

IMPORTANT NOTICE:

The Government Printing Works will not be held responsible for any errors that might occur due to the submission of incomplete / incorrect / illegible copy.

NO FUTURE QUERIES WILL BE HANDLED IN CONNECTION WITH THE ABOVE.

Contents

	Page
	No.
Transport, Department of	
Cross Border Road Transport Agency: Applications for Permits	
Menlyn	3
Applications concerning Operating Licences	
Goodwood	11
Johannesburg – AMEND 29	62
Johannesburg – GPGTSHW827	250
Johannesburg – TRP AMEND 28	714
Queenstown—Chris Hani District	731

CROSS-BORDER ROAD TRANSPORT AGENCY

APPLICATIONS FOR PERMITS

Particulars in respect of applications for permits as submitted to the Cross-Border Road Transport Agency, indicating, firstly, the reference number, and then-

- (i) the name of the applicant and the name of the applicant's representative, if applicable;
- (ii) the country of departure, destination and, where applicable, transit;
- (iii) the applicant's postal address or, in the case of a representative applying on behalf of the applicant, the representative's postal address;
- (iv) the number and type of vehicles, including the carrying capacity of each vehicle; and
- (v) a full route description

Particulars concerning any existing authorization of the applicant must be available for scrutiny at the offices of the Agency.

In terms of the regulation 3 of the Cross-Border Road Transport Regulations, 1998, if any interested party wants to object to an application being granted, he or she has to do so by putting the reasons therefor in writing and handing over five copies thereof personally, or by posting them by registered post, to the Regulatory Committee, and so handing over or posting one copy thereof to the applicant or his or her representative, within 21 days of the publication in the Gazette.

MENLYN

Address to which representations must be submitted:

The Chief Executive Officer, PO Box 560, Menlyn, 0063 and the respective applicant.

Full particulars in respect of each applicant are open to inspection at the Regulatory Committee, Glen Manor Office Block, Building No 3, Frikkie de Beer Street, Menlyn, Pretoria, 0063.

O.P. 870196(2) HIGHLINE TRAVEL SERVICES (PTY) LTD T/A HIGHLINE TRAVEL SERVICES I.N. 201539093307 (3) Regions: Republic of South Africa - Tourism (4) NO 08 WATSON STREET CAPE TOWN WESTERN CAPE 8001 (5) New Permit (6) 1 x 26 passenger Bus (Single Deck)(7) SOUTH AFRICA-SWAZILAND: Tourists and their personal effects from points within South Africa to points within Swaziland through the RSA/Swaziland border at (see list below); and/or tourists from points within Swaziland to points within South Africa through the Swaziland/RSA border at (see border post list below): South Africa/Swaziland: Mananga Border Gate; Jeppe's Reef/Matsamo; Josefsdal/Bulembu; Oshoek/Ngwenya; Waverley/Lunatsi; Nerston/Sandlane; Houtkop: Bothashoop/Gege; Onverwacht/Salitje; Mahamba; Emahlathini/Sicunusa; Golela/Lavumisa. SWAZILAND - MOZAMBIQUE: Tourists and their personal effects from points within Swaziland to points within Mozambique through the Swaziland/Mozambique border at border post (see list below); and/or tourists and their personal effects from points within Mozambique to points within Swaziland through the Mozambique/Swaziland border at (see border post list below): Swaziland/Mozambique: Lomahasha/Namaacha; Mhlumeni/Goba Fronteira. MOZAMBIQUE-MALAWI: Tourists and their personal effects from points within Mozambique to points within Malawi through the Mozambique/Malawi border at (see border post list below); and/or tourists and their personal effects from points within Malawi to points within Mozambique through the Malawi/Mozambique border at (see border post list below): Mozambique/Malawi: Ulongwe/Dedza; Zobue/Mwanza; Milange/Mulanje; Mandimba/Chiponde. **MOZAMBIQUE-ZIMBABWE**: Tourists and their personal effects from points within Mozambique to points within Zimbabwe through the Mozambique/Zimbabwe border at (see border post list below); and/or tourists and their personal effects from points within Zimbabwe to points within Mozambique through the Mozambique/Zimbabwe border at: (see border list below): Mozambique/Zimbabwe: Chicualacuala/Sango; Espungabera/Mount post Selinda; Machipanda/Forbes-Mutare; Rotanda/Cashel; Cochemane/Nyamapanda; Mukumbura/Mukumbura; Zomba/Kanyemba. SOUTH AFRICA-MOZAMBIQUE: Tourists and their personal effects from points within South Africa to points within Mozambique through the RSA/Mozambique border at (see border post list below); and/or tourists and their personal effects from points within Mozambique to points within South Africa through the Mozambique/RSA border at (see border post list below): South Africa/Mozambique: Lebombo/Ressano Garcia; Kosi Bay (Tourist use only); Giriyondo (Tourist use only); Pafuri (Tourist use only). SOUTH AFRICA-ZIMBABWE: Tourists and their personal effects from points within South Africa to points within Zimbabwe through the RSA/Zimbabwe border at (see border post list below); and/or tourists and their personal effects from points within Zimbabwe to points within South Africa through the Zimbabwe/RSA border at (see border post list below): South Africa/Zimbabwe: Beit Bridge/Beit Bridge. ZIMBABWE-ZAMBIA: Tourists and their personal effects from points within Zimbabwe to points within Zambia through the Zimbabwe/Zambia border at (see border post list below); and/or tourists and their personal effects from points within Zambia to points within Zimbabwe through the Zambia/Zimbabwe border at (see border post list below): Zimbabwe/Zambia: Victoria Falls/Livingstone; Kariba; Chirundu. ZAMBIA-MALAWI: Tourists and their personal effects from points within Zambia to points within Malawi through the Zambia/Malawi border at (see border post list below); and/or tourists and their personal effects from points within Malawi to points within Zambia through the Malawi/Zambia border at (see border post list below): Zambia/Malawi: Chipata/Mchinji: Chitipa/Nyika Plateau. **ZIMBABWE-BOTSWANA**: Tourists and their personal effects from points within Zimbabwe to points within Botswana through the Zimbabwe/Botswana border at (see border post list below); and/or tourists and their personal effects from points within Botswana to points within Zimbabwe through the Botswana/Zimbabwe border at (see border post list below): Zimbabwe/Botswana: Kazungula/Kazungula Road; Pandamatenga; Plumtree/Ramokawebana. SOUTH AFRICA-BOTSWANA: Tourists and their personal effects from points within South Africa to points within Botswana through the RSA/Botswana border at (see border post list below); and/or tourists and their personal effects from points within Botswana to points within South Africa through the Botswana/RSA border at (see border post list below): South Africa/Botswana: Boshoek; Bray; Derdepoort/Sikwane; Gemsbok; Groblersbrug/Martin's Drift; Kopfontein/Tlokweng; Makgobistad; McCarthysrust; Middelputs; Makopong; Platjan/Baine's Drift; Pontdrift/Mashatu; Ramatlabama; Skilpadshek/Pioneer Gate; Stockpoort/Parr's Halt; Swartkoppiesfontein/Ramotswa; Zanzibar. BOTSWANA-ZAMBIA: Tourists and their personal effects from points within Botswana to points within Zambia through the Botswana/Zambia border at (see border post list below); and/or tourists and their personal effects from points within Zambia to points within Botswana through the Zambia/Botswana border at (see border post list below): Botswana/ Zambia: Kazungula Ferry/Kazungula Ferry; Ferry/Kazungula Ferry. BOTSWANA-NAMIBIA: Tourists and their personal effects from points within Botswana to points within Namibia through the Botswana/Namibia border at (see border post list below); and/or tourists and their personal effects from points within Namibia to points within Botswana through the Namibia/Botswana border at (see border post list below): Botswana/Namibia: Ngoma Bridge/Ngoma; Shakawe/Muhembo; Buitepos/Mamuno. NAMIBIA-ZAMBIA: Tourists and their personal effects from points within Namibia to points within Zambia through the Namibia/Zambia border at (see border post list below); and/or tourists and their personal effects from points within Zambia to points within Namibia through the Zambia/Namibia border at (see border post list below): Namibia/Zambia: Katima Mulilo/Sesheke. SOUTH AFRICA-NAMIBIA: Tourists and their personal effects from points within South Africa to points within Namibia through the RSA/Namibia border at: (see border post list below); and/or tourists and their personal effects from points within Namibia to points within South Africa through the Namibia/RSA border at (see border post list below): South Africa/Namibia: Klein Menasse/Rietfontein; Nakop/Ariamsvlei; Noenieput; Onseepkans/Velloorsdrift; Nakop/Ariamsvlei; Noenieput; Onseepkans/Velloorsdrift; Vioolsdrift/Noordoewer; Mata-Mata (Tourist use only); Welverdiend; Sendelingsdrif (Tourist use only). SOUTH AFRICA-LESOTHO: Tourists and their personal effects from points within South Africa to points within Lesotho through the RSA/Lesotho border at: (see border post list below); and/or tourists and their personal effects from points within Lesotho to points within South Africa through the Lesotho/RSA border at (see border post list below): South Africa/Lesotho: Caledonspoort; Ficksburg Bridge/Maputsoe; Makhaleen Bridge; Maseru Bridge; Monantsa's Pass; Ongeluksnek; Peka Bridge; Qacha's Nek; Ramatseliso's Gate; Sani Pass; Sepapu's Gate; Bushman's Nek/Nkonkoana; Tele Bridge; Van Rooyen's Gate/Mafeteng. **General Condition**: Any tour conducted in terms of this permit and route description must start and/or end within the Republic of South Africa.

O.P. 870197(2) HIGHLINE TRAVEL SERVICES (PTY) LTD T/A HIGHLINE TRAVEL SERVICES I.N. 201539093307 (3) Regions: Republic of South Africa - Tourism (4) NO 08 WATSON STREET CAPE TOWN WESTERN CAPE 8001 (5) New Permit (6) 1 x 26 passenger Bus (Single Deck)(7) SOUTH AFRICA-SWAZILAND: Tourists and their personal effects from points within South Africa to points within Swaziland through the RSA/Swaziland border at (see list below); and/or tourists from points within Swaziland to points within South Africa through the Swaziland/RSA border at (see border post list below): South Africa/Swaziland: Mananga Border Gate; Jeppe's Reef/Matsamo; Josefsdal/Bulembu; Oshoek/Ngwenya; Waverley/Lunatsi; Nerston/Sandlane; Houtkop; Bothashoop/Gege; Onverwacht/Salitje; Mahamba; Emahlathini/Sicunusa; Golela/Lavumisa. SWAZILAND - MOZAMBIQUE: Tourists and their personal effects from points within Swaziland to points within Mozambique through the Swaziland/Mozambique border at border post (see list below); and/or tourists and their personal effects from points within Mozambique to points within Swaziland through the Mozambique/Swaziland border at (see border post list below): Swaziland/Mozambique: Lomahasha/Namaacha; Mhlumeni/Goba Fronteira. MOZAMBIQUE-MALAWI: Tourists and their personal effects from points within Mozambique to points within Malawi through the Mozambique/Malawi border at (see border post list below); and/or tourists and their personal effects from points within Malawi to points within Mozambique through the Malawi/Mozambique border at (see border post list below): Mozambique/Malawi: Ulongwe/Dedza; Zobue/Mwanza; Milange/Mulanje; Mandimba/Chiponde. MOZAMBIQUE-ZIMBABWE: Tourists and their personal effects from points within Mozambique to points within Zimbabwe through the Mozambique/Zimbabwe border at (see border post list below); and/or tourists and their personal effects from points within Zimbabwe to points within Mozambique through the Mozambique/Zimbabwe border at: (see border post list below): Mozambique/Zimbabwe: Chicualacuala/Sango; Espungabera/Mount Selinda; Machipanda/Forbes-Mutare; Rotanda/Cashel; Cochemane/Nyamapanda; Mukumbura/Mukumbura; Zomba/Kanyemba. SOUTH AFRICA-MOZAMBIQUE: Tourists and their personal effects from points within South Africa to points within Mozambique through the $\widehat{\text{RSA}}/\text{Mozambique}$ border at (see border post list below); and/or tourists and their personal effects from points within Mozambique to points within South Africa through the Mozambique/RSA border at (see border post list below): South Africa/Mozambique: Lebombo/Ressano Garcia; Kosi Bay (Tourist use only); Giriyondo (Tourist use only); Pafuri (Tourist use only). SOUTH AFRICA-ZIMBABWE: Tourists and their personal effects from points within South Africa to points within Zimbabwe through the RSA/Zimbabwe border at (see border post list below); and/or tourists and their personal effects from points within Zimbabwe to points within South Africa through the Zimbabwe/RSA border at (see border post list below): South Africa/Zimbabwe: Beit Bridge/Beit Bridge. ZIMBABWE-ZAMBIA: Tourists and their personal effects from points within Zimbabwe to points within Zambia through the Zimbabwe/Zambia border at (see border post list below); and/or tourists and their personal effects from points within Zambia to points within Zimbabwe through the Zambia/Zimbabwe border at (see border post list below): Zimbabwe/Zambia: Victoria Falls/Livingstone; Kariba; Chirundu. ZAMBIA-MALAWI: Tourists and their personal effects from points within Zambia to points within Malawi through the Zambia/Malawi border at (see border post list below); and/or tourists and their personal effects from points within Malawi to points within Zambia through the Malawi/Zambia border at (see border post list below): Zambia/Malawi: Chipata/Mchinji: Chitipa/Nyika Plateau. **ZIMBABWE-BOTSWANA**: Tourists and their personal effects from points within Zimbabwe to points within Botswana through the Zimbabwe/Botswana border at (see border post list below); and/or tourists and their personal effects from points within Botswana to points within Zimbabwe through the Botswana/Zimbabwe border at (see border post list below): Zimbabwe/Botswana: Kazungula/Kazungula Road; Pandamatenga; Plumtree/Ramokawebana. SOUTH AFRICA-BOTSWANA: Tourists and their personal effects from points within South Africa to points within Botswana through the RSA/Botswana border at (see border post list below); and/or tourists and their personal effects from points within Botswana to points within South Africa through the Botswana/RSA border at (see border post list below): South Africa/Botswana: Boshoek; Bray; Derdepoort/Sikwane; Gemsbok; Groblersbrug/Martin's Drift; Kopfontein/Tlokweng; Makgobistad; McCarthysrust; Middelputs; Makopong; Platjan/Baine's Drift; Pontdrift/Mashatu; Ramatlabama; Skilpadshek/Pioneer Gate; Stockpoort/Parr's Halt; Swartkoppiesfontein/Ramotswa; Zanzibar. BOTSWANA-ZAMBIA: Tourists and their personal effects from points within Botswana to points within Zambia through the Botswana/Zambia border at (see border post list below); and/or tourists and their personal effects from points within Zambia to points within Botswana through the Zambia/Botswana border at (see border post list below): Botswana/ Zambia: Kazungula Ferry/Kazungula Ferry; Ferry/Kazungula Ferry. BOTSWANA-NAMIBIA: Tourists and their personal effects from points within Botswana to points within Namibia through the Botswana/Namibia border at (see border post list below); and/or tourists and their personal effects from points within Namibia to points within Botswana through the Namibia/Botswana border at (see border post list below): Botswana/Namibia: Ngoma Bridge/Ngoma; Shakawe/Muhembo; Buitepos/Mamuno. **NAMIBIA-ZAMBIA**: Tourists and their personal effects from points within Namibia to points within Zambia through the Namibia/Zambia border at (see border post list below); and/or tourists and their personal effects from points within Zambia to points within Namibia through the Zambia/Namibia border at (see border post list below): Namibia/Zambia: Katima Mulilo/Sesheke. SOUTH AFRICA-NAMIBIA: Tourists and their personal effects from points within South Africa to points within Namibia through the RSA/Namibia border at: (see border post list below); and/or tourists and their personal effects from points within Namibia to points within South Africa through the Namibia/RSA border at (see border post list below): South Africa/Namibia: Klein Menasse/Rietfontein; Nakop/Ariamsvlei; Noenieput; Onseepkans/Velloorsdrift; Vioolsdrift/Noordoewer; Mata-Mata (Tourist use only); Welverdiend; Sendelingsdrif (Tourist use only). SOUTH AFRICA-LESOTHO: Tourists and their personal effects from points within South Africa to points within Lesotho through the RSA/Lesotho border at: (see border post list below); and/or tourists and their personal effects from points within South Africa through the Lesotho/RSA border at (see border post list below): South Africa/Lesotho: Caledonspoort; Ficksburg Bridge/Maputsoe; Makhaleen Bridge; Maseru Bridge; Monantsa's Pass; Ongeluksnek; Peka Bridge; Qacha's Nek; Ramatseliso's Gate; Sani Pass; Sepapu's Gate; Bushman's Nek/Nkonkoana; Tele Bridge; Van Rooyen's Gate/Mafeteng. General Condition: Any tour conducted in terms of this permit and route description must start and/or end within the Republic of South Africa.

O.P. 872141(2) BUSCOR (PTY) LTD T/A PROTOURS I.N. 200001887807L (3) Regions: Republic of South Africa - Tourism (4) PO BOX 14400 LYTTELTON 0140(5) **New Permit** (6) 4 x 57 passenger Bus (Single Deck)(7) SOUTH AFRICA-SWAZILAND: Tourists and their personal effects from points within South Africa to points within Swaziland through the RSA/Swaziland border at (see list below); and/or tourists from points within Swaziland to points within South Africa through the Swaziland/RSA border at (see border post list below): South Africa/Swaziland: Mananga Border Josefsdal/Bulembu; Jeppe's Reef/Matsamo; Oshoek/Ngwenya; Waverlev/Lunatsi; Gate; Nerston/Sandlane; Houtkop; Bothashoop/Gege; Onverwacht/Salitje; Mahamba; Emahlathini/Sicunusa; Golela/Lavumisa. SWAZILAND - MOZAMBIQUE: Tourists and their personal effects from points within Swaziland to points within Mozambique through the Swaziland/Mozambique border at border post (see list below); and/or tourists and their personal effects from points within Mozambique to points within Swaziland through the Mozambique/Swaziland border at (see border post list below): Swaziland/Mozambique: Lomahasha/Namaacha; Mhlumeni/Goba Fronteira MOZAMBIQUE-MALAWI: Tourists and their personal effects from points within Mozambique to points within Malawi through the Mozambique/Malawi border at (see border post list below); and/or tourists and their personal effects from points within Malawi to points within Mozambique through the Malawi/Mozambique border at (see border post list below): Mozambique/Malawi: Ulongwe/Dedza; Zobue/Mwanza; Milange/Mulanje; Mandimba/Chiponde. MOZAMBIQUE-ZIMBABWE: Tourists and their personal effects from points within Mozambique to points within Zimbabwe through the Mozambique/Zimbabwe border at (see border post list below); and/or tourists and their personal effects from points within Zimbabwe to points within Mozambique through the Mozambique/Zimbabwe border at: (see border post list below): Mozambique/Zimbabwe: Chicualacuala/Sango; Espungabera/Mount Selinda; Machipanda/Forbes-Mutare; Rotanda/Cashel; Cochemane/Nyamapanda; Mukumbura/Mukumbura; Zomba/Kanyemba. SOUTH AFRICA-MOZAMBIQUE: Tourists and their personal effects from points within South Africa to points within Mozambique through the RSA/Mozambique border at (see border post list below); and/or tourists and their personal effects from points within Mozambique to points within South Africa through the Mozambique/RSA border at (see border post list below): South Africa/Mozambique: Lebombo/Ressano Garcia; Kosi Bay (Tourist use only); Giriyondo (Tourist use only); Pafuri (Tourist use only). SOUTH AFRICA-ZIMBABWE: Tourists and their personal effects from points within South Africa to points within Zimbabwe through the RSA/Zimbabwe border at (see border post list below); and/or tourists and their personal effects from points within Zimbabwe to points within South Africa through the Zimbabwe/RSA border at (see border post list below): South Africa/Zimbabwe: Beit Bridge/Beit Bridge. ZIMBABWE-ZAMBIA: Tourists and their personal effects from points within Zimbabwe to points within Zambia through the Zimbabwe/Zambia border at (see border post list below); and/or tourists and their personal effects from points within Zambia to points within Zimbabwe through the Zambia/Zimbabwe border at (see border post list below): Zimbabwe/Zambia: Victoria Falls/Livingstone; Kariba; Chirundu. ZAMBIA-MALAWI: Tourists and their personal effects from points within Zambia to points within Malawi through the Zambia/Malawi border at (see border post list below); and/or tourists and their personal effects from points within Malawi to points within Zambia through the Malawi/Zambia border at (see border post list below): Zambia/Malawi: Chipata/Mchinji: Chitipa/Nyika Plateau. **ZIMBABWE-BOTSWANA**: Tourists and their personal effects from points within Zimbabwe to points within Botswana through the Zimbabwe/Botswana border at (see border post list below); and/or tourists and their personal effects from points within Botswana to points within Zimbabwe through the Botswana/Zimbabwe border at (see border post list below): Zimbabwe/Botswana: Kazungula/Kazungula Road; Pandamatenga; Plumtree/Ramokawebana. **SOUTH AFRICA-BOTSWANA**: Tourists and their personal effects from points within South Africa to points within Botswana through the RSA/Botswana border at (see border post list below); and/or tourists and their personal effects from points within Botswana to points within South Africa through the Botswana/RSA border at (see border post list below): South Africa/Botswana: Boshoek; Bray; Derdepoort/Sikwane; Gemsbok: Groblersbrug/Martin's Drift; Kopfontein/Tlokweng; Makgobistad; McCarthysrust; Middelputs; Makopong; Platjan/Baine's Drift; Pontdrift/Mashatu; Ramatlabama; Skilpadshek/Pioneer Gate; Stockpoort/Parr's Halt; Swartkoppiesfontein/Ramotswa; Zanzibar. BOTSWANA-ZAMBIA: Tourists and their personal effects from points within Botswana to points within Zambia through the Botswana/Zambia border at (see border post list below); and/or tourists and their personal effects from points within Zambia to points within Botswana through the Zambia/Botswana border at (see border post list below): Botswana/ Zambia: Kazungula Ferry/Kazungula Ferry; Ferry/Kazungula Ferry. **BOTSWANA-NAMIBIA**: Tourists and their personal effects from points within Botswana to points within Namibia through the Botswana/Namibia border at (see border post list below); and/or tourists and their personal effects from points within Namibia to points within Botswana through the Namibia/Botswana border at (see border post list below): Botswana/Namibia: Ngoma Bridge/Ngoma; Shakawe/Muhembo; Buitepos/Mamuno. NAMIBIA-ZAMBIA:

Tourists and their personal effects from points within Namibia to points within Zambia through the Namibia/Zambia border at (see border post list below); and/or tourists and their personal effects from points within Zambia to points within Namibia through the Zambia/Namibia border at (see border post list below): Namibia/Zambia: Katima Mulilo/Sesheke. SOUTH AFRICA-NAMIBIA: Tourists and their personal effects from points within South Africa to points within Namibia through the RSA/Namibia border at: (see border post list below); and/or tourists and their personal effects from points within Namibia to points within South Africa through the Mamibia/RSA border at (see border post list below): South Africa/Namibia: Klein Menasse/Rietfontein; Nakop/Ariamsvlei; Noenieput; Onseepkans/Velloorsdrift; Vioolsdrift/Noordoewer; Mata-Mata (Tourist use only); Welverdiend; Sendelingsdrif (Tourist use only). SOUTH AFRICA-LESOTHO: Tourists and their personal effects from points within South Africa to points within Lesotho through the RSA/Lesotho border at: (see border post list below); and/or tourists and their personal effects from points within Lesotho to points within South Africa through the Lesotho/RSA border at (see border post list below): South Africa/Lesotho: Caledonspoort; Ficksburg Bridge/Maputsoe; Makhaleen Bridge; Maseru Bridge; Monantsa's Pass; Ongeluksnek; Peka Bridge; Qacha's Nek; Ramatseliso's Gate; Sani Pass; Sepapu's Gate; Bushman's Nek/Nkonkoana; Tele Bridge; Van Rooyen's Gate/Mafeteng. **General Condition:** Any tour conducted in terms of this permit and route description must start and/or end within the Republic of South Africa.

O.P. 872268(2) GUAMBE K I.N. 6810106858083(3) Regions: Republic of South Africa/Mozambique (4) C/O VAAL MAPUTO TAXI ASSOCIATION PO BOX 358 SEBOKENG 1962 (5) **New Permit** (6) 1 x 16 passenger Micro bus(7) Taxi passengers and their personal effects from Sebokeng Taxi City Rank, into Moshoeshoe Road, into Vereeniging Road, onto Golden Highway, pass Evaton, Palm Springs, Orange Farm, Fine Town, Ennerdale, Lenasia, Zakariya Park, Kliprivier Bridge, onto the N12 East pass Germiston, Boksburg, Benoni Onto the N4 pass Witbank, Middelburg, Belfast, Machadodorp, Nelspruit, Kaapmuiden, Malelane, Hectorspruit and Komatipoort to the RSA/Mozambique border at Lebombo/Ressano Garcia border post onto the EN4 pass Moamba Tollgate and Matola Tollgate, Maputo, onto the EN1 pass Macia, Xai-Xai, Inharrime and Maxixe to Massinga Taxi Rank. Return via the same route in reverse. Subject to the condition that passengers will be picked up from Sebokeng Taxi City Rank and set down at Massinga Taxi Rank and that on the return journey passengers will be picked up from Massinga Taxi Rank and set down at Sebokeng Taxi City Rank. No intermediate passengers may be conveyed on the route.

O.P. 872274(2) KHOZA S I.N. 6702045261083(3) Regions: Republic of South Africa/Mozambique (4) C/O VAAL MAPUTO TAXI ASSOCIATION PO BOX 358 SEBOKENG 1962 (5) **New Permit** (6) 1 x 16 passenger Micro bus (7) Taxi passengers and their personal effects from Sebokeng Taxi City Rank, into Moshoeshoe Road, into Vereeniging Road, onto Golden Highway, pass Evaton, Palm Springs, Orange Farm, Fine Town, Ennerdale, Lenasia, Zakariya Park, Kliprivier Bridge, onto the N12 East pass Germiston, Boksburg, Benoni Onto the N4 pass Witbank, Middelburg, Belfast, Machadodorp, Nelspruit, Kaapmuiden, Malelane, Hectorspruit and Komatipoort to the RSA/Mozambique border at Lebombo/Ressano Garcia border post onto the EN4 pass Moamba Tollgate and Matola Tollgate, Maputo, onto the EN1 pass Macia, Xai-Xai, Inharrime, and Maxixe to Massinga Taxi Rank. Return via the same route in reverse. Subject to the condition that passengers will be picked up from Sebokeng Taxi City Rank and set down at Massinga Taxi Rank and that on the return journey nassengers will be picked up from Massinga Taxi Rank and set down at Sebokeng Taxi City Rank. No intermediate passengers may be conveyed on the route.

O.P. 872420(2) MALESA TO I.N. 8208075322082(3) Regions: Republic of South Africa/Zimbabwe (Templehof) (4) C/O MUSINA METER TAXI ASSOCIATION PO BOX 739 MUSINA 0900 (5) **New Permit** (6) 1 x 5 passenger Motorcar (7) Meter Taxi Passengers and their personal effects from Musina Town, Old AutoZone Building in Limpopo Laan in Musina, onto the N1 to the RSA/Zimbabwe Border at Beit Bridge Border Post and drop passengers at Templehof. Return via the same route in reverse. Subject to the condition that on the forward journey passengers may only be picked up from Old AutoZone Building in Limpopo Laan in Musina and set down at Templehof and that on the return journey passengers may only be picked up from Templehof and set down at Old AutoZone Building in Limpopo Laan in Musina. Templehof Taxi Rank must only be used as a drop off and pick up point. No intermediate passengers may be conveyed on the route.

O.P. 872768(2) MNCUBE MM I.N. 8406106100085(3) Regions: Republic of South Africa/Mozambique (4) C/O BOKSBURG CROSS BORDER TAXI ASSOCIATION KIMAX BUILDING 69 MARKET STREET 1ST FLOOR 2 BOKSBURG 1460(5) **New Permit** (6) 1 x 16 passenger Micro bus(7) Taxi Passengers and their personal effects from the Market Street Taxi Rank, Boksburg, onto the R21, onto the N12 pass Benoni, Springs, Delmas and Ogies, onto the N4 pass Witbank, Middelburg, Belfast, Machadodorp, Waterval-Boven, Ngodwana, Nelspruit, Kaapmuiden, Malelane, Hectorspruit and Komatipoort to the RSA/Mozambique Border at Lebombo/Ressano Garcia Border Post ontoEN4 pass Matola and Maputo, onto EN1 pass Macia, Xai-Xai, Massinga, onto the EN4 pass Moamba Tollgate and Matola Tollgate, Maputo onto EN1 pass Macia, Xai-Xai, Inharrime, Maxixe, Massinga to Beira Taxi Rank in Mozambique. Return via the same route in reverse. Subject to the condition that on the forward journey passengers may be picked up only at Market Street Taxi Rank, Boksburg and set down at Beira Taxi Rank, Mozambique and that on the return journey passengers may be picked up from Beira Taxi Rank, Mozambique and set down at Market Street Taxi Rank, Boksburg. No intermediate passengers may be conveyed on the route.

O.P. 872802(2) ZULU B I.N. 8503085722085(3) Regions: Republic of South Africa/Zimbabwe (4) C/O BOKSBURG CROSS BORDER TAXI ASSOCIATION 69 MARKET STREET KIMAX BUILDING 1^{ST} FLOOR ROOM 2 BOKSBURG 1460 (5) **New Permit** (6) 1 x 16 passenger Micro bus(7) Taxi Passengers and their

personal effects from Market Street Taxi Rank in Boksburg onto R21, onto N1 pass Pretoria, Hammanskraal, Modimolle, Mookgophong and Polokwane, onto N1 pass Makhado and Musina through the RSA/Zimbabwe Border at Beit Bridge Border Post, onto the A6, proceed and pass West Nicholson, Gwanda, Esigodini, into A5, pass Gweru to Kwekwe Taxi Rank in Zimbabwe. Return via the same route in reverse. Subject to the condition that on the forward journey passengers will only be picked up from Market Street Taxi Rank in Boksburg and set down at Kwekwe Taxi Rank in Zimbabwe and that on the return journey passengers will only be picked up from Kwekwe Taxi Rank in Zimbabwe and set down at Market Street Taxi Rank in Boksburg. No intermediate passengers may be conveyed on route.

O.P. 873005(2) MHLANGA WG I.N. 8112175279087 (3) Regions: Republic of South Africa/Zimbabwe (4) C/O VAAL MAPUTO TAXI ASSOCIATION P O BOX 357 ZONE 11 SEBOKENG 1982(5) New Permit (6) 1 x 16 passenger Micro bus (7) Taxi Passengers and their personal effects from Sebokeng Taxi Rank, into Moshoeshoe Road, onto the Golden highway, onto the N12 pass Johannesburg onto the M1 North pass Midrand, Centurion and Pretoria, onto the N1 North pass the Zambezi Toll Plaza, Bela-Bela, Mokopane, Polokwane, Makhado and Musina to the RSA/Zimbabwe Border at Beit Bridge Border Post, onto the A6 pass West Nicholson, Gwanda, Esigodini to Bulawayo, turn right into A5 to Kudzanayi Long Distance Terminus in Gweru, Zimbabwe. Return via the same route in reverse. Subject to the condition that on the forward journey passengers may be picked up only from Gweru Bus Taxi Rank in Zimbabwe and that on the return journey passengers may be picked up only from Gweru Bus Taxi Rank in Zimbabwe and set down at Sebokeng Taxi Rank. No intermediate passengers may be conveyed on the route.

O.P. 873009(2) SKOSANA LL I.N. 7604076003088(3) Regions: Republic of South Africa/Zimbabwe (4) C/O VAAL MAPUTO TAXI ASSOCIATION P O BOX 357 ZONE 11 SEBOKENG 1982 (5) **New Permit** (6) 1 x 14 passenger Micro bus(7) Taxi Passengers and their personal effects from Sebokeng Taxi Rank, into Moshoeshoe Road, onto the Golden highway, onto the N12 pass Johannesburg onto the M1 North pass Midrand, Centurion and Pretoria, onto the N1 North pass the Zambezi Toll Plaza, Bela-Bela, Mokopane, Polokwane, Makhado and Musina to the RSA/Zimbabwe Border at Beit Bridge Border Post, onto the A6 pass West Nicholson, Gwanda, Esigodini to Bulawayo, turn right into A5 to Kudzanayi Long Distance Terminus in Gweru, Zimbabwe. Return via the same route in reverse. Subject to the condition that on the forward journey passengers may be picked up only from Sebokeng Taxi Rank and set down at Gweru Bus Taxi Rank in Zimbabwe and that on the return journey passengers may be picked up only from Gweru Bus Taxi Rank in Zimbabwe and set down at Sebokeng Taxi Rank. No intermediate passengers may be conveyed on the route.

O.P. 873016(2) MAKHUBELE NM I.N. 7703236308088(3) Regions: Republic of South Africa/Mozambique (4) C/O KEMPTON PARK TAXI ASSOCIATION 30 PRETORIA ROAD ROOM 203A 2ND FLOOR GELDERLAND BUILDING KEMPTON PARK 2000 (5) **New Permit** (6) 1 x 23 passenger Micro bus(7) Taxi passengers and their personal effects from Kempton Park Taxi Rank in Pretoria Road, Kempton Park, onto the R21, onto the N4 pass Witbank Middelburg, Belfast, Machadodorp, Nelspruit, Malelane and Komatipoort to the RSA/Mozambique Border at Lebombo/Ressano Garcia Border Post, onto the EN4 pass Moamba Tollgate and Matola Tollgate, Maputo, onto the EN1 pass Macia to Xai-Xai, turn left to Chibuto Taxi Rank. Return via the same route in reverse. Subject to the condition that on the forward journey passengers may only be picked up from Kempton Park Taxi Rank and set down at Chibuto Taxi Rank in Mozambique and that on the return journey passengers may only be picked up from Chibuto Taxi Rank in Mozambique and set down at the Kempton Park Taxi Rank. No intermediate passengers may be conveyed on the route.

O.P. 873028(2) MATUSSE S S I.N. 7212026276182(3) Regions: Republic of South Africa/Mozambique (4) C/O KEMPTON PARK TAXI ASSOCIATION 30 PRETORIA ROAD ROAM 203A 2ND FLOOR GELDERLAND BUILDING KEMPTON PARK 2000 (5) **New Permit** (6) 3 x 23 passenger Midi-Eus(7) Taxi passengers and their personal effects from Kempton Park Taxi Rank in Pretoria Road, Kempton Park, onto the R21, onto the N4 pass Witbank Middelburg, Belfast, Machadodorp, Nelspruit, Malelane and Komatipoort to the RSA/Mozambique Border at Lebombo/Ressano Garcia Border Post, onto the EN4 pass Moamba Tollgate and Matola Tollgate, Maputo, onto the EN1 pass Macia to Xai-Xai, turn left to Chibuto Taxi Rank. Return via the same route in reverse. Subject to the condition that on the forward journey passengers may only be picked up from Kempton Park Taxi Rank and set down at Chibuto Taxi Rank in Mozambique and that on the return journey passengers may only be picked up from Chibuto Taxi Rank in Mozambique and set down at the Kempton Park Taxi Rank. No intermediate passengers may be conveyed on the route.

O.P. 873708(2) MPHAKATHI IS I.N. 7702035731086 (3) Regions: Republic of South Africa/Zimbabwe (4) C/O JBZ TAXI ASSOCIATION PO BOX 763 BRAMLEY 2018(5) **New Permit** (6) 1 x 23 passenger Midi-Bus (7) Taxi Passengers and their personal effects from Alexandra Pan Africa Taxi Rank, into 3rd Street, into Old Pretoria Main Road, into Marlboro Drive, onto the M1 North, onto the N1 North pass Makhado and Musina to the RSA/Zimbabwe border at Beit Bridge border post onto the A6, proceed and pass West Nicholson, Gwanda, Esigodini, Bulawayo, turn left into A7, pass Marula to Plumtree Taxi Rank. Subject to the condition that on the forward journey passengers may only be picked up from Alexandra Pan Africa Taxi Rank and set down at Plumtree Taxi Rank and set down at Alexandra Pan Africa Taxi Rank. No intermediate passengers may be conveyed on the route.

APPLICATIONS CONCERNING OPERATING LICENCES

Particulars in respect of applications concerning operating licences and permits (as submitted to the respective Provincial Regulatory Entities/Operating Licensing Boards or the National Public Transport Regulator) indicating, firstly, the reference number, and then—

- (a) the name of the applicant;
- (b) the place where the applicant conducts his/her/its business or wishes to conduct such business, as well as his/her/its postal address;
- (c) the nature of the application, that is whether it is an application for-
 - (i) the granting of an operating licence;
 - (ii) the granting of additional authority;
 - (iii) the amendment of a route;
 - (iv) the amendment of a time-table;
 - (v) the amendment of tariffs;
 - (vi) the transfer of an operating licence or permit;
 - (vii) the change of the name of the undertaking concerned;
 - (viii) an additional vehicle with existing authorisation; or,
 - (ix) the conversion of a permit to an operating licence (conversion from radius/area based permit to route specific operating licence in case of a minibus taxi-type or scheduled service);

as well as, in the case of an application contemplated in (ii) to (ix)-

- (x) the number of the operating licence or permit concerned.
- (d) the number and type of the vehicle or vehicles, including the passenger carrying capacity of the vehicle or vehicles involved in the application;
- (e) the nature of the public transport or proposed public transport; and
- (f) the points between or the route or routes along or the area or areas within which the public transport is conducted or the proposed public transport is to be conducted,

where any of (a) to (f) above are applicable, are published below in terms of section 59 of the National Land Transport Act, 2009 (Act No. 5 of 2009).

In terms of regulation 17 (4) of the National Land Transport Regulations, 2009, written representations supporting or opposing these applications must be lodged by hand with, or sent by registered post, electronic mail (e-mail) or fax to, the Provincial Regulatory Entity/Operating Licensing Board concerned/Public Transport Regulatory Entity, in quadruplicate and lodged by hand with, or sent by registered post, e-mail or fax to, the applicant at his/her/its advertised address [see (b) above], in single copy, within 21 (twenty-one) days from the date of this publication.

AANSOEKE AANGAANDE BEDRYFSLISENSIES

Besonderhede ten opsigte van aansoeke om bedryfslisensies en permitte (soos by die onderskeie Provinsiale Reguleringsentiteite/Bedryfslisensierade of die Nasionale Openbare Vervoerreguleerder), met aanduiding van, eerstens die verwysingsnommer, en dan-

- (a) die naam van die aansoeker;
- (b) die plek waar die aansoeker sy/haar besigheid dryf of wil dryf, asook sy/haar posadres;
- (c) die aard van die aansoek, dit wil sê of dit 'n aansoek is om-
 - (i) die toestaan van 'n bedryfslisensie;
 - (ii) die toestaan van bykomende magtiging;
 - (iii) die wysiging van 'n roete;

- (iv) die wysiging van 'n tydtafel;
- (v) die wysiging van tariewe;
- (vi) die oordrag van 'n bedryfslisensie of permit;
- (vii) die verandering van die naam van die betrokke onderneming;
- (viii) 'n bykomende voertuig met bestaande magtiging; of
- (ix) die omskakeling van 'n permit in 'n bedryfslisensie (omskakeling van radius/gebiedgebaseerde permit na roetespesifieke bedryfslisensie in die geval van 'n minibus taxitipe of geskeduleerde diens);

asook in die geval van 'n aansoek in (ii) tot (ix) bedoel-

- (x) die nommer van die betrokke bedryfslisensie of permit;
- (d) die getal en tipe voertuig of voertuie, met inbegrip van die passasierdravermoë van die voertuig of voertuie wat by die aansoek betrokke is;
- (e) die aard van die openbare vervoer of voorgenome openbare vervoer; en,
- (f) die punte waartussen, die roete of roetes waaroor, of die gebied of geiede waarbinne die openbare vervoer of voorgestelde openbare vervoer onderneem word of staan te word,

waar enige van (a) tot (f) hierbo van toepassing is, word ingevolge artikel 59 van die Wet op Nasionale Landvervoer, 2009 (Wet No. 5 van 2009), hieronder gepubliseer.

Ingevolge regulasie 17 (4) van die Nasionale Landvervoerregulasies, 2009, moet skriftelike vertoë ter ondersteuning of bestryding van hierdie aansoeke, binne 21 (een-en-twintig) dae vanaf die datum van hierdie publikasie, in viervoud, óf per hand ingedien word by, óf per geregistreerde pos gestuur word aan, die betrokke Provinsiale Reguleringsentiteit/Bedryfslisensieraad of die Nasionale Openbare Vervoerreguleerder en in enkelvoud óf per hand ingedien word óf per geregistreerde pos gestuur word aan die aansoeker by sy gepubliseerde adres [kyk (b) hierbo].

GOODWOOD

Address to which representations must be submitted: The Secretary, Local Road Transportation Board, Private Bag X8, Goodwood, 7460, and the respective applicant.

Adres waarheen vertoë gerig moet word: Die Sekretaris, Plaaslike Padvervoerraad, Privaat Sak X8, Goodwood, 7460, en die betrokke applikant.

Full particulars in respect of each application are open to inspection at the Local Road Transportation Board's Office, 5 Magnolia, Valencia Park, 1201.

Volle besonderhede ten opsigte van elke aansoek lê ter insae by die Plaaslike Padvervoerraad se Kantoor, Magnolia 5, Valencia Park, 1201.

FROM/VAN: 2017/05/12 FROM/VAN: 2017/05/12 TO/TOT: 2017/05/12 TO/TOT: 2017/05/12 OP.8364603. (2) BRENTON HAVEN ID NO 200601563207. (3) DISTRICT: KNYSNA. POSTAL ADDRESS: 198 CR SWART DRIVE, BRENTON ON SEA, KNYSNA, 6570. (4) NEW APPLICATION. (5) 1 X 13 PASSENGERS. (6) THE CONVEYANCE OF OTHER. (7) AUTHORITY: STAFF SERVICE

THE CONVEYANCE OF STAFF FROM THEIR RESIDENCES IN NEKKIES, KHAYALETHU, BONGANI, CONCORDIA, JOODSEKAMP, RHOBOLOLO, WHITE LOCATION, HORNLEE, DAMSEBOS AND KNYSNA TO THEIR PLACE OF WORK NAMELY THE BRENTON HAVEN BEACHFRONT RESORT IN BRENTON ON SEA AND RETURN.

OP.8364650. (2) BRIANS GRILL ID NO 201014779123. (3) DISTRICT: OUDTSHOORN. POSTAL ADDRESS: P O BOX 1346, OUDTSHOORN, OUDTSHOORN, 6625. (4) NEW APPLICATION. (5) 1 X 9 PASSENGERS. (6) THE CONVEYANCE OF OTHER. (7) AUTHORITY: STAFF SERVICE

THE CONVEYANCE OF STAFF FROM THEIR RESIDENCES IN OUDTSHOORN TO THEIR RESPECTIVE WORKPLACES NAMELY BRIAN'S GRILL AND FAMILY RESTAURANT AND KAROOPOT RESTAURANT IN OUDTSHOORN AND RETURN. TIMETABLE:

DAILY FROM 07H00 UNTIL 02H00 OF THE FOLLOWING DAY CHARTER SERVICE

FROM PLACE OF BUSINESS SITUATED AT 44 BARON VAN REEDE STREET, OUDTSHOORN TO POINTS WITHIN THE WESTERN CAPE AND RETURN.

OP.8364918. (2) DERICK MTHUNZI DM ID NO 8209226447083. (3) DISTRICT: MOSSELBAAI. POSTAL ADDRESS: 5061 SADRAAN STREET, MOSSELBAY, ASLA-PARK, 6500. (4) NEW APPLICATION. (5) 1 X 7 PASSENGERS. (6) THE CONVEYANCE OF OTHER. (7) AUTHORITY: SCHOLAR SERVICE

THE CONVEYANCE OF LEARNERS FROM THEIR RESIDENCES IN MOSSEL BAY, ASLA PARK, HIGHWAY PARK, KWANONQABA AND CIVIC PARK TO THEIR RESPECTIVE SCHOOLS NAMELY INDWE SECONDARY SCHOOL, IMEKHAYA PRIMARY SCHOOL, ISALATHISO PRIMARY SCHOOL, ST. BLAIZE PRIMARY SCHOOL AND ERIKA PRIMARY SCHOOL AND RETURN AS PER TIMETABLE. TIMETABLE:

MORNINGS: 06H00 TO 08H00 AFTERNOONS: 13H00 TO 15H00 CHARTER SERVICE

FROM PICK-UP POINTS IN MOSSEL BAY TO POINTS WITHIN THE REPUBLIC OF SOUTH AFRICA AND RETURN.

OP.8364931. (2) JULIES GRAHAM NEVILLE GN ID NO 6710295189086. (3) DISTRICT: OUDTSHOORN. POSTAL ADDRESS: DYSSELSWEG 605, DYSSELSDORP, DYSSELSDORP, 6628. (4) NEW APPLICATION. (5) 1 X 7 PASSENGERS. (6) THE CONVEYANCE OF OTHER. (7) AUTHORITY: MINIBUS TAXI SERVICE

J36 OUDTSHOORN - GRASSY PARK

FROM UNIE SQUARE TAXI RANK (OUDTSHOORN) IN BOND STREET RIGHT INTO ADDERLEY STREET RIGHT INTO ADDERLEY ROAD AND PROCEED ONTO R62 ROUTE VIA CALITZDORP, VIA LADISMITH, VIA BARRYDALE, VIA MONTAGU, VIA ASHTON, VIA ROBERTSON, VIA WORCESTER AND PROCEED ON THE N1 VIA PAARL, VIA KRAAIFONTEIN CROSS THE R300 RIGHT INTO VANGUARD DRIVE LEFT INTO LANSDOWNE ROAD RIGHT INTO 5TH AVENUE GRASSY PARK PROCEED TO NORWICH TAXI VERENIGING OFFICE AND RETURN ALONG THE SAME ROUTE TO OUDTSHOORN. CHARTER SERVICE

FROM PICK-UP POINTS IN OUDTSHOORN TO POINTS WITHIN THE REPUBLIC OF SOUTH

AFRICA AND RETURN.

OP.8367797. (2) STEVENS TRANSPORT CC ID NO 198601776723. (3) DISTRICT: MOSSELBAAI. POSTAL ADDRESS: PO BOX 938, DA GAMAS KOP, MOSSEL BAY, 6501. (4) NEW APP (LATE RENEWAL). (5) 1 X 70 PASSENGERS. (6) THE CONVEYANCE OF OTHER. (7) AUTHORITY: CHARTER SERVICE

WITH A PICK UP RADIUS OF 80 KM FROM PLACE OF BUSINESS SITUATED AT 11 KEEROM STREET, HEIDERAND, MOSSEL BAY TO POINTS WITHIN THE REPUBLIC OF SOUTH AFRICA AND RETURN.

LEANERS TRANSPORT

CONTRACT NO. B/WCED 1956/11: ROUTE NO. 157: TRANSPORTATION OF 620 LEANERS OVER A RETURN DISTANCE OF 10.2KM FROM NEKKIES, DAM SE BOS AND PERCY MADALA SECONDARY SCHOOL TO THEMBELITSHA PRIMARY SCHOOL AND RETURN.

VALID FROM 13 JANUARY 2012 - 31 DECEMBER 2016

CONTRACT NO. B/WCED 2254/14 - ROUTE NO. T043: TRANSPORTATION OF LEANERS OVER ARETURN DISTANCE OF 139KM FROM LENSKLIP, BLIKHUIS, ROOIDAK FARM AND MELKHOUTFONTEIN RESIDENTIAL AREA TO MELKHOUTFONTEIN PRIMARY SCHOOL AND FROM THERE TO STILBAAI BRIDGE, BOTTERKLOOF, DROEVLAKTE, MELKHOUTKRAAL TURN-OFF, WINDSOR/SOEBATERSVLAKTE, STILBAAI TURN OFF AND SOETMELKFONTEIN TO PANORAMA, VOORWAARTS PRIMARY SCHOOL AND GERRIT DU PLESSIS SECONDARY SCHOOL AND RETURN.

VALID FROM 1 OCTOBER 2014 - 31 SEPTEMBER 2019 CONTRACT NO. BWCED 1534/10 - ROUTE NO. 154: TRANSPORTATION OF 20 LEANERS OVER A RETURN DISTANCE OF 75.2 KM TOLANGE, RACECOURSE, GROOT-ZOUTPAN, SWARTKLIP AND DRIE-FONTEIN TO OKER PRIMARY SCHOOL AND RETURN.

VALID FROM 1 JANUARY 2011 - 31 DECEMBER 2015 CONTRACT NO.B/WCED 1415/10: ROUTE NO. 149: TRANSPORTATION OF 79 LEANERS OVER A RETURN DISTANCE OF 43.6KM FROM JONKERSBERG, SONSKYNVALLEI PLAYGROUP, JONKERSBERG FORESTRY, JONKERSHOEK, BOPLAAS, GOEDEHOOP, FANCOURT, DRIE BRUGGIES, DIEPKLOOF, DIEPKLOOF PRIMARY SCHOOL, SINKSABRUG, MOUNT PLEASANT AND QUTENIQUA TO GROOTBRAKRIVIER SECONDARY SCHOOL AND RETURN.

VALLID FROM 1 JANUARY 2011 - 31 DECEMBER 2015 CONTRACT NO. BWCED 1704/10 - ROUTE NO. 048: TRANSPORTATION OF 130 LEANERS OVER A RETURN DISTANCE OF 34.4 KM FROM RIVERSIDE RESORT, ROOI-HEUWEL TURN INN, REBOCK/KLEIN BRAKRIVIER JUNCTION, TERGNIET/SORGFONTEIN CROSSING AND VOGELSANG TO GROOT BRAKRIVIER PRIMARY SCHOOL AND GROOT BRAKRIVIER SECONDARY SCHOOL AND RETURN.

VALID FROM 1 MARCH 2011 - 31 MARCH 2016 CONTRACT NO. B/WCED 1487/10 - ROUTE NO. T468 TRANSPORTATION OF 26 LEANERS OVER A DISTANCE OF 25.4 KM FROM ASSEGAAIBOS, DIE DRAAI I, DIE DRAAI II, KUILENHOF/KRUISRIVIER, GREENFIELDS, BAKENSKOP AND PLATKOP TO VOORWAARTS AND PANORAMA PRIMARY SCHOOLS AND GERRIT DU PLESSIS SECONDARY SCHOOL AND RETURN.

VALID FROM 1 JANUARY 2011 - 31 DECEMBER 2015 CONTRACT NO. B/WCED 1419/10: ROUTE NO. 165: TRANSPORTATION OF 24 LEANERS OVER ARETURN DISTANCE OF 80 KM FROM KWEEKKRAAL I, KWEEKKRAAL II, BRAKRIVER, UITKYK, KORINGPLAAS, KLIPDRIFT, AND HEUNINGFONTEIN TO PANORAMA AND VOORWAARTS PRIMARY SCHOOLS AND GERRIT DU PLESSIS SECONDARY SCHOOL AND RETURN.

VALID FROM 1 JANUARY 2011 - 31 DECEMBER 2015 CONTRACT NO. BWCED 1887/11 - ROUTE NO 562: TRANSPORTATION OF 47 LEANERS OVER A RETURN DISTANCE OF 61.2 KM FROM KLEINBERG, BARTELSFONTEIN II, BARTELSFONTEIN I, MOS INDUSTRIA AND RIETVLEI TO GARDEN ROUTE PRIMARY SCHOOL AND HILLCREST AND SOA BRAS SECONDARY SCHOOL AND RETURN.

VALID FROM 1 SEPTEMBER 2011 - JUNE 2016 CONTRACT NO. B/WCED - ROUTE NO. T045: TRANSPORTATION OF 63 LEANERS OVER A RETURN DISTANCE OF 25 KM FROM GARCIA BOSDORP, NOVO TURN INN, OAKDALE ARGRICULTURAL SCHOOL JUCTION TO LANGENHOVEN HIGH SCHOOL AND VOLSHENK, PANORAMA AND VOORWAARTS PRIMARY SCHOOLS AND GERRIT DU PLESSIS SECONDARY SCHOOL AND RETURN.

VALID FROM 1 JANUARY 2011 - 31 DECEMBER 2015

CONTRACT NO B/WCED 1342/10 NO 332: TRANSPOTATION OF 80 LEARNERS OVER A RETURN DISTANCE OF 76.2 KM FROM RUITERBOS FORESTRY STATION, EIGHT BELLS, HAELKRAAL, TURN INN AND KWEPERTUIN TO BRANDWACHT PRIMARY SCHOOL AND FROM THERE TO TRANSAND AND HARTENBOS TO HILLCREST AND SAO BRA SCONDARY SCHOOL. FROM 10-01-2011 TO 31-12-2015

OP.8367798. (2) STEVENS TRANSPORT CC ID NO 198601776723. (3) DISTRICT: MOSSELBAAI. POSTAL ADDRESS: PO BOX 938, DA GAMAS KOP, MOSSEL BAY, 6501. (4) NEW APP (LATE RENEWAL). (5) 1 X 32 PASSENGERS. (6) THE CONVEYANCE OF OTHER. (7) AUTHORITY: SCHOLAR TRANSPORT

CONTRACT NO.B/WCED 1534/10: ROUTE NO. 154: TRANSPORTATION OF 20 LEANERS OVER A RETURN DISTANCE OF 75.2 KM FROM TOLANGE, RACECOURSE, GROOT-ZOUTPAN, SWARTKLIP AND DRIEFONTEIN TO OKER PRIMARY SCHOOL AND RETURN.

CONTRACT VALID FROM 01 JANUARY 2016 - 31 MARCH 2017 CONTRACT NO.B/WCED 1415/10: ROUTE 149: TRANSPORTATION OF 112 LEARNERS OVER A RETURN DISTANCE OF 87.2 KM FROM JONKERSBERG, SONVALLEI PLAYGROUP, JONKERSBERG FORESTRY, JONKERSHOEK, BOPLAAS, GOEDEHOOP, FANCOURT, DRIE BRUGGIES, DIEPKLOOF, DIEPKLOOF PRIMARY SCHOOL, SINKSABRUG, MOUNT PLEASANT AND OUTENIQUA TO GROOTBRAKRIVIER SECONDARY SCHOOL AND RETURN.

CONTRACT VALID FROM 01 JANUARY 2016 - 31 MARCH 2017 CONTRACT NO.B/WCED 1487/10: ROUTE 468: TRANSPORTATION OF 44 LEARNERS OVER A RETURN DISTANCE OF 84.4 KM FROM ASSEGAAIBOS, DIE DRAAI I, II; KUILENHOF / KRUISRIVIER, GREENFIELDS, BAKENSKOP AND PLATKOP TO VOORWAARTS AND PANORAMA PRIMARY SCHOOL AND GERRIT DU PLESSIS SECONDARY SCHOOL AND RETURN.

CONTRACT VALID FROM 01 JANUARY 2016 - 31 MARCH 2017 CONTRACT NO.B/WCED 1608/10: ROUTE 045: TRANSPORTATION OF 71 LEARNERS OVER A RETURN DISTANCE OF 25 KM FROM GARCIA BOSDORP, NOVO TURN INN, OAKDALE AGRICULTURAL SCHOOL JUNCTION TO LANGENHOVEN HIGH SCHOOL AND VOLSCHENK, PANORAMA AND VOORWAARTS PRIMARY SCHOOLS AND GERRIT DU PLESSIS SECONDARY SCHOOL AND RETURN.

CONTRACT VALID FROM 01 JANUARY 2016 - 31 MARCH 2017 ROUTE 165: TRANSPORATION OF 24 LEARNERS OVER A RETURN DISTANCE OF 80 KM FROM KWEEKKRAAL I, KWEEKKRAAL II, BRAKRIVER, UITKYK, KORINGPLAAS, KLIPDRIFT AND HEUNINGFONTEIN TO PANORAMA AND VOORWAARTS PRIMARY SCHOOL AND GERRIT DU PLESSIS SECONDARY SCHOOL AND RETURN.

CONTRACT VALID FROM 01 JANUARY 2016 - 31 MARCH 2017 CONTRACT NO.B/WCED 1887/11 - ROUTE 562: TRANPORTATION OF 47 LEARNERS OVER A RETURN DISTANCE 61.2 KM FROM KLEINBERG, BARTELSFONTEIN II, BARTELSFONTEIN I, MOS INDUSTRIA AND RIETVLEI TO GARDEN ROUTE PRIMARY SCHOOL AND HILCREST AND SAO BRAS SECONDARY SCHOOL AND RETURN.

CONTRACT VALID FROM 01 SEPTEMBER 2011 - 31 JUNE 2016 CONTRACT NO.WCED 2254/14 - ROUTE T043: TRANSPORTATION OF 130 LEARNERS OVER A RETURN DISTANCE OF 137.20 KM FROM RIETVLEI, LENSKLIP/ZEEZICHT, BLIKHUIS, ROOIHEUWEL, ROOIDAK FARM AND MELKHOUTFONTEIN RESIDENTIAL AREA TO MELKHOUTFONTEIN PRIMARY SCHOOL AND FROM THERE TO STILBAAI BRIDGE, RIVER LODGE, BOTTERKLOOF, DROEVLAKTE, MELKHOUTKRAAL, SWARTKLIP, KLINKERHUIS, SOETMELKFONTEIN AND JIREH FARMS TO PANORAMA AND VOORWAARTS PRIMARY SCHOOL AND GERRIT DU PLESSIS SECONDARY SCHOOL AND RETURN.

CONTRACT VALID FROM 01 OCTOBER 2014 - 30 SEPTEMBER 2019 CONTRACT NO.B/WCED 1956/11: ROUTE 157: TRANSPORTATION OF 620 LEARNERS OVER A RETURN DISTANCE OF 10.2 KM FROM NEKKIES, DAM SE BOS AND PERCY MADALA SECONDARY SCHOOL TO THEMBELITSHA PRIMARY SCHOOL AND RETURN.

CONTRACT VALID FROM 13 JANUARY 2012 - 31 DECEMBER 2016 CONTRACT NO.B/WCED 1704/10 - ROUTE 048: TRANSPORTATION OF 130 LEARNERS OVER A RETURN DISTANCE OF 34.4 KM FROM RIVERSIDE RESORT, ROOI-HEUWEL TURN INN, REBOCK/KLEIN BRAKRIVIER JUNCTION, TERGNIET/SORGFONTEIN CROSSING AND VOGELSANG TO GROOT BRAKRIVER PRIMARY SCHOOL AND GROOT BRAKRIVER SECONDARY SCHOOL AND RETURN.

This gazette is also available free online at www.gpwonline.co.za

CONTRACT VALID FROM 01 APRIL 2011 - 31 MARCH 2016 CHARTER SERVICE FROM PICK UP POINTS SITUATED WITHIN A RADIUS OF 80KM FROM OPERATORS PLACE OF BUSINESS SITUATED AT :

1) KEEROM STREET, HEIDERAND, MOSSEL BAY

2) 104 DURBAN STREET, RIVERSDALE, TO POINTS WITHIN THE REPUBLIC OF SOUTH AFRICA AND RETURN.

OP.8367799. (2) STEVENS TRANSPORT CC ID NO 198601776723. (3) DISTRICT: MOSSELBAAI. POSTAL ADDRESS: PO BOX 938, DA GAMAS KOP, MOSSEL BAY, 6501. (4) NEW APP (LATE RENEWAL). (5) 1 X 33 PASSENGERS. (6) THE CONVEYANCE OF OTHER. (7) AUTHORITY: SCHOLAR TRANSPORT

CONTRACT NO.B/WCED 1534/10: ROUTE NO. 154: TRANSPORTATION OF 20 LEANERS OVER A RETURN DISTANCE OF 75.2 KM FROM TOLANGE, RACECOURSE, GROOT-ZOUTPAN, SWARTKLIP AND DRIEFONTEIN TO OKER PRIMARY SCHOOL AND RETURN.

CONTRACT VALID FROM 01 JANUARY 2016 - 31 MARCH 2017 CONTRACT NO.B/WCED 1415/10: ROUTE 149: TRANSPORTATION OF 112 LEARNERS OVER A RETURN DISTANCE OF 87.2 KM FROM JONKERSBERG, SONVALLEI PLAYGROUP, JONKERSBERG FORESTRY, JONKERSHOEK, BOPLAAS, GOEDEHOOP, FANCOURT, DRIE BRUGGIES, DIEPKLOOF, DIEPKLOOF PRIMARY SCHOOL, SINKSABRUG, MOUNT PLEASANT AND OUTENIQUA TO GROOTBRAKRIVIER SECONDARY SCHOOL AND RETURN.

CONTRACT VALID FROM 01 JANUARY 2016 - 31 MARCH 2017 CONTRACT NO.B/WCED 1487/10: ROUTE 468: TRANSPORTATION OF 44 LEARNERS OVER A RETURN DISTANCE OF 84.4 KM FROM ASSEGAAIBOS, DIE DRAAI I, II; KUILENHOF / KRUISRIVIER, GREENFIELDS, BAKENSKOP AND PLATKOP TO VOORWAARTS AND PANORAMA PRIMARY SCHOOL AND GERRIT DU PLESSIS SECONDARY SCHOOL AND RETURN.

CONTRACT VALID FROM 01 JANUARY 2016 - 31 MARCH 2017 CONTRACT NO.B/WCED 1608/10: ROUTE 045: TRANSPORTATION OF 71 LEARNERS OVER A RETURN DISTANCE OF 25 KM FROM GARCIA BOSDORP, NOVO TURN INN, OAKDALE AGRICULTURAL SCHOOL JUNCTION TO LANGENHOVEN HIGH SCHOOL AND VOLSCHENK, PANORAMA AND VOORWAARTS PRIMARY SCHOOLS AND GERRIT DU PLESSIS SECONDARY SCHOOL AND RETURN.

CONTRACT VALID FROM 01 JANUARY 2016 - 31 MARCH 2017 ROUTE 165: TRANSPORATION OF 24 LEARNERS OVER A RETURN DISTANCE OF 80 KM FROM KWEEKKRAAL I, KWEEKKRAAL II, BRAKRIVER, UITKYK, KORINGPLAAS, KLIPDRIFT AND HEUNINGFONTEIN TO PANORAMA AND VOORWAARTS PRIMARY SCHOOL AND GERRIT DU PLESSIS SECONDARY SCHOOL AND RETURN.

CONTRACT VALID FROM 01 JANUARY 2016 - 31 MARCH 2017 CONTRACT NO.B/WCED 1887/11 - ROUTE 562: TRANPORTATION OF 47 LEARNERS OVER A RETURN DISTANCE 61.2 KM FROM KLEINBERG, BARTELSFONTEIN II, BARTELSFONTEIN I, MOS INDUSTRIA AND RIETVLEI TO GARDEN ROUTE PRIMARY SCHOOL AND HILCREST AND SAO BRAS SECONDARY SCHOOL AND RETURN.

CONTRACT VALID FROM 01 SEPTEMBER 2011 - 31 JUNE 2016 CONTRACT NO.WCED 2254/14 - ROUTE T043: TRANSPORTATION OF 130 LEARNERS OVER A RETURN DISTANCE OF 137.20 KM FROM RIETVLEI, LENSKLIP/ZEEZICHT, BLIKHUIS, ROOIHEUWEL, ROOIDAK FARM AND MELKHOUTFONTEIN RESIDENTIAL AREA TO MELKHOUTFONTEIN PRIMARY SCHOOL AND FROM THERE TO STILBAAI BRIDGE, RIVER LODGE, BOTTERKLOOF, DROEVLAKTE, MELKHOUTKRAAL, SWARTKLIP, KLINKERHUIS, SOETMELKFONTEIN AND JIREH FARMS TO PANORAMA AND VOORWAARTS PRIMARY SCHOOL AND GERRIT DU PLESSIS SECONDARY SCHOOL AND RETURN.

CONTRACT VALID FROM 01 OCTOBER 2014 - 30 SEPTEMBER 2019 CONTRACT NO.B/WCED 1956/11: ROUTE 157: TRANSPORTATION OF 620 LEARNERS OVER A RETURN DISTANCE OF 10.2 KM FROM NEKKIES, DAM SE BOS AND PERCY MADALA SECONDARY SCHOOL TO THEMBELITSHA PRIMARY SCHOOL AND RETURN.

CONTRACT VALID FROM 13 JANUARY 2012 - 31 DECEMBER 2016 CONTRACT NO.B/WCED 1704/10 - ROUTE 048: TRANSPORTATION OF 130 LEARNERS OVER A RETURN DISTANCE OF 34.4 KM FROM RIVERSIDE RESORT, ROOI-HEUWEL TURN INN, REBOCK/KLEIN BRAKRIVIER JUNCTION, TERGNIET/SORGFONTEIN CROSSING AND VOGELSANG TO GROOT BRAKRIVER PRIMARY SCHOOL AND GROOT BRAKRIVER SECONDARY SCHOOL AND RETURN.

CONTRACT VALID FROM 01 APRIL 2011 - 31 MARCH 2016 CHARTER SERVICE

FROM PICK UP POINTS SITUATED WITHIN A RADIUS OF 80KM FROM OPERATORS PLACE OF BUSINESS SITUATED AT :

1) KEEROM STREET, HEIDERAND, MOSSEL BAY

2) 104 DURBAN STREET, RIVERSDALE, TO POINTS WITHIN THE REPUBLIC OF SOUTH AFRICA AND RETURN.

OP.8367800. (2) STEVENS TRANSPORT CC ID NO 198601776723. (3) DISTRICT: MOSSELBAAI. POSTAL ADDRESS: PO BOX 938, DA GAMAS KOP, MOSSEL BAY, 6501. (4) NEW APP (LATE RENEWAL). (5) 1 X 61 PASSENGERS. (6) THE CONVEYANCE OF OTHER. (7) AUTHORITY: LEARNER SERVICES: -

1. ROUTE T149: TRANSPORTATION OF 79 LEARNERS OVER A RETURN DISTANCE OF 43.6 KM FROM JONKERSBERG, SONVALLEI PLAYGROUP, JONKERSBERG FORESTRY, JONKERSHOEK, BOPLAAS, GOEDEHOOP, FANCOURT, DRIE BRUGGIES, DIEPKLOOF, DIEPKLOOF PRIMARY SCHOOL, SINKSABRUG, MOUNT PLEASANT AND OUTENIQUA TO GROOTBRAKRIVIER SECONDARY SCHOOL AND RETURN.

2. ROUTE T048: FROM RIVERSIDE RESORT, ROOI-HEUWEL TURN INN, REEBOCK / KLEIN BRAKRIVIER JUNCTION, TERGNIET / SORGFONTEIN CROSSING AND VOGEL - SANG TO GROOTBRAKRIVER PRIMARY SCHOOL AND GREAT BRAKRIVER SECONDARY SCHOOL AND RETURN.

T468: TRANSPORTATION OF 26 LEARNERS OVER A RETUN DISTANCE OF 26.4KM FROM ASSEGAAIBOS, DIE DRAAI I, II, KUILANDHOF / KRUISRIVIER, GREENFILEDS, BAKANDSKOP ANDPLATKOP TO VOORWAARTS AND PANORAMA PRIMARY SCHOOLS AND GERRIT

DU PLESSIS SECONDARY SCHOOL AND RETURN.

T562: FROM LEEUWIN, KLEINBERG-INDRAAI, BARTELSFONTEIN II AND BARTELSFONTEIN I, MOSINDUTRIA AND RIETVLEI TO GARDEN ROUTE PRIMARY SCHOOL AND HILLCREST AND SAO BRA SECONDARY SCHOOL AND RETURN.

T165: TRANSPORTATION OF 24 LEARNERS OVER A RETURN DISTANCE OF 80KM FROM KWEEKKRAAL I, KWEEKKRAAL II, BRAKRIVER, UITKYK, KORINGPLAAS, KLIPDRIFT AND HEUNINGFONTEIN TO PANORAMA AND VOORWAARTS PRIMARY SCHOOL AND GERRIT DU PLESSIS SECONDARY SCHOOL AND RETURN.

T045: FROM GARCIA BOSDORP, NOVO TURN INN, OAKDALE AGRICULTURAL SCHOOL JUNCTION TO LANGENHOVEN HIGH SCHOOL AND VOLCHENCK, PANORAMA AND VOORWAARTS PRIMARY SCHOOLS AND GERRIT DU PLESSIS SECONDARY SCHOOL AND RETURN. T154: TRANSPORTATION OF 20 LEARNERS OVER A RETURN DISTANCE OF 75.2 KM FROM TOLANGE, RACECOURSE, GROOT-ZOUTPAN, SWARTKLIP AND DRIE-FONTIEN TO OKER PRIMARY SCHOOL AND RETURN.

T157: B/WCED 1956/11 - ROUTE NO 157: TRANSPORTATION OF 620 LEARNERS OVER A DISTANCE OF 10.2 KM FROM NEKKIES, DAM SE BOS AND PERCY MADALA SECONDARY SCHOOL TO THEMBELITSHA PRIMARY SCHOOL AND RETURN. T556: TRANSPORTATION OF 185 LEARNERS OVER A RETURN DISTANCE OF 12.6 KM FROM JJ KAMP (THEMBALETHU SINETHEMBA EDUCARE CENTRE) TO SECONDARY SCHOOL INDWE AND RETURN. CHARTER SERVICE

PERSONS WHO HAVE ORGANIZED THEMSELVES INTO A PARTY WITH THEIR PERSONAL BELONGINGS AND BAGGAGE FROM PICK UP POINTS SITUATED WITHIN A RADIUS OF 80KMS FROM OPERATOR'S PLACE OF BUSINESS SITUATED AT: 1. KEEROM STREET, HEIDERAND, MOSSEL BAY

2. 104 DURBAN STREET, RIVERSDALE, TO POINTS WITHIN THE R.S.A AND RETURN.

OP.8367812. (2) SOPAYISE MKHUSELI HELPUS MH ID NO 7307235618081. (3) DISTRICT: GEORGE. POSTAL ADDRESS: P.O. BOX 3042, GEORGE IND, GEORGE, 6530. (4) NEW APP (LATE RENEWAL). (5) 1 X 14 PASSENGERS. (6) THE CONVEYANCE OF TAXI PASSENGERS. (7) AUTHORITY: MINIBUS TAXI SERVICE

880 THEMBALETHU - GEORGE

FROM POINTS WITHIN THE SUBURD OF THEMBALETHU ALONG SANDKRAAL ROAD, LEFT INTO NGCAKANI STREET, RIGHT INTO SANDKRAAL ROAD, LEFT TO NEW EXTENSION WITHOUT STREET NAMES, LEFT INTO SANDKRAAL ROAD, INTO ALBERT STREET, RIGHT

INTO CRADOCK STREET, RIGHT INTO TAXI RANK INTO CRADOCK STREET GEORGE AND RETURN ALONG THE SAME ROUTE SUBJECT TO CONDITION THAT NO PASSENGERS ARE PICK UP ALONG SANDKRAAL ROAD. I88 GEORGE - OUDTSHOORN

FROM CRADOCK STREET TAXI RANK, LEFT INTO CRADOCK STREET, RIGHT INTO MARKET STREET, RIGHT INTO YORK STREET, LEFT INTO LANGENHOVEN ROAD MOVE PASS OUTENIKWA PASS, LEFT TO OUDTSHOORN FROM LANGENHOVEN ROAD, RIGHT INTO HOOG STREET, RIGHT INTO VOORTREKKER ROAD, LEFT INTO ADDERLEY STREET TILL TAXI RANK AND RETURN.

189 GEORGE - MOSSEL BAY

FROM TAXI RANK IN CRADOCK STREET, LEFT INTO CRADOCK STREET, RIGHT IN MARK STREET, LEFT INTO YORK STREET, RIGHT INTO N2, LEFT INTO LINKS ROAD, RIGHT INTO LOUIS FOURIE ROAD, LEFT INTO GEORGE ROAD, RIGHT INTO KERK STREET, LEFT INTO MARSH STREET, RIGHT INTO ZIETSMAN STEER TO TAXI RANK AND RETURN. 190 GEORGE - BEAUFORT WEST

FROM CRADOCK TAXI RANK, LEFT INTO CRADOCK STREET, RIGHT INTO MARK STREET, RIGHT INTO YORK STREET, LEFT INTO LANGENHOVEN ROAD MOVE PASS OUTENIKWA PASS, LEFT TO OUDTSHOORN FROM LANGENHOVEN ROAD, RIGHT INTO BARON VAN RHEEDE STREET TO ROBOT STRAIGHT TO R62, RIGHT INTO N1 MOVE INTO DONKIN STREET TO TAXI RANK IN DONKIN STREET AND RETURN. 191 GEORGE - MOSSEL BAY

FROM TAXI RANK IN CRADOCK STREET, LEFT INTO CRADOCK STREET, RIGHT IN MARK STREET, LEFT INTO YORK STREET, RIGHT INTO N2, LEFT INTO LINKS ROAD, RIGHT INTO LOUIS FOURIE ROAD, LEFT INTO GEORGE ROAD, RIGHT INTO KERK STREET, LEFT INTO MARSH STREET, RIGHT INTO ZIETSMAN STEER TO TAXI RANK AND RETURN. 752 THEMBALETHU - GEORGE

FROM SANDKRAAL ROAD THEMBALETHU INTO SANKRAAL ROAD, LEFT INTO N2, LEFT AT CROSSING TO PICK 'N PAY THEN TO CHECKERS COURTNAY STREET FORWARD TILL FRIENDLY GROCER, RIGHT INTO WELLINGTON STREET TILL PALLOT DENNE OORD AND RETURN INTO COURTNAY STREET, RIGHT INTO YORK STREET, LEFT AT THE COURT THEN TO DROP OFF AT GAME RETURN TO YORK STREET, RIGHT INTO VICTORIA STREET, LEFT INTO CRADOCK STREET TO GEORGE TAXI RANK GEORGE AND RETURN ALONG THE SAME ROUTE.

N44 THEMBALETHU - OUBAAI GOLF CLUB

FROM THEMBALETHU TAXI RANK ONTO SANDKRAAL ROAD TURN RIGHT ONTO N2 VIA PACALTSDORP VIA AIRPORT TURN LEFT TO HEROLDSBAY EXT 1 & 2, PROCEED TO OUBAAI GOLF CLUB, DROP OFF AND PICK UP AND RETURN VIA THE SAME ROUTE. N45 THEMBALETHU - BLANCO

FROM THEMBALETHU TAXI RANK TO SANDKRAAL ROAD, ENTER ALBERT STREET, TURN RIGHT TO YORK STREET TURN LEFT ONTO LANGENHOVEN ROAD VIA GEORGE HOSPITAL, TURN LEFT TO BLANCO AND PROCEED TO LINKS DROP OFF, RETURN VIA THE SAME ROUTE.

P93 THEMBALETHU - GARDEN ROUTE MALL

FROM THEMBALETHU TAXI RANK TO SANDKRAAL ROAD, TURN RIGHT INTO SANDKRAAL ROAD, TURN RIGHT ONTO THE N2, TURN LEFT TO KNYSNA ROAD TURN LEFT INTO GARDEN ROUTE MALL DROP OFF AND PICK UP ONLY. N7 GEORGE - WILDERNESS

FROM TAXI RANK THEMBALETHU INTO SANDKRAAL ROAD, RIGHT INTO N2 VIA N2 TO HOLIDAY INN GARAGE WILDERNESS AND RETURN ALONG THE SAME ROUTE. S40 THEMBALETHU - KINGSWOOD

FROM THEMBALETHU TAXI RANK RIGHT INTO SANDKRAAL ROAD LEFT AT BINNE STREET RIGHT INTO RAND STREET STRAIGHT INTO UNION STREET PROCEED INTO PLATNER BOULEVARD TO KINGSWOOD DROP OFF AND RETURN. S41 THEMBALETHU - HAROLD'S BAY

FROM THEMBALETHU TAXI RANK RIGHT INTO SANDKRAAL ROAD LEFT INTO N2 LEFT INTO R404 STRAIGHT INTO HEROLDS BAY DROP OFF AND PICK UP AND RETURN VIA THE SAME ROUTE.

M4 GEORGE - GRAAFF - REINETT

FROM THEMBALETHU TAXI RANK, RIGHT INTO SANDKRAAL ROAD, CROSS TO ALBERT STREET, RIGHT INTO YORK STREET, LEFT INTO LANGENHOVEN ROAD CROSS TO N9 -UNIONDALE, VIA WILLOWMORE, VIA ABERDEEN, GRAAFF-REINET AND RETURN. M2 GEORGE - QUEENSTOWN

FROM THEMBALETHU TAXI RANK, RIGHT INTO SANDKRAAL ROAD ACROSS TO ALBERT STREET, RIGHT INTO YORK STREET, LEFT INTO LANGENHOVEN ROAD ACROSS TO N9 -UNIONDALE, WILLOWMORE, ABERDEEN, GRAAFF-REINET, MIDDLEBURG, RIGHT AT N10 TO CRADOCK PROCEED TO R61 TO QUEENSTOWN AND RETURN. M5 GEORGE - WHITTLESEA

FROM THEMBALETHU, RIGHT INTO SANDKRAAL ROAD, RIGHT AT N2 VIA KNYSNA, VIA PLETTENBERG BAY, VIA HUMANSDORP, VIA JEFFREYS BAY VIA PORT ELIZABETH VIA GRAHAMSTOWN VIA FORT BEAUFORT, VIA SEAMORE TO WHITTLESEA TAXI RANK AND RETURN.

M3 GEORGE - PORT ELIZABETH

FROM THEMBALETHU, RIGHT INTO SANDKRAAL ROAD, RIGHT AT N2 VIA KNYSNA, VIA PLETTENBERG BAY, VIA HUMANDORPS, VIA JEFFREYS BAY, VIA UITENHAGE ROAD TO NBEKISH ROAD TO STRUANDALE ROAD TO DEK ROAD AND TO NJOLI AT PORT ELIZABETH AND RETURN.

N61 GEORGE - UMTATA

FROM THEMBALETHU TAXI RANK TO SANDKRAAL ROAD, ONTO N2, VIA KNYSNA, VIA PLETTENBERG BAY, VIA HUMANSDORP, VIA PORT ELIZABETH, VIA GRAHAMSTOWN, VIA KING WILLIAMS TOWN, VIA KOMGA, VIA BUTTERWORTH TO UMTATA TAXI RANK AND RETURN VIA THE SAME ROUTE.

N62 GEORGE - UMQANDULI

FROM THEMBALETHU TAXI RANK, TO SANDKRAAL ROAD, ONTO N2 VIA KNYSNA, VIA PLETTENBERG BAY, VIA HUMANSDORP, VIA PORT ELIZABETH, VIA GRAHAMSTOWN, VIA KING WILLIAMS TOWN, VIA KOMGA, VIA BUTTERWORTH, VIA IDUTYWA TURN RIGHT TO UMQANDULI AND RETURN BACK VIA THE SAME ROUTE. N63 GEORGE - EAST LONDON

FROM THEMBALETHU TAXI RANK, TO SANDKRAAL ROAD, ONTO N2 VIA KNYSNA, VIA PLETTENBERG BAY, VIA HUMANSDORP, VIA PORT ELIZABETH, VIA PORT ALFRED PROCEED TO EAST LONDON ENTER BUFFALO STREET, TURN LEFT TO EMTHINI TAXI RANK IN EAST LONDON AND RETURN BACK VIA THE SAME ROUTE. P3 THEMBALETHU ELLIOTDALE

FROM THEMBALETHU TAXI RANK TO SANDKRAAL ROAD, ONTO THE N2 VIA KNYSNA, VIA PLETTENBERG BAY, VIA HUMANSDORP, VIA PORT ELIZABETH, VIA GRAHAMSTOWN, VIA KING WILLIAM'S TOWN, VIA KOMGA, VIA BUTTERWORTH, VIA VIEGSVILLE, VIA UMQANDULI TO ELLIOTDALE TAXI RANK AND RETURN VIA SAME ROUTE. P4 THEMBALETHU - EAST LONDON

FROM THEMBALETHU TAXI RANK, TO SANDKRAAL ROAD, ONTO N2 VIA KNYSNA, VIA PLETTENBERG BAY, VIA HUMANSDORP, VIA PORT ALFRED PROCEED TO EAST LONDON ENTER BUFFALO STREET TURN LEFT TO EMTHINI TAXI RANK IN EAST LONDON AND RETURN BACK VIA THE SAME ROUTE. P5 THEMBALETHU - LADY FRERE

FROM THEMBALETHU TAXI RANK, TO SANDKRAAL ENTER ALBERT STREET TURN LEFT IN

YORKS STREET VIA UNIONDALE, VIA WILLOWMORE, VIA ABERDEEN, VIA GRAAFF-REINET, VIA MIDDLEBERG, VIA CRADOCK, VIA TARKASTAD, VIA QUEENTOWNS TO LADY FRERE TAXI RANK AND RETURN BACK VIA SAME ROUTE. S57 THEMBALETHU - LUSIKISIKI

FROM THEMBALETHU TAXI RANK TO SANDKRAAL ROAD ONTO N2 VIA KNYSNA VIA PLETTENBERG BAY VIA HUMANSDORP VIA PORT ELIZABETH VIA GRAHAMSTOWN VIA KING WILLIAMS TOWN VIA KOMGA VIA BUTTERWORTH VIA UMTATA VIA MISTY MOUNT VIA NTLAZA, PORT ST JOHNS AND PROCEED TO LUSIKISIKI TAXI RANK OFF LOAD AND PICK UP AND RETURN VIA THE SAME ROUTE. N64 GEORGE - WORCESTER

FROM THEMBALETHU TAXI RANK TO SANDKRAAL ROAD ENTER N2 VIA MOSSELBAY VIA SWELLENDAM VIA ASHTON VIA ROBERTSON PROCEED TO WORCESTER ALONG HIGH STREET, TURN RIGHT AT BARING STREET AND PROCEED TILL TULBAGH STREET, TURN RIGHT TO TAXI RANK IN TULBAGH STREET AND RETURN ALONG THE SAME ROUTE. O66 GEORGE TO CAPE TOWN / BELLVILLE

FROM THEMBALETHU TAXI RANK TURN RIGHT ONTO SANDKRAAL ROAD, TURN LEFT ON N2, TURN LEFT, VIA MOSSELBAY, VIA RIVERSDALE, VIA SWELLENDAM, VIA RIVIERSONDEREND, VIA GRABOUW, N2 ALONG ANDRIES PRETORIUS TO SOMERSET WEST RANK, DROP OFF ONLY, PROCEED ALONG N2, TURN INTO R300, TURN LEFT INTO STRAND (VOORTREKKER ROAD) AND PROCEED TO RANK TO BELLVILLE, DROP OFF AND PICK UP AND RETURN VIA THE SAME ROUTE. W63 GEORGE - KNYSNA

FROM CRADOCK TAXI RANK LEFT INTO CRADOCK STREET RIGHT INTO COURTENAY STREET LEFT INTO N2 VIA WILDERNESS VIA SEDGEFIELD TO KNYSNA TAXI RANK IN NELSON STREET AND RETURN. CHARTER SERVICE

FROM PLACE OF BUSINESS SITUATED AT 8493 ZONE 6, THEMBALETHU, GEORGE TO POINTS WITHIN THE REPUBLIC OF SOUTH AFRICA AND RETURN.

OP.8368624. (2) JANSE VAN RENSBURG BENNET B ID NO 5102075004084. (3) DISTRICT: KNYSNA. POSTAL ADDRESS: POSBUS 1, HARKERVILLE, DISTRIK KNYSNA, 6604. (4) NEW APPLICATION. (5) 1 X 15 PASSENGERS. (6) THE CONVEYANCE OF OTHER. (7) AUTHORITY: CONVEYANCE OF STAFF/WORKERS

CONVEYANCE OF STAFF FROM PLACE OF RESIDENCE SITUATED IN KWANOKUTHULA, PLETTENBERG BAY TO THEIR PLACE OF EMPLOYMENT NAMELY SKI BOAT ASSOCIATION IN PLETTENBERG BAY AND RETURN. TIME TABLE

EVERY SUNDAY : 16H00 FROM PLACE OF WORK TO KWANOKUTHULA EVERY EVENING : 22H30 CLOSE OF BUSINESS CONVEYANCE OF STAFF/WORKERS

CONVEYANCE OF STAFF FROM THEIR RESIDENCES IN KWANOKUTHULA AND NEW HORIZON TO THEIR PLACE OF EMPLOYMENT AT WIMPY IN PLETTENBERG BAY AND RETURN. TIME TABLE

06:00 KWANOKUTHULA TO WIMPY 12:45 KWANOKUTHULA & NEW HORIZON TO WIMPY 13:30 WIMPY TO NEW HORIZON & KWANOKUTHULA 17:45 KWANOKUTHULA TO WIMPY 18:00 WIMPY TO KWANOKUTHULA & NEW HORIZON 20:00 WIMPY TO KWANOKUTHULA & NEW HORIZON LEARNER TRANSPORT

CONTRACT NO B/WCED 2020/12: ROUTE NO 591: TRANSPORTATION OF 82 LEARNERS OVER A RETURN DISTANCE OF 16.4 KM FROM WITTEDRIFT POST OFFICE AND WITTEDRIFT RESIDENTAIL AREA (GREEN VALLEY TURN OFF) TO PLETTENBERG BAY SCONDARY SCHOOL. SCHOLAR SERVICE

THE CONVEYANCE OF LEARNERS FROM THEIR RESIDENCES AND PICK UP POINTS IN PLETTENBERG BAY TO WITTEDRIFT HIGH SCHOOL IN WITTEDRIFT AND RETURN.

OP.8368625. (2) JANSE VAN RENSBURG BENNET B ID NO 5102075004084. (3) DISTRICT: KNYSNA. POSTAL ADDRESS: POSBUS 1, HARKERVILLE, DISTRIK KNYSNA, 6604. (4) NEW APPLICATION. (5) 1 X 60 PASSENGERS. (6) THE CONVEYANCE OF OTHER. (7) AUTHORITY: LEARNER TRANSPORT

CONTRACT NO B/WCED 2020/12: ROUTE NO 591: TRANSPORTATION OF 145 LEARNERS OVER A RETURN DISTANCE OF 16.4KM FROM WITTEDRIFT POST OFFICE AND RESIDENTIAL AREA (GREEN VALLEY TURN OFF) TO PLETTENBERG BAY SECONDARY SCHOOL.

SCHOLAR SERVICE

THE CONVEYANCE OF LEARNERS FROM THEIR RESIDENCES AND PICK UP POINTS IN PLETTENBERG BAY TO WITTEDRIFT HIGH SCHOOL IN WITTEDRIFT AND RETURN.

OP.8368684. (2) SHELDON TERRENCE FILLIES ID NO 8107295165083. (3) DISTRICT: MOSSELBAAI. POSTAL ADDRESS: 166 VALLEY VIEW, BRANDWAG, MOSSEL BAY, 6500. (4) NEW APPLICATION. (5) 1 X 15 PASSENGERS. (6) THE CONVEYANCE OF TAXI PASSENGERS. (7) AUTHORITY: MINIBUS TAXI SERVICE

858 MOSSEL BAY - MOSSEL BAY

FROM THE TAXI RANK IN MOSSEL BAY TO POINTS WITHIN THE MUNICIPAL AREA OF MOSSEL BAY AND RETURN. X43 MOSSEL BAY - THEMBALETHU

FROM MOSSEL BAY LONG DISTANCE TAXI RANK, RIGHT IN POWRIE STREET, RIGHT IN MONTAQUE STREET, RIGHT IN CHURCH STREET, LEFT IN GEORGE ROAD, RIGHT IN LOUIS FOURIE ROAD, LEFT IN LINK ROAD, RIGHT ONTO THE N2 TO THEMBALETHU TAXI RANK AND RETURN ON THE SAME ROUTE.

W84 MOSSEL BAY - PORT ELIZABETH (NORWICH RANK)

FROM MOSSEL BAY TAXI RANK JOIN N2 VIA GEORGE SMALL TOWNS AND VILLAGE / FARMS VIA WILDERNESS VIA SEDGEFIELD VIA KNYSNA VIA PLETTENBERG BAY VIA TSITSIKAMA VIA HUMANSDORP TO PORT ELIZABETH (NORWICH RANK) AND RETURN. **P96 MOSSEL BAY - STERKSPRUIT**

FROM MOSSEL BAY TAXI RANK JOIN N2 PROCEED STRAIGHT TURN LEFT TO JOIN N9 PROCEED STRAIGHT UNIONDALE, WILLOWMORE, ABERDEEN, GRAAFF REINET, MIDDELBURG, TURN LEFT JOIN R61 TO STEYNSBURG PROCEED STRAIGHT AND TURN LEFT BURGERSDORP, ALIWAL NORTH, TURN LEFT LADY GREY TURN LEFT TO STERKSPRUIT AND RETURN.

X54 MOSSEL BAY - NJOLI

FROM MOSSEL BAY TAXI RANK INTO MARSH STREET TURN RIGHT INLOUIS FOURIE ROAD TURN LEFT IN LINK ROAD TURN RIGHT ONTO THE N2 VIA GEORGE, VIA WILDERNESS, VIA SEDGEFIELD, KNYSNA, VIA PLETTENBERG BAY VIA TSITSIKAMMA, VIA HUMANSDORP VIA JEFFREYS BAY, TO NJOLI TAXI RANK AND RETURN BACK ALONG THE SAME ROUTE.

X55 MOSSEL BAY - BEAUFORT WEST

FROM MOSSEL BAY TAXI RANK TURN RIGHT IN LOUIS FOURIE ROAD, JOIN THE R328 VIA BRANDWACHT VIA RUITER BOS VIA OUDTSHOORN, VIA DYSSEL DORP VIA DE RUST TO BEAUFORT WEST AND RETURN BACK ALONG THE SAME ROUTE. **U35 MOSSEL BAY - LADY FRERE**

FROM KWA NONQABA TAXI RANK IN MOSSEL BAY VIA N2 VIA GEORGE VIA UNIONDALE VIA WILLOWMORE VIA ABERDEEN VIA GRAAF - REINET VIA CRADOCK VIA TARKASTAD VIA QUEENSTOWN TO LADY FRERE AND RETURN ALONG THE SAME ROUTE. J9 MOSSELBAY - OUDTSHOORN

FROM MOSSEL BAY TAXI RANK TURN RIGHT INTO MARSH STREET TURN RIGHT LOUIS FOURIE ROAD CROSS ROBINSEN PASS TURN RIGHT INTO VOORTREKKER STREET LEFT INTO ADDERLEY STREET LEFT INTO BOND STREET PROCEED UNTIL UNIE PLEIN TAXI RANK OUDTSHOORN AND RETURN ALONG THE SAME ROUTE. N2 MOSSEL BAY - UMTATA

FROM MOSSEL BAY TAXI RANK MAYIXHALE STREET, KWANONQABA RANK, LEFT IN LOUIS FOURIE ROAD, LEFT INTO LINK ROAD ONTO N2 OFF-RAMP, VIA GEORGE AIRPORT (MR347), JOIN TR101 TO BLANCO AND PROCEED WITH N9, UNIONDALE, WILLOWMORE, ABERDEEN, GRAAFF-REINETTE, TURN RIGHT TO CRADOCK, TARKASTAD, QUEENSTOWN, COFIMVABA, ENGCOBO, UMTATA AND RETURN SUBJECT TO THE CONDITION THAT NO PASSENGERS ARE TO BE PICKED UP AFTER LEAVING MOSSEL BAY AND ON THE RETURN JOURNEY THAT NO PASSENGERS TO BE SET DOWN BEFORE REACHING MOSSEL BAY. X48 MOSSEL BAY - ENGCOBO

FROM KWANONQABA TAXI RANK, MAYIXHALE STREET, LEFT IN LOUIS FOURIE ROAD, LEFT INTO LINK ROAD ONTO THE N2 OFF-RAMP, VIA GEORGE AIRPORT (MR347), JOIN TR101 TO BLANCO AND PROCEED WITH N9 VIA UNIONALE, VIA ABERDEEN VIA GRAAF -REINETTE TURN RIGHT TO CRADOCK VIA TARKASTAD VIA QEEUNSTOWN, COFIMVABA TO ENGCOBO AND RETURN WITH THE SAME ROUTE. V28 MOSSEL BAY - MITCHELL'S PLAIN

FROM MOSSEL BAY LONG DISTANCE TAXI RANK JOIN N2 VIA SWELLENDAM VIA HEIDELBERG VIA CALEDON VIA GRABOUW VIA SOMERSET WEST TO MITCHELL'S PLAIN LONG DISTANCE TAXI RANK AND RETURN ALONG THE SAME ROUTE. T62 MOSSEL BAY - KHAYELITSHA SITE C LONG DISTANCE

FROM MOSSEL BAY TAXI RANK VIA N2 VIA RIVERSDALE VIA SWELLENDAM VIA HEIDELBERG VIA RIVIERSONDEREND VIA CALEDON VIA GRABOUW VIA SOMERSET WEST TO KHAYELITSHA LONG DISTANCE TAXI RANK (KUWAIT) AND RETURN. U11 MOSSEL BAY - KNYSNA

FROM MOSSEL BAY LONG DISTANCE TAXI RANK VIA GROOT BRAKRIVIER VIA GEORGE VIA WILDERNESS VIA SEDGEFIELD TO KNYSNA TAXI RANK AND RETURN ALONG THE SAME ROUTE.

U10 MOSSEL BAY - UMTATA

FROM MOSSEL BAY LONG DISTANCE TAXI RANK VIA GEORGE VIA KNYSNA VIA PLETTENBERG BAY VIA HUMANSDORP VIA JEFFREY'S BAY VIA PORT ELIZABETH VIA GRAHAMS TOWN VIA PEDDIE VIA KING WILLIAMSTOWN VIA KOMGA VIA BUTTERWORTH TO UMTATA TAXI RANK AND RETURN ALONG THE SAME ROUTE. W86 MOSSEL BAY - KAHYELITSHA

FROM MOSSEL BAY VIA RIVERSDALE VIA HEIDELBERG, VIA SWELLENDAM TURN RIGHT TO ROBERTSON, VIA WORCESTER TURN LEFT TO N1 PAARL, VIA KRAAIFONTEIN, TURN LEFT TO R300 AND TURN LEFT TO N2, TO KHAYELITSHA AND RETURN. U52 MOSSEL BAY - LUSIKISIKI

FROM MOSSEL BAY LONG DISTANCE TAXI RANK VIA BLANCO, VIA UNIONDALE VIA ABERDEEN VIA GRAAF - REINET VIA CRADOCK VIA QUEENSTOWN VIA COMFIMVABA VIA ENGCOBO VIA UMTATA TO LUSIKISIKI TAXI RANK AND RETURN ALONG THE SAME ROUTE. O75 MOSSEL BAY - LUSIKISIKI

FROM MOSSEL BAY TAXI RANK VIA N2 VIA GEORGE VIA KNYSNA VIA PLETTENBERG BAY VIA HUMANSDORP VIA PORT ELIZABETH VIA KING WILLIAMS TOWN VIA UMTATA TO LUSIKISIKI LONG DISTANCE RANK AND RETURN ALONG THE SAME ROUTE. U40 MOSSEL BAY - NOUPOORT FROM KWA NONQABA TAXI RANK IN MOSSEL BAY VIA N2 VIA GEORGE VIA UNIONDALE VIA WILLOWMORE VIA GRAAF - REINET VIA MIDDLEBURG CAPE TO NOUPOORT AND RETURN ALONG THE SAME ROUTE.

OP.8369011. (2) NOMAXABISO EUNICE GXAVU ID NO 7803081024085. (3) DISTRICT: MOSSELBAAI. POSTAL ADDRESS: 72 MABOLO STREET, KHAYELITSHA, MOSSEL BAY, 6506. (4) NEW APPLICATION. (5) 1 X 13 PASSENGERS. (6) THE CONVEYANCE OF TAXI PASSENGERS. (7) AUTHORITY:

MINIBUS TAXI SERVICE

858 MOSSEL BAY - MOSSEL BAY

FROM THE TAXI RANK IN MOSSEL BAY TO POINTS WITHIN THE MUNICIPAL AREA OF MOSSEL BAY AND RETURN.

OP.8369450. (2) MJOLI SMILO ZITHULELE SZ ID NO 6001017385081. (3) DISTRICT: KNYSNA. POSTAL ADDRESS: 7301 PHASE 3, KWANOKUTHULA, PLETTENBERG BAY, 6600. (4) NEW APPLICATION. (5) 1 X 15 PASSENGERS. (6) THE CONVEYANCE OF TAXI PASSENGERS. (7) AUTHORITY:

MINIBUS TAXI SERVICE

O90 KWANOKUTHULA - UMTATA

FROM KWANOKUTHULA TAXI RANK, LEFT INTO SKOSANA STREET, RIGHT INTO SISHUBA STREET, RIGHT AT N2, PROCEED VIA HUMANSDORP VIA NJOLI SQUARE, VIA GRAHAMSTOWN, VIA PEDDIE, THROUGH KING WILLIAM'S TOWN, THROUGH KOMGA, VIA BUTTERWORTH TAXI RANK, VIA IDUTYWA, PROCEED TO UMTATA TAXI RANK AND RETURN BY THE SAME ROUTE.

O95 PLETTENBERG BAY - OUDTSHOORN

FROM PLETTENBERG BAY TAXI RANK VIA KNYSNA VIA MOSSELBAY PROCEED TO OUDTSHOORN TAXI RANK AND RETURN VIA THE SAME ROUTE. X39 PLETTENBERG BAY - GEORGE

FROM PLETTENBERG BAY TAXI RANK INTO MARINE DRIVE, LEFT ONTO N2 VIA KNYSNA, VIA SEDGEFIELD, VIA WILDERNESS, PROCEED TO GEORGE AND RETURN ALONG THE SAME ROUTE.

X40 PLETTENBERG BAY - MOSSELBAY

FROM PLETTENBERG BAY TAXI RANK, TURN RIGHT INTO MARINE DRIVE, LEFT ONTO N2, PROCEED VIA KNYSNA, VIA SEDGEFIELD, VIA WILDERNESS, VIA GEORGE, LEFT OFF N2 TO LANGEBERG MALL, TURN RIGHT AND PROCEED TO MOSSELBAY TAXI RANK AND RETURN ALONG THE SAME ROUTE.

X31 KWANOKUTHULA - KEURBOOMS

FROM KWANOKUTHULA TAXI RANK INTO SISHUBA STREET, RIGHT ONTO N2 RIGHT TO KEURBOOMS STAND AND RETURN ALONG THE SAME ROUTE. N5 PLETTENBERG BAY - MARKET SQUARE

FROM PLETTENBERG BAY TAXI RANK LEFT INTO HIGH STREET LEFT INTO BEACON ROAD LEFT INTO MARKET SQUARE AND RETURN ALONG THE SAME ROUTE.

OP.8369544. (2) SIPHELELE MTSI ID NO 9012246101089. (3) DISTRICT: GEORGE. POSTAL ADDRESS: 6521 ZONE 9 NQWEMASHA STREET, THEMBALETHU, GEORGE, 6529. (4) NEW APPLICATION. (5) 1 X 16 PASSENGERS. (6) THE CONVEYANCE OF TAXI PASSENGERS. (7) AUTHORITY:

MINIBUS TAXI SERVICE

P87 SIZAMILE TOWNSHIP - SEDGEFIELD

FROM OYSTERVANGERWEG IN SIZAMILE TO QUALI STREET AND TURN RIGHT TO KING

FISHER STREET TURN LEFT ON THE CIRCLE TO TARENTAL STREET IN SEDGEFIELD TO THE TAXI RANK AND RETURN VIA THE SAME ROUTE. J18 SEDGEFIELD - KNYSNA

FROM TAXI RANK IN KING FISCHER STREET, SEDGEFIELD, RIGHT ONTO N2 TURN RIGHT INTO MAIN STREET ONTO N2 PROCEED TO KNYSNA THEN TURN RIGHT INTO NELSON STREET PROCEED TO TAXI RANK IN KNYSNA TURN RIGHT INTO RAWSON STREET PROCEED MAIN ROAD ONTO N2 TURN LEFT ONTO N2 AND RETURN ALONG THE SAME ROUTE. P88 GEORGE - SEDGEFIELD

FROM SEDGEFIELD TAXI RANK TO N2 VIA KLEINKRANS VIA WILDERNESS PROCEED TO CRADOCK STREET, GEORGE TAXI RANK DROP OFF AND PICK UP AND RETURN VIA THE SAME ROUTE.

U55 SEDGEFIELD - SEDGEFIELD

FROM SEDGEFIELD TAXI RANK TO POINTS WITHIN THE MUNICIPALITY AREA OF SEDGEFIELD AND RETURN.

OP.8369582. (2) NCUBE DANNY TSHEPO DT ID NO 8505136182086. (3) DISTRICT: WYNBERG. POSTAL ADDRESS: 302 CULM ROAD, PLUMSTEAD, CAPE TOWN, 7800. (4) NEW APPLICATION. (5) 1 X 5 PASSENGERS. (6) THE CONVEYANCE OF OTHER. (7) AUTHORITY: CHARTER SERVICE

FROM PICK UP POINTS WITHIN A RADIUS OF 50 KILOMETRES FROM PLACE OF BUSINESS SITUATED AT 302 CULM ROAD, PLUMSTEAD TO POINTS WITHIN THE REPUBLIC OF SOUTH AFRICA AND RETURN. STAFF SERVICE

THE CONVEYANCE OF STAFF OR EMPLOYEES FROM THEIR PLACE OF RESIDENCES SITUATED AT CLAREMONT, WATERFRONT AND OTTERY TO PLACE OF EMPLOYMENT CANAL WALK MALL AND RETURN ALONG THE SAME ROUTE. TIMETABLE

MORNING: 07H00 - 09H00 AFTERNOON: 20H00 - 21H00

OP.8369882. (2) LAMANI PHUMZILE SOLOMON PS ID NO 6004245346081. (3) DISTRICT: MOSSELBAAI. POSTAL ADDRESS: BOKWESTRAAT 46, KWANONQABA, MOSSELBAAI, 6500. (4) NEW APPLICATION. (5) 1 X 15 PASSENGERS. (6) THE CONVEYANCE OF TAXI PASSENGERS. (7) AUTHORITY:

MINIBUS TAXI SERVICE

858 MOSSEL BAY - MOSSEL BAY

FROM THE TAXI RANK IN MOSSEL BAY TO POINTS WITHIN THE MUNICIPAL AREA OF MOSSEL BAY AND RETURN.

OP.8370036. (2) DLOKWENI ZITHOBILE Z ID NO 7311205515087. (3) DISTRICT: KNYSNA. POSTAL ADDRESS: 3505 BONGANI ROAD, CONCORDIA, KNYSNA, 6570. (4) NEW APP (LATE RENEWAL). (5) 1 X 15 PASSENGERS. (6) THE CONVEYANCE OF TAXI PASSENGERS. (7) AUTHORITY: MINIBUS TAXI SERVICE

974 KNYSNA - DAMSEBOS

FROM TAXI RANK IN NELSON STREET KNYSNA, RIGHT INTO GEORGE STREET, LEFT INTO MARKET STREET, RIGHT INTO MAIN ROAD, STRAIGHT ONTO THE N2 PROCEED TO TURN-OFF FOR DAMSEBOS TO DAMSEBOS AND RETURN ALONG THE SAME ROUTE. 997 KNYSNA - NEKKIES

FROM TAXI RANK AT NELSON STREET KNYSNA RIGHT INTO ST GEORGE STREET LEFT INTO MARKET STREET RIGHT INTO MAIN STREET TO INTERSECTION WITH N2 ALONG THE N2 LEFT WITH TURN OFF TO NEKKIES LEFT INTO UNION ROAD TILL DROP OFF POINT INTO NEKKIES AND RETURN ALONG THE SAME ROUTE. 998 KNYSNA - CONCORDIA (KNYSNA)

FROM TAXI RANK AT NELSON STREET KNYSNA RIGHT INTO ST GEORGE STREET RIGHT INTO GREY STREET STRAIGHT PASS WHITE INFORMAL SETTLEMENT TO CONCARDIA (KNYSNA) AND RETURN ALONG THE SAME ROUTE. 999 KNYSNA - KEURHOEK

FROM TAXI RANK AT NELSON STREET KNYSNA RIGHT INTO ST GEORGE STREET RIGHT INTO GREY STREET LEFT INTO INTERSECTION WITH N2 ALONG N2 FOR 8KM TILL TURN OFF TO KEURHOEK SUBURB AND RETURN ALONG THE SAME ROUTE. P86 KNYSNA SANLAM TAXI RANK - PORT ELIZABETH

FROM SANLAM TAXI RANK IN KNYSNA TURN LEFT TO N2 VIA PLETTENBERG BAY VIA HUMANSDORP VIA JEFFREYS BAY PROCEED TO PORT ELIZABETH TURN LEFT TO STRUANDALE ROAD TO DAKU ROAD TO NJOLI SQUARE TAXI RANK DROP OFF AND RETURN. P83 KNYSNA SANLAM TAXI RANK - QUEENSTOWN

FROM SANLAM TANI RANK IN KNYSNA JOIN N2 PASS PLETTENBERG BAY PASS HUMANSDORP, PASS JEFFREYS BAY, PASS PORT ELIZABETH, PASS GRAHAMSTOWN, PASS FORT BEAUFORT, PASS SEYMORE, PASS WITTLESEA PROCEED TO QUEENSTOWN TAXI RANK DROP OFF AND RETURN.

P85 KNYSNA SANLAM TAXI RANK - UMTATA

FROM SANLAM TAXI RANK IN KNYSNA TURN LEFT JOIN N2 PASS PLETTENBERG BAY. PASS HUMANSDORP, PASS JEFFREY'S BAY, PASS PORT ELIZABETH, PASS GRAHAMSTOWN PASS FORT BEAUFORT PASS CATH CART PASS COFIMVABA PASS ENGCOBO PROCEED TO UMTATA TAXI RANK DROPP OF AND RETURN. P82 KNYSNA SANLAM TAXI RANK - KEISKAMAHOEK

FROM SANLAM TAXI RANK IN KNYSNA TURN LEFT JOIN N2 PASS PLETTENBERG BAY, PASS HUMANSDORP, PASS JEFFREY'S BAY, PASS PORT ELIZABETH, PASS GRAHAMSTOWN, PASS FORT BEAUFORT, PASS ALICE, PASS MIDDLEDRIFT, PASS DEBENEK, TURN LEFT PASS NTABAKANDODA AND PROCEED TO KEISKAMAHOEK TAXI RANK DROP OFF AND RETURN.

P84 KNYSNA SANLAM TAXI RANK - LUSIKISIKI

FROM SANLAM TAXI RANK IN KNYSNA TURN LEFT TO JOIN N2 VIA PLETTENBERG BAY VIA HUMANSDORP VIA JEFFREYS BAY VIA PORT ELIZABETH VIA GRAHAMSTOWN VIA PEDDIE VIA KING WILLIAMS TOWN VIA KOMGA VIA BUTTERWORTH VIA IDUTYWA VIA UMTATA VIA LIBODE VIA PORT ST. JOHNS PROCEED TO LUSIKISIKI TAXI RANK DROP OFF AND RETURN.

P81 KNYSNA SANLAM TAXI RANK - EAST LONDON

FROM SANLAM TAXI RANK IN KNYSNA JOIN THE N2 PASS PLETTENBERG BAY, PASS HUMANSDORP, PASS JEFFREYS BAY, PASS PORT ELIZABETH, PASS PORT ALFRED AND PROCEDD TO EAST LONDON TAXI RANK DROP OFF AND RETURN. T88 KNYSNA SANLAM TAXI RANK - KHAYELITSHA, SITE B

FROM SANLAM TAXI RANK IN KNYSNA TURN LEFT JOIN N2 VIA SEDGEFIELD VIA WILDERNESS VIA GEORGE VIA MOSSELBAY VIA ALBERTINIA VIA RIVERSDALE VIA SWELLENDAM VIA RIVIERSONDEREND VIA SOMERSET WEST AND PROCEED TO KHAYALITSHA TAXI RANK, SITE B, DROP OFF AND RETURN. **U46 KNYSNA SANLAM TAXI RANK - MATATIELE**

FROM SANLAM TAXI RANK IN KNYSNA TURN LEFT JOIN N2 PASS PLETTENBERG BAY PASS HUMANSDORP PASS JEFFREYS BAY PASS PORT ELIZABETH PASS FORT BEAFORT PASS SEYMOUR PASS WHITTLESEA PASS QUEENSTOWN PASS LADY FRERE PASS CALA PASS ELLIOT PASS UGIE PASS MACLEAR PASS MOUNT FLETCHER PROCEED TO MATATIELE DROP OFF AND PICK UP AND RETURN THE SAME ROUTE. U47 KNYSNA SANLAM TAXI RANK - QUMBU

FROM SANLAM TAXI RANK IN KNYSNA TURN LEFT JOIN N2 PASS PLETTENBERG BAY PAS HUMANSDORP PASS JEFFREYS BAY PASS PORT ELIZABETH PASS GRAHAMSTOWN PASS PEDDIE PASS KING WILLIAMSTOWN PASS KOMGA PASS BUTTERWORTH PASS IDUTYWA PASS UMTATA PASS TSOLO PROCEED TO QUMBU DROP OFF AND PICK UP AND RETURN. U49 KNYSNA SANLAM TAXI RANK - LADY FRERE

FROM SANLAM TAXI RANK IN KNYSNA TURN RIGHT JOIN N2 PASS WILDERNESS PASS GEORGE PASS UNIONDALE PASS WILLOWMORE PASS ABERDEEN PASS GRAAFF REINETT PASS CRADOCK PASS TARKASTAD PASS QUEENSTOWN PROCEED TO LADY FRERE DROP OFF AND PICK UP AND RETURN.

OP.8370058. (2) GAMGAM ERIC E ID NO 7004165933081. (3) DISTRICT: KNYSNA. POSTAL ADDRESS: 606 DAMSEBOS, PRIVATE BAG X006, KNYSNA, 6571. (4) NEW APP (LATE RENEWAL). (5) 1 X 15 PASSENGERS. (6) THE CONVEYANCE OF TAXI PASSENGERS. (7) AUTHORITY: 974 KNYSNA - DAMSEBOS

FROM TAXI RANK IN NELSON STREET KNYSNA, RIGHT INTO GEORGE STREET, LEFT INTO MARKET STREET, RIGHT INTO MAIN ROAD, STRAIGHT ONTO THE N2 PROCEED TO TURN-OFF FOR DAMSEBOS TO DAMSEBOS AND RETURN ALONG THE SAME ROUTE. 996 KNYSNA - HORNLEE

FROM TAXI RANK AT NELSON STREET KNYSNA RIGHT INTO GEORGE STREET LEFT INTO MARKET STREET RIGHT INTO MAIN STREET PROCEED TO INTERSECTION WITH N2 RIGHT WITH TURN OFF TO HORNLEE LEFT INTO SUNRIDGE STREET LEFT INTO DAVIDSON STREET HORNLEE AND RETURN ALONG THE SAME ROUTE. 997 KNYSNA - NEKKIES

FROM TAXI RANK AT NELSON STREET KNYSNA RIGHT INTO GEORGE STREET LEFT INTO MARKET STREET RIGHT INTO MAIN STREET TO INTERSECTION WITH N2 ALONG THE N2 LEFT WITH TURN OFF TO NEKKIES LEFT INTO UNION ROAD TILL DROP OFF POINT INTO NEKKIES AND RETURN ALONG THE SAME ROUTE. 867 KNYSNA - KNYSNA

FROM TAXI RANK AT KNYSNA TO POINTS WITHIN THE MUNICIPAL AREA OF KNYSNA AND RETURN.

998 KNYSNA - CONCORDIA (KNYSNA)

FROM TAXI RANK AT NELSON STREET KNYSNA RIGHT INTO GEORGE STREET RIGHT INTO GREY STREET STRAIGHT PASS WHITE INFORMAL SETTLEMENT TO CONCARDIA (KNYSNA) AND RETURN ALONG THE SAME ROUTE. 999 KNYSNA - KEURHOEK

FROM TAXI RANK AT NELSON STREET KNYSNA RIGHT INTO GEORGE STREET RIGHT INTO GREY STREET LEFT INTO INTERSECTION WITH N2 ALONG N2 FOR 8KM TILL TURN OFF TO KEURHOEK SUBURB AND RETURN ALONG THE SAME ROUTE. CHARTER SERVICE

FROM POINTS SITUATED IN KNYSNA TO POINTS SITUATED WITHIN EASTERN CAPE AND WESTERN CAPE PROVINCES ANS RETURN. P86 KNYSNA SANLAM TAXI RANK - PORT ELIZABETH

FOURITSINA SANLAW TAXI NANK - FOR

FROM SANLAM TAXI RANK IN KNYSNA TURN LEFT TO N2 VIA PLETTENBERG BAY VIA HUMANSDORP VIA JEFFREYS BAY PROCEED TO PORT ELIZABETH TURN LEFT TO STRUANDALE ROAD TO DAKU ROAD TO NJOLI SQUARE TAXI RANK DROP OFF. P83 KNYSNA SANLAM TAXI RANK - QUEENSTOWN

FROM SANLAM TAXI RANK IN KNYSNA JOIN N2 PASS PLETTENBERG BAY PASS HUMANSDORP PASS JEFFREYS BAY PASS PORT ELIZABETH PASS GRAHAMSTOWN PASS FORT BEAUFORT PASS SEYMOUR PASS WHITTLESEA PROCEED TO QUEENSTOWN TAXI RANK DROP OFF

P24 KNYSNA - PLETTENBERG BAY

FROM TAXI RANK IN NELSON STREET ,KNYSNA ALONG THE N2 TO PLETTENBERG BAY ,TURN OFF FOR KWANOKUTHULA ,RIGHT TO SHUBA STREET DROP OFF IN KWANOKUTHULA TAXI RANK AND RETURN TO KNYSNA WITH THE SAME ROUTE,NO PASSENGERS TO BE PICKED UP , ONLY DROP OFF AND RETURN ALONG THE SAME ROUTE. P81 KNYSNA SANLAM TAXI RANK - EAST LONDON

FROM SANLAM TAXI RANK IN KNYSNA JOIN THE N2 VIA PLETTENEBERG BAY VIA HUMANSDORP VIA JEFFREYS BAY VIA PORT ELIZABETH VIA PORT ALFRED PROCEED TO EAST LONDON TAXI RANK DROP OFF.

P85 KNYSNA SANLAM TAXI RANK - UMTATA

FROM SANLAM TAXI RANK IN KNYSNA TURN LEFT JOIN N2 PASS PLETTENBERG BAY PASS HUMANSDORP PASS JEFFREYS BAY PASS PORT ELIZABETH PASS GRAHAMSTOWN PASS FORT BEAUFORT PASS CATH CART PASS COFIMVABA PASS ENGCOBO PROCEED TO UMATA TAXI RANK DROP OFF AND RETURN.

P82 KNYSNA SANLAM TAXI RANK - KEISKAMMAHOEK

FROM SANLAM TAXI RANK IN KNYSNA TURN LEFT JOIN N2, PASS PLETTENBERG BAY, PASS HUMANSDORP, PASS JEFFREYS BAY, PASS PORT ELIZABETH, PASS GRAHAMSTOWN, PASS FORT BEAUFORT, PASS ALICE, PASS MIDDLEDRIFT, PASS DEBENEK, TURN LRFT PASS NTABAKANDODA AND PROCEED TO KEISKAMMAHOEK TAXI RANK DROP OFF AND RETURN.

P84 KNYSNA SANLAM TAXI RANK - LUSIKISIKI

FROM SANLAM TAXI RANK IN KNYSNA TURN LEFT TO JOIN N2 VIA PLETTENBERG BAY VIA HUMANSDORP VIA JEFFREYS BAY VIA PORT ELIZABETH VIA GRAHAMSTOWN VIA PEDDIE VIA KING WILLIAMS TOWN VIA KOMGA VIA BUTTERWORTH VIA IDUTYWA VIA UMTATA VIA LIBODE VIA PORT ST. JOHNS PROCEED TO LUSIKISIKI TAXI RANK DROP OFF.

U46 SANLAM TAXI RANK - MATATIELE

FROM SANLAM TAXI RANK IN KNYSNA TURN LEFT JOIN N2, PASS PLETTENBERG BAY, PASS HUMANSDORP, PASS JEFFREY'S BAY, PASS PORT ELIZABETH, PASS FORT BEAUFORT, PASS SEYMOUR, PASS WHITTLESEA, PASS QUEENSTOWN, PASS LADY FRERE, PASS CALA, PASS ELLIOT, PASS UGIE, PASS MACLEAR, PASS MOUNT FLETCHER AND PROCEED TO MATATIELE DROP OFF AND PICK UP AND RETURN ALONG THE SAME ROUTE. U47 SANLAM TAXI RANK - QUMBU

FROM SANLAM TAXI RANK IN KNYSNA TURN LEFT JOIN N2 PASS PLETTENBERG BAY PASS HUMANSDORP PASS JEFFREYS BAY PASS PORT ELIZABETH PASS GRAHAMSTOWN PASS PEDDIE PASS KING WILLIAMS TOWN PASS KOMGA PASS BUTTERWORTH PASS IDUTYWA PASS UMTATA PASS TSOLO PROCEED TO QUMBU DROP-OFF AND PICK- UP AND RETURN ALONG THE SAME ROUTE.

U48 SANLAM TAXI RANK - ELLIOT

FROM SANLAM TAXI RANK IN KNYSNA TURN RIGHT JOIN N2 PASS WILDERNESS PASS GEORGE PASS UNIONDALE PASS WILLOWMORE PASS ABERDEEN PASS GRAAFF REINET PASS CRADOCK PASS TARKASTAD PASS QUEENSTOWN PASS LADY FRERE PASS CALA PROCEED TO ELLIOT DROP-OFF AND PICK-UP AND RETURN ALONG THE SAME ROUTE. N14 KNYSNA - KING WILLIAMS TOWN

FROM THE TAXI RANK TO NELSON STREET, TURN RIGHT AT THE ROBOT, TURN RIGHT AGAIN OUT OF TOWN, ON N2, VIA PLETTENBERGBAY, VIA HUMANSDORP, PORT ELIZABETH, GRAHAMSTOWN, PEDDIE AND KING WILLIAMS TOWN, DROP OFF AT THE RANK IN KING WILLIAMS TOWN, COME BACK TO PORT ELIZABETH, LOAD AT THE RANK AND RETURN TO KNYSNA.

V64 KNYSNA - JOHANNESBURG

FROM SANLAM TAXI RANK IN KNYSNA VIA SEDGEFIELD VIA GEORGE VIA OUDTSHOORN VIA DE RUST VIA BEAUFORT WEST VIA COLESBURG VIA BLOEMFONTEIN VIA WELKOM VIA KROONSTAD TO JOHANNESBURG PARK STATION TAXI RANK. DROP OFF AND PICK UP AND RETURN ALONG THE SAME ROUTE. W42 KNYSNA - SEDGEFIELD

FROM KNYSNA TAXI RANK IN NELSON STREET ONTO N2 TO SEDGEFIELD TAXI RANK IN VINK STREET AND RETURN. T88 KNYSNA SANLAM TAXI RANK - KHAYELITSHA, SITE B

FROM SANLAM TAXI RANK IN KNYSNA TURN LEFT JOIN N2 VIA SEDGEFIELD VIA WILDERNESS VIA GEORGE VIA MOSSEL BAY VIA ALBERTINIA VIA RIVERSDALE VIA SWELLENDAM VIA RIVIERSONDEREND VIA SOMERSET WEST AND PROCEED TO KHAYALITSHA TAXI RANK, SITE B, DROP OFF AND RETURN. U49 SANLAM TAXI RANK - LADY FRERE

FROM SANLAM TAXI RANK IN KNYSNA TURN RIGHT JOIN N2 PASS WILDERNESS PASS GEORGE PASS UNIONDALE PASS WILLOWMORE PASS ABERDEEN PASS GRAAFF-REINET PASS CRADOCK PASS TARKASTAD PASS QUEENSTOWN PROCEED TO LADY FRERE DROP-OFF AND PICK-UP AND RETURN ALONG THE SAME ROUTE.

OP.8370114. (2) MKHALAKAHLA WAKHILE MICHAEL WM ID NO 5901065651089. (3) DISTRICT: MOSSELBAAI. POSTAL ADDRESS: P O BOX 806, MOSSELBAAI, 6500. (4) NEW APP (LATE RENEWAL). (5) 1 X 15 PASSENGERS. (6) THE CONVEYANCE OF OTHER. (7) AUTHORITY: MINIBUS TAXI SERVICE

858 MOSSEL BAY - MOSSEL BAY

FROM THE TAXI RANK IN MOSSEL BAY TO POINTS WITHIN THE MUNICIPAL AREA OF MOSSEL BAY AND RETURN. CHARTER SERVICE

WITH PICK-UP POINTS WITHIN THE DISTRICT OF MOSSEL BAY TO POINTS WITHIN THE REPUBLIC OF SOUTH AFRICA AND RETURN.

OP.8370306. (2) ZENZILE BONGANI B ID NO 7406125716086. (3) DISTRICT: MOSSELBAAI. POSTAL ADDRESS: P O BOX 806, DA GAMASKOP, MOSSEL BAY, 6501. (4) NEW APPLICATION. (5) 1 X 15 PASSENGERS. (6) THE CONVEYANCE OF TAXI PASSENGERS. (7) AUTHORITY: MINIBUS TAXI SERVICE

858 MOSSEL BAY - MOSSEL BAY

FROM THE TAXI RANK IN MOSSEL BAY TO POINTS WITHIN THE MUNICIPAL AREA OF MOSSEL BAY AND RETURN.

OP.8370316. (2) SIMAKADE BH BH ID NO 7806015856084. (3) DISTRICT: MOSSELBAAI. POSTAL ADDRESS: PO BOX 945, MOSSEL BAY, 6500, 0000. (4) NEW APP (LATE RENEWAL). (5) 1 X 9 PASSENGERS. (6) THE CONVEYANCE OF TAXI PASSENGERS. (7) AUTHORITY: MINIBUS TAXI SERVICE

858 MOSSEL BAY - MOSSEL BAY

FROM THE TAXI RANK IN MOSSEL BAY TO POINTS WITHIN THE MUNICIPAL AREA OF MOSSEL BAY AND RETURN.

OP.8370325. (2) MFENGWANA SIPHIWO FELIX SF ID NO 5410135696082. (3) DISTRICT: MOSSELBAAI. POSTAL ADDRESS: 44 THEMBELI AVE, KWANONQABA, MOSSELBAY, 6500. (4) NEW APP (LATE RENEWAL). (5) 1 X 13 PASSENGERS. (6) THE CONVEYANCE OF TAXI PASSENGERS. (7) AUTHORITY:

MINIBUS TAXI SERVICES

858 MOSSEL BAY - MOSSEL BAY

FROM THE TAXI RANK IN MOSSEL BAY TO POINTS WITHIN THE MUNICIPAL AREA OF MOSSEL BAY AND RETURN.

K27 MOSSEL BAY TO GEORGE

FROM MOSSEL BAY TAXI RANK IN MATFIELD STREET RIGHT INTO MARSH STREET RIGHT INTO LOUIS FOURIE ROAD LEFT ONTO N2 LEFT TO GROOT BRAKRIVIER PROCEED UNTIL GROOT BRAKRIVIER AND RETURN LEFT ONTO R102 LEFT INTO YORK STREET RIGHT INTO MARK STREET LEFT INTO CRADOCK STREET RIGHT INTO GEORGE RANK AND RETURN. J09 MOSSEL BAY TO OUDTSHOORN

FROM MOSSEL BAY TAXI RANK TURN RIGHT INTO MARSH STREET TURN RIGHT LOUIS FOURIE ROAD CROSS ROBINSEN PASS TURN RIGHT INTO VOORTREKKER STREET LEFT INTO ADDERLEY STREET LEFT INTO BOND STREET PROCEED UNTIL UNION SQUARE TAXI RANK OUDTSHOORN AND RETURN ALONG THE SAME ROUTE. N1 MOSSEL BAY - STERKSPRUIT

FROM MOSSEL BAY TAXI RANK MAYIXHALE STREET, KWANONQABA RANK, LEFT IN LOUIS FOURIE ROAD, LEFT INTO LINK ROAD ONTO N2 OFF-RAMP, GEORGE AIRPORT (MR347), JOIN TR101 TO BLANCO AND PROCEED WITH N9, UNIONDALE, WILLOWMORE, ABERDEEN, GRAAFF-REINETTE, MIDDELBURG, TURN LEFT JOIN R61, TO STEYNBURG, PROCEED STRAIGHT AND TURN LEFT, BURGERSDORP, ALIWAL NORTH, TURN LEFT, LADY GREY, TURN LEFT TO STERKSPRUIT AND RETURN, SUBJECT TO THE CONDITION THAT NO PASSENGERS ARE TO BE PICKED UP AFTER LEAVING MOSSEL BAY AND ON THE RETURN JOURNEY THAT NO PASSENGERS ARE TO BE SET DOWN BEFORE REACHING MOSSEL BAY. N3 MOSSEL BAY TO QUEENSTOWN

FROM MOSSEL BAY TAXI RANK MAYIXHALE STREET KWANONQABA RANK LEFT IN LOUIS FOURIE ROAD, LEFT IN LINK ROAD ON N2 OFFRAMP, GEORGE AIRPORT (MR347), JION TR101 TO BLONCO AND PROCEED WITH N9 UNIONDALE, WILLOWMORE, ABERDEEN, GRAAF-REINETTE TURN RIGHT TO CRADOCK, TARKASTAD, QUEENSTOWN TO VAALBANK AND RETURN SUBJECT TO THE CONDITION THAT NO PASSENGERS ARE PICKED UP AFTER LEAVING MOSSEL BAY AND ON THE RETURN JOURNEY THAT NO PASSENGERS TO BE SET DOWN BEFORE REACHING MOSSEL BAY.

OP.8370394. (2) NTETA KHAYALETHU CHRIS KC ID NO 7210106907080. (3) DISTRICT: CAPE TOWN. POSTAL ADDRESS: 43 QUEEN STREET, KWA NONQABA, MOSSEL BAY, 6500. (4) ADDITIONAL AUTHORITY, PERMIT NO. 1846549/0 FROM NTETA KHAYALETHU CHRIS KC (15 X PASSENGERS, DISTRICT: CAPE TOWN). (5) 1 X 15 PASSENGERS. (6) THE CONVEYANCE OF TAXI PASSENGERS. (7) AUTHORITY:

Permit No. 1846549/0 ADDITIONAL AUTHORITY

MINIBUS TAXI SERVICE

N2 MOSSEL BAY - UMTATA

FROM MOSSEL BAY TAXI RANK MAYIXHALE STREET, KWANONQABA RANK, LEFT IN LOUIS FOURIE ROAD, LEFT INTO LINK ROAD ONTO N2 OFF-RAMP, VIA GEORGE AIRPORT (MR347), JOIN TR101 TO BLANCO AND PROCEED WITH N9, UNIONDALE, WILLOWMORE, ABERDEEN, GRAAFF-REINETTE, TURN RIGHT TO CRADOCK, TARKASTAD, QUEENSTOWN, COFIMVABA, ENGCOBO, UMTATA AND RETURN SUBJECT TO THE CONDITION THAT NO PASSENGERS ARE TO BE PICKED UP AFTER LEAVING MOSSEL BAY AND ON THE RETURN JOURNEY THAT NO PASSENGERS TO BE SET DOWN BEFORE REACHING MOSSEL BAY. X48 MOSSEL BAY - ENGCOBO

FROM KWANONQABA TAXI RANK, MAYIXHALE STREET, LEFT IN LOUIS FOURIE ROAD, LEFT INTO LINK ROAD ONTO THE N2 OFF-RAMP, VIA GEORGE AIRPORT (MR347), JOIN TR101 TO BLANCO AND PROCEED WITH N9 VIA UNIONALE, VIA ABERDEEN VIA GRAAF -REINETTE TURN RIGHT TO CRADOCK VIA TARKASTAD VIA QEEUNSTOWN, COFIMVABA TO ENGCOBO AND RETURN WITH THE SAME ROUTE. N1 MOSSEL BAY - STERKSPRUIT

FROM MOSSEL BAY TAXI RANK MAYIXHALE STREET, KWANONQABA RANK, LEFT IN LOUIS FOURIE ROAD, LEFT INTO LINK ROAD ONTO N2 OFF-RAMP, GEORGE AIRPORT (MR347),

JOIN TR101 TO BLANCO AND PROCEED WITH N9, UNIONDALE, WILLOWMORE, ABERDEEN, GRAAFF-REINETTE, MIDDELBURG, TURN LEFT JOIN R61, TO STEYNBURG, PROCEED STRAIGHT AND TURN LEFT, BURGERSDORP, ALIWAL NORTH, TURN LEFT, LADY GREY, TURN LEFT TO STERKSPRUIT AND RETURN. SUBJECT TO THE CONDITION THAT NO PASSENGERS ARE TO BE PICKED UP AFTER LEAVING MOSSEL BAY AND ON THE RETURN JOURNEY THAT NO PASSENGERS ARE TO BE SET DOWN BEFORE REACHING MOSSEL BAY. P79 MOSSEL BAY - LUSIKISIKI

FROM MOSSEL BAY VIA N2, GEORGE, KNYSNA, PLETTENEBRG BAY, TSITSIKAMA, PORT ELIZABETH, UITENHAGE, COLCHESTER, CRADOCK, PORT ALFRED, GRAHAMSTOWN, PEDDIE, KING WILLIAMS TOWN, BISHO, KOMGA, BUTTERWORTH, IDUTYWA, UMTATA TO LUSIKISIKI AND RETURN.

V28 MOSSEL BAY - MITCHELL'S PLAIN

FROM MOSSEL BAY LONG DISTANCE TAXI RANK JOIN N2 VIA SWELLENDAM VIA HEIDELBERG VIA CALEDON VIA GRABOUW VIA SOMERSET WEST TO MITCHELL'S PLAIN LONG DISTANCE TAXI RANK AND RETURN ALONG THE SAME ROUTE. W84 MOSSEL BAY - PORT ELIZABETH (NORWICH RANK)

FROM MOSSEL BAY TAXI RANK JOIN N2 VIA GEORGE SMALL TOWNS AND VILLAGE / FARMS VIA WILDERNESS VIA SEDGEFIELD VIA KNYSNA VIA PLETTENBERG BAY VIA TSITSIKAMA VIA HUMANSDORP TO PORT ELIZABETH (NORWICH RANK) AND RETURN. STAFF SERVICE

THE CONVEYANCE OF EMPLOYEES FROM THEIR RESIDENTIAL AREAS IN MOSSEL BAY TO THEIR RESPECTIVE WORKPLACES NAMELY PATRICK'S RESTAURANT, PONTO RESTAURANT AND KINGFISHER RESTAURANT AND RETURN.

OP.8370457. (2) NTETA KHAYALETHU CHRIS KC ID NO 7210106907080. (3) DISTRICT: MOSSELBAAI. POSTAL ADDRESS: 43 QUEEN STREET, KWA NONQABA, MOSSEL BAY, 6500. (4) NEW APP (LATE RENEWAL). (5) 1 X 22 PASSENGERS. (6) THE CONVEYANCE OF OTHER. (7) AUTHORITY: STAFF

-

THE CONVEYANCE OF STAFF FROM THEIR PLACE OF RESIDENTIAL AREAS IN MOSSEL BAY TO THEIR RESPECTIVE PLACE OF EMPLOYMENT AT CAPE HARVANA RESTURANT, THE SEA GYPSY CAFE, PRONTO GRILLE AND CARVERY, KING FISHER RESTURANT AND PATRICKS RESTURANT AND RETURN. TIMETABLE:

MORNINGS : 07H00 - 08H00 AFTERNOONS: 16H30 - 23H00 CHARTER SERVICE

FROM MOSSEL BAY TO PLACES WITHIN THE BOUNDARIES OF THE REPUBLIC OF SOUTH AFRICA AND RETURN.

OP.8370461. (2) NTETA KHAYALETHU CHRIS KC ID NO 7210106907080. (3) DISTRICT: CAPE TOWN. POSTAL ADDRESS: 43 QUEEN STREET, KWA NONQABA, MOSSEL BAY, 6500. (4) ADDITIONAL AUTHORITY, PERMIT NO. 1847816/3 FROM NTETA KHAYALETHU CHRIS KC (15 X PASSENGERS, DISTRICT: CAPE TOWN). (5) 1 X 15 PASSENGERS. (6) THE CONVEYANCE OF TAXI PASSENGERS. (7) AUTHORITY:

Permit No. 1847816/3 ADDITIONAL AUTHORITY

MINIBUS TAXI SERVICE

N2 MOSSEL BAY - UMTATA

FROM MOSSEL BAY TAXI RANK MAYIXHALE STREET, KWANONQABA RANK, LEFT IN LOUIS FOURIE ROAD, LEFT INTO LINK ROAD ONTO N2 OFF-RAMP, VIA GEORGE AIRPORT (MR347), JOIN TR101 TO BLANCO AND PROCEED WITH N9, UNIONDALE, WILLOWMORE, ABERDEEN, GRAAFF-REINETTE, TURN RIGHT TO CRADOCK, TARKASTAD, QUEENSTOWN, COFIMVABA, ENGCOBO, UMTATA AND RETURN SUBJECT TO THE CONDITION THAT NO PASSENGERS ARE TO BE PICKED UP AFTER LEAVING MOSSEL BAY AND ON THE RETURN JOURNEY THAT NO PASSENGERS TO BE SET DOWN BEFORE REACHING MOSSEL BAY. X48 MOSSEL BAY - ENGCOBO

FROM KWANONQABA TAXI RANK, MAYIXHALE STREET, LEFT IN LOUIS FOURIE ROAD, LEFT INTO LINK ROAD ONTO THE N2 OFF-RAMP, VIA GEORGE AIRPORT (MR347), JOIN TR101 TO BLANCO AND PROCEED WITH N9 VIA UNIONALE, VIA ABERDEEN VIA GRAAF -REINETTE TURN RIGHT TO CRADOCK VIA TARKASTAD VIA QEEUNSTOWN, COFIMVABA TO ENGCOBO AND RETURN WITH THE SAME ROUTE.

N1 MOSSEL BAY - STERKSPRUIT

FROM MOSSEL BAY TAXI RANK MAYIXHALE STREET, KWANONQABA RANK, LEFT IN LOUIS FOURIE ROAD, LEFT INTO LINK ROAD ONTO N2 OFF-RAMP, GEORGE AIRPORT (MR347), JOIN TR101 TO BLANCO AND PROCEED WITH N9, UNIONDALE, WILLOWMORE, ABERDEEN, GRAAFF-REINETTE, MIDDELBURG, TURN LEFT JOIN R61, TO STEYNBURG, PROCEED STRAIGHT AND TURN LEFT, BURGERSDORP, ALIWAL NORTH, TURN LEFT, LADY GREY, TURN LEFT TO STERKSPRUIT AND RETURN. SUBJECT TO THE CONDITION THAT NO PASSENGERS ARE TO BE PICKED UP AFTER LEAVING MOSSEL BAY AND ON THE RETURN JOURNEY THAT NO PASSENGERS ARE TO BE SET DOWN BEFORE REACHING MOSSEL BAY. P79 MOSSEL BAY - LUSIKISIKI

FROM MOSSEL BAY VIA N2, GEORGE, KNYSNA, PLETTENEBRG BAY, TSITSIKAMA, PORT ELIZABETH, UITENHAGE, COLCHESTER, CRADOCK, PORT ALFRED, GRAHAMSTOWN, PEDDIE, KING WILLIAMS TOWN, BISHO, KOMGA, BUTTERWORTH, IDUTYWA, UMTATA TO LUSIKISIKI AND RETURN.

V28 MOSSEL BAY - MITCHELL'S PLAIN

FROM MOSSEL BAY LONG DISTANCE TAXI RANK JOIN N2 VIA SWELLENDAM VIA HEIDELBERG VIA CALEDON VIA GRABOUW VIA SOMERSET WEST TO MITCHELL'S PLAIN LONG DISTANCE TAXI RANK AND RETURN ALONG THE SAME ROUTE.

W84 MOSSEL BAY - PORT ELIZABETH (NORWICH RANK)

FROM MOSSEL BAY TAXI RANK JOIN N2 VIA GEORGE SMALL TOWNS AND VILLAGE / FARMS VIA WILDERNESS VIA SEDGEFIELD VIA KNYSNA VIA PLETTENBERG BAY VIA TSITSIKAMA VIA HUMANSDORP TO PORT ELIZABETH (NORWICH RANK) AND RETURN. STAFF SERVICE

THE CONVEYANCE OF EMPLOYEES FROM THEIR RESIDENTIAL AREAS IN MOSSEL BAY TO THEIR RESPECTIVE WORKPLACES NAMELY PATRICK'S RESTAURANT, PONTO RESTAURANT AND KINGFISHER RESTAURANT AND RETURN.

OP.8370462. (2) NTETA KHAYALETHU CHRIS KC ID NO 7210106907080. (3) DISTRICT: MOSSELBAAI. POSTAL ADDRESS: 43 QUEEN STREET, KWA NONQABA, MOSSEL BAY, 6500. (4) ADDITIONAL AUTHORITY, PERMIT NO. 1866053/0 FROM NTETA KHAYALETHU CHRIS KC (15 X PASSENGERS, DISTRICT: MOSSELBAAI). (5) 1 X 15 PASSENGERS. (6) THE CONVEYANCE OF TAXI PASSENGERS. (7) AUTHORITY:

Permit No. 1866053/0 ADDITIONAL AUTHORITY

MINIBUS TAXI SERVICE

N2 MOSSEL BAY - UMTATA

FROM MOSSEL BAY TAXI RANK MAYIXHALE STREET, KWANONQABA RANK, LEFT IN LOUIS FOURIE ROAD, LEFT INTO LINK ROAD ONTO N2 OFF-RAMP, VIA GEORGE AIRPORT (MR347), JOIN TR101 TO BLANCO AND PROCEED WITH N9, UNIONDALE, WILLOWMORE, ABERDEEN, GRAAFF-REINETTE, TURN RIGHT TO CRADOCK, TARKASTAD, QUEENSTOWN, COFIMVABA, ENGCOBO, UMTATA AND RETURN SUBJECT TO THE CONDITION THAT NO PASSENGERS ARE TO BE PICKED UP AFTER LEAVING MOSSEL BAY AND ON THE RETURN JOURNEY THAT NO PASSENGERS TO BE SET DOWN BEFORE REACHING MOSSEL BAY. X48 MOSSEL BAY - ENGCOBO

FROM KWANONQABA TAXI RANK, MAYIXHALE STREET, LEFT IN LOUIS FOURIE ROAD, LEFT INTO LINK ROAD ONTO THE N2 OFF-RAMP, VIA GEORGE AIRPORT (MR347), JOIN TR101 TO BLANCO AND PROCEED WITH N9 VIA UNIONALE, VIA ABERDEEN VIA GRAAF -REINETTE TURN RIGHT TO CRADOCK VIA TARKASTAD VIA QEEUNSTOWN, COFIMVABA TO ENGCOBO AND RETURN WITH THE SAME ROUTE. N1 MOSSEL BAY - STERKSPRUIT

FROM MOSSEL BAY TAXI RANK MAYIXHALE STREET, KWANONQABA RANK, LEFT IN LOUIS FOURIE ROAD, LEFT INTO LINK ROAD ONTO N2 OFF-RAMP, GEORGE AIRPORT (MR347), JOIN TR101 TO BLANCO AND PROCEED WITH N9, UNIONDALE, WILLOWMORE, ABERDEEN, GRAAFF-REINETTE, MIDDELBURG, TURN LEFT JOIN R61, TO STEYNBURG, PROCEED STRAIGHT AND TURN LEFT, BURGERSDORP, ALIWAL NORTH, TURN LEFT, LADY GREY, TURN LEFT TO STERKSPRUIT AND RETURN. SUBJECT TO THE CONDITION THAT NO PASSENGERS ARE TO BE PICKED UP AFTER LEAVING MOSSEL BAY AND ON THE RETURN JOURNEY THAT NO PASSENGERS ARE TO BE SET DOWN BEFORE REACHING MOSSEL BAY. P79 MOSSEL BAY - LUSIKISIKI

FROM MOSSEL BAY VIA N2, GEORGE, KNYSNA, PLETTENEBRG BAY, TSITSIKAMA, PORT ELIZABETH, UITENHAGE, COLCHESTER, CRADOCK, PORT ALFRED, GRAHAMSTOWN, PEDDIE, KING WILLIAMS TOWN, BISHO, KOMGA, BUTTERWORTH, IDUTYWA, UMTATA TO LUSIKISIKI AND RETURN.

V28 MOSSEL BAY - MITCHELL'S PLAIN

FROM MOSSEL BAY LONG DISTANCE TAXI RANK JOIN N2 VIA SWELLENDAM VIA HEIDELBERG VIA CALEDON VIA GRABOUW VIA SOMERSET WEST TO MITCHELL'S PLAIN LONG DISTANCE TAXI RANK AND RETURN ALONG THE SAME ROUTE. W84 MOSSEL BAY - PORT ELIZABETH (NORWICH RANK)

FROM MOSSEL BAY TAXI RANK JOIN N2 VIA GEORGE SMALL TOWNS AND VILLAGE / FARMS VIA WILDERNESS VIA SEDGEFIELD VIA KNYSNA VIA PLETTENBERG BAY VIA TSITSIKAMA VIA HUMANSDORP TO PORT ELIZABETH (NORWICH RANK) AND RETURN. STAFF SERVICE

THE CONVEYANCE OF EMPLOYEES FROM THEIR RESIDENTIAL AREAS IN MOSSEL BAY TO THEIR RESPECTIVE WORKPLACES NAMELY PATRICK'S RESTAURANT, PONTO RESTAURANT AND KINGFISHER RESTAURANT AND RETURN.

OP.8370463. (2) NTETA KHAYALETHU CHRIS KC ID NO 7210106907080. (3) DISTRICT: CAPE TOWN. POSTAL ADDRESS: 43 QUEEN STREET, KWA NONQABA, MOSSEL BAY, 6500. (4) ADDITIONAL AUTHORITY, PERMIT NO. 1854652/0 FROM NTETA KHAYALETHU CHRIS KC (15 X PASSENGERS, DISTRICT: CAPE TOWN). (5) 1 X 15 PASSENGERS. (6) THE CONVEYANCE OF TAXI PASSENGERS. (7) AUTHORITY:

Permit No. 1854652/0 ADDITIONAL AUTHORITY

MINIBUS TAXI SERVICE

N2 MOSSEL BAY - UMTATA

FROM MOSSEL BAY TAXI RANK MAYIXHALE STREET, KWANONQABA RANK, LEFT IN LOUIS FOURIE ROAD, LEFT INTO LINK ROAD ONTO N2 OFF-RAMP, VIA GEORGE AIRPORT (MR347), JOIN TR101 TO BLANCO AND PROCEED WITH N9, UNIONDALE, WILLOWMORE, ABERDEEN, GRAAFF-REINETTE, TURN RIGHT TO CRADOCK, TARKASTAD, QUEENSTOWN, COFIMVABA, ENGCOBO, UMTATA AND RETURN SUBJECT TO THE CONDITION THAT NO PASSENGERS ARE TO BE PICKED UP AFTER LEAVING MOSSEL BAY AND ON THE RETURN JOURNEY THAT NO PASSENGERS TO BE SET DOWN BEFORE REACHING MOSSEL BAY. X48 MOSSEL BAY - ENGCOBO

FROM KWANONQABA TAXI RANK, MAYIXHALE STREET, LEFT IN LOUIS FOURIE ROAD, LEFT INTO LINK ROAD ONTO THE N2 OFF-RAMP, VIA GEORGE AIRPORT (MR347), JOIN TR101 TO BLANCO AND PROCEED WITH N9 VIA UNIONALE, VIA ABERDEEN VIA GRAAF -REINETTE TURN RIGHT TO CRADOCK VIA TARKASTAD VIA QEEUNSTOWN, COFIMVABA TO ENGCOBO AND RETURN WITH THE SAME ROUTE. N1 MOSSEL BAY - STERKSPRUIT

FROM MOSSEL BAY TAXI RANK MAYIXHALE STREET, KWANONQABA RANK, LEFT IN LOUIS FOURIE ROAD, LEFT INTO LINK ROAD ONTO N2 OFF-RAMP, GEORGE AIRPORT (MR347), JOIN TR101 TO BLANCO AND PROCEED WITH N9, UNIONDALE, WILLOWMORE, ABERDEEN, GRAAFF-REINETTE, MIDDELBURG, TURN LEFT JOIN R61, TO STEYNBURG, PROCEED STRAIGHT AND TURN LEFT, BURGERSDORP, ALIWAL NORTH, TURN LEFT, LADY GREY, TURN LEFT TO STERKSPRUIT AND RETURN. SUBJECT TO THE CONDITION THAT NO PASSENGERS ARE TO BE PICKED UP AFTER LEAVING MOSSEL BAY AND ON THE RETURN JOURNEY THAT NO PASSENGERS ARE TO BE SET DOWN BEFORE REACHING MOSSEL BAY. P79 MOSSEL BAY - LUSIKISIKI

FROM MOSSEL BAY VIA N2, GEORGE, KNYSNA, PLETTENEBRG BAY, TSITSIKAMA, PORT ELIZABETH, UITENHAGE, COLCHESTER, CRADOCK, PORT ALFRED, GRAHAMSTOWN, PEDDIE, KING WILLIAMS TOWN, BISHO, KOMGA, BUTTERWORTH, IDUTYWA, UMTATA TO LUSIKISIKI AND RETURN.

V28 MOSSEL BAY - MITCHELL'S PLAIN

FROM MOSSEL BAY LONG DISTANCE TAXI RANK JOIN N2 VIA SWELLENDAM VIA HEIDELBERG VIA CALEDON VIA GRABOUW VIA SOMERSET WEST TO MITCHELL'S PLAIN LONG DISTANCE TAXI RANK AND RETURN ALONG THE SAME ROUTE. W84 MOSSEL BAY - PORT ELIZABETH (NORWICH RANK)

FROM MOSSEL BAY TAXI RANK JOIN N2 VIA GEORGE SMALL TOWNS AND VILLAGE / FARMS VIA WILDERNESS VIA SEDGEFIELD VIA KNYSNA VIA PLETTENBERG BAY VIA TSITSIKAMA VIA HUMANSDORP TO PORT ELIZABETH (NORWICH RANK) AND RETURN. STAFF SERVICE

THE CONVEYANCE OF EMPLOYEES FROM THEIR RESIDENTIAL AREAS IN MOSSEL BAY TO THEIR RESPECTIVE WORKPLACES NAMELY PATRICK'S RESTAURANT, PONTO RESTAURANT AND KINGFISHER RESTAURANT AND RETURN.

OP.8370465. (2) MESI GALELEKILE G ID NO 6811225357080. (3) DISTRICT: KNYSNA. POSTAL ADDRESS: 3 DAHLIA STREET, FRAAISIG, KNYSNA, 6570. (4) ADDITIONAL AUTHORITY, PERMIT NO. 1756922/8 FROM MESI GALELEKILE G (15 X PASSENGERS, DISTRICT: KNYSNA). (5) 1 X 15 PASSENGERS. (6) THE CONVEYANCE OF TAXI PASSENGERS. (7) AUTHORITY: Permit No. 1756922/8

ADDITIONAL AUTHORITY

STAFF SERVICE

THE CONVEYANCE OF STAFF FROM THEIR RESIDENCES IN NEKKIES, DAMSEBOS, KHAYELETHU, BONGANI, CONCORDIA, WHITE LOCATION AND HORNLEE TO THEIR PLACE OF WORK NAMELY THE PHANTOM FOREST ECO RESERVE AND RETURN AS PER TIMETABLE. TIMETABLE:

MORNINGS: 06H00 TO 07H00 AFTERNOONS: 14H30 TO 15H30 EVENINGS: 22H00 TO 00H30 SCHOLAR SERVICE

THE CONVEYANCE OF LEARNERS FROM THEIR RESIDENCES IN SEDGEFIELD TO KNYSNA HIGH SCHOOL IN KNYSNA AND RETURN.

OP.8370472. (2) KANZI VUYISANI V ID NO 7809035722088. (3) DISTRICT: MOSSELBAAI. POSTAL ADDRESS: 78 THEMBELIHLE STREET, ELANGENI, KWANONQABA, 6500. (4) NEW APPLICATION. (5) 1 X 15 PASSENGERS. (6) THE CONVEYANCE OF TAXI PASSENGERS. (7) AUTHORITY: MINIBUS TAXI SERVICE

858 MOSSEL BAY - MOSSEL BAY

FROM THE TAXI RANK IN MOSSEL BAY TO POINTS WITHIN THE MUNICIPAL AREA OF MOSSEL BAY AND RETURN.

OP.8370491. (2) JUVENTUS TAVERN AND TRANSPORT ID NO 201533028007. (3) DISTRICT: MOSSELBAAI. POSTAL ADDRESS: 20 MPETSHWA STREET, JOE SLOVO, MOSSEL BAY, 6501. (4) ADDITIONAL AUTHORITY, PERMIT NO. 1876353/0 FROM JUVENTUS TAVERN AND TRANSPORT (15 X PASSENGERS, DISTRICT: MOSSELBAAI). (5) 1 X 15 PASSENGERS. (6) THE CONVEYANCE OF TAXI PASSENGERS. (7) AUTHORITY:

Permit No. 1876353/0 ADDITIONAL AUTHORITY

MINIBUS TAXI SERVICE

N2 MOSSEL BAY - UMTATA

FROM MOSSEL BAY TAXI RANK MAYIXHALE STREET, KWANONQABA RANK, LEFT IN LOUIS FOURIE ROAD, LEFT INTO LINK ROAD ONTO N2 OFF-RAMP, VIA GEORGE AIRPORT (MR347), JOIN TR101 TO BLANCO AND PROCEED WITH N9, UNIONDALE, WILLOWMORE, ABERDEEN, GRAAFF-REINETTE, TURN RIGHT TO CRADOCK, TARKASTAD, QUEENSTOWN, COFIMVABA, ENGCOBO, UMTATA AND RETURN SUBJECT TO THE CONDITION THAT NO PASSENGERS ARE TO BE PICKED UP AFTER LEAVING MOSSEL BAY AND ON THE RETURN JOURNEY THAT NO PASSENGERS TO BE SET DOWN BEFORE REACHING MOSSEL BAY. X48 MOSSEL BAY - ENGCOBO

FROM KWANONQABA TAXI RANK, MAYIXHALE STREET, LEFT IN LOUIS FOURIE ROAD, LEFT INTO LINK ROAD ONTO THE N2 OFF-RAMP, VIA GEORGE AIRPORT (MR347), JOIN TR101 TO BLANCO AND PROCEED WITH N9 VIA UNIONALE, VIA ABERDEEN VIA GRAAF -REINETTE TURN RIGHT TO CRADOCK VIA TARKASTAD VIA QEEUNSTOWN, COFIMVABA TO ENGCOBO AND RETURN WITH THE SAME ROUTE. N1 MOSSEL BAY - STERKSPRUIT

FROM MOSSEL BAY TAXI RANK MAYIXHALE STREET, KWANONQABA RANK, LEFT IN LOUIS FOURIE ROAD, LEFT INTO LINK ROAD ONTO N2 OFF-RAMP, GEORGE AIRPORT (MR347), JOIN TR101 TO BLANCO AND PROCEED WITH N9, UNIONDALE, WILLOWMORE, ABERDEEN, GRAAFF-REINETTE, MIDDELBURG, TURN LEFT JOIN R61, TO STEYNBURG, PROCEED STRAIGHT AND TURN LEFT, BURGERSDORP, ALIWAL NORTH, TURN LEFT, LADY GREY, TURN LEFT TO STERKSPRUIT AND RETURN. SUBJECT TO THE CONDITION THAT NO PASSENGERS ARE TO BE PICKED UP AFTER LEAVING MOSSEL BAY AND ON THE RETURN JOURNEY THAT NO PASSENGERS ARE TO BE SET DOWN BEFORE REACHING MOSSEL BAY. P79 MOSSEL BAY - LUSIKISIKI

FROM MOSSEL BAY VIA N2, GEORGE, KNYSNA, PLETTENEBRG BAY, TSITSIKAMA, PORT ELIZABETH, UITENHAGE, COLCHESTER, CRADOCK, PORT ALFRED, GRAHAMSTOWN, PEDDIE, KING WILLIAMS TOWN, BISHO, KOMGA, BUTTERWORTH, IDUTYWA, UMTATA TO LUSIKISIKI AND RETURN.

J9 MOSSELBAY - OUDTSHOORN

FROM MOSSEL BAY TAXI RANK TURN RIGHT INTO MARSH STREET TURN RIGHT LOUIS FOURIE ROAD CROSS ROBINSEN PASS TURN RIGHT INTO VOORTREKKER STREET LEFT INTO ADDERLEY STREET LEFT INTO BOND STREET PROCEED UNTIL UNIE PLEIN TAXI RANK OUDTSHOORN AND RETURN ALONG THE SAME ROUTE. V28 MOSSEL BAY - MITCHELL'S PLAIN

FROM MOSSEL BAY LONG DISTANCE TAXI RANK JOIN N2 VIA SWELLENDAM VIA HEIDELBERG VIA CALEDON VIA GRABOUW VIA SOMERSET WEST TO MITCHELL'S PLAIN LONG DISTANCE TAXI RANK AND RETURN ALONG THE SAME ROUTE. W84 MOSSEL BAY - PORT ELIZABETH (NORWICH RANK)

FROM MOSSEL BAY TAXI RANK JOIN N2 VIA GEORGE SMALL TOWNS AND VILLAGE / FARMS VIA WILDERNESS VIA SEDGEFIELD VIA KNYSNA VIA PLETTENBERG BAY VIA TSITSIKAMA VIA HUMANSDORP TO PORT ELIZABETH (NORWICH RANK) AND RETURN.

OP.8370497. (2) NONYUSA BERTHA NOLHI BN ID NO 6109030527082. (3) DISTRICT: CAPE TOWN. POSTAL ADDRESS: P O BOX 1560, PLETTENBERG BAY, PLETTENBERG BAY, 6600. (4) ADDITIONAL AUTHORITY, PERMIT NO. 1864547/1 FROM NONYUSA BERTHA NOLHI BN (15 X PASSENGERS, DISTRICT: CAPE TOWN). (5) 1 X 15 PASSENGERS. (6) THE CONVEYANCE OF TAXI PASSENGERS. (7) AUTHORITY:

Permit No. 1864547/1 ADDITIONAL AUTHORITY

MINIBUS TAXI SERVICE

777 KWANONKUTHULA - PLETTENBERG BAY

FROM TAXI RANK AT CORNER OF SKOSANA AND SISHUBU STREETS KWANONKUTHULA, INTO SISHUBA STREET, RIGHT ONTO THE N2, ALONG N2, RIGHT INTO MARINE DRIVE, LEFT INTO SEAWITCH AVENUE TO THE TAXI RANK IN PLETTENBERG BAY AND RETURN ALONG THE SAME ROUTE.

776 PLETTENBERG BAY - KWANONKUTHULA

FROM TAXI RANK IN MARINE DRIVE PLETTENBERG BAY, RIGHT INTO MARINE ROAD, ALONG MARINE DRIVE, LEFT ONTO N2, ALONG N2, LEFT INTO KWANONKUTHULA OFF-RAMP INTO SISHUBA STREET, RIGHT INTO SKOSANA STREET TO TAXI RANK IN KWANONKUTHULA AND RETURN ALONG THE SAME ROUTE. 826 PLETTENBERG BAY - KNYSNA

FROM TAXI RANK AT PLETTENBERG BAY INTO HOOG STREET RIGHT INTO MARINE ROAD LEFT INTO N2 LINK TO MAIN STREET KNYSNA LEFT INTO GREY STREET LEFT INTO NELSON STREET TO TAXI RANK AT KNYSNA AND RETURN ALONG THE SAME ROUTE. X31 KWANOKUTHULA - KEURBOOMS

FROM KWANOKUTHULA TAXI RANK INTO SISHUBA STREET, RIGHT ONTO N2 RIGHT TO KEURBOOMS STAND AND RETURN ALONG THE SAME ROUTE. X41 KWANOKUTHULA - MARKETSQUARE

FROM THE TAXI RANK AT THE CORNER OF SKOSANA AND SISHUBA STREET, KWANOKUTHULA, INTO SISHUBA STREET, RIGHT INTO N2, ALONG N2, RIGHT INTO MARINE DRIVE, LEFT INTO SEAWITCH AVENUE, TO TAXI RANK IN PLETTENBERG BAY, FROM PLETTENBERG BAY TAXI RANK, LEFT INTO HIGH STREET, LEFT TO BEACON WAY, THROUGH INTO MARKET SQUARE AND RETURN ALONG THE SAME ROUTE. X39 PLETTENBERG BAY - GEORGE

FROM PLETTENBERG BAY TAXI RANK INTO MARINE DRIVE, LEFT ONTO N2 VIA KNYSNA, VIA SEDGEFIELD, VIA WILDERNESS, PROCEED TO GEORGE AND RETURN ALONG THE SAME ROUTE.

N5 PLETTENBERG BAY - MARKET SQUARE

FROM PLETTENBERG BAY TAXI RANK LEFT INTO HIGH STREET LEFT INTO BEACON ROAD LEFT INTO MARKET SQUARE AND RETURN ALONG THE SAME ROUTE. SCHOLAR SERVICE

THE CONVEYANCE OF LEARNERS FROM THEIR RESIDENCES IN NEW HORIZON, WELCOME AND KWANOKUTHULA TO THEIR RESPECTIVE SCHOOLS NAMELY PHAKAMISANI PRIMARY SCHOOL, KWANOKUTHULA PRIMARY SCHOOL AND MURRAY HIGH SCHOOL AND RETURN AS PER TIMETABLE. TIMETABLE:

MORNINGS: 06H45 TO 07H30 AFTERNOONS: 14H15 TO 15H30 CHARTER SERVICE -----

FROM PICK-UP POINTS IN THE PLETTENBERG BAY MUNICIPALITY TO POINTS WITHIN THE REPUBLIC OF SOUTH AFRICA AND RETURN.

OP.8370498. (2) NONYUSA BERTHA NOLHI BN ID NO 6109030527082. (3) DISTRICT: KNYSNA. POSTAL ADDRESS: P O BOX 1560, PLETTENBERG BAY, PLETTENBERG BAY, 6600. (4) ADDITIONAL AUTHORITY, PERMIT NO. 1783613/4 FROM NONYUSA BERTHA NOLHI BN (14 X PASSENGERS, DISTRICT: KNYSNA). (5) 1 X 14 PASSENGERS. (6) THE CONVEYANCE OF TAXI PASSENGERS. (7) AUTHORITY:

Permit No. 1783613/4 ADDITIONAL AUTHORITY

MINIBUS TAXI SERVICE

X39 PLETTENBERG BAY - GEORGE

FROM PLETTENBERG BAY TAXI RANK INTO MARINE DRIVE, LEFT ONTO N2 VIA KNYSNA, VIA SEDGEFIELD, VIA WILDERNESS, PROCEED TO GEORGE AND RETURN ALONG THE SAME ROUTE.

X31 KWANOKUTHULA - KEURBOOMS

FROM KWANOKUTHULA TAXI RANK INTO SISHUBA STREET, RIGHT ONTO N2 RIGHT TO KEURBOOMS STAND AND RETURN ALONG THE SAME ROUTE. X41 KWANOKUTHULA - MARKETSQUARE

FROM THE TAXI RANK AT THE CORNER OF SKOSANA AND SISHUBA STREET, KWANOKUTHULA, INTO SISHUBA STREET, RIGHT INTO N2, ALONG N2, RIGHT INTO MARINE DRIVE, LEFT INTO SEAWITCH AVENUE, TO TAXI RANK IN PLETTENBERG BAY, FROM PLETTENBERG BAY TAXI RANK, LEFT INTO HIGH STREET, LEFT TO BEACON WAY, THROUGH INTO MARKET SQUARE AND RETURN ALONG THE SAME ROUTE. N5 PLETTENBERG BAY - MARKET SQUARE

FROM PLETTENBERG BAY TAXI RANK LEFT INTO HIGH STREET LEFT INTO BEACON ROAD LEFT INTO MARKET SQUARE AND RETURN ALONG THE SAME ROUTE. 776 PLETTENBERG BAY - KWANONKUTHULA

FROM TAXI RANK IN MARINE DRIVE PLETTENBERG BAY, RIGHT INTO MARINE ROAD, ALONG MARINE DRIVE, LEFT ONTO N2, ALONG N2, LEFT INTO KWANONKUTHULA OFF-RAMP INTO SISHUBA STREET, RIGHT INTO SKOSANA STREET TO TAXI RANK IN KWANONKUTHULA AND RETURN ALONG THE SAME ROUTE. SCHOLAR SERVICE

THE CONVEYANCE OF LEARNERS FROM THEIR RESIDENCES IN NEW HORIZON, WELCOME AND KWANOKUTHULA TO THEIR RESPECTIVE SCHOOLS NAMELY PHAKAMISANI PRIMARY SCHOOL, KWANOKUTHULA PRIMARY SCHOOL AND MURRAY HIGH SCHOOL AND RETURN AS PER TIMETABLE.

TIMETABLE:

MORNINGS: 06H45 TO 07H30 AFTERNOONS: 14H15 TO 15H30 CHARTER SERVICE

FROM PICK-UP POINTS IN THE PLETTENBERG BAY MUNICIPALITY TO POINTS WITHIN THE REPUBLIC OF SOUTH AFRICA AND RETURN.

OP.8370547. (2) LONWABO JUSTICE WILLIAMS ID NO 8711045575085. (3) DISTRICT: MOSSELBAAI. POSTAL ADDRESS: 21 GOZANGO STREET, KWANONQABA, MOSSEL BAY, 6506. (4) NEW APPLICATION. (5) 1 X 15 PASSENGERS. (6) THE CONVEYANCE OF TAXI PASSENGERS. (7) AUTHORITY: MINIBUS TAXI SERVICE

858 MOSSEL BAY - MOSSEL BAY

FROM THE TAXI RANK IN MOSSEL BAY TO POINTS WITHIN THE MUNICIPAL AREA OF MOSSEL BAY AND RETURN.

OP.8372058. (2) NJOKWENI LAWUKAZI MATILDA LM ID NO 4208050353080. (3) DISTRICT: WYNBERG. POSTAL ADDRESS: CODETA SOLOMON TSHUKU AVE, SITE C, KHAYELITSHA, 7784. (4) NEW APPLICATION. (5) 1 X 16 PASSENGERS. (6) THE CONVEYANCE OF TAXI PASSENGERS. (7) AUTHORITY:

MINIBUS TAXI-TYPE SERVICE

D29 KHAYELITSHA - MOWBRAY

FROM TAXI RANK IN SITE C KHAYELITSHA, RIGHT INTO HOZA STREET, LEFT INTO LANSDOWNE EXTENSION, LEFT ONTO N2, LEFT INTO RAPENBERG/FOREST DRIVE, RIGHT INTO KLIPFONTEIN ROAD, KLIPFONTEIN ROAD BECOMES DURBAN ROAD, ALONG DURBAN ROAD INTO TAXI RANK AT MOWBRAY AND RETURN ALONG THE SAME ROUTE. D30 KHAYELITSHA - WOODSTOCK

FROM TAXI RANK IN SITE C KHAYELITSHA, RIGHT INTO HOZA STREET, LEFT INTO LANSDOWNE EXTENSION, LEFT ONTO N2, LEFT INTO RAPENBERG/FOREST DRIVE, RIGHT INTO KLIPFONTEIN ROAD, KLIPFONTEIN ROAD BECOMES DURBAN ROAD, ALONG DURBAN ROAD, INTO ST PETERS ROAD, RIGHT INTO MAIN ROAD MOWBRAY, ALONG MAIN ROAD WHICH BECOMES VICTORIA ROAD TO SEARLE STREET WOODSTOCK SUBJECT TO THE CONDITION THAT NO PASSENGERS ARE PICKED-UP BETWEEN MAIN ROAD MOWBRAY AND SEARLE STREET WOODSTOCK.

OP.8372414. (2) MNCAYI CLIFFORD POLOKO CP ID NO 5009165697083. (3) DISTRICT: CAPE TOWN. POSTAL ADDRESS: 28 RIVER STREET, BROOKLYN, 7405. (4) NEW APPLICATION. (5) 1 X 15 PASSENGERS. (6) THE CONVEYANCE OF OTHER. (7) AUTHORITY: CHARTER SERVICE

FROM PICK-UP POINTS SITUATED WITHIN A RADIUS OF 35 KILOMETRES FROM PLACE OF BUSINESS SITUATED AT 28 RIVER STREET, BROOKLYN TO POINTS WITHIN THE REPUBLIC OF SOUTH AFRICA AND RETURN. STAFF SERVICE

THE CONVEYANCE OF STAFF FROM THEIR RESIDENCES IN BROOKLYN, JOE SLOVO, KENSINGTON, LANGA, GUGULETHU, NYANGA, PHILIPPI, MANDALAY, KHAYELITSHA, MFULENI, DELFT, BLUE DOWNS, KRAAIFONTEIN, BELLVILLE, ELSIES RIVER AND GOODWOOD TO THEIR PLACE OF WORK AT KIDROGEN AND RETURN.

OP.8372415. (2) MNCAYI CLIFFORD POLOKO CP ID NO 5009165697083. (3) DISTRICT: CAPE TOWN. POSTAL ADDRESS: 28 RIVER STREET, BROOKLYN, 7405. (4) NEW APPLICATION. (5) 1 X 15 PASSENGERS. (6) THE CONVEYANCE OF OTHER. (7) AUTHORITY: CHARTER SERVICE

FROM PICK-UP POINTS SITUATED WITHIN A RADIUS OF 35 KILOMETRES FROM PLACE OF BUSINESS SITUATED AT 28 RIVER STREET, BROOKLYN TO POINTS WITHIN THE REPUBLIC OF SOUTH AFRICA AND RETURN. STAFF SERVICE

THE CONVEYANCE OF STAFF FROM THEIR RESIDENCES IN BROOKLYN, JOE SLOVO, KENSINGTON, LANGA, GUGULETHU, NYANGA, PHILIPPI, MANDALAY, KHAYELITSHA, MFULENI, DELFT, BLUE DOWNS, KRAAIFONTEIN, BELLVILLE, ELSIES RIVER AND GOODWOOD TO THEIR PLACE OF WORK AT KIDROGEN AND RETURN.

OP.8372891. (2) IDI AMISI A ID NO 7001146163184. (3) DISTRICT: SIMONSTAD. POSTAL ADDRESS: 188 HARMONY ROAD, CAPRICON PARK, HUIZENBERG, 8001 C/O UBER 0000. (4) NEW APPLICATION. (5) 1 X 5 PASSENGERS. (6) THE CONVEYANCE OF OTHER. (7) AUTHORITY: METERED TAXI

FROM THE HOLDER'S PLACE OF BUSINESS SITUATED AT 188 HARMONY ROAD CAPRICORN

PARK, CAPE TOWN TO PLACES WITHIN A RADIUS OF 35 KILOMETRES AND RETURN. TARIFF: START (FLAG FALL).....R2, 00 FOR EACH KILOMETRE.....R10, 00 WAITING TIME: FOR EVERY HOUR WAITING TIME.R48, 00 (ONLY TO BE CHARGE WHEN THE HIRER REQUEST THE TAXI TO WAIT) LUGGAGE: FOR THE FIRST 25 KILOGRAMSNO CHARGE OP.8372892. (2) MPANDO BOOKER B ID NO 8007245974180. (3) DISTRICT: KIMBERLEY. POSTAL ADDRESS: 37A WATERLOO ROAD, KENWYN, CAPE TOWN, 8001 C/O UBER 0000. (4) NEW APPLICATION. (5) 1 X 5 PASSENGERS. (6) THE CONVEYANCE OF OTHER. (7) AUTHORITY: METERED TAXI FROM THE HOLDER'S PLACE OF BUSINESS SITUATED AT 37A WATERLOO ROAD, KENWYN, CAPE TOWN TO PLACES WITHIN A RADIUS OF 35 KILOMETRES AND RETURN. TARIFF: START (FLAG FALL).....R2, 00 FOR EACH KILOMETRE.....R10, 00 WAITING TIME: FOR EVERY HOUR WAITING TIME.R48, 00 (ONLY TO BE CHARGE WHEN THE HIRER REQUEST THE TAXI TO WAIT) LUGGAGE: FOR THE FIRST 25 KILOGRAMSNO CHARGE OP.8372893. (2) DISEMBA SHABANGU D ID NO 7812265208083. (3) DISTRICT: CAPE TOWN. POSTAL ADDRESS: 1 APOLLO WAY, PHOENIX VILLAGE, MILNERTON, 8001 C/O UBER 0000. (4) NEW APPLICATION. (5) 1 X 5 PASSENGERS. (6) THE CONVEYANCE OF OTHER. (7) AUTHORITY: METERED TAXI FROM THE HOLDER'S PLACE OF BUSINESS SITUATED AT 1 APOLLO WAY, PHOENIX, MILNERTON, CAPE TOWN TO PLACES WITHIN A RADIUS OF 35 KILOMETRES AND RETURN. TARIFF: START (FLAG FALL).....R2, 00 FOR EACH KILOMETRER10, 00 WAITING TIME: FOR EVERY HOUR WAITING TIME......R48, 00 OP.8372894. (2) KAMWENDO AMOS A ID NO DN847615. (3) DISTRICT: WYNBERG. POSTAL ADDRESS: F012 PALMS SPRINGS, WEHYSS STREET, BROOKLYN CAPETOWN, 8001 C/O UBER 0000. (4) NEW APPLICATION. (5) 1 X 5 PASSENGERS. (6) THE CONVEYANCE OF OTHER. (7) AUTHORITY: METERED TAXI FROM THE HOLDER'S PLACE OF BUSINESS SITUATED AT 21 MAIN ROAD, RONDEBOSCH. CAPE TOWN TO PLACES WITHIN A RADIUS OF 35 KILOMETRES AND RETURN. TARIFF: START (FLAG FALL).....R2, 00 FOR EACH KILOMETRE......R10, 00 WAITING TIME: FOR EVERY HOUR WAITING TIME.R48, 00 (ONLY TO BE CHARGE WHEN THE HIRER REQUEST THE TAXI TO WAIT) LUGGAGE: FOR THE FIRST 25 KILOGRAMSNO CHARGE OP.8372897. (2) SOGIDASHE LUVO LOVE LL ID NO 8412145673082. (3) DISTRICT: KUILSRIVIER. POSTAL ADDRESS: 4 NYAMAKAZI ROAD, LUZUKO PARK, PHILLIPI, 7751 C/O UBER 0000. (4) NEW APPLICATION. (5) 1 X 5 PASSENGERS. (6) THE CONVEYANCE OF OTHER. (7) AUTHORITY: METERED TAXI FROM THE HOLDER'S PLACE OF BUSINESS SITUATED AT 34244 FELLOWSHIP STREET,

BLUE DOWNS, CAPE TOWN TO PLACES WITHIN A RADIUS OF 35 KILOMETRES AND RETURN. TARIFF: START (FLAG FALL).....R2, 00 FOR EACH KILOMETRE.....R10, 00 WAITING TIME: FOR EVERY HOUR WAITING TIME.R48, 00 (ONLY TO BE CHARGE WHEN THE HIRER REQUEST THE TAXI TO WAIT) UUGGAGE: FOR THE FIRST 25 KILOGRAMSNO CHARGE OP.8372898. (2) LAIDLAW-TYLER MARY M ID NO 5604010063083. (3) DISTRICT: CAPE TOWN. POSTAL ADDRESS: 24 ECHIUM ROAD, UNIT 21 PARK CLOSE, TABLE WIEV, 8001 C/O UBER 0000. (4) NEW APPLICATION. (5) 1 X 5 PASSENGERS. (6) THE CONVEYANCE OF OTHER. (7) AUTHORITY: METERED TAXI FROM THE HOLDER'S PLACE OF BUSINESS SITUATED AT 24 ECHIUM ROAD UNIT 21 PARK CLOSE, TABLEVIEW, CAPE TOWN TO PLACES WITHIN A RADIUS OF 35 KILOMETRES AND RETURN. TARIFF: _____ START (FLAG FALL).....R2, 00 FOR EACH KILOMETRE.....R10, 00 WAITING TIME: FOR EVERY HOUR WAITING TIME.R48, 00 (ONLY TO BE CHARGE WHEN THE HIRER REQUEST THE TAXI TO WAIT) LUGGAGE: FOR THE FIRST 25 KILOGRAMSNO CHARGE OP.8372899. (2) MUTIZWA TAURAI T ID NO CN037761. (3) DISTRICT: CAPE TOWN. POSTAL ADDRESS: 40 SAILORS GREEN, SUMMER GREENS, CAPE TOWN, 8001 C/O UBER 0000. (4) NEW APPLICATION. (5) 1 X 5 PASSENGERS. (6) THE CONVEYANCE OF OTHER. (7) AUTHORITY: METERED TAXI FROM THE HOLDER'S PLACE OF BUSINESS SITUATED AT 40 SAILORS GREEN, SUMMER GREENS, CAPE TOWN TO PLACES WITHIN A RADIUS OF 35 KILOMETRES AND RETURN. TARIFF: START (FLAG FALL).....R2, 00 FOR EACH KILOMETRE.....R10, 00 WAITING TIME: FOR EVERY HOUR WAITING TIME R48, 00 OP.8372900. (2) WILLIAMS RAFIEQAH R ID NO 8211160053083. (3) DISTRICT: GOODWOOD. POSTAL ADDRESS: 4 MCHANUS CLOSE, KENSINGTON, CAPE TOWN, 8001 C/O UBER 0000. (4) NEW APPLICATION. (5) 1 X 5 PASSENGERS. (6) THE CONVEYANCE OF OTHER. (7) AUTHORITY: METERED TAXI FROM THE HOLDER'S PLACE OF BUSINESS SITUATED AT 4 MCHANUS CLOSE, KENSINGTON, CAPE TOWN TO PLACES WITHIN A RADIUS OF 35 KILOMETRES AND RETURN. TARIFF: START (FLAG FALL).....R2, 00 FOR EACH KILOMETRE.....R10, 00 WAITING TIME: FOR EVERY HOUR WAITING TIMER48, 00 OP.8372901. (2) MAWRE VASCO V ID NO DN281119. (3) DISTRICT: WYNBERG. POSTAL ADDRESS: 5 DAN PIENAAR, PLUMSTEAD, WYNBERG, 8001 C/O UBER 0000. (4) NEW APPLICATION. (5) 1 X 5 PASSENGERS. (6) THE CONVEYANCE OF OTHER. (7) AUTHORITY: METERED TAXI FROM THE HOLDER'S PLACE OF BUSINESS SITUATED AT 5 DAN PIENAAR, PLUMSTEAD,

CAPE TOWN TO PLACES WITHIN A RADIUS OF 35 KILOMETRES AND RETURN. TARIFF: START (FLAG FALL).....R2, 00 FOR EACH KILOMETRE.....R10, 00 WAITING TIME: FOR EVERY HOUR WAITING TIME R48, 00 OP.8372902. (2) MATINDIKE KUDZAYI JOSEPH KJ ID NO 8304306019181. (3) DISTRICT: SIMONSTAD. POSTAL ADDRESS: 179 PAGODA STREET, MUIZENBERG, CAPE TOWN, 8001 C/O UBER 0000. (4) NEW APPLICATION. (5) 1 X 7 PASSENGERS. (6) THE CONVEYANCE OF OTHER. (7) AUTHORITY: METERED TAXI FROM THE HOLDER'S PLACE OF BUSINESS SITUATED AT 179 PAGODA STREET, MUIZENBERG, CAPE TOWN TO PLACES WITHIN A RADIUS OF 35 KILOMETRES AND RETURN. TARIFF: START (FLAG FALL)R2, 00 FOR EACH KILOMETRE.....R10, 00 WAITING TIME: FOR EVERY HOUR WAITING TIME.R48, 00 (ONLY TO BE CHARGE WHEN THE HIRER REQUEST THE TAXI TO WAIT) LUGGAGE: FOR THE FIRST 25 KILOGRAMSNO CHARGE OP.8372904. (2) BANDA EDWARD E ID NO 7212165183082. (3) DISTRICT: WYNBERG. POSTAL ADDRESS: 12 HANLEY STREET, PLUMSTEAD, WYNBERG, 8001 C/O UBER 0000. (4) NEW APPLICATION. (5) 1 X 7 PASSENGERS. (6) THE CONVEYANCE OF OTHER. (7) AUTHORITY: METERED TAXI FROM THE HOLDER'S PLACE OF BUSINESS SITUATED AT 21 HANLEY STREET. PLUMSTEAD, CAPE TOWN TO PLACES WITHIN A RADIUS OF 35 KILOMETRES AND RETURN. TARIFF: START (FLAG FALL).....R2, 00 FOR EACH KILOMETRER10, 00 WAITING TIME: FOR EVERY HOUR WAITING TIMER48, 00 OP.8372908. (2) BIDOUNGA-MILANDOU ROLAND DIDACE RD ID NO 7212286132182. (3) DISTRICT: KUILSRIVIER. POSTAL ADDRESS: 4 SANDUI CRESCENT, ROSENDAL, DELFT, 7100 C/O UBER 0000. (4) NEW APPLICATION. (5) 1 X 7 PASSENGERS. (6) THE CONVEYANCE OF OTHER. (7) AUTHORITY: METERED TAXI FROM THE HOLDER'S PLACE OF BUSINESS SITUATED AT 4 SANDUI CRESCENT ROSENDALE, DELFT, CAPE TOWN TO PLACES WITHIN A RADIUS OF 35 KILOMETRES AND RETURN. TARIFF: START (FLAG FALL).....R2, 00 FOR EACH KILOMETRE.....R10, 00 WAITING TIME: FOR EVERY HOUR WAITING TIME R48, 00 OP.8372909. (2) BASIL JOSHUA DANIEL BD ID NO 4804155086086. (3) DISTRICT: WYNBERG. POSTAL ADDRESS: 8 HAYBANK ROAD, DIEP RIVER, CAPE TOWN, 8001 C/O UBER 0000. (4) NEW APPLICATION. (5) 1 X 5 PASSENGERS. (6) THE CONVEYANCE OF OTHER. (7) AUTHORITY: METERED TAXI FROM THE HOLDER'S PLACE OF BUSINESS SITUATED AT 8 MAYBANK ROAD, DIEP RIVER, CAPE TOWN TO PLACES WITHIN A RADIUS OF 35 KILOMETRES AND RETURN. TARIFF:

START (FLAG FALL)......R2, 00 FOR EACH KILOMETRE......R10, 00 WAITING TIME: FOR EVERY HOUR WAITING TIME.R48, 00 (ONLY TO BE CHARGE WHEN THE HIRER REQUEST THE TAXI TO WAIT) LUGGAGE: FOR THE FIRST 25 KILOGRAMSNO CHARGE EVERY EXTRA 25 KILOGRAMS OR PART THEREOF...........30C

OP.8372910. (2) AUGUST CLIFFORD C ID NO 6405295654086. (3) DISTRICT: WYNBERG. POSTAL ADDRESS: 4 UNITY ROAD, RETREAT, 7945 C/O UBER 0000. (4) NEW APPLICATION. (5) 1 X 5 PASSENGERS. (6) THE CONVEYANCE OF OTHER. (7) AUTHORITY: METERED TAXI

FROM THE HOLDER'S PLACE OF BUSINESS SITUATED AT 6 MORRIS WAY, SQUARE HILL, RETREAT, CAPE TOWN, 8001 TO PLACES WITHIN A RADIUS OF 35 KILOMETRES AND RETURN. TARIFF:

.....

START (FLAG FALL)R2, 00 FOR EACH KILOMETRE.....R10, 00 WAITING TIME: FOR EVERY HOUR WAITING TIME....R48, 00 (ONLY TO BE CHARGE WHEN THE HIRER REQUEST THE TAXI TO WAIT) LUGGAGE: FOR THE FIRST 25 KILOGRAMSNO CHARGE EVERY EXTRA 25 KILOGRAMS OR PART THEREOF......30C

OP.8372911. (2) MUSWOSWE JOB J ID NO CN451208. (3) DISTRICT: CAPE TOWN. POSTAL ADDRESS: 23 LOWESTOFT STREET, PAARDEN EILAND, MILNERTON, 8001 C/O UBER 0000. (4) NEW APPLICATION. (5) 1 X 5 PASSENGERS. (6) THE CONVEYANCE OF OTHER. (7) AUTHORITY: METERED TAXI

FROM THE HOLDER'S PLACE OF BUSINESS SITUATED AT 23 LOWE STOFT STREET, PAARDEN EILAND, CAPE TOWN TO PLACES WITHIN A RADIUS OF 35 KILOMETRES AND RETURN.

TARIFF:

START (FLAG FALL)......R2, 00 FOR EACH KILOMETRER10, 00 WAITING TIME: FOR EVERY HOUR WAITING TIME.......R48, 00

OP.8372970. (2) GEORGE RANDALL LEONARD RL ID NO 7607195126086. (3) DISTRICT: WYNBERG. POSTAL ADDRESS: 23 SHIRE CLOSE, WESTRIDGE, MITCHELLS PLAIN, 7785. (4) NEW APPLICATION. (5) 1 X 21 PASSENGERS. (6) THE CONVEYANCE OF OTHER. (7) AUTHORITY: CHARTER SERVICE

FROM PICKUP POINTS WITHIN THE RADIUS OF 35 KILOMETRES FROM PLACE OF BUSINESS SITUATED AT 23 SHIRE CLOSE, WESTRIDGE, MITCHELL'S PLAIN TO POINTS WITHIN THE REPUBLIC OF SOUTH AFRICA AND RETURN.

OP.8372972. (2) GELDERBLOM LETICIA ELIZABETH JOHANNA LEJ ID NO 6206150099080. (3) DISTRICT: KUILSRIVIER. POSTAL ADDRESS: 42 DE KUILEN STREET, KUILSRIVER, 7580. (4) ADDITIONAL AUTHORITY, PERMIT NO. 1866057/0 FROM GELDERBLOM LETICIA ELIZABETH JOHANNA LEJ (7 X PASSENGERS, DISTRICT: KUILSRIVIER). (5) 1 X 7 PASSENGERS. (6) THE CONVEYANCE OF OTHER. (7) AUTHORITY:

Permit No. 1866057/0

ADDITIONAL AUTHORITY

STAFF SERVICE

THE CONVEYANCE OF EMPLOYEES FROM THEIR RESIDENCES SITUATED IN SAMORA MATCHELL, WESBANK, KRAAIFONTEIN, AND BELLVILLE TO THEIR PLACE OF EMPLOYMENT COUNTY FAIR (PTY) LTD (HOCROFT), KLIPHEUWELPAD, DURBANVILLE AND RETURN. TIME TABLE

DAY SHIFT - 03H15 - 18H00 NIGHT SHIFT - 17H30 - 07H15

OP.8372985. (2) NERO JACOBUS J ID NO 7408075198083. (3) DISTRICT: VREDENDAL. POSTAL ADDRESS: POSBUS 22, MOLSVLEI, 8202. (4) NEW APPLICATION. (5) 1 X 10 PASSENGERS. (6) THE CONVEYANCE OF TAXI PASSENGERS. (7) AUTHORITY: MINIBUS TAXI-TYPE SERVICE

Y 51 MOSLVLEI-VREDENDAL

VANAF STAANPLEK TE GEMEENSKAPSAAL TE STOFKRAAL, NA RIETPOORT, NA PUTSEKLOOF , NA BITTERFONTEIN WOONBUURT, TERUG NA N7, DRAAI LINKS NA KLIPRAND WOONBURT EN WEER TERUG OP DIE N7, DRAAI LINKS OP DIE N7 EN NUWERUS TAXI RANK AN WEER TERUG NA DIE N7 NA VANRHYNSDORP, DRAAI LINKS NA DIE R27, DRAAI REGS OP DIE R27 NA VREDENDAL VOORTREKKERSTRAAT, DRAAI LINKS IN LOOPSTRAT TOT BY WATERKANTSTRAAT TAXI-RANK EN TERUG NA SENTRAALSTRAAT, REGS IN DORPSTRAAT EN LINKS IN KERKSTRAAT TOT BY VREDENDAL MALL EN WEER TERUG OOR DIESELFDE ROUTE.

CHATER SERVICE

VANAF BESIGHEIDSADRES, MOLSVLEI ERF 133, MET "N RADIUS VAN 50 KILOMETRES EN NA PUNTE BINNE DIE SOUTH AFRICA EN TERUG.

OP.8372991. (2) ADAMS CLINTON ELTON CE ID NO 7805155082089. (3) DISTRICT: KUILSRIVIER. POSTAL ADDRESS: 6 APPLE BAY, WEST BANK, KUILSRIVER, 7580. (4) NEW APPLICATION. (5) 1 X 22 PASSENGERS. (6) THE CONVEYANCE OF OTHER. (7) AUTHORITY: CHARTER SERVICE

FROM PICKUP POINTS WITHIN THE RADIUS OF 15 KILOMETRES FROM PLACE OF BUSINESS SITUATED AT NUMBER 6 APPLEBY STREET, WESBANK - KUILSRIVER TO POINTS WITHIN THE REPUBLIC OF SOUTH AFRICA AND RETURN.

OP.8373022. (2) JACOBS MATTHEW RICHARD JON JMR ID NO 8510295183081. (3) DISTRICT: STELLENBOSCH. POSTAL ADDRESS: 17 BAKKER STREET, IDAS VALLEY, STELLENBOSCH, 7600. (4) NEW APPLICATION. (5) 1 X 15 PASSENGERS. (6) THE CONVEYANCE OF OTHER. (7) AUTHORITY:

CHARTER SERVICE

FROM PICK UP POINTS WITHIN A RADIUS OF 50 KILOMETRES FROM PLACE OF BUSINESS SITUATED AT 17 BAKKER STREET, IDASVALLEY, STELLENBOSCH TO POINTS WITHIN THE REPUBLIC OF SOUTH AFRICA AND RETURN. STAFF SERVICE

THE CONVEYANCE OF STAFF OR EMPLOYEES FROM THEIR PLACE OF RESIDENCES SITUATED IN IDASVALLEY, CLOETESVILLE, KHAYAMANDI, JAMESTOWN, STRAND AND KUILSRIVER TO THEIR PLACE OF EMPLOYMENT RESTAURANT BARRIQUE AND ROSTBERG AND RETURN ALONG THE SAME ROUTE. TIMETABLE

MORNING: 06H00 - 08H00 AFTERNOON: 13H00 - 16H00 SCHOLAR SERVICE

THE CONVEYANCE OF LEARNERS FROM THEIR RESIDENCES SITUATED IN IDASVALLEY, CLOETESVILLE, KHAYAMANDI, JONKERSHOEK TO THEIR SCHOOLS NAMELY LUCKHOFF SENIOR SECONDARY, IDASVALLEY PRIMARY, A.F LOUW PRIMARY, ST IDAS PRIMARY, DE KUILEN PRIMARY SCHOOL AND RETURN. TIMETABLE

MORNING: 06H00 - 08H00 AFTERNOON: 13H00 - 16H00 OP.8373039. (2) MBESHU THEOPHYLLUS ID NO 7002106259087. (3) DISTRICT: STELLENBOSCH. POSTAL ADDRESS: 14999 NONDUMISO STREET, BLOEKOMBOS, KRAAIFONTEIN, 7570. (4) ADDITIONAL AUTHORITY, PERMIT NO. 1854801/0 FROM MBESHU THEOPHYLLUS (22 X PASSENGERS, DISTRICT: STELLENBOSCH). (5) 1 X 22 PASSENGERS. (6) THE CONVEYANCE OF TAXI PASSENGERS. (7) AUTHORITY:

Permit No. 1854801/0 ADDITIONAL AUTHORITY

ADDITIONAL AUTHORITY

Y48 STELLENBOSCH - R310 VIA ANNANDALE ROAD (ROUTE 1)

FROM TAXI RANK AT BERGZICHT STELLENBOSCH, LEFT INTO BIRD STREET, LEFT INTO MERRIMAN AVENUE, LEFT INTO ADAM TAS ROAD, ONTO THE R44, RIGHT INTO TECHNO PARK. FROM TECHNO PARK, RIGHT ONTO THE R44, INTO ANNANDALE ROAD, LEFT ONTO THE R310 (BADEN POWELL DRIVE) UNTIL STELLENBOSCH WC024 BORDER, BACK ONTO THE R310 (BADEN POWELL DRIVE), RIGHT INTO ANNANDALE ROAD, LEFT ONTO THE R44, LEFT INTO TECHNO PARK. FROM TECHNO PARK, LEFT ONTO THE R44 AND THE SURROUNDING SUBURBS NAMELY; PARADYSKLOOF, ONDER PAPEGAAIBERG, DIE BOORD, DALSIG, KRIGEVILLE, KARINDAL, UNIEPARK, SIMONSWYK, PLAKENBERG, INDUSTRIAL AREA AND DEVON VALLEY INDUSTRIAL AREA TO TAXI RANK AT BERGZICHT STELLENBOSCH. "SUBJECT TO THE FOLLOWING CONDITIONS: 1-PASSENGERS MAY ONLY BE PICKED-UP AT BERGZICHT TAXI RANK AND NO PASSENGERS TO EMBARK ON THE R44 UNTIL BERGZICHT RANK IS REACHED. 2-PASSENGERS CAN ONLY DISEMBARK ON THE FORWARD JOURNEY FROM BERGZICHT TAXI RANK. 3-PASSENGERS CAN ONLY EMBARK AT DE ZALZE WITH THE RETURN JOURNEY TO STELLENBOSCH. 4- PASSENGERS CAN ONLY EMBARK AT SPIER ON THE R310 (BADEN POWELL DRIVE) WITH THE RETURN JOURNEY TO STELLENBOSCH. 5- NO PASSENGERS TO EMBARK OR DISEMBARK ON THE FORWARD AND RETURN JOURNEYS" Y49 STELLENBOSCH - R310 VIA ANNANDALE ROAD (ROUTE 2)

FROM TAXI RANK AT BERGZICHT STELLENBOSCH, LEFT INTO BIRD STREET, LEFT INTO MERRIMAN AVENUE, LEFT INTO ADAM TAS ROAD, ONTO THE R44, RIGHT INTO TECHNO PARK. FROM TECHNO PARK, RIGHT ONTO THE R44, INTO ANNANDALE ROAD, LEFT ONTO THE R310 (BADEN POWELL DRIVE) UNTIL STELLENBOSCH WC024 BORDER, BACK ONTO THE R310 (BADEN POWELL DRIVE), STRAIGHT ALONG THE R310 (BADEN POWELL DRIVE) RIGHT ONTO THE M12 TO TAXI RANK AND BERGZICHT STELLENBOSCH... "SUBJECT TO THE FOLLOWING CONDITIONS: 1- PASSENGERS MAY ONLY BE PICKED-UP AT BERGZICHT TAXI RANK AND NO PASSENGERS TO EMBARK ON THE R44 UNTIL BERGZICHT RANK IS REACHED. 2- PASSENGERS CAN ONLY DISEMBARK ON THE FORWARD JOURNEY FROM BERGZICHT TAXI RANK. 3- PASSENGERS CAN ONLY EMBARK AT DE ZALZE WITH THE RETURN JOURNEY TO STELLENBOSCH. 4- PASSENGERS CAN ONLY EMBARK AT SPIER ON THE R310 (BADEN POWELL DRIVE) WITH THE RETURN JOURNEY TO STELLENBOSCH. 5- NO PASSENGERS TO EMBARK OR DISEMBARK ON THE FORWARD AND RETURN JOURNEYS"

Y50 STELLENBOSCH - R310 VIA ANNANDALE ROAD (ROUTE3)

FROM TAXI RANK AT BERGZICHT STELLENBOSCH, LEFT INTO BIRD STREET, LEFT INTO MERRIMAN AVENUE, LEFT INTO ADAM TAS ROAD, ONTO THE R44, RIGHT INTO ADAM TAS ROAD, STRAIGHT ALONG ADAM TAS ROAD, TO THE R310 (BADEN POWELL DRIVE), LEFT ON THE R310 (BADEN POWELL DRIVE), LEFT INTO ANNANDALE ROAD, LEFT ONTO THE R44 LEFT INTO TECHNO PARK. FROM TECHNO PARK, LEFT ONTO THE R44 AND THE SURROUNDING SUBURBS NAMELY; PARADYSKLOOF, ONDER PAPEGAAIBERG, DIE BOORD, DALSIG, KRIGEVILLE, KARINDAL, UNIEPARK, SIMONSWYK TO TAXI RANK AT BERGZICHT STELLENBOSCH. "SUBJECT TO THE FOLLOWING CONDITIONS: 1- PASSENGERS MAY ONLY BE PICKED-UP AT BERGZICHT TAXI RANK AND NO PASSENGERS TO EMBARK ON THE R44 UNTIL BERGZICHT RANK IS REACHED. 2- PASSENGERS CAN ONLY DISEMBARK ON THE

FORWARD JOURNEY FROM BERGZICHT TAXI RANK. 3- PASSENGERS CAN ONLY EMBARK AT DE ZALZE WITH THE RETURN JOURNEY TO STELLENBOSCH. 4- PASSENGERS CAN ONLY EMBARK AT SPIER ON THE R310 (BADEN POWELL DRIVE) WITH THE RETURN JOURNEY TO STELLENBOSCH. 5- 'ROUTE 3' - PASSENGERS CAN ONLY DISEMBARK AT SPIER. 6- NO PASSENGERS TO EMBARK OR DISEMBARK ON THE FORWARD AND RETURN JOURNEYS" OP.8373040. (2) MTIYA NOSOMI AGNES NA ID NO 5506120723086. (3) DISTRICT: STELLENBOSCH. POSTAL ADDRESS: D126 MONDE CRESCENT, KHAYAMANDI, STELLENBOSCH, 7600. (4) ADDITIONAL AUTHORITY, PERMIT NO. 1806309/5 FROM MTIYA NOSOMI AGNES NA (15 X PASSENGERS, DISTRICT: STELLENBOSCH). (5) 1 X 15 PASSENGERS. (6) THE CONVEYANCE OF TAXI PASSENGERS. (7) AUTHORITY:

Permit No. 1806309/5 ADDITIONAL AUTHORITY

Y48 STELLENBOSCH - R310 VIA ANNANDALE ROAD (ROUTE 1)

FROM TAXI RANK AT BERGZICHT STELLENBOSCH, LEFT INTO BIRD STREET, LEFT INTO MERRIMAN AVENUE, LEFT INTO ADAM TAS ROAD, ONTO THE R44, RIGHT INTO TECHNO PARK. FROM TECHNO PARK, RIGHT ONTO THE R44, INTO ANNANDALE ROAD, LEFT ONTO THE R310 (BADEN POWELL DRIVE) UNTIL STELLENBOSCH WC024 BORDER, BACK ONTO THE R310 (BADEN POWELL DRIVE), RIGHT INTO ANNANDALE ROAD, LEFT ONTO THE R44, LEFT INTO TECHNO PARK. FROM TECHNO PARK, LEFT ONTO THE R44 AND THE SURROUNDING SUBURBS NAMELY; PARADYSKLOOF, ONDER PAPEGAAIBERG, DIE BOORD, DALSIG, KRIGEVILLE, KARINDAL, UNIEPARK, SIMONSWYK, PLAKENBERG, INDUSTRIAL AREA AND DEVON VALLEY INDUSTRIAL AREA TO TAXI RANK AT BERGZICHT STELLENBOSCH. "SUBJECT TO THE FOLLOWING CONDITIONS: 1-PASSENGERS MAY ONLY BE PICKED-UP AT BERGZICHT TAXI RANK AND NO PASSENGERS TO EMBARK ON THE R44 UNTIL BERGZICHT RANK IS REACHED. 2-PASSENGERS CAN ONLY DISEMBARK ON THE FORWARD JOURNEY FROM BERGZICHT TAXI RANK. 3-PASSENGERS CAN ONLY EMBARK AT DE ZALZE WITH THE RETURN JOURNEY TO STELLENBOSCH. 4- PASSENGERS CAN ONLY EMBARK AT SPIER ON THE R310 (BADEN POWELL DRIVE) WITH THE RETURN JOURNEY TO STELLENBOSCH. 5- NO PASSENGERS TO EMBARK OR DISEMBARK ON THE FORWARD AND RETURN JOURNEYS" Y49 STELLENBOSCH - R310 VIA ANNANDALE ROAD (ROUTE 2)

FROM TAXI RANK AT BERGZICHT STELLENBOSCH, LEFT INTO BIRD STREET, LEFT INTO MERRIMAN AVENUE, LEFT INTO ADAM TAS ROAD, ONTO THE R44, RIGHT INTO TECHNO PARK. FROM TECHNO PARK, RIGHT ONTO THE R44, INTO ANNANDALE ROAD, LEFT ONTO THE R310 (BADEN POWELL DRIVE) UNTIL STELLENBOSCH WC024 BORDER, BACK ONTO THE R310 (BADEN POWELL DRIVE), STRAIGHT ALONG THE R310 (BADEN POWELL DRIVE) RIGHT ONTO THE M12 TO TAXI RANK AND BERGZICHT STELLENBOSCH.. "SUBJECT TO THE FOLLOWING CONDITIONS: 1- PASSENGERS MAY ONLY BE PICKED-UP AT BERGZICHT TAXI RANK AND NO PASSENGERS TO EMBARK ON THE R44 UNTIL BERGZICHT RANK IS REACHED. 2- PASSENGERS CAN ONLY DISEMBARK ON THE FORWARD JOURNEY FROM BERGZICHT TAXI RANK. 3- PASSENGERS CAN ONLY EMBARK AT DE ZALZE WITH THE RETURN JOURNEY TO STELLENBOSCH. 4- PASSENGERS CAN ONLY EMBARK AT SPIER ON THE R310 (BADEN POWELL DRIVE) WITH THE RETURN JOURNEY TO STELLENBOSCH. 5- NO PASSENGERS TO EMBARK OR DISEMBARK ON THE FORWARD AND RETURN JOURNEYS"

Y50 STELLENBOSCH - R310 VIA ANNANDALE ROAD (ROUTE3)

FROM TAXI RANK AT BERGZICHT STELLENBOSCH, LEFT INTO BIRD STREET, LEFT INTO MERRIMAN AVENUE, LEFT INTO ADAM TAS ROAD, ONTO THE R44, RIGHT INTO ADAM TAS ROAD, STRAIGHT ALONG ADAM TAS ROAD, TO THE R310 (BADEN POWELL DRIVE), LEFT ON THE R310 (BADEN POWELL DRIVE), LEFT INTO ANNANDALE ROAD, LEFT ONTO THE R44 LEFT INTO TECHNO PARK. FROM TECHNO PARK, LEFT ONTO THE R44 AND THE SURROUNDING SUBURBS NAMELY; PARADYSKLOOF, ONDER PAPEGAAIBERG, DIE BOORD,

DALSIG, KRIGEVILLE, KARINDAL, UNIEPARK, SIMONSWYK TO TAXI RANK AT BERGZICHT STELLENBOSCH. "SUBJECT TO THE FOLLOWING CONDITIONS: 1- PASSENGERS MAY ONLY BE PICKED-UP AT BERGZICHT TAXI RANK AND NO PASSENGERS TO EMBARK ON THE R44 UNTIL BERGZICHT RANK IS REACHED. 2- PASSENGERS CAN ONLY DISEMBARK ON THE FORWARD JOURNEY FROM BERGZICHT TAXI RANK. 3- PASSENGERS CAN ONLY EMBARK AT DE ZALZE WITH THE RETURN JOURNEY TO STELLENBOSCH. 4- PASSENGERS CAN ONLY EMBARK AT SPIER ON THE R310 (BADEN POWELL DRIVE) WITH THE RETURN JOURNEY TO STELLENBOSCH. 5- 'ROUTE 3' - PASSENGERS CAN ONLY DISEMBARK AT SPIER. 6- NO PASSENGERS TO EMBARK OR DISEMBARK ON THE FORWARD AND RETURN JOURNEYS" OP.8373041. (2) TSHALI NDABANGANYE ERIC NE ID NO 7012245675085. (3) DISTRICT: STELLENBOSCH. POSTAL ADDRESS: O 461 C VINE YARD STREET, KAYAMANDI, STELLENBOSCH, 7600. (4) ADDITIONAL AUTHORITY, PERMIT NO. 1815960/4 FROM TSHALI NDABANGANYE ERIC NE (13 X PASSENGERS, DISTRICT: STELLENBOSCH). (5) 1 X 13 PASSENGERS. (6) THE CONVEYANCE OF OTHER. (7) AUTHORITY:

Permit No. 1815960/4 ADDITIONAL AUTHORITY

Y48 STELLENBOSCH - R310 VIA ANNANDALE ROAD (ROUTE 1)

FROM TAXI RANK AT BERGZICHT STELLENBOSCH, LEFT INTO BIRD STREET, LEFT INTO MERRIMAN AVENUE, LEFT INTO ADAM TAS ROAD, ONTO THE R44, RIGHT INTO TECHNO PARK. FROM TECHNO PARK, RIGHT ONTO THE R44, INTO ANNANDALE ROAD, LEFT ONTO THE R310 (BADEN POWELL DRIVE) UNTIL STELLENBOSCH WC024 BORDER, BACK ONTO THE R310 (BADEN POWELL DRIVE), RIGHT INTO ANNANDALE ROAD, LEFT ONTO THE R44, LEFT INTO TECHNO PARK. FROM TECHNO PARK, LEFT ONTO THE R44 AND THE SURROUNDING SUBURBS NAMELY; PARADYSKLOOF, ONDER PAPEGAAIBERG, DIE BOORD, DALSIG, KRIGEVILLE, KARINDAL, UNIEPARK, SIMONSWYK, PLAKENBERG, INDUSTRIAL AREA AND DEVON VALLEY INDUSTRIAL AREA TO TAXI RANK AT BERGZICHT STELLENBOSCH. "SUBJECT TO THE FOLLOWING CONDITIONS: 1-PASSENGERS MAY ONLY BE PICKED-UP AT BERGZICHT TAXI RANK AND NO PASSENGERS TO EMBARK ON THE R44 UNTIL BERGZICHT RANK IS REACHED. 2-PASSENGERS CAN ONLY DISEMBARK ON THE FORWARD JOURNEY FROM BERGZICHT TAXI RANK. 3-PASSENGERS CAN ONLY EMBARK AT DE ZALZE WITH THE RETURN JOURNEY TO STELLENBOSCH. 4- PASSENGERS CAN ONLY EMBARK AT SPIER ON THE R310 (BADEN POWELL DRIVE) WITH THE RETURN JOURNEY TO STELLENBOSCH. 5- NO PASSENGERS TO EMBARK OR DISEMBARK ON THE FORWARD AND RETURN JOURNEYS" Y49 STELLENBOSCH - R310 VIA ANNANDALE ROAD (ROUTE 2)

FROM TAXI RANK AT BERGZICHT STELLENBOSCH, LEFT INTO BIRD STREET, LEFT INTO MERRIMAN AVENUE, LEFT INTO ADAM TAS ROAD, ONTO THE R44, RIGHT INTO TECHNO PARK. FROM TECHNO PARK, RIGHT ONTO THE R44, INTO ANNANDALE ROAD, LEFT ONTO THE R310 (BADEN POWELL DRIVE) UNTIL STELLENBOSCH WC024 BORDER, BACK ONTO THE R310 (BADEN POWELL DRIVE), STRAIGHT ALONG THE R310 (BADEN POWELL DRIVE) RIGHT ONTO THE M12 TO TAXI RANK AND BERGZICHT STELLENBOSCH.. "SUBJECT TO THE FOLLOWING CONDITIONS: 1- PASSENGERS MAY ONLY BE PICKED-UP AT BERGZICHT TAXI RANK AND NO PASSENGERS TO EMBARK ON THE R44 UNTIL BERGZICHT RANK IS REACHED. 2- PASSENGERS CAN ONLY DISEMBARK ON THE FORWARD JOURNEY FROM BERGZICHT TAXI RANK. 3- PASSENGERS CAN ONLY EMBARK AT DE ZALZE WITH THE RETURN JOURNEY TO STELLENBOSCH. 4- PASSENGERS CAN ONLY EMBARK AT SPIER ON THE R310 (BADEN POWELL DRIVE) WITH THE RETURN JOURNEY TO STELLENBOSCH. 5- NO PASSENGERS TO EMBARK OR DISEMBARK ON THE FORWARD AND RETURN JOURNEYS"

Y50 STELLENBOSCH - R310 VIA ANNANDALE ROAD (ROUTE3)

FROM TAXI RANK AT BERGZICHT STELLENBOSCH, LEFT INTO BIRD STREET, LEFT INTO MERRIMAN AVENUE, LEFT INTO ADAM TAS ROAD, ONTO THE R44, RIGHT INTO ADAM TAS ROAD, STRAIGHT ALONG ADAM TAS ROAD, TO THE R310 (BADEN POWELL DRIVE), LEFT ON THE R310 (BADEN POWELL DRIVE), LEFT INTO ANNANDALE ROAD, LEFT ONTO THE R44 LEFT INTO TECHNO PARK. FROM TECHNO PARK, LEFT ONTO THE R44 AND THE SURROUNDING SUBURBS NAMELY; PARADYSKLOOF, ONDER PAPEGAAIBERG, DIE BOORD,

DALSIG, KRIGEVILLE, KARINDAL, UNIEPARK, SIMONSWYK TO TAXI RANK AT BERGZICHT STELLENBOSCH. "SUBJECT TO THE FOLLOWING CONDITIONS: 1- PASSENGERS MAY ONLY BE PICKED-UP AT BERGZICHT TAXI RANK AND NO PASSENGERS TO EMBARK ON THE R44 UNTIL BERGZICHT RANK IS REACHED. 2- PASSENGERS CAN ONLY DISEMBARK ON THE

FORWARD JOURNEY FROM BERGZICHT TAXI RANK. 3- PASSENGERS CAN ONLY EMBARK AT DE ZALZE WITH THE RETURN JOURNEY TO STELLENBOSCH. 4- PASSENGERS CAN ONLY EMBARK AT SPIER ON THE R310 (BADEN POWELL DRIVE) WITH THE RETURN JOURNEY TO STELLENBOSCH. 5- 'ROUTE 3' - PASSENGERS CAN ONLY DISEMBARK AT SPIER. 6- NO PASSENGERS TO EMBARK OR DISEMBARK ON THE FORWARD AND RETURN JOURNEYS"

OP.8373042. (2) MNYANDA ZOLILE Z ID NO 7710115375088. (3) DISTRICT: STELLENBOSCH. POSTAL ADDRESS: 195 BASSIE STREET, KAYAMANDI, STELLENBOSCH, 7600. (4) ADDITIONAL AUTHORITY, PERMIT NO. 1814763/4 FROM MNYANDA ZOLILE Z (15 X PASSENGERS, DISTRICT: STELLENBOSCH). (5) 1 X 15 PASSENGERS. (6) THE CONVEYANCE OF TAXI PASSENGERS. (7) AUTHORITY:

Permit No. 1814763/4 ADDITIONAL AUTHORITY

Y48 STELLENBOSCH - R310 VIA ANNANDALE ROAD (ROUTE 1)

FROM TAXI RANK AT BERGZICHT STELLENBOSCH, LEFT INTO BIRD STREET, LEFT INTO MERRIMAN AVENUE, LEFT INTO ADAM TAS ROAD, ONTO THE R44, RIGHT INTO TECHNO PARK. FROM TECHNO PARK, RIGHT ONTO THE R44, INTO ANNANDALE ROAD, LEFT ONTO THE R310 (BADEN POWELL DRIVE) UNTIL STELLENBOSCH WC024 BORDER, BACK ONTO THE R310 (BADEN POWELL DRIVE), RIGHT INTO ANNANDALE ROAD, LEFT ONTO THE R44, LEFT INTO TECHNO PARK. FROM TECHNO PARK, LEFT ONTO THE R44 AND THE SURROUNDING SUBURBS NAMELY; PARADYSKLOOF, ONDER PAPEGAAIBERG, DIE BOORD, DALSIG, KRIGEVILLE, KARINDAL, UNIEPARK, SIMONSWYK, PLAKENBERG, INDUSTRIAL AREA AND DEVON VALLEY INDUSTRIAL AREA TO TAXI RANK AT BERGZICHT STELLENBOSCH. "SUBJECT TO THE FOLLOWING CONDITIONS: 1- PASSENGERS MAY ONLY BE PICKED-UP AT BERGZICHT TAXI RANK AND NO PASSENGERS TO EMBARK ON THE R44 UNTIL BERGZICHT RANK IS REACHED. 2- PASSENGERS CAN ONLY DISEMBARK ON THE FORWARD JOURNEY FROM BERGZICHT TAXI RANK. 3- PASSENGERS CAN ONLY EMBARK AT DE ZALZE WITH THE RETURN JOURNEY TO STELLENBOSCH. 4-PASSENGERS CAN ONLY EMBARK AT SPIER ON THE R310 (BADEN POWELL DRIVE) WITH THE RETURN JOURNEY TO STELLENBOSCH. 5- NO PASSENGERS TO EMBARK OR DISEMBARK ON THE FORWARD AND RETURN JOURNEYS"

Y49 STELLENBOSCH - R310 VIA ANNANDALE ROAD (ROUTE 2)

FROM TAXI RANK AT BERGZICHT STELLENBOSCH, LEFT INTO BIRD STREET, LEFT INTO MERRIMAN AVENUE, LEFT INTO ADAM TAS ROAD, ONTO THE R44, RIGHT INTO TECHNO PARK. FROM TECHNO PARK, RIGHT ONTO THE R44, INTO ANNANDALE ROAD, LEFT ONTO THE R310 (BADEN POWELL DRIVE) UNTIL STELLENBOSCH WC024 BORDER, BACK ONTO THE R310 (BADEN POWELL DRIVE), STRAIGHT ALONG THE R310 (BADEN POWELL DRIVE) RIGHT ONTO THE M12 TO TAXI RANK AND BERGZICHT STELLENBOSCH.. "SUBJECT TO THE FOLLOWING CONDITIONS: 1- PASSENGERS MAY ONLY BE PICKED-UP AT BERGZICHT TAXI RANK AND NO PASSENGERS TO EMBARK ON THE R44 UNTIL BERGZICHT RANK IS REACHED. 2- PASSENGERS CAN ONLY DISEMBARK ON THE FORWARD JOURNEY FROM BERGZICHT TAXI RANK. 3- PASSENGERS CAN ONLY EMBARK AT DE ZALZE WITH THE RETURN JOURNEY TO STELLENBOSCH. 4- PASSENGERS CAN ONLY EMBARK AT SPIER ON THE R310 (BADEN POWELL DRIVE) WITH THE RETURN JOURNEY TO STELLENBOSCH. 5- NO PASSENGERS TO EMBARK OR DISEMBARK ON THE FORWARD AND RETURN JOURNEYS"

Y50 STELLENBOSCH - R310 VIA ANNANDALE ROAD (ROUTE3)

FROM TAXI RANK AT BERGZICHT STELLENBOSCH, LEFT INTO BIRD STREET, LEFT INTO MERRIMAN AVENUE, LEFT INTO ADAM TAS ROAD, ONTO THE R44, RIGHT INTO ADAM TAS ROAD, STRAIGHT ALONG ADAM TAS ROAD, TO THE R310 (BADEN POWELL DRIVE), LEFT ON THE R310 (BADEN POWELL DRIVE), LEFT INTO ANNANDALE ROAD, LEFT ONTO THE

R44 LEFT INTO TECHNO PARK. FROM TECHNO PARK, LEFT ONTO THE R44 AND THE SURROUNDING SUBURBS NAMELY; PARADYSKLOOF, ONDER PAPEGAAIBERG, DIE BOORD, DALSIG, KRIGEVILLE, KARINDAL, UNIEPARK, SIMONSWYK TO TAXI RANK AT

BERGZICHT STELLENBOSCH. "SUBJECT TO THE FOLLOWING CONDITIONS: 1- PASSENGERS MAY ONLY BE PICKED-UP AT BERGZICHT TAXI RANK AND NO PASSENGERS TO EMBARK ON THE R44 UNTIL BERGZICHT RANK IS REACHED. 2- PASSENGERS CAN ONLY DISEMBARK ON THE

FORWARD JOURNEY FROM BERGZICHT TAXI RANK. 3- PASSENGERS CAN ONLY EMBARK AT DE ZALZE WITH THE RETURN JOURNEY TO STELLENBOSCH. 4- PASSENGERS CAN ONLY EMBARK AT SPIER ON THE R310 (BADEN POWELL DRIVE) WITH THE RETURN JOURNEY TO STELLENBOSCH. 5- 'ROUTE 3' - PASSENGERS CAN ONLY DISEMBARK AT SPIER. 6- NO PASSENGERS TO EMBARK OR DISEMBARK ON THE FORWARD AND RETURN JOURNEYS"

OP.8373276. (2) BEDFORD NAZIEM N ID NO 6106195178081. (3) DISTRICT: WYNBERG. POSTAL ADDRESS: 60 NERO STREET, EASTRIDGE, MITCHELLS PLAIN, 7785. (4) NEW APPLICATION. (5) 1 X 5 PASSENGERS. (6) THE CONVEYANCE OF OTHER. (7) AUTHORITY: METER TAXI

THE PROVISION OF BASE METERED TAXI SERVICES BY MEANS OF HAILING WHILE ROAMING, BY TELEPHONE (CALL CENTRE) OR OTHERWISE;

FROM PICK UP POINTS WITHIN A RADIUS OF 10KM FROM PLACE OF BUSINESS SITUATED AT 60 NERO STREET EASTRIDGE MITCHELLS PLAIN TO POINTS WITHIN A RADIUS OF 35KM AND RETURN.

FROM PICK UP POINTS WITHIN A RADIUS OF 10KM FROM PLACE OF BUSINESS SITUATED AT 60 NERO STREET EASTRIDGE MITCHELL PLAIN TO POINTS WITHIN A RADIUS OF 15KM FROM PLACE OF BUSINESS SITUATED AT 60 NERO STREET EASTRIDGE MITCHELLS PLAIN TO POINTS WITHIN A RADIUS OF 35KM AND RETURN. TARIFFS

START (FLAG FALL)R2.00 RATE PER KILOMETRE......R10.00

WAITING RATE PER HOURR48.00

(ONLY TO BE CHARGED WHERE THE PASSENGER REQUESTS THE DRIVER/OPERATOR TO WAIT)

LUGGAGE: NO CHARGE FOR THE FIRST 25 KILOGRAMS. THEREAFTER R1.00 FOR EVERY ADDITIONAL 25 KILOGRAMS OR PART THEREOF.

OP.8373324. (2) MASANGO LUBABALO THEODORIC LT ID NO 7508215776084. (3) DISTRICT: GOODWOOD. POSTAL ADDRESS: 3752 MIRANDA NGCULU STREET, SAMORA MACHEL, PHILLIPI, 7785. (4) NEW APPLICATION. (5) 1 X 14 PASSENGERS. (6) THE CONVEYANCE OF TAXI PASSENGERS. (7) AUTHORITY:

72 MAITLAND - KOEBERG POWER STATION

FROM TAXI RANK AT MAITLAND RAILWAY STATION, RIGHT INTO STATION ROAD, LEFT AT CORONATION ROAD, RIGHT AT KOEBERG ROAD, PASSING BROOKLYN, RUGBY, LEFT INTO BOUNDARY ROAD, RIGHT INTO OTTO DU PLESSIS DRIVE, LEFT INTO OCEAN WAY DRIVE SUNSET BEACH, RIGHT AT BAY BEACH AVENUE, LEFT INTO OTTO DU PLESSIS DRIVE, LEFT AT MARINE DRIVE, PASSING DOLPHIN BEACH HOTEL, LEFT AT SIR DAVID BAIRD DRIVE BLOUBERGSTRAND, LEFT AT MARINE DRIVE, LEFT INTO OTTO DU PLESSIS DRIVE MELKBOSSTRAND UNTIL KOEBERG POWER STATION AND RETURN AS FOLLOWS: INTO OTTO DU PLESSIS DRIVE, RIGHT INTO MARINE DRIVE, LEFT INTO BLAAUWBERG ROAD, PASSING BAYSIDE CENTRE TABLE VIEW, RIGHT INTO KOEBERG ROAD, PASSING KILLARNEY, MONTAGUE GARDENS, MARCONI BEAM, RIGHT INTO RACE COURSE ROAD, RETURN INTO KOEBERG ROAD, RIGHT INTO KOEBERG ROAD, LEFT INTO FREEDOM WAY TO JOE SLOVO PARK, RETURN INTO FREEDOM WAY, RIGHT INTO MILKY WAY DRIVE PHOENIX, LEFT AT KOEBERG ROAD PASSING CAMBRIDGE CENTRE POINT, RUGBY, BROOKLYN, LEFT INTO CORONATION ROAD, RIGHT INTO STATION ROAD, LEFT TO TAXI TERMINUS AT MAITLAND RAILWAY STATION. 137 MAITLAND - BLOUBERGSTRAND

137 MAITLAND - BLOUBERGSTRA

FROM TAXI RANK AT MAITLAND RAILWAY STATION, RIGHT AT STATION ROAD, LEFT AT CORONATION ROAD, RIGHT AT KOEBERG ROAD, ALONG KOEBERG ROAD, LEFT INTO BOUNDARY ROAD AT THE START OF MILNERTON, RIGHT INTO OTTO DU PLESSIS DRIVE, LEFT AT OCEAN WAY DRIVE SUNSET BEACH, RIGHT AT BAY BEACH AVENUE, LEFT AT OTTO DU PLESSIS DRIVE, LEFT AT MARINE DRIVE PASSING DOLPHIN BEACH HOTEL, LEFT INTO SIR DAVID BAIRD DRIVE BLOUBERGSTRAND AND RETURN ALONG THE SAME ROUTE.

357 MAITLAND - MONTAGUE GARDENS

FROM TAXI RANK AT MAITLAND RAILWAY STATION, RIGHT INTO STATION ROAD, LEFT INTO CORONATION ROAD, RIGHT INTO KOEBERG ROAD, ALONG KOEBERG ROAD, RIGHT ONTO N1, LEFT AT N7 TURN-OFF, LEFT INTO BOSMANSDAM ROAD, RIGHT INTO

MONTAGUE DRIVE MONTAGUE GARDENS AND RETURN AS FOLLOWS: LEFT INTO FREEDOM ROAD OR RACE COURSE ROAD, LEFT INTO KOEBERG ROAD, VIA CAMBRIDGE TAXI RANK, PROCEED ALONG KOEBERG ROAD, LEFT INTO CORONATION ROAD, RIGHT INTO STATION ROAD, TO MAITLAND RAILWAY STATION. 358 MAITLAND - KILLARNEY

550 MAILEAND - RIELARNE

FROM TAXI RANK MAITLAND RAILWAY STATION, RIGHT INTO STATION ROAD, LEFT INTO CORONATION ROAD, RIGHT INTO KOEBERG ROAD, ALONG KOEBERG ROAD TO KILLARNEY AND RETURN ALONG THE SAME ROUTE. 415 MAITLAND - KILLARNEY GARDENS

413 MAILAND - RIELARNET GAR

FROM TAXI RANK IN MAITLAND, RIGHT INTO STATION ROAD, LEFT INTO CORONATION ROAD, RIGHT INTO KOEBERG ROAD, ALONG KOEBERG ROAD, INTO POTSDAM ROAD, RIGHT INTO KILLARNEY AVENUE KILLARNEY AND RETURN ALONG THE SAME ROUTE. 052 MAITLAND STATION TO PARKLANDS VIA KOEBERG ROAD

FROM MAITLAND STATION, RIGHT FERNDALE ROAD, LEFT MCGREGOR STREET, RIGHT DUBLIN STREET, LEFT VOORTREKKER ROAD, RIGHT INTO KOEBERG ROAD, ALONG KOEBERG ROAD PASSING BROOKLYN, RUGBY, CAMBRIDGE, MILNERTON RACE COURSE, MONTAGUE GARDENS, CALTEX REFINERY AND TURN LEFT INTO BLAAUWBERG ROAD AT KILLARNEY, TURN RIGHT INTO GIE ROAD, ALONG GIE ROAD AT CIRCLE LEFT INTO PARKLANDS MAIN ROAD AT CIRCLE IN PARKLANDS MAIN ROAD, TURN RIGHT INTO LINK ROAD, CROSS INTO PARK DRIVE, LEFT INTO WEST COAST ROAD TO BAYSIDE SHOPPING CENTRE, LEFT INTO BLAAUWBERG ROAD ALONG BLAAUWBERG ROAD, LEFT GREY AVENUE, RIGHT INTO ARUM ROAD ACROSS INTO NORTH ROAD, RIGHT SHELLEY ROAD INTO BOYDE GOEDE CIRCLE, LEFT INTO BLAAUWBERG ROAD, OR LEFT JANSEN OR LEFT WOOD DRIVE, RIGHT NORTH ROAD, RIGHT ARNOLD ROAD, OR RIGHT

GIE ROAD AND LEFT INTO BLAAUWBERG ROAD, RIGHT INTO KOEBERG ROAD TO MAITLAND STATION.

O54 LANGA - CENTURY CITY

FROM LANGA OPPOSITE MUNICIPAL OFFICES, LEFT INTO WASHINGTON STREET, LEFT INTO VANGUARD DRIVE GOODWOOD, N7 LEFT INTO BOSMAN'S DAN ROAD, LEFT INTO CENTURY CITY AND RETURN ALONG THE SAME ROUTE INTO LANGA TAXI TERMINUS. O46 MAITLAND STATION - KILLARNEY AND DU NOON VIA N1 AND N7

FROM MAITLAND STATION DOWN FERNDALE ROAD, RIGHT VOORTREKKER ROAD TO KOEBERG ROAD ROBOTS, RIGHT KOEBERG ROAD, RIGHT ONTO N1 FREE WAY, LEFT ONTO N7, ALONG N7, LEFT ONTO PLATTEKLOOF OFF RAMP INTO PLATTEKLOOF, LEFT PLATTEKLOOF ROAD, RIGHT KOEBERG ROAD, ALONG KOEBERG ROAD INTO POTSDAM ROAD PAST KILLARNEY, KILLARNEY GARDENS GATE 1, GATE 2, GATE 3 AND TO DU NOON, RIGHT INTO USASAZA DRIVE INTO MNANDI AVENUE LEFT INTO CURRY STREET, RIGHT MNANDI DRIVE, LEFT DUMANI DRIVE TO DU NOON RANK, LEFT POTSDAM ROAD AND RETURN TO MAITLAND STATION ALONG KOEBERG ROAD, LEFT OMURAMBA ROAD, RIGHT INTO FREEDOM WAY, THROUGH JOE SLOVO AND PHOENIX VILLAGE, LEFT MILKY WAY, RIGHT SCHOOL STREET, LEFT KOEBERG ROAD, RIGHT ZASTRON ROAD, LEFT ASCOT ROAD, ALONG ASCOT ROAD INTO UNION ROAD, LEFT

BOUNDARY ROAD, RIGHT INTO KOEBERG ROAD, ALONG KOEBERG ROAD, RIGHT STANBERRY ROAD, LEFT EGRET STREET INTO CURLEW STREET, LEFT POOLE STREET, RIGHT DA GAMA ROAD, LEFT FENWICK STREET, RIGHT INTO KOEBERG ROAD, LEFT INTO VOORTREKKER ROAD, RIGHT INTO DUBLIN STREET, LEFT INTO MCGREGOR ROAD RIGHT INTO FERNDALE STREET TO MAITLAND.

O47 MAITLAND STATION VIA PAARDEN EILAND TO 3RD STEEN BIG BAY

FROM MAITLAND STATION DOWN FERNDALE ROAD, LEFT VOORTREKKER ROAD, RIGHT KOEBERG ROAD, LEFT SECTION STREET, THROUGH PAARDEN EILAND, RIGHT INTO MARINE DRIVE, ALONG MARINE DRIVE PASSING LAGOON BEACH, WOODBRIDGE ISLAND SUNSET BEACH, BAY BEACH, LEFT OTTO DU PLESSIS DRIVE PASSING DOLFIN BEACH, LEFT SIR DAVID BAIRD DRIVE, LEFT INTO STADLER ROAD/GENERAL JANSEN ROAD LEFT SIR DAVID BAIRD DRIVE, LEFT INTO POPHAM STREET, RIGHT INTO DE MIST STREET, LEFT INTO SIR DAVID BAIRD STREET PASSING CIRCLE AT BIG BAY BOULEVARD, INTO OTTO DU PLESSIS DRIVE PASSING 1ST STEEN, 2DE STEEN AND TURN AROUND AT 3DE STEEN RETURNING ALONG OTTO DU PLESSIS DRIVE, LEFT INTO CORMORANT AVENUE, TURN RIGHT INTO WEST COAST ROAD, ALONG WEST COAST ROAD PASSING BLOUBERG SANDS, BLOUBERG RISE, WEST BEACH, PARKLANDS,

SUNNINGDALE AND TURN LEFT AT BLAAUWBERG ROAD ALONG BLAAUWBERG ROAD TURN RIGHT INTO JANSENS AVENUE, LEFT INTO ATHENS ROAD, CROSSING INTO SOUTH ROAD OR RIGHT INTO STUDY STREET, LEFT INTO SOUTH ROAD, LEFT INTO GILL ROAD, RIGHT INTO BLAAUWBERG ROAD, RIGHT INTO KOEBERG ROAD AND RETURN TO MAITLAND STATION ALONG KOEBERG ROAD, RIGHT INTO RACE COURSE ROAD, LEFT INTO MARINE DRIVE LEFT INTO SECTION STREET, RIGHT KOEBERG ROAD, LEFT VOORTREKKER ROAD, AND RIGHT FERNDALE ROAD TO MAITLAND.

O48 MAITLAND STATION - SUMMER GREENS VIA SANDDRIFT

FROM MAITLAND STATION DOWN FERNDALE ROAD, LEFT VOORTREKKER ROAD, RIGHT HIGHCLERE ROAD, LEFT ROYAL ROAD, RIGHT KOEBERG ROAD, ALONG KOEBERG ROAD PAST BROOKLYN, RUGBY, CAMBRIDGE AND MILNERTON, RIGHT INTO BOSMANSDAM ROAD PASSING SANDDRIFT, ALONG BOSMANSDAM ROAD TO INTERSECTION MONTAGUE DRIVE ROBOTS, RIGHT CENTURY AVENUE, LEFT SUMMER GREENS DRIVE, RIGHT SOLDIER WAY, INTO BLACKSMITH WAY, RIGHT LODGER ROAD INTO GREEN STREET ROUND CIRCLE AT VICTORIA PALMS AND RETURN LONG SUMMER GREENS DRIVE, RIGHT CENTURY AVENUE, LEFT BOSMANSDAM ROAD, LEFT OCEAN SPIRIT AVENUE, LEFT RATANGA ROAD LEFT SABLE ROAD AND RIGHT ONTO N1 FREEWAY, LEFT ONTO KOEBERG ROAD OFF RAMP INTO KOEBERG ROAD, LEFT VOORTREKKER ROAD, RIGHT DUBLIN STREET, LEFT MCGREGOR ROAD RIGHT INTO FERNDALE STREET TO MAITLAND.

O49 MAITLAND STATION TO WEST BEACH, SUNNINGDALE AND PARKLANDS

FROM MAITLAND STATION DOWN FERNDALE ROAD, LEFT INTO VOORTREKKER ROAD, RIGHT INTO KOEBERG ROAD, ALONG KOEBERG ROAD PASSING BROOKLYN, RUGBY TO CENTRE POINT, AT ROBOTS, LEFT INTO LOXTON ROAD, RIGHT INTO MARINE DRIVE ALONG MARINE DRIVE PASSING SUNSET BEACH, BAY BEACH, DOLFIN BEACH CROSSING BLAAUWBERG ROAD ONTO WEST COAST ROAD, ALONG WEST COAST ROAD, LEFT INTO SANDOWN ROAD THROUGH BLOUBERG SANDS AND WEST BEACH TURNING RIGHT INTO WEST COAST ROAD, LEFT INTO SUNNINGDALE DRIVE, FIRST ROAD RIGHT ALSO SUNNINGDALE DRIVE, LEFT INTO HUMEWOOD DRIVE. ALONG HUMEWOOD DRIVE LEFT INTO GARDEN DRIVE, AT CORNER OF PARK AND LINK DRIVE, TURN LEFT INTO LINK ROAD, LEFT INTO PARKLANDS MAIN ROAD UNTIL THE CIRCLE AT GIE ROAD, TURN AROUND AND BACK ALONG PARKLANDS MAIN ROAD, AT CIRCLE OF

PARKLANDS AND LINK ROAD, TURN LEFT AND FOLLOW PARKLANDS MAIN ROAD INTO RAATS DRIVE, ALONG RAATS DRIVE TURN RIGHT INTO BLAAUWBERG ROAD AND LEFT INTO MARINE DRIVE, ALONG MARINE DRIVE, LEFT INTO BROAD ROAD, AROUND CIRCLE, RIGHT INTO ASCOT ROAD, LEFT INTO LOXTON ROAD RIGHT INTO KOEBERG ROAD TO MAITLAND STATION, LEFT INTO VOORTREKKER ROAD, RIGHT INTO FERNDALE STREET TO MAITLAND STATION.

O50 MAITLAND - KILLARNEY AND DU NOON VIA KOEBERG

FROM MAITLAND STATION DOWN FERNDALE ROAD, LEFT VOORTREKKER ROAD, RIGHT INTO KOEBERG ROAD, ALONG KOEBERG ROAD PASSING BROOKLYN, RUGBY, CAMBRIDGE, MILNERTON, PHOENIX VILLAGE, JOE SLOVO, PADDOCKS, MARCONI BEAM, MONTAGUE GARDEN INTO KILLARNEY INTO POTSDAM ROAD, RIGHT KILLARNEY AVENUE, LEFT MONZA ROAD, RIGHT MANSELL ROAD, LEFT KILLARNEY ROAD AND RIGHT INTO POTSDAM ROAD, ALONG POTSDAM ROAD, RIGHT INTO DUMANI DRIVE PASSING DU NOON RANK, RIGHT MNANDI DRIVE INTO CURRY STREET, RIGHT MNANDI DRIVE, INTO USASAZA DRIVE, LEFT INTO POTSDAM ROAD INTO KOEBERG ROAD AND RETURN ALONG THE SAME ROUTE TO MAITLAND.

O51 MAITLAND STATION - MILNERTON RIDGE VIA ASCOT VILLAGE

FROM MAITLAND STATION DOWN FERNDALE ROAD INTO STATION ROAD, LEFT INTO CORONATION ROAD, RIGHT INTO KOEBERG ROAD, ALONG KOEBERG ROAD PASSING BROOKLYN, RUGBY, CAMBRIDGE, PHOENIX, JOE SLOVO AND TURN LEFT INTO RACE COURSE ROAD, RIGHT INTO GRAND NATIONAL BOULEVARD TILL LAST CIRCLE AND BACK UP GRAND NATIONAL BOULEVARD, RIGHT AT PARADE ROAD CIRCLE, LEFT BRIDLE WAY, RIGHT INTO MILNERTON DRIVE, ALONG MILNERTON DRIVE, RIGHT SEA COTTAGE, LEFT WILLIAM PENN STREET, LEFT MONTAGUE DRIVE, RIGHT INTO KOEBERG ROAD AND RETURN TO MAITLAND STATION ALONG KOEBERG ROAD, LEFT RACE COURSE ROAD, RIGHT INTO UMURAMBA ROAD, RIGHT INTO BOSMANSDAM ROAD, PASSING SANDDRIFT, LEFT INTO KOEBERG ROAD, RIGHT INTO WEMYSS STREET, LEFT INTO KINGS ROAD, LEFT INTO SECTION STREET, RIGHT INTO KOEBERG ROAD,

LEFT ROYAL ROAD, RIGHT STATION INTO FERNDALE ROAD TO MAITLAND STATION. H6 RATANGA JUNCTION CENTURY CITY - MAITLAND RAILWAY STATION

FROM TAXI RANK AT RATANGA JUNCTION, CENTURY CITY INTO RATANGA ROAD, LEFT INTO BOSMANSDAM ROAD, LEFT INTO KOEBERG ROAD ALONG KOEBERG ROAD LEFT INTO VOORTREKKER ROAD RIGHT INTO STATION ROAD TO MAITLAND RAILWAY STATION AND RETURN FROM MAITLAND RAILWAY STATION. RIGHT INTO STATION ROAD, LEFT AT VOORTREKKER ROAD, RIGHT INTO KOEBERG ROAD, RIGHT ONTO THE N1, LEFT INTO SABLE ROAD, RIGHT INTO TAXI RANK AT RATANGA JUNCTION CENTURY CITY SUBJECT TO THE CONDITION THAT ON THE FORWARD JOURNEY NO PASSENGERS TO BE PICKED UP AFTER LEAVING RATANGA JUNCTION, CENTURY CITY AND ON THE RETURN JOURNEY NO PASSENGERS TO BE DROPPED OFF BEFORE RATANGA JUNCTION, CENTURY CITY IS REACHED.

OP.8373325. (2) MASANGO LUBABALO THEODORIC LT ID NO 7508215776084. (3) DISTRICT: GOODWOOD. POSTAL ADDRESS: 3752 MIRANDA NGCULU STREET, SAMORA MACHEL, PHILLIPI, 7785. (4) NEW APPLICATION. (5) 1 X 15 PASSENGERS. (6) THE CONVEYANCE OF TAXI PASSENGERS. (7) AUTHORITY:

72 MAITLAND - KOEBERG POWER STATION

FROM TAXI RANK AT MAITLAND RAILWAY STATION, RIGHT INTO STATION ROAD, LEFT AT CORONATION ROAD, RIGHT AT KOEBERG ROAD, PASSING BROOKLYN, RUGBY, LEFT INTO BOUNDARY ROAD, RIGHT INTO OTTO DU PLESSIS DRIVE, LEFT INTO OCEAN WAY DRIVE SUNSET BEACH, RIGHT AT BAY BEACH AVENUE, LEFT INTO OTTO DU PLESSIS DRIVE, LEFT AT MARINE DRIVE, PASSING DOLPHIN BEACH HOTEL, LEFT AT SIR DAVID BAIRD DRIVE BLOUBERGSTRAND, LEFT AT MARINE DRIVE, LEFT INTO OTTO DU PLESSIS DRIVE MELKBOSSTRAND UNTIL KOEBERG POWER STATION AND RETURN AS FOLLOWS: INTO OTTO DU PLESSIS DRIVE, RIGHT INTO MARINE DRIVE, LEFT INTO BLAAUWBERG ROAD, PASSING BAYSIDE CENTRE TABLE VIEW, RIGHT INTO KOEBERG ROAD, PASSING KILLARNEY, MONTAGUE GARDENS, MARCONI BEAM, RIGHT INTO RACE COURSE ROAD, RETURN INTO KOEBERG ROAD, RIGHT INTO KOEBERG ROAD, LEFT INTO FREEDOM WAY TO JOE SLOVO PARK, RETURN INTO FREEDOM WAY, RIGHT INTO MILKY WAY DRIVE PHOENIX, LEFT AT KOEBERG ROAD PASSING CAMBRIDGE CENTRE POINT, RUGBY, BROOKLYN, LEFT INTO CORONATION ROAD, RIGHT INTO STATION ROAD, LEFT TO TAXI TERMINUS AT MAITLAND RAILWAY STATION. 137 MAITLAND - BLOUBERGSTRAND

FROM TAXI RANK AT MAITLAND RAILWAY STATION, RIGHT AT STATION ROAD, LEFT AT CORONATION ROAD, RIGHT AT KOEBERG ROAD, ALONG KOEBERG ROAD, LEFT INTO BOUNDARY ROAD AT THE START OF MILNERTON, RIGHT INTO OTTO DU PLESSIS DRIVE, LEFT AT OCEAN WAY DRIVE SUNSET BEACH, RIGHT AT BAY BEACH AVENUE, LEFT AT OTTO DU PLESSIS DRIVE, LEFT AT MARINE DRIVE PASSING DOLPHIN BEACH HOTEL, LEFT INTO SIR DAVID BAIRD DRIVE BLOUBERGSTRAND AND RETURN ALONG THE SAME ROUTE.

357 MAITLAND - MONTAGUE GARDENS

FROM TAXI RANK AT MAITLAND RAILWAY STATION, RIGHT INTO STATION ROAD, LEFT INTO CORONATION ROAD, RIGHT INTO KOEBERG ROAD, ALONG KOEBERG ROAD, RIGHT ONTO N1, LEFT AT N7 TURN-OFF, LEFT INTO BOSMANSDAM ROAD, RIGHT INTO MONTAGUE DRIVE MONTAGUE GARDENS AND RETURN AS FOLLOWS: LEFT INTO FREEDOM ROAD OR RACE COURSE ROAD, LEFT INTO KOEBERG ROAD, VIA CAMBRIDGE TAXI RANK, PROCEED ALONG KOEBERG ROAD, LEFT INTO CORONATION ROAD, RIGHT INTO STATION ROAD, TO MAITLAND RAILWAY STATION. 358 MAITLAND - KILLARNEY

FROM TAXI RANK MAITLAND RAILWAY STATION, RIGHT INTO STATION ROAD, LEFT INTO CORONATION ROAD, RIGHT INTO KOEBERG ROAD, ALONG KOEBERG ROAD TO KILLARNEY AND RETURN ALONG THE SAME ROUTE.

415 MAITLAND - KILLARNEY GARDENS

FROM TAXI RANK IN MAITLAND, RIGHT INTO STATION ROAD, LEFT INTO CORONATION ROAD, RIGHT INTO KOEBERG ROAD, ALONG KOEBERG ROAD, INTO POTSDAM ROAD, RIGHT INTO KILLARNEY AVENUE KILLARNEY AND RETURN ALONG THE SAME ROUTE. 052 MAITLAND STATION TO PARKLANDS VIA KOEBERG ROAD

FROM MAITLAND STATION, RIGHT FERNDALE ROAD, LEFT MCGREGOR STREET, RIGHT DUBLIN STREET, LEFT VOORTREKKER ROAD, RIGHT INTO KOEBERG ROAD, ALONG KOEBERG ROAD PASSING BROOKLYN, RUGBY, CAMBRIDGE, MILNERTON RACE COURSE, MONTAGUE GARDENS, CALTEX REFINERY AND TURN LEFT INTO BLAAUWBERG ROAD AT KILLARNEY, TURN RIGHT INTO GIE ROAD, ALONG GIE ROAD AT CIRCLE LEFT INTO PARKLANDS MAIN ROAD AT CIRCLE IN PARKLANDS MAIN ROAD, TURN RIGHT INTO LINK ROAD, CROSS INTO PARK DRIVE, LEFT INTO WEST COAST ROAD TO BAYSIDE SHOPPING CENTRE, LEFT INTO BLAAUWBERG ROAD ALONG BLAAUWBERG ROAD, LEFT GREY AVENUE, RIGHT INTO ARUM ROAD ACROSS INTO NORTH ROAD, RIGHT SHELLEY ROAD INTO BOYDE GOEDE CIRCLE, LEFT INTO BLAAUWBERG ROAD, OR LEFT JANSEN OR LEFT WOOD DRIVE, RIGHT NORTH ROAD, RIGHT ARNOLD ROAD, OR RIGHT

GIE ROAD AND LEFT INTO BLAAUWBERG ROAD, RIGHT INTO KOEBERG ROAD TO MAITLAND STATION.

O53 LANGA - CAPE TOWN

FROM LANGA OPPOSITE MUNICIPAL OFFICES TURN RIGHT INTO WASHINGTON STREET LEFT BUNGA AVENUE ,RIGHT SETTLERS WAY, N2 BECOMES EASTERN BOULEVARD, LEFT INTO HERTOG BOULEVARD, LEFT OSWALD, PIROW ROAD, RIGHT INTO TOP DECK, CAPE TOWN RAILWAY STATION AND RETURN ALONG THE SAME ROUTE INTO LANGA TERMINUS. 054 LANGA - CENTURY CITY

FROM LANGA OPPOSITE MUNICIPAL OFFICES, LEFT INTO WASHINGTON STREET, LEFT INTO VANGUARD DRIVE GOODWOOD, N7 LEFT INTO BOSMAN'S DAN ROAD, LEFT INTO CENTURY CITY AND RETURN ALONG THE SAME ROUTE INTO LANGA TAXI TERMINUS. 045 MAITLAND STATION - SUMMER GREENS VIA N1 FREEWAY

FROM MAITLAND STATION INTO STATION ROAD, LEFT MCGREGOR, RIGHT DUBLIN STREET, LEFT VOORTREKKER ROAD, RIGHT AT ROBOTS INTO KOEBERG ROAD ALONG KOEBERG ROAD, RIGHT ONTO N1 FREEWAY, LEFT ONTO OFF RAMP INTO SABLE ROAD, RIGHT RATANGA ROAD, RIGHT BOSMANSDAM ROAD, AT INTERSECTION ROBOTS OFF MONTAGUE DRIVE AND BOSMANSDAM ROAD, TURN RIGHT INTO CENTURY DRIVE AND LEFT INTO SUMMER GREENS DRIVE ALONG SUMMER GREENS DRIVE, RIGHT INTO SOLDIER WAY INTO BLACKSMITH WAY, RIGHT INTO LODGER ROAD INTO GREEN STREET, ROUND CIRCLE AT THE END OF VICTORIA DRIVE AND RETURN ALONG SUMMER GREENS DRIVE, RIGHT CENTURY AVENUE INTO MONTAGUE DRIVE, LEFT INTO FREEDOM WAY, LEFT INTO DEMOCRACY WAY, RIGHT INTO

BOSMANSDAM ROAD, LEFT INTO CORSAIR ROAD, RIGHT INTO PRINGLE ROAD, RIGHT NOBLE ROAD, LEFT MASSON ROAD, RIGHT DE GRENDEL ROAD AND LEFT INTO KOEBERG ROAD, ALONG KOEBERG ROAD, LEFT INTO GALTON ROAD, RIGHT INTO GRANVILLE ROAD, LEFT MARTELL STREET, RIGHT BOLMEAR ROAD OR RIGHT INTO IONA ROAD, INTO GANNET STREET, LEFT AT GLUCKMAN AVENUE, RIGHT AT HUSSAR STREET, LEFT INTO ZALKIN STREET, LEFT MAX ROAD, RIGHT NAHUM STREET INTO WILLIAM MASSON STREET, RIGHT INTO KOEBERG ROAD, ALONG KOEBERG ROAD, LEFT INTO PIET GROBBELAAR STREET, RIGHT PRINCESS ALICE AVENUE, RIGHT LADY ANNE WALK OR RIGHT ROOS STREET, LEFT CLARENDON CIRCLE, LEFT KOEBERG ROAD, LEFT ROYAL ROAD, RIGHT STATION ROAD, LEFT CORONATION ROAD, RIGHT COLIN STREET, LEFT VOORTREKKER ROAD, AND RIGHT FERNDALE ROAD TO MAITLAND. O46 MAITLAND STATION - KILLARNEY AND DU NOON VIA N1 AND N7

FROM MAITLAND STATION DOWN FERNDALE ROAD, RIGHT VOORTREKKER ROAD TO KOEBERG ROAD ROBOTS, RIGHT KOEBERG ROAD, RIGHT ONTO N1 FREE WAY, LEFT ONTO N7, ALONG N7, LEFT ONTO PLATTEKLOOF OFF RAMP INTO PLATTEKLOOF, LEFT PLATTEKLOOF ROAD, RIGHT KOEBERG ROAD, ALONG KOEBERG ROAD INTO POTSDAM ROAD PAST KILLARNEY, KILLARNEY GARDENS GATE 1, GATE 2, GATE 3 AND TO DU NOON, RIGHT INTO USASAZA DRIVE INTO MNANDI AVENUE LEFT INTO CURRY STREET, RIGHT MNANDI DRIVE, LEFT DUMANI DRIVE TO DU NOON RANK, LEFT POTSDAM ROAD AND RETURN TO MAITLAND STATION ALONG KOEBERG ROAD, LEFT OMURAMBA ROAD, RIGHT INTO FREEDOM WAY, THROUGH JOE SLOVO AND PHOENIX VILLAGE, LEFT MILKY WAY, RIGHT SCHOOL STREET, LEFT KOEBERG ROAD, RIGHT ZASTRON ROAD, LEFT ASCOT ROAD, ALONG ASCOT ROAD INTO UNION ROAD, LEFT

BOUNDARY ROAD, RIGHT INTO KOEBERG ROAD, ALONG KOEBERG ROAD, RIGHT STANBERRY ROAD, LEFT EGRET STREET INTO CURLEW STREET, LEFT POOLE STREET, RIGHT DA GAMA ROAD, LEFT FENWICK STREET, RIGHT INTO KOEBERG ROAD, LEFT INTO VOORTREKKER ROAD, RIGHT INTO DUBLIN STREET, LEFT INTO MCGREGOR ROAD RIGHT INTO FERNDALE STREET TO MAITLAND.

O47 MAITLAND STATION VIA PAARDEN EILAND TO 3RD STEEN BIG BAY

FROM MAITLAND STATION DOWN FERNDALE ROAD, LEFT VOORTREKKER ROAD, RIGHT KOEBERG ROAD, LEFT SECTION STREET, THROUGH PAARDEN EILAND, RIGHT INTO MARINE DRIVE, ALONG MARINE DRIVE PASSING LAGOON BEACH, WOODBRIDGE ISLAND SUNSET BEACH, BAY BEACH, LEFT OTTO DU PLESSIS DRIVE PASSING DOLFIN BEACH, LEFT SIR DAVID BAIRD DRIVE, LEFT INTO STADLER ROAD/GENERAL JANSEN ROAD LEFT SIR DAVID BAIRD DRIVE, LEFT INTO POPHAM STREET, RIGHT INTO DE MIST STREET, LEFT INTO SIR DAVID BAIRD STREET PASSING CIRCLE AT BIG BAY BOULEVARD, INTO OTTO DU PLESSIS DRIVE PASSING 1ST STEEN, 2DE STEEN AND TURN AROUND AT 3DE STEEN RETURNING ALONG OTTO DU PLESSIS DRIVE, LEFT INTO CORMORANT AVENUE, TURN RIGHT INTO WEST COAST ROAD, ALONG WEST COAST ROAD PASSING BLOUBERG SANDS, BLOUBERG RISE, WEST BEACH, PARKLANDS,

SUNNINGDALE AND TURN LEFT AT BLAAUWBERG ROAD ALONG BLAAUWBERG ROAD TURN RIGHT INTO JANSENS AVENUE, LEFT INTO ATHENS ROAD, CROSSING INTO SOUTH ROAD OR RIGHT INTO STUDY STREET, LEFT INTO SOUTH ROAD, LEFT INTO GILL ROAD, RIGHT INTO BLAAUWBERG ROAD, RIGHT INTO KOEBERG ROAD AND RETURN TO MAITLAND STATION ALONG KOEBERG ROAD, RIGHT INTO RACE COURSE ROAD, LEFT INTO MARINE DRIVE LEFT INTO SECTION STREET, RIGHT KOEBERG ROAD, LEFT VOORTREKKER ROAD, AND RIGHT FERNDALE ROAD TO MAITLAND.

O48 MAITLAND STATION - SUMMER GREENS VIA SANDDRIFT

FROM MAITLAND STATION DOWN FERNDALE ROAD, LEFT VOORTREKKER ROAD, RIGHT HIGHCLERE ROAD, LEFT ROYAL ROAD, RIGHT KOEBERG ROAD, ALONG KOEBERG ROAD PAST BROOKLYN, RUGBY, CAMBRIDGE AND MILNERTON, RIGHT INTO BOSMANSDAM ROAD PASSING SANDDRIFT, ALONG BOSMANSDAM ROAD TO INTERSECTION MONTAGUE DRIVE ROBOTS, RIGHT CENTURY AVENUE, LEFT SUMMER GREENS DRIVE, RIGHT SOLDIER WAY, INTO BLACKSMITH WAY, RIGHT LODGER ROAD INTO GREEN STREET ROUND CIRCLE AT VICTORIA PALMS AND RETURN LONG SUMMER GREENS DRIVE, RIGHT CENTURY AVENUE, LEFT BOSMANSDAM ROAD, LEFT OCEAN SPIRIT AVENUE, LEFT RATANGA ROAD LEFT SABLE ROAD AND RIGHT ONTO N1 FREEWAY, LEFT ONTO KOEBERG ROAD OFF RAMP INTO KOEBERG ROAD, LEFT VOORTREKKER ROAD, RIGHT DUBLIN STREET, LEFT MCGREGOR ROAD RIGHT INTO FERNDALE STREET TO MAITLAND.

049 MAITLAND STATION TO WEST BEACH, SUNNINGDALE AND PARKLANDS

FROM MAITLAND STATION DOWN FERNDALE ROAD, LEFT INTO VOORTREKKER ROAD, RIGHT INTO KOEBERG ROAD, ALONG KOEBERG ROAD PASSING BROOKLYN, RUGBY TO CENTRE POINT, AT ROBOTS, LEFT INTO LOXTON ROAD, RIGHT INTO MARINE DRIVE ALONG MARINE DRIVE PASSING SUNSET BEACH, BAY BEACH, DOLFIN BEACH CROSSING BLAAUWBERG ROAD ONTO WEST COAST ROAD, ALONG WEST COAST ROAD, LEFT INTO SANDOWN ROAD THROUGH BLOUBERG SANDS AND WEST BEACH TURNING RIGHT INTO WEST COAST ROAD, LEFT INTO SUNNINGDALE DRIVE, FIRST ROAD RIGHT ALSO SUNNINGDALE DRIVE, LEFT INTO HUMEWOOD DRIVE. ALONG HUMEWOOD DRIVE LEFT INTO GARDEN DRIVE, AT CORNER OF PARK AND LINK DRIVE, TURN LEFT INTO LINK ROAD, LEFT INTO PARKLANDS MAIN ROAD UNTIL THE CIRCLE AT GIE ROAD, TURN AROUND AND BACK ALONG PARKLANDS MAIN ROAD, AT CIRCLE OF

PARKLANDS AND LINK ROAD, TURN LEFT AND FOLLOW PARKLANDS MAIN ROAD INTO RAATS DRIVE, ALONG RAATS DRIVE TURN RIGHT INTO BLAAUWBERG ROAD AND LEFT INTO MARINE DRIVE, ALONG MARINE DRIVE, LEFT INTO BROAD ROAD, AROUND CIRCLE, RIGHT INTO ASCOT ROAD, LEFT INTO LOXTON ROAD RIGHT INTO KOEBERG ROAD TO MAITLAND STATION, LEFT INTO VOORTREKKER ROAD, RIGHT INTO FERNDALE STREET TO MAITLAND STATION.

O50 MAITLAND - KILLARNEY AND DU NOON VIA KOEBERG

FROM MAITLAND STATION DOWN FERNDALE ROAD, LEFT VOORTREKKER ROAD, RIGHT INTO KOEBERG ROAD, ALONG KOEBERG ROAD PASSING BROOKLYN, RUGBY, CAMBRIDGE, MILNERTON, PHOENIX VILLAGE, JOE SLOVO, PADDOCKS, MARCONI BEAM, MONTAGUE GARDEN INTO KILLARNEY INTO POTSDAM ROAD, RIGHT KILLARNEY AVENUE, LEFT MONZA ROAD, RIGHT MANSELL ROAD, LEFT KILLARNEY ROAD AND RIGHT INTO POTSDAM ROAD, ALONG POTSDAM ROAD, RIGHT INTO DUMANI DRIVE PASSING DU NOON RANK, RIGHT MNANDI DRIVE INTO CURRY STREET, RIGHT MNANDI DRIVE, INTO USASAZA DRIVE, LEFT INTO POTSDAM ROAD INTO KOEBERG ROAD AND RETURN ALONG THE SAME ROUTE TO MAITLAND.

O51 MAITLAND STATION - MILNERTON RIDGE VIA ASCOT VILLAGE

FROM MAITLAND STATION DOWN FERNDALE ROAD INTO STATION ROAD, LEFT INTO CORONATION ROAD, RIGHT INTO KOEBERG ROAD, ALONG KOEBERG ROAD PASSING BROOKLYN, RUGBY, CAMBRIDGE, PHOENIX, JOE SLOVO AND TURN LEFT INTO RACE COURSE ROAD, RIGHT INTO GRAND NATIONAL BOULEVARD TILL LAST CIRCLE AND BACK UP GRAND NATIONAL BOULEVARD, RIGHT AT PARADE ROAD CIRCLE, LEFT BRIDLE WAY, RIGHT INTO MILNERTON DRIVE, ALONG MILNERTON DRIVE, RIGHT SEA COTTAGE, LEFT WILLIAM PENN STREET, LEFT MONTAGUE DRIVE, RIGHT INTO KOEBERG ROAD AND RETURN TO MAITLAND STATION ALONG KOEBERG ROAD, LEFT RACE COURSE ROAD, RIGHT INTO UMURAMBA ROAD, RIGHT INTO BOSMANSDAM ROAD, PASSING SANDDRIFT, LEFT INTO KOEBERG ROAD, RIGHT INTO WEMYSS STREET, LEFT INTO KINGS ROAD, LEFT INTO SECTION STREET, RIGHT INTO KOEBERG ROAD,

LEFT ROYAL ROAD, RIGHT STATION INTO FERNDALE ROAD TO MAITLAND STATION.

OP.8373489. (2) DE VRIES DUDLEY HERSCHEL DH ID NO 7409035060082. (3) DISTRICT: STELLENBOSCH. POSTAL ADDRESS: 4 RAZIET STREET, CLOETESVILLE, STELLENBOSCH, 7600. (4) NEW APPLICATION. (5) 1 X 14 PASSENGERS. (6) THE CONVEYANCE OF OTHER. (7) AUTHORITY: SCHOLAR SERVICE

SCHOLAR SERV

THE CONVEYANCE OF LEARNERS FROM THEIR PLACE OF RESIDENCE SITUATED IN IDASVALLEY AND CLOETESVILLE TO THEIR RESPECTIVE SCHOOLS NAMELY ST.JOSEPHS NURSERY, LUCKHOFF SENIOR SECONDARY SCHOOL AND IDASVALLEY PRIMARY SCHOOL AND RETURN. TIME TABLE

MORNINGS - 06H30-08H30 AFTERNOONS - 13H30-18H00 CHARTER SERVICE

FROM PICKUP POINTS WITHIN THE RADIUS OF 30 KILOMETRES FROM PLACE OF BUSINESS SITUATED AT 4 RAZIET STREET, CLOETESVILLE, STELLENBOSCH TO POINTS WITHIN THE REPUBLIC OF SOUTH AFRICA AND RETURN.

OP.8373503. (2) JULAYI ANDILE A A ID NO 8108265717085. (3) DISTRICT: STELLENBOSCH. POSTAL ADDRESS: F113 STRONG YARD, KAYAMANDI, STELLENBOSCH, 7600. (4) ADDITIONAL AUTHORITY, PERMIT NO. 1805046/6 FROM JULAYI ANDILE A A (15 X PASSENGERS, DISTRICT: STELLENBOSCH). (5) 1 X 15 PASSENGERS. (6) THE CONVEYANCE OF TAXI PASSENGERS. (7) AUTHORITY:

Permit No. 1805046/6

THIS OPERATING LICENCE HAS ALREADY BEEN USED FOR SCRAPPING/RECAPITALISATION AND A SECOND APPLICATION FOR SCRAPPING MAY NOT BE MADE WITH THIS OPERATING LICENCE.

ADDITIONAL AUTHORITY

Y48 STELLENBOSCH - R310 VIA ANNANDALE ROAD (ROUTE 1)

FROM TAXI RANK AT BERGZICHT STELLENBOSCH, LEFT INTO BIRD STREET, LEFT INTO

MERRIMAN AVENUE, LEFT INTO ADAM TAS ROAD, ONTO THE R44, RIGHT INTO TECHNO PARK. FROM TECHNO PARK, RIGHT ONTO THE R44, INTO ANNANDALE ROAD, LEFT ONTO THE R310 (BADEN POWELL DRIVE) UNTIL STELLENBOSCH WC024 BORDER, BACK ONTO THE R310 (BADEN POWELL DRIVE), RIGHT INTO ANNANDALE ROAD, LEFT ONTO THE R44, LEFT INTO TECHNO PARK. FROM TECHNO PARK, LEFT ONTO THE R44 AND THE SURROUNDING SUBURBS NAMELY; PARADYSKLOOF, ONDER PAPEGAAIBERG, DIE BOORD, DALSIG, KRIGEVILLE, KARINDAL, UNIEPARK, SIMONSWYK, PLAKENBERG, INDUSTRIAL AREA AND DEVON VALLEY INDUSTRIAL AREA TO TAXI RANK AT BERGZICHT STELLENBOSCH. "SUBJECT TO THE FOLLOWING CONDITIONS: 1- PASSENGERS MAY ONLY BE PICKED-UP AT BERGZICHT TAXI RANK AND NO PASSENGERS TO EMBARK ON THE R44 UNTIL BERGZICHT RANK IS REACHED. 2- PASSENGERS CAN ONLY DISEMBARK ON THE FORWARD JOURNEY FROM BERGZICHT TAXI RANK. 3- PASSENGERS CAN ONLY EMBARK AT DE ZALZE WITH THE RETURN JOURNEY TO STELLENBOSCH. 4- PASSENGERS CAN ONLY EMBARK AT SPIER ON THE R310 (BADEN POWELL DRIVE) WITH THE RETURN JOURNEY TO STELLENBOSCH. 5- NO PASSENGERS TO EMBARK OR DISEMBARK ON THE FORWARD AND RETURN JOURNEYS"

Y49 STELLENBOSCH - R310 VIA ANNANDALE ROAD (ROUTE 2)

FROM TAXI RANK AT BERGZICHT STELLENBOSCH, LEFT INTO BIRD STREET, LEFT INTO MERRIMAN AVENUE, LEFT INTO ADAM TAS ROAD, ONTO THE R44, RIGHT INTO TECHNO PARK. FROM TECHNO PARK, RIGHT ONTO THE R44, INTO ANNANDALE ROAD, LEFT ONTO THE R310 (BADEN POWELL DRIVE) UNTIL STELLENBOSCH WC024 BORDER, BACK ONTO THE R310 (BADEN POWELL DRIVE), STRAIGHT ALONG THE R310 (BADEN POWELL DRIVE) RIGHT ONTO THE M12 TO TAXI RANK AND BERGZICHT STELLENBOSCH... "SUBJECT TO THE FOLLOWING CONDITIONS: 1- PASSENGERS MAY ONLY BE PICKED-UP AT BERGZICHT TAXI RANK AND NO PASSENGERS TO EMBARK ON THE R44 UNTIL BERGZICHT RANK IS REACHED. 2- PASSENGERS CAN ONLY DISEMBARK ON THE FORWARD JOURNEY FROM BERGZICHT TAXI RANK. 3- PASSENGERS CAN ONLY EMBARK AT DE ZALZE WITH THE RETURN JOURNEY TO STELLENBOSCH.

4- PASSENGERS CAN ONLY EMBARK AT SPIER ON THE R310 (BADEN POWELL DRIVE) WITH THE RETURN JOURNEY TO STELLENBOSCH. 5- NO PASSENGERS TO EMBARK OR DISEMBARK ON THE FORWARD AND RETURN JOURNEYS" Y50 STELLENBOSCH - R310 VIA ANNANDALE ROAD (ROUTE3)

130 STELLENDOSCH - NSTO VIA ANNANDALE NOAD (NOOTE

FROM TAXI RANK AT BERGZICHT STELLENBOSCH, LEFT INTO BIRD STREET, LEFT INTO MERRIMAN AVENUE, LEFT INTO ADAM TAS ROAD, ONTO THE R44, RIGHT INTO ADAM TAS ROAD, STRAIGHT ALONG ADAM TAS ROAD, TO THE R310 (BADEN POWELL DRIVE), LEFT ON THE R310 (BADEN POWELL DRIVE), LEFT INTO ANNANDALE ROAD, LEFT ONTO THE R44 LEFT INTO TECHNO PARK. FROM TECHNO PARK, LEFT ONTO THE R44 AND THE SURROUNDING SUBURBS NAMELY; PARADYSKLOOF, ONDER PAPEGAAIBERG, DIE BOORD, DALSIG, KRIGEVILLE, KARINDAL, UNIEPARK, SIMONSWYK TO TAXI RANK AT BERGZICHT STELLENBOSCH. "SUBJECT TO THE FOLLOWING CONDITIONS: 1- PASSENGERS MAY ONLY BE PICKED-UP AT BERGZICHT TAXI RANK AND NO PASSENGERS TO EMBARK ON THE R44 UNTIL BERGZICHT RANK IS REACHED. 2- PASSENGERS CAN ONLY DISEMBARK ON THE

FORWARD JOURNEY FROM BERGZICHT TAXI RANK. 3- PASSENGERS CAN ONLY EMBARK AT DE ZALZE WITH THE RETURN JOURNEY TO STELLENBOSCH. 4- PASSENGERS CAN ONLY EMBARK AT SPIER ON THE R310 (BADEN POWELL DRIVE) WITH THE RETURN JOURNEY TO STELLENBOSCH. 5- 'ROUTE 3' - PASSENGERS CAN ONLY DISEMBARK AT SPIER. 6-

NO PASSENGERS TO EMBARK OR DISEMBARK ON THE FORWARD AND RETURN JOURNEYS"

OP.8373506. (2) TSHOTSHO BOY SYDNEY BS BS ID NO 6010315379084. (3) DISTRICT: STELLENBOSCH. POSTAL ADDRESS: A118 SECOND AVENUE, KHAYAMNANDI, STELLENBOSCH, 7600. (4) ADDITIONAL AUTHORITY, PERMIT NO. 1804868/4 FROM TSHOTSHO BOY SYDNEY BS BS (15 X PASSENGERS, DISTRICT: STELLENBOSCH). (5) 1 X 15 PASSENGERS. (6) THE CONVEYANCE OF TAXI PASSENGERS. (7) AUTHORITY:

Permit No. 1804868/4 ADDITIONAL AUTHORITY

Y48 STELLENBOSCH - R310 VIA ANNANDALE ROAD (ROUTE 1)

FROM TAXI RANK AT BERGZICHT STELLENBOSCH, LEFT INTO BIRD STREET, LEFT INTO

MERRIMAN AVENUE, LEFT INTO ADAM TAS ROAD, ONTO THE R44, RIGHT INTO TECHNO PARK. FROM TECHNO PARK, RIGHT ONTO THE R44, INTO ANNANDALE ROAD, LEFT ONTO THE R310 (BADEN POWELL DRIVE) UNTIL STELLENBOSCH WC024 BORDER, BACK ONTO THE R310 (BADEN POWELL DRIVE), RIGHT INTO ANNANDALE ROAD, LEFT ONTO THE R44, LEFT INTO TECHNO PARK. FROM TECHNO PARK, LEFT ONTO THE R44 AND THE SURROUNDING SUBURBS NAMELY; PARADYSKLOOF, ONDER PAPEGAAIBERG, DIE BOORD, DALSIG, KRIGEVILLE, KARINDAL, UNIEPARK, SIMONSWYK, PLAKENBERG, INDUSTRIAL AREA AND DEVON VALLEY INDUSTRIAL AREA

TO TAXI RANK AT BERGZICHT STELLENBOSCH. "SUBJECT TO THE FOLLOWING CONDITIONS: 1- PASSENGERS MAY ONLY BE PICKED-UP AT BERGZICHT TAXI RANK AND NO PASSENGERS TO EMBARK ON THE R44 UNTIL BERGZICHT RANK IS REACHED. 2-PASSENGERS CAN ONLY DISEMBARK ON THE FORWARD JOURNEY FROM BERGZICHT TAXI RANK. 3- PASSENGERS CAN ONLY EMBARK AT DE ZALZE WITH THE RETURN JOURNEY TO STELLENBOSCH. 4- PASSENGERS CAN ONLY EMBARK AT SPIER ON THE R310 (BADEN POWELL DRIVE) WITH THE RETURN JOURNEY TO STELLENBOSCH. 5- NO PASSENGERS TO EMBARK OR DISEMBARK ON THE FORWARD AND RETURN JOURNEYS" Y49 STELLENBOSCH - R310 VIA ANNANDALE ROAD (ROUTE 2)

FROM TAXI RANK AT BERGZICHT STELLENBOSCH, LEFT INTO BIRD STREET, LEFT INTO MERRIMAN AVENUE, LEFT INTO ADAM TAS ROAD, ONTO THE R44, RIGHT INTO TECHNO PARK. FROM TECHNO PARK, RIGHT ONTO THE R44, INTO ANNANDALE ROAD, LEFT ONTO THE R310 (BADEN POWELL DRIVE) UNTIL STELLENBOSCH WC024 BORDER, BACK ONTO THE R310 (BADEN POWELL DRIVE), STRAIGHT ALONG THE R310 (BADEN POWELL DRIVE) RIGHT ONTO THE M12 TO TAXI RANK AND BERGZICHT STELLENBOSCH... "SUBJECT TO THE FOLLOWING CONDITIONS: 1- PASSENGERS MAY ONLY BE PICKED-UP AT BERGZICHT TAXI RANK AND NO PASSENGERS TO EMBARK ON THE R44 UNTIL BERGZICHT RANK IS REACHED. 2- PASSENGERS CAN ONLY DISEMBARK ON THE FORWARD JOURNEY FROM BERGZICHT TAXI RANK. 3- PASSENGERS CAN ONLY EMBARK AT DE

ZALZE WITH THE RETURN JOURNEY TO STELLENBOSCH. 4- PASSENGERS CAN ONLY EMBARK AT SPIER ON THE R310 (BADEN POWELL DRIVE) WITH THE RETURN JOURNEY TO STELLENBOSCH. 5- NO PASSENGERS TO EMBARK OR DISEMBARK ON THE FORWARD AND RETURN JOURNEYS"

Y50 STELLENBOSCH - R310 VIA ANNANDALE ROAD (ROUTE3)

FROM TAXI RANK AT BERGZICHT STELLENBOSCH, LEFT INTO BIRD STREET, LEFT INTO MERRIMAN AVENUE, LEFT INTO ADAM TAS ROAD, ONTO THE R44, RIGHT INTO ADAM TAS ROAD, STRAIGHT ALONG ADAM TAS ROAD, TO THE R310 (BADEN POWELL DRIVE), LEFT ON THE R310 (BADEN POWELL DRIVE), LEFT INTO ANNANDALE ROAD, LEFT ONTO THE R44 LEFT INTO TECHNO PARK. FROM TECHNO PARK, LEFT ONTO THE R44 AND THE SURROUNDING SUBURBS NAMELY; PARADYSKLOOF, ONDER PAPEGAAIBERG, DIE BOORD, DALSIG, KRIGEVILLE, KARINDAL, UNIEPARK, SIMONSWYK TO TAXI RANK AT BERGZICHT STELLENBOSCH. "SUBJECT TO THE FOLLOWING CONDITIONS: 1- PASSENGERS MAY ONLY BE PICKED-UP AT BERGZICHT TAXI RANK AND NO PASSENGERS TO EMBARK ON THE R44 UNTIL BERGZICHT RANK IS REACHED. 2- PASSENGERS CAN ONLY DISEMBARK ON THE

FORWARD JOURNEY FROM BERGZICHT TAXI RANK. 3- PASSENGERS CAN ONLY EMBARK AT DE ZALZE WITH THE RETURN JOURNEY TO STELLENBOSCH. 4- PASSENGERS CAN ONLY EMBARK AT SPIER ON THE R310 (BADEN POWELL DRIVE) WITH THE RETURN JOURNEY TO STELLENBOSCH. 5- 'ROUTE 3' - PASSENGERS CAN ONLY DISEMBARK AT SPIER. 6- NO PASSENGERS TO EMBARK OR DISEMBARK ON THE FORWARD AND RETURN JOURNEYS"

OP.8373511. (2) MAGQAZA SIYABONGA ELVIS SE SE ID NO 7701085542088. (3) DISTRICT: WYNBERG. POSTAL ADDRESS: J 359, MCEWULA STREET, KHAYELITSHA, 7784. (4) NEW APPLICATION. (5) 1 X 13 PASSENGERS. (6) THE CONVEYANCE OF OTHER. (7) AUTHORITY: CHARTER SERVICE

FROM PICK UP POINTS WITHIN A RADIUS OF 50 KILOMETRES FROM PLACE OF BUSINESS SITUATED AT J359 MCEWULA STREET, KHAYELITSHA TO POINTS WITHIN THE REPUBLIC OF SOUTH AFRICA AND RETURN. SCHOLAR SERVICE

THE CONVEYANCE OF LEARNERS FROM THEIR PLACE OF RESIDENCES SITUATED IN

KHAYELITSHA TO THEIR SCHOOLS NAMELY HOLY CROSS PRIMARY AND PRESTWICH STREET PRIMARY SCHOOL AND RETURN ALONG THE SAME ROUTE. TIMETABLE MORNING: 05H00 - 08H00 AFTERNOON: 12H00 - 16H00 OP.8373512. (2) NOVEMBER LORRI-ANNE CARMEN LC LAC ID NO 8101190163087. (3) DISTRICT: MALMESBURY. POSTAL ADDRESS: 47 SNIP STREET, ROBINVALE, ATLANTIS, 7349. (4) NEW APPLICATION. (5) 1 X 12 PASSENGERS. (6) THE CONVEYANCE OF OTHER. (7) AUTHORITY: SCHOLAR SERVICE THE CONVEYANCE OF LEARNERS FROM THEIR PLACE OF RESIDENCES SITUATED AT ATLANTIS TO THEIR SCHOOLS NAMELY JOHN STREBEL EDUCARE, AVONDALE PRIMARY AND WESFLEUR PRIMARY SCHOOL AND RETURN. TIMETABLE MORNING: 06H00 - 08H00 AFTERNOON: 12H00 - 16H00 OP.8373514. (2) RY - NET 24HRS TAXI SERVICES ID NO 200404587123. (3) DISTRICT: MALMESBURY. POSTAL ADDRESS: 10 DATURA STREET, PROTEA PARK, ATLANTIS, 7349. (4) NEW APPLICATION. (5) 1 X 4 PASSENGERS. (6) THE CONVEYANCE OF OTHER. (7) AUTHORITY: METER TAXI SERVICE WITHIN A PICK UP RADIUS OF 10KM FROM PLACE OF BUSINESS SITUATED AT 10 DATURA PARK, PROTEA PARK, ATLANTIS TO POINTS WITHIN A RADIUS OF 60KM AND RETURN. START (FLAG FALL) - R2.00 RATE PER KILOMETRE - R10.00

WAITING RATE PER HOUR - R48.00 (ONLY TO BE CHARGED WHERE THE PASSENGER REQUESTS THE DRIVER/OPERATOR TO WAIT)

LUGGAGE - NO CHARGE FOR THE FIRST 25 KILOGRAMS. THEREAFTER 30 CENTS EVERY ADDITIONAL 25 KILOGRAMS OR PART THEREOF.

OP.8373515. (2) RY - NET 24HRS TAXI SERVICES ID NO 200404587123. (3) DISTRICT: MALMESBURY. POSTAL ADDRESS: 10 DATURA STREET, PROTEA PARK, ATLANTIS, 7349. (4) NEW APPLICATION. (5) 1 X 5 PASSENGERS. (6) THE CONVEYANCE OF OTHER. (7) AUTHORITY: METER TAXI SERVICE

WITH A PICK UP RADIUS OF 10KM FROM PLACE OF BUSINESS AT 10 DATURA PARK, PROTEA PARK, ATLANTIS TO POINTS WITHIN A RADIUS OF 60KM AND RETURN. START (FLAG FALL) - R2.00 RATE PER KILOMETRE - R10.00 WAITING RATE PER HOUR - R48.00 (ONLY TO BE CHARGED WHERE THE PASSENGER

LUGGAGE REQUESTS THE DRIVER/OPERATOR TO WAIT) - NO CHARGE FOR THE FIRST 25 KILOGRAMS. THEREAFTER 30 CENTS EVERY ADDITIONAL 25 KILOGRAMS OR PART THEREOF.

OP.8373517. (2) JCE TRANSPORT (PTY) LTD ID NO 201403263107. (3) DISTRICT: WYNBERG. POSTAL ADDRESS: 164 10TH AVENUE, RETREAT, RETREAT, 7945. (4) NEW APPLICATION. (5) 1 X 10 PASSENGERS. (6) THE CONVEYANCE OF OTHER. (7) AUTHORITY: CHARTER SERVICE

FROM PICK UP POINTS SITUATED WITHIN A RADIUS OF 35 KILOMETRES FROM PLACE OF BUSINESS SITUATED AT 164 10TH AVENUE, RETREAT TO POINTS WITHIN THE REPUBLIC OF SOUTH AFRICA AND RETURN.

OP.8373555. (2) MILLER XOLISA ROBERT XR ID NO 8911125324087. (3) DISTRICT: WYNBERG. POSTAL ADDRESS: M1386 ZWELITSHA DRIVE, NYANGA EAST, 7755. (4) NEW APPLICATION. (5) 1 X 7 PASSENGERS. (6) THE CONVEYANCE OF OTHER. (7) AUTHORITY: CHARTER SERVICE

FROM PICK UP POINTS WITHIN A RADIUS OF 35 KILOMETRES FROM PLACE OF BUSINESS SITUATED AT M1386 ZWELITSHA DRIVE, NYANGA TO POINTS WITHIN THE REPUBLIC OF SOUTH AFRICA AND RETURN. STAFF SERVICE

THE CONVEYANCE OF STAFF OR EMPLOYEES FROM THEIR RESIDENCES SITUATED IN MUIZENBERG, LENTEGEUR AND NYANGA TO THEIR PLACE OF EMPLOYMENT THE COUNCIL FOR HEALTH SERVICE ACCREDITATION OF SOUTH AFRICA AND RETURN ALONG THE SAME ROUTE.

TIMETABLE

MORNING: 05H00 - 06H30 AFTERNOON: 16H00 - 17H00 SCHOLAR SERVICE

THE CONVEYANCE OF LEARNERS FROM THEIR PLACE OF RESIDENCES IN NYANGA , GUGULETHU, ATHLONE, CRAWFORD, LANSDOWN AND KENWYN TO THEIR SCHOOL NAMELY EDU- CARE DAYCARE CENTRE AND RETURN. TIMETABLE

MORNING: 07H00 - 09H00 AFTERNOON: 13H00 - 14H30

OP.8373560. (2) JEASH TOURS AND TRANSFERS (PTY)LTD ID NO 201205155507. (3) DISTRICT: CAPE TOWN. POSTAL ADDRESS: 11 BLAAUWBERG YERSTERPLAAT, BROUKLYN, BROUKLYN, 7504. (4) NEW APPLICATION. (5) 1 X 38 PASSENGERS. (6) THE CONVEYANCE OF OTHER. (7) AUTHORITY:

CHARTER SERVICE

FROM PICK UP POINTS WITHIN A RADIUS OF 50 KILOMETRES FROM PLACE OF BUSINESS SITUATED AT 11 BLAAUWBERG STREET, YSTERPLAAT TO POINTS WITHIN THE REPUBLIC OF SOUTH AFRICA AND RETURN.

OP.8373561. (2) JEASH TOURS AND TRANSFERS (PTY)LTD ID NO 201205155507. (3) DISTRICT: CAPE TOWN. POSTAL ADDRESS: 11 BLAAUWBERG YERSTERPLAAT, BROUKLYN, BROUKLYN, 7504. (4) NEW APPLICATION. (5) 1 X 36 PASSENGERS. (6) THE CONVEYANCE OF OTHER. (7) AUTHORITY:

CHARTER SERVICE

FROM PICK UP POINTS WITHIN A RADIUS OF 50 KILOMETRES FROM PLACE OF BUSINESS SITUATED AT 11 BLAAUWBERG STREET, YSTERPLAAT TO POINTS WITHIN THE REPUBLIC OF SOUTH AFRICA AND RETURN.

OP.8373564. (2) HOBE GCINIKHAYA LUCAS GL ID NO 8311066028088. (3) DISTRICT: WYNBERG. POSTAL ADDRESS: BT 698, SITE C, KHAYELITSHA, 7784. (4) NEW APPLICATION. (5) 1 X 15 PASSENGERS. (6) THE CONVEYANCE OF OTHER. (7) AUTHORITY: CHARTER SERVICE

FROM PICK UP POINTS WITHIN A RADIUS OF 35 KILOMETRES FROM PLACE OF BUSINESS SITUATED AT BT 698 SITE C, KHAYELITSHA TO POINTS WITHIN THE REPUBHLIC OF SOUTH AFRICA AND RETURN.

OP.8373573. (2) RODGERS JULIAN ALROY JA JA ID NO 6602025216083. (3) DISTRICT: VREDENBURG. POSTAL ADDRESS: POSBUS 911, DIAZVILLE, SALDANHA, 7395. (4) ADDITIONAL AUTHORITY, PERMIT NO. 518103/6 FROM RODGERS JULIAN ALROY JA JA (15 X PASSENGERS, DISTRICT: VREDENBURG). (5) 1 X 15 PASSENGERS. (6) THE CONVEYANCE OF OTHER. (7) AUTHORITY: Permit No. 518103/6 ADDITIONAL AUTHORITY

X44 VREDENBURG - WESKUS MALL

FROM VREDENBURG TAXI RANK, RIGHT INTO JAKOB STREET, LEFT INTO STEPHAN STREET, RIGHT INTO SALDANHA WAY UNTIL WESKUS MALL TAXI RANK AND RETURN ALONG THE SAME ROUTE. 626 VREDENBURG - CALVINIA

FROM TAXI RANK AT VREDENBURG ALONG R399 TILL THE N7 TILL VREDENDAL LEFT ONTO R27 THROUGH NIEWOUDTVILLE TILL CALVINIA AND RETURN ALONG THE SAME ROUTE.

J41 VREDENBURG - ENGCOBO

FROM TAXI RANK AT VREDENBURG IN STEPHEN STREET RIGHT INTO MARK STREET INTO MAIN STREET TILL THE R27 CROSSING CROSS R27 TO LANGEBAAN ROAD CROSS HOPEFILED TO MOORREESBURG, RIEBEECK WEST, TULBAGH, CERES, LAINGSBURG, LEEU GAMKA, ABERDEEN, GRAAFF-REINET, CRADOCK, TARKASTAD, QUEENSTOWN, COFIMVABA TO ENGCOBO TO TAXI AND RETURN ALONG THE SAME ROUTE. J44 VREDENBURG - PORT NOLLOTH

FROM TAXI RANK AT VREDENBURG IN STEPHAN STREET LEFT INTO MARK STREET RIGHT INTO MAIN ROAD VREDENBURG PROCEED TO THE VELDRIFT INTERSECTION LEFT TO STOMPNEUS BAY AND RETURN BACK TO THE VELDRIFT INTERSECTION LEFT TO VELDRIFT RIGHT TO PIKETBERG LEFT ONTO N7 PROCEED TO CITRUSDAL, TO CLANWILLIAM TO KLAWER TO VANRHYNSDORP TO VREDENDAL TO GARIES TO KAMMIESKROON TO SPRINGBOK TO STEINKOPF TO PORT NOLLOTH AND RETURN ALONG THE SAME ROUTE. 918 SALDANHA - SALDANHA STEEL

FROM TAXI RANK IN MAIN ROAD SALDANHA, RIGHT INTO KAMP STREET, RIGHT INTO HAWE ROAD TO SALDANHA STEEL AND RETURN ALONG THE SAME ROUTE. T48 SALDANHA - MOSSGAS PROJECT

FROM COMMUNITY HALL IN DIAZVILLE, RIGHT INTO DIAZ WAY, TO FOUR WAY STOP LEFT INTO SALDANHA MAIN ROAD, RIGHT INTO KAMP STREET, RIGHT INTO PLUTINU STREET, STRAIGHT PASS DUFERCO RIGHT TO THE MOSSGAS PROJECT AND RETURN ALONG THE SAME ROUTE.

J42 VREDENBURG - MOUNT FLETCHER

FROM THE TAXI RANK IN VREDENBURG INTO STEPHAN STREET RIGHT INTO MARK STREET TO THE MAIN ROAD PROCEED TO THE R27 INTERSECTION CROSS THE R27 INTERSECTION PROCEED TO LANGEBAAN ROAD PASS HOPEFIELD TO MOORREESBURG, RIEBEECK WEST, TULBAGH, CERES, LAINGSBURG, LEEU-GAMKA, ABERDEEN, GRAAF-REINETT, MIDDLEBURG, STEYNSBURG, MOLTENO, DORDRECHT, INWE, ELLIOTSDALE, UGIE, MACLEAR PROCEED TO MOUNT FLETCHER TAXI RANK AND RETURN. N24 SALDANHA - PORT ELIZABETH

VANAF SALDANHA TAXI RANK NA VREDENBURG REGS OP R27 (WESKUSPAD), REGS OP N2 NA SWELLENDAM, RIVERSDAL, MOSSELBAAI NA GEORGE, KNYSNA, HUMANSDORP NA PORT ELIZABETH WOONGEBIED EN TERUG OOR DIESELFDE ROETE. 080 VREDENBURG - UMTATA

FROM VREDEBURG TAXI RANK AT MARK STREET RIGHT INTO MAIN STREET VREDENBURG PROCEED TO THE R27 INTERSECTION PROCEED TO LANGEBAAN ROAD, HOPEFIELD, MOORREESBURG, RIEBEECK WEST, WOLSLEY ONTO THE N1 PROCEED TO TOUWSRIVER, LIANGSBURG, LEEU GAMKA TO BEUAFORT WEST, GRAAF REINETT, CRADOCK, TARKASTAD, QUEENSTOWN, COFIMVABA, ENGCOBO TO UMTATA TAXI RANK AND RETURN ALONG THE SAME ROUTE.

L51 SALDANHA - WILLOWVALE

FROM SALDANHA PROCEED TO VREDENBURG CROSS LANGEBAAN ROAD, HOPEFIELD,

MOORREESSBURG, RIEBEECK WEST, TULBACH CROSS CERES, LAINGSBURG, LEEU GAMKA, BEUAFORT WEST PROCEED TO ABERDEEN, GRAAF REINET, CRADOCK, TARKASTAD, QUEENSTOWN, COFIMVABA CROSS TSOMO, BUTTERWORTH, IDUTYWA PROCEED TO WILLOWVALE AND RETURN ALONG THE SAME ROUTE. N23 SALDANHA - KING WILLIAMSTOWN

VANAF SALDANHA TAXI RANK NA VREDENBURG OOR R27 KRUISING, VERBY LANGEBAANWEG, OOR HOPEFIELD NA MOOREESBURG, OOR RIEBEECK-WES, CERES OP N1 NA TOUWSRIVIER, LAINGSBURG, BEAUFORT WEST, REGS NA ABERDEEN NA GRAAF REINETT, REGS NA PEARSTON, LINKS NA SOMERSET EAST, NA COOKHOUSE, NA ADELAIDE NA FORT BEAUFORT NA ALICE REGS NA KING WILLIAMS TOWN MUNISIPALE WOONGEBIED EN TERUG OOR DIESELFDE ROETE. L45 VREDENBURG - ELANDSBAAI

VANAF VREDENBURG TAXI STAANPLEK TE MARKSTRAAT, REGS IN HOOFSTRAAT VREDENBURG TOT BY LAAIPLEK TOT BY PIKETBERG, LINKS OP N7 NA CITRUSDAL, NA CLANWILLIAM, LINKS NA GRAAF WATER, LAMBERTSBAAI NA ELANDSBAAI EN TERUG. U56 SALDANHA - CENTANI

FROM SALDANHA TAXI RANK ALONG THE R27 ROAD TO MELKBOSSTRAND, CAPE TOWN ALONG N2 TO STRAND, GRABOUW, SWELLENDAM, CALEDON, RIVERSDALE, GEORGE, KNYSNA, PLETTENBERG BAY, PORT ELIZABETH, GRAHAMSTOWN VIA KING WILLIAM'S TOWN, EAST LONDON TO NORTH - EAST EXPRESS WAY TO KOMGA ALONG N2 TO BUTTERWORTH, NCIRANA TO CENTANI AND RETURN ALONG THE SAME.

OP.8373574. (2) RODGERS JULIAN ALROY JA JA ID NO 6602025216083. (3) DISTRICT: VREDENBURG. POSTAL ADDRESS: POSBUS 911, DIAZVILLE, SALDANHA, 7395. (4) ADDITIONAL AUTHORITY, PERMIT NO. 515308/8 FROM RODGERS JULIAN ALROY JA JA (15 X PASSENGERS, DISTRICT: VREDENBURG). (5) 1 X 15 PASSENGERS. (6) THE CONVEYANCE OF TAXI PASSENGERS. (7) AUTHORITY:

Permit No. 515308/8 ADDITIONAL AUTHORITY

X44 VREDENBURG - WESKUS MALL

FROM VREDENBURG TAXI RANK, RIGHT INTO JAKOB STREET, LEFT INTO STEPHAN STREET, RIGHT INTO SALDANHA WAY UNTIL WESKUS MALL TAXI RANK AND RETURN ALONG THE SAME ROUTE. 626 VREDENBURG - CALVINIA

FROM TAXI RANK AT VREDENBURG ALONG R399 TILL THE N7 TILL VREDENDAL LEFT ONTO R27 THROUGH NIEWOUDTVILLE TILL CALVINIA AND RETURN ALONG THE SAME ROUTE.

J41 VREDENBURG - ENGCOBO

FROM TAXI RANK AT VREDENBURG IN STEPHEN STREET RIGHT INTO MARK STREET INTO MAIN STREET TILL THE R27 CROSSING CROSS R27 TO LANGEBAAN ROAD CROSS HOPEFILED TO MOORREESBURG, RIEBEECK WEST, TULBAGH, CERES, LAINGSBURG, LEEU GAMKA, ABERDEEN, GRAAFF-REINET, CRADOCK, TARKASTAD, QUEENSTOWN, COFIMVABA TO ENGCOBO TO TAXI AND RETURN ALONG THE SAME ROUTE. J44 VREDENBURG - PORT NOLLOTH

FROM TAXI RANK AT VREDENBURG IN STEPHAN STREET LEFT INTO MARK STREET RIGHT INTO MAIN ROAD VREDENBURG PROCEED TO THE VELDRIFT INTERSECTION LEFT TO STOMPNEUS BAY AND RETURN BACK TO THE VELDRIFT INTERSECTION LEFT TO VELDRIFT RIGHT TO PIKETBERG LEFT ONTO N7 PROCEED TO CITRUSDAL, TO CLANWILLIAM TO KLAWER TO VANRHYNSDORP TO VREDENDAL TO GARIES TO KAMMIESKROON TO SPRINGBOK TO STEINKOPF TO PORT NOLLOTH AND RETURN ALONG THE SAME ROUTE. 918 SALDANHA - SALDANHA STEEL

FROM TAXI RANK IN MAIN ROAD SALDANHA, RIGHT INTO KAMP STREET, RIGHT INTO HAWE ROAD TO SALDANHA STEEL AND RETURN ALONG THE SAME ROUTE.

T48 SALDANHA - MOSSGAS PROJECT

FROM COMMUNITY HALL IN DIAZVILLE, RIGHT INTO DIAZ WAY, TO FOUR WAY STOP LEFT INTO SALDANHA MAIN ROAD, RIGHT INTO KAMP STREET, RIGHT INTO PLUTINU STREET, STRAIGHT PASS DUFERCO RIGHT TO THE MOSSGAS PROJECT AND RETURN ALONG THE SAME ROUTE.

J42 VREDENBURG - MOUNT FLETCHER

FROM THE TAXI RANK IN VREDENBURG INTO STEPHAN STREET RIGHT INTO MARK STREET TO THE MAIN ROAD PROCEED TO THE R27 INTERSECTION CROSS THE R27 INTERSECTION PROCEED TO LANGEBAAN ROAD PASS HOPEFIELD TO MOORREESBURG, RIEBEECK WEST, TULBAGH, CERES, LAINGSBURG, LEEU-GAMKA, ABERDEEN, GRAAF-REINETT, MIDDLEBURG, STEYNSBURG, MOLTENO, DORDRECHT, INWE, ELLIOTSDALE, UGIE, MACLEAR PROCEED TO MOUNT FLETCHER TAXI RANK AND RETURN. N24 SALDANHA - PORT ELIZABETH

VANAF SALDANHA TAXI RANK NA VREDENBURG REGS OP R27 (WESKUSPAD), REGS OP N2 NA SWELLENDAM, RIVERSDAL, MOSSELBAAI NA GEORGE, KNYSNA, HUMANSDORP NA PORT ELIZABETH WOONGEBIED EN TERUG OOR DIESELFDE ROETE. 080 VREDENBURG - UMTATA

FROM VREDEBURG TAXI RANK AT MARK STREET RIGHT INTO MAIN STREET VREDENBURG PROCEED TO THE R27 INTERSECTION PROCEED TO LANGEBAAN ROAD, HOPEFIELD, MOORREESBURG, RIEBEECK WEST, WOLSLEY ONTO THE N1 PROCEED TO TOUWSRIVER, LIANGSBURG, LEEU GAMKA TO BEUAFORT WEST, GRAAF REINETT, CRADOCK, TARKASTAD, QUEENSTOWN, COFIMVABA, ENGCOBO TO UMTATA TAXI RANK AND RETURN ALONG THE SAME ROUTE.

L51 SALDANHA - WILLOWVALE

FROM SALDANHA PROCEED TO VREDENBURG CROSS LANGEBAAN ROAD, HOPEFIELD, MOORREESSBURG, RIEBEECK WEST, TULBACH CROSS CERES, LAINGSBURG, LEEU GAMKA, BEUAFORT WEST PROCEED TO ABERDEEN, GRAAF REINET, CRADOCK, TARKASTAD, QUEENSTOWN, COFIMVABA CROSS TSOMO, BUTTERWORTH, IDUTYWA PROCEED TO WILLOWVALE AND RETURN ALONG THE SAME ROUTE. N23 SALDANHA - KING WILLIAMSTOWN

VANAF SALDANHA TAXI RANK NA VREDENBURG OOR R27 KRUISING, VERBY LANGEBAANWEG, OOR HOPEFIELD NA MOOREESBURG, OOR RIEBEECK-WES, CERES OP N1 NA TOUWSRIVIER, LAINGSBURG, BEAUFORT WEST, REGS NA ABERDEEN NA GRAAF REINETT, REGS NA PEARSTON, LINKS NA SOMERSET EAST, NA COOKHOUSE, NA ADELAIDE NA FORT BEAUFORT NA ALICE REGS NA KING WILLIAMS TOWN MUNISIPALE WOONGEBIED EN TERUG OOR DIESELFDE ROETE. L45 VREDENBURG - ELANDSBAAI

VANAF VREDENBURG TAXI STAANPLEK TE MARKSTRAAT, REGS IN HOOFSTRAAT VREDENBURG TOT BY LAAIPLEK TOT BY PIKETBERG, LINKS OP N7 NA CITRUSDAL, NA CLANWILLIAM, LINKS NA GRAAF WATER, LAMBERTSBAAI NA ELANDSBAAI EN TERUG. U56 SALDANHA - CENTANI

FROM SALDANHA TAXI RANK ALONG THE R27 ROAD TO MELKBOSSTRAND, CAPE TOWN ALONG N2 TO STRAND, GRABOUW, SWELLENDAM, CALEDON, RIVERSDALE, GEORGE, KNYSNA, PLETTENBERG BAY, PORT ELIZABETH, GRAHAMSTOWN VIA KING WILLIAM'S TOWN, EAST LONDON TO NORTH - EAST EXPRESS WAY TO KOMGA ALONG N2 TO BUTTERWORTH, NCIRANA TO CENTANI AND RETURN ALONG THE SAME.

OP.8373576. (2) NTOZIMBI NOHOZA N ID NO 6310115757087. (3) DISTRICT: CALVINIA. POSTAL ADDRESS: 8970 RYLAAN STRAAT, MIDDELPOS, SALDANHA, 7395. (4) NEW APPLICATION. (5) 1 X 15 PASSENGERS. (6) THE CONVEYANCE OF TAXI PASSENGERS. (7) AUTHORITY: 738 MIDDELPOS SALDANHA - SALDANHA

FROM MIDDELPOS TAXI RANK IN MURRAY STREET INFOARMAL SETTLEMENT IN SALDANHA, LEFT INTO VRAAGOM STREET, RIGHT INTO GOODHOPE STREET, LEFT INTO DIAZ STREET

PASS CARTOL, RIGHT INTO SALDANHA ROAD TILL SOUTHERN SEAS AND SEA HARVEST SALDANHA AND RETURN ALONG THE SAME ROUTE. 739 MIDDELPOS SALDANHA - SALDANHA

FROM MIDDELPOS TAXI RANK IN MURRAY STREET MIDDELPOS INFORMAL SETTLEMENT IN SALDANHA, LEFT INTO VRAAGOM STREET, RIGHT INTO GOODHOPE STREET, LEFT INTO DIAZ ROAD PASS CATROL, LEFT INTO SALDANHA ROAD TILL SALDANHA TAXI RANK AND RETURN LONG THE SAME ROUTE. H88 SALDANHA - LANGEBAAN

FROM TAXI RANK AT SALDANHA IN SALDANHA ROAD RIGHT INTO SALDANHA ROAD RIGHT INTO KAMP STREET RIGHT ONTO R27 RIGHT ONTO M233 PROCEED UNTIL THE MUNICIPALITY SUBURB OF LANGEBAAN AND RETURN ALONG THE SAME ROUTE. 737 MIDDELPOS SALDANHA - VREDENBURG

FROM MIDDELPOS TAXI RANK IN MURRAY STREET, MIDDELPOS INFORMAL SETTLEMENT IN SALDANHA, LEFT INTO VRAAGOM STREET, RIGHT INTO GOODHOPE STREET, LEFT INTO DIAZ ROAD PASS CARTOL, LEFT INTO SALDANHA ROAD, RIGHT INTO JACOB SADIES STREET TO VREDENBURG TAXI RANK AND RETURN ALONG THE SAME ROUTE. J41 VREDENBURG - ENGCOBO

FROM TAXI RANK AT VREDENBURG IN STEPHEN STREET RIGHT INTO MARK STREET INTO MAIN STREET TILL THE R27 CROSSING CROSS R27 TO LANGEBAAN ROAD CROSS HOPEFILED TO MOORREESBURG, RIEBEECK WEST, TULBAGH, CERES, LAINGSBURG, LEEU GAMKA, ABERDEEN, GRAAFF-REINET, CRADOCK, TARKASTAD, QUEENSTOWN, COFIMVABA TO ENGCOBO TO TAXI AND RETURN ALONG THE SAME ROUTE. J42 VREDENBURG - MOUNT FLETCHER

FROM THE TAXI RANK IN STEPHAN STREET VREDENBURG, RIGHT IN MARK STREET TO HIGHWAY AT THE R27 CROSSING, PASS R27 CROSSING, TO LANGE BAAN WAY, PASS HOPE FIELD, TO MOORREESBURG, RIEBEECK WES, TULBAGH, CERES, LAINGSBURG, LEEU-GAMKA, ABERDEEN, GRAAFF-REINET, MIDDELBURG, STEYNSBURG, MOLTENO, DORDRECHT, INDWE, ELLIOT DALE, UGIE, MACLEAR TO MOUNT FLETCHER TAXI RANK AND RETURN.

L51 SALDANHA - WILLOWVALE

FROM SALDANHA PROCEED TO VREDENBURG CROSS LANGEBAAN ROAD, HOPEFIELD, MOORREESSBURG, RIEBEECK WEST, TULBACH CROSS CERES, LAINGSBURG, LEEU GAMKA, BEUAFORT WEST PROCEED TO ABERDEEN, GRAAF REINET, CRADOCK, TARKASTAD, QUEENSTOWN, COFIMVABA CROSS TSOMO, BUTTERWORTH, IDUTYWA PROCEED TO WILLOWVALE AND RETURN ALONG THE SAME ROUTE. O79 VREDENBURG TO PORT ELIZABETH

FROM VREDENBURG TO LANGEBAANWEG, HOPEFIELD, MALMESBURY, PAARL, SWELLENDAM, RIVIERSONDEREND, ALBERTINA, MOSSELBAY, GEORGE, KNYSNA, PLETTENBURGBAY, HUMANSDORP, PORT ELIZABETH AND RETURN ALONG THE SAME ROUTE.

OP.8373577. (2) NOPHULULA MSIKELELI M ID NO 7401045990085. (3) DISTRICT: WYNBERG. POSTAL ADDRESS: 40280 QEKEZANA STREET, MAKAZA, KHAYELITSHA, 7784. (4) NEW APPLICATION. (5) 1 X 15 PASSENGERS. (6) THE CONVEYANCE OF OTHER. (7) AUTHORITY: CHARTER SERVICE

FROM PICK UP POINTS WITHIN A RADIUS OF 50 KILOMETRES FROM PLACE OF BUSINESS SITUATED AT 40280 QHEKEZANI STREET, MAKAZA, KHAYELITSHA TO POINTS WITHIN THE REPUBLIC OF SOUTH AFRICA AND RETURN.

OP.8373586. (2) ZONGWANA LUBONGO L ID NO 8708075891085. (3) DISTRICT: SIMONSTAD. POSTAL ADDRESS: 2520 MASEMOLA STREET, MASIPHUMELELE, FISH HOEK, 7975. (4) NEW APPLICATION. (5) 1 X 15 PASSENGERS. (6) THE CONVEYANCE OF OTHER. (7) AUTHORITY: CHARTER SERVICE

FROM PICK UP POINTS WITHIN A RADIUS OF 50 KILOMETRES FROM PLACE OF BUSINESS

SITUATED AT 2520 MASEMOLA STREET, MASIPHUMELELE, FISH HOEK TO POINTS WITHIN THE REPUBLIC OF SOUTH AFRICA AND RETURN.

JOHANNESBURG

Address to which representations must be submitted: The Secretary, Local Road Transportation Board, 11 Diagonal Street, Johannesburg, and the respective applicant.

Adres waarheen vertoë gerig moet word: Die Sekretaris, Plaaslike Padvervoerraad, 11 Diagonalstraat, Johannesburg, en die betrokke applikant.

Full particulars in respect of each application are open to inspection at the Local Road Transportation Board's office.

Volle besonderhede ten opsigte van elke aansoek lê ter insae by die Plaaslike Padvervoerraad se kantoor.

AMEND 29

- 1) AOGPGP0117523 2) GM MNISI 5806105987080
- 4) LGPGP0184267 Amendment of Route6)
- 7.1.) Proposed List of Routes
- 7.1.1.) Minibus taxi-type service

ALEXANDRA, JOHANNESBURG, 2090 ALEXANDRA RANDBURG MIDRAND SANDTON LOCAL AND LONG DISTANCE TAXI ASSOCIATION 5) 1 x 14 (Seating) Gazette Number: AMEND 29 (18 Apr 2017)

3) 862 STARLLREG CRESCENT, EAST BANK

- 7.1.1.1. SANDTON TAXI RANK (Origin), DAVEYTON SQUARE TAXI RANK (Destination) GPCOJ(ARMTA) BTA 1202JV(1001NO1001TP10192790)FROM SANDTON TAXI RANK LOAD AND TURN RIGHT INTO WET STREET, TURN LEFT INTO KATHERINE STREET, PROCEED STRAIGHT AND TURN RIGHT INTO MARLBORO DRIVE, PROCEED AND JOIN N3, PROCEED STRAIGHT AND TRURN LEFT INTO R12 (TOTOWAY), PROCEED STRAIGHT AND TURN LEFT INTOMODDERFONTEI B ROAD, TURN RIGHT INTO KINGSWAY STREET, PROCEED STRAIGHT AND TURN LEFT INTO HEALD STREET AND LEFT INTO ESSELEN STREET, TURN LEFT INTO MMOKI STREET AND RIGHT INTO EMBUSWENI STREET, PROCEED STRAIGHT INTO DAVETON SQUARE TAXI RANK OFFLOAD AND LOAD, RETURN BACK THE ROUTE. NB: (JOINT VENTURE WITH BENONI TAXI ASSOCIATION)
- 7.1.1.2. MIDRAND MAIN TAXI RANK (Origin), DAVEYTON SQUARE TAXI RANK (Destination) GPCOJ(ARMTA) BTA 1204JV(1001KO1001TP10192791)FROM MIDRAND TAXI RANK PROCEED STRAIGHT INTO OLD PRETORIA ROAD, PROCEED AND JOIN MOTORWAY ROAD, PROCEED AND JOIN N1, PROCEED AND JOIN N3, PROCEED AND JOIN N12, PROCEED AND JOIN MODDERFONTEIN B/R51 ROAD, TURN RIGHT INTO KINGSWAY STREET, PROCEED STRAIGHT AND TURN LEFT INTO HEALD STREET AND LEFT INTO ESSELEN STREET, TURN LEFT INTO MOOKI STREET AND RIGHT INTO EMBUSWENI STREET, PROCEED STRAIGHT INTO DAVETON SQUARE TAXI RANK OFFLOAD AND LOAD, RETURN BACK THE ROUTE. NB: (JOINT VENTURE WITH BENONI TAXI ASSOCIATION)
- 7.1.1.3. ALEXANDRA MAIN TAXI RANK @ 15TH AVENUE (Origin), Dunswart North JUNCTION (Destination) GPCOJ(ARMTA) BTA 1206JV(1001KI1000J210192792)FROM ALEXANDRA TAXI RANK TURN RIGHT INTO 3RD STREET, LEFT INTO ARKWRIGHT STREET PROCEED STRAIGHT AND JOIN LONDON ROAD, TURN LEFT AND JOIN N3 MOTORWAY, PROCEED STRAIGHT AND TURN LEFT INTO N12, OFF RAMP AND TURN RIGHT INTO ATLAS ROAD AND LEFT INTO COMMISSIONER STREET, PROCEED STRAIGHT INTODUNSWART JUNCTION TAXI RANK OFFLOAD AND LOAD. RETUN BACK THE SAME ROUTE NB: (JOINT VENTURE WITH BENONI TAXI ASSOCIATION)
- 7.1.1.4. ALEXANDRA MAIN TAXI RANK @ 15TH AVENUE (Origin), DAVEYTON SQUARE TAXI RANK (Destination) -GPCOJ(ARMTA) BTA 1205JV(1001KI1001TP10192789)FROM RANDBURG TAXI RANK PROCEED AND TURN LEFT INTO JAN SMUTS STREET, PROCEED STRAIGHT AND JOIN BRAAMFISCHER DRIVE, PROCEED AND JOIN MAI REEF ROAD, PROCEED STRAIGHT AND JOIN WILLIAM NICOLE DRIVE AND TURN RIGHT AND JOIN N1 MOTORWAY, PROCEED AND JOIN N3, PROCEED TO JOIN N12 TO KINGS WAY AND JOIN MODDERFONTEIN B/R51 ROAD, TURN RIGHT INTO KINGSWAY STREET, PROCEED STRAIGHT AND TURN LEFT INTO HEALD STREET AND LEFT INTO ESSELEN STREET, TURN LEFT INTO MOOKI STREET AND RIGHT INTO EMBUSWENI STREET, PROCEED STRAIGHT INTO DAVETON SQUARE TAXI RANK OFFLOAD AND LOAD, RETURN BACK THE ROUTE. NB: (JOINT VENTURE WITH BENONI TAXI ASSOCIATION
- 7.1.1.5. ALEXANDRA MAIN TAXI RANK @ 15TH AVENUE (Origin), DAVEYTON SQUARE TAXI RANK (Destination) -GPCOJ(ARMTA)BTA 1201JV(1001KI1001TP10192788)FROM ALEXANDRA MAIN TAXI RANK LOAD AND TURN RIGHT INTO 3RD STREET, PROCEED STRAIGHT AND TURN LEFT INTO ARKWRIGHT STREET, PROCEED STRAIGHT AND ON RAMP INTO N3, PROCEED STRAIGHT AND TURN LEFT INTO R12, PROCEED STRAIGHT AND OFF RAMP INTO MODDERFONTEIN B/R51 ROAD, TURN RIGHT INTO KINGSWAY STREET, PROCEED STRAIGHT AND TURN LEFT INTO HEALD STREET AND LEFT INTO ESSELEN STREET, TURN LEFT INTO MMOKI STREET AND RIGHT INTO EMBUSWENI STREET, PROCEED STRAIGHT INTO DAVETON SQUARE TAXI RANK OFFLOAD AND LOAD, RETURN BACK THE ROUTE.NB: (JOINT VENTURE WITH BENONI TAXI ASSOCIATION)
- 7.1.1.6. Woodmead Shopping Centre (R55 and van Reenen St) (Origin), DAVEYTON SQUARE TAXI RANK (Destination) -GPCOJ(ARMTA) BTA 1203JV(1000I71001TP10192793)FROM WOODMEAD TAXI RANK LOAD AND TURN LEFT INTO WOODMEAD DRIVE, PROCEED STRAIGHT AND TURN RIGHT INTO OLD MAIN PRETORIA ROAD, PROCEED STRAIGHT AND TURN LEFT INTO NORTH WAY DRIVE, PROCEED AND TURN LEFT INTO MARLBORO DRIVE, PROCEED STRAIGHT AND JOIN N3, PROCEED STRAIGHT AND JOIN N12 MOTORWAY ROAD, PROCEED AND TURN LEFT INTO R51, TURN RIGHT INTO KINGSWAY STREET, PROCEED STRAIGHT AND TURN LEFT INTO N3 MOTORWAY, PROCEED AND JOIN ESSELEN STREET, TURN LEFT INTO MOOKI STREET, TURN RIGHT INTO EMBUSWENI STREET, PROCEED STRAIGHT INTO CBD SUARE TAXI RANK OFFLOD AND LOAD. RETURN BACK THE SAME ROUTE. NB: (JOINT VENTURE WITH BENONI TAXI ASSOCIATION)
- 7.1.1.7. OLIVAENHOUTBOSCH TEMPORARY ALLOCATED TAXI RANK (Origin), Thohoyandou (Thohayandou) (Destination) -GPCOJ(ARMSTA) 0271INT(10024C5209HL10196582)FROM OLIVANHOUTBOSCTH TAXI RANK TURN LEFT INTO R559, PROCEED AND TURN INTO N14, PROCEED AND JOIN N1, PROCEED STRIAGHT AND JOIN BEN SCHOEMAN, PROCEED AND JOIN POTGIETER STREET, TURN RIGHT BOOM STREET, TURN LEFT INTO HAMMANSKRAAL ROAD R101 PROCEED STRAIGHT AND PASS THE FOLLOWING TOWNS: HAMMANSKRAAL DROP OFF, PIENAARSRIVER, BELA-BELA, MODIMOLELLE, MOOKGOPONG DROP OFF, MOKOPANE DROP OFF, PROCEED STRAIGHT TO POLOKWANE AND TURN LEFT INTO GROBLER STREET, TURN LEFT INTO MARKET

STREET, PROCEED AND TURN LEFT INTO EXCELSIOR STREET, TURN RIGHT INTO PIETERSBURG INDIAN COMPLEX TEMPORARY ALLOCATED, PROCEED TURN RIGHT AND JOIN R524 AT MAKHADO, PROCEED TO SIBASA TAXI RANK, PASS SIBASA TO MUTALE BAND TAXI RANK AND BACK THE SAME ROUTE

ALTINATIVE-1 INT OLIVANHOUTBOSCTH TAXI RANK VENDA (THOHOYANDOU) SIBASA TAXI RANK FROM OLIVANHOUTBOSCTH TAXI RANK TURN LEFT INTO R559, PROCEED AND TURN INTO N14, PROCEED AND JOIN N1, PROCEED STRIAGHT AND JOIN BEN SCHOEMAN, PROCEED AND JOIN POTGIETER STREET, TURN RIGHT BOOM STREET, TURN LEFT INTO HAMMANSKRAAL ROAD R101 PROCEED STRAIGHT AND PASS THE FOLLOWING TOWNS: HAMMANSKRAAL DROP OFF, PIENAARSRIVER, BELA-BELA, MODIMOLELLE, MOOKGOPONG DROP OFF, MOKOPANE DROP OFF, PROCEED STRAIGHT TO POLOKWANE AND TURN LEFT INTO GROBLER STREET, TURN LEFT INTO MARKET STREET, PROCEED AND TURN LEFT INTO EXCELSIOR STREET, TURN RIGHT INTO PIETERSBURG INDIAN COMPLEX TEMPORARY ALLOCATED, PROCEED AND TURN RIGHT INTO R523 TURN LEFT INTO KHAKHU ROAD PROCEED STRAIGHT TO TSHIXWADZA AND PASS MUSWADI TO MUTALE BAND TAXI RANK AND BACK THE SAME ROUTE GPCOJ(ARMSTA) 0273A2 INT OLIVANHOUTBOSCTH TAXI RANK VENDA (THOHOYANDOU) SIBASA TAXI RANK FROM ÓLIVANHOUTBOSCTH TAXI RANK TURN LEFT INTO R559, PROCEED AND TURN INTO N14, PROCEED AND JOIN N1, PROCEED STRIAGHT AND JOIN BEN SCHOEMAN, PROCEED AND JOIN POTGIETER STREET, TURN RIGHT BOOM STREET, TURN LEFT INTO HAMMANSKRAAL ROAD R101 PROCEED STRAIGHT AND PASS THE FOLLOWING TOWNS: HAMMANSKRAAL DROP OFF, PIENAARSRIVER, BELA-BELA. MODIMOLELLE, MOOKGOPONG DROP OFF, MOKOPANE DROP OFF, PROCEED STRAIGHT TO POLOKWANE AND TURN LEFT INTO GROBLER STREET, TURN LEFT INTO MARKET STREET, PROCEED AND TURN LEFT INTO EXCELSIOR STREET, TURN RIGHT INTO PIETERSBURG INDIAN COMPLEX TEMPORARY ALLOCATED, COMPLEX PROCEED TURN LEFT INTO N1, TURN RIGHT INTO R528, PROCEED AND TURN LEFT INTO VUWANI ROAD, TURN LEFT INTO D1253, TURN RIGHT INTO R524, PROCEED AND TURN LEFT INTO MAN ROAD TO SIBASA TAXI, PROCEED TO MOTALE BAND TAXI RANK AND BACK THE SAME ROUTE GPCOJ(ARMSTA) 0274A3 INT OLIVANHOUTBOSCTH TAXI RANK VENDA (THOHOYANDOU) SIBASA TAXI FROM OLIVANHOUTBOSCTH TAXI RANK TURN LEFT INTO R559, PROCEED AND TURN INTO N14, RANK PROCEED AND JOIN N1, PROCEED STRIAGHT AND JOIN BEN SCHOEMAN, PROCEED AND JOIN POTGIETER STREET, TURN RIGHT BOOM STREET, TURN LEFT INTO HAMMANSKRAAL ROAD R101 PROCEED STRAIGHT AND PASS THE FOLLOWING TOWNS: HAMMANSKRAAL DROP OFF, PIENAARSRIVER, BELA-BELA MODIMOLELLE, MOOKGOPONG DROP OFF, MOKOPANE DROP OFF, PROCEED STRAIGHT TO POLOKWANE AND TURN LEFT INTO GROBLER STREET, TURN LEFT INTO MARKET STREET, PROCEED AND TURN LEFT INTO EXCELSIOR STREET, TURN RIGHT INTO PIETERSBURG INDIAN COMPLEX TEMPORARY ALLOCATED, PROCEED AND TURN RIGHT TO JOIN R523 TO SILOMO HOSPITAL TAXI RANK, PROCEED TO SIBASA TAXI RANK, PROCEED TO MUTALE BAND TAXI RANK AND BACK THE SAME ROUTE

- 7.1.1.8. ALEXANDRA MAIN TAXI RANK @ 15TH AVENUE (Origin), LIMBRO PARK TEMPORARY ALLOCATED TAXI RANK (Destination) - GPCOJ(ARMSTA)0234 (1001KI1001NR00138733)FROM 15TH AVENUE, TURN LEFT INTO ROOSEVELDT, TURN RIGHT INTO LOMBARD ROAD,TURN LEFT INTO SOUTH AFRICA,TURN LEFT INTO AFRICA CRESCENT,INTO SOUTH AFRICA BLVD,TURN LEFT INTO ALGERIA DRIVE,TURN RIGHT INTO LOMBARDY ROAD,TURN RIGHT INTO FAR EAST BANK,TURN RIGHT INTO MARLBORO DRIVE,TURN LEFT INTO STAR SHEFFIELD DRIVE,TURN LEFT INTO BUSSINESS CENTRE,INTO LIMBRO PARK TEMPORARY ALLOCATED TAXI RANK DROP OFF AND LOAD AND RETURN BACK SAME ROUTE TO 15TH AVENUE TAXI RANK. (JOINT VENTURE –ATA)
- 7.1.1.9. KYALAMI TEMPORARY ALLOCATED TAXI RANNK (Origin), TEMBISA THITENG TAXI RANK (Destination) -GPCOJ(ARMSTA)0233 (1001NT1001MK10138729)FROM KYALAMI PARK RANK CORNER MAIN ROAD AND KENNILWORTH STREET LOAD, TURN LEFT INTO R55, TURN LEFT INTO KYALAMI ROAD, INTO ALLANDALE ROAD, PROCEED INTO M39, TURN LEFT INTO DANE ROAD ,TURN RIGHT INTO MODDERFONTEIN ROAD, LEFT INTO PHOMOLONG, TURN LEFT INTO JOHN CHAPMAN ROAD, TURN RIGHT INTO THITENG TAXI RANK (TEMBISA RANK)DROP OFF AND LOAD AND RETURN BACK SAME ROUTE TO KYALAMI TAXI RANK.
- 7.1.1.1 MIDRAND MAIN TAXI RANK (Origin), SANDTON TAXI RANK (Destination) GPCOJ(ARMSTA)0232 (1001KO1001NO00138687)FROM MIDRAND TAXI RANK LOAD,TURN LEFT INTO OLD PRETORIA MAIN ROAD, TURN RIGHT INTO ALLANDALE ROAD, TURN LEFT INTO N1,TURN RIGHT INTO GRAYSTON DRIVE,TURN LEFT INTO CATHERINE AVENUE,TURN LEFT INTO WEST STREET, TURN LEFT INTO SANDTON TAXI RANK DROP OFF AND LAOD AND RETURN BACK SAME ROUTE TO MIDRAND TAXI RANK.
- 7.1.1.1 MIDRAND MAIN TAXI RANK (Origin), RANDBURG MAIN TAXI RANK @ HOMESTEAD AND HENDRICK VERWOERD DRIVE (Destination) - GPCOJ(ARMSTA)0231(1001KO1001LA00138685)FROM MIDRAND TAXI RANK LOAD,TURN LEFT INTO OLD PRETORIA MAIN ROAD,TURN RIGHT INTO ALLANDALE ROAD, TURN LEFT INTO R55, TURN RIGHT INTO SHAKESPEARE ROAD. PROCEED STRAIGHT INTO MAIN ROAD, PROCEED STRAIGHT TO LEEUKOP ROAD, TURN RIGHT INTO NAVASHA ROAD, TURN LEFT INTO RIVONIA ROAD, TURN RIGHT INTO WITKOPPEN, TURN LEFT INTO CAMBRIDGE, TURN RIGHT INTO HAMILTON STREET, TURN LEFT INTO WILTON, TURN RIGHT INTO BRYANSTON ROAD, TURN LEFT INTO MAIN ROAD. PROCEED STRAIGHT INTO HENDRICK VERWOERD DRIVE INTO FERNDALE TAXI RANK DROP OFF AND LOAD, PROCEED STRAIGHT INTO RANDBURG TAXI RANK DROP OFF AND LOAD AND RETURN BACK THE SAME ROUTE TO MIDRAND TAXI RANK.

- 7.1.1.1 MIDRAND MAIN TAXI RANK (Origin), KYALAMI TEMPORARY ALLOCATED TAXI RANNK (Destination) -GPCOJ(ARMSTA)0218(1001KO1001NT00138629)FROM MIDRAND TAXI RANK LOAD, TURN RIGHT INTO OLD PRETORIA MAIN ROAD, TURN LEFT INTO ALEXANDRA ROAD, TURN LEFT INTO VAN HEERDEN ROAD, TURN RIGHT 7TH ROAD, TURN LEFT INTO WALTON ROAD, PROCEED STRAIGHT INTO NATURE STREET, AND TURN LEFT INTO R55,PROCEED STRAIGHT INTO KYALAMI TEMPORARY ALLOCATED TAXI RANK CORNER MAIN ROAD KENNILWORTH STREET DROP OFF AND LOAD AND RETURN BACK THE SAME ROUTE TO MIDRAND TAXI RANK.
- 7.1.1.1 MIDRAND MAIN TAXI RANK @ HALFWAY HOUSE (Origin), Vorna Valley (Albertyn St & Harry Gaulaun Drive) (Destination) - GPCOJ(ARMSTA)0217 (1001KN1000IA00138628)FROM MIDRAND TAXI RANK LOAD, TURN LEFT INTO OLD PRETORIA MAIN ROAD, TURN RIGHT INTO LE ROUX ROAD, TURN RIGHT INTO HARRY GALAUN ROAD, PROCEED STRAIGHT INTO VORNA VALLEY SHOPPING CENTRE TAXI RANK DROP OFF AND LOAD AND RETURN BACK THE SAME ROUTE TO MIDRAND TAXI RANK.
- 7.1.1.1 ALEXANDRA PAN AFRICA TAXI RANK (Origin), Centurion (Centurion) (Destination) -GPCOJ(ARMSTA)0215A1(1001NM1205MG10138627) ALEXANDRA PAN AFRICAN TAXI RANK RANTJIES TEMPORARY ALLOCATED TAXI RANK FROM ALEXANDRA PAN AFRICAN TAXI RANK LOAD,TURN LEFT NTO 3RD STRET,TURN RIGHT INTO WATT STREET,TURN RIGHT INTO OLD PRETORIA ROAD,PROCEED STRAIGHT AND TURN LEFT INTO ALLANDALE ROAD,TURN RIGHT INTO OLD PRETORIA ROAD, TURN LEFT INTO WOODMEAD DRIVE,TURN RIGHT INTO N1,TURN LEFT INTO ALLANDALE ROAD,TURN RIGHT INTO HARRY GALAUN STREET,PROCEED STRAIGHT INTO N1,TURN LEFT INTO ALLANDALE ROAD,TURN RIGHT INTO HARRY GALAUN STREET,PROCEED STRAIGHT INTO LEVER ROAD,TURN RIGHT INTO 6TH ROAD,TURN LEFT INTO 14TH ROAD,AT VODAWORLD DROP OFF AND LOAD,TURN LEFT INTO COURROUGH STREET,TURN RIGHT INTO RIETSPRUIT ROAD,TURN RIGHT INTO M36,SAMRAND DROP OFF AND LOAD,PROCEED STRAIGHT INTO RANTJIES TEMPORARY ALLOCATED TAXI RANK DROP OFF AND LOAD AND RETURN BACK SAME ROUTE TO PAN AFRICAN TAXI RANK.
- 7.1.1.1 ALEXANDRA MAIN TAXI RANK @ 15TH AVENUE (Origin), Centurion (Destination) GPCOJ(ARMSTA)0215 (1001KI11002Z10138626)FROM 15TH AVENUE TAXI RANK IN ALEXANDRA LOAD, TURN LEFT INTO ROOSEVELDT STREET,TURN LEFT INTO LOMBARD ROAD,TURN RIGHT INTO FAR EAST BANK DRIVE,PROCEED STRAIGHT INTO NORTH WAY,TURN RIGHT INTO OLD PRETORIA ROAD,TURN LEFT INTO WOODMEAD DRIVE,TURN RIGHT INTO N1,TURN LEFT INTO ALLANDALE ROAD,TURN RIGHT INTO HARRY GALAUN STREET,PROCEED STRAIGHT INTO LEVER ROAD,TURN RIGHT INTO 6TH ROAD,TURN LEFT INTO 14TH ROAD,AT VODAWORLD DROP OFF AND LOAD,TURN LEFT INTO COURROUGH STREET,TURN RIGHT INTO RIETSPRUIT ROAD,TURN RIGHT INTO M36,SAMRAND DROP OFF AND LOAD,PROCEED STRAIGHT INTO RANTJIES TEMPORARY ALLOCATED TAXI RANK DROP OFF AND LOAD AND RETURN BACK SAME ROUTE TO 15TH AVENUE TAXI RANK.
- 7.1.1.1 ALEXANDRA PAN AFRICA TAXI RANK (Origin), WOODMEAD (R55) (Midrand) (Destination) -GPCOJ(ARMSTA)0214A1(1001NM135NIL00138625)FROM ALEXANDRA PAN AFRICAN TAXI RANK LOAD, TURN LEFT NTO 3RD STREET, TURN RIGHT INTO WATT STREET, TURN RIGHT INTO OLD PRETORIA ROAD, TURN LEFT INTO WOODMEAD DRIVE, PROCEED STRAIGHT INTO R55, DROP OFF AND LOAD, PROCEED STRAIGHT INTO OLIVENHOUTBOSCH TAXI RANK DROP OFF AND LOAD AND RETURN BACK SAME ROUTE TO PAN AFRICAN TAXI RANK.
- 7.1.1.1 ALEXANDRA MAIN TAXI RANK @ 15TH AVENUE (Origin), WOODMEAD (R55) (Midrand) (Destination) -GPCOJ(ARMSTA)0214(1001KI136J4200138624)FROM ALEXANDRA PAN AFRICAN TAXI RANK LOAD, TURN LEFT NTO 3RD STREET TURN RIGHT INTO WATT STREET, TURN RIGHT INTO OLD PRETORIA ROAD, TURN LEFT INTO WOODMEAD DRIVE, PROCEED STRAIGHT INTO R55, DROP OFF AND LOAD, PROCEED STRAIGHT INTO OLIVENHOUTBOSCH TAXI RANK DROP OFF AND LOAD AND RETURN BACK SAME ROUTE TO PAN AFRICAN TAXI RANK. ALTINATIVE: FROM 15TH AVENUE TAXI RANK IN ALEXANDRA LOAD, TURN LEFT INTO ROOSEVELDT STREET. TURN RIGHT INTO 16TH AVENUE, TURN LEFT INTO LONDON ROAD, LEFT INTO N3, RIGHT INTO N1 SOUTH, OFFRAMP AND TURN RIGHT INTO R55, LEFT INTO R55/ WOODMEAD, TURN RIGHT INTO MAXWELL DRIVE DROP OFF AND LOAD, TURN LEFT TO ALLENDALE ROAD OFFFLOAD AND LOAD, TURN RIGHT INTO WILLOWAY DRIVE, TURN RIGHT INTO MAPLE AVENUE, LEFT INTO LYNDRO DRIVE, RETURN BACK TO ALLANDALE ROAD. RIGHT INTO R55 PROCEED TO KHAYALAMI TAXI RANK LOAD AND OFFLOD, TURN RIGHT INTO ARTHURWEG LOAD AND OFFLOAD, PROCEED TO NEPTON STREET LOAD AND OFFLOAD, PROCEED AND JOOIN WALTON ROAD LOAD AND OFFLOAD, PROCEED TO GILLFORD AND WILTON ROAD, LEFT INTO 7TH ROAD LOAD AND OFFLOAD, PROCEED TO GARDEN ROAD LOAD AND OFFLOAD AT MIMOSA ROAD, PROCEED TURN LEFT INTO PLANTATION ROAD, TURN RIGHT INTO SUMMIT ROAD R562, PROCEED TO SAVANAH HILL LOAD AND OFFLOAD, RETURN TO R562, PROCEED AND TURN RIGHT INTO R55, PROCEED AND TURN LEFT INTO WATERBACK ROAD, RIGHT INTO MORODI STREET OFFLOAD AND LOAD, PROCEED TO BOKAN STREET, PROCEED TO OLIVANHOUTBOCH TAXI RANK, BACK THE SAME ROUTE
- 7.1.1.1 ALEXANDRA MAIN TAXI RANK @ 15TH AVENUE (Origin), HELEN (Buccleugh) (Destination) -

GPCOJ(ARMSTA)0212(1001KI136IIH00138623)FROM 15TH AVENUE TAXI RANK IN ALEXANDRA LOAD, TURN LEFT INTO ROOSEVELD STREET, TURN LEFT INTO LOMBARDY ROAD, TURN RIGHT INTO FAR EAST DRIVE,PROCEED STRAIGHT INTO CORNER NORTH WAY AND OLDENSWAY DROP OFF AND LOAD, TURN RIGHT INTO OLD PRETORIA ROAD,TURN RIGHT INTO GIBSON DRIVE WEST, TURN LEFT INTO BUCCLEUGH DRIVE,TURN LEFT INTO MARGARET AVENUE,TURN LEFT INTO HELEN STREET DROP OFF AND LOAD.

RETURN ROUTE :TURN LEFT INTO ALLISSON AVENUE,TURN RIGHT INTO BUCCLEUCH DRIVE, AND RETURN BACK SAME ROUTE TO 15TH AVENUE TAXI RANK.

- 7.1.1.1 ALEXANDRA PAN AFRICA TAXI RANK (Origin), HELEN (Buccleugh) (Destination) -GPCOJ(ARMSTA)0212A1(1001NM136IIH00138622)FROM ALEXANDRA PAN AFRICAN TAXI RANK LOAD,TURN LEFT NTO 3RD STREET,TURN RIGHT INTO WATT STREET ,TURN RIGHT INTO OLD PRETORIA ROAD,PROCEED STRAIGHT INTO CORNER NORTHWAY AND OLD PRETORIA ROAD DROP OFF AND LOAD,PROCEED STRAIGHT AND TURN RIGHT INTO GIBSON DRIVE WEST,TURN LEFT INTO BUCCLEUCH RYLAAN,TURN LEFT INTO MARGARET AVENUE,TURN LEFT INTO HELEN STREET, DROP OFF AND LOAD, INTO BUCCLEUCH TEMPORARY ALLOCATED TAXI RANK AND RETURN BACK SAME ROUTE TO ALEXANDRA PAN AFRICAN TAXI RANK.
- 7.1.1.2 ALEXANDRA MAIN TAXI RANK @ 15TH AVENUE (Origin), Leeukop Prison (M71 Highway) (Destination) -GPCOJ(ARMSTA)0209(1001KI1000GL00138621)FROM 15TH AVENUE TAXI RANK IN ALEXANDRA LOAD, TURN RIGHT INTO ROOSEVELDT, TURN LEFT INTO 13TH AVENUE,TURN RIGHT INTO LONDON ROAD,TURN RIGHT INTO OLD PRETORIA ROAD,TURN LEFT INTO MARLBORO DRIVE, TURN RIGHT INTO BOWLING ROAD,TURN LEFT INTO SOUTH STREET,TURN RIGHT INTO RIVONIA ROAD,TURN LEFT INTO WITKOPPEN ROAD,TURN RIGHT INTO UMHLANGA AVENUE,TURN LEFT INTO UMKOMAAS STREET,TURN RIGHT INTO ISIPINGO ROAD,TURN RIGHT INTO LEEUKOP STAIRS DROP OFF AND LOAD AND RETURN BACK SAME ROUTE TO 15TH AVENUE TAXI RANK. (JOINT VENTURE –ATA)
- 7.1.1.2 ALEXANDRA PAN AFRICA TAXI RANK (Origin), Leeukop Prison (M71 Highway) (Destination) -GPCOJ(ARMSTA)0208A1(1001NM1000GL00138620)FROM ALEXANDRA PAN AFRICAN TAXI RANK LOAD, TURN LEFT INTO 3RD STREET, TURN RIGHT INTO WATT STREET ,TURN RIGHT INTO OLD PRETORIA ROAD., TURN LEFT INTO MARLBORO DRIVE, TURN RIGHT INTO BOWLING, TURN LEFT INTO SOUTH ROAD, TURN RIGHT INTO RIVONIA ROAD, TURN LEFT INTO WITKOPPEN STREET ,TURN RIGHT INTO MAIN ROAD(R55), INTO LEEUWKOP PRISON TEMPORARY ALLOCATED TAXI RANK DROP OFF AND LOAD AND RETURN BACK SAME ROUTE TO PAN AFRICAN TAXI RANK.

(JOINT VENTURE - ATA)

- 7.1.1.2 ALEXANDRA MAIN TAXI RANK @ 15TH AVENUE (Origin), Leeukop Prison (M71 Highway) (Destination) -GPCOJ(ARMSTA)0208 (1001KI1000GL00138619)ALEXANDRA 15TH AVENUE TAXI RANK LEEUKOP PRISON TEMPORARY ALLOCATED TAXI RANK FROM 15TH AVENUE TAXI RANK IN ALEXANDRA LOAD, TURN RIGHT INTO ROOSEVELDT, TURN LEFT INTO 13TH AVENUE, TURN RIGHT INTO LONDON ROAD, TURN RIGHT INTO OLD PRETORIA ROAD, TURN LEFT INTO MARLBORO DRIVE, TURN RIGHT INTO BOWLING ROAD, TURN LEFT INTO SOUTH STREET, TURN RIGHT INTO RIVONIA ROAD, TURN RIGHT INTO OUTSPAN, TURN RIGHT INTO BALLY CLARE DRIVE, TURN RIGHT INTO COLERAINE DRIVE, TURN LEFT INTO SUMMIT ROAD, TURN RIGHT INTO DOVENSHIRE AVENUE, TURN RIGHT INTO CAMBRIDGE ROAD, PROCED STRAIGHT INTO UMHLANGA AVENUE, TURN LEFT INTO UMKOMAAZ STREET, TURN RIGHT INTO ISIPINGO STREET, TURN RIGHT INTO DROP OFF AND LOAD AND RETURN BACK SAME ROUTE TO 15TH AVENUE TAXI RANK (JOINT VENTURE-ATA)
- 7.1.1.2 ALEXANDRA MAIN TAXI RANK @ 15TH AVENUE (Origin), Morningside (Sandton / Rosebank) (Destination) -GPCOJ(ARMSTA)0207A1(1001KI1205X700138618)FROM ALEXANDRA PAN AFRICAN TAXI RANK LOAD,TURN LEFT INTO 3RD STREET,TURN RIGHT INTO WATT STREET ,TURN RIGHT INTO OLD PRETORIA ROAD.,TURN LEFT INTO MARLBORO DRIVE,TURN RIGHT INTO BOWLING,TURN LEFT INTO SOUTH ROAD,TURN RIGHT INTO RIVONIA ROAD TURN LEFT INTO OUTSPAN, TURN RIGHT INTO BALLYCLARE DRIVE, TURN RIGHT INTO COLLERAIN ROAD, TURN LEFT INTO SUMMIT ROAD,TURN RIGHT INTO CORNER BRYANSTON DRIVE AND CAMBRIDGE ROAD AT MORNINGSIDE DROP OFF AND LOAD AND RETURN BACK THE SAME WAY TO PAN AFRICAN TAXI RANK

(JOINT VENTURE – ATA).

7.1.1.2 ALEXANDRA MAIN TAXI RANK @ 15TH AVENUE (Origin), Thohoyandou (Thohayandou) (Destination) GPCOJ(ARMSTA) 0261A1(1001KI5209HL10196580)INT ALEXANDRA 15TH AVENUE TAXI RANK
 VENDA (THOHOYANDOU) SIBASA TAXI RANK FROM ALEXANDRA PAN AFRICA TAXI RAN LOAD,
 TURN LEFT INTO 3RD STREET, TURN RIGHT INTO OLD PRETORIA MAIN ROAD PROCEED STRAIGHT AND TURN
 RIGHT INTO MARKET STREET AND TURN LEFT INTO MIDRAND TAXI RANK LOAD, RETURN BACK TO OLD

PRETORIA ROAD, TURN LEFT INTO NEW ROAD, PROCEED AND JOIN N1 PROCEED STRIAGHT AND JOIN BEN SCHOEMAN, PROCEED AND JOIN POTGIETER STREET, TURN RIGHT BOOM STREET, TURN LEFT INTO HAMMANSKRAAL ROAD R101 PROCEED STRAIGHT AND PASS THE FOLLOWING TOWNS: HAMMANSKRAAL DROP OFF, PIENAARSRIVER, BELA-BELA, MODIMOLELLE, MOOKGOPONG DROP OFF, MOKOPANE DROP OFF, PROCEED STRAIGHT TO POLOKWANE AND TURN LEFT INTO GROBLER STREET, TURN LEFT INTO MARKET STREET, PROCEED AND TURN LEFT INTO EXCELSIOR STREET, TURN RIGHT INTO PIETERSBURG INDIAN COMPLEX TEMPORARY ALLOCATED, PROCEED TURN LEFT INTO N1, TURN RIGHT INTO R528, PROCEED AND TURN LEFT INTO VUWANI ROAD, TURN LEFT INTO D1253, TURN RIGHT INTO R524, PROCEED AND TURN LEFT INTO MAN ROAD TO SIBASA TAXI, PROCEED TO MOTALE BAND TAXI RANK AND BACK THE SAME ROUTE

- 7.1.1.2 OLIVAENHOUTBOSCH TEMPORARY ALLOCATED TAXI RANK (Origin), JOHANNESBURG JACK MINCER TAXI RANK (Destination) - GPCOJ(ARMSTA)0219A(10024C1001YI00176646)FROM OLIVENHOUTBOCH TAXI RANK PROCEED STRAIGHT TO AND JOIN BOKAN STREET, TURN LEFT MORODI STREET, TURN RIGHT INTO WATERBACK STREET, LEFT INTO R55, PROCEED STAIGHT AND JOIN R562, LEFT INTO PLANTATION ROAD, PROCEED TO MIMOSA ROAD LOAD AND OFFLOAD, PROCEED AND JOIN GARDEN ROAD, PROCEED WILTON AND GILLFORD, PROCEED TO NEPTON STREET LOAD AND OFFLOAD, LEFT INTO ARTHURWEG LOAD AND OFFLOAD, PROCEED STRAIGHT TO KHAYALAMI TAXI RANK,LOAD AND OFFLOAD,RETURN BACK TO R55,TURN RIGHT INTO N1, TURN LEFT INTO HOUGHTON DRIVE, TURN RIGHT INTO WILLIE STREET,PROCEED STRAIGHT INTO CLARENDON PLACE, PROCEED STRAIGHT INTO KLEIN STREET,TURN LEFT INTO PLEIN STREET,TURN LEFT INTO TWIST STREET, TURN LEFT INTO JACK MINCER TAXI RANK DROP OFF AND LOAD AND RETURN BACK SAME ROUTE TO OLIVENHOUTBOSCH TEMPORARY ALLOCATED TAXI RANK.
- 7.1.1.2 JOHANNESBURG JACK MINCER TAXI RANK (Origin), Ranjiespark (Northcliff) (Destination) GPCOJ(ARMSTA)0237 (1001YI12061000138745)FROM JACK MINCER TAXI RANK LOAD, TURN LEF TINTO TWIST STREET, TURN RIGHT INTO CLARENDON PLACE, PROCEED STRAIGHT INTO WILLIE STREET, TURN LEFT INTO HOUGHTON DRIVE, TURN RIGHT INTO N1, TURN LEFT INTO ALLANDALE ROAD, TURN RIGHT INTO HARRY GALAUN STREET, STRAIGHT INTO LEVER ROAD, TURN RIGHT INTO 6TH ROAD, TURN LEFT INTO 14TH ROAD DROP OFF AND LOAD AT VODAWORLD TEMPORARY RANK, TURN LEFT INTO COURROUGH STREET, TURN RIGHT INTO RIESTSRUIT, TURN RIGHT INTO M36 SAMRAND AVENUE, INTO RANDJIES TEMPORARY ALLCATED TAXI RANK DROP OFF AND LOAD AND RETURN BACK SAME ROUTE TO JACK MINCER TAXI RANK.
- 7.1.1.2 ALEXANDRA MAIN TAXI RANK @ 15TH AVENUE (Origin), FOURWAYS TEMPORARY ALLOCATED TAXI RANK (Destination) - GPCOJ(ARMSTA)0206 (1001KI1001NS00138617)ALEXANDRA 15TH AVENUE TAXI RANK FOURWAYS MALL TEMPORARY ALLOCATED TAXI RANK FROM 15TH AVENUE TAXI RANK IN ALEXANDRA LOAD, TURN RIGHT INTO ROOSEVELDT, TURN RIGHT 16TH AVENUE, TURN LEFT INTO LONDON ROAD,TURN LEFT INTO N3,PROCEED STRAIGHT INTO WESTERN BYPASS,TURN RIGHT INTO WILLIAM NICOLE DRIVE,TURN LEFT INTO FOURWAYS BLVD, TURN LEFT INTO FOURWAYS MALL TEMPPORARY ALLOCATED TAXI RANK DROP OF AND LOAD AND RETURN BACK THE SAME ROUTE TO 15TH AVENUE TAXI RANK.
- 7.1.1.2 ALEXANDRA MAIN TAXI RANK @ 15TH AVENUE (Origin), Morningside (Sandton / Rosebank) (Destination) -GPCOJ(ARMSTA)0207(1001KI1205X700138616)FROM 15TH AVENUE TAXI RANK IN ALEXANDRA, TURN RIGHT INTO ROOSEVELDT,TURN LEFT INTO 13TH AVENUE,TURN RIGHT INTO LONDON ROAD,PROCEED STRAIGHT INTO AWRIGHT STREET,TURN TURN LEFT INTO GRAYSTON,TURN RIGHT INTO RIVONIA ROAD,TURN LEFT INTO OUTSPAN, TURN RIGHT INTO BALLYCLARE DRIVE, TURN RIGHT INTO COLLERAIN ROAD, TURN LEFT INTO CORNER BRYANSTON DRIVE AND CAMBRIDGE ROAD AT MORNINGSIDE DROP OFF AND LOAD AND RETURN BACK THE SAME WAY TO 15TH AVENUE TAXI RANK

(JOINT VENTURE -ATA).

- 7.1.1.2 ALEXANDRA PAN AFRICA TAXI RANK (Origin), LOMBARDY (Fourways) (Destination) GPCOJ(ARMSTA)0204A3 (1001NM1363FY00138614)ALEXANDRA PAN AFRICANTAXI RANK EASTBANK TEMPORARY ALLOCATED TAXI RANK FROM ALEXANDRA PAN AFRICAN TAXI RANK LOAD, TURN LEFT INTO 3RD STRET, TURN LEFT INTO WATT STREET, TURN RIGHT INTO 1ST STREET, TURN RIGHT INTO SELBOURNE STREET, TURN RIGHT INTO 12TH AVENUE, TURN LEFT INTO ROOSEVELDT, TURN LEFT INTO LOMBARDY STREET, PROCEED STRAIGHT INTO CORNER ALGERIA DRIVE AND SOUTH AFRICA BLVD, DROP OFF AND LOAD AND RETURN BACK SAME ROUTE TO ALEXANDRA PAN AFRICAN TAXI RANK. (JOINT VENTURE WITH ATA)
- 7.1.1.3 ALEXANDRA PAN AFRICA TAXI RANK (Origin), Fourways Mall (Witkoppen Road) (Destination) -GPCOJ(ARMSTA)0206A1(1001NM1000GI00138612)FROM ALEXANDRA PAN AFRICAN TAXI RANK LOAD,TURN LEFT INTO 3RD STREET,TURN RIGHT INTO WATT STREET ,TURN RIGHT INTO OLD PRETORIA ROAD.,TURN LEFT INTO MARLBORO DRIVE,TURN RIGHT INTO BOWLING,TURN LEFT INTO SOUTH ROAD,TURN RIGHT INTO RIVONIA ROAD,TURN LEFT INTO WITKOPPEN ROAD,TURN LEFT INTO MONTECASSINO BLVD,TURN RIGHT INTO WILLIAM NICOLE DRIVE,TURN LEFT INTO FOURWAYS BLVD, TURN LEFT INTO FOURWAYS MALL TEMPORARY ALLOCATED TAXI RANK DROP OF AND LOAD AND RETURN BACK THE SAME ROUTE TO PAN AFRICAN TAXI RANK.

- 7.1.1.3 ALEXANDRA MAIN TAXI RANK @ 15TH AVENUE (Origin), Fourways (Diepsloot) (Destination) -GPCOJ(ARMSTA)0206(1001KI1205HS00138610) ALEXANDRA 15TH AVENUE TAXI RANK FOURWAYS MALL TEMPORARY ALLOCATED TAXI RANK FROM 15TH AVENUE TAXI RANK IN ALEXANDRA LOAD, TURN RIGHT INTO ROOSEVELDT, TURN RIGHT 16TH AVENUE, TURN LEFT INTO LONDON ROAD, TURN LEFT INTO N3,PROCEED STRAIGHT INTO WESTERN BYPASS, TURN RIGHT INTO WILLIAM NICOLE DRIVE, TURN LEFT INTO FOURWAYS BLVD, TURN LEFT INTO FOURWAYS MALL TEMPPORARY ALLOCATED TAXI RANK DROP OF AND LOAD AND RETURN BACK THE SAME ROUTE TO 15TH AVENUE TAXI RANK .
- 7.1.1.3 ALEXANDRA PAN AFRICA TAXI RANK (Origin), SOUTH (Bruma Lake) (Destination) -GPCOJ(ARMSTA)0204A2(1001NM136ARA00138606) ALEXANDRA PAN AFRICANTAXI RANK EASTBANK TEMPORARY ALLOCATED TAXI RANK FROM ALEXANDRA PAN AFRICAN TAXI RANK LOAD, TURN LEFT INTO 3RD STRET, TURN LEFT INTO WATT STREET, TURN RIGHT INTO 2ND STREET, TURN LEFT INTO LONDON ROAD, TURN LEFT INTO LOMBARDY ROAD, TURN RIGHT INTO SOUTH AFRICA, TURN LEFT INTO AFRICA CRESCENT PROCEED STRAIGHT INTO SOUTH AFRICA BLVD, DROP OFF AND LOAD AND RETRUN BACK SAME ROUTE TO ALEXANDRA PAN AFRICAN TAXI RANK. (JOINT VENTURE WITH ATA)
- 7.1.1.3 ALEXANDRA PAN AFRICA TAXI RANK (Origin), SOUTH (Bruma Lake) (Destination) -GPCOJ(ARMSTA)0204A1(1001NM136ARA00138602) ALEXANDRA PAN AFRICAN TAXI RANK EASTBANK TEMPORARY ALLOCATED TAXI RANK FROM ALEXANDRA PAN AFRICAN TAXI RANK LOAD,TURN LEFT INTO 3RD STREET,TURN RIGHT INTO WATT STREET,TURN RIGHT INTO 1ST STREET,TURN LEFT INTO ROOSEVELDT STREET,TURN LEFT INTO EASTBANK AVENUE,TURN RIGHT INTO ALGERIA DRIVE, STRAIGHT INTO SOUTH AFRICA BLVD,DROP OFF AND LOAD AND RETRUN BACK SAME ROUTE TO ALEXANDRA PAN AFRICAN TAXI RANK. (JOINT VENTURE WITH ATA)
- 7.1.1.3 ALEXANDRA MAIN TAXI RANK @ 15TH AVENUE (Origin), SOUTH (Bruma Lake) (Destination) -GPCOJ(ARMSTA)0204(1001KI136ARA00138598)ALEXANDRA 15TH AVENUE TAXI RANK EASTBANK TEMPORARY ALLOCATED TAXI RANK FROM 15TH AVENUE TAXI RANK IN ALEXANDRA LOAD, TURN LEFT INTO ROOSEVELDT, TURN RIGHT INTO LOMBARDY RAOD, TURN LEFT INTO SOUTH AFRICAN AVENUE, TURN LEFT INTO AFRICA CRESCENT ,STRAIGHT INTO SOUTH AFRICA BOULEVARD, DROP OFF AND LOAD AND RETURN BACK SAME ROUTE TO ALEXANDRA 15TH AVENUE TAXI RANK.

(JOINT VENTURE WITH ATA)

- 7.1.1.3 ALEXANDRA PAN AFRICA TAXI RANK (Origin), MIDRAND MAIN TAXI RANK @ HALFWAY HOUSE (Destination) -GPCOJ(ARMSTA)0203A1(1001NM1001KN00138596)FROM ALEXANDRA PAN AFRICAN TAXI RANK LOAD,TURN LEFT INTO 3RD STRET,TURN RIGHT INTO WATT STREET,TURN RIGHT INTO OLD PRETORIA ROAD,PROCEED STRAIGHT AND TURN LEFT INTO ALLANDALE ROAD,TURN RIGHT INTO OLD PRETORIA ROAD,INTO MIDRAND TAXI RANK DROP OFF AND LOAD AND RETRUN BACK THE SAME ROUTE TO PAN AFRICAN TAXI RANK IN ALEXANDRA.
- 7.1.1.3 ALEXANDRA MAIN TAXI RANK @ 15TH AVENUE (Origin), MIDRAND MAIN TAXI RANK @ HALFWAY HOUSE (Destination) - GPCOJ(ARMSTA)0203(1001KI1001KN00138590)FROM 15TH AVENUE TAXI RANK IN ALEXANDRA LOAD, TURN LEFT INTO ROOSEVELDT, TURN RIGHT 16TH AVENUE, TURN LEFT INTO LONDON ROAD,TURN LEFT INTO N3,TURN RIGHT INTO N1 NORTH,TURN RIGHT INTO ALLANDALE ROAD,TURN LEFT INTO OLD PRETORIA ROAD,PROCEED STRAIGHT INTO MIDRAND TAXI RANK DROP OFF AND LOAD AND RETURN BACK THE SAME ROUTE TO ALEXANDRA 15TH AVENUE TAXI RANK.
- 7.1.1.3 ALEXANDRA PAN AFRICA TAXI RANK (Origin), Wynberg (Sandton / Rosebank) (Destination) -GPCOJ(ARMSTA)0202A1(1001NM1205IB00138587) ALEXANDRA PAN AFRICAN TAXI RANK WYNBERG CORNER 6TH STREET & ROTENBACHT TEMPOORARY ALLOCATED TAXI RANLK FROM ALEXANDRA PAN AFRICAN TAXI RANK LOAD, TURN LEFT INTO 3RD STRET, TURN RIGHT INTO WATT STREET, TURN RIGHT INTO OLD PRETRORIA ROAD, TURN LEFT INTO THORA CRESCENT, TURN LEFT INTO 5TH STREET, TURN RIGHT INTO ANDRIES STREET, TURN LEFT INTO 6TH STREET, TURN LEFT INTO ROUTTENBACHT STREET DROP OFF AND LOAD.

RETURN ROUTE: TURN LEFT INTO 6TH STREET, TURN RIGHT INTO ANDRIES AND BACK THE SAME ROUTE TO ALEXANDRA PAN AFRICAN TAXI RANK.

7.1.1.3 ALEXANDRA MAIN TAXI RANK @ 15TH AVENUE (Origin), Wynberg (Sandton / Rosebank) (Destination) -GPCOJ(ARMSTA)0202(1205IE1205IB00138586) ALEXANDRA 15th AVENUE TAXI RANK WYNBERG CORNER 6TH STREET & ROTTENBACHT TEMPORARY ALLOCATED TAXI RANK FROM 15TH AVENUE TAXI RANK IN ALEXANDRA LOAD, TURN RIGHT INTO ROOSEVELDT, TURN RIGHT INTO 13TH AVENUE, TURN RIGHT INTO LONDON ROAD, PROCEED STRAIGHT INTO ARKWRIGHT, TURN RIGHT INTO CORNER 6TH STREET AND ROTTENBACHT STREET DROP OFF AND LOAD.

RETURN ROUTE: TURN RIGHT INTO ROUTTENBACHT STREET, TURN RIGHT INTO 5TH STREET, TURN LEFT INTO AWKRIGHT AND BACK THE SAME WAY.

- 7.1.1.3 ALEXANDRA MAIN TAXI RANK @ 15TH AVENUE (Origin), Sunnnghill (Midrand / Ivory Park) (Destination) -GPCOJ(ARMSTA)0201 A1(1205IE1205J700138584)FROM 15TH AVENUE TAXI RANK IN ALEXANDRA LOAD, TURN LEFT INTO ROOSEVELDT STREET, TURN RIGHT INTO 16TH AVENUE, TURN LEFT INTO LONDON ROAD, TURN LEFT INTO N3, TURN LEFT INTO DE VILLIERS GRAAF MOTORWAY, TURN RIGHT INTO WOODMEAD DRIVE, TURN LEFT INTO MAXWELL DRIVE, PROCEED STRAIGHT INTO SPITFIRE STREET, TURN LEFT INTO TUDOR STREET, TURN RIGHT INTO LINGERETT AVENUE, TURN LEFT INTO TANA ROAD, TURN LEFT INTO NAIVASHA STREET, DROP OFF AND LOAD AT PICK UP POINT AT CORNER MALINDI ROAD AND NAIVASHA ROAD, TURN RIGHT INTO SUNNINGHILL SHOPPING CENTRE DROP OFF AND LOAD AND RETURN BACK SAME ROUTE TO 15TH AVENUE TAXI RANK.
- 7.1.1.4 Pan Africa (Third & Second) (Origin), Sunnnghill (Midrand / Ivory Park) (Destination) -GPCOJ(ARMSTA)0201A3(1000HL1205J700138583) ALEXANDRA PAN AFRICAN TAXI RANK SUNNINGHILL SHOPPING CENTRE TEMPORARY ALLOCATED TAXI RANK FROM ALEXANDRA PAN AFRICAN TAXI RANK LOAD, TURN LEFT INTO 3rd STREET, TURN RIGHT INTO WATT STREET, TURN RIGHT INTO OLD PRETORIA ROAD, TURN LEFT INTO WOODMEAD DRIVE, TURN LEFT INTO MAXWELL DRIVE, PROCEED STRAIGHT INTO SPITFIRE STREET, TURN LEFT INTO TUDOR STREET, TURN RIGHT INTO LINGERETT AVENUE, TURN LEFT INTO TANA ROAD INTO SUNNINGHILL SHOPPING CENTRE DROP OFF AND LOAD AND RETURN BACK SAME ROUTE TO PAN AFRICAN TAXI RANK.
- 7.1.1.4 ALEXANDRA PAN AFRICA TAXI RANK (Origin), Sunnnghill (Midrand / Ivory Park) (Destination) -GPCOJ(ARMSTA)0201A1(1001NM1205J700138575) ALEXANDRA PAN AFRICAN TAXI RANK SUNNINGHILL SHOPPING CENTRE TEMPORARY ALLOCATED TAXI RANK FROM ALEXANDRA PAN AFRICAN TAXI RANK LOAD, TURN LEFT INTO 3rd STREET, TURN RIGHT INTO WATT STREET,TURN RIGHT INTO OLD PRETORIA ROAD,TURN LEFT INTO MARLBORO DRIVE,TURN RIGHT INTO BOWLING AVENUE,PROCEED STRAIGHT INTO NANYUKI ROAD,TURN LEFT INTO TANA ROAD,PROCEED INTO SUNNING HILL SHOPPING CENTRE TEMPORARY ALLOCATED TAXI RANK AND RETURN BACK THE SAME ROUTE TO ALEXANDRA PAN AFRICAN TAXI RANK.
- 7.1.1.4 ALEXANDRA MAIN TAXI RANK @ 15TH AVENUE (Origin), Sunnnghill (Midrand / Ivory Park) (Destination) -GPCOJ(ARMSTA)0201(1205IE1205J700138574)FROM 15TH AVENUE TAXI RANK IN ALEXANDRA LOAD, TURN LEFT INTO ROOSEVELDT STREET,TURN RIGHT INTO 16TH AVENUE,TURN LEFT INTO LONDON ROAD,TURN LEFT INTO N3,PROCEED STRAIGHT INTO WESTERN BYPASS,TURN RIGHT INTO RIVONIA ROAD,PROCEED STRAIGHT INTO LINKS ROAD,TURN RIGHT INTOI NAIVASHA ROAD, PROCEED STRAIGHT INTO SUNNINGHILL SHOPPING CENTRE TAXI RANK DROP OFF AND LOAD AND BACK THE SAME ROUT TO 15TH AVENUE TAXI RANK.
- 7.1.1.4 MIDRAND MAIN TAXI RANK (Origin), Thohoyandou (Thohayandou) (Destination) -GPCOJ(ARMSLDTA)0264A1(1001KO5209HL10199493)FROM MIDRAND TAXI RANK CORNER SOUTH STREET AND MARKET STREET LOAD, TURN RIGHT INTO OLD PRETORIA ROAD, PROCEED STRAIGHT AND TURN LEFT INTO NEW ROAD, TURN RIGHT INTO NI NORTH, N1 PROCEED STRIAGHT AND JOIN BEN SCHOEMAN, PROCEED AND JOIN POTGIETER STREET, TURN RIGHT BOOM STREET, TURN LEFT INTO HAMMANSKRAAL ROAD R101 PROCEED STRAIGHT AND PASS THE FOLLOWING TOWNS: HAMMANSKRAAL DROP OFF, PIENAARSRIVER, BELA-BELA, MODIMOLELLE, MOOKGOPONG DROP OFF, MOKOPANE DROP OFF, PROCEED STRAIGHT TO POLOKWANE AND TURN LEFT INTO GROBLER STREET, TURN LEFT INTO MARKET STREET, PROCEED AND TURN LEFT INTO EXCELSIOR STREET, TURN RIGHT INTO PIETERSBURG INDIAN COMPLEX TEMPORARY ALLOCATED, PROCEED AND JOIN R523 TO SELOMU HOSPITAL TAXI RANK, PROCEED TO SIBASA TAXI RANK, PROCEED TO MUTALE BAND TAXI RANK AND BACK THE SAME ROUTE
- 7.1.1.4 Woodmead Shopping Centre (R55 and van Reenen St) (Origin), Randburg Taxi Rank (Destination) -GPCOJ(ARMSTA)2088(1000I71000ZB00199492)FROM WOODMEAD LOAD AND PROCEED STRAIGHT, TURN RIGHT INTO WOODLAND DRIVE, PROCEED STRAIGHT AND TURN RIGHT INTO KELVIN ROAD, PROCEED STRAIGHT AND TURN LEFT INTO BOWLING AVENUE, PROCEED STAIGHT AND TURN RIGHT INTO BLACKFORD ROAD, LEFT STRAIGHT AND TURN RIGHT INTO RIDGEWAY STREET, PROCEED STRAIGHT AND TURN LEFT INTO EAST STREET, PROCEED STRAIGHT AND TURN RIGHT INTO ALON ROAD, PROCEED STRAIGHT AND TURN LEFT INTO RIVONIA ROAD, PROCEED STRAIGHT AND TURN LEFT INTO OUTSPAN ROAD, PROCEED STRAIGHT AND TURN RUGHT INTO BALLYCLARE DRIVE, PROCEED STRAIGHT AND TURN LEFT INTO NICOL

DRIVE, STRAIGHT AND TURN RIGHT INTO PETERPLACE DRIVE, STRAIGHT AND TURN LEFT INTO MAIN ROAD, PROCEED STRAIGHT AND TURN RIGHT INTO JAN SMUTS AVENUE, STRAIGHT AND TURN RIGHT INTO RANDBURG RANK, OFFLOAD AND LOAD BACK THE SAME WAY.

- 7.1.1.4 ALEXANDRA PAN AFRICA TAXI RANK (Origin), Thohoyandou (Thohayandou) (Destination) -GPCOJ(ARMSLDTA)026INT(1001NM5209HL10199491)FROM ALEXANDRA PAN AFRICA TAXI RAN LOAD, TURN LEFT INTO 3RD STREET, TURN RIGHT INTO OLD PRETORIA MAIN ROAD PROCEED STRAIGHT AND TURN RIGHT INTO MARKET STREET AND TURN LEFT INTO MIDRAND TAXI RANK LOAD, RETURN BACK TO OLD PRETORIA ROAD, TURN LEFT INTO NEW ROAD, PROCEED AND JOIN N1 PROCEED STRAIGHT AND JOIN BEN SCHOEMAN, PROCEED AND JOIN POTGIETER STREET, TURN RIGHT BOOM STREET, TURN LEFT INTO HAMMANSKRAAL ROAD R101 PROCEED STRAIGHT AND PASS THE FOLLOWING TOWNS: HAMMANSKRAAL DROP OFF, PIENAARSRIVER, BELA-BELA, MODIMOLELLE, MOOKGOPONG DROP OFF, MOKOPANE DROP OFF, PROCEED STRAIGHT TO POLOKWANE AND TURN LEFT INTO GROBLER STREET, TURN LEFT INTO MARKET STREET, PROCEED AND TURN LEFT INTO EXCELSIOR STREET, TURN RIGHT INTO PIETERSBURG INDIAN COMPLEX TEMPORARY ALLOCATED, PROCEED STRAIGHT AN JOIN R524 AT MAKHADO, PROCEED AND TURN LEFT INTO MAN ROAD, PROCEED TO SIBASA, PASS SIBASA TO MUTALE BAND TAXI RANK AND BACK THE SAME ROUTE
- 7.1.1.4 OLIVENHOUTSBOSCH TAXI RANK (Origin), WATERFALL CBD TAXI RANK MIDRAND (Destination) -GPCOJ(ARMSTA)2087(10024U10024T00199489)FROM OLIEVENHOUTBOSCH TAXI RANK TO,LOAD AND TURN LEFT INTO (R55), PROCEED AND TURN LEFT INTO SUMMIT ROAD (R562), PROCEED STRAIGHT AND TURN RIGHT INTO PLANTATION ROAD, TURN LEFT INTO GARDEN ROAD, PROCEED STRAIGHT INTO SEVEN ROAD, TURN RIGHT INTO HARRY GALAUM DRIVE, PROCEED STRAIGHT INTO BERGER STREET, PROCEED STRAIGHT AND TURN LEFT INTO ALLANDALE ROAD, PROCEED AND TURN LEFT INTO LONE CREEK STREET, PROCEED AND TURN LEFT INTO MAGWA STREET, DROP OFF AND PROCEED STRAIGHT, TURN RIGHT INTO JUKSKEI VIEW STREET, DROP OFF AND LOAD, PROCEED STRAIGHT AND TURN RIGHT INTO JUKSKEI VIEW STREET, DROP OFF AND LOAD, PROCEED STRAIGHT AND TURN RIGHT INTO JUKSKEI VIEW STREET, DROP OFF AND LOAD, PROCEED STRAIGHT AND TURN RIGHT INTO MAGWA STREET, AND BACK THE SAME WAY.
- 7.1.1.4 MIDRAND MAIN TAXI RANK (Origin), WATERFALL CBD TAXI RANK MIDRAND (Destination) -GPCOJ(ARMSTA)2085(1001KO10024T00199487)FROM MIDRAND RANK,LOAD AND TURN LEFT INTO PRETORIA MAIN ROAD, PROCEED STRAIGHT AND TURN LEFT INTO LE ROUX STREET, PROCEED STRAIGHT AND TURN LEFT INTO BEKKER STREET, PROCEED STRAIGHT AND TURN RIGHT INTO ALLANDALE ROAD PROCEED AND TURN LEFT INTO LONE CREEK STREET, PROCEED AND TURN LEFT INTO MAGWA STREET, DROP OFF AND PROCEED STRAIGHT, TURN RIGHT INTO JUKSKEI VIEW STREET, DROP OFF AND LOAD, PROCEED STRAIGHT AND TURN RIGHT INTO MAGWA STREET, AND BACK THE SAME WAY.
- 7.1.1.4 JOHANNESBURG JACK MINCER TAXI RANK (Origin), WATERFALL CBD TAXI RANK MIDRAND (Destination) -GPCOJ(ARMSTA)2084A(1001YI10024T00199486)FROM JOHANNESBURG JACK MINCER TAXI RANK, LOAD AND TURN LEFT INTO TWIST STREET, PROCEED STRAIGHT AND TURN RIGHT INTO CLARENDON PLACE, PROCEED STRAIGHT AND INTO WILLIES STREET, PROCEED STRAIGHT AND TURN LEFT INTO HOUGHTO DRIVE, PROCEED STRAIGHT AND ONRAMP ONTO M1 NORTH, PROCEED STRAIGHT AND ONTO N1 NORTH, PROCEED AND OFFRAMP ONTO ALLANDALE ROAD, TURN LEFT INTO ALLANDALE ROAD, PROCEED AND TURN LEFT INTO INTO LONE CREEK STREET, TURN LEFT INTO KARKLOOP STREET, PROCEED STRAIGHT AND TURN LEFT INTO JUKSKEI VIEW STREET, DROP OFF AND LOAD. BACK, PROCEED WITH JUKSKEI VIEW , TURN RIGHT INTO MAGWA STREET, PROCEED STRAIGHT AND TURN LEFT INTO LONE CREEK STREET AND CONTINUE BACK THE SAME WAY
- 7.1.1.4 JOHANNESBURG JACK MINCER TAXI RANK (Origin), JUKSKEI (Riverclub) (Destination) -GPCOJ(ARMSTA)2084(1001YI135L9P00199484)FROM JOHANNESBURG JACK MINCER TAXI RANK,LOAD AND TURN LEFT INTO TWIST STREET, PROCEED STRAIGHT AND TURN RIGHT INTO CLARENDON PLACE, PROCEED STRAIGHT AND INTO WILLIES STREET, PROCEED STRAIGHT AND TURN LEFT INTO HOUGHTO DRIVE, PROCEED STRAIGHT AND ONRAMP ONTO M1 NORTH, PROCEED STRAIGHT AND ONTO N1 NORTH, PROCEED STRAIGHT AND OFFRAMP ONTO WOODMEAD DRIVE (R55), PROCEED STRAIGHT AND TURN RIGHT INTO MAXWELL DRIVE, PROCEED STRAIGHT AND TURN RIGHT INTO JUKSKEI DRIVE, DROP OFF AND LOAD, PROCEED STRAIGHT AND TURN LEFT INTOP MAGWA STREET, PROCEED STRAIGHT AND TURN LEFT INTO JUKSKEI DRIVE, DROP OFF AND LOAD AND BACK THE SAME WAY.
- 7.1.1.5 ALEXANDRA PAN AFRICA TAXI RANK (Origin), Gallo Manor (Alexandra) (Destination) -GPCOJ(ARMSTA)2083(1001NM1205XA00199483)FROM ALEXANDRA TAXI RANK, LOAD AND TURN LEFT INTO 3RD STREET, PROCEED STRAIGHT AND TURN RIGHT INTO WATT STREET, PROCEED STRAIGHT AND TURN LEFT INTO OLD PRETORIA ROAD, PROCEED STRAIGHT AND TURN LEFT INTOMARLBORO DRIVE, PROCEED STRAIGHT AND TURN RIGHT INTO BOWLING DRIVE, PROCEED STRAIGHT AND INTO GALLO-MANOR RANK, DROP OFF AND LOAD BACK THE SAME WAY.
- 7.1.1.5 ALEXANDRA PAN AFRICA TAXI RANK (Origin), JUKSKEI (Riverclub) (Destination) -GPCOJ(ARMSTA)0282(1001NM135L9P00199468)FROM ALEXANDRA RANK TO WATERFALL CBD TAXI RANK. LOAD AND TURN LEFT INTO 3RD STREET, TURN RIGHT INTO WATT STREET, PROCEED STRAIGHT AND TURN LEFT INTO PRETORIA MAIN ROAD, PROCEED STRAIGHT AND TURN LEFT INTO MARLBORO DRIVE, PROCEED AND ONRAMP ONTO M1 NORTH, PROCEED AND TURN RIGHT INTO MAXWELL DRIVE, PROCEED STRAIGHT AND TURN RIGHT INTO JUKSKEI DRIVE, DROP OFF AND LOAD, PROCEED STRAIGHT AND TURN LEFT INTO

MAGWA STREET, PROCEED STRAIGHT AND TURN LEFT INTO JUKSKEI DRIVE, DROP OFF AND LOAD AND BACK THE SAME WAY.

- 7.1.1.5 ALEXANDRA PAN AFRICA TAXI RANK (Origin), ATTERIDGEVILLE MPHALANE MAIN TAXI RANK (Destination) -GPCOJ(ARMSTA)0241A1 (1001NM1001QV10138759)FROM ALEXANDRA PAN AFRICAN TAXI RANK LOAD, TURN LEFT INTO 3RD STREET, TURN RIGHT INTO WATT STREET, TURN RIGHT INTO OLD PRETORIA ROAD, TURN LEFT INTO MARLBORO DRIVE, TURN RIGHT INTO N1, TURN LEFT INTO R55, PROCEED STRAIGHT INTO QUAGGA ROAD, TURN LEFT INTO MAUNDE STREET, TURN LEFT INTO MPHALANE STREET, TURN RIGHT INTO ATTERIDGEVILLE TAXI RANK DROP OFF AND LOAD, AND RETURN BACK SAME ROUTE TOP 15TH AVENUE TAXI RANK. (JOINT VENTURE – ASTOA)
- 7.1.1.5 ALEXANDRA MAIN TAXI RANK @ 15TH AVENUE (Origin), ATTERIDGEVILLE MPHALANE MAIN TAXI RANK (Destination) - GPCOJ(ARMSTA)0241 (1001KI1001QV10138754)FROM 15TH AVENUE TAXI RANK IN ALEXANDRA LOAD, TURN RIGHT INTO ROOSEVELDT, TURN RIGHT 16TH AVENUE, TURN LEFT INTO LONDON ROAD, TURN LEFT INTO N3,TURN RIGHT INTO N1,TURN LEFT INTO R55,PROCEED STRAIGHT INTO QUAGGA ROAD,TURN LEFT INTOMAUNDE STREET,TURN LEFT TNTO MPHALANE STREET,TURN RIGHT INTO ATTERIDGEVILLE TAXI RANK DROP OFF AND LOAD,AND RETURN BACK SAME ROUTE TOP 15TH AVENUE TAXI RANK.
- 7.1.1.5 ALEXANDRA PAN AFRICA TAXI RANK (Origin), MARLBORO (Marlboro Park) (Destination) -GPCOJ(ARMSTA)0236A1(1001NM1367UV00138743)FROM ALEXANDRA PAN AFRICAN TAXI RANK LOAD,TURN LEFT INTO 3RD STREET,TURN RIGHT INTO WATT STREET,TURN RIGHT INTO OLD PRETORIA ROAD,TURN RIGHT INTO 8TH STREET,TURN RIGHT INTO ZINNIAR DRIVE,TURN LEFT INTO LILIUM AVENUE,TURN RIGHT INTO MARLBORO DRIVE,TURN LEFT INTO SOUTH WAY,TURN LEFT INTO OLYMPIA AVENUE, DROP OFF AND LOAD.

RETURN ROUTE :TURN LEFT INTO 15TH STREET,TURN RIGHT INTO 5TH AVENUE,TURN LEFT INTO MARLBORO DRIVE AND BACK THE SAME ROUTE TO 15TH AVENUE TAXI RANK.

- 7.1.1.5 ALEXANDRA MAIN TAXI RANK @ 15TH AVENUE (Origin), MARLBORO (Marlboro Park) (Destination) -GPCOJ(ARMSTA)0236 (1001KI1367UV00138742)FROM 15TH AVENUE TAXI RANK IN ALEXANDRA LOAD, TURN LEFT INTO ROOSEVELDT STREET, TURN LEFT INTO LOMBARDY ROAD, TURN RIGHT INTO FAR EAST BANK DRIVE, TURN LEFT INTO MARLBORO DRIVE, TURN RIGHT INTO SOUTH WAT STREET, TURN LEFT INTO OLYMPIA AVENUE, DROP OFF AND LOAD. RETURN ROUTE :TURN LEFT INTO 15TH STREET, TURN RIGHT INTO 5TH AVENUE, TURN LEFT INTO MARLBORO DRIVE AND BACK THE SAME ROUTE TO 15TH AVENUE TAXI RANK.
- 7.1.1.5 ALEXANDRA PAN AFRICA TAXI RANK (Origin), LIMBRO PARK TEMPORARY ALLOCATED TAXI RANK (Destination) - GPCOJ(ARMSTA)0234A1 (1001NM1001NR00138736)FROM ALEXANDRA PAN AFRICAN TAXI RANK, TURN LEFT INTO 3RD STREET,TURN RIGHT INTO WATT STREET,TURN RIGHT INTO OLD PRETORIA ROAD,TURN RIGHT INTO MARLBORO DRIVE,TURN LEFT INTO STAR SHEFFIELD DRIVE,TURN LEFT INTO BUSSINESS CENTRE,INTO LIMBRO PARK TEMPORARY ALLOCATED TAXI RANK DROP OFF AND LOAD AND RETRUN BACK SAME ROUTE TO 15TH AVENUE TAXI RANK.
- 7.1.1.5 ALEXANDRA MAIN TAXI RANK @ 15TH AVENUE (Origin), SLOANE (Bryanston) (Destination) -GPCOJ(ARMSTA)0228(1001KI13647Z00138670)FROM 15TH AVENUE RANK LOAD, TURN RIGHT INTO ROOSEVELDT, TURN LEFT INTO 13TH AVENUE,TURN RIGHT INTO LONDON ROAD,PROCEED STRAIGHT INTO AWKRIGHT AVENUE,TURN RIGHT INTO OLD PRETORIA ROAD,TURN LEFT INTO MARLBORO DRIVE ,TURN RIGHT INTO BOWLING ROAD,TURN LEFT INTO SOUTH STREET, TURN RIGHT INTO RIVONIA ROAD,TURN LEFT INTO SUMMIT ROAD,PROCEED STRAIGHT INTO BRYANSTON,TURN RIGHT INTO EATON LANE,TURN LEFT INTO SLOANE STREET,TURN LEFT INTO WILLIAM NICOLE DRIVE,INTO SLOANE SHOPPING CENTRE DROP OFF AND LOAD AND RETURN BACK SAME ROUTE TO 15TH AVENUE TAXI RANK.
- 7.1.1.5 ALEXANDRA PAN AFRICA TAXI RANK (Origin), Rosebank (Oxford) (Destination) -GPCOJ(ARMSTA)0226A1(1001NM1000FZ00138665)FROM ALEXANDRA PAN AFRICAN TAXI RANK LOAD,TURN LEFT INTO 3RD STREET,TURN RIGHT INTO WATT STREET,TURN LEFT INTO OLD PRETORIA ROAD,TURN RIGHT INTO CORLETT DRIVE,TURN LEFT INTO OXFORD ROAD,INTO ROSEBANK TAXI RANK DROP OFF AND LOAD.

RETURN ROUTE: FROM TAXI RANK ,TURN RIGHT INTO OXFORD STREET,TURN LEFT INTO MELROSE STREET,TURN LEF TINTO ATHOL OAKLANDS,PROCEED INTO SCOTT ROAD,TURN RIGHT INTO CORLETT DRIVE AND RETURN BACK SAME ROUTE TO PAN AFRICAN TAXI RANK.

7.1.1.5 ALEXANDRA MAIN TAXI RANK @ 15TH AVENUE (Origin), Rosebank (Oxford) (Destination) -GPCOJ(ARMSTA)0226(1001KI1000FZ00138664)FROM 15TH AVENUE TAXI RANK LOAD, TURN RIGHT INTO

ROOSEVELDT, TURN LEFT INTO 13TH AVENUE, TURN RIGHT INTO LONDON ROAD, PROCEED STRAIGHT INTO AWKRIGHT AVENUE, TURN LEFT INTO OLD PRETORIA ROAD, TURN RIGHT INTO CORLETT DRIVE, TURN LEFT INTO OXFORD ROAD, INTO ROSEBANK TAXI RANK DROP OFF AND LOAD.

RETURN ROUTE: FROM TAXI RANK ,TURN RIGHT INTO OXFORD STREET,TURN LEFT INTO MELROSE STREET,TURN LEFT INTO AATHOL OAKLANDS,PROCEED INTO SCOTT ROAD,TURN RIGHT INTO CORLETT DRIVE AND RETURN BACK SAME ROUTE TO 15TH AVENUE TAXI RANK.

- 7.1.1.6 ALEXANDRA PAN AFRICA TAXI RANK (Origin), JOHANNESBURG JACK MINCER TAXI RANK (Destination) -GPCOJ(ARMSTA)0225A1(1001NM1001YI00138661)FROM ALEXANDRA PAN AFRICAN TAXI RANK LOAD, TURN LEFT INTO 3RD STREET, TURN RIGHT INTO WATT STREET, TURN LEFT INTO OLD PRETORIA ROAD, PROCEED STRAIGHT INTO LOUIS BOTHA DRIVE, STRAIGHT INTO WILLIE STREET, PROCEED INTO CLARENDON PLACE, INTO KLEIN STREET, TURN LEFT INTO PLEIN STREET, TURN LEF INTO TWIST STREET, TURN LEFT INTO JACK MINCER TAXI RANK DROP OFF AND LOAD AND RETURN BACK SAME ROUTE TO PAN AFRICAN TAXI RANK.
- 7.1.1.6 MIDRAND MAIN TAXI RANK (Origin), FOURWAYS SHOPPING CENTRE MAIN TAXI RANK (Destination) -GPCOJ(ARMSTA)0229(1001KO1001LE00138676)FROM MIDRAND TAXI RANK LOAD, TURN RIGHT INTO OLD PRETORIA ROAD TURN LEFT INTO ALEXANDRA ROAD, TURN LEFT INTO VAN HEERDEN ROAD, TURN RIGHT INTO 7TH ROAD, TURN LEFT INTO WALTON ROAD, PROCEED STRAIGHT INTO NATURE STREET AND LEFT INTO R55,PROCEED STRAIGHT INTO R55 BRYANSTON, PROCEED STRAIGHT AND TURN RIGHT INTO WITKOPPEN, TURN RIGHT INTO MONTECASSINO BLVD,TURN RIGHT INTO WILLIAM NICOLE DRIVE,TURN LEFT INTO FOURWAYS BLVD,INTO FOURWAYS MALL TAXI RANK DROP OFF AND LOAD AND RETURN BACK THE SAME ROUTE TO MIDRAND.
- 7.1.1.6 ALEXANDRA PAN AFRICA TAXI RANK (Origin), SLOANE (Bryanston) (Destination) -GPCOJ(ARMSTA)0228A1(1001NM13647Z00138673)FROM ALEXANDRA PAN AFRICAN TAXI RANK LOAD,TURN LEFT INTO 3RD STREET,TURN RIGHT INTO WATT STREET,TURN RIGHT INTO OLD PRETORIA ROAD, TURN LEFT INTO MARLBORO DRIVE ,TURN RIGHT INTO BOWLING ROAD,TURN LEFT INTO SOUTH STREET, TURN RIGHT INTO RIVONIA ROAD,TURN LEFT INTO SUMMIT ROAD,PROCEED STRAIGHT INTO BRYANSTON,TURN RIGHT INTO EATON LANE,TURN LEFT INTO SLOANE STREET,TURN LEFT INTO WILLIAM NICOLE DRIVE,INTO SLOANE SHOPPING CENTRE DROP OFF AND LOAD AND RETURN BACK SAME ROUTE TO 15TH AVENUE TAXI RANK.
- 7.1.1.6 ALEXANDRA MAIN TAXI RANK @ 15TH AVENUE (Origin), JOHANNESBURG JACK MINCER TAXI RANK (Destination) - GPCOJ(ARMSTA)0225(1001KI1001YI00138657)15TH AVENUE IN ALEXANDRA LOAD, TURN RIGHT INTO ROOSEVELDT, TURN LEFT INTO 13TH AVENUE,TURN RIGHT INTO LONDON ROAD,PROCEED STRAIGHT INTO ARKWRIGHT AVENUE,TURN LEFT INTO OLD PRETORIA ROAD,PROCEED STRAIGHT INTO LOUIS BOTHA DRIVE,STRAIGHT INTO WILLIE STREET,PROCEED INTO CLARENDON PLACE,INTO KLEIN STREET,TURN LEFT INTO PLEIN STREET,TURN LEFT INTO TWIT STREET INTO JACK MINCER TAXI RANK DROP OFF AND LOAD AND RETURN BACK SAME ROUTE TO 15TH AVENUE TAXI RANK.
- 7.1.1.6 ALEXANDRA PAN AFRICA TAXI RANK (Origin), Sandton (West & Revonia) (Destination) -GPCOJ(ARMSTA)0223A1(1001NM1000HK00138637)FROM ALEXANDRA PAN AFRICAN TAXI RANK LOAD,TURN LEFT INTO 3RD STRET,TURN RIGHT INTO WATT STREET,TURN RIGHT INTO OLD PRETORIA ROAD,TURN RIGHT INTO ARKWRIGHT,TURN LEFT INTO GRAYSTON STREET, TURN LEFT INTO CATHERINE STREET,TURN RIGHT INTO WEST STREET INTO A TEMPORARY ALLOCATED TAXI RANK DROP OFF AND LOAD AND RETURN BACK SAME ROUTE TO PAN AFRICAN TAXI RANK.
- 7.1.1.6 ALEXANDRA MAIN TAXI RANK @ 15TH AVENUE (Origin), Sandton (West & Revonia) (Destination) -GPCOJ(ARMSTA)0223(1001KI1000HK00138636)FROM 15TH AVENUE TAXI RANK IN ALEXANDRA LOAD, TURN RIGHT INTO ROOSEVELDT, TURN LEFT INTO 13TH AVENUE,TURN RIGHT INTO LONDON ROAD,STRAIGHT IINTO ARKWRIGHT ,TURN LEFT INTO GRAYSTON STREET, TURN LEFT INTO CATHERINE STREET,TURN RIGHT INTO WEST STREET INTO A TEMPORARY ALLOCATED TAXI RANK DROP OFF AND LOAD AND RETURN BACK SAME ROUTE TO 15TH AVENUE TAXI RANK.
- 7.1.1.6 ALEXANDRA PAN AFRICA TAXI RANK (Origin), Parkmore (Sandton / Rosebank) (Destination) -GPCOJ(ARMSTA)0222A1(1001NM12060C00138635)FROM ALEXANDRA PAN AFRICAN TAXI RANK LOAD, TURN LEFT INTO 3RD STREET, TURN LEFT INTO WATT STREET, TURN LEFT INTO OLD PRETORIA ROAD, TURN RIGHT INTO ARKRIGHT STREET, TURN LEFT INTO GRAYSTON DRIVE, ,TURN RIGHT INTO 11TH STREET INTO A TEMPORARY ALLOCATED TAXI RANK DROP OFF AND LOAD AND RETURN BACK SAME ROUTE TO PAN

AFRICAN TAXI RANK.

- 7.1.1.6 ALEXANDRA MAIN TAXI RANK @ 15TH AVENUE (Origin), Parkmore (Sandton / Rosebank) (Destination) -GPCOJ(ARMSTA)0222 (1001KI12060C00138634)FROM 15TH AVENUE TAXI RANK IN ALEXANDRA LOAD, TURN RIGHT INTO ROOSEVELDT, TURN LEFT INTO 13TH AVENUE,TURN RIGHT INTO LONDON ROAD,STRAIGHT INTO ARKWRIGHT ,TURN LEFT INTO GRAYSTON STREET,TURN RIGHT INTO 11TH STREET INTO A TEMPORARY ALLOCATED TAXI RANK DROP OFF AND LOAD AND RETURN BACK SAME ROUTE TO 15TH AVENUE TAXI RANK.
- 7.1.1.6 ALEXANDRA PAN AFRICA TAXI RANK (Origin), Randburg Mall (Jan Smuts Ave) (Destination) -GPCOJ(ARMSTA)0221A1(1001NM1000HM00138633)FROM ALEXANDRA PAN AFRICAN TAXI RANK LOAD, TURN LEFT NTO 3RD STRET, TURN RIGHT INTO WATT STREET, TURN LEFT INTO OLD PRETORIA ROAD, TURN RIGHT INTO ARKWRIGHT ,TURN LEFT INTO GRAYSTON STREET, TURN RIGHT INTO SANTON DRIVE, TURN RIGHT INTO WILLIAM NICOLE DRIVE ,TURN LEFT INTO REPUBLIC ROAD, TURN RIGHT INTO JAN SMUTS AVENUE, TURN LEFT INTO RANDBURG MALL SHOPPING CENTRE TAXI RANK DROP OFF AND LOAD AND RETURN BACK SAME ROUTE TO PAN AFRICAN TAXI RANK.
- 7.1.1.6 ALEXANDRA MAIN TAXI RANK @ 15TH AVENUE (Origin), Randburg Mall (Jan Smuts Ave) (Destination) -GPCOJ(ARMSTA)0221(1001KI1000HM00138632)FROM 15TH AVENUE TAXI RANK IN ALEXANDRA LOAD, TURN RIGHT INTO ROOSEVELDT, TURN LEFT INTO 13TH AVENUE,TURN RIGHT INTO LONDON ROAD,STRAIGHT IINTO ARKWRIGHT ,TURN LEFT INTO GRAYSTON STREET,TURN RIGHT INTO SANTON DRIVE,TURN RIGHT INTO WILLIAM NICOLE DRIVE ,TURN LEFT INTO REPUBLIC ROAD,TURN RIGHT INTO JAN SMUTS AVENUE,TURN LEFT INTO RANDBURG MALL SHOPPING CENTRE TAXI RANK DROP OFF AND LOAD AND RETURN BACK SAME ROUTE TO 15TH AVENUE TAXI RANK.
- 7.1.1.7 ALEXANDRA MAIN TAXI RANK @ 15TH AVENUE (Origin), Diepsloot(1) (Diepsloot 1) (Destination) -GPCOJ(ARMSTA)2076(1001KI1000GT00199232)From Alexandra 15th avenue taxi rank turn left into 15th avenue turn left into Vasco da Gam into 1st street turn right into 1st avenue into viola turn left into leed street turn right into Pretoria main road proceed straight turn left into woodmead drive (R55) proceed straight pass woodmead shopping centre proceed straight turn left into summit road proceed straight turn left into William Nichol drive turn right into main road turn right into Diepsloot Taxi Rank.
- 7.1.1.7 ALEXANDRA MAIN TAXI RANK @ 15TH AVENUE (Origin), Diepsloot(1) (Diepsloot 1) (Destination) -GPCOJ(ARMSTA)0273(1001KI1000GT00199231)From Alexandra 15th taxi rank right into 15th avenue turn left into Roosevelt turn right into 16th avenue turn left into London road turn left into N3 into N1 right into Rivonia road turn left into Witkoppen road proceed straight turn right into William Nichol drive proceed straight turn left into main road turn right into Diepsloot Taxi Rank.
- 7.1.1.7 OLIVAENHOUTBOSCH TEMPORARY ALLOCATED TAXI RANK (Origin), Rosebank Killarney mall (Destination) -GPCOJ(ARMSTA)0272(10024C10024S00199141)FROM OLIVANHOUTBOTCH TAXI RANK LOAD AND LEFT INTO R55, PROCEED AND ONRAMP INTO M1 AND OFF RAMP INTO CORLETT DRIVE, TURN LEFT INTO OXFORD ROAD DROP OFF AND LOAD, BACK INTO OXFORD ROAD AND PROCEED STRAIGHT AND LEFT INTO RIVERIA ROAD TO KILLARNEY MALL DROP OFF AND LOAD AND BACK THE SAME ROUTE
- 7.1.1.7 JOHANNESBURG JACK MINCER TAXI RANK (Origin), Lone creek street temp. rank (Destination) -GPCOJ(ARMSTA)0271(1001YI10024R00199140)FROM JACK MINCER LOAD AND TURN LEFT INTO TWIST STREET/ PROCEED STRAIGHT AND TURN RIGHT INTO CLEARDON PLACE AND PROCEED TO WILLIES STREET, PROCEED AND TURN LEFT INTO HOUGHTON DRIVE AND OFF RAOMP INTO M1, PROCEED STRAIGHT AND JOIN N1 AND OFF RAMP INTO ALLANDALE ROAD AND LEFT INTO LONE GREEK STREET AND LEFT INTO KARKLOOP STREET AND LEFT INTO JUKSKEI VIEW STREET, OFF-LOAD AND LOAD, BACK TO JUKSKEI STREET AND RIGHT INTO MAGWA STREET AND LEFT INTO LONE CREEK STREETAND BACK THE SAME ROUTE. ALTINATIVE: FROM N1 OFF-RAMP INTO JUKSKEI VIEW STREET, OFF-LOAD AND TURN RIGHT INTO MAXIWELL DRIVE RIGHT INTO JUKSKEI VIEW STREET, OFF-LOAD AND TURN RIGHT INTO RIGHT INTO MAGWA STREET AND LEFT INTO LONE CREEK STREETAND BACK TO JUKSKEI STREET AND RIGHT INTO MAGWA STREET AND LEFT INTO LONE CREEK STREETAND BACK TO JUKSKEI STREET AND RIGHT INTO MAGWA STREET AND LEFT INTO LONE CREEK STREETAND BACK TO JUKSKEI STREET AND
- 7.1.1.7 Rabie Ridge (Next to Police Station) (Origin), Thohoyandou (Thohayandou) (Destination) GPCOJ(ARMSTA) 0267INT(1000ID5209HL10196586)FROM STRANDLOPER ROAD AND DASSIEVANGER CRES, TURN LEFT RIEDUIKER ROAD, CONTINUE RIETDUIKER ROAD, CONTINUE DANE ROAD, TURN RIGHT WEST ROAD, TURN RIGHT OLD PRETORIA MAIN (R101) ROAD, TURN LEFT DALE ROAD, CONTINUE KERK STREET, TURN LEFT MARKET STREET, FROM MIDRAND TAXI RANK CORNER SOUTH STREET AND MARKET STREET LOAD,TURN RIGHT INTO OLD PRETORIA ROAD,PROCEED STRAIGHT AND TURN LEFT INTO NEW ROAD,TURN RIGHT INTO NI NORTH, N1 PROCEED STRIAGHT AND JOIN BEN SCHOEMAN, PROCEED AND JOIN POTGIETER STREET, TURN RIGHT BOOM STREET, TURN LEFT INTO HAMMANSKRAAL ROAD R101 PROCEED STRAIGHT AND PASS THE FOLLOWING TOWNS: HAMMANSKRAAL DROP OFF, PIENAARSRIVER, BELA-BELA, MODIMOLELLE, MOOKGOPONG DROP OFF, MOKOPANE DROP OFF, PROCEED STRAIGHT TO POLOKWANE AND TURN LEFT INTO GROBLER STREET, TURN LEFT INTO MARKET STREET, PROCEED AND TURN LEFT INTO EXCELSIOR STREET, TURN RIGHT INTO PIETERSBURG INDIAN COMPLEX TEMPORARY ALLOCATED, PROCEED STRAIGHT

AN JOIN R524 AT MAKHADU, TURN LEFT INTO MAN ROAD, PROCEED TO SIBASA TAXI RANK, PASS SIBASA TO MUTALE BAND TAXI RANK AND BACK THE SAME ROUTE

GPCOJ(ARMSTA) 0268A1 INT RABIE RIDGE TAXI RANK VENDA (THOHOYANDOU) SIBASA TAXI RANK FROM STRANDLOPER ROAD AND DASSIEVANGER CRES, TURN LEFT RIEDUIKER ROAD, CONTINUE RIETDUIKER ROAD, CONTINUE DANE ROAD, TURN RIGHT WEST ROAD, TURN RIGHT OLD PRETORIA MAIN (R101) ROAD, TURN LEFT DALE ROAD, CONTINUE KERK STREET, TURN LEFT MARKET STREET, FROM MIDRAND TAXI RANK CORNER SOUTH STREET AND MARKET STREET LOAD,TURN RIGHT INTO OLD PRETORIA ROAD,PROCEED STRAIGHT AND TURN LEFT INTO NEW ROAD,TURN RIGHT INTO NI NORTH, N1 PROCEED STRIAGHT AND JOIN BEN SCHOEMAN, PROCEED AND JOIN POTGIETER STREET, TURN RIGHT BOOM STREET, TURN LEFT INTO HAMMANSKRAAL ROAD R101 PROCEED STRAIGHT AND PASS THE FOLLOWING TOWNS: HAMMANSKRAAL DROP OFF, PIENAARSRIVER, BELA-BELA, MODIMOLELLE, MOOKGOPONG DROP OFF, MOKOPANE DROP OFF, PROCEED STRAIGHT TO POLOKWANE AND TURN LEFT INTO GROBLER STREET, TURN LEFT INTO MARKET STREET, PROCEED AND TURN LEFT INTO EXCELSIOR STREET, TURN RIGHT INTO PIETERSBURG INDIAN COMPLEX PROCEED TURN LEFT INTO N1, TURN RIGHT INTO R528, PROCEED AND TURN LEFT INTO VUWANI ROAD, TURN LEFT INTO D1253, TURN RIGHT INTO R524, PROCEED AND TURN LEFT INTO MAN ROAD TO SIBASA TAXI, PROCEED TO MOTALE BAND TAXI RANK AND BACK THE SAME ROUTE

GPCOJ(ARMSTA) 0269A2 INT RABIE RIDGE TAXI RANK VENDA (THOHOYANDOU) SIBASA TAXI RANK FROM STRANDLOPER ROAD AND DASSIEVANGER CRES, TURN LEFT RIEDUIKER ROAD, CONTINUE RIETDUIKER ROAD, CONTINUE DANE ROAD, TURN RIGHT WEST ROAD, TURN RIGHT OLD PRETORIA MAIN (R101) ROAD, TURN LEFT DALE ROAD, CONTINUE KERK STREET, TURN LEFT MARKET STREET, FROM MIDRAND TAXI RANK CORNER SOUTH STREET AND MARKET STREET LOAD,TURN RIGHT INTO OLD PRETORIA ROAD,PROCEED STRAIGHT AND TURN LEFT INTO NEW ROAD,TURN RIGHT INTO NI NORTH, N1 PROCEED STRIAGHT AND JOIN BEN SCHOEMAN, PROCEED AND JOIN POTGIETER STREET, TURN RIGHT BOOM STREET, TURN LEFT INTO HAMMANSKRAAL ROAD R101 PROCEED STRAIGHT AND PASS THE FOLLOWING TOWNS: HAMMANSKRAAL DROP OFF, PIENAARSRIVER, BELA-BELA, MODIMOLELLE, MOOKGOPONG DROP OFF, MOKOPANE DROP OFF, PROCEED STRAIGHT TO POLOKWANE AND TURN LEFT INTO GROBLER STREET, TURN LEFT INTO MARKET STREET, PROCEED AND TURN LEFT INTO GROBLER STREET, TURN LEFT INTO MARKET STREET, PROCEED AND TURN LEFT INTO GROBLER STREET, TURN LEFT INTO MARKET STREET, PROCEED AND TURN LEFT INTO BROBLER STREET, TURN LEFT INTO MARKET STREET, PROCEED AND TURN LEFT INTO BROBLER STREET, TURN LEFT INTO MARKET STREET, PROCEED AND TURN LEFT INTO BROBLER STREET, TURN LEFT INTO MARKET STREET, PROCEED AND TURN LEFT INTO FIGHT INTO PIETERSBURG INDIAN COMPLEX TEMPORARY ALLOCATED, PROCEED AND TURN RIGHT TO JOIN R523 TO SILOMO HOSPITAL TAXI RANK, PROCEED TO SIBASA TAXI RANK, PROCEED TO MUTALE BAND TAXI RANK AND BACK THE SAME ROUTE

GPCOJ(ARMSTA) 0270A3 INT RABIE RIDGE TAXI RANK VENDA (THOHOYANDOU) SIBASA TAXI RANK FROM STRANDLOPER ROAD AND DASSIEVANGER CRES, TURN LEFT RIEDUIKER ROAD, CONTINUE RIETDUIKER ROAD, CONTINUE DANE ROAD, TURN RIGHT WEST ROAD, TURN RIGHT OLD PRETORIA MAIN (R101) ROAD, TURN LEFT DALE ROAD, CONTINUE KERK STREET, TURN LEFT MARKET STREET, FROM MIDRAND TAXI RANK CORNER SOUTH STREET AND MARKET STREET LOAD, TURN RIGHT INTO OLD PRETORIA ROAD, PROCEED STRAIG

- 7.1.1.7 MIDRAND MAIN TAXI RANK @ HALFWAY HOUSE (Origin), Thohoyandou (Thohayandou) (Destination) -GPCOJ(ARMSTA) 0263INT(1001KN5209HL10196584)FROM MIDRAND TAXI RANK CORNER SOUTH STREET AND MARKET STREET LOAD, TURN RIGHT INTO OLD PRETORIA ROAD, PROCEED STRAIGHT AND TURN LEFT INTO NEW ROAD, TURN RIGHT INTO NI NORTH, N1 PROCEED STRIAGHT AND JOIN BEN SCHOEMAN, PROCEED AND JOIN POTGIETER STREET, TURN RIGHT BOOM STREET, TURN LEFT INTO HAMMANSKRAAL ROAD R101 PROCEED STRAIGHT AND PASS THE FOLLOWING TOWNS: HAMMANSKRAAL DROP OFF, PIENAARSRIVER, BELA-BELA, MODIMOLELLE, MOOKGOPONG DROP OFF, MOKOPANE DROP OFF, PIENAARSRIVER, BELA-BELA, MODIMOLELLE, MOOKGOPONG DROP OFF, MOKOPANE DROP OFF, PROCEED STRAIGHT TO POLOKWANE AND TURN LEFT INTO GROBLER STREET, TURN LEFT INTO MARKET STREET, PROCEED AND TURN LEFT INTO EXCELSIOR STREET, TURN RIGHT INTO PIETERSBURG INDIAN COMPLEX, PROCEED TURN LEFT INTO N1, TURN RIGHT INTO R528, PROCEED AND TURN LEFT INTO VUWANI ROAD, TURN LEFT INTO D1253, TURN RIGHT INTO R524, PROCEED AND TURN LEFT INTO MAN ROAD TO SIBASA TAXI, PROCEED TO MOTALE BAND TAXI RANK AND BACK THE SAME ROUTE
- 7.1.1.7 ALEXANDRA PAN AFRICA TAXI RANK (Origin), DIEPSLOOT MAIN TAXI RANK (Destination) GPCOJ(ARMSTA) 2078(1001NM1001RE00199504)From Pan Africa Tax Rank turn right into 3rd street turn into left Arckwright Avenue into Andries street turn right into M1 proceed straight into N1 turn left into Olifansfontein road proceed straight and left into Summit road turn left into William Nichol turn right into main road turn right into Diepsloot Taxi Rank.
- 7.1.1.7 ALEXANDRA PAN AFRICA TAXI RANK (Origin), DIEPSLOOT MAIN TAXI RANK (Destination) -GPCOJ(ARMSTA)2078A(1001NM1001RE00199558)FROM PAN AFRICA TAX RANK TURN RIGHT INTO 3RD STREET TURN INTO LEFT ARCKWRIGHT AVENUE INTO ANDRIES STREET TURN RIGHT INTO M1 PROCEED STRAIGHT INTO N1 TURN LEFT INTO OLIFANSFONTEIN ROAD PROCEED STRAIGHT AND LEFT INTO SUMMIT ROAD TURN LEFT INTO WILLIAM NICHOL TURN RIGHT INTO MAIN ROAD TURN RIGHT INTO DIEPSLOOT TAXI RANK
- 7.1.1.7 ALEXANDRA MAIN TAXI RANK @ 15TH AVENUE (Origin), DIEPSLOOT MAIN TAXI RANK (Destination) -

GPCOJ(ARMSLTA)2078(1001KI1001RE00199571)FROM ALEXANDRA 15TH TAXI RANK LOAD AND TURN RIGHT INTO 15TH AVENUE THEN LEFT INTO ROOSEVELT, TURN RIGHT INTO 16TH AVENUE THEN LEFT INTO LONDON ROAD AND LEFT INTO N3 INTO N1 TURN RIGHT INTO RIVONIA ROAD, LEFT INTO WITKOPPEN ROAD AND PROCEED TO WILLIAM NOCHOL DRIVE AND TURN LEFT INTO MAIN ROAD AND RIGHT INTO DIEPSLOOT TAXI RANK. ALTINATIVE: LEFT INTO 3RD STREET AND TURN LEFT INTO ARCKWRIGHT AVENUE INTO ANDRIES STREET AND RIGHT INTO M1, PROCEED STRAIGHT AND JOIN N1 AND OFF RAMP INTO OLIFANTSFONTEIN ROAD, PROCEED STRAIGHT INTO SUMMIT ROAD AND RIGHT INTO WILLIAM NICHOL DRIVE AND PROCEED TO MAIN ROAD, TURN RIGHT INTO DIEPSLOOT TAXI RANK.

- 7.1.1.7 FOURWAYS SHOPPING CENTRE MAIN TAXI RANK (Origin), ENNERALE INTERNAL (LOCAL) (Destination) -GPCOJ(ARMSTA)0254(1001LE10020000199572)FROM FOURWAYS TAXI RANK LOAD,TURN RIGHT INTO FOURWAYS BLVD.TURN RIGHT INTO WILLIAM NICOLE DRIVE,TURN RIGHT INTO M1 SOUTH, PROCEED STRAIGHT INTO GRASMERE TOLL PLAZA TURN RIGHT INTO R557,PROCEED STRAIGHT AND TURN LEFT INTO ENNERDALE TAXI RANK DROP OFF AND LOAD AND RETURN BACK SAME ROUTE TO FOURWAYS TAXI RANK.
- 7.1.1.8 MIDRAND MAIN TAXI RANK (Origin), Atteridgeville (Pretoria) (Destination) -GPCOJ(ARMSTA)0245(1001KO1205TT10199573)FROM MIDRAND TAXI RANK LOAD, TURN RIGHT INTO OLD PRETORIA ROAD, TURN LEFT INTO R562, TURN RIGHT INMTO R55, PROCEED STRAIGHT INTO QUAGGA ROAD, TURN LEFT INTO MAUNDE STREET, TURN LEFT INTO MPHALANE STREET, TURN RIGHT INTO ATTERIDGEVILLE TAXI RANK DROP OFF AND LOAD, AND RETURN BACK SAME ROUTE TO SANDTON TAXI RANK. (JOINT VENTURE ASTOA),
- 7.1.1.8 RANDBURG MAIN TAXI RANK (Origin), Ennerdale & Lawley Taxi Rank (Destination) -GPCOJ(ARMSTA)0253(1001RB10017M00199574)FROM RANDBURG TAXI RANK LOAD, TURN LEFT INTO JAN SMUTS AVENUE, TURN RIGHT INTO HENDRICK VERWOERD DRIVE, TURN LEFT INTO BOND STREET, TURN RIGHT INTO MAIN AVENUE, TURN LEFT INTO OXFORD STREET, TURN RIGHT INTO STRYDOM DRIVE, TURN LEFT INTO M1 SOUTH, PROCEED STRAIGHT INTO GRASMERE TOLL PLAZA TURN RIGHT INTO R557, PROCEED STRAIGHT AND TURN LEFT INTO ENNERDALE TAXI RANK DROP OFF AND LOAD AND RETURN BACK SAME ROUTE TO RANDBURG TAXI RANK.
- 7.1.1.8 OLIVENHOUTSBOSCH TAXI RANK (Origin), ENNERDALE MAIN TAXI RANK (Main Road & James str) (Destination) -GPCOJ(ARMSTA)0252(10024U10002T00199575)FROM OLIVENHOUTBOSCH TAXI RANK LOAD, TURN LEFT INTO R55, PROCEED STRAIGHT INTO KYALAMI TAXI RANKLOAD,TURN LEFT INTO R55,PROCEED STRAIGHT AND TURN RIGHT INTO MAXWELL ROAD,TURN LEFT INTO WITKOPPEN ROAD,TURN LEFT INTO RIVONIA ROAD, TURN RIGHT INTO M1 SOUTH,PROCEED STRAIGHT INTO GRASMERE TOLL PLAZA TURN RIGHT INTO R557,PROCEED STRAIGHT AND TURN LEFT INTO ENNERDALE TAXI RANK DROP OFF AND LOAD AND RETURN BACK SAME ROUTE TO OLIVENHOUTBOSCH TAXI RANK.
- 7.1.1.8 SANDTON TAXI RANK (Origin), DIEPSLOOT MAIN TAXI RANK (Destination) -GPCOJ(ARMSTA)2078A1(1001NO1001RE00199576)FROM SANDTON TAXI RANK TURN RIGHT INTO 5TH STREET AND LEFT INTO RIVOONIA ROAD PROCEED STRAIGHT AND TURN LEFT INTO WITKOPPEN ROAD AND PROCEED TO WILLIAM NICHOL DRIVE, PROCEED STRAIGHT AND TURN LEFT INTO MAIN ROAD AND RIGHT INTO DIEPSLOOT TAXI RANK. ALTINATIVE: FORM RIVONIA ROAD PROCEED STRAIGHT AND TURN LEFT INTO WITKOPPEN ROAD AND TURN RIGHT INTO WILLIAM NICHOL DRIVE , PROCEED STRAIGHT MAIN ROAD AND RIGHT INTO DIEPSLOOT TAXI RANK.
- 7.1.1.8 MIDRAND MAIN TAXI RANK (Origin), Thohoyandou (Thohayandou) (Destination) GPCOJ(ARMSTA) 0266A3 INT(1001KO5209HL10199577)FROM MIDRAND TAXI RANK CORNER SOUTH STREET AND MARKET STREET LOAD, TURN RIGHT INTO OLD PRETORIA ROAD, PROCEED STRAIGHT AND TURN LEFT INTO NEW ROAD, TURN RIGHT INTO NI NORTH, N1 PROCEED STRIAGHT AND JOIN BEN SCHOEMAN, PROCEED AND JOIN POTGIETER STREET, TURN RIGHT BOOM STREET, TURN LEFT INTO HAMMANSKRAAL ROAD R101 PROCEED STRAIGHT AND PASS THE FOLLOWING TOWNS: HAMMANSKRAAL DROP OFF, PIENAARSRIVER, BELA-BELA, MODIMOLELLE, MOOKGOPONG DROP OFF, MOKOPANE DROP OFF, PROCEED STRAIGHT TO POLOKWANE AND TURN LEFT INTO GROBLER STREET, TURN LEFT INTO MARKET STREET, PROCEED AND TURN LEFT INTO EXCELSIOR STREET, TURN RIGHT INTO PIETERSBURG INDIAN COMPLEX TEMPORARY ALLOCATED, PROCEED AND JOIN R523 TO KHAKHU ROAD TO TSHIXWADZA AND PASS MUSWADI TO MUTALE BAND TAXI RANK AND BACK THE SAME ROUTE
- 7.1.1.8 MIDRAND MAIN TAXI RANK (Origin), Thohoyandou (Thohayandou) (Destination) GPCOJ(ARMSLDTA) 0265A2 INT(1001KO5209HL10199494)FROM MIDRAND TAXI RANK CORNER SOUTH STREET AND MARKET STREET LOAD, TURN RIGHT INTO OLD PRETORIA ROAD, PROCEED STRAIGHT AND TURN LEFT INTO NEW ROAD, TURN RIGHT INTO NI NORTH, N1 PROCEED STRIAGHT AND JOIN BEN SCHOEMAN, PROCEED AND JOIN POTGIETER STREET, TURN RIGHT BOOM STREET, TURN LEFT INTO HAMMANSKRAAL ROAD R101 PROCEED STRAIGHT AND PASS THE FOLLOWING TOWNS: HAMMANSKRAAL DROP OFF, PIENAARSRIVER, BELA-BELA,

MODIMOLELLE, MOOKGOPONG DROP OFF, MOKOPANE DROP OFF, PROCEED STRAIGHT TO POLOKWANE AND TURN LEFT INTO GROBLER STREET, TURN LEFT INTO MARKET STREET, PROCEED AND TURN LEFT INTO EXCELSIOR STREET, TURN RIGHT INTO PIETERSBURG INDIAN COMPLEX TEMPORARY ALLOCATED, PROCEED STRAIGHT AN JOIN R524 AT MAKHADU, TURN LEFT INTO MAN ROAD, PROCEED TO SIBASA, PASS SIBASA TO MUTALE BAND TAXI RANK AND BACK THE SAME ROUTE

- 7.1.1.8 ALEXANDRA PAN AFRICA TAXI RANK (Origin), Rivonia (Sandton / Rosebank) (Destination) -GPCOJ(ARMSTA)0205A1(1001NM1205XB00140640)FROM ALEXANDRA PAN AFRICAN TAXI RANK LOAD,TURN LEFT INTO 3RD STREET,TURN RIGHT INTO WATT STREET ,TURN RIGHT INTO OLD PRETORIA ROAD.,TURN LEFT INTO MARLBORO DRIVE,TURN RIGHT INTO BOWLING,TURN LEFT INTO SOUTH ROAD,TURN RIGHT INTO EAST ROAD,TURN LEFT INTO ALLON ROAD,ROAD, TURN LEFT INTO CORNER WITKOPPEN ROAD AND RIVONIA ROAD DROP OFF AND LOAD AND RETURN BACK SAME ROUTE TO 15TH AVENUE TAXI RANK IN ALEXANDRA.
- 7.1.1.8 ALEXANDRA PAN AFRICA TAXI RANK (Origin), Sunninghill Main Rank (Edison Street) (Destination) -GPCOJ(ARMSTA)0201A2(1001NM1000I600140639)FROM ALEXANDRA PAN AFRICAN TAXI RANK LOAD, TURN LEFT INTO 3rd STREET, TURN RIGHT INTO WATT STREET,TURN RIGHT INTO OLD PRETORIA ROAD,TURN LEFT INTO MARLBORO DRIVE,TURN RIGHT INTO BOWLING AVENUE,PROCEED STRAIGHT INTO NANYUKI ROAD,TURN LEFT INTO TANA ROAD,PROCEED INTO SUNNING HILL SHOPPING CENTRE TEMPORARY ALLOCATED TAXI RANK AND RETURN BACK THE SAME ROUTE TO ALEXANDRA PAN AFRICAN TAXI RANK.
- 7.1.1.8 KYALAMI TEMPORARY ALLOCATED TAXI RANNK (Origin), ATTERIDGEVILLE MPHALANE MAIN TAXI RANK (Destination) - GPCOJ(ARMSTA)0244 (1001NT1001QV10138785)KYALAMI TAXI RANK CNR. MAIN ROAD & KENNILWORTH STREET ATTERIDGEVILLE TAXI RANK FROM KYALAMI TAXI RANK CNR. MAIN ROAD &KENNILWORTH STREET LOAD,PROCEED STRAIGHT INTO R55, PROCEED STRAIGHT INTO QUAGGA ROAD,TURN LEFT INTO MAUNDE STREET,TURN LEFT INTO MPHALANE STREET,TURN RIGHT INTO ATTERIDGEVILLE TAXI RANK DROP OFF AND LOAD,AND RETURN BACK SAME ROUTE TO SANDTON TAXI RANK.

(JOINT VENTURE ASTOA),

- 7.1.1.8 ALEXANDRA PAN AFRICA TAXI RANK (Origin), Thohoyandou (Thohayandou) (Destination) GPCOJ(ARMSTA) 0262A2 INT(1001NM5209HL10196581)FROM ALEXANDRA PAN AFRICA TAXI RAN LOAD, TURN LEFT INTO 3RD STREET, TURN RIGHT INTO OLD PRETORIA MAIN ROAD PROCEED STRAIGHT AND TURN RIGHT INTO MARKET STREET AND TURN LEFT INTO MIDRAND TAXI RANK LOAD, RETURN BACK TO OLD PRETORIA ROAD, TURN LEFT INTO NEW ROAD, PROCEED AND JOIN N1 PROCEED STRIAGHT AND JOIN BEN SCHOEMAN, PROCEED AND JOIN POTGIETER STREET, TURN RIGHT BOOM STREET, TURN LEFT INTO HAMMANSKRAAL ROAD R101 PROCEED STRAIGHT AND PASS THE FOLLOWING TOWNS: HAMMANSKRAAL DROP OFF, PIENAARSRIVER, BELA-BELA, MODIMOLELLE, MOOKGOPONG DROP OFF, MOKOPANE DROP OFF, PROCEED STRAIGHT TO POLOKWANE AND TURN LEFT INTO GROBLER STREET, TURN RIGHT INTO MARKET STREET, PROCEED AND TURN LEFT INTO EXCELSIOR STREET, TURN RIGHT INTO PIETERSBURG INDIAN COMPLEX, PROCEED AND TURN RIGHT TO JOIN R523 TO SILOMU HOSPITAL TAXI RANK, PROCEED TO SIBASA TAXI RANK, PROCEED TO MUTALE BAND TAXI RANK AND BACK THE SAME ROUTE
- 7.1.1.9 Randburg Taxi Rank (Origin), ATTERIDGEVILLE MPHALANE MAIN TAXI RANK (Destination) -GPCOJ(ARMSTA)0243(1000ZB1001QV10138784)FROM RANDBURG TAXI RANK LOAD, TURN LEFT INTO JAN SMUTS, TURN RIGHT INTO JOHN FOSTER DRIVE INTO FERNDALE TAXI RANK DROP OFF AND LOAD, PROCEED WITH JOHN FOSTER DRIVE, INTO MAIN ROAD, TURN LEFT INTO WILLIAM NICOLE DRIVE, TURN RIGHT INTO WESTERN BYPASS, TURN LEFT INTO RIVONIA ROAD, TURN RIGHT INTO NAVASHA ROAD, TURN RIGHT INTO MALINDI STREET, PROCEED AND JOIN MAIN ROAD, TURN RIGHT INTO SHAKESPEARE ROAD, TURN LEFT INTO R55 PROCEED STRAIGHT INTO QUAGGA ROAD, TURN LEFT INTO MAUNDE STREET, TURN LEFT INTO MPHALANE STREET, TURN RIGHT INTO ATTERIDGEVILLE TAXI RANK DROP OFF AND LOAD, AND RETURN BACK SAME ROUTE TO SANDTON TAXI RANK.

(JOINT VENTURE ASTOA),

7.1.1.9 Sunninghill Main Rank (Edison Street) (Origin), JOHANNESBURG JACK MINCER TAXI RANK (Destination) -GPCOJ(ARMSTA)0240 (1000I61001YI00138748)FROM SUNNING HILL SHOPPING CENTRE TAXI RANK LOAD, PROCEED STRAIGHT TO TANA ROAD, TURN RIGHT INTO NANYUKI ROAD, PROCEED STRAIGHT INTO BOWLING ROAD, TURN LEFT INTO MALBORO DRIVE, TURN RIGHT INTO N1, TURN LEFT INTO HOUGHTON DRIVE, TURN RIGHT INTO WILLIE DRIVE,INTO CLARENDON PLACE,PROCEED STRAIGHT INTO KLEIN STREET, TURN RIGHT INTO SMITH STREET, TURN LEFT INTO KLEIN STREET, TURN LEFT INTO PLEIN STREET, TURN LEFT INTO TWIST STREET AND TURN LEFT INTO JACK MINCER TXI RANK DROP OFF AND LOAD.

RETURN ROUTE : TURN LEFT INTO TWIST STREET, TURN RIGHT INTO CLARENDON PLACE AND BACK THE 14

SAME WAY.

- 7.1.1.9 ALEXANDRA PAN AFRICA TAXI RANK (Origin), Midrand (Diepsloot) (Destination) -GPCOJARMSTA)0213A1(1001NM1205HV00138816)FROM ALEXANDRA PAN AFRICAN TAXI RANK LOAD, TURN LEFT INTO 3RD STRET, TURN RIGHT INTO WATT STREET, TURN RIGHT INTO OLD PRETORIA ROAD, PROCEED STRAIGHT AND TURN LEFT INTO ALLANDALE ROAD, TURN RIGHT INTO OLD PRETORIA ROAD, TURN LEFT TURN LEFT INTO CORPORATE PARK TEMPORARY ALLOCATED TAXI RANK OPPOSITE SHOPPING COMPLEX DROP OFF AND LOAD AND RETURN BACK SAME ROUTE TO ALEXANDR PAN AFRICAN TAXI RANK.
- 7.1.1.9 ALEXANDRA MAIN TAXI RANK @ 15TH AVENUE (Origin), Midrand (Diepsloot) (Destination) GPCOJARMSTA)0213 (1001KI1205HV00138820)FROM 15TH AVENUE TAXI RANK IN ALEXANDRA LOAD TURN RIGHT INTO ROOSEVELDT, TURN RIGHT 16TH AVENUE, TURN LEFT INTO LONDON ROAD, TURN LEFT INTO N3, TURN RIGHT INTO N1 NORTH, TURN RIGHT INTO R562, TURN LEFT INTO OLD PRETORIA ROAD, TURN LEFT INTO CORPORATE PARK TEMPORARY ALLOCATED TAXI RANK OPPOSITE SHOPPING COMPLEX DROP OFF AND LOAD AND RETURN BACK SAME ROUTE TO 15TH AVENUE TAXI RANK.
- 7.1.1.9 OLIVENHOUTSBOSCH TAXI RANK (Origin), ATTERIDGEVILLE MPHALANE MAIN TAXI RANK (Destination) -GPCOJ(ARMSTA)0246(10024U1001QV10199578)FROM OLIVENHOUTBOSCH TAXI RANK LOAD,TURN LEFT INTO R55, PROCEED STRAIGHT INTO QUAGGA ROAD,TURN LEFT INTO MAUNDE STREET,TURN LEFT INTO MPHALANE STREET,TURN RIGHT INTO ATTERIDGEVILLE TAXI RANK DROP OFF AND LOAD,AND RETURN BACK SAME ROUTE TO SANDTON TAXI RANK.

(JOINT VENTURE ASTOA), (J.V.AGREEMENTS WITH ASTOA BROGHT FORWARD)

- 7.1.1.9 TSUTSUMANI TAXI RANK (Origin), DIEPSLOOT MAIN TAXI RANK (Destination) -GPCOJ(ARMSTA)2078A3(10024V1001RE00199579)FROM TSUTSUMANI TEMPORARY TAXI RANK TURN LEFT INTO EASTBANK DRIVE AND LEFT INTO LONDON ROAD, LEFT INTO N3 TURN RIGHT INTO N1 TURN RIGHT INTO RIVONIA ROAD, LEFT INTO WITKOPPEN ROAD AND PROCEED TO WILLIAM NOCHOL DRIVE AND TURN PROCEED TO MAIN ROAD AND PROCEED TO DIEPSLOOT TAXI RANK.
- 7.1.1.9 SANDTON TAXI RANK (Origin), DIEPSLOOT MAIN TAXI RANK (Destination) -GPCOJ(ARMSTA)2081(1001NO1001RE00199236)From Sandton taxi rank turn left into 5th street turn left into Rivonia road proceed straight pass Sandton police station proceed straight turn left into witkoppen road proceed straight turn right into William Nichol drive pass fourways turn left into main road turn right into Diepsloot Taxi Rank.
- 7.1.1.9 SANDTON TAXI RANK (Origin), DIEPSLOOT MAIN TAXI RANK (Destination) -GPCOJ(ARMSTA)2079(1001NO1001RE00199235)From Sandton taxi rank turn into 5th street turn left into Grayston drive turn right into Sandton drive turn right into William Nichol proceed straight pass fourways Monte Casino proceed straight turn left into main road turn right into Diepsloot Taxi Rank.
- 7.1.1.9 Woodmead (Sandton / Rosebank) (Origin), DIEPSLOOT MAIN TAXI RANK (Destination) -GPCOJ(ARMSTA)2078A4(1205J61001RE00199580)FROM WOODMEAD TEMPORARY RANK PROCEEDS STRAIGHT NORTH AND TURN LEFT INTO SUMMIT ROAD. PROCEED STRAIGHT AND LEFT INTO WILLIAM NICHOL DRIVE PROCEED STRAIGHT AND TURN LEFT INTO MAIN ROAD AND RIGHT INTO DIEPSLOOT TAXI RANK
- 7.1.1.9 Olivedale (Roodepoort) (Origin), MIDRAND MAIN TAXI RANK @ HALFWAY HOUSE (Destination) -GPCOJ(ARMSTA)0216(12060N1001KN00140637)FROM OLIVENHOUT BOSCH TAXI RANK LOAD, TURN RIGHT INTO R55, TURN LEFT INTO R562, TURN RIGHT INTO OLD PRETROIA ROAD, PROCEED STRAIGHT INTO MIDRAND TAXI RANK DROP OFF AND LOAD AND RETURN BACK SAME ROUTE TO OLIVENHOUTBOSCH TAXI RANK.
- 7.1.1.1 WEST (Houghton Estate) (Origin), FOURWAYS SHOPPING CENTRE MAIN TAXI RANK (Destination) -GPCOJ(ARMSTA)0258(135LYW1001LE00140635)FROM WEST STEET TAXI RANK IN SANDTON TURN LEFT INTO RIVONIA ROAD,PROCEED STRAIGHT UP SANDOWN CNR.GREYSTONE DRIVE ,DROP OFF AND LOAD,PROCEED STRAIGHT UP TO CNR SOUTH AND RIVONIA ROAD,DROP OFF AND LOAD,PROCEED STRAIGHT UP TO CNR OUTSPAN ROAD AND RIVONIA ROAD,(MORNING SIDE SHOPPING CENTRE)DROP OFF AND LOAD,PROCEED STRAIGHT UP TO KELVIN DRIVE AND RIVONIA ROAD,DROP OFF AND LOAD,PROCEED STRAIGHT CNR 7TH AVENUE AND RIVONIA ROAD,DROP OFF ANF LOAD PROCEED STRAIGHT UP 12TH AVENUE AND RIVONIA ROAD,DROP OFF AND LOAD,PROCEED STRAIGHT UP CNR WITKOPPEN ROAD DROP OFF AND LOAD PROCEED STTRAIGHT INTO UMHLANGA DRIVE AND WITKOPPEN ROAD, DROP OFF AND LOAD STRAIGHT UP TO WITKOPPEN AND MAIN ROAD DROP OFF AND LOAD,PROCEED STRAIGHT UP TO WILLIAM-NICOL,TURN RIGHT INTO FOURWAYS MALL TAXI RANK DROP OFF AND LOADAND RETURN BACK THE SAME ROUTE

- 7.1.1.1 WOODMEAD (R55) (Woodmead) (Origin), FOURWAYS TEMPORARY ALLOCATED TAXI RANK (Destination) -GPCOJ(ARMSTA)0255(136IJF1001NS00138828) WOODMEAD TEMPORARY ALLOCATED TAXI RANK(Cnr. WOODLANDS DRIVE AND WOODMEAD DRIVE) FOURWAYS MALL SHOPPING CENTRE TAXI RANK FROM WOODMEAD TEMPORARY ALLOCATED TAXI RANK(Cnr. WOODLANDS DRIVE WOODMEAD DRIVE),LOAD,TURN LEFT INTO R55 WOODMEAD DRIVE ,TURN LEFT INTO MAIN ROAD,PROCEED AND PASS LEEUKOP CORRECTIONAL SERVICES,TURN RIGHT INTO LONEHILL BLVD,PROCEED STRAIGHT INTO MULBARTON ROAD,TURN LEFT INTO WILLIAM NICOLE DRIVE,TURN RIGHT INTO FOURWAYS BLVD,TURN LEFT INTO FOURWAYS TEMPORARY ALLOCATED TAXI RANK DROP OFF AND LOAD AND RETRUN BACK SAME ROUTE.
- 7.1.1.1 WOODMEAD (R55) (Woodmead) (Origin), SANDTON TAXI RANK (Destination) GPCOJ(ARMSTA)0256 (136IJF1001NO00138826)WOODMEAD TEMPORARY ALLOCATED TAXI RANK(Cnr. WOODLANDS DRIVE AND

WOODMEAD DRIVE) SANDTON TAXI RANK FROM WOODMEAD TEMPORARY ALLOCATED TAXI RANK(Cnr. WOODLANDS DRIVE WOODMEAD DRIVE),LOAD,TURN RIGHT INTO WOODLANDS DRIVE,TURN RIGHT INTO KELVIN DRIVE,TURN LEF TINTO RIVONIA ROAD,PROCEED STRAIGHT AND TURN RIGHT INTO GREYSTON DRIVE,TURN LEF TINTO WEST STREET,TURN RIGHT INTO SANDTON TAXI RANK DROP OFF AND LOAD AND RETRUN BACK SAME ROUTE.

- 7.1.1.1 Woodmead (Sandton / Rosebank) (Origin), DIEPSLOOT MAIN TAXI RANK (Destination) -GPCOJ(ARMSTA)2080(1205J61001RE00199237)From Woedmead temporary Taxi Rank on R55 proceed straight North pass Woodmead shopping centre, turn left into summit road, proceed straight and turn left into William Nichol Drive, turn right into main road, turn right into Diepsloot Taxi Rank.
- 7.1.1.1 EAST BANK (Alexandra) (Origin), Diepsloot Informal (Diepsloot) (Destination) -GPCOJ(ARMSTA)2077(136AN91205I100199233)From Tsutsumani temporary allocated taxi rank turn left into Eastbank drive turn left into London road turn left into N3 proceed straight turn right into N1 proceed straight turn left into Olifansfontein road proceed straight into summit road turn left into William Nichol drive turn right into main road turn right into Diepsloot Taxi Rank.
- 7.1.1.1 Midrand (Diepsloot) (Origin), SANDTON TAXI RANK (Destination) GPCOJ(ARMSTA)0220 (1205HV1001NO00138631)FROM OLIVEN NORTH BOSCH TEMPORARY ALLOCATED TAXI RANK LOAD, TURN RIGHT INTO R55, TURN RIGHT INTO R564, TURN LEFT INTO BOWLING ROAD, PROCEED STRAIGHT INTO CATHERINE AVENUE, TURN RIGHT INTO WEST STREET, AT SANDTON TEMPORARY ALLOCATED TAXI RANK DROP OF AND LOAD AND RETURN BACLK SAME ROUTE TO OLIVENHOUTBOSCH TEMPORARY RANK..
- 7.1.1.1 R55 (Olievenhoutbosch) (Origin), RANDBURG MAIN TAXI RANK (Destination) GPCOJ(ARMSTA)0230 (136WN01001RB10138681)FROM OLIVEN NORTH BOSCH TEMPORARY ALLOCATED TAXI RANK LOAD, TURN RIGHT INTO R55, TURN RIGHT INTO SHAKESPEARE ROAD, PROCEED STRAIGHT INTO MAIN ROAD ,PROCEED STRAIGHT INTO LEEUKOP ROAD, TURN RIGHT INTO NAVASHA ROAD, TURN LEFT INTO RIVONIA ROAD ,TURN RIGHT INTO WITKOPPEN ,TURN LEFT INTO CAMBRIDGE ROAD ,TURN RIGHT INTO HAMILTON STREET, TURN LEFT INTO WILTON AVENUE, TURN RIGHT INTO BRYANSTON ROAD ,TURN LEFT INTO MAIN ROAD. PROCEED STRAIGHT INTO HENDRICK VERWOED DRIVE, INTO FERNDAL TAXI RANK DROP OFF AND LOAD,PROCEED STRAIGHT INTO RANDBURG TAXI RANK DROP OFF AND LOAD AND RETURN BACK THE SAME ROUTE TO OLIVENHOUTBOSCH TEMPORARY ALLOCATED TAXI RANK.

7.2.) Current List of Routes

7.2.1.) Minibus taxi-type service

7.2.1.1. ALEXANDRA MAIN TAXI RANK @ 15TH AVENUE (Origin), Wynberg (Sandton / Rosebank) (Destination) -GPCOJ(ARMSTA)0202(1205IE1205IB00138586) ALEXANDRA 15th AVENUE TAXI RANK WYNBERG CORNER 6TH STREET & ROTTENBACHT TEMPORARY ALLOCATED TAXI RANK FROM 15TH AVENUE TAXI RANK IN ALEXANDRA LOAD, TURN RIGHT INTO ROOSEVELDT, TURN RIGHT INTO 13TH AVENUE, TURN RIGHT INTO LONDON ROAD,PROCEED STRAIGHT INTO ARKWRIGHT, TURN RIGHT INTO CORNER 6TH STREET AND ROTTENBACHT STREET DROP OFF AND LOAD.

RETURN ROUTE: TURN RIGHT INTO ROUTTENBACHT STREET, TURN RIGHT INTO 5TH STREET, TURN LEFT INTO AWKRIGHT AND BACK THE SAME WAY.

7.2.1.2. ALEXANDRA PAN AFRICA TAXI RANK (Origin), Wynberg (Sandton / Rosebank) (Destination) -GPCOJ(ARMSTA)0202A1(1001NM1205IB00138587) ALEXANDRA PAN AFRICAN TAXI RANK WYNBERG CORNER 6TH STREET & ROTENBACHT TEMPOORARY ALLOCATED TAXI RANLK FROM ALEXANDRA PAN

AFRICAN TAXI RANK LOAD, TURN LEFT INTO 3RD STRET, TURN RIGHT INTO WATT STREET, TURN RIGHT INTO OLD PRETRORIA ROAD, TURN LEFT INTO THORA CRESCENT, TURN LEFT INTO 5TH STREET, TURN RIGHT INTO ANDRIES STREET, TURN LEFT INTO 6TH STREET, TURN LEFT INTO ROUTTENBACHT STREET DROP OFF AND LOAD.

RETURN ROUTE: TURN LEFT INTO 6TH STREET, TURN RIGHT INTO ANDRIES AND BACK THE SAME ROUTE TO ALEXANDRA PAN AFRICAN TAXI RANK.

- 7.2.1.3. MIDRAND MAIN TAXI RANK @ HALFWAY HOUSE (Origin), Vorna Valley (Albertyn St & Harry Gaulaun Drive) (Destination) - GPCOJ(ARMSTA)0217 (1001KN1000IA00138628)FROM MIDRAND TAXI RANK LOAD, TURN LEFT INTO OLD PRETORIA MAIN ROAD, TURN RIGHT INTO LE ROUX ROAD, TURN RIGHT INTO HARRY GALAUN ROAD, PROCEED STRAIGHT INTO VORNA VALLEY SHOPPING CENTRE TAXI RANK DROP OFF AND LOAD AND RETURN BACK THE SAME ROUTE TO MIDRAND TAXI RANK.
- 7.2.1.4. MIDRAND MAIN TAXI RANK (Origin), KYALAMI TEMPORARY ALLOCATED TAXI RANNK (Destination) -GPCOJ(ARMSTA)0218(1001KO1001NT00138629)FROM MIDRAND TAXI RANK LOAD, TURN RIGHT INTO OLD PRETORIA MAIN ROAD, TURN LEFT INTO ALEXANDRA ROAD, TURN LEFT INTO VAN HEERDEN ROAD, TURN RIGHT 7TH ROAD, TURN LEFT INTO WALTON ROAD, PROCEED STRAIGHT INTO NATURE STREET, AND TURN LEFT INTO R55,PROCEED STRAIGHT INTO KYALAMI TEMPORARY ALLOCATED TAXI RANK CORNER MAIN ROAD KENNILWORTH STREET DROP OFF AND LOAD AND RETURN BACK THE SAME ROUTE TO MIDRAND TAXI RANK.
- 7.2.1.5. ALEXANDRA MAIN TAXI RANK @ 15TH AVENUE (Origin), Sunnnghill (Midrand / Ivory Park) (Destination) -GPCOJ(ARMSTA)0201(1205IE1205J700138574)FROM 15TH AVENUE TAXI RANK IN ALEXANDRA LOAD, TURN LEFT INTO ROOSEVELDT STREET, TURN RIGHT INTO 16TH AVENUE, TURN LEFT INTO LONDON ROAD, TURN LEFT INTO N3, PROCEED STRAIGHT INTO WESTERN BYPASS, TURN RIGHT INTO RIVONIA ROAD, PROCEED STRAIGHT INTO LINKS ROAD, TURN RIGHT INTOI NAIVASHA ROAD, PROCEED STRAIGHT INTO SUNNINGHILL SHOPPING CENTRE TAXI RANK DROP OFF AND LOAD AND BACK THE SAME ROUT TO 15TH AVENUE TAXI RANK.
- 7.2.1.6. ALEXANDRA PAN AFRICA TAXI RANK (Origin), Sunnnghill (Midrand / Ivory Park) (Destination) -GPCOJ(ARMSTA)0201A1(1001NM1205J700138575) ALEXANDRA PAN AFRICAN TAXI RANK SUNNINGHILL SHOPPING CENTRE TEMPORARY ALLOCATED TAXI RANK FROM ALEXANDRA PAN AFRICAN TAXI RANK LOAD, TURN LEFT INTO 3rd STREET, TURN RIGHT INTO WATT STREET, TURN RIGHT INTO OLD PRETORIA ROAD, TURN LEFT INTO MARLBORO DRIVE, TURN RIGHT INTO BOWLING AVENUE, PROCEED STRAIGHT INTO NANYUKI ROAD, TURN LEFT INTO TANA ROAD, PROCEED INTO SUNNING HILL SHOPPING CENTRE TEMPORARY ALLOCATED TAXI RANK AND RETURN BACK THE SAME ROUTE TO ALEXANDRA PAN AFRICAN TAXI RANK.
- 7.2.1.7. Pan Africa (Third & Second) (Origin), Sunnnghill (Midrand / Ivory Park) (Destination) -GPCOJ(ARMSTA)0201A3(1000HL1205J700138583) ALEXANDRA PAN AFRICAN TAXI RANK SUNNINGHILL SHOPPING CENTRE TEMPORARY ALLOCATED TAXI RANK FROM ALEXANDRA PAN AFRICAN TAXI RANK LOAD, TURN LEFT INTO 3rd STREET, TURN RIGHT INTO WATT STREET, TURN RIGHT INTO OLD PRETORIA ROAD, TURN LEFT INTO WOODMEAD DRIVE, TURN LEFT INTO MAXWELL DRIVE, PROCEED STRAIGHT INTO SPITFIRE STREET, TURN LEFT INTO TUDOR STREET, TURN RIGHT INTO LINGERETT AVENUE, TURN LEFT INTO TANA ROAD INTO SUNNINGHILL SHOPPING CENTRE DROP OFF AND LOAD AND RETURN BACK SAME ROUTE TO PAN AFRICAN TAXI RANK.
- 7.2.1.8. ALEXANDRA MAIN TAXI RANK @ 15TH AVENUE (Origin), Sunnighill (Midrand / Ivory Park) (Destination) -GPCOJ(ARMSTA)0201 A1(1205IE1205J700138584)FROM 15TH AVENUE TAXI RANK IN ALEXANDRA LOAD, TURN LEFT INTO ROOSEVELDT STREET, TURN RIGHT INTO 16TH AVENUE, TURN LEFT INTO LONDON ROAD, TURN LEFT INTO N3, TURN LEFT INTO DE VILLIERS GRAAF MOTORWAY, TURN RIGHT INTO WOODMEAD DRIVE, TURN LEFT INTO MAXWELL DRIVE, PROCEED STRAIGHT INTO SPITFIRE STREET, TURN LEFT INTO TUDOR STREET, TURN RIGHT INTO LINGERETT AVENUE, TURN LEFT INTO TANA ROAD, TURN LEFT INTO NAIVASHA STREET, DROP OFF AND LOAD AT PICK UP POINT AT CORNER MALINDI ROAD AND NAIVASHA ROAD, TURN RIGHT INTO SUNNINGHILL SHOPPING CENTRE DROP OFF AND LOAD AND RETURN BACK SAME ROUTE TO 15TH AVENUE TAXI RANK.
- 7.2.1.9. ALEXANDRA MAIN TAXI RANK @ 15TH AVENUE (Origin), Randburg Mall (Jan Smuts Ave) (Destination) -GPCOJ(ARMSTA)0221(1001KI1000HM00138632)FROM 15TH AVENUE TAXI RANK IN ALEXANDRA LOAD, TURN RIGHT INTO ROOSEVELDT, TURN LEFT INTO 13TH AVENUE,TURN RIGHT INTO LONDON ROAD,STRAIGHT IINTO ARKWRIGHT ,TURN LEFT INTO GRAYSTON STREET,TURN RIGHT INTO SANTON DRIVE,TURN RIGHT INTO WILLIAM NICOLE DRIVE ,TURN LEFT INTO REPUBLIC ROAD,TURN RIGHT INTO JAN SMUTS AVENUE,TURN

LEFT INTO RANDBURG MALL SHOPPING CENTRE TAXI RANK DROP OFF AND LOAD AND RETURN BACK SAME ROUTE TO 15TH AVENUE TAXI RANK.

- 7.2.1.1 ALEXANDRA PAN AFRICA TAXI RANK (Origin), Fourways Mall (Witkoppen Road) (Destination) -GPCOJ(ARMSTA)0206A1(1001NM1000GI00138612)FROM ALEXANDRA PAN AFRICAN TAXI RANK LOAD,TURN LEFT INTO 3RD STREET,TURN RIGHT INTO WATT STREET, TURN RIGHT INTO OLD PRETORIA ROAD.,TURN LEFT INTO MARLBORO DRIVE,TURN RIGHT INTO BOWLING,TURN LEFT INTO SOUTH ROAD,TURN RIGHT INTO RIVONIA ROAD,TURN LEFT INTO WITKOPPEN ROAD,TURN LEFT INTO MONTECASSINO BLVD,TURN RIGHT INTO WILLIAM NICOLE DRIVE,TURN LEFT INTO FOURWAYS BLVD, TURN LEFT INTO FOURWAYS MALL TEMPORARY ALLOCATED TAXI RANK DROP OF AND LOAD AND RETURN BACK THE SAME ROUTE TO PAN AFRICAN TAXI RANK.
- 7.2.1.1 ALEXANDRA PAN AFRICA TAXI RANK (Origin), LOMBARDY (Fourways) (Destination) GPCOJ(ARMSTA)0204A3 (1001NM1363FY00138614)ALEXANDRA PAN AFRICANTAXI RANK EASTBANK TEMPORARY ALLOCATED TAXI RANK FROM ALEXANDRA PAN AFRICAN TAXI RANK LOAD,TURN LEFT INTO 3RD STRET,TURN LEFT INTO WATT STREET,TURN RIGHT INTO 1ST STREET,TURN RIGHT INTO SELBOURNE STREET,TURN RIGHT INTO 12TH AVENUE, TURN LEFT INTO ROOSEVELDT,TURN LEFT INTO LOMBARDY STREET, PROCEED STRAIGHT INTO CORNER ALGERIA DRIVE AND SOUTH AFRICA BLVD,DROP OFF AND LOAD AND RETURN BACK SAME ROUTE TO ALEXANDRA PAN AFRICAN TAXI RANK. (JOINT VENTURE WITH ATA)
- 7.2.1.1 ALEXANDRA MAIN TAXI RANK @ 15TH AVENUE (Origin), Morningside (Sandton / Rosebank) (Destination) -GPCOJ(ARMSTA)0207(1001KI1205X700138616)FROM 15TH AVENUE TAXI RANK IN ALEXANDRA, TURN RIGHT INTO ROOSEVELDT,TURN LEFT INTO 13TH AVENUE,TURN RIGHT INTO LONDON ROAD,PROCEED STRAIGHT INTO AWRIGHT STREET,TURN TURN LEFT INTO GRAYSTON,TURN RIGHT INTO RIVONIA ROAD,TURN LEFT INTO OUTSPAN, TURN RIGHT INTO BALLYCLARE DRIVE, TURN RIGHT INTO COLLERAIN ROAD, TURN LEFT INTO CORNER BRYANSTON DRIVE AND CAMBRIDGE ROAD AT MORNINGSIDE DROP OFF AND LOAD AND RETURN BACK THE SAME WAY TO 15TH AVENUE TAXI RANK

(JOINT VENTURE -ATA).

- 7.2.1.1 ALEXANDRA MAIN TAXI RANK @ 15TH AVENUE (Origin), FOURWAYS TEMPORARY ALLOCATED TAXI RANK (Destination) - GPCOJ(ARMSTA)0206 (1001KI1001NS00138617)ALEXANDRA 15TH AVENUE TAXI RANK FOURWAYS MALL TEMPORARY ALLOCATED TAXI RANK FROM 15TH AVENUE TAXI RANK IN ALEXANDRA LOAD, TURN RIGHT INTO ROOSEVELDT, TURN RIGHT 16TH AVENUE, TURN LEFT INTO LONDON ROAD, TURN LEFT INTO N3,PROCEED STRAIGHT INTO WESTERN BYPASS,TURN RIGHT INTO WILLIAM NICOLE DRIVE,TURN LEFT INTO FOURWAYS BLVD, TURN LEFT INTO FOURWAYS MALL TEMPPORARY ALLOCATED TAXI RANK DROP OF AND LOAD AND RETURN BACK THE SAME ROUTE TO 15TH AVENUE TAXI RANK.
- 7.2.1.1 ALEXANDRA MAIN TAXI RANK @ 15TH AVENUE (Origin), Morningside (Sandton / Rosebank) (Destination) -GPCOJ(ARMSTA)0207A1(1001KI1205X700138618)FROM ALEXANDRA PAN AFRICAN TAXI RANK LOAD, TURN LEFT INTO 3RD STREET, TURN RIGHT INTO WATT STREET, TURN RIGHT INTO OLD PRETORIA ROAD., TURN LEFT INTO MARLBORO DRIVE, TURN RIGHT INTO BOWLING, TURN LEFT INTO SOUTH ROAD, TURN RIGHT INTO RIVONIA ROAD TURN LEFT INTO OUTSPAN, TURN RIGHT INTO BALLYCLARE DRIVE, TURN RIGHT INTO COLLERAIN ROAD, TURN LEFT INTO SUMMIT ROAD, TURN RIGHT INTO CORNER BRYANSTON DRIVE AND CAMBRIDGE ROAD AT MORNINGSIDE DROP OFF AND LOAD AND RETURN BACK THE SAME WAY TO PAN AFRICAN TAXI RANK

(JOINT VENTURE –ATA).

- 7.2.1.1 ALEXANDRA MAIN TAXI RANK @ 15TH AVENUE (Origin), Leeukop Prison (M71 Highway) (Destination) -GPCOJ(ARMSTA)0208 (1001KI1000GL00138619)ALEXANDRA 15TH AVENUE TAXI RANK LEEUKOP PRISON TEMPORARY ALLOCATED TAXI RANK FROM 15TH AVENUE TAXI RANK IN ALEXANDRA LOAD, TURN RIGHT INTO ROOSEVELDT, TURN LEFT INTO 13TH AVENUE, TURN RIGHT INTO LONDON ROAD, TURN RIGHT INTO OLD PRETORIA ROAD, TURN LEFT INTO MARLBORO DRIVE, TURN RIGHT INTO BOWLING ROAD, TURN LEFT INTO SOUTH STREET, TURN RIGHT INTO RIVONIA ROAD, TURN RIGHT INTO OUTSPAN, TURN RIGHT INTO BALLY CLARE DRIVE, TURN RIGHT INTO COLERAINE DRIVE, TURN LEFT INTO SUMMIT ROAD, TURN RIGHT INTO DOVENSHIRE AVENUE, TURN RIGHT INTO CAMBRIDGE ROAD, PROCED STRAIGHT INTO UMHLANGA AVENUE, TURN LEFT INTO UMKOMAAZ STREET, TURN RIGHT INTO ISIPINGO STREET, TURN RIGHT INTO DROP OFF AND LOAD AND RETURN BACK SAME ROUTE TO 15TH AVENUE TAXI RANK (JOINT VENTURE-ATA)
- 7.2.1.1 ALEXANDRA PAN AFRICA TAXI RANK (Origin), Leeukop Prison (M71 Highway) (Destination) -GPCOJ(ARMSTA)0208A1(1001NM1000GL00138620)FROM ALEXANDRA PAN AFRICAN TAXI RANK LOAD, TURN LEFT INTO 3RD STREET, TURN RIGHT INTO WATT STREET , TURN RIGHT INTO OLD PRETORIA ROAD., TURN LEFT INTO MARLBORO DRIVE, TURN RIGHT INTO BOWLING, TURN LEFT INTO SOUTH ROAD, TURN RIGHT INTO

RIVONIA ROAD, TURN LEFT INTO WITKOPPEN STREET , TURN RIGHT INTO MAIN ROAD(R55), INTO LEEUWKOP PRISON TEMPORARY ALLOCATED TAXI RANK DROP OFF AND LOAD AND RETURN BACK SAME ROUTE TO PAN AFRICAN TAXI RANK.

(JOINT VENTURE – ATA)

- 7.2.1.1 ALEXANDRA MAIN TAXI RANK @ 15TH AVENUE (Origin), Leeukop Prison (M71 Highway) (Destination) -GPCOJ(ARMSTA)0209(1001KI1000GL00138621)FROM 15TH AVENUE TAXI RANK IN ALEXANDRA LOAD, TURN RIGHT INTO ROOSEVELDT, TURN LEFT INTO 13TH AVENUE,TURN RIGHT INTO LONDON ROAD,TURN RIGHT INTO OLD PRETORIA ROAD,TURN LEFT INTO MARLBORO DRIVE ,TURN RIGHT INTO BOWLING ROAD,TURN LEFT INTO SOUTH STREET,TURN RIGHT INTO RIVONIA ROAD,TURN LEFT INTO WITKOPPEN ROAD,TURN RIGHT INTO UMHLANGA AVENUE,TURN LEFT INTO UMKOMAAS STREET,TURN RIGHT INTO ISIPINGO ROAD,TURN RIGHT INTO LEEUKOP STAIRS DROP OFF AND LOAD AND RETURN BACK SAME ROUTE TO 15TH AVENUE TAXI RANK. (JOINT VENTURE –ATA)
- 7.2.1.1 ALEXANDRA PAN AFRICA TAXI RANK (Origin), HELEN (Buccleugh) (Destination) -GPCOJ(ARMSTA)0212A1(1001NM136IIH00138622)FROM ALEXANDRA PAN AFRICAN TAXI RANK LOAD,TURN LEFT NTO 3RD STREET,TURN RIGHT INTO WATT STREET ,TURN RIGHT INTO OLD PRETORIA ROAD,PROCEED STRAIGHT INTO CORNER NORTHWAY AND OLD PRETORIA ROAD DROP OFF AND LOAD,PROCEED STRAIGHT AND TURN RIGHT INTO GIBSON DRIVE WEST,TURN LEFT INTO BUCCLEUCH RYLAAN,TURN LEFT INTO MARGARET AVENUE,TURN LEFT INTO HELEN STREET, DROP OFF AND LOAD, INTO BUCCLEUCH TEMPORARY ALLOCATED TAXI RANK AND RETURN BACK SAME ROUTE TO ALEXANDRA PAN AFRICAN TAXI RANK.
- 7.2.1.1 ALEXANDRA MAIN TAXI RANK @ 15TH AVENUE (Origin), HELEN (Buccleugh) (Destination) -GPCOJ(ARMSTA)0212(1001KI136IIH00138623)FROM 15TH AVENUE TAXI RANK IN ALEXANDRA LOAD, TURN LEFT INTO ROOSEVELD STREET, TURN LEFT INTO LOMBARDY ROAD,TURN RIGHT INTO FAR EAST DRIVE,PROCEED STRAIGHT INTO CORNER NORTH WAY AND OLDENSWAY DROP OFF AND LOAD ,TURN RIGHT INTO OLD PRETORIA ROAD,TURN RIGHT INTO GIBSON DRIVE WEST ,TURN LEFT INTO BUCCLEUGH DRIVE,TURN LEFT INTO MARGARET AVENUE,TURN LEFT INTO HELEN STREET DROP OFF AND LOAD.

RETURN ROUTE :TURN LEFT INTO ALLISSON AVENUE, TURN RIGHT INTO BUCCLEUCH DRIVE, AND RETURN BACK SAME ROUTE TO 15TH AVENUE TAXI RANK.

7.2.1.2 ALEXANDRA MAIN TAXI RANK @ 15TH AVENUE (Origin), WOODMEAD (R55) (Midrand) (Destination) -GPCOJ(ARMSTA)0214(1001KI136J4200138624)FROM ALEXANDRA PAN AFRICAN TAXI RANK LOAD,TURN LEFT NTO 3RD STREET,TURN RIGHT INTO WATT STREET,TURN RIGHT INTO OLD PRETORIA ROAD, TURN LEFT INTO WOODMEAD DRIVE, PROCEED STRAIGHT INTO R55,DROP OFF AND LOAD,PROCEED STRAIGHT INTO OLIVENHOUTBOSCH TAXI RANK DROP OFF AND LOAD AND RETURN BACK SAME ROUTE TO PAN AFRICAN TAXI RANK.

ALTINATIVE: FROM 15TH AVENUE TAXI RANK IN ALEXANDRA LOAD, TURN LEFT INTO ROOSEVELDT STREET, TURN RIGHT INTO 16TH AVENUE, TURN LEFT INTO LONDON ROAD, LEFT INTO N3, RIGHT INTO N1 SOUTH, OFFRAMP AND TURN RIGHT INTO R55, LEFT INTO R55/ WOODMEAD, TURN RIGHT INTO MAXWELL DRIVE DROP OFF AND LOAD, TURN LEFT TO ALLENDALE ROAD OFFLOAD AND LOAD, TURN RIGHT INTO WILLOWAY DRIVE, TURN RIGHT INTO MAPLE AVENUE, LEFT INTO LYNDRO DRIVE, RETURN BACK TO ALLANDALE ROAD. RIGHT INTO R55 PROCEED TO KHAYALAMI TAXI RANK LOAD AND OFFLOAD, TURN RIGHT INTO ARTHURWEG LOAD AND OFFLOAD, PROCEED TO KHAYALAMI TAXI RANK LOAD AND OFFLOAD, PROCEED AND JOOIN WALTON ROAD LOAD AND OFFLOAD, PROCEED TO GILLFORD AND WILTON ROAD, LEFT INTO 7TH ROAD LOAD AND OFFLOAD, PROCEED TO GILLFORD AND OFFLOAD, ROCEED TO MAD AND OFFLOAD AND OFFLOAD, PROCEED TO GILLFORD AND OFFLOAD AND NO DAD LOAD AND OFFLOAD AND LOAD AND OFFLOAD, PROCEED TO GILLFORD AND OFFLOAD, PROCEED TO MEPTINTO SUMMIT ROAD R562, PROCEED TO SAVANAH HILL LOAD AND OFFLOAD, RETURN TO R562, PROCEED AND TURN RIGHT INTO WATERBACK ROAD, RIGHT INTO MORODI STREET OFFLOAD AND LOAD, PROCEED TO BOKAN STREET, PROCEED TO OLIVANHOUTBOCH TAXI RANK, BACK THE SAME ROUTE

- 7.2.1.2 ALEXANDRA PAN AFRICA TAXI RANK (Origin), WOODMEAD (R55) (Midrand) (Destination) -GPCOJ(ARMSTA)0214A1(1001NM135NIL00138625)FROM ALEXANDRA PAN AFRICAN TAXI RANK LOAD, TURN LEFT NTO 3RD STREET, TURN RIGHT INTO WATT STREET, TURN RIGHT INTO OLD PRETORIA ROAD, TURN LEFT INTO WOODMEAD DRIVE, PROCEED STRAIGHT INTO R55, DROP OFF AND LOAD, PROCEED STRAIGHT INTO OLIVENHOUTBOSCH TAXI RANK DROP OFF AND LOAD AND RETURN BACK SAME ROUTE TO PAN AFRICAN TAXI RANK.
- 7.2.1.2 ALEXANDRA MAIN TAXI RANK @ 15TH AVENUE (Origin), Centurion (Destination) GPCOJ(ARMSTA)0215 (1001KI11002Z10138626)FROM 15TH AVENUE TAXI RANK IN ALEXANDRA LOAD, TURN LEFT INTO ROOSEVELDT STREET, TURN LEFT INTO LOMBARD ROAD, TURN RIGHT INTO FAR EAST BANK DRIVE, PROCEED STRAIGHT INTO NORTH WAY, TURN RIGHT INTO OLD PRETORIA ROAD, TURN LEFT INTO WOODMEAD

DRIVE, TURN RIGHT INTO N1, TURN LEFT INTO ALLANDALE ROAD, TURN RIGHT INTO HARRY GALAUN STREET, PROCEED STRAIGHT INTO LEVER ROAD, TURN RIGHT INTO 6TH ROAD, TURN LEFT INTO 14TH ROAD, AT VODAWORLD DROP OFF AND LOAD, TURN LEFT INTO COURROUGH STREET, TURN RIGHT INTO RIETSPRUIT ROAD, TURN RIGHT INTO M36, SAMRAND DROP OFF AND LOAD, PROCEED STRAIGHT INTO RANTJIES TEMPORARY ALLOCATED TAXI RANK DROP OFF AND LOAD AND RETURN BACK SAME ROUTE TO 15TH AVENUE TAXI RANK.

- 7.2.1.2 ALEXANDRA PAN AFRICA TAXI RANK (Origin), Centurion (Centurion) (Destination) -GPCOJ(ARMSTA)0215A1(1001NM1205MG10138627) ALEXANDRA PAN AFRICAN TAXI RANK RANTJIES TEMPORARY ALLOCATED TAXI RANK FROM ALEXANDRA PAN AFRICAN TAXI RANK LOAD,TURN LEFT NTO 3RD STRET,TURN RIGHT INTO WATT STREET,TURN RIGHT INTO OLD PRETORIA ROAD,PROCEED STRAIGHT AND TURN LEFT INTO ALLANDALE ROAD,TURN RIGHT INTO OLD PRETORIA ROAD, TURN LEFT INTO WOODMEAD DRIVE,TURN RIGHT INTO N1,TURN LEFT INTO ALLANDALE ROAD,TURN RIGHT INTO HARRY GALAUN STREET,PROCEED STRAIGHT INTO LEVER ROAD,TURN RIGHT INTO 6TH ROAD,TURN LEFT INTO 14TH ROAD,AT VODAWORLD DROP OFF AND LOAD,TURN LEFT INTO COURROUGH STREET,TURN RIGHT INTO RIETSPRUIT ROAD,TURN RIGHT INTO M36,SAMRAND DROP OFF AND LOAD,PROCEED STRAIGHT INTO RANTJIES TEMPORARY ALLOCATED TAXI RANK DROP OFF AND LOAD AND RETURN BACK SAME ROUTE TO PAN AFRICAN TAXI RANK.
- 7.2.1.2 ALEXANDRA PAN AFRICA TAXI RANK (Origin), SOUTH (Bruma Lake) (Destination) -GPCOJ(ARMSTA)0204A2(1001NM136ARA00138606) ALEXANDRA PAN AFRICANTAXI RANK EASTBANK TEMPORARY ALLOCATED TAXI RANK FROM ALEXANDRA PAN AFRICAN TAXI RANK LOAD, TURN LEFT INTO 3RD STRET, TURN LEFT INTO WATT STREET, TURN RIGHT INTO 2ND STREET, TURN LEFT INTO LONDON ROAD, TURN LEFT INTO LOMBARDY ROAD, TURN RIGHT INTO SOUTH AFRICA, TURN LEFT INTO AFRICA CRESCENT PROCEED STRAIGHT INTO SOUTH AFRICA BLVD, DROP OFF AND LOAD AND RETRUN BACK SAME ROUTE TO ALEXANDRA PAN AFRICAN TAXI RANK. (JOINT VENTURE WITH ATA)
- 7.2.1.2 ALEXANDRA MAIN TAXI RANK @ 15TH AVENUE (Origin), Fourways (Diepsloot) (Destination) -GPCOJ(ARMSTA)0206(1001KI1205HS00138610) ALEXANDRA 15TH AVENUE TAXI RANK FOURWAYS MALL TEMPORARY ALLOCATED TAXI RANK FROM 15TH AVENUE TAXI RANK IN ALEXANDRA LOAD, TURN RIGHT INTO ROOSEVELDT, TURN RIGHT 16TH AVENUE, TURN LEFT INTO LONDON ROAD, TURN LEFT INTO N3,PROCEED STRAIGHT INTO WESTERN BYPASS, TURN RIGHT INTO WILLIAM NICOLE DRIVE, TURN LEFT INTO FOURWAYS BLVD, TURN LEFT INTO FOURWAYS MALL TEMPPORARY ALLOCATED TAXI RANK DROP OF AND LOAD AND RETURN BACK THE SAME ROUTE TO 15TH AVENUE TAXI RANK .
- 7.2.1.2 ALEXANDRA MAIN TAXI RANK @ 15TH AVENUE (Origin), MIDRAND MAIN TAXI RANK @ HALFWAY HOUSE (Destination) - GPCOJ(ARMSTA)0203(1001KI1001KN00138590)FROM 15TH AVENUE TAXI RANK IN ALEXANDRA LOAD, TURN LEFT INTO ROOSEVELDT, TURN RIGHT 16TH AVENUE, TURN LEFT INTO LONDON ROAD,TURN LEFT INTO N3,TURN RIGHT INTO N1 NORTH,TURN RIGHT INTO ALLANDALE ROAD,TURN LEFT INTO OLD PRETORIA ROAD,PROCEED STRAIGHT INTO MIDRAND TAXI RANK DROP OFF AND LOAD AND RETURN BACK THE SAME ROUTE TO ALEXANDRA 15TH AVENUE TAXI RANK.
- 7.2.1.2 ALEXANDRA PAN AFRICA TAXI RANK (Origin), MIDRAND MAIN TAXI RANK @ HALFWAY HOUSE (Destination) -GPCOJ(ARMSTA)0203A1(1001NM1001KN00138596)FROM ALEXANDRA PAN AFRICAN TAXI RANK LOAD,TURN LEFT INTO 3RD STRET,TURN RIGHT INTO WATT STREET,TURN RIGHT INTO OLD PRETORIA ROAD,PROCEED STRAIGHT AND TURN LEFT INTO ALLANDALE ROAD,TURN RIGHT INTO OLD PRETORIA ROAD,INTO MIDRAND TAXI RANK DROP OFF AND LOAD AND RETRUN BACK THE SAME ROUTE TO PAN AFRICAN TAXI RANK IN ALEXANDRA.

7.2.1.2 ALEXANDRA MAIN TAXI RANK @ 15TH AVENUE (Origin), SOUTH (Bruma Lake) (Destination) -GPCOJ(ARMSTA)0204(1001KI136ARA00138598)ALEXANDRA 15TH AVENUE TAXI RANK EASTBANK TEMPORARY ALLOCATED TAXI RANK FROM 15TH AVENUE TAXI RANK IN ALEXANDRA LOAD, TURN LEFT INTO ROOSEVELDT, TURN RIGHT INTO LOMBARDY RAOD, TURN LEFT INTO SOUTH AFRICAN AVENUE, TURN LEFT INTO AFRICA CRESCENT ,STRAIGHT INTO SOUTH AFRICA BOULEVARD, DROP OFF AND LOAD AND RETURN BACK SAME ROUTE TO ALEXANDRA 15TH AVENUE TAXI RANK.

(JOINT VENTURE WITH ATA)

7.2.1.2 ALEXANDRA PAN AFRICA TAXI RANK (Origin), SOUTH (Bruma Lake) (Destination) -GPCOJ(ARMSTA)0204A1(1001NM136ARA00138602) ALEXANDRA PAN AFRICAN TAXI RANK EASTBANK TEMPORARY ALLOCATED TAXI RANK FROM ALEXANDRA PAN AFRICAN TAXI RANK LOAD,TURN LEFT INTO 3RD STREET,TURN RIGHT INTO WATT STREET,TURN RIGHT INTO 1ST STREET,TURN LEFT INTO ROOSEVELDT STREET,TURN LEFT INTO EASTBANK AVENUE,TURN RIGHT INTO ALGERIA DRIVE, STRAIGHT

INTO SOUTH AFRICA BLVD, DROP OFF AND LOAD AND RETRUN BACK SAME ROUTE TO ALEXANDRA PAN AFRICAN TAXI RANK. (JOINT VENTURE WITH ATA)

- 7.2.1.3 ALEXANDRA PAN AFRICA TAXI RANK (Origin), Randburg Mall (Jan Smuts Ave) (Destination) -GPCOJ(ARMSTA)0221A1(1001NM1000HM00138633)FROM ALEXANDRA PAN AFRICAN TAXI RANK LOAD, TURN LEFT NTO 3RD STRET, TURN RIGHT INTO WATT STREET, TURN LEFT INTO OLD PRETORIA ROAD, TURN RIGHT INTO ARKWRIGHT ,TURN LEFT INTO GRAYSTON STREET, TURN RIGHT INTO SANTON DRIVE, TURN RIGHT INTO WILLIAM NICOLE DRIVE ,TURN LEFT INTO REPUBLIC ROAD, TURN RIGHT INTO JAN SMUTS AVENUE, TURN LEFT INTO RANDBURG MALL SHOPPING CENTRE TAXI RANK DROP OFF AND LOAD AND RETURN BACK SAME ROUTE TO PAN AFRICAN TAXI RANK.
- 7.2.1.3 ALEXANDRA MAIN TAXI RANK @ 15TH AVENUE (Origin), Parkmore (Sandton / Rosebank) (Destination) -GPCOJ(ARMSTA)0222 (1001KI12060C00138634)FROM 15TH AVENUE TAXI RANK IN ALEXANDRA LOAD, TURN RIGHT INTO ROOSEVELDT, TURN LEFT INTO 13TH AVENUE,TURN RIGHT INTO LONDON ROAD,STRAIGHT INTO ARKWRIGHT ,TURN LEFT INTO GRAYSTON STREET,TURN RIGHT INTO 11TH STREET INTO A TEMPORARY ALLOCATED TAXI RANK DROP OFF AND LOAD AND RETURN BACK SAME ROUTE TO 15TH AVENUE TAXI RANK.
- 7.2.1.3 ALEXANDRA PAN AFRICA TAXI RANK (Origin), Parkmore (Sandton / Rosebank) (Destination) -GPCOJ(ARMSTA)0222A1(1001NM12060C00138635)FROM ALEXANDRA PAN AFRICAN TAXI RANK LOAD, TURN LEFT INTO 3RD STREET, TURN LEFT INTO WATT STREET, TURN LEFT INTO OLD PRETORIA ROAD, TURN RIGHT INTO ARKRIGHT STREET, TURN LEFT INTO GRAYSTON DRIVE, ,TURN RIGHT INTO 11TH STREET INTO A TEMPORARY ALLOCATED TAXI RANK DROP OFF AND LOAD AND RETURN BACK SAME ROUTE TO PAN AFRICAN TAXI RANK.
- 7.2.1.3 ALEXANDRA MAIN TAXI RANK @ 15TH AVENUE (Origin), Sandton (West & Revonia) (Destination) -GPCOJ(ARMSTA)0223(1001KI1000HK00138636)FROM 15TH AVENUE TAXI RANK IN ALEXANDRA LOAD, TURN RIGHT INTO ROOSEVELDT, TURN LEFT INTO 13TH AVENUE,TURN RIGHT INTO LONDON ROAD,STRAIGHT IINTO ARKWRIGHT ,TURN LEFT INTO GRAYSTON STREET, TURN LEFT INTO CATHERINE STREET,TURN RIGHT INTO WEST STREET INTO A TEMPORARY ALLOCATED TAXI RANK DROP OFF AND LOAD AND RETURN BACK SAME ROUTE TO 15TH AVENUE TAXI RANK.
- 7.2.1.3 ALEXANDRA PAN AFRICA TAXI RANK (Origin), Sandton (West & Revonia) (Destination) -GPCOJ(ARMSTA)0223A1(1001NM1000HK00138637)FROM ALEXANDRA PAN AFRICAN TAXI RANK LOAD,TURN LEFT INTO 3RD STRET,TURN RIGHT INTO WATT STREET,TURN RIGHT INTO OLD PRETORIA ROAD,TURN RIGHT INTO ARKWRIGHT,TURN LEFT INTO GRAYSTON STREET, TURN LEFT INTO CATHERINE STREET,TURN RIGHT INTO WEST STREET INTO A TEMPORARY ALLOCATED TAXI RANK DROP OFF AND LOAD AND RETURN BACK SAME ROUTE TO PAN AFRICAN TAXI RANK.
- 7.2.1.3 ALEXANDRA MAIN TAXI RANK @ 15TH AVENUE (Origin), JOHANNESBURG JACK MINCER TAXI RANK (Destination) - GPCOJ(ARMSTA)0225(1001KI1001YI00138657)15TH AVENUE IN ALEXANDRA LOAD, TURN RIGHT INTO ROOSEVELDT, TURN LEFT INTO 13TH AVENUE,TURN RIGHT INTO LONDON ROAD,PROCEED STRAIGHT INTO ARKWRIGHT AVENUE,TURN LEFT INTO OLD PRETORIA ROAD,PROCEED STRAIGHT INTO LOUIS BOTHA DRIVE,STRAIGHT INTO WILLIE STREET,PROCEED INTO CLARENDON PLACE,INTO KLEIN STREET,TURN LEFT INTO PLEIN STREET,TURN LEFT INTO TWIT STREET INTO JACK MINCER TAXI RANK DROP OFF AND LOAD AND RETURN BACK SAME ROUTE TO 15TH AVENUE TAXI RANK.
- 7.2.1.3 ALEXANDRA PAN AFRICA TAXI RANK (Origin), JOHANNESBURG JACK MINCER TAXI RANK (Destination) -GPCOJ(ARMSTA)0225A1(1001NM1001YI00138661)FROM ALEXANDRA PAN AFRICAN TAXI RANK LOAD,TURN LEFT INTO 3RD STREET,TURN RIGHT INTO WATT STREET,TURN LEFT INTO OLD PRETORIA ROAD, PROCEED STRAIGHT INTO LOUIS BOTHA DRIVE,STRAIGHT INTO WILLIE STREET,PROCEED INTO CLARENDON PLACE,INTO KLEIN STREET,TURN LEFT INTO PLEIN STREET,TURN LEF INTO TWIST STREET,TURN LEFT INTO JACK MINCER TAXI RANK DROP OFF AND LOAD AND RETURN BACK SAME ROUTE TO PAN AFRICAN TAXI RANK.
- 7.2.1.3 ALEXANDRA MAIN TAXI RANK @ 15TH AVENUE (Origin), Rosebank (Oxford) (Destination) -GPCOJ(ARMSTA)0226(1001KI1000FZ00138664)FROM 15TH AVENUE TAXI RANK LOAD, TURN RIGHT INTO ROOSEVELDT, TURN LEFT INTO 13TH AVENUE,TURN RIGHT INTO LONDON ROAD,PROCEED STRAIGHT INTO AWKRIGHT AVENUE,TURN LEFT INTO OLD PRETORIA ROAD,TURN RIGHT INTO CORLETT DRIVE,TURN LEFT INTO OXFORD ROAD,INTO ROSEBANK TAXI RANK DROP OFF AND LOAD.

RETURN ROUTE: FROM TAXI RANK ,TURN RIGHT INTO OXFORD STREET,TURN LEFT INTO MELROSE STREET,TURN LEFT INTO AATHOL OAKLANDS,PROCEED INTO SCOTT ROAD,TURN RIGHT INTO CORLETT DRIVE AND RETURN BACK SAME ROUTE TO 15TH AVENUE TAXI RANK.

7.2.1.3 ALEXANDRA PAN AFRICA TAXI RANK (Origin), Rosebank (Oxford) (Destination) -GPCOJ(ARMSTA)0226A1(1001NM1000FZ00138665)FROM ALEXANDRA PAN AFRICAN TAXI RANK LOAD, TURN LEFT INTO 3RD STREET, TURN RIGHT INTO WATT STREET, TURN LEFT INTO OLD PRETORIA ROAD, TURN RIGHT INTO CORLETT DRIVE, TURN LEFT INTO OXFORD ROAD, INTO ROSEBANK TAXI RANK DROP OFF AND LOAD.

RETURN ROUTE: FROM TAXI RANK ,TURN RIGHT INTO OXFORD STREET,TURN LEFT INTO MELROSE STREET,TURN LEF TINTO ATHOL OAKLANDS,PROCEED INTO SCOTT ROAD,TURN RIGHT INTO CORLETT DRIVE AND RETURN BACK SAME ROUTE TO PAN AFRICAN TAXI RANK.

- 7.2.1.3 ALEXANDRA MAIN TAXI RANK @ 15TH AVENUE (Origin), SLOANE (Bryanston) (Destination) -GPCOJ(ARMSTA)0228(1001KI13647Z00138670)FROM 15TH AVENUE RANK LOAD, TURN RIGHT INTO ROOSEVELDT, TURN LEFT INTO 13TH AVENUE,TURN RIGHT INTO LONDON ROAD,PROCEED STRAIGHT INTO AWKRIGHT AVENUE,TURN RIGHT INTO OLD PRETORIA ROAD,TURN LEFT INTO MARLBORO DRIVE ,TURN RIGHT INTO BOWLING ROAD,TURN LEFT INTO SOUTH STREET, TURN RIGHT INTO RIVONIA ROAD,TURN LEFT INTO SUMMIT ROAD,PROCEED STRAIGHT INTO BRYANSTON,TURN RIGHT INTO EATON LANE,TURN LEFT INTO SLOANE STREET,TURN LEFT INTO WILLIAM NICOLE DRIVE,INTO SLOANE SHOPPING CENTRE DROP OFF AND LOAD AND RETURN BACK SAME ROUTE TO 15TH AVENUE TAXI RANK.
- 7.2.1.4 ALEXANDRA PAN AFRICA TAXI RANK (Origin), SLOANE (Bryanston) (Destination) -GPCOJ(ARMSTA)0228A1(1001NM13647Z00138673)FROM ALEXANDRA PAN AFRICAN TAXI RANK LOAD,TURN LEFT INTO 3RD STREET,TURN RIGHT INTO WATT STREET,TURN RIGHT INTO OLD PRETORIA ROAD, TURN LEFT INTO MARLBORO DRIVE ,TURN RIGHT INTO BOWLING ROAD,TURN LEFT INTO SOUTH STREET, TURN RIGHT INTO RIVONIA ROAD,TURN LEFT INTO SUMMIT ROAD,PROCEED STRAIGHT INTO BRYANSTON,TURN RIGHT INTO EATON LANE,TURN LEFT INTO SLOANE STREET,TURN LEFT INTO WILLIAM NICOLE DRIVE,INTO SLOANE SHOPPING CENTRE DROP OFF AND LOAD AND RETURN BACK SAME ROUTE TO 15TH AVENUE TAXI RANK.
- 7.2.1.4 MIDRAND MAIN TAXI RANK (Origin), FOURWAYS SHOPPING CENTRE MAIN TAXI RANK (Destination) -GPCOJ(ARMSTA)0229(1001KO1001LE00138676)FROM MIDRAND TAXI RANK LOAD, TURN RIGHT INTO OLD PRETORIA ROAD TURN LEFT INTO ALEXANDRA ROAD, TURN LEFT INTO VAN HEERDEN ROAD, TURN RIGHT INTO 7TH ROAD, TURN LEFT INTO WALTON ROAD, PROCEED STRAIGHT INTO NATURE STREET AND LEFT INTO R55,PROCEED STRAIGHT INTO R55 BRYANSTON, PROCEED STRAIGHT AND TURN RIGHT INTO WITKOPPEN, TURN RIGHT INTO MONTECASSINO BLVD,TURN RIGHT INTO WILLIAM NICOLE DRIVE,TURN LEFT INTO FOURWAYS BLVD,INTO FOURWAYS MALL TAXI RANK DROP OFF AND LOAD AND RETURN BACK THE SAME ROUTE TO MIDRAND.
- 7.2.1.4 MIDRAND MAIN TAXI RANK (Origin), RANDBURG MAIN TAXI RANK @ HOMESTEAD AND HENDRICK VERWOERD DRIVE (Destination) - GPCOJ(ARMSTA)0231(1001KO1001LA00138685)FROM MIDRAND TAXI RANK LOAD,TURN LEFT INTO OLD PRETORIA MAIN ROAD,TURN RIGHT INTO ALLANDALE ROAD, TURN LEFT INTO R55, TURN RIGHT INTO SHAKESPEARE ROAD. PROCEED STRAIGHT INTO MAIN ROAD, PROCEED STRAIGHT TO LEEUKOP ROAD, TURN RIGHT INTO NAVASHA ROAD, TURN LEFT INTO RIVONIA ROAD, TURN RIGHT INTO WITKOPPEN, TURN LEFT INTO CAMBRIDGE, TURN RIGHT INTO HAMILTON STREET, TURN LEFT INTO WILTON, TURN RIGHT INTO BRYANSTON ROAD, TURN LEFT INTO MAIN ROAD. PROCEED STRAIGHT INTO HENDRICK VERWOERD DRIVE INTO FERNDALE TAXI RANK DROP OFF AND LOAD, PROCEED STRAIGHT INTO RANDBURG TAXI RANK DROP OFF AND LOAD AND RETURN BACK THE SAME ROUTE TO MIDRAND TAXI RANK.
- 7.2.1.4 MIDRAND MAIN TAXI RANK (Origin), SANDTON TAXI RANK (Destination) GPCOJ(ARMSTA)0232 (1001KO1001NO00138687)FROM MIDRAND TAXI RANK LOAD, TURN LEFT INTO OLD PRETORIA MAIN ROAD, TURN RIGHT INTO ALLANDALE ROAD, TURN LEFT INTO N1, TURN RIGHT INTO GRAYSTON DRIVE, TURN LEFT INTO CATHERINE AVENUE, TURN LEFT INTO WEST STREET, TURN LEFT INTO SANDTON TAXI RANK DROP OFF AND LAOD AND RETURN BACK SAME ROUTE TO MIDRAND TAXI RANK.
- 7.2.1.4 KYALAMI TEMPORARY ALLOCATED TAXI RANNK (Origin), TEMBISA THITENG TAXI RANK (Destination) -GPCOJ(ARMSTA)0233 (1001NT1001MK10138729)FROM KYALAMI PARK RANK CORNER MAIN ROAD AND KENNILWORTH STREET LOAD, TURN LEFT INTO R55, TURN LEFT INTO KYALAMI ROAD, INTO ALLANDALE ROAD, PROCEED INTO M39, TURN LEFT INTO DANE ROAD ,TURN RIGHT INTO MODDERFONTEIN ROAD, LEFT INTO PHOMOLONG, TURN LEFT INTO JOHN CHAPMAN ROAD, TURN RIGHT INTO THITENG TAXI RANK

(TEMBISA RANK)DROP OFF AND LOAD AND RETURN BACK SAME ROUTE TO KYALAMI TAXI RANK .

- 7.2.1.4 OLIVAENHOUTBOSCH TEMPORARY ALLOCATED TAXI RANK (Origin), JOHANNESBURG JACK MINCER TAXI RANK (Destination) - GPCOJ(ARMSTA)0219A(10024C1001YI00176646)FROM OLIVENHOUTBOCH TAXI RANK PROCEED STRAIGHT TO AND JOIN BOKAN STREET, TURN LEFT MORODI STREET, TURN RIGHT INTO WATERBACK STREET, LEFT INTO R55, PROCEED STAIGHT AND JOIN R562, LEFT INTO PLANTATION ROAD, PROCEED TO MIMOSA ROAD LOAD AND OFFLOAD, PROCEED AND JOIN GARDEN ROAD, PROCEED WILTON AND GILLFORD,PROCEED TO NEPTON STREET LOAD AND OFFLOAD, LEFT INTO ARTHURWEG LOAD AND OFFLOAD, PROCEED STRAIGHT TO KHAYALAMI TAXI RANK,LOAD AND OFFLOAD,RETURN BACK TO R55,TURN RIGHT INTO N1, TURN LEFT INTO HOUGHTON DRIVE, TURN RIGHT INTO WILLIE STREET,PROCEED STRAIGHT INTO CLARENDON PLACE ,PROCEED STRAIGHT INTO KLEIN STREET,TURN LEFT INTO PLEIN STREET,TURN LEFT INTO TWIST STREET, TURN LEFT INTO JACK MINCER TAXI RANK DROP OFF AND LOAD AND RETURN BACK SAME ROUTE TO OLIVENHOUTBOSCH TEMPORARY ALLOCATED TAXI RANK.
- 7.2.1.4 ALEXANDRA MAIN TAXI RANK @ 15TH AVENUE (Origin), LIMBRO PARK TEMPORARY ALLOCATED TAXI RANK (Destination) - GPCOJ(ARMSTA)0234 (1001KI1001NR00138733)FROM 15TH AVENUE, TURN LEFT INTO ROOSEVELDT, TURN RIGHT INTO LOMBARD ROAD,TURN LEFT INTO SOUTH AFRICA,TURN LEFT INTO AFRICA CRESCENT,INTO SOUTH AFRICA BLVD,TURN LEFT INTO ALGERIA DRIVE,TURN RIGHT INTO LOMBARDY ROAD,TURN RIGHT INTO FAR EAST BANK,TURN RIGHT INTO MARLBORO DRIVE,TURN LEFT INTO STAR SHEFFIELD DRIVE,TURN LEFT INTO BUSSINESS CENTRE,INTO LIMBRO PARK TEMPORARY ALLOCATED TAXI RANK DROP OFF AND LOAD AND RETURN BACK SAME ROUTE TO 15TH AVENUE TAXI RANK. (JOINT VENTURE –ATA)
- 7.2.1.4 ALEXANDRA PAN AFRICA TAXI RANK (Origin), LIMBRO PARK TEMPORARY ALLOCATED TAXI RANK (Destination) - GPCOJ(ARMSTA)0234A1 (1001NM1001NR00138736)FROM ALEXANDRA PAN AFRICAN TAXI RANK, TURN LEFT INTO 3RD STREET,TURN RIGHT INTO WATT STREET,TURN RIGHT INTO OLD PRETORIA ROAD,TURN RIGHT INTO MARLBORO DRIVE,TURN LEFT INTO STAR SHEFFIELD DRIVE,TURN LEFT INTO BUSSINESS CENTRE,INTO LIMBRO PARK TEMPORARY ALLOCATED TAXI RANK DROP OFF AND LOAD AND RETRUN BACK SAME ROUTE TO 15TH AVENUE TAXI RANK.
- 7.2.1.4 ALEXANDRA MAIN TAXI RANK @ 15TH AVENUE (Origin), MARLBORO (Marlboro Park) (Destination) -GPCOJ(ARMSTA)0236 (1001KI1367UV00138742)FROM 15TH AVENUE TAXI RANK IN ALEXANDRA LOAD, TURN LEFT INTO ROOSEVELDT STREET,TURN LEFT INTO LOMBARDY ROAD,TURN RIGHT INTO FAR EAST BANK DRIVE,TURN LEFT INTO MARLBORO DRIVE,TURN RIGHT INTO SOUTH WAT STREET,TURN LEFT INTO OLYMPIA AVENUE, DROP OFF AND LOAD. RETURN ROUTE :TURN LEFT INTO 15TH STREET,TURN RIGHT INTO 5TH AVENUE,TURN LEFT TINTO MARLBORO DRIVE AND BACK THE SAME ROUTE TO 15TH AVENUE TAXI RANK.
- 7.2.1.4 ALEXANDRA PAN AFRICA TAXI RANK (Origin), MARLBORO (Marlboro Park) (Destination) -GPCOJ(ARMSTA)0236A1(1001NM1367UV00138743)FROM ALEXANDRA PAN AFRICAN TAXI RANK LOAD,TURN LEFT INTO 3RD STREET,TURN RIGHT INTO WATT STREET,TURN RIGHT INTO OLD PRETORIA ROAD,TURN RIGHT INTO 8TH STREET,TURN RIGHT INTO ZINNIAR DRIVE,TURN LEFT INTO LILIUM AVENUE,TURN RIGHT INTO MARLBORO DRIVE,TURN LEFT INTO SOUTH WAY,TURN LEFT INTO OLYMPIA AVENUE, DROP OFF AND LOAD.

RETURN ROUTE :TURN LEFT INTO 15TH STREET,TURN RIGHT INTO 5TH AVENUE,TURN LEFT INTO MARLBORO DRIVE AND BACK THE SAME ROUTE TO 15TH AVENUE TAXI RANK.

- 7.2.1.5 JOHANNESBURG JACK MINCER TAXI RANK (Origin), Ranjiespark (Northcliff) (Destination) GPCOJ(ARMSTA)0237 (1001YI12061000138745)FROM JACK MINCER TAXI RANK LOAD, TURN LEF TINTO TWIST STREET, TURN RIGHT INTO CLARENDON PLACE, PROCEED STRAIGHT INTO WILLIE STREET, TURN LEFT INTO HOUGHTON DRIVE, TURN RIGHT INTO N1, TURN LEFT INTO ALLANDALE ROAD, TURN RIGHT INTO HARRY GALAUN STREET, STRAIGHT INTO LEVER ROAD, TURN RIGHT INTO 6TH ROAD, TURN LEFT INTO 14TH ROAD DROP OFF AND LOAD AT VODAWORLD TEMPORARY RANK, TURN LEFT INTO COURROUGH STREET, TURN RIGHT INTO RIESTSRUIT, TURN RIGHT INTO M36 SAMRAND AVENUE, INTO RANDJIES TEMPORARY ALLCATED TAXI RANK DROP OFF AND LOAD AND RETURN BACK SAME ROUTE TO JACK MINCER TAXI RANK.
- 7.2.1.5 Sunninghill Main Rank (Edison Street) (Origin), JOHANNESBURG JACK MINCER TAXI RANK (Destination) -GPCOJ(ARMSTA)0240 (1000I61001YI00138748)FROM SUNNING HILL SHOPPING CENTRE TAXI RANK LOAD, PROCEED STRAIGHT TO TANA ROAD, TURN RIGHT INTO NANYUKI ROAD, PROCEED STRAIGHT INTO BOWLING ROAD, TURN LEFT INTO MALBORO DRIVE, TURN RIGHT INTO N1, TURN LEFT INTO HOUGHTON DRIVE, TURN RIGHT INTO WILLIE DRIVE,INTO CLARENDON PLACE,PROCEED STRAIGHT INTO KLEIN STREET, TURN RIGHT INTO SMITH STREET, TURN LEFT INTO KLEIN STREET, TURN LEFT INTO PLEIN STREET, TURN LEFT INTO TWIST STREET AND TURN LEFT INTO JACK MINCER TXI RANK DROP OFF AND LOAD.

RETURN ROUTE : TURN LEFT INTO TWIST STREET, TURN RIGHT INTO CLARENDON PLACE AND BACK THE SAME WAY.

- 7.2.1.5 ALEXANDRA MAIN TAXI RANK @ 15TH AVENUE (Origin), ATTERIDGEVILLE MPHALANE MAIN TAXI RANK (Destination) - GPCOJ(ARMSTA)0241 (1001KI1001QV10138754)FROM 15TH AVENUE TAXI RANK IN ALEXANDRA LOAD, TURN RIGHT INTO ROOSEVELDT, TURN RIGHT 16TH AVENUE, TURN LEFT INTO LONDON ROAD, TURN LEFT INTO N3,TURN RIGHT INTO N1,TURN LEFT INTO R55,PROCEED STRAIGHT INTO QUAGGA ROAD,TURN LEFT INTOMAUNDE STREET,TURN LEFT TNTO MPHALANE STREET,TURN RIGHT INTO ATTERIDGEVILLE TAXI RANK DROP OFF AND LOAD,AND RETURN BACK SAME ROUTE TOP 15TH AVENUE TAXI RANK.
- 7.2.1.5 ALEXANDRA PAN AFRICA TAXI RANK (Origin), ATTERIDGEVILLE MPHALANE MAIN TAXI RANK (Destination) -GPCOJ(ARMSTA)0241A1 (1001NM1001QV10138759)FROM ALEXANDRA PAN AFRICAN TAXI RANK LOAD,TURN LEFT INTO 3RD STREET,TURN RIGHT INTO WATT STREET ,TURN RIGHT INTO OLD PRETORIA ROAD,TURN LEFT INTO MARLBORO DRIVE,TURN RIGHT INTO N1,TURN LEFT INTO R55, PROCEED STRAIGHT INTO QUAGGA ROAD,TURN LEFT INTO MAUNDE STREET,TURN LEFT INTO MPHALANE STREET,TURN RIGHT INTO ATTERIDGEVILLE TAXI RANK DROP OFF AND LOAD,AND RETURN BACK SAME ROUTE TOP 15TH AVENUE TAXI RANK. (JOINT VENTURE – ASTOA)
- 7.2.1.5 Randburg Taxi Rank (Origin), ATTERIDGEVILLE MPHALANE MAIN TAXI RANK (Destination) -GPCOJ(ARMSTA)0243(1000ZB1001QV10138784)FROM RANDBURG TAXI RANK LOAD,TURN LEFT INTO JAN SMUTS,TURN RIGHT INTO JOHN FOSTER DRIVE INTO FERNDALE TAXI RANK DROP OFF AND LOAD,PROCEED WITH JOHN FOSTER DRIVE,INTO MAIN ROAD,TURN LEFT INTO WILLIAM NICOLE DRIVE,TURN RIGHT INTO WESTERN BYPASS,TURN LEFT INTO RIVONIA ROAD,TURN RIGHT INTO NAVASHA ROAD,TURN RIGHT INTO MALINDI STREET,PROCEED AND JOIN MAIN ROAD,TURN RIGHT INTO SHAKESPEARE ROAD,TURN LEFT INTO R55 PROCEED STRAIGHT INTO QUAGGA ROAD,TURN LEFT INTO MAUNDE STREET,TURN LEFT INTO MPHALANE STREET,TURN RIGHT INTO ATTERIDGEVILLE TAXI RANK DROP OFF AND LOAD,AND RETURN BACK SAME ROUTE TO SANDTON TAXI RANK.

(JOINT VENTURE ASTOA),

7.2.1.5 KYALAMI TEMPORARY ALLOCATED TAXI RANNK (Origin), ATTERIDGEVILLE MPHALANE MAIN TAXI RANK (Destination) - GPCOJ(ARMSTA)0244 (1001NT1001QV10138785)KYALAMI TAXI RANK CNR. MAIN ROAD & KENNILWORTH STREET ATTERIDGEVILLE TAXI RANK FROM KYALAMI TAXI RANK CNR. MAIN ROAD &KENNILWORTH STREET LOAD,PROCEED STRAIGHT INTO R55, PROCEED STRAIGHT INTO QUAGGA ROAD,TURN LEFT INTO MAUNDE STREET,TURN LEFT INTO MPHALANE STREET,TURN RIGHT INTO ATTERIDGEVILLE TAXI RANK DROP OFF AND LOAD,AND RETURN BACK SAME ROUTE TO SANDTON TAXI RANK.

(JOINT VENTURE ASTOA),

- 7.2.1.5 ALEXANDRA PAN AFRICA TAXI RANK (Origin), Midrand (Diepsloot) (Destination) -GPCOJARMSTA)0213A1(1001NM1205HV00138816)FROM ALEXANDRA PAN AFRICAN TAXI RANK LOAD,TURN LEFT INTO 3RD STRET,TURN RIGHT INTO WATT STREET,TURN RIGHT INTO OLD PRETORIA ROAD,PROCEED STRAIGHT AND TURN LEFT INTO ALLANDALE ROAD,TURN RIGHT INTO OLD PRETORIA ROAD,TURN LEFT TURN LEFT INTO CORPORATE PARK TEMPORARY ALLOCATED TAXI RANK OPPOSITE SHOPPING COMPLEX DROP OFF AND LOAD AND RETURN BACK SAME ROUTE TO ALEXANDR PAN AFRICAN TAXI RANK.
- 7.2.1.5 ALEXANDRA MAIN TAXI RANK @ 15TH AVENUE (Origin), Midrand (Diepsloot) (Destination) GPCOJARMSTA)0213 (1001KI1205HV00138820)FROM 15TH AVENUE TAXI RANK IN ALEXANDRA LOAD TURN RIGHT INTO ROOSEVELDT, TURN RIGHT 16TH AVENUE, TURN LEFT INTO LONDON ROAD, TURN LEFT INTO N3, TURN RIGHT INTO N1 NORTH, TURN RIGHT INTO R562, TURN LEFT INTO OLD PRETORIA ROAD, TURN LEFT INTO CORPORATE PARK TEMPORARY ALLOCATED TAXI RANK OPPOSITE SHOPPING COMPLEX DROP OFF AND LOAD AND RETURN BACK SAME ROUTE TO 15TH AVENUE TAXI RANK.
- 7.2.1.5 ALEXANDRA PAN AFRICA TAXI RANK (Origin), Sunninghill Main Rank (Edison Street) (Destination) -GPCOJ(ARMSTA)0201A2(1001NM1000I600140639)FROM ALEXANDRA PAN AFRICAN TAXI RANK LOAD, TURN LEFT INTO 3rd STREET, TURN RIGHT INTO WATT STREET,TURN RIGHT INTO OLD PRETORIA ROAD,TURN LEFT INTO MARLBORO DRIVE,TURN RIGHT INTO BOWLING AVENUE,PROCEED STRAIGHT INTO NANYUKI ROAD,TURN LEFT INTO TANA ROAD,PROCEED INTO SUNNING HILL SHOPPING CENTRE TEMPORARY ALLOCATED TAXI RANK AND RETURN BACK THE SAME ROUTE TO ALEXANDRA PAN AFRICAN TAXI RANK.
- 7.2.1.5 ALEXANDRA PAN AFRICA TAXI RANK (Origin), Rivonia (Sandton / Rosebank) (Destination) -GPCOJ(ARMSTA)0205A1(1001NM1205XB00140640)FROM ALEXANDRA PAN AFRICAN TAXI RANK LOAD, TURN LEFT INTO 3RD STREET, TURN RIGHT INTO WATT STREET , TURN RIGHT INTO OLD PRETORIA ROAD., TURN LEFT INTO MARLBORO DRIVE, TURN RIGHT INTO BOWLING, TURN LEFT INTO SOUTH ROAD, TURN RIGHT INTO EAST ROAD, TURN LEFT INTO ALLON ROAD, ROAD, TURN LEFT INTO CORNER WITKOPPEN ROAD AND

RIVONIA ROAD DROP OFF AND LOAD AND RETURN BACK SAME ROUTE TO 15TH AVENUE TAXI RANK IN ALEXANDRA.

- 7.2.1.6 R55 (Olievenhoutbosch) (Origin), RANDBURG MAIN TAXI RANK (Destination) GPCOJ(ARMSTA)0230 (136WN01001RB10138681)FROM OLIVEN NORTH BOSCH TEMPORARY ALLOCATED TAXI RANK LOAD, TURN RIGHT INTO R55, TURN RIGHT INTO SHAKESPEARE ROAD, PROCEED STRAIGHT INTO MAIN ROAD , PROCEED STRAIGHT INTO LEEUKOP ROAD, TURN RIGHT INTO NAVASHA ROAD, TURN LEFT INTO RIVONIA ROAD , TURN RIGHT INTO WITKOPPEN , TURN LEFT INTO CAMBRIDGE ROAD , TURN RIGHT INTO HAMILTON STREET, TURN LEFT INTO WILTON AVENUE, TURN RIGHT INTO BRYANSTON ROAD ,TURN LEFT INTO MAIN ROAD. PROCEED STRAIGHT INTO HENDRICK VERWOED DRIVE, INTO FERNDAL TAXI RANK DROP OFF AND LOAD, PROCEED STRAIGHT INTO RANDBURG TAXI RANK DROP OFF AND LOAD AND RETURN BACK THE SAME ROUTE TO OLIVENHOUTBOSCH TEMPORARY ALLOCATED TAXI RANK.
- 7.2.1.6 Midrand (Diepsloot) (Origin), SANDTON TAXI RANK (Destination) GPCOJ(ARMSTA)0220 (1205HV1001NO00138631)FROM OLIVEN NORTH BOSCH TEMPORARY ALLOCATED TAXI RANK LOAD, TURN RIGHT INTO R55, TURN RIGHT INTO R564, TURN LEFT INTO BOWLING ROAD, PROCEED STRAIGHT INTO CATHERINE AVENUE, TURN RIGHT INTO WEST STREET, AT SANDTON TEMPORARY ALLOCATED TAXI RANK DROP OF AND LOAD AND RETURN BACLK SAME ROUTE TO OLIVENHOUTBOSCH TEMPORARY RANK..
- 7.2.1.6 WEST (Houghton Estate) (Origin), FOURWAYS SHOPPING CENTRE MAIN TAXI RANK (Destination) -GPCOJ(ARMSTA)0258(135LYW1001LE00140635)FROM WEST STEET TAXI RANK IN SANDTON TURN LEFT INTO RIVONIA ROAD, PROCEED STRAIGHT UP SANDOWN CNR. GREYSTONE DRIVE , DROP OFF AND LOAD, PROCEED STRAIGHT UP TO CNR SOUTH AND RIVONIA ROAD.DROP OFF AND LOAD.PROCEED STRAIGHT UP TO CNR OUTSPAN ROAD AND RIVONIA ROAD, (MORNING SIDE SHOPPING CENTRE)DROP OFF AND LOAD, PROCEED STRAIGHT UP TO KELVIN DRIVE AND RIVONIA ROAD, DROP OFF AND LOAD, PROCEED STRAIGHT CNR 7TH AVENUE AND RIVONIA ROAD, DROP OFF ANF LOAD PROCEED STRAIGHT UP 12TH AVENUE AND RIVONIA ROAD, DROP OFF AND LOAD, PROCEED STRAIGHT UP CNR WITKOPPEN ROAD DROP OFF AND LOAD PROCEED STTRAIGHT INTO UMHLANGA DRIVE AND WITKOPPPEN ROAD, DROP OFF AND LOAD , PROCEED STRAIGHT UP TO WITKOPPEN AND MAIN ROAD DROP OFF AND LOAD, PROCEED STRAIGHT UP TO WILLIAM-NICOL, TURN RIGHT INTO FOURWAYS MALL TAXI RANK DROP OFF AND LOADAND RETURN BACK THE SAME ROUTE
- 7.2.1.6 Olivedale (Roodepoort) (Origin), MIDRAND MAIN TAXI RANK @ HALFWAY HOUSE (Destination) -GPCOJ(ARMSTA)0216(12060N1001KN00140637)FROM OLIVENHOUT BOSCH TAXI RANK LOAD TURN RIGHT INTO R55, TURN LEFT INTO R562, TURN RIGHT INTO OLD PRETROIA ROAD, PROCEED STRAIGHT INTO MIDRAND TAXI RANK DROP OFF AND LOAD AND RETURN BACK SAME ROUTE TO OLIVENHOUTBOSCH TAXI RANK.
- 7.2.1.6 WOODMEAD (R55) (Woodmead) (Origin), SANDTON TAXI RANK (Destination) GPCOJ(ARMSTA)0256 (136IJF1001NO00138826)WOODMEAD TEMPORARY ALLOCATED TAXI RANK(Cnr. WOODLANDS DRIVE AND

WOODMEAD DRIVE) SANDTON TAXI RANK FROM WOODMEAD TEMPORARY ALLOCATED TAXI RANK(Cnr. WOODLANDS DRIVE WOODMEAD DRIVE), LOAD, TURN RIGHT INTO WOODLANDS DRIVE, TURN RIGHT INTO KELVIN DRIVE, TURN LEF TINTO RIVONIA ROAD, PROCEED STRAIGHT AND TURN RIGHT INTO GREYSTON DRIVE, TURN LEF TINTO WEST STREET, TURN RIGHT INTO SANDTON TAXI RANK DROP OFF AND LOAD AND RETRUN BACK SAME ROUTE.

7.2.1.6 WOODMEAD (R55) (Woodmead) (Origin), FOURWAYS TEMPORARY ALLOCATED TAXI RANK (Destination) -GPCOJ(ARMŠTA)0255(136IJF1001NŠ00138828) WOODMEAD TEMPORARY ALLOCATED TÀXI RANK(Ćnr. WOODLANDS DRIVE AND WOODMEAD DRIVE) FOURWAYS MALL SHOPPING CENTRE TAXI RANK F FROM WOODMEAD TEMPORARY ALLOCATED TAXI RANK(Cnr. WOODLANDS DRIVE WOODMEAD DRIVE),LOAD,TURN LEFT INTO R55 WOODMEAD DRIVE , TURN LEFT INTO MAIN ROAD, PROCEED AND PASS LEEUKOP CORRECTIONAL SERVICES, TURN RIGHT INTO LONEHILL BLVD, PROCEED STRAIGHT INTO MULBARTON ROAD, TURN LEFT INTO WILLIAM NICOLE DRIVE, TURN RIGHT INTO FOURWAYS BLVD, TURN LEFT INTO FOURWAYS TEMPORARY ALLOCATED TAXI RANK DROP OFF AND LOAD AND RETRUN BACK SAME ROUTE.

3) 293 WEAVER STREET, EASTBANK, ALEXANDRA 1) AOGPGP0117527 2) MP MAHLARE 5108235209083 TOWNSHIP, 2090 ALEXANDRA RANDBURG MIDRAND SANDTON LOCAL AND LONG DISTANCE

8

TAXI ASSOCIATION

Gazette Number: AMEND 29 (18 Apr 2017)

5) 1 x 15 (Seating)

4) LGPGP0167288 Amendment of Route

6)

7.1.) Proposed List of Routes

7.1.1.) Minibus taxi-type service

- 7.1.1.1. ALEXANDRA PAN AFRICA TAXI RANK (Origin), Rivonia (Sandton / Rosebank) (Destination) -GPCOJ(ARMSTA)0205A1(1001NM1205XB00140640)FROM ALEXANDRA PAN AFRICAN TAXI RANK LOAD,TURN LEFT INTO 3RD STREET,TURN RIGHT INTO WATT STREET ,TURN RIGHT INTO OLD PRETORIA ROAD.,TURN LEFT INTO MARLBORO DRIVE,TURN RIGHT INTO BOWLING,TURN LEFT INTO SOUTH ROAD,TURN RIGHT INTO EAST ROAD,TURN LEFT INTO ALLON ROAD,ROAD, TURN LEFT INTO CORNER WITKOPPEN ROAD AND RIVONIA ROAD DROP OFF AND LOAD AND RETURN BACK SAME ROUTE TO 15TH AVENUE TAXI RANK IN ALEXANDRA.
- 7.1.1.2. OLIVAENHOUTBOSCH TEMPORARY ALLOCATED TAXI RANK (Origin), JOHANNESBURG JACK MINCER TAXI RANK (Destination) - GPCOJ(ARMSTA)0219A(10024C1001YI00176646)FROM OLIVENHOUTBOCH TAXI RANK PROCEED STRAIGHT TO AND JOIN BOKAN STREET, TURN LEFT MORODI STREET, TURN RIGHT INTO WATERBACK STREET, LEFT INTO R55, PROCEED STAIGHT AND JOIN R562, LEFT INTO PLANTATION ROAD, PROCEED TO MIMOSA ROAD LOAD AND OFFLOAD, PROCEED AND JOIN GARDEN ROAD, PROCEED WILTON AND GILLFORD,PROCEED TO NEPTON STREET LOAD AND OFFLOAD, LEFT INTO ARTHURWEG LOAD AND OFFLOAD, PROCEED STRAIGHT TO KHAYALAMI TAXI RANK,LOAD AND OFFLOAD,RETURN BACK TO R55,TURN RIGHT INTO N1, TURN LEFT INTO HOUGHTON DRIVE, TURN RIGHT INTO WILLIE STREET,PROCEED STRAIGHT INTO CLARENDON PLACE,PROCEED STRAIGHT INTO KLEIN STREET,TURN LEFT INTO PLEIN STREET,TURN LEFT INTO TWIST STREET, TURN LEFT INTO JACK MINCER TAXI RANK DROP OFF AND LOAD AND RETURN BACK SAME ROUTE TO OLIVENHOUTBOSCH TEMPORARY ALLOCATED TAXI RANK.
- 7.1.1.3. ALEXANDRA MAIN TAXI RANK @ 15TH AVENUE (Origin), Midrand (Diepsloot) (Destination) GPCOJARMSTA)0213 (1001KI1205HV00138820)FROM 15TH AVENUE TAXI RANK IN ALEXANDRA LOAD TURN RIGHT INTO ROOSEVELDT, TURN RIGHT 16TH AVENUE, TURN LEFT INTO LONDON ROAD, TURN LEFT INTO N3, TURN RIGHT INTO N1 NORTH, TURN RIGHT INTO R562, TURN LEFT INTO OLD PRETORIA ROAD, TURN LEFT INTO CORPORATE PARK TEMPORARY ALLOCATED TAXI RANK OPPOSITE SHOPPING COMPLEX DROP OFF AND LOAD AND RETURN BACK SAME ROUTE TO 15TH AVENUE TAXI RANK.
- 7.1.1.4. ALEXANDRA PAN AFRICA TAXI RANK (Origin), Sunninghill Main Rank (Edison Street) (Destination) -GPCOJ(ARMSTA)0201A2(1001NM1000I600140639)FROM ALEXANDRA PAN AFRICAN TAXI RANK LOAD, TURN LEFT INTO 3rd STREET, TURN RIGHT INTO WATT STREET,TURN RIGHT INTO OLD PRETORIA ROAD,TURN LEFT INTO MARLBORO DRIVE,TURN RIGHT INTO BOWLING AVENUE,PROCEED STRAIGHT INTO NANYUKI ROAD,TURN LEFT INTO TANA ROAD,PROCEED INTO SUNNING HILL SHOPPING CENTRE TEMPORARY ALLOCATED TAXI RANK AND RETURN BACK THE SAME ROUTE TO ALEXANDRA PAN AFRICAN TAXI RANK.
- 7.1.1.5. KYALAMI TEMPORARY ALLOCATED TAXI RANNK (Origin), ATTERIDGEVILLE MPHALANE MAIN TAXI RANK (Destination) - GPCOJ(ARMSTA)0244 (1001NT1001QV10138785)KYALAMI TAXI RANK CNR. MAIN ROAD & KENNILWORTH STREET ATTERIDGEVILLE TAXI RANK FROM KYALAMI TAXI RANK CNR. MAIN ROAD &KENNILWORTH STREET LOAD, PROCEED STRAIGHT INTO R55, PROCEED STRAIGHT INTO QUAGGA ROAD, TURN LEFT INTO MAUNDE STREET, TURN LEFT INTO MPHALANE STREET, TURN RIGHT INTO ATTERIDGEVILLE TAXI RANK DROP OFF AND LOAD, AND RETURN BACK SAME ROUTE TO SANDTON TAXI RANK. (JOINT VENTURE ASTOA).
- 7.1.1.6. ALEXANDRA PAN AFRICA TAXI RANK (Origin), Midrand (Diepsloot) (Destination) -GPCOJARMSTA)0213A1(1001NM1205HV00138816)FROM ALEXANDRA PAN AFRICAN TAXI RANK LOAD,TURN LEFT INTO 3RD STRET,TURN RIGHT INTO WATT STREET,TURN RIGHT INTO OLD PRETORIA ROAD,PROCEED STRAIGHT AND TURN LEFT INTO ALLANDALE ROAD,TURN RIGHT INTO OLD PRETORIA ROAD,TURN LEFT TURN LEFT INTO CORPORATE PARK TEMPORARY ALLOCATED TAXI RANK OPPOSITE SHOPPING COMPLEX DROP OFF AND LOAD AND RETURN BACK SAME ROUTE TO ALEXANDR PAN AFRICAN TAXI RANK.
- 7.1.1.7. ALEXANDRA PAN AFRICA TAXI RANK (Origin), ATTERIDGEVILLE MPHALANE MAIN TAXI RANK (Destination) -GPCOJ(ARMSTA)0241A1 (1001NM1001QV10138759)FROM ALEXANDRA PAN AFRICAN TAXI RANK LOAD,TURN LEFT INTO 3RD STREET,TURN RIGHT INTO WATT STREET ,TURN RIGHT INTO OLD PRETORIA ROAD,TURN LEFT INTO MARLBORO DRIVE,TURN RIGHT INTO N1,TURN LEFT INTO R55, PROCEED STRAIGHT INTO QUAGGA ROAD,TURN LEFT INTO MAUNDE STREET,TURN LEFT INTO MPHALANE STREET,TURN RIGHT 26

INTO ATTERIDGEVILLE TAXI RANK DROP OFF AND LOAD, AND RETURN BACK SAME ROUTE TOP 15TH AVENUE TAXI RANK.

(JOINT VENTURE – ASTOA)

7.1.1.8. Randburg Taxi Rank (Origin), ATTERIDGEVILLE MPHALANE MAIN TAXI RANK (Destination) -GPCOJ(ARMSTA)0243(1000ZB1001QV10138784)FROM RANDBURG TAXI RANK LOAD, TURN LEFT INTO JAN SMUTS, TURN RIGHT INTO JOHN FOSTER DRIVE INTO FERNDALE TAXI RANK DROP OFF AND LOAD, PROCEED WITH JOHN FOSTER DRIVE, INTO MAIN ROAD, TURN LEFT INTO WILLIAM NICOLE DRIVE, TURN RIGHT INTO WESTERN BYPASS, TURN LEFT INTO RIVONIA ROAD, TURN RIGHT INTO NAVASHA ROAD, TURN RIGHT INTO MALINDI STREET, PROCEED AND JOIN MAIN ROAD, TURN RIGHT INTO SHAKESPEARE ROAD, TURN LEFT INTO R55 PROCEED STRAIGHT INTO QUAGGA ROAD, TURN LEFT INTO MAUNDE STREET, TURN LEFT INTO MPHALANE STREET, TURN RIGHT INTO ATTERIDGEVILLE TAXI RANK DROP OFF AND LOAD, AND RETURN BACK SAME ROUTE TO SANDTON TAXI RANK.

(JOINT VENTURE ASTOA),

7.1.1.9. Sunninghill Main Rank (Edison Street) (Origin), JOHANNESBURG JACK MINCER TAXI RANK (Destination) -GPCOJ(ARMSTA)0240 (1000I61001YI00138748)FROM SUNNING HILL SHOPPING CENTRE TAXI RANK LOAD, PROCEED STRAIGHT TO TANA ROAD, TURN RIGHT INTO NANYUKI ROAD, PROCEED STRAIGHT INTO BOWLING ROAD, TURN LEFT INTO MALBORO DRIVE, TURN RIGHT INTO N1, TURN LEFT INTO HOUGHTON DRIVE,TURN RIGHT INTO WILLIE DRIVE,INTO CLARENDON PLACE,PROCEED STRAIGHT INTO KLEIN STREET, TURN RIGHT INTO SMITH STREET, TURN LEFT INTO KLEIN STREET, TURN LEFT INTO PLEIN STREET, TURN LEFT INTO TWIST STREET AND TURN LEFT INTO JACK MINCER TXI RANK DROP OFF AND LOAD.

RETURN ROUTE : TURN LEFT INTO TWIST STREET, TURN RIGHT INTO CLARENDON PLACE AND BACK THE SAME WAY.

- 7.1.1.1 ALEXANDRA MAIN TAXI RANK @ 15TH AVENUE (Origin), ATTERIDGEVILLE MPHALANE MAIN TAXI RANK (Destination) - GPCOJ(ARMSTA)0241 (1001KI1001QV10138754)FROM 15TH AVENUE TAXI RANK IN ALEXANDRA LOAD, TURN RIGHT INTO ROOSEVELDT, TURN RIGHT 16TH AVENUE, TURN LEFT INTO LONDON ROAD, TURN LEFT INTO N3,TURN RIGHT INTO N1,TURN LEFT INTO R55,PROCEED STRAIGHT INTO QUAGGA ROAD,TURN LEFT INTOMAUNDE STREET,TURN LEFT TNTO MPHALANE STREET,TURN RIGHT INTO ATTERIDGEVILLE TAXI RANK DROP OFF AND LOAD,AND RETURN BACK SAME ROUTE TOP 15TH AVENUE TAXI RANK.
- 7.1.1.1 ALEXANDRA PAN AFRICA TAXI RANK (Origin), MARLBORO (Marlboro Park) (Destination) -GPCOJ(ARMSTA)0236A1(1001NM1367UV00138743)FROM ALEXANDRA PAN AFRICAN TAXI RANK LOAD,TURN LEFT INTO 3RD STREET,TURN RIGHT INTO WATT STREET,TURN RIGHT INTO OLD PRETORIA ROAD,TURN RIGHT INTO 8TH STREET,TURN RIGHT INTO ZINNIAR DRIVE,TURN LEFT INTO LILIUM AVENUE,TURN RIGHT INTO MARLBORO DRIVE,TURN LEFT INTO SOUTH WAY,TURN LEFT INTO OLYMPIA AVENUE, DROP OFF AND LOAD.

RETURN ROUTE :TURN LEFT INTO 15TH STREET,TURN RIGHT INTO 5TH AVENUE,TURN LEFT INTO MARLBORO DRIVE AND BACK THE SAME ROUTE TO 15TH AVENUE TAXI RANK.

- 7.1.1.1 JOHANNESBURG JACK MINCER TAXI RANK (Origin), Ranjiespark (Northcliff) (Destination) GPCOJ(ARMSTA)0237 (1001YI12061000138745)FROM JACK MINCER TAXI RANK LOAD, TURN LEF TINTO TWIST STREET, TURN RIGHT INTO CLARENDON PLACE, PROCEED STRAIGHT INTO WILLIE STREET, TURN LEFT INTO HOUGHTON DRIVE, TURN RIGHT INTO N1, TURN LEFT INTO ALLANDALE ROAD, TURN RIGHT INTO HARRY GALAUN STREET, STRAIGHT INTO LEVER ROAD, TURN RIGHT INTO 6TH ROAD, TURN LEFT INTO 14TH ROAD DROP OFF AND LOAD AT VODAWORLD TEMPORARY RANK, TURN LEFT INTO COURROUGH STREET, TURN RIGHT INTO RIESTSRUIT, TURN RIGHT INTO M36 SAMRAND AVENUE, INTO RANDJIES TEMPORARY ALLCATED TAXI RANK DROP OFF AND LOAD AND RETURN BACK SAME ROUTE TO JACK MINCER TAXI RANK.
- 7.1.1.1 ALEXANDRA PAN AFRICA TAXI RANK (Origin), LIMBRO PARK TEMPORARY ALLOCATED TAXI RANK (Destination) - GPCOJ(ARMSTA)0234A1 (1001NM1001NR00138736)FROM ALEXANDRA PAN AFRICAN TAXI RANK, TURN LEFT INTO 3RD STREET,TURN RIGHT INTO WATT STREET,TURN RIGHT INTO OLD PRETORIA ROAD,TURN RIGHT INTO MARLBORO DRIVE,TURN LEFT INTO STAR SHEFFIELD DRIVE,TURN LEFT INTO BUSSINESS CENTRE,INTO LIMBRO PARK TEMPORARY ALLOCATED TAXI RANK DROP OFF AND LOAD AND RETRUN BACK SAME ROUTE TO 15TH AVENUE TAXI RANK.
- 7.1.1.1 ALEXANDRA MAIN TAXI RANK @ 15TH AVENUE (Origin), MARLBORO (Marlboro Park) (Destination) -GPCOJ(ARMSTA)0236 (1001KI1367UV00138742)FROM 15TH AVENUE TAXI RANK IN ALEXANDRA LOAD, TURN LEFT INTO ROOSEVELDT STREET,TURN LEFT INTO LOMBARDY ROAD,TURN RIGHT INTO FAR EAST BANK DRIVE,TURN LEFT INTO MARLBORO DRIVE,TURN RIGHT INTO SOUTH WAT STREET,TURN LEFT INTO OLYMPIA AVENUE, DROP OFF AND LOAD. RETURN ROUTE :TURN LEFT INTO 15TH STREET,TURN RIGHT INTO 5TH AVENUE,TURN LEFT TINTO MARLBORO DRIVE AND BACK THE SAME ROUTE TO 15TH AVENUE TAXI RANK.

- 7.1.1.1 ALEXANDRA MAIN TAXI RANK @ 15TH AVENUE (Origin), DAVEYTON SQUARE TAXI RANK (Destination) -GPCOJ(ARMTA)BTA 1201JV(1001KI1001TP10192788)FROM ALEXANDRA MAIN TAXI RANK LOAD AND TURN RIGHT INTO 3RD STREET, PROCEED STRAIGHT AND TURN LEFT INTO ARKWRIGHT STREET, PROCEED STRAIGHT AND ON RAMP INTO N3, PROCEED STRAIGHT AND TURN LEFT INTO R12, PROCEED STRAIGHT AND OFF RAMP INTO MODDERFONTEIN B/R51 ROAD, TURN RIGHT INTO KINGSWAY STREET, PROCEED STRAIGHT AND TURN LEFT INTO HEALD STREET AND LEFT INTO ESSELEN STREET, TURN LEFT INTO MMOKI STREET AND RIGHT INTO EMBUSWENI STREET, PROCEED STRAIGHT INTO DAVETON SQUARE TAXI RANK OFFLOAD AND LOAD, RETURN BACK THE ROUTE.NB: (JOINT VENTURE WITH BENONI TAXI ASSOCIATION)
- 7.1.1.1 ALEXANDRA MAIN TAXI RANK @ 15TH AVENUE (Origin), DAVEYTON SQUARE TAXI RANK (Destination) -GPCOJ(ARMTA) BTA 1205JV(1001KI1001TP10192789)FROM RANDBURG TAXI RANK PROCEED AND TURN LEFT INTO JAN SMUTS STREET, PROCEED STRAIGHT AND JOIN BRAAMFISCHER DRIVE, PROCEED AND JOIN MAI REEF ROAD, PROCEED STRAIGHT AND JOIN WILLIAM NICOLE DRIVE AND TURN RIGHT AND JOIN N1 MOTORWAY, PROCEED AND JOIN N3, PROCEED TO JOIN N12 TO KINGS WAY AND JOIN MODDERFONTEIN B/R51 ROAD, TURN RIGHT INTO KINGSWAY STREET, PROCEED STRAIGHT AND TURN LEFT INTO HEALD STREET AND LEFT INTO ESSELEN STREET, TURN LEFT INTO MOOKI STREET AND RIGHT INTO EMBUSWENI STREET, PROCEED STRAIGHT INTO DAVETON SQUARE TAXI RANK OFFLOAD AND LOAD, RETURN BACK THE ROUTE. NB: (JOINT VENTURE WITH BENONI TAXI ASSOCIATION
- 7.1.1.1 SANDTON TAXI RANK (Origin), DAVEYTON SQUARE TAXI RANK (Destination) GPCOJ(ARMTA) BTA 1202JV(1001NO1001TP10192790)FROM SANDTON TAXI RANK LOAD AND TURN RIGHT INTO WET STREET, TURN LEFT INTO KATHERINE STREET, PROCEED STRAIGHT AND TURN RIGHT INTO MARLBORO DRIVE, PROCEED AND JOIN N3, PROCEED STRAIGHT AND TRURN LEFT INTO R12 (TOTOWAY), PROCEED STRAIGHT AND TURN LEFT INTOMODDERFONTEI B ROAD, TURN RIGHT INTO KINGSWAY STREET, PROCEED STRAIGHT AND TURN LEFT INTO HEALD STREET AND LEFT INTO ESSELEN STREET, TURN LEFT INTO MMOKI STREET AND RIGHT INTO EMBUSWENI STREET, PROCEED STRAIGHT INTO DAVETON SQUARE TAXI RANK OFFLOAD AND LOAD, RETURN BACK THE ROUTE. NB: (JOINT VENTURE WITH BENONI TAXI ASSOCIATION)
- 7.1.1.1 MIDRAND MAIN TAXI RANK (Origin), DAVEYTON SQUARE TAXI RANK (Destination) GPCOJ(ARMTA) BTA 1204JV(1001KO1001TP10192791)FROM MIDRAND TAXI RANK PROCEED STRAIGHT INTO OLD PRETORIA ROAD, PROCEED AND JOIN MOTORWAY ROAD, PROCEED AND JOIN N1, PROCEED AND JOIN N3, PROCEED AND JOIN N12, PROCEED AND JOIN MODDERFONTEIN B/R51 ROAD, TURN RIGHT INTO KINGSWAY STREET, PROCEED STRAIGHT AND TURN LEFT INTO HEALD STREET AND LEFT INTO ESSELEN STREET, TURN LEFT INTO MOOKI STREET AND RIGHT INTO EMBUSWENI STREET, PROCEED STRAIGHT INTO DAVETON SQUARE TAXI RANK OFFLOAD AND LOAD, RETURN BACK THE ROUTE. NB: (JOINT VENTURE WITH BENONI TAXI ASSOCIATION)
- 7.1.1.1 ALEXANDRA MAIN TAXI RANK @ 15TH AVENUE (Origin), Dunswart North JUNCTION (Destination) GPCOJ(ARMTA) BTA 1206JV(1001KI1000J210192792)FROM ALEXANDRA TAXI RANK TURN RIGHT INTO 3RD STREET, LEFT INTO ARKWRIGHT STREET PROCEED STRAIGHT AND JOIN LONDON ROAD, TURN LEFT AND JOIN N3 MOTORWAY, PROCEED STRAIGHT AND TURN LEFT INTO N12, OFF RAMP AND TURN RIGHT INTO ATLAS ROAD AND LEFT INTO COMMISSIONER STREET, PROCEED STRAIGHT INTODUNSWART JUNCTION TAXI RANK OFFLOAD AND LOAD. RETUN BACK THE SAME ROUTE NB: (JOINT VENTURE WITH BENONI TAXI ASSOCIATION)
- 7.1.1.2 Woodmead Shopping Centre (R55 and van Reenen St) (Origin), DAVEYTON SQUARE TAXI RANK (Destination) -GPCOJ(ARMTA) BTA 1203JV(1000I71001TP10192793)FROM WOODMEAD TAXI RANK LOAD AND TURN LEFT INTO WOODMEAD DRIVE, PROCEED STRAIGHT AND TURN RIGHT INTO OLD MAIN PRETORIA ROAD, PROCEED STRAIGHT AND TURN LEFT INTO NORTH WAY DRIVE, PROCEED AND TURN LEFT INTO MARLBORO DRIVE, PROCEED STRAIGHT AND JOIN N3, PROCEED STRAIGHT AND JOIN N12 MOTORWAY ROAD, PROCEED AND TURN LEFT INTO R51, TURN RIGHT INTO KINGSWAY STREET, PROCEED STRAIGHT AND TURN LEFT INTO N3 MOTORWAY, PROCEED AND JOIN ESSELEN STREET, TURN LEFT INTO MOOKI STREET, TURN RIGHT INTO EMBUSWENI STREET, PROCEED STRAIGHT INTO CBD SUARE TAXI RANK OFFLOD AND LOAD. RETURN BACK THE SAME ROUTE. NB: (JOINT VENTURE WITH BENONI TAXI ASSOCIATION)
- 7.1.1.2 ALEXANDRA MAIN TAXI RANK @ 15TH AVENUE (Origin), Thohoyandou (Thohayandou) (Destination) -GPCOJ(ARMSTA) 0261A1(1001KI5209HL10196580)INT ALEXANDRA 15TH AVENUE TAXI RANK VENDA (THOHOYANDOU) SIBASA TAXI RANK FROM ALEXANDRA PAN AFRICA TAXI RAN LOAD, TURN LEFT INTO 3RD STREET, TURN RIGHT INTO OLD PRETORIA MAIN ROAD PROCEED STRAIGHT AND TURN RIGHT INTO MARKET STREET AND TURN LEFT INTO MIDRAND TAXI RANK LOAD, RETURN BACK TO OLD PRETORIA ROAD, TURN LEFT INTO NEW ROAD, PROCEED AND JOIN N1 PROCEED STRIAGHT AND JOIN BEN SCHOEMAN, PROCEED AND JOIN POTGIETER STREET, TURN RIGHT BOOM STREET, TURN LEFT INTO HAMMANSKRAAL ROAD R101 PROCEED STRAIGHT AND PASS THE FOLLOWING TOWNS: HAMMANSKRAAL DROP OFF, PIENAARSRIVER, BELA-BELA, MODIMOLELLE, MOOKGOPONG DROP OFF, MOKOPANE DROP OFF, PROCEED STRAIGHT TO POLOKWANE AND TURN LEFT INTO GROBLER STREET, TURN LEFT INTO MARKET STREET, PROCEED AND TURN LEFT INTO EXCELSIOR STREET, TURN RIGHT INTO PIETERSBURG INDIAN COMPLEX TEMPORARY ALLOCATED, PROCEED TURN LEFT INTO N1, TURN RIGHT INTO R528, PROCEED AND TURN LEFT INTO VUWANI ROAD, TURN LEFT INTO D1253, TURN RIGHT INTO R524, PROCEED AND TURN LEFT INTO MAN ROAD TO SIBASA TAXI, PROCEED TO MOTALE BAND TAXI RANK AND BACK THE SAME ROUTE

- 7.1.1.2 ALEXANDRA PAN AFRICA TAXI RANK (Origin), Thohoyandou (Thohayandou) (Destination) GPCOJ(ARMSTA) 0262A2 INT(1001NM5209HL10196581)FROM ALEXANDRA PAN AFRICA TAXI RAN LOAD, TURN LEFT INTO 3RD STREET, TURN RIGHT INTO OLD PRETORIA MAIN ROAD PROCEED STRAIGHT AND TURN RIGHT INTO MARKET STREET AND TURN LEFT INTO MIDRAND TAXI RANK LOAD, RETURN BACK TO OLD PRETORIA ROAD, TURN LEFT INTO NEW ROAD, PROCEED AND JOIN N1 PROCEED STRAIGHT AND JOIN BEN SCHOEMAN, PROCEED AND JOIN POTGIETER STREET, TURN RIGHT BOOM STREET, TURN LEFT INTO HAMMANSKRAAL ROAD R101 PROCEED STRAIGHT AND PASS THE FOLLOWING TOWNS: HAMMANSKRAAL DROP OFF, PIENAARSRIVER, BELA-BELA, MODIMOLELLE, MOOKGOPONG DROP OFF, MOKOPANE DROP OFF, PROCEED STRAIGHT TO POLOKWANE AND TURN LEFT INTO GROBLER STREET, TURN LEFT INTO MARKET STREET, PROCEED AND TURN LEFT INTO EXCELSIOR STREET, TURN RIGHT INTO PIETERSBURG INDIAN COMPLEX, PROCEED AND TURN RIGHT TO JOIN R523 TO SILOMU HOSPITAL TAXI RANK, PROCEED TO SIBASA TAXI RANK, PROCEED TO MUTALE BAND TAXI RANK AND BACK THE SAME ROUTE
- 7.1.1.2 OLIVAENHOUTBOSCH TEMPORARY ALLOCATED TAXI RANK (Origin), Thohoyandou (Thohayandou) (Destination) -GPCOJ(ARMSTA) 0271INT(10024C5209HL10196582)FROM OLIVANHOUTBOSCTH TAXI RANK TURN LEFT INTO R559, PROCEED AND TURN INTO N14, PROCEED AND JOIN N1, PROCEED STRIAGHT AND JOIN BEN SCHOEMAN, PROCEED AND JOIN POTGIETER STREET, TURN RIGHT BOOM STREET, TURN LEFT INTO HAMMANSKRAAL ROAD R101 PROCEED STRIAGHT AND PASS THE FOLLOWING TOWNS: HAMMANSKRAAL DROP OFF, PIENAARSRIVER, BELA-BELA, MODIMOLELLE, MOOKGOPONG DROP OFF, MOKOPANE DROP OFF, PROCEED STRAIGHT TO POLOKWANE AND TURN LEFT INTO GROBLER STREET, TURN LEFT INTO MARKET STREET, PROCEED AND TURN LEFT INTO EXCELSIOR STREET, TURN RIGHT INTO PIETERSBURG INDIAN COMPLEX TEMPORARY ALLOCATED, PROCEED TURN RIGHT AND JOIN R524 AT MAKHADO, PROCEED TO SIBASA TAXI RANK, PASS SIBASA TO MUTALE BAND TAXI RANK AND BACK THE SAME ROUTE

ALTINATIVE-1 INT OLIVANHOUTBOSCTH TAXI RANK VENDA (THOHOYANDOU) SIBASA TAXI RANK FROM OLIVANHOUTBOSCTH TAXI RANK TURN LEFT INTO R559, PROCEED AND TURN INTO N14, PROCEED AND JOIN N1, PROCEED STRIAGHT AND JOIN BEN SCHOEMAN, PROCEED AND JOIN POTGIETER STREET. TURN RIGHT BOOM STREET. TURN LEFT INTO HAMMANSKRAAL ROAD R101 PROCEED STRAIGHT AND PASS THE FOLLOWING TOWNS: HAMMANSKRAAL DROP OFF, PIENAARSRIVER, BELA-BELA, MODIMOLELLE, MOOKGOPONG DROP OFF, MOKOPANE DROP OFF, PROCEED STRAIGHT TO POLOKWANE AND TURN LEFT INTO GROBLER STREET, TURN LEFT INTO MARKET STREET, PROCEED AND TURN LEFT INTO EXCELSIOR STREET, TURN RIGHT INTO PIETERSBURG INDIAN COMPLEX TEMPORARY ALLOCATED, PROCEED AND TURN RIGHT INTO R523 TURN LEFT INTO KHAKHU ROAD PROCEED STRAIGHT TO TSHIXWADZA AND PASS MUSWADI TO MUTALE BAND TAXI RANK AND BACK THE SAME ROUTE GPCOJ(ARMSTA) 0273A2 INT OLIVANHOUTBOSCTH TAXI RANK VENDA (THOHOYANDOU) SIBASA TAXI FROM ÓLIVANHOUTBOSCTH TAXI RANK TURN LEFT INTO R559, PROCEED AND TURN INTO N14, RANK PROCEED AND JOIN N1, PROCEED STRIAGHT AND JOIN BEN SCHOEMAN, PROCEED AND JOIN POTGIETER STREET, TURN RIGHT BOOM STREET, TURN LEFT INTO HAMMANSKRAAL ROAD R101 PROCEED STRAIGHT AND PASS THE FOLLOWING TOWNS: HAMMANSKRAAL DROP OFF, PIENAARSRIVER, BELA-BELA, MODIMOLELLE, MOOKGOPONG DROP OFF, MOKOPANE DROP OFF, PROCEED STRAIGHT TO POLOKWANE AND TURN LEFT INTO GROBLER STREET, TURN LEFT INTO MARKET STREET, PROCEED AND TURN LEFT INTO EXCELSIOR STREET, TURN RIGHT INTO PIETERSBURG INDIAN COMPLEX TEMPORARY ALLOCATED, COMPLEX PROCEED TURN LEFT INTO N1, TURN RIGHT INTO R528, PROCEED AND TURN LEFT INTO VUWANI ROAD, TURN LEFT INTO D1253, TURN RIGHT INTO R524, PROCEED AND TURN LEFT INTO MAN ROAD TO SIBASA TAXI, PROCEED TO MOTALE BAND TAXI RANK AND BACK THE SAME ROUTE GPCOJ(ARMSTA) 0274A3 INT OLIVANHOUTBOSCTH TAXI RANK VENDA (THOHOYANDOU) SIBASA TAXI FROM ÓLIVANHOUTBOSCTH TAXI RANK TURN LEFT INTO R559, PROCEED AND TURN INTO N14. RANK PROCEED AND JOIN N1, PROCEED STRIAGHT AND JOIN BEN SCHOEMAN, PROCEED AND JOIN POTGIETER STREET, TURN RIGHT BOOM STREET, TURN LEFT INTO HAMMANSKRAAL ROAD R101 PROCEED STRAIGHT AND PASS THE FOLLOWING TOWNS: HAMMANSKRAAL DROP OFF, PIENAARSRIVER, BELA-BELA MODIMOLELLE, MOOKGOPONG DROP OFF, MOKOPANE DROP OFF, PROCEED STRAIGHT TO POLOKWANE AND TURN LEFT INTO GROBLER STREET, TURN LEFT INTO MARKET STREET, PROCEED AND TURN LEFT INTO EXCELSIOR STREET, TURN RIGHT INTO PIETERSBURG INDIAN COMPLEX TEMPORARY ALLOCATED. PROCEED AND TURN RIGHT TO JOIN R523 TO SILOMO HOSPITAL TAXI RANK, PROCEED TO SIBASA TAXI RANK, PROCEED TO MUTALE BAND TAXI RANK AND BACK THE SAME ROUTE

7.1.1.2 MIDRAND MAIN TAXI RANK @ HALFWAY HOUSE (Origin), Thohoyandou (Thohayandou) (Destination) -GPCOJ(ARMSTA) 0263INT(1001KN5209HL10196584)FROM MIDRAND TAXI RANK CORNER SOUTH STREET AND MARKET STREET LOAD, TURN RIGHT INTO OLD PRETORIA ROAD, PROCEED STRAIGHT AND TURN LEFT INTO NEW ROAD, TURN RIGHT INTO NI NORTH, N1 PROCEED STRIAGHT AND JOIN BEN SCHOEMAN, PROCEED AND JOIN POTGIETER STREET, TURN RIGHT BOOM STREET, TURN LEFT INTO HAMMANSKRAAL ROAD R101 PROCEED STRAIGHT AND PASS THE FOLLOWING TOWNS: HAMMANSKRAAL DROP OFF, PIENAARSRIVER, BELA-BELA, MODIMOLELLE, MOOKGOPONG DROP OFF, MOKOPANE DROP OFF, PROCEED STRAIGHT TO POLOKWANE AND TURN LEFT INTO GROBLER STREET, TURN LEFT INTO MARKET STREET, PROCEED AND TURN LEFT INTO EXCELSIOR STREET, TURN RIGHT INTO PIETERSBURG INDIAN COMPLEX, PROCEED TURN LEFT INTO N1, TURN RIGHT INTO R528, PROCEED AND TURN LEFT INTO VUWANI ROAD, TURN LEFT INTO D1253, TURN RIGHT INTO R524, PROCEED AND TURN LEFT INTO MAN ROAD TO SIBASA TAXI, PROCEED TO MOTALE BAND TAXI RANK AND BACK THE SAME ROUTE 7.1.1.2 Rabie Ridge (Next to Police Station) (Origin), Thohoyandou (Thohayandou) (Destination) - GPCOJ(ARMSTA) 0267INT(1000ID5209HL10196586)FROM STRANDLOPER ROAD AND DASSIEVANGER CRES, TURN LEFT RIEDUIKER ROAD, CONTINUE RIETDUIKER ROAD, CONTINUE DANE ROAD, TURN RIGHT WEST ROAD, TURN RIGHT OLD PRETORIA MAIN (R101) ROAD, TURN LEFT DALE ROAD, CONTINUE KERK STREET, TURN LEFT MARKET STREET, FROM MIDRAND TAXI RANK CORNER SOUTH STREET AND MARKET STREET LOAD,TURN RIGHT INTO OLD PRETORIA ROAD,PROCEED STRAIGHT AND TURN LEFT INTO NEW ROAD,TURN RIGHT INTO NI NORTH, N1 PROCEED STRIAGHT AND JOIN BEN SCHOEMAN, PROCEED AND JOIN POTGIETER STREET, TURN RIGHT BOOM STREET, TURN LEFT INTO HAMMANSKRAAL ROAD R101 PROCEED STRAIGHT AND PASS THE FOLLOWING TOWNS: HAMMANSKRAAL DROP OFF, PIENAARSRIVER, BELA-BELA, MODIMOLELLE, MOOKGOPONG DROP OFF, MOKOPANE DROP OFF, PROCEED STRAIGHT TO POLOKWANE AND TURN LEFT INTO GROBLER STREET, TURN LEFT INTO MARKET STREET, PROCEED AND TURN LEFT INTO GROBLER STREET, TURN LEFT INTO MARKET STREET, PROCEED AND TURN LEFT INTO GROBLER STREET, TURN LEFT INTO MARKET STREET, PROCEED AND TURN LEFT INTO ROBLER STREET, TURN LEFT INTO MARKET STREET, PROCEED AND TURN LEFT INTO ROBLER STREET, TURN LEFT INTO MARKET STREET, PROCEED AND TURN LEFT INTO EXCELSIOR STREET, TURN RIGHT INTO PIETERSBURG INDIAN COMPLEX TEMPORARY ALLOCATED, PROCEED STRAIGHT AN JOIN R524 AT MAKHADU, TURN LEFT INTO MAN ROAD, PROCEED TO SIBASA TAXI RANK, PASS SIBASA TO MUTALE BAND TAXI RANK AND BACK THE SAME ROUTE

GPCOJ(ARMSTA) 0268A1 INT RABIE RIDGE TAXI RANK VENDA (THOHOYANDOU) SIBASA TAXI RANK FROM STRANDLOPER ROAD AND DASSIEVANGER CRES, TURN LEFT RIEDUIKER ROAD, CONTINUE RIETDUIKER ROAD, CONTINUE DANE ROAD, TURN RIGHT WEST ROAD, TURN RIGHT OLD PRETORIA MAIN (R101) ROAD, TURN LEFT DALE ROAD, CONTINUE KERK STREET, TURN LEFT MARKET STREET, FROM MIDRAND TAXI RANK CORNER SOUTH STREET AND MARKET STREET LOAD,TURN RIGHT INTO OLD PRETORIA ROAD,PROCEED STRAIGHT AND TURN LEFT INTO NEW ROAD,TURN RIGHT INTO NI NORTH, N1 PROCEED STRIAGHT AND JOIN BEN SCHOEMAN, PROCEED AND JOIN POTGIETER STREET, TURN RIGHT BOOM STREET, TURN LEFT INTO HAMMANSKRAAL ROAD R101 PROCEED STRAIGHT AND PASS THE FOLLOWING TOWNS: HAMMANSKRAAL DROP OFF, PIENAARSRIVER, BELA-BELA, MODIMOLELLE, MOOKGOPONG DROP OFF, MOKOPANE DROP OFF, PROCEED STRAIGHT TO POLOKWANE AND TURN LEFT INTO GROBLER STREET, TURN LEFT INTO MARKET STREET, PROCEED AND TURN LEFT INTO EXCELSIOR STREET, TURN RIGHT INTO PIETERSBURG INDIAN COMPLEX PROCEED TURN LEFT INTO N1, TURN RIGHT INTO R528, PROCEED AND TURN LEFT INTO VUWANI ROAD, TURN LEFT INTO D1253, TURN RIGHT INTO R524, PROCEED AND TURN LEFT INTO MAN ROAD TO SIBASA TAXI, PROCEED TO MOTALE BAND TAXI RANK AND BACK THE SAME ROUTE

GPCOJ(ARMSTA) 0269A2 INT RABIE RIDGE TAXI RANK VENDA (THOHOYANDOU) SIBASA TAXI RANK FROM STRANDLOPER ROAD AND DASSIEVANGER CRES, TURN LEFT RIEDUIKER ROAD, CONTINUE RIETDUIKER ROAD, CONTINUE DANE ROAD, TURN RIGHT WEST ROAD, TURN RIGHT OLD PRETORIA MAIN (R101) ROAD, TURN LEFT DALE ROAD, CONTINUE KERK STREET, TURN LEFT MARKET STREET, FROM MIDRAND TAXI RANK CORNER SOUTH STREET AND MARKET STREET LOAD,TURN RIGHT INTO OLD PRETORIA ROAD,PROCEED STRAIGHT AND TURN LEFT INTO NEW ROAD,TURN RIGHT INTO NI NORTH, N1 PROCEED STRIAGHT AND JOIN BEN SCHOEMAN, PROCEED AND JOIN POTGIETER STREET, TURN RIGHT BOOM STREET, TURN LEFT INTO HAMMANSKRAAL ROAD R101 PROCEED STRAIGHT AND PASS THE FOLLOWING TOWNS: HAMMANSKRAAL DROP OFF, PIENAARSRIVER, BELA-BELA, MODIMOLELLE, MOOKGOPONG DROP OFF, MOKOPANE DROP OFF, PROCEED STRAIGHT TO POLOKWANE AND TURN LEFT INTO GROBLER STREET, TURN LEFT INTO MARKET STREET, PROCEED AND TURN LEFT INTO GROBLER STREET, TURN LEFT INTO MARKET STREET, PROCEED AND TURN LEFT INTO GROBLER STREET, TURN LEFT INTO MARKET STREET, PROCEED AND TURN LEFT INTO CROBLER STREET, TURN LEFT INTO MARKET STREET, PROCEED AND TURN LEFT INTO ROBLER STREET, TURN LEFT INTO MARKET STREET, PROCEED AND TURN LEFT INTO ROBLER STREET, TURN LEFT INTO MARKET STREET, PROCEED AND TURN LEFT INTO EXCELSIOR STREET, TURN RIGHT INTO PIETERSBURG INDIAN COMPLEX TEMPORARY ALLOCATED, PROCEED AND TURN RIGHT TO JOIN R523 TO SILOMO HOSPITAL TAXI RANK, PROCEED TO SIBASA TAXI RANK, PROCEED TO MUTALE BAND TAXI RANK AND BACK THE SAME ROUTE

GPCOJ(ARMSTA) 0270A3 INT RABIE RIDGE TAXI RANK VENDA (THOHOYANDOU) SIBASA TAXI RANK FROM STRANDLOPER ROAD AND DASSIEVANGER CRES, TURN LEFT RIEDUIKER ROAD, CONTINUE RIETDUIKER ROAD, CONTINUE DANE ROAD, TURN RIGHT WEST ROAD, TURN RIGHT OLD PRETORIA MAIN (R101) ROAD, TURN LEFT DALE ROAD, CONTINUE KERK STREET, TURN LEFT MARKET STREET, FROM MIDRAND TAXI RANK CORNER SOUTH STREET AND MARKET STREET LOAD, TURN RIGHT INTO OLD PRETORIA ROAD, PROCEED STRAIG

- 7.1.1.2 JOHANNESBURG JACK MINCER TAXI RANK (Origin), Lone creek street temp. rank (Destination) -GPCOJ(ARMSTA)0271(1001YI10024R00199140)FROM JACK MINCER LOAD AND TURN LEFT INTO TWIST STREET/ PROCEED STRAIGHT AND TURN RIGHT INTO CLEARDON PLACE AND PROCEED TO WILLIES STREET, PROCEED AND TURN LEFT INTO HOUGHTON DRIVE AND OFF RAOMP INTO M1, PROCEED STRAIGHT AND JOIN N1 AND OFF RAMP INTO ALLANDALE ROAD AND LEFT INTO LONE GREEK STREET AND LEFT INTO KARKLOOP STREET AND LEFT INTO JUKSKEI VIEW STREET, OFF-LOAD AND LOAD, BACK TO JUKSKEI STREET AND RIGHT INTO MAGWA STREET AND LEFT INTO LONE CREEK STREETAND BACK THE SAME ROUTE. ALTINATIVE: FROM N1 OFF-RAMP INTO JUKSKEI VIEW STREET, OFF-LOAD AND TURN RIGHT INTO MAXIWELL DRIVE RIGHT INTO JUKSKEI VIEW STREET, OFF-LOAD AND TURN RIGHT INTO RIGHT INTO MAGWA STREET AND LEFT INTO LONE CREEK STREETAND BACK TO JUKSKEI STREET AND RIGHT INTO MAGWA STREET AND LEFT INTO LONE CREEK STREETAND BACK TO JUKSKEI STREET AND RIGHT INTO MAGWA STREET AND LEFT INTO LONE CREEK STREETAND BACK TO JUKSKEI STREET AND RIGHT INTO MAGWA STREET AND LEFT INTO LONE CREEK STREETAND BACK TO JUKSKEI STREET AND RIGHT INTO MAGWA STREET AND LEFT INTO LONE CREEK STREETAND BACK THE SAME ROUTE.
- 7.1.1.2 OLIVAENHOUTBOSCH TEMPORARY ALLOCATED TAXI RANK (Origin), Rosebank Killarney mall (Destination) -GPCOJ(ARMSTA)0272(10024C10024S00199141)FROM OLIVANHOUTBOTCH TAXI RANK LOAD AND LEFT INTO R55, PROCEED AND ONRAMP INTO M1 AND OFF RAMP INTO CORLETT DRIVE, TURN LEFT INTO OXFORD ROAD DROP OFF AND LOAD, BACK INTO OXFORD ROAD AND PROCEED STRAIGHT AND LEFT INTO RIVERIA ROAD TO KILLARNEY MALL DROP OFF AND LOAD AND BACK THE SAME ROUTE

- 7.1.1.2 ALEXANDRA MAIN TAXI RANK @ 15TH AVENUE (Origin), Diepsloot(1) (Diepsloot 1) (Destination) -GPCOJ(ARMSTA)0273(1001KI1000GT00199231)From Alexandra 15th taxi rank right into 15th avenue turn left into Roosevelt turn right into 16th avenue turn left into London road turn left into N3 into N1 right into Rivonia road turn left into Witkoppen road proceed straight turn right into William Nichol drive proceed straight turn left into main road turn right into Diepsloot Taxi Rank.
- 7.1.1.2 ALEXANDRA MAIN TAXI RANK @ 15TH AVENUE (Origin), Diepsloot(1) (Diepsloot 1) (Destination) -GPCOJ(ARMSTA)2076(1001KI1000GT00199232)From Alexandra 15th avenue taxi rank turn left into 15th avenue turn left into Vasco da Gam into 1st street turn right into 1st avenue into viola turn left into leed street turn right into Pretoria main road proceed straight turn left into woodmead drive (R55) proceed straight pass woodmead shopping centre proceed straight turn left into summit road proceed straight turn left into William Nichol drive turn right into main road turn right into Diepsloot Taxi Rank.
- 7.1.1.3 ALEXANDRA PAN AFRICA TAXI RANK (Origin), JUKSKEI (Riverclub) (Destination) -GPCOJ(ARMSTA)0282(1001NM135L9P00199468)FROM ALEXANDRA RANK TO WATERFALL CBD TAXI RANK. LOAD AND TURN LEFT INTO 3RD STREET, TURN RIGHT INTO WATT STREET, PROCEED STRAIGHT AND TURN LEFT INTO PRETORIA MAIN ROAD, PROCEED STRAIGHT AND TURN LEFT INTO MARLBORO DRIVE, PROCEED AND ONRAMP ONTO M1 NORTH, PROCEED AND TURN RIGHT INTO MAXWELL DRIVE, PROCEED STRAIGHT AND TURN RIGHT INTO JUKSKEI DRIVE, DROP OFF AND LOAD, PROCEED STRAIGHT AND TURN LEFT INTO MAGWA STREET, PROCEED STRAIGHT AND TURN LEFT INTO JUKSKEI DRIVE, DROP OFF AND LOAD AND BACK THE SAME WAY.
- 7.1.1.3 ALEXANDRA PAN AFRICA TAXI RANK (Origin), Gallo Manor (Alexandra) (Destination) -GPCOJ(ARMSTA)2083(1001NM1205XA00199483)FROM ALEXANDRA TAXI RANK, LOAD AND TURN LEFT INTO 3RD STREET, PROCEED STRAIGHT AND TURN RIGHT INTO WATT STREET, PROCEED STRAIGHT AND TURN LEFT INTO OLD PRETORIA ROAD, PROCEED STRAIGHT AND TURN LEFT INTOMARLBORO DRIVE, PROCEED STRAIGHT AND TURN RIGHT INTO BOWLING DRIVE, PROCEED STRAIGHT AND INTO GALLO-MANOR RANK, DROP OFF AND LOAD BACK THE SAME WAY.
- 7.1.1.3 JOHANNESBURG JACK MINCER TAXI RANK (Origin), JUKSKEI (Riverclub) (Destination) -GPCOJ(ARMSTA)2084(1001YI135L9P00199484)FROM JOHANNESBURG JACK MINCER TAXI RANK,LOAD AND TURN LEFT INTO TWIST STREET, PROCEED STRAIGHT AND TURN RIGHT INTO CLARENDON PLACE, PROCEED STRAIGHT AND INTO WILLIES STREET, PROCEED STRAIGHT AND TURN LEFT INTO HOUGHTO DRIVE, PROCEED STRAIGHT AND ONRAMP ONTO M1 NORTH, PROCEED STRAIGHT AND ONTO N1 NORTH, PROCEED STRAIGHT AND OFFRAMP ONTO WOODMEAD DRIVE (R55), PROCEED STRAIGHT AND TURN RIGHT INTO MAXWELL DRIVE, PROCEED STRAIGHT AND TURN RIGHT INTO JUKSKEI DRIVE, DROP OFF AND LOAD, PROCEED STRAIGHT AND TURN LEFT INTOP MAGWA STREET, PROCEED STRAIGHT AND TURN LEFT INTO JUKSKEI DRIVE, DROP OFF AND LOAD AND BACK THE SAME WAY.
- 7.1.1.3 JOHANNESBURG JACK MINCER TAXI RANK (Origin), WATERFALL CBD TAXI RANK MIDRAND (Destination) -GPCOJ(ARMSTA)2084A(1001YI10024T00199486)FROM JOHANNESBURG JACK MINCER TAXI RANK, LOAD AND TURN LEFT INTO TWIST STREET, PROCEED STRAIGHT AND TURN RIGHT INTO CLARENDON PLACE, PROCEED STRAIGHT AND INTO WILLIES STREET, PROCEED STRAIGHT AND TURN LEFT INTO HOUGHTO DRIVE, PROCEED STRAIGHT AND ONRAMP ONTO M1 NORTH, PROCEED STRAIGHT AND ONTO N1 NORTH, PROCEED AND OFFRAMP ONTO ALLANDALE ROAD, TURN LEFT INTO ALLANDALE ROAD, PROCEED AND TURN LEFT INTO LONE CREEK STREET, TURN LEFT INTO KARKLOOP STREET, PROCEED STRAIGHT AND TURN LEFT INTO JUKSKEI VIEW STREET, DROP OFF AND LOAD. BACK, PROCEED WITH JUKSKEI VIEW, TURN RIGHT INTO MAGWA STREET, PROCEED STRAIGHT AND TURN LEFT INTO LONE CREEK STREET AND CONTINUE BACK THE SAME WAY
- 7.1.1.3 MIDRAND MAIN TAXI RANK (Origin), WATERFALL CBD TAXI RANK MIDRAND (Destination) -GPCOJ(ARMSTA)2085(1001KO10024T00199487)FROM MIDRAND RANK,LOAD AND TURN LEFT INTO PRETORIA MAIN ROAD, PROCEED STRAIGHT AND TURN LEFT INTO LE ROUX STREET, PROCEED STRAIGHT AND TURN LEFT INTO BEKKER STREET, PROCEED STRAIGHT AND TURN RIGHT INTO ALLANDALE ROAD PROCEED AND TURN LEFT INTO LONE CREEK STREET, PROCEED AND TURN LEFT INTO MAGWA STREET, DROP OFF AND PROCEED STRAIGHT, TURN RIGHT INTO JUKSKEI VIEW STREET, DROP OFF AND LOAD, PROCEED STRAIGHT AND TURN RIGHT INTO MAGWA STREET, AND BACK THE SAME WAY.
- 7.1.1.3 OLIVENHOUTSBOSCH TAXI RANK (Origin), WATERFALL CBD TAXI RANK MIDRAND (Destination) -GPCOJ(ARMSTA)2087(10024U10024T00199489)FROM OLIEVENHOUTBOSCH TAXI RANK TO,LOAD AND TURN LEFT INTO (R55), PROCEED AND TURN LEFT INTO SUMMIT ROAD (R562), PROCEED STRAIGHT AND TURN RIGHT INTO PLANTATION ROAD, TURN LEFT INTO GARDEN ROAD, PROCEED STRAIGHT INTO SEVEN ROAD, TURN RIGHT INTO HARRY GALAUM DRIVE, PROCEED STRAIGHT INTO BERGER STREET, PROCEED STRAIGHT AND TURN LEFT INTO ALLANDALE ROAD, PROCEED AND TURN LEFT INTO LONE CREEK STREET, PROCEED AND TURN LEFT INTO MAGWA STREET, DROP OFF AND PROCEED STRAIGHT, TURN RIGHT INTO JUKSKEI VIEW STREET, DROP OFF AND LOAD, PROCEED STRAIGHT AND TURN RIGHT INTO JUKSKEI VIEW STREET, DROP OFF AND LOAD, PROCEED STRAIGHT AND TURN RIGHT INTO MAGWA STREET, AND BACK THE SAME WAY.
- 7.1.1.3 ALEXANDRA PAN AFRICA TAXI RANK (Origin), Thohoyandou (Thohayandou) (Destination) -

GPCOJ(ARMSLDTA)026INT(1001NM5209HL10199491)FROM ALEXANDRA PAN AFRICA TAXI RAN LOAD, TURN LEFT INTO 3RD STREET, TURN RIGHT INTO OLD PRETORIA MAIN ROAD PROCEED STRAIGHT AND TURN RIGHT INTO MARKET STREET AND TURN LEFT INTO MIDRAND TAXI RANK LOAD, RETURN BACK TO OLD PRETORIA ROAD, TURN LEFT INTO NEW ROAD, PROCEED AND JOIN N1 PROCEED STRIAGHT AND JOIN BEN SCHOEMAN, PROCEED AND JOIN POTGIETER STREET, TURN RIGHT BOOM STREET, TURN LEFT INTO HAMMANSKRAAL ROAD R101 PROCEED STRAIGHT AND PASS THE FOLLOWING TOWNS: HAMMANSKRAAL DROP OFF, PIENAARSRIVER, BELA-BELA, MODIMOLELLE, MOOKGOPONG DROP OFF, MOKOPANE DROP OFF, PROCEED STRAIGHT TO POLOKWANE AND TURN LEFT INTO GROBLER STREET, TURN LEFT INTO MARKET STREET, PROCEED AND TURN LEFT INTO EXCELSIOR STREET, TURN RIGHT INTO PIETERSBURG INDIAN COMPLEX TEMPORARY ALLOCATED, PROCEED STRAIGHT AN JOIN R524 AT MAKHADO, PROCEED AND TURN LEFT INTO MAN ROAD, PROCEED TO SIBASA, PASS SIBASA TO MUTALE BAND TAXI RANK AND BACK THE SAME ROUTE

- 7.1.1.3 Woodmead Shopping Centre (R55 and van Reenen St) (Origin), Randburg Taxi Rank (Destination) -GPCOJ(ARMSTA)2088(1000I71000ZB00199492)FROM WOODMEAD LOAD AND PROCEED STRAIGHT, TURN RIGHT INTO WOODLAND DRIVE, PROCEED STRAIGHT AND TURN RIGHT INTO KELVIN ROAD, PROCEED STRAIGHT AND TURN LEFT INTO BOWLING AVENUE, PROCEED STAIGHT AND TURN RIGHT INTO BLACKFORD ROAD, LEFT STRAIGHT AND TURN RIGHT INTO RIDGEWAY STREET, PROCEED STRAIGHT AND TURN LEFT INTO EAST STREET, PROCEED STRAIGHT AND TURN RIGHT INTO ALON ROAD, PROCEED STRAIGHT AND TURN LEFT INTO RIVONIA ROAD, PROCEED STRAIGHT AND TURN LEFT INTO OUTSPAN ROAD, PROCEED STRAIGHT AND TURN RUGHT INTO BALLYCLARE DRIVE, PROCEED STRAIGHT AND TURN LEFT INTO MAIN ROAD, PROCEED STRAIGHT AND TURN RIGHT INTO PETERPLACE DRIVE, STRAIGHT AND TURN LEFT INTO MAIN ROAD, PROCEED STRAIGHT AND TURN RIGHT INTO JAN SMUTS AVENUE, STRAIGHT AND TURN RIGHT INTO RANDBURG RANK, OFFLOAD AND LOAD BACK THE SAME WAY.
- 7.1.1.3 MIDRAND MAIN TAXI RANK (Origin), Thohoyandou (Thohayandou) (Destination) -GPCOJ(ARMSLDTA)0264A1(1001KO5209HL10199493)FROM MIDRAND TAXI RANK CORNER SOUTH STREET AND MARKET STREET LOAD, TURN RIGHT INTO OLD PRETORIA ROAD, PROCEED STRAIGHT AND TURN LEFT INTO NEW ROAD, TURN RIGHT INTO NI NORTH, N1 PROCEED STRIAGHT AND JOIN BEN SCHOEMAN, PROCEED AND JOIN POTGIETER STREET, TURN RIGHT BOOM STREET, TURN LEFT INTO HAMMANSKRAAL ROAD R101 PROCEED STRAIGHT AND PASS THE FOLLOWING TOWNS: HAMMANSKRAAL DROP OFF, PIENAARSRIVER, BELA-BELA, MODIMOLELLE, MOOKGOPONG DROP OFF, MOKOPANE DROP OFF, PROCEED STRAIGHT TO POLOKWANE AND TURN LEFT INTO GROBLER STREET, TURN LEFT INTO MARKET STREET, PROCEED AND TURN LEFT INTO EXCELSIOR STREET, TURN RIGHT INTO PIETERSBURG INDIAN COMPLEX TEMPORARY ALLOCATED, PROCEED AND JOIN R523 TO SELOMU HOSPITAL TAXI RANK, PROCEED TO SIBASA TAXI RANK, PROCEED TO MUTALE BAND TAXI RANK AND BACK THE SAME ROUTE
- 7.1.1.3 MIDRAND MAIN TAXI RANK (Origin), Thohoyandou (Thohayandou) (Destination) GPCOJ(ARMSLDTA) 0265A2 INT(1001KO5209HL10199494)FROM MIDRAND TAXI RANK CORNER SOUTH STREET AND MARKET STREET LOAD,TURN RIGHT INTO OLD PRETORIA ROAD,PROCEED STRAIGHT AND TURN LEFT INTO NEW ROAD,TURN RIGHT INTO NI NORTH, N1 PROCEED STRIAGHT AND JOIN BEN SCHOEMAN, PROCEED AND JOIN POTGIETER STREET, TURN RIGHT BOOM STREET, TURN LEFT INTO HAMMANSKRAAL ROAD R101 PROCEED STRAIGHT AND PASS THE FOLLOWING TOWNS: HAMMANSKRAAL DROP OFF, PIENAARSRIVER, BELA-BELA, MODIMOLELLE, MOOKGOPONG DROP OFF, MOKOPANE DROP OFF, PROCEED STRAIGHT TO POLOKWANE AND TURN LEFT INTO GROBLER STREET, TURN LEFT INTO MARKET STREET, PROCEED AND TURN LEFT INTO EXCELSIOR STREET, TURN RIGHT INTO PIETERSBURG INDIAN COMPLEX TEMPORARY ALLOCATED, PROCEED STRAIGHT AN JOIN R524 AT MAKHADU, TURN LEFT INTO MAN ROAD, PROCEED TO SIBASA, PASS SIBASA TO MUTALE BAND TAXI RANK AND BACK THE SAME ROUTE
- 7.1.1.4 ALEXANDRA PAN AFRICA TAXI RANK (Origin), DIEPSLOOT MAIN TAXI RANK (Destination) GPCOJ(ARMSTA) 2078(1001NM1001RE00199504)From Pan Africa Tax Rank turn right into 3rd street turn into left Arckwright Avenue into Andries street turn right into M1 proceed straight into N1 turn left into Olifansfontein road proceed straight and left into Summit road turn left into William Nichol turn right into main road turn right into Diepsloot Taxi Rank.
- 7.1.1.4 ALEXANDRA PAN AFRICA TAXI RANK (Origin), DIEPSLOOT MAIN TAXI RANK (Destination) -GPCOJ(ARMSTA)2078A(1001NM1001RE00199558)FROM PAN AFRICA TAX RANK TURN RIGHT INTO 3RD STREET TURN INTO LEFT ARCKWRIGHT AVENUE INTO ANDRIES STREET TURN RIGHT INTO M1 PROCEED STRAIGHT INTO N1 TURN LEFT INTO OLIFANSFONTEIN ROAD PROCEED STRAIGHT AND LEFT INTO SUMMIT ROAD TURN LEFT INTO WILLIAM NICHOL TURN RIGHT INTO MAIN ROAD TURN RIGHT INTO DIEPSLOOT TAXI RANK.
- 7.1.1.4 ALEXANDRA MAIN TAXI RANK @ 15TH AVENUE (Origin), DIEPSLOOT MAIN TAXI RANK (Destination) -GPCOJ(ARMSLTA)2078(1001KI1001RE00199571)FROM ALEXANDRA 15TH TAXI RANK LOAD AND TURN RIGHT INTO 15TH AVENUE THEN LEFT INTO ROOSEVELT, TURN RIGHT INTO 16TH AVENUE THEN LEFT INTO LONDON ROAD AND LEFT INTO N3 INTO N1 TURN RIGHT INTO RIVONIA ROAD, LEFT INTO WITKOPPEN ROAD AND PROCEED TO WILLIAM NOCHOL DRIVE AND TURN LEFT INTO MAIN ROAD AND RIGHT INTO DIEPSLOOT TAXI

RANK. ALTINATIVE: LEFT INTO 3RD STREET AND TURN LEFT INTO ARCKWRIGHT AVENUE INTO ANDRIES STREET AND RIGHT INTO M1, PROCEED STRAIGHT AND JOIN N1 AND OFF RAMP INTO OLIFANTSFONTEIN ROAD, PROCEED STRAIGHT INTO SUMMIT ROAD AND RIGHT INTO WILLIAM NICHOL DRIVE AND PROCEED TO MAIN ROAD, TURN RIGHT INTO DIEPSLOOT TAXI RANK.

- 7.1.1.4 FOURWAYS SHOPPING CENTRE MAIN TAXI RANK (Origin), ENNERALE INTERNAL (LOCAL) (Destination) -GPCOJ(ARMSTA)0254(1001LE10020000199572)FROM FOURWAYS TAXI RANK LOAD,TURN RIGHT INTO FOURWAYS BLVD.TURN RIGHT INTO WILLIAM NICOLE DRIVE,TURN RIGHT INTO M1 SOUTH, PROCEED STRAIGHT INTO GRASMERE TOLL PLAZA TURN RIGHT INTO R557,PROCEED STRAIGHT AND TURN LEFT INTO ENNERDALE TAXI RANK DROP OFF AND LOAD AND RETURN BACK SAME ROUTE TO FOURWAYS TAXI RANK.
- 7.1.1.4 MIDRAND MAIN TAXI RANK (Origin), Atteridgeville (Pretoria) (Destination) -GPCOJ(ARMSTA)0245(1001KO1205TT10199573)FROM MIDRAND TAXI RANK LOAD, TURN RIGHT INTO OLD PRETORIA ROAD, TURN LEFT INTO R562, TURN RIGHT INMTO R55, PROCEED STRAIGHT INTO QUAGGA ROAD, TURN LEFT INTO MAUNDE STREET, TURN LEFT INTO MPHALANE STREET, TURN RIGHT INTO ATTERIDGEVILLE TAXI RANK DROP OFF AND LOAD, AND RETURN BACK SAME ROUTE TO SANDTON TAXI RANK. (JOINT VENTURE ASTOA).
- 7.1.1.4 RANDBURG MAIN TAXI RANK (Origin), Ennerdale & Lawley Taxi Rank (Destination) -GPCOJ(ARMSTA)0253(1001RB10017M00199574)FROM RANDBURG TAXI RANK LOAD, TURN LEFT INTO JAN SMUTS AVENUE, TURN RIGHT INTO HENDRICK VERWOERD DRIVE, TURN LEFT INTO BOND STREET, TURN RIGHT INTO MAIN AVENUE, TURN LEFT INTO OXFORD STREET, TURN RIGHT INTO STRYDOM DRIVE, TURN LEFT INTO M1 SOUTH, PROCEED STRAIGHT INTO GRASMERE TOLL PLAZA TURN RIGHT INTO R557, PROCEED STRAIGHT AND TURN LEFT INTO ENNERDALE TAXI RANK DROP OFF AND LOAD AND RETURN BACK SAME ROUTE TO RANDBURG TAXI RANK.
- 7.1.1.4 OLIVENHOUTSBOSCH TAXI RANK (Origin), ENNERDALE MAIN TAXI RANK (Main Road & James str) (Destination) -GPCOJ(ARMSTA)0252(10024U10002T00199575)FROM OLIVENHOUTBOSCH TAXI RANK LOAD, TURN LEFT INTO R55, PROCEED STRAIGHT INTO KYALAMI TAXI RANKLOAD,TURN LEFT INTO R55,PROCEED STRAIGHT AND TURN RIGHT INTO MAXWELL ROAD,TURN LEFT INTO WITKOPPEN ROAD,TURN LEFT INTO RIVONIA ROAD, TURN RIGHT INTO M1 SOUTH,PROCEED STRAIGHT INTO GRASMERE TOLL PLAZA TURN RIGHT INTO R557,PROCEED STRAIGHT AND TURN LEFT INTO ENNERDALE TAXI RANK DROP OFF AND LOAD AND RETURN BACK SAME ROUTE TO OLIVENHOUTBOSCH TAXI RANK.
- 7.1.1.4 SANDTON TAXI RANK (Origin), DIEPSLOOT MAIN TAXI RANK (Destination) -GPCOJ(ARMSTA)2078A1(1001NO1001RE00199576)FROM SANDTON TAXI RANK TURN RIGHT INTO 5TH STREET AND LEFT INTO RIVOONIA ROAD PROCEED STRAIGHT AND TURN LEFT INTO WITKOPPEN ROAD AND PROCEED TO WILLIAM NICHOL DRIVE, PROCEED STRAIGHT AND TURN LEFT INTO MAIN ROAD AND RIGHT INTO DIEPSLOOT TAXI RANK. ALTINATIVE: FORM RIVONIA ROAD PROCEED STRAIGHT AND TURN LEFT INTO WITKOPPEN ROAD AND TURN RIGHT INTO WILLIAM NICHOL DRIVE , PROCEED STRAIGHT MAIN ROAD AND RIGHT INTO DIEPSLOOT TAXI RANK.
- 7.1.1.4 MIDRAND MAIN TAXI RANK (Origin), Thohoyandou (Thohayandou) (Destination) GPCOJ(ARMSTA) 0266A3 INT(1001KO5209HL10199577)FROM MIDRAND TAXI RANK CORNER SOUTH STREET AND MARKET STREET LOAD, TURN RIGHT INTO OLD PRETORIA ROAD, PROCEED STRAIGHT AND TURN LEFT INTO NEW ROAD, TURN RIGHT INTO NI NORTH, N1 PROCEED STRIAGHT AND JOIN BEN SCHOEMAN, PROCEED AND JOIN POTGIETER STREET, TURN RIGHT BOOM STREET, TURN LEFT INTO HAMMANSKRAAL ROAD R101 PROCEED STRAIGHT AND PASS THE FOLLOWING TOWNS: HAMMANSKRAAL DROP OFF, PIENAARSRIVER, BELA-BELA, MODIMOLELLE, MOOKGOPONG DROP OFF, MOKOPANE DROP OFF, PROCEED STRAIGHT TO POLOKWANE AND TURN LEFT INTO GROBLER STREET, TURN LEFT INTO MARKET STREET, PROCEED AND TURN LEFT INTO EXCELSIOR STREET, TURN RIGHT INTO PIETERSBURG INDIAN COMPLEX TEMPORARY ALLOCATED, PROCEED AND JOIN R523 TO KHAKHU ROAD TO TSHIXWADZA AND PASS MUSWADI TO MUTALE BAND TAXI RANK AND BACK THE SAME ROUTE
- 7.1.1.4 OLIVENHOUTSBOSCH TAXI RANK (Origin), ATTERIDGEVILLE MPHALANE MAIN TAXI RANK (Destination) -GPCOJ(ARMSTA)0246(10024U1001QV10199578)FROM OLIVENHOUTBOSCH TAXI RANK LOAD, TURN LEFT INTO R55, PROCEED STRAIGHT INTO QUAGGA ROAD, TURN LEFT INTO MAUNDE STREET, TURN LEFT INTO MPHALANE STREET, TURN RIGHT INTO ATTERIDGEVILLE TAXI RANK DROP OFF AND LOAD, AND RETURN BACK SAME ROUTE TO SANDTON TAXI RANK.

(JOINT VENTURE ASTOA), (J.V.AGREEMENTS WITH ASTOA BROGHT FORWARD)

7.1.1.5 TSUTSUMANI TAXI RANK (Origin), DIEPSLOOT MAIN TAXI RANK (Destination) -

GPCOJ(ARMSTA)2078A3(10024V1001RE00199579)FROM TSUTSUMANI TEMPORARY TAXI RANK TURN LEFT INTO EASTBANK DRIVE AND LEFT INTO LONDON ROAD, LEFT INTO N3 TURN RIGHT INTO N1 TURN RIGHT INTO RIVONIA ROAD, LEFT INTO WITKOPPEN ROAD AND PROCEED TO WILLIAM NOCHOL DRIVE AND TURN PROCEED TO MAIN ROAD AND PROCEED TO DIEPSLOOT TAXI RANK.

- 7.1.1.5 KYALAMI TEMPORARY ALLOCATED TAXI RANNK (Origin), TEMBISA THITENG TAXI RANK (Destination) -GPCOJ(ARMSTA)0233 (1001NT1001MK10138729)FROM KYALAMI PARK RANK CORNER MAIN ROAD AND KENNILWORTH STREET LOAD, TURN LEFT INTO R55, TURN LEFT INTO KYALAMI ROAD, INTO ALLANDALE ROAD, PROCEED INTO M39, TURN LEFT INTO DANE ROAD ,TURN RIGHT INTO MODDERFONTEIN ROAD, LEFT INTO PHOMOLONG, TURN LEFT INTO JOHN CHAPMAN ROAD, TURN RIGHT INTO THITENG TAXI RANK (TEMBISA RANK)DROP OFF AND LOAD AND RETURN BACK SAME ROUTE TO KYALAMI TAXI RANK .
- 7.1.1.5 ALEXANDRA MAIN TAXI RANK @ 15TH AVENUE (Origin), LIMBRO PARK TEMPORARY ALLOCATED TAXI RANK (Destination) - GPCOJ(ARMSTA)0234 (1001KI1001NR00138733)FROM 15TH AVENUE, TURN LEFT INTO ROOSEVELDT, TURN RIGHT INTO LOMBARD ROAD,TURN LEFT INTO SOUTH AFRICA,TURN LEFT INTO AFRICA CRESCENT,INTO SOUTH AFRICA BLVD,TURN LEFT INTO ALGERIA DRIVE,TURN RIGHT INTO LOMBARDY ROAD,TURN RIGHT INTO FAR EAST BANK,TURN RIGHT INTO MARLBORO DRIVE,TURN LEFT INTO STAR SHEFFIELD DRIVE,TURN LEFT INTO BUSSINESS CENTRE,INTO LIMBRO PARK TEMPORARY ALLOCATED TAXI RANK DROP OFF AND LOAD AND RETURN BACK SAME ROUTE TO 15TH AVENUE TAXI RANK. (JOINT VENTURE –ATA)
- 7.1.1.5 MIDRAND MAIN TAXI RANK (Origin), RANDBURG MAIN TAXI RANK @ HOMESTEAD AND HENDRICK VERWOERD DRIVE (Destination) - GPCOJ(ARMSTA)0231(1001KO1001LA00138685)FROM MIDRAND TAXI RANK LOAD, TURN LEFT INTO OLD PRETORIA MAIN ROAD, TURN RIGHT INTO ALLANDALE ROAD, TURN LEFT INTO R55, TURN RIGHT INTO SHAKESPEARE ROAD. PROCEED STRAIGHT INTO MAIN ROAD, PROCEED STRAIGHT TO LEEUKOP ROAD, TURN RIGHT INTO NAVASHA ROAD, TURN LEFT INTO RIVONIA ROAD, TURN RIGHT INTO WITKOPPEN, TURN LEFT INTO CAMBRIDGE, TURN RIGHT INTO HAMILTON STREET, TURN LEFT INTO WILTON, TURN RIGHT INTO BRYANSTON ROAD, TURN LEFT INTO MAIN ROAD. PROCEED STRAIGHT INTO HENDRICK VERWOERD DRIVE INTO FERNDALE TAXI RANK DROP OFF AND LOAD, PROCEED STRAIGHT INTO RANDBURG TAXI RANK DROP OFF AND LOAD AND RETURN BACK THE SAME ROUTE TO MIDRAND TAXI RANK.
- 7.1.1.5 MIDRAND MAIN TAXI RANK (Origin), SANDTON TAXI RANK (Destination) GPCOJ(ARMSTA)0232 (1001KO1001NO00138687)FROM MIDRAND TAXI RANK LOAD, TURN LEFT INTO OLD PRETORIA MAIN ROAD, TURN RIGHT INTO ALLANDALE ROAD , TURN LEFT INTO N1 ,TURN RIGHT INTO GRAYSTON DRIVE, TURN LEFT INTO CATHERINE AVENUE, TURN LEFT INTO WEST STREET, TURN LEFT INTO SANDTON TAXI RANK DROP OFF AND LAOD AND RETURN BACK SAME ROUTE TO MIDRAND TAXI RANK.
- 7.1.1.5 MIDRAND MAIN TAXI RANK (Origin), KYALAMI TEMPORARY ALLOCATED TAXI RANNK (Destination) -GPCOJ(ARMSTA)0218(1001KO1001NT00138629)FROM MIDRAND TAXI RANK LOAD, TURN RIGHT INTO OLD PRETORIA MAIN ROAD, TURN LEFT INTO ALEXANDRA ROAD, TURN LEFT INTO VAN HEERDEN ROAD, TURN RIGHT 7TH ROAD, TURN LEFT INTO WALTON ROAD, PROCEED STRAIGHT INTO NATURE STREET, AND TURN LEFT INTO R55,PROCEED STRAIGHT INTO KYALAMI TEMPORARY ALLOCATED TAXI RANK CORNER MAIN ROAD KENNILWORTH STREET DROP OFF AND LOAD AND RETURN BACK THE SAME ROUTE TO MIDRAND TAXI RANK.
- 7.1.1.5 MIDRAND MAIN TAXI RANK (Origin), FOURWAYS SHOPPING CENTRE MAIN TAXI RANK (Destination) -GPCOJ(ARMSTA)0229(1001KO1001LE00138676)FROM MIDRAND TAXI RANK LOAD, TURN RIGHT INTO OLD PRETORIA ROAD TURN LEFT INTO ALEXANDRA ROAD, TURN LEFT INTO VAN HEERDEN ROAD, TURN RIGHT INTO 7TH ROAD, TURN LEFT INTO WALTON ROAD, PROCEED STRAIGHT INTO NATURE STREET AND LEFT INTO R55,PROCEED STRAIGHT INTO R55 BRYANSTON, PROCEED STRAIGHT AND TURN RIGHT INTO WITKOPPEN, TURN RIGHT INTO MONTECASSINO BLVD,TURN RIGHT INTO WILLIAM NICOLE DRIVE,TURN LEFT INTO FOURWAYS BLVD,INTO FOURWAYS MALL TAXI RANK DROP OFF AND LOAD AND RETURN BACK THE SAME ROUTE TO MIDRAND.
- 7.1.1.5 ALEXANDRA MAIN TAXI RANK @ 15TH AVENUE (Origin), SLOANE (Bryanston) (Destination) -GPCOJ(ARMSTA)0228(1001KI13647Z00138670)FROM 15TH AVENUE RANK LOAD, TURN RIGHT INTO ROOSEVELDT, TURN LEFT INTO 13TH AVENUE,TURN RIGHT INTO LONDON ROAD,PROCEED STRAIGHT INTO AWKRIGHT AVENUE,TURN RIGHT INTO OLD PRETORIA ROAD,TURN LEFT INTO MARLBORO DRIVE ,TURN RIGHT INTO BOWLING ROAD,TURN LEFT INTO SOUTH STREET, TURN RIGHT INTO RIVONIA ROAD,TURN LEFT INTO SUMMIT ROAD,PROCEED STRAIGHT INTO BRYANSTON,TURN RIGHT INTO EATON LANE,TURN LEFT INTO SLOANE STREET,TURN LEFT INTO WILLIAM NICOLE DRIVE,INTO SLOANE SHOPPING CENTRE DROP OFF AND LOAD AND RETURN BACK SAME ROUTE TO 15TH AVENUE TAXI RANK.
- 7.1.1.5 ALEXANDRA PAN AFRICA TAXI RANK (Origin), SLOANE (Bryanston) (Destination) -GPCOJ(ARMSTA)0228A1(1001NM13647Z00138673)FROM ALEXANDRA PAN AFRICAN TAXI RANK LOAD, TURN LEFT INTO 3RD STREET, TURN RIGHT INTO WATT STREET, TURN RIGHT INTO OLD PRETORIA ROAD, TURN

LEFT INTO MARLBORO DRIVE ,TURN RIGHT INTO BOWLING ROAD,TURN LEFT INTO SOUTH STREET, TURN RIGHT INTO RIVONIA ROAD,TURN LEFT INTO SUMMIT ROAD,PROCEED STRAIGHT INTO BRYANSTON,TURN RIGHT INTO EATON LANE,TURN LEFT INTO SLOANE STREET,TURN LEFT INTO WILLIAM NICOLE DRIVE,INTO SLOANE SHOPPING CENTRE DROP OFF AND LOAD AND RETURN BACK SAME ROUTE TO 15TH AVENUE TAXI RANK.

7.1.1.5 ALEXANDRA MAIN TAXI RANK @ 15TH AVENUE (Origin), Rosebank (Oxford) (Destination) -GPCOJ(ARMSTA)0226(1001KI1000FZ00138664)FROM 15TH AVENUE TAXI RANK LOAD, TURN RIGHT INTO ROOSEVELDT, TURN LEFT INTO 13TH AVENUE,TURN RIGHT INTO LONDON ROAD,PROCEED STRAIGHT INTO AWKRIGHT AVENUE,TURN LEFT INTO OLD PRETORIA ROAD,TURN RIGHT INTO CORLETT DRIVE,TURN LEFT INTO OXFORD ROAD,INTO ROSEBANK TAXI RANK DROP OFF AND LOAD.

RETURN ROUTE: FROM TAXI RANK ,TURN RIGHT INTO OXFORD STREET,TURN LEFT INTO MELROSE STREET,TURN LEFT INTO AATHOL OAKLANDS,PROCEED INTO SCOTT ROAD,TURN RIGHT INTO CORLETT DRIVE AND RETURN BACK SAME ROUTE TO 15TH AVENUE TAXI RANK.

7.1.1.6 ALEXANDRA PAN AFRICA TAXI RANK (Origin), Rosebank (Oxford) (Destination) -GPCOJ(ARMSTA)0226A1(1001NM1000FZ00138665)FROM ALEXANDRA PAN AFRICAN TAXI RANK LOAD,TURN LEFT INTO 3RD STREET,TURN RIGHT INTO WATT STREET,TURN LEFT INTO OLD PRETORIA ROAD,TURN RIGHT INTO CORLETT DRIVE,TURN LEFT INTO OXFORD ROAD,INTO ROSEBANK TAXI RANK DROP OFF AND LOAD.

RETURN ROUTE: FROM TAXI RANK ,TURN RIGHT INTO OXFORD STREET,TURN LEFT INTO MELROSE STREET,TURN LEF TINTO ATHOL OAKLANDS,PROCEED INTO SCOTT ROAD,TURN RIGHT INTO CORLETT DRIVE AND RETURN BACK SAME ROUTE TO PAN AFRICAN TAXI RANK.

- 7.1.1.6 ALEXANDRA MAIN TAXI RANK @ 15TH AVENUE (Origin), JOHANNESBURG JACK MINCER TAXI RANK (Destination) - GPCOJ(ARMSTA)0225(1001KI1001YI00138657)15TH AVENUE IN ALEXANDRA LOAD, TURN RIGHT INTO ROOSEVELDT, TURN LEFT INTO 13TH AVENUE,TURN RIGHT INTO LONDON ROAD,PROCEED STRAIGHT INTO ARKWRIGHT AVENUE,TURN LEFT INTO OLD PRETORIA ROAD,PROCEED STRAIGHT INTO LOUIS BOTHA DRIVE,STRAIGHT INTO WILLIE STREET,PROCEED INTO CLARENDON PLACE,INTO KLEIN STREET,TURN LEFT INTO PLEIN STREET,TURN LEFT INTO TWIT STREET INTO JACK MINCER TAXI RANK DROP OFF AND LOAD AND RETURN BACK SAME ROUTE TO 15TH AVENUE TAXI RANK.
- 7.1.1.6 ALEXANDRA PAN AFRICA TAXI RANK (Origin), JOHANNESBURG JACK MINCER TAXI RANK (Destination) -GPCOJ(ARMSTA)0225A1(1001NM1001YI00138661)FROM ALEXANDRA PAN AFRICAN TAXI RANK LOAD,TURN LEFT INTO 3RD STREET,TURN RIGHT INTO WATT STREET,TURN LEFT INTO OLD PRETORIA ROAD, PROCEED STRAIGHT INTO LOUIS BOTHA DRIVE,STRAIGHT INTO WILLIE STREET,PROCEED INTO CLARENDON PLACE,INTO KLEIN STREET,TURN LEFT INTO PLEIN STREET,TURN LEF INTO TWIST STREET,TURN LEFT INTO JACK MINCER TAXI RANK DROP OFF AND LOAD AND RETURN BACK SAME ROUTE TO PAN AFRICAN TAXI RANK.
- 7.1.1.6 ALEXANDRA MAIN TAXI RANK @ 15TH AVENUE (Origin), Sandton (West & Revonia) (Destination) -GPCOJ(ARMSTA)0223(1001KI1000HK00138636)FROM 15TH AVENUE TAXI RANK IN ALEXANDRA LOAD, TURN RIGHT INTO ROOSEVELDT, TURN LEFT INTO 13TH AVENUE,TURN RIGHT INTO LONDON ROAD,STRAIGHT IINTO ARKWRIGHT ,TURN LEFT INTO GRAYSTON STREET, TURN LEFT INTO CATHERINE STREET,TURN RIGHT INTO WEST STREET INTO A TEMPORARY ALLOCATED TAXI RANK DROP OFF AND LOAD AND RETURN BACK SAME ROUTE TO 15TH AVENUE TAXI RANK.
- 7.1.1.6 ALEXANDRA PAN AFRICA TAXI RANK (Origin), Sandton (West & Revonia) (Destination) -GPCOJ(ARMSTA)0223A1(1001NM1000HK00138637)FROM ALEXANDRA PAN AFRICAN TAXI RANK LOAD,TURN LEFT INTO 3RD STRET,TURN RIGHT INTO WATT STREET,TURN RIGHT INTO OLD PRETORIA ROAD,TURN RIGHT INTO ARKWRIGHT,TURN LEFT INTO GRAYSTON STREET, TURN LEFT INTO CATHERINE STREET,TURN RIGHT INTO WEST STREET INTO A TEMPORARY ALLOCATED TAXI RANK DROP OFF AND LOAD AND RETURN BACK SAME ROUTE TO PAN AFRICAN TAXI RANK.
- 7.1.1.6 ALEXANDRA MAIN TAXI RANK @ 15TH AVENUE (Origin), Parkmore (Sandton / Rosebank) (Destination) -GPCOJ(ARMSTA)0222 (1001KI12060C00138634)FROM 15TH AVENUE TAXI RANK IN ALEXANDRA LOAD, TURN RIGHT INTO ROOSEVELDT, TURN LEFT INTO 13TH AVENUE, TURN RIGHT INTO LONDON ROAD, STRAIGHT INTO ARKWRIGHT ,TURN LEFT INTO GRAYSTON STREET, TURN RIGHT INTO 11TH STREET INTO A TEMPORARY

ALLOCATED TAXI RANK DROP OFF AND LOAD AND RETURN BACK SAME ROUTE TO 15TH AVENUE TAXI RANK.

- 7.1.1.6 ALEXANDRA PAN AFRICA TAXI RANK (Origin), Parkmore (Sandton / Rosebank) (Destination) -GPCOJ(ARMSTA)0222A1(1001NM12060C00138635)FROM ALEXANDRA PAN AFRICAN TAXI RANK LOAD,TURN LEFT INTO 3RD STREET,TURN LEFT INTO WATT STREET,TURN LEFT INTO OLD PRETORIA ROAD,TURN RIGHT INTO ARKRIGHT STREET,TURN LEFT INTO GRAYSTON DRIVE, ,TURN RIGHT INTO 11TH STREET INTO A TEMPORARY ALLOCATED TAXI RANK DROP OFF AND LOAD AND RETURN BACK SAME ROUTE TO PAN AFRICAN TAXI RANK.
- 7.1.1.6 ALEXANDRA PAN AFRICA TAXI RANK (Origin), MIDRAND MAIN TAXI RANK @ HALFWAY HOUSE (Destination) -GPCOJ(ARMSTA)0203A1(1001NM1001KN00138596)FROM ALEXANDRA PAN AFRICAN TAXI RANK LOAD,TURN LEFT INTO 3RD STRET,TURN RIGHT INTO WATT STREET,TURN RIGHT INTO OLD PRETORIA ROAD,PROCEED STRAIGHT AND TURN LEFT INTO ALLANDALE ROAD,TURN RIGHT INTO OLD PRETORIA ROAD,INTO MIDRAND TAXI RANK DROP OFF AND LOAD AND RETRUN BACK THE SAME ROUTE TO PAN AFRICAN TAXI RANK IN ALEXANDRA.
- 7.1.1.6 ALEXANDRA MAIN TAXI RANK @ 15TH AVENUE (Origin), SOUTH (Bruma Lake) (Destination) -GPCOJ(ARMSTA)0204(1001KI136ARA00138598)ALEXANDRA 15TH AVENUE TAXI RANK EASTBANK TEMPORARY ALLOCATED TAXI RANK

FROM 15TH AVENUE TAXI RANK IN ALEXANDRA LOAD, TURN LEFT INTO ROOSEVELDT, TURN RIGHT INTO LOMBARDY RAOD, TURN LEFT INTO SOUTH AFRICAN AVENUE, TURN LEFT INTO AFRICA CRESCENT, STRAIGHT INTO SOUTH AFRICA BOULEVARD, DROP OFF AND LOAD AND RETURN BACK SAME ROUTE TO ALEXANDRA 15TH AVENUE TAXI RANK.

(JOINT VENTURE WITH ATA)

7.1.1.6 ALEXANDRA PAN AFRICA TAXI RANK (Origin), Wynberg (Sandton / Rosebank) (Destination) -GPCOJ(ARMSTA)0202A1(1001NM1205IB00138587) ALEXANDRA PAN AFRICAN TAXI RANK WYNBERG CORNER 6TH STREET & ROTENBACHT TEMPOORARY ALLOCATED TAXI RANLK FROM ALEXANDRA PAN AFRICAN TAXI RANK LOAD, TURN LEFT INTO 3RD STRET, TURN RIGHT INTO WATT STREET, TURN RIGHT INTO OLD PRETRORIA ROAD, TURN LEFT INTO THORA CRESCENT, TURN LEFT INTO 5TH STREET, TURN RIGHT INTO ANDRIES STREET, TURN LEFT INTO 6TH STREET, TURN LEFT INTO ROUTTENBACHT STREET DROP OFF AND LOAD.

RETURN ROUTE: TURN LEFT INTO 6TH STREET, TURN RIGHT INTO ANDRIES AND BACK THE SAME ROUTE TO ALEXANDRA PAN AFRICAN TAXI RANK.

- 7.1.1.7 ALEXANDRA MAIN TAXI RANK @ 15TH AVENUE (Origin), MIDRAND MAIN TAXI RANK @ HALFWAY HOUSE (Destination) - GPCOJ(ARMSTA)0203(1001KI1001KN00138590)FROM 15TH AVENUE TAXI RANK IN ALEXANDRA LOAD, TURN LEFT INTO ROOSEVELDT, TURN RIGHT 16TH AVENUE, TURN LEFT INTO LONDON ROAD,TURN LEFT INTO N3,TURN RIGHT INTO N1 NORTH,TURN RIGHT INTO ALLANDALE ROAD,TURN LEFT INTO OLD PRETORIA ROAD,PROCEED STRAIGHT INTO MIDRAND TAXI RANK DROP OFF AND LOAD AND RETURN BACK THE SAME ROUTE TO ALEXANDRA 15TH AVENUE TAXI RANK.
- 7.1.1.7 ALEXANDRA MAIN TAXI RANK @ 15TH AVENUE (Origin), Sunnnghill (Midrand / Ivory Park) (Destination) -GPCOJ(ARMSTA)0201 A1(1205IE1205J700138584)FROM 15TH AVENUE TAXI RANK IN ALEXANDRA LOAD, TURN LEFT INTO ROOSEVELDT STREET, TURN RIGHT INTO 16TH AVENUE, TURN LEFT INTO LONDON ROAD, TURN LEFT INTO N3, TURN LEFT INTO DE VILLIERS GRAAF MOTORWAY, TURN RIGHT INTO WOODMEAD DRIVE, TURN LEFT INTO MAXWELL DRIVE, PROCEED STRAIGHT INTO SPITFIRE STREET, TURN LEFT INTO TUDOR STREET, TURN RIGHT INTO LINGERETT AVENUE, TURN LEFT INTO TANA ROAD, TURN LEFT INTO NAIVASHA STREET, DROP OFF AND LOAD AT PICK UP POINT AT CORNER MALINDI ROAD AND NAIVASHA ROAD, TURN RIGHT INTO SUNNINGHILL SHOPPING CENTRE DROP OFF AND LOAD AND RETURN BACK SAME ROUTE TO 15TH AVENUE TAXI RANK.
- 7.1.1.7 ALEXANDRA MAIN TAXI RANK @ 15TH AVENUE (Origin), Wynberg (Sandton / Rosebank) (Destination) -GPCOJ(ARMSTA)0202(1205IE1205IB00138586) ALEXANDRA 15th AVENUE TAXI RANK WYNBERG CORNER 6TH STREET & ROTTENBACHT TEMPORARY ALLOCATED TAXI RANK FROM 15TH AVENUE TAXI RANK IN ALEXANDRA LOAD, TURN RIGHT INTO ROOSEVELDT, TURN RIGHT INTO 13TH AVENUE, TURN RIGHT INTO LONDON ROAD,PROCEED STRAIGHT INTO ARKWRIGHT, TURN RIGHT INTO CORNER 6TH STREET AND ROTTENBACHT STREET DROP OFF AND LOAD.

RETURN ROUTE: TURN RIGHT INTO ROUTTENBACHT STREET, TURN RIGHT INTO 5TH STREET, TURN LEFT

INTO AWKRIGHT AND BACK THE SAME WAY.

- 7.1.1.7 ALEXANDRA PAN AFRICA TAXI RANK (Origin), Sunnnghill (Midrand / Ivory Park) (Destination) -GPCOJ(ARMSTA)0201A1(1001NM1205J700138575) ALEXANDRA PAN AFRICAN TAXI RANK SUNNINGHILL SHOPPING CENTRE TEMPORARY ALLOCATED TAXI RANK FROM ALEXANDRA PAN AFRICAN TAXI RANK LOAD, TURN LEFT INTO 3rd STREET, TURN RIGHT INTO WATT STREET,TURN RIGHT INTO OLD PRETORIA ROAD,TURN LEFT INTO MARLBORO DRIVE,TURN RIGHT INTO BOWLING AVENUE,PROCEED STRAIGHT INTO NANYUKI ROAD,TURN LEFT INTO TANA ROAD,PROCEED INTO SUNNING HILL SHOPPING CENTRE TEMPORARY ALLOCATED TAXI RANK AND RETURN BACK THE SAME ROUTE TO ALEXANDRA PAN AFRICAN TAXI RANK.
- 7.1.1.7 Pan Africa (Third & Second) (Origin), Sunnnghill (Midrand / Ivory Park) (Destination) -GPCOJ(ARMSTA)0201A3(1000HL1205J700138583) ALEXANDRA PAN AFRICAN TAXI RANK SUNNINGHILL SHOPPING CENTRE TEMPORARY ALLOCATED TAXI RANK FROM ALEXANDRA PAN AFRICAN TAXI RANK LOAD, TURN LEFT INTO 3rd STREET, TURN RIGHT INTO WATT STREET, TURN RIGHT INTO OLD PRETORIA ROAD, TURN LEFT INTO WOODMEAD DRIVE, TURN LEFT INTO MAXWELL DRIVE, PROCEED STRAIGHT INTO SPITFIRE STREET, TURN LEFT INTO TUDOR STREET, TURN RIGHT INTO LINGERETT AVENUE, TURN LEFT INTO TANA ROAD INTO SUNNINGHILL SHOPPING CENTRE DROP OFF AND LOAD AND RETURN BACK SAME ROUTE TO PAN AFRICAN TAXI RANK.
- 7.1.1.7 ALEXANDRA PAN AFRICA TAXI RANK (Origin), Centurion (Centurion) (Destination) -GPCOJ(ARMSTA)0215A1(1001NM1205MG10138627) ALEXANDRA PAN AFRICAN TAXI RANK RANTJIES TEMPORARY ALLOCATED TAXI RANK FROM ALEXANDRA PAN AFRICAN TAXI RANK LOAD,TURN LEFT NTO 3RD STRET,TURN RIGHT INTO WATT STREET,TURN RIGHT INTO OLD PRETORIA ROAD,PROCEED STRAIGHT AND TURN LEFT INTO ALLANDALE ROAD,TURN RIGHT INTO OLD PRETORIA ROAD, TURN LEFT INTO WOODMEAD DRIVE,TURN RIGHT INTO N1,TURN LEFT INTO ALLANDALE ROAD,TURN RIGHT INTO HARRY GALAUN STREET,PROCEED STRAIGHT INTO N1,TURN LEFT INTO ALLANDALE ROAD,TURN RIGHT INTO HARRY INTO WOODMEAD DRIVE,TURN RIGHT INTO LEVER ROAD,TURN RIGHT INTO 6TH ROAD,TURN LEFT INTO 14TH ROAD,AT VODAWORLD DROP OFF AND LOAD,TURN LEFT INTO COURROUGH STREET,TURN RIGHT INTO RIETSPRUIT ROAD,TURN RIGHT INTO M36,SAMRAND DROP OFF AND LOAD,PROCEED STRAIGHT INTO RANTJIES TEMPORARY ALLOCATED TAXI RANK DROP OFF AND LOAD AND RETURN BACK SAME ROUTE TO PAN AFRICAN TAXI RANK.
- 7.1.1.7 MIDRAND MAIN TAXI RANK @ HALFWAY HOUSE (Origin), Vorna Valley (Albertyn St & Harry Gaulaun Drive) (Destination) - GPCOJ(ARMSTA)0217 (1001KN1000IA00138628)FROM MIDRAND TAXI RANK LOAD, TURN LEFT INTO OLD PRETORIA MAIN ROAD, TURN RIGHT INTO LE ROUX ROAD, TURN RIGHT INTO HARRY GALAUN ROAD, PROCEED STRAIGHT INTO VORNA VALLEY SHOPPING CENTRE TAXI RANK DROP OFF AND LOAD AND RETURN BACK THE SAME ROUTE TO MIDRAND TAXI RANK.
- 7.1.1.7 ALEXANDRA PAN AFRICA TAXI RANK (Origin), WOODMEAD (R55) (Midrand) (Destination) -GPCOJ(ARMSTA)0214A1(1001NM135NIL00138625)FROM ALEXANDRA PAN AFRICAN TAXI RANK LOAD, TURN LEFT NTO 3RD STREET, TURN RIGHT INTO WATT STREET, TURN RIGHT INTO OLD PRETORIA ROAD, TURN LEFT INTO WOODMEAD DRIVE, PROCEED STRAIGHT INTO R55, DROP OFF AND LOAD, PROCEED STRAIGHT INTO OLIVENHOUTBOSCH TAXI RANK DROP OFF AND LOAD AND RETURN BACK SAME ROUTE TO PAN AFRICAN TAXI RANK.
- 7.1.1.7 ALEXANDRA MAIN TAXI RANK @ 15TH AVENUE (Origin), Centurion (Destination) GPCOJ(ARMSTA)0215 (1001KI11002Z10138626)FROM 15TH AVENUE TAXI RANK IN ALEXANDRA LOAD, TURN LEFT INTO ROOSEVELDT STREET, TURN LEFT INTO LOMBARD ROAD, TURN RIGHT INTO FAR EAST BANK DRIVE, PROCEED STRAIGHT INTO NORTH WAY, TURN RIGHT INTO OLD PRETORIA ROAD, TURN LEFT INTO WOODMEAD DRIVE, TURN RIGHT INTO N1, TURN LEFT INTO ALLANDALE ROAD, TURN RIGHT INTO HARRY GALAUN STREET, PROCEED STRAIGHT INTO N1, TURN LEFT INTO ALLANDALE ROAD, TURN RIGHT INTO HARRY GALAUN STREET, PROCEED STRAIGHT INTO LEVER ROAD, TURN RIGHT INTO 6TH ROAD, TURN LEFT INTO 14TH ROAD, AT VODAWORLD DROP OFF AND LOAD, TURN LEFT INTO COURROUGH STREET, TURN RIGHT INTO RIETSPRUIT ROAD, TURN RIGHT INTO M36, SAMRAND DROP OFF AND LOAD, PROCEED STRAIGHT INTO RANTJIES TEMPORARY ALLOCATED TAXI RANK DROP OFF AND LOAD AND RETURN BACK SAME ROUTE TO 15TH AVENUE TAXI RANK.
- 7.1.1.7 ALEXANDRA MAIN TAXI RANK @ 15TH AVENUE (Origin), HELEN (Buccleugh) (Destination) -GPCOJ(ARMSTA)0212(1001KI136IIH00138623)FROM 15TH AVENUE TAXI RANK IN ALEXANDRA LOAD, TURN LEFT INTO ROOSEVELD STREET, TURN LEFT INTO LOMBARDY ROAD,TURN RIGHT INTO FAR EAST DRIVE,PROCEED STRAIGHT INTO CORNER NORTH WAY AND OLDENSWAY DROP OFF AND LOAD ,TURN RIGHT INTO OLD PRETORIA ROAD,TURN RIGHT INTO GIBSON DRIVE WEST ,TURN LEFT INTO BUCCLEUGH DRIVE,TURN LEFT INTO MARGARET AVENUE,TURN LEFT INTO HELEN STREET DROP OFF AND LOAD.

RETURN ROUTE :TURN LEFT INTO ALLISSON AVENUE, TURN RIGHT INTO BUCCLEUCH DRIVE, AND RETURN BACK SAME ROUTE TO 15TH AVENUE TAXI RANK.

7.1.1.8 ALEXANDRA MAIN TAXI RANK @ 15TH AVENUE (Origin), WOODMEAD (R55) (Midrand) (Destination) -GPCOJ(ARMSTA)0214(1001KI136J4200138624)FROM ALEXANDRA PAN AFRICAN TAXI RANK LOAD, TURN LEFT NTO 3RD STREET, TURN RIGHT INTO WATT STREET, TURN RIGHT INTO OLD PRETORIA ROAD, TURN LEFT INTO WOODMEAD DRIVE, PROCEED STRAIGHT INTO R55, DROP OFF AND LOAD, PROCEED STRAIGHT INTO OLIVENHOUTBOSCH TAXI RANK DROP OFF AND LOAD AND RETURN BACK SAME ROUTE TO PAN AFRICAN TAXI RANK.

ALTINATIVE: FROM 15TH AVENUE TAXI RANK IN ALEXANDRA LOAD, TURN LEFT INTO ROOSEVELDT STREET, TURN RIGHT INTO 16TH AVENUE, TURN LEFT INTO LONDON ROAD, LEFT INTO N3, RIGHT INTO N1 SOUTH, OFFRAMP AND TURN RIGHT INTO R55, LEFT INTO R55/ WOODMEAD, TURN RIGHT INTO MAXWELL DRIVE DROP OFF AND LOAD, TURN LEFT TO ALLENDALE ROAD OFFLOAD AND LOAD, TURN RIGHT INTO WILLOWAY DRIVE, TURN RIGHT INTO MAPLE AVENUE, LEFT INTO LYNDRO DRIVE, RETURN BACK TO ALLANDALE ROAD. RIGHT INTO R55 PROCEED TO KHAYALAMI TAXI RANK LOAD AND OFFLOAD, TURN RIGHT INTO ARTHURWEG LOAD AND OFFLOAD, PROCEED TO KHAYALAMI TAXI RANK LOAD AND OFFLOAD, PROCEED AND JOOIN WALTON ROAD LOAD AND OFFLOAD, PROCEED TO GILLFORD AND WILTON ROAD, LEFT INTO 7TH ROAD LOAD AND OFFLOAD, PROCEED TO GILLFORD AND OFFLOAD, ROAD LOAD AND OFFLOAD AND OFFLOAD, PROCEED TO GARDEN ROAD LOAD AND OFFLOAD, PROCEED TO MENTON STREET LOAD AND OFFLOAD, PROCEED TURN LEFT INTO PLANTATION ROAD, TURN RIGHT INTO SUMMIT ROAD R562, PROCEED TO SAVANAH HILL LOAD AND OFFLOAD, RETURN TO R562, PROCEED AND TURN RIGHT INTO WATERBACK ROAD, RIGHT INTO MORODI STREET OFFLOAD AND LOAD, PROCEED TO BOKAN STREET, PROCEED TO OLIVANHOUTBOCH TAXI RANK, BACK THE SAME ROUTE

- 7.1.1.8 ALEXANDRA MAIN TAXI RANK @ 15TH AVENUE (Origin), Leeukop Prison (M71 Highway) (Destination) -GPCOJ(ARMSTA)0209(1001KI1000GL00138621)FROM 15TH AVENUE TAXI RANK IN ALEXANDRA LOAD, TURN RIGHT INTO ROOSEVELDT, TURN LEFT INTO 13TH AVENUE,TURN RIGHT INTO LONDON ROAD,TURN RIGHT INTO OLD PRETORIA ROAD,TURN LEFT INTO MARLBORO DRIVE, TURN RIGHT INTO BOWLING ROAD,TURN LEFT INTO SOUTH STREET,TURN RIGHT INTO RIVONIA ROAD,TURN LEFT INTO WITKOPPEN ROAD,TURN RIGHT INTO UMHLANGA AVENUE,TURN LEFT INTO UMKOMAAS STREET,TURN RIGHT INTO ISIPINGO ROAD,TURN RIGHT INTO LEEUKOP STAIRS DROP OFF AND LOAD AND RETURN BACK SAME ROUTE TO 15TH AVENUE TAXI RANK. (JOINT VENTURE –ATA)
- 7.1.1.8 ALEXANDRA PAN AFRICA TAXI RANK (Origin), HELEN (Buccleugh) (Destination) -GPCOJ(ARMSTA)0212A1(1001NM136IIH00138622)FROM ALEXANDRA PAN AFRICAN TAXI RANK LOAD, TURN LEFT NTO 3RD STREET, TURN RIGHT INTO WATT STREET, TURN RIGHT INTO OLD PRETORIA ROAD, PROCEED STRAIGHT INTO CORNER NORTHWAY AND OLD PRETORIA ROAD DROP OFF AND LOAD, PROCEED STRAIGHT AND TURN RIGHT INTO GIBSON DRIVE WEST, TURN LEFT INTO BUCCLEUCH RYLAAN, TURN LEFT INTO MARGARET AVENUE, TURN LEFT INTO HELEN STREET, DROP OFF AND LOAD, INTO BUCCLEUCH TEMPORARY ALLOCATED TAXI RANK AND RETURN BACK SAME ROUTE TO ALEXANDRA PAN AFRICAN TAXI RANK.
- 7.1.1.8 ALEXANDRA MAIN TAXI RANK @ 15TH AVENUE (Origin), Leeukop Prison (M71 Highway) (Destination) -GPCOJ(ARMSTA)0208 (1001KI1000GL00138619)ALEXANDRA 15TH AVENUE TAXI RANK LEEUKOP PRISON TEMPORARY ALLOCATED TAXI RANK FROM 15TH AVENUE TAXI RANK IN ALEXANDRA LOAD, TURN RIGHT INTO ROOSEVELDT, TURN LEFT INTO 13TH AVENUE, TURN RIGHT INTO LONDON ROAD, TURN RIGHT INTO OLD PRETORIA ROAD, TURN LEFT INTO MARLBORO DRIVE, TURN RIGHT INTO BOWLING ROAD, TURN LEFT INTO SOUTH STREET, TURN RIGHT INTO RIVONIA ROAD, TURN RIGHT INTO OUTSPAN, TURN RIGHT INTO BALLY CLARE DRIVE, TURN RIGHT INTO COLERAINE DRIVE, TURN LEFT INTO SUMMIT ROAD, TURN RIGHT INTO DOVENSHIRE AVENUE, TURN RIGHT INTO CAMBRIDGE ROAD, PROCED STRAIGHT INTO UMHLANGA AVENUE, TURN LEFT INTO UMKOMAAZ STREET, TURN RIGHT INTO ISIPINGO STREET, TURN RIGHT INTO DROP OFF AND LOAD AND RETURN BACK SAME ROUTE TO 15TH AVENUE TAXI RANK (JOINT VENTURE-ATA)
- 7.1.1.8 ALEXANDRA PAN AFRICA TAXI RANK (Origin), Leeukop Prison (M71 Highway) (Destination) -GPCOJ(ARMSTA)0208A1(1001NM1000GL00138620)FROM ALEXANDRA PAN AFRICAN TAXI RANK LOAD,TURN LEFT INTO 3RD STREET,TURN RIGHT INTO WATT STREET ,TURN RIGHT INTO OLD PRETORIA ROAD.,TURN LEFT INTO MARLBORO DRIVE,TURN RIGHT INTO BOWLING,TURN LEFT INTO SOUTH ROAD, TURN RIGHT INTO RIVONIA ROAD,TURN LEFT INTO WITKOPPEN STREET ,TURN RIGHT INTO MAIN ROAD(R55),INTO LEEUWKOP PRISON TEMPORARY ALLOCATED TAXI RANK DROP OFF AND LOAD AND RETURN BACK SAME ROUTE TO PAN AFRICAN TAXI RANK.

(JOINT VENTURE - ATA)

7.1.1.8 ALEXANDRA MAIN TAXI RANK @ 15TH AVENUE (Origin), FOURWAYS TEMPORARY ALLOCATED TAXI RANK (Destination) - GPCOJ(ARMSTA)0206 (1001KI1001NS00138617)ALEXANDRA 15TH AVENUE TAXI RANK

FOURWAYS MALL TEMPORARY ALLOCATED TAXI RANK FROM 15TH AVENUE TAXI RANK IN ALEXANDRA LOAD, TURN RIGHT INTO ROOSEVELDT, TURN RIGHT 16TH AVENUE, TURN LEFT INTO LONDON ROAD,TURN LEFT INTO N3,PROCEED STRAIGHT INTO WESTERN BYPASS,TURN RIGHT INTO WILLIAM NICOLE DRIVE,TURN LEFT INTO FOURWAYS BLVD, TURN LEFT INTO FOURWAYS MALL TEMPPORARY ALLOCATED TAXI RANK DROP OF AND LOAD AND RETURN BACK THE SAME ROUTE TO 15TH AVENUE TAXI RANK.

7.1.1.8 ALEXANDRA MAIN TAXI RANK @ 15TH AVENUE (Origin), Morningside (Sandton / Rosebank) (Destination) -GPCOJ(ARMSTA)0207A1(1001KI1205X700138618)FROM ALEXANDRA PAN AFRICAN TAXI RANK LOAD,TURN LEFT INTO 3RD STREET,TURN RIGHT INTO WATT STREET ,TURN RIGHT INTO OLD PRETORIA ROAD.,TURN LEFT INTO MARLBORO DRIVE,TURN RIGHT INTO BOWLING,TURN LEFT INTO SOUTH ROAD,TURN RIGHT INTO RIVONIA ROAD TURN LEFT INTO OUTSPAN, TURN RIGHT INTO BALLYCLARE DRIVE, TURN RIGHT INTO COLLERAIN ROAD, TURN LEFT INTO SUMMIT ROAD,TURN RIGHT INTO CORNER BRYANSTON DRIVE AND CAMBRIDGE ROAD AT MORNINGSIDE DROP OFF AND LOAD AND RETURN BACK THE SAME WAY TO PAN AFRICAN TAXI RANK

(JOINT VENTURE -ATA).

- 7.1.1.8 ALEXANDRA PAN AFRICA TAXI RANK (Origin), LOMBARDY (Fourways) (Destination) GPCOJ(ARMSTA)0204A3 (1001NM1363FY00138614)ALEXANDRA PAN AFRICANTAXI RANK EASTBANK TEMPORARY ALLOCATED TAXI RANK FROM ALEXANDRA PAN AFRICAN TAXI RANK LOAD, TURN LEFT INTO 3RD STRET, TURN LEFT INTO WATT STREET, TURN RIGHT INTO 1ST STREET, TURN RIGHT INTO SELBOURNE STREET, TURN RIGHT INTO 12TH AVENUE, TURN LEFT INTO ROOSEVELDT, TURN LEFT INTO LOMBARDY STREET, PROCEED STRAIGHT INTO CORNER ALGERIA DRIVE AND SOUTH AFRICA BLVD, DROP OFF AND LOAD AND RETURN BACK SAME ROUTE TO ALEXANDRA PAN AFRICAN TAXI RANK. (JOINT VENTURE WITH ATA)
- 7.1.1.8 ALEXANDRA MAIN TAXI RANK @ 15TH AVENUE (Origin), Morningside (Sandton / Rosebank) (Destination) -GPCOJ(ARMSTA)0207(1001KI1205X700138616)FROM 15TH AVENUE TAXI RANK IN ALEXANDRA, TURN RIGHT INTO ROOSEVELDT,TURN LEFT INTO 13TH AVENUE,TURN RIGHT INTO LONDON ROAD,PROCEED STRAIGHT INTO AWRIGHT STREET,TURN TURN LEFT INTO GRAYSTON,TURN RIGHT INTO RIVONIA ROAD,TURN LEFT INTO OUTSPAN, TURN RIGHT INTO BALLYCLARE DRIVE, TURN RIGHT INTO COLLERAIN ROAD, TURN LEFT INTO CORNER BRYANSTON DRIVE AND CAMBRIDGE ROAD AT MORNINGSIDE DROP OFF AND LOAD AND RETURN BACK THE SAME WAY TO 15TH AVENUE TAXI RANK

(JOINT VENTURE -ATA).

- 7.1.1.8 ALEXANDRA PAN AFRICA TAXI RANK (Origin), SOUTH (Bruma Lake) (Destination) -GPCOJ(ARMSTA)0204A1(1001NM136ARA00138602) ALEXANDRA PAN AFRICAN TAXI RANK EASTBANK TEMPORARY ALLOCATED TAXI RANK FROM ALEXANDRA PAN AFRICAN TAXI RANK LOAD, TURN LEFT INTO 3RD STREET, TURN RIGHT INTO WATT STREET, TURN RIGHT INTO 1ST STREET, TURN LEFT INTO ROOSEVELDT STREET, TURN LEFT INTO EASTBANK AVENUE, TURN RIGHT INTO ALGERIA DRIVE, STRAIGHT INTO SOUTH AFRICA BLVD, DROP OFF AND LOAD AND RETRUN BACK SAME ROUTE TO ALEXANDRA PAN AFRICAN TAXI RANK. (JOINT VENTURE WITH ATA)
- 7.1.1.9 ALEXANDRA PAN AFRICA TAXI RANK (Origin), SOUTH (Bruma Lake) (Destination) -GPCOJ(ARMSTA)0204A2(1001NM136ARA00138606) ALEXANDRA PAN AFRICANTAXI RANK EASTBANK TEMPORARY ALLOCATED TAXI RANK FROM ALEXANDRA PAN AFRICAN TAXI RANK LOAD, TURN LEFT INTO 3RD STRET, TURN LEFT INTO WATT STREET, TURN RIGHT INTO 2ND STREET, TURN LEFT INTO LONDON ROAD, TURN LEFT INTO LOMBARDY ROAD, TURN RIGHT INTO SOUTH AFRICA, TURN LEFT INTO AFRICA CRESCENT PROCEED STRAIGHT INTO SOUTH AFRICA BLVD, DROP OFF AND LOAD AND RETRUN BACK SAME ROUTE TO ALEXANDRA PAN AFRICAN TAXI RANK. (JOINT VENTURE WITH ATA)
- 7.1.1.9 ALEXANDRA MAIN TAXI RANK @ 15TH AVENUE (Origin), Fourways (Diepsloot) (Destination) -GPCOJ(ARMSTA)0206(1001KI1205HS00138610) ALEXANDRA 15TH AVENUE TAXI RANK FOURWAYS MALL TEMPORARY ALLOCATED TAXI RANK FROM 15TH AVENUE TAXI RANK IN ALEXANDRA LOAD, TURN RIGHT INTO ROOSEVELDT, TURN RIGHT 16TH AVENUE, TURN LEFT INTO LONDON ROAD, TURN LEFT INTO N3,PROCEED STRAIGHT INTO WESTERN BYPASS, TURN RIGHT INTO WILLIAM NICOLE DRIVE, TURN LEFT INTO FOURWAYS BLVD, TURN LEFT INTO FOURWAYS MALL TEMPPORARY ALLOCATED TAXI RANK DROP OF AND LOAD AND RETURN BACK THE SAME ROUTE TO 15TH AVENUE TAXI RANK .
- 7.1.1.9 ALEXANDRA PAN AFRICA TAXI RANK (Origin), Fourways Mall (Witkoppen Road) (Destination) -GPCOJ(ARMSTA)0206A1(1001NM1000GI00138612)FROM ALEXANDRA PAN AFRICAN TAXI RANK LOAD,TURN LEFT INTO 3RD STREET,TURN RIGHT INTO WATT STREET ,TURN RIGHT INTO OLD PRETORIA ROAD.,TURN LEFT INTO MARLBORO DRIVE,TURN RIGHT INTO BOWLING,TURN LEFT INTO SOUTH ROAD,TURN RIGHT INTO RIVONIA ROAD,TURN LEFT INTO WITKOPPEN ROAD,TURN LEFT INTO MONTECASSINO BLVD,TURN RIGHT

INTO WILLIAM NICOLE DRIVE, TURN LEFT INTO FOURWAYS BLVD, TURN LEFT INTO FOURWAYS MALL TEMPORARY ALLOCATED TAXI RANK DROP OF AND LOAD AND RETURN BACK THE SAME ROUTE TO PAN AFRICAN TAXI RANK .

- 7.1.1.9 ALEXANDRA MAIN TAXI RANK @ 15TH AVENUE (Origin), Randburg Mall (Jan Smuts Ave) (Destination) -GPCOJ(ARMSTA)0221(1001KI1000HM00138632)FROM 15TH AVENUE TAXI RANK IN ALEXANDRA LOAD, TURN RIGHT INTO ROOSEVELDT, TURN LEFT INTO 13TH AVENUE,TURN RIGHT INTO LONDON ROAD,STRAIGHT IINTO ARKWRIGHT ,TURN LEFT INTO GRAYSTON STREET,TURN RIGHT INTO SANTON DRIVE,TURN RIGHT INTO WILLIAM NICOLE DRIVE ,TURN LEFT INTO REPUBLIC ROAD,TURN RIGHT INTO JAN SMUTS AVENUE,TURN LEFT INTO RANDBURG MALL SHOPPING CENTRE TAXI RANK DROP OFF AND LOAD AND RETURN BACK SAME ROUTE TO 15TH AVENUE TAXI RANK.
- 7.1.1.9 ALEXANDRA PAN AFRICA TAXI RANK (Origin), Randburg Mall (Jan Smuts Ave) (Destination) -GPCOJ(ARMSTA)0221A1(1001NM1000HM00138633)FROM ALEXANDRA PAN AFRICAN TAXI RANK LOAD,TURN LEFT NTO 3RD STRET,TURN RIGHT INTO WATT STREET,TURN LEFT INTO OLD PRETORIA ROAD,TURN RIGHT INTO ARKWRIGHT ,TURN LEFT INTO GRAYSTON STREET,TURN RIGHT INTO SANTON DRIVE,TURN RIGHT INTO WILLIAM NICOLE DRIVE ,TURN LEFT INTO REPUBLIC ROAD,TURN RIGHT INTO JAN SMUTS AVENUE,TURN LEFT INTO RANDBURG MALL SHOPPING CENTRE TAXI RANK DROP OFF AND LOAD AND RETURN BACK SAME ROUTE TO PAN AFRICAN TAXI RANK.
- 7.1.1.9 ALEXANDRA MAIN TAXI RANK @ 15TH AVENUE (Origin), Sunnnghill (Midrand / Ivory Park) (Destination) -GPCOJ(ARMSTA)0201(1205IE1205J700138574)FROM 15TH AVENUE TAXI RANK IN ALEXANDRA LOAD, TURN LEFT INTO ROOSEVELDT STREET, TURN RIGHT INTO 16TH AVENUE, TURN LEFT INTO LONDON ROAD, TURN LEFT INTO N3, PROCEED STRAIGHT INTO WESTERN BYPASS, TURN RIGHT INTO RIVONIA ROAD, PROCEED STRAIGHT INTO LINKS ROAD, TURN RIGHT INTO I NAIVASHA ROAD, PROCEED STRAIGHT INTO SUNNINGHILL SHOPPING CENTRE TAXI RANK DROP OFF AND LOAD AND BACK THE SAME ROUT TO 15TH AVENUE TAXI RANK.
- 7.1.1.9 SANDTON TAXI RANK (Origin), DIEPSLOOT MAIN TAXI RANK (Destination) -GPCOJ(ARMSTA)2079(1001NO1001RE00199235)From Sandton taxi rank turn into 5th street turn left into Grayston drive turn right into Sandton drive turn right into William Nichol proceed straight pass fourways Monte Casino proceed straight turn left into main road turn right into Diepsloot Taxi Rank.
- 7.1.1.9 SANDTON TAXI RANK (Origin), DIEPSLOOT MAIN TAXI RANK (Destination) -GPCOJ(ARMSTA)2081(1001NO1001RE00199236)From Sandton taxi rank turn left into 5th street turn left into Rivonia road proceed straight pass Sandton police station proceed straight turn left into witkoppen road proceed straight turn right into William Nichol drive pass fourways turn left into main road turn right into Diepsloot Taxi Rank.
- 7.1.1.9 WOODMEAD (R55) (Woodmead) (Origin), FOURWAYS TEMPORARY ALLOCATED TAXI RANK (Destination) -GPCOJ(ARMSTA)0255(136IJF1001NS00138828) WOODMEAD TEMPORARY ALLOCATED TAXI RANK(Cnr. WOODLANDS DRIVE AND WOODMEAD DRIVE) FOURWAYS MALL SHOPPING CENTRE TAXI RANK FROM WOODMEAD TEMPORARY ALLOCATED TAXI RANK(Cnr. WOODLANDS DRIVE WOODMEAD DRIVE),LOAD,TURN LEFT INTO R55 WOODMEAD DRIVE ,TURN LEFT INTO MAIN ROAD,PROCEED AND PASS LEEUKOP CORRECTIONAL SERVICES,TURN RIGHT INTO LONEHILL BLVD,PROCEED STRAIGHT INTO MULBARTON ROAD,TURN LEFT INTO WILLIAM NICOLE DRIVE,TURN RIGHT INTO FOURWAYS BLVD,TURN LEFT INTO FOURWAYS TEMPORARY ALLOCATED TAXI RANK DROP OFF AND LOAD AND RETRUN BACK SAME ROUTE.
- 7.1.1.9 WEST (Houghton Estate) (Origin), FOURWAYS SHOPPING CENTRE MAIN TAXI RANK (Destination) -GPCOJ(ARMSTA)0258(135LYW1001LE00140635)FROM WEST STEET TAXI RANK IN SANDTON TURN LEFT INTO RIVONIA ROAD,PROCEED STRAIGHT UP SANDOWN CNR.GREYSTONE DRIVE ,DROP OFF AND LOAD,PROCEED STRAIGHT UP TO CNR SOUTH AND RIVONIA ROAD,DROP OFF AND LOAD,PROCEED STRAIGHT UP TO CNR OUTSPAN ROAD AND RIVONIA ROAD,(MORNING SIDE SHOPPING CENTRE)DROP OFF AND LOAD,PROCEED STRAIGHT UP TO KELVIN DRIVE AND RIVONIA ROAD,DROP OFF AND LOAD,PROCEED STRAIGHT CNR 7TH AVENUE AND RIVONIA ROAD,DROP OFF AND LOAD PROCEED STRAIGHT UP 10 KELVIN DRIVE AND RIVONIA ROAD PROCEED STRAIGHT UP 12TH AVENUE AND RIVONIA ROAD,DROP OFF AND LOAD,PROCEED STRAIGHT UP CNR WITKOPPEN ROAD DROP OFF AND LOAD PROCEED STTRAIGHT INTO UMHLANGA DRIVE AND WITKOPPEN ROAD, DROP OFF AND LOAD ,PROCEED STRAIGHT UP TO WITKOPPEN AND MAIN ROAD DROP OFF AND LOAD,PROCEED STRAIGHT UP TO WILLIAM-NICOL,TURN RIGHT INTO FOURWAYS MALL TAXI RANK DROP OFF AND LOADAND RETURN BACK THE SAME ROUTE
- 7.1.1.1 Olivedale (Roodepoort) (Origin), MIDRAND MAIN TAXI RANK @ HALFWAY HOUSE (Destination) -GPCOJ(ARMSTA)0216(12060N1001KN00140637)FROM OLIVENHOUT BOSCH TAXI RANK LOAD, TURN RIGHT INTO R55, TURN LEFT INTO R562, TURN RIGHT INTO OLD PRETROIA ROAD, PROCEED STRAIGHT INTO MIDRAND TAXI RANK DROP OFF AND LOAD AND RETURN BACK SAME ROUTE TO OLIVENHOUTBOSCH TAXI RANK.

- 7.1.1.1 Woodmead (Sandton / Rosebank) (Origin), DIEPSLOOT MAIN TAXI RANK (Destination) -GPCOJ(ARMSTA)2078A4(1205J61001RE00199580)FROM WOODMEAD TEMPORARY RANK PROCEEDS STRAIGHT NORTH AND TURN LEFT INTO SUMMIT ROAD. PROCEED STRAIGHT AND LEFT INTO WILLIAM NICHOL DRIVE PROCEED STRAIGHT AND TURN LEFT INTO MAIN ROAD AND RIGHT INTO DIEPSLOOT TAXI RANK
- 7.1.1.1 WOODMEAD (R55) (Woodmead) (Origin), SANDTON TAXI RANK (Destination) GPCOJ(ARMSTA)0256 (136IJF1001NO00138826)WOODMEAD TEMPORARY ALLOCATED TAXI RANK(Cnr. WOODLANDS DRIVE AND

WOODMEAD DRIVE) SANDTON TAXI RANK FROM WOODMEAD TEMPORARY ALLOCATED TAXI RANK(Cnr. WOODLANDS DRIVE WOODMEAD DRIVE),LOAD,TURN RIGHT INTO WOODLANDS DRIVE,TURN RIGHT INTO KELVIN DRIVE,TURN LEF TINTO RIVONIA ROAD,PROCEED STRAIGHT AND TURN RIGHT INTO GREYSTON DRIVE,TURN LEF TINTO WEST STREET,TURN RIGHT INTO SANDTON TAXI RANK DROP OFF AND LOAD AND RETRUN BACK SAME ROUTE.

- 7.1.1.1 Diepsloot west (Roodepoort) (Origin), Johannesburg Other (Johannesburg South) (Destination) -GPCOJ(ARMSTA)0219.(120A0Z12059J00220827)FROM OLIVENHOUTSCH TEMPORARY ALLOCATED TAXI RANK LOAD, TURN RIGHT INTO R55, PROCEED STRAIGHT INTO CORNER MAIN ROAD AND KENNILWORTH STREET DROP OFF ANF LOAD AT PICK UP POINT, RETURN BACK TO R55, TURN RIGHT INTO N1, TURN LEFT INTO HOUGHTON DRIVE, RIGHT INTO WILLIE STREET, PROCEED STRAIGHT INTO CLARENDON PLACE, PROCEED STRAIGHT INTO KLEIN STREET, TURN LEFT INTO PLEIN STRET, TURN LEFT INTO TWIST STREET, TURN LEFT INTO JACK MINCER TAXI RANK DROP-OFF AND LOAD. RETURN ROUTE: FROM JACK MINCER TAXI RANK LOAD, TURN LEFT INTO TWIST STREET, TURN LEFT INTO PLEIN STREET, TURN RIGHT INTO KLEIN STREET, PROCEED STRAIGHT INTO CLARENDON PLACE, LEFT INTO WILLIE STREET, PROCEED AND JOIN N1 NORTH, LEFT INTO R55/WOODMEAD, TURN RIGHT INTO MAXWEEL DRIVE DROP OFF AND LOAD, TURN LEFT INTO ALLANDALE ROAD OFFLOAD AND LOAD, TURN RIGHT INTO WILLOWAY DRIVE , TURN RIGHT INTO MAPLE AVENUE, LEFT INTO LYNDRO DRIVE, RETURN BACK TO ALLANDALE ROAD, TURN RIGHT INTO R55 PROCEED TO KHAYALAMI TAXI RANK LOAD AND OFF-LOAD, TURN RIGHT INTO ARTHURWEG LOAND AND OFFLOAD, PROCEED TO NEPTON STREET LOAD AND OFF-LOAD, PROCEED AND JOOIN WALTON ROAD LOAD AND OFF-LOAD, PROCED TO GILFORD AND WILTON ROAD, LEFT INT 7TH ROAD LOAD AND OFF-LOAD PROCEED TO GARDEN ROAD LOADNAND OFF-LOAD AT MIMOSA ROAD. PROCEED TURN LEFT INTO PLANTATION ROAD, TURN RIGHT INTO SUMMIT ROAD R562, PROCEED TO SAVANAH HILL LOAD AND OFF-LOAD, RETURN TO R562, PROCEED AND TURN RIGHT INTO R55, PROCEED AND TURN LEFT INTO WATERBACK ROAD, RIGHT INTO MORODI STREET OFF-LAOD AND LOAD, PROCEED TO BOKANI STREET, PROCEED TO OLIVENHOUTBOSCH TAXI RANK, BACK THE SAME
- 7.1.1.1 Woodmead (Sandton / Rosebank) (Origin), DIEPSLOOT MAIN TAXI RANK (Destination) -GPCOJ(ARMSTA)2080(1205J61001RE00199237)From Woedmead temporary Taxi Rank on R55 proceed straight North pass Woodmead shopping centre, turn left into summit road, proceed straight and turn left into William Nichol Drive, turn right into main road, turn right into Diepsloot Taxi Rank.
- 7.1.1.1 Midrand (Diepsloot) (Origin), SANDTON TAXI RANK (Destination) GPCOJ(ARMSTA)0220 (1205HV1001NO00138631)FROM OLIVEN NORTH BOSCH TEMPORARY ALLOCATED TAXI RANK LOAD, TURN RIGHT INTO R55, TURN RIGHT INTO R564, TURN LEFT INTO BOWLING ROAD, PROCEED STRAIGHT INTO CATHERINE AVENUE, TURN RIGHT INTO WEST STREET, AT SANDTON TEMPORARY ALLOCATED TAXI RANK DROP OF AND LOAD AND RETURN BACLK SAME ROUTE TO OLIVENHOUTBOSCH TEMPORARY RANK..
- 7.1.1.1 R55 (Olievenhoutbosch) (Origin), RANDBURG MAIN TAXI RANK (Destination) GPCOJ(ARMSTA)0230 (136WN01001RB10138681)FROM OLIVEN NORTH BOSCH TEMPORARY ALLOCATED TAXI RANK LOAD,TURN RIGHT INTO R55, TURN RIGHT INTO SHAKESPEARE ROAD, PROCEED STRAIGHT INTO MAIN ROAD ,PROCEED STRAIGHT INTO LEEUKOP ROAD, TURN RIGHT INTO NAVASHA ROAD, TURN LEFT INTO RIVONIA ROAD ,TURN RIGHT INTO WITKOPPEN ,TURN LEFT INTO CAMBRIDGE ROAD ,TURN RIGHT INTO HAMILTON STREET, TURN LEFT INTO WILTON AVENUE, TURN RIGHT INTO BRYANSTON ROAD ,TURN LEFT INTO MAIN ROAD. PROCEED STRAIGHT INTO HENDRICK VERWOED DRIVE, INTO FERNDAL TAXI RANK DROP OFF AND LOAD,PROCEED STRAIGHT INTO RANDBURG TAXI RANK DROP OFF AND LOAD AND RETURN BACK THE SAME ROUTE TO OLIVENHOUTBOSCH TEMPORARY ALLOCATED TAXI RANK.
- 7.1.1.1 EAST BANK (Alexandra) (Origin), Diepsloot Informal (Diepsloot) (Destination) -GPCOJ(ARMSTA)2077(136AN912051100199233)From Tsutsumani temporary allocated taxi rank turn left into Eastbank drive turn left into London road turn left into N3 proceed straight turn right into N1 proceed straight turn left into Olifansfontein road proceed straight into summit road turn left into William Nichol drive turn right into main road turn right into Diepsloot Taxi Rank.

- 7.2.) Current List of Routes
- 7.2.1.) Minibus taxi-type service
- 7.2.1.1. ALEXANDRA MAIN TAXI RANK @ 15TH AVENUE (Origin), Randburg Mall (Jan Smuts Ave) (Destination) -GPCOJ(ARMSTA)0221(1001KI1000HM00138632)FROM 15TH AVENUE TAXI RANK IN ALEXANDRA LOAD, TURN RIGHT INTO ROOSEVELDT, TURN LEFT INTO 13TH AVENUE,TURN RIGHT INTO LONDON ROAD,STRAIGHT IINTO ARKWRIGHT ,TURN LEFT INTO GRAYSTON STREET,TURN RIGHT INTO SANTON DRIVE,TURN RIGHT INTO WILLIAM NICOLE DRIVE ,TURN LEFT INTO REPUBLIC ROAD,TURN RIGHT INTO JAN SMUTS AVENUE,TURN LEFT INTO RANDBURG MALL SHOPPING CENTRE TAXI RANK DROP OFF AND LOAD AND RETURN BACK SAME ROUTE TO 15TH AVENUE TAXI RANK.
- 7.2.1.2. ALEXANDRA PAN AFRICA TAXI RANK (Origin), Randburg Mall (Jan Smuts Ave) (Destination) -GPCOJ(ARMSTA)0221A1(1001NM1000HM00138633)FROM ALEXANDRA PAN AFRICAN TAXI RANK LOAD, TURN LEFT NTO 3RD STRET, TURN RIGHT INTO WATT STREET, TURN LEFT INTO OLD PRETORIA ROAD, TURN RIGHT INTO ARKWRIGHT ,TURN LEFT INTO GRAYSTON STREET, TURN RIGHT INTO SANTON DRIVE, TURN RIGHT INTO WILLIAM NICOLE DRIVE ,TURN LEFT INTO REPUBLIC ROAD, TURN RIGHT INTO JAN SMUTS AVENUE, TURN LEFT INTO RANDBURG MALL SHOPPING CENTRE TAXI RANK DROP OFF AND LOAD AND RETURN BACK SAME ROUTE TO PAN AFRICAN TAXI RANK.

1) AOGPGP0117549 2) NL NETSHITUNI 6204205867080 6	3) P.O BOX81074, PARKHURST, GAUTENG, 2121 ALEXANDRA RANDBURG MIDRAND SANDTON LOCAL AND LONG DISTANCE TAXI ASSOCIATION
4) LGPGP0138113 Amendment of Route6)	5) 1 x 15 (Seating) Gazette Number: AMEND 29 (18 Apr 2017)

7.1.) Proposed List of Routes

7.1.1.) Minibus taxi-type service

- 7.1.1.1 ALEXANDRA PAN AFRICA TAXI RANK (Origin), Randburg Mall (Jan Smuts Ave) (Destination) -GPCOJ(ARMSTA)0221A1(1001NM1000HM00138633)FROM ALEXANDRA PAN AFRICAN TAXI RANK LOAD,TURN LEFT NTO 3RD STRET,TURN RIGHT INTO WATT STREET,TURN LEFT INTO OLD PRETORIA ROAD,TURN RIGHT INTO ARKWRIGHT ,TURN LEFT INTO GRAYSTON STREET,TURN RIGHT INTO SANTON DRIVE,TURN RIGHT INTO WILLIAM NICOLE DRIVE ,TURN LEFT INTO REPUBLIC ROAD,TURN RIGHT INTO JAN SMUTS AVENUE,TURN LEFT INTO RANDBURG MALL SHOPPING CENTRE TAXI RANK DROP OFF AND LOAD AND RETURN BACK SAME ROUTE TO PAN AFRICAN TAXI RANK.
- 7.1.1.2. ALEXANDRA MAIN TAXI RANK @ 15TH AVENUE (Origin), Sunnnghill (Midrand / Ivory Park) (Destination) -GPCOJ(ARMSTA)0201(1205IE1205J700138574)FROM 15TH AVENUE TAXI RANK IN ALEXANDRA LOAD, TURN LEFT INTO ROOSEVELDT STREET, TURN RIGHT INTO 16TH AVENUE, TURN LEFT INTO LONDON ROAD, TURN LEFT INTO N3, PROCEED STRAIGHT INTO WESTERN BYPASS, TURN RIGHT INTO RIVONIA ROAD, PROCEED STRAIGHT INTO LINKS ROAD, TURN RIGHT INTO I NAIVASHA ROAD, PROCEED STRAIGHT INTO SUNNINGHILL SHOPPING CENTRE TAXI RANK DROP OFF AND LOAD AND BACK THE SAME ROUT TO 15TH AVENUE TAXI RANK.
- 7.1.1.3. ALEXANDRA PAN AFRICA TAXI RANK (Origin), Sunnnghill (Midrand / Ivory Park) (Destination) -GPCOJ(ARMSTA)0201A1(1001NM1205J700138575) ALEXANDRA PAN AFRICAN TAXI RANK SUNNINGHILL SHOPPING CENTRE TEMPORARY ALLOCATED TAXI RANK FROM ALEXANDRA PAN AFRICAN TAXI RANK LOAD, TURN LEFT INTO 3rd STREET, TURN RIGHT INTO WATT STREET, TURN RIGHT INTO OLD PRETORIA ROAD, TURN LEFT INTO MARLBORO DRIVE, TURN RIGHT INTO BOWLING AVENUE, PROCEED STRAIGHT INTO NANYUKI ROAD, TURN LEFT INTO TANA ROAD, PROCEED INTO SUNNING HILL SHOPPING CENTRE TEMPORARY ALLOCATED TAXI RANK AND RETURN BACK THE SAME ROUTE TO ALEXANDRA PAN AFRICAN TAXI RANK.
- 7.1.1.4. MIDRAND MAIN TAXI RANK (Origin), KYALAMI TEMPORARY ALLOCATED TAXI RANNK (Destination) -GPCOJ(ARMSTA)0218(1001KO1001NT00138629)FROM MIDRAND TAXI RANK LOAD, TURN RIGHT INTO OLD PRETORIA MAIN ROAD, TURN LEFT INTO ALEXANDRA ROAD, TURN LEFT INTO VAN HEERDEN ROAD, TURN RIGHT 7TH ROAD, TURN LEFT INTO WALTON ROAD, PROCEED STRAIGHT INTO NATURE STREET, AND TURN LEFT INTO R55,PROCEED STRAIGHT INTO KYALAMI TEMPORARY ALLOCATED TAXI RANK CORNER MAIN ROAD KENNILWORTH STREET DROP OFF AND LOAD AND RETURN BACK THE SAME ROUTE TO MIDRAND TAXI RANK.
- 7.1.1.5. ALEXANDRA MAIN TAXI RANK @ 15TH AVENUE (Origin), Randburg Mall (Jan Smuts Ave) (Destination) -GPCOJ(ARMSTA)0221(1001KI1000HM00138632)FROM 15TH AVENUE TAXI RANK IN ALEXANDRA LOAD, TURN

RIGHT INTO ROOSEVELDT, TURN LEFT INTO 13TH AVENUE,TURN RIGHT INTO LONDON ROAD,STRAIGHT IINTO ARKWRIGHT ,TURN LEFT INTO GRAYSTON STREET,TURN RIGHT INTO SANTON DRIVE,TURN RIGHT INTO WILLIAM NICOLE DRIVE ,TURN LEFT INTO REPUBLIC ROAD,TURN RIGHT INTO JAN SMUTS AVENUE,TURN LEFT INTO RANDBURG MALL SHOPPING CENTRE TAXI RANK DROP OFF AND LOAD AND RETURN BACK SAME ROUTE TO 15TH AVENUE TAXI RANK.

- 7.1.1.6. ALEXANDRA PAN AFRICA TAXI RANK (Origin), Fourways Mall (Witkoppen Road) (Destination) -GPCOJ(ARMSTA)0206A1(1001NM1000GI00138612)FROM ALEXANDRA PAN AFRICAN TAXI RANK LOAD,TURN LEFT INTO 3RD STREET,TURN RIGHT INTO WATT STREET ,TURN RIGHT INTO OLD PRETORIA ROAD.,TURN LEFT INTO MARLBORO DRIVE,TURN RIGHT INTO BOWLING,TURN LEFT INTO SOUTH ROAD,TURN RIGHT INTO RIVONIA ROAD,TURN LEFT INTO WITKOPPEN ROAD,TURN LEFT INTO MONTECASSINO BLVD,TURN RIGHT INTO WILLIAM NICOLE DRIVE,TURN LEFT INTO FOURWAYS BLVD, TURN LEFT INTO FOURWAYS MALL TEMPORARY ALLOCATED TAXI RANK DROP OF AND LOAD AND RETURN BACK THE SAME ROUTE TO PAN AFRICAN TAXI RANK .
- 7.1.1.7. ALEXANDRA PAN AFRICA TAXI RANK (Origin), SOUTH (Bruma Lake) (Destination) -GPCOJ(ARMSTA)0204A2(1001NM136ARA00138606) ALEXANDRA PAN AFRICANTAXI RANK EASTBANK TEMPORARY ALLOCATED TAXI RANK FROM ALEXANDRA PAN AFRICAN TAXI RANK LOAD, TURN LEFT INTO 3RD STRET, TURN LEFT INTO WATT STREET, TURN RIGHT INTO 2ND STREET, TURN LEFT INTO LONDON ROAD, TURN LEFT INTO LOMBARDY ROAD, TURN RIGHT INTO SOUTH AFRICA, TURN LEFT INTO AFRICA CRESCENT PROCEED STRAIGHT INTO SOUTH AFRICA BLVD, DROP OFF AND LOAD AND RETRUN BACK SAME ROUTE TO ALEXANDRA PAN AFRICAN TAXI RANK. (JOINT VENTURE WITH ATA)
- 7.1.1.8. ALEXANDRA MAIN TAXI RANK @ 15TH AVENUE (Origin), Morningside (Sandton / Rosebank) (Destination) -GPCOJ(ARMSTA)0207(1001KI1205X700138616)FROM 15TH AVENUE TAXI RANK IN ALEXANDRA, TURN RIGHT INTO ROOSEVELDT,TURN LEFT INTO 13TH AVENUE,TURN RIGHT INTO LONDON ROAD,PROCEED STRAIGHT INTO AWRIGHT STREET,TURN TURN LEFT INTO GRAYSTON,TURN RIGHT INTO RIVONIA ROAD,TURN LEFT INTO OUTSPAN, TURN RIGHT INTO BALLYCLARE DRIVE, TURN RIGHT INTO COLLERAIN ROAD, TURN LEFT INTO CORNER BRYANSTON DRIVE AND CAMBRIDGE ROAD AT MORNINGSIDE DROP OFF AND LOAD AND RETURN BACK THE SAME WAY TO 15TH AVENUE TAXI RANK

(JOINT VENTURE -ATA).

- 7.1.1.9. ALEXANDRA PAN AFRICA TAXI RANK (Origin), LOMBARDY (Fourways) (Destination) GPCOJ(ARMSTA)0204A3 (1001NM1363FY00138614)ALEXANDRA PAN AFRICANTAXI RANK EASTBANK TEMPORARY ALLOCATED TAXI RANK FROM ALEXANDRA PAN AFRICAN TAXI RANK LOAD, TURN LEFT INTO 3RD STRET, TURN LEFT INTO WATT STREET, TURN RIGHT INTO 1ST STREET, TURN RIGHT INTO SELBOURNE STREET, TURN RIGHT INTO 12TH AVENUE, TURN LEFT INTO ROOSEVELDT, TURN LEFT INTO LOMBARDY STREET, PROCEED STRAIGHT INTO CORNER ALGERIA DRIVE AND SOUTH AFRICA BLVD, DROP OFF AND LOAD AND RETURN BACK SAME ROUTE TO ALEXANDRA PAN AFRICAN TAXI RANK. (JOINT VENTURE WITH ATA)
- 7.1.1.1 ALEXANDRA MAIN TAXI RANK @ 15TH AVENUE (Origin), Morningside (Sandton / Rosebank) (Destination) -GPCOJ(ARMSTA)0207A1(1001KI1205X700138618)FROM ALEXANDRA PAN AFRICAN TAXI RANK LOAD,TURN LEFT INTO 3RD STREET,TURN RIGHT INTO WATT STREET ,TURN RIGHT INTO OLD PRETORIA ROAD.,TURN LEFT INTO MARLBORO DRIVE,TURN RIGHT INTO BOWLING,TURN LEFT INTO SOUTH ROAD,TURN RIGHT INTO RIVONIA ROAD TURN LEFT INTO OUTSPAN, TURN RIGHT INTO BALLYCLARE DRIVE, TURN RIGHT INTO COLLERAIN ROAD, TURN LEFT INTO SUMMIT ROAD,TURN RIGHT INTO CORNER BRYANSTON DRIVE AND CAMBRIDGE ROAD AT MORNINGSIDE DROP OFF AND LOAD AND RETURN BACK THE SAME WAY TO PAN AFRICAN TAXI RANK

(JOINT VENTURE -ATA).

- 7.1.1.1 ALEXANDRA MAIN TAXI RANK @ 15TH AVENUE (Origin), FOURWAYS TEMPORARY ALLOCATED TAXI RANK (Destination) - GPCOJ(ARMSTA)0206 (1001KI1001NS00138617)ALEXANDRA 15TH AVENUE TAXI RANK FOURWAYS MALL TEMPORARY ALLOCATED TAXI RANK FROM 15TH AVENUE TAXI RANK IN ALEXANDRA LOAD, TURN RIGHT INTO ROOSEVELDT, TURN RIGHT 16TH AVENUE, TURN LEFT INTO LONDON ROAD,TURN LEFT INTO N3,PROCEED STRAIGHT INTO WESTERN BYPASS,TURN RIGHT INTO WILLIAM NICOLE DRIVE,TURN LEFT INTO FOURWAYS BLVD, TURN LEFT INTO FOURWAYS MALL TEMPPORARY ALLOCATED TAXI RANK DROP OF AND LOAD AND RETURN BACK THE SAME ROUTE TO 15TH AVENUE TAXI RANK.
- 7.1.1.1 ALEXANDRA PAN AFRICA TAXI RANK (Origin), Leeukop Prison (M71 Highway) (Destination) -GPCOJ(ARMSTA)0208A1(1001NM1000GL00138620)FROM ALEXANDRA PAN AFRICAN TAXI RANK LOAD, TURN LEFT INTO 3RD STREET, TURN RIGHT INTO WATT STREET ,TURN RIGHT INTO OLD PRETORIA ROAD., TURN LEFT INTO MARLBORO DRIVE, TURN RIGHT INTO BOWLING, TURN LEFT INTO SOUTH ROAD, TURN RIGHT INTO RIVONIA ROAD, TURN LEFT INTO WITKOPPEN STREET ,TURN RIGHT INTO MAIN ROAD(R55), INTO LEEUWKOP

PRISON TEMPORARY ALLOCATED TAXI RANK DROP OFF AND LOAD AND RETURN BACK SAME ROUTE TO PAN AFRICAN TAXI RANK.

(JOINT VENTURE – ATA)

- 7.1.1.1 ALEXANDRA MAIN TAXI RANK @ 15TH AVENUE (Origin), Leeukop Prison (M71 Highway) (Destination) -GPCOJ(ARMSTA)0208 (1001KI1000GL00138619)ALEXANDRA 15TH AVENUE TAXI RANK LEEUKOP PRISON TEMPORARY ALLOCATED TAXI RANK FROM 15TH AVENUE TAXI RANK IN ALEXANDRA LOAD, TURN RIGHT INTO ROOSEVELDT, TURN LEFT INTO 13TH AVENUE,TURN RIGHT INTO LONDON ROAD,TURN RIGHT INTO OLD PRETORIA ROAD,TURN LEFT INTO MARLBORO DRIVE, TURN RIGHT INTO BOWLING ROAD,TURN LEFT INTO SOUTH STREET,TURN RIGHT INTO RIVONIA ROAD,TURN RIGHT INTO OUTSPAN, TURN RIGHT INTO BALLY CLARE DRIVE,TURN RIGHT INTO COLERAINE DRIVE,TURN LEFT INTO SUMMIT ROAD,TURN RIGHT INTO DOVENSHIRE AVENUE,TURN RIGHT INTO CAMBRIDGE ROAD,PROCED STRAIGHT INTO UMHLANGA AVENUE,TURN LEFT INTO UMKOMAAZ STREET,TURN RIGHT INTO ISIPINGO STREET, TURN RIGHT INTO DROP OFF AND LOAD AND RETURN BACK SAME ROUTE TO 15TH AVENUE TAXI RANK (JOINT VENTURE-ATA)
- 7.1.1.1 ALEXANDRA PAN AFRICA TAXI RANK (Origin), HELEN (Buccleugh) (Destination) -GPCOJ(ARMSTA)0212A1(1001NM136IIH00138622)FROM ALEXANDRA PAN AFRICAN TAXI RANK LOAD, TURN LEFT NTO 3RD STREET, TURN RIGHT INTO WATT STREET , TURN RIGHT INTO OLD PRETORIA ROAD, PROCEED STRAIGHT INTO CORNER NORTHWAY AND OLD PRETORIA ROAD DROP OFF AND LOAD, PROCEED STRAIGHT AND TURN RIGHT INTO GIBSON DRIVE WEST, TURN LEFT INTO BUCCLEUCH RYLAAN, TURN LEFT INTO MARGARET AVENUE, TURN LEFT INTO HELEN STREET, DROP OFF AND LOAD, INTO BUCCLEUCH TEMPORARY ALLOCATED TAXI RANK AND RETURN BACK SAME ROUTE TO ALEXANDRA PAN AFRICAN TAXI RANK.
- 7.1.1.1 ALEXANDRA MAIN TAXI RANK @ 15TH AVENUE (Origin), Leeukop Prison (M71 Highway) (Destination) -GPCOJ(ARMSTA)0209(1001KI1000GL00138621)FROM 15TH AVENUE TAXI RANK IN ALEXANDRA LOAD, TURN RIGHT INTO ROOSEVELDT, TURN LEFT INTO 13TH AVENUE,TURN RIGHT INTO LONDON ROAD,TURN RIGHT INTO OLD PRETORIA ROAD,TURN LEFT INTO MARLBORO DRIVE,TURN RIGHT INTO BOWLING ROAD,TURN LEFT INTO SOUTH STREET,TURN RIGHT INTO RIVONIA ROAD,TURN LEFT INTO WITKOPPEN ROAD,TURN RIGHT INTO UMHLANGA AVENUE,TURN LEFT INTO UMKOMAAS STREET,TURN RIGHT INTO ISIPINGO ROAD,TURN RIGHT INTO LEEUKOP STAIRS DROP OFF AND LOAD AND RETURN BACK SAME ROUTE TO 15TH AVENUE TAXI RANK. (JOINT VENTURE –ATA)
- 7.1.1.1 ALEXANDRA MAIN TAXI RANK @ 15TH AVENUE (Origin), WOODMEAD (R55) (Midrand) (Destination) -GPCOJ(ARMSTA)0214(1001KI136J4200138624)FROM ALEXANDRA PAN AFRICAN TAXI RANK LOAD,TURN LEFT NTO 3RD STREET,TURN RIGHT INTO WATT STREET,TURN RIGHT INTO OLD PRETORIA ROAD, TURN LEFT INTO WOODMEAD DRIVE, PROCEED STRAIGHT INTO R55,DROP OFF AND LOAD,PROCEED STRAIGHT INTO OLIVENHOUTBOSCH TAXI RANK DROP OFF AND LOAD AND RETURN BACK SAME ROUTE TO PAN AFRICAN TAXI RANK.

ALTINATIVE: FROM 15TH AVENUE TAXI RANK IN ALEXANDRA LOAD, TURN LEFT INTO ROOSEVELDT STREET, TURN RIGHT INTO 16TH AVENUE, TURN LEFT INTO LONDON ROAD, LEFT INTO N3, RIGHT INTO N1 SOUTH, OFFRAMP AND TURN RIGHT INTO R55, LEFT INTO R55/ WOODMEAD, TURN RIGHT INTO MAXWELL DRIVE DROP OFF AND LOAD, TURN LEFT TO ALLENDALE ROAD OFFFLOAD AND LOAD, TURN RIGHT INTO WILLOWAY DRIVE, TURN RIGHT INTO MAPLE AVENUE, LEFT INTO LYNDRO DRIVE, RETURN BACK TO ALLANDALE ROAD. RIGHT INTO R55 PROCEED TO KHAYALAMI TAXI RANK LOAD AND OFFLOAD, TURN RIGHT INTO ARTHURWEG LOAD AND OFFLOAD, PROCEED TO KHAYALAMI TAXI RANK LOAD AND OFFLOAD, PROCEED AND JOOIN WALTON ROAD LOAD AND OFFLOAD, PROCEED TO GILLFORD AND WILTON ROAD, LEFT INTO 7TH ROAD LOAD AND OFFLOAD, PROCEED TO GILLFORD AND OFFLOAD AT MIMOSA ROAD, PROCEED TURN LEFT INTO PLANTATION ROAD, TURN RIGHT INTO SUMMIT ROAD R562, PROCEED TO SAVANAH HILL LOAD AND OFFLOAD, RIGHT INTO MORODI STREET OFFLOAD AND LOAD, PROCEED TO BOKAN STREET, PROCEED TO OLIVANHOUTBOCH TAXI RANK, BACK THE SAME ROUTE

7.1.1.1 ALEXANDRA MAIN TAXI RANK @ 15TH AVENUE (Origin), HELEN (Buccleugh) (Destination) -GPCOJ(ARMSTA)0212(1001KI136IIH00138623)FROM 15TH AVENUE TAXI RANK IN ALEXANDRA LOAD, TURN LEFT INTO ROOSEVELD STREET, TURN LEFT INTO LOMBARDY ROAD,TURN RIGHT INTO FAR EAST DRIVE,PROCEED STRAIGHT INTO CORNER NORTH WAY AND OLDENSWAY DROP OFF AND LOAD ,TURN RIGHT INTO OLD PRETORIA ROAD,TURN RIGHT INTO GIBSON DRIVE WEST ,TURN LEFT INTO BUCCLEUGH DRIVE,TURN LEFT INTO MARGARET AVENUE,TURN LEFT INTO HELEN STREET DROP OFF AND LOAD.

RETURN ROUTE :TURN LEFT INTO ALLISSON AVENUE,TURN RIGHT INTO BUCCLEUCH DRIVE, AND RETURN BACK SAME ROUTE TO 15TH AVENUE TAXI RANK.

- 7.1.1.1 ALEXANDRA MAIN TAXI RANK @ 15TH AVENUE (Origin), Centurion (Destination) GPCOJ(ARMSTA)0215 (1001KI11002Z10138626)FROM 15TH AVENUE TAXI RANK IN ALEXANDRA LOAD, TURN LEFT INTO ROOSEVELDT STREET,TURN LEFT INTO LOMBARD ROAD,TURN RIGHT INTO FAR EAST BANK DRIVE,PROCEED STRAIGHT INTO NORTH WAY,TURN RIGHT INTO OLD PRETORIA ROAD,TURN LEFT INTO WOODMEAD DRIVE,TURN RIGHT INTO N1,TURN LEFT INTO ALLANDALE ROAD,TURN RIGHT INTO HARRY GALAUN STREET,PROCEED STRAIGHT INTO LEVER ROAD,TURN RIGHT INTO 6TH ROAD,TURN LEFT INTO 14TH ROAD,AT VODAWORLD DROP OFF AND LOAD,TURN LEFT INTO COURROUGH STREET,TURN RIGHT INTO RIETSPRUIT ROAD,TURN RIGHT INTO M36,SAMRAND DROP OFF AND LOAD,PROCEED STRAIGHT INTO RANTJIES TEMPORARY ALLOCATED TAXI RANK DROP OFF AND LOAD AND RETURN BACK SAME ROUTE TO 15TH AVENUE TAXI RANK.
- 7.1.1.1 ALEXANDRA PAN AFRICA TAXI RANK (Origin), WOODMEAD (R55) (Midrand) (Destination) -GPCOJ(ARMSTA)0214A1(1001NM135NIL00138625)FROM ALEXANDRA PAN AFRICAN TAXI RANK LOAD, TURN LEFT NTO 3RD STREET, TURN RIGHT INTO WATT STREET, TURN RIGHT INTO OLD PRETORIA ROAD, TURN LEFT INTO WOODMEAD DRIVE, PROCEED STRAIGHT INTO R55, DROP OFF AND LOAD, PROCEED STRAIGHT INTO OLIVENHOUTBOSCH TAXI RANK DROP OFF AND LOAD AND RETURN BACK SAME ROUTE TO PAN AFRICAN TAXI RANK.
- 7.1.1.2 MIDRAND MAIN TAXI RANK @ HALFWAY HOUSE (Origin), Vorna Valley (Albertyn St & Harry Gaulaun Drive) (Destination) - GPCOJ(ARMSTA)0217 (1001KN1000IA00138628)FROM MIDRAND TAXI RANK LOAD, TURN LEFT INTO OLD PRETORIA MAIN ROAD, TURN RIGHT INTO LE ROUX ROAD, TURN RIGHT INTO HARRY GALAUN ROAD, PROCEED STRAIGHT INTO VORNA VALLEY SHOPPING CENTRE TAXI RANK DROP OFF AND LOAD AND RETURN BACK THE SAME ROUTE TO MIDRAND TAXI RANK.
- 7.1.1.2 ALEXANDRA PAN AFRICA TAXI RANK (Origin), Centurion (Centurion) (Destination) -GPCOJ(ARMSTA)0215A1(1001NM1205MG10138627) ALEXANDRA PAN AFRICAN TAXI RANK RANTJIES TEMPORARY ALLOCATED TAXI RANK FROM ALEXANDRA PAN AFRICAN TAXI RANK LOAD, TURN LEFT NTO 3RD STRET, TURN RIGHT INTO WATT STREET, TURN RIGHT INTO OLD PRETORIA ROAD, PROCEED STRAIGHT AND TURN LEFT INTO ALLANDALE ROAD, TURN RIGHT INTO OLD PRETORIA ROAD, TURN LEFT INTO WOODMEAD DRIVE, TURN RIGHT INTO N1, TURN LEFT INTO ALLANDALE ROAD, TURN RIGHT INTO HARRY GALAUN STREET, PROCEED STRAIGHT INTO N1, TURN LEFT INTO ALLANDALE ROAD, TURN RIGHT INTO HARRY GALAUN STREET, PROCEED STRAIGHT INTO LEVER ROAD, TURN RIGHT INTO 6TH ROAD, TURN LEFT INTO 14TH ROAD, AT VODAWORLD DROP OFF AND LOAD, TURN LEFT INTO COURROUGH STREET, TURN RIGHT INTO RIETSPRUIT ROAD, TURN RIGHT INTO M36, SAMRAND DROP OFF AND LOAD, PROCEED STRAIGHT INTO RANTJIES TEMPORARY ALLOCATED TAXI RANK DROP OFF AND LOAD AND RETURN BACK SAME ROUTE TO PAN AFRICAN TAXI RANK.
- 7.1.1.2 Pan Africa (Third & Second) (Origin), Sunnnghill (Midrand / Ivory Park) (Destination) -GPCOJ(ARMSTA)0201A3(1000HL1205J700138583) ALEXANDRA PAN AFRICAN TAXI RANK SUNNINGHILL SHOPPING CENTRE TEMPORARY ALLOCATED TAXI RANK FROM ALEXANDRA PAN AFRICAN TAXI RANK LOAD, TURN LEFT INTO 3rd STREET, TURN RIGHT INTO WATT STREET, TURN RIGHT INTO OLD PRETORIA ROAD, TURN LEFT INTO WOODMEAD DRIVE, TURN LEFT INTO MAXWELL DRIVE, PROCEED STRAIGHT INTO SPITFIRE STREET, TURN LEFT INTO TUDOR STREET, TURN RIGHT INTO LINGERETT AVENUE, TURN LEFT INTO TANA ROAD INTO SUNNINGHILL SHOPPING CENTRE DROP OFF AND LOAD AND RETURN BACK SAME ROUTE TO PAN AFRICAN TAXI RANK.
- 7.1.1.2 ALEXANDRA MAIN TAXI RANK @ 15TH AVENUE (Origin), Wynberg (Sandton / Rosebank) (Destination) -GPCOJ(ARMSTA)0202(1205IE1205IB00138586) ALEXANDRA 15th AVENUE TAXI RANK WYNBERG CORNER 6TH STREET & ROTTENBACHT TEMPORARY ALLOCATED TAXI RANK FROM 15TH AVENUE TAXI RANK IN ALEXANDRA LOAD, TURN RIGHT INTO ROOSEVELDT, TURN RIGHT INTO 13TH AVENUE, TURN RIGHT INTO LONDON ROAD,PROCEED STRAIGHT INTO ARKWRIGHT, TURN RIGHT INTO CORNER 6TH STREET AND ROTTENBACHT STREET DROP OFF AND LOAD.

RETURN ROUTE: TURN RIGHT INTO ROUTTENBACHT STREET, TURN RIGHT INTO 5TH STREET, TURN LEFT INTO AWKRIGHT AND BACK THE SAME WAY.

7.1.1.2 ALEXANDRA PAN AFRICA TAXI RANK (Origin), Wynberg (Sandton / Rosebank) (Destination) -GPCOJ(ARMSTA)0202A1(1001NM1205IB00138587) ALEXANDRA PAN AFRICAN TAXI RANK WYNBERG CORNER 6TH STREET & ROTENBACHT TEMPOORARY ALLOCATED TAXI RANLK FROM ALEXANDRA PAN AFRICAN TAXI RANK LOAD, TURN LEFT INTO 3RD STRET, TURN RIGHT INTO WATT STREET, TURN RIGHT INTO OLD PRETRORIA ROAD, TURN LEFT INTO THORA CRESCENT, TURN LEFT INTO 5TH STREET, TURN RIGHT INTO ANDRIES STREET, TURN LEFT INTO 6TH STREET, TURN LEFT INTO ROUTTENBACHT STREET DROP OFF AND LOAD. RETURN ROUTE: TURN LEFT INTO 6TH STREET, TURN RIGHT INTO ANDRIES AND BACK THE SAME ROUTE TO ALEXANDRA PAN AFRICAN TAXI RANK.

- 7.1.1.2 ALEXANDRA MAIN TAXI RANK @ 15TH AVENUE (Origin), Sunnnghill (Midrand / Ivory Park) (Destination) -GPCOJ(ARMSTA)0201 A1(1205IE1205J700138584)FROM 15TH AVENUE TAXI RANK IN ALEXANDRA LOAD, TURN LEFT INTO ROOSEVELDT STREET, TURN RIGHT INTO 16TH AVENUE, TURN LEFT INTO LONDON ROAD, TURN LEFT INTO N3, TURN LEFT INTO DE VILLIERS GRAAF MOTORWAY, TURN RIGHT INTO WOODMEAD DRIVE, TURN LEFT INTO MAXWELL DRIVE, PROCEED STRAIGHT INTO SPITFIRE STREET, TURN LEFT INTO TUDOR STREET, TURN RIGHT INTO LINGERETT AVENUE, TURN LEFT INTO TANA ROAD, TURN LEFT INTO NAIVASHA STREET, DROP OFF AND LOAD AT PICK UP POINT AT CORNER MALINDI ROAD AND NAIVASHA ROAD, TURN RIGHT INTO SUNNINGHILL SHOPPING CENTRE DROP OFF AND LOAD AND RETURN BACK SAME ROUTE TO 15TH AVENUE TAXI RANK.
- 7.1.1.2 ALEXANDRA MAIN TAXI RANK @ 15TH AVENUE (Origin), MIDRAND MAIN TAXI RANK @ HALFWAY HOUSE (Destination) - GPCOJ(ARMSTA)0203(1001KI1001KN00138590)FROM 15TH AVENUE TAXI RANK IN ALEXANDRA LOAD, TURN LEFT INTO ROOSEVELDT, TURN RIGHT 16TH AVENUE, TURN LEFT INTO LONDON ROAD,TURN LEFT INTO N3,TURN RIGHT INTO N1 NORTH,TURN RIGHT INTO ALLANDALE ROAD,TURN LEFT INTO OLD PRETORIA ROAD,PROCEED STRAIGHT INTO MIDRAND TAXI RANK DROP OFF AND LOAD AND RETURN BACK THE SAME ROUTE TO ALEXANDRA 15TH AVENUE TAXI RANK.
- 7.1.1.2 ALEXANDRA PAN AFRICA TAXI RANK (Origin), MIDRAND MAIN TAXI RANK @ HALFWAY HOUSE (Destination) -GPCOJ(ARMSTA)0203A1(1001NM1001KN00138596)FROM ALEXANDRA PAN AFRICAN TAXI RANK LOAD,TURN LEFT INTO 3RD STRET,TURN RIGHT INTO WATT STREET,TURN RIGHT INTO OLD PRETORIA ROAD,PROCEED STRAIGHT AND TURN LEFT INTO ALLANDALE ROAD,TURN RIGHT INTO OLD PRETORIA ROAD,INTO MIDRAND TAXI RANK DROP OFF AND LOAD AND RETRUN BACK THE SAME ROUTE TO PAN AFRICAN TAXI RANK IN ALEXANDRA.
- 7.1.1.2 ALEXANDRA MAIN TAXI RANK @ 15TH AVENUE (Origin), SOUTH (Bruma Lake) (Destination) -GPCOJ(ARMSTA)0204(1001KI136ARA00138598)ALEXANDRA 15TH AVENUE TAXI RANK EASTBANK TEMPORARY ALLOCATED TAXI RANK FROM 15TH AVENUE TAXI RANK IN ALEXANDRA LOAD, TURN LEFT INTO ROOSEVELDT, TURN RIGHT INTO LOMBARDY RAOD, TURN LEFT INTO SOUTH AFRICAN AVENUE, TURN LEFT INTO AFRICA CRESCENT ,STRAIGHT INTO SOUTH AFRICA BOULEVARD, DROP OFF AND LOAD AND RETURN BACK SAME ROUTE TO ALEXANDRA 15TH AVENUE TAXI RANK.

(JOINT VENTURE WITH ATA)

- 7.1.1.2 ALEXANDRA PAN AFRICA TAXI RANK (Origin), SOUTH (Bruma Lake) (Destination) -GPCOJ(ARMSTA)0204A1(1001NM136ARA00138602) ALEXANDRA PAN AFRICAN TAXI RANK EASTBANK TEMPORARY ALLOCATED TAXI RANK FROM ALEXANDRA PAN AFRICAN TAXI RANK LOAD, TURN LEFT INTO 3RD STREET, TURN RIGHT INTO WATT STREET, TURN RIGHT INTO 1ST STREET, TURN LEFT INTO ROOSEVELDT STREET, TURN LEFT INTO EASTBANK AVENUE, TURN RIGHT INTO ALGERIA DRIVE, STRAIGHT INTO SOUTH AFRICA BLVD, DROP OFF AND LOAD AND RETRUN BACK SAME ROUTE TO ALEXANDRA PAN AFRICAN TAXI RANK. (JOINT VENTURE WITH ATA)
- 7.1.1.3 ALEXANDRA MAIN TAXI RANK @ 15TH AVENUE (Origin), Fourways (Diepsloot) (Destination) -GPCOJ(ARMSTA)0206(1001KI1205HS00138610) ALEXANDRA 15TH AVENUE TAXI RANK FOURWAYS MALL TEMPORARY ALLOCATED TAXI RANK FROM 15TH AVENUE TAXI RANK IN ALEXANDRA LOAD, TURN RIGHT INTO ROOSEVELDT, TURN RIGHT 16TH AVENUE, TURN LEFT INTO LONDON ROAD, TURN LEFT INTO N3,PROCEED STRAIGHT INTO WESTERN BYPASS, TURN RIGHT INTO WILLIAM NICOLE DRIVE, TURN LEFT INTO FOURWAYS BLVD, TURN LEFT INTO FOURWAYS MALL TEMPPORARY ALLOCATED TAXI RANK DROP OF AND LOAD AND RETURN BACK THE SAME ROUTE TO 15TH AVENUE TAXI RANK .
- 7.1.1.3 ALEXANDRA PAN AFRICA TAXI RANK (Origin), Parkmore (Sandton / Rosebank) (Destination) -GPCOJ(ARMSTA)0222A1(1001NM12060C00138635)FROM ALEXANDRA PAN AFRICAN TAXI RANK LOAD,TURN LEFT INTO 3RD STREET,TURN LEFT INTO WATT STREET,TURN LEFT INTO OLD PRETORIA ROAD,TURN RIGHT INTO ARKRIGHT STREET,TURN LEFT INTO GRAYSTON DRIVE, ,TURN RIGHT INTO 11TH STREET INTO A TEMPORARY ALLOCATED TAXI RANK DROP OFF AND LOAD AND RETURN BACK SAME ROUTE TO PAN AFRICAN TAXI RANK.
- 7.1.1.3 ALEXANDRA MAIN TAXI RANK @ 15TH AVENUE (Origin), Parkmore (Sandton / Rosebank) (Destination) -GPCOJ(ARMSTA)0222 (1001KI12060C00138634)FROM 15TH AVENUE TAXI RANK IN ALEXANDRA LOAD, TURN RIGHT INTO ROOSEVELDT, TURN LEFT INTO 13TH AVENUE, TURN RIGHT INTO LONDON ROAD, STRAIGHT INTO

ARKWRIGHT ,TURN LEFT INTO GRAYSTON STREET,TURN RIGHT INTO 11TH STREET INTO A TEMPORARY ALLOCATED TAXI RANK DROP OFF AND LOAD AND RETURN BACK SAME ROUTE TO 15TH AVENUE TAXI RANK.

- 7.1.1.3 ALEXANDRA PAN AFRICA TAXI RANK (Origin), Sandton (West & Revonia) (Destination) -GPCOJ(ARMSTA)0223A1(1001NM1000HK00138637)FROM ALEXANDRA PAN AFRICAN TAXI RANK LOAD,TURN LEFT INTO 3RD STRET,TURN RIGHT INTO WATT STREET,TURN RIGHT INTO OLD PRETORIA ROAD,TURN RIGHT INTO ARKWRIGHT,TURN LEFT INTO GRAYSTON STREET, TURN LEFT INTO CATHERINE STREET,TURN RIGHT INTO WEST STREET INTO A TEMPORARY ALLOCATED TAXI RANK DROP OFF AND LOAD AND RETURN BACK SAME ROUTE TO PAN AFRICAN TAXI RANK.
- 7.1.1.3 ALEXANDRA MAIN TAXI RANK @ 15TH AVENUE (Origin), Sandton (West & Revonia) (Destination) -GPCOJ(ARMSTA)0223(1001KI1000HK00138636)FROM 15TH AVENUE TAXI RANK IN ALEXANDRA LOAD, TURN RIGHT INTO ROOSEVELDT, TURN LEFT INTO 13TH AVENUE,TURN RIGHT INTO LONDON ROAD,STRAIGHT IINTO ARKWRIGHT ,TURN LEFT INTO GRAYSTON STREET, TURN LEFT INTO CATHERINE STREET,TURN RIGHT INTO WEST STREET INTO A TEMPORARY ALLOCATED TAXI RANK DROP OFF AND LOAD AND RETURN BACK SAME ROUTE TO 15TH AVENUE TAXI RANK.
- 7.1.1.3 ALEXANDRA PAN AFRICA TAXI RANK (Origin), JOHANNESBURG JACK MINCER TAXI RANK (Destination) -GPCOJ(ARMSTA)0225A1(1001NM1001YI00138661)FROM ALEXANDRA PAN AFRICAN TAXI RANK LOAD, TURN LEFT INTO 3RD STREET, TURN RIGHT INTO WATT STREET, TURN LEFT INTO OLD PRETORIA ROAD, PROCEED STRAIGHT INTO LOUIS BOTHA DRIVE, STRAIGHT INTO WILLIE STREET, PROCEED INTO CLARENDON PLACE, INTO KLEIN STREET, TURN LEFT INTO PLEIN STREET, TURN LEF INTO TWIST STREET, TURN LEFT INTO JACK MINCER TAXI RANK DROP OFF AND LOAD AND RETURN BACK SAME ROUTE TO PAN AFRICAN TAXI RANK.
- 7.1.1.3 ALEXANDRA MAIN TAXI RANK @ 15TH AVENUE (Origin), JOHANNESBURG JACK MINCER TAXI RANK (Destination) - GPCOJ(ARMSTA)0225(1001KI1001YI00138657)15TH AVENUE IN ALEXANDRA LOAD, TURN RIGHT INTO ROOSEVELDT, TURN LEFT INTO 13TH AVENUE,TURN RIGHT INTO LONDON ROAD,PROCEED STRAIGHT INTO ARKWRIGHT AVENUE,TURN LEFT INTO OLD PRETORIA ROAD,PROCEED STRAIGHT INTO LOUIS BOTHA DRIVE,STRAIGHT INTO WILLIE STREET,PROCEED INTO CLARENDON PLACE,INTO KLEIN STREET,TURN LEFT INTO PLEIN STREET,TURN LEFT INTO TWIT STREET INTO JACK MINCER TAXI RANK DROP OFF AND LOAD AND RETURN BACK SAME ROUTE TO 15TH AVENUE TAXI RANK.
- 7.1.1.3 ALEXANDRA PAN AFRICA TAXI RANK (Origin), Rosebank (Oxford) (Destination) -GPCOJ(ARMSTA)0226A1(1001NM1000FZ00138665)FROM ALEXANDRA PAN AFRICAN TAXI RANK LOAD,TURN LEFT INTO 3RD STREET,TURN RIGHT INTO WATT STREET,TURN LEFT INTO OLD PRETORIA ROAD,TURN RIGHT INTO CORLETT DRIVE,TURN LEFT INTO OXFORD ROAD,INTO ROSEBANK TAXI RANK DROP OFF AND LOAD.

RETURN ROUTE: FROM TAXI RANK ,TURN RIGHT INTO OXFORD STREET,TURN LEFT INTO MELROSE STREET,TURN LEFT INTO ATHOL OAKLANDS,PROCEED INTO SCOTT ROAD,TURN RIGHT INTO CORLETT DRIVE AND RETURN BACK SAME ROUTE TO PAN AFRICAN TAXI RANK.

7.1.1.3 ALEXANDRA MAIN TAXI RANK @ 15TH AVENUE (Origin), Rosebank (Oxford) (Destination) -GPCOJ(ARMSTA)0226(1001KI1000FZ00138664)FROM 15TH AVENUE TAXI RANK LOAD, TURN RIGHT INTO ROOSEVELDT, TURN LEFT INTO 13TH AVENUE,TURN RIGHT INTO LONDON ROAD,PROCEED STRAIGHT INTO AWKRIGHT AVENUE,TURN LEFT INTO OLD PRETORIA ROAD,TURN RIGHT INTO CORLETT DRIVE,TURN LEFT INTO OXFORD ROAD,INTO ROSEBANK TAXI RANK DROP OFF AND LOAD.

RETURN ROUTE: FROM TAXI RANK ,TURN RIGHT INTO OXFORD STREET,TURN LEFT INTO MELROSE STREET,TURN LEFT INTO AATHOL OAKLANDS,PROCEED INTO SCOTT ROAD,TURN RIGHT INTO CORLETT DRIVE AND RETURN BACK SAME ROUTE TO 15TH AVENUE TAXI RANK.

7.1.1.3 ALEXANDRA PAN AFRICA TAXI RANK (Origin), SLOANE (Bryanston) (Destination) -GPCOJ(ARMSTA)0228A1(1001NM13647Z00138673)FROM ALEXANDRA PAN AFRICAN TAXI RANK LOAD, TURN LEFT INTO 3RD STREET, TURN RIGHT INTO WATT STREET, TURN RIGHT INTO OLD PRETORIA ROAD, TURN LEFT INTO MARLBORO DRIVE, TURN RIGHT INTO BOWLING ROAD, TURN LEFT INTO SOUTH STREET, TURN RIGHT INTO RIVONIA ROAD, TURN LEFT INTO SUMMIT ROAD, PROCEED STRAIGHT INTO BRYANSTON, TURN RIGHT INTO EATON LANE, TURN LEFT INTO SLOANE STREET, TURN LEFT INTO WILLIAM NICOLE DRIVE, NTO

SLOANE SHOPPING CENTRE DROP OFF AND LOAD AND RETURN BACK SAME ROUTE TO 15TH AVENUE TAXI RANK.

- 7.1.1.4 ALEXANDRA MAIN TAXI RANK @ 15TH AVENUE (Origin), SLOANE (Bryanston) (Destination) -GPCOJ(ARMSTA)0228(1001KI13647Z00138670)FROM 15TH AVENUE RANK LOAD, TURN RIGHT INTO ROOSEVELDT, TURN LEFT INTO 13TH AVENUE,TURN RIGHT INTO LONDON ROAD,PROCEED STRAIGHT INTO AWKRIGHT AVENUE,TURN RIGHT INTO OLD PRETORIA ROAD,TURN LEFT INTO MARLBORO DRIVE ,TURN RIGHT INTO BOWLING ROAD,TURN LEFT INTO SOUTH STREET, TURN RIGHT INTO RIVONIA ROAD,TURN LEFT INTO SUMMIT ROAD,PROCEED STRAIGHT INTO BRYANSTON,TURN RIGHT INTO EATON LANE,TURN LEFT INTO SLOANE STREET,TURN LEFT INTO WILLIAM NICOLE DRIVE,INTO SLOANE SHOPPING CENTRE DROP OFF AND LOAD AND RETURN BACK SAME ROUTE TO 15TH AVENUE TAXI RANK.
- 7.1.1.4 MIDRAND MAIN TAXI RANK (Origin), FOURWAYS SHOPPING CENTRE MAIN TAXI RANK (Destination) -GPCOJ(ARMSTA)0229(1001KO1001LE00138676)FROM MIDRAND TAXI RANK LOAD, TURN RIGHT INTO OLD PRETORIA ROAD TURN LEFT INTO ALEXANDRA ROAD, TURN LEFT INTO VAN HEERDEN ROAD, TURN RIGHT INTO 7TH ROAD, TURN LEFT INTO WALTON ROAD, PROCEED STRAIGHT INTO NATURE STREET AND LEFT INTO R55,PROCEED STRAIGHT INTO R55 BRYANSTON, PROCEED STRAIGHT AND TURN RIGHT INTO WITKOPPEN, TURN RIGHT INTO MONTECASSINO BLVD,TURN RIGHT INTO WILLIAM NICOLE DRIVE,TURN LEFT INTO FOURWAYS BLVD,INTO FOURWAYS MALL TAXI RANK DROP OFF AND LOAD AND RETURN BACK THE SAME ROUTE TO MIDRAND.
- 7.1.1.4 MIDRAND MAIN TAXI RANK (Origin), SANDTON TAXI RANK (Destination) GPCOJ(ARMSTA)0232 (1001KO1001NO00138687)FROM MIDRAND TAXI RANK LOAD,TURN LEFT INTO OLD PRETORIA MAIN ROAD, TURN RIGHT INTO ALLANDALE ROAD, TURN LEFT INTO N1,TURN RIGHT INTO GRAYSTON DRIVE,TURN LEFT INTO CATHERINE AVENUE,TURN LEFT INTO WEST STREET, TURN LEFT INTO SANDTON TAXI RANK DROP OFF AND LAOD AND RETURN BACK SAME ROUTE TO MIDRAND TAXI RANK.
- 7.1.1.4 MIDRAND MAIN TAXI RANK (Origin), RANDBURG MAIN TAXI RANK @ HOMESTEAD AND HENDRICK VERWOERD DRIVE (Destination) - GPCOJ(ARMSTA)0231(1001KO1001LA00138685)FROM MIDRAND TAXI RANK LOAD, TURN LEFT INTO OLD PRETORIA MAIN ROAD, TURN RIGHT INTO ALLANDALE ROAD, TURN LEFT INTO R55, TURN RIGHT INTO SHAKESPEARE ROAD. PROCEED STRAIGHT INTO MAIN ROAD, PROCEED STRAIGHT TO LEEUKOP ROAD, TURN RIGHT INTO NAVASHA ROAD, TURN LEFT INTO RIVONIA ROAD, TURN RIGHT INTO WITKOPPEN, TURN LEFT INTO CAMBRIDGE, TURN RIGHT INTO HAMILTON STREET, TURN LEFT INTO WILTON, TURN RIGHT INTO BRYANSTON ROAD, TURN LEFT INTO MAIN ROAD. PROCEED STRAIGHT INTO HENDRICK VERWOERD DRIVE INTO FERNDALE TAXI RANK DROP OFF AND LOAD, PROCEED STRAIGHT INTO RANDBURG TAXI RANK DROP OFF AND LOAD AND RETURN BACK THE SAME ROUTE TO MIDRAND TAXI RANK.
- 7.1.1.4 ALEXANDRA MAIN TAXI RANK @ 15TH AVENUE (Origin), LIMBRO PARK TEMPORARY ALLOCATED TAXI RANK (Destination) - GPCOJ(ARMSTA)0234 (1001KI1001NR00138733)FROM 15TH AVENUE, TURN LEFT INTO ROOSEVELDT, TURN RIGHT INTO LOMBARD ROAD,TURN LEFT INTO SOUTH AFRICA,TURN LEFT INTO AFRICA CRESCENT,INTO SOUTH AFRICA BLVD,TURN LEFT INTO ALGERIA DRIVE,TURN RIGHT INTO LOMBARDY ROAD,TURN RIGHT INTO FAR EAST BANK,TURN RIGHT INTO MARLBORO DRIVE,TURN LEFT INTO STAR SHEFFIELD DRIVE,TURN LEFT INTO BUSSINESS CENTRE,INTO LIMBRO PARK TEMPORARY ALLOCATED TAXI RANK DROP OFF AND LOAD AND RETURN BACK SAME ROUTE TO 15TH AVENUE TAXI RANK. (JOINT VENTURE –ATA)
- 7.1.1.4 KYALAMI TEMPORARY ALLOCATED TAXI RANNK (Origin), TEMBISA THITENG TAXI RANK (Destination) -GPCOJ(ARMSTA)0233 (1001NT1001MK10138729)FROM KYALAMI PARK RANK CORNER MAIN ROAD AND KENNILWORTH STREET LOAD, TURN LEFT INTO R55, TURN LEFT INTO KYALAMI ROAD, INTO ALLANDALE ROAD, PROCEED INTO M39, TURN LEFT INTO DANE ROAD, TURN RIGHT INTO MODDERFONTEIN ROAD, LEFT INTO PHOMOLONG, TURN LEFT INTO JOHN CHAPMAN ROAD, TURN RIGHT INTO THITENG TAXI RANK (TEMBISA RANK)DROP OFF AND LOAD AND RETURN BACK SAME ROUTE TO KYALAMI TAXI RANK.
- 7.1.1.4 ALEXANDRA MAIN TAXI RANK @ 15TH AVENUE (Origin), MARLBORO (Marlboro Park) (Destination) -GPCOJ(ARMSTA)0236 (1001KI1367UV00138742)FROM 15TH AVENUE TAXI RANK IN ALEXANDRA LOAD, TURN LEFT INTO ROOSEVELDT STREET, TURN LEFT INTO LOMBARDY ROAD, TURN RIGHT INTO FAR EAST BANK DRIVE, TURN LEFT INTO MARLBORO DRIVE, TURN RIGHT INTO SOUTH WAT STREET, TURN LEFT INTO OLYMPIA AVENUE, DROP OFF AND LOAD. RETURN ROUTE :TURN LEFT INTO 15TH STREET, TURN RIGHT INTO 5TH AVENUE, TURN LEFT TINTO MARLBORO DRIVE AND BACK THE SAME ROUTE TO 15TH AVENUE TAXI RANK.
- 7.1.1.4 ALEXANDRA PAN AFRICA TAXI RANK (Origin), LIMBRO PARK TEMPORARY ALLOCATED TAXI RANK (Destination) - GPCOJ(ARMSTA)0234A1 (1001NM1001NR00138736)FROM ALEXANDRA PAN AFRICAN TAXI RANK, TURN LEFT INTO 3RD STREET,TURN RIGHT INTO WATT STREET,TURN RIGHT INTO OLD PRETORIA ROAD,TURN RIGHT INTO MARLBORO DRIVE,TURN LEFT INTO STAR SHEFFIELD DRIVE,TURN LEFT INTO BUSSINESS

CENTRE,INTO LIMBRO PARK TEMPORARY ALLOCATED TAXI RANK DROP OFF AND LOAD AND RETRUN BACK SAME ROUTE TO 15TH AVENUE TAXI RANK.

- 7.1.1.4 JOHANNESBURG JACK MINCER TAXI RANK (Origin), Ranjiespark (Northcliff) (Destination) GPCOJ(ARMSTA)0237 (1001YI12061000138745)FROM JACK MINCER TAXI RANK LOAD, TURN LEF TINTO TWIST STREET, TURN RIGHT INTO CLARENDON PLACE, PROCEED STRAIGHT INTO WILLIE STREET, TURN LEFT INTO HOUGHTON DRIVE, TURN RIGHT INTO N1, TURN LEFT INTO ALLANDALE ROAD, TURN RIGHT INTO HARRY GALAUN STREET, STRAIGHT INTO LEVER ROAD, TURN RIGHT INTO 6TH ROAD, TURN LEFT INTO 14TH ROAD DROP OFF AND LOAD AT VODAWORLD TEMPORARY RANK, TURN LEFT INTO COURROUGH STREET, TURN RIGHT INTO RIESTSRUIT, TURN RIGHT INTO M36 SAMRAND AVENUE, INTO RANDJIES TEMPORARY ALLCATED TAXI RANK DROP OFF AND LOAD AND RETURN BACK SAME ROUTE TO JACK MINCER TAXI RANK.
- 7.1.1.4 ALEXANDRA PAN AFRICA TAXI RANK (Origin), MARLBORO (Marlboro Park) (Destination) -GPCOJ(ARMSTA)0236A1(1001NM1367UV00138743)FROM ALEXANDRA PAN AFRICAN TAXI RANK LOAD,TURN LEFT INTO 3RD STREET,TURN RIGHT INTO WATT STREET,TURN RIGHT INTO OLD PRETORIA ROAD,TURN RIGHT INTO 8TH STREET,TURN RIGHT INTO ZINNIAR DRIVE,TURN LEFT INTO LILIUM AVENUE,TURN RIGHT INTO MARLBORO DRIVE,TURN LEFT INTO SOUTH WAY,TURN LEFT INTO OLYMPIA AVENUE, DROP OFF AND LOAD.

RETURN ROUTE :TURN LEFT INTO 15TH STREET, TURN RIGHT INTO 5TH AVENUE, TURN LEFT INTO MARLBORO DRIVE AND BACK THE SAME ROUTE TO 15TH AVENUE TAXI RANK.

- 7.1.1.5 ALEXANDRA MAIN TAXI RANK @ 15TH AVENUE (Origin), ATTERIDGEVILLE MPHALANE MAIN TAXI RANK (Destination) - GPCOJ(ARMSTA)0241 (1001KI1001QV10138754)FROM 15TH AVENUE TAXI RANK IN ALEXANDRA LOAD, TURN RIGHT INTO ROOSEVELDT, TURN RIGHT 16TH AVENUE, TURN LEFT INTO LONDON ROAD, TURN LEFT INTO N3,TURN RIGHT INTO N1,TURN LEFT INTO R55,PROCEED STRAIGHT INTO QUAGGA ROAD,TURN LEFT INTOMAUNDE STREET,TURN LEFT TNTO MPHALANE STREET,TURN RIGHT INTO ATTERIDGEVILLE TAXI RANK DROP OFF AND LOAD,AND RETURN BACK SAME ROUTE TOP 15TH AVENUE TAXI RANK.
- 7.1.1.5 Sunninghill Main Rank (Edison Street) (Origin), JOHANNESBURG JACK MINCER TAXI RANK (Destination) -GPCOJ(ARMSTA)0240 (1000I61001YI00138748)FROM SUNNING HILL SHOPPING CENTRE TAXI RANK LOAD, PROCEED STRAIGHT TO TANA ROAD, TURN RIGHT INTO NANYUKI ROAD, PROCEED STRAIGHT INTO BOWLING ROAD, TURN LEFT INTO MALBORO DRIVE, TURN RIGHT INTO N1, TURN LEFT INTO HOUGHTON DRIVE, TURN RIGHT INTO WILLIE DRIVE,INTO CLARENDON PLACE,PROCEED STRAIGHT INTO KLEIN STREET, TURN RIGHT INTO SMITH STREET, TURN LEFT INTO KLEIN STREET, TURN LEFT INTO PLEIN STREET, TURN LEFT INTO TWIST STREET AND TURN LEFT INTO JACK MINCER TXI RANK DROP OFF AND LOAD.

RETURN ROUTE : TURN LEFT INTO TWIST STREET, TURN RIGHT INTO CLARENDON PLACE AND BACK THE SAME WAY.

7.1.1.5 Randburg Taxi Rank (Origin), ATTERIDGEVILLE MPHALANE MAIN TAXI RANK (Destination) -GPCOJ(ARMSTA)0243(1000ZB1001QV10138784)FROM RANDBURG TAXI RANK LOAD,TURN LEFT INTO JAN SMUTS,TURN RIGHT INTO JOHN FOSTER DRIVE INTO FERNDALE TAXI RANK DROP OFF AND LOAD,PROCEED WITH JOHN FOSTER DRIVE,INTO MAIN ROAD,TURN LEFT INTO WILLIAM NICOLE DRIVE,TURN RIGHT INTO WESTERN BYPASS,TURN LEFT INTO RIVONIA ROAD,TURN RIGHT INTO NAVASHA ROAD,TURN RIGHT INTO MALINDI STREET,PROCEED AND JOIN MAIN ROAD,TURN RIGHT INTO SHAKESPEARE ROAD,TURN LEFT INTO R55 PROCEED STRAIGHT INTO QUAGGA ROAD,TURN LEFT INTO MAUNDE STREET,TURN LEFT INTO MPHALANE STREET,TURN RIGHT INTO ATTERIDGEVILLE TAXI RANK DROP OFF AND LOAD,AND RETURN BACK SAME ROUTE TO SANDTON TAXI RANK.

(JOINT VENTURE ASTOA),

- 7.1.1.5 ALEXANDRA PAN AFRICA TAXI RANK (Origin), ATTERIDGEVILLE MPHALANE MAIN TAXI RANK (Destination) -GPCOJ(ARMSTA)0241A1 (1001NM1001QV10138759)FROM ALEXANDRA PAN AFRICAN TAXI RANK LOAD, TURN LEFT INTO 3RD STREET, TURN RIGHT INTO WATT STREET , TURN RIGHT INTO OLD PRETORIA ROAD, TURN LEFT INTO MARLBORO DRIVE, TURN RIGHT INTO N1, TURN LEFT INTO R55, PROCEED STRAIGHT INTO QUAGGA ROAD, TURN LEFT INTO MAUNDE STREET, TURN LEFT INTO MPHALANE STREET, TURN RIGHT INTO ATTERIDGEVILLE TAXI RANK DROP OFF AND LOAD, AND RETURN BACK SAME ROUTE TOP 15TH AVENUE TAXI RANK. (JOINT VENTURE – ASTOA)
- 7.1.1.5 KYALAMI TEMPORARY ALLOCATED TAXI RANNK (Origin), ATTERIDGEVILLE MPHALANE MAIN TAXI RANK (Destination) - GPCOJ(ARMSTA)0244 (1001NT1001QV10138785)KYALAMI TAXI RANK CNR. MAIN ROAD & KENNILWORTH STREET ATTERIDGEVILLE TAXI RANK FROM KYALAMI TAXI RANK CNR. MAIN ROAD &KENNILWORTH STREET LOAD,PROCEED STRAIGHT INTO R55, PROCEED STRAIGHT INTO QUAGGA ROAD,TURN LEFT INTO MAUNDE STREET,TURN LEFT INTO MPHALANE STREET,TURN RIGHT INTO ATTERIDGEVILLE TAXI RANK DROP OFF AND LOAD,AND RETURN BACK SAME ROUTE TO SANDTON TAXI

RANK. (JOINT VENTURE ASTOA),

- 7.1.1.5 OLIVAENHOUTBOSCH TEMPORARY ALLOCATED TAXI RANK (Origin), Rosebank Killarney mall (Destination) -GPCOJ(ARMSTA)0272(10024C10024S00199141)FROM OLIVANHOUTBOTCH TAXI RANK LOAD AND LEFT INTO R55, PROCEED AND ONRAMP INTO M1 AND OFF RAMP INTO CORLETT DRIVE, TURN LEFT INTO OXFORD ROAD DROP OFF AND LOAD, BACK INTO OXFORD ROAD AND PROCEED STRAIGHT AND LEFT INTO RIVERIA ROAD TO KILLARNEY MALL DROP OFF AND LOAD AND BACK THE SAME ROUTE
- 7.1.1.5 ALEXANDRA MAIN TAXI RANK @ 15TH AVENUE (Origin), Diepsloot(1) (Diepsloot 1) (Destination) -GPCOJ(ARMSTA)0273(1001KI1000GT00199231)From Alexandra 15th taxi rank right into 15th avenue turn left into Roosevelt turn right into 16th avenue turn left into London road turn left into N3 into N1 right into Rivonia road turn left into Witkoppen road proceed straight turn right into William Nichol drive proceed straight turn left into main road turn right into Diepsloot Taxi Rank.
- 7.1.1.5 Woodmead Shopping Centre (R55 and van Reenen St) (Origin), DAVEYTON SQUARE TAXI RANK (Destination) -GPCOJ(ARMTA) BTA 1203JV(1000I71001TP10192793)FROM WOODMEAD TAXI RANK LOAD AND TURN LEFT INTO WOODMEAD DRIVE, PROCEED STRAIGHT AND TURN RIGHT INTO OLD MAIN PRETORIA ROAD, PROCEED STRAIGHT AND TURN LEFT INTO NORTH WAY DRIVE, PROCEED AND TURN LEFT INTO MARLBORO DRIVE, PROCEED STRAIGHT AND JOIN N3, PROCEED STRAIGHT AND JOIN N12 MOTORWAY ROAD, PROCEED AND TURN LEFT INTO R51, TURN RIGHT INTO KINGSWAY STREET, PROCEED STRAIGHT AND TURN LEFT INTO N3 MOTORWAY, PROCEEED AND JOIN ESSELEN STREET, TURN LEFT INTO MOOKI STREET, TURN RIGHT INTO EMBUSWENI STREET, PROCEED STRAIGHT INTO CBD SUARE TAXI RANK OFFLOD AND LOAD. RETURN BACK THE SAME ROUTE. NB: (JOINT VENTURE WITH BENONI TAXI ASSOCIATION)
- 7.1.1.5 ALEXANDRA MAIN TAXI RANK @ 15TH AVENUE (Origin), Diepsloot(1) (Diepsloot 1) (Destination) -GPCOJ(ARMSTA)2076(1001KI1000GT00199232)From Alexandra 15th avenue taxi rank turn left into 15th avenue turn left into Vasco da Gam into 1st street turn right into 1st avenue into viola turn left into leed street turn right into Pretoria main road proceed straight turn left into woodmead drive (R55) proceed straight pass woodmead shopping centre proceed straight turn left into summit road proceed straight turn left into William Nichol drive turn right into main road turn right into Diepsloot Taxi Rank.
- 7.1.1.5 ALEXANDRA PAN AFRICA TAXI RANK (Origin), Sunninghill Main Rank (Edison Street) (Destination) -GPCOJ(ARMSTA)0201A2(1001NM1000I600140639)FROM ALEXANDRA PAN AFRICAN TAXI RANK LOAD, TURN LEFT INTO 3rd STREET, TURN RIGHT INTO WATT STREET,TURN RIGHT INTO OLD PRETORIA ROAD,TURN LEFT INTO MARLBORO DRIVE,TURN RIGHT INTO BOWLING AVENUE,PROCEED STRAIGHT INTO NANYUKI ROAD,TURN LEFT INTO TANA ROAD,PROCEED INTO SUNNING HILL SHOPPING CENTRE TEMPORARY ALLOCATED TAXI RANK AND RETURN BACK THE SAME ROUTE TO ALEXANDRA PAN AFRICAN TAXI RANK.
- 7.1.1.6 ALEXANDRA PAN AFRICA TAXI RANK (Origin), Rivonia (Sandton / Rosebank) (Destination) -GPCOJ(ARMSTA)0205A1(1001NM1205XB00140640)FROM ALEXANDRA PAN AFRICAN TAXI RANK LOAD,TURN LEFT INTO 3RD STREET,TURN RIGHT INTO WATT STREET ,TURN RIGHT INTO OLD PRETORIA ROAD.,TURN LEFT INTO MARLBORO DRIVE,TURN RIGHT INTO BOWLING,TURN LEFT INTO SOUTH ROAD,TURN RIGHT INTO EAST ROAD,TURN LEFT INTO ALLON ROAD,ROAD, TURN LEFT INTO CORNER WITKOPPEN ROAD AND RIVONIA ROAD DROP OFF AND LOAD AND RETURN BACK SAME ROUTE TO 15TH AVENUE TAXI RANK IN ALEXANDRA.
- 7.1.1.6 OLIVAENHOUTBOSCH TEMPORARY ALLOCATED TAXI RANK (Origin), JOHANNESBURG JACK MINCER TAXI RANK (Destination) - GPCOJ(ARMSTA)0219A(10024C1001YI00176646)FROM OLIVENHOUTBOCH TAXI RANK PROCEED STRAIGHT TO AND JOIN BOKAN STREET, TURN LEFT MORODI STREET, TURN RIGHT INTO WATERBACK STREET, LEFT INTO R55, PROCEED STAIGHT AND JOIN R562, LEFT INTO PLANTATION ROAD, PROCEED TO MIMOSA ROAD LOAD AND OFFLOAD, PROCEED AND JOIN GARDEN ROAD, PROCEED WILTON AND GILLFORD,PROCEED TO NEPTON STREET LOAD AND OFFLOAD, LEFT INTO ARTHURWEG LOAD AND OFFLOAD, PROCEED STRAIGHT TO KHAYALAMI TAXI RANK,LOAD AND OFFLOAD,RETURN BACK TO R55,TURN RIGHT INTO N1, TURN LEFT INTO HOUGHTON DRIVE, TURN RIGHT INTO WILLIE STREET,PROCEED STRAIGHT INTO CLARENDON PLACE ,PROCEED STRAIGHT INTO KLEIN STREET,TURN LEFT INTO PLEIN STREET,TURN LEFT INTO TWIST STREET ,TURN LEFT INTO JACK MINCER TAXI RANK DROP OFF AND LOAD AND RETURN BACK SAME ROUTE TO OLIVENHOUTBOSCH TEMPORARY ALLOCATED TAXI RANK.
- 7.1.1.6 ALEXANDRA MAIN TAXI RANK @ 15TH AVENUE (Origin), DAVEYTON SQUARE TAXI RANK (Destination) -GPCOJ(ARMTA)BTA 1201JV(1001KI1001TP10192788)FROM ALEXANDRA MAIN TAXI RANK LOAD AND TURN RIGHT INTO 3RD STREET, PROCEED STRAIGHT AND TURN LEFT INTO ARKWRIGHT STREET, PROCEED STRAIGHT AND ON RAMP INTO N3, PROCEED STRAIGHT AND TURN LEFT INTO R12, PROCEED STRAIGHT AND OFF RAMP INTO MODDERFONTEIN B/R51 ROAD, TURN RIGHT INTO KINGSWAY STREET, PROCEED STRAIGHT

AND TURN LEFT INTO HEALD STREET AND LEFT INTO ESSELEN STREET, TURN LEFT INTO MMOKI STREET AND RIGHT INTO EMBUSWENI STREET, PROCEED STRAIGHT INTO DAVETON SQUARE TAXI RANK OFFLOAD AND LOAD, RETURN BACK THE ROUTE.NB: (JOINT VENTURE WITH BENONI TAXI ASSOCIATION)

- 7.1.1.6 ALEXANDRA MAIN TAXI RANK @ 15TH AVENUE (Origin), DAVEYTON SQUARE TAXI RANK (Destination) -GPCOJ(ARMTA) BTA 1205JV(1001KI1001TP10192789)FROM RANDBURG TAXI RANK PROCEED AND TURN LEFT INTO JAN SMUTS STREET, PROCEED STRAIGHT AND JOIN BRAAMFISCHER DRIVE, PROCEED AND JOIN MAI REEF ROAD, PROCEED STRAIGHT AND JOIN WILLIAM NICOLE DRIVE AND TURN RIGHT AND JOIN N1 MOTORWAY, PROCEED AND JOIN N3, PROCEED TO JOIN N12 TO KINGS WAY AND JOIN MODDERFONTEIN B/R51 ROAD, TURN RIGHT INTO KINGSWAY STREET, PROCEED STRAIGHT AND TURN LEFT INTO HEALD STREET AND LEFT INTO ESSELEN STREET, TURN LEFT INTO MOOKI STREET AND RIGHT INTO EMBUSWENI STREET, PROCEED STRAIGHT INTO DAVETON SQUARE TAXI RANK OFFLOAD AND LOAD, RETURN BACK THE ROUTE. NB: (JOINT VENTURE WITH BENONI TAXI ASSOCIATION
- 7.1.1.6 SANDTON TAXI RANK (Origin), DAVEYTON SQUARE TAXI RANK (Destination) GPCOJ(ARMTA) BTA 1202JV(1001NO1001TP10192790)FROM SANDTON TAXI RANK LOAD AND TURN RIGHT INTO WET STREET, TURN LEFT INTO KATHERINE STREET, PROCEED STRAIGHT AND TURN RIGHT INTO MARLBORO DRIVE, PROCEED AND JOIN N3, PROCEED STRAIGHT AND TRURN LEFT INTO R12 (TOTOWAY), PROCEED STRAIGHT AND TURN LEFT INTOMODDERFONTEI B ROAD, TURN RIGHT INTO KINGSWAY STREET, PROCEED STRAIGHT AND TURN LEFT INTO HEALD STREET AND LEFT INTO ESSELEN STREET, TURN LEFT INTO MMOKI STREET AND RIGHT INTO EMBUSWENI STREET, PROCEED STRAIGHT INTO DAVETON SQUARE TAXI RANK OFFLOAD AND LOAD, RETURN BACK THE ROUTE. NB: (JOINT VENTURE WITH BENONI TAXI ASSOCIATION)
- 7.1.1.6 MIDRAND MAIN TAXI RANK (Origin), DAVEYTON SQUARE TAXI RANK (Destination) GPCOJ(ARMTA) BTA 1204JV(1001KO1001TP10192791)FROM MIDRAND TAXI RANK PROCEED STRAIGHT INTO OLD PRETORIA ROAD, PROCEED AND JOIN MOTORWAY ROAD, PROCEED AND JOIN N1, PROCEED AND JOIN N3, PROCEED AND JOIN N12, PROCEED AND JOIN MODDERFONTEIN B/R51 ROAD, TURN RIGHT INTO KINGSWAY STREET, PROCEED STRAIGHT AND TURN LEFT INTO HEALD STREET AND LEFT INTO ESSELEN STREET, TURN LEFT INTO MOOKI STREET AND RIGHT INTO EMBUSWENI STREET, PROCEED STRAIGHT INTO DAVETON SQUARE TAXI RANK OFFLOAD AND LOAD, RETURN BACK THE ROUTE. NB: (JOINT VENTURE WITH BENONI TAXI ASSOCIATION)
- 7.1.1.6 ALEXANDRA MAIN TAXI RANK @ 15TH AVENUE (Origin), Dunswart North JUNCTION (Destination) GPCOJ(ARMTA) BTA 1206JV(1001KI1000J210192792)FROM ALEXANDRA TAXI RANK TURN RIGHT INTO 3RD STREET, LEFT INTO ARKWRIGHT STREET PROCEED STRAIGHT AND JOIN LONDON ROAD, TURN LEFT AND JOIN N3 MOTORWAY, PROCEED STRAIGHT AND TURN LEFT INTO N12, OFF RAMP AND TURN RIGHT INTO ATLAS ROAD AND LEFT INTO COMMISSIONER STREET, PROCEED STRAIGHT INTODUNSWART JUNCTION TAXI RANK OFFLOAD AND LOAD. RETUN BACK THE SAME ROUTE NB: (JOINT VENTURE WITH BENONI TAXI ASSOCIATION)
- 7.1.1.6 ALEXANDRA MAIN TAXI RANK @ 15TH AVENUE (Origin), Thohoyandou (Thohayandou) (Destination) -GPCOJ(ARMSTA) 0261A1(1001KI5209HL10196580)INT ALEXANDRA 15TH AVENUE TAXI RANK VENDA (THOHOYANDOU) SIBASA TAXI RANK FROM ALEXANDRA PAN AFRICA TAXI RAN LOAD, TURN LEFT INTO 3RD STREET, TURN RIGHT INTO OLD PRETORIA MAIN ROAD PROCEED STRAIGHT AND TURN RIGHT INTO MARKET STREET AND TURN LEFT INTO MIDRAND TAXI RANK LOAD, RETURN BACK TO OLD PRETORIA ROAD, TURN LEFT INTO NEW ROAD, PROCEED AND JOIN N1 PROCEED STRAIGHT AND JOIN BEN SCHOEMAN, PROCEED AND JOIN POTGIETER STREET, TURN RIGHT BOOM STREET, TURN LEFT INTO HAMMANSKRAAL ROAD R101 PROCEED STRAIGHT AND PASS THE FOLLOWING TOWNS: HAMMANSKRAAL DROP OFF, PIENAARSRIVER, BELA-BELA, MODIMOLELLE, MOOKGOPONG DROP OFF, MOKOPANE DROP OFF, PROCEED STRAIGHT TO POLOKWANE AND TURN LEFT INTO GROBLER STREET, TURN LEFT INTO MARKET STREET, PROCEED AND TURN LEFT INTO EXCELSIOR STREET, TURN RIGHT INTO PIETERSBURG INDIAN COMPLEX TEMPORARY ALLOCATED, PROCEED TURN LEFT INTO N1, TURN RIGHT INTO R528, PROCEED AND TURN LEFT INTO VUWANI ROAD, TURN LEFT INTO D1253, TURN RIGHT INTO R524, PROCEED AND TURN LEFT INTO MAN ROAD TO SIBASA TAXI, PROCEED TO MOTALE BAND TAXI RANK AND BACK THE SAME ROUTE
- 7.1.1.6 ALEXANDRA PAN AFRICA TAXI RANK (Origin), Thohoyandou (Thohayandou) (Destination) GPCOJ(ARMSTA) 0262A2 INT(1001NM5209HL10196581)FROM ALEXANDRA PAN AFRICA TAXI RAN LOAD, TURN LEFT INTO 3RD STREET, TURN RIGHT INTO OLD PRETORIA MAIN ROAD PROCEED STRAIGHT AND TURN RIGHT INTO MARKET STREET AND TURN LEFT INTO MIDRAND TAXI RANK LOAD, RETURN BACK TO OLD PRETORIA ROAD, TURN LEFT INTO NEW ROAD, PROCEED AND JOIN N1 PROCEED STRIAGHT AND JOIN BEN SCHOEMAN, PROCEED AND JOIN POTGIETER STREET, TURN RIGHT BOOM STREET, TURN LEFT INTO HAMMANSKRAAL ROAD R101 PROCEED STRAIGHT AND PASS THE FOLLOWING TOWNS: HAMMANSKRAAL DROP OFF, PIENAARSRIVER, BELA-BELA, MODIMOLELLE, MOOKGOPONG DROP OFF, MOKOPANE DROP OFF, PROCEED STRAIGHT TO POLOKWANE AND TURN LEFT INTO GROBLER STREET, TURN RIGHT INTO MARKET STREET, PROCEED AND TURN LEFT INTO EXCELSIOR STREET, TURN RIGHT INTO PIETERSBURG INDIAN COMPLEX, PROCEED AND TURN RIGHT TO JOIN R523 TO SILOMU HOSPITAL TAXI RANK, PROCEED TO SIBASA TAXI RANK, PROCEED TO MUTALE BAND TAXI RANK AND BACK THE SAME ROUTE
- 7.1.1.6 OLIVAENHOUTBOSCH TEMPORARY ALLOCATED TAXI RANK (Origin), Thohoyandou (Thohayandou) (Destination) -GPCOJ(ARMSTA) 0271INT(10024C5209HL10196582)FROM OLIVANHOUTBOSCTH TAXI RANK TURN LEFT INTO R559, PROCEED AND TURN INTO N14, PROCEED AND JOIN N1, PROCEED STRIAGHT AND JOIN BEN

SCHOEMAN, PROCEED AND JOIN POTGIETER STREET, TURN RIGHT BOOM STREET, TURN LEFT INTO HAMMANSKRAAL ROAD R101 PROCEED STRAIGHT AND PASS THE FOLLOWING TOWNS: HAMMANSKRAAL DROP OFF, PIENAARSRIVER, BELA-BELA, MODIMOLELLE, MOOKGOPONG DROP OFF, MOKOPANE DROP OFF, PROCEED STRAIGHT TO POLOKWANE AND TURN LEFT INTO GROBLER STREET, TURN LEFT INTO MARKET STREET, PROCEED AND TURN LEFT INTO EXCELSIOR STREET, TURN RIGHT INTO PIETERSBURG INDIAN COMPLEX TEMPORARY ALLOCATED, PROCEED TURN RIGHT AND JOIN R524 AT MAKHADO, PROCEED TO SIBASA TAXI RANK, PASS SIBASA TO MUTALE BAND TAXI RANK AND BACK THE SAME ROUTE

ALTINATIVE-1 INT OLIVANHOUTBOSCTH TAXI RANK VENDA (THOHOYANDOU) SIBASA TAXI RANK FROM OLIVANHOUTBOSCTH TAXI RANK TURN LEFT INTO R559, PROCEED AND TURN INTO N14, PROCEED AND JOIN N1, PROCEED STRIAGHT AND JOIN BEN SCHOEMAN, PROCEED AND JOIN POTGIETER STREET, TURN RIGHT BOOM STREET, TURN LEFT INTO HAMMANSKRAAL ROAD R101 PROCEED STRAIGHT AND PASS THE FOLLOWING TOWNS: HAMMANSKRAAL DROP OFF, PIENAARSRIVER, BELA-BELA MODIMOLELLE, MOOKGOPONG DROP OFF, MOKOPANE DROP OFF, PROCEED STRAIGHT TO POLOKWANE AND TURN LEFT INTO GROBLER STREET, TURN LEFT INTO MARKET STREET, PROCEED AND TURN LEFT INTO EXCELSIOR STREET, TURN RIGHT INTO PIETERSBURG INDIAN COMPLEX TEMPORARY ALLOCATED, PROCEED AND TURN RIGHT INTO R523 TURN LEFT INTO KHAKHU ROAD PROCEED STRAIGHT TO TSHIXWADZA AND PASS MUSWADI TO MUTALE BAND TAXI RANK AND BACK THE SAME ROUTE OLIVANHOUTBOSCTH TAXI RANK VENDA (THOHOYANDOU) SIBASA TAXI GPCOJ(ARMSTA) 0273A2 INT FROM OLIVANHOUTBOSCTH TAXI RANK TURN LEFT INTO R559, PROCEED AND TURN INTO N14, RANK PROCEED AND JOIN N1, PROCEED STRIAGHT AND JOIN BEN SCHOEMAN, PROCEED AND JOIN POTGIETER STREET, TURN RIGHT BOOM STREET, TURN LEFT INTO HAMMANSKRAAL ROAD R101 PROCEED STRAIGHT AND PASS THE FOLLOWING TOWNS: HAMMANSKRAAL DROP OFF, PIENAARSRIVER, BELA-BELA, MODIMOLELLE, MOOKGOPONG DROP OFF, MOKOPANE DROP OFF, PROCEED STRAIGHT TO POLOKWANE AND TURN LEFT INTO GROBLER STREET, TURN LEFT INTO MARKET STREET, PROCEED AND TURN LEFT INTO EXCELSIOR STREET, TURN RIGHT INTO PIETERSBURG INDIAN COMPLEX TEMPORARY ALLOCATED, COMPLEX PROCEED TURN LEFT INTO N1, TURN RIGHT INTO R528, PROCEED AND TURN LEFT INTO VUWANI ROAD, TURN LEFT INTO D1253, TURN RIGHT INTO R524, PROCEED AND TURN LEFT INTO MAN ROAD TO SIBASA TAXI, PROCEED TO MOTALE BAND TAXI RANK AND BACK THE SAME ROUTE GPCOJ(ARMSTA) 0274A3 INT OLIVANHOUTBOSCTH TAXI RANK VENDA (THOHOYANDOU) SIBASA TAXI RANK FROM OLIVANHOUTBOSCTH TAXI RANK TURN LEFT INTO R559, PROCEED AND TURN INTO N14, PROCEED AND JOIN N1, PROCEED STRIAGHT AND JOIN BEN SCHOEMAN, PROCEED AND JOIN POTGIETER STREET, TURN RIGHT BOOM STREET, TURN LEFT INTO HAMMANSKRAAL ROAD R101 PROCEED STRAIGHT AND PASS THE FOLLOWING TOWNS: HAMMANSKRAAL DROP OFF, PIENAARSRIVER, BELA-BELA, MODIMOLELLE, MOOKGOPONG DROP OFF, MOKOPANE DROP OFF, PROCEED STRAIGHT TO POLOKWANE AND TURN LEFT INTO GROBLER STREET, TURN LEFT INTO MARKET STREET, PROCEED AND TURN LEFT INTO EXCELSIOR STREET, TURN RIGHT INTO PIETERSBURG INDIAN COMPLEX TEMPORARY ALLOCATED, PROCEED AND TURN RIGHT TO JOIN R523 TO SILOMO HOSPITAL TAXI RANK, PROCEED TO SIBASA TAXI RANK, PROCEED TO MUTALE BAND TAXI RANK AND BACK THE SAME ROUTE

- 7.1.1.7 MIDRAND MAIN TAXI RANK @ HALFWAY HOUSE (Origin), Thohoyandou (Thohayandou) (Destination) -GPCOJ(ARMSTA) 0263INT(1001KN5209HL10196584)FROM MIDRAND TAXI RANK CORNER SOUTH STREET AND MARKET STREET LOAD, TURN RIGHT INTO OLD PRETORIA ROAD, PROCEED STRAIGHT AND TURN LEFT INTO NEW ROAD, TURN RIGHT INTO NI NORTH, N1 PROCEED STRIAGHT AND JOIN BEN SCHOEMAN, PROCEED AND JOIN POTGIETER STREET, TURN RIGHT BOOM STREET, TURN LEFT INTO HAMMANSKRAAL ROAD R101 PROCEED STRAIGHT AND PASS THE FOLLOWING TOWNS: HAMMANSKRAAL DROP OFF, PIENAARSRIVER, BELA-BELA, MODIMOLELLE, MOOKGOPONG DROP OFF, MOKOPANE DROP OFF, PROCEED STRAIGHT TO POLOKWANE AND TURN LEFT INTO GROBLER STREET, TURN LEFT INTO MARKET STREET, PROCEED AND TURN LEFT INTO EXCELSIOR STREET, TURN RIGHT INTO PIETERSBURG INDIAN COMPLEX, PROCEED TURN LEFT INTO N1, TURN RIGHT INTO R528, PROCEED AND TURN LEFT INTO VUWANI ROAD, TURN LEFT INTO D1253, TURN RIGHT INTO R524, PROCEED AND TURN LEFT INTO MAN ROAD TO SIBASA TAXI, PROCEED TO MOTALE BAND TAXI RANK AND BACK THE SAME ROUTE
- 7.1.1.7 Rabie Ridge (Next to Police Station) (Origin), Thohoyandou (Thohayandou) (Destination) GPCOJ(ARMSTA) 0267INT(1000ID5209HL10196586)FROM STRANDLOPER ROAD AND DASSIEVANGER CRES, TURN LEFT RIEDUIKER ROAD, CONTINUE RIETDUIKER ROAD, CONTINUE DANE ROAD, TURN RIGHT WEST ROAD, TURN RIGHT OLD PRETORIA MAIN (R101) ROAD, TURN LEFT DALE ROAD, CONTINUE KERK STREET, TURN LEFT MARKET STREET, FROM MIDRAND TAXI RANK CORNER SOUTH STREET AND MARKET STREET LOAD,TURN RIGHT INTO OLD PRETORIA ROAD,PROCEED STRAIGHT AND TURN LEFT INTO NEW ROAD,TURN RIGHT INTO NI NORTH, N1 PROCEED STRIAGHT AND JOIN BEN SCHOEMAN, PROCEED AND JOIN POTGIETER STREET, TURN RIGHT BOOM STREET, TURN LEFT INTO HAMMANSKRAAL ROAD R101 PROCEED STRAIGHT AND PASS THE FOLLOWING TOWNS: HAMMANSKRAAL DROP OFF, PIENAARSRIVER, BELA-BELA, MODIMOLELLE, MOOKGOPONG DROP OFF, MOKOPANE DROP OFF, PROCEED STRAIGHT TO POLOKWANE AND TURN LEFT INTO GROBLER STREET, TURN LEFT INTO MARKET STREET, PROCEED AND TURN LEFT INTO GROBLER STREET, TURN LEFT INTO MARKET STREET, PROCEED AND TURN LEFT INTO GROBLER STREET, TURN LEFT INTO MARKET STREET, PROCEED AND TURN LEFT INTO ROBLER STREET, TURN LEFT INTO MARKET STREET, PROCEED AND TURN LEFT INTO EXCELSIOR STREET, TURN RIGHT INTO PIETERSBURG INDIAN COMPLEX TEMPORARY ALLOCATED, PROCEED STRAIGHT AN JOIN R524 AT MAKHADU, TURN LEFT INTO MAN ROAD, PROCEED TO SIBASA TAXI RANK, PASS SIBASA TO MUTALE BAND TAXI RANK AND BACK THE SAME ROUTE

GPCOJ(ARMSTA) 0268A1 INT RABIE RIDGE TAXI RANK VENDA (THOHOYANDOU) SIBASA TAXI RANK

FROM STRANDLOPER ROAD AND DASSIEVANGER CRES, TURN LEFT RIEDUIKER ROAD, CONTINUE RIETDUIKER ROAD, CONTINUE DANE ROAD, TURN RIGHT WEST ROAD, TURN RIGHT OLD PRETORIA MAIN (R101) ROAD, TURN LEFT DALE ROAD, CONTINUE KERK STREET, TURN LEFT MARKET STREET, FROM MIDRAND TAXI RANK CORNER SOUTH STREET AND MARKET STREET LOAD,TURN RIGHT INTO OLD PRETORIA ROAD,PROCEED STRAIGHT AND TURN LEFT INTO NEW ROAD,TURN RIGHT INTO NI NORTH, N1 PROCEED STRIAGHT AND JOIN BEN SCHOEMAN, PROCEED AND JOIN POTGIETER STREET, TURN RIGHT BOOM STREET, TURN LEFT INTO HAMMANSKRAAL ROAD R101 PROCEED STRAIGHT AND PASS THE FOLLOWING TOWNS: HAMMANSKRAAL DROP OFF, PIENAARSRIVER, BELA-BELA, MODIMOLELLE, MOOKGOPONG DROP OFF, MOKOPANE DROP OFF, PROCEED STRAIGHT TO POLOKWANE AND TURN LEFT INTO GROBLER STREET, TURN LEFT INTO MARKET STREET, PROCEED AND TURN LEFT INTO EXCELSIOR STREET, TURN RIGHT INTO PIETERSBURG INDIAN COMPLEX PROCEED TURN LEFT INTO N1, TURN RIGHT INTO R528, PROCEED AND TURN LEFT INTO VUWANI ROAD, TURN LEFT INTO D1253, TURN RIGHT INTO R524, PROCEED AND TURN LEFT INTO MAN ROAD TO SIBASA TAXI, PROCEED TO MOTALE BAND TAXI RANK AND BACK THE SAME ROUTE

GPCOJ(ARMSTA) 0269A2 INT RABIE RIDGE TAXI RANK VENDA (THOHOYANDOU) SIBASA TAXI RANK FROM STRANDLOPER ROAD AND DASSIEVANGER CRES, TURN LEFT RIEDUIKER ROAD, CONTINUE RIETDUIKER ROAD, CONTINUE DANE ROAD, TURN RIGHT WEST ROAD, TURN RIGHT OLD PRETORIA MAIN (R101) ROAD, TURN LEFT DALE ROAD, CONTINUE KERK STREET, TURN LEFT MARKET STREET, FROM MIDRAND TAXI RANK CORNER SOUTH STREET AND MARKET STREET LOAD,TURN RIGHT INTO OLD PRETORIA ROAD,PROCEED STRAIGHT AND TURN LEFT INTO NEW ROAD,TURN RIGHT INTO NI NORTH, N1 PROCEED STRIAGHT AND JOIN BEN SCHOEMAN, PROCEED AND JOIN POTGIETER STREET, TURN RIGHT BOOM STREET, TURN LEFT INTO HAMMANSKRAAL ROAD R101 PROCEED STRAIGHT AND PASS THE FOLLOWING TOWNS: HAMMANSKRAAL DROP OFF, PIENAARSRIVER, BELA-BELA, MODIMOLELLE, MOOKGOPONG DROP OFF, MOKOPANE DROP OFF, PROCEED STRAIGHT TO POLOKWANE AND TURN LEFT INTO GROBLER STREET, TURN LEFT INTO MARKET STREET, PROCEED AND TURN LEFT INTO EXCELSIOR STREET, TURN RIGHT INTO PIETERSBURG INDIAN COMPLEX TEMPORARY ALLOCATED, PROCEED AND TURN RIGHT TO JOIN R523 TO SILOMO HOSPITAL TAXI RANK, PROCEED TO SIBASA TAXI RANK, PROCEED TO MUTALE BAND TAXI RANK AND BACK THE SAME ROUTE

GPCOJ(ARMSTA) 0270A3 INT RABIE RIDGE TAXI RANK VENDA (THOHOYANDOU) SIBASA TAXI RANK FROM STRANDLOPER ROAD AND DASSIEVANGER CRES, TURN LEFT RIEDUIKER ROAD, CONTINUE RIETDUIKER ROAD, CONTINUE DANE ROAD, TURN RIGHT WEST ROAD, TURN RIGHT OLD PRETORIA MAIN (R101) ROAD, TURN LEFT DALE ROAD, CONTINUE KERK STREET, TURN LEFT MARKET STREET, FROM MIDRAND TAXI RANK CORNER SOUTH STREET AND MARKET STREET LOAD, TURN RIGHT INTO OLD PRETORIA ROAD, PROCEED STRAIG

- 7.1.1.7 JOHANNESBURG JACK MINCER TAXI RANK (Origin), Lone creek street temp. rank (Destination) -GPCOJ(ARMSTA)0271(1001YI10024R00199140)FROM JACK MINCER LOAD AND TURN LEFT INTO TWIST STREET/ PROCEED STRAIGHT AND TURN RIGHT INTO CLEARDON PLACE AND PROCEED TO WILLIES STREET, PROCEED AND TURN LEFT INTO HOUGHTON DRIVE AND OFF RAOMP INTO M1, PROCEED STRAIGHT AND JOIN N1 AND OFF RAMP INTO ALLANDALE ROAD AND LEFT INTO LONE GREEK STREET AND LEFT INTO KARKLOOP STREET AND LEFT INTO JUKSKEI VIEW STREET, OFF-LOAD AND LOAD, BACK TO JUKSKEI STREET AND RIGHT INTO MAGWA STREET AND LEFT INTO LONE CREEK STREETAND BACK THE SAME ROUTE. ALTINATIVE: FROM N1 OFF-RAMP INTO WOODMEAD DRIVE (R55), PROCEED AND TURN RIGHT INTO MAXIWELL DRIVE RIGHT INTO JUKSKEI VIEW STREET, OFF-LOAD AND LOAD, BACK TO JUKSKEI STREET AND RIGHT INTO MAGWA STREET AND LEFT INTO WOODMEAD DRIVE (R55), PROCEED AND TURN RIGHT INTO MAXIWELL DRIVE RIGHT INTO JUKSKEI VIEW STREET, OFF-LOAD AND LOAD, BACK TO JUKSKEI STREET AND RIGHT INTO MAGWA STREET AND LEFT INTO LONE CREEK STREETAND BACK THE SAME ROUTE.
- 7.1.1.7 ALEXANDRA PAN AFRICA TAXI RANK (Origin), Midrand (Diepsloot) (Destination) -GPCOJARMSTA)0213A1(1001NM1205HV00138816)FROM ALEXANDRA PAN AFRICAN TAXI RANK LOAD,TURN LEFT INTO 3RD STRET,TURN RIGHT INTO WATT STREET,TURN RIGHT INTO OLD PRETORIA ROAD,PROCEED STRAIGHT AND TURN LEFT INTO ALLANDALE ROAD,TURN RIGHT INTO OLD PRETORIA ROAD,TURN LEFT TURN LEFT INTO CORPORATE PARK TEMPORARY ALLOCATED TAXI RANK OPPOSITE SHOPPING COMPLEX DROP OFF AND LOAD AND RETURN BACK SAME ROUTE TO ALEXANDR PAN AFRICAN TAXI RANK.
- 7.1.1.7 ALEXANDRA MAIN TAXI RANK @ 15TH AVENUE (Origin), Midrand (Diepsloot) (Destination) GPCOJARMSTA)0213 (1001KI1205HV00138820)FROM 15TH AVENUE TAXI RANK IN ALEXANDRA LOAD TURN RIGHT INTO ROOSEVELDT, TURN RIGHT 16TH AVENUE, TURN LEFT INTO LONDON ROAD, TURN LEFT INTO N3, TURN RIGHT INTO N1 NORTH,TURN RIGHT INTO R562,TURN LEFT INTO OLD PRETORIA ROAD,TURN LEFT INTO CORPORATE PARK TEMPORARY ALLOCATED TAXI RANK OPPOSITE SHOPPING COMPLEX DROP OFF AND LOAD AND RETURN BACK SAME ROUTE TO 15TH AVENUE TAXI RANK.
- 7.1.1.7 SANDTON TAXI RANK (Origin), DIEPSLOOT MAIN TAXI RANK (Destination) -GPCOJ(ARMSTA)2079(1001NO1001RE00199235)From Sandton taxi rank turn into 5th street turn left into Grayston drive turn right into Sandton drive turn right into William Nichol proceed straight pass fourways Monte Casino proceed straight turn left into main road turn right into Diepsloot Taxi Rank.
- 7.1.1.7 SANDTON TAXI RANK (Origin), DIEPSLOOT MAIN TAXI RANK (Destination) -

GPCOJ(ARMSTA)2081(1001NO1001RE00199236)From Sandton taxi rank turn left into 5th street turn left into Rivonia road proceed straight pass Sandton police station proceed straight turn left into witkoppen road proceed straight turn right into William Nichol drive pass fourways turn left into main road turn right into Diepsloot Taxi Rank.

- 7.1.1.7 ALEXANDRA PAN AFRICA TAXI RANK (Origin), JUKSKEI (Riverclub) (Destination) -GPCOJ(ARMSTA)0282(1001NM135L9P00199468)FROM ALEXANDRA RANK TO WATERFALL CBD TAXI RANK. LOAD AND TURN LEFT INTO 3RD STREET, TURN RIGHT INTO WATT STREET, PROCEED STRAIGHT AND TURN LEFT INTO PRETORIA MAIN ROAD, PROCEED STRAIGHT AND TURN LEFT INTO MARLBORO DRIVE, PROCEED AND ONRAMP ONTO M1 NORTH, PROCEED AND TURN RIGHT INTO MAXWELL DRIVE, PROCEED STRAIGHT AND TURN RIGHT INTO JUKSKEI DRIVE, DROP OFF AND LOAD, PROCEED STRAIGHT AND TURN LEFT INTO MAGWA STREET, PROCEED STRAIGHT AND TURN LEFT INTO JUKSKEI DRIVE, DROP OFF AND LOAD AND BACK THE SAME WAY.
- 7.1.1.7 ALEXANDRA PAN AFRICA TAXI RANK (Origin), Gallo Manor (Alexandra) (Destination) -GPCOJ(ARMSTA)2083(1001NM1205XA00199483)FROM ALEXANDRA TAXI RANK, LOAD AND TURN LEFT INTO 3RD STREET, PROCEED STRAIGHT AND TURN RIGHT INTO WATT STREET, PROCEED STRAIGHT AND TURN LEFT INTO OLD PRETORIA ROAD, PROCEED STRAIGHT AND TURN LEFT INTOMARLBORO DRIVE, PROCEED STRAIGHT AND TURN RIGHT INTO BOWLING DRIVE, PROCEED STRAIGHT AND INTO GALLO-MANOR RANK, DROP OFF AND LOAD BACK THE SAME WAY.
- 7.1.1.7 JOHANNESBURG JACK MINCER TAXI RANK (Origin), JUKSKEI (Riverclub) (Destination) -GPCOJ(ARMSTA)2084(1001YI135L9P00199484)FROM JOHANNESBURG JACK MINCER TAXI RANK,LOAD AND TURN LEFT INTO TWIST STREET, PROCEED STRAIGHT AND TURN RIGHT INTO CLARENDON PLACE, PROCEED STRAIGHT AND INTO WILLIES STREET, PROCEED STRAIGHT AND TURN LEFT INTO HOUGHTO DRIVE, PROCEED STRAIGHT AND ONRAMP ONTO M1 NORTH, PROCEED STRAIGHT AND ONTO N1 NORTH, PROCEED STRAIGHT AND OFFRAMP ONTO WOODMEAD DRIVE (R55), PROCEED STRAIGHT AND TURN RIGHT INTO MAXWELL DRIVE, PROCEED STRAIGHT AND TURN RIGHT INTO JUKSKEI DRIVE, DROP OFF AND LOAD, PROCEED STRAIGHT AND TURN LEFT INTOP MAGWA STREET, PROCEED STRAIGHT AND TURN LEFT INTO JUKSKEI DRIVE, DROP OFF AND LOAD AND BACK THE SAME WAY.
- 7.1.1.8 JOHANNESBURG JACK MINCER TAXI RANK (Origin), WATERFALL CBD TAXI RANK MIDRAND (Destination) -GPCOJ(ARMSTA)2084A(1001YI10024T00199486)FROM JOHANNESBURG JACK MINCER TAXI RANK, LOAD AND TURN LEFT INTO TWIST STREET, PROCEED STRAIGHT AND TURN RIGHT INTO CLARENDON PLACE, PROCEED STRAIGHT AND INTO WILLIES STREET, PROCEED STRAIGHT AND TURN LEFT INTO HOUGHTO DRIVE, PROCEED STRAIGHT AND ONRAMP ONTO M1 NORTH, PROCEED STRAIGHT AND ONTO N1 NORTH, PROCEED AND OFFRAMP ONTO ALLANDALE ROAD, TURN LEFT INTO ALLANDALE ROAD, PROCEED AND TURN LEFT INTO LONE CREEK STREET, TURN LEFT INTO KARKLOOP STREET, PROCEED STRAIGHT AND TURN LEFT INTO JUKSKEI VIEW STREET, DROP OFF AND LOAD. BACK, PROCEED WITH JUKSKEI VIEW, TURN RIGHT INTO MAGWA STREET, PROCEED STRAIGHT AND TURN LEFT INTO LONE CREEK STREET AND CONTINUE BACK THE SAME WAY
- 7.1.1.8 MIDRAND MAIN TAXI RANK (Origin), WATERFALL CBD TAXI RANK MIDRAND (Destination) -GPCOJ(ARMSTA)2085(1001KO10024T00199487)FROM MIDRAND RANK,LOAD AND TURN LEFT INTO PRETORIA MAIN ROAD, PROCEED STRAIGHT AND TURN LEFT INTO LE ROUX STREET, PROCEED STRAIGHT AND TURN LEFT INTO BEKKER STREET, PROCEED STRAIGHT AND TURN RIGHT INTO ALLANDALE ROAD PROCEED AND TURN LEFT INTO LONE CREEK STREET, PROCEED AND TURN LEFT INTO MAGWA STREET, DROP OFF AND PROCEED STRAIGHT, TURN RIGHT INTO JUKSKEI VIEW STREET, DROP OFF AND LOAD, PROCEED STRAIGHT AND TURN RIGHT INTO MAGWA STREET, AND BACK THE SAME WAY.
- 7.1.1.8 OLIVENHOUTSBOSCH TAXI RANK (Origin), WATERFALL CBD TAXI RANK MIDRAND (Destination) -GPCOJ(ARMSTA)2087(10024U10024T00199489)FROM OLIEVENHOUTBOSCH TAXI RANK TO,LOAD AND TURN LEFT INTO (R55), PROCEED AND TURN LEFT INTO SUMMIT ROAD (R562), PROCEED STRAIGHT AND TURN RIGHT INTO PLANTATION ROAD, TURN LEFT INTO GARDEN ROAD, PROCEED STRAIGHT INTO SEVEN ROAD, TURN RIGHT INTO HARRY GALAUM DRIVE, PROCEED STRAIGHT INTO BERGER STREET, PROCEED STRAIGHT AND TURN LEFT INTO ALLANDALE ROAD, PROCEED AND TURN LEFT INTO LONE CREEK STREET, PROCEED AND TURN LEFT INTO MAGWA STREET, DROP OFF AND PROCEED STRAIGHT, TURN RIGHT INTO JUKSKEI VIEW STREET, DROP OFF AND LOAD, PROCEED STRAIGHT AND TURN RIGHT INTO MAGWA STREET, AND BACK THE SAME WAY.
- 7.1.1.8 ALEXANDRA PAN AFRICA TAXI RANK (Origin), Thohoyandou (Thohayandou) (Destination) -GPCOJ(ARMSLDTA)026INT(1001NM5209HL10199491)FROM ALEXANDRA PAN AFRICA TAXI RAN LOAD, TURN LEFT INTO 3RD STREET, TURN RIGHT INTO OLD PRETORIA MAIN ROAD PROCEED STRAIGHT AND TURN RIGHT INTO MARKET STREET AND TURN LEFT INTO MIDRAND TAXI RANK LOAD, RETURN BACK TO OLD PRETORIA ROAD, TURN LEFT INTO NEW ROAD, PROCEED AND JOIN N1 PROCEED STRIAGHT AND JOIN BEN SCHOEMAN, PROCEED AND JOIN POTGIETER STREET, TURN RIGHT BOOM STREET, TURN LEFT INTO HAMMANSKRAAL ROAD R101 PROCEED STRAIGHT AND PASS THE FOLLOWING TOWNS: HAMMANSKRAAL DROP OFF, PIENAARSRIVER, BELA-BELA, MODIMOLELLE, MOOKGOPONG DROP OFF, MOKOPANE DROP OFF, PROCEED STRAIGHT TO POLOKWANE AND TURN LEFT INTO GROBLER STREET, TURN LEFT INTO MARKET STREET, PROCEED AND TURN LEFT INTO EXCELSIOR STREET, TURN RIGHT INTO PIETERSBURG INDIAN COMPLEX TEMPORARY ALLOCATED, PROCEED STRAIGHT AN JOIN R524 AT MAKHADO, PROCEED AND TURN

LEFT INTO MAN ROAD, PROCEED TO SIBASA, PASS SIBASA TO MUTALE BAND TAXI RANK AND BACK THE SAME ROUTE

- 7.1.1.8 Woodmead Shopping Centre (R55 and van Reenen St) (Origin), Randburg Taxi Rank (Destination) -GPCOJ(ARMSTA)2088(1000I71000ZB00199492)FROM WOODMEAD LOAD AND PROCEED STRAIGHT, TURN RIGHT INTO WOODLAND DRIVE, PROCEED STRAIGHT AND TURN RIGHT INTO KELVIN ROAD, PROCEED STRAIGHT AND TURN LEFT INTO BOWLING AVENUE, PROCEED STAIGHT AND TURN RIGHT INTO BLACKFORD ROAD, LEFT STRAIGHT AND TURN RIGHT INTO RIDGEWAY STREET, PROCEED STRAIGHT AND TURN LEFT INTO EAST STREET, PROCEED STRAIGHT AND TURN RIGHT INTO ALON ROAD, PROCEED STRAIGHT AND TURN LEFT INTO RIVONIA ROAD, PROCEED STRAIGHT AND TURN LEFT INTO OUTSPAN ROAD, PROCEED STRAIGHT AND TURN RUGHT INTO BALLYCLARE DRIVE, PROCEED STRAIGHT AND TURN LEFT INTO NICOL DRIVE, STRAIGHT AND TURN RIGHT INTO PETERPLACE DRIVE, STRAIGHT AND TURN LEFT INTO MAIN ROAD, PROCEED STRAIGHT AND TURN RIGHT INTO JAN SMUTS AVENUE, STRAIGHT AND TURN RIGHT INTO RANDBURG RANK, OFFLOAD AND LOAD BACK THE SAME WAY.
- 7.1.1.8 MIDRAND MAIN TAXI RANK (Origin), Thohoyandou (Thohayandou) (Destination) -GPCOJ(ARMSLDTA)0264A1(1001KO5209HL10199493)FROM MIDRAND TAXI RANK CORNER SOUTH STREET AND MARKET STREET LOAD, TURN RIGHT INTO OLD PRETORIA ROAD, PROCEED STRAIGHT AND TURN LEFT INTO NEW ROAD, TURN RIGHT INTO NI NORTH, N1 PROCEED STRIAGHT AND JOIN BEN SCHOEMAN, PROCEED AND JOIN POTGIETER STREET, TURN RIGHT BOOM STREET, TURN LEFT INTO HAMMANSKRAAL ROAD R101 PROCEED STRAIGHT AND PASS THE FOLLOWING TOWNS: HAMMANSKRAAL DROP OFF, PIENAARSRIVER, BELA-BELA, MODIMOLELLE, MOOKGOPONG DROP OFF, MOKOPANE DROP OFF, PROCEED STRAIGHT TO POLOKWANE AND TURN LEFT INTO GROBLER STREET, TURN LEFT INTO MARKET STREET, PROCEED AND TURN LEFT INTO EXCELSIOR STREET, TURN RIGHT INTO PIETERSBURG INDIAN COMPLEX TEMPORARY ALLOCATED, PROCEED AND JOIN R523 TO SELOMU HOSPITAL TAXI RANK, PROCEED TO SIBASA TAXI RANK, PROCEED TO MUTALE BAND TAXI RANK AND BACK THE SAME ROUTE
- 7.1.1.8 MIDRAND MAIN TAXI RANK (Origin), Thohoyandou (Thohayandou) (Destination) GPCOJ(ARMSLDTA) 0265A2 INT(1001KO5209HL10199494)FROM MIDRAND TAXI RANK CORNER SOUTH STREET AND MARKET STREET LOAD, TURN RIGHT INTO OLD PRETORIA ROAD, PROCEED STRAIGHT AND TURN LEFT INTO NEW ROAD, TURN RIGHT INTO NI NORTH, N1 PROCEED STRIAGHT AND JOIN BEN SCHOEMAN, PROCEED AND JOIN POTGIETER STREET, TURN RIGHT BOOM STREET, TURN LEFT INTO HAMMANSKRAAL ROAD R101 PROCEED STRAIGHT AND PASS THE FOLLOWING TOWNS: HAMMANSKRAAL DROP OFF, PIENAARSRIVER, BELA-BELA, MODIMOLELLE, MOOKGOPONG DROP OFF, MOKOPANE DROP OFF, PROCEED STRAIGHT TO POLOKWANE AND TURN LEFT INTO GROBLER STREET, TURN LEFT INTO MARKET STREET, PROCEED AND TURN LEFT INTO EXCELSIOR STREET, TURN RIGHT INTO PIETERSBURG INDIAN COMPLEX TEMPORARY ALLOCATED, PROCEED STRAIGHT AN JOIN R524 AT MAKHADU, TURN LEFT INTO MAN ROAD, PROCEED TO SIBASA, PASS SIBASA TO MUTALE BAND TAXI RANK AND BACK THE SAME ROUTE
- 7.1.1.8 ALEXANDRA PAN AFRICA TAXI RANK (Origin), DIEPSLOOT MAIN TAXI RANK (Destination) GPCOJ(ARMSTA) 2078(1001NM1001RE00199504)From Pan Africa Tax Rank turn right into 3rd street turn into left Arckwright Avenue into Andries street turn right into M1 proceed straight into N1 turn left into Olifansfontein road proceed straight and left into Summit road turn left into William Nichol turn right into main road turn right into Diepsloot Taxi Rank.
- 7.1.1.8 ALEXANDRA PAN AFRICA TAXI RANK (Origin), DIEPSLOOT MAIN TAXI RANK (Destination) -GPCOJ(ARMSTA)2078A(1001NM1001RE00199558)FROM PAN AFRICA TAX RANK TURN RIGHT INTO 3RD STREET TURN INTO LEFT ARCKWRIGHT AVENUE INTO ANDRIES STREET TURN RIGHT INTO M1 PROCEED STRAIGHT INTO N1 TURN LEFT INTO OLIFANSFONTEIN ROAD PROCEED STRAIGHT AND LEFT INTO SUMMIT ROAD TURN LEFT INTO WILLIAM NICHOL TURN RIGHT INTO MAIN ROAD TURN RIGHT INTO DIEPSLOOT TAXI RANK.
- 7.1.1.8 ALEXANDRA MAIN TAXI RANK @ 15TH AVENUE (Origin), DIEPSLOOT MAIN TAXI RANK (Destination) -GPCOJ(ARMSLTA)2078(1001KI1001RE00199571)FROM ALEXANDRA 15TH TAXI RANK LOAD AND TURN RIGHT INTO 15TH AVENUE THEN LEFT INTO ROOSEVELT, TURN RIGHT INTO 16TH AVENUE THEN LEFT INTO LONDON ROAD AND LEFT INTO N3 INTO N1 TURN RIGHT INTO RIVONIA ROAD, LEFT INTO WITKOPPEN ROAD AND PROCEED TO WILLIAM NOCHOL DRIVE AND TURN LEFT INTO MAIN ROAD AND RIGHT INTO DIEPSLOOT TAXI RANK. ALTINATIVE: LEFT INTO 3RD STREET AND TURN LEFT INTO ARCKWRIGHT AVENUE INTO ANDRIES STREET AND RIGHT INTO M1, PROCEED STRAIGHT AND JOIN N1 AND OFF RAMP INTO OLIFANTSFONTEIN ROAD, PROCEED STRAIGHT INTO SUMMIT ROAD AND RIGHT INTO WILLIAM NICHOL DRIVE AND PROCEED TO MAIN ROAD, TURN RIGHT INTO DIEPSLOOT TAXI RANK.
- 7.1.1.9 FOURWAYS SHOPPING CENTRE MAIN TAXI RANK (Origin), ENNERALE INTERNAL (LOCAL) (Destination) -GPCOJ(ARMSTA)0254(1001LE10020000199572)FROM FOURWAYS TAXI RANK LOAD,TURN RIGHT INTO FOURWAYS BLVD.TURN RIGHT INTO WILLIAM NICOLE DRIVE,TURN RIGHT INTO M1 SOUTH, PROCEED STRAIGHT INTO GRASMERE TOLL PLAZA TURN RIGHT INTO R557,PROCEED STRAIGHT AND TURN LEFT INTO ENNERDALE TAXI RANK DROP OFF AND LOAD AND RETURN BACK SAME ROUTE TO FOURWAYS TAXI RANK.

- 7.1.1.9 MIDRAND MAIN TAXI RANK (Origin), Atteridgeville (Pretoria) (Destination) -GPCOJ(ARMSTA)0245(1001KO1205TT10199573)FROM MIDRAND TAXI RANK LOAD, TURN RIGHT INTO OLD PRETORIA ROAD, TURN LEFT INTO R562, TURN RIGHT INMTO R55, PROCEED STRAIGHT INTO QUAGGA ROAD, TURN LEFT INTO MAUNDE STREET, TURN LEFT INTO MPHALANE STREET, TURN RIGHT INTO ATTERIDGEVILLE TAXI RANK DROP OFF AND LOAD, AND RETURN BACK SAME ROUTE TO SANDTON TAXI RANK. (JOINT VENTURE ASTOA),
- 7.1.1.9 OLIVENHOUTSBOSCH TAXI RANK (Origin), ATTERIDGEVILLE MPHALANE MAIN TAXI RANK (Destination) -GPCOJ(ARMSTA)0246(10024U1001QV10199578)FROM OLIVENHOUTBOSCH TAXI RANK LOAD, TURN LEFT INTO R55, PROCEED STRAIGHT INTO QUAGGA ROAD, TURN LEFT INTO MAUNDE STREET, TURN LEFT INTO MPHALANE STREET, TURN RIGHT INTO ATTERIDGEVILLE TAXI RANK DROP OFF AND LOAD, AND RETURN BACK SAME ROUTE TO SANDTON TAXI RANK.

(JOINT VENTURE ASTOA), (J.V.AGREEMENTS WITH ASTOA BROGHT FORWARD)

- 7.1.1.9 TSUTSUMANI TAXI RANK (Origin), DIEPSLOOT MAIN TAXI RANK (Destination) -GPCOJ(ARMSTA)2078A3(10024V1001RE00199579)FROM TSUTSUMANI TEMPORARY TAXI RANK TURN LEFT INTO EASTBANK DRIVE AND LEFT INTO LONDON ROAD, LEFT INTO N3 TURN RIGHT INTO N1 TURN RIGHT INTO RIVONIA ROAD, LEFT INTO WITKOPPEN ROAD AND PROCEED TO WILLIAM NOCHOL DRIVE AND TURN PROCEED TO MAIN ROAD AND PROCEED TO DIEPSLOOT TAXI RANK.
- 7.1.1.9 RANDBURG MAIN TAXI RANK (Origin), Ennerdale & Lawley Taxi Rank (Destination) -GPCOJ(ARMSTA)0253(1001RB10017M00199574)FROM RANDBURG TAXI RANK LOAD, TURN LEFT INTO JAN SMUTS AVENUE, TURN RIGHT INTO HENDRICK VERWOERD DRIVE, TURN LEFT INTO BOND STREET, TURN RIGHT INTO MAIN AVENUE, TURN LEFT INTO OXFORD STREET, TURN RIGHT INTO STRYDOM DRIVE, TURN LEFT INTO M1 SOUTH, PROCEED STRAIGHT INTO GRASMERE TOLL PLAZA TURN RIGHT INTO R557, PROCEED STRAIGHT AND TURN LEFT INTO ENNERDALE TAXI RANK DROP OFF AND LOAD AND RETURN BACK SAME ROUTE TO RANDBURG TAXI RANK.
- 7.1.1.9 OLIVENHOUTSBOSCH TAXI RANK (Origin), ENNERDALE MAIN TAXI RANK (Main Road & James str) (Destination) -GPCOJ(ARMSTA)0252(10024U10002T00199575)FROM OLIVENHOUTBOSCH TAXI RANK LOAD, TURN LEFT INTO R55, PROCEED STRAIGHT INTO KYALAMI TAXI RANKLOAD,TURN LEFT INTO R55,PROCEED STRAIGHT AND TURN RIGHT INTO MAXWELL ROAD,TURN LEFT INTO WITKOPPEN ROAD,TURN LEFT INTO RIVONIA ROAD, TURN RIGHT INTO M1 SOUTH,PROCEED STRAIGHT INTO GRASMERE TOLL PLAZA TURN RIGHT INTO R557,PROCEED STRAIGHT AND TURN LEFT INTO ENNERDALE TAXI RANK DROP OFF AND LOAD AND RETURN BACK SAME ROUTE TO OLIVENHOUTBOSCH TAXI RANK.
- 7.1.1.9 SANDTON TAXI RANK (Origin), DIEPSLOOT MAIN TAXI RANK (Destination) -GPCOJ(ARMSTA)2078A1(1001NO1001RE00199576)FROM SANDTON TAXI RANK TURN RIGHT INTO 5TH STREET AND LEFT INTO RIVOONIA ROAD PROCEED STRAIGHT AND TURN LEFT INTO WITKOPPEN ROAD AND PROCEED TO WILLIAM NICHOL DRIVE, PROCEED STRAIGHT AND TURN LEFT INTO MAIN ROAD AND RIGHT INTO DIEPSLOOT TAXI RANK. ALTINATIVE: FORM RIVONIA ROAD PROCEED STRAIGHT AND TURN LEFT INTO WITKOPPEN ROAD AND TURN RIGHT INTO WILLIAM NICHOL DRIVE , PROCEED STRAIGHT MAIN ROAD AND RIGHT INTO DIEPSLOOT TAXI RANK.
- 7.1.1.9 MIDRAND MAIN TAXI RANK (Origin), Thohoyandou (Thohayandou) (Destination) GPCOJ(ARMSTA) 0266A3 INT(1001KO5209HL10199577)FROM MIDRAND TAXI RANK CORNER SOUTH STREET AND MARKET STREET LOAD, TURN RIGHT INTO OLD PRETORIA ROAD, PROCEED STRAIGHT AND TURN LEFT INTO NEW ROAD, TURN RIGHT INTO NI NORTH, N1 PROCEED STRIAGHT AND JOIN BEN SCHOEMAN, PROCEED AND JOIN POTGIETER STREET, TURN RIGHT BOOM STREET, TURN LEFT INTO HAMMANSKRAAL ROAD R101 PROCEED STRAIGHT AND PASS THE FOLLOWING TOWNS: HAMMANSKRAAL DROP OFF, PIENAARSRIVER, BELA-BELA, MODIMOLELLE, MOOKGOPONG DROP OFF, MOKOPANE DROP OFF, PROCEED STRAIGHT TO POLOKWANE AND TURN LEFT INTO GROBLER STREET, TURN LEFT INTO MARKET STREET, PROCEED AND TURN LEFT INTO EXCELSIOR STREET, TURN RIGHT INTO PIETERSBURG INDIAN COMPLEX TEMPORARY ALLOCATED, PROCEED AND JOIN R523 TO KHAKHU ROAD TO TSHIXWADZA AND PASS MUSWADI TO MUTALE BAND TAXI RANK AND BACK THE SAME ROUTE
- 7.1.1.9 R55 (Olievenhoutbosch) (Origin), RANDBURG MAIN TAXI RANK (Destination) GPCOJ(ARMSTA)0230 (136WN01001RB10138681)FROM OLIVEN NORTH BOSCH TEMPORARY ALLOCATED TAXI RANK LOAD,TURN RIGHT INTO R55, TURN RIGHT INTO SHAKESPEARE ROAD, PROCEED STRAIGHT INTO MAIN ROAD ,PROCEED STRAIGHT INTO LEEUKOP ROAD, TURN RIGHT INTO NAVASHA ROAD, TURN LEFT INTO RIVONIA ROAD ,TURN RIGHT INTO WITKOPPEN ,TURN LEFT INTO CAMBRIDGE ROAD ,TURN RIGHT INTO

HAMILTON STREET, TURN LEFT INTO WILTON AVENUE, TURN RIGHT INTO BRYANSTON ROAD ,TURN LEFT INTO MAIN ROAD. PROCEED STRAIGHT INTO HENDRICK VERWOED DRIVE, INTO FERNDAL TAXI RANK DROP OFF AND LOAD,PROCEED STRAIGHT INTO RANDBURG TAXI RANK DROP OFF AND LOAD AND RETURN BACK THE SAME ROUTE TO OLIVENHOUTBOSCH TEMPORARY ALLOCATED TAXI RANK.

- 7.1.1.9 Midrand (Diepsloot) (Origin), SANDTON TAXI RANK (Destination) GPCOJ(ARMSTA)0220 (1205HV1001NO00138631)FROM OLIVEN NORTH BOSCH TEMPORARY ALLOCATED TAXI RANK LOAD, TURN RIGHT INTO R55, TURN RIGHT INTO R564, TURN LEFT INTO BOWLING ROAD, PROCEED STRAIGHT INTO CATHERINE AVENUE, TURN RIGHT INTO WEST STREET, AT SANDTON TEMPORARY ALLOCATED TAXI RANK DROP OF AND LOAD AND RETURN BACLK SAME ROUTE TO OLIVENHOUTBOSCH TEMPORARY RANK..
- 7.1.1.1 EAST BANK (Alexandra) (Origin), Diepsloot Informal (Diepsloot) (Destination) -GPCOJ(ARMSTA)2077(136AN91205I100199233)From Tsutsumani temporary allocated taxi rank turn left into Eastbank drive turn left into London road turn left into N3 proceed straight turn right into N1 proceed straight turn left into Olifansfontein road proceed straight into summit road turn left into William Nichol drive turn right into main road turn right into Diepsloot Taxi Rank.
- 7.1.1.1 Woodmead (Sandton / Rosebank) (Origin), DIEPSLOOT MAIN TAXI RANK (Destination) -GPCOJ(ARMSTA)2080(1205J61001RE00199237)From Woedmead temporary Taxi Rank on R55 proceed straight North pass Woodmead shopping centre, turn left into summit road, proceed straight and turn left into William Nichol Drive, turn right into main road, turn right into Diepsloot Taxi Rank.
- 7.1.1.1 WOODMEAD (R55) (Woodmead) (Origin), SANDTON TAXI RANK (Destination) GPCOJ(ARMSTA)0256 (136IJF1001NO00138826)WOODMEAD TEMPORARY ALLOCATED TAXI RANK(Cnr. WOODLANDS DRIVE AND
 WOODMEAD DRIVE) SANDTON TAXI RANK FROM WOODMEAD TEMPORARY ALLOCATED TAXI RANK(Cnr. WOODLANDS DRIVE WOODMEAD DRIVE),LOAD,TURN RIGHT INTO WOODLANDS DRIVE,TURN RIGHT INTO KELVIN DRIVE,TURN LEF TINTO RIVONIA ROAD,PROCEED STRAIGHT AND TURN RIGHT INTO GREYSTON DRIVE,TURN LEF TINTO WEST STREET,TURN RIGHT INTO SANDTON TAXI RANK DROP OFF AND LOAD AND RETRUN BACK SAME ROUTE.
- 7.1.1.1 WOODMEAD (R55) (Woodmead) (Origin), FOURWAYS TEMPORARY ALLOCATED TAXI RANK (Destination) -GPCOJ(ARMSTA)0255(136IJF1001NS00138828) WOODMEAD TEMPORARY ALLOCATED TAXI RANK(Cnr. WOODLANDS DRIVE AND WOODMEAD DRIVE) FOURWAYS MALL SHOPPING CENTRE TAXI RANK FROM WOODMEAD TEMPORARY ALLOCATED TAXI RANK(Cnr. WOODLANDS DRIVE WOODMEAD DRIVE),LOAD,TURN LEFT INTO R55 WOODMEAD DRIVE ,TURN LEFT INTO MAIN ROAD,PROCEED AND PASS LEEUKOP CORRECTIONAL SERVICES,TURN RIGHT INTO LONEHILL BLVD,PROCEED STRAIGHT INTO MULBARTON ROAD,TURN LEFT INTO WILLIAM NICOLE DRIVE,TURN RIGHT INTO FOURWAYS BLVD,TURN LEFT INTO FOURWAYS TEMPORARY ALLOCATED TAXI RANK DROP OFF AND LOAD AND RETRUN BACK SAME ROUTE.
- 7.1.1.1 WEST (Houghton Estate) (Origin), FOURWAYS SHOPPING CENTRE MAIN TAXI RANK (Destination) -GPCOJ(ARMSTA)0258(135LYW1001LE00140635)FROM WEST STEET TAXI RANK IN SANDTON TURN LEFT INTO RIVONIA ROAD,PROCEED STRAIGHT UP SANDOWN CNR.GREYSTONE DRIVE ,DROP OFF AND LOAD,PROCEED STRAIGHT UP TO CNR SOUTH AND RIVONIA ROAD,DROP OFF AND LOAD,PROCEED STRAIGHT UP TO CNR OUTSPAN ROAD AND RIVONIA ROAD,(MORNING SIDE SHOPPING CENTRE)DROP OFF AND LOAD,PROCEED STRAIGHT UP TO KELVIN DRIVE AND RIVONIA ROAD,DROP OFF AND LOAD,PROCEED STRAIGHT CNR 7TH AVENUE AND RIVONIA ROAD,DROP OFF AND LOAD PROCEED STRAIGHT UP 12TH AVENUE AND RIVONIA ROAD,DROP OFF AND LOAD,PROCEED STRAIGHT UP 12TH AVENUE AND RIVONIA ROAD,DROP OFF AND LOAD,PROCEED STRAIGHT UP CNR WITKOPPEN ROAD DROP OFF AND LOAD PROCEED STRAIGHT INTO UMHLANGA DRIVE AND WITKOPPEN ROAD, DROP OFF AND LOAD,PROCEED STRAIGHT UP TO WITKOPPEN AND MAIN ROAD DROP OFF AND LOAD,PROCEED STRAIGHT UP TO WILLIAM-NICOL,TURN RIGHT INTO FOURWAYS MALL TAXI RANK DROP OFF AND LOADAND RETURN BACK THE SAME ROUTE
- 7.1.1.1 Olivedale (Roodepoort) (Origin), MIDRAND MAIN TAXI RANK @ HALFWAY HOUSE (Destination) -GPCOJ(ARMSTA)0216(12060N1001KN00140637)FROM OLIVENHOUT BOSCH TAXI RANK LOAD, TURN RIGHT INTO R55, TURN LEFT INTO R562, TURN RIGHT INTO OLD PRETROIA ROAD , PROCEED STRAIGHT INTO MIDRAND TAXI RANK DROP OFF AND LOAD AND RETURN BACK SAME ROUTE TO OLIVENHOUTBOSCH TAXI RANK.
- 7.1.1.1 Woodmead (Sandton / Rosebank) (Origin), DIEPSLOOT MAIN TAXI RANK (Destination) -GPCOJ(ARMSTA)2078A4(1205J61001RE00199580)FROM WOODMEAD TEMPORARY RANK PROCEEDS STRAIGHT NORTH AND TURN LEFT INTO SUMMIT ROAD. PROCEED STRAIGHT AND LEFT INTO WILLIAM NICHOL DRIVE PROCEED STRAIGHT AND TURN LEFT INTO MAIN ROAD AND RIGHT INTO DIEPSLOOT TAXI RANK

- 7.2.) Current List of Routes
- 7.2.1.) Minibus taxi-type service
- 7.2.1.1. ALEXANDRA MAIN TAXI RANK @ 15TH AVENUE (Origin), JOHANNESBURG JACK MINCER TAXI RANK (Destination) - GPCOJ(ARMSTA)0225(1001KI1001YI00138657)15TH AVENUE IN ALEXANDRA LOAD, TURN RIGHT INTO ROOSEVELDT, TURN LEFT INTO 13TH AVENUE,TURN RIGHT INTO LONDON ROAD,PROCEED STRAIGHT INTO ARKWRIGHT AVENUE,TURN LEFT INTO OLD PRETORIA ROAD,PROCEED STRAIGHT INTO LOUIS BOTHA DRIVE,STRAIGHT INTO WILLIE STREET,PROCEED INTO CLARENDON PLACE,INTO KLEIN STREET,TURN LEFT INTO PLEIN STREET,TURN LEFT INTO TWIT STREET INTO JACK MINCER TAXI RANK DROP OFF AND LOAD AND RETURN BACK SAME ROUTE TO 15TH AVENUE TAXI RANK.
- 7.2.1.2. ALEXANDRA PAN AFRICA TAXI RANK (Origin), JOHANNESBURG JACK MINCER TAXI RANK (Destination) -GPCOJ(ARMSTA)0225A1(1001NM1001YI00138661)FROM ALEXANDRA PAN AFRICAN TAXI RANK LOAD, TURN LEFT INTO 3RD STREET, TURN RIGHT INTO WATT STREET, TURN LEFT INTO OLD PRETORIA ROAD, PROCEED STRAIGHT INTO LOUIS BOTHA DRIVE, STRAIGHT INTO WILLIE STREET, PROCEED INTO CLARENDON PLACE, INTO KLEIN STREET, TURN LEFT INTO PLEIN STREET, TURN LEF INTO TWIST STREET, TURN LEFT INTO JACK MINCER TAXI RANK DROP OFF AND LOAD AND RETURN BACK SAME ROUTE TO PAN AFRICAN TAXI RANK.
- 7.2.1.3. ALEXANDRA MAIN TAXI RANK @ 15TH AVENUE (Origin), Rosebank (Oxford) (Destination) -GPCOJ(ARMSTA)0226(1001KI1000FZ00138664)FROM 15TH AVENUE TAXI RANK LOAD, TURN RIGHT INTO ROOSEVELDT, TURN LEFT INTO 13TH AVENUE,TURN RIGHT INTO LONDON ROAD,PROCEED STRAIGHT INTO AWKRIGHT AVENUE,TURN LEFT INTO OLD PRETORIA ROAD,TURN RIGHT INTO CORLETT DRIVE,TURN LEFT INTO OXFORD ROAD,INTO ROSEBANK TAXI RANK DROP OFF AND LOAD.

RETURN ROUTE: FROM TAXI RANK ,TURN RIGHT INTO OXFORD STREET,TURN LEFT INTO MELROSE STREET,TURN LEFT INTO AATHOL OAKLANDS,PROCEED INTO SCOTT ROAD,TURN RIGHT INTO CORLETT DRIVE AND RETURN BACK SAME ROUTE TO 15TH AVENUE TAXI RANK.

7.2.1.4. ALEXANDRA PAN AFRICA TAXI RANK (Origin), Rosebank (Oxford) (Destination) -GPCOJ(ARMSTA)0226A1(1001NM1000FZ00138665)FROM ALEXANDRA PAN AFRICAN TAXI RANK LOAD,TURN LEFT INTO 3RD STREET,TURN RIGHT INTO WATT STREET,TURN LEFT INTO OLD PRETORIA ROAD,TURN RIGHT INTO CORLETT DRIVE,TURN LEFT INTO OXFORD ROAD,INTO ROSEBANK TAXI RANK DROP OFF AND LOAD.

RETURN ROUTE: FROM TAXI RANK ,TURN RIGHT INTO OXFORD STREET,TURN LEFT INTO MELROSE STREET,TURN LEF TINTO ATHOL OAKLANDS,PROCEED INTO SCOTT ROAD,TURN RIGHT INTO CORLETT DRIVE AND RETURN BACK SAME ROUTE TO PAN AFRICAN TAXI RANK.

1) AOGPGP0118877 2) SB MSIBI 6510300247089 7	3) 845 A GAMA STREET ZONE 6, MEADOWLANDS, JOHANNESBURG, 1852 THUTHUKANI DAGGASKRAAL TAXI ASSOCIATION
4) LGPGP0176082 Amendment of Route6)	5) 1 x 15 (Seating) Gazette Number: AMEND 29 (18 Apr 2017)

- 7.1.) Proposed List of Routes
- 7.1.1.) Minibus taxi-type service
- 7.1.1.1. JOHANNESBURG PARK CITY MAIN TAXI RANK (Origin), Daggakraal 1 (Seme Rural) (Destination) -GPCOJ(TDTA)8301.A1.INP(1001S082025V10122898)FROM JOHANNESBURG PARK CITY TAXI RANK LOAD, TURN RIGHT INTO WANDERERS STREET, TURN RIGHT INTO DE VILLIERS STREET, TURN RIGHT INTO RISSIK STREET, TURN RIGHT INTO SMITH STREET, PROCEED STRAIGHT INTO SARATOGA, PROCEED STRAIGHT INTO CHARLTON TERRACE, TURN RIGHT INTO SIVEWRIGHT, PROCEED STRAIGHT INTO M2 EAST, TURN LEFT INTO N3, PROCEED STRAIGHT INTO HEILDELBURG, TURN LEFT INTO R23 STANDERTON, PROCEED STRAIGHT UNTIL PERDEKOP OFF LOAD, PROCEED STRAIGHT WITH P97/1, PROCEED STRAIGHT WITH R35, ARMERSFOORT PROCEED STRAIGHT INTO N11 OFF LOAD, PROCEED STRAIGHT AND TURN LEFT INTO D254 INTO DAGGARKRAAL TAXI RANK OFF LOAD AND RETURN BACK SAME ROUTE TO JOHANNESBURG PARK CITY TAXI RANK.
- 7.1.1.2. JOHANNESBURG PARK CITY MAIN TAXI RANK (Origin), Daggakraal 1 (Seme Rural) (Destination) -GPCOJ(TDTA)8301.INP(1001S082025V10122897)FROM JOHANNESBURG PARK CITY TAXI RANK LOAD, TURN RIGHT INTO WANDERERS STREET, TURN RIGHT INTO DE VILLIERS STREET, TURN RIGHT INTO RISSIK

STREET, TURN RIGHT INTO SMITH STREET, PROCEED STRAIGHT INTO SARATOGA, PROCEED STRAIGHT INTO CHARLTON TERRACE, TURN RIGHT INTO SIVEWRIGHT, PROCEED STRAIGHT INTO M2 EAST, TURN LEFT INTO N3, PROCEED STRAIGHT INTO HEILDELBURG, TURN LEFT INTO R23, PROCEED STRAIGHT INTO STANDERTON, PROCEED STRAIGHT INTO P/5, OFF LOAD ALONG THE ROUTE ON ALL FARMS UNTIL JOIN R35, ARMERSFOORT PROCEED STRAIGHT INTO N11 OFF LOAD, PROCEED STRAIGHT AND TURN LEFT INTO D254 INTO DAGGARKRAAL TAXI RANK OFF LOAD AND LOAD AND RETURN BACK SAME ROUTE TO JOHANNESBURG PARK CITY TAXI RANK.

- 7.1.1.3. JOHANNESBURG PARK CITY MAIN TAXI RANK (Origin), Daggakraal 1 (Seme Rural) (Destination) -GPCOJ(TDTA)8301.A1(1001S082025V10219567)FROM JOHANNESBURG PARK CITY TAXI RANK LOAD, TURN RIGHT INTO WANDERERS STREET, TURN RIGHT INTO DE VILLIERS STREET, TURN RIGHT INTO RISSIK STREET, TURN RIGHT INTO SMITH STREET, PROCEED STRAIGHT INTO SARATOGA, PROCEED STRAIGHT INTO CHARLTON TERRACE, TURN RIGHT INTO SIVEWRIGHT, PROCEED STRAIGHT INTO M2 EAST, TURN LEFT INTO N3, PROCEED STRAIGHT INTO HEILDELBURG, TURN LEFT INTO R23 STANDERTON , PROCEED STRAIGHT UNTIL PERDEKOP OFF LOAD, PROCEED STRAIGHT WITH P97/1, PROCEED STRAIGHT WITH R35, ARMERSFOORT PROCEED STRAIGHT INTO N11 OFF LOAD, PROCEED STRAIGHT AND TURN LEFT INTO D254 INTO DAGGARKRAAL TAXI RANK OFF LOAD AND LOAD. RETURN ROUTE - FROM DAGGAKRAAL LOAD AND JOIN D254 ROAD AND PROCEED TO JOIN N11 TO AMERSFOORT TAXI RANK AND LOAD, PROCEED TO JOIN R35 AND TURN RIGHT INTO P97/1 ROAD, PROCEED TO PERDEKOP TOWN AND LOAD, THEN PROCEED TO TURN RIGHT INTO DURBAN STREET, AND JOIN R23, AND PROCEED TO STANDERTON, PROCEED TO R23 AND PASS GREYLINGSTAD, AND PROCEED WITH R23 TO PASS BALFOUR AND JOIN N3 FREEWAY AND OFF LOAD VOSLOORUS (GOLD-SPOT RANK) AND PROCEED WITH N3 TO JOHANNESBURG (PARK-CITY TAXI RANK) AND OFF LOAD
- 7.1.1.4. JOHANNESBURG PARK CITY MAIN TAXI RANK (Origin), Daggakraal 1 (Seme Rural) (Destination) -GPCOJ(TDTA)8301(1001S082025V10219572)FROM JOHANNESBURG PARK CITY TAXI RANK LOAD, TURN RIGHT INTO WANDERERS STREET, TURN RIGHT INTO DE VILLIERS STREET, TURN RIGHT INTO RISSIK STREET, TURN RIGHT INTO SMITH STREET, PROCEED STRAIGHT INTO SARATOGA, PROCEED STRAIGHT INTO CHARLTON TERRACE, TURN RIGHT INTO SIVEWRIGHT, PROCEED STRAIGHT INTO M2 EAST, TURN LEFT INTO N3, PROCEED STRAIGHT INTO HEILDELBURG, TURN LEFT INTO R23, PROCEED STRAIGHT INTO STANDERTON, PROCEED STRAIGHT INTO P/5, OFF LOAD ALONG THE ROUTE ON ALL FARMS UNTIL JOIN R35. ARMERSFOORT PROCEED STRAIGHT INTO N11 OFF LOAD, PROCEED STRAIGHT AND TURN LEFT INTO D254 INTO DAGGARKRAAL TAXI RANK OFF LOAD AND LOAD. RETURN ROUTE - FROM DAGGAKRAAL LOAD AND JOIN D254 ROAD AND PROCEED TO JOIN N11 TO

AMERSFOORT TAXI RANK AND LOAD, PROCEED TO JOIN R35 AND TURN RIGHT INTO P97/1 ROAD, PROCEED TO PERDEKOP TOWN AND LOAD, THEN PROCEED TO TURN RIGHT INTO DURBAN STREET, AND JOIN R23, AND PROCEED TO STANDERTON, PROCEED TO R23 AND PASS GREYLINGSTAD, AND PROCEED WITH R23 TO PASS BALFOUR AND JOIN N3 FREEWAY AND OFF LOAD VOSLOORUS (GOLD-SPOT RANK) AND PROCEED WITH N3 TO JOHANNESBURG (PARK-CITY TAXI RANK) AND OFF LOAD.

- 7.2.) Current List of Routes
- 7.2.1.) Minibus taxi-type service
- 7.2.1.1. JOHANNESBURG PARK CITY MAIN TAXI RANK (Origin), Daggakraal 1 (Seme Rural) (Destination) -GPCOJ(TDTA)8301.A1.INP(1001S082025V10122898)FROM JOHANNESBURG PARK CITY TAXI RANK LOAD, TURN RIGHT INTO WANDERERS' STREET, TURN RIGHT INTO DE VILLIERS STREET, TURN RIGHT INTO RISSIK STREET, TURN RIGHT INTO SMITH STREET, PROCEED STRAIGHT INTO SARATOGA, PROCEED STRAIGHT INTO CHARLTON TERRACE, TURN RIGHT INTO SIVEWRIGHT, PROCEED STRAIGHT INTO M2 EAST, TURN LEFT INTO N3, PROCEED STRAIGHT INTO HEILDELBURG, TURN LEFT INTO R23 STANDERTON, PROCEED STRAIGHT UNTIL PERDEKOP OFF LOAD, PROCEED STRAIGHT WITH P97/1, PROCEED STRAIGHT WITH R35, ARMERSFOORT PROCEED STRAIGHT INTO N11 OFF LOAD, PROCEED STRAIGHT AND TURN LEFT INTO D254 INTO DAGGARKRAAL TAXI RANK OFF LOAD AND LOAD AND RETURN BACK SAME ROUTE TO JOHANNESBURG PARK CITY TAXI RANK.
- 7.2.1.2. JOHANNESBURG PARK CITY MAIN TAXI RANK (Origin), Daggakraal 1 (Seme Rural) (Destination) -GPCOJ(TDTA)8301.INP(1001S082025V10122897)FROM JOHANNESBURG PARK CITY TAXI RANK LOAD, TURN RIGHT INTO WANDERERS STREET, TURN RIGHT INTO DE VILLIERS STREET, TURN RIGHT INTO RISSIK STREET, TURN RIGHT INTO SMITH STREET, PROCEED STRAIGHT INTO SARATOGA, PROCEED STRAIGHT INTO CHARLTON TERRACE, TURN RIGHT INTO SIVEWRIGHT, PROCEED STRAIGHT INTO M2 EAST, TURN LEFT INTO N3, PROCEED STRAIGHT INTO HEILDELBURG, TURN LEFT INTO R23, PROCEED STRAIGHT INTO STANDERTON, PROCEED STRAIGHT INTO P/5, OFF LOAD ALONG THE ROUTE ON ALL FARMS UNTIL JOIN R35. ARMERSFOORT PROCEED STRAIGHT INTO N11 OFF LOAD. PROCEED STRAIGHT AND TURN LEFT INTO D254 INTO DAGGARKRAAL TAXI RANK OFF LOAD AND LOAD AND RETURN BACK SAME ROUTE TO JOHANNESBURG PARK CITY TAXI RANK.

1) AOGPGP0118877 2) ME SHONGWE 5012125346080

ASSOCIATION

Gazette Number: AMEND 29 (18 Apr 2017)

5) 1 x 13 (Seating)

4) LGPGP0171398 Amendment of Route

6)

7.1.) Proposed List of Routes

7.1.1.) Minibus taxi-type service

- 7.1.1.1. JOHANNESBURG PARK CITY MAIN TAXI RANK (Origin), Daggakraal 1 (Seme Rural) (Destination) -GPCOJ(TDTA)8301.A1.INP(1001S082025V10122898)FROM JOHANNESBURG PARK CITY TAXI RANK LOAD, TURN RIGHT INTO WANDERERS STREET, TURN RIGHT INTO DE VILLIERS STREET, TURN RIGHT INTO RISSIK STREET, TURN RIGHT INTO SMITH STREET, PROCEED STRAIGHT INTO SARATOGA, PROCEED STRAIGHT INTO CHARLTON TERRACE, TURN RIGHT INTO SIVEWRIGHT, PROCEED STRAIGHT INTO M2 EAST, TURN LEFT INTO N3, PROCEED STRAIGHT INTO HEILDELBURG, TURN LEFT INTO R23 STANDERTON, PROCEED STRAIGHT UNTIL PERDEKOP OFF LOAD, PROCEED STRAIGHT WITH P97/1, PROCEED STRAIGHT WITH R35, ARMERSFOORT PROCEED STRAIGHT INTO N11 OFF LOAD, PROCEED STRAIGHT AND TURN LEFT INTO D254 INTO DAGGARKRAAL TAXI RANK OFF LOAD AND LOAD AND RETURN BACK SAME ROUTE TO JOHANNESBURG PARK CITY TAXI RANK.
- 7.1.1.2. JOHANNESBURG PARK CITY MAIN TAXI RANK (Origin), Daggakraal 1 (Seme Rural) (Destination) -GPCOJ(TDTA)8301.INP(1001S082025V10122897)FROM JOHANNESBURG PARK CITY TAXI RANK LOAD, TURN RIGHT INTO WANDERERS STREET, TURN RIGHT INTO DE VILLIERS STREET, TURN RIGHT INTO RISSIK STREET, TURN RIGHT INTO SMITH STREET, PROCEED STRAIGHT INTO SARATOGA, PROCEED STRAIGHT INTO CHARLTON TERRACE, TURN RIGHT INTO SIVEWRIGHT, PROCEED STRAIGHT INTO M2 EAST, TURN LEFT INTO N3,PROCEED STRAIGHT INTO HEILDELBURG, TURN LEFT INTO R23,PROCEED STRAIGHT INTO STANDERTON, PROCEED STRAIGHT INTO P/5, OFF LOAD ALONG THE ROUTE ON ALL FARMS UNTIL JOIN R35, ARMERSFOORT PROCEED STRAIGHT INTO N11 OFF LOAD, PROCEED STRAIGHT AND TURN LEFT INTO D254 INTO DAGGARKRAAL TAXI RANK OFF LOAD AND LOAD AND RETURN BACK SAME ROUTE TO JOHANNESBURG PARK CITY TAXI RANK.

7.1.1.3. JOHANNESBURG PARK CITY MAIN TAXI RANK (Origin), Daggakraal 1 (Seme Rural) (Destination) -GPCOJ(TDTA)8301(1001S082025V10219572)FROM JOHANNESBURG PARK CITY TAXI RANK LOAD, TURN RIGHT INTO WANDERERS STREET, TURN RIGHT INTO DE VILLIERS STREET, TURN RIGHT INTO RISSIK STREET, TURN RIGHT INTO SMITH STREET, PROCEED STRAIGHT INTO SARATOGA, PROCEED STRAIGHT INTO CHARLTON TERRACE,TURN RIGHT INTO SIVEWRIGHT, PROCEED STRAIGHT INTO M2 EAST, TURN LEFT INTO N3,PROCEED STRAIGHT INTO HEILDELBURG, TURN LEFT INTO R23,PROCEED STRAIGHT INTO STANDERTON, PROCEED STRAIGHT INTO P/5, OFF LOAD ALONG THE ROUTE ON ALL FARMS UNTIL JOIN R35, ARMERSFOORT PROCEED STRAIGHT INTO N11 OFF LOAD, PROCEED STRAIGHT AND TURN LEFT INTO D254 INTO DAGGARKRAAL TAXI RANK OFF LOAD AND LOAD.
RETURN ROUTE – FROM DAGGAKRAAL LOAD AND JOIN D254 ROAD AND PROCEED TO JOIN N11 TO AMERSFOORT TAXI RANK AND LOAD, PROCEED TO JOIN R35 AND TURN RIGHT INTO P97/1 ROAD, PROCEED TO PERDEKOP TOWN AND LOAD, THEN PROCEED TO TURN RIGHT INTO DURBAN STREET, AND JOIN R23, AND PROCEED TO STANDERTON, PROCEED TO R23 AND PASS GREYLINGSTAD, AND PROCEED WITH R23 TO PASS BALFOUR AND JOIN N3 FREEWAY AND OFF LOAD VOSLOORUS (GOLD-SPOT RANK) AND PROCEED WITH N3 TO JOHANNESBURG (PARK-CITY TAXI RANK) AND OFF LOAD.

7.1.1.4. JOHANNESBURG PARK CITY MAIN TAXI RANK (Origin), Daggakraal 1 (Seme Rural) (Destination) -GPCOJ(TDTA)8301.A1(1001S082025V10219567)FROM JOHANNESBURG PARK CITY TAXI RANK LOAD, TURN RIGHT INTO WANDERERS STREET, TURN RIGHT INTO DE VILLIERS STREET, TURN RIGHT INTO RISSIK STREET, TURN RIGHT INTO SMITH STREET, PROCEED STRAIGHT INTO SARATOGA, PROCEED STRAIGHT INTO CHARLTON TERRACE, TURN RIGHT INTO SIVEWRIGHT, PROCEED STRAIGHT INTO M2 EAST, TURN LEFT INTO N3, PROCEED STRAIGHT INTO HEILDELBURG, TURN LEFT INTO R23 STANDERTON, PROCEED STRAIGHT UNTIL PERDEKOP OFF LOAD, PROCEED STRAIGHT WITH P97/1, PROCEED STRAIGHT WITH R35, ARMERSFOORT PROCEED STRAIGHT INTO N11 OFF LOAD, PROCEED STRAIGHT AND TURN LEFT INTO D254 INTO DAGGARKRAAL TAXI RANK OFF LOAD AND LOAD. RETURN ROUTE – FROM DAGGAKRAAL LOAD AND JOIN D254 ROAD AND PROCEED TO JOIN N11 TO AMERSFOORT TAXI RANK AND LOAD, PROCEED TO JOIN R35 AND TURN RIGHT INTO P97/1 ROAD, PROCEED TO PERDEKOP TOWN AND LOAD, THEN PROCEED TO TURN RIGHT INTO DURBAN STREET, AND JOIN R23, AND PROCEED TO STANDERTON, PROCEED TO R23 AND PASS GREYLINGSTAD, AND PROCEED WITH R23 TO PASS BALFOUR AND JOIN N3 FREEWAY AND OFF LOAD VOSLOORUS (GOLD-SPOT RANK) AND PROCEED WITH N3 TO JOHANNESBURG (PARK-CITY TAXI RANK) AND OFF LOAD

- 7.2.) Current List of Routes
- 7.2.1.) Minibus taxi-type service
- 7.2.1.1. JOHANNESBURG PARK CITY MAIN TAXI RANK (Origin), Daggakraal 1 (Seme Rural) (Destination) -GPCOJ(TDTA)8301.A1.INP(1001S082025V10122898)FROM JOHANNESBURG PARK CITY TAXI RANK LOAD, TURN RIGHT INTO WANDERERS STREET, TURN RIGHT INTO DE VILLIERS STREET, TURN RIGHT INTO RISSIK STREET, TURN RIGHT INTO SMITH STREET, PROCEED STRAIGHT INTO SARATOGA, PROCEED STRAIGHT INTO

CHARLTON TERRACE, TURN RIGHT INTO SIVEWRIGHT, PROCEED STRAIGHT INTO M2 EAST, TURN LEFT INTO N3, PROCEED STRAIGHT INTO HEILDELBURG, TURN LEFT INTO R23 STANDERTON, PROCEED STRAIGHT UNTIL PERDEKOP OFF LOAD, PROCEED STRAIGHT WITH P97/1, PROCEED STRAIGHT WITH R35, ARMERSFOORT PROCEED STRAIGHT INTO N11 OFF LOAD, PROCEED STRAIGHT AND TURN LEFT INTO D254 INTO DAGGARKRAAL TAXI RANK OFF LOAD AND LOAD AND RETURN BACK SAME ROUTE TO JOHANNESBURG PARK CITY TAXI RANK.

7.2.1.2. JOHANNESBURG PARK CITY MAIN TAXI RANK (Origin), Daggakraal 1 (Seme Rural) (Destination) -GPCOJ(TDTA)8301.INP(1001S082025V10122897)FROM JOHANNESBURG PARK CITY TAXI RANK LOAD, TURN RIGHT INTO WANDERERS STREET, TURN RIGHT INTO DE VILLIERS STREET, TURN RIGHT INTO RISSIK STREET, TURN RIGHT INTO SMITH STREET, PROCEED STRAIGHT INTO SARATOGA, PROCEED STRAIGHT INTO CHARLTON TERRACE,TURN RIGHT INTO SIVEWRIGHT, PROCEED STRAIGHT INTO M2 EAST, TURN LEFT INTO N3,PROCEED STRAIGHT INTO HEILDELBURG, TURN LEFT INTO R23,PROCEED STRAIGHT INTO SANDERTON, PROCEED STRAIGHT INTO P/5, OFF LOAD ALONG THE ROUTE ON ALL FARMS UNTIL JOIN R35, ARMERSFOORT PROCEED STRAIGHT INTO N11 OFF LOAD, PROCEED STRAIGHT AND TURN LEFT INTO D254 INTO DAGGARKRAAL TAXI RANK OFF LOAD AND LOAD AND RETURN BACK SAME ROUTE TO JOHANNESBURG PARK CITY TAXI RANK.

1) AOGPGP0118878 2) ZACHARIA SHONGWE 63101054790803)	27 MOSS STREET, JIPPLES TOWN,
0	JOHANNESBURG, 2094 THUTHUKANI
	DAGGASKRAAL TAXI ASSOCIATION
4) LGPGP0166628 Amendment of Route 5)	1 x 13 (Seating)
6) Ga	azette Number: AMEND 29 (18 Apr 2017)

7.1.) Proposed List of Routes

- 7.1.1.) Minibus taxi-type service
- 7.1.1.1. JOHANNESBURG PARK CITY MAIN TAXI RANK (Origin), Daggakraal 1 (Seme Rural) (Destination) -GPCOJ(TDTA)8301.INP(1001S082025V10122897)FROM JOHANNESBURG PARK CITY TAXI RANK LOAD, TURN RIGHT INTO WANDERERS STREET, TURN RIGHT INTO DE VILLIERS STREET, TURN RIGHT INTO RISSIK STREET, TURN RIGHT INTO SMITH STREET, PROCEED STRAIGHT INTO SARATOGA, PROCEED STRAIGHT INTO CHARLTON TERRACE,TURN RIGHT INTO SIVEWRIGHT, PROCEED STRAIGHT INTO M2 EAST, TURN LEFT INTO N3,PROCEED STRAIGHT INTO HEILDELBURG, TURN LEFT INTO R23,PROCEED STRAIGHT INTO STANDERTON, PROCEED STRAIGHT INTO P/5, OFF LOAD ALONG THE ROUTE ON ALL FARMS UNTIL JOIN R35, ARMERSFOORT PROCEED STRAIGHT INTO N11 OFF LOAD, PROCEED STRAIGHT AND TURN LEFT INTO D254 INTO DAGGARKRAAL TAXI RANK OFF LOAD AND LOAD AND RETURN BACK SAME ROUTE TO JOHANNESBURG PARK CITY TAXI RANK.
- 7.1.1.2. JOHANNESBURG PARK CITY MAIN TAXI RANK (Origin), Daggakraal 1 (Seme Rural) (Destination) -GPCOJ(TDTA)8301.A1.INP(1001S082025V10122898)FROM JOHANNESBURG PARK CITY TAXI RANK LOAD, TURN RIGHT INTO WANDERERS STREET, TURN RIGHT INTO DE VILLIERS STREET, TURN RIGHT INTO RISSIK STREET, TURN RIGHT INTO SMITH STREET, PROCEED STRAIGHT INTO SARATOGA, PROCEED STRAIGHT INTO CHARLTON TERRACE, TURN RIGHT INTO SIVEWRIGHT, PROCEED STRAIGHT INTO M2 EAST, TURN LEFT INTO N3, PROCEED STRAIGHT INTO HEILDELBURG, TURN LEFT INTO R23 STANDERTON, PROCEED STRAIGHT UNTIL PERDEKOP OFF LOAD, PROCEED STRAIGHT WITH P97/1, PROCEED STRAIGHT WITH R35, ARMERSFOORT PROCEED STRAIGHT INTO N11 OFF LOAD, PROCEED STRAIGHT AND TURN LEFT INTO D254 INTO DAGGARKRAAL TAXI RANK OFF LOAD AND LOAD AND RETURN BACK SAME ROUTE TO JOHANNESBURG PARK CITY TAXI RANK.
- 7.1.1.3. JOHANNESBURG PARK CITY MAIN TAXI RANK (Origin), Daggakraal 1 (Seme Rural) (Destination) -GPCOJ(TDTA)8301.A1(1001S082025V10219567)FROM JOHANNESBURG PARK CITY TAXI RANK LOAD, TURN RIGHT INTO WANDERERS STREET, TURN RIGHT INTO DE VILLIERS STREET, TURN RIGHT INTO RISSIK STREET, TURN RIGHT INTO SMITH STREET, PROCEED STRAIGHT INTO SARATOGA, PROCEED STRAIGHT INTO CHARLTON TERRACE, TURN RIGHT INTO SIVEWRIGHT, PROCEED STRAIGHT INTO M2 EAST, TURN LEFT INTO N3, PROCEED STRAIGHT INTO HEILDELBURG, TURN LEFT INTO R23 STANDERTON, PROCEED STRAIGHT UNTIL PERDEKOP OFF LOAD, PROCEED STRAIGHT WITH P97/1, PROCEED STRAIGHT WITH R35, ARMERSFOORT PROCEED STRAIGHT INTO N11 OFF LOAD, PROCEED STRAIGHT AND TURN LEFT INTO D254 INTO DAGGAKKRAAL TAXI RANK OFF LOAD AND LOAD.
 RETURN ROUTE – FROM DAGGAKRAAL LOAD AND JOIN D254 ROAD AND PROCEED TO JOIN N11 TO AMERSFOORT TAXI RANK AND LOAD, PROCEED TO JOIN R35 AND TURN RIGHT INTO P97/1 ROAD, PROCEED TO PERDEKOP TOWN AND LOAD, THEN PROCEED TO TURN RIGHT INTO DURBAN STREET, AND JOIN R23, AND PROCEED TO STANDERTON, PROCEED TO R23 AND PASS GREYLINGSTAD, AND PROCEED WITH R23 TO PASS BALFOUR AND JOIN N3 FREEWAY AND OFF LOAD VOSLOORUS (GOLD-SPOT RANK) AND PROCEED WITH N3 TO JOHANNESBURG (PARK-CITY TAXI RANK) AND OFF LOAD
- 7.1.1.4. JOHANNESBURG PARK CITY MAIN TAXI RANK (Origin), Daggakraal 1 (Seme Rural) (Destination) -GPCOJ(TDTA)8301(1001S082025V10219572)FROM JOHANNESBURG PARK CITY TAXI RANK LOAD, TURN RIGHT INTO WANDERERS STREET, TURN RIGHT INTO DE VILLIERS STREET, TURN RIGHT INTO RISSIK STREET,

TURN RIGHT INTO SMITH STREET, PROCEED STRAIGHT INTO SARATOGA, PROCEED STRAIGHT INTO CHARLTON TERRACE, TURN RIGHT INTO SIVEWRIGHT, PROCEED STRAIGHT INTO M2 EAST, TURN LEFT INTO N3, PROCEED STRAIGHT INTO HEILDELBURG, TURN LEFT INTO R23, PROCEED STRAIGHT INTO STANDERTON, PROCEED STRAIGHT INTO P/5, OFF LOAD ALONG THE ROUTE ON ALL FARMS UNTIL JOIN R35, ARMERSFOORT PROCEED STRAIGHT INTO N11 OFF LOAD, PROCEED STRAIGHT AND TURN LEFT INTO D254 INTO DAGGARKRAAL TAXI RANK OFF LOAD AND LOAD. RETURN ROUTE – FROM DAGGAKRAAL LOAD AND JOIN D254 ROAD AND PROCEED TO JOIN N11 TO AMERSFOORT TAXI RANK AND LOAD, PROCEED TO JOIN R35 AND TURN RIGHT INTO P97/1 ROAD, PROCEED TO PERDEKOP TOWN AND LOAD, THEN PROCEED TO TURN RIGHT INTO DURBAN STREET, AND JOIN R23, AND PROCEED TO STANDERTON, PROCEED TO R23 AND PASS GREYLINGSTAD, AND PROCEED WITH R23 TO PASS BALFOUR AND JOIN N3 FREEWAY AND OFF LOAD VOSLOORUS (GOLD-SPOT RANK) AND PROCEED

- 7.2.) Current List of Routes
- 7.2.1.) Minibus taxi-type service
- 7.2.1.1. JOHANNESBURG PARK CITY MAIN TAXI RANK (Origin), Daggakraal 1 (Seme Rural) (Destination) -GPCOJ(TDTA)8301.A1.INP(1001S082025V10122898)FROM JOHANNESBURG PARK CITY TAXI RANK LOAD, TURN RIGHT INTO WANDERERS STREET, TURN RIGHT INTO DE VILLIERS STREET, TURN RIGHT INTO RISSIK STREET, TURN RIGHT INTO SMITH STREET, PROCEED STRAIGHT INTO SARATOGA, PROCEED STRAIGHT INTO CHARLTON TERRACE, TURN RIGHT INTO SIVEWRIGHT, PROCEED STRAIGHT INTO M2 EAST, TURN LEFT INTO N3, PROCEED STRAIGHT INTO HEILDELBURG, TURN LEFT INTO R23 STANDERTON, PROCEED STRAIGHT UNTIL PERDEKOP OFF LOAD, PROCEED STRAIGHT WITH P97/1, PROCEED STRAIGHT WITH R35, ARMERSFOORT PROCEED STRAIGHT INTO N11 OFF LOAD, PROCEED STRAIGHT AND TURN LEFT INTO D254 INTO DAGGARKRAAL TAXI RANK OFF LOAD AND RETURN BACK SAME ROUTE TO JOHANNESBURG PARK CITY TAXI RANK.

WITH N3 TO JOHANNESBURG (PARK-CITY TAXI RANK) AND OFF LOAD.

7.2.1.2. JOHANNESBURG PARK CITY MAIN TAXI RANK (Origin), Daggakraal 1 (Seme Rural) (Destination) -GPCOJ(TDTA)8301.INP(1001S082025V10122897)FROM JOHANNESBURG PARK CITY TAXI RANK LOAD, TURN RIGHT INTO WANDERERS STREET, TURN RIGHT INTO DE VILLIERS STREET, TURN RIGHT INTO RISSIK STREET, TURN RIGHT INTO SMITH STREET, PROCEED STRAIGHT INTO SARATOGA, PROCEED STRAIGHT INTO CHARLTON TERRACE, TURN RIGHT INTO SIVEWRIGHT, PROCEED STRAIGHT INTO M2 EAST, TURN LEFT INTO N3,PROCEED STRAIGHT INTO HEILDELBURG, TURN LEFT INTO R23,PROCEED STRAIGHT INTO STANDERTON, PROCEED STRAIGHT INTO P/5, OFF LOAD ALONG THE ROUTE ON ALL FARMS UNTIL JOIN R35, ARMERSFOORT PROCEED STRAIGHT INTO N11 OFF LOAD, PROCEED STRAIGHT AND TURN LEFT INTO D254 INTO DAGGARKRAAL TAXI RANK OFF LOAD AND LOAD AND RETURN BACK SAME ROUTE TO JOHANNESBURG PARK CITY TAXI RANK.

1) AOGPGP0118878 2) NE NGWENYA 5710300332086 5	3) 11279 LENONG STR, THOKOZA, JOHANNESBURG, 1431 THUTHUKANI DAGGASKRAAL TAXI ASSOCIATION
4) LGPGP0174490 Amendment of Route6)	5) 1 x 13 (Seating) Gazette Number: AMEND 29 (18 Apr 2017)

7.1.) Proposed List of Routes

7.1.1.) Minibus taxi-type service

- 7.1.1.1. JOHANNESBURG PARK CITY MAIN TAXI RANK (Origin), Daggakraal 1 (Seme Rural) (Destination) -GPCOJ(TDTA)8301.A1.INP(1001S082025V10122898)FROM JOHANNESBURG PARK CITY TAXI RANK LOAD, TURN RIGHT INTO WANDERERS STREET, TURN RIGHT INTO DE VILLIERS STREET, TURN RIGHT INTO RISSIK STREET, TURN RIGHT INTO SMITH STREET, PROCEED STRAIGHT INTO SARATOGA, PROCEED STRAIGHT INTO CHARLTON TERRACE, TURN RIGHT INTO SIVEWRIGHT, PROCEED STRAIGHT INTO M2 EAST, TURN LEFT INTO N3, PROCEED STRAIGHT INTO HEILDELBURG, TURN LEFT INTO R23 STANDERTON, PROCEED STRAIGHT UNTIL PERDEKOP OFF LOAD, PROCEED STRAIGHT WITH P97/1, PROCEED STRAIGHT WITH R35, ARMERSFOORT PROCEED STRAIGHT INTO N11 OFF LOAD, PROCEED STRAIGHT AND TURN LEFT INTO D254 INTO DAGGARKRAAL TAXI RANK OFF LOAD AND RETURN BACK SAME ROUTE TO JOHANNESBURG PARK CITY TAXI RANK.
- 7.1.1.2. JOHANNESBURG PARK CITY MAIN TAXI RANK (Origin), Daggakraal 1 (Seme Rural) (Destination) -GPCOJ(TDTA)8301.INP(1001S082025V10122897)FROM JOHANNESBURG PARK CITY TAXI RANK LOAD, TURN RIGHT INTO WANDERERS STREET, TURN RIGHT INTO DE VILLIERS STREET, TURN RIGHT INTO RISSIK STREET, TURN RIGHT INTO SMITH STREET, PROCEED STRAIGHT INTO SARATOGA, PROCEED STRAIGHT INTO CHARLTON TERRACE,TURN RIGHT INTO SIVEWRIGHT, PROCEED STRAIGHT INTO M2 EAST, TURN LEFT INTO N3,PROCEED STRAIGHT INTO HEILDELBURG, TURN LEFT INTO R23,PROCEED STRAIGHT INTO STANDERTON, PROCEED STRAIGHT INTO P/5, OFF LOAD ALONG THE ROUTE ON ALL FARMS UNTIL JOIN R35, ARMERSFOORT PROCEED STRAIGHT INTO N11 OFF LOAD, PROCEED STRAIGHT AND TURN LEFT INTO D254 INTO DAGGARKRAAL TAXI RANK OFF LOAD AND LOAD AND RETURN BACK SAME ROUTE TO JOHANNESBURG

PARK CITY TAXI RANK.

- 7.1.1.3. JOHANNESBURG PARK CITY MAIN TAXI RANK (Origin), Daggakraal 1 (Seme Rural) (Destination) -GPCOJ(TDTA)8301(1001S082025V10219572)FROM JOHANNESBURG PARK CITY TAXI RANK LOAD, TURN RIGHT INTO WANDERERS STREET, TURN RIGHT INTO DE VILLIERS STREET, TURN RIGHT INTO RISSIK STREET, TURN RIGHT INTO SMITH STREET, PROCEED STRAIGHT INTO SARATOGA, PROCEED STRAIGHT INTO CHARLTON TERRACE,TURN RIGHT INTO SIVEWRIGHT, PROCEED STRAIGHT INTO M2 EAST, TURN LEFT INTO N3,PROCEED STRAIGHT INTO HEILDELBURG, TURN LEFT INTO R23,PROCEED STRAIGHT INTO STANDERTON, PROCEED STRAIGHT INTO P/5, OFF LOAD ALONG THE ROUTE ON ALL FARMS UNTIL JOIN R35, ARMERSFOORT PROCEED STRAIGHT INTO N11 OFF LOAD, PROCEED STRAIGHT AND TURN LEFT INTO D254 INTO DAGGARKRAAL TAXI RANK OFF LOAD AND LOAD.
 RETURN ROUTE – FROM DAGGAKRAAL LOAD AND JOIN D254 ROAD AND PROCEED TO JOIN N11 TO AMERSFOORT TAXI RANK AND LOAD, PROCEED TO JOIN R35 AND TURN RIGHT INTO P97/1 ROAD, PROCEED TO PERDEKOP TOWN AND LOAD, THEN PROCEED TO TURN RIGHT INTO DURBAN STREET, AND JOIN R23, AND PROCEED TO STANDERTON, PROCEED TO R23 AND PASS GREYLINGSTAD, AND PROCEED WITH R23 TO PASS BALFOUR AND JOIN N3 FREEWAY AND OFF LOAD VOSLOORUS (GOLD-SPOT RANK) AND PROCEED WITH N3 TO JOHANNESBURG (PARK-CITY TAXI RANK) AND OFF LOAD.
- 7.1.1.4. JOHANNESBURG PARK CITY MAIN TAXI RANK (Origin), Daggakraal 1 (Seme Rural) (Destination) -GPCOJ(TDTA)8301.A1(1001S082025V10219567)FROM JOHANNESBURG PARK CITY TAXI RANK LOAD, TURN RIGHT INTO WANDERERS STREET, TURN RIGHT INTO DE VILLIERS STREET, TURN RIGHT INTO RISSIK STREET, TURN RIGHT INTO SMITH STREET, PROCEED STRAIGHT INTO SARATOGA, PROCEED STRAIGHT INTO CHARLTON TERRACE, TURN RIGHT INTO SIVEWRIGHT, PROCEED STRAIGHT INTO M2 EAST, TURN LEFT INTO N3, PROCEED STRAIGHT INTO HEILDELBURG, TURN LEFT INTO R23 STANDERTON , PROCEED STRAIGHT UNTIL PERDEKOP OFF LOAD, PROCEED STRAIGHT WITH P97/1, PROCEED STRAIGHT WITH R35, ARMERSFOORT PROCEED STRAIGHT INTO N11 OFF LOAD, PROCEED STRAIGHT AND TURN LEFT INTO D254 INTO DAGGARKRAAL TAXI RANK OFF LOAD AND LOAD. RETURN ROUTE – FROM DAGGAKRAAL LOAD AND JOIN D254 ROAD AND PROCEED TO JOIN N11 TO AMERSFOORT TAXI RANK AND LOAD, PROCEED TO JOIN R35 AND TURN RIGHT INTO P97/1 ROAD, PROCEED TO PERDEKOP TOWN AND LOAD, THEN PROCEED TO JOIN R35 AND TURN RIGHT INTO P97/1 ROAD, PROCEED TO PERDEKOP TOWN AND LOAD, THEN PROCEED TO TURN RIGHT INTO DURBAN STREET, AND JOIN R23, AND PROCEED TO STANDERTON, PROCEED TO R23 AND PASS GREYLINGSTAD, AND PROCEED WITH R23 TO PASS BALFOUR AND JOIN N3 FREEWAY AND OFF LOAD VOSLOORUS (GOLD-SPOT RANK) AND PROCEED WITH N3 TO JOHANNESBURG (PARK-CITY TAXI RANK) AND OFF LOAD
- 7.2.) Current List of Routes
- 7.2.1.) Minibus taxi-type service
- 7.2.1.1. JOHANNESBURG PARK CITY MAIN TAXI RANK (Origin), Daggakraal 1 (Seme Rural) (Destination) -GPCOJ(TDTA)8301.INP(1001S082025V10122897)FROM JOHANNESBURG PARK CITY TAXI RANK LOAD, TURN RIGHT INTO WANDERERS STREET, TURN RIGHT INTO DE VILLIERS STREET, TURN RIGHT INTO RISSIK STREET, TURN RIGHT INTO SMITH STREET, PROCEED STRAIGHT INTO SARATOGA, PROCEED STRAIGHT INTO CHARLTON TERRACE,TURN RIGHT INTO SIVEWRIGHT, PROCEED STRAIGHT INTO M2 EAST, TURN LEFT INTO N3,PROCEED STRAIGHT INTO HEILDELBURG, TURN LEFT INTO R23,PROCEED STRAIGHT INTO STANDERTON, PROCEED STRAIGHT INTO P/5, OFF LOAD ALONG THE ROUTE ON ALL FARMS UNTIL JOIN R35, ARMERSFOORT PROCEED STRAIGHT INTO N11 OFF LOAD, PROCEED STRAIGHT AND TURN LEFT INTO D254 INTO DAGGARKRAAL TAXI RANK OFF LOAD AND LOAD AND RETURN BACK SAME ROUTE TO JOHANNESBURG PARK CITY TAXI RANK.
- 7.2.1.2. JOHANNESBURG PARK CITY MAIN TAXI RANK (Origin), Daggakraal 1 (Seme Rural) (Destination) -GPCOJ(TDTA)8301.A1.INP(1001S082025V10122898)FROM JOHANNESBURG PARK CITY TAXI RANK LOAD, TURN RIGHT INTO WANDERERS STREET, TURN RIGHT INTO DE VILLIERS STREET, TURN RIGHT INTO RISSIK STREET, TURN RIGHT INTO SMITH STREET, PROCEED STRAIGHT INTO SARATOGA, PROCEED STRAIGHT INTO CHARLTON TERRACE, TURN RIGHT INTO SIVEWRIGHT, PROCEED STRAIGHT INTO M2 EAST, TURN LEFT INTO N3, PROCEED STRAIGHT INTO HEILDELBURG, TURN LEFT INTO R23 STANDERTON, PROCEED STRAIGHT UNTIL PERDEKOP OFF LOAD, PROCEED STRAIGHT WITH P97/1, PROCEED STRAIGHT WITH R35, ARMERSFOORT PROCEED STRAIGHT INTO N11 OFF LOAD, PROCEED STRAIGHT AND TURN LEFT INTO D254 INTO DAGGARKRAAL TAXI RANK OFF LOAD AND LOAD AND RETURN BACK SAME ROUTE TO JOHANNESBURG PARK CITY TAXI RANK.
- 1) AOGPGP0118878 2) MJ MNISI 4511055414082
- 7
- 4) LGPGP0173165 Amendment of Route
- 6)

7.1.) Proposed List of Routes

7.1.1.) Minibus taxi-type service

3) 242 DORAH STREET, MALVERN, GAUTENG, 2094 THUTHUKANI DAGGASKRAAL TAXI ASSOCIATION
5) 1 x 13 (Seating)
Gazette Number: AMEND 29 (18 Apr 2017)

- 7.1.1.1. JOHANNESBURG PARK CITY MAIN TAXI RANK (Origin), Daggakraal 1 (Seme Rural) (Destination) -GPCOJ(TDTA)8301.A1.INP(1001S082025V10122898)FROM JOHANNESBURG PARK CITY TAXI RANK LOAD, TURN RIGHT INTO WANDERERS STREET, TURN RIGHT INTO DE VILLIERS STREET, TURN RIGHT INTO RISSIK STREET, TURN RIGHT INTO SMITH STREET, PROCEED STRAIGHT INTO SARATOGA, PROCEED STRAIGHT INTO CHARLTON TERRACE, TURN RIGHT INTO SIVEWRIGHT, PROCEED STRAIGHT INTO M2 EAST, TURN LEFT INTO N3, PROCEED STRAIGHT INTO HEILDELBURG, TURN LEFT INTO R23 STANDERTON, PROCEED STRAIGHT UNTIL PERDEKOP OFF LOAD, PROCEED STRAIGHT WITH P97/1, PROCEED STRAIGHT WITH R35, ARMERSFOORT PROCEED STRAIGHT INTO N11 OFF LOAD, PROCEED STRAIGHT AND TURN LEFT INTO D254 INTO DAGGARKRAAL TAXI RANK OFF LOAD AND RETURN BACK SAME ROUTE TO JOHANNESBURG PARK CITY TAXI RANK.
- 7.1.1.2. JOHANNESBURG PARK CITY MAIN TAXI RANK (Origin), Daggakraal 1 (Seme Rural) (Destination) -GPCOJ(TDTA)8301.INP(1001S082025V10122897)FROM JOHANNESBURG PARK CITY TAXI RANK LOAD, TURN RIGHT INTO WANDERERS STREET, TURN RIGHT INTO DE VILLIERS STREET, TURN RIGHT INTO RISSIK STREET, TURN RIGHT INTO SMITH STREET, PROCEED STRAIGHT INTO SARATOGA, PROCEED STRAIGHT INTO CHARLTON TERRACE, TURN RIGHT INTO SIVEWRIGHT, PROCEED STRAIGHT INTO M2 EAST, TURN LEFT INTO N3,PROCEED STRAIGHT INTO HEILDELBURG, TURN LEFT INTO R23,PROCEED STRAIGHT INTO STANDERTON, PROCEED STRAIGHT INTO P/5, OFF LOAD ALONG THE ROUTE ON ALL FARMS UNTIL JOIN R35, ARMERSFOORT PROCEED STRAIGHT INTO N11 OFF LOAD, PROCEED STRAIGHT AND TURN LEFT INTO D254 INTO DAGGARKRAAL TAXI RANK OFF LOAD AND LOAD AND RETURN BACK SAME ROUTE TO JOHANNESBURG PARK CITY TAXI RANK.
- 7.1.1.3. JOHANNESBURG PARK CITY MAIN TAXI RANK (Origin), Daggakraal 1 (Seme Rural) (Destination) -GPCOJ(TDTA)8301.A1(1001S082025V10219567)FROM JOHANNESBURG PARK CITY TAXI RANK LOAD, TURN RIGHT INTO WANDERERS STREET, TURN RIGHT INTO DE VILLIERS STREET, TURN RIGHT INTO RISSIK STREET, TURN RIGHT INTO SMITH STREET, PROCEED STRAIGHT INTO SARATOGA, PROCEED STRAIGHT INTO CHARLTON TERRACE, TURN RIGHT INTO SIVEWRIGHT, PROCEED STRAIGHT INTO M2 EAST, TURN LEFT INTO N3, PROCEED STRAIGHT INTO HEILDELBURG, TURN LEFT INTO R23 STANDERTON, PROCEED STRAIGHT UNTIL PERDEKOP OFF LOAD, PROCEED STRAIGHT WITH P97/1, PROCEED STRAIGHT WITH R35, ARMERSFOORT PROCEED STRAIGHT INTO N11 OFF LOAD, PROCEED STRAIGHT AND TURN LEFT INTO D254 INTO DAGGARKRAAL TAXI RANK OFF LOAD AND LOAD. RETURN ROUTE – FROM DAGGAKRAAL LOAD AND JOIN D254 ROAD AND PROCEED TO JOIN N11 TO AMERSFOORT TAXI RANK AND LOAD, PROCEED TO JOIN R35 AND TURN RIGHT INTO P97/1 ROAD, PROCEED TO PERDEKOP TOWN AND LOAD, THEN PROCEED TO TURN RIGHT INTO DURBAN STREET, AND JOIN R23, AND PROCEED TO STANDERTON, PROCEED TO R23 AND PASS GREYLINGSTAD, AND PROCEED WITH R23 TO PASS BALFOUR AND JOIN N3 FREEWAY AND OFF LOAD VOSLOORUS (GOLD-SPOT RANK) AND PROCEED WITH N3 TO JOHANNESBURG (PARK-CITY TAXI RANK) AND OFF LOAD
- 7.1.1.4. JOHANNESBURG PARK CITY MAIN TAXI RANK (Origin), Daggakraal 1 (Seme Rural) (Destination) -GPCOJ(TDTA)8301(1001S082025V10219572)FROM JOHANNESBURG PARK CITY TAXI RANK LOAD, TURN RIGHT INTO WANDERERS STREET, TURN RIGHT INTO DE VILLIERS STREET, TURN RIGHT INTO RISSIK STREET, TURN RIGHT INTO SMITH STREET, PROCEED STRAIGHT INTO SARATOGA, PROCEED STRAIGHT INTO CHARLTON TERRACE, TURN RIGHT INTO SIVEWRIGHT, PROCEED STRAIGHT INTO M2 EAST, TURN LEFT INTO N3,PROCEED STRAIGHT INTO HEILDELBURG, TURN LEFT INTO R23,PROCEED STRAIGHT INTO STANDERTON, PROCEED STRAIGHT INTO P/5, OFF LOAD ALONG THE ROUTE ON ALL FARMS UNTIL JOIN R35, ARMERSFOORT PROCEED STRAIGHT INTO N11 OFF LOAD, PROCEED STRAIGHT AND TURN LEFT INTO D254 INTO DAGGARKRAAL TAXI RANK OFF LOAD AND LOAD. RETURN ROUTE – FROM DAGGAKRAAL LOAD AND JOIN D254 ROAD AND PROCEED TO JOIN N11 TO AMERSFOORT TAXI RANK AND LOAD, PROCEED TO JOIN R35 AND TURN RIGHT INTO P97/1 ROAD, PROCEED TO PERDEKOP TOWN AND LOAD, THEN PROCEED TO TURN RIGHT INTO DURBAN STREET, AND JOIN R23, AND PROCEED TO STANDERTON, PROCEED TO R23 AND PASS GREYLINGSTAD, AND PROCEED WITH R23 TO PASS BALFOUR AND JOIN N3 FREEWAY AND OFF LOAD VOSLOORUS (GOLD-SPOT RANK) AND PROCEED WITH N3 TO JOHANNESBURG (PARK-CITY TAXI RANK) AND OFF LOAD.
- 7.2.) Current List of Routes
- 7.2.1.) Minibus taxi-type service
- 7.2.1.1. JOHANNESBURG PARK CITY MAIN TAXI RANK (Origin), Daggakraal 1 (Seme Rural) (Destination) -GPCOJ(TDTA)8301.INP(1001S082025V10122897)FROM JOHANNESBURG PARK CITY TAXI RANK LOAD, TURN RIGHT INTO WANDERERS STREET, TURN RIGHT INTO DE VILLIERS STREET, TURN RIGHT INTO RISSIK STREET, TURN RIGHT INTO SMITH STREET, PROCEED STRAIGHT INTO SARATOGA, PROCEED STRAIGHT INTO CHARLTON TERRACE, TURN RIGHT INTO SIVEWRIGHT, PROCEED STRAIGHT INTO M2 EAST, TURN LEFT INTO N3,PROCEED STRAIGHT INTO HEILDELBURG, TURN LEFT INTO R23,PROCEED STRAIGHT INTO STANDERTON, PROCEED STRAIGHT INTO P/5, OFF LOAD ALONG THE ROUTE ON ALL FARMS UNTIL JOIN R35, ARMERSFOORT PROCEED STRAIGHT INTO N11 OFF LOAD, PROCEED STRAIGHT AND TURN LEFT INTO D254 INTO DAGGARKRAAL TAXI RANK OFF LOAD AND LOAD AND RETURN BACK SAME ROUTE TO JOHANNESBURG PARK CITY TAXI RANK.

7.2.1.2. JOHANNESBURG PARK CITY MAIN TAXI RANK (Origin), Daggakraal 1 (Seme Rural) (Destination) -GPCOJ(TDTA)8301.A1.INP(1001S082025V10122898)FROM JOHANNESBURG PARK CITY TAXI RANK LOAD, TURN RIGHT INTO WANDERERS STREET, TURN RIGHT INTO DE VILLIERS STREET, TURN RIGHT INTO RISSIK STREET, TURN RIGHT INTO SMITH STREET, PROCEED STRAIGHT INTO SARATOGA, PROCEED STRAIGHT INTO CHARLTON TERRACE, TURN RIGHT INTO SIVEWRIGHT, PROCEED STRAIGHT INTO M2 EAST, TURN LEFT INTO N3, PROCEED STRAIGHT INTO HEILDELBURG, TURN LEFT INTO R23 STANDERTON, PROCEED STRAIGHT UNTIL PERDEKOP OFF LOAD, PROCEED STRAIGHT WITH P97/1, PROCEED STRAIGHT WITH R35, ARMERSFOORT PROCEED STRAIGHT INTO N11 OFF LOAD, PROCEED STRAIGHT AND TURN LEFT INTO D254 INTO DAGGARKRAAL TAXI RANK OFF LOAD AND RETURN BACK SAME ROUTE TO JOHANNESBURG PARK CITY TAXI RANK.

1) AOGPGP0118878 2) KZ ZONDO 4506285214088	3) TBC, TBC, TBC, 0000 THUTHUKANI DAGGASKRAAL
8	TAXI ASSOCIATION
4) LGPGP0167043 Amendment of Route6)	5) 1 x 15 (Seating) Gazette Number: AMEND 29 (18 Apr 2017)

7.1.) Proposed List of Routes


7.1.1.) Minibus taxi-type service

- 7.1.1.1. JOHANNESBURG PARK CITY MAIN TAXI RANK (Origin), Daggakraal 1 (Seme Rural) (Destination) -GPCOJ(TDTA)8301.A1.INP(1001S082025V10122898)FROM JOHANNESBURG PARK CITY TAXI RANK LOAD, TURN RIGHT INTO WANDERERS STREET, TURN RIGHT INTO DE VILLIERS STREET, TURN RIGHT INTO RISSIK STREET, TURN RIGHT INTO SMITH STREET, PROCEED STRAIGHT INTO SARATOGA, PROCEED STRAIGHT INTO CHARLTON TERRACE, TURN RIGHT INTO SIVEWRIGHT, PROCEED STRAIGHT INTO M2 EAST, TURN LEFT INTO N3, PROCEED STRAIGHT INTO HEILDELBURG, TURN LEFT INTO R23 STANDERTON, PROCEED STRAIGHT UNTIL PERDEKOP OFF LOAD, PROCEED STRAIGHT WITH P97/1, PROCEED STRAIGHT WITH R35, ARMERSFOORT PROCEED STRAIGHT INTO N11 OFF LOAD, PROCEED STRAIGHT AND TURN LEFT INTO D254 INTO DAGGARKRAAL TAXI RANK OFF LOAD AND RETURN BACK SAME ROUTE TO JOHANNESBURG PARK CITY TAXI RANK.
- 7.1.1.2. JOHANNESBURG PARK CITY MAIN TAXI RANK (Origin), Daggakraal 1 (Seme Rural) (Destination) -GPCOJ(TDTA)8301.INP(1001S082025V10122897)FROM JOHANNESBURG PARK CITY TAXI RANK LOAD, TURN RIGHT INTO WANDERERS STREET, TURN RIGHT INTO DE VILLIERS STREET, TURN RIGHT INTO RISSIK STREET, TURN RIGHT INTO SMITH STREET, PROCEED STRAIGHT INTO SARATOGA, PROCEED STRAIGHT INTO CHARLTON TERRACE,TURN RIGHT INTO SIVEWRIGHT, PROCEED STRAIGHT INTO MEAST, TURN LEFT INTO N3,PROCEED STRAIGHT INTO HEILDELBURG, TURN LEFT INTO R23,PROCEED STRAIGHT INTO STANDERTON, PROCEED STRAIGHT INTO P/5, OFF LOAD ALONG THE ROUTE ON ALL FARMS UNTIL JOIN R35, ARMERSFOORT PROCEED STRAIGHT INTO N11 OFF LOAD, PROCEED STRAIGHT AND TURN LEFT INTO D254 INTO DAGGARKRAAL TAXI RANK OFF LOAD AND LOAD AND RETURN BACK SAME ROUTE TO JOHANNESBURG PARK CITY TAXI RANK.
- 7.1.1.3. JOHANNESBURG PARK CITY MAIN TAXI RANK (Origin), Daggakraal 1 (Seme Rural) (Destination) -GPCOJ(TDTA)8301(1001S082025V10219572)FROM JOHANNESBURG PARK CITY TAXI RANK LOAD, TURN RIGHT INTO WANDERERS STREET, TURN RIGHT INTO DE VILLIERS STREET, TURN RIGHT INTO RISSIK STREET, TURN RIGHT INTO SMITH STREET, PROCEED STRAIGHT INTO SARATOGA, PROCEED STRAIGHT INTO CHARLTON TERRACE,TURN RIGHT INTO SIVEWRIGHT, PROCEED STRAIGHT INTO M2 EAST, TURN LEFT INTO N3,PROCEED STRAIGHT INTO HEILDELBURG, TURN LEFT INTO R23,PROCEED STRAIGHT INTO STANDERTON, PROCEED STRAIGHT INTO P/5, OFF LOAD ALONG THE ROUTE ON ALL FARMS UNTIL JOIN R35, ARMERSFOORT PROCEED STRAIGHT INTO N11 OFF LOAD, PROCEED STRAIGHT AND TURN LEFT INTO D254 INTO DAGGARKRAAL TAXI RANK OFF LOAD AND LOAD. RETURN ROUTE – FROM DAGGAKRAAL LOAD AND JOIN D254 ROAD AND PROCEED TO JOIN N11 TO AMERSFOORT TAXI RANK AND LOAD, PROCEED TO JOIN R35 AND TURN RIGHT INTO P97/1 ROAD, PROCEED TO PERDEKOP TOWN AND LOAD, THEN PROCEED TO TURN RIGHT INTO DURBAN STREET, AND JOIN R23, AND PROCEED TO STANDERTON, PROCEED TO R23 AND PASS GREYLINGSTAD, AND PROCEED WITH R23 TO PASS BALFOUR AND JOIN N3 FREEWAY AND OFF LOAD VOSLOORUS (GOLD-SPOT RANK) AND PROCEED WITH N3 TO JOHANNESBURG (PARK-CITY TAXI RANK) AND OFF LOAD.
- 7.1.1.4. JOHANNESBURG PARK CITY MAIN TAXI RANK (Origin), Daggakraal 1 (Seme Rural) (Destination) -GPCOJ(TDTA)8301.A1(1001S082025V10219567)FROM JOHANNESBURG PARK CITY TAXI RANK LOAD, TURN RIGHT INTO WANDERERS STREET, TURN RIGHT INTO DE VILLIERS STREET, TURN RIGHT INTO RISSIK STREET, TURN RIGHT INTO SMITH STREET, PROCEED STRAIGHT INTO SARATOGA, PROCEED STRAIGHT INTO CHARLTON TERRACE, TURN RIGHT INTO SIVEWRIGHT, PROCEED STRAIGHT INTO M2 EAST, TURN LEFT INTO N3, PROCEED STRAIGHT INTO HEILDELBURG, TURN LEFT INTO R23 STANDERTON, PROCEED STRAIGHT UNTIL PERDEKOP OFF LOAD, PROCEED STRAIGHT WITH P97/1, PROCEED STRAIGHT WITH R35, ARMERSFOORT PROCEED STRAIGHT INTO N11 OFF LOAD, PROCEED STRAIGHT AND TURN LEFT INTO D254 INTO DAGGARKRAAL TAXI RANK OFF LOAD AND LOAD. RETURN ROUTE – FROM DAGGAKRAAL LOAD AND JOIN D254 ROAD AND PROCEED TO JOIN N11 TO

AMERSFOORT TAXI RANK AND LOAD, PROCEED TO JOIN R35 AND TURN RIGHT INTO P97/1 ROAD, PROCEED TO JOIN R35 AND TURN RIGHT INTO P97/1 ROAD, PROCEED 65

CONTINUES ON PAGE 130 - PART 2

This gazette is also available free online at www.gpwonline.co.za



TO PERDEKOP TOWN AND LOAD, THEN PROCEED TO TURN RIGHT INTO DURBAN STREET, AND JOIN R23, AND PROCEED TO STANDERTON, PROCEED TO R23 AND PASS GREYLINGSTAD, AND PROCEED WITH R23 TO PASS BALFOUR AND JOIN N3 FREEWAY AND OFF LOAD VOSLOORUS (GOLD-SPOT RANK) AND PROCEED WITH N3 TO JOHANNESBURG (PARK-CITY TAXI RANK) AND OFF LOAD

- 7.2.) Current List of Routes
- 7.2.1.) Minibus taxi-type service
- 7.2.1.1. JOHANNESBURG PARK CITY MAIN TAXI RANK (Origin), Daggakraal 1 (Seme Rural) (Destination) -GPCOJ(TDTA)8301.INP(1001S082025V10122897)FROM JOHANNESBURG PARK CITY TAXI RANK LOAD, TURN RIGHT INTO WANDERERS STREET, TURN RIGHT INTO DE VILLIERS STREET, TURN RIGHT INTO RISSIK STREET, TURN RIGHT INTO SMITH STREET, PROCEED STRAIGHT INTO SARATOGA, PROCEED STRAIGHT INTO CHARLTON TERRACE, TURN RIGHT INTO SIVEWRIGHT, PROCEED STRAIGHT INTO M2 EAST, TURN LEFT INTO N3,PROCEED STRAIGHT INTO HEILDELBURG, TURN LEFT INTO R23,PROCEED STRAIGHT INTO STANDERTON, PROCEED STRAIGHT INTO P/5, OFF LOAD ALONG THE ROUTE ON ALL FARMS UNTIL JOIN R35, ARMERSFOORT PROCEED STRAIGHT INTO N11 OFF LOAD, PROCEED STRAIGHT AND TURN LEFT INTO D254 INTO DAGGARKRAAL TAXI RANK OFF LOAD AND LOAD AND RETURN BACK SAME ROUTE TO JOHANNESBURG PARK CITY TAXI RANK.
- 7.2.1.2. JOHANNESBURG PARK CITY MAIN TAXI RANK (Origin), Daggakraal 1 (Seme Rural) (Destination) -GPCOJ(TDTA)8301.A1.INP(1001S082025V10122898)FROM JOHANNESBURG PARK CITY TAXI RANK LOAD, TURN RIGHT INTO WANDERERS STREET, TURN RIGHT INTO DE VILLIERS STREET, TURN RIGHT INTO RISSIK STREET, TURN RIGHT INTO SMITH STREET, PROCEED STRAIGHT INTO SARATOGA, PROCEED STRAIGHT INTO CHARLTON TERRACE, TURN RIGHT INTO SIVEWRIGHT, PROCEED STRAIGHT INTO M2 EAST, TURN LEFT INTO N3, PROCEED STRAIGHT INTO HEILDELBURG, TURN LEFT INTO R23 STANDERTON, PROCEED STRAIGHT UNTIL PERDEKOP OFF LOAD, PROCEED STRAIGHT WITH P97/1, PROCEED STRAIGHT WITH R35, ARMERSFOORT PROCEED STRAIGHT INTO N11 OFF LOAD, PROCEED STRAIGHT AND TURN LEFT INTO D254 INTO DAGGARKRAAL TAXI RANK OFF LOAD AND LOAD AND RETURN BACK SAME ROUTE TO JOHANNESBURG PARK CITY TAXI RANK.

1) AOGPGP0118878 2) I MBHONANE 5510245539088 9	3) 671 MAGAGULA HEIGHTS, KATLEHONG, GERMISTON, 1432 THUTHUKANI DAGGASKRAAL TAXI ASSOCIATION
4) LGPGP0126899 Amendment of Route6)	5) 1 x 15 (Seating) Gazette Number: AMEND 29 (18 Apr 2017)

- 7.1.) Proposed List of Routes
- 7.1.1.) Long distance service
- 7.1.1.1. JOHANNESBURG PARK CITY MAIN TAXI RANK (Origin), Daggakraal 1 (Seme Rural) (Destination) -GPCOJ(TDTA)8301.INP(1001S082025V10122897)FROM JOHANNESBURG PARK CITY TAXI RANK LOAD, TURN RIGHT INTO WANDERERS STREET, TURN RIGHT INTO DE VILLIERS STREET, TURN RIGHT INTO RISSIK STREET, TURN RIGHT INTO SMITH STREET, PROCEED STRAIGHT INTO SARATOGA, PROCEED STRAIGHT INTO CHARLTON TERRACE,TURN RIGHT INTO SIVEWRIGHT, PROCEED STRAIGHT INTO M2 EAST, TURN LEFT INTO N3,PROCEED STRAIGHT INTO HEILDELBURG, TURN LEFT INTO R23,PROCEED STRAIGHT INTO STANDERTON, PROCEED STRAIGHT INTO P/5, OFF LOAD ALONG THE ROUTE ON ALL FARMS UNTIL JOIN R35, ARMERSFOORT PROCEED STRAIGHT INTO N11 OFF LOAD, PROCEED STRAIGHT AND TURN LEFT INTO D254 INTO DAGGARKRAAL TAXI RANK OFF LOAD AND LOAD AND RETURN BACK SAME ROUTE TO JOHANNESBURG PARK CITY TAXI RANK.
- 7.1.1.2. JOHANNESBURG PARK CITY MAIN TAXI RANK (Origin), Daggakraal 1 (Seme Rural) (Destination) -GPCOJ(TDTA)8301.A1.INP(1001S082025V10122898)FROM JOHANNESBURG PARK CITY TAXI RANK LOAD, TURN RIGHT INTO WANDERERS STREET, TURN RIGHT INTO DE VILLIERS STREET, TURN RIGHT INTO RISSIK STREET, TURN RIGHT INTO SMITH STREET, PROCEED STRAIGHT INTO SARATOGA, PROCEED STRAIGHT INTO CHARLTON TERRACE, TURN RIGHT INTO SIVEWRIGHT, PROCEED STRAIGHT INTO M2 EAST, TURN LEFT INTO N3, PROCEED STRAIGHT INTO HEILDELBURG, TURN LEFT INTO R23 STANDERTON, PROCEED STRAIGHT UNTIL PERDEKOP OFF LOAD, PROCEED STRAIGHT WITH P97/1, PROCEED STRAIGHT WITH R35, ARMERSFOORT PROCEED STRAIGHT INTO N11 OFF LOAD, PROCEED STRAIGHT AND TURN LEFT INTO D254 INTO DAGGARKRAAL TAXI RANK OFF LOAD AND RETURN BACK SAME ROUTE TO JOHANNESBURG PARK CITY TAXI RANK.

7.2.) Current List of Routes

- 7.2.1.) Long distance service
- 7.2.1.1. JOHANNESBURG PARK CITY MAIN TAXI RANK (Origin), Daggakraal 1 (Seme Rural) (Destination) -

GPCOJ(TDTA)8301.INP(1001S082025V10122897)FROM JOHANNESBURG PARK CITY TAXI RANK LOAD, TURN RIGHT INTO WANDERERS STREET, TURN RIGHT INTO DE VILLIERS STREET, TURN RIGHT INTO RISSIK STREET, TURN RIGHT INTO SMITH STREET, PROCEED STRAIGHT INTO SARATOGA, PROCEED STRAIGHT INTO CHARLTON TERRACE,TURN RIGHT INTO SIVEWRIGHT, PROCEED STRAIGHT INTO M2 EAST, TURN LEFT INTO N3,PROCEED STRAIGHT INTO HEILDELBURG, TURN LEFT INTO R23,PROCEED STRAIGHT INTO STANDERTON, PROCEED STRAIGHT INTO P/5, OFF LOAD ALONG THE ROUTE ON ALL FARMS UNTIL JOIN R35, ARMERSFOORT PROCEED STRAIGHT INTO N11 OFF LOAD, PROCEED STRAIGHT AND TURN LEFT INTO D254 INTO DAGGARKRAAL TAXI RANK OFF LOAD AND LOAD AND RETURN BACK SAME ROUTE TO JOHANNESBURG PARK CITY TAXI RANK.

7.2.1.2. JOHANNESBURG PARK CITY MAIN TAXI RANK (Origin), Daggakraal 1 (Seme Rural) (Destination) -GPCOJ(TDTA)8301.A1.INP(1001S082025V10122898)FROM JOHANNESBURG PARK CITY TAXI RANK LOAD, TURN RIGHT INTO WANDERERS STREET, TURN RIGHT INTO DE VILLIERS STREET, TURN RIGHT INTO RISSIK STREET, TURN RIGHT INTO SMITH STREET, PROCEED STRAIGHT INTO SARATOGA, PROCEED STRAIGHT INTO CHARLTON TERRACE, TURN RIGHT INTO SIVEWRIGHT, PROCEED STRAIGHT INTO M2 EAST, TURN LEFT INTO N3, PROCEED STRAIGHT INTO HEILDELBURG, TURN LEFT INTO R23 STANDERTON, PROCEED STRAIGHT UNTIL PERDEKOP OFF LOAD, PROCEED STRAIGHT WITH P97/1, PROCEED STRAIGHT WITH R35, ARMERSFOORT PROCEED STRAIGHT INTO N11 OFF LOAD, PROCEED STRAIGHT AND TURN LEFT INTO D254 INTO DAGGARKRAAL TAXI RANK OFF LOAD AND LOAD AND RETURN BACK SAME ROUTE TO JOHANNESBURG PARK CITY TAXI RANK.

1) AOGPGP0118899 2) MJ MNISI 4511055414082	3) 242 DORAH STREET, MALVERN, GAUTENG, 2094
0	THUTHUKANI DAGGASKRAAL TAXI ASSOCIATION
4) LGPGP0167280 Amendment of Route6)	5) 1 x 13 (Seating) Gazette Number: AMEND 29 (18 Apr 2017)

- 7.1.) Proposed List of Routes
- 7.1.1.) Minibus taxi-type service
- 7.1.1.1. JOHANNESBURG PARK CITY MAIN TAXI RANK (Origin), Daggakraal 1 (Seme Rural) (Destination) -GPCOJ(TDTA)8301.INP(1001S082025V10122897)FROM JOHANNESBURG PARK CITY TAXI RANK LOAD, TURN RIGHT INTO WANDERERS STREET, TURN RIGHT INTO DE VILLIERS STREET, TURN RIGHT INTO RISSIK STREET, TURN RIGHT INTO SMITH STREET, PROCEED STRAIGHT INTO SARATOGA, PROCEED STRAIGHT INTO CHARLTON TERRACE, TURN RIGHT INTO SIVEWRIGHT, PROCEED STRAIGHT INTO M2 EAST, TURN LEFT INTO N3,PROCEED STRAIGHT INTO HEILDELBURG, TURN LEFT INTO R23,PROCEED STRAIGHT INTO STANDERTON, PROCEED STRAIGHT INTO P/5, OFF LOAD ALONG THE ROUTE ON ALL FARMS UNTIL JOIN R35, ARMERSFOORT PROCEED STRAIGHT INTO N11 OFF LOAD, PROCEED STRAIGHT AND TURN LEFT INTO D254 INTO DAGGARKRAAL TAXI RANK OFF LOAD AND LOAD AND RETURN BACK SAME ROUTE TO JOHANNESBURG PARK CITY TAXI RANK.
- 7.1.1.2. JOHANNESBURG PARK CITY MAIN TAXI RANK (Origin), Daggakraal 1 (Seme Rural) (Destination) -GPCOJ(TDTA)8301.A1.INP(1001S082025V10122898)FROM JOHANNESBURG PARK CITY TAXI RANK LOAD, TURN RIGHT INTO WANDERERS STREET, TURN RIGHT INTO DE VILLIERS STREET, TURN RIGHT INTO RISSIK STREET, TURN RIGHT INTO SMITH STREET, PROCEED STRAIGHT INTO SARATOGA, PROCEED STRAIGHT INTO CHARLTON TERRACE, TURN RIGHT INTO SIVEWRIGHT, PROCEED STRAIGHT INTO M2 EAST, TURN LEFT INTO N3, PROCEED STRAIGHT INTO HEILDELBURG, TURN LEFT INTO R23 STANDERTON, PROCEED STRAIGHT UNTIL PERDEKOP OFF LOAD, PROCEED STRAIGHT WITH P97/1, PROCEED STRAIGHT WITH R35, ARMERSFOORT PROCEED STRAIGHT INTO N11 OFF LOAD, PROCEED STRAIGHT AND TURN LEFT INTO D254 INTO DAGGARKRAAL TAXI RANK OFF LOAD AND LOAD AND RETURN BACK SAME ROUTE TO JOHANNESBURG PARK CITY TAXI RANK.
- 7.1.1.3. JOHANNESBURG PARK CITY MAIN TAXI RANK (Origin), Daggakraal 1 (Seme Rural) (Destination) -GPCOJ(TDTA)8301(1001S082025V10219572)FROM JOHANNESBURG PARK CITY TAXI RANK LOAD, TURN RIGHT INTO WANDERERS STREET, TURN RIGHT INTO DE VILLIERS STREET, TURN RIGHT INTO RISSIK STREET, TURN RIGHT INTO SMITH STREET, PROCEED STRAIGHT INTO SARATOGA, PROCEED STRAIGHT INTO CHARLTON TERRACE,TURN RIGHT INTO SIVEWRIGHT, PROCEED STRAIGHT INTO M2 EAST, TURN LEFT INTO N3,PROCEED STRAIGHT INTO HEILDELBURG, TURN LEFT INTO R23,PROCEED STRAIGHT INTO STANDERTON, PROCEED STRAIGHT INTO P/5, OFF LOAD ALONG THE ROUTE ON ALL FARMS UNTIL JOIN R35, ARMERSFOORT PROCEED STRAIGHT INTO N11 OFF LOAD, PROCEED STRAIGHT AND TURN LEFT INTO D254 INTO DAGGARKRAAL TAXI RANK OFF LOAD AND LOAD.
 RETURN ROUTE – FROM DAGGAKRAAL LOAD AND JOIN D254 ROAD AND PROCEED TO JOIN N11 TO AMERSFOORT TAXI RANK AND LOAD, PROCEED TO JOIN R35 AND TURN RIGHT INTO P97/1 ROAD, PROCEED TO PERDEKOP TOWN AND LOAD, THEN PROCEED TO TURN RIGHT INTO DURBAN STREET, AND JOIN R23, AND PROCEED TO STANDERTON, PROCEED TO R23 AND PASS GREYLINGSTAD, AND PROCEED WITH R23 TO PASS BALFOUR AND JOIN N3 FREEWAY AND OFF LOAD VOSLOORUS (GOLD-SPOT RANK) AND PROCEED WITH N3 TO JOHANNESBURG (PARK-CITY TAXI RANK) AND OFF LOAD.
- 7.1.1.4. JOHANNESBURG PARK CITY MAIN TAXI RANK (Origin), Daggakraal 1 (Seme Rural) (Destination) -

GPCOJ(TDTA)8301.A1(1001S082025V10219567)FROM JOHANNESBURG PARK CITY TAXI RANK LOAD, TURN RIGHT INTO WANDERERS STREET, TURN RIGHT INTO DE VILLIERS STREET, TURN RIGHT INTO RISSIK STREET, TURN RIGHT INTO SMITH STREET, PROCEED STRAIGHT INTO SARATOGA, PROCEED STRAIGHT INTO CHARLTON TERRACE, TURN RIGHT INTO SIVEWRIGHT, PROCEED STRAIGHT INTO M2 EAST, TURN LEFT INTO N3, PROCEED STRAIGHT INTO HEILDELBURG, TURN LEFT INTO R23 STANDERTON, PROCEED STRAIGHT UNTIL PERDEKOP OFF LOAD, PROCEED STRAIGHT WITH P97/1, PROCEED STRAIGHT WITH R35, ARMERSFOORT PROCEED STRAIGHT INTO N11 OFF LOAD, PROCEED STRAIGHT AND TURN LEFT INTO D254 INTO DAGGARKRAAL TAXI RANK OFF LOAD AND LOAD. RETURN ROUTE – FROM DAGGAKRAAL LOAD AND JOIN D254 ROAD AND PROCEED TO JOIN N11 TO

RETURN ROUTE – FROM DAGGAKRAAL LOAD AND JOIN D254 ROAD AND PROCEED TO JOIN N11 TO AMERSFOORT TAXI RANK AND LOAD, PROCEED TO JOIN R35 AND TURN RIGHT INTO P97/1 ROAD, PROCEED TO PERDEKOP TOWN AND LOAD, THEN PROCEED TO TURN RIGHT INTO DURBAN STREET, AND JOIN R23, AND PROCEED TO STANDERTON, PROCEED TO R23 AND PASS GREYLINGSTAD, AND PROCEED WITH R23 TO PASS BALFOUR AND JOIN N3 FREEWAY AND OFF LOAD VOSLOORUS (GOLD-SPOT RANK) AND PROCEED WITH N3 TO JOHANNESBURG (PARK-CITY TAXI RANK) AND OFF LOAD

- 7.2.) Current List of Routes
- 7.2.1.) Minibus taxi-type service
- 7.2.1.1. JOHANNESBURG PARK CITY MAIN TAXI RANK (Origin), Daggakraal 1 (Seme Rural) (Destination) -GPCOJ(TDTA)8301.INP(1001S082025V10122897)FROM JOHANNESBURG PARK CITY TAXI RANK LOAD, TURN RIGHT INTO WANDERERS STREET, TURN RIGHT INTO DE VILLIERS STREET, TURN RIGHT INTO RISSIK STREET, TURN RIGHT INTO SMITH STREET, PROCEED STRAIGHT INTO SARATOGA, PROCEED STRAIGHT INTO CHARLTON TERRACE, TURN RIGHT INTO SIVEWRIGHT, PROCEED STRAIGHT INTO M2 EAST, TURN LEFT INTO N3,PROCEED STRAIGHT INTO HEILDELBURG, TURN LEFT INTO R23,PROCEED STRAIGHT INTO STANDERTON, PROCEED STRAIGHT INTO P/5, OFF LOAD ALONG THE ROUTE ON ALL FARMS UNTIL JOIN R35, ARMERSFOORT PROCEED STRAIGHT INTO N11 OFF LOAD, PROCEED STRAIGHT AND TURN LEFT INTO D254 INTO DAGGARKRAAL TAXI RANK OFF LOAD AND LOAD AND RETURN BACK SAME ROUTE TO JOHANNESBURG PARK CITY TAXI RANK.

7.2.1.2. JOHANNESBURG PARK CITY MAIN TAXI RANK (Origin), Daggakraal 1 (Seme Rural) (Destination) -GPCOJ(TDTA)8301.A1.INP(1001S082025V10122898)FROM JOHANNESBURG PARK CITY TAXI RANK LOAD, TURN RIGHT INTO WANDERERS STREET, TURN RIGHT INTO DE VILLIERS STREET, TURN RIGHT INTO RISSIK STREET, TURN RIGHT INTO SMITH STREET, PROCEED STRAIGHT INTO SARATOGA, PROCEED STRAIGHT INTO CHARLTON TERRACE, TURN RIGHT INTO SIVEWRIGHT, PROCEED STRAIGHT INTO M2 EAST, TURN LEFT INTO N3, PROCEED STRAIGHT INTO HEILDELBURG, TURN LEFT INTO R23 STANDERTON, PROCEED STRAIGHT UNTIL PERDEKOP OFF LOAD, PROCEED STRAIGHT WITH P97/1, PROCEED STRAIGHT WITH R35, ARMERSFOORT PROCEED STRAIGHT INTO N11 OFF LOAD, PROCEED STRAIGHT AND TURN LEFT INTO D254 INTO DAGGARKRAAL TAXI RANK OFF LOAD AND LOAD AND RETURN BACK SAME ROUTE TO JOHANNESBURG PARK CITY TAXI RANK.

1) AOGPGP0118899 2) NZ NSIBANYONI 6906015356084	3) 15-17 AVENUE, ALEXANDRA, ALEXANDRA, 2090
2	THUTHUKANI DAGGASKRAAL TAXI ASSOCIATION
4) LGPGP0157928 Amendment of Route6)	5) 1 x 14 (Seating) Gazette Number: AMEND 29 (18 Apr 2017)

7.1.) Proposed List of Routes

7.1.1.) Long distance service

- 7.1.1.1. JOHANNESBURG PARK CITY MAIN TAXI RANK (Origin), Daggakraal 1 (Seme Rural) (Destination) -GPCOJ(TDTA)8301.A1.INP(1001S082025V10122898)FROM JOHANNESBURG PARK CITY TAXI RANK LOAD, TURN RIGHT INTO WANDERERS STREET, TURN RIGHT INTO DE VILLIERS STREET, TURN RIGHT INTO RISSIK STREET, TURN RIGHT INTO SMITH STREET, PROCEED STRAIGHT INTO SARATOGA, PROCEED STRAIGHT INTO CHARLTON TERRACE, TURN RIGHT INTO SIVEWRIGHT, PROCEED STRAIGHT INTO M2 EAST, TURN LEFT INTO N3, PROCEED STRAIGHT INTO HEILDELBURG, TURN LEFT INTO R23 STANDERTON, PROCEED STRAIGHT UNTIL PERDEKOP OFF LOAD, PROCEED STRAIGHT WITH P97/1, PROCEED STRAIGHT WITH R35, ARMERSFOORT PROCEED STRAIGHT INTO N11 OFF LOAD, PROCEED STRAIGHT AND TURN LEFT INTO D254 INTO DAGGARKRAAL TAXI RANK OFF LOAD AND LOAD AND RETURN BACK SAME ROUTE TO JOHANNESBURG PARK CITY TAXI RANK.
- 7.1.1.2. JOHANNESBURG PARK CITY MAIN TAXI RANK (Origin), Daggakraal 1 (Seme Rural) (Destination) -GPCOJ(TDTA)8301.INP(1001S082025V10122897)FROM JOHANNESBURG PARK CITY TAXI RANK LOAD, TURN RIGHT INTO WANDERERS STREET, TURN RIGHT INTO DE VILLIERS STREET, TURN RIGHT INTO RISSIK STREET, TURN RIGHT INTO SMITH STREET, PROCEED STRAIGHT INTO SARATOGA, PROCEED STRAIGHT INTO CHARLTON TERRACE,TURN RIGHT INTO SIVEWRIGHT, PROCEED STRAIGHT INTO M2 EAST, TURN LEFT INTO N3,PROCEED STRAIGHT INTO HEILDELBURG, TURN LEFT INTO R23,PROCEED STRAIGHT INTO STANDERTON, PROCEED STRAIGHT INTO P/5, OFF LOAD ALONG THE ROUTE ON ALL FARMS UNTIL JOIN R35, ARMERSFOORT PROCEED STRAIGHT INTO N11 OFF LOAD, PROCEED STRAIGHT AND TURN LEFT INTO D254

INTO DAGGARKRAAL TAXI RANK OFF LOAD AND LOAD AND RETURN BACK SAME ROUTE TO JOHANNESBURG PARK CITY TAXI RANK.

- 7.2.) Current List of Routes
- 7.2.1.) Long distance service
- 7.2.1.1. JOHANNESBURG PARK CITY MAIN TAXI RANK (Origin), Daggakraal 1 (Seme Rural) (Destination) -GPCOJ(TDTA)8301.INP(1001S082025V10122897)FROM JOHANNESBURG PARK CITY TAXI RANK LOAD, TURN RIGHT INTO WANDERERS STREET, TURN RIGHT INTO DE VILLIERS STREET, TURN RIGHT INTO RISSIK STREET, TURN RIGHT INTO SMITH STREET, PROCEED STRAIGHT INTO SARATOGA, PROCEED STRAIGHT INTO CHARLTON TERRACE,TURN RIGHT INTO SIVEWRIGHT, PROCEED STRAIGHT INTO M2 EAST, TURN LEFT INTO N3,PROCEED STRAIGHT INTO HEILDELBURG, TURN LEFT INTO R23,PROCEED STRAIGHT INTO STANDERTON, PROCEED STRAIGHT INTO P/5, OFF LOAD ALONG THE ROUTE ON ALL FARMS UNTIL JOIN R35, ARMERSFOORT PROCEED STRAIGHT INTO N11 OFF LOAD, PROCEED STRAIGHT AND TURN LEFT INTO D254 INTO DAGGARKRAAL TAXI RANK OFF LOAD AND LOAD AND RETURN BACK SAME ROUTE TO JOHANNESBURG PARK CITY TAXI RANK.
- 7.2.1.2. JOHANNESBURG PARK CITY MAIN TAXI RANK (Origin), Daggakraal 1 (Seme Rural) (Destination) -GPCOJ(TDTA)8301.A1.INP(1001S082025V10122898)FROM JOHANNESBURG PARK CITY TAXI RANK LOAD, TURN RIGHT INTO WANDERERS STREET, TURN RIGHT INTO DE VILLIERS STREET, TURN RIGHT INTO RISSIK STREET, TURN RIGHT INTO SMITH STREET, PROCEED STRAIGHT INTO SARATOGA, PROCEED STRAIGHT INTO CHARLTON TERRACE, TURN RIGHT INTO SIVEWRIGHT, PROCEED STRAIGHT INTO M2 EAST, TURN LEFT INTO N3, PROCEED STRAIGHT INTO HEILDELBURG, TURN LEFT INTO R23 STANDERTON, PROCEED STRAIGHT UNTIL PERDEKOP OFF LOAD, PROCEED STRAIGHT WITH P97/1, PROCEED STRAIGHT WITH R35, ARMERSFOORT PROCEED STRAIGHT INTO N11 OFF LOAD, PROCEED STRAIGHT AND TURN LEFT INTO D254 INTO DAGGARKRAAL TAXI RANK OFF LOAD AND LOAD AND RETURN BACK SAME ROUTE TO JOHANNESBURG PARK CITY TAXI RANK.

1) AOGPGP0118899 2) NZ NSIBANYONI 6906015356084	3) 15-17 AVENUE, ALEXANDRA, ALEXANDRA, 2090
3	THUTHUKANI DAGGASKRAAL TAXI ASSOCIATION
4) LGPGP0167279 Amendment of Route6)	5) 1 x 14 (Seating) Gazette Number: AMEND 29 (18 Apr 2017)

- 7.1.) Proposed List of Routes
- 7.1.1.) Minibus taxi-type service
- 7.1.1.1. JOHANNESBURG PARK CITY MAIN TAXI RANK (Origin), Daggakraal 1 (Seme Rural) (Destination) -GPCOJ(TDTA)8301.A1.INP(1001S082025V10122898)FROM JOHANNESBURG PARK CITY TAXI RANK LOAD, TURN RIGHT INTO WANDERERS STREET, TURN RIGHT INTO DE VILLIERS STREET, TURN RIGHT INTO RISSIK STREET, TURN RIGHT INTO SMITH STREET, PROCEED STRAIGHT INTO SARATOGA, PROCEED STRAIGHT INTO CHARLTON TERRACE, TURN RIGHT INTO SIVEWRIGHT, PROCEED STRAIGHT INTO M2 EAST, TURN LEFT INTO N3, PROCEED STRAIGHT INTO HEILDELBURG, TURN LEFT INTO R23 STANDERTON, PROCEED STRAIGHT UNTIL PERDEKOP OFF LOAD, PROCEED STRAIGHT WITH P97/1, PROCEED STRAIGHT WITH R35, ARMERSFOORT PROCEED STRAIGHT INTO N11 OFF LOAD, PROCEED STRAIGHT AND TURN LEFT INTO D254 INTO DAGGARKRAAL TAXI RANK OFF LOAD AND RETURN BACK SAME ROUTE TO JOHANNESBURG PARK CITY TAXI RANK.
- 7.1.1.2. JOHANNESBURG PARK CITY MAIN TAXI RANK (Origin), Daggakraal 1 (Seme Rural) (Destination) -GPCOJ(TDTA)8301.INP(1001S082025V10122897)FROM JOHANNESBURG PARK CITY TAXI RANK LOAD, TURN RIGHT INTO WANDERERS STREET, TURN RIGHT INTO DE VILLIERS STREET, TURN RIGHT INTO RISSIK STREET, TURN RIGHT INTO SMITH STREET, PROCEED STRAIGHT INTO SARATOGA, PROCEED STRAIGHT INTO CHARLTON TERRACE, TURN RIGHT INTO SIVEWRIGHT, PROCEED STRAIGHT INTO M2 EAST, TURN LEFT INTO N3,PROCEED STRAIGHT INTO HEILDELBURG, TURN LEFT INTO R23,PROCEED STRAIGHT INTO STANDERTON, PROCEED STRAIGHT INTO P/5, OFF LOAD ALONG THE ROUTE ON ALL FARMS UNTIL JOIN R35, ARMERSFOORT PROCEED STRAIGHT INTO N11 OFF LOAD, PROCEED STRAIGHT AND TURN LEFT INTO D254 INTO DAGGARKRAAL TAXI RANK OFF LOAD AND LOAD AND RETURN BACK SAME ROUTE TO JOHANNESBURG PARK CITY TAXI RANK.
- 7.1.1.3. JOHANNESBURG PARK CITY MAIN TAXI RANK (Origin), Daggakraal 1 (Seme Rural) (Destination) -GPCOJ(TDTA)8301.A1(1001S082025V10219567)FROM JOHANNESBURG PARK CITY TAXI RANK LOAD, TURN RIGHT INTO WANDERERS STREET, TURN RIGHT INTO DE VILLIERS STREET, TURN RIGHT INTO RISSIK STREET, TURN RIGHT INTO SMITH STREET, PROCEED STRAIGHT INTO SARATOGA, PROCEED STRAIGHT INTO CHARLTON TERRACE, TURN RIGHT INTO SIVEWRIGHT, PROCEED STRAIGHT INTO M2 EAST, TURN LEFT INTO N3, PROCEED STRAIGHT INTO HEILDELBURG, TURN LEFT INTO R23 STANDERTON, PROCEED STRAIGHT UNTIL PERDEKOP OFF LOAD, PROCEED STRAIGHT WITH P97/1, PROCEED STRAIGHT WITH R35, ARMERSFOORT PROCEED STRAIGHT INTO N11 OFF LOAD, PROCEED STRAIGHT AND TURN LEFT INTO D254 INTO DAGGARKRAAL TAXI RANK OFF LOAD AND LOAD.

RETURN ROUTE – FROM DAGGAKRAAL LOAD AND JOIN D254 ROAD AND PROCEED TO JOIN N11 TO AMERSFOORT TAXI RANK AND LOAD, PROCEED TO JOIN R35 AND TURN RIGHT INTO P97/1 ROAD, PROCEED TO PERDEKOP TOWN AND LOAD, THEN PROCEED TO TURN RIGHT INTO DURBAN STREET, AND JOIN R23, AND PROCEED TO STANDERTON, PROCEED TO R23 AND PASS GREYLINGSTAD, AND PROCEED WITH R23 TO PASS BALFOUR AND JOIN N3 FREEWAY AND OFF LOAD VOSLOORUS (GOLD-SPOT RANK) AND PROCEED WITH N3 TO JOHANNESBURG (PARK-CITY TAXI RANK) AND OFF LOAD

- 7.1.1.4. JOHANNESBURG PARK CITY MAIN TAXI RANK (Origin), Daggakraal 1 (Seme Rural) (Destination) -GPCOJ(TDTA)8301(1001S082025V10219572)FROM JOHANNESBURG PARK CITY TAXI RANK LOAD, TURN RIGHT INTO WANDERERS STREET, TURN RIGHT INTO DE VILLIERS STREET, TURN RIGHT INTO RISSIK STREET, TURN RIGHT INTO SMITH STREET, PROCEED STRAIGHT INTO SARATOGA, PROCEED STRAIGHT INTO CHARLTON TERRACE, TURN RIGHT INTO SIVEWRIGHT, PROCEED STRAIGHT INTO M2 EAST, TURN LEFT INTO N3,PROCEED STRAIGHT INTO HEILDELBURG, TURN LEFT INTO R23,PROCEED STRAIGHT INTO STANDERTON, PROCEED STRAIGHT INTO P/5, OFF LOAD ALONG THE ROUTE ON ALL FARMS UNTIL JOIN R35, ARMERSFOORT PROCEED STRAIGHT INTO N11 OFF LOAD, PROCEED STRAIGHT AND TURN LEFT INTO D254 INTO DAGGAKRAAL TAXI RANK OFF LOAD AND LOAD.
 RETURN ROUTE – FROM DAGGAKRAAL LOAD AND JOIN D254 ROAD AND PROCEED TO JOIN N11 TO AMERSFOORT TAXI RANK AND LOAD, PROCEED TO JOIN R35 AND TURN RIGHT INTO P97/1 ROAD, PROCEED TO PERDEKOP TOWN AND LOAD, THEN PROCEED TO TURN RIGHT INTO DURBAN STREET, AND JOIN R23, AND PROCEED TO STANDERTON, PROCEED TO R23 AND PASS GREYLINGSTAD, AND PROCEED WITH R23 TO PASS BALFOUR AND JOIN N3 FREEWAY AND OFF LOAD VOSLOORUS (GOLD-SPOT RANK) AND PROCEED WITH N3 TO JOHANNESBURG (PARK-CITY TAXI RANK) AND OFF LOAD.
- 7.2.) Current List of Routes
- 7.2.1.) Minibus taxi-type service
- 7.2.1.1. JOHANNESBURG PARK CITY MAIN TAXI RANK (Origin), Daggakraal 1 (Seme Rural) (Destination) -GPCOJ(TDTA)8301.INP(1001S082025V10122897)FROM JOHANNESBURG PARK CITY TAXI RANK LOAD, TURN RIGHT INTO WANDERERS STREET, TURN RIGHT INTO DE VILLIERS STREET, TURN RIGHT INTO RISSIK STREET, TURN RIGHT INTO SMITH STREET, PROCEED STRAIGHT INTO SARATOGA, PROCEED STRAIGHT INTO CHARLTON TERRACE, TURN RIGHT INTO SIVEWRIGHT, PROCEED STRAIGHT INTO M2 EAST, TURN LEFT INTO N3,PROCEED STRAIGHT INTO HEILDELBURG, TURN LEFT INTO R23,PROCEED STRAIGHT INTO STANDERTON, PROCEED STRAIGHT INTO P/5, OFF LOAD ALONG THE ROUTE ON ALL FARMS UNTIL JOIN R35, ARMERSFOORT PROCEED STRAIGHT INTO N11 OFF LOAD, PROCEED STRAIGHT AND TURN LEFT INTO D254 INTO DAGGARKRAAL TAXI RANK OFF LOAD AND LOAD AND RETURN BACK SAME ROUTE TO JOHANNESBURG PARK CITY TAXI RANK.
- 7.2.1.2. JOHANNESBURG PARK CITY MAIN TAXI RANK (Origin), Daggakraal 1 (Seme Rural) (Destination) -GPCOJ(TDTA)8301.A1.INP(1001S082025V10122898)FROM JOHANNESBURG PARK CITY TAXI RANK LOAD, TURN RIGHT INTO WANDERERS STREET, TURN RIGHT INTO DE VILLIERS STREET, TURN RIGHT INTO RISSIK STREET, TURN RIGHT INTO SMITH STREET, PROCEED STRAIGHT INTO SARATOGA, PROCEED STRAIGHT INTO CHARLTON TERRACE, TURN RIGHT INTO SIVEWRIGHT, PROCEED STRAIGHT INTO M2 EAST, TURN LEFT INTO N3, PROCEED STRAIGHT INTO HEILDELBURG, TURN LEFT INTO R23 STANDERTON, PROCEED STRAIGHT UNTIL PERDEKOP OFF LOAD, PROCEED STRAIGHT WITH P97/1, PROCEED STRAIGHT WITH R35, ARMERSFOORT PROCEED STRAIGHT INTO N11 OFF LOAD, PROCEED STRAIGHT AND TURN LEFT INTO D254 INTO DAGGARKRAAL TAXI RANK OFF LOAD AND RETURN BACK SAME ROUTE TO JOHANNESBURG PARK CITY TAXI RANK.

1) AOGPGP0118912 2) CM MALINGA 7508086411084 4	3) 12 KRUIS STREET, FACTORY HOUSE, JOHANNESBURG, 2001 THUTHUKANI DAGGASKRAAL TAXI ASSOCIATION
4) LGPGP0199356 Amendment of Route	5) 1 x 13 (Seating)
6)	Gazette Number: AMEND 29 (18 Apr 2017)
7.1.) Proposed List of Routes	

- 7.1.1.) Minibus taxi-type service
- 7.1.1.1. JOHANNESBURG PARK CITY MAIN TAXI RANK (Origin), Daggakraal 1 (Seme Rural) (Destination) -GPCOJ(TDTA)8301.A1.INP(1001S082025V10122898)FROM JOHANNESBURG PARK CITY TAXI RANK LOAD, TURN RIGHT INTO WANDERERS STREET, TURN RIGHT INTO DE VILLIERS STREET, TURN RIGHT INTO RISSIK STREET, TURN RIGHT INTO SMITH STREET, PROCEED STRAIGHT INTO SARATOGA, PROCEED STRAIGHT INTO CHARLTON TERRACE, TURN RIGHT INTO SIVEWRIGHT, PROCEED STRAIGHT INTO M2 EAST, TURN LEFT INTO N3, PROCEED STRAIGHT INTO HEILDELBURG, TURN LEFT INTO R23 STANDERTON, PROCEED STRAIGHT UNTIL PERDEKOP OFF LOAD, PROCEED STRAIGHT WITH P97/1, PROCEED STRAIGHT WITH R35, ARMERSFOORT PROCEED STRAIGHT INTO N11 OFF LOAD, PROCEED STRAIGHT AND TURN LEFT INTO D254 INTO DAGGARKRAAL TAXI RANK OFF LOAD AND LOAD AND RETURN BACK SAME ROUTE TO JOHANNESBURG PARK CITY TAXI RANK.

- 7.1.1.2. JOHANNESBURG PARK CITY MAIN TAXI RANK (Origin), Daggakraal 1 (Seme Rural) (Destination) -GPCOJ(TDTA)8301.INP(1001S082025V10122897)FROM JOHANNESBURG PARK CITY TAXI RANK LOAD, TURN RIGHT INTO WANDERERS STREET, TURN RIGHT INTO DE VILLIERS STREET, TURN RIGHT INTO RISSIK STREET, TURN RIGHT INTO SMITH STREET, PROCEED STRAIGHT INTO SARATOGA, PROCEED STRAIGHT INTO CHARLTON TERRACE, TURN RIGHT INTO SIVEWRIGHT, PROCEED STRAIGHT INTO M2 EAST, TURN LEFT INTO N3,PROCEED STRAIGHT INTO HEILDELBURG, TURN LEFT INTO R23,PROCEED STRAIGHT INTO STANDERTON, PROCEED STRAIGHT INTO P/5, OFF LOAD ALONG THE ROUTE ON ALL FARMS UNTIL JOIN R35, ARMERSFOORT PROCEED STRAIGHT INTO N11 OFF LOAD, PROCEED STRAIGHT AND TURN LEFT INTO D254 INTO DAGGARKRAAL TAXI RANK OFF LOAD AND LOAD AND RETURN BACK SAME ROUTE TO JOHANNESBURG PARK CITY TAXI RANK.
- 7.1.1.3. JOHANNESBURG PARK CITY MAIN TAXI RANK (Origin), Daggakraal 1 (Seme Rural) (Destination) -GPCOJ(TDTA)8301(1001S082025V10219572)FROM JOHANNESBURG PARK CITY TAXI RANK LOAD, TURN RIGHT INTO WANDERERS STREET, TURN RIGHT INTO DE VILLIERS STREET, TURN RIGHT INTO RISSIK STREET, TURN RIGHT INTO SMITH STREET, PROCEED STRAIGHT INTO SARATOGA, PROCEED STRAIGHT INTO CHARLTON TERRACE,TURN RIGHT INTO SIVEWRIGHT, PROCEED STRAIGHT INTO M2 EAST, TURN LEFT INTO N3,PROCEED STRAIGHT INTO HEILDELBURG, TURN LEFT INTO R23,PROCEED STRAIGHT INTO STANDERTON, PROCEED STRAIGHT INTO P/5, OFF LOAD ALONG THE ROUTE ON ALL FARMS UNTIL JOIN R35, ARMERSFOORT PROCEED STRAIGHT INTO N11 OFF LOAD, PROCEED STRAIGHT AND TURN LEFT INTO D254 INTO DAGGARKRAAL TAXI RANK OFF LOAD AND LOAD. RETURN ROUTE – FROM DAGGAKRAAL LOAD AND JOIN D254 ROAD AND PROCEED TO JOIN N11 TO AMERSFOORT TAXI RANK AND LOAD, PROCEED TO JOIN R35 AND TURN RIGHT INTO P97/1 ROAD, PROCEED TO PERDEKOP TOWN AND LOAD, THEN PROCEED TO TURN RIGHT INTO DURBAN STREET, AND JOIN R23, AND PROCEED TO STANDERTON, PROCEED TO R23 AND PASS GREYLINGSTAD, AND PROCEED WITH R23 TO PASS BALFOUR AND JOIN N3 FREEWAY AND OFF LOAD VOSLOORUS (GOLD-SPOT RANK) AND PROCEED WITH N3 TO JOHANNESBURG (PARK-CITY TAXI RANK) AND OFF LOAD.
- 7.1.1.4. JOHANNESBURG PARK CITY MAIN TAXI RANK (Origin), Daggakraal 1 (Seme Rural) (Destination) -GPCOJ(TDTA)8301.A1(1001S082025V10219567)FROM JOHANNESBURG PARK CITY TAXI RANK LOAD, TURN RIGHT INTO WANDERERS STREET, TURN RIGHT INTO DE VILLIERS STREET, TURN RIGHT INTO RISSIK STREET, TURN RIGHT INTO SMITH STREET, PROCEED STRAIGHT INTO SARATOGA, PROCEED STRAIGHT INTO CHARLTON TERRACE, TURN RIGHT INTO SIVEWRIGHT, PROCEED STRAIGHT INTO M2 EAST, TURN LEFT INTO N3, PROCEED STRAIGHT INTO HEILDELBURG, TURN LEFT INTO R23 STANDERTON, PROCEED STRAIGHT UNTIL PERDEKOP OFF LOAD, PROCEED STRAIGHT WITH P97/1, PROCEED STRAIGHT WITH R35, ARMERSFOORT PROCEED STRAIGHT INTO N11 OFF LOAD, PROCEED STRAIGHT AND TURN LEFT INTO D254 INTO DAGGARKRAAL TAXI RANK OFF LOAD AND LOAD.
 RETURN ROUTE – FROM DAGGAKRAAL LOAD AND JOIN D254 ROAD AND PROCEED TO JOIN N11 TO AMERSFOORT TAXI RANK AND LOAD, PROCEED TO JOIN R35 AND TURN RIGHT INTO P97/1 ROAD, PROCEED TO PERDEKOP TOWN AND LOAD, THEN PROCEED TO TURN RIGHT INTO DURBAN STREET, AND JOIN R23, AND PROCEED TO STANDERTON, PROCEED TO R23 AND PASS GREYLINGSTAD, AND PROCEED WITH R23 TO PASS BALFOUR AND JOIN N3 FREEWAY AND OFF LOAD VOSLOORUS (GOLD-SPOT RANK) AND PROCEED WITH N3 TO JOHANNESBURG (PARK-CITY TAXI RANK) AND OFF LOAD
- 7.2.) Current List of Routes
- 7.2.1.) Minibus taxi-type service
- 7.2.1.1. JOHANNESBURG PARK CITY MAIN TAXI RANK (Origin), Daggakraal 1 (Seme Rural) (Destination) -GPCOJ(TDTA)8301.INP(1001S082025V10122897)FROM JOHANNESBURG PARK CITY TAXI RANK LOAD, TURN RIGHT INTO WANDERERS STREET, TURN RIGHT INTO DE VILLIERS STREET, TURN RIGHT INTO RISSIK STREET, TURN RIGHT INTO SMITH STREET, PROCEED STRAIGHT INTO SARATOGA, PROCEED STRAIGHT INTO CHARLTON TERRACE, TURN RIGHT INTO SIVEWRIGHT, PROCEED STRAIGHT INTO M2 EAST, TURN LEFT INTO N3,PROCEED STRAIGHT INTO HEILDELBURG, TURN LEFT INTO R23,PROCEED STRAIGHT INTO STANDERTON, PROCEED STRAIGHT INTO P/5, OFF LOAD ALONG THE ROUTE ON ALL FARMS UNTIL JOIN R35, ARMERSFOORT PROCEED STRAIGHT INTO N11 OFF LOAD, PROCEED STRAIGHT AND TURN LEFT INTO D254 INTO DAGGARKRAAL TAXI RANK OFF LOAD AND LOAD AND RETURN BACK SAME ROUTE TO JOHANNESBURG PARK CITY TAXI RANK.
- 7.2.1.2. JOHANNESBURG PARK CITY MAIN TAXI RANK (Origin), Daggakraal 1 (Seme Rural) (Destination) -GPCOJ(TDTA)8301.A1.INP(1001S082025V10122898)FROM JOHANNESBURG PARK CITY TAXI RANK LOAD, TURN RIGHT INTO WANDERERS STREET, TURN RIGHT INTO DE VILLIERS STREET, TURN RIGHT INTO RISSIK STREET, TURN RIGHT INTO SMITH STREET, PROCEED STRAIGHT INTO SARATOGA, PROCEED STRAIGHT INTO CHARLTON TERRACE, TURN RIGHT INTO SIVEWRIGHT, PROCEED STRAIGHT INTO M2 EAST, TURN LEFT INTO N3, PROCEED STRAIGHT INTO HEILDELBURG, TURN LEFT INTO R23 STANDERTON, PROCEED STRAIGHT UNTIL PERDEKOP OFF LOAD, PROCEED STRAIGHT WITH P97/1, PROCEED STRAIGHT WITH R35, ARMERSFOORT PROCEED STRAIGHT INTO N11 OFF LOAD, PROCEED STRAIGHT AND TURN LEFT INTO D254 INTO DAGGARKRAAL TAXI RANK OFF LOAD AND RETURN BACK SAME ROUTE TO JOHANNESBURG PARK CITY TAXI RANK.

1)	AOGPGP0118912 6	2) PM NTSHALINTSHALI	,		(T 1, KATLEHONG, KATLE ANI DAGGASKRAAL TAXI	HONG,
				ASSOCIATION		
4)	LGPGP0189182	Amendment of Route	5)	1 x 13 (Seating)		
6)			Ga	zette Number:	AMEND 29 (18 Apr 2017)	

7.1.) Proposed List of Routes

7.1.1.) Minibus taxi-type service

- 7.1.1.1. JOHANNESBURG PARK CITY MAIN TAXI RANK (Origin), Daggakraal 1 (Seme Rural) (Destination) -GPCOJ(TDTA)8301.INP(1001S082025V10122897)FROM JOHANNESBURG PARK CITY TAXI RANK LOAD, TURN RIGHT INTO WANDERERS STREET, TURN RIGHT INTO DE VILLIERS STREET, TURN RIGHT INTO RISSIK STREET, TURN RIGHT INTO SMITH STREET, PROCEED STRAIGHT INTO SARATOGA, PROCEED STRAIGHT INTO CHARLTON TERRACE, TURN RIGHT INTO SIVEWRIGHT, PROCEED STRAIGHT INTO M2 EAST, TURN LEFT INTO N3,PROCEED STRAIGHT INTO HEILDELBURG, TURN LEFT INTO R23,PROCEED STRAIGHT INTO STANDERTON, PROCEED STRAIGHT INTO P/5, OFF LOAD ALONG THE ROUTE ON ALL FARMS UNTIL JOIN R35, ARMERSFOORT PROCEED STRAIGHT INTO N11 OFF LOAD, PROCEED STRAIGHT AND TURN LEFT INTO D254 INTO DAGGARKRAAL TAXI RANK OFF LOAD AND LOAD AND RETURN BACK SAME ROUTE TO JOHANNESBURG PARK CITY TAXI RANK.
- 7.1.1.2. JOHANNESBURG PARK CITY MAIN TAXI RANK (Origin), Daggakraal 1 (Seme Rural) (Destination) -GPCOJ(TDTA)8301.A1.INP(1001S082025V10122898)FROM JOHANNESBURG PARK CITY TAXI RANK LOAD, TURN RIGHT INTO WANDERERS STREET, TURN RIGHT INTO DE VILLIERS STREET, TURN RIGHT INTO RISSIK STREET, TURN RIGHT INTO SMITH STREET, PROCEED STRAIGHT INTO SARATOGA, PROCEED STRAIGHT INTO CHARLTON TERRACE, TURN RIGHT INTO SIVEWRIGHT, PROCEED STRAIGHT INTO M2 EAST, TURN LEFT INTO N3, PROCEED STRAIGHT INTO HEILDELBURG, TURN LEFT INTO R23 STANDERTON, PROCEED STRAIGHT UNTIL PERDEKOP OFF LOAD, PROCEED STRAIGHT WITH P97/1, PROCEED STRAIGHT WITH R35, ARMERSFOORT PROCEED STRAIGHT INTO N11 OFF LOAD, PROCEED STRAIGHT AND TURN LEFT INTO D254 INTO DAGGARKRAAL TAXI RANK OFF LOAD AND RETURN BACK SAME ROUTE TO JOHANNESBURG PARK CITY TAXI RANK.
- 7.1.1.3. JOHANNESBURG PARK CITY MAIN TAXI RANK (Origin), Daggakraal 1 (Seme Rural) (Destination) -GPCOJ(TDTA)8301(1001S082025V10219572)FROM JOHANNESBURG PARK CITY TAXI RANK LOAD, TURN RIGHT INTO WANDERERS STREET, TURN RIGHT INTO DE VILLIERS STREET, TURN RIGHT INTO RISSIK STREET, TURN RIGHT INTO SMITH STREET, PROCEED STRAIGHT INTO SARATOGA, PROCEED STRAIGHT INTO CHARLTON TERRACE,TURN RIGHT INTO SIVEWRIGHT, PROCEED STRAIGHT INTO M2 EAST, TURN LEFT INTO N3,PROCEED STRAIGHT INTO HEILDELBURG, TURN LEFT INTO R23,PROCEED STRAIGHT INTO STANDERTON, PROCEED STRAIGHT INTO P/5, OFF LOAD ALONG THE ROUTE ON ALL FARMS UNTIL JOIN R35, ARMERSFOORT PROCEED STRAIGHT INTO N11 OFF LOAD, PROCEED STRAIGHT AND TURN LEFT INTO D254 INTO DAGGARKRAAL TAXI RANK OFF LOAD AND LOAD. RETURN ROUTE – FROM DAGGAKRAAL LOAD AND JOIN D254 ROAD AND PROCEED TO JOIN N11 TO AMERSFOORT TAXI RANK AND LOAD, PROCEED TO JOIN R35 AND TURN RIGHT INTO P97/1 ROAD, PROCEED TO PERDEKOP TOWN AND LOAD, THEN PROCEED TO TURN RIGHT INTO DURBAN STREET, AND JOIN R23, AND PROCEED TO STANDERTON, PROCEED TO R23 AND PASS GREYLINGSTAD, AND PROCEED WITH R23 TO PASS BALFOUR AND JOIN N3 FREEWAY AND OFF LOAD VOSLOORUS (GOLD-SPOT RANK) AND PROCEED WITH N3 TO JOHANNESBURG (PARK-CITY TAXI RANK) AND OFF LOAD.
- 7.1.1.4. JOHANNESBURG PARK CITY MAIN TAXI RANK (Origin), Daggakraal 1 (Seme Rural) (Destination) -GPCOJ(TDTA)8301.A1(1001S082025V10219567)FROM JOHANNESBURG PARK CITY TAXI RANK LOAD, TURN RIGHT INTO WANDERERS STREET, TURN RIGHT INTO DE VILLIERS STREET, TURN RIGHT INTO RISSIK STREET, TURN RIGHT INTO SMITH STREET, PROCEED STRAIGHT INTO SARATOGA, PROCEED STRAIGHT INTO CHARLTON TERRACE, TURN RIGHT INTO SIVEWRIGHT, PROCEED STRAIGHT INTO M2 EAST, TURN LEFT INTO N3, PROCEED STRAIGHT INTO HEILDELBURG, TURN LEFT INTO R23 STANDERTON, PROCEED STRAIGHT UNTIL PERDEKOP OFF LOAD, PROCEED STRAIGHT WITH P97/1, PROCEED STRAIGHT WITH R35, ARMERSFOORT PROCEED STRAIGHT INTO N11 OFF LOAD, PROCEED STRAIGHT AND TURN LEFT INTO D254 INTO DAGGAKKRAAL TAXI RANK OFF LOAD AND LOAD. RETURN ROUTE – FROM DAGGAKRAAL LOAD AND JOIN D254 ROAD AND PROCEED TO JOIN N11 TO AMERSFOORT TAXI RANK AND LOAD, PROCEED TO JOIN R35 AND TURN RIGHT INTO P97/1 ROAD, PROCEED TO PERDEKOP TOWN AND LOAD, THEN PROCEED TO TURN RIGHT INTO DURBAN STREET, AND JOIN R23, AND PROCEED TO STANDERTON, PROCEED TO R23 AND PASS GREYLINGSTAD, AND PROCEED WITH R23 TO PASS BALFOUR AND JOIN N3 FREEWAY AND OFF LOAD VOSLOORUS (GOLD-SPOT RANK) AND PROCEED WITH N3 TO JOHANNESBURG (PARK-CITY TAXI RANK) AND OFF LOAD

7.2.) Current List of Routes

7.2.1.) Minibus taxi-type service

- 7.2.1.1. JOHANNESBURG PARK CITY MAIN TAXI RANK (Origin), Daggakraal 1 (Seme Rural) (Destination) -GPCOJ(TDTA)8301.INP(1001S082025V10122897)FROM JOHANNESBURG PARK CITY TAXI RANK LOAD, TURN RIGHT INTO WANDERERS STREET, TURN RIGHT INTO DE VILLIERS STREET, TURN RIGHT INTO RISSIK STREET, TURN RIGHT INTO SMITH STREET, PROCEED STRAIGHT INTO SARATOGA, PROCEED STRAIGHT INTO CHARLTON TERRACE, TURN RIGHT INTO SIVEWRIGHT, PROCEED STRAIGHT INTO M2 EAST, TURN LEFT INTO N3,PROCEED STRAIGHT INTO HEILDELBURG, TURN LEFT INTO R23,PROCEED STRAIGHT INTO STANDERTON, PROCEED STRAIGHT INTO P/5, OFF LOAD ALONG THE ROUTE ON ALL FARMS UNTIL JOIN R35, ARMERSFOORT PROCEED STRAIGHT INTO N11 OFF LOAD, PROCEED STRAIGHT AND TURN LEFT INTO D254 INTO DAGGARKRAAL TAXI RANK OFF LOAD AND LOAD AND RETURN BACK SAME ROUTE TO JOHANNESBURG PARK CITY TAXI RANK.
- 7.2.1.2. JOHANNESBURG PARK CITY MAIN TAXI RANK (Origin), Daggakraal 1 (Seme Rural) (Destination) -GPCOJ(TDTA)8301.A1.INP(1001S082025V10122898)FROM JOHANNESBURG PARK CITY TAXI RANK LOAD, TURN RIGHT INTO WANDERERS STREET, TURN RIGHT INTO DE VILLIERS STREET, TURN RIGHT INTO RISSIK STREET, TURN RIGHT INTO SMITH STREET, PROCEED STRAIGHT INTO SARATOGA, PROCEED STRAIGHT INTO CHARLTON TERRACE, TURN RIGHT INTO SIVEWRIGHT, PROCEED STRAIGHT INTO M2 EAST, TURN LEFT INTO N3, PROCEED STRAIGHT INTO HEILDELBURG, TURN LEFT INTO R23 STANDERTON, PROCEED STRAIGHT UNTIL PERDEKOP OFF LOAD, PROCEED STRAIGHT WITH P97/1, PROCEED STRAIGHT WITH R35, ARMERSFOORT PROCEED STRAIGHT INTO N11 OFF LOAD, PROCEED STRAIGHT AND TURN LEFT INTO D254 INTO DAGGARKRAAL TAXI RANK OFF LOAD AND LOAD AND RETURN BACK SAME ROUTE TO JOHANNESBURG PARK CITY TAXI RANK.

1) AOGPGP0118912 2) J.M MNISI 6012255957085 7	3) 7TH STREET NO.15, MARLVERN, JOHANNESBURG, 2094 THUTHUKANI DAGGASKRAAL TAXI ASSOCIATION
4) LGPGP0167585 Amendment of Route6)	5) 1 x 13 (Seating) Gazette Number: AMEND 29 (18 Apr 2017)

7.1.) Proposed List of Routes

7.1.1.) Minibus taxi-type service

- 7.1.1.1. JOHANNESBURG PARK CITY MAIN TAXI RANK (Origin), Daggakraal 1 (Seme Rural) (Destination) -GPCOJ(TDTA)8301.INP(1001S082025V10122897)FROM JOHANNESBURG PARK CITY TAXI RANK LOAD, TURN RIGHT INTO WANDERERS STREET, TURN RIGHT INTO DE VILLIERS STREET, TURN RIGHT INTO RISSIK STREET, TURN RIGHT INTO SMITH STREET, PROCEED STRAIGHT INTO SARATOGA, PROCEED STRAIGHT INTO CHARLTON TERRACE,TURN RIGHT INTO SIVEWRIGHT, PROCEED STRAIGHT INTO M2 EAST, TURN LEFT INTO N3,PROCEED STRAIGHT INTO HEILDELBURG, TURN LEFT INTO R23,PROCEED STRAIGHT INTO STANDERTON, PROCEED STRAIGHT INTO P/5, OFF LOAD ALONG THE ROUTE ON ALL FARMS UNTIL JOIN R35, ARMERSFOORT PROCEED STRAIGHT INTO N11 OFF LOAD, PROCEED STRAIGHT AND TURN LEFT INTO D254 INTO DAGGARKRAAL TAXI RANK OFF LOAD AND LOAD AND RETURN BACK SAME ROUTE TO JOHANNESBURG PARK CITY TAXI RANK.
- 7.1.1.2. JOHANNESBURG PARK CITY MAIN TAXI RANK (Origin), Daggakraal 1 (Seme Rural) (Destination) -GPCOJ(TDTA)8301.A1.INP(1001S082025V10122898)FROM JOHANNESBURG PARK CITY TAXI RANK LOAD, TURN RIGHT INTO WANDERERS STREET, TURN RIGHT INTO DE VILLIERS STREET, TURN RIGHT INTO RISSIK STREET, TURN RIGHT INTO SMITH STREET, PROCEED STRAIGHT INTO SARATOGA, PROCEED STRAIGHT INTO CHARLTON TERRACE, TURN RIGHT INTO SIVEWRIGHT, PROCEED STRAIGHT INTO M2 EAST, TURN LEFT INTO N3, PROCEED STRAIGHT INTO HEILDELBURG, TURN LEFT INTO R23 STANDERTON, PROCEED STRAIGHT UNTIL PERDEKOP OFF LOAD, PROCEED STRAIGHT WITH P97/1, PROCEED STRAIGHT WITH R35, ARMERSFOORT PROCEED STRAIGHT INTO N11 OFF LOAD, PROCEED STRAIGHT AND TURN LEFT INTO D254 INTO DAGGARKRAAL TAXI RANK OFF LOAD AND LOAD AND RETURN BACK SAME ROUTE TO JOHANNESBURG PARK CITY TAXI RANK.
- 7.1.1.3. JOHANNESBURG PARK CITY MAIN TAXI RANK (Origin), Daggakraal 1 (Seme Rural) (Destination) -GPCOJ(TDTA)8301(1001S082025V10219572)FROM JOHANNESBURG PARK CITY TAXI RANK LOAD, TURN RIGHT INTO WANDERERS STREET, TURN RIGHT INTO DE VILLIERS STREET, TURN RIGHT INTO RISSIK STREET, TURN RIGHT INTO SMITH STREET, PROCEED STRAIGHT INTO SARATOGA, PROCEED STRAIGHT INTO CHARLTON TERRACE, TURN RIGHT INTO SIVEWRIGHT, PROCEED STRAIGHT INTO M2 EAST, TURN LEFT INTO N3,PROCEED STRAIGHT INTO HEILDELBURG, TURN LEFT INTO R23,PROCEED STRAIGHT INTO STANDERTON, PROCEED STRAIGHT INTO P/5, OFF LOAD ALONG THE ROUTE ON ALL FARMS UNTIL JOIN R35, ARMERSFOORT PROCEED STRAIGHT INTO N11 OFF LOAD, PROCEED STRAIGHT AND TURN LEFT INTO D254 INTO DAGGARKRAAL TAXI RANK OFF LOAD AND LOAD. RETURN ROUTE – FROM DAGGAKRAAL LOAD AND JOIN D254 ROAD AND PROCEED TO JOIN N11 TO AMERSFOORT TAXI RANK AND LOAD, PROCEED TO JOIN R35 AND TURN RIGHT INTO P97/1 ROAD, PROCEED TO DEPDEKOR TOWN AND LOAD. THEN PROCEED TO JOIN R35 AND TURN RIGHT INTO P97/1 ROAD, PROCEED

TO PERDEKOP TOWN AND LOAD, THEN PROCEED TO TURN RIGHT INTO DURBAN STREET, AND JOIN R23, AND PROCEED TO STANDERTON, PROCEED TO R23 AND PASS GREYLINGSTAD, AND PROCEED WITH R23 TO PASS BALFOUR AND JOIN N3 FREEWAY AND OFF LOAD VOSLOORUS (GOLD-SPOT RANK) AND PROCEED WITH N3 TO JOHANNESBURG (PARK-CITY TAXI RANK) AND OFF LOAD. 7.1.1.4. JOHANNESBURG PARK CITY MAIN TAXI RANK (Origin), Daggakraal 1 (Seme Rural) (Destination) -GPCOJ(TDTA)8301.A1(1001S082025V10219567)FROM JOHANNESBURG PARK CITY TAXI RANK LOAD, TURN RIGHT INTO WANDERERS STREET, TURN RIGHT INTO DE VILLIERS STREET, TURN RIGHT INTO RISSIK STREET, TURN RIGHT INTO SMITH STREET, PROCEED STRAIGHT INTO SARATOGA, PROCEED STRAIGHT INTO CHARLTON TERRACE, TURN RIGHT INTO SIVEWRIGHT, PROCEED STRAIGHT INTO M2 EAST, TURN LEFT INTO N3, PROCEED STRAIGHT INTO HEILDELBURG, TURN LEFT INTO R23 STANDERTON, PROCEED STRAIGHT UNTIL PERDEKOP OFF LOAD, PROCEED STRAIGHT WITH P97/1, PROCEED STRAIGHT WITH R35, ARMERSFOORT PROCEED STRAIGHT INTO N11 OFF LOAD, PROCEED STRAIGHT AND TURN LEFT INTO D254 INTO DAGGARKRAAL TAXI RANK OFF LOAD AND LOAD. RETURN ROUTE – FROM DAGGAKRAAL LOAD AND JOIN D254 ROAD AND PROCEED TO JOIN N11 TO AMERSFOORT TAXI RANK AND LOAD, PROCEED TO JOIN R35 AND TURN RIGHT INTO P97/1 ROAD, PROCEED TO PERDEKOP TOWN AND LOAD, THEN PROCEED TO TURN RIGHT INTO DURBAN STREET, AND JOIN R23, AND PROCEED TO STANDERTON, PROCEED TO R23 AND PASS GREYLINGSTAD, AND PROCEED WITH R23 TO PASS BALFOUR AND JOIN N3 FREEWAY AND OFF LOAD VOSLOORUS (GOLD-SPOT RANK) AND PROCEED WITH N3 TO JOHANNESBURG (PARK-CITY TAXI RANK) AND OFF LOAD

- 7.2.) Current List of Routes
- 7.2.1.) Minibus taxi-type service
- 7.2.1.1. JOHANNESBURG PARK CITY MAIN TAXI RANK (Origin), Daggakraal 1 (Seme Rural) (Destination) -GPCOJ(TDTA)8301.INP(1001S082025V10122897)FROM JOHANNESBURG PARK CITY TAXI RANK LOAD, TURN RIGHT INTO WANDERERS STREET, TURN RIGHT INTO DE VILLIERS STREET, TURN RIGHT INTO RISSIK STREET, TURN RIGHT INTO SMITH STREET, PROCEED STRAIGHT INTO SARATOGA, PROCEED STRAIGHT INTO CHARLTON TERRACE, TURN RIGHT INTO SIVEWRIGHT, PROCEED STRAIGHT INTO M2 EAST, TURN LEFT INTO N3,PROCEED STRAIGHT INTO HEILDELBURG, TURN LEFT INTO R23,PROCEED STRAIGHT INTO STANDERTON, PROCEED STRAIGHT INTO P/5, OFF LOAD ALONG THE ROUTE ON ALL FARMS UNTIL JOIN R35, ARMERSFOORT PROCEED STRAIGHT INTO N11 OFF LOAD, PROCEED STRAIGHT AND TURN LEFT INTO D254 INTO DAGGARKRAAL TAXI RANK OFF LOAD AND LOAD AND RETURN BACK SAME ROUTE TO JOHANNESBURG PARK CITY TAXI RANK.

7.2.1.2. JOHANNESBURG PARK CITY MAIN TAXI RANK (Origin), Daggakraal 1 (Seme Rural) (Destination) -GPCOJ(TDTA)8301.A1.INP(1001S082025V10122898)FROM JOHANNESBURG PARK CITY TAXI RANK LOAD, TURN RIGHT INTO WANDERERS STREET, TURN RIGHT INTO DE VILLIERS STREET, TURN RIGHT INTO RISSIK STREET, TURN RIGHT INTO SMITH STREET, PROCEED STRAIGHT INTO SARATOGA, PROCEED STRAIGHT INTO CHARLTON TERRACE, TURN RIGHT INTO SVEWRIGHT, PROCEED STRAIGHT INTO M2 EAST, TURN LEFT INTO N3, PROCEED STRAIGHT INTO HEILDELBURG, TURN LEFT INTO R23 STANDERTON, PROCEED STRAIGHT UNTIL PERDEKOP OFF LOAD, PROCEED STRAIGHT WITH P97/1, PROCEED STRAIGHT WITH R35, ARMERSFOORT PROCEED STRAIGHT INTO N11 OFF LOAD, PROCEED STRAIGHT AND TURN LEFT INTO D254 INTO DAGGARKRAAL TAXI RANK OFF LOAD AND LOAD AND RETURN BACK SAME ROUTE TO JOHANNESBURG PARK CITY TAXI RANK.

1) AOGPGP0119912 2) EM BULANE 6311230951084 5	3) 2145 MTHIMKULU STREET, PHOMOLONG SECTION , TEMBISA, 1639 ALEXANDRA RANDBURG MIDRAND SANDTON LOCAL AND LONG DISTANCE TAXI ASSOCIATION
4) LGPGP0138123 Amendment of Route6)	5) 1 x 14 (Seating) Gazette Number: AMEND 29 (18 Apr 2017)

7.1.) Proposed List of Routes

7.1.1.) Minibus taxi-type service

- 7.1.1.1. ALEXANDRA MAIN TAXI RANK @ 15TH AVENUE (Origin), Sunnnghill (Midrand / Ivory Park) (Destination) -GPCOJ(ARMSTA)0201(1205IE1205J700138574)FROM 15TH AVENUE TAXI RANK IN ALEXANDRA LOAD, TURN LEFT INTO ROOSEVELDT STREET,TURN RIGHT INTO 16TH AVENUE,TURN LEFT INTO LONDON ROAD,TURN LEFT INTO N3,PROCEED STRAIGHT INTO WESTERN BYPASS,TURN RIGHT INTO RIVONIA ROAD,PROCEED STRAIGHT INTO LINKS ROAD,TURN RIGHT INTOI NAIVASHA ROAD, PROCEED STRAIGHT INTO SUNNINGHILL SHOPPING CENTRE TAXI RANK DROP OFF AND LOAD AND BACK THE SAME ROUT TO 15TH AVENUE TAXI RANK.
- 7.1.1.2. ALEXANDRA PAN AFRICA TAXI RANK (Origin), Sunnnghill (Midrand / Ivory Park) (Destination) -GPCOJ(ARMSTA)0201A1(1001NM1205J700138575) ALEXANDRA PAN AFRICAN TAXI RANK SUNNINGHILL SHOPPING CENTRE TEMPORARY ALLOCATED TAXI RANK FROM ALEXANDRA PAN AFRICAN TAXI RANK LOAD, TURN LEFT INTO 3rd STREET, TURN RIGHT INTO WATT STREET, TURN RIGHT INTO OLD PRETORIA ROAD, TURN LEFT INTO MARLBORO DRIVE, TURN RIGHT INTO BOWLING AVENUE, PROCEED STRAIGHT INTO NANYUKI ROAD, TURN LEFT INTO TANA ROAD, PROCEED INTO SUNNING HILL SHOPPING CENTRE

TEMPORARY ALLOCATED TAXI RANK AND RETURN BACK THE SAME ROUTE TO ALEXANDRA PAN AFRICAN TAXI RANK.

- 7.1.1.3. Pan Africa (Third & Second) (Origin), Sunnnghill (Midrand / Ivory Park) (Destination) -GPCOJ(ARMSTA)0201A3(1000HL1205J700138583) ALEXANDRA PAN AFRICAN TAXI RANK SUNNINGHILL SHOPPING CENTRE TEMPORARY ALLOCATED TAXI RANK FROM ALEXANDRA PAN AFRICAN TAXI RANK LOAD, TURN LEFT INTO 3rd STREET, TURN RIGHT INTO WATT STREET, TURN RIGHT INTO OLD PRETORIA ROAD, TURN LEFT INTO WOODMEAD DRIVE, TURN LEFT INTO MAXWELL DRIVE, PROCEED STRAIGHT INTO SPITFIRE STREET, TURN LEFT INTO TUDOR STREET, TURN RIGHT INTO LINGERETT AVENUE, TURN LEFT INTO TANA ROAD INTO SUNNINGHILL SHOPPING CENTRE DROP OFF AND LOAD AND RETURN BACK SAME ROUTE TO PAN AFRICAN TAXI RANK TAXI RANK.
- 7.1.1.4. ALEXANDRA MAIN TAXI RANK @ 15TH AVENUE (Origin), Sunnnghill (Midrand / Ivory Park) (Destination) -GPCOJ(ARMSTA)0201 A1(1205)E1205J700138584)FROM 15TH AVENUE TAXI RANK IN ALEXANDRA LOAD, TURN LEFT INTO ROOSEVELDT STREET,TURN RIGHT INTO 16TH AVENUE,TURN LEFT INTO LONDON ROAD,TURN LEFT INTO N3,TURN LEFT INTO DE VILLIERS GRAAF MOTORWAY,TURN RIGHT INTO WOODMEAD DRIVE,TURN LEFT INTO MAXWELL DRIVE,PROCEED STRAIGHT INTO SPITFIRE STREET,TURN LEFT INTO TUDOR STREET,TURN RIGHT INTO LINGERETT AVENUE,TURN LEFT INTO TANA ROAD,TURN LEFT INTO NAIVASHA STREET,DROP OFF AND LOAD AT PICK UP POINT AT CORNER MALINDI ROAD AND NAIVASHA ROAD,TURN RIGHT INTO SUNNINGHILL SHOPPING CENTRE DROP OFF AND LOAD AND RETURN BACK SAME ROUTE TO 15TH AVENUE TAXI RANK.
- 7.1.1.5. ALEXANDRA MAIN TAXI RANK @ 15TH AVENUE (Origin), Wynberg (Sandton / Rosebank) (Destination) -GPCOJ(ARMSTA)0202(1205IE1205IB00138586) ALEXANDRA 15th AVENUE TAXI RANK WYNBERG CORNER 6TH STREET & ROTTENBACHT TEMPORARY ALLOCATED TAXI RANK FROM 15TH AVENUE TAXI RANK IN ALEXANDRA LOAD, TURN RIGHT INTO ROOSEVELDT, TURN RIGHT INTO 13TH AVENUE, TURN RIGHT INTO LONDON ROAD,PROCEED STRAIGHT INTO ARKWRIGHT, TURN RIGHT INTO CORNER 6TH STREET AND ROTTENBACHT STREET DROP OFF AND LOAD.

RETURN ROUTE: TURN RIGHT INTO ROUTTENBACHT STREET, TURN RIGHT INTO 5TH STREET, TURN LEFT INTO AWKRIGHT AND BACK THE SAME WAY.

7.1.1.6. ALEXANDRA PAN AFRICA TAXI RANK (Origin), Wynberg (Sandton / Rosebank) (Destination) -GPCOJ(ARMSTA)0202A1(1001NM1205IB00138587) ALEXANDRA PAN AFRICAN TAXI RANK WYNBERG CORNER 6TH STREET & ROTENBACHT TEMPOORARY ALLOCATED TAXI RANLK FROM ALEXANDRA PAN AFRICAN TAXI RANK LOAD, TURN LEFT INTO 3RD STRET, TURN RIGHT INTO WATT STREET, TURN RIGHT INTO OLD PRETRORIA ROAD, TURN LEFT INTO THORA CRESCENT, TURN LEFT INTO 5TH STREET, TURN RIGHT INTO ANDRIES STREET, TURN LEFT INTO 6TH STREET, TURN LEFT INTO ROUTTENBACHT STREET DROP OFF AND LOAD.

RETURN ROUTE: TURN LEFT INTO 6TH STREET, TURN RIGHT INTO ANDRIES AND BACK THE SAME ROUTE TO ALEXANDRA PAN AFRICAN TAXI RANK.

- 7.1.1.7. ALEXANDRA MAIN TAXI RANK @ 15TH AVENUE (Origin), MIDRAND MAIN TAXI RANK @ HALFWAY HOUSE (Destination) - GPCOJ(ARMSTA)0203(1001KI1001KN00138590)FROM 15TH AVENUE TAXI RANK IN ALEXANDRA LOAD, TURN LEFT INTO ROOSEVELDT, TURN RIGHT 16TH AVENUE, TURN LEFT INTO LONDON ROAD,TURN LEFT INTO N3,TURN RIGHT INTO N1 NORTH,TURN RIGHT INTO ALLANDALE ROAD,TURN LEFT INTO OLD PRETORIA ROAD,PROCEED STRAIGHT INTO MIDRAND TAXI RANK DROP OFF AND LOAD AND RETURN BACK THE SAME ROUTE TO ALEXANDRA 15TH AVENUE TAXI RANK.
- 7.1.1.8. ALEXANDRA PAN AFRICA TAXI RANK (Origin), MIDRAND MAIN TAXI RANK @ HALFWAY HOUSE (Destination) -GPCOJ(ARMSTA)0203A1(1001NM1001KN00138596)FROM ALEXANDRA PAN AFRICAN TAXI RANK LOAD,TURN LEFT INTO 3RD STRET,TURN RIGHT INTO WATT STREET,TURN RIGHT INTO OLD PRETORIA ROAD,PROCEED STRAIGHT AND TURN LEFT INTO ALLANDALE ROAD,TURN RIGHT INTO OLD PRETORIA ROAD,INTO MIDRAND TAXI RANK DROP OFF AND LOAD AND RETRUN BACK THE SAME ROUTE TO PAN AFRICAN TAXI RANK IN ALEXANDRA.
- 7.1.1.9. ALEXANDRA MAIN TAXI RANK @ 15TH AVENUE (Origin), SOUTH (Bruma Lake) (Destination) -GPCOJ(ARMSTA)0204(1001KI136ARA00138598)ALEXANDRA 15TH AVENUE TAXI RANK EASTBANK TEMPORARY ALLOCATED TAXI RANK FROM 15TH AVENUE TAXI RANK IN ALEXANDRA LOAD, TURN LEFT INTO ROOSEVELDT, TURN RIGHT INTO LOMBARDY RAOD, TURN LEFT INTO SOUTH AFRICAN AVENUE, TURN LEFT INTO AFRICA CRESCENT

,STRAIGHT INTO SOUTH AFRICA BOULEVARD,DROP OFF AND LOAD AND RETURN BACK SAME ROUTE TO ALEXANDRA 15TH AVENUE TAXI RANK.

(JOINT VENTURE WITH ATA)

- 7.1.1.1 ALEXANDRA PAN AFRICA TAXI RANK (Origin), SOUTH (Bruma Lake) (Destination) -GPCOJ(ARMSTA)0204A1(1001NM136ARA00138602) ALEXANDRA PAN AFRICAN TAXI RANK EASTBANK TEMPORARY ALLOCATED TAXI RANK FROM ALEXANDRA PAN AFRICAN TAXI RANK LOAD, TURN LEFT INTO 3RD STREET, TURN RIGHT INTO WATT STREET, TURN RIGHT INTO 1ST STREET, TURN LEFT INTO ROOSEVELDT STREET, TURN LEFT INTO EASTBANK AVENUE, TURN RIGHT INTO ALGERIA DRIVE, STRAIGHT INTO SOUTH AFRICA BLVD, DROP OFF AND LOAD AND RETRUN BACK SAME ROUTE TO ALEXANDRA PAN AFRICAN TAXI RANK. (JOINT VENTURE WITH ATA)
- 7.1.1.1 ALEXANDRA PAN AFRICA TAXI RANK (Origin), SOUTH (Bruma Lake) (Destination) -GPCOJ(ARMSTA)0204A2(1001NM136ARA00138606) ALEXANDRA PAN AFRICANTAXI RANK EASTBANK TEMPORARY ALLOCATED TAXI RANK FROM ALEXANDRA PAN AFRICAN TAXI RANK LOAD,TURN LEFT INTO 3RD STRET,TURN LEFT INTO WATT STREET,TURN RIGHT INTO 2ND STREET,TURN LEFT INTO LONDON ROAD,TURN LEFT INTO LOMBARDY ROAD,TURN RIGHT INTO SOUTH AFRICA,TURN LEFT INTO AFRICA CRESCENT PROCEED STRAIGHT INTO SOUTH AFRICA BLVD,DROP OFF AND LOAD AND RETRUN BACK SAME ROUTE TO ALEXANDRA PAN AFRICAN TAXI RANK. (JOINT VENTURE WITH ATA)
- 7.1.1.1 ALEXANDRA MAIN TAXI RANK @ 15TH AVENUE (Origin), Fourways (Diepsloot) (Destination) -GPCOJ(ARMSTA)0206(1001KI1205HS00138610) ALEXANDRA 15TH AVENUE TAXI RANK FOURWAYS MALL TEMPORARY ALLOCATED TAXI RANK FROM 15TH AVENUE TAXI RANK IN ALEXANDRA LOAD, TURN RIGHT INTO ROOSEVELDT, TURN RIGHT 16TH AVENUE, TURN LEFT INTO LONDON ROAD, TURN LEFT INTO N3,PROCEED STRAIGHT INTO WESTERN BYPASS, TURN RIGHT INTO WILLIAM NICOLE DRIVE, TURN LEFT INTO FOURWAYS BLVD, TURN LEFT INTO FOURWAYS MALL TEMPPORARY ALLOCATED TAXI RANK DROP OF AND LOAD AND RETURN BACK THE SAME ROUTE TO 15TH AVENUE TAXI RANK .
- 7.1.1.1 ALEXANDRA PAN AFRICA TAXI RANK (Origin), Fourways Mall (Witkoppen Road) (Destination) -GPCOJ(ARMSTA)0206A1(1001NM1000GI00138612)FROM ALEXANDRA PAN AFRICAN TAXI RANK LOAD, TURN LEFT INTO 3RD STREET, TURN RIGHT INTO WATT STREET, TURN RIGHT INTO OLD PRETORIA ROAD., TURN LEFT INTO MARLBORO DRIVE, TURN RIGHT INTO BOWLING, TURN LEFT INTO SOUTH ROAD, TURN RIGHT INTO RIVONIA ROAD, TURN LEFT INTO WITKOPPEN ROAD, TURN LEFT INTO MONTECASSINO BLVD, TURN RIGHT INTO WILLIAM NICOLE DRIVE, TURN LEFT INTO FOURWAYS BLVD, TURN LEFT INTO FOURWAYS MALL TEMPORARY ALLOCATED TAXI RANK DROP OF AND LOAD AND RETURN BACK THE SAME ROUTE TO PAN AFRICAN TAXI RANK.
- 7.1.1.1 ALEXANDRA PAN AFRICA TAXI RANK (Origin), LOMBARDY (Fourways) (Destination) GPCOJ(ARMSTA)0204A3 (1001NM1363FY00138614)ALEXANDRA PAN AFRICANTAXI RANK EASTBANK TEMPORARY ALLOCATED TAXI RANK FROM ALEXANDRA PAN AFRICAN TAXI RANK LOAD, TURN LEFT INTO 3RD STRET, TURN LEFT INTO WATT STREET, TURN RIGHT INTO 1ST STREET, TURN RIGHT INTO SELBOURNE STREET, TURN RIGHT INTO 12TH AVENUE, TURN LEFT INTO ROOSEVELDT, TURN LEFT INTO LOMBARDY STREET, PROCEED STRAIGHT INTO CORNER ALGERIA DRIVE AND SOUTH AFRICA BLVD, DROP OFF AND LOAD AND RETURN BACK SAME ROUTE TO ALEXANDRA PAN AFRICAN TAXI RANK. (JOINT VENTURE WITH ATA)
- 7.1.1.1 ALEXANDRA MAIN TAXI RANK @ 15TH AVENUE (Origin), Morningside (Sandton / Rosebank) (Destination) -GPCOJ(ARMSTA)0207(1001KI1205X700138616)FROM 15TH AVENUE TAXI RANK IN ALEXANDRA, TURN RIGHT INTO ROOSEVELDT,TURN LEFT INTO 13TH AVENUE,TURN RIGHT INTO LONDON ROAD,PROCEED STRAIGHT INTO AWRIGHT STREET,TURN TURN LEFT INTO GRAYSTON,TURN RIGHT INTO RIVONIA ROAD,TURN LEFT INTO OUTSPAN, TURN RIGHT INTO BALLYCLARE DRIVE, TURN RIGHT INTO COLLERAIN ROAD, TURN LEFT INTO CORNER BRYANSTON DRIVE AND CAMBRIDGE ROAD AT MORNINGSIDE DROP OFF AND LOAD AND RETURN BACK THE SAME WAY TO 15TH AVENUE TAXI RANK

(JOINT VENTURE -ATA).

7.1.1.1 ALEXANDRA MAIN TAXI RANK @ 15TH AVENUE (Origin), FOURWAYS TEMPORARY ALLOCATED TAXI RANK (Destination) - GPCOJ(ARMSTA)0206 (1001KI1001NS00138617)ALEXANDRA 15TH AVENUE TAXI RANK FOURWAYS MALL TEMPORARY ALLOCATED TAXI RANK FROM 15TH AVENUE TAXI RANK IN ALEXANDRA LOAD, TURN RIGHT INTO ROOSEVELDT, TURN RIGHT 16TH AVENUE, TURN LEFT INTO LONDON ROAD,TURN LEFT INTO N3,PROCEED STRAIGHT INTO WESTERN BYPASS,TURN RIGHT INTO WILLIAM NICOLE DRIVE,TURN LEFT INTO FOURWAYS BLVD, TURN LEFT INTO FOURWAYS MALL TEMPPORARY ALLOCATED TAXI RANK DROP OF AND LOAD AND RETURN BACK THE SAME ROUTE TO 15TH AVENUE TAXI RANK. 7.1.1.1 ALEXANDRA MAIN TAXI RANK @ 15TH AVENUE (Origin), Morningside (Sandton / Rosebank) (Destination) -GPCOJ(ARMSTA)0207A1(1001KI1205X700138618)FROM ALEXANDRA PAN AFRICAN TAXI RANK LOAD,TURN LEFT INTO 3RD STREET,TURN RIGHT INTO WATT STREET ,TURN RIGHT INTO OLD PRETORIA ROAD.,TURN LEFT INTO MARLBORO DRIVE,TURN RIGHT INTO BOWLING,TURN LEFT INTO SOUTH ROAD,TURN RIGHT INTO RIVONIA ROAD TURN LEFT INTO OUTSPAN, TURN RIGHT INTO BALLYCLARE DRIVE, TURN RIGHT INTO COLLERAIN ROAD, TURN LEFT INTO SUMMIT ROAD,TURN RIGHT INTO CORNER BRYANSTON DRIVE AND CAMBRIDGE ROAD AT MORNINGSIDE DROP OFF AND LOAD AND RETURN BACK THE SAME WAY TO PAN AFRICAN TAXI RANK

(JOINT VENTURE -ATA).

- 7.1.1.1 ALEXANDRA MAIN TAXI RANK @ 15TH AVENUE (Origin), Leeukop Prison (M71 Highway) (Destination) -GPCOJ(ARMSTA)0208 (1001KI1000GL00138619)ALEXANDRA 15TH AVENUE TAXI RANK LEEUKOP PRISON TEMPORARY ALLOCATED TAXI RANK FROM 15TH AVENUE TAXI RANK IN ALEXANDRA LOAD, TURN RIGHT INTO ROOSEVELDT, TURN LEFT INTO 13TH AVENUE,TURN RIGHT INTO LONDON ROAD,TURN RIGHT INTO OLD PRETORIA ROAD,TURN LEFT INTO MARLBORO DRIVE ,TURN RIGHT INTO BOWLING ROAD,TURN LEFT INTO SOUTH STREET,TURN RIGHT INTO RIVONIA ROAD,TURN RIGHT INTO OUTSPAN, TURN RIGHT INTO BALLY CLARE DRIVE,TURN RIGHT INTO COLERAINE DRIVE,TURN LEFT INTO SUMMIT ROAD,TURN RIGHT INTO DOVENSHIRE AVENUE,TURN RIGHT INTO CAMBRIDGE ROAD,PROCED STRAIGHT INTO UMHLANGA AVENUE,TURN LEFT INTO UMKOMAAZ STREET,TURN RIGHT INTO ISIPINGO STREET, TURN RIGHT INTO DROP OFF AND LOAD AND RETURN BACK SAME ROUTE TO 15TH AVENUE TAXI RANK (JOINT VENTURE-ATA)
- 7.1.1.1 ALEXANDRA PAN AFRICA TAXI RANK (Origin), Leeukop Prison (M71 Highway) (Destination) -GPCOJ(ARMSTA)0208A1(1001NM1000GL00138620)FROM ALEXANDRA PAN AFRICAN TAXI RANK LOAD,TURN LEFT INTO 3RD STREET,TURN RIGHT INTO WATT STREET ,TURN RIGHT INTO OLD PRETORIA ROAD.,TURN LEFT INTO MARLBORO DRIVE,TURN RIGHT INTO BOWLING,TURN LEFT INTO SOUTH ROAD, TURN RIGHT INTO RIVONIA ROAD,TURN LEFT INTO WITKOPPEN STREET ,TURN RIGHT INTO MAIN ROAD(R55),INTO LEEUWKOP PRISON TEMPORARY ALLOCATED TAXI RANK DROP OFF AND LOAD AND RETURN BACK SAME ROUTE TO PAN AFRICAN TAXI RANK.

(JOINT VENTURE – ATA)

- 7.1.1.2 ALEXANDRA MAIN TAXI RANK @ 15TH AVENUE (Origin), Leeukop Prison (M71 Highway) (Destination) -GPCOJ(ARMSTA)0209(1001KI1000GL00138621)FROM 15TH AVENUE TAXI RANK IN ALEXANDRA LOAD, TURN RIGHT INTO ROOSEVELDT, TURN LEFT INTO 13TH AVENUE,TURN RIGHT INTO LONDON ROAD,TURN RIGHT INTO OLD PRETORIA ROAD,TURN LEFT INTO MARLBORO DRIVE, TURN RIGHT INTO BOWLING ROAD,TURN LEFT INTO SOUTH STREET,TURN RIGHT INTO RIVONIA ROAD,TURN LEFT INTO WITKOPPEN ROAD,TURN RIGHT INTO UMHLANGA AVENUE,TURN LEFT INTO UMKOMAAS STREET,TURN RIGHT INTO ISIPINGO ROAD,TURN RIGHT INTO LEEUKOP STAIRS DROP OFF AND LOAD AND RETURN BACK SAME ROUTE TO 15TH AVENUE TAXI RANK. (JOINT VENTURE –ATA)
- 7.1.1.2 ALEXANDRA PAN AFRICA TAXI RANK (Origin), HELEN (Buccleugh) (Destination) -GPCOJ(ARMSTA)0212A1(1001NM136IIH00138622)FROM ALEXANDRA PAN AFRICAN TAXI RANK LOAD,TURN LEFT NTO 3RD STREET,TURN RIGHT INTO WATT STREET ,TURN RIGHT INTO OLD PRETORIA ROAD,PROCEED STRAIGHT INTO CORNER NORTHWAY AND OLD PRETORIA ROAD DROP OFF AND LOAD,PROCEED STRAIGHT AND TURN RIGHT INTO GIBSON DRIVE WEST,TURN LEFT INTO BUCCLEUCH RYLAAN,TURN LEFT INTO MARGARET AVENUE,TURN LEFT INTO HELEN STREET, DROP OFF AND LOAD, INTO BUCCLEUCH TEMPORARY ALLOCATED TAXI RANK AND RETURN BACK SAME ROUTE TO ALEXANDRA PAN AFRICAN TAXI RANK.
- 7.1.1.2 ALEXANDRA MAIN TAXI RANK @ 15TH AVENUE (Origin), HELEN (Buccleugh) (Destination) -GPCOJ(ARMSTA)0212(1001KI136IIH00138623)FROM 15TH AVENUE TAXI RANK IN ALEXANDRA LOAD, TURN LEFT INTO ROOSEVELD STREET, TURN LEFT INTO LOMBARDY ROAD,TURN RIGHT INTO FAR EAST DRIVE,PROCEED STRAIGHT INTO CORNER NORTH WAY AND OLDENSWAY DROP OFF AND LOAD ,TURN RIGHT INTO OLD PRETORIA ROAD,TURN RIGHT INTO GIBSON DRIVE WEST ,TURN LEFT INTO BUCCLEUGH DRIVE,TURN LEFT INTO MARGARET AVENUE,TURN LEFT INTO HELEN STREET DROP OFF AND LOAD.

RETURN ROUTE :TURN LEFT INTO ALLISSON AVENUE, TURN RIGHT INTO BUCCLEUCH DRIVE, AND RETURN BACK SAME ROUTE TO 15TH AVENUE TAXI RANK.

7.1.1.2 ALEXANDRA MAIN TAXI RANK @ 15TH AVENUE (Origin), WOODMEAD (R55) (Midrand) (Destination) -GPCOJ(ARMSTA)0214(1001KI136J4200138624)FROM ALEXANDRA PAN AFRICAN TAXI RANK LOAD,TURN LEFT NTO 3RD STREET,TURN RIGHT INTO WATT STREET,TURN RIGHT INTO OLD PRETORIA ROAD, TURN LEFT INTO WOODMEAD DRIVE, PROCEED STRAIGHT INTO R55, DROP OFF AND LOAD, PROCEED STRAIGHT INTO OLIVENHOUTBOSCH TAXI RANK DROP OFF AND LOAD AND RETURN BACK SAME ROUTE TO PAN AFRICAN TAXI RANK.

ALTINATIVE: FROM 15TH AVENUE TAXI RANK IN ALEXANDRA LOAD, TURN LEFT INTO ROOSEVELDT STREET, TURN RIGHT INTO 16TH AVENUE, TURN LEFT INTO LONDON ROAD, LEFT INTO N3, RIGHT INTO N1 SOUTH, OFFRAMP AND TURN RIGHT INTO R55, LEFT INTO R55/ WOODMEAD, TURN RIGHT INTO MAXWELL DRIVE DROP OFF AND LOAD, TURN LEFT TO ALLENDALE ROAD OFFFLOAD AND LOAD, TURN RIGHT INTO WILLOWAY DRIVE, TURN RIGHT INTO MAPLE AVENUE, LEFT INTO LYNDRO DRIVE, RETURN BACK TO ALLANDALE ROAD. RIGHT INTO R55 PROCEED TO KHAYALAMI TAXI RANK LOAD AND OFFLOAD, TURN RIGHT INTO ARTHURWEG LOAD AND OFFLOAD, PROCEED TO KHAYALAMI TAXI RANK LOAD AND OFFLOAD, PROCEED AND JOOIN WALTON ROAD LOAD AND OFFLOAD, PROCEED TO GILLFORD AND WILTON ROAD, LEFT INTO 7TH ROAD LOAD AND OFFLOAD, PROCEED TO GILLFORD AND OFFLOAD AND NO PROCEED TURN LEFT INTO PLANTATION ROAD, TURN RIGHT INTO SUMMIT ROAD R562, PROCEED TO SAVANAH HILL LOAD AND OFFLOAD, ROAD LOAD AND OFFLOAD, ROAD LOAD AND OFFLOAD, ROCEED AND TURN RIGHT INTO SUMMIT ROAD R562, PROCEED TO BOKAN STREET, PROCEED TO BOKAN STREET, PROCEED TO OLIVANHOUTBOCH TAXI RANK, BACK THE SAME ROUTE

- 7.1.1.2 ALEXANDRA PAN AFRICA TAXI RANK (Origin), WOODMEAD (R55) (Midrand) (Destination) -GPCOJ(ARMSTA)0214A1(1001NM135NIL00138625)FROM ALEXANDRA PAN AFRICAN TAXI RANK LOAD, TURN LEFT NTO 3RD STREET, TURN RIGHT INTO WATT STREET, TURN RIGHT INTO OLD PRETORIA ROAD, TURN LEFT INTO WOODMEAD DRIVE, PROCEED STRAIGHT INTO R55, DROP OFF AND LOAD, PROCEED STRAIGHT INTO OLIVENHOUTBOSCH TAXI RANK DROP OFF AND LOAD AND RETURN BACK SAME ROUTE TO PAN AFRICAN TAXI RANK.
- 7.1.1.2 ALEXANDRA MAIN TAXI RANK @ 15TH AVENUE (Origin), Centurion (Destination) GPCOJ(ARMSTA)0215 (1001KI11002Z10138626)FROM 15TH AVENUE TAXI RANK IN ALEXANDRA LOAD, TURN LEFT INTO ROOSEVELDT STREET,TURN LEFT INTO LOMBARD ROAD,TURN RIGHT INTO FAR EAST BANK DRIVE,PROCEED STRAIGHT INTO NORTH WAY,TURN RIGHT INTO OLD PRETORIA ROAD,TURN LEFT INTO WOODMEAD DRIVE,TURN RIGHT INTO N1,TURN LEFT INTO ALLANDALE ROAD,TURN RIGHT INTO HARRY GALAUN STREET,PROCEED STRAIGHT INTO LEVER ROAD,TURN RIGHT INTO 6TH ROAD,TURN LEFT INTO 14TH ROAD,AT VODAWORLD DROP OFF AND LOAD,TURN LEFT INTO COURROUGH STREET,TURN RIGHT INTO RIETSPRUIT ROAD,TURN RIGHT INTO M36,SAMRAND DROP OFF AND LOAD,PROCEED STRAIGHT INTO RANTJIES TEMPORARY ALLOCATED TAXI RANK DROP OFF AND LOAD AND RETURN BACK SAME ROUTE TO 15TH AVENUE TAXI RANK.
- 7.1.1.2 ALEXANDRA PAN AFRICA TAXI RANK (Origin), Centurion (Centurion) (Destination) -GPCOJ(ARMSTA)0215A1(1001NM1205MG10138627) ALEXANDRA PAN AFRICAN TAXI RANK RANTJIES TEMPORARY ALLOCATED TAXI RANK FROM ALEXANDRA PAN AFRICAN TAXI RANK LOAD, TURN LEFT NTO 3RD STRET, TURN RIGHT INTO WATT STREET, TURN RIGHT INTO OLD PRETORIA ROAD, PROCEED STRAIGHT AND TURN LEFT INTO ALLANDALE ROAD, TURN RIGHT INTO OLD PRETORIA ROAD, TURN LEFT INTO WOODMEAD DRIVE, TURN RIGHT INTO N1, TURN LEFT INTO ALLANDALE ROAD, TURN RIGHT INTO HARRY GALAUN STREET, PROCEED STRAIGHT INTO N1, TURN LEFT INTO ALLANDALE ROAD, TURN RIGHT INTO HARRY INTO WOODMEAD DRIVE, TURN RIGHT INTO N1, TURN LEFT INTO COURROUGH STREET, TURN RIGHT INTO ATH ROAD, AT VODAWORLD DROP OFF AND LOAD, TURN LEFT INTO COURROUGH STREET, TURN RIGHT INTO RIETSPRUIT ROAD, TURN RIGHT INTO M36, SAMRAND DROP OFF AND LOAD, PROCEED STRAIGHT INTO RANTJIES TEMPORARY ALLOCATED TAXI RANK DROP OFF AND LOAD AND RETURN BACK SAME ROUTE TO PAN AFRICAN TAXI RANK.
- 7.1.1.2 MIDRAND MAIN TAXI RANK @ HALFWAY HOUSE (Origin), Vorna Valley (Albertyn St & Harry Gaulaun Drive) (Destination) - GPCOJ(ARMSTA)0217 (1001KN1000IA00138628)FROM MIDRAND TAXI RANK LOAD, TURN LEFT INTO OLD PRETORIA MAIN ROAD, TURN RIGHT INTO LE ROUX ROAD, TURN RIGHT INTO HARRY GALAUN ROAD, PROCEED STRAIGHT INTO VORNA VALLEY SHOPPING CENTRE TAXI RANK DROP OFF AND LOAD AND RETURN BACK THE SAME ROUTE TO MIDRAND TAXI RANK.
- 7.1.1.2 MIDRAND MAIN TAXI RANK (Origin), KYALAMI TEMPORARY ALLOCATED TAXI RANNK (Destination) -GPCOJ(ARMSTA)0218(1001KO1001NT00138629)FROM MIDRAND TAXI RANK LOAD, TURN RIGHT INTO OLD PRETORIA MAIN ROAD, TURN LEFT INTO ALEXANDRA ROAD, TURN LEFT INTO VAN HEERDEN ROAD, TURN RIGHT 7TH ROAD, TURN LEFT INTO WALTON ROAD, PROCEED STRAIGHT INTO NATURE STREET, AND TURN LEFT INTO R55,PROCEED STRAIGHT INTO KYALAMI TEMPORARY ALLOCATED TAXI RANK CORNER MAIN ROAD KENNILWORTH STREET DROP OFF AND LOAD AND RETURN BACK THE SAME ROUTE TO MIDRAND TAXI RANK.
- 7.1.1.2 ALEXANDRA MAIN TAXI RANK @ 15TH AVENUE (Origin), Randburg Mall (Jan Smuts Ave) (Destination) -GPCOJ(ARMSTA)0221(1001KI1000HM00138632)FROM 15TH AVENUE TAXI RANK IN ALEXANDRA LOAD, TURN RIGHT INTO ROOSEVELDT, TURN LEFT INTO 13TH AVENUE,TURN RIGHT INTO LONDON ROAD,STRAIGHT IINTO ARKWRIGHT ,TURN LEFT INTO GRAYSTON STREET,TURN RIGHT INTO SANTON DRIVE,TURN RIGHT

INTO WILLIAM NICOLE DRIVE , TURN LEFT INTO REPUBLIC ROAD, TURN RIGHT INTO JAN SMUTS AVENUE, TURN LEFT INTO RANDBURG MALL SHOPPING CENTRE TAXI RANK DROP OFF AND LOAD AND RETURN BACK SAME ROUTE TO 15TH AVENUE TAXI RANK.

- 7.1.1.3 ALEXANDRA PAN AFRICA TAXI RANK (Origin), Randburg Mall (Jan Smuts Ave) (Destination) -GPCOJ(ARMSTA)0221A1(1001NM1000HM00138633)FROM ALEXANDRA PAN AFRICAN TAXI RANK LOAD, TURN LEFT NTO 3RD STRET, TURN RIGHT INTO WATT STREET, TURN LEFT INTO OLD PRETORIA ROAD, TURN RIGHT INTO ARKWRIGHT ,TURN LEFT INTO GRAYSTON STREET, TURN RIGHT INTO SANTON DRIVE, TURN RIGHT INTO WILLIAM NICOLE DRIVE ,TURN LEFT INTO REPUBLIC ROAD, TURN RIGHT INTO JAN SMUTS AVENUE, TURN LEFT INTO RANDBURG MALL SHOPPING CENTRE TAXI RANK DROP OFF AND LOAD AND RETURN BACK SAME ROUTE TO PAN AFRICAN TAXI RANK.
- 7.1.1.3 ALEXANDRA MAIN TAXI RANK @ 15TH AVENUE (Origin), Parkmore (Sandton / Rosebank) (Destination) -GPCOJ(ARMSTA)0222 (1001KI12060C00138634)FROM 15TH AVENUE TAXI RANK IN ALEXANDRA LOAD, TURN RIGHT INTO ROOSEVELDT, TURN LEFT INTO 13TH AVENUE,TURN RIGHT INTO LONDON ROAD,STRAIGHT INTO ARKWRIGHT ,TURN LEFT INTO GRAYSTON STREET,TURN RIGHT INTO 11TH STREET INTO A TEMPORARY ALLOCATED TAXI RANK DROP OFF AND LOAD AND RETURN BACK SAME ROUTE TO 15TH AVENUE TAXI RANK.
- 7.1.1.3 ALEXANDRA PAN AFRICA TAXI RANK (Origin), Parkmore (Sandton / Rosebank) (Destination) -GPCOJ(ARMSTA)0222A1(1001NM12060C00138635)FROM ALEXANDRA PAN AFRICAN TAXI RANK LOAD, TURN LEFT INTO 3RD STREET, TURN LEFT INTO WATT STREET, TURN LEFT INTO OLD PRETORIA ROAD, TURN RIGHT INTO ARKRIGHT STREET, TURN LEFT INTO GRAYSTON DRIVE, ,TURN RIGHT INTO 11TH STREET INTO A TEMPORARY ALLOCATED TAXI RANK DROP OFF AND LOAD AND RETURN BACK SAME ROUTE TO PAN AFRICAN TAXI RANK.
- 7.1.1.3 ALEXANDRA MAIN TAXI RANK @ 15TH AVENUE (Origin), Sandton (West & Revonia) (Destination) -GPCOJ(ARMSTA)0223(1001KI1000HK00138636)FROM 15TH AVENUE TAXI RANK IN ALEXANDRA LOAD, TURN RIGHT INTO ROOSEVELDT, TURN LEFT INTO 13TH AVENUE,TURN RIGHT INTO LONDON ROAD,STRAIGHT IINTO ARKWRIGHT ,TURN LEFT INTO GRAYSTON STREET, TURN LEFT INTO CATHERINE STREET,TURN RIGHT INTO WEST STREET INTO A TEMPORARY ALLOCATED TAXI RANK DROP OFF AND LOAD AND RETURN BACK SAME ROUTE TO 15TH AVENUE TAXI RANK.
- 7.1.1.3 ALEXANDRA PAN AFRICA TAXI RANK (Origin), Sandton (West & Revonia) (Destination) -GPCOJ(ARMSTA)0223A1(1001NM1000HK00138637)FROM ALEXANDRA PAN AFRICAN TAXI RANK LOAD,TURN LEFT INTO 3RD STRET,TURN RIGHT INTO WATT STREET,TURN RIGHT INTO OLD PRETORIA ROAD,TURN RIGHT INTO ARKWRIGHT,TURN LEFT INTO GRAYSTON STREET, TURN LEFT INTO CATHERINE STREET,TURN RIGHT INTO WEST STREET INTO A TEMPORARY ALLOCATED TAXI RANK DROP OFF AND LOAD AND RETURN BACK SAME ROUTE TO PAN AFRICAN TAXI RANK.
- 7.1.1.3 ALEXANDRA MAIN TAXI RANK @ 15TH AVENUE (Origin), JOHANNESBURG JACK MINCER TAXI RANK (Destination) - GPCOJ(ARMSTA)0225(1001KI1001YI00138657)15TH AVENUE IN ALEXANDRA LOAD, TURN RIGHT INTO ROOSEVELDT, TURN LEFT INTO 13TH AVENUE,TURN RIGHT INTO LONDON ROAD,PROCEED STRAIGHT INTO ARKWRIGHT AVENUE,TURN LEFT INTO OLD PRETORIA ROAD,PROCEED STRAIGHT INTO LOUIS BOTHA DRIVE,STRAIGHT INTO WILLIE STREET,PROCEED INTO CLARENDON PLACE,INTO KLEIN STREET,TURN LEFT INTO PLEIN STREET,TURN LEFT INTO TWIT STREET INTO JACK MINCER TAXI RANK DROP OFF AND LOAD AND RETURN BACK SAME ROUTE TO 15TH AVENUE TAXI RANK.
- 7.1.1.3 MIDRAND MAIN TAXI RANK (Origin), SANDTON TAXI RANK (Destination) GPCOJ(ARMSTA)0232 (1001KO1001NO00138687)FROM MIDRAND TAXI RANK LOAD, TURN LEFT INTO OLD PRETORIA MAIN ROAD, TURN RIGHT INTO ALLANDALE ROAD, TURN LEFT INTO N1, TURN RIGHT INTO GRAYSTON DRIVE, TURN LEFT INTO CATHERINE AVENUE, TURN LEFT INTO WEST STREET, TURN LEFT INTO SANDTON TAXI RANK DROP OFF AND LAOD AND RETURN BACK SAME ROUTE TO MIDRAND TAXI RANK.
- 7.1.1.3 KYALAMI TEMPORARY ALLOCATED TAXI RANNK (Origin), TEMBISA THITENG TAXI RANK (Destination) -GPCOJ(ARMSTA)0233 (1001NT1001MK10138729)FROM KYALAMI PARK RANK CORNER MAIN ROAD AND KENNILWORTH STREET LOAD, TURN LEFT INTO R55, TURN LEFT INTO KYALAMI ROAD, INTO ALLANDALE ROAD, PROCEED INTO M39, TURN LEFT INTO DANE ROAD ,TURN RIGHT INTO MODDERFONTEIN ROAD, LEFT INTO PHOMOLONG, TURN LEFT INTO JOHN CHAPMAN ROAD, TURN RIGHT INTO THITENG TAXI RANK (TEMBISA RANK)DROP OFF AND LOAD AND RETURN BACK SAME ROUTE TO KYALAMI TAXI RANK .

- 7.1.1.3 ALEXANDRA PAN AFRICA TAXI RANK (Origin), SLOANE (Bryanston) (Destination) -GPCOJ(ARMSTA)0228A1(1001NM13647Z00138673)FROM ALEXANDRA PAN AFRICAN TAXI RANK LOAD,TURN LEFT INTO 3RD STREET,TURN RIGHT INTO WATT STREET,TURN RIGHT INTO OLD PRETORIA ROAD, TURN LEFT INTO MARLBORO DRIVE ,TURN RIGHT INTO BOWLING ROAD,TURN LEFT INTO SOUTH STREET, TURN RIGHT INTO RIVONIA ROAD,TURN LEFT INTO SUMMIT ROAD,PROCEED STRAIGHT INTO BRYANSTON,TURN RIGHT INTO EATON LANE,TURN LEFT INTO SLOANE STREET,TURN LEFT INTO WILLIAM NICOLE DRIVE,INTO SLOANE SHOPPING CENTRE DROP OFF AND LOAD AND RETURN BACK SAME ROUTE TO 15TH AVENUE TAXI RANK.
- 7.1.1.3 MIDRAND MAIN TAXI RANK (Origin), FOURWAYS SHOPPING CENTRE MAIN TAXI RANK (Destination) -GPCOJ(ARMSTA)0229(1001KO1001LE00138676)FROM MIDRAND TAXI RANK LOAD, TURN RIGHT INTO OLD PRETORIA ROAD TURN LEFT INTO ALEXANDRA ROAD, TURN LEFT INTO VAN HEERDEN ROAD, TURN RIGHT INTO 7TH ROAD, TURN LEFT INTO WALTON ROAD, PROCEED STRAIGHT INTO NATURE STREET AND LEFT INTO R55,PROCEED STRAIGHT INTO R55 BRYANSTON, PROCEED STRAIGHT AND TURN RIGHT INTO WITKOPPEN, TURN RIGHT INTO MONTECASSINO BLVD,TURN RIGHT INTO WILLIAM NICOLE DRIVE,TURN LEFT INTO FOURWAYS BLVD,INTO FOURWAYS MALL TAXI RANK DROP OFF AND LOAD AND RETURN BACK THE SAME ROUTE TO MIDRAND.
- 7.1.1.4 MIDRAND MAIN TAXI RANK (Origin), RANDBURG MAIN TAXI RANK @ HOMESTEAD AND HENDRICK VERWOERD DRIVE (Destination) - GPCOJ(ARMSTA)0231(1001KO1001LA00138685)FROM MIDRAND TAXI RANK LOAD,TURN LEFT INTO OLD PRETORIA MAIN ROAD,TURN RIGHT INTO ALLANDALE ROAD, TURN LEFT INTO R55, TURN RIGHT INTO SHAKESPEARE ROAD. PROCEED STRAIGHT INTO MAIN ROAD, PROCEED STRAIGHT TO LEEUKOP ROAD, TURN RIGHT INTO NAVASHA ROAD, TURN LEFT INTO RIVONIA ROAD, TURN RIGHT INTO WITKOPPEN, TURN LEFT INTO CAMBRIDGE, TURN RIGHT INTO HAMILTON STREET, TURN LEFT INTO WILTON, TURN RIGHT INTO BRYANSTON ROAD, TURN LEFT INTO MAIN ROAD. PROCEED STRAIGHT INTO HENDRICK VERWOERD DRIVE INTO FERNDALE TAXI RANK DROP OFF AND LOAD, PROCEED STRAIGHT INTO RANDBURG TAXI RANK DROP OFF AND LOAD AND RETURN BACK THE SAME ROUTE TO MIDRAND TAXI RANK.
- 7.1.1.4 ALEXANDRA PAN AFRICA TAXI RANK (Origin), JOHANNESBURG JACK MINCER TAXI RANK (Destination) -GPCOJ(ARMSTA)0225A1(1001NM1001YI00138661)FROM ALEXANDRA PAN AFRICAN TAXI RANK LOAD, TURN LEFT INTO 3RD STREET, TURN RIGHT INTO WATT STREET, TURN LEFT INTO OLD PRETORIA ROAD, PROCEED STRAIGHT INTO LOUIS BOTHA DRIVE, STRAIGHT INTO WILLIE STREET, PROCEED INTO CLARENDON PLACE, INTO KLEIN STREET, TURN LEFT INTO PLEIN STREET, TURN LEF INTO TWIST STREET, TURN LEFT INTO JACK MINCER TAXI RANK DROP OFF AND LOAD AND RETURN BACK SAME ROUTE TO PAN AFRICAN TAXI RANK.
- 7.1.1.4 ALEXANDRA MAIN TAXI RANK @ 15TH AVENUE (Origin), Rosebank (Oxford) (Destination) -GPCOJ(ARMSTA)0226(1001KI1000FZ00138664)FROM 15TH AVENUE TAXI RANK LOAD, TURN RIGHT INTO ROOSEVELDT, TURN LEFT INTO 13TH AVENUE,TURN RIGHT INTO LONDON ROAD,PROCEED STRAIGHT INTO AWKRIGHT AVENUE,TURN LEFT INTO OLD PRETORIA ROAD,TURN RIGHT INTO CORLETT DRIVE,TURN LEFT INTO OXFORD ROAD,INTO ROSEBANK TAXI RANK DROP OFF AND LOAD.

RETURN ROUTE: FROM TAXI RANK ,TURN RIGHT INTO OXFORD STREET,TURN LEFT INTO MELROSE STREET,TURN LEFT INTO AATHOL OAKLANDS,PROCEED INTO SCOTT ROAD,TURN RIGHT INTO CORLETT DRIVE AND RETURN BACK SAME ROUTE TO 15TH AVENUE TAXI RANK.

7.1.1.4 ALEXANDRA PAN AFRICA TAXI RANK (Origin), Rosebank (Oxford) (Destination) -GPCOJ(ARMSTA)0226A1(1001NM1000FZ00138665)FROM ALEXANDRA PAN AFRICAN TAXI RANK LOAD,TURN LEFT INTO 3RD STREET,TURN RIGHT INTO WATT STREET,TURN LEFT INTO OLD PRETORIA ROAD,TURN RIGHT INTO CORLETT DRIVE,TURN LEFT INTO OXFORD ROAD,INTO ROSEBANK TAXI RANK DROP OFF AND LOAD.

RETURN ROUTE: FROM TAXI RANK ,TURN RIGHT INTO OXFORD STREET,TURN LEFT INTO MELROSE STREET,TURN LEF TINTO ATHOL OAKLANDS,PROCEED INTO SCOTT ROAD,TURN RIGHT INTO CORLETT DRIVE AND RETURN BACK SAME ROUTE TO PAN AFRICAN TAXI RANK.

7.1.1.4 ALEXANDRA MAIN TAXI RANK @ 15TH AVENUE (Origin), SLOANE (Bryanston) (Destination) -GPCOJ(ARMSTA)0228(1001KI13647Z00138670)FROM 15TH AVENUE RANK LOAD, TURN RIGHT INTO ROOSEVELDT, TURN LEFT INTO 13TH AVENUE,TURN RIGHT INTO LONDON ROAD,PROCEED STRAIGHT INTO AWKRIGHT AVENUE,TURN RIGHT INTO OLD PRETORIA ROAD,TURN LEFT INTO MARLBORO DRIVE ,TURN RIGHT INTO BOWLING ROAD,TURN LEFT INTO SOUTH STREET, TURN RIGHT INTO RIVONIA ROAD,TURN LEFT INTO SUMMIT ROAD,PROCEED STRAIGHT INTO BRYANSTON,TURN RIGHT INTO EATON LANE,TURN LEFT INTO SLOANE STREET,TURN LEFT INTO WILLIAM NICOLE DRIVE,INTO SLOANE SHOPPING CENTRE DROP OFF AND LOAD AND RETURN BACK SAME ROUTE TO 15TH AVENUE TAXI RANK.

- 7.1.1.4 ALEXANDRA PAN AFRICA TAXI RANK (Origin), Midrand (Diepsloot) (Destination) -GPCOJARMSTA)0213A1(1001NM1205HV00138816)FROM ALEXANDRA PAN AFRICAN TAXI RANK LOAD, TURN LEFT INTO 3RD STRET, TURN RIGHT INTO WATT STREET, TURN RIGHT INTO OLD PRETORIA ROAD, PROCEED STRAIGHT AND TURN LEFT INTO ALLANDALE ROAD, TURN RIGHT INTO OLD PRETORIA ROAD, TURN LEFT TURN LEFT INTO CORPORATE PARK TEMPORARY ALLOCATED TAXI RANK OPPOSITE SHOPPING COMPLEX DROP OFF AND LOAD AND RETURN BACK SAME ROUTE TO ALEXANDR PAN AFRICAN TAXI RANK.
- 7.1.1.4 ALEXANDRA MAIN TAXI RANK @ 15TH AVENUE (Origin), Midrand (Diepsloot) (Destination) GPCOJARMSTA)0213 (1001KI1205HV00138820)FROM 15TH AVENUE TAXI RANK IN ALEXANDRA LOAD TURN RIGHT INTO ROOSEVELDT, TURN RIGHT 16TH AVENUE, TURN LEFT INTO LONDON ROAD, TURN LEFT INTO N3, TURN RIGHT INTO N1 NORTH, TURN RIGHT INTO R562, TURN LEFT INTO OLD PRETORIA ROAD, TURN LEFT INTO CORPORATE PARK TEMPORARY ALLOCATED TAXI RANK OPPOSITE SHOPPING COMPLEX DROP OFF AND LOAD AND RETURN BACK SAME ROUTE TO 15TH AVENUE TAXI RANK.
- 7.1.1.4 ALEXANDRA MAIN TAXI RANK @ 15TH AVENUE (Origin), ATTERIDGEVILLE MPHALANE MAIN TAXI RANK (Destination) - GPCOJ(ARMSTA)0241 (1001KI1001QV10138754)FROM 15TH AVENUE TAXI RANK IN ALEXANDRA LOAD, TURN RIGHT INTO ROOSEVELDT, TURN RIGHT 16TH AVENUE, TURN LEFT INTO LONDON ROAD, TURN LEFT INTO N3,TURN RIGHT INTO N1,TURN LEFT INTO R55,PROCEED STRAIGHT INTO QUAGGA ROAD,TURN LEFT INTOMAUNDE STREET,TURN LEFT TNTO MPHALANE STREET,TURN RIGHT INTO ATTERIDGEVILLE TAXI RANK DROP OFF AND LOAD,AND RETURN BACK SAME ROUTE TOP 15TH AVENUE TAXI RANK.
- 7.1.1.4 ALEXANDRA PAN AFRICA TAXI RANK (Origin), ATTERIDGEVILLE MPHALANE MAIN TAXI RANK (Destination) -GPCOJ(ARMSTA)0241A1 (1001NM1001QV10138759)FROM ALEXANDRA PAN AFRICAN TAXI RANK LOAD, TURN LEFT INTO 3RD STREET, TURN RIGHT INTO WATT STREET, TURN RIGHT INTO OLD PRETORIA ROAD, TURN LEFT INTO MARLBORO DRIVE, TURN RIGHT INTO N1, TURN LEFT INTO R55, PROCEED STRAIGHT INTO QUAGGA ROAD, TURN LEFT INTO MAUNDE STREET, TURN LEFT INTO MPHALANE STREET, TURN RIGHT INTO ATTERIDGEVILLE TAXI RANK DROP OFF AND LOAD, AND RETURN BACK SAME ROUTE TOP 15TH AVENUE TAXI RANK.

(JOINT VENTURE – ASTOA)

7.1.1.4 Randburg Taxi Rank (Origin), ATTERIDGEVILLE MPHALANE MAIN TAXI RANK (Destination) -GPCOJ(ARMSTA)0243(1000ZB1001QV10138784)FROM RANDBURG TAXI RANK LOAD, TURN LEFT INTO JAN SMUTS, TURN RIGHT INTO JOHN FOSTER DRIVE INTO FERNDALE TAXI RANK DROP OFF AND LOAD, PROCEED WITH JOHN FOSTER DRIVE, INTO MAIN ROAD, TURN LEFT INTO WILLIAM NICOLE DRIVE, TURN RIGHT INTO WESTERN BYPASS, TURN LEFT INTO RIVONIA ROAD, TURN RIGHT INTO NAVASHA ROAD, TURN RIGHT INTO MALINDI STREET, PROCEED AND JOIN MAIN ROAD, TURN RIGHT INTO SHAKESPEARE ROAD, TURN LEFT INTO R55 PROCEED STRAIGHT INTO QUAGGA ROAD, TURN LEFT INTO MAUNDE STREET, TURN LEFT INTO MPHALANE STREET, TURN RIGHT INTO ATTERIDGEVILLE TAXI RANK DROP OFF AND LOAD, AND RETURN BACK SAME ROUTE TO SANDTON TAXI RANK.

(JOINT VENTURE ASTOA),

- 7.1.1.5 KYALAMI TEMPORARY ALLOCATED TAXI RANNK (Origin), ATTERIDGEVILLE MPHALANE MAIN TAXI RANK (Destination) - GPCOJ(ARMSTA)0244 (1001NT1001QV10138785)KYALAMI TAXI RANK CNR. MAIN ROAD & KENNILWORTH STREET ATTERIDGEVILLE TAXI RANK FROM KYALAMI TAXI RANK CNR. MAIN ROAD &KENNILWORTH STREET LOAD, PROCEED STRAIGHT INTO R55, PROCEED STRAIGHT INTO QUAGGA ROAD, TURN LEFT INTO MAUNDE STREET, TURN LEFT INTO MPHALANE STREET, TURN RIGHT INTO ATTERIDGEVILLE TAXI RANK DROP OFF AND LOAD, AND RETURN BACK SAME ROUTE TO SANDTON TAXI RANK. (JOINT VENTURE ASTOA).
- 7.1.1.5 ALEXANDRA MAIN TAXI RANK @ 15TH AVENUE (Origin), LIMBRO PARK TEMPORARY ALLOCATED TAXI RANK (Destination) - GPCOJ(ARMSTA)0234 (1001KI1001NR00138733)FROM 15TH AVENUE, TURN LEFT INTO ROOSEVELDT, TURN RIGHT INTO LOMBARD ROAD,TURN LEFT INTO SOUTH AFRICA,TURN LEFT INTO AFRICA CRESCENT,INTO SOUTH AFRICA BLVD,TURN LEFT INTO ALGERIA DRIVE,TURN RIGHT INTO LOMBARDY ROAD,TURN RIGHT INTO FAR EAST BANK,TURN RIGHT INTO MARLBORO DRIVE,TURN LEFT INTO STAR SHEFFIELD DRIVE,TURN LEFT INTO BUSSINESS CENTRE,INTO LIMBRO PARK TEMPORARY ALLOCATED TAXI RANK DROP OFF AND LOAD AND RETURN BACK SAME ROUTE TO 15TH AVENUE TAXI RANK. (JOINT VENTURE –ATA)
- 7.1.1.5 ALEXANDRA PAN AFRICA TAXI RANK (Origin), LIMBRO PARK TEMPORARY ALLOCATED TAXI RANK (Destination) - GPCOJ(ARMSTA)0234A1 (1001NM1001NR00138736)FROM ALEXANDRA PAN AFRICAN TAXI RANK, TURN LEFT INTO 3RD STREET,TURN RIGHT INTO WATT STREET,TURN RIGHT INTO OLD PRETORIA ROAD,TURN RIGHT INTO MARLBORO DRIVE,TURN LEFT INTO STAR SHEFFIELD DRIVE,TURN LEFT INTO BUSSINESS

CENTRE,INTO LIMBRO PARK TEMPORARY ALLOCATED TAXI RANK DROP OFF AND LOAD AND RETRUN BACK SAME ROUTE TO 15TH AVENUE TAXI RANK.

- 7.1.1.5 ALEXANDRA MAIN TAXI RANK @ 15TH AVENUE (Origin), MARLBORO (Marlboro Park) (Destination) -GPCOJ(ARMSTA)0236 (1001KI1367UV00138742)FROM 15TH AVENUE TAXI RANK IN ALEXANDRA LOAD, TURN LEFT INTO ROOSEVELDT STREET,TURN LEFT INTO LOMBARDY ROAD,TURN RIGHT INTO FAR EAST BANK DRIVE,TURN LEFT INTO MARLBORO DRIVE,TURN RIGHT INTO SOUTH WAT STREET,TURN LEFT INTO OLYMPIA AVENUE, DROP OFF AND LOAD. RETURN ROUTE :TURN LEFT INTO 15TH STREET,TURN RIGHT INTO 5TH AVENUE,TURN LEFT TINTO MARLBORO DRIVE AND BACK THE SAME ROUTE TO 15TH AVENUE TAXI RANK.
- 7.1.1.5 ALEXANDRA PAN AFRICA TAXI RANK (Origin), MARLBORO (Marlboro Park) (Destination) -GPCOJ(ARMSTA)0236A1(1001NM1367UV00138743)FROM ALEXANDRA PAN AFRICAN TAXI RANK LOAD, TURN LEFT INTO 3RD STREET, TURN RIGHT INTO WATT STREET, TURN RIGHT INTO OLD PRETORIA ROAD, TURN RIGHT INTO 8TH STREET, TURN RIGHT INTO ZINNIAR DRIVE, TURN LEFT INTO LILIUM AVENUE, TURN RIGHT INTO MARLBORO DRIVE, TURN LEFT INTO SOUTH WAY, TURN LEFT INTO OLYMPIA AVENUE, DROP OFF AND LOAD.

RETURN ROUTE :TURN LEFT INTO 15TH STREET,TURN RIGHT INTO 5TH AVENUE,TURN LEFT INTO MARLBORO DRIVE AND BACK THE SAME ROUTE TO 15TH AVENUE TAXI RANK.

- 7.1.1.5 JOHANNESBURG JACK MINCER TAXI RANK (Origin), Ranjiespark (Northcliff) (Destination) GPCOJ(ARMSTA)0237 (1001YI12061000138745)FROM JACK MINCER TAXI RANK LOAD, TURN LEF TINTO TWIST STREET, TURN RIGHT INTO CLARENDON PLACE, PROCEED STRAIGHT INTO WILLIE STREET, TURN LEFT INTO HOUGHTON DRIVE, TURN RIGHT INTO N1, TURN LEFT INTO ALLANDALE ROAD, TURN RIGHT INTO HARRY GALAUN STREET, STRAIGHT INTO LEVER ROAD, TURN RIGHT INTO 6TH ROAD, TURN LEFT INTO 14TH ROAD DROP OFF AND LOAD AT VODAWORLD TEMPORARY RANK, TURN LEFT INTO COURROUGH STREET, TURN RIGHT INTO RIESTSRUIT, TURN RIGHT INTO M36 SAMRAND AVENUE, INTO RANDJIES TEMPORARY ALLCATED TAXI RANK DROP OFF AND LOAD AND RETURN BACK SAME ROUTE TO JACK MINCER TAXI RANK.
- 7.1.1.5 Sunninghill Main Rank (Edison Street) (Origin), JOHANNESBURG JACK MINCER TAXI RANK (Destination) -GPCOJ(ARMSTA)0240 (1000I61001YI00138748)FROM SUNNING HILL SHOPPING CENTRE TAXI RANK LOAD, PROCEED STRAIGHT TO TANA ROAD, TURN RIGHT INTO NANYUKI ROAD, PROCEED STRAIGHT INTO BOWLING ROAD, TURN LEFT INTO MALBORO DRIVE, TURN RIGHT INTO N1, TURN LEFT INTO HOUGHTON DRIVE,TURN RIGHT INTO WILLIE DRIVE,INTO CLARENDON PLACE,PROCEED STRAIGHT INTO KLEIN STREET, TURN RIGHT INTO SMITH STREET, TURN LEFT INTO KLEIN STREET, TURN LEFT INTO PLEIN STREET, TURN LEFT INTO TWIST STREET AND TURN LEFT INTO JACK MINCER TXI RANK DROP OFF AND LOAD.

RETURN ROUTE : TURN LEFT INTO TWIST STREET, TURN RIGHT INTO CLARENDON PLACE AND BACK THE SAME WAY.

- 7.1.1.5 JOHANNESBURG JACK MINCER TAXI RANK (Origin), Lone creek street temp. rank (Destination) -GPCOJ(ARMSTA)0271(1001YI10024R00199140)FROM JACK MINCER LOAD AND TURN LEFT INTO TWIST STREET/ PROCEED STRAIGHT AND TURN RIGHT INTO CLEARDON PLACE AND PROCEED TO WILLIES STREET, PROCEED AND TURN LEFT INTO HOUGHTON DRIVE AND OFF RAOMP INTO M1, PROCEED STRAIGHT AND JOIN N1 AND OFF RAMP INTO ALLANDALE ROAD AND LEFT INTO LONE GREEK STREET AND LEFT INTO KARKLOOP STREET AND LEFT INTO JUKSKEI VIEW STREET, OFF-LOAD AND LOAD, BACK TO JUKSKEI STREET AND RIGHT INTO MAGWA STREET AND LEFT INTO LONE CREEK STREETAND BACK THE SAME ROUTE. ALTINATIVE: FROM N1 OFF-RAMP INTO WOODMEAD DRIVE (R55), PROCEED AND TURN RIGHT INTO MAXIWELL DRIVE RIGHT INTO JUKSKEI VIEW STREET, OFF-LOAD AND LOAD, BACK TO JUKSKEI STREET AND RIGHT INTO MAGWA STREET AND LEFT INTO LONE CREEK STREETAND BACK TO JUKSKEI STREET AND RIGHT INTO MAGWA STREET AND LEFT INTO LONE CREEK STREETAND BACK TO JUKSKEI STREET AND RIGHT INTO MAGWA STREET AND LEFT INTO LONE CREEK STREETAND BACK TO JUKSKEI STREET AND
- 7.1.1.5 OLIVAENHOUTBOSCH TEMPORARY ALLOCATED TAXI RANK (Origin), Rosebank Killarney mall (Destination) -GPCOJ(ARMSTA)0272(10024C10024S00199141)FROM OLIVANHOUTBOTCH TAXI RANK LOAD AND LEFT INTO R55, PROCEED AND ONRAMP INTO M1 AND OFF RAMP INTO CORLETT DRIVE, TURN LEFT INTO OXFORD ROAD DROP OFF AND LOAD, BACK INTO OXFORD ROAD AND PROCEED STRAIGHT AND LEFT INTO RIVERIA ROAD TO KILLARNEY MALL DROP OFF AND LOAD AND BACK THE SAME ROUTE
- 7.1.1.5 MIDRAND MAIN TAXI RANK @ HALFWAY HOUSE (Origin), Thohoyandou (Thohayandou) (Destination) -GPCOJ(ARMSTA) 0263INT(1001KN5209HL10196584)FROM MIDRAND TAXI RANK CORNER SOUTH STREET AND MARKET STREET LOAD, TURN RIGHT INTO OLD PRETORIA ROAD, PROCEED STRAIGHT AND TURN LEFT INTO NEW ROAD, TURN RIGHT INTO NI NORTH, N1 PROCEED STRIAGHT AND JOIN BEN SCHOEMAN, PROCEED AND JOIN POTGIETER STREET, TURN RIGHT BOOM STREET, TURN LEFT INTO HAMMANSKRAAL ROAD R101 PROCEED STRAIGHT AND PASS THE FOLLOWING TOWNS: HAMMANSKRAAL DROP OFF, PIENAARSRIVER, BELA-BELA, MODIMOLELLE, MOOKGOPONG DROP OFF, MOKOPANE DROP OFF, PROCEED STRAIGHT TO POLOKWANE AND TURN LEFT INTO GROBLER STREET, TURN LEFT INTO MARKET STREET, PROCEED AND TURN LEFT INTO EXCELSIOR STREET, TURN RIGHT INTO PIETERSBURG INDIAN COMPLEX, PROCEED TURN

LEFT INTO N1, TURN RIGHT INTO R528, PROCEED AND TURN LEFT INTO VUWANI ROAD, TURN LEFT INTO D1253, TURN RIGHT INTO R524, PROCEED AND TURN LEFT INTO MAN ROAD TO SIBASA TAXI, PROCEED TO MOTALE BAND TAXI RANK AND BACK THE SAME ROUTE

7.1.1.6 Rabie Ridge (Next to Police Station) (Origin), Thohoyandou (Thohayandou) (Destination) - GPCOJ(ARMSTA) 0267INT(1000ID5209HL10196586)FROM STRANDLOPER ROAD AND DASSIEVANGER CRES, TURN LEFT RIEDUIKER ROAD, CONTINUE RIETDUIKER ROAD, CONTINUE DANE ROAD, TURN RIGHT WEST ROAD, TURN RIGHT OLD PRETORIA MAIN (R101) ROAD, TURN LEFT DALE ROAD, CONTINUE KERK STREET, TURN LEFT MARKET STREET, FROM MIDRAND TAXI RANK CORNER SOUTH STREET AND MARKET STREET LOAD,TURN RIGHT INTO OLD PRETORIA ROAD,PROCEED STRAIGHT AND TURN LEFT INTO NEW ROAD,TURN RIGHT INTO NI NORTH, N1 PROCEED STRIAGHT AND JOIN BEN SCHOEMAN, PROCEED AND JOIN POTGIETER STREET, TURN RIGHT BOOM STREET, TURN LEFT INTO HAMMANSKRAAL ROAD R101 PROCEED STRAIGHT AND PASS THE FOLLOWING TOWNS: HAMMANSKRAAL DROP OFF, PIENAARSRIVER, BELA-BELA, MODIMOLELLE, MOOKGOPONG DROP OFF, MOKOPANE DROP OFF, PROCEED STRAIGHT TO POLOKWANE AND TURN LEFT INTO GROBLER STREET, TURN LEFT INTO MARKET STREET, TURN LEFT INTO STREET, TURN LEFT INTO MARKET STREET, TURN RIGHT INTO EXCELSIOR STREET, TURN RIGHT INTO PIETERSBURG INDIAN COMPLEX TEMPORARY ALLOCATED, PROCEED STRAIGHT AN JOIN R524 AT MAKHADU, TURN LEFT INTO MAN ROAD, PROCEED TO SIBASA TAXI RANK, PASS SIBASA TO MUTALE BAND TAXI RANK AND BACK THE SAME ROUTE

GPCOJ(ARMSTA) 0268A1 INT RABIE RIDGE TAXI RANK VENDA (THOHOYANDOU) SIBASA TAXI RANK FROM STRANDLOPER ROAD AND DASSIEVANGER CRES, TURN LEFT RIEDUIKER ROAD, CONTINUE RIETDUIKER ROAD, CONTINUE DANE ROAD, TURN RIGHT WEST ROAD, TURN RIGHT OLD PRETORIA MAIN (R101) ROAD, TURN LEFT DALE ROAD, CONTINUE KERK STREET, TURN LEFT MARKET STREET, FROM MIDRAND TAXI RANK CORNER SOUTH STREET AND MARKET STREET LOAD,TURN RIGHT INTO OLD PRETORIA ROAD,PROCEED STRAIGHT AND TURN LEFT INTO NEW ROAD,TURN RIGHT INTO NI NORTH, N1 PROCEED STRIAGHT AND JOIN BEN SCHOEMAN, PROCEED AND JOIN POTGIETER STREET, TURN RIGHT BOOM STREET, TURN LEFT INTO HAMMANSKRAAL ROAD R101 PROCEED STRAIGHT AND PASS THE FOLLOWING TOWNS: HAMMANSKRAAL DROP OFF, PIENAARSRIVER, BELA-BELA, MODIMOLELLE, MOOKGOPONG DROP OFF, MOKOPANE DROP OFF, PROCEED STRAIGHT TO POLOKWANE AND TURN LEFT INTO GROBLER STREET, TURN LEFT INTO MARKET STREET, PROCEED AND TURN LEFT INTO EXCELSIOR STREET, TURN RIGHT INTO PIETERSBURG INDIAN COMPLEX PROCEED TURN LEFT INTO N1, TURN RIGHT INTO R528, PROCEED AND TURN LEFT INTO VUWANI ROAD, TURN LEFT INTO D1253, TURN RIGHT INTO R524, PROCEED AND TURN LEFT INTO MAN ROAD TO SIBASA TAXI, PROCEED TO MOTALE BAND TAXI RANK AND BACK THE SAME ROUTE

GPCOJ(ARMSTA) 0269A2 INT RABIE RIDGE TAXI RANK VENDA (THOHOYANDOU) SIBASA TAXI RANK FROM STRANDLOPER ROAD AND DASSIEVANGER CRES, TURN LEFT RIEDUIKER ROAD, CONTINUE RIETDUIKER ROAD, CONTINUE DANE ROAD, TURN RIGHT WEST ROAD, TURN RIGHT OLD PRETORIA MAIN (R101) ROAD, TURN LEFT DALE ROAD, CONTINUE KERK STREET, TURN LEFT MARKET STREET, FROM MIDRAND TAXI RANK CORNER SOUTH STREET AND MARKET STREET LOAD,TURN RIGHT INTO OLD PRETORIA ROAD,PROCEED STRAIGHT AND TURN LEFT INTO NEW ROAD,TURN RIGHT INTO NI NORTH, N1 PROCEED STRIAGHT AND JOIN BEN SCHOEMAN, PROCEED AND JOIN POTGIETER STREET, TURN RIGHT BOOM STREET, TURN LEFT INTO HAMMANSKRAAL ROAD R101 PROCEED STRAIGHT AND PASS THE FOLLOWING TOWNS: HAMMANSKRAAL DROP OFF, PIENAARSRIVER, BELA-BELA, MODIMOLELLE, MOOKGOPONG DROP OFF, MOKOPANE DROP OFF, PROCEED STRAIGHT TO POLOKWANE AND TURN LEFT INTO GROBLER STREET, TURN LEFT INTO MARKET STREET, PROCEED AND TURN LEFT INTO GROBLER STREET, TURN LEFT INTO MARKET STREET, PROCEED AND TURN LEFT INTO GROBLER STREET, TURN LEFT INTO MARKET STREET, PROCEED AND TURN LEFT INTO BROBLER STREET, TURN LEFT INTO MARKET STREET, PROCEED AND TURN LEFT INTO EXCELSIOR STREET, TURN RIGHT INTO PIETERSBURG INDIAN COMPLEX TEMPORARY ALLOCATED, PROCEED AND TURN RIGHT TO JOIN R523 TO SILOMO HOSPITAL TAXI RANK, PROCEED TO SIBASA TAXI RANK, PROCEED TO MUTALE BAND TAXI RANK AND BACK THE SAME ROUTE

GPCOJ(ARMSTA) 0270A3 INT RABIE RIDGE TAXI RANK VENDA (THOHOYANDOU) SIBASA TAXI RANK FROM STRANDLOPER ROAD AND DASSIEVANGER CRES, TURN LEFT RIEDUIKER ROAD, CONTINUE RIETDUIKER ROAD, CONTINUE DANE ROAD, TURN RIGHT WEST ROAD, TURN RIGHT OLD PRETORIA MAIN (R101) ROAD, TURN LEFT DALE ROAD, CONTINUE KERK STREET, TURN LEFT MARKET STREET, FROM MIDRAND TAXI RANK CORNER SOUTH STREET AND MARKET STREET LOAD, TURN RIGHT INTO OLD PRETORIA ROAD, PROCEED STRAIG

7.1.1.6 ALEXANDRA PAN AFRICA TAXI RANK (Origin), Thohoyandou (Thohayandou) (Destination) - GPCOJ(ARMSTA) 0262A2 INT(1001NM5209HL10196581)FROM ALEXANDRA PAN AFRICA TAXI RAN LOAD, TURN LEFT INTO 3RD STREET, TURN RIGHT INTO OLD PRETORIA MAIN ROAD PROCEED STRAIGHT AND TURN RIGHT INTO MARKET STREET AND TURN LEFT INTO MIDRAND TAXI RANK LOAD, RETURN BACK TO OLD PRETORIA ROAD, TURN LEFT INTO NEW ROAD, PROCEED AND JOIN N1 PROCEED STRAIGHT AND JOIN BEN SCHOEMAN, PROCEED AND JOIN POTGIETER STREET, TURN RIGHT BOOM STREET, TURN LEFT INTO HAMMANSKRAAL ROAD R101 PROCEED STRAIGHT AND PASS THE FOLLOWING TOWNS: HAMMANSKRAAL DROP OFF, PIENAARSRIVER, BELA-BELA, MODIMOLELLE, MOOKGOPONG DROP OFF, MOKOPANE DROP OFF, PROCEED STRAIGHT TO POLOKWANE AND TURN LEFT INTO GROBLER STREET, TURN LEFT INTO MARKET STREET, PROCEED AND TURN LEFT INTO EXCELSIOR STREET, TURN RIGHT INTO PIETERSBURG INDIAN COMPLEX, PROCEED AND TURN RIGHT TO JOIN R523 TO SILOMU HOSPITAL TAXI RANK, PROCEED TO SIBASA TAXI RANK, PROCEED TO MUTALE BAND TAXI RANK AND BACK THE SAME ROUTE

7.1.1.6 OLIVAENHOUTBOSCH TEMPORARY ALLOCATED TAXI RANK (Origin), Thohoyandou (Thohayandou) (Destination) -GPCOJ(ARMSTA) 0271INT(10024C5209HL10196582)FROM OLIVANHOUTBOSCTH TAXI RANK TURN LEFT INTO R559, PROCEED AND TURN INTO N14, PROCEED AND JOIN N1, PROCEED STRIAGHT AND JOIN BEN SCHOEMAN, PROCEED AND JOIN POTGIETER STREET, TURN RIGHT BOOM STREET, TURN LEFT INTO HAMMANSKRAAL ROAD R101 PROCEED STRIAGHT AND PASS THE FOLLOWING TOWNS: HAMMANSKRAAL DROP OFF, PIENAARSRIVER, BELA-BELA, MODIMOLELLE, MOOKGOPONG DROP OFF, MOKOPANE DROP OFF, PROCEED STRAIGHT TO POLOKWANE AND TURN LEFT INTO GROBLER STREET, TURN LEFT INTO MARKET STREET, PROCEED AND TURN LEFT INTO EXCELSIOR STREET, TURN RIGHT INTO PIETERSBURG INDIAN COMPLEX TEMPORARY ALLOCATED, PROCEED TURN RIGHT AND JOIN R524 AT MAKHADO, PROCEED TO SIBASA TAXI RANK, PASS SIBASA TO MUTALE BAND TAXI RANK AND BACK THE SAME ROUTE

ALTINATIVE-1 INT OLIVANHOUTBOSCTH TAXI RANK VENDA (THOHOYANDOU) SIBASA TAXI RANK FROM OLIVANHOUTBOSCTH TAXI RANK TURN LEFT INTO R559, PROCEED AND TURN INTO N14, PROCEED AND JOIN N1, PROCEED STRIAGHT AND JOIN BEN SCHOEMAN, PROCEED AND JOIN POTGIETER STREET, TURN RIGHT BOOM STREET, TURN LEFT INTO HAMMANSKRAAL ROAD R101 PROCEED STRAIGHT AND PASS THE FOLLOWING TOWNS: HAMMANSKRAAL DROP OFF, PIENAARSRIVER, BELA-BELA MODIMOLELLE, MOOKGOPONG DROP OFF, MOKOPANE DROP OFF, PROCEED STRAIGHT TO POLOKWANE AND TURN LEFT INTO GROBLER STREET. TURN LEFT INTO MARKET STREET. PROCEED AND TURN LEFT INTO EXCELSIOR STREET, TURN RIGHT INTO PIETERSBURG INDIAN COMPLEX TEMPORARY ALLOCATED, PROCEED AND TURN RIGHT INTO R523 TURN LEFT INTO KHAKHU ROAD PROCEED STRAIGHT TO TSHIXWADZA AND PASS MUSWADI TO MUTALE BAND TAXI RANK AND BACK THE SAME ROUTE GPCOJ(ARMSTA) 0273A2 INT OLIVANHOUTBOSCTH TAXI RANK VENDA (THOHOYANDOU) SIBASA TAXI FROM OLIVANHOUTBOSCTH TAXI RANK TURN LEFT INTO R559, PROCEED AND TURN INTO N14, RANK PROCEED AND JOIN N1, PROCEED STRIAGHT AND JOIN BEN SCHOEMAN, PROCEED AND JOIN POTGIETER STREET, TURN RIGHT BOOM STREET, TURN LEFT INTO HAMMANSKRAAL ROAD R101 PROCEED STRAIGHT AND PASS THE FOLLOWING TOWNS: HAMMANSKRAAL DROP OFF, PIENAARSRIVER, BELA-BELA, MODIMOLELLE, MOOKGOPONG DROP OFF, MOKOPANE DROP OFF, PROCEED STRAIGHT TO POLOKWANE AND TURN LEFT INTO GROBLER STREET, TURN LEFT INTO MARKET STREET, PROCEED AND TURN LEFT INTO EXCELSIOR STREET, TURN RIGHT INTO PIETERSBURG INDIAN COMPLEX TEMPORARY ALLOCATED, COMPLEX PROCEED TURN LEFT INTO N1, TURN RIGHT INTO R528, PROCEED AND TURN LEFT INTO VUWANI ROAD, TURN LEFT INTO D1253, TURN RIGHT INTO R524, PROCEED AND TURN LEFT INTO MAN ROAD TO SIBASA TAXI, PROCEED TO MOTALE BAND TAXI RANK AND BACK THE SAME ROUTE GPCOJ(ARMSTA) 0274A3 INT OLIVANHOUTBOSCTH TAXI RANK VENDA (THOHOYANDOU) SIBASA TAXI FROM ÓLIVANHOUTBOSCTH TAXI RANK TURN LEFT INTO R559, PROCEED AND TURN INTO N14, RANK PROCEED AND JOIN N1, PROCEED STRIAGHT AND JOIN BEN SCHOEMAN, PROCEED AND JOIN POTGIETER STREET, TURN RIGHT BOOM STREET, TURN LEFT INTO HAMMANSKRAAL ROAD R101 PROCEED STRAIGHT AND PASS THE FOLLOWING TOWNS: HAMMANSKRAAL DROP OFF, PIENAARSRIVER, BELA-BELA, MODIMOLELLE, MOOKGOPONG DROP OFF, MOKOPANE DROP OFF, PROCEED STRAIGHT TO POLOKWANE AND TURN LEFT INTO GROBLER STREET, TURN LEFT INTO MARKET STREET, PROCEED AND TURN LEFT INTO EXCELSIOR STREET, TURN RIGHT INTO PIETERSBURG INDIAN COMPLEX TEMPORARY ALLOCATED, PROCEED AND TURN RIGHT TO JOIN R523 TO SILOMO HOSPITAL TAXI RANK, PROCEED TO SIBASA TAXI RANK, PROCEED TO MUTALE BAND TAXI RANK AND BACK THE SAME ROUTE

- 7.1.1.6 MIDRAND MAIN TAXI RANK (Origin), DAVEYTON SQUARE TAXI RANK (Destination) GPCOJ(ARMTA) BTA 1204JV(1001KO1001TP10192791)FROM MIDRAND TAXI RANK PROCEED STRAIGHT INTO OLD PRETORIA ROAD, PROCEED AND JOIN MOTORWAY ROAD, PROCEED AND JOIN N1, PROCEED AND JOIN N3, PROCEED AND JOIN N12, PROCEED AND JOIN MODDERFONTEIN B/R51 ROAD, TURN RIGHT INTO KINGSWAY STREET, PROCEED STRAIGHT AND TURN LEFT INTO HEALD STREET AND LEFT INTO ESSELEN STREET, TURN LEFT INTO MOOKI STREET AND RIGHT INTO EMBUSWENI STREET, PROCEED STRAIGHT INTO DAVETON SQUARE TAXI RANK OFFLOAD AND LOAD, RETURN BACK THE ROUTE. NB: (JOINT VENTURE WITH BENONI TAXI ASSOCIATION)
- 7.1.1.6 ALEXANDRA MAIN TAXI RANK @ 15TH AVENUE (Origin), Dunswart North JUNCTION (Destination) GPCOJ(ARMTA) BTA 1206JV(1001KI1000J210192792)FROM ALEXANDRA TAXI RANK TURN RIGHT INTO 3RD STREET, LEFT INTO ARKWRIGHT STREET PROCEED STRAIGHT AND JOIN LONDON ROAD, TURN LEFT AND JOIN N3 MOTORWAY, PROCEED STRAIGHT AND TURN LEFT INTO N12, OFF RAMP AND TURN RIGHT INTO ATLAS ROAD AND LEFT INTO COMMISSIONER STREET, PROCEED STRAIGHT INTODUNSWART JUNCTION TAXI RANK OFFLOAD AND LOAD. RETUN BACK THE SAME ROUTE NB: (JOINT VENTURE WITH BENONI TAXI ASSOCIATION)
- 7.1.1.6 ALEXANDRA MAIN TAXI RANK @ 15TH AVENUE (Origin), DAVEYTON SQUARE TAXI RANK (Destination) -GPCOJ(ARMTA) BTA 1205JV(1001KI1001TP10192789)FROM RANDBURG TAXI RANK PROCEED AND TURN LEFT INTO JAN SMUTS STREET, PROCEED STRAIGHT AND JOIN BRAAMFISCHER DRIVE, PROCEED AND JOIN MAI REEF ROAD, PROCEED STRAIGHT AND JOIN WILLIAM NICOLE DRIVE AND TURN RIGHT AND JOIN N1 MOTORWAY, PROCEED AND JOIN N3, PROCEED TO JOIN N12 TO KINGS WAY AND JOIN MODDERFONTEIN B/R51 ROAD, TURN RIGHT INTO KINGSWAY STREET, PROCEED STRAIGHT AND TURN LEFT INTO HEALD STREET AND LEFT INTO ESSELEN STREET, TURN LEFT INTO MOOKI STREET AND RIGHT INTO EMBUSWENI STREET, PROCEED STRAIGHT INTO DAVETON SQUARE TAXI RANK OFFLOAD AND LOAD, RETURN BACK THE ROUTE. NB: (JOINT VENTURE WITH BENONI TAXI ASSOCIATION
- 7.1.1.6 SANDTON TAXI RANK (Origin), DAVEYTON SQUARE TAXI RANK (Destination) GPCOJ(ARMTA) BTA

1202JV(1001NO1001TP10192790)FROM SANDTON TAXI RANK LOAD AND TURN RIGHT INTO WET STREET, TURN LEFT INTO KATHERINE STREET, PROCEED STRAIGHT AND TURN RIGHT INTO MARLBORO DRIVE, PROCEED AND JOIN N3, PROCEED STRAIGHT AND TRURN LEFT INTO R12 (TOTOWAY), PROCEED STRAIGHT AND TURN LEFT INTOMODDERFONTEI B ROAD, TURN RIGHT INTO KINGSWAY STREET, PROCEED STRAIGHT AND TURN LEFT INTO HEALD STREET AND LEFT INTO ESSELEN STREET, TURN LEFT INTO MMOKI STREET AND RIGHT INTO EMBUSWENI STREET, PROCEED STRAIGHT INTO DAVETON SQUARE TAXI RANK OFFLOAD AND LOAD, RETURN BACK THE ROUTE. NB: (JOINT VENTURE WITH BENONI TAXI ASSOCIATION)

- 7.1.1.6 OLIVAENHOUTBOSCH TEMPORARY ALLOCATED TAXI RANK (Origin), JOHANNESBURG JACK MINCER TAXI RANK (Destination) - GPCOJ(ARMSTA)0219A(10024C1001YI00176646)FROM OLIVENHOUTBOCH TAXI RANK PROCEED STRAIGHT TO AND JOIN BOKAN STREET, TURN LEFT MORODI STREET, TURN RIGHT INTO WATERBACK STREET, LEFT INTO R55, PROCEED STAIGHT AND JOIN R562, LEFT INTO PLANTATION ROAD, PROCEED TO MIMOSA ROAD LOAD AND OFFLOAD, PROCEED AND JOIN GARDEN ROAD, PROCEED WILTON AND GILLFORD,PROCEED TO NEPTON STREET LOAD AND OFFLOAD, LEFT INTO ARTHURWEG LOAD AND OFFLOAD, PROCEED STRAIGHT TO KHAYALAMI TAXI RANK,LOAD AND OFFLOAD,RETURN BACK TO R55,TURN RIGHT INTO N1, TURN LEFT INTO HOUGHTON DRIVE, TURN RIGHT INTO WILLIE STREET,PROCEED STRAIGHT INTO CLARENDON PLACE ,PROCEED STRAIGHT INTO KLEIN STREET,TURN LEFT INTO PLEIN STREET,TURN LEFT INTO TWIST STREET, TURN LEFT INTO JACK MINCER TAXI RANK DROP OFF AND LOAD AND RETURN BACK SAME ROUTE TO OLIVENHOUTBOSCH TEMPORARY ALLOCATED TAXI RANK.
- 7.1.1.6 ALEXANDRA MAIN TAXI RANK @ 15TH AVENUE (Origin), DAVEYTON SQUARE TAXI RANK (Destination) -GPCOJ(ARMTA)BTA 1201JV(1001KI1001TP10192788)FROM ALEXANDRA MAIN TAXI RANK LOAD AND TURN RIGHT INTO 3RD STREET, PROCEED STRAIGHT AND TURN LEFT INTO ARKWRIGHT STREET, PROCEED STRAIGHT AND ON RAMP INTO N3, PROCEED STRAIGHT AND TURN LEFT INTO R12, PROCEED STRAIGHT AND OFF RAMP INTO MODDERFONTEIN B/R51 ROAD, TURN RIGHT INTO KINGSWAY STREET, PROCEED STRAIGHT AND TURN LEFT INTO HEALD STREET AND LEFT INTO ESSELEN STREET, TURN LEFT INTO MMOKI STREET AND RIGHT INTO EMBUSWENI STREET, PROCEED STRAIGHT INTO DAVETON SQUARE TAXI RANK OFFLOAD AND LOAD, RETURN BACK THE ROUTE.NB: (JOINT VENTURE WITH BENONI TAXI ASSOCIATION)
- 7.1.1.6 ALEXANDRA PAN AFRICA TAXI RANK (Origin), Sunninghill Main Rank (Edison Street) (Destination) -GPCOJ(ARMSTA)0201A2(1001NM1000I600140639)FROM ALEXANDRA PAN AFRICAN TAXI RANK LOAD, TURN LEFT INTO 3rd STREET, TURN RIGHT INTO WATT STREET,TURN RIGHT INTO OLD PRETORIA ROAD,TURN LEFT INTO MARLBORO DRIVE,TURN RIGHT INTO BOWLING AVENUE,PROCEED STRAIGHT INTO NANYUKI ROAD,TURN LEFT INTO TANA ROAD,PROCEED INTO SUNNING HILL SHOPPING CENTRE TEMPORARY ALLOCATED TAXI RANK AND RETURN BACK THE SAME ROUTE TO ALEXANDRA PAN AFRICAN TAXI RANK.
- 7.1.1.7 ALEXANDRA PAN AFRICA TAXI RANK (Origin), Rivonia (Sandton / Rosebank) (Destination) -GPCOJ(ARMSTA)0205A1(1001NM1205XB00140640)FROM ALEXANDRA PAN AFRICAN TAXI RANK LOAD,TURN LEFT INTO 3RD STREET,TURN RIGHT INTO WATT STREET ,TURN RIGHT INTO OLD PRETORIA ROAD.,TURN LEFT INTO MARLBORO DRIVE,TURN RIGHT INTO BOWLING,TURN LEFT INTO SOUTH ROAD,TURN RIGHT INTO EAST ROAD,TURN LEFT INTO ALLON ROAD,ROAD, TURN LEFT INTO CORNER WITKOPPEN ROAD AND RIVONIA ROAD DROP OFF AND LOAD AND RETURN BACK SAME ROUTE TO 15TH AVENUE TAXI RANK IN ALEXANDRA.
- 7.1.1.7 Woodmead Shopping Centre (R55 and van Reenen St) (Origin), DAVEYTON SQUARE TAXI RANK (Destination) -GPCOJ(ARMTA) BTA 1203JV(1000I71001TP10192793)FROM WOODMEAD TAXI RANK LOAD AND TURN LEFT INTO WOODMEAD DRIVE, PROCEED STRAIGHT AND TURN RIGHT INTO OLD MAIN PRETORIA ROAD, PROCEED STRAIGHT AND TURN LEFT INTO NORTH WAY DRIVE, PROCEED AND TURN LEFT INTO MARLBORO DRIVE, PROCEED STRAIGHT AND JOIN N3, PROCEED STRAIGHT AND JOIN N12 MOTORWAY ROAD, PROCEED AND TURN LEFT INTO R51, TURN RIGHT INTO KINGSWAY STREET, PROCEED STRAIGHT AND TURN LEFT INTO N3 MOTORWAY, PROCEED AND JOIN ESSELEN STREET, TURN LEFT INTO MOOKI STREET, TURN RIGHT INTO EMBUSWENI STREET, PROCEED STRAIGHT INTO CBD SUARE TAXI RANK OFFLOD AND LOAD. RETURN BACK THE SAME ROUTE. NB: (JOINT VENTURE WITH BENONI TAXI ASSOCIATION)
- 7.1.1.7 ALEXANDRA MAIN TAXI RANK @ 15TH AVENUE (Origin), Thohoyandou (Thohayandou) (Destination) -GPCOJ(ARMSTA) 0261A1(1001KI5209HL10196580)INT ALEXANDRA 15TH AVENUE TAXI RANK VENDA (THOHOYANDOU) SIBASA TAXI RANK FROM ALEXANDRA PAN AFRICA TAXI RAN LOAD, TURN LEFT INTO 3RD STREET, TURN RIGHT INTO OLD PRETORIA MAIN ROAD PROCEED STRAIGHT AND TURN RIGHT INTO MARKET STREET AND TURN LEFT INTO MIDRAND TAXI RANK LOAD, RETURN BACK TO OLD PRETORIA ROAD, TURN LEFT INTO NEW ROAD, PROCEED AND JOIN N1 PROCEED STRAIGHT AND JOIN BEN SCHOEMAN, PROCEED AND JOIN POTGIETER STREET, TURN RIGHT BOOM STREET, TURN LEFT INTO HAMMANSKRAAL ROAD R101 PROCEED STRAIGHT AND PASS THE FOLLOWING TOWNS: HAMMANSKRAAL DROP OFF, PIENAARSRIVER, BELA-BELA, MODIMOLELLE, MOOKGOPONG DROP OFF, MOKOPANE DROP OFF, PROCEED STRAIGHT TO POLOKWANE AND TURN LEFT INTO GROBLER STREET, TURN LEFT INTO MARKET STREET, PROCEED AND TURN LEFT INTO EXCELSIOR STREET, TURN RIGHT INTO PIETERSBURG INDIAN

COMPLEX TEMPORARY ALLOCATED, PROCEED TURN LEFT INTO N1, TURN RIGHT INTO R528, PROCEED AND TURN LEFT INTO VUWANI ROAD, TURN LEFT INTO D1253, TURN RIGHT INTO R524, PROCEED AND TURN LEFT INTO MAN ROAD TO SIBASA TAXI, PROCEED TO MOTALE BAND TAXI RANK AND BACK THE SAME ROUTE

- 7.1.1.7 SANDTON TAXI RANK (Origin), DIEPSLOOT MAIN TAXI RANK (Destination) -GPCOJ(ARMSTA)2079(1001NO1001RE00199235)From Sandton taxi rank turn into 5th street turn left into Grayston drive turn right into Sandton drive turn right into William Nichol proceed straight pass fourways Monte Casino proceed straight turn left into main road turn right into Diepsloot Taxi Rank.
- 7.1.1.7 ALEXANDRA MAIN TAXI RANK @ 15TH AVENUE (Origin), Diepsloot(1) (Diepsloot 1) (Destination) -GPCOJ(ARMSTA)0273(1001KI1000GT00199231)From Alexandra 15th taxi rank right into 15th avenue turn left into Roosevelt turn right into 16th avenue turn left into London road turn left into N3 into N1 right into Rivonia road turn left into Witkoppen road proceed straight turn right into William Nichol drive proceed straight turn left into main road turn right into Diepsloot Taxi Rank.
- 7.1.1.7 ALEXANDRA MAIN TAXI RANK @ 15TH AVENUE (Origin), Diepsloot(1) (Diepsloot 1) (Destination) -GPCOJ(ARMSTA)2076(1001KI1000GT00199232)From Alexandra 15th avenue taxi rank turn left into 15th avenue turn left into Vasco da Gam into 1st street turn right into 1st avenue into viola turn left into leed street turn right into Pretoria main road proceed straight turn left into woodmead drive (R55) proceed straight pass woodmead shopping centre proceed straight turn left into summit road proceed straight turn left into William Nichol drive turn right into main road turn right into Diepsloot Taxi Rank.
- 7.1.1.7 MIDRAND MAIN TAXI RANK (Origin), Thohoyandou (Thohayandou) (Destination) GPCOJ(ARMSTA) 0266A3 INT(1001KO5209HL10199577)FROM MIDRAND TAXI RANK CORNER SOUTH STREET AND MARKET STREET LOAD,TURN RIGHT INTO OLD PRETORIA ROAD,PROCEED STRAIGHT AND TURN LEFT INTO NEW ROAD,TURN RIGHT INTO NI NORTH, N1 PROCEED STRIAGHT AND JOIN BEN SCHOEMAN, PROCEED AND JOIN POTGIETER STREET, TURN RIGHT BOOM STREET, TURN LEFT INTO HAMMANSKRAAL ROAD R101 PROCEED STRAIGHT AND PASS THE FOLLOWING TOWNS: HAMMANSKRAAL DROP OFF, PIENAARSRIVER, BELA-BELA, MODIMOLELLE, MOOKGOPONG DROP OFF, MOKOPANE DROP OFF, PROCEED STRAIGHT TO POLOKWANE AND TURN LEFT INTO GROBLER STREET, TURN LEFT INTO MARKET STREET, PROCEED AND TURN LEFT INTO EXCELSIOR STREET, TURN RIGHT INTO PIETERSBURG INDIAN COMPLEX TEMPORARY ALLOCATED, PROCEED AND JOIN R523 TO KHAKHU ROAD TO TSHIXWADZA AND PASS MUSWADI TO MUTALE BAND TAXI RANK AND BACK THE SAME ROUTE
- 7.1.1.7 OLIVENHOUTSBOSCH TAXI RANK (Origin), ATTERIDGEVILLE MPHALANE MAIN TAXI RANK (Destination) -GPCOJ(ARMSTA)0246(10024U1001QV10199578)FROM OLIVENHOUTBOSCH TAXI RANK LOAD,TURN LEFT INTO R55, PROCEED STRAIGHT INTO QUAGGA ROAD,TURN LEFT INTO MAUNDE STREET,TURN LEFT INTO MPHALANE STREET,TURN RIGHT INTO ATTERIDGEVILLE TAXI RANK DROP OFF AND LOAD,AND RETURN BACK SAME ROUTE TO SANDTON TAXI RANK.

(JOINT VENTURE ASTOA), (J.V.AGREEMENTS WITH ASTOA BROGHT FORWARD)

- 7.1.1.7 OLIVENHOUTSBOSCH TAXI RANK (Origin), ENNERDALE MAIN TAXI RANK (Main Road & James str) (Destination) -GPCOJ(ARMSTA)0252(10024U10002T00199575)FROM OLIVENHOUTBOSCH TAXI RANK LOAD, TURN LEFT INTO R55, PROCEED STRAIGHT INTO KYALAMI TAXI RANKLOAD,TURN LEFT INTO R55,PROCEED STRAIGHT AND TURN RIGHT INTO MAXWELL ROAD,TURN LEFT INTO WITKOPPEN ROAD,TURN LEFT INTO RIVONIA ROAD, TURN RIGHT INTO M1 SOUTH,PROCEED STRAIGHT INTO GRASMERE TOLL PLAZA TURN RIGHT INTO R557,PROCEED STRAIGHT AND TURN LEFT INTO ENNERDALE TAXI RANK DROP OFF AND LOAD AND RETURN BACK SAME ROUTE TO OLIVENHOUTBOSCH TAXI RANK.
- 7.1.1.7 SANDTON TAXI RANK (Origin), DIEPSLOOT MAIN TAXI RANK (Destination) -GPCOJ(ARMSTA)2078A1(1001NO1001RE00199576)FROM SANDTON TAXI RANK TURN RIGHT INTO 5TH STREET AND LEFT INTO RIVOONIA ROAD PROCEED STRAIGHT AND TURN LEFT INTO WITKOPPEN ROAD AND PROCEED TO WILLIAM NICHOL DRIVE, PROCEED STRAIGHT AND TURN LEFT INTO MAIN ROAD AND RIGHT INTO DIEPSLOOT TAXI RANK. ALTINATIVE: FORM RIVONIA ROAD PROCEED STRAIGHT AND TURN LEFT INTO WITKOPPEN ROAD AND TURN RIGHT INTO WILLIAM NICHOL DRIVE , PROCEED STRAIGHT MAIN ROAD AND RIGHT INTO DIEPSLOOT TAXI RANK.
- 7.1.1.8 TSUTSUMANI TAXI RANK (Origin), DIEPSLOOT MAIN TAXI RANK (Destination) -GPCOJ(ARMSTA)2078A3(10024V1001RE00199579)FROM TSUTSUMANI TEMPORARY TAXI RANK TURN LEFT INTO EASTBANK DRIVE AND LEFT INTO LONDON ROAD, LEFT INTO N3 TURN RIGHT INTO N1 TURN RIGHT INTO RIVONIA ROAD, LEFT INTO WITKOPPEN ROAD AND PROCEED TO WILLIAM NOCHOL DRIVE AND TURN PROCEED TO MAIN ROAD AND PROCEED TO DIEPSLOOT TAXI RANK.
- 7.1.1.8 MIDRAND MAIN TAXI RANK (Origin), Atteridgeville (Pretoria) (Destination) -GPCOJ(ARMSTA)0245(1001KO1205TT10199573)FROM MIDRAND TAXI RANK LOAD, TURN RIGHT INTO OLD

PRETORIA ROAD, TURN LEFT INTO R562, TURN RIGHT INMTO R55, PROCEED STRAIGHT INTO QUAGGA ROAD, TURN LEFT INTO MAUNDE STREET, TURN LEFT INTO MPHALANE STREET, TURN RIGHT INTO ATTERIDGEVILLE TAXI RANK DROP OFF AND LOAD, AND RETURN BACK SAME ROUTE TO SANDTON TAXI RANK.

(JOINT VENTURE ASTOA),

- 7.1.1.8 RANDBURG MAIN TAXI RANK (Origin), Ennerdale & Lawley Taxi Rank (Destination) -GPCOJ(ARMSTA)0253(1001RB10017M00199574)FROM RANDBURG TAXI RANK LOAD, TURN LEFT INTO JAN SMUTS AVENUE, TURN RIGHT INTO HENDRICK VERWOERD DRIVE, TURN LEFT INTO BOND STREET, TURN RIGHT INTO MAIN AVENUE, TURN LEFT INTO OXFORD STREET, TURN RIGHT INTO STRYDOM DRIVE, TURN LEFT INTO M1 SOUTH, PROCEED STRAIGHT INTO GRASMERE TOLL PLAZA TURN RIGHT INTO R557, PROCEED STRAIGHT AND TURN LEFT INTO ENNERDALE TAXI RANK DROP OFF AND LOAD AND RETURN BACK SAME ROUTE TO RANDBURG TAXI RANK.
- 7.1.1.8 ALEXANDRA MAIN TAXI RANK @ 15TH AVENUE (Origin), DIEPSLOOT MAIN TAXI RANK (Destination) -GPCOJ(ARMSLTA)2078(1001KI1001RE00199571)FROM ALEXANDRA 15TH TAXI RANK LOAD AND TURN RIGHT INTO 15TH AVENUE THEN LEFT INTO ROOSEVELT, TURN RIGHT INTO 16TH AVENUE THEN LEFT INTO LONDON ROAD AND LEFT INTO N3 INTO N1 TURN RIGHT INTO RIVONIA ROAD, LEFT INTO WITKOPPEN ROAD AND PROCEED TO WILLIAM NOCHOL DRIVE AND TURN LEFT INTO MAIN ROAD AND RIGHT INTO DIEPSLOOT TAXI RANK. ALTINATIVE: LEFT INTO 3D STREET AND TURN LEFT INTO ARCKWRIGHT AVENUE INTO ANDRIES STREET AND RIGHT INTO M1, PROCEED STRAIGHT AND JOIN N1 AND OFF RAMP INTO OLIFANTSFONTEIN ROAD, PROCEED STRAIGHT INTO SUMMIT ROAD AND RIGHT INTO WILLIAM NICHOL DRIVE AND PROCEED TO MAIN ROAD, TURN RIGHT INTO DIEPSLOOT TAXI RANK.
- 7.1.1.8 FOURWAYS SHOPPING CENTRE MAIN TAXI RANK (Origin), ENNERALE INTERNAL (LOCAL) (Destination) -GPCOJ(ARMSTA)0254(1001LE10020000199572)FROM FOURWAYS TAXI RANK LOAD,TURN RIGHT INTO FOURWAYS BLVD.TURN RIGHT INTO WILLIAM NICOLE DRIVE,TURN RIGHT INTO M1 SOUTH, PROCEED STRAIGHT INTO GRASMERE TOLL PLAZA TURN RIGHT INTO R557,PROCEED STRAIGHT AND TURN LEFT INTO ENNERDALE TAXI RANK DROP OFF AND LOAD AND RETURN BACK SAME ROUTE TO FOURWAYS TAXI RANK.
- 7.1.1.8 ALEXANDRA PAN AFRICA TAXI RANK (Origin), DIEPSLOOT MAIN TAXI RANK (Destination) GPCOJ(ARMSTA) 2078(1001NM1001RE00199504)From Pan Africa Tax Rank turn right into 3rd street turn into left Arckwright Avenue into Andries street turn right into M1 proceed straight into N1 turn left into Olifansfontein road proceed straight and left into Summit road turn left into William Nichol turn right into main road turn right into Diepsloot Taxi Rank.
- 7.1.1.8 ALEXANDRA PAN AFRICA TAXI RANK (Origin), DIEPSLOOT MAIN TAXI RANK (Destination) -GPCOJ(ARMSTA)2078A(1001NM1001RE00199558)FROM PAN AFRICA TAX RANK TURN RIGHT INTO 3RD STREET TURN INTO LEFT ARCKWRIGHT AVENUE INTO ANDRIES STREET TURN RIGHT INTO M1 PROCEED STRAIGHT INTO N1 TURN LEFT INTO OLIFANSFONTEIN ROAD PROCEED STRAIGHT AND LEFT INTO SUMMIT ROAD TURN LEFT INTO WILLIAM NICHOL TURN RIGHT INTO MAIN ROAD TURN RIGHT INTO DIEPSLOOT TAXI RANK.
- 7.1.1.8 MIDRAND MAIN TAXI RANK (Origin), Thohoyandou (Thohayandou) (Destination) -GPCOJ(ARMSLDTA)0264A1(1001KO5209HL10199493)FROM MIDRAND TAXI RANK CORNER SOUTH STREET AND MARKET STREET LOAD, TURN RIGHT INTO OLD PRETORIA ROAD, PROCEED STRAIGHT AND TURN LEFT INTO NEW ROAD, TURN RIGHT INTO NI NORTH, N1 PROCEED STRIAGHT AND JOIN BEN SCHOEMAN, PROCEED AND JOIN POTGIETER STREET, TURN RIGHT BOOM STREET, TURN LEFT INTO HAMMANSKRAAL ROAD R101 PROCEED STRAIGHT AND PASS THE FOLLOWING TOWNS: HAMMANSKRAAL DROP OFF, PIENAARSRIVER, BELA-BELA, MODIMOLELLE, MOOKGOPONG DROP OFF, MOKOPANE DROP OFF, PROCEED STRAIGHT TO POLOKWANE AND TURN LEFT INTO GROBLER STREET, TURN LEFT INTO MARKET STREET, PROCEED AND TURN LEFT INTO EXCELSIOR STREET, TURN RIGHT INTO PIETERSBURG INDIAN COMPLEX TEMPORARY ALLOCATED, PROCEED AND JOIN R523 TO SELOMU HOSPITAL TAXI RANK, PROCEED TO SIBASA TAXI RANK, PROCEED TO MUTALE BAND TAXI RANK AND BACK THE SAME ROUTE
- 7.1.1.8 MIDRAND MAIN TAXI RANK (Origin), Thohoyandou (Thohayandou) (Destination) GPCOJ(ARMSLDTA) 0265A2 INT(1001KO5209HL10199494)FROM MIDRAND TAXI RANK CORNER SOUTH STREET AND MARKET STREET LOAD, TURN RIGHT INTO OLD PRETORIA ROAD, PROCEED STRAIGHT AND TURN LEFT INTO NEW ROAD, TURN RIGHT INTO NI NORTH, N1 PROCEED STRIAGHT AND JOIN BEN SCHOEMAN, PROCEED AND JOIN POTGIETER STREET, TURN RIGHT BOOM STREET, TURN LEFT INTO HAMMANSKRAAL ROAD R101 PROCEED STRAIGHT AND PASS THE FOLLOWING TOWNS: HAMMANSKRAAL DROP OFF, PIENAARSRIVER, BELA-BELA, MODIMOLELLE, MOOKGOPONG DROP OFF, MOKOPANE DROP OFF, PROCEED STRAIGHT TO POLOKWANE AND TURN LEFT INTO GROBLER STREET, TURN LEFT INTO MARKET STREET, PROCEED AND TURN LEFT INTO EXCELSIOR STREET, TURN RIGHT INTO PIETERSBURG INDIAN COMPLEX TEMPORARY ALLOCATED, PROCEED STRAIGHT AN JOIN R524 AT MAKHADU, TURN LEFT INTO MAN ROAD, PROCEED TO SIBASA, PASS

SIBASA TO MUTALE BAND TAXI RANK AND BACK THE SAME ROUTE

- 7.1.1.8 ALEXANDRA PAN AFRICA TAXI RANK (Origin), Thohoyandou (Thohayandou) (Destination) -GPCOJ(ARMSLDTA)026INT(1001NM5209HL10199491)FROM ALEXANDRA PAN AFRICA TAXI RAN LOAD, TURN LEFT INTO 3RD STREET, TURN RIGHT INTO OLD PRETORIA MAIN ROAD PROCEED STRAIGHT AND TURN RIGHT INTO MARKET STREET AND TURN LEFT INTO MIDRAND TAXI RANK LOAD, RETURN BACK TO OLD PRETORIA ROAD, TURN LEFT INTO NEW ROAD, PROCEED AND JOIN N1 PROCEED STRIAGHT AND JOIN BEN SCHOEMAN, PROCEED AND JOIN POTGIETER STREET, TURN RIGHT BOOM STREET, TURN LEFT INTO HAMMANSKRAAL ROAD R101 PROCEED STRAIGHT AND PASS THE FOLLOWING TOWNS: HAMMANSKRAAL DROP OFF, PIENAARSRIVER, BELA-BELA, MODIMOLELLE, MOOKGOPONG DROP OFF, MOKOPANE DROP OFF, PROCEED STRAIGHT TO POLOKWANE AND TURN LEFT INTO GROBLER STREET, TURN LEFT INTO MARKET STREET, PROCEED AND TURN LEFT INTO EXCELSIOR STREET, TURN RIGHT INTO PIETERSBURG INDIAN COMPLEX TEMPORARY ALLOCATED, PROCEED STRAIGHT AN JOIN R524 AT MAKHADO, PROCEED AND TURN LEFT INTO MAN ROAD, PROCEED TO SIBASA, PASS SIBASA TO MUTALE BAND TAXI RANK AND BACK THE SAME ROUTE
- 7.1.1.9 Woodmead Shopping Centre (R55 and van Reenen St) (Origin), Randburg Taxi Rank (Destination) -GPCOJ(ARMSTA)2088(1000I71000ZB00199492)FROM WOODMEAD LOAD AND PROCEED STRAIGHT, TURN RIGHT INTO WOODLAND DRIVE, PROCEED STRAIGHT AND TURN RIGHT INTO KELVIN ROAD, PROCEED STRAIGHT AND TURN LEFT INTO BOWLING AVENUE, PROCEED STAIGHT AND TURN RIGHT INTO BLACKFORD ROAD, LEFT STRAIGHT AND TURN RIGHT INTO RIDGEWAY STREET, PROCEED STRAIGHT AND TURN LEFT INTO EAST STREET, PROCEED STRAIGHT AND TURN RIGHT INTO ALON ROAD, PROCEED STRAIGHT AND TURN LEFT INTO RIVONIA ROAD, PROCEED STRAIGHT AND TURN LEFT INTO OUTSPAN ROAD, PROCEED STRAIGHT AND TURN RUGHT INTO BALLYCLARE DRIVE, PROCEED STRAIGHT AND TURN LEFT INTO MAIN ROAD, ROCEED STRAIGHT AND TURN RIGHT INTO PETERPLACE DRIVE, STRAIGHT AND TURN LEFT INTO MAIN ROAD, PROCEED STRAIGHT AND TURN RIGHT INTO JAN SMUTS AVENUE, STRAIGHT AND TURN RIGHT INTO RANDBURG RANK, OFFLOAD AND LOAD BACK THE SAME WAY.
- 7.1.1.9 MIDRAND MAIN TAXI RANK (Origin), WATERFALL CBD TAXI RANK MIDRAND (Destination) -GPCOJ(ARMSTA)2085(1001KO10024T00199487)FROM MIDRAND RANK,LOAD AND TURN LEFT INTO PRETORIA MAIN ROAD, PROCEED STRAIGHT AND TURN LEFT INTO LE ROUX STREET, PROCEED STRAIGHT AND TURN LEFT INTO BEKKER STREET, PROCEED STRAIGHT AND TURN RIGHT INTO ALLANDALE ROAD PROCEED AND TURN LEFT INTO LONE CREEK STREET, PROCEED AND TURN LEFT INTO MAGWA STREET, DROP OFF AND PROCEED STRAIGHT, TURN RIGHT INTO JUKSKEI VIEW STREET, DROP OFF AND LOAD, PROCEED STRAIGHT AND TURN RIGHT INTO MAGWA STREET, AND BACK THE SAME WAY.
- 7.1.1.9 OLIVENHOUTSBOSCH TAXI RANK (Origin), WATERFALL CBD TAXI RANK MIDRAND (Destination) -GPCOJ(ARMSTA)2087(10024U10024T00199489)FROM OLIEVENHOUTBOSCH TAXI RANK TO,LOAD AND TURN LEFT INTO (R55), PROCEED AND TURN LEFT INTO SUMMIT ROAD (R562), PROCEED STRAIGHT AND TURN RIGHT INTO PLANTATION ROAD, TURN LEFT INTO GARDEN ROAD, PROCEED STRAIGHT INTO SEVEN ROAD, TURN RIGHT INTO HARRY GALAUM DRIVE, PROCEED STRAIGHT INTO BERGER STREET, PROCEED STRAIGHT AND TURN LEFT INTO ALLANDALE ROAD, PROCEED AND TURN LEFT INTO LONE CREEK STREET, PROCEED AND TURN LEFT INTO MAGWA STREET, DROP OFF AND PROCEED STRAIGHT, TURN RIGHT INTO JUKSKEI VIEW STREET, DROP OFF AND LOAD, PROCEED STRAIGHT AND TURN RIGHT INTO MAGWA STREET, AND BACK THE SAME WAY.
- 7.1.1.9 JOHANNESBURG JACK MINCER TAXI RANK (Origin), JUKSKEI (Riverclub) (Destination) -GPCOJ(ARMSTA)2084(1001YI135L9P00199484)FROM JOHANNESBURG JACK MINCER TAXI RANK,LOAD AND TURN LEFT INTO TWIST STREET, PROCEED STRAIGHT AND TURN RIGHT INTO CLARENDON PLACE, PROCEED STRAIGHT AND INTO WILLIES STREET, PROCEED STRAIGHT AND TURN LEFT INTO HOUGHTO DRIVE, PROCEED STRAIGHT AND ONRAMP ONTO M1 NORTH, PROCEED STRAIGHT AND ONTO N1 NORTH, PROCEED STRAIGHT AND OFFRAMP ONTO WOODMEAD DRIVE (R55), PROCEED STRAIGHT AND TURN RIGHT INTO MAXWELL DRIVE, PROCEED STRAIGHT AND TURN RIGHT INTO JUKSKEI DRIVE, DROP OFF AND LOAD, PROCEED STRAIGHT AND TURN LEFT INTOP MAGWA STREET, PROCEED STRAIGHT AND TURN LEFT INTO JUKSKEI DRIVE, DROP OFF AND LOAD AND BACK THE SAME WAY.
- 7.1.1.9 JOHANNESBURG JACK MINCER TAXI RANK (Origin), WATERFALL CBD TAXI RANK MIDRAND (Destination) -GPCOJ(ARMSTA)2084A(1001YI10024T00199486)FROM JOHANNESBURG JACK MINCER TAXI RANK, LOAD AND TURN LEFT INTO TWIST STREET, PROCEED STRAIGHT AND TURN RIGHT INTO CLARENDON PLACE, PROCEED STRAIGHT AND INTO WILLIES STREET, PROCEED STRAIGHT AND TURN LEFT INTO HOUGHTO DRIVE, PROCEED STRAIGHT AND ONRAMP ONTO M1 NORTH, PROCEED STRAIGHT AND ONTO N1 NORTH, PROCEED AND OFFRAMP ONTO ALLANDALE ROAD, TURN LEFT INTO ALLANDALE ROAD, PROCEED AND TURN LEFT INTO LONE CREEK STREET, URN LEFT INTO KARKLOOP STREET, PROCEED STRAIGHT AND TURN LEFT INTO JUKSKEI VIEW STREET, DROP OFF AND LOAD. BACK, PROCEED WITH JUKSKEI VIEW , TURN RIGHT INTO MAGWA STREET, PROCEED STRAIGHT AND TURN LEFT INTO LONE CREEK STREET AND CONTINUE BACK THE SAME WAY
- 7.1.1.9 ALEXANDRA PAN AFRICA TAXI RANK (Origin), JUKSKEI (Riverclub) (Destination) -GPCOJ(ARMSTA)0282(1001NM135L9P00199468)FROM ALEXANDRA RANK TO WATERFALL CBD TAXI RANK.

LOAD AND TURN LEFT INTO 3RD STREET, TURN RIGHT INTO WATT STREET, PROCEED STRAIGHT AND TURN LEFT INTO PRETORIA MAIN ROAD, PROCEED STRAIGHT AND TURN LEFT INTO MARLBORO DRIVE, PROCEED AND ONRAMP ONTO M1 NORTH, PROCEED AND TURN RIGHT INTO MAXWELL DRIVE, PROCEED STRAIGHT AND TURN RIGHT INTO JUKSKEI DRIVE, DROP OFF AND LOAD, PROCEED STRAIGHT AND TURN LEFT INTOP MAGWA STREET, PROCEED STRAIGHT AND TURN LEFT INTO JUKSKEI DRIVE, DROP OFF AND LOAD AND BACK THE SAME WAY.

- 7.1.1.9 ALEXANDRA PAN AFRICA TAXI RANK (Origin), Gallo Manor (Alexandra) (Destination) -GPCOJ(ARMSTA)2083(1001NM1205XA00199483)FROM ALEXANDRA TAXI RANK, LOAD AND TURN LEFT INTO 3RD STREET, PROCEED STRAIGHT AND TURN RIGHT INTO WATT STREET, PROCEED STRAIGHT AND TURN LEFT INTO OLD PRETORIA ROAD, PROCEED STRAIGHT AND TURN LEFT INTOMARLBORO DRIVE, PROCEED STRAIGHT AND TURN RIGHT INTO BOWLING DRIVE, PROCEED STRAIGHT AND INTO GALLO-MANOR RANK, DROP OFF AND LOAD BACK THE SAME WAY.
- 7.1.1.9 SANDTON TAXI RANK (Origin), DIEPSLOOT MAIN TAXI RANK (Destination) -GPCOJ(ARMSTA)2081(1001NO1001RE00199236)From Sandton taxi rank turn left into 5th street turn left into Rivonia road proceed straight pass Sandton police station proceed straight turn left into witkoppen road proceed straight turn right into William Nichol drive pass fourways turn left into main road turn right into Diepsloot Taxi Rank.
- 7.1.1.9 Diepsloot west (Roodepoort) (Origin), Johannesburg Other (Johannesburg South) (Destination) -GPCOJ(ARMSTA)0219.(120A0Z12059J00220827)FROM OLIVENHOUTSCH TEMPORARY ALLOCATED TAXI RANK LOAD, TURN RIGHT INTO R55, PROCEED STRAIGHT INTO CORNER MAIN ROAD AND KENNILWORTH STREET DROP OFF ANF LOAD AT PICK UP POINT, RETURN BACK TO R55, TURN RIGHT INTO N1, TURN LEFT INTO HOUGHTON DRIVE, RIGHT INTO WILLIE STREET, PROCEED STRAIGHT INTO CLARENDON PLACE, PROCEED STRAIGHT INTO KLEIN STREET, TURN LEFT INTO PLEIN STRET, TURN LEFT INTO TWIST STREET, TURN LEFT INTO JACK MINCER TAXI RANK DROP-OFF AND LOAD. RETURN ROUTE: FROM JACK MINCER TAXI RANK LOAD, TURN LEFT INTO TWIST STREET, TURN LEFT INTO PLEIN STREET, TURN RIGHT INTO KLEIN STREET, PROCEED STRAIGHT INTO CLARENDON PLACE, LEFT INTO WILLIE STREET, PROCEED AND JOIN N1 NORTH, LEFT INTO R55/WOODMEAD, TURN RIGHT INTO MAXWEEL DRIVE DROP OFF AND LOAD, TURN LEFT INTO ALLANDALE ROAD OFFLOAD AND LOAD, TURN RIGHT INTO WILLOWAY DRIVE , TURN RIGHT INTO MAPLE AVENUE, LEFT INTO LYNDRO DRIVE, RETURN BACK TO ALLANDALE ROAD, TURN RIGHT INTO R55 PROCEED TO KHAYALAMI TAXI RANK LOAD AND OFF-LOAD, TURN RIGHT INTO ARTHURWEG LOAND AND OFFLOAD, PROCEED TO NEPTON STREET LOAD AND OFF-LOAD, PROCEED AND JOOIN WALTON ROAD LOAD AND OFF-LOAD, PROCED TO GILFORD AND WILTON ROAD, LEFT INT 7TH ROAD LOAD AND OFF-LOAD, PROCEED TO GARDEN ROAD LOADNAND OFF-LOAD AT MIMOSA ROAD, PROCEED TURN LEFT INTO PLANTATION ROAD, TURN RIGHT INTO SUMMIT ROAD R562, PROCEED TO SAVANAH HILL LOAD AND OFF-LOAD, RETURN TO R562, PROCEED AND TURN RIGHT INTO R55, PROCEED AND TURN LEFT INTO WATERBACK ROAD, RIGHT INTO MORODI STREET OFF-LAOD AND LOAD, PROCEED TO BOKANI STREET, PROCEED TO OLIVENHOUTBOSCH TAXI RANK, BACK THE SAME
- 7.1.1.9 WEST (Houghton Estate) (Origin), FOURWAYS SHOPPING CENTRE MAIN TAXI RANK (Destination) -GPCOJ(ARMSTA)0258(135LYW1001LE00140635)FROM WEST STEET TAXI RANK IN SANDTON TURN LEFT INTO RIVONIA ROAD,PROCEED STRAIGHT UP SANDOWN CNR.GREYSTONE DRIVE ,DROP OFF AND LOAD,PROCEED STRAIGHT UP TO CNR SOUTH AND RIVONIA ROAD,DROP OFF AND LOAD,PROCEED STRAIGHT UP TO CNR OUTSPAN ROAD AND RIVONIA ROAD,(MORNING SIDE SHOPPING CENTRE)DROP OFF AND LOAD,PROCEED STRAIGHT UP TO KELVIN DRIVE AND RIVONIA ROAD,DROP OFF AND LOAD,PROCEED STRAIGHT CNR 7TH AVENUE AND RIVONIA ROAD,DROP OFF ANF LOAD PROCEED STRAIGHT UP 12TH AVENUE AND RIVONIA ROAD,DROP OFF AND LOAD,PROCEED STRAIGHT UP 12TH AVENUE AND RIVONIA ROAD,DROP OFF AND LOAD,PROCEED STRAIGHT UP CNR WITKOPPEN ROAD DROP OFF AND LOAD PROCEED STTRAIGHT INTO UMHLANGA DRIVE AND WITKOPPEN ROAD, DROP OFF AND LOAD STRAIGHT UP TO WITKOPPEN AND MAIN ROAD DROP OFF AND LOAD,PROCEED STRAIGHT UP TO WILLIAM-NICOL,TURN RIGHT INTO FOURWAYS MALL TAXI RANK DROP OFF AND LOADAND RETURN BACK THE SAME ROUTE
- 7.1.1.1 Olivedale (Roodepoort) (Origin), MIDRAND MAIN TAXI RANK @ HALFWAY HOUSE (Destination) -GPCOJ(ARMSTA)0216(12060N1001KN00140637)FROM OLIVENHOUT BOSCH TAXI RANK LOAD, TURN RIGHT INTO R55, TURN LEFT INTO R562, TURN RIGHT INTO OLD PRETROIA ROAD, PROCEED STRAIGHT INTO MIDRAND TAXI RANK DROP OFF AND LOAD AND RETURN BACK SAME ROUTE TO OLIVENHOUTBOSCH TAXI RANK.
- 7.1.1.1 Woodmead (Sandton / Rosebank) (Origin), DIEPSLOOT MAIN TAXI RANK (Destination) -GPCOJ(ARMSTA)2078A4(1205J61001RE00199580)FROM WOODMEAD TEMPORARY RANK PROCEEDS STRAIGHT NORTH AND TURN LEFT INTO SUMMIT ROAD. PROCEED STRAIGHT AND LEFT INTO WILLIAM NICHOL DRIVE PROCEED STRAIGHT AND TURN LEFT INTO MAIN ROAD AND RIGHT INTO DIEPSLOOT TAXI RANK
- 7.1.1.1 WOODMEAD (R55) (Woodmead) (Origin), SANDTON TAXI RANK (Destination) GPCOJ(ARMSTA)0256 (136IJF1001NO00138826)WOODMEAD TEMPORARY ALLOCATED TAXI RANK(Cnr. WOODLANDS DRIVE AND

WOODMEAD DRIVE) SANDTON TAXI RANK FROM WOODMEAD TEMPORARY ALLOCATED TAXI RANK(Cnr. WOODLANDS DRIVE WOODMEAD DRIVE),LOAD,TURN RIGHT INTO WOODLANDS DRIVE,TURN RIGHT INTO KELVIN DRIVE,TURN LEF TINTO RIVONIA ROAD,PROCEED STRAIGHT AND TURN RIGHT INTO GREYSTON DRIVE,TURN LEF TINTO WEST STREET,TURN RIGHT INTO SANDTON TAXI RANK DROP OFF AND LOAD AND RETRUN BACK SAME ROUTE.

- 7.1.1.1 WOODMEAD (R55) (Woodmead) (Origin), FOURWAYS TEMPORARY ALLOCATED TAXI RANK (Destination) -GPCOJ(ARMSTA)0255(136IJF1001NS00138828) WOODMEAD TEMPORARY ALLOCATED TAXI RANK(Cnr. WOODLANDS DRIVE AND WOODMEAD DRIVE) FOURWAYS MALL SHOPPING CENTRE TAXI RANK FROM WOODMEAD TEMPORARY ALLOCATED TAXI RANK(Cnr. WOODLANDS DRIVE WOODMEAD DRIVE),LOAD,TURN LEFT INTO R55 WOODMEAD DRIVE ,TURN LEFT INTO MAIN ROAD,PROCEED AND PASS LEEUKOP CORRECTIONAL SERVICES,TURN RIGHT INTO LONEHILL BLVD,PROCEED STRAIGHT INTO MULBARTON ROAD,TURN LEFT INTO WILLIAM NICOLE DRIVE,TURN RIGHT INTO FOURWAYS BLVD,TURN LEFT INTO FOURWAYS TEMPORARY ALLOCATED TAXI RANK DROP OFF AND LOAD AND RETRUN BACK SAME ROUTE.
- 7.1.1.1 Woodmead (Sandton / Rosebank) (Origin), DIEPSLOOT MAIN TAXI RANK (Destination) -GPCOJ(ARMSTA)2080(1205J61001RE00199237)From Woedmead temporary Taxi Rank on R55 proceed straight North pass Woodmead shopping centre, turn left into summit road, proceed straight and turn left into William Nichol Drive, turn right into main road, turn right into Diepsloot Taxi Rank.
- 7.1.1.1 EAST BANK (Alexandra) (Origin), Diepsloot Informal (Diepsloot) (Destination) -GPCOJ(ARMSTA)2077(136AN91205I100199233)From Tsutsumani temporary allocated taxi rank turn left into Eastbank drive turn left into London road turn left into N3 proceed straight turn right into N1 proceed straight turn left into Olifansfontein road proceed straight into summit road turn left into William Nichol drive turn right into main road turn right into Diepsloot Taxi Rank.
- 7.1.1.1 R55 (Olievenhoutbosch) (Origin), RANDBURG MAIN TAXI RANK (Destination) GPCOJ(ARMSTA)0230 (136WN01001RB10138681)FROM OLIVEN NORTH BOSCH TEMPORARY ALLOCATED TAXI RANK LOAD, TURN RIGHT INTO R55, TURN RIGHT INTO SHAKESPEARE ROAD, PROCEED STRAIGHT INTO MAIN ROAD ,PROCEED STRAIGHT INTO LEEUKOP ROAD, TURN RIGHT INTO NAVASHA ROAD, TURN LEFT INTO RIVONIA ROAD ,TURN RIGHT INTO WITKOPPEN ,TURN LEFT INTO CAMBRIDGE ROAD ,TURN RIGHT INTO HAMILTON STREET, TURN LEFT INTO WILTON AVENUE, TURN RIGHT INTO BRYANSTON ROAD ,TURN LEFT INTO MAIN ROAD. PROCEED STRAIGHT INTO HENDRICK VERWOED DRIVE, INTO FERNDAL TAXI RANK DROP OFF AND LOAD,PROCEED STRAIGHT INTO RANDBURG TAXI RANK DROP OFF AND LOAD AND RETURN BACK THE SAME ROUTE TO OLIVENHOUTBOSCH TEMPORARY ALLOCATED TAXI RANK.
- 7.1.1.1 Midrand (Diepsloot) (Origin), SANDTON TAXI RANK (Destination) GPCOJ(ARMSTA)0220 (1205HV1001NO00138631)FROM OLIVEN NORTH BOSCH TEMPORARY ALLOCATED TAXI RANK LOAD, TURN RIGHT INTO R55, TURN RIGHT INTO R564, TURN LEFT INTO BOWLING ROAD, PROCEED STRAIGHT INTO CATHERINE AVENUE, TURN RIGHT INTO WEST STREET, AT SANDTON TEMPORARY ALLOCATED TAXI RANK DROP OF AND LOAD AND RETURN BACLK SAME ROUTE TO OLIVENHOUTBOSCH TEMPORARY RANK..
- 7.2.) Current List of Routes
- 7.2.1.) Minibus taxi-type service
- 7.2.1.1. ALEXANDRA PAN AFRICA TAXI RANK (Origin), Centurion (Centurion) (Destination) -GPCOJ(ARMSTA)0215A1(1001NM1205MG10138627) ALEXANDRA PAN AFRICAN TAXI RANK RANTJIES TEMPORARY ALLOCATED TAXI RANK FROM ALEXANDRA PAN AFRICAN TAXI RANK LOAD,TURN LEFT NTO 3RD STRET,TURN RIGHT INTO WATT STREET,TURN RIGHT INTO OLD PRETORIA ROAD,PROCEED STRAIGHT AND TURN LEFT INTO ALLANDALE ROAD,TURN RIGHT INTO OLD PRETORIA ROAD, TURN LEFT INTO WOODMEAD DRIVE,TURN RIGHT INTO N1,TURN LEFT INTO ALLANDALE ROAD,TURN RIGHT INTO HARRY GALAUN STREET,PROCEED STRAIGHT INTO LEVER ROAD,TURN RIGHT INTO 6TH ROAD,TURN LEFT INTO 14TH ROAD,AT VODAWORLD DROP OFF AND LOAD,TURN LEFT INTO COURROUGH STREET,TURN RIGHT INTO RIETSPRUIT ROAD,TURN RIGHT INTO M36,SAMRAND DROP OFF AND LOAD,PROCEED STRAIGHT INTO RANTJIES TEMPORARY ALLOCATED TAXI RANK DROP OFF AND LOAD AND RETURN BACK SAME ROUTE TO PAN AFRICAN TAXI RANK.
- 7.2.1.2. ALEXANDRA MAIN TAXI RANK @ 15TH AVENUE (Origin), Centurion (Destination) GPCOJ(ARMSTA)0215 (1001KI11002Z10138626)FROM 15TH AVENUE TAXI RANK IN ALEXANDRA LOAD, TURN LEFT INTO ROOSEVELDT STREET,TURN LEFT INTO LOMBARD ROAD,TURN RIGHT INTO FAR EAST BANK DRIVE,PROCEED STRAIGHT INTO NORTH WAY,TURN RIGHT INTO OLD PRETORIA ROAD,TURN LEFT INTO WOODMEAD DRIVE,TURN RIGHT INTO N1,TURN LEFT INTO ALLANDALE ROAD,TURN RIGHT INTO HARRY GALAUN STREET,PROCEED STRAIGHT INTO LEVER ROAD,TURN RIGHT INTO 6TH ROAD,TURN LEFT INTO 14TH

ROAD,AT VODAWORLD DROP OFF AND LOAD,TURN LEFT INTO COURROUGH STREET,TURN RIGHT INTO RIETSPRUIT ROAD,TURN RIGHT INTO M36,SAMRAND DROP OFF AND LOAD,PROCEED STRAIGHT INTO RANTJIES TEMPORARY ALLOCATED TAXI RANK DROP OFF AND LOAD AND RETURN BACK SAME ROUTE TO 15TH AVENUE TAXI RANK.

- 7.2.1.3. ALEXANDRA PAN AFRICA TAXI RANK (Origin), Sunnnghill (Midrand / Ivory Park) (Destination) -GPCOJ(ARMSTA)0201A1(1001NM1205J700138575) ALEXANDRA PAN AFRICAN TAXI RANK SUNNINGHILL SHOPPING CENTRE TEMPORARY ALLOCATED TAXI RANK FROM ALEXANDRA PAN AFRICAN TAXI RANK LOAD, TURN LEFT INTO 3rd STREET, TURN RIGHT INTO WATT STREET, TURN RIGHT INTO OLD PRETORIA ROAD,TURN LEFT INTO MARLBORO DRIVE,TURN RIGHT INTO BOWLING AVENUE,PROCEED STRAIGHT INTO NANYUKI ROAD,TURN LEFT INTO TANA ROAD,PROCEED INTO SUNNING HILL SHOPPING CENTRE TEMPORARY ALLOCATED TAXI RANK AND RETURN BACK THE SAME ROUTE TO ALEXANDRA PAN AFRICAN TAXI RANK.
- 7.2.1.4. Pan Africa (Third & Second) (Origin), Sunnnghill (Midrand / Ivory Park) (Destination) -GPCOJ(ARMSTA)0201A3(1000HL1205J700138583) ALEXANDRA PAN AFRICAN TAXI RANK SUNNINGHILL SHOPPING CENTRE TEMPORARY ALLOCATED TAXI RANK FROM ALEXANDRA PAN AFRICAN TAXI RANK LOAD, TURN LEFT INTO 3rd STREET, TURN RIGHT INTO WATT STREET, TURN RIGHT INTO OLD PRETORIA ROAD, TURN LEFT INTO WOODMEAD DRIVE, TURN LEFT INTO MAXWELL DRIVE, PROCEED STRAIGHT INTO SPITFIRE STREET, TURN LEFT INTO TUDOR STREET, TURN RIGHT INTO LINGERETT AVENUE, TURN LEFT INTO TANA ROAD INTO SUNNINGHILL SHOPPING CENTRE DROP OFF AND LOAD AND RETURN BACK SAME ROUTE TO PAN AFRICAN TAXI RANK.
- 7.2.1.5. ALEXANDRA MAIN TAXI RANK @ 15TH AVENUE (Origin), Sunnnghill (Midrand / Ivory Park) (Destination) -GPCOJ(ARMSTA)0201(1205IE1205J700138574)FROM 15TH AVENUE TAXI RANK IN ALEXANDRA LOAD, TURN LEFT INTO ROOSEVELDT STREET, TURN RIGHT INTO 16TH AVENUE, TURN LEFT INTO LONDON ROAD, TURN LEFT INTO N3, PROCEED STRAIGHT INTO WESTERN BYPASS, TURN RIGHT INTO RIVONIA ROAD, PROCEED STRAIGHT INTO LINKS ROAD, TURN RIGHT INTO I NAIVASHA ROAD, PROCEED STRAIGHT INTO SUNNINGHILL SHOPPING CENTRE TAXI RANK DROP OFF AND LOAD AND BACK THE SAME ROUT TO 15TH AVENUE TAXI RANK.

1) AOGPGP0119912 2) EM BULANE 6311230951084 7	3) 2145 MTHIMKULU STREET, PHOMOLONG SECTION , TEMBISA, 1639 ALEXANDRA RANDBURG MIDRAND SANDTON LOCAL AND LONG DISTANCE TAXI ASSOCIATION
4) LGPGP0142975 Amendment of Route6)	5) 1 x 15 (Seating) Gazette Number: AMEND 29 (18 Apr 2017)

7.1.) Proposed List of Routes

7.1.1.) Minibus taxi-type service

- 7.1.1.1. ALEXANDRA MAIN TAXI RANK @ 15TH AVENUE (Origin), Sunnnghill (Midrand / Ivory Park) (Destination) -GPCOJ(ARMSTA)0201(1205IE1205J700138574)FROM 15TH AVENUE TAXI RANK IN ALEXANDRA LOAD, TURN LEFT INTO ROOSEVELDT STREET,TURN RIGHT INTO 16TH AVENUE,TURN LEFT INTO LONDON ROAD,TURN LEFT INTO N3,PROCEED STRAIGHT INTO WESTERN BYPASS,TURN RIGHT INTO RIVONIA ROAD,PROCEED STRAIGHT INTO LINKS ROAD,TURN RIGHT INTOI NAIVASHA ROAD, PROCEED STRAIGHT INTO SUNNINGHILL SHOPPING CENTRE TAXI RANK DROP OFF AND LOAD AND BACK THE SAME ROUT TO 15TH AVENUE TAXI RANK.
- 7.1.1.2. ALEXANDRA PAN AFRICA TAXI RANK (Origin), Sunnnghill (Midrand / Ivory Park) (Destination) -GPCOJ(ARMSTA)0201A1(1001NM1205J700138575) ALEXANDRA PAN AFRICAN TAXI RANK SUNNINGHILL SHOPPING CENTRE TEMPORARY ALLOCATED TAXI RANK FROM ALEXANDRA PAN AFRICAN TAXI RANK LOAD, TURN LEFT INTO 3rd STREET, TURN RIGHT INTO WATT STREET, TURN RIGHT INTO OLD PRETORIA ROAD, TURN LEFT INTO MARLBORO DRIVE, TURN RIGHT INTO BOWLING AVENUE, PROCEED STRAIGHT INTO NANYUKI ROAD, TURN LEFT INTO TANA ROAD, PROCEED INTO SUNNING HILL SHOPPING CENTRE TEMPORARY ALLOCATED TAXI RANK AND RETURN BACK THE SAME ROUTE TO ALEXANDRA PAN AFRICAN TAXI RANK.
- 7.1.1.3. Pan Africa (Third & Second) (Origin), Sunnghill (Midrand / Ivory Park) (Destination) -GPCOJ(ARMSTA)0201A3(1000HL1205J700138583) ALEXANDRA PAN AFRICAN TAXI RANK SUNNINGHILL SHOPPING CENTRE TEMPORARY ALLOCATED TAXI RANK FROM ALEXANDRA PAN AFRICAN TAXI RANK LOAD, TURN LEFT INTO 3rd STREET,TURN RIGHT INTO WATT STREET,TURN RIGHT INTO OLD PRETORIA

ROAD, TURN LEFT INTO WOODMEAD DRIVE, TURN LEFT INTO MAXWELL DRIVE, PROCEED STRAIGHT INTO SPITFIRE STREET, TURN LEFT INTO TUDOR STREET, TURN RIGHT INTO LINGERETT AVENUE, TURN LEFT INTO TANA ROAD INTO SUNNINGHILL SHOPPING CENTRE DROP OFF AND LOAD AND RETURN BACK SAME ROUTE TO PAN AFRICAN TAXI RANK TAXI RANK.

- 7.1.1.4. ALEXANDRA MAIN TAXI RANK @ 15TH AVENUE (Origin), Sunnnghill (Midrand / Ivory Park) (Destination) -GPCOJ(ARMSTA)0201 A1(1205IE1205J700138584)FROM 15TH AVENUE TAXI RANK IN ALEXANDRA LOAD, TURN LEFT INTO ROOSEVELDT STREET,TURN RIGHT INTO 16TH AVENUE,TURN LEFT INTO LONDON ROAD,TURN LEFT INTO N3,TURN LEFT INTO DE VILLIERS GRAAF MOTORWAY,TURN RIGHT INTO WOODMEAD DRIVE,TURN LEFT INTO MAXWELL DRIVE,PROCEED STRAIGHT INTO SPITFIRE STREET,TURN LEFT INTO TUDOR STREET,TURN RIGHT INTO LINGERETT AVENUE,TURN LEFT INTO TANA ROAD,TURN LEFT INTO NAIVASHA STREET,DROP OFF AND LOAD AT PICK UP POINT AT CORNER MALINDI ROAD AND NAIVASHA ROAD,TURN RIGHT INTO SUNNINGHILL SHOPPING CENTRE DROP OFF AND LOAD AND RETURN BACK SAME ROUTE TO 15TH AVENUE TAXI RANK.
- 7.1.1.5. ALEXANDRA MAIN TAXI RANK @ 15TH AVENUE (Origin), Wynberg (Sandton / Rosebank) (Destination) -GPCOJ(ARMSTA)0202(1205IE1205IB00138586) ALEXANDRA 15th AVENUE TAXI RANK WYNBERG CORNER 6TH STREET & ROTTENBACHT TEMPORARY ALLOCATED TAXI RANK FROM 15TH AVENUE TAXI RANK IN ALEXANDRA LOAD, TURN RIGHT INTO ROOSEVELDT, TURN RIGHT INTO 13TH AVENUE, TURN RIGHT INTO LONDON ROAD,PROCEED STRAIGHT INTO ARKWRIGHT, TURN RIGHT INTO CORNER 6TH STREET AND ROTTENBACHT STREET DROP OFF AND LOAD.

RETURN ROUTE: TURN RIGHT INTO ROUTTENBACHT STREET, TURN RIGHT INTO 5TH STREET, TURN LEFT INTO AWKRIGHT AND BACK THE SAME WAY.

7.1.1.6. ALEXANDRA PAN AFRICA TAXI RANK (Origin), Wynberg (Sandton / Rosebank) (Destination) -GPCOJ(ARMSTA)0202A1(1001NM1205IB00138587) ALEXANDRA PAN AFRICAN TAXI RANK WYNBERG CORNER 6TH STREET & ROTENBACHT TEMPOORARY ALLOCATED TAXI RANLK FROM ALEXANDRA PAN AFRICAN TAXI RANK LOAD, TURN LEFT INTO 3RD STRET, TURN RIGHT INTO WATT STREET, TURN RIGHT INTO OLD PRETRORIA ROAD, TURN LEFT INTO THORA CRESCENT, TURN LEFT INTO 5TH STREET, TURN RIGHT INTO ANDRIES STREET, TURN LEFT INTO 6TH STREET, TURN LEFT INTO ROUTTENBACHT STREET DROP OFF AND LOAD.

RETURN ROUTE: TURN LEFT INTO 6TH STREET, TURN RIGHT INTO ANDRIES AND BACK THE SAME ROUTE TO ALEXANDRA PAN AFRICAN TAXI RANK.

- 7.1.1.7. ALEXANDRA MAIN TAXI RANK @ 15TH AVENUE (Origin), MIDRAND MAIN TAXI RANK @ HALFWAY HOUSE (Destination) - GPCOJ(ARMSTA)0203(1001KI1001KN00138590)FROM 15TH AVENUE TAXI RANK IN ALEXANDRA LOAD, TURN LEFT INTO ROOSEVELDT, TURN RIGHT 16TH AVENUE, TURN LEFT INTO LONDON ROAD,TURN LEFT INTO N3,TURN RIGHT INTO N1 NORTH,TURN RIGHT INTO ALLANDALE ROAD,TURN LEFT INTO OLD PRETORIA ROAD,PROCEED STRAIGHT INTO MIDRAND TAXI RANK DROP OFF AND LOAD AND RETURN BACK THE SAME ROUTE TO ALEXANDRA 15TH AVENUE TAXI RANK.
- 7.1.1.8. ALEXANDRA PAN AFRICA TAXI RANK (Origin), MIDRAND MAIN TAXI RANK @ HALFWAY HOUSE (Destination) -GPCOJ(ARMSTA)0203A1(1001NM1001KN00138596)FROM ALEXANDRA PAN AFRICAN TAXI RANK LOAD,TURN LEFT INTO 3RD STRET,TURN RIGHT INTO WATT STREET,TURN RIGHT INTO OLD PRETORIA ROAD,PROCEED STRAIGHT AND TURN LEFT INTO ALLANDALE ROAD,TURN RIGHT INTO OLD PRETORIA ROAD,INTO MIDRAND TAXI RANK DROP OFF AND LOAD AND RETRUN BACK THE SAME ROUTE TO PAN AFRICAN TAXI RANK IN ALEXANDRA.
- 7.1.1.9. ALEXANDRA PAN AFRICA TAXI RANK (Origin), Fourways Mall (Witkoppen Road) (Destination) -GPCOJ(ARMSTA)0206A1(1001NM1000GI00138612)FROM ALEXANDRA PAN AFRICAN TAXI RANK LOAD, TURN LEFT INTO 3RD STREET, TURN RIGHT INTO WATT STREET, TURN RIGHT INTO OLD PRETORIA ROAD., TURN LEFT INTO MARLBORO DRIVE, TURN RIGHT INTO BOWLING, TURN LEFT INTO SOUTH ROAD, TURN RIGHT INTO RIVONIA ROAD, TURN LEFT INTO WITKOPPEN ROAD, TURN LEFT INTO MONTECASSINO BLVD, TURN RIGHT INTO WILLIAM NICOLE DRIVE, TURN LEFT INTO FOURWAYS BLVD, TURN LEFT INTO FOURWAYS MALL TEMPORARY ALLOCATED TAXI RANK DROP OF AND LOAD AND RETURN BACK THE SAME ROUTE TO PAN AFRICAN TAXI RANK.
- 7.1.1.1 ALEXANDRA MAIN TAXI RANK @ 15TH AVENUE (Origin), SOUTH (Bruma Lake) (Destination) -GPCOJ(ARMSTA)0204(1001KI136ARA00138598)ALEXANDRA 15TH AVENUE TAXI RANK EASTBANK TEMPORARY ALLOCATED TAXI RANK

FROM 15TH AVENUE TAXI RANK IN ALEXANDRA LOAD, TURN LEFT INTO ROOSEVELDT, TURN RIGHT INTO LOMBARDY RAOD, TURN LEFT INTO SOUTH AFRICAN AVENUE, TURN LEFT INTO AFRICA CRESCENT, STRAIGHT INTO SOUTH AFRICA BOULEVARD, DROP OFF AND LOAD AND RETURN BACK SAME ROUTE TO ALEXANDRA 15TH AVENUE TAXI RANK.

(JOINT VENTURE WITH ATA)

- 7.1.1.1 ALEXANDRA PAN AFRICA TAXI RANK (Origin), SOUTH (Bruma Lake) (Destination) -GPCOJ(ARMSTA)0204A1(1001NM136ARA00138602) ALEXANDRA PAN AFRICAN TAXI RANK EASTBANK TEMPORARY ALLOCATED TAXI RANK FROM ALEXANDRA PAN AFRICAN TAXI RANK LOAD, TURN LEFT INTO 3RD STREET, TURN RIGHT INTO WATT STREET, TURN RIGHT INTO 1ST STREET, TURN LEFT INTO ROOSEVELDT STREET, TURN LEFT INTO EASTBANK AVENUE, TURN RIGHT INTO ALGERIA DRIVE, STRAIGHT INTO SOUTH AFRICA BLVD, DROP OFF AND LOAD AND RETRUN BACK SAME ROUTE TO ALEXANDRA PAN AFRICAN TAXI RANK. (JOINT VENTURE WITH ATA)
- 7.1.1.1 ALEXANDRA PAN AFRICA TAXI RANK (Origin), SOUTH (Bruma Lake) (Destination) -GPCOJ(ARMSTA)0204A2(1001NM136ARA00138606) ALEXANDRA PAN AFRICANTAXI RANK EASTBANK TEMPORARY ALLOCATED TAXI RANK FROM ALEXANDRA PAN AFRICAN TAXI RANK LOAD, TURN LEFT INTO 3RD STRET, TURN LEFT INTO WATT STREET, TURN RIGHT INTO 2ND STREET, TURN LEFT INTO LONDON ROAD, TURN LEFT INTO LOMBARDY ROAD, TURN RIGHT INTO SOUTH AFRICA, TURN LEFT INTO AFRICA CRESCENT PROCEED STRAIGHT INTO SOUTH AFRICA BLVD, DROP OFF AND LOAD AND RETRUN BACK SAME ROUTE TO ALEXANDRA PAN AFRICAN TAXI RANK. (JOINT VENTURE WITH ATA)
- 7.1.1.1 ALEXANDRA MAIN TAXI RANK @ 15TH AVENUE (Origin), Fourways (Diepsloot) (Destination) -GPCOJ(ARMSTA)0206(1001KI1205HS00138610) ALEXANDRA 15TH AVENUE TAXI RANK FOURWAYS MALL TEMPORARY ALLOCATED TAXI RANK FROM 15TH AVENUE TAXI RANK IN ALEXANDRA LOAD, TURN RIGHT INTO ROOSEVELDT, TURN RIGHT 16TH AVENUE, TURN LEFT INTO LONDON ROAD, TURN LEFT INTO N3,PROCEED STRAIGHT INTO WESTERN BYPASS, TURN RIGHT INTO WILLIAM NICOLE DRIVE, TURN LEFT INTO FOURWAYS BLVD, TURN LEFT INTO FOURWAYS MALL TEMPPORARY ALLOCATED TAXI RANK DROP OF AND LOAD AND RETURN BACK THE SAME ROUTE TO 15TH AVENUE TAXI RANK .
- 7.1.1.1 Midrand (Diepsloot) (Origin), SANDTON TAXI RANK (Destination) GPCOJ(ARMSTA)0220 (1205HV1001NO00138631)FROM OLIVEN NORTH BOSCH TEMPORARY ALLOCATED TAXI RANK LOAD, TURN RIGHT INTO R55, TURN RIGHT INTO R564, TURN LEFT INTO BOWLING ROAD, PROCEED STRAIGHT INTO CATHERINE AVENUE, TURN RIGHT INTO WEST STREET, AT SANDTON TEMPORARY ALLOCATED TAXI RANK DROP OF AND LOAD AND RETURN BACLK SAME ROUTE TO OLIVENHOUTBOSCH TEMPORARY RANK..
- 7.1.1.1 EAST BANK (Alexandra) (Origin), Diepsloot Informal (Diepsloot) (Destination) -GPCOJ(ARMSTA)2077(136AN91205I100199233)From Tsutsumani temporary allocated taxi rank turn left into Eastbank drive turn left into London road turn left into N3 proceed straight turn right into N1 proceed straight turn left into Olifansfontein road proceed straight into summit road turn left into William Nichol drive turn right into main road turn right into Diepsloot Taxi Rank.
- 7.1.1.1 WOODMEAD (R55) (Woodmead) (Origin), FOURWAYS TEMPORARY ALLOCATED TAXI RANK (Destination) -GPCOJ(ARMSTA)0255(136IJF1001NS00138828) WOODMEAD TEMPORARY ALLOCATED TAXI RANK(Cnr. WOODLANDS DRIVE AND WOODMEAD DRIVE) FOURWAYS MALL SHOPPING CENTRE TAXI RANK FROM WOODMEAD TEMPORARY ALLOCATED TAXI RANK(Cnr. WOODLANDS DRIVE WOODMEAD DRIVE),LOAD,TURN LEFT INTO R55 WOODMEAD DRIVE ,TURN LEFT INTO MAIN ROAD,PROCEED AND PASS LEEUKOP CORRECTIONAL SERVICES,TURN RIGHT INTO LONEHILL BLVD,PROCEED STRAIGHT INTO MULBARTON ROAD,TURN LEFT INTO WILLIAM NICOLE DRIVE,TURN RIGHT INTO FOURWAYS BLVD,TURN LEFT INTO FOURWAYS TEMPORARY ALLOCATED TAXI RANK DROP OFF AND LOAD AND RETRUN BACK SAME ROUTE.
- 7.1.1.1 WEST (Houghton Estate) (Origin), FOURWAYS SHOPPING CENTRE MAIN TAXI RANK (Destination) -GPCOJ(ARMSTA)0258(135LYW1001LE00140635)FROM WEST STEET TAXI RANK IN SANDTON TURN LEFT INTO RIVONIA ROAD,PROCEED STRAIGHT UP SANDOWN CNR.GREYSTONE DRIVE ,DROP OFF AND LOAD,PROCEED STRAIGHT UP TO CNR SOUTH AND RIVONIA ROAD,DROP OFF AND LOAD,PROCEED STRAIGHT UP TO CNR OUTSPAN ROAD AND RIVONIA ROAD,(MORNING SIDE SHOPPING CENTRE)DROP OFF AND LOAD,PROCEED STRAIGHT UP TO KELVIN DRIVE AND RIVONIA ROAD,DROP OFF AND LOAD,PROCEED STRAIGHT CNR 7TH AVENUE AND RIVONIA ROAD,DROP OFF ANF LOAD PROCEED STRAIGHT UP 12TH AVENUE AND RIVONIA ROAD,DROP OFF AND LOAD,PROCEED STRAIGHT UP CNR WITKOPPEN ROAD DROP OFF AND LOAD PROCEED STRAIGHT INTO UMHLANGA DRIVE AND WITKOPPEN ROAD, DROP OFF AND LOAD STRAIGHT UP TO WITKOPPEN AND MAIN ROAD DROP OFF AND LOAD,PROCEED STRAIGHT UP TO WILLIAM-NICOL,TURN RIGHT INTO FOURWAYS MALL TAXI RANK DROP OFF AND LOADAND RETURN BACK THE SAME ROUTE

- 7.1.1.1 Olivedale (Roodepoort) (Origin), MIDRAND MAIN TAXI RANK @ HALFWAY HOUSE (Destination) -GPCOJ(ARMSTA)0216(12060N1001KN00140637)FROM OLIVENHOUT BOSCH TAXI RANK LOAD, TURN RIGHT INTO R55, TURN LEFT INTO R562, TURN RIGHT INTO OLD PRETROIA ROAD, PROCEED STRAIGHT INTO MIDRAND TAXI RANK DROP OFF AND LOAD AND RETURN BACK SAME ROUTE TO OLIVENHOUTBOSCH TAXI RANK.
- 7.1.1.1 R55 (Olievenhoutbosch) (Origin), RANDBURG MAIN TAXI RANK (Destination) GPCOJ(ARMSTA)0230 (136WN01001RB10138681)FROM OLIVEN NORTH BOSCH TEMPORARY ALLOCATED TAXI RANK LOAD, TURN RIGHT INTO R55, TURN RIGHT INTO SHAKESPEARE ROAD, PROCEED STRAIGHT INTO MAIN ROAD ,PROCEED STRAIGHT INTO LEEUKOP ROAD, TURN RIGHT INTO NAVASHA ROAD, TURN LEFT INTO RIVONIA ROAD ,TURN RIGHT INTO WITKOPPEN ,TURN LEFT INTO CAMBRIDGE ROAD ,TURN RIGHT INTO HAMILTON STREET, TURN LEFT INTO WILTON AVENUE, TURN RIGHT INTO BRYANSTON ROAD ,TURN LEFT INTO MAIN ROAD. PROCEED STRAIGHT INTO HENDRICK VERWOED DRIVE, INTO FERNDAL TAXI RANK DROP OFF AND LOAD,PROCEED STRAIGHT INTO RANDBURG TAXI RANK DROP OFF AND LOAD AND RETURN BACK THE SAME ROUTE TO OLIVENHOUTBOSCH TEMPORARY ALLOCATED TAXI RANK.
- 7.1.1.2 ALEXANDRA MAIN TAXI RANK @ 15TH AVENUE (Origin), SLOANE (Bryanston) (Destination) -GPCOJ(ARMSTA)0228(1001KI13647Z00138670)FROM 15TH AVENUE RANK LOAD, TURN RIGHT INTO ROOSEVELDT, TURN LEFT INTO 13TH AVENUE,TURN RIGHT INTO LONDON ROAD,PROCEED STRAIGHT INTO AWKRIGHT AVENUE,TURN RIGHT INTO OLD PRETORIA ROAD,TURN LEFT INTO MARLBORO DRIVE ,TURN RIGHT INTO BOWLING ROAD,TURN LEFT INTO SOUTH STREET, TURN RIGHT INTO RIVONIA ROAD,TURN LEFT INTO SUMMIT ROAD,PROCEED STRAIGHT INTO BRYANSTON,TURN RIGHT INTO EATON LANE,TURN LEFT INTO SLOANE STREET,TURN LEFT INTO WILLIAM NICOLE DRIVE,INTO SLOANE SHOPPING CENTRE DROP OFF AND LOAD AND RETURN BACK SAME ROUTE TO 15TH AVENUE TAXI RANK.
- 7.1.1.2 ALEXANDRA PAN AFRICA TAXI RANK (Origin), SLOANE (Bryanston) (Destination) -GPCOJ(ARMSTA)0228A1(1001NM13647Z00138673)FROM ALEXANDRA PAN AFRICAN TAXI RANK LOAD,TURN LEFT INTO 3RD STREET,TURN RIGHT INTO WATT STREET,TURN RIGHT INTO OLD PRETORIA ROAD, TURN LEFT INTO MARLBORO DRIVE ,TURN RIGHT INTO BOWLING ROAD,TURN LEFT INTO SOUTH STREET, TURN RIGHT INTO RIVONIA ROAD,TURN LEFT INTO SUMMIT ROAD,PROCEED STRAIGHT INTO BRYANSTON,TURN RIGHT INTO EATON LANE,TURN LEFT INTO SLOANE STREET,TURN LEFT INTO WILLIAM NICOLE DRIVE,INTO SLOANE SHOPPING CENTRE DROP OFF AND LOAD AND RETURN BACK SAME ROUTE TO 15TH AVENUE TAXI RANK.
- 7.1.1.2 MIDRAND MAIN TAXI RANK (Origin), FOURWAYS SHOPPING CENTRE MAIN TAXI RANK (Destination) -GPCOJ(ARMSTA)0229(1001KO1001LE00138676)FROM MIDRAND TAXI RANK LOAD, TURN RIGHT INTO OLD PRETORIA ROAD TURN LEFT INTO ALEXANDRA ROAD, TURN LEFT INTO VAN HEERDEN ROAD, TURN RIGHT INTO 7TH ROAD, TURN LEFT INTO WALTON ROAD, PROCEED STRAIGHT INTO NATURE STREET AND LEFT INTO R55,PROCEED STRAIGHT INTO R55 BRYANSTON, PROCEED STRAIGHT AND TURN RIGHT INTO WITKOPPEN, TURN RIGHT INTO MONTECASSINO BLVD,TURN RIGHT INTO WILLIAM NICOLE DRIVE,TURN LEFT INTO FOURWAYS BLVD,INTO FOURWAYS MALL TAXI RANK DROP OFF AND LOAD AND RETURN BACK THE SAME ROUTE TO MIDRAND.
- 7.1.1.2 SANDTON TAXI RANK (Origin), DIEPSLOOT MAIN TAXI RANK (Destination) -GPCOJ(ARMSTA)2079(1001NO1001RE00199235)From Sandton taxi rank turn into 5th street turn left into Grayston drive turn right into Sandton drive turn right into William Nichol proceed straight pass fourways Monte Casino proceed straight turn left into main road turn right into Diepsloot Taxi Rank.
- 7.1.1.2 SANDTON TAXI RANK (Origin), DIEPSLOOT MAIN TAXI RANK (Destination) -GPCOJ(ARMSTA)2081(1001NO1001RE00199236)From Sandton taxi rank turn left into 5th street turn left into Rivonia road proceed straight pass Sandton police station proceed straight turn left into witkoppen road proceed straight turn right into William Nichol drive pass fourways turn left into main road turn right into Diepsloot Taxi Rank.
- 7.1.1.2 Woodmead (Sandton / Rosebank) (Origin), DIEPSLOOT MAIN TAXI RANK (Destination) -GPCOJ(ARMSTA)2080(1205J61001RE00199237)From Woedmead temporary Taxi Rank on R55 proceed straight North pass Woodmead shopping centre, turn left into summit road, proceed straight and turn left into William Nichol Drive, turn right into main road, turn right into Diepsloot Taxi Rank.
- 7.1.1.2 Woodmead (Sandton / Rosebank) (Origin), DIEPSLOOT MAIN TAXI RANK (Destination) -GPCOJ(ARMSTA)2078A4(1205J61001RE00199580)FROM WOODMEAD TEMPORARY RANK PROCEEDS STRAIGHT NORTH AND TURN LEFT INTO SUMMIT ROAD. PROCEED STRAIGHT AND LEFT INTO WILLIAM NICHOL DRIVE PROCEED STRAIGHT AND TURN LEFT INTO MAIN ROAD AND RIGHT INTO DIEPSLOOT TAXI RANK

7.1.1.2 Diepsloot west (Roodepoort) (Origin), Johannesburg Other (Johannesburg South) (Destination) -

GPCOJ(ARMSTA)0219.(120A0Z12059J00220827)FROM OLIVENHOUTSCH TEMPORARY ALLOCATED TAXI RANK LOAD, TURN RIGHT INTO R55, PROCEED STRAIGHT INTO CORNER MAIN ROAD AND KENNILWORTH STREET DROP OFF ANF LOAD AT PICK UP POINT, RETURN BACK TO R55, TURN RIGHT INTO N1, TURN LEFT INTO HOUGHTON DRIVE, RIGHT INTO WILLIE STREET, PROCEED STRAIGHT INTO CLARENDON PLACE, PROCEED STRAIGHT INTO KLEIN STREET, TURN LEFT INTO PLEIN STRET, TURN LEFT INTO TWIST STREET, TURN LEFT INTO JACK MINCER TAXI RANK DROP-OFF AND LOAD.

RETURN ROUTE: FROM JACK MINCER TAXI RANK LOAD, TURN LEFT INTO TWIST STREET, TURN LEFT INTO PLEIN STREET, TURN RIGHT INTO KLEIN STREET, PROCEED STRAIGHT INTO CLARENDON PLACE, LEFT INTO WILLIE STREET, PROCEED AND JOIN N1 NORTH, LEFT INTO R55/WOODMEAD, TURN RIGHT INTO MAXWEEL DRIVE DROP OFF AND LOAD, TURN LEFT INTO ALLANDALE ROAD OFFLOAD AND LOAD, TURN RIGHT INTO WILLOWAY DRIVE, TURN RIGHT INTO MAPLE AVENUE, LEFT INTO LYNDRO DRIVE, RETURN BACK TO ALLANDALE ROAD, TURN RIGHT INTO R55 PROCEED TO KHAYALAMI TAXI RANK LOAD AND OFF-LOAD, TURN RIGHT INTO R55 PROCEED TO KHAYALAMI TAXI RANK LOAD AND OFF-LOAD, TURN RIGHT INTO ROAD LOAD AND OFF-LOAD, PROCEED AND JOOIN WALTON ROAD LOAD AND OFF-LOAD, PROCEED TO MEPTON STREET LOAD AND OFF-LOAD, LEFT INTO HANDAL DAD AND OFF-LOAD, PROCEED TURN LEFT INTO PLANTATION ROAD, TURN RIGHT INTO SUMMIT ROAD R562, PROCEED TO SAVANAH HILL LOAD AND OFF-LOAD, RETURN TO R562, PROCEED TO SAVANAH HILL LOAD AND OFF-LOAD, RIGHT INTO MORODI STREET OFF-LAOD AND LOAD, PROCEED TO BOKANI STREET, PROCEED TO OLIVENHOUTBOSCH TAXI RANK, BACK THE SAME

7.1.1.2 WOODMEAD (R55) (Woodmead) (Origin), SANDTON TAXI RANK (Destination) - GPCOJ(ARMSTA)0256 (136IJF1001NO00138826)WOODMEAD TEMPORARY ALLOCATED TAXI RANK(Cnr. WOODLANDS DRIVE AND

WOODMEAD DRIVE) SANDTON TAXI RANK FROM WOODMEAD TEMPORARY ALLOCATED TAXI RANK(Cnr. WOODLANDS DRIVE WOODMEAD DRIVE),LOAD,TURN RIGHT INTO WOODLANDS DRIVE,TURN RIGHT INTO KELVIN DRIVE,TURN LEF TINTO RIVONIA ROAD,PROCEED STRAIGHT AND TURN RIGHT INTO GREYSTON DRIVE,TURN LEF TINTO WEST STREET,TURN RIGHT INTO SANDTON TAXI RANK DROP OFF AND LOAD AND RETRUN BACK SAME ROUTE.

- 7.1.1.2 ALEXANDRA PAN AFRICA TAXI RANK (Origin), LOMBARDY (Fourways) (Destination) GPCOJ(ARMSTA)0204A3 (1001NM1363FY00138614)ALEXANDRA PAN AFRICANTAXI RANK EASTBANK TEMPORARY ALLOCATED TAXI RANK FROM ALEXANDRA PAN AFRICAN TAXI RANK LOAD, TURN LEFT INTO 3RD STRET, TURN LEFT INTO WATT STREET, TURN RIGHT INTO 1ST STREET, TURN RIGHT INTO SELBOURNE STREET, TURN RIGHT INTO 12TH AVENUE, TURN LEFT INTO ROOSEVELDT, TURN LEFT INTO LOMBARDY STREET, PROCEED STRAIGHT INTO CORNER ALGERIA DRIVE AND SOUTH AFRICA BLVD, DROP OFF AND LOAD AND RETURN BACK SAME ROUTE TO ALEXANDRA PAN AFRICAN TAXI RANK. (JOINT VENTURE WITH ATA)
- 7.1.1.3 ALEXANDRA MAIN TAXI RANK @ 15TH AVENUE (Origin), Morningside (Sandton / Rosebank) (Destination) -GPCOJ(ARMSTA)0207(1001KI1205X700138616)FROM 15TH AVENUE TAXI RANK IN ALEXANDRA, TURN RIGHT INTO ROOSEVELDT,TURN LEFT INTO 13TH AVENUE,TURN RIGHT INTO LONDON ROAD,PROCEED STRAIGHT INTO AWRIGHT STREET,TURN TURN LEFT INTO GRAYSTON,TURN RIGHT INTO RIVONIA ROAD,TURN LEFT INTO OUTSPAN, TURN RIGHT INTO BALLYCLARE DRIVE, TURN RIGHT INTO COLLERAIN ROAD, TURN LEFT INTO CORNER BRYANSTON DRIVE AND CAMBRIDGE ROAD AT MORNINGSIDE DROP OFF AND LOAD AND RETURN BACK THE SAME WAY TO 15TH AVENUE TAXI RANK

(JOINT VENTURE -ATA).

- 7.1.1.3 ALEXANDRA MAIN TAXI RANK @ 15TH AVENUE (Origin), FOURWAYS TEMPORARY ALLOCATED TAXI RANK (Destination) - GPCOJ(ARMSTA)0206 (1001KI1001NS00138617)ALEXANDRA 15TH AVENUE TAXI RANK FOURWAYS MALL TEMPORARY ALLOCATED TAXI RANK FROM 15TH AVENUE TAXI RANK IN ALEXANDRA LOAD, TURN RIGHT INTO ROOSEVELDT, TURN RIGHT 16TH AVENUE, TURN LEFT INTO LONDON ROAD,TURN LEFT INTO N3,PROCEED STRAIGHT INTO WESTERN BYPASS,TURN RIGHT INTO WILLIAM NICOLE DRIVE,TURN LEFT INTO FOURWAYS BLVD, TURN LEFT INTO FOURWAYS MALL TEMPPORARY ALLOCATED TAXI RANK DROP OF AND LOAD AND RETURN BACK THE SAME ROUTE TO 15TH AVENUE TAXI RANK.
- 7.1.1.3 ALEXANDRA MAIN TAXI RANK @ 15TH AVENUE (Origin), Morningside (Sandton / Rosebank) (Destination) -GPCOJ(ARMSTA)0207A1(1001KI1205X700138618)FROM ALEXANDRA PAN AFRICAN TAXI RANK LOAD,TURN LEFT INTO 3RD STREET,TURN RIGHT INTO WATT STREET, TURN RIGHT INTO OLD PRETORIA ROAD.,TURN LEFT INTO MARLBORO DRIVE,TURN RIGHT INTO BOWLING,TURN LEFT INTO SOUTH ROAD,TURN RIGHT INTO RIVONIA ROAD TURN LEFT INTO OUTSPAN, TURN RIGHT INTO BALLYCLARE DRIVE, TURN RIGHT INTO COLLERAIN ROAD, TURN LEFT INTO SUMMIT ROAD,TURN RIGHT INTO CORNER BRYANSTON DRIVE AND CAMBRIDGE ROAD AT MORNINGSIDE DROP OFF AND LOAD AND RETURN BACK THE SAME WAY TO PAN AFRICAN TAXI RANK

(JOINT VENTURE -ATA).

- 7.1.1.3 ALEXANDRA MAIN TAXI RANK @ 15TH AVENUE (Origin), Leeukop Prison (M71 Highway) (Destination) -GPCOJ(ARMSTA)0208 (1001KI1000GL00138619)ALEXANDRA 15TH AVENUE TAXI RANK LEEUKOP PRISON TEMPORARY ALLOCATED TAXI RANK FROM 15TH AVENUE TAXI RANK IN ALEXANDRA LOAD, TURN RIGHT INTO ROOSEVELDT, TURN LEFT INTO 13TH AVENUE,TURN RIGHT INTO LONDON ROAD,TURN RIGHT INTO OLD PRETORIA ROAD,TURN LEFT INTO MARLBORO DRIVE, TURN RIGHT INTO BOWLING ROAD,TURN LEFT INTO SOUTH STREET,TURN RIGHT INTO RIVONIA ROAD,TURN RIGHT INTO OUTSPAN, TURN RIGHT INTO BALLY CLARE DRIVE,TURN RIGHT INTO COLREAINE DRIVE,TURN LEFT INTO SUMMIT ROAD,TURN RIGHT INTO DOVENSHIRE AVENUE,TURN RIGHT INTO CAMBRIDGE ROAD,PROCED STRAIGHT INTO UMHLANGA AVENUE,TURN LEFT INTO UMKOMAAZ STREET,TURN RIGHT INTO ISIPINGO STREET, TURN RIGHT INTO DROP OFF AND LOAD AND RETURN BACK SAME ROUTE TO 15TH AVENUE TAXI RANK (JOINT VENTURE-ATA)
- 7.1.1.3 ALEXANDRA PAN AFRICA TAXI RANK (Origin), Leeukop Prison (M71 Highway) (Destination) -GPCOJ(ARMSTA)0208A1(1001NM1000GL00138620)FROM ALEXANDRA PAN AFRICAN TAXI RANK LOAD, TURN LEFT INTO 3RD STREET, TURN RIGHT INTO WATT STREET , TURN RIGHT INTO OLD PRETORIA ROAD., TURN LEFT INTO MARLBORO DRIVE, TURN RIGHT INTO BOWLING, TURN LEFT INTO SOUTH ROAD, TURN RIGHT INTO RIVONIA ROAD, TURN LEFT INTO WITKOPPEN STREET , TURN RIGHT INTO MAIN ROAD(R55), INTO LEEUWKOP PRISON TEMPORARY ALLOCATED TAXI RANK DROP OFF AND LOAD AND RETURN BACK SAME ROUTE TO PAN AFRICAN TAXI RANK.

(JOINT VENTURE - ATA)

- 7.1.1.3 ALEXANDRA MAIN TAXI RANK @ 15TH AVENUE (Origin), Leeukop Prison (M71 Highway) (Destination) -GPCOJ(ARMSTA)0209(1001KI1000GL00138621)FROM 15TH AVENUE TAXI RANK IN ALEXANDRA LOAD, TURN RIGHT INTO ROOSEVELDT, TURN LEFT INTO 13TH AVENUE,TURN RIGHT INTO LONDON ROAD,TURN RIGHT INTO OLD PRETORIA ROAD,TURN LEFT INTO MARLBORO DRIVE, TURN RIGHT INTO BOWLING ROAD,TURN LEFT INTO SOUTH STREET,TURN RIGHT INTO RIVONIA ROAD,TURN LEFT INTO WITKOPPEN ROAD,TURN RIGHT INTO UMHLANGA AVENUE,TURN LEFT INTO UMKOMAAS STREET,TURN RIGHT INTO ISIPINGO ROAD,TURN RIGHT INTO LEEUKOP STAIRS DROP OFF AND LOAD AND RETURN BACK SAME ROUTE TO 15TH AVENUE TAXI RANK. (JOINT VENTURE –ATA)
- 7.1.1.3 ALEXANDRA PAN AFRICA TAXI RANK (Origin), HELEN (Buccleugh) (Destination) -GPCOJ(ARMSTA)0212A1(1001NM136IIH00138622)FROM ALEXANDRA PAN AFRICAN TAXI RANK LOAD, TURN LEFT NTO 3RD STREET, TURN RIGHT INTO WATT STREET , TURN RIGHT INTO OLD PRETORIA ROAD, PROCEED STRAIGHT INTO CORNER NORTHWAY AND OLD PRETORIA ROAD DROP OFF AND LOAD, PROCEED STRAIGHT AND TURN RIGHT INTO GIBSON DRIVE WEST, TURN LEFT INTO BUCCLEUCH RYLAAN, TURN LEFT INTO MARGARET AVENUE, TURN LEFT INTO HELEN STREET, DROP OFF AND LOAD, INTO BUCCLEUCH TEMPORARY ALLOCATED TAXI RANK AND RETURN BACK SAME ROUTE TO ALEXANDRA PAN AFRICAN TAXI RANK.
- 7.1.1.3 ALEXANDRA MAIN TAXI RANK @ 15TH AVENUE (Origin), HELEN (Buccleugh) (Destination) -GPCOJ(ARMSTA)0212(1001KI136IIH00138623)FROM 15TH AVENUE TAXI RANK IN ALEXANDRA LOAD, TURN LEFT INTO ROOSEVELD STREET, TURN LEFT INTO LOMBARDY ROAD,TURN RIGHT INTO FAR EAST DRIVE,PROCEED STRAIGHT INTO CORNER NORTH WAY AND OLDENSWAY DROP OFF AND LOAD ,TURN RIGHT INTO OLD PRETORIA ROAD,TURN RIGHT INTO GIBSON DRIVE WEST ,TURN LEFT INTO BUCCLEUGH DRIVE,TURN LEFT INTO MARGARET AVENUE,TURN LEFT INTO HELEN STREET DROP OFF AND LOAD.

RETURN ROUTE :TURN LEFT INTO ALLISSON AVENUE,TURN RIGHT INTO BUCCLEUCH DRIVE, AND RETURN BACK SAME ROUTE TO 15TH AVENUE TAXI RANK.

7.1.1.3 ALEXANDRA MAIN TAXI RANK @ 15TH AVENUE (Origin), WOODMEAD (R55) (Midrand) (Destination) -GPCOJ(ARMSTA)0214(1001KI136J4200138624)FROM ALEXANDRA PAN AFRICAN TAXI RANK LOAD, TURN LEFT NTO 3RD STREET, TURN RIGHT INTO WATT STREET, TURN RIGHT INTO OLD PRETORIA ROAD, TURN LEFT INTO WOODMEAD DRIVE, PROCEED STRAIGHT INTO R55, DROP OFF AND LOAD, PROCEED STRAIGHT INTO OLIVENHOUTBOSCH TAXI RANK DROP OFF AND LOAD AND RETURN BACK SAME ROUTE TO PAN AFRICAN TAXI RANK.

ALTINATIVE: FROM 15TH AVENUE TAXI RANK IN ALEXANDRA LOAD, TURN LEFT INTO ROOSEVELDT STREET, TURN RIGHT INTO 16TH AVENUE, TURN LEFT INTO LONDON ROAD, LEFT INTO N3, RIGHT INTO N1 SOUTH, OFFRAMP AND TURN RIGHT INTO R55, LEFT INTO R55/ WOODMEAD, TURN RIGHT INTO MAXWELL DRIVE DROP OFF AND LOAD, TURN LEFT TO ALLENDALE ROAD OFFFLOAD AND LOAD, TURN RIGHT INTO WILLOWAY DRIVE, TURN RIGHT INTO MAPLE AVENUE, LEFT INTO LYNDRO DRIVE, RETURN BACK TO ALLANDALE ROAD. RIGHT INTO R55 PROCEED TO KHAYALAMI TAXI RANK LOAD AND OFFLOD, TURN RIGHT INTO ARTHURWEG LOAD AND OFFLOAD, PROCEED TO NEPTON STREET LOAD AND OFFLOAD, PROCEED AND JOOIN WALTON ROAD LOAD AND OFFLOAD, PROCEED TO GILLFORD AND WILTON ROAD, LEFT INTO 7TH ROAD LOAD AND

OFFLOAD, PROCEED TO GARDEN ROAD LOAD AND OFFLOAD AT MIMOSA ROAD, PROCEED TURN LEFT INTO PLANTATION ROAD, TURN RIGHT INTO SUMMIT ROAD R562, PROCEED TO SAVANAH HILL LOAD AND OFFLOAD, RETURN TO R562, PROCEED AND TURN RIGHT INTO R55, PROCEED AND TURN LEFT INTO WATERBACK ROAD, RIGHT INTO MORODI STREET OFFLOAD AND LOAD, PROCEED TO BOKAN STREET, PROCEED TO OLIVANHOUTBOCH TAXI RANK, BACK THE SAME ROUTE

- 7.1.1.3 ALEXANDRA PAN AFRICA TAXI RANK (Origin), WOODMEAD (R55) (Midrand) (Destination) -GPCOJ(ARMSTA)0214A1(1001NM135NIL00138625)FROM ALEXANDRA PAN AFRICAN TAXI RANK LOAD, TURN LEFT NTO 3RD STREET, TURN RIGHT INTO WATT STREET, TURN RIGHT INTO OLD PRETORIA ROAD, TURN LEFT INTO WOODMEAD DRIVE, PROCEED STRAIGHT INTO R55, DROP OFF AND LOAD, PROCEED STRAIGHT INTO OLIVENHOUTBOSCH TAXI RANK DROP OFF AND LOAD AND RETURN BACK SAME ROUTE TO PAN AFRICAN TAXI RANK.
- 7.1.1.4 ALEXANDRA MAIN TAXI RANK @ 15TH AVENUE (Origin), Centurion (Destination) GPCOJ(ARMSTA)0215 (1001KI11002Z10138626)FROM 15TH AVENUE TAXI RANK IN ALEXANDRA LOAD, TURN LEFT INTO ROOSEVELDT STREET,TURN LEFT INTO LOMBARD ROAD,TURN RIGHT INTO FAR EAST BANK DRIVE,PROCEED STRAIGHT INTO NORTH WAY,TURN RIGHT INTO OLD PRETORIA ROAD,TURN LEFT INTO WOODMEAD DRIVE,TURN RIGHT INTO N1,TURN LEFT INTO ALLANDALE ROAD,TURN RIGHT INTO HARRY GALAUN STREET,PROCEED STRAIGHT INTO LEVER ROAD,TURN RIGHT INTO 6TH ROAD,TURN LEFT INTO 14TH ROAD,AT VODAWORLD DROP OFF AND LOAD,TURN LEFT INTO COURROUGH STREET,TURN RIGHT INTO RIETSPRUIT ROAD,TURN RIGHT INTO M36,SAMRAND DROP OFF AND LOAD,PROCEED STRAIGHT INTO RANTJIES TEMPORARY ALLOCATED TAXI RANK DROP OFF AND LOAD AND RETURN BACK SAME ROUTE TO 15TH AVENUE TAXI RANK.
- 7.1.1.4 ALEXANDRA PAN AFRICA TAXI RANK (Origin), Centurion (Centurion) (Destination) -GPCOJ(ARMSTA)0215A1(1001NM1205MG10138627) ALEXANDRA PAN AFRICAN TAXI RANK RANTJIES TEMPORARY ALLOCATED TAXI RANK FROM ALEXANDRA PAN AFRICAN TAXI RANK LOAD,TURN LEFT NTO 3RD STRET,TURN RIGHT INTO WATT STREET,TURN RIGHT INTO OLD PRETORIA ROAD,PROCEED STRAIGHT AND TURN LEFT INTO ALLANDALE ROAD,TURN RIGHT INTO OLD PRETORIA ROAD, TURN LEFT INTO WOODMEAD DRIVE,TURN RIGHT INTO N1,TURN LEFT INTO ALLANDALE ROAD,TURN RIGHT INTO HARRY GALAUN STREET,PROCEED STRAIGHT INTO LEVER ROAD,TURN RIGHT INTO 6TH ROAD,TURN LEFT INTO 14TH ROAD,AT VODAWORLD DROP OFF AND LOAD,TURN LEFT INTO COURROUGH STREET,TURN RIGHT INTO RIETSPRUIT ROAD,TURN RIGHT INTO M36,SAMRAND DROP OFF AND LOAD,PROCEED STRAIGHT INTO RANTJIES TEMPORARY ALLOCATED TAXI RANK DROP OFF AND LOAD AND RETURN BACK SAME ROUTE TO PAN AFRICAN TAXI RANK.
- 7.1.1.4 MIDRAND MAIN TAXI RANK @ HALFWAY HOUSE (Origin), Vorna Valley (Albertyn St & Harry Gaulaun Drive) (Destination) - GPCOJ(ARMSTA)0217 (1001KN1000IA00138628)FROM MIDRAND TAXI RANK LOAD, TURN LEFT INTO OLD PRETORIA MAIN ROAD, TURN RIGHT INTO LE ROUX ROAD, TURN RIGHT INTO HARRY GALAUN ROAD, PROCEED STRAIGHT INTO VORNA VALLEY SHOPPING CENTRE TAXI RANK DROP OFF AND LOAD AND RETURN BACK THE SAME ROUTE TO MIDRAND TAXI RANK.
- 7.1.1.4 MIDRAND MAIN TAXI RANK (Origin), KYALAMI TEMPORARY ALLOCATED TAXI RANNK (Destination) -GPCOJ(ARMSTA)0218(1001KO1001NT00138629)FROM MIDRAND TAXI RANK LOAD, TURN RIGHT INTO OLD PRETORIA MAIN ROAD, TURN LEFT INTO ALEXANDRA ROAD, TURN LEFT INTO VAN HEERDEN ROAD, TURN RIGHT 7TH ROAD, TURN LEFT INTO WALTON ROAD, PROCEED STRAIGHT INTO NATURE STREET, AND TURN LEFT INTO R55,PROCEED STRAIGHT INTO KYALAMI TEMPORARY ALLOCATED TAXI RANK CORNER MAIN ROAD KENNILWORTH STREET DROP OFF AND LOAD AND RETURN BACK THE SAME ROUTE TO MIDRAND TAXI RANK.
- 7.1.1.4 MIDRAND MAIN TAXI RANK (Origin), RANDBURG MAIN TAXI RANK @ HOMESTEAD AND HENDRICK VERWOERD DRIVE (Destination) - GPCOJ(ARMSTA)0231(1001KO1001LA00138685)FROM MIDRAND TAXI RANK LOAD, TURN LEFT INTO OLD PRETORIA MAIN ROAD, TURN RIGHT INTO ALLANDALE ROAD, TURN LEFT INTO R55, TURN RIGHT INTO SHAKESPEARE ROAD. PROCEED STRAIGHT INTO MAIN ROAD, PROCEED STRAIGHT TO LEEUKOP ROAD, TURN RIGHT INTO NAVASHA ROAD, TURN LEFT INTO RIVONIA ROAD, TURN RIGHT INTO WITKOPPEN, TURN LEFT INTO CAMBRIDGE, TURN RIGHT INTO HAMILTON STREET, TURN LEFT INTO WILTON, TURN RIGHT INTO BRYANSTON ROAD, TURN LEFT INTO MAIN ROAD. PROCEED STRAIGHT INTO HENDRICK VERWOERD DRIVE INTO FERNDALE TAXI RANK DROP OFF AND LOAD, PROCEED STRAIGHT INTO RANDBURG TAXI RANK DROP OFF AND LOAD AND RETURN BACK THE SAME ROUTE TO MIDRAND TAXI RANK.
- 7.1.1.4 KYALAMI TEMPORARY ALLOCATED TAXI RANNK (Origin), TEMBISA THITENG TAXI RANK (Destination) -GPCOJ(ARMSTA)0233 (1001NT1001MK10138729)FROM KYALAMI PARK RANK CORNER MAIN ROAD AND KENNILWORTH STREET LOAD, TURN LEFT INTO R55, TURN LEFT INTO KYALAMI ROAD, INTO ALLANDALE ROAD, PROCEED INTO M39, TURN LEFT INTO DANE ROAD ,TURN RIGHT INTO MODDERFONTEIN ROAD, LEFT

INTO PHOMOLONG, TURN LEFT INTO JOHN CHAPMAN ROAD, TURN RIGHT INTO THITENG TAXI RANK (TEMBISA RANK)DROP OFF AND LOAD AND RETURN BACK SAME ROUTE TO KYALAMI TAXI RANK .

- 7.1.1.4 MIDRAND MAIN TAXI RANK (Origin), SANDTON TAXI RANK (Destination) GPCOJ(ARMSTA)0232 (1001KO1001NO00138687)FROM MIDRAND TAXI RANK LOAD,TURN LEFT INTO OLD PRETORIA MAIN ROAD, TURN RIGHT INTO ALLANDALE ROAD, TURN LEFT INTO N1,TURN RIGHT INTO GRAYSTON DRIVE,TURN LEFT INTO CATHERINE AVENUE,TURN LEFT INTO WEST STREET, TURN LEFT INTO SANDTON TAXI RANK DROP OFF AND LAOD AND RETURN BACK SAME ROUTE TO MIDRAND TAXI RANK.
- 7.1.1.4 ALEXANDRA PAN AFRICA TAXI RANK (Origin), LIMBRO PARK TEMPORARY ALLOCATED TAXI RANK (Destination) - GPCOJ(ARMSTA)0234A1 (1001NM1001NR00138736)FROM ALEXANDRA PAN AFRICAN TAXI RANK, TURN LEFT INTO 3RD STREET,TURN RIGHT INTO WATT STREET,TURN RIGHT INTO OLD PRETORIA ROAD,TURN RIGHT INTO MARLBORO DRIVE,TURN LEFT INTO STAR SHEFFIELD DRIVE,TURN LEFT INTO BUSSINESS CENTRE,INTO LIMBRO PARK TEMPORARY ALLOCATED TAXI RANK DROP OFF AND LOAD AND RETRUN BACK SAME ROUTE TO 15TH AVENUE TAXI RANK.
- 7.1.1.4 ALEXANDRA MAIN TAXI RANK @ 15TH AVENUE (Origin), LIMBRO PARK TEMPORARY ALLOCATED TAXI RANK (Destination) - GPCOJ(ARMSTA)0234 (1001KI1001NR00138733)FROM 15TH AVENUE, TURN LEFT INTO ROOSEVELDT, TURN RIGHT INTO LOMBARD ROAD,TURN LEFT INTO SOUTH AFRICA,TURN LEFT INTO AFRICA CRESCENT,INTO SOUTH AFRICA BLVD,TURN LEFT INTO ALGERIA DRIVE,TURN RIGHT INTO LOMBARDY ROAD,TURN RIGHT INTO FAR EAST BANK,TURN RIGHT INTO MARLBORO DRIVE,TURN LEFT INTO STAR SHEFFIELD DRIVE,TURN LEFT INTO BUSSINESS CENTRE,INTO LIMBRO PARK TEMPORARY ALLOCATED TAXI RANK DROP OFF AND LOAD AND RETURN BACK SAME ROUTE TO 15TH AVENUE TAXI RANK. (JOINT VENTURE –ATA)
- 7.1.1.4 ALEXANDRA MAIN TAXI RANK @ 15TH AVENUE (Origin), MARLBORO (Marlboro Park) (Destination) -GPCOJ(ARMSTA)0236 (1001Ki1367UV00138742)FROM 15TH AVENUE TAXI RANK IN ALEXANDRA LOAD, TURN LEFT INTO ROOSEVELDT STREET, TURN LEFT INTO LOMBARDY ROAD, TURN RIGHT INTO FAR EAST BANK DRIVE, TURN LEFT INTO MARLBORO DRIVE, TURN RIGHT INTO SOUTH WAT STREET, TURN LEFT INTO OLYMPIA AVENUE, DROP OFF AND LOAD. RETURN ROUTE :TURN LEFT INTO 15TH STREET, TURN RIGHT INTO 5TH AVENUE, TURN LEFT TINTO MARLBORO DRIVE AND BACK THE SAME ROUTE TO 15TH AVENUE TAXI RANK.
- 7.1.1.5 ALEXANDRA PAN AFRICA TAXI RANK (Origin), MARLBORO (Marlboro Park) (Destination) -GPCOJ(ARMSTA)0236A1(1001NM1367UV00138743)FROM ALEXANDRA PAN AFRICAN TAXI RANK LOAD, TURN LEFT INTO 3RD STREET, TURN RIGHT INTO WATT STREET, TURN RIGHT INTO OLD PRETORIA ROAD, TURN RIGHT INTO 8TH STREET, TURN RIGHT INTO ZINNIAR DRIVE, TURN LEFT INTO LILIUM AVENUE, TURN RIGHT INTO MARLBORO DRIVE, TURN LEFT INTO SOUTH WAY, TURN LEFT INTO OLYMPIA AVENUE, DROP OFF AND LOAD.

RETURN ROUTE :TURN LEFT INTO 15TH STREET,TURN RIGHT INTO 5TH AVENUE,TURN LEFT INTO MARLBORO DRIVE AND BACK THE SAME ROUTE TO 15TH AVENUE TAXI RANK.

- 7.1.1.5 JOHANNESBURG JACK MINCER TAXI RANK (Origin), Ranjiespark (Northcliff) (Destination) GPCOJ(ARMSTA)0237 (1001YI12061000138745)FROM JACK MINCER TAXI RANK LOAD, TURN LEF TINTO TWIST STREET, TURN RIGHT INTO CLARENDON PLACE, PROCEED STRAIGHT INTO WILLIE STREET, TURN LEFT INTO HOUGHTON DRIVE, TURN RIGHT INTO N1, TURN LEFT INTO ALLANDALE ROAD, TURN RIGHT INTO HARRY GALAUN STREET, STRAIGHT INTO LEVER ROAD, TURN RIGHT INTO 6TH ROAD, TURN LEFT INTO 14TH ROAD DROP OFF AND LOAD AT VODAWORLD TEMPORARY RANK, TURN LEFT INTO COURROUGH STREET, TURN RIGHT INTO RIESTSRUIT, TURN RIGHT INTO M36 SAMRAND AVENUE, INTO RANDJIES TEMPORARY ALLCATED TAXI RANK DROP OFF AND LOAD AND RETURN BACK SAME ROUTE TO JACK MINCER TAXI RANK.
- 7.1.1.5 Sunninghill Main Rank (Edison Street) (Origin), JOHANNESBURG JACK MINCER TAXI RANK (Destination) -GPCOJ(ARMSTA)0240 (1000I61001YI00138748)FROM SUNNING HILL SHOPPING CENTRE TAXI RANK LOAD, PROCEED STRAIGHT TO TANA ROAD, TURN RIGHT INTO NANYUKI ROAD, PROCEED STRAIGHT INTO BOWLING ROAD, TURN LEFT INTO MALBORO DRIVE, TURN RIGHT INTO N1, TURN LEFT INTO HOUGHTON DRIVE,TURN RIGHT INTO WILLIE DRIVE,INTO CLARENDON PLACE,PROCEED STRAIGHT INTO KLEIN STREET, TURN RIGHT INTO SMITH STREET, TURN LEFT INTO KLEIN STREET, TURN LEFT INTO PLEIN STREET, TURN LEFT INTO TWIST STREET AND TURN LEFT INTO JACK MINCER TXI RANK DROP OFF AND LOAD.

RETURN ROUTE : TURN LEFT INTO TWIST STREET, TURN RIGHT INTO CLARENDON PLACE AND BACK THE SAME WAY.

7.1.1.5 ALEXANDRA PAN AFRICA TAXI RANK (Origin), ATTERIDGEVILLE MPHALANE MAIN TAXI RANK (Destination) -GPCOJ(ARMSTA)0241A1 (1001NM1001QV10138759)FROM ALEXANDRA PAN AFRICAN TAXI RANK LOAD,TURN LEFT INTO 3RD STREET,TURN RIGHT INTO WATT STREET ,TURN RIGHT INTO OLD PRETORIA

ROAD, TURN LEFT INTO MARLBORO DRIVE, TURN RIGHT INTO N1, TURN LEFT INTO R55, PROCEED STRAIGHT INTO QUAGGA ROAD, TURN LEFT INTO MAUNDE STREET, TURN LEFT INTO MPHALANE STREET, TURN RIGHT INTO ATTERIDGEVILLE TAXI RANK DROP OFF AND LOAD, AND RETURN BACK SAME ROUTE TOP 15TH AVENUE TAXI RANK.

(JOINT VENTURE - ASTOA)

- 7.1.1.5 ALEXANDRA MAIN TAXI RANK @ 15TH AVENUE (Origin), ATTERIDGEVILLE MPHALANE MAIN TAXI RANK (Destination) - GPCOJ(ARMSTA)0241 (1001KI1001QV10138754)FROM 15TH AVENUE TAXI RANK IN ALEXANDRA LOAD, TURN RIGHT INTO ROOSEVELDT, TURN RIGHT 16TH AVENUE, TURN LEFT INTO LONDON ROAD, TURN LEFT INTO N3,TURN RIGHT INTO N1,TURN LEFT INTO R55,PROCEED STRAIGHT INTO QUAGGA ROAD,TURN LEFT INTOMAUNDE STREET,TURN LEFT TNTO MPHALANE STREET,TURN RIGHT INTO ATTERIDGEVILLE TAXI RANK DROP OFF AND LOAD,AND RETURN BACK SAME ROUTE TOP 15TH AVENUE TAXI RANK.
- 7.1.1.5 KYALAMI TEMPORARY ALLOCATED TAXI RANNK (Origin), ATTERIDGEVILLE MPHALANE MAIN TAXI RANK (Destination) - GPCOJ(ARMSTA)0244 (1001NT1001QV10138785)KYALAMI TAXI RANK CNR. MAIN ROAD & KENNILWORTH STREET ATTERIDGEVILLE TAXI RANK FROM KYALAMI TAXI RANK CNR. MAIN ROAD &KENNILWORTH STREET LOAD,PROCEED STRAIGHT INTO R55, PROCEED STRAIGHT INTO QUAGGA ROAD,TURN LEFT INTO MAUNDE STREET,TURN LEFT INTO MPHALANE STREET,TURN RIGHT INTO ATTERIDGEVILLE TAXI RANK DROP OFF AND LOAD,AND RETURN BACK SAME ROUTE TO SANDTON TAXI RANK.

(JOINT VENTURE ASTOA),

7.1.1.5 Randburg Taxi Rank (Origin), ATTERIDGEVILLE MPHALANE MAIN TAXI RANK (Destination) -GPCOJ(ARMSTA)0243(1000ZB1001QV10138784)FROM RANDBURG TAXI RANK LOAD, TURN LEFT INTO JAN SMUTS, TURN RIGHT INTO JOHN FOSTER DRIVE INTO FERNDALE TAXI RANK DROP OFF AND LOAD, PROCEED WITH JOHN FOSTER DRIVE, INTO MAIN ROAD, TURN LEFT INTO WILLIAM NICOLE DRIVE, TURN RIGHT INTO WESTERN BYPASS, TURN LEFT INTO RIVONIA ROAD, TURN RIGHT INTO NAVASHA ROAD, TURN RIGHT INTO MALINDI STREET, PROCEED AND JOIN MAIN ROAD, TURN RIGHT INTO SHAKESPEARE ROAD, TURN LEFT INTO R55 PROCEED STRAIGHT INTO QUAGGA ROAD, TURN LEFT INTO MAUNDE STREET, TURN LEFT INTO MPHALANE STREET, TURN RIGHT INTO ATTERIDGEVILLE TAXI RANK DROP OFF AND LOAD, AND RETURN BACK SAME ROUTE TO SANDTON TAXI RANK.

(JOINT VENTURE ASTOA),

- 7.1.1.5 ALEXANDRA PAN AFRICA TAXI RANK (Origin), Midrand (Diepsloot) (Destination) -GPCOJARMSTA)0213A1(1001NM1205HV00138816)FROM ALEXANDRA PAN AFRICAN TAXI RANK LOAD,TURN LEFT INTO 3RD STRET,TURN RIGHT INTO WATT STREET,TURN RIGHT INTO OLD PRETORIA ROAD,PROCEED STRAIGHT AND TURN LEFT INTO ALLANDALE ROAD,TURN RIGHT INTO OLD PRETORIA ROAD,TURN LEFT TURN LEFT INTO CORPORATE PARK TEMPORARY ALLOCATED TAXI RANK OPPOSITE SHOPPING COMPLEX DROP OFF AND LOAD AND RETURN BACK SAME ROUTE TO ALEXANDR PAN AFRICAN TAXI RANK.
- 7.1.1.5 ALEXANDRA MAIN TAXI RANK @ 15TH AVENUE (Origin), Midrand (Diepsloot) (Destination) GPCOJARMSTA)0213 (1001KI1205HV00138820)FROM 15TH AVENUE TAXI RANK IN ALEXANDRA LOAD TURN RIGHT INTO ROOSEVELDT, TURN RIGHT 16TH AVENUE, TURN LEFT INTO LONDON ROAD, TURN LEFT INTO N3, TURN RIGHT INTO N1 NORTH, TURN RIGHT INTO R562, TURN LEFT INTO OLD PRETORIA ROAD, TURN LEFT INTO CORPORATE PARK TEMPORARY ALLOCATED TAXI RANK OPPOSITE SHOPPING COMPLEX DROP OFF AND LOAD AND RETURN BACK SAME ROUTE TO 15TH AVENUE TAXI RANK.
- 7.1.1.5 ALEXANDRA PAN AFRICA TAXI RANK (Origin), Sunninghill Main Rank (Edison Street) (Destination) -GPCOJ(ARMSTA)0201A2(1001NM1000I600140639)FROM ALEXANDRA PAN AFRICAN TAXI RANK LOAD, TURN LEFT INTO 3rd STREET, TURN RIGHT INTO WATT STREET,TURN RIGHT INTO OLD PRETORIA ROAD,TURN LEFT INTO MARLBORO DRIVE,TURN RIGHT INTO BOWLING AVENUE,PROCEED STRAIGHT INTO NANYUKI ROAD,TURN LEFT INTO TANA ROAD,PROCEED INTO SUNNING HILL SHOPPING CENTRE TEMPORARY ALLOCATED TAXI RANK AND RETURN BACK THE SAME ROUTE TO ALEXANDRA PAN AFRICAN TAXI RANK.
- 7.1.1.6 ALEXANDRA PAN AFRICA TAXI RANK (Origin), Rivonia (Sandton / Rosebank) (Destination) -GPCOJ(ARMSTA)0205A1(1001NM1205XB00140640)FROM ALEXANDRA PAN AFRICAN TAXI RANK LOAD,TURN LEFT INTO 3RD STREET,TURN RIGHT INTO WATT STREET ,TURN RIGHT INTO OLD PRETORIA ROAD.,TURN LEFT INTO MARLBORO DRIVE,TURN RIGHT INTO BOWLING,TURN LEFT INTO SOUTH ROAD,TURN RIGHT INTO EAST ROAD,TURN LEFT INTO ALLON ROAD,ROAD, TURN LEFT INTO CORNER WITKOPPEN ROAD AND RIVONIA ROAD DROP OFF AND LOAD AND RETURN BACK SAME ROUTE TO 15TH AVENUE TAXI RANK IN ALEXANDRA.

- 7.1.1.6 ALEXANDRA MAIN TAXI RANK @ 15TH AVENUE (Origin), DAVEYTON SQUARE TAXI RANK (Destination) -GPCOJ(ARMTA)BTA 1201JV(1001KI1001TP10192788)FROM ALEXANDRA MAIN TAXI RANK LOAD AND TURN RIGHT INTO 3RD STREET, PROCEED STRAIGHT AND TURN LEFT INTO ARKWRIGHT STREET, PROCEED STRAIGHT AND ON RAMP INTO N3, PROCEED STRAIGHT AND TURN LEFT INTO R12, PROCEED STRAIGHT AND OFF RAMP INTO MODDERFONTEIN B/R51 ROAD, TURN RIGHT INTO KINGSWAY STREET, PROCEED STRAIGHT AND TURN LEFT INTO HEALD STREET AND LEFT INTO ESSELEN STREET, TURN LEFT INTO MMOKI STREET AND RIGHT INTO EMBUSWENI STREET, PROCEED STRAIGHT INTO DAVETON SQUARE TAXI RANK OFFLOAD AND LOAD, RETURN BACK THE ROUTE.NB: (JOINT VENTURE WITH BENONI TAXI ASSOCIATION)
- 7.1.1.6 OLIVAENHOUTBOSCH TEMPORARY ALLOCATED TAXI RANK (Origin), JOHANNESBURG JACK MINCER TAXI RANK (Destination) - GPCOJ(ARMSTA)0219A(10024C1001YI00176646)FROM OLIVENHOUTBOCH TAXI RANK PROCEED STRAIGHT TO AND JOIN BOKAN STREET, TURN LEFT MORODI STREET, TURN RIGHT INTO WATERBACK STREET, LEFT INTO R55, PROCEED STAIGHT AND JOIN R562, LEFT INTO PLANTATION ROAD, PROCEED TO MIMOSA ROAD LOAD AND OFFLOAD, PROCEED AND JOIN GARDEN ROAD, PROCEED WILTON AND GILLFORD,PROCEED TO NEPTON STREET LOAD AND OFFLOAD, LEFT INTO ARTHURWEG LOAD AND OFFLOAD, PROCEED STRAIGHT TO KHAYALAMI TAXI RANK,LOAD AND OFFLOAD,RETURN BACK TO R55,TURN RIGHT INTO N1, TURN LEFT INTO HOUGHTON DRIVE, TURN RIGHT INTO WILLIE STREET,PROCEED STRAIGHT INTO CLARENDON PLACE ,PROCEED STRAIGHT INTO KLEIN STREET,TURN LEFT INTO PLEIN STREET,TURN LEFT INTO TWIST STREET ,TURN LEFT INTO JACK MINCER TAXI RANK DROP OFF AND LOAD AND RETURN BACK SAME ROUTE TO OLIVENHOUTBOSCH TEMPORARY ALLOCATED TAXI RANK.
- 7.1.1.6 SANDTON TAXI RANK (Origin), DAVEYTON SQUARE TAXI RANK (Destination) GPCOJ(ARMTA) BTA 1202JV(1001NO1001TP10192790)FROM SANDTON TAXI RANK LOAD AND TURN RIGHT INTO WET STREET, TURN LEFT INTO KATHERINE STREET, PROCEED STRAIGHT AND TURN RIGHT INTO MARLBORO DRIVE, PROCEED AND JOIN N3, PROCEED STRAIGHT AND TRURN LEFT INTO R12 (TOTOWAY), PROCEED STRAIGHT AND TURN LEFT INTOMODDERFONTEI B ROAD, TURN RIGHT INTO KINGSWAY STREET, PROCEED STRAIGHT AND TURN LEFT INTO HEALD STREET AND LEFT INTO ESSELEN STREET, TURN LEFT INTO MMOKI STREET AND RIGHT INTO EMBUSWENI STREET, PROCEED STRAIGHT INTO DAVETON SQUARE TAXI RANK OFFLOAD AND LOAD, RETURN BACK THE ROUTE. NB: (JOINT VENTURE WITH BENONI TAXI ASSOCIATION)
- 7.1.1.6 ALEXANDRA MAIN TAXI RANK @ 15TH AVENUE (Origin), DAVEYTON SQUARE TAXI RANK (Destination) -GPCOJ(ARMTA) BTA 1205JV(1001KI1001TP10192789)FROM RANDBURG TAXI RANK PROCEED AND TURN LEFT INTO JAN SMUTS STREET, PROCEED STRAIGHT AND JOIN BRAAMFISCHER DRIVE, PROCEED AND JOIN MAI REEF ROAD, PROCEED STRAIGHT AND JOIN WILLIAM NICOLE DRIVE AND TURN RIGHT AND JOIN N1 MOTORWAY, PROCEED AND JOIN N3, PROCEED TO JOIN N12 TO KINGS WAY AND JOIN MODDERFONTEIN B/R51 ROAD, TURN RIGHT INTO KINGSWAY STREET, PROCEED STRAIGHT AND TURN LEFT INTO HEALD STREET AND LEFT INTO ESSELEN STREET, TURN LEFT INTO MOOKI STREET AND RIGHT INTO EMBUSWENI STREET, PROCEED STRAIGHT INTO DAVETON SQUARE TAXI RANK OFFLOAD AND LOAD, RETURN BACK THE ROUTE. NB: (JOINT VENTURE WITH BENONI TAXI ASSOCIATION
- 7.1.1.6 MIDRAND MAIN TAXI RANK (Origin), DAVEYTON SQUARE TAXI RANK (Destination) GPCOJ(ARMTA) BTA 1204JV(1001KO1001TP10192791)FROM MIDRAND TAXI RANK PROCEED STRAIGHT INTO OLD PRETORIA ROAD, PROCEED AND JOIN MOTORWAY ROAD, PROCEED AND JOIN N1, PROCEED AND JOIN N3, PROCEED AND JOIN N12, PROCEED AND JOIN MODDERFONTEIN B/R51 ROAD, TURN RIGHT INTO KINGSWAY STREET, PROCEED STRAIGHT AND TURN LEFT INTO HEALD STREET AND LEFT INTO ESSELEN STREET, TURN LEFT INTO MOOKI STREET AND RIGHT INTO EMBUSWENI STREET, PROCEED STRAIGHT INTO DAVETON SQUARE TAXI RANK OFFLOAD AND LOAD, RETURN BACK THE ROUTE. NB: (JOINT VENTURE WITH BENONI TAXI ASSOCIATION)
- 7.1.1.6 ALEXANDRA MAIN TAXI RANK @ 15TH AVENUE (Origin), Dunswart North JUNCTION (Destination) GPCOJ(ARMTA) BTA 1206JV(1001KI1000J210192792)FROM ALEXANDRA TAXI RANK TURN RIGHT INTO 3RD STREET, LEFT INTO ARKWRIGHT STREET PROCEED STRAIGHT AND JOIN LONDON ROAD, TURN LEFT AND JOIN N3 MOTORWAY, PROCEED STRAIGHT AND TURN LEFT INTO N12, OFF RAMP AND TURN RIGHT INTO ATLAS ROAD AND LEFT INTO COMMISSIONER STREET, PROCEED STRAIGHT INTODUNSWART JUNCTION TAXI RANK OFFLOAD AND LOAD. RETUN BACK THE SAME ROUTE NB: (JOINT VENTURE WITH BENONI TAXI ASSOCIATION)
- 7.1.1.6 Woodmead Shopping Centre (R55 and van Reenen St) (Origin), DAVEYTON SQUARE TAXI RANK (Destination) -GPCOJ(ARMTA) BTA 1203JV(1000I71001TP10192793)FROM WOODMEAD TAXI RANK LOAD AND TURN LEFT INTO WOODMEAD DRIVE, PROCEED STRAIGHT AND TURN RIGHT INTO OLD MAIN PRETORIA ROAD, PROCEED STRAIGHT AND TURN LEFT INTO NORTH WAY DRIVE, PROCEED AND TURN LEFT INTO MARLBORO DRIVE, PROCEED STRAIGHT AND JOIN N3, PROCEED STRAIGHT AND JOIN N12 MOTORWAY ROAD, PROCEED AND TURN LEFT INTO R51, TURN RIGHT INTO KINGSWAY STREET, PROCEED STRAIGHT AND TURN LEFT INTO N3 MOTORWAY, PROCEED AND JOIN ESSELEN STREET, TURN LEFT INTO MOOKI STREET, TURN RIGHT INTO EMBUSWENI STREET, PROCEED STRAIGHT INTO CBD SUARE TAXI RANK OFFLOD AND LOAD. RETURN BACK THE SAME ROUTE. NB: (JOINT VENTURE WITH BENONI TAXI ASSOCIATION)
- 7.1.1.6 ALEXANDRA MAIN TAXI RANK @ 15TH AVENUE (Origin), Thohoyandou (Thohayandou) (Destination) -GPCOJ(ARMSTA) 0261A1(1001KI5209HL10196580)INT ALEXANDRA 15TH AVENUE TAXI RANK VENDA (THOHOYANDOU) SIBASA TAXI RANK FROM ALEXANDRA PAN AFRICA TAXI RAN LOAD,

TURN LEFT INTO 3RD STREET, TURN RIGHT INTO OLD PRETORIA MAIN ROAD PROCEED STRAIGHT AND TURN RIGHT INTO MARKET STREET AND TURN LEFT INTO MIDRAND TAXI RANK LOAD, RETURN BACK TO OLD PRETORIA ROAD, TURN LEFT INTO NEW ROAD, PROCEED AND JOIN N1 PROCEED STRIAGHT AND JOIN BEN SCHOEMAN, PROCEED AND JOIN POTGIETER STREET, TURN RIGHT BOOM STREET, TURN LEFT INTO HAMMANSKRAAL ROAD R101 PROCEED STRAIGHT AND PASS THE FOLLOWING TOWNS: HAMMANSKRAAL DROP OFF, PIENAARSRIVER, BELA-BELA, MODIMOLELLE, MOOKGOPONG DROP OFF, MOKOPANE DROP OFF, PROCEED STRAIGHT TO POLOKWANE AND TURN LEFT INTO GROBLER STREET, TURN LEFT INTO MARKET STREET, PROCEED AND TURN LEFT INTO EXCELSIOR STREET, TURN RIGHT INTO PIETERSBURG INDIAN COMPLEX TEMPORARY ALLOCATED, PROCEED TURN LEFT INTO N1, TURN RIGHT INTO R528, PROCEED AND TURN LEFT INTO VUWANI ROAD, TURN LEFT INTO D1253, TURN RIGHT INTO R524, PROCEED AND TURN LEFT INTO MAN ROAD TO SIBASA TAXI, PROCEED TO MOTALE BAND TAXI RANK AND BACK THE SAME ROUTE

7.1.1.6 OLIVAENHOUTBOSCH TEMPORARY ALLOCATED TAXI RANK (Origin), Thohoyandou (Thohayandou) (Destination) -GPCOJ(ARMSTA) 0271INT(10024C5209HL10196582)FROM OLIVANHOUTBOSCTH TAXI RANK TURN LEFT INTO R559, PROCEED AND TURN INTO N14, PROCEED AND JOIN N1, PROCEED STRIAGHT AND JOIN BEN SCHOEMAN, PROCEED AND JOIN POTGIETER STREET, TURN RIGHT BOOM STREET, TURN LEFT INTO HAMMANSKRAAL ROAD R101 PROCEED STRAIGHT AND PASS THE FOLLOWING TOWNS: HAMMANSKRAAL DROP OFF, PIENAARSRIVER, BELA-BELA, MODIMOLELLE, MOOKGOPONG DROP OFF, MOKOPANE DROP OFF, PROCEED STRAIGHT TO POLOKWANE AND TURN LEFT INTO GROBLER STREET, TURN LEFT INTO MARKET STREET, PROCEED AND TURN LEFT INTO EXCELSIOR STREET, TURN RIGHT INTO PIETERSBURG INDIAN COMPLEX TEMPORARY ALLOCATED, PROCEED TURN RIGHT AND JOIN R524 AT MAKHADO, PROCEED TO SIBASA TAXI RANK, PASS SIBASA TO MUTALE BAND TAXI RANK AND BACK THE SAME ROUTE

ALTINATIVE-1 INT OLIVANHOUTBOSCTH TAXI RANK VENDA (THOHOYANDOU) SIBASA TAXI RANK FROM OLIVANHOUTBOSCTH TAXI RANK TURN LEFT INTO R559, PROCEED AND TURN INTO N14, PROCEED AND JOIN N1, PROCEED STRIAGHT AND JOIN BEN SCHOEMAN, PROCEED AND JOIN POTGIETER STREET, TURN RIGHT BOOM STREET, TURN LEFT INTO HAMMANSKRAAL ROAD R101 PROCEED STRAIGHT AND PASS THE FOLLOWING TOWNS: HAMMANSKRAAL DROP OFF, PIENAARSRIVER, BELA-BELA. MODIMOLELLE, MOOKGOPONG DROP OFF, MOKOPANE DROP OFF, PROCEED STRAIGHT TO POLOKWANE AND TURN LEFT INTO GROBLER STREET, TURN LEFT INTO MARKET STREET, PROCEED AND TURN LEFT INTO EXCELSIOR STREET, TURN RIGHT INTO PIETERSBURG INDIAN COMPLEX TEMPORARY ALLOCATED, PROCEED AND TURN RIGHT INTO R523 TURN LEFT INTO KHAKHU ROAD PROCEED STRAIGHT TO TSHIXWADZA AND PASS MUSWADI TO MUTALE BAND TAXI RANK AND BACK THE SAME ROUTE GPCOJ(ARMSTA) 0273A2 INT OLIVANHOUTBOSCTH TAXI RANK VENDA (THOHOYANDOU) SIBASA TAXI FROM ÓLIVANHOUTBOSCTH TAXI RANK TURN LEFT INTO R559, PROCEED AND TURN INTO N14, RANK PROCEED AND JOIN N1, PROCEED STRIAGHT AND JOIN BEN SCHOEMAN, PROCEED AND JOIN POTGIETER STREET, TURN RIGHT BOOM STREET, TURN LEFT INTO HAMMANSKRAAL ROAD R101 PROCEED STRAIGHT AND PASS THE FOLLOWING TOWNS: HAMMANSKRAAL DROP OFF, PIENAARSRIVER, BELA-BELA, MODIMOLELLE, MOOKGOPONG DROP OFF, MOKOPANE DROP OFF, PROCEED STRAIGHT TO POLOKWANE AND TURN LEFT INTO GROBLER STREET, TURN LEFT INTO MARKET STREET, PROCEED AND TURN LEFT INTO EXCELSIOR STREET, TURN RIGHT INTO PIETERSBURG INDIAN COMPLEX TEMPORARY ALLOCATED COMPLEX PROCEED TURN LEFT INTO N1, TURN RIGHT INTO R528, PROCEED AND TURN LEFT INTO VUWANI ROAD, TURN LEFT INTO D1253, TURN RIGHT INTO R524, PROCEED AND TURN LEFT INTO MAN ROAD TO SIBASA TAXI, PROCEED TO MOTALE BAND TAXI RANK AND BACK THE SAME ROUTE GPCOJ(ARMSTA) 0274A3 INT OLIVANHOUTBOSCTH TAXI RANK VENDA (THOHOYANDOU) SIBASA TAXI FROM OLIVANHOUTBOSCTH TAXI RANK TURN LEFT INTO R559, PROCEED AND TURN INTO N14, RANK PROCEED AND JOIN N1, PROCEED STRIAGHT AND JOIN BEN SCHOEMAN, PROCEED AND JOIN POTGIETER STREET, TURN RIGHT BOOM STREET, TURN LEFT INTO HAMMANSKRAAL ROAD R101 PROCEED STRAIGHT AND PASS THE FOLLOWING TOWNS: HAMMANSKRAAL DROP OFF, PIENAARSRIVER, BELA-BELA, MODIMOLELLE, MOOKGOPONG DROP OFF, MOKOPANE DROP OFF, PROCEED STRAIGHT TO POLOKWANE AND TURN LEFT INTO GROBLER STREET, TURN LEFT INTO MARKET STREET, PROCEED AND TURN LEFT INTO EXCELSIOR STREET, TURN RIGHT INTO PIETERSBURG INDIAN COMPLEX TEMPORARY ALLOCATED, PROCEED AND TURN RIGHT TO JOIN R523 TO SILOMO HOSPITAL TAXI RANK, PROCEED TO SIBASA TAXI RANK, PROCEED TO MUTALE BAND TAXI RANK AND BACK THE SAME ROUTE

7.1.1.7 ALEXANDRA PAN AFRICA TAXI RANK (Origin), Thohoyandou (Thohayandou) (Destination) - GPCOJ(ARMSTA) 0262A2 INT(1001NM5209HL10196581)FROM ALEXANDRA PAN AFRICA TAXI RAN LOAD, TURN LEFT INTO 3RD STREET, TURN RIGHT INTO OLD PRETORIA MAIN ROAD PROCEED STRAIGHT AND TURN RIGHT INTO MARKET STREET AND TURN LEFT INTO MIDRAND TAXI RANK LOAD, RETURN BACK TO OLD PRETORIA ROAD, TURN LEFT INTO NEW ROAD, PROCEED AND JOIN N1 PROCEED STRIAGHT AND JOIN BEN SCHOEMAN, PROCEED AND JOIN POTGIETER STREET, TURN RIGHT BOOM STREET, TURN LEFT INTO HAMMANSKRAAL ROAD R101 PROCEED STRAIGHT AND PASS THE FOLLOWING TOWNS: HAMMANSKRAAL DROP OFF, PIENAARSRIVER, BELA-BELA, MODIMOLELLE, MOOKGOPONG DROP OFF, MOKOPANE DROP OFF, PROCEED STRAIGHT TO POLOKWANE AND TURN LEFT INTO GROBLER STREET, TURN RIGHT INTO MARKET STREET, PROCEED AND TURN LEFT INTO EXCELSIOR STREET, TURN RIGHT INTO PIETERSBURG INDIAN COMPLEX, PROCEED AND TURN RIGHT TO JOIN R523 TO SILOMU HOSPITAL TAXI RANK, PROCEED TO SIBASA TAXI RANK, PROCEED TO MUTALE BAND TAXI RANK AND BACK THE SAME ROUTE

7.1.1.7 Rabie Ridge (Next to Police Station) (Origin), Thohoyandou (Thohayandou) (Destination) - GPCOJ(ARMSTA)

0267INT(1000ID5209HL10196586)FROM STRANDLOPER ROAD AND DASSIEVANGER CRES, TURN LEFT RIEDUIKER ROAD, CONTINUE RIETDUIKER ROAD, CONTINUE DANE ROAD, TURN RIGHT WEST ROAD, TURN RIGHT OLD PRETORIA MAIN (R101) ROAD, TURN LEFT DALE ROAD, CONTINUE KERK STREET, TURN LEFT MARKET STREET, FROM MIDRAND TAXI RANK CORNER SOUTH STREET AND MARKET STREET LOAD,TURN RIGHT INTO OLD PRETORIA ROAD,PROCEED STRAIGHT AND TURN LEFT INTO NEW ROAD,TURN RIGHT INTO NI NORTH, N1 PROCEED STRIAGHT AND JOIN BEN SCHOEMAN, PROCEED AND JOIN POTGIETER STREET, TURN RIGHT BOOM STREET, TURN LEFT INTO HAMMANSKRAAL ROAD R101 PROCEED STRAIGHT AND PASS THE FOLLOWING TOWNS: HAMMANSKRAAL DROP OFF, PIENAARSRIVER, BELA-BELA, MODIMOLELLE, MOOKGOPONG DROP OFF, MOKOPANE DROP OFF, PROCEED STRAIGHT TO POLOKWANE AND TURN LEFT INTO GROBLER STREET, TURN LEFT INTO MARKET STREET, PROCEED AND TURN LEFT INTO EXCELSIOR STREET, TURN RIGHT INTO PIETERSBURG INDIAN COMPLEX TEMPORARY ALLOCATED, PROCEED STRAIGHT AN JOIN R524 AT MAKHADU, TURN LEFT INTO MAN ROAD, PROCEED TO SIBASA TAXI RANK, PASS SIBASA TO MUTALE BAND TAXI RANK AND BACK THE SAME ROUTE

GPCOJ(ARMSTA) 0268A1 INT RABIE RIDGE TAXI RANK VENDA (THOHOYANDOU) SIBASA TAXI RANK FROM STRANDLOPER ROAD AND DASSIEVANGER CRES, TURN LEFT RIEDUIKER ROAD, CONTINUE RIETDUIKER ROAD, CONTINUE DANE ROAD, TURN RIGHT WEST ROAD, TURN RIGHT OLD PRETORIA MAIN (R101) ROAD, TURN LEFT DALE ROAD, CONTINUE KERK STREET, TURN LEFT MARKET STREET, FROM MIDRAND TAXI RANK CORNER SOUTH STREET AND MARKET STREET LOAD,TURN RIGHT INTO OLD PRETORIA ROAD,PROCEED STRAIGHT AND TURN LEFT INTO NEW ROAD,TURN RIGHT INTO NI NORTH, N1 PROCEED STRIAGHT AND JOIN BEN SCHOEMAN, PROCEED AND JOIN POTGIETER STREET, TURN RIGHT BOOM STREET, TURN LEFT INTO HAMMANSKRAAL ROAD R101 PROCEED STRAIGHT AND PASS THE FOLLOWING TOWNS: HAMMANSKRAAL DROP OFF, PIENAARSRIVER, BELA-BELA, MODIMOLELLE, MOOKGOPONG DROP OFF, MOKOPANE DROP OFF, PROCEED STRAIGHT TO POLOKWANE AND TURN LEFT INTO GROBLER STREET, TURN LEFT INTO MARKET STREET, PROCEED AND TURN LEFT INTO EXCELSIOR STREET, TURN RIGHT INTO PIETERSBURG INDIAN COMPLEX PROCEED TURN LEFT INTO N1, TURN RIGHT INTO R528, PROCEED AND TURN LEFT INTO VUWANI ROAD, TURN LEFT INTO D1253, TURN RIGHT INTO R524, PROCEED AND TURN LEFT INTO MAN ROAD TO SIBASA TAXI, PROCEED TO MOTALE BAND TAXI RANK AND BACK THE SAME ROUTE

GPCOJ(ARMSTA) 0269A2 INT RABIE RIDGE TAXI RANK VENDA (THOHOYANDOU) SIBASA TAXI RANK FROM STRANDLOPER ROAD AND DASSIEVANGER CRES, TURN LEFT RIEDUIKER ROAD, CONTINUE RIETDUIKER ROAD, CONTINUE DANE ROAD, TURN RIGHT WEST ROAD, TURN RIGHT OLD PRETORIA MAIN (R101) ROAD, TURN LEFT DALE ROAD, CONTINUE KERK STREET, TURN LEFT MARKET STREET, FROM MIDRAND TAXI RANK CORNER SOUTH STREET AND MARKET STREET LOAD,TURN RIGHT INTO OLD PRETORIA ROAD,PROCEED STRAIGHT AND TURN LEFT INTO NEW ROAD,TURN RIGHT INTO NI NORTH, N1 PROCEED STRIAGHT AND JOIN BEN SCHOEMAN, PROCEED AND JOIN POTGIETER STREET, TURN RIGHT BOOM STREET, TURN LEFT INTO HAMMANSKRAAL ROAD R101 PROCEED STRAIGHT AND PASS THE FOLLOWING TOWNS: HAMMANSKRAAL DROP OFF, PIENAARSRIVER, BELA-BELA, MODIMOLELLE, MOOKGOPONG DROP OFF, MOKOPANE DROP OFF, PROCEED STRAIGHT TO POLOKWANE AND TURN LEFT INTO GROBLER STREET, TURN LEFT INTO MARKET STREET, PROCEED AND TURN LEFT INTO GROBLER STREET, TURN LEFT INTO MARKET STREET, PROCEED AND TURN LEFT INTO BROWN STREET, TURN LEFT INTO MARKET STREET, PROCEED AND TURN LEFT INTO CROBLER STREET, TURN LEFT INTO MARKET STREET, PROCEED AND TURN LEFT INTO EXCELSIOR STREET, TURN RIGHT INTO PIETERSBURG INDIAN COMPLEX TEMPORARY ALLOCATED, PROCEED AND TURN RIGHT TO JOIN R523 TO SILOMO HOSPITAL TAXI RANK, PROCEED TO SIBASA TAXI RANK, PROCEED TO MUTALE BAND TAXI RANK AND BACK THE SAME ROUTE

GPCOJ(ARMSTA) 0270A3 INT RABIE RIDGE TAXI RANK VENDA (THOHOYANDOU) SIBASA TAXI RANK FROM STRANDLOPER ROAD AND DASSIEVANGER CRES, TURN LEFT RIEDUIKER ROAD, CONTINUE RIETDUIKER ROAD, CONTINUE DANE ROAD, TURN RIGHT WEST ROAD, TURN RIGHT OLD PRETORIA MAIN (R101) ROAD, TURN LEFT DALE ROAD, CONTINUE KERK STREET, TURN LEFT MARKET STREET, FROM MIDRAND TAXI RANK CORNER SOUTH STREET AND MARKET STREET LOAD, TURN RIGHT INTO OLD PRETORIA ROAD, PROCEED STRAIG

- 7.1.1.7 MIDRAND MAIN TAXI RANK @ HALFWAY HOUSE (Origin), Thohoyandou (Thohayandou) (Destination) -GPCOJ(ARMSTA) 0263INT(1001KN5209HL10196584)FROM MIDRAND TAXI RANK CORNER SOUTH STREET AND MARKET STREET LOAD, TURN RIGHT INTO OLD PRETORIA ROAD, PROCEED STRAIGHT AND TURN LEFT INTO NEW ROAD, TURN RIGHT INTO NI NORTH, N1 PROCEED STRIAGHT AND JOIN BEN SCHOEMAN, PROCEED AND JOIN POTGIETER STREET, TURN RIGHT BOOM STREET, TURN LEFT INTO HAMMANSKRAAL ROAD R101 PROCEED STRAIGHT AND PASS THE FOLLOWING TOWNS: HAMMANSKRAAL DROP OFF, PIENAARSRIVER, BELA-BELA, MODIMOLELLE, MOOKGOPONG DROP OFF, MOKOPANE DROP OFF, PROCEED STRAIGHT TO POLOKWANE AND TURN LEFT INTO GROBLER STREET, TURN LEFT INTO MARKET STREET, PROCEED AND TURN LEFT INTO EXCELSIOR STREET, TURN RIGHT INTO PIETERSBURG INDIAN COMPLEX, PROCEED AND LEFT INTO N1, TURN RIGHT INTO R528, PROCEED AND TURN LEFT INTO VUWANI ROAD, TURN LEFT INTO D1253, TURN RIGHT INTO R524, PROCEED AND TURN LEFT INTO MAN ROAD TO SIBASA TAXI, PROCEED TO MOTALE BAND TAXI RANK AND BACK THE SAME ROUTE
- 7.1.1.7 JOHANNESBURG JACK MINCER TAXI RANK (Origin), Lone creek street temp. rank (Destination) -GPCOJ(ARMSTA)0271(1001YI10024R00199140)FROM JACK MINCER LOAD AND TURN LEFT INTO TWIST STREET/ PROCEED STRAIGHT AND TURN RIGHT INTO CLEARDON PLACE AND PROCEED TO WILLIES STREET, PROCEED AND TURN LEFT INTO HOUGHTON DRIVE AND OFF RAOMP INTO M1, PROCEED STRAIGHT AND

JOIN N1 AND OFF RAMP INTO ALLANDALE ROAD AND LEFT INTO LONE GREEK STREET AND LEFT INTO KARKLOOP STREET AND LEFT INTO JUKSKEI VIEW STREET, OFF-LOAD AND LOAD, BACK TO JUKSKEI STREET AND RIGHT INTO MAGWA STREET AND LEFT INTO LONE CREEK STREETAND BACK THE SAME ROUTE. ALTINATIVE: FROM N1 OFF-RAMP INTO WOODMEAD DRIVE (R55), PROCEED AND TURN RIGHT INTO MAXIWELL DRIVE RIGHT INTO JUKSKEI VIEW STREET, OFF-LOAD AND LOAD, BACK TO JUKSKEI STREET AND RIGHT INTO MAGWA STREET AND LEFT INTO LONE CREEK STREETAND BACK THE SAME ROUTE.

- 7.1.1.7 OLIVAENHOUTBOSCH TEMPORARY ALLOCATED TAXI RANK (Origin), Rosebank Killarney mall (Destination) -GPCOJ(ARMSTA)0272(10024C10024S00199141)FROM OLIVANHOUTBOTCH TAXI RANK LOAD AND LEFT INTO R55, PROCEED AND ONRAMP INTO M1 AND OFF RAMP INTO CORLETT DRIVE, TURN LEFT INTO OXFORD ROAD DROP OFF AND LOAD, BACK INTO OXFORD ROAD AND PROCEED STRAIGHT AND LEFT INTO RIVERIA ROAD TO KILLARNEY MALL DROP OFF AND LOAD AND BACK THE SAME ROUTE
- 7.1.1.7 ALEXANDRA MAIN TAXI RANK @ 15TH AVENUE (Origin), Diepsloot(1) (Diepsloot 1) (Destination) -GPCOJ(ARMSTA)0273(1001KI1000GT00199231)From Alexandra 15th taxi rank right into 15th avenue turn left into Roosevelt turn right into 16th avenue turn left into London road turn left into N3 into N1 right into Rivonia road turn left into Witkoppen road proceed straight turn right into William Nichol drive proceed straight turn left into main road turn right into Diepsloot Taxi Rank.
- 7.1.1.7 ALEXANDRA MAIN TAXI RANK @ 15TH AVENUE (Origin), Diepsloot(1) (Diepsloot 1) (Destination) -GPCOJ(ARMSTA)2076(1001KI1000GT00199232)From Alexandra 15th avenue taxi rank turn left into 15th avenue turn left into Vasco da Gam into 1st street turn right into 1st avenue into viola turn left into leed street turn right into Pretoria main road proceed straight turn left into woodmead drive (R55) proceed straight pass woodmead shopping centre proceed straight turn left into summit road proceed straight turn left into William Nichol drive turn right into main road turn right into Diepsloot Taxi Rank.
- 7.1.1.7 ALEXANDRA PAN AFRICA TAXI RANK (Origin), Gallo Manor (Alexandra) (Destination) -GPCOJ(ARMSTA)2083(1001NM1205XA00199483)FROM ALEXANDRA TAXI RANK, LOAD AND TURN LEFT INTO 3RD STREET, PROCEED STRAIGHT AND TURN RIGHT INTO WATT STREET, PROCEED STRAIGHT AND TURN LEFT INTO OLD PRETORIA ROAD, PROCEED STRAIGHT AND TURN LEFT INTOMARLBORO DRIVE, PROCEED STRAIGHT AND TURN RIGHT INTO BOWLING DRIVE, PROCEED STRAIGHT AND INTO GALLO-MANOR RANK, DROP OFF AND LOAD BACK THE SAME WAY.
- 7.1.1.7 ALEXANDRA PAN AFRICA TAXI RANK (Origin), JUKSKEI (Riverclub) (Destination) -GPCOJ(ARMSTA)0282(1001NM135L9P00199468)FROM ALEXANDRA RANK TO WATERFALL CBD TAXI RANK. LOAD AND TURN LEFT INTO 3RD STREET, TURN RIGHT INTO WATT STREET, PROCEED STRAIGHT AND TURN LEFT INTO PRETORIA MAIN ROAD, PROCEED STRAIGHT AND TURN LEFT INTO MARLBORO DRIVE, PROCEED AND ONRAMP ONTO M1 NORTH, PROCEED AND TURN RIGHT INTO MAXWELL DRIVE, PROCEED STRAIGHT AND TURN RIGHT INTO JUKSKEI DRIVE, DROP OFF AND LOAD, PROCEED STRAIGHT AND TURN LEFT INTO MAGWA STREET, PROCEED STRAIGHT AND TURN LEFT INTO JUKSKEI DRIVE, DROP OFF AND LOAD AND BACK THE SAME WAY.
- 7.1.1.7 JOHANNESBURG JACK MINCER TAXI RANK (Origin), WATERFALL CBD TAXI RANK MIDRAND (Destination) -GPCOJ(ARMSTA)2084A(1001YI10024T00199486)FROM JOHANNESBURG JACK MINCER TAXI RANK, LOAD AND TURN LEFT INTO TWIST STREET, PROCEED STRAIGHT AND TURN RIGHT INTO CLARENDON PLACE, PROCEED STRAIGHT AND INTO WILLIES STREET, PROCEED STRAIGHT AND TURN LEFT INTO HOUGHTO DRIVE, PROCEED STRAIGHT AND ONRAMP ONTO M1 NORTH, PROCEED STRAIGHT AND ONTO N1 NORTH, PROCEED AND OFFRAMP ONTO ALLANDALE ROAD, TURN LEFT INTO ALLANDALE ROAD, PROCEED AND TURN LEFT INTO LONE CREEK STREET, TURN LEFT INTO KARKLOOP STREET, PROCEED STRAIGHT AND TURN LEFT INTO JUKSKEI VIEW STREET, DROP OFF AND LOAD. BACK, PROCEED WITH JUKSKEI VIEW , TURN RIGHT INTO MAGWA STREET, PROCEED STRAIGHT AND TURN LEFT INTO LONE CREEK STREET AND CONTINUE BACK THE SAME WAY
- 7.1.1.8 JOHANNESBURG JACK MINCER TAXI RANK (Origin), JUKSKEI (Riverclub) (Destination) -GPCOJ(ARMSTA)2084(1001YI135L9P00199484)FROM JOHANNESBURG JACK MINCER TAXI RANK,LOAD AND TURN LEFT INTO TWIST STREET, PROCEED STRAIGHT AND TURN RIGHT INTO CLARENDON PLACE, PROCEED STRAIGHT AND INTO WILLIES STREET, PROCEED STRAIGHT AND TURN LEFT INTO HOUGHTO DRIVE, PROCEED STRAIGHT AND ONRAMP ONTO M1 NORTH, PROCEED STRAIGHT AND ONTO N1 NORTH, PROCEED STRAIGHT AND OFFRAMP ONTO WOODMEAD DRIVE (R55), PROCEED STRAIGHT AND TURN RIGHT INTO MAXWELL DRIVE, PROCEED STRAIGHT AND TURN RIGHT INTO JUKSKEI DRIVE, DROP OFF AND LOAD, PROCEED STRAIGHT AND TURN LEFT INTOP MAGWA STREET, PROCEED STRAIGHT AND TURN LEFT INTO JUKSKEI DRIVE, DROP OFF AND LOAD AND BACK THE SAME WAY.
- 7.1.1.8 MIDRAND MAIN TAXI RANK (Origin), WATERFALL CBD TAXI RANK MIDRAND (Destination) -GPCOJ(ARMSTA)2085(1001KO10024T00199487)FROM MIDRAND RANK,LOAD AND TURN LEFT INTO PRETORIA MAIN ROAD, PROCEED STRAIGHT AND TURN LEFT INTO LE ROUX STREET, PROCEED STRAIGHT AND TURN LEFT INTO BEKKER STREET, PROCEED STRAIGHT AND TURN RIGHT INTO ALLANDALE ROAD PROCEED AND TURN LEFT INTO LONE CREEK STREET, PROCEED AND TURN LEFT INTO MAGWA STREET, DROP OFF AND PROCEED STRAIGHT, TURN RIGHT INTO JUKSKEI VIEW STREET, DROP OFF AND LOAD, PROCEED STRAIGHT AND TURN RIGHT INTO MAGWA STREET, AND BACK THE SAME WAY.

- 7.1.1.8 OLIVENHOUTSBOSCH TAXI RANK (Origin), WATERFALL CBD TAXI RANK MIDRAND (Destination) -GPCOJ(ARMSTA)2087(10024U10024T00199489)FROM OLIEVENHOUTBOSCH TAXI RANK TO,LOAD AND TURN LEFT INTO (R55), PROCEED AND TURN LEFT INTO SUMMIT ROAD (R562), PROCEED STRAIGHT AND TURN RIGHT INTO PLANTATION ROAD, TURN LEFT INTO GARDEN ROAD, PROCEED STRAIGHT INTO SEVEN ROAD, TURN RIGHT INTO HARRY GALAUM DRIVE, PROCEED STRAIGHT INTO BERGER STREET, PROCEED STRAIGHT AND TURN LEFT INTO ALLANDALE ROAD, PROCEED AND TURN LEFT INTO LONE CREEK STREET, PROCEED AND TURN LEFT INTO MAGWA STREET, DROP OFF AND PROCEED STRAIGHT, TURN RIGHT INTO JUKSKEI VIEW STREET, DROP OFF AND LOAD, PROCEED STRAIGHT AND TURN RIGHT INTO JUKSKEI BACK THE SAME WAY.
- 7.1.1.8 ALEXANDRA PAN AFRICA TAXI RANK (Origin), Thohoyandou (Thohayandou) (Destination) -GPCOJ(ARMSLDTA)026INT(1001NM5209HL10199491)FROM ALEXANDRA PAN AFRICA TAXI RAN LOAD, TURN LEFT INTO 3RD STREET, TURN RIGHT INTO OLD PRETORIA MAIN ROAD PROCEED STRAIGHT AND TURN RIGHT INTO MARKET STREET AND TURN LEFT INTO MIDRAND TAXI RANK LOAD, RETURN BACK TO OLD PRETORIA ROAD, TURN LEFT INTO NEW ROAD, PROCEED AND JOIN N1 PROCEED STRIAGHT AND JOIN BEN SCHOEMAN, PROCEED AND JOIN POTGIETER STREET, TURN RIGHT BOOM STREET, TURN LEFT INTO HAMMANSKRAAL ROAD R101 PROCEED STRAIGHT AND PASS THE FOLLOWING TOWNS: HAMMANSKRAAL DROP OFF, PIENAARSRIVER, BELA-BELA, MODIMOLELLE, MOOKGOPONG DROP OFF, MOKOPANE DROP OFF, PROCEED STRAIGHT TO POLOKWANE AND TURN LEFT INTO GROBLER STREET, TURN LEFT INTO MARKET STREET, PROCEED AND TURN LEFT INTO EXCELSIOR STREET, TURN RIGHT INTO PIETERSBURG INDIAN COMPLEX TEMPORARY ALLOCATED, PROCEED STRAIGHT AN JOIN R524 AT MAKHADO, PROCEED AND TURN LEFT INTO MAN ROAD, PROCEED TO SIBASA, PASS SIBASA TO MUTALE BAND TAXI RANK AND BACK THE SAME ROUTE
- 7.1.1.8 Woodmead Shopping Centre (R55 and van Reenen St) (Origin), Randburg Taxi Rank (Destination) -GPCOJ(ARMSTA)2088(1000I71000ZB00199492)FROM WOODMEAD LOAD AND PROCEED STRAIGHT, TURN RIGHT INTO WOODLAND DRIVE, PROCEED STRAIGHT AND TURN RIGHT INTO KELVIN ROAD, PROCEED STRAIGHT AND TURN LEFT INTO BOWLING AVENUE, PROCEED STAIGHT AND TURN RIGHT INTO BLACKFORD ROAD, LEFT STRAIGHT AND TURN RIGHT INTO RIDGEWAY STREET, PROCEED STRAIGHT AND TURN LEFT INTO EAST STREET, PROCEED STRAIGHT AND TURN RIGHT INTO ALON ROAD, PROCEED STRAIGHT AND TURN LEFT INTO RIVONIA ROAD, PROCEED STRAIGHT AND TURN LEFT INTO OUTSPAN ROAD, PROCEED STRAIGHT AND TURN RUGHT INTO BALLYCLARE DRIVE, PROCEED STRAIGHT AND TURN LEFT INTO MAIN ROAD, ROAD, STRAIGHT AND TURN RIGHT INTO PETERPLACE DRIVE, STRAIGHT AND TURN LEFT INTO MAIN ROAD, PROCEED STRAIGHT AND TURN RIGHT INTO JAN SMUTS AVENUE, STRAIGHT AND TURN RIGHT INTO RANDBURG RANK, OFFLOAD AND LOAD BACK THE SAME WAY.
- 7.1.1.8 MIDRAND MAIN TAXI RANK (Origin), Thohoyandou (Thohayandou) (Destination) GPCOJ(ARMSLDTA) 0265A2 INT(1001KO5209HL10199494)FROM MIDRAND TAXI RANK CORNER SOUTH STREET AND MARKET STREET LOAD,TURN RIGHT INTO OLD PRETORIA ROAD,PROCEED STRAIGHT AND TURN LEFT INTO NEW ROAD,TURN RIGHT INTO NI NORTH, N1 PROCEED STRIAGHT AND JOIN BEN SCHOEMAN, PROCEED AND JOIN POTGIETER STREET, TURN RIGHT BOOM STREET, TURN LEFT INTO HAMMANSKRAAL ROAD R101 PROCEED STRAIGHT AND PASS THE FOLLOWING TOWNS: HAMMANSKRAAL DROP OFF, PIENAARSRIVER, BELA-BELA, MODIMOLELLE, MOOKGOPONG DROP OFF, MOKOPANE DROP OFF, PROCEED STRAIGHT TO POLOKWANE AND TURN LEFT INTO GROBLER STREET, TURN LEFT INTO MARKET STREET, PROCEED AND TURN LEFT INTO EXCELSIOR STREET, TURN RIGHT INTO PIETERSBURG INDIAN COMPLEX TEMPORARY ALLOCATED, PROCEED STRAIGHT AN JOIN R524 AT MAKHADU, TURN LEFT INTO MAN ROAD, PROCEED TO SIBASA, PASS SIBASA TO MUTALE BAND TAXI RANK AND BACK THE SAME ROUTE
- 7.1.1.8 MIDRAND MAIN TAXI RANK (Origin), Thohoyandou (Thohayandou) (Destination) -GPCOJ(ARMSLDTA)0264A1(1001KO5209HL10199493)FROM MIDRAND TAXI RANK CORNER SOUTH STREET AND MARKET STREET LOAD, TURN RIGHT INTO OLD PRETORIA ROAD, PROCEED STRAIGHT AND TURN LEFT INTO NEW ROAD, TURN RIGHT INTO NI NORTH, N1 PROCEED STRIAGHT AND JOIN BEN SCHOEMAN, PROCEED AND JOIN POTGIETER STREET, TURN RIGHT BOOM STREET, TURN LEFT INTO HAMMANSKRAAL ROAD R101 PROCEED STRAIGHT AND PASS THE FOLLOWING TOWNS: HAMMANSKRAAL DROP OFF, PIENAARSRIVER, BELA-BELA, MODIMOLELLE, MOOKGOPONG DROP OFF, MOKOPANE DROP OFF, PROCEED STRAIGHT TO POLOKWANE AND TURN LEFT INTO GROBLER STREET, TURN LEFT INTO MARKET STREET, PROCEED AND TURN LEFT INTO EXCELSIOR STREET, TURN RIGHT INTO PIETERSBURG INDIAN COMPLEX TEMPORARY ALLOCATED, PROCEED AND JOIN R523 TO SELOMU HOSPITAL TAXI RANK, PROCEED TO SIBASA TAXI RANK, PROCEED TO MUTALE BAND TAXI RANK AND BACK THE SAME ROUTE
- 7.1.1.8 ALEXANDRA PAN AFRICA TAXI RANK (Origin), DIEPSLOOT MAIN TAXI RANK (Destination) -GPCOJ(ARMSTA)2078A(1001NM1001RE00199558)FROM PAN AFRICA TAX RANK TURN RIGHT INTO 3RD STREET TURN INTO LEFT ARCKWRIGHT AVENUE INTO ANDRIES STREET TURN RIGHT INTO M1 PROCEED STRAIGHT INTO N1 TURN LEFT INTO OLIFANSFONTEIN ROAD PROCEED STRAIGHT AND LEFT INTO SUMMIT ROAD TURN LEFT INTO WILLIAM NICHOL TURN RIGHT INTO MAIN ROAD TURN RIGHT INTO DIEPSLOOT TAXI RANK.

- 7.1.1.8 ALEXANDRA PAN AFRICA TAXI RANK (Origin), DIEPSLOOT MAIN TAXI RANK (Destination) GPCOJ(ARMSTA) 2078(1001NM1001RE00199504)From Pan Africa Tax Rank turn right into 3rd street turn into left Arckwright Avenue into Andries street turn right into M1 proceed straight into N1 turn left into Olifansfontein road proceed straight and left into Summit road turn left into William Nichol turn right into main road turn right into Diepsloot Taxi Rank.
- 7.1.1.8 ALEXANDRA MAIN TAXI RANK @ 15TH AVENUE (Origin), DIEPSLOOT MAIN TAXI RANK (Destination) -GPCOJ(ARMSLTA)2078(1001KI1001RE00199571)FROM ALEXANDRA 15TH TAXI RANK LOAD AND TURN RIGHT INTO 15TH AVENUE THEN LEFT INTO ROOSEVELT, TURN RIGHT INTO 16TH AVENUE THEN LEFT INTO LONDON ROAD AND LEFT INTO N3 INTO N1 TURN RIGHT INTO RIVONIA ROAD, LEFT INTO WITKOPPEN ROAD AND PROCEED TO WILLIAM NOCHOL DRIVE AND TURN LEFT INTO MAIN ROAD AND RIGHT INTO DIEPSLOOT TAXI RANK. ALTINATIVE: LEFT INTO 3RD STREET AND TURN LEFT INTO ARCKWRIGHT AVENUE INTO ANDRIES STREET AND RIGHT INTO M1, PROCEED STRAIGHT AND JOIN N1 AND OFF RAMP INTO OLIFANTSFONTEIN ROAD, PROCEED STRAIGHT INTO SUMMIT ROAD AND RIGHT INTO WILLIAM NICHOL DRIVE AND PROCEED TO MAIN ROAD, TURN RIGHT INTO DIEPSLOOT TAXI RANK.
- 7.1.1.9 FOURWAYS SHOPPING CENTRE MAIN TAXI RANK (Origin), ENNERALE INTERNAL (LOCAL) (Destination) -GPCOJ(ARMSTA)0254(1001LE10020000199572)FROM FOURWAYS TAXI RANK LOAD,TURN RIGHT INTO FOURWAYS BLVD.TURN RIGHT INTO WILLIAM NICOLE DRIVE,TURN RIGHT INTO M1 SOUTH, PROCEED STRAIGHT INTO GRASMERE TOLL PLAZA TURN RIGHT INTO R557,PROCEED STRAIGHT AND TURN LEFT INTO ENNERDALE TAXI RANK DROP OFF AND LOAD AND RETURN BACK SAME ROUTE TO FOURWAYS TAXI RANK.
- 7.1.1.9 MIDRAND MAIN TAXI RANK (Origin), Atteridgeville (Pretoria) (Destination) -GPCOJ(ARMSTA)0245(1001KO1205TT10199573)FROM MIDRAND TAXI RANK LOAD, TURN RIGHT INTO OLD PRETORIA ROAD, TURN LEFT INTO R562, TURN RIGHT INMTO R55, PROCEED STRAIGHT INTO QUAGGA ROAD, TURN LEFT INTO MAUNDE STREET, TURN LEFT INTO MPHALANE STREET, TURN RIGHT INTO ATTERIDGEVILLE TAXI RANK DROP OFF AND LOAD, AND RETURN BACK SAME ROUTE TO SANDTON TAXI RANK. (JOINT VENTURE ASTOA),
- 7.1.1.9 RANDBURG MAIN TAXI RANK (Origin), Ennerdale & Lawley Taxi Rank (Destination) -GPCOJ(ARMSTA)0253(1001RB10017M00199574)FROM RANDBURG TAXI RANK LOAD, TURN LEFT INTO JAN SMUTS AVENUE, TURN RIGHT INTO HENDRICK VERWOERD DRIVE, TURN LEFT INTO BOND STREET, TURN RIGHT INTO MAIN AVENUE, TURN LEFT INTO OXFORD STREET, TURN RIGHT INTO STRYDOM DRIVE, TURN LEFT INTO M1 SOUTH, PROCEED STRAIGHT INTO GRASMERE TOLL PLAZA TURN RIGHT INTO R557, PROCEED STRAIGHT AND TURN LEFT INTO ENNERDALE TAXI RANK DROP OFF AND LOAD AND RETURN BACK SAME ROUTE TO RANDBURG TAXI RANK.
- 7.1.1.9 SANDTON TAXI RANK (Origin), DIEPSLOOT MAIN TAXI RANK (Destination) -GPCOJ(ARMSTA)2078A1(1001NO1001RE00199576)FROM SANDTON TAXI RANK TURN RIGHT INTO 5TH STREET AND LEFT INTO RIVOONIA ROAD PROCEED STRAIGHT AND TURN LEFT INTO WITKOPPEN ROAD AND PROCEED TO WILLIAM NICHOL DRIVE, PROCEED STRAIGHT AND TURN LEFT INTO MAIN ROAD AND RIGHT INTO DIEPSLOOT TAXI RANK. ALTINATIVE: FORM RIVONIA ROAD PROCEED STRAIGHT AND TURN LEFT INTO WITKOPPEN ROAD AND TURN RIGHT INTO WILLIAM NICHOL DRIVE , PROCEED STRAIGHT MAIN ROAD AND RIGHT INTO DIEPSLOOT TAXI RANK.
- 7.1.1.9 OLIVENHOUTSBOSCH TAXI RANK (Origin), ENNERDALE MAIN TAXI RANK (Main Road & James str) (Destination) -GPCOJ(ARMSTA)0252(10024U10002T00199575)FROM OLIVENHOUTBOSCH TAXI RANK LOAD, TURN LEFT INTO R55, PROCEED STRAIGHT INTO KYALAMI TAXI RANKLOAD,TURN LEFT INTO R55,PROCEED STRAIGHT AND TURN RIGHT INTO MAXWELL ROAD,TURN LEFT INTO WITKOPPEN ROAD,TURN LEFT INTO RIVONIA ROAD, TURN RIGHT INTO M1 SOUTH,PROCEED STRAIGHT INTO GRASMERE TOLL PLAZA TURN RIGHT INTO R557,PROCEED STRAIGHT AND TURN LEFT INTO ENNERDALE TAXI RANK DROP OFF AND LOAD AND RETURN BACK SAME ROUTE TO OLIVENHOUTBOSCH TAXI RANK.
- 7.1.1.9 OLIVENHOUTSBOSCH TAXI RANK (Origin), ATTERIDGEVILLE MPHALANE MAIN TAXI RANK (Destination) -GPCOJ(ARMSTA)0246(10024U1001QV10199578)FROM OLIVENHOUTBOSCH TAXI RANK LOAD, TURN LEFT INTO R55, PROCEED STRAIGHT INTO QUAGGA ROAD, TURN LEFT INTO MAUNDE STREET, TURN LEFT INTO MPHALANE STREET, TURN RIGHT INTO ATTERIDGEVILLE TAXI RANK DROP OFF AND LOAD, AND RETURN BACK SAME ROUTE TO SANDTON TAXI RANK.

(JOINT VENTURE ASTOA), (J.V.AGREEMENTS WITH ASTOA BROGHT FORWARD)

7.1.1.9 MIDRAND MAIN TAXI RANK (Origin), Thohoyandou (Thohayandou) (Destination) - GPCOJ(ARMSTA) 0266A3 INT(1001KO5209HL10199577)FROM MIDRAND TAXI RANK CORNER SOUTH STREET AND MARKET STREET

LOAD, TURN RIGHT INTO OLD PRETORIA ROAD, PROCEED STRAIGHT AND TURN LEFT INTO NEW ROAD, TURN RIGHT INTO NI NORTH, N1 PROCEED STRIAGHT AND JOIN BEN SCHOEMAN, PROCEED AND JOIN POTGIETER STREET, TURN RIGHT BOOM STREET, TURN LEFT INTO HAMMANSKRAAL ROAD R101 PROCEED STRAIGHT AND PASS THE FOLLOWING TOWNS: HAMMANSKRAAL DROP OFF, PIENAARSRIVER, BELA-BELA, MODIMOLELLE, MOOKGOPONG DROP OFF, MOKOPANE DROP OFF, PROCEED STRAIGHT TO POLOKWANE AND TURN LEFT INTO GROBLER STREET, TURN LEFT INTO MARKET STREET, PROCEED AND TURN LEFT INTO EXCELSIOR STREET, TURN RIGHT INTO PIETERSBURG INDIAN COMPLEX TEMPORARY ALLOCATED, PROCEED AND JOIN R523 TO KHAKHU ROAD TO TSHIXWADZA AND PASS MUSWADI TO MUTALE BAND TAXI RANK AND BACK THE SAME ROUTE

- 7.1.1.9 TSUTSUMANI TAXI RANK (Origin), DIEPSLOOT MAIN TAXI RANK (Destination) -GPCOJ(ARMSTA)2078A3(10024V1001RE00199579)FROM TSUTSUMANI TEMPORARY TAXI RANK TURN LEFT INTO EASTBANK DRIVE AND LEFT INTO LONDON ROAD, LEFT INTO N3 TURN RIGHT INTO N1 TURN RIGHT INTO RIVONIA ROAD, LEFT INTO WITKOPPEN ROAD AND PROCEED TO WILLIAM NOCHOL DRIVE AND TURN PROCEED TO MAIN ROAD AND PROCEED TO DIEPSLOOT TAXI RANK.
- 7.1.1.9 ALEXANDRA MAIN TAXI RANK @ 15TH AVENUE (Origin), Randburg Mall (Jan Smuts Ave) (Destination) -GPCOJ(ARMSTA)0221(1001KI1000HM00138632)FROM 15TH AVENUE TAXI RANK IN ALEXANDRA LOAD, TURN RIGHT INTO ROOSEVELDT, TURN LEFT INTO 13TH AVENUE,TURN RIGHT INTO LONDON ROAD,STRAIGHT IINTO ARKWRIGHT ,TURN LEFT INTO GRAYSTON STREET,TURN RIGHT INTO SANTON DRIVE,TURN RIGHT INTO WILLIAM NICOLE DRIVE ,TURN LEFT INTO REPUBLIC ROAD,TURN RIGHT INTO JAN SMUTS AVENUE,TURN LEFT INTO RANDBURG MALL SHOPPING CENTRE TAXI RANK DROP OFF AND LOAD AND RETURN BACK SAME ROUTE TO 15TH AVENUE TAXI RANK.
- 7.1.1.9 ALEXANDRA PAN AFRICA TAXI RANK (Origin), Randburg Mall (Jan Smuts Ave) (Destination) -GPCOJ(ARMSTA)0221A1(1001NM1000HM00138633)FROM ALEXANDRA PAN AFRICAN TAXI RANK LOAD,TURN LEFT NTO 3RD STRET,TURN RIGHT INTO WATT STREET,TURN LEFT INTO OLD PRETORIA ROAD,TURN RIGHT INTO ARKWRIGHT ,TURN LEFT INTO GRAYSTON STREET,TURN RIGHT INTO SANTON DRIVE,TURN RIGHT INTO WILLIAM NICOLE DRIVE ,TURN LEFT INTO REPUBLIC ROAD,TURN RIGHT INTO JAN SMUTS AVENUE,TURN LEFT INTO RANDBURG MALL SHOPPING CENTRE TAXI RANK DROP OFF AND LOAD AND RETURN BACK SAME ROUTE TO PAN AFRICAN TAXI RANK.
- 7.1.1.1 ALEXANDRA MAIN TAXI RANK @ 15TH AVENUE (Origin), Parkmore (Sandton / Rosebank) (Destination) -GPCOJ(ARMSTA)0222 (1001KI12060C00138634)FROM 15TH AVENUE TAXI RANK IN ALEXANDRA LOAD, TURN RIGHT INTO ROOSEVELDT, TURN LEFT INTO 13TH AVENUE,TURN RIGHT INTO LONDON ROAD,STRAIGHT INTO ARKWRIGHT ,TURN LEFT INTO GRAYSTON STREET,TURN RIGHT INTO 11TH STREET INTO A TEMPORARY ALLOCATED TAXI RANK DROP OFF AND LOAD AND RETURN BACK SAME ROUTE TO 15TH AVENUE TAXI RANK.
- 7.1.1.1 ALEXANDRA MAIN TAXI RANK @ 15TH AVENUE (Origin), Sandton (West & Revonia) (Destination) -GPCOJ(ARMSTA)0223(1001KI1000HK00138636)FROM 15TH AVENUE TAXI RANK IN ALEXANDRA LOAD, TURN RIGHT INTO ROOSEVELDT, TURN LEFT INTO 13TH AVENUE,TURN RIGHT INTO LONDON ROAD,STRAIGHT IINTO ARKWRIGHT ,TURN LEFT INTO GRAYSTON STREET, TURN LEFT INTO CATHERINE STREET,TURN RIGHT INTO WEST STREET INTO A TEMPORARY ALLOCATED TAXI RANK DROP OFF AND LOAD AND RETURN BACK SAME ROUTE TO 15TH AVENUE TAXI RANK.
- 7.1.1.1 ALEXANDRA PAN AFRICA TAXI RANK (Origin), Parkmore (Sandton / Rosebank) (Destination) -GPCOJ(ARMSTA)0222A1(1001NM12060C00138635)FROM ALEXANDRA PAN AFRICAN TAXI RANK LOAD,TURN LEFT INTO 3RD STREET,TURN LEFT INTO WATT STREET,TURN LEFT INTO OLD PRETORIA ROAD,TURN RIGHT INTO ARKRIGHT STREET,TURN LEFT INTO GRAYSTON DRIVE, ,TURN RIGHT INTO 11TH STREET INTO A TEMPORARY ALLOCATED TAXI RANK DROP OFF AND LOAD AND RETURN BACK SAME ROUTE TO PAN AFRICAN TAXI RANK.
- 7.1.1.1 ALEXANDRA MAIN TAXI RANK @ 15TH AVENUE (Origin), JOHANNESBURG JACK MINCER TAXI RANK (Destination) - GPCOJ(ARMSTA)0225(1001KI1001YI00138657)15TH AVENUE IN ALEXANDRA LOAD, TURN RIGHT INTO ROOSEVELDT, TURN LEFT INTO 13TH AVENUE,TURN RIGHT INTO LONDON ROAD,PROCEED STRAIGHT INTO ARKWRIGHT AVENUE,TURN LEFT INTO OLD PRETORIA ROAD,PROCEED STRAIGHT INTO LOUIS BOTHA DRIVE,STRAIGHT INTO WILLIE STREET,PROCEED INTO CLARENDON PLACE,INTO KLEIN STREET,TURN LEFT INTO PLEIN STREET,TURN LEFT INTO TWIT STREET INTO JACK MINCER TAXI RANK DROP OFF AND LOAD AND RETURN BACK SAME ROUTE TO 15TH AVENUE TAXI RANK.
- 7.1.1.1 ALEXANDRA PAN AFRICA TAXI RANK (Origin), Sandton (West & Revonia) (Destination) -

GPCOJ(ARMSTA)0223A1(1001NM1000HK00138637)FROM ALEXANDRA PAN AFRICAN TAXI RANK LOAD,TURN LEFT INTO 3RD STRET,TURN RIGHT INTO WATT STREET,TURN RIGHT INTO OLD PRETORIA ROAD,TURN RIGHT INTO ARKWRIGHT,TURN LEFT INTO GRAYSTON STREET, TURN LEFT INTO CATHERINE STREET,TURN RIGHT INTO WEST STREET INTO A TEMPORARY ALLOCATED TAXI RANK DROP OFF AND LOAD AND RETURN BACK SAME ROUTE TO PAN AFRICAN TAXI RANK.

- 7.1.1.1 ALEXANDRA PAN AFRICA TAXI RANK (Origin), JOHANNESBURG JACK MINCER TAXI RANK (Destination) -GPCOJ(ARMSTA)0225A1(1001NM1001YI00138661)FROM ALEXANDRA PAN AFRICAN TAXI RANK LOAD,TURN LEFT INTO 3RD STREET,TURN RIGHT INTO WATT STREET,TURN LEFT INTO OLD PRETORIA ROAD, PROCEED STRAIGHT INTO LOUIS BOTHA DRIVE,STRAIGHT INTO WILLIE STREET,PROCEED INTO CLARENDON PLACE,INTO KLEIN STREET,TURN LEFT INTO PLEIN STREET,TURN LEF INTO TWIST STREET,TURN LEFT INTO JACK MINCER TAXI RANK DROP OFF AND LOAD AND RETURN BACK SAME ROUTE TO PAN AFRICAN TAXI RANK.
- 7.1.1.1 ALEXANDRA MAIN TAXI RANK @ 15TH AVENUE (Origin), Rosebank (Oxford) (Destination) -GPCOJ(ARMSTA)0226(1001KI1000FZ00138664)FROM 15TH AVENUE TAXI RANK LOAD, TURN RIGHT INTO ROOSEVELDT, TURN LEFT INTO 13TH AVENUE,TURN RIGHT INTO LONDON ROAD,PROCEED STRAIGHT INTO AWKRIGHT AVENUE,TURN LEFT INTO OLD PRETORIA ROAD,TURN RIGHT INTO CORLETT DRIVE,TURN LEFT INTO OXFORD ROAD,INTO ROSEBANK TAXI RANK DROP OFF AND LOAD.

RETURN ROUTE: FROM TAXI RANK ,TURN RIGHT INTO OXFORD STREET,TURN LEFT INTO MELROSE STREET,TURN LEFT INTO AATHOL OAKLANDS,PROCEED INTO SCOTT ROAD,TURN RIGHT INTO CORLETT DRIVE AND RETURN BACK SAME ROUTE TO 15TH AVENUE TAXI RANK.

7.1.1.1 ALEXANDRA PAN AFRICA TAXI RANK (Origin), Rosebank (Oxford) (Destination) -GPCOJ(ARMSTA)0226A1(1001NM1000FZ00138665)FROM ALEXANDRA PAN AFRICAN TAXI RANK LOAD,TURN LEFT INTO 3RD STREET,TURN RIGHT INTO WATT STREET,TURN LEFT INTO OLD PRETORIA ROAD,TURN RIGHT INTO CORLETT DRIVE,TURN LEFT INTO OXFORD ROAD,INTO ROSEBANK TAXI RANK DROP OFF AND LOAD.

RETURN ROUTE: FROM TAXI RANK ,TURN RIGHT INTO OXFORD STREET,TURN LEFT INTO MELROSE STREET,TURN LEF TINTO ATHOL OAKLANDS,PROCEED INTO SCOTT ROAD,TURN RIGHT INTO CORLETT DRIVE AND RETURN BACK SAME ROUTE TO PAN AFRICAN TAXI RANK.

- 7.2.) Current List of Routes
- 7.2.1.) Minibus taxi-type service
- 7.2.1.1. ALEXANDRA MAIN TAXI RANK @ 15TH AVENUE (Origin), Sunnnghill (Midrand / Ivory Park) (Destination) -GPCOJ(ARMSTA)0201(1205IE1205J700138574)FROM 15TH AVENUE TAXI RANK IN ALEXANDRA LOAD, TURN LEFT INTO ROOSEVELDT STREET, TURN RIGHT INTO 16TH AVENUE, TURN LEFT INTO LONDON ROAD, TURN LEFT INTO N3, PROCEED STRAIGHT INTO WESTERN BYPASS, TURN RIGHT INTO RIVONIA ROAD, PROCEED STRAIGHT INTO LINKS ROAD, TURN RIGHT INTO I NAIVASHA ROAD, PROCEED STRAIGHT INTO SUNNINGHILL SHOPPING CENTRE TAXI RANK DROP OFF AND LOAD AND BACK THE SAME ROUT TO 15TH AVENUE TAXI RANK.
- 7.2.1.2. Pan Africa (Third & Second) (Origin), Sunnnghill (Midrand / Ivory Park) (Destination) -GPCOJ(ARMSTA)0201A3(1000HL1205J700138583) ALEXANDRA PAN AFRICAN TAXI RANK SUNNINGHILL SHOPPING CENTRE TEMPORARY ALLOCATED TAXI RANK FROM ALEXANDRA PAN AFRICAN TAXI RANK LOAD, TURN LEFT INTO 3rd STREET, TURN RIGHT INTO WATT STREET, TURN RIGHT INTO OLD PRETORIA ROAD, TURN LEFT INTO WOODMEAD DRIVE, TURN LEFT INTO MAXWELL DRIVE, PROCEED STRAIGHT INTO SPITFIRE STREET, TURN LEFT INTO TUDOR STREET, TURN RIGHT INTO LINGERETT AVENUE, TURN LEFT INTO TANA ROAD INTO SUNNINGHILL SHOPPING CENTRE DROP OFF AND LOAD AND RETURN BACK SAME ROUTE TO PAN AFRICAN TAXI RANK TAXI RANK.
- 7.2.1.3. ALEXANDRA MAIN TAXI RANK @ 15TH AVENUE (Origin), Sunnighill (Midrand / Ivory Park) (Destination) -GPCOJ(ARMSTA)0201 A1(1205IE1205J700138584)FROM 15TH AVENUE TAXI RANK IN ALEXANDRA LOAD, TURN LEFT INTO ROOSEVELDT STREET, TURN RIGHT INTO 16TH AVENUE, TURN LEFT INTO LONDON ROAD, TURN LEFT INTO N3, TURN LEFT INTO DE VILLIERS GRAAF MOTORWAY, TURN RIGHT INTO WOODMEAD DRIVE, TURN LEFT INTO MAXWELL DRIVE, PROCEED STRAIGHT INTO SPITFIRE STREET, TURN LEFT INTO TUDOR STREET, TURN RIGHT INTO LINGERETT AVENUE, TURN LEFT INTO TANA ROAD, TURN LEFT INTO NAIVASHA STREET, DROP OFF AND LOAD AT PICK UP POINT AT CORNER MALINDI ROAD AND NAIVASHA

ROAD, TURN RIGHT INTO SUNNINGHILL SHOPPING CENTRE DROP OFF AND LOAD AND RETURN BACK SAME ROUTE TO 15TH AVENUE TAXI RANK.

7.2.1.4. ALEXANDRA MAIN TAXI RANK @ 15TH AVENUE (Origin), Wynberg (Sandton / Rosebank) (Destination) -GPCOJ(ARMSTA)0202(1205IE1205IB00138586) ALEXANDRA 15th AVENUE TAXI RANK WYNBERG CORNER 6TH STREET & ROTTENBACHT TEMPORARY ALLOCATED TAXI RANK FROM 15TH AVENUE TAXI RANK IN ALEXANDRA LOAD, TURN RIGHT INTO ROOSEVELDT, TURN RIGHT INTO 13TH AVENUE, TURN RIGHT INTO LONDON ROAD,PROCEED STRAIGHT INTO ARKWRIGHT, TURN RIGHT INTO CORNER 6TH STREET AND ROTTENBACHT STREET DROP OFF AND LOAD.

RETURN ROUTE: TURN RIGHT INTO ROUTTENBACHT STREET, TURN RIGHT INTO 5TH STREET, TURN LEFT INTO AWKRIGHT AND BACK THE SAME WAY.

7.2.1.5. ALEXANDRA MAIN TAXI RANK @ 15TH AVENUE (Origin), HELEN (Buccleugh) (Destination) -GPCOJ(ARMSTA)0212(1001KI136IIH00138623)FROM 15TH AVENUE TAXI RANK IN ALEXANDRA LOAD, TURN LEFT INTO ROOSEVELD STREET, TURN LEFT INTO LOMBARDY ROAD,TURN RIGHT INTO FAR EAST DRIVE,PROCEED STRAIGHT INTO CORNER NORTH WAY AND OLDENSWAY DROP OFF AND LOAD ,TURN RIGHT INTO OLD PRETORIA ROAD,TURN RIGHT INTO GIBSON DRIVE WEST ,TURN LEFT INTO BUCCLEUGH DRIVE,TURN LEFT INTO MARGARET AVENUE,TURN LEFT INTO HELEN STREET DROP OFF AND LOAD.

RETURN ROUTE :TURN LEFT INTO ALLISSON AVENUE,TURN RIGHT INTO BUCCLEUCH DRIVE, AND RETURN BACK SAME ROUTE TO 15TH AVENUE TAXI RANK.

- 7.2.1.6. ALEXANDRA MAIN TAXI RANK @ 15TH AVENUE (Origin), Leeukop Prison (M71 Highway) (Destination) -GPCOJ(ARMSTA)0209(1001KI1000GL00138621)FROM 15TH AVENUE TAXI RANK IN ALEXANDRA LOAD, TURN RIGHT INTO ROOSEVELDT, TURN LEFT INTO 13TH AVENUE,TURN RIGHT INTO LONDON ROAD,TURN RIGHT INTO OLD PRETORIA ROAD,TURN LEFT INTO MARLBORO DRIVE ,TURN RIGHT INTO BOWLING ROAD,TURN LEFT INTO SOUTH STREET,TURN RIGHT INTO RIVONIA ROAD,TURN LEFT INTO WITKOPPEN ROAD,TURN RIGHT INTO UMHLANGA AVENUE,TURN LEFT INTO UMKOMAAS STREET,TURN RIGHT INTO ISIPINGO ROAD,TURN RIGHT INTO LEEUKOP STAIRS DROP OFF AND LOAD AND RETURN BACK SAME ROUTE TO 15TH AVENUE TAXI RANK. (JOINT VENTURE –ATA)
- 7.2.1.7. ALEXANDRA PAN AFRICA TAXI RANK (Origin), HELEN (Buccleugh) (Destination) -GPCOJ(ARMSTA)0212A1(1001NM136IIH00138622)FROM ALEXANDRA PAN AFRICAN TAXI RANK LOAD,TURN LEFT NTO 3RD STREET,TURN RIGHT INTO WATT STREET ,TURN RIGHT INTO OLD PRETORIA ROAD,PROCEED STRAIGHT INTO CORNER NORTHWAY AND OLD PRETORIA ROAD DROP OFF AND LOAD,PROCEED STRAIGHT AND TURN RIGHT INTO GIBSON DRIVE WEST,TURN LEFT INTO BUCCLEUCH RYLAAN,TURN LEFT INTO MARGARET AVENUE,TURN LEFT INTO HELEN STREET, DROP OFF AND LOAD, INTO BUCCLEUCH TEMPORARY ALLOCATED TAXI RANK AND RETURN BACK SAME ROUTE TO ALEXANDRA PAN AFRICAN TAXI RANK.
- 7.2.1.8. ALEXANDRA PAN AFRICA TAXI RANK (Origin), Sunninghill Main Rank (Edison Street) (Destination) -GPCOJ(ARMSTA)0201A2(1001NM1000I600140639)FROM ALEXANDRA PAN AFRICAN TAXI RANK LOAD, TURN LEFT INTO 3rd STREET, TURN RIGHT INTO WATT STREET,TURN RIGHT INTO OLD PRETORIA ROAD,TURN LEFT INTO MARLBORO DRIVE,TURN RIGHT INTO BOWLING AVENUE,PROCEED STRAIGHT INTO NANYUKI ROAD,TURN LEFT INTO TANA ROAD,PROCEED INTO SUNNING HILL SHOPPING CENTRE TEMPORARY ALLOCATED TAXI RANK AND RETURN BACK THE SAME ROUTE TO ALEXANDRA PAN AFRICAN TAXI RANK.

1) AOGPGP0120466 2) NH RATSHIVHADELO 6006066	3352080 3) P.O. BOX 2282, BOKSBURG, BOKSBURG, 1459
5	ALEXANDRA RANDBURG MIDRAND SANDTON LOCAL AND LONG DISTANCE TAXI ASSOCIATION
4) LGPGP0162237 Amendment of Route	5) 1 x 14 (Seating)
6)	Gazette Number: AMEND 29 (18 Apr 2017)

7.1.) Proposed List of Routes

7.1.1.) Minibus taxi-type service

7.1.1.1. ALEXANDRA PAN AFRICA TAXI RANK (Origin), Leeukop Prison (M71 Highway) (Destination) -GPCOJ(ARMSTA)0208A1(1001NM1000GL00138620)FROM ALEXANDRA PAN AFRICAN TAXI RANK LOAD,TURN LEFT INTO 3RD STREET,TURN RIGHT INTO WATT STREET ,TURN RIGHT INTO OLD PRETORIA ROAD.,TURN

LEFT INTO MARLBORO DRIVE, TURN RIGHT INTO BOWLING, TURN LEFT INTO SOUTH ROAD, TURN RIGHT INTO RIVONIA ROAD, TURN LEFT INTO WITKOPPEN STREET, TURN RIGHT INTO MAIN ROAD(R55), INTO LEEUWKOP PRISON TEMPORARY ALLOCATED TAXI RANK DROP OFF AND LOAD AND RETURN BACK SAME ROUTE TO PAN AFRICAN TAXI RANK.

(JOINT VENTURE – ATA)

7.1.1.2. ALEXANDRA MAIN TAXI RANK @ 15TH AVENUE (Origin), HELEN (Buccleugh) (Destination) -GPCOJ(ARMSTA)0212(1001KI136IIH00138623)FROM 15TH AVENUE TAXI RANK IN ALEXANDRA LOAD, TURN LEFT INTO ROOSEVELD STREET, TURN LEFT INTO LOMBARDY ROAD,TURN RIGHT INTO FAR EAST DRIVE,PROCEED STRAIGHT INTO CORNER NORTH WAY AND OLDENSWAY DROP OFF AND LOAD ,TURN RIGHT INTO OLD PRETORIA ROAD,TURN RIGHT INTO GIBSON DRIVE WEST ,TURN LEFT INTO BUCCLEUGH DRIVE,TURN LEFT INTO MARGARET AVENUE,TURN LEFT INTO HELEN STREET DROP OFF AND LOAD.

RETURN ROUTE :TURN LEFT INTO ALLISSON AVENUE, TURN RIGHT INTO BUCCLEUCH DRIVE, AND RETURN BACK SAME ROUTE TO 15TH AVENUE TAXI RANK.

- 7.1.1.3. ALEXANDRA PAN AFRICA TAXI RANK (Origin), HELEN (Buccleugh) (Destination) -GPCOJ(ARMSTA)0212A1(1001NM136IIH00138622)FROM ALEXANDRA PAN AFRICAN TAXI RANK LOAD, TURN LEFT NTO 3RD STREET, TURN RIGHT INTO WATT STREET , TURN RIGHT INTO OLD PRETORIA ROAD, PROCEED STRAIGHT INTO CORNER NORTHWAY AND OLD PRETORIA ROAD DROP OFF AND LOAD, PROCEED STRAIGHT AND TURN RIGHT INTO GIBSON DRIVE WEST, TURN LEFT INTO BUCCLEUCH RYLAAN, TURN LEFT INTO MARGARET AVENUE, TURN LEFT INTO HELEN STREET, DROP OFF AND LOAD, INTO BUCCLEUCH TEMPORARY ALLOCATED TAXI RANK AND RETURN BACK SAME ROUTE TO ALEXANDRA PAN AFRICAN TAXI RANK.
- 7.1.1.4. ALEXANDRA PAN AFRICA TAXI RANK (Origin), WOODMEAD (R55) (Midrand) (Destination) -GPCOJ(ARMSTA)0214A1(1001NM135NIL00138625)FROM ALEXANDRA PAN AFRICAN TAXI RANK LOAD, TURN LEFT NTO 3RD STREET, TURN RIGHT INTO WATT STREET, TURN RIGHT INTO OLD PRETORIA ROAD, TURN LEFT INTO WOODMEAD DRIVE, PROCEED STRAIGHT INTO R55, DROP OFF AND LOAD, PROCEED STRAIGHT INTO OLIVENHOUTBOSCH TAXI RANK DROP OFF AND LOAD AND RETURN BACK SAME ROUTE TO PAN AFRICAN TAXI RANK.
- 7.1.1.5. ALEXANDRA MAIN TAXI RANK @ 15TH AVENUE (Origin), Leeukop Prison (M71 Highway) (Destination) -GPCOJ(ARMSTA)0209(1001KI1000GL00138621)FROM 15TH AVENUE TAXI RANK IN ALEXANDRA LOAD, TURN RIGHT INTO ROOSEVELDT, TURN LEFT INTO 13TH AVENUE,TURN RIGHT INTO LONDON ROAD,TURN RIGHT INTO OLD PRETORIA ROAD,TURN LEFT INTO MARLBORO DRIVE ,TURN RIGHT INTO BOWLING ROAD,TURN LEFT INTO SOUTH STREET,TURN RIGHT INTO RIVONIA ROAD,TURN LEFT INTO WITKOPPEN ROAD,TURN RIGHT INTO UMHLANGA AVENUE,TURN LEFT INTO UMKOMAAS STREET,TURN RIGHT INTO ISIPINGO ROAD,TURN RIGHT INTO LEEUKOP STAIRS DROP OFF AND LOAD AND RETURN BACK SAME ROUTE TO 15TH AVENUE TAXI RANK. (JOINT VENTURE –ATA)
- 7.1.1.6. ALEXANDRA MAIN TAXI RANK @ 15TH AVENUE (Origin), Morningside (Sandton / Rosebank) (Destination) -GPCOJ(ARMSTA)0207(1001KI1205X700138616)FROM 15TH AVENUE TAXI RANK IN ALEXANDRA, TURN RIGHT INTO ROOSEVELDT, TURN LEFT INTO 13TH AVENUE, TURN RIGHT INTO LONDON ROAD, PROCEED STRAIGHT INTO AWRIGHT STREET, TURN TURN LEFT INTO GRAYSTON, TURN RIGHT INTO RIVONIA ROAD, TURN LEFT INTO OUTSPAN, TURN RIGHT INTO BALLYCLARE DRIVE, TURN RIGHT INTO COLLERAIN ROAD, TURN LEFT INTO CORNER BRYANSTON DRIVE AND CAMBRIDGE ROAD AT MORNINGSIDE DROP OFF AND LOAD AND RETURN BACK THE SAME WAY TO 15TH AVENUE TAXI RANK

(JOINT VENTURE -ATA).

7.1.1.7. ALEXANDRA MAIN TAXI RANK @ 15TH AVENUE (Origin), Morningside (Sandton / Rosebank) (Destination) -GPCOJ(ARMSTA)0207A1(1001KI1205X700138618)FROM ALEXANDRA PAN AFRICAN TAXI RANK LOAD,TURN LEFT INTO 3RD STREET,TURN RIGHT INTO WATT STREET ,TURN RIGHT INTO OLD PRETORIA ROAD.,TURN LEFT INTO MARLBORO DRIVE,TURN RIGHT INTO BOWLING,TURN LEFT INTO SOUTH ROAD,TURN RIGHT INTO RIVONIA ROAD TURN LEFT INTO OUTSPAN, TURN RIGHT INTO BALLYCLARE DRIVE, TURN RIGHT INTO COLLERAIN ROAD, TURN LEFT INTO SUMMIT ROAD,TURN RIGHT INTO CORNER BRYANSTON DRIVE AND CAMBRIDGE ROAD AT MORNINGSIDE DROP OFF AND LOAD AND RETURN BACK THE SAME WAY TO PAN AFRICAN TAXI RANK

(JOINT VENTURE - ATA).

7.1.1.8. ALEXANDRA MAIN TAXI RANK @ 15TH AVENUE (Origin), Leeukop Prison (M71 Highway) (Destination) -

GPCOJ(ARMSTA)0208 (1001KI1000GL00138619)ALEXANDRA 15TH AVENUE TAXI RANK LEEUKOP PRISON TEMPORARY ALLOCATED TAXI RANK FROM 15TH AVENUE TAXI RANK IN ALEXANDRA LOAD, TURN RIGHT INTO ROOSEVELDT, TURN LEFT INTO 13TH AVENUE, TURN RIGHT INTO LONDON ROAD, TURN RIGHT INTO OLD PRETORIA ROAD, TURN LEFT INTO MARLBORO DRIVE, TURN RIGHT INTO BOWLING ROAD, TURN LEFT INTO SOUTH STREET, TURN RIGHT INTO RIVONIA ROAD, TURN RIGHT INTO OUSPAN, TURN RIGHT INTO BALLY CLARE DRIVE, TURN RIGHT INTO COLERAINE DRIVE, TURN LEFT INTO SUMMIT ROAD, TURN RIGHT INTO DOVENSHIRE AVENUE, TURN RIGHT INTO CAMBRIDGE ROAD, PROCED STRAIGHT INTO UMHLANGA AVENUE, TURN LEFT INTO UMKOMAAZ STREET, TURN RIGHT INTO ISIPINGO STREET, TURN RIGHT INTO DROP OFF AND LOAD AND RETURN BACK SAME ROUTE TO 15TH AVENUE TAXI RANK (JOINT VENTURE-ATA)

- 7.1.1.9. ALEXANDRA MAIN TAXI RANK @ 15TH AVENUE (Origin), FOURWAYS TEMPORARY ALLOCATED TAXI RANK (Destination) - GPCOJ(ARMSTA)0206 (1001KI1001NS00138617)ALEXANDRA 15TH AVENUE TAXI RANK FOURWAYS MALL TEMPORARY ALLOCATED TAXI RANK FROM 15TH AVENUE TAXI RANK IN ALEXANDRA LOAD, TURN RIGHT INTO ROOSEVELDT, TURN RIGHT 16TH AVENUE, TURN LEFT INTO LONDON ROAD,TURN LEFT INTO N3,PROCEED STRAIGHT INTO WESTERN BYPASS,TURN RIGHT INTO WILLIAM NICOLE DRIVE,TURN LEFT INTO FOURWAYS BLVD, TURN LEFT INTO FOURWAYS MALL TEMPPORARY ALLOCATED TAXI RANK DROP OF AND LOAD AND RETURN BACK THE SAME ROUTE TO 15TH AVENUE TAXI RANK.
- 7.1.1.1 ALEXANDRA MAIN TAXI RANK @ 15TH AVENUE (Origin), WOODMEAD (R55) (Midrand) (Destination) -GPCOJ(ARMSTA)0214(1001KI136J4200138624)FROM ALEXANDRA PAN AFRICAN TAXI RANK LOAD, TURN LEFT NTO 3RD STREET, TURN RIGHT INTO WATT STREET, TURN RIGHT INTO OLD PRETORIA ROAD, TURN LEFT INTO WOODMEAD DRIVE, PROCEED STRAIGHT INTO R55, DROP OFF AND LOAD, PROCEED STRAIGHT INTO OLIVENHOUTBOSCH TAXI RANK DROP OFF AND LOAD AND RETURN BACK SAME ROUTE TO PAN AFRICAN TAXI RANK.

ALTINATIVE: FROM 15TH AVENUE TAXI RANK IN ALEXANDRA LOAD, TURN LEFT INTO ROOSEVELDT STREET, TURN RIGHT INTO 16TH AVENUE, TURN LEFT INTO LONDON ROAD, LEFT INTO N3, RIGHT INTO N1 SOUTH, OFFRAMP AND TURN RIGHT INTO R55, LEFT INTO R55/ WOODMEAD, TURN RIGHT INTO MAXWELL DRIVE DROP OFF AND LOAD, TURN LEFT TO ALLENDALE ROAD OFFFLOAD AND LOAD, TURN RIGHT INTO WILLOWAY DRIVE, TURN RIGHT INTO MAPLE AVENUE, LEFT INTO LYNDRO DRIVE, RETURN BACK TO ALLANDALE ROAD. RIGHT INTO R55 PROCEED TO KHAYALAMI TAXI RANK LOAD AND OFFLOAD, TURN RIGHT INTO ARTHURWEG LOAD AND OFFLOAD, PROCEED TO KHAYALAMI TAXI RANK LOAD AND OFFLOAD, PROCEED AND JOOIN WALTON ROAD LOAD AND OFFLOAD, PROCEED TO GILLFORD AND WILTON ROAD, LEFT INTO 7TH ROAD LOAD AND OFFLOAD, PROCEED TO GILLFORD AND OFFLOAD AND LOAD, PROCEED TURN LEFT INTO PLANTATION ROAD, TURN RIGHT INTO SUMMIT ROAD R562, PROCEED TO SAVANAH HILL LOAD AND OFFLOAD, RIGHT INTO MORODI STREET OFFLOAD AND LOAD, PROCEED TO BOKAN STREET, PROCEED TO OLIVANHOUTBOCH TAXI RANK, BACK THE SAME ROUTE

- 7.1.1.1 ALEXANDRA MAIN TAXI RANK @ 15TH AVENUE (Origin), Centurion (Destination) GPCOJ(ARMSTA)0215 (1001KI11002Z10138626)FROM 15TH AVENUE TAXI RANK IN ALEXANDRA LOAD, TURN LEFT INTO ROOSEVELDT STREET, TURN LEFT INTO LOMBARD ROAD, TURN RIGHT INTO FAR EAST BANK DRIVE, PROCEED STRAIGHT INTO NORTH WAY, TURN RIGHT INTO OLD PRETORIA ROAD, TURN LEFT INTO WOODMEAD DRIVE, TURN RIGHT INTO N1, TURN LEFT INTO ALLANDALE ROAD, TURN RIGHT INTO HARRY GALAUN STREET, PROCEED STRAIGHT INTO LEVER ROAD, TURN RIGHT INTO 6TH ROAD, TURN LEFT INTO 14TH ROAD, AT VODAWORLD DROP OFF AND LOAD, TURN LEFT INTO COURROUGH STREET, TURN RIGHT INTO RIETSPRUIT ROAD, TURN RIGHT INTO M36, SAMRAND DROP OFF AND LOAD, PROCEED STRAIGHT INTO RANTJIES TEMPORARY ALLOCATED TAXI RANK DROP OFF AND LOAD AND RETURN BACK SAME ROUTE TO 15TH AVENUE TAXI RANK.
- 7.1.1.1 ALEXANDRA PAN AFRICA TAXI RANK (Origin), Centurion (Centurion) (Destination) -GPCOJ(ARMSTA)0215A1(1001NM1205MG10138627) ALEXANDRA PAN AFRICAN TAXI RANK RANTJIES TEMPORARY ALLOCATED TAXI RANK FROM ALEXANDRA PAN AFRICAN TAXI RANK LOAD,TURN LEFT NTO 3RD STRET,TURN RIGHT INTO WATT STREET,TURN RIGHT INTO OLD PRETORIA ROAD,PROCEED STRAIGHT AND TURN LEFT INTO ALLANDALE ROAD,TURN RIGHT INTO OLD PRETORIA ROAD, TURN LEFT INTO WOODMEAD DRIVE,TURN RIGHT INTO N1,TURN LEFT INTO ALLANDALE ROAD,TURN RIGHT INTO HARRY GALAUN STREET,PROCEED STRAIGHT INTO N1,TURN LEFT INTO ALLANDALE ROAD,TURN RIGHT INTO HARRY INTO WODMEAD DRIVE,TURN RIGHT INTO LEVER ROAD,TURN RIGHT INTO 6TH ROAD,TURN LEFT INTO 14TH ROAD,AT VODAWORLD DROP OFF AND LOAD,TURN LEFT INTO COURROUGH STREET,TURN RIGHT INTO RIETSPRUIT ROAD,TURN RIGHT INTO M36,SAMRAND DROP OFF AND LOAD,PROCEED STRAIGHT INTO RANTJIES TEMPORARY ALLOCATED TAXI RANK DROP OFF AND LOAD AND RETURN BACK SAME ROUTE TO PAN AFRICAN TAXI RANK.
- 7.1.1.1 MIDRAND MAIN TAXI RANK @ HALFWAY HOUSE (Origin), Vorna Valley (Albertyn St & Harry Gaulaun Drive) (Destination) - GPCOJ(ARMSTA)0217 (1001KN1000IA00138628)FROM MIDRAND TAXI RANK LOAD, TURN LEFT INTO OLD PRETORIA MAIN ROAD, TURN RIGHT INTO LE ROUX ROAD, TURN RIGHT INTO HARRY GALAUN ROAD, PROCEED STRAIGHT INTO VORNA VALLEY SHOPPING CENTRE TAXI RANK DROP OFF AND LOAD AND 110

This gazette is also available free online at www.gpwonline.co.za

RETURN BACK THE SAME ROUTE TO MIDRAND TAXI RANK.

- 7.1.1.1 MIDRAND MAIN TAXI RANK (Origin), KYALAMI TEMPORARY ALLOCATED TAXI RANNK (Destination) -GPCOJ(ARMSTA)0218(1001KO1001NT00138629)FROM MIDRAND TAXI RANK LOAD, TURN RIGHT INTO OLD PRETORIA MAIN ROAD, TURN LEFT INTO ALEXANDRA ROAD, TURN LEFT INTO VAN HEERDEN ROAD, TURN RIGHT 7TH ROAD, TURN LEFT INTO WALTON ROAD, PROCEED STRAIGHT INTO NATURE STREET, AND TURN LEFT INTO R55,PROCEED STRAIGHT INTO KYALAMI TEMPORARY ALLOCATED TAXI RANK CORNER MAIN ROAD KENNILWORTH STREET DROP OFF AND LOAD AND RETURN BACK THE SAME ROUTE TO MIDRAND TAXI RANK.
- 7.1.1.1 Pan Africa (Third & Second) (Origin), Sunnnghill (Midrand / Ivory Park) (Destination) -GPCOJ(ARMSTA)0201A3(1000HL1205J700138583) ALEXANDRA PAN AFRICAN TAXI RANK SUNNINGHILL SHOPPING CENTRE TEMPORARY ALLOCATED TAXI RANK FROM ALEXANDRA PAN AFRICAN TAXI RANK LOAD, TURN LEFT INTO 3rd STREET, TURN RIGHT INTO WATT STREET, TURN RIGHT INTO OLD PRETORIA ROAD, TURN LEFT INTO WOODMEAD DRIVE, TURN LEFT INTO MAXWELL DRIVE, PROCEED STRAIGHT INTO SPITFIRE STREET, TURN LEFT INTO TUDOR STREET, TURN RIGHT INTO LINGERETT AVENUE, TURN LEFT INTO TANA ROAD INTO SUNNINGHILL SHOPPING CENTRE DROP OFF AND LOAD AND RETURN BACK SAME ROUTE TO PAN AFRICAN TAXI RANK TAXI RANK.
- 7.1.1.1 ALEXANDRA MAIN TAXI RANK @ 15TH AVENUE (Origin), Sunnighill (Midrand / Ivory Park) (Destination) -GPCOJ(ARMSTA)0201 A1(1205IE1205J700138584)FROM 15TH AVENUE TAXI RANK IN ALEXANDRA LOAD, TURN LEFT INTO ROOSEVELDT STREET, TURN RIGHT INTO 16TH AVENUE, TURN LEFT INTO LONDON ROAD, TURN LEFT INTO N3, TURN LEFT INTO DE VILLIERS GRAAF MOTORWAY, TURN RIGHT INTO WOODMEAD DRIVE, TURN LEFT INTO MAXWELL DRIVE, PROCEED STRAIGHT INTO SPITFIRE STREET, TURN LEFT INTO TUDOR STREET, TURN RIGHT INTO LINGERETT AVENUE, TURN LEFT INTO TANA ROAD, TURN LEFT INTO NAIVASHA STREET, DROP OFF AND LOAD AT PICK UP POINT AT CORNER MALINDI ROAD AND NAIVASHA ROAD, TURN RIGHT INTO SUNNINGHILL SHOPPING CENTRE DROP OFF AND LOAD AND RETURN BACK SAME ROUTE TO 15TH AVENUE TAXI RANK.
- 7.1.1.1 ALEXANDRA PAN AFRICA TAXI RANK (Origin), Sunnnghill (Midrand / Ivory Park) (Destination) -GPCOJ(ARMSTA)0201A1(1001NM1205J700138575) ALEXANDRA PAN AFRICAN TAXI RANK SUNNINGHILL SHOPPING CENTRE TEMPORARY ALLOCATED TAXI RANK FROM ALEXANDRA PAN AFRICAN TAXI RANK LOAD, TURN LEFT INTO 3rd STREET, TURN RIGHT INTO WATT STREET,TURN RIGHT INTO OLD PRETORIA ROAD,TURN LEFT INTO MARLBORO DRIVE,TURN RIGHT INTO BOWLING AVENUE,PROCEED STRAIGHT INTO NANYUKI ROAD,TURN LEFT INTO TANA ROAD,PROCEED INTO SUNNING HILL SHOPPING CENTRE TEMPORARY ALLOCATED TAXI RANK AND RETURN BACK THE SAME ROUTE TO ALEXANDRA PAN AFRICAN TAXI RANK.
- 7.1.1.1 ALEXANDRA MAIN TAXI RANK @ 15TH AVENUE (Origin), Sunnnghill (Midrand / Ivory Park) (Destination) -GPCOJ(ARMSTA)0201(1205IE1205J700138574)FROM 15TH AVENUE TAXI RANK IN ALEXANDRA LOAD, TURN LEFT INTO ROOSEVELDT STREET, TURN RIGHT INTO 16TH AVENUE, TURN LEFT INTO LONDON ROAD, TURN LEFT INTO N3, PROCEED STRAIGHT INTO WESTERN BYPASS, TURN RIGHT INTO RIVONIA ROAD, PROCEED STRAIGHT INTO LINKS ROAD, TURN RIGHT INTOI NAIVASHA ROAD, PROCEED STRAIGHT INTO SUNNINGHILL SHOPPING CENTRE TAXI RANK DROP OFF AND LOAD AND BACK THE SAME ROUT TO 15TH AVENUE TAXI RANK.
- 7.1.1.1 ALEXANDRA PAN AFRICA TAXI RANK (Origin), LOMBARDY (Fourways) (Destination) GPCOJ(ARMSTA)0204A3 (1001NM1363FY00138614)ALEXANDRA PAN AFRICANTAXI RANK EASTBANK TEMPORARY ALLOCATED TAXI RANK FROM ALEXANDRA PAN AFRICAN TAXI RANK LOAD,TURN LEFT INTO 3RD STRET,TURN LEFT INTO WATT STREET,TURN RIGHT INTO 1ST STREET,TURN RIGHT INTO SELBOURNE STREET,TURN RIGHT INTO 12TH AVENUE, TURN LEFT INTO ROOSEVELDT,TURN LEFT INTO LOMBARDY STREET, PROCEED STRAIGHT INTO CORNER ALGERIA DRIVE AND SOUTH AFRICA BLVD,DROP OFF AND LOAD AND RETURN BACK SAME ROUTE TO ALEXANDRA PAN AFRICAN TAXI RANK. (JOINT VENTURE WITH ATA)
- 7.1.1.2 ALEXANDRA PAN AFRICA TAXI RANK (Origin), SOUTH (Bruma Lake) (Destination) -GPCOJ(ARMSTA)0204A2(1001NM136ARA00138606) ALEXANDRA PAN AFRICANTAXI RANK EASTBANK TEMPORARY ALLOCATED TAXI RANK FROM ALEXANDRA PAN AFRICAN TAXI RANK LOAD, TURN LEFT INTO 3RD STRET, TURN LEFT INTO WATT STREET, TURN RIGHT INTO 2ND STREET, TURN LEFT INTO LONDON ROAD, TURN LEFT INTO LOMBARDY ROAD, TURN RIGHT INTO SOUTH AFRICA, TURN LEFT INTO AFRICA CRESCENT PROCEED STRAIGHT INTO SOUTH AFRICA BLVD, DROP OFF AND LOAD AND RETRUN BACK SAME ROUTE TO ALEXANDRA PAN AFRICAN TAXI RANK. (JOINT VENTURE WITH ATA)

- 7.1.1.2 ALEXANDRA PAN AFRICA TAXI RANK (Origin), Fourways Mall (Witkoppen Road) (Destination) -GPCOJ(ARMSTA)0206A1(1001NM1000GI00138612)FROM ALEXANDRA PAN AFRICAN TAXI RANK LOAD, TURN LEFT INTO 3RD STREET, TURN RIGHT INTO WATT STREET, TURN RIGHT INTO OLD PRETORIA ROAD., TURN LEFT INTO MARLBORO DRIVE, TURN RIGHT INTO BOWLING, TURN LEFT INTO SOUTH ROAD, TURN RIGHT INTO RIVONIA ROAD, TURN LEFT INTO WITKOPPEN ROAD, TURN LEFT INTO MONTECASSINO BLVD, TURN RIGHT INTO WILLIAM NICOLE DRIVE, TURN LEFT INTO FOURWAYS BLVD, TURN LEFT INTO FOURWAYS MALL TEMPORARY ALLOCATED TAXI RANK DROP OF AND LOAD AND RETURN BACK THE SAME ROUTE TO PAN AFRICAN TAXI RANK.
- 7.1.1.2 ALEXANDRA MAIN TAXI RANK @ 15TH AVENUE (Origin), Fourways (Diepsloot) (Destination) -GPCOJ(ARMSTA)0206(1001KI1205HS00138610) ALEXANDRA 15TH AVENUE TAXI RANK FOURWAYS MALL TEMPORARY ALLOCATED TAXI RANK FROM 15TH AVENUE TAXI RANK IN ALEXANDRA LOAD, TURN RIGHT INTO ROOSEVELDT, TURN RIGHT 16TH AVENUE, TURN LEFT INTO LONDON ROAD, TURN LEFT INTO N3,PROCEED STRAIGHT INTO WESTERN BYPASS, TURN RIGHT INTO WILLIAM NICOLE DRIVE, TURN LEFT INTO FOURWAYS BLVD, TURN LEFT INTO FOURWAYS MALL TEMPPORARY ALLOCATED TAXI RANK DROP OF AND LOAD AND RETURN BACK THE SAME ROUTE TO 15TH AVENUE TAXI RANK .
- 7.1.1.2 ALEXANDRA MAIN TAXI RANK @ 15TH AVENUE (Origin), MIDRAND MAIN TAXI RANK @ HALFWAY HOUSE (Destination) - GPCOJ(ARMSTA)0203(1001KI1001KN00138590)FROM 15TH AVENUE TAXI RANK IN ALEXANDRA LOAD, TURN LEFT INTO ROOSEVELDT, TURN RIGHT 16TH AVENUE, TURN LEFT INTO LONDON ROAD,TURN LEFT INTO N3,TURN RIGHT INTO N1 NORTH,TURN RIGHT INTO ALLANDALE ROAD,TURN LEFT INTO OLD PRETORIA ROAD,PROCEED STRAIGHT INTO MIDRAND TAXI RANK DROP OFF AND LOAD AND RETURN BACK THE SAME ROUTE TO ALEXANDRA 15TH AVENUE TAXI RANK.
- 7.1.1.2 ALEXANDRA MAIN TAXI RANK @ 15TH AVENUE (Origin), SOUTH (Bruma Lake) (Destination) -GPCOJ(ARMSTA)0204(1001KI136ARA00138598)ALEXANDRA 15TH AVENUE TAXI RANK EASTBANK TEMPORARY ALLOCATED TAXI RANK FROM 15TH AVENUE TAXI RANK IN ALEXANDRA LOAD, TURN LEFT INTO ROOSEVELDT, TURN RIGHT INTO LOMBARDY RAOD, TURN LEFT INTO SOUTH AFRICAN AVENUE, TURN LEFT INTO AFRICA CRESCENT ,STRAIGHT INTO SOUTH AFRICA BOULEVARD, DROP OFF AND LOAD AND RETURN BACK SAME ROUTE TO ALEXANDRA 15TH AVENUE TAXI RANK.

(JOINT VENTURE WITH ATA)

- 7.1.1.2 ALEXANDRA PAN AFRICA TAXI RANK (Origin), SOUTH (Bruma Lake) (Destination) -GPCOJ(ARMSTA)0204A1(1001NM136ARA00138602) ALEXANDRA PAN AFRICAN TAXI RANK EASTBANK TEMPORARY ALLOCATED TAXI RANK FROM ALEXANDRA PAN AFRICAN TAXI RANK LOAD, TURN LEFT INTO 3RD STREET, TURN RIGHT INTO WATT STREET, TURN RIGHT INTO 1ST STREET, TURN LEFT INTO ROOSEVELDT STREET, TURN LEFT INTO EASTBANK AVENUE, TURN RIGHT INTO ALGERIA DRIVE, STRAIGHT INTO SOUTH AFRICA BLVD, DROP OFF AND LOAD AND RETRUN BACK SAME ROUTE TO ALEXANDRA PAN AFRICAN TAXI RANK. (JOINT VENTURE WITH ATA)
- 7.1.1.2 ALEXANDRA PAN AFRICA TAXI RANK (Origin), MIDRAND MAIN TAXI RANK @ HALFWAY HOUSE (Destination) -GPCOJ(ARMSTA)0203A1(1001NM1001KN00138596)FROM ALEXANDRA PAN AFRICAN TAXI RANK LOAD,TURN LEFT INTO 3RD STRET,TURN RIGHT INTO WATT STREET,TURN RIGHT INTO OLD PRETORIA ROAD,PROCEED STRAIGHT AND TURN LEFT INTO ALLANDALE ROAD,TURN RIGHT INTO OLD PRETORIA ROAD,INTO MIDRAND TAXI RANK DROP OFF AND LOAD AND RETRUN BACK THE SAME ROUTE TO PAN AFRICAN TAXI RANK IN ALEXANDRA.
- 7.1.1.2 ALEXANDRA PAN AFRICA TAXI RANK (Origin), Wynberg (Sandton / Rosebank) (Destination) -GPCOJ(ARMSTA)0202A1(1001NM1205IB00138587) ALEXANDRA PAN AFRICAN TAXI RANK WYNBERG CORNER 6TH STREET & ROTENBACHT TEMPOORARY ALLOCATED TAXI RANLK FROM ALEXANDRA PAN AFRICAN TAXI RANK LOAD, TURN LEFT INTO 3RD STRET, TURN RIGHT INTO WATT STREET, TURN RIGHT INTO OLD PRETRORIA ROAD, TURN LEFT INTO THORA CRESCENT, TURN LEFT INTO 5TH STREET, TURN RIGHT INTO ANDRIES STREET, TURN LEFT INTO 6TH STREET, TURN LEFT INTO ROUTTENBACHT STREET DROP OFF AND LOAD.

RETURN ROUTE: TURN LEFT INTO 6TH STREET, TURN RIGHT INTO ANDRIES AND BACK THE SAME ROUTE TO ALEXANDRA PAN AFRICAN TAXI RANK.

7.1.1.2 ALEXANDRA MAIN TAXI RANK @ 15TH AVENUE (Origin), Wynberg (Sandton / Rosebank) (Destination) -GPCOJ(ARMSTA)0202(1205IE1205IB00138586) ALEXANDRA 15th AVENUE TAXI RANK WYNBERG CORNER 6TH STREET & ROTTENBACHT TEMPORARY ALLOCATED TAXI RANK FROM 15TH AVENUE TAXI RANK IN ALEXANDRA LOAD, TURN

RIGHT INTO ROOSEVELDT. TURN RIGHT INTO 13TH AVENUE. TURN RIGHT INTO LONDON ROAD.PROCEED STRAIGHT INTO ARKWRIGHT, TURN RIGHT INTO CORNER 6TH STREET AND ROTTENBACHT STREET DROP OFF AND LOAD.

RETURN ROUTE: TURN RIGHT INTO ROUTTENBACHT STREET, TURN RIGHT INTO 5TH STREET, TURN LEFT INTO AWKRIGHT AND BACK THE SAME WAY.

- 7.1.1.2 ALEXANDRA PAN AFRICA TAXI RANK (Origin), JOHANNESBURG JACK MINCER TAXI RANK (Destination) -GPCOJ(ARMSTA)0225A1(1001NM1001YI00138661)FROM ALEXANDRA PAN AFRICAN TAXI RANK LOAD, TURN LEFT INTO 3RD STREET, TURN RIGHT INTO WATT STREET, TURN LEFT INTO OLD PRETORIA ROAD, PROCEED STRAIGHT INTO LOUIS BOTHA DRIVE, STRAIGHT INTO WILLIE STREET, PROCEED INTO CLARENDON PLACE, INTO KLEIN STREET, TURN LEFT INTO PLEIN STREET, TURN LEF INTO TWIST STREET, TURN LEFT INTO JACK MINCER TAXI RANK DROP OFF AND LOAD AND RETURN BACK SAME ROUTE TO PAN AFRICAN TAXI RANK.
- 7.1.1.3 ALEXANDRA PAN AFRICA TAXI RANK (Origin), Rosebank (Oxford) (Destination) -GPCOJ(ARMSTA)0226A1(1001NM1000FZ00138665)FROM ALEXANDRA PAN AFRICAN TAXI RANK LOAD, TURN LEFT INTO 3RD STREET TURN RIGHT INTO WATT STREET TURN LEFT INTO OLD PRETORIA ROAD TURN RIGHT INTO CORLETT DRIVE, TURN LEFT INTO OXFORD ROAD, INTO ROSEBANK TAXI RANK DROP OFF AND LOAD.

RETURN ROUTE: FROM TAXI RANK , TURN RIGHT INTO OXFORD STREET, TURN LEFT INTO MELROSE STREET, TURN LEF TINTO ATHOL OAKLANDS, PROCEED INTO SCOTT ROAD, TURN RIGHT INTO CORLETT DRIVE AND RETURN BACK SAME ROUTE TO PAN AFRICAN TAXI RANK.

7.1.1.3 ALEXANDRA MAIN TAXI RANK @ 15TH AVENUE (Origin), Rosebank (Oxford) (Destination) -GPCOJ(ARMSTA)0226(1001KI1000FZ00138664)FROM 15TH AVENUE TAXI RANK LOAD, TURN RIGHT INTO ROOSEVELDT, TURN LEFT INTO 13TH AVENUE, TURN RIGHT INTO LONDON ROAD, PROCEED STRAIGHT INTO AWKRIGHT AVENUE, TURN LEFT INTO OLD PRETORIA ROAD, TURN RIGHT INTO CORLETT DRIVE, TURN LEFT INTO OXFORD ROAD, INTO ROSEBANK TAXI RANK DROP OFF AND LOAD.

RETURN ROUTE: FROM TAXI RANK ,TURN RIGHT INTO OXFORD STREET,TURN LEFT INTO MELROSE STREET TURN LEFT INTO AATHOL OAKLANDS PROCEED INTO SCOTT ROAD TURN RIGHT INTO CORLETT DRIVE AND RETURN BACK SAME ROUTE TO 15TH AVENUE TAXI RANK.

- 7.1.1.3 ALEXANDRA MAIN TAXI RANK @ 15TH AVENUE (Origin), JOHANNESBURG JACK MINCER TAXI RANK (Destination) - GPCOJ(ARMSTA)0225(1001KI1001YI00138657)15TH_AVENUE IN ALEXANDRA LOAD, TURN RIGHT INTO ROOSEVELDT, TURN LEFT INTO 13TH AVENUE, TURN RIGHT INTO LONDON ROAD, PROCEED STRAIGHT INTO ARKWRIGHT AVENUE TURN LEFT INTO OLD PRETORIA ROAD PROCEED STRAIGHT INTO LOUIS BOTHA DRIVE, STRAIGHT INTO WILLIE STREET, PROCEED INTO CLARENDON PLACE, INTO KLEIN STREET, TURN LEFT INTO PLEIN STREET, TURN LEFT INTO TWIT STREET INTO JACK MINCER TAXI RANK DROP OFF AND LOAD AND RETURN BACK SAME ROUTE TO 15TH AVENUE TAXI RANK.
- 7.1.1.3 ALEXANDRA PAN AFRICA TAXI RANK (Origin), Parkmore (Sandton / Rosebank) (Destination) -GPCOJ(ARMSTA)0222A1(1001NM12060C00138635)FROM ALEXANDRA PAN AFRICAN TAXI RANK LOAD, TURN LEFT INTO 3RD STREET, TURN LEFT INTO WATT STREET, TURN LEFT INTO OLD PRETORIA ROAD, TURN RIGHT INTO ARKRIGHT STREET, TURN LEFT INTO GRAYSTON DRIVE, , TURN RIGHT INTO 11TH STREET INTO A TEMPORARY ALLOCATED TAXI RANK DROP OFF AND LOAD AND RETURN BACK SAME ROUTE TO PAN AFRICAN TAXI RANK.
- 7.1.1.3 ALEXANDRA PAN AFRICA TAXI RANK (Origin), Sandton (West & Revonia) (Destination) -GPCOJ(ARMSTA)0223A1(1001NM1000HK00138637)FROM ALEXANDRA PAN AFRICAN TAXI RANK LOAD TURN LEFT INTO 3RD STRET, TURN RIGHT INTO WATT STREET, TURN RIGHT INTO OLD PRETORIA ROAD, TURN RIGHT INTO ARKWRIGHT, TURN LEFT INTO GRAYSTON STREET, TURN LEFT INTO CATHERINE STREET, TURN RIGHT INTO WEST STREET INTO A TEMPORARY ALLOCATED TAXI RANK DROP OFF AND LOAD AND RETURN BACK SAME ROUTE TO PAN AFRICAN TAXI RANK.
- 7.1.1.3 ALEXANDRA MAIN TAXI RANK @ 15TH AVENUE (Origin), Sandton (West & Revonia) (Destination) -GPCOJ(ARMSTA)0223(1001KI1000HK00138636)FROM 15TH AVENUE TAXI RANK IN ALEXANDRA LOAD, TURN RIGHT INTO ROÓSEVELDT, TURN LEFT INTO 13TH AVENUE, TURN RIGHT INTO LONDON ROAD, STRAIGHT IINTO ARKWRIGHT , TURN LEFT INTO GRAYSTON STREET, TURN LEFT INTO CATHERINE STREET, TURN RIGHT INTO WEST STREET INTO A TEMPORARY ALLOCATED TAXI RANK DROP OFF AND LOAD AND RETURN BACK 113

SAME ROUTE TO 15TH AVENUE TAXI RANK.

- 7.1.1.3 ALEXANDRA MAIN TAXI RANK @ 15TH AVENUE (Origin), Parkmore (Sandton / Rosebank) (Destination) -GPCOJ(ARMSTA)0222 (1001KI12060C00138634)FROM 15TH AVENUE TAXI RANK IN ALEXANDRA LOAD, TURN RIGHT INTO ROOSEVELDT, TURN LEFT INTO 13TH AVENUE,TURN RIGHT INTO LONDON ROAD,STRAIGHT INTO ARKWRIGHT ,TURN LEFT INTO GRAYSTON STREET,TURN RIGHT INTO 11TH STREET INTO A TEMPORARY ALLOCATED TAXI RANK DROP OFF AND LOAD AND RETURN BACK SAME ROUTE TO 15TH AVENUE TAXI RANK.
- 7.1.1.3 TSUTSUMANI TAXI RANK (Origin), DIEPSLOOT MAIN TAXI RANK (Destination) -GPCOJ(ARMSTA)2078A3(10024V1001RE00199579)FROM TSUTSUMANI TEMPORARY TAXI RANK TURN LEFT INTO EASTBANK DRIVE AND LEFT INTO LONDON ROAD, LEFT INTO N3 TURN RIGHT INTO N1 TURN RIGHT INTO RIVONIA ROAD, LEFT INTO WITKOPPEN ROAD AND PROCEED TO WILLIAM NOCHOL DRIVE AND TURN PROCEED TO MAIN ROAD AND PROCEED TO DIEPSLOOT TAXI RANK.
- 7.1.1.3 ALEXANDRA PAN AFRICA TAXI RANK (Origin), Randburg Mall (Jan Smuts Ave) (Destination) -GPCOJ(ARMSTA)0221A1(1001NM1000HM00138633)FROM ALEXANDRA PAN AFRICAN TAXI RANK LOAD, TURN LEFT NTO 3RD STRET, TURN RIGHT INTO WATT STREET, TURN LEFT INTO OLD PRETORIA ROAD, TURN RIGHT INTO ARKWRIGHT ,TURN LEFT INTO GRAYSTON STREET, TURN RIGHT INTO SANTON DRIVE, TURN RIGHT INTO WILLIAM NICOLE DRIVE ,TURN LEFT INTO REPUBLIC ROAD, TURN RIGHT INTO JAN SMUTS AVENUE, TURN LEFT INTO RANDBURG MALL SHOPPING CENTRE TAXI RANK DROP OFF AND LOAD AND RETURN BACK SAME ROUTE TO PAN AFRICAN TAXI RANK.
- 7.1.1.3 ALEXANDRA MAIN TAXI RANK @ 15TH AVENUE (Origin), Randburg Mall (Jan Smuts Ave) (Destination) -GPCOJ(ARMSTA)0221(1001KI1000HM00138632)FROM 15TH AVENUE TAXI RANK IN ALEXANDRA LOAD, TURN RIGHT INTO ROOSEVELDT, TURN LEFT INTO 13TH AVENUE,TURN RIGHT INTO LONDON ROAD,STRAIGHT IINTO ARKWRIGHT ,TURN LEFT INTO GRAYSTON STREET,TURN RIGHT INTO SANTON DRIVE,TURN RIGHT INTO WILLIAM NICOLE DRIVE ,TURN LEFT INTO REPUBLIC ROAD,TURN RIGHT INTO JAN SMUTS AVENUE,TURN LEFT INTO RANDBURG MALL SHOPPING CENTRE TAXI RANK DROP OFF AND LOAD AND RETURN BACK SAME ROUTE TO 15TH AVENUE TAXI RANK.
- 7.1.1.4 OLIVENHOUTSBOSCH TAXI RANK (Origin), ATTERIDGEVILLE MPHALANE MAIN TAXI RANK (Destination) -GPCOJ(ARMSTA)0246(10024U1001QV10199578)FROM OLIVENHOUTBOSCH TAXI RANK LOAD,TURN LEFT INTO R55, PROCEED STRAIGHT INTO QUAGGA ROAD,TURN LEFT INTO MAUNDE STREET,TURN LEFT INTO MPHALANE STREET,TURN RIGHT INTO ATTERIDGEVILLE TAXI RANK DROP OFF AND LOAD,AND RETURN BACK SAME ROUTE TO SANDTON TAXI RANK.

(JOINT VENTURE ASTOA), (J.V.AGREEMENTS WITH ASTOA BROGHT FORWARD)

- 7.1.1.4 OLIVENHOUTSBOSCH TAXI RANK (Origin), ENNERDALE MAIN TAXI RANK (Main Road & James str) (Destination) -GPCOJ(ARMSTA)0252(10024U10002T00199575)FROM OLIVENHOUTBOSCH TAXI RANK LOAD, TURN LEFT INTO R55, PROCEED STRAIGHT INTO KYALAMI TAXI RANKLOAD,TURN LEFT INTO R55,PROCEED STRAIGHT AND TURN RIGHT INTO MAXWELL ROAD,TURN LEFT INTO WITKOPPEN ROAD,TURN LEFT INTO RIVONIA ROAD, TURN RIGHT INTO M1 SOUTH,PROCEED STRAIGHT INTO GRASMERE TOLL PLAZA TURN RIGHT INTO R557,PROCEED STRAIGHT AND TURN LEFT INTO ENNERDALE TAXI RANK DROP OFF AND LOAD AND RETURN BACK SAME ROUTE TO OLIVENHOUTBOSCH TAXI RANK.
- 7.1.1.4 MIDRAND MAIN TAXI RANK (Origin), Thohoyandou (Thohayandou) (Destination) GPCOJ(ARMSTA) 0266A3 INT(1001KO5209HL10199577)FROM MIDRAND TAXI RANK CORNER SOUTH STREET AND MARKET STREET LOAD,TURN RIGHT INTO OLD PRETORIA ROAD,PROCEED STRAIGHT AND TURN LEFT INTO NEW ROAD,TURN RIGHT INTO NI NORTH, N1 PROCEED STRIAGHT AND JOIN BEN SCHOEMAN, PROCEED AND JOIN POTGIETER STREET, TURN RIGHT BOOM STREET, TURN LEFT INTO HAMMANSKRAAL ROAD R101 PROCEED STRAIGHT AND PASS THE FOLLOWING TOWNS: HAMMANSKRAAL DROP OFF, PIENAARSRIVER, BELA-BELA, MODIMOLELLE, MOOKGOPONG DROP OFF, MOKOPANE DROP OFF, PROCEED STRAIGHT TO POLOKWANE AND TURN LEFT INTO GROBLER STREET, TURN LEFT INTO MARKET STREET, PROCEED AND TURN LEFT INTO EXCELSIOR STREET, TURN RIGHT INTO PIETERSBURG INDIAN COMPLEX TEMPORARY ALLOCATED, PROCEED AND JOIN R523 TO KHAKHU ROAD TO TSHIXWADZA AND PASS MUSWADI TO MUTALE BAND TAXI RANK AND BACK THE SAME ROUTE
- 7.1.1.4 SANDTON TAXI RANK (Origin), DIEPSLOOT MAIN TAXI RANK (Destination) -GPCOJ(ARMSTA)2078A1(1001NO1001RE00199576)FROM SANDTON TAXI RANK TURN RIGHT INTO 5TH STREET AND LEFT INTO RIVOONIA ROAD PROCEED STRAIGHT AND TURN LEFT INTO WITKOPPEN ROAD AND

PROCEED TO WILLIAM NICHOL DRIVE, PROCEED STRAIGHT AND TURN LEFT INTO MAIN ROAD AND RIGHT INTO DIEPSLOOT TAXI RANK. ALTINATIVE: FORM RIVONIA ROAD PROCEED STRAIGHT AND TURN LEFT INTO WITKOPPEN ROAD AND TURN RIGHT INTO WILLIAM NICHOL DRIVE, PROCEED STRAIGHT MAIN ROAD AND **RIGHT INTO DIEPSLOOT TAXI RANK**

- 7.1.1.4 RANDBURG MAIN TAXI RANK (Origin), Ennerdale & Lawley Taxi Rank (Destination) -GPCOJ(ARMSTA)0253(1001RB10017M00199574)FROM RANDBURG TAXI RANK LOAD. TURN LEFT INTO JAN SMUTS AVENUE, TURN RIGHT INTO HENDRICK VERWOERD DRIVE, TURN LEFT INTO BOND STREET, TURN RIGHT INTO MAIN AVENUE, TURN LEFT INTO OXFORD STREET, TURN RIGHT INTO STRYDOM DRIVE, TURN LEFT INTO M1 SOUTH, PROCEED STRAIGHT INTO GRASMERE TOLL PLAZA TURN RIGHT INTO R557, PROCEED STRAIGHT AND TURN LEFT INTO ENNERDALE TAXI RANK DROP OFF AND LOAD AND RETURN BACK SAME ROUTE TO RANDBURG TAXI RANK.
- 7.1.1.4 ALEXANDRA MAIN TAXI RANK @ 15TH AVENUE (Origin), DIEPSLOOT MAIN TAXI RANK (Destination) -GPCOJ(ARMSLTA)2078(1001KI1001RE00199571)FROM ALEXANDRA 15TH TAXI RANK LOAD AND TURN RIGHT INTO 15TH AVENUE THEN LEFT INTO ROOSEVELT, TURN RIGHT INTO 16TH AVENUE THEN LEFT INTO LONDON ROAD AND LEFT INTO N3 INTO N1 TURN RIGHT INTO RIVONIA ROAD, LEFT INTO WITKOPPEN ROAD AND PROCEED TO WILLIAM NOCHOL DRIVE AND TURN LEFT INTO MAIN ROAD AND RIGHT INTO DIEPSLOOT TAXI RANK. ALTINATIVE: LEFT INTO 3RD STREET AND TURN LEFT INTO ARCKWRIGHT AVENUE INTO ANDRIES STREET AND RIGHT INTO M1, PROCEED STRAIGHT AND JOIN N1 AND OFF RAMP INTO OLIFANTSFONTEIN ROAD. PROCEED STRAIGHT INTO SUMMIT ROAD AND RIGHT INTO WILLIAM NICHOL DRIVE AND PROCEED TO MAIN ROAD, TURN RIGHT INTO DIEPSLOOT TAXI RANK.
- 7.1.1.4 MIDRAND MAIN TAXI RANK (Origin), Atteridgeville (Pretoria) (Destination) -GPCOJ(ARMSTA)0245(1001KO1205TT10199573)FROM MIDRAND TAXI RANK LOAD, TURN RIGHT INTO OLD PRETORIA ROAD, TURN LEFT INTO R562, TURN RIGHT INMTO R55, PROCEED STRAIGHT INTO QUAGGA ROAD TURN LEFT INTO MAUNDE STREET TURN LEFT INTO MPHALANE STREET TURN RIGHT INTO ATTERIDGEVILLE TAXI RANK DROP OFF AND LOAD, AND RETURN BACK SAME ROUTE TO SANDTON TAXI RANK

(JOINT VENTURE ASTOA),

- 7.1.1.4 FOURWAYS SHOPPING CENTRE MAIN TAXI RANK (Origin), ENNERALE INTERNAL (LOCAL) (Destination) -GPCOJ(ARMSTA)0254(1001LE10020O00199572)FROM FOURWAYS TAXI RANK LOAD, TURN RIGHT INTO FOURWAYS BLVD. TURN RIGHT INTO WILLIAM NICOLE DRIVE, TURN RIGHT INTO M1 SOUTH, PROCEED STRAIGHT INTO GRASMERE TOLL PLAZA TURN RIGHT INTO R557 PROCEED STRAIGHT AND TURN LEFT INTO ENNERDALE TAXI RANK DROP OFF AND LOAD AND RETURN BACK SAME ROUTE TO FOURWAYS TAXI RANK.
- 7.1.1.4 ALEXANDRA PAN AFRICA TAXI RANK (Origin), DIEPSLOOT MAIN TAXI RANK (Destination) -GPCOJ(ARMSTA)2078A(1001NM1001RE00199558)FROM PAN AFRICA TAX RANK TURN RIGHT INTO 3RD STREET TURN INTO LEFT ARCKWRIGHT AVENUE INTO ANDRIES STREET TURN RIGHT INTO M1 PROCEED STRAIGHT INTO N1 TURN LEFT INTO OLIFANSFONTEIN ROAD PROCEED STRAIGHT AND LEFT INTO SUMMIT ROAD TURN LEFT INTO WILLIAM NICHOL TURN RIGHT INTO MAIN ROAD TURN RIGHT INTO DIEPSLOOT TAXI RANK
- 7.1.1.4 MIDRAND MAIN TAXI RANK (Origin), Thohoyandou (Thohayandou) (Destination) -GPCOJ(ARMSLDTA)0264A1(1001KO5209HL10199493)FROM MIDRAND TAXI RANK CORNER SOUTH STREET AND MARKET STREET LOAD, TURN RIGHT INTO OLD PRETORIA ROAD, PROCEED STRAIGHT AND TURN LEFT INTO NEW ROAD, TURN RIGHT INTO NI NORTH, N1 PROCEED STRIAGHT AND JOIN BEN SCHOEMAN, PROCEED AND JOIN POTGIETER STREET, TURN RIGHT BOOM STREET, TURN LEFT INTO HAMMANSKRAAL ROAD R101 PROCEED STRAIGHT AND PASS THE FOLLOWING TOWNS: HAMMANSKRAAL DROP OFF, PIENAARSRIVER, BELA-BELA, MODIMOLELLE, MOOKGOPONG DROP OFF, MOKOPANE DROP OFF, PROCEED STRAIGHT TO POLOKWANE AND TURN LEFT INTO GROBLER STREET, TURN LEFT INTO MARKET STREET, PROCEED AND TURN LEFT INTO EXCELSIOR STREET, TURN RIGHT INTO PIETERSBURG INDIAN COMPLEX TEMPORARY ALLOCATED, PROCEED AND JOIN R523 TO SELOMU HOSPITAL TAXI RANK, PROCEED TO SIBASA TAXI RANK, PROCEED TO MUTALE BAND TAXI RANK AND BACK THE SAME ROUTE
- 7.1.1.5 ALEXANDRA PAN AFRICA TAXI RANK (Origin), DIEPSLOOT MAIN TAXI RANK (Destination) GPCOJ(ARMSTA) 2078(1001NM1001RE00199504)From Pan Africa Tax Rank turn right into 3rd street turn into left Arckwright Avenue into Andries street turn right into M1 proceed straight into N1 turn left into Olifansfontein road proceed straight and left into Summit road turn left into William Nichol turn right into main road turn right into Diepsloot Taxi Rank.
- 7.1.1.5 MIDRAND MAIN TAXI RANK (Origin), Thohoyandou (Thohayandou) (Destination) GPCOJ(ARMSLDTA) 0265A2 INT(1001KO5209HL10199494)FROM MIDRAND TAXI RANK CORNER SOUTH STREET AND MARKET STREET LOAD, TURN RIGHT INTO OLD PRETORIA ROAD, PROCEED STRAIGHT AND TURN LEFT INTO NEW ROAD, TURN

RIGHT INTO NI NORTH, N1 PROCEED STRIAGHT AND JOIN BEN SCHOEMAN, PROCEED AND JOIN POTGIETER STREET, TURN RIGHT BOOM STREET, TURN LEFT INTO HAMMANSKRAAL ROAD R101 PROCEED STRAIGHT AND PASS THE FOLLOWING TOWNS: HAMMANSKRAAL DROP OFF, PIENAARSRIVER, BELA-BELA, MODIMOLELLE, MOOKGOPONG DROP OFF, MOKOPANE DROP OFF, PROCEED STRAIGHT TO POLOKWANE AND TURN LEFT INTO GROBLER STREET, TURN LEFT INTO MARKET STREET, PROCEED AND TURN LEFT INTO EXCELSIOR STREET, TURN RIGHT INTO PIETERSBURG INDIAN COMPLEX TEMPORARY ALLOCATED, PROCEED STRAIGHT AN JOIN R524 AT MAKHADU, TURN LEFT INTO MAN ROAD, PROCEED TO SIBASA, PASS SIBASA TO MUTALE BAND TAXI RANK AND BACK THE SAME ROUTE

- 7.1.1.5 Woodmead Shopping Centre (R55 and van Reenen St) (Origin), Randburg Taxi Rank (Destination) -GPCOJ(ARMSTA)2088(1000I71000ZB00199492)FROM WOODMEAD LOAD AND PROCEED STRAIGHT, TURN RIGHT INTO WOODLAND DRIVE, PROCEED STRAIGHT AND TURN RIGHT INTO KELVIN ROAD, PROCEED STRAIGHT AND TURN LEFT INTO BOWLING AVENUE, PROCEED STAIGHT AND TURN RIGHT INTO BLACKFORD ROAD, LEFT STRAIGHT AND TURN RIGHT INTO RIDGEWAY STREET, PROCEED STRAIGHT AND TURN LEFT INTO EAST STREET, PROCEED STRAIGHT AND TURN RIGHT INTO ALON ROAD, PROCEED STRAIGHT AND TURN LEFT INTO RIVONIA ROAD, PROCEED STRAIGHT AND TURN LEFT INTO OUTSPAN ROAD, PROCEED STRAIGHT AND TURN RUGHT INTO BALLYCLARE DRIVE, PROCEED STRAIGHT AND TURN LEFT INTO MAIN ROAD, ROAD, STRAIGHT AND TURN RIGHT INTO PETERPLACE DRIVE, STRAIGHT AND TURN LEFT INTO MAIN ROAD, PROCEED STRAIGHT AND TURN RIGHT INTO JAN SMUTS AVENUE, STRAIGHT AND TURN RIGHT INTO RANDBURG RANK, OFFLOAD AND LOAD BACK THE SAME WAY.
- 7.1.1.5 MIDRAND MAIN TAXI RANK (Origin), WATERFALL CBD TAXI RANK MIDRAND (Destination) -GPCOJ(ARMSTA)2085(1001KO10024T00199487)FROM MIDRAND RANK,LOAD AND TURN LEFT INTO PRETORIA MAIN ROAD, PROCEED STRAIGHT AND TURN LEFT INTO LE ROUX STREET, PROCEED STRAIGHT AND TURN LEFT INTO BEKKER STREET, PROCEED STRAIGHT AND TURN RIGHT INTO ALLANDALE ROAD PROCEED AND TURN LEFT INTO LONE CREEK STREET, PROCEED AND TURN LEFT INTO MAGWA STREET, DROP OFF AND PROCEED STRAIGHT, TURN RIGHT INTO JUKSKEI VIEW STREET, DROP OFF AND LOAD, PROCEED STRAIGHT AND TURN RIGHT INTO MAGWA STREET, AND BACK THE SAME WAY.
- 7.1.1.5 ALEXANDRA PAN AFRICA TAXI RANK (Origin), Thohoyandou (Thohayandou) (Destination) -GPCOJ(ARMSLDTA)026INT(1001NM5209HL10199491)FROM ALEXANDRA PAN AFRICA TAXI RAN LOAD, TURN LEFT INTO 3RD STREET, TURN RIGHT INTO OLD PRETORIA MAIN ROAD PROCEED STRAIGHT AND TURN RIGHT INTO MARKET STREET AND TURN LEFT INTO MIDRAND TAXI RANK LOAD, RETURN BACK TO OLD PRETORIA ROAD, TURN LEFT INTO NEW ROAD, PROCEED AND JOIN N1 PROCEED STRIAGHT AND JOIN BEN SCHOEMAN, PROCEED AND JOIN POTGIETER STREET, TURN RIGHT BOOM STREET, TURN LEFT INTO HAMMANSKRAAL ROAD R101 PROCEED STRAIGHT AND PASS THE FOLLOWING TOWNS: HAMMANSKRAAL DROP OFF, PIENAARSRIVER, BELA-BELA, MODIMOLELLE, MOOKGOPONG DROP OFF, MOKOPANE DROP OFF, PROCEED STRAIGHT TO POLOKWANE AND TURN LEFT INTO GROBLER STREET, TURN LEFT INTO MARKET STREET, PROCEED AND TURN LEFT INTO EXCELSIOR STREET, TURN RIGHT INTO PIETERSBURG INDIAN COMPLEX TEMPORARY ALLOCATED, PROCEED STRAIGHT AN JOIN R524 AT MAKHADO, PROCEED AND TURN LEFT INTO MAN ROAD, PROCEED TO SIBASA, PASS SIBASA TO MUTALE BAND TAXI RANK AND BACK THE SAME ROUTE
- 7.1.1.5 OLIVENHOUTSBOSCH TAXI RANK (Origin), WATERFALL CBD TAXI RANK MIDRAND (Destination) -GPCOJ(ARMSTA)2087(10024U10024T00199489)FROM OLIEVENHOUTBOSCH TAXI RANK TO,LOAD AND TURN LEFT INTO (R55), PROCEED AND TURN LEFT INTO SUMMIT ROAD (R562), PROCEED STRAIGHT AND TURN RIGHT INTO PLANTATION ROAD, TURN LEFT INTO GARDEN ROAD, PROCEED STRAIGHT INTO SEVEN ROAD, TURN RIGHT INTO HARRY GALAUM DRIVE, PROCEED STRAIGHT INTO BERGER STREET, PROCEED STRAIGHT AND TURN LEFT INTO ALLANDALE ROAD, PROCEED AND TURN LEFT INTO LONE CREEK STREET, PROCEED AND TURN LEFT INTO MAGWA STREET, DROP OFF AND PROCEED STRAIGHT, TURN RIGHT INTO JUKSKEI VIEW STREET, DROP OFF AND LOAD, PROCEED STRAIGHT AND TURN RIGHT INTO JUKSKEI BACK THE SAME WAY.
- 7.1.1.5 JOHANNESBURG JACK MINCER TAXI RANK (Origin), WATERFALL CBD TAXI RANK MIDRAND (Destination) -GPCOJ(ARMSTA)2084A(1001YI10024T00199486)FROM JOHANNESBURG JACK MINCER TAXI RANK, LOAD AND TURN LEFT INTO TWIST STREET, PROCEED STRAIGHT AND TURN RIGHT INTO CLARENDON PLACE, PROCEED STRAIGHT AND INTO WILLIES STREET, PROCEED STRAIGHT AND TURN LEFT INTO HOUGHTO DRIVE, PROCEED STRAIGHT AND ONRAMP ONTO M1 NORTH, PROCEED STRAIGHT AND ONTO N1 NORTH, PROCEED AND OFFRAMP ONTO ALLANDALE ROAD, TURN LEFT INTO ALLANDALE ROAD, PROCEED AND TURN LEFT INTO INTO LONE CREEK STREET, TURN LEFT INTO KARKLOOP STREET, PROCEED STRAIGHT AND TURN LEFT INTO JUKSKEI VIEW STREET, DROP OFF AND LOAD. BACK, PROCEED WITH JUKSKEI VIEW , TURN RIGHT INTO MAGWA STREET, PROCEED STRAIGHT AND TURN LEFT INTO LONE CREEK STREET AND CONTINUE BACK THE SAME WAY
- 7.1.1.5 ALEXANDRA PAN AFRICA TAXI RANK (Origin), JUKSKEI (Riverclub) (Destination) -GPCOJ(ARMSTA)0282(1001NM135L9P00199468)FROM ALEXANDRA RANK TO WATERFALL CBD TAXI RANK. LOAD AND TURN LEFT INTO 3RD STREET, TURN RIGHT INTO WATT STREET, PROCEED STRAIGHT AND TURN LEFT INTO PRETORIA MAIN ROAD, PROCEED STRAIGHT AND TURN LEFT INTO MARLBORO DRIVE, PROCEED AND ONRAMP ONTO M1 NORTH, PROCEED AND TURN RIGHT INTO MAXWELL DRIVE, PROCEED STRAIGHT

AND TURN RIGHT INTO JUKSKEI DRIVE, DROP OFF AND LOAD, PROCEED STRAIGHT AND TURN LEFT INTOP MAGWA STREET, PROCEED STRAIGHT AND TURN LEFT INTO JUKSKEI DRIVE, DROP OFF AND LOAD AND BACK THE SAME WAY.

- 7.1.1.5 JOHANNESBURG JACK MINCER TAXI RANK (Origin), JUKSKEI (Riverclub) (Destination) -GPCOJ(ARMSTA)2084(1001YI135L9P00199484)FROM JOHANNESBURG JACK MINCER TAXI RANK,LOAD AND TURN LEFT INTO TWIST STREET, PROCEED STRAIGHT AND TURN RIGHT INTO CLARENDON PLACE, PROCEED STRAIGHT AND INTO WILLIES STREET, PROCEED STRAIGHT AND TURN LEFT INTO HOUGHTO DRIVE, PROCEED STRAIGHT AND ONRAMP ONTO M1 NORTH, PROCEED STRAIGHT AND ONTO N1 NORTH, PROCEED STRAIGHT AND OFFRAMP ONTO WOODMEAD DRIVE (R55), PROCEED STRAIGHT AND TURN RIGHT INTO MAXWELL DRIVE, PROCEED STRAIGHT AND TURN RIGHT INTO JUKSKEI DRIVE, DROP OFF AND LOAD, PROCEED STRAIGHT AND TURN LEFT INTOP MAGWA STREET, PROCEED STRAIGHT AND TURN LEFT INTO JUKSKEI DRIVE, DROP OFF AND LOAD AND BACK THE SAME WAY.
- 7.1.1.5 ALEXANDRA PAN AFRICA TAXI RANK (Origin), Gallo Manor (Alexandra) (Destination) -GPCOJ(ARMSTA)2083(1001NM1205XA00199483)FROM ALEXANDRA TAXI RANK, LOAD AND TURN LEFT INTO 3RD STREET, PROCEED STRAIGHT AND TURN RIGHT INTO WATT STREET, PROCEED STRAIGHT AND TURN LEFT INTO OLD PRETORIA ROAD, PROCEED STRAIGHT AND TURN LEFT INTOMARLBORO DRIVE, PROCEED STRAIGHT AND TURN RIGHT INTO BOWLING DRIVE, PROCEED STRAIGHT AND INTO GALLO-MANOR RANK, DROP OFF AND LOAD BACK THE SAME WAY.
- 7.1.1.6 ALEXANDRA MAIN TAXI RANK @ 15TH AVENUE (Origin), Diepsloot(1) (Diepsloot 1) (Destination) -GPCOJ(ARMSTA)2076(1001KI1000GT00199232)From Alexandra 15th avenue taxi rank turn left into 15th avenue turn left into Vasco da Gam into 1st street turn right into 1st avenue into viola turn left into leed street turn right into Pretoria main road proceed straight turn left into woodmead drive (R55) proceed straight pass woodmead shopping centre proceed straight turn left into summit road proceed straight turn left into William Nichol drive turn right into main road turn right into Diepsloot Taxi Rank.
- 7.1.1.6 JOHANNESBURG JACK MINCER TAXI RANK (Origin), Lone creek street temp. rank (Destination) -GPCOJ(ARMSTA)0271(1001YI10024R00199140)FROM JACK MINCER LOAD AND TURN LEFT INTO TWIST STREET/ PROCEED STRAIGHT AND TURN RIGHT INTO CLEARDON PLACE AND PROCEED TO WILLIES STREET, PROCEED AND TURN LEFT INTO HOUGHTON DRIVE AND OFF RAOMP INTO M1, PROCEED STRAIGHT AND JOIN N1 AND OFF RAMP INTO ALLANDALE ROAD AND LEFT INTO LONE GREEK STREET AND LEFT INTO KARKLOOP STREET AND LEFT INTO JUKSKEI VIEW STREET, OFF-LOAD AND LOAD, BACK TO JUKSKEI STREET AND RIGHT INTO MAGWA STREET AND LEFT INTO LONE CREEK STREETAND BACK THE SAME ROUTE. ALTINATIVE: FROM N1 OFF-RAMP INTO WOODMEAD DRIVE (R55), PROCEED AND TURN RIGHT INTO MAXIWELL DRIVE RIGHT INTO JUKSKEI VIEW STREET, OFF-LOAD AND LOAD, BACK TO JUKSKEI STREET AND RIGHT INTO MAGWA STREET AND LEFT INTO LONE CREEK STREETAND BACK THE SAME ROUTE.
- 7.1.1.6 ALEXANDRA MAIN TAXI RANK @ 15TH AVENUE (Origin), Diepsloot(1) (Diepsloot 1) (Destination) -GPCOJ(ARMSTA)0273(1001KI1000GT00199231)From Alexandra 15th taxi rank right into 15th avenue turn left into Roosevelt turn right into 16th avenue turn left into London road turn left into N3 into N1 right into Rivonia road turn left into Witkoppen road proceed straight turn right into William Nichol drive proceed straight turn left into main road turn right into Diepsloot Taxi Rank.
- 7.1.1.6 OLIVAENHOUTBOSCH TEMPORARY ALLOCATED TAXI RANK (Origin), Rosebank Killarney mall (Destination) -GPCOJ(ARMSTA)0272(10024C10024S00199141)FROM OLIVANHOUTBOTCH TAXI RANK LOAD AND LEFT INTO R55, PROCEED AND ONRAMP INTO M1 AND OFF RAMP INTO CORLETT DRIVE, TURN LEFT INTO OXFORD ROAD DROP OFF AND LOAD, BACK INTO OXFORD ROAD AND PROCEED STRAIGHT AND LEFT INTO RIVERIA ROAD TO KILLARNEY MALL DROP OFF AND LOAD AND BACK THE SAME ROUTE
- 7.1.1.6 Rabie Ridge (Next to Police Station) (Origin), Thohoyandou (Thohayandou) (Destination) GPCOJ(ARMSTA) 0267INT(1000ID5209HL10196586)FROM STRANDLOPER ROAD AND DASSIEVANGER CRES, TURN LEFT RIEDUIKER ROAD, CONTINUE RIETDUIKER ROAD, CONTINUE DANE ROAD, TURN RIGHT WEST ROAD, TURN RIGHT OLD PRETORIA MAIN (R101) ROAD, TURN LEFT DALE ROAD, CONTINUE KERK STREET, TURN LEFT MARKET STREET, FROM MIDRAND TAXI RANK CORNER SOUTH STREET AND MARKET STREET LOAD,TURN RIGHT INTO OLD PRETORIA ROAD,PROCEED STRAIGHT AND TURN LEFT INTO NEW ROAD,TURN RIGHT INTO NI NORTH, N1 PROCEED STRIAGHT AND JOIN BEN SCHOEMAN, PROCEED AND JOIN POTGIETER STREET, TURN RIGHT BOOM STREET, TURN LEFT INTO HAMMANSKRAAL ROAD R101 PROCEED STRAIGHT AND PASS THE FOLLOWING TOWNS: HAMMANSKRAAL DROP OFF, PIENAARSRIVER, BELA-BELA, MODIMOLELLE, MOOKGOPONG DROP OFF, MOKOPANE DROP OFF, PROCEED STRAIGHT TO POLOKWANE AND TURN LEFT INTO GROBLER STREET, TURN LEFT INTO MARKET STREET, PROCEED AND TURN LEFT INTO GROBLER STREET, TURN LEFT INTO MARKET STREET, PROCEED AND TURN LEFT INTO GROBLER STREET, TURN LEFT INTO MARKET STREET, PROCEED AND TURN LEFT INTO ROBLER STREET, TURN LEFT INTO MARKET STREET, PROCEED AND TURN LEFT INTO ROBLER STREET, TURN LEFT INTO MARKET STREET, PROCEED AND TURN LEFT INTO EXCELSIOR STREET, TURN RIGHT INTO PIETERSBURG INDIAN COMPLEX TEMPORARY ALLOCATED, PROCEED STRAIGHT AN JOIN R524 AT MAKHADU, TURN LEFT INTO MAN ROAD, PROCEED TO SIBASA TAXI RANK, PASS SIBASA TO MUTALE BAND TAXI RANK AND BACK THE SAME ROUTE

GPCOJ(ARMSTA) 0268A1 INT RABIE RIDGE TAXI RANK VENDA (THOHOYANDOU) SIBASA TAXI RANK FROM STRANDLOPER ROAD AND DASSIEVANGER CRES, TURN LEFT RIEDUIKER ROAD, CONTINUE RIETDUIKER ROAD, CONTINUE DANE ROAD, TURN RIGHT WEST ROAD, TURN RIGHT OLD PRETORIA MAIN (R101) ROAD, TURN LEFT DALE ROAD, CONTINUE KERK STREET, TURN LEFT MARKET STREET, FROM MIDRAND TAXI RANK CORNER SOUTH STREET AND MARKET STREET LOAD, TURN RIGHT INTO OLD PRETORIA ROAD, PROCEED STRAIGHT AND TURN LEFT INTO NEW ROAD, TURN RIGHT INTO NI NORTH, N1 PROCEED STRIAGHT AND JOIN BEN SCHOEMAN, PROCEED AND JOIN POTGIETER STREET, TURN RIGHT BOOM STREET, TURN LEFT INTO HAMMANSKRAAL ROAD R101 PROCEED STRAIGHT AND PASS THE FOLLOWING TOWNS: HAMMANSKRAAL DROP OFF, PIENAARSRIVER, BELA-BELA, MODIMOLELLE, MOOKGOPONG DROP OFF, MOKOPANE DROP OFF, PROCEED STRAIGHT TO POLOKWANE AND TURN LEFT INTO GROBLER STREET, TURN LEFT INTO MARKET STREET, PROCEED AND TURN LEFT INTO EXCELSIOR STREET, TURN RIGHT INTO PIETERSBURG INDIAN COMPLEX PROCEED TURN LEFT INTO N1, TURN RIGHT INTO R528, PROCEED AND TURN LEFT INTO VUWANI ROAD, TURN LEFT INTO D1253, TURN RIGHT INTO R524, PROCEED AND TURN LEFT INTO MAN ROAD TO SIBASA TAXI, PROCEED TO MOTALE BAND TAXI RANK AND BACK THE SAME ROUTE

GPCOJ(ARMSTA) 0269A2 INT RABIE RIDGE TAXI RANK VENDA (THOHOYANDOU) SIBASA TAXI RANK FROM STRANDLOPER ROAD AND DASSIEVANGER CRES, TURN LEFT RIEDUIKER ROAD, CONTINUE RIETDUIKER ROAD, CONTINUE DANE ROAD, TURN RIGHT WEST ROAD, TURN RIGHT OLD PRETORIA MAIN (R101) ROAD, TURN LEFT DALE ROAD, CONTINUE KERK STREET, TURN LEFT MARKET STREET, FROM MIDRAND TAXI RANK CORNER SOUTH STREET AND MARKET STREET LOAD,TURN RIGHT INTO OLD PRETORIA ROAD,PROCEED STRAIGHT AND TURN LEFT INTO NEW ROAD,TURN RIGHT INTO NI NORTH, N1 PROCEED STRIAGHT AND JOIN BEN SCHOEMAN, PROCEED AND JOIN POTGIETER STREET, TURN RIGHT BOOM STREET, TURN LEFT INTO HAMMANSKRAAL ROAD R101 PROCEED STRAIGHT AND PASS THE FOLLOWING TOWNS: HAMMANSKRAAL DROP OFF, PIENAARSRIVER, BELA-BELA, MODIMOLELLE, MOOKGOPONG DROP OFF, MOKOPANE DROP OFF, PROCEED STRAIGHT TO POLOKWANE AND TURN LEFT INTO GROBLER STREET, TURN LEFT INTO MARKET STREET, PROCEED AND TURN LEFT INTO GROBLER STREET, TURN LEFT INTO MARKET STREET, PROCEED AND TURN LEFT INTO GROBLER STREET, TURN LEFT INTO MARKET STREET, PROCEED AND TURN LEFT INTO BROBLER STREET, TURN LEFT INTO MARKET STREET, PROCEED AND TURN LEFT INTO BROBLER STREET, TURN LEFT INTO MARKET STREET, PROCEED AND TURN LEFT INTO BROBLER STREET, TURN LEFT INTO MARKET STREET, PROCEED AND TURN LEFT INTO BROBLER STREET, TURN LEFT INTO MARKET STREET, PROCEED AND TURN LEFT INTO BROBLER STREET, TURN LEFT INTO MARKET STREET, PROCEED AND TURN LEFT INTO FOLLOWN RIGHT INTO PIETERSBURG INDIAN COMPLEX TEMPORARY ALLOCATED, PROCEED AND TURN RIGHT TO JOIN R523 TO SILOMO HOSPITAL TAXI RANK, PROCEED TO SIBASA TAXI RANK, PROCEED TO MUTALE BAND TAXI RANK AND BACK THE SAME ROUTE

GPCOJ(ARMSTA) 0270A3 INT RABIE RIDGE TAXI RANK VENDA (THOHOYANDOU) SIBASA TAXI RANK FROM STRANDLOPER ROAD AND DASSIEVANGER CRES, TURN LEFT RIEDUIKER ROAD, CONTINUE RIETDUIKER ROAD, CONTINUE DANE ROAD, TURN RIGHT WEST ROAD, TURN RIGHT OLD PRETORIA MAIN (R101) ROAD, TURN LEFT DALE ROAD, CONTINUE KERK STREET, TURN LEFT MARKET STREET, FROM MIDRAND TAXI RANK CORNER SOUTH STREET AND MARKET STREET LOAD, TURN RIGHT INTO OLD PRETORIA ROAD, PROCEED STRAIG

- 7.1.1.6 ALEXANDRA PAN AFRICA TAXI RANK (Origin), Thohoyandou (Thohayandou) (Destination) GPCOJ(ARMSTA) 0262A2 INT(1001NM5209HL10196581)FROM ALEXANDRA PAN AFRICA TAXI RAN LOAD, TURN LEFT INTO 3RD STREET, TURN RIGHT INTO OLD PRETORIA MAIN ROAD PROCEED STRAIGHT AND TURN RIGHT INTO MARKET STREET AND TURN LEFT INTO MIDRAND TAXI RANK LOAD, RETURN BACK TO OLD PRETORIA ROAD, TURN LEFT INTO NEW ROAD, PROCEED AND JOIN N1 PROCEED STRIAGHT AND JOIN BEN SCHOEMAN, PROCEED AND JOIN POTGIETER STREET, TURN RIGHT BOOM STREET, TURN LEFT INTO HAMMANSKRAAL ROAD R101 PROCEED STRAIGHT AND PASS THE FOLLOWING TOWNS: HAMMANSKRAAL DROP OFF, PIENAARSRIVER, BELA-BELA, MODIMOLELLE, MOOKGOPONG DROP OFF, MOKOPANE DROP OFF, PROCEED STRAIGHT TO POLOKWANE AND TURN LEFT INTO GROBLER STREET, TURN RIGHT INTO MARKET STREET, PROCEED AND TURN LEFT INTO EXCELSIOR STREET, TURN RIGHT INTO PIETERSBURG INDIAN COMPLEX, PROCEED AND TURN RIGHT TO JOIN R523 TO SILOMU HOSPITAL TAXI RANK, PROCEED TO SIBASA TAXI RANK, PROCEED TO MUTALE BAND TAXI RANK AND BACK THE SAME ROUTE
- 7.1.1.6 MIDRAND MAIN TAXI RANK @ HALFWAY HOUSE (Origin), Thohoyandou (Thohayandou) (Destination) -GPCOJ(ARMSTA) 0263INT(1001KN5209HL10196584)FROM MIDRAND TAXI RANK CORNER SOUTH STREET AND MARKET STREET LOAD, TURN RIGHT INTO OLD PRETORIA ROAD, PROCEED STRAIGHT AND TURN LEFT INTO NEW ROAD, TURN RIGHT INTO NI NORTH, N1 PROCEED STRIAGHT AND JOIN BEN SCHOEMAN, PROCEED AND JOIN POTGIETER STREET, TURN RIGHT BOOM STREET, TURN LEFT INTO HAMMANSKRAAL ROAD R101 PROCEED STRAIGHT AND PASS THE FOLLOWING TOWNS: HAMMANSKRAAL DROP OFF, PIENAARSRIVER, BELA-BELA, MODIMOLELLE, MOOKGOPONG DROP OFF, MOKOPANE DROP OFF, PROCEED STRAIGHT TO POLOKWANE AND TURN LEFT INTO GROBLER STREET, TURN LEFT INTO MARKET STREET, PROCEED AND TURN LEFT INTO EXCELSIOR STREET, TURN RIGHT INTO PIETERSBURG INDIAN COMPLEX, PROCEED TURN LEFT INTO N1, TURN RIGHT INTO R528, PROCEED AND TURN LEFT INTO VUWANI ROAD, TURN LEFT INTO D1253, TURN RIGHT INTO R524, PROCEED AND TURN LEFT INTO MAN ROAD TO SIBASA TAXI, PROCEED TO MOTALE BAND TAXI RANK AND BACK THE SAME ROUTE
- 7.1.1.6 OLIVAENHOUTBOSCH TEMPORARY ALLOCATED TAXI RANK (Origin), Thohoyandou (Thohayandou) (Destination) -GPCOJ(ARMSTA) 0271INT(10024C5209HL10196582)FROM OLIVANHOUTBOSCTH TAXI RANK TURN LEFT INTO R559, PROCEED AND TURN INTO N14, PROCEED AND JOIN N1, PROCEED STRIAGHT AND JOIN BEN SCHOEMAN, PROCEED AND JOIN POTGIETER STREET, TURN RIGHT BOOM STREET, TURN LEFT INTO HAMMANSKRAAL ROAD R101 PROCEED STRAIGHT AND PASS THE FOLLOWING TOWNS: HAMMANSKRAAL DROP OFF, PIENAARSRIVER, BELA-BELA, MODIMOLELLE, MOOKGOPONG DROP OFF, MOKOPANE DROP OFF, PROCEED STRAIGHT TO POLOKWANE AND TURN LEFT INTO GROBLER STREET, TURN LEFT INTO MARKET STREET, PROCEED AND TURN LEFT INTO EXCELSIOR STREET, TURN RIGHT INTO PIETERSBURG INDIAN COMPLEX TEMPORARY ALLOCATED, PROCEED TURN RIGHT AND JOIN R524 AT MAKHADO, PROCEED TO

SIBASA TAXI RANK, PASS SIBASA TO MUTALE BAND TAXI RANK AND BACK THE SAME ROUTE

ALTINATIVE-1 INT OLIVANHOUTBOSCTH TAXI RANK VENDA (THOHOYANDOU) SIBASA TAXI RANK FROM OLIVANHOUTBOSCTH TAXI RANK TURN LEFT INTO R559, PROCEED AND TURN INTO N14, PROCEED AND JOIN N1, PROCEED STRIAGHT AND JOIN BEN SCHOEMAN, PROCEED AND JOIN POTGIETER STREET, TURN RIGHT BOOM STREET, TURN LEFT INTO HAMMANSKRAAL ROAD R101 PROCEED STRAIGHT AND PASS THE FOLLOWING TOWNS: HAMMANSKRAAL DROP OFF, PIENAARSRIVER, BELA-BELA. MODIMOLELLE, MOOKGOPONG DROP OFF, MOKOPANE DROP OFF, PROCEED STRAIGHT TO POLOKWANE AND TURN LEFT INTO GROBLER STREET, TURN LEFT INTO MARKET STREET, PROCEED AND TURN LEFT INTO EXCELSIOR STREET, TURN RIGHT INTO PIETERSBURG INDIAN COMPLEX TEMPORARY ALLOCATED, PROCEED AND TURN RIGHT INTO R523 TURN LEFT INTO KHAKHU ROAD PROCEED STRAIGHT TO TSHIXWADZA AND PASS MUSWADI TO MUTALE BAND TAXI RANK AND BACK THE SAME ROUTE GPCOJ(ARMSTA) 0273A2 INT OLIVANHOUTBOSCTH TAXI RANK VENDA (THOHOYANDOU) SIBASA TAXI FROM ÓLIVANHOUTBOSCTH TAXI RANK TURN LEFT INTO R559, PROCEED AND TURN INTO N14, RANK PROCEED AND JOIN N1, PROCEED STRIAGHT AND JOIN BEN SCHOEMAN, PROCEED AND JOIN POTGIETER STREET, TURN RIGHT BOOM STREET, TURN LEFT INTO HAMMANSKRAAL ROAD R101 PROCEED STRAIGHT AND PASS THE FOLLOWING TOWNS: HAMMANSKRAAL DROP OFF, PIENAARSRIVER, BELA-BELA, MODIMOLELLE, MOOKGOPONG DROP OFF, MOKOPANE DROP OFF, PROCEED STRAIGHT TO POLOKWANE AND TURN LEFT INTO GROBLER STREET, TURN LEFT INTO MARKET STREET, PROCEED AND TURN LEFT INTO EXCELSIOR STREET, TURN RIGHT INTO PIETERSBURG INDIAN COMPLEX TEMPORARY ALLOCATED, COMPLEX PROCEED TURN LEFT INTO N1, TURN RIGHT INTO R528, PROCEED AND TURN LEFT INTO VUWANI ROAD, TURN LEFT INTO D1253, TURN RIGHT INTO R524, PROCEED AND TURN LEFT INTO MAN ROAD TO SIBASA TAXI, PROCEED TO MOTALE BAND TAXI RANK AND BACK THE SAME ROUTE GPCOJ(ARMSTA) 0274A3 INT OLIVANHOUTBOSCTH TAXI RANK VENDA (THOHOYANDOU) SIBASA TAXI FROM OLIVANHOUTBOSCTH TAXI RANK TURN LEFT INTO R559, PROCEED AND TURN INTO N14, RANK PROCEED AND JOIN N1, PROCEED STRIAGHT AND JOIN BEN SCHOEMAN, PROCEED AND JOIN POTGIETER STREET, TURN RIGHT BOOM STREET, TURN LEFT INTO HAMMANSKRAAL ROAD R101 PROCEED STRAIGHT AND PASS THE FOLLOWING TOWNS: HAMMANSKRAAL DROP OFF, PIENAARSRIVER, BELA-BELA, MODIMOLELLE, MOOKGOPONG DROP OFF, MOKOPANE DROP OFF, PROCEED STRAIGHT TO POLOKWANE AND TURN LEFT INTO GROBLER STREET, TURN LEFT INTO MARKET STREET, PROCEED AND TURN LEFT INTO EXCELSIOR STREET, TURN RIGHT INTO PIETERSBURG INDIAN COMPLEX TEMPORARY ALLOCATED, PROCEED AND TURN RIGHT TO JOIN R523 TO SILOMO HOSPITAL TAXI RANK, PROCEED TO SIBASA TAXI RANK, PROCEED TO MUTALE BAND TAXI RANK AND BACK THE SAME ROUTE

- 7.1.1.6 ALEXANDRA MAIN TAXI RANK @ 15TH AVENUE (Origin), Thohoyandou (Thohayandou) (Destination) -GPCOJ(ARMSTA) 0261A1(1001KI5209HL10196580)INT ALEXANDRA 15TH AVENUE TAXI RANK VENDA (THOHOYANDOU) SIBASA TAXI RANK FROM ALEXANDRA PAN AFRICA TAXI RAN LOAD, TURN LEFT INTO 3RD STREET, TURN RIGHT INTO OLD PRETORIA MAIN ROAD PROCEED STRAIGHT AND TURN RIGHT INTO MARKET STREET AND TURN LEFT INTO MIDRAND TAXI RANK LOAD, RETURN BACK TO OLD PRETORIA ROAD, TURN LEFT INTO NEW ROAD, PROCEED AND JOIN N1 PROCEED STRAIGHT AND JOIN BEN SCHOEMAN, PROCEED AND JOIN POTGIETER STREET, TURN RIGHT BOOM STREET, TURN LEFT INTO HAMMANSKRAAL ROAD R101 PROCEED STRAIGHT AND PASS THE FOLLOWING TOWNS: HAMMANSKRAAL DROP OFF, PIENAARSRIVER, BELA-BELA, MODIMOLELLE, MOOKGOPONG DROP OFF, MOKOPANE DROP OFF, PROCEED STRAIGHT TO POLOKWANE AND TURN LEFT INTO GROBLER STREET, TURN LEFT INTO MARKET STREET, PROCEED AND TURN LEFT INTO EXCELSIOR STREET, TURN RIGHT INTO PIETERSBURG INDIAN COMPLEX TEMPORARY ALLOCATED, PROCEED TURN LEFT INTO N1, TURN RIGHT INTO R528, PROCEED AND TURN LEFT INTO VUWANI ROAD, TURN LEFT INTO D1253, TURN RIGHT INTO R524, PROCEED AND TURN LEFT INTO MAN ROAD TO SIBASA TAXI, PROCEED TO MOTALE BAND TAXI RANK AND BACK THE SAME ROUTE
- 7.1.1.6 MIDRAND MAIN TAXI RANK (Origin), DAVEYTON SQUARE TAXI RANK (Destination) GPCOJ(ARMTA) BTA 1204JV(1001KO1001TP10192791)FROM MIDRAND TAXI RANK PROCEED STRAIGHT INTO OLD PRETORIA ROAD, PROCEED AND JOIN MOTORWAY ROAD, PROCEED AND JOIN N1, PROCEED AND JOIN N3, PROCEED AND JOIN N12, PROCEED AND JOIN MODDERFONTEIN B/R51 ROAD, TURN RIGHT INTO KINGSWAY STREET, PROCEED STRAIGHT AND TURN LEFT INTO HEALD STREET AND LEFT INTO ESSELEN STREET, TURN LEFT INTO MOOKI STREET AND RIGHT INTO EMBUSWENI STREET, PROCEED STRAIGHT INTO DAVETON SQUARE TAXI RANK OFFLOAD AND LOAD, RETURN BACK THE ROUTE. NB: (JOINT VENTURE WITH BENONI TAXI ASSOCIATION)
- 7.1.1.7 Woodmead Shopping Centre (R55 and van Reenen St) (Origin), DAVEYTON SQUARE TAXI RANK (Destination) -GPCOJ(ARMTA) BTA 1203JV(1000I71001TP10192793)FROM WOODMEAD TAXI RANK LOAD AND TURN LEFT INTO WOODMEAD DRIVE, PROCEED STRAIGHT AND TURN RIGHT INTO OLD MAIN PRETORIA ROAD, PROCEED STRAIGHT AND TURN LEFT INTO NORTH WAY DRIVE, PROCEED AND TURN LEFT INTO MARLBORO DRIVE, PROCEED STRAIGHT AND JOIN N3, PROCEED STRAIGHT AND JOIN N12 MOTORWAY ROAD, PROCEED AND TURN LEFT INTO R51, TURN RIGHT INTO KINGSWAY STREET, PROCEED STRAIGHT AND TURN LEFT INTO N3 MOTORWAY, PROCEED AND JOIN ESSELEN STREET, TURN LEFT INTO MOOKI STREET, TURN RIGHT INTO EMBUSWENI STREET, PROCEED STRAIGHT INTO CBD SUARE TAXI RANK OFFLOD AND LOAD. RETURN BACK THE SAME ROUTE. NB: (JOINT VENTURE WITH BENONI TAXI ASSOCIATION)
- 7.1.1.7 ALEXANDRA MAIN TAXI RANK @ 15TH AVENUE (Origin), Dunswart North JUNCTION (Destination) GPCOJ(ARMTA) BTA 1206JV(1001KI1000J210192792)FROM ALEXANDRA TAXI RANK TURN RIGHT INTO 3RD STREET, LEFT INTO

ARKWRIGHT STREET PROCEED STRAIGHT AND JOIN LONDON ROAD, TURN LEFT AND JOIN N3 MOTORWAY, PROCEED STRAIGHT AND TURN LEFT INTO N12, OFF RAMP AND TURN RIGHT INTO ATLAS ROAD AND LEFT INTO COMMISSIONER STREET, PROCEED STRAIGHT INTODUNSWART JUNCTION TAXI RANK OFFLOAD AND LOAD. RETUN BACK THE SAME ROUTE NB: (JOINT VENTURE WITH BENONI TAXI ASSOCIATION)

- 7.1.1.7 SANDTON TAXI RANK (Origin), DAVEYTON SQUARE TAXI RANK (Destination) GPCOJ(ARMTA) BTA 1202JV(1001NO1001TP10192790)FROM SANDTON TAXI RANK LOAD AND TURN RIGHT INTO WET STREET, TURN LEFT INTO KATHERINE STREET, PROCEED STRAIGHT AND TURN RIGHT INTO MARLBORO DRIVE, PROCEED AND JOIN N3, PROCEED STRAIGHT AND TRURN LEFT INTO R12 (TOTOWAY), PROCEED STRAIGHT AND TURN LEFT INTOMODDERFONTEI B ROAD, TURN RIGHT INTO KINGSWAY STREET, PROCEED STRAIGHT AND TURN LEFT INTO HEALD STREET AND LEFT INTO ESSELEN STREET, TURN LEFT INTO MMOKI STREET AND RIGHT INTO EMBUSWENI STREET, PROCEED STRAIGHT INTO DAVETON SQUARE TAXI RANK OFFLOAD AND LOAD, RETURN BACK THE ROUTE. NB: (JOINT VENTURE WITH BENONI TAXI ASSOCIATION)
- 7.1.1.7 OLIVAENHOUTBOSCH TEMPORARY ALLOCATED TAXI RANK (Origin), JOHANNESBURG JACK MINCER TAXI RANK (Destination) - GPCOJ(ARMSTA)0219A(10024C1001YI00176646)FROM OLIVENHOUTBOCH TAXI RANK PROCEED STRAIGHT TO AND JOIN BOKAN STREET, TURN LEFT MORODI STREET, TURN RIGHT INTO WATERBACK STREET, LEFT INTO R55, PROCEED STAIGHT AND JOIN R562, LEFT INTO PLANTATION ROAD, PROCEED TO MIMOSA ROAD LOAD AND OFFLOAD, PROCEED AND JOIN GARDEN ROAD, PROCEED WILTON AND GILLFORD,PROCEED TO NEPTON STREET LOAD AND OFFLOAD, LEFT INTO ARTHURWEG LOAD AND OFFLOAD, PROCEED STRAIGHT TO KHAYALAMI TAXI RANK,LOAD AND OFFLOAD,RETURN BACK TO R55,TURN RIGHT INTO N1, TURN LEFT INTO HOUGHTON DRIVE, TURN RIGHT INTO WILLIE STREET,PROCEED STRAIGHT INTO CLARENDON PLACE,PROCEED STRAIGHT INTO KLEIN STREET,TURN LEFT INTO PLEIN STREET,TURN LEFT INTO TWIST STREET ,TURN LEFT INTO JACK MINCER TAXI RANK DROP OFF AND LOAD AND RETURN BACK SAME ROUTE TO OLIVENHOUTBOSCH TEMPORARY ALLOCATED TAXI RANK.
- 7.1.1.7 ALEXANDRA MAIN TAXI RANK @ 15TH AVENUE (Origin), DAVEYTON SQUARE TAXI RANK (Destination) -GPCOJ(ARMTA) BTA 1205JV(1001KI1001TP10192789)FROM RANDBURG TAXI RANK PROCEED AND TURN LEFT INTO JAN SMUTS STREET, PROCEED STRAIGHT AND JOIN BRAAMFISCHER DRIVE, PROCEED AND JOIN MAI REEF ROAD, PROCEED STRAIGHT AND JOIN WILLIAM NICOLE DRIVE AND TURN RIGHT AND JOIN N1 MOTORWAY, PROCEED AND JOIN N3, PROCEED TO JOIN N12 TO KINGS WAY AND JOIN MODDERFONTEIN B/R51 ROAD, TURN RIGHT INTO KINGSWAY STREET, PROCEED STRAIGHT AND TURN LEFT INTO HEALD STREET AND LEFT INTO ESSELEN STREET, TURN LEFT INTO MOOKI STREET AND RIGHT INTO EMBUSWENI STREET, PROCEED STRAIGHT INTO DAVETON SQUARE TAXI RANK OFFLOAD AND LOAD, RETURN BACK THE ROUTE. NB: (JOINT VENTURE WITH BENONI TAXI ASSOCIATION
- 7.1.1.7 ALEXANDRA MAIN TAXI RANK @ 15TH AVENUE (Origin), DAVEYTON SQUARE TAXI RANK (Destination) -GPCOJ(ARMTA)BTA 1201JV(1001KI1001TP10192788)FROM ALEXANDRA MAIN TAXI RANK LOAD AND TURN RIGHT INTO 3RD STREET, PROCEED STRAIGHT AND TURN LEFT INTO ARKWRIGHT STREET, PROCEED STRAIGHT AND ON RAMP INTO N3, PROCEED STRAIGHT AND TURN LEFT INTO R12, PROCEED STRAIGHT AND OFF RAMP INTO MODDERFONTEIN B/R51 ROAD, TURN RIGHT INTO KINGSWAY STREET, PROCEED STRAIGHT AND TURN LEFT INTO HEALD STREET AND LEFT INTO ESSELEN STREET, TURN LEFT INTO MMOKI STREET AND RIGHT INTO EMBUSWENI STREET, PROCEED STRAIGHT INTO DAVETON SQUARE TAXI RANK OFFLOAD AND LOAD, RETURN BACK THE ROUTE.NB: (JOINT VENTURE WITH BENONI TAXI ASSOCIATION)
- 7.1.1.7 ALEXANDRA PAN AFRICA TAXI RANK (Origin), Rivonia (Sandton / Rosebank) (Destination) -GPCOJ(ARMSTA)0205A1(1001NM1205XB00140640)FROM ALEXANDRA PAN AFRICAN TAXI RANK LOAD,TURN LEFT INTO 3RD STREET,TURN RIGHT INTO WATT STREET ,TURN RIGHT INTO OLD PRETORIA ROAD.,TURN LEFT INTO MARLBORO DRIVE,TURN RIGHT INTO BOWLING,TURN LEFT INTO SOUTH ROAD,TURN RIGHT INTO EAST ROAD,TURN LEFT INTO ALLON ROAD,ROAD, TURN LEFT INTO CORNER WITKOPPEN ROAD AND RIVONIA ROAD DROP OFF AND LOAD AND RETURN BACK SAME ROUTE TO 15TH AVENUE TAXI RANK IN ALEXANDRA.
- 7.1.1.7 ALEXANDRA PAN AFRICA TAXI RANK (Origin), Midrand (Diepsloot) (Destination) -GPCOJARMSTA)0213A1(1001NM1205HV00138816)FROM ALEXANDRA PAN AFRICAN TAXI RANK LOAD,TURN LEFT INTO 3RD STRET,TURN RIGHT INTO WATT STREET,TURN RIGHT INTO OLD PRETORIA ROAD,PROCEED STRAIGHT AND TURN LEFT INTO ALLANDALE ROAD,TURN RIGHT INTO OLD PRETORIA ROAD,TURN LEFT TURN LEFT INTO CORPORATE PARK TEMPORARY ALLOCATED TAXI RANK OPPOSITE SHOPPING COMPLEX DROP OFF AND LOAD AND RETURN BACK SAME ROUTE TO ALEXANDR PAN AFRICAN TAXI RANK.
- 7.1.1.7 ALEXANDRA PAN AFRICA TAXI RANK (Origin), Sunninghill Main Rank (Edison Street) (Destination) -GPCOJ(ARMSTA)0201A2(1001NM1000I600140639)FROM ALEXANDRA PAN AFRICAN TAXI RANK LOAD, TURN LEFT INTO 3rd STREET, TURN RIGHT INTO WATT STREET,TURN RIGHT INTO OLD PRETORIA ROAD,TURN LEFT INTO MARLBORO DRIVE,TURN RIGHT INTO BOWLING AVENUE,PROCEED STRAIGHT INTO NANYUKI ROAD,TURN LEFT INTO TANA ROAD,PROCEED INTO SUNNING HILL SHOPPING CENTRE TEMPORARY

ALLOCATED TAXI RANK AND RETURN BACK THE SAME ROUTE TO ALEXANDRA PAN AFRICAN TAXI RANK.

- 7.1.1.7 ALEXANDRA MAIN TAXI RANK @ 15TH AVENUE (Origin), Midrand (Diepsloot) (Destination) GPCOJARMSTA)0213 (1001KI1205HV00138820)FROM 15TH AVENUE TAXI RANK IN ALEXANDRA LOAD TURN RIGHT INTO ROOSEVELDT, TURN RIGHT 16TH AVENUE, TURN LEFT INTO LONDON ROAD, TURN LEFT INTO N3, TURN RIGHT INTO N1 NORTH, TURN RIGHT INTO R562, TURN LEFT INTO OLD PRETORIA ROAD, TURN LEFT INTO CORPORATE PARK TEMPORARY ALLOCATED TAXI RANK OPPOSITE SHOPPING COMPLEX DROP OFF AND LOAD AND RETURN BACK SAME ROUTE TO 15TH AVENUE TAXI RANK.
- 7.1.1.8 KYALAMI TEMPORARY ALLOCATED TAXI RANNK (Origin), ATTERIDGEVILLE MPHALANE MAIN TAXI RANK (Destination) - GPCOJ(ARMSTA)0244 (1001NT1001QV10138785)KYALAMI TAXI RANK CNR. MAIN ROAD & KENNILWORTH STREET ATTERIDGEVILLE TAXI RANK FROM KYALAMI TAXI RANK CNR. MAIN ROAD &KENNILWORTH STREET LOAD, PROCEED STRAIGHT INTO R55, PROCEED STRAIGHT INTO QUAGGA ROAD, TURN LEFT INTO MAUNDE STREET, TURN LEFT INTO MPHALANE STREET, TURN RIGHT INTO ATTERIDGEVILLE TAXI RANK DROP OFF AND LOAD, AND RETURN BACK SAME ROUTE TO SANDTON TAXI RANK. (JOINT VENTURE ASTOA).
- 7.1.1.8 ALEXANDRA MAIN TAXI RANK @ 15TH AVENUE (Origin), ATTERIDGEVILLE MPHALANE MAIN TAXI RANK (Destination) - GPCOJ(ARMSTA)0241 (1001KI1001QV10138754)FROM 15TH AVENUE TAXI RANK IN ALEXANDRA LOAD, TURN RIGHT INTO ROOSEVELDT, TURN RIGHT 16TH AVENUE, TURN LEFT INTO LONDON ROAD, TURN LEFT INTO N3,TURN RIGHT INTO N1,TURN LEFT INTO R55,PROCEED STRAIGHT INTO QUAGGA ROAD,TURN LEFT INTOMAUNDE STREET,TURN LEFT TNTO MPHALANE STREET,TURN RIGHT INTO ATTERIDGEVILLE TAXI RANK DROP OFF AND LOAD,AND RETURN BACK SAME ROUTE TOP 15TH AVENUE TAXI RANK.
- 7.1.1.8 Randburg Taxi Rank (Origin), ATTERIDGEVILLE MPHALANE MAIN TAXI RANK (Destination) -GPCOJ(ARMSTA)0243(1000ZB1001QV10138784)FROM RANDBURG TAXI RANK LOAD,TURN LEFT INTO JAN SMUTS,TURN RIGHT INTO JOHN FOSTER DRIVE INTO FERNDALE TAXI RANK DROP OFF AND LOAD,PROCEED WITH JOHN FOSTER DRIVE,INTO MAIN ROAD,TURN LEFT INTO WILLIAM NICOLE DRIVE,TURN RIGHT INTO WESTERN BYPASS,TURN LEFT INTO RIVONIA ROAD,TURN RIGHT INTO NAVASHA ROAD,TURN RIGHT INTO MALINDI STREET,PROCEED AND JOIN MAIN ROAD,TURN RIGHT INTO SHAKESPEARE ROAD,TURN LEFT INTO R55 PROCEED STRAIGHT INTO QUAGGA ROAD,TURN LEFT INTO MAUNDE STREET,TURN LEFT INTO MPHALANE STREET,TURN RIGHT INTO ATTERIDGEVILLE TAXI RANK DROP OFF AND LOAD,AND RETURN BACK SAME ROUTE TO SANDTON TAXI RANK.

(JOINT VENTURE ASTOA),

- 7.1.1.8 ALEXANDRA PAN AFRICA TAXI RANK (Origin), ATTERIDGEVILLE MPHALANE MAIN TAXI RANK (Destination) -GPCOJ(ARMSTA)0241A1 (1001NM1001QV10138759)FROM ALEXANDRA PAN AFRICAN TAXI RANK LOAD,TURN LEFT INTO 3RD STREET,TURN RIGHT INTO WATT STREET ,TURN RIGHT INTO OLD PRETORIA ROAD,TURN LEFT INTO MARLBORO DRIVE,TURN RIGHT INTO N1,TURN LEFT INTO R55, PROCEED STRAIGHT INTO QUAGGA ROAD,TURN LEFT INTO MAUNDE STREET,TURN LEFT INTO MPHALANE STREET,TURN RIGHT INTO ATTERIDGEVILLE TAXI RANK DROP OFF AND LOAD,AND RETURN BACK SAME ROUTE TOP 15TH AVENUE TAXI RANK. (JOINT VENTURE – ASTOA)
- 7.1.1.8 Sunninghill Main Rank (Edison Street) (Origin), JOHANNESBURG JACK MINCER TAXI RANK (Destination) -GPCOJ(ARMSTA)0240 (1000I61001YI00138748)FROM SUNNING HILL SHOPPING CENTRE TAXI RANK LOAD, PROCEED STRAIGHT TO TANA ROAD, TURN RIGHT INTO NANYUKI ROAD, PROCEED STRAIGHT INTO BOWLING ROAD, TURN LEFT INTO MALBORO DRIVE, TURN RIGHT INTO N1, TURN LEFT INTO HOUGHTON DRIVE, TURN RIGHT INTO WILLIE DRIVE,INTO CLARENDON PLACE,PROCEED STRAIGHT INTO KLEIN STREET, TURN RIGHT INTO SMITH STREET, TURN LEFT INTO KLEIN STREET, TURN LEFT INTO PLEIN STREET, TURN LEFT INTO TWIST STREET AND TURN LEFT INTO JACK MINCER TXI RANK DROP OFF AND LOAD.

RETURN ROUTE : TURN LEFT INTO TWIST STREET, TURN RIGHT INTO CLARENDON PLACE AND BACK THE SAME WAY.

7.1.1.8 ALEXANDRA MAIN TAXI RANK @ 15TH AVENUE (Origin), MARLBORO (Marlboro Park) (Destination) -GPCOJ(ARMSTA)0236 (1001KI1367UV00138742)FROM 15TH AVENUE TAXI RANK IN ALEXANDRA LOAD, TURN LEFT INTO ROOSEVELDT STREET,TURN LEFT INTO LOMBARDY ROAD,TURN RIGHT INTO FAR EAST BANK DRIVE,TURN LEFT INTO MARLBORO DRIVE,TURN RIGHT INTO SOUTH WAT STREET,TURN LEFT INTO OLYMPIA AVENUE, DROP OFF AND LOAD. RETURN ROUTE :TURN LEFT INTO 15TH STREET,TURN RIGHT INTO 5TH AVENUE,TURN LEFT TINTO MARLBORO DRIVE AND BACK THE SAME ROUTE TO 15TH AVENUE TAXI RANK.

- 7.1.1.8 JOHANNESBURG JACK MINCER TAXI RANK (Origin), Ranjiespark (Northcliff) (Destination) GPCOJ(ARMSTA)0237 (1001YI12061000138745)FROM JACK MINCER TAXI RANK LOAD, TURN LEF TINTO TWIST STREET, TURN RIGHT INTO CLARENDON PLACE, PROCEED STRAIGHT INTO WILLIE STREET, TURN LEFT INTO HOUGHTON DRIVE, TURN RIGHT INTO N1, TURN LEFT INTO ALLANDALE ROAD, TURN RIGHT INTO HARRY GALAUN STREET, STRAIGHT INTO LEVER ROAD, TURN RIGHT INTO 6TH ROAD, TURN LEFT INTO 14TH ROAD DROP OFF AND LOAD AT VODAWORLD TEMPORARY RANK, TURN LEFT INTO COURROUGH STREET, TURN RIGHT INTO RIESTSRUIT, TURN RIGHT INTO M36 SAMRAND AVENUE, INTO RANDJIES TEMPORARY ALLCATED TAXI RANK DROP OFF AND LOAD AND RETURN BACK SAME ROUTE TO JACK MINCER TAXI RANK.
- 7.1.1.8 ALEXANDRA PAN AFRICA TAXI RANK (Origin), MARLBORO (Marlboro Park) (Destination) -GPCOJ(ARMSTA)0236A1(1001NM1367UV00138743)FROM ALEXANDRA PAN AFRICAN TAXI RANK LOAD,TURN LEFT INTO 3RD STREET,TURN RIGHT INTO WATT STREET,TURN RIGHT INTO OLD PRETORIA ROAD,TURN RIGHT INTO 8TH STREET,TURN RIGHT INTO ZINNIAR DRIVE,TURN LEFT INTO LILIUM AVENUE,TURN RIGHT INTO MARLBORO DRIVE,TURN LEFT INTO SOUTH WAY,TURN LEFT INTO OLYMPIA AVENUE, DROP OFF AND LOAD.

RETURN ROUTE :TURN LEFT INTO 15TH STREET, TURN RIGHT INTO 5TH AVENUE, TURN LEFT INTO MARLBORO DRIVE AND BACK THE SAME ROUTE TO 15TH AVENUE TAXI RANK.

- 7.1.1.8 ALEXANDRA PAN AFRICA TAXI RANK (Origin), LIMBRO PARK TEMPORARY ALLOCATED TAXI RANK (Destination) - GPCOJ(ARMSTA)0234A1 (1001NM1001NR00138736)FROM ALEXANDRA PAN AFRICAN TAXI RANK, TURN LEFT INTO 3RD STREET,TURN RIGHT INTO WATT STREET,TURN RIGHT INTO OLD PRETORIA ROAD,TURN RIGHT INTO MARLBORO DRIVE,TURN LEFT INTO STAR SHEFFIELD DRIVE,TURN LEFT INTO BUSSINESS CENTRE,INTO LIMBRO PARK TEMPORARY ALLOCATED TAXI RANK DROP OFF AND LOAD AND RETRUN BACK SAME ROUTE TO 15TH AVENUE TAXI RANK.
- 7.1.1.8 MIDRAND MAIN TAXI RANK (Origin), SANDTON TAXI RANK (Destination) GPCOJ(ARMSTA)0232 (1001KO1001NO00138687)FROM MIDRAND TAXI RANK LOAD, TURN LEFT INTO OLD PRETORIA MAIN ROAD, TURN RIGHT INTO ALLANDALE ROAD , TURN LEFT INTO N1 ,TURN RIGHT INTO GRAYSTON DRIVE, TURN LEFT INTO CATHERINE AVENUE, TURN LEFT INTO WEST STREET, TURN LEFT INTO SANDTON TAXI RANK DROP OFF AND LAOD AND RETURN BACK SAME ROUTE TO MIDRAND TAXI RANK.
- 7.1.1.9 ALEXANDRA MAIN TAXI RANK @ 15TH AVENUE (Origin), LIMBRO PARK TEMPORARY ALLOCATED TAXI RANK (Destination) - GPCOJ(ARMSTA)0234 (1001KI1001NR00138733)FROM 15TH AVENUE, TURN LEFT INTO ROOSEVELDT, TURN RIGHT INTO LOMBARD ROAD,TURN LEFT INTO SOUTH AFRICA,TURN LEFT INTO AFRICA CRESCENT,INTO SOUTH AFRICA BLVD,TURN LEFT INTO ALGERIA DRIVE,TURN RIGHT INTO LOMBARDY ROAD,TURN RIGHT INTO FAR EAST BANK,TURN RIGHT INTO MARLBORO DRIVE,TURN LEFT INTO STAR SHEFFIELD DRIVE,TURN LEFT INTO BUSSINESS CENTRE,INTO LIMBRO PARK TEMPORARY ALLOCATED TAXI RANK DROP OFF AND LOAD AND RETURN BACK SAME ROUTE TO 15TH AVENUE TAXI RANK. (JOINT VENTURE –ATA)
- 7.1.1.9 KYALAMI TEMPORARY ALLOCATED TAXI RANNK (Origin), TEMBISA THITENG TAXI RANK (Destination) -GPCOJ(ARMSTA)0233 (1001NT1001MK10138729)FROM KYALAMI PARK RANK CORNER MAIN ROAD AND KENNILWORTH STREET LOAD, TURN LEFT INTO R55, TURN LEFT INTO KYALAMI ROAD, INTO ALLANDALE ROAD, PROCEED INTO M39, TURN LEFT INTO DANE ROAD ,TURN RIGHT INTO MODDERFONTEIN ROAD, LEFT INTO PHOMOLONG, TURN LEFT INTO JOHN CHAPMAN ROAD, TURN RIGHT INTO THITENG TAXI RANK (TEMBISA RANK)DROP OFF AND LOAD AND RETURN BACK SAME ROUTE TO KYALAMI TAXI RANK .
- 7.1.1.9 MIDRAND MAIN TAXI RANK (Origin), RANDBURG MAIN TAXI RANK @ HOMESTEAD AND HENDRICK VERWOERD DRIVE (Destination) - GPCOJ(ARMSTA)0231(1001KO1001LA00138685)FROM MIDRAND TAXI RANK LOAD, TURN LEFT INTO OLD PRETORIA MAIN ROAD, TURN RIGHT INTO ALLANDALE ROAD, TURN LEFT INTO R55, TURN RIGHT INTO SHAKESPEARE ROAD. PROCEED STRAIGHT INTO MAIN ROAD, PROCEED STRAIGHT TO LEEUKOP ROAD, TURN RIGHT INTO NAVASHA ROAD, TURN LEFT INTO RIVONIA ROAD, TURN RIGHT INTO WITKOPPEN, TURN LEFT INTO CAMBRIDGE, TURN RIGHT INTO HAMILTON STREET, TURN LEFT INTO WILTON, TURN RIGHT INTO BRYANSTON ROAD, TURN LEFT INTO MAIN ROAD. PROCEED STRAIGHT INTO HENDRICK VERWOERD DRIVE INTO FERNDALE TAXI RANK DROP OFF AND LOAD, PROCEED STRAIGHT INTO RANDBURG TAXI RANK DROP OFF AND LOAD AND RETURN BACK THE SAME ROUTE TO MIDRAND TAXI RANK.
- 7.1.1.9 Diepsloot west (Roodepoort) (Origin), Johannesburg Other (Johannesburg South) (Destination) -GPCOJ(ARMSTA)0219.(120A0Z12059J00220827)FROM OLIVENHOUTSCH TEMPORARY ALLOCATED TAXI RANK LOAD, TURN RIGHT INTO R55, PROCEED STRAIGHT INTO CORNER MAIN ROAD AND KENNILWORTH STREET DROP OFF ANF LOAD AT PICK UP POINT, RETURN BACK TO R55, TURN RIGHT INTO N1, TURN LEFT INTO HOUGHTON DRIVE, RIGHT INTO WILLIE STREET, PROCEED STRAIGHT INTO CLARENDON PLACE, PROCEED STRAIGHT INTO KLEIN STREET, TURN LEFT INTO PLEIN STRET, TURN LEFT INTO TWIST STREET, TURN LEFT INTO JACK MINCER TAXI RANK DROP-OFF AND LOAD. RETURN ROUTE: FROM JACK MINCER TAXI RANK LOAD, TURN LEFT INTO TWIST STREET, TURN LEFT INTO

PLEIN STREET, TURN RIGHT INTO KLEIN STREET, PROCEED STRAIGHT INTO CLARENDON PLACE, LEFT INTO WILLIE STREET, PROCEED AND JOIN N1 NORTH, LEFT INTO R55/WOODMEAD, TURN RIGHT INTO MAXWEEL DRIVE DROP OFF AND LOAD, TURN LEFT INTO ALLANDALE ROAD OFFLOAD AND LOAD, TURN RIGHT INTO WILLOWAY DRIVE, TURN RIGHT INTO MAPLE AVENUE, LEFT INTO LYNDRO DRIVE, RETURN BACK TO ALLANDALE ROAD, TURN RIGHT INTO R55 PROCEED TO KHAYALAMI TAXI RANK LOAD AND OFF-LOAD, TURN RIGHT INTO RS5 PROCEED TO KHAYALAMI TAXI RANK LOAD AND OFF-LOAD, TURN RIGHT INTO RCED AND OFF-LOAD, PROCEED TO NEPTON STREET LOAD AND OFF-LOAD, PROCEED AND JOOIN WALTON ROAD LOAD AND OFF-LOAD, PROCEED TO GILFORD AND WILTON ROAD, LEFT INTO TH ROAD LOAD AND OFF-LOAD, PROCEED TO GARDEN ROAD LOADNAND OFF-LOAD AT MIMOSA ROAD, PROCEED TURN LEFT INTO PLANTATION ROAD, TURN RIGHT INTO SUMMIT ROAD R562, PROCEED TO SAVANAH HILL LOAD AND OFF-LOAD, RETURN TO R562, PROCEED AND TURN RIGHT INTO R55, PROCEED TO BOKANI STREET, PROCEED TO OLIVENHOUTBOSCH TAXI RANK, BACK THE SAME

7.1.1.9 WOODMEAD (R55) (Woodmead) (Origin), SANDTON TAXI RANK (Destination) - GPCOJ(ARMSTA)0256 (136IJF1001NO00138826)WOODMEAD TEMPORARY ALLOCATED TAXI RANK(Cnr. WOODLANDS DRIVE AND

WOODMEAD DRIVE) SANDTON TAXI RANK FROM WOODMEAD TEMPORARY ALLOCATED TAXI RANK(Cnr. WOODLANDS DRIVE WOODMEAD DRIVE),LOAD,TURN RIGHT INTO WOODLANDS DRIVE,TURN RIGHT INTO KELVIN DRIVE,TURN LEF TINTO RIVONIA ROAD,PROCEED STRAIGHT AND TURN RIGHT INTO GREYSTON DRIVE,TURN LEF TINTO WEST STREET,TURN RIGHT INTO SANDTON TAXI RANK DROP OFF AND LOAD AND RETRUN BACK SAME ROUTE.

- 7.1.1.9 Woodmead (Sandton / Rosebank) (Origin), DIEPSLOOT MAIN TAXI RANK (Destination) -GPCOJ(ARMSTA)2078A4(1205J61001RE00199580)FROM WOODMEAD TEMPORARY RANK PROCEEDS STRAIGHT NORTH AND TURN LEFT INTO SUMMIT ROAD. PROCEED STRAIGHT AND LEFT INTO WILLIAM NICHOL DRIVE PROCEED STRAIGHT AND TURN LEFT INTO MAIN ROAD AND RIGHT INTO DIEPSLOOT TAXI RANK
- 7.1.1.9 Woodmead (Sandton / Rosebank) (Origin), DIEPSLOOT MAIN TAXI RANK (Destination) -GPCOJ(ARMSTA)2080(1205J61001RE00199237)From Woedmead temporary Taxi Rank on R55 proceed straight North pass Woodmead shopping centre, turn left into summit road, proceed straight and turn left into William Nichol Drive, turn right into main road, turn right into Diepsloot Taxi Rank.
- 7.1.1.9 SANDTON TAXI RANK (Origin), DIEPSLOOT MAIN TAXI RANK (Destination) -GPCOJ(ARMSTA)2079(1001NO1001RE00199235)From Sandton taxi rank turn into 5th street turn left into Grayston drive turn right into Sandton drive turn right into William Nichol proceed straight pass fourways Monte Casino proceed straight turn left into main road turn right into Diepsloot Taxi Rank.
- 7.1.1.9 MIDRAND MAIN TAXI RANK (Origin), FOURWAYS SHOPPING CENTRE MAIN TAXI RANK (Destination) -GPCOJ(ARMSTA)0229(1001KO1001LE00138676)FROM MIDRAND TAXI RANK LOAD, TURN RIGHT INTO OLD PRETORIA ROAD TURN LEFT INTO ALEXANDRA ROAD, TURN LEFT INTO VAN HEERDEN ROAD, TURN RIGHT INTO 7TH ROAD, TURN LEFT INTO WALTON ROAD, PROCEED STRAIGHT INTO NATURE STREET AND LEFT INTO R55,PROCEED STRAIGHT INTO R55 BRYANSTON, PROCEED STRAIGHT AND TURN RIGHT INTO WITKOPPEN, TURN RIGHT INTO MONTECASSINO BLVD,TURN RIGHT INTO WILLIAM NICOLE DRIVE,TURN LEFT INTO FOURWAYS BLVD,INTO FOURWAYS MALL TAXI RANK DROP OFF AND LOAD AND RETURN BACK THE SAME ROUTE TO MIDRAND.
- 7.1.1.9 ALEXANDRA MAIN TAXI RANK @ 15TH AVENUE (Origin), SLOANE (Bryanston) (Destination) -GPCOJ(ARMSTA)0228(1001KI13647Z00138670)FROM 15TH AVENUE RANK LOAD, TURN RIGHT INTO ROOSEVELDT, TURN LEFT INTO 13TH AVENUE,TURN RIGHT INTO LONDON ROAD,PROCEED STRAIGHT INTO AWKRIGHT AVENUE,TURN RIGHT INTO OLD PRETORIA ROAD,TURN LEFT INTO MARLBORO DRIVE ,TURN RIGHT INTO BOWLING ROAD,TURN LEFT INTO SOUTH STREET, TURN RIGHT INTO RIVONIA ROAD,TURN LEFT INTO SUMMIT ROAD,PROCEED STRAIGHT INTO BRYANSTON,TURN RIGHT INTO EATON LANE,TURN LEFT INTO SLOANE STREET,TURN LEFT INTO WILLIAM NICOLE DRIVE,INTO SLOANE SHOPPING CENTRE DROP OFF AND LOAD AND RETURN BACK SAME ROUTE TO 15TH AVENUE TAXI RANK.
- 7.1.1.1 SANDTON TAXI RANK (Origin), DIEPSLOOT MAIN TAXI RANK (Destination) -GPCOJ(ARMSTA)2081(1001NO1001RE00199236)From Sandton taxi rank turn left into 5th street turn left into Rivonia road proceed straight pass Sandton police station proceed straight turn left into witkoppen road proceed straight turn right into William Nichol drive pass fourways turn left into main road turn right into Diepsloot Taxi Rank.
- 7.1.1.1 ALEXANDRA PAN AFRICA TAXI RANK (Origin), SLOANE (Bryanston) (Destination) -GPCOJ(ARMSTA)0228A1(1001NM13647Z00138673)FROM ALEXANDRA PAN AFRICAN TAXI RANK LOAD,TURN LEFT INTO 3RD STREET,TURN RIGHT INTO WATT STREET,TURN RIGHT INTO OLD PRETORIA ROAD, TURN LEFT INTO MARLBORO DRIVE ,TURN RIGHT INTO BOWLING ROAD,TURN LEFT INTO SOUTH STREET, TURN RIGHT INTO RIVONIA ROAD,TURN LEFT INTO SUMMIT ROAD,PROCEED STRAIGHT INTO BRYANSTON,TURN RIGHT INTO EATON LANE,TURN LEFT INTO SLOANE STREET,TURN LEFT INTO WILLIAM NICOLE DRIVE,INTO SLOANE SHOPPING CENTRE DROP OFF AND LOAD AND RETURN BACK SAME ROUTE TO 15TH AVENUE TAXI

RANK.

- 7.1.1.1 R55 (Olievenhoutbosch) (Origin), RANDBURG MAIN TAXI RANK (Destination) GPCOJ(ARMSTA)0230 (136WN01001RB10138681)FROM OLIVEN NORTH BOSCH TEMPORARY ALLOCATED TAXI RANK LOAD, TURN RIGHT INTO R55, TURN RIGHT INTO SHAKESPEARE ROAD, PROCEED STRAIGHT INTO MAIN ROAD, PROCEED STRAIGHT INTO LEEUKOP ROAD, TURN RIGHT INTO NAVASHA ROAD, TURN LEFT INTO RIVONIA ROAD, TURN RIGHT INTO UITKOPPEN, TURN LEFT INTO CAMBRIDGE ROAD, TURN RIGHT INTO HAMILTON STREET, TURN LEFT INTO WILTON AVENUE, TURN RIGHT INTO BRYANSTON ROAD ,TURN LEFT INTO MAIN ROAD. PROCEED STRAIGHT INTO HENDRICK VERWOED DRIVE, INTO FERNDAL TAXI RANK DROP OFF AND LOAD,PROCEED STRAIGHT INTO RANDBURG TAXI RANK DROP OFF AND LOAD AND RETURN BACK THE SAME ROUTE TO OLIVENHOUTBOSCH TEMPORARY ALLOCATED TAXI RANK.
- 7.1.1.1 Olivedale (Roodepoort) (Origin), MIDRAND MAIN TAXI RANK @ HALFWAY HOUSE (Destination) -GPCOJ(ARMSTA)0216(12060N1001KN00140637)FROM OLIVENHOUT BOSCH TAXI RANK LOAD, TURN RIGHT INTO R55, TURN LEFT INTO R562, TURN RIGHT INTO OLD PRETROIA ROAD, PROCEED STRAIGHT INTO MIDRAND TAXI RANK DROP OFF AND LOAD AND RETURN BACK SAME ROUTE TO OLIVENHOUTBOSCH TAXI RANK.
- 7.1.1.1 WOODMEAD (R55) (Woodmead) (Origin), FOURWAYS TEMPORARY ALLOCATED TAXI RANK (Destination) -GPCOJ(ARMSTA)0255(136IJF1001NS00138828) WOODMEAD TEMPORARY ALLOCATED TAXI RANK(Cnr. WOODLANDS DRIVE AND WOODMEAD DRIVE) FOURWAYS MALL SHOPPING CENTRE TAXI RANK FROM WOODMEAD TEMPORARY ALLOCATED TAXI RANK(Cnr. WOODLANDS DRIVE WOODMEAD DRIVE),LOAD,TURN LEFT INTO R55 WOODMEAD DRIVE ,TURN LEFT INTO MAIN ROAD,PROCEED AND PASS LEEUKOP CORRECTIONAL SERVICES,TURN RIGHT INTO LONEHILL BLVD,PROCEED STRAIGHT INTO MULBARTON ROAD,TURN LEFT INTO WILLIAM NICOLE DRIVE,TURN RIGHT INTO FOURWAYS BLVD,TURN LEFT INTO FOURWAYS TEMPORARY ALLOCATED TAXI RANK DROP OFF AND LOAD AND RETRUN BACK SAME ROUTE.
- 7.1.1.1 WEST (Houghton Estate) (Origin), FOURWAYS SHOPPING CENTRE MAIN TAXI RANK (Destination) -GPCOJ(ARMSTA)0258(135LYW1001LE00140635)FROM WEST STEET TAXI RANK IN SANDTON TURN LEFT INTO RIVONIA ROAD,PROCEED STRAIGHT UP SANDOWN CNR.GREYSTONE DRIVE ,DROP OFF AND LOAD,PROCEED STRAIGHT UP TO CNR SOUTH AND RIVONIA ROAD,DROP OFF AND LOAD,PROCEED STRAIGHT UP TO CNR OUTSPAN ROAD AND RIVONIA ROAD,(MORNING SIDE SHOPPING CENTRE)DROP OFF AND LOAD,PROCEED STRAIGHT UP TO KELVIN DRIVE AND RIVONIA ROAD,DROP OFF AND LOAD,PROCEED STRAIGHT CNR 7TH AVENUE AND RIVONIA ROAD,DROP OFF ANF LOAD PROCEED STRAIGHT UP 12TH AVENUE AND RIVONIA ROAD,DROP OFF AND LOAD,PROCEED STRAIGHT UP 12TH AVENUE AND RIVONIA ROAD,DROP OFF AND LOAD,PROCEED STRAIGHT UP CNR WITKOPPEN ROAD DROP OFF AND LOAD PROCEED STTRAIGHT INTO UMHLANGA DRIVE AND WITKOPPEN ROAD, DROP OFF AND LOAD STRAIGHT UP TO WITKOPPEN AND MAIN ROAD DROP OFF AND LOAD,PROCEED STRAIGHT UP TO WILLIAM-NICOL,TURN RIGHT INTO FOURWAYS MALL TAXI RANK DROP OFF AND LOADAND RETURN BACK THE SAME ROUTE
- 7.1.1.1 EAST BANK (Alexandra) (Origin), Diepsloot Informal (Diepsloot) (Destination) -GPCOJ(ARMSTA)2077(136AN91205I100199233)From Tsutsumani temporary allocated taxi rank turn left into Eastbank drive turn left into London road turn left into N3 proceed straight turn right into N1 proceed straight turn left into Olifansfontein road proceed straight into summit road turn left into William Nichol drive turn right into main road turn right into Diepsloot Taxi Rank.
- 7.1.1.1 Midrand (Diepsloot) (Origin), SANDTON TAXI RANK (Destination) GPCOJ(ARMSTA)0220 (1205HV1001NO00138631)FROM OLIVEN NORTH BOSCH TEMPORARY ALLOCATED TAXI RANK LOAD, TURN RIGHT INTO R55, TURN RIGHT INTO R564, TURN LEFT INTO BOWLING ROAD, PROCEED STRAIGHT INTO CATHERINE AVENUE, TURN RIGHT INTO WEST STREET, AT SANDTON TEMPORARY ALLOCATED TAXI RANK DROP OF AND LOAD AND RETURN BACLK SAME ROUTE TO OLIVENHOUTBOSCH TEMPORARY RANK..
- 7.2.) Current List of Routes
- 7.2.1.) Minibus taxi-type service
- 7.2.1.1. ALEXANDRA MAIN TAXI RANK @ 15TH AVENUE (Origin), Wynberg (Sandton / Rosebank) (Destination) -GPCOJ(ARMSTA)0202(1205IE1205IB00138586) ALEXANDRA 15th AVENUE TAXI RANK WYNBERG CORNER 6TH STREET & ROTTENBACHT TEMPORARY ALLOCATED TAXI RANK FROM 15TH AVENUE TAXI RANK IN ALEXANDRA LOAD, TURN RIGHT INTO ROOSEVELDT, TURN RIGHT INTO 13TH AVENUE, TURN RIGHT INTO LONDON ROAD,PROCEED STRAIGHT INTO ARKWRIGHT, TURN RIGHT INTO CORNER 6TH STREET AND ROTTENBACHT STREET DROP OFF AND LOAD.

RETURN ROUTE: TURN RIGHT INTO ROUTTENBACHT STREET, TURN RIGHT INTO 5TH STREET, TURN LEFT INTO AWKRIGHT AND BACK THE SAME WAY.

- 7.2.1.2. ALEXANDRA MAIN TAXI RANK @ 15TH AVENUE (Origin), MIDRAND MAIN TAXI RANK @ HALFWAY HOUSE (Destination) - GPCOJ(ARMSTA)0203(1001KI1001KN00138590)FROM 15TH AVENUE TAXI RANK IN ALEXANDRA LOAD, TURN LEFT INTO ROOSEVELDT, TURN RIGHT 16TH AVENUE, TURN LEFT INTO LONDON ROAD,TURN LEFT INTO N3,TURN RIGHT INTO N1 NORTH,TURN RIGHT INTO ALLANDALE ROAD,TURN LEFT INTO OLD PRETORIA ROAD,PROCEED STRAIGHT INTO MIDRAND TAXI RANK DROP OFF AND LOAD AND RETURN BACK THE SAME ROUTE TO ALEXANDRA 15TH AVENUE TAXI RANK.
- 7.2.1.3. ALEXANDRA PAN AFRICA TAXI RANK (Origin), Wynberg (Sandton / Rosebank) (Destination) -GPCOJ(ARMSTA)0202A1(1001NM1205IB00138587) ALEXANDRA PAN AFRICAN TAXI RANK WYNBERG CORNER 6TH STREET & ROTENBACHT TEMPOORARY ALLOCATED TAXI RANLK FROM ALEXANDRA PAN AFRICAN TAXI RANK LOAD, TURN LEFT INTO 3RD STRET, TURN RIGHT INTO WATT STREET, TURN RIGHT INTO OLD PRETRORIA ROAD, TURN LEFT INTO THORA CRESCENT, TURN LEFT INTO 5TH STREET, TURN RIGHT INTO ANDRIES STREET, TURN LEFT INTO 6TH STREET, TURN LEFT INTO ROUTTENBACHT STREET DROP OFF AND LOAD.

RETURN ROUTE: TURN LEFT INTO 6TH STREET, TURN RIGHT INTO ANDRIES AND BACK THE SAME ROUTE TO ALEXANDRA PAN AFRICAN TAXI RANK.

- 7.2.1.4. ALEXANDRA PAN AFRICA TAXI RANK (Origin), MIDRAND MAIN TAXI RANK @ HALFWAY HOUSE (Destination) -GPCOJ(ARMSTA)0203A1(1001NM1001KN00138596)FROM ALEXANDRA PAN AFRICAN TAXI RANK LOAD,TURN LEFT INTO 3RD STRET,TURN RIGHT INTO WATT STREET,TURN RIGHT INTO OLD PRETORIA ROAD,PROCEED STRAIGHT AND TURN LEFT INTO ALLANDALE ROAD,TURN RIGHT INTO OLD PRETORIA ROAD,INTO MIDRAND TAXI RANK DROP OFF AND LOAD AND RETRUN BACK THE SAME ROUTE TO PAN AFRICAN TAXI RANK IN ALEXANDRA.
- 7.2.1.5. ALEXANDRA PAN AFRICA TAXI RANK (Origin), SOUTH (Bruma Lake) (Destination) -GPCOJ(ARMSTA)0204A1(1001NM136ARA00138602) ALEXANDRA PAN AFRICAN TAXI RANK EASTBANK TEMPORARY ALLOCATED TAXI RANK FROM ALEXANDRA PAN AFRICAN TAXI RANK LOAD, TURN LEFT INTO 3RD STREET, TURN RIGHT INTO WATT STREET, TURN RIGHT INTO 1ST STREET, TURN LEFT INTO ROOSEVELDT STREET, TURN LEFT INTO EASTBANK AVENUE, TURN RIGHT INTO ALGERIA DRIVE, STRAIGHT INTO SOUTH AFRICA BLVD, DROP OFF AND LOAD AND RETRUN BACK SAME ROUTE TO ALEXANDRA PAN AFRICAN TAXI RANK. (JOINT VENTURE WITH ATA)
- 7.2.1.6. ALEXANDRA PAN AFRICA TAXI RANK (Origin), SOUTH (Bruma Lake) (Destination) -GPCOJ(ARMSTA)0204A2(1001NM136ARA00138606) ALEXANDRA PAN AFRICANTAXI RANK EASTBANK TEMPORARY ALLOCATED TAXI RANK FROM ALEXANDRA PAN AFRICAN TAXI RANK LOAD,TURN LEFT INTO 3RD STRET,TURN LEFT INTO WATT STREET,TURN RIGHT INTO 2ND STREET,TURN LEFT INTO LONDON ROAD,TURN LEFT INTO LOMBARDY ROAD,TURN RIGHT INTO SOUTH AFRICA,TURN LEFT INTO AFRICA CRESCENT PROCEED STRAIGHT INTO SOUTH AFRICA BLVD,DROP OFF AND LOAD AND RETRUN BACK SAME ROUTE TO ALEXANDRA PAN AFRICAN TAXI RANK. (JOINT VENTURE WITH ATA)
- 7.2.1.7. ALEXANDRA MAIN TAXI RANK @ 15TH AVENUE (Origin), SOUTH (Bruma Lake) (Destination) -GPCOJ(ARMSTA)0204(1001KI136ARA00138598)ALEXANDRA 15TH AVENUE TAXI RANK EASTBANK TEMPORARY ALLOCATED TAXI RANK FROM 15TH AVENUE TAXI RANK IN ALEXANDRA LOAD, TURN LEFT INTO ROOSEVELDT, TURN RIGHT INTO LOMBARDY RAOD, TURN LEFT INTO SOUTH AFRICAN AVENUE, TURN LEFT INTO AFRICA CRESCENT ,STRAIGHT INTO SOUTH AFRICA BOULEVARD, DROP OFF AND LOAD AND RETURN BACK SAME ROUTE TO ALEXANDRA 15TH AVENUE TAXI RANK.

(JOINT VENTURE WITH ATA)

7.2.1.8. ALEXANDRA MAIN TAXI RANK @ 15TH AVENUE (Origin), Fourways (Diepsloot) (Destination) -GPCOJ(ARMSTA)0206(1001KI1205HS00138610) ALEXANDRA 15TH AVENUE TAXI RANK FOURWAYS MALL TEMPORARY ALLOCATED TAXI RANK FROM 15TH AVENUE TAXI RANK IN ALEXANDRA LOAD, TURN RIGHT INTO ROOSEVELDT, TURN RIGHT 16TH AVENUE, TURN LEFT INTO LONDON ROAD, TURN LEFT INTO N3,PROCEED STRAIGHT INTO WESTERN BYPASS, TURN RIGHT INTO WILLIAM NICOLE DRIVE, TURN LEFT INTO FOURWAYS BLVD, TURN LEFT INTO FOURWAYS MALL TEMPPORARY ALLOCATED TAXI RANK DROP OF AND LOAD AND RETURN BACK THE SAME ROUTE TO 15TH AVENUE TAXI RANK . 7.2.1.9. ALEXANDRA MAIN TAXI RANK @ 15TH AVENUE (Origin), Morningside (Sandton / Rosebank) (Destination) -GPCOJ(ARMSTA)0207(1001KI1205X700138616)FROM 15TH AVENUE TAXI RANK IN ALEXANDRA, TURN RIGHT INTO ROOSEVELDT,TURN LEFT INTO 13TH AVENUE,TURN RIGHT INTO LONDON ROAD,PROCEED STRAIGHT INTO AWRIGHT STREET,TURN TURN LEFT INTO GRAYSTON,TURN RIGHT INTO RIVONIA ROAD,TURN LEFT INTO OUTSPAN, TURN RIGHT INTO BALLYCLARE DRIVE, TURN RIGHT INTO COLLERAIN ROAD, TURN LEFT INTO CORNER BRYANSTON DRIVE AND CAMBRIDGE ROAD AT MORNINGSIDE DROP OFF AND LOAD AND RETURN BACK THE SAME WAY TO 15TH AVENUE TAXI RANK

(JOINT VENTURE -ATA).

- 7.2.1.1 ALEXANDRA PAN AFRICA TAXI RANK (Origin), Fourways Mall (Witkoppen Road) (Destination) -GPCOJ(ARMSTA)0206A1(1001NM1000GI00138612)FROM ALEXANDRA PAN AFRICAN TAXI RANK LOAD,TURN LEFT INTO 3RD STREET,TURN RIGHT INTO WATT STREET ,TURN RIGHT INTO OLD PRETORIA ROAD.,TURN LEFT INTO MARLBORO DRIVE,TURN RIGHT INTO BOWLING,TURN LEFT INTO SOUTH ROAD,TURN RIGHT INTO RIVONIA ROAD,TURN LEFT INTO WITKOPPEN ROAD,TURN LEFT INTO MONTECASSINO BLVD,TURN RIGHT INTO WILLIAM NICOLE DRIVE,TURN LEFT INTO FOURWAYS BLVD, TURN LEFT INTO FOURWAYS MALL TEMPORARY ALLOCATED TAXI RANK DROP OF AND LOAD AND RETURN BACK THE SAME ROUTE TO PAN AFRICAN TAXI RANK .
- 7.2.1.1 ALEXANDRA PAN AFRICA TAXI RANK (Origin), LOMBARDY (Fourways) (Destination) GPCOJ(ARMSTA)0204A3 (1001NM1363FY00138614)ALEXANDRA PAN AFRICANTAXI RANK EASTBANK TEMPORARY ALLOCATED TAXI RANK FROM ALEXANDRA PAN AFRICAN TAXI RANK LOAD, TURN LEFT INTO 3RD STRET, TURN LEFT INTO WATT STREET, TURN RIGHT INTO 1ST STREET, TURN RIGHT INTO SELBOURNE STREET, TURN RIGHT INTO 12TH AVENUE, TURN LEFT INTO ROOSEVELDT, TURN LEFT INTO LOMBARDY STREET, PROCEED STRAIGHT INTO CORNER ALGERIA DRIVE AND SOUTH AFRICA BLVD, DROP OFF AND LOAD AND RETURN BACK SAME ROUTE TO ALEXANDRA PAN AFRICAN TAXI RANK. (JOINT VENTURE WITH ATA)
- 7.2.1.1 ALEXANDRA MAIN TAXI RANK @ 15TH AVENUE (Origin), Sunnnghill (Midrand / Ivory Park) (Destination) -GPCOJ(ARMSTA)0201(1205IE1205J700138574)FROM 15TH AVENUE TAXI RANK IN ALEXANDRA LOAD, TURN LEFT INTO ROOSEVELDT STREET, TURN RIGHT INTO 16TH AVENUE, TURN LEFT INTO LONDON ROAD, TURN LEFT INTO N3, PROCEED STRAIGHT INTO WESTERN BYPASS, TURN RIGHT INTO RIVONIA ROAD, PROCEED STRAIGHT INTO LINKS ROAD, TURN RIGHT INTO I NAIVASHA ROAD, PROCEED STRAIGHT INTO SUNNINGHILL SHOPPING CENTRE TAXI RANK DROP OFF AND LOAD AND BACK THE SAME ROUT TO 15TH AVENUE TAXI RANK.
- 7.2.1.1 ALEXANDRA PAN AFRICA TAXI RANK (Origin), Sunnnghill (Midrand / Ivory Park) (Destination) -GPCOJ(ARMSTA)0201A1(1001NM1205J700138575) ALEXANDRA PAN AFRICAN TAXI RANK SUNNINGHILL SHOPPING CENTRE TEMPORARY ALLOCATED TAXI RANK FROM ALEXANDRA PAN AFRICAN TAXI RANK LOAD, TURN LEFT INTO 3rd STREET, TURN RIGHT INTO WATT STREET, TURN RIGHT INTO OLD PRETORIA ROAD, TURN LEFT INTO MARLBORO DRIVE, TURN RIGHT INTO BOWLING AVENUE, PROCEED STRAIGHT INTO NANYUKI ROAD, TURN LEFT INTO TANA ROAD, PROCEED INTO SUNNING HILL SHOPPING CENTRE TEMPORARY ALLOCATED TAXI RANK AND RETURN BACK THE SAME ROUTE TO ALEXANDRA PAN AFRICAN TAXI RANK.
- 7.2.1.1 ALEXANDRA MAIN TAXI RANK @ 15TH AVENUE (Origin), Sunnghill (Midrand / Ivory Park) (Destination) -GPCOJ(ARMSTA)0201 A1(1205IE1205J700138584)FROM 15TH AVENUE TAXI RANK IN ALEXANDRA LOAD, TURN LEFT INTO ROOSEVELDT STREET, TURN RIGHT INTO 16TH AVENUE, TURN LEFT INTO LONDON ROAD, TURN LEFT INTO N3, TURN LEFT INTO DE VILLIERS GRAAF MOTORWAY, TURN RIGHT INTO WOODMEAD DRIVE, TURN LEFT INTO MAXWELL DRIVE, PROCEED STRAIGHT INTO SPITFIRE STREET, TURN LEFT INTO TUDOR STREET, TURN RIGHT INTO LINGERETT AVENUE, TURN LEFT INTO TANA ROAD, TURN LEFT INTO NAIVASHA STREET, DROP OFF AND LOAD AT PICK UP POINT AT CORNER MALINDI ROAD AND NAIVASHA ROAD, TURN RIGHT INTO SUNNINGHILL SHOPPING CENTRE DROP OFF AND LOAD AND RETURN BACK SAME ROUTE TO 15TH AVENUE TAXI RANK.
- 7.2.1.1 Pan Africa (Third & Second) (Origin), Sunnnghill (Midrand / Ivory Park) (Destination) -GPCOJ(ARMSTA)0201A3(1000HL1205J700138583) ALEXANDRA PAN AFRICAN TAXI RANK SUNNINGHILL SHOPPING CENTRE TEMPORARY ALLOCATED TAXI RANK FROM ALEXANDRA PAN AFRICAN TAXI RANK LOAD, TURN LEFT INTO 3rd STREET, TURN RIGHT INTO WATT STREET, TURN RIGHT INTO OLD PRETORIA ROAD, TURN LEFT INTO WOODMEAD DRIVE, TURN LEFT INTO MAXWELL DRIVE, PROCEED STRAIGHT INTO SPITFIRE STREET, TURN LEFT INTO TUDOR STREET, TURN RIGHT INTO LINGERETT AVENUE, TURN LEFT INTO TANA ROAD INTO SUNNINGHILL SHOPPING CENTRE DROP OFF AND LOAD AND RETURN BACK SAME ROUTE TO PAN AFRICAN TAXI RANK.

- 7.2.1.1 MIDRAND MAIN TAXI RANK (Origin), KYALAMI TEMPORARY ALLOCATED TAXI RANNK (Destination) -GPCOJ(ARMSTA)0218(1001KO1001NT00138629)FROM MIDRAND TAXI RANK LOAD, TURN RIGHT INTO OLD PRETORIA MAIN ROAD, TURN LEFT INTO ALEXANDRA ROAD, TURN LEFT INTO VAN HEERDEN ROAD, TURN RIGHT 7TH ROAD, TURN LEFT INTO WALTON ROAD, PROCEED STRAIGHT INTO NATURE STREET, AND TURN LEFT INTO R55,PROCEED STRAIGHT INTO KYALAMI TEMPORARY ALLOCATED TAXI RANK CORNER MAIN ROAD KENNILWORTH STREET DROP OFF AND LOAD AND RETURN BACK THE SAME ROUTE TO MIDRAND TAXI RANK.
- 7.2.1.1 MIDRAND MAIN TAXI RANK @ HALFWAY HOUSE (Origin), Vorna Valley (Albertyn St & Harry Gaulaun Drive) (Destination) - GPCOJ(ARMSTA)0217 (1001KN1000IA00138628)FROM MIDRAND TAXI RANK LOAD, TURN LEFT INTO OLD PRETORIA MAIN ROAD, TURN RIGHT INTO LE ROUX ROAD, TURN RIGHT INTO HARRY GALAUN ROAD, PROCEED STRAIGHT INTO VORNA VALLEY SHOPPING CENTRE TAXI RANK DROP OFF AND LOAD AND RETURN BACK THE SAME ROUTE TO MIDRAND TAXI RANK.
- 7.2.1.1 ALEXANDRA PAN AFRICA TAXI RANK (Origin), Centurion (Centurion) (Destination) -GPCOJ(ARMSTA)0215A1(1001NM1205MG10138627) ALEXANDRA PAN AFRICAN TAXI RANK RANTJIES TEMPORARY ALLOCATED TAXI RANK FROM ALEXANDRA PAN AFRICAN TAXI RANK LOAD,TURN LEFT NTO 3RD STRET,TURN RIGHT INTO WATT STREET,TURN RIGHT INTO OLD PRETORIA ROAD,PROCEED STRAIGHT AND TURN LEFT INTO ALLANDALE ROAD,TURN RIGHT INTO OLD PRETORIA ROAD, TURN LEFT INTO WOODMEAD DRIVE,TURN RIGHT INTO N1,TURN LEFT INTO ALLANDALE ROAD,TURN RIGHT INTO HARRY GALAUN STREET,PROCEED STRAIGHT INTO LEVER ROAD,TURN RIGHT INTO 6TH ROAD,TURN LEFT INTO 14TH ROAD,AT VODAWORLD DROP OFF AND LOAD,TURN LEFT INTO COURROUGH STREET,TURN RIGHT INTO RIETSPRUIT ROAD,TURN RIGHT INTO M36,SAMRAND DROP OFF AND LOAD,PROCEED STRAIGHT INTO RANTJIES TEMPORARY ALLOCATED TAXI RANK DROP OFF AND LOAD AND RETURN BACK SAME ROUTE TO PAN AFRICAN TAXI RANK.
- 7.2.1.1 ALEXANDRA MAIN TAXI RANK @ 15TH AVENUE (Origin), Centurion (Destination) GPCOJ(ARMSTA)0215 (1001KI11002Z10138626)FROM 15TH AVENUE TAXI RANK IN ALEXANDRA LOAD, TURN LEFT INTO ROOSEVELDT STREET,TURN LEFT INTO LOMBARD ROAD,TURN RIGHT INTO FAR EAST BANK DRIVE,PROCEED STRAIGHT INTO NORTH WAY,TURN RIGHT INTO OLD PRETORIA ROAD,TURN LEFT INTO WOODMEAD DRIVE,TURN RIGHT INTO N1,TURN LEFT INTO ALLANDALE ROAD,TURN RIGHT INTO HARRY GALAUN STREET,PROCEED STRAIGHT INTO LEVER ROAD,TURN RIGHT INTO 6TH ROAD,TURN LEFT INTO 14TH ROAD,AT VODAWORLD DROP OFF AND LOAD,TURN LEFT INTO COURROUGH STREET,TURN RIGHT INTO RIETSPRUIT ROAD,TURN RIGHT INTO M36,SAMRAND DROP OFF AND LOAD,PROCEED STRAIGHT INTO RANTJIES TEMPORARY ALLOCATED TAXI RANK DROP OFF AND LOAD AND RETURN BACK SAME ROUTE TO 15TH AVENUE TAXI RANK.
- 7.2.1.2 ALEXANDRA MAIN TAXI RANK @ 15TH AVENUE (Origin), JOHANNESBURG JACK MINCER TAXI RANK (Destination) - GPCOJ(ARMSTA)0225(1001KI1001YI00138657)15TH AVENUE IN ALEXANDRA LOAD, TURN RIGHT INTO ROOSEVELDT, TURN LEFT INTO 13TH AVENUE,TURN RIGHT INTO LONDON ROAD,PROCEED STRAIGHT INTO ARKWRIGHT AVENUE,TURN LEFT INTO OLD PRETORIA ROAD,PROCEED STRAIGHT INTO LOUIS BOTHA DRIVE,STRAIGHT INTO WILLIE STREET,PROCEED INTO CLARENDON PLACE,INTO KLEIN STREET,TURN LEFT INTO PLEIN STREET,TURN LEFT INTO TWIT STREET INTO JACK MINCER TAXI RANK DROP OFF AND LOAD AND RETURN BACK SAME ROUTE TO 15TH AVENUE TAXI RANK.
- 7.2.1.2 ALEXANDRA PAN AFRICA TAXI RANK (Origin), Randburg Mall (Jan Smuts Ave) (Destination) -GPCOJ(ARMSTA)0221A1(1001NM1000HM00138633)FROM ALEXANDRA PAN AFRICAN TAXI RANK LOAD, TURN LEFT NTO 3RD STRET, TURN RIGHT INTO WATT STREET, TURN LEFT INTO OLD PRETORIA ROAD, TURN RIGHT INTO ARKWRIGHT ,TURN LEFT INTO GRAYSTON STREET, TURN RIGHT INTO SANTON DRIVE, TURN RIGHT INTO WILLIAM NICOLE DRIVE ,TURN LEFT INTO REPUBLIC ROAD, TURN RIGHT INTO JAN SMUTS AVENUE, TURN LEFT INTO RANDBURG MALL SHOPPING CENTRE TAXI RANK DROP OFF AND LOAD AND RETURN BACK SAME ROUTE TO PAN AFRICAN TAXI RANK.
- 7.2.1.2 ALEXANDRA PAN AFRICA TAXI RANK (Origin), Parkmore (Sandton / Rosebank) (Destination) -GPCOJ(ARMSTA)0222A1(1001NM12060C00138635)FROM ALEXANDRA PAN AFRICAN TAXI RANK LOAD, TURN LEFT INTO 3RD STREET, TURN LEFT INTO WATT STREET, TURN LEFT INTO OLD PRETORIA ROAD, TURN RIGHT INTO ARKRIGHT STREET, TURN LEFT INTO GRAYSTON DRIVE, , TURN RIGHT INTO 11TH STREET INTO A TEMPORARY ALLOCATED TAXI RANK DROP OFF AND LOAD AND RETURN BACK SAME ROUTE TO PAN AFRICAN TAXI RANK.
- 7.2.1.2 ALEXANDRA MAIN TAXI RANK @ 15TH AVENUE (Origin), Sandton (West & Revonia) (Destination) -GPCOJ(ARMSTA)0223(1001KI1000HK00138636)FROM 15TH AVENUE TAXI RANK IN ALEXANDRA LOAD, TURN RIGHT INTO ROOSEVELDT, TURN LEFT INTO 13TH AVENUE,TURN RIGHT INTO LONDON ROAD,STRAIGHT

IINTO ARKWRIGHT ,TURN LEFT INTO GRAYSTON STREET, TURN LEFT INTO CATHERINE STREET,TURN RIGHT INTO WEST STREET INTO A TEMPORARY ALLOCATED TAXI RANK DROP OFF AND LOAD AND RETURN BACK SAME ROUTE TO 15TH AVENUE TAXI RANK.

- 7.2.1.2 ALEXANDRA MAIN TAXI RANK @ 15TH AVENUE (Origin), Parkmore (Sandton / Rosebank) (Destination) -GPCOJ(ARMSTA)0222 (1001KI12060C00138634)FROM 15TH AVENUE TAXI RANK IN ALEXANDRA LOAD, TURN RIGHT INTO ROOSEVELDT, TURN LEFT INTO 13TH AVENUE, TURN RIGHT INTO LONDON ROAD, STRAIGHT INTO ARKWRIGHT ,TURN LEFT INTO GRAYSTON STREET, TURN RIGHT INTO 11TH STREET INTO A TEMPORARY ALLOCATED TAXI RANK DROP OFF AND LOAD AND RETURN BACK SAME ROUTE TO 15TH AVENUE TAXI RANK.
- 7.2.1.2 ALEXANDRA MAIN TAXI RANK @ 15TH AVENUE (Origin), Randburg Mall (Jan Smuts Ave) (Destination) -GPCOJ(ARMSTA)0221(1001KI1000HM00138632)FROM 15TH AVENUE TAXI RANK IN ALEXANDRA LOAD, TURN RIGHT INTO ROOSEVELDT, TURN LEFT INTO 13TH AVENUE,TURN RIGHT INTO LONDON ROAD,STRAIGHT IINTO ARKWRIGHT ,TURN LEFT INTO GRAYSTON STREET,TURN RIGHT INTO SANTON DRIVE,TURN RIGHT INTO WILLIAM NICOLE DRIVE ,TURN LEFT INTO REPUBLIC ROAD,TURN RIGHT INTO JAN SMUTS AVENUE,TURN LEFT INTO RANDBURG MALL SHOPPING CENTRE TAXI RANK DROP OFF AND LOAD AND RETURN BACK SAME ROUTE TO 15TH AVENUE TAXI RANK.
- 7.2.1.2 ALEXANDRA MAIN TAXI RANK @ 15TH AVENUE (Origin), FOURWAYS TEMPORARY ALLOCATED TAXI RANK (Destination) - GPCOJ(ARMSTA)0206 (1001KI1001NS00138617)ALEXANDRA 15TH AVENUE TAXI RANK FOURWAYS MALL TEMPORARY ALLOCATED TAXI RANK FROM 15TH AVENUE TAXI RANK IN ALEXANDRA LOAD, TURN RIGHT INTO ROOSEVELDT, TURN RIGHT 16TH AVENUE, TURN LEFT INTO LONDON ROAD,TURN LEFT INTO N3,PROCEED STRAIGHT INTO WESTERN BYPASS,TURN RIGHT INTO WILLIAM NICOLE DRIVE,TURN LEFT INTO FOURWAYS BLVD, TURN LEFT INTO FOURWAYS MALL TEMPPORARY ALLOCATED TAXI RANK DROP OF AND LOAD AND RETURN BACK THE SAME ROUTE TO 15TH AVENUE TAXI RANK.
- 7.2.1.2 ALEXANDRA MAIN TAXI RANK @ 15TH AVENUE (Origin), Leeukop Prison (M71 Highway) (Destination) -GPCOJ(ARMSTA)0208 (1001KI1000GL00138619)ALEXANDRA 15TH AVENUE TAXI RANK LEEUKOP PRISON TEMPORARY ALLOCATED TAXI RANK FROM 15TH AVENUE TAXI RANK IN ALEXANDRA LOAD, TURN RIGHT INTO ROOSEVELDT, TURN LEFT INTO 13TH AVENUE, TURN RIGHT INTO LONDON ROAD, TURN RIGHT INTO OLD PRETORIA ROAD, TURN LEFT INTO MARLBORO DRIVE, TURN RIGHT INTO BOWLING ROAD, TURN LEFT INTO SOUTH STREET, TURN RIGHT INTO RIVONIA ROAD, TURN RIGHT INTO OUTSPAN, TURN RIGHT INTO BALLY CLARE DRIVE, TURN RIGHT INTO COLERAINE DRIVE, TURN LEFT INTO SUMMIT ROAD, TURN RIGHT INTO DOVENSHIRE AVENUE, TURN RIGHT INTO CAMBRIDGE ROAD, PROCED STRAIGHT INTO UMHLANGA AVENUE, TURN LEFT INTO UMKOMAAZ STREET, TURN RIGHT INTO ISIPINGO STREET, TURN RIGHT INTO DROP OFF AND LOAD AND RETURN BACK SAME ROUTE TO 15TH AVENUE TAXI RANK (JOINT VENTURE-ATA)
- 7.2.1.2 ALEXANDRA PAN AFRICA TAXI RANK (Origin), Leeukop Prison (M71 Highway) (Destination) -GPCOJ(ARMSTA)0208A1(1001NM1000GL00138620)FROM ALEXANDRA PAN AFRICAN TAXI RANK LOAD, TURN LEFT INTO 3RD STREET, TURN RIGHT INTO WATT STREET ,TURN RIGHT INTO OLD PRETORIA ROAD., TURN LEFT INTO MARLBORO DRIVE, TURN RIGHT INTO BOWLING, TURN LEFT INTO SOUTH ROAD, TURN RIGHT INTO RIVONIA ROAD, TURN LEFT INTO WITKOPPEN STREET ,TURN RIGHT INTO MAIN ROAD(R55), INTO LEEUWKOP PRISON TEMPORARY ALLOCATED TAXI RANK DROP OFF AND LOAD AND RETURN BACK SAME ROUTE TO PAN AFRICAN TAXI RANK.

(JOINT VENTURE – ATA)

7.2.1.2 ALEXANDRA MAIN TAXI RANK @ 15TH AVENUE (Origin), Morningside (Sandton / Rosebank) (Destination) -GPCOJ(ARMSTA)0207A1(1001KI1205X700138618)FROM ALEXANDRA PAN AFRICAN TAXI RANK LOAD, TURN LEFT INTO 3RD STREET, TURN RIGHT INTO WATT STREET, TURN RIGHT INTO OLD PRETORIA ROAD., TURN LEFT INTO MARLBORO DRIVE, TURN RIGHT INTO BOWLING, TURN LEFT INTO SOUTH ROAD, TURN RIGHT INTO RIVONIA ROAD TURN LEFT INTO OUTSPAN, TURN RIGHT INTO BALLYCLARE DRIVE, TURN RIGHT INTO COLLERAIN ROAD, TURN LEFT INTO SUMMIT ROAD, TURN RIGHT INTO CORNER BRYANSTON DRIVE AND CAMBRIDGE ROAD AT MORNINGSIDE DROP OFF AND LOAD AND RETURN BACK THE SAME WAY TO PAN AFRICAN TAXI RANK

(JOINT VENTURE -ATA).

7.2.1.3 ALEXANDRA MAIN TAXI RANK @ 15TH AVENUE (Origin), Leeukop Prison (M71 Highway) (Destination) -GPCOJ(ARMSTA)0209(1001KI1000GL00138621)FROM 15TH AVENUE TAXI RANK IN ALEXANDRA LOAD, TURN RIGHT INTO ROOSEVELDT, TURN LEFT INTO 13TH AVENUE, TURN RIGHT INTO LONDON ROAD, TURN RIGHT INTO OLD PRETORIA ROAD, TURN LEFT INTO MARLBORO DRIVE, TURN RIGHT INTO BOWLING ROAD, TURN

LEFT INTO SOUTH STREET, TURN RIGHT INTO RIVONIA ROAD, TURN LEFT INTO WITKOPPEN ROAD, TURN RIGHT INTO UMHLANGA AVENUE, TURN LEFT INTO UMKOMAAS STREET, TURN RIGHT INTO ISIPINGO ROAD, TURN RIGHT INTO LEEUKOP STAIRS DROP OFF AND LOAD AND RETURN BACK SAME ROUTE TO 15TH AVENUE TAXI RANK. (JOINT VENTURE –ATA)

- 7.2.1.3 ALEXANDRA PAN AFRICA TAXI RANK (Origin), WOODMEAD (R55) (Midrand) (Destination) -GPCOJ(ARMSTA)0214A1(1001NM135NIL00138625)FROM ALEXANDRA PAN AFRICAN TAXI RANK LOAD, TURN LEFT NTO 3RD STREET, TURN RIGHT INTO WATT STREET, TURN RIGHT INTO OLD PRETORIA ROAD, TURN LEFT INTO WOODMEAD DRIVE, PROCEED STRAIGHT INTO R55, DROP OFF AND LOAD, PROCEED STRAIGHT INTO OLIVENHOUTBOSCH TAXI RANK DROP OFF AND LOAD AND RETURN BACK SAME ROUTE TO PAN AFRICAN TAXI RANK.
- 7.2.1.3 ALEXANDRA MAIN TAXI RANK @ 15TH AVENUE (Origin), WOODMEAD (R55) (Midrand) (Destination) -GPCOJ(ARMSTA)0214(1001KI136J4200138624)FROM ALEXANDRA PAN AFRICAN TAXI RANK LOAD,TURN LEFT NTO 3RD STREET,TURN RIGHT INTO WATT STREET,TURN RIGHT INTO OLD PRETORIA ROAD, TURN LEFT INTO WOODMEAD DRIVE, PROCEED STRAIGHT INTO R55,DROP OFF AND LOAD,PROCEED STRAIGHT INTO OLIVENHOUTBOSCH TAXI RANK DROP OFF AND LOAD AND RETURN BACK SAME ROUTE TO PAN AFRICAN TAXI RANK.

ALTINATIVE: FROM 15TH AVENUE TAXI RANK IN ALEXANDRA LOAD, TURN LEFT INTO ROOSEVELDT STREET, TURN RIGHT INTO 16TH AVENUE, TURN LEFT INTO LONDON ROAD, LEFT INTO N3, RIGHT INTO N1 SOUTH, OFFRAMP AND TURN RIGHT INTO R55, LEFT INTO R55/ WOODMEAD, TURN RIGHT INTO MAXWELL DRIVE DROP OFF AND LOAD, TURN LEFT TO ALLENDALE ROAD OFFFLOAD AND LOAD, TURN RIGHT INTO WILLOWAY DRIVE, TURN RIGHT INTO MAPLE AVENUE, LEFT INTO LYNDRO DRIVE, RETURN BACK TO ALLANDALE ROAD. RIGHT INTO R55 PROCEED TO KHAYALAMI TAXI RANK LOAD AND OFFLOAD, TURN RIGHT INTO ARTHURWEG LOAD AND OFFLOAD, PROCEED TO KHAYALAMI TAXI RANK LOAD AND OFFLOAD, PROCEED AND JOOIN WALTON ROAD LOAD AND OFFLOAD, PROCEED TO GILLFORD AND WILTON ROAD, LEFT INTO 7TH ROAD LOAD AND OFFLOAD, PROCEED TO GILLFORD AND OFFLOAD, LEFT INTO 7TH ROAD LOAD AND OFFLOAD, PROCEED TO GARDEN ROAD LOAD AND OFFLOAD AT MIMOSA ROAD, PROCEED TURN LEFT INTO PLANTATION ROAD, TURN RIGHT INTO SUMMIT ROAD R562, PROCEED TO SAVANAH HILL LOAD AND OFFLOAD, RIGHT INTO MORODI STREET OFFLOAD AND LOAD, PROCEED TO BOKAN STREET, PROCEED TO OLIVANHOUTBOCH TAXI RANK, BACK THE SAME ROUTE

7.2.1.3 ALEXANDRA MAIN TAXI RANK @ 15TH AVENUE (Origin), HELEN (Buccleugh) (Destination) -GPCOJ(ARMSTA)0212(1001KI136IIH00138623)FROM 15TH AVENUE TAXI RANK IN ALEXANDRA LOAD, TURN LEFT INTO ROOSEVELD STREET, TURN LEFT INTO LOMBARDY ROAD,TURN RIGHT INTO FAR EAST DRIVE,PROCEED STRAIGHT INTO CORNER NORTH WAY AND OLDENSWAY DROP OFF AND LOAD ,TURN RIGHT INTO OLD PRETORIA ROAD,TURN RIGHT INTO GIBSON DRIVE WEST ,TURN LEFT INTO BUCCLEUGH DRIVE,TURN LEFT INTO MARGARET AVENUE,TURN LEFT INTO HELEN STREET DROP OFF AND LOAD.

RETURN ROUTE :TURN LEFT INTO ALLISSON AVENUE,TURN RIGHT INTO BUCCLEUCH DRIVE, AND RETURN BACK SAME ROUTE TO 15TH AVENUE TAXI RANK.

- 7.2.1.3 ALEXANDRA PAN AFRICA TAXI RANK (Origin), HELEN (Buccleugh) (Destination) -GPCOJ(ARMSTA)0212A1(1001NM136IIH00138622)FROM ALEXANDRA PAN AFRICAN TAXI RANK LOAD, TURN LEFT NTO 3RD STREET, TURN RIGHT INTO WATT STREET , TURN RIGHT INTO OLD PRETORIA ROAD, PROCEED STRAIGHT INTO CORNER NORTHWAY AND OLD PRETORIA ROAD DROP OFF AND LOAD, PROCEED STRAIGHT AND TURN RIGHT INTO GIBSON DRIVE WEST, TURN LEFT INTO BUCCLEUCH RYLAAN, TURN LEFT INTO MARGARET AVENUE, TURN LEFT INTO HELEN STREET, DROP OFF AND LOAD, INTO BUCCLEUCH TEMPORARY ALLOCATED TAXI RANK AND RETURN BACK SAME ROUTE TO ALEXANDRA PAN AFRICAN TAXI RANK.
- 7.2.1.3 ALEXANDRA PAN AFRICA TAXI RANK (Origin), Sunninghill Main Rank (Edison Street) (Destination) -GPCOJ(ARMSTA)0201A2(1001NM1000I600140639)FROM ALEXANDRA PAN AFRICAN TAXI RANK LOAD, TURN LEFT INTO 3rd STREET, TURN RIGHT INTO WATT STREET,TURN RIGHT INTO OLD PRETORIA ROAD,TURN LEFT INTO MARLBORO DRIVE,TURN RIGHT INTO BOWLING AVENUE,PROCEED STRAIGHT INTO NANYUKI ROAD,TURN LEFT INTO TANA ROAD,PROCEED INTO SUNNING HILL SHOPPING CENTRE TEMPORARY ALLOCATED TAXI RANK AND RETURN BACK THE SAME ROUTE TO ALEXANDRA PAN AFRICAN TAXI RANK.
- 7.2.1.3 ALEXANDRA PAN AFRICA TAXI RANK (Origin), Rivonia (Sandton / Rosebank) (Destination) -GPCOJ(ARMSTA)0205A1(1001NM1205XB00140640)FROM ALEXANDRA PAN AFRICAN TAXI RANK LOAD, TURN LEFT INTO 3RD STREET, TURN RIGHT INTO WATT STREET , TURN RIGHT INTO OLD PRETORIA ROAD., TURN LEFT INTO MARLBORO DRIVE, TURN RIGHT INTO BOWLING, TURN LEFT INTO SOUTH ROAD, TURN RIGHT INTO EAST ROAD, TURN LEFT INTO ALLON ROAD, ROAD, TURN LEFT INTO CORNER WITKOPPEN ROAD AND RIVONIA ROAD DROP OFF AND LOAD AND RETURN BACK SAME ROUTE TO 15TH AVENUE TAXI RANK IN

ALEXANDRA.

- 7.2.1.3 OLIVAENHOUTBOSCH TEMPORARY ALLOCATED TAXI RANK (Origin), JOHANNESBURG JACK MINCER TAXI RANK (Destination) - GPCOJ(ARMSTA)0219A(10024C1001YI00176646)FROM OLIVENHOUTBOCH TAXI RANK PROCEED STRAIGHT TO AND JOIN BOKAN STREET, TURN LEFT MORODI STREET, TURN RIGHT INTO WATERBACK STREET, LEFT INTO R55, PROCEED STAIGHT AND JOIN R562, LEFT INTO PLANTATION ROAD, PROCEED TO MIMOSA ROAD LOAD AND OFFLOAD, PROCEED AND JOIN GARDEN ROAD, PROCEED WILTON AND GILLFORD,PROCEED TO NEPTON STREET LOAD AND OFFLOAD, LEFT INTO ARTHURWEG LOAD AND OFFLOAD, PROCEED STRAIGHT TO KHAYALAMI TAXI RANK,LOAD AND OFFLOAD,RETURN BACK TO R55,TURN RIGHT INTO N1, TURN LEFT INTO HOUGHTON DRIVE, TURN RIGHT INTO WILLIE STREET,PROCEED STRAIGHT INTO CLARENDON PLACE,PROCEED STRAIGHT INTO KLEIN STREET,TURN LEFT INTO PLEIN STREET,TURN LEFT INTO TWIST STREET, TURN LEFT INTO JACK MINCER TAXI RANK DROP OFF AND LOAD AND RETURN BACK SAME ROUTE TO OLIVENHOUTBOSCH TEMPORARY ALLOCATED TAXI RANK.
- 7.2.1.3 Sunninghill Main Rank (Edison Street) (Origin), JOHANNESBURG JACK MINCER TAXI RANK (Destination) -GPCOJ(ARMSTA)0240 (1000I61001YI00138748)FROM SUNNING HILL SHOPPING CENTRE TAXI RANK LOAD, PROCEED STRAIGHT TO TANA ROAD, TURN RIGHT INTO NANYUKI ROAD, PROCEED STRAIGHT INTO BOWLING ROAD, TURN LEFT INTO MALBORO DRIVE, TURN RIGHT INTO N1, TURN LEFT INTO HOUGHTON DRIVE, TURN RIGHT INTO WILLIE DRIVE,INTO CLARENDON PLACE,PROCEED STRAIGHT INTO KLEIN STREET, TURN RIGHT INTO SMITH STREET, TURN LEFT INTO KLEIN STREET, TURN LEFT INTO PLEIN STREET, TURN LEFT INTO TWIST STREET AND TURN LEFT INTO JACK MINCER TXI RANK DROP OFF AND LOAD.

RETURN ROUTE : TURN LEFT INTO TWIST STREET, TURN RIGHT INTO CLARENDON PLACE AND BACK THE SAME WAY.

- 7.2.1.3 ALEXANDRA MAIN TAXI RANK @ 15TH AVENUE (Origin), LIMBRO PARK TEMPORARY ALLOCATED TAXI RANK (Destination) - GPCOJ(ARMSTA)0234 (1001KI1001NR00138733)FROM 15TH AVENUE, TURN LEFT INTO ROOSEVELDT, TURN RIGHT INTO LOMBARD ROAD,TURN LEFT INTO SOUTH AFRICA,TURN LEFT INTO AFRICA CRESCENT,INTO SOUTH AFRICA BLVD,TURN LEFT INTO ALGERIA DRIVE,TURN RIGHT INTO LOMBARDY ROAD,TURN RIGHT INTO FAR EAST BANK,TURN RIGHT INTO MARLBORO DRIVE,TURN LEFT INTO STAR SHEFFIELD DRIVE,TURN LEFT INTO BUSSINESS CENTRE,INTO LIMBRO PARK TEMPORARY ALLOCATED TAXI RANK DROP OFF AND LOAD AND RETURN BACK SAME ROUTE TO 15TH AVENUE TAXI RANK. (JOINT VENTURE –ATA)
- 7.2.1.4 ALEXANDRA MAIN TAXI RANK @ 15TH AVENUE (Origin), MARLBORO (Marlboro Park) (Destination) GPCOJ(ARMSTA)0236 (1001KI1367UV00138742)FROM 15TH AVENUE TAXI RANK IN ALEXANDRA LOAD, TURN
 LEFT INTO ROOSEVELDT STREET, TURN LEFT INTO LOMBARDY ROAD, TURN RIGHT INTO FAR EAST BANK
 DRIVE, TURN LEFT INTO MARLBORO DRIVE, TURN RIGHT INTO SOUTH WAT STREET, TURN LEFT INTO OLYMPIA
 AVENUE, DROP OFF AND LOAD.
 RETURN ROUTE :TURN LEFT INTO 15TH STREET, TURN RIGHT INTO 5TH AVENUE, TURN LEFT TINTO MARLBORO
 DRIVE AND BACK THE SAME ROUTE TO 15TH AVENUE TAXI RANK.
- 7.2.1.4 JOHANNESBURG JACK MINCER TAXI RANK (Origin), Ranjiespark (Northcliff) (Destination) GPCOJ(ARMSTA)0237 (1001YI12061000138745)FROM JACK MINCER TAXI RANK LOAD, TURN LEF TINTO TWIST STREET, TURN RIGHT INTO CLARENDON PLACE, PROCEED STRAIGHT INTO WILLIE STREET, TURN LEFT INTO HOUGHTON DRIVE, TURN RIGHT INTO N1, TURN LEFT INTO ALLANDALE ROAD, TURN RIGHT INTO HARRY GALAUN STREET, STRAIGHT INTO LEVER ROAD, TURN RIGHT INTO 6TH ROAD, TURN LEFT INTO 14TH ROAD DROP OFF AND LOAD AT VODAWORLD TEMPORARY RANK, TURN LEFT INTO COURROUGH STREET, TURN RIGHT INTO RIESTSRUIT, TURN RIGHT INTO M36 SAMRAND AVENUE, INTO RANDJIES TEMPORARY ALLCATED TAXI RANK DROP OFF AND LOAD AND RETURN BACK SAME ROUTE TO JACK MINCER TAXI RANK.
- 7.2.1.4 ALEXANDRA MAIN TAXI RANK @ 15TH AVENUE (Origin), ATTERIDGEVILLE MPHALANE MAIN TAXI RANK (Destination) - GPCOJ(ARMSTA)0241 (1001KI1001QV10138754)FROM 15TH AVENUE TAXI RANK IN ALEXANDRA LOAD, TURN RIGHT INTO ROOSEVELDT, TURN RIGHT 16TH AVENUE, TURN LEFT INTO LONDON ROAD, TURN LEFT INTO N3,TURN RIGHT INTO N1,TURN LEFT INTO R55,PROCEED STRAIGHT INTO QUAGGA ROAD,TURN LEFT INTOMAUNDE STREET,TURN LEFT TNTO MPHALANE STREET,TURN RIGHT INTO ATTERIDGEVILLE TAXI RANK DROP OFF AND LOAD,AND RETURN BACK SAME ROUTE TOP 15TH AVENUE TAXI RANK.
- 7.2.1.4 ALEXANDRA PAN AFRICA TAXI RANK (Origin), MARLBORO (Marlboro Park) (Destination) -GPCOJ(ARMSTA)0236A1(1001NM1367UV00138743)FROM ALEXANDRA PAN AFRICAN TAXI RANK LOAD, TURN LEFT INTO 3RD STREET, TURN RIGHT INTO WATT STREET, TURN RIGHT INTO OLD PRETORIA ROAD, TURN RIGHT INTO 8TH STREET, TURN RIGHT INTO ZINNIAR DRIVE, TURN LEFT INTO LILIUM AVENUE, TURN RIGHT INTO MARLBORO DRIVE, TURN LEFT INTO SOUTH WAY, TURN LEFT INTO OLYMPIA AVENUE, DROP OFF AND 130

LOAD.

RETURN ROUTE :TURN LEFT INTO 15TH STREET, TURN RIGHT INTO 5TH AVENUE, TURN LEFT INTO MARLBORO DRIVE AND BACK THE SAME ROUTE TO 15TH AVENUE TAXI RANK.

- 7.2.1.4 ALEXANDRA PAN AFRICA TAXI RANK (Origin), LIMBRO PARK TEMPORARY ALLOCATED TAXI RANK (Destination) - GPCOJ(ARMSTA)0234A1 (1001NM1001NR00138736)FROM ALEXANDRA PAN AFRICAN TAXI RANK, TURN LEFT INTO 3RD STREET,TURN RIGHT INTO WATT STREET,TURN RIGHT INTO OLD PRETORIA ROAD,TURN RIGHT INTO MARLBORO DRIVE,TURN LEFT INTO STAR SHEFFIELD DRIVE,TURN LEFT INTO BUSSINESS CENTRE,INTO LIMBRO PARK TEMPORARY ALLOCATED TAXI RANK DROP OFF AND LOAD AND RETRUN BACK SAME ROUTE TO 15TH AVENUE TAXI RANK.
- 7.2.1.4 KYALAMI TEMPORARY ALLOCATED TAXI RANNK (Origin), ATTERIDGEVILLE MPHALANE MAIN TAXI RANK (Destination) - GPCOJ(ARMSTA)0244 (1001NT1001QV10138785)KYALAMI TAXI RANK CNR. MAIN ROAD & KENNILWORTH STREET ATTERIDGEVILLE TAXI RANK FROM KYALAMI TAXI RANK CNR. MAIN ROAD &KENNILWORTH STREET LOAD,PROCEED STRAIGHT INTO R55, PROCEED STRAIGHT INTO QUAGGA ROAD,TURN LEFT INTO MAUNDE STREET,TURN LEFT INTO MPHALANE STREET,TURN RIGHT INTO ATTERIDGEVILLE TAXI RANK DROP OFF AND LOAD,AND RETURN BACK SAME ROUTE TO SANDTON TAXI RANK. (JOINT VENTURE ASTOA).

7.2.1.4 ALEXANDRA PAN AFRICA TAXI RANK (Origin), ATTERIDGEVILLE MPHALANE MAIN TAXI RANK (Destination) -GPCOJ(ARMSTA)0241A1 (1001NM1001QV10138759)FROM ALEXANDRA PAN AFRICAN TAXI RANK LOAD, TURN LEFT INTO 3RD STREET, TURN RIGHT INTO WATT STREET, TURN RIGHT INTO OLD PRETORIA ROAD, TURN LEFT INTO MARLBORO DRIVE, TURN RIGHT INTO N1, TURN LEFT INTO R55, PROCEED STRAIGHT INTO QUAGGA ROAD, TURN LEFT INTO MAUNDE STREET, TURN LEFT INTO MPHALANE STREET, TURN RIGHT INTO ATTERIDGEVILLE TAXI RANK DROP OFF AND LOAD, AND RETURN BACK SAME ROUTE TOP 15TH AVENUE TAXI RANK.

(JOINT VENTURE – ASTOA)

7.2.1.4 Randburg Taxi Rank (Origin), ATTERIDGEVILLE MPHALANE MAIN TAXI RANK (Destination) -GPCOJ(ARMSTA)0243(1000ZB1001QV10138784)FROM RANDBURG TAXI RANK LOAD, TURN LEFT INTO JAN SMUTS, TURN RIGHT INTO JOHN FOSTER DRIVE INTO FERNDALE TAXI RANK DROP OFF AND LOAD, PROCEED WITH JOHN FOSTER DRIVE, INTO MAIN ROAD, TURN LEFT INTO WILLIAM NICOLE DRIVE, TURN RIGHT INTO WESTERN BYPASS, TURN LEFT INTO RIVONIA ROAD, TURN RIGHT INTO NAVASHA ROAD, TURN RIGHT INTO MALINDI STREET, PROCEED AND JOIN MAIN ROAD, TURN RIGHT INTO SHAKESPEARE ROAD, TURN LEFT INTO R55 PROCEED STRAIGHT INTO QUAGGA ROAD, TURN LEFT INTO MAUNDE STREET, TURN LEFT INTO MPHALANE STREET, TURN RIGHT INTO ATTERIDGEVILLE TAXI RANK DROP OFF AND LOAD, AND RETURN BACK SAME ROUTE TO SANDTON TAXI RANK.

(JOINT VENTURE ASTOA),

- 7.2.1.4 ALEXANDRA PAN AFRICA TAXI RANK (Origin), Midrand (Diepsloot) (Destination) -GPCOJARMSTA)0213A1(1001NM1205HV00138816)FROM ALEXANDRA PAN AFRICAN TAXI RANK LOAD,TURN LEFT INTO 3RD STRET,TURN RIGHT INTO WATT STREET,TURN RIGHT INTO OLD PRETORIA ROAD,PROCEED STRAIGHT AND TURN LEFT INTO ALLANDALE ROAD,TURN RIGHT INTO OLD PRETORIA ROAD,TURN LEFT TURN LEFT INTO CORPORATE PARK TEMPORARY ALLOCATED TAXI RANK OPPOSITE SHOPPING COMPLEX DROP OFF AND LOAD AND RETURN BACK SAME ROUTE TO ALEXANDR PAN AFRICAN TAXI RANK.
- 7.2.1.4 ALEXANDRA MAIN TAXI RANK @ 15TH AVENUE (Origin), Midrand (Diepsloot) (Destination) GPCOJARMSTA)0213 (1001KI1205HV00138820)FROM 15TH AVENUE TAXI RANK IN ALEXANDRA LOAD TURN RIGHT INTO ROOSEVELDT, TURN RIGHT 16TH AVENUE, TURN LEFT INTO LONDON ROAD, TURN LEFT INTO N3, TURN RIGHT INTO N1 NORTH, TURN RIGHT INTO R562, TURN LEFT INTO OLD PRETORIA ROAD, TURN LEFT INTO CORPORATE PARK TEMPORARY ALLOCATED TAXI RANK OPPOSITE SHOPPING COMPLEX DROP OFF AND LOAD AND RETURN BACK SAME ROUTE TO 15TH AVENUE TAXI RANK.
- 7.2.1.5 ALEXANDRA MAIN TAXI RANK @ 15TH AVENUE (Origin), SLOANE (Bryanston) (Destination) -GPCOJ(ARMSTA)0228(1001KI13647Z00138670)FROM 15TH AVENUE RANK LOAD, TURN RIGHT INTO ROOSEVELDT, TURN LEFT INTO 13TH AVENUE,TURN RIGHT INTO LONDON ROAD,PROCEED STRAIGHT INTO AWKRIGHT AVENUE,TURN RIGHT INTO OLD PRETORIA ROAD,TURN LEFT INTO MARLBORO DRIVE ,TURN RIGHT INTO BOWLING ROAD,TURN LEFT INTO SOUTH STREET, TURN RIGHT INTO RIVONIA ROAD,TURN LEFT INTO SUMMIT ROAD,PROCEED STRAIGHT INTO BRYANSTON,TURN RIGHT INTO EATON LANE,TURN LEFT INTO SLOANE STREET,TURN LEFT INTO WILLIAM NICOLE DRIVE,INTO SLOANE SHOPPING CENTRE DROP OFF AND LOAD AND RETURN BACK SAME ROUTE TO 15TH AVENUE TAXI RANK.

7.2.1.5 ALEXANDRA MAIN TAXI RANK @ 15TH AVENUE (Origin), Rosebank (Oxford) (Destination) -GPCOJ(ARMSTA)0226(1001KI1000FZ00138664)FROM 15TH AVENUE TAXI RANK LOAD, TURN RIGHT INTO ROOSEVELDT, TURN LEFT INTO 13TH AVENUE, TURN RIGHT INTO LONDON ROAD, PROCEED STRAIGHT INTO AWKRIGHT AVENUE, TURN LEFT INTO OLD PRETORIA ROAD, TURN RIGHT INTO CORLETT DRIVE, TURN LEFT INTO OXFORD ROAD, INTO ROSEBANK TAXI RANK DROP OFF AND LOAD.

RETURN ROUTE: FROM TAXI RANK ,TURN RIGHT INTO OXFORD STREET,TURN LEFT INTO MELROSE STREET TURN LEFT INTO AATHOL OAKLANDS PROCEED INTO SCOTT ROAD TURN RIGHT INTO CORLETT DRIVE AND RETURN BACK SAME ROUTE TO 15TH AVENUE TAXI RANK.

- 7.2.1.5 ALEXANDRA PAN AFRICA TAXI RANK (Origin), JOHANNESBURG JACK MINCER TAXI RANK (Destination) -GPCOJ(ARMSTA)0225A1(1001NM1001Y100138661)FROM ALEXANDRA PAN AFRICAN TAXI RANK LOAD, TURN LEFT INTO 3RD STREET, TURN RIGHT INTO WATT STREET, TURN LEFT INTO OLD PRETORIA ROAD, PROCEED STRAIGHT INTO LOUIS BOTHA DRIVE, STRAIGHT INTO WILLIE STREET, PROCEED INTO CLARENDON PLACE, INTO KLEIN STREET, TURN LEFT INTO PLEIN STREET, TURN LEFT INTO TWIST STREET, TURN LEFT INTO JACK MINCER TAXI RANK DROP OFF AND LOAD AND RETURN BACK SAME ROUTE TO PAN AFRICAN TAXI RANK
- 7.2.1.5 ALEXANDRA PAN AFRICA TAXI RANK (Origin), Sandton (West & Revonia) (Destination) -GPCOJ(ARMSTA)0223A1(1001NM1000HK00138637)FROM ALEXANDRA PAN AFRICAN TAXI RANK LOAD TURN LEFT INTO 3RD STRET, TURN RIGHT INTO WATT STREET, TURN RIGHT INTO OLD PRETORIA ROAD, TURN RIGHT INTO ARKWRIGHT, TURN LEFT INTO GRAYSTON STREET, TURN LEFT INTO CATHERINE STREET, TURN RIGHT INTO WEST STREET INTO A TEMPORARY ALLOCATED TAXI RANK DROP OFF AND LOAD AND RETURN BACK SAME ROUTE TO PAN AFRICAN TAXI RANK.
- 7.2.1.5 MIDRAND MAIN TAXI RANK (Origin), RANDBURG MAIN TAXI RANK @ HOMESTEAD AND HENDRICK VERWOERD DRIVE (Destination) - GPCOJ(ARMSTA)0231(1001KO1001LA00138685)FROM MIDRAND TAXI RANK LOAD, TURN LEFT INTO OLD PRETORIA MAIN ROAD, TURN RIGHT INTO ALLANDALE ROAD, TURN LEFT INTO R55, TURN RIGHT INTO SHAKESPEARE ROAD. PROCEED STRAIGHT INTO MAIN ROAD, PROCEED STRAIGHT TO LEEUKOP ROAD, TURN RIGHT INTO NAVASHA ROAD, TURN LEFT INTO RIVONIA ROAD, TURN RIGHT INTO WITKOPPEN, TURN LEFT INTO CAMBRIDGE, TURN RIGHT INTO HAMILTON STREET, TURN LEFT INTO WILTON, TURN RIGHT INTO BRYANSTON ROAD, TURN LEFT INTO MAIN ROAD. PROCEED STRAIGHT INTO HENDRICK VERWOERD DRIVE INTO FERNDALE TAXI RANK DROP OFF AND LOAD, PROCEED STRAIGHT INTO RANDBURG TAXI RANK DROP OFF AND LOAD AND RETURN BACK THE SAME ROUTE TO MIDRAND TAXI RANK.
- 7.2.1.5 MIDRAND MAIN TAXI RANK (Origin), FOURWAYS SHOPPING CENTRE MAIN TAXI RANK (Destination) -GPCOJ(ARMSTA)0229(1001KO1001LE00138676)FROM MIDRAND TAXI RANK LOAD, TURN RIGHT INTO OLD PRETORIA ROAD TURN LEFT INTO ALEXANDRÁ ROAD, TURN LEFT INTO VAN HEERDEN ROAD, TURN RIGHT INTO 7TH ROAD, TURN LEFT INTO WALTON ROAD, PROCEED STRAIGHT INTO NATURE STREET AND LEFT INTO R55, PROCEED STRAIGHT INTO R55 BRYANSTON, PROCEED STRAIGHT AND TURN RIGHT INTO WITKOPPEN, TURN RIGHT INTO MONTECASSINO BLVD, TURN RIGHT INTO WILLIAM NICOLE DRIVE, TURN LEFT INTO FOURWAYS BLVD , INTO FOURWAYS MALL TAXI RANK DROP OFF AND LOAD AND RETURN BACK THE SAME ROUTE TO MIDRAND.
- 7.2.1.5 KYALAMI TEMPORARY ALLOCATED TAXI RANNK (Origin), TEMBISA THITENG TAXI RANK (Destination) -GPCOJ(ARMSTA)0233 (1001NT1001MK10138729)FROM KYALAMI PARK RANK CORNER MAIN ROAD AND KENNILWORTH STREET LOAD, TURN LEFT INTO R55, TURN LEFT INTO KYALAMI ROAD, INTO ALLANDALE ROAD, PROCEED INTO M39, TURN LEFT INTO DANE ROAD , TURN RIGHT INTO MODDERFONTEIN ROAD, LEFT INTO PHOMOLONG, TURN LEFT INTO JOHN CHAPMAN ROAD, TURN RIGHT INTO THITENG TAXI RANK (TEMBISA RANK)DROP OFF AND LOAD AND RETURN BACK SAME ROUTE TO KYALAMI TAXI RANK .
- 7.2.1.5 ALEXANDRA PAN AFRICA TAXI RANK (Origin), Rosebank (Oxford) (Destination) -GPCOJ(ARMSTA)0226A1(1001NM1000FZ00138665)FROM ALEXANDRA PAN AFRICAN TAXI RANK LOAD, TURN LEFT INTO 3RD STREET, TURN RIGHT INTO WATT STREET, TURN LEFT INTO OLD PRETORIA ROAD, TURN RIGHT INTO CORLETT DRIVE, TURN LEFT INTO OXFORD ROAD, INTO ROSEBANK TAXI RANK DROP OFF AND LOAD.

RETURN ROUTE: FROM TAXI RANK , TURN RIGHT INTO OXFORD STREET, TURN LEFT INTO MELROSE STREET, TURN LEF TINTO ATHOL OAKLANDS, PROCEED INTO SCOTT ROAD, TURN RIGHT INTO CORLETT DRIVE AND RETURN BACK SAME ROUTE TO PAN AFRICAN TAXI RANK.

7.2.1.5 ALEXANDRA PAN AFRICA TAXI RANK (Origin), SLOANE (Bryanston) (Destination) -GPCOJ(ARMSTA)0228A1(1001NM13647Z00138673)FROM ALEXANDRA PAN AFRICAN TAXI RANK LOAD,TURN LEFT INTO 3RD STREET, TURN RIGHT INTO WATT STREET, TURN RIGHT INTO OLD PRETORIA ROAD, TURN

LEFT INTO MARLBORO DRIVE ,TURN RIGHT INTO BOWLING ROAD,TURN LEFT INTO SOUTH STREET, TURN RIGHT INTO RIVONIA ROAD,TURN LEFT INTO SUMMIT ROAD,PROCEED STRAIGHT INTO BRYANSTON,TURN RIGHT INTO EATON LANE,TURN LEFT INTO SLOANE STREET,TURN LEFT INTO WILLIAM NICOLE DRIVE,INTO SLOANE SHOPPING CENTRE DROP OFF AND LOAD AND RETURN BACK SAME ROUTE TO 15TH AVENUE TAXI RANK.

- 7.2.1.5 MIDRAND MAIN TAXI RANK (Origin), SANDTON TAXI RANK (Destination) GPCOJ(ARMSTA)0232 (1001KO1001NO00138687)FROM MIDRAND TAXI RANK LOAD,TURN LEFT INTO OLD PRETORIA MAIN ROAD, TURN RIGHT INTO ALLANDALE ROAD, TURN LEFT INTO N1,TURN RIGHT INTO GRAYSTON DRIVE,TURN LEFT INTO CATHERINE AVENUE,TURN LEFT INTO WEST STREET, TURN LEFT INTO SANDTON TAXI RANK DROP OFF AND LAOD AND RETURN BACK SAME ROUTE TO MIDRAND TAXI RANK.
- 7.2.1.6 Midrand (Diepsloot) (Origin), SANDTON TAXI RANK (Destination) GPCOJ(ARMSTA)0220 (1205HV1001NO00138631)FROM OLIVEN NORTH BOSCH TEMPORARY ALLOCATED TAXI RANK LOAD, TURN RIGHT INTO R55, TURN RIGHT INTO R564, TURN LEFT INTO BOWLING ROAD, PROCEED STRAIGHT INTO CATHERINE AVENUE, TURN RIGHT INTO WEST STREET, AT SANDTON TEMPORARY ALLOCATED TAXI RANK DROP OF AND LOAD AND RETURN BACLK SAME ROUTE TO OLIVENHOUTBOSCH TEMPORARY RANK..
- 7.2.1.6 R55 (Olievenhoutbosch) (Origin), RANDBURG MAIN TAXI RANK (Destination) GPCOJ(ARMSTA)0230 (136WN01001RB10138681)FROM OLIVEN NORTH BOSCH TEMPORARY ALLOCATED TAXI RANK LOAD, TURN RIGHT INTO R55, TURN RIGHT INTO SHAKESPEARE ROAD, PROCEED STRAIGHT INTO MAIN ROAD ,PROCEED STRAIGHT INTO LEEUKOP ROAD, TURN RIGHT INTO NAVASHA ROAD, TURN LEFT INTO RIVONIA ROAD ,TURN RIGHT INTO WITKOPPEN ,TURN LEFT INTO CAMBRIDGE ROAD ,TURN RIGHT INTO HAMILTON STREET, TURN LEFT INTO WILTON AVENUE, TURN RIGHT INTO BRYANSTON ROAD ,TURN LEFT INTO MAIN ROAD. PROCEED STRAIGHT INTO HENDRICK VERWOED DRIVE, INTO FERNDAL TAXI RANK DROP OFF AND LOAD,PROCEED STRAIGHT INTO RANDBURG TAXI RANK DROP OFF AND LOAD AND RETURN BACK THE SAME ROUTE TO OLIVENHOUTBOSCH TEMPORARY ALLOCATED TAXI RANK.

7.2.1.6 WOODMEAD (R55) (Woodmead) (Origin), SANDTON TAXI RANK (Destination) - GPCOJ(ARMSTA)0256 (136IJF1001NO00138826)WOODMEAD TEMPORARY ALLOCATED TAXI RANK(Cnr. WOODLANDS DRIVE AND
WOODMEAD DRIVE) SANDTON TAXI RANK FROM WOODMEAD TEMPORARY ALLOCATED TAXI RANK(Cnr. WOODLANDS DRIVE WOODMEAD DRIVE),LOAD,TURN RIGHT INTO WOODLANDS DRIVE,TURN RIGHT INTO KELVIN DRIVE,TURN LEF TINTO RIVONIA ROAD,PROCEED STRAIGHT AND TURN RIGHT INTO GREYSTON DRIVE,TURN LEF TINTO WEST STREET,TURN RIGHT INTO SANDTON TAXI RANK DROP OFF AND LOAD AND RETRUN BACK SAME ROUTE.

- 7.2.1.6 WOODMEAD (R55) (Woodmead) (Origin), FOURWAYS TEMPORARY ALLOCATED TAXI RANK (Destination) -GPCOJ(ARMSTA)0255(136IJF1001NS00138828) WOODMEAD TEMPORARY ALLOCATED TAXI RANK(Cnr. WOODLANDS DRIVE AND WOODMEAD DRIVE) FOURWAYS MALL SHOPPING CENTRE TAXI RANK FROM WOODMEAD TEMPORARY ALLOCATED TAXI RANK(Cnr. WOODLANDS DRIVE WOODMEAD DRIVE),LOAD,TURN LEFT INTO R55 WOODMEAD DRIVE ,TURN LEFT INTO MAIN ROAD,PROCEED AND PASS LEEUKOP CORRECTIONAL SERVICES,TURN RIGHT INTO LONEHILL BLVD,PROCEED STRAIGHT INTO MULBARTON ROAD,TURN LEFT INTO WILLIAM NICOLE DRIVE,TURN RIGHT INTO FOURWAYS BLVD,TURN LEFT INTO FOURWAYS TEMPORARY ALLOCATED TAXI RANK DROP OFF AND LOAD AND RETRUN BACK SAME ROUTE.
- 7.2.1.6 WEST (Houghton Estate) (Origin), FOURWAYS SHOPPING CENTRE MAIN TAXI RANK (Destination) -GPCOJ(ARMSTA)0258(135LYW1001LE00140635)FROM WEST STEET TAXI RANK IN SANDTON TURN LEFT INTO RIVONIA ROAD,PROCEED STRAIGHT UP SANDOWN CNR.GREYSTONE DRIVE ,DROP OFF AND LOAD,PROCEED STRAIGHT UP TO CNR SOUTH AND RIVONIA ROAD,DROP OFF AND LOAD,PROCEED STRAIGHT UP TO CNR OUTSPAN ROAD AND RIVONIA ROAD,(MORNING SIDE SHOPPING CENTRE)DROP OFF AND LOAD,PROCEED STRAIGHT UP TO KELVIN DRIVE AND RIVONIA ROAD,DROP OFF AND LOAD,PROCEED STRAIGHT CNR 7TH AVENUE AND RIVONIA ROAD,DROP OFF ANF LOAD PROCEED STRAIGHT UP 12TH AVENUE AND RIVONIA ROAD,DROP OFF AND LOAD,PROCEED STRAIGHT UP 12TH AVENUE AND RIVONIA ROAD,DROP OFF AND LOAD,PROCEED STRAIGHT UP CNR WITKOPPEN ROAD DROP OFF AND LOAD PROCEED STTRAIGHT INTO UMHLANGA DRIVE AND WITKOPPEN ROAD, DROP OFF AND LOAD,PROCEED STRAIGHT UP TO WITKOPPEN AND MAIN ROAD DROP OFF AND LOAD,PROCEED STRAIGHT UP TO WILLIAM-NICOL,TURN RIGHT INTO FOURWAYS MALL TAXI RANK DROP OFF AND LOADAND RETURN BACK THE SAME ROUTE
- 7.2.1.6 Olivedale (Roodepoort) (Origin), MIDRAND MAIN TAXI RANK @ HALFWAY HOUSE (Destination) -GPCOJ(ARMSTA)0216(12060N1001KN00140637)FROM OLIVENHOUT BOSCH TAXI RANK LOAD, TURN RIGHT INTO R55, TURN LEFT INTO R562, TURN RIGHT INTO OLD PRETROIA ROAD , PROCEED STRAIGHT INTO MIDRAND TAXI RANK DROP OFF AND LOAD AND RETURN BACK SAME ROUTE TO OLIVENHOUTBOSCH TAXI 133

RANK.

 AOGPGP0120642 2) MAHLO ANDRICKA MOLOTO 9 5512060757084 LGPGP0165903 Amendment of Route 	 3) 208 SWALLOW STREET, EASTBANK, ALEXANDRA, 2001 ALEXANDRA RANDBURG MIDRAND SANDTON LOCAL AND LONG DISTANCE TAXI ASSOCIATION 5) 1 x 13 (Seating)
6)	Gazette Number: AMEND 29 (18 Apr 2017)
7.1.) Proposed List of Routes7.1.1.) Minibus taxi-type service	
7.1.1.1. ALEXANDRA PAN AFRICA TAXI RANK (Origin), SOUTH (Bruma Lake) (Destination) - GPCOJ(ARMSTA)0204A2(1001NM136ARA00138606) ALEXANDRA PAN AFRICANTAXI RANK EASTBANK TEMPORARY ALLOCATED TAXI RANK FROM ALEXANDRA PAN AFRICAN TAXI RANK LOAD,TURN LEFT INTO 3RD STRET,TURN LEFT INTO WATT STREET,TURN RIGHT INTO 2ND STREET,TURN LEFT INTO LONDON ROAD,TURN LEFT INTO LOMBARDY ROAD,TURN RIGHT INTO SOUTH AFRICA,TURN LEFT INTO AFRICA CRESCENT PROCEED STRAIGHT INTO SOUTH AFRICA BLVD,DROP OFF AND LOAD AND RETRUN BACK SAME ROUTE TO ALEXANDRA PAN AFRICAN TAXI RANK. (JOINT VENTURE WITH ATA)	
7.1.1.2. ALEXANDRA MAIN TAXI RANK @ 15TH AVENUE (Origin), Fourways (Diepsloot) (Destination) -

- 7.1.1.2. ALEXANDRA MAIN TAXI RANK @ 15TH AVENUE (Origin), Fourways (Diepsloot) (Destination) -GPCOJ(ARMSTA)0206(1001KI1205HS00138610) ALEXANDRA 15TH AVENUE TAXI RANK FOURWAYS MALL TEMPORARY ALLOCATED TAXI RANK FROM 15TH AVENUE TAXI RANK IN ALEXANDRA LOAD, TURN RIGHT INTO ROOSEVELDT, TURN RIGHT 16TH AVENUE, TURN LEFT INTO LONDON ROAD, TURN LEFT INTO N3,PROCEED STRAIGHT INTO WESTERN BYPASS,TURN RIGHT INTO WILLIAM NICOLE DRIVE,TURN LEFT INTO FOURWAYS BLVD, TURN LEFT INTO FOURWAYS MALL TEMPPORARY ALLOCATED TAXI RANK DROP OF AND LOAD AND RETURN BACK THE SAME ROUTE TO 15TH AVENUE TAXI RANK .
- 7.1.1.3. ALEXANDRA MAIN TAXI RANK @ 15TH AVENUE (Origin), SOUTH (Bruma Lake) (Destination) -GPCOJ(ARMSTA)0204(1001KI136ARA00138598)ALEXANDRA 15TH AVENUE TAXI RANK EASTBANK TEMPORARY ALLOCATED TAXI RANK FROM 15TH AVENUE TAXI RANK IN ALEXANDRA LOAD, TURN LEFT INTO ROOSEVELDT, TURN RIGHT

INTO LOMBARDY RAOD, TURN LEFT INTO SOUTH AFRICAN AVENUE, TURN LEFT INTO AFRICA CRESCENT STRAIGHT INTO SOUTH AFRICA BOULEVARD, DROP OFF AND LOAD AND RETURN BACK SAME ROUTE TO ALEXANDRA 15TH AVENUE TAXI RANK.

(JOINT VENTURE WITH ATA)

- 7.1.1.4. ALEXANDRA PAN AFRICA TAXI RANK (Origin), SOUTH (Bruma Lake) (Destination) -GPCOJ(ARMSTA)0204A1(1001NM136ARA00138602) ALEXANDRA PAN AFRICAN TAXI RANK EASTBANK TEMPORARY ALLOCATED TAXI RANK FROM ALEXANDRA PAN AFRICAN TAXI RANK LOAD,TURN LEFT INTO 3RD STREET,TURN RIGHT INTO WATT STREET,TURN RIGHT INTO 1ST STREET,TURN LEFT INTO ROOSEVELDT STREET,TURN LEFT INTO EASTBANK AVENUE,TURN RIGHT INTO ALGERIA DRIVE, STRAIGHT INTO SOUTH AFRICA BLVD,DROP OFF AND LOAD AND RETRUN BACK SAME ROUTE TO ALEXANDRA PAN AFRICAN TAXI RANK. (JOINT VENTURE WITH ATA)
- 7.1.1.5. ALEXANDRA PAN AFRICA TAXI RANK (Origin), Fourways Mall (Witkoppen Road) (Destination) -GPCOJ(ARMSTA)0206A1(1001NM1000GI00138612)FROM ALEXANDRA PAN AFRICAN TAXI RANK LOAD, TURN LEFT INTO 3RD STREET, TURN RIGHT INTO WATT STREET, TURN RIGHT INTO OLD PRETORIA ROAD., TURN LEFT INTO MARLBORO DRIVE, TURN RIGHT INTO BOWLING, TURN LEFT INTO SOUTH ROAD, TURN RIGHT INTO RIVONIA ROAD, TURN LEFT INTO WITKOPPEN ROAD, TURN LEFT INTO MONTECASSINO BLVD, TURN RIGHT INTO WILLIAM NICOLE DRIVE, TURN LEFT INTO FOURWAYS BLVD, TURN LEFT INTO FOURWAYS MALL TEMPORARY ALLOCATED TAXI RANK DROP OF AND LOAD AND RETURN BACK THE SAME ROUTE TO PAN AFRICAN TAXI RANK .
- 7.1.1.6. ALEXANDRA MAIN TAXI RANK @ 15TH AVENUE (Origin), MIDRAND MAIN TAXI RANK @ HALFWAY HOUSE (Destination) - GPCOJ(ARMSTA)0203(1001KI1001KN00138590)FROM 15TH AVENUE TAXI RANK IN ALEXANDRA LOAD, TURN LEFT INTO ROOSEVELDT, TURN RIGHT 16TH AVENUE, TURN LEFT INTO LONDON ROAD,TURN LEFT INTO N3,TURN RIGHT INTO N1 NORTH,TURN RIGHT INTO ALLANDALE ROAD,TURN LEFT INTO OLD PRETORIA ROAD,PROCEED STRAIGHT INTO MIDRAND TAXI RANK DROP OFF AND LOAD AND RETURN BACK THE SAME ROUTE TO ALEXANDRA 15TH AVENUE TAXI RANK.
- 7.1.1.7. ALEXANDRA PAN AFRICA TAXI RANK (Origin), MIDRAND MAIN TAXI RANK @ HALFWAY HOUSE (Destination) -134

GPCOJ(ARMSTA)0203A1(1001NM1001KN00138596)FROM ALEXANDRA PAN AFRICAN TAXI RANK LOAD,TURN LEFT INTO 3RD STRET,TURN RIGHT INTO WATT STREET,TURN RIGHT INTO OLD PRETORIA ROAD,PROCEED STRAIGHT AND TURN LEFT INTO ALLANDALE ROAD,TURN RIGHT INTO OLD PRETORIA ROAD,INTO MIDRAND TAXI RANK DROP OFF AND LOAD AND RETRUN BACK THE SAME ROUTE TO PAN AFRICAN TAXI RANK IN ALEXANDRA.

7.1.1.8. ALEXANDRA PAN AFRICA TAXI RANK (Origin), Wynberg (Sandton / Rosebank) (Destination) -GPCOJ(ARMSTA)0202A1(1001NM1205IB00138587) ALEXANDRA PAN AFRICAN TAXI RANK WYNBERG CORNER 6TH STREET & ROTENBACHT TEMPOORARY ALLOCATED TAXI RANLK FROM ALEXANDRA PAN AFRICAN TAXI RANK LOAD, TURN LEFT INTO 3RD STRET, TURN RIGHT INTO WATT STREET, TURN RIGHT INTO OLD PRETRORIA ROAD, TURN LEFT INTO THORA CRESCENT, TURN LEFT INTO 5TH STREET, TURN RIGHT INTO ANDRIES STREET, TURN LEFT INTO 6TH STREET, TURN LEFT INTO ROUTTENBACHT STREET DROP OFF AND LOAD.

RETURN ROUTE: TURN LEFT INTO 6TH STREET, TURN RIGHT INTO ANDRIES AND BACK THE SAME ROUTE TO ALEXANDRA PAN AFRICAN TAXI RANK.

7.1.1.9. ALEXANDRA MAIN TAXI RANK @ 15TH AVENUE (Origin), Wynberg (Sandton / Rosebank) (Destination) -GPCOJ(ARMSTA)0202(1205IE1205IB00138586) ALEXANDRA 15th AVENUE TAXI RANK WYNBERG CORNER 6TH STREET & ROTTENBACHT TEMPORARY ALLOCATED TAXI RANK FROM 15TH AVENUE TAXI RANK IN ALEXANDRA LOAD, TURN RIGHT INTO ROOSEVELDT, TURN RIGHT INTO 13TH AVENUE, TURN RIGHT INTO LONDON ROAD,PROCEED STRAIGHT INTO ARKWRIGHT, TURN RIGHT INTO CORNER 6TH STREET AND ROTTENBACHT STREET DROP OFF AND LOAD.

RETURN ROUTE: TURN RIGHT INTO ROUTTENBACHT STREET, TURN RIGHT INTO 5TH STREET, TURN LEFT INTO AWKRIGHT AND BACK THE SAME WAY.

- 7.1.1.1 Pan Africa (Third & Second) (Origin), Sunnnghill (Midrand / Ivory Park) (Destination) -GPCOJ(ARMSTA)0201A3(1000HL1205J700138583) ALEXANDRA PAN AFRICAN TAXI RANK SUNNINGHILL SHOPPING CENTRE TEMPORARY ALLOCATED TAXI RANK FROM ALEXANDRA PAN AFRICAN TAXI RANK LOAD, TURN LEFT INTO 3rd STREET, TURN RIGHT INTO WATT STREET, TURN RIGHT INTO OLD PRETORIA ROAD, TURN LEFT INTO WOODMEAD DRIVE, TURN LEFT INTO MAXWELL DRIVE, PROCEED STRAIGHT INTO SPITFIRE STREET, TURN LEFT INTO TUDOR STREET, TURN RIGHT INTO LINGERETT AVENUE, TURN LEFT INTO TANA ROAD INTO SUNNINGHILL SHOPPING CENTRE DROP OFF AND LOAD AND RETURN BACK SAME ROUTE TO PAN AFRICAN TAXI RANK.
- 7.1.1.1 ALEXANDRA MAIN TAXI RANK @ 15TH AVENUE (Origin), Sunnnghill (Midrand / Ivory Park) (Destination) -GPCOJ(ARMSTA)0201 A1(1205IE1205J700138584)FROM 15TH AVENUE TAXI RANK IN ALEXANDRA LOAD, TURN LEFT INTO ROOSEVELDT STREET,TURN RIGHT INTO 16TH AVENUE,TURN LEFT INTO LONDON ROAD,TURN LEFT INTO N3,TURN LEFT INTO DE VILLIERS GRAAF MOTORWAY,TURN RIGHT INTO WOODMEAD DRIVE,TURN LEFT INTO MAXWELL DRIVE,PROCEED STRAIGHT INTO SPITFIRE STREET,TURN LEFT INTO TUDOR STREET,TURN RIGHT INTO LINGERETT AVENUE,TURN LEFT INTO TANA ROAD,TURN LEFT INTO NAIVASHA STREET,DROP OFF AND LOAD AT PICK UP POINT AT CORNER MALINDI ROAD AND NAIVASHA ROAD,TURN RIGHT INTO SUNNINGHILL SHOPPING CENTRE DROP OFF AND LOAD AND RETURN BACK SAME ROUTE TO 15TH AVENUE TAXI RANK.
- 7.1.1.1 ALEXANDRA MAIN TAXI RANK @ 15TH AVENUE (Origin), Sunnnghill (Midrand / Ivory Park) (Destination) -GPCOJ(ARMSTA)0201(1205IE1205J700138574)FROM 15TH AVENUE TAXI RANK IN ALEXANDRA LOAD, TURN LEFT INTO ROOSEVELDT STREET, TURN RIGHT INTO 16TH AVENUE, TURN LEFT INTO LONDON ROAD, TURN LEFT INTO N3, PROCEED STRAIGHT INTO WESTERN BYPASS, TURN RIGHT INTO RIVONIA ROAD, PROCEED STRAIGHT INTO LINKS ROAD, TURN RIGHT INTOI NAIVASHA ROAD, PROCEED STRAIGHT INTO SUNNINGHILL SHOPPING CENTRE TAXI RANK DROP OFF AND LOAD AND BACK THE SAME ROUT TO 15TH AVENUE TAXI RANK.
- 7.1.1.1 ALEXANDRA PAN AFRICA TAXI RANK (Origin), Sunnnghill (Midrand / Ivory Park) (Destination) -GPCOJ(ARMSTA)0201A1(1001NM1205J700138575) ALEXANDRA PAN AFRICAN TAXI RANK SUNNINGHILL SHOPPING CENTRE TEMPORARY ALLOCATED TAXI RANK FROM ALEXANDRA PAN AFRICAN TAXI RANK LOAD, TURN LEFT INTO 3rd STREET, TURN RIGHT INTO WATT STREET,TURN RIGHT INTO OLD PRETORIA ROAD,TURN LEFT INTO MARLBORO DRIVE,TURN RIGHT INTO BOWLING AVENUE,PROCEED STRAIGHT INTO NANYUKI ROAD,TURN LEFT INTO TANA ROAD,PROCEED INTO SUNNING HILL SHOPPING CENTRE TEMPORARY ALLOCATED TAXI RANK AND RETURN BACK THE SAME ROUTE TO ALEXANDRA PAN AFRICAN TAXI RANK.

7.1.1.1 Woodmead (Sandton / Rosebank) (Origin), DIEPSLOOT MAIN TAXI RANK (Destination) -GPCOJ(ARMSTA)2078A4(1205J61001RE00199580)FROM WOODMEAD TEMPORARY RANK PROCEEDS STRAIGHT NORTH AND TURN LEFT INTO SUMMIT ROAD. PROCEED STRAIGHT AND LEFT INTO WILLIAM NICHOL DRIVE PROCEED STRAIGHT AND TURN LEFT INTO MAIN ROAD AND RIGHT INTO DIEPSLOOT TAXI RANK

7.1.1.1 Diepsloot west (Roodepoort) (Origin), Johannesburg Other (Johannesburg South) (Destination) -GPCOJ(ARMSTA)0219.(120A0Z12059J00220827)FROM OLIVENHOUTŠCH TEMPORARY ALLOCATED TAXI RANK LOAD, TURN RIGHT INTO R55, PROCEED STRAIGHT INTO CORNER MAIN ROAD AND KENNILWORTH STREET DROP OFF ANF LOAD AT PICK UP POINT, RETURN BACK TO R55, TURN RIGHT INTO N1, TURN LEFT INTO HOUGHTON DRIVE, RIGHT INTO WILLIE STREET, PROCEED STRAIGHT INTO CLARENDON PLACE, PROCEED STRAIGHT INTO KLEIN STREET, TURN LEFT INTO PLEIN STRET, TURN LEFT INTO TWIST STREET, TURN LEFT INTO JACK MINCER TAXI RANK DROP-OFF AND LOAD. RETURN ROUTE: FROM JACK MINCER TAXI RANK LOAD, TURN LEFT INTO TWIST STREET, TURN LEFT INTO PLEIN STREET, TURN RIGHT INTO KLEIN STREET, PROCEED STRAIGHT INTO CLARENDON PLACE, LEFT INTO WILLIE STREET, PROCEED AND JOIN N1 NORTH, LEFT INTO R55/WOODMEAD, TURN RIGHT INTO MAXWEEL DRIVE DROP OFF AND LOAD, TURN LEFT INTO ALLANDALE ROAD OFFLOAD AND LOAD, TURN RIGHT INTO WILLOWAY DRIVE, TURN RIGHT INTO MAPLE AVENUE, LEFT INTO LYNDRO DRIVE, RETURN BACK TO ALLANDALE ROAD, TURN RIGHT INTO R55 PROCEED TO KHAYALAMI TAXI RANK LOAD AND OFF-LOAD, TURN RIGHT INTO ARTHURWEG LOAND AND OFFLOAD, PROCEED TO NEPTON STREET LOAD AND OFF-LOAD, PROCEED AND JOOIN WALTON ROAD LOAD AND OFF-LOAD, PROCED TO GILFORD AND WILTON ROAD, LEFT INT 7TH ROAD LOAD AND OFF-LOAD, PROCEED TO GARDEN ROAD LOADNAND OFF-LOAD AT MIMOSA ROAD, PROCEED TURN LEFT INTO PLANTATION ROAD, TURN RIGHT INTO SUMMIT ROAD R562, PROCEED TO SAVANAH HILL LOAD AND OFF-LOAD, RETURN TO R562, PROCEED AND TURN RIGHT INTO R55, PROCEED AND TURN LEFT INTO WATERBACK ROAD, RIGHT INTO MORODI STREET OFF-LAOD AND LOAD, PROCEED TO BOKANI STREET, PROCEED TO OLIVENHOUTBOSCH TAXI RANK, BACK THE SAME

7.1.1.1 WOODMEAD (R55) (Woodmead) (Origin), SANDTON TAXI RANK (Destination) - GPCOJ(ARMSTA)0256 (136IJF1001NO00138826)WOODMEAD TEMPORARY ALLOCATED TAXI RANK(Cnr. WOODLANDS DRIVE AND

WOODMEAD DRIVE) SANDTON TAXI RANK FROM WOODMEAD TEMPORARY ALLOCATED TAXI RANK(Cnr. WOODLANDS DRIVE WOODMEAD DRIVE),LOAD,TURN RIGHT INTO WOODLANDS DRIVE,TURN RIGHT INTO KELVIN DRIVE,TURN LEF TINTO RIVONIA ROAD,PROCEED STRAIGHT AND TURN RIGHT INTO GREYSTON DRIVE,TURN LEF TINTO WEST STREET,TURN RIGHT INTO SANDTON TAXI RANK DROP OFF AND LOAD AND RETRUN BACK SAME ROUTE.

- 7.1.1.1 WOODMEAD (R55) (Woodmead) (Origin), FOURWAYS TEMPORARY ALLOCATED TAXI RANK (Destination) -GPCOJ(ARMSTA)0255(136IJF1001NS00138828) WOODMEAD TEMPORARY ALLOCATED TAXI RANK(Cnr. WOODLANDS DRIVE AND WOODMEAD DRIVE) FOURWAYS MALL SHOPPING CENTRE TAXI RANK FROM WOODMEAD TEMPORARY ALLOCATED TAXI RANK(Cnr. WOODLANDS DRIVE WOODMEAD DRIVE),LOAD,TURN LEFT INTO R55 WOODMEAD DRIVE ,TURN LEFT INTO MAIN ROAD,PROCEED AND PASS LEEUKOP CORRECTIONAL SERVICES,TURN RIGHT INTO LONEHILL BLVD,PROCEED STRAIGHT INTO MULBARTON ROAD,TURN LEFT INTO WILLIAM NICOLE DRIVE,TURN RIGHT INTO FOURWAYS BLVD,TURN LEFT INTO FOURWAYS TEMPORARY ALLOCATED TAXI RANK DROP OFF AND LOAD AND RETRUN BACK SAME ROUTE.
- 7.1.1.1 Woodmead (Sandton / Rosebank) (Origin), DIEPSLOOT MAIN TAXI RANK (Destination) -GPCOJ(ARMSTA)2080(1205J61001RE00199237)From Woedmead temporary Taxi Rank on R55 proceed straight North pass Woodmead shopping centre, turn left into summit road, proceed straight and turn left into William Nichol Drive, turn right into main road, turn right into Diepsloot Taxi Rank.
- 7.1.1.1 SANDTON TAXI RANK (Origin), DIEPSLOOT MAIN TAXI RANK (Destination) -GPCOJ(ARMSTA)2079(1001NO1001RE00199235)From Sandton taxi rank turn into 5th street turn left into Grayston drive turn right into Sandton drive turn right into William Nichol proceed straight pass fourways Monte Casino proceed straight turn left into main road turn right into Diepsloot Taxi Rank.
- 7.1.1.2 ALEXANDRA PAN AFRICA TAXI RANK (Origin), SLOANE (Bryanston) (Destination) -GPCOJ(ARMSTA)0228A1(1001NM13647Z00138673)FROM ALEXANDRA PAN AFRICAN TAXI RANK LOAD,TURN LEFT INTO 3RD STREET,TURN RIGHT INTO WATT STREET,TURN RIGHT INTO OLD PRETORIA ROAD, TURN LEFT INTO MARLBORO DRIVE ,TURN RIGHT INTO BOWLING ROAD,TURN LEFT INTO SOUTH STREET, TURN RIGHT INTO RIVONIA ROAD,TURN LEFT INTO SUMMIT ROAD,PROCEED STRAIGHT INTO BRYANSTON,TURN RIGHT INTO EATON LANE,TURN LEFT INTO SLOANE STREET,TURN LEFT INTO WILLIAM NICOLE DRIVE,INTO SLOANE SHOPPING CENTRE DROP OFF AND LOAD AND RETURN BACK SAME ROUTE TO 15TH AVENUE TAXI RANK.
- 7.1.1.2 MIDRAND MAIN TAXI RANK (Origin), FOURWAYS SHOPPING CENTRE MAIN TAXI RANK (Destination) -GPCOJ(ARMSTA)0229(1001KO1001LE00138676)FROM MIDRAND TAXI RANK LOAD, TURN RIGHT INTO OLD

PRETORIA ROAD TURN LEFT INTO ALEXANDRA ROAD, TURN LEFT INTO VAN HEERDEN ROAD, TURN RIGHT INTO 7TH ROAD, TURN LEFT INTO WALTON ROAD, PROCEED STRAIGHT INTO NATURE STREET AND LEFT INTO R55, PROCEED STRAIGHT INTO R55 BRYANSTON, PROCEED STRAIGHT AND TURN RIGHT INTO WITKOPPEN, TURN RIGHT INTO MONTECASSINO BLVD, TURN RIGHT INTO WILLIAM NICOLE DRIVE, TURN LEFT INTO FOURWAYS BLVD, INTO FOURWAYS MALL TAXI RANK DROP OFF AND LOAD AND RETURN BACK THE SAME ROUTE TO MIDRAND.

- 7.1.1.2 SANDTON TAXI RANK (Origin), DIEPSLOOT MAIN TAXI RANK (Destination) -GPCOJ(ARMSTA)2081(1001NO1001RE00199236)From Sandton taxi rank turn left into 5th street turn left into Rivonia road proceed straight pass Sandton police station proceed straight turn left into witkoppen road proceed straight turn right into William Nichol drive pass fourways turn left into main road turn right into Diepsloot Taxi Rank.
- 7.1.1.2 EAST BANK (Alexandra) (Origin), Diepsloot Informal (Diepsloot) (Destination) -GPCOJ(ARMSTA)2077(136AN91205I100199233)From Tsutsumani temporary allocated taxi rank turn left into Eastbank drive turn left into London road turn left into N3 proceed straight turn right into N1 proceed straight turn left into Olifansfontein road proceed straight into summit road turn left into William Nichol drive turn right into main road turn right into Diepsloot Taxi Rank.
- 7.1.1.2 Midrand (Diepsloot) (Origin), SANDTON TAXI RANK (Destination) GPCOJ(ARMSTA)0220 (1205HV1001NO00138631)FROM OLIVEN NORTH BOSCH TEMPORARY ALLOCATED TAXI RANK LOAD, TURN RIGHT INTO R55, TURN RIGHT INTO R564, TURN LEFT INTO BOWLING ROAD, PROCEED STRAIGHT INTO CATHERINE AVENUE, TURN RIGHT INTO WEST STREET, AT SANDTON TEMPORARY ALLOCATED TAXI RANK DROP OF AND LOAD AND RETURN BACLK SAME ROUTE TO OLIVENHOUTBOSCH TEMPORARY RANK..
- 7.1.1.2 WEST (Houghton Estate) (Origin), FOURWAYS SHOPPING CENTRE MAIN TAXI RANK (Destination) -GPCOJ(ARMSTA)0258(135LYW1001LE00140635)FROM WEST STEET TAXI RANK IN SANDTON TURN LEFT INTO RIVONIA ROAD,PROCEED STRAIGHT UP SANDOWN CNR.GREYSTONE DRIVE ,DROP OFF AND LOAD,PROCEED STRAIGHT UP TO CNR SOUTH AND RIVONIA ROAD,DROP OFF AND LOAD,PROCEED STRAIGHT UP TO CNR OUTSPAN ROAD AND RIVONIA ROAD,(MORNING SIDE SHOPPING CENTRE)DROP OFF AND LOAD,PROCEED STRAIGHT UP TO KELVIN DRIVE AND RIVONIA ROAD,DROP OFF AND LOAD,PROCEED STRAIGHT CNR 7TH AVENUE AND RIVONIA ROAD,DROP OFF ANF LOAD PROCEED STRAIGHT UP 12TH AVENUE AND RIVONIA ROAD,DROP OFF AND LOAD,PROCEED STRAIGHT UP 12TH AVENUE AND RIVONIA ROAD,DROP OFF AND LOAD,PROCEED STRAIGHT UP CNR WITKOPPEN ROAD DROP OFF AND LOAD PROCEED STTRAIGHT INTO UMHLANGA DRIVE AND WITKOPPEN ROAD, DROP OFF AND LOAD STRAIGHT UP TO WITKOPPEN AND MAIN ROAD DROP OFF AND LOAD,PROCEED STRAIGHT UP TO WILLIAM-NICOL,TURN RIGHT INTO FOURWAYS MALL TAXI RANK DROP OFF AND LOADAND RETURN BACK THE SAME ROUTE
- 7.1.1.2 Olivedale (Roodepoort) (Origin), MIDRAND MAIN TAXI RANK @ HALFWAY HOUSE (Destination) -GPCOJ(ARMSTA)0216(12060N1001KN00140637)FROM OLIVENHOUT BOSCH TAXI RANK LOAD, TURN RIGHT INTO R55, TURN LEFT INTO R562, TURN RIGHT INTO OLD PRETROIA ROAD, PROCEED STRAIGHT INTO MIDRAND TAXI RANK DROP OFF AND LOAD AND RETURN BACK SAME ROUTE TO OLIVENHOUTBOSCH TAXI RANK.
- 7.1.1.2 R55 (Olievenhoutbosch) (Origin), RANDBURG MAIN TAXI RANK (Destination) GPCOJ(ARMSTA)0230 (136WN01001RB10138681)FROM OLIVEN NORTH BOSCH TEMPORARY ALLOCATED TAXI RANK LOAD, TURN RIGHT INTO R55, TURN RIGHT INTO SHAKESPEARE ROAD, PROCEED STRAIGHT INTO MAIN ROAD, PROCEED STRAIGHT INTO LEEUKOP ROAD, TURN RIGHT INTO NAVASHA ROAD, TURN LEFT INTO RIVONIA ROAD ,TURN RIGHT INTO WITKOPPEN, TURN LEFT INTO CAMBRIDGE ROAD, TURN RIGHT INTO HAMILTON STREET, TURN LEFT INTO WILTON AVENUE, TURN RIGHT INTO BRYANSTON ROAD ,TURN LEFT INTO MAIN ROAD. PROCEED STRAIGHT INTO HENDRICK VERWOED DRIVE, INTO FERNDAL TAXI RANK DROP OFF AND LOAD,PROCEED STRAIGHT INTO RANDBURG TAXI RANK DROP OFF AND LOAD AND RETURN BACK THE SAME ROUTE TO OLIVENHOUTBOSCH TEMPORARY ALLOCATED TAXI RANK.
- 7.1.1.2 MIDRAND MAIN TAXI RANK (Origin), SANDTON TAXI RANK (Destination) GPCOJ(ARMSTA)0232 (1001KO1001NO00138687)FROM MIDRAND TAXI RANK LOAD, TURN LEFT INTO OLD PRETORIA MAIN ROAD, TURN RIGHT INTO ALLANDALE ROAD, TURN LEFT INTO N1, TURN RIGHT INTO GRAYSTON DRIVE, TURN LEFT INTO CATHERINE AVENUE, TURN LEFT INTO WEST STREET, TURN LEFT INTO SANDTON TAXI RANK DROP OFF AND LAOD AND RETURN BACK SAME ROUTE TO MIDRAND TAXI RANK.
- 7.1.1.2 KYALAMI TEMPORARY ALLOCATED TAXI RANNK (Origin), TEMBISA THITENG TAXI RANK (Destination) -GPCOJ(ARMSTA)0233 (1001NT1001MK10138729)FROM KYALAMI PARK RANK CORNER MAIN ROAD AND KENNILWORTH STREET LOAD, TURN LEFT INTO R55, TURN LEFT INTO KYALAMI ROAD, INTO ALLANDALE ROAD, PROCEED INTO M39, TURN LEFT INTO DANE ROAD ,TURN RIGHT INTO MODDERFONTEIN ROAD, LEFT INTO PHOMOLONG, TURN LEFT INTO JOHN CHAPMAN ROAD, TURN RIGHT INTO THITENG TAXI RANK (TEMBISA RANK)DROP OFF AND LOAD AND RETURN BACK SAME ROUTE TO KYALAMI TAXI RANK .

7.1.1.3 ALEXANDRA MAIN TAXI RANK @ 15TH AVENUE (Origin), MARLBORO (Marlboro Park) (Destination) -GPCOJ(ARMSTA)0236 (1001KI1367UV00138742)FROM 15TH AVENUE TAXI RANK IN ALEXANDRA LOAD, TURN LEFT INTO ROOSEVELDT STREET, TURN LEFT INTO LOMBARDY ROAD, TURN RIGHT INTO FAR EAST BANK DRIVE, TURN LEFT INTO MARLBORO DRIVE, TURN RIGHT INTO SOUTH WAT STREET, TURN LEFT INTO OLYMPIA AVENUE, DROP OFF AND LOAD. RETURN ROUTE :TURN LEFT INTO 15TH STREET, TURN RIGHT INTO 5TH AVENUE, TURN LEFT INTO MARLBORO DRIVE AND BACK THE SAME ROUTE TO 15TH AVENUE TAXI RANK.

7.1.1.3 ALEXANDRA PAN AFRICA TAXI RANK (Origin), MARLBORO (Marlboro Park) (Destination) -GPCOJ(ARMSTA)0236A1(1001NM1367UV00138743)FROM ALEXANDRA PAN AFRICAN TAXI RANK LOAD, TURN LEFT INTO 3RD STREET, TURN RIGHT INTO WATT STREET, TURN RIGHT INTO OLD PRETORIA ROAD, TURN RIGHT INTO 8TH STREET, TURN RIGHT INTO ZINNIAR DRIVE, TURN LEFT INTO LILIUM AVENUE, TURN RIGHT INTO MARLBORO DRIVE, TURN LEFT INTO SOUTH WAY, TURN LEFT INTO OLYMPIA AVENUE, DROP OFF AND LOAD.

RETURN ROUTE :TURN LEFT INTO 15TH STREET,TURN RIGHT INTO 5TH AVENUE,TURN LEFT INTO MARLBORO DRIVE AND BACK THE SAME ROUTE TO 15TH AVENUE TAXI RANK.

- 7.1.1.3 ALEXANDRA MAIN TAXI RANK @ 15TH AVENUE (Origin), LIMBRO PARK TEMPORARY ALLOCATED TAXI RANK (Destination) - GPCOJ(ARMSTA)0234 (1001KI1001NR00138733)FROM 15TH AVENUE, TURN LEFT INTO ROOSEVELDT, TURN RIGHT INTO LOMBARD ROAD,TURN LEFT INTO SOUTH AFRICA,TURN LEFT INTO AFRICA CRESCENT,INTO SOUTH AFRICA BLVD,TURN LEFT INTO ALGERIA DRIVE,TURN RIGHT INTO LOMBARDY ROAD,TURN RIGHT INTO FAR EAST BANK,TURN RIGHT INTO MARLBORO DRIVE,TURN LEFT INTO STAR SHEFFIELD DRIVE,TURN LEFT INTO BUSSINESS CENTRE,INTO LIMBRO PARK TEMPORARY ALLOCATED TAXI RANK DROP OFF AND LOAD AND RETURN BACK SAME ROUTE TO 15TH AVENUE TAXI RANK. (JOINT VENTURE –ATA)
- 7.1.1.3 ALEXANDRA PAN AFRICA TAXI RANK (Origin), LIMBRO PARK TEMPORARY ALLOCATED TAXI RANK (Destination) - GPCOJ(ARMSTA)0234A1 (1001NM1001NR00138736)FROM ALEXANDRA PAN AFRICAN TAXI RANK, TURN LEFT INTO 3RD STREET,TURN RIGHT INTO WATT STREET,TURN RIGHT INTO OLD PRETORIA ROAD,TURN RIGHT INTO MARLBORO DRIVE,TURN LEFT INTO STAR SHEFFIELD DRIVE,TURN LEFT INTO BUSSINESS CENTRE,INTO LIMBRO PARK TEMPORARY ALLOCATED TAXI RANK DROP OFF AND LOAD AND RETRUN BACK SAME ROUTE TO 15TH AVENUE TAXI RANK.
- 7.1.1.3 JOHANNESBURG JACK MINCER TAXI RANK (Origin), Ranjiespark (Northcliff) (Destination) GPCOJ(ARMSTA)0237 (1001YI12061000138745)FROM JACK MINCER TAXI RANK LOAD, TURN LEF TINTO TWIST STREET, TURN RIGHT INTO CLARENDON PLACE, PROCEED STRAIGHT INTO WILLIE STREET, TURN LEFT INTO HOUGHTON DRIVE, TURN RIGHT INTO N1, TURN LEFT INTO ALLANDALE ROAD, TURN RIGHT INTO HARRY GALAUN STREET, STRAIGHT INTO LEVER ROAD, TURN RIGHT INTO 6TH ROAD, TURN LEFT INTO 14TH ROAD DROP OFF AND LOAD AT VODAWORLD TEMPORARY RANK, TURN LEFT INTO COURROUGH STREET, TURN RIGHT INTO RIESTSRUIT, TURN RIGHT INTO M36 SAMRAND AVENUE, INTO RANDJIES TEMPORARY ALLCATED TAXI RANK DROP OFF AND LOAD AND RETURN BACK SAME ROUTE TO JACK MINCER TAXI RANK.
- 7.1.1.3 Sunninghill Main Rank (Edison Street) (Origin), JOHANNESBURG JACK MINCER TAXI RANK (Destination) -GPCOJ(ARMSTA)0240 (1000161001YI00138748)FROM SUNNING HILL SHOPPING CENTRE TAXI RANK LOAD, PROCEED STRAIGHT TO TANA ROAD, TURN RIGHT INTO NANYUKI ROAD, PROCEED STRAIGHT INTO BOWLING ROAD, TURN LEFT INTO MALBORO DRIVE, TURN RIGHT INTO N1, TURN LEFT INTO HOUGHTON DRIVE,TURN RIGHT INTO WILLIE DRIVE,INTO CLARENDON PLACE,PROCEED STRAIGHT INTO KLEIN STREET, TURN RIGHT INTO SMITH STREET, TURN LEFT INTO KLEIN STREET, TURN LEFT INTO PLEIN STREET, TURN LEFT INTO TWIST STREET AND TURN LEFT INTO JACK MINCER TXI RANK DROP OFF AND LOAD.

RETURN ROUTE : TURN LEFT INTO TWIST STREET, TURN RIGHT INTO CLARENDON PLACE AND BACK THE SAME WAY.

- 7.1.1.3 ALEXANDRA PAN AFRICA TAXI RANK (Origin), LOMBARDY (Fourways) (Destination) GPCOJ(ARMSTA)0204A3 (1001NM1363FY00138614)ALEXANDRA PAN AFRICANTAXI RANK EASTBANK TEMPORARY ALLOCATED TAXI RANK FROM ALEXANDRA PAN AFRICAN TAXI RANK LOAD, TURN LEFT INTO 3RD STRET, TURN LEFT INTO WATT STREET, TURN RIGHT INTO 1ST STREET, TURN RIGHT INTO SELBOURNE STREET, TURN RIGHT INTO 12TH AVENUE, TURN LEFT INTO ROOSEVELDT, TURN LEFT INTO LOMBARDY STREET, PROCEED STRAIGHT INTO CORNER ALGERIA DRIVE AND SOUTH AFRICA BLVD, DROP OFF AND LOAD AND RETURN BACK SAME ROUTE TO ALEXANDRA PAN AFRICAN TAXI RANK. (JOINT VENTURE WITH ATA)
- 7.1.1.3 MIDRAND MAIN TAXI RANK (Origin), RANDBURG MAIN TAXI RANK @ HOMESTEAD AND HENDRICK VERWOERD DRIVE (Destination) - GPCOJ(ARMSTA)0231(1001KO1001LA00138685)FROM MIDRAND TAXI RANK LOAD,TURN LEFT INTO OLD PRETORIA MAIN ROAD,TURN RIGHT INTO ALLANDALE ROAD, TURN LEFT INTO R55, TURN 138

RIGHT INTO SHAKESPEARE ROAD. PROCEED STRAIGHT INTO MAIN ROAD, PROCEED STRAIGHT TO LEEUKOP ROAD, TURN RIGHT INTO NAVASHA ROAD, TURN LEFT INTO RIVONIA ROAD, TURN RIGHT INTO WITKOPPEN, TURN LEFT INTO CAMBRIDGE, TURN RIGHT INTO HAMILTON STREET, TURN LEFT INTO WILTON, TURN RIGHT INTO BRYANSTON ROAD, TURN LEFT INTO MAIN ROAD. PROCEED STRAIGHT INTO HENDRICK VERWOERD DRIVE INTO FERNDALE TAXI RANK DROP OFF AND LOAD, PROCEED STRAIGHT INTO RANDBURG TAXI RANK DROP OFF AND LOAD AND RETURN BACK THE SAME ROUTE TO MIDRAND TAXI RANK.

- 7.1.1.3 MIDRAND MAIN TAXI RANK @ HALFWAY HOUSE (Origin), Vorna Valley (Albertyn St & Harry Gaulaun Drive) (Destination) - GPCOJ(ARMSTA)0217 (1001KN1000IA00138628)FROM MIDRAND TAXI RANK LOAD, TURN LEFT INTO OLD PRETORIA MAIN ROAD, TURN RIGHT INTO LE ROUX ROAD, TURN RIGHT INTO HARRY GALAUN ROAD, PROCEED STRAIGHT INTO VORNA VALLEY SHOPPING CENTRE TAXI RANK DROP OFF AND LOAD AND RETURN BACK THE SAME ROUTE TO MIDRAND TAXI RANK.
- 7.1.1.3 MIDRAND MAIN TAXI RANK (Origin), KYALAMI TEMPORARY ALLOCATED TAXI RANNK (Destination) -GPCOJ(ARMSTA)0218(1001KO1001NT00138629)FROM MIDRAND TAXI RANK LOAD, TURN RIGHT INTO OLD PRETORIA MAIN ROAD, TURN LEFT INTO ALEXANDRA ROAD, TURN LEFT INTO VAN HEERDEN ROAD, TURN RIGHT 7TH ROAD, TURN LEFT INTO WALTON ROAD, PROCEED STRAIGHT INTO NATURE STREET, AND TURN LEFT INTO R55,PROCEED STRAIGHT INTO KYALAMI TEMPORARY ALLOCATED TAXI RANK CORNER MAIN ROAD KENNILWORTH STREET DROP OFF AND LOAD AND RETURN BACK THE SAME ROUTE TO MIDRAND TAXI RANK.
- 7.1.1.4 ALEXANDRA MAIN TAXI RANK @ 15TH AVENUE (Origin), Centurion (Destination) GPCOJ(ARMSTA)0215 (1001KI11002Z10138626)FROM 15TH AVENUE TAXI RANK IN ALEXANDRA LOAD, TURN LEFT INTO ROOSEVELDT STREET, TURN LEFT INTO LOMBARD ROAD, TURN RIGHT INTO FAR EAST BANK DRIVE, PROCEED STRAIGHT INTO NORTH WAY, TURN RIGHT INTO OLD PRETORIA ROAD, TURN LEFT INTO WOODMEAD DRIVE, TURN RIGHT INTO NI, TURN LEFT INTO ALLANDALE ROAD, TURN RIGHT INTO HARRY GALAUN STREET, PROCEED STRAIGHT INTO LEVER ROAD, TURN RIGHT INTO 6TH ROAD, TURN LEFT INTO 14TH ROAD, AV VODAWORLD DROP OFF AND LOAD, TURN LEFT INTO COURROUGH STREET, TURN RIGHT INTO M36, SAMRAND DROP OFF AND LOAD, PROCEED STRAIGHT INTO RANTJIES TEMPORARY ALLOCATED TAXI RANK DROP OFF AND LOAD AND RETURN BACK SAME ROUTE TO 15TH AVENUE TAXI RANK.
- 7.1.1.4 ALEXANDRA PAN AFRICA TAXI RANK (Origin), Centurion (Centurion) (Destination) -GPCOJ(ARMSTA)0215A1(1001NM1205MG10138627) ALEXANDRA PAN AFRICAN TAXI RANK RANTJIES TEMPORARY ALLOCATED TAXI RANK FROM ALEXANDRA PAN AFRICAN TAXI RANK LOAD,TURN LEFT NTO 3RD STRET,TURN RIGHT INTO WATT STREET,TURN RIGHT INTO OLD PRETORIA ROAD,PROCEED STRAIGHT AND TURN LEFT INTO ALLANDALE ROAD,TURN RIGHT INTO OLD PRETORIA ROAD, TURN LEFT INTO WOODMEAD DRIVE,TURN RIGHT INTO N1,TURN LEFT INTO ALLANDALE ROAD,TURN RIGHT INTO HARRY GALAUN STREET,PROCEED STRAIGHT INTO N1,TURN LEFT INTO ALLANDALE ROAD,TURN RIGHT INTO HARRY INTO WODAWORLD DROP OFF AND LOAD,TURN LEFT INTO COURROUGH STREET,TURN RIGHT INTO ATH ROAD,AT VODAWORLD DROP OFF AND LOAD,TURN LEFT INTO COURROUGH STREET,TURN RIGHT INTO RIETSPRUIT ROAD,TURN RIGHT INTO M36,SAMRAND DROP OFF AND LOAD,PROCEED STRAIGHT INTO RANTJIES TEMPORARY ALLOCATED TAXI RANK DROP OFF AND LOAD AND RETURN BACK SAME ROUTE TO PAN AFRICAN TAXI RANK.
- 7.1.1.4 ALEXANDRA MAIN TAXI RANK @ 15TH AVENUE (Origin), WOODMEAD (R55) (Midrand) (Destination) -GPCOJ(ARMSTA)0214(1001KI136J4200138624)FROM ALEXANDRA PAN AFRICAN TAXI RANK LOAD, TURN LEFT NTO 3RD STREET TURN RIGHT INTO WATT STREET, TURN RIGHT INTO OLD PRETORIA ROAD, TURN LEFT INTO WOODMEAD DRIVE, PROCEED STRAIGHT INTO R55, DROP OFF AND LOAD, PROCEED STRAIGHT INTO OLIVENHOUTBOSCH TAXI RANK DROP OFF AND LOAD AND RETURN BACK SAME ROUTE TO PAN AFRICAN TAXI RANK. ALTINATIVE: FROM 15TH AVENUE TAXI RANK IN ALEXANDRA LOAD, TURN LEFT INTO ROOSEVELDT STREET. TURN RIGHT INTO 16TH AVENUE, TURN LEFT INTO LONDON ROAD, LEFT INTO N3, RIGHT INTO N1 SOUTH, OFFRAMP AND TURN RIGHT INTO R55, LEFT INTO R55/ WOODMEAD, TURN RIGHT INTO MAXWELL DRIVE DROP OFF AND LOAD, TURN LEFT TO ALLENDALE ROAD OFFFLOAD AND LOAD, TURN RIGHT INTO WILLOWAY DRIVE, TURN RIGHT INTO MAPLE AVENUE, LEFT INTO LYNDRO DRIVE, RETURN BACK TO ALLANDALE ROAD. RIGHT INTO R55 PROCEED TO KHAYALAMI TAXI RANK LOAD AND OFFLOD, TURN RIGHT INTO ARTHURWEG LOAD AND OFFLOAD, PROCEED TO NEPTON STREET LOAD AND OFFLOAD, PROCEED AND JOOIN WALTON ROAD LOAD AND OFFLOAD, PROCEED TO GILLFORD AND WILTON ROAD, LEFT INTO 7TH ROAD LOAD AND OFFLOAD, PROCEED TO GARDEN ROAD LOAD AND OFFLOAD AT MIMOSA ROAD, PROCEED TURN LEFT INTO PLANTATION ROAD, TURN RIGHT INTO SUMMIT ROAD R562, PROCEED TO SAVANAH HILL LOAD AND OFFLOAD, RETURN TO R562, PROCEED AND TURN RIGHT INTO R55, PROCEED AND TURN LEFT INTO WATERBACK ROAD, RIGHT INTO MORODI STREET OFFLOAD AND LOAD, PROCEED TO BOKAN STREET, PROCEED TO OLIVANHOUTBOCH TAXI RANK, BACK THE SAME ROUTE
- 7.1.1.4 ALEXANDRA PAN AFRICA TAXI RANK (Origin), WOODMEAD (R55) (Midrand) (Destination) -

GPCOJ(ARMSTA)0214A1(1001NM135NIL00138625)FROM ALEXANDRA PAN AFRICAN TAXI RANK LOAD, TURN LEFT NTO 3RD STREET, TURN RIGHT INTO WATT STREET, TURN RIGHT INTO OLD PRETORIA ROAD, TURN LEFT INTO WOODMEAD DRIVE, PROCEED STRAIGHT INTO R55, DROP OFF AND LOAD, PROCEED STRAIGHT INTO OLIVENHOUTBOSCH TAXI RANK DROP OFF AND LOAD AND RETURN BACK SAME ROUTE TO PAN AFRICAN TAXI RANK.

- 7.1.1.4 ALEXANDRA PAN AFRICA TAXI RANK (Origin), HELEN (Buccleugh) (Destination) -GPCOJ(ARMSTA)0212A1(1001NM136IIH00138622)FROM ALEXANDRA PAN AFRICAN TAXI RANK LOAD,TURN LEFT NTO 3RD STREET,TURN RIGHT INTO WATT STREET ,TURN RIGHT INTO OLD PRETORIA ROAD,PROCEED STRAIGHT INTO CORNER NORTHWAY AND OLD PRETORIA ROAD DROP OFF AND LOAD,PROCEED STRAIGHT AND TURN RIGHT INTO GIBSON DRIVE WEST,TURN LEFT INTO BUCCLEUCH RYLAAN,TURN LEFT INTO MARGARET AVENUE,TURN LEFT INTO HELEN STREET, DROP OFF AND LOAD, INTO BUCCLEUCH TEMPORARY ALLOCATED TAXI RANK AND RETURN BACK SAME ROUTE TO ALEXANDRA PAN AFRICAN TAXI RANK.
- 7.1.1.4 ALEXANDRA MAIN TAXI RANK @ 15TH AVENUE (Origin), HELEN (Buccleugh) (Destination) -GPCOJ(ARMSTA)0212(1001KI136IIH00138623)FROM 15TH AVENUE TAXI RANK IN ALEXANDRA LOAD, TURN LEFT INTO ROOSEVELD STREET, TURN LEFT INTO LOMBARDY ROAD,TURN RIGHT INTO FAR EAST DRIVE,PROCEED STRAIGHT INTO CORNER NORTH WAY AND OLDENSWAY DROP OFF AND LOAD ,TURN RIGHT INTO OLD PRETORIA ROAD,TURN RIGHT INTO GIBSON DRIVE WEST ,TURN LEFT INTO BUCCLEUGH DRIVE,TURN LEFT INTO MARGARET AVENUE,TURN LEFT INTO HELEN STREET DROP OFF AND LOAD.

RETURN ROUTE :TURN LEFT INTO ALLISSON AVENUE,TURN RIGHT INTO BUCCLEUCH DRIVE, AND RETURN BACK SAME ROUTE TO 15TH AVENUE TAXI RANK.

7.1.1.4 ALEXANDRA PAN AFRICA TAXI RANK (Origin), Leeukop Prison (M71 Highway) (Destination) -GPCOJ(ARMSTA)0208A1(1001NM1000GL00138620)FROM ALEXANDRA PAN AFRICAN TAXI RANK LOAD, TURN LEFT INTO 3RD STREET, TURN RIGHT INTO WATT STREET , TURN RIGHT INTO OLD PRETORIA ROAD., TURN LEFT INTO MARLBORO DRIVE, TURN RIGHT INTO BOWLING, TURN LEFT INTO SOUTH ROAD, TURN RIGHT INTO RIVONIA ROAD, TURN LEFT INTO WITKOPPEN STREET , TURN RIGHT INTO MAIN ROAD(R55), INTO LEEUWKOP PRISON TEMPORARY ALLOCATED TAXI RANK DROP OFF AND LOAD AND RETURN BACK SAME ROUTE TO PAN AFRICAN TAXI RANK.

(JOINT VENTURE – ATA)

- 7.1.1.4 ALEXANDRA MAIN TAXI RANK @ 15TH AVENUE (Origin), Leeukop Prison (M71 Highway) (Destination) -GPCOJ(ARMSTA)0209(1001KI1000GL00138621)FROM 15TH AVENUE TAXI RANK IN ALEXANDRA LOAD, TURN RIGHT INTO ROOSEVELDT, TURN LEFT INTO 13TH AVENUE,TURN RIGHT INTO LONDON ROAD,TURN RIGHT INTO OLD PRETORIA ROAD,TURN LEFT INTO MARLBORO DRIVE, TURN RIGHT INTO BOWLING ROAD,TURN LEFT INTO SOUTH STREET,TURN RIGHT INTO RIVONIA ROAD,TURN LEFT INTO WITKOPPEN ROAD,TURN RIGHT INTO UMHLANGA AVENUE,TURN LEFT INTO UMKOMAAS STREET,TURN RIGHT INTO ISIPINGO ROAD,TURN RIGHT INTO LEEUKOP STAIRS DROP OFF AND LOAD AND RETURN BACK SAME ROUTE TO 15TH AVENUE TAXI RANK. (JOINT VENTURE –ATA)
- 7.1.1.4 ALEXANDRA MAIN TAXI RANK @ 15TH AVENUE (Origin), Morningside (Sandton / Rosebank) (Destination) -GPCOJ(ARMSTA)0207A1(1001KI1205X700138618)FROM ALEXANDRA PAN AFRICAN TAXI RANK LOAD,TURN LEFT INTO 3RD STREET,TURN RIGHT INTO WATT STREET ,TURN RIGHT INTO OLD PRETORIA ROAD.,TURN LEFT INTO MARLBORO DRIVE,TURN RIGHT INTO BOWLING,TURN LEFT INTO SOUTH ROAD,TURN RIGHT INTO RIVONIA ROAD TURN LEFT INTO OUTSPAN, TURN RIGHT INTO BALLYCLARE DRIVE, TURN RIGHT INTO COLLERAIN ROAD, TURN LEFT INTO SUMMIT ROAD,TURN RIGHT INTO CORNER BRYANSTON DRIVE AND CAMBRIDGE ROAD AT MORNINGSIDE DROP OFF AND LOAD AND RETURN BACK THE SAME WAY TO PAN AFRICAN TAXI RANK

(JOINT VENTURE -ATA).

7.1.1.4 ALEXANDRA MAIN TAXI RANK @ 15TH AVENUE (Origin), Leeukop Prison (M71 Highway) (Destination) -GPCOJ(ARMSTA)0208 (1001KI1000GL00138619)ALEXANDRA 15TH AVENUE TAXI RANK LEEUKOP PRISON TEMPORARY ALLOCATED TAXI RANK FROM 15TH AVENUE TAXI RANK IN ALEXANDRA LOAD, TURN RIGHT INTO ROOSEVELDT, TURN LEFT INTO 13TH AVENUE, TURN RIGHT INTO LONDON ROAD, TURN RIGHT INTO OLD PRETORIA ROAD, TURN LEFT INTO MARLBORO DRIVE, TURN RIGHT INTO BOWLING ROAD, TURN LEFT INTO SOUTH STREET, TURN RIGHT INTO RIVONIA ROAD, TURN RIGHT INTO BALLY CLARE DRIVE, TURN RIGHT INTO COLERAINE DRIVE, TURN LEFT INTO SUMMIT ROAD, TURN RIGHT INTO DOVENSHIRE AVENUE, TURN RIGHT INTO CAMBRIDGE ROAD, PROCED STRAIGHT INTO UMHLANGA AVENUE, TURN LEFT INTO UMKOMAAZ STREET, TURN RIGHT INTO ISIPINGO STREET, TURN RIGHT INTO DROP OFF AND LOAD AND RETURN BACK SAME ROUTE TO 15TH AVENUE TAXI RANK

(JOINT VENTURE-ATA)

7.1.1.5 ALEXANDRA MAIN TAXI RANK @ 15TH AVENUE (Origin), Morningside (Sandton / Rosebank) (Destination) -GPCOJ(ARMSTA)0207(1001KI1205X700138616)FROM 15TH AVENUE TAXI RANK IN ALEXANDRA, TURN RIGHT INTO ROOSEVELDT, TURN LEFT INTO 13TH AVENUE, TURN RIGHT INTO LONDON ROAD, PROCEED STRAIGHT INTO AWRIGHT STREET, TURN TURN LEFT INTO GRAYSTON, TURN RIGHT INTO RIVONIA ROAD, TURN LEFT INTO OUTSPAN, TURN RIGHT INTO BALLYCLARE DRIVE, TURN RIGHT INTO COLLERAIN ROAD, TURN LEFT INTO CORNER BRYANSTON DRIVE AND CAMBRIDGE ROAD AT MORNINGSIDE DROP OFF AND LOAD AND RETURN BACK THE SAME WAY TO 15TH AVENUE TAXI RANK

(JOINT VENTURE -ATA).

- 7.1.1.5 ALEXANDRA MAIN TAXI RANK @ 15TH AVENUE (Origin), FOURWAYS TEMPORARY ALLOCATED TAXI RANK (Destination) - GPCOJ(ARMSTA)0206 (1001KI1001NS00138617)ALEXANDRA 15TH AVENUE TAXI RANK FOURWAYS MALL TEMPORARY ALLOCATED TAXI RANK FROM 15TH AVENUE TAXI RANK IN ALEXANDRA LOAD, TURN RIGHT INTO ROOSEVELDT, TURN RIGHT 16TH AVENUE, TURN LEFT INTO LONDON ROAD,TURN LEFT INTO N3,PROCEED STRAIGHT INTO WESTERN BYPASS,TURN RIGHT INTO WILLIAM NICOLE DRIVE,TURN LEFT INTO FOURWAYS BLVD, TURN LEFT INTO FOURWAYS MALL TEMPPORARY ALLOCATED TAXI RANK DROP OF AND LOAD AND RETURN BACK THE SAME ROUTE TO 15TH AVENUE TAXI RANK.
- 7.1.1.5 ALEXANDRA MAIN TAXI RANK @ 15TH AVENUE (Origin), ATTERIDGEVILLE MPHALANE MAIN TAXI RANK (Destination) - GPCOJ(ARMSTA)0241 (1001KI1001QV10138754)FROM 15TH AVENUE TAXI RANK IN ALEXANDRA LOAD, TURN RIGHT INTO ROOSEVELDT, TURN RIGHT 16TH AVENUE, TURN LEFT INTO LONDON ROAD, TURN LEFT INTO N3,TURN RIGHT INTO N1,TURN LEFT INTO R55,PROCEED STRAIGHT INTO QUAGGA ROAD,TURN LEFT INTOMAUNDE STREET,TURN LEFT TNTO MPHALANE STREET,TURN RIGHT INTO ATTERIDGEVILLE TAXI RANK DROP OFF AND LOAD,AND RETURN BACK SAME ROUTE TOP 15TH AVENUE TAXI RANK.
- 7.1.1.5 ALEXANDRA PAN AFRICA TAXI RANK (Origin), ATTERIDGEVILLE MPHALANE MAIN TAXI RANK (Destination) -GPCOJ(ARMSTA)0241A1 (1001NM1001QV10138759)FROM ALEXANDRA PAN AFRICAN TAXI RANK LOAD, TURN LEFT INTO 3RD STREET, TURN RIGHT INTO WATT STREET, TURN RIGHT INTO OLD PRETORIA ROAD, TURN LEFT INTO MARLBORO DRIVE, TURN RIGHT INTO N1, TURN LEFT INTO R55, PROCEED STRAIGHT INTO QUAGGA ROAD, TURN LEFT INTO MAUNDE STREET, TURN LEFT INTO MPHALANE STREET, TURN RIGHT INTO ATTERIDGEVILLE TAXI RANK DROP OFF AND LOAD, AND RETURN BACK SAME ROUTE TOP 15TH AVENUE TAXI RANK.

(JOINT VENTURE - ASTOA)

- 7.1.1.5 ALEXANDRA PAN AFRICA TAXI RANK (Origin), Midrand (Diepsloot) (Destination) -GPCOJARMSTA)0213A1(1001NM1205HV00138816)FROM ALEXANDRA PAN AFRICAN TAXI RANK LOAD,TURN LEFT INTO 3RD STRET,TURN RIGHT INTO WATT STREET,TURN RIGHT INTO OLD PRETORIA ROAD,PROCEED STRAIGHT AND TURN LEFT INTO ALLANDALE ROAD,TURN RIGHT INTO OLD PRETORIA ROAD,TURN LEFT TURN LEFT INTO CORPORATE PARK TEMPORARY ALLOCATED TAXI RANK OPPOSITE SHOPPING COMPLEX DROP OFF AND LOAD AND RETURN BACK SAME ROUTE TO ALEXANDR PAN AFRICAN TAXI RANK.
- 7.1.1.5 ALEXANDRA MAIN TAXI RANK @ 15TH AVENUE (Origin), Midrand (Diepsloot) (Destination) GPCOJARMSTA)0213 (1001KI1205HV00138820)FROM 15TH AVENUE TAXI RANK IN ALEXANDRA LOAD TURN RIGHT INTO ROOSEVELDT, TURN RIGHT 16TH AVENUE, TURN LEFT INTO LONDON ROAD, TURN LEFT INTO N3, TURN RIGHT INTO N1 NORTH, TURN RIGHT INTO R562, TURN LEFT INTO OLD PRETORIA ROAD, TURN LEFT INTO CORPORATE PARK TEMPORARY ALLOCATED TAXI RANK OPPOSITE SHOPPING COMPLEX DROP OFF AND LOAD AND RETURN BACK SAME ROUTE TO 15TH AVENUE TAXI RANK.
- 7.1.1.5 Randburg Taxi Rank (Origin), ATTERIDGEVILLE MPHALANE MAIN TAXI RANK (Destination) -GPCOJ(ARMSTA)0243(1000ZB1001QV10138784)FROM RANDBURG TAXI RANK LOAD, TURN LEFT INTO JAN SMUTS, TURN RIGHT INTO JOHN FOSTER DRIVE INTO FERNDALE TAXI RANK DROP OFF AND LOAD, PROCEED WITH JOHN FOSTER DRIVE, INTO MAIN ROAD, TURN LEFT INTO WILLIAM NICOLE DRIVE, TURN RIGHT INTO WESTERN BYPASS, TURN LEFT INTO RIVONIA ROAD, TURN RIGHT INTO NAVASHA ROAD, TURN RIGHT INTO MALINDI STREET, PROCEED AND JOIN MAIN ROAD, TURN RIGHT INTO SHAKESPEARE ROAD, TURN LEFT INTO R55 PROCEED STRAIGHT INTO QUAGGA ROAD, TURN LEFT INTO MAUNDE STREET, TURN LEFT INTO MPHALANE STREET, TURN RIGHT INTO ATTERIDGEVILLE TAXI RANK DROP OFF AND LOAD, AND RETURN BACK SAME ROUTE TO SANDTON TAXI RANK.

(JOINT VENTURE ASTOA),

7.1.1.5 KYALAMI TEMPORARY ALLOCATED TAXI RANNK (Origin), ATTERIDGEVILLE MPHALANE MAIN TAXI RANK (Destination) - GPCOJ(ARMSTA)0244 (1001NT1001QV10138785)KYALAMI TAXI RANK CNR. MAIN ROAD &

KENNILWORTH STREET ATTERIDGEVILLE TAXI RANK FROM KYALAMI TAXI RANK CNR. MAIN ROAD &KENNILWORTH STREET LOAD, PROCEED STRAIGHT INTO R55, PROCEED STRAIGHT INTO QUAGGA ROAD, TURN LEFT INTO MAUNDE STREET, TURN LEFT INTO MPHALANE STREET, TURN RIGHT INTO ATTERIDGEVILLE TAXI RANK DROP OFF AND LOAD, AND RETURN BACK SAME ROUTE TO SANDTON TAXI RANK.

(JOINT VENTURE ASTOA),

- 7.1.1.5 ALEXANDRA PAN AFRICA TAXI RANK (Origin), Sunninghill Main Rank (Edison Street) (Destination) -GPCOJ(ARMSTA)0201A2(1001NM1000I600140639)FROM ALEXANDRA PAN AFRICAN TAXI RANK LOAD, TURN LEFT INTO 3rd STREET, TURN RIGHT INTO WATT STREET,TURN RIGHT INTO OLD PRETORIA ROAD,TURN LEFT INTO MARLBORO DRIVE,TURN RIGHT INTO BOWLING AVENUE,PROCEED STRAIGHT INTO NANYUKI ROAD,TURN LEFT INTO TANA ROAD,PROCEED INTO SUNNING HILL SHOPPING CENTRE TEMPORARY ALLOCATED TAXI RANK AND RETURN BACK THE SAME ROUTE TO ALEXANDRA PAN AFRICAN TAXI RANK.
- 7.1.1.5 ALEXANDRA PAN AFRICA TAXI RANK (Origin), Rivonia (Sandton / Rosebank) (Destination) -GPCOJ(ARMSTA)0205A1(1001NM1205XB00140640)FROM ALEXANDRA PAN AFRICAN TAXI RANK LOAD,TURN LEFT INTO 3RD STREET,TURN RIGHT INTO WATT STREET ,TURN RIGHT INTO OLD PRETORIA ROAD.,TURN LEFT INTO MARLBORO DRIVE,TURN RIGHT INTO BOWLING,TURN LEFT INTO SOUTH ROAD,TURN RIGHT INTO EAST ROAD,TURN LEFT INTO ALLON ROAD,ROAD, TURN LEFT INTO CORNER WITKOPPEN ROAD AND RIVONIA ROAD DROP OFF AND LOAD AND RETURN BACK SAME ROUTE TO 15TH AVENUE TAXI RANK IN ALEXANDRA.
- 7.1.1.6 OLIVAENHOUTBOSCH TEMPORARY ALLOCATED TAXI RANK (Origin), JOHANNESBURG JACK MINCER TAXI RANK (Destination) - GPCOJ(ARMSTA)0219A(10024C1001YI00176646)FROM OLIVENHOUTBOCH TAXI RANK PROCEED STRAIGHT TO AND JOIN BOKAN STREET, TURN LEFT MORODI STREET, TURN RIGHT INTO WATERBACK STREET, LEFT INTO R55, PROCEED STAIGHT AND JOIN R562, LEFT INTO PLANTATION ROAD, PROCEED TO MIMOSA ROAD LOAD AND OFFLOAD, PROCEED AND JOIN GARDEN ROAD, PROCEED WILTON AND GILLFORD,PROCEED TO NEPTON STREET LOAD AND OFFLOAD, LEFT INTO ARTHURWEG LOAD AND OFFLOAD, PROCEED STRAIGHT TO KHAYALAMI TAXI RANK,LOAD AND OFFLOAD,RETURN BACK TO R55,TURN RIGHT INTO N1, TURN LEFT INTO HOUGHTON DRIVE, TURN RIGHT INTO WILLIE STREET,PROCEED STRAIGHT INTO CLARENDON PLACE ,PROCEED STRAIGHT INTO KLEIN STREET,TURN LEFT INTO PLEIN STREET,TURN LEFT INTO TWIST STREET ,TURN LEFT INTO JACK MINCER TAXI RANK DROP OFF AND LOAD AND RETURN BACK SAME ROUTE TO OLIVENHOUTBOSCH TEMPORARY ALLOCATED TAXI RANK.
- 7.1.1.6 ALEXANDRA MAIN TAXI RANK @ 15TH AVENUE (Origin), DAVEYTON SQUARE TAXI RANK (Destination) -GPCOJ(ARMTA)BTA 1201JV(1001KI1001TP10192788)FROM ALEXANDRA MAIN TAXI RANK LOAD AND TURN RIGHT INTO 3RD STREET, PROCEED STRAIGHT AND TURN LEFT INTO ARKWRIGHT STREET, PROCEED STRAIGHT AND ON RAMP INTO N3, PROCEED STRAIGHT AND TURN LEFT INTO R12, PROCEED STRAIGHT AND OFF RAMP INTO MODDERFONTEIN B/R51 ROAD, TURN RIGHT INTO KINGSWAY STREET, PROCEED STRAIGHT AND TURN LEFT INTO HEALD STREET AND LEFT INTO ESSELEN STREET, TURN LEFT INTO MMOKI STREET AND RIGHT INTO EMBUSWENI STREET, PROCEED STRAIGHT INTO DAVETON SQUARE TAXI RANK OFFLOAD AND LOAD, RETURN BACK THE ROUTE.NB: (JOINT VENTURE WITH BENONI TAXI ASSOCIATION)
- 7.1.1.6 MIDRAND MAIN TAXI RANK (Origin), DAVEYTON SQUARE TAXI RANK (Destination) GPCOJ(ARMTA) BTA 1204JV(1001KO1001TP10192791)FROM MIDRAND TAXI RANK PROCEED STRAIGHT INTO OLD PRETORIA ROAD, PROCEED AND JOIN MOTORWAY ROAD, PROCEED AND JOIN N1, PROCEED AND JOIN N3, PROCEED AND JOIN N12, PROCEED AND JOIN MODDERFONTEIN B/R51 ROAD, TURN RIGHT INTO KINGSWAY STREET, PROCEED STRAIGHT AND TURN LEFT INTO HEALD STREET AND LEFT INTO ESSELEN STREET, TURN LEFT INTO MOOKI STREET AND RIGHT INTO EMBUSWENI STREET, PROCEED STRAIGHT INTO DAVETON SQUARE TAXI RANK OFFLOAD AND LOAD, RETURN BACK THE ROUTE. NB: (JOINT VENTURE WITH BENONI TAXI ASSOCIATION)
- 7.1.1.6 ALEXANDRA MAIN TAXI RANK @ 15TH AVENUE (Origin), Dunswart North JUNCTION (Destination) GPCOJ(ARMTA) BTA 1206JV(1001KI1000J210192792)FROM ALEXANDRA TAXI RANK TURN RIGHT INTO 3RD STREET, LEFT INTO ARKWRIGHT STREET PROCEED STRAIGHT AND JOIN LONDON ROAD, TURN LEFT AND JOIN N3 MOTORWAY, PROCEED STRAIGHT AND TURN LEFT INTO N12, OFF RAMP AND TURN RIGHT INTO ATLAS ROAD AND LEFT INTO COMMISSIONER STREET, PROCEED STRAIGHT INTODUNSWART JUNCTION TAXI RANK OFFLOAD AND LOAD. RETUN BACK THE SAME ROUTE NB: (JOINT VENTURE WITH BENONI TAXI ASSOCIATION)
- 7.1.1.6 ALEXANDRA MAIN TAXI RANK @ 15TH AVENUE (Origin), DAVEYTON SQUARE TAXI RANK (Destination) -GPCOJ(ARMTA) BTA 1205JV(1001KI1001TP10192789)FROM RANDBURG TAXI RANK PROCEED AND TURN LEFT INTO JAN SMUTS STREET, PROCEED STRAIGHT AND JOIN BRAAMFISCHER DRIVE, PROCEED AND JOIN MAI REEF ROAD, PROCEED STRAIGHT AND JOIN WILLIAM NICOLE DRIVE AND TURN RIGHT AND JOIN N1 MOTORWAY, PROCEED AND JOIN N3, PROCEED TO JOIN N12 TO KINGS WAY AND JOIN MODDERFONTEIN B/R51 ROAD, TURN RIGHT INTO KINGSWAY STREET, PROCEED STRAIGHT AND TURN LEFT INTO HEALD

STREET AND LEFT INTO ESSELEN STREET, TURN LEFT INTO MOOKI STREET AND RIGHT INTO EMBUSWENI STREET, PROCEED STRAIGHT INTO DAVETON SQUARE TAXI RANK OFFLOAD AND LOAD, RETURN BACK THE ROUTE. NB: (JOINT VENTURE WITH BENONI TAXI ASSOCIATION

- 7.1.1.6 SANDTON TAXI RANK (Origin), DAVEYTON SQUARE TAXI RANK (Destination) GPCOJ(ARMTA) BTA 1202JV(1001NO1001TP10192790)FROM SANDTON TAXI RANK LOAD AND TURN RIGHT INTO WET STREET, TURN LEFT INTO KATHERINE STREET, PROCEED STRAIGHT AND TURN RIGHT INTO MARLBORO DRIVE, PROCEED AND JOIN N3, PROCEED STRAIGHT AND TRURN LEFT INTO R12 (TOTOWAY), PROCEED STRAIGHT AND TURN LEFT INTOMODDERFONTEI B ROAD, TURN RIGHT INTO KINGSWAY STREET, PROCEED STRAIGHT AND TURN LEFT INTO HEALD STREET AND LEFT INTO ESSELEN STREET, TURN LEFT INTO MMOKI STREET AND RIGHT INTO EMBUSWENI STREET, PROCEED STRAIGHT INTO DAVETON SQUARE TAXI RANK OFFLOAD AND LOAD, RETURN BACK THE ROUTE. NB: (JOINT VENTURE WITH BENONI TAXI ASSOCIATION)
- 7.1.1.6 Woodmead Shopping Centre (R55 and van Reenen St) (Origin), DAVEYTON SQUARE TAXI RANK (Destination) -GPCOJ(ARMTA) BTA 1203JV(1000I71001TP10192793)FROM WOODMEAD TAXI RANK LOAD AND TURN LEFT INTO WOODMEAD DRIVE, PROCEED STRAIGHT AND TURN RIGHT INTO OLD MAIN PRETORIA ROAD, PROCEED STRAIGHT AND TURN LEFT INTO NORTH WAY DRIVE, PROCEED AND TURN LEFT INTO MARLBORO DRIVE, PROCEED STRAIGHT AND JOIN N3, PROCEED STRAIGHT AND JOIN N12 MOTORWAY ROAD, PROCEED AND TURN LEFT INTO R51, TURN RIGHT INTO KINGSWAY STREET, PROCEED STRAIGHT AND TURN LEFT INTO N3 MOTORWAY, PROCEEED AND JOIN ESSELEN STREET, TURN LEFT INTO MOOKI STREET, TURN RIGHT INTO EMBUSWENI STREET, PROCEED STRAIGHT INTO CBD SUARE TAXI RANK OFFLOD AND LOAD. RETURN BACK THE SAME ROUTE. NB: (JOINT VENTURE WITH BENONI TAXI ASSOCIATION)
- 7.1.1.6 ALEXANDRA MAIN TAXI RANK @ 15TH AVENUE (Origin), Thohoyandou (Thohayandou) (Destination) -GPCOJ(ARMSTA) 0261A1(1001KI5209HL10196580)INT ALEXANDRA 15TH AVENUE TAXI RANK VENDA (THOHOYANDOU) SIBASA TAXI RANK FROM ALEXANDRA PAN AFRICA TAXI RAN LOAD, TURN LEFT INTO 3RD STREET, TURN RIGHT INTO OLD PRETORIA MAIN ROAD PROCEED STRAIGHT AND TURN RIGHT INTO MARKET STREET AND TURN LEFT INTO MIDRAND TAXI RANK LOAD, RETURN BACK TO OLD PRETORIA ROAD, TURN LEFT INTO NEW ROAD, PROCEED AND JOIN N1 PROCEED STRAIGHT AND JOIN BEN SCHOEMAN, PROCEED AND JOIN POTGIETER STREET, TURN RIGHT BOOM STREET, TURN LEFT INTO HAMMANSKRAAL ROAD R101 PROCEED STRAIGHT AND PASS THE FOLLOWING TOWNS: HAMMANSKRAAL DROP OFF, PIENAARSRIVER, BELA-BELA, MODIMOLELLE, MOOKGOPONG DROP OFF, MOKOPANE DROP OFF, PROCEED STRAIGHT TO POLOKWANE AND TURN LEFT INTO GROBLER STREET, TURN LEFT INTO MARKET STREET, PROCEED AND TURN LEFT INTO EXCELSIOR STREET, TURN RIGHT INTO PIETERSBURG INDIAN COMPLEX TEMPORARY ALLOCATED, PROCEED TURN LEFT INTO N1, TURN RIGHT INTO R528, PROCEED AND TURN LEFT INTO VUWANI ROAD, TURN LEFT INTO D1253, TURN RIGHT INTO R524, PROCEED AND TURN LEFT INTO MAN ROAD TO SIBASA TAXI, PROCEED TO MOTALE BAND TAXI RANK AND BACK THE SAME ROUTE
- 7.1.1.6 ALEXANDRA PAN AFRICA TAXI RANK (Origin), Thohoyandou (Thohayandou) (Destination) GPCOJ(ARMSTA) 0262A2 INT(1001NM5209HL10196581)FROM ALEXANDRA PAN AFRICA TAXI RAN LOAD, TURN LEFT INTO 3RD STREET, TURN RIGHT INTO OLD PRETORIA MAIN ROAD PROCEED STRAIGHT AND TURN RIGHT INTO MARKET STREET AND TURN LEFT INTO MIDRAND TAXI RANK LOAD, RETURN BACK TO OLD PRETORIA ROAD, TURN LEFT INTO NEW ROAD, PROCEED AND JOIN N1 PROCEED STRIAGHT AND JOIN BEN SCHOEMAN, PROCEED AND JOIN POTGIETER STREET, TURN RIGHT BOOM STREET, TURN LEFT INTO HAMMANSKRAAL ROAD R101 PROCEED STRAIGHT AND PASS THE FOLLOWING TOWNS: HAMMANSKRAAL DROP OFF, PIENAARSRIVER, BELA-BELA, MODIMOLELLE, MOOKGOPONG DROP OFF, MOKOPANE DROP OFF, PROCEED STRAIGHT TO POLOKWANE AND TURN LEFT INTO GROBLER STREET, TURN RIGHT INTO MARKET STREET, PROCEED AND TURN LEFT INTO EXCELSIOR STREET, TURN RIGHT INTO PIETERSBURG INDIAN COMPLEX, PROCEED AND TURN RIGHT TO JOIN R523 TO SILOMU HOSPITAL TAXI RANK, PROCEED TO SIBASA TAXI RANK, PROCEED TO MUTALE BAND TAXI RANK AND BACK THE SAME ROUTE
- 7.1.1.6 OLIVAENHOUTBOSCH TEMPORARY ALLOCATED TAXI RANK (Origin), Thohoyandou (Thohayandou) (Destination) -GPCOJ(ARMSTA) 0271INT(10024C5209HL10196582)FROM OLIVANHOUTBOSCTH TAXI RANK TURN LEFT INTO R559, PROCEED AND TURN INTO N14, PROCEED AND JOIN N1, PROCEED STRIAGHT AND JOIN BEN SCHOEMAN, PROCEED AND JOIN POTGIETER STREET, TURN RIGHT BOOM STREET, TURN LEFT INTO HAMMANSKRAAL ROAD R101 PROCEED STRAIGHT AND PASS THE FOLLOWING TOWNS: HAMMANSKRAAL DROP OFF, PIENAARSRIVER, BELA-BELA, MODIMOLELLE, MOOKGOPONG DROP OFF, MOKOPANE DROP OFF, PROCEED STRAIGHT TO POLOKWANE AND TURN LEFT INTO GROBLER STREET, TURN LEFT INTO MARKET STREET, PROCEED AND TURN LEFT INTO EXCELSIOR STREET, TURN RIGHT INTO PIETERSBURG INDIAN COMPLEX TEMPORARY ALLOCATED, PROCEED TURN RIGHT AND JOIN R524 AT MAKHADO, PROCEED TO SIBASA TAXI RANK, PASS SIBASA TO MUTALE BAND TAXI RANK AND BACK THE SAME ROUTE

ALTINATIVE-1 INT OLIVANHOUTBOSCTH TAXI RANK VENDA (THOHOYANDOU) SIBASA TAXI RANK FROM OLIVANHOUTBOSCTH TAXI RANK TURN LEFT INTO R559, PROCEED AND TURN INTO N14, PROCEED AND JOIN N1, PROCEED STRIAGHT AND JOIN BEN SCHOEMAN, PROCEED AND JOIN POTGIETER STREET, TURN RIGHT BOOM STREET, TURN LEFT INTO HAMMANSKRAAL ROAD R101 PROCEED STRAIGHT AND PASS THE FOLLOWING TOWNS: HAMMANSKRAAL DROP OFF, PIENAARSRIVER, BELA-BELA, MODIMOLELLE, MOOKGOPONG DROP OFF, MOKOPANE DROP OFF, PROCEED STRAIGHT TO POLOKWANE AND TURN LEFT INTO GROBLER STREET, TURN LEFT INTO MARKET STREET, PROCEED AND TURN LEFT INTO EXCELSIOR STREET, TURN RIGHT INTO PIETERSBURG INDIAN COMPLEX TEMPORARY ALLOCATED. PROCEED AND TURN RIGHT INTO R523 TURN LEFT INTO KHAKHU ROAD PROCEED STRAIGHT TO TSHIXWADZA AND PASS MUSWADI TO MUTALE BAND TAXI RANK AND BACK THE SAME ROUTE GPCOJ(ARMSTA) 0273A2 INT OLIVANHOUTBOSCTH TAXI RANK VENDA (THOHOYANDOU) SIBASA TAXI RANK FROM OLIVANHOUTBOSCTH TAXI RANK TURN LEFT INTO R559, PROCEED AND TURN INTO N14, PROCEED AND JOIN N1, PROCEED STRIAGHT AND JOIN BEN SCHOEMAN, PROCEED AND JOIN POTGIETER STREET, TURN RIGHT BOOM STREET, TURN LEFT INTO HAMMANSKRAAL ROAD R101 PROCEED STRAIGHT AND PASS THE FOLLOWING TOWNS: HAMMANSKRAAL DROP OFF, PIENAARSRIVER, BELA-BELA, MODIMOLELLE, MOOKGOPONG DROP OFF, MOKOPANE DROP OFF, PROCEED STRAIGHT TO POLOKWANE AND TURN LEFT INTO GROBLER STREET, TURN LEFT INTO MARKET STREET, PROCEED AND TURN LEFT INTO EXCELSIOR STREET, TURN RIGHT INTO PIETERSBURG INDIAN COMPLEX TEMPORARY ALLOCATED, COMPLEX PROCEED TURN LEFT INTO N1, TURN RIGHT INTO R528, PROCEED AND TURN LEFT INTO VUWANI ROAD, TURN LEFT INTO D1253, TURN RIGHT INTO R524, PROCEED AND TURN LEFT INTO MAN ROAD TO SIBASA TAXI, PROCEED TO MOTALE BAND TAXI RANK AND BACK THE SAME ROUTE GPCOJ(ARMSTA) 0274A3 INT OLIVANHOUTBOSCTH TAXI RANK VENDA (THOHOYANDOU) SIBASA TAXI RANK FROM ÓLIVANHOUTBOSCTH TAXI RANK TURN LEFT INTO R559, PROCEED AND TURN INTO N14, PROCEED AND JOIN N1, PROCEED STRIAGHT AND JOIN BEN SCHOEMAN, PROCEED AND JOIN POTGIETER STREET, TURN RIGHT BOOM STREET, TURN LEFT INTO HAMMANSKRAAL ROAD R101 PROCEED STRAIGHT AND PASS THE FOLLOWING TOWNS: HAMMANSKRAAL DROP OFF, PIENAARSRIVER, BELA-BELA. MODIMOLELLE, MOOKGOPONG DROP OFF, MOKOPANE DROP OFF, PROCEED STRAIGHT TO POLOKWANE AND TURN LEFT INTO GROBLER STREET, TURN LEFT INTO MARKET STREET, PROCEED AND TURN LEFT INTO EXCELSIOR STREET, TURN RIGHT INTO PIETERSBURG INDIAN COMPLEX TEMPORARY ALLOCATED, PROCEED AND TURN RIGHT TO JOIN R523 TO SILOMO HOSPITAL TAXI RANK, PROCEED TO SIBASA TAXI RANK, PROCEED TO MUTALE BAND TAXI RANK AND BACK THE SAME ROUTE

- 7.1.1.7 JOHANNESBURG JACK MINCER TAXI RANK (Origin), Lone creek street temp. rank (Destination) -GPCOJ(ARMSTA)0271(1001YI10024R00199140)FROM JACK MINCER LOAD AND TURN LEFT INTO TWIST STREET/ PROCEED STRAIGHT AND TURN RIGHT INTO CLEARDON PLACE AND PROCEED TO WILLIES STREET, PROCEED AND TURN LEFT INTO HOUGHTON DRIVE AND OFF RAOMP INTO M1, PROCEED STRAIGHT AND JOIN N1 AND OFF RAMP INTO ALLANDALE ROAD AND LEFT INTO LONE GREEK STREET AND LEFT INTO KARKLOOP STREET AND LEFT INTO JUKSKEI VIEW STREET, OFF-LOAD AND LOAD, BACK TO JUKSKEI STREET AND RIGHT INTO MAGWA STREET AND LEFT INTO LONE CREEK STREETAND BACK THE SAME ROUTE. ALTINATIVE: FROM N1 OFF-RAMP INTO WOODMEAD DRIVE (R55), PROCEED AND TURN RIGHT INTO MAXIWELL DRIVE RIGHT INTO JUKSKEI VIEW STREET, OFF-LOAD AND LOAD, BACK TO JUKSKEI STREET AND RIGHT INTO MAGWA STREET AND LEFT INTO LONE CREEK STREETAND BACK TO JUKSKEI STREET AND RIGHT INTO MAGWA STREET AND LEFT INTO LONE CREEK STREETAND BACK TO JUKSKEI STREET AND RIGHT INTO MAGWA STREET AND LEFT INTO LONE CREEK STREETAND BACK TO JUKSKEI STREET AND RIGHT INTO MAGWA STREET AND LEFT INTO LONE CREEK STREETAND BACK TO JUKSKEI STREET AND RIGHT INTO MAGWA STREET AND LEFT INTO LONE CREEK STREETAND BACK THE SAME ROUTE.
- 7.1.1.7 OLIVAENHOUTBOSCH TEMPORARY ALLOCATED TAXI RANK (Origin), Rosebank Killarney mall (Destination) -GPCOJ(ARMSTA)0272(10024C10024S00199141)FROM OLIVANHOUTBOTCH TAXI RANK LOAD AND LEFT INTO R55, PROCEED AND ONRAMP INTO M1 AND OFF RAMP INTO CORLETT DRIVE, TURN LEFT INTO OXFORD ROAD DROP OFF AND LOAD, BACK INTO OXFORD ROAD AND PROCEED STRAIGHT AND LEFT INTO RIVERIA ROAD TO KILLARNEY MALL DROP OFF AND LOAD AND BACK THE SAME ROUTE
- 7.1.1.7 MIDRAND MAIN TAXI RANK @ HALFWAY HOUSE (Origin), Thohoyandou (Thohayandou) (Destination) -GPCOJ(ARMSTA) 0263INT(1001KN5209HL10196584)FROM MIDRAND TAXI RANK CORNER SOUTH STREET AND MARKET STREET LOAD, TURN RIGHT INTO OLD PRETORIA ROAD, PROCEED STRAIGHT AND TURN LEFT INTO NEW ROAD, TURN RIGHT INTO NI NORTH, N1 PROCEED STRIAGHT AND JOIN BEN SCHOEMAN, PROCEED AND JOIN POTGIETER STREET, TURN RIGHT BOOM STREET, TURN LEFT INTO HAMMANSKRAAL ROAD R101 PROCEED STRAIGHT AND PASS THE FOLLOWING TOWNS: HAMMANSKRAAL DROP OFF, PIENAARSRIVER, BELA-BELA, MODIMOLELLE, MOOKGOPONG DROP OFF, MOKOPANE DROP OFF, PIENAARSRIVER, BELA-BELA, MODIMOLELLE, MOOKGOPONG DROP OFF, MOKOPANE DROP OFF, PROCEED STRAIGHT TO POLOKWANE AND TURN LEFT INTO GROBLER STREET, TURN LEFT INTO MARKET STREET, PROCEED AND TURN LEFT INTO EXCELSIOR STREET, TURN RIGHT INTO PIETERSBURG INDIAN COMPLEX, PROCEED TURN LEFT INTO N1, TURN RIGHT INTO R528, PROCEED AND TURN LEFT INTO VUWANI ROAD, TURN LEFT INTO D1253, TURN RIGHT INTO R524, PROCEED AND TURN LEFT INTO MAN ROAD TO SIBASA TAXI, PROCEED TO MOTALE BAND TAXI RANK AND BACK THE SAME ROUTE
- 7.1.1.7 Rabie Ridge (Next to Police Station) (Origin), Thohoyandou (Thohayandou) (Destination) GPCOJ(ARMSTA) 0267INT(1000ID5209HL10196586)FROM STRANDLOPER ROAD AND DASSIEVANGER CRES, TURN LEFT RIEDUIKER ROAD, CONTINUE RIETDUIKER ROAD, CONTINUE DANE ROAD, TURN RIGHT WEST ROAD, TURN RIGHT OLD PRETORIA MAIN (R101) ROAD, TURN LEFT DALE ROAD, CONTINUE KERK STREET, TURN LEFT MARKET STREET, FROM MIDRAND TAXI RANK CORNER SOUTH STREET AND MARKET STREET LOAD,TURN RIGHT INTO OLD PRETORIA ROAD,PROCEED STRAIGHT AND TURN LEFT INTO NEW ROAD,TURN RIGHT INTO NI NORTH, N1 PROCEED STRIAGHT AND JOIN BEN SCHOEMAN, PROCEED AND JOIN POTGIETER STREET, TURN RIGHT BOOM STREET, TURN LEFT INTO HAMMANSKRAAL ROAD R101 PROCEED STRAIGHT AND PASS THE FOLLOWING TOWNS: HAMMANSKRAAL DROP OFF, PIENAARSRIVER, BELA-BELA, MODIMOLELLE, MOOKGOPONG DROP OFF, MOKOPANE DROP OFF, PROCEED STRAIGHT TO POLOKWANE AND TURN LEFT INTO GROBLER STREET, TURN LEFT INTO MARKET STREET, PROCEED AND TURN LEFT INTO EXCELSIOR STREET, TURN RIGHT INTO PIETERSBURG INDIAN COMPLEX TEMPORARY ALLOCATED, PROCEED STRAIGHT AN JOIN R524 AT MAKHADU, TURN LEFT INTO MAN ROAD, PROCEED TO SIBASA TAXI RANK, PASS SIBASA TO MUTALE BAND TAXI RANK AND BACK THE SAME ROUTE

GPCOJ(ARMSTA) 0268A1 INT RABIE RIDGE TAXI RANK VENDA (THOHOYANDOU) SIBASA TAXI RANK FROM STRANDLOPER ROAD AND DASSIEVANGER CRES, TURN LEFT RIEDUIKER ROAD, CONTINUE RIETDUIKER ROAD, CONTINUE DANE ROAD, TURN RIGHT WEST ROAD, TURN RIGHT OLD PRETORIA MAIN (R101) ROAD, TURN LEFT DALE ROAD, CONTINUE KERK STREET, TURN LEFT MARKET STREET, FROM MIDRAND TAXI RANK CORNER SOUTH STREET AND MARKET STREET LOAD,TURN RIGHT INTO OLD PRETORIA ROAD,PROCEED STRAIGHT AND TURN LEFT INTO NEW ROAD,TURN RIGHT INTO NI NORTH, N1 PROCEED STRIAGHT AND JOIN BEN SCHOEMAN, PROCEED AND JOIN POTGIETER STREET, TURN RIGHT BOOM STREET, TURN LEFT INTO HAMMANSKRAAL ROAD R101 PROCEED STRAIGHT AND PASS THE FOLLOWING TOWNS: HAMMANSKRAAL DROP OFF, PIENAARSRIVER, BELA-BELA, MODIMOLELLE, MOOKGOPONG DROP OFF, MOKOPANE DROP OFF, PROCEED STRAIGHT TO POLOKWANE AND TURN LEFT INTO GROBLER STREET, TURN LEFT INTO MARKET STREET, PROCEED AND TURN LEFT INTO EXCELSIOR STREET, TURN RIGHT INTO PIETERSBURG INDIAN COMPLEX PROCEED TURN LEFT INTO N1, TURN RIGHT INTO R528, PROCEED AND TURN LEFT INTO VUWANI ROAD, TURN LEFT INTO D1253, TURN RIGHT INTO R524, PROCEED AND TURN LEFT INTO MAN ROAD TO SIBASA TAXI, PROCEED TO MOTALE BAND TAXI RANK AND BACK THE SAME ROUTE

GPCOJ(ARMSTA) 0269A2 INT RABIE RIDGE TAXI RANK VENDA (THOHOYANDOU) SIBASA TAXI RANK FROM STRANDLOPER ROAD AND DASSIEVANGER CRES, TURN LEFT RIEDUIKER ROAD, CONTINUE RIETDUIKER ROAD, CONTINUE DANE ROAD, TURN RIGHT WEST ROAD, TURN RIGHT OLD PRETORIA MAIN (R101) ROAD, TURN LEFT DALE ROAD, CONTINUE KERK STREET, TURN LEFT MARKET STREET, FROM MIDRAND TAXI RANK CORNER SOUTH STREET AND MARKET STREET LOAD, TURN RIGHT INTO OLD PRETORIA ROAD,PROCEED STRAIGHT AND TURN LEFT INTO NEW ROAD,TURN RIGHT INTO NI NORTH, N1 PROCEED STRIAGHT AND JOIN BEN SCHOEMAN, PROCEED AND JOIN POTGIETER STREET, TURN RIGHT BOOM STREET, TURN LEFT INTO HAMMANSKRAAL ROAD R101 PROCEED STRAIGHT AND PASS THE FOLLOWING TOWNS: HAMMANSKRAAL DROP OFF, PIENAARSRIVER, BELA-BELA, MODIMOLELLE, MOOKGOPONG DROP OFF, MOKOPANE DROP OFF, PROCEED STRAIGHT TO POLOKWANE AND TURN LEFT INTO GROBLER STREET, TURN LEFT INTO MARKET STREET, PROCEED AND TURN LEFT INTO EXCELSIOR STREET, TURN RIGHT INTO PIETERSBURG INDIAN COMPLEX TEMPORARY ALLOCATED, PROCEED AND TURN RIGHT TO JOIN R523 TO SILOMO HOSPITAL TAXI RANK, PROCEED TO SIBASA TAXI RANK, PROCEED TO MUTALE BAND TAXI RANK AND BACK THE SAME ROUTE

GPCOJ(ARMSTA) 0270A3 INT RABIE RIDGE TAXI RANK VENDA (THOHOYANDOU) SIBASA TAXI RANK FROM STRANDLOPER ROAD AND DASSIEVANGER CRES, TURN LEFT RIEDUIKER ROAD, CONTINUE RIETDUIKER ROAD, CONTINUE DANE ROAD, TURN RIGHT WEST ROAD, TURN RIGHT OLD PRETORIA MAIN (R101) ROAD, TURN LEFT DALE ROAD, CONTINUE KERK STREET, TURN LEFT MARKET STREET, FROM MIDRAND TAXI RANK CORNER SOUTH STREET AND MARKET STREET LOAD, TURN RIGHT INTO OLD PRETORIA ROAD, PROCEED STRAIG

- 7.1.1.7 ALEXANDRA MAIN TAXI RANK @ 15TH AVENUE (Origin), Diepsloot(1) (Diepsloot 1) (Destination) -GPCOJ(ARMSTA)0273(1001KI1000GT00199231)From Alexandra 15th taxi rank right into 15th avenue turn left into Roosevelt turn right into 16th avenue turn left into London road turn left into N3 into N1 right into Rivonia road turn left into Witkoppen road proceed straight turn right into William Nichol drive proceed straight turn left into main road turn right into Diepsloot Taxi Rank.
- 7.1.1.7 ALEXANDRA MAIN TAXI RANK @ 15TH AVENUE (Origin), Diepsloot(1) (Diepsloot 1) (Destination) -GPCOJ(ARMSTA)2076(1001KI1000GT00199232)From Alexandra 15th avenue taxi rank turn left into 15th avenue turn left into Vasco da Gam into 1st street turn right into 1st avenue into viola turn left into leed street turn right into Pretoria main road proceed straight turn left into woodmead drive (R55) proceed straight pass woodmead shopping centre proceed straight turn left into summit road proceed straight turn left into William Nichol drive turn right into main road turn right into Diepsloot Taxi Rank.
- 7.1.1.7 ALEXANDRA PAN AFRICA TAXI RANK (Origin), JUKSKEI (Riverclub) (Destination) -GPCOJ(ARMSTA)0282(1001NM135L9P00199468)FROM ALEXANDRA RANK TO WATERFALL CBD TAXI RANK. LOAD AND TURN LEFT INTO 3RD STREET, TURN RIGHT INTO WATT STREET, PROCEED STRAIGHT AND TURN LEFT INTO PRETORIA MAIN ROAD, PROCEED STRAIGHT AND TURN LEFT INTO MARLBORO DRIVE, PROCEED AND ONRAMP ONTO M1 NORTH, PROCEED AND TURN RIGHT INTO MAXWELL DRIVE, PROCEED STRAIGHT AND TURN RIGHT INTO JUKSKEI DRIVE, DROP OFF AND LOAD, PROCEED STRAIGHT AND TURN LEFT INTO MAGWA STREET, PROCEED STRAIGHT AND TURN LEFT INTO JUKSKEI DRIVE, DROP OFF AND LOAD AND BACK THE SAME WAY.
- 7.1.1.7 ALEXANDRA PAN AFRICA TAXI RANK (Origin), Gallo Manor (Alexandra) (Destination) -GPCOJ(ARMSTA)2083(1001NM1205XA00199483)FROM ALEXANDRA TAXI RANK, LOAD AND TURN LEFT INTO 3RD STREET, PROCEED STRAIGHT AND TURN RIGHT INTO WATT STREET, PROCEED STRAIGHT AND TURN LEFT INTO OLD PRETORIA ROAD, PROCEED STRAIGHT AND TURN LEFT INTOMARLBORO DRIVE, PROCEED STRAIGHT AND TURN RIGHT INTO BOWLING DRIVE, PROCEED STRAIGHT AND INTO GALLO-MANOR RANK, DROP OFF AND LOAD BACK THE SAME WAY.
- 7.1.1.7 MIDRAND MAIN TAXI RANK (Origin), WATERFALL CBD TAXI RANK MIDRAND (Destination) -GPCOJ(ARMSTA)2085(1001KO10024T00199487)FROM MIDRAND RANK,LOAD AND TURN LEFT INTO PRETORIA

MAIN ROAD, PROCEED STRAIGHT AND TURN LEFT INTO LE ROUX STREET, PROCEED STRAIGHT AND TURN LEFT INTO BEKKER STREET, PROCEED STRAIGHT AND TURN RIGHT INTO ALLANDALE ROAD PROCEED AND TURN LEFT INTO LONE CREEK STREET, PROCEED AND TURN LEFT INTO MAGWA STREET, DROP OFF AND PROCEED STRAIGHT, TURN RIGHT INTO JUKSKEI VIEW STREET, DROP OFF AND LOAD, PROCEED STRAIGHT AND TURN RIGHT INTO MAGWA STREET, AND BACK THE SAME WAY.

- 7.1.1.7 OLIVENHOUTSBOSCH TAXI RANK (Origin), WATERFALL CBD TAXI RANK MIDRAND (Destination) -GPCOJ(ARMSTA)2087(10024U10024T00199489)FROM OLIEVENHOUTBOSCH TAXI RANK TO,LOAD AND TURN LEFT INTO (R55), PROCEED AND TURN LEFT INTO SUMMIT ROAD (R562), PROCEED STRAIGHT AND TURN RIGHT INTO PLANTATION ROAD, TURN LEFT INTO GARDEN ROAD, PROCEED STRAIGHT INTO SEVEN ROAD, TURN RIGHT INTO HARRY GALAUM DRIVE, PROCEED STRAIGHT INTO BERGER STREET, PROCEED STRAIGHT AND TURN LEFT INTO ALLANDALE ROAD, PROCEED AND TURN LEFT INTO LONE CREEK STREET, PROCEED AND TURN LEFT INTO MAGWA STREET, DROP OFF AND PROCEED STRAIGHT, TURN RIGHT INTO JUKSKEI VIEW STREET, DROP OFF AND LOAD, PROCEED STRAIGHT AND TURN RIGHT INTO JUKSKEI BACK THE SAME WAY.
- 7.1.1.8 JOHANNESBURG JACK MINCER TAXI RANK (Origin), JUKSKEI (Riverclub) (Destination) -GPCOJ(ARMSTA)2084(1001YI135L9P00199484)FROM JOHANNESBURG JACK MINCER TAXI RANK,LOAD AND TURN LEFT INTO TWIST STREET, PROCEED STRAIGHT AND TURN RIGHT INTO CLARENDON PLACE, PROCEED STRAIGHT AND INTO WILLIES STREET, PROCEED STRAIGHT AND TURN LEFT INTO HOUGHTO DRIVE, PROCEED STRAIGHT AND ONRAMP ONTO M1 NORTH, PROCEED STRAIGHT AND ONTO N1 NORTH, PROCEED STRAIGHT AND OFFRAMP ONTO WOODMEAD DRIVE (R55), PROCEED STRAIGHT AND TURN RIGHT INTO MAXWELL DRIVE, PROCEED STRAIGHT AND TURN RIGHT INTO JUKSKEI DRIVE, DROP OFF AND LOAD, PROCEED STRAIGHT AND TURN LEFT INTOP MAGWA STREET, PROCEED STRAIGHT AND TURN LEFT INTO JUKSKEI DRIVE, DROP OFF AND LOAD AND BACK THE SAME WAY.
- 7.1.1.8 JOHANNESBURG JACK MINCER TAXI RANK (Origin), WATERFALL CBD TAXI RANK MIDRAND (Destination) -GPCOJ(ARMSTA)2084A(1001YI10024T00199486)FROM JOHANNESBURG JACK MINCER TAXI RANK, LOAD AND TURN LEFT INTO TWIST STREET, PROCEED STRAIGHT AND TURN RIGHT INTO CLARENDON PLACE, PROCEED STRAIGHT AND INTO WILLIES STREET, PROCEED STRAIGHT AND TURN LEFT INTO HOUGHTO DRIVE, PROCEED STRAIGHT AND ONRAMP ONTO M1 NORTH, PROCEED STRAIGHT AND ONTO N1 NORTH, PROCEED AND OFFRAMP ONTO ALLANDALE ROAD, TURN LEFT INTO ALLANDALE ROAD, PROCEED AND TURN LEFT INTO LONE CREEK STREET, URN LEFT INTO KARKLOOP STREET, PROCEED STRAIGHT AND TURN LEFT INTO JUKSKEI VIEW STREET, DROP OFF AND LOAD. BACK, PROCEED WITH JUKSKEI VIEW , TURN RIGHT INTO MAGWA STREET, PROCEED STRAIGHT AND TURN LEFT INTO LONE CREEK STREET AND CONTINUE BACK THE SAME WAY
- 7.1.1.8 ALEXANDRA PAN AFRICA TAXI RANK (Origin), Thohoyandou (Thohayandou) (Destination) -GPCOJ(ARMSLDTA)026INT(1001NM5209HL10199491)FROM ALEXANDRA PAN AFRICA TAXI RAN LOAD, TURN LEFT INTO 3RD STREET, TURN RIGHT INTO OLD PRETORIA MAIN ROAD PROCEED STRAIGHT AND TURN RIGHT INTO MARKET STREET AND TURN LEFT INTO MIDRAND TAXI RANK LOAD, RETURN BACK TO OLD PRETORIA ROAD, TURN LEFT INTO NEW ROAD, PROCEED AND JOIN N1 PROCEED STRIAGHT AND JOIN BEN SCHOEMAN, PROCEED AND JOIN POTGIETER STREET, TURN RIGHT BOOM STREET, TURN LEFT INTO HAMMANSKRAAL ROAD R101 PROCEED STRAIGHT AND PASS THE FOLLOWING TOWNS: HAMMANSKRAAL DROP OFF, PIENAARSRIVER, BELA-BELA, MODIMOLELLE, MOOKGOPONG DROP OFF, MOKOPANE DROP OFF, PROCEED STRAIGHT TO POLOKWANE AND TURN LEFT INTO GROBLER STREET, TURN LEFT INTO MARKET STREET, PROCEED AND TURN LEFT INTO EXCELSIOR STREET, TURN RIGHT INTO PIETERSBURG INDIAN COMPLEX TEMPORARY ALLOCATED, PROCEED STRAIGHT AN JOIN R524 AT MAKHADO, PROCEED AND TURN LEFT INTO MAN ROAD, PROCEED TO SIBASA, PASS SIBASA TO MUTALE BAND TAXI RANK AND BACK THE SAME ROUTE
- 7.1.1.8 Woodmead Shopping Centre (R55 and van Reenen St) (Origin), Randburg Taxi Rank (Destination) -GPCOJ(ARMSTA)2088(1000I71000ZB00199492)FROM WOODMEAD LOAD AND PROCEED STRAIGHT, TURN RIGHT INTO WOODLAND DRIVE, PROCEED STRAIGHT AND TURN RIGHT INTO KELVIN ROAD, PROCEED STRAIGHT AND TURN LEFT INTO BOWLING AVENUE, PROCEED STAIGHT AND TURN RIGHT INTO BLACKFORD ROAD, LEFT STRAIGHT AND TURN RIGHT INTO RIDGEWAY STREET, PROCEED STRAIGHT AND TURN LEFT INTO EAST STREET, PROCEED STRAIGHT AND TURN RIGHT INTO ALON ROAD, PROCEED STRAIGHT AND TURN LEFT INTO RIVONIA ROAD, PROCEED STRAIGHT AND TURN LEFT INTO OUTSPAN ROAD, PROCEED STRAIGHT AND TURN RUGHT INTO BALLYCLARE DRIVE, PROCEED STRAIGHT AND TURN LEFT INTO NICOL DRIVE, STRAIGHT AND TURN RIGHT INTO PETERPLACE DRIVE, STRAIGHT AND TURN LEFT INTO MAIN ROAD, PROCEED STRAIGHT AND TURN RIGHT INTO PATERPLACE DRIVE, STRAIGHT AND TURN LEFT INTO MAIN ROAD, PROCEED STRAIGHT AND TURN RIGHT INTO JAN SMUTS AVENUE, STRAIGHT AND TURN RIGHT INTO RANDBURG RANK, OFFLOAD AND LOAD BACK THE SAME WAY.
- 7.1.1.8 MIDRAND MAIN TAXI RANK (Origin), Thohoyandou (Thohayandou) (Destination) -GPCOJ(ARMSLDTA)0264A1(1001KO5209HL10199493)FROM MIDRAND TAXI RANK CORNER SOUTH STREET AND MARKET STREET LOAD, TURN RIGHT INTO OLD PRETORIA ROAD, PROCEED STRAIGHT AND TURN LEFT INTO NEW ROAD, TURN RIGHT INTO NI NORTH, N1 PROCEED STRIAGHT AND JOIN BEN SCHOEMAN, PROCEED AND JOIN POTGIETER STREET, TURN RIGHT BOOM STREET, TURN LEFT INTO HAMMANSKRAAL ROAD R101 PROCEED STRAIGHT AND PASS THE FOLLOWING TOWNS: HAMMANSKRAAL DROP OFF, PIENAARSRIVER, BELA-BELA, MODIMOLELLE, MOOKGOPONG DROP OFF, MOKOPANE DROP OFF, PROCEED STRAIGHT TO 146

POLOKWANE AND TURN LEFT INTO GROBLER STREET, TURN LEFT INTO MARKET STREET, PROCEED AND TURN LEFT INTO EXCELSIOR STREET, TURN RIGHT INTO PIETERSBURG INDIAN COMPLEX TEMPORARY ALLOCATED, PROCEED AND JOIN R523 TO SELOMU HOSPITAL TAXI RANK, PROCEED TO SIBASA TAXI RANK, PROCEED TO MUTALE BAND TAXI RANK AND BACK THE SAME ROUTE

- 7.1.1.8 MIDRAND MAIN TAXI RANK (Origin), Thohoyandou (Thohayandou) (Destination) GPCOJ(ARMSLDTA) 0265A2 INT(1001KO5209HL10199494)FROM MIDRAND TAXI RANK CORNER SOUTH STREET AND MARKET STREET LOAD, TURN RIGHT INTO OLD PRETORIA ROAD, PROCEED STRAIGHT AND TURN LEFT INTO NEW ROAD, TURN RIGHT INTO NI NORTH, N1 PROCEED STRIAGHT AND JOIN BEN SCHOEMAN, PROCEED AND JOIN POTGIETER STREET, TURN RIGHT BOOM STREET, TURN LEFT INTO HAMMANSKRAAL ROAD R101 PROCEED STRAIGHT AND PASS THE FOLLOWING TOWNS: HAMMANSKRAAL DROP OFF, PIENAARSRIVER, BELA-BELA, MODIMOLELLE, MOOKGOPONG DROP OFF, MOKOPANE DROP OFF, PROCEED STRAIGHT TO POLOKWANE AND TURN LEFT INTO GROBLER STREET, TURN LEFT INTO MARKET STREET, PROCEED AND TURN LEFT INTO EXCELSIOR STREET, TURN RIGHT INTO PIETERSBURG INDIAN COMPLEX TEMPORARY ALLOCATED, PROCEED STRAIGHT AN JOIN R524 AT MAKHADU, TURN LEFT INTO MAN ROAD, PROCEED TO SIBASA, PASS SIBASA TO MUTALE BAND TAXI RANK AND BACK THE SAME ROUTE
- 7.1.1.8 ALEXANDRA MAIN TAXI RANK @ 15TH AVENUE (Origin), DIEPSLOOT MAIN TAXI RANK (Destination) -GPCOJ(ARMSLTA)2078(1001KI1001RE00199571)FROM ALEXANDRA 15TH TAXI RANK LOAD AND TURN RIGHT INTO 15TH AVENUE THEN LEFT INTO ROOSEVELT, TURN RIGHT INTO 16TH AVENUE THEN LEFT INTO LONDON ROAD AND LEFT INTO N3 INTO N1 TURN RIGHT INTO RIVONIA ROAD, LEFT INTO WITKOPPEN ROAD AND PROCEED TO WILLIAM NOCHOL DRIVE AND TURN LEFT INTO MAIN ROAD AND RIGHT INTO DIEPSLOOT TAXI RANK. ALTINATIVE: LEFT INTO 3RD STREET AND TURN LEFT INTO ARCKWRIGHT AVENUE INTO ANDRIES STREET AND RIGHT INTO M1, PROCEED STRAIGHT AND JOIN N1 AND OFF RAMP INTO OLIFANTSFONTEIN ROAD, PROCEED STRAIGHT INTO SUMMIT ROAD AND RIGHT INTO WILLIAM NICHOL DRIVE AND PROCEED TO MAIN ROAD, TURN RIGHT INTO DIEPSLOOT TAXI RANK.
- 7.1.1.8 FOURWAYS SHOPPING CENTRE MAIN TAXI RANK (Origin), ENNERALE INTERNAL (LOCAL) (Destination) -GPCOJ(ARMSTA)0254(1001LE10020000199572)FROM FOURWAYS TAXI RANK LOAD,TURN RIGHT INTO FOURWAYS BLVD.TURN RIGHT INTO WILLIAM NICOLE DRIVE,TURN RIGHT INTO M1 SOUTH, PROCEED STRAIGHT INTO GRASMERE TOLL PLAZA TURN RIGHT INTO R557,PROCEED STRAIGHT AND TURN LEFT INTO ENNERDALE TAXI RANK DROP OFF AND LOAD AND RETURN BACK SAME ROUTE TO FOURWAYS TAXI RANK.
- 7.1.1.8 ALEXANDRA PAN AFRICA TAXI RANK (Origin), DIEPSLOOT MAIN TAXI RANK (Destination) GPCOJ(ARMSTA) 2078(1001NM1001RE00199504)From Pan Africa Tax Rank turn right into 3rd street turn into left Arckwright Avenue into Andries street turn right into M1 proceed straight into N1 turn left into Olifansfontein road proceed straight and left into Summit road turn left into William Nichol turn right into main road turn right into Diepsloot Taxi Rank.
- 7.1.1.8 ALEXANDRA PAN AFRICA TAXI RANK (Origin), DIEPSLOOT MAIN TAXI RANK (Destination) -GPCOJ(ARMSTA)2078A(1001NM1001RE00199558)FROM PAN AFRICA TAX RANK TURN RIGHT INTO 3RD STREET TURN INTO LEFT ARCKWRIGHT AVENUE INTO ANDRIES STREET TURN RIGHT INTO M1 PROCEED STRAIGHT INTO N1 TURN LEFT INTO OLIFANSFONTEIN ROAD PROCEED STRAIGHT AND LEFT INTO SUMMIT ROAD TURN LEFT INTO WILLIAM NICHOL TURN RIGHT INTO MAIN ROAD TURN RIGHT INTO DIEPSLOOT TAXI RANK
- 7.1.1.9 MIDRAND MAIN TAXI RANK (Origin), Atteridgeville (Pretoria) (Destination) -GPCOJ(ARMSTA)0245(1001KO1205TT10199573)FROM MIDRAND TAXI RANK LOAD, TURN RIGHT INTO OLD PRETORIA ROAD, TURN LEFT INTO R562, TURN RIGHT INMTO R55, PROCEED STRAIGHT INTO QUAGGA ROAD, TURN LEFT INTO MAUNDE STREET, TURN LEFT INTO MPHALANE STREET, TURN RIGHT INTO ATTERIDGEVILLE TAXI RANK DROP OFF AND LOAD, AND RETURN BACK SAME ROUTE TO SANDTON TAXI RANK. (JOINT VENTURE ASTOA).
- 7.1.1.9 RANDBURG MAIN TAXI RANK (Origin), Ennerdale & Lawley Taxi Rank (Destination) -GPCOJ(ARMSTA)0253(1001RB10017M00199574)FROM RANDBURG TAXI RANK LOAD, TURN LEFT INTO JAN SMUTS AVENUE, TURN RIGHT INTO HENDRICK VERWOERD DRIVE, TURN LEFT INTO BOND STREET, TURN RIGHT INTO MAIN AVENUE, TURN LEFT INTO OXFORD STREET, TURN RIGHT INTO STRYDOM DRIVE, TURN LEFT INTO M1 SOUTH, PROCEED STRAIGHT INTO GRASMERE TOLL PLAZA TURN RIGHT INTO R557, PROCEED STRAIGHT AND TURN LEFT INTO ENNERDALE TAXI RANK DROP OFF AND LOAD AND RETURN BACK SAME ROUTE TO RANDBURG TAXI RANK.
- 7.1.1.9 OLIVENHOUTSBOSCH TAXI RANK (Origin), ENNERDALE MAIN TAXI RANK (Main Road & James str) (Destination) -GPCOJ(ARMSTA)0252(10024U10002T00199575)FROM OLIVENHOUTBOSCH TAXI RANK LOAD, TURN LEFT INTO

R55, PROCEED STRAIGHT INTO KYALAMI TAXI RANKLOAD, TURN LEFT INTO R55, PROCEED STRAIGHT AND TURN RIGHT INTO MAXWELL ROAD, TURN LEFT INTO WITKOPPEN ROAD, TURN LEFT INTO RIVONIA ROAD, TURN RIGHT INTO M1 SOUTH, PROCEED STRAIGHT INTO GRASMERE TOLL PLAZA TURN RIGHT INTO R557, PROCEED STRAIGHT AND TURN LEFT INTO ENNERDALE TAXI RANK DROP OFF AND LOAD AND RETURN BACK SAME ROUTE TO OLIVENHOUTBOSCH TAXI RANK.

- 7.1.1.9 SANDTON TAXI RANK (Origin), DIEPSLOOT MAIN TAXI RANK (Destination) -GPCOJ(ARMSTA)2078A1(1001NO1001RE00199576)FROM SANDTON TAXI RANK TURN RIGHT INTO 5TH STREET AND LEFT INTO RIVOONIA ROAD PROCEED STRAIGHT AND TURN LEFT INTO WITKOPPEN ROAD AND PROCEED TO WILLIAM NICHOL DRIVE, PROCEED STRAIGHT AND TURN LEFT INTO MAIN ROAD AND RIGHT INTO DIEPSLOOT TAXI RANK. ALTINATIVE: FORM RIVONIA ROAD PROCEED STRAIGHT AND TURN LEFT INTO WITKOPPEN ROAD AND TURN RIGHT INTO WILLIAM NICHOL DRIVE, PROCEED STRAIGHT MAIN ROAD AND RIGHT INTO DIEPSLOOT TAXI RANK.
- 7.1.1.9 TSUTSUMANI TAXI RANK (Origin), DIEPSLOOT MAIN TAXI RANK (Destination) -GPCOJ(ARMSTA)2078A3(10024V1001RE00199579)FROM TSUTSUMANI TEMPORARY TAXI RANK TURN LEFT INTO EASTBANK DRIVE AND LEFT INTO LONDON ROAD, LEFT INTO N3 TURN RIGHT INTO N1 TURN RIGHT INTO RIVONIA ROAD, LEFT INTO WITKOPPEN ROAD AND PROCEED TO WILLIAM NOCHOL DRIVE AND TURN PROCEED TO MAIN ROAD AND PROCEED TO DIEPSLOOT TAXI RANK.
- 7.1.1.9 ALEXANDRA MAIN TAXI RANK @ 15TH AVENUE (Origin), Randburg Mall (Jan Smuts Ave) (Destination) -GPCOJ(ARMSTA)0221(1001KI1000HM00138632)FROM 15TH AVENUE TAXI RANK IN ALEXANDRA LOAD, TURN RIGHT INTO ROOSEVELDT, TURN LEFT INTO 13TH AVENUE,TURN RIGHT INTO LONDON ROAD,STRAIGHT IINTO ARKWRIGHT ,TURN LEFT INTO GRAYSTON STREET,TURN RIGHT INTO SANTON DRIVE,TURN RIGHT INTO WILLIAM NICOLE DRIVE ,TURN LEFT INTO REPUBLIC ROAD,TURN RIGHT INTO JAN SMUTS AVENUE,TURN LEFT INTO RANDBURG MALL SHOPPING CENTRE TAXI RANK DROP OFF AND LOAD AND RETURN BACK SAME ROUTE TO 15TH AVENUE TAXI RANK.
- 7.1.1.9 MIDRAND MAIN TAXI RANK (Origin), Thohoyandou (Thohayandou) (Destination) GPCOJ(ARMSTA) 0266A3 INT(1001KO5209HL10199577)FROM MIDRAND TAXI RANK CORNER SOUTH STREET AND MARKET STREET LOAD,TURN RIGHT INTO OLD PRETORIA ROAD,PROCEED STRAIGHT AND TURN LEFT INTO NEW ROAD,TURN RIGHT INTO NI NORTH, N1 PROCEED STRIAGHT AND JOIN BEN SCHOEMAN, PROCEED AND JOIN POTGIETER STREET, TURN RIGHT BOOM STREET, TURN LEFT INTO HAMMANSKRAAL ROAD R101 PROCEED STRAIGHT AND PASS THE FOLLOWING TOWNS: HAMMANSKRAAL DROP OFF, PIENAARSRIVER, BELA-BELA, MODIMOLELLE, MOOKGOPONG DROP OFF, MOKOPANE DROP OFF, PROCEED STRAIGHT TO POLOKWANE AND TURN LEFT INTO GROBLER STREET, TURN LEFT INTO MARKET STREET, PROCEED AND TURN LEFT INTO EXCELSIOR STREET, TURN RIGHT INTO PIETERSBURG INDIAN COMPLEX TEMPORARY ALLOCATED, PROCEED AND JOIN R523 TO KHAKHU ROAD TO TSHIXWADZA AND PASS MUSWADI TO MUTALE BAND TAXI RANK AND BACK THE SAME ROUTE
- 7.1.1.9 OLIVENHOUTSBOSCH TAXI RANK (Origin), ATTERIDGEVILLE MPHALANE MAIN TAXI RANK (Destination) -GPCOJ(ARMSTA)0246(10024U1001QV10199578)FROM OLIVENHOUTBOSCH TAXI RANK LOAD, TURN LEFT INTO R55, PROCEED STRAIGHT INTO QUAGGA ROAD, TURN LEFT INTO MAUNDE STREET, TURN LEFT INTO MPHALANE STREET, TURN RIGHT INTO ATTERIDGEVILLE TAXI RANK DROP OFF AND LOAD, AND RETURN BACK SAME ROUTE TO SANDTON TAXI RANK.

(JOINT VENTURE ASTOA), (J.V.AGREEMENTS WITH ASTOA BROGHT FORWARD)

- 7.1.1.9 ALEXANDRA PAN AFRICA TAXI RANK (Origin), Randburg Mall (Jan Smuts Ave) (Destination) -GPCOJ(ARMSTA)0221A1(1001NM1000HM00138633)FROM ALEXANDRA PAN AFRICAN TAXI RANK LOAD, TURN LEFT NTO 3RD STRET, TURN RIGHT INTO WATT STREET, TURN LEFT INTO OLD PRETORIA ROAD, TURN RIGHT INTO ARKWRIGHT ,TURN LEFT INTO GRAYSTON STREET, TURN RIGHT INTO SANTON DRIVE, TURN RIGHT INTO WILLIAM NICOLE DRIVE ,TURN LEFT INTO REPUBLIC ROAD, TURN RIGHT INTO JAN SMUTS AVENUE, TURN LEFT INTO RANDBURG MALL SHOPPING CENTRE TAXI RANK DROP OFF AND LOAD AND RETURN BACK SAME ROUTE TO PAN AFRICAN TAXI RANK.
- 7.1.1.9 ALEXANDRA MAIN TAXI RANK @ 15TH AVENUE (Origin), Parkmore (Sandton / Rosebank) (Destination) -GPCOJ(ARMSTA)0222 (1001KI12060C00138634)FROM 15TH AVENUE TAXI RANK IN ALEXANDRA LOAD, TURN RIGHT INTO ROOSEVELDT, TURN LEFT INTO 13TH AVENUE,TURN RIGHT INTO LONDON ROAD,STRAIGHT INTO ARKWRIGHT ,TURN LEFT INTO GRAYSTON STREET,TURN RIGHT INTO 11TH STREET INTO A TEMPORARY ALLOCATED TAXI RANK DROP OFF AND LOAD AND RETURN BACK SAME ROUTE TO 15TH AVENUE TAXI RANK.
- 7.1.1.1 ALEXANDRA PAN AFRICA TAXI RANK (Origin), Parkmore (Sandton / Rosebank) (Destination) -GPCOJ(ARMSTA)0222A1(1001NM12060C00138635)FROM ALEXANDRA PAN AFRICAN TAXI RANK LOAD,TURN

LEFT INTO 3RD STREET,TURN LEFT INTO WATT STREET,TURN LEFT INTO OLD PRETORIA ROAD,TURN RIGHT INTO ARKRIGHT STREET,TURN LEFT INTO GRAYSTON DRIVE, ,TURN RIGHT INTO 11TH STREET INTO A TEMPORARY ALLOCATED TAXI RANK DROP OFF AND LOAD AND RETURN BACK SAME ROUTE TO PAN AFRICAN TAXI RANK.

- 7.1.1.1 ALEXANDRA MAIN TAXI RANK @ 15TH AVENUE (Origin), Sandton (West & Revonia) (Destination) -GPCOJ(ARMSTA)0223(1001KI1000HK00138636)FROM 15TH AVENUE TAXI RANK IN ALEXANDRA LOAD, TURN RIGHT INTO ROOSEVELDT, TURN LEFT INTO 13TH AVENUE,TURN RIGHT INTO LONDON ROAD,STRAIGHT IINTO ARKWRIGHT ,TURN LEFT INTO GRAYSTON STREET, TURN LEFT INTO CATHERINE STREET,TURN RIGHT INTO WEST STREET INTO A TEMPORARY ALLOCATED TAXI RANK DROP OFF AND LOAD AND RETURN BACK SAME ROUTE TO 15TH AVENUE TAXI RANK.
- 7.1.1.1 ALEXANDRA PAN AFRICA TAXI RANK (Origin), JOHANNESBURG JACK MINCER TAXI RANK (Destination) -GPCOJ(ARMSTA)0225A1(1001NM1001YI00138661)FROM ALEXANDRA PAN AFRICAN TAXI RANK LOAD,TURN LEFT INTO 3RD STREET,TURN RIGHT INTO WATT STREET,TURN LEFT INTO OLD PRETORIA ROAD, PROCEED STRAIGHT INTO LOUIS BOTHA DRIVE,STRAIGHT INTO WILLIE STREET,PROCEED INTO CLARENDON PLACE,INTO KLEIN STREET,TURN LEFT INTO PLEIN STREET,TURN LEF INTO TWIST STREET,TURN LEFT INTO JACK MINCER TAXI RANK DROP OFF AND LOAD AND RETURN BACK SAME ROUTE TO PAN AFRICAN TAXI RANK.
- 7.1.1.1 ALEXANDRA MAIN TAXI RANK @ 15TH AVENUE (Origin), Rosebank (Oxford) (Destination) -GPCOJ(ARMSTA)0226(1001KI1000FZ00138664)FROM 15TH AVENUE TAXI RANK LOAD, TURN RIGHT INTO ROOSEVELDT, TURN LEFT INTO 13TH AVENUE,TURN RIGHT INTO LONDON ROAD,PROCEED STRAIGHT INTO AWKRIGHT AVENUE,TURN LEFT INTO OLD PRETORIA ROAD,TURN RIGHT INTO CORLETT DRIVE,TURN LEFT INTO OXFORD ROAD,INTO ROSEBANK TAXI RANK DROP OFF AND LOAD.

RETURN ROUTE: FROM TAXI RANK ,TURN RIGHT INTO OXFORD STREET,TURN LEFT INTO MELROSE STREET,TURN LEFT INTO AATHOL OAKLANDS,PROCEED INTO SCOTT ROAD,TURN RIGHT INTO CORLETT DRIVE AND RETURN BACK SAME ROUTE TO 15TH AVENUE TAXI RANK.

- 7.1.1.1 ALEXANDRA PAN AFRICA TAXI RANK (Origin), Sandton (West & Revonia) (Destination) -GPCOJ(ARMSTA)0223A1(1001NM1000HK00138637)FROM ALEXANDRA PAN AFRICAN TAXI RANK LOAD,TURN LEFT INTO 3RD STRET,TURN RIGHT INTO WATT STREET,TURN RIGHT INTO OLD PRETORIA ROAD,TURN RIGHT INTO ARKWRIGHT,TURN LEFT INTO GRAYSTON STREET, TURN LEFT INTO CATHERINE STREET,TURN RIGHT INTO WEST STREET INTO A TEMPORARY ALLOCATED TAXI RANK DROP OFF AND LOAD AND RETURN BACK SAME ROUTE TO PAN AFRICAN TAXI RANK.
- 7.1.1.1 ALEXANDRA MAIN TAXI RANK @ 15TH AVENUE (Origin), JOHANNESBURG JACK MINCER TAXI RANK (Destination) - GPCOJ(ARMSTA)0225(1001KI1001YI00138657)15TH AVENUE IN ALEXANDRA LOAD, TURN RIGHT INTO ROOSEVELDT, TURN LEFT INTO 13TH AVENUE,TURN RIGHT INTO LONDON ROAD,PROCEED STRAIGHT INTO ARKWRIGHT AVENUE,TURN LEFT INTO OLD PRETORIA ROAD,PROCEED STRAIGHT INTO LOUIS BOTHA DRIVE,STRAIGHT INTO WILLIE STREET,PROCEED INTO CLARENDON PLACE,INTO KLEIN STREET,TURN LEFT INTO PLEIN STREET,TURN LEFT INTO TWIT STREET INTO JACK MINCER TAXI RANK DROP OFF AND LOAD AND RETURN BACK SAME ROUTE TO 15TH AVENUE TAXI RANK.
- 7.1.1.1 ALEXANDRA PAN AFRICA TAXI RANK (Origin), Rosebank (Oxford) (Destination) -GPCOJ(ARMSTA)0226A1(1001NM1000FZ00138665)FROM ALEXANDRA PAN AFRICAN TAXI RANK LOAD,TURN LEFT INTO 3RD STREET,TURN RIGHT INTO WATT STREET,TURN LEFT INTO OLD PRETORIA ROAD,TURN RIGHT INTO CORLETT DRIVE,TURN LEFT INTO OXFORD ROAD,INTO ROSEBANK TAXI RANK DROP OFF AND LOAD.

RETURN ROUTE: FROM TAXI RANK ,TURN RIGHT INTO OXFORD STREET,TURN LEFT INTO MELROSE STREET,TURN LEFT INTO ATHOL OAKLANDS,PROCEED INTO SCOTT ROAD,TURN RIGHT INTO CORLETT DRIVE AND RETURN BACK SAME ROUTE TO PAN AFRICAN TAXI RANK.

7.1.1.1 ALEXANDRA MAIN TAXI RANK @ 15TH AVENUE (Origin), SLOANE (Bryanston) (Destination) -GPCOJ(ARMSTA)0228(1001KI13647Z00138670)FROM 15TH AVENUE RANK LOAD, TURN RIGHT INTO ROOSEVELDT, TURN LEFT INTO 13TH AVENUE,TURN RIGHT INTO LONDON ROAD,PROCEED STRAIGHT INTO AWKRIGHT AVENUE,TURN RIGHT INTO OLD PRETORIA ROAD,TURN LEFT INTO MARLBORO DRIVE ,TURN RIGHT INTO BOWLING ROAD,TURN LEFT INTO SOUTH STREET, TURN RIGHT INTO RIVONIA ROAD,TURN LEFT 110

INTO SUMMIT ROAD, PROCEED STRAIGHT INTO BRYANSTON, TURN RIGHT INTO EATON LANE, TURN LEFT INTO SLOANE STREET, TURN LEFT INTO WILLIAM NICOLE DRIVE, INTO SLOANE SHOPPING CENTRE DROP OFF AND LOAD AND RETURN BACK SAME ROUTE TO 15TH AVENUE TAXI RANK.

- 7.2.) Current List of Routes
- 7.2.1.) Minibus taxi-type service
- 7.2.1.1. KYALAMI TEMPORARY ALLOCATED TAXI RANNK (Origin), TEMBISA THITENG TAXI RANK (Destination) -GPCOJ(ARMSTA)0233 (1001NT1001MK10138729)FROM KYALAMI PARK RANK CORNER MAIN ROAD AND KENNILWORTH STREET LOAD, TURN LEFT INTO R55, TURN LEFT INTO KYALAMI ROAD, INTO ALLANDALE ROAD, PROCEED INTO M39, TURN LEFT INTO DANE ROAD, TURN RIGHT INTO MODDERFONTEIN ROAD, LEFT INTO PHOMOLONG, TURN LEFT INTO JOHN CHAPMAN ROAD, TURN RIGHT INTO THITENG TAXI RANK (TEMBISA RANK)DROP OFF AND LOAD AND RETURN BACK SAME ROUTE TO KYALAMI TAXI RANK.
- 7.2.1.2. ALEXANDRA MAIN TAXI RANK @ 15TH AVENUE (Origin), LIMBRO PARK TEMPORARY ALLOCATED TAXI RANK (Destination) - GPCOJ(ARMSTA)0234 (1001KI1001NR00138733)FROM 15TH AVENUE, TURN LEFT INTO ROOSEVELDT, TURN RIGHT INTO LOMBARD ROAD,TURN LEFT INTO SOUTH AFRICA,TURN LEFT INTO AFRICA CRESCENT,INTO SOUTH AFRICA BLVD,TURN LEFT INTO ALGERIA DRIVE,TURN RIGHT INTO LOMBARDY ROAD,TURN RIGHT INTO FAR EAST BANK,TURN RIGHT INTO MARLBORO DRIVE,TURN LEFT INTO STAR SHEFFIELD DRIVE,TURN LEFT INTO BUSSINESS CENTRE,INTO LIMBRO PARK TEMPORARY ALLOCATED TAXI RANK DROP OFF AND LOAD AND RETURN BACK SAME ROUTE TO 15TH AVENUE TAXI RANK. (JOINT VENTURE –ATA)
- 7.2.1.3. MIDRAND MAIN TAXI RANK (Origin), FOURWAYS SHOPPING CENTRE MAIN TAXI RANK (Destination) -GPCOJ(ARMSTA)0229(1001KO1001LE00138676)FROM MIDRAND TAXI RANK LOAD, TURN RIGHT INTO OLD PRETORIA ROAD TURN LEFT INTO ALEXANDRA ROAD, TURN LEFT INTO VAN HEERDEN ROAD, TURN RIGHT INTO 7TH ROAD, TURN LEFT INTO WALTON ROAD, PROCEED STRAIGHT INTO NATURE STREET AND LEFT INTO R55,PROCEED STRAIGHT INTO R55 BRYANSTON, PROCEED STRAIGHT AND TURN RIGHT INTO WITKOPPEN, TURN RIGHT INTO MONTECASSINO BLVD,TURN RIGHT INTO WILLIAM NICOLE DRIVE,TURN LEFT INTO FOURWAYS BLVD,INTO FOURWAYS MALL TAXI RANK DROP OFF AND LOAD AND RETURN BACK THE SAME ROUTE TO MIDRAND.
- 7.2.1.4. MIDRAND MAIN TAXI RANK (Origin), RANDBURG MAIN TAXI RANK @ HOMESTEAD AND HENDRICK VERWOERD DRIVE (Destination) - GPCOJ(ARMSTA)0231(1001KO1001LA00138685)FROM MIDRAND TAXI RANK LOAD,TURN LEFT INTO OLD PRETORIA MAIN ROAD,TURN RIGHT INTO ALLANDALE ROAD, TURN LEFT INTO R55, TURN RIGHT INTO SHAKESPEARE ROAD. PROCEED STRAIGHT INTO MAIN ROAD, PROCEED STRAIGHT TO LEEUKOP ROAD, TURN RIGHT INTO NAVASHA ROAD, TURN LEFT INTO RIVONIA ROAD, TURN RIGHT INTO WITKOPPEN, TURN LEFT INTO CAMBRIDGE, TURN RIGHT INTO HAMILTON STREET, TURN LEFT INTO WILTON, TURN RIGHT INTO BRYANSTON ROAD, TURN LEFT INTO MAIN ROAD. PROCEED STRAIGHT INTO HENDRICK VERWOERD DRIVE INTO FERNDALE TAXI RANK DROP OFF AND LOAD, PROCEED STRAIGHT INTO RANDBURG TAXI RANK DROP OFF AND LOAD AND RETURN BACK THE SAME ROUTE TO MIDRAND TAXI RANK.
- 7.2.1.5. MIDRAND MAIN TAXI RANK (Origin), SANDTON TAXI RANK (Destination) GPCOJ(ARMSTA)0232 (1001KO1001NO00138687)FROM MIDRAND TAXI RANK LOAD, TURN LEFT INTO OLD PRETORIA MAIN ROAD, TURN RIGHT INTO ALLANDALE ROAD, TURN LEFT INTO N1, TURN RIGHT INTO GRAYSTON DRIVE, TURN LEFT INTO CATHERINE AVENUE, TURN LEFT INTO WEST STREET, TURN LEFT INTO SANDTON TAXI RANK DROP OFF AND LAOD AND RETURN BACK SAME ROUTE TO MIDRAND TAXI RANK.
- 7.2.1.6. ALEXANDRA PAN AFRICA TAXI RANK (Origin), JOHANNESBURG JACK MINCER TAXI RANK (Destination) -GPCOJ(ARMSTA)0225A1(1001NM1001YI00138661)FROM ALEXANDRA PAN AFRICAN TAXI RANK LOAD,TURN LEFT INTO 3RD STREET,TURN RIGHT INTO WATT STREET,TURN LEFT INTO OLD PRETORIA ROAD, PROCEED STRAIGHT INTO LOUIS BOTHA DRIVE,STRAIGHT INTO WILLIE STREET,PROCEED INTO CLARENDON PLACE,INTO KLEIN STREET,TURN LEFT INTO PLEIN STREET,TURN LEF INTO TWIST STREET,TURN LEFT INTO JACK MINCER TAXI RANK DROP OFF AND LOAD AND RETURN BACK SAME ROUTE TO PAN AFRICAN TAXI RANK.
- 7.2.1.7. ALEXANDRA MAIN TAXI RANK @ 15TH AVENUE (Origin), JOHANNESBURG JACK MINCER TAXI RANK (Destination) - GPCOJ(ARMSTA)0225(1001KI1001YI00138657)15TH AVENUE IN ALEXANDRA LOAD, TURN RIGHT INTO ROOSEVELDT, TURN LEFT INTO 13TH AVENUE,TURN RIGHT INTO LONDON ROAD,PROCEED STRAIGHT INTO ARKWRIGHT AVENUE,TURN LEFT INTO OLD PRETORIA ROAD,PROCEED STRAIGHT INTO LOUIS BOTHA DRIVE,STRAIGHT INTO WILLIE STREET,PROCEED INTO CLARENDON PLACE,INTO KLEIN STREET,TURN LEFT INTO PLEIN STREET,TURN LEFT INTO TWIT STREET INTO JACK MINCER TAXI RANK DROP OFF AND LOAD AND RETURN BACK SAME ROUTE TO 15TH AVENUE TAXI RANK.

7.2.1.8. ALEXANDRA MAIN TAXI RANK @ 15TH AVENUE (Origin), Rosebank (Oxford) (Destination) -GPCOJ(ARMSTA)0226(1001KI1000FZ00138664)FROM 15TH AVENUE TAXI RANK LOAD, TURN RIGHT INTO ROOSEVELDT, TURN LEFT INTO 13TH AVENUE,TURN RIGHT INTO LONDON ROAD,PROCEED STRAIGHT INTO AWKRIGHT AVENUE,TURN LEFT INTO OLD PRETORIA ROAD,TURN RIGHT INTO CORLETT DRIVE,TURN LEFT INTO OXFORD ROAD,INTO ROSEBANK TAXI RANK DROP OFF AND LOAD.

RETURN ROUTE: FROM TAXI RANK ,TURN RIGHT INTO OXFORD STREET,TURN LEFT INTO MELROSE STREET,TURN LEFT INTO AATHOL OAKLANDS,PROCEED INTO SCOTT ROAD,TURN RIGHT INTO CORLETT DRIVE AND RETURN BACK SAME ROUTE TO 15TH AVENUE TAXI RANK.

7.2.1.9. ALEXANDRA PAN AFRICA TAXI RANK (Origin), Rosebank (Oxford) (Destination) -GPCOJ(ARMSTA)0226A1(1001NM1000FZ00138665)FROM ALEXANDRA PAN AFRICAN TAXI RANK LOAD,TURN LEFT INTO 3RD STREET,TURN RIGHT INTO WATT STREET,TURN LEFT INTO OLD PRETORIA ROAD,TURN RIGHT INTO CORLETT DRIVE,TURN LEFT INTO OXFORD ROAD,INTO ROSEBANK TAXI RANK DROP OFF AND LOAD.

RETURN ROUTE: FROM TAXI RANK ,TURN RIGHT INTO OXFORD STREET,TURN LEFT INTO MELROSE STREET,TURN LEF TINTO ATHOL OAKLANDS,PROCEED INTO SCOTT ROAD,TURN RIGHT INTO CORLETT DRIVE AND RETURN BACK SAME ROUTE TO PAN AFRICAN TAXI RANK.

- 7.2.1.1 ALEXANDRA MAIN TAXI RANK @ 15TH AVENUE (Origin), SLOANE (Bryanston) (Destination) -GPCOJ(ARMSTA)0228(1001KI13647Z00138670)FROM 15TH AVENUE RANK LOAD, TURN RIGHT INTO ROOSEVELDT, TURN LEFT INTO 13TH AVENUE,TURN RIGHT INTO LONDON ROAD,PROCEED STRAIGHT INTO AWKRIGHT AVENUE,TURN RIGHT INTO OLD PRETORIA ROAD,TURN LEFT INTO MARLBORO DRIVE ,TURN RIGHT INTO BOWLING ROAD,TURN LEFT INTO SOUTH STREET, TURN RIGHT INTO RIVONIA ROAD,TURN LEFT INTO SUMMIT ROAD,PROCEED STRAIGHT INTO BRYANSTON,TURN RIGHT INTO EATON LANE,TURN LEFT INTO SLOANE STREET,TURN LEFT INTO WILLIAM NICOLE DRIVE,INTO SLOANE SHOPPING CENTRE DROP OFF AND LOAD AND RETURN BACK SAME ROUTE TO 15TH AVENUE TAXI RANK.
- 7.2.1.1 ALEXANDRA PAN AFRICA TAXI RANK (Origin), SLOANE (Bryanston) (Destination) -GPCOJ(ARMSTA)0228A1(1001NM13647Z00138673)FROM ALEXANDRA PAN AFRICAN TAXI RANK LOAD,TURN LEFT INTO 3RD STREET,TURN RIGHT INTO WATT STREET,TURN RIGHT INTO OLD PRETORIA ROAD, TURN LEFT INTO MARLBORO DRIVE ,TURN RIGHT INTO BOWLING ROAD,TURN LEFT INTO SOUTH STREET, TURN RIGHT INTO RIVONIA ROAD,TURN LEFT INTO SUMMIT ROAD,PROCEED STRAIGHT INTO BRYANSTON,TURN RIGHT INTO EATON LANE,TURN LEFT INTO SLOANE STREET,TURN LEFT INTO WILLIAM NICOLE DRIVE,INTO SLOANE SHOPPING CENTRE DROP OFF AND LOAD AND RETURN BACK SAME ROUTE TO 15TH AVENUE TAXI RANK.
- 7.2.1.1 ALEXANDRA MAIN TAXI RANK @ 15TH AVENUE (Origin), Midrand (Diepsloot) (Destination) GPCOJARMSTA)0213 (1001KI1205HV00138820)FROM 15TH AVENUE TAXI RANK IN ALEXANDRA LOAD TURN RIGHT INTO ROOSEVELDT, TURN RIGHT 16TH AVENUE, TURN LEFT INTO LONDON ROAD, TURN LEFT INTO N3, TURN RIGHT INTO N1 NORTH, TURN RIGHT INTO R562, TURN LEFT INTO OLD PRETORIA ROAD, TURN LEFT INTO CORPORATE PARK TEMPORARY ALLOCATED TAXI RANK OPPOSITE SHOPPING COMPLEX DROP OFF AND LOAD AND RETURN BACK SAME ROUTE TO 15TH AVENUE TAXI RANK.
- 7.2.1.1 ALEXANDRA PAN AFRICA TAXI RANK (Origin), Sunninghill Main Rank (Edison Street) (Destination) -GPCOJ(ARMSTA)0201A2(1001NM1000I600140639)FROM ALEXANDRA PAN AFRICAN TAXI RANK LOAD, TURN LEFT INTO 3rd STREET, TURN RIGHT INTO WATT STREET,TURN RIGHT INTO OLD PRETORIA ROAD,TURN LEFT INTO MARLBORO DRIVE,TURN RIGHT INTO BOWLING AVENUE,PROCEED STRAIGHT INTO NANYUKI ROAD,TURN LEFT INTO TANA ROAD,PROCEED INTO SUNNING HILL SHOPPING CENTRE TEMPORARY ALLOCATED TAXI RANK AND RETURN BACK THE SAME ROUTE TO ALEXANDRA PAN AFRICAN TAXI RANK.
- 7.2.1.1 ALEXANDRA PAN AFRICA TAXI RANK (Origin), ATTERIDGEVILLE MPHALANE MAIN TAXI RANK (Destination) -GPCOJ(ARMSTA)0241A1 (1001NM1001QV10138759)FROM ALEXANDRA PAN AFRICAN TAXI RANK LOAD, TURN LEFT INTO 3RD STREET, TURN RIGHT INTO WATT STREET, TURN RIGHT INTO OLD PRETORIA ROAD, TURN LEFT INTO MARLBORO DRIVE, TURN RIGHT INTO N1, TURN LEFT INTO R55, PROCEED STRAIGHT INTO QUAGGA ROAD, TURN LEFT INTO MAUNDE STREET, TURN LEFT INTO MPHALANE STREET, TURN RIGHT INTO ATTERIDGEVILLE TAXI RANK DROP OFF AND LOAD, AND RETURN BACK SAME ROUTE TOP 15TH AVENUE TAXI RANK. (JOINT VENTURE – ASTOA)
- 7.2.1.1 Randburg Taxi Rank (Origin), ATTERIDGEVILLE MPHALANE MAIN TAXI RANK (Destination) -GPCOJ(ARMSTA)0243(1000ZB1001QV10138784)FROM RANDBURG TAXI RANK LOAD,TURN LEFT INTO JAN

SMUTS, TURN RIGHT INTO JOHN FOSTER DRIVE INTO FERNDALE TAXI RANK DROP OFF AND LOAD, PROCEED WITH JOHN FOSTER DRIVE, INTO MAIN ROAD, TURN LEFT INTO WILLIAM NICOLE DRIVE, TURN RIGHT INTO WESTERN BYPASS, TURN LEFT INTO RIVONIA ROAD, TURN RIGHT INTO NAVASHA ROAD, TURN RIGHT INTO MALINDI STREET, PROCEED AND JOIN MAIN ROAD, TURN RIGHT INTO SHAKESPEARE ROAD, TURN LEFT INTO R55 PROCEED STRAIGHT INTO QUAGGA ROAD, TURN LEFT INTO MAUNDE STREET, TURN LEFT INTO MPHALANE STREET, TURN RIGHT INTO ATTERIDGEVILLE TAXI RANK DROP OFF AND LOAD, AND RETURN BACK SAME ROUTE TO SANDTON TAXI RANK.

(JOINT VENTURE ASTOA),

7.2.1.1 KYALAMI TEMPORARY ALLOCATED TAXI RANNK (Origin), ATTERIDGEVILLE MPHALANE MAIN TAXI RANK (Destination) - GPCOJ(ARMSTA)0244 (1001NT1001QV10138785)KYALAMI TAXI RANK CNR. MAIN ROAD & KENNILWORTH STREET ATTERIDGEVILLE TAXI RANK FROM KYALAMI TAXI RANK CNR. MAIN ROAD &KENNILWORTH STREET LOAD,PROCEED STRAIGHT INTO R55, PROCEED STRAIGHT INTO QUAGGA ROAD,TURN LEFT INTO MAUNDE STREET,TURN LEFT INTO MPHALANE STREET,TURN RIGHT INTO ATTERIDGEVILLE TAXI RANK DROP OFF AND LOAD,AND RETURN BACK SAME ROUTE TO SANDTON TAXI RANK.

(JOINT VENTURE ASTOA),

- 7.2.1.1 ALEXANDRA PAN AFRICA TAXI RANK (Origin), Midrand (Diepsloot) (Destination) -GPCOJARMSTA)0213A1(1001NM1205HV00138816)FROM ALEXANDRA PAN AFRICAN TAXI RANK LOAD,TURN LEFT INTO 3RD STRET,TURN RIGHT INTO WATT STREET,TURN RIGHT INTO OLD PRETORIA ROAD,PROCEED STRAIGHT AND TURN LEFT INTO ALLANDALE ROAD,TURN RIGHT INTO OLD PRETORIA ROAD,TURN LEFT TURN LEFT INTO CORPORATE PARK TEMPORARY ALLOCATED TAXI RANK OPPOSITE SHOPPING COMPLEX DROP OFF AND LOAD AND RETURN BACK SAME ROUTE TO ALEXANDR PAN AFRICAN TAXI RANK.
- 7.2.1.1 ALEXANDRA PAN AFRICA TAXI RANK (Origin), LIMBRO PARK TEMPORARY ALLOCATED TAXI RANK (Destination) - GPCOJ(ARMSTA)0234A1 (1001NM1001NR00138736)FROM ALEXANDRA PAN AFRICAN TAXI RANK, TURN LEFT INTO 3RD STREET,TURN RIGHT INTO WATT STREET,TURN RIGHT INTO OLD PRETORIA ROAD,TURN RIGHT INTO MARLBORO DRIVE,TURN LEFT INTO STAR SHEFFIELD DRIVE,TURN LEFT INTO BUSSINESS CENTRE,INTO LIMBRO PARK TEMPORARY ALLOCATED TAXI RANK DROP OFF AND LOAD AND RETRUN BACK SAME ROUTE TO 15TH AVENUE TAXI RANK.
- 7.2.1.1 ALEXANDRA MAIN TAXI RANK @ 15TH AVENUE (Origin), MARLBORO (Marlboro Park) (Destination) -GPCOJ(ARMSTA)0236 (1001KI1367UV00138742)FROM 15TH AVENUE TAXI RANK IN ALEXANDRA LOAD, TURN LEFT INTO ROOSEVELDT STREET, TURN LEFT INTO LOMBARDY ROAD, TURN RIGHT INTO FAR EAST BANK DRIVE, TURN LEFT INTO MARLBORO DRIVE, TURN RIGHT INTO SOUTH WAT STREET, TURN LEFT INTO OLYMPIA AVENUE, DROP OFF AND LOAD. RETURN ROUTE :TURN LEFT INTO 15TH STREET, TURN RIGHT INTO 5TH AVENUE, TURN LEFT INTO MARLBORO DRIVE AND BACK THE SAME ROUTE TO 15TH AVENUE TAXI RANK.
- 7.2.1.2 ALEXANDRA PAN AFRICA TAXI RANK (Origin), MARLBORO (Marlboro Park) (Destination) -GPCOJ(ARMSTA)0236A1(1001NM1367UV00138743)FROM ALEXANDRA PAN AFRICAN TAXI RANK LOAD,TURN LEFT INTO 3RD STREET,TURN RIGHT INTO WATT STREET,TURN RIGHT INTO OLD PRETORIA ROAD,TURN RIGHT INTO 8TH STREET,TURN RIGHT INTO ZINNIAR DRIVE,TURN LEFT INTO LILIUM AVENUE,TURN RIGHT INTO MARLBORO DRIVE,TURN LEFT INTO SOUTH WAY,TURN LEFT INTO OLYMPIA AVENUE, DROP OFF AND LOAD.

RETURN ROUTE :TURN LEFT INTO 15TH STREET,TURN RIGHT INTO 5TH AVENUE,TURN LEFT INTO MARLBORO DRIVE AND BACK THE SAME ROUTE TO 15TH AVENUE TAXI RANK.

- 7.2.1.2 JOHANNESBURG JACK MINCER TAXI RANK (Origin), Ranjiespark (Northcliff) (Destination) GPCOJ(ARMSTA)0237 (1001YI12061000138745)FROM JACK MINCER TAXI RANK LOAD, TURN LEF TINTO TWIST STREET, TURN RIGHT INTO CLARENDON PLACE, PROCEED STRAIGHT INTO WILLIE STREET, TURN LEFT INTO HOUGHTON DRIVE, TURN RIGHT INTO N1, TURN LEFT INTO ALLANDALE ROAD, TURN RIGHT INTO HARRY GALAUN STREET, STRAIGHT INTO LEVER ROAD, TURN RIGHT INTO 6TH ROAD, TURN LEFT INTO 14TH ROAD DROP OFF AND LOAD AT VODAWORLD TEMPORARY RANK, TURN LEFT INTO COURROUGH STREET, TURN RIGHT INTO RIESTSRUIT, TURN RIGHT INTO M36 SAMRAND AVENUE, INTO RANDJIES TEMPORARY ALLCATED TAXI RANK DROP OFF AND LOAD AND RETURN BACK SAME ROUTE TO JACK MINCER TAXI RANK.
- 7.2.1.2 Sunninghill Main Rank (Edison Street) (Origin), JOHANNESBURG JACK MINCER TAXI RANK (Destination) -GPCOJ(ARMSTA)0240 (1000I61001YI00138748)FROM SUNNING HILL SHOPPING CENTRE TAXI RANK LOAD, PROCEED STRAIGHT TO TANA ROAD, TURN RIGHT INTO NANYUKI ROAD, PROCEED STRAIGHT INTO BOWLING ROAD, TURN LEFT INTO MALBORO DRIVE, TURN RIGHT INTO N1, TURN LEFT INTO HOUGHTON DRIVE,TURN RIGHT INTO WILLIE DRIVE,INTO CLARENDON PLACE,PROCEED STRAIGHT INTO KLEIN STREET, TURN RIGHT INTO SMITH STREET, TURN LEFT INTO KLEIN STREET, TURN LEFT INTO PLEIN STREET, TURN 152

LEFT INTO TWIST STREET AND TURN LEFT INTO JACK MINCER TXI RANK DROP OFF AND LOAD.

RETURN ROUTE : TURN LEFT INTO TWIST STREET, TURN RIGHT INTO CLARENDON PLACE AND BACK THE SAME WAY.

- 7.2.1.2 ALEXANDRA MAIN TAXI RANK @ 15TH AVENUE (Origin), ATTERIDGEVILLE MPHALANE MAIN TAXI RANK (Destination) - GPCOJ(ARMSTA)0241 (1001KI1001QV10138754)FROM 15TH AVENUE TAXI RANK IN ALEXANDRA LOAD, TURN RIGHT INTO ROOSEVELDT, TURN RIGHT 16TH AVENUE, TURN LEFT INTO LONDON ROAD, TURN LEFT INTO N3,TURN RIGHT INTO N1,TURN LEFT INTO R55,PROCEED STRAIGHT INTO QUAGGA ROAD,TURN LEFT INTOMAUNDE STREET,TURN LEFT TNTO MPHALANE STREET,TURN RIGHT INTO ATTERIDGEVILLE TAXI RANK DROP OFF AND LOAD,AND RETURN BACK SAME ROUTE TOP 15TH AVENUE TAXI RANK.
- 7.2.1.2 ALEXANDRA PAN AFRICA TAXI RANK (Origin), Rivonia (Sandton / Rosebank) (Destination) -GPCOJ(ARMSTA)0205A1(1001NM1205XB00140640)FROM ALEXANDRA PAN AFRICAN TAXI RANK LOAD,TURN LEFT INTO 3RD STREET,TURN RIGHT INTO WATT STREET ,TURN RIGHT INTO OLD PRETORIA ROAD.,TURN LEFT INTO MARLBORO DRIVE,TURN RIGHT INTO BOWLING,TURN LEFT INTO SOUTH ROAD,TURN RIGHT INTO EAST ROAD,TURN LEFT INTO ALLON ROAD,ROAD, TURN LEFT INTO CORNER WITKOPPEN ROAD AND RIVONIA ROAD DROP OFF AND LOAD AND RETURN BACK SAME ROUTE TO 15TH AVENUE TAXI RANK IN ALEXANDRA.
- 7.2.1.2 OLIVAENHOUTBOSCH TEMPORARY ALLOCATED TAXI RANK (Origin), JOHANNESBURG JACK MINCER TAXI RANK (Destination) - GPCOJ(ARMSTA)0219A(10024C1001YI00176646)FROM OLIVENHOUTBOCH TAXI RANK PROCEED STRAIGHT TO AND JOIN BOKAN STREET, TURN LEFT MORODI STREET, TURN RIGHT INTO WATERBACK STREET, LEFT INTO R55, PROCEED STAIGHT AND JOIN R562, LEFT INTO PLANTATION ROAD, PROCEED TO MIMOSA ROAD LOAD AND OFFLOAD, PROCEED AND JOIN GARDEN ROAD, PROCEED WILTON AND GILLFORD,PROCEED TO NEPTON STREET LOAD AND OFFLOAD, LEFT INTO ARTHURWEG LOAD AND OFFLOAD, PROCEED STRAIGHT TO KHAYALAMI TAXI RANK,LOAD AND OFFLOAD,RETURN BACK TO R55,TURN RIGHT INTO N1, TURN LEFT INTO HOUGHTON DRIVE, TURN RIGHT INTO WILLIE STREET,PROCEED STRAIGHT INTO CLARENDON PLACE,PROCEED STRAIGHT INTO KLEIN STREET,TURN LEFT INTO PLEIN STREET,TURN LEFT INTO TWIST STREET, TURN LEFT INTO JACK MINCER TAXI RANK DROP OFF AND LOAD AND RETURN BACK SAME ROUTE TO OLIVENHOUTBOSCH TEMPORARY ALLOCATED TAXI RANK.
- 7.2.1.2 ALEXANDRA MAIN TAXI RANK @ 15TH AVENUE (Origin), DAVEYTON SQUARE TAXI RANK (Destination) -GPCOJ(ARMTA)BTA 1201JV(1001KI1001TP10192788)FROM ALEXANDRA MAIN TAXI RANK LOAD AND TURN RIGHT INTO 3RD STREET, PROCEED STRAIGHT AND TURN LEFT INTO ARKWRIGHT STREET, PROCEED STRAIGHT AND ON RAMP INTO N3, PROCEED STRAIGHT AND TURN LEFT INTO R12, PROCEED STRAIGHT AND OFF RAMP INTO MODDERFONTEIN B/R51 ROAD, TURN RIGHT INTO KINGSWAY STREET, PROCEED STRAIGHT AND TURN LEFT INTO HEALD STREET AND LEFT INTO ESSELEN STREET, TURN LEFT INTO MMOKI STREET AND RIGHT INTO EMBUSWENI STREET, PROCEED STRAIGHT INTO DAVETON SQUARE TAXI RANK OFFLOAD AND LOAD, RETURN BACK THE ROUTE.NB: (JOINT VENTURE WITH BENONI TAXI ASSOCIATION)
- 7.2.1.2 ALEXANDRA MAIN TAXI RANK @ 15TH AVENUE (Origin), DAVEYTON SQUARE TAXI RANK (Destination) -GPCOJ(ARMTA) BTA 1205JV(1001KI1001TP10192789)FROM RANDBURG TAXI RANK PROCEED AND TURN LEFT INTO JAN SMUTS STREET, PROCEED STRAIGHT AND JOIN BRAAMFISCHER DRIVE, PROCEED AND JOIN MAI REEF ROAD, PROCEED STRAIGHT AND JOIN WILLIAM NICOLE DRIVE AND TURN RIGHT AND JOIN N1 MOTORWAY, PROCEED AND JOIN N3, PROCEED TO JOIN N12 TO KINGS WAY AND JOIN MODDERFONTEIN B/R51 ROAD, TURN RIGHT INTO KINGSWAY STREET, PROCEED STRAIGHT AND TURN LEFT INTO HEALD STREET AND LEFT INTO ESSELEN STREET, TURN LEFT INTO MOOKI STREET AND RIGHT INTO EMBUSWENI STREET, PROCEED STRAIGHT INTO DAVETON SQUARE TAXI RANK OFFLOAD AND LOAD, RETURN BACK THE ROUTE. NB: (JOINT VENTURE WITH BENONI TAXI ASSOCIATION
- 7.2.1.2 SANDTON TAXI RANK (Origin), DAVEYTON SQUARE TAXI RANK (Destination) GPCOJ(ARMTA) BTA 1202JV(1001NO1001TP10192790)FROM SANDTON TAXI RANK LOAD AND TURN RIGHT INTO WET STREET, TURN LEFT INTO KATHERINE STREET, PROCEED STRAIGHT AND TURN RIGHT INTO MARLBORO DRIVE, PROCEED AND JOIN N3, PROCEED STRAIGHT AND TRURN LEFT INTO R12 (TOTOWAY), PROCEED STRAIGHT AND TURN LEFT INTOMODDERFONTEI B ROAD, TURN RIGHT INTO KINGSWAY STREET, PROCEED STRAIGHT AND TURN LEFT INTO HEALD STREET AND LEFT INTO ESSELEN STREET, TURN LEFT INTO MMOKI STREET AND RIGHT INTO EMBUSWENI STREET, PROCEED STRAIGHT INTO DAVETON SQUARE TAXI RANK OFFLOAD AND LOAD, RETURN BACK THE ROUTE. NB: (JOINT VENTURE WITH BENONI TAXI ASSOCIATION)
- 7.2.1.2 MIDRAND MAIN TAXI RANK (Origin), DAVEYTON SQUARE TAXI RANK (Destination) GPCOJ(ARMTA) BTA 1204JV(1001KO1001TP10192791)FROM MIDRAND TAXI RANK PROCEED STRAIGHT INTO OLD PRETORIA ROAD, PROCEED AND JOIN MOTORWAY ROAD, PROCEED AND JOIN N1, PROCEED AND JOIN N3, PROCEED AND JOIN N12, PROCEED AND JOIN MODDERFONTEIN B/R51 ROAD, TURN RIGHT INTO KINGSWAY STREET, PROCEED

STRAIGHT AND TURN LEFT INTO HEALD STREET AND LEFT INTO ESSELEN STREET, TURN LEFT INTO MOOKI STREET AND RIGHT INTO EMBUSWENI STREET, PROCEED STRAIGHT INTO DAVETON SQUARE TAXI RANK OFFLOAD AND LOAD, RETURN BACK THE ROUTE. NB: (JOINT VENTURE WITH BENONI TAXI ASSOCIATION)

- 7.2.1.3 ALEXANDRA MAIN TAXI RANK @ 15TH AVENUE (Origin), Dunswart North JUNCTION (Destination) GPCOJ(ARMTA) BTA 1206JV(1001KI1000J210192792)FROM ALEXANDRA TAXI RANK TURN RIGHT INTO 3RD STREET, LEFT INTO ARKWRIGHT STREET PROCEED STRAIGHT AND JOIN LONDON ROAD, TURN LEFT AND JOIN N3 MOTORWAY, PROCEED STRAIGHT AND TURN LEFT INTO N12, OFF RAMP AND TURN RIGHT INTO ATLAS ROAD AND LEFT INTO COMMISSIONER STREET, PROCEED STRAIGHT INTODUNSWART JUNCTION TAXI RANK OFFLOAD AND LOAD. RETUN BACK THE SAME ROUTE NB: (JOINT VENTURE WITH BENONI TAXI ASSOCIATION)
- 7.2.1.3 Woodmead Shopping Centre (R55 and van Reenen St) (Origin), DAVEYTON SQUARE TAXI RANK (Destination) -GPCOJ(ARMTA) BTA 1203JV(1000I71001TP10192793)FROM WOODMEAD TAXI RANK LOAD AND TURN LEFT INTO WOODMEAD DRIVE, PROCEED STRAIGHT AND TURN RIGHT INTO OLD MAIN PRETORIA ROAD, PROCEED STRAIGHT AND TURN LEFT INTO NORTH WAY DRIVE, PROCEED AND TURN LEFT INTO MARLBORO DRIVE, PROCEED STRAIGHT AND JOIN N3, PROCEED STRAIGHT AND JOIN N12 MOTORWAY ROAD, PROCEED AND TURN LEFT INTO R51, TURN RIGHT INTO KINGSWAY STREET, PROCEED STRAIGHT AND TURN LEFT INTO N3 MOTORWAY, PROCEED AND JOIN ESSELEN STREET, TURN LEFT INTO MOOKI STREET, TURN RIGHT INTO EMBUSWENI STREET, PROCEED STRAIGHT INTO CBD SUARE TAXI RANK OFFLOD AND LOAD. RETURN BACK THE SAME ROUTE. NB: (JOINT VENTURE WITH BENONI TAXI ASSOCIATION)
- 7.2.1.3 ALEXANDRA PAN AFRICA TAXI RANK (Origin), HELEN (Buccleugh) (Destination) -GPCOJ(ARMSTA)0212A1(1001NM136IIH00138622)FROM ALEXANDRA PAN AFRICAN TAXI RANK LOAD, TURN LEFT NTO 3RD STREET, TURN RIGHT INTO WATT STREET , TURN RIGHT INTO OLD PRETORIA ROAD, PROCEED STRAIGHT INTO CORNER NORTHWAY AND OLD PRETORIA ROAD DROP OFF AND LOAD, PROCEED STRAIGHT AND TURN RIGHT INTO GIBSON DRIVE WEST, TURN LEFT INTO BUCCLEUCH RYLAAN, TURN LEFT INTO MARGARET AVENUE, TURN LEFT INTO HELEN STREET, DROP OFF AND LOAD, INTO BUCCLEUCH TEMPORARY ALLOCATED TAXI RANK AND RETURN BACK SAME ROUTE TO ALEXANDRA PAN AFRICAN TAXI RANK.
- 7.2.1.3 ALEXANDRA MAIN TAXI RANK @ 15TH AVENUE (Origin), HELEN (Buccleugh) (Destination) -GPCOJ(ARMSTA)0212(1001KI136IIH00138623)FROM 15TH AVENUE TAXI RANK IN ALEXANDRA LOAD, TURN LEFT INTO ROOSEVELD STREET, TURN LEFT INTO LOMBARDY ROAD,TURN RIGHT INTO FAR EAST DRIVE,PROCEED STRAIGHT INTO CORNER NORTH WAY AND OLDENSWAY DROP OFF AND LOAD ,TURN RIGHT INTO OLD PRETORIA ROAD,TURN RIGHT INTO GIBSON DRIVE WEST ,TURN LEFT INTO BUCCLEUGH DRIVE,TURN LEFT INTO MARGARET AVENUE,TURN LEFT INTO HELEN STREET DROP OFF AND LOAD.

RETURN ROUTE :TURN LEFT INTO ALLISSON AVENUE,TURN RIGHT INTO BUCCLEUCH DRIVE, AND RETURN BACK SAME ROUTE TO 15TH AVENUE TAXI RANK.

7.2.1.3 ALEXANDRA MAIN TAXI RANK @ 15TH AVENUE (Origin), WOODMEAD (R55) (Midrand) (Destination) -GPCOJ(ARMSTA)0214(1001KI136J4200138624)FROM ALEXANDRA PAN AFRICAN TAXI RANK LOAD, TURN LEFT NTO 3RD STREET, TURN RIGHT INTO WATT STREET, TURN RIGHT INTO OLD PRETORIA ROAD, TURN LEFT INTO WOODMEAD DRIVE, PROCEED STRAIGHT INTO R55, DROP OFF AND LOAD, PROCEED STRAIGHT INTO OLIVENHOUTBOSCH TAXI RANK DROP OFF AND LOAD AND RETURN BACK SAME ROUTE TO PAN AFRICAN TAXI RANK.

ALTINATIVE: FROM 15TH AVENUE TAXI RANK IN ALEXANDRA LOAD, TURN LEFT INTO ROOSEVELDT STREET, TURN RIGHT INTO 16TH AVENUE, TURN LEFT INTO LONDON ROAD, LEFT INTO N3, RIGHT INTO N1 SOUTH, OFFRAMP AND TURN RIGHT INTO R55, LEFT INTO R55/ WOODMEAD, TURN RIGHT INTO MAXWELL DRIVE DROP OFF AND LOAD, TURN LEFT TO ALLENDALE ROAD OFFFLOAD AND LOAD, TURN RIGHT INTO WILLOWAY DRIVE, TURN RIGHT INTO MAPLE AVENUE, LEFT INTO LYNDRO DRIVE, RETURN BACK TO ALLANDALE ROAD. RIGHT INTO R55 PROCEED TO KHAYALAMI TAXI RANK LOAD AND OFFLOAD, TURN RIGHT INTO ARTHURWEG LOAD AND OFFLOAD, PROCEED TO NEPTON STREET LOAD AND OFFLOAD, PROCEED AND JOOIN WALTON ROAD LOAD AND OFFLOAD, PROCEED TO GILLFORD AND WILTON ROAD, LEFT INTO 7TH ROAD LOAD AND OFFLOAD, PROCEED TO GARDEN ROAD LOAD AND OFFLOAD AND MILTON ROAD, PROCEED TURN LEFT INTO PLANTATION ROAD, TURN RIGHT INTO SUMMIT ROAD R562, PROCEED TO SAVANAH HILL LOAD AND OFFLOAD, RETURN TO R562, PROCEED AND TURN RIGHT INTO WATERBACK ROAD, RIGHT INTO MORODI STREET OFFLOAD AND LOAD, PROCEED TO BOKAN STREET, PROCEED TO GALPT INTO MORODI STREET OFFLOAD AND LOAD, PROCEED TO BOKAN STREET, PROCEED TO OLIVANHOUTBOCH TAXI RANK, BACK THE SAME ROUTE

7.2.1.3 ALEXANDRA PAN AFRICA TAXI RANK (Origin), WOODMEAD (R55) (Midrand) (Destination) -GPCOJ(ARMSTA)0214A1(1001NM135NIL00138625)FROM ALEXANDRA PAN AFRICAN TAXI RANK LOAD, TURN LEFT NTO 3RD STREET, TURN RIGHT INTO WATT STREET, TURN RIGHT INTO OLD PRETORIA ROAD, TURN LEFT INTO WOODMEAD DRIVE, PROCEED STRAIGHT INTO R55, DROP OFF AND LOAD, PROCEED STRAIGHT INTO OLIVENHOUTBOSCH TAXI RANK DROP OFF AND LOAD AND RETURN BACK SAME ROUTE TO PAN AFRICAN TAXI RANK.

- 7.2.1.3 ALEXANDRA MAIN TAXI RANK @ 15TH AVENUE (Origin), Centurion (Destination) GPCOJ(ARMSTA)0215 (1001KI11002Z10138626)FROM 15TH AVENUE TAXI RANK IN ALEXANDRA LOAD, TURN LEFT INTO ROOSEVELDT STREET,TURN LEFT INTO LOMBARD ROAD,TURN RIGHT INTO FAR EAST BANK DRIVE,PROCEED STRAIGHT INTO NORTH WAY,TURN RIGHT INTO OLD PRETORIA ROAD,TURN LEFT INTO WOODMEAD DRIVE,TURN RIGHT INTO N1,TURN LEFT INTO ALLANDALE ROAD,TURN RIGHT INTO HARRY GALAUN STREET,PROCEED STRAIGHT INTO LEVER ROAD,TURN RIGHT INTO 6TH ROAD,TURN LEFT INTO 14TH ROAD,AT VODAWORLD DROP OFF AND LOAD,TURN LEFT INTO COURROUGH STREET,TURN RIGHT INTO RIETSPRUIT ROAD,TURN RIGHT INTO M36,SAMRAND DROP OFF AND LOAD,PROCEED STRAIGHT INTO RANTJIES TEMPORARY ALLOCATED TAXI RANK DROP OFF AND LOAD AND RETURN BACK SAME ROUTE TO 15TH AVENUE TAXI RANK.
- 7.2.1.3 ALEXANDRA MAIN TAXI RANK @ 15TH AVENUE (Origin), Leeukop Prison (M71 Highway) (Destination) -GPCOJ(ARMSTA)0209(1001KI1000GL00138621)FROM 15TH AVENUE TAXI RANK IN ALEXANDRA LOAD, TURN RIGHT INTO ROOSEVELDT, TURN LEFT INTO 13TH AVENUE,TURN RIGHT INTO LONDON ROAD,TURN RIGHT INTO OLD PRETORIA ROAD,TURN LEFT INTO MARLBORO DRIVE,TURN RIGHT INTO BOWLING ROAD,TURN LEFT INTO SOUTH STREET,TURN RIGHT INTO RIVONIA ROAD,TURN LEFT INTO WITKOPPEN ROAD,TURN RIGHT INTO UMHLANGA AVENUE,TURN LEFT INTO UMKOMAAS STREET,TURN RIGHT INTO ISIPINGO ROAD,TURN RIGHT INTO LEEUKOP STAIRS DROP OFF AND LOAD AND RETURN BACK SAME ROUTE TO 15TH AVENUE TAXI RANK. (JOINT VENTURE –ATA)
- 7.2.1.3 ALEXANDRA MAIN TAXI RANK @ 15TH AVENUE (Origin), Leeukop Prison (M71 Highway) (Destination) -GPCOJ(ARMSTA)0208 (1001KI1000GL00138619)ALEXANDRA 15TH AVENUE TAXI RANK LEEUKOP PRISON TEMPORARY ALLOCATED TAXI RANK FROM 15TH AVENUE TAXI RANK IN ALEXANDRA LOAD, TURN RIGHT INTO ROOSEVELDT, TURN LEFT INTO 13TH AVENUE,TURN RIGHT INTO LONDON ROAD,TURN RIGHT INTO OLD PRETORIA ROAD,TURN LEFT INTO MARLBORO DRIVE, TURN RIGHT INTO BOWLING ROAD,TURN LEFT INTO SOUTH STREET,TURN RIGHT INTO RIVONIA ROAD,TURN RIGHT INTO OUTSPAN, TURN RIGHT INTO BALLY CLARE DRIVE,TURN RIGHT INTO COLERAINE DRIVE,TURN LEFT INTO SUMMIT ROAD,TURN RIGHT INTO DOVENSHIRE AVENUE,TURN RIGHT INTO CAMBRIDGE ROAD,PROCED STRAIGHT INTO UMHLANGA AVENUE,TURN LEFT INTO UMKOMAAZ STREET,TURN RIGHT INTO ISIPINGO STREET, TURN RIGHT INTO DROP OFF AND LOAD AND RETURN BACK SAME ROUTE TO 15TH AVENUE TAXI RANK (JOINT VENTURE-ATA)
- 7.2.1.3 ALEXANDRA PAN AFRICA TAXI RANK (Origin), Leeukop Prison (M71 Highway) (Destination) -GPCOJ(ARMSTA)0208A1(1001NM1000GL00138620)FROM ALEXANDRA PAN AFRICAN TAXI RANK LOAD, TURN LEFT INTO 3RD STREET, TURN RIGHT INTO WATT STREET , TURN RIGHT INTO OLD PRETORIA ROAD., TURN LEFT INTO MARLBORO DRIVE, TURN RIGHT INTO BOWLING, TURN LEFT INTO SOUTH ROAD, TURN RIGHT INTO RIVONIA ROAD, TURN LEFT INTO WITKOPPEN STREET , TURN RIGHT INTO MAIN ROAD(R55), INTO LEEUWKOP PRISON TEMPORARY ALLOCATED TAXI RANK DROP OFF AND LOAD AND RETURN BACK SAME ROUTE TO PAN AFRICAN TAXI RANK.

(JOINT VENTURE – ATA)

- 7.2.1.4 ALEXANDRA MAIN TAXI RANK @ 15TH AVENUE (Origin), FOURWAYS TEMPORARY ALLOCATED TAXI RANK (Destination) - GPCOJ(ARMSTA)0206 (1001KI1001NS00138617)ALEXANDRA 15TH AVENUE TAXI RANK FOURWAYS MALL TEMPORARY ALLOCATED TAXI RANK FROM 15TH AVENUE TAXI RANK IN ALEXANDRA LOAD, TURN RIGHT INTO ROOSEVELDT, TURN RIGHT 16TH AVENUE, TURN LEFT INTO LONDON ROAD,TURN LEFT INTO N3,PROCEED STRAIGHT INTO WESTERN BYPASS,TURN RIGHT INTO WILLIAM NICOLE DRIVE,TURN LEFT INTO FOURWAYS BLVD, TURN LEFT INTO FOURWAYS MALL TEMPPORARY ALLOCATED TAXI RANK DROP OF AND LOAD AND RETURN BACK THE SAME ROUTE TO 15TH AVENUE TAXI RANK .
- 7.2.1.4 ALEXANDRA MAIN TAXI RANK @ 15TH AVENUE (Origin), Morningside (Sandton / Rosebank) (Destination) -GPCOJ(ARMSTA)0207A1(1001KI1205X700138618)FROM ALEXANDRA PAN AFRICAN TAXI RANK LOAD,TURN LEFT INTO 3RD STREET,TURN RIGHT INTO WATT STREET ,TURN RIGHT INTO OLD PRETORIA ROAD.,TURN LEFT INTO MARLBORO DRIVE,TURN RIGHT INTO BOWLING,TURN LEFT INTO SOUTH ROAD,TURN RIGHT INTO RIVONIA ROAD TURN LEFT INTO OUTSPAN, TURN RIGHT INTO BALLYCLARE DRIVE, TURN RIGHT INTO COLLERAIN ROAD, TURN LEFT INTO SUMMIT ROAD,TURN RIGHT INTO CORNER BRYANSTON DRIVE AND CAMBRIDGE ROAD AT MORNINGSIDE DROP OFF AND LOAD AND RETURN BACK THE SAME WAY TO PAN AFRICAN TAXI RANK

(JOINT VENTURE -ATA).

7.2.1.4 ALEXANDRA MAIN TAXI RANK @ 15TH AVENUE (Origin), Randburg Mall (Jan Smuts Ave) (Destination) -GPCOJ(ARMSTA)0221(1001KI1000HM00138632)FROM 15TH AVENUE TAXI RANK IN ALEXANDRA LOAD, TURN RIGHT INTO ROOSEVELDT, TURN LEFT INTO 13TH AVENUE,TURN RIGHT INTO LONDON ROAD,STRAIGHT IINTO ARKWRIGHT ,TURN LEFT INTO GRAYSTON STREET,TURN RIGHT INTO SANTON DRIVE,TURN RIGHT 155 INTO WILLIAM NICOLE DRIVE ,TURN LEFT INTO REPUBLIC ROAD,TURN RIGHT INTO JAN SMUTS AVENUE,TURN LEFT INTO RANDBURG MALL SHOPPING CENTRE TAXI RANK DROP OFF AND LOAD AND RETURN BACK SAME ROUTE TO 15TH AVENUE TAXI RANK.

- 7.2.1.4 ALEXANDRA PAN AFRICA TAXI RANK (Origin), Randburg Mall (Jan Smuts Ave) (Destination) -GPCOJ(ARMSTA)0221A1(1001NM1000HM00138633)FROM ALEXANDRA PAN AFRICAN TAXI RANK LOAD, TURN LEFT NTO 3RD STRET, TURN RIGHT INTO WATT STREET, TURN LEFT INTO OLD PRETORIA ROAD, TURN RIGHT INTO ARKWRIGHT ,TURN LEFT INTO GRAYSTON STREET, TURN RIGHT INTO SANTON DRIVE, TURN RIGHT INTO WILLIAM NICOLE DRIVE ,TURN LEFT INTO REPUBLIC ROAD, TURN RIGHT INTO JAN SMUTS AVENUE, TURN LEFT INTO RANDBURG MALL SHOPPING CENTRE TAXI RANK DROP OFF AND LOAD AND RETURN BACK SAME ROUTE TO PAN AFRICAN TAXI RANK.
- 7.2.1.4 ALEXANDRA MAIN TAXI RANK @ 15TH AVENUE (Origin), Parkmore (Sandton / Rosebank) (Destination) -GPCOJ(ARMSTA)0222 (1001KI12060C00138634)FROM 15TH AVENUE TAXI RANK IN ALEXANDRA LOAD, TURN RIGHT INTO ROOSEVELDT, TURN LEFT INTO 13TH AVENUE, TURN RIGHT INTO LONDON ROAD, STRAIGHT INTO ARKWRIGHT ,TURN LEFT INTO GRAYSTON STREET, TURN RIGHT INTO 11TH STREET INTO A TEMPORARY ALLOCATED TAXI RANK DROP OFF AND LOAD AND RETURN BACK SAME ROUTE TO 15TH AVENUE TAXI RANK.
- 7.2.1.4 ALEXANDRA PAN AFRICA TAXI RANK (Origin), Parkmore (Sandton / Rosebank) (Destination) -GPCOJ(ARMSTA)0222A1(1001NM12060C00138635)FROM ALEXANDRA PAN AFRICAN TAXI RANK LOAD,TURN LEFT INTO 3RD STREET,TURN LEFT INTO WATT STREET,TURN LEFT INTO OLD PRETORIA ROAD,TURN RIGHT INTO ARKRIGHT STREET,TURN LEFT INTO GRAYSTON DRIVE, ,TURN RIGHT INTO 11TH STREET INTO A TEMPORARY ALLOCATED TAXI RANK DROP OFF AND LOAD AND RETURN BACK SAME ROUTE TO PAN AFRICAN TAXI RANK.
- 7.2.1.4 ALEXANDRA MAIN TAXI RANK @ 15TH AVENUE (Origin), Sandton (West & Revonia) (Destination) -GPCOJ(ARMSTA)0223(1001KI1000HK00138636)FROM 15TH AVENUE TAXI RANK IN ALEXANDRA LOAD, TURN RIGHT INTO ROOSEVELDT, TURN LEFT INTO 13TH AVENUE,TURN RIGHT INTO LONDON ROAD,STRAIGHT IINTO ARKWRIGHT ,TURN LEFT INTO GRAYSTON STREET, TURN LEFT INTO CATHERINE STREET,TURN RIGHT INTO WEST STREET INTO A TEMPORARY ALLOCATED TAXI RANK DROP OFF AND LOAD AND RETURN BACK SAME ROUTE TO 15TH AVENUE TAXI RANK.
- 7.2.1.4 ALEXANDRA PAN AFRICA TAXI RANK (Origin), Sandton (West & Revonia) (Destination) -GPCOJ(ARMSTA)0223A1(1001NM1000HK00138637)FROM ALEXANDRA PAN AFRICAN TAXI RANK LOAD,TURN LEFT INTO 3RD STRET,TURN RIGHT INTO WATT STREET,TURN RIGHT INTO OLD PRETORIA ROAD,TURN RIGHT INTO ARKWRIGHT,TURN LEFT INTO GRAYSTON STREET, TURN LEFT INTO CATHERINE STREET,TURN RIGHT INTO WEST STREET INTO A TEMPORARY ALLOCATED TAXI RANK DROP OFF AND LOAD AND RETURN BACK SAME ROUTE TO PAN AFRICAN TAXI RANK.
- 7.2.1.4 ALEXANDRA PAN AFRICA TAXI RANK (Origin), Centurion (Centurion) (Destination) -GPCOJ(ARMSTA)0215A1(1001NM1205MG10138627) ALEXANDRA PAN AFRICAN TAXI RANK RANTJIES TEMPORARY ALLOCATED TAXI RANK FROM ALEXANDRA PAN AFRICAN TAXI RANK LOAD,TURN LEFT NTO 3RD STRET,TURN RIGHT INTO WATT STREET,TURN RIGHT INTO OLD PRETORIA ROAD,PROCEED STRAIGHT AND TURN LEFT INTO ALLANDALE ROAD,TURN RIGHT INTO OLD PRETORIA ROAD, TURN LEFT INTO WOODMEAD DRIVE,TURN RIGHT INTO N1,TURN LEFT INTO ALLANDALE ROAD,TURN RIGHT INTO HARRY GALAUN STREET,PROCEED STRAIGHT INTO LEVER ROAD,TURN RIGHT INTO 6TH ROAD,TURN LEFT INTO 14TH ROAD,AT VODAWORLD DROP OFF AND LOAD,TURN LEFT INTO COURROUGH STREET,TURN RIGHT INTO RIETSPRUIT ROAD,TURN RIGHT INTO M36,SAMRAND DROP OFF AND LOAD,PROCEED STRAIGHT INTO RANTJIES TEMPORARY ALLOCATED TAXI RANK DROP OFF AND LOAD AND RETURN BACK SAME ROUTE TO PAN AFRICAN TAXI RANK.
- 7.2.1.4 MIDRAND MAIN TAXI RANK @ HALFWAY HOUSE (Origin), Vorna Valley (Albertyn St & Harry Gaulaun Drive) (Destination) - GPCOJ(ARMSTA)0217 (1001KN1000IA00138628)FROM MIDRAND TAXI RANK LOAD, TURN LEFT INTO OLD PRETORIA MAIN ROAD, TURN RIGHT INTO LE ROUX ROAD, TURN RIGHT INTO HARRY GALAUN ROAD, PROCEED STRAIGHT INTO VORNA VALLEY SHOPPING CENTRE TAXI RANK DROP OFF AND LOAD AND RETURN BACK THE SAME ROUTE TO MIDRAND TAXI RANK.
- 7.2.1.5 MIDRAND MAIN TAXI RANK (Origin), KYALAMI TEMPORARY ALLOCATED TAXI RANNK (Destination) -GPCOJ(ARMSTA)0218(1001KO1001NT00138629)FROM MIDRAND TAXI RANK LOAD, TURN RIGHT INTO OLD

PRETORIA MAIN ROAD, TURN LEFT INTO ALEXANDRA ROAD, TURN LEFT INTO VAN HEERDEN ROAD, TURN RIGHT 7TH ROAD, TURN LEFT INTO WALTON ROAD, PROCEED STRAIGHT INTO NATURE STREET, AND TURN LEFT INTO R55,PROCEED STRAIGHT INTO KYALAMI TEMPORARY ALLOCATED TAXI RANK CORNER MAIN ROAD KENNILWORTH STREET DROP OFF AND LOAD AND RETURN BACK THE SAME ROUTE TO MIDRAND TAXI RANK.

7.2.1.5 ALEXANDRA MAIN TAXI RANK @ 15TH AVENUE (Origin), Wynberg (Sandton / Rosebank) (Destination) -GPCOJ(ARMSTA)0202(1205IE1205IB00138586) ALEXANDRA 15th AVENUE TAXI RANK WYNBERG CORNER 6TH STREET & ROTTENBACHT TEMPORARY ALLOCATED TAXI RANK FROM 15TH AVENUE TAXI RANK IN ALEXANDRA LOAD, TURN RIGHT INTO ROOSEVELDT, TURN RIGHT INTO 13TH AVENUE, TURN RIGHT INTO LONDON ROAD,PROCEED STRAIGHT INTO ARKWRIGHT, TURN RIGHT INTO CORNER 6TH STREET AND ROTTENBACHT STREET DROP OFF AND LOAD.

RETURN ROUTE: TURN RIGHT INTO ROUTTENBACHT STREET, TURN RIGHT INTO 5TH STREET, TURN LEFT INTO AWKRIGHT AND BACK THE SAME WAY.

- 7.2.1.5 ALEXANDRA MAIN TAXI RANK @ 15TH AVENUE (Origin), Sunnnghill (Midrand / Ivory Park) (Destination) -GPCOJ(ARMSTA)0201 A1(1205IE1205J700138584)FROM 15TH AVENUE TAXI RANK IN ALEXANDRA LOAD, TURN LEFT INTO ROOSEVELDT STREET, TURN RIGHT INTO 16TH AVENUE, TURN LEFT INTO LONDON ROAD, TURN LEFT INTO N3, TURN LEFT INTO DE VILLIERS GRAAF MOTORWAY, TURN RIGHT INTO WOODMEAD DRIVE, TURN LEFT INTO MAXWELL DRIVE, PROCEED STRAIGHT INTO SPITFIRE STREET, TURN LEFT INTO TUDOR STREET, TURN RIGHT INTO LINGERETT AVENUE, TURN LEFT INTO TANA ROAD, TURN LEFT INTO NAIVASHA STREET, DROP OFF AND LOAD AT PICK UP POINT AT CORNER MALINDI ROAD AND NAIVASHA ROAD, TURN RIGHT INTO SUNNINGHILL SHOPPING CENTRE DROP OFF AND LOAD AND RETURN BACK SAME ROUTE TO 15TH AVENUE TAXI RANK.
- 7.2.1.5 ALEXANDRA PAN AFRICA TAXI RANK (Origin), Sunnnghill (Midrand / Ivory Park) (Destination) -GPCOJ(ARMSTA)0201A1(1001NM1205J700138575) ALEXANDRA PAN AFRICAN TAXI RANK SUNNINGHILL SHOPPING CENTRE TEMPORARY ALLOCATED TAXI RANK FROM ALEXANDRA PAN AFRICAN TAXI RANK LOAD, TURN LEFT INTO 3rd STREET, TURN RIGHT INTO WATT STREET, TURN RIGHT INTO OLD PRETORIA ROAD, TURN LEFT INTO MARLBORO DRIVE, TURN RIGHT INTO BOWLING AVENUE, PROCEED STRAIGHT INTO NANYUKI ROAD, TURN LEFT INTO TANA ROAD, PROCEED INTO SUNNING HILL SHOPPING CENTRE TEMPORARY ALLOCATED TAXI RANK AND RETURN BACK THE SAME ROUTE TO ALEXANDRA PAN AFRICAN TAXI RANK.
- 7.2.1.5 Pan Africa (Third & Second) (Origin), Sunnnghill (Midrand / Ivory Park) (Destination) -GPCOJ(ARMSTA)0201A3(1000HL1205J700138583) ALEXANDRA PAN AFRICAN TAXI RANK SUNNINGHILL SHOPPING CENTRE TEMPORARY ALLOCATED TAXI RANK FROM ALEXANDRA PAN AFRICAN TAXI RANK LOAD, TURN LEFT INTO 3rd STREET, TURN RIGHT INTO WATT STREET, TURN RIGHT INTO OLD PRETORIA ROAD, TURN LEFT INTO WOODMEAD DRIVE, TURN LEFT INTO MAXWELL DRIVE, PROCEED STRAIGHT INTO SPITFIRE STREET, TURN LEFT INTO TUDOR STREET, TURN RIGHT INTO LINGERETT AVENUE, TURN LEFT INTO TANA ROAD INTO SUNNINGHILL SHOPPING CENTRE DROP OFF AND LOAD AND RETURN BACK SAME ROUTE TO PAN AFRICAN TAXI RANK.
- 7.2.1.5 ALEXANDRA MAIN TAXI RANK @ 15TH AVENUE (Origin), Sunnnghill (Midrand / Ivory Park) (Destination) -GPCOJ(ARMSTA)0201(1205IE1205J700138574)FROM 15TH AVENUE TAXI RANK IN ALEXANDRA LOAD, TURN LEFT INTO ROOSEVELDT STREET, TURN RIGHT INTO 16TH AVENUE, TURN LEFT INTO LONDON ROAD, TURN LEFT INTO N3, PROCEED STRAIGHT INTO WESTERN BYPASS, TURN RIGHT INTO RIVONIA ROAD, PROCEED STRAIGHT INTO LINKS ROAD, TURN RIGHT INTO I NAIVASHA ROAD, PROCEED STRAIGHT INTO SUNNINGHILL SHOPPING CENTRE TAXI RANK DROP OFF AND LOAD AND BACK THE SAME ROUT TO 15TH AVENUE TAXI RANK.
- 7.2.1.5 ALEXANDRA PAN AFRICA TAXI RANK (Origin), LOMBARDY (Fourways) (Destination) GPCOJ(ARMSTA)0204A3 (1001NM1363FY00138614)ALEXANDRA PAN AFRICANTAXI RANK EASTBANK TEMPORARY ALLOCATED TAXI RANK FROM ALEXANDRA PAN AFRICAN TAXI RANK LOAD, TURN LEFT INTO 3RD STRET, TURN LEFT INTO WATT STREET, TURN RIGHT INTO 1ST STREET, TURN RIGHT INTO SELBOURNE STREET, TURN RIGHT INTO 12TH AVENUE, TURN LEFT INTO ROOSEVELDT, TURN LEFT INTO LOMBARDY STREET, PROCEED STRAIGHT INTO CORNER ALGERIA DRIVE AND SOUTH AFRICA BLVD, DROP OFF AND LOAD AND RETURN BACK SAME ROUTE TO ALEXANDRA PAN AFRICAN TAXI RANK. (JOINT VENTURE WITH ATA)
- 7.2.1.5 ALEXANDRA MAIN TAXI RANK @ 15TH AVENUE (Origin), Morningside (Sandton / Rosebank) (Destination) -GPCOJ(ARMSTA)0207(1001KI1205X700138616)FROM 15TH AVENUE TAXI RANK IN ALEXANDRA, TURN RIGHT

INTO ROOSEVELDT, TURN LEFT INTO 13TH AVENUE, TURN RIGHT INTO LONDON ROAD, PROCEED STRAIGHT INTO AWRIGHT STREET, TURN TURN LEFT INTO GRAYSTON, TURN RIGHT INTO RIVONIA ROAD, TURN LEFT INTO OUTSPAN, TURN RIGHT INTO BALLYCLARE DRIVE, TURN RIGHT INTO COLLERAIN ROAD, TURN LEFT INTO CORNER BRYANSTON DRIVE AND CAMBRIDGE ROAD AT MORNINGSIDE DROP OFF AND LOAD AND RETURN BACK THE SAME WAY TO 15TH AVENUE TAXI RANK

(JOINT VENTURE -ATA).

- 7.2.1.5 ALEXANDRA MAIN TAXI RANK @ 15TH AVENUE (Origin), Fourways (Diepsloot) (Destination) -GPCOJ(ARMSTA)0206(1001KI1205HS00138610) ALEXANDRA 15TH AVENUE TAXI RANK FOURWAYS MALL TEMPORARY ALLOCATED TAXI RANK FROM 15TH AVENUE TAXI RANK IN ALEXANDRA LOAD, TURN RIGHT INTO ROOSEVELDT, TURN RIGHT 16TH AVENUE, TURN LEFT INTO LONDON ROAD, TURN LEFT INTO N3,PROCEED STRAIGHT INTO WESTERN BYPASS, TURN RIGHT INTO WILLIAM NICOLE DRIVE, TURN LEFT INTO FOURWAYS BLVD, TURN LEFT INTO FOURWAYS MALL TEMPPORARY ALLOCATED TAXI RANK DROP OF AND LOAD AND RETURN BACK THE SAME ROUTE TO 15TH AVENUE TAXI RANK .
- 7.2.1.5 ALEXANDRA PAN AFRICA TAXI RANK (Origin), Fourways Mall (Witkoppen Road) (Destination) -GPCOJ(ARMSTA)0206A1(1001NM1000GI00138612)FROM ALEXANDRA PAN AFRICAN TAXI RANK LOAD,TURN LEFT INTO 3RD STREET,TURN RIGHT INTO WATT STREET ,TURN RIGHT INTO OLD PRETORIA ROAD.,TURN LEFT INTO MARLBORO DRIVE,TURN RIGHT INTO BOWLING,TURN LEFT INTO SOUTH ROAD,TURN RIGHT INTO RIVONIA ROAD,TURN LEFT INTO WITKOPPEN ROAD,TURN LEFT INTO MONTECASSINO BLVD,TURN RIGHT INTO WILLIAM NICOLE DRIVE,TURN LEFT INTO FOURWAYS BLVD, TURN LEFT INTO FOURWAYS MALL TEMPORARY ALLOCATED TAXI RANK DROP OF AND LOAD AND RETURN BACK THE SAME ROUTE TO PAN AFRICAN TAXI RANK .
- 7.2.1.6 ALEXANDRA PAN AFRICA TAXI RANK (Origin), SOUTH (Bruma Lake) (Destination) -GPCOJ(ARMSTA)0204A1(1001NM136ARA00138602) ALEXANDRA PAN AFRICAN TAXI RANK EASTBANK TEMPORARY ALLOCATED TAXI RANK FROM ALEXANDRA PAN AFRICAN TAXI RANK LOAD,TURN LEFT INTO 3RD STREET,TURN RIGHT INTO WATT STREET,TURN RIGHT INTO 1ST STREET,TURN LEFT INTO ROOSEVELDT STREET,TURN LEFT INTO EASTBANK AVENUE,TURN RIGHT INTO ALGERIA DRIVE, STRAIGHT INTO SOUTH AFRICA BLVD,DROP OFF AND LOAD AND RETRUN BACK SAME ROUTE TO ALEXANDRA PAN AFRICAN TAXI RANK. (JOINT VENTURE WITH ATA)
- 7.2.1.6 ALEXANDRA PAN AFRICA TAXI RANK (Origin), SOUTH (Bruma Lake) (Destination) -GPCOJ(ARMSTA)0204A2(1001NM136ARA00138606) ALEXANDRA PAN AFRICANTAXI RANK EASTBANK TEMPORARY ALLOCATED TAXI RANK FROM ALEXANDRA PAN AFRICAN TAXI RANK LOAD, TURN LEFT INTO 3RD STRET, TURN LEFT INTO WATT STREET, TURN RIGHT INTO 2ND STREET, TURN LEFT INTO LONDON ROAD, TURN LEFT INTO LOMBARDY ROAD, TURN RIGHT INTO SOUTH AFRICA, TURN LEFT INTO AFRICA CRESCENT PROCEED STRAIGHT INTO SOUTH AFRICA BLVD, DROP OFF AND LOAD AND RETRUN BACK SAME ROUTE TO ALEXANDRA PAN AFRICAN TAXI RANK. (JOINT VENTURE WITH ATA)
- 7.2.1.6 ALEXANDRA PAN AFRICA TAXI RANK (Origin), MIDRAND MAIN TAXI RANK @ HALFWAY HOUSE (Destination) -GPCOJ(ARMSTA)0203A1(1001NM1001KN00138596)FROM ALEXANDRA PAN AFRICAN TAXI RANK LOAD,TURN LEFT INTO 3RD STRET,TURN RIGHT INTO WATT STREET,TURN RIGHT INTO OLD PRETORIA ROAD,PROCEED STRAIGHT AND TURN LEFT INTO ALLANDALE ROAD,TURN RIGHT INTO OLD PRETORIA ROAD,INTO MIDRAND TAXI RANK DROP OFF AND LOAD AND RETRUN BACK THE SAME ROUTE TO PAN AFRICAN TAXI RANK IN ALEXANDRA.
- 7.2.1.6 ALEXANDRA MAIN TAXI RANK @ 15TH AVENUE (Origin), SOUTH (Bruma Lake) (Destination) -GPCOJ(ARMSTA)0204(1001KI136ARA00138598)ALEXANDRA 15TH AVENUE TAXI RANK EASTBANK TEMPORARY ALLOCATED TAXI RANK FROM 15TH AVENUE TAXI RANK IN ALEXANDRA LOAD, TURN LEFT INTO ROOSEVELDT, TURN RIGHT INTO LOMBARDY RAOD, TURN LEFT INTO SOUTH AFRICAN AVENUE, TURN LEFT INTO AFRICA CRESCENT

INTO LOMBARDY RAOD, TURN LEFT INTO SOUTH AFRICAN AVENUE, TURN LEFT INTO AFRICA CRESCENT ,STRAIGHT INTO SOUTH AFRICA BOULEVARD, DROP OFF AND LOAD AND RETURN BACK SAME ROUTE TO ALEXANDRA 15TH AVENUE TAXI RANK.

(JOINT VENTURE WITH ATA)

7.2.1.6 ALEXANDRA PAN AFRICA TAXI RANK (Origin), Wynberg (Sandton / Rosebank) (Destination) -GPCOJ(ARMSTA)0202A1(1001NM1205IB00138587) ALEXANDRA PAN AFRICAN TAXI RANK WYNBERG CORNER 6TH STREET & ROTENBACHT TEMPOORARY ALLOCATED TAXI RANLK FROM ALEXANDRA PAN AFRICAN TAXI RANK LOAD, TURN LEFT INTO 3RD STRET, TURN RIGHT INTO WATT STREET, TURN RIGHT INTO OLD PRETRORIA ROAD, TURN LEFT INTO THORA CRESCENT, TURN LEFT INTO 5TH STREET, TURN RIGHT INTO ANDRIES STREET, TURN LEFT INTO 6TH STREET, TURN LEFT INTO ROUTTENBACHT STREET DROP OFF AND

LOAD.

RETRUN BACK SAME ROUTE.

RETURN ROUTE: TURN LEFT INTO 6TH STREET, TURN RIGHT INTO ANDRIES AND BACK THE SAME ROUTE TO ALEXANDRA PAN AFRICAN TAXI RANK.

- 7.2.1.6 ALEXANDRA MAIN TAXI RANK @ 15TH AVENUE (Origin), MIDRAND MAIN TAXI RANK @ HALFWAY HOUSE (Destination) - GPCOJ(ARMSTA)0203(1001KI1001KN00138590)FROM 15TH AVENUE TAXI RANK IN ALEXANDRA LOAD, TURN LEFT INTO ROOSEVELDT, TURN RIGHT 16TH AVENUE, TURN LEFT INTO LONDON ROAD,TURN LEFT INTO N3,TURN RIGHT INTO N1 NORTH,TURN RIGHT INTO ALLANDALE ROAD,TURN LEFT INTO OLD PRETORIA ROAD,PROCEED STRAIGHT INTO MIDRAND TAXI RANK DROP OFF AND LOAD AND RETURN BACK THE SAME ROUTE TO ALEXANDRA 15TH AVENUE TAXI RANK.
- 7.2.1.6 Midrand (Diepsloot) (Origin), SANDTON TAXI RANK (Destination) GPCOJ(ARMSTA)0220 (1205HV1001NO00138631)FROM OLIVEN NORTH BOSCH TEMPORARY ALLOCATED TAXI RANK LOAD, TURN RIGHT INTO R55, TURN RIGHT INTO R564, TURN LEFT INTO BOWLING ROAD, PROCEED STRAIGHT INTO CATHERINE AVENUE, TURN RIGHT INTO WEST STREET, AT SANDTON TEMPORARY ALLOCATED TAXI RANK DROP OF AND LOAD AND RETURN BACLK SAME ROUTE TO OLIVENHOUTBOSCH TEMPORARY RANK..
- 7.2.1.6 R55 (Olievenhoutbosch) (Origin), RANDBURG MAIN TAXI RANK (Destination) GPCOJ(ARMSTA)0230 (136WN01001RB10138681)FROM OLIVEN NORTH BOSCH TEMPORARY ALLOCATED TAXI RANK LOAD, TURN RIGHT INTO R55, TURN RIGHT INTO SHAKESPEARE ROAD, PROCEED STRAIGHT INTO MAIN ROAD ,PROCEED STRAIGHT INTO LEEUKOP ROAD, TURN RIGHT INTO NAVASHA ROAD, TURN LEFT INTO RIVONIA ROAD ,TURN RIGHT INTO WITKOPPEN ,TURN LEFT INTO CAMBRIDGE ROAD ,TURN RIGHT INTO HAMILTON STREET, TURN LEFT INTO WILTON AVENUE, TURN RIGHT INTO BRYANSTON ROAD ,TURN LEFT INTO MAIN ROAD. PROCEED STRAIGHT INTO HENDRICK VERWOED DRIVE, INTO FERNDAL TAXI RANK DROP OFF AND LOAD,PROCEED STRAIGHT INTO RANDBURG TAXI RANK DROP OFF AND LOAD AND RETURN BACK THE SAME ROUTE TO OLIVENHOUTBOSCH TEMPORARY ALLOCATED TAXI RANK.

7.2.1.6 WOODMEAD (R55) (Woodmead) (Origin), SANDTON TAXI RANK (Destination) - GPCOJ(ARMSTA)0256 (136IJF1001NO00138826)WOODMEAD TEMPORARY ALLOCATED TAXI RANK(Cnr. WOODLANDS DRIVE AND WOODMEAD DRIVE) SANDTON TAXI RANK FROM WOODMEAD TEMPORARY ALLOCATED TAXI RANK(Cnr. WOODLANDS DRIVE WOODMEAD DRIVE),LOAD,TURN RIGHT INTO WOODLANDS DRIVE,TURN RIGHT INTO KELVIN DRIVE,TURN LEF TINTO RIVONIA ROAD,PROCEED STRAIGHT AND TURN RIGHT INTO GREYSTON DRIVE,TURN LEF TINTO WEST STREET,TURN RIGHT INTO SANDTON TAXI RANK DROP OFF AND LOAD AND

- 7.2.1.6 WOODMEAD (R55) (Woodmead) (Origin), FOURWAYS TEMPORARY ALLOCATED TAXI RANK (Destination) -GPCOJ(ARMSTA)0255(136IJF1001NS00138828) WOODMEAD TEMPORARY ALLOCATED TAXI RANK(Cnr. WOODLANDS DRIVE AND WOODMEAD DRIVE) FOURWAYS MALL SHOPPING CENTRE TAXI RANK FROM WOODMEAD TEMPORARY ALLOCATED TAXI RANK(Cnr. WOODLANDS DRIVE WOODMEAD DRIVE),LOAD,TURN LEFT INTO R55 WOODMEAD DRIVE ,TURN LEFT INTO MAIN ROAD,PROCEED AND PASS LEEUKOP CORRECTIONAL SERVICES,TURN RIGHT INTO LONEHILL BLVD,PROCEED STRAIGHT INTO MULBARTON ROAD,TURN LEFT INTO WILLIAM NICOLE DRIVE,TURN RIGHT INTO FOURWAYS BLVD,TURN LEFT INTO FOURWAYS TEMPORARY ALLOCATED TAXI RANK DROP OFF AND LOAD AND RETRUN BACK SAME ROUTE.
- 7.2.1.7 WEST (Houghton Estate) (Origin), FOURWAYS SHOPPING CENTRE MAIN TAXI RANK (Destination) -GPCOJ(ARMSTA)0258(135LYW1001LE00140635)FROM WEST STEET TAXI RANK IN SANDTON TURN LEFT INTO RIVONIA ROAD,PROCEED STRAIGHT UP SANDOWN CNR.GREYSTONE DRIVE ,DROP OFF AND LOAD,PROCEED STRAIGHT UP TO CNR SOUTH AND RIVONIA ROAD,DROP OFF AND LOAD,PROCEED STRAIGHT UP TO CNR OUTSPAN ROAD AND RIVONIA ROAD,(MORNING SIDE SHOPPING CENTRE)DROP OFF AND LOAD,PROCEED STRAIGHT UP TO KELVIN DRIVE AND RIVONIA ROAD,DROP OFF AND LOAD,PROCEED STRAIGHT CNR 7TH AVENUE AND RIVONIA ROAD,DROP OFF ANF LOAD PROCEED STRAIGHT UP 12TH AVENUE AND RIVONIA ROAD,DROP OFF AND LOAD,PROCEED STRAIGHT UP 12TH AVENUE AND RIVONIA ROAD,DROP OFF AND LOAD,PROCEED STRAIGHT UP CNR WITKOPPEN ROAD DROP OFF AND LOAD PROCEED STTRAIGHT INTO UMHLANGA DRIVE AND WITKOPPEN ROAD, DROP OFF AND LOAD,PROCEED STRAIGHT UP TO WITKOPPEN AND MAIN ROAD DROP OFF AND LOAD,PROCEED STRAIGHT UP TO WILLIAM-NICOL,TURN RIGHT INTO FOURWAYS MALL TAXI RANK DROP OFF AND LOADAND RETURN BACK THE SAME ROUTE
- 7.2.1.7 Olivedale (Roodepoort) (Origin), MIDRAND MAIN TAXI RANK @ HALFWAY HOUSE (Destination) -GPCOJ(ARMSTA)0216(12060N1001KN00140637)FROM OLIVENHOUT BOSCH TAXI RANK LOAD, TURN RIGHT INTO R55, TURN LEFT INTO R562, TURN RIGHT INTO OLD PRETROIA ROAD, PROCEED STRAIGHT INTO MIDRAND TAXI RANK DROP OFF AND LOAD AND RETURN BACK SAME ROUTE TO OLIVENHOUTBOSCH TAXI 159

RANK.

1) AOGPGP0121043 2) VL RATSHILINDELA 7904055579086 0	3) 7 HERMES PLACE, BLOUBOSRAND EXT3, RANDBURG, 2188 RANDBURG UNITED LOCAL &
	LONG DISTANCE
4) LGPGP0136777 Amendment of Route	5) 1 x 15 (Seating)
6)	Gazette Number: AMEND 29 (18 Apr 2017)

7.1.) Proposed List of Routes

- 7.1.1.) Minibus taxi-type service
- 7.1.1.1. Kya sand (Bennie & Precision) (Origin), JOHANNESBURG METRO MALL TAXI RANK (Destination) -GPCOJ(RULLDTA)7245(1000G81001RW00126937)FROM KYASAND TAXI RANK PROCEED ON RIVER RD AND TURN LEFT ON MALIBONGWE DRIVE, PROCEED STRAIGHT AND TURN LEFT ON EPSOM AVENUE AND TURN RIGHT ON MEW MARKET ROAD PROCEED TO HYPERION DRIVE CARRY ON STRAIGHT AND TURN RIGHT ON BELLAIRS DRIVE AND TURN LEFT ON BLANDFORD ROAD, CARRY ON STRAIGHT AND TURN RIGHT ON JIM FOUCHE DRIVE TURN LEFT ON MALIBONGWE DRIVE PROCEED STRAIGHT AND PASS STRYDOM PARK AND TURN LEFT ON SOUTH RD AND TURN RIGHT ON 1ST AVE AND TURN LEFT ON 1ST AVE LINDEN PROCEED TO RUSTENBURG RD PROCEED TO BARRY HERTZOG AVE AND JOINT ANNET RD AND TURN LEFT ON ENOCH SONTONGA DR PROCEED TO JORISSEN STR AND TURN ON BERTHA STR OVER MANDELA BRIDGE INTO BREE STREET TAXI RANK. SAME WAY BACK.
- 7.1.1.2. Kya sand (Bennie & Precision) (Origin), JOHANNESBURG METRO MALL TAXI RANK (Destination) -GPCOJ(RULLDTA)7245.A1(1000G81001RW00127022)FROM KYASAND TAXI RANK PROCEED ON RIVER RD AND TURN LEFT ON HANS STRYDOM DR AND RIGHT ON NORTH THUMBERLAND RD PROCEED AND TURN LEFT ON BEYERS NAUDE DR PROCEED TO MAIN RD, UNIVERSITY RD AND TURN LEFT ON ANNET RD PROCEED AND TURN LEFT ON ENOCH SONTONGA DR PROCEED TO JORISSEN STR AND TURN ON BERTHA STR OVER MANDELA BRIDGE INTO BREE STREET TAXI RANK. SAME WAY BACK.
- 7.1.1.3. RANDBURG MALL TAXI RANK @ JAN SMUTS & HENDRICK VERWOERD DRIVE (Origin), Strijdompark A (Hans Strijdom Dr) (Destination) - GPCOJ(RULLDTA)7201(1001L81000GA00057252)Start JAN SMUTS AVENUE (c/o JAN SMUTS Av and SELKIRK St), Continue HENDRIK VERWOERD DRIVE, Turn Left DOVER STREET, Turn Right YORK AVENUE, Turn Left BOND STREET, Continue ETON AVENUE, Turn Left OXFORD STREET, End (c/o C.R SWART Dr and HANS STRIJDOM Dr)
- 7.1.1.4. RANDBURG MALL TAXI RANK @ JAN SMUTS & HENDRICK VERWOERD DRIVE (Origin), FOURWAYS TEMPORARY ALLOCATED TAXI RANK (Destination) - GPCOJ(RULLDTA)7202(1001L81001NS00057253)Start JAN SMUTS AVENUE (c/o JAN SMUTS Av and SELIKIRK St), Continue HENDRIK VERVOERD DRIVE, Continue MAIN ROAD, Continue WILLIAM NICOL DRIVE, Turn Left FOURWAYS BOULEVARD, Turn Right CEDAR AVENUE, Turn Right URANIUM STREET, Turn Left BUSHWILLOW AVENUE, End (c/o BUSHWILLOW Av and RICHARD Rd)
- 7.1.1.5. RANDBURG MALL TAXI RANK @ JAN SMUTS & HENDRICK VERWOERD DRIVE (Origin), Lonehill (Midrand / Ivory Park) (Destination) GPCOJ(RULLDTA)7203(1001L81000GA00057254)FROM RANDURG MALL TAXI RANK TURN RIGHT ON JAN SMUTS AVE AND TURN RIGHT ON SELKIRK STREET AND TURN RIGHT ON HENDRICK VERWOERD DR PROCEED STRAIGHT AND TURN LEFT WILLIAM NICOL DR CARRY ON STRAIGHT AND TURN RIGHT WITKOPPEN ROAD TURN LEFT ON LESLIE AVE TURN RIGHT TURLEY ROAD AND TURN LEFT ON CHEYNEY ROAD PROCEED TO CONCOURSE CR AND TURN LEFT BOULEVARD UP TO LONEHILL SHOPPING COMPLEX SAME WAY BACK.
- 7.1.1.6. DIEPSLOOT MAIN TAXI RANK (Origin), Bree A (Bree Street) (Destination) -GPCOJ(RULLDTA)7210(1001RE1000F100057256)Start WEST STREET (c/o WEST St and BREE St), Continue QUEEN ELIZABETH, Continue BERTHA STREET, Continue JAN SMUTS AVENUE, Turn Right WILLIAM NICOL DRIVE, Continue WILLIAM NICOL DRIVE, Continue WILLIAM NICOL DRIVE, End (c/o WILLIAM NICOL Dr and SLOANE St)
- 7.1.1.7. DIEPSLOOT MAIN TAXI RANK (Origin), Bree A (Bree Street) (Destination) -GPCOJ(RULLDTA)7210.A1(1001RE1000F100057257)Start WEST STREET (c/o WEST ST and BREE St), Continue QUEEN ELIZABETH, Continue BERTHA STREET, Continue JAN SMUTS AVENUE, Continue WILLIAM NICOL DRIVE, Continue MAIN ROAD, Turn Left WITKOPPEN ROAD, Turn Left WILLIAM NICOL DRIVE (and Continue Right), End (c/o WILLIAM NICOL Dr and FOURWAYS Blvd)

RETURN ROUTE

Start WILLIAM NICOL DRIVE (c/o WILLIAM NICOL Dr and FOURWAYS Blvd), Turn Left WITKOPPEN ROAD, Turn Right MAIN ROAD, Continue WILLIAM NICOL DRIVE, Continue JAN SMUTS AVENUE, Continue BERTHA STREET, Continue QUEEN ELIZABETH, Continue WEST STREET, End (c/o WEST ST and BREE St

- 7.1.1.8. DIEPSLOOT MAIN TAXI RANK (Origin), Lonehill (Midrand / Ivory Park) (Destination) -GPCOJ(RULLDTA)7217(1001RE1000GA00057258)FROM DIEPSLOOT TAXI RANK TURN LEFT ON MAIN ROAD AND TURN RIGHT ON R511 PROCEED TO WILLIAM NICOL DR TURN LEFT ON MULBURTON DR PROCEED TO LONEHILL BOULAVARD AND TURN RIGHT INTO LONEHILL SHOPPING CENTRE. SAME WAY BACK.
- 7.1.1.9. Cresta Rank(Pendoring-North) (Pendoring Road) (Origin), RANDBURG MALL TAXI RANK @ JAN SMUTS & HENDRICK VERWOERD DRIVE (Destination) GPCOJ(RULLDTA)7226(1000EK1001L800057259)Start BEYERS NAUDE DRIVE (c/o BEYERS NAUDE and PASTEUR Rd), Turn Right PENDORING ROAD, Turn Left REPUBLIC ROAD, Turn Left HENDRIK VERWOERD DRIVE, Turn Right JAN SMUTS AVENUE, End JAN SMUTS AVENUE (c/o JAN SMUTS Av and SELKIRK St)

RETURN ROUTE

Start JAN SMUTS AVENUE (c/o JAN SMUTS Av and SELKIRK Av), Turn Left HENDRIK VERWOERD DRIVE, Turn Right REPUBLIC ROAD, Continue REPUBLIC ROAD, Turn Right PENDORING ROAD, Turn Left BEYERS NAUDE DRIVE, End (c/o BEYERS NAUDE Dr and PASTEUR Rd)

7.1.1.1 Cresta Mall (Beyers Naude Street) (Origin), RANDBURG MALL TAXI RANK @ JAN SMUTS & HENDRICK VERWOERD DRIVE (Destination) - GPCOJ(RULLDTA)7226.A1(1000EL1001L800057260)Start ARBOR ROAD, Turn Right WELTEVREDEN ROAD, Turn Right BEYERS NAUDE DRIVE, Turn Right PENDORING ROAD, Turn Left REPUBLIC ROAD, Turn Left HENDRIK VERWOERD DRIVE, Turn Right SELKIRK AVENUE, Turn Left JAN SMUTS AVENUE, End (c/o JAN SMUTS Av and HENDRIK VERWOERD Dr)

RETURN ROUTE

Start JAN SMUTS AVENUE (c/o JAN SMUTS Av and HENDRIK VERWOERD Dr), Turn Right SELKIRK AVENUE, Turn Left HENDRIK VERWOERD DRIVE, Turn Right REPUBLIC ROAD, Turn Right PENDORING ROAD, Turn Left BEYERS NAUDE DRIVE, Turn Left WELTEVREDEN ROAD, Turn Left ARBOR ROAD, End (ARBOR Rd)

7.1.1.1 RANDBURG MALL TAXI RANK @ JAN SMUTS & HENDRICK VERWOERD DRIVE (Origin), SPAR (HONEYDEW TAXI RANK) (Destination) - GPCOJ(RULLDTA)7227(1001L81001ZG00057261)Start JAN SMUTS AVENUE (c/o JAN SMUTS Av and HENDRIK VERWOERD Dr), Turn Right SELKIRK AVENUE, Continue HARLEY STREET, Turn Right SURREY AVENUE, Turn Left HILL STREET, Continue HANS SCHOEMAN STREET, Turn Right PRES FOUCHE STREET, Turn Left KELLY AVENUE, Turn Right YSTERHOUT DRIVE, Turn Right BEYERS NAUDE DRIVE, Continue MAIN (M5) ROAD, End (c/o MAIN Rd and BLUEBERRY Rd)

RETURN ROUTE

Start MAIN (M5) ROAD (c/o MAIN Rd and BLUEBERRY Rd), Continue BEYERS NAUDE DRIVE, Turn Left YSTERHOUT DRIVE, Turn Left KELLY AVENUE, Turn Right PRES FOUCHE STREET, Turn Left HANS SCHOEMAN STREET, Continue HILL STREET, Turn Right SURREY AVENUE, Turn Left HARLEY STREET, Continue SELKIRK AVENUE, Turn Left JAN SMUTS AVENUE, End (c/o JAN SMUTS Av and HENDRIK VERWOERD Dr)

- 7.1.1.1 RANDBURG MALL TAXI RANK @ JAN SMUTS & HENDRICK VERWOERD DRIVE (Origin), Hillfox Rank (Hendrick Potgieter Road) (Destination) GPCOJ(RULLDTA)7228(1001L81000EB00057262)Start JAN SMUTS AVENUE (c/o JAN SMUTS Av and SELKIRK St), Continue HENDRIK VERWOERD DRIVE, Turn Left DOVER STREET, Turn Right MAIN AVENUE, Turn Left OXFORD STREET, Turn Left HANS STRIJDOM DRIVE, Turn Right HANS SCHOEMAN STREET, Continue YSTERHOUT DRIVE, Turn Left BEYERS NAUDE DRIVE, Turn Right JIM FOUCHE ROAD, Turn Left HENDRIK POTGIETER ROAD, Turn Left ALBERT STREET, End (c/o ALBERT St and GANSIEBOS St)
- 7.1.1.1 RANDBURG MALL TAXI RANK @ JAN SMUTS & HENDRICK VERWOERD DRIVE (Origin), Hillfox Rank (Hendrick Potgieter Road) (Destination) GPCOJ(RULLDTA)7228.A1(1001L81000EB00057263)Start HENDRIK VERWOERD DRIVE (c/o JAN SMUTS Av and HENDRIK VERWOERD Dr), Turn Right REPUBLIC ROAD, Turn Right HANS STRIJDOM DRIVE, Turn Left HANS SCHOEMAN STREET, Continue YSTERHOUT DRIVE, Turn Left BEYERS NAUDE DRIVE, Turn Right JIM FOUCHE ROAD, Turn Left HENDRIK POTGIETER ROAD, Turn Left ALBERT STREET, Turn Right GANSIEBOS STREET, Turn Right OUPITJIE AVENUE, End (c/o OUPITJIE Av)
- 7.1.1.1 RANDBURG MALL TAXI RANK @ JAN SMUTS & HENDRICK VERWOERD DRIVE (Origin), Trade Centre (Trade Centre(Constatia Kloof)) (Destination) GPCOJ(RULLDTA)7228.A2(1001L81000EC00057264)Start JAN SMUTS AVENUE (c/o JAN SMUTS Av and HENDRIK VERWOERD Dr), Turn Right SELKIRK AVENUE, Continue HARLEY STREET, Turn Right SURREY AVENUE, Turn Left HILL STREET, Continue HANS SCHOEMAN STRE, Continue

YSTERHOUT DRIVE, Turn Left MOLOPE ROAD, Turn Left BEYERS NAUDE DRIVE, Turn Right JIM FOUCHE ROAD, Turn Left J G STRIJDOM ROAD, Turn Left CORNELIUS STREET, Backtrack CORNELIUS STREET, Turn Left J G STRIJDOM ROAD, Turn Right SPRINGHAAS ROAD, Turn Left RHINOCEROS ROAD, End (c/o RHINOCEROS Rd and HENDRIK POTGIETER Rd)

RETURN ROUTE

Start RHINOCEROS ROAD (c/o RHINOCEROS Rd and HENDRIK POTGIETER Rd), Turn Right SPRINGHAAS ROAD, Turn Left J G STRIJDOM ROAD, Turn Right CORNELIUS STREET, Backtrack CORNELIUS STREET, Turn Right J G STRIJDOM ROAD, Turn Right JIM FOUCHE ROAD, Turn Left BEYERS NAUDE DRIVE, Turn Right MOLOPE ROAD, Turn Right YSTERHOUT DRIVE, Continue HANS SCHOEMAN STREET, Continue HILL STREET, Turn Right SURREY AVENUE, Turn Left HARLEY STREET, Continue SELKIRK AVENUE, Turn Left JAN SMUTS AVENUE, End (c/o JAN SMUTS Av and HENDRIK VERWOERD Dr)

- 7.1.1.1 RANDBURG MALL TAXI RANK @ JAN SMUTS & HENDRICK VERWOERD DRIVE (Origin), Boskruin (Roodepoort) (Destination) - GPCOJ(RULLDTA)7229(1001L81000F100057265)FROM RANDBURG MALL TAXI RANK TURN LEFT ON JAN SMUTS AVE AND TURN LEFT HENDRICK VERWOERD DR AND TURN RIGHT HARLEY ROAD AND TURN RIGHT ON SURREY STREET AND TURN LEFT ON HILL STREET PROCEED TO HANS SCHOEMAN, YSTERHOUT DR, AND TURN RIGHT ON KELLY STREET INTO BOSKRUIN. SAME WAY BACK.
- 7.1.1.1 RANDBURG MALL TAXI RANK @ JAN SMUTS & HENDRICK VERWOERD DRIVE (Origin), Johannesburg Other (Johannesburg South) (Destination) - GPCOJ(RULLDTA)7230(1001L81000F100057266)FROM RANDBURG MALL TAXI RANK TURN LEFT ON JAN SMUTS AVE AND TURN RIGHT ON HENDRICK VERWOERD DR AND TURN LEFT ON DOVE STREET AND TURN LEFT ON KENT STREET AND TURN RIGHT HILL STREET AND TURN RIGHT ON HANS STRYDOM DR PROCEED TO R512 CARRY ON STRAIGHT AND PASS LANSERIA AIRPORT. DROP OFF AND LOAD.

RETURN USING SAME ROUTE

- 7.1.1.1 RANDBURG MALL TAXI RANK @ JAN SMUTS & HENDRICK VERWOERD DRIVE (Origin), Johannesburg Other (Johannesburg South) (Destination) - GPCOJ(RULLDTA)7231(1001L81000F100057267)FROM RANDBURG TAXI MALL TURN LEFT ON JAN SMUTS AVENUE AND TURN RIGHT ON HENDRICK VERWOERD DRIVE PROCEED STRAIGHT TO MAIN ROAD, CARRY ON STRAIGHT TURN LEFT ON WILLIAM NICOL DRIVE PROCEED STRAIGHT TO R511 UP TO PELINDABA TURN LEFT ON CHURCH STREET PROCEED STRAIGHT TO SANGIRO CHICKEN FARM SAME WAY BACK.
- 7.1.1.1 RANDBURG MALL TAXI RANK @ JAN SMUTS & HENDRICK VERWOERD DRIVE (Origin), North Riding Shopping Centre (Hanstrijdom RLYN) (Destination) - GPCOJ(RULLDTA)7232(1001L81000G900057268)Start JAN SMUTS AVENUE (c/o JAN SMUTS Av and SELKIRK St), Continue HENDRIK VERWOERD DRIVE, Turn Left STREET, Continue BOND STREET, Turn Right MAIN AVENUE, Turn Left OXFORD STREET, Turn Right HANS STRIJDOM DRIVE, Turn Left C.R. SWART DRIVE, Continue PUTTICK AVENUE, Turn Right DENNE STREET, Turn Left HARDEKOOL STREET, Continue KEURBOOM STREET, Turn Right TAURUS ROAD, Turn Left DRYSDALE ROAD, Continue OLIEVENHOUT AVENUE, Continue NORTHGATE STREET, End (c/o NORTHGATE St and NORTHGATE St)

RETURN ROUTE

Start NORTHGATE STREET (c/o NORTHGATE St and NORTHGATE St), Continue OLIEVENHOUT AVENUE, Continue DRYSDALE ROAD, Turn Right TAURUS ROAD, Turn Left KEURBOOM STREET, Continue HARDEKOOL STREET, Turn Right DENNE STREET, Turn Left PUTTICK AVENUE, Continue C.R. SWART DRIVE, Turn Right HANS STRIJDOM DRIVE, Turn Left OXFORD STREET, Turn Right MAIN AVENUE, Turn Left BOND STREET, Continue STREET, Turn Right HENDRIK VERWOERD DRIVE, Continue JAN SMUTS AVENUE, End (c/o JAN SMUTS Av and SELKIRK St)

- 7.1.1.1 RANDBURG MALL TAXI RANK @ JAN SMUTS & HENDRICK VERWOERD DRIVE (Origin), North Riding Shopping Centre (Hanstrijdom RLYN) (Destination) - GPCOJ(RULLDTA)7232.A1(1001L81000G900057269)Start OLIEVENHOUT AVENUE (c/o OLIEVENHOUT Av and STREET), Turn Right HANS STRIJDOM DRIVE, Turn Left OXFORD STREET, Turn Right MAIN AVENUE, Turn Left BOND STREET, Continue STREET, Turn Right HENDRIK VERWOERD DRIVE, Continue JAN SMUTS AVENUE, End (c/o JAN SMUTS Av and SELKIRK Av)
- 7.1.1.2 RANDBURG MALL TAXI RANK @ JAN SMUTS & HENDRICK VERWOERD DRIVE (Origin), Vuras (Rock Cottage) (Hans Road) (Destination) - GPCOJ(RULLDTA)7233(1001L81000DN00057270)FROM RANDBURG MALL TAXI RANK TURN LEFT ON JAN SMUTS AND TURN LEFT ON HENDRICK VERWOERD DR AND TURN RIGHT ON HARLEY STREET AND TURN RIGHT SURREY STREET AND TURN LEFT ON HILL STREET PROCEED TO HANS SCHOEMAN DR AND JOINT YSTERHOUT DR, JOHN VORSTER ROAD, TAYLOR AVE AND TURN LEFT ON PAUL KRUGER ROAD INTO HONEYDEW RIDGE SHOPPING CENTRE. SAME WAY BACK.
- 7.1.1.2 RANDBURG MALL TAXI RANK @ JAN SMUTS & HENDRICK VERWOERD DRIVE (Origin), Lion park(Lanseria) (Next to Lanseria Airport) (Destination) - GPCOJ(RULLDTA)7234(1001L81000GE00057271)Start JAN SMUTS AVENUE (c/o JAN SMUTS Av and SELKIRK Av), Continue HENDRIK VERWOERD DRIVE, Continue HENDRIK VERVOERD DRIVE, 162

Continue MAIN ROAD, Continue WILLIAM NICOL DRIVE, Turn Left URANIUM STREET, Turn Right CEDAR AVENUE, Continue RIETVALLEI ROAD, Continue SIXTH ROAD, Turn Left M34 ROAD, Turn Right SIXTH ROAD, Turn Left MIDDEL (R512) STREET, Continue R512, Continue R512 ROAD, End (c/o R512 Rd and M34 Rd)

RETURN ROUTE

Start R512 ROAD (c/o R512 Rd and M34 Rd), Continue R512, Continue MIDDEL (R512) STREET, Turn Right SIXTH ROAD, Turn Left M34 ROAD, Turn Right SIXTH ROAD, Continue SIXTH ROAD, Continue RIETVALLEI ROAD, Continue CEDAR AVENUE, Turn Left URANIUM STREET, Continue WILLIAM NICOL DRIVE, Turn Right MAIN ROAD, Continue HENDRIK VERVOERD DRIVE, Continue HENDRIK VERWOERD DRIVE, Continue JAN SMUTS AVENUE, End (c/o JAN SMUTS Av and SELKIRK Av)

- 7.1.1.2 RANDBURG MALL TAXI RANK @ JAN SMUTS & HENDRICK VERWOERD DRIVE (Origin), BRYANSTON TEMPORARY ALLOCATED TAXI RANK (Destination) - GPCOJ(RULLDTA)7235(1001L81001L000057276)Start HENDRIK VERWOERD DRIVE (c/o HENDRIK VERWOERD Dr and JAN SMUTS Av), Turn Left REPUBLIC ROAD, Turn Left WILLIAM NICOL DRIVE, End (c/o WILLIAM NICOL Dr and GROSVENOR Rd)
- 7.1.1.2 RANDBURG MALL TAXI RANK @ JAN SMUTS & HENDRICK VERWOERD DRIVE (Origin), MARINA (Rand Park Ridge) (Destination) - GPCOJ(RULLDTA)7238(1001L81000EB00057277)Start JAN SMUTS AVENUE (c/o JAN SMUTS Av and HENDRIK VERWOERD Dr), Turn Right SELKIRK AVENUE, Continue HARLEY STREET, Turn Right SURREY AVENUE, Turn Left HILL STREET, Continue HANS SCHOEMAN STREET, Continue YSTERHOUT DRIVE, Turn Right BEYERS NAUDE DRIVE, Continue MAIN (M5) ROAD, Turn Right MARINA STREET, Backtrack MARINA STREET, End (c/o MARINA St and ROAD)

RETURN ROUTE

Start MARINA STREET (c/o MARINA St and ROAD), Turn Left MAIN (M5) ROAD, Continue BEYERS NAUDE DRIVE, Turn Left YSTERHOUT DRIVE, Continue HANS SCHOEMAN STREET, Continue HILL STREET, Turn Right SURREY AVENUE, Turn Left HARLEY STREET, Continue SELKIRK AVENUE, Turn Left JAN SMUTS AVENUE, End (c/o JAN SMUTS Av and HENDRIK VERWOERD Dr)

7.1.1.2 SANDRINGHAM MAIN TAXI RANK (Origin), Strydom Park Taxi Rank (Randburg) (Destination) -GPCOJ(RULLDTA)7240(1001KV10017P00057278)Start MAIN (M5) ROAD (MAIN Rd and PETER Rd), Continue BEYERS NAUDE DRIVE, Turn Left C.R. SWART DRIVE, Continue ROCKY STREET, End (c/o ROCKY St and HANS STRIJDOM Dr)

RETURN ROUTE

Start ROCKY STREET (c/o ROCKY St and HANS STRIJDOM Dr), Continue C.R. SWART DRIVE, Turn Right BEYERS NAUDE DRIVE, Continue MAIN (M5) ROAD, End (c/o MAIN Rd and PETER Rd)

- 7.1.1.2 RANDBURG MAIN TAXI RANK (Origin), Inanda (Kya Sand Road) (Destination) -GPCOJRULLDTA7205(1001RB1000GF00058488)FROM RANDURG TAXI MALL LEFT ON JAN SMUTS AVE RIGHT ON HENDRICK VERWOERD DR TURN LEFT ON DOVER STREET RIGHT ON MAIN AVE AND LEFT ON OXFORD ROAD PROCEED STRAIGHT TO HANS STRYDOM DR AND TURN ON WITKOPPEN ROAD AND LEFT ON RIVER BAND ROAD AND LEFT ON VLOOT AND LEFT ON AQULHAS STREET TO BRIDGE TOWN GATE WESTERN SIDE AND TURN BACK AGAIN ON RIVER BAND RIGHT AGAIN TO INANDA AND KYASAND INDUSTRIAL AND SAME WAY BACK
- 7.1.1.2 RANDBURG MAIN TAXI RANK (Origin), DIEPSLOOT MAIN TAXI RANK (Destination) -GPCOJRULLDTA7206(1001RB1001RE00058489)FROM DIEPSLOOT TAXI RANK TURN LEFT ON MAIN ROAD AND TURN RIGHT R511 PROCEED STRAIGHT INTO WILLIAM NICOL DR AND TURN RIGHT ON MAIN ROAD PROCEED TO HENDRICK VERWOERD DR AND TURN LEFT ON JAN SMUTS AVE TURN RIGHT INTO RANDBURG MALL TAXI RANK SAME WAY BACK.
- 7.1.1.2 Zewefontein (Zewefontein) (Origin), RANDBURG MALL TAXI RANK @ JAN SMUTS & HENDRICK VERWOERD DRIVE (Destination) - GPCOJ(RULLDTA)7216(1000GG1001L800058498)7216 FROM ZEVENFONTEIN TAXI RANK TURN LEFT ON CEDAR ROAD CARRY ON STRAIGHT AND TURN LEFT ON WILLIAM NICOL DR PROCEED AND TURN RIGHT TO MAIN ROAD PROCEED STRAIGHT INTO HENDRICK VERWOERD DR CARRY ON AND TURN LEFT ON JAN SMUTS AVE TURN RIGHT INTO RANDBURG MALL TAXI RANK SAME WAY BACK.
- 7.1.1.2 Zewefontein (Zewefontein) (Origin), JOHANNESBURG METRO MALL TAXI RANK (Destination) -GPCOJ(RULLDTA)7220(1000GG1001RW00058500)FROM ZEVENFONTEIN TAXI RANK TURN LEFT ON CEDAR ROAD PROCEED STRAIGHT AND LEFT ON WITKOPPEN ROAD AND PROCEED TO RIVONIA ROAD TURN LEFT ON N1 NORTH AND TURN RIGHT ON M1 SOUTH ON BEN SCHOEMAN FREEWAY PROCEED AND TURN LEFT ON HOUGHTON DR TURN RIGHT LOUIS BOTHA AVE TURN LEFT ON CLAIM STREET TURN RIGHT PLEIN STREET AND TURN RIGHT TO QUARTZ TAXI RANK. SAME WAY BACK.
- 7.1.1.2 RANDBURG MAIN TAXI RANK (Origin), Olievenhoutbosch (Olievenhoutbosch) (Destination) -

GPCOJ(RULLDTA)7222(1001RB135MO400058501)FROM RANDBURG MALL TAXI RANK TURN RIGHT ON JAN SMUTS AVE AND TURN RIGHT ON HENDRICK VERWOERD DR PROCEED TO M71 MAIN ROAD TURN LEFT ON R55 PROCEED STRAIGHT TO OLIEVENHOUTBOSCH TAXI RANK. SAME WAY BACK

- 7.1.1.3 Post Office(Lanseria Airport) (Next to Lanseria Airport) (Origin), RANDBURG MALL TAXI RANK @ JAN SMUTS & HENDRICK VERWOERD DRIVE (Destination) GPCOJ(RULLDTA)7225(1000GQ1001L800058504)FROM LANSERIA AIRPORT TAXI RANK TURN LEFT ON R512 PROCEED TO HANS STRYDOM DR AND TURN LEFT ON HILL STREET AND TURN LEFT ON KENT STREET AND TURN RIGHT ON DOVER STREET AND TURN RIGHT ON HENDRICK VERWOERD DR AND TURN LEFT ON JANS SMUTS AND TURN RIGHT INTO RANDBURG MALL TAXI RANK. SAME WAY BACK.
- 7.1.1.3 Post Office(Lanseria Airport) (Next to Lanseria Airport) (Origin), PLEIN QUARTZ (Destination) -GPCOJ(RULLDTA)7241(1000GQ1A43VI00058507)FROM LANSERIA TAXI RANK TURN LEFT ON R512 PROCEED TO HANS STRYDOM DR CARRY ON N1 NORTH AND TURN LEFT ON M1 SOUTH PROCEED ON BEN SCHOEMAN FREEWAY AND TURN LEFT ON JOE SLOVO DR, HOUGHTON DR TURN RIGHT LOUIS BOTHA AVE TURN LEFT ON CLAIM STREET TURN RIGHT PLEIN STREET AND TURN RIGHT TO QUARTZ TAXI RANK. SAME WAY BACK VIA TWIST STREET
- 7.1.1.3 Olievenhoutbosch (Olievenhoutbosch) (Origin), RANDBURG MAIN TAXI RANK (Destination) -GPCOJ(RULLDTA)7223(1000JQ1001RB10058502)FROM OLIEVENHOUTBOSCH TAXI RANK TURN LEFT ON R55 PROCEED STRAIGHT AND RIGHT ON M71 PROCEED TO MAIN ROAD CARRY ON AND JOIN HENDRICK VERWOERD DR AND TURN LEFT ON JAN SMUTS AVE AND TURN RIGHT INTO RANDBURG MALL TAXI RANK. SAME WAY BACK.
- 7.1.1.3 Olievenhoutbosch (Olievenhoutbosch) (Origin), RANDBURG MALL TAXI RANK @ JAN SMUTS & HENDRICK VERWOERD DRIVE (Destination) - GPCOJ(RULLDTA)7224(1000JQ1001L810058503)FROM RANDBURG MALL TAXI RANK TURN LEFT JAN SMUTS AVE AND TURN RIGHT ON HENDRICK VERWOERD DR PROCEED TO MAIN ROAD AND TURN LEFT WILLIAM NICOL DR PROCEED TO R511 AND TURN RIGHT TO MNANDI AND TURN RIGHT ON R562 AND TURN LEFT ON R55 TO OLIEVENHOUTBOSCH TAXI RANK. SAME WAY BACK.
- 7.2.) Current List of Routes
- 7.2.1.) Minibus taxi-type service
- 7.2.1.1. Kya sand (Bennie & Precision) (Origin), JOHANNESBURG METRO MALL TAXI RANK (Destination) -GPCOJ(RULLDTA)7245(1000G81001RW00126937)FROM KYASAND TAXI RANK PROCEED ON RIVER RD AND TURN LEFT ON MALIBONGWE DRIVE, PROCEED STRAIGHT AND TURN LEFT ON EPSOM AVENUE AND TURN RIGHT ON MEW MARKET ROAD PROCEED TO HYPERION DRIVE CARRY ON STRAIGHT AND TURN RIGHT ON BELLAIRS DRIVE AND TURN LEFT ON BLANDFORD ROAD, CARRY ON STRAIGHT AND TURN RIGHT ON JIM FOUCHE DRIVE TURN LEFT ON MALIBONGWE DRIVE PROCEED STRAIGHT AND PASS STRYDOM PARK AND TURN LEFT ON SOUTH RD AND TURN RIGHT ON 1ST AVE AND TURN LEFT ON 1ST AVE LINDEN PROCEED TO RUSTENBURG RD PROCEED TO BARRY HERTZOG AVE AND JOINT ANNET RD AND TURN LEFT ON ENOCH SONTONGA DR PROCEED TO JORISSEN STR AND TURN ON BERTHA STR OVER MANDELA BRIDGE INTO BREE STREET TAXI RANK. SAME WAY BACK.
- 7.2.1.2. Kya sand (Bennie & Precision) (Origin), JOHANNESBURG METRO MALL TAXI RANK (Destination) -GPCOJ(RULLDTA)7245.A1(1000G81001RW00127022)FROM KYASAND TAXI RANK PROCEED ON RIVER RD AND TURN LEFT ON HANS STRYDOM DR AND RIGHT ON NORTH THUMBERLAND RD PROCEED AND TURN LEFT ON BEYERS NAUDE DR PROCEED TO MAIN RD, UNIVERSITY RD AND TURN LEFT ON ANNET RD PROCEED AND TURN LEFT ON ENOCH SONTONGA DR PROCEED TO JORISSEN STR AND TURN ON BERTHA STR OVER MANDELA BRIDGE INTO BREE STREET TAXI RANK. SAME WAY BACK.
- 7.2.1.3. Post Office(Lanseria Airport) (Next to Lanseria Airport) (Origin), RANDBURG MALL TAXI RANK @ JAN SMUTS & HENDRICK VERWOERD DRIVE (Destination) GPCOJ(RULLDTA)7225(1000GQ1001L800058504)FROM LANSERIA AIRPORT TAXI RANK TURN LEFT ON R512 PROCEED TO HANS STRYDOM DR AND TURN LEFT ON HILL STREET AND TURN LEFT ON KENT STREET AND TURN RIGHT ON DOVER STREET AND TURN RIGHT ON HENDRICK VERWOERD DR AND TURN LEFT ON JANS SMUTS AND TURN RIGHT INTO RANDBURG MALL TAXI RANK. SAME WAY BACK.
- 7.2.1.4. Post Office(Lanseria Airport) (Next to Lanseria Airport) (Origin), PLEIN QUARTZ (Destination) -GPCOJ(RULLDTA)7241(1000GQ1A43VI00058507)FROM LANSERIA TAXI RANK TURN LEFT ON R512 PROCEED TO HANS STRYDOM DR CARRY ON N1 NORTH AND TURN LEFT ON M1 SOUTH PROCEED ON BEN SCHOEMAN FREEWAY AND TURN LEFT ON JOE SLOVO DR, HOUGHTON DR TURN RIGHT LOUIS BOTHA AVE TURN LEFT ON CLAIM STREET TURN RIGHT PLEIN STREET AND TURN RIGHT TO QUARTZ TAXI RANK. SAME WAY BACK VIA TWIST STREET
- 7.2.1.5. RANDBURG MAIN TAXI RANK (Origin), DIEPSLOOT MAIN TAXI RANK (Destination) -

GPCOJRULLDTA7206(1001RB1001RE00058489)FROM DIEPSLOOT TAXI RANK TURN LEFT ON MAIN ROAD AND TURN RIGHT R511 PROCEED STRAIGHT INTO WILLIAM NICOL DR AND TURN RIGHT ON MAIN ROAD PROCEED TO HENDRICK VERWOERD DR AND TURN LEFT ON JAN SMUTS AVE TURN RIGHT INTO RANDBURG MALL TAXI RANK SAME WAY BACK.

- 7.2.1.6. RANDBURG MAIN TAXI RANK (Origin), Inanda (Kya Sand Road) (Destination) -GPCOJRULLDTA7205(1001RB1000GF00058488)FROM RANDURG TAXI MALL LEFT ON JAN SMUTS AVE RIGHT ON HENDRICK VERWOERD DR TURN LEFT ON DOVER STREET RIGHT ON MAIN AVE AND LEFT ON OXFORD ROAD PROCEED STRAIGHT TO HANS STRYDOM DR AND TURN ON WITKOPPEN ROAD AND LEFT ON RIVER BAND ROAD AND LEFT ON VLOOT AND LEFT ON AQULHAS STREET TO BRIDGE TOWN GATE WESTERN SIDE AND TURN BACK AGAIN ON RIVER BAND RIGHT AGAIN TO INANDA AND KYASAND INDUSTRIAL AND SAME WAY BACK
- 7.2.1.7. RANDBURG MALL TAXI RANK @ JAN SMUTS & HENDRICK VERWOERD DRIVE (Origin), Strijdompark A (Hans Strijdom Dr) (Destination) - GPCOJ(RULLDTA)7201(1001L81000GA00057252)Start JAN SMUTS AVENUE (c/o JAN SMUTS Av and SELKIRK St), Continue HENDRIK VERWOERD DRIVE, Turn Left DOVER STREET, Turn Right YORK AVENUE, Turn Left BOND STREET, Continue ETON AVENUE, Turn Left OXFORD STREET, End (c/o C.R SWART Dr and HANS STRIJDOM Dr)
- 7.2.1.8. RANDBURG MALL TAXI RANK @ JAN SMUTS & HENDRICK VERWOERD DRIVE (Origin), FOURWAYS TEMPORARY ALLOCATED TAXI RANK (Destination) - GPCOJ(RULLDTA)7202(1001L81001NS00057253)Start JAN SMUTS AVENUE (c/o JAN SMUTS Av and SELIKIRK St), Continue HENDRIK VERVOERD DRIVE, Continue MAIN ROAD, Continue WILLIAM NICOL DRIVE, Turn Left FOURWAYS BOULEVARD, Turn Right CEDAR AVENUE, Turn Right URANIUM STREET, Turn Left BUSHWILLOW AVENUE, End (c/o BUSHWILLOW Av and RICHARD Rd)
- 7.2.1.9. RANDBURG MALL TAXI RANK @ JAN SMUTS & HENDRICK VERWOERD DRIVE (Origin), Lonehill (Midrand / Ivory Park) (Destination) GPCOJ(RULLDTA)7203(1001L81000GA00057254)FROM RANDURG MALL TAXI RANK TURN RIGHT ON JAN SMUTS AVE AND TURN RIGHT ON SELKIRK STREET AND TURN RIGHT ON HENDRICK VERWOERD DR PROCEED STRAIGHT AND TURN LEFT WILLIAM NICOL DR CARRY ON STRAIGHT AND TURN RIGHT WITKOPPEN ROAD TURN LEFT ON LESLIE AVE TURN RIGHT TURLEY ROAD AND TURN LEFT ON CHEYNEY ROAD PROCEED TO CONCOURSE CR AND TURN LEFT BOULEVARD UP TO LONEHILL SHOPPING COMPLEX SAME WAY BACK.
- 7.2.1.1 DIEPSLOOT MAIN TAXI RANK (Origin), Bree A (Bree Street) (Destination) -GPCOJ(RULLDTA)7210(1001RE1000F100057256)Start WEST STREET (c/o WEST St and BREE St), Continue QUEEN ELIZABETH, Continue BERTHA STREET, Continue JAN SMUTS AVENUE, Turn Right WILLIAM NICOL DRIVE, Continue WILLIAM NICOL DRIVE, Continue WILLIAM NICOL DRIVE, End (c/o WILLIAM NICOL Dr and SLOANE St)

7.2.1.1 DIEPSLOOT MAIN TAXI RANK (Origin), Bree A (Bree Street) (Destination) -GPCOJ(RULLDTA)7210.A1(1001RE1000F100057257)Start WEST STREET (c/o WEST ST and BREE St), Continue QUEEN ELIZABETH, Continue BERTHA STREET, Continue JAN SMUTS AVENUE, Continue WILLIAM NICOL DRIVE, Continue MAIN ROAD, Turn Left WITKOPPEN ROAD, Turn Left WILLIAM NICOL DRIVE (and Continue Right), End (c/o WILLIAM NICOL Dr and FOURWAYS Blvd) RETURN ROUTE Start WILLIAM NICOL DRIVE (c/o WILLIAM NICOL Dr and FOURWAYS Blvd), Turn Left WITKOPPEN ROAD, Turn

Start WILLIAM NICOL DRIVE (c/o WILLIAM NICOL Dr and FOURWAYS Bivd), Turn Left WITKOPPEN ROAD, Turn Right MAIN ROAD, Continue WILLIAM NICOL DRIVE, Continue JAN SMUTS AVENUE, Continue BERTHA STREET, Continue QUEEN ELIZABETH, Continue WEST STREET, End (c/o WEST ST and BREE St

- 7.2.1.1 DIEPSLOOT MAIN TAXI RANK (Origin), Lonehill (Midrand / Ivory Park) (Destination) -GPCOJ(RULLDTA)7217(1001RE1000GA00057258)FROM DIEPSLOOT TAXI RANK TURN LEFT ON MAIN ROAD AND TURN RIGHT ON R511 PROCEED TO WILLIAM NICOL DR TURN LEFT ON MULBURTON DR PROCEED TO LONEHILL BOULAVARD AND TURN RIGHT INTO LONEHILL SHOPPING CENTRE. SAME WAY BACK.
- 7.2.1.1 Cresta Rank(Pendoring-North) (Pendoring Road) (Origin), RANDBURG MALL TAXI RANK @ JAN SMUTS & HENDRICK VERWOERD DRIVE (Destination) GPCOJ(RULLDTA)7226(1000EK1001L800057259)Start BEYERS NAUDE DRIVE (c/o BEYERS NAUDE and PASTEUR Rd), Turn Right PENDORING ROAD, Turn Left REPUBLIC ROAD, Turn Left HENDRIK VERWOERD DRIVE, Turn Right JAN SMUTS AVENUE, End JAN SMUTS AVENUE (c/o JAN SMUTS Av and SELKIRK St)

RETURN ROUTE

Start JAN SMUTS AVENUE (c/o JAN SMUTS Av and SELKIRK Av), Turn Left HENDRIK VERWOERD DRIVE, Turn Right REPUBLIC ROAD, Continue REPUBLIC ROAD, Turn Right PENDORING ROAD, Turn Left BEYERS NAUDE

DRIVE, End (c/o BEYERS NAUDE Dr and PASTEUR Rd)

7.2.1.1 Cresta Mall (Beyers Naude Street) (Origin), RANDBURG MALL TAXI RANK @ JAN SMUTS & HENDRICK VERWOERD DRIVE (Destination) - GPCOJ(RULLDTA)7226.A1(1000EL1001L800057260)Start ARBOR ROAD, Turn Right WELTEVREDEN ROAD, Turn Right BEYERS NAUDE DRIVE, Turn Right PENDORING ROAD, Turn Left REPUBLIC ROAD, Turn Left HENDRIK VERWOERD DRIVE, Turn Right SELKIRK AVENUE, Turn Left JAN SMUTS AVENUE, End (c/o JAN SMUTS Av and HENDRIK VERWOERD Dr)

RETURN ROUTE

Start JAN SMUTS AVENUE (c/o JAN SMUTS Av and HENDRIK VERWOERD Dr), Turn Right SELKIRK AVENUE, Turn Left HENDRIK VERWOERD DRIVE, Turn Right REPUBLIC ROAD, Turn Right PENDORING ROAD, Turn Left BEYERS NAUDE DRIVE, Turn Left WELTEVREDEN ROAD, Turn Left ARBOR ROAD, End (ARBOR Rd)

7.2.1.1 RANDBURG MALL TAXI RANK @ JAN SMUTS & HENDRICK VERWOERD DRIVE (Origin), SPAR (HONEYDEW TAXI RANK) (Destination) - GPCOJ(RULLDTA)7227(1001L81001ZG00057261)Start JAN SMUTS AVENUE (c/o JAN SMUTS Av and HENDRIK VERWOERD Dr), Turn Right SELKIRK AVENUE, Continue HARLEY STREET, Turn Right SURREY AVENUE, Turn Left HILL STREET, Continue HANS SCHOEMAN STREET, Turn Right PRES FOUCHE STREET, Turn Left KELLY AVENUE, Turn Right YSTERHOUT DRIVE, Turn Right BEYERS NAUDE DRIVE, Continue MAIN (M5) ROAD, End (c/o MAIN Rd and BLUEBERRY Rd)

RETURN ROUTE

Start MAIN (M5) ROAD (c/o MAIN Rd and BLUEBERRY Rd), Continue BEYERS NAUDE DRIVE, Turn Left YSTERHOUT DRIVE, Turn Left KELLY AVENUE, Turn Right PRES FOUCHE STREET, Turn Left HANS SCHOEMAN STREET, Continue HILL STREET, Turn Right SURREY AVENUE, Turn Left HARLEY STREET, Continue SELKIRK AVENUE, Turn Left JAN SMUTS AVENUE, End (c/o JAN SMUTS Av and HENDRIK VERWOERD Dr)

- 7.2.1.1 RANDBURG MALL TAXI RANK @ JAN SMUTS & HENDRICK VERWOERD DRIVE (Origin), Hillfox Rank (Hendrick Potgieter Road) (Destination) GPCOJ(RULLDTA)7228(1001L81000EB00057262)Start JAN SMUTS AVENUE (c/o JAN SMUTS Av and SELKIRK St), Continue HENDRIK VERWOERD DRIVE, Turn Left DOVER STREET, Turn Right MAIN AVENUE, Turn Left OXFORD STREET, Turn Left HANS STRIJDOM DRIVE, Turn Right HANS SCHOEMAN STREET, Continue YSTERHOUT DRIVE, Turn Left BEYERS NAUDE DRIVE, Turn Right JIM FOUCHE ROAD, Turn Left HENDRIK POTGIETER ROAD, Turn Left ALBERT STREET, End (c/o ALBERT St and GANSIEBOS St)
- 7.2.1.1 RANDBURG MALL TAXI RANK @ JAN SMUTS & HENDRICK VERWOERD DRIVE (Origin), Hillfox Rank (Hendrick Potgieter Road) (Destination) GPCOJ(RULLDTA)7228.A1(1001L81000EB00057263)Start HENDRIK VERWOERD DRIVE (c/o JAN SMUTS Av and HENDRIK VERWOERD Dr), Turn Right REPUBLIC ROAD, Turn Right HANS STRIJDOM DRIVE, Turn Left HANS SCHOEMAN STREET, Continue YSTERHOUT DRIVE, Turn Left BEYERS NAUDE DRIVE, Turn Right JIM FOUCHE ROAD, Turn Left HENDRIK POTGIETER ROAD, Turn Left ALBERT STREET, Turn Right GANSIEBOS STREET, Turn Right OUPITJIE AVENUE, End (c/o OUPITJIE Av)
- 7.2.1.1 RANDBURG MALL TAXI RANK @ JAN SMUTS & HENDRICK VERWOERD DRIVE (Origin), Trade Centre (Trade Centre(Constatia Kloof)) (Destination) GPCOJ(RULLDTA)7228.A2(1001L81000EC00057264)Start JAN SMUTS AVENUE (c/o JAN SMUTS Av and HENDRIK VERWOERD Dr), Turn Right SELKIRK AVENUE, Continue HARLEY STREET, Turn Right SURREY AVENUE, Turn Left HILL STREET, Continue HANS SCHOEMAN STRE, Continue YSTERHOUT DRIVE, Turn Left MOLOPE ROAD, Turn Left BEYERS NAUDE DRIVE, Turn Right JIM FOUCHE ROAD, Turn Left J G STRIJDOM ROAD, Turn Left CORNELIUS STREET, Backtrack CORNELIUS STREET, Turn Left J G STRIJDOM ROAD, Turn Right SPRINGHAAS ROAD, Turn Left RHINOCEROS ROAD, End (c/o RHINOCEROS Rd and HENDRIK POTGIETER Rd)

RETURN ROUTE

Start RHINOCEROS ROAD (c/o RHINOCEROS Rd and HENDRIK POTGIETER Rd), Turn Right SPRINGHAAS ROAD, Turn Left J G STRIJDOM ROAD, Turn Right CORNELIUS STREET, Backtrack CORNELIUS STREET, Turn Right J G STRIJDOM ROAD, Turn Right JIM FOUCHE ROAD, Turn Left BEYERS NAUDE DRIVE, Turn Right MOLOPE ROAD, Turn Right YSTERHOUT DRIVE, Continue HANS SCHOEMAN STREET, Continue HILL STREET, Turn Right SURREY AVENUE, Turn Left HARLEY STREET, Continue SELKIRK AVENUE, Turn Left JAN SMUTS AVENUE, End (c/o JAN SMUTS Av and HENDRIK VERWOERD Dr)

- 7.2.1.1 RANDBURG MALL TAXI RANK @ JAN SMUTS & HENDRICK VERWOERD DRIVE (Origin), Boskruin (Roodepoort) (Destination) - GPCOJ(RULLDTA)7229(1001L81000F100057265)FROM RANDBURG MALL TAXI RANK TURN LEFT ON JAN SMUTS AVE AND TURN LEFT HENDRICK VERWOERD DR AND TURN RIGHT HARLEY ROAD AND TURN RIGHT ON SURREY STREET AND TURN LEFT ON HILL STREET PROCEED TO HANS SCHOEMAN, YSTERHOUT DR, AND TURN RIGHT ON KELLY STREET INTO BOSKRUIN. SAME WAY BACK.
- 7.2.1.2 RANDBURG MALL TAXI RANK @ JAN SMUTS & HENDRICK VERWOERD DRIVE (Origin), Johannesburg Other 166

(Johannesburg South) (Destination) - GPCOJ(RULLDTA)7230(1001L81000F100057266)FROM RANDBURG MALL TAXI RANK TURN LEFT ON JAN SMUTS AVE AND TURN RIGHT ON HENDRICK VERWOERD DR AND TURN LEFT ON DOVE STREET AND TURN LEFT ON KENT STREET AND TURN RIGHT HILL STREET AND TURN RIGHT ON HANS STRYDOM DR PROCEED TO R512 CARRY ON STRAIGHT AND PASS LANSERIA AIRPORT. DROP OFF AND LOAD.

RETURN USING SAME ROUTE

- 7.2.1.2 RANDBURG MALL TAXI RANK @ JAN SMUTS & HENDRICK VERWOERD DRIVE (Origin), Johannesburg Other (Johannesburg South) (Destination) - GPCOJ(RULLDTA)7231(1001L81000F100057267)FROM RANDBURG TAXI MALL TURN LEFT ON JAN SMUTS AVENUE AND TURN RIGHT ON HENDRICK VERWOERD DRIVE PROCEED STRAIGHT TO MAIN ROAD, CARRY ON STRAIGHT TURN LEFT ON WILLIAM NICOL DRIVE PROCEED STRAIGHT TO R511 UP TO PELINDABA TURN LEFT ON CHURCH STREET PROCEED STRAIGHT TO SANGIRO CHICKEN FARM SAME WAY BACK.
- 7.2.1.2 RANDBURG MALL TAXI RANK @ JAN SMUTS & HENDRICK VERWOERD DRIVE (Origin), North Riding Shopping Centre (Hanstrijdom RLYN) (Destination) - GPCOJ(RULLDTA)7232(1001L81000G900057268)Start JAN SMUTS AVENUE (c/o JAN SMUTS Av and SELKIRK St), Continue HENDRIK VERWOERD DRIVE, Turn Left STREET, Continue BOND STREET, Turn Right MAIN AVENUE, Turn Left OXFORD STREET, Turn Right HANS STRIJDOM DRIVE, Turn Left C.R. SWART DRIVE, Continue PUTTICK AVENUE, Turn Right DENNE STREET, Turn Left HARDEKOOL STREET, Continue KEURBOOM STREET, Turn Right TAURUS ROAD, Turn Left DRYSDALE ROAD, Continue OLIEVENHOUT AVENUE, Continue NORTHGATE STREET, End (c/o NORTHGATE St and NORTHGATE St)

RETURN ROUTE

Start NORTHGATE STREET (c/o NORTHGATE St and NORTHGATE St), Continue OLIEVENHOUT AVENUE, Continue DRYSDALE ROAD, Turn Right TAURUS ROAD, Turn Left KEURBOOM STREET, Continue HARDEKOOL STREET, Turn Right DENNE STREET, Turn Left PUTTICK AVENUE, Continue C.R. SWART DRIVE, Turn Right HANS STRIJDOM DRIVE, Turn Left OXFORD STREET, Turn Right MAIN AVENUE, Turn Left BOND STREET, Continue STREET, Turn Right HENDRIK VERWOERD DRIVE, Continue JAN SMUTS AVENUE, End (c/o JAN SMUTS Av and SELKIRK St)

- 7.2.1.2 RANDBURG MALL TAXI RANK @ JAN SMUTS & HENDRICK VERWOERD DRIVE (Origin), North Riding Shopping Centre (Hanstrijdom RLYN) (Destination) - GPCOJ(RULLDTA)7232.A1(1001L81000G900057269)Start OLIEVENHOUT AVENUE (c/o OLIEVENHOUT Av and STREET), Turn Right HANS STRIJDOM DRIVE, Turn Left OXFORD STREET, Turn Right MAIN AVENUE, Turn Left BOND STREET, Continue STREET, Turn Right HENDRIK VERWOERD DRIVE, Continue JAN SMUTS AVENUE, End (c/o JAN SMUTS Av and SELKIRK Av)
- 7.2.1.2 RANDBURG MALL TAXI RANK @ JAN SMUTS & HENDRICK VERWOERD DRIVE (Origin), Vuras (Rock Cottage) (Hans Road) (Destination) - GPCOJ(RULLDTA)7233(1001L8100DN00057270)FROM RANDBURG MALL TAXI RANK TURN LEFT ON JAN SMUTS AND TURN LEFT ON HENDRICK VERWOERD DR AND TURN RIGHT ON HARLEY STREET AND TURN RIGHT SURREY STREET AND TURN LEFT ON HILL STREET PROCEED TO HANS SCHOEMAN DR AND JOINT YSTERHOUT DR, JOHN VORSTER ROAD, TAYLOR AVE AND TURN LEFT ON PAUL KRUGER ROAD INTO HONEYDEW RIDGE SHOPPING CENTRE. SAME WAY BACK.
- 7.2.1.2 RANDBURG MALL TAXI RANK @ JAN SMUTS & HENDRICK VERWOERD DRIVE (Origin), Lion park(Lanseria) (Next to Lanseria Airport) (Destination) GPCOJ(RULLDTA)7234(1001L81000GE00057271)Start JAN SMUTS AVENUE (c/o JAN SMUTS Av and SELKIRK Av), Continue HENDRIK VERWOERD DRIVE, Continue HENDRIK VERVOERD DRIVE, Continue MAIN ROAD, Continue WILLIAM NICOL DRIVE, Turn Left URANIUM STREET, Turn Right CEDAR AVENUE, Continue RIETVALLEI ROAD, Continue SIXTH ROAD, Turn Left M34 ROAD, Turn Right SIXTH ROAD, Turn Left MIDDEL (R512) STREET, Continue R512, Continue R512 ROAD, End (c/o R512 Rd and M34 Rd)

RETURN ROUTE

Start R512 ROAD (c/o R512 Rd and M34 Rd), Continue R512, Continue MIDDEL (R512) STREET, Turn Right SIXTH ROAD, Turn Left M34 ROAD, Turn Right SIXTH ROAD, Continue SIXTH ROAD, Continue RIETVALLEI ROAD, Continue CEDAR AVENUE, Turn Left URANIUM STREET, Continue WILLIAM NICOL DRIVE, Turn Right MAIN ROAD, Continue HENDRIK VERVOERD DRIVE, Continue HENDRIK VERWOERD DRIVE, Continue JAN SMUTS AVENUE, End (c/o JAN SMUTS Av and SELKIRK Av)

- 7.2.1.2 RANDBURG MALL TAXI RANK @ JAN SMUTS & HENDRICK VERWOERD DRIVE (Origin), BRYANSTON TEMPORARY ALLOCATED TAXI RANK (Destination) - GPCOJ(RULLDTA)7235(1001L81001L000057276)Start HENDRIK VERWOERD DRIVE (c/o HENDRIK VERWOERD Dr and JAN SMUTS Av), Turn Left REPUBLIC ROAD, Turn Left WILLIAM NICOL DRIVE, End (c/o WILLIAM NICOL Dr and GROSVENOR Rd)
- 7.2.1.2 RANDBURG MALL TAXI RANK @ JAN SMUTS & HENDRICK VERWOERD DRIVE (Origin), MARINA (Rand Park Ridge) (Destination) - GPCOJ(RULLDTA)7238(1001L81000EB00057277)Start JAN SMUTS AVENUE (c/o JAN SMUTS Av and HENDRIK VERWOERD Dr), Turn Right SELKIRK AVENUE, Continue HARLEY STREET, Turn Right SURREY

AVENUE, Turn Left HILL STREET, Continue HANS SCHOEMAN STREET, Continue YSTERHOUT DRIVE, Turn Right BEYERS NAUDE DRIVE, Continue MAIN (M5) ROAD, Turn Right MARINA STREET, Backtrack MARINA STREET, End (c/o MARINA St and ROAD)

RETURN ROUTE

Start MARINA STREET (c/o MARINA St and ROAD), Turn Left MAIN (M5) ROAD, Continue BEYERS NAUDE DRIVE, Turn Left YSTERHOUT DRIVE, Continue HANS SCHOEMAN STREET, Continue HILL STREET, Turn Right SURREY AVENUE, Turn Left HARLEY STREET, Continue SELKIRK AVENUE, Turn Left JAN SMUTS AVENUE, End (c/o JAN SMUTS Av and HENDRIK VERWOERD Dr)

7.2.1.2 SANDRINGHAM MAIN TAXI RANK (Origin), Strydom Park Taxi Rank (Randburg) (Destination) -GPCOJ(RULLDTA)7240(1001KV10017P00057278)Start MAIN (M5) ROAD (MAIN Rd and PETER Rd), Continue BEYERS NAUDE DRIVE, Turn Left C.R. SWART DRIVE, Continue ROCKY STREET, End (c/o ROCKY St and HANS STRIJDOM Dr)

RETURN ROUTE

Start ROCKY STREET (c/o ROCKY St and HANS STRIJDOM Dr), Continue C.R. SWART DRIVE, Turn Right BEYERS NAUDE DRIVE, Continue MAIN (M5) ROAD, End (c/o MAIN Rd and PETER Rd)

- 7.2.1.2 Zewefontein (Zewefontein) (Origin), RANDBURG MALL TAXI RANK @ JAN SMUTS & HENDRICK VERWOERD DRIVE (Destination) - GPCOJ(RULLDTA)7216(1000GG1001L800058498)7216 FROM ZEVENFONTEIN TAXI RANK TURN LEFT ON CEDAR ROAD CARRY ON STRAIGHT AND TURN LEFT ON WILLIAM NICOL DR PROCEED AND TURN RIGHT TO MAIN ROAD PROCEED STRAIGHT INTO HENDRICK VERWOERD DR CARRY ON AND TURN LEFT ON JAN SMUTS AVE TURN RIGHT INTO RANDBURG MALL TAXI RANK SAME WAY BACK.
- 7.2.1.3 Zewefontein (Zewefontein) (Origin), JOHANNESBURG METRO MALL TAXI RANK (Destination) -GPCOJ(RULLDTA)7220(1000GG1001RW00058500)FROM ZEVENFONTEIN TAXI RANK TURN LEFT ON CEDAR ROAD PROCEED STRAIGHT AND LEFT ON WITKOPPEN ROAD AND PROCEED TO RIVONIA ROAD TURN LEFT ON N1 NORTH AND TURN RIGHT ON M1 SOUTH ON BEN SCHOEMAN FREEWAY PROCEED AND TURN LEFT ON HOUGHTON DR TURN RIGHT LOUIS BOTHA AVE TURN LEFT ON CLAIM STREET TURN RIGHT PLEIN STREET AND TURN RIGHT TO QUARTZ TAXI RANK. SAME WAY BACK.
- 7.2.1.3 RANDBURG MAIN TAXI RANK (Origin), Olievenhoutbosch (Olievenhoutbosch) (Destination) -GPCOJ(RULLDTA)7222(1001RB135MO400058501)FROM RANDBURG MALL TAXI RANK TURN RIGHT ON JAN SMUTS AVE AND TURN RIGHT ON HENDRICK VERWOERD DR PROCEED TO M71 MAIN ROAD TURN LEFT ON R55 PROCEED STRAIGHT TO OLIEVENHOUTBOSCH TAXI RANK. SAME WAY BACK
- 7.2.1.3 Olievenhoutbosch (Olievenhoutbosch) (Origin), RANDBURG MAIN TAXI RANK (Destination) -GPCOJ(RULLDTA)7223(1000JQ1001RB10058502)FROM OLIEVENHOUTBOSCH TAXI RANK TURN LEFT ON R55 PROCEED STRAIGHT AND RIGHT ON M71 PROCEED TO MAIN ROAD CARRY ON AND JOIN HENDRICK VERWOERD DR AND TURN LEFT ON JAN SMUTS AVE AND TURN RIGHT INTO RANDBURG MALL TAXI RANK. SAME WAY BACK.
- 7.2.1.3 Olievenhoutbosch (Olievenhoutbosch) (Origin), RANDBURG MALL TAXI RANK @ JAN SMUTS & HENDRICK VERWOERD DRIVE (Destination) - GPCOJ(RULLDTA)7224(1000JQ1001L810058503)FROM RANDBURG MALL TAXI RANK TURN LEFT JAN SMUTS AVE AND TURN RIGHT ON HENDRICK VERWOERD DR PROCEED TO MAIN ROAD AND TURN LEFT WILLIAM NICOL DR PROCEED TO R511 AND TURN RIGHT TO MNANDI AND TURN RIGHT ON R562 AND TURN LEFT ON R55 TO OLIEVENHOUTBOSCH TAXI RANK. SAME WAY BACK.

1) AOGPGP0121610 2) ML MAHAPELETJA 8109225915082 6	3) 112 PRITCHARD STREET, JOHANNESBURG, JOHANNESBURG, 2001 ALEXANDRA RANDBURG MIDRAND SANDTON LOCAL AND LONG DISTANCE TAXI ASSOCIATION
4) LGPGP0134651 Amendment of Route6)	5) 1 x 15 (Seating) Gazette Number: AMEND 29 (18 Apr 2017)

7.1.) Proposed List of Routes

7.1.1.) Minibus taxi-type service

7.1.1.1. ALEXANDRA MAIN TAXI RANK @ 15TH AVENUE (Origin), Sunnghill (Midrand / Ivory Park) (Destination) -GPCOJ(ARMSTA)0201(1205IE1205J700138574)FROM 15TH AVENUE TAXI RANK IN ALEXANDRA LOAD, TURN LEFT INTO ROOSEVELDT STREET,TURN RIGHT INTO 16TH AVENUE,TURN LEFT INTO LONDON ROAD,TURN LEFT INTO N3,PROCEED STRAIGHT INTO WESTERN BYPASS,TURN RIGHT INTO RIVONIA ROAD,PROCEED STRAIGHT INTO LINKS ROAD,TURN RIGHT INTOI NAIVASHA ROAD, PROCEED STRAIGHT INTO SUNNINGHILL SHOPPING CENTRE TAXI RANK DROP OFF AND LOAD AND BACK THE SAME ROUT TO 15TH AVENUE TAXI RANK.

- 7.1.1.2. ALEXANDRA PAN AFRICA TAXI RANK (Origin), Sunnnghill (Midrand / Ivory Park) (Destination) -GPCOJ(ARMSTA)0201A1(1001NM1205J700138575) ALEXANDRA PAN AFRICAN TAXI RANK SUNNINGHILL SHOPPING CENTRE TEMPORARY ALLOCATED TAXI RANK FROM ALEXANDRA PAN AFRICAN TAXI RANK LOAD, TURN LEFT INTO 3rd STREET, TURN RIGHT INTO WATT STREET, TURN RIGHT INTO OLD PRETORIA ROAD, TURN LEFT INTO MARLBORO DRIVE, TURN RIGHT INTO BOWLING AVENUE, PROCEED STRAIGHT INTO NANYUKI ROAD, TURN LEFT INTO TANA ROAD, PROCEED INTO SUNNING HILL SHOPPING CENTRE TEMPORARY ALLOCATED TAXI RANK AND RETURN BACK THE SAME ROUTE TO ALEXANDRA PAN AFRICAN TAXI RANK.
- 7.1.1.3. Pan Africa (Third & Second) (Origin), Sunnnghill (Midrand / Ivory Park) (Destination) -GPCOJ(ARMSTA)0201A3(1000HL1205J700138583) ALEXANDRA PAN AFRICAN TAXI RANK SUNNINGHILL SHOPPING CENTRE TEMPORARY ALLOCATED TAXI RANK FROM ALEXANDRA PAN AFRICAN TAXI RANK LOAD, TURN LEFT INTO 3rd STREET, TURN RIGHT INTO WATT STREET, TURN RIGHT INTO OLD PRETORIA ROAD, TURN LEFT INTO WOODMEAD DRIVE, TURN LEFT INTO MAXWELL DRIVE, PROCEED STRAIGHT INTO SPITFIRE STREET, TURN LEFT INTO TUDOR STREET, TURN RIGHT INTO LINGERETT AVENUE, TURN LEFT INTO TANA ROAD INTO SUNNINGHILL SHOPPING CENTRE DROP OFF AND LOAD AND RETURN BACK SAME ROUTE TO PAN AFRICAN TAXI RANK TAXI RANK.
- 7.1.1.4. ALEXANDRA MAIN TAXI RANK @ 15TH AVENUE (Origin), Sunnighill (Midrand / Ivory Park) (Destination) -GPCOJ(ARMSTA)0201 A1(1205IE1205J700138584)FROM 15TH AVENUE TAXI RANK IN ALEXANDRA LOAD, TURN LEFT INTO ROOSEVELDT STREET, TURN RIGHT INTO 16TH AVENUE, TURN LEFT INTO LONDON ROAD, TURN LEFT INTO N3, TURN LEFT INTO DE VILLIERS GRAAF MOTORWAY, TURN RIGHT INTO WOODMEAD DRIVE, TURN LEFT INTO MAXWELL DRIVE, PROCEED STRAIGHT INTO SPITFIRE STREET, TURN LEFT INTO TUDOR STREET, TURN RIGHT INTO LINGERETT AVENUE, TURN LEFT INTO TANA ROAD, TURN LEFT INTO NAIVASHA STREET, DROP OFF AND LOAD AT PICK UP POINT AT CORNER MALINDI ROAD AND NAIVASHA ROAD, TURN RIGHT INTO SUNNINGHILL SHOPPING CENTRE DROP OFF AND LOAD AND RETURN BACK SAME ROUTE TO 15TH AVENUE TAXI RANK.
- 7.1.1.5. ALEXANDRA MAIN TAXI RANK @ 15TH AVENUE (Origin), Wynberg (Sandton / Rosebank) (Destination) -GPCOJ(ARMSTA)0202(1205IE1205IB00138586) ALEXANDRA 15th AVENUE TAXI RANK WYNBERG CORNER 6TH STREET & ROTTENBACHT TEMPORARY ALLOCATED TAXI RANK FROM 15TH AVENUE TAXI RANK IN ALEXANDRA LOAD, TURN RIGHT INTO ROOSEVELDT, TURN RIGHT INTO 13TH AVENUE, TURN RIGHT INTO LONDON ROAD,PROCEED STRAIGHT INTO ARKWRIGHT, TURN RIGHT INTO CORNER 6TH STREET AND ROTTENBACHT STREET DROP OFF AND LOAD.

RETURN ROUTE: TURN RIGHT INTO ROUTTENBACHT STREET, TURN RIGHT INTO 5TH STREET, TURN LEFT INTO AWKRIGHT AND BACK THE SAME WAY.

7.1.1.6. ALEXANDRA PAN AFRICA TAXI RANK (Origin), Wynberg (Sandton / Rosebank) (Destination) -GPCOJ(ARMSTA)0202A1(1001NM1205IB00138587) ALEXANDRA PAN AFRICAN TAXI RANK WYNBERG CORNER 6TH STREET & ROTENBACHT TEMPOORARY ALLOCATED TAXI RANLK FROM ALEXANDRA PAN AFRICAN TAXI RANK LOAD, TURN LEFT INTO 3RD STRET, TURN RIGHT INTO WATT STREET, TURN RIGHT INTO OLD PRETRORIA ROAD, TURN LEFT INTO THORA CRESCENT, TURN LEFT INTO 5TH STREET, TURN RIGHT INTO ANDRIES STREET, TURN LEFT INTO 6TH STREET, TURN LEFT INTO ROUTTENBACHT STREET DROP OFF AND LOAD.

RETURN ROUTE: TURN LEFT INTO 6TH STREET, TURN RIGHT INTO ANDRIES AND BACK THE SAME ROUTE TO ALEXANDRA PAN AFRICAN TAXI RANK.

- 7.1.1.7. ALEXANDRA MAIN TAXI RANK @ 15TH AVENUE (Origin), MIDRAND MAIN TAXI RANK @ HALFWAY HOUSE (Destination) - GPCOJ(ARMSTA)0203(1001KI1001KN00138590)FROM 15TH AVENUE TAXI RANK IN ALEXANDRA LOAD, TURN LEFT INTO ROOSEVELDT, TURN RIGHT 16TH AVENUE, TURN LEFT INTO LONDON ROAD,TURN LEFT INTO N3,TURN RIGHT INTO N1 NORTH,TURN RIGHT INTO ALLANDALE ROAD,TURN LEFT INTO OLD PRETORIA ROAD,PROCEED STRAIGHT INTO MIDRAND TAXI RANK DROP OFF AND LOAD AND RETURN BACK THE SAME ROUTE TO ALEXANDRA 15TH AVENUE TAXI RANK.
- 7.1.1.8. ALEXANDRA PAN AFRICA TAXI RANK (Origin), MIDRAND MAIN TAXI RANK @ HALFWAY HOUSE (Destination) -GPCOJ(ARMSTA)0203A1(1001NM1001KN00138596)FROM ALEXANDRA PAN AFRICAN TAXI RANK LOAD,TURN LEFT INTO 3RD STRET,TURN RIGHT INTO WATT STREET,TURN RIGHT INTO OLD PRETORIA ROAD,PROCEED STRAIGHT AND TURN LEFT INTO ALLANDALE ROAD,TURN RIGHT INTO OLD PRETORIA ROAD,INTO MIDRAND TAXI RANK DROP OFF AND LOAD AND RETRUN BACK THE SAME ROUTE TO PAN AFRICAN TAXI RANK IN

ALEXANDRA.

7.1.1.9. ALEXANDRA MAIN TAXI RANK @ 15TH AVENUE (Origin), SOUTH (Bruma Lake) (Destination) -GPCOJ(ARMSTA)0204(1001KI136ARA00138598)ALEXANDRA 15TH AVENUE TAXI RANK EASTBANK TEMPORARY ALLOCATED TAXI RANK FROM 15TH AVENUE TAXI RANK IN ALEXANDRA LOAD, TURN LEFT INTO ROOSEVELDT, TURN RIGHT INTO LOMBARDY RAOD, TURN LEFT INTO SOUTH AFRICAN AVENUE, TURN LEFT INTO AFRICA CRESCENT , STRAIGHT INTO SOUTH AFRICA BOULEVARD, DROP OFF AND LOAD AND RETURN BACK SAME ROUTE TO ALEXANDRA 15TH AVENUE TAXI RANK.

(JOINT VENTURE WITH ATA)

- 7.1.1.1 ALEXANDRA PAN AFRICA TAXI RANK (Origin), SOUTH (Bruma Lake) (Destination) -GPCOJ(ARMSTA)0204A1(1001NM136ARA00138602) ALEXANDRA PAN AFRICAN TAXI RANK EASTBANK TEMPORARY ALLOCATED TAXI RANK FROM ALEXANDRA PAN AFRICAN TAXI RANK LOAD, TURN LEFT INTO 3RD STREET, TURN RIGHT INTO WATT STREET, TURN RIGHT INTO 1ST STREET, TURN LEFT INTO ROOSEVELDT STREET, TURN LEFT INTO EASTBANK AVENUE, TURN RIGHT INTO ALGERIA DRIVE, STRAIGHT INTO SOUTH AFRICA BLVD, DROP OFF AND LOAD AND RETRUN BACK SAME ROUTE TO ALEXANDRA PAN AFRICAN TAXI RANK. (JOINT VENTURE WITH ATA)
- 7.1.1.1 ALEXANDRA PAN AFRICA TAXI RANK (Origin), SOUTH (Bruma Lake) (Destination) -GPCOJ(ARMSTA)0204A2(1001NM136ARA00138606) ALEXANDRA PAN AFRICANTAXI RANK EASTBANK TEMPORARY ALLOCATED TAXI RANK FROM ALEXANDRA PAN AFRICAN TAXI RANK LOAD, TURN LEFT INTO 3RD STRET, TURN LEFT INTO WATT STREET, TURN RIGHT INTO 2ND STREET, TURN LEFT INTO LONDON ROAD, TURN LEFT INTO LOMBARDY ROAD, TURN RIGHT INTO SOUTH AFRICA, TURN LEFT INTO AFRICA CRESCENT PROCEED STRAIGHT INTO SOUTH AFRICA BLVD, DROP OFF AND LOAD AND RETRUN BACK SAME ROUTE TO ALEXANDRA PAN AFRICAN TAXI RANK. (JOINT VENTURE WITH ATA)
- 7.1.1.1 ALEXANDRA MAIN TAXI RANK @ 15TH AVENUE (Origin), Fourways (Diepsloot) (Destination) -GPCOJ(ARMSTA)0206(1001KI1205HS00138610) ALEXANDRA 15TH AVENUE TAXI RANK FOURWAYS MALL TEMPORARY ALLOCATED TAXI RANK FROM 15TH AVENUE TAXI RANK IN ALEXANDRA LOAD, TURN RIGHT INTO ROOSEVELDT, TURN RIGHT 16TH AVENUE, TURN LEFT INTO LONDON ROAD, TURN LEFT INTO N3,PROCEED STRAIGHT INTO WESTERN BYPASS, TURN RIGHT INTO WILLIAM NICOLE DRIVE, TURN LEFT INTO FOURWAYS BLVD, TURN LEFT INTO FOURWAYS MALL TEMPPORARY ALLOCATED TAXI RANK DROP OF AND LOAD AND RETURN BACK THE SAME ROUTE TO 15TH AVENUE TAXI RANK .
- 7.1.1.1 ALEXANDRA PAN AFRICA TAXI RANK (Origin), Fourways Mall (Witkoppen Road) (Destination) -GPCOJ(ARMSTA)0206A1(1001NM1000GI00138612)FROM ALEXANDRA PAN AFRICAN TAXI RANK LOAD, TURN LEFT INTO 3RD STREET, TURN RIGHT INTO WATT STREET, TURN RIGHT INTO OLD PRETORIA ROAD., TURN LEFT INTO MARLBORO DRIVE, TURN RIGHT INTO BOWLING, TURN LEFT INTO SOUTH ROAD, TURN RIGHT INTO RIVONIA ROAD, TURN LEFT INTO WITKOPPEN ROAD, TURN LEFT INTO MONTECASSINO BLVD, TURN RIGHT INTO WILLIAM NICOLE DRIVE, TURN LEFT INTO FOURWAYS BLVD, TURN LEFT INTO FOURWAYS MALL TEMPORARY ALLOCATED TAXI RANK DROP OF AND LOAD AND RETURN BACK THE SAME ROUTE TO PAN AFRICAN TAXI RANK .
- 7.1.1.1 SANDTON TAXI RANK (Origin), DIEPSLOOT MAIN TAXI RANK (Destination) -GPCOJ(ARMSTA)2079(1001NO1001RE00199235)From Sandton taxi rank turn into 5th street turn left into Grayston drive turn right into Sandton drive turn right into William Nichol proceed straight pass fourways Monte Casino proceed straight turn left into main road turn right into Diepsloot Taxi Rank.
- 7.1.1.1 SANDTON TAXI RANK (Origin), DIEPSLOOT MAIN TAXI RANK (Destination) -GPCOJ(ARMSTA)2081(1001NO1001RE00199236)From Sandton taxi rank turn left into 5th street turn left into Rivonia road proceed straight pass Sandton police station proceed straight turn left into witkoppen road proceed straight turn right into William Nichol drive pass fourways turn left into main road turn right into Diepsloot Taxi Rank.
- 7.1.1.1 MIDRAND MAIN TAXI RANK (Origin), FOURWAYS SHOPPING CENTRE MAIN TAXI RANK (Destination) -GPCOJ(ARMSTA)0229(1001KO1001LE00138676)FROM MIDRAND TAXI RANK LOAD, TURN RIGHT INTO OLD PRETORIA ROAD TURN LEFT INTO ALEXANDRA ROAD, TURN LEFT INTO VAN HEERDEN ROAD, TURN RIGHT INTO 7TH ROAD, TURN LEFT INTO WALTON ROAD, PROCEED STRAIGHT INTO NATURE STREET AND LEFT INTO R55,PROCEED STRAIGHT INTO R55 BRYANSTON, PROCEED STRAIGHT AND TURN RIGHT INTO WITKOPPEN, TURN RIGHT INTO MONTECASSINO BLVD,TURN RIGHT INTO WILLIAM NICOLE DRIVE,TURN LEFT INTO FOURWAYS BLVD,INTO FOURWAYS MALL TAXI RANK DROP OFF AND LOAD AND RETURN BACK THE SAME ROUTE TO MIDRAND.
- 7.1.1.1 ALEXANDRA MAIN TAXI RANK @ 15TH AVENUE (Origin), SLOANE (Bryanston) (Destination) -

GPCOJ(ARMSTA)0228(1001KI13647Z00138670)FROM 15TH AVENUE RANK LOAD, TURN RIGHT INTO ROOSEVELDT, TURN LEFT INTO 13TH AVENUE, TURN RIGHT INTO LONDON ROAD, PROCEED STRAIGHT INTO AWKRIGHT AVENUE, TURN RIGHT INTO OLD PRETORIA ROAD, TURN LEFT INTO MARLBORO DRIVE, TURN RIGHT INTO BOWLING ROAD, TURN LEFT INTO SOUTH STREET, TURN RIGHT INTO RIVONIA ROAD, TURN LEFT INTO SUMMIT ROAD, PROCEED STRAIGHT INTO BRYANSTON, TURN RIGHT INTO EATON LANE, TURN LEFT INTO SLOANE STREET, TURN LEFT INTO WILLIAM NICOLE DRIVE, INTO SLOANE SHOPPING CENTRE DROP OFF AND LOAD AND RETURN BACK SAME ROUTE TO 15TH AVENUE TAXI RANK.

- 7.1.1.1 ALEXANDRA PAN AFRICA TAXI RANK (Origin), SLOANE (Bryanston) (Destination) -GPCOJ(ARMSTA)0228A1(1001NM13647Z00138673)FROM ALEXANDRA PAN AFRICAN TAXI RANK LOAD, TURN LEFT INTO 3RD STREET, TURN RIGHT INTO WATT STREET, TURN RIGHT INTO OLD PRETORIA ROAD, TURN LEFT INTO MARLBORO DRIVE, TURN RIGHT INTO BOWLING ROAD, TURN LEFT INTO SOUTH STREET, TURN RIGHT INTO RIVONIA ROAD, TURN LEFT INTO SUMMIT ROAD, PROCEED STRAIGHT INTO BRYANSTON, TURN RIGHT INTO EATON LANE, TURN LEFT INTO SLOANE STREET, TURN LEFT INTO WILLIAM NICOLE DRIVE, INTO SLOANE SHOPPING CENTRE DROP OFF AND LOAD AND RETURN BACK SAME ROUTE TO 15TH AVENUE TAXI RANK.
- 7.1.1.1 Woodmead (Sandton / Rosebank) (Origin), DIEPSLOOT MAIN TAXI RANK (Destination) -GPCOJ(ARMSTA)2080(1205J61001RE00199237)From Woedmead temporary Taxi Rank on R55 proceed straight North pass Woodmead shopping centre, turn left into summit road, proceed straight and turn left into William Nichol Drive, turn right into main road, turn right into Diepsloot Taxi Rank.
- 7.1.1.2 Woodmead (Sandton / Rosebank) (Origin), DIEPSLOOT MAIN TAXI RANK (Destination) -GPCOJ(ARMSTA)2078A4(1205J61001RE00199580)FROM WOODMEAD TEMPORARY RANK PROCEEDS STRAIGHT NORTH AND TURN LEFT INTO SUMMIT ROAD. PROCEED STRAIGHT AND LEFT INTO WILLIAM NICHOL DRIVE PROCEED STRAIGHT AND TURN LEFT INTO MAIN ROAD AND RIGHT INTO DIEPSLOOT TAXI RANK
- 7.1.1.2 Diepsloot west (Roodepoort) (Origin), Johannesburg Other (Johannesburg South) (Destination) -GPCOJ(ARMSTA)0219.(120A0Z12059J00220827)FROM OLIVENHOUTSCH TEMPORARY ALLOCATED TAXI RANK LOAD, TURN RIGHT INTO R55, PROCEED STRAIGHT INTO CORNER MAIN ROAD AND KENNILWORTH STREET DROP OFF ANF LOAD AT PICK UP POINT, RETURN BACK TO R55, TURN RIGHT INTO N1, TURN LEFT INTO HOUGHTON DRIVE, RIGHT INTO WILLIE STREET, PROCEED STRAIGHT INTO CLARENDON PLACE, PROCEED STRAIGHT INTO KLEIN STREET, TURN LEFT INTO PLEIN STRET, TURN LEFT INTO TWIST STREET, TURN LEFT INTO JACK MINCER TAXI RANK DROP-OFF AND LOAD. RETURN ROUTE: FROM JACK MINCER TAXI RANK LOAD, TURN LEFT INTO TWIST STREET, TURN LEFT INTO PLEIN STREET, TURN RIGHT INTO KLEIN STREET, PROCEED STRAIGHT INTO CLARENDON PLACE, LEFT INTO WILLIE STREET, PROCEED AND JOIN N1 NORTH, LEFT INTO R55/WOODMEAD, TURN RIGHT INTO MAXWEEL DRIVE DROP OFF AND LOAD, TURN LEFT INTO ALLANDALE ROAD OFFLOAD AND LOAD, TURN RIGHT INTO WILLOWAY DRIVE , TURN RIGHT INTO MAPLE AVENUE, LEFT INTO LYNDRO DRIVE, RETURN BACK TO ALLANDALE ROAD, TURN RIGHT INTO R55 PROCEED TO KHAYALAMI TAXI RANK LOAD AND OFF-LOAD, TURN RIGHT INTO ARTHURWEG LOAND AND OFFLOAD, PROCEED TO NEPTON STREET LOAD AND OFF-LOAD, PROCEED AND JOOIN WALTON ROAD LOAD AND OFF-LOAD, PROCED TO GILFORD AND WILTON ROAD, LEFT INT 7TH ROAD LOAD AND OFF-LOAD, PROCEED TO GARDEN ROAD LOADNAND OFF-LOAD AT MIMOSA ROAD, PROCEED TURN LEFT INTO PLANTATION ROAD, TURN RIGHT INTO SUMMIT ROAD R562, PROCEED TO SAVANAH HILL LOAD AND OFF-LOAD, RETURN TO R562, PROCEED AND TURN RIGHT INTO R55, PROCEED AND TURN LEFT INTO WATERBACK ROAD, RIGHT INTO MORODI STREET OFF-LAOD AND LOAD, PROCEED TO BOKANI STREET, PROCEED TO OLIVENHOUTBOSCH TAXI RANK, BACK THE SAME
- 7.1.1.2 WOODMEAD (R55) (Woodmead) (Origin), SANDTON TAXI RANK (Destination) GPCOJ(ARMSTA)0256 (136IJF1001NO00138826)WOODMEAD TEMPORARY ALLOCATED TAXI RANK(Cnr. WOODLANDS DRIVE AND

WOODMEAD DRIVE) SANDTON TAXI RANK FROM WOODMEAD TEMPORARY ALLOCATED TAXI RANK(Cnr. WOODLANDS DRIVE WOODMEAD DRIVE),LOAD,TURN RIGHT INTO WOODLANDS DRIVE,TURN RIGHT INTO KELVIN DRIVE,TURN LEF TINTO RIVONIA ROAD,PROCEED STRAIGHT AND TURN RIGHT INTO GREYSTON DRIVE,TURN LEF TINTO WEST STREET,TURN RIGHT INTO SANDTON TAXI RANK DROP OFF AND LOAD AND RETRUN BACK SAME ROUTE.

- 7.1.1.2 EAST BANK (Alexandra) (Origin), Diepsloot Informal (Diepsloot) (Destination) -GPCOJ(ARMSTA)2077(136AN91205I100199233)From Tsutsumani temporary allocated taxi rank turn left into Eastbank drive turn left into London road turn left into N3 proceed straight turn right into N1 proceed straight turn left into Olifansfontein road proceed straight into summit road turn left into William Nichol drive turn right into main road turn right into Diepsloot Taxi Rank.
- 7.1.1.2 Midrand (Diepsloot) (Origin), SANDTON TAXI RANK (Destination) GPCOJ(ARMSTA)0220 (1205HV1001NO00138631)FROM OLIVEN NORTH BOSCH TEMPORARY ALLOCATED TAXI RANK LOAD, TURN RIGHT INTO R55, TURN RIGHT INTO R564, TURN LEFT INTO BOWLING ROAD, PROCEED STRAIGHT INTO

CATHERINE AVENUE, TURN RIGHT INTO WEST STREET, AT SANDTON TEMPORARY ALLOCATED TAXI RANK DROP OF AND LOAD AND RETURN BACLK SAME ROUTE TO OLIVENHOUTBOSCH TEMPORARY RANK..

- 7.1.1.2 Olivedale (Roodepoort) (Origin), MIDRAND MAIN TAXI RANK @ HALFWAY HOUSE (Destination) -GPCOJ(ARMSTA)0216(12060N1001KN00140637)FROM OLIVENHOUT BOSCH TAXI RANK LOAD, TURN RIGHT INTO R55, TURN LEFT INTO R562, TURN RIGHT INTO OLD PRETROIA ROAD, PROCEED STRAIGHT INTO MIDRAND TAXI RANK DROP OFF AND LOAD AND RETURN BACK SAME ROUTE TO OLIVENHOUTBOSCH TAXI RANK.
- 7.1.1.2 WOODMEAD (R55) (Woodmead) (Origin), FOURWAYS TEMPORARY ALLOCATED TAXI RANK (Destination) -GPCOJ(ARMSTA)0255(136IJF1001NS00138828) WOODMEAD TEMPORARY ALLOCATED TAXI RANK(Cnr. WOODLANDS DRIVE AND WOODMEAD DRIVE) FOURWAYS MALL SHOPPING CENTRE TAXI RANK FROM WOODMEAD TEMPORARY ALLOCATED TAXI RANK(Cnr. WOODLANDS DRIVE WOODMEAD DRIVE),LOAD,TURN LEFT INTO R55 WOODMEAD DRIVE ,TURN LEFT INTO MAIN ROAD,PROCEED AND PASS LEEUKOP CORRECTIONAL SERVICES,TURN RIGHT INTO LONEHILL BLVD,PROCEED STRAIGHT INTO MULBARTON ROAD,TURN LEFT INTO WILLIAM NICOLE DRIVE,TURN RIGHT INTO FOURWAYS BLVD,TURN LEFT INTO FOURWAYS TEMPORARY ALLOCATED TAXI RANK DROP OFF AND LOAD AND RETRUN BACK SAME ROUTE.
- 7.1.1.2 WEST (Houghton Estate) (Origin), FOURWAYS SHOPPING CENTRE MAIN TAXI RANK (Destination) -GPCOJ(ARMSTA)0258(135LYW1001LE00140635)FROM WEST STEET TAXI RANK IN SANDTON TURN LEFT INTO RIVONIA ROAD,PROCEED STRAIGHT UP SANDOWN CNR.GREYSTONE DRIVE ,DROP OFF AND LOAD,PROCEED STRAIGHT UP TO CNR SOUTH AND RIVONIA ROAD,DROP OFF AND LOAD,PROCEED STRAIGHT UP TO CNR OUTSPAN ROAD AND RIVONIA ROAD,(MORNING SIDE SHOPPING CENTRE)DROP OFF AND LOAD,PROCEED STRAIGHT UP TO KELVIN DRIVE AND RIVONIA ROAD,DROP OFF AND LOAD,PROCEED STRAIGHT CNR 7TH AVENUE AND RIVONIA ROAD,DROP OFF AND LOAD PROCEED STRAIGHT UP 12TH AVENUE AND RIVONIA ROAD,DROP OFF AND LOAD,PROCEED STRAIGHT UP CNR WITKOPPEN ROAD DROP OFF AND LOAD PROCEED STTRAIGHT INTO UMHLANGA DRIVE AND WITKOPPEN ROAD, DROP OFF AND LOAD STRAIGHT UP TO WITKOPPEN AND MAIN ROAD DROP OFF AND LOAD,PROCEED STRAIGHT UP TO WILLIAM-NICOL,TURN RIGHT INTO FOURWAYS MALL TAXI RANK DROP OFF AND LOADAND RETURN BACK THE SAME ROUTE
- 7.1.1.2 R55 (Olievenhoutbosch) (Origin), RANDBURG MAIN TAXI RANK (Destination) GPCOJ(ARMSTA)0230 (136WN01001RB10138681)FROM OLIVEN NORTH BOSCH TEMPORARY ALLOCATED TAXI RANK LOAD,TURN RIGHT INTO R55, TURN RIGHT INTO SHAKESPEARE ROAD, PROCEED STRAIGHT INTO MAIN ROAD,PROCEED STRAIGHT INTO LEEUKOP ROAD, TURN RIGHT INTO NAVASHA ROAD, TURN LEFT INTO RIVONIA ROAD ,TURN RIGHT INTO UEEUKOPPEN, TURN LEFT INTO CAMBRIDGE ROAD, TURN RIGHT INTO HAMILTON STREET, TURN LEFT INTO WITKOPPEN, TURN LEFT INTO CAMBRIDGE ROAD, TURN RIGHT INTO HAMILTON STREET, TURN LEFT INTO WILTON AVENUE, TURN RIGHT INTO BRYANSTON ROAD ,TURN LEFT INTO MAIN ROAD. PROCEED STRAIGHT INTO HENDRICK VERWOED DRIVE, INTO FERNDAL TAXI RANK DROP OFF AND LOAD,PROCEED STRAIGHT INTO RANDBURG TAXI RANK DROP OFF AND LOAD AND RETURN BACK THE SAME ROUTE TO OLIVENHOUTBOSCH TEMPORARY ALLOCATED TAXI RANK.
- 7.1.1.2 ALEXANDRA MAIN TAXI RANK @ 15TH AVENUE (Origin), Rosebank (Oxford) (Destination) -GPCOJ(ARMSTA)0226(1001KI1000FZ00138664)FROM 15TH AVENUE TAXI RANK LOAD, TURN RIGHT INTO ROOSEVELDT, TURN LEFT INTO 13TH AVENUE,TURN RIGHT INTO LONDON ROAD,PROCEED STRAIGHT INTO AWKRIGHT AVENUE,TURN LEFT INTO OLD PRETORIA ROAD,TURN RIGHT INTO CORLETT DRIVE,TURN LEFT INTO OXFORD ROAD,INTO ROSEBANK TAXI RANK DROP OFF AND LOAD.

RETURN ROUTE: FROM TAXI RANK ,TURN RIGHT INTO OXFORD STREET,TURN LEFT INTO MELROSE STREET,TURN LEFT INTO AATHOL OAKLANDS,PROCEED INTO SCOTT ROAD,TURN RIGHT INTO CORLETT DRIVE AND RETURN BACK SAME ROUTE TO 15TH AVENUE TAXI RANK.

7.1.1.3 ALEXANDRA PAN AFRICA TAXI RANK (Origin), Rosebank (Oxford) (Destination) -GPCOJ(ARMSTA)0226A1(1001NM1000FZ00138665)FROM ALEXANDRA PAN AFRICAN TAXI RANK LOAD,TURN LEFT INTO 3RD STREET,TURN RIGHT INTO WATT STREET,TURN LEFT INTO OLD PRETORIA ROAD,TURN RIGHT INTO CORLETT DRIVE,TURN LEFT INTO OXFORD ROAD,INTO ROSEBANK TAXI RANK DROP OFF AND LOAD.

RETURN ROUTE: FROM TAXI RANK ,TURN RIGHT INTO OXFORD STREET,TURN LEFT INTO MELROSE STREET,TURN LEFT INTO ATHOL OAKLANDS,PROCEED INTO SCOTT ROAD,TURN RIGHT INTO CORLETT DRIVE AND RETURN BACK SAME ROUTE TO PAN AFRICAN TAXI RANK.

7.1.1.3 ALEXANDRA MAIN TAXI RANK @ 15TH AVENUE (Origin), JOHANNESBURG JACK MINCER TAXI RANK

(Destination) - GPCOJ(ARMSTA)0225(1001KI1001YI00138657)15TH AVENUE IN ALEXANDRA LOAD, TURN RIGHT INTO ROOSEVELDT, TURN LEFT INTO 13TH AVENUE,TURN RIGHT INTO LONDON ROAD,PROCEED STRAIGHT INTO ARKWRIGHT AVENUE,TURN LEFT INTO OLD PRETORIA ROAD,PROCEED STRAIGHT INTO LOUIS BOTHA DRIVE,STRAIGHT INTO WILLIE STREET,PROCEED INTO CLARENDON PLACE,INTO KLEIN STREET,TURN LEFT INTO PLEIN STREET,TURN LEFT INTO TWIT STREET INTO JACK MINCER TAXI RANK DROP OFF AND LOAD AND RETURN BACK SAME ROUTE TO 15TH AVENUE TAXI RANK.

- 7.1.1.3 ALEXANDRA PAN AFRICA TAXI RANK (Origin), JOHANNESBURG JACK MINCER TAXI RANK (Destination) -GPCOJ(ARMSTA)0225A1(1001NM1001YI00138661)FROM ALEXANDRA PAN AFRICAN TAXI RANK LOAD, TURN LEFT INTO 3RD STREET, TURN RIGHT INTO WATT STREET, TURN LEFT INTO OLD PRETORIA ROAD, PROCEED STRAIGHT INTO LOUIS BOTHA DRIVE, STRAIGHT INTO WILLIE STREET, PROCEED INTO CLARENDON PLACE, INTO KLEIN STREET, TURN LEFT INTO PLEIN STREET, TURN LEF INTO TWIST STREET, TURN LEFT INTO JACK MINCER TAXI RANK DROP OFF AND LOAD AND RETURN BACK SAME ROUTE TO PAN AFRICAN TAXI RANK.
- 7.1.1.3 ALEXANDRA MAIN TAXI RANK @ 15TH AVENUE (Origin), Sandton (West & Revonia) (Destination) -GPCOJ(ARMSTA)0223(1001KI1000HK00138636)FROM 15TH AVENUE TAXI RANK IN ALEXANDRA LOAD, TURN RIGHT INTO ROOSEVELDT, TURN LEFT INTO 13TH AVENUE,TURN RIGHT INTO LONDON ROAD,STRAIGHT IINTO ARKWRIGHT ,TURN LEFT INTO GRAYSTON STREET, TURN LEFT INTO CATHERINE STREET,TURN RIGHT INTO WEST STREET INTO A TEMPORARY ALLOCATED TAXI RANK DROP OFF AND LOAD AND RETURN BACK SAME ROUTE TO 15TH AVENUE TAXI RANK.
- 7.1.1.3 ALEXANDRA PAN AFRICA TAXI RANK (Origin), Sandton (West & Revonia) (Destination) -GPCOJ(ARMSTA)0223A1(1001NM1000HK00138637)FROM ALEXANDRA PAN AFRICAN TAXI RANK LOAD,TURN LEFT INTO 3RD STRET,TURN RIGHT INTO WATT STREET,TURN RIGHT INTO OLD PRETORIA ROAD,TURN RIGHT INTO ARKWRIGHT,TURN LEFT INTO GRAYSTON STREET, TURN LEFT INTO CATHERINE STREET,TURN RIGHT INTO WEST STREET INTO A TEMPORARY ALLOCATED TAXI RANK DROP OFF AND LOAD AND RETURN BACK SAME ROUTE TO PAN AFRICAN TAXI RANK.
- 7.1.1.3 ALEXANDRA MAIN TAXI RANK @ 15TH AVENUE (Origin), Parkmore (Sandton / Rosebank) (Destination) -GPCOJ(ARMSTA)0222 (1001KI12060C00138634)FROM 15TH AVENUE TAXI RANK IN ALEXANDRA LOAD, TURN RIGHT INTO ROOSEVELDT, TURN LEFT INTO 13TH AVENUE,TURN RIGHT INTO LONDON ROAD,STRAIGHT INTO ARKWRIGHT ,TURN LEFT INTO GRAYSTON STREET,TURN RIGHT INTO 11TH STREET INTO A TEMPORARY ALLOCATED TAXI RANK DROP OFF AND LOAD AND RETURN BACK SAME ROUTE TO 15TH AVENUE TAXI RANK.
- 7.1.1.3 ALEXANDRA PAN AFRICA TAXI RANK (Origin), Parkmore (Sandton / Rosebank) (Destination) -GPCOJ(ARMSTA)0222A1(1001NM12060C00138635)FROM ALEXANDRA PAN AFRICAN TAXI RANK LOAD, TURN LEFT INTO 3RD STREET, TURN LEFT INTO WATT STREET, TURN LEFT INTO OLD PRETORIA ROAD, TURN RIGHT INTO ARKRIGHT STREET, TURN LEFT INTO GRAYSTON DRIVE, ,TURN RIGHT INTO 11TH STREET INTO A TEMPORARY ALLOCATED TAXI RANK DROP OFF AND LOAD AND RETURN BACK SAME ROUTE TO PAN AFRICAN TAXI RANK.
- 7.1.1.3 ALEXANDRA MAIN TAXI RANK @ 15TH AVENUE (Origin), Randburg Mall (Jan Smuts Ave) (Destination) -GPCOJ(ARMSTA)0221(1001KI1000HM00138632)FROM 15TH AVENUE TAXI RANK IN ALEXANDRA LOAD, TURN RIGHT INTO ROOSEVELDT, TURN LEFT INTO 13TH AVENUE,TURN RIGHT INTO LONDON ROAD,STRAIGHT IINTO ARKWRIGHT ,TURN LEFT INTO GRAYSTON STREET,TURN RIGHT INTO SANTON DRIVE,TURN RIGHT INTO WILLIAM NICOLE DRIVE ,TURN LEFT INTO REPUBLIC ROAD,TURN RIGHT INTO JAN SMUTS AVENUE,TURN LEFT INTO RANDBURG MALL SHOPPING CENTRE TAXI RANK DROP OFF AND LOAD AND RETURN BACK SAME ROUTE TO 15TH AVENUE TAXI RANK.
- 7.1.1.3 ALEXANDRA PAN AFRICA TAXI RANK (Origin), Randburg Mall (Jan Smuts Ave) (Destination) -GPCOJ(ARMSTA)0221A1(1001NM1000HM00138633)FROM ALEXANDRA PAN AFRICAN TAXI RANK LOAD, TURN LEFT NTO 3RD STRET, TURN RIGHT INTO WATT STREET, TURN LEFT INTO OLD PRETORIA ROAD, TURN RIGHT INTO ARKWRIGHT ,TURN LEFT INTO GRAYSTON STREET, TURN RIGHT INTO SANTON DRIVE, TURN RIGHT INTO WILLIAM NICOLE DRIVE ,TURN LEFT INTO REPUBLIC ROAD, TURN RIGHT INTO JAN SMUTS AVENUE, TURN LEFT INTO RANDBURG MALL SHOPPING CENTRE TAXI RANK DROP OFF AND LOAD AND RETURN BACK SAME ROUTE TO PAN AFRICAN TAXI RANK.
- 7.1.1.3 OLIVENHOUTSBOSCH TAXI RANK (Origin), ATTERIDGEVILLE MPHALANE MAIN TAXI RANK (Destination) -GPCOJ(ARMSTA)0246(10024U1001QV10199578)FROM OLIVENHOUTBOSCH TAXI RANK LOAD, TURN LEFT INTO

R55, PROCEED STRAIGHT INTO QUAGGA ROAD, TURN LEFT INTO MAUNDE STREET, TURN LEFT INTO MPHALANE STREET, TURN RIGHT INTO ATTERIDGEVILLE TAXI RANK DROP OFF AND LOAD, AND RETURN BACK SAME ROUTE TO SANDTON TAXI RANK.

(JOINT VENTURE ASTOA), (J.V.AGREEMENTS WITH ASTOA BROGHT FORWARD)

- 7.1.1.4 TSUTSUMANI TAXI RANK (Origin), DIEPSLOOT MAIN TAXI RANK (Destination) -GPCOJ(ARMSTA)2078A3(10024V1001RE00199579)FROM TSUTSUMANI TEMPORARY TAXI RANK TURN LEFT INTO EASTBANK DRIVE AND LEFT INTO LONDON ROAD, LEFT INTO N3 TURN RIGHT INTO N1 TURN RIGHT INTO RIVONIA ROAD, LEFT INTO WITKOPPEN ROAD AND PROCEED TO WILLIAM NOCHOL DRIVE AND TURN PROCEED TO MAIN ROAD AND PROCEED TO DIEPSLOOT TAXI RANK.
- 7.1.1.4 FOURWAYS SHOPPING CENTRE MAIN TAXI RANK (Origin), ENNERALE INTERNAL (LOCAL) (Destination) -GPCOJ(ARMSTA)0254(1001LE10020000199572)FROM FOURWAYS TAXI RANK LOAD,TURN RIGHT INTO FOURWAYS BLVD.TURN RIGHT INTO WILLIAM NICOLE DRIVE,TURN RIGHT INTO M1 SOUTH, PROCEED STRAIGHT INTO GRASMERE TOLL PLAZA TURN RIGHT INTO R557,PROCEED STRAIGHT AND TURN LEFT INTO ENNERDALE TAXI RANK DROP OFF AND LOAD AND RETURN BACK SAME ROUTE TO FOURWAYS TAXI RANK.
- 7.1.1.4 MIDRAND MAIN TAXI RANK (Origin), Atteridgeville (Pretoria) (Destination) -GPCOJ(ARMSTA)0245(1001KO1205TT10199573)FROM MIDRAND TAXI RANK LOAD, TURN RIGHT INTO OLD PRETORIA ROAD, TURN LEFT INTO R562, TURN RIGHT INMTO R55, PROCEED STRAIGHT INTO QUAGGA ROAD, TURN LEFT INTO MAUNDE STREET, TURN LEFT INTO MPHALANE STREET, TURN RIGHT INTO ATTERIDGEVILLE TAXI RANK DROP OFF AND LOAD, AND RETURN BACK SAME ROUTE TO SANDTON TAXI RANK. (JOINT VENTURE ASTOA).
- 7.1.1.4 RANDBURG MAIN TAXI RANK (Origin), Ennerdale & Lawley Taxi Rank (Destination) -GPCOJ(ARMSTA)0253(1001RB10017M00199574)FROM RANDBURG TAXI RANK LOAD, TURN LEFT INTO JAN SMUTS AVENUE, TURN RIGHT INTO HENDRICK VERWOERD DRIVE, TURN LEFT INTO BOND STREET, TURN RIGHT INTO MAIN AVENUE, TURN LEFT INTO OXFORD STREET, TURN RIGHT INTO STRYDOM DRIVE, TURN LEFT INTO M1 SOUTH, PROCEED STRAIGHT INTO GRASMERE TOLL PLAZA TURN RIGHT INTO R557, PROCEED STRAIGHT AND TURN LEFT INTO ENNERDALE TAXI RANK DROP OFF AND LOAD AND RETURN BACK SAME ROUTE TO RANDBURG TAXI RANK.
- 7.1.1.4 OLIVENHOUTSBOSCH TAXI RANK (Origin), ENNERDALE MAIN TAXI RANK (Main Road & James str) (Destination) -GPCOJ(ARMSTA)0252(10024U10002T00199575)FROM OLIVENHOUTBOSCH TAXI RANK LOAD, TURN LEFT INTO R55, PROCEED STRAIGHT INTO KYALAMI TAXI RANKLOAD,TURN LEFT INTO R55,PROCEED STRAIGHT AND TURN RIGHT INTO MAXWELL ROAD,TURN LEFT INTO WITKOPPEN ROAD,TURN LEFT INTO RIVONIA ROAD, TURN RIGHT INTO M1 SOUTH,PROCEED STRAIGHT INTO GRASMERE TOLL PLAZA TURN RIGHT INTO R557,PROCEED STRAIGHT AND TURN LEFT INTO ENNERDALE TAXI RANK DROP OFF AND LOAD AND RETURN BACK SAME ROUTE TO OLIVENHOUTBOSCH TAXI RANK.
- 7.1.1.4 SANDTON TAXI RANK (Origin), DIEPSLOOT MAIN TAXI RANK (Destination) -GPCOJ(ARMSTA)2078A1(1001NO1001RE00199576)FROM SANDTON TAXI RANK TURN RIGHT INTO 5TH STREET AND LEFT INTO RIVOONIA ROAD PROCEED STRAIGHT AND TURN LEFT INTO WITKOPPEN ROAD AND PROCEED TO WILLIAM NICHOL DRIVE, PROCEED STRAIGHT AND TURN LEFT INTO MAIN ROAD AND RIGHT INTO DIEPSLOOT TAXI RANK. ALTINATIVE: FORM RIVONIA ROAD PROCEED STRAIGHT AND TURN LEFT INTO WITKOPPEN ROAD AND TURN RIGHT INTO WILLIAM NICHOL DRIVE , PROCEED STRAIGHT MAIN ROAD AND RIGHT INTO DIEPSLOOT TAXI RANK.
- 7.1.1.4 MIDRAND MAIN TAXI RANK (Origin), Thohoyandou (Thohayandou) (Destination) GPCOJ(ARMSTA) 0266A3 INT(1001KO5209HL10199577)FROM MIDRAND TAXI RANK CORNER SOUTH STREET AND MARKET STREET LOAD,TURN RIGHT INTO OLD PRETORIA ROAD,PROCEED STRAIGHT AND TURN LEFT INTO NEW ROAD,TURN RIGHT INTO NI NORTH, N1 PROCEED STRIAGHT AND JOIN BEN SCHOEMAN, PROCEED AND JOIN POTGIETER STREET, TURN RIGHT BOOM STREET, TURN LEFT INTO HAMMANSKRAAL ROAD R101 PROCEED STRAIGHT AND PASS THE FOLLOWING TOWNS: HAMMANSKRAAL DROP OFF, PIENAARSRIVER, BELA-BELA, MODIMOLELLE, MOOKGOPONG DROP OFF, MOKOPANE DROP OFF, PROCEED STRAIGHT TO POLOKWANE AND TURN LEFT INTO GROBLER STREET, TURN LEFT INTO MARKET STREET, PROCEED AND TURN LEFT INTO EXCELSIOR STREET, TURN RIGHT INTO PIETERSBURG INDIAN COMPLEX TEMPORARY ALLOCATED, PROCEED AND JOIN R523 TO KHAKHU ROAD TO TSHIXWADZA AND PASS MUSWADI TO MUTALE BAND TAXI RANK AND BACK THE SAME ROUTE
- 7.1.1.4 ALEXANDRA PAN AFRICA TAXI RANK (Origin), DIEPSLOOT MAIN TAXI RANK (Destination) -GPCOJ(ARMSTA)2078A(1001NM1001RE00199558)FROM PAN AFRICA TAX RANK TURN RIGHT INTO 3RD STREET

TURN INTO LEFT ARCKWRIGHT AVENUE INTO ANDRIES STREET TURN RIGHT INTO M1 PROCEED STRAIGHT INTO N1 TURN LEFT INTO OLIFANSFONTEIN ROAD PROCEED STRAIGHT AND LEFT INTO SUMMIT ROAD TURN LEFT INTO WILLIAM NICHOL TURN RIGHT INTO MAIN ROAD TURN RIGHT INTO DIEPSLOOT TAXI RANK

- 7.1.1.4 ALEXANDRA MAIN TAXI RANK @ 15TH AVENUE (Origin), DIEPSLOOT MAIN TAXI RANK (Destination) -GPCOJ(ARMSLTA)2078(1001KI1001RE00199571)FROM ALEXANDRA 15TH TAXI RANK LOAD AND TURN RIGHT INTO 15TH AVENUE THEN LEFT INTO ROOSEVELT, TURN RIGHT INTO 16TH AVENUE THEN LEFT INTO LONDON ROAD AND LEFT INTO N3 INTO N1 TURN RIGHT INTO RIVONIA ROAD, LEFT INTO WITKOPPEN ROAD AND PROCEED TO WILLIAM NOCHOL DRIVE AND TURN LEFT INTO MAIN ROAD AND RIGHT INTO DIEPSLOOT TAXI RANK. ALTINATIVE: LEFT INTO 3RD STREET AND TURN LEFT INTO ARCKWRIGHT AVENUE INTO ANDRIES STREET AND RIGHT INTO M1, PROCEED STRAIGHT AND JOIN N1 AND OFF RAMP INTO OLIFANTSFONTEIN ROAD, PROCEED STRAIGHT INTO SUMMIT ROAD AND RIGHT INTO WILLIAM NICHOL DRIVE AND PROCEED TO MAIN ROAD, TURN RIGHT INTO DIEPSLOOT TAXI RANK.
- 7.1.1.4 MIDRAND MAIN TAXI RANK (Origin), Thohoyandou (Thohayandou) (Destination) GPCOJ(ARMSLDTA) 0265A2 INT(1001KO5209HL10199494)FROM MIDRAND TAXI RANK CORNER SOUTH STREET AND MARKET STREET LOAD, TURN RIGHT INTO OLD PRETORIA ROAD, PROCEED STRAIGHT AND TURN LEFT INTO NEW ROAD, TURN RIGHT INTO NI NORTH, N1 PROCEED STRIAGHT AND JOIN BEN SCHOEMAN, PROCEED AND JOIN POTGIETER STREET, TURN RIGHT BOOM STREET, TURN LEFT INTO HAMMANSKRAAL ROAD R101 PROCEED STRAIGHT AND PASS THE FOLLOWING TOWNS: HAMMANSKRAAL DROP OFF, PIENAARSRIVER, BELA-BELA, MODIMOLELLE, MOOKGOPONG DROP OFF, MOKOPANE DROP OFF, PROCEED STRAIGHT TO POLOKWANE AND TURN LEFT INTO GROBLER STREET, TURN LEFT INTO MARKET STREET, PROCEED AND TURN LEFT INTO EXCELSIOR STREET, TURN RIGHT INTO PIETERSBURG INDIAN COMPLEX TEMPORARY ALLOCATED, PROCEED STRAIGHT AN JOIN R524 AT MAKHADU, TURN LEFT INTO MAN ROAD, PROCEED TO SIBASA, PASS SIBASA TO MUTALE BAND TAXI RANK AND BACK THE SAME ROUTE
- 7.1.1.5 ALEXANDRA PAN AFRICA TAXI RANK (Origin), DIEPSLOOT MAIN TAXI RANK (Destination) GPCOJ(ARMSTA) 2078(1001NM1001RE00199504)From Pan Africa Tax Rank turn right into 3rd street turn into left Arckwright Avenue into Andries street turn right into M1 proceed straight into N1 turn left into Olifansfontein road proceed straight and left into Summit road turn left into William Nichol turn right into main road turn right into Diepsloot Taxi Rank.
- 7.1.1.5 Woodmead Shopping Centre (R55 and van Reenen St) (Origin), Randburg Taxi Rank (Destination) -GPCOJ(ARMSTA)2088(1000I71000ZB00199492)FROM WOODMEAD LOAD AND PROCEED STRAIGHT, TURN RIGHT INTO WOODLAND DRIVE, PROCEED STRAIGHT AND TURN RIGHT INTO KELVIN ROAD, PROCEED STRAIGHT AND TURN LEFT INTO BOWLING AVENUE, PROCEED STAIGHT AND TURN RIGHT INTO BLACKFORD ROAD, LEFT STRAIGHT AND TURN RIGHT INTO RIDGEWAY STREET, PROCEED STRAIGHT AND TURN LEFT INTO EAST STREET, PROCEED STRAIGHT AND TURN RIGHT INTO ALON ROAD, PROCEED STRAIGHT AND TURN LEFT INTO RIVONIA ROAD, PROCEED STRAIGHT AND TURN LEFT INTO OUTSPAN ROAD, PROCEED STRAIGHT AND TURN RUGHT INTO BALLYCLARE DRIVE, PROCEED STRAIGHT AND TURN LEFT INTO MAIN ROAD, PROCEED STRAIGHT AND TURN RIGHT INTO PETERPLACE DRIVE, STRAIGHT AND TURN LEFT INTO MAIN ROAD, PROCEED STRAIGHT AND TURN RIGHT INTO JAN SMUTS AVENUE, STRAIGHT AND TURN RIGHT INTO RANDBURG RANK, OFFLOAD AND LOAD BACK THE SAME WAY.
- 7.1.1.5 MIDRAND MAIN TAXI RANK (Origin), Thohoyandou (Thohayandou) (Destination) -GPCOJ(ARMSLDTA)0264A1(1001KO5209HL10199493)FROM MIDRAND TAXI RANK CORNER SOUTH STREET AND MARKET STREET LOAD, TURN RIGHT INTO OLD PRETORIA ROAD, PROCEED STRAIGHT AND TURN LEFT INTO NEW ROAD, TURN RIGHT INTO NI NORTH, N1 PROCEED STRIAGHT AND JOIN BEN SCHOEMAN, PROCEED AND JOIN POTGIETER STREET, TURN RIGHT BOOM STREET, TURN LEFT INTO HAMMANSKRAAL ROAD R101 PROCEED STRAIGHT AND PASS THE FOLLOWING TOWNS: HAMMANSKRAAL DROP OFF, PIENAARSRIVER, BELA-BELA, MODIMOLELLE, MOOKGOPONG DROP OFF, MOKOPANE DROP OFF, PROCEED STRAIGHT TO POLOKWANE AND TURN LEFT INTO GROBLER STREET, TURN LEFT INTO MARKET STREET, PROCEED AND TURN LEFT INTO EXCELSIOR STREET, TURN RIGHT INTO PIETERSBURG INDIAN COMPLEX TEMPORARY ALLOCATED, PROCEED AND JOIN R523 TO SELOMU HOSPITAL TAXI RANK, PROCEED TO SIBASA TAXI RANK, PROCEED TO MUTALE BAND TAXI RANK AND BACK THE SAME ROUTE
- 7.1.1.5 OLIVENHOUTSBOSCH TAXI RANK (Origin), WATERFALL CBD TAXI RANK MIDRAND (Destination) -GPCOJ(ARMSTA)2087(10024U10024T00199489)FROM OLIEVENHOUTBOSCH TAXI RANK TO,LOAD AND TURN LEFT INTO (R55), PROCEED AND TURN LEFT INTO SUMMIT ROAD (R562), PROCEED STRAIGHT AND TURN RIGHT INTO PLANTATION ROAD, TURN LEFT INTO GARDEN ROAD, PROCEED STRAIGHT INTO SEVEN ROAD, TURN RIGHT INTO HARRY GALAUM DRIVE, PROCEED STRAIGHT INTO BERGER STREET, PROCEED STRAIGHT AND TURN LEFT INTO ALLANDALE ROAD, PROCEED AND TURN LEFT INTO LONE CREEK STREET, PROCEED AND TURN LEFT INTO MAGWA STREET, DROP OFF AND PROCEED STRAIGHT, TURN RIGHT INTO JUKSKEI VIEW STREET, DROP OFF AND LOAD, PROCEED STRAIGHT AND TURN RIGHT INTO JUKSKEI VIEW STREET, DROP OFF AND LOAD, PROCEED STRAIGHT AND TURN RIGHT INTO MAGWA STREET, AND BACK THE SAME WAY.

- 7.1.1.5 ALEXANDRA PAN AFRICA TAXI RANK (Origin), Thohoyandou (Thohayandou) (Destination) -GPCOJ(ARMSLDTA)026INT(1001NM5209HL10199491)FROM ALEXANDRA PAN AFRICA TAXI RAN LOAD, TURN LEFT INTO 3RD STREET, TURN RIGHT INTO OLD PRETORIA MAIN ROAD PROCEED STRAIGHT AND TURN RIGHT INTO MARKET STREET AND TURN LEFT INTO MIDRAND TAXI RANK LOAD, RETURN BACK TO OLD PRETORIA ROAD, TURN LEFT INTO NEW ROAD, PROCEED AND JOIN N1 PROCEED STRIAGHT AND JOIN BEN SCHOEMAN, PROCEED AND JOIN POTGIETER STREET, TURN RIGHT BOOM STREET, TURN LEFT INTO HAMMANSKRAAL ROAD R101 PROCEED STRAIGHT AND PASS THE FOLLOWING TOWNS: HAMMANSKRAAL DROP OFF, PIENAARSRIVER, BELA-BELA, MODIMOLELLE, MOOKGOPONG DROP OFF, MOKOPANE DROP OFF, PROCEED STRAIGHT TO POLOKWANE AND TURN LEFT INTO GROBLER STREET, TURN LEFT INTO MARKET STREET, PROCEED AND TURN LEFT INTO EXCELSIOR STREET, TURN RIGHT INTO PIETERSBURG INDIAN COMPLEX TEMPORARY ALLOCATED, PROCEED STRAIGHT AN JOIN R524 AT MAKHADO, PROCEED AND TURN LEFT INTO MAN ROAD, PROCEED TO SIBASA, PASS SIBASA TO MUTALE BAND TAXI RANK AND BACK THE SAME ROUTE
- 7.1.1.5 JOHANNESBURG JACK MINCER TAXI RANK (Origin), WATERFALL CBD TAXI RANK MIDRAND (Destination) -GPCOJ(ARMSTA)2084A(1001YI10024T00199486)FROM JOHANNESBURG JACK MINCER TAXI RANK, LOAD AND TURN LEFT INTO TWIST STREET, PROCEED STRAIGHT AND TURN RIGHT INTO CLARENDON PLACE, PROCEED STRAIGHT AND INTO WILLIES STREET, PROCEED STRAIGHT AND TURN LEFT INTO HOUGHTO DRIVE, PROCEED STRAIGHT AND ONRAMP ONTO M1 NORTH, PROCEED STRAIGHT AND ONTO N1 NORTH, PROCEED AND OFFRAMP ONTO ALLANDALE ROAD, TURN LEFT INTO ALLANDALE ROAD, PROCEED AND TURN LEFT INTO LONE CREEK STREET, TURN LEFT INTO KARKLOOP STREET, PROCEED STRAIGHT AND TURN LEFT INTO JUKSKEI VIEW STREET, DROP OFF AND LOAD. BACK, PROCEED WITH JUKSKEI VIEW , TURN RIGHT INTO MAGWA STREET, PROCEED STRAIGHT AND TURN LEFT INTO LONE CREEK STREET AND CONTINUE BACK THE SAME WAY
- 7.1.1.5 MIDRAND MAIN TAXI RANK (Origin), WATERFALL CBD TAXI RANK MIDRAND (Destination) -GPCOJ(ARMSTA)2085(1001KO10024T00199487)FROM MIDRAND RANK,LOAD AND TURN LEFT INTO PRETORIA MAIN ROAD, PROCEED STRAIGHT AND TURN LEFT INTO LE ROUX STREET, PROCEED STRAIGHT AND TURN LEFT INTO BEKKER STREET, PROCEED STRAIGHT AND TURN RIGHT INTO ALLANDALE ROAD PROCEED AND TURN LEFT INTO LONE CREEK STREET, PROCEED AND TURN LEFT INTO MAGWA STREET, DROP OFF AND PROCEED STRAIGHT, TURN RIGHT INTO JUKSKEI VIEW STREET, DROP OFF AND LOAD, PROCEED STRAIGHT AND TURN RIGHT INTO MAGWA STREET, AND BACK THE SAME WAY.
- 7.1.1.5 ALEXANDRA MAIN TAXI RANK @ 15TH AVENUE (Origin), Diepsloot(1) (Diepsloot 1) (Destination) -GPCOJ(ARMSTA)2076(1001KI1000GT00199232)From Alexandra 15th avenue taxi rank turn left into 15th avenue turn left into Vasco da Gam into 1st street turn right into 1st avenue into viola turn left into leed street turn right into Pretoria main road proceed straight turn left into woodmead drive (R55) proceed straight pass woodmead shopping centre proceed straight turn left into summit road proceed straight turn left into William Nichol drive turn right into main road turn right into Diepsloot Taxi Rank.
- 7.1.1.5 ALEXANDRA PAN AFRICA TAXI RANK (Origin), JUKSKEI (Riverclub) (Destination) -GPCOJ(ARMSTA)0282(1001NM135L9P00199468)FROM ALEXANDRA RANK TO WATERFALL CBD TAXI RANK. LOAD AND TURN LEFT INTO 3RD STREET, TURN RIGHT INTO WATT STREET, PROCEED STRAIGHT AND TURN LEFT INTO PRETORIA MAIN ROAD, PROCEED STRAIGHT AND TURN LEFT INTO MARLBORO DRIVE, PROCEED AND ONRAMP ONTO M1 NORTH, PROCEED AND TURN RIGHT INTO MAXWELL DRIVE, PROCEED STRAIGHT AND TURN RIGHT INTO JUKSKEI DRIVE, DROP OFF AND LOAD, PROCEED STRAIGHT AND TURN LEFT INTO MAGWA STREET, PROCEED STRAIGHT AND TURN LEFT INTO JUKSKEI DRIVE, DROP OFF AND LOAD AND BACK THE SAME WAY.
- 7.1.1.5 ALEXANDRA PAN AFRICA TAXI RANK (Origin), Gallo Manor (Alexandra) (Destination) -GPCOJ(ARMSTA)2083(1001NM1205XA00199483)FROM ALEXANDRA TAXI RANK, LOAD AND TURN LEFT INTO 3RD STREET, PROCEED STRAIGHT AND TURN RIGHT INTO WATT STREET, PROCEED STRAIGHT AND TURN LEFT INTO OLD PRETORIA ROAD, PROCEED STRAIGHT AND TURN LEFT INTOMARLBORO DRIVE, PROCEED STRAIGHT AND TURN RIGHT INTO BOWLING DRIVE, PROCEED STRAIGHT AND INTO GALLO-MANOR RANK, DROP OFF AND LOAD BACK THE SAME WAY.
- 7.1.1.6 JOHANNESBURG JACK MINCER TAXI RANK (Origin), JUKSKEI (Riverclub) (Destination) -GPCOJ(ARMSTA)2084(1001YI135L9P00199484)FROM JOHANNESBURG JACK MINCER TAXI RANK,LOAD AND TURN LEFT INTO TWIST STREET, PROCEED STRAIGHT AND TURN RIGHT INTO CLARENDON PLACE, PROCEED STRAIGHT AND INTO WILLIES STREET, PROCEED STRAIGHT AND TURN LEFT INTO HOUGHTO DRIVE, PROCEED STRAIGHT AND ONRAMP ONTO M1 NORTH, PROCEED STRAIGHT AND ONTO N1 NORTH, PROCEED STRAIGHT AND OFFRAMP ONTO WOODMEAD DRIVE (R55), PROCEED STRAIGHT AND TURN RIGHT INTO MAXWELL DRIVE, PROCEED STRAIGHT AND TURN RIGHT INTO JUKSKEI DRIVE, DROP OFF AND LOAD, PROCEED STRAIGHT AND TURN LEFT INTOP MAGWA STREET, PROCEED STRAIGHT AND TURN LEFT INTO JUKSKEI DRIVE, DROP OFF AND LOAD AND BACK THE SAME WAY.
- 7.1.1.6 OLIVAENHOUTBOSCH TEMPORARY ALLOCATED TAXI RANK (Origin), Rosebank Killarney mall (Destination) -GPCOJ(ARMSTA)0272(10024C10024S00199141)FROM OLIVANHOUTBOTCH TAXI RANK LOAD AND LEFT INTO R55, PROCEED AND ONRAMP INTO M1 AND OFF RAMP INTO CORLETT DRIVE, TURN LEFT INTO OXFORD ROAD DROP OFF AND LOAD, BACK INTO OXFORD ROAD AND PROCEED STRAIGHT AND LEFT INTO RIVERIA 176

ROAD TO KILLARNEY MALL DROP OFF AND LOAD AND BACK THE SAME ROUTE

- 7.1.1.6 ALEXANDRA MAIN TAXI RANK @ 15TH AVENUE (Origin), Diepsloot(1) (Diepsloot 1) (Destination) -GPCOJ(ARMSTA)0273(1001KI1000GT00199231)From Alexandra 15th taxi rank right into 15th avenue turn left into Roosevelt turn right into 16th avenue turn left into London road turn left into N3 into N1 right into Rivonia road turn left into Witkoppen road proceed straight turn right into William Nichol drive proceed straight turn left into main road turn right into Diepsloot Taxi Rank.
- 7.1.1.6 Rabie Ridge (Next to Police Station) (Origin), Thohoyandou (Thohayandou) (Destination) GPCOJ(ARMSTA) 0267INT(1000ID5209HL10196586)FROM STRANDLOPER ROAD AND DASSIEVANGER CRES, TURN LEFT RIEDUIKER ROAD, CONTINUE RIETDUIKER ROAD, CONTINUE DANE ROAD, TURN RIGHT WEST ROAD, TURN RIGHT OLD PRETORIA MAIN (R101) ROAD, TURN LEFT DALE ROAD, CONTINUE KERK STREET, TURN LEFT MARKET STREET, FROM MIDRAND TAXI RANK CORNER SOUTH STREET AND MARKET STREET LOAD,TURN RIGHT INTO OLD PRETORIA ROAD,PROCEED STRAIGHT AND TURN LEFT INTO NEW ROAD,TURN RIGHT INTO NI NORTH, N1 PROCEED STRIAGHT AND JOIN BEN SCHOEMAN, PROCEED AND JOIN POTGIETER STREET, TURN RIGHT BOOM STREET, TURN LEFT INTO HAMMANSKRAAL ROAD R101 PROCEED STRAIGHT AND PASS THE FOLLOWING TOWNS: HAMMANSKRAAL DROP OFF, PIENAARSRIVER, BELA-BELA, MODIMOLELLE, MOOKGOPONG DROP OFF, MOKOPANE DROP OFF, PROCEED STRAIGHT TO POLOKWANE AND TURN LEFT INTO GROBLER STREET, TURN LEFT INTO MARKET STREET, PROCEED AND TURN LEFT INTO EXCELSIOR STREET, TURN RIGHT INTO PIETERSBURG INDIAN COMPLEX TEMPORARY ALLOCATED, PROCEED STRAIGHT AN JOIN R524 AT MAKHADU, TURN LEFT INTO MAN ROAD, PROCEED TO SIBASA TAXI RANK, PASS SIBASA TO MUTALE BAND TAXI RANK AND BACK THE SAME ROUTE

GPCOJ(ARMSTA) 0268A1 INT RABIE RIDGE TAXI RANK VENDA (THOHOYANDOU) SIBASA TAXI RANK FROM STRANDLOPER ROAD AND DASSIEVANGER CRES, TURN LEFT RIEDUIKER ROAD, CONTINUE RIETDUIKER ROAD, CONTINUE DANE ROAD, TURN RIGHT WEST ROAD, TURN RIGHT OLD PRETORIA MAIN (R101) ROAD, TURN LEFT DALE ROAD, CONTINUE KERK STREET, TURN LEFT MARKET STREET, FROM MIDRAND TAXI RANK CORNER SOUTH STREET AND MARKET STREET LOAD,TURN RIGHT INTO OLD PRETORIA ROAD,PROCEED STRAIGHT AND TURN LEFT INTO NEW ROAD,TURN RIGHT INTO NI NORTH, N1 PROCEED STRIAGHT AND JOIN BEN SCHOEMAN, PROCEED AND JOIN POTGIETER STREET, TURN RIGHT BOOM STREET, TURN LEFT INTO HAMMANSKRAAL ROAD R101 PROCEED STRAIGHT AND PASS THE FOLLOWING TOWNS: HAMMANSKRAAL DROP OFF, PIENAARSRIVER, BELA-BELA, MODIMOLELLE, MOOKGOPONG DROP OFF, MOKOPANE DROP OFF, PROCEED STRAIGHT TO POLOKWANE AND TURN LEFT INTO GROBLER STREET, TURN LEFT INTO MARKET STREET, PROCEED AND TURN LEFT INTO EXCELSIOR STREET, TURN RIGHT INTO PIETERSBURG INDIAN COMPLEX PROCEED TURN LEFT INTO N1, TURN RIGHT INTO R528, PROCEED AND TURN LEFT INTO VUWANI ROAD, TURN LEFT INTO D1253, TURN RIGHT INTO R524, PROCEED AND TURN LEFT INTO MAN ROAD TO SIBASA TAXI, PROCEED TO MOTALE BAND TAXI RANK AND BACK THE SAME ROUTE

GPCOJ(ARMSTA) 0269A2 INT RABIE RIDGE TAXI RANK VENDA (THOHOYANDOU) SIBASA TAXI RANK FROM STRANDLOPER ROAD AND DASSIEVANGER CRES, TURN LEFT RIEDUIKER ROAD, CONTINUE RIETDUIKER ROAD, CONTINUE DANE ROAD, TURN RIGHT WEST ROAD, TURN RIGHT OLD PRETORIA MAIN (R101) ROAD, TURN LEFT DALE ROAD, CONTINUE KERK STREET, TURN LEFT MARKET STREET, FROM MIDRAND TAXI RANK CORNER SOUTH STREET AND MARKET STREET LOAD,TURN RIGHT INTO OLD PRETORIA ROAD,PROCEED STRAIGHT AND TURN LEFT INTO NEW ROAD,TURN RIGHT INTO NI NORTH, N1 PROCEED STRIAGHT AND JOIN BEN SCHOEMAN, PROCEED AND JOIN POTGIETER STREET, TURN RIGHT BOOM STREET, TURN LEFT INTO HAMMANSKRAAL ROAD R101 PROCEED STRAIGHT AND PASS THE FOLLOWING TOWNS: HAMMANSKRAAL DROP OFF, PIENAARSRIVER, BELA-BELA, MODIMOLELLE, MOOKGOPONG DROP OFF, MOKOPANE DROP OFF, PROCEED STRAIGHT TO POLOKWANE AND TURN LEFT INTO GROBLER STREET, TURN LEFT INTO MARKET STREET, PROCEED AND TURN LEFT INTO EXCELSIOR STREET, TURN RIGHT INTO PIETERSBURG INDIAN COMPLEX TEMPORARY ALLOCATED, PROCEED AND TURN RIGHT TO JOIN R523 TO SILOMO HOSPITAL TAXI RANK, PROCEED TO SIBASA TAXI RANK, PROCEED TO MUTALE BAND TAXI RANK AND BACK THE SAME ROUTE

GPCOJ(ARMSTA) 0270A3 INT RABIE RIDGE TAXI RANK VENDA (THOHOYANDOU) SIBASA TAXI RANK FROM STRANDLOPER ROAD AND DASSIEVANGER CRES, TURN LEFT RIEDUIKER ROAD, CONTINUE RIETDUIKER ROAD, CONTINUE DANE ROAD, TURN RIGHT WEST ROAD, TURN RIGHT OLD PRETORIA MAIN (R101) ROAD, TURN LEFT DALE ROAD, CONTINUE KERK STREET, TURN LEFT MARKET STREET, FROM MIDRAND TAXI RANK CORNER SOUTH STREET AND MARKET STREET LOAD, TURN RIGHT INTO OLD PRETORIA ROAD, PROCEED STRAIG

7.1.1.6 JOHANNESBURG JACK MINCER TAXI RANK (Origin), Lone creek street temp. rank (Destination) -GPCOJ(ARMSTA)0271(1001YI10024R00199140)FROM JACK MINCER LOAD AND TURN LEFT INTO TWIST STREET/ PROCEED STRAIGHT AND TURN RIGHT INTO CLEARDON PLACE AND PROCEED TO WILLIES STREET, PROCEED AND TURN LEFT INTO HOUGHTON DRIVE AND OFF RAOMP INTO M1, PROCEED STRAIGHT AND JOIN N1 AND OFF RAMP INTO ALLANDALE ROAD AND LEFT INTO LONE GREEK STREET AND LEFT INTO KARKLOOP STREET AND LEFT INTO JUKSKEI VIEW STREET, OFF-LOAD AND LOAD, BACK TO JUKSKEI STREET AND RIGHT INTO MAGWA STREET AND LEFT INTO LONE CREEK STREETAND BACK THE SAME ROUTE. ALTINATIVE: FROM N1 OFF-RAMP INTO WOODMEAD DRIVE (R55), PROCEED AND TURN RIGHT INTO MAXIWELL DRIVE RIGHT INTO JUKSKEI VIEW STREET, OFF-LOAD AND LOAD, BACK TO JUKSKEI STREET AND

RIGHT INTO MAGWA STREET AND LEFT INTO LONE CREEK STREETAND BACK THE SAME ROUTE.

7.1.1.6 OLIVAENHOUTBOSCH TEMPORARY ALLOCATED TAXI RANK (Origin), Thohoyandou (Thohayandou) (Destination) -GPCOJ(ARMSTA) 0271INT(10024C5209HL10196582)FROM OLIVANHOUTBOSCTH TAXI RANK TURN LEFT INTO R559, PROCEED AND TURN INTO N14, PROCEED AND JOIN N1, PROCEED STRIAGHT AND JOIN BEN SCHOEMAN, PROCEED AND JOIN POTGIETER STREET, TURN RIGHT BOOM STREET, TURN LEFT INTO HAMMANSKRAAL ROAD R101 PROCEED STRAIGHT AND PASS THE FOLLOWING TOWNS: HAMMANSKRAAL DROP OFF, PIENAARSRIVER, BELA-BELA, MODIMOLELLE, MOOKGOPONG DROP OFF, MOKOPANE DROP OFF, PROCEED STRAIGHT TO POLOKWANE AND TURN LEFT INTO GROBLER STREET, TURN LEFT INTO MARKET STREET, PROCEED AND TURN LEFT INTO EXCELSIOR STREET, TURN RIGHT INTO PIETERSBURG INDIAN COMPLEX TEMPORARY ALLOCATED, PROCEED TURN RIGHT AND JOIN R524 AT MAKHADO, PROCEED TO SIBASA TAXI RANK, PASS SIBASA TO MUTALE BAND TAXI RANK AND BACK THE SAME ROUTE

ALTINATIVE-1 INT OLIVANHOUTBOSCTH TAXI RANK VENDA (THOHOYANDOU) SIBASA TAXI RANK FROM OLIVANHOUTBOSCTH TAXI RANK TURN LEFT INTO R559, PROCEED AND TURN INTO N14, PROCEED AND JOIN N1, PROCEED STRIAGHT AND JOIN BEN SCHOEMAN, PROCEED AND JOIN POTGIETER STREET, TURN RIGHT BOOM STREET, TURN LEFT INTO HAMMANSKRAAL ROAD R101 PROCEED STRAIGHT AND PASS THE FOLLOWING TOWNS: HAMMANSKRAAL DROP OFF, PIENAARSRIVER, BELA-BELA, MODIMOLELLE, MOOKGOPONG DROP OFF, MOKOPANE DROP OFF, PROCEED STRAIGHT TO POLOKWANE AND TURN LEFT INTO GROBLER STREET, TURN LEFT INTO MARKET STREET, PROCEED AND TURN LEFT INTO EXCELSIOR STREET, TURN RIGHT INTO PIETERSBURG INDIAN COMPLEX TEMPORARY ALLOCATED, PROCEED AND TURN RIGHT INTO R523 TURN LEFT INTO KHAKHU ROAD PROCEED STRAIGHT TO TSHIXWADZA AND PASS MUSWADI TO MUTALE BAND TAXI RANK AND BACK THE SAME ROUTE GPCOJ(ARMSTA) 0273A2 INT OLIVANHOUTBOSCTH TAXI RANK VENDA (THOHOYANDOU) SIBASA TAXI FROM OLIVANHOUTBOSCTH TAXI RANK TURN LEFT INTO R559, PROCEED AND TURN INTO N14, RANK PROCEED AND JOIN N1, PROCEED STRIAGHT AND JOIN BEN SCHOEMAN, PROCEED AND JOIN POTGIETER STREET, TURN RIGHT BOOM STREET, TURN LEFT INTO HAMMANSKRAAL ROAD R101 PROCEED STRAIGHT AND PASS THE FOLLOWING TOWNS: HAMMANSKRAAL DROP OFF, PIENAARSRIVER, BELA-BELA, MODIMOLELLE, MOOKGOPONG DROP OFF, MOKOPANE DROP OFF, PROCEED STRAIGHT TO POLOKWANE AND TURN LEFT INTO GROBLER STREET, TURN LEFT INTO MARKET STREET, PROCEED AND TURN LEFT INTO EXCELSIOR STREET, TURN RIGHT INTO PIETERSBURG INDIAN COMPLEX TEMPORARY ALLOCATED, COMPLEX PROCEED TURN LEFT INTO N1, TURN RIGHT INTO R528, PROCEED AND TURN LEFT INTO VUWANI ROAD, TURN LEFT INTO D1253, TURN RIGHT INTO R524, PROCEED AND TURN LEFT INTO MAN ROAD TO SIBASA TAXI, PROCEED TO MOTALE BAND TAXI RANK AND BACK THE SAME ROUTE GPCOJ(ARMSTA) 0274A3 INT OLIVANHOUTBOSCTH TAXI RANK VENDA (THOHOYANDOU) SIBASA TAXI FROM OLIVANHOUTBOSCTH TAXI RANK TURN LEFT INTO R559, PROCEED AND TURN INTO N14, RANK PROCEED AND JOIN N1, PROCEED STRIAGHT AND JOIN BEN SCHOEMAN, PROCEED AND JOIN POTGIETER STREET, TURN RIGHT BOOM STREET, TURN LEFT INTO HAMMANSKRAAL ROAD R101 PROCEED STRAIGHT AND PASS THE FOLLOWING TOWNS: HAMMANSKRAAL DROP OFF, PIENAARSRIVER, BELA-BELA, MODIMOLELLE, MOOKGOPONG DROP OFF, MOKOPANE DROP OFF, PROCEED STRAIGHT TO POLOKWANE AND TURN LEFT INTO GROBLER STREET, TURN LEFT INTO MARKET STREET, PROCEED AND TURN LEFT INTO EXCELSIOR STREET, TURN RIGHT INTO PIETERSBURG INDIAN COMPLEX TEMPORARY ALLOCATED. PROCEED AND TURN RIGHT TO JOIN R523 TO SILOMO HOSPITAL TAXI RANK, PROCEED TO SIBASA TAXI RANK, PROCEED TO MUTALE BAND TAXI RANK AND BACK THE SAME ROUTE

- 7.1.1.6 MIDRAND MAIN TAXI RANK @ HALFWAY HOUSE (Origin), Thohoyandou (Thohayandou) (Destination) -GPCOJ(ARMSTA) 0263INT(1001KN5209HL10196584)FROM MIDRAND TAXI RANK CORNER SOUTH STREET AND MARKET STREET LOAD, TURN RIGHT INTO OLD PRETORIA ROAD, PROCEED STRAIGHT AND TURN LEFT INTO NEW ROAD, TURN RIGHT INTO NI NORTH, N1 PROCEED STRIAGHT AND JOIN BEN SCHOEMAN, PROCEED AND JOIN POTGIETER STREET, TURN RIGHT BOOM STREET, TURN LEFT INTO HAMMANSKRAAL ROAD R101 PROCEED STRAIGHT AND PASS THE FOLLOWING TOWNS: HAMMANSKRAAL DROP OFF, PIENAARSRIVER, BELA-BELA, MODIMOLELLE, MOOKGOPONG DROP OFF, MOKOPANE DROP OFF, PROCEED STRAIGHT TO POLOKWANE AND TURN LEFT INTO GROBLER STREET, TURN LEFT INTO MARKET STREET, PROCEED AND TURN LEFT INTO EXCELSIOR STREET, TURN RIGHT INTO PIETERSBURG INDIAN COMPLEX, PROCEED TURN LEFT INTO N1, TURN RIGHT INTO R528, PROCEED AND TURN LEFT INTO VUWANI ROAD, TURN LEFT INTO D1253, TURN RIGHT INTO R524, PROCEED AND TURN LEFT INTO MAN ROAD TO SIBASA TAXI, PROCEED TO MOTALE BAND TAXI RANK AND BACK THE SAME ROUTE
- 7.1.1.6 ALEXANDRA MAIN TAXI RANK @ 15TH AVENUE (Origin), Thohoyandou (Thohayandou) (Destination) -GPCOJ(ARMSTA) 0261A1(1001KI5209HL10196580)INT ALEXANDRA 15TH AVENUE TAXI RANK VENDA (THOHOYANDOU) SIBASA TAXI RANK FROM ALEXANDRA PAN AFRICA TAXI RAN LOAD, TURN LEFT INTO 3RD STREET, TURN RIGHT INTO OLD PRETORIA MAIN ROAD PROCEED STRAIGHT AND TURN RIGHT INTO MARKET STREET AND TURN LEFT INTO MIDRAND TAXI RANK LOAD, RETURN BACK TO OLD PRETORIA ROAD, TURN LEFT INTO NEW ROAD, PROCEED AND JOIN N1 PROCEED STRIAGHT AND JOIN BEN SCHOEMAN, PROCEED AND JOIN POTGIETER STREET, TURN RIGHT BOOM STREET, TURN LEFT INTO HAMMANSKRAAL ROAD R101 PROCEED STRAIGHT AND PASS THE FOLLOWING TOWNS: HAMMANSKRAAL DROP OFF, PIENAARSRIVER, BELA-BELA, MODIMOLELLE, MOOKGOPONG DROP OFF, MOKOPANE DROP OFF, PROCEED STRAIGHT TO POLOKWANE AND TURN LEFT INTO GROBLER STREET, TURN LEFT INTO MARKET STREET, PROCEED AND TURN LEFT INTO EXCELSIOR STREET, TURN RIGHT INTO PIETERSBURG INDIAN

COMPLEX TEMPORARY ALLOCATED, PROCEED TURN LEFT INTO N1, TURN RIGHT INTO R528, PROCEED AND TURN LEFT INTO VUWANI ROAD, TURN LEFT INTO D1253, TURN RIGHT INTO R524, PROCEED AND TURN LEFT INTO MAN ROAD TO SIBASA TAXI, PROCEED TO MOTALE BAND TAXI RANK AND BACK THE SAME ROUTE

- 7.1.1.6 ALEXANDRA PAN AFRICA TAXI RANK (Origin), Thohoyandou (Thohayandou) (Destination) GPCOJ(ARMSTA) 0262A2 INT(1001NM5209HL10196581)FROM ALEXANDRA PAN AFRICA TAXI RAN LOAD, TURN LEFT INTO 3RD STREET, TURN RIGHT INTO OLD PRETORIA MAIN ROAD PROCEED STRAIGHT AND TURN RIGHT INTO MARKET STREET AND TURN LEFT INTO MIDRAND TAXI RANK LOAD, RETURN BACK TO OLD PRETORIA ROAD, TURN LEFT INTO NEW ROAD, PROCEED AND JOIN N1 PROCEED STRAIGHT AND JOIN BEN SCHOEMAN, PROCEED AND JOIN POTGIETER STREET, TURN RIGHT BOOM STREET, TURN LEFT INTO HAMMANSKRAAL ROAD R101 PROCEED STRAIGHT AND PASS THE FOLLOWING TOWNS: HAMMANSKRAAL DROP OFF, PIENAARSRIVER, BELA-BELA, MODIMOLELLE, MOOKGOPONG DROP OFF, MOKOPANE DROP OFF, PROCEED STRAIGHT TO POLOKWANE AND TURN LEFT INTO GROBLER STREET, TURN LEFT INTO MARKET STREET, PROCEED AND TURN LEFT INTO EXCELSIOR STREET, TURN RIGHT INTO PIETERSBURG INDIAN COMPLEX, PROCEED AND TURN RIGHT TO JOIN R523 TO SILOMU HOSPITAL TAXI RANK, PROCEED TO SIBASA TAXI RANK, PROCEED TO MUTALE BAND TAXI RANK AND BACK THE SAME ROUTE
- 7.1.1.6 ALEXANDRA MAIN TAXI RANK @ 15TH AVENUE (Origin), Dunswart North JUNCTION (Destination) GPCOJ(ARMTA) BTA 1206JV(1001KI1000J210192792)FROM ALEXANDRA TAXI RANK TURN RIGHT INTO 3RD STREET, LEFT INTO ARKWRIGHT STREET PROCEED STRAIGHT AND JOIN LONDON ROAD, TURN LEFT AND JOIN N3 MOTORWAY, PROCEED STRAIGHT AND TURN LEFT INTO N12, OFF RAMP AND TURN RIGHT INTO ATLAS ROAD AND LEFT INTO COMMISSIONER STREET, PROCEED STRAIGHT INTODUNSWART JUNCTION TAXI RANK OFFLOAD AND LOAD. RETUN BACK THE SAME ROUTE NB: (JOINT VENTURE WITH BENONI TAXI ASSOCIATION)
- 7.1.1.7 Woodmead Shopping Centre (R55 and van Reenen St) (Origin), DAVEYTON SQUARE TAXI RANK (Destination) -GPCOJ(ARMTA) BTA 1203JV(1000I71001TP10192793)FROM WOODMEAD TAXI RANK LOAD AND TURN LEFT INTO WOODMEAD DRIVE, PROCEED STRAIGHT AND TURN RIGHT INTO OLD MAIN PRETORIA ROAD, PROCEED STRAIGHT AND TURN LEFT INTO NORTH WAY DRIVE, PROCEED AND TURN LEFT INTO MARLBORO DRIVE, PROCEED STRAIGHT AND JOIN N3, PROCEED STRAIGHT AND JOIN N12 MOTORWAY ROAD, PROCEED AND TURN LEFT INTO R51, TURN RIGHT INTO KINGSWAY STREET, PROCEED STRAIGHT AND TURN LEFT INTO N3 MOTORWAY, PROCEED AND JOIN ESSELEN STREET, TURN LEFT INTO MOOKI STREET, TURN RIGHT INTO EMBUSWENI STREET, PROCEED STRAIGHT INTO CBD SUARE TAXI RANK OFFLOD AND LOAD. RETURN BACK THE SAME ROUTE. NB: (JOINT VENTURE WITH BENONI TAXI ASSOCIATION)
- 7.1.1.7 SANDTON TAXI RANK (Origin), DAVEYTON SQUARE TAXI RANK (Destination) GPCOJ(ARMTA) BTA 1202JV(1001NO1001TP10192790)FROM SANDTON TAXI RANK LOAD AND TURN RIGHT INTO WET STREET, TURN LEFT INTO KATHERINE STREET, PROCEED STRAIGHT AND TURN RIGHT INTO MARLBORO DRIVE, PROCEED AND JOIN N3, PROCEED STRAIGHT AND TRURN LEFT INTO R12 (TOTOWAY), PROCEED STRAIGHT AND TURN LEFT INTOMODDERFONTEI B ROAD, TURN RIGHT INTO KINGSWAY STREET, PROCEED STRAIGHT AND TURN LEFT INTO HEALD STREET AND LEFT INTO ESSELEN STREET, TURN LEFT INTO MMOKI STREET AND RIGHT INTO EMBUSWENI STREET, PROCEED STRAIGHT INTO DAVETON SQUARE TAXI RANK OFFLOAD AND LOAD, RETURN BACK THE ROUTE. NB: (JOINT VENTURE WITH BENONI TAXI ASSOCIATION)
- 7.1.1.7 MIDRAND MAIN TAXI RANK (Origin), DAVEYTON SQUARE TAXI RANK (Destination) GPCOJ(ARMTA) BTA 1204JV(1001KO1001TP10192791)FROM MIDRAND TAXI RANK PROCEED STRAIGHT INTO OLD PRETORIA ROAD, PROCEED AND JOIN MOTORWAY ROAD, PROCEED AND JOIN N1, PROCEED AND JOIN N3, PROCEED AND JOIN N12, PROCEED AND JOIN MODDERFONTEIN B/R51 ROAD, TURN RIGHT INTO KINGSWAY STREET, PROCEED STRAIGHT AND TURN LEFT INTO HEALD STREET AND LEFT INTO ESSELEN STREET, TURN LEFT INTO MOOKI STREET AND RIGHT INTO EMBUSWENI STREET, PROCEED STRAIGHT INTO DAVETON SQUARE TAXI RANK OFFLOAD AND LOAD, RETURN BACK THE ROUTE. NB: (JOINT VENTURE WITH BENONI TAXI ASSOCIATION)
- 7.1.1.7 ALEXANDRA MAIN TAXI RANK @ 15TH AVENUE (Origin), Midrand (Diepsloot) (Destination) GPCOJARMSTA)0213 (1001KI1205HV00138820)FROM 15TH AVENUE TAXI RANK IN ALEXANDRA LOAD TURN RIGHT INTO ROOSEVELDT, TURN RIGHT 16TH AVENUE, TURN LEFT INTO LONDON ROAD, TURN LEFT INTO N3, TURN RIGHT INTO N1 NORTH, TURN RIGHT INTO R562, TURN LEFT INTO OLD PRETORIA ROAD, TURN LEFT INTO CORPORATE PARK TEMPORARY ALLOCATED TAXI RANK OPPOSITE SHOPPING COMPLEX DROP OFF AND LOAD AND RETURN BACK SAME ROUTE TO 15TH AVENUE TAXI RANK.
- 7.1.1.7 ALEXANDRA PAN AFRICA TAXI RANK (Origin), Sunninghill Main Rank (Edison Street) (Destination) -GPCOJ(ARMSTA)0201A2(1001NM1000I600140639)FROM ALEXANDRA PAN AFRICAN TAXI RANK LOAD, TURN LEFT INTO 3rd STREET, TURN RIGHT INTO WATT STREET,TURN RIGHT INTO OLD PRETORIA ROAD,TURN LEFT INTO MARLBORO DRIVE,TURN RIGHT INTO BOWLING AVENUE,PROCEED STRAIGHT INTO NANYUKI ROAD,TURN LEFT INTO TANA ROAD,PROCEED INTO SUNNING HILL SHOPPING CENTRE TEMPORARY ALLOCATED TAXI RANK AND RETURN BACK THE SAME ROUTE TO ALEXANDRA PAN AFRICAN TAXI RANK.
- 7.1.1.7 ALEXANDRA PAN AFRICA TAXI RANK (Origin), Rivonia (Sandton / Rosebank) (Destination) -GPCOJ(ARMSTA)0205A1(1001NM1205XB00140640)FROM ALEXANDRA PAN AFRICAN TAXI RANK LOAD,TURN

LEFT INTO 3RD STREET, TURN RIGHT INTO WATT STREET, TURN RIGHT INTO OLD PRETORIA ROAD., TURN LEFT INTO MARLBORO DRIVE, TURN RIGHT INTO BOWLING, TURN LEFT INTO SOUTH ROAD, TURN RIGHT INTO EAST ROAD, TURN LEFT INTO ALLON ROAD, ROAD, TURN LEFT INTO CORNER WITKOPPEN ROAD AND RIVONIA ROAD DROP OFF AND LOAD AND RETURN BACK SAME ROUTE TO 15TH AVENUE TAXI RANK IN ALEXANDRA.

- 7.1.1.7 OLIVAENHOUTBOSCH TEMPORARY ALLOCATED TAXI RANK (Origin), JOHANNESBURG JACK MINCER TAXI RANK (Destination) - GPCOJ(ARMSTA)0219A(10024C1001YI00176646)FROM OLIVENHOUTBOCH TAXI RANK PROCEED STRAIGHT TO AND JOIN BOKAN STREET, TURN LEFT MORODI STREET, TURN RIGHT INTO WATERBACK STREET, LEFT INTO R55, PROCEED STAIGHT AND JOIN R562, LEFT INTO PLANTATION ROAD, PROCEED TO MIMOSA ROAD LOAD AND OFFLOAD, PROCEED AND JOIN GARDEN ROAD, PROCEED WILTON AND GILLFORD,PROCEED TO NEPTON STREET LOAD AND OFFLOAD, LEFT INTO ARTHURWEG LOAD AND OFFLOAD, PROCEED STRAIGHT TO KHAYALAMI TAXI RANK,LOAD AND OFFLOAD,RETURN BACK TO R55,TURN RIGHT INTO N1, TURN LEFT INTO HOUGHTON DRIVE, TURN RIGHT INTO WILLIE STREET,PROCEED STRAIGHT INTO CLARENDON PLACE,PROCEED STRAIGHT INTO KLEIN STREET,TURN LEFT INTO PLEIN STREET,TURN LEFT INTO TWIST STREET ,TURN LEFT INTO JACK MINCER TAXI RANK DROP OFF AND LOAD AND RETURN BACK SAME ROUTE TO OLIVENHOUTBOSCH TEMPORARY ALLOCATED TAXI RANK.
- 7.1.1.7 ALEXANDRA MAIN TAXI RANK @ 15TH AVENUE (Origin), DAVEYTON SQUARE TAXI RANK (Destination) -GPCOJ(ARMTA)BTA 1201JV(1001KI1001TP10192788)FROM ALEXANDRA MAIN TAXI RANK LOAD AND TURN RIGHT INTO 3RD STREET, PROCEED STRAIGHT AND TURN LEFT INTO ARKWRIGHT STREET, PROCEED STRAIGHT AND ON RAMP INTO N3, PROCEED STRAIGHT AND TURN LEFT INTO R12, PROCEED STRAIGHT AND OFF RAMP INTO MODDERFONTEIN B/R51 ROAD, TURN RIGHT INTO KINGSWAY STREET, PROCEED STRAIGHT AND TURN LEFT INTO HEALD STREET AND LEFT INTO ESSELEN STREET, TURN LEFT INTO MMOKI STREET AND RIGHT INTO EMBUSWENI STREET, PROCEED STRAIGHT INTO DAVETON SQUARE TAXI RANK OFFLOAD AND LOAD, RETURN BACK THE ROUTE.NB: (JOINT VENTURE WITH BENONI TAXI ASSOCIATION)
- 7.1.1.7 ALEXANDRA MAIN TAXI RANK @ 15TH AVENUE (Origin), DAVEYTON SQUARE TAXI RANK (Destination) -GPCOJ(ARMTA) BTA 1205JV(1001KI1001TP10192789)FROM RANDBURG TAXI RANK PROCEED AND TURN LEFT INTO JAN SMUTS STREET, PROCEED STRAIGHT AND JOIN BRAAMFISCHER DRIVE, PROCEED AND JOIN MAI REEF ROAD, PROCEED STRAIGHT AND JOIN WILLIAM NICOLE DRIVE AND TURN RIGHT AND JOIN N1 MOTORWAY, PROCEED AND JOIN N3, PROCEED TO JOIN N12 TO KINGS WAY AND JOIN MODDERFONTEIN B/R51 ROAD, TURN RIGHT INTO KINGSWAY STREET, PROCEED STRAIGHT AND TURN LEFT INTO HEALD STREET AND LEFT INTO ESSELEN STREET, TURN LEFT INTO MOOKI STREET AND RIGHT INTO EMBUSWENI STREET, PROCEED STRAIGHT INTO DAVETON SQUARE TAXI RANK OFFLOAD AND LOAD, RETURN BACK THE ROUTE. NB: (JOINT VENTURE WITH BENONI TAXI ASSOCIATION
- 7.1.1.7 KYALAMI TEMPORARY ALLOCATED TAXI RANNK (Origin), ATTERIDGEVILLE MPHALANE MAIN TAXI RANK (Destination) - GPCOJ(ARMSTA)0244 (1001NT1001QV10138785)KYALAMI TAXI RANK CNR. MAIN ROAD & KENNILWORTH STREET ATTERIDGEVILLE TAXI RANK FROM KYALAMI TAXI RANK CNR. MAIN ROAD &KENNILWORTH STREET LOAD, PROCEED STRAIGHT INTO R55, PROCEED STRAIGHT INTO QUAGGA ROAD, TURN LEFT INTO MAUNDE STREET, TURN LEFT INTO MPHALANE STREET, TURN RIGHT INTO ATTERIDGEVILLE TAXI RANK DROP OFF AND LOAD, AND RETURN BACK SAME ROUTE TO SANDTON TAXI RANK. (JOINT VENTURE ASTOA).
- 7.1.1.8 ALEXANDRA PAN AFRICA TAXI RANK (Origin), Midrand (Diepsloot) (Destination) -GPCOJARMSTA)0213A1(1001NM1205HV00138816)FROM ALEXANDRA PAN AFRICAN TAXI RANK LOAD,TURN LEFT INTO 3RD STRET,TURN RIGHT INTO WATT STREET,TURN RIGHT INTO OLD PRETORIA ROAD,PROCEED STRAIGHT AND TURN LEFT INTO ALLANDALE ROAD,TURN RIGHT INTO OLD PRETORIA ROAD,TURN LEFT TURN LEFT INTO CORPORATE PARK TEMPORARY ALLOCATED TAXI RANK OPPOSITE SHOPPING COMPLEX DROP OFF AND LOAD AND RETURN BACK SAME ROUTE TO ALEXANDR PAN AFRICAN TAXI RANK.
- 7.1.1.8 ALEXANDRA PAN AFRICA TAXI RANK (Origin), ATTERIDGEVILLE MPHALANE MAIN TAXI RANK (Destination) -GPCOJ(ARMSTA)0241A1 (1001NM1001QV10138759)FROM ALEXANDRA PAN AFRICAN TAXI RANK LOAD, TURN LEFT INTO 3RD STREET, TURN RIGHT INTO WATT STREET, TURN RIGHT INTO OLD PRETORIA ROAD, TURN LEFT INTO MARLBORO DRIVE, TURN RIGHT INTO N1, TURN LEFT INTO R55, PROCEED STRAIGHT INTO QUAGGA ROAD, TURN LEFT INTO MAUNDE STREET, TURN LEFT INTO MPHALANE STREET, TURN RIGHT INTO ATTERIDGEVILLE TAXI RANK DROP OFF AND LOAD, AND RETURN BACK SAME ROUTE TOP 15TH AVENUE TAXI RANK. (JOINT VENTURE – ASTOA)
- 7.1.1.8 Randburg Taxi Rank (Origin), ATTERIDGEVILLE MPHALANE MAIN TAXI RANK (Destination) -GPCOJ(ARMSTA)0243(1000ZB1001QV10138784)FROM RANDBURG TAXI RANK LOAD, TURN LEFT INTO JAN

SMUTS, TURN RIGHT INTO JOHN FOSTER DRIVE INTO FERNDALE TAXI RANK DROP OFF AND LOAD, PROCEED WITH JOHN FOSTER DRIVE, INTO MAIN ROAD, TURN LEFT INTO WILLIAM NICOLE DRIVE, TURN RIGHT INTO WESTERN BYPASS, TURN LEFT INTO RIVONIA ROAD, TURN RIGHT INTO NAVASHA ROAD, TURN RIGHT INTO MALINDI STREET, PROCEED AND JOIN MAIN ROAD, TURN RIGHT INTO SHAKESPEARE ROAD, TURN LEFT INTO R55 PROCEED STRAIGHT INTO QUAGGA ROAD, TURN LEFT INTO MAUNDE STREET, TURN LEFT INTO MPHALANE STREET, TURN RIGHT INTO ATTERIDGEVILLE TAXI RANK DROP OFF AND LOAD, AND RETURN BACK SAME ROUTE TO SANDTON TAXI RANK.

(JOINT VENTURE ASTOA),

- 7.1.1.8 ALEXANDRA PAN AFRICA TAXI RANK (Origin), LOMBARDY (Fourways) (Destination) GPCOJ(ARMSTA)0204A3 (1001NM1363FY00138614)ALEXANDRA PAN AFRICANTAXI RANK EASTBANK TEMPORARY ALLOCATED TAXI RANK FROM ALEXANDRA PAN AFRICAN TAXI RANK LOAD, TURN LEFT INTO 3RD STRET, TURN LEFT INTO WATT STREET, TURN RIGHT INTO 1ST STREET, TURN RIGHT INTO SELBOURNE STREET, TURN RIGHT INTO 12TH AVENUE, TURN LEFT INTO ROOSEVELDT, TURN LEFT INTO LOMBARDY STREET, PROCEED STRAIGHT INTO CORNER ALGERIA DRIVE AND SOUTH AFRICA BLVD, DROP OFF AND LOAD AND RETURN BACK SAME ROUTE TO ALEXANDRA PAN AFRICAN TAXI RANK. (JOINT VENTURE WITH ATA)
- 7.1.1.8 ALEXANDRA MAIN TAXI RANK @ 15TH AVENUE (Origin), Morningside (Sandton / Rosebank) (Destination) -GPCOJ(ARMSTA)0207(1001KI1205X700138616)FROM 15TH AVENUE TAXI RANK IN ALEXANDRA, TURN RIGHT INTO ROOSEVELDT,TURN LEFT INTO 13TH AVENUE,TURN RIGHT INTO LONDON ROAD,PROCEED STRAIGHT INTO AWRIGHT STREET,TURN TURN LEFT INTO GRAYSTON,TURN RIGHT INTO RIVONIA ROAD,TURN LEFT INTO OUTSPAN, TURN RIGHT INTO BALLYCLARE DRIVE, TURN RIGHT INTO COLLERAIN ROAD, TURN LEFT INTO CORNER BRYANSTON DRIVE AND CAMBRIDGE ROAD AT MORNINGSIDE DROP OFF AND LOAD AND RETURN BACK THE SAME WAY TO 15TH AVENUE TAXI RANK

(JOINT VENTURE -ATA).

- 7.1.1.8 ALEXANDRA MAIN TAXI RANK @ 15TH AVENUE (Origin), FOURWAYS TEMPORARY ALLOCATED TAXI RANK (Destination) - GPCOJ(ARMSTA)0206 (1001KI1001NS00138617)ALEXANDRA 15TH AVENUE TAXI RANK FOURWAYS MALL TEMPORARY ALLOCATED TAXI RANK FROM 15TH AVENUE TAXI RANK IN ALEXANDRA LOAD, TURN RIGHT INTO ROOSEVELDT, TURN RIGHT 16TH AVENUE, TURN LEFT INTO LONDON ROAD,TURN LEFT INTO N3,PROCEED STRAIGHT INTO WESTERN BYPASS,TURN RIGHT INTO WILLIAM NICOLE DRIVE,TURN LEFT INTO FOURWAYS BLVD, TURN LEFT INTO FOURWAYS MALL TEMPPORARY ALLOCATED TAXI RANK DROP OF AND LOAD AND RETURN BACK THE SAME ROUTE TO 15TH AVENUE TAXI RANK.
- 7.1.1.8 ALEXANDRA MAIN TAXI RANK @ 15TH AVENUE (Origin), Morningside (Sandton / Rosebank) (Destination) -GPCOJ(ARMSTA)0207A1(1001KI1205X700138618)FROM ALEXANDRA PAN AFRICAN TAXI RANK LOAD,TURN LEFT INTO 3RD STREET,TURN RIGHT INTO WATT STREET ,TURN RIGHT INTO OLD PRETORIA ROAD.,TURN LEFT INTO MARLBORO DRIVE,TURN RIGHT INTO BOWLING,TURN LEFT INTO SOUTH ROAD,TURN RIGHT INTO RIVONIA ROAD TURN LEFT INTO OUTSPAN, TURN RIGHT INTO BALLYCLARE DRIVE, TURN RIGHT INTO COLLERAIN ROAD, TURN LEFT INTO SUMMIT ROAD,TURN RIGHT INTO CORNER BRYANSTON DRIVE AND CAMBRIDGE ROAD AT MORNINGSIDE DROP OFF AND LOAD AND RETURN BACK THE SAME WAY TO PAN AFRICAN TAXI RANK

(JOINT VENTURE – ATA).

- 7.1.1.8 ALEXANDRA MAIN TAXI RANK @ 15TH AVENUE (Origin), Leeukop Prison (M71 Highway) (Destination) -GPCOJ(ARMSTA)0208 (1001KI1000GL00138619)ALEXANDRA 15TH AVENUE TAXI RANK LEEUKOP PRISON TEMPORARY ALLOCATED TAXI RANK FROM 15TH AVENUE TAXI RANK IN ALEXANDRA LOAD, TURN RIGHT INTO ROOSEVELDT, TURN LEFT INTO 13TH AVENUE, TURN RIGHT INTO LONDON ROAD, TURN RIGHT INTO OLD PRETORIA ROAD, TURN LEFT INTO MARLBORO DRIVE, TURN RIGHT INTO BOWLING ROAD, TURN LEFT INTO SOUTH STREET, TURN RIGHT INTO RIVONIA ROAD, TURN RIGHT INTO OUTSPAN, TURN RIGHT INTO BALLY CLARE DRIVE, TURN RIGHT INTO COLERAINE DRIVE, TURN LEFT INTO SUMMIT ROAD, TURN RIGHT INTO DOVENSHIRE AVENUE, TURN RIGHT INTO CAMBRIDGE ROAD, PROCED STRAIGHT INTO UMHLANGA AVENUE, TURN LEFT INTO UMKOMAAZ STREET, TURN RIGHT INTO ISIPINGO STREET, TURN RIGHT INTO DROP OFF AND LOAD AND RETURN BACK SAME ROUTE TO 15TH AVENUE TAXI RANK (JOINT VENTURE-ATA)
- 7.1.1.8 ALEXANDRA PAN AFRICA TAXI RANK (Origin), Leeukop Prison (M71 Highway) (Destination) -GPCOJ(ARMSTA)0208A1(1001NM1000GL00138620)FROM ALEXANDRA PAN AFRICAN TAXI RANK LOAD,TURN LEFT INTO 3RD STREET,TURN RIGHT INTO WATT STREET ,TURN RIGHT INTO OLD PRETORIA ROAD.,TURN LEFT INTO MARLBORO DRIVE,TURN RIGHT INTO BOWLING,TURN LEFT INTO SOUTH ROAD, TURN RIGHT INTO RIVONIA ROAD,TURN LEFT INTO WITKOPPEN STREET ,TURN RIGHT INTO MAIN ROAD(R55),INTO LEEUWKOP PRISON TEMPORARY ALLOCATED TAXI RANK DROP OFF AND LOAD AND RETURN BACK SAME ROUTE TO PAN AFRICAN TAXI RANK.

(JOINT VENTURE - ATA)

- 7.1.1.8 ALEXANDRA MAIN TAXI RANK @ 15TH AVENUE (Origin), Leeukop Prison (M71 Highway) (Destination) -GPCOJ(ARMSTA)0209(1001KI1000GL00138621)FROM 15TH AVENUE TAXI RANK IN ALEXANDRA LOAD, TURN RIGHT INTO ROOSEVELDT, TURN LEFT INTO 13TH AVENUE,TURN RIGHT INTO LONDON ROAD,TURN RIGHT INTO OLD PRETORIA ROAD,TURN LEFT INTO MARLBORO DRIVE, TURN RIGHT INTO BOWLING ROAD,TURN LEFT INTO SOUTH STREET,TURN RIGHT INTO RIVONIA ROAD,TURN LEFT INTO WITKOPPEN ROAD,TURN RIGHT INTO UMHLANGA AVENUE,TURN LEFT INTO UMKOMAAS STREET,TURN RIGHT INTO ISIPINGO ROAD,TURN RIGHT INTO LEEUKOP STAIRS DROP OFF AND LOAD AND RETURN BACK SAME ROUTE TO 15TH AVENUE TAXI RANK. (JOINT VENTURE –ATA)
- 7.1.1.9 ALEXANDRA PAN AFRICA TAXI RANK (Origin), HELEN (Buccleugh) (Destination) -GPCOJ(ARMSTA)0212A1(1001NM136IIH00138622)FROM ALEXANDRA PAN AFRICAN TAXI RANK LOAD, TURN LEFT NTO 3RD STREET, TURN RIGHT INTO WATT STREET , TURN RIGHT INTO OLD PRETORIA ROAD, PROCEED STRAIGHT INTO CORNER NORTHWAY AND OLD PRETORIA ROAD DROP OFF AND LOAD, PROCEED STRAIGHT AND TURN RIGHT INTO GIBSON DRIVE WEST, TURN LEFT INTO BUCCLEUCH RYLAAN, TURN LEFT INTO MARGARET AVENUE, TURN LEFT INTO HELEN STREET, DROP OFF AND LOAD, INTO BUCCLEUCH TEMPORARY ALLOCATED TAXI RANK AND RETURN BACK SAME ROUTE TO ALEXANDRA PAN AFRICAN TAXI RANK.
- 7.1.1.9 ALEXANDRA MAIN TAXI RANK @ 15TH AVENUE (Origin), HELEN (Buccleugh) (Destination) -GPCOJ(ARMSTA)0212(1001KI136IIH00138623)FROM 15TH AVENUE TAXI RANK IN ALEXANDRA LOAD, TURN LEFT INTO ROOSEVELD STREET, TURN LEFT INTO LOMBARDY ROAD,TURN RIGHT INTO FAR EAST DRIVE,PROCEED STRAIGHT INTO CORNER NORTH WAY AND OLDENSWAY DROP OFF AND LOAD ,TURN RIGHT INTO OLD PRETORIA ROAD,TURN RIGHT INTO GIBSON DRIVE WEST ,TURN LEFT INTO BUCCLEUGH DRIVE,TURN LEFT INTO MARGARET AVENUE,TURN LEFT INTO HELEN STREET DROP OFF AND LOAD.

RETURN ROUTE :TURN LEFT INTO ALLISSON AVENUE,TURN RIGHT INTO BUCCLEUCH DRIVE, AND RETURN BACK SAME ROUTE TO 15TH AVENUE TAXI RANK.

7.1.1.9 ALEXANDRA MAIN TAXI RANK @ 15TH AVENUE (Origin), WOODMEAD (R55) (Midrand) (Destination) -GPCOJ(ARMSTA)0214(1001KI136J4200138624)FROM ALEXANDRA PAN AFRICAN TAXI RANK LOAD,TURN LEFT NTO 3RD STREET,TURN RIGHT INTO WATT STREET,TURN RIGHT INTO OLD PRETORIA ROAD, TURN LEFT INTO WOODMEAD DRIVE, PROCEED STRAIGHT INTO R55,DROP OFF AND LOAD,PROCEED STRAIGHT INTO OLIVENHOUTBOSCH TAXI RANK DROP OFF AND LOAD AND RETURN BACK SAME ROUTE TO PAN AFRICAN TAXI RANK.

ALTINATIVE: FROM 15TH AVENUE TAXI RANK IN ALEXANDRA LOAD, TURN LEFT INTO ROOSEVELDT STREET, TURN RIGHT INTO 16TH AVENUE, TURN LEFT INTO LONDON ROAD, LEFT INTO N3, RIGHT INTO N1 SOUTH, OFFRAMP AND TURN RIGHT INTO R55, LEFT INTO R55/ WOODMEAD, TURN RIGHT INTO MAXWELL DRIVE DROP OFF AND LOAD, TURN LEFT TO ALLENDALE ROAD OFFLOAD AND LOAD, TURN RIGHT INTO WILLOWAY DRIVE, TURN RIGHT INTO MAPLE AVENUE, LEFT INTO LYNDRO DRIVE, RETURN BACK TO ALLANDALE ROAD. RIGHT INTO R55 PROCEED TO KHAYALAMI TAXI RANK LOAD AND OFFLOAD, TURN RIGHT INTO ARTHURWEG LOAD AND OFFLOAD, PROCEED TO KHAYALAMI TAXI RANK LOAD AND OFFLOAD, PROCEED AND JOOIN WALTON ROAD LOAD AND OFFLOAD, PROCEED TO GILLFORD AND WILTON ROAD, LEFT INTO 7TH ROAD LOAD AND OFFLOAD, PROCEED TO GILLFORD AND OFFLOAD AT MIMOSA ROAD, PROCEED TURN LEFT INTO PLANTATION ROAD, TURN RIGHT INTO SUMMIT ROAD R562, PROCEED TO SAVANAH HILL LOAD AND OFFLOAD, RIGHT INTO MORODI STREET OFFLOAD AND LOAD, PROCEED TO BOKAN STREET, PROCEED TO OLIVANHOUTBOCH TAXI RANK, BACK THE SAME ROUTE

- 7.1.1.9 ALEXANDRA PAN AFRICA TAXI RANK (Origin), WOODMEAD (R55) (Midrand) (Destination) -GPCOJ(ARMSTA)0214A1(1001NM135NIL00138625)FROM ALEXANDRA PAN AFRICAN TAXI RANK LOAD,TURN LEFT NTO 3RD STREET,TURN RIGHT INTO WATT STREET,TURN RIGHT INTO OLD PRETORIA ROAD, TURN LEFT INTO WOODMEAD DRIVE, PROCEED STRAIGHT INTO R55,DROP OFF AND LOAD,PROCEED STRAIGHT INTO OLIVENHOUTBOSCH TAXI RANK DROP OFF AND LOAD AND RETURN BACK SAME ROUTE TO PAN AFRICAN TAXI RANK.
- 7.1.1.9 ALEXANDRA MAIN TAXI RANK @ 15TH AVENUE (Origin), Centurion (Destination) GPCOJ(ARMSTA)0215 (1001KI11002Z10138626)FROM 15TH AVENUE TAXI RANK IN ALEXANDRA LOAD, TURN LEFT INTO ROOSEVELDT STREET,TURN LEFT INTO LOMBARD ROAD,TURN RIGHT INTO FAR EAST BANK DRIVE,PROCEED STRAIGHT INTO NORTH WAY,TURN RIGHT INTO OLD PRETORIA ROAD,TURN LEFT INTO WOODMEAD DRIVE,TURN RIGHT INTO N1,TURN LEFT INTO ALLANDALE ROAD,TURN RIGHT INTO HARRY GALAUN STREET,PROCEED STRAIGHT INTO LEVER ROAD,TURN RIGHT INTO 6TH ROAD,TURN LEFT INTO 14TH ROAD,AT VODAWORLD DROP OFF AND LOAD,TURN LEFT INTO COURROUGH STREET,TURN RIGHT INTO 182

RIETSPRUIT ROAD, TURN RIGHT INTO M36, SAMRAND DROP OFF AND LOAD, PROCEED STRAIGHT INTO RANTJIES TEMPORARY ALLOCATED TAXI RANK DROP OFF AND LOAD AND RETURN BACK SAME ROUTE TO 15TH AVENUE TAXI RANK.

- 7.1.1.9 ALEXANDRA PAN AFRICA TAXI RANK (Origin), Centurion (Centurion) (Destination) -GPCOJ(ARMSTA)0215A1(1001NM1205MG10138627) ALEXANDRA PAN AFRICAN TAXI RANK RANTJIES TEMPORARY ALLOCATED TAXI RANK FROM ALEXANDRA PAN AFRICAN TAXI RANK LOAD, TURN LEFT NTO 3RD STRET, TURN RIGHT INTO WATT STREET, TURN RIGHT INTO OLD PRETORIA ROAD, PROCEED STRAIGHT AND TURN LEFT INTO ALLANDALE ROAD, TURN RIGHT INTO OLD PRETORIA ROAD, TURN LEFT INTO WOODMEAD DRIVE, TURN RIGHT INTO N1, TURN LEFT INTO ALLANDALE ROAD, TURN RIGHT INTO HARRY GALAUN STREET, PROCEED STRAIGHT INTO LEVER ROAD, TURN RIGHT INTO 6TH ROAD, TURN LEFT INTO 14TH ROAD, AT VODAWORLD DROP OFF AND LOAD, TURN LEFT INTO COURROUGH STREET, TURN RIGHT INTO RIETSPRUIT ROAD, TURN RIGHT INTO M36, SAMRAND DROP OFF AND LOAD, PROCEED STRAIGHT INTO RANTJIES TEMPORARY ALLOCATED TAXI RANK DROP OFF AND LOAD AND RETURN BACK SAME ROUTE TO PAN AFRICAN TAXI RANK.
- 7.1.1.9 MIDRAND MAIN TAXI RANK @ HALFWAY HOUSE (Origin), Vorna Valley (Albertyn St & Harry Gaulaun Drive) (Destination) - GPCOJ(ARMSTA)0217 (1001KN1000IA00138628)FROM MIDRAND TAXI RANK LOAD, TURN LEFT INTO OLD PRETORIA MAIN ROAD, TURN RIGHT INTO LE ROUX ROAD, TURN RIGHT INTO HARRY GALAUN ROAD, PROCEED STRAIGHT INTO VORNA VALLEY SHOPPING CENTRE TAXI RANK DROP OFF AND LOAD AND RETURN BACK THE SAME ROUTE TO MIDRAND TAXI RANK.
- 7.1.1.9 MIDRAND MAIN TAXI RANK (Origin), KYALAMI TEMPORARY ALLOCATED TAXI RANNK (Destination) -GPCOJ(ARMSTA)0218(1001KO1001NT00138629)FROM MIDRAND TAXI RANK LOAD, TURN RIGHT INTO OLD PRETORIA MAIN ROAD, TURN LEFT INTO ALEXANDRA ROAD, TURN LEFT INTO VAN HEERDEN ROAD, TURN RIGHT 7TH ROAD, TURN LEFT INTO WALTON ROAD, PROCEED STRAIGHT INTO NATURE STREET, AND TURN LEFT INTO R55,PROCEED STRAIGHT INTO KYALAMI TEMPORARY ALLOCATED TAXI RANK CORNER MAIN ROAD KENNILWORTH STREET DROP OFF AND LOAD AND RETURN BACK THE SAME ROUTE TO MIDRAND TAXI RANK.
- 7.1.1.9 Sunninghill Main Rank (Edison Street) (Origin), JOHANNESBURG JACK MINCER TAXI RANK (Destination) -GPCOJ(ARMSTA)0240 (1000I61001YI00138748)FROM SUNNING HILL SHOPPING CENTRE TAXI RANK LOAD, PROCEED STRAIGHT TO TANA ROAD, TURN RIGHT INTO NANYUKI ROAD, PROCEED STRAIGHT INTO BOWLING ROAD, TURN LEFT INTO MALBORO DRIVE, TURN RIGHT INTO N1, TURN LEFT INTO HOUGHTON DRIVE,TURN RIGHT INTO WILLIE DRIVE,INTO CLARENDON PLACE,PROCEED STRAIGHT INTO KLEIN STREET, TURN RIGHT INTO SMITH STREET, TURN LEFT INTO KLEIN STREET, TURN LEFT INTO PLEIN STREET, TURN LEFT INTO TWIST STREET AND TURN LEFT INTO JACK MINCER TXI RANK DROP OFF AND LOAD.

RETURN ROUTE : TURN LEFT INTO TWIST STREET, TURN RIGHT INTO CLARENDON PLACE AND BACK THE SAME WAY.

- 7.1.1.9 ALEXANDRA MAIN TAXI RANK @ 15TH AVENUE (Origin), ATTERIDGEVILLE MPHALANE MAIN TAXI RANK (Destination) - GPCOJ(ARMSTA)0241 (1001KI1001QV10138754)FROM 15TH AVENUE TAXI RANK IN ALEXANDRA LOAD, TURN RIGHT INTO ROOSEVELDT, TURN RIGHT 16TH AVENUE, TURN LEFT INTO LONDON ROAD, TURN LEFT INTO N3,TURN RIGHT INTO N1,TURN LEFT INTO R55,PROCEED STRAIGHT INTO QUAGGA ROAD,TURN LEFT INTOMAUNDE STREET,TURN LEFT TNTO MPHALANE STREET,TURN RIGHT INTO ATTERIDGEVILLE TAXI RANK DROP OFF AND LOAD,AND RETURN BACK SAME ROUTE TOP 15TH AVENUE TAXI RANK.
- 7.1.1.1 ALEXANDRA PAN AFRICA TAXI RANK (Origin), MARLBORO (Marlboro Park) (Destination) -GPCOJ(ARMSTA)0236A1(1001NM1367UV00138743)FROM ALEXANDRA PAN AFRICAN TAXI RANK LOAD, TURN LEFT INTO 3RD STREET, TURN RIGHT INTO WATT STREET, TURN RIGHT INTO OLD PRETORIA ROAD, TURN RIGHT INTO 8TH STREET, TURN RIGHT INTO ZINNIAR DRIVE, TURN LEFT INTO LILIUM AVENUE, TURN RIGHT INTO MARLBORO DRIVE, TURN LEFT INTO SOUTH WAY, TURN LEFT INTO OLYMPIA AVENUE, DROP OFF AND LOAD.

RETURN ROUTE :TURN LEFT INTO 15TH STREET,TURN RIGHT INTO 5TH AVENUE,TURN LEFT INTO MARLBORO DRIVE AND BACK THE SAME ROUTE TO 15TH AVENUE TAXI RANK.

7.1.1.1 JOHANNESBURG JACK MINCER TAXI RANK (Origin), Ranjiespark (Northcliff) (Destination) - GPCOJ(ARMSTA)0237 (1001YI12061000138745)FROM JACK MINCER TAXI RANK LOAD, TURN LEF TINTO TWIST STREET, TURN RIGHT INTO CLARENDON PLACE, PROCEED STRAIGHT INTO WILLIE STREET, TURN LEFT INTO HOUGHTON DRIVE, TURN RIGHT INTO N1, TURN LEFT INTO ALLANDALE ROAD, TURN RIGHT INTO HARRY GALAUN STREET, STRAIGHT INTO LEVER ROAD, TURN RIGHT INTO 6TH ROAD, TURN LEFT INTO 14TH ROAD DROP OFF AND LOAD AT VODAWORLD TEMPORARY RANK, TURN LEFT INTO COURROUGH STREET, TURN RIGHT INTO 183 RIESTSRUIT ,TURN RIGHT INTO M36 SAMRAND AVENUE,INTO RANDJIES TEMPORARY ALLCATED TAXI RANK DROP OFF AND LOAD AND RETURN BACK SAME ROUTE TO JACK MINCER TAXI RANK.

- 7.1.1.1 ALEXANDRA PAN AFRICA TAXI RANK (Origin), LIMBRO PARK TEMPORARY ALLOCATED TAXI RANK (Destination) - GPCOJ(ARMSTA)0234A1 (1001NM1001NR00138736)FROM ALEXANDRA PAN AFRICAN TAXI RANK, TURN LEFT INTO 3RD STREET,TURN RIGHT INTO WATT STREET,TURN RIGHT INTO OLD PRETORIA ROAD,TURN RIGHT INTO MARLBORO DRIVE,TURN LEFT INTO STAR SHEFFIELD DRIVE,TURN LEFT INTO BUSSINESS CENTRE,INTO LIMBRO PARK TEMPORARY ALLOCATED TAXI RANK DROP OFF AND LOAD AND RETRUN BACK SAME ROUTE TO 15TH AVENUE TAXI RANK.
- 7.1.1.1 ALEXANDRA MAIN TAXI RANK @ 15TH AVENUE (Origin), MARLBORO (Marlboro Park) (Destination) -GPCOJ(ARMSTA)0236 (1001KI1367UV00138742)FROM 15TH AVENUE TAXI RANK IN ALEXANDRA LOAD, TURN LEFT INTO ROOSEVELDT STREET,TURN LEFT INTO LOMBARDY ROAD,TURN RIGHT INTO FAR EAST BANK DRIVE,TURN LEFT INTO MARLBORO DRIVE,TURN RIGHT INTO SOUTH WAT STREET,TURN LEFT INTO OLYMPIA AVENUE, DROP OFF AND LOAD.
 RETURN ROUTE :TURN LEFT INTO 15TH STREET,TURN RIGHT INTO 5TH AVENUE,TURN LEFT TINTO MARLBORO DRIVE AND BACK THE SAME ROUTE TO 15TH AVENUE TAXI RANK.
- 7.1.1.1 MIDRAND MAIN TAXI RANK (Origin), RANDBURG MAIN TAXI RANK @ HOMESTEAD AND HENDRICK VERWOERD DRIVE (Destination) - GPCOJ(ARMSTA)0231(1001KO1001LA00138685)FROM MIDRAND TAXI RANK LOAD,TURN LEFT INTO OLD PRETORIA MAIN ROAD,TURN RIGHT INTO ALLANDALE ROAD, TURN LEFT INTO R55, TURN RIGHT INTO SHAKESPEARE ROAD. PROCEED STRAIGHT INTO MAIN ROAD, PROCEED STRAIGHT TO LEEUKOP ROAD, TURN RIGHT INTO NAVASHA ROAD, TURN LEFT INTO RIVONIA ROAD, TURN RIGHT INTO WITKOPPEN, TURN LEFT INTO CAMBRIDGE, TURN RIGHT INTO HAMILTON STREET, TURN LEFT INTO WILTON, TURN RIGHT INTO BRYANSTON ROAD, TURN LEFT INTO MAIN ROAD. PROCEED STRAIGHT INTO HENDRICK VERWOERD DRIVE INTO FERNDALE TAXI RANK DROP OFF AND LOAD, PROCEED STRAIGHT INTO RANDBURG TAXI RANK DROP OFF AND LOAD AND RETURN BACK THE SAME ROUTE TO MIDRAND TAXI RANK.
- 7.1.1.1 MIDRAND MAIN TAXI RANK (Origin), SANDTON TAXI RANK (Destination) GPCOJ(ARMSTA)0232 (1001KO1001NO00138687)FROM MIDRAND TAXI RANK LOAD,TURN LEFT INTO OLD PRETORIA MAIN ROAD, TURN RIGHT INTO ALLANDALE ROAD , TURN LEFT INTO N1 ,TURN RIGHT INTO GRAYSTON DRIVE,TURN LEFT INTO CATHERINE AVENUE,TURN LEFT INTO WEST STREET, TURN LEFT INTO SANDTON TAXI RANK DROP OFF AND LAOD AND RETURN BACK SAME ROUTE TO MIDRAND TAXI RANK.
- 7.1.1.1 KYALAMI TEMPORARY ALLOCATED TAXI RANNK (Origin), TEMBISA THITENG TAXI RANK (Destination) -GPCOJ(ARMSTA)0233 (1001NT1001MK10138729)FROM KYALAMI PARK RANK CORNER MAIN ROAD AND KENNILWORTH STREET LOAD, TURN LEFT INTO R55, TURN LEFT INTO KYALAMI ROAD, INTO ALLANDALE ROAD, PROCEED INTO M39, TURN LEFT INTO DANE ROAD ,TURN RIGHT INTO MODDERFONTEIN ROAD, LEFT INTO PHOMOLONG, TURN LEFT INTO JOHN CHAPMAN ROAD, TURN RIGHT INTO THITENG TAXI RANK (TEMBISA RANK)DROP OFF AND LOAD AND RETURN BACK SAME ROUTE TO KYALAMI TAXI RANK.
- 7.1.1.1 ALEXANDRA MAIN TAXI RANK @ 15TH AVENUE (Origin), LIMBRO PARK TEMPORARY ALLOCATED TAXI RANK (Destination) - GPCOJ(ARMSTA)0234 (1001KI1001NR00138733)FROM 15TH AVENUE, TURN LEFT INTO ROOSEVELDT, TURN RIGHT INTO LOMBARD ROAD,TURN LEFT INTO SOUTH AFRICA,TURN LEFT INTO AFRICA CRESCENT,INTO SOUTH AFRICA BLVD,TURN LEFT INTO ALGERIA DRIVE,TURN RIGHT INTO LOMBARDY ROAD,TURN RIGHT INTO FAR EAST BANK,TURN RIGHT INTO MARLBORO DRIVE,TURN LEFT INTO STAR SHEFFIELD DRIVE,TURN LEFT INTO BUSSINESS CENTRE,INTO LIMBRO PARK TEMPORARY ALLOCATED TAXI RANK DROP OFF AND LOAD AND RETURN BACK SAME ROUTE TO 15TH AVENUE TAXI RANK. (JOINT VENTURE –ATA)
- 7.2.) Current List of Routes
- 7.2.1.) Minibus taxi-type service
- 7.2.1.1. ALEXANDRA MAIN TAXI RANK @ 15TH AVENUE (Origin), JOHANNESBURG JACK MINCER TAXI RANK (Destination) - GPCOJ(ARMSTA)0225(1001KI1001YI00138657)15TH AVENUE IN ALEXANDRA LOAD, TURN RIGHT INTO ROOSEVELDT, TURN LEFT INTO 13TH AVENUE,TURN RIGHT INTO LONDON ROAD,PROCEED STRAIGHT INTO ARKWRIGHT AVENUE,TURN LEFT INTO OLD PRETORIA ROAD,PROCEED STRAIGHT INTO LOUIS BOTHA DRIVE,STRAIGHT INTO WILLIE STREET,PROCEED INTO CLARENDON PLACE,INTO KLEIN STREET,TURN LEFT INTO PLEIN STREET,TURN LEFT INTO TWIT STREET INTO JACK MINCER TAXI RANK DROP OFF AND LOAD AND RETURN BACK SAME ROUTE TO 15TH AVENUE TAXI RANK.
- 7.2.1.2. ALEXANDRA PAN AFRICA TAXI RANK (Origin), JOHANNESBURG JACK MINCER TAXI RANK (Destination) -GPCOJ(ARMSTA)0225A1(1001NM1001YI00138661)FROM ALEXANDRA PAN AFRICAN TAXI RANK LOAD,TURN

LEFT INTO 3RD STREET, TURN RIGHT INTO WATT STREET, TURN LEFT INTO OLD PRETORIA ROAD, PROCEED STRAIGHT INTO LOUIS BOTHA DRIVE, STRAIGHT INTO WILLIE STREET, PROCEED INTO CLARENDON PLACE, INTO KLEIN STREET, TURN LEFT INTO PLEIN STREET, TURN LEFT INTO TWIST STREET, TURN LEFT INTO JACK MINCER TAXI RANK DROP OFF AND LOAD AND RETURN BACK SAME ROUTE TO PAN AFRICAN TAXI RANK.

JOHANNESBURG

Address to which representations must be submitted: The Secretary, Local Road Transportation Board, Private Bag X12, Johannesburg, 2000, and the respective applicant.

Adres waarheen vertoë gerig moet word: Die Sekretaris, Plaaslike Padvervoerraad, Privaat Sak X12, Johannesburg, 2000, en die betrokke applikant.

Full particulars in respect of each application are open to inspection at the Local Road Transportation Board's office.

Volle besonderhede ten opsigte van elke aansoek lê ter insae by die Plaaslike Padvervoerraad se kantoor.

GPGTSHW827

5) 1 x 15 (Seating)

- 1) AOGPGP0120601 2) PIET KAISARA MOSUPYOE 0 8102015354083
- 3) 8259 PHASE 2, MORULA VIEW-MABOPANE, TSHWANE, 0190 Mabopane Winterveldt Klipgat Taxi Association

Gazette Number: GPGTSHW827 (07 Apr 2017)

4) LNWN/A22986 Transfer of OL

6)

- 7.1.) Proposed List of Routes
- 7.1.1.) Minibus taxi-type service
- 7.1.1.1. Mabopane railway Station Taxi Rank(Brits) (Origin), Bloed Street Taxi Rank(Pretoria) (Destination) -BRCNWMAWIKTA08(6000ZC10010010047802)From various parts of Winterveldt and Mabopane through Sun Valley,M17 into Ruth First into R80 Mabopane Highway, join Wellem street, Claremont street to Moot street, DF Malan street, Schubart street,Vermeulen street,DU Toit street,Beatrix street,Bloed street to Bloed street taxi rank and back. ALTENATIVE 1

From Mabopane to Pretoria through Sun valley,M17 into Ruth First join Bremmer street into Wellem street connecting Claremont street to Moot street,DF Malan street into Bloed street to Bloed street taxi rank and back. ALTERNATIVE 2

From Mabopane through Onderstepoort, Pretoria North into DF Malan, Boom street, Andries street, Du Toit street into Bloed street to Bloed street taxi rank.

ALTERNATIVE 3

From Mabopane through Onderstepoort into DF Malan,Boom street,PAUL kruger street,Andries street,Du Toit street into Bloed street to Bloed street taxi rank and back.

ALTERNATIVE 4

Mabopane railway station taxi rank through M17, Ruth First turn right into Mabopane highway,turn left into N4 through N1 turn left into Atterbury turn left Menlyn Shopping Centre.

From Mabopane railway station rank through Sun Valley,M17,Ruth First turn right to Mabopane Highway, turn left into Witbank highway N4,N1,turn into Lyn East turn off into Stormvoel street,Denneboon railway station to Mamelodi and back.

1) AOGPGP0121064 2) JS MASANGO 6009135462088	3) PO BOX 40019, GARSFONTEIN EAST, MENLO
2	PARK, 0060 ELARDUS PARK TAXI ASSOCIATION
4) not available New OL6)	5) 1 x 13 (Seating) Gazette Number: GPGTSHW827 (07 Apr 2017)

- 7.1.) Proposed List of Routes
- 7.1.1.) Minibus taxi-type service
- 7.1.1.1. DR SAVAGE MAIN TAXI RANK. (Origin), ELARDUS PARK 7 ELEVEN SHOPPING CENTER INFORMAL TAXI RANK. (Destination) - GPTSH(EPTA)1001(1001U41001U500054799)FROM DOCTOR SAVAGE MAIN TAXI RANK, LOAD, TURN RIGHT INTO PRINSLOO STREET, PROCEED AND TURN LEFT INTO JACOB MAREE STREET, OFFLOAD AND LOAD, PROCEED INTO RISSIK STREET, OFFLOAD AND LOAD, PROCEED TO WALKER STREET, OFFLOAD AND LOAD , TURN RIGHT INTO QUEEN WELLEMINAH STREET, PROCEED STRAGHT AND TURN RIGHT INTO TITUS STREET, OFFLOAD AND LOAD, PROCEED AND TURN LEFT INTO GEORGE STORER STREET, OFFLOAD AND LOAD, PROCEED AND TURN RIGHT INTO QUEEN WILLEMINAH, OFFLOAD AND LOAD, PROCEED AND TURN LEFT RIGEL AVENUE, OFFLOAD AND LOAD , PROCEED AND TURN RIGHT INTO ERIDANUS STREET OFFLOAD AND LOAD, PROCEED AND TURN RIGHT INTO SKILPAD STREET, OFFLOAD AND LOAD, PROCEED AND TURN LEFT INTO ELEPHANT STREET , PROCEED AND TURN RIGHT INTO ORION STREET , PROCEED AND TURN RIGHT INTO MUSKETJAAT, OFFLOAD AND LOAD, PROCEED AND TURN LEFT INTO CLIFF AVENUE OFFLOAD AND LOAD , PROCEED AND TURN RIGHT KOEDOESNEK STREET , OFFLOAD AND LOAD , PROCEED AND TURN LEFT INTO HANS STRYDOM DRIVE, OFFLOAD AND LOAD, PROCEED AND TURN RIGHT INTO BOEING STREET, OFFLOAD AND LOAD, PROCEED AND TURN LEFT INTO ALLEN DALE STREET, OFFLOAD AND LOAD , PROCEED AND TURN LEFT INTO ALOETE STREET, OFFLOAD AND LOAD , PROCEED AND TURN LEFT VISCOT STREET, OFFLOAD AND LOAD, PROCEED AND TURN LEFT INTO PIERING STREET, OFFLOAD AND LOAD , PROCEED INTO DEVILLEBOSMAREE STREET , DROP OFF AND LOAD , PROCEED AND TURN RIGHT INTO 7 ELVEN SHOPPING CENTRE INFORMAL TAXI RANK IN ELARDUS PARK, OFFLOAD AND LOAD .

RETURN TO DR SAVAGE USING THE SAME ROUTE.

7.1.1.2. DR SAVAGE MAIN TAXI RANK. (Origin), ELARDUS PARK 7 ELEVEN SHOPPING CENTER INFORMAL TAXI RANK. (Destination) - GPTSH(EPTA)1001.A1(1001U41001U500054800)FROM DOCTOR SAVAGE MAIN TAXI RANK, LOAD, TURN RIGHT INTO PRINSLOO STREET, TURN LEFT INTO DOCTOR MANDELA DRIVE, TURN LEFT INTO R21, PROCEED AND TURN LEFT INTO HANS STRYDOM DRIVE, OFFLOAD AND LOAD, PROCEED STRAIGHT WITH HANS STRYDOM AND TURN LEFT INTO ELARDUS PARK INFORMAL TAXI RANK, OFFLOAD AND LOAD.

RETURN USING SAME ROUTE

252 No. 40835

7.1.1.3. DR SAVAGE MAIN TAXI RANK. (Origin), ERUSMASKLOOF BARNARD STREET INFORMAL TAXI RANK. (Destination) - GPTSH(EPTA)1002(1001U41001U600054801)FROM DR SAVAGE TAXI RANK, TURN RIGHT INTO PRINSLOO STREET, TURN LEFT INTO JACOB MARE, OFFLOAD AND LOAD, PROCEED INTO RISSIK STREET, PROCEED INTO WALKER STREET, OFFLOAD AND LOAD, PROCEED AND TURN RIGHT INTO QUEEN WELLEMINA ,PROCEED AND TURN RIGHT INTO TOTIUS STREET, OFFLOAD AND LOAD, PROCEED AND TURN LEFT INTO GEORGE STORRAR, OFFLOAD AND LOAD, PROCEED AND TURN RIGHT INTO QUEEN WILLEMIAH, OFFLOAD AND LOAD, PROCEED AND TURN LEFT INTO RIGHT INTO NOSOB STREET, PROCEED AND TURN RIGHT INTO QUEEN WILLEMIAH, OFFLOAD AND LOAD, PROCEED AND TURN LEFT INTO RIGEL AVENUE NORTH, OFFLOAD AND LOAD PROCEEDE AND TURN RIGHT INTO NOSOB STREET, PROCEED AND TURN RIGHT INTO LOUIS STREET OFF LOAD AND LOAD, PROCEED INTO REUBEN STEYN, PROCEED AND TURN RIGHT INTO PEDI STREET, OFFLOAD AND LOAD, PROCEED AND TURN RIGHT INTO KLIPBANK STREET, OFFLOAD AND LOAD, PROCEED AND TURN LEFT INTO BARNARD STREET, OFFLOAD AND LOAD.

RETURN ROUTE ERUSMASKLOOF TO DR SAVAGE. RETURN USING THE SAME ROUTE

7.1.1.4. DR SAVAGE MAIN TAXI RANK. (Origin), PIERRE VAN REYNEVELD INFORMAL TAXI RANK (Destination) -GPTSH(EPTA)1003(1001U41001U700054802)FROM DR SAVAGE TAXI RANK,LOAD, TURN RIGHT INTO PRINSLOO STREET, PROCEED AND TURN LEFT INTO JACOB MAREE STREET, OFFLOAD AND LOAD, PROCEED AND JOIN RISSIK STREET, OFFLOAD AND LOAD, PROCEED TO WALKER STREET, OFFLOAD AND LOAD, PROCEED AND TURN RIGHT INTO QUEEN WILLEMINAH STREET, OFFLOAD AND LOAD, PROCEED AND TURN RIGHT INTO TITUS STREET, OFFLOAD AND LOAD, PROCEED AND TURN LEFT INTO GEORGE STORER ROAD, OFFLOAD AND LOAD, PROCEED AND TURN RIGHT INTO QUEEN WILLEMINAH, OFFLOAD AND LOAD, PROCEED AND TURN LEFT INTO RIGEL STREET, OFFLOAD AND LOAD, PROCEED AND TURN RIGHT INTO ERIDANUS, OFFLOAD AND LOAD, PROCEED AND TURN RIGHT INTO SKILPAD STREET, OFFLOAD AND LOAD, PROCEED TO CLIFF STREET, OFFLOAD AND LOAD, PROCEED AND TURN TO THE RIGHT INTO KIERRIE KLAPPER STREET, OFFLOAD AND LOAD, PROCEED INTO PIERIE VAN RYNEVELD ROAD, OFFLOAD AND LOAD, PROCEED TURN RIGHT INTO HERTZOG STREET, OFFLOAD AND LOAD, PROCEED AND TURN LEFT INTO DANIE PIENAAR STREET, OFFLOAD AND LOAD, PROCEED AND TURN LEFT INTO DANIE PIENAAR STREET, OFFLOAD AND LOAD, PROCEED AND TURN LEFT INTO DANIE PIENAAR STREET, OFFLOAD AND LOAD, PROCEED AND TURN LEFT INTO PIERRE VAN RYNEVELD TEMPORARY TAXI RANK, OFFLOAD AND LOAD.

RETURN BACK TO DR SAVAGE TAXI RANK USING THE SAME ROUTE

7.1.1.5. DR SAVAGE MAIN TAXI RANK. (Origin), PIERRE VAN REYNEVELD INFORMAL TAXI RANK (Destination) -GPTSH(EPTA)1003.A1(1001U41001U700054803)ALTERNATIVE ROUTE A1: FROM DR SAVAGE TAXI RANK ,LOAD, TURN RIGHT INTO PRINSLOO, PROCEED AND TURN LEFT INTO JACOB MAREE STREET, OFFLOAD AND LOAD, PROCEED AND JOIN RISSIK STREET, OFFLOAD AND LOAD, PROCEED TO WALKER STREET, OFFLOAD AND LOAD, PROCEED AND TURN RIGHT INTO QUEEN WILLEMINAH STREET, OFFLOAD AND LOAD, PROCEED AND TURN RIGHT INTO QUEEN WILLEMINAH STREET, OFFLOAD AND LOAD, PROCEED AND TURN RIGHT INTO QUEEN RIGHT INTO QUEEN WILLEMINAH STREET, OFFLOAD AND LOAD, PROCEED AND TURN LEFT INTO RIGEL STREET, OFFLOAD AND LOAD, PROCEEDAND LOAD, PROCEED AND TURN LEFT INTO RIGEL STREET, OFFLOAD AND LOAD, PROCEEDAND TURN RIGHT INTO ERIDANUS STREET, OFFLOAD AND LOAD, PROCEED AND TURN RIGHT INTO SKILPAD STREET, OFFLOAD AND LOAD, PROCEED AND TURN LEFT INTO ELEPHANT STREET, OFFLOAD AND LOAD, PROCEED AND TURN RIGHT INTO ORION STREET, OFFLOAD AND LOAD, LOAD, PROCEED AND TURN RIGHT INTO MUSKEJAAT STREET, OFFLOAD AND LOAD, PROCEED AND TURN LEFT INTO CLIFF ROAD, OFFLOAD AND LOAD, PROCEED AND TURN RIGHT KIERRIE KLAPPER STREET, OFFLOAD AND LOAD, PROCEED INTO PIERRE VAN RYNEVELD ROAD TEMPORARY TAXI RANK, OFFLOAD AND LOAD.

RETURN BACK TO DR SAVAGE USING THE SAME ROUTE

7.1.1.6. DR SAVAGE MAIN TAXI RANK. (Origin), WATERKLOOF HEIGHTS CLUB STREET INFORMAL TAXI RANK (Destination) - GPTSH(EPTA)1004(1001U41001U800054804)FROM DR SAVAGE TAXI RANK LOAD, TURN RIGHT INTO PRINSLOO STREET, PROCEED TO JACOB MAREE, OFFLOAD AND LOAD, PROCEED AND JOIN RISSIK STREET, OFFLOAD AND LOAD, PROCEED INTO WALKER STREET, OFFLOAD AND LOAD, PROCEED AND TURN RIGHT INTO QUEEN WILLEMINAH STREET, OFFLOAD AND LOAD, PROCEED AND TURN RIGHT INTO TITUS STREET, OFFLOAD AND LOAD, PROCEED AND TURN LEFT INTO GEORGE STORER STREET, OFFLOAD AND LOAD, PROCEED AND TURN RIGHT INTO QUEEN WILLEMINAH STREET, OFFLOAD AND LOAD, PROCEED AND TURN LEFT INTO RIGEL STREET, OFFLOAD AND LOAD, PROCEED AND TURN LEFT INTO RIGHT INTO STREET, OFFLOAD AND LOAD, PROCEED INTO AURUS STREET, OFFLOAD AND LOAD, PROCEED AND TURN RIGHT INTO RIGEL STREET, OFFLOAD AND LOAD, PROCEED AND TURN LEFT INTO REIDINUS STREET, OFFLOAD AND LOAD, PROCEED INTO TAURUS STREET, OFFLOAD AND LOAD, PROCEED AND TURN RIGHT INTO FORBES STREET, OFFLOAD AND LOAD, PROCEED INTO CLUB STREET INFORMAL TAXI RANK, OFFLOAD AND LOAD.

RETURN ROUTE FROM CLUB STREET INFORMAL RANK TO DR SAVAGE TAXI RANK

RETURN USING THE SAME ROUTE

7.1.1.7. DR SAVAGE MAIN TAXI RANK. (Origin), Delmas NU (Delmas Rural) (Destination) -GPTSH(EPTA)1005(1001U48205RV10166817) DR SAVAGE MAIN TAXI RANK to MBALENHLE TAXI RANK (DELMAS) FROM DR. SAVAGE TAXI RANK TO PRINSLOO, STRAIGHT TO OR. TAMBO HIGH WAY, TURN LEFT TO HANSTRYDOM, TURN RIGHT INTO DELMAS ROAD OFFLOAD AND LOAD, PROCEED TO BAPSTONTEIN OFFLOAD AND LOAD, PROCEED STRAIGHT TO DELMAS OFFLOADD AND LOAD, PROCEED TO MBALENHLE AND RETURN BACK THE SAME ROUTE.

1) AOGPGP0121136 2) SB SKOSANA 9703065461089 1	3) 4394 TEMBA, TEMBA, PRETORIA, 0407 Temba Taxi Association	
4) LNWN/A21309 Transfer of OL6)	5) 1 x 15 (Seating) Gazette Number: GPGTSHW827 (07 Apr 2017)	
7.1.) Proposed List of Routes7.1.1.) Minibus taxi-type service		
 7.1.1.1. Kopanong Shopping Complex (Origin), Temba NU (Moretele Rural) (Destination) - BRCNWTEMBA01(6001DE6201GD00046613)KOPANONG TAXI RANK THROUGH MAJANENG, LEPHENGVILLE, TWEEFONTEIN, DILOPYE, DRYGIN, MAROKOLONG, RAMOTSE, RENSTOWN, BOSPLAAS EAST ANS WEST CAROUSEL BABELEGI, SEKAMPANG, THABOVILLE, MANDELA VILLAGE POSITION 12,9, KEKANA GARDEN, LEHWELERENG KANANA, PIENAARSRIVIER, OPPERMAN THULWE, PRIEKA POTONE TO TEMBA CITY AND BACK. THE CORRECT ROUTE IS. 		
1) AOGPGP0121136 2) SB SKOSANA 9703065461089 2	3) 4394 TEMBA, TEMBA, PRETORIA, 0407 Temba Taxi Association	
4) LNWN/A23004 Transfer of OL6)	5) 1 x 15 (Seating) Gazette Number: GPGTSHW827 (07 Apr 2017)	
7.1.) Proposed List of Routes7.1.1.) Minibus taxi-type service		
 7.1.1.1. Kopanong Shopping Complex (Origin), Temba NU (Moretele Rural) (Destination) - BRCNWTEMBA01(6001DE6201GD00046613)KOPANONG TAXI RANK THROUGH MAJANENG, LEPHENGVILLE, TWEEFONTEIN, DILOPYE, DRYGIN, MAROKOLONG, RAMOTSE, RENSTOWN, BOSPLAAS EAST ANS WEST CAROUSEL BABELEGI, SEKAMPANG, THABOVILLE, MANDELA VILLAGE POSITION 12,9, KEKANA GARDEN, LEHWELERENG KANANA, PIENAARSRIVIER, OPPERMAN THULWE, PRIEKA POTONE TO TEMBA CITY AND BACK. THE CORRECT ROUTE IS. 		
1) AOGPGP0121136 2) SB SKOSANA 9703065461089 3	 4394 TEMBA, TEMBA, PRETORIA, 0407 Temba Taxi Association 	
4) LNWN/A19840 Transfer of OL6)	5) 1 x 15 (Seating) Gazette Number: GPGTSHW827 (07 Apr 2017)	
7.1.) Proposed List of Routes7.1.1.) Minibus taxi-type service		
7.1.1.1. Kopanong Shopping Complex (Origin), Temba NU (Moretele Rural) (Destination) - BRCNWTEMBA01(6001DE6201GD00046613)KOPANONG TAXI RANK THROUGH MAJANENG, LEPHENGVILLE, TWEEFONTEIN, DILOPYE, DRYGIN, MAROKOLONG, RAMOTSE, RENSTOWN, BOSPLAAS EAST ANS WEST CAROUSEL BABELEGI, SEKAMPANG, THABOVILLE, MANDELA VILLAGE POSITION 12,9, KEKANA GARDEN, LEHWELERENG KANANA, PIENAARSRIVIER, OPPERMAN THULWE, PRIEKA POTONE TO TEMBA CITY AND BACK. THE CORRECT ROUTE IS.		
1) AOGPGP0121137 2) LM MASEKOAMENG 7506051448081 8	3) 30279 EXT 10, MAMELODI EAST, TSHWANE, 0122 MAMELODI AMALGAMATED TAXI ASSOCIATION	
 4) not available New OL 6) 	5) 1 x 15 (Seating) Gazette Number: GPGTSHW827 (07 Apr 2017)	
7.1.) Proposed List of Routes7.1.1.) Minibus taxi-type service		
7.1.1.1. DENNEBOOM STATION MAIN TAXI RANK (Origin), G GPSTH(MATA)1934 (1001MY52096L10170534)DEN	apamadi (Greater Groblersdal Rural) (Destination) - INEBOOM /MAMELODI EAST TAXI RANK. GA-GAPANE 3	

MAIN TAXI RANK FROM DENNEBOOM/MAMELODI EAST TAXI RANK, LOAD, TURN LEFT INTO TSAMAYA ROAD, PROCEED STRAIGHT AND JOIN STORMVOEL ROAD, TURN RIGHT INTO N1 NORTH, OFFRAMP INTO TZANEEN ROAD, PROCEED AND PASS PIETERSBURG, TURN RIGHT INTO SOLOMON DALE ROAD, PROCEED AND PASS MOEKETSI RAILWAY STATION, JOIN DUIWELKLOOF ROAD, TURN LEFT INTO MODJADJI DRIVE, TURN LEFT INTO GA-KGAPANE MAIN TAXI RANK. OFF-LOAD AND LOAD. RETURN BACK SAME ROUTE TO DENNEBOOM /MAMELODI EAST TAXI RANK.

7.1.1.2. DENNEBOOM\MAMELODI MAIN TAXI RANK (Origin), CENTURION TAXI RANK (Destination) -

GPTSH(MATA)1935(1001P91001KT00170561)ALTERNATIVE: From N1 turn left into Rigel Avenue, turn right into Rigel Avenue proceed straight and turn left into Nepture street proceed and turn left into Orion street and turn right into Muskejaad street proceed turn right into Cliff street proceed into Skilpal street proceed and turn left into Elephant street proceed and turn left into Cliff street.

Proceed and off rand into Delmas Road turn right into Hans strydom proceed and join M10 Sunderland Ridge turn left into Kruger Avenue turn right into Hofmeyer turn left into Botha Avenue proceed and turn right into M19 Cantonment Road.

Proceed and join Rabie proceed and turn left into Jean Avenue proceed and turn right into Hendrick Verwoed Avenue. Proceed and turn left into Embarkment road proceed and turn right into Gordon Hood and turn left into Heuwel Avenue proceed and turn right into Mike Crawford street proceed into Centurion taxi rank. RETURN ROUTE FROM CENTURION TO MAMELODI

Nellmapius to John Voster.

From Centurion main taxi rank proceed and turn right into South street proceed and turn right into Heuwel street proceed and turn left into John Voster proceed and turn left into Nellmapius road proceed straight pass R21 proceed and turn left into Delmas Road proceed and turn right into N1 north proceed and join N4 proceed and turn left into Water Meyer proceed and join Watloo Road proceed and turn right into Tsamaya Road, proceed and turn right into Denneboom main taxi rank.

7.1.1.3. Silverton (Old Pretoria Rd) (Origin), EASTLYN PLAZA MAIN TAXI RANK (Destination) -

GPTSH(MATA)1936(1000PH1001TZ00170565)From Silverton station on Moreleta street proceed straight towards west turn right into Dykor street proceed straight, turn left into Stormvoel street proceed straight turn right into Malgas road and turn left into East Lynn taxi rank. Drop off and load all the way.

B. From Silverton station on Moreleta street towards west proceed straight turn right into Cresswell street proceed turn left into koedoespoort street proceed straight into Baviaanspoort road and turn left into Malgas street and turn left into East Lynn taxi tank. Drop off and load all the way.

7.1.1.4. Silverton (Old Pretoria Rd) (Origin), Silverton (Old Pretoria Rd) (Destination) -

GPTSH(MATA)1937(1000PH1000PH00170570)FROM SILVERTON RAILWAY STATION TO AROUND SILVERTON AREA

From Silverton station on Moreleta street towards west proceed straight turn left into Cresswell street proceed turn right into Pretoria Road proceed straight turn left into Cussonia street proceed straight turn left into Onida street proceed join Fakkel street proceed straight turn left into Moreleta street to Silverton station load and off load. Drop off and load all the way.

B. From Silverton station on Moreleta street toward west into Dykor street proceed straight turn left into Pretoria street proceed and turn right into Fakkel street proceed and turn left into President street proceed straight turn left into Van wyk street proceed straight turn left into Jansmyn street proceed and turn right into Fountain street proceed turn left into Moreleta street. Proceed up to Silverton station informal taxi rank, drop off and load all the way.

7.1.1.5. DENNEBOOM\MAMELODI MAIN TAXI RANK (Origin), DE LA REY (Lyttleton Manor) (Destination) -

GPTSH(MATA)1938(1001P91372YD00170574)ALTERNATIVE

From Denneboom – Simon Ver Mooten turn left proceed – drop and load on corner Hans Strydom (M10) and R104 (Bronkhorstpruit) proceed straight drop and load into Mooiplaas A.H. proceed into Pienaarspoort A.H. area drop and load proceed and turn right on R515 (R25) Kempton park.

Proceed into Bapsfontein A.H. Road. Proceed drop & load in Donkerhoek A.H. area proceed drop/load in Boschkop A.H. area proceed drop/load in Kanana informal settlement area.

Proceed and turn left into R25 drop/load on Rietfontein A.H. area proceed drop/load in Dorstfontein A.H. area proceed drop/load in Vaalbank A.H. area. Proceed and turn left into Dela Ray street proceed turn right into Lamhan street informal taxi rank.

Return the same route drop off and load all the way.

RETURN ROUTE

From Onbekend informal taxi rank proceed straight on R25 Bronkhorstpruit Road proceed and pass corner M6 and R25 informal taxi rank proceed on R25 north and turn left into R515 (R25) proceed and turn left into R104 proceed and turn right into Hans Strydom proceed into Mamelodi East taxi rank drop off and load all the way.

7.1.1.6. DENNEBOOM/MAMELODI EAST TAXI RANK (Origin), SOSHANGUVE (SOSHANGUVE) (Destination) -

GPTSH(MATA)1936A(1001QA1000MW00170899) From Denneboom Taxi Rank in Mamelodi via Stormvoel Road into N1 High way join to Bakwena Platinum Road- join Mabopane High Way (R80) – join Commissioner Street- proceed and turn right into Buitekant Street – proceed and turn left into Rietgat Taxi Rank and back to Mamelodi using the same route off loading only.

From Rietgat Taxi rank in Soshanguve- turn right into Buitekant Street- proceed into Commissioner Street – join Mabopane High Way (R80) join Bakwena Platinum Road join N1 High Way into Stormvoel Road turn right into Denneboom Taxi rank off loading only and return back to Soshanguve using the same route.

ALTERNATIVE ROUTE

From Denneboom Taxi Rank in Mamelodi turn left into Stormvoel road, proceed with Stormvoel road, turn right into N1 Pietersburg High Way proceed and turn left into Walmanstal R163 road proceed and turn right into Hammanskraal R101 road, turn right into Rooival R101 road proceed and turn right into Soutpans M35 road, proceed and turn left into Soshanguve road and turn right into Commissioner road proceed and turn right into Buitekant Street proceed and turn left into Rietgat Taxi Rank in Soshanguve and return using the same route(back to denneboom taxi rank) in Mamelodi.

- 7.1.1.7. MAMELODI EAST TEMPORARY ALLOCATED TAXI RANK (Origin), ROSSLYN MAIN TAXI RANK (Destination) -GPTSH(MATA)1931A1(10024D1001Q600170903)From Mamelodi East informal Taxi Rank join Baviaan Road proceed and turn left into Zambezi/ cullinan Road proceed, drop and load at Baviaanspoort, kameeldrift, Zambezi Shopping mall, kolonade, Sinoville proceed and turn right into Lavender road, turn left into Onderstepoort, proceed and pass Akasia proceed and join Brits Road proceed and join Rosslyn road proceed and turn left into Rosslyn Shopping Centre proceed and turn left into Rosslyn Taxi Rank drop and load all the way.
- 7.1.1.8. DENNEBOOM STATION MAIN TAXI RANK (Origin), DENNILTON MAIN TAXI RANK* (Destination) -GPSTH(MATA)1933 (1001MY10020G00170533)FROM DENNEBOOM/ MAMELODI EAST TAXI RANK LOAD, TURN RIGHT INTO TSAMAYA ROAD, PROCEED AND TURN LEFT INTO BAVIAAN ROAD, PROCEED STRAIGHT AND JOIN MOLOTO, PROCEED AND PASS MOLOTO VILLAGE, PROCEED AND TURN LEFT INTO KWAMHLANGA TAXI RANK, OFF LOAD AND RETURN BACK TO MOLOTO ROAD, PROCEED AND TURN RIGHT INTO DENNILTON ROAD, PROCEED AND OFFF LOAD AT MOTHETSI SHOPPING CENTER, PHILADELPHIA HOSPITAL, TURN RIGHT INTO VERINA ROAD, TURN LEFT INTO DENNILTON TAXI RANK, OFFLOAD AND LOAD.

RETURN BACK SAME ROUTE TO DENNEBOOM /MAMELODI EAST TAXI RANK.

7.1.1.9. DENNEBOOM STATION MAIN TAXI RANK (Origin), PRETORIA BLOED STREET MAIN TAXI RANK (Destination) -GPTSHMATA1901(1001MY1001OL00052037)FROM DENNEBOOM/MAMELODI EAST TAXI RANK, LOAD, TURN LEFT INTO TSAMAYA ROAD,PROCEED TO WATLOO ROAD, TURN RIGHT INTO OLD PRETORIA ROAD, PROCEED INTO CHURCH STREET, PROCEED AND TURN LEFT INTO PRINSLOO STREET,TURN RIGHT INTO PRETORIUS STREET, TURN RIGHT INTO VANDER WALT STREET, PROCEED AND TURN RIGHT INTO BLOED STREET TAXI RANK, OFFLOAD AND LOAD. OFFLOAD AND LOAD ALL THE WAY.

RETURN ROUTE:

FROM BLOED STREET MAIN TAXI RANK, LOAD, TURN RIGHT INTO PRINSLOO STREET, PROCEED AND TURN LEFT INTO VERMELEUN STREET, PROCEED INTO CHURCH STREET, PROCEED TO OLD PRETORIA ROAD, PROCEED AND TURN LEFT INTO WATLOO ROAD, TURN INTO ZASM STREET, TURN INTO MASAKHANE ROAD, PROCEED AND ENTER DENNEBOOM/ MAMELODI EAST TAXI RANK, OFFLOAD AND LOAD ALL THE WAY.

7.1.1.1 DENNEBOOM/MAMELODI MAIN TAXI RANK (Origin), PRETORIA CBD (Destination) -GPTSHMATA1901A1(1001MY1001OL00052038)ALTERNATIVE 1. FROM DENNEBOOM STATION MAIN TAXI RANK, PROCEED AND JOIN PRETORIUS STREET, COLBAYN, PROCEED AND TURN LEFT INTO HEMILTON ROAD, TURN RIGHT IN EASLYN STREET, PROCEED TO SUNNYSIDE, JOIN SKINNER STREET, TURN RIGHT VAN DER WALT STRET, PROCEED INTO BLOED STREET, PROCEED TO BLOED STREET MAIN TAXI RANK, OFFLOAD ONLY,

RETURN ROUTE:

FROM BLOED STREET MAIN TAXI RANK, TURN RIGHT INTO BOOM STREET, TURN RIGHT INTO PRINSLOO STREET, LOAD, PROCEED AND TURN LEFT INTO SCHOEMAN STREET, PROCEED STRAIGHT INTO N4 EAST, TURN LEFT INTO WATERMEYER STREET, PROCEED STRAIGHT INTO WATLOO ROAD, PROCEED AND TURN LEFT INTO ZASM STREET, PROCEED AND TURN RIGHT INTO MASAKHANE STREET, PROCEED AND ENTER DENNEBOOM STATION MAIN TAXI RANK. OFFLOAD AND LOAD.


7.1.1.1 DENNEBOOM STATION MAIN TAXI RANK (Origin), BOSMAN STATION TAXI RANK (Destination) -GPTSHMATA1902(1001MY1001K100052041)FROM DENNEBOOM STATION MAIN TAXI RANK, LOAD, PROCEED STRAIGHT INTO MASAKHANE ROAD, PROCEED STRAIGHT INTO WATLOO ROAD, PROCEED STRAIGHT INTO WATERMEYER ROAD, PROCEED AND TURN RIGHT INTO N4 WEST, PROCEED STRAIGHT INTO PRETORIUS STREET, PROCEED AND TURN LEFT INTO GORDON ROAD, LOAD AND OFFLOAD, PROCEED AND TURN RIGHT INTO DUNCAN STREET, OFFLOAD ONLY, PROCEED AND TURN RIGHT INTO LYNWOOD ROAD, LOAD AND OFFLOAD, PROCEED AND TURN RIGHT INTO PARK STREET, OFFLOAD, PROCEED AND PASS LOFTUS STADIUM, PROCEED AND TURN LEFT INTO ANDRIES STREET OFFLOAD PROCEED AND TURN RIGHT INTO BOSMAN STATION MAIN TAXI RANK, LOAD AND OFFLOAD.

RETURN USING SAME ROUTE:

7.1.1.1 DENNEBOOM/MAMELODI EAST TAXI RANK (Origin), MARABASTAD VIA GEZINA/SOUTPAN/CHAMBELIN (Destination) - GPTSHMATA1903(1001MY1001IF00052042)(A) FROM DENNEBOOM TAXI RANK, LOAD, TURN LEFT INTO TSAMAYA ROAD, PROCEED TO STORMVEOL ROAD, PROCEED TO MICHAEL BRINK STREET, TURN LEFT INTO D.F. MALAN, TURN RIGHT INTO H.F VERWOED DRIVE, PROCEED AND TURN RIGHT INTO DR SALVAGE ROAD, PROCEED TURN LEFT INTO BLOED STREET, PROCEED TURN RIGHT INTO JERUSALEM STREET, PROCEED AND ENTER JERUSALEM TAXI RANK, OFFLOAD

CONTINUES ON PAGE 258 - PART 3

This gazette is also available free online at www.gpwonline.co.za



AND LOAD ALL THE WAY.

RETURN ROUTE:

FROM JERUSALEM TAXI RANK, LOAD, PROCEED TO BOOM STREET, PROCEED AND TURN LEFT INTO DR SALVAGE STREET, PROCEED AND TURN LEFT INTO VOORTREKKER ROAD, PROCEED TURN RIGHT INTO FREDERIKA STREET, PROCEED AND STURN RIGHT INTO FRATES STREET, PROCED AND TURN LEFT INTO MICHAEL BRIK, PROCEED TO STORMVOEL ROAD, PROCEED AND TURN RIGHT INTO MASAKHANE ROAD, PROCEED AND TURN RIGHT INTO ZASM STREET, TURN RIGHT INTO MASAKHANE STREET, PROCEED AND ENTER DENNEBOOM TAXI RANK, OFFLOAD AND LOAD ALL THE WAY.

7.1.1.1 DENNEBOOM/MAMELODI EAST TAXI RANK (Origin), MARABASTAD VIA GEZINA/SOUTPAN/CHAMBELIN (Destination) - GPTSHMATA1903A1(1001MY1001IF00052044)FROM DENNEBOOM TAXI RANK, LOAD, TURN LEFT INTO TSAMAYA ROAD, PROCEED TO STORMVOEL, PROCEED AND TURN LEFT INTO SOUTPAN ROAD, PROCEED TO BLOED STREET, OFFLOAD ONLY, TURN RIGHT INTO JERUSALEM STREET, PROCEED AND ENTER JERUSALEM TAXI RANK, OFFLOAD AND LOAD ALL THE WAY.

RETURN ROUTE:

FROM JERUSALEM TAXI RANK, LOAD, TURN RIGHT INTO BOOM STREET, PROCEED TO DR SALVAGE, PROCEED TO SOUTPAN ROAD, PROCEED AND TURN LEFT INTO SOUTPAN, PROCEED INTO MICHAEL BRINK, PROCEED TO STORMVOEL, PROCEED TO MASAKHANE ROAD, PROCEED AND TURN RIGHT INTO ZASM STREET, TURN RIGHT INTO MASAKHANE STREET, PROCEED AND ENTER DENNEBOOM TAXI RANK, OFFLOAD AND LOAD ALL THE WAY.

7.1.1.1 DENNEBOOM/MAMELODI EAST TAXI RANK (Origin), MARABASTAD VIA GEZINA/SOUTPAN/CHAMBELIN (Destination) - GPTSHMATA1903A2(1001MY1001IF00052045)FROM DENNEBOOM TAXI RANK, TURN RIGHT INTO TSAMAYA ROAD, PROCEED TO STORMVOEL ROAD,PROCEED TO MICHAEL BRINK, TURN LEFT INTO CHAMBERLIAN ROAD, PROCEED TURN RIGHT INTO SOUTPAN ROAD,PROCEED TO BLOED STREET, OFFLOAD ONLY, TURN RIGHT INTO JERUSALEM STREET, PROCEED AND ENTER JERUSALEM TAXI RANK, OFFLOAD AND LOAD ALL THE WAY.

RETURN ROUTE:

FROM JERUSALEM TAXI RANK, LOAD, TURN RIGHT INTO BOOM STREET, PROCEED TO DR SALVAGE, PROCEED TO SOUTPAN ROAD, PROCEED AND TURN LEFT INTO SOUTPAN, PROCEED TO STORMVOEL, PROCEED TO MASAKHANE ROAD, PROCEED AND TURN RIGHT INTO ZASM STREET, TURN RIGHT INTO MASAKHANE STREET, PROCEED AND ENTER DENNEBOOM TAXI RANK, OFFLOAD AND LOAD ALL THE WAY

7.1.1.1 DENNEBOOM/MAMELODI EAST TAXI RANK (Origin), MARABASTAD VIA GEZINA/SOUTPAN/CHAMBELIN (Destination) - GPTSHMATA1903A3(1001MY1001IF00052051)FROM MAMELODI EAST TAXI RANK, LOAD, TURN LEFT INTO TSAMAYA ROAD, TURN RIGHT INTO CROSS ROAD, PROCEED INTO LEDWABA STREET, PROCEED INTO SIBANDA STREET, TURN RIGHT INTO TSAMAYA ROAD, PASS DENNEBOOM TAXI RANK, PROCEED TO STORMVEOL ROAD, PROCEED TO MICHAEL BRINK STREET, TURN LEFT INTO D.F. MALAN, TURN RIGHT INTO H.F VERWOED DRIVE, PROCEED AND TURN RIGHT INTO DR SALVAGE ROAD, PROCEED TURN LEFT INTO BLOED STREET, PROCEED TURN RIGHT INTO JERUSALEM STREET, PROCEED AND ENTER JERUSALEM TAXI RANK, OFFLOAD AND LOAD ALL THE WAY.

RETURN ROUTE:

FROM JERUSALEM TAXI RANK, LOAD, PROCEED TO BOOM STREET, PROCEED AND TURN LEFT INTO DR SALVAGE STREET, PROCEED AND TURN LEFT INTO VOORTREKKER ROAD, PROCEED TURN RIGHT INTO FREDERIKA STREET, PROCEED AND TURN RIGHT INTO FRATES STREET, PROCEED AND TURN LEFT INTO MICHAEL BRINK, PROCEED TO STORMVOEL ROAD, PROCEED AND TURN RIGHT INTO MASAKHANE ROAD, PROCEED INTO TSAMAYA ROAD, TURN LEFT INTO SIBANDA STREET, TURN RIGHT INTO LEDWABA STREET, PROCEED INTO CROSS ROAD, PROCEED AND TURN LEFT INTO TSAMAYA ROAD, PROCEED AND ENTER MAMELODI EAST TAXI RANK, OFFLOAD AND ALL THE WAY.

7.1.1.1 DENNEBOOM/MAMELODI EAST TAXI RANK (Origin), MARABASTAD VIA GEZINA/SOUTPAN/CHAMBELIN (Destination) - GPTSHMATA1903A4(1001MY1001IF00052052)FROM MAMELODI EAST TAXI RANK, LOAD, TURN LEFT INTO TSAMAYA ROAD, TURN RIGHT INTO CROSS ROAD, PROCEED INTO LEDWABA STREET, PROCEED INTO SIBANDA STREET, TURN RIGHT INTO TSAMAYA ROAD, PASS DENNEBOOM TAXI RANK, PROCEED TO STORMVEOL ROAD, TURN LEFT INTO SOUTPAN ROAD, PROCEED TO DR SALVAGE ROAD, PROCEED STRAIGHT INTO BLOED STREET, OFFLOAD AND LOAD, PROCEED AND TURN RIGHT INTO JERUSALEM STREET, PROCEED AND ENTER MARABASTAD MAIN TAXI RANK, OFFLOAD AND LOAD.

RETURN USING SAME ROUTE

7.1.1.1 NELLMAPIUS TAXI RANK (Origin), MARABASTAD\JERUSELEM TAXI RANK (Destination) -

GPTSHMATA1904(1000PO1001IF00052069)FROM NELLMAPIUS TOWNSHIP MAIN TAXI RANK, LOAD, PROCEED TO ALWYN STREET, TURN RIGHT INTO OLD PRETORIA STREET, TURN RIGHT INTO HANS STRYDOM, TURN RIGHT INTO N4 WEST, PROCEED TO PRETORIUS STREET, PROCEED AND TURN RIGHT INTO BOSMAN STREET, PROCEED TURN LEFT INTO BLOEDSTREET, PROCEED TURN RIGHT INTO JERUSALEM STREET, PROCEED AND ENTER JERUSALEM TAXI RANK, OFFLOAD AND LOAD.

RETURN ROUTE:

FROM JERUSALEM TAXI RANK, LOAD, PROCEED TO BOOM STREET, PROCEED AND TURN RIGHTY INTO ANDRIES STREET, PROCEED AND TUR NLEFT INTO SCHOEMAN STREET, PROCEED TO N2 EAST, PROCEED, TURN HANS STRYDOM STREET, PROCEED AN D TURN LEFT INTO OLD PRETORIA ROAD, PROCEED AND TURN ALWYN STREET, PROCEED AND ENTER NELLMAPIUS TOWN, OFFLAOD AND LOAD ALL THE WAY.

7.1.1.1 NELLMAPIUS MAIN TAXI RANK (Origin), PRINSLOO TEMPORARY ALLOCATED TAXI RANK (Destination) -GPTSHMATA1905(1000PN1000LT00052070)FROM NELLMAPIUS MAIN TAXI RANK, LOAD, PROCEED TO ALWYN STREET, TURN RIGHT INTO OLD PRETORIA ROAD, PROCEED TO CHURCH STREET, PROCEED AND TUR NLEFT IJNTO PRINSLOO STREET, TURN RIGHT INTO PRETORIA STREET, PROCEED AND TURN RIGHT INTO VANDERWALT STREET, PROCEED TO BLOED TAXI RANK, OFFLOAD, PROCEED AND TURN RIGHT INTO BOOM STREET, PROCEED INTO PRINSLOO STREET, AND ENTER PRINSLOO STREET TEMPORARY RANK, OFFLOAD AND LOAD ALL THE WAY.

RETURN ROUTE:

FROM PRINSLOO STREET TEMPORARY TAXI RANK, LOAD, PROCEED AND TURN LEFT INTO CHURCH STREET, PROCEED TO OLD PRETORIA ROAD, PROCEED AND TURN LEFT INTO ALWYN STREET, AND ENTER NELLMAPIUS TAXI RANK, OFFLOAD AND LOAD ALL THE WAY.

7.1.1.1 NELLMAPIUS MAIN TAXI RANK (Origin), BOSMAN STATION TAXI RANK (Destination) -GPTSHMATA1906(1000PN10012J00052071)FROM NELLMAPIUS TAXI RANK, LOAD, PROCEED TO ALWYN STREET, TURN LEFT INTO LESEDI STREET, PROCEED TO OLD PRETORIA ROAD, TURN LEFT INTO SIMON VERMOTEN, PROCEED AND TURN RIGHT INTO N4, PROCEED TO PRETORIUS STREET, TURN LEFT INTO PAUL KRUGER STREET,TURN RIGHT INTO SCHIDING STREET,PROCEED TO BOSMAN STATION, OFFLOAD,

RETURN BY TURNING RIGHT INTO JACOB MAREE STREET, TURN RIGHT INTO SCHOEMAN STREET, BACK INTO N4 EAST, PROCEED TURN LEFT INTO SIMON VERMOTEN, PROCEED AND TURN RIGHT INTO OLD PRETORIA ROAD, PROCEED AND ENTER NELLMAPIUS TAXI RANK, OFFLOAD AND LOAD ALL THE WAY.

7.1.1.2 NELLMAPIUS MAIN TAXI RANK (Origin), PRETORIA BLOED STREET MAIN TAXI RANK (Destination) -GPTSHMATA1907(1000PN10010L00052072)FROM NELLMIPIUS TAXI RANK, LOAD, PROCEED INTO ALWYN STREET, TURN RIGHT INTO OLD PRETORIA ROAD, PROCEED AND TURN LEFT INTO WATERMEYER ROAD, PROCEED AND TURN RIGHT INTO N4 WEST, PROCEED TO PRETORIA STREET, PROCEED AND TURN RIGHT INTO BEATRICE STREET, PROCEEDAND TURN LEFT INTO DR SALVAGE ROAD, PROCEED TO BLOED STREET, OFFLOAD AND LOAD ALL THE WAY.

RETURN ROUTE:

FROM BLOED STREET, LOAD, TURN RIGHT INTO BOOM STREET, PROCEED AND TURN RIGHT INTO PRINSLOO STREET, PROCEED AND TURN RIGHT INOT PRINSLOO STREET, PROCEED AND TURN LEFT INTO WATERMEYER ROAD, PROCEED AND TURN RIGHT INTO PRETORIA ROAD, PROCEED AND TURN LEFT INTO ALWYN STREET, PROCEED AND ENTER NELLMAPIUS TAXI RANK, OFFLOAD AND LOAD ALL THE WAY.

7.1.1.2 NELLMAPIUS MAIN TAXI RANK (Origin), PRETORIA BLOED STREET MAIN TAXI RANK (Destination) -GPTSHMATA1907A1(1000PN10010L00052073)FROM NELLMIPIUS TAXI RANK, LOAD, PROCEED ALWYN STREET, TURN RIGHT INTO OLD PRETORIA ROAD, PROCEED TRURN RIGHT INTO SILVERTON OAKLAND ROAD, PROCEED TO STORMVOEL ROAD, PROCEED TO MICHAEL BRINK ROAD, PROCEED AND TURN LEFT INTO H.F. VERWOED DRIVE, PROCEED AND TURN RIGHT INTO DOCTOR SAVAGE ROAD, PROCEDD TO BLOED STREET RANK OFFLOAD AND LOAD ALL THE WAY.

RETURN ROUTE:

FROM BLOED STREET TAXI RANK, TURN RIGHT INTO BOOM STREET, PROCEED TO DR SALVAGE ROAD, TURN LEFT INOT VOORTREKKER ROAD, PROCEED TURN RIGHT INTO FREDERIKA STREET, PROCEED AND TURN RIGHT INTO FRATES DRIVE, TURN LEFT INTO MICHAEL BRINK STREET, PROCEED TO STORMVOEL ROAD, PROCEED AND TURN RIGHT INTO SILVERTON AUCKLAND ROAD, PROCEED AND TURN RIGHT INTO PRETORIA ROAD, PROCEED AND TURN LEFT INTO ALWYN ROAD, PROCEED AND ENTER NELLMAPIUS TAXI RANK, OFFLOAD AND LOAD ALL THE WAY.

7.1.1.2 DENNEBOOM STATION MAIN TAXI RANK (Origin), BUFFERZONE/IKAGENG/PHOMOLONG/MAMELODI

EXTENSION 6 TEMPORARY ALLOCATED TAXI RANK (Destination) -

GPTSHMATA1908(1001MY1000GX00052074)FROM DENNEBOOM STATION MAIN TAXI RANK, LOAD, TURN RIGHT INTO TSAMAYA ROAD PROCEED INTO SERAPENG STREET, PASS MAMELODI DAY HOSPITAL PROCEED ,TURN LEFT INTO MOTIMALENYORA STREET, DROP OFF AND LOAD,PROCEED AND TURN RIGHT INTO POLOMETSI STREET, DROP OFF AND LOAD,TURN RIGHT INTO MOLOKOLOKO STREET DROP OFF AND LOAD ,PROCEED TURN RIGHT INTO HINTER LAND DRIVE,PROCEED AND PASS HANS STRYDOM ROAD, DROP OFF AND LOAD,PROCEED AND CHANGE INTO MOHWELERENG STREET PROCEED UP TO HANS STRYDOM ROAD DROP OFF AND LOAD.

RETURN BACK USING THE SAME ROUTES LOAD.

7.1.1.2 DENNEBOOM STATION MAIN TAXI RANK (Origin), SHELL GARAGE\PHOMOLONG\EXT 6 TEMPORARY ALLOCATED TAXI RANK (Destination) - GPTSHMATA1909(1001MY1000GX00052075)FROM DENNEBOOM STATION MAIN TAXI RANK, LOAD, TURN RIGHT INTO TSAMAYA ROAD PROCEED AND TURN RIGHT INTO HINTER LAND DRIVE PROCEED AND PASS HANS STRYDOM ROAD, DROP OFF AND LOAD,PROCEED AND CHANGE INTO MOHWELERENG STREET PROCEED UP TO HANS STRYDOM ROAD DROP OFF AND LOAD.

RETURN1:

FROM MAHWELERENG TURN LEFT INTO HANS STRYDOM ROAD, PROCEED TURN RIGHT INTO HINTER LAND DRIVE, PROCEED TURN LEFT INTO TSAMAYA ROAD PROCEED TURN LEFT INTO DENNEBOOM MAIN TAXI RANK, DROP OFF AND LOAD.

- 7.1.1.2 DENNEBOOM STATION MAIN TAXI RANK (Origin), LION BRIDGE\MOTIMALENYORA\EXT 4 TEMPORARY ALLOCATED TAXI RANK (Destination) - GPTSHMATA1910(1001MY1001MY00052076)FROM DENNEBOOM STATION MAIN TAXI RANK .TURN RIGHT INTO TSAMAYA ROAD PROCEED AND TURN RIGHT INTO PHIRI STREET PROCEED TURN LEFT INTO HINTER LAND DRIVE PROCEED AND TURN LEFT INTO BROADWAY DRIVE ,PROCEED AND JOIN PHATUDI STREET,PROCEED TURN LEFT INTO TSAMAYA ROAD ,PROCEED NAD TURN LEFT INTO THE DENNEBOOM MAIN TAXI RANK.DROP OFF AND LOAD.
- 7.1.1.2 DENNEBOOM STATION MAIN TAXI RANK (Origin), PHASE 5\RDP\LUSAKA\EXT1\EXT 5 TEMPORARY ALLOACTED TAXI RANK (Destination) - GPTSHMATA1911(1001MY1205RN00052079)FROM DENNEBOOM STATION MAIN TAXI RANK .TURN RIGHT INTO TSAMAYA ROAD PROCEED AND TURN RIGHT INTO SHILOBANE STREET DROP OFF AND LOAD,PROCEED TURN LEFT INTO HANS STRYDOM ROAD,PROCEED AND TURN RIGHT INTO HECTOR PIETERSON DRIVE DROP OFF AND LOAD.

RETURN BACK USING THE SAME ROUTES.

- 7.1.1.2 DENNEBOOM STATION MAIN TAXI RANK (Origin), MAHUBE\EXT10\EXT17 TEMPORARY ALLOCATED TAXI RANK (Destination) - GPTSHMATA1912(1001MY1000NP00052081)FROM DENNEBOOM STATION MAIN TAXI RANK .TURN RIGHT INTO TSAMAYA ROAD PROCEED AND TURN RIGHT INTO MALULEKE STREET, JOIN HANS STRYDOM,TURN LEFT IN TSAMAYA ROAD PROCEED AND TURN LEFT INTO DENNEBOOM STATION MAIN TAXI RANK.
- 7.1.1.2 DENNEBOOM STATION MAIN TAXI RANK (Origin), SANDS\MASEKO TEMPORARY ALLOCATED TAXI RANK (Destination) - GPTSHMATA1913(1001MY138EEQ00052086)FROM DENNEBOOM STATION MAIN TAXI RANK .TURN RIGHT INTO TSAMAYA ROAD PROCEED AND TURN LEFT INTO DR REBEIRO DRIVE, TURN RIGHT INTO SHABANGU STREET, AND PROCEED PASS MASEKO SHOPPING CENTRE, PROCEED AND JOIN TSOMO STREET, TURN LEFT INTO SIBANDA STREET, DROP OFF AND LOAD PROCEED TO WATERKLOOF STREET.THEN JOIN TSAMAYA ROAD, DROP OFF AND LOAD, THE PROCEED TO DENNEBOOM STATION MAIN TAXI RANK,

RETURN BACK USING THE SAME ROUTES.

7.1.1.2 DENNEBOOM STATION MAIN TAXI RANK (Origin), SANDS\KUBONE TEMPORARY ALLOCATED TAXI RANK (Destination) - GPTSHMATA1914(1001MY138AP600052094)FROM DENNEBOOM STATION MAIN TAXI RANK .TURN LEFT INTO TSAMAYA ROAD ,TURN RIGHT INTO MAKHUBELA STREET,DROP OFF AND LOAD ,JOIN KUBONE STREET,PROCEED INTO H.M PITJE STREET,TURN LEFT INTO TSOMO STREET DROP OFF AND LOAD,PROCEED TO BALEBOGENG CENTRE,DROP OFF AND LOAD.

RETURN BACK USING THE SAME ROUTES.

7.1.1.2 DENNEBOOM STATION MAIN TAXI RANK (Origin), NEW ROAD\B3 TEMPORARY ALLOCATED TAXI RANK (Destination) - GPTSHMATA1915(1001MY13743Y00052095)FROM DENNEBOOM STATION MAIN TAXI RANK LOAD,

TURN LEFT INTO TSAMAYA ROAD ,TURN RIGHT INTO MAKHUBELA STREET, DROP OFF AND LOAD,TURN LEFT INTO SHABANGU STREET, DROP OFF AND LOAD, TURN RIGHT INTO SIBANDA STREET, DROP OFF AND LOAD, PROCEED AND TURN RIGHT INTO MASEHLE STREET, DROP OFF AND LOAD, TURN RIGHT INTO KUBONE STREET, DROP OFF AND LOAD,

RETURN

FROM KUBONE STREET, PROCEED INTO MAKHUBELA STREET, DROP OFF AND LOAD, PROCEED AND TURN LEFT INTO TSAMAYA ROAD, DROP OFF AND LOAD, TURN RIGHT INTO DENNEBOOM STATION MAIN TAXI RANK.DROP OFF AND LOAD.

7.1.1.3 DENNEBOOM/MAMELODI EAST TAXI RANK (Origin), WATERKLOOF VIA HYPERAMA (INFORMALTAXI RANK) (Destination) - GPTSHMATA1917(1001MY1205O400052097)FROM DENNEBOOM/MAMELODI EAST TAXI RANK LOAD, PROCEED INTO MASAKHANE ROAD, DROP OFF AND LOAD PROCEED AND JOIN WATLOO ROAD, DROP OFF AND LOAD, PROCEED AND JOIN WATER MEYER STREET, DROP OFF AND LOAD, TURN LEFT INTO GLENWOOD ROAD, DROP OFF AND LOAD PROCEED AND TURN RIGHT INTO INGERSOL ROAD DROP OFF AND LOAD, PROCEED AND JOIN LOIS AVENUE DROP OFF AND LOAD, PROCEED STRAIGHT AND TURN RIGHT INTO HYPERAMA SHOPPING CENTRE DROP OFF AND LOAD.

RETURN BACK THE SAME ROUTE TO DENNEBOOM/ MAMELODI EAST TAXI RANK DROP OFF AND LOAD.

7.1.1.3 DENNEBOOM/MAMELODI EAST TAXI RANK (Origin), WATERKLOOF VIA LYNWOOD ROAD (BROOKLYN SHOPPING CENTRE) (Destination) - GPTSHMATA1918(1001MY1205O400052098)FROM DENNEBOOM/MAMELODI EAST TAXI RANK LOAD, PROCEED INTO MASAKHANE ROAD, PROCEED AND JOIN WATLOO ROAD, PROCEED AND JOIN WATER MEYER ROAD DROP OFF AND LOAD, PROCEED AND JOIN LYNBURG STREET DROP OFF AND LOAD, PROCEED AND TURN LEFT INTO GLENWOOD ROAD DROP OFF AND LOAD, TURN RIGHT INTO LYNWOOD ROAD DROP OFF AND LOAD, PROCEED STRAIGHT AND TURN LEFT INTO DUNCAN ROAD DROP OFF AND LOAD, TURN LEFT INTO CROWN STREET DROP OFF AND LOAD, PROCEED AND TURN RIGHT INTO BROOKLYN SHOPPING CENTRE DROP OFF AND LOAD.

RETURN BACK THE SAME ROUTE, DROP OFF AND LOAD.

7.1.1.3 DENNEBOOM/MAMELODI EAST TAXI RANK (Origin), ERASMUS KLOOF TAXI RANK (Destination) -GPTSHMATA1919(1001MY10011Q00052099)FROM DENNEBOOM/MAMELODI EAST TAXI RANK LOAD, PROCEED INTO MASAKHANE ROAD, TURN LEFT INTO SIMON VER MOOTEN ROAD DROP OFF AND LOAD, PROCEED STRAIGHT AND TURN LEFT INTO LYNWOOD ROAD DROP OFF AND LOAD, TURN RIGHT INTO HANS STRYDOM ROAD DROP OFF AND LOAD, PROCEED AND TURN LEFT INTO DELFY STREET DROP OFF AND LOAD, PROCEED AND TURN RIGHT INTO RUBEN STEIN ROAD DROP OFF AND LOAD, PROCEED STRAIGHT INTO ERASMUS KLOOF TAXI RANK DROP OFF AND LOAD.

RETURN BACK THE SAME ROUTE, AND DROPPING OFF AND LOAD.

7.1.1.3 DENNEBOOM/MAMELODI EAST TAXI RANK (Origin), SILVERLAKE TEMORARY ALLOCATED TAXI RANK (Destination) - GPTSHMATA1920(1001MY1000MM00052112)FROM DENNEBOOM/MAMELODI EAST TAXI RANK LOAD, PROCEED AND JOIN MASAKHANE ROAD, PROCEED AND JOIN SIMON VER MOOTEN ROAD DROP OFF AND LOAD, PROCEED AND TURN LEFT INTO LYNWOOD ROAD DROP OFF AND LOAD, PROCEED AND PASS HANSDRIJDOM ROAD, PROCEED STRAIGHT INTO SILVERLAKE TEMPORARY ALLOCATED TAXI RANK DROP OFF AND LOAD.

RETURN

FROM SILVERLAKE TEMPORARY ALLOCATED TAXI RANK LOAD, PROCEED AND JOIN LYNWOOD ROAD, PROCEED STRAIGHT AND TURN RIGHT INTO SIMON VER MOOTEN ROAD DROP OFF AND LOAD, PROCEED AND JOIN ZASAM STREET DROP OFF AND LOAD, PROCEED AND TURN RIGHT INTO MASAKHANE ROAD, PROCEED INTO DENNEBOOM/MAMELODI EAST TAXI RANK.

7.1.1.3 DENNEBOOM/MAMELODI EAST TAXI RANK (Origin), SILVERLAKE TEMORARY ALLOCATED TAXI RANK (Destination) - GPTSHMATA1920A1(1001MY1000MM00052113)FROM DENNEBOOM/MAMELODI EAST TAXI RANK LOAD, PROCEED INTO MASAKHANE ROAD, PROCEED AND JOIN SIMON VER MOOTEN ROAD DROP OFF AND LOAD, PROCEED AND TURN LEFT INTO OLD PRETORIA ROAD DROP OFF AND LOAD, PROCEED AND TURN RIGHT INTO LIBERTAS ROAD DROP OFF AND LOAD, PROCEED AND TURN LEFT INTO STELLENBERG ROAD DROP OFF AND LOAD, PROCEED AND PASS HANSDRIJDOM ROAD, PROCEED INTO TRADE CENTRE DROP OFF AND LOAD.

RETURN BACK THE SAME ROUTE, DROP OFF AND LOAD.

7.1.1.3 DENNEBOOM/MAMELODI EAST TAXI RANK (Origin), CONSTANTIA PARK TEMPORARY ALLOCATED TAXI RANK (Destination) - GPTSHMATA1921(1001MY1205OE00052114)FROM DENNEBOOM/MAMELODI EAST TAXI RANK LOAD, PROCEED AND JOIN MASAKHANE ROAD, PROCEED AND JOIN SIMON VER MOOTEN ROAD DROP OFF AND LOAD, PROCEED AND TURN RIGHT INTO LYNWOOD ROAD DROP OFF AND LOAD, PROCEED AND TURN LEFT INTO GENERAL LOUIS BOTHA AVENUE DROP OFF AND LOAD, PROCEED STRAIGHT AND TURN LEFT INTO ATTER BURY ROAD DROP OFF AND LOAD, PROCEED TURN RIGHT INTO WINDSOR DRIVE DROP OFF AND LOAD, PROCEED AND TURN RIGHT INTO JAQUELINE STREET DROP OFF AND LOAD, PROCEED TURN LEFT INTO SERENE STREET DROP OFF AND LOAD, PROCEED AND TURN LEFT INTO SERENE STREET DROP OFF AND LOAD, PROCEED AND TURN LEFT INTO ISIE SMUTS STREET DROP OFF AND LOAD, PROCEED AND TURN LEFT INTO DUVERNOY STREET DROP OFF AND LOAD, PROCEED STRAIGHT INTO CONSTANTIA PARK TEMPORARY ALLOCATED TAXI RANK DROP OFF AND LOAD.

RETURN BACK THE SAME ROUTE, DROP OFF AND LOAD.

7.1.1.3 DENNEBOOM/MAMELODI EAST TAXI RANK (Origin), ELARDUSPARK VIA MORELETA PARK TEMPORARY ALLOCATED TAXI RANK (Destination) - GPTSHMATA1922(1001MY1205MT00052115)FROM DENNEBOOM/MAMELODI EAST TAXI RANK LOAD, PROCEED AND JOIN MASAKHANE ROAD, PROCEED AND JOIN WATLOO ROAD, PROCEED AND JOIN WATER MEYER STREET DROP OFF AND LOAD, PROCEED AND TURN RIGHT INTO CUSSONIA STREET DROP OFF AND LOAD, PROCEED AND TURN LEFT INTO MEIRING NAUDE STREET DROP OFF AND LOAD, PROCEED AND CROSS LYNWOOD ROAD, PROCEED STRAIGHT INTO N1 SOUTH, PROCEED STRIAGHT AND TURN LEFT INTO DELMAS OFF RAMP, TURN RIGHT INTO ELARDUS PARK SHOPPING CENTRE DROP OFF AND LOAD.

RETURN BACK THE SAME ROUTE, DROP OFF AND LOAD.

7.1.1.3 DENNEBOOM/MAMELODI EAST TAXI RANK (Origin), WOODLOANDS/MORELETA EAST TEMPORARY ALLOCATED TAXI RANK (Destination) - GPTSHMATA1923(1001MY1205MW00052116)FROM DENNEBOOM/MAMELODI EAST TAXI RANK LOAD, PROCEED AND JOIN MASAKHANE ROAD, TURN LEFT INTO SIMON VER MOOTEN ROAD DROP OFF AND LOAD, PROCEED AND TURN LEFT INTO OLD PRETORIA ROAD DROP OFF AND LOAD, PROCEED TURN RIGHT INTO LIBERTAS ROAD DROP OFF AND LOAD, PROCEED TURN LEFT INTO STELLENBERG AVENUE DROP OFF AND LOAD, PROCEED AND TURN RIGHT INTO HANS STRYDOM ROAD DROP OFF AND LOAD, PROCEED AND TURN LEFT INTO OLYMPUS DRIVE DROP OFF AND LOAD, PROCEED AND JOIN DEVILLE BOIS MARVIL DRIVE DROP OFF AND LOAD, PROCEED AND PROCEED AND PROCEED BOULEVARD AND GOLF COURT DROP OFF AND LOAD, PROCEED STRAIGHT UPTO OLIVEWOOD CENTRE DROP OFF AND LOAD, PROCEED STRAIGHT UPTO ELARDUS PARK SHOPPING CENTRE DROP OFF AND LOAD.

RETURN BACK THE SAME ROUTE, DROP OFF AND LOAD.

7.1.1.3 DENNEBOOM/MAMELODI EAST TAXI RANK (Origin), ONBEKEND/WELBEKEND TEMPORARY ALLOCATED TAXI RANK (Destination) - GPTSHMATA1924(1001MY1205UD00052118)FROM DENNEBOOM/MAMELODI EAST TAXI RANK LOAD, PROCEED AND JOIN MASAKHANE ROAD, PROCEED AND JOIN SIMON VER MOOTEN ROAD DROP OFF AND LOAD, PROCEED AND TURN LEFT INTO LYWOOD ROAD DROP OFF AND LOAD, PROCEED AND TURN RIGHT INTO HANS STRYDOM ROAD DROP OFF AND LOAD, PROCEED AND TURN LEFT INTO GARSFONTEIN ROAD DROP OFF AND LOAD, PROCEED AND PASS PRETORIA EAST HOSPITAL DROP OFF AND LOAD, PASS WOODLANDS BOULEVARD, MOOIKLOOF, RIETFONTIEN, GROOTFONTEIN, TIERPOORT, PROCEED AND TURN LEFT INTO R25 TO BRONKHORSPRUIT, PROCEED AND TURN LEFT INTO M6(LYNWOOD ROAD) DROP OFF AND LOAD.

RETURN BACK THE SAME ROUTE, DROP OFF AND LOAD.

7.1.1.3 DENNEBOOM/MAMELODI EAST TAXI RANK (Origin), BROOKLYN TAXI RANK (Destination) -GPTSHMATA1925(1001MY1000L300052119)FROM DENNEBOOM/MAMELODI EAST TAXI RANK LOAD, PROCEED AND JOIN MASAKHANE ROAD, PROCEED AND JOIN SIMON VER MOOTEN ROAD DROP OFF AND LOAD, PROCEED AND TURN RIGHT INTO N4, TO PRETORIA, PROCEED AND TURN LEFT INTO GORDON ROAD DROP OFF AND LOAD, PROCEED AND JOIN DUNCAN ROAD DROP OFF AND LOAD, PROCEED UPTO BROOKLYN SHOPPING CENTRE TAXI RANK DROP OFF AND LOAD.

RETURN ROUTE:

FROM BROOKLYN SHOPPING CENTRE TAXI RANK LOAD, PROCEED INTO DUNCAN STREET, PROCEED AND TURN RIGHT INTO LYNWOOD ROAD DROP OFF AND LOAD, PROCEED AND TURN LEFT INTO LYNBURN ROAD DROP OFF AND LOAD, PROCEED TURN RIGHT INTO WATER MEYER STREET DROP OFF AND LOAD, PROCEED AND JOIN WATLOO ROAD, TURN LEFT INTO ZASM ROAD, PROCEED STRAIGHT INTO DENNEBOOM/MAMELODI EAST TAXI RANK.

7.1.1.4 DENNEBOOM/MAMELODI EAST TAXI RANK (Origin), CENTURION TAXI RANK (Destination) -GPTSHMATA1926(1001MY1001KT00052120)FROM DENNEBOOM/MAMELODI EAST MAIN TAXI RANK, LOAD,

PROCEED INTO MASAKHANE ROAD, PROCEED INTO WATLOO ROAD, PROCEED INTO WATERMEYER ROAD, PROCEED AND TURN RIGHT INTO N4 WEST, PROCEED ANDD TURN LEFT INTO N1 SOUTH, PROCEED AND OFFRAMP LEFT INTO JOHN VOSTER DRIVE, PROCEED AND TURN RIGHT INTO LENCHEN AVENUE, TURN LEFT INTO SOUTH STREET, TURN LEFT INTO CENTURION MAIN TAXI RANK, OFFLOAD AND LOAD.

RETURN TRIP.

FROM CENTURION MAIN TAXI RANK, LOAD, TURN RIGHT INTO SOUTH STREET, PROCEED AND TURN RIGHT INTO HEUEEL STREET, PROCEED AND TURN LEFT INTO JOHN VOSTER DRIVE, PROCEED AND TURN LEFT INTO N1 NORTH, PROCEED AND TURN LEFT INTO N4 EAST, PROCEED AND TURN LEFT INTO WATERMEYER ROAD, PROCEED AINTO WATLOO ROAD, TURN LEFT INTO ZASM STREET, PROCEED AND TURN RIGHT INTO MASAKHANE ROAD, PROCEED AND ENTER DENNEBOOM STATION MAIN TAXI RANK, OFFLOAD AND LOAD,

7.1.1.4 DENNEBOOM/MAMELODI EAST TAXI RANK (Origin), MIDRAND/ALEXANDRA/SANDTON CITY (Destination) -GPTSHMATA1927(1001MY1001KO10052121)FROM DENNEBOOM/MAMELODI EAST MAIN TAXI RANK, LOAD, PROCEED INTO MASAKHANE ROAD, PROCEED INTO WATLOO ROAD, PROCEED STRAIGHT INTO WATERMEYER ROAD, PROCEED AND TURN RIGHT INTO N4 WEST, PROCEED AND TURN LEFT N1 SOUTH, PROCEED AND PASS CENTURION, PROCEED TURN LEFT INTO OLD JOHANNESBURG ROAD, PROCEED AND TURN RIGHT INTO BRAKFONTEIN ROAD, PROCEED AND TURN LEFT INTO OLD JOHANNESBURG ROAD, PROCEED AND TURN RIGHT INTO R562 WEST, TURN LEFT INTO NOORDWYK LEYER ROAD, PLROCEED AND TURN LEFT INTO VODACOM BOULEVARD, OFFLOAD ONLY, TURN BACK INTO BOULEVARD ROAD, PROCEED AND TURN LEFT INTO NOORDWYK LEYER ROAD, PROCEED AND TURN LEFT INTO NEW ROAD AVENUE PROCEED AND TURN RIGHT INTO OLD PRETORIA MAIN ROAD, PROCEED AND TURN LEFT INTO SUID STREET, PROCEED INTO MIDRAND TAXI RANK, OFFLOAD ONLY, TURN RIGHT INTO SUID STREET, TURN LEFT INTO OLD PRETORIA MAIN ROAD, PROCEED AND TURN RIGHT INTO ALLENDALE ROAD, TURN LEFT MI SOUTH, PROCEED AND OFFRAMP LEFT INTO WOODMEAD ROAD, PROCEED AND TURN LEFT INTO WOODMEAD DRIVE, PROCEED AND TURN RIGHT INTO PRETORIA MAIN ROAD, PROCEED AND TURN LEFT INTO WATT AVENUE, PROCEED AND TURN LEFT INTO THIRD AVENUE, PROCEED INTO ALEXANDER MAIN TAXI RANK, OFFLOAD ONLY, PROCEED AND TURN RIGHT INTO THIRD AVENUE, PROCEED AND TURN LEFT INTO OLD PRETORIA MAIN ROAD, PROCEED AND TURN RIGHT INTO M85 (ARTRIGHT DRIVE), PROCEED AND TURN LEFT INTO KATHERINE AVENUE, TURN RIGHT SANDTON CITY MAIN TAXI RANK, OFFLOAD AND LOAD.

RETURN BACK USING SAME ROUTE.

7.1.1.4 DENNEBOOM/MAMELODI EAST TAXI RANK (Origin), HAMMANSKRAAL/KOPANONG MAIN TAXI RANK (Destination) - GPTSHMATA1928(1001MY1001N100052122)FROM DENNEBOOM STATION MAIN TAXI RANK, LOAD, TURN LEFT INTO TSAMAYA ROAD, PROCEED STRAIGHT INTO STORMVOEL STREET, PROCEED AND TURN RIGHT INTO N1 NORTH, PROCEED TURN LEFT AT WALLMANSTHAL OFF RAMP, TURN RIGHT INTO R101 NORTH, PROCEED AND CROSS DOUGLAS ROAD, PROCEED AND TURN LEFT INTO HAMMANSKRAAL/KOPANONG MAIN TAXI RANK.

FROM HAMMANSKRAAL KOPANONG MAIN TAXI RANK, LOAD, TURN RIGHT INTO HERMAN STREET, TURN RIGHT INTO R101, TURN LEFT TOWARDS WALLMANSTHAL ROAD, PROCEED AND TURN RIGHT INTO N1 SOUTH, PROCEED AND TURN LEFT INTO STORMVOEL/MAMELODI OFF RAMP, PROCEED AND TURN LEFT STORMVOEL ROAD, PROCEED AND TURN RIGHT INTO MASAKHANE ROAD, TURN RIGHT INTO ZASM STREET, PROCEE INTO DENNEBOOM MAIN TAXI RANK. OFFLOAD AND LOAD

7.1.1.4 DENNEBOOM STATION MAIN TAXI RANK (Origin), EKANGALA TEMPORARY ALLOCATED TAXI RANK (Destination) - GPTSHMATA1929(1001MY1201D410052123)FROM DENNEBOOM STATION LOAD, TURN RIGHT INTO TSAMAYA ROAD, PROCEED AND TURN LEFT INTO BAVIAAN ROAD,PROCEED AND RIGHT INTO CULLINAN ROAD, PROCEED AND PASS CULLINAN SHOPPING CENTRE, PROCEED AND TURN LEFT INTO BRONKORSPRUIT ROAD, PROCEED AND TURN RIGHT INTO EKANGALA TAXI RANK, OFFLOAD AND LOAD.

RETURN SAME ROUTE

7.1.1.4 DENNEBOOM/MAMELODI EAST TAXI RANK (Origin), WONDERBOOM STATION/WONDERPARK/ROSSLYN (Destination) - GPTSHMATA1931(1001MY1000N800052124)FROM DENNEBOOM/MAMELODI EAST TAXI RANK LOAD, INTO TSAMAYA ROAD PROCEED AND JOIN STORMVOEL PROCEED TURN RIGHT INTO N1 TO PIETERSBURG PROCEED TURN LEFT INTO ZAMBESI DRIVE PROCEED PASS KOLONADE, SINOVILLE PROCEED AND TURN RIGHT INTO LAVENDER ROAD, TURN LEFT INTO ONDERSTEPOORT ROAD TURN LEFT INTO M1 TO PRETORIA PROCEED UPTO WONDERBOOM STATION DROP OFF AND LOAD, TURN RIGHT INTO RACHEL DE BEER STREET PROCEED PASS THERESA PARK DROP OFF, PROCEED ON RACHEL DE BEER, PROCEED AND JOIN BRITS ROAD, CROSS OVER (R80) MABOPANE HIGHWAY TURN RIGHT INTO HEINRICH AVENUE TURN RIGHT INTO WONDERPARK SHOPPING CENTRE DROP OFF AND LOAD, FROM WONDERPARK SHOPPING CENTRE TURN LEFT INTO HEINRICH AVENUE TURN LEFT INTO BRITS ROAD PROCEED AND TURN LEFT INTO R80 MABOPANE HIGHWAY PROCEED UNTIL AT ROSSLYN OFF RAMP TURN LEFT INTO BRITS ROAD PROCEED AND JOIN ROSSLYN ROAD INTO ROSSLYN SHOPPING CENTRE DROP OFF AND LOAD,

RETURN BACK SAME ROUTE TO WONDERBOOM STATION, TURN RIGHT INTO ONDERSTEPOORT ROAD PROCEED AND TURN RIGHT INTO LAVENDER ROAD PROCEED AND TURN LEFT INTO ZAMBESI ROAD PROCEED, PASS SINOVILLE, PASS KOLONADE PROCEED AND TURN RIGHT INTO N1 SOUTH PROCEED AND TURN LEFT INTO STORNVOEL / MAMELODI OFF RAMP PROCEED AND TURN LEFT STORMVOEL ROAD TURN RIGHT INTO MASAKHANE ROAD TURN RIGHT INTO ZASM STREET, TURN RIGHT INTO DENNEBOOM STATION DROP OFF.

7.1.1.4 DENNEBOOM/MAMELODI EAST TAXI RANK (Origin), WONDERBOOM STATION/WONDERPARK/ROSSLYN (Destination) - GPTSHMATA1931A1(1001MY1000N900052125)FROM DENNEBOOM/MAMELODI EAST TAXI RANK LOAD, INTO TSAMAYA ROAD PROCEED AND JOIN STORMVOEL PROCEED TURN RIGHT INTO N1 TO PIETERSBURG PROCEED TURN LEFT INTO ZAMBESI DRIVE PROCEED PASS KOLONADE, SINOVILLE PROCEED AND TURN RIGHT INTO LAVENDER ROAD, TURN LEFT INTO ONDERSTEPOORT, PROCEED AND PASS AKASIA, PROCEED AND JOIN BRITS ROAD PROCEED AND JOIN ROSSELYN ROAD, PROCEED STRAIGHT INTO ROSSLYN TAXI RANK DROP OFF AND LOAD.

RETURN BACK THE SAME ROUTE. DROP OFF AND LOAD.

7.1.1.4 DENNEBOOM/MAMELODI EAST TAXI RANK (Origin), TEMBISA OAKMOOR TAXI RANK (Destination) -GPTSHMATA1932(1001MY1001MK10052126)FROM DENNEBOOM/MAMELODI EAST TAXI RANK LOAD, PROCEED AND JOIN MASAKHANE ROAD, PROCEED AND JOIN WATLOO ROAD, PROCEED AND JOIN WATER MEYER ROAD, TURN RIGHT INTO N4 WEST, PROCEED AND TURN LEFT INTO N1 SOUTH, PROCEED TURN LEFT INTO JAN SMUTS OFF RAMP (R21) PROCEED AND TURN LEFT INTO OLIFANTSFONTEIN OFF RAMP, TURN RIGHT OLD KEMPTON PARK ROAD DROP OFF, PROCEED STRAIGHT AND TURN LEFT INTO OLD KEMPTON PARK DROP OFF ROAD, TURN RIGHT INTO TEMBISA SOUTH ROAD DROP OFF, PROCEED AND TURN LEFT INTO BRIAN MAZIBUKO STREET DROP OFF, PROCEED STRAIGHT INTO TEMBISA OAKMOOR TAXI RANK DROP OFF AND LOAD.

RETURN BACK THE SAME ROUTE.

7.1.1.4 DENNEBOOM/MAMELODI EAST TAXI RANK (Origin), TEMBISA OAKMOOR TAXI RANK (Destination) -GPTSHMATA1932A1(1001MY1001MK10052127)FROM DENNEBOOM/MAMELODI EAST TAXI RANK LOAD, PROCEED AND JOIN MASAKHANE ROAD, PROCEED AND JOIN WATLOO ROAD, PROCEED AND JOIN WATER MEYER ROAD, TURN RIGHT INTO N4 WEST, PROCEED AND TURN LEFT INTO N1 SOUTH, PROCEED TURN LEFT INTO BOTHA AVENUE, DROP OFF AT IRENE STATION, PROCEED AND JOIN IRENE ROAD, PROCEED STRAIGHT UNTIL AT OLIFANTS FONTEIN ROAD DROP OFF, PROCEED AND PASS TEMBISA HOSPITAL DROP OFF, PROCEED AND JOIN BRIAN MAZIBUKO STREET, PROCEED STRAIGHT INTO TEMBISA OAKMOOR TAXI RANK DROP OFF AND LOAD.

RETURN BACK THE SAME ROUTE.

7.1.1.4 DENNEBOOM STATION MAIN TAXI RANK (Origin), NELLMAPIUS\EXT1,2,3,4 (Destination) -GPTSHMATA1916(1001MY1001PO00052312)FROM DENNEBOOM STATION MAIN TAXI RANK .TURN LEFT INTO MASAKHANE ROAD,JOIN SIMON VERMOOTEN ROAD,DROP OFF AND LOAD,TURN LEFT INTO PRETORIA ROAD,TURN LEFT INTO LOV DRIVE AVENUE INTO NELLMAPIUS. DROP OFF AND LOAD.

RETURN BACK THE SAME ROUTES.

7.1.1.4 DENNEBOOM/MAMELODI EAST TAXI RANK (Origin), Cullinan (Oak Ave & R513) (Destination) -GPTSH(MATA)1930(1001QA1000Q210120460)FROM DENNEBOOM/ MAMELODI EAST TAXI RANK LOAD, TURN RIGHT INTO TSAMAYA ROAD, PROCEED AND TURN LEFT INTO BAVIAAN ROAD, PROCEED AND RIGHT INTO CULLINAN ROAD, PROCEED STRAIGHT INTO CULLINAN SHOPPING CENTRE DROP OFF AND LOAD,AND RETURN BACK SAME ROUTE TO DENNEBOOM /MAMELODI EAST TAXI RANK.

1) AOGPGP01211	40 2) Moepeng Honeyglenda Marakalla	3) 1820 Motlhamme Crescent, Unit 8, Mmabatho, 2735
7	5708310823086	Temba Taxi Association
not available	New OL	5) 1 x 15 (Seating)
6)		Gazette Number: GPGTSHW827 (07 Apr 2017)

- 7.1.) Proposed List of Routes
- 7.1.1.) Minibus taxi-type service
- 7.1.1.1. TEMBA MAGISTRATE COURT TAXI RANK (Origin), Rustenburg Taxi Rank(Rustenburg) (Destination) -GPTSH(TTA)3904(1001T66000YJ10199129)FROM TEMBA CITY TAXI RANK, TAMBOVILLE, SEKAMPANENG, SUURMAN, DILOPYE, STINKWATER, EERSTERUS F4, SOUTPAN, SOSHANGUVE, BAKWENA HIGHWAY (R4), RUSTENBURG TAXI RANK AND RETURN, ALTERNATIVE ROUTE: TEMBA CITY TAXI RANK THROUGH JUBILEE MALL AND KOPANONG TAXI RANK, INTO R101 PASS PETRONELLA, PASS VASFONTEIN, PASS PYRAMID, TURN LEFT AT BONACCORD INTO N4, BAKWENA HIGHWAY PROCEED TO RUSTENBURG LOAD/OFF LOAD AT RUSTENBURG AND RETURN USING THE SAME ROUTE TO TEMBA CITY TAXI RANK 7.1.1.2. TEMBA CITY (TEMBA) (Origin), Mmabatho Shopping Centre Terminus (Destination) -GPTSH(TTA)3905(1000NS60017G10199132)FROM TEMBA CITY TAXI RANK, INTO M17 ROAD PROCEED STRAIGHT PASS SEKAMPANENG, SUURMÁN, DILOPYE, STINKWATER, EERSTERUS F4, SOUTPAN, SOSHANGUVE, WINTERVELDT, MABOPANE, HEBRON, GA-RANKUWA TURN RIGHT INTO R566 PROCEED STRAIGHT TO BRITS TURN RIGHT INTO N4 BAKWENA INTO N4 RUSTENBURG LOAD/OFF LOAD, SWARTRUGGENS, ZEERUST M17, MAFIKENG. ALTERNATIVE ROUTE: TEMBA CITY TAXI RANK, THROUGH JUBILEEMALL, KOPANONG TAXI RANK, INTO R101, PASS PETRONELLA, PASS VASFONTEIN, PASS PYRAMID, TURN LEFT AT BONACCORD, INTO N4 BAKWEN HIGHWAY, PROCEED TO RUSTENBURG, LOAD/OFF LOAD PROCEED TO SWARTRUGGENS LOAD/OFF LOAD, PROCEED TO ZEERUST LOAD/OFF LOAD, PROCEED TO MAFIKENG LOAD/OFF LOAD RETURN USING SAME ROUTE RUSTENBURG FROM N4 TURN LEFT AT RUSTENBURG, INTO R52 KRUGERDORP ROAD PROCEED STRAIGHT TURN RIGHT PROCEED STRAIGHT TO DERBY, TURN RIGHT INTO DERBY LOAD/OFF LOAD, PROCEED STRAIGHT INTO R52 TO KOSTER LOAD/OFF LOAD, PROCEED WITH R52 TO LICHTENBURG, TURN RIGHT TO MAFIKENG ROAD, PASS ITSOSENG OFF RAMP PROCEED TO ROOIGROND PRISON LOAD/OFF LOAD, PROCEED INTO MAFIKENG, TURN RIGHT INTO VRYBURG ROAD, TURN RIGHT TO MMABATHO TAXI RANK AND RETURN USING THE SAME ROUTE. 7.1.1.3. TEMBA CITY (TEMBA) (Origin), MABOPANE STATION TAXI RANK (Destination) -GPTSH(TTA)3906(1000NS1001QI00199133)FROM TEMBA CITY TAXI RANK, TAMBOVILLE TURN INTO M17 SEKAMPANENG LOAD/OFF LOAD, SUURMAN LOAD/OFF LOAD, DILOPYE LOAD/OFF LOAD, STINKWATER LOAD /OFF LOAD, EERSTERUS LOAD/OFF LOAD, F4, TURN LEFT INTO SOUTPAN ROAD, PROCEED RIGHT INTO SOSHANGUVE OFF LOAD, PROCEED STRAIGHT TO MABOPANE STATION TAXI RANK AND RETURN. 7.1.1.4. TEMBA CITY (TEMBA) (Origin), Kwamhlanga (Kwamahlanga) (Destination) -GPTSH(TTA)3907(1000NS8201D610199135)FROM TEMBA CITY RANK THROUGH JUBILEE MALL, RENBRO CENTRE, RUST DE VENTER, REŃSTOWN, PROCEED STRAIGHT TO RUSTE VENTER ROAD, LOAD /OFF LOAD PORTION 12,/REFILWE, KEKANA GARDENS, KWALATA LODGE, KLIPDRIFT P SCHOOL, MPHIHLO GAME LODGE, SAFARI MALL/ELIFE P SCHOOL, MILLING, MONGENA DIDIMALA LODGE, DE WAGEN DRIFT, DOOREN SHOP, TURN LEFT INTO KORWE LODGE, ROOIBANK KALLAAGTE, MOLOTO MALL, MOLOTO ROAD LOAD/OFF LOAD AND PROCEED TO MHLANGA SHOPPING CENTRE AND RETURN. 7.1.1.5. Kopanong Shopping Complex (Origin), Temba NU (Moretele Rural) (Destination) -GPTSH(TTA)3902(1001DE1201GD00152882)FROM KOPANONG SHOPPING COMPLEX TAXI RANK TURN LEFT INTO HÀRRÝ GWÀLA STREET, PROCEED ŚTRAIHGT TO TEMBA, PASS THROUGH KANANA VILLGE (LEHWELERENG), TEMBA VILLAGE, TAMBO VILLAGE, UNIT D VILLAGE, UNIT 5,6 AND 7, ROCKVILL, LEBONENG, MAJANENG, LEPHENG VILLAGE, SUURMAN VILLAGE (TWEEFONTEIN), DILOPYE, DRYGIN, BOSPLAAS EAST AND WEST, BABEGI, PROCEED AND JOIN R101 TO CAROUSEL, RAMOTSE, SEKAMPANENG, MAROKONG, POSION 9 AND 12, REFILWE, KEKANA GARDENS, RENS TOWN, MANDELA VILLAGE, PIENAARS RIVIER, MAUBANE VILLAGE, GREEN SIDE, ONE AND TEN, OPPERMAN, THULWE, PRISKA, POTOANE AND TEMBA CITY SHOPPING COMPLEX RETURN BACK THE SAME ROUTE.
- 7.1.1.6. Kopanong Shopping Complex (Origin), Makapanstad Taxi Rank (Destination) -GPTSH(TTA)3901(1001DE10011H00152883)FROM KOPANONG SHOPPING COMPLEX TAXI RANK TURN LEFT INTO HARRY GWALA STREET, PROCEED STRAIHGT TO TEMBA, PASS THROUGH MAJANENG, BABELEGI, BOSPLAAS EAST, PROCEED TO DAN HOUSE VILLAGE, THOUGH MATHIBE STAD,AND PROCEED TO MAKANSTAD TAXI RANK AND RETURN BACK THE SAME ROUTE KOPANONG SHOPPING COMLEX TAXI RANK
- 7.1.1.7. Makapanstad Taxi Rank (Origin), HAMMANSKRAAL MAIN TAXI RANK (Destination) -GPTSH(TTA)3903(10011H1001N110152884)From Makapanstad Taxi rank through Mathibistad,Dertig,Dan house bosplaas, Majaneng,Temba city ,Kopanong to Hammanskraal taxi rank and return
- 7.1.1.8. Kopanong Shopping Complex (Origin), Temba NU (Moretele Rural) (Destination) -BRCNWTEMBA01(6001DE6201GD00046613)KOPANONG TAXI RANK THROUGH MAJANENG, LEPHENGVILLE,

TWEEFONTEIN, DILOPYE, DRYGIN, MAROKOLONG, RAMOTSE, RENSTOWN, BOSPLAAS EAST ANS WEST CAROUSEL BABELEGI, SEKAMPANG, THABOVILLE, MANDELA VILLAGE POSITION 12,9, KEKANA GARDEN, LEHWELERENG KANANA, PIENAARSRIVIER, OPPERMAN THULWE, PRIEKA POTONE TO TEMBA CITY AND BACK. THE CORRECT ROUTE IS.

- 7.1.1.9. Kopanong Shopping Complex (Origin), Makapanstad (Moretele Rural) (Destination) -BRCNWTEMBA02(6001DE62056000046614)KOPANONG SHOPPING CENTER TAXI RANK THROUGH TEMBA CITY TAXI RANK, BOSPLAAS EAST, MAJANENG,BABELEGI, DAN HOUSE, DERTIG, MATHIBESTAD TO MAKAPANSTAD TAXI RANK AND RETURN.
- 7.1.1.1 Makapanstad (Moretele Rural) (Origin), Hammanskraal (Hammanskraal) (Destination) -BRCNWMAUTA13(62056O1204R310047740)From Makapanstad taxi rank throught Mathibistad , Dertig, Danhouse, Bosplaas, Majaneng, Temba City,Kopanong to Hammanskraal taxi rank and return.

1) AOGPGP0121140 2) MD MASHIGO 4504275442082	3) 56 MANAKA STREET, ATTERIDGEVILLE, TSHWANE,
8	0008 SIMUNYE TAXI ASSOCIATION
4) not available New OL	5) 1 x 15 (Seating)
6)	Gazette Number: GPGTSHW827 (07 Apr 2017)

7.1.) Proposed List of Routes

7.1.1.) Minibus taxi-type service

- 7.1.1.1. HAMMANSKRAAL/KOPANONG MAIN TAXI RANK (Origin), Marapyane (Dr J S Moroka Rural) (Destination) -GPTSH(SITA)3304(1001Q08201M610195969)FROM HAMMANSKRAAL TAXI RANK TURN LEFT INTO MAMAKARA ROAD. TURN LEFT INTO RUSTE IWTER ROAD, TURN RIGHT INTO PANKOP ROAD, OFFLOAD AND PROCEED AND OFFLOAD IN PHAKE, PROCEED TO MAMETHLAKE AND OFFLOAD, PROCEED TO NOKENG AND OFFLOAD, TURN LEFT TOWARDS GA-SEABE AND OFFLOAD, TURN RIGHT TOWARDS GREENSIDE OFFLOAD AND PROCEED TO MARAPYANE, TURN RIGHT INTO MARAPYANE TAXI RANK OOFLOAD AND LOAD. RETURN THE SAME WAY BACK TO HAMMANSKRAAL TAXI RANK.
- 7.1.1.2. BELLE OMBRE MAIN TAXI RANK (Origin), Giyani Taxi Rank (Destination) -

GPTSH(SITA)3305(1001R95001EP10195971)FROM BELLE OMBRE TAXI RANK LOAD, TURN RIGHT INTO SCHUBART STREET, TURN LEFT INTO SCHOEMAN STREET, PROCEED STRAIGHT AND JOIN N1 NORTH, PROCEED STRAIGHT INTO BAKWENA PLAZA TOLL GATE, PROCEED STAIGHT INTO CAROUSEL PLAZA, TURNLEFT INMTO R101, IN VAN RENSBURG, PROCEED STRAIGHT INTO PHIPHIRUST, PROCEED STRAIGHT ON N1 THROUGH PIETERSBURG, OFF RAMP INTO GROBLERS STREET, TURTNNLEFT INTO MARKET STREET, PROCEED STAIGHT AND JOIN N1, TO MATOKS DROP OFF, AT MASUBELELE TAXI RANK, PROCEED STRAIGHT WITH RAMPOKGOPA ROAD.OFF RAMP INTO MOEKETSI ROAD PROCEED STRAIGHT AND JOIN R81, PROCEED STRAIGHT INTO GIYANE SHELL GARAGE DROP OFF, PROCEED STRAIGHT INTO GIYANE TAXI RANK DROP OFF AND LOAD.

RETURN ROUTE: RETURN BACK SAME ROUTE UNTIL N1, PROCEED STRAIGHT AND JOIN N1 , PROCEED STRAIGHT AND JOIN TO BELLE NM2 NORTH, NORTH PRETORIA STREET, TURN LEFT INTYO NELSON MANDELA DRIVE, TURN RIGHT INTO SKINNERT STREET, TURN LEFT INTO ANDRIES STREET, TURN RIGHT INTO SCHEIDING STREET, TURN RIGHT INTO BOSMAN STREET, DROP OFF, TURN LEFT INTO PRETOIUS STREET, TURN RIGHT INTO POT GIETER STREET, DROP OFF AT BELLE OMBRE TAXI RANK.

7.1.1.3. BELLE OMBRE MAIN TAXI RANK (Origin), Hoedspruit (Drakensberg Rural) (Destination) -

GPTSH(SITA)3302(1001R95209C510195973)FROM BELLE OMBRE TAXI RANK LOAD, TURN LEFT INTO BOOM STREET, PROCEED AND JOIN EDMOND STREET, TURN RIGHT INTO MANDELA DRIVE, TURN LEFT INTO SCHOEMAN STREET AD JOIN N14 HIGH WAY TOWARDS WITBANK AND TURN LEFT INTO BELLFAST AND RIHGT INTO DULLSTROOM ROAD AND PROCEED LYDENBURG, PROCEED TO OHRIGSTAD, PROCEED AND PASS THROUGH JG STRYDOM TUNNEL AND LEFT INTO TZANEEN ROAD, TURN LEFT INTO THE OAKS TAXI RANK FOOLOAD AND LOAD, RETURN THE SAME ROUTE UNTIL N4 AND JOIN PRETORIA STREET, TURN LEFT INTO PRISLOO STREET, TURN RIHGT NITO READ STREET, TURN RIGHT INTO WALKER STREET STREET THEN PROCEED INTO AND RIGHT INTO SCHEDING STREET, PROCEED INTO BOSMAN STREET, OFFLOAD AND TURN LEFT INTOBLOED STREET AND RIGHT INTO JERUSALEM STREET, OFFLOAD AND TURN RIGHT INTO BOOM STREET, TURN LEFT INTO POTGIETER STREET AND STRAIGHT INTO BELLE OMBRE TAXI RANK OFFLOAD AND LOAD.

- 7.1.1.4. HAMMANSKRAAL/KOPANONG MAIN TAXI RANK (Origin), Marapyane (Dr J S Moroka Rural) (Destination) -GPTSH(SITA)3304A(1001Q08201M610196053)FROM HAMMANSKRAAL TAXI RANK TURN LEFT INTO MAMAKARA ROAD. TURN RIGHT INTO R101, PROCEED STRAIGHT AND JOIN PIENAARS, TURN RIGHT INTO RUST DE WINTER ROAD, TURN LEFT INTO PANKOP ROAD, PROCEED STRAIGHT OFF LOADING AND LOAD ALL THE WAY UNTIL MARAPYANE TAXI RANK OFF-LOAD AND LOAD AND BACK THE SAME ROUTE.
- 7.1.1.5. BLOED STREET TAXI RANK (Origin), NATALSPRUIT HOSPITAL TAXI RANK (Destination) -GTSH(SITA)3306(10010510024510197754)FROM BLOED MALL TAXI RANK TURN RIGHT INTO BLOED STR, AND TURN LEFT INTO THABO SEHUME (ANDRIES) STR. PROCEED INTO NELSON MANDELA DRIVE , JOIN M3, JOIN

N14 AT THE TRAFFIC LIGHTS TURN RIGHT, IMMEDIATELY TURN LEFT INTO N14. PROCEED INTO N1(JHB) PROCEED ALONG N1 (JHB) INTO N3, TURN LEFT INTO OLD HEIDELBURG RD, AND TURN RIGHT INTO BLACK REEF RD. TURN RIGHT, PROCEED WITH BLACK REEF RD. JOIN KGOTSO STR, PROCEED INTO NATALSPRUIT TAXI RANK DROP –OFF AND LOAD. RETURN THE SAME ROUTE.

ALTERNATIVE ROUTE: FROM BLOED MALL TAXI RANK TURN RIGHT INTO BLOED STR, AND LEFT INTO THABO SEHUME (ANDRIES) STR. PROCEED INTO NELSON MANDELA DRIVE, JOIN R21. PROCEED AND JOIN R24 (JHB) JOIN N3. TURN LEFT INTO OLD HEIDELBURG RD, AND TURN RIGHT INTO BLACK REEF RD, TURN RIGHT . PROCEED WITH BLACK REEF RD. JOIN KGOTSO STR, PROCEED INTO NATALSPRUIT TAXI RANK DROP-OFF AND LOAD.

7.1.1.6. BLOED STREET TAXI RANK (Origin), Esangweni (Esangweni) (Destination) -GTSH(SITA)3307(1001051000JB10197755)FROM BLOED MALL TAXI RANK TURN RIGHT INTO BLOED STR, AND TURN LEFT INTO SCHUBART STR. PROCEED TO CORRECTIONAL SERVICES. PROCEED WITH BEN SCHOEMAN HIGHWAY. JOIN N14, PROCEED INTO N1(JHB) OFF –RAMP INTO ALLAN ROAD. PROCEED INTO MODDERFONTEIN RD. PROCEED AND TURN LEFT INTO E.T MDAKA AVENUE, TURN LEFT INTO MADUNA DRIVE. TURN LEFT INTO NYATHI STR. TURN LEFT INTO ANDREW MAPHETO DRIVE. TURN RIGHT INTO BENDI STR. TURN LEFT INTO THITENG / ESANGWENI TAXI RANK. DROP-OFF AND LOAD.RETURN THE SAME ROUTF

FROM BLOED TAXI RANK TURN RIGHT INTO BLOED STR, TURN LEFT INTO ANDRIES STR. PROCEED AND TURN RIGHT INTO NELSON MANDELA DRIVE. PROCEED INTO M18 (CENTURION). TURN RIGHT INTO EUFEES RD (M7) IMMEDIATELY TURN LEFT INTO M14. PROCEED INTO N1 (JHB) OFF-RAMP INTO ERASMUS (OLD JHB RD). PROCEED AND TURN RIGHT INTO BRAKFONTEIN RD. (R562). PROCEED AND TURN RIGHT INTO MODDERFONTEIN RD. PROCEED AND TURN LEFT INTO E.T MDAKA AVENUE. TURN LEFT INTO MADUNA DRIVE . TURN LEFT INTO NYATHI STR. TURN LEFT INTO ANDREW MAPHETO DRIVE . TURN RIGHT INTO BENDI STR. TURN LEFT INTO THITENG / ESANGWENI TAXI RANK DROP –OFF AND LOAD.

ALTERNATIVE ROUTE: FROM BLOED MALL TAXI RANK TURN RIGHT INTO BLOED STR, TURN LEFT INTO THABO SEHUME (ANDRIES) STR. PROCEED TO M18 (OLIFANTSFONTEIN RD) TURN RIGHT INTO R562 (MIDRAND). PROCEED AND TURN LEFT INTO INDUSTRIAL RD. PROCEED INTO RTJ NAMANE DR. PROCEED AND RIGHT INTO ANDREW MAPHETO DR. PROCEED AND TURN LEFT INTO BENJAMIN STR. PROCEED AND TURN LEFT INTO THITENG TAXI RANK DROP-OFF AND LOAD.

- 7.1.1.7. BELLE OMBRE MAIN TAXI RANK (Origin), Burgersfort Taxi Rank (Destination) -GPTSH(SITA)3401(1001R95000ZA10120851)FROM BELLE OMBRE RANK LOAD, TURN RIGHT INTO SHUBART STREET, TURN LEFT INTO SCHOEMAN STREET AND JOIN N4, PROCEED STRAIGHTAND OFF RAMP IN MIDDLEBURG R35, TURN RIGHT INTO ROSENEKAL OFF LOAD, PROCEED STRAIGHT ON R555, TO STEEL POORT OFF LOAD, TURN RIGHT INTO R37, PROCEED STRAIGHT AND TURN LEFT INTO BURGERSFORT TAXI RANK DROP OFF AND LOAD AND RETURN BACK SAME ROUTE STRAIGHT INTO PRETORUIS STREET TURN LEFT INTO MANDELA STREET AND TURN RIGHT INTO SKINNER STREET, AND TURN RIGHT INTO ANDRIES STREET, TURN RIGHT INTO SCHEIDING STREET,AND TURN RIGHT INTO BOSMAN STREET, OFF LOAD AND TURN LEFT INTO PRETORIUS STREET, TURN RIGHT INTO POTGIETER STREET AND PROCEED STRAIGHT INTO POTGIETER STREET AND PROCEED STRAIGHT INTO BELLE OMBRE TAXI RANK
- 7.1.1.8. BELLE OMBRE MAIN TAXI RANK (Origin), Giyani Taxi Rank (Destination) -GPTSH(SITA)3402(1001R95001EP10120852)FROM GIYANE TAXI RANK LOAD, TURN RIGHT INTO SHIRBART STREET, TURN LEFT INTO SCHOEMAN STREET, JOIN N1 NORTH, PROCEED STRAIGHT INTO BAKWENA PLAZA TOLL GATE, PROCEED STRAIGHT INTO CAROUSEL PLAZA, TURN LEFT INTO R101 IN VAN RENSBURG, PROCEED STRAIGHT INTO PHIPHIRUST, PROCEED ON N1 THROUGH PIETERSBURG, OFF RAMP INTO GROBLERS STREET TURN LEFT INTO MARKET STEET, JOIN N1 STREET TO MATOKS, OFF LOAD AT MASUBELELE TAXI RANK PROCEED STRAIGHT INTO RAMOKGOPA ROAD, OFF RAMP INTO MOEKETSI ROAD, JOIN R81, PROCEED STRAIGHT INTO GIYANE SHELL GARAGE AND PROCEED STRAIGHT INTO GIYANE TAXI RANK OFF LOAD AND LOAD AND RETURN BACK SAME ROUTE UNTIL N1, JOIN N2 NORTH PRETORIA STREET AND TURN LEFT INTO NELSON MANDELA DRIVE, TURN RIGHT INTO SKINNER STREET, TURN LEFT INTO ANDRIES STREET, TURN RIGHT INTO SCHEIDING STREET, TURN RIGH INTO BOSMAN STREET OFF LOAD, TURN LEFT INTO PRETIORIUS STREET, TURN RIGHT INTO POTGIETER STREET, OFF LOAD AT BELLE OMBRE TAXI RANK.
- 7.1.1.9. PRETORIA BLOED STREET MAIN TAXI RANK (Origin), Marapyane (Dr J S Moroka Rural) (Destination) -GPTSH(SITA)3403(10010L8201M610120853)FROM PRETORIA BLOED WEST TAXI RANK LOAD, TURN LEFT INTO VAN DER WALT AND TURN RIGHT INTO BOOM STREET, TURN LEFT INTO DR SALVAGE, PROCEED STRAIGHT INTO SOUTPAN ROAD, TURN LEFT INTO C.R. SWART AVENUE, TURN RIGHT INTO STORMVOEL, TURN LEFT INTO N1 NORTH, OFF RAMP INTO PIENAARS RIVER TURN RIGHT INTO RUST DER VENTER, TURN LEFT INTO PANKOP VILLAGE, OFF LOAD, PROCEED STRAIGHT UNTIL PHAKE VILLAGE, OFF LOAD PROCEED STRAIGHT

UNTIL MAMEHLAKE VILLAGE, OFF LOAD PROCEED STRAIGHT UNITL NOKANENG VILLAGE OFF LOAD, PROCEED UNTIL SIABE VILLAGE OFF LOAD PROCEED STRAIGHT AND TURN RIGHT INTO MARAPIYANE TAXI RANK, OFF LOAD AND LAOD AND RETURN BACK THE SAME ROUT UNTIL PRINSLOO STREET. TURN RIGHT INTO BLOED STREET TURN RIGHT INTO RIET STREET, TURN RIGHTI INTO WALKER STREET TURN INTO SCHEIDING STREET AND PROCEED STRAIGHT INTO BOSMAN STREET OFF LOAD AND TURN LEFT INTO BLOED STREET PROCEED STRAIGHT AND TURN RIGHT INTO JERUSALEM STREET OFF LOAD AND TURN RIGHT INTO BOOM STRRET TURN LEFT INTO POTGIETER STREET, PROCEED INTO BELL OMBRE STREET OFF LOAD AND RETURN TO BOOM STREET TURN RIGHT INTO BLOEDWEST TAXI RANK.

5) 1 x 21 (Seating)

3) 56 MANAKA STREET, ATTERIDGEVILLE, TSHWANE,

0008 SIMUNYE TAXI ASSOCIATION

Gazette Number: GPGTSHW827 (07 Apr 2017)

1) AOGPGP0121141 2)	MD MASHIGO 4504275442082
0	

4) not available New OL

6)

7.1.) Proposed List of Routes

7.1.1.) Minibus taxi-type service

7.1.1.1. BELLE OMBRE MAIN TAXI RANK (Origin), Giyani Taxi Rank (Destination) -

- GPTSH(SITA)3402(1001R95001EP10120852) FROM GIYANE TAXI RANK LOAD, TURN RIGHT INTO SHIRBART STREET, TURN LEFT INTO SCHOEMAN STREET, JOIN N1 NORTH, PROCEED STRAIGHT INTO BAKWENA PLAZA TOLL GATE, PROCEED STRAIGHT INTO CAROUSEL PLAZA, TURN LEFT INTO R101 IN VAN RENSBURG, PROCEED STRAIGHT INTO PHIPHIRUST, PROCEED ON N1 THROUGH PIETERSBURG, OFF RAMP INTO GROBLERS STREET TURN LEFT INTO MARKET STEET, JOIN N1 STREET TO MATOKS, OFF LOAD AT MASUBELELE TAXI RANK PROCEED STRAIGHT INTO RAMOKGOPA ROAD, OFF RAMP INTO MOEKETSI ROAD, JOIN R81, PROCEED STRAIGHT INTO GIYANE SHELL GARAGE AND PROCEED STRAIGHT INTO GIYANE TAXI RANK OFF LOAD AND LOAD AND RETURN BACK SAME ROUTE UNTIL N1, JOIN N2 NORTH PRETORIA STREET AND TURN LEFT INTO NELSON MANDELA DRIVE, TURN RIGHT INTO SKINNER STREET, TURN LEFT INTO ANDRIES STREET, TURN RIGHT INTO SCHEIDING STREET, TURN RIGH INTO BOSMAN STREET OFF LOAD, TURN LEFT INTO PRETIORIUS STREET, TURN RIGHT INTO POTGIETER STREET, OFF LOAD AT BELLE OMBRE TAXI RANK.
- 7.1.1.2. PRETORIA BLOED STREET MAIN TAXI RANK (Origin), Marapyane (Dr J S Moroka Rural) (Destination) -GPTSH(SITA)3403(10010L8201M610120853)FROM PRETORIA BLOED WEST TAXI RANK LOAD, TURN LEFT INTO VAN DER WALT AND TURN RIGHT INTO BOOM STREET, TURN LEFT INTO DR SALVAGE, PROCEED STRAIGHT INTO SOUTPAN ROAD, TURN LEFT INTO C.R. SWART AVENUE, TURN RIGHT INTO STORMVOEL, TURN LEFT INTO N1 NORTH, OFF RAMP INTO PIENAARS RIVER TURN RIGHT INTO RUST DER VENTER, TURN LEFT INTO PANKOP VILLAGE, OFF LOAD, PROCEED STRAIGHT UNTIL PHAKE VILLAGE, OFF LOAD PROCEED STRAIGHT UNTIL MAMEHLAKE VILLAGE, OFF LOAD PROCEED STRAIGHT UNTIL NOKANENG VILLAGE OFF LOAD, PROCEED UNTIL SIABE VILLAGE OFF LOAD PROCEED STRAIGHT UNTIL NOKANENG VILLAGE OFF LOAD, PROCEED UNTIL SIABE VILLAGE OFF LOAD PROCEED STRAIGHT NOT TURN RIGHT INTO MARAPIYANE TAXI RANK, OFF LOAD AND LAOD AND RETURN BACK THE SAME ROUT UNTIL PRINSLOO STREET. TURN RIGHT INTO BLOED STREET TURN RIGHT INTO RIET STREET, TURN RIGHTI INTO WALKER STREET TURN INTO SCHEIDING STREET AND PROCEED STRAIGHT INTO BOSMAN STREET OFF LOAD AND TURN LEFT INTO BLOED STREET PROCEED STRAIGHT AND TURN RIGHT INTO JERUSALEM STREET OFF LOAD AND TURN RIGHT INTO BOOM STRRET TURN LEFT INTO POTGIETER STREET, PROCEED INTO BELL OMBRE STREET OFF LOAD AND RETURN TO BOOM STREET TURN RIGHT INTO BLOEDWEST TAXI RANK.

7.1.1.3. BELLE OMBRE MAIN TAXI RANK (Origin), Burgersfort Taxi Rank (Destination) -GPTSH(SITA)3401(1001R95000ZA10120851)FROM BELLE OMBRE RANK LOAD, TURN RIGHT INTO SHUBART STREET, TURN LEFT INTO SCHOEMAN STREET AND JOIN N4, PROCEED STRAIGHTAND OFF RAMP IN MIDDLEBURG R35, TURN RIGHT INTO ROSENEKAL OFF LOAD, PROCEED STRAIGHT ON R555, TO STEEL POORT OFF LOAD, TURN RIGHT INTO R37, PROCEED STRAIGHT AND TURN LEFT INTO BURGERSFORT TAXI RANK DROP OFF AND LOAD AND RETURN BACK SAME ROUTE STRAIGHT INTO PRETORUIS STREET TURN LEFT INTO MANDELA STREET AND TURN RIGHT INTO SKINNER STREET, AND TURN RIGHT INTO ANDRIES STREET, TURN RIGHT INTO SCHEIDING STREET,AND TURN RIGHT INTO BOSMAN STREET, OFF LOAD AND TURN LEFT INTO PRETORIUS STREET, TURN RIGHT INTO POTGIETER STREET AND PROCEED STRAIGHT

INTO POTGIETER STREET AND PROCEED STRAIGHT INTO BELLE OMBRE TAXI RANK

7.1.1.4. BLOED STREET TAXI RANK (Origin), Esangweni (Esangweni) (Destination) -GTSH(SITA)3307(1001051000JB10197755)FROM BLOED MALL TAXI RANK TURN RIGHT INTO BLOED STR, AND TURN LEFT INTO SCHUBART STR. PROCEED TO CORRECTIONAL SERVICES. PROCEED WITH BEN SCHOEMAN HIGHWAY. JOIN N14, PROCEED INTO N1(JHB) OFF -RAMP INTO ALLAN ROAD. PROCEED INTO MODDERFONTEIN RD. PROCEED AND TURN LEFT INTO E.T MDAKA AVENUE, TURN LEFT INTO MADUNA DRIVE. TURN LEFT INTO NYATHI STR. TURN LEFT INTO ANDREW MAPHETO DRIVE. TURN RIGHT INTO BENDI STR. TURN LEFT INTO THITENG / ESANGWENI TAXI RANK. DROP-OFF AND LOAD.RETURN THE SAME

ROUTE.

FROM BLOED TAXI RANK TURN RIGHT INTO BLOED STR, TURN LEFT INTO ANDRIES STR. PROCEED AND TURN RIGHT INTO NELSON MANDELA DRIVE. PROCEED INTO M18 (CENTURION). TURN RIGHT INTO EUFEES RD (M7) IMMEDIATELY TURN LEFT INTO M14. PROCEED INTO N1 (JHB) OFF-RAMP INTO ERASMUS (OLD JHB RD). PROCEED AND TURN RIGHT INTO BRAKFONTEIN RD. (R562). PROCEED AND TURN RIGHT INTO MODDERFONTEIN RD. PROCEED AND TURN LEFT INTO E.T MDAKA AVENUE. TURN LEFT INTO MADUNA DRIVE . TURN LEFT INTO NYATHI STR. TURN LEFT INTO ANDREW MAPHETO DRIVE . TURN RIGHT INTO BENDI STR. TURN LEFT INTO THITENG / ESANGWENI TAXI RANK DROP –OFF AND LOAD.

ALTERNATIVE ROUTE: FROM BLOED MALL TAXI RANK TURN RIGHT INTO BLOED STR, TURN LEFT INTO THABO SEHUME (ANDRIES) STR. PROCEED TO M18 (OLIFANTSFONTEIN RD) TURN RIGHT INTO R562 (MIDRAND). PROCEED AND TURN LEFT INTO INDUSTRIAL RD. PROCEED INTO RTJ NAMANE DR. PROCEED AND RIGHT INTO ANDREW MAPHETO DR. PROCEED AND TURN LEFT INTO BENJAMIN STR. PROCEED AND TURN LEFT INTO THITENG TAXI RANK DROP-OFF AND LOAD.

- 7.1.1.5. HAMMANSKRAAL/KOPANONG MAIN TAXI RANK (Origin), Marapyane (Dr J S Moroka Rural) (Destination) -GPTSH(SITA)3304A(1001Q08201M610196053)FROM HAMMANSKRAAL TAXI RANK TURN LEFT INTO MAMAKARA ROAD. TURN RIGHT INTO R101, PROCEED STRAIGHT AND JOIN PIENAARS, TURN RIGHT INTO RUST DE WINTER ROAD, TURN LEFT INTO PANKOP ROAD, PROCEED STRAIGHT OFF LOADING AND LOAD ALL THE WAY UNTIL MARAPYANE TAXI RANK OFF-LOAD AND LOAD AND BACK THE SAME ROUTE.
- 7.1.1.6. BLOED STREET TAXI RANK (Origin), NATALSPRUIT HOSPITAL TAXI RANK (Destination) -GTSH(SITA)3306(10010510024510197754)FROM BLOED MALL TAXI RANK TURN RIGHT INTO BLOED STR, AND TURN LEFT INTO THABO SEHUME (ANDRIES) STR. PROCEED INTO NELSON MANDELA DRIVE, JOIN M3, JOIN N14 AT THE TRAFFIC LIGHTS TURN RIGHT, IMMEDIATELY TURN LEFT INTO N14. PROCEED INTO N1(JHB) PROCEED ALONG N1 (JHB) INTO N3, TURN LEFT INTO OLD HEIDELBURG RD, AND TURN RIGHT INTO BLACK REEF RD. TURN RIGHT, PROCEED WITH BLACK REEF RD. JOIN KGOTSO STR, PROCEED INTO NATALSPRUIT TAXI RANK DROP –OFF AND LOAD. RETURN THE SAME ROUTE.

ALTERNATIVE ROUTE: FROM BLOED MALL TAXI RANK TURN RIGHT INTO BLOED STR, AND LEFT INTO THABO SEHUME (ANDRIES) STR. PROCEED INTO NELSON MANDELA DRIVE, JOIN R21. PROCEED AND JOIN R24 (JHB) JOIN N3. TURN LEFT INTO OLD HEIDELBURG RD, AND TURN RIGHT INTO BLACK REEF RD, TURN RIGHT . PROCEED WITH BLACK REEF RD. JOIN KGOTSO STR, PROCEED INTO NATALSPRUIT TAXI RANK DROP-OFF AND LOAD.

7.1.1.7. BELLE OMBRE MAIN TAXI RANK (Origin), Giyani Taxi Rank (Destination) -GPTSH(SITA)3305(1001R95001EP10195971)FROM BELLE OMBRE TAXI RANK LOAD, TURN RIGHT INTO SCHUBART STREET, TURN LEFT INTO SCHOEMAN STREET, PROCEED STRAIGHT AND JOIN N1 NORTH, PROCEED STRAIGHT INTO BAKWENA PLAZA TOLL GATE, PROCEED STAIGHT INTO CAROUSEL PLAZA, TURNLEFT INMTO R101, IN VAN RENSBURG, PROCEED STRAIGHT INTO PHIPHIRUST, PROCEED STRAIGHT ON N1 THROUGH PIETERSBURG, OFF RAMP INTO GROBLERS STREET, TURTNNLEFT INTO MARKET STREET, PROCEED STAIGHT AND JOIN N1, TO MATOKS DROP OFF, AT MASUBELELE TAXI RANK, PROCEED STRAIGHT WITH RAMPOKGOPA ROAD.OFF RAMP INTO MOEKETSI ROAD PROCEED STRAIGHT AND JOIN R81, PROCEED STRAIGHT INTO GIYANE SHELL GARAGE DROP OFF, PROCEED STRAIGHT INTO GIYANE TAXI RANK DROP OFF AND LOAD. RETURN ROUTE: RETURN BACK SAME ROUTE UNTIL N1, PROCEED STRAIGHT AND JOIN N1, PROCEED STRAIGHT AND JOIN TO BELLE NM2 NORTH PRETORIA STREET TURN LEFT INTYO NEL SON MANDELA

STRAIGHT AND JOIN TO BELLE NM2 NORTH,NORTH PRETORIA STREET,TURN LEFT INTYO NELSON MANDELA DRIVE,TURN RIGHT INTO SKINNERT STREET,TURN LEFT INTO ANDRIES STREET,TURN RIGHT INTO SCHEIDING STREET,TURN RIGHT INTO BOSMAN STREET,DROP OFF,TURN LEFT INTO PRETOIUS STREET,TURN RIGHT INTO POT GIETER STREET,DROP OFF AT BELLE OMBRE TAXI RANK.

- 7.1.1.8. BELLE OMBRE MAIN TAXI RANK (Origin), Hoedspruit (Drakensberg Rural) (Destination) -GPTSH(SITA)3302(1001R95209C510195973)FROM BELLE OMBRE TAXI RANK LOAD, TURN LEFT INTO BOOM STREET, PROCEED AND JOIN EDMOND STREET, TURN RIGHT INTO MANDELA DRIVE, TURN LEFT INTO SCHOEMAN STREET AD JOIN N14 HIGH WAY TOWARDS WITBANK AND TURN LEFT INTO BELLFAST AND RIHGT INTO DULLSTROOM ROAD AND PROCEED LYDENBURG, PROCEED TO OHRIGSTAD, PROCEED AND PASS THROUGH JG STRYDOM TUNNEL AND LEFT INTO TZANEEN ROAD, TURN LEFT INTO THE OAKS TAXI RANK FOOLOAD AND LOAD, RETURN THE SAME ROUTE UNTIL N4 AND JOIN PRETORIA STREET, TURN LEFT INTO PRISLOO STREET, TURN RIHGT NITO READ STREET, TURN RIGHT INTO WALKER STREET STREET THEN PROCEED INTO AND RIGHT INTO SCHEDING STREET, PROCEED INTO BOSMAN STREET, OFFLOAD AND TURN LEFT INTOBLOED STREET AND RIGHT INTO JERUSALEM STREET, OFFLOAD AND TURN RIGHT INTO BOOM STREET, TURN LEFT INTO POTGIETER STREET AND STRAIGHT INTO BELLE OMBRE TAXI RANK OFFLOAD AND LOAD.
- 7.1.1.9. HAMMANSKRAAL/KOPANONG MAIN TAXI RANK (Origin), Marapyane (Dr J S Moroka Rural) (Destination) -GPTSH(SITA)3304(1001Q08201M610195969)FROM HAMMANSKRAAL TAXI RANK TURN LEFT INTO MAMAKARA

ROAD. TURN LEFT INTO RUSTE IWTER ROAD, TURN RIGHT INTO PANKOP ROAD, OFFLOAD AND PROCEED AND OFFLOAD IN PHAKE, PROCEED TO MAMETHLAKE AND OFFLOAD, PROCEED TO NOKENG AND OFFLOAD, TURN LEFT TOWARDS GA-SEABE AND OFFLOAD, TURN RIGHT TOWARDS GREENSIDE OFFLOAD AND PROCEED TO MARAPYANE, TURN RIGHT INTO MARAPYANE TAXI RANK OOFLOAD AND LOAD. RETURN THE SAME WAY BACK TO HAMMANSKRAAL TAXI RANK.

 AOGPGP0121143 2) MPHO MICHAEL SELETSWANE 2 8709185917083 not available New OL 	 3) 25 11TH AVENUEMIDAS AND QUARE STREET, HEBRON, TSHWANE, 0193 Ga-Rankuwa United Taxi Association 5) 1 x 15 (Seating)
6)	Gazette Number: GPGTSHW827 (07 Apr 2017)
7.1.) Proposed List of Routes	

7.1.1.) Minibus taxi-type service

7.1.1.1. GA-RANKUWA MAIN TAXI RANK (Origin), Bloed Street Taxi Rank(Pretoria) (Destination) -GPTSH(GUTA)4013(10021A10010O00202146)From Ga-rankuwa taxi rank to Pretoria Bloed Street Taxi rank via Rosslyn, Orchards, Chantelle, WonderPark, Tereza Park, PTA North, Wonderboom, Park town, DF Malan, Capital Park, Paul Kruger St, Andries St, Vermeulen St, Du Toit St, Bloed Street Taxi Rank and Back.

- 7.1.1.2. Ga-Rankuwa Taxi Rank(Ga-Rankuwa) (Origin), Van Der Waldt & Bloed (Van Der Waldt & Bloed) (Destination) -GPTSH(GUTA)4014(1000ZJ1000LF00202147)From Ga-Rankuwa taxi Rank to Pretoria Taxi Rank (Van der Walt Street) via Rosslyn, Orchards, WonderPark via R80, VanderHoff St, Marabastad to Pretoria Taxi Rank-Van Der Walt Street and return.ALTERNATIVE 1. From Ga-Rankuwa taxi Rank through Klersroord, Wonderboom, D.F. Malan drive, Boom Street, Schubart street, Paul Kruger, Andries street, into Vermeulen Street, Beatrix Street, Du Toit street into Bloed Street to Bloede Street Taxi Rank and Back.
- 7.1.1.3. Ga-Rankuwa Zone1 (Ga Rankuwa) (Origin), Soshanguve (Northern Pretoria) (Destination) -GPTSH(GUTA)4006(12062012055T00202094)GARANKUWA TAXI RANK TO SOSHANGUVE:FROM GARANKUWA TAXI RANK AND GEORGE MUKHARI HOSPITAL LOAD AND TURN LEFT PASS MEDUNSA AND MEDUNSA STATION.PROCEED AND TURN LEFT INTO (M17) DROP OFF/LOAD.PROCEED INTO EXTENSION 10 AND 11 DROP OFF/LOAD. PROCEED INTO T.T EXTENSION DROP OFF/LOAD. PROCEED INTO SOSHANGUVE EXT UU AND WW DROP OFF/LOAD. PROCEED TURN LEFT INTO BUITEKANT ROAD (LEBALENG) DROP OFF/LOAD PROCEED, TURN LEFT INTO SOSHANGUVE BLUE MAIN TAXI RANK DROP OFF/LOAD TURN BACK SAME ROUTE TO GARANKUWA TAXI RANK AND GEORGE MUKHARI HOSPITAL.
- 7.1.1.4. Ga-Rankuwa NU (Brits Rural) (Origin), Mabopane railway Station Taxi Rank(Brits) (Destination) -BRCNWGUTA01(6201FP6000ZC00047262) From Ga- Rankuwa Taxi Rank to Mabopane Railway Station through Zones 1.2,3,4,5,6,7,8 Ga-Rankuwa Heights,Ga Rankuwa View (RDP)Hebron,Morula sun,Morula View,Block B through Loveday Street, Terminus to Walter Garage, Lebanon, Malatlheng, Manamelong School to Mabopne Railway Station and return Alternative

From Ga-Rankuwa Taxi Rank through M17 to Soshanguve and back.

- 7.1.1.5. Ga-Rankuwa NU (Brits Rural) (Origin), Brits Taxi Rank (Destination) BRCNWGUTA05(6201FP6000Z800047268)From Ga-Rankuwa Taxi Rank and areas within Ga-Rankuwa TLC jurisdiction to Brits through Mothutlung to Brits Taxi Rank through Brits Road to Zenex Garage turn right to Brits Taxi Rank and return.
- 7.1.1.6. Ga-Rankuwa NU (Brits Rural) (Origin), Rustenburg Taxi Rank(Rustenburg) (Destination) -BRCNWGUTA06(6201FP6000YJ10047269)From De-Wildt railway station to Rustenburg via Marikana
- 7.1.1.7. Ga-Rankuwa NU (Brits Rural) (Origin), Mafikeng Taxi Rank (Destination) -BRCNWGUTA07(6201FP6000YX10047271)From Garankuwa Taxi Rank, Kgware Road to De- Wildt, Brits Road to Rustenburg, Zeerust, Swartruggens, Mafikeng through Derby, Koster, Lichtenburg to Mafikeng Taxi Rank and back.
- 7.1.1.8. Ga-Rankuwa NU (Brits Rural) (Origin), Van Der Waldt & Bloed (Van Der Waldt & Bloed) (Destination) -BRCNWGUTA03(6201FP1000LF10047307)From Ga-Rankuwa Taxi Rank to Pretoria Taxi Rank via Rosslyn, Orchards, Wonderpark via Pretoria North, Wonderboom, Park Town, Marabastad to Pretoria Taxi Rank(Van Der Waldt Street) and return.

ALTERNATIVE 1 From Ga-rankuwa taxi rank through klerksoord, Wonderboom, D.F. Malan drive, Boom street, Schubart street, Paul Kruger street, Andries street, into Vermeulen street, Beatrix street, Du Toit street into Bloed street to Bloed Street taxi rank and back.

7.1.1.9. Ga-Rankuwa NU (Brits Rural) (Origin), Rietgat (Brits Rural) (Destination) -BRCNWGUTA04(6201FP6201FN00047431)From G arankuwa Hospitaal Taxi Rank through Zone1,2,3,4,5,6,7,8,9,17 Ga Rankuwa View (RDP), Hebron, Morula Sun, Morola View, Block B, through Loveday, Terminus, Walter garage, lebanon,molatlhegi,Manamelong, toMabopane Station ,G a Rankuwa Hospital via m17 into Ruth 1st through Block L Vilakazi or Total Garage through Block F to Rietgat Taxi Rank

- 7.1.1.1 Ga-Rankuwa NU (Brits Rural) (Origin), Mothutlung Taxi Rank(Brits) (Destination) -BRCNW09(6201FP60010C00047761)From Ga-Rankuwa Taxi Rank to Mothutlung Taxi Rank and return.
- 7.1.1.1 Ga-Rankuwa NU (Brits Rural) (Origin), Mabopane railway Station Taxi Rank(Brits) (Destination) -BRCNWGUTA10(6201FP6000ZC00047800)From Ga-rankuwa hospital taxi rank through Zones 1,2,3,4,5,6,7,8 and Ga-rankuwa Heights,Ga-rankuwa view (RDP)Hebron, Morula View,Block B through Lovedy street,Terminus to Walter Garage,Lebanon,Malatlheng,Manamelong School to Mabopane Railway Station taxi rank and back.

ALTERNATIVE

From Ga-rankuwa hospital taxi rank through M17, Soshanguve to Mabopane station taxi rank and back.

- 7.1.1.1 Ga-Rankuwa NU (Brits Rural) (Origin), Mafikeng Taxi Rank (Destination) -GPTSH(GUTA)4001(1201FP6000YX10152885)FROM GA-RANKUWA TAXI RANK TURN LEFT INTO PILANE STREET. PROCEED STRAIHGT AND TURN LEFT INTO KGWARE ROAD (M21), TURN RIGHT INTO (OLD N4) ROAD, PROCEED TO SPOORWEG R566,TURN RIGHT HERWOED(R511),TURN LEFT PIENAAR STREET,TURN LEFT DEWITS STREET INTO BRITS TAXI RANK OFFLOAD/LOAD BACK INTO RUGTER STREET, TURN RIGHT INTO(N4) PROCEEDTHROUGH SHELL ULTRA CITY MARIKANA TOLL PLAZA OFF RAMP(R30), NELSON MANDELA DRIVE,TURN RIGHT BOSCH STREET,PROCEED TURN LEFT.PRESS MBEKI STREET STRAIGHT INTO RUSTERNBURG TAXI RANK OFFLOAD /LOAD AND BACK INTO WATSONIA STREET, BACK INTO RUSTERNBURG KLOOF(N4), PROCEED STRAIGHT MOGWASE (R566)HIGHWAY LOST CITY (R566) PROCEED STRAIGHT INTO SWARTRUGENS (N4), TURN INTO (R509) PROCEED STRAIGHT TO TAXI RANK OFFLOAD, PROCEED STRAIGHT INTO (N4) HIGHWAY MAIN STREET TO MAFIKENG TURN LEFT GERRIT MARITS , TURN LEFT TO SHIPPART STREET (R49) TURN RIGHT INTO RISSIK STREET INTO MAFIKENG TAXI RANK AND RETURN THE SAME THE SAME ROUTE.
- 7.1.1.1 Ga-Rankuwa NU (Brits Rural) (Origin), Mafikeng Taxi Rank (Destination) -GPTSH(GUTA)4001A1(1201FP6000YX10152886)FROM GARANKUWA TAXI RANK THROUGH PILANE STREET TURN LEFT KGWARE ROAD ,JUMP OLD (N4) HIGHWAY ,DE WILD (R566) ROAD PROCEED STRAIGHT BRITS (R512) ROAD PROCEED STRAIGHT MARIKANA TOLL PLAZA ,PROCEED STRAIGHT RUSTERNBURG (R513) TURN LEFT KOSTER ROAD (R52) PROCEED STRAIGHT LICHTENBURG(R503) TURN RIGHT RISSIK STREET TURN RIGHT GERRIT MARITS(R18) DRIVE PROCEED STRAIGHT TURN LEFT ROOIGROUND (ITSOSENG)DRIVE TURN RIGHT BAKERVILLE (505) ROAD TURN RIGHT INTO SHIPPORT (R49) TURN LEFT INTO SLURRY ROAD INTO MAFIKENG TAXI RANK OFFLOAD/LOAD BACK INTO MOFOLO STREET LEFT INTO VALLEY STRAIGHT PROCEED TO MMABATHO TAXI RANK OFFLOAD/LOAD RETURN THE SAME ROUTE.
- 7.1.1.1 Ga-Rankuwa NU (Brits Rural) (Origin), Rustenburg Taxi Rank(Rustenburg) (Destination) -GPTSH(GUTA)4002(1201FP6000YJ10152887)FROM GARANKUWA TAXI RANK TURN LEFT INTO PILANE STREET TURN LEFT INTO KGWARI ROAD (M21),TURN RIGHT INTO DE WILD (R566) ROAD PROCEED STRAIGHT BOKFONTEIN STREET TURN LEFT(R30) ROAD TURN RIGHT INTO (N4) FREEWAY NEXT TO SHELL GARAGE POROCEED STRAIGHT MOOI NOOI TOLL PLAZA,PROCEED INTO (N4) HIGHWAY INTO (R30) ROAD TURN LEFT ENGINE GARAGE ,LEFT INTO NELSON MANDELA DRIVE, STRAIGHT BETWEEN TWO BP GARAGE TURN LEFT,INTO MALAN STREET LEFT INTO RUSTERNBURG TAXI RANK OFFLOAD/LOAD AND RETURN THE SAME ROUTE.
- 7.1.1.1 Ga-Rankuwa NU (Brits Rural) (Origin), Rustenburg Taxi Rank(Rustenburg) (Destination) -GPTSH(GUTA)4002A1(1201FP6000YJ10152888)FROM GARANKUWA TAXI RANK MOLOTLE STREET TURN LEFT PILANE STREET, TURN LEFT INTO KWARI ROAD(M21) PROCEED UP TO SKIETFONTEIN BUTCHERY TURN RIGHT INTO SILKAATSNEK STREET TURN LEFT XANADU ROAD(R512) PELINDABA TOLL PLAZA BROEDESTROOM ROAD(R512) TURN LEFT INTO (R512) TUNNEL PROCEED STRAIGHT NEXT TO IFAFA MALL TURN LEFT ECO-PARK STREET TURN RIGHT INTO (R512) TUNNEL PROCEED STRAIGHT NEXT TO IFAFA MALL TURN LEFT ECO-PARK STREET) TURN RIGHT WESTLAKE STREET PROCEED STRAIGHT INTO RIETFONTEIN(CHARLES STREET) TURN RIGHT INTO BYEKOS STREET (R514) BEETHOVEN STREET (R511) TURN LEFT RUSTERNBURG ROAD THEN INTO SCOTT STREET HAKUNA MATATA TUNNEL NEXT TO ENGINE GARAGE PROCEED STRAIGHT(R512) ROAD TYHEN INTO MOOI NOOI ROAD(R104),BUFFELSFONTEIN STREET INTO MAJAKANENI STREET STRAIGHT INTO ELANDSDRIF ROAD (R104) AND PROCEED ALONG (R104) INTO (N4) FREEWAY OFFRAMP.TURN INTO VALENCIA STREET(R24) TURN RIGHT WATERVAL ROAD (R30) TURN LEFT MOLEM STREET INTO NELSON MANDELA DRIVE TURN RIGHT MALAN STREET LEFT INTO RUSTERNBURG TAXI RANK OFFLOAD/LOAD RETURN THE SAME ROUTE.
- 7.1.1.1 Ga-Rankuwa NU (Brits Rural) (Origin), Brits Taxi Rank (Destination) -GPTSH(GUTA)4004(1201FP1000Z800152889)FROM GOERGE MUKHARI HOSPITAL TAXI RANK LOAD,TURN RIGHT INTO PILANE STREET AND LEFT PROCEED STRAIGHT AND TURN LEFT INTO KGWARE ROAD PROCEED AND TURN RIGHT INTO (R566) PROCEED STRAIGHT INTO INDUSTRIAL SITE TURN RIGHT INTO KROKODIL DRIFT AVENUE PROCEED AND TURN RIGHT INTO PIET-PRETORIUS STREET PROCEED AND TURN LEFT INTO TARF STREET PROCEED AND TURN LEFT INTO MARTHINUS RUS STREET DROP OFF PROCEED TURN RIGHT INTO BRITS HENDRICK VERWOED AVENUE PROCEED STRAIGHT AND TURN RIGHT INTO BRITS MAIN TAXI RANK DROP OFF GO BACK AND JOIN CROCODILE,TURN RIGHT PROCEED,TURN LEFT INTO PIENAAR STREET BRITS C.B.D DROP OFF PROCEED AND TURN LEFT INTO BEHRENSSTREET PROCEED TURN RIGHT INTO BEHRENS GARAGE ,TAXI RANK DROP OFF/LOAD TURN RIGHT INTO BEHRENS STREET TURN LEFT INTO RAILWAY STREET PROCEED AND TURN RIGHT INTO RAILWAY LINE,TURN LEFT INTO TOM STREET

PROCEED, STOP SIGN TURN INTO CAREL STREET PROCEED AND TURN LEFT INTO CROCODILE STREET PROCEED, ROBOT TURN RIGHT INTO HENDRIK VERWOED AVENUE GO BACK TO GARANKUWA USING THE SAME ROUTE.

- 7.1.1.1 Ga-Rankuwa NU (Brits Rural) (Origin), Mabopane railway Station Taxi Rank(Brits) (Destination) -GPTSH(GUTA)4005(1201FP1000ZC00152890)FROM GARANKUWA TAXI RANK, LOAD, TURN LEFT INTO MOLOTLEGI STREET, TURN RIGHT INTO GARANKUWA SHOPPING COMPLEX. DROPOFF/LOAD, TURN INTO Various ZONES (1,2,3,4,5,6,7,8,15RDP,16 & 20) TURN BACK INTO MOLOTLEGI STREET PROCEED AND TURN RIGHT INTO LUCAS MANGOPE DRIVE (M21) DROP OFF/LOAD PROCEED THROUGH TSUNAMI VILLAGE.DROP OFF/LOAD PROCEED INTO UNIT 17 DROP OFF/LOAD PROCEED INTO GARANKUWA INDUSTRIAL SITE DOP OFF/LOAD.PROCEED INTO HEBRON DROP OFF/LOAD PROCEED INTO ODI HOSPITAL DROP OFF/LOAD. PROCEED STRAIGHT WITH ODINBURG ROAD, PROCEED TO KLIPGAT TAXI RAK OFFLOAD, BACK TO ODINBURG ROAD TURN LEFT TO ODI PRESON STREET, TURN BACK INTO LUCAS MANGOPE DRIVE PROCEED INTO MORULA SUN DROP OFF/LOAD,PROCEED INTO MABOPANE TOWNSHIP DROP OFF/LOAD PROCEED TURN LEFT INTO LUCAS MANGOPE ROAD DROP OFF/LOAD PROCEED TO LEBANON STREET. TURN RIGHT INTO NGAKA MASEKO HIGH SCHOOL, DROP OFF/LOAD PROCEED TURN RIGHT MATHLENG STREET ,DROP OFF/LOAD PROCEED INTO SIAMISANG PRIMARY SCHOOL DROP OFF/LOAD. PROCEED AND TURN RIGHT AND LEFT DROP OFF/LOAD PROCEED INTO MABOPANE SHOPPING COMPLEX DROP OFF. PROCEED AND TURN RIGHT INTO MABOPANE STATION TAXI RANK.DROP OFF/LOAD TURN BACK THE SAME ROUTE TO GARANKUWA.
- 7.1.1.1 Ga-Rankuwa NU (Brits Rural) (Origin), BLOED STREET TAXI RANK (Destination) -GPTSH(GUTA)4007(1201FP1001O510152891)FROM GARANKUWA HOSPITAL TAXI RANK INTO PILANE PILANE STREET,TURN RIGHT INTO MOLOTLEGI,TURN RIGHT INTO(R566)ROSSLYN ROAD PROCEED STRAIGHT,TURN RIGHT INTO DOREEN ROAD(M20) SPAR COMPLEX.TURN LEFT TO DAAN DE WET NEL DRIVE INTO FIRST STREET TO PRETORIA NORTH INTO GERRIT MARITZ, TURN RIGHT KOOS DE LANEY DROP OFF/LOAD TURN LEFT PRESIDENT STEYN,TURN RIGHT TO RACHEL DE BEER STREET DROP OFF/LOAD,PAUL KRUGER TO WONDERBOOM DROP OFF/LOAD, DF MALAN(M1) DRIVE.TURN LEFT TO LAVENDER DRIVE,MAKRO TO LOUIS TRIECHARTT STREET, TO FRED NICHOLSON STREET, FRANCINAHSTREET, VOORTREKKER STREET, Y-JUNCTION,HF VERWOED STREET TO VOORTREKKER STREET(M5), DR SAVAGE STREET,SOUTPANSBERG STREET,BOOM STREET DROP OFF/LOAD AND TURN RIGHT INTO PRINSLOO STREET,TURN LEFT TO VAN DER WALDT STREET AND TO BLOED STREET TAXI RANK.
- 7.1.1.1 Ga-Rankuwa NU (Brits Rural) (Origin), Mothutlung Taxi Rank(Brits) (Destination) -GPTSH(GUTA)4003(1201FP10010C00152892)FROM GARANKUWA OK TAXI RANK,LOAD,TURN RIGHT AND LEFT INTO KGWARE ROAD PROCEED STRAIGHT INTO ZONE 16,JEALOUS DOWN TURN RIGHT PROCEED-STRAIGHT INTO MMAKAU DROP OFF AND LOAD,PROCEED STRAIGHT TO MOUMONG DROP OFF/LOAD TURN RIGHT INTO MOTHUTLUNG DROPOFF/LOAD,PROCEED TO ENGEN GARAGE TURN LEFT DROP OFF/LOAD. PROCEED STRAIGHT AND TURN RIGHT DROP OFF/ LOAD,PROCEED STRAIGHT TO STOP SIGN,TURN RIGHT DROP OFF/LOAD.PROCEED STRAIGHT BACK TO GARANKUWA SAME ROUTE.

1) AOGPGP0121143 2) MPHO MICHAEL SELETSWANE 4 8709185917083	 25 11TH AVENUEMIDAS AND QUARE STREET, HEBRON, TSHWANE, 0193 Ga-Rankuwa United Taxi
4) not available New OL	Association 5) 1 x 15 (Seating)
6)	Gazette Number: GPGTSHW827 (07 Apr 2017)

7.1.) Proposed List of Routes

7.1.1.) Minibus taxi-type service

- 7.1.1.1. GA-RANKUWA MAIN TAXI RANK (Origin), Bloed Street Taxi Rank(Pretoria) (Destination) -GPTSH(GUTA)4013(10021A10010O00202146)From Ga-rankuwa taxi rank to Pretoria Bloed Street Taxi rank via Rosslyn, Orchards, Chantelle, WonderPark, Tereza Park, PTA North, Wonderboom, Park town, DF Malan, Capital Park, Paul Kruger St, Andries St, Vermeulen St, Du Toit St, Bloed Street Taxi Rank and Back.
- 7.1.1.2. Ga-Rankuwa Taxi Rank(Ga-Rankuwa) (Origin), Van Der Waldt & Bloed (Van Der Waldt & Bloed) (Destination) -GPTSH(GUTA)4014(1000ZJ1000LF00202147)From Ga-Rankuwa taxi Rank to Pretoria Taxi Rank (Van der Walt Street) via Rosslyn, Orchards, WonderPark via R80, VanderHoff St, Marabastad to Pretoria Taxi Rank-Van Der Walt Street and return.ALTERNATIVE 1. From Ga-Rankuwa taxi Rank through Klersroord, Wonderboom, D.F. Malan drive, Boom Street, Schubart street, Paul Kruger, Andries street, into Vermeulen Street, Beatrix Street, Du Toit street into Bloed Street to Bloede Street Taxi Rank and Back.
- 7.1.1.3. Ga-Rankuwa NU (Brits Rural) (Origin), Mabopane railway Station Taxi Rank(Brits) (Destination) -BRCNWGUTA01(6201FP6000ZC00047262) From Ga- Rankuwa Taxi Rank to Mabopane Railway Station through Zones 1,2,3,4,5,6,7,8 Ga-Rankuwa Heights,Ga Rankuwa View (RDP)Hebron,Morula sun,Morula View,Block B through Loveday Street,Terminus to Walter Garage,Lebanon,Malatlheng,Manamelong School to Mabopne Railway Station and return Alternative

From Ga-Rankuwa Taxi Rank through M17 to Soshanguve and back.

- 7.1.1.4. Ga-Rankuwa NU (Brits Rural) (Origin), Brits Taxi Rank (Destination) BRCNWGUTA05(6201FP6000Z800047268)From Ga-Rankuwa Taxi Rank and areas within Ga-Rankuwa TLC jurisdiction to Brits through Mothutlung to Brits Taxi Rank through Brits Road to Zenex Garage turn right to Brits Taxi Rank and return.
- 7.1.1.5. Ga-Rankuwa NU (Brits Rural) (Origin), Rustenburg Taxi Rank(Rustenburg) (Destination) -BRCNWGUTA06(6201FP6000YJ10047269)From De-Wildt railway station to Rustenburg via Marikana
- 7.1.1.6. Ga-Rankuwa NU (Brits Rural) (Origin), Mafikeng Taxi Rank (Destination) -BRCNWGUTA07(6201FP6000YX10047271)From Garankuwa Taxi Rank,Kgware Road to De- Wildt,Brits Road to Rustenburg,Zeerust,Swartruggens,Mafikeng through Derby,Koster,Lichtenburg to Mafikeng Taxi Rank and back.
- 7.1.1.7. Ga-Rankuwa NU (Brits Rural) (Origin), Van Der Waldt & Bloed (Van Der Waldt & Bloed) (Destination) -BRCNWGUTA03(6201FP1000LF10047307)From Ga-Rankuwa Taxi Rank to Pretoria Taxi Rank via Rosslyn, Orchards, Wonderpark via Pretoria North, Wonderboom, Park Town, Marabastad to Pretoria Taxi Rank(Van Der Waldt Street) and return.

ALTERNATIVE 1 From Ga-rankuwa taxi rank through klerksoord, Wonderboom, D.F. Malan drive, Boom street, Schubart street, Paul Kruger street, Andries street, into Vermeulen street, Beatrix street, Du Toit street into Bloed street to Bloed Street taxi rank and back.

- 7.1.1.8. Ga-Rankuwa NU (Brits Rural) (Origin), Rietgat (Brits Rural) (Destination) -BRCNWGUTA04(6201FP6201FN00047431)From G arankuwa Hospitaal Taxi Rank through Zone1,2,3,4,5,6,7,8,9,17 Ga Rankuwa View (RDP),Hebron,Morula Sun,Morola View,Block B,through Loveday, Terminus,Walter garage, lebanon,molatlhegi,Manamelong, toMabopane Station ,G a Rankuwa Hospital via m17 into Ruth 1st through Block L Vilakazi or Total Garage through Block F to Rietgat Taxi Rank
- 7.1.1.9. Ga-Rankuwa NU (Brits Rural) (Origin), Mothutlung Taxi Rank(Brits) (Destination) -BRCNW09(6201FP60010C00047761)From Ga-Rankuwa Taxi Rank to Mothutlung Taxi Rank and return.
- 7.1.1.1 Ga-Rankuwa NU (Brits Rural) (Origin), Mabopane railway Station Taxi Rank(Brits) (Destination) -BRCNWGUTA10(6201FP6000ZC00047800)From Ga-rankuwa hospital taxi rank through Zones 1,2,3,4,5,6,7,8 and Ga-rankuwa Heights,Ga-rankuwa view (RDP)Hebron, Morula View,Block B through Lovedy street,Terminus to Walter Garage,Lebanon,Malatlheng,Manamelong School to Mabopane Railway Station taxi rank and back.

ALTERNATIVE From Ga-rankuwa hospital taxi rank through M17, Soshanguve to Mabopane station taxi rank and back.

- 7.1.1.1 Ga-Rankuwa NU (Brits Rural) (Origin), Mafikeng Taxi Rank (Destination) -GPTSH(GUTA)4001(1201FP6000YX10152885)FROM GA-RANKUWA TAXI RANK TURN LEFT INTO PILANE STREET. PROCEED STRAIHGT AND TURN LEFT INTO KGWARE ROAD (M21), TURN RIGHT INTO (OLD N4) ROAD, PROCEED TO SPOORWEG R566,TURN RIGHT HERWOED(R511),TURN LEFT PIENAAR STREET,TURN LEFT DEWITS STREET INTO BRITS TAXI RANK OFFLOAD/LOAD BACK INTO RUGTER STREET, TURN RIGHT INTO(N4) PROCEEDTHROUGH SHELL ULTRA CITY MARIKANA TOLL PLAZA OFF RAMP(R30), NELSON MANDELA DRIVE,TURN RIGHT BOSCH STREET,PROCEED TURN LEFT.PRESS MBEKI STREET STRAIGHT INTO RUSTERNBURG TAXI RANK OFFLOAD /LOAD AND BACK INTO WATSONIA STREET, BACK INTO RUSTERNBURG KLOOF(N4), PROCEED STRAIGHT MOGWASE (R566)HIGHWAY LOST CITY (R566) PROCEED STRAIGHT INTO SWARTRUGENS (N4), TURN INTO (R509) PROCEED STRAIGHT TO TAXI RANK OFFLOAD, PROCEED STRAIGHT INTO (N4) HIGHWAY MAIN STREET TO MAFIKENG TURN LEFT GERRIT MARITS , TURN LEFT TO SHIPPART STREET (R49) TURN RIGHT INTO RISSIK STREET INTO MAFIKENG TAXI RANK AND RETURN THE SAME THE SAME ROUTE.
- 7.1.1.1 Ga-Rankuwa NU (Brits Rural) (Origin), Mafikeng Taxi Rank (Destination) -GPTSH(GUTA)4001A1(1201FP6000YX10152886)FROM GARANKUWA TAXI RANK THROUGH PILANE STREET TURN LEFT KGWARE ROAD ,JUMP OLD (N4) HIGHWAY ,DE WILD (R566) ROAD PROCEED STRAIGHT BRITS (R512) ROAD PROCEED STRAIGHT MARIKANA TOLL PLAZA ,PROCEED STRAIGHT RUSTERNBURG (R513) TURN LEFT KOSTER ROAD (R52) PROCEED STRAIGHT LICHTENBURG(R503) TURN RIGHT RISSIK STREET TURN RIGHT GERRIT MARITS(R18) DRIVE PROCEED STRAIGHT TURN LEFT ROOIGROUND (ITSOSENG)DRIVE TURN RIGHT BAKERVILLE (505) ROAD TURN RIGHT INTO SHIPPORT (R49) TURN LEFT INTO SLURRY ROAD INTO MAFIKENG TAXI RANK OFFLOAD/LOAD BACK INTO MOFOLO STREET LEFT INTO VALLEY STRAIGHT PROCEED TO MMABATHO TAXI RANK OFFLOAD/LOAD RETURN THE SAME ROUTE.
- 7.1.1.1 Ga-Rankuwa NU (Brits Rural) (Origin), Rustenburg Taxi Rank(Rustenburg) (Destination) -GPTSH(GUTA)4002(1201FP6000YJ10152887)FROM GARANKUWA TAXI RANK TURN LEFT INTO PILANE STREET TURN LEFT INTO KGWARI ROAD (M21),TURN RIGHT INTO DE WILD (R566) ROAD PROCEED STRAIGHT BOKFONTEIN STREET TURN LEFT(R30) ROAD TURN RIGHT INTO (N4) FREEWAY NEXT TO SHELL GARAGE POROCEED STRAIGHT MOOI NOOI TOLL PLAZA,PROCEED INTO (N4) HIGHWAY INTO (R30) ROAD TURN LEFT ENGINE GARAGE ,LEFT INTO NELSON MANDELA DRIVE, STRAIGHT BETWEEN TWO BP GARAGE TURN

LEFT, INTO MALAN STREET LEFT INTO RUSTERNBURG TAXI RANK OFFLOAD/LOAD AND RETURN THE SAME ROUTE.

- 7.1.1.1 Ga-Rankuwa NU (Brits Rural) (Origin), Rustenburg Taxi Rank(Rustenburg) (Destination) -GPTSH(GUTA)4002A1(1201FP6000YJ10152888)FROM GARANKUWA TAXI RANK MOLOTLE STREET TURN LEFT PILANE STREET, TURN LEFT INTO KWARI ROAD(M21) PROCEED UP TO SKIETFONTEIN BUTCHERY TURN RIGHT INTO SILKAATSNEK STREET TURN LEFT XANADU ROAD(R512) PELINDABA TOLL PLAZA BROEDESTROOM ROAD(R512) TURN LEFT INTO (R512) TUNNEL PROCEED STRAIGHT NEXT TO IFAFA MALL TURN LEFT ECO-PARK STREET TURN RIGHT WESTLAKE STREET PROCEED STRAIGHT NEXT TO IFAFA MALL TURN LEFT ECO-PARK STREET) TURN RIGHT INTO BYEKOS STREET (R514) BEETHOVEN STREET (R511) TURN LEFT RUSTERNBURG ROAD THEN INTO SCOTT STREET HAKUNA MATATA TUNNEL NEXT TO ENGINE GARAGE PROCEED STRAIGHT(R512) ROAD TYHEN INTO MOOI NOOI ROAD(R104),BUFFELSFONTEIN STREET INTO MAJAKANENI STREET STRAIGHT INTO ELANDSDRIF ROAD (R104) AND PROCEED ALONG (R104) INTO (N4) FREEWAY OFFRAMP.TURN INTO VALENCIA STREET(R24) TURN RIGHT WATERVAL ROAD (R30) TURN LEFT MOLEM STREET INTO NELSON MANDELA DRIVE TURN RIGHT MALAN STREET LEFT INTO RUSTERNBURG TAXI RANK OFFLOAD/LOAD RETURN THE SAME ROUTE.
- 7.1.1.1 Ga-Rankuwa NU (Brits Rural) (Origin), Brits Taxi Rank (Destination) -GPTSH(GUTA)4004(1201FP1000Z800152889)FROM GOERGE MUKHARI HOSPITAL TAXI RANK LOAD,TURN RIGHT INTO PILANE STREET AND LEFT PROCEED STRAIGHT AND TURN LEFT INTO KGWARE ROAD PROCEED AND TURN RIGHT INTO (R566) PROCEED STRAIGHT INTO INDUSTRIAL SITE TURN RIGHT INTO KROKODIL DRIFT AVENUE PROCEED AND TURN RIGHT INTO PIET-PRETORIUS STREET PROCEED AND TURN LEFT INTO TARF STREET PROCEED AND TURN LEFT INTO MARTHINUS RUS STREET DROP OFF PROCEED TURN RIGHT INTO BRITS HENDRICK VERWOED AVENUE PROCEED STRAIGHT AND TURN RIGHT INTO BRITS MAIN TAXI RANK DROP OFF GO BACK AND JOIN CROCODILE,TURN RIGHT PROCEED,TURN LEFT INTO PIENAAR STREET BRITS C.B.D DROP OFF PROCEED AND TURN LEFT INTO BEHRENSSTREET PROCEED TURN RRIGHT INTO BEHRENS GARAGE ,TAXI RANK DROP OFF/LOAD TURN RIGHT INTO BEHRENS STREET TURN LEFT INTO RAILWAY STREET PROCEED AND TURN RIGHT INTO RAILWAY LINE,TURN LEFT INTO TOM STREET PROCEED,STOP SIGN TURN INTO CAREL STREET PROCEED AND TURN LEFT INTO CROCODILE STREET PROCEED,ROBOT TURN RIGHT INTO HENDRIK VERWOED AVENUE GO BACK TO GARANKUWA USING THE SAME ROUTE.
- 7.1.1.1 Ga-Rankuwa NU (Brits Rural) (Origin), Mabopane railway Station Taxi Rank(Brits) (Destination) -GPTSH(GUTA)4005(1201FP1000ZC00152890)FROM GARANKUWA TAXI RANK, LOAD, TURN LEFT INTO MOLOTLEGI STREET, TURN RIGHT INTO GARANKUWA SHOPPING COMPLEX. DROPOFF/LOAD, TURN INTO Various ZONES (1,2,3,4,5,6,7,8,15RDP,16 & 20) TURN BACK INTO MOLOTLEGI STREET PROCEED AND TURN RIGHT INTO LUCAS MANGOPE DRIVE (M21) DROP OFF/LOAD PROCEED THROUGH TSUNAMI VILLAGE DROP OFF/LOAD PROCEED INTO UNIT 17 DROP OFF/LOAD PROCEED INTO GARANKUWA INDUSTRIAL SITE DOP OFF/LOAD.PROCEED INTO HEBRON DROP OFF/LOAD PROCEED INTO ODI HOSPITAL DROP OFF/LOAD. PROCEED STRAIGHT WITH ODINBURG ROAD, PROCEED TO KLIPGAT TAXI RAK OFFLOAD, BACK TO ODINBURG ROAD TURN LEFT TO ODI PRESON STREET, TURN BACK INTO LUCAS MANGOPE DRIVE PROCEED INTO MORULA SUN DROP OFF/LOAD, PROCEED INTO MABOPANE TOWNSHIP DROP OFF/LOAD PROCEED TURN LEFT INTO LUCAS MANGOPE ROAD DROP OFF/LOAD PROCEED TO LEBANON STREET. TURN RIGHT INTO NGAKA MASEKO HIGH SCHOOL, DROP OFF/LOAD PROCEED TURN RIGHT MATHLENG STREET , DROP OFF/LOAD PROCEED INTO SIAMISANG PRIMARY SCHOOL DROP OFF/LOAD. PROCEED AND TURN RIGHT AND LEFT DROP OFF/LOAD PROCEED INTO MABOPANE SHOPPING COMPLEX DROP OFF. PROCEED AND TURN RIGHT INTO MABOPANE STATION TAXI RANK.DROP OFF/LOAD TURN BACK THE SAME ROUTE TO GARANKUWA.
- 7.1.1.1 Ga-Rankuwa NU (Brits Rural) (Origin), BLOED STREET TAXI RANK (Destination) -GPTSH(GUTA)4007(1201FP1001O510152891)FROM GARANKUWA HOSPITAL TAXI RANK INTO PILANE PILANE STREET,TURN RIGHT INTO MOLOTLEGI,TURN RIGHT INTO(R566)ROSSLYN ROAD PROCEED STRAIGHT,TURN RIGHT INTO DOREEN ROAD(M20) SPAR COMPLEX.TURN LEFT TO DAAN DE WET NEL DRIVE INTO FIRST STREET TO PRETORIA NORTH INTO GERRIT MARITZ, TURN RIGHT KOOS DE LANEY DROP OFF/LOAD TURN LEFT PRESIDENT STEYN,TURN RIGHT TO RACHEL DE BEER STREET DROP OFF/LOAD,PAUL KRUGER TO WONDERBOOM DROP OFF/LOAD, DF MALAN(M1) DRIVE.TURN LEFT TO LAVENDER DRIVE,MAKRO TO LOUIS TRIECHARTT STREET, TO FRED NICHOLSON STREET, FRANCINAHSTREET, VOORTREKKER STREET, Y-JUNCTION,HF VERWOED STREET TO VOORTREKKER STREET(M5), DR SAVAGE STREET,SOUTPANSBERG STREET,BOOM STREET DROP OFF/LOAD AND TURN RIGHT INTO PRINSLOO STREET,TURN LEFT TO VAN DER WALDT STREET AND TO BLOED STREET TAXI RANK.
- 7.1.1.1 Ga-Rankuwa NU (Brits Rural) (Origin), Mothutlung Taxi Rank(Brits) (Destination) -GPTSH(GUTA)4003(1201FP10010C00152892)FROM GARANKUWA OK TAXI RANK,LOAD,TURN RIGHT AND LEFT INTO KGWARE ROAD PROCEED STRAIGHT INTO ZONE 16,JEALOUS DOWN TURN RIGHT PROCEED-STRAIGHT INTO MMAKAU DROP OFF AND LOAD,PROCEED STRAIGHT TO MOUMONG DROP OFF/LOAD TURN RIGHT INTO MOTHUTLUNG DROPOFF/LOAD,PROCEED TO ENGEN GARAGE TURN LEFT DROP OFF/LOAD. PROCEED STRAIGHT AND TURN RIGHT DROP OFF/ LOAD,PROCEED STRAIGHT TO STOP SIGN,TURN RIGHT DROP OFF/LOAD.PROCEED STRAIGHT BACK TO GARANKUWA SAME ROUTE.

7.1.1.1 Ga-Rankuwa Zone1 (Ga Rankuwa) (Origin), Soshanguve (Northern Pretoria) (Destination) -

GPTSH(GUTA)4006(12062012055T00202094)GARĂNKUWA TAXI RANK TO SOSHANGUVE:FROM GARANKUWA TAXI RANK AND GEORGE MUKHARI HOSPITAL LOAD AND TURN LEFT PASS MEDUNSA AND MEDUNSA STATION.PROCEED AND TURN LEFT INTO (M17) DROP OFF/LOAD.PROCEED INTO EXTENSION 10 AND 11 DROP OFF/LOAD. PROCEED INTO T.T EXTENSION DROP OFF/LOAD. PROCEED INTO SOSHANGUVE EXT UU AND WW DROP OFF/LOAD. PROCEED TURN LEFT INTO BUITEKANT ROAD (LEBALENG) DROP OFF/LOAD PROCEED, TURN LEFT INTO SOSHANGUVE BLUE MAIN TAXI RANK DROP OFF/LOAD TURN BACK SAME ROUTE TO GARANKUWA TAXI RANK AND GEORGE MUKHARI HOSPITAL.

1) AOGPGP0121143 2) W MADISE 5812230990080 5	3) 560 GLENCO STREET, NELLMAPHUIS, SILVERTON, 0162 MAMELODI AMALGAMATED TAXI ASSOCIATION
4) not available New OL6)	5) 1 x 15 (Seating) Gazette Number: GPGTSHW827 (07 Apr 2017)

7.1.) Proposed List of Routes

7.1.1.) Minibus taxi-type service

7.1.1.1. DENNEBOOM\MAMELODI MAIN TAXI RANK (Origin), CENTURION TAXI RANK (Destination) -

GPTSH(MATA)1935(1001P91001KT00170561)ALTERNATIVE: From N1 turn left into Rigel Avenue, turn right into Rigel Avenue proceed straight and turn left into Nepture street proceed and turn left into Orion street and turn right into Muskejaad street proceed turn right into Cliff street proceed into Skilpal street proceed and turn left into Elephant street proceed and turn left into Cliff street.

Proceed and off rand into Delmas Road turn right into Hans strydom proceed and join M10 Sunderland Ridge turn left into Kruger Avenue turn right into Hofmeyer turn left into Botha Avenue proceed and turn right into M19 Cantonment Road.

Proceed and join Rabie proceed and turn left into Jean Avenue proceed and turn right into Hendrick Verwoed Avenue. Proceed and turn left into Embarkment road proceed and turn right into Gordon Hood and turn left into Heuwel Avenue proceed and turn right into Mike Crawford street proceed into Centurion taxi rank. RETURN ROUTE FROM CENTURION TO MAMELODI

Nellmapius to John Voster.

From Centurion main taxi rank proceed and turn right into South street proceed and turn right into Heuwel street proceed and turn left into John Voster proceed and turn left into Nellmapius road proceed straight pass R21 proceed and turn left into Delmas Road proceed and turn right into N1 north proceed and join N4 proceed and turn left into Water Meyer proceed and join Watloo Road proceed and turn right into Tsamaya Road, proceed and turn right into Denneboom main taxi rank.

7.1.1.2. Silverton (Old Pretoria Rd) (Origin), EASTLYN PLAZA MAIN TAXI RANK (Destination) -

GPTSH(MATA)1936(1000PH1001TZ00170565)From Silverton station on Moreleta street proceed straight towards west turn right into Dykor street proceed straight, turn left into Stormvoel street proceed straight turn right into Malgas road and turn left into East Lynn taxi rank. Drop off and load all the way.

B. From Silverton station on Moreleta street towards west proceed straight turn right into Cresswell street proceed turn left into koedoespoort street proceed straight into Baviaanspoort road and turn left into Malgas street and turn left into East Lynn taxi tank. Drop off and load all the way.

7.1.1.3. DENNEBOOM/MAMELODI EAST TAXI RANK (Origin), SOSHANGUVE (SOSHANGUVE) (Destination) -GPTSH(MATA)1936A(1001QA1000MW00170899)From Denneboom Taxi Rank in Mamelodi via Stormvoel Road into N1 High way join to Bakwena Platinum Road- join Mabopane High Way (R80) – join Commissioner Street- proceed and turn right into Buitekant Street – proceed and turn left into Rietgat Taxi Rank and back to Mamelodi using the same route off

loading only. From Rietgat Taxi rank in Soshanguve- turn right into Buitekant Street- proceed into Commissioner Street – join Mabopane High Way (R80) join Bakwena Platinum Road join N1 High Way into Stormvoel Road turn right into Denneboom Taxi rank off loading only and return back to Soshanguve using the same route. ALTERNATIVE ROUTE

From Denneboom Taxi Rank in Mamelodi turn left into Stormvoel road, proceed with Stormvoel road, turn right into N1 Pietersburg High Way proceed and turn left into Walmanstal R163 road proceed and turn right into Hammanskraal R101 road, turn right into Rooival R101 road proceed and turn right into Soutpans M35 road, proceed and turn left into Soshanguve road and turn right into Commissioner road proceed and turn right into Buitekant Street proceed and turn left into Rietgat Taxi Rank in Soshanguve and return using the same route(back to denneboom taxi rank) in Mamelodi.

- 7.1.1.4. MAMELODI EAST TEMPORARY ALLOCATED TAXI RANK (Origin), ROSSLYN MAIN TAXI RANK (Destination) -GPTSH(MATA)1931A1(10024D1001Q600170903)From Mamelodi East informal Taxi Rank join Baviaan Road proceed and turn left into Zambezi/ cullinan Road proceed, drop and load at Baviaanspoort, kameeldrift, Zambezi Shopping mall, kolonade, Sinoville proceed and turn right into Lavender road, turn left into Onderstepoort, proceed and pass Akasia proceed and join Brits Road proceed and join Rosslyn road proceed and turn left into Rosslyn Shopping Centre proceed and turn left into Rosslyn Taxi Rank drop and load all the way.
- 7.1.1.5. Silverton (Old Pretoria Rd) (Origin), Silverton (Old Pretoria Rd) (Destination) -

GPTSH(MATA)1937(1000PH1000PH00170570)FROM SILVERTON RAILWAY STATION TO AROUND SILVERTON AREA

From Silverton station on Moreleta street towards west proceed straight turn left into Cresswell street proceed turn right into Pretoria Road proceed straight turn left into Cussonia street proceed straight turn left into Onida street proceed join Fakkel street proceed straight turn left into Moreleta street to Silverton station load and off load. Drop off and load all the way.

B. From Silverton station on Moreleta street toward west into Dykor street proceed straight turn left into Pretoria street proceed and turn right into Fakkel street proceed and turn left into President street proceed straight turn left into Van wyk street proceed straight turn left into Jansmyn street proceed and turn right into Fountain street proceed turn left into Moreleta street. Proceed up to Silverton station informal taxi rank, drop off and load all the way.

7.1.1.6. DENNEBOOM\MAMELODI MAIN TAXI RANK (Origin), DE LA REY (Lyttleton Manor) (Destination) -

GPTSH(MATA)1938(1001P91372YD00170574)ALTERNATIVE

From Denneboom – Simon Ver Mooten turn left proceed – drop and load on corner Hans Strydom (M10) and R104 (Bronkhorstpruit) proceed straight drop and load into Mooiplaas A.H. proceed into Pienaarspoort A.H. area drop and load proceed and turn right on R515 (R25) Kempton park.

Proceed into Bapsfontein A.H. Road. Proceed drop & load in Donkerhoek A.H. area proceed drop/load in Boschkop A.H. area proceed drop/load in Kanana informal settlement area.

Proceed and turn left into R25 drop/load on Rietfontein A.H. area proceed drop/load in Dorstfontein A.H. area proceed drop/load in Vaalbank A.H. area. Proceed and turn left into Dela Ray street proceed turn right into Lamhan street informal taxi rank.

Return the same route drop off and load all the way.

RETURN ROUTE

From Onbekend informal taxi rank proceed straight on R25 Bronkhorstpruit Road proceed and pass corner M6 and R25 informal taxi rank proceed on R25 north and turn left into R515 (R25) proceed and turn left into R104 proceed and turn right into Hans Strydom proceed into Mamelodi East taxi rank drop off and load all the way.

7.1.1.7. DENNEBOOM STATION MAIN TAXI RANK (Origin), DENNILTON MAIN TAXI RANK* (Destination) -GPSTH(MATA)1933 (1001MY10020G00170533)FROM DENNEBOOM/ MAMELODI EAST TAXI RANK LOAD, TURN RIGHT INTO TSAMAYA ROAD, PROCEED AND TURN LEFT INTO BAVIAAN ROAD, PROCEED STRAIGHT AND JOIN MOLOTO, PROCEED AND PASS MOLOTO VILLAGE, PROCEED AND TURN LEFT INTO KWAMHLANGA TAXI RANK, OFF LOAD AND RETURN BACK TO MOLOTO ROAD, PROCEED AND TURN RIGHT INTO DENNILTON ROAD, PROCEED AND OFFF LOAD AT MOTHETSI SHOPPING CENTER, PHILADELPHIA HOSPITAL, TURN RIGHT INTO VERINA ROAD, TURN LEFT INTO DENNILTON TAXI RANK, OFFLOAD AND LOAD.

RETURN BACK SAME ROUTE TO DENNEBOOM /MAMELODI EAST TAXI RANK.

- 7.1.1.8. DENNEBOOM STATION MAIN TAXI RANK (Origin), Gapamadi (Greater Groblersdal Rural) (Destination) -GPSTH(MATA)1934 (1001MY52096L10170534)DENNEBOOM /MAMELODI EAST TAXI RANK. GA-GAPANE MAIN TAXI RANK FROM DENNEBOOM/MAMELODI EAST TAXI RANK, LOAD, TURN LEFT INTO TSAMAYA ROAD, PROCEED STRAIGHT AND JOIN STORMVOEL ROAD, TURN RIGHT INTO N1 NORTH, OFFRAMP INTO TZANEEN ROAD, PROCEED AND PASS PIETERSBURG, TURN RIGHT INTO SOLOMON DALE ROAD, PROCEED AND PASS MOEKETSI RAILWAY STATION, JOIN DUIWELKLOOF ROAD, TURN LEFT INTO MODJADJI DRIVE , TURN LEFT INTO GA-KGAPANE MAIN TAXI RANK. OFF-LOAD AND LOAD. RETURN BACK SAME ROUTE TO DENNEBOOM /MAMELODI EAST TAXI RANK.
- 7.1.1.9. DENNEBOOM/MAMELODI EAST TAXI RANK (Origin), MARABASTAD VIA GEZINA/SOUTPAN/CHAMBELIN (Destination) - GPTSHMATA1903A1(1001MY1001IF00052044)FROM DENNEBOOM TAXI RANK, LOAD, TURN LEFT INTO TSAMAYA ROAD, PROCEED TO STORMVOEL, PROCEED AND TURN LEFT INTO SOUTPAN ROAD, PROCEED TO BLOED STREET, OFFLOAD ONLY, TURN RIGHT INTO JERUSALEM STREET, PROCEED AND ENTER JERUSALEM TAXI RANK, OFFLOAD AND LOAD ALL THE WAY.

RETURN ROUTE:

FROM JERUSALEM TAXI RANK, LOAD, TURN RIGHT INTO BOOM STREET, PROCEED TO DR SALVAGE, PROCEED TO SOUTPAN ROAD, PROCEED AND TURN LEFT INTO SOUTPAN, PROCEED INTO MICHAEL BRINK, PROCEED TO STORMVOEL, PROCEED TO MASAKHANE ROAD, PROCEED AND TURN RIGHT INTO ZASM STREET, TURN RIGHT INTO MASAKHANE STREET, PROCEED AND ENTER DENNEBOOM TAXI RANK, OFFLOAD AND LOAD ALL THE WAY.

7.1.1.1 DENNEBOOM STATION MAIN TAXI RANK (Origin), BOSMAN STATION TAXI RANK (Destination) -GPTSHMATA1902(1001MY1001K100052041)FROM DENNEBOOM STATION MAIN TAXI RANK, LOAD, PROCEED STRAIGHT INTO MASAKHANE ROAD, PROCEED STRAIGHT INTO WATLOO ROAD, PROCEED STRAIGHT INTO WATERMEYER ROAD, PROCEED AND TURN RIGHT INTO N4 WEST, PROCEED STRAIGHT INTO PRETORIUS STREET, PROCEED AND TURN LEFT INTO GORDON ROAD, LOAD AND OFFLOAD, PROCEED AND TURN RIGHT INTO DUNCAN STREET, OFFLOAD ONLY, PROCEED AND TURN RIGHT INTO LYNWOOD ROAD, LOAD AND OFFLOAD, PROCEED AND TURN RIGHT INTO PARK STREET, OFFLOAD, PROCEED AND PASS LOFTUS STADIUM, PROCEED AND TURN LEFT INTO ANDRIES STREET OFFLOAD PROCEED AND TURN RIGHT INTO BOSMAN STATION MAIN TAXI RANK, LOAD AND OFFLOAD.

RETURN USING SAME ROUTE:

7.1.1.1 DENNEBOOM STATION MAIN TAXI RANK (Origin), PRETORIA BLOED STREET MAIN TAXI RANK (Destination) -GPTSHMATA1901(1001MY1001OL00052037)FROM DENNEBOOM/MAMELODI EAST TAXI RANK, LOAD, TURN LEFT INTO TSAMAYA ROAD,PROCEED TO WATLOO ROAD, TURN RIGHT INTO OLD PRETORIA ROAD, PROCEED INTO CHURCH STREET, PROCEED AND TURN LEFT INTO PRINSLOO STREET,TURN RIGHT INTO PRETORIUS STREET, TURN RIGHT INTO VANDER WALT STREET, PROCEED AND TURN RIGHT INTO BLOED STREET TAXI RANK, OFFLOAD AND LOAD. OFFLOAD AND LOAD ALL THE WAY.

RETURN ROUTE:

FROM BLOED STREET MAIN TAXI RANK, LOAD, TURN RIGHT INTO PRINSLOO STREET, PROCEED AND TURN LEFT INTO VERMELEUN STREET, PROCEED INTO CHURCH STREET, PROCEED TO OLD PRETORIA ROAD, PROCEED AND TURN LEFT INTO WATLOO ROAD, TURN INTO ZASM STREET, TURN INTO MASAKHANE ROAD, PROCEED AND ENTER DENNEBOOM/ MAMELODI EAST TAXI RANK, OFFLOAD AND LOAD ALL THE WAY.

7.1.1.1 DENNEBOOM\MAMELODI MAIN TAXI RANK (Origin), PRETORIA CBD (Destination) -GPTSHMATA1901A1(1001MY1001OL00052038)ALTERNATIVE 1.

FROM DENNEBOOM STATION MAIN TAXI RANK, PROCEED AND JOIN PRETORIUS STREET, COLBAYN, PROCEED AND TURN LEFT INTO HEMILTON ROAD, TURN RIGHT IN EASLYN STREET, PROCEED TO SUNNYSIDE, JOIN SKINNER STREET, TURN RIGHT VAN DER WALT STRET, PROCEED INTO BLOED STREET, PROCEED TO BLOED STREET MAIN TAXI RANK, OFFLOAD ONLY,

RETURN ROUTE:

FROM BLOED STREET MAIN TAXI RANK, TURN RIGHT INTO BOOM STREET, TURN RIGHT INTO PRINSLOO STREET, LOAD, PROCEED AND TURN LEFT INTO SCHOEMAN STREET, PROCEED STRAIGHT INTO N4 EAST, TURN LEFT INTO WATERMEYER STREET, PROCEED STRAIGHT INTO WATLOO ROAD, PROCEED AND TURN LEFT INTO ZASM STREET, PROCEED AND TURN RIGHT INTO MASAKHANE STREET, PROCEED AND ENTER DENNEBOOM STATION MAIN TAXI RANK. OFFLOAD AND LOAD.

7.1.1.1 DENNEBOOM/MAMELODI EAST TAXI RANK (Origin), BROOKLYN TAXI RANK (Destination) -

GPTSHMATA1925(1001MY1000L300052119) FROM DENNEBOOM/MAMELODI EAST TAXI RANK LOAD, PROCEED AND JOIN MASAKHANE ROAD, PROCEED AND JOIN SIMON VER MOOTEN ROAD DROP OFF AND LOAD, PROCEED AND TURN RIGHT INTO N4, TO PRETORIA, PROCEED AND TURN LEFT INTO GORDON ROAD DROP OFF AND LOAD, PROCEED AND JOIN DUNCAN ROAD DROP OFF AND LOAD, PROCEED UPTO BROOKLYN SHOPPING CENTRE TAXI RANK DROP OFF AND LOAD.

RETURN ROUTE:

FROM BROOKLYN SHOPPING CENTRE TAXI RANK LOAD, PROCEED INTO DUNCAN STREET, PROCEED AND TURN RIGHT INTO LYNWOOD ROAD DROP OFF AND LOAD, PROCEED AND TURN LEFT INTO LYNBURN ROAD DROP OFF AND LOAD, PROCEED TURN RIGHT INTO WATER MEYER STREET DROP OFF AND LOAD, PROCEED AND JOIN WATLOO ROAD, TURN LEFT INTO ZASM ROAD, PROCEED STRAIGHT INTO DENNEBOOM/MAMELODI EAST TAXI RANK.

7.1.1.1 DENNEBOOM/MAMELODI EAST TAXI RANK (Origin), WOODLOANDS/MORELETA EAST TEMPORARY ALLOCATED TAXI RANK (Destination) - GPTSHMATA1923(1001MY1205MW00052116)FROM DENNEBOOM/MAMELODI EAST TAXI RANK LOAD, PROCEED AND JOIN MASAKHANE ROAD, TURN LEFT INTO SIMON VER MOOTEN ROAD DROP OFF AND LOAD, PROCEED AND TURN LEFT INTO OLD PRETORIA ROAD DROP OFF AND LOAD, PROCEED TURN RIGHT INTO LIBERTAS ROAD DROP OFF AND LOAD, PROCEED TURN RIGHT INTO LIBERTAS ROAD DROP OFF AND LOAD, PROCEED TURN RIGHT INTO LIBERTAS ROAD DROP OFF AND LOAD, PROCEED TURN RIGHT INTO STELLENBERG AVENUE DROP OFF AND LOAD, PROCEED AND TURN LEFT INTO OLYMPUS DRIVE DROP OFF AND LOAD, PROCEED AND JOIN DEVILLE BOIS MARVIL DRIVE DROP OFF AND LOAD, PROCEED AND PROCEED AND PROCEED AND TURN LEFT INTO OLYMPUS DRIVE DROP OFF AND LOAD, PROCEED AND JOIN DEVILLE BOIS MARVIL DRIVE DROP OFF AND LOAD, PROCEED STRAIGHT UPTO OLIVEWOOD CENTRE DROP OFF AND LOAD, PROCEED STRAIGHT UPTO OLIVEWOOD CENTRE DROP OFF AND LOAD, PROCEED STRAIGHT UPTO ELARDUS PARK SHOPPING CENTRE DROP OFF AND LOAD.

RETURN BACK THE SAME ROUTE, DROP OFF AND LOAD.

7.1.1.1 DENNEBOOM/MAMELODI EAST TAXI RANK (Origin), CONSTANTIA PARK TEMPORARY ALLOCATED TAXI RANK (Destination) - GPTSHMATA1921(1001MY1205OE00052114)FROM DENNEBOOM/MAMELODI EAST TAXI RANK LOAD, PROCEED AND JOIN MASAKHANE ROAD, PROCEED AND JOIN SIMON VER MOOTEN ROAD DROP OFF AND LOAD, PROCEED AND TURN RIGHT INTO LYNWOOD ROAD DROP OFF AND LOAD, PROCEED AND TURN LEFT INTO GENERAL LOUIS BOTHA AVENUE DROP OFF AND LOAD, PROCEED STRAIGHT AND TURN LEFT INTO ATTER BURY ROAD DROP OFF AND LOAD, PROCEED TURN RIGHT INTO JAQUELINE STREET DROP OFF AND LOAD, PROCEED TURN LEFT INTO SERENE STREET DROP OFF AND LOAD, PROCEED AND TURN LEFT INTO SERENE STREET DROP OFF AND LOAD, PROCEED AND TURN LEFT INTO SERENE STREET DROP OFF AND LOAD, PROCEED AND TURN LEFT INTO SERENE STREET DROP OFF AND LOAD, PROCEED AND TURN LEFT INTO SERENE STREET DROP OFF AND LOAD, PROCEED AND TURN LEFT INTO SERENE STREET DROP OFF AND LOAD, PROCEED AND TURN LEFT INTO SERENE STREET DROP OFF AND LOAD, PROCEED AND TURN LEFT INTO SERENE STREET DROP OFF AND LOAD, PROCEED AND TURN LEFT INTO DIVERNOY STREET DROP OFF AND LOAD, PROCEED AND TURN LEFT INTO DIVERNOY STREET DROP OFF AND LOAD, PROCEED AND TURN LEFT INTO DIVERNOY STREET DROP OFF AND LOAD.

RETURN BACK THE SAME ROUTE, DROP OFF AND LOAD.

7.1.1.1 DENNEBOOM STATION MAIN TAXI RANK (Origin), SANDS\KUBONE TEMPORARY ALLOCATED TAXI RANK (Destination) - GPTSHMATA1914(1001MY138AP600052094)FROM DENNEBOOM STATION MAIN TAXI RANK .TURN LEFT INTO TSAMAYA ROAD ,TURN RIGHT INTO MAKHUBELA STREET,DROP OFF AND LOAD ,JOIN KUBONE STREET,PROCEED INTO H.M PITJE STREET,TURN LEFT INTO TSOMO STREET DROP OFF AND LOAD,PROCEED TO BALEBOGENG CENTRE,DROP OFF AND LOAD.

RETURN BACK USING THE SAME ROUTES.

7.1.1.1 DENNEBOOM/MAMELODI EAST TAXI RANK (Origin), WATERKLOOF VIA HYPERAMA (INFORMALTAXI RANK) (Destination) - GPTSHMATA1917(1001MY1205O400052097)FROM DENNEBOOM/MAMELODI EAST TAXI RANK LOAD, PROCEED INTO MASAKHANE ROAD, DROP OFF AND LOAD PROCEED AND JOIN WATLOO ROAD, DROP OFF AND LOAD, PROCEED AND JOIN WATER MEYER STREET, DROP OFF AND LOAD, TURN LEFT INTO GLENWOOD ROAD, DROP OFF AND LOAD PROCEED AND TURN RIGHT INTO INGERSOL ROAD DROP OFF AND LOAD, PROCEED AND JOIN LOIS AVENUE DROP OFF AND LOAD, PROCEED STRAIGHT AND TURN RIGHT INTO HYPERAMA SHOPPING CENTRE DROP OFF AND LOAD.

RETURN BACK THE SAME ROUTE TO DENNEBOOM/ MAMELODI EAST TAXI RANK DROP OFF AND LOAD.

7.1.1.1 DENNEBOOM/MAMELODI EAST TAXI RANK (Origin), ERASMUS KLOOF TAXI RANK (Destination) -GPTSHMATA1919(1001MY10011Q00052099)FROM DENNEBOOM/MAMELODI EAST TAXI RANK LOAD, PROCEED INTO MASAKHANE ROAD, TURN LEFT INTO SIMON VER MOOTEN ROAD DROP OFF AND LOAD, PROCEED STRAIGHT AND TURN LEFT INTO LYNWOOD ROAD DROP OFF AND LOAD, TURN RIGHT INTO HANS STRYDOM ROAD DROP OFF AND LOAD, PROCEED AND TURN LEFT INTO DELFY STREET DROP OFF AND LOAD, PROCEED AND TURN RIGHT INTO RUBEN STEIN ROAD DROP OFF AND LOAD, PROCEED STRAIGHT INTO ERASMUS KLOOF TAXI RANK DROP OFF AND LOAD.

RETURN BACK THE SAME ROUTE, AND DROPPING OFF AND LOAD.

7.1.1.1 DENNEBOOM/MAMELODI EAST TAXI RANK (Origin), SILVERLAKE TEMORARY ALLOCATED TAXI RANK (Destination) - GPTSHMATA1920A1(1001MY1000MM00052113)FROM DENNEBOOM/MAMELODI EAST TAXI RANK LOAD, PROCEED INTO MASAKHANE ROAD, PROCEED AND JOIN SIMON VER MOOTEN ROAD DROP OFF AND LOAD, PROCEED AND TURN LEFT INTO OLD PRETORIA ROAD DROP OFF AND LOAD, PROCEED AND TURN RIGHT INTO LIBERTAS ROAD DROP OFF AND LOAD, PROCEED AND TURN LEFT INTO STELLENBERG ROAD DROP OFF AND LOAD, PROCEED AND PASS HANSDRIJDOM ROAD, PROCEED INTO TRADE CENTRE DROP OFF AND LOAD.

RETURN BACK THE SAME ROUTE, DROP OFF AND LOAD.

7.1.1.2 DENNEBOOM/MAMELODI EAST TAXI RANK (Origin), SILVERLAKE TEMORARY ALLOCATED TAXI RANK (Destination) - GPTSHMATA1920(1001MY1000MM00052112)FROM DENNEBOOM/MAMELODI EAST TAXI RANK LOAD, PROCEED AND JOIN MASAKHANE ROAD, PROCEED AND JOIN SIMON VER MOOTEN ROAD DROP OFF AND LOAD, PROCEED AND TURN LEFT INTO LYNWOOD ROAD DROP OFF AND LOAD, PROCEED AND PASS HANSDRIJDOM ROAD, PROCEED STRAIGHT INTO SILVERLAKE TEMPORARY ALLOCATED TAXI RANK DROP OFF AND LOAD.

RETURN

FROM SILVERLAKE TEMPORARY ALLOCATED TAXI RANK LOAD, PROCEED AND JOIN LYNWOOD ROAD, PROCEED STRAIGHT AND TURN RIGHT INTO SIMON VER MOOTEN ROAD DROP OFF AND LOAD, PROCEED AND JOIN ZASAM STREET DROP OFF AND LOAD, PROCEED AND TURN RIGHT INTO MASAKHANE ROAD, PROCEED INTO DENNEBOOM/MAMELODI EAST TAXI RANK.

7.1.1.2 DENNEBOOM/MAMELODI EAST TAXI RANK (Origin), WATERKLOOF VIA LYNWOOD ROAD (BROOKLYN SHOPPING CENTRE) (Destination) - GPTSHMATA1918(1001MY1205O400052098)FROM DENNEBOOM/MAMELODI EAST TAXI RANK LOAD, PROCEED INTO MASAKHANE ROAD, PROCEED AND JOIN WATLOO ROAD, PROCEED AND JOIN WATER MEYER ROAD DROP OFF AND LOAD, PROCEED AND JOIN LYNBURG STREET DROP OFF AND LOAD, PROCEED AND TURN LEFT INTO GLENWOOD ROAD DROP OFF AND LOAD, TURN RIGHT INTO LYNWOOD ROAD DROP OFF AND LOAD, PROCEED STRAIGHT AND TURN LEFT INTO DUNCAN ROAD DROP OFF AND LOAD, TURN LEFT INTO CROWN STREET DROP OFF AND LOAD, PROCEED AND TURN RIGHT INTO BROOKLYN SHOPPING CENTRE DROP OFF AND LOAD.

RETURN BACK THE SAME ROUTE, DROP OFF AND LOAD.

7.1.1.2 DENNEBOOM STATION MAIN TAXI RANK (Origin), NEW ROAD\B3 TEMPORARY ALLOCATED TAXI RANK (Destination) - GPTSHMATA1915(1001MY13743Y00052095)FROM DENNEBOOM STATION MAIN TAXI RANK LOAD, TURN LEFT INTO TSAMAYA ROAD, TURN RIGHT INTO MAKHUBELA STREET, DROP OFF AND LOAD, TURN LEFT INTO SHABANGU STREET, DROP OFF AND LOAD, TURN RIGHT INTO SIBANDA STREET, DROP OFF AND LOAD, PROCEED AND TURN RIGHT INTO MASEHLE STREET, DROP OFF AND LOAD, TURN RIGHT INTO KUBONE STREET, DROP OFF AND LOAD,

RETURN

FROM KUBONE STREET, PROCEED INTO MAKHUBELA STREET, DROP OFF AND LOAD, PROCEED AND TURN LEFT INTO TSAMAYA ROAD, DROP OFF AND LOAD, TURN RIGHT INTO DENNEBOOM STATION MAIN TAXI RANK.DROP OFF AND LOAD.

7.1.1.2 DENNEBOOM STATION MAIN TAXI RANK (Origin), SANDS\MASEKO TEMPORARY ALLOCATED TAXI RANK (Destination) - GPTSHMATA1913(1001MY138EEQ00052086)FROM DENNEBOOM STATION MAIN TAXI RANK .TURN RIGHT INTO TSAMAYA ROAD PROCEED AND TURN LEFT INTO DR REBEIRO DRIVE, TURN RIGHT INTO SHABANGU STREET, AND PROCEED PASS MASEKO SHOPPING CENTRE, PROCEED AND JOIN TSOMO STREET, TURN LEFT INTO SIBANDA STREET, DROP OFF AND LOAD PROCEED TO WATERKLOOF STREET.THEN JOIN TSAMAYA ROAD, DROP OFF AND LOAD, THE PROCEED TO DENNEBOOM STATION MAIN TAXI RANK,

RETURN BACK USING THE SAME ROUTES.

7.1.1.2 DENNEBOOM STATION MAIN TAXI RANK (Origin), PHASE 5\RDP\LUSAKA\EXT1\EXT 5 TEMPORARY ALLOACTED TAXI RANK (Destination) - GPTSHMATA1911(1001MY1205RN00052079)FROM DENNEBOOM STATION MAIN TAXI RANK .TURN RIGHT INTO TSAMAYA ROAD PROCEED AND TURN RIGHT INTO SHILOBANE STREET DROP OFF AND LOAD,PROCEED TURN LEFT INTO HANS STRYDOM ROAD,PROCEED AND TURN RIGHT INTO HECTOR PIETERSON DRIVE DROP OFF AND LOAD.

RETURN BACK USING THE SAME ROUTES.

7.1.1.2 NELLMAPIUS MAIN TAXI RANK (Origin), PRETORIA BLOED STREET MAIN TAXI RANK (Destination) -GPTSHMATA1907(1000PN1001OL00052072)FROM NELLMIPIUS TAXI RANK, LOAD, PROCEED INTO ALWYN STREET, TURN RIGHT INTO OLD PRETORIA ROAD, PROCEED AND TURN LEFT INTO WATERMEYER ROAD, PROCEED AND TURN RIGHT INTO N4 WEST, PROCEED TO PRETORIA STREET, PROCEED AND TURN RIGHT INTO BEATRICE STREET, PROCEEDAND TURN LEFT INTO DR SALVAGE ROAD, PROCEED TO BLOED STREET, OFFLOAD AND LOAD ALL THE WAY.

RETURN ROUTE:

FROM BLOED STREET, LOAD, TURN RIGHT INTO BOOM STREET, PROCEED AND TURN RIGHT INTO PRINSLOO STREET, PROCEED AND TURN RIGHT INOT PRINSLOO STREET, PROCEED AND TURN LEFT INTO WATERMEYER ROAD, PROCEED AND TURN RIGHT INTO PRETORIA ROAD, PROCEED AND TURN LEFT INTO ALWYN STREET, PROCEED AND ENTER NELLMAPIUS TAXI RANK, OFFLOAD AND LOAD ALL THE WAY.

7.1.1.2 DENNEBOOM STATION MAIN TAXI RANK (Origin), BUFFERZONE/IKAGENG/PHOMOLONG/MAMELODI EXTENSION 6 TEMPORARY ALLOCATED TAXI RANK (Destination) -GPTSHMATA1908(1001MY1000GX00052074)FROM DENNEBOOM STATION MAIN TAXI RANK, LOAD, TURN RIGHT INTO TSAMAYA ROAD PROCEED INTO SERAPENG STREET, PASS MAMELODI DAY HOSPITAL PROCEED ,TURN LEFT INTO MOTIMALENYORA STREET, DROP OFF AND LOAD,PROCEED AND TURN RIGHT INTO POLOMETSI STREET, DROP OFF AND LOAD,TURN RIGHT INTO MOLOKOLOKO STREET DROP OFF AND LOAD ,PROCEED TURN RIGHT INTO HINTER LAND DRIVE,PROCEED AND PASS HANS STRYDOM ROAD, DROP OFF AND LOAD,PROCEED AND CHANGE INTO MOHWELERENG STREET PROCEED UP TO HANS STRYDOM ROAD DROP OFF AND LOAD.

RETURN BACK USING THE SAME ROUTES LOAD.

7.1.1.2 DENNEBOOM STATION MAIN TAXI RANK (Origin), LION BRIDGE\MOTIMALENYORA\EXT 4 TEMPORARY ALLOCATED TAXI RANK (Destination) - GPTSHMATA1910(1001MY1001MY00052076)FROM DENNEBOOM STATION MAIN TAXI RANK .TURN RIGHT INTO TSAMAYA ROAD PROCEED AND TURN RIGHT INTO PHIRI STREET PROCEED TURN LEFT INTO HINTER LAND DRIVE PROCEED AND TURN LEFT INTO BROADWAY DRIVE ,PROCEED AND JOIN PHATUDI STREET,PROCEED TURN LEFT INTO TSAMAYA ROAD ,PROCEED NAD TURN LEFT INTO THE DENNEBOOM MAIN TAXI RANK.DROP OFF AND LOAD.

- 7.1.1.2 DENNEBOOM STATION MAIN TAXI RANK (Origin), MAHUBE\EXT10\EXT17 TEMPORARY ALLOCATED TAXI RANK (Destination) - GPTSHMATA1912(1001MY1000NP00052081)FROM DENNEBOOM STATION MAIN TAXI RANK .TURN RIGHT INTO TSAMAYA ROAD PROCEED AND TURN RIGHT INTO MALULEKE STREET, JOIN HANS STRYDOM,TURN LEFT IN TSAMAYA ROAD PROCEED AND TURN LEFT INTO DENNEBOOM STATION MAIN TAXI RANK.
- 7.1.1.2 DENNEBOOM STATION MAIN TAXI RANK (Origin), SHELL GARAGE\PHOMOLONG\EXT 6 TEMPORARY ALLOCATED TAXI RANK (Destination) - GPTSHMATA1909(1001MY1000GX00052075)FROM DENNEBOOM STATION MAIN TAXI RANK, LOAD, TURN RIGHT INTO TSAMAYA ROAD PROCEED AND TURN RIGHT INTO HINTER LAND DRIVE PROCEED AND PASS HANS STRYDOM ROAD, DROP OFF AND LOAD,PROCEED AND CHANGE INTO MOHWELERENG STREET PROCEED UP TO HANS STRYDOM ROAD DROP OFF AND LOAD.

RETURN1:

FROM MAHWELERENG TURN LEFT INTO HANS STRYDOM ROAD, PROCEED TURN RIGHT INTO HINTER LAND DRIVE, PROCEED TURN LEFT INTO TSAMAYA ROAD PROCEED TURN LEFT INTO DENNEBOOM MAIN TAXI RANK, DROP OFF AND LOAD.

7.1.1.3 NELLMAPIUS MAIN TAXI RANK (Origin), PRETORIA BLOED STREET MAIN TAXI RANK (Destination) -GPTSHMATA1907A1(1000PN10010L00052073)FROM NELLMIPIUS TAXI RANK, LOAD, PROCEED ALWYN STREET, TURN RIGHT INTO OLD PRETORIA ROAD, PROCEED TRURN RIGHT INTO SILVERTON OAKLAND ROAD, PROCEED TO STORMVOEL ROAD, PROCEED TO MICHAEL BRINK ROAD, PROCEED AND TURN LEFT INTO H.F. VERWOED DRIVE, PROCEED AND TURN RIGHT INTO DOCTOR SAVAGE ROAD, PROCEDD TO BLOED STREET RANK OFFLOAD AND LOAD ALL THE WAY.

RETURN ROUTE:

FROM BLOED STREET TAXI RANK, TURN RIGHT INTO BOOM STREET, PROCEED TO DR SALVAGE ROAD, TURN LEFT INOT VOORTREKKER ROAD, PROCEED TURN RIGHT INTO FREDERIKA STREET, PROCEED AND TURN RIGHT INTO FRATES DRIVE, TURN LEFT INTO MICHAEL BRINK STREET, PROCEED TO STORMVOEL ROAD, PROCEED AND TURN RIGHT INTO SILVERTON AUCKLAND ROAD, PROCEED AND TURN RIGHT INTO PRETORIA ROAD, PROCEED AND TURN LEFT INTO ALWYN ROAD, PROCEED AND ENTER NELLMAPIUS TAXI RANK, OFFLOAD AND LOAD ALL THE WAY.

7.1.1.3 NELLMAPIUS MAIN TAXI RANK (Origin), BOSMAN STATION TAXI RANK (Destination) -GPTSHMATA1906(1000PN10012J00052071)FROM NELLMAPIUS TAXI RANK, LOAD, PROCEED TO ALWYN STREET, TURN LEFT INTO LESEDI STREET, PROCEED TO OLD PRETORIA ROAD, TURN LEFT INTO SIMON VERMOTEN, PROCEED AND TURN RIGHT INTO N4, PROCEED TO PRETORIUS STREET, TURN LEFT INTO PAUL KRUGER STREET,TURN RIGHT INTO SCHIDING STREET,PROCEED TO BOSMAN STATION, OFFLOAD,

RETURN BY TURNING RIGHT INTO JACOB MAREE STREET, TURN RIGHT INTO SCHOEMAN STREET, BACK INTO N4 EAST, PROCEED TURN LEFT INTO SIMON VERMOTEN, PROCEED AND TURN RIGHT INTO OLD PRETORIA ROAD, PROCEED AND ENTER NELLMAPIUS TAXI RANK, OFFLOAD AND LOAD ALL THE WAY.

7.1.1.3 DENNEBOOM/MAMELODI EAST TAXI RANK (Origin), MARABASTAD VIA GEZINA/SOUTPAN/CHAMBELIN (Destination) - GPTSHMATA1903(1001MY1001IF00052042)(A) FROM DENNEBOOM TAXI RANK, LOAD, TURN LEFT INTO TSAMAYA ROAD, PROCEED TO STORMVEOL ROAD, PROCEED TO MICHAEL BRINK STREET, TURN LEFT INTO D.F. MALAN, TURN RIGHT INTO H.F VERWOED DRIVE, PROCEED AND TURN RIGHT INTO DR SALVAGE ROAD, PROCEED TURN LEFT INTO BLOED STREET, PROCEED TURN RIGHT INTO JERUSALEM STREET, PROCEED AND ENTER JERUSALEM TAXI RANK, OFFLOAD AND LOAD ALL THE WAY.

RETURN ROUTE:

FROM JERUSALEM TAXI RANK, LOAD, PROCEED TO BOOM STREET, PROCEED AND TURN LEFT INTO DR SALVAGE STREET, PROCEED AND TURN LEFT INTO VOORTREKKER ROAD, PROCEED TURN RIGHT INTO FREDERIKA STREET, PROCEED AND STURN RIGHT INTO FRATES STREET, PROCED AND TURN LEFT INTO MICHAEL BRIK, PROCEED TO STORMVOEL ROAD, PROCEED AND TURN RIGHT INTO MASAKHANE ROAD, PROCEED AND TURN RIGHT INTO ZASM STREET, TURN RIGHT INTO MASAKHANE STREET, PROCEED AND ENTER DENNEBOOM TAXI RANK, OFFLOAD AND LOAD ALL THE WAY.

7.1.1.3 DENNEBOOM/MAMELODI EAST TAXI RANK (Origin), MARABASTAD VIA GEZINA/SOUTPAN/CHAMBELIN (Destination) - GPTSHMATA1903A2(1001MY1001IF00052045)FROM DENNEBOOM TAXI RANK, TURN RIGHT INTO TSAMAYA ROAD, PROCEED TO STORMVOEL ROAD,PROCEED TO MICHAEL BRINK, TURN LEFT INTO CHAMBERLIAN ROAD, PROCEED TURN RIGHT INTO SOUTPAN ROAD,PROCEED TO BLOED STREET, OFFLOAD ONLY, TURN RIGHT INTO JERUSALEM STREET, PROCEED AND ENTER JERUSALEM TAXI RANK, OFFLOAD AND LOAD ALL THE WAY. RETURN ROUTE:

FROM JERUSALEM TAXI RANK, LOAD, TURN RIGHT INTO BOOM STREET, PROCEED TO DR SALVAGE, PROCEED TO SOUTPAN ROAD, PROCEED AND TURN LEFT INTO SOUTPAN, PROCEED TO STORMVOEL, PROCEED TO MASAKHANE ROAD, PROCEED AND TURN RIGHT INTO ZASM STREET, TURN RIGHT INTO MASAKHANE STREET, PROCEED AND ENTER DENNEBOOM TAXI RANK, OFFLOAD AND LOAD ALL THE WAY

7.1.1.3 DENNEBOOM/MAMELODI EAST TAXI RANK (Origin), MARABASTAD VIA GEZINA/SOUTPAN/CHAMBELIN (Destination) - GPTSHMATA1903A4(1001MY1001IF00052052)FROM MAMELODI EAST TAXI RANK, LOAD, TURN LEFT INTO TSAMAYA ROAD, TURN RIGHT INTO CROSS ROAD, PROCEED INTO LEDWABA STREET, PROCEED INTO SIBANDA STREET, TURN RIGHT INTO TSAMAYA ROAD, PASS DENNEBOOM TAXI RANK, PROCEED TO STORMVEOL ROAD, TURN LEFT INTO SOUTPAN ROAD, PROCEED TO DR SALVAGE ROAD, PROCEED STRAIGHT INTO BLOED STREET, OFFLOAD AND LOAD, PROCEED AND TURN RIGHT INTO JERUSALEM STREET, PROCEED AND ENTER MARABASTAD MAIN TAXI RANK, OFFLOAD AND LOAD.

RETURN USING SAME ROUTE

7.1.1.3 NELLMAPIUS MAIN TAXI RANK (Origin), PRINSLOO TEMPORARY ALLOCATED TAXI RANK (Destination) -GPTSHMATA1905(1000PN1000LT00052070)FROM NELLMAPIUS MAIN TAXI RANK, LOAD, PROCEED TO ALWYN STREET, TURN RIGHT INTO OLD PRETORIA ROAD, PROCEED TO CHURCH STREET, PROCEED AND TUR NLEFT IJNTO PRINSLOO STREET, TURN RIGHT INTO PRETORIA STREET, PROCEED AND TURN RIGHT INTO VANDERWALT STREET, PROCEED TO BLOED TAXI RANK, OFFLOAD, PROCEED AND TURN RIGHT INTO BOOM STREET, PROCEED INTO PRINSLOO STREET, AND ENTER PRINSLOO STREET TEMPORARY RANK, OFFLOAD AND LOAD ALL THE WAY.

RETURN ROUTE:

FROM PRINSLOO STREET TEMPORARY TAXI RANK, LOAD, PROCEED AND TURN LEFT INTO CHURCH STREET, PROCEED TO OLD PRETORIA ROAD, PROCEED AND TURN LEFT INTO ALWYN STREET, AND ENTER NELLMAPIUS TAXI RANK, OFFLOAD AND LOAD ALL THE WAY.

7.1.1.3 NELLMAPIUS TAXI RANK (Origin), MARABASTAD\JERUSELEM TAXI RANK (Destination) -GPTSHMATA1904(1000PO1001IF00052069)FROM NELLMAPIUS TOWNSHIP MAIN TAXI RANK, LOAD, PROCEED TO ALWYN STREET, TURN RIGHT INTO OLD PRETORIA STREET,TURN RIGHT INTO HANS STRYDOM, TURN RIGHT INTO N4 WEST,PROCEED TO PRETORIUS STREET, PROCEED AND TURN RIGHT INTO BOSMAN STREET,PROCEED TURN LEFT INTO BLOEDSTREET, PROCEED TURN RIGHT INTO JERUSALEM STREET, PROCEED AND ENTER JERUSALEM TAXI RANK, OFFLOAD AND LOAD.

RETURN ROUTE:

FROM JERUSALEM TAXI RANK, LOAD, PROCEED TO BOOM STREET, PROCEED AND TURN RIGHTY INTO ANDRIES STREET, PROCEED AND TUR NLEFT INTO SCHOEMAN STREET, PROCEED TO N2 EAST, PROCEED, TURN HANS STRYDOM STREET, PROCEED AN D TURN LEFT INTO OLD PRETORIA ROAD, PROCEED AND TURN ALWYN STREET, PROCEED AND ENTER NELLMAPIUS TOWN, OFFLAOD AND LOAD ALL THE WAY.

7.1.1.3 DENNEBOOM/MAMELODI EAST TAXI RANK (Origin), MARABASTAD VIA GEZINA/SOUTPAN/CHAMBELIN (Destination) - GPTSHMATA1903A3(1001MY1001)F00052051)FROM MAMELODI EAST TAXI RANK, LOAD, TURN LEFT INTO TSAMAYA ROAD, TURN RIGHT INTO CROSS ROAD, PROCEED INTO LEDWABA STREET, PROCEED INTO SIBANDA STREET, TURN RIGHT INTO TSAMAYA ROAD, PASS DENNEBOOM TAXI RANK, PROCEED TO STORMVEOL ROAD, PROCEED TO MICHAEL BRINK STREET, TURN LEFT INTO D.F. MALAN, TURN RIGHT INTO H.F VERWOED DRIVE, PROCEED AND TURN RIGHT INTO DR SALVAGE ROAD, PROCEED TURN LEFT INTO BLOED STREET, PROCEED TURN RIGHT INTO JERUSALEM STREET, PROCEED AND ENTER JERUSALEM TAXI RANK, OFFLOAD AND LOAD ALL THE WAY.

RETURN ROUTE:

FROM JERUSALEM TAXI RANK, LOAD, PROCEED TO BOOM STREET, PROCEED AND TURN LEFT INTO DR SALVAGE STREET, PROCEED AND TURN LEFT INTO VOORTREKKER ROAD, PROCEED TURN RIGHT INTO FREDERIKA STREET, PROCEED AND TURN RIGHT INTO FRATES STREET, PROCEED AND TURN LEFT INTO MICHAEL BRINK, PROCEED TO STORMVOEL ROAD, PROCEED AND TURN RIGHT INTO MASAKHANE ROAD, PROCEED INTO TSAMAYA ROAD, TURN LEFT INTO SIBANDA STREET, TURN RIGHT INTO LEDWABA STREET, PROCEED INTO CROSS ROAD, PROCEED AND TURN LEFT INTO TSAMAYA ROAD, PROCEED AND ENTER MAMELODI EAST TAXI RANK, OFFLOAD AND ALL THE WAY.

7.1.1.3 DENNEBOOM/MAMELODI EAST TAXI RANK (Origin), Cullinan (Oak Ave & R513) (Destination) -GPTSH(MATA)1930(1001QA1000Q210120460)FROM DENNEBOOM/ MAMELODI EAST TAXI RANK LOAD, TURN RIGHT INTO TSAMAYA ROAD, PROCEED AND TURN LEFT INTO BAVIAAN ROAD, PROCEED AND RIGHT INTO CULLINAN ROAD, PROCEED STRAIGHT INTO CULLINAN SHOPPING CENTRE DROP OFF AND LOAD,AND

RETURN BACK SAME ROUTE TO DENNEBOOM /MAMELODI EAST TAXI RANK.

7.1.1.3 DENNEBOOM/MAMELODI EAST TAXI RANK (Origin), WONDERBOOM STATION/WONDERPARK/ROSSLYN (Destination) - GPTSHMATA1931(1001MY1000N800052124)FROM DENNEBOOM/MAMELODI EAST TAXI RANK LOAD, INTO TSAMAYA ROAD PROCEED AND JOIN STORMVOEL PROCEED TURN RIGHT INTO N1 TO PIETERSBURG PROCEED TURN LEFT INTO ZAMBESI DRIVE PROCEED PASS KOLONADE, SINOVILLE PROCEED AND TURN RIGHT INTO LAVENDER ROAD, TURN LEFT INTO ONDERSTEPOORT ROAD TURN LEFT INTO M1 TO PRETORIA PROCEED UPTO WONDERBOOM STATION DROP OFF AND LOAD, TURN RIGHT INTO RACHEL DE BEER STREET PROCEED PASS THERESA PARK DROP OFF, PROCEED ON RACHEL DE BEER, PROCEED AND JOIN BRITS ROAD, CROSS OVER (R80) MABOPANE HIGHWAY TURN RIGHT INTO HEINRICH AVENUE TURN RIGHT INTO WONDERPARK SHOPPING CENTRE DROP OFF AND LOAD, FROM WONDERPARK SHOPPING CENTRE TURN LEFT INTO HEINRICH AVENUE TURN LEFT INTO BRITS ROAD PROCEED AND TURN LEFT INTO R80 MABOPANE HIGHWAY PROCEED UNTIL AT ROSSLYN OFF RAMP TURN LEFT INTO BRITS ROAD PROCEED AND JOIN ROSSLYN ROAD INTO ROSSLYN SHOPPING CENTRE DROP OFF AND LOAD,

RETURN BACK SAME ROUTE TO WONDERBOOM STATION, TURN RIGHT INTO ONDERSTEPOORT ROAD PROCEED AND TURN RIGHT INTO LAVENDER ROAD PROCEED AND TURN LEFT INTO ZAMBESI ROAD PROCEED, PASS SINOVILLE, PASS KOLONADE PROCEED AND TURN RIGHT INTO N1 SOUTH PROCEED AND TURN LEFT INTO STORNVOEL / MAMELODI OFF RAMP PROCEED AND TURN LEFT STORMVOEL ROAD TURN RIGHT INTO MASAKHANE ROAD TURN RIGHT INTO ZASM STREET, TURN RIGHT INTO DENNEBOOM STATION DROP OFF.

7.1.1.4 DENNEBOOM/MAMELODI EAST TAXI RANK (Origin), TEMBISA OAKMOOR TAXI RANK (Destination) -GPTSHMATA1932(1001MY1001MK10052126)FROM DENNEBOOM/MAMELODI EAST TAXI RANK LOAD, PROCEED AND JOIN MASAKHANE ROAD, PROCEED AND JOIN WATLOO ROAD, PROCEED AND JOIN WATER MEYER ROAD, TURN RIGHT INTO N4 WEST, PROCEED AND TURN LEFT INTO N1 SOUTH, PROCEED TURN LEFT INTO JAN SMUTS OFF RAMP (R21) PROCEED AND TURN LEFT INTO OLIFANTSFONTEIN OFF RAMP, TURN RIGHT OLD KEMPTON PARK ROAD DROP OFF, PROCEED STRAIGHT AND TURN LEFT INTO OLD KEMPTON PARK DROP OFF ROAD, TURN RIGHT INTO TEMBISA SOUTH ROAD DROP OFF, PROCEED AND TURN LEFT INTO BRIAN MAZIBUKO STREET DROP OFF, PROCEED STRAIGHT INTO TEMBISA OAKMOOR TAXI RANK DROP OFF AND LOAD.

RETURN BACK THE SAME ROUTE.

7.1.1.4 DENNEBOOM/MAMELODI EAST TAXI RANK (Origin), TEMBISA OAKMOOR TAXI RANK (Destination) -GPTSHMATA1932A1(1001MY1001MK10052127)FROM DENNEBOOM/MAMELODI EAST TAXI RANK LOAD, PROCEED AND JOIN MASAKHANE ROAD, PROCEED AND JOIN WATLOO ROAD, PROCEED AND JOIN WATER MEYER ROAD, TURN RIGHT INTO N4 WEST, PROCEED AND TURN LEFT INTO N1 SOUTH, PROCEED TURN LEFT INTO BOTHA AVENUE, DROP OFF AT IRENE STATION, PROCEED AND JOIN IRENE ROAD, PROCEED STRAIGHT UNTIL AT OLIFANTS FONTEIN ROAD DROP OFF, PROCEED AND PASS TEMBISA HOSPITAL DROP OFF, PROCEED AND JOIN BRIAN MAZIBUKO STREET, PROCEED STRAIGHT INTO TEMBISA OAKMOOR TAXI RANK DROP OFF AND LOAD.

RETURN BACK THE SAME ROUTE.

7.1.1.4 DENNEBOOM/MAMELODI EAST TAXI RANK (Origin), WONDERBOOM STATION/WONDERPARK/ROSSLYN (Destination) - GPTSHMATA1931A1(1001MY1000N900052125)FROM DENNEBOOM/MAMELODI EAST TAXI RANK LOAD, INTO TSAMAYA ROAD PROCEED AND JOIN STORMVOEL PROCEED TURN RIGHT INTO N1 TO PIETERSBURG PROCEED TURN LEFT INTO ZAMBESI DRIVE PROCEED PASS KOLONADE, SINOVILLE PROCEED AND TURN RIGHT INTO LAVENDER ROAD, TURN LEFT INTO ONDERSTEPOORT, PROCEED AND PASS AKASIA, PROCEED AND JOIN BRITS ROAD PROCEED AND JOIN ROSSELYN ROAD, PROCEED STRAIGHT INTO ROSSLYN TAXI RANK DROP OFF AND LOAD.

RETURN BACK THE SAME ROUTE. DROP OFF AND LOAD.

7.1.1.4 DENNEBOOM STATION MAIN TAXI RANK (Origin), EKANGALA TEMPORARY ALLOCATED TAXI RANK (Destination) - GPTSHMATA1929(1001MY1201D410052123)FROM DENNEBOOM STATION LOAD, TURN RIGHT INTO TSAMAYA ROAD, PROCEED AND TURN LEFT INTO BAVIAAN ROAD,PROCEED AND RIGHT INTO CULLINAN ROAD, PROCEED AND PASS CULLINAN SHOPPING CENTRE, PROCEED AND TURN LEFT INTO BRONKORSPRUIT ROAD, PROCEED AND TURN RIGHT INTO EKANGALA TAXI RANK, OFFLOAD AND LOAD.

RETURN SAME ROUTE

7.1.1.4 DENNEBOOM/MAMELODI EAST TAXI RANK (Origin), MIDRAND/ALEXANDRA/SANDTON CITY (Destination) -GPTSHMATA1927(1001MY1001KO10052121)FROM DENNEBOOM/MAMELODI EAST MAIN TAXI RANK, LOAD, PROCEED INTO MASAKHANE ROAD, PROCEED INTO WATLOO ROAD, PROCEED STRAIGHT INTO WATERMEYER ROAD, PROCEED AND TURN RIGHT INTO N4 WEST, PROCEED AND TURN LEFT N1 SOUTH, PROCEED AND PASS CENTURION, PROCEED TURN LEFT INTO OLD JOHANNESBURG ROAD, PROCEED AND TURN RIGHT INTO BRAKFONTEIN ROAD, PROCEED AND TURN LEFT INTO OLD JOHANNESBURG ROAD. PROCEED AND TURN RIGHT INTO R562 WEST, TURN LEFT INTO NOORDWYK LEYER ROAD, PLROCEED AND TURN LEFT INTO VODACOM BOULEVARD, OFFLOAD ONLY, TURN BACK INTO BOULEVARD ROAD, PROCEED AND TURN LEFT INTO NOORDWYK LEYER ROAD, PROCEED AND TURN LEFT INTO NEW ROAD AVENUE, PROCEED AND TURN RIGHT INTO OLD PRETORIA MAIN ROAD, PROCEED AND TURN LEFT INTO SUID STREET, PROCEED INTO MIDRAND TAXI RANK, OFFLOAD ONLY, TURN RIGHT INTO SUID STREET, TURN LEFT INTO OLD PRETORIA MAIN ROAD, PROCEED AND TURN RIGHT INTO ALLENDALE ROAD, TURN LEFT MI SOUTH. PROCEED AND OFFRAMP LEFT INTO WOODMEAD ROAD, PROCEED AND TURN LEFT INTO WOODMEAD DRIVE. PROCEED AND TURN RIGHT INTO PRETORIA MAIN ROAD, PROCEED AND TURN LEFT INTO WATT AVENUE, PROCEED AND TURN LEFT INTO THIRD AVENUE, PROCEED INTO ALEXANDER MAIN TAXI RANK, OFFLOAD ONLY, PROCEED AND TURN RIGHT INTO THIRD AVENUE, PROCEED AND TURN LEFT INTO OLD PRETORIA MAIN ROAD, PROCEED AND TURN RIGHT INTO M85 (ARTRIGHT DRIVE), PROCEED AND TURN LEFT INTO KATHERINE AVENUE, TURN RIGHT SANDTON CITY MAIN TAXI RANK, OFFLOAD AND LOAD.

RETURN BACK USING SAME ROUTE.

7.1.1.4 DENNEBOOM/MAMELODI EAST TAXI RANK (Origin), ELARDUSPARK VIA MORELETA PARK TEMPORARY ALLOCATED TAXI RANK (Destination) - GPTSHMATA1922(1001MY1205MT00052115)FROM DENNEBOOM/MAMELODI EAST TAXI RANK LOAD, PROCEED AND JOIN MASAKHANE ROAD, PROCEED AND JOIN WATLOO ROAD, PROCEED AND JOIN WATER MEYER STREET DROP OFF AND LOAD, PROCEED AND TURN RIGHT INTO CUSSONIA STREET DROP OFF AND LOAD, PROCEED AND TURN LEFT INTO MEIRING NAUDE STREET DROP OFF AND LOAD, PROCEED AND CROSS LYNWOOD ROAD, PROCEED STRAIGHT INTO N1 SOUTH, PROCEED STRIAGHT AND TURN LEFT INTO DELMAS OFF RAMP, TURN RIGHT INTO ELARDUS PARK SHOPPING CENTRE DROP OFF AND LOAD.

RETURN BACK THE SAME ROUTE, DROP OFF AND LOAD.

7.1.1.4 DENNEBOOM/MAMELODI EAST TAXI RANK (Origin), ONBEKEND/WELBEKEND TEMPORARY ALLOCATED TAXI RANK (Destination) - GPTSHMATA1924(1001MY1205UD00052118)FROM DENNEBOOM/MAMELODI EAST TAXI RANK LOAD, PROCEED AND JOIN MASAKHANE ROAD, PROCEED AND JOIN SIMON VER MOOTEN ROAD DROP OFF AND LOAD, PROCEED AND TURN LEFT INTO LYWOOD ROAD DROP OFF AND LOAD, PROCEED AND TURN RIGHT INTO HANS STRYDOM ROAD DROP OFF AND LOAD, PROCEED AND TURN LEFT INTO GARSFONTEIN ROAD DROP OFF AND LOAD, PROCEED AND PASS PRETORIA EAST HOSPITAL DROP OFF AND LOAD, PASS WOODLANDS BOULEVARD, MOOIKLOOF, RIETFONTIEN, GROOTFONTEIN, TIERPOORT, PROCEED AND TURN LEFT INTO R25 TO BRONKHORSPRUIT, PROCEED AND TURN LEFT INTO M6(LYNWOOD ROAD) DROP OFF AND LOAD.

RETURN BACK THE SAME ROUTE, DROP OFF AND LOAD.

7.1.1.4 DENNEBOOM/MAMELODI EAST TAXI RANK (Origin), CENTURION TAXI RANK (Destination) -GPTSHMATA1926(1001MY1001KT00052120)FROM DENNEBOOM/MAMELODI EAST MAIN TAXI RANK, LOAD, PROCEED INTO MASAKHANE ROAD, PROCEED INTO WATLOO ROAD, PROCEED INTO WATERMEYER ROAD, PROCEED AND TURN RIGHT INTO N4 WEST, PROCEED ANDD TURN LEFT INTO N1 SOUTH, PROCEED AND OFFRAMP LEFT INTO JOHN VOSTER DRIVE, PROCEED AND TURN RIGHT INTO LENCHEN AVENUE, TURN LEFT INTO SOUTH STREET, TURN LEFT INTO CENTURION MAIN TAXI RANK, OFFLOAD AND LOAD.

RETURN TRIP.

FROM CENTURION MAIN TAXI RANK, LOAD, TURN RIGHT INTO SOUTH STREET, PROCEED AND TURN RIGHT INTO HEUEEL STREET, PROCEED AND TURN LEFT INTO JOHN VOSTER DRIVE, PROCEED AND TURN LEFT INTO N1 NORTH, PROCEED AND TURN LEFT INTO N4 EAST, PROCEED AND TURN LEFT INTO WATERMEYER ROAD, PROCEED AINTO WATLOO ROAD, TURN LEFT INTO ZASM STREET, PROCEED AND TURN RIGHT INTO MASAKHANE ROAD, PROCEED AND ENTER DENNEBOOM STATION MAIN TAXI RANK, OFFLOAD AND LOAD,

7.1.1.4 DENNEBOOM/MAMELODI EAST TAXI RANK (Origin), HAMMANSKRAAL/KOPANONG MAIN TAXI RANK (Destination) - GPTSHMATA1928(1001MY1001N100052122)FROM DENNEBOOM STATION MAIN TAXI RANK, LOAD, TURN LEFT INTO TSAMAYA ROAD, PROCEED STRAIGHT INTO STORMVOEL STREET, PROCEED AND TURN RIGHT INTO N1 NORTH, PROCEED TURN LEFT AT WALLMANSTHAL OFF RAMP, TURN RIGHT INTO R101 NORTH, PROCEED AND CROSS DOUGLAS ROAD, PROCEED AND TURN LEFT INTO HAMMANSKRAAL/KOPANONG MAIN TAXI RANK. FROM HAMMANSKRAAL KOPANONG MAIN TAXI RANK, LOAD, TURN RIGHT INTO HERMAN STREET, TURN RIGHT INTO R101, TURN LEFT TOWARDS WALLMANSTHAL ROAD, PROCEED AND TURN RIGHT INTO N1 SOUTH, PROCEED AND TURN LEFT INTO STORMVOEL/MAMELODI OFF RAMP, PROCEED AND TURN LEFT STORMVOEL ROAD, PROCEED AND TURN RIGHT INTO MASAKHANE ROAD, TURN RIGHT INTO ZASM STREET, PROCEE INTO DENNEBOOM MAIN TAXI RANK. OFFLOAD AND LOAD

7.1.1.4 DENNEBOOM STATION MAIN TAXI RANK (Origin), NELLMAPIUS\EXT1,2,3,4 (Destination) -GPTSHMATA1916(1001MY1001PO00052312)FROM DENNEBOOM STATION MAIN TAXI RANK .TURN LEFT INTO MASAKHANE ROAD,JOIN SIMON VERMOOTEN ROAD,DROP OFF AND LOAD,TURN LEFT INTO PRETORIA ROAD,TURN LEFT INTO LOV DRIVE AVENUE INTO NELLMAPIUS. DROP OFF AND LOAD.

RETURN BACK THE SAME ROUTES.

1) AOGPGP0121143 2) B MTHIMUNYE 7103080458081 6	3) 3478 SECTION L, MAMELODI WEST, PRETORIA, 0101 MAMELODI AMALGAMATED TAXI ASSOCIATION
4) not available New OL6)	5) 1 x 15 (Seating) Gazette Number: GPGTSHW827 (07 Apr 2017)

7.1.) Proposed List of Routes

- 7.1.1.) Minibus taxi-type service
- 7.1.1.1. DENNEBOOM STATION MAIN TAXI RANK (Origin), DENNILTON MAIN TAXI RANK* (Destination) -GPSTH(MATA)1933 (1001MY10020G00170533)FROM DENNEBOOM/ MAMELODI EAST TAXI RANK LOAD, TURN RIGHT INTO TSAMAYA ROAD, PROCEED AND TURN LEFT INTO BAVIAAN ROAD, PROCEED STRAIGHT AND JOIN MOLOTO, PROCEED AND PASS MOLOTO VILLAGE, PROCEED AND TURN LEFT INTO KWAMHLANGA TAXI RANK, OFF LOAD AND RETURN BACK TO MOLOTO ROAD, PROCEED AND TURN RIGHT INTO DENNILTON ROAD, PROCEED AND OFFF LOAD AT MOTHETSI SHOPPING CENTER, PHILADELPHIA HOSPITAL, TURN RIGHT INTO VERINA ROAD, TURN LEFT INTO DENNILTON TAXI RANK, OFFLOAD AND LOAD.

RETURN BACK SAME ROUTE TO DENNEBOOM /MAMELODI EAST TAXI RANK.

7.1.1.2. DENNEBOOM STATION MAIN TAXI RANK (Origin), Gapamadi (Greater Groblersdal Rural) (Destination) -GPSTH(MATA)1934 (1001MY52096L10170534)DENNEBOOM /MAMELODI EAST TAXI RANK. GA-GAPANE MAIN TAXI RANK FROM DENNEBOOM/MAMELODI EAST TAXI RANK, LOAD, TURN LEFT INTO TSAMAYA ROAD, PROCEED STRAIGHT AND JOIN STORMVOEL ROAD, TURN RIGHT INTO N1 NORTH, OFFRAMP INTO TZANEEN ROAD, PROCEED AND PASS PIETERSBURG, TURN RIGHT INTO SOLOMON DALE ROAD, PROCEED AND PASS MOEKETSI RAILWAY STATION, JOIN DUIWELKLOOF ROAD, TURN LEFT INTO MODJADJI DRIVE , TURN LEFT INTO GA-KGAPANE MAIN TAXI RANK. OFF-LOAD AND LOAD. RETURN BACK SAME ROUTE TO DENNEBOOM /MAMELODI EAST TAXI RANK.

7.1.1.3. DENNEBOOM\MAMELODI MAIN TAXI RANK (Origin), CENTURION TAXI RANK (Destination) -GPTSH(MATA)1935(1001P91001KT00170561)ALTERNATIVE: From N1 turn left into Rigel Avenue, turn right into Rigel Avenue proceed straight and turn left into Nepture street proceed and turn left into Orion street and turn right into Muskejaad street proceed turn right into Cliff street proceed into Skilpal street proceed and turn left into Elephant street proceed and turn left into Cliff street.

Proceed and off rand into Delmas Road turn right into Hans strydom proceed and join M10 Sunderland Ridge turn left into Kruger Avenue turn right into Hofmeyer turn left into Botha Avenue proceed and turn right into M19 Cantonment Road.

Proceed and join Rabie proceed and turn left into Jean Avenue proceed and turn right into Hendrick Verwoed Avenue. Proceed and turn left into Embarkment road proceed and turn right into Gordon Hood and turn left into Heuwel Avenue proceed and turn right into Mike Crawford street proceed into Centurion taxi rank. RETURN ROUTE FROM CENTURION TO MAMELODI

Nellmapius to John Voster.

From Centurion main taxi rank proceed and turn right into South street proceed and turn right into Heuwel street proceed and turn left into John Voster proceed and turn left into Nellmapius road proceed straight pass R21 proceed and turn left into Delmas Road proceed and turn right into N1 north proceed and join N4 proceed and turn left into Water Meyer proceed and join Watloo Road proceed and turn right into Tsamaya Road, proceed and turn right into Denneboom main taxi rank.

7.1.1.4. Silverton (Old Pretoria Rd) (Origin), EASTLYN PLAZA MAIN TAXI RANK (Destination) -

GPTSH(MATA)1936(1000PH1001TZ00170565)From Silverton station on Moreleta street proceed straight towards west turn right into Dykor street proceed straight, turn left into Stormvoel street proceed straight turn right into Malgas road and turn left into East Lynn taxi rank. Drop off and load all the way.

B. From Silverton station on Moreleta street towards west proceed straight turn right into Cresswell street proceed turn left into koedoespoort street proceed straight into Baviaanspoort road and turn left into Malgas street and turn left into

East Lvnn taxi tank. Drop off and load all the way.

7.1.1.5. Silverton (Old Pretoria Rd) (Origin), Silverton (Old Pretoria Rd) (Destination) -

GPTSH(MATA)1937(1000PH1000PH00170570)FROM SILVERTON RAILWAY STATION TO AROUND SILVERTON AREA

From Silverton station on Moreleta street towards west proceed straight turn left into Cresswell street proceed turn right into Pretoria Road proceed straight turn left into Cussonia street proceed straight turn left into Onida street proceed join Fakkel street proceed straight turn left into Moreleta street to Silverton station load and off load. Drop off and load all the wav.

B. From Silverton station on Moreleta street toward west into Dykor street proceed straight turn left into Pretoria street proceed and turn right into Fakkel street proceed and turn left into President street proceed straight turn left into Van wyk street proceed straight turn left into Jansmyn street proceed and turn right into Fountain street proceed turn left into Moreleta street. Proceed up to Silverton station informal taxi rank, drop off and load all the way.

7.1.1.6. DENNEBOOM/MAMELODI MAIN TAXI RANK (Origin), DE LA REY (Lyttleton Manor) (Destination) -

GPTSH(MATA)1938(1001P91372YD00170574)ALTERNATIVE

From Denneboom - Simon Ver Mooten turn left proceed - drop and load on corner Hans Strydom (M10) and R104 (Bronkhorstpruit) proceed straight drop and load into Mooiplaas A.H. proceed into Pienaarspoort A.H. area drop and load proceed and turn right on R515 (R25) Kempton park. Proceed into Bapsfontein A.H. Road. Proceed drop & load in Donkerhoek A.H. area proceed drop/load in Boschkop A.H.

area proceed drop/load in Kanana informal settlement area.

Proceed and turn left into R25 drop/load on Rietfontein A.H. area proceed drop/load in Dorstfontein A.H. area proceed drop/load in Vaalbank A.H. area. Proceed and turn left into Dela Ray street proceed turn right into Lamhan street informal taxi rank.

Return the same route drop off and load all the way.

RETURN ROUTE

From Onbekend informal taxi rank proceed straight on R25 Bronkhorstpruit Road proceed and pass corner M6 and R25 informal taxi rank proceed on R25 north and turn left into R515 (R25) proceed and turn left into R104 proceed and turn right into Hans Strydom proceed into Mamelodi East taxi rank drop off and load all the way.

7.1.1.7. DENNEBOOM/MAMELODI EAST TAXI RANK (Origin), SOSHANGUVE (SOSHANGUVE) (Destination) -

GPTSH(MATA)1936A(1001QA1000MW00170899)From Denneboom Taxi Rank in Mamelodi via Stormvoel Road into N1 High way join to Bakwena Platinum Road- join Mabopane High Way (R80) - join Commissioner Street- proceed and turn right into Buitekant Street - proceed and turn left into Rietgat Taxi Rank and back to Mamelodi using the same route off loading only.

From Rietgat Taxi rank in Soshanguve- turn right into Buitekant Street- proceed into Commissioner Street - join Mabopane High Way (R80) join Bakwena Platinum Road join N1 High Way into Stormvoel Road turn right into Denneboom Taxi rank off loading only and return back to Soshanguve using the same route. ALTERNATIVE ROUTE

From Denneboom Taxi Rank in Mamelodi turn left into Stormvoel road, proceed with Stormvoel road, turn right into N1 Pietersburg High Way proceed and turn left into Walmanstal R163 road proceed and turn right into Hammanskraal R101 road, turn right into Rooival R101 road proceed and turn right into Soutpans M35 road, proceed and turn left into Soshanguve road and turn right into Commissioner road proceed and turn right into Buitekant Street proceed and turn left into Rietgat Taxi Rank in Soshanguve and return using the same route(back to denneboom taxi rank) in Mamelodi.

- 7.1.1.8. MAMELODI EAST TEMPORARY ALLOCATED TAXI RANK (Origin), ROSSLYN MAIN TAXI RANK (Destination) -GPTSH(MATA)1931A1(10024D1001Q600170903)From Mamelodi East informal Taxi Rank join Baviaan Road proceed and turn left into Zambezi/ cullinan Road proceed, drop and load at Baviaanspoort, kameeldrift, Zambezi Shopping mall, kolonade. Sinoville proceed and turn right into Lavender road, turn left into Onderstepport, proceed and pass Akasia proceed and join Brits Road proceed and join Rosslyn road proceed and turn left into Rosslyn Shopping Centre proceed and turn left into Rosslyn Taxi Rank drop and load all the way.
- 7.1.1.9. DENNEBOOM/MAMELODI EAST TAXI RANK (Origin), Cullinan (Oak Ave & R513) (Destination) -GPTSH(MATA)1930(1001QA1000Q210120460)FROM DENNEBOOM/ MAMELODI EAST TAXI RANK LOAD, TURN RIGHT INTO TSAMAYA ROAD. PROCEED AND TURN LEFT INTO BAVIAAN ROAD, PROCEED AND RIGHT INTO CULLINAN ROAD, PROCEED STRAIGHT INTO CULLINAN SHOPPING CENTRE DROP OFF AND LOAD AND RETURN BACK SAME ROUTE TO DENNEBOOM /MAMELODI EAST TAXI RANK.
- 7.1.1.1 DENNEBOOM/MAMELODI EAST TAXI RANK (Origin), TEMBISA OAKMOOR TAXI RANK (Destination) -GPTSHMATA1932A1(1001MY1001MK10052127)FROM DENNEBOOM/MAMELODI EAST TAXI RANK LOAD. PROCEED AND JOIN MASAKHANE ROAD, PRÓCEED AND JOIN WATLOO ROAD, PROCEED AND JOIN WATER MEYER ROAD, TURN RIGHT INTO N4 WEST, PROCEED AND TURN LEFT INTO N1 SOUTH, PROCEED TURN LEFT INTO BOTHA AVENUE, DROP OFF AT IRENE STATION, PROCEED AND JOIN IRENE ROAD, PROCEED STRAIGHT UNTIL AT OLIFANTS FONTEIN ROAD DROP OFF, PROCEED AND PASS TEMBISA HOSPITAL DROP OFF, PROCEED AND JOIN BRIAN MAZIBUKO STREET, PROCEED STRAIGHT INTO TEMBISA OAKMOOR TAXI RANK DROP OFF AND LOAD.

RETURN BACK THE SAME ROUTE.

7.1.1.1 DENNEBOOM STATION MAIN TAXI RANK (Origin), NELLMAPIUS\EXT1,2,3,4 (Destination) -GPTSHMATA1916(1001MY1001PO00052312)FROM DENNEBOOM STATION MAIN TAXI RANK .TURN LEFT INTO MASAKHANE ROAD,JOIN SIMON VERMOOTEN ROAD,DROP OFF AND LOAD,TURN LEFT INTO PRETORIA ROAD,TURN LEFT INTO LOV DRIVE AVENUE INTO NELLMAPIUS. DROP OFF AND LOAD.

RETURN BACK THE SAME ROUTES.

7.1.1.1 DENNEBOOM/MAMELODI EAST TAXI RANK (Origin), WONDERBOOM STATION/WONDERPARK/ROSSLYN (Destination) - GPTSHMATA1931A1(1001MY1000N900052125)FROM DENNEBOOM/MAMELODI EAST TAXI RANK LOAD, INTO TSAMAYA ROAD PROCEED AND JOIN STORMVOEL PROCEED TURN RIGHT INTO N1 TO PIETERSBURG PROCEED TURN LEFT INTO ZAMBESI DRIVE PROCEED PASS KOLONADE, SINOVILLE PROCEED AND TURN RIGHT INTO LAVENDER ROAD, TURN LEFT INTO ONDERSTEPOORT, PROCEED AND PASS AKASIA, PROCEED AND JOIN BRITS ROAD PROCEED AND JOIN ROSSELYN ROAD, PROCEED STRAIGHT INTO ROSSLYN TAXI RANK DROP OFF AND LOAD.

RETURN BACK THE SAME ROUTE. DROP OFF AND LOAD.

7.1.1.1 DENNEBOOM/MAMELODI EAST TAXI RANK (Origin), TEMBISA OAKMOOR TAXI RANK (Destination) -GPTSHMATA1932(1001MY1001MK10052126)FROM DENNEBOOM/MAMELODI EAST TAXI RANK LOAD, PROCEED AND JOIN MASAKHANE ROAD, PROCEED AND JOIN WATLOO ROAD, PROCEED AND JOIN WATER MEYER ROAD, TURN RIGHT INTO N4 WEST, PROCEED AND TURN LEFT INTO N1 SOUTH, PROCEED TURN LEFT INTO JAN SMUTS OFF RAMP (R21) PROCEED AND TURN LEFT INTO OLIFANTSFONTEIN OFF RAMP, TURN RIGHT OLD KEMPTON PARK ROAD DROP OFF, PROCEED STRAIGHT AND TURN LEFT INTO OLD KEMPTON PARK DROP OFF ROAD, TURN RIGHT INTO TEMBISA SOUTH ROAD DROP OFF, PROCEED AND TURN LEFT INTO BRIAN MAZIBUKO STREET DROP OFF, PROCEED STRAIGHT INTO TEMBISA OAKMOOR TAXI RANK DROP OFF AND LOAD.

RETURN BACK THE SAME ROUTE.

7.1.1.1 DENNEBOOM/MAMELODI EAST TAXI RANK (Origin), CENTURION TAXI RANK (Destination) -GPTSHMATA1926(1001MY1001KT00052120)FROM DENNEBOOM/MAMELODI EAST MAIN TAXI RANK, LOAD, PROCEED INTO MASAKHANE ROAD, PROCEED INTO WATLOO ROAD, PROCEED INTO WATERMEYER ROAD, PROCEED AND TURN RIGHT INTO N4 WEST, PROCEED ANDD TURN LEFT INTO N1 SOUTH, PROCEED AND OFFRAMP LEFT INTO JOHN VOSTER DRIVE, PROCEED AND TURN RIGHT INTO LENCHEN AVENUE, TURN LEFT INTO SOUTH STREET, TURN LEFT INTO CENTURION MAIN TAXI RANK, OFFLOAD AND LOAD.

RETURN TRIP.

FROM CENTURION MAIN TAXI RANK, LOAD, TURN RIGHT INTO SOUTH STREET, PROCEED AND TURN RIGHT INTO HEUEEL STREET, PROCEED AND TURN LEFT INTO JOHN VOSTER DRIVE, PROCEED AND TURN LEFT INTO N1 NORTH, PROCEED AND TURN LEFT INTO N4 EAST, PROCEED AND TURN LEFT INTO WATERMEYER ROAD, PROCEED AINTO WATLOO ROAD, TURN LEFT INTO ZASM STREET, PROCEED AND TURN RIGHT INTO MASAKHANE ROAD, PROCEED AND ENTER DENNEBOOM STATION MAIN TAXI RANK, OFFLOAD AND LOAD,

7.1.1.1 DENNEBOOM/MAMELODI EAST TAXI RANK (Origin), MIDRAND/ALEXANDRA/SANDTON CITY (Destination) -GPTSHMATA1927(1001MY1001KO10052121)FROM DENNEBOOM/MAMELODI EAST MAIN TAXI RANK, LOAD, PROCEED INTO MASAKHANE ROAD, PROCEED INTO WATLOO ROAD, PROCEED STRAIGHT INTO WATERMEYER ROAD, PROCEED AND TURN RIGHT INTO N4 WEST, PROCEED AND TURN LEFT N1 SOUTH, PROCEED AND PASS CENTURION, PROCEED TURN LEFT INTO OLD JOHANNESBURG ROAD, PROCEED AND TURN RIGHT INTO BRAKFONTEIN ROAD, PROCEED AND TURN LEFT INTO OLD JOHANNESBURG ROAD, PROCEED AND TURN RIGHT INTO R562 WEST, TURN LEFT INTO NOORDWYK LEYER ROAD, PLROCEED AND TURN LEFT INTO VODACOM BOULEVARD, OFFLOAD ONLY, TURN BACK INTO BOULEVARD ROAD, PROCEED AND TURN LEFT INTO NOORDWYK LEYER ROAD. PROCEED AND TURN LEFT INTO NEW ROAD AVENUE PROCEED AND TURN RIGHT INTO OLD PRETORIA MAIN ROAD, PROCEED AND TURN LEFT INTO SUID STREET, PROCEED INTO MIDRAND TAXI RANK, OFFLOAD ONLY, TURN RIGHT INTO SUID STREET, TURN LEFT INTO OLD PRETORIA MAIN ROAD, PROCEED AND TURN RIGHT INTO ALLENDALE ROAD, TURN LEFT MI SOUTH, PROCEED AND OFFRAMP LEFT INTO WOODMEAD ROAD, PROCEED AND TURN LEFT INTO WOODMEAD DRIVE, PROCEED AND TURN RIGHT INTO PRETORIA MAIN ROAD, PROCEED AND TURN LEFT INTO WATT AVENUE, PROCEED AND TURN LEFT INTO THIRD AVENUE, PROCEED INTO ALEXANDER MAIN TAXI RANK, OFFLOAD ONLY, PROCEED AND TURN RIGHT INTO THIRD AVENUE, PROCEED AND TURN LEFT INTO OLD PRETORIA MAIN ROAD, PROCEED AND TURN RIGHT INTO M85 (ARTRIGHT DRIVE), PROCEED AND TURN LEFT INTO KATHERINE AVENUE, TURN RIGHT SANDTON CITY MAIN TAXI RANK, OFFLOAD AND LOAD.

RETURN BACK USING SAME ROUTE.

7.1.1.1 DENNEBOOM/MAMELODI EAST TAXI RANK (Origin), HAMMANSKRAAL/KOPANONG MAIN TAXI RANK (Destination) - GPTSHMATA1928(1001MY1001N100052122)FROM DENNEBOOM STATION MAIN TAXI RANK, LOAD, TURN LEFT INTO TSAMAYA ROAD, PROCEED STRAIGHT INTO STORMVOEL STREET, PROCEED AND TURN RIGHT INTO N1 NORTH, PROCEED TURN LEFT AT WALLMANSTHAL OFF RAMP, TURN RIGHT INTO R101 NORTH, PROCEED AND CROSS DOUGLAS ROAD, PROCEED AND TURN LEFT INTO HAMMANSKRAAL/KOPANONG MAIN TAXI RANK.

FROM HAMMANSKRAAL KOPANONG MAIN TAXI RANK, LOAD, TURN RIGHT INTO HERMAN STREET, TURN RIGHT INTO R101, TURN LEFT TOWARDS WALLMANSTHAL ROAD, PROCEED AND TURN RIGHT INTO N1 SOUTH, PROCEED AND TURN LEFT INTO STORMVOEL/MAMELODI OFF RAMP, PROCEED AND TURN LEFT STORMVOEL ROAD, PROCEED AND TURN RIGHT INTO MASAKHANE ROAD, TURN RIGHT INTO ZASM STREET, PROCEE INTO DENNEBOOM MAIN TAXI RANK. OFFLOAD AND LOAD

7.1.1.1 DENNEBOOM STATION MAIN TAXI RANK (Origin), EKANGALA TEMPORARY ALLOCATED TAXI RANK (Destination) - GPTSHMATA1929(1001MY1201D410052123)FROM DENNEBOOM STATION LOAD, TURN RIGHT INTO TSAMAYA ROAD, PROCEED AND TURN LEFT INTO BAVIAAN ROAD,PROCEED AND RIGHT INTO CULLINAN ROAD, PROCEED AND PASS CULLINAN SHOPPING CENTRE, PROCEED AND TURN LEFT INTO BRONKORSPRUIT ROAD, PROCEED AND TURN RIGHT INTO EKANGALA TAXI RANK, OFFLOAD AND LOAD.

RETURN SAME ROUTE

7.1.1.1 DENNEBOOM/MAMELODI EAST TAXI RANK (Origin), WONDERBOOM STATION/WONDERPARK/ROSSLYN (Destination) - GPTSHMATA1931(1001MY1000N800052124)FROM DENNEBOOM/MAMELODI EAST TAXI RANK LOAD, INTO TSAMAYA ROAD PROCEED AND JOIN STORMVOEL PROCEED TURN RIGHT INTO N1 TO PIETERSBURG PROCEED TURN LEFT INTO ZAMBESI DRIVE PROCEED PASS KOLONADE, SINOVILLE PROCEED AND TURN RIGHT INTO LAVENDER ROAD, TURN LEFT INTO ONDERSTEPOORT ROAD TURN LEFT INTO M1 TO PRETORIA PROCEED UPTO WONDERBOOM STATION DROP OFF AND LOAD, TURN RIGHT INTO RACHEL DE BEER STREET PROCEED PASS THERESA PARK DROP OFF, PROCEED ON RACHEL DE BEER, PROCEED AND JOIN BRITS ROAD, CROSS OVER (R80) MABOPANE HIGHWAY TURN RIGHT INTO HEINRICH AVENUE TURN RIGHT INTO WONDERPARK SHOPPING CENTRE DROP OFF AND LOAD, FROM WONDERPARK SHOPPING CENTRE TURN LEFT INTO HEINRICH AVENUE TURN LEFT INTO BRITS ROAD PROCEED AND TURN LEFT INTO R80 MABOPANE HIGHWAY PROCEED UNTIL AT ROSSLYN OFF RAMP TURN LEFT INTO BRITS ROAD PROCEED AND JOIN ROSSLYN ROAD INTO ROSSLYN SHOPPING CENTRE DROP OFF AND LOAD,

RETURN BACK SAME ROUTE TO WONDERBOOM STATION, TURN RIGHT INTO ONDERSTEPOORT ROAD PROCEED AND TURN RIGHT INTO LAVENDER ROAD PROCEED AND TURN LEFT INTO ZAMBESI ROAD PROCEED, PASS SINOVILLE, PASS KOLONADE PROCEED AND TURN RIGHT INTO N1 SOUTH PROCEED AND TURN LEFT INTO STORNVOEL / MAMELODI OFF RAMP PROCEED AND TURN LEFT STORMVOEL ROAD TURN RIGHT INTO MASAKHANE ROAD TURN RIGHT INTO ZASM STREET, TURN RIGHT INTO DENNEBOOM STATION DROP OFF.

- 7.1.1.1 DENNEBOOM STATION MAIN TAXI RANK (Origin), LION BRIDGE\MOTIMALENYORA\EXT 4 TEMPORARY ALLOCATED TAXI RANK (Destination) - GPTSHMATA1910(1001MY1001MY00052076)FROM DENNEBOOM STATION MAIN TAXI RANK .TURN RIGHT INTO TSAMAYA ROAD PROCEED AND TURN RIGHT INTO PHIRI STREET PROCEED TURN LEFT INTO HINTER LAND DRIVE PROCEED AND TURN LEFT INTO BROADWAY DRIVE ,PROCEED AND JOIN PHATUDI STREET,PROCEED TURN LEFT INTO TSAMAYA ROAD ,PROCEED NAD TURN LEFT INTO THE DENNEBOOM MAIN TAXI RANK.DROP OFF AND LOAD.
- 7.1.1.2 DENNEBOOM STATION MAIN TAXI RANK (Origin), PHASE 5\RDP\LUSAKA\EXT1\EXT 5 TEMPORARY ALLOACTED TAXI RANK (Destination) - GPTSHMATA1911(1001MY1205RN00052079)FROM DENNEBOOM STATION MAIN TAXI RANK .TURN RIGHT INTO TSAMAYA ROAD PROCEED AND TURN RIGHT INTO SHILOBANE STREET DROP OFF AND LOAD,PROCEED TURN LEFT INTO HANS STRYDOM ROAD,PROCEED AND TURN RIGHT INTO HECTOR PIETERSON DRIVE DROP OFF AND LOAD.

RETURN BACK USING THE SAME ROUTES.

7.1.1.2 DENNEBOOM STATION MAIN TAXI RANK (Origin), MAHUBE\EXT10\EXT17 TEMPORARY ALLOCATED TAXI RANK (Destination) - GPTSHMATA1912(1001MY1000NP00052081)FROM DENNEBOOM STATION MAIN TAXI RANK .TURN RIGHT INTO TSAMAYA ROAD PROCEED AND TURN RIGHT INTO MALULEKE STREET, JOIN HANS STRYDOM,TURN LEFT IN TSAMAYA ROAD PROCEED AND TURN LEFT INTO DENNEBOOM STATION MAIN TAXI RANK.

7.1.1.2 DENNEBOOM STATION MAIN TAXI RANK (Origin), SANDS\MASEKO TEMPORARY ALLOCATED TAXI RANK (Destination) - GPTSHMATA1913(1001MY138EEQ00052086)FROM DENNEBOOM STATION MAIN TAXI RANK .TURN RIGHT INTO TSAMAYA ROAD PROCEED AND TURN LEFT INTO DR REBEIRO DRIVE, TURN RIGHT INTO SHABANGU STREET, AND PROCEED PASS MASEKO SHOPPING CENTRE, PROCEED AND JOIN TSOMO STREET, TURN LEFT INTO SIBANDA STREET, DROP OFF AND LOAD PROCEED TO WATERKLOOF STREET.THEN JOIN TSAMAYA ROAD, DROP OFF AND LOAD, THE PROCEED TO DENNEBOOM STATION MAIN TAXI RANK,

RETURN BACK USING THE SAME ROUTES.

7.1.1.2 DENNEBOOM STATION MAIN TAXI RANK (Origin), SANDS\KUBONE TEMPORARY ALLOCATED TAXI RANK (Destination) - GPTSHMATA1914(1001MY138AP600052094)FROM DENNEBOOM STATION MAIN TAXI RANK .TURN LEFT INTO TSAMAYA ROAD ,TURN RIGHT INTO MAKHUBELA STREET,DROP OFF AND LOAD ,JOIN KUBONE STREET,PROCEED INTO H.M PITJE STREET,TURN LEFT INTO TSOMO STREET DROP OFF AND LOAD,PROCEED TO BALEBOGENG CENTRE,DROP OFF AND LOAD.

RETURN BACK USING THE SAME ROUTES.

7.1.1.2 DENNEBOOM STATION MAIN TAXI RANK (Origin), NEW ROAD\B3 TEMPORARY ALLOCATED TAXI RANK (Destination) - GPTSHMATA1915(1001MY13743Y00052095)FROM DENNEBOOM STATION MAIN TAXI RANK LOAD, TURN LEFT INTO TSAMAYA ROAD ,TURN RIGHT INTO MAKHUBELA STREET, DROP OFF AND LOAD,TURN LEFT INTO SHABANGU STREET, DROP OFF AND LOAD, TURN RIGHT INTO SIBANDA STREET, DROP OFF AND LOAD, PROCEED AND TURN RIGHT INTO MASEHLE STREET, DROP OFF AND LOAD, TURN RIGHT INTO KUBONE STREET, DROP OFF AND LOAD,

RETURN

FROM KUBONE STREET, PROCEED INTO MAKHUBELA STREET, DROP OFF AND LOAD, PROCEED AND TURN LEFT INTO TSAMAYA ROAD, DROP OFF AND LOAD, TURN RIGHT INTO DENNEBOOM STATION MAIN TAXI RANK.DROP OFF AND LOAD.

7.1.1.2 DENNEBOOM/MAMELODI EAST TAXI RANK (Origin), WATERKLOOF VIA HYPERAMA (INFORMALTAXI RANK) (Destination) - GPTSHMATA1917(1001MY1205O400052097)FROM DENNEBOOM/MAMELODI EAST TAXI RANK LOAD, PROCEED INTO MASAKHANE ROAD, DROP OFF AND LOAD PROCEED AND JOIN WATLOO ROAD, DROP OFF AND LOAD, PROCEED AND JOIN WATER MEYER STREET, DROP OFF AND LOAD, TURN LEFT INTO GLENWOOD ROAD, DROP OFF AND LOAD PROCEED AND TURN RIGHT INTO INGERSOL ROAD DROP OFF AND LOAD, PROCEED AND JOIN LOIS AVENUE DROP OFF AND LOAD, PROCEED STRAIGHT AND TURN RIGHT INTO HYPERAMA SHOPPING CENTRE DROP OFF AND LOAD.

RETURN BACK THE SAME ROUTE TO DENNEBOOM/ MAMELODI EAST TAXI RANK DROP OFF AND LOAD.

7.1.1.2 DENNEBOOM/MAMELODI EAST TAXI RANK (Origin), WATERKLOOF VIA LYNWOOD ROAD (BROOKLYN SHOPPING CENTRE) (Destination) - GPTSHMATA1918(1001MY1205O400052098)FROM DENNEBOOM/MAMELODI EAST TAXI RANK LOAD, PROCEED INTO MASAKHANE ROAD, PROCEED AND JOIN WATLOO ROAD, PROCEED AND JOIN WATER MEYER ROAD DROP OFF AND LOAD, PROCEED AND JOIN LYNBURG STREET DROP OFF AND LOAD, PROCEED AND TURN LEFT INTO GLENWOOD ROAD DROP OFF AND LOAD, TURN RIGHT INTO LYNWOOD ROAD DROP OFF AND LOAD, PROCEED STRAIGHT AND TURN LEFT INTO DUNCAN ROAD DROP OFF AND LOAD, TURN LEFT INTO CROWN STREET DROP OFF AND LOAD, PROCEED AND TURN RIGHT INTO BROOKLYN SHOPPING CENTRE DROP OFF AND LOAD.

RETURN BACK THE SAME ROUTE, DROP OFF AND LOAD.

7.1.1.2 DENNEBOOM/MAMELODI EAST TAXI RANK (Origin), ERASMUS KLOOF TAXI RANK (Destination) -GPTSHMATA1919(1001MY10011Q00052099)FROM DENNEBOOM/MAMELODI EAST TAXI RANK LOAD, PROCEED INTO MASAKHANE ROAD, TURN LEFT INTO SIMON VER MOOTEN ROAD DROP OFF AND LOAD, PROCEED STRAIGHT AND TURN LEFT INTO LYNWOOD ROAD DROP OFF AND LOAD, TURN RIGHT INTO HANS STRYDOM ROAD DROP OFF AND LOAD, PROCEED AND TURN LEFT INTO DELFY STREET DROP OFF AND LOAD, PROCEED AND TURN RIGHT INTO RUBEN STEIN ROAD DROP OFF AND LOAD, PROCEED STRAIGHT INTO ERASMUS KLOOF TAXI RANK DROP OFF AND LOAD.

RETURN BACK THE SAME ROUTE, AND DROPPING OFF AND LOAD.

7.1.1.2 DENNEBOOM/MAMELODI EAST TAXI RANK (Origin), SILVERLAKE TEMORARY ALLOCATED TAXI RANK

(Destination) - GPTSHMATA1920(1001MY1000MM00052112)FROM DENNEBOOM/MAMELODI EAST TAXI RANK LOAD, PROCEED AND JOIN MASAKHANE ROAD, PROCEED AND JOIN SIMON VER MOOTEN ROAD DROP OFF AND LOAD, PROCEED AND TURN LEFT INTO LYNWOOD ROAD DROP OFF AND LOAD, PROCEED AND PASS HANSDRIJDOM ROAD, PROCEED STRAIGHT INTO SILVERLAKE TEMPORARY ALLOCATED TAXI RANK DROP OFF AND LOAD.

RETURN

FROM SILVERLAKE TEMPORARY ALLOCATED TAXI RANK LOAD, PROCEED AND JOIN LYNWOOD ROAD, PROCEED STRAIGHT AND TURN RIGHT INTO SIMON VER MOOTEN ROAD DROP OFF AND LOAD, PROCEED AND JOIN ZASAM STREET DROP OFF AND LOAD, PROCEED AND TURN RIGHT INTO MASAKHANE ROAD, PROCEED INTO DENNEBOOM/MAMELODI EAST TAXI RANK.

7.1.1.2 DENNEBOOM/MAMELODI EAST TAXI RANK (Origin), SILVERLAKE TEMORARY ALLOCATED TAXI RANK (Destination) - GPTSHMATA1920A1(1001MY1000MM00052113)FROM DENNEBOOM/MAMELODI EAST TAXI RANK LOAD, PROCEED INTO MASAKHANE ROAD, PROCEED AND JOIN SIMON VER MOOTEN ROAD DROP OFF AND LOAD, PROCEED AND TURN LEFT INTO OLD PRETORIA ROAD DROP OFF AND LOAD, PROCEED AND TURN RIGHT INTO LIBERTAS ROAD DROP OFF AND LOAD, PROCEED AND TURN LEFT INTO STELLENBERG ROAD DROP OFF AND LOAD, PROCEED AND PASS HANSDRIJDOM ROAD, PROCEED INTO TRADE CENTRE DROP OFF AND LOAD.

RETURN BACK THE SAME ROUTE, DROP OFF AND LOAD.

7.1.1.3 DENNEBOOM/MAMELODI EAST TAXI RANK (Origin), CONSTANTIA PARK TEMPORARY ALLOCATED TAXI RANK (Destination) - GPTSHMATA1921(1001MY1205OE00052114)FROM DENNEBOOM/MAMELODI EAST TAXI RANK LOAD, PROCEED AND JOIN MASAKHANE ROAD, PROCEED AND JOIN SIMON VER MOOTEN ROAD DROP OFF AND LOAD, PROCEED AND TURN RIGHT INTO LYNWOOD ROAD DROP OFF AND LOAD, PROCEED AND TURN LEFT INTO GENERAL LOUIS BOTHA AVENUE DROP OFF AND LOAD, PROCEED STRAIGHT AND TURN LEFT INTO ATTER BURY ROAD DROP OFF AND LOAD, PROCEED TURN RIGHT INTO WINDSOR DRIVE DROP OFF AND LOAD, PROCEED AND TURN RIGHT INTO JAQUELINE STREET DROP OFF AND LOAD, PROCEED TURN LEFT INTO SERENE STREET DROP OFF AND LOAD, PROCEED AND TURN LEFT INTO SERENE STREET DROP OFF AND LOAD, PROCEED AND TURN LEFT INTO ISIE SMUTS STREET DROP OFF AND LOAD, PROCEED AND TURN LEFT INTO DUVERNOY STREET DROP OFF AND LOAD, PROCEED STRAIGHT INTO CONSTANTIA PARK TEMPORARY ALLOCATED TAXI RANK DROP OFF AND LOAD.

RETURN BACK THE SAME ROUTE, DROP OFF AND LOAD.

7.1.1.3 DENNEBOOM/MAMELODI EAST TAXI RANK (Origin), ELARDUSPARK VIA MORELETA PARK TEMPORARY ALLOCATED TAXI RANK (Destination) - GPTSHMATA1922(1001MY1205MT00052115)FROM DENNEBOOM/MAMELODI EAST TAXI RANK LOAD, PROCEED AND JOIN MASAKHANE ROAD, PROCEED AND JOIN WATLOO ROAD, PROCEED AND JOIN WATER MEYER STREET DROP OFF AND LOAD, PROCEED AND TURN RIGHT INTO CUSSONIA STREET DROP OFF AND LOAD, PROCEED AND TURN LEFT INTO MEIRING NAUDE STREET DROP OFF AND LOAD, PROCEED AND CROSS LYNWOOD ROAD, PROCEED STRAIGHT INTO N1 SOUTH, PROCEED STRIAGHT AND TURN LEFT INTO DELMAS OFF RAMP, TURN RIGHT INTO ELARDUS PARK SHOPPING CENTRE DROP OFF AND LOAD.

RETURN BACK THE SAME ROUTE, DROP OFF AND LOAD.

7.1.1.3 DENNEBOOM/MAMELODI EAST TAXI RANK (Origin), WOODLOANDS/MORELETA EAST TEMPORARY ALLOCATED TAXI RANK (Destination) - GPTSHMATA1923(1001MY1205MW00052116)FROM DENNEBOOM/MAMELODI EAST TAXI RANK LOAD, PROCEED AND JOIN MASAKHANE ROAD, TURN LEFT INTO SIMON VER MOOTEN ROAD DROP OFF AND LOAD, PROCEED AND TURN LEFT INTO OLD PRETORIA ROAD DROP OFF AND LOAD, PROCEED TURN RIGHT INTO LIBERTAS ROAD DROP OFF AND LOAD, PROCEED TURN LEFT INTO STELLENBERG AVENUE DROP OFF AND LOAD, PROCEED AND TURN RIGHT INTO HANS STRYDOM ROAD DROP OFF AND LOAD, PROCEED AND TURN LEFT INTO OLYMPUS DRIVE DROP OFF AND LOAD, PROCEED AND JOIN DEVILLE BOIS MARVIL DRIVE DROP OFF AND LOAD, PROCEED AND PROSED AND PROSED BOULEVARD AND GOLF COURT DROP OFF AND LOAD, PROCEED STRAIGHT UPTO OLIVEWOOD CENTRE DROP OFF AND LOAD, PROCEED STRAIGHT UPTO ELARDUS PARK SHOPPING CENTRE DROP OFF AND LOAD.

RETURN BACK THE SAME ROUTE, DROP OFF AND LOAD.

7.1.1.3 DENNEBOOM/MAMELODI EAST TAXI RANK (Origin), ONBEKEND/WELBEKEND TEMPORARY ALLOCATED TAXI RANK (Destination) - GPTSHMATA1924(1001MY1205UD00052118)FROM DENNEBOOM/MAMELODI EAST TAXI RANK LOAD, PROCEED AND JOIN MASAKHANE ROAD, PROCEED AND JOIN SIMON VER MOOTEN ROAD DROP OFF AND LOAD, PROCEED AND TURN LEFT INTO LYWOOD ROAD DROP OFF AND LOAD, PROCEED AND TURN RIGHT INTO HANS STRYDOM ROAD DROP OFF AND LOAD, PROCEED AND TURN LEFT INTO GARSFONTEIN ROAD DROP OFF AND LOAD, PROCEED AND PASS PRETORIA EAST HOSPITAL DROP OFF AND LOAD, PROCE

WOODLANDS BOULEVARD, MOOIKLOOF, RIETFONTIEN, GROOTFONTEIN, TIERPOORT, PROCEED AND TURN LEFT INTO R25 TO BRONKHORSPRUIT, PROCEED AND TURN LEFT INTO M6(LYNWOOD ROAD) DROP OFF AND LOAD.

RETURN BACK THE SAME ROUTE, DROP OFF AND LOAD.

7.1.1.3 DENNEBOOM/MAMELODI EAST TAXI RANK (Origin), BROOKLYN TAXI RANK (Destination) -GPTSHMATA1925(1001MY1000L300052119)FROM DENNEBOOM/MAMELODI EAST TAXI RANK LOAD, PROCEED AND JOIN MASAKHANE ROAD, PROCEED AND JOIN SIMON VER MOOTEN ROAD DROP OFF AND LOAD, PROCEED AND TURN RIGHT INTO N4, TO PRETORIA, PROCEED AND TURN LEFT INTO GORDON ROAD DROP OFF AND LOAD, PROCEED AND JOIN DUNCAN ROAD DROP OFF AND LOAD, PROCEED UPTO BROOKLYN SHOPPING CENTRE TAXI RANK DROP OFF AND LOAD.

RETURN ROUTE:

FROM BROOKLYN SHOPPING CENTRE TAXI RANK LOAD, PROCEED INTO DUNCAN STREET, PROCEED AND TURN RIGHT INTO LYNWOOD ROAD DROP OFF AND LOAD, PROCEED AND TURN LEFT INTO LYNBURN ROAD DROP OFF AND LOAD, PROCEED TURN RIGHT INTO WATER MEYER STREET DROP OFF AND LOAD, PROCEED AND JOIN WATLOO ROAD, TURN LEFT INTO ZASM ROAD, PROCEED STRAIGHT INTO DENNEBOOM/MAMELODI EAST TAXI RANK.

7.1.1.3 DENNEBOOM STATION MAIN TAXI RANK (Origin), BUFFERZONE/IKAGENG/PHOMOLONG/MAMELODI EXTENSION 6 TEMPORARY ALLOCATED TAXI RANK (Destination) -GPTSHMATA1908(1001MY1000GX00052074)FROM DENNEBOOM STATION MAIN TAXI RANK, LOAD, TURN RIGHT INTO TSAMAYA ROAD PROCEED INTO SERAPENG STREET, PASS MAMELODI DAY HOSPITAL PROCEED ,TURN LEFT INTO MOTIMALENYORA STREET, DROP OFF AND LOAD,PROCEED AND TURN RIGHT INTO POLOMETSI STREET, DROP OFF AND LOAD,TURN RIGHT INTO MOLOKOLOKO STREET DROP OFF AND LOAD ,PROCEED TURN RIGHT INTO HINTER LAND DRIVE,PROCEED AND PASS HANS STRYDOM ROAD, DROP OFF AND LOAD,PROCEED AND CHANGE INTO MOHWELERENG STREET PROCEED UP TO HANS STRYDOM ROAD DROP OFF AND LOAD.

RETURN BACK USING THE SAME ROUTES LOAD.

7.1.1.3 DENNEBOOM STATION MAIN TAXI RANK (Origin), SHELL GARAGE\PHOMOLONG\EXT 6 TEMPORARY ALLOCATED TAXI RANK (Destination) - GPTSHMATA1909(1001MY1000GX00052075)FROM DENNEBOOM STATION MAIN TAXI RANK, LOAD, TURN RIGHT INTO TSAMAYA ROAD PROCEED AND TURN RIGHT INTO HINTER LAND DRIVE PROCEED AND PASS HANS STRYDOM ROAD, DROP OFF AND LOAD,PROCEED AND CHANGE INTO MOHWELERENG STREET PROCEED UP TO HANS STRYDOM ROAD DROP OFF AND LOAD.

RETURN1:

FROM MAHWELERENG TURN LEFT INTO HANS STRYDOM ROAD, PROCEED TURN RIGHT INTO HINTER LAND DRIVE, PROCEED TURN LEFT INTO TSAMAYA ROAD PROCEED TURN LEFT INTO DENNEBOOM MAIN TAXI RANK, DROP OFF AND LOAD.

7.1.1.3 DENNEBOOM STATION MAIN TAXI RANK (Origin), PRETORIA BLOED STREET MAIN TAXI RANK (Destination) -GPTSHMATA1901(1001MY1001OL00052037)FROM DENNEBOOM/MAMELODI EAST TAXI RANK, LOAD, TURN LEFT INTO TSAMAYA ROAD,PROCEED TO WATLOO ROAD, TURN RIGHT INTO OLD PRETORIA ROAD, PROCEED INTO CHURCH STREET, PROCEED AND TURN LEFT INTO PRINSLOO STREET,TURN RIGHT INTO PRETORIUS STREET, TURN RIGHT INTO VANDER WALT STREET, PROCEED AND TURN RIGHT INTO BLOED STREET TAXI RANK, OFFLOAD AND LOAD. OFFLOAD AND LOAD ALL THE WAY.

RETURN ROUTE:

FROM BLOED STREET MAIN TAXI RANK, LOAD, TURN RIGHT INTO PRINSLOO STREET, PROCEED AND TURN LEFT INTO VERMELEUN STREET, PROCEED INTO CHURCH STREET, PROCEED TO OLD PRETORIA ROAD, PROCEED AND TURN LEFT INTO WATLOO ROAD, TURN INTO ZASM STREET, TURN INTO MASAKHANE ROAD, PROCEED AND ENTER DENNEBOOM/ MAMELODI EAST TAXI RANK, OFFLOAD AND LOAD ALL THE WAY.

7.1.1.3 DENNEBOOM\MAMELODI MAIN TAXI RANK (Origin), PRETORIA CBD (Destination) -GPTSHMATA1901A1(1001MY1001OL00052038)ALTERNATIVE 1. FROM DENNEBOOM STATION MAIN TAXI RANK, PROCEED AND JOIN PRETORIUS STREET, COLBAYN, PROCEED AND TURN LEFT INTO HEMILTON ROAD, TURN RIGHT IN EASLYN STREET, PROCEED TO SUNNYSIDE, JOIN SKINNER STREET, TURN RIGHT VAN DER WALT STRET, PROCEED INTO BLOED STREET, PROCEED TO BLOED STREET MAIN TAXI RANK, OFFLOAD ONLY,

RETURN ROUTE:

FROM BLOED STREET MAIN TAXI RANK, TURN RIGHT INTO BOOM STREET, TURN RIGHT INTO PRINSLOO STREET, LOAD, PROCEED AND TURN LEFT INTO SCHOEMAN STREET, PROCEED STRAIGHT INTO N4 EAST,

TURN LEFT INTO WATERMEYER STREET, PROCEED STRAIGHT INTO WATLOO ROAD, PROCEED AND TURN LEFT INTO ZASM STREET, PROCEED AND TURN RIGHT INTO MASAKHANE STREET, PROCEED AND ENTER DENNEBOOM STATION MAIN TAXI RANK. OFFLOAD AND LOAD.

7.1.1.3 DENNEBOOM STATION MAIN TAXI RANK (Origin), BOSMAN STATION TAXI RANK (Destination) -GPTSHMATA1902(1001MY1001K100052041)FROM DENNEBOOM STATION MAIN TAXI RANK, LOAD, PROCEED STRAIGHT INTO MASAKHANE ROAD, PROCEED STRAIGHT INTO WATLOO ROAD, PROCEED STRAIGHT INTO WATERMEYER ROAD, PROCEED AND TURN RIGHT INTO N4 WEST, PROCEED STRAIGHT INTO PRETORIUS STREET, PROCEED AND TURN LEFT INTO GORDON ROAD, LOAD AND OFFLOAD, PROCEED AND TURN RIGHT INTO DUNCAN STREET, OFFLOAD ONLY, PROCEED AND TURN RIGHT INTO LYNWOOD ROAD, LOAD AND OFFLOAD, PROCEED AND TURN RIGHT INTO PARK STREET, OFFLOAD, PROCEED AND TURN RIGHT INTO STADIUM, PROCEED AND TURN LEFT INTO ANDRIES STREET OFFLOAD PROCEED AND TURN RIGHT INTO BOSMAN STATION MAIN TAXI RANK, LOAD AND OFFLOAD.

RETURN USING SAME ROUTE:

7.1.1.4 DENNEBOOM/MAMELODI EAST TAXI RANK (Origin), MARABASTAD VIA GEZINA/SOUTPAN/CHAMBELIN (Destination) - GPTSHMATA1903(1001MY1001IF00052042)(A) FROM DENNEBOOM TAXI RANK, LOAD, TURN LEFT INTO TSAMAYA ROAD, PROCEED TO STORMVEOL ROAD, PROCEED TO MICHAEL BRINK STREET, TURN LEFT INTO D.F. MALAN, TURN RIGHT INTO H.F VERWOED DRIVE, PROCEED AND TURN RIGHT INTO DR SALVAGE ROAD, PROCEED TURN LEFT INTO BLOED STREET, PROCEED TURN RIGHT INTO JERUSALEM STREET, PROCEED AND ENTER JERUSALEM TAXI RANK, OFFLOAD AND LOAD ALL THE WAY.

RETURN ROUTE:

FROM JERUSALEM TAXI RANK, LOAD, PROCEED TO BOOM STREET, PROCEED AND TURN LEFT INTO DR SALVAGE STREET, PROCEED AND TURN LEFT INTO VOORTREKKER ROAD, PROCEED TURN RIGHT INTO FREDERIKA STREET, PROCEED AND STURN RIGHT INTO FRATES STREET, PROCED AND TURN LEFT INTO MICHAEL BRIK, PROCEED TO STORMVOEL ROAD, PROCEED AND TURN RIGHT INTO MASAKHANE ROAD, PROCEED AND TURN RIGHT INTO ZASM STREET, TURN RIGHT INTO MASAKHANE STREET, PROCEED AND ENTER DENNEBOOM TAXI RANK, OFFLOAD AND LOAD ALL THE WAY.

7.1.1.4 DENNEBOOM/MAMELODI EAST TAXI RANK (Origin), MARABASTAD VIA GEZINA/SOUTPAN/CHAMBELIN (Destination) - GPTSHMATA1903A1(1001MY1001IF00052044)FROM DENNEBOOM TAXI RANK, LOAD, TURN LEFT INTO TSAMAYA ROAD, PROCEED TO STORMVOEL, PROCEED AND TURN LEFT INTO SOUTPAN ROAD, PROCEED TO BLOED STREET, OFFLOAD ONLY, TURN RIGHT INTO JERUSALEM STREET, PROCEED AND ENTER JERUSALEM TAXI RANK, OFFLOAD AND LOAD ALL THE WAY.

RETURN ROUTE:

FROM JERUSALEM TAXI RANK, LOAD, TURN RIGHT INTO BOOM STREET, PROCEED TO DR SALVAGE, PROCEED TO SOUTPAN ROAD, PROCEED AND TURN LEFT INTO SOUTPAN, PROCEED INTO MICHAEL BRINK, PROCEED TO STORMVOEL, PROCEED TO MASAKHANE ROAD, PROCEED AND TURN RIGHT INTO ZASM STREET, TURN RIGHT INTO MASAKHANE STREET, PROCEED AND ENTER DENNEBOOM TAXI RANK, OFFLOAD AND LOAD ALL THE WAY.

7.1.1.4 DENNEBOOM/MAMELODI EAST TAXI RANK (Origin), MARABASTAD VIA GEZINA/SOUTPAN/CHAMBELIN (Destination) - GPTSHMATA1903A2(1001MY1001IF00052045)FROM DENNEBOOM TAXI RANK, TURN RIGHT INTO TSAMAYA ROAD, PROCEED TO STORMVOEL ROAD,PROCEED TO MICHAEL BRINK, TURN LEFT INTO CHAMBERLIAN ROAD, PROCEED TURN RIGHT INTO SOUTPAN ROAD,PROCEED TO BLOED STREET, OFFLOAD ONLY, TURN RIGHT INTO JERUSALEM STREET, PROCEED AND ENTER JERUSALEM TAXI RANK, OFFLOAD AND LOAD ALL THE WAY.

RETURN ROUTE:

FROM JERUSALEM TAXI RANK, LOAD, TURN RIGHT INTO BOOM STREET, PROCEED TO DR SALVAGE, PROCEED TO SOUTPAN ROAD, PROCEED AND TURN LEFT INTO SOUTPAN, PROCEED TO STORMVOEL, PROCEED TO MASAKHANE ROAD, PROCEED AND TURN RIGHT INTO ZASM STREET, TURN RIGHT INTO MASAKHANE STREET, PROCEED AND ENTER DENNEBOOM TAXI RANK, OFFLOAD AND LOAD ALL THE WAY

7.1.1.4 DENNEBOOM/MAMELODI EAST TAXI RANK (Origin), MARABASTAD VIA GEZINA/SOUTPAN/CHAMBELIN (Destination) - GPTSHMATA1903A3(1001MY1001IF00052051)FROM MAMELODI EAST TAXI RANK, LOAD, TURN LEFT INTO TSAMAYA ROAD, TURN RIGHT INTO CROSS ROAD, PROCEED INTO LEDWABA STREET, PROCEED INTO SIBANDA STREET, TURN RIGHT INTO TSAMAYA ROAD, PASS DENNEBOOM TAXI RANK, PROCEED TO STORMVEOL ROAD, PROCEED TO MICHAEL BRINK STREET, TURN LEFT INTO D.F. MALAN, TURN RIGHT INTO H.F VERWOED DRIVE, PROCEED AND TURN RIGHT INTO DR SALVAGE ROAD, PROCEED TURN LEFT INTO BLOED STREET, PROCEED TURN RIGHT INTO JERUSALEM STREET, PROCEED AND ENTER JERUSALEM TAXI RANK, OFFLOAD AND LOAD ALL THE WAY.

RETURN ROUTE:

FROM JERUSALEM TAXI RANK, LOAD, PROCEED TO BOOM STREET, PROCEED AND TURN LEFT INTO DR SALVAGE STREET, PROCEED AND TURN LEFT INTO VOORTREKKER ROAD, PROCEED TURN RIGHT INTO FREDERIKA STREET, PROCEED AND TURN RIGHT INTO FRATES STREET, PROCEED AND TURN LEFT INTO MICHAEL BRINK, PROCEED TO STORMVOEL ROAD, PROCEED AND TURN RIGHT INTO MASAKHANE ROAD, PROCEED INTO TSAMAYA ROAD, TURN LEFT INTO SIBANDA STREET, TURN RIGHT INTO LEDWABA STREET, PROCEED INTO CROSS ROAD, PROCEED AND TURN LEFT INTO TSAMAYA ROAD, PROCEED AND ENTER MAMELODI EAST TAXI RANK, OFFLOAD AND ALL THE WAY.

7.1.1.4 DENNEBOOM/MAMELODI EAST TAXI RANK (Origin), MARABASTAD VIA GEZINA/SOUTPAN/CHAMBELIN (Destination) - GPTSHMATA1903A4(1001MY1001IF00052052)FROM MAMELODI EAST TAXI RANK, LOAD, TURN LEFT INTO TSAMAYA ROAD, TURN RIGHT INTO CROSS ROAD, PROCEED INTO LEDWABA STREET, PROCEED INTO SIBANDA STREET, TURN RIGHT INTO TSAMAYA ROAD, PASS DENNEBOOM TAXI RANK, PROCEED TO STORMVEOL ROAD, TURN LEFT INTO SOUTPAN ROAD, PROCEED TO DR SALVAGE ROAD, PROCEED STRAIGHT INTO BLOED STREET, OFFLOAD AND LOAD, PROCEED AND TURN RIGHT INTO JERUSALEM STREET, PROCEED AND ENTER MARABASTAD MAIN TAXI RANK, OFFLOAD AND LOAD.

RETURN USING SAME ROUTE

7.1.1.4 NELLMAPIUS TAXI RANK (Origin), MARABASTAD\JERUSELEM TAXI RANK (Destination) -GPTSHMATA1904(1000PO1001IF00052069)FROM NELLMAPIUS TOWNSHIP MAIN TAXI RANK, LOAD, PROCEED TO ALWYN STREET, TURN RIGHT INTO OLD PRETORIA STREET,TURN RIGHT INTO HANS STRYDOM, TURN RIGHT INTO N4 WEST, PROCEED TO PRETORIUS STREET, PROCEED AND TURN RIGHT INTO BOSMAN STREET,PROCEED TURN LEFT INTO BLOEDSTREET, PROCEED TURN RIGHT INTO JERUSALEM STREET, PROCEED AND ENTER JERUSALEM TAXI RANK, OFFLOAD AND LOAD.

RETURN ROUTE:

FROM JERUSALEM TAXI RANK, LOAD, PROCEED TO BOOM STREET, PROCEED AND TURN RIGHTY INTO ANDRIES STREET, PROCEED AND TUR NLEFT INTO SCHOEMAN STREET, PROCEED TO N2 EAST, PROCEED, TURN HANS STRYDOM STREET, PROCEED AND TURN LEFT INTO OLD PRETORIA ROAD, PROCEED AND TURN ALWYN STREET, PROCEED AND ENTER NELLMAPIUS TOWN, OFFLAOD AND LOAD ALL THE WAY.

7.1.1.4 NELLMAPIUS MAIN TAXI RANK (Origin), PRINSLOO TEMPORARY ALLOCATED TAXI RANK (Destination) -GPTSHMATA1905(1000PN1000LT00052070)FROM NELLMAPIUS MAIN TAXI RANK, LOAD, PROCEED TO ALWYN STREET, TURN RIGHT INTO OLD PRETORIA ROAD, PROCEED TO CHURCH STREET, PROCEED AND TUR NLEFT IJNTO PRINSLOO STREET, TURN RIGHT INTO PRETORIA STREET, PROCEED AND TURN RIGHT INTO VANDERWALT STREET, PROCEED TO BLOED TAXI RANK, OFFLOAD, PROCEED AND TURN RIGHT INTO BOOM STREET, PROCEED INTO PRINSLOO STREET, AND ENTER PRINSLOO STREET TEMPORARY RANK, OFFLOAD AND LOAD ALL THE WAY.

RETURN ROUTE:

FROM PRINSLOO STREET TEMPORARY TAXI RANK, LOAD, PROCEED AND TURN LEFT INTO CHURCH STREET, PROCEED TO OLD PRETORIA ROAD, PROCEED AND TURN LEFT INTO ALWYN STREET, AND ENTER NELLMAPIUS TAXI RANK, OFFLOAD AND LOAD ALL THE WAY.

7.1.1.4 NELLMAPIUS MAIN TAXI RANK (Origin), BOSMAN STATION TAXI RANK (Destination) -GPTSHMATA1906(1000PN10012J00052071)FROM NELLMAPIUS TAXI RANK, LOAD, PROCEED TO ALWYN STREET, TURN LEFT INTO LESEDI STREET, PROCEED TO OLD PRETORIA ROAD, TURN LEFT INTO SIMON VERMOTEN, PROCEED AND TURN RIGHT INTO N4, PROCEED TO PRETORIUS STREET, TURN LEFT INTO PAUL KRUGER STREET,TURN RIGHT INTO SCHIDING STREET,PROCEED TO BOSMAN STATION, OFFLOAD,

RETURN BY TURNING RIGHT INTO JACOB MAREE STREET, TURN RIGHT INTO SCHOEMAN STREET, BACK INTO N4 EAST, PROCEED TURN LEFT INTO SIMON VERMOTEN, PROCEED AND TURN RIGHT INTO OLD PRETORIA ROAD, PROCEED AND ENTER NELLMAPIUS TAXI RANK, OFFLOAD AND LOAD ALL THE WAY.

7.1.1.4 NELLMAPIUS MAIN TAXI RANK (Origin), PRETORIA BLOED STREET MAIN TAXI RANK (Destination) -GPTSHMATA1907(1000PN1001OL00052072)FROM NELLMIPIUS TAXI RANK, LOAD, PROCEED INTO ALWYN STREET, TURN RIGHT INTO OLD PRETORIA ROAD, PROCEED AND TURN LEFT INTO WATERMEYER ROAD, PROCEED AND TURN RIGHT INTO N4 WEST, PROCEED TO PRETORIA STREET, PROCEED AND TURN RIGHT INTO BEATRICE STREET, PROCEEDAND TURN LEFT INTO DR SALVAGE ROAD, PROCEED TO BLOED STREET, OFFLOAD AND LOAD ALL THE WAY.

RETURN ROUTE: FROM BLOED STREET, LOAD, TURN RIGHT INTO BOOM STREET, PROCEED AND TURN RIGHT INTO PRINSLOO

STREET, PROCEED AND TURN RIGHT INOT PRINSLOO STREET, PROCEED AND TURN LEFT INTO WATERMEYER ROAD, PROCEED AND TURN RIGHT INTO PRETORIA ROAD, PROCEED AND TURN LEFT INTO ALWYN STREET, PROCEED AND ENTER NELLMAPIUS TAXI RANK, OFFLOAD AND LOAD ALL THE WAY.

7.1.1.4 NELLMAPIUS MAIN TAXI RANK (Origin), PRETORIA BLOED STREET MAIN TAXI RANK (Destination) -GPTSHMATA1907A1(1000PN10010L00052073)FROM NELLMIPIUS TAXI RANK, LOAD, PROCEED ALWYN STREET, TURN RIGHT INTO OLD PRETORIA ROAD, PROCEED TRURN RIGHT INTO SILVERTON OAKLAND ROAD, PROCEED TO STORMVOEL ROAD, PROCEED TO MICHAEL BRINK ROAD, PROCEED AND TURN LEFT INTO H.F. VERWOED DRIVE, PROCEED AND TURN RIGHT INTO DOCTOR SAVAGE ROAD, PROCEDD TO BLOED STREET RANK OFFLOAD AND LOAD ALL THE WAY.

RETURN ROUTE:

FROM BLOED STREET TAXI RANK, TURN RIGHT INTO BOOM STREET, PROCEED TO DR SALVAGE ROAD, TURN LEFT INOT VOORTREKKER ROAD, PROCEED TURN RIGHT INTO FREDERIKA STREET, PROCEED AND TURN RIGHT INTO FRATES DRIVE, TURN LEFT INTO MICHAEL BRINK STREET, PROCEED TO STORMVOEL ROAD, PROCEED AND TURN RIGHT INTO SILVERTON AUCKLAND ROAD, PROCEED AND TURN RIGHT INTO PRETORIA ROAD, PROCEED AND TURN LEFT INTO ALWYN ROAD, PROCEED AND ENTER NELLMAPIUS TAXI RANK, OFFLOAD AND LOAD ALL THE WAY.

1) AOGPGP01211	43 2) NTHABISENG ROSE SAMBO	3) 46 BLOCK WW, MOWADI ST, SOSHANGUVE,
8	8104180555080	TSHWANE, 0152 GAMOKONE STINKWATER
		HAMMANSKRAAL TAXI ASSOCIATION.
not available	New OL	5) 1 x 15 (Seating)
6)		Gazette Number: GPGTSHW827 (07 Apr 2017)

7.1.) Proposed List of Routes

7.1.1.) Minibus taxi-type service

7.1.1.1. MARABASTAD MAIN TAXI RANK (Origin), Newcastle Taxi Rank (Destination) -

GPTSH(GSHTA)1206-INP(1001IF20018Z10175862)FROM MARABASTAD BAZAAR TAXI RANK LOAD, TURN LEFT TO SEVENTH STREET, TURN LEFT INTO BOOM STREET, TURN RIGHT TO SCHUBART STREET, TURN LEFT TO SKINNER STREET, TURN RIGHT TO PAUL KRUGER STREET, TURN RIGHT TO SCHUBART STREET, PROCEED TO BOSMAN STREET, TURN LEFT TO JACOB MARIE LOAD AT BOSMAN STATION TAXI RANK, PROCEED ON JACOB MARIE AND TURN LEFT TO N1, PROCEED TO M1 SOUTH AND PROCEED TO N1, , TURN LEFT INTO M2 EAST, TURN LEFT INTO N3, PROCEED AND TURN LEFT INTO R26 IN VILLIERS, TURN RIGHT INTO R103, PROCEED AND TURN LEFT INTO R543, TURN RIGHT INTO NEWCASTLE ROAD, PROCEED AND TURN RIGHT INTO VOLKRUST ROAD, TURN RIGHT INTO MURCHISON STREET, TURN RIGHT INTO VOORTREKKER ROAD, PROCEED AND ENTER NEWCASTLE MAIN TAXI RANK, DROP OFF AND LOAD, RETURN BACK USING THE SAME ROUTE

7.1.1.2. MARABASTAD MAIN TAXI RANK (Origin), Umtata Main Rank (Destination) -

GPTSH(GSHTA)1207-INP(1001IF30014B10175863)FROM MARABASTAD BAZAAR TAXI RANK LOAD, TURN LEFT TO SEVENTH STREET, TURN LEFT INTO BOOM STREET, TURN RIGHT TO SCHUBART STREET, TURN LEFT TO SKINNER STREET, TURN RIGHT TO PAUL KRUGER STREET, TURN RIGHT TO SCHUBART STREET, PROCEED TO BOSMAN STREET, TURN LEFT TO JACOB MARIE LOAD AT BOSMAN STATION TAXI RANK, PROCEED ON JACOB MARIE AND TURN LEFT TO N1, PROCEED TO M1 SOUTH AND PROCEED TO JOIN N1. TOWARDS JOHANNESBURG, TAKE THE EXIT TOWARDS EASTERN BYPASS/N3, KEEP LEFT TOWARDS N3 EAST AND JOIN N3 EAST TOWARDS HEIDELBURG/DURBAN/ N17 SPRINGS, PROCEED STRAIGHT AND PASS HEIDELBERG, VILLIERS, WARDEN, HARRISMITH, ESCOURT, MOOI RIVER, HOWICK, PROCEED STRAIGHT AND TURN RIGHT INTO CITY STREET AT PETERMARITZBURG, PROCEED AND TURN LEFT INTO CHURCH STREET, PROCEED AND TURN RIGHT INTO R56, PROCEED STRAIGHT PASS RICHMOND, IXOPO, UMZIMKHULU DROP OFF AND PROCEED STRAIGHT TO KOKSATAD DROP OFF, PROCEED TO MATATIELE DROP OFF, AND RETURN TO KOKSTAD PROCEED AND JOIN N2 TOWARDS MT AYLIFF DROP OFF, MT FRERE DROP OFF, QUMBU DROP OFF, TSOLO DROP OFF PROCEED STRAIGHT INTO MADEIRA STREET, TURN LEFT INTO EAGLE STREET TEMPORALY ALLOCATED TAXI RANK, LOAD AND RETURN THE SAME ROUTE.

7.1.1.3. HAMMANSKRAAL MAIN TAXI RANK (Origin), Thabazimbi (Thabazimbi) (Destination) -GPTSH(GSHTA)1208-INP(1001N15201JO10175864)FROM HAMMANSKRAAL TAXI RANK TO R101, PROCEED TURN LEFT AT BONACORD, PROCEED TURN RIGHT TO N4 ROAD PROCEED, TURN LEFT TO ROSLYN R566, TURN LEFT AGAIN, PROCEED ROSLYN, PROCEED STRAIGHT TO DE WILDT SETTLEMENT LOAD AND OFF LOAD, PROCEED TO BRITS AND TURN RIGHT AT R512, HENDRICVERVOED AVENUE, TURN RIGHT AT CROCODILE STREET TO BRITS TAXI RANK, LOAD AND OFF LOAD, RETURN SAME ROAD TO R566 PROCEED, TURN LEFT TO N4 ROAD PROCEED, OFF RAMP AT SUN CITY ROAD, PROCEED, TURN RIGHT TO MAJAKANENG ROAD, PROCEED AND TURN RIGHT AT FOUR WAY STOP, JOIN NORTHEM ROAD, PROCEED TILL NORTHEM TAXI RANK, LOAD AND OFF LOAD, RETURN SAME ROADS LOAD AND OFF LOAD, PROCEED TO THABAZIMBI TAXI RANK, LOAD AND OFF LOAD. RETURN SAME ROADS LOAD AND OFF LOAD.

7.1.1.4. MARABASTAD MAIN TAXI RANK (Origin), Umtata Main Rank (Destination) -

- GPTSH(GSHTA)1207A(1001IF30014B10178613)FROM MARABASTAD BAZAAR TAXI RANK LOAD, TURN LEFT TO SEVENTH STREET, TURN LEFT INTO BOOM STREET, TURN RIGHT TO SCHUBART STREET, TURN LEFT TO SKINNER STREET, TURN RIGHT TO PAUL KRUGER STREET, TURN RIGHT TO SCHEIDING STREET, PROCEED TO BOSMAN STREET, TURN LEFT TO JACOB MARIE LOAD AT BOSMAN STATION TAXI RANK, PROCEED ON JACOB MARIE AND TURN LEFT TO N1, PROCEED TO M1 SOUTH AND PROCEED TO JOIN N1. PROCEED AND PASS KROONSTAD, VENTERSBURG, WELKOM, PROCCED TO WYNBURG, PROCEED TO BLOEMFONTEIN, OFFRAMP AND JOIN N6, PROCEED TO RIEDERSBURG DROP OFF, PROCEED AND PASS SMITHFIELD, ROUXVILLE, ALIWAL NORTH DROP OFF ALL THE WAY, PROCEED AND TURN LEFT INTO R56, PROCEED TO LADYGREY, BARKLEY EAST PROCEED TO ELLIOT OFF RAMP ALL THE WAY, PROCEED TO ENGCOBO, TURN LEFT INTO R61, TURN RIGHT INTO MADEIRA STREET, TURN LEFT INTO EAGLE STREET TEMPORARY ALLOCATED TAXI RANK, OFFLOAD AND LOAD. RETURN BACK THE SAME ROUTE.
- 7.1.1.5. MARABASTAD MAIN TAXI RANK (Origin), Moria City (Polokwane Rural) (Destination) -GPTSH(GSHTA)1208A(1001IF520AI810178617)FROM MARABASTAD TAXI RANK LOAD, PROCEED AND TURN LEFT INTO SENTH STREET, TURN LEFT TO BOOM STREET, PROCEED AND TURN LEFT INTO PAUL KRUGER STREET, TURN RIGHT INTO ROSSLYN ROAD, TURN LEFT INTO R101, PROCEED AND TURN LEFT INTO HAMMANSKRAAL TAXI RANK, LOAD AND OFFLOAD, PROCEED TO JOIN N1 NORTH, PROCEED TO MOKOPANE TAXI RANK OFFLOAD, PROCEED AND JOIN N1 AGAIN TO POLOKWANE, OFFRAMP INTO GROBLER STREET, PROCEED STRAIGHT TO MORIA CITY AND RETURN BACK THE SAME ROUTE
- 7.1.1.6. MARABASTAD MAIN TAXI RANK (Origin), Postmasburg Taxi Rank (Destination) -GPTSH(GSHTA)1289INP(1001IF9001DM10181013)FROM MARABASTAD TAXI RANK, LOAD, PROCEED TO SEVENTH STREET, TURN RIGHT INTO BLOED
 STREET, TURN RIGHTI INTO N1, TURN LEFT INTO N14 PROCEED STRAIGHT AND TURN RIGHT INTO KRUGERSDORP TO VENTERSDORP (N.WEST)PROCEED WITH N14 TO OLIFANTSHOEK, PROCEED STRAGHT TO POSTMASBURG TAXI RANK.
 ALTINATIVE ROUTE: FROM N1 TURN LEFT INTO N12, PROCEED AND OFFRAMP INTO R54, PROCEED TO BLOEMHOFF, PROCEED STRAIGHT TO WARRENTON, PROCEED AND TURN RIGHT INTO R374 TO BAKLY WEST, TURN RIGHT INTO R31 TO KURUMAN, PROCEED TO POSTMASBURG TAXI RANK OFF-LOAD AND LOAD, RETURN BACK THE SAME ROUTE.
 No. Route Description Route Name National Route Code Board Route Code Route Nodes Printed
- 7.1.1.7. MARABASTAD MAIN TAXI RANK (Origin), HAMMANSKRAAL/(TEMBA CITY) MAIN TAXI RANK (Destination) -GPTSHGSHTA1201(1001IF1001MW00052375)FROM MARABASTAD TAXI RANK, LOAD, PROCEED TO SEVENTH STREET, TURN RIGHT INTO BLOED STREET, TURN RIGHTI INTO D.F. MALAN STREET, PROCEED AND TURN LEFT INTO PAULKRUGER STREET TURN RIGHT INTO (ROSSLYN ROAD) R101, PROCEED AND TURN LEFT TO HAMMANSKRAAL ROAD, OFFLOAD, ... PROCEED AND TURN LEFT INTO KUDUBE ROAD, PROCEED AND TURN RIGHT INTO JUBILEE ROAD, OFFLOAD, PROCEED TO TEMBA CITY SHOPPING CENTRE TEMPORARY ALLOCATED RANK, OFFLOAD, RETURN BACK TO JUBILEE ROAD AND TURN LEFT INTO KUDUBE ROAD, PROCEED AND TURN RIGHT INTO R101, PASS HAMMANSKRAAL TAXI RANK, PROCEED WITH R101 UNTIL ROSSLYN ROAD, OFFLOAD AND LOAD, PROCEED AND TURN LEFT INTO PAUL KRUGER STREET, OFFLOAD AND LOAD, PROCEED TO WONDERBOOM OFFLOAD AND LOAD, PROCEED AND TURN RIGHT INTO D.F MALAN STREET, OFFLOAD AND LAOD, TURN LEFT INTO BOOM STREET, OFFLOAD, PROCEED AND TURN RIGHT INTO SCHURBART STREET, OFFLAOD, PROCEED AND TURN LEFT INTO VERMULEN STREET, OFFLOAD, PROCEED AND TURN LEFT INTO BEATRIX STREET, OFFLOAD, TURN LEFT INTO PROES STREET, PROCEED AND TURN RIGHT INTO DU TOIT STREET, PROCEED AND TURN LEFT INTO BLOED STREET, PROCEED AND TURN RIGHT INTO VADERWALDT STREET, PROCEED AND ENTER BLOED STREET TAXI RANK, OFFLOAD AND LOAD. NO LOADING OF PASSENGERS ON RETURN TRIP AT HAMMANSKRAAL TAXI RANK AND ON THE ROUTE IN HAMMANSKRAAL.
- 7.1.1.8. BAZAAR MAIN TAXI RANK (Origin), MAKAPANSTAD MAIN TAXI RANK (Destination) -GPTSH(GSHTA)1202(1001TA1001T400054323)FROM BAZAAR TAXI RANK,LOAD, PROCEED TO SEVENTH STREET,PROCEED AND TURN LEFT INTO BOOM STREET,PROCEED AND TURN LEFT INTO PAUL KRUGER STREET, PROCEED TO WONDERBOOM, OFFLOAD AND LOAD, PROCEED AND TURN LEFT INTO ROSSLYN ROAD, TURN RIGHT INTO SOUTPAN ROAD,OFFLOAD AND LOAD, PROCEED TO BLOCK R,OFFLOAD AND LOAD,PROCEED TO BLOCK V,OFFLOAD AND LOAD, PROCEED TO MOTLE, OFFLOAD AND LOAD, PROCEED TO SWARTDAM, OFFLOAD AND LOAD, PROCEED TO MAKAPANSTAD TAXI RANK, OFFLOAD AND LOAD.

RETURN BACK THE SAME ROUTE TO BAZAAR.

7.1.1.9. KOPANONG TAXI RANK (Origin), MABOPANE STATION MAIN TAXI RANK (Destination) -GPTSH(GSHTA)1205(1001T81001T900054324)FROM KOPANONG TAXI RANK, LOAD, PROCEED AND TURN LEFT INTO R101, TURN LEFT INTO KUDUBE ROAD, PROCEED TO KANAKA, OFFLOAD AND LOAD,PROCEED TO SEKAMPANENG, DROP OFF AND LOAD, PROCEED TO SUURMAN, DROP OFF AND LOAD, PROCEED TO

DILOPYE DROP OFF AND LOAD , PROCEED TO STINKWATER , DROP OFF AND LOAD, PROCEED TO EESTERUS DROP OFF AND LOAD, PROCEED TO F4 DROP OFF AND LOAD PROCEED TO MABOPANE TAXI RANK DROP OFF AND LOAD RETURN BACK THE SAME ROUTE

7.1.1.1 SOUTPAN MAIN TAXI RANK (Origin), TEMBA MAGISTRATE COURT TAXI RANK (Destination) -GPTSH(GSHTA)1204(1001T71001T600054325)FROM SOUTPAN TAXI RANK, LOAD, PROCEED TO SOUTPAN ROAD, PROCEED STRAIGHT TO MOTLE, OFFLOAD AND LOAD, PROCEED TO MOGOGELE, OFFLOAD AND LOAD, PROCEEDAND TURN LEFT INTO STINKWATER, OFFLOAD AND LAOD, PROCEED TO DILOPYE, OFFLOAD AND LAOD, PROCEED TO SUURMAN, OFFLOAD AND LOAD, PROCEED TO SEKAMPANENG, OFFLOAD AND LOAD, PROCEED TO TEMBA MAGISTRATE COURT, OFFLOAD AND LOAD.

RETURN THE SAME ROUTE.

7.1.1.1 BLOED STREET TAXI RANK (Origin), STINKWATER (Destination) -

GPTSHGSHTA1203(10010510017500054683)FROM BLOED STREET MAIN TAXI RANK, LOAD, PROCEED AND TURN RIGHT INTO PAUL KRUGER STREET, OFFLOAD AND LOAD, PROCEED TO WONDERBOOM, OFFLOAD AND LOAD, PROCEED INTO ONDERSTEPOORT, INTO LEFT INTO ROSSLYN ROAD, TURN RIGHT INTO ROSSLYN ROAD ,OFFLOAD AND LOAD, TURN RIGHT INTO SOUTPAN ROAD, PROCEED TO BLOCK R, OFFLOAD AND LOAD, TURN RIGHT INTO KUDUBE ROAD, OFFLOAD AND LOAD, PROCEED TO BLOCK T, OFFLOAD AND LOAD. PROCEED TO F4. PROCEED TO EERSTERUS. OFFLOAD AND LOAD. PROCEED TO MOGOGELO. OFFLOAD AND LOAD, PROCEED TO STINKWATER, OFFLOAD AND LOAD, PROCEED TO REFENTSE RDP SETLEMENT, OFFLOAD AND LOAD, PROCEED TO DILOPYE SUURMAN SKAMPANENG, OFF LOAD AND LOAD, PROCEED TO KANANA OFFLAOD AND LAOD.

RETURN BACK THE SAME WAY TO BLOED STREET MAIN TAXI I RANK.

1) AOGPGP0121146 2) SEAGENG MANALENG 71030956770833) 1849 NELMAPIUS EXT 24, MAMELODI EAST, TSHWANE, 0122 Mamelodi Local Long Distance Taxi 6 Association 5) 1 x 15 (Seating) 4) not available New OI Gazette Number: GPGTSHW827 (07 Apr 2017)

6)

- 7.1.) Proposed List of Routes
- 7.1.1.) Minibus taxi-type service
- 7.1.1.1. DENNEBOOM STATION MAIN TAXI RANK (Origin), BELLE OMBRE MAIN TAXI RANK (Destination) -GPTSH(MALLDTA)2001(1001MY1001R900056743)FROM DENNEBOOM STATION MAIN TAXI RANK, LOAD, TURN LEFT INTO TSAMAYA ROAD, PROCEED INTO STORMVOEL ROAD, PROCEED TO WATLOO STATION, OFFLOAD AND LOAD, PROCEED TO EERSTERUS STATION, OFFLOAD AND LOAD, PROCEED TO EASTLY SHOPPING CENTER, OFFLOAD AND LOAD, PROCEED AND TURN LEFT INTO C.R SWART AVENUE, PROCEED TO KILNER PARK SHOPPING CENTER, OFFLOAD AND LOAD, PROCEED AND TURN RIGHT INTO SOUTPANSBERG ROAD, OFFLOAD AND LOAD, PROCEED TO QUEENSWOOD SHOPPING CENTER, OFFLOAD AND LOAD, PROCEED TO RIETEN DALE OLD AGE HOSPITAL, OFFLOAD AND LOAD, PROCEED STRAIGHT INTO DOCTOR SAVAGE ROAD, TURN RIGHT INTO BLOED STREET, PROCEED TO BLOED STREET TAXI RANK, OFFLOAD, PROCEED AND TURN RIGHT INTO JERUSALEM STREET, OFFLOAD, TURN RIGHT INTO BOOM STREET, OFFLOAD, PROCEED TO MARABASTAD/BELLE OMBRE MAIN TAXI RANK, OFFLOAD AND LOAD, RETURN BACK USING THE SAME ROUTE.
- 7.1.1.2. DENNEBOOM STATION MAIN TAXI RANK (Origin), BELLE OMBRE MAIN TAXI RANK (Destination) -GPTSH(MALLDTA)2001.A1(1001MY1001R900056746)FROM DENNEBOOM STATION MAIN TAXI RANK, LOAD, TURN LEFT INTO TSAMAYA ROAD, PROCEED INTO STORMVOEL ROAD, PROCEED TO WATLOO STATION, OFFLOAD AND LOAD, PROCEED TO EERSTERUS STATION, OFFLOAD AND LOAD, PROCEED TO EASTLY SHOPPING CENTER, OFFLOAD AND LOAD, PROCEED AND TURN LEFT INTO C.R SWART AVENUE, PROCEED INTO MICHEAL BRINK STREET, PROCEED TO VILLERIA, DROP OFF AN DLOAD, PROCEED TO GEZINA, DROP OFF AND LOAD, PROCEED AND TURN LEFT INTO HF VERWOERD 9TH AVENUE, DROP OFF AND LOAD, TURN RIGHT INTO DOCTOR SAVAGE ROAD, PROCEED TO HF VERWOERD HOSPITAL, DROP OFF AND LOAD, PROCEED AND TURN RIGHT INTO BLOED STREET, PROCEED TO PRINSLOO TAXI RANK, OFFLOA, PROCEED AND TURN RIGHT INTO JERUSALEM STREET, PROCEED AND TURN RIGHT INTO BOOM STREET, OFFLOAD, PROCEED TO MARABASTAD/BELLE OMBRE MAIN TAXI RANK, OFFLOAD AND LOAD,

RETURN ROUTE:

FROM MARABASTAD/BELLE OMBRE MAIN TAXI RANK, LOAD, TURN LEFT INTO BOOM STREET, TURN LEFT INTO VOORTEKKER ROAD, PROCEED AND TURN RIGHT INTO FREDERIKA STREET, OFFLOAD AND LOAD, TURN RIGHT INTO FRATES STRET, PROCEED AND TURN LEFT INTO MICHAEL BRINK STREET, OFFLOAD AND

LOAD,...CONTINUE USING SAME ROUTE AS TAKEN WHEN COMING TO BELLE OMBRE, ALL THE WAY BACK TO DENNEBOOM STATIO MAIN TAXI RANK.

7.1.1.3. DENNEBOOM STATION MAIN TAXI RANK (Origin), Pretorius & Van Der Waldt (Pretorius & Van Der Waldt) (Destination) - GPTSH(MALLDTA)2002(1001MY1000L800056748)FROM DENNEBOOM STATION MAIN TAXI RANK, LOAD, TURN LEFT INTO MASAKHANE ROAD, PROCEED STRAIGHT INTO WATLOO ROAD, TURN RIGHT INTO PRETORIA STREET, PROCEED TO SILVERTON, OFFLOAD AND LOAD, PROCEED STRAIGHT INTO CHURCH STREET, OFFLOAD AND LOAD, PROCEED AND TURN RIGHT INTO VAN DER WALT STREET, OFFLOAD AND LOAD.

RETURN ROUTE:

FROM PRETORIA VAN DER WALT STREET INFORMAL TAXI, LOAD, TURN RIGHT INTO BOOM STREET, TURN RIGHT INTO PRINSLOO STREET, PROCEED AND TURN LEFT INTO CHURCH STREET,...PROCEED USING THE SAME ROUTE BACK TO DENNEBOOM STATION MAIN TAXI RANK.

7.1.1.4. DENNEBOOM STATION MAIN TAXI RANK (Origin), MAMELODI DENNEBOOM TAXI RANK (Destination) -GPTSH(MALLDTA)2003(1001MY1001KB00056749)FROM DENNEBOOM TAXI RANK LOAD AND PROCEED AND TURN RIGHT INTO TSAMAYA, PROCEED AND TURN RIGHT INTO BUFFERZONE SECTION, OFFLOAD AND LOAD, PROCEED TO IKAGENG SECTION, OFFLOAD AND LOAD, PROCEED TO EXTENTION 6, OFFLOAD AND LOAD ALL THE WAY, PROCEED TO EXTENTION 5, OFFLOAD AND LOAD.

RETURN ROUTE, FROM EXTENTION 5 TO DENNEBOOOM, FROM EXTENTION FIVE LOAD, RETURN USING THE SAME ROUTE, LOADING AND OFFLOADNG ALL THE WAY.

7.1.1.5. DENNEBOOM STATION MAIN TAXI RANK (Origin), MAMELODI DENNEBOOM TAXI RANK (Destination) -GPTSH(MALLDTA)2004(1001MY1001KB00056750)FROM DENNEBOOM TAXI RANK , LOAD AND TURN RIGHT INTO TSAMAYA ROAD , OFFLOAD AND LOAD , PROCEED TO MAHUBE VALLEY , TURN RIGHT INTO BOKAMOSO ROAD , OFFLOAD AND LOAD , PROCEED AND TURN RIGHT INTO HECTOR PETERSON STREET , OFFLOAD AND LOAD , PROCEED AND TURN LEFT INTO TSAMAYA ROAD , OFFLOADN AND LOAD ALONG THE WAY ,AND TURN LEFT INTO DENNEBOOM TAXI RANK , OFFLOAD AND LOAD.

RETURN USING SAME ROUTE

- 7.1.1.6. DENNEBOOM STATION MAIN TAXI RANK (Origin), MAMELODI DENNEBOOM TAXI RANK (Destination) -GPTSH(MALLDTA)2005(1001MY1001KB00056751)FROM DENNEBOOM TAXI RANK TURN RIGHT INTO TSAMAYA ROAD, PROCEED AND TURN RIGHT INTO SHILOVANE STREET, PROCEED AND TURN LEFT INTO HANS STRYDOM STREET, PROCEED AND TURN RIGHT INTO HECTOR PETERSON, PROCEED AND PASS PHASE 5 SECTION, PROCEED TO SECTION 11, OFFLOAD AND LOAD, PROCEED TO SECTION EXTENTION 22, OFFLOAD AND LOAD AFTER TRAFFIC CIRCLE MAKE A U-TURN INTO HECTOR PETERSON AND RETURN USING THE SAME ROUTE.
- 7.1.1.7. DENNEBOOM STATION MAIN TAXI RANK (Origin), MACHIDING MAIN TAXI RANK* (Destination) -GPTSH(MALLDTA)2006.INP(1001MY10021Q00056755)FROM DENNEBOOM STATION MAIN TAXI RANK, LOAD, TURN RIGHT INTO TSAMAYA ROAD, TURN LEFT INTO HANS STRYDOM ROAD, PROCEED STRAIGHT INTO R573, PROCEED AND TURN RIGHT INTO MOLOTO ROAD, PROCEED AND PASS KWA MHLANGA, PROCEED AND TURN RIGHT INTO DENILTON TAXI RANK, OFFLOAD ONLY, PROCEED AND TURN RIGHT INTO MOLOTO ROAD, PROCEED AND TURN LEFT INTO MACHIDING ROAD, PROCEED AND TURN RIGHT INTO MOLOTO ROAD, RIGHT INTO DENILTON TAXI RANK, OFFLOAD ONLY, PROCEED AND TURN RIGHT INTO MACHIDING MAIN TAXI RANK, OFFLOAD AND LOAD.

RETURN BACK USING SAME ROUTE:

7.1.1.8. DENNEBOOM STATION MAIN TAXI RANK (Origin), KWANDEBELE – KWA MHLANGA MAIN TAXI RANK* (Destination) - GPTSH(MALLDTA)2007.INP(1001MY10021R00056758)FROM DENNEBOOM STATION MAIN TAXI RANK, LOAD, TURN RIGHT INTO TSAMAYA ROAD, PROCEED AND TURN LEFT INTO HANS STRYDOM ROAD, PROCEED STRAIGHT R573, PROCEED AND TURN RIGHT INTO MOLOTO ROAD, PROCEED AND TURN LEFT INTO KWA MHLANGA TAXI RANK, OFFLOAD AND LOAD.

RETURN BACK USING SAME ROUTE.

7.1.1.9. DENNEBOOM STATION MAIN TAXI RANK (Origin), FALBANK MAIN TAXI RANK* (Destination) -GPTSH(MALLDTA)2008.INP(1001MY10021S00056759)FROM DENNEBOOM STATION MAIN TAXI RANK, LOAD, TURN RIGHT INTO TSAMAYA ROAD, PROCEED AND TURN LEFT INTO HANS STRYDOM STREET, PROCEED

STRAIGHT INTO R573, PROCEED AND TURN RIGHT INTO MOLOTO ROAD, PROCEED TO MOLOTO VILLAGE, OFFLOAD, PROCEED AND TURN INTO R568, PROCEED AND TURN LEFT INTO VALBANK ROAD, PROCEED AND TURN RIGHT INTO VALBANK MAIN TAXI RANK. OFFLOAD AND LOAD.

RETURN BACK USING SAME ROUTE

7.1.1.1 DENNEBOOM STATION MAIN TAXI RANK (Origin), BRONKHORSPRUIT MAIN TAXI RANK (Destination) -GPTSH(MALLDTA)2010.INP(1001MY10020800056761)FROM DENNEBOOM STATION MAIN TAXI RANK, LOAD, TURN LEFT INTO MASAKHANE ROAD, PROCEED STRAIGHT INTO WATLOO ROAD, TURN LEFT INTO CHURCH STREET, PROCEED SILVERTON, PROCEED INTO PRETORIA STREET, LOAD, PROCEED AND TURN LEFT INTO KRUGER STREET, PROCEED AND TURN RIGHT INTO BRONKHOSPRUIT MAIN TAXI RANK, OFFLAOD AND LOAD,

RETURN USING THE SAME ROUTE.

7.1.1.1 MAMELODI DENNEBOOM TAXI RANK (Origin), Daveyton Square (Daveyton Square) (Destination) -GPTSH(MALLDTA) 2113(1001KB1000P610195630)From Mahube Maxcity Taxi Rank turn left into M8 proceed to Hans Strydom (Solomon Mahlangu) M10 road load and offload, pass Vista University load and offload proceed to Nellmaphius load and offload proceed to Trade Centre Six Fountains load and offload , proceed turn left into Graham road M6 (Onbekend), proceed pass Silverlakes offload and turn into R25 load and offload , proceed pass Wellbekend Police Station load and offload, turn left into R50 Delmas road proceed and turn right into Hollfontein road proceed into Ethwathwa proceed into Esselen street load and offload, proceed into the Circle turn left and proceed into SquareTaxi Rank load and offload using the same route back to Mamelodi Maxcity Taxi Rank.

On return:From Square Mall Taxi Rank turn right into Esselen street straight to the Circle Jan Heald street proceed straight to Kingsway road and turn right into Pretoria R51, proceed straight into M44 Bronkhorspruit road and turn left into Pamona M32, proceed straight into R24 and turn right, proceed into R21 to N1 North, proceed into N4 East ramp, proceed into Watermeyer off ramp North, proceed straight into Watloo road over Masakhane Bridge into Tsamaya turn right into Denneboom Taxi Rank load and offload, proceed into Tsamaya turn right and proceed to Mahube Maxcity Taxi Rank, turn back using the same route to Daveyton Square Taxi Rank.

From Square Mall Taxi Rank turn right into Esselen street straight to the Circle Jan Heald street proceed straight to Kingsway road and turn right straight to Springs road R51 turn right into M44 Bronkhorspruit road, turn left into M32 Pamona road, proceed into R23 and proceed into R21 to N1 North, proceed into Stormvoel offramp, proceed and turn right into Stormvoel road, proceed into baviaanspoort and turn left and proceed turn right into Eastlynn Satelite Taxi rank load and offload, proceed into Stormvoel road proceed load and offload pass Eersterust load and offload, proceed into Denlyn Satelite Taxi Rank load and offload, proceed into Tsamaya road turn right into Denneboom Taxi Rank load and offload, proceed to Mahube Maxcity Taxi Rank.

7.1.1.1 MAHUBE VALLEY (MAMELODI EAST) (Origin), CENTURION CBD MAIN TAXI RANK (Destination) -GPTSH(MALLDTA)2114(1000PR1001U900195631)From Mahube Maxcity Taxi Rank turn left to Hans Strydjom Road proceed turn left into Hector Peterson Avenue proceed to Lusaka at Trafic Circle on Konyane Street offload and load and get back to Hector Peterson Road proceed into Hector Peterson Avenue proceed past Kgarara Avenue on the left proceed past Tepanyeko Avenue on the right proceed pick - up at corner at Tshukudu street next to Victory General Dealer proceed past Meetsee – A – Bophelo Primary School on the right proceed past Benjamin Seema street proceed past Maswanganye street proceed past Benjamin Seema street on the right proceed Shubane Street on the left past Napasadi Street on the right proceed past the clinic on the left past Ndwandwa Street on the right past Rev. Smith Street on the right turn left into Hans Strydjom proceed past Shilovane Street proceed past Mohwelere street / Hintercand Avenue and Vista University Campus on the right proceed past Hartherland Landfill Road on the left proceed past Nellmapuis on the right proceed past Alwyn street on the right proceed past Pretoria road (104) proceed and turn right into the N4 Pretoria highway past Gateway industrial park on the right proceed to Simon Vermooten drive off- ramp on the left past Rousseau road off - ramp on the left past Watermeyer street off -ramp on the left proceed past CSIR on the left and turn left into the (N1) Johannesburg proceed past the King highway bridge proceed past Meiring Nause (M6) off - ramp on the laft proceed past Lynnwood road off- ramp on the left past Garsfontein road bridge (M10) proceed past Rigel Avenue off-ramp on the left proceed past OR Tambo International Airport (21) proceed at (M18) Botha Avenue. From (N1) Johannesburg South proceed on (M18) Botha Avenue and turn right into Alexandra roads proceed past Jean Avenue proceed past Agri company offices on the right offload and load proceed and turn left into john Vooster Drive (M17) proceed past the engine garage on the right proceed past the highveld Spar shopping centre on the right offload and load proceed past Golf Estate on the left offload and load proceed past Golf Estate on the left offload and load past Damelin College on the right on the right and proceed past Nellmapius Raod and turn right into South downs Mall drop off and load proceed and back with John Vooster Drive (M17) to the CBD Taxi Rank, Centurion Drop Off. **RETURN JOURNEY**

Pick- up from the CBD Taxi Rank in Centurion turn right into Lechen Avenue and turn right into South Street past Continental Tyres and Tiger Wheel and tyre and turn right into Heuwel Street proceed and turn left into John Vooster Drive 0(M17) proceed past the Centurion gate Mall and turn left into (N1) Polokwane Highway and proceed in the same route in reverse and drop – off Lusaka at the Traffic Circle on Kenyana street.

7.1.1.1 MAHUBE VALLEY (MAMELODI EAST) (Origin), Akasia (Northern Pretoria) (Destination) -GPTSH(MALLDTA)2012A1(1000PR1201GG00195633)From Mamelodi East Taxi Rank (Mahube) turn left into Tsamaya Drive proceed at Balebogeng turn right into Cross Street proceed turn left into Ledwaba street proceed turn left into

Sibande street proceed turn left into Tsomo Street proceed at the Traffic Circle turn left into Shabangu Street proceed at Maseko temporary allocated Taxi Rank load and turn right into Pitje Street proceed at Traffic Circle turn left into Sekhukhune Street proceed at Traffic Circle turn left into Maphalla Street proceed at Traffic Circle load and turn left into Denneboom Drive proceed turn right at Stormvoel Road proceed turn right Jan Cotzee Street proceed at Spar Shopping Centre offload proceed at Baviaan Road turn right proceed turn left into Zambezi Drive using our original Road to Akasia and back.

- 7.1.1.1 DENNEBOOM/MAMELODI EAST TAXI RANK (Origin), DENNEBOOM/MAMELODI MAIN TAXI RANK (Destination) -GPTSH(MALLDTA)2115(1001QA1001P900195634)Dennboom into Tsamaya road and turn left and proceed into Stormvoel road proceed and pass Eersterus load and offload and proceed straight to East Lynn load and offload and proceed into Traffic Circle turn right into Fry Street proceed and turn left into Benswart Street proceed into Cordonia street offload and load proceed into Waverley Mall load and offload turn left into Heritzog proceed into Frates road and turn left load and offload proceed into Benswart Street turn right load and offload proceed into Voortrekker road load and offload proceed into Lavender road pass Wonderboom Junction load and offload proceed into D. F. Malan Drive proceed into Mayville mall load and offload using Van Rensberg road turn right Mansfield Ave proceed into Fred Nicholson Street load and offload proceed pass Eugen Marais Hospital load and offload proceed cross Voortrekker road load and offload turn right into Hendrick Verwoed Drive proceed and turn left into Benswart road load and offload proceed and turn left into Stormvoel road load and offload proceed pass EastLynn load and offload pass Eersterus load and offload proceed into Denneboom.
- 7.1.1.1 Eerste Fabrieke (Eerste Fabrieke Station) (Origin), NELLMAPIUS MAIN TAXI RANK (Destination) -GPTSH(MALLDTA)2116(1000PP1001Q900195635)EERSTE FABRIEKE TAXI RANK TO LUSAKA VIA NELLMAPUIS From Eerste Fabrieke Taxi rank proceed turn left into Alwyn Street load and offload proceed into Traffic circle load and offload turn left into Hanstrydom road load and offload proceed turn right into Hatherley road load and offload proceed into Hatherley Cemetry and surrounding sections (Areas) load and offload turn and return back to Hanstrydom turn right proceed load and offload proceed turn right into Mohwelere Street load and offload proceed turn right to Hanstrydom proceed load and offload into Mahube Valley Maxcity proceed to StoffelPark load and offload return using the same route to Eerste Fabrieke Station.
- 7.1.1.1 DENNEBOOM STATION MAIN TAXI RANK (Origin), CENTURION CBD MAIN TAXI RANK (Destination) -GPTSH(MALLDTA)2117(1001MY1001U900195637)From DenneboomTaxi rank turn left into Tsamaya Road proceed at Masakhane Bridge ¡V turn left into Watloo road proceed and join Watermeyer road, turn right into N4 highway proceed and turn left into N1 Johannesburg highway iV proceed until John Vorster Drive offramp iV proceed until Lenchen Avenue North ¡V turn right and turn left into Centurion Taxi Rank and return (Back to Denneboom) turn into South street and turn left into Hendrick Verwoed (R25)street change into John Vorster drive Witbank and proceed / turn left into Watermeyer road iV change into Watloo road and turn left into Zasm road into Denneboom Taxi Rank. ALTENATIVE ROAD FROM DENNEBOOM TO CENTURION TAXI RANK fæ From Denneboom Taxi rank turn left to Tsamaya road, proceed straight to Sternvoort Road ¡V turn left into Petrolium road, proceed, turn right to Watloo Road, turn left into Pretoria Road proceed and turn right into Hans Strydjom road iV proceed straight and join Delmas road join Littleton road ¡V turn right into Centurion Taxi rank ¡V offload and load turn right into Botha street, again go back to Denneboom Taxi Rank in Mamelodi using the same route. fæ ALTENATIVE ROAD FROM CENTURION TO DENNEBOOM TAXI RANK Turn left into Botha Ave, proceed turn right into M10, left into Sunderland Ridge, proceed to M10 Garsfontein, proceed pass R21, proceed pass M29 proceed pass M57, proceed pass M50 Delmas Road, proceed pass M33 into Lynwood Ridge, proceed pass M30 into Menlyn proceed pass Gildah Street proceed pass S. T. Barnard Road proceed pass M11 Atterbury Road proceed pass M6 Onbekend Road, proceed pass Silverlake, proceed to Circle pass over N4 Witbank Highway turn into Pretoria Road, proceed turn left into Simon Vermoeten Road iV proceed into Watlooo Road and turn into right into Tsamaya Road into Denneboom Taxi Rank.
- 7.1.1.1 DENNEBOOM STATION MAIN TAXI RANK (Origin), Monsterloos (Greater Groblersdal Rural) (Destination) -GPTSH(MALLDTA)2011(1001MY520B5S10170127)FROM DENNEBOOM TAXI RANK VIA TSAMAYA ROAD, TURN LEFT AT HANS STRYDJOM ROAD,
 PROCEED AND JOIN R573 ROAD, TURN RIGHT AT MOLOTO ROAD, PROCEED STRAIGHT PAST KWAMHLANGA, TURN RIGHT AT MOTETI ROAD PAST PHILADELPHIA HOSPITAL. TURN LEFT AT R25 ROAD, PROCEED RIGHT AT R33 ROAD AND PROCEED PAST GROBLERSOAL THROUGH JAN VAN RIEBECK STREET, TURN LEFT AT MOTETEMA ROAD, PROCEED PAST MOTETEMA, PROCEED PAST TAFELKOP, TURN RIGHT AT R759 ROAD PROCEED AND GET INTO MONSERLUS TAXI RANK, OFFLOAD AND LOAD RETURN BACK TO DENNEBOOM TAXI RANK USING THE SAME ROUTE.
- 7.1.1.1 MAMELODI DENNEBOOM TAXI RANK (Origin), Akasia (Northern Pretoria) (Destination) -GPTSH(MALLDTA)2012(1001KB1201GG00170129)MAMELODI TO WONDERPARK FROM MAMELODI EAST TAXI RANK(MAHUBE) TURN RIGHT INTO HANS STRYDJOM, TURN LEFT INTO BAVIAANSPOORT WEG, PROCEED INTO ZAMBESI DRIVE, PROCEED PASS KOLONADE SHOPPING COMPLEX OFFLOADING, PROCEED PASS SINOVILLE. OFFLOAD AND PROCEED PASS WONDERBOOM STATION, OFFLOAD AND TURN LEFT INTO GERITZ MARITZ STREET, PROCEED AND TURN LEFT INTO BRITS ROAD, PROCEED AND TURN RIGHT INTO WONDERPARK SHOPPING CENTRE. OFFLOAD AND LOAD, RETURN BACK TO MAMELODI EAST (MAHUBE) TAXI RANK USING THE SAME ROUTE.

1) AOGPGP0121146 2) ANDRIES MOKGADI MAKATA 8 7510105890082	3) STAND 279 BLOCK XX, SOSHANGUVE, TSHWANE, 0152 ERASMUS AKASIA TAXI ASSOCIATION
4) not available New OL	5) 1 x 15 (Seating)
6)	Gazette Number: GPGTSHW827 (07 Apr 2017)
7.1.) Proposed List of Routes7.1.1.) Minibus taxi-type service	

7.1.1.1. ROSSLYN MAIN TAXI RANK (Origin), ERASMUS MAIN TAXI RANK (Destination) -GPTSHEATA1101(1001Q610011Q00052225)FROM ROSSLYN TAXI RANK, LOAD TURN LEFT INTO PIET PRETORIUS STREET, PROCEED AND TURN LEFT INTO M20, PROCEED AND CROSS M17, PROCEED AND TURN LEFT INTO ERUSMUS TAXI RANK. DROP OFF AND LOAD PICK UP AND DROP OFF ALONG THE ROUTE.

RETURN ROUTE:

FROM ERASMUS TAXI RANK, LOAD, TIRN RIGHT INTO M20, PROCEED AND CROSS M17, PROCEED AND TURN RIGHT INTO KITSHOF STREET, TURN LEFT INTO PIET RAUTEMBACH STREET, TURN LEFT INTO R566, TURN RIGHT INTO HAARDE MULLER STREET, TURN RIGHT INTO WILLIAM HOY STREET, TURN LEFT INTO HENDRIEK VAN DER BIJL STREET, TURN LEFT INTO HENDRIEK VAN ECK STREET, TURN RIGHT INTO HAARDE MULLER STREET, MAKE A U-TURN AT ROSSLYN STATION, BACK ONTO HAARDE MULLER STREET, TURN LEFT INTO HENDRIEK VAN ECK STREET, TURN RIGHT INTO R566, PROCEED STRAIGHT AND TURN RIGHT INTO ERNEST OPPENHEIMER STREET, TURN RIGHT INTO R566, PROCEED AND TURN LEFT INTO M20, TURN RIGHT INTO FRED OTTO STREET, MAKE A U-TURN AT AKASIA STATION AND REJOIN FRED OTTO STREET, TURN LEFT INTO DEVAAL STREET, PROCEED UNTIL YOU ENTER ROSSLYN TAXI RANK. DROP OFF AND LOAD PICK UP AND DROP OFF ALONG THE ROUTE

7.1.1.2. ERASMUS MAIN TAXI RANK (Origin), ROSSLYN MAIN TAXI RANK (Destination) -

GPTSHEATA1103(10011Q1001Q600052226)FROM ERASMUS TAXI RANK, LOAD, TURN RIGHT INTO M20, PROCEED AND CROSS M17, PROCEED AND TURN RIGHT INTO KITSHOF STREET, TURN LEFT INTO PIET RAUTEMBACH STREET, TURN LEFT INTO R566, TURN RIGHT INTO HAARDE MULLER STREET, TURN RIGHT INTO WILLIAM HOY STREET, TURN LEFT INTO HENDRIEK VAN DER BIJL STREET, TURN LEFT INTO HENDRIEK VAN ECK STREET, TURN RIGHT INTO HAARDE MULLER STREET, MAKE A U-TURN AT ROSSLYN STATION, BACK ONTO HAARDE MULLER STREET, TURN LEFT INTO HENDRIEK VAN ECK STREET, PROCEED STRAIGHT INTO WILLIAM TO ERNEST OPPENHEIMER STREET, TURN RIGHT INTO R566, PROCEED AND TURN LEFT INTO M20, TURN RIGHT INTO FRED OTTO STREET, MAKE A U-TURN AT AKASIA STATION AND REJOIN FRED OTTO STREET, TURN LEFT INTO DEVAAL STREET, PROCEED UNTIL YOU ENTER ROSSLYN TAXI RANK. DROP OFF AND LOAD

PICK UP AND DROP OFF ALONG THE ROUTE

RETURN ROUTE: FROM ROSSLYN TAXI RANK, LOAD, TURN LEFT INTO PIET PRETORIUS STREET, PROCEED AND TURN LEFT INTO M20, PROCEED AND CROSS M17, PROCEED AND TURN LEFT INTO ERUSMUS MAIN TAXI RANK. PICK UP AND DROP OFF PICK UP AND DROP OFF ALONG THE ROUTE

7.1.1.3. ERASMUS MAIN TAXI RANK (Origin), PRETORIA MARABASTAD STATION MAIN TAXI RANK (Destination) -GPTSH(EATA)1102(1001QJ1001QC00168184)FROM ERASMUS MAIN TAXI RANK, LOAD, TURN RIGHT INTO M20, TURN LEFT INTO SEKOKO ROAD, PROCEED AND TURN LEFT INTO M17, TURN LEFT INTO BLOCK TT, PROCEED THROUGH EXTENTIONS 2,3 & 4, TURN LEFT INTO M20. PROCEED STRAIGHT AND CROSS R566 INTERSECTION, PROCEED AND INTO DOREEN AVENUE, TURN LEFT INTO DAN DE WET NEL ROAD, TURN LEFT INTO GERT MARITZ STREET, PROCEED AND TURN RIGHT KOOS DE LA REY STREET, TURN LEFT INTO RACHEL DE BEER STREET, TURN RIGHT INTO PAUL KRUGER STREET, PROCEED AND TURN RIGHT INTO DF MALAN ROAD, TURN LEFT INOT BOOM STREET, TURN LEFT INTO POTGITER STREET, PROCEED AND ENTER PRETORIA MARABASTAD MAIN TAXI RANK.DROP OFF AND LOAD. PASSENGERS TO BE LOADED AND OFFLOADED ALONG THE ROUTE.

RETURN ROUTE:

FROM PRETORIA MARABASTAD MAIN TAXI RANK, LOAD, TURN LEFT INTO BOOM STREET, TURN LEFT INTO PAUL KRUGER STREET, PROCEED AND TURN LEFT INTO RACHEL DE BEER STREET, TURN LEFT INTO BRITS ROAD, TURN RIGHT INTO DOREEN AVENUE, PROCEED STRAIGHT INTO M20, PROCEED AND CROSS M35, PROCEED INTO EXTENTIONS 2 AND 4, PROCEED INTO BLOCK TT, TURN LEFT INTO M17, TURN RIGHT INTO M20, PROCEED AND TURN LEFT INTO ERASMUS MAIN TAXI RANK. DROP OFF AND LOAD PASSENGERS WILL BE PICKED UP ALONG THE ROUTE:

ALTERNATIVE A1

FROM ERASMUS MAIN TAXI RANK, LOAD, TURN RIGHT INTO M20, PROCEED TO ROSSLYN, TURN LEFT INTO R566, TURN RIGHT INTO PAUL KRUGER STREET, TURN LEFT INTO VERMOELEN STREET, TURN LEFT INTO BETRIX STREET, TURN LEFT INTO SOUTPANSBERG STREET, TURN LEFT INTO DOCTOR SAVAGE STREET, TURN RIGHT INTO BLOED STREET, PROCEED AND TURN RIGHT INTO POTGITER, PROCEED AND ENTER INTO PRETORIA MARABASTAD MAIN TAXI RANK. DROP OFF AND LOAD

PASSENGERS WILL BE PICKED UP AND DROPPED OFF ALONG THE ROUTE.

RETURN ROUTE:

7.1.1.4. ERASMUS MAIN TAXI RANK (Origin), PRETORIA BLOED STREET MAIN TAXI RANK (Destination) -GPTSH(EATA)1104(1001QJ10010L00168185)

FROM ERASMUS MAIN TAXI RANK, LOAD, TURN RIGHT INTO M20, PROCEED AND CROSS M17 INTERSECTION, TURN RIGHT INTO AYANDA SCHOOL ROAD, PROCEED INTO EXTENTIONS 8, 9 AND 10, PROCEED AND TURN RIGHT INTO M20, TURN LEFT INTO R566, TURN LEFT INTO R80, PROCEED AND TURN LEFT INTO R55, TURN LEFT INTO WILLEM STREET, TURN LEFT INTO CLEREMONT STREET, TURN LEFT INTO MOOT STREET, TURN RIGHT INTO DF MALAN ROAD, TURN LEFT INTO BOOM STREET, TURN RIGHT INTO SCHUBBAT STREET TURN LEFT INTO VERMOELEN STREET, TURN LEFT INTO DU TOIT STREET, TURN LEFT INTO BLOED STREET, PROCEED AND TURN RIGHT INTO PRETORIA BLOED STREET MAIN TAXI RANK. DROP OFF AND LOAD

PASSENGERS WILL BE PICKED UP AND DROPPED OFF ALONG THIS ROUTE EXCEPT ON R80 AND R55 ROADS.

RETURN ROUTE:

FROM PRETORIA BLOED STREET MAIN TAXI RANK, LOAD, TURN RIGHT INTO BLOED STREET, TURN RIGHT INTO PAUL KRUGER STREET, TURN LEFT INTO R566, TURN RIGHT INTO M20, TURN LEFT INTO AYANDA SCHOOL ROAD, TURN LEFT INTO M20, PROCEED AND TURN LEFT INTO ERASMUS MAIN TAXI RANK.

PASSENGERS WILL BE PICKED UP AND DROPPED OFF ALONG THIS ROUTE EXCEPT ON R80 AND R55 ROADS.

ALTERNATIVE RETURN ROUTE:A1

FROM PRETORIA BLOED STREET MAIN TAXI RANK, LOAD, TURN RIGHT INTO BLOED STREET, PROCEED AND TURN RIGHT INTO DF MALAN, TURN LEFT INTO R80, TURN LEFT INTO HEBRON ROAD, PROCEED AND TURN LEFT INTO ERASMUS MAIN TAXI RANK. DROP OFF AND LOAD.

PASSENGERS WILL BE PICKED UP AND DROPPED OFF ALONG THIS ROUTE EXCEPT ON R80 AND R55 ROADS.

7.1.1.5. ERASMUS MAIN TAXI RANK (Origin), WONDERBOOM STATION MAIN TAXI RANK (Destination) -GPTSH(EATA)1109(1001QJ1001U300168187)FROM ERASMUS TAXI RANK TURN LEFT INTO M20, PROCEED AND JOIN DOREEN AVENUE IN ROSSLYN AND TURN LEFT INTO R566, TURN RIGHT INTO PAUL KRUGER STREET, TURN LEFT INTO LAVENDER ROAD, PROCEED AND TURN LEFT INTO WONDERBOOM JUNCTION MALL. ALTERNATIVE1: FROM ERASMUS TAXI RANK TURN LEFT INTO M20, PROCEED AND JOIN DOREEN AVENUE, TURN LEFT INTO R566, TURN LEFT INTO LAVENDER ROAD, PROCEED AND TURN RIGHT INTO WONDERBOOM JUNCTION MALL.

RETURN ROUTE: FROM WONDERBOOM JUNCTION TURN RIGHT INTO LAVENDER ROAD, TURN RIGHT INTO PAUL KRUGER STREET, PROCEED STRAIGHT AND TURN LEFT INTO R566, TURN RIGHT INTO DOREEN AVENUE, PROCEED STRAIGHT AND TURN LEFT INTO M20 AND LEFT INTO ERASMUS TAXI RANK / FROM WONDERBOOM JUNCTION TURN RIGHT INTO LAVENDER ROAD AND LEFT INTO R566, TURN LEFT INTO DOREEN AVENUE, PROCEED STRAIGHT AND TURN LEFT INTO M20 AND LEFT INTO R566, TURN LEFT INTO DOREEN AVENUE, PROCEED STRAIGHT AND TURN LEFT INTO M20 AND LEFT INTO R566, TURN LEFT INTO DOREEN AVENUE, PROCEED STRAIGHT AND TURN LEFT INTO M20 AND LEFT INTO R566, TURN LEFT INTO DOREEN AVENUE, PROCEED STRAIGHT AND TURN LEFT INTO M20 AND LEFT INTO R566, TURN LEFT INTO DOREEN AVENUE, PROCEED STRAIGHT AND TURN LEFT INTO M20 AND LEFT INTO R566, TURN LEFT INTO DOREEN AVENUE, PROCEED STRAIGHT AND TURN LEFT INTO M20 AND LEFT INTO R566, TURN LEFT INTO DOREEN AVENUE, PROCEED STRAIGHT AND TURN LEFT INTO M20 AND LEFT INTO R566, TURN LEFT INTO DOREEN AVENUE, PROCEED STRAIGHT AND TURN LEFT INTO M20 AND LEFT INTO R566, TURN LEFT INTO DOREEN AVENUE, PROCEED STRAIGHT AND TURN LEFT INTO M20 AND LEFT INTO R566, TURN LEFT INTO DOREEN AVENUE, PROCEED STRAIGHT AND TURN LEFT INTO M20 AND LEFT INTO R566, TURN LEFT INTO DOREEN AVENUE, PROCEED STRAIGHT AND TURN LEFT INTO M20 AND LEFT INTO R566, TURN LEFT INTO M20 AND LEFT INTO R566, TURN R500 AND LEFT INTO R560, TURN R500 AND R500 A

- 7.1.1.6. ERASMUS MAIN TAXI RANK (Origin), PRETORIA NORTH SHOPPING CENTRE MAIN TAXI RANK (Destination) -GPTSH(EATA)1108(1001QJ1001Q700168188)FROM ERASMUS TAXI RANK TURN LEFT INTO M20, TURN RIGHT INTO DOREEN AVENUE, TURN RIGHT INTO DAN DE WET NEL ROAD, PROCEED AND JOIN ORCHARDS STREET, TURN RIGHT INTO MISPEL AVENUE, PROCEED AND JOIN RAILWAY AVENUE THROUGH EXTENTION 21,22,23,42,43,46,47 AND 48 INTO LONGMORE STREET, TURN LEFT INTO HULTON STREET, TURN RIGHT INTO DOREEN ROAD, TURN LEFT INTO FIRST AVENUERIGHT INTO HEINRICK AVENUE, LEFT INTO R513, PROCEED TO RACHEL DE BEER THROUGH TO KAREN PARK, THERESA PARK TO FLORAUNA INTO PRETORIA NORTH, TURN LEFT INTO KOOS DE LA REY STREET AND LEFT INTO GERRIT MARITZ STREET, PROCEED INTO DAN DE WET NEL ROAD AND RIGHT INTO DOREEN AVENUE, PROCEED INTO M20 AND TURN LEFT INTO ERASMUS TAXI RANK
- 7.1.1.7. ERASMUS MAIN TAXI RANK (Origin), STEVE BIKO HOSPITAL TAXI RANK (Destination) -GPTSH(EATA)1107(1001QJ10024B00168191)FROM ERASMUS TAXI RANK TURN LEFT INTO M20, PROCEED AND TURN LEFT INTO M17, PROCEED STRAIGHT AND TURN LEFT INTO GA-RANKUWA ROAD, PROCEED STRAIGHT AND TURN RIGHT INTO R566, PROCEED AND TURN LEFT INTO M17, TURN LEFT VAN DER HOFF STREET, TURN RIGHT INTO DF MALAN DRIVE, TURN LEFT INTO BOOM STREET, TURN LEFT INTO DR. SAVAGE DRIVE, TURN LEFT INTO VOORTREKKER ROAD, PROCEED INTO STEVE BIKO ACADEMIC HOSPITAL, RETURN BACK THE SAME ROUTE.

ALTERNATIVE1: FROM ERASMUS TAXI RANK TURN LEFT INTO M20, PROCEED AND TURN LEFT INTO R556, TURN RIGHT INTO PAUL KRUGER STREET, TURN LEFT INTO LOUIS TRICHARDT STREET, TURN RIGHT INTO VOORTREKKER STREET AND PROCEED STRAIGHT AND TURN RIGHT INTO STEVE BIKO ACADEMIC HOSPITAL. RETURN ROUTE: FROM STEVE BIKO LOAD, TURN LEFT INTO VOORTREKKER STREET, TURN LEFT INTO LOUIS TRICHARDT STREET, TURN RIGHT INTO PAUL KRUGER, TURN RIGHT INTO R566, TURN RIGHT INTO DOREEN AVENUE AND LEFT INTO M20, LEFT INTO ERASMUS TAXI RANK

- 7.1.1.8. ERASMUS MAIN TAXI RANK (Origin), Central City(ok) (Central City(ok)) (Destination) -GPTSH(EATA)1106(1001QJ1000N000168192)FROM ERASMUS TAXI RANK TURN LEFT INTO M20, PROCEED AND TURN LEFT INTO M17, PROCEED STRAIGHT AND TURN LEFT INTO CENTRAL CITY TAXI RANK, ALTERNATIVELY PROCEED FROM M20 TO MANGOPE HIGH-WAY, PROCEED STRAIGHT AND TURN RIGHT AT IPELENG TRAFFIC DEPARTMENT, TURN RIGHT INTO M17, TURN RIGHT INTO CENTRAL CITY TAXI RANK, RETURN BACK THE SAME ROUTE.
- 7.1.1.9. ERASMUS MAIN TAXI RANK (Origin), Brits Taxi Rank (Destination) -GPTSH(EATA)1105(1001QJ6000Z810169663)FROM ERASMUS TAXI RANK TURN LEFT INTO M20, PROCEED AND TURN RIGHT INTO M17, TURN RIGHT INTO R566, PROCEED AND TURN LEFT INTO BEHRENS AVENUE, PROCEED STRAIGHT AND TURN LEFT INTO BEHRENS TAXI RANK BRITS

ALTERNATIVE RETURN ROUTE:A1

FROM ERASMUS TAXI RANK TURN LEFT INTO M20, PROCEED STRAIGHT TO MANGOPE, HEBRON, KGABALATSANE, RABOKALA, OSKRAAL, CENTREVILLE TO LETLHABILE, TURN LEFT INTO LETLHABILE NEW ROAD, TURN RIGHT INTO R566, RIGHT INTO R511 AND LEFT INTO PIENAAR STREET, TURN LEFT INTO BEHRENS AVENUE TO BEHRENS TAXI RANK, RETURN BACK THE SAME ROUTE.

1) AOGPGP0121146 2) BM MASEMOLA 7807215448086	 33268 SOMPISE STR, MAMELODI EAST, PRETORIA,
9	0122 Mamelodi Local Long Distance Taxi Association
4) not available New OL6)	5) 1 x 15 (Seating) Gazette Number: GPGTSHW827 (07 Apr 2017)

7.1.) Proposed List of Routes

7.1.1.) Minibus taxi-type service

7.1.1.1 DENNEBOOM STATION MAIN TAXI RANK (Origin), Monsterloos (Greater Groblersdal Rural) (Destination) -GPTSH(MALLDTA)2011(1001MY520B5S10170127)FROM DENNEBOOM TAXI RANK VIA TSAMAYA ROAD, TURN LEFT AT HANS STRYDJOM ROAD, PROCEED AND JOIN R573 ROAD, TURN RIGHT AT MOLOTO ROAD, PROCEED STRAIGHT PAST KWAMHLANGA, TURN RIGHT AT MOTETI ROAD PAST PHILADELPHIA HOSPITAL. TURN LEFT AT R25 ROAD, PROCEED RIGHT AT R33 ROAD AND PROCEED PAST GROBLERSOAL THROUGH JAN VAN RIEBECK STREET, TURN LEFT AT MOTETEMA ROAD, PROCEED PAST MOTETEMA, PROCEED PAST TAFELKOP, TURN RIGHT AT R759 ROAD PROCEED AND GET INTO MONSERLUS TAXI RANK, OFFLOAD AND LOAD RETURN BACK TO DENNEBOOM TAXI RANK USING THE SAME ROUTE.

7.1.1.2. MAMELODI DENNEBOOM TAXI RANK (Origin), Daveyton Square (Daveyton Square) (Destination) -GPTSH(MALLDTA) 2113(1001KB1000P610195630)From Mahube Maxcity Taxi Rank turn left into M8 proceed to Hans Strydom (Solomon Mahlangu) M10 road load and offload, pass Vista University load and offload proceed to Nellmaphius load and offload proceed to Trade Centre Six Fountains load and offload , proceed turn left into Graham road M6 (Onbekend), proceed pass Silverlakes offload and turn into R25 load and offload , proceed pass Wellbekend Police Station load and offload, turn left into R50 Delmas road proceed and turn right into Hollfontein road proceed into Ethwathwa proceed into Esselen street load and offload, proceed into the Circle turn left and proceed into SquareTaxi Rank load and offload using the same route back to Mamelodi Maxcity Taxi Rank.

On return:From Square Mall Taxi Rank turn right into Esselen street straight to the Circle Jan Heald street proceed straight to Kingsway road and turn right into Pretoria R51, proceed straight into M44 Bronkhorspruit road and turn left into Pamona M32, proceed straight into R24 and turn right, proceed into R21 to N1 North, proceed into N4 East ramp, proceed into Watermeyer off ramp North, proceed straight into Watloo road over Masakhane Bridge into Tsamaya turn right into Denneboom Taxi Rank load and offload, proceed into Tsamaya turn right and proceed to Mahube Maxcity Taxi Rank, turn back using the same route to Daveyton Square Taxi Rank.

From Square Mall Taxi Rank turn right into Esselen street straight to the Circle Jan Heald street proceed straight to Kingsway road and turn right straight to Springs road R51 turn right into M44 Bronkhorspruit road, turn left into M32 Pamona road, proceed into R23 and proceed into R21 to N1 North, proceed into Stormvoel offramp, proceed and turn right into Stormvoel road, proceed into baviaanspoort and turn left and proceed turn right into Eastlynn Satelite Taxi rank load and offload, proceed into Stormvoel road proceed load and offload pass Eersterust load and offload, proceed into Denlyn Satelite Taxi Rank load and offload, proceed into Tsamaya road turn right into Denneboom Taxi Rank load and offload, proceed to Mahube Maxcity Taxi Rank.

7.1.1.3. MAHUBE VALLEY (MAMELODI EAST) (Origin), CENTURION CBD MAIN TAXI RANK (Destination) -GPTSH(MALLDTA)2114(1000PR1001U900195631)From Mahube Maxcity Taxi Rank turn left to Hans Strydjom Road

proceed turn left into Hector Peterson Avenue proceed to Lusaka at Trafic Circle on Konvane Street offload and load and get back to Hector Peterson Road proceed into Hector Peterson Avenue proceed past Kgarara Avenue on the left proceed past Tepanyeko Avenue on the right proceed pick - up at corner at Tshukudu street next to Victory General Dealer proceed past Meetsee – A – Bophelo Primary School on the right proceed past Benjamin Seema street proceed past Maswanganye street proceed past Benjamin Seema street on the right proceed Shubane Street on the left past Napasadi Street on the right proceed past the clinic on the left past Ndwandwa Street on the right past Rev. Smith Street on the right turn left into Hans Strydjom proceed past Shilovane Street proceed past Mohwelere street / Hintercand Avenue and Vista University Campus on the right proceed past Hartherland Landfill Road on the left proceed past Nellmapuis on the right proceed past Alwyn street on the right proceed past Pretoria road (104) proceed and turn right into the N4 Pretoria highway past Gateway industrial park on the right proceed to Simon Vermooten drive off- ramp on the left past Rousseau road off - ramp on the left past Watermeyer street off -ramp on the left proceed past CSIR on the left and turn left into the (N1) Johannesburg proceed past the King highway bridge proceed past Meiring Nause (M6) off - ramp on the laft proceed past Lynnwood road off- ramp on the left past Garsfontein road bridge (M10) proceed past Rigel Avenue off-ramp on the left proceed past OR Tambo International Airport (21) proceed at (M18) Botha Avenue. From (N1) Johannesburg South proceed on (M18) Botha Avenue and turn right into Alexandra roads proceed past Jean Avenue proceed past Agri company offices on the right offload and load proceed and turn left into john Vooster Drive (M17) proceed past the engine garage on the right proceed past the highveld Spar shopping centre on the right offload and load proceed past Golf Estate on the left offload and load proceed past Golf Estate on the left offload and load past Damelin College on the right on the right and proceed past Nellmapius Raod and turn right into South downs Mall drop off and load proceed and back with John Vooster Drive (M17) to the CBD Taxi Rank, Centurion Drop Off. **RETURN JOURNEY**

Pick- up from the CBD Taxi Rank in Centurion turn right into Lechen Avenue and turn right into South Street past Continental Tyres and Tiger Wheel and tyre and turn right into Heuwel Street proceed and turn left into John Vooster Drive 0(M17) proceed past the Centurion gate Mall and turn left into (N1) Polokwane Highway and proceed in the same route in reverse and drop – off Lusaka at the Traffic Circle on Kenyana street.

- 7.1.1.4. MAHUBE VALLEY (MAMELODI EAST) (Origin), Akasia (Northern Pretoria) (Destination) -GPTSH(MALLDTA)2012A1(1000PR1201GG00195633)From Mamelodi East Taxi Rank (Mahube) turn left into Tsamaya Drive proceed at Balebogeng turn right into Cross Street proceed turn left into Ledwaba street proceed turn left into Sibande street proceed turn left into Tsomo Street proceed at the Traffic Circle turn left into Shabangu Street proceed at Maseko temporary allocated Taxi Rank load and turn right into Pitje Street proceed at Traffic Circle turn left into Sekhukhune Street proceed at Traffic Circle load and turn left into Denpehoom Drive proceed turn right at Storwoel Road proceed
 - Street proceed at Traffic Circle load and turn left into Denneboom Drive proceed turn right at Stormvoel Road proceed turn right Jan Cotzee Street proceed at Spar Shopping Centre offload proceed at Baviaan Road turn right proceed turn left into Zambezi Drive using our original Road to Akasia and back.
- 7.1.1.5. DENNEBOOM/MAMELODI EAST TAXI RANK (Origin), DENNEBOOM/MAMELODI MAIN TAXI RANK (Destination) -GPTSH(MALLDTA)2115(1001QA1001P900195634)Dennboom into Tsamaya road and turn left and proceed into Stormvoel road proceed and pass Eersterus load and offload and proceed straight to East Lynn load and offload and proceed into Traffic Circle turn right into Fry Street proceed and turn left into Benswart Street proceed into Cordonia street offload and load proceed into Waverley Mall load and offload turn left into Heritzog proceed into Frates road and turn left load and offload proceed into Benswart Street turn right load and offload proceed into D. F. Malan Drive proceed into Mayville mall load and offload using Van Rensberg road turn right Mansfield Ave proceed into Fred Nicholson Street load and offload proceed pass Eugen Marais Hospital load and offload proceed cross Voortrekker road load and offload turn right into Hendrick Verwoed Drive proceed and turn left into Benswart road load and offload proceed and turn left into Stormvoel road load and offload proceed pass EastLynn load and offload pass Eersterus load and offload proceed into Treed into Denneboom.
- 7.1.1.6. Eerste Fabrieke (Eerste Fabrieke Station) (Origin), NELLMAPIUS MAIN TAXI RANK (Destination) -GPTSH(MALLDTA)2116(1000PP1001Q900195635)EERSTE FABRIEKE TAXI RANK TO LUSAKA VIA NELLMAPUIS From Eerste Fabrieke Taxi rank proceed turn left into Alwyn Street load and offload proceed into Traffic circle load and offload turn left into Hanstrydom road load and offload proceed turn right into Hatherley road load and offload proceed into Hatherley Cemetry and surrounding sections (Areas) load and offload turn and return back to Hanstrydom turn right proceed load and offload proceed turn right into Mohwelere Street load and offload proceed turn right to Hanstrydom proceed load and offload into Mahube Valley Maxcity proceed to StoffelPark load and offload return using the same route to Eerste Fabrieke Station.
- 7.1.1.7. DENNEBOOM STATION MAIN TAXI RANK (Origin), CENTURION CBD MAIN TAXI RANK (Destination) -GPTSH(MALLDTA)2117(1001MY1001U900195637)From DenneboomTaxi rank turn left into Tsamaya Road proceed at Masakhane Bridge ¡V turn left into Watloo road proceed and join Watermeyer road, turn right into N4 highway proceed and turn left into N1 Johannesburg highway ¡V proceed until John Vorster Drive offramp ¡V proceed until Lenchen Avenue North ¡V turn right and turn left into Centurion Taxi Rank and return (Back to Denneboom) turn into South street and turn left into Hendrick Verwoed (R25)street change into John Vorster drive Witbank and proceed / turn left into Watermeyer road ¡V change into Watloo road and turn left into Zasm road into Denneboom Taxi Rank. fæ ALTENATIVE ROAD FROM DENNEBOOM TO CENTURION TAXI RANK From Denneboom Taxi rank turn left to Tsamaya road, proceed straight to Sternvoort Road ¡V turn left into Petrolium

road, proceed, turn right to Watloo Road, turn left into Pretoria Road proceed and turn right into Hans Strydjom road iV proceed straight and join Delmas road join Littleton road iV turn right into Centurion Taxi rank iV offload and load turn right into Botha street, again go back to Denneboom Taxi Rank in Mamelodi using the same route. fæ ALTENATIVE ROAD FROM CENTURION TO DENNEBOOM TAXI RANK Turn left into Botha Ave, proceed turn right into M10, left into Sunderland Ridge, proceed to M10 Garsfontein, proceed pass R21, proceed pass M29 proceed pass M57, proceed pass M50 Delmas Road, proceed pass M33 into Lynwood Ridge, proceed pass M30 into Menlyn proceed pass Gildah Street proceed pass S. T. Barnard Road proceed pass M11 Atterbury Road proceed pass M6 Onbekend Road, proceed pass Silverlake, proceed to Circle pass over N4 Witbank Highway turn into Pretoria Road, proceed turn left into Simon Vermoeten Road ¡V proceed into Watlooo Road and turn into right into Tsamaya Road into Denneboom Taxi Rank.

- 7.1.1.8. MAMELODI DENNEBOOM TAXI RANK (Origin), Akasia (Northern Pretoria) (Destination) -GPTSH(MALLDTA)2012(1001KB1201GG00170129)MAMELODI TO WONDERPARK FROM MAMELODI EAST TAXI RANK(MAHUBE) TURN RIGHT INTO HANS STRYDJOM, TURN LEFT INTO BAVIAANSPOORT WEG, PROCEED INTO ZAMBESI DRIVE, PROCEED PASS KOLONADE SHOPPING COMPLEX OFFLOADING, PROCEED PASS SINOVILLE. OFFLOAD AND PROCEED PASS WONDERBOOM STATION, OFFLOAD AND TURN LEFT INTO GERITZ MARITZ STREET, PROCEED AND TURN LEFT INTO BRITS ROAD, PROCEED AND TURN RIGHT INTO WONDERPARK SHOPPING CENTRE. OFFLOAD AND LOAD, RETURN BACK TO MAMELODI EAST (MAHUBE) TAXI RANK USING THE SAME ROUTE.
- 7.1.1.9. DENNEBOOM STATION MAIN TAXI RANK (Origin), BELLE OMBRE MAIN TAXI RANK (Destination) -GPTSH(MALLDTA)2001(1001MY1001R900056743)FROM DENNEBOOM STATION MAIN TAXI RANK, LOAD, TURN LEFT INTO TSAMAYA ROAD, PROCEED INTO STORMVOEL ROAD, PROCEED TO WATLOO STATION, OFFLOAD AND LOAD, PROCEED TO EERSTERUS STATION, OFFLOAD AND LOAD, PROCEED TO EASTLY SHOPPING CENTER, OFFLOAD AND LOAD, PROCEED AND TURN LEFT INTO C.R SWART AVENUE, PROCEED TO KILNER PARK SHOPPING CENTER, OFFLOAD AND LOAD, PROCEED AND TURN RIGHT INTO SOUTPANSBERG ROAD, OFFLOAD AND LOAD, PROCEED TO QUEENSWOOD SHOPPING CENTER, OFFLOAD AND LOAD, PROCEED TO RIETEN DALE OLD AGE HOSPITAL, OFFLOAD AND LOAD, PROCEED STRAIGHT INTO DOCTOR SAVAGE ROAD, TURN RIGHT INTO BLOED STREET, PROCEED TO BLOED STREET TAXI RANK, OFFLOAD, PROCEED AND TURN RIGHT INTO JERUSALEM STREET, OFFLOAD, TURN RIGHT INTO BOOM STREET, OFFLOAD, PROCEED TO MARABASTAD/BELLE OMBRE MAIN TAXI RANK, OFFLOAD AND LOAD, RETURN BACK USING THE SAME ROUTE.
- 7.1.1.1 DENNEBOOM STATION MAIN TAXI RANK (Origin), BELLE OMBRE MAIN TAXI RANK (Destination) -GPTSH(MALLDTA)2001.A1(1001MY1001R900056746)FROM DENNEBOOM STATION MAIN TAXI RANK, LOAD, TURN LEFT INTO TSAMAYA ROAD, PROCEED INTO STORMVOEL ROAD, PROCEED TO WATLOO STATION, OFFLOAD AND LOAD, PROCEED TO EERSTERUS STATION, OFFLOAD AND LOAD, PROCEED TO EASTLY SHOPPING CENTER, OFFLOAD AND LOAD, PROCEED AND TURN LEFT INTO C.R SWART AVENUE, PROCEED INTO MICHEAL BRINK STREET, PROCEED TO VILLERIA, DROP OFF AN DLOAD, PROCEED TO GEZINA, DROP OFF AND LOAD, PROCEED AND TURN LEFT INTO HVERWOERD 9TH AVENUE, DROP OFF AND LOAD, TURN RIGHT INTO DOCTOR SAVAGE ROAD, PROCEED TO HF VERWOERD HOSPITAL, DROP OFF AND LOAD, PROCEED AND TURN RIGHT INTO BLOED STREET, PROCEED TO PRINSLOO TAXI RANK, OFFLOA, PROCEED AND TURN RIGHT INTO JERUSALEM STREET, PROCEED AND TURN RIGHT INTO BOOM STREET, OFFLOAD, PROCEED TO MARABASTAD/BELLE OMBRE MAIN TAXI RANK, OFFLOAD AND LOAD,

RETURN ROUTE:

FROM MARABASTAD/BELLE OMBRE MAIN TAXI RANK, LOAD, TURN LEFT INTO BOOM STREET, TURN LEFT INTO VOORTEKKER ROAD, PROCEED AND TURN RIGHT INTO FREDERIKA STREET, OFFLOAD AND LOAD, TURN RIGHT INTO FRATES STRET, PROCEED AND TURN LEFT INTO MICHAEL BRINK STREET, OFFLOAD AND LOAD,...CONTINUE USING SAME ROUTE AS TAKEN WHEN COMING TO BELLE OMBRE, ALL THE WAY BACK TO DENNEBOOM STATIO MAIN TAXI RANK.

7.1.1.1 DENNEBOOM STATION MAIN TAXI RANK (Origin), Pretorius & Van Der Waldt (Pretorius & Van Der Waldt) (Destination) - GPTSH(MALLDTA)2002(1001MY1000L800056748)FROM DENNEBOOM STATION MAIN TAXI RANK, LOAD, TURN LEFT INTO MASAKHANE ROAD, PROCEED STRAIGHT INTO WATLOO ROAD, TURN RIGHT INTO PRETORIA STREET, PROCEED TO SILVERTON, OFFLOAD AND LOAD, PROCEED STRAIGHT INTO CHURCH STREET, OFFLOAD AND LOAD, PROCEED AND TURN RIGHT INTO VAN DER WALT STREET, OFFLOAD AND LOAD.

RETURN ROUTE:

FROM PRETORIA VAN DER WALT STREET INFORMAL TAXI, LOAD, TURN RIGHT INTO BOOM STREET, TURN RIGHT INTO PRINSLOO STREET, PROCEED AND TURN LEFT INTO CHURCH STREET,...PROCEED USING THE SAME ROUTE BACK TO DENNEBOOM STATION MAIN TAXI RANK.

7.1.1.1 DENNEBOOM STATION MAIN TAXI RANK (Origin), MAMELODI DENNEBOOM TAXI RANK (Destination) -GPTSH(MALLDTA)2003(1001MY1001KB00056749)FROM DENNEBOOM TAXI RANK LOAD AND PROCEED AND TURN RIGHT INTO TSAMAYA, PROCEED AND TURN RIGHT INTO BUFFERZONE SECTION, OFFLOAD AND LOAD, PROCEED TO IKAGENG SECTION, OFFLOAD AND LOAD, PROCEED TO EXTENTION 6, OFFLOAD AND LOAD ALL

THE WAY, PROCEED TO EXTENTION 5, OFFLOAD AND LOAD.

RETURN ROUTE, FROM EXTENTION 5 TO DENNEBOOOM, FROM EXTENTION FIVE LOAD, RETURN USING THE SAME ROUTE, LOADING AND OFFLOADNG ALL THE WAY.

7.1.1.1 DENNEBOOM STATION MAIN TAXI RANK (Origin), MAMELODI DENNEBOOM TAXI RANK (Destination) -GPTSH(MALLDTA)2004(1001MY1001KB00056750)FROM DENNEBOOM TAXI RANK, LOAD AND TURN RIGHT INTO TSAMAYA ROAD, OFFLOAD AND LOAD, PROCEED TO MAHUBE VALLEY, TURN RIGHT INTO BOKAMOSO ROAD, OFFLOAD AND LOAD, PROCEED AND TURN RIGHT INTO HECTOR PETERSON STREET, OFFLOAD AND LOAD, PROCEED AND TURN LEFT INTO TSAMAYA ROAD, OFFLOADN AND LOAD ALONG THE WAY, AND TURN LEFT INTO DENNEBOOM TAXI RANK, OFFLOAD AND LOAD.

RETURN USING SAME ROUTE

- 7.1.1.1 DENNEBOOM STATION MAIN TAXI RANK (Origin), MAMELODI DENNEBOOM TAXI RANK (Destination) -GPTSH(MALLDTA)2005(1001MY1001KB00056751)FROM DENNEBOOM TAXI RANK TURN RIGHT INTO TSAMAYA ROAD, PROCEED AND TURN RIGHT INTO SHILOVANE STREET, PROCEED AND TURN LEFT INTO HANS STRYDOM STREET, PROCEED AND TURN RIGHT INTO HECTOR PETERSON, PROCEED AND PASS PHASE 5 SECTION, PROCEED TO SECTION 11, OFFLOAD AND LOAD, PROCEED TO SECTION EXTENTION 22, OFFLOAD AND LOAD AFTER TRAFFIC CIRCLE MAKE A U-TURN INTO HECTOR PETERSON AND RETURN USING THE SAME ROUTE.
- 7.1.1.1 DENNEBOOM STATION MAIN TAXI RANK (Origin), MACHIDING MAIN TAXI RANK* (Destination) -GPTSH(MALLDTA)2006.INP(1001MY10021Q00056755)FROM DENNEBOOM STATION MAIN TAXI RANK, LOAD, TURN RIGHT INTO TSAMAYA ROAD, TURN LEFT INTO HANS STRYDOM ROAD, PROCEED STRAIGHT INTO R573, PROCEED AND TURN RIGHT INTO MOLOTO ROAD, PROCEED AND PASS KWA MHLANGA, PROCEED AND TURN RIGHT INTO DENILTON TAXI RANK, OFFLOAD ONLY, PROCEED AND TURN RIGHT INTO MOLOTO ROAD, PROCEED AND TURN LEFT INTO MACHIDING ROAD, PROCEED AND TURN RIGHT INTO MACHIDING MAIN TAXI RANK, OFFLOAD AND LOAD.

RETURN BACK USING SAME ROUTE:

7.1.1.1 DENNEBOOM STATION MAIN TAXI RANK (Origin), KWANDEBELE – KWA MHLANGA MAIN TAXI RANK* (Destination) - GPTSH(MALLDTA)2007.INP(1001MY10021R00056758)FROM DENNEBOOM STATION MAIN TAXI RANK, LOAD, TURN RIGHT INTO TSAMAYA ROAD, PROCEED AND TURN LEFT INTO HANS STRYDOM ROAD, PROCEED STRAIGHT R573, PROCEED AND TURN RIGHT INTO MOLOTO ROAD, PROCEED AND TURN LEFT INTO KWA MHLANGA TAXI RANK, OFFLOAD AND LOAD.

RETURN BACK USING SAME ROUTE.

7.1.1.1 DENNEBOOM STATION MAIN TAXI RANK (Origin), FALBANK MAIN TAXI RANK* (Destination) -GPTSH(MALLDTA)2008.INP(1001MY10021S00056759)FROM DENNEBOOM STATION MAIN TAXI RANK, LOAD, TURN RIGHT INTO TSAMAYA ROAD, PROCEED AND TURN LEFT INTO HANS STRYDOM STREET, PROCEED STRAIGHT INTO R573, PROCEED AND TURN RIGHT INTO MOLOTO ROAD, PROCEED TO MOLOTO VILLAGE, OFFLOAD, PROCEED AND TURN INTO R568, PROCEED AND TURN LEFT INTO VALBANK ROAD, PROCEED AND TURN RIGHT INTO VALBANK MAIN TAXI RANK. OFFLOAD AND LOAD.

RETURN BACK USING SAME ROUTE

7.1.1.1 DENNEBOOM STATION MAIN TAXI RANK (Origin), BRONKHORSPRUIT MAIN TAXI RANK (Destination) -GPTSH(MALLDTA)2010.INP(1001MY10020800056761)FROM DENNEBOOM STATION MAIN TAXI RANK, LOAD, TURN LEFT INTO MASAKHANE ROAD, PROCEED STRAIGHT INTO WATLOO ROAD, TURN LEFT INTO CHURCH STREET, PROCEED SILVERTON, PROCEED INTO PRETORIA STREET, LOAD, PROCEED AND TURN LEFT INTO KRUGER STREET, PROCEED AND TURN RIGHT INTO BRONKHOSPRUIT MAIN TAXI RANK, OFFLAOD AND LOAD,

RETURN USING THE SAME ROUTE.

 AOGPGP01211 	47 2) SOLOMON OLEBOGENG MOLETE	712 BLOCK DD, SOSHANGUVE, TSHWANE,
1	6705065816082	Soshanguve Taxi Owners Association
not available	New OL	5) 1 x 15 (Seating)

52

Gazette Number: GPGTSHW827 (07 Apr 2017)

6)

7.1.) Proposed List of Routes

- 7.1.1.) Minibus taxi-type service
- 7.1.1.1. SOSHANGUVE RIETGAT MAIN TAXI RANK (Origin), GA-RANKUWA GEORGE MUKHARI HOSPITAL TAXI RANK (Destination) - GPTSHSOTOA3603(1000MW1000MP00051941)FROM SOSHANGUVE TRANSFER TAXI RANK, LOAD, PROCEED INTO COMMISSIONER STREET, PASS BUITEKANT STREET, PROCEED AND TURN LEFT AT WALTER'S GARAGE, LOAD AND OFFLOAD ALL THE WAY, TURN LEFT INTO LOVEDAY STREET, TURN RIGHT IN BETWEEN BLOCK C AND UX, PROCEED AND TURN LEFT INTO LUCAS MANGOPE HIGHWAY, PROCEED STRAIGHT INTO ZONE 16, PROCEED AND TURN LEFT INTO ZONE 1, TURN LEFT INTO GA-RANKUWA GEORGE MUKHARI HOSPITAL TAXI RANK, OFFLOAD AND LOAD.

RETURN BACK USING THE SAME ROUTE......UP UNTIL SOSHANGUVE TRANSFER TEMPORARY TAXI RANK.

7.1.1.2. SOSHANGUVE RIETGAT MAIN TAXI RANK (Origin), GA-RANKUWA GEORGE MUKHARI HOSPITAL TAXI RANK (Destination) - GPTSHSOTOA3604(1000MW1000MP00051942)FROM SOSHANGUVE TRANSFER TAXI RANK, LOAD, TURN RIGHT INTO BUITEKANT STREET,TURN RIGHT INTO RUTH FIRST STREET, LEFT INTO M17, PROCEED STRAIGHT BETWEEN BLOCK TT AND EXT 1, PASS M20, PROCEED STRAIGHT BETWEEN EXT 8 AND 11, AND FUTURE EXT 15, OFFLOAD AND LOAD ALL THE WAY, TURN RIGHT INTO GA-RANKUWA/ GEORGE MUKHARI HOSPITAL TAXI RANK, OFFLOAD AND LOAD.

RETURN BACK THE SAME ROUTE ... UP UNTIL SOSHANGUVE RIETGAT MAIN TAXI RANK.

7.1.1.3. SOSHANGUVE RIETGAT MAIN TAXI RANK (Origin), PRETORIA BLOED STREET MAIN TAXI RANK (Destination) -GPTSHSOTOA3601(1000MW1001FJ00051943)FROM SOSHANGUVE RIETGART MAIN TAXI RANK, LOAD, TURN RIGHT INTO BUITEKANT STREET, PROCEED AND TURN LEFT INTO COMMISSIONER STREET, LOAD, PROCEED INTO R80, PROCEED AND WONDERPARK SHOPPING COMPLEX, PROCEED AND TURN RIGHT INTO D.F MALAN ROAD, LOAD AND OFFLOD, TURN LEFT INTO BOOM STREET, LOAD AND OFFLOAD, PROCEED AND TURN RIGHT INTO SCHUBBART STREET, LOAD AND OFFLOAD, TURN LEFT INTO VERMUELEN STREET, OFFLOAD AND LOAD, TURN LEFT INTO DU TOIT STREET, OFFLOAD AND LOAD, TURN RIGHT INTO BLOED STREET MAIN TAXI RANK. DROP OFF AND LOAD.

RETURN ROUTE FROM PRETORIA BLOED STREET MAIN TAXI RANK, LOAD, TURN RIGHT INTO BLOED STREET, RIGHT INTO D.F MALAN, PROCEED ON THE SAME ROUTE AS TAKEN ON FORWARD JOURNEY.

7.1.1.4. SOSHANGUVE RIETGAT MAIN TAXI RANK (Origin), PRETORIA BLOED STREET MAIN TAXI RANK (Destination) -GPTSHSOTOA3601A4(1000MW1001MX00051945)FROM SOSHANGUVE REIGART MAIN TAXI RANK, LOAD, TURN LEFT INTO BUITEKANT STREET, PROCEED TO BLOCK BB, OFF LOAD AND LOAD, PROCEED TO BLOCK FF, LOAD AND OFF LOAD, PROCEED TO BLOCK NN, OFFLOAD AND LOAD, PROCEED TO BLOCK GG AND LL, OFFLOAD AND LOAD, PROCEED AND PASS MANGOPE HIGHWAY, PROCEED TO BLOCK JJ AND HH, LOAD AND OFFLOAD, PROCEED STRAIGHT BETWEEN APLA AND BLOCK HH, OFFLOAD AND LOAD, PROCEED STRAIGHT ALONGSIDE BLOCK HH AND ACA JOE, OFFLOAD AND LOAD, PROCEED TO KOPANONG POLICE STATION, OFFLOAD AND LOAD, PROCEED STRAIGHT ALONG BLOCK GG, OFFLOAD AND LOAD, PROCEED ALONG BLOCK FF, OFFLOAD AND LOAD, PROCEED ALONG BLOCK BB AND BLOCK DD, OFFLOAD AND LOAD, PROCEED STRAIGHT BETWEEN BLOCK AA AND CC, OFFLOAD AND LOAD, PROCEED TO BLOCK G AND F, OFFLOAD AND LOAD, PROCEED BETWEEN BLOCK F ND H, OFFLOAD AND LOAD, TURN LEFT INTO TOTAL GARAGE, OFF LOAD AND LOAD, TURN LEFT INTO COMMISSIONER STREET, OFFLOAD AND LOAD, PROCEED TO TRANSFER TAXI RANK, OFFLOAD AND LOAD, TURN RIGHT INTO R80, PROCEED AND PASS WONDERPARK SHOPPING COMPLEX, PROCEED AND TURN RIGHT INTO D.F MALAN ROAD, LOAD AND OFFLOD, TURN LEFT INTO BOOM STREET, LOAD AND OFFLOAD, PROCEED AND TURN RIGHT INTO SCHUBBART STREET, LOAD AND OFFLOAD, TURN LEFT INTO VERMUELEN STREET, OFFLOAD AND LOAD, PROCEED STRAIGHT AND TURN LEFT INTO BEATRICE STREET, OFFLOAD AND LOAD, TURN LEFT INTO SOUTSPANBERG ROAD, OFFLOAD AND LOAD, PROCEED INTO DR SALVAGE ROAD, TURN RIGHT INTO BLOED STREET, PROCEED AND TURN RIGHT INTO PRETORIA BLOED STREET MAIN TAXI RANK OFF LOAD AND LOAD.

RETURN ROUTE:

FROM PRETORIA BLOED STREETMAIN TAXI RANK, LOAD, TURN RIGHT INTO BLOED STREET, PROCEED AND TURN RIGHT INTO DF MALAN DRIVE, PROCEED ON SAME ROUTE AS TAKEN WHEN COMING, UP TO RIETGAT TAXI RANK.

7.1.1.5. SOSHANGUVE RIETGAT MAIN TAXI RANK (Origin), PRETORIA BLOED STREET MAIN TAXI RANK (Destination) -GPTSHSOTOA3601A1(1000MW1001MX00051946)ALTERNATIVE ROUTE:A1 FROM MABOPANE STATION REITGART TAXI RANK, LOAD, TURN LEFT INTO BUITEKANT STREET, TURN RIGHT INTO MASHAMAITE FOURWAY STOP, PROCEED TO BLOCK BB AND FF, LOAD AND OFFLOAD, PROCEED TO BLOCK KK, LOAD AND OFFLOAD, TURN LEFT INTO SOUTPAN ROAD,LOAD AND OFFLOAD, PROCEED AND

TURN RIGHT INTO SOSHANGUVE BLOCK T, LOAD AND OFFLOAD, PROCEED TO BLOCK V, LOAD AND OFFLOAD, TURN RIGHT INTO LUCAS MANGOPE HIGHWAY, TURN LEFT INTO BLOCK W AND BLOCK S, PROCEED STRAIGHT BETWEEN BLOCK X AND BLOCK R, LOAD AND OFFLOAD, PROCEED TO BLOCK Y AND BLOCK P, LOAD AND OFFLOAD, TURN RIGHT BETWEEN BLOCK MM AND BLOCK P, LOAD AND OFFLOAD, TURN LEFT INTO M35 (SOUTPAN ROAD), LOAD AND OFFLOAD, PROCEED AND TURN LEFT INTO R566, LOAD AND OFFLOAD, TURN RIGHT INTO LAVENDER STREET, LOAD AND OFFLOAD, TURN LEFT INTO VOORTREKKER STREET, LOAD AND OFFLOAD, TURN RIGHT INTO DOCTOR SAVAGE ROAD, OFFLOAD AND LOAD, TURN RIGHT INTO PRETORIA BLOED STREET MAIN TAXI RANK. LOAD AND OFFLOAD.

RETURN ROUTE

FROM BLOED STREET MAIN TAXI RANK. LOAD, TURN RIGHT INTO BLOED STREET, TURN RIGHT INTO VAN DER WALT STREET, TURN RIGHT INTO BOOM STREET, TURN LEFT INTO DOCTOR SAVAGE STREET, CONTINUE ON SAME ROUTE AS TAKEN WHEN COMING LOADING AND OFFLOADING FROM THIS POINT.

7.1.1.6. SOSHANGUVE RIETGAT MAIN TAXI RANK (Origin), PRETORIA BLOED STREET MAIN TAXI RANK (Destination) -GPTSHSOTOA3601A3(1000MW1001MX00051947)ALTERNATIVE ROUTE: A3 FROM SOSHANGUVE RIETGAT MAIN TAXI RANK, LOAD, TURN RIGHT INTO BUITEKANT STREET, PROCEED AND PASS COMMISSIONER STREET, TURN RIGHT INTO RUTH FIRST STREET, OFFLOAD AND LOAD, TURN LEFT INTO M17, OFFLOAD AND LOAD, PROCEED AND TURN LEFT INTO M20, PROCEED TO BLOCK XX, LOAD AND OFFLOAD, AND TURN LEFT INTO R80, PROCEED AND TURN LEFT INTO BREMMER STREET, OFFLOAD ONLY, TURN LEFT INTO WILHELEM STREET, OFFLOAD ONLY, TURN LEFT INTO CLEREMONT STREET, OFFLOAD ONLY, TURN RIGHT INTO MOET STREET, OFFLOAD, TURN RIGHT INTO D.F MALAN STREET, OFFLOAD, TURN LEFT INTO BOOM STREET, OFFLOAD AND LOAD, PROCEED AND TURN RIGHT INTO BLOE STREET, PROCEED AND TURN RIGHT INTO BLOED STREET MAIN TAXI RANK, OFFLOAD AND LOAD.

RETURN ROUTE:

FORM PRETORIA BLOED STREET MAIN TAXI RANK, LOAD, TURN RIGHT INTO BLOED STREET, TURN RIGHT INTO D.F MALAN STREET,.....PROCEED ON THE SOME ROUTE AS TAKEN WHEN COMING, UP UNTIL SOSHANGUVE REITGAT MAIN TAXI RANK,

7.1.1.7. SOSHANGUVE RIETGAT MAIN TAXI RANK (Origin), PRETORIA BLOED STREET MAIN TAXI RANK (Destination) -GPTSHSOTOA3601A2(1000MW1001MX00051948)ALTERNATIVE ROUTE A2: FROM SOSHANGUVE RIETGAT MAIN TAXI RANK, LOAD, TURN RIGHT INTO BUITEKANT STREET, PROCEED AND PASS COMMISSIONER STREET, PROCEED ALONG SIDE BLOCK M, OFFLOAD AND LOAD, TURN RIGHT INTO RUTH FIRST, OFFLOAD AND LOAD, TURN LEFT INTO M17 CENTRAL HOUSE ROAD, OFF LOAD AND LOAD, PROCEEDAND TURN LEFT INTO M20 BETWEEN EXT.8 AND 3, PROCEED AND TURN RIGHT INTO M20, BETWEEN EXT.4,5, AND 9, PROCEED STRAIGHT INTO ROSSLYN, PASS R566 INTO DOREEN STREET, OFFLOAD AND LOAD, TURN LEFT INTO FIRST ROAD, TURN RIGHT INTO HENDRICH STREET, PROCEED AND ENTER WONERPARK SHOPPING COMPLEX, OFFLOAD AND LOAD, TURN LEFT INTO HENDRICH STREET, PROCEED AND TURN LEFT INTO R513, PROCEED STRAIGHT INTO PRETORIA NORTH, OFFLOAD AND LOAD, TURN LEFT DAN DE WIT NEL, OFFLOAD AND LOAD, TURN RIGHT INTO GERT MARITZ STREET, LOAD AND OFFLOAD, TURN LEFT INTO EMILY HOPHOUSE STREET, TURN RIGHT PRETORIA NORTH SHOPRITE CHECKERS TEMPORARY ALLOCATED TAXI RANK, OFFLOAD AND LOAD, TURN LEFT INTO FERT MARITZ STREET, TURN RIGHT INTO KOOS DE LA REY STREET, OFFLOAD AND LOAD, TURN LEFT INTO RACHEL DE BEER, PROCEED STRAIGHT INTO WONDERBOOM INFORMAL TAXI RANK, DROP OFF AND LOAD, PROCEED INTO PAUL KRUGER STREET, TURN LEFT INTO BOOM STREET, OFFLOAD ONLY, TURN RIGHT INTO ADRIES STREET, OFFLOAD ONLY, LEFT INTO VERMUELEN, OFFFLOAD ONLY, TURN LEFT INTO VAN DER WALT STREET, OFFLOAD ONLY, TURN RIGHT INTO BOOM STREET, OFFLOAD ONLY, TURN RIGHT INTO BLOED STREET, PROCEED AND TURN RIGHT INTO BLOED STREET TAXI RANK, OFFLOAD AND LOAD,

RETURN ROUTE:

FROM BLOED STREET MAIN TAXI RANK, LOAD, TURN RIGHT INTO BLOED STREET, TURN RIGHT INTO PAUL KRUGER STREET, PROCEED ON SAME ROUTE AS TAKEN WHEN COMING, UP UNTIL SOSHANGUVE REITGAT MAIN TAXI RANK.

7.1.1.8. SOSHANGUVE TRANSFER TEMPORARY TAXI RANK (Origin), WINTERVELD CHECKERS SHOPPING CENTRE (Destination) - GPTSHSOTOA3602(10010M12056F00052053)FROM SOSHANGUVE TRANSFER TEMPORARY TAXI RANK, LOAD, PROCEED STRAIGHT INTO COMMISSIONER STREET, OFFLOAD AND LOAD, PROCEED TO WALTER, OFFLOAD AND LOAD,PROCEED ALONG BLOCK E AND LEWATE POLICE STATION, OFFLOAD AND LOAD, PROCEED TO MAGATOE, OFFLOAD AND LOAD, PROCEED INTO CHECKERS SHOPPING CENTRE, OFFLOAD AND LOAD.

RETURN BACK USING THE SAME ROUTE.

7.1.1.9. SOSHANGUVE RIETGAT MAIN TAXI RANK (Origin), WONDERPARK SHOPPING COMPLEX TAXI RANK (Destination) - GPTSH(SOTOA)3607.A1(1001OK1001UM00055570)FROM SOSHANGUVE RIETGAT MAIN TAXI RANK, LOAD, TURN RIGHT INTO BUITEKANT STREET, PROCEED AND PASS COMMISSIONER STREET, PROCEED ALONG

SIDE BLOCK M, OFFLOAD AND LOAD, PROCEED STAIGHT BETWENN BLOCK UU AND WW, OFFLOAD AND LOAD. TURN LEFT INTO M20, TURN RIGHT INTO BLOCK XX, PROCEED INTO BLOCK XX INFORMAL TAXI RANK, LOAD AND OFFLOAD, PROCEED AND TURN LEFT INTO M20, TURN LEFT INTO M20 BETWEEN EXT.4,5, AND 9, PROCEED STRAIGHT INTO TURN RIGHT INTO PIET PRETORIUS STREET, TURN RIGHT INTO ROSSLYN TAXI RANK, LOAD AND OFFLOAD, PROCEED AND TURN RIGHT INTO PIET PRETORIUS STREET, TURN RIGHT INTO ROSSLYN TAXI RANK, LOAD AND OFFLOAD, PROCEED AND TURN RIGHT INTO PIET PRETORIUS STREET, TURN LEFT INTO R566, TURN RIGHT INTO DOREEN STREET, OFFLOAD AND LOAD, TURN LEFT INTO FIRST ROAD, TURN RIGHT INTO HENDRICH STREET, PROCEED AND ENTER WONERPARK SHOPPING COMPLEX INFORMAL TAXI RANK. OFFLOAD AND LOAD.

RETURN USING SAME ROUTE

- 7.1.1.1 SOSHANGUVE RIETGAT MAIN TAXI RANK (Origin), ALL LOCAL OPERATIONS (Destination) -GPTSH(SOTOA)3608(1001OK1001UN00055571)FROM ALL SECTIONS OF SOSHNGUVE i.e. BLOCKS AA, BB, CC, DD, FF, GG, HH, JJ, KK, MM, NN, SS, TT, XX, UU, YY, WW, F, G, L, M, N, P, R, S, T, U, V, W, X, Y AND EXTENSIONS 1 – 13 AND ALL FUTURE EXTENSIONS AND RETURN.
- 1) AOGPGP0121150 2) S.E NDABA 4301025185081

4) not available New OL

3) P.O BOX 24596, INNESDALE, GEZINA, 0031 Pretoria United Long Distance Taxi Association
5) 1 x 15 (Seating)
Gazette Number: GPGTSHW827 (07 Apr 2017)

6)

5

- 7.1.) Proposed List of Routes
- 7.1.1.) Minibus taxi-type service
- 7.1.1.1. DR SAVAGE MAIN TAXI RANK. (Origin), Nelspruit (Destination) -GPTSH(PULDTA)3101.INP(1001U48100F310169195)FROM PRETORIA DR SAVAGE TAXI RANK LOAD, TUTN RIGHT INTO PRINSLOO STREET ,TURN LEFT INTO SCHOEMAN STREET ,PROCEED INTO N14 EAST,PROC AND TURN LEFT INTO R33 ,TURN RIGHT INTO BELFAST TAXI RANK ,OFFFLOAD ,TURN LEFT INTO R33,TU

RIGHT INTO PRINSLOO STREET ,TURN LEFT INTO SCHOEMAN STREET ,PROCEED INTO N14 EAST,PROCEED AND TURN LEFT INTO R33 ,TURN RIGHT INTO BELFAST TAXI RANK ,OFFFLOAD ,TURN LEFT INTO R33,TURN LEFT INTO N4 ,PROCEED AND STRAIGHT INTO ANDREW STREET PROCEED AND ENTERE NELSPRUIT MAIN TAXI RANK OFFLOAD AND LOAD

RETURN ROUTE PROCEED WITH THE SAME ROUTE BACK TO PRETORIA, UP UNTIL N4 WEST ,PROCEED STRAIGHT INTO PRETORIUS STREET, TURN RIGHT INTO BEATRIX STREET TURN LEFT INTO SOUTPANSBERG ROAD ,PROCEEED INTO DR SAVAGE STREET ,TURN RIGHT INTO DR SAVAGE INFORMAL TAXI RANK

ROAD , TURN LEFT INTO OLD PRETORIA ROAD, PROCEED TO ANDREW STREET, PROCEED STRAIGHT INTO

- 7.1.1.2. DR SAVAGE MAIN TAXI RANK. (Origin), Nelspruit NU (Mbombela Rural) (Destination) -GPTSH(PULDTA)3101A.INP(1001U48207R610169198)FROM PRETORIA DR SAVAGE TAXI RANK LOAD, TURN RIGHT INTO PRINSLOO STREET, TURN LEFT INTO SCHOEMAN STREET, PROCEED INTO N4 EAST . OFFRAMP AND TURN RIGHT INTO R33, TURN LEFT INTO R38 PROCEED TP BADPLASS MINERAL SPRING, OFFLOAD ,PROCEEED TO NHLAZATSHE TAXI RANK ,OFFLOAD ,TURN RIGHT INTO R38, TURN RIGHT INTO BARBERTON
- 7.1.1.3. DR SAVAGE MAIN TAXI RANK. (Origin), Burgersfort Taxi Rank (Destination) -GPTSH(PULDTA)3102.INP(1001U45000ZA10169524)FROM PRETORIA DOCTOR SAVAGE TAXI RANK ,LOAD TURN RIGHT INTO DOCTOR SAVAGE STREET, PROCEED STRAIGHT INTO PRINSLOO STREET, TURN LEFT INTO SCHOEMAN STREET PROCEED STRAIGHT INTO N4, PROCEED AND OFFRAMP LEFT INTO BETHAL ROAD ,TURN RIGHT INTO VAN RIEBEEK STREET, TURN LEFT INTO MEYER STREET, PROCEED STRAIGHT INTO R555 ,PROCEED AND TURN RIGHT INTO ROSSENEKAAL ROAD PROCEED TO STEELPOORT, OFFLOAD, PROCEED AND TURN RIGHT INTO R37, TURN LEFT INTO BURGESFORD MAIN TAXI RANK
 - RETURN ROUTE

FROM BUGERSFORT MAIN TAXI RANK ,LOAD ,TURN RIGHT INTO R37 ROAD ,TURN LEFT INTO R555, PROCEED AND TURN RIGHT INTO VAN RIEBEEK STREET ,TURN LEFT INTO BETHAL ROAD ,TURN RIGHT INTO N4 WEST ,PROCEED STRAIGHT INTO PRETORIUS STREET,TURN RIGHT INTO BEATRIX STREET ,TURN LEFT INTO SOUTPANSBERG ROAD PROCEED STRAIGHT INTO DR SAVAGE STREET TURN RIGHT INTO BLOED STREET ,TURN LEFT INTO ANDRIES STREET ,TURN RIGHT INTO SCHEDING STREET ,OFFLOAD ,PROCEED AND TURN RIGHT INTO BOSMAN STREET ,TURN LEFT INTO BLOED STREET TURN ,TURN RIGHT INTO JERUSALEM STREET,OFFLOAD, TURN RIGHT INTO BOOM STREET ,PROCEED AND ENTER DR SAVAGE TAXI RANK,OFFLOAD AND LOAD

7.1.1.4. DR SAVAGE MAIN TAXI RANK. (Origin), Witbank (Destination) -

NELSPRUIT MAIN TAXI RANK ,OFFLOAD AND LOAD

GPTSH(PULDTA)3103.INP(1001U48100MX10169529)FROM PRETORIA DOCTOR SAVAGE TAXI RANK,LOAD .TURN LEFT INTO DU -TOIT STREET , TURN RIGHT INTO MANDELA DRIVE , TURN LEFT INTO SCHOEMAN STREET, PROCEED STRAIGHT INTO N4 EAST, OFFRAMP AND TURN LEFT INTO EDDIE STREET ,TURN RIGHT INTO

WITBANK MAIN TAXI RANK, OFFLOAD AND LOAD

RETURN ROUTE

FROM WITBANK MAIN TAXI RANK ,LOAD ,TURN LEFT INTO EDDIE STREET ,TURN RIGHT INTO N4 WEST, PROCEED STRAIGHT INTO PRETORIUS STREET,TURN RIGHT INTO BEATRIX STREET ,TURN LEFT INTO SOTPANSBERG ROAD ,PROCEED STRAIGHT INTO DR SAVAGE STREET ,TURN RIGHT INTO DR SAVAGE INFORMAL TAXI RANK, OFFLOAD AND LOAD

7.1.1.5. DR SAVAGE MAIN TAXI RANK. (Origin), Middelburg - MP (Destination) -

GPTSH(PULDTA)3104.INP(1001U48100DN10169530)FROM PRETORIA DR SAVAGE TAXI RANK LOAD ,TURN RIGHT INTO SOUTPANSBERG ROAD,TURN RIGHT INTO HAMMILTON STREET ,TURN LEFT INTO SCHOEMAN STREET ,PROCEED STRAIGHT INTO N4 EAST ,OFFRAMP LEFT INTO VAN DYK ROAD ,TURN RIGHT INTO R555,TURN RIGHT INTO VAN RIEBEEK STREET,TURN LEFT INTO MEYER STREET ,TURN RIGHT INTO MIDDLEBURG MAIN TAXI RANK OFFLOAD AND LOAD

RETURN ROUTE

FROM MIDDLEBURG MAI ATXI RANK ,LOAD ,TURN LEFT INTO MEYER STREET ,TURN RIGHT INTO VAN RIEBEEK ROAD ,TURN LEFT INTO R555, TURN LEFT INTO VAN DYK ROAD ,TURN RIGHT INTO N4 WEST PROCEED STRAIGHT INTO PRETORIA STREET TURN RIGHT INTO BEATRIX STREET ,TURN LEFT INTO SOUTPANSBERG ROAD ,PROCEED STRAIGHT INTO DOCTOR SAVAGE STREET ,TURN RIGHT INTO DOCTOR SAVAGE TAXI RANK, OFGFLOAD AND LOAD

7.1.1.6. DR SAVAGE MAIN TAXI RANK. (Origin), Kwamahlanga (Destination) -GPTSH(PULDTA)3105.INP(1001U48100BA10169531)FROM PRETORIA DR SAVAGE TAXI RANK,LOAD ,TURN RIGHT INTO SOUTPANSBERG ROAD TURN LEFT INTO C.R SWART ROAD ,PROCEED STRAIGHT AND TURN RIGHT INTO STORMVOEL ROAD ,TURN LEFT INTO BAVIANSPOORT ROAD PROCEED STRAIGHT INTO R573 (MOLOTO ROAD) PROCEED STRAIGHT AND TURN LEFT INTO R568, TURN RIGHT INTO KWA –MHLANGA MAIN TAXI RANK OFFLOAD AND LOAD.RETURN USING THE SAME ROUTE.

7.1.1.7. DR SAVAGE MAIN TAXI RANK. (Origin), Marblehall (Destination) -

GPTSH(PULDTA)3107.INP(1001U45100CX10169544)FROM DR SAVAGE MAIN TAXI RANK ,LOAD,TURN RIGHT INTO SOUTPANSBERRG ROAD ,TURN LEFT INTO CR SWART , ROAD,STRAIGHT INTO MOREGLOED CIRCLE ,TURN RIGHT INTO STORMVOEL WEG JOIN BAVIAANSPOORT WEG, JOIN MOLOTO ROAD ,(R573), TURN LEFT INTO R568, PROCEED AND JOIN, R573, TURN LEFT INTO MABLE HALL MAIN TAXI RANK DROP OFF , PROCEED AND TURN LEFT INTO N11 TO MARBLE HALL COMPLEX, TURN LEFT INTO TOMPI SELEKA ROAD, PROCEED STRAIGHT TO PIET GOUWS DAM FOLLOWING TOMPI SELEKA TO MEHLARENG MAIN TAXI RANK TO ZEBEDIELA ROAD R519,, TURN RIGHT INTO MEHLARENG TAXI RANK, OFF-LOAD AND LOAD, BACK TO MABLE HALL TAXI RANK LOAD.

RETURN ROUTE

FROM MABLE HALL MAIN TAXI RANK, LOAD, TURN LEFT INTO CULLINAN ROAD, TURN RIGHT INTO, TSAMAYA ROAD, TURN LEFT INTO DENEBOOM STATION DROP OFF ONLY TURN LEFT INTO STORMVOEL WEG ,TURNLEFT INTO CR SWART ROAD TURN RIGHT INTO SOUTPANSBERG ROAD, JOIN DR SAVAGE STREET, TURN RIGHT INTO BLOED STREET, TURN RIGHT INTO JERUSALEM STREET, DROP OFF ONLY, TURN RIGHT INTO BOOM STREET ENTER DR SAVAGE MAIN TAXI RANK.

7.1.1.8. DR SAVAGE MAIN TAXI RANK. (Origin), Bethal NU (Highveld East Rural) (Destination) -

GPTSH(PULDTA)3109.INP(1001U482025M10169546)FROM DR SAVAGE MAIN TAXÍ RANK, LOAD, TURN RIGHT INTO DR SAVAGE STREET,TURN RIGHT INTO PRINSLOO STREET ,JOIN JAN SMUTS AVENUE ,TURN LEFT INTOELANDOS PARK ROAD, PROCEED INTO BABSFONTTEIN ROAD TURN RIGHT INTO DELMAS ROAD , TURN LEFT INTO LESLY ROAD, PASS KNGGROSS STREET, TURN RIGHT INTO BETHAL MAIN TAXI RANK. DROP OFF AND LOAD

RETURN ROUTE

FROM BETHAL MAIN TAXI RANK ,LOAD, TURN RIGHT INTO N17 ,PROCEEED AND TURN RIGHT INTO ERMELO TAXI RANK, OFFLOAD AND LOAD, TURN RIGHT INTO N11 OR TURN LEFT INTO R545, PASS OGIES ROAD, TURN LEFT INTO N4 ,JOIN PRETORIUS STREET, TURN RIGHT INTO BETRIX STREET, TURN LEFT INTO SOUTPANSBERG ROAD , JOIN DR SAVAGE STREET ,TURN RIGHT INTO DR SAVAGE MAIN TAXI RANK DROP OFF AND LOAD

7.1.1.9. DR SAVAGE MAIN TAXI RANK. (Origin), Motetema (Greater Groblersdal Rural) (Destination) -

GPTSH(PULDTA)3106.INP(1001U45201OA10169547)FROM DR SAVAGE TAXI RANK ,LOAD ,TURN RIGHT INTO SOUTPANSBERG ROAD ,TURN LEFT INTO CR SWART,ROAD,STRAIGHT INTO MOREGLOED CIRCLE,TURN RIGHT INTO STORMVOEL WEG JOIN BAVIAANSPOORT WEG ,JOIN MOLOTO ROAD ,(R573),TURN RIGHT INTO MOTETI ROAD, DROP OFF AND LOAD, TURN LEFT INTO R25, TURN RIGHT INTO R23 ,JOIN VANRIEBERG STREET ,TURN RIGHT INTO R11, TURN LEFT INTO KLIP STREET ,TURN LEFT INTO GROBLERSDAL MAIN TAXI RANK, DROP OFF AND LOAD ,TURN RIGHT INTO R33 JOIN MOTETEMA ROAD ,TURN RIGHT INTO R579, TURN RIGHT INTO MONSTERLOOS MAIN TAXI RANK,DROP OFF AND LOAD ,RETURN BACK USING THE SAME ROUTE 7.1.1.1 STRUBEN (Pretoria CBD) (Origin), EKANGALA TEMPORARY ALLOCATED TAXI RANK (Destination) -GPTSH(PULDTA)3108.INP(136UMC1001Q110169542)FROM PRETORIA STREUBEN STREET TAXI RANK ,LOAD ,PROCEED WITH STREUBEN STREET, TURN RIGHT INTO MANDELA DRIVE, TURN LEFT INTO SCHOEMAN STREET ,PROCEED STRAIGHT INTO N4 EAST , PROCEED AND OFF RAMP LEFT INTO R568 TURN RIGHT INTO CHURCH STREET, TURN LEFT INTO BRONKHOSPRUIT TAXI RANK ,OFFLOAD ONLY , PROCEED AND TURN LEFT INTO BRONKHOSPRUIT INDUSTRIAL ROAD , PROCEED STRAIGHT INTO R568, PROCEED AND TURN RIGHT INTO ENKANGALA TAXI RANK, OFFLOAD AND LOAD

RETURN ROUTE

FROM ENKANGALA MAIN TAXI RANK, LOAD , TURN LEFT INTO R568, TURN RIGHT INTO R513 (CULLINAN ROAD) PROCEED AND TURN LEFT INTO R573, TURN LEFT INTO BAVIANSPOORT ROAD , PROCEED AND TURN RIGHT INTO STORMVOEL ROAD , TURN LEFT INTO C.R SWART ROAD , TURN RIGHT INTO SOUTPANSBERG ROAD , TURN LEFT INTO HAMMILTON STREET , TURN RIGHT INTO VA DER WALT , TURN RIGHT INTO STREUBEN STREET TAXI RANK, OFFLOAD AND LOAD

1) AOGPGP0121151 2) MS MATLAILA 5405210540080 5	3) 3845 MASHIMONG 2, MAJANENG, PRETORIA, 0400 SOSHANGUVE LOCAL & LONG DISTANCE TAXI ASSOCIATION
4) not available New OL6)	5) 1 x 15 (Seating) Gazette Number: GPGTSHW827 (07 Apr 2017)

- 7.1.) Proposed List of Routes
- 7.1.1.) Minibus taxi-type service
- 7.1.1.1. RIET-GAT TAXI RANK (MABOPANE) (Origin), SOSHANGUVE BLOCK K, L AND M ENDING AT CIRCUIT OFFICE (Destination) - GPTSH(SOLLDTA)3501.A4(1001KJ10020X00056674)ALTERNATIVE:A4 FROM RIETGAT MAIN TAXI RANK, LOAD, TURN RIGHT INTO BUITERKANT STREET, PROCEED AND TURN RIGHT UNTIL BLOCK K (POWER STATION) PROCEED WITHIN BLOCK K, PROCEED AND PASS MASHIGO FUNERAL UNDERTAKER, PROCEED TURN RIGHT AT KALALA SHOPPING CENTRE (HILTOP), PROCEED STRAIGHT UNTIL T.JUNCTION AND TURN LEFT INTO T.U.T ROAD, TURN RIGHT AND PROCEED TOWARDS T.U.T MAIN GATE, PROCEED AND TURN LEFT INTO PHILLIP ROAD, DROP OFF AND LOAD, TURN RIGHT INTO BLOCK V V, PROCEED WITHIN BLOCK V V, TURN RIGHT INTO PHILLIP ROAD, PROCEED UNTIL TRANSFER ROAD, DROP OFF AND LOAD, PROCEED STRAIGHT AND RETURN BACK TO RIERGAT MAIN TAXI RANK.
- 7.1.1.2. RIET-GAT TAXI RANK (MABOPANE) (Origin), ROSSLYN MAIN TAXI RANK (Destination) -GPTSH(SOLLDTA)3502(1001KJ1001Q600056680)NO INFORMATION ON ARTA FORM FROM REITGAT MAIN TAXI RANK, LOAD, TURN RIGHT INTO BUITERKANT STREET, PROCEED AND PASS COMMISIONER STREET, TURN RIGHT INTO RUTH FIRST STREET, TURN LEFT INTO M17, TURN LEFT INTO M20 (HEBRON ROAD), PROCEED AND TURN RIGHT INTO M20 (ROSSLYN ROAD), TURN RIGHT INTO KITSHOFF STREET, DROP OFF ONLY, TURN LEFT INTO PIET RAUTERNBACH STREET, DROP OFF ONLY, TURN LEFT INTO R566, DROP OFF, TURN RIGHT INTO HARDIE MULLER STREET, DROP OFF, PROCEED AND TURN RIGHT INTO FRANCE DU TOIT STREET, DROP OFF, PROCEED UNTIL BMW FACTORY, DROP OFF, TURN RIGHT INTO COR DELFOS STREET, DROP OFF, TURN RIGHT INTO HENDRIC VAN ECK STREET, DROP OFF, PROCEED AND TURN RIGHT INTO ERNEST OPPENHEIMER STREET, DROP OFF, PROCEED AND TURN LEFT INTO HILIUM STREET, DROP OFF, PROCEED AND TURN RIGHT INTO M20 (ROSSLYN ROAD), PROCEED AND TURN RIGHT INTO PIET PRETORIUS STREET, PROCEED AND TURN RIGHT INTO M20 (ROSSLYN ROAD), PROCEED AND TURN RIGHT INTO PIET PRETORIUS STREET, PROCEED AND TURN RIGHT INTO ROSSLYN MAIN TAXI RANK, DROP OFF AND LOAD. RETURN

FROM ROSSLYN MAIN TAXI RANK, TURN LEFT INTO PIET PRETORIUS STREET, TURN LEFT INTO M20 ROSSLYN ROAD, PROCEED AND TURN LEFT M20 (HEBRON ROAD), TURN RIGHT INTO M17, PROCEED AND TURN RIGHT INTO RUTH FIRST ROAD, TURN LEFT INTO BUITEKANT STREET, PROCEED STRAIGHT TO RIETGAT MAIN TAXI RANK DROP OFF AND LOAD.

7.1.1.3. RIET-GAT TAXI RANK (MABOPANE) (Origin), AKASIA STATION MAIN TAXI RANK (Destination) -GPTSH(SOLLDTA)3503(1001KJ10020Y00056685)FROM RIETGAT MAIN TAXI RANK, LOAD, TURN RIGHT INTO BUITEKANT STREET, PROCEED AND PASS COMMISIONER STREET, TURN RIGHT INTO RUTH FIRST STREET, TURN LEFT INTO M17, TURN LEFT INTO M20 (HEBRON ROAD), PROCEED AND TURN RIGHT INTO M20 (ROSSLYN ROAD), TURN RIGHT INTO PIET PRETORIUS STREET, PROCEED AND TURN LEFT INTO DE-WAAL STREET, TURN RIGHT INTO DOREEN LAAN STREEET, PROCEED AND TURN LEFT INTO FRED OTTO STREET, PROCEED AND ENTER AKASIA STATION MAIN TAXI RANK, DROP OFF AND LOAD.

RETURN USING SAME ROUTE

7.1.1.4. RIET-GAT TAXI RANK (MABOPANE) (Origin), PRETORIA BLOED STREET RETAIL PARK MAIN TAXI RANK (Destination) - GPTSH(SOLLDTA)3505(1001KJ1001MX00056687)FROM RIETGAT MAIN TAXI RANK, LOAD, TURN

RIGHT INTO BUITERKANT STREET, PROCEED AND TURN LEFT INTO COMMISIONER STREET, PROCEED STRAIGHT INTO R80, PROCEED STRAIGHT AND TURN RIGHT INTO DF MALAN ROAD, TURN LEFT INTO BOOM STREET, OFFLOAD, TURN RIGH INTO SCHURBAT STREET, DROP OFF ONLY, TURN LEFT INTO VERMEULEN STREET, DROP OFF, TURN LEFT INTO VAN DER- WALT STREET, DROP OFF ONLY, TURN RIGHT INTO BOOM STREET, DROP OFF, TURN RIGHT INTO PRINSLO STREET, TURN RIGHT INTO BLOED STREET, PROCEED AND TURN RIGHT INTO BLOED STREET RETAIL PARK MAIN TAXI RANK. DROP OFF AND LOAD.

RETURN :

FROM BLOED MAIN TAXI RANK, LOAD, TURN RIGHT INTO BLOED STREET, TURN RIGHT INTO DF MALAN ROAD, TURN LEFT INTO R80, PROCEED STRAIGHT INTO COMMISSIONER STREET, PROCEED AND TURN RIGHT INTO BUITERKANT STREET, PROCEED AND TURN LEFT IINTO RIETGAT MAIN TAXI RANK. DROP OFF.

7.1.1.5. RIET-GAT TAXI RANK (MABOPANE) (Origin), PRETORIA BLOED STREET RETAIL PARK MAIN TAXI RANK (Destination) - GPTSH(SOLLDTA)3505.A1(1001KJ1001MX00056690)A1 ALTERNATIVE:A1 FROM RIETGAT MAIN TAXI RANK, LOAD, TURN RIGHT INTO BUITERKANT STREET, PROCEED AND TURN LEFT INTO COMMISIONER STREET, PROCEED STRAIGHT INTO R80, PROCEED STRAIGHT AND TURN RIGHT INTO DF MALAN ROAD, TURN LEFT INTO BOOM STREET, OFFLOAD, TURN RIGHT INTO SCHUBARD STREET, OFFLOAD, TURN LEFT INTO VERMEULEN STREET, OFFLOAD, TURN LEFT INTO DU TOIT STREET, OFFLOAD, PROCEED AND TURN LEFT INTO BLOED STREET, OFFLOAD, PROCEED AND TURN RIGHT INTO BLOED STREET RETAIL PARK MAIN TAXI RANK, DROP OFF AND LOAD.

RETURN :

FROM BLOED MAIN TAXI RANK, LOAD, TURN RIGHT INTO BLOED STREET, TURN RIGHT INTO DF MALAN ROAD, TURN LEFT INTO R80, PROCEED STRAIGHT INTO COMMISSIONER STREET, PROCEED AND TURN RIGHT INTO BUITERKANT STREET, PROCEED AND TURN LEFT IINTO RIETGAT MAIN TAXI RANK. DROP OFF.

7.1.1.6. RIET-GAT TAXI RANK (MABOPANE) (Origin), WONDERPARK SHOPPING COMPLEX TAXI RANK (Destination) -GPTSH(SOLLDTA)3504(1001KJ1001UM00056697)FROM RIETGAT MAIN TAXI RANK, LOAD, TURN RIGHT INTO BUITEKANT STREET, PROCEED AND PASS COMMISIONER STREET, TURN RIGHT INTO RUTH FIRST STREET, TURN LEFT INTO M17, TURN LEFT INTO M20 (HEBRON ROAD), PROCEED AND TURN RIGHT INTO M20 (ROSSLYN ROAD), TURN RIGHT INTO PIET PRETORIUS STREET, PROCEED AND TURN LEFT INTO DE-WAAL STREET, TURN RIGHT INTO DOREEN LAAN STREEET, TURN LEFT INTO FIRST AVENUE, TURN RIGHT INTO REGINALD LAAN STREET, TURN LEFT INTO DALE LAAN, DROP OFF AND LOAD, PROCEED TO AKASIA MUNICIPALITY OFFICES, OFFLOAD AND LOAD, TURN RIGHT INTO HENDRICK STREET, TURN LEFT INTO WONDERPARK SHOPPING COMPLEX, OFFLOAD AND LOAD.

RETURN BACK USING THE SAME ROUTE.

7.1.1.7. RIET-GAT TAXI RANK (MABOPANE) (Origin), PRETORIA BLOED STREET RETAIL PARK MAIN TAXI RANK (Destination) - GPTSH(SOLLDTA)3505.A4(1001KJ1001MX00056702)ALTERNATIVE:A4 FROM RIETGAT MAIN TAXI RANK, LOAD, TURN RIGHT INTO BUITERKANT STREET, PROCEED AND TURN LEFT INTO COMMISIONER STREET, PROCEED STRAIGHT INTO R80, PROCEED AND TURN RIGHT INTO DF MALAN ROAD, TURN LEFT INTO BOOM STREET, OFFLOAD, PROCEED AND TURN RIGHT INTO PAUL KRUGER, OFFOAD, TURNLEFT INTO VERMEULIN STREET, OFFLOAD, TURN LEFT INTO VANDER WALT STREET, OFFLOAD, TURN RIGHT INTO BOOM STREET, OFFLOAD, TURN RIGHT INTO PRINSLO STREET, PROCEED AND TURN RIGHT INTO BLOED STREET RATEIL PARK MAIN TAXI RANK.

RETURN :

FROM BLOED MAIN TAXI RANK, LOAD, TURN RIGHT INTO BLOED STREET, TURN RIGHT INTO DF MALAN ROAD, TURN LEFT INTO R80, PROCEED STRAIGHT INTO COMMISSIONER STREET, PROCEED AND TURN RIGHT INTO BUITERKANT STREET, PROCEED AND TURN LEFT IINTO RIETGAT MAIN TAXI RANK. DROP OFF.

7.1.1.8. RIET-GAT TAXI RANK (MABOPANE) (Origin), PRETORIA BLOED STREET RETAIL PARK MAIN TAXI RANK (Destination) - GPTSH(SOLLDTA)3505.A5(1001KJ1001MX00056709)ALTERNATIVE :A5 FROM RIETGAT MAIN TAXI RANK, LOAD, TURN RIGHT INTO BUITERKANT STREET, PROCEED AND TURN LEFT INTO COMMISIONER STREET, PROCEED STRAIGHT INTO R80, PROCEED AND OFF-RAMP LEFT INTO BREMMER STREET, OFFLOAD, PROCEED AND TURN LEFT INTO MOOT STREET, OFFLOAD, TURN RIGHT INTO DF MALAN ROAD, OFFLOAD, PROCEED AND TURN LEFT INTO BOOM STREET, OFFLOAD, PROCEED AND TURN RIGHT INTO PRINSLO STREET, OFFLOAD, TURN RIGHT INTO BLOED STREET, PROCEED AND TURN RIGHT INTO BLOED STREET MAIN TAXI RANK.

RETURN :

FROM BLOED MAIN TAXI RANK, LOAD, TURN RIGHT INTO BLOED STREET, TURN RIGHT INTO DF MALAN ROAD,

TURN LEFT INTO R80, PROCEED STRAIGHT INTO COMMISSIONER STREET, PROCEED AND TURN RIGHT INTO BUITERKANT STREET, PROCEED AND TURN LEFT IINTO RIETGAT MAIN TAXI RANK. DROP OFF.

7.1.1.9. RIET-GAT TAXI RANK (MABOPANE) (Origin), SOSHANGUVE BLOCK HH (Destination) -GPTSH(SOLLDTA)3510(1001KJ10021100056710)FROM RIETGAT MAIN TAXI RANK, LOAD, TURN LEFT INTO BUITEKANT STREET, PROCEED TO BLOCK IA TO FF, DROP OFF AND LOAD, PROCEED TO BLOCK LL AND GG, OFFLOAD AND LOAD, PROCEED TO BLOCK JJ AND HH, DROP OFF AND LOAD, TURN RIGHT INTO BLOCK HH, DROP OFF AND LOAD,

RETURN:

FROM SOSHANGUVE BLOCK HH, LOAD, PROCEED AND TURN LEFT INTO LERATO BOTTLE STORE ROAD, OFFLOAD AND LOAD, TURN LEFT INTO BUITEKANT STREET, LOAD AND OFFLOAD, PROCEED AND TURN RIGHT INTO RIETGAT MAIN TAXI RANK.

7.1.1.1 SOSHANGUVE RIETGAT MAIN TAXI RANK (Origin), SOSHANGUVE BLOCK F, G AND H. (TRANSFER) (Destination) -GPTSH(SOLLDTA)3501.A2(10010K10020W00056711)ALTERNATIVE : FROM REITGAT MAIN TAXI RANK, LOAD, TURN RIGHT INTO BUITEKANT STREET, TURN LEFT AT GARDEN CENTRE, PROCEED STRAIGHT AND TURN LEFT INTO TOTAL GARAGE ROAD, PROCEED AND TURN RIGHT INTO HALALA ROAD, TURN RIGHT INTO COLLEGE ROAD. PROCEED STRAIGHT UNTIL TRANSFER, DROP OFF AND LOAD ALONG THE ROUTE.

RETURN BACK THE SAME ROUTE TO RIETGAT MAIN TAXI RANK.

7.1.1.1 RIET-GAT TAXI RANK (MABOPANE) (Origin), PRETORIA BLOED STREET RETAIL PARK MAIN TAXI RANK (Destination) - GPTSH(SOLLDTA)3505.A2(1001KJ1001MX00056712)ALTERNATIVE: FROM RIETGAT MAIN TAXI RANK, LOAD, TURN RIGHT INTO BUITERKANT STREET, PROCEED AND TURN LEFT INTO COMMISIONER STREET, PROCEED STRAIGHT INTO R80, PROCEED STRAIGHT AND TURN RIGHT INTO DF MALAN, TURN LEFT INTO BOOM STREET, DROP OFF, TURN RIGH INTO SCHURBAT STREET, DROP OFF ONLY, TURN LEFT INTO VERMEULEN STREET, DROP OFF, PROCEED STRAIGHT AND TURN LEFT INTO BEATRIX STREET, DROP OFF, TURN RIGHT INTO DR SAVAGE ROAD, DROP OFF, PROCEED AND TURN RIGHT INTO BLOED STREET, DROP OFF, PROCEED AND TURN RIGHT INTO BLOED STREET MAIN TAXI RANK, DROP OFF AND LOAD.

RETURN :

FROM BLOED MAIN TAXI RANK, LOAD, TURN RIGHT INTO BLOED STREET, TURN RIGHT INTO DF MALAN ROAD, TURN LEFT INTO R80, PROCEED STRAIGHT INTO COMMISSIONER STREET, PROCEED AND TURN RIGHT INTO BUITERKANT STREET, PROCEED AND TURN LEFT IINTO RIETGAT MAIN TAXI RANK. DROP OFF.

7.1.1.1 RIET-GAT TAXI RANK (MABOPANE) (Origin), PRETORIA BLOED STREET RETAIL PARK MAIN TAXI RANK (Destination) - GPTSH(SOLLDTA)3505.A3(1001KJ1001MX00056713)ALTERNATIVE : FROM RIETGAT MAIN TAXI RANK, LOAD, TURN RIGHT INTO BUITERKANT STREET, PROCEED AND TURN LEFT INTO COMMISIONER STREET, PROCEED UNTIL R80, PROCEED STRAIGHT AND TURN RIGHT INTO DF MALAN ROAD, TURN LEFT INTO BOOM STREET, OFFLOAD, TURN RIGHT INTO SCHURBAT STREET, DROP OFF ONLY, TURN LEFT INTO VERMEULEN STREET, OFFLOAD, PROCEED AND TURN LEFT INTO BEATRIX STREET, OFFLOAD, PROCEED AND TURN LEFT INTO PROES STREET, OFFLOAD, TURN RIGHT INTO DU TOIT STREET, OFFLOAD, PROCEED STRAIGHT AND JOIN BLOED STREET, TURN RIGHT INTO BLOED STREET MAIN TAXI RANK. DROP OFF AND LOAD.

RETURN :

FROM BLOED MAIN TAXI RANK, LOAD, TURN RIGHT INTO BLOED STREET, TURN RIGHT INTO DF MALAN ROAD, TURN LEFT INTO R80, PROCEED STRAIGHT INTO COMMISSIONER STREET, PROCEED AND TURN RIGHT INTO BUITERKANT STREET, PROCEED AND TURN LEFT IINTO RIETGAT MAIN TAXI RANK. DROP OFF.

7.1.1.1 RIET-GAT TAXI RANK (MABOPANE) (Origin), PRETORIA BELLE OMBRE MAIN TAXI RANK (Destination) -GPTSH(SOLLDTA)3506(1001KJ1001R800056714)FROM RIETGAT MAIN TAXI RANK, LOAD, TURN RIGHT INTO BUITERKANT STREET, PROCEED AND TURN LEFT INTO COMMISIONER STREET, PROCEED STRAIGHT INTO R80, OFF RAMP AND TURN LEFT INTO BREMMER STREET, OFFLOAD, PROCEED AND TURN LEFT INTO MOOT STREET, OFFLOAD, TURN RIGHT INTO DF MALAN ROAD, OFFLOAD, PROCEED AND TURN LEFT INTO BOOM STREET, OFFLOAD, PROCEED AND TURN LEFT INTO PORTGITER STREET, OFFLOAD, PROCEED AND TURN RIGHT INTO BELLE OMBRE PLAZA MAIN TAXI RANK, DROP OFF AND LOAD.

RETURN :

FROM BELLE OMBRE PLAZA MAIN TAXI RANK, LOAD, PROCEED STRAIGHT INTO SCHUBARD STREET, TURN RIGHT INTO BLOED STREET, PROCEED AND TURN RIGHT INTO DF MALAN ROAD, PROCEED AND TURN LEFT INTO R80, PROCEED STRAIGHT INTO COMMISSIONER STREET, OFFLOAD, PROCEED AND TURN RIGHT INTO BUITERKANT STREET, OFFLOAD, PROCEED AND TURN LEFT INTO RIETGAT MAIN TAXI RANK.

7.1.1.1 RIET-GAT TAXI RANK (MABOPANE) (Origin), BELLE OMBRE STATION MAIN TAXI RANK (Destination) - GPTSH(SOLLDTA)3506.A1(1001KJ1001RA00056715)ALTERNATIVE:

FROM RIETGAT MAIN TAXI RANK, LOAD, TURN RIGHT INTO BUITERKANT STREET, PROCEED AND TURN LEFT INTO COMMISIONER STREET, PROCEED STAIGHT INTO R80, OFF RAMP AND TURN LEFT INTO BREMMER STREET, OFFLOAD, PROCEED AND TURN LEFT INTO MOOT STREET, OFFLOAD, TURN RIGHT INTO DF MALAN ROAD, OFFLOAD, PROCEED AND TURN LEFT INTO BOOM STREET, OFFLOAD, PROCEED AND TURN LEFT INTO COWIE STREET, PROCEED AND TURN RIGHT INTO BELLE OMBRE STATION MAIN TAXI RANK, DROP OFF AND LOAD.

RETURN:

FROM BELLE OMBRE MAIN TAXI RANK, LOAD, TURN LEFT INTO COWIE STREET, TURN RIGHT INTO BLOED STREET, PROCEED AND TURN RIGHT INTO DF MALAN ROAD, TURN LEFT INTO MABOPANE HIGH-WAY (R80), PROCEED STAIGHT INTO COMMISIONER STREET, OFFLOAD, PROCEED AND TURN RIGHT INTO BUITERKANT STREET, OFFLOAD, PROCEED AND TURN LEFT INTO RIETGAT MAIN TAXI RANK, DROP OFF AND LOAD.

7.1.1.1 RIET-GAT TAXI RANK (MABOPANE) (Origin), PRETORIA BLOED STREET RETAIL PARK MAIN TAXI RANK (Destination) - GPTSH(SOLLDTA)3507(1001KJ1001MX00056716)FROM RIETGAT MAIN TAXI RANK, LOAD, TURN RIGHT INTO BUITERKANT STREET, PROCEEED AND TURN LEFT INTO COMMISIONER STREET, PROCEED STRAIGHT INTO R80, TURN LEFT INTO MOPANE ROAD, TURN RIGHT INTO SOUTPAN ROAD (M35), OFFLOAD, PROCEEED TO ONDERSTERPOORT HOSPITAL, OFFLOAD, TURN LEFT INTO R566, PROCEED AND TURN RIGHT INTO M1 SOUTH, PROCEED TO PRETORIA ROAD, DROP OFF AND LOAD, PROCEED AND TURN RIGHT INTO PAUL KRUGER STREET, OFFLOAD AND LOAD, TURN LEFT INTO BOOM STREET, OFFLOAD, TURN RIGHT INTO PRINSLOO STREET, OFFLOAD, TURN RIGHT INTO BLOED STREET, PROCEED AND TURN RIGHT INTO BLOED STREET MAIN TAXI RANK, DROP OFF AND LOAD.

RETURN:

FROM BLOED STREET MAIN TAXI RANK, LOAD, TURN RIGHT INTO BLOED STREET, TURN RIGHT INTO PAUL KRUGER STREET, PROCEED STRAIGHT INTO MANSFIELD ROAD OR PAULKRUGER STREET, OFFLOAD, PROCEED AND STRAIGHT INTO DF MALAN ROAD, TURN LEFT INTO R566, TURN RIGHT INTO M35 (SOUTPAN ROAD), OFFLOAD, TURN LEFT INTO MOPANE ROAD, OFFLOAD, TURN RIGHT INTO COMMISIONER STREET, OFFLOAD, PROCEED AND TURN RIGHT INTO BUITERKANT STREET, OFFLOAD, PROCEED AND TURN LEFT INTO RIETGAT MAIN TAXI RANK.

7.1.1.1 RIET-GAT TAXI RANK (MABOPANE) (Origin), PRETORIA BLOED STREET RETAIL PARK MAIN TAXI RANK (Destination) - GPTSH(SOLLDTA)3507.A1(1001KJ1001MX00056717)ALTERNATIVE: FROM RIETGAT MAIN TAXI RANK, LOAD, TURN RIGHT INTO BUITERKANT STREET, PROCEEED, TURN LEFT INTO COMMISIONER STREET, PROCEED STRAIGHT INTO R80, TURN LEFT INTO MOPANE ROAD, TURN RIGHT INTO SOUTPAN ROAD (M35), OFFLOAD, PROCEED TO ONDERSTERPOORT HOSPITAL, OFFLOAD, TURN LEFT INTO R556, PROCEED AND TURN RIGHT INTO M1, PROCEED AND PASS PRETORIA ROAD, DROP OFF AND LOAD, PROCEED AND TURN RIGHT INTO PAUL KRUGER STREET, DROP OFF AND LOAD, PROCEED AND TURN LEFT INTO VERMEULIN STREET, OFFLOAD, TURN LEFT INTO VAN DER WALT STREET, OFFLOAD, TURN RIGHT INTO BOOM STREET, OFFLOAD, TURN RIGHT INTO PRINSLOO STREET, OFFLOAD, PROCEED AND TURN RIGHT INTO BLOED STREET RETAIL PARK MAIN TAXI RANK, DROP OFF AND LOAD.

RETURN:

FROM BLOED STREET MAIN TAXI RANK, LOAD, TURN RIGHT INTO BLOED STREET, TURN RIGHT INTO PAUL KRUGER STREET, PROCEED STRAIGHT INTO MANSFIELD ROAD OR PAUL KRUGER STREET, PROCEED STRAIGHT INTO DF MALAN ROAD, TURN LEFT INTO R566, TURN RIGHT INTO M35 SOUTPAN ROAD, OFFLOAD, TURN LEFT INTO MOPANE ROAD, OFFLOAD, TURN RIGHT INTO COMMISIONER STREET, OFFLOAD, PROCEED AND TURN RIGHT INTO BUITERKANT STREET OFFLOAD, PROCEED AND TURN LEFT INTO RIETGAT MAIN TAXI RANK.

ALTERNATIVE RETURN:

FROM BLOED STREET MAIN TAXI RANK, LOAD, TURN RIGHT INTO BLOED STREET, TURN RIGHT INTO PAUL KRUGER STREET, PROCEED STRAIGHT INTO MANSFIELD ROAD OR PAULKRUGER STREET, PROCEED STRAIGHT INTO DF MALAN ROAD, TURN LEFT INTO R566, PROCEED STRAIGHT AND TURN LEFT INTO R80, PROCEED STRAIGHT INTO COMMISINER STREET, OFFLOAD, TURN RIGHT INTO BUITERKANT STREET, OFFLOAD, PROCEED AND TURN LEFT INTO RIETGAT MAIN TAXI RANK.

7.1.1.1 RIET-GAT TAXI RANK (MABOPANE) (Origin), PRETORIA BLOED STREET RETAIL PARK MAIN TAXI RANK (Destination) - GPTSH(SOLLDTA)3507.A3(1001KJ1001MX00056719)ALTERNATIVE: FROM RIETGAT MAIN TAXI RANK, LOAD, TURN RIGHT INTO BUITEKANT STREET, PROCEED AND TURN LEFT INTO RUTH FIRST ROAD, PROCEED TO BLOCK UU, WW, LKK, LOAD, PROCEED AND TURN LEFT INTO M20, LOAD, TURN RIGHT INTO BLOCK XX, LOAD, TURN RIGHT INTO THAPELO KHUNGWANA FUNERAL PARLOUR,

LOAD, TURN RIGHT WITHIN BLOCK XX AND PROCEED TO WHITE HOUSE, LOAD, PROCEED TO BIG TIME CELL C, LOAD, TURN RIGHT INTO LETLAPENG PASSAGE, LOAD, TURN LEFT NEXT TO MASHIPISANE SHOP, LOAD, TURN RIGHT INTO UMPHOKO STREET, LAOD, TURN RIGHT INTO UMPHAFA STREET, LAOD, TURN LEFT INTO RETHUSASECHABA TUCK SHOP, LOAD, PROCEED TO THANDABANTU TUCK SHOP, LOAD, TURN AT PAULINE TACK SHOP, LOAD, TURN RIGHT INTO M20, TURN LEFT INTO R80, PROCEED AND TURN RIGHT INTO DF MALAN ROAD, TURN LEFT INTO BOOM STREET, OFFLOAD, TURN RIGHT INTO PRINSLOO STREET, OFFLOAD, TURN RIGHT INTO BLOED STREET, OFFLOAD, PROCEED AND TURN RIGHT INTO BLOED STREET MAIN TAXI RANK. OFFLOAD AND LOAD.

RETURN:

FROM BLOED STREET MAIN TAXI RANK, LOAD, TURN RIGHT INTO BLOED STREET, TURN RIGHT INTO DF MALAN ROAD, TURN LEFT INTO R80, PROCEED AND TURN LEFT INTO M20 (HEBRON ROAD), TURN LEFT INTO BLOCK XX, OFFLOAD, TURN RIGHT INTO THAPELO KHUNGWANA FUNERAL PARLOUR, OFFLOAD, TURN RIGHT AND PROCEED STRAIGHT TO WHITE HOUSE, OFFLOAD, PROCEED TO BIG TIME CELL C, OFFLOAD, TURN RIGHT AND TURN LEFT INTO LETLAPENG, OFFLOAD, TURN LEFT NEXT TO MASHIPISANE SHOP, OFFLOAD, TURN RIGHT INTO UMPHOKO STREET, OFFLOAD, TURN RIGHT INTO UMPHAFA STREET, OFFLOAD, TURN LEFT AND RIGHT INTO RETHUSASECHABA TUCK SHOP, OFFLOAD, PROCEED TO THANDABANTU TUCK SHOP OFFLOAD, MAKE A U-TURN TURN AT PAULINE TACK SHOP, TURN LEFT INTO M20, PROCEED AND TURN RIGHT INTO BLCKS UU AND WW, PROCEED STRAIGHT INTO BUITEKANT STREET, PROCEED AND CROSS COMMISSIONER STREET, PROCEED AND TURN LEFT INTO RIETGAT MAIN TAXI RANK. OFFLOAD AND LOAD.

7.1.1.1 SOSHANGUVE RIETGAT MAIN TAXI RANK (Origin), SOSHANGUVE BLOCK NN (Destination) -GPTSH(SOLLDTA)3508(1001OK10020200056720)FROM SOSHANGUVE RIETGAT MAIN TAXI RANK, LOAD, TURN LEFT INTO BUITEKANT STREET, PROCEED AND TURN LEFT INTO MASHAMAITE ROAD, TURN RIGHT INTO BUS DEPOT ROAD, TURN LEFT INTO BLOCK NN, DROP OFF AND LOAD,

RETURN

FROM SOSHANGUVE BLOCK NN, LOAD, TURN RIGHT INTO LUCAS MANGOPE HIGH-WAY, DROP OFF AND LOAD, TURN RIGHT INTO BUITEKANT STREET, TURN RIGHT INTO SOSHANGUVE RIETGAT MAIN TAXI RANK.

7.1.1.1 SOSHANGUVE RIETGAT MAIN TAXI RANK (Origin), SOSHANGUVE APLA SECTION (Destination) -GPTSH(SOLLDTA)3509(10010K10021000056721)FROM RIETGAT MAIN TAXI RANK, LOAD, TURN LEFT INTO BUITEKANT STREET, PROCEED STRAIGHT TO BLOCK IA AND FF, DROP OFF AND LOAD, PROCEED TO BLOCK LL AND GG, DROP OFF AND LOAD, PROCEED TO BLOCK JJ AND HH, DROP OFF AND LOAD, TURN LEFT INTO BLOCK JJ, PROCEED STRAIGHT UNTIL SOSHANGUVE APLA SECTION, DROP OFF AND LOAD,

RETURN BACK USING THE SAME ROUTE

7.1.1.2 RIET-GAT TAXI RANK (MABOPANE) (Origin), SOSHANGUVE BLOCK F, G AND H. (TRANSFER) (Destination) -GPTSH(SOLLDTA)3511(1001KJ10020W00056722)3511 FROM REITGAT MAIN TAXI RANK, LOAD, TURN RIGHT INTO BUITERKANT STREET, DROP OFF AND LOAD, TURN LEFT INTO GARDEN CENTER ROAD, OFFLOAD AND LOAD, PROCEED BETWEEN BLOCK AA AND F, OFFLOAD AND LOAD, TURN LEFT INTO TOTAL GARAGE ROAD, OFFLOAD AND LOAD, TURN RIGHT INTO HALALA ROAD, DROP OFF AND LOAD, PROCEED AND TURN RIGHT INTO COLLEGE ROAD, PROCEED UNTIL TRANSFER, OFFLOAD AND LOAD.

RETURN BACK THE SAME ROUTE

7.1.1.2 RIET-GAT TAXI RANK (MABOPANE) (Origin), SOSHANGUVE BLOCK F, G AND H. (TRANSFER) (Destination) -GPTSH(SOLLDTA)3512(1001KJ10020W00056726)FROM SOSHANGUVE REITGAT MAIN TAXI RANK, LOAD, PROCEED STRAIGHT INTO CARAVAN ROAD, TURN LEFT INTO SOSHANGUVE BLOCK BB, PROCEED ACROSS FOURWAY STOP, PROCEED INTO BLOCK DD, OFFLOAD AND OFFLOAD, PROCEED AND MAKE A U-TURN AT CIRCLE, OFFLOAD AND LOAD.

RETURN USING SAME ROUTE:

3512.A1 ALTERNATIVE:A1

FROM SOSHANGUVE RIETGAT MAIN TAXI RANK, LOAD, PROCEED STRAIGHT INTO CARAVAN ROAD, OFFLOAD AND LOAD, TURN LEFT BETWEEN BLOCK BB AND DD, OFFLOAD AND LOAD, TURN RIGHT INTO BLOCK DD, OFFLOAD AND LOAD, PROCEED AND MAKE AU-TURN AT END OF ROAD CIRCLE, DROP OFF AND LOAD,

RETURN

FROM BLOCK DD END OF ROAD CIRCLE, PROCEED AND TURN RIGHT BETWEEN BLOCK DD AND BB, OFFLOAD AND LOAD, PROCEED AND TURN LEFT INTO MASHAMAITE GARAGE ROAD, OFFLOAD AND LOAD, PROCEED AND TURN LEFT INTO BUITERKANT STREET, PROCEED AND TURN RIGHT INTO RIETGAT MAIN TAXI RANK, OFFLOAD AND LOAD.

7.1.1.2 RIET-GAT TAXI RANK (MABOPANE) (Origin), SOSHANGUVE BLOCK P AND Y (Destination) -

GPTSH(SOLLDTA)3513(1001KJ10021200056728)FROM SOSHANGUVE RETGAT MAIN TAXI RANK, LOAD, TURN LEFT INTO BUITEKANT STREET, PROCEED AND TURN RIGHT IN TO MASHAMAITE GARAGE ROAD, OFFLOAD AND LOAD, PROCEED AND TURN RIGHT INTO BLOCK SS, OFFLOAD AND LOAD, PROCEED STRAIGHT AND TURN LEFT INTO BLOCK P, OFFLOAD AND LOAD, PROCEED STRAIGHT INTO BLOCK Y, DROP OFF AND LOAD, TURN LEFT WITHIN BLOCK Y, OFFLOAD AND LOAD,

RETURN

FROM SOSHANGUVE BLOCK Y, LOAD, PROCEED INTO BLOCK P, TURN LEFT INTO MASHAMAITE ROAD, OFFLOAD AND LOAD, TURN LEFT INTO BUITERKANT STREET, OFFLOAD AND LOAD, PROCEED AND TURN RIGHT INTO RIETGAT MAIN TAXI RANK, DROP OFF AND LOAD.

7.1.1.2 RIET-GAT TAXI RANK (MABOPANE) (Origin), SOSHANGUVE BLOCK MM (Destination) -GPTSH(SOLLDTA)3514(1001KJ10021300056729)FROM SOSHANGUVE RETGAT MAIN TAXI RANK, LOAD, TURN LEFT INTO BUITEKANT STREET, PROCEED AND TURN RIGHT IN TO MASHAMAITE GARAGE ROAD, OFFLOAD AND LOAD, PROCEED AND TURN RIGHT INTO BLOCK SS, OFFLOAD AND LOAD, PROCEED STRAIGHT AND TURN LEFT INTO BLOCK P, OFFLOAD AND LOAD, PROCEED STRAIGHT INTO BLOCK Y, DROP OFF AND LOAD, TURN LEFT WITHIN BLOCK Y, OFFLOAD AND LOAD, PROCEED STRAIGHT AND TURN LEFT AT INTERSECTION, TURN LEFT INTO BLOCK MM, DROP OFF AND LOAD WITHIN BLOCK MM.

RETURN USING SAME ROUTE (OFFLOAD AND LOAD ALL THE WAY)

- 7.1.1.2 RIET-GAT TAXI RANK (MABOPANE) (Origin), SOSHANGUVE BLOCK KK, R, S, X AND P (Destination) -GPTSH(SOLLDTA)3515(1001KJ10021400056731)FROM RIETGAT MAIN TAXI RANK, LOAD, PROCEED AND TURN LEFT INTO BUITEKANT STREET, TURN RIGHT INTO MASHAMAITE ROAD, PROCEED TO BLOCK KK, OFFLOAD AND LOAD, TURN LEFT INTO BLOCK KK, TURN LEFT INTO SOUTPAN ROAD, PROCEED AND TURN RIGHT BETWEEEN BLOCK S AND R, OFFLOAD AND LOAD, PROCEED AND TURN RIGHT BETWEEEN BLOCK R AND X, OFFLOAD AND LOAD, PROCEED AND TURN RIGHT BETWEEEN BLOCK R AND P, OFFLOAD AND LOAD, PROCEED AND CROSS SOUTPAN ROAD, PROCEED STRAIGHT INTO MASHAMAITE ROAD, TURN LEFT INTO BUITEKANT STREET, OFFLOAD AND LOAD, PROCEED AND TURN RIGHT INTO RIETGAT MAIN TAXI RANK.
- 7.1.1.2 RIET-GAT TAXI RANK (MABOPANE) (Origin), SOSHANGUVE BLOCK X (Destination) -GPTSH(SOLLDTA)3516(1001KJ10021500056733)FROM RIETGAT MAIN TAXI RANK, LOAD, TURN LEFT INTO BUITEKANT STREET, TURN RIGHT INTO MASHAMAITE ROAD, OFFLOAD AND LOAD, PROCEED TO BLOCK KK, OFFLAOD AND LOAD, PROCEED AND TURN LEFT INTO M35, PROCEED AND TURN RIGHT BETWEEN BLOCK S AND R, PROCEED STRAIGHT AND ENTER SOSHANGUVE BLOLCK X, PROCEED AND CIRCULATE WITHIN BLOCK X, OFFLOAD AND LOAD,

RETURN WITH THE SAME ROUTE BACK TO RIETGAT TAXI RANK, OFFLOADING AND LOAD ALL THE WAY.

7.1.1.2 RIET-GAT TAXI RANK (MABOPANE) (Origin), SOSHANGUVE BLOCK S AND W (Destination) -GPTSH(SOLLDTA)3517(1001KJ10021600056734)FROM RIETGAT MAIN TAXI RANK, LOAD, PROCEED AND TURN LEFT INTO BUITEKANT STREET, TURN RIGHT INTO MASHAMAITE ROAD, PROCEED TO KK, OFFLOAD AND LOAD, PROCEED AND TURN LEFT INTO SOUTPAN ROAD (M35), OFFLOAD AND LOAD, TURN RIGHT AND PROCEED BETWEEN BLOCK S AND R, OFFLOAD AND LOAD, TURN LEFT BETWEEN BLOCK S AND W, PROCEED AND TURN RIGHT INTO BLOCK W, OFFLOAD AND LOAD,

RETURN

FROM SOSHANGUVE BLOCK S AND W, LOAD, PROCEED AND TURN RIGHT BETWEEN S AND R, OFFLOAD AND LOAD, PROCEED AND TURN LEFT INTO SOUTPAN ROAD, OFFLOAD AND LOAD, TURN RIGHT INTO MASHAMAITE ROAD, OFFLOAD AND LOAD, TURN RIGHT INTO BUITEKANT ROAD, OFFLOAD AND LOAD, PROCEED AND TURN RIGHT INTO RIETGAT MAIN TAXI RANK, OFFLOAD AND LOAD

7.1.1.2 RIET-GAT TAXI RANK (MABOPANE) (Origin), SOSHANGUVE BLOCK FF, GG AND PP (Destination) -GPTSH(SOLLDTA)3518(1001KJ10021700056735)FROM RIETGAT MAIN TAXI RANK, LOAD, PROCEED AND TURN LEFT INTO BUITEKANT STREET, PROCEED AND TURN RIGHT INTO MASHAMAITE STREET, OFFLOAD AND LOAD, TURN LEFT INTO BLOCK FF, OFFLOAD AND LOAD, PROCEED AND TURN LEFT BETWEEN BLOCK FF AND GG, OFFLOAD AND LAOD, TURN RIGHT INTO BLOCK GG, OFFLOAD AND LOAD, PROCEED AND TURN RIGHT MANGOPE HIGHWAY, PROCEED AND TURN LEFT BETWEEN BLOCK HH AND CHRIS- HANI, OFFLOAD AND LOAD, PROCEED AND TURN RIGHT INTO BLOCK PP, OFFLOAD AND LOAD,

RETURN

FROM SOSHANGUVE CHRIS HANI (BLOCK PP), LOAD, PROCEED TO BLOCK HH, OFFLOAD AND LOAD, TURN LEFT BETWEEN BLOCK HH AND JJ, OFFLOAD AND LOAD, PROCEED STRAIGHT INTO BUITEKANT STREET, OFFLOAD AND LOAD, PROCEED AND TURN RIGHT INTO RIETGAT MAIN TAXI RANK, OFFLOAD AND LOAD.

7.1.1.2 RIET-GAT TAXI RANK (MABOPANE) (Origin), SOSHANGUVE BLOCK T AND V (Destination) -GPTSH(SOLLDTA)3519(1001KJ10021800056736)FROM RIETGAT MAIN TAXI RANK, LOAD, PROCEED AND TURN LEFT INTO BUITEKANT STREET, PROCEED AND TURN RIGHT INTO MASHAMAITE STREET, PROCEED AND TURN LEFT INTO SOUTPAN ROAD, PROCEED STRAIGHT UNTIL STOOTSKOOL, OFFLOAD AND LOAD, TURN RIGHT INTO HAMMANSKRAAL ROAD, TURN LEFT INTO BLOCK T, OFFLOAD AND LOAD, PROCEED AND TURN RIGHT INTO BLOCK V, OFFLOAD AND LOAD,

RETURN

FROM SOSHANGUVE BLOCK V, PROCEED AND TURN RIGHT INTO HAMMANSKRAAL ROAD, PROCEED AND TURN LEFT INTO BLOCKS W, R, X, Y, P, S, MM, OFFLOAD AND LOD, TURN RIGHT INTO SOUTPAN ROAD, TURN LEFT INTO MASHAMAITE ROAD, PROCEED STRAIGHT AND TURN RIGHT INTO RIETGAT MAIN TAXI RANK, OFFLOAD AND LOAD, ALL THE WAY.

7.1.1.2 RIET-GAT TAXI RANK (MABOPANE) (Origin), SOSHANGUVE BLOCK T AND V (Destination) -GPTSH(SOLLDTA)3520(1001KJ10021800056737)FROM RIETGAT MAIN TAXI RANK, LOAD, TURN LEFT INTO BUITEKANT STREET, PROCEED AND TURN RIGHT INTO MASHAMAITE ROAD, PROCEED STRAIGHT UNTIL BLOCK DD CROSSROAD, TURN LEFT INTO BLOCK FF OUTLINE, PROCEED AND TURN RIGHT INTO HAMMANSKRAL ROAD, PROCEED AND TURN LEFT INTO BLOCK T, OFFLOAD AND LOAD, PROCEED AND TURN RIGHT INTO BLOCK V, PROCEED AND TURN RIGHT INTO HAMMANSKRAAL ROAD,

RETURN

ROM SOSHANGUVE BLOCK V, PROCEED AND TURN RIGHT INTO HAMMANSKRAAL ROAD, PROCEED AND TURN LEFT INTO BLOCKS W, R, X, Y, P, S, MM, OFFLOAD AND LOD, TURN RIGHT INTO SOUTPAN ROAD, TURN LEFT INTO MASHAMAITE ROAD, PROCEED STRAIGHT AND TURN RIGHT INTO RIETGAT MAIN TAXI RANK, OFFLOAD AND LOAD, ALL THE WAY.

- 7.1.1.3 RIET-GAT TAXI RANK (MABOPANE) (Origin), SOUTPAN TEMPORARY ALLOCATED TAXI RANK (Destination) -GPTSH(SOLLDTA)3521(1001KJ10021900056738)FROM RIETGAT MAIN TAXI RANK, LOAD, PROCEED AND TURN LEFT INTO BUITEKANT STREET, PROCEED AND TURN RIGHT INTO MASHAMAITE ROAD, PROCEED STRAIGHT UNTIL BLOCK DD CROSSROAD, TURN LEFT INTO BLOCK FF OUTLINE, PROCEED AND TURN RIGHT INTO HAMMANSKRAL ROAD, TURN LEFT INTO M35, PROCEED STRAIGHT UNTIL SOUTPAN TRADING STORE, OFFLOAD AND LOAD, TURN RIGHT INTO SOSHANGUVE SOUTPAN SECTION, PROCEED TO SOUTPAN TEMPORARY ALLOCATED TAXI RANK, DROP OFF AND LOAD. RETURN USING SAME ROUTE:
- 7.1.1.3 RIET-GAT TAXI RANK (MABOPANE) (Origin), GA-RANKUWA MAIN TAXI RANK (Destination) -GPTSH(SOLLDTA)3522(1001KJ10021A00056739)FROM RIETGAT MAIN TAXI RANK, LOAD, TURN RIGHT INTO BUITERKANT STREET, PROCEED AND TURN RIGHT INTO COMMISIONER STREET, PROCEED UNTIL WALTER GARAGE, TURN LEFT BETWEEN BLOCK A AND B, DROP OFF ONLY, PROCEED INTO GARANKUWA ZONE 16, PROCEED TO RAMOGODU SECTION, OFFLOAD, TURN LEFT INTO TAILUS STATION, OFFLOAD, PROCEED AND TURN RIGHT INTO HOSPITAL ROAD, OFFLOAD, PROCEED AND TURN LEFT INTO GEORGE MOKHARI HOSPITAL MAIN TAXI RANK, DROP OFF AND LOAD.

RETURN BACK THE SAME ROUTE.

- 7.1.1.3 RIET-GAT TAXI RANK (MABOPANE) (Origin), GA-RANKUWA GEORGE MUKHARI HOSPITAL TAXI RANK (Destination) - GPTSH(SOLLDTA)3522.A1(1001KJ1001ON00056740)ALTERNATIVE: FROM RIETGAT MAIN TAXI RANK, LOAD, TURN RIGHT INTO BUITERKANT STREET, PROCEED AND TURN RIGHT INTO COMMISIONER STREET, PROCEED UNTIL WALTER GARAGE, TURN LEFT BETWEEN BLOCK A AND B, PROCEED UNTIL OLD BUS TERMINUS, TURN LEFT AND PROCEED AND PROCEED AND TURN RIGHT INTO LOVEDAY STREET AT TRAFFIC CIRCLE, TURN LEFT INTO MORULA SUN ROAD, PROCEED TO HEBRON ROAD, DROP OFF ONLY, PROCEED AND TURN LEFT INTO OK SHOPPING CENTRE, DROP OFF ONLY, PROCEED STRAIGHT AND JOIN GEORGE MOKHARI ROAD, PROCEED STRAIGHT AND TURN LEFT INTO GEORGE MOKHARI HOSPITAL MAIN TAXI RANK. DROP OFF AND LOAD, RETURN BACK USING SAME ROUTE.
- 7.1.1.3 RIET-GAT TAXI RANK (MABOPANE) (Origin), Ga-Rankuwa Hospital (Ga-Rankuwa) (Destination) -GPTSH(SOLLDTA)3522.A2(1001KJ1000MP00056741)ALTERNATIVE: FROM REITGAT MAIN TAXI RANK, LOAD, TURN RIGHT INTO BUITERKANT STREET, TURN RIGHT INTO RUTH FIRST ROAD, TURN LEFT INTO M17, PROCEED STRAIGHT AND TURN RIGHT INTO GEORGE MOKHARI ROAD, PROCEED AND TURN RIGHT INTO GEORGE MOKHARI MAIN TAXI RANK ENTER MAIN TAXI RANK, DROP OFF AND LOAD,

RETURN BACK USING THE SAME ROUTE.

7.1.1.3 RIET-GAT TAXI RANK (MABOPANE) (Origin), SOSHANGUVE EXTENSION 10 (Destination) -

GPTSH(SOLLDTA)3523(1001KJ10021B00056742)FROM REITGAT MAIN TAXI RANK, LOAD, TURN RIGHT INTO BUITEKANT STREET, TURN RIGHT INTO RUTH FIRST ROAD, TURN LEFT INTO M17, TURN LEFT INTO BLOCK TT SHOPPING COMPLEX, PROCEED TO REFITLHILEPELE PRIMARY SCHOOL, OFFLOAD AND LOAD, TURN RIGHT INTO COLLEN TAVERN, OFFLOAD AND LOAD, TURN LEFT INTO MADIBA PRIMARY SCHOOL, OFFLOAD AND LOAD, PROCEED AND PASS DITAUNG SECTION NEXT TO ZCC CHURCH, TURN RIGHT INTO EXTENTION 3, OFFLOAD AND LOAD, PROCEED STRAIGHT UNTIL M20 CROSS ROAD, TURN RIGHT INTO KOPANONG RAILWAY STATION, DROP OFF AND LOAD, TURN RIGHT INTO SOSHANGUVE EXTENTION 4, DROP OFF AND LOAD, PROCEED TO PHOMOLONG STATION, OFFLOAD AND LOAD, TURN LEFT INTO M20, PROCEED UNTIL SOSHANGUVE EXTENTION 5, DROP OFF AND LOAD, TURN LEFT INTO SOSHANGUVE EXTENTION 9, DROP OFF AND LOAD, TURN RIGHT INTO EXTENTION 10, DROP OFF AND LOAD, PROCEED STRAIGHT AND PASS TUMISANG DAY CARE CENTRE, PROCEED TO BOIPELO DAY CARE CENTRE, DROP OFF AND LOAD, PROCEED TO KGETHEGO DAY CARE CENTRE, DROP OFF AND LOAD, PROCEED TO AYANDA PRIMARY SCHOOL. OFFLOAD AND LOAD, PROCEED TO NEW SOUTH AFRICA HARDWARE, OFFLOAD AND LOAD, TURN LEFT INTO SOSHANGUVE EXTENTION 2, OFFLOAD AND LOAD, PROCEED AND TURN RIGHT INTO ITUMELENG PRIMARY SCHOOL ROAD, DROP OFF AND LOAD, TURN LEFT INTO SEKHIKHUNI STREET, PROCEED STRAIGHT AND JOIN M17. DROP OFF AND LOAD

RETURN BACK THE SAME ROUTE

7.1.1.3 RIET-GAT TAXI RANK (MABOPANE) (Origin), SOSHANGUVE BLOCK NN (Destination) -GPTSH(SOLLDTA)3512.A1(1001KJ10020200057152)ALTERNATIVE:A1 FROM SOSHANGUVE RIETGAT MAIN TAXI RANK, LOAD, PROCEED STRAIGHT INTO CARAVAN ROAD, OFFLOAD AND LOAD, TURN LEFT BETWEEN BLOCK BB AND DD, OFFLOAD AND LOAD, TURN RIGHT INTO BLOCK DD, OFFLOAD AND LOAD, PROCEED AND MAKE A U-TURN AT END OF ROAD CIRCLE, DROP OFF AND LOAD,

RETURN

FROM BLOCK DD END OF ROAD CIRCLE, PROCEED AND TURN RIGHT BETWEEN BLOCK DD AND BB, OFFLOAD AND LOAD, PROCEED AND TURN LEFT INTO MASHAMAITE GARAGE ROAD, OFFLOAD AND LOAD, PROCEED AND TURN LEFT INTO BUITERKANT STREET, PROCEED AND TURN RIGHT INTO RIETGAT MAIN TAXI RANK, OFFLOAD AND LOAD.

7.1.1.3 RIET-GAT TAXI RANK (MABOPANE) (Origin), WONDERBOOM STATION MAIN TAXI RANK (Destination) -GPTSH(SOLLDTA)3524(1001KJ1001U300056747)FROM RIETGAT MAIN TAXI RANK, LOAD, TURN RIGHT INTO BUITERKANT STREET, TURN LEFT INTO COMMISIONER STREET, OFF- RAMP INTO R566 (ROSSLYN ROAD), TURN RIGHT INTO WILLEM KRUYWAGEL ROAD, DROP OFF AND LOAD, PROCEED AND TURN LEFT INTO DAAN DEWAT NEL ROAD, OFFLOAD AND LOAD, PROCEED AND TURN LEFT INTO GERRIET MARITZ STREET, OFFLOAD AND LOAD, PROCEED AND TO OK SHOPPING COMPLEX, OFFLOAD AND LOAD, PROCEED INTO GERITZ MARITZ STREET, OFFLOAD AND LOAD, TURN RIGHT INTO KOOS DELAREY STREET, OFFLAOD AND LOAD, TURN LEFT INTO RACHEL- DE BEER STREET, DROP OFF AND LOAD, PROCEED UNTIL WONDERBOOOM STATION MAIN TAXI RANK, DROP OFF AND LOAD.

RETURN:

FROM WONERBOOM MAIN TAXI RANK, LOAD, TURN RIGHT INTO RACHEL DE-BEER STREET, TURN LEFT INTO KOOS DELAREY ROAD, PROCEED AND TURN RIGHT INTO DAAN DE-WET NEL SREET, TURN LEFT INTO WILLEM KRYWAGEL ROAD, TURN RIGHT AND JOIN R566, PROCEED AND ON RAMP LEFT ONTO R80, PROCED INTO COMMISSIONER STREET, OFFLOAD, TURN RIGHT INTO BUITERKANT STREET, OFFLOAD, PROCEED AND TURN LEFT INTO RIETGAT MAIN TAXI RANK, OFFLOAD AND LAOD,

7.1.1.3 RIET-GAT TAXI RANK (MABOPANE) (Origin), SOSHANGUVE EXTENTION 10, 12 AND 13 (Destination) -GPTSH(SOLLDTA)3523.A1(1001KJ10021C00056744)ALTERNATIVE: FROM RIETGAT MAIN TAXI RANK, LOAD, TURN RIGHT INTO BUITERKANT STREET, TURN RIGHT INTO RUTH FIRST STREET, OFFLOAD AND LOAD, TURN LEFT INTO M17, OFFLOAD AND LOAD, PROCEED STRAIGHT BETWEEN BLOCK TT AND EXTENTION 1, OFFLOAD AND LOAD, PROCEED AND TURN LEFT IKNTO HEBRON ROAD, OFFLOAD AND LOAD, TURN LEFT INTO EXTENTION 13 AND 12, DROP OFF AND LOAD, PROCEED AND TURN LEFT INTO EXTENTION 10, DROP OFF AND LOAD, PROCEED AND TURN RIGHT INTO KGETHEGO DAY CARE CENTRE ROAD, OFFLOAD AND LOAD, PROCEED TO AYANDA DAY CARE CENTRE, OFFLOAD AND LOAD, RETURN BACK USING THE SAME ROUTE.

7.1.1.3 RIET-GAT TAXI RANK (MABOPANE) (Origin), SOSHANGUVE EXTENTION 1 (Destination) -GPTSH(SOLLDTA)3523.A2(1001KJ10021D00056745)ALTERNATIVE: FROM RIETGAT MAIN TAXI RANK, LOAD, TURN RIGHT INTO BUITERKANT STREET, TURN RIGHT INTO RUTH FIRST ROAD, TURN LEFT INTO M17, TURN RIGHT AT FOURWAY STOP, PROCEED AND ENTER EXTENTION 1, DROP OFF AND LOAD, RETURN: FROM SOSHANGUVE EXTENSION 1, LOAD, PROCEED STRAIGHT INTO HEBRON ROAD, OFFLOAD AND LOAD, PROCEED AND TURN LEFT INTO M17, PROCEED AND TURN RIGHT INTO RUTH FIRST ROAD, PROCEED AND TURN LEFT INTO BUITEKANT STREET, PROCEED AND TURN LEFT INTO RIETGAT MAIN TAXI RANK,

- 7.1.1.3 SOSHANGUVE RIETGAT MAIN TAXI RANK (Origin), polokwane pick `n pay taxi rank (Pietersburg) (Destination) -GPTSH(SOLLDTA)3525.INP(1001OK520AJX10119560)FROM RIETGAT TAXI RANK LOAD, TURN LEFT INTO BUITEKANT STREET, TURN RIGHT INTO MASHMAID STREET, PROCEED STRAIGHT AND TURN LEFT INTO OUTLINE ROAD, PROCEED AND TURN RIGHT INTO LUCAS MANGOPE ROAD, PROCEED STRAIGHT UNTIL HAMMANSKRAAL AND TURN RIGHT INTO SAPS COLLEGE ROAD AND TURN RIGHT INTO R101, TURN LEFT INTO SECOND ROBOTS, PROCEED STRAIGHT AND TURN LEFT INTO N1 NORTH, PROCEED STRAIGHT AND PASS MANZOLE, MANTSOLE, OFF RAMP INTO MOKGOPONG, ON R101, PROCEED STRAIGHT ON MOKOPANE ON THABO MBEKI ROAD, PROCEED STRAIGHT INTO RISSIK STREET,TURN RIGHT INTO PAUL KRUGER STREET UNTIL POLOKWANE PICK'N PAY TAXI RANK DROP OFF AND LOAD AND RETURN BACK SAME ROUTE TO RIETGAT TAXI RANK.
- 7.1.1.4 SOSHANGUVE RIETGAT MAIN TAXI RANK (Origin), polokwane pick 'n pay taxi rank (Pietersburg) (Destination) -GPTSH(SOLLDTA)3525.A1.INP(10010K520AJX10119561)FROM RIETGAT TAXI RANK LOAD, TURN LEFT INTO BUITEKANT STREET, TURN RIGHT INTO MASHMAID STREET, PROCEED STRAIGHT AND TURN LEFT INTO OUTLINE ROAD, PROCEED AND TURN RIGHT INTO LUCAS MANGOPE ROAD, PROCEED STRAIGHT UNTIL HAMMANSKRAAL, PROCEED STRAIGHT ON LUCAS MANGOPE TURN RIGHT INTO TEMBA SHOPPING COMPLEX AND TURN RIGHT AN DPROCEED STRAIGHT SND TURN LEFT INTO R101, PASS MOKOPONG, PROCEED STRAIGHT ON MOKOPANE ON THABO MBEKI ROAD, PROCEED STRAIGHT ON R101 UNTIL POLOKWANE TURN LEFT INTO BOK STREET PROCEED STRAIGHT AND TURN RIGHT INTO RISSIK STREET, TURN RIGHT INTO PAUL KRUGER STREET UNTIL POLOKWANE PICK'N PAY TAXI RANK DROP OFF AND LOAD AND RETURN BACK SAME ROUTE TO RIETGAT TAXI RANK.
- 7.1.1.4 SOSHANGUVE RIETGAT MAIN TAXI RANK (Origin), polokwane pick `n pay taxi rank (Pietersburg) (Destination) -GPTSH(SOLLDTA)3525.A2.INP(1001OK520AJX10119562)FROM RIETGAT TAXI RANK LOAD, TURN LEFT INTO BUITEKANT STREET, TURN LEFT INTO COMMISIONER STREET, TURN LEFT INTI MOPANE STREET TUTN LEFT INTO ROOIVAAL ROAD, TURN LEFT INTO BUILT ROAD, TURN LEFT INTO LESHOF ROAD, TURN LEFT INTO WARMBATH ROAD TURN LEFT INTO MARRY HILL ROAD, TURN LEFT INTO N1 NORTH, PROCEED STRAIGHT INTO POLOKWANE PICK'N PAY TAXI RANK AND RETURN BACK SAME ROUTE TO RIETGAT TAXI RANK.
- 7.1.1.4 SOSHANGUVE RIETGAT MAIN TAXI RANK (Origin), Giyani Taxi Rank (Destination) -GPTSH(SOLLDTA)3526.INP(1001OK520AJX10119563)FROM RIETGAT TAXI RANK LOAD, TURN TURN LEFT INTO BUITEKANT STREET, TURN RIGHT INTO MASHMAID STREET, PROCEED STRAIGHT AND TURN LEFT INTO OUTLINE ROAD, PROCEED AND TURN RIGHT INTO LUCAS MANGOPE ROAD, PROCEED STRAIGHT UNTIL HAMMANSKRAAL AND TURN RIGHT INTO SAPS COLLEGE ROAD AND TURN RIGHT INTO R101, TURN LEFT INTO SECOND ROBOTS, PROCEED STRAIGHT AND TURN LEFT INTO N1 NORTH, PROCEED STRAIGHT AND PASS MANZOLE, MANTSOLE, OFF RAMP INTO MOKGOPONG, ON R101, PROCEED STRAIGHT ON MOKOPANE ON THABO MBEKI ROAD,PROCEED STRAIGHT ON R101 UNTIL POLOKWANE, PROCEED STRAIGHT IN GROBLER STREET, TURN LEFT INTO MOEKETSI ROAD, PROCEED STRIGHT INTO MAPALOLE AND PROCEED STRAIGHT INTO MAPAPATI VILLAGE, TURN RIGHT INTO GIYANE TAXI RANK LOFF LOAD AND LOAD AND RETURN BACK SAME ROUTE TO RIETGAT TAXI RANK.
- 7.1.1.4 SOSHANGUVE RIETGAT MAIN TAXI RANK (Origin), Kwamhlanga NU (Kwamahlanga) (Destination) -GPTSH(SOLLDTA)3527(10010K8201D510119564)3527 FROM RIETGAT TAXI RANK LOAD TURN RIGHT INTO BUITEKANT STREET TURN LEFT INTO COMMISIONER TURNLEFT INTO MOPANE ROAD, TURN RIGHT INTO M35 SOUTPAN ROAD, TRUN LEFT INTO ROOIVAAL ROAD, TURN LEFT INTI WARMBATH ROAD, TURN LEFT INTO VAALMASDAL ROAD AND PASS VAALMANSDAL MILITARY BASE, PROCEED STRAIGHT AND TURN RIGHT INTO 573 ROAD MOLOTO ROAD, PROCEED STRAIGHT AND PASS MOLOTO PROCEED AND TURN INTO KWAMHLANGA TAXI RANK FROP OFF AND LOAD AND RETURN BACK SAME ROUTE TO RIETGAT TAXI RANK.
- 7.1.1.4 SOSHANGUVE RIETGAT MAIN TAXI RANK (Origin), SOSHANGUVE BLOCK F, G AND H. (TRANSFER) (Destination) -GPTSH(SOLLDTA)3501(1001OK10020W00056661)FROM RIETGAT MAIN TAXI RANK, LOAD, TURN RIGHT INTO BUITEKANT STREET, TURN LEFT INTO F WEST ROUTE, PROCEED STRAIGHT, TURN LEFT INTO OLD OFFICE ROAD, AT 3 WAY STOP TURN LEFT INTO TOTAL GARAGE ROAD BLOCK F, PROCEED STRAIGHT BETWEEN BLOCK F AND H, PROCEED STRAIGHT PASS FALALA UNTIL ENGEN GARAGE, BLOCK CC. RETURN BACK LOADING AND OFFLOADING, TURN LEFT INTO VILAKAZI ROAD, PROCEED STRAIGHT AND TURN RIGHT INTO COLLEGE ROAD PROCEED STRAIGHT UNTIL TRANSFER, DROP OFF AND LOAD ALONG THE ROUTE.

RETURN BACK THE SAME ROUTE TO RIETGAT MAIN TAXI RANK.

7.1.1.4 SOSHANGUVE RIETGAT MAIN TAXI RANK (Origin), SOSHANGUVE BLOCK F, G AND H. (TRANSFER) (Destination) -

GPTSH(SOLLDTA)3501.A1(1001OK10020W00056663)ALTERNATIVE :A1

FROM RIETGAT MAIN TAXI RANK, LOAD, PROCEED STRAIGHT INTO CARAVAN ROAD, TURN RIGHT INTO BLOCK AA, DROP OFF AND LOAD, PROCEED INTO NYATHIKAZI ROAD. DROP OFF AND LOAD, PROCEED AND TURN LEFT INTO BUITEKANT STREET, DROP OFF AND LOAD, TURN LEFT INTO F WEST ROAD, DROP OFF AND LOAD, PROCEED STRAIGHT AND TURN LEFT INTO OLD OFFICE ROAD, AT 3 WAY STOP TURN LEFT INTO TOTAL GARAGE ROAD BLOCK F, PROCEED STRAIGHT BETWEEN BLOCK F AND H, PROCEED STRAIGHT PASS FALALA UNTIL ENGEN GARAGE, BLOCK CC. RETURN BACK LOADING AND OFFLOADING, TURN LEFT INTO VILAKAZI ROAD, PROCEED STRAIGHT AND TURN RIGHT INTO COLLEGE ROAD PROCEED STRAIGHT UNTIL TRANSFER, DROP OFF AND LOAD ALONG THE ROUTE.

7.1.1.4 RIET-GAT TAXI RANK (MABOPANE) (Origin), SOSHANGUVE BLOCK K, L AND M ENDING AT CIRCUIT OFFICE (Destination) - GPTSH(SOLLDTA)3501.A3(1001KJ10020X00056672)ALTERNATIVE:3 FROM RIETGAT MAIN TAXI RANK, LOAD, TURN RIGHT INTO BUITERKANT STREET, PROCEED AND TURN RIGHT INTO BLOCK K, DROP OFF AND LOAD, PROCEED STRAIGHT INTO BLOCK M, DROP OFF AND LOAD, PROCEED UNTIL SOSHANGUVE TSHWANE UNIVERSITY OF TECHNOLOGY, DROP OFF AND LOAD, TURN RIGHT INTO T.U.T ROAD, PROCEED UNTIL CIRCUIT OFFICE, DROP OFF AND LOAD.

RETURN:

FROM CIRUIT OFFICE, LOAD, PROCEED STRAIGHT UNTIL T.U.T MAIN GATE, DROP OFF AND LOAD, PROCEED AND TURN RIGHT INTO PHILLIP ROAD, TURN RIGHT INTO BLOCK V V, PROCEED WITHIN BLOCK V V, TURN RIGHT INTO PHILLIP ROAD, PROCEED UNTIL TRANSFER ROAD, DROP OFF AND LOAD, PROCEED STRAIGHT AND RETURN BACK TO RIERGAT MAIN TAXI RANK.

1) AOGPGP0121155 2) Seleso Koos Motshegoa 5307215286083) P O Box 2075, Hammanskraal, Temba, 0400 Temba Taxi Association
4) LNWN/A47118 Transfer of OL
5) 1 x 15 (Seating)
6) Gazette Number: GPGTSHW827 (07 Apr 2017)

7.1.) Proposed List of Routes

7.1.1.) Minibus taxi-type service

7.1.1.1. Kopanong Shopping Complex (Origin), Temba NU (Moretele Rural) (Destination) -GPTSH(TTA)3902(1001DE1201GD00152882)FROM KOPANONG SHOPPING COMPLEX TAXI RANK TURN LEFT INTO HARRY GWALA STREET, PROCEED STRAIHGT TO TEMBA, PASS THROUGH KANANA VILLGE (LEHWELERENG), TEMBA VILLAGE, TAMBO VILLAGE, UNIT D VILLAGE, UNIT 5,6 AND 7, ROCKVILL, LEBONENG, MAJANENG, LEPHENG VILLAGE, SUURMAN VILLAGE (TWEEFONTEIN), DILOPYE, DRYGIN, BOSPLAAS EAST AND WEST, BABEGI, PROCEED AND JOIN R101 TO CAROUSEL, RAMOTSE, SEKAMPANENG, MAROKONG, POSION 9 AND 12, REFILWE, KEKANA GARDENS, RENS TOWN, MANDELA VILLAGE, PIENAARS RIVIER, MAUBANE VILLAGE, GREEN SIDE, ONE AND TEN, OPPERMAN, THULWE, PRISKA, POTOANE AND TEMBA CITY SHOPPING COMPLEX RETURN BACK THE SAME ROUTE.

1) AOGPGP0121155 2) TP MOKOANA 7305035636089 9	3) 7707 SECTION V, MAMELODI WEST, PRETORIA, 0122 MAMELODI AMALGAMATED TAXI ASSOCIATION
4) LGPGP0171099 Transfer of OL	5) 1 x 15 (Seating)
6)	Gazette Number: GPGTSHW827 (07 Apr 2017)

- 7.1.) Proposed List of Routes
- 7.1.1.) Minibus taxi-type service
- 7.1.1.1. NELLMAPIUS TAXI RANK (Origin), MARABASTAD\JERUSELEM TAXI RANK (Destination) -GPTSHMATA1904(1000PO1001IF00052069)FROM NELLMAPIUS TOWNSHIP MAIN TAXI RANK, LOAD, PROCEED TO ALWYN STREET, TURN RIGHT INTO OLD PRETORIA STREET, TURN RIGHT INTO HANS STRYDOM, TURN RIGHT INTO N4 WEST, PROCEED TO PRETORIUS STREET, PROCEED AND TURN RIGHT INTO BOSMAN STREET,PROCEED TURN LEFT INTO BLOEDSTREET, PROCEED TURN RIGHT INTO JERUSALEM STREET, PROCEED AND ENTER JERUSALEM TAXI RANK, OFFLOAD AND LOAD.

RETURN ROUTE:

FROM JERUSALEM TAXI RANK, LOAD, PROCEED TO BOOM STREET, PROCEED AND TURN RIGHTY INTO ANDRIES STREET, PROCEED AND TUR NLEFT INTO SCHOEMAN STREET, PROCEED TO N2 EAST, PROCEED, TURN HANS STRYDOM STREET, PROCEED AN D TURN LEFT INTO OLD PRETORIA ROAD, PROCEED AND TURN ALWYN STREET, PROCEED AND ENTER NELLMAPIUS TOWN, OFFLAOD AND LOAD ALL THE WAY.

7.1.1.2. DENNEBOOM/MAMELODI EAST TAXI RANK (Origin), MARABASTAD VIA GEZINA/SOUTPAN/CHAMBELIN (Destination) - GPTSHMATA1903A3(1001MY1001IF00052051)FROM MAMELODI EAST TAXI RANK, LOAD, TURN LEFT INTO TSAMAYA ROAD, TURN RIGHT INTO CROSS ROAD, PROCEED INTO LEDWABA STREET, PROCEED INTO SIBANDA STREET, TURN RIGHT INTO TSAMAYA ROAD, PASS DENNEBOOM TAXI RANK, PROCEED TO STORMVEOL ROAD, PROCEED TO MICHAEL BRINK STREET, TURN LEFT INTO D.F. MALAN, TURN RIGHT INTO H.F VERWOED DRIVE, PROCEED AND TURN RIGHT INTO DR SALVAGE ROAD, PROCEED TURN LEFT INTO BLOED STREET, PROCEED TURN RIGHT INTO JERUSALEM STREET, PROCEED AND ENTER JERUSALEM TAXI RANK, OFFLOAD AND LOAD ALL THE WAY.

RETURN ROUTE:

FROM JERUSALEM TAXI RANK, LOAD, PROCEED TO BOOM STREET, PROCEED AND TURN LEFT INTO DR SALVAGE STREET, PROCEED AND TURN LEFT INTO VOORTREKKER ROAD, PROCEED TURN RIGHT INTO FREDERIKA STREET, PROCEED AND TURN RIGHT INTO FRATES STREET, PROCEED AND TURN LEFT INTO MICHAEL BRINK, PROCEED TO STORMVOEL ROAD, PROCEED AND TURN RIGHT INTO MASAKHANE ROAD, PROCEED INTO TSAMAYA ROAD, TURN LEFT INTO SIBANDA STREET, TURN RIGHT INTO LEDWABA STREET, PROCEED INTO CROSS ROAD, PROCEED AND TURN LEFT INTO TSAMAYA ROAD, PROCEED AND ENTER MAMELODI EAST TAXI RANK, OFFLOAD AND ALL THE WAY.

7.1.1.3. DENNEBOOM/MAMELODI EAST TAXI RANK (Origin), MARABASTAD VIA GEZINA/SOUTPAN/CHAMBELIN (Destination) - GPTSHMATA1903A4(1001MY1001IF00052052)FROM MAMELODI EAST TAXI RANK, LOAD, TURN LEFT INTO TSAMAYA ROAD, TURN RIGHT INTO CROSS ROAD, PROCEED INTO LEDWABA STREET, PROCEED INTO SIBANDA STREET, TURN RIGHT INTO TSAMAYA ROAD, PASS DENNEBOOM TAXI RANK, PROCEED TO STORMVEOL ROAD, TURN LEFT INTO SOUTPAN ROAD, PROCEED TO DR SALVAGE ROAD, PROCEED STRAIGHT INTO BLOED STREET, OFFLOAD AND LOAD, PROCEED AND TURN RIGHT INTO JERUSALEM STREET, PROCEED AND ENTER MARABASTAD MAIN TAXI RANK, OFFLOAD AND LOAD.

RETURN USING SAME ROUTE

7.1.1.4. NELLMAPIUS MAIN TAXI RANK (Origin), PRINSLOO TEMPORARY ALLOCATED TAXI RANK (Destination) -GPTSHMATA1905(1000PN1000LT00052070)FROM NELLMAPIUS MAIN TAXI RANK, LOAD, PROCEED TO ALWYN STREET, TURN RIGHT INTO OLD PRETORIA ROAD, PROCEED TO CHURCH STREET, PROCEED AND TUR NLEFT IJNTO PRINSLOO STREET, TURN RIGHT INTO PRETORIA STREET, PROCEED AND TURN RIGHT INTO VANDERWALT STREET, PROCEED TO BLOED TAXI RANK, OFFLOAD, PROCEED AND TURN RIGHT INTO BOOM STREET, PROCEED INTO PRINSLOO STREET, AND ENTER PRINSLOO STREET TEMPORARY RANK, OFFLOAD AND LOAD ALL THE WAY.

RETURN ROUTE:

FROM PRINSLOO STREET TEMPORARY TAXI RANK, LOAD, PROCEED AND TURN LEFT INTO CHURCH STREET, PROCEED TO OLD PRETORIA ROAD, PROCEED AND TURN LEFT INTO ALWYN STREET, AND ENTER NELLMAPIUS TAXI RANK, OFFLOAD AND LOAD ALL THE WAY.

7.1.1.5. NELLMAPIUS MAIN TAXI RANK (Origin), BOSMAN STATION TAXI RANK (Destination) -GPTSHMATA1906(1000PN10012J00052071)FROM NELLMAPIUS TAXI RANK, LOAD, PROCEED TO ALWYN STREET, TURN LEFT INTO LESEDI STREET, PROCEED TO OLD PRETORIA ROAD, TURN LEFT INTO SIMON VERMOTEN, PROCEED AND TURN RIGHT INTO N4, PROCEED TO PRETORIUS STREET, TURN LEFT INTO PAUL KRUGER STREET,TURN RIGHT INTO SCHIDING STREET,PROCEED TO BOSMAN STATION, OFFLOAD,

RETURN BY TURNING RIGHT INTO JACOB MAREE STREET, TURN RIGHT INTO SCHOEMAN STREET, BACK INTO N4 EAST, PROCEED TURN LEFT INTO SIMON VERMOTEN, PROCEED AND TURN RIGHT INTO OLD PRETORIA ROAD, PROCEED AND ENTER NELLMAPIUS TAXI RANK, OFFLOAD AND LOAD ALL THE WAY.

7.1.1.6. NELLMAPIUS MAIN TAXI RANK (Origin), PRETORIA BLOED STREET MAIN TAXI RANK (Destination) -GPTSHMATA1907(1000PN1001OL00052072)FROM NELLMIPIUS TAXI RANK, LOAD, PROCEED INTO ALWYN STREET, TURN RIGHT INTO OLD PRETORIA ROAD, PROCEED AND TURN LEFT INTO WATERMEYER ROAD, PROCEED AND TURN RIGHT INTO N4 WEST, PROCEED TO PRETORIA STREET, PROCEED AND TURN RIGHT INTO BEATRICE STREET, PROCEEDAND TURN LEFT INTO DR SALVAGE ROAD, PROCEED TO BLOED STREET, OFFLOAD AND LOAD ALL THE WAY.

RETURN ROUTE:

FROM BLOED STREET, LOAD, TURN RIGHT INTO BOOM STREET, PROCEED AND TURN RIGHT INTO PRINSLOO STREET, PROCEED AND TURN RIGHT INOT PRINSLOO STREET, PROCEED AND TURN LEFT INTO WATERMEYER ROAD, PROCEED AND TURN RIGHT INTO PRETORIA ROAD, PROCEED AND TURN LEFT INTO ALWYN STREET, PROCEED AND ENTER NELLMAPIUS TAXI RANK, OFFLOAD AND LOAD ALL THE WAY.

7.1.1.7. NELLMAPIUS MAIN TAXI RANK (Origin), PRETORIA BLOED STREET MAIN TAXI RANK (Destination) -GPTSHMATA1907A1(1000PN10010L00052073)FROM NELLMIPIUS TAXI RANK, LOAD, PROCEED ALWYN STREET, TURN RIGHT INTO OLD PRETORIA ROAD, PROCEED TRURN RIGHT INTO SILVERTON OAKLAND ROAD, PROCEED TO STORMVOEL ROAD, PROCEED TO MICHAEL BRINK ROAD, PROCEED AND TURN LEFT INTO H.F. VERWOED DRIVE, PROCEED AND TURN RIGHT INTO DOCTOR SAVAGE ROAD, PROCEDD TO BLOED STREET RANK OFFLOAD AND LOAD ALL THE WAY.

RETURN ROUTE:

FROM BLOED STREET TAXI RANK, TURN RIGHT INTO BOOM STREET, PROCEED TO DR SALVAGE ROAD, TURN LEFT INOT VOORTREKKER ROAD, PROCEED TURN RIGHT INTO FREDERIKA STREET, PROCEED AND TURN RIGHT INTO FRATES DRIVE, TURN LEFT INTO MICHAEL BRINK STREET, PROCEED TO STORMVOEL ROAD, PROCEED AND TURN RIGHT INTO SILVERTON AUCKLAND ROAD, PROCEED AND TURN RIGHT INTO PRETORIA ROAD, PROCEED AND TURN LEFT INTO ALWYN ROAD, PROCEED AND ENTER NELLMAPIUS TAXI RANK, OFFLOAD AND LOAD ALL THE WAY.

7.1.1.8. DENNEBOOM STATION MAIN TAXI RANK (Origin), PRETORIA BLOED STREET MAIN TAXI RANK (Destination) -GPTSHMATA1901(1001MY1001OL00052037)FROM DENNEBOOM/MAMELODI EAST TAXI RANK, LOAD, TURN LEFT INTO TSAMAYA ROAD,PROCEED TO WATLOO ROAD, TURN RIGHT INTO OLD PRETORIA ROAD, PROCEED INTO CHURCH STREET, PROCEED AND TURN LEFT INTO PRINSLOO STREET,TURN RIGHT INTO PRETORIUS STREET, TURN RIGHT INTO VANDER WALT STREET, PROCEED AND TURN RIGHT INTO BLOED STREET TAXI RANK, OFFLOAD AND LOAD. OFFLOAD AND LOAD ALL THE WAY.

RETURN ROUTE:

FROM BLOED STREET MAIN TAXI RANK, LOAD, TURN RIGHT INTO PRINSLOO STREET, PROCEED AND TURN LEFT INTO VERMELEUN STREET, PROCEED INTO CHURCH STREET, PROCEED TO OLD PRETORIA ROAD, PROCEED AND TURN LEFT INTO WATLOO ROAD, TURN INTO ZASM STREET, TURN INTO MASAKHANE ROAD, PROCEED AND ENTER DENNEBOOM/ MAMELODI EAST TAXI RANK, OFFLOAD AND LOAD ALL THE WAY.

7.1.1.9. DENNEBOOM/MAMELODI MAIN TAXI RANK (Origin), PRETORIA CBD (Destination) -GPTSHMATA1901A1(1001MY1001OL00052038)ALTERNATIVE 1. FROM DENNEBOOM STATION MAIN TAXI RANK, PROCEED AND JOIN PRETORIUS STREET, COLBAYN, PROCEED AND TURN LEFT INTO HEMILTON ROAD, TURN RIGHT IN EASLYN STREET, PROCEED TO SUNNYSIDE, JOIN SKINNER STREET, TURN RIGHT VAN DER WALT STRET, PROCEED INTO BLOED STREET, PROCEED TO BLOED STREET MAIN TAXI RANK, OFFLOAD ONLY,

RETURN ROUTE:

FROM BLOED STREET MAIN TAXI RANK, TURN RIGHT INTO BOOM STREET, TURN RIGHT INTO PRINSLOO STREET, LOAD, PROCEED AND TURN LEFT INTO SCHOEMAN STREET, PROCEED STRAIGHT INTO N4 EAST, TURN LEFT INTO WATERMEYER STREET, PROCEED STRAIGHT INTO WATLOO ROAD, PROCEED AND TURN LEFT INTO ZASM STREET, PROCEED AND TURN RIGHT INTO MASAKHANE STREET, PROCEED AND ENTER DENNEBOOM STATION MAIN TAXI RANK. OFFLOAD AND LOAD.

7.1.1.1 DENNEBOOM STATION MAIN TAXI RANK (Origin), BOSMAN STATION TAXI RANK (Destination) -GPTSHMATA1902(1001MY1001K100052041)FROM DENNEBOOM STATION MAIN TAXI RANK, LOAD, PROCEED STRAIGHT INTO MASAKHANE ROAD, PROCEED STRAIGHT INTO WATLOO ROAD, PROCEED STRAIGHT INTO WATERMEYER ROAD, PROCEED AND TURN RIGHT INTO N4 WEST, PROCEED STRAIGHT INTO PRETORIUS STREET, PROCEED AND TURN LEFT INTO GORDON ROAD, LOAD AND OFFLOAD, PROCEED AND TURN RIGHT INTO DUNCAN STREET, OFFLOAD ONLY, PROCEED AND TURN RIGHT INTO LYNWOOD ROAD, LOAD AND OFFLOAD, PROCEED AND TURN RIGHT INTO PARK STREET, OFFLOAD, PROCEED AND TURN RIGHT INTO STADIUM, PROCEED AND TURN LEFT INTO ANDRIES STREET OFFLOAD PROCEED AND TURN RIGHT INTO BOSMAN STATION MAIN TAXI RANK, LOAD AND OFFLOAD.

RETURN USING SAME ROUTE:

7.1.1.1 DENNEBOOM/MAMELODI EAST TAXI RANK (Origin), MARABASTAD VIA GEZINA/SOUTPAN/CHAMBELIN (Destination) - GPTSHMATA1903(1001MY1001IF00052042)(A) FROM DENNEBOOM TAXI RANK, LOAD, TURN LEFT INTO TSAMAYA ROAD, PROCEED TO STORMVEOL ROAD, PROCEED TO MICHAEL BRINK STREET, TURN LEFT INTO D.F. MALAN, TURN RIGHT INTO H.F VERWOED DRIVE, PROCEED AND TURN RIGHT INTO DR SALVAGE ROAD, PROCEED TURN LEFT INTO BLOED STREET, PROCEED TURN RIGHT INTO JERUSALEM STREET, PROCEED AND ENTER JERUSALEM TAXI RANK, OFFLOAD AND LOAD ALL THE WAY.

RETURN ROUTE:

FROM JERUSALEM TAXI RANK, LOAD, PROCEED TO BOOM STREET, PROCEED AND TURN LEFT INTO DR SALVAGE STREET, PROCEED AND TURN LEFT INTO VOORTREKKER ROAD, PROCEED TURN RIGHT INTO FREDERIKA STREET, PROCEED AND STURN RIGHT INTO FRATES STREET, PROCED AND TURN LEFT INTO

MICHAEL BRIK, PROCEED TO STORMVOEL ROAD, PROCEED AND TURN RIGHT INTO MASAKHANE ROAD, PROCEED AND TURN RIGHT INTO ZASM STREET, TURN RIGHT INTO MASAKHANE STREET, PROCEED AND ENTER DENNEBOOM TAXI RANK, OFFLOAD AND LOAD ALL THE WAY.

7.1.1.1 DENNEBOOM/MAMELODI EAST TAXI RANK (Origin), MARABASTAD VIA GEZINA/SOUTPAN/CHAMBELIN (Destination) - GPTSHMATA1903A1(1001MY1001IF00052044)FROM DENNEBOOM TAXI RANK, LOAD, TURN LEFT INTO TSAMAYA ROAD, PROCEED TO STORMVOEL, PROCEED AND TURN LEFT INTO SOUTPAN ROAD, PROCEED TO BLOED STREET, OFFLOAD ONLY, TURN RIGHT INTO JERUSALEM STREET, PROCEED AND ENTER JERUSALEM TAXI RANK, OFFLOAD AND LOAD ALL THE WAY.

RETURN ROUTE:

FROM JERUSALEM TAXI RANK, LOAD, TURN RIGHT INTO BOOM STREET, PROCEED TO DR SALVAGE, PROCEED TO SOUTPAN ROAD, PROCEED AND TURN LEFT INTO SOUTPAN, PROCEED INTO MICHAEL BRINK, PROCEED TO STORMVOEL, PROCEED TO MASAKHANE ROAD, PROCEED AND TURN RIGHT INTO ZASM STREET, TURN RIGHT INTO MASAKHANE STREET, PROCEED AND ENTER DENNEBOOM TAXI RANK, OFFLOAD AND LOAD ALL THE WAY.

7.1.1.1 DENNEBOOM/MAMELODI EAST TAXI RANK (Origin), MARABASTAD VIA GEZINA/SOUTPAN/CHAMBELIN (Destination) - GPTSHMATA1903A2(1001MY1001IF00052045)FROM DENNEBOOM TAXI RANK, TURN RIGHT INTO TSAMAYA ROAD, PROCEED TO STORMVOEL ROAD,PROCEED TO MICHAEL BRINK, TURN LEFT INTO CHAMBERLIAN ROAD, PROCEED TURN RIGHT INTO SOUTPAN ROAD,PROCEED TO BLOED STREET, OFFLOAD ONLY, TURN RIGHT INTO JERUSALEM STREET, PROCEED AND ENTER JERUSALEM TAXI RANK, OFFLOAD AND LOAD ALL THE WAY.

RETURN ROUTE:

FROM JERUSALEM TAXI RANK, LOAD, TURN RIGHT INTO BOOM STREET, PROCEED TO DR SALVAGE, PROCEED TO SOUTPAN ROAD, PROCEED AND TURN LEFT INTO SOUTPAN, PROCEED TO STORMVOEL, PROCEED TO MASAKHANE ROAD, PROCEED AND TURN RIGHT INTO ZASM STREET, TURN RIGHT INTO MASAKHANE STREET, PROCEED AND ENTER DENNEBOOM TAXI RANK, OFFLOAD AND LOAD ALL THE WAY

7.1.1.1 DENNEBOOM/MAMELODI EAST TAXI RANK (Origin), TEMBISA OAKMOOR TAXI RANK (Destination) -GPTSHMATA1932A1(1001MY1001MK10052127)FROM DENNEBOOM/MAMELODI EAST TAXI RANK LOAD, PROCEED AND JOIN MASAKHANE ROAD, PROCEED AND JOIN WATLOO ROAD, PROCEED AND JOIN WATER MEYER ROAD, TURN RIGHT INTO N4 WEST, PROCEED AND TURN LEFT INTO N1 SOUTH, PROCEED TURN LEFT INTO BOTHA AVENUE, DROP OFF AT IRENE STATION, PROCEED AND JOIN IRENE ROAD, PROCEED STRAIGHT UNTIL AT OLIFANTS FONTEIN ROAD DROP OFF, PROCEED AND PASS TEMBISA HOSPITAL DROP OFF, PROCEED AND JOIN BRIAN MAZIBUKO STREET, PROCEED STRAIGHT INTO TEMBISA OAKMOOR TAXI RANK DROP OFF AND LOAD.

RETURN BACK THE SAME ROUTE.

7.1.1.1 DENNEBOOM/MAMELODI EAST TAXI RANK (Origin), TEMBISA OAKMOOR TAXI RANK (Destination) -GPTSHMATA1932(1001MY1001MK10052126)FROM DENNEBOOM/MAMELODI EAST TAXI RANK LOAD, PROCEED AND JOIN MASAKHANE ROAD, PROCEED AND JOIN WATLOO ROAD, PROCEED AND JOIN WATER MEYER ROAD, TURN RIGHT INTO N4 WEST, PROCEED AND TURN LEFT INTO N1 SOUTH, PROCEED TURN LEFT INTO JAN SMUTS OFF RAMP (R21) PROCEED AND TURN LEFT INTO OLIFANTSFONTEIN OFF RAMP, TURN RIGHT OLD KEMPTON PARK ROAD DROP OFF, PROCEED STRAIGHT AND TURN LEFT INTO OLD KEMPTON PARK DROP OFF ROAD, TURN RIGHT INTO TEMBISA SOUTH ROAD DROP OFF, PROCEED AND TURN LEFT INTO BRIAN MAZIBUKO STREET DROP OFF, PROCEED STRAIGHT INTO TEMBISA OAKMOOR TAXI RANK DROP OFF AND LOAD.

RETURN BACK THE SAME ROUTE.

7.1.1.1 DENNEBOOM/MAMELODI EAST TAXI RANK (Origin), ONBEKEND/WELBEKEND TEMPORARY ALLOCATED TAXI RANK (Destination) - GPTSHMATA1924(1001MY1205UD00052118)FROM DENNEBOOM/MAMELODI EAST TAXI RANK LOAD, PROCEED AND JOIN MASAKHANE ROAD, PROCEED AND JOIN SIMON VER MOOTEN ROAD DROP OFF AND LOAD, PROCEED AND TURN LEFT INTO LYWOOD ROAD DROP OFF AND LOAD, PROCEED AND TURN RIGHT INTO HANS STRYDOM ROAD DROP OFF AND LOAD, PROCEED AND TURN LEFT INTO GARSFONTEIN ROAD DROP OFF AND LOAD, PROCEED AND PASS PRETORIA EAST HOSPITAL DROP OFF AND LOAD, PASS WOODLANDS BOULEVARD, MOOIKLOOF, RIETFONTIEN, GROOTFONTEIN, TIERPOORT, PROCEED AND TURN LEFT INTO R25 TO BRONKHORSPRUIT, PROCEED AND TURN LEFT INTO M6(LYNWOOD ROAD) DROP OFF AND LOAD.

RETURN BACK THE SAME ROUTE, DROP OFF AND LOAD.

7.1.1.1 DENNEBOOM/MAMELODI EAST TAXI RANK (Origin), BROOKLYN TAXI RANK (Destination) -

GPTSHMATA1925(1001MY1000L300052119)FROM DENNEBOOM/MAMELODI EAST TAXI RANK LOAD, PROCEED AND JOIN MASAKHANE ROAD, PROCEED AND JOIN SIMON VER MOOTEN ROAD DROP OFF AND LOAD, PROCEED AND TURN RIGHT INTO N4, TO PRETORIA, PROCEED AND TURN LEFT INTO GORDON ROAD DROP OFF AND LOAD, PROCEED AND JOIN DUNCAN ROAD DROP OFF AND LOAD, PROCEED UPTO BROOKLYN SHOPPING CENTRE TAXI RANK DROP OFF AND LOAD.

RETURN ROUTE:

FROM BROOKLYN SHOPPING CENTRE TAXI RANK LOAD, PROCEED INTO DUNCAN STREET, PROCEED AND TURN RIGHT INTO LYNWOOD ROAD DROP OFF AND LOAD, PROCEED AND TURN LEFT INTO LYNBURN ROAD DROP OFF AND LOAD, PROCEED TURN RIGHT INTO WATER MEYER STREET DROP OFF AND LOAD, PROCEED AND JOIN WATLOO ROAD, TURN LEFT INTO ZASM ROAD, PROCEED STRAIGHT INTO DENNEBOOM/MAMELODI EAST TAXI RANK.

7.1.1.1 DENNEBOOM/MAMELODI EAST TAXI RANK (Origin), CENTURION TAXI RANK (Destination) -

GPTSHMATA1926(1001MY1001KT00052120)FROM DENNEBOOM/MAMELODI EAST MAIN TAXI RANK, LOAD, PROCEED INTO MASAKHANE ROAD, PROCEED INTO WATLOO ROAD, PROCEED INTO WATERMEYER ROAD, PROCEED AND TURN RIGHT INTO N4 WEST, PROCEED ANDD TURN LEFT INTO N1 SOUTH, PROCEED AND OFFRAMP LEFT INTO JOHN VOSTER DRIVE, PROCEED AND TURN RIGHT INTO LENCHEN AVENUE, TURN LEFT INTO SOUTH STREET, TURN LEFT INTO CENTURION MAIN TAXI RANK, OFFLOAD AND LOAD.

RETURN TRIP.

FROM CENTURION MAIN TAXI RANK, LOAD, TURN RIGHT INTO SOUTH STREET, PROCEED AND TURN RIGHT INTO HEUEEL STREET, PROCEED AND TURN LEFT INTO JOHN VOSTER DRIVE, PROCEED AND TURN LEFT INTO N1 NORTH, PROCEED AND TURN LEFT INTO N4 EAST, PROCEED AND TURN LEFT INTO WATERMEYER ROAD, PROCEED AINTO WATLOO ROAD, TURN LEFT INTO ZASM STREET, PROCEED AND TURN RIGHT INTO MASAKHANE ROAD, PROCEED AND ENTER DENNEBOOM STATION MAIN TAXI RANK, OFFLOAD AND LOAD,

7.1.1.1 DENNEBOOM/MAMELODI EAST TAXI RANK (Origin), MIDRAND/ALEXANDRA/SANDTON CITY (Destination) -GPTSHMATA1927(1001MY1001KO10052121)FROM DENNEBOOM/MAMELODI EAST MAIN TAXI RANK, LOAD, PROCEED INTO MASAKHANE ROAD, PROCEED INTO WATLOO ROAD, PROCEED STRAIGHT INTO WATERMEYER ROAD, PROCEED AND TURN RIGHT INTO N4 WEST, PROCEED AND TURN LEFT N1 SOUTH, PROCEED AND PASS CENTURION, PROCEED TURN LEFT INTO OLD JOHANNESBURG ROAD, PROCEED AND TURN RIGHT INTO BRAKFONTEIN ROAD, PROCEED AND TURN LEFT INTO OLD JOHANNESBURG ROAD. PROCEED AND TURN RIGHT INTO R562 WEST, TURN LEFT INTO NOORDWYK LEYER ROAD, PLROCEED AND TURN LEFT INTO VODACOM BOULEVARD, OFFLOAD ONLY, TURN BACK INTO BOULEVARD ROAD, PROCEED AND TURN LEFT INTO NOORDWYK LEYER ROAD, PROCEED AND TURN LEFT INTO NEW ROAD AVENUE PROCEED AND TURN RIGHT INTO OLD PRETORIA MAIN ROAD, PROCEED AND TURN LEFT INTO SUID STREET, PROCEED INTO MIDRAND TAXI RANK, OFFLOAD ONLY, TURN RIGHT INTO SUID STREET, TURN LEFT INTO OLD PRETORIA MAIN ROAD, PROCEED AND TURN RIGHT INTO ALLENDALE ROAD, TURN LEFT MI SOUTH, PROCEED AND OFFRAMP LEFT INTO WOODMEAD ROAD, PROCEED AND TURN LEFT INTO WOODMEAD DRIVE, PROCEED AND TURN RIGHT INTO PRETORIA MAIN ROAD, PROCEED AND TURN LEFT INTO WATT AVENUE, PROCEED AND TURN LEFT INTO THIRD AVENUE, PROCEED INTO ALEXANDER MAIN TAXI RANK, OFFLOAD ONLY, PROCEED AND TURN RIGHT INTO THIRD AVENUE, PROCEED AND TURN LEFT INTO OLD PRETORIA MAIN ROAD, PROCEED AND TURN RIGHT INTO M85 (ARTRIGHT DRIVE), PROCEED AND TURN LEFT INTO KATHERINE AVENUE, TURN RIGHT SANDTON CITY MAIN TAXI RANK, OFFLOAD AND LOAD.

RETURN BACK USING SAME ROUTE.

7.1.1.2 DENNEBOOM/MAMELODI EAST TAXI RANK (Origin), HAMMANSKRAAL/KOPANONG MAIN TAXI RANK (Destination) - GPTSHMATA1928(1001MY1001N100052122)FROM DENNEBOOM STATION MAIN TAXI RANK, LOAD, TURN LEFT INTO TSAMAYA ROAD, PROCEED STRAIGHT INTO STORMVOEL STREET, PROCEED AND TURN RIGHT INTO N1 NORTH, PROCEED TURN LEFT AT WALLMANSTHAL OFF RAMP, TURN RIGHT INTO R101 NORTH, PROCEED AND CROSS DOUGLAS ROAD, PROCEED AND TURN LEFT INTO HAMMANSKRAAL/KOPANONG MAIN TAXI RANK.

FROM HAMMANSKRAAL KOPANONG MAIN TAXI RANK, LOAD, TURN RIGHT INTO HERMAN STREET, TURN RIGHT INTO R101, TURN LEFT TOWARDS WALLMANSTHAL ROAD, PROCEED AND TURN RIGHT INTO N1 SOUTH, PROCEED AND TURN LEFT INTO STORMVOEL/MAMELODI OFF RAMP, PROCEED AND TURN LEFT STORMVOEL ROAD, PROCEED AND TURN RIGHT INTO MASAKHANE ROAD, TURN RIGHT INTO ZASM STREET, PROCEE INTO DENNEBOOM MAIN TAXI RANK. OFFLOAD AND LOAD

7.1.1.2 DENNEBOOM STATION MAIN TAXI RANK (Origin), EKANGALA TEMPORARY ALLOCATED TAXI RANK (Destination)

- GPTSHMATA1929(1001MY1201D410052123)FROM DENNEBOOM STATION LOAD, TURN RIGHT INTO TSAMAYA ROAD, PROCEED AND TURN LEFT INTO BAVIAAN ROAD,PROCEED AND RIGHT INTO CULLINAN ROAD, PROCEED AND PASS CULLINAN SHOPPING CENTRE, PROCEED AND TURN LEFT INTO BRONKORSPRUIT ROAD, PROCEED AND TURN RIGHT INTO EKANGALA TAXI RANK, OFFLOAD AND LOAD.

RETURN SAME ROUTE

7.1.1.2 DENNEBOOM/MAMELODI EAST TAXI RANK (Origin), WONDERBOOM STATION/WONDERPARK/ROSSLYN (Destination) - GPTSHMATA1931(1001MY1000N800052124)FROM DENNEBOOM/MAMELODI EAST TAXI RANK LOAD, INTO TSAMAYA ROAD PROCEED AND JOIN STORMVOEL PROCEED TURN RIGHT INTO N1 TO PIETERSBURG PROCEED TURN LEFT INTO ZAMBESI DRIVE PROCEED PASS KOLONADE, SINOVILLE PROCEED AND TURN RIGHT INTO LAVENDER ROAD, TURN LEFT INTO ONDERSTEPOORT ROAD TURN LEFT INTO M1 TO PRETORIA PROCEED UPTO WONDERBOOM STATION DROP OFF AND LOAD, TURN RIGHT INTO RACHEL DE BEER STREET PROCEED PASS THERESA PARK DROP OFF, PROCEED ON RACHEL DE BEER, PROCEED AND JOIN BRITS ROAD, CROSS OVER (R80) MABOPANE HIGHWAY TURN RIGHT INTO HEINRICH AVENUE TURN RIGHT INTO WONDERPARK SHOPPING CENTRE DROP OFF AND LOAD, FROM WONDERPARK SHOPPING CENTRE TURN LEFT INTO HEINRICH AVENUE TURN LEFT INTO BRITS ROAD PROCEED AND TURN LEFT INTO R80 MABOPANE HIGHWAY PROCEED UNTIL AT ROSSLYN OFF RAMP TURN LEFT INTO BRITS ROAD PROCEED AND JOIN ROSSLYN ROAD INTO ROSSLYN SHOPPING CENTRE DROP OFF AND LOAD,

RETURN BACK SAME ROUTE TO WONDERBOOM STATION, TURN RIGHT INTO ONDERSTEPOORT ROAD PROCEED AND TURN RIGHT INTO LAVENDER ROAD PROCEED AND TURN LEFT INTO ZAMBESI ROAD PROCEED, PASS SINOVILLE, PASS KOLONADE PROCEED AND TURN RIGHT INTO N1 SOUTH PROCEED AND TURN LEFT INTO STORNVOEL / MAMELODI OFF RAMP PROCEED AND TURN LEFT STORMVOEL ROAD TURN RIGHT INTO MASAKHANE ROAD TURN RIGHT INTO ZASM STREET, TURN RIGHT INTO DENNEBOOM STATION DROP OFF.

7.1.1.2 DENNEBOOM/MAMELODI EAST TAXI RANK (Origin), WONDERBOOM STATION/WONDERPARK/ROSSLYN (Destination) - GPTSHMATA1931A1(1001MY1000N900052125)FROM DENNEBOOM/MAMELODI EAST TAXI RANK LOAD, INTO TSAMAYA ROAD PROCEED AND JOIN STORMVOEL PROCEED TURN RIGHT INTO N1 TO PIETERSBURG PROCEED TURN LEFT INTO ZAMBESI DRIVE PROCEED PASS KOLONADE, SINOVILLE PROCEED AND TURN RIGHT INTO LAVENDER ROAD, TURN LEFT INTO ONDERSTEPOORT, PROCEED AND PASS AKASIA, PROCEED AND JOIN BRITS ROAD PROCEED AND JOIN ROSSELYN ROAD, PROCEED STRAIGHT INTO ROSSLYN TAXI RANK DROP OFF AND LOAD.

RETURN BACK THE SAME ROUTE. DROP OFF AND LOAD.

7.1.1.2 DENNEBOOM STATION MAIN TAXI RANK (Origin), BUFFERZONE/IKAGENG/PHOMOLONG/MAMELODI EXTENSION 6 TEMPORARY ALLOCATED TAXI RANK (Destination) -GPTSHMATA1908(1001MY1000GX00052074)FROM DENNEBOOM STATION MAIN TAXI RANK, LOAD, TURN RIGHT INTO TSAMAYA ROAD PROCEED INTO SERAPENG STREET, PASS MAMELODI DAY HOSPITAL PROCEED ,TURN LEFT INTO MOTIMALENYORA STREET, DROP OFF AND LOAD,PROCEED AND TURN RIGHT INTO POLOMETSI STREET, DROP OFF AND LOAD,TURN RIGHT INTO MOLOKOLOKO STREET DROP OFF AND LOAD ,PROCEED TURN RIGHT INTO HINTER LAND DRIVE,PROCEED AND PASS HANS STRYDOM ROAD, DROP OFF AND LOAD,PROCEED AND CHANGE INTO MOHWELERENG STREET PROCEED UP TO HANS STRYDOM ROAD DROP OFF AND LOAD.

RETURN BACK USING THE SAME ROUTES LOAD.

7.1.1.2 DENNEBOOM STATION MAIN TAXI RANK (Origin), SHELL GARAGE\PHOMOLONG\EXT 6 TEMPORARY ALLOCATED TAXI RANK (Destination) - GPTSHMATA1909(1001MY1000GX00052075)FROM DENNEBOOM STATION MAIN TAXI RANK, LOAD, TURN RIGHT INTO TSAMAYA ROAD PROCEED AND TURN RIGHT INTO HINTER LAND DRIVE PROCEED AND PASS HANS STRYDOM ROAD, DROP OFF AND LOAD,PROCEED AND CHANGE INTO MOHWELERENG STREET PROCEED UP TO HANS STRYDOM ROAD DROP OFF AND LOAD.

RETURN1:

FROM MAHWELERENG TURN LEFT INTO HANS STRYDOM ROAD, PROCEED TURN RIGHT INTO HINTER LAND DRIVE, PROCEED TURN LEFT INTO TSAMAYA ROAD PROCEED TURN LEFT INTO DENNEBOOM MAIN TAXI RANK, DROP OFF AND LOAD.

7.1.1.2 DENNEBOOM STATION MAIN TAXI RANK (Origin), LION BRIDGE\MOTIMALENYORA\EXT 4 TEMPORARY ALLOCATED TAXI RANK (Destination) - GPTSHMATA1910(1001MY1001MY00052076)FROM DENNEBOOM STATION MAIN TAXI RANK .TURN RIGHT INTO TSAMAYA ROAD PROCEED AND TURN RIGHT INTO PHIRI STREET PROCEED TURN LEFT INTO HINTER LAND DRIVE PROCEED AND TURN LEFT INTO BROADWAY DRIVE ,PROCEED AND JOIN PHATUDI STREET,PROCEED TURN LEFT INTO TSAMAYA ROAD ,PROCEED NAD TURN

LEFT INTO THE DENNEBOOM MAIN TAXI RANK.DROP OFF AND LOAD.

7.1.1.2 DENNEBOOM STATION MAIN TAXI RANK (Origin), PHASE 5\RDP\LUSAKA\EXT1\EXT 5 TEMPORARY ALLOACTED TAXI RANK (Destination) - GPTSHMATA1911(1001MY1205RN00052079)FROM DENNEBOOM STATION MAIN TAXI RANK. TURN RIGHT INTO TSAMAYA ROAD PROCEED AND TURN RIGHT INTO SHILOBANE STREET DROP OFF AND LOAD, PROCEED TURN LEFT INTO HANS STRYDOM ROAD, PROCEED AND TURN RIGHT INTO HECTOR PIETERSON DRIVE DROP OFF AND LOAD.

RETURN BACK USING THE SAME ROUTES.

- 7.1.1.2 DENNEBOOM STATION MAIN TAXI RANK (Origin), MAHUBE\EXT10\EXT17 TEMPORARY ALLOCATED TAXI RANK (Destination) - GPTSHMATA1912(1001MY1000NP00052081)FROM DENNEBOOM STATION MAIN TAXI RANK .TURN RIGHT INTO TSAMAYA ROAD PROCEED AND TURN RIGHT INTO MALULEKE STREET, JOIN HANS STRYDOM, TURN LEFT IN TSAMAYA ROAD PROCEED AND TURN LEFT INTO DENNEBOOM STATION MAIN TAXI RANK.
- 7.1.1.2 DENNEBOOM STATION MAIN TAXI RANK (Origin), SANDS\MASEKO TEMPORARY ALLOCATED TAXI RANK (Destination) - GPTSHMATA1913(1001MY138EEQ00052086)FROM DENNEBOOM STATION MAIN TAXI RANK. TURN RIGHT INTÓ TSAMAYA ROAD PROCEED AND TURN LEFT INTO DR REBEIRO DRIVE, TURN RIGHT INTO SHABANGU STREET, AND PROCEED PASS MASEKO SHOPPING CENTRE, PROCEED AND JOIN TSOMO STREET, TURN LEFT INTO SIBANDA STREET, DROP OFF AND LOAD PROCEED TO WATERKLOOF STREET.THEN JOIN TSAMAYA ROAD, DROP OFF AND LOAD, THE PROCEED TO DENNEBOOM STATION MAIN TAXI RANK.

RETURN BACK USING THE SAME ROUTES.

7.1.1.3 DENNEBOOM STATION MAIN TAXI RANK (Origin), SANDS\KUBONE TEMPORARY ALLOCATED TAXI RANK (Destination) - GPTSHMATA1914(1001MY138AP600052094)FROM DENNEBOOM STATION MAIN TAXI RANK .TURN LEFT INTO TSAMAYA ROAD , TURN RIGHT INTO MAKHUBELA STREET, DROP OFF AND LOAD , JOIN KUBONE STREET, PROCEED INTO H.M PITJE STREET, TURN LEFT INTO TSOMO STREET DROP OFF AND LOAD, PROCEED TO BALEBOGENG CENTRE, DROP OFF AND LOAD.

RETURN BACK USING THE SAME ROUTES.

7.1.1.3 DENNEBOOM STATION MAIN TAXI RANK (Origin), NEW ROAD\B3 TEMPORARY ALLOCATED TAXI RANK (Destination) - GPTSHMATA1915(1001MY13743Y00052095)FROM DENNEBOOM STATION MAIN TAXI RANK LOAD, TURN LEFT INTO TSAMAYA ROAD, TURN RIGHT INTO MAKHUBELA STREET, DROP OFF AND LOAD, TURN LEFT INTO SHABANGU STREET, DROP OFF AND LOAD, TURN RIGHT INTO SIBANDA STREET, DROP OFF AND LOAD, PROCEED AND TURN RIGHT INTO MASEHLE STREET, DROP OFF AND LOAD, TURN RIGHT INTO KUBONE STREET, DROP OFF AND LOAD,

RFTURN

FROM KUBONE STREET, PROCEED INTO MAKHUBELA STREET, DROP OFF AND LOAD, PROCEED AND TURN LEFT INTO TSAMAYA ROAD, DROP OFF AND LOAD, TURN RIGHT INTO DENNEBOOM STATION MAIN TAXI RANK DROP OFF AND LOAD

7.1.1.3 DENNEBOOM/MAMELODI EAST TAXI RANK (Origin), WATERKLOOF VIA HYPERAMA (INFORMALTAXI RANK) (Destination) - GPTSHMATA1917(1001MY1205O400052097)FROM DENNEBOOM/MAMELODI EAST TAXI RANK LOAD, PROCEED INTO MASAKHANE ROAD, DROP OFF AND LOAD PROCEED AND JOIN WATLOO ROAD, DROP OFF AND LOAD, PROCEED AND JOIN WATER MEYER STREET, DROP OFF AND LOAD, TURN LEFT INTO GLENWOOD ROAD, DROP OFF AND LOAD PROCEED AND TURN RIGHT INTO INGERSOL ROAD DROP OFF AND LOAD, PROCEED AND JOIN LOIS AVENUE DROP OFF AND LOAD, PROCEED STRAIGHT AND TURN RIGHT INTO HYPERAMA SHOPPING CENTRE DROP OFF AND LOAD.

RETURN BACK THE SAME ROUTE TO DENNEBOOM/ MAMELODI EAST TAXI RANK DROP OFF AND LOAD.

7.1.1.3 DENNEBOOM/MAMELODI EAST TAXI RANK (Origin), WATERKLOOF VIA LYNWOOD ROAD (BROOKLYN SHOPPING CENTRE) (Destination) - GPTSHMATA1918(1001MY1205O400052098)FROM DENNEBOOM/MAMELODI EAST TAXI RANK LOAD, PROCEED INTO MASAKHANE ROAD, PROCEED AND JOIN WATLOO ROAD, PROCEED AND JOIN WATER MEYER ROAD DROP OFF AND LOAD, PROCEED AND JOIN LYNBURG STREET DROP OFF AND LOAD, PROCEED AND TURN LEFT INTO GLENWOOD ROAD DROP OFF AND LOAD, TURN RIGHT INTO LYNWOOD ROAD DROP OFF AND LOAD, PROCEED STRAIGHT AND TURN LEFT INTO DUNCAN ROAD DROP 72

OFF AND LOAD, TURN LEFT INTO CROWN STREET DROP OFF AND LOAD, PROCEED AND TURN RIGHT INTO BROOKLYN SHOPPING CENTRE DROP OFF AND LOAD.

RETURN BACK THE SAME ROUTE, DROP OFF AND LOAD.

7.1.1.3 DENNEBOOM/MAMELODI EAST TAXI RANK (Origin), ERASMUS KLOOF TAXI RANK (Destination) -GPTSHMATA1919(1001MY10011Q00052099)FROM DENNEBOOM/MAMELODI EAST TAXI RANK LOAD, PROCEED INTO MASAKHANE ROAD, TURN LEFT INTO SIMON VER MOOTEN ROAD DROP OFF AND LOAD, PROCEED STRAIGHT AND TURN LEFT INTO LYNWOOD ROAD DROP OFF AND LOAD, TURN RIGHT INTO HANS STRYDOM ROAD DROP OFF AND LOAD, PROCEED AND TURN LEFT INTO DELFY STREET DROP OFF AND LOAD, PROCEED AND TURN RIGHT INTO RUBEN STEIN ROAD DROP OFF AND LOAD, PROCEED STRAIGHT INTO ERASMUS KLOOF TAXI RANK DROP OFF AND LOAD.

RETURN BACK THE SAME ROUTE, AND DROPPING OFF AND LOAD.

7.1.1.3 DENNEBOOM/MAMELODI EAST TAXI RANK (Origin), SILVERLAKE TEMORARY ALLOCATED TAXI RANK (Destination) - GPTSHMATA1920(1001MY1000MM00052112)FROM DENNEBOOM/MAMELODI EAST TAXI RANK LOAD, PROCEED AND JOIN MASAKHANE ROAD, PROCEED AND JOIN SIMON VER MOOTEN ROAD DROP OFF AND LOAD, PROCEED AND TURN LEFT INTO LYNWOOD ROAD DROP OFF AND LOAD, PROCEED AND PASS HANSDRIJDOM ROAD, PROCEED STRAIGHT INTO SILVERLAKE TEMPORARY ALLOCATED TAXI RANK DROP OFF AND LOAD.

RETURN

FROM SILVERLAKE TEMPORARY ALLOCATED TAXI RANK LOAD, PROCEED AND JOIN LYNWOOD ROAD, PROCEED STRAIGHT AND TURN RIGHT INTO SIMON VER MOOTEN ROAD DROP OFF AND LOAD, PROCEED AND JOIN ZASAM STREET DROP OFF AND LOAD, PROCEED AND TURN RIGHT INTO MASAKHANE ROAD, PROCEED INTO DENNEBOOM/MAMELODI EAST TAXI RANK.

7.1.1.3 DENNEBOOM/MAMELODI EAST TAXI RANK (Origin), SILVERLAKE TEMORARY ALLOCATED TAXI RANK (Destination) - GPTSHMATA1920A1(1001MY1000MM00052113)FROM DENNEBOOM/MAMELODI EAST TAXI RANK LOAD, PROCEED INTO MASAKHANE ROAD, PROCEED AND JOIN SIMON VER MOOTEN ROAD DROP OFF AND LOAD, PROCEED AND TURN LEFT INTO OLD PRETORIA ROAD DROP OFF AND LOAD, PROCEED AND TURN RIGHT INTO LIBERTAS ROAD DROP OFF AND LOAD, PROCEED AND TURN LEFT INTO STELLENBERG ROAD DROP OFF AND LOAD, PROCEED AND PASS HANSDRIJDOM ROAD, PROCEED INTO TRADE CENTRE DROP OFF AND LOAD.

RETURN BACK THE SAME ROUTE, DROP OFF AND LOAD.

7.1.1.3 DENNEBOOM/MAMELODI EAST TAXI RANK (Origin), CONSTANTIA PARK TEMPORARY ALLOCATED TAXI RANK (Destination) - GPTSHMATA1921(1001MY1205OE00052114)FROM DENNEBOOM/MAMELODI EAST TAXI RANK LOAD, PROCEED AND JOIN MASAKHANE ROAD, PROCEED AND JOIN SIMON VER MOOTEN ROAD DROP OFF AND LOAD, PROCEED AND TURN RIGHT INTO LYNWOOD ROAD DROP OFF AND LOAD, PROCEED AND TURN LEFT INTO GENERAL LOUIS BOTHA AVENUE DROP OFF AND LOAD, PROCEED STRAIGHT AND TURN LEFT INTO ATTER BURY ROAD DROP OFF AND LOAD, PROCEED TURN RIGHT INTO JAQUELINE STREET DROP OFF AND LOAD, PROCEED TURN LEFT INTO SERENE STREET DROP OFF AND LOAD, PROCEED AND TURN LEFT INTO SERENE STREET DROP OFF AND LOAD, PROCEED AND TURN LEFT INTO SERENE STREET DROP OFF AND LOAD, PROCEED AND TURN LEFT INTO SERENE STREET DROP OFF AND LOAD, PROCEED AND TURN LEFT INTO SERENE STREET DROP OFF AND LOAD, PROCEED AND TURN LEFT INTO SERENE STREET DROP OFF AND LOAD, PROCEED AND TURN LEFT INTO SERENE STREET DROP OFF AND LOAD, PROCEED AND TURN LEFT INTO SERENE STREET DROP OFF AND LOAD, PROCEED AND TURN LEFT INTO SERENE STREET DROP OFF AND LOAD, PROCEED AND TURN LEFT INTO DUVERNOY STREET DROP OFF AND LOAD, PROCEED AND TURN LEFT INTO DUVERNOY STREET DROP OFF AND LOAD, PROCEED STRAIGHT INTO CONSTANTIA PARK TEMPORARY ALLOCATED TAXI RANK DROP OFF AND LOAD.

RETURN BACK THE SAME ROUTE, DROP OFF AND LOAD.

7.1.1.3 DENNEBOOM/MAMELODI EAST TAXI RANK (Origin), ELARDUSPARK VIA MORELETA PARK TEMPORARY ALLOCATED TAXI RANK (Destination) - GPTSHMATA1922(1001MY1205MT00052115)FROM DENNEBOOM/MAMELODI EAST TAXI RANK LOAD, PROCEED AND JOIN MASAKHANE ROAD, PROCEED AND JOIN WATLOO ROAD, PROCEED AND JOIN WATER MEYER STREET DROP OFF AND LOAD, PROCEED AND TURN RIGHT INTO CUSSONIA STREET DROP OFF AND LOAD, PROCEED AND TURN LEFT INTO MEIRING NAUDE STREET DROP OFF AND LOAD, PROCEED AND CROSS LYNWOOD ROAD, PROCEED STRAIGHT INTO N1 SOUTH, PROCEED STRIAGHT AND TURN LEFT INTO DELMAS OFF RAMP, TURN RIGHT INTO ELARDUS PARK SHOPPING CENTRE DROP OFF AND LOAD.

RETURN BACK THE SAME ROUTE, DROP OFF AND LOAD.

7.1.1.3 DENNEBOOM/MAMELODI EAST TAXI RANK (Origin), WOODLOANDS/MORELETA EAST TEMPORARY ALLOCATED TAXI RANK (Destination) - GPTSHMATA1923(1001MY1205MW00052116)FROM DENNEBOOM/MAMELODI EAST

TAXI RANK LOAD, PROCEED AND JOIN MASAKHANE ROAD, TURN LEFT INTO SIMON VER MOOTEN ROAD DROP OFF AND LOAD, PROCEED AND TURN LEFT INTO OLD PRETORIA ROAD DROP OFF AND LOAD, PROCEED TURN RIGHT INTO LIBERTAS ROAD DROP OFF AND LOAD, PROCEED TURN LEFT INTO STELLENBERG AVENUE DROP OFF AND LOAD, PROCEED AND TURN RIGHT INTO HANS STRYDOM ROAD DROP OFF AND LOAD, PROCEED AND TURN LEFT INTO OLYMPUS DRIVE DROP OFF AND LOAD, PROCEED AND JOIN DEVILLE BOIS MARVIL DRIVE DROP OFF AND LOAD, PROCEED STRAIGHT UPTO OLIVEWOOD CENTRE DROP OFF AND LOAD, PROCEED STRAIGHT UPTO ELARDUS PARK SHOPPING CENTRE DROP OFF AND LOAD.

RETURN BACK THE SAME ROUTE, DROP OFF AND LOAD.

7.1.1.4 DENNEBOOM STATION MAIN TAXI RANK (Origin), NELLMAPIUS\EXT1,2,3,4 (Destination) -GPTSHMATA1916(1001MY1001PO00052312)FROM DENNEBOOM STATION MAIN TAXI RANK .TURN LEFT INTO MASAKHANE ROAD,JOIN SIMON VERMOOTEN ROAD,DROP OFF AND LOAD,TURN LEFT INTO PRETORIA ROAD,TURN LEFT INTO LOV DRIVE AVENUE INTO NELLMAPIUS. DROP OFF AND LOAD.

RETURN BACK THE SAME ROUTES.

- 7.1.1.4 MAMELODI EAST TEMPORARY ALLOCATED TAXI RANK (Origin), ROSSLYN MAIN TAXI RANK (Destination) -GPTSH(MATA)1931A1(10024D1001Q600170903)From Mamelodi East informal Taxi Rank join Baviaan Road proceed and turn left into Zambezi/ cullinan Road proceed, drop and load at Baviaanspoort, kameeldrift, Zambezi Shopping mall, kolonade, Sinoville proceed and turn right into Lavender road, turn left into Onderstepoort, proceed and pass Akasia proceed and join Brits Road proceed and join Rosslyn road proceed and turn left into Rosslyn Shopping Centre proceed and turn left into Rosslyn Taxi Rank drop and load all the way.
- 7.1.1.4 Silverton (Old Pretoria Rd) (Origin), Silverton (Old Pretoria Rd) (Destination) -GPTSH(MATA)1937(1000PH1000PH00170570)FROM SILVERTON RAILWAY STATION TO AROUND SILVERTON AREA

From Silverton station on Moreleta street towards west proceed straight turn left into Cresswell street proceed turn right into Pretoria Road proceed straight turn left into Cussonia street proceed straight turn left into Onida street proceed join Fakkel street proceed straight turn left into Moreleta street to Silverton station load and off load. Drop off and load all the way.

B. From Silverton station on Moreleta street toward west into Dykor street proceed straight turn left into Pretoria street proceed and turn right into Fakkel street proceed and turn left into President street proceed straight turn left into Van wyk street proceed straight turn left into Jansmyn street proceed and turn right into Fountain street proceed turn left into Moreleta street. Proceed up to Silverton station informal taxi rank, drop off and load all the way.

7.1.1.4 DENNEBOOM\MAMELODI MAIN TAXI RANK (Origin), DE LA REY (Lyttleton Manor) (Destination) -

GPTSH(MATA)1938(1001P91372YD00170574)ALTERNATIVE

From Denneboom – Simon Ver Mooten turn left proceed – drop and load on corner Hans Strydom (M10) and R104 (Bronkhorstpruit) proceed straight drop and load into Mooiplaas A.H. proceed into Pienaarspoort A.H. area drop and load proceed and turn right on R515 (R25) Kempton park.

Proceed into Bapsfontein A.H. Road. Proceed drop & load in Donkerhoek A.H. area proceed drop/load in Boschkop A.H. area proceed drop/load in Kanana informal settlement area.

Proceed and turn left into R25 drop/load on Rietfontein A.H. area proceed drop/load in Dorstfontein A.H. area proceed drop/load in Vaalbank A.H. area. Proceed and turn left into Dela Ray street proceed turn right into Lamhan street informal taxi rank.

Return the same route drop off and load all the way.

RETURN ROUTE

From Onbekend informal taxi rank proceed straight on R25 Bronkhorstpruit Road proceed and pass corner M6 and R25 informal taxi rank proceed on R25 north and turn left into R515 (R25) proceed and turn left into R104 proceed and turn right into Hans Strydom proceed into Mamelodi East taxi rank drop off and load all the way.

7.1.1.4 DENNEBOOM/MAMELODI EAST TAXI RANK (Origin), SOSHANGUVE (SOSHANGUVE) (Destination) -

GPTSH(MATA)1936A(1001QA1000MW00170899)From Denneboom Taxi Rank in Mamelodi via Stormvoel Road into N1 High way join to Bakwena Platinum Road- join Mabopane High Way (R80) – join Commissioner Street- proceed and turn right into Buitekant Street – proceed and turn left into Rietgat Taxi Rank and back to Mamelodi using the same route off loading only.

From Rietgat Taxi rank in Soshanguve- turn right into Buitekant Street- proceed into Commissioner Street – join Mabopane High Way (R80) join Bakwena Platinum Road join N1 High Way into Stormvoel Road turn right into Denneboom Taxi rank off loading only and return back to Soshanguve using the same route. ALTERNATIVE ROUTE

From Denneboom Taxi Rank in Mamelodi turn left into Stormvoel road, proceed with Stormvoel road, turn right into N1 Pietersburg High Way proceed and turn left into Walmanstal R163 road proceed and turn right into Hammanskraal R101 road, turn right into Rooival R101 road proceed and turn right into Soutpans M35 road, proceed and turn left into Soshanguve road and turn right into Commissioner road proceed and turn right into Buitekant Street proceed and turn left into Rietgat Taxi Rank in Soshanguve and return using the same route(back to denneboom taxi rank) in Mamelodi.

- 7.1.1.4 DENNEBOOM/MAMELODI EAST TAXI RANK (Origin), Cullinan (Oak Ave & R513) (Destination) -GPTSH(MATA)1930(1001QA1000Q210120460)FROM DENNEBOOM/ MAMELODI EAST TAXI RANK LOAD, TURN RIGHT INTO TSAMAYA ROAD, PROCEED AND TURN LEFT INTO BAVIAAN ROAD, PROCEED AND RIGHT INTO CULLINAN ROAD, PROCEED STRAIGHT INTO CULLINAN SHOPPING CENTRE DROP OFF AND LOAD,AND RETURN BACK SAME ROUTE TO DENNEBOOM /MAMELODI EAST TAXI RANK.
- 7.1.1.4 DENNEBOOM STATION MAIN TAXI RANK (Origin), DENNILTON MAIN TAXI RANK* (Destination) -GPSTH(MATA)1933 (1001MY10020G00170533)FROM DENNEBOOM/ MAMELODI EAST TAXI RANK LOAD, TURN RIGHT INTO TSAMAYA ROAD, PROCEED AND TURN LEFT INTO BAVIAAN ROAD, PROCEED STRAIGHT AND JOIN MOLOTO, PROCEED AND PASS MOLOTO VILLAGE, PROCEED AND TURN LEFT INTO KWAMHLANGA TAXI RANK, OFF LOAD AND RETURN BACK TO MOLOTO ROAD, PROCEED AND TURN RIGHT INTO DENNILTON ROAD, PROCEED AND OFFF LOAD AT MOTHETSI SHOPPING CENTER, PHILADELPHIA HOSPITAL, TURN RIGHT INTO VERINA ROAD, TURN LEFT INTO DENNILTON TAXI RANK, OFFLOAD AND LOAD.

RETURN BACK SAME ROUTE TO DENNEBOOM /MAMELODI EAST TAXI RANK.

- 7.1.1.4 DENNEBOOM STATION MAIN TAXI RANK (Origin), Gapamadi (Greater Groblersdal Rural) (Destination) -GPSTH(MATA)1934 (1001MY52096L10170534)DENNEBOOM /MAMELODI EAST TAXI RANK. GA-GAPANE MAIN TAXI RANK FROM DENNEBOOM/MAMELODI EAST TAXI RANK, LOAD, TURN LEFT INTO TSAMAYA ROAD, PROCEED STRAIGHT AND JOIN STORMVOEL ROAD, TURN RIGHT INTO N1 NORTH, OFFRAMP INTO TZANEEN ROAD, PROCEED AND PASS PIETERSBURG, TURN RIGHT INTO SOLOMON DALE ROAD, PROCEED AND PASS MOEKETSI RAILWAY STATION, JOIN DUIWELKLOOF ROAD, TURN LEFT INTO MODJADJI DRIVE , TURN LEFT INTO GA-KGAPANE MAIN TAXI RANK. OFF-LOAD AND LOAD. RETURN BACK SAME ROUTE TO DENNEBOOM /MAMELODI EAST TAXI RANK.
- 7.1.1.4 DENNEBOOM\MAMELODI MAIN TAXI RANK (Origin), CENTURION TAXI RANK (Destination) -GPTSH(MATA)1935(1001P91001KT00170561)ALTERNATIVE: From N1 turn left into Rigel Avenue, turn right into Rigel Avenue proceed straight and turn left into Nepture street proceed and turn left into Orion street and turn right into Muskejaad street proceed turn right into Cliff street proceed into Skilpal street proceed and turn left into Elephant street proceed and turn left into Cliff street.

Proceed and off rand into Delmas Road turn right into Hans strydom proceed and join M10 Sunderland Ridge turn left into Kruger Avenue turn right into Hofmeyer turn left into Botha Avenue proceed and turn right into M19 Cantonment Road.

Proceed and join Rabie proceed and turn left into Jean Avenue proceed and turn right into Hendrick Verwoed Avenue. Proceed and turn left into Embarkment road proceed and turn right into Gordon Hood and turn left into Heuwel Avenue proceed and turn right into Mike Crawford street proceed into Centurion taxi rank. RETURN ROUTE FROM CENTURION TO MAMELODI

Nellmapius to John Voster.

From Centurion main taxi rank proceed and turn right into South street proceed and turn right into Heuwel street proceed and turn left into John Voster proceed and turn left into Nellmapius road proceed straight pass R21 proceed and turn left into Delmas Road proceed and turn right into N1 north proceed and join N4 proceed and turn left into Water Meyer proceed and join Watloo Road proceed and turn right into Tsamaya Road, proceed and turn right into Denneboom main taxi rank.

7.1.1.4 Silverton (Old Pretoria Rd) (Origin), EASTLYN PLAZA MAIN TAXI RANK (Destination) -

GPTSH(MATA)1936(1000PH1001TZ00170565)From Silverton station on Moreleta street proceed straight towards west turn right into Dykor street proceed straight, turn left into Stormvoel street proceed straight turn right into Malgas road and turn left into East Lynn taxi rank. Drop off and load all the way.

B. From Silverton station on Moreleta street towards west proceed straight turn right into Cresswell street proceed turn left into koedoespoort street proceed straight into Baviaanspoort road and turn left into Malgas street and turn left into East Lynn taxi tank. Drop off and load all the way.

1) AOGPGP0121157 2) JS MUNGUAMBE 6409145302086	3) 890 BLOCK B, SEKAMPENG, TSHWANE, 0407
5	HAMMANSKRAAL TAXI ORGANISATION
4) LGPGP0142596 Transfer of OL6)	5) 1 x 15 (Seating) Gazette Number: GPGTSHW827 (07 Apr 2017)

7.1.) Proposed List of Routes

7.1.1.) Minibus taxi-type service

7.1.1.1. HAMMANSKRAAL/(TEMBA CITY) MAIN TAXI RANK (Origin), PRETORIA BLOED STREET RETAIL PARK MAIN TAXI RANK (Destination) - GPTSHHATO1401A2(1000NU1001K100051772)ALTERNATIVE ROUTE: A2 FROM TEMBA CITY\HAMMANSKRAAL MAIN TAXI RANK, LOAD, TURN RIGHT INTO MABOPANE ROAD, PROCEED AND TURN LEFT INTO JUBILEE ROAD, PROCEED INTO KANANA, LOAD ONLY, PROCEED TO MOTSUMI BUSH CAMP, LOAD, TURN RIGHT INTO R101 SOUTH, PROCEED TO PETRONELLA, OFFLOAD AND LOAD, PROCEED TO VASFONTEIN, OFFLOAD AND LOAD, PROCEED TO PYRAMID, OFFLOAD AND LOAD, PROCEED TO BON ACCORD, LOAD AND OFFLOAD, PROCEED INTO LAVENDER ROAD, LOAD AND OFFLOAD, TURN LEFT INTO

PAUL KRUGER OR MANSFIELD AVENUE, PROCEED AND TURN LEFT BOOM STREET, TURN RIGHT PRINSLOO STREET, OFFLOAD ONLY, TURN LEFT INTO SCHOEMAN STREET, OFFLOAD ONLY, PROCEED AND TURN LEFT INTO BEATRIX STREET, OFFLOAD ONLY, PROCEED INTO PROES STREET, OFFLOAD, TURN RIGHT DU TOIT STREET, PROCEED INTO BLOED STREET, TURN RIGHT INTO VAN DER WALT STREET, PROCEED AND TURN LEFT INTO BLOED STREET RETAIL PARK MAIN TAXI RANK.OFFLOAD AND LOAD.

RETURN ROUTE:

FROM BLOED STREET RETAI PARK MAIN TAXI RANK, LOAD, TURN RIGHT INTO BLOED STREET, TURN RIGHT INTO PAUL KRUGER STREET/MANSFIELD, PROCEED AND TURN RIGHT INTO ONDERSTEPOORT ROAD, PROCEED AND TURNLEFT INTO R101, OFFLOADING AND LOADING, PROCEED TO BON ACCORD, OFFLOAD AND LOAD, PROCEED TO PYRAMID, OFFLOAD AND LOAD, PROCEED TO VASFONTEIN, OFFLOAD AND LOAD, PROCEED TO PETRONELLA, OFFLOAD AND LOAD, PROCEED AND TURN LEFT INTO MOTSUMI BUSH CAMP ROAD, PROCEED AND TURN RIGHT INTO KANANA ROAD, OFFLOAD ONLY, PROCEED TO JUBILEE ROAD, OFFLOAD, TURN RIGHT INTO MABOPANE ROAD, PROCEED AND TURN LEFT INTO HAMMANSKRAAL/TEMBA CITY MAIN TAXI RANK. OFFLOAD AND LOAD.

7.1.1.2. HAMMANSKRAAL/(TEMBA CITY) MAIN TAXI RANK (Origin), PRETORIA BLOED STREET RETAIL PARK MAIN TAXI RANK (Destination) - GPTSHHATO1401A1(1000NU1001K100051773)ALTERNATIVE: A1

FROM HAMMANSKRAAL/TEMBA CITY MAIN TAXI RANK, LOAD, TURN RIGHT INTO MABOPANE ROAD, PROCEED AND TURN LEFT INTO JUBILEE ROAD, LOAD ONLY, TURN LEFT INTO KUDUBE ROAD, PROCEED AND PASS HAMMANSKRAAL POLICE STATION, TURN RIGHT INTO R101, DO NOT LOAD UP TO DOUGLAS RENS STREET, PROCEED TO PETRONELLA, OFFLOAD AND LOAD, PROCEED TO VASFONTEIN, OFFLOAD AND LOAD, PROCEED TO PYRAMID, OFFLOAD AND LOAD, PROCEED TO BON ACCORD, OFFLOAD AND LOAD, PROCEED AND TURN LEFT INTO VOORTREKKER ROAD, PROCEED AND INTO HENDRIK VERWOERD ROAD, TURN RIGHT INTO SOUTPAN ROAD, OFFLOAD ONLY, PROCEED INTO BLOED STREET, PROCEED AND TURN RIGHT INTO VAN DER WALT STREET, PROCEED AND TURN LEFT INTO PRETORIA BLOED STREET RETAIL PARK MAIN TAXI RANK, OFFLOAD AND LOAD.

RETURN ROUTE:

FROM PRETORIA BLOED STREET RETAIL PARK MAIN TAXI RANK, LOAD, TURN RIGHT INTO BOOM STREET, PROCEED AND TURN LEFT INTO DOCTOR SAVAGE ROAD, PROCEED INTO SOUTPAN ROAD, TURN LEFT INTO VOORTREKKER ROAD, PROCEED LOADING, PROCEED AND JOIN LAVENDER ROAD, PROCEED INTO R101, OFFLOAD AND LOAD, PROCEED TO BON ACCORD, OFFLOAD AND LOAD, PROCEED TO PYRAMID, OFFLOAD AND LOAD, PROCEED TO VASFONTEIN, OFFLOAD AND LOAD, PROCEED TO PETRONELLA, OFFLOAD AND LOAD, PROCEED AND TURN LEFT INTO DOUGLASRENS ROAD, PROCEED AND TURN LEFT INTO KOPANONG TAXI RANK, OFFLOAD ONLY, PROCEED INTO HERMAN STREET, TURN LEFT INTO R101, PROCEED AND TURN LEFT INTO KUDUBE ROAD, OFFLOAD ONLY, PROCEED AND TURN LEFT INTO JUBILLE ROAD, OFFLOAD ONLY, TURN RIGHT INTO JUBILLE ROAD, OFFLOAD ONLY, TURN RIGHT INTO TEMBA CITY\ HAMMANSKRAAL MAIN TAXI RANK. DROP OFF AND LOAD.

7.1.1.3. HAMMANSKRAAL MAIN TAXI RANK (Origin), KEKANA GARDENS TEMPORARY ALLOCATED TAXI RANK (Destination) - GPTSHHATO1405(1000NU1204R300051774)FROM HAMMANSKRAAL MAIN TAXI RANK, LOAD, TURN RIGHT INTO HERMAN STREET, PROCEED AND PASS MANDELA SETTLEMENT, PROCEED AND TURN LEFT INTO RUS DE VENTER ROAD, TURN LEFT INTO KEKANA GARDENS FARM JR90, PORCEED TO DEWITSKRAAL, LOAD AND OFFLOAD.

RETURN USING SAME ROUTE.

7.1.1.4. HAMMANSKRAAL MAIN TAXI RANK (Origin), GERMISTON STATION MAIN TAXI RANK (Destination) -GPTSHHATO1406(1000NU1001MM10051775)FROM HAMMANSKRAAL MAIN TAXI RANK, LOAD, TURN RIGHT INTO HERMAN STREET, PROCEED AND TURN RIGHT INTO N1 SOUTH, PROCEED AND TURN LEFT INTO R21, PROCEED TO KALFONTEIN OLD ROAD, PROCEED TO KAALFONTEIN STATION, OFFLOAD ONLY, PROCEED TO KEMPTON PARK, OFFLOAD ONLY, PROCEED INTO R24, PROCEED TO GERMISTON STATION, DROP OFF AND LOAD.

RETURN USING SAME ROUTE LOAD ON RETURN ON ALL OFFLOADING POINTS ON FORWARD JOURNEY.

7.1.1.5. HAMMANSKRAAL/(TEMBA CITY) MAIN TAXI RANK (Origin), MENLYN SHOPPING CENTRE MAIN TAXI RANK (Destination) - GPTSHHATO1403(1000NU1000M800051776)FROM HAMMANSKRAAL/ TEMBA CITY MAIN TAXI RANK, LOAD, TURN RIGHT INTO MABOPANE ROAD, PROCEED AND TURN LEFT INTO JUBILEE ROAD, LOAD ONLY, TURN LEFT INTO KUDUBE ROAD, PROCEED AND PASS HAMMANSKRAAL POLICE STATION, TURN RIGHT INTO R101, DO NOT LOAD UP TO DOUGLAS STREET, PROCEED TO PETRONELLA, OFFLOAD AND LOAD, PROCEED TO VASFONTEIN, OFFLOAD AND LOAD, TURN LEFT INTO WALLMANSTHALL ROAD, LOAD AND OFFLOAD, TURN RIGHT INTO N1 SOUTH, PROCEED AND OFFRAMP INTO WALLMANSTHALL PETROPORT,

OFFLOAD AND LOAD, PROCEED BACK INTO N1 SOUTH, PROCEED AND TURN LEFT INTO ATTURBURY ROAD, PROCEED AND ENTER MENLYN SHOPPING MALL MAIN TAXI RANK, OFFLOAD LOAD.

RETURN ROUTE:

FROM MENLYN SHOPPING CENTER MAIN TAXI RANK, LOAD, TURN LEFT INTO ATTERBURY, TURN LEFT INTO N1 NORTH, PROCEED AND OFFRAMP LEFT INTO ZAMBEZI ROAD, LOAD AND OFFLOAD, TURN RIGHT INTO R101, OFFLOADING AND LOADING, PROCEED TO BON ACCORD, OFFLOAD AND LOAD, PROCEED TO PYRAMID, OFFLOAD AND LOAD, PROCEED TO VASFONTEIN, OFFLOAD AND LOAD, PROCEED TO PETRONELLA, OFFLOAD AND LOAD, PROCEED AND TURN LEFT INTO DOUGLASRENS ROAD, PROCEED AND TURN LEFT INTO KOPANONG TAXI RANK, OFFLOAD ONLY, PROCEED INTO HERMAN STREET, TURN LEFT INTO R101, PROCEED AND TURN LEFT INTO KUDUBE ROAD, OFFLOAD ONLY, PROCEED AND TURN RIGHT INTO JUBILLE ROAD, OFFLOAD ONLY, TURN RIGHT INTO MABOPANE ROAD, PROCEED AND TURN LEFT INTO HAMMANSKRAAL/TEMBA CITY MAIN TAXI RANK. DROP OFF AND LOAD.

7.1.1.6. HAMMANSKRAAL/(TEMBA CITY) MAIN TAXI RANK (Origin), PRETORIA BLOED STREET RETAIL PARK MAIN TAXI RANK (Destination) - GPTSHHATO1401(1000NU1001K100051777)FROM HAMMANSKRAAL/TEMBA CITY MAIN TAXI RANK, LOAD, TURN LEFT INTO DOUGLASRENS ROAD, PROCEED AND TURN RIGHT INTO R101, PROCEED TO PETRONELLA, OFFLOAD AND LOAD, PROCEED TO VASFONTEIN, OFFLOAD AND LOAD, PROCEED TO PYRAMID, OFFLOAD AND LOAD, PROCEED TO BON ACCORD, LOAD AND OFFLOAD, PROCEED INTO LAVENDER ROAD, LOAD AND OFFLOAD, TURN LEFT INTO PAUL KRUGER OR MANSFIELD AVENUE, PROCEED AND TURN LEFT BOOM STREET, TURN RIGHT ANDRIES STREET, OFFLOAD ONLY, TURN RIGHT SCHEIDING STREET, OFFLOAD ONLY PROCEED TO BOSMAN STATION, OFFLOAD ONLY, PROCEED INTO BOSMAN STREET, TURN RIGHT BOOM STREET, PROCEED AND TURN RIGHT INTO BLOED STREET RETAIL PARK MAIN TAXI RANK.OFFLOAD AND LOAD.

RETURN ROUTE

FROM PRETORIA BLOED STREET RETAIL PARK MAIN TAXI RANK, LOAD, TURN RIGHT INTO BLOED STREET, PROCEED AND TURN RIGHT INTO PAUL KRUGER STREET, PROCEED AND TURN RIGHT INTO ONDERSTEPOORT ROAD (R566), TURN LEFT INTO R101, PROCEED TO BON ACCORD, LOAD AND OFFLOAD, PROCEED TO PYRAMID, OFFLOAD AND LOAD, PROCEED TO PETRONELLA, OFFLOAD AND LOAD, PROCEED AND TURN LEFT INTO DOUGLASRENS ROAD, TURN LEFT INTO KOPANONG TAXI RANK IN HAMMANSKRAAL, OFFLOAD ONLY, PROCEED INTO HERMAN STREET, TURN LEFT INTO R101, PROCEED AND TURN LEFT INTO KUDUBE AVENUE, OFFLOAD ONLY, PROCEED AND TURN RIGHT INTO JUBILEE ROAD, PROCEED AND TURN RIGHT INTO MABOPANE ROAD, PROCEED AND TURN LEFT TO ENTER TEMBA CITY/HAMMANSKRAAL MAIN TAXI RANK, OFFLOAD AND LOAD.

7.1.1.7. HAMMANSKRAAL/(TEMBA CITY) MAIN TAXI RANK (Origin), DENNEBOOM STATION MAIN TAXI RANK (Destination) - GPTSHHATO1402(1000NU1000PM00051778)FROM HAMMANSKRAAL/TEMBA CITY MAIN TAXI RANK, LOAD, TURN RIGHT INTO MABOPANE ROAD, PROCEED AND TURN LEFT INTO JUBILEE ROAD, LOAD ONLY, TURN LEFT INTO KUDUBE ROAD, PROCEED AND PASS HAMMANSKRAAL POLICE STATION, TURN RIGHT INTO R101, DO NOT LOAD UP TO DOUGLAS STREET, PROCEED TO PETRONELLA, OFFLOAD AND LOAD, PROCEED TO VASFONTEIN, OFFLOAD AND LOAD, TURN LEFT INTO WALLMANSTHALL ROAD, LOAD AND OFFLOAD, TURN RIGHT INTO N1 SOUTH, PROCEED AND OFFRAMP INTO WALLMANSTHALL PETROPORT, OFFLOAD AND LOAD, PROCEED BACK INTO N1 SOUTH, PROCEED AND OFFRAMP LEFT INTO ZAMBEZI ROAD, TURN RIGHT INTO KOOS DE LAREY ROAD, TURN RIGHT INTO BAVIANSPOORT ROAD OFFLOAD ONLY, PROCEED TO EASTLYN TAXI RANK, OFFLOAD ONLY, AND TURN LEFT INTO STORMVOEL ROAD, PROCEED INTO TSAMAYA ROAD, TURN RIGHT INTO WATLOO ROAD, PROCEED AND TURN RIGHT INTO ZASM STREET, PROCEED AND ENTER INTO DENNEBOOM TAXI RANK, OFFLOAD AND LOAD.

RETURN ROUTE:

FROM DENNEBOOM STATION MAIN TAXI RANK, LOAD, TURN LEFT INTO ZASM ROAD, TURN LEFT INTO WATLOO ROAD AND TURN LEFT INTO TSAMAYA ROAD, PROCEED INTO STORMVOEL ROAD, TURN RIGHT INTO BAVIANSPOORT ROAD, TURN LEFT INTO EASTLYN TAXI RANK, LOAD ONLY, PROCEED AND TURN RIGHT INTO BAVIANSPOORT ROAD, TURN RIGHT INTO STORMVOEL ROAD, TURN RIGHT TOWARDS NI NORTH AND LOAD, PROCEED INTO N1 NORTH, PROCEED AND OFFRAMP INTO WALLMANSTHALL PETROPORT, OFFLOAD AND LOAD, PROCEED BACK ONTO N1 NORTH, PROCEED AND OFFRAMP LEFT INTO WALLMANSTHALL ROAD, TURN RIGHT INTO R101, PROCEED TO VASFONTEIN, OFFLOAD AND LOAD, PROCEED AND TURN LEFT INTO DUGLASRENS ROAD, PROCEED AND ENTER KOPANONG TAXI RANK, OFFLOAD ONLY, PROCEED INTO HERMAN STREET, TURN LEFT INTO R101, PROCEED AND TURN LEFT INTO HERMAN STREET, TURN LEFT INTO R101, PROCEED AND ONLY, PROCEED AND TURN RIGHT INTO R101, PROCEED AND Y, PROCEED AND TURN RIGHT INTO R101, PROCEED AND TURN LEFT INTO HERMAN STREET, TURN LEFT INTO R101, PROCEED AND TURN LEFT INTO HERMAN STREET, TURN LEFT INTO R101, PROCEED AND TURN LEFT INTO HERMAN STREET, TURN LEFT INTO R101, PROCEED AND TURN LEFT INTO HERMAN STREET, TURN LEFT INTO R101, PROCEED AND TURN LEFT INTO TURN RIGHT INTO R101, PROCEED AND TURN LEFT INTO HERMAN STREET, TURN LEFT INTO R101, PROCEED AND TURN LEFT INTO TURN RIGHT INTO R101, PROCEED AND TURN LEFT INTO TURN RIGHT INTO R101, PROCEED AND TURN LEFT INTO TURN RIGHT INTO R101, PROCEED AND TURN LEFT INTO TURN RIGHT INTO R101, PROCEED AND TURN LEFT INTO TURN RIGHT INTO R101, PROCEED AND TURN LEFT INTO TURN RIGHT INTO R101, PROCEED AND TURN LEFT INTO TURN RIGHT INTO R101, PROCEED AND TURN R100, OFFLOAD ONLY, TURN R100, OFFLOAD ONLY, PROCEED AND TURN R100, OFFLOAD ONLY, PROCEED AND TURN R100, OFFLOAD ONLY ALONG THE WAY, PROCEED AND TURN LEFT INTO TEMBA CITY/HAMMANSKRAAL MAIN TAXI RANK.

7.1.1.8. HAMMANSKRAAL(TEMBA CITY/KOPANONG) (Origin), PRETORIA(MARABASTAD/BELLE OMBRE) MAIN TAXI RANK (Destination) - GPTSHHATO1407(1000NU1001K100051779)FROM TEMBA CITY/HAMMANSKRAAL MAIN TAXI RANK, LOAD, TURN LEFT OR RIGHT INTO MABOPANE ROAD, TURN LEFT INTO JUBILEE ROAD, PROCEED OFFLOADING AND LOADING, TURN LEFT KUDUBE ROAD, TURN RIGHT INTO R101, PROCEED TO PETRONELLA, OFFLOAD AND LOAD, PROCEED TO VASFONTEIN, OFFLOAD AND LOAD, PROCEED TO PYRAMID, OFFLOAD AND LOAD, PROCEED TO BON ACCORD, OFFLOAD AND LOAD, PROCEED INTO LAVENDER STREET, TURN RIGHT INTO ONDERSTEPOORT ROAD, TURN LEFT INTO PAUL KRUGER STREET, OFFLOAD ONLY, PROCEED TO WONDERBOOM STATION, OFFLOAD ONLY, PROCEED AND TURN RIGHT INTO DF MALAN DRIVE, OFFLOAD ONLY, PROCEED AND TURN LEFT INTO BOOM STREET, OFFLOAD ONLY, PROCEED AND TURN LEFT INTO POTGITER STREET, PROCEED AND ENTER BELLE OMBRE MAIN TAXI RANK, OFFLOAD AND LOAD.

RETURN ROUTE:

FROM PRETORIA MARABASTAD/BELLE OMBRE MAIN TAXI RANK, LOAD, TURN RIGHT INTO SCHUBART STREET, TURN LEFT INTO BOOM STREET, PROCEED AND TURN LEFT INTO PAUL KRUGER STREET, PROCEED WITH PAUL KRUGER STREET OR MANSFIELD STREET, OFFLOAD AND LOAD, PROCEED AND TURN RIGHT INTO ONDERSTEPOORT ROAD (R566), TURN LEFT INTO R101, LOAD AND OFFLOAD, PROCEED TO BON ACCORD, OFFLOAD AND LOAD, PROCEED TO PYRAMID, OFFLOAD AND LOAD, PROCEED TO VASFONTEIN, OFFLOAD AND LOAD, PROCEED TO PETRONELLA, OFFLOAD AND LOAD, PROCEED AND TURN LEFT INTO DOUGLASRENS STREET, PROCEED AND ENTER KOPANONG TAXI RANK, OFFLOAD ONLY, PROCEED INTO HERMAN STREET, TURN LEFT INTO R101, PROCEED AND TURN LEFT INTO KUDUBE ROAD, OFFLOAD, PROCEED AND TURN RIGHT INTO JUBILLE ROAD, OFFLOAD ONLY, PROCEED OFFLOADING AND TURN RIGHT INTO MABOPANE ROAD, OFFLOAD ONLY, PROCEED AND ENTER HAMMANSKRAAL/TEMBA CITY MAIN TAXI RANK. OFFLOAD AND LOAD.

1) AOGPGP0121157 2) AT MAHLANGU 8505156434086 7	 17/18 FLAMINGO BUILDING, MAMELODI EAST, MAMELODI, 0122 Mamelodi Local Long Distance Taxi Association
4) LGPGP0132453 Transfer of OL6)	5) 1 x 15 (Seating) Gazette Number: GPGTSHW827 (07 Apr 2017)

7.1.) Proposed List of Routes

7.1.1.) Minibus taxi-type service

- 7.1.1.1. DENNEBOOM STATION MAIN TAXI RANK (Origin), BELLE OMBRE MAIN TAXI RANK (Destination) -GPTSH(MALLDTA)2001(1001MY1001R900056743)FROM DENNEBOOM STATION MAIN TAXI RANK, LOAD, TURN LEFT INTO TSAMAYA ROAD, PROCEED INTO STORMVOEL ROAD, PROCEED TO WATLOO STATION, OFFLOAD AND LOAD, PROCEED TO EERSTERUS STATION, OFFLOAD AND LOAD, PROCEED TO EASTLY SHOPPING CENTER, OFFLOAD AND LOAD, PROCEED AND TURN LEFT INTO C.R SWART AVENUE, PROCEED TO KILNER PARK SHOPPING CENTER, OFFLOAD AND LOAD, PROCEED AND TURN RIGHT INTO SOUTPANSBERG ROAD, OFFLOAD AND LOAD, PROCEED TO QUEENSWOOD SHOPPING CENTER, OFFLOAD AND LOAD, PROCEED TO RIETEN DALE OLD AGE HOSPITAL, OFFLOAD AND LOAD, PROCEED STRAIGHT INTO DOCTOR SAVAGE ROAD, TURN RIGHT INTO BLOED STREET, PROCEED TO BLOED STREET TAXI RANK, OFFLOAD, PROCEED AND TURN RIGHT INTO JERUSALEM STREET, OFFLOAD, TURN RIGHT INTO BOOM STREET, OFFLOAD, PROCEED TO MARABASTAD/BELLE OMBRE MAIN TAXI RANK, OFFLOAD AND LOAD, RETURN BACK USING THE SAME ROUTE.
- 7.1.1.2. DENNEBOOM STATION MAIN TAXI RANK (Origin), BELLE OMBRE MAIN TAXI RANK (Destination) -GPTSH(MALLDTA)2001.A1(1001MY1001R900056746)FROM DENNEBOOM STATION MAIN TAXI RANK, LOAD, TURN LEFT INTO TSAMAYA ROAD, PROCEED INTO STORMVOEL ROAD, PROCEED TO WATLOO STATION, OFFLOAD AND LOAD, PROCEED TO ERSTERUS STATION, OFFLOAD AND LOAD, PROCEED TO EASTLY SHOPPING CENTER, OFFLOAD AND LOAD, PROCEED AND TURN LEFT INTO C.R SWART AVENUE, PROCEED INTO MICHEAL BRINK STREET, PROCEED TO VILLERIA, DROP OFF AN DLOAD, PROCEED TO GEZINA, DROP OFF AND LOAD, PROCEED AND TURN LEFT INTO H VERWOERD 9TH AVENUE, DROP OFF AND LOAD, TURN RIGHT INTO DOCTOR SAVAGE ROAD, PROCEED TO HF VERWOERD HOSPITAL, DROP OFF AND LOAD, PROCEED AND TURN RIGHT INTO BLOED STREET, PROCEED TO PRINSLOO TAXI RANK, OFFLOA, PROCEED AND TURN RIGHT INTO JERUSALEM STREET, PROCEED AND TURN RIGHT INTO BOOM STREET, OFFLOAD, PROCEED TO MARABASTAD/BELLE OMBRE MAIN TAXI RANK, OFFLOAD AND LOAD,

RETURN ROUTE:

FROM MARABASTAD/BELLE OMBRE MAIN TAXI RANK, LOAD, TURN LEFT INTO BOOM STREET, TURN LEFT INTO VOORTEKKER ROAD, PROCEED AND TURN RIGHT INTO FREDERIKA STREET, OFFLOAD AND LOAD, TURN RIGHT INTO FRATES STRET, PROCEED AND TURN LEFT INTO MICHAEL BRINK STREET, OFFLOAD AND LOAD,...CONTINUE USING SAME ROUTE AS TAKEN WHEN COMING TO BELLE OMBRE, ALL THE WAY BACK TO DENNEBOOM STATIO MAIN TAXI RANK.

7.1.1.3. DENNEBOOM STATION MAIN TAXI RANK (Origin), Pretorius & Van Der Waldt (Pretorius & Van Der Waldt) (Destination) - GPTSH(MALLDTA)2002(1001MY1000L800056748)FROM DENNEBOOM STATION MAIN TAXI RANK,

LOAD, TURN LEFT INTO MASAKHANE ROAD, PROCEED STRAIGHT INTO WATLOO ROAD, TURN RIGHT INTO PRETORIA STREET, PROCEED TO SILVERTON, OFFLOAD AND LOAD, PROCEED STRAIGHT INTO CHURCH STREET, OFFLOAD AND LOAD, PROCEED AND TURN RIGHT INTO VAN DER WALT STREET, OFFLOAD AND LOAD.

RETURN ROUTE:

FROM PRETORIA VAN DER WALT STREET INFORMAL TAXI, LOAD, TURN RIGHT INTO BOOM STREET, TURN RIGHT INTO PRINSLOO STREET, PROCEED AND TURN LEFT INTO CHURCH STREET,...PROCEED USING THE SAME ROUTE BACK TO DENNEBOOM STATION MAIN TAXI RANK.

7.1.1.4. DENNEBOOM STATION MAIN TAXI RANK (Origin), MAMELODI DENNEBOOM TAXI RANK (Destination) -GPTSH(MALLDTA)2003(1001MY1001KB00056749)FROM DENNEBOOM TAXI RANK LOAD AND PROCEED AND TURN RIGHT INTO TSAMAYA, PROCEED AND TURN RIGHT INTO BUFFERZONE SECTION, OFFLOAD AND LOAD, PROCEED TO IKAGENG SECTION, OFFLOAD AND LOAD, PROCEED TO EXTENTION 6, OFFLOAD AND LOAD ALL THE WAY, PROCEED TO EXTENTION 5, OFFLOAD AND LOAD.

RETURN ROUTE, FROM EXTENTION 5 TO DENNEBOOOM, FROM EXTENTION FIVE LOAD, RETURN USING THE SAME ROUTE, LOADING AND OFFLOADNG ALL THE WAY.

7.1.1.5. DENNEBOOM STATION MAIN TAXI RANK (Origin), MAMELODI DENNEBOOM TAXI RANK (Destination) -GPTSH(MALLDTA)2004(1001MY1001KB00056750)FROM DENNEBOOM TAXI RANK , LOAD AND TURN RIGHT INTO TSAMAYA ROAD , OFFLOAD AND LOAD , PROCEED TO MAHUBE VALLEY , TURN RIGHT INTO BOKAMOSO ROAD , OFFLOAD AND LOAD , PROCEED AND TURN RIGHT INTO HECTOR PETERSON STREET , OFFLOAD AND LOAD , PROCEED AND TURN LEFT INTO TSAMAYA ROAD , OFFLOADN AND LOAD ALONG THE WAY ,AND TURN LEFT INTO DENNEBOOM TAXI RANK , OFFLOAD AND LOAD.

RETURN USING SAME ROUTE

7.1.1.6. DENNEBOOM STATION MAIN TAXI RANK (Origin), MAMELODI DENNEBOOM TAXI RANK (Destination) -GPTSH(MALLDTA)2005(1001MY1001KB00056751)FROM DENNEBOOM TAXI RANK TURN RIGHT INTO TSAMAYA ROAD, PROCEED AND TURN RIGHT INTO SHILOVANE STREET, PROCEED AND TURN LEFT INTO HANS STRYDOM STREET, PROCEED AND TURN RIGHT INTO HECTOR PETERSON, PROCEED AND PASS PHASE 5 SECTION, PROCEED TO SECTION 11, OFFLOAD AND LOAD, PROCEED TO SECTION EXTENTION 22, OFFLOAD AND LOAD AFTER TRAFFIC CIRCLE MAKE A U-TURN INTO HECTOR PETERSON AND RETURN USING THE SAME ROUTE.

1) AOGPGP0121166 2 7	2) MK KABINI 5804035384080	3) 34954 EXTENSION 6, MAMELODI EAST, PRETORIA, 0122 JERUSALEM UNITED LONG DISTANCE TAXI
		ASSOCIATION
4) not available	New OL	5) 1 x 15 (Seating)
6)		Gazette Number: GPGTSHW827 (07 Apr 2017)

7.1.) Proposed List of Routes

7.1.1.) Minibus taxi-type service

- 7.1.1.1. Marabastad (Kroonstad) (Origin), Vaalbank (Dr J S Moroka Rural) (Destination) -GP0113(7204XO8201M810044123)MARABASTAD - VAALBANK
- 7.1.1.2. Marabastad (Kroonstad) (Origin), Middelburg (Middelburg EC) (Destination) GP0065(7204XO32006610044106)MARABASTAD MIDDELBURG
- 7.1.1.3. Marabastad (Kroonstad) (Origin), Moreleta Park (Pretoria) (Destination) -GP0085(7204XO1205MW10044112)MARABASTAD - MORELETA PARK
- 7.1.1.4. Johannesburg South (Destination) GP0048(1209ZM8100NK10044089)BELLE OMBRE EASTERN SURBUBS
- 7.1.1.5. Johannesburg South (Destination) GP0114(7204XO8100NK10044124)MARABASTAD GROBELAARSDAL
- 7.1.1.6. Marabastad (Kroonstad) (Origin), Kwamhlanga (Kwamahlanga) (Destination) -GP0131(7204XO8201D610044136)MARABASTAD - KWAMHLANGA
- 7.1.1.7. Marabastad (Kroonstad) (Origin), Siyabuswa (Dr J S Moroka Rural) (Destination) -GP0132(7204XO8201MS10044137)MARABASTAD - SIYABUSWA

7.1.1.8. MARABASTAD MAIN TAXI RANK (Origin), Vaalbank (Dr J S Moroka Rural) (Destination) -GPTSH(JULDTA)1502(1001IF8201D610058415)FROM MARABAASTAD TAXI RANK LOAD, TURN RIGHT INTO GRAND STREET, JOIN STRUBEN STREET, TURN LEFT INTO BEATRIX STREET, TURN RIGHT INTO SOUTPAN ROAD, TURN LFT INTO C.R. SWART STREET, TURN RIGHT INTO STORMVOEL ROAD, TURN LEFT INTO N1, OFF RAMP INTO ZAMBEZI, TURN LEFT INTO R573 MOLOTO ROAD, JOIN R568(R115 BATALLION ROAD)TURN LEFT INTO D2906, TURN RIGHT INTO VAAL BANK TAXI RANK DROP OFF AND LOAD.

RETURN BACK THE SAME ROUTE TO MARABASTAD TAXI RANK.

7.1.1.9. MARABASTAD MAIN TAXI RANK (Origin), Groblersdal (Groblersdal) (Destination) -

GPTSH(JULDTA)1503(1001IF8201NM10058416)FROM MARABASTAD TAXI RANK LOAD,TURN LEFT INTO JERUSALEM STREET,TURN RIGHT INTO GRAND STREET,TURN RIGHT INTO COWIE STREET,TURN LEFT INTO STRUEBEN STREET,TURN LEFT INTO BEATRIX STREET, AND TURN RIGHT INTO SOUTPAN ROAD,TURN LEFT INTO C.R. SWART STREET, TURN RIGHT INTO STORMVOEL STREET, TURN LEFT INTO N1, OFF RAMP INTO ZAMBEZI ROAD,TURN RIGHT AND JOIN R573 MOLOTO ROAD, TURN RIGHT INTO D856, TURN LEFT INTO P951(R25 ROAD),TURN RIGHT INTO VAN RIEBEECK STREET,TURN RIGHT INTO VOORTREKKER STREET, TURN LEFT INTO KLIP STREET,TURN LEFT INTO GROBLERSDAL TAXI RANK DROP OFF AND LOAD AND RETURN BACK TO KLIPSTREET AND TURN RIGHT INTO VAN RIEBEECK STREET AND TURN RIGHT INTO MOSTERLOOS TAXI RANK.

RETURN BACK SAME ROUTE TO MARABASTAD TAXI RANK.

7.1.1.1 MARABASTAD MAIN TAXI RANK (Origin), Middelburg - MP (Destination) -GPTSH(JULDTA)1501(1001IF8100DN10058414)FROM MARABASTAD TAXI RANK ,LOAD TURN RIGHT INTO JERUSALEM,TURN RIGHT INTO BOOM STREET TURN RIGHT INTO SCHUBART STREET,JOIN N4,TURN LEFT INTO R25 OFF RAMP,TURN LEFT INTO CHURCH STREET,TURN RIGHT INTO BRONKHORSTPRUIT TAXI RANK DROP OFF AND TURN RIGHT AND JOIN R25,PROCEED STRAIGHT INTO WITBANK,TURN LEFT INTO EDDIE STREET,TURN RIGHT INTO LEYLAND STREET,INTO WITBANK TAXI RANK DROP OFF AND RETURN TO N4 AND PROCEED STRAIGHT INTO MIDDLEBURG TAXI RANK DROP OFF AND LOAD.

RETURN BACK SAME ROUTE UNTIL PRETORIUS STREET AND TURN RIGHT INTO PRINCESS PARK STREET,TURN LEFT INTO CHURCH STREET,TURN RIGHT INTO COWIE STREET TURN LEFT INTO BLOED STREET, TURN RIGHT INTO JERUSALEM TAXI RANK TO MARABASTAD TAXI RANK.

7.1.1.1 MARABASTAD MAIN TAXI RANK (Origin), Kwamhlanga (Kwamahlanga) (Destination) -GPTSH(JULDTA)1504(1001IF8201D610058417)FROM MARABASTAD TAXI RANK LOAD, TURN RIGHT INTO BOOM STREET PROCEED STRAIGHT INTO SOUTPAN STREET, TURN LEFT INTO C. R. SWART STREET, TURN RIGHT INTO STORMVOEL ROAD, TURN LEFT INTO BAVANSPOORT AND PROCEED STRAIGHT INTO R573 MOLOTO ROAD,TURN LEFT INTO R568 (115 BATALLION ROAD)AND TURN RIGHT INTO KWAMHLANGA TAXI RANK DROP OFF AND LOAD.

RETURN BACK SAME ROUTE TO MARABASTAD TAXI RANK.

7.1.1.1 MARABASTAD MAIN TAXI RANK (Origin), Siyabuswa (Dr J S Moroka Rural) (Destination) -GPTSH(JULDTA)1505(1001IF8201MS10058418)FROM MARASTAD TAXI RANK LOAD,TURN RIGHT INTO BOOM STREET PROCEED STRAIGHT INTO SOUTPAN STREET, TURN LEFT INTO C. R. SWART STREET,TURN RIGHT INTO STORMVOEL ROAD,TURN LEFT INTO BAVANS POORT AND PROCEED STRAIGHT INTO R573 MOLOTO ROAD,TURN RIGHT INTO KWAGGAFONTEIN TAXI RANK DROP OFF, AND BACK TO R573 MOLOTO ROAD AND TURN RIGHT INTO KGOBOKWANE TAXI RANK DROP OFF AND BACK TO R573 MOLOTO ROAD,TURN LEFT INTO SIYABUSWA TAXI RANK DROP OFF AND LOAD AND RETURN BACK SAME ROUTE UNTIL SOUTPAN STREET JOINING DR. SALVAGE STREET,TURN RIGHT INTO BLOED STRET, TURN RIGHT INTO JERUSALEM STREET IN MARABASTED TAXI RANK.

1) AOGPGP0121166 2) MK KABINI 5804035384080 9

4) not available New OL

6)

 3) 34954 EXTENSION 6, MAMELODI EAST, PRETORIA, 0122 JERUSALEM UNITED LONG DISTANCE TAXI ASSOCIATION
 5) 1 x 21 (Seating)
 Gazette Number: GPGTSHW827 (07 Apr 2017)

7.1.) Proposed List of Routes

7.1.1.) Minibus taxi-type service

7.1.1.1. Marabastad (Kroonstad) (Origin), Siyabuswa (Dr J S Moroka Rural) (Destination) -GP0132(7204XO8201MS10044137)MARABASTAD - SIYABUSWA

- 7.1.1.2. Johannesburg South (Destination) GP0114(7204XO8100NK10044124)MARABASTAD GROBELAARSDAL
- 7.1.1.3. Johannesburg South (Destination) GP0048(1209ZM8100NK10044089)BELLE OMBRE EASTERN SURBUBS
- 7.1.1.4. Marabastad (Kroonstad) (Origin), Moreleta Park (Pretoria) (Destination) -GP0085(7204XO1205MW10044112)MARABASTAD - MORELETA PARK
- 7.1.1.5. Marabastad (Kroonstad) (Origin), Vaalbank (Dr J S Moroka Rural) (Destination) -GP0113(7204XO8201M810044123)MARABASTAD - VAALBANK
- 7.1.1.6. Marabastad (Kroonstad) (Origin), Kwamhlanga (Kwamahlanga) (Destination) -GP0131(7204XO8201D610044136)MARABASTAD - KWAMHLANGA
- 7.1.1.7. Marabastad (Kroonstad) (Origin), Middelburg (Middelburg EC) (Destination) -GP0065(7204XO32006610044106)MARABASTAD - MIDDELBURG
- 7.1.1.8. MARABASTAD MAIN TAXI RANK (Origin), Middelburg MP (Destination) -GPTSH(JULDTA)1501(1001IF8100DN10058414)FROM MARABASTAD TAXI RANK ,LOAD TURN RIGHT INTO JERUSALEM,TURN RIGHT INTO BOOM STREET TURN RIGHT INTO SCHUBART STREET,JOIN N4,TURN LEFT INTO R25 OFF RAMP,TURN LEFT INTO CHURCH STREET,TURN RIGHT INTO BRONKHORSTPRUIT TAXI RANK DROP OFF AND TURN RIGHT AND JOIN R25,PROCEED STRAIGHT INTO WITBANK,TURN LEFT INTO EDDIE STREET,TURN RIGHT INTO LEYLAND STREET,INTO WITBANK TAXI RANK DROP OFF AND RETURN TO N4 AND PROCEED STRAIGHT INTO MIDDLEBURG TAXI RANK DROP OFF AND LOAD.

RETURN BACK SAME ROUTE UNTIL PRETORIUS STREET AND TURN RIGHT INTO PRINCESS PARK STREET,TURN LEFT INTO CHURCH STREET,TURN RIGHT INTO COWIE STREET TURN LEFT INTO BLOED STREET, TURN RIGHT INTO JERUSALEM TAXI RANK TO MARABASTAD TAXI RANK.

7.1.1.9. MARABASTAD MAIN TAXI RANK (Origin), Vaalbank (Dr J S Moroka Rural) (Destination) -GPTSH(JULDTA)1502(1001IF8201D610058415)FROM MARABAASTAD TAXI RANK LOAD,TURN RIGHT INTO GRAND STREET,JOIN STRUBEN STREET,TURN LEFT INTO BEATRIX STREET, TURN RIGHT INTO SOUTPAN ROAD,TURN LFT INTO C.R. SWART STREET,TURN RIGHT INTO STORMVOEL ROAD,TURN LEFT INTO N1,OFF RAMP INTO ZAMBEZI, TURN LEFT INTO R573 MOLOTO ROAD, JOIN R568(R115 BATALLION ROAD)TURN LEFT INTO D2906, TURN RIGHT INTO VAAL BANK TAXI RANK DROP OFF AND LOAD.

RETURN BACK THE SAME ROUTE TO MARABASTAD TAXI RANK.

- 7.1.1.1 MARABASTAD MAIN TAXI RANK (Origin), Groblersdal (Groblersdal) (Destination) -GPTSH(JULDTA)1503(1001IF8201NM10058416)FROM MARABASTAD TAXI RANK LOAD,TURN LEFT INTO JERUSALEM STREET,TURN RIGHT INTO GRAND STREET,TURN RIGHT INTO COWIE STREET,TURN LEFT INTO STRUEBEN STREET,TURN LEFT INTO BEATRIX STREET, AND TURN RIGHT INTO SOUTPAN ROAD,TURN LEFT INTO C.R. SWART STREET, TURN RIGHT INTO STORMVOEL STREET, TURN LEFT INTO N1, OFF RAMP INTO ZAMBEZI ROAD,TURN RIGHT AND JOIN R573 MOLOTO ROAD, TURN RIGHT INTO 0856, TURN LEFT INTO P951(R25 ROAD),TURN RIGHT INTO VAN RIEBEECK STREET,TURN RIGHT INTO VOORTREKKER STREET , TURN LEFT INTO KLIP STREET,TURN LEFT INTO GROBLERSDAL TAXI RANK DROP OFF AND LOAD AND RETURN BACK TO KLIPSTREET AND TURN RIGHT INTO VAN RIEBEECK STREET AND TURN RIGHT INTO MOSTERLOOS TAXI RANK. RETURN BACK SAME ROUTE TO MARABASTAD TAXI RANK.
- 7.1.1.1 MARABASTAD MAIN TAXI RANK (Origin), Kwamhlanga (Kwamahlanga) (Destination) -
- GPTSH(JULDTA)1504(1001IF8201D610058417)FROM MARABASTAD TAXI RANK LOAD, TURN RIGHT INTO BOOM STREET PROCEED STRAIGHT INTO SOUTPAN STREET, TURN LEFT INTO C. R. SWART STREET, TURN RIGHT INTO STORMVOEL ROAD, TURN LEFT INTO BAVANSPOORT AND PROCEED STRAIGHT INTO R573 MOLOTO ROAD,TURN LEFT INTO R568 (115 BATALLION ROAD)AND TURN RIGHT INTO KWAMHLANGA TAXI RANK DROP OFF AND LOAD.

RETURN BACK SAME ROUTE TO MARABASTAD TAXI RANK.

7.1.1.1 MARABASTAD MAIN TAXI RANK (Origin), Siyabuswa (Dr J S Moroka Rural) (Destination) -GPTSH(JULDTA)1505(1001IF8201MS10058418)FROM MARASTAD TAXI RANK LOAD,TURN RIGHT INTO BOOM STREET PROCEED STRAIGHT INTO SOUTPAN STREET, TURN LEFT INTO C. R. SWART STREET,TURN RIGHT INTO STORMVOEL ROAD,TURN LEFT INTO BAVANS POORT AND PROCEED STRAIGHT INTO R573 MOLOTO ROAD,TURN RIGHT INTO KWAGGAFONTEIN TAXI RANK DROP OFF, AND BACK TO R573 MOLOTO ROAD AND TURN RIGHT INTO KWAGGAFONTEIN TAXI RANK DROP OFF, AND BACK TO R573 MOLOTO ROAD,TURN LEFT INTO SIYABUSWA TAXI RANK DROP OFF AND LOAD AND RETURN BACK SAME ROUTE UNTIL SOUTPAN STREET JOINING DR. SALVAGE STREET,TURN RIGHT INTO BLOED STRET, TURN RIGHT INTO JERUSALEM STREET IN MARABASTED TAXI RANK. 5) 1 x 15 (Seating)

3) 8154 EXT 2, SOSHANGUVE, SOSHANGUVE, 0152 Mamelodi Local Long Distance Taxi Association

Gazette Number: GPGTSHW827 (07 Apr 2017)

1) AOGPGP0121170 2) D KHOZA 5806215834081

0

not available New OL

6)

7.1.) Proposed List of Routes

7.1.1.) Minibus taxi-type service

7.1.1.1. DENNEBOOM STATION MAIN TAXI RANK (Origin), BRONKHORSPRUIT MAIN TAXI RANK (Destination) -GPTSH(MALLDTA)2010.INP(1001MY10020800056761)FROM DENNEBOOM STATION MAIN TAXI RANK, LOAD, TURN LEFT INTO MASAKHANE ROAD, PROCEED STRAIGHT INTO WATLOO ROAD, TURN LEFT INTO CHURCH STREET, PROCEED SILVERTON, PROCEED INTO PRETORIA STREET, LOAD, PROCEED AND TURN LEFT INTO KRUGER STREET, PROCEED AND TURN RIGHT INTO BRONKHOSPRUIT MAIN TAXI RANK, OFFLAOD AND LOAD,

RETURN USING THE SAME ROUTE.

- 7.1.1.2. DENNEBOOM STATION MAIN TAXI RANK (Origin), MAMELODI DENNEBOOM TAXI RANK (Destination) -GPTSH(MALLDTA)2005(1001MY1001KB00056751)FROM DENNEBOOM TAXI RANK TURN RIGHT INTO TSAMAYA ROAD, PROCEED AND TURN RIGHT INTO SHILOVANE STREET, PROCEED AND TURN LEFT INTO HANS STRYDOM STREET, PROCEED AND TURN RIGHT INTO HECTOR PETERSON, PROCEED AND PASS PHASE 5 SECTION, PROCEED TO SECTION 11, OFFLOAD AND LOAD, PROCEED TO SECTION EXTENTION 22, OFFLOAD AND LOAD AFTER TRAFFIC CIRCLE MAKE A U-TURN INTO HECTOR PETERSON AND RETURN USING THE SAME ROUTE.
- 7.1.1.3. DENNEBOOM STATION MAIN TAXI RANK (Origin), MACHIDING MAIN TAXI RANK* (Destination) -GPTSH(MALLDTA)2006.INP(1001MY10021Q00056755)FROM DENNEBOOM STATION MAIN TAXI RANK, LOAD, TURN RIGHT INTO TSAMAYA ROAD, TURN LEFT INTO HANS STRYDOM ROAD, PROCEED STRAIGHT INTO R573, PROCEED AND TURN RIGHT INTO MOLOTO ROAD, PROCEED AND PASS KWA MHLANGA, PROCEED AND TURN RIGHT INTO DENILTON TAXI RANK, OFFLOAD ONLY, PROCEED AND TURN RIGHT INTO MOLOTO ROAD, PROCEED AND TURN LEFT INTO MACHIDING ROAD, PROCEED AND TURN RIGHT INTO MOLOTO ROAD, RIGHT INTO DENILTON TAXI RANK, OFFLOAD ONLY, PROCEED AND TURN RIGHT INTO MACHIDING MAIN TAXI RANK, OFFLOAD AND LOAD.

RETURN BACK USING SAME ROUTE:

7.1.1.4. DENNEBOOM STATION MAIN TAXI RANK (Origin), KWANDEBELE – KWA MHLANGA MAIN TAXI RANK* (Destination) - GPTSH(MALLDTA)2007.INP(1001MY10021R00056758)FROM DENNEBOOM STATION MAIN TAXI RANK, LOAD, TURN RIGHT INTO TSAMAYA ROAD, PROCEED AND TURN LEFT INTO HANS STRYDOM ROAD, PROCEED STRAIGHT R573, PROCEED AND TURN RIGHT INTO MOLOTO ROAD, PROCEED AND TURN LEFT INTO KWA MHLANGA TAXI RANK, OFFLOAD AND LOAD.

RETURN BACK USING SAME ROUTE.

7.1.1.5. DENNEBOOM STATION MAIN TAXI RANK (Origin), FALBANK MAIN TAXI RANK* (Destination) -GPTSH(MALLDTA)2008.INP(1001MY10021S00056759)FROM DENNEBOOM STATION MAIN TAXI RANK, LOAD, TURN RIGHT INTO TSAMAYA ROAD, PROCEED AND TURN LEFT INTO HANS STRYDOM STREET, PROCEED STRAIGHT INTO R573, PROCEED AND TURN RIGHT INTO MOLOTO ROAD, PROCEED TO MOLOTO VILLAGE, OFFLOAD, PROCEED AND TURN INTO R568, PROCEED AND TURN LEFT INTO VALBANK ROAD, PROCEED AND TURN RIGHT INTO VALBANK MAIN TAXI RANK. OFFLOAD AND LOAD.

RETURN BACK USING SAME ROUTE

7.1.1.6. DENNEBOOM STATION MAIN TAXI RANK (Origin), BELLE OMBRE MAIN TAXI RANK (Destination) -GPTSH(MALLDTA)2001(1001MY1001R900056743)FROM DENNEBOOM STATION MAIN TAXI RANK, LOAD, TURN LEFT INTO TSAMAYA ROAD, PROCEED INTO STORMVOEL ROAD, PROCEED TO WATLOO STATION, OFFLOAD AND LOAD, PROCEED TO EERSTERUS STATION, OFFLOAD AND LOAD, PROCEED TO EASTLY SHOPPING CENTER, OFFLOAD AND LOAD, PROCEED AND TURN LEFT INTO C.R SWART AVENUE, PROCEED TO KILNER PARK SHOPPING CENTER, OFFLOAD AND LOAD, PROCEED AND TURN RIGHT INTO SOUTPANSBERG ROAD, OFFLOAD AND LOAD, PROCEED TO QUEENSWOOD SHOPPING CENTER, OFFLOAD AND LOAD, PROCEED TO RIETEN DALE OLD AGE HOSPITAL, OFFLOAD AND LOAD, PROCEED STRAIGHT INTO DOCTOR SAVAGE ROAD,

TURN RIGHT INTO BLOED STREET, PROCEED TO BLOED STREET TAXI RANK, OFFLOAD, PROCEED AND TURN RIGHT INTO JERUSALEM STREET, OFFLOAD, TURN RIGHT INTO BOOM STREET, OFFLOAD, PROCEED TO MARABASTAD/BELLE OMBRE MAIN TAXI RANK, OFFLOAD AND LOAD, RETURN BACK USING THE SAME ROUTE.

7.1.1.7. DENNEBOOM STATION MAIN TAXI RANK (Origin), BELLE OMBRE MAIN TAXI RANK (Destination) -GPTSH(MALLDTA)2001.A1(1001MY1001R900056746)FROM DENNEBOOM STATION MAIN TAXI RANK, LOAD, TURN LEFT INTO TSAMAYA ROAD, PROCEED INTO STORMVOEL ROAD, PROCEED TO WATLOO STATION, OFFLOAD AND LOAD, PROCEED TO EERSTERUS STATION, OFFLOAD AND LOAD, PROCEED TO EASTLY SHOPPING CENTER, OFFLOAD AND LOAD, PROCEED AND TURN LEFT INTO C.R SWART AVENUE, PROCEED INTO MICHEAL BRINK STREET, PROCEED TO VILLERIA, DROP OFF AN DLOAD, PROCEED TO GEZINA, DROP OFF AND LOAD, PROCEED AND TURN LEFT INTO HF VERWOERD 9TH AVENUE, DROP OFF AND LOAD, TURN RIGHT INTO DOCTOR SAVAGE ROAD, PROCEED TO HF VERWOERD HOSPITAL, DROP OFF AND LOAD, PROCEED AND TURN RIGHT INTO BLOED STREET, PROCEED TO PRINSLOO TAXI RANK, OFFLOA, PROCEED AND TURN RIGHT INTO JERUSALEM STREET, PROCEED AND TURN RIGHT INTO BOOM STREET, OFFLOAD, PROCEED TO MARABASTAD/BELLE OMBRE MAIN TAXI RANK, OFFLOAD AND LOAD,

RETURN ROUTE:

FROM MARABASTAD/BELLE OMBRE MAIN TAXI RANK, LOAD, TURN LEFT INTO BOOM STREET, TURN LEFT INTO VOORTEKKER ROAD, PROCEED AND TURN RIGHT INTO FREDERIKA STREET, OFFLOAD AND LOAD, TURN RIGHT INTO FRATES STRET, PROCEED AND TURN LEFT INTO MICHAEL BRINK STREET, OFFLOAD AND LOAD,...CONTINUE USING SAME ROUTE AS TAKEN WHEN COMING TO BELLE OMBRE, ALL THE WAY BACK TO DENNEBOOM STATIO MAIN TAXI RANK.

7.1.1.8. DENNEBOOM STATION MAIN TAXI RANK (Origin), Pretorius & Van Der Waldt (Pretorius & Van Der Waldt) (Destination) - GPTSH(MALLDTA)2002(1001MY1000L800056748)FROM DENNEBOOM STATION MAIN TAXI RANK, LOAD, TURN LEFT INTO MASAKHANE ROAD, PROCEED STRAIGHT INTO WATLOO ROAD, TURN RIGHT INTO PRETORIA STREET, PROCEED TO SILVERTON, OFFLOAD AND LOAD, PROCEED STRAIGHT INTO CHURCH STREET, OFFLOAD AND LOAD, PROCEED AND TURN RIGHT INTO VAN DER WALT STREET, OFFLOAD AND LOAD.

RETURN ROUTE:

FROM PRETORIA VAN DER WALT STREET INFORMAL TAXI, LOAD, TURN RIGHT INTO BOOM STREET, TURN RIGHT INTO PRINSLOO STREET, PROCEED AND TURN LEFT INTO CHURCH STREET,...PROCEED USING THE SAME ROUTE BACK TO DENNEBOOM STATION MAIN TAXI RANK.

7.1.1.9. DENNEBOOM STATION MAIN TAXI RANK (Origin), MAMELODI DENNEBOOM TAXI RANK (Destination) -GPTSH(MALLDTA)2003(1001MY1001KB00056749)FROM DENNEBOOM TAXI RANK LOAD AND PROCEED AND TURN RIGHT INTO TSAMAYA, PROCEED AND TURN RIGHT INTO BUFFERZONE SECTION, OFFLOAD AND LOAD, PROCEED TO IKAGENG SECTION, OFFLOAD AND LOAD, PROCEED TO EXTENTION 6, OFFLOAD AND LOAD ALL THE WAY, PROCEED TO EXTENTION 5, OFFLOAD AND LOAD.

RETURN ROUTE, FROM EXTENTION 5 TO DENNEBOOOM, FROM EXTENTION FIVE LOAD, RETURN USING THE SAME ROUTE, LOADING AND OFFLOADNG ALL THE WAY.

7.1.1.1 DENNEBOOM STATION MAIN TAXI RANK (Origin), MAMELODI DENNEBOOM TAXI RANK (Destination) -GPTSH(MALLDTA)2004(1001MY1001KB00056750)FROM DENNEBOOM TAXI RANK, LOAD AND TURN RIGHT INTO TSAMAYA ROAD, OFFLOAD AND LOAD, PROCEED TO MAHUBE VALLEY, TURN RIGHT INTO BOKAMOSO ROAD, OFFLOAD AND LOAD, PROCEED AND TURN RIGHT INTO HECTOR PETERSON STREET, OFFLOAD AND LOAD, PROCEED AND TURN LEFT INTO TSAMAYA ROAD, OFFLOADN AND LOAD ALONG THE WAY, AND TURN LEFT INTO DENNEBOOM TAXI RANK, OFFLOAD AND LOAD.

RETURN USING SAME ROUTE

- 7.1.1.1 DENNEBOOM STATION MAIN TAXI RANK (Origin), Monsterloos (Greater Groblersdal Rural) (Destination) -GPTSH(MALLDTA)2011(1001MY520B5S10170127)FROM DENNEBOOM TAXI RANK VIA TSAMAYA ROAD, TURN LEFT AT HANS STRYDJOM ROAD, PROCEED AND JOIN R573 ROAD, TURN RIGHT AT MOLOTO ROAD, PROCEED STRAIGHT PAST KWAMHLANGA, TURN RIGHT AT MOTETI ROAD PAST PHILADELPHIA HOSPITAL. TURN LEFT AT R25 ROAD, PROCEED RIGHT AT R33 ROAD AND PROCEED PAST GROBLERSOAL THROUGH JAN VAN RIEBECK STREET, TURN LEFT AT MOTETEMA ROAD, PROCEED PAST MOTETEMA, PROCEED PAST TAFELKOP, TURN RIGHT AT R759 ROAD PROCEED AND GET INTO MONSERLUS TAXI RANK, OFFLOAD AND LOAD RETURN BACK TO DENNEBOOM TAXI RANK USING THE SAME ROUTE.
- 7.1.1.1 MAMELODI DENNEBOOM TAXI RANK (Origin), Akasia (Northern Pretoria) (Destination) -GPTSH(MALLDTA)2012(1001KB1201GG00170129)MAMELODI TO WONDERPARK

FROM MAMELODI EAST TAXI RANK(MAHUBE) TURN RIGHT INTO HANS STRYDJOM, TURN LEFT INTO BAVIAANSPOORT WEG, PROCEED INTO ZAMBESI DRIVE, PROCEED PASS KOLONADE SHOPPING COMPLEX OFFLOADING, PROCEED PASS SINOVILLE. OFFLOAD AND PROCEED PASS WONDERBOOM STATION, OFFLOAD AND TURN LEFT INTO GERITZ MARITZ STREET, PROCEED AND TURN LEFT INTO BRITS ROAD, PROCEED AND TURN RIGHT INTO WONDERPARK SHOPPING CENTRE. OFFLOAD AND LOAD, RETURN BACK TO MAMELODI EAST (MAHUBE) TAXI RANK USING THE SAME ROUTE.

7.1.1.1 MAMELODI DENNEBOOM TAXI RANK (Origin), Daveyton Square (Daveyton Square) (Destination) -GPTSH(MALLDTA) 2113(1001KB1000P610195630)From Mahube Maxcity Taxi Rank turn left into M8 proceed to Hans Strydom (Solomon Mahlangu) M10 road load and offload, pass Vista University load and offload proceed to Nellmaphius load and offload proceed to Trade Centre Six Fountains load and offload , proceed turn left into Graham road M6 (Onbekend), proceed pass Silverlakes offload and turn into R25 load and offload , proceed pass Wellbekend Police Station load and offload, turn left into R50 Delmas road proceed and turn right into Hollfontein road proceed into Ethwathwa proceed into Esselen street load and offload, proceed into the Circle turn left and proceed into SquareTaxi Rank load and offload using the same route back to Mamelodi Maxcity Taxi Rank.

On return:From Square Mall Taxi Rank turn right into Esselen street straight to the Circle Jan Heald street proceed straight to Kingsway road and turn right into Pretoria R51, proceed straight into M44 Bronkhorspruit road and turn left into Pamona M32, proceed straight into R24 and turn right, proceed into R21 to N1 North, proceed into N4 East ramp, proceed into Watermeyer off ramp North, proceed straight into Watloo road over Masakhane Bridge into Tsamaya turn right into Denneboom Taxi Rank load and offload, proceed into Tsamaya turn right and proceed to Mahube Maxcity Taxi Rank, turn back using the same route to Daveyton Square Taxi Rank.

From Square Mall Taxi Rank turn right into Esselen street straight to the Circle Jan Heald street proceed straight to Kingsway road and turn right straight to Springs road R51 turn right into M44 Bronkhorspruit road, turn left into M32 Pamona road, proceed into R23 and proceed into R21 to N1 North, proceed into Stormvoel offramp, proceed and turn right into Stormvoel road, proceed into baviaanspoort and turn left and proceed turn right into Eastlynn Satelite Taxi rank load and offload, proceed into Stormvoel road proceed into Tsamaya road turn right into Denneboom Taxi Rank load and offload, proceed into Tsamaya and turn right, proceed to Mahube Maxcity Taxi Rank.

7.1.1.1 MAHUBE VALLEY (MAMELODI EAST) (Origin), CENTURION CBD MAIN TAXI RANK (Destination) -

GPTSH(MALLDTA)2114(1000PR1001U900195631)From Mahube Maxcity Taxi Rank turn left to Hans Strydjom Road proceed turn left into Hector Peterson Avenue proceed to Lusaka at Trafic Circle on Konyane Street offload and load and get back to Hector Peterson Road proceed into Hector Peterson Avenue proceed past Kgarara Avenue on the left proceed past Tepanyeko Avenue on the right proceed pick - up at corner at Tshukudu street next to Victory General Dealer proceed past Meetsee – A – Bophelo Primary School on the right proceed past Benjamin Seema street proceed past Maswanganye street proceed past Benjamin Seema street on the right proceed Shubane Street on the left past Napasadi Street on the right proceed past the clinic on the left past Ndwandwa Street on the right past Rev. Smith Street on the right turn left into Hans Strydjom proceed past Shilovane Street proceed past Mohwelere street / Hintercand Avenue and Vista University Campus on the right proceed past Hartherland Landfill Road on the left proceed past Nellmapuis on the right proceed past Alwyn street on the right proceed past Pretoria road (104) proceed and turn right into the N4 Pretoria highway past Gateway industrial park on the right proceed to Simon Vermooten drive off- ramp on the left past Rousseau road off - ramp on the left past Watermeyer street off -ramp on the left proceed past CSIR on the left and turn left into the (N1) Johannesburg proceed past the King highway bridge proceed past Meiring Nause (M6) off - ramp on the laft proceed past Lynnwood road off- ramp on the left past Garsfontein road bridge (M10) proceed past Rigel Avenue off-ramp on the left proceed past OR Tambo International Airport (21) proceed at (M18) Botha Avenue. From (N1) Johannesburg South proceed on (M18) Botha Avenue and turn right into Alexandra roads proceed past Jean Avenue proceed past Agri company offices on the right offload and load proceed and turn left into john Vooster Drive (M17) proceed past the engine garage on the right proceed past the highveld Spar shopping centre on the right offload and load proceed past Golf Estate on the left offload and load proceed past Golf Estate on the left offload and load past Damelin College on the right on the right and proceed past Nellmapius Raod and turn right into South downs Mall drop off and load proceed and back with John Vooster Drive (M17) to the CBD Taxi Rank, Centurion Drop Off. RETURN JOURNEY

Pick- up from the CBD Taxi Rank in Centurion turn right into Lechen Avenue and turn right into South Street past Continental Tyres and Tiger Wheel and tyre and turn right into Heuwel Street proceed and turn left into John Vooster Drive 0(M17) proceed past the Centurion gate Mall and turn left into (N1) Polokwane Highway and proceed in the same route in reverse and drop – off Lusaka at the Traffic Circle on Kenyana street.

7.1.1.1 MAHUBE VALLEY (MAMELODI EAST) (Origin), Akasia (Northern Pretoria) (Destination) -

GPTSH(MALLDTA)2012A1(1000PR1201GG00195633)From Mamelodi East Taxi Rank (Mahube) turn left into Tsamaya Drive proceed at Balebogeng turn right into Cross Street proceed turn left into Ledwaba street proceed turn left into Sibande street proceed turn left into Tsomo Street proceed at the Traffic Circle turn left into Shabangu Street proceed at Maseko temporary allocated Taxi Rank load and turn right into Pitje Street proceed at Traffic Circle turn left into Sekhukhune Street proceed at Traffic Circle turn left into Maphalla Street proceed at Traffic Circle load and turn left into Denneboom Drive proceed turn right at Stormvoel Road proceed turn right Jan Cotzee Street proceed at Spar Shopping Centre offload proceed at Baviaan Road turn right proceed turn left into Zambezi Drive using our original Road to Akasia and back.

7.1.1.1 DENNEBOOM/MAMELODI EAST TAXI RANK (Origin), DENNEBOOM/MAMELODI MAIN TAXI RANK (Destination) -

GPTSH(MALLDTA)2115(1001QA1001P900195634)Dennboom into Tsamaya road and turn left and proceed into Stormvoel road proceed and pass Eersterus load and offload and proceed straight to East Lynn load and offload and proceed into Traffic Circle turn right into Fry Street proceed and turn left into Benswart Street proceed into Cordonia street offload and load proceed into Waverley Mall load and offload turn left into Heritzog proceed into Frates road and turn left load and offload proceed into Benswart Street turn right load and offload proceed into Voortrekker road load and offload proceed into Lavender road pass Wonderboom Junction load and offload proceed into D. F. Malan Drive proceed into Mayville mall load and offload urn right Mansfield Ave proceed into Fred Nicholson Street load and offload proceed pass Eugen Marais Hospital load and offload proceed cross Voortrekker road load and offload turn right into Hendrick Verwoed Drive proceed and turn left into Benswart road load and offload proceed and turn left into Benswart road load and offload proceed into Drive proceed and turn left into Benswart road load and offload proceed into Fred Nicholson Street load and offload proceed pass Eugen Marais Hospital load and offload proceed cross Voortrekker road load and offload turn right into Hendrick Verwoed Drive proceed and turn left into Benswart road load and offload proceed and turn left into Benswart road load and offload proceed into Droceed into Droceed into Droceed into Droceed into Free Nicholson Street load and offload proceed pass EastLynn load and offload proceed into Benswart road load and offload proceed into Droceed into Droceed into Droceed into Benswart road load and offload proceed into Droceed into Droceed into Benswart road load and offload proceed into Droceed into Dro

- 7.1.1.1 Eerste Fabrieke (Eerste Fabrieke Station) (Origin), NELLMAPIUS MAIN TAXI RANK (Destination) -GPTSH(MALLDTA)2116(1000PP1001Q900195635)EERSTE FABRIEKE TAXI RANK TO LUSAKA VIA NELLMAPUIS From Eerste Fabrieke Taxi rank proceed turn left into Alwyn Street load and offload proceed into Traffic circle load and offload turn left into Hanstrydom road load and offload proceed turn right into Hatherley road load and offload proceed into Hatherley Cemetry and surrounding sections (Areas) load and offload turn and return back to Hanstrydom turn right proceed load and offload proceed turn right into Mohwelere Street load and offload proceed turn right to Hanstrydom proceed load and offload into Mahube Valley Maxcity proceed to StoffelPark load and offload return using the same route to Eerste Fabrieke Station.
- 7.1.1.1 DENNEBOOM STATION MAIN TAXI RANK (Origin), CENTURION CBD MAIN TAXI RANK (Destination) -GPTSH(MALLDTA)2117(1001MY1001U900195637)From DenneboomTaxi rank turn left into Tsamaya Road proceed at Masakhane Bridge ¡V turn left into Watloo road proceed and join Watermeyer road, turn right into N4 highway proceed and turn left into N1 Johannesburg highway ¡V proceed until John Vorster Drive offramp ¡V proceed until Lenchen Avenue North ¡V turn right and turn left into Centurion Taxi Rank and return (Back to Denneboom) turn into South street and turn left into Hendrick Verwoed (R25)street change into John Vorster drive Witbank and proceed / turn left into Watermeyer road ¡V change into Watloo road and turn left into Zasm road into Denneboom Taxi Rank. fæ ALTENATIVE ROAD FROM DENNEBOOM TO CENTURION TAXI RANK

From Denneboom Taxi rank turn left to Tsamaya road, proceed straight to Sternvoort Road _iV turn left into Petrolium road, proceed, turn right to Watloo Road, turn left into Pretoria Road proceed and turn right into Hans Strydjom road _iV proceed straight and join Delmas road join Littleton road _iV turn right into Centurion Taxi rank _iV offload and load turn right into Botha street, again go back to Denneboom Taxi Rank in Mamelodi using the same route. fæ ALTENATIVE ROAD FROM CENTURION TO DENNEBOOM TAXI RANK

Turn left into Botha Ave, proceed turn right into M10, left into Sunderland Ridge, proceed to M10 Garsfontein, proceed pass R21, proceed pass M29 proceed pass M57, proceed pass M50 Delmas Road, proceed pass M33 into Lynwood Ridge, proceed pass M30 into Menlyn proceed pass Gildah Street proceed pass S. T. Barnard Road proceed pass M11 Atterbury Road proceed pass M6 Onbekend Road, proceed pass Silverlake, proceed to Circle pass over N4 Witbank Highway turn into Pretoria Road, proceed turn left into Simon Vermoeten Road ¡V proceed into Watlooo Road and turn into right into Tsamaya Road into Denneboom Taxi Rank.

 1) AOGPGP0121170 2) ND TAU 5212015557081
 3) 6353 SECTION R, MAMELODI WEST, TSHWANE, 0122 MAMELODI AMALGAMATED TAXI ASSOCIATION

 4) not available
 New OL
 5) 1 x 15 (Seating)

 6)
 Gazette Number:
 GPGTSHW827 (07 Apr 2017)

7.1.) Proposed List of Routes

7.1.1.) Minibus taxi-type service

7.1.1.1. DENNEBOOM/MAMELODI EAST TAXI RANK (Origin), WOODLOANDS/MORELETA EAST TEMPORARY ALLOCATED TAXI RANK (Destination) - GPTSHMATA1923(1001MY1205MW00052116)FROM DENNEBOOM/MAMELODI EAST TAXI RANK LOAD, PROCEED AND JOIN MASAKHANE ROAD, TURN LEFT INTO SIMON VER MOOTEN ROAD DROP OFF AND LOAD, PROCEED AND TURN LEFT INTO OLD PRETORIA ROAD DROP OFF AND LOAD, PROCEED TURN RIGHT INTO LIBERTAS ROAD DROP OFF AND LOAD, PROCEED TURN LEFT INTO STELLENBERG AVENUE DROP OFF AND LOAD, PROCEED AND TURN RIGHT INTO HANS STRYDOM ROAD DROP OFF AND LOAD, PROCEED AND TURN LEFT INTO OLYMPUS DRIVE DROP OFF AND LOAD, PROCEED AND JOIN DEVILLE BOIS MARVIL DRIVE DROP OFF AND LOAD, PROCEED AND PROCEED AND TURN RIGHT UPTO OLIVEWOOD CENTRE DROP OFF AND LOAD, PROCEED STRAIGHT UPTO ELARDUS PARK SHOPPING CENTRE DROP OFF AND LOAD.

RETURN BACK THE SAME ROUTE, DROP OFF AND LOAD.

7.1.1.2. DENNEBOOM/MAMELODI EAST TAXI RANK (Origin), ONBEKEND/WELBEKEND TEMPORARY ALLOCATED TAXI RANK (Destination) - GPTSHMATA1924(1001MY1205UD00052118)FROM DENNEBOOM/MAMELODI EAST TAXI RANK LOAD, PROCEED AND JOIN MASAKHANE ROAD, PROCEED AND JOIN SIMON VER MOOTEN ROAD DROP

OFF AND LOAD, PROCEED AND TURN LEFT INTO LYWOOD ROAD DROP OFF AND LOAD, PROCEED AND TURN RIGHT INTO HANS STRYDOM ROAD DROP OFF AND LOAD, PROCEED AND TURN LEFT INTO GARSFONTEIN ROAD DROP OFF AND LOAD, PROCEED AND PASS PRETORIA EAST HOSPITAL DROP OFF AND LOAD, PASS WOODLANDS BOULEVARD, MOOIKLOOF, RIETFONTIEN, GROOTFONTEIN, TIERPOORT, PROCEED AND TURN LEFT INTO R25 TO BRONKHORSPRUIT, PROCEED AND TURN LEFT INTO M6(LYNWOOD ROAD) DROP OFF AND LOAD.

RETURN BACK THE SAME ROUTE, DROP OFF AND LOAD.

7.1.1.3. DENNEBOOM/MAMELODI EAST TAXI RANK (Origin), WATERKLOOF VIA LYNWOOD ROAD (BROOKLYN SHOPPING CENTRE) (Destination) - GPTSHMATA1918(1001MY1205O400052098)FROM DENNEBOOM/MAMELODI EAST TAXI RANK LOAD, PROCEED INTO MASAKHANE ROAD, PROCEED AND JOIN WATLOO ROAD, PROCEED AND JOIN WATER MEYER ROAD DROP OFF AND LOAD, PROCEED AND JOIN LYNBURG STREET DROP OFF AND LOAD, PROCEED AND TURN LEFT INTO GLENWOOD ROAD DROP OFF AND LOAD, TURN RIGHT INTO LYNWOOD ROAD DROP OFF AND LOAD, PROCEED STRAIGHT AND TURN LEFT INTO DUNCAN ROAD DROP OFF AND LOAD, TURN LEFT INTO CROWN STREET DROP OFF AND LOAD, PROCEED AND TURN RIGHT INTO BROOKLYN SHOPPING CENTRE DROP OFF AND LOAD.

RETURN BACK THE SAME ROUTE, DROP OFF AND LOAD.

7.1.1.4. DENNEBOOM/MAMELODI EAST TAXI RANK (Origin), ERASMUS KLOOF TAXI RANK (Destination) -GPTSHMATA1919(1001MY10011Q00052099)FROM DENNEBOOM/MAMELODI EAST TAXI RANK LOAD, PROCEED INTO MASAKHANE ROAD, TURN LEFT INTO SIMON VER MOOTEN ROAD DROP OFF AND LOAD, PROCEED STRAIGHT AND TURN LEFT INTO LYNWOOD ROAD DROP OFF AND LOAD, TURN RIGHT INTO HANS STRYDOM ROAD DROP OFF AND LOAD, PROCEED AND TURN LEFT INTO DELFY STREET DROP OFF AND LOAD, PROCEED AND TURN RIGHT INTO RUBEN STEIN ROAD DROP OFF AND LOAD, PROCEED STRAIGHT INTO ERASMUS KLOOF TAXI RANK DROP OFF AND LOAD.

RETURN BACK THE SAME ROUTE, AND DROPPING OFF AND LOAD.

7.1.1.5. DENNEBOOM/MAMELODI EAST TAXI RANK (Origin), SILVERLAKE TEMORARY ALLOCATED TAXI RANK (Destination) - GPTSHMATA1920(1001MY1000MM00052112)FROM DENNEBOOM/MAMELODI EAST TAXI RANK LOAD, PROCEED AND JOIN MASAKHANE ROAD, PROCEED AND JOIN SIMON VER MOOTEN ROAD DROP OFF AND LOAD, PROCEED AND TURN LEFT INTO LYNWOOD ROAD DROP OFF AND LOAD, PROCEED AND PASS HANSDRIJDOM ROAD, PROCEED STRAIGHT INTO SILVERLAKE TEMPORARY ALLOCATED TAXI RANK DROP OFF AND LOAD.

RETURN

FROM SILVERLAKE TEMPORARY ALLOCATED TAXI RANK LOAD, PROCEED AND JOIN LYNWOOD ROAD, PROCEED STRAIGHT AND TURN RIGHT INTO SIMON VER MOOTEN ROAD DROP OFF AND LOAD, PROCEED AND JOIN ZASAM STREET DROP OFF AND LOAD, PROCEED AND TURN RIGHT INTO MASAKHANE ROAD, PROCEED INTO DENNEBOOM/MAMELODI EAST TAXI RANK.

7.1.1.6. DENNEBOOM/MAMELODI EAST TAXI RANK (Origin), SILVERLAKE TEMORARY ALLOCATED TAXI RANK (Destination) - GPTSHMATA1920A1(1001MY1000MM00052113)FROM DENNEBOOM/MAMELODI EAST TAXI RANK LOAD, PROCEED INTO MASAKHANE ROAD, PROCEED AND JOIN SIMON VER MOOTEN ROAD DROP OFF AND LOAD, PROCEED AND TURN LEFT INTO OLD PRETORIA ROAD DROP OFF AND LOAD, PROCEED AND TURN RIGHT INTO LIBERTAS ROAD DROP OFF AND LOAD, PROCEED AND TURN LEFT INTO STELLENBERG ROAD DROP OFF AND LOAD, PROCEED AND PASS HANSDRIJDOM ROAD, PROCEED INTO TRADE CENTRE DROP OFF AND LOAD.

RETURN BACK THE SAME ROUTE, DROP OFF AND LOAD.

7.1.1.7. DENNEBOOM/MAMELODI EAST TAXI RANK (Origin), CONSTANTIA PARK TEMPORARY ALLOCATED TAXI RANK (Destination) - GPTSHMATA1921(1001MY1205OE00052114)FROM DENNEBOOM/MAMELODI EAST TAXI RANK LOAD, PROCEED AND JOIN MASAKHANE ROAD, PROCEED AND JOIN SIMON VER MOOTEN ROAD DROP OFF AND LOAD, PROCEED AND TURN RIGHT INTO LYNWOOD ROAD DROP OFF AND LOAD, PROCEED AND TURN LEFT INTO GENERAL LOUIS BOTHA AVENUE DROP OFF AND LOAD, PROCEED STRAIGHT AND TURN LEFT INTO ATTER BURY ROAD DROP OFF AND LOAD, PROCEED TURN RIGHT INTO WINDSOR DRIVE DROP OFF AND LOAD, PROCEED AND TURN RIGHT INTO JAQUELINE STREET DROP OFF AND LOAD, PROCEED TURN LEFT INTO SERENE STREET DROP OFF AND LOAD, PROCEED AND TURN LEFT INTO SERENE STREET DROP OFF AND LOAD, PROCEED AND TURN LEFT INTO ISIE SMUTS STREET DROP OFF AND LOAD, PROCEED AND TURN LEFT INTO DUVERNOY STREET DROP OFF AND LOAD, PROCEED STRAIGHT INTO CONSTANTIA PARK TEMPORARY ALLOCATED TAXI RANK DROP OFF AND LOAD.

RETURN BACK THE SAME ROUTE, DROP OFF AND LOAD.

7.1.1.8. DENNEBOOM/MAMELODI EAST TAXI RANK (Origin), ELARDUSPARK VIA MORELETA PARK TEMPORARY ALLOCATED TAXI RANK (Destination) - GPTSHMATA1922(1001MY1205MT00052115)FROM DENNEBOOM/MAMELODI EAST TAXI RANK LOAD, PROCEED AND JOIN MASAKHANE ROAD, PROCEED AND JOIN WATLOO ROAD, PROCEED AND JOIN WATER MEYER STREET DROP OFF AND LOAD, PROCEED AND TURN RIGHT INTO CUSSONIA STREET DROP OFF AND LOAD, PROCEED AND TURN LEFT INTO MEIRING NAUDE STREET DROP OFF AND LOAD, PROCEED AND CROSS LYNWOOD ROAD, PROCEED STRAIGHT INTO N1 SOUTH, PROCEED STRIAGHT AND TURN LEFT INTO DELMAS OFF RAMP, TURN RIGHT INTO ELARDUS PARK SHOPPING CENTRE DROP OFF AND LOAD.

RETURN BACK THE SAME ROUTE, DROP OFF AND LOAD.

7.1.1.9. DENNEBOOM STATION MAIN TAXI RANK (Origin), PRETORIA BLOED STREET MAIN TAXI RANK (Destination) -GPTSHMATA1901(1001MY1001OL00052037)FROM DENNEBOOM/MAMELODI EAST TAXI RANK, LOAD, TURN LEFT INTO TSAMAYA ROAD,PROCEED TO WATLOO ROAD, TURN RIGHT INTO OLD PRETORIA ROAD, PROCEED INTO CHURCH STREET, PROCEED AND TURN LEFT INTO PRINSLOO STREET,TURN RIGHT INTO PRETORIUS STREET, TURN RIGHT INTO VANDER WALT STREET, PROCEED AND TURN RIGHT INTO BLOED STREET TAXI RANK, OFFLOAD AND LOAD. OFFLOAD AND LOAD ALL THE WAY.

RETURN ROUTE:

FROM BLOED STREET MAIN TAXI RANK, LOAD, TURN RIGHT INTO PRINSLOO STREET, PROCEED AND TURN LEFT INTO VERMELEUN STREET, PROCEED INTO CHURCH STREET, PROCEED TO OLD PRETORIA ROAD, PROCEED AND TURN LEFT INTO WATLOO ROAD, TURN INTO ZASM STREET, TURN INTO MASAKHANE ROAD, PROCEED AND ENTER DENNEBOOM/ MAMELODI EAST TAXI RANK, OFFLOAD AND LOAD ALL THE WAY.

7.1.1.1 DENNEBOOM\MAMELODI MAIN TAXI RANK (Origin), PRETORIA CBD (Destination) -GPTSHMATA1901A1(1001MY1001OL00052038)ALTERNATIVE 1. FROM DENNEBOOM STATION MAIN TAXI RANK, PROCEED AND JOIN PRETORIUS STREET, COLBAYN, PROCEED AND TURN LEFT INTO HEMILTON ROAD, TURN RIGHT IN EASLYN STREET, PROCEED TO SUNNYSIDE, JOIN SKINNER STREET, TURN RIGHT VAN DER WALT STRET, PROCEED INTO BLOED STREET, PROCEED TO BLOED STREET MAIN TAXI RANK, OFFLOAD ONLY,

RETURN ROUTE:

FROM BLOED STREET MAIN TAXI RANK, TURN RIGHT INTO BOOM STREET, TURN RIGHT INTO PRINSLOO STREET, LOAD, PROCEED AND TURN LEFT INTO SCHOEMAN STREET, PROCEED STRAIGHT INTO N4 EAST, TURN LEFT INTO WATERMEYER STREET, PROCEED STRAIGHT INTO WATLOO ROAD, PROCEED AND TURN LEFT INTO ZASM STREET, PROCEED AND TURN RIGHT INTO MASAKHANE STREET, PROCEED AND ENTER DENNEBOOM STATION MAIN TAXI RANK. OFFLOAD AND LOAD.

7.1.1.1 DENNEBOOM STATION MAIN TAXI RANK (Origin), BOSMAN STATION TAXI RANK (Destination) -GPTSHMATA1902(1001MY1001K100052041)FROM DENNEBOOM STATION MAIN TAXI RANK, LOAD, PROCEED STRAIGHT INTO MASAKHANE ROAD, PROCEED STRAIGHT INTO WATLOO ROAD, PROCEED STRAIGHT INTO WATERMEYER ROAD, PROCEED AND TURN RIGHT INTO N4 WEST, PROCEED STRAIGHT INTO PRETORIUS STREET, PROCEED AND TURN LEFT INTO GORDON ROAD, LOAD AND OFFLOAD, PROCEED AND TURN RIGHT INTO DUNCAN STREET, OFFLOAD ONLY, PROCEED AND TURN RIGHT INTO LYNWOOD ROAD, LOAD AND OFFLOAD, PROCEED AND TURN RIGHT INTO PARK STREET, OFFLOAD, PROCEED AND PASS LOFTUS STADIUM, PROCEED AND TURN LEFT INTO ANDRIES STREET OFFLOAD PROCEED AND TURN RIGHT INTO BOSMAN STATION MAIN TAXI RANK, LOAD AND OFFLOAD.

RETURN USING SAME ROUTE:

7.1.1.1 DENNEBOOM/MAMELODI EAST TAXI RANK (Origin), MARABASTAD VIA GEZINA/SOUTPAN/CHAMBELIN (Destination) - GPTSHMATA1903(1001MY1001IF00052042)(A) FROM DENNEBOOM TAXI RANK, LOAD, TURN LEFT INTO TSAMAYA ROAD, PROCEED TO STORMVEOL ROAD, PROCEED TO MICHAEL BRINK STREET, TURN LEFT INTO D.F. MALAN, TURN RIGHT INTO H.F VERWOED DRIVE, PROCEED AND TURN RIGHT INTO DR SALVAGE ROAD, PROCEED TURN LEFT INTO BLOED STREET, PROCEED TURN RIGHT INTO JERUSALEM STREET, PROCEED AND ENTER JERUSALEM TAXI RANK, OFFLOAD AND LOAD ALL THE WAY.

RETURN ROUTE:

FROM JERUSALEM TAXI RANK, LOAD, PROCEED TO BOOM STREET, PROCEED AND TURN LEFT INTO DR SALVAGE STREET, PROCEED AND TURN LEFT INTO VOORTREKKER ROAD, PROCEED TURN RIGHT INTO FREDERIKA STREET, PROCEED AND STURN RIGHT INTO FRATES STREET, PROCED AND TURN LEFT INTO MICHAEL BRIK, PROCEED TO STORMVOEL ROAD, PROCEED AND TURN RIGHT INTO MASAKHANE ROAD, PROCEED AND TURN RIGHT INTO ZASM STREET, TURN RIGHT INTO MASAKHANE STREET, PROCEED AND ENTER DENNEBOOM TAXI RANK, OFFLOAD AND LOAD ALL THE WAY. 7.1.1.1 DENNEBOOM/MAMELODI EAST TAXI RANK (Origin), MARABASTAD VIA GEZINA/SOUTPAN/CHAMBELIN (Destination) - GPTSHMATA1903A1(1001MY1001IF00052044)FROM DENNEBOOM TAXI RANK, LOAD, TURN LEFT INTO TSAMAYA ROAD, PROCEED TO STORMVOEL, PROCEED AND TURN LEFT INTO SOUTPAN ROAD, PROCEED TO BLOED STREET, OFFLOAD ONLY, TURN RIGHT INTO JERUSALEM STREET, PROCEED AND ENTER JERUSALEM TAXI RANK, OFFLOAD AND LOAD ALL THE WAY.

RETURN ROUTE:

FROM JERUSALEM TAXI RANK, LOAD, TURN RIGHT INTO BOOM STREET, PROCEED TO DR SALVAGE, PROCEED TO SOUTPAN ROAD, PROCEED AND TURN LEFT INTO SOUTPAN, PROCEED INTO MICHAEL BRINK, PROCEED TO STORMVOEL, PROCEED TO MASAKHANE ROAD, PROCEED AND TURN RIGHT INTO ZASM STREET, TURN RIGHT INTO MASAKHANE STREET, PROCEED AND ENTER DENNEBOOM TAXI RANK, OFFLOAD AND LOAD ALL THE WAY.

7.1.1.1 DENNEBOOM/MAMELODI EAST TAXI RANK (Origin), MARABASTAD VIA GEZINA/SOUTPAN/CHAMBELIN (Destination) - GPTSHMATA1903A2(1001MY1001IF00052045)FROM DENNEBOOM TAXI RANK, TURN RIGHT INTO TSAMAYA ROAD, PROCEED TO STORMVOEL ROAD,PROCEED TO MICHAEL BRINK, TURN LEFT INTO CHAMBERLIAN ROAD, PROCEED TURN RIGHT INTO SOUTPAN ROAD,PROCEED TO BLOED STREET, OFFLOAD ONLY, TURN RIGHT INTO JERUSALEM STREET, PROCEED AND ENTER JERUSALEM TAXI RANK, OFFLOAD AND LOAD ALL THE WAY.

RETURN ROUTE:

FROM JERUSALEM TAXI RANK, LOAD, TURN RIGHT INTO BOOM STREET, PROCEED TO DR SALVAGE, PROCEED TO SOUTPAN ROAD, PROCEED AND TURN LEFT INTO SOUTPAN, PROCEED TO STORMVOEL, PROCEED TO MASAKHANE ROAD, PROCEED AND TURN RIGHT INTO ZASM STREET, TURN RIGHT INTO MASAKHANE STREET, PROCEED AND ENTER DENNEBOOM TAXI RANK, OFFLOAD AND LOAD ALL THE WAY

7.1.1.1 DENNEBOOM/MAMELODI EAST TAXI RANK (Origin), MARABASTAD VIA GEZINA/SOUTPAN/CHAMBELIN (Destination) - GPTSHMATA1903A3(1001MY1001IF00052051)FROM MAMELODI EAST TAXI RANK, LOAD, TURN LEFT INTO TSAMAYA ROAD, TURN RIGHT INTO CROSS ROAD, PROCEED INTO LEDWABA STREET, PROCEED INTO SIBANDA STREET, TURN RIGHT INTO TSAMAYA ROAD, PASS DENNEBOOM TAXI RANK, PROCEED TO STORMVEOL ROAD, PROCEED TO MICHAEL BRINK STREET, TURN LEFT INTO D.F. MALAN, TURN RIGHT INTO H.F VERWOED DRIVE, PROCEED AND TURN RIGHT INTO DR SALVAGE ROAD, PROCEED TURN LEFT INTO BLOED STREET, PROCEED TURN RIGHT INTO JERUSALEM STREET, PROCEED AND ENTER JERUSALEM TAXI RANK, OFFLOAD AND LOAD ALL THE WAY.

RETURN ROUTE:

FROM JERUSALEM TAXI RANK, LOAD, PROCEED TO BOOM STREET, PROCEED AND TURN LEFT INTO DR SALVAGE STREET, PROCEED AND TURN LEFT INTO VOORTREKKER ROAD, PROCEED TURN RIGHT INTO FREDERIKA STREET, PROCEED AND TURN RIGHT INTO FRATES STREET, PROCEED AND TURN LEFT INTO MICHAEL BRINK, PROCEED TO STORMVOEL ROAD, PROCEED AND TURN RIGHT INTO MASAKHANE ROAD, PROCEED INTO TSAMAYA ROAD, TURN LEFT INTO SIBANDA STREET, TURN RIGHT INTO LEDWABA STREET, PROCEED INTO CROSS ROAD, PROCEED AND TURN LEFT INTO TSAMAYA ROAD, PROCEED AND ENTER MAMELODI EAST TAXI RANK, OFFLOAD AND ALL THE WAY.

7.1.1.1 DENNEBOOM/MAMELODI EAST TAXI RANK (Origin), MARABASTAD VIA GEZINA/SOUTPAN/CHAMBELIN (Destination) - GPTSHMATA1903A4(1001MY1001IF00052052)FROM MAMELODI EAST TAXI RANK, LOAD, TURN LEFT INTO TSAMAYA ROAD, TURN RIGHT INTO CROSS ROAD, PROCEED INTO LEDWABA STREET, PROCEED INTO SIBANDA STREET, TURN RIGHT INTO TSAMAYA ROAD, PASS DENNEBOOM TAXI RANK, PROCEED TO STORMVEOL ROAD, TURN LEFT INTO SOUTPAN ROAD, PROCEED TO DR SALVAGE ROAD, PROCEED STRAIGHT INTO BLOED STREET, OFFLOAD AND LOAD, PROCEED AND TURN RIGHT INTO JERUSALEM STREET, PROCEED AND ENTER MARABASTAD MAIN TAXI RANK, OFFLOAD AND LOAD.

RETURN USING SAME ROUTE

7.1.1.1 NELLMAPIUS TAXI RANK (Origin), MARABASTAD\JERUSELEM TAXI RANK (Destination) -GPTSHMATA1904(1000PO1001IF00052069)FROM NELLMAPIUS TOWNSHIP MAIN TAXI RANK, LOAD, PROCEED TO ALWYN STREET, TURN RIGHT INTO OLD PRETORIA STREET,TURN RIGHT INTO HANS STRYDOM, TURN RIGHT INTO N4 WEST,PROCEED TO PRETORIUS STREET, PROCEED AND TURN RIGHT INTO BOSMAN STREET,PROCEED TURN LEFT INTO BLOEDSTREET, PROCEED TURN RIGHT INTO JERUSALEM STREET, PROCEED AND ENTER JERUSALEM TAXI RANK, OFFLOAD AND LOAD.

RETURN ROUTE:

FROM JERUSALEM TAXI RANK, LOAD, PROCEED TO BOOM STREET, PROCEED AND TURN RIGHTY INTO ANDRIES STREET, PROCEED AND TUR NLEFT INTO SCHOEMAN STREET, PROCEED TO N2 EAST, PROCEED, TURN HANS STRYDOM STREET, PROCEED AN D TURN LEFT INTO OLD PRETORIA ROAD, PROCEED AND

TURN ALWYN STREET, PROCEED AND ENTER NELLMAPIUS TOWN, OFFLAOD AND LOAD ALL THE WAY.

7.1.1.1 NELLMAPIUS MAIN TAXI RANK (Origin), PRINSLOO TEMPORARY ALLOCATED TAXI RANK (Destination) -GPTSHMATA1905(1000PN1000LT00052070)FROM NELLMAPIUS MAIN TAXI RANK, LOAD, PROCEED TO ALWYN STREET, TURN RIGHT INTO OLD PRETORIA ROAD, PROCEED TO CHURCH STREET, PROCEED AND TUR NLEFT IJNTO PRINSLOO STREET, TURN RIGHT INTO PRETORIA STREET, PROCEED AND TURN RIGHT INTO VANDERWALT STREET, PROCEED TO BLOED TAXI RANK, OFFLOAD, PROCEED AND TURN RIGHT INTO BOOM STREET, PROCEED INTO PRINSLOO STREET, AND ENTER PRINSLOO STREET TEMPORARY RANK, OFFLOAD AND LOAD ALL THE WAY.

RETURN ROUTE:

FROM PRINSLOO STREET TEMPORARY TAXI RANK, LOAD, PROCEED AND TURN LEFT INTO CHURCH STREET, PROCEED TO OLD PRETORIA ROAD, PROCEED AND TURN LEFT INTO ALWYN STREET, AND ENTER NELLMAPIUS TAXI RANK, OFFLOAD AND LOAD ALL THE WAY.

7.1.1.1 NELLMAPIUS MAIN TAXI RANK (Origin), BOSMAN STATION TAXI RANK (Destination) -

GPTSHMATA1906(1000PN10012J00052071)FROM NELLMAPIUS TAXI RÀNK, LOAD, PROCEED TO ALWYN STREET, TURN LEFT INTO LESEDI STREET, PROCEED TO OLD PRETORIA ROAD, TURN LEFT INTO SIMON VERMOTEN, PROCEED AND TURN RIGHT INTO N4, PROCEED TO PRETORIUS STREET, TURN LEFT INTO PAUL KRUGER STREET,TURN RIGHT INTO SCHIDING STREET,PROCEED TO BOSMAN STATION, OFFLOAD,

RETURN BY TURNING RIGHT INTO JACOB MAREE STREET, TURN RIGHT INTO SCHOEMAN STREET, BACK INTO N4 EAST, PROCEED TURN LEFT INTO SIMON VERMOTEN, PROCEED AND TURN RIGHT INTO OLD PRETORIA ROAD, PROCEED AND ENTER NELLMAPIUS TAXI RANK, OFFLOAD AND LOAD ALL THE WAY.

7.1.1.2 NELLMAPIUS MAIN TAXI RANK (Origin), PRETORIA BLOED STREET MAIN TAXI RANK (Destination) -GPTSHMATA1907(1000PN10010L00052072)FROM NELLMIPIUS TAXI RANK, LOAD, PROCEED INTO ALWYN STREET, TURN RIGHT INTO OLD PRETORIA ROAD, PROCEED AND TURN LEFT INTO WATERMEYER ROAD, PROCEED AND TURN RIGHT INTO N4 WEST, PROCEED TO PRETORIA STREET, PROCEED AND TURN RIGHT INTO BEATRICE STREET, PROCEEDAND TURN LEFT INTO DR SALVAGE ROAD, PROCEED TO BLOED STREET, OFFLOAD AND LOAD ALL THE WAY.

RETURN ROUTE:

FROM BLOED STREET, LOAD, TURN RIGHT INTO BOOM STREET, PROCEED AND TURN RIGHT INTO PRINSLOO STREET, PROCEED AND TURN RIGHT INOT PRINSLOO STREET, PROCEED AND TURN LEFT INTO WATERMEYER ROAD, PROCEED AND TURN RIGHT INTO PRETORIA ROAD, PROCEED AND TURN LEFT INTO ALWYN STREET, PROCEED AND ENTER NELLMAPIUS TAXI RANK, OFFLOAD AND LOAD ALL THE WAY.

7.1.1.2 NELLMAPIUS MAIN TAXI RANK (Origin), PRETORIA BLOED STREET MAIN TAXI RANK (Destination) -GPTSHMATA1907A1(1000PN10010L00052073)FROM NELLMIPIUS TAXI RANK, LOAD, PROCEED ALWYN STREET, TURN RIGHT INTO OLD PRETORIA ROAD, PROCEED TRURN RIGHT INTO SILVERTON OAKLAND ROAD, PROCEED TO STORMVOEL ROAD, PROCEED TO MICHAEL BRINK ROAD, PROCEED AND TURN LEFT INTO H.F. VERWOED DRIVE, PROCEED AND TURN RIGHT INTO DOCTOR SAVAGE ROAD, PROCEDD TO BLOED STREET RANK OFFLOAD AND LOAD ALL THE WAY.

RETURN ROUTE:

FROM BLOED STREET TAXI RANK, TURN RIGHT INTO BOOM STREET, PROCEED TO DR SALVAGE ROAD, TURN LEFT INOT VOORTREKKER ROAD, PROCEED TURN RIGHT INTO FREDERIKA STREET, PROCEED AND TURN RIGHT INTO FRATES DRIVE, TURN LEFT INTO MICHAEL BRINK STREET, PROCEED TO STORMVOEL ROAD, PROCEED AND TURN RIGHT INTO SILVERTON AUCKLAND ROAD, PROCEED AND TURN RIGHT INTO PRETORIA ROAD, PROCEED AND TURN LEFT INTO ALWYN ROAD, PROCEED AND ENTER NELLMAPIUS TAXI RANK, OFFLOAD AND LOAD ALL THE WAY.

7.1.1.2 DENNEBOOM STATION MAIN TAXI RANK (Origin), BUFFERZONE/IKAGENG/PHOMOLONG/MAMELODI EXTENSION 6 TEMPORARY ALLOCATED TAXI RANK (Destination) -GPTSHMATA1908(1001MY1000GX00052074)FROM DENNEBOOM STATION MAIN TAXI RANK, LOAD, TURN RIGHT INTO TSAMAYA ROAD PROCEED INTO SERAPENG STREET, PASS MAMELODI DAY HOSPITAL PROCEED ,TURN LEFT INTO MOTIMALENYORA STREET, DROP OFF AND LOAD,PROCEED AND TURN RIGHT INTO POLOMETSI STREET, DROP OFF AND LOAD,TURN RIGHT INTO MOLOKOLOKO STREET DROP OFF AND LOAD ,PROCEED TURN RIGHT INTO HINTER LAND DRIVE,PROCEED AND PASS HANS STRYDOM ROAD, DROP OFF AND LOAD,PROCEED AND CHANGE INTO MOHWELERENG STREET PROCEED UP TO HANS STRYDOM ROAD DROP OFF AND LOAD.

RETURN BACK USING THE SAME ROUTES LOAD.

7.1.1.2 DENNEBOOM STATION MAIN TAXI RANK (Origin), SHELL GARAGE\PHOMOLONG\EXT 6 TEMPORARY ALLOCATED TAXI RANK (Destination) - GPTSHMATA1909(1001MY1000GX00052075)FROM DENNEBOOM STATION MAIN TAXI RANK, LOAD, TURN RIGHT INTO TSAMAYA ROAD PROCEED AND TURN RIGHT INTO HINTER LAND DRIVE PROCEED AND PASS HANS STRYDOM ROAD, DROP OFF AND LOAD,PROCEED AND CHANGE INTO MOHWELERENG STREET PROCEED UP TO HANS STRYDOM ROAD DROP OFF AND LOAD.

RETURN1:

FROM MAHWELERENG TURN LEFT INTO HANS STRYDOM ROAD, PROCEED TURN RIGHT INTO HINTER LAND DRIVE, PROCEED TURN LEFT INTO TSAMAYA ROAD PROCEED TURN LEFT INTO DENNEBOOM MAIN TAXI RANK, DROP OFF AND LOAD.

- 7.1.1.2 DENNEBOOM STATION MAIN TAXI RANK (Origin), LION BRIDGE\MOTIMALENYORA\EXT 4 TEMPORARY ALLOCATED TAXI RANK (Destination) - GPTSHMATA1910(1001MY1001MY00052076)FROM DENNEBOOM STATION MAIN TAXI RANK .TURN RIGHT INTO TSAMAYA ROAD PROCEED AND TURN RIGHT INTO PHIRI STREET PROCEED TURN LEFT INTO HINTER LAND DRIVE PROCEED AND TURN LEFT INTO BROADWAY DRIVE ,PROCEED AND JOIN PHATUDI STREET,PROCEED TURN LEFT INTO TSAMAYA ROAD ,PROCEED NAD TURN LEFT INTO THE DENNEBOOM MAIN TAXI RANK.DROP OFF AND LOAD.
- 7.1.1.2 DENNEBOOM STATION MAIN TAXI RANK (Origin), PHASE 5\RDP\LUSAKA\EXT1\EXT 5 TEMPORARY ALLOACTED TAXI RANK (Destination) - GPTSHMATA1911(1001MY1205RN00052079)FROM DENNEBOOM STATION MAIN TAXI RANK .TURN RIGHT INTO TSAMAYA ROAD PROCEED AND TURN RIGHT INTO SHILOBANE STREET DROP OFF AND LOAD,PROCEED TURN LEFT INTO HANS STRYDOM ROAD,PROCEED AND TURN RIGHT INTO HECTOR PIETERSON DRIVE DROP OFF AND LOAD.

RETURN BACK USING THE SAME ROUTES.

- 7.1.1.2 DENNEBOOM STATION MAIN TAXI RANK (Origin), MAHUBE\EXT10\EXT17 TEMPORARY ALLOCATED TAXI RANK (Destination) GPTSHMATA1912(1001MY1000NP00052081)FROM DENNEBOOM STATION MAIN TAXI RANK .TURN RIGHT INTO TSAMAYA ROAD PROCEED AND TURN RIGHT INTO MALULEKE STREET, JOIN HANS STRYDOM,TURN LEFT IN TSAMAYA ROAD PROCEED AND TURN LEFT INTO DENNEBOOM STATION MAIN TAXI RANK.
- 7.1.1.2 DENNEBOOM STATION MAIN TAXI RANK (Origin), SANDS\MASEKO TEMPORARY ALLOCATED TAXI RANK (Destination) - GPTSHMATA1913(1001MY138EEQ00052086)FROM DENNEBOOM STATION MAIN TAXI RANK .TURN RIGHT INTO TSAMAYA ROAD PROCEED AND TURN LEFT INTO DR REBEIRO DRIVE, TURN RIGHT INTO SHABANGU STREET, AND PROCEED PASS MASEKO SHOPPING CENTRE, PROCEED AND JOIN TSOMO STREET, TURN LEFT INTO SIBANDA STREET, DROP OFF AND LOAD PROCEED TO WATERKLOOF STREET.THEN JOIN TSAMAYA ROAD, DROP OFF AND LOAD, THE PROCEED TO DENNEBOOM STATION MAIN TAXI RANK,

RETURN BACK USING THE SAME ROUTES.

7.1.1.2 DENNEBOOM STATION MAIN TAXI RANK (Origin), SANDS\KUBONE TEMPORARY ALLOCATED TAXI RANK (Destination) - GPTSHMATA1914(1001MY138AP600052094)FROM DENNEBOOM STATION MAIN TAXI RANK .TURN LEFT INTO TSAMAYA ROAD ,TURN RIGHT INTO MAKHUBELA STREET,DROP OFF AND LOAD ,JOIN KUBONE STREET,PROCEED INTO H.M PITJE STREET,TURN LEFT INTO TSOMO STREET DROP OFF AND LOAD,PROCEED TO BALEBOGENG CENTRE,DROP OFF AND LOAD.

RETURN BACK USING THE SAME ROUTES.

7.1.1.2 DENNEBOOM STATION MAIN TAXI RANK (Origin), NEW ROAD\B3 TEMPORARY ALLOCATED TAXI RANK (Destination) - GPTSHMATA1915(1001MY13743Y00052095)FROM DENNEBOOM STATION MAIN TAXI RANK LOAD, TURN LEFT INTO TSAMAYA ROAD, TURN RIGHT INTO MAKHUBELA STREET, DROP OFF AND LOAD,TURN LEFT INTO SHABANGU STREET, DROP OFF AND LOAD, TURN RIGHT INTO SIBANDA STREET, DROP OFF AND LOAD, PROCEED AND TURN RIGHT INTO MASEHLE STREET, DROP OFF AND LOAD, TURN RIGHT INTO KUBONE STREET, DROP OFF AND LOAD,

RETURN

FROM KUBONE STREET, PROCEED INTO MAKHUBELA STREET, DROP OFF AND LOAD, PROCEED AND TURN LEFT INTO TSAMAYA ROAD, DROP OFF AND LOAD, TURN RIGHT INTO DENNEBOOM STATION MAIN TAXI RANK.DROP OFF AND LOAD.

7.1.1.3 DENNEBOOM/MAMELODI EAST TAXI RANK (Origin), WATERKLOOF VIA HYPERAMA (INFORMALTAXI RANK) (Destination) - GPTSHMATA1917(1001MY1205O400052097)FROM DENNEBOOM/MAMELODI EAST TAXI RANK LOAD, PROCEED INTO MASAKHANE ROAD, DROP OFF AND LOAD PROCEED AND JOIN WATLOO ROAD, DROP OFF AND LOAD, PROCEED AND JOIN WATER MEYER STREET, DROP OFF AND LOAD, TURN LEFT INTO GLENWOOD ROAD, DROP OFF AND LOAD PROCEED AND TURN RIGHT INTO INGERSOL ROAD DROP OFF AND LOAD, PROCEED AND JOIN LOIS AVENUE DROP OFF AND LOAD, PROCEED STRAIGHT AND TURN RIGHT INTO HYPERAMA SHOPPING CENTRE DROP OFF AND LOAD.

RETURN BACK THE SAME ROUTE TO DENNEBOOM/ MAMELODI EAST TAXI RANK DROP OFF AND LOAD.

7.1.1.3 DENNEBOOM/MAMELODI EAST TAXI RANK (Origin), BROOKLYN TAXI RANK (Destination) -GPTSHMATA1925(1001MY1000L300052119)FROM DENNEBOOM/MAMELODI EAST TAXI RANK LOAD, PROCEED AND JOIN MASAKHANE ROAD, PROCEED AND JOIN SIMON VER MOOTEN ROAD DROP OFF AND LOAD, PROCEED AND TURN RIGHT INTO N4, TO PRETORIA, PROCEED AND TURN LEFT INTO GORDON ROAD DROP OFF AND LOAD, PROCEED AND JOIN DUNCAN ROAD DROP OFF AND LOAD, PROCEED UPTO BROOKLYN SHOPPING CENTRE TAXI RANK DROP OFF AND LOAD.

RETURN ROUTE:

FROM BROOKLYN SHOPPING CENTRE TAXI RANK LOAD, PROCEED INTO DUNCAN STREET, PROCEED AND TURN RIGHT INTO LYNWOOD ROAD DROP OFF AND LOAD, PROCEED AND TURN LEFT INTO LYNBURN ROAD DROP OFF AND LOAD, PROCEED TURN RIGHT INTO WATER MEYER STREET DROP OFF AND LOAD, PROCEED AND JOIN WATLOO ROAD, TURN LEFT INTO ZASM ROAD, PROCEED STRAIGHT INTO DENNEBOOM/MAMELODI EAST TAXI RANK.

7.1.1.3 DENNEBOOM/MAMELODI EAST TAXI RANK (Origin), CENTURION TAXI RANK (Destination) -GPTSHMATA1926(1001MY1001KT00052120)FROM DENNEBOOM/MAMELODI EAST MAIN TAXI RANK, LOAD, PROCEED INTO MASAKHANE ROAD, PROCEED INTO WATLOO ROAD, PROCEED INTO WATERMEYER ROAD, PROCEED AND TURN RIGHT INTO N4 WEST, PROCEED ANDD TURN LEFT INTO N1 SOUTH, PROCEED AND OFFRAMP LEFT INTO JOHN VOSTER DRIVE, PROCEED AND TURN RIGHT INTO LENCHEN AVENUE, TURN LEFT INTO SOUTH STREET, TURN LEFT INTO CENTURION MAIN TAXI RANK, OFFLOAD AND LOAD.

RETURN TRIP.

FROM CENTURION MAIN TAXI RANK, LOAD, TURN RIGHT INTO SOUTH STREET, PROCEED AND TURN RIGHT INTO HEUEEL STREET, PROCEED AND TURN LEFT INTO JOHN VOSTER DRIVE, PROCEED AND TURN LEFT INTO N1 NORTH, PROCEED AND TURN LEFT INTO N4 EAST, PROCEED AND TURN LEFT INTO WATERMEYER ROAD, PROCEED AINTO WATLOO ROAD, TURN LEFT INTO ZASM STREET, PROCEED AND TURN RIGHT INTO MASAKHANE ROAD, PROCEED AND ENTER DENNEBOOM STATION MAIN TAXI RANK, OFFLOAD AND LOAD,

7.1.1.3 DENNEBOOM/MAMELODI EAST TAXI RANK (Origin), MIDRAND/ALEXANDRA/SANDTON CITY (Destination) -GPTSHMATA1927(1001MY1001KO10052121)FROM DENNEBOOM/MAMELODI EAST MAIN TAXI RANK, LOAD, PROCEED INTO MASAKHANE ROAD, PROCEED INTO WATLOO ROAD, PROCEED STRAIGHT INTO WATERMEYER ROAD, PROCEED AND TURN RIGHT INTO N4 WEST, PROCEED AND TURN LEFT N1 SOUTH, PROCEED AND PASS CENTURION, PROCEED TURN LEFT INTO OLD JOHANNESBURG ROAD, PROCEED AND TURN RIGHT INTO BRAKFONTEIN ROAD, PROCEED AND TURN LEFT INTO OLD JOHANNESBURG ROAD, PROCEED AND TURN RIGHT INTO R562 WEST, TURN LEFT INTO NOORDWYK LEYER ROAD, PLROCEED AND TURN LEFT INTO VODACOM BOULEVARD, OFFLOAD ONLY, TURN BACK INTO BOULEVARD ROAD, PROCEED AND TURN LEFT INTO NOORDWYK LEYER ROAD, PROCEED AND TURN LEFT INTO NEW ROAD AVENUE PROCEED AND TURN RIGHT INTO OLD PRETORIA MAIN ROAD, PROCEED AND TURN LEFT INTO SUID STREET, PROCEED INTO MIDRAND TAXI RANK, OFFLOAD ONLY, TURN RIGHT INTO SUID STREET, TURN LEFT INTO OLD PRETORIA MAIN ROAD, PROCEED AND TURN RIGHT INTO ALLENDALE ROAD, TURN LEFT MI SOUTH, PROCEED AND OFFRAMP LEFT INTO WOODMEAD ROAD, PROCEED AND TURN LEFT INTO WOODMEAD DRIVE, PROCEED AND TURN RIGHT INTO PRETORIA MAIN ROAD, PROCEED AND TURN LEFT INTO WATT AVENUE, PROCEED AND TURN LEFT INTO THIRD AVENUE, PROCEED INTO ALEXANDER MAIN TAXI RANK, OFFLOAD ONLY, PROCEED AND TURN RIGHT INTO THIRD AVENUE, PROCEED AND TURN LEFT INTO OLD PRETORIA MAIN ROAD, PROCEED AND TURN RIGHT INTO M85 (ARTRIGHT DRIVE), PROCEED AND TURN LEFT INTO KATHERINE AVENUE, TURN RIGHT SANDTON CITY MAIN TAXI RANK, OFFLOAD AND LOAD.

RETURN BACK USING SAME ROUTE.

7.1.1.3 DENNEBOOM/MAMELODI EAST TAXI RANK (Origin), HAMMANSKRAAL/KOPANONG MAIN TAXI RANK (Destination) - GPTSHMATA1928(1001MY1001N100052122)FROM DENNEBOOM STATION MAIN TAXI RANK, LOAD, TURN LEFT INTO TSAMAYA ROAD, PROCEED STRAIGHT INTO STORMVOEL STREET, PROCEED AND TURN RIGHT INTO N1 NORTH, PROCEED TURN LEFT AT WALLMANSTHAL OFF RAMP, TURN RIGHT INTO R101 NORTH, PROCEED

AND CROSS DOUGLAS ROAD, PROCEED AND TURN LEFT INTO HAMMANSKRAAL/KOPANONG MAIN TAXI RANK.

FROM HAMMANSKRAAL KOPANONG MAIN TAXI RANK, LOAD, TURN RIGHT INTO HERMAN STREET, TURN RIGHT INTO R101, TURN LEFT TOWARDS WALLMANSTHAL ROAD, PROCEED AND TURN RIGHT INTO N1 SOUTH, PROCEED AND TURN LEFT INTO STORMVOEL/MAMELODI OFF RAMP, PROCEED AND TURN LEFT STORMVOEL ROAD, PROCEED AND TURN RIGHT INTO MASAKHANE ROAD, TURN RIGHT INTO ZASM STREET, PROCEE INTO DENNEBOOM MAIN TAXI RANK. OFFLOAD AND LOAD

7.1.1.3 DENNEBOOM STATION MAIN TAXI RANK (Origin), EKANGALA TEMPORARY ALLOCATED TAXI RANK (Destination) - GPTSHMATA1929(1001MY1201D410052123)FROM DENNEBOOM STATION LOAD, TURN RIGHT INTO TSAMAYA ROAD, PROCEED AND TURN LEFT INTO BAVIAAN ROAD,PROCEED AND RIGHT INTO CULLINAN ROAD, PROCEED AND PASS CULLINAN SHOPPING CENTRE, PROCEED AND TURN LEFT INTO BRONKORSPRUIT ROAD, PROCEED AND TURN RIGHT INTO EKANGALA TAXI RANK, OFFLOAD AND LOAD.

RETURN SAME ROUTE

7.1.1.3 DENNEBOOM/MAMELODI EAST TAXI RANK (Origin), WONDERBOOM STATION/WONDERPARK/ROSSLYN (Destination) - GPTSHMATA1931(1001MY1000N800052124)FROM DENNEBOOM/MAMELODI EAST TAXI RANK LOAD, INTO TSAMAYA ROAD PROCEED AND JOIN STORMVOEL PROCEED TURN RIGHT INTO N1 TO PIETERSBURG PROCEED TURN LEFT INTO ZAMBESI DRIVE PROCEED PASS KOLONADE, SINOVILLE PROCEED AND TURN RIGHT INTO LAVENDER ROAD, TURN LEFT INTO ONDERSTEPOORT ROAD TURN LEFT INTO M1 TO PRETORIA PROCEED UPTO WONDERBOOM STATION DROP OFF AND LOAD, TURN RIGHT INTO RACHEL DE BEER STREET PROCEED PASS THERESA PARK DROP OFF, PROCEED ON RACHEL DE BEER, PROCEED AND JOIN BRITS ROAD, CROSS OVER (R80) MABOPANE HIGHWAY TURN RIGHT INTO HEINRICH AVENUE TURN RIGHT INTO WONDERPARK SHOPPING CENTRE DROP OFF AND LOAD, FROM WONDERPARK SHOPPING CENTRE TURN LEFT INTO HEINRICH AVENUE TURN LEFT INTO BRITS ROAD PROCEED AND TURN LEFT INTO R80 MABOPANE HIGHWAY PROCEED UNTIL AT ROSSLYN OFF RAMP TURN LEFT INTO BRITS ROAD PROCEED AND JOIN ROSSLYN ROAD INTO ROSSLYN SHOPPING CENTRE DROP OFF AND LOAD,

RETURN BACK SAME ROUTE TO WONDERBOOM STATION, TURN RIGHT INTO ONDERSTEPOORT ROAD PROCEED AND TURN RIGHT INTO LAVENDER ROAD PROCEED AND TURN LEFT INTO ZAMBESI ROAD PROCEED, PASS SINOVILLE, PASS KOLONADE PROCEED AND TURN RIGHT INTO N1 SOUTH PROCEED AND TURN LEFT INTO STORNVOEL / MAMELODI OFF RAMP PROCEED AND TURN LEFT STORMVOEL ROAD TURN RIGHT INTO MASAKHANE ROAD TURN RIGHT INTO ZASM STREET, TURN RIGHT INTO DENNEBOOM STATION DROP OFF.

7.1.1.3 DENNEBOOM/MAMELODI EAST TAXI RANK (Origin), WONDERBOOM STATION/WONDERPARK/ROSSLYN (Destination) - GPTSHMATA1931A1(1001MY1000N900052125)FROM DENNEBOOM/MAMELODI EAST TAXI RANK LOAD, INTO TSAMAYA ROAD PROCEED AND JOIN STORMVOEL PROCEED TURN RIGHT INTO N1 TO PIETERSBURG PROCEED TURN LEFT INTO ZAMBESI DRIVE PROCEED PASS KOLONADE, SINOVILLE PROCEED AND TURN RIGHT INTO LAVENDER ROAD, TURN LEFT INTO ONDERSTEPOORT, PROCEED AND PASS AKASIA, PROCEED AND JOIN BRITS ROAD PROCEED AND JOIN ROSSELYN ROAD, PROCEED STRAIGHT INTO ROSSLYN TAXI RANK DROP OFF AND LOAD.

RETURN BACK THE SAME ROUTE. DROP OFF AND LOAD.

7.1.1.3 DENNEBOOM/MAMELODI EAST TAXI RANK (Origin), TEMBISA OAKMOOR TAXI RANK (Destination) -GPTSHMATA1932(1001MY1001MK10052126)FROM DENNEBOOM/MAMELODI EAST TAXI RANK LOAD, PROCEED AND JOIN MASAKHANE ROAD, PROCEED AND JOIN WATLOO ROAD, PROCEED AND JOIN WATER MEYER ROAD, TURN RIGHT INTO N4 WEST, PROCEED AND TURN LEFT INTO N1 SOUTH, PROCEED TURN LEFT INTO JAN SMUTS OFF RAMP (R21) PROCEED AND TURN LEFT INTO OLIFANTSFONTEIN OFF RAMP, TURN RIGHT OLD KEMPTON PARK ROAD DROP OFF, PROCEED STRAIGHT AND TURN LEFT INTO OLD KEMPTON PARK DROP OFF ROAD, TURN RIGHT INTO TEMBISA SOUTH ROAD DROP OFF, PROCEED AND TURN LEFT INTO BRIAN MAZIBUKO STREET DROP OFF, PROCEED STRAIGHT INTO TEMBISA OAKMOOR TAXI RANK DROP OFF AND LOAD.

RETURN BACK THE SAME ROUTE.

7.1.1.3 DENNEBOOM/MAMELODI EAST TAXI RANK (Origin), TEMBISA OAKMOOR TAXI RANK (Destination) -GPTSHMATA1932A1(1001MY1001MK10052127)FROM DENNEBOOM/MAMELODI EAST TAXI RANK LOAD, PROCEED AND JOIN MASAKHANE ROAD, PROCEED AND JOIN WATLOO ROAD, PROCEED AND JOIN WATER MEYER ROAD, TURN RIGHT INTO N4 WEST, PROCEED AND TURN LEFT INTO N1 SOUTH, PROCEED TURN LEFT INTO BOTHA AVENUE, DROP OFF AT IRENE STATION, PROCEED AND JOIN IRENE ROAD, PROCEED STRAIGHT

UNTIL AT OLIFANTS FONTEIN ROAD DROP OFF, PROCEED AND PASS TEMBISA HOSPITAL DROP OFF, PROCEED AND JOIN BRIAN MAZIBUKO STREET, PROCEED STRAIGHT INTO TEMBISA OAKMOOR TAXI RANK DROP OFF AND LOAD.

RETURN BACK THE SAME ROUTE.

7.1.1.4 DENNEBOOM STATION MAIN TAXI RANK (Origin), NELLMAPIUS\EXT1,2,3,4 (Destination) -GPTSHMATA1916(1001MY1001PO00052312)FROM DENNEBOOM STATION MAIN TAXI RANK .TURN LEFT INTO MASAKHANE ROAD,JOIN SIMON VERMOOTEN ROAD,DROP OFF AND LOAD,TURN LEFT INTO PRETORIA ROAD,TURN LEFT INTO LOV DRIVE AVENUE INTO NELLMAPIUS. DROP OFF AND LOAD.

RETURN BACK THE SAME ROUTES.

7.1.1.4 DENNEBOOM/MAMELODI EAST TAXI RANK (Origin), SOSHANGUVE (SOSHANGUVE) (Destination) -GPTSH(MATA)1936A(1001QA1000MW00170899)From Denneboom Taxi Rank in Mamelodi via Stormvoel Road into N1 High way join to Bakwena Platinum Road- join Mabopane High Way (R80) – join Commissioner Street- proceed and turn right into Buitekant Street – proceed and turn left into Rietgat Taxi Rank and back to Mamelodi using the same route off loading only.

From Rietgat Taxi rank in Soshanguve- turn right into Buitekant Street- proceed into Commissioner Street – join Mabopane High Way (R80) join Bakwena Platinum Road join N1 High Way into Stormvoel Road turn right into Denneboom Taxi rank off loading only and return back to Soshanguve using the same route. ALTERNATIVE ROUTE

From Denneboom Taxi Rank in Mamelodi turn left into Stormvoel road, proceed with Stormvoel road, turn right into N1 Pietersburg High Way proceed and turn left into Walmanstal R163 road proceed and turn right into Hammanskraal R101 road, turn right into Rooival R101 road proceed and turn right into Soutpans M35 road, proceed and turn left into Soshanguve road and turn right into Commissioner road proceed and turn right into Buitekant Street proceed and turn left into Rietgat Taxi Rank in Soshanguve and return using the same route(back to denneboom taxi rank) in Mamelodi.

- 7.1.1.4 MAMELODI EAST TEMPORARY ALLOCATED TAXI RANK (Origin), ROSSLYN MAIN TAXI RANK (Destination) -GPTSH(MATA)1931A1(10024D1001Q600170903)From Mamelodi East informal Taxi Rank join Baviaan Road proceed and turn left into Zambezi/ cullinan Road proceed, drop and load at Baviaanspoort, kameeldrift, Zambezi Shopping mall, kolonade, Sinoville proceed and turn right into Lavender road, turn left into Onderstepoort, proceed and pass Akasia proceed and join Brits Road proceed and join Rosslyn road proceed and turn left into Rosslyn Shopping Centre proceed and turn left into Rosslyn Taxi Rank drop and load all the way.
- 7.1.1.4 DENNEBOOM STATION MAIN TAXI RANK (Origin), DENNILTON MAIN TAXI RANK* (Destination) -GPSTH(MATA)1933 (1001MY10020G00170533)FROM DENNEBOOM/ MAMELODI EAST TAXI RANK LOAD, TURN RIGHT INTO TSAMAYA ROAD, PROCEED AND TURN LEFT INTO BAVIAAN ROAD, PROCEED STRAIGHT AND JOIN MOLOTO, PROCEED AND PASS MOLOTO VILLAGE, PROCEED AND TURN LEFT INTO KWAMHLANGA TAXI RANK, OFF LOAD AND RETURN BACK TO MOLOTO ROAD, PROCEED AND TURN RIGHT INTO DENNILTON ROAD, PROCEED AND OFFF LOAD AT MOTHETSI SHOPPING CENTER, PHILADELPHIA HOSPITAL, TURN RIGHT INTO VERINA ROAD, TURN LEFT INTO DENNILTON TAXI RANK, OFFLOAD AND LOAD.

RETURN BACK SAME ROUTE TO DENNEBOOM /MAMELODI EAST TAXI RANK.

7.1.1.4 DENNEBOOM STATION MAIN TAXI RANK (Origin), Gapamadi (Greater Groblersdal Rural) (Destination) -GPSTH(MATA)1934 (1001MY52096L10170534)DENNEBOOM /MAMELODI EAST TAXI RANK. GA-GAPANE MAIN TAXI RANK FROM DENNEBOOM/MAMELODI EAST TAXI RANK, LOAD, TURN LEFT INTO TSAMAYA ROAD, PROCEED STRAIGHT AND JOIN STORMVOEL ROAD, TURN RIGHT INTO N1 NORTH, OFFRAMP INTO TZANEEN ROAD, PROCEED AND PASS PIETERSBURG, TURN RIGHT INTO SOLOMON DALE ROAD, PROCEED AND PASS MOEKETSI RAILWAY STATION, JOIN DUIWELKLOOF ROAD, TURN LEFT INTO MODJADJI DRIVE , TURN LEFT INTO GA-KGAPANE MAIN TAXI RANK. OFF-LOAD AND LOAD. RETURN BACK SAME ROUTE TO DENNEBOOM /MAMELODI EAST TAXI RANK.

7.1.1.4 DENNEBOOM\MAMELODI MAIN TAXI RANK (Origin), CENTURION TAXI RANK (Destination) -GPTSH(MATA)1935(1001P91001KT00170561)ALTERNATIVE: From N1 turn left into Rigel Avenue, turn right into Rigel Avenue proceed straight and turn left into Nepture street proceed and turn left into Orion street and turn right into Muskejaad street proceed turn right into Cliff street proceed into Skilpal street proceed and turn left into Elephant street proceed and turn left into Cliff street.

Proceed and off rand into Delmas Road turn right into Hans strydom proceed and join M10 Sunderland Ridge turn left into Kruger Avenue turn right into Hofmeyer turn left into Botha Avenue proceed and turn right into M19 Cantonment Road.

Proceed and join Rabie proceed and turn left into Jean Avenue proceed and turn right into Hendrick Verwoed Avenue. Proceed and turn left into Embarkment road proceed and turn right into Gordon Hood and turn left into Heuwel Avenue proceed and turn right into Mike Crawford street proceed into Centurion taxi rank. RETURN ROUTE FROM CENTURION TO MAMELODI

Nellmapius to John Voster.

From Centurion main taxi rank proceed and turn right into South street proceed and turn right into Heuwel street proceed

and turn left into John Voster proceed and turn left into Nellmapius road proceed straight pass R21 proceed and turn left into Delmas Road proceed and turn right into N1 north proceed and join N4 proceed and turn left into Water Meyer proceed and join Watloo Road proceed and turn right into Tsamaya Road, proceed and turn right into Denneboom main taxi rank.

7.1.1.4 Silverton (Old Pretoria Rd) (Origin), EASTLYN PLAZA MAIN TAXI RANK (Destination) -GPTSH(MATA)1936(1000PH1001TZ00170565)From Silverton station on Moreleta street proceed straight towards west turn right into Dykor street proceed straight, turn left into Stormvoel street proceed straight turn right into Malgas road and turn left into East Lynn taxi rank. Drop off and load all the way. B. From Silverton station on Moreleta street towards west proceed straight turn right into Cresswell street proceed turn left into koedoespoort street proceed straight into Baviaanspoort road and turn left into Malgas street and turn left into East Lynn taxi tank. Drop off and load all the way.

7.1.1.4 Silverton (Old Pretoria Rd) (Origin), Silverton (Old Pretoria Rd) (Destination) -GPTSH(MATA)1937(1000PH1000PH00170570)FROM SILVERTON RAILWAY STATION TO AROUND SILVERTON AREA

From Silverton station on Moreleta street towards west proceed straight turn left into Cresswell street proceed turn right into Pretoria Road proceed straight turn left into Cussonia street proceed straight turn left into Onida street proceed join Fakkel street proceed straight turn left into Moreleta street to Silverton station load and off load. Drop off and load all the way

B. From Silverton station on Moreleta street toward west into Dykor street proceed straight turn left into Pretoria street proceed and turn right into Fakkel street proceed and turn left into President street proceed straight turn left into Van wyk street proceed straight turn left into Jansmyn street proceed and turn right into Fountain street proceed turn left into Moreleta street. Proceed up to Silverton station informal taxi rank, drop off and load all the way.

7.1.1.4 DENNEBOOM\MAMELODI MAIN TAXI RANK (Origin), DE LA REY (Lyttleton Manor) (Destination) -GPTSH(MATA)1938(1001P91372YD00170574)ALTERNATIVE

From Denneboom - Simon Ver Mooten turn left proceed - drop and load on corner Hans Strydom (M10) and R104 (Bronkhorstpruit) proceed straight drop and load into Mooiplaas A.H. proceed into Pienaarspoort A.H. area drop and load proceed and turn right on R515 (R25) Kempton park.

Proceed into Bapsfontein A.H. Road. Proceed drop & load in Donkerhoek A.H. area proceed drop/load in Boschkop A.H. area proceed drop/load in Kanana informal settlement area.

Proceed and turn left into R25 drop/load on Rietfontein A.H. area proceed drop/load in Dorstfontein A.H. area proceed drop/load in Vaalbank A.H. area. Proceed and turn left into Dela Ray street proceed turn right into Lamhan street informal taxi rank

Return the same route drop off and load all the way.

RETURN ROUTE

From Onbekend informal taxi rank proceed straight on R25 Bronkhorstpruit Road proceed and pass corner M6 and R25 informal taxi rank proceed on R25 north and turn left into R515 (R25) proceed and turn left into R104 proceed and turn right into Hans Strydom proceed into Mamelodi East taxi rank drop off and load all the way.

- 7.1.1.4 DENNEBOOM/MAMELODI EAST TAXI RANK (Origin), Cullinan (Oak Ave & R513) (Destination) -GPTSH(MATA)1930(1001QA1000Q210120460)FROM DENNEBOOM/ MAMELODI EAST TAXI RANK LOAD, TURN RIGHT INTO TSAMAYA ROAD, PROCEED AND TURN LEFT INTO BAVIAAN ROAD, PROCEED AND RIGHT INTO CULLINAN ROAD, PROCEED STRAIGHT INTO CULLINAN SHOPPING CENTRE DROP OFF AND LOAD, AND RETURN BACK SAME ROUTE TO DENNEBOOM /MAMELODI EAST TAXI RANK.
- 1) AOGPGP0121171 2) Elias Mekoa Sedio 5901145785089 3) 924 LEBANON, TSHWANE, PRETORIA, 0190 Ω Mabopane Winterveldt Klipgat Taxi Association 4) not available 5) 1 x 15 (Seating) New OL Gazette Number: GPGTSHW827 (07 Apr 2017)
- 6)

7.1.) Proposed List of Routes

- 7.1.1.) Minibus taxi-type service
- 7.1.1.1. Mabopane railway Station Taxi Rank(Brits) (Origin), Winterveld (Destination) -BRCNEMAWIKTA02(6000ZC1100MW10047258)From Mabopane Railway Station Taxi Rank through Makgatho, Flats, Nkuna, Checkers to Makaunyane and back.

ALTERNATIVE 1

From Mabopane railway taxi rank through Manamelong School, Pinkies, Seloane, Mabitsela, Phalama, slovo and back.

AI TERNATIVE 2

From Mabopane ailway station taxi rank through Jakalas, Maloka, Nonyane and back

ALTERNATIVE 3

From Mabopane railway taxi rank through Cosmos, Boekenhout office, turn right at Anglican church straight

toWinterveldt,Beirut,Slovo,Lebanon,Block U through Malatlheng to Terminus and back.

7.1.1.2. Mabopane railway Station Taxi Rank(Brits) (Origin), Klipgat (Brits Rural) (Destination) -

BRCNWMAWIKTA03(6000ZC62062N00047261)From Mabopane railway station taxi rank through Odi prison to Klipgat and back.

ALTERNATIVE

From Mabopane railway station taxi rank through Ipeleng Multipurpose Centre, Morula Sun turn right to Odi hospital to Klipgat and back.

7.1.1.3. Mabopane railway Station Taxi Rank(Brits) (Origin), Ga-Rankuwa NU (Brits Rural) (Destination) -BRCNWMAWIKTA01(6000ZC6201FP00047255) From Mabopane railway station taxi rank through Winterveld at Ipeleng,turn left into Mangope highway to Zone Morula Sun,Hebron, Zone 16,Ramogodi,Zone 1 to George Mokhari hospital and back.

ALTERNATIVE 1

From Mabopane railway station taxi rank through Odi prison, Extention U,oDI hospital turn right into Hebron road, Zone 15, Garankuwa shopping complex, Sakkies road, Zone 2 to George Mokhari hospital and back.

ALTERNATIVE 2

From Mabopane railway station taxi rank through Soshanguve, M17 at George Mokhari hospital and back.

7.1.1.4. Mabopane railway Station Taxi Rank(Brits) (Origin), Bloed Street Taxi Rank(Pretoria) (Destination) -

BRCNWMAWIKTA08(6000ZC10010010047802)From various parts of Winterveldt and Mabopane through Sun Valley,M17 into Ruth First into R80 Mabopane Highway, join Wellem street ,Claremont street to Moot street, DF Malan street, Schubart street,Vermeulen street,DU Toit street,Beatrix street,Bloed street to Bloed street taxi rank and back. ALTENATIVE 1

From Mabopane to Pretoria through Sun valley,M17 into Ruth First join Bremmer street into Wellem street connecting Claremont street to Moot street,DF Malan street into Bloed street to Bloed street taxi rank and back. ALTERNATIVE 2

From Mabopane through Onderstepoort,Pretoria North into DF Malan,Boom street,Andries street,Du Toit street into Bloed street to Bloed street taxi rank.

ALTERNATIVE 3

From Mabopane through Onderstepoort into DF Malan, Boom street, PAUL kruger street, Andries street, Du Toit street into Bloed street to Bloed street taxi rank and back.

ALTERNATIVE 4

Mabopane railway station taxi rank through M17, Ruth First turn right into Mabopane highway,turn left into N4 through N1 turn left into Atterbury turn left Menlyn Shopping Centre.

From Mabopane railway station rank through Sun Valley,M17,Ruth First turn right to Mabopane Highway, turn left into Witbank highway N4,N1,turn into Lyn East turn off into Stormvoel street,Denneboon railway station to Mamelodi and back.

- 7.1.1.5. Mabopane railway Station Taxi Rank(Brits) (Origin), Rosslyn(Main Rank) (Piet Pretorius) (Destination) -BRCNWMAWIKTA05(6000ZC1000MV10047306)From Mabopane Railway Station taxi rank through M17,turn left into Rosslyn road, to Rosslyn taxi rank and back.
- 7.1.1.6. Mabopane railway Station Taxi Rank(Brits) (Origin), Brits Taxi Rank (Destination) -BRCNWMAWIKTA06(6000ZC6000Z800047428)From Mabopane Railway Station taxi rank through M17 Turn left into Rosslyn road turn right into Brits road to Brits taxi Rank.

ALTERNATIVE ROUTE

From Mabopane Railway station through Morula Sun, Hebron, Ga Rankuwa, through Zone 16, Ramogodi turn right into Brits road to Brits Taxi rank and back.

7.1.1.7. Mabopane railway Station Taxi Rank(Brits) (Origin), Mafikeng (Destination) -BRCNWMAWIKTA07(6000ZC61000I10054639)FROM MABOPANE RAILWAY STATION THROUGH M17, TURN LEFT INTO ROSSLYN ROAD AT GA RANKUWA T JUNCTION, TURN RIGHT INTO BRITS ROAD, TURN LEFT INTO HAARTEBEES ROAD TURN RIGHT INTO BAKWENA PLATINUM MINE HIGHWAY THROUGH RUSTERNBURG, SWARTRUGGENS, ZEERUST TO MAFIKENG TAXI RANK AND BACK. ALTERNATIVE ROUTE FROM MABOPANE RAILWAY STATION TRHOUGH M17 TURN LEFT INTO ROSSLYN ROAD AT GA-RANKUWA T JUNCTION, TURN RIGHT INTO BRITS ROAD, HARTEBEES ROAD, BAKWENA PLATINUM HIGHWAY, TURN LEFT INTO OLD RUSTERNBURG ROAD, REX ROADD, TURN LEFT INTO DERBY ROAD, RIGHT INTO KOSTER ROAD THROUGH LICHTERNBURG, ROOIGROND TO MAFIKENG TAXI RANK AND BACK.

1) AOGPGP0121171 1	2) Elias Mekoa Sedio 5901145785089	, ,	TSHWANE, PRETORIA, 0190 terveldt Klipgat Taxi Association	
4) not available	New OL	5) 1 x 15 (Seating)	1	
6)		Gazette Number:	GPGTSHW827 (07 Apr 2017)	
				95

Calono Hambon Chontholi (017 ph 2017)

۰,

7.1.) Proposed List of Routes

7.1.1.) Minibus taxi-type service

- 7.1.1.1. Mabopane railway Station Taxi Rank(Brits) (Origin), Mafikeng (Destination) -BRCNWMAWIKTA07(6000ZC61000I10054639)FROM MABOPANE RAILWAY STATION THROUGH M17, TURN LEFT INTO ROSSLYN ROAD AT GA RANKUWA T JUNCTION,TURN RIGHT INTO BRITS ROAD,TURN LEFT INTO HAARTEBEES ROAD TURN RIGHT INTO BAKWENA PLATINUM MINE HIGHWAY THROUGH RUSTERNBURG, SWARTRUGGENS, ZEERUST TO MAFIKENG TAXI RANK AND BACK. ALTERNATIVE ROUTE FROM MABOPANE RAILWAY STATION TRHOUGH M17 TURN LEFT INTO ROSSLYN ROAD AT GA-RANKUWA T JUNCTION,TURN RIGHT INTO BRITS ROAD,HARTEBEES ROAD,BAKWENA PLATINUM HIGHWAY,TURN LEFT INTO OLD RUSTERNBURG ROAD,REX ROADD,TURN LEFT INTO DERBY ROAD,RIGHT INTO KOSTER ROAD THROUGH LICHTERNBURG,ROOIGROND TO MAFIKENG TAXI RANK AND BACK.
- 7.1.1.2. Mabopane railway Station Taxi Rank(Brits) (Origin), Brits Taxi Rank (Destination) -BRCNWMAWIKTA06(6000ZC6000Z800047428)From Mabopane Railway Station taxi rank through M17 Turn left into Rosslyn road turn right into Brits road to Brits taxi Rank.

ALTERNATIVE ROUTE

From Mabopane Railway station through Morula Sun, Hebron, Ga Rankuwa, through Zone 16, Ramogodi turn right into Brits road to Brits Taxi rank and back.

7.1.1.3. Mabopane railway Station Taxi Rank(Brits) (Origin), Bloed Street Taxi Rank(Pretoria) (Destination) -BRCNWMAWIKTA08(6000ZC10010010047802)From various parts of Winterveldt and Mabopane through Sun Valley,M17 into Ruth First into R80 Mabopane Highway, join Wellem street, Claremont street to Moot street, DF Malan street, Schubart street,Vermeulen street,DU Toit street,Beatrix street,Bloed street to Bloed street taxi rank and back. ALTENATIVE 1

From Mabopane to Pretoria through Sun valley,M17 into Ruth First join Bremmer street into Wellem street connecting Claremont street to Moot street,DF Malan street into Bloed street to Bloed street taxi rank and back. ALTERNATIVE 2

From Mabopane through Onderstepoort, Pretoria North into DF Malan, Boom street, Andries street, Du Toit street into Bloed street to Bloed street taxi rank.

ALTERNATIVE 3

From Mabopane through Onderstepoort into DF Malan, Boom street, PAUL kruger street, Andries street, Du Toit street into Bloed street taxi rank and back.

ALTERNATIVE 4

Mabopane railway station taxi rank through M17, Ruth First turn right into Mabopane highway,turn left into N4 through N1 turn left into Atterbury turn left Menlyn Shopping Centre.

From Mabopane railway station rank through Sun Valley,M17,Ruth First turn right to Mabopane Highway, turn left into Witbank highway N4,N1,turn into Lyn East turn off into Stormvoel street,Denneboon railway station to Mamelodi and back.

7.1.1.4. Mabopane railway Station Taxi Rank(Brits) (Origin), Ga-Rankuwa NU (Brits Rural) (Destination) -BRCNWMAWIKTA01(6000ZC6201FP00047255)

From Mabopane railway station taxi rank through Winterveld at Ipeleng,turn left into Mangope highway to Zone Morula Sun,Hebron, Zone 16,Ramogodi,Zone 1 to George Mokhari hospital and back.

ALTERNATIVE 1

From Mabopane railway station taxi rank through Odi prison, Extention U,oDI hospital turn right into Hebron road, Zone 15, Garankuwa shopping complex, Sakkies road, Zone 2 to George Mokhari hospital and back.

ALTERNATIVE 2

From Mabopane railway station taxi rank through Soshanguve, M17 at George Mokhari hospital and back.

7.1.1.5. Mabopane railway Station Taxi Rank(Brits) (Origin), Klipgat (Brits Rural) (Destination) -BRCNWMAWIKTA03(6000ZC62062N00047261)From Mabopane railway station taxi rank through Odi prison to Klipgat and back. ALTERNATIVE

From Mabopane railway station taxi rank through Ipeleng Multipurpose Centre, Morula Sun turn right to Odi hospital to Klipgat and back.

7.1.1.6. Mabopane railway Station Taxi Rank(Brits) (Origin), Winterveld (Destination) -BRCNEMAWIKTA02(6000ZC1100MW10047258)From Mabopane Railway Station Taxi Rank through Makgatho,Flats,Nkuna,Checkers to Makaunyane and back.

ALTERNATIVE 1

From Mabopane railway taxi rank through Manamelong School, Pinkies, Seloane, Mabitsela, Phalama, slovo and back.

ALTERNATIVE 2

From Mabopane ailway station taxi rank through Jakalas, Maloka, Nonyane and back

ALTERNATIVE 3

From Mabopane railway taxi rank through Cosmos,Boekenhout office,turn right at Anglican church straight toWinterveldt,Beirut,Slovo,Lebanon,Block U through Malatlheng to Terminus and back.

7.1.1.7. Mabopane railway Station Taxi Rank(Brits) (Origin), Rosslyn(Main Rank) (Piet Pretorius) (Destination) -BRCNWMAWIKTA05(6000ZC1000MV10047306)From Mabopane Railway Station taxi rank through M17,turn left into Rosslyn road, to Rosslyn taxi rank and back.

1) AOGPGP0121172 2) AMR HLEZA 5407285697084 2	3) 19200 BLOCK A, MAMELODI WEST, PRETORIA, 0122 MAMELODI AMALGAMATED TAXI ASSOCIATION
4) LGPGP0124996 Transfer of OL6)	5) 1 x 15 (Seating) Gazette Number: GPGTSHW827 (07 Apr 2017)

7.1.) Proposed List of Routes

7.1.1.) Minibus taxi-type service

7.1.1.1. DENNEBOOM STATION MAIN TAXI RANK (Origin), NEW ROAD\B3 TEMPORARY ALLOCATED TAXI RANK (Destination) - GPTSHMATA1915(1001MY13743Y00052095)FROM DENNEBOOM STATION MAIN TAXI RANK LOAD, TURN LEFT INTO TSAMAYA ROAD, TURN RIGHT INTO MAKHUBELA STREET, DROP OFF AND LOAD, TURN LEFT INTO SHABANGU STREET, DROP OFF AND LOAD, TURN RIGHT INTO SIBANDA STREET, DROP OFF AND LOAD, PROCEED AND TURN RIGHT INTO MASEHLE STREET, DROP OFF AND LOAD, TURN RIGHT INTO KUBONE STREET, DROP OFF AND LOAD,

RETURN

FROM KUBONE STREET, PROCEED INTO MAKHUBELA STREET, DROP OFF AND LOAD, PROCEED AND TURN LEFT INTO TSAMAYA ROAD, DROP OFF AND LOAD, TURN RIGHT INTO DENNEBOOM STATION MAIN TAXI RANK.DROP OFF AND LOAD.

7.1.1.2. DENNEBOOM/MAMELODI EAST TAXI RANK (Origin), WATERKLOOF VIA HYPERAMA (INFORMALTAXI RANK) (Destination) - GPTSHMATA1917(1001MY1205O400052097)FROM DENNEBOOM/MAMELODI EAST TAXI RANK LOAD, PROCEED INTO MASAKHANE ROAD, DROP OFF AND LOAD PROCEED AND JOIN WATLOO ROAD, DROP OFF AND LOAD, PROCEED AND JOIN WATER MEYER STREET, DROP OFF AND LOAD, TURN LEFT INTO GLENWOOD ROAD, DROP OFF AND LOAD PROCEED AND TURN RIGHT INTO INGERSOL ROAD DROP OFF AND LOAD, PROCEED AND JOIN LOIS AVENUE DROP OFF AND LOAD, PROCEED STRAIGHT AND TURN RIGHT INTO HYPERAMA SHOPPING CENTRE DROP OFF AND LOAD.

RETURN BACK THE SAME ROUTE TO DENNEBOOM/ MAMELODI EAST TAXI RANK DROP OFF AND LOAD.

7.1.1.3. DENNEBOOM STATION MAIN TAXI RANK (Origin), SANDS\MASEKO TEMPORARY ALLOCATED TAXI RANK (Destination) - GPTSHMATA1913(1001MY138EEQ00052086)FROM DENNEBOOM STATION MAIN TAXI RANK .TURN RIGHT INTO TSAMAYA ROAD PROCEED AND TURN LEFT INTO DR REBEIRO DRIVE, TURN RIGHT INTO SHABANGU STREET, AND PROCEED PASS MASEKO SHOPPING CENTRE, PROCEED AND JOIN TSOMO STREET, TURN LEFT INTO SIBANDA STREET, DROP OFF AND LOAD PROCEED TO WATERKLOOF STREET.THEN JOIN TSAMAYA ROAD, DROP OFF AND LOAD, THE PROCEED TO DENNEBOOM STATION MAIN TAXI RANK,

RETURN BACK USING THE SAME ROUTES.

7.1.1.4. DENNEBOOM STATION MAIN TAXI RANK (Origin), SANDS\KUBONE TEMPORARY ALLOCATED TAXI RANK (Destination) - GPTSHMATA1914(1001MY138AP600052094)FROM DENNEBOOM STATION MAIN TAXI RANK .TURN LEFT INTO TSAMAYA ROAD ,TURN RIGHT INTO MAKHUBELA STREET,DROP OFF AND LOAD ,JOIN KUBONE STREET,PROCEED INTO H.M PITJE STREET,TURN LEFT INTO TSOMO STREET DROP OFF AND LOAD,PROCEED TO BALEBOGENG CENTRE,DROP OFF AND LOAD.

RETURN BACK USING THE SAME ROUTES.

7.1.1.5. DENNEBOOM STATION MAIN TAXI RANK (Origin), PHASE 5\RDP\LUSAKA\EXT1\EXT 5 TEMPORARY ALLOACTED TAXI RANK (Destination) - GPTSHMATA1911(1001MY1205RN00052079)FROM DENNEBOOM STATION MAIN TAXI RANK .TURN RIGHT INTO TSAMAYA ROAD PROCEED AND TURN RIGHT INTO SHILOBANE STREET DROP OFF AND LOAD,PROCEED TURN LEFT INTO HANS STRYDOM ROAD,PROCEED AND TURN RIGHT INTO HECTOR

PIETERSON DRIVE DROP OFF AND LOAD.

RETURN BACK USING THE SAME ROUTES.

- 7.1.1.6. DENNEBOOM STATION MAIN TAXI RANK (Origin), MAHUBE\EXT10\EXT17 TEMPORARY ALLOCATED TAXI RANK (Destination) - GPTSHMATA1912(1001MY1000NP00052081)FROM DENNEBOOM STATION MAIN TAXI RANK .TURN RIGHT INTO TSAMAYA ROAD PROCEED AND TURN RIGHT INTO MALULEKE STREET, JOIN HANS STRYDOM,TURN LEFT IN TSAMAYA ROAD PROCEED AND TURN LEFT INTO DENNEBOOM STATION MAIN TAXI RANK.
- 7.1.1.7. DENNEBOOM STATION MAIN TAXI RANK (Origin), SHELL GARAGE\PHOMOLONG\EXT 6 TEMPORARY ALLOCATED TAXI RANK (Destination) - GPTSHMATA1909(1001MY1000GX00052075)FROM DENNEBOOM STATION MAIN TAXI RANK, LOAD, TURN RIGHT INTO TSAMAYA ROAD PROCEED AND TURN RIGHT INTO HINTER LAND DRIVE PROCEED AND PASS HANS STRYDOM ROAD, DROP OFF AND LOAD,PROCEED AND CHANGE INTO MOHWELERENG STREET PROCEED UP TO HANS STRYDOM ROAD DROP OFF AND LOAD.

RETURN1:

FROM MAHWELERENG TURN LEFT INTO HANS STRYDOM ROAD, PROCEED TURN RIGHT INTO HINTER LAND DRIVE, PROCEED TURN LEFT INTO TSAMAYA ROAD PROCEED TURN LEFT INTO DENNEBOOM MAIN TAXI RANK, DROP OFF AND LOAD.

- 7.1.1.8. DENNEBOOM STATION MAIN TAXI RANK (Origin), LION BRIDGE\MOTIMALENYORA\EXT 4 TEMPORARY ALLOCATED TAXI RANK (Destination) - GPTSHMATA1910(1001MY1001MY00052076)FROM DENNEBOOM STATION MAIN TAXI RANK .TURN RIGHT INTO TSAMAYA ROAD PROCEED AND TURN RIGHT INTO PHIRI STREET PROCEED TURN LEFT INTO HINTER LAND DRIVE PROCEED AND TURN LEFT INTO BROADWAY DRIVE ,PROCEED AND JOIN PHATUDI STREET,PROCEED TURN LEFT INTO TSAMAYA ROAD ,PROCEED NAD TURN LEFT INTO THE DENNEBOOM MAIN TAXI RANK.DROP OFF AND LOAD.
- 7.1.1.9. NELLMAPIUS MAIN TAXI RANK (Origin), PRETORIA BLOED STREET MAIN TAXI RANK (Destination) -GPTSHMATA1907A1(1000PN10010L00052073)FROM NELLMIPIUS TAXI RANK, LOAD, PROCEED ALWYN STREET, TURN RIGHT INTO OLD PRETORIA ROAD, PROCEED TRURN RIGHT INTO SILVERTON OAKLAND ROAD, PROCEED TO STORMVOEL ROAD, PROCEED TO MICHAEL BRINK ROAD, PROCEED AND TURN LEFT INTO H.F. VERWOED DRIVE, PROCEED AND TURN RIGHT INTO DOCTOR SAVAGE ROAD, PROCEDD TO BLOED STREET RANK OFFLOAD AND LOAD ALL THE WAY.

RETURN ROUTE:

FROM BLOED STREET TAXI RANK, TURN RIGHT INTO BOOM STREET, PROCEED TO DR SALVAGE ROAD, TURN LEFT INOT VOORTREKKER ROAD, PROCEED TURN RIGHT INTO FREDERIKA STREET, PROCEED AND TURN RIGHT INTO FRATES DRIVE, TURN LEFT INTO MICHAEL BRINK STREET, PROCEED TO STORMVOEL ROAD, PROCEED AND TURN RIGHT INTO SILVERTON AUCKLAND ROAD, PROCEED AND TURN RIGHT INTO PRETORIA ROAD, PROCEED AND TURN LEFT INTO ALWYN ROAD, PROCEED AND ENTER NELLMAPIUS TAXI RANK, OFFLOAD AND LOAD ALL THE WAY.

7.1.1.1 DENNEBOOM STATION MAIN TAXI RANK (Origin), BUFFERZONE/IKAGENG/PHOMOLONG/MAMELODI EXTENSION 6 TEMPORARY ALLOCATED TAXI RANK (Destination) -GPTSHMATA1908(1001MY1000GX00052074)FROM DENNEBOOM STATION MAIN TAXI RANK, LOAD, TURN RIGHT INTO TSAMAYA ROAD PROCEED INTO SERAPENG STREET, PASS MAMELODI DAY HOSPITAL PROCEED ,TURN LEFT INTO MOTIMALENYORA STREET, DROP OFF AND LOAD,PROCEED AND TURN RIGHT INTO POLOMETSI STREET, DROP OFF AND LOAD,TURN RIGHT INTO MOLOKOLOKO STREET DROP OFF AND LOAD,PROCEED TURN RIGHT INTO HINTER LAND DRIVE,PROCEED AND PASS HANS STRYDOM ROAD, DROP OFF AND LOAD,PROCEED AND CHANGE INTO MOHWELERENG STREET PROCEED UP TO HANS STRYDOM ROAD DROP OFF AND LOAD.

RETURN BACK USING THE SAME ROUTES LOAD.

7.1.1.1 NELLMAPIUS MAIN TAXI RANK (Origin), BOSMAN STATION TAXI RANK (Destination) -GPTSHMATA1906(1000PN10012J00052071)FROM NELLMAPIUS TAXI RANK, LOAD, PROCEED TO ALWYN STREET, TURN LEFT INTO LESEDI STREET, PROCEED TO OLD PRETORIA ROAD, TURN LEFT INTO SIMON VERMOTEN, PROCEED AND TURN RIGHT INTO N4, PROCEED TO PRETORIUS STREET, TURN LEFT INTO PAUL KRUGER STREET,TURN RIGHT INTO SCHIDING STREET,PROCEED TO BOSMAN STATION, OFFLOAD,

RETURN BY TURNING RIGHT INTO JACOB MAREE STREET, TURN RIGHT INTO SCHOEMAN STREET, BACK INTO N4 EAST, PROCEED TURN LEFT INTO SIMON VERMOTEN, PROCEED AND TURN RIGHT INTO OLD PRETORIA ROAD, PROCEED AND ENTER NELLMAPIUS TAXI RANK, OFFLOAD AND LOAD ALL THE WAY.

7.1.1.1 NELLMAPIUS MAIN TAXI RANK (Origin), PRETORIA BLOED STREET MAIN TAXI RANK (Destination) -GPTSHMATA1907(1000PN10010L00052072)FROM NELLMIPIUS TAXI RANK, LOAD, PROCEED INTO ALWYN STREET, TURN RIGHT INTO OLD PRETORIA ROAD, PROCEED AND TURN LEFT INTO WATERMEYER ROAD, PROCEED AND TURN RIGHT INTO N4 WEST, PROCEED TO PRETORIA STREET, PROCEED AND TURN RIGHT INTO BEATRICE STREET, PROCEEDAND TURN LEFT INTO DR SALVAGE ROAD, PROCEED TO BLOED STREET, OFFLOAD AND LOAD ALL THE WAY.

RETURN ROUTE:

FROM BLOED STREET, LOAD, TURN RIGHT INTO BOOM STREET, PROCEED AND TURN RIGHT INTO PRINSLOO STREET, PROCEED AND TURN RIGHT INOT PRINSLOO STREET, PROCEED AND TURN LEFT INTO WATERMEYER ROAD, PROCEED AND TURN RIGHT INTO PRETORIA ROAD, PROCEED AND TURN LEFT INTO ALWYN STREET, PROCEED AND ENTER NELLMAPIUS TAXI RANK, OFFLOAD AND LOAD ALL THE WAY.

7.1.1.1 NELLMAPIUS TAXI RANK (Origin), MARABASTAD\JERUSELEM TAXI RANK (Destination) -GPTSHMATA1904(1000PO1001IF00052069)FROM NELLMAPIUS TOWNSHIP MAIN TAXI RANK, LOAD, PROCEED TO ALWYN STREET, TURN RIGHT INTO OLD PRETORIA STREET,TURN RIGHT INTO HANS STRYDOM, TURN RIGHT INTO N4 WEST,PROCEED TO PRETORIUS STREET, PROCEED AND TURN RIGHT INTO BOSMAN STREET,PROCEED TURN LEFT INTO BLOEDSTREET, PROCEED TURN RIGHT INTO JERUSALEM STREET, PROCEED AND ENTER JERUSALEM TAXI RANK, OFFLOAD AND LOAD.

RETURN ROUTE:

FROM JERUSALEM TAXI RANK, LOAD, PROCEED TO BOOM STREET, PROCEED AND TURN RIGHTY INTO ANDRIES STREET, PROCEED AND TUR NLEFT INTO SCHOEMAN STREET, PROCEED TO N2 EAST, PROCEED, TURN HANS STRYDOM STREET, PROCEED AND TURN LEFT INTO OLD PRETORIA ROAD, PROCEED AND TURN ALWYN STREET, PROCEED AND ENTER NELLMAPIUS TOWN, OFFLAOD AND LOAD ALL THE WAY.

7.1.1.1 NELLMAPIUS MAIN TAXI RANK (Origin), PRINSLOO TEMPORARY ALLOCATED TAXI RANK (Destination) -GPTSHMATA1905(1000PN1000LT00052070)FROM NELLMAPIUS MAIN TAXI RANK, LOAD, PROCEED TO ALWYN STREET, TURN RIGHT INTO OLD PRETORIA ROAD, PROCEED TO CHURCH STREET, PROCEED AND TUR NLEFT IJNTO PRINSLOO STREET, TURN RIGHT INTO PRETORIA STREET, PROCEED AND TURN RIGHT INTO VANDERWALT STREET, PROCEED TO BLOED TAXI RANK, OFFLOAD, PROCEED AND TURN RIGHT INTO BOOM STREET, PROCEED INTO PRINSLOO STREET, AND ENTER PRINSLOO STREET TEMPORARY RANK, OFFLOAD AND LOAD ALL THE WAY.

RETURN ROUTE:

FROM PRINSLOO STREET TEMPORARY TAXI RANK, LOAD, PROCEED AND TURN LEFT INTO CHURCH STREET, PROCEED TO OLD PRETORIA ROAD, PROCEED AND TURN LEFT INTO ALWYN STREET, AND ENTER NELLMAPIUS TAXI RANK, OFFLOAD AND LOAD ALL THE WAY.

7.1.1.1 DENNEBOOM/MAMELODI EAST TAXI RANK (Origin), MARABASTAD VIA GEZINA/SOUTPAN/CHAMBELIN (Destination) - GPTSHMATA1903A4(1001MY1001IF00052052)FROM MAMELODI EAST TAXI RANK, LOAD, TURN LEFT INTO TSAMAYA ROAD, TURN RIGHT INTO CROSS ROAD, PROCEED INTO LEDWABA STREET, PROCEED INTO SIBANDA STREET, TURN RIGHT INTO TSAMAYA ROAD, PASS DENNEBOOM TAXI RANK, PROCEED TO STORMVEOL ROAD, TURN LEFT INTO SOUTPAN ROAD, PROCEED TO DR SALVAGE ROAD, PROCEED STRAIGHT INTO BLOED STREET, OFFLOAD AND LOAD, PROCEED AND TURN RIGHT INTO JERUSALEM STREET, PROCEED AND ENTER MARABASTAD MAIN TAXI RANK, OFFLOAD AND LOAD.

RETURN USING SAME ROUTE

7.1.1.1 DENNEBOOM/MAMELODI EAST TAXI RANK (Origin), MARABASTAD VIA GEZINA/SOUTPAN/CHAMBELIN (Destination) - GPTSHMATA1903A3(1001MY1001IF00052051)FROM MAMELODI EAST TAXI RANK, LOAD, TURN LEFT INTO TSAMAYA ROAD, TURN RIGHT INTO CROSS ROAD, PROCEED INTO LEDWABA STREET, PROCEED INTO SIBANDA STREET, TURN RIGHT INTO TSAMAYA ROAD, PASS DENNEBOOM TAXI RANK, PROCEED TO STORMVEOL ROAD, PROCEED TO MICHAEL BRINK STREET, TURN LEFT INTO D.F. MALAN, TURN RIGHT INTO H.F VERWOED DRIVE, PROCEED AND TURN RIGHT INTO DR SALVAGE ROAD, PROCEED TURN LEFT INTO BLOED STREET, PROCEED TURN RIGHT INTO JERUSALEM STREET, PROCEED AND ENTER JERUSALEM TAXI RANK, OFFLOAD AND LOAD ALL THE WAY.

RETURN ROUTE:

FROM JERUSALEM TAXI RANK, LOAD, PROCEED TO BOOM STREET, PROCEED AND TURN LEFT INTO DR SALVAGE STREET, PROCEED AND TURN LEFT INTO VOORTREKKER ROAD, PROCEED TURN RIGHT INTO FREDERIKA STREET, PROCEED AND TURN RIGHT INTO FRATES STREET, PROCEED AND TURN LEFT INTO MICHAEL BRINK, PROCEED TO STORMVOEL ROAD, PROCEED AND TURN RIGHT INTO MASAKHANE ROAD, PROCEED INTO TSAMAYA ROAD, TURN LEFT INTO SIBANDA STREET, TURN RIGHT INTO LEDWABA STREET, PROCEED INTO CROSS ROAD, PROCEED AND TURN LEFT INTO TSAMAYA ROAD, PROCEED AND ENTER MAMELODI EAST TAXI RANK, OFFLOAD AND ALL THE WAY.

7.1.1.1 DENNEBOOM/MAMELODI EAST TAXI RANK (Origin), MARABASTAD VIA GEZINA/SOUTPAN/CHAMBELIN (Destination) - GPTSHMATA1903A2(1001MY1001IF00052045)FROM DENNEBOOM TAXI RANK, TURN RIGHT INTO TSAMAYA ROAD, PROCEED TO STORMVOEL ROAD,PROCEED TO MICHAEL BRINK, TURN LEFT INTO CHAMBERLIAN ROAD, PROCEED TURN RIGHT INTO SOUTPAN ROAD,PROCEED TO BLOED STREET, OFFLOAD ONLY, TURN RIGHT INTO JERUSALEM STREET, PROCEED AND ENTER JERUSALEM TAXI RANK, OFFLOAD AND LOAD ALL THE WAY.

RETURN ROUTE:

FROM JERUSALEM TAXI RANK, LOAD, TURN RIGHT INTO BOOM STREET, PROCEED TO DR SALVAGE, PROCEED TO SOUTPAN ROAD, PROCEED AND TURN LEFT INTO SOUTPAN, PROCEED TO STORMVOEL, PROCEED TO MASAKHANE ROAD, PROCEED AND TURN RIGHT INTO ZASM STREET, TURN RIGHT INTO MASAKHANE STREET, PROCEED AND ENTER DENNEBOOM TAXI RANK, OFFLOAD AND LOAD ALL THE WAY

7.1.1.1 DENNEBOOM/MAMELODI EAST TAXI RANK (Origin), MARABASTAD VIA GEZINA/SOUTPAN/CHAMBELIN (Destination) - GPTSHMATA1903A1(1001MY1001IF00052044)FROM DENNEBOOM TAXI RANK, LOAD, TURN LEFT INTO TSAMAYA ROAD, PROCEED TO STORMVOEL, PROCEED AND TURN LEFT INTO SOUTPAN ROAD, PROCEED TO BLOED STREET, OFFLOAD ONLY, TURN RIGHT INTO JERUSALEM STREET, PROCEED AND ENTER JERUSALEM TAXI RANK, OFFLOAD AND LOAD ALL THE WAY.

RETURN ROUTE:

FROM JERUSALEM TAXI RANK, LOAD, TURN RIGHT INTO BOOM STREET, PROCEED TO DR SALVAGE, PROCEED TO SOUTPAN ROAD, PROCEED AND TURN LEFT INTO SOUTPAN, PROCEED INTO MICHAEL BRINK, PROCEED TO STORMVOEL, PROCEED TO MASAKHANE ROAD, PROCEED AND TURN RIGHT INTO ZASM STREET, TURN RIGHT INTO MASAKHANE STREET, PROCEED AND ENTER DENNEBOOM TAXI RANK, OFFLOAD AND LOAD ALL THE WAY.

7.1.1.1 DENNEBOOM/MAMELODI EAST TAXI RANK (Origin), MARABASTAD VIA GEZINA/SOUTPAN/CHAMBELIN (Destination) - GPTSHMATA1903(1001MY1001IF00052042)(A) FROM DENNEBOOM TAXI RANK, LOAD, TURN LEFT INTO TSAMAYA ROAD, PROCEED TO STORMVEOL ROAD, PROCEED TO MICHAEL BRINK STREET, TURN LEFT INTO D.F. MALAN, TURN RIGHT INTO H.F VERWOED DRIVE, PROCEED AND TURN RIGHT INTO DR SALVAGE ROAD, PROCEED TURN LEFT INTO BLOED STREET, PROCEED TURN RIGHT INTO JERUSALEM STREET, PROCEED AND ENTER JERUSALEM TAXI RANK, OFFLOAD AND LOAD ALL THE WAY.

RETURN ROUTE:

FROM JERUSALEM TAXI RANK, LOAD, PROCEED TO BOOM STREET, PROCEED AND TURN LEFT INTO DR SALVAGE STREET, PROCEED AND TURN LEFT INTO VOORTREKKER ROAD, PROCEED TURN RIGHT INTO FREDERIKA STREET, PROCEED AND STURN RIGHT INTO FRATES STREET, PROCED AND TURN LEFT INTO MICHAEL BRIK, PROCEED TO STORMVOEL ROAD, PROCEED AND TURN RIGHT INTO MASAKHANE ROAD, PROCEED AND TURN RIGHT INTO ZASM STREET, TURN RIGHT INTO MASAKHANE STREET, PROCEED AND ENTER DENNEBOOM TAXI RANK, OFFLOAD AND LOAD ALL THE WAY.

7.1.1.2 DENNEBOOM STATION MAIN TAXI RANK (Origin), BOSMAN STATION TAXI RANK (Destination) -GPTSHMATA1902(1001MY1001K100052041)FROM DENNEBOOM STATION MAIN TAXI RANK, LOAD, PROCEED STRAIGHT INTO MASAKHANE ROAD, PROCEED STRAIGHT INTO WATLOO ROAD, PROCEED STRAIGHT INTO WATERMEYER ROAD, PROCEED AND TURN RIGHT INTO N4 WEST, PROCEED STRAIGHT INTO PRETORIUS STREET, PROCEED AND TURN LEFT INTO GORDON ROAD, LOAD AND OFFLOAD, PROCEED AND TURN RIGHT INTO DUNCAN STREET, OFFLOAD ONLY, PROCEED AND TURN RIGHT INTO LYNWOOD ROAD, LOAD AND OFFLOAD, PROCEED AND TURN RIGHT INTO PARK STREET, OFFLOAD, PROCEED AND TURN RIGHT STADIUM, PROCEED AND TURN LEFT INTO ANDRIES STREET OFFLOAD PROCEED AND TURN RIGHT INTO BOSMAN STATION MAIN TAXI RANK, LOAD AND OFFLOAD.

RETURN USING SAME ROUTE:

7.1.1.2 DENNEBOOM STATION MAIN TAXI RANK (Origin), PRETORIA BLOED STREET MAIN TAXI RANK (Destination) -GPTSHMATA1901(1001MY1001OL00052037)FROM DENNEBOOM/MAMELODI EAST TAXI RANK, LOAD, TURN LEFT INTO TSAMAYA ROAD,PROCEED TO WATLOO ROAD, TURN RIGHT INTO OLD PRETORIA ROAD, PROCEED INTO CHURCH STREET, PROCEED AND TURN LEFT INTO PRINSLOO STREET,TURN RIGHT INTO PRETORIUS STREET, TURN RIGHT INTO VANDER WALT STREET, PROCEED AND TURN RIGHT INTO BLOED STREET TAXI RANK, OFFLOAD AND LOAD. OFFLOAD AND LOAD ALL THE WAY.

RETURN ROUTE:

FROM BLOED STREET MAIN TAXI RANK, LOAD, TURN RIGHT INTO PRINSLOO STREET, PROCEED AND TURN LEFT INTO VERMELEUN STREET, PROCEED INTO CHURCH STREET, PROCEED TO OLD PRETORIA ROAD, PROCEED AND TURN LEFT INTO WATLOO ROAD, TURN INTO ZASM STREET, TURN INTO MASAKHANE ROAD, PROCEED AND ENTER DENNEBOOM/ MAMELODI EAST TAXI RANK, OFFLOAD AND LOAD ALL THE WAY.

7.1.1.2 DENNEBOOM\MAMELODI MAIN TAXI RANK (Origin), PRETORIA CBD (Destination) -GPTSHMATA1901A1(1001MY1001OL00052038)ALTERNATIVE 1. FROM DENNEBOOM STATION MAIN TAXI RANK, PROCEED AND JOIN PRETORIUS STREET, COLBAYN, PROCEED AND TURN LEFT INTO HEMILTON ROAD, TURN RIGHT IN EASLYN STREET, PROCEED TO SUNNYSIDE, JOIN SKINNER STREET, TURN RIGHT VAN DER WALT STRET, PROCEED INTO BLOED STREET, PROCEED TO BLOED STREET MAIN TAXI RANK, OFFLOAD ONLY,

RETURN ROUTE:

FROM BLOED STREET MAIN TAXI RANK, TURN RIGHT INTO BOOM STREET, TURN RIGHT INTO PRINSLOO STREET, LOAD, PROCEED AND TURN LEFT INTO SCHOEMAN STREET, PROCEED STRAIGHT INTO N4 EAST, TURN LEFT INTO WATERMEYER STREET, PROCEED STRAIGHT INTO WATLOO ROAD, PROCEED AND TURN LEFT INTO ZASM STREET, PROCEED AND TURN RIGHT INTO MASAKHANE STREET, PROCEED AND ENTER DENNEBOOM STATION MAIN TAXI RANK. OFFLOAD AND LOAD.

7.1.1.2 DENNEBOOM/MAMELODI EAST TAXI RANK (Origin), CONSTANTIA PARK TEMPORARY ALLOCATED TAXI RANK (Destination) - GPTSHMATA1921(1001MY1205OE00052114)FROM DENNEBOOM/MAMELODI EAST TAXI RANK LOAD, PROCEED AND JOIN MASAKHANE ROAD, PROCEED AND JOIN SIMON VER MOOTEN ROAD DROP OFF AND LOAD, PROCEED AND TURN RIGHT INTO LYNWOOD ROAD DROP OFF AND LOAD, PROCEED AND TURN LEFT INTO GENERAL LOUIS BOTHA AVENUE DROP OFF AND LOAD, PROCEED STRAIGHT AND TURN LEFT INTO ATTER BURY ROAD DROP OFF AND LOAD, PROCEED TURN RIGHT INTO WINDSOR DRIVE DROP OFF AND LOAD, PROCEED AND TURN RIGHT INTO JAQUELINE STREET DROP OFF AND LOAD, PROCEED TURN LEFT INTO SERENE STREET DROP OFF AND LOAD, PROCEED AND TURN LEFT INTO SERENE STREET DROP OFF AND LOAD, PROCEED AND TURN LEFT INTO SERENE STREET DROP OFF AND LOAD, PROCEED AND TURN LEFT INTO ISIE SMUTS STREET DROP OFF AND LOAD, PROCEED AND TURN LEFT INTO DUVERNOY STREET DROP OFF AND LOAD, PROCEED STRAIGHT INTO CONSTANTIA PARK TEMPORARY ALLOCATED TAXI RANK DROP OFF AND LOAD.

RETURN BACK THE SAME ROUTE, DROP OFF AND LOAD.

7.1.1.2 DENNEBOOM/MAMELODI EAST TAXI RANK (Origin), ELARDUSPARK VIA MORELETA PARK TEMPORARY ALLOCATED TAXI RANK (Destination) - GPTSHMATA1922(1001MY1205MT00052115)FROM DENNEBOOM/MAMELODI EAST TAXI RANK LOAD, PROCEED AND JOIN MASAKHANE ROAD, PROCEED AND JOIN WATLOO ROAD, PROCEED AND JOIN WATER MEYER STREET DROP OFF AND LOAD, PROCEED AND TURN RIGHT INTO CUSSONIA STREET DROP OFF AND LOAD, PROCEED AND TURN LEFT INTO MEIRING NAUDE STREET DROP OFF AND LOAD, PROCEED AND CROSS LYNWOOD ROAD, PROCEED STRAIGHT INTO N1 SOUTH, PROCEED STRIAGHT AND TURN LEFT INTO DELMAS OFF RAMP, TURN RIGHT INTO ELARDUS PARK SHOPPING CENTRE DROP OFF AND LOAD.

RETURN BACK THE SAME ROUTE, DROP OFF AND LOAD.

7.1.1.2 DENNEBOOM/MAMELODI EAST TAXI RANK (Origin), SILVERLAKE TEMORARY ALLOCATED TAXI RANK (Destination) - GPTSHMATA1920(1001MY1000MM00052112)FROM DENNEBOOM/MAMELODI EAST TAXI RANK LOAD, PROCEED AND JOIN MASAKHANE ROAD, PROCEED AND JOIN SIMON VER MOOTEN ROAD DROP OFF AND LOAD, PROCEED AND TURN LEFT INTO LYNWOOD ROAD DROP OFF AND LOAD, PROCEED AND PASS HANSDRIJDOM ROAD, PROCEED STRAIGHT INTO SILVERLAKE TEMPORARY ALLOCATED TAXI RANK DROP OFF AND LOAD.

RETURN

FROM SILVERLAKE TEMPORARY ALLOCATED TAXI RANK LOAD, PROCEED AND JOIN LYNWOOD ROAD, PROCEED STRAIGHT AND TURN RIGHT INTO SIMON VER MOOTEN ROAD DROP OFF AND LOAD, PROCEED AND JOIN ZASAM STREET DROP OFF AND LOAD, PROCEED AND TURN RIGHT INTO MASAKHANE ROAD, PROCEED INTO DENNEBOOM/MAMELODI EAST TAXI RANK.

7.1.1.2 DENNEBOOM/MAMELODI EAST TAXI RANK (Origin), SILVERLAKE TEMORARY ALLOCATED TAXI RANK (Destination) - GPTSHMATA1920A1(1001MY1000MM00052113)FROM DENNEBOOM/MAMELODI EAST TAXI RANK LOAD, PROCEED INTO MASAKHANE ROAD, PROCEED AND JOIN SIMON VER MOOTEN ROAD DROP OFF AND LOAD, PROCEED AND TURN LEFT INTO OLD PRETORIA ROAD DROP OFF AND LOAD, PROCEED AND TURN RIGHT INTO LIBERTAS ROAD DROP OFF AND LOAD, PROCEED AND TURN LEFT INTO STELLENBERG ROAD DROP OFF AND LOAD, PROCEED AND PASS HANSDRIJDOM ROAD, PROCEED INTO TRADE CENTRE DROP OFF AND LOAD.

RETURN BACK THE SAME ROUTE, DROP OFF AND LOAD.

7.1.1.2 DENNEBOOM/MAMELODI EAST TAXI RANK (Origin), WATERKLOOF VIA LYNWOOD ROAD (BROOKLYN SHOPPING CENTRE) (Destination) - GPTSHMATA1918(1001MY1205O400052098)FROM DENNEBOOM/MAMELODI EAST TAXI RANK LOAD, PROCEED INTO MASAKHANE ROAD, PROCEED AND JOIN WATLOO ROAD, PROCEED AND JOIN WATER MEYER ROAD DROP OFF AND LOAD, PROCEED AND JOIN LYNBURG STREET DROP OFF AND LOAD, PROCEED AND TURN LEFT INTO GLENWOOD ROAD DROP OFF AND LOAD, TURN RIGHT INTO LYNWOOD ROAD DROP OFF AND LOAD, PROCEED STRAIGHT AND TURN LEFT INTO DUNCAN ROAD DROP OFF AND LOAD, TURN LEFT INTO CROWN STREET DROP OFF AND LOAD, PROCEED AND TURN RIGHT INTO BROOKLYN SHOPPING CENTRE DROP OFF AND LOAD.

RETURN BACK THE SAME ROUTE, DROP OFF AND LOAD.

7.1.1.2 DENNEBOOM/MAMELODI EAST TAXI RANK (Origin), ERASMUS KLOOF TAXI RANK (Destination) -GPTSHMATA1919(1001MY10011Q00052099)FROM DENNEBOOM/MAMELODI EAST TAXI RANK LOAD, PROCEED INTO MASAKHANE ROAD, TURN LEFT INTO SIMON VER MOOTEN ROAD DROP OFF AND LOAD, PROCEED STRAIGHT AND TURN LEFT INTO LYNWOOD ROAD DROP OFF AND LOAD, TURN RIGHT INTO HANS STRYDOM ROAD DROP OFF AND LOAD, PROCEED AND TURN LEFT INTO DELFY STREET DROP OFF AND LOAD, PROCEED AND TURN RIGHT INTO RUBEN STEIN ROAD DROP OFF AND LOAD, PROCEED STRAIGHT INTO ERASMUS KLOOF TAXI RANK DROP OFF AND LOAD.

RETURN BACK THE SAME ROUTE, AND DROPPING OFF AND LOAD.

7.1.1.2 DENNEBOOM/MAMELODI EAST TAXI RANK (Origin), WOODLOANDS/MORELETA EAST TEMPORARY ALLOCATED TAXI RANK (Destination) - GPTSHMATA1923(1001MY1205MW00052116)FROM DENNEBOOM/MAMELODI EAST TAXI RANK LOAD, PROCEED AND JOIN MASAKHANE ROAD, TURN LEFT INTO SIMON VER MOOTEN ROAD DROP OFF AND LOAD, PROCEED AND TURN LEFT INTO OLD PRETORIA ROAD DROP OFF AND LOAD, PROCEED TURN RIGHT INTO LIBERTAS ROAD DROP OFF AND LOAD, PROCEED TURN LEFT INTO STELLENBERG AVENUE DROP OFF AND LOAD, PROCEED AND TURN RIGHT INTO HANS STRYDOM ROAD DROP OFF AND LOAD, PROCEED AND TURN LEFT INTO OLYMPUS DRIVE DROP OFF AND LOAD, PROCEED AND JOIN DEVILLE BOIS MARVIL DRIVE DROP OFF AND LOAD, PROCEED AND PASS WOOD LANDS BOULEVARD AND GOLF COURT DROP OFF AND LOAD, PROCEED STRAIGHT UPTO OLIVEWOOD CENTRE DROP OFF AND LOAD, PROCEED STRAIGHT UPTO ELARDUS PARK SHOPPING CENTRE DROP OFF AND LOAD.

RETURN BACK THE SAME ROUTE, DROP OFF AND LOAD.

7.1.1.3 DENNEBOOM/MAMELODI EAST TAXI RANK (Origin), ONBEKEND/WELBEKEND TEMPORARY ALLOCATED TAXI RANK (Destination) - GPTSHMATA1924(1001MY1205UD00052118)FROM DENNEBOOM/MAMELODI EAST TAXI RANK LOAD, PROCEED AND JOIN MASAKHANE ROAD, PROCEED AND JOIN SIMON VER MOOTEN ROAD DROP OFF AND LOAD, PROCEED AND TURN LEFT INTO LYWOOD ROAD DROP OFF AND LOAD, PROCEED AND TURN RIGHT INTO HANS STRYDOM ROAD DROP OFF AND LOAD, PROCEED AND TURN LEFT INTO GARSFONTEIN ROAD DROP OFF AND LOAD, PROCEED AND PASS PRETORIA EAST HOSPITAL DROP OFF AND LOAD, PASS WOODLANDS BOULEVARD, MOOIKLOOF, RIETFONTIEN, GROOTFONTEIN, TIERPOORT, PROCEED AND TURN LEFT INTO R25 TO BRONKHORSPRUIT, PROCEED AND TURN LEFT INTO M6(LYNWOOD ROAD) DROP OFF AND LOAD.

RETURN BACK THE SAME ROUTE, DROP OFF AND LOAD.

- 7.1.1.3 DENNEBOOM/MAMELODI EAST TAXI RANK (Origin), Cullinan (Oak Ave & R513) (Destination) -GPTSH(MATA)1930(1001QA1000Q210120460)FROM DENNEBOOM/ MAMELODI EAST TAXI RANK LOAD, TURN RIGHT INTO TSAMAYA ROAD, PROCEED AND TURN LEFT INTO BAVIAAN ROAD, PROCEED AND RIGHT INTO CULLINAN ROAD, PROCEED STRAIGHT INTO CULLINAN SHOPPING CENTRE DROP OFF AND LOAD, AND RETURN BACK SAME ROUTE TO DENNEBOOM /MAMELODI EAST TAXI RANK.
- 7.1.1.3 DENNEBOOM/MAMELODI EAST TAXI RANK (Origin), TEMBISA OAKMOOR TAXI RANK (Destination) -GPTSHMATA1932A1(1001MY1001MK10052127)FROM DENNEBOOM/MAMELODI EAST TAXI RANK LOAD, PROCEED AND JOIN MASAKHANE ROAD, PROCEED AND JOIN WATLOO ROAD, PROCEED AND JOIN WATER MEYER ROAD, TURN RIGHT INTO N4 WEST, PROCEED AND TURN LEFT INTO N1 SOUTH, PROCEED TURN LEFT INTO BOTHA AVENUE, DROP OFF AT IRENE STATION, PROCEED AND JOIN IRENE ROAD, PROCEED STRAIGHT UNTIL AT OLIFANTS FONTEIN ROAD DROP OFF, PROCEED AND PASS TEMBISA HOSPITAL DROP OFF, PROCEED AND JOIN BRIAN MAZIBUKO STREET, PROCEED STRAIGHT INTO TEMBISA OAKMOOR TAXI RANK DROP OFF AND LOAD.

RETURN BACK THE SAME ROUTE.

7.1.1.3 DENNEBOOM STATION MAIN TAXI RANK (Origin), NELLMAPIUS\EXT1,2,3,4 (Destination) -

GPTSHMATA1916(1001MY1001PO00052312)FROM DENNEBOOM STATION MAIN TAXI RANK .TURN LEFT INTO MASAKHANE ROAD, JOIN SIMON VERMOOTEN ROAD, DROP OFF AND LOAD, TURN LEFT INTO PRETORIA ROAD, TURN LEFT INTO LOV DRIVE AVENUE INTO NELLMAPIUS. DROP OFF AND LOAD.

RETURN BACK THE SAME ROUTES.

7.1.1.3 DENNEBOOM/MAMELODI EAST TAXI RANK (Origin), WONDERBOOM STATION/WONDERPARK/ROSSLYN (Destination) - GPTSHMATA1931A1(1001MY1000N900052125)FROM DENNEBOOM/MAMELODI EAST TAXI RANK LOAD, INTO TSAMAYA ROAD PROCEED AND JOIN STORMVOEL PROCEED TURN RIGHT INTO N1 TO PIETERSBURG PROCEED TURN LEFT INTO ZAMBESI DRIVE PROCEED PASS KOLONADE, SINOVILLE PROCEED AND TURN RIGHT INTO LAVENDER ROAD, TURN LEFT INTO ONDERSTEPOORT, PROCEED AND PASS AKASIA, PROCEED AND JOIN BRITS ROAD PROCEED AND JOIN ROSSELYN ROAD, PROCEED STRAIGHT INTO ROSSLYN TAXI RANK DROP OFF AND LOAD.

RETURN BACK THE SAME ROUTE. DROP OFF AND LOAD.

7.1.1.3 DENNEBOOM/MAMELODI EAST TAXI RANK (Origin), TEMBISA OAKMOOR TAXI RANK (Destination) -GPTSHMATA1932(1001MY1001MK10052126)FROM DENNEBOOM/MAMELODI EAST TAXI RANK LOAD, PROCEED AND JOIN MASAKHANE ROAD, PROCEED AND JOIN WATLOO ROAD, PROCEED AND JOIN WATER MEYER ROAD, TURN RIGHT INTO N4 WEST, PROCEED AND TURN LEFT INTO N1 SOUTH, PROCEED TURN LEFT INTO JAN SMUTS OFF RAMP (R21) PROCEED AND TURN LEFT INTO OLIFANTSFONTEIN OFF RAMP, TURN RIGHT OLD KEMPTON PARK ROAD DROP OFF, PROCEED STRAIGHT AND TURN LEFT INTO OLD KEMPTON PARK DROP OFF ROAD, TURN RIGHT INTO TEMBISA SOUTH ROAD DROP OFF, PROCEED AND TURN LEFT INTO BRIAN MAZIBUKO STREET DROP OFF, PROCEED STRAIGHT INTO TEMBISA OAKMOOR TAXI RANK DROP OFF AND LOAD.

RETURN BACK THE SAME ROUTE.

7.1.1.3 DENNEBOOM STATION MAIN TAXI RANK (Origin), EKANGALA TEMPORARY ALLOCATED TAXI RANK (Destination) - GPTSHMATA1929(1001MY1201D410052123)FROM DENNEBOOM STATION LOAD, TURN RIGHT INTO TSAMAYA ROAD, PROCEED AND TURN LEFT INTO BAVIAAN ROAD,PROCEED AND RIGHT INTO CULLINAN ROAD, PROCEED AND PASS CULLINAN SHOPPING CENTRE, PROCEED AND TURN LEFT INTO BRONKORSPRUIT ROAD, PROCEED AND TURN RIGHT INTO EKANGALA TAXI RANK, OFFLOAD AND LOAD.

RETURN SAME ROUTE

7.1.1.3 DENNEBOOM/MAMELODI EAST TAXI RANK (Origin), WONDERBOOM STATION/WONDERPARK/ROSSLYN (Destination) - GPTSHMATA1931(1001MY1000N800052124)FROM DENNEBOOM/MAMELODI EAST TAXI RANK LOAD, INTO TSAMAYA ROAD PROCEED AND JOIN STORMVOEL PROCEED TURN RIGHT INTO N1 TO PIETERSBURG PROCEED TURN LEFT INTO ZAMBESI DRIVE PROCEED PASS KOLONADE, SINOVILLE PROCEED AND TURN RIGHT INTO LAVENDER ROAD, TURN LEFT INTO ONDERSTEPOORT ROAD TURN LEFT INTO M1 TO PRETORIA PROCEED UPTO WONDERBOOM STATION DROP OFF AND LOAD, TURN RIGHT INTO RACHEL DE BEER STREET PROCEED PASS THERESA PARK DROP OFF, PROCEED ON RACHEL DE BEER, PROCEED AND JOIN BRITS ROAD, CROSS OVER (R80) MABOPANE HIGHWAY TURN RIGHT INTO HEINRICH AVENUE TURN RIGHT INTO WONDERPARK SHOPPING CENTRE DROP OFF AND LOAD, FROM WONDERPARK SHOPPING CENTRE TURN LEFT INTO HEINRICH AVENUE TURN LEFT INTO BRITS ROAD PROCEED AND TURN LEFT INTO R80 MABOPANE HIGHWAY PROCEED UNTIL AT ROSSLYN OFF RAMP TURN LEFT INTO BRITS ROAD PROCEED AND JOIN ROSSLYN ROAD INTO ROSSLYN SHOPPING CENTRE DROP OFF AND LOAD,

RETURN BACK SAME ROUTE TO WONDERBOOM STATION, TURN RIGHT INTO ONDERSTEPOORT ROAD PROCEED AND TURN RIGHT INTO LAVENDER ROAD PROCEED AND TURN LEFT INTO ZAMBESI ROAD PROCEED, PASS SINOVILLE, PASS KOLONADE PROCEED AND TURN RIGHT INTO N1 SOUTH PROCEED AND TURN LEFT INTO STORNVOEL / MAMELODI OFF RAMP PROCEED AND TURN LEFT STORMVOEL ROAD TURN RIGHT INTO MASAKHANE ROAD TURN RIGHT INTO ZASM STREET, TURN RIGHT INTO DENNEBOOM STATION DROP OFF.

7.1.1.3 DENNEBOOM/MAMELODI EAST TAXI RANK (Origin), MIDRAND/ALEXANDRA/SANDTON CITY (Destination) -GPTSHMATA1927(1001MY1001KO10052121)FROM DENNEBOOM/MAMELODI EAST MAIN TAXI RANK, LOAD, PROCEED INTO MASAKHANE ROAD, PROCEED INTO WATLOO ROAD, PROCEED STRAIGHT INTO WATERMEYER ROAD, PROCEED AND TURN RIGHT INTO N4 WEST, PROCEED AND TURN LEFT N1 SOUTH, PROCEED AND PASS CENTURION, PROCEED TURN LEFT INTO OLD JOHANNESBURG ROAD, PROCEED AND TURN RIGHT INTO BRAKFONTEIN ROAD, PROCEED AND TURN LEFT INTO OLD JOHANNESBURG ROAD, PROCEED AND TURN RIGHT INTO R562 WEST, TURN LEFT INTO NOORDWYK LEYER ROAD, PLROCEED AND TURN LEFT INTO VODACOM BOULEVARD, OFFLOAD ONLY, TURN BACK INTO BOULEVARD ROAD, PROCEED

AND TURN LEFT INTO NOORDWYK LEYER ROAD, PROCEED AND TURN LEFT INTO NEW ROAD AVENUE, PROCEED AND TURN RIGHT INTO OLD PRETORIA MAIN ROAD, PROCEED AND TURN LEFT INTO SUID STREET, PROCEED INTO MIDRAND TAXI RANK, OFFLOAD ONLY, TURN RIGHT INTO SUID STREET, TURN LEFT INTO OLD PRETORIA MAIN ROAD, PROCEED AND TURN RIGHT INTO ALLENDALE ROAD, TURN LEFT MI SOUTH, PROCEED AND OFFRAMP LEFT INTO WOODMEAD ROAD, PROCEED AND TURN LEFT INTO WOODMEAD DRIVE, PROCEED AND TURN RIGHT INTO PRETORIA MAIN ROAD, PROCEED AND TURN LEFT INTO WATT AVENUE, PROCEED AND TURN RIGHT INTO PRETORIA MAIN ROAD, PROCEED AND TURN LEFT INTO WATT AVENUE, PROCEED AND TURN LEFT INTO THIRD AVENUE, PROCEED INTO ALEXANDER MAIN TAXI RANK, OFFLOAD ONLY, PROCEED AND TURN RIGHT INTO THIRD AVENUE, PROCEED AND TURN LEFT INTO OLD PRETORIA MAIN ROAD, PROCEED AND TURN RIGHT INTO M85 (ARTRIGHT DRIVE), PROCEED AND TURN LEFT INTO KATHERINE AVENUE, TURN RIGHT SANDTON CITY MAIN TAXI RANK, OFFLOAD AND LOAD.

RETURN BACK USING SAME ROUTE.

7.1.1.3 DENNEBOOM/MAMELODI EAST TAXI RANK (Origin), HAMMANSKRAAL/KOPANONG MAIN TAXI RANK (Destination) - GPTSHMATA1928(1001MY1001N100052122)FROM DENNEBOOM STATION MAIN TAXI RANK, LOAD, TURN LEFT INTO TSAMAYA ROAD, PROCEED STRAIGHT INTO STORMVOEL STREET, PROCEED AND TURN RIGHT INTO N1 NORTH, PROCEED TURN LEFT AT WALLMANSTHAL OFF RAMP, TURN RIGHT INTO R101 NORTH, PROCEED AND CROSS DOUGLAS ROAD, PROCEED AND TURN LEFT INTO HAMMANSKRAAL/KOPANONG MAIN TAXI RANK.

FROM HAMMANSKRAAL KOPANONG MAIN TAXI RANK, LOAD, TURN RIGHT INTO HERMAN STREET, TURN RIGHT INTO R101, TURN LEFT TOWARDS WALLMANSTHAL ROAD, PROCEED AND TURN RIGHT INTO N1 SOUTH, PROCEED AND TURN LEFT INTO STORMVOEL/MAMELODI OFF RAMP, PROCEED AND TURN LEFT STORMVOEL ROAD, PROCEED AND TURN RIGHT INTO MASAKHANE ROAD, TURN RIGHT INTO ZASM STREET, PROCEE INTO DENNEBOOM MAIN TAXI RANK. OFFLOAD AND LOAD

7.1.1.4 DENNEBOOM/MAMELODI EAST TAXI RANK (Origin), BROOKLYN TAXI RANK (Destination) -GPTSHMATA1925(1001MY1000L300052119)FROM DENNEBOOM/MAMELODI EAST TAXI RANK LOAD, PROCEED AND JOIN MASAKHANE ROAD, PROCEED AND JOIN SIMON VER MOOTEN ROAD DROP OFF AND LOAD, PROCEED AND TURN RIGHT INTO N4, TO PRETORIA, PROCEED AND TURN LEFT INTO GORDON ROAD DROP OFF AND LOAD, PROCEED AND JOIN DUNCAN ROAD DROP OFF AND LOAD, PROCEED UPTO BROOKLYN SHOPPING CENTRE TAXI RANK DROP OFF AND LOAD.

RETURN ROUTE:

FROM BROOKLYN SHOPPING CENTRE TAXI RANK LOAD, PROCEED INTO DUNCAN STREET, PROCEED AND TURN RIGHT INTO LYNWOOD ROAD DROP OFF AND LOAD, PROCEED AND TURN LEFT INTO LYNBURN ROAD DROP OFF AND LOAD, PROCEED TURN RIGHT INTO WATER MEYER STREET DROP OFF AND LOAD, PROCEED AND JOIN WATLOO ROAD, TURN LEFT INTO ZASM ROAD, PROCEED STRAIGHT INTO DENNEBOOM/MAMELODI EAST TAXI RANK.

7.1.1.4 DENNEBOOM/MAMELODI EAST TAXI RANK (Origin), CENTURION TAXI RANK (Destination) -GPTSHMATA1926(1001MY1001KT00052120)FROM DENNEBOOM/MAMELODI EAST MAIN TAXI RANK, LOAD, PROCEED INTO MASAKHANE ROAD, PROCEED INTO WATLOO ROAD, PROCEED INTO WATERMEYER ROAD, PROCEED AND TURN RIGHT INTO N4 WEST, PROCEED ANDD TURN LEFT INTO N1 SOUTH, PROCEED AND OFFRAMP LEFT INTO JOHN VOSTER DRIVE, PROCEED AND TURN RIGHT INTO LENCHEN AVENUE, TURN LEFT INTO SOUTH STREET, TURN LEFT INTO CENTURION MAIN TAXI RANK, OFFLOAD AND LOAD.

RETURN TRIP.

7.1.) Proposed List of Routes

FROM CENTURION MAIN TAXI RANK, LOAD, TURN RIGHT INTO SOUTH STREET, PROCEED AND TURN RIGHT INTO HEUEEL STREET, PROCEED AND TURN LEFT INTO JOHN VOSTER DRIVE, PROCEED AND TURN LEFT INTO N1 NORTH, PROCEED AND TURN LEFT INTO N4 EAST, PROCEED AND TURN LEFT INTO WATERMEYER ROAD, PROCEED AINTO WATLOO ROAD, TURN LEFT INTO ZASM STREET, PROCEED AND TURN RIGHT INTO MASAKHANE ROAD, PROCEED AND ENTER DENNEBOOM STATION MAIN TAXI RANK, OFFLOAD AND LOAD,

1) AOGPGP0121178 2) A MOTSHWENI 7712085504085 5	3) 14544 MAMELODI, MAMELODI EAST, TSHWANE, 0122 MAMELODI AMALGAMATED TAXI ASSOCIATION
4) LGPGP01111900 Transfer of OL6)	5) 1 x 15 (Seating) Gazette Number: GPGTSHW827 (07 Apr 2017)

- 7.1.1.) Minibus taxi-type service
- 7.1.1.1. NELLMAPIUS MAIN TAXI RANK (Origin), PRETORIA BLOED STREET MAIN TAXI RANK (Destination) -GPTSHMATA1907A1(1000PN10010L00052073)FROM NELLMIPIUS TAXI RANK, LOAD, PROCEED ALWYN STREET, TURN RIGHT INTO OLD PRETORIA ROAD, PROCEED TRURN RIGHT INTO SILVERTON OAKLAND ROAD, PROCEED TO STORMVOEL ROAD, PROCEED TO MICHAEL BRINK ROAD, PROCEED AND TURN LEFT INTO H.F. VERWOED DRIVE, PROCEED AND TURN RIGHT INTO DOCTOR SAVAGE ROAD, PROCEDD TO BLOED STREET RANK OFFLOAD AND LOAD ALL THE WAY.

RETURN ROUTE:

FROM BLOED STREET TAXI RANK, TURN RIGHT INTO BOOM STREET, PROCEED TO DR SALVAGE ROAD, TURN LEFT INOT VOORTREKKER ROAD, PROCEED TURN RIGHT INTO FREDERIKA STREET, PROCEED AND TURN RIGHT INTO FRATES DRIVE, TURN LEFT INTO MICHAEL BRINK STREET, PROCEED TO STORMVOEL ROAD, PROCEED AND TURN RIGHT INTO SILVERTON AUCKLAND ROAD, PROCEED AND TURN RIGHT INTO PRETORIA ROAD, PROCEED AND TURN LEFT INTO ALWYN ROAD, PROCEED AND ENTER NELLMAPIUS TAXI RANK, OFFLOAD AND LOAD ALL THE WAY.

7.1.1.2. DENNEBOOM STATION MAIN TAXI RANK (Origin), BUFFERZONE/IKAGENG/PHOMOLONG/MAMELODI EXTENSION 6 TEMPORARY ALLOCATED TAXI RANK (Destination) -GPTSHMATA1908(1001MY1000GX00052074)FROM DENNEBOOM STATION MAIN TAXI RANK, LOAD, TURN RIGHT INTO TSAMAYA ROAD PROCEED INTO SERAPENG STREET, PASS MAMELODI DAY HOSPITAL PROCEED ,TURN LEFT INTO MOTIMALENYORA STREET, DROP OFF AND LOAD,PROCEED AND TURN RIGHT INTO POLOMETSI STREET, DROP OFF AND LOAD,TURN RIGHT INTO MOLOKOLOKO STREET DROP OFF AND LOAD ,PROCEED TURN RIGHT INTO HINTER LAND DRIVE,PROCEED AND PASS HANS STRYDOM ROAD, DROP OFF AND LOAD,PROCEED AND CHANGE INTO MOHWELERENG STREET PROCEED UP TO HANS STRYDOM ROAD DROP OFF AND LOAD.

RETURN BACK USING THE SAME ROUTES LOAD.

7.1.1.3. DENNEBOOM STATION MAIN TAXI RANK (Origin), SHELL GARAGE\PHOMOLONG\EXT 6 TEMPORARY ALLOCATED TAXI RANK (Destination) - GPTSHMATA1909(1001MY1000GX00052075)FROM DENNEBOOM STATION MAIN TAXI RANK, LOAD, TURN RIGHT INTO TSAMAYA ROAD PROCEED AND TURN RIGHT INTO HINTER LAND DRIVE PROCEED AND PASS HANS STRYDOM ROAD, DROP OFF AND LOAD,PROCEED AND CHANGE INTO MOHWELERENG STREET PROCEED UP TO HANS STRYDOM ROAD DROP OFF AND LOAD.

RETURN1:

FROM MAHWELERENG TURN LEFT INTO HANS STRYDOM ROAD, PROCEED TURN RIGHT INTO HINTER LAND DRIVE, PROCEED TURN LEFT INTO TSAMAYA ROAD PROCEED TURN LEFT INTO DENNEBOOM MAIN TAXI RANK, DROP OFF AND LOAD.

- 7.1.1.4. DENNEBOOM STATION MAIN TAXI RANK (Origin), LION BRIDGE\MOTIMALENYORA\EXT 4 TEMPORARY ALLOCATED TAXI RANK (Destination) - GPTSHMATA1910(1001MY1001MY00052076)FROM DENNEBOOM STATION MAIN TAXI RANK .TURN RIGHT INTO TSAMAYA ROAD PROCEED AND TURN RIGHT INTO PHIRI STREET PROCEED TURN LEFT INTO HINTER LAND DRIVE PROCEED AND TURN LEFT INTO BROADWAY DRIVE ,PROCEED AND JOIN PHATUDI STREET,PROCEED TURN LEFT INTO TSAMAYA ROAD ,PROCEED NAD TURN LEFT INTO THE DENNEBOOM MAIN TAXI RANK.DROP OFF AND LOAD.
- 7.1.1.5. DENNEBOOM/MAMELODI EAST TAXI RANK (Origin), Cullinan (Oak Ave & R513) (Destination) -GPTSH(MATA)1930(1001QA1000Q210120460)FROM DENNEBOOM/ MAMELODI EAST TAXI RANK LOAD, TURN RIGHT INTO TSAMAYA ROAD, PROCEED AND TURN LEFT INTO BAVIAAN ROAD, PROCEED AND RIGHT INTO CULLINAN ROAD, PROCEED STRAIGHT INTO CULLINAN SHOPPING CENTRE DROP OFF AND LOAD, AND RETURN BACK SAME ROUTE TO DENNEBOOM /MAMELODI EAST TAXI RANK.
- 7.1.1.6. DENNEBOOM/MAMELODI EAST TAXI RANK (Origin), WONDERBOOM STATION/WONDERPARK/ROSSLYN (Destination) - GPTSHMATA1931(1001MY1000N800052124)FROM DENNEBOOM/MAMELODI EAST TAXI RANK LOAD, INTO TSAMAYA ROAD PROCEED AND JOIN STORMVOEL PROCEED TURN RIGHT INTO N1 TO PIETERSBURG PROCEED TURN LEFT INTO ZAMBESI DRIVE PROCEED PASS KOLONADE, SINOVILLE PROCEED AND TURN RIGHT INTO LAVENDER ROAD, TURN LEFT INTO ONDERSTEPOORT ROAD TURN LEFT INTO M1 TO PRETORIA PROCEED UPTO WONDERBOOM STATION DROP OFF AND LOAD, TURN RIGHT INTO RACHEL DE BEER STREET PROCEED PASS THERESA PARK DROP OFF, PROCEED ON RACHEL DE BEER, PROCEED AND JOIN BRITS ROAD, CROSS OVER (R80) MABOPANE HIGHWAY TURN RIGHT INTO HEINRICH AVENUE TURN RIGHT INTO WONDERPARK SHOPPING CENTRE DROP OFF AND LOAD, FROM WONDERPARK SHOPPING CENTRE TURN LEFT INTO HEINRICH AVENUE TURN LEFT INTO BRITS ROAD PROCEED AND TURN LEFT INTO R80 MABOPANE HIGHWAY PROCEED UNTIL AT ROSSLYN OFF RAMP TURN LEFT INTO BRITS ROAD PROCEED AND JOIN ROSSLYN ROAD INTO ROSSLYN SHOPPING CENTRE DROP OFF AND LOAD,

RETURN BACK SAME ROUTE TO WONDERBOOM STATION, TURN RIGHT INTO ONDERSTEPOORT ROAD PROCEED AND TURN RIGHT INTO LAVENDER ROAD PROCEED AND TURN LEFT INTO ZAMBESI ROAD PROCEED, PASS SINOVILLE, PASS KOLONADE PROCEED AND TURN RIGHT INTO N1 SOUTH PROCEED AND TURN LEFT INTO STORNVOEL / MAMELODI OFF RAMP PROCEED AND TURN LEFT STORMVOEL ROAD TURN RIGHT INTO MASAKHANE ROAD TURN RIGHT INTO ZASM STREET, TURN RIGHT INTO DENNEBOOM STATION DROP OFF.

7.1.1.7. DENNEBOOM/MAMELODI EAST TAXI RANK (Origin), WONDERBOOM STATION/WONDERPARK/ROSSLYN (Destination) - GPTSHMATA1931A1(1001MY1000N900052125)FROM DENNEBOOM/MAMELODI EAST TAXI RANK LOAD, INTO TSAMAYA ROAD PROCEED AND JOIN STORMVOEL PROCEED TURN RIGHT INTO N1 TO PIETERSBURG PROCEED TURN LEFT INTO ZAMBESI DRIVE PROCEED PASS KOLONADE, SINOVILLE PROCEED AND TURN RIGHT INTO LAVENDER ROAD, TURN LEFT INTO ONDERSTEPOORT, PROCEED AND PASS AKASIA, PROCEED AND JOIN BRITS ROAD PROCEED AND JOIN ROSSELYN ROAD, PROCEED STRAIGHT INTO ROSSLYN TAXI RANK DROP OFF AND LOAD.

RETURN BACK THE SAME ROUTE. DROP OFF AND LOAD.

7.1.1.8. DENNEBOOM/MAMELODI EAST TAXI RANK (Origin), MIDRAND/ALEXANDRA/SANDTON CITY (Destination) GPTSHMATA1927(1001MY1001KO10052121)FROM DENNEBOOM/MAMELODI EAST MAIN TAXI RANK. LOAD. PROCEED INTO MASAKHANE ROAD, PROCEED INTO WATLOO ROAD, PROCEED STRAIGHT INTO WATERMEYER ROAD, PROCEED AND TURN RIGHT INTO N4 WEST, PROCEED AND TURN LEFT N1 SOUTH, PROCEED AND PASS CENTURION, PROCEED TURN LEFT INTO OLD JOHANNESBURG ROAD, PROCEED AND TURN RIGHT INTO BRAKFONTEIN ROAD, PROCEED AND TURN LEFT INTO OLD JOHANNESBURG ROAD, PROCEED AND TURN RIGHT INTO R562 WEST, TURN LEFT INTO NOORDWYK LEYER ROAD, PLROCEED AND TURN LEFT INTO VODACOM BOULEVARD, OFFLOAD ONLY, TURN BACK INTO BOULEVARD ROAD, PROCEED AND TURN LEFT INTO NOORDWYK LEYER ROAD, PROCEED AND TURN LEFT INTO NEW ROAD AVENUE, PROCEED AND TURN RIGHT INTO OLD PRETORIA MAIN ROAD, PROCEED AND TURN LEFT INTO SUID STREET, PROCEED INTO MIDRAND TAXI RANK, OFFLOAD ONLY, TURN RIGHT INTO SUID STREET, TURN LEFT INTO OLD PRETORIA MAIN ROAD, PROCEED AND TURN RIGHT INTO ALLENDALE ROAD, TURN LEFT MI SOUTH, PROCEED AND OFFRAMP LEFT INTO WOODMEAD ROAD, PROCEED AND TURN LEFT INTO WOODMEAD DRIVE, PROCEED AND TURN RIGHT INTO PRETORIA MAIN ROAD, PROCEED AND TURN LEFT INTO WATT AVENUE, PROCEED AND TURN LEFT INTO THIRD AVENUE, PROCEED INTO ALEXANDER MAIN TAXI RANK, OFFLOAD ONLY, PROCEED AND TURN RIGHT INTO THIRD AVENUE, PROCEED AND TURN LEFT INTO OLD PRETORIA MAIN ROAD, PROCEED AND TURN RIGHT INTO M85 (ARTRIGHT DRIVE), PROCEED AND TURN LEFT INTO KATHERINE AVENUE, TURN RIGHT SANDTON CITY MAIN TAXI RANK, OFFLOAD AND LOAD.

RETURN BACK USING SAME ROUTE.

7.1.1.9. DENNEBOOM/MAMELODI EAST TAXI RANK (Origin), HAMMANSKRAAL/KOPANONG MAIN TAXI RANK (Destination) - GPTSHMATA1928(1001MY1001N100052122)FROM DENNEBOOM STATION MAIN TAXI RANK, LOAD, TURN LEFT INTO TSAMAYA ROAD, PROCEED STRAIGHT INTO STORMVOEL STREET, PROCEED AND TURN RIGHT INTO N1 NORTH, PROCEED TURN LEFT AT WALLMANSTHAL OFF RAMP, TURN RIGHT INTO R101 NORTH, PROCEED AND CROSS DOUGLAS ROAD, PROCEED AND TURN LEFT INTO HAMMANSKRAAL/KOPANONG MAIN TAXI RANK.

FROM HAMMANSKRAAL KOPANONG MAIN TAXI RANK, LOAD, TURN RIGHT INTO HERMAN STREET, TURN RIGHT INTO R101, TURN LEFT TOWARDS WALLMANSTHAL ROAD, PROCEED AND TURN RIGHT INTO N1 SOUTH, PROCEED AND TURN LEFT INTO STORMVOEL/MAMELODI OFF RAMP, PROCEED AND TURN LEFT STORMVOEL ROAD, PROCEED AND TURN RIGHT INTO MASAKHANE ROAD, TURN RIGHT INTO ZASM STREET, PROCEE INTO DENNEBOOM MAIN TAXI RANK. OFFLOAD AND LOAD

7.1.1.1 DENNEBOOM/MAMELODI EAST TAXI RANK (Origin), TEMBISA OAKMOOR TAXI RANK (Destination) -GPTSHMATA1932(1001MY1001MK10052126)FROM DENNEBOOM/MAMELODI EAST TAXI RANK LOAD, PROCEED AND JOIN MASAKHANE ROAD, PROCEED AND JOIN WATLOO ROAD, PROCEED AND JOIN WATER MEYER ROAD, TURN RIGHT INTO N4 WEST, PROCEED AND TURN LEFT INTO N1 SOUTH, PROCEED TURN LEFT INTO JAN SMUTS OFF RAMP (R21) PROCEED AND TURN LEFT INTO OLIFANTSFONTEIN OFF RAMP, TURN RIGHT OLD KEMPTON PARK ROAD DROP OFF, PROCEED STRAIGHT AND TURN LEFT INTO OLD KEMPTON PARK DROP OFF ROAD, TURN RIGHT INTO TEMBISA SOUTH ROAD DROP OFF, PROCEED AND TURN LEFT INTO BRIAN MAZIBUKO STREET DROP OFF, PROCEED STRAIGHT INTO TEMBISA OAKMOOR TAXI RANK DROP OFF AND LOAD.

RETURN BACK THE SAME ROUTE.

7.1.1.1 DENNEBOOM/MAMELODI EAST TAXI RANK (Origin), TEMBISA OAKMOOR TAXI RANK (Destination) -GPTSHMATA1932A1(1001MY1001MK10052127)FROM DENNEBOOM/MAMELODI EAST TAXI RANK LOAD, PROCEED AND JOIN MASAKHANE ROAD, PROCEED AND JOIN WATLOO ROAD, PROCEED AND JOIN WATER MEYER ROAD, TURN RIGHT INTO N4 WEST, PROCEED AND TURN LEFT INTO N1 SOUTH, PROCEED TURN LEFT INTO BOTHA AVENUE, DROP OFF AT IRENE STATION, PROCEED AND JOIN IRENE ROAD, PROCEED STRAIGHT UNTIL AT OLIFANTS FONTEIN ROAD DROP OFF, PROCEED AND PASS TEMBISA HOSPITAL DROP OFF, PROCEED AND JOIN BRIAN MAZIBUKO STREET, PROCEED STRAIGHT INTO TEMBISA OAKMOOR TAXI RANK DROP OFF AND LOAD.

RETURN BACK THE SAME ROUTE.

7.1.1.1 DENNEBOOM STATION MAIN TAXI RANK (Origin), NELLMAPIUS\EXT1,2,3,4 (Destination) -GPTSHMATA1916(1001MY1001PO00052312)FROM DENNEBOOM STATION MAIN TAXI RANK .TURN LEFT INTO MASAKHANE ROAD,JOIN SIMON VERMOOTEN ROAD,DROP OFF AND LOAD,TURN LEFT INTO PRETORIA ROAD,TURN LEFT INTO LOV DRIVE AVENUE INTO NELLMAPIUS. DROP OFF AND LOAD.

RETURN BACK THE SAME ROUTES.

7.1.1.1 DENNEBOOM/MAMELODI EAST TAXI RANK (Origin), BROOKLYN TAXI RANK (Destination) -GPTSHMATA1925(1001MY1000L300052119)FROM DENNEBOOM/MAMELODI EAST TAXI RANK LOAD, PROCEED AND JOIN MASAKHANE ROAD, PROCEED AND JOIN SIMON VER MOOTEN ROAD DROP OFF AND LOAD, PROCEED AND TURN RIGHT INTO N4, TO PRETORIA, PROCEED AND TURN LEFT INTO GORDON ROAD DROP OFF AND LOAD, PROCEED AND JOIN DUNCAN ROAD DROP OFF AND LOAD, PROCEED UPTO BROOKLYN SHOPPING CENTRE TAXI RANK DROP OFF AND LOAD.

RETURN ROUTE:

FROM BROOKLYN SHOPPING CENTRE TAXI RANK LOAD, PROCEED INTO DUNCAN STREET, PROCEED AND TURN RIGHT INTO LYNWOOD ROAD DROP OFF AND LOAD, PROCEED AND TURN LEFT INTO LYNBURN ROAD DROP OFF AND LOAD, PROCEED TURN RIGHT INTO WATER MEYER STREET DROP OFF AND LOAD, PROCEED AND JOIN WATLOO ROAD, TURN LEFT INTO ZASM ROAD, PROCEED STRAIGHT INTO DENNEBOOM/MAMELODI EAST TAXI RANK.

7.1.1.1 DENNEBOOM/MAMELODI EAST TAXI RANK (Origin), CENTURION TAXI RANK (Destination) -GPTSHMATA1926(1001MY1001KT00052120)FROM DENNEBOOM/MAMELODI EAST MAIN TAXI RANK, LOAD, PROCEED INTO MASAKHANE ROAD, PROCEED INTO WATLOO ROAD, PROCEED INTO WATERMEYER ROAD, PROCEED AND TURN RIGHT INTO N4 WEST, PROCEED ANDD TURN LEFT INTO N1 SOUTH, PROCEED AND OFFRAMP LEFT INTO JOHN VOSTER DRIVE, PROCEED AND TURN RIGHT INTO LENCHEN AVENUE, TURN LEFT INTO SOUTH STREET, TURN LEFT INTO CENTURION MAIN TAXI RANK, OFFLOAD AND LOAD.

RETURN TRIP.

FROM CENTURION MAIN TAXI RANK, LOAD, TURN RIGHT INTO SOUTH STREET, PROCEED AND TURN RIGHT INTO HEUEEL STREET, PROCEED AND TURN LEFT INTO JOHN VOSTER DRIVE, PROCEED AND TURN LEFT INTO N1 NORTH, PROCEED AND TURN LEFT INTO N4 EAST, PROCEED AND TURN LEFT INTO WATERMEYER ROAD, PROCEED AINTO WATLOO ROAD, TURN LEFT INTO ZASM STREET, PROCEED AND TURN RIGHT INTO MASAKHANE ROAD, PROCEED AND ENTER DENNEBOOM STATION MAIN TAXI RANK, OFFLOAD AND LOAD,

7.1.1.1 DENNEBOOM/MAMELODI EAST TAXI RANK (Origin), WOODLOANDS/MORELETA EAST TEMPORARY ALLOCATED TAXI RANK (Destination) - GPTSHMATA1923(1001MY1205MW00052116)FROM DENNEBOOM/MAMELODI EAST TAXI RANK LOAD, PROCEED AND JOIN MASAKHANE ROAD, TURN LEFT INTO SIMON VER MOOTEN ROAD DROP OFF AND LOAD, PROCEED AND TURN LEFT INTO OLD PRETORIA ROAD DROP OFF AND LOAD, PROCEED TURN RIGHT INTO LIBERTAS ROAD DROP OFF AND LOAD, PROCEED TURN LEFT INTO STELLENBERG AVENUE DROP OFF AND LOAD, PROCEED AND TURN RIGHT INTO HANS STRYDOM ROAD DROP OFF AND LOAD, PROCEED AND TURN LEFT INTO OLYMPUS DRIVE DROP OFF AND LOAD, PROCEED AND JOIN DEVILLE BOIS MARVIL DRIVE DROP OFF AND LOAD, PROCEED AND PROCEED AND TURN RIGHT UPTO OLIVEWOOD CENTRE DROP OFF AND LOAD, PROCEED STRAIGHT UPTO ELARDUS PARK SHOPPING CENTRE DROP OFF AND LOAD.

RETURN BACK THE SAME ROUTE, DROP OFF AND LOAD.

7.1.1.1 DENNEBOOM/MAMELODI EAST TAXI RANK (Origin), ONBEKEND/WELBEKEND TEMPORARY ALLOCATED TAXI RANK (Destination) - GPTSHMATA1924(1001MY1205UD00052118)FROM DENNEBOOM/MAMELODI EAST TAXI RANK LOAD, PROCEED AND JOIN MASAKHANE ROAD, PROCEED AND JOIN SIMON VER MOOTEN ROAD DROP OFF AND LOAD, PROCEED AND TURN LEFT INTO LYWOOD ROAD DROP OFF AND LOAD, PROCEED AND TURN

RIGHT INTO HANS STRYDOM ROAD DROP OFF AND LOAD, PROCEED AND TURN LEFT INTO GARSFONTEIN ROAD DROP OFF AND LOAD, PROCEED AND PASS PRETORIA EAST HOSPITAL DROP OFF AND LOAD, PASS WOODLANDS BOULEVARD, MOOIKLOOF, RIETFONTIEN, GROOTFONTEIN, TIERPOORT, PROCEED AND TURN LEFT INTO R25 TO BRONKHORSPRUIT, PROCEED AND TURN LEFT INTO M6(LYNWOOD ROAD) DROP OFF AND LOAD.

RETURN BACK THE SAME ROUTE, DROP OFF AND LOAD.

7.1.1.1 DENNEBOOM/MAMELODI EAST TAXI RANK (Origin), CONSTANTIA PARK TEMPORARY ALLOCATED TAXI RANK (Destination) - GPTSHMATA1921(1001MY1205OE00052114)FROM DENNEBOOM/MAMELODI EAST TAXI RANK LOAD, PROCEED AND JOIN MASAKHANE ROAD, PROCEED AND JOIN SIMON VER MOOTEN ROAD DROP OFF AND LOAD, PROCEED AND TURN RIGHT INTO LYNWOOD ROAD DROP OFF AND LOAD, PROCEED AND TURN LEFT INTO GENERAL LOUIS BOTHA AVENUE DROP OFF AND LOAD, PROCEED STRAIGHT AND TURN LEFT INTO ATTER BURY ROAD DROP OFF AND LOAD, PROCEED TURN RIGHT INTO WINDSOR DRIVE DROP OFF AND LOAD, PROCEED AND TURN RIGHT INTO JAQUELINE STREET DROP OFF AND LOAD, PROCEED TURN LEFT INTO SERENE STREET DROP OFF AND LOAD, PROCEED AND TURN LEFT INTO SERENE STREET DROP OFF AND LOAD, PROCEED AND TURN LEFT INTO ISIE SMUTS STREET DROP OFF AND LOAD, PROCEED AND TURN LEFT INTO DUVERNOY STREET DROP OFF AND LOAD, PROCEED STRAIGHT INTO CONSTANTIA PARK TEMPORARY ALLOCATED TAXI RANK DROP OFF AND LOAD.

RETURN BACK THE SAME ROUTE, DROP OFF AND LOAD.

7.1.1.1 DENNEBOOM/MAMELODI EAST TAXI RANK (Origin), ELARDUSPARK VIA MORELETA PARK TEMPORARY ALLOCATED TAXI RANK (Destination) - GPTSHMATA1922(1001MY1205MT00052115)FROM DENNEBOOM/MAMELODI EAST TAXI RANK LOAD, PROCEED AND JOIN MASAKHANE ROAD, PROCEED AND JOIN WATLOO ROAD, PROCEED AND JOIN WATER MEYER STREET DROP OFF AND LOAD, PROCEED AND TURN RIGHT INTO CUSSONIA STREET DROP OFF AND LOAD, PROCEED AND TURN LEFT INTO MEIRING NAUDE STREET DROP OFF AND LOAD, PROCEED AND CROSS LYNWOOD ROAD, PROCEED STRAIGHT INTO N1 SOUTH, PROCEED STRIAGHT AND TURN LEFT INTO DELMAS OFF RAMP, TURN RIGHT INTO ELARDUS PARK SHOPPING CENTRE DROP OFF AND LOAD.

RETURN BACK THE SAME ROUTE, DROP OFF AND LOAD.

7.1.1.1 DENNEBOOM/MAMELODI EAST TAXI RANK (Origin), SILVERLAKE TEMORARY ALLOCATED TAXI RANK (Destination) - GPTSHMATA1920(1001MY1000MM00052112)FROM DENNEBOOM/MAMELODI EAST TAXI RANK LOAD, PROCEED AND JOIN MASAKHANE ROAD, PROCEED AND JOIN SIMON VER MOOTEN ROAD DROP OFF AND LOAD, PROCEED AND TURN LEFT INTO LYNWOOD ROAD DROP OFF AND LOAD, PROCEED AND PASS HANSDRIJDOM ROAD, PROCEED STRAIGHT INTO SILVERLAKE TEMPORARY ALLOCATED TAXI RANK DROP OFF AND LOAD.

RETURN

FROM SILVERLAKE TEMPORARY ALLOCATED TAXI RANK LOAD, PROCEED AND JOIN LYNWOOD ROAD, PROCEED STRAIGHT AND TURN RIGHT INTO SIMON VER MOOTEN ROAD DROP OFF AND LOAD, PROCEED AND JOIN ZASAM STREET DROP OFF AND LOAD, PROCEED AND TURN RIGHT INTO MASAKHANE ROAD, PROCEED INTO DENNEBOOM/MAMELODI EAST TAXI RANK.

7.1.1.2 DENNEBOOM/MAMELODI EAST TAXI RANK (Origin), SILVERLAKE TEMORARY ALLOCATED TAXI RANK (Destination) - GPTSHMATA1920A1(1001MY1000MM00052113)FROM DENNEBOOM/MAMELODI EAST TAXI RANK LOAD, PROCEED INTO MASAKHANE ROAD, PROCEED AND JOIN SIMON VER MOOTEN ROAD DROP OFF AND LOAD, PROCEED AND TURN LEFT INTO OLD PRETORIA ROAD DROP OFF AND LOAD, PROCEED AND TURN RIGHT INTO LIBERTAS ROAD DROP OFF AND LOAD, PROCEED AND TURN LEFT INTO STELLENBERG ROAD DROP OFF AND LOAD, PROCEED AND PASS HANSDRIJDOM ROAD, PROCEED INTO TRADE CENTRE DROP OFF AND LOAD.

RETURN BACK THE SAME ROUTE, DROP OFF AND LOAD.

7.1.1.2 DENNEBOOM/MAMELODI EAST TAXI RANK (Origin), WATERKLOOF VIA LYNWOOD ROAD (BROOKLYN SHOPPING CENTRE) (Destination) - GPTSHMATA1918(1001MY1205O400052098)FROM DENNEBOOM/MAMELODI EAST TAXI RANK LOAD, PROCEED INTO MASAKHANE ROAD, PROCEED AND JOIN WATLOO ROAD, PROCEED AND JOIN WATER MEYER ROAD DROP OFF AND LOAD, PROCEED AND JOIN LYNBURG STREET DROP OFF AND LOAD, PROCEED AND TURN LEFT INTO GLENWOOD ROAD DROP OFF AND LOAD, TURN RIGHT INTO LYNWOOD ROAD DROP OFF AND LOAD, PROCEED STRAIGHT AND TURN LEFT INTO DUNCAN ROAD DROP OFF AND LOAD, TURN LEFT INTO CROWN STREET DROP OFF AND LOAD, PROCEED AND TURN RIGHT INTO BROOKLYN SHOPPING CENTRE DROP OFF AND LOAD.

RETURN BACK THE SAME ROUTE, DROP OFF AND LOAD.

7.1.1.2 DENNEBOOM/MAMELODI EAST TAXI RANK (Origin), ERASMUS KLOOF TAXI RANK (Destination) -GPTSHMATA1919(1001MY10011Q00052099)FROM DENNEBOOM/MAMELODI EAST TAXI RANK LOAD, PROCEED INTO MASAKHANE ROAD, TURN LEFT INTO SIMON VER MOOTEN ROAD DROP OFF AND LOAD, PROCEED STRAIGHT AND TURN LEFT INTO LYNWOOD ROAD DROP OFF AND LOAD, TURN RIGHT INTO HANS STRYDOM ROAD DROP OFF AND LOAD, PROCEED AND TURN LEFT INTO DELFY STREET DROP OFF AND LOAD, PROCEED AND TURN RIGHT INTO RUBEN STEIN ROAD DROP OFF AND LOAD, PROCEED STRAIGHT INTO ERASMUS KLOOF TAXI RANK DROP OFF AND LOAD.

RETURN BACK THE SAME ROUTE, AND DROPPING OFF AND LOAD.

7.1.1.2 DENNEBOOM STATION MAIN TAXI RANK (Origin), NEW ROAD\B3 TEMPORARY ALLOCATED TAXI RANK (Destination) - GPTSHMATA1915(1001MY13743Y00052095)FROM DENNEBOOM STATION MAIN TAXI RANK LOAD, TURN LEFT INTO TSAMAYA ROAD ,TURN RIGHT INTO MAKHUBELA STREET, DROP OFF AND LOAD,TURN LEFT INTO SHABANGU STREET, DROP OFF AND LOAD, TURN RIGHT INTO SIBANDA STREET, DROP OFF AND LOAD, PROCEED AND TURN RIGHT INTO MASEHLE STREET, DROP OFF AND LOAD, TURN RIGHT INTO KUBONE STREET, DROP OFF AND LOAD,

RETURN

FROM KUBONE STREET, PROCEED INTO MAKHUBELA STREET, DROP OFF AND LOAD, PROCEED AND TURN LEFT INTO TSAMAYA ROAD, DROP OFF AND LOAD, TURN RIGHT INTO DENNEBOOM STATION MAIN TAXI RANK.DROP OFF AND LOAD.

7.1.1.2 DENNEBOOM/MAMELODI EAST TAXI RANK (Origin), WATERKLOOF VIA HYPERAMA (INFORMALTAXI RANK) (Destination) - GPTSHMATA1917(1001MY1205O400052097)FROM DENNEBOOM/MAMELODI EAST TAXI RANK LOAD, PROCEED INTO MASAKHANE ROAD, DROP OFF AND LOAD PROCEED AND JOIN WATLOO ROAD, DROP OFF AND LOAD, PROCEED AND JOIN WATER MEYER STREET, DROP OFF AND LOAD, TURN LEFT INTO GLENWOOD ROAD, DROP OFF AND LOAD PROCEED AND TURN RIGHT INTO INGERSOL ROAD DROP OFF AND LOAD, PROCEED AND JOIN LOIS AVENUE DROP OFF AND LOAD, PROCEED STRAIGHT AND TURN RIGHT INTO HYPERAMA SHOPPING CENTRE DROP OFF AND LOAD.

RETURN BACK THE SAME ROUTE TO DENNEBOOM/ MAMELODI EAST TAXI RANK DROP OFF AND LOAD.

7.1.1.2 DENNEBOOM STATION MAIN TAXI RANK (Origin), SANDS\MASEKO TEMPORARY ALLOCATED TAXI RANK (Destination) - GPTSHMATA1913(1001MY138EEQ00052086)FROM DENNEBOOM STATION MAIN TAXI RANK .TURN RIGHT INTO TSAMAYA ROAD PROCEED AND TURN LEFT INTO DR REBEIRO DRIVE, TURN RIGHT INTO SHABANGU STREET, AND PROCEED PASS MASEKO SHOPPING CENTRE, PROCEED AND JOIN TSOMO STREET, TURN LEFT INTO SIBANDA STREET, DROP OFF AND LOAD PROCEED TO WATERKLOOF STREET.THEN JOIN TSAMAYA ROAD, DROP OFF AND LOAD, THE PROCEED TO DENNEBOOM STATION MAIN TAXI RANK,

RETURN BACK USING THE SAME ROUTES.

7.1.1.2 DENNEBOOM STATION MAIN TAXI RANK (Origin), SANDS\KUBONE TEMPORARY ALLOCATED TAXI RANK (Destination) - GPTSHMATA1914(1001MY138AP600052094)FROM DENNEBOOM STATION MAIN TAXI RANK .TURN LEFT INTO TSAMAYA ROAD ,TURN RIGHT INTO MAKHUBELA STREET,DROP OFF AND LOAD ,JOIN KUBONE STREET,PROCEED INTO H.M PITJE STREET,TURN LEFT INTO TSOMO STREET DROP OFF AND LOAD,PROCEED TO BALEBOGENG CENTRE,DROP OFF AND LOAD.

RETURN BACK USING THE SAME ROUTES.

7.1.1.2 DENNEBOOM STATION MAIN TAXI RANK (Origin), PHASE 5\RDP\LUSAKA\EXT1\EXT 5 TEMPORARY ALLOACTED TAXI RANK (Destination) - GPTSHMATA1911(1001MY1205RN00052079)FROM DENNEBOOM STATION MAIN TAXI RANK .TURN RIGHT INTO TSAMAYA ROAD PROCEED AND TURN RIGHT INTO SHILOBANE STREET DROP OFF AND LOAD,PROCEED TURN LEFT INTO HANS STRYDOM ROAD,PROCEED AND TURN RIGHT INTO HECTOR PIETERSON DRIVE DROP OFF AND LOAD.

RETURN BACK USING THE SAME ROUTES.

7.1.1.2 DENNEBOOM STATION MAIN TAXI RANK (Origin), MAHUBE\EXT10\EXT17 TEMPORARY ALLOCATED TAXI RANK (Destination) - GPTSHMATA1912(1001MY1000NP00052081)FROM DENNEBOOM STATION MAIN TAXI RANK .TURN RIGHT INTO TSAMAYA ROAD PROCEED AND TURN RIGHT INTO MALULEKE STREET, JOIN HANS STRYDOM,TURN LEFT IN TSAMAYA ROAD PROCEED AND TURN LEFT INTO DENNEBOOM STATION MAIN TAXI

RANK.

7.1.1.2 DENNEBOOM STATION MAIN TAXI RANK (Origin), PRETORIA BLOED STREET MAIN TAXI RANK (Destination) -GPTSHMATA1901(1001MY1001OL00052037)FROM DENNEBOOM/MAMELODI EAST TAXI RANK, LOAD, TURN LEFT INTO TSAMAYA ROAD,PROCEED TO WATLOO ROAD, TURN RIGHT INTO OLD PRETORIA ROAD, PROCEED INTO CHURCH STREET, PROCEED AND TURN LEFT INTO PRINSLOO STREET,TURN RIGHT INTO PRETORIUS STREET, TURN RIGHT INTO VANDER WALT STREET, PROCEED AND TURN RIGHT INTO BLOED STREET TAXI RANK, OFFLOAD AND LOAD. OFFLOAD AND LOAD ALL THE WAY.

RETURN ROUTE:

FROM BLOED STREET MAIN TAXI RANK, LOAD, TURN RIGHT INTO PRINSLOO STREET, PROCEED AND TURN LEFT INTO VERMELEUN STREET, PROCEED INTO CHURCH STREET, PROCEED TO OLD PRETORIA ROAD, PROCEED AND TURN LEFT INTO WATLOO ROAD, TURN INTO ZASM STREET, TURN INTO MASAKHANE ROAD, PROCEED AND ENTER DENNEBOOM/ MAMELODI EAST TAXI RANK, OFFLOAD AND LOAD ALL THE WAY.

7.1.1.3 DENNEBOOM\MAMELODI MAIN TAXI RANK (Origin), PRETORIA CBD (Destination) -GPTSHMATA1901A1(1001MY1001OL00052038)ALTERNATIVE 1.

FROM DENNEBOOM STATION MAIN TAXI RANK, PROCEED AND JOIN PRETORIUS STREET, COLBAYN, PROCEED AND TURN LEFT INTO HEMILTON ROAD, TURN RIGHT IN EASLYN STREET, PROCEED TO SUNNYSIDE, JOIN SKINNER STREET, TURN RIGHT VAN DER WALT STRET, PROCEED INTO BLOED STREET, PROCEED TO BLOED STREET MAIN TAXI RANK, OFFLOAD ONLY,

RETURN ROUTE:

FROM BLOED STREET MAIN TAXI RANK, TURN RIGHT INTO BOOM STREET, TURN RIGHT INTO PRINSLOO STREET, LOAD, PROCEED AND TURN LEFT INTO SCHOEMAN STREET, PROCEED STRAIGHT INTO N4 EAST, TURN LEFT INTO WATERMEYER STREET, PROCEED STRAIGHT INTO WATLOO ROAD, PROCEED AND TURN LEFT INTO ZASM STREET, PROCEED AND TURN RIGHT INTO MASAKHANE STREET, PROCEED AND ENTER DENNEBOOM STATION MAIN TAXI RANK. OFFLOAD AND LOAD.

7.1.1.3 DENNEBOOM STATION MAIN TAXI RANK (Origin), BOSMAN STATION TAXI RANK (Destination) -GPTSHMATA1902(1001MY1001K100052041)FROM DENNEBOOM STATION MAIN TAXI RANK, LOAD, PROCEED STRAIGHT INTO MASAKHANE ROAD, PROCEED STRAIGHT INTO WATLOO ROAD, PROCEED STRAIGHT INTO WATERMEYER ROAD, PROCEED AND TURN RIGHT INTO N4 WEST, PROCEED STRAIGHT INTO PRETORIUS STREET, PROCEED AND TURN LEFT INTO GORDON ROAD, LOAD AND OFFLOAD, PROCEED AND TURN RIGHT INTO DUNCAN STREET, OFFLOAD ONLY, PROCEED AND TURN RIGHT INTO LYNWOOD ROAD, LOAD AND OFFLOAD, PROCEED AND TURN RIGHT INTO PARK STREET, OFFLOAD, PROCEED AND PASS LOFTUS STADIUM, PROCEED AND TURN LEFT INTO ANDRIES STREET OFFLOAD PROCEED AND TURN RIGHT INTO BOSMAN STATION MAIN TAXI RANK, LOAD AND OFFLOAD.

RETURN USING SAME ROUTE:

7.1.1.3 DENNEBOOM/MAMELODI EAST TAXI RANK (Origin), MARABASTAD VIA GEZINA/SOUTPAN/CHAMBELIN (Destination) - GPTSHMATA1903(1001MY1001IF00052042)(A) FROM DENNEBOOM TAXI RANK, LOAD, TURN LEFT INTO TSAMAYA ROAD, PROCEED TO STORMVEOL ROAD, PROCEED TO MICHAEL BRINK STREET, TURN LEFT INTO D.F. MALAN, TURN RIGHT INTO H.F VERWOED DRIVE, PROCEED AND TURN RIGHT INTO DR SALVAGE ROAD, PROCEED TURN LEFT INTO BLOED STREET, PROCEED TURN RIGHT INTO JERUSALEM STREET, PROCEED AND ENTER JERUSALEM TAXI RANK, OFFLOAD AND LOAD ALL THE WAY.

RETURN ROUTE:

FROM JERUSALEM TAXI RANK, LOAD, PROCEED TO BOOM STREET, PROCEED AND TURN LEFT INTO DR SALVAGE STREET, PROCEED AND TURN LEFT INTO VOORTREKKER ROAD, PROCEED TURN RIGHT INTO FREDERIKA STREET, PROCEED AND STURN RIGHT INTO FRATES STREET, PROCED AND TURN LEFT INTO MICHAEL BRIK, PROCEED TO STORMVOEL ROAD, PROCEED AND TURN RIGHT INTO MASAKHANE ROAD, PROCEED AND TURN RIGHT INTO ZASM STREET, TURN RIGHT INTO MASAKHANE STREET, PROCEED AND ENTER DENNEBOOM TAXI RANK, OFFLOAD AND LOAD ALL THE WAY.

7.1.1.3 DENNEBOOM/MAMELODI EAST TAXI RANK (Origin), MARABASTAD VIA GEZINA/SOUTPAN/CHAMBELIN (Destination) - GPTSHMATA1903A1(1001MY1001IF00052044)FROM DENNEBOOM TAXI RANK, LOAD, TURN LEFT INTO TSAMAYA ROAD, PROCEED TO STORMVOEL, PROCEED AND TURN LEFT INTO SOUTPAN ROAD, PROCEED TO BLOED STREET, OFFLOAD ONLY, TURN RIGHT INTO JERUSALEM STREET, PROCEED AND ENTER JERUSALEM TAXI RANK, OFFLOAD AND LOAD ALL THE WAY.

RETURN ROUTE:

FROM JERUSALEM TAXI RANK, LOAD, TURN RIGHT INTO BOOM STREET, PROCEED TO DR SALVAGE, PROCEED TO SOUTPAN ROAD, PROCEED AND TURN LEFT INTO SOUTPAN, PROCEED INTO MICHAEL BRINK, PROCEED TO STORMVOEL, PROCEED TO MASAKHANE ROAD, PROCEED AND TURN RIGHT INTO ZASM

STREET, TURN RIGHT INTO MASAKHANE STREET, PROCEED AND ENTER DENNEBOOM TAXI RANK, OFFLOAD AND LOAD ALL THE WAY.

7.1.1.3 DENNEBOOM/MAMELODI EAST TAXI RANK (Origin), MARABASTAD VIA GEZINA/SOUTPAN/CHAMBELIN (Destination) - GPTSHMATA1903A2(1001MY1001IF00052045)FROM DENNEBOOM TAXI RANK, TURN RIGHT INTO TSAMAYA ROAD, PROCEED TO STORMVOEL ROAD,PROCEED TO MICHAEL BRINK, TURN LEFT INTO CHAMBERLIAN ROAD, PROCEED TURN RIGHT INTO SOUTPAN ROAD,PROCEED TO BLOED STREET, OFFLOAD ONLY, TURN RIGHT INTO JERUSALEM STREET, PROCEED AND ENTER JERUSALEM TAXI RANK, OFFLOAD AND LOAD ALL THE WAY.

RETURN ROUTE:

FROM JERUSALEM TAXI RANK, LOAD, TURN RIGHT INTO BOOM STREET, PROCEED TO DR SALVAGE, PROCEED TO SOUTPAN ROAD, PROCEED AND TURN LEFT INTO SOUTPAN, PROCEED TO STORMVOEL, PROCEED TO MASAKHANE ROAD, PROCEED AND TURN RIGHT INTO ZASM STREET, TURN RIGHT INTO MASAKHANE STREET, PROCEED AND ENTER DENNEBOOM TAXI RANK, OFFLOAD AND LOAD ALL THE WAY

7.1.1.3 DENNEBOOM/MAMELODI EAST TAXI RANK (Origin), MARABASTAD VIA GEZINA/SOUTPAN/CHAMBELIN (Destination) - GPTSHMATA1903A3(1001MY1001IF00052051)FROM MAMELODI EAST TAXI RANK, LOAD, TURN LEFT INTO TSAMAYA ROAD, TURN RIGHT INTO CROSS ROAD, PROCEED INTO LEDWABA STREET, PROCEED INTO SIBANDA STREET, TURN RIGHT INTO TSAMAYA ROAD, PASS DENNEBOOM TAXI RANK, PROCEED TO STORMVEOL ROAD, PROCEED TO MICHAEL BRINK STREET, TURN LEFT INTO D.F. MALAN, TURN RIGHT INTO H.F VERWOED DRIVE, PROCEED AND TURN RIGHT INTO DR SALVAGE ROAD, PROCEED TURN LEFT INTO BLOED STREET, PROCEED TURN RIGHT INTO JERUSALEM STREET, PROCEED AND ENTER JERUSALEM TAXI RANK, OFFLOAD AND LOAD ALL THE WAY.

RETURN ROUTE:

FROM JERUSALEM TAXI RANK, LOAD, PROCEED TO BOOM STREET, PROCEED AND TURN LEFT INTO DR SALVAGE STREET, PROCEED AND TURN LEFT INTO VOORTREKKER ROAD, PROCEED TURN RIGHT INTO FREDERIKA STREET, PROCEED AND TURN RIGHT INTO FRATES STREET, PROCEED AND TURN LEFT INTO MICHAEL BRINK, PROCEED TO STORMVOEL ROAD, PROCEED AND TURN RIGHT INTO MASAKHANE ROAD, PROCEED INTO TSAMAYA ROAD, TURN LEFT INTO SIBANDA STREET, TURN RIGHT INTO LEDWABA STREET, PROCEED INTO CROSS ROAD, PROCEED AND TURN LEFT INTO TSAMAYA ROAD, PROCEED AND ENTER MAMELODI EAST TAXI RANK, OFFLOAD AND ALL THE WAY.

7.1.1.3 DENNEBOOM/MAMELODI EAST TAXI RANK (Origin), MARABASTAD VIA GEZINA/SOUTPAN/CHAMBELIN (Destination) - GPTSHMATA1903A4(1001MY1001IF00052052)FROM MAMELODI EAST TAXI RANK, LOAD, TURN LEFT INTO TSAMAYA ROAD, TURN RIGHT INTO CROSS ROAD, PROCEED INTO LEDWABA STREET, PROCEED INTO SIBANDA STREET, TURN RIGHT INTO TSAMAYA ROAD, PASS DENNEBOOM TAXI RANK, PROCEED TO STORMVEOL ROAD, TURN LEFT INTO SOUTPAN ROAD, PROCEED TO DR SALVAGE ROAD, PROCEED STRAIGHT INTO BLOED STREET, OFFLOAD AND LOAD, PROCEED AND TURN RIGHT INTO JERUSALEM STREET, PROCEED AND ENTER MARABASTAD MAIN TAXI RANK, OFFLOAD AND LOAD.

RETURN USING SAME ROUTE

7.1.1.3 NELLMAPIUS TAXI RANK (Origin), MARABASTAD\JERUSELEM TAXI RANK (Destination) -GPTSHMATA1904(1000PO1001IF00052069)FROM NELLMAPIUS TOWNSHIP MAIN TAXI RANK, LOAD, PROCEED TO ALWYN STREET, TURN RIGHT INTO OLD PRETORIA STREET,TURN RIGHT INTO HANS STRYDOM, TURN RIGHT INTO N4 WEST,PROCEED TO PRETORIUS STREET, PROCEED AND TURN RIGHT INTO BOSMAN STREET,PROCEED TURN LEFT INTO BLOEDSTREET, PROCEED TURN RIGHT INTO JERUSALEM STREET, PROCEED AND ENTER JERUSALEM TAXI RANK, OFFLOAD AND LOAD.

RETURN ROUTE:

FROM JERUSALEM TAXI RANK, LOAD, PROCEED TO BOOM STREET, PROCEED AND TURN RIGHTY INTO ANDRIES STREET, PROCEED AND TUR NLEFT INTO SCHOEMAN STREET, PROCEED TO N2 EAST, PROCEED, TURN HANS STRYDOM STREET, PROCEED AN D TURN LEFT INTO OLD PRETORIA ROAD, PROCEED AND TURN ALWYN STREET, PROCEED AND ENTER NELLMAPIUS TOWN, OFFLAOD AND LOAD ALL THE WAY.

7.1.1.3 NELLMAPIUS MAIN TAXI RANK (Origin), PRINSLOO TEMPORARY ALLOCATED TAXI RANK (Destination) -GPTSHMATA1905(1000PN1000LT00052070)FROM NELLMAPIUS MAIN TAXI RANK, LOAD, PROCEED TO ALWYN STREET, TURN RIGHT INTO OLD PRETORIA ROAD, PROCEED TO CHURCH STREET, PROCEED AND TUR NLEFT IJNTO PRINSLOO STREET, TURN RIGHT INTO PRETORIA STREET, PROCEED AND TURN RIGHT INTO VANDERWALT STREET, PROCEED TO BLOED TAXI RANK, OFFLOAD, PROCEED AND TURN RIGHT INTO BOOM STREET, PROCEED INTO PRINSLOO STREET, AND ENTER PRINSLOO STREET TEMPORARY RANK, OFFLOAD AND LOAD ALL THE WAY. **RETURN ROUTE:**

FROM PRINSLOO STREET TEMPORARY TAXI RANK, LOAD, PROCEED AND TURN LEFT INTO CHURCH STREET, PROCEED TO OLD PRETORIA ROAD, PROCEED AND TURN LEFT INTO ALWYN STREET, AND ENTER NELLMAPIUS TAXI RANK, OFFLOAD AND LOAD ALL THE WAY.

7.1.1.3 NELLMAPIUS MAIN TAXI RANK (Origin), BOSMAN STATION TAXI RANK (Destination) -GPTSHMATA1906(1000PN10012J00052071)FROM NELLMAPIUS TAXI RANK, LOAD, PROCEED TO ALWYN STREET, TURN LEFT INTO LESEDI STREET, PROCEED TO OLD PRETORIA ROAD, TURN LEFT INTO SIMON VERMOTEN, PROCEED AND TURN RIGHT INTO N4, PROCEED TO PRETORIUS STREET, TURN LEFT INTO PAUL KRUGER STREET,TURN RIGHT INTO SCHIDING STREET,PROCEED TO BOSMAN STATION, OFFLOAD,

RETURN BY TURNING RIGHT INTO JACOB MAREE STREET, TURN RIGHT INTO SCHOEMAN STREET, BACK INTO N4 EAST, PROCEED TURN LEFT INTO SIMON VERMOTEN, PROCEED AND TURN RIGHT INTO OLD PRETORIA ROAD, PROCEED AND ENTER NELLMAPIUS TAXI RANK, OFFLOAD AND LOAD ALL THE WAY.

7.1.1.4 NELLMAPIUS MAIN TAXI RANK (Origin), PRETORIA BLOED STREET MAIN TAXI RANK (Destination) -GPTSHMATA1907(1000PN10010L00052072)FROM NELLMIPIUS TAXI RANK, LOAD, PROCEED INTO ALWYN STREET, TURN RIGHT INTO OLD PRETORIA ROAD, PROCEED AND TURN LEFT INTO WATERMEYER ROAD, PROCEED AND TURN RIGHT INTO N4 WEST, PROCEED TO PRETORIA STREET, PROCEED AND TURN RIGHT INTO BEATRICE STREET, PROCEEDAND TURN LEFT INTO DR SALVAGE ROAD, PROCEED TO BLOED STREET, OFFLOAD AND LOAD ALL THE WAY.

RETURN ROUTE:

FROM BLOED STREET, LOAD, TURN RIGHT INTO BOOM STREET, PROCEED AND TURN RIGHT INTO PRINSLOO STREET, PROCEED AND TURN RIGHT INOT PRINSLOO STREET, PROCEED AND TURN LEFT INTO WATERMEYER ROAD, PROCEED AND TURN RIGHT INTO PRETORIA ROAD, PROCEED AND TURN LEFT INTO ALWYN STREET, PROCEED AND ENTER NELLMAPIUS TAXI RANK, OFFLOAD AND LOAD ALL THE WAY.

1) AOGPGP0121178 2) TEPI PAULINAH MOTSWENI	3)	1454
6	5305100411089		TSHV
			ASSO

4) LGPGP01110522 Transfer of OL6)

 14544 P O RETHABILE, MAMELODI EAST, TSHWANE, 0122 MAMELODI AMALGAMATED TAXI ASSOCIATION
 1 x 21 (Seating)
 Gazette Number: GPGTSHW827 (07 Apr 2017)

- 7.1.) Proposed List of Routes
- 7.1.1.) Minibus taxi-type service
- 7.1.1.1. DENNEBOOM/MAMELODI EAST TAXI RANK (Origin), MARABASTAD VIA GEZINA/SOUTPAN/CHAMBELIN (Destination) - GPTSHMATA1903(1001MY1001IF00052042)(A)

FROM DENNEBOOM TAXI RANK, LOAD, TURN LEFT INTO TSAMAYA ROAD, PROCEED TO STORMVEOL ROAD, PROCEED TO MICHAEL BRINK STREET, TURN LEFT INTO D.F. MALAN, TURN RIGHT INTO H.F VERWOED DRIVE, PROCEED AND TURN RIGHT INTO DR SALVAGE ROAD, PROCEED TURN LEFT INTO BLOED STREET, PROCEED TURN RIGHT INTO JERUSALEM STREET, PROCEED AND ENTER JERUSALEM TAXI RANK, OFFLOAD AND LOAD ALL THE WAY.

RETURN ROUTE:

FROM JERUSALEM TAXI RANK, LOAD, PROCEED TO BOOM STREET, PROCEED AND TURN LEFT INTO DR SALVAGE STREET, PROCEED AND TURN LEFT INTO VOORTREKKER ROAD, PROCEED TURN RIGHT INTO FREDERIKA STREET, PROCEED AND STURN RIGHT INTO FRATES STREET, PROCED AND TURN LEFT INTO MICHAEL BRIK, PROCEED TO STORMVOEL ROAD, PROCEED AND TURN RIGHT INTO MASAKHANE ROAD, PROCEED AND TURN RIGHT INTO ZASM STREET, TURN RIGHT INTO MASAKHANE STREET, PROCEED AND ENTER DENNEBOOM TAXI RANK, OFFLOAD AND LOAD ALL THE WAY.

7.1.1.2. DENNEBOOM/MAMELODI EAST TAXI RANK (Origin), MARABASTAD VIA GEZINA/SOUTPAN/CHAMBELIN (Destination) - GPTSHMATA1903A1(1001MY1001IF00052044)FROM DENNEBOOM TAXI RANK, LOAD, TURN LEFT INTO TSAMAYA ROAD, PROCEED TO STORMVOEL, PROCEED AND TURN LEFT INTO SOUTPAN ROAD, PROCEED TO BLOED STREET, OFFLOAD ONLY, TURN RIGHT INTO JERUSALEM STREET, PROCEED AND ENTER JERUSALEM TAXI RANK, OFFLOAD AND LOAD ALL THE WAY.

RETURN ROUTE:

FROM JERUSALEM TAXI RANK, LOAD, TURN RIGHT INTO BOOM STREET, PROCEED TO DR SALVAGE, PROCEED TO SOUTPAN ROAD, PROCEED AND TURN LEFT INTO SOUTPAN, PROCEED INTO MICHAEL BRINK, PROCEED TO STORMVOEL, PROCEED TO MASAKHANE ROAD, PROCEED AND TURN RIGHT INTO ZASM

STREET, TURN RIGHT INTO MASAKHANE STREET, PROCEED AND ENTER DENNEBOOM TAXI RANK, OFFLOAD AND LOAD ALL THE WAY.

7.1.1.3. DENNEBOOM\MAMELODI MAIN TAXI RANK (Origin), PRETORIA CBD (Destination) -GPTSHMATA1901A1(1001MY1001OL00052038)ALTERNATIVE 1. FROM DENNEBOOM STATION MAIN TAXI RANK, PROCEED AND JOIN PRETORIUS STREET, COLBAYN, PROCEED AND TURN LEFT INTO HEMILTON ROAD, TURN RIGHT IN EASLYN STREET, PROCEED TO SUNNYSIDE, JOIN SKINNER STREET, TURN RIGHT VAN DER WALT STRET, PROCEED INTO BLOED STREET, PROCEED TO BLOED STREET MAIN TAXI RANK, OFFLOAD ONLY,

RETURN ROUTE:

FROM BLOED STREET MAIN TAXI RANK, TURN RIGHT INTO BOOM STREET, TURN RIGHT INTO PRINSLOO STREET, LOAD, PROCEED AND TURN LEFT INTO SCHOEMAN STREET, PROCEED STRAIGHT INTO N4 EAST, TURN LEFT INTO WATERMEYER STREET, PROCEED STRAIGHT INTO WATLOO ROAD, PROCEED AND TURN LEFT INTO ZASM STREET, PROCEED AND TURN RIGHT INTO MASAKHANE STREET, PROCEED AND ENTER DENNEBOOM STATION MAIN TAXI RANK. OFFLOAD AND LOAD.

7.1.1.4. DENNEBOOM STATION MAIN TAXI RANK (Origin), BOSMAN STATION TAXI RANK (Destination) -GPTSHMATA1902(1001MY1001K100052041)FROM DENNEBOOM STATION MAIN TAXI RANK, LOAD, PROCEED STRAIGHT INTO MASAKHANE ROAD, PROCEED STRAIGHT INTO WATLOO ROAD, PROCEED STRAIGHT INTO WATERMEYER ROAD, PROCEED AND TURN RIGHT INTO N4 WEST, PROCEED STRAIGHT INTO PRETORIUS STREET, PROCEED AND TURN LEFT INTO GORDON ROAD, LOAD AND OFFLOAD, PROCEED AND TURN RIGHT INTO DUNCAN STREET, OFFLOAD ONLY, PROCEED AND TURN RIGHT INTO LYNWOOD ROAD, LOAD AND OFFLOAD, PROCEED AND TURN RIGHT INTO PARK STREET, OFFLOAD, PROCEED AND PASS LOFTUS STADIUM, PROCEED AND TURN LEFT INTO ANDRIES STREET OFFLOAD PROCEED AND TURN RIGHT INTO BOSMAN STATION MAIN TAXI RANK, LOAD AND OFFLOAD.

RETURN USING SAME ROUTE:

7.1.1.5. DENNEBOOM STATION MAIN TAXI RANK (Origin), PRETORIA BLOED STREET MAIN TAXI RANK (Destination) -GPTSHMATA1901(1001MY1001OL00052037)FROM DENNEBOOM/MAMELODI EAST TAXI RANK, LOAD, TURN LEFT INTO TSAMAYA ROAD,PROCEED TO WATLOO ROAD, TURN RIGHT INTO OLD PRETORIA ROAD, PROCEED INTO CHURCH STREET, PROCEED AND TURN LEFT INTO PRINSLOO STREET,TURN RIGHT INTO PRETORIUS STREET, TURN RIGHT INTO VANDER WALT STREET, PROCEED AND TURN RIGHT INTO BLOED STREET TAXI RANK, OFFLOAD AND LOAD. OFFLOAD AND LOAD ALL THE WAY.

RETURN ROUTE:

FROM BLOED STREET MAIN TAXI RANK, LOAD, TURN RIGHT INTO PRINSLOO STREET, PROCEED AND TURN LEFT INTO VERMELEUN STREET, PROCEED INTO CHURCH STREET, PROCEED TO OLD PRETORIA ROAD, PROCEED AND TURN LEFT INTO WATLOO ROAD, TURN INTO ZASM STREET, TURN INTO MASAKHANE ROAD, PROCEED AND ENTER DENNEBOOM/ MAMELODI EAST TAXI RANK, OFFLOAD AND LOAD ALL THE WAY.

7.1.1.6. NELLMAPIUS MAIN TAXI RANK (Origin), PRETORIA BLOED STREET MAIN TAXI RANK (Destination) -GPTSHMATA1907A1(1000PN10010L00052073)FROM NELLMIPIUS TAXI RANK, LOAD, PROCEED ALWYN STREET, TURN RIGHT INTO OLD PRETORIA ROAD, PROCEED TRURN RIGHT INTO SILVERTON OAKLAND ROAD, PROCEED TO STORMVOEL ROAD, PROCEED TO MICHAEL BRINK ROAD, PROCEED AND TURN LEFT INTO H.F. VERWOED DRIVE, PROCEED AND TURN RIGHT INTO DOCTOR SAVAGE ROAD, PROCEDD TO BLOED STREET RANK OFFLOAD AND LOAD ALL THE WAY.

RETURN ROUTE:

FROM BLOED STREET TAXI RANK, TURN RIGHT INTO BOOM STREET, PROCEED TO DR SALVAGE ROAD, TURN LEFT INOT VOORTREKKER ROAD, PROCEED TURN RIGHT INTO FREDERIKA STREET, PROCEED AND TURN RIGHT INTO FRATES DRIVE, TURN LEFT INTO MICHAEL BRINK STREET, PROCEED TO STORMVOEL ROAD, PROCEED AND TURN RIGHT INTO SILVERTON AUCKLAND ROAD, PROCEED AND TURN RIGHT INTO PRETORIA ROAD, PROCEED AND TURN LEFT INTO ALWYN ROAD, PROCEED AND ENTER NELLMAPIUS TAXI RANK, OFFLOAD AND LOAD ALL THE WAY.

7.1.1.7. NELLMAPIUS MAIN TAXI RANK (Origin), PRETORIA BLOED STREET MAIN TAXI RANK (Destination) -GPTSHMATA1907(1000PN10010L00052072)FROM NELLMIPIUS TAXI RANK, LOAD, PROCEED INTO ALWYN STREET, TURN RIGHT INTO OLD PRETORIA ROAD, PROCEED AND TURN LEFT INTO WATERMEYER ROAD, PROCEED AND TURN RIGHT INTO N4 WEST, PROCEED TO PRETORIA STREET, PROCEED AND TURN RIGHT INTO BEATRICE STREET, PROCEEDAND TURN LEFT INTO DR SALVAGE ROAD, PROCEED TO BLOED STREET, OFFLOAD AND LOAD ALL THE WAY.

RETURN ROUTE:

FROM BLOED STREET, LOAD, TURN RIGHT INTO BOOM STREET, PROCEED AND TURN RIGHT INTO PRINSLOO STREET, PROCEED AND TURN RIGHT INOT PRINSLOO STREET, PROCEED AND TURN LEFT INTO

WATERMEYER ROAD, PROCEED AND TURN RIGHT INTO PRETORIA ROAD, PROCEED AND TURN LEFT INTO ALWYN STREET, PROCEED AND ENTER NELLMAPIUS TAXI RANK, OFFLOAD AND LOAD ALL THE WAY.

7.1.1.8. NELLMAPIUS MAIN TAXI RANK (Origin), BOSMAN STATION TAXI RANK (Destination) -GPTSHMATA1906(1000PN10012J00052071)FROM NELLMAPIUS TAXI RANK, LOAD, PROCEED TO ALWYN STREET, TURN LEFT INTO LESEDI STREET, PROCEED TO OLD PRETORIA ROAD, TURN LEFT INTO SIMON VERMOTEN, PROCEED AND TURN RIGHT INTO N4, PROCEED TO PRETORIUS STREET, TURN LEFT INTO PAUL KRUGER STREET,TURN RIGHT INTO SCHIDING STREET,PROCEED TO BOSMAN STATION, OFFLOAD,

RETURN BY TURNING RIGHT INTO JACOB MAREE STREET, TURN RIGHT INTO SCHOEMAN STREET, BACK INTO N4 EAST, PROCEED TURN LEFT INTO SIMON VERMOTEN, PROCEED AND TURN RIGHT INTO OLD PRETORIA ROAD, PROCEED AND ENTER NELLMAPIUS TAXI RANK, OFFLOAD AND LOAD ALL THE WAY.

7.1.1.9. NELLMAPIUS MAIN TAXI RANK (Origin), PRINSLOO TEMPORARY ALLOCATED TAXI RANK (Destination) -GPTSHMATA1905(1000PN1000LT00052070)FROM NELLMAPIUS MAIN TAXI RANK, LOAD, PROCEED TO ALWYN STREET, TURN RIGHT INTO OLD PRETORIA ROAD, PROCEED TO CHURCH STREET, PROCEED AND TUR NLEFT IJNTO PRINSLOO STREET, TURN RIGHT INTO PRETORIA STREET, PROCEED AND TURN RIGHT INTO VANDERWALT STREET, PROCEED TO BLOED TAXI RANK, OFFLOAD, PROCEED AND TURN RIGHT INTO BOOM STREET, PROCEED INTO PRINSLOO STREET, AND ENTER PRINSLOO STREET TEMPORARY RANK, OFFLOAD AND LOAD ALL THE WAY.

RETURN ROUTE:

FROM PRINSLOO STREET TEMPORARY TAXI RANK, LOAD, PROCEED AND TURN LEFT INTO CHURCH STREET, PROCEED TO OLD PRETORIA ROAD, PROCEED AND TURN LEFT INTO ALWYN STREET, AND ENTER NELLMAPIUS TAXI RANK, OFFLOAD AND LOAD ALL THE WAY.

7.1.1.1 DENNEBOOM/MAMELODI EAST TAXI RANK (Origin), MARABASTAD VIA GEZINA/SOUTPAN/CHAMBELIN (Destination) - GPTSHMATA1903A2(1001MY1001IF00052045)FROM DENNEBOOM TAXI RANK, TURN RIGHT INTO TSAMAYA ROAD, PROCEED TO STORMVOEL ROAD,PROCEED TO MICHAEL BRINK, TURN LEFT INTO CHAMBERLIAN ROAD, PROCEED TURN RIGHT INTO SOUTPAN ROAD,PROCEED TO BLOED STREET, OFFLOAD ONLY, TURN RIGHT INTO JERUSALEM STREET, PROCEED AND ENTER JERUSALEM TAXI RANK, OFFLOAD AND LOAD ALL THE WAY.

RETURN ROUTE:

FROM JERUSALEM TAXI RANK, LOAD, TURN RIGHT INTO BOOM STREET, PROCEED TO DR SALVAGE, PROCEED TO SOUTPAN ROAD, PROCEED AND TURN LEFT INTO SOUTPAN, PROCEED TO STORMVOEL, PROCEED TO MASAKHANE ROAD, PROCEED AND TURN RIGHT INTO ZASM STREET, TURN RIGHT INTO MASAKHANE STREET, PROCEED AND ENTER DENNEBOOM TAXI RANK, OFFLOAD AND LOAD ALL THE WAY

7.1.1.1 DENNEBOOM/MAMELODI EAST TAXI RANK (Origin), MARABASTAD VIA GEZINA/SOUTPAN/CHAMBELIN (Destination) - GPTSHMATA1903A3(1001MY1001IF00052051)FROM MAMELODI EAST TAXI RANK, LOAD, TURN LEFT INTO TSAMAYA ROAD, TURN RIGHT INTO CROSS ROAD, PROCEED INTO LEDWABA STREET, PROCEED INTO SIBANDA STREET, TURN RIGHT INTO TSAMAYA ROAD, PASS DENNEBOOM TAXI RANK, PROCEED TO STORMVEOL ROAD, PROCEED TO MICHAEL BRINK STREET, TURN LEFT INTO D.F. MALAN, TURN RIGHT INTO H.F VERWOED DRIVE, PROCEED AND TURN RIGHT INTO DR SALVAGE ROAD, PROCEED TURN LEFT INTO BLOED STREET, PROCEED TURN RIGHT INTO JERUSALEM STREET, PROCEED AND ENTER JERUSALEM TAXI RANK, OFFLOAD AND LOAD ALL THE WAY.

RETURN ROUTE:

FROM JERUSALEM TAXI RANK, LOAD, PROCEED TO BOOM STREET, PROCEED AND TURN LEFT INTO DR SALVAGE STREET, PROCEED AND TURN LEFT INTO VOORTREKKER ROAD, PROCEED TURN RIGHT INTO FREDERIKA STREET, PROCEED AND TURN RIGHT INTO FRATES STREET, PROCEED AND TURN LEFT INTO MICHAEL BRINK, PROCEED TO STORMVOEL ROAD, PROCEED AND TURN RIGHT INTO MASAKHANE ROAD, PROCEED INTO TSAMAYA ROAD, TURN LEFT INTO SIBANDA STREET, TURN RIGHT INTO LEDWABA STREET, PROCEED INTO CROSS ROAD, PROCEED AND TURN LEFT INTO TSAMAYA ROAD, PROCEED AND ENTER MAMELODI EAST TAXI RANK, OFFLOAD AND ALL THE WAY.

7.1.1.1 NELLMAPIUS TAXI RANK (Origin), MARABASTAD\JERUSELEM TAXI RANK (Destination) -GPTSHMATA1904(1000PO1001IF00052069)FROM NELLMAPIUS TOWNSHIP MAIN TAXI RANK, LOAD, PROCEED TO ALWYN STREET, TURN RIGHT INTO OLD PRETORIA STREET,TURN RIGHT INTO HANS STRYDOM, TURN RIGHT INTO N4 WEST,PROCEED TO PRETORIUS STREET, PROCEED AND TURN RIGHT INTO BOSMAN STREET,PROCEED TURN LEFT INTO BLOEDSTREET, PROCEED TURN RIGHT INTO JERUSALEM STREET, PROCEED AND ENTER JERUSALEM TAXI RANK, OFFLOAD AND LOAD. RETURN ROUTE:

FROM JERUSALEM TAXI RANK, LOAD, PROCEED TO BOOM STREET, PROCEED AND TURN RIGHTY INTO ANDRIES STREET, PROCEED AND TUR NLEFT INTO SCHOEMAN STREET, PROCEED TO N2 EAST, PROCEED, TURN HANS STRYDOM STREET, PROCEED AND TURN LEFT INTO OLD PRETORIA ROAD, PROCEED AND TURN ALWYN STREET, PROCEED AND ENTER NELLMAPIUS TOWN, OFFLAOD AND LOAD ALL THE WAY.

7.1.1.1 DENNEBOOM/MAMELODI EAST TAXI RANK (Origin), MARABASTAD VIA GEZINA/SOUTPAN/CHAMBELIN (Destination) - GPTSHMATA1903A4(1001MY1001IF00052052)FROM MAMELODI EAST TAXI RANK, LOAD, TURN LEFT INTO TSAMAYA ROAD, TURN RIGHT INTO CROSS ROAD, PROCEED INTO LEDWABA STREET, PROCEED INTO SIBANDA STREET, TURN RIGHT INTO TSAMAYA ROAD, PASS DENNEBOOM TAXI RANK, PROCEED TO STORMVEOL ROAD, TURN LEFT INTO SOUTPAN ROAD, PROCEED TO DR SALVAGE ROAD, PROCEED STRAIGHT INTO BLOED STREET, OFFLOAD AND LOAD, PROCEED AND TURN RIGHT INTO JERUSALEM STREET, PROCEED AND ENTER MARABASTAD MAIN TAXI RANK, OFFLOAD AND LOAD.

RETURN USING SAME ROUTE

7.1.1.1 DENNEBOOM/MAMELODI EAST TAXI RANK (Origin), WOODLOANDS/MORELETA EAST TEMPORARY ALLOCATED TAXI RANK (Destination) - GPTSHMATA1923(1001MY1205MW00052116)FROM DENNEBOOM/MAMELODI EAST TAXI RANK LOAD, PROCEED AND JOIN MASAKHANE ROAD, TURN LEFT INTO SIMON VER MOOTEN ROAD DROP OFF AND LOAD, PROCEED AND TURN LEFT INTO OLD PRETORIA ROAD DROP OFF AND LOAD, PROCEED TURN RIGHT INTO LIBERTAS ROAD DROP OFF AND LOAD, PROCEED TURN LEFT INTO STELLENBERG AVENUE DROP OFF AND LOAD, PROCEED AND TURN RIGHT INTO HANS STRYDOM ROAD DROP OFF AND LOAD, PROCEED AND TURN LEFT INTO OLYMPUS DRIVE DROP OFF AND LOAD, PROCEED AND JOIN DEVILLE BOIS MARVIL DRIVE DROP OFF AND LOAD, PROCEED AND PASS WOOD LANDS BOULEVARD AND GOLF COURT DROP OFF AND LOAD, PROCEED STRAIGHT UPTO OLIVEWOOD CENTRE DROP OFF AND LOAD, PROCEED STRAIGHT UPTO ELARDUS PARK SHOPPING CENTRE DROP OFF AND LOAD.

RETURN BACK THE SAME ROUTE, DROP OFF AND LOAD.

7.1.1.1 DENNEBOOM/MAMELODI EAST TAXI RANK (Origin), ELARDUSPARK VIA MORELETA PARK TEMPORARY ALLOCATED TAXI RANK (Destination) - GPTSHMATA1922(1001MY1205MT00052115)FROM DENNEBOOM/MAMELODI EAST TAXI RANK LOAD, PROCEED AND JOIN MASAKHANE ROAD, PROCEED AND JOIN WATLOO ROAD, PROCEED AND JOIN WATER MEYER STREET DROP OFF AND LOAD, PROCEED AND TURN RIGHT INTO CUSSONIA STREET DROP OFF AND LOAD, PROCEED AND TURN LEFT INTO MEIRING NAUDE STREET DROP OFF AND LOAD, PROCEED AND CROSS LYNWOOD ROAD, PROCEED STRAIGHT INTO N1 SOUTH, PROCEED STRIAGHT AND TURN LEFT INTO DELMAS OFF RAMP, TURN RIGHT INTO ELARDUS PARK SHOPPING CENTRE DROP OFF AND LOAD.

RETURN BACK THE SAME ROUTE, DROP OFF AND LOAD.

7.1.1.1 DENNEBOOM/MAMELODI EAST TAXI RANK (Origin), CONSTANTIA PARK TEMPORARY ALLOCATED TAXI RANK (Destination) - GPTSHMATA1921(1001MY1205OE00052114)FROM DENNEBOOM/MAMELODI EAST TAXI RANK LOAD, PROCEED AND JOIN MASAKHANE ROAD, PROCEED AND JOIN SIMON VER MOOTEN ROAD DROP OFF AND LOAD, PROCEED AND TURN RIGHT INTO LYNWOOD ROAD DROP OFF AND LOAD, PROCEED AND TURN LEFT INTO GENERAL LOUIS BOTHA AVENUE DROP OFF AND LOAD, PROCEED STRAIGHT AND TURN LEFT INTO ATTER BURY ROAD DROP OFF AND LOAD, PROCEED TURN RIGHT INTO WINDSOR DRIVE DROP OFF AND LOAD, PROCEED AND TURN RIGHT INTO JAQUELINE STREET DROP OFF AND LOAD, PROCEED TURN LEFT INTO SERENE STREET DROP OFF AND LOAD, PROCEED AND TURN LEFT INTO SERENE STREET DROP OFF AND LOAD, PROCEED AND TURN LEFT INTO SERENE STREET DROP OFF AND LOAD, PROCEED AND TURN LEFT INTO DUVERNOY STREET DROP OFF AND LOAD, PROCEED STRAIGHT INTO CONSTANTIA PARK TEMPORARY ALLOCATED TAXI RANK DROP OFF AND LOAD.

RETURN BACK THE SAME ROUTE, DROP OFF AND LOAD.

7.1.1.1 DENNEBOOM/MAMELODI EAST TAXI RANK (Origin), SILVERLAKE TEMORARY ALLOCATED TAXI RANK (Destination) - GPTSHMATA1920A1(1001MY1000MM00052113)FROM DENNEBOOM/MAMELODI EAST TAXI RANK LOAD, PROCEED INTO MASAKHANE ROAD, PROCEED AND JOIN SIMON VER MOOTEN ROAD DROP OFF AND LOAD, PROCEED AND TURN LEFT INTO OLD PRETORIA ROAD DROP OFF AND LOAD, PROCEED AND TURN RIGHT INTO LIBERTAS ROAD DROP OFF AND LOAD, PROCEED AND TURN LEFT INTO STELLENBERG ROAD DROP OFF AND LOAD, PROCEED AND PASS HANSDRIJDOM ROAD, PROCEED INTO TRADE CENTRE DROP OFF AND LOAD.

RETURN BACK THE SAME ROUTE, DROP OFF AND LOAD.

7.1.1.1 DENNEBOOM/MAMELODI EAST TAXI RANK (Origin), SILVERLAKE TEMORARY ALLOCATED TAXI RANK

(Destination) - GPTSHMATA1920(1001MY1000MM00052112)FROM DENNEBOOM/MAMELODI EAST TAXI RANK LOAD, PROCEED AND JOIN MASAKHANE ROAD, PROCEED AND JOIN SIMON VER MOOTEN ROAD DROP OFF AND LOAD, PROCEED AND TURN LEFT INTO LYNWOOD ROAD DROP OFF AND LOAD, PROCEED AND PASS HANSDRIJDOM ROAD, PROCEED STRAIGHT INTO SILVERLAKE TEMPORARY ALLOCATED TAXI RANK DROP OFF AND LOAD.

RETURN

FROM SILVERLAKE TEMPORARY ALLOCATED TAXI RANK LOAD, PROCEED AND JOIN LYNWOOD ROAD, PROCEED STRAIGHT AND TURN RIGHT INTO SIMON VER MOOTEN ROAD DROP OFF AND LOAD, PROCEED AND JOIN ZASAM STREET DROP OFF AND LOAD, PROCEED AND TURN RIGHT INTO MASAKHANE ROAD, PROCEED INTO DENNEBOOM/MAMELODI EAST TAXI RANK.

7.1.1.1 DENNEBOOM/MAMELODI EAST TAXI RANK (Origin), ERASMUS KLOOF TAXI RANK (Destination) -GPTSHMATA1919(1001MY10011Q00052099)FROM DENNEBOOM/MAMELODI EAST TAXI RANK LOAD, PROCEED INTO MASAKHANE ROAD, TURN LEFT INTO SIMON VER MOOTEN ROAD DROP OFF AND LOAD, PROCEED STRAIGHT AND TURN LEFT INTO LYNWOOD ROAD DROP OFF AND LOAD, TURN RIGHT INTO HANS STRYDOM ROAD DROP OFF AND LOAD, PROCEED AND TURN LEFT INTO DELFY STREET DROP OFF AND LOAD, PROCEED AND TURN RIGHT INTO RUBEN STEIN ROAD DROP OFF AND LOAD, PROCEED STRAIGHT INTO ERASMUS KLOOF TAXI RANK DROP OFF AND LOAD.

RETURN BACK THE SAME ROUTE, AND DROPPING OFF AND LOAD.

7.1.1.2 DENNEBOOM/MAMELODI EAST TAXI RANK (Origin), WATERKLOOF VIA LYNWOOD ROAD (BROOKLYN SHOPPING CENTRE) (Destination) - GPTSHMATA1918(1001MY1205O400052098)FROM DENNEBOOM/MAMELODI EAST TAXI RANK LOAD, PROCEED INTO MASAKHANE ROAD, PROCEED AND JOIN WATLOO ROAD, PROCEED AND JOIN WATER MEYER ROAD DROP OFF AND LOAD, PROCEED AND JOIN LYNBURG STREET DROP OFF AND LOAD, PROCEED AND TURN LEFT INTO GLENWOOD ROAD DROP OFF AND LOAD, TURN RIGHT INTO LYNWOOD ROAD DROP OFF AND LOAD, PROCEED STRAIGHT AND TURN LEFT INTO DUNCAN ROAD DROP OFF AND LOAD, TURN LEFT INTO CROWN STREET DROP OFF AND LOAD, PROCEED AND TURN RIGHT INTO BROOKLYN SHOPPING CENTRE DROP OFF AND LOAD.

RETURN BACK THE SAME ROUTE, DROP OFF AND LOAD.

7.1.1.2 DENNEBOOM/MAMELODI EAST TAXI RANK (Origin), WATERKLOOF VIA HYPERAMA (INFORMALTAXI RANK) (Destination) - GPTSHMATA1917(1001MY1205O400052097)FROM DENNEBOOM/MAMELODI EAST TAXI RANK LOAD, PROCEED INTO MASAKHANE ROAD, DROP OFF AND LOAD PROCEED AND JOIN WATLOO ROAD, DROP OFF AND LOAD, PROCEED AND JOIN WATER MEYER STREET, DROP OFF AND LOAD, TURN LEFT INTO GLENWOOD ROAD, DROP OFF AND LOAD PROCEED AND TURN RIGHT INTO INGERSOL ROAD DROP OFF AND LOAD, PROCEED AND JOIN LOIS AVENUE DROP OFF AND LOAD, PROCEED STRAIGHT AND TURN RIGHT INTO HYPERAMA SHOPPING CENTRE DROP OFF AND LOAD.

RETURN BACK THE SAME ROUTE TO DENNEBOOM/ MAMELODI EAST TAXI RANK DROP OFF AND LOAD.

7.1.1.2 DENNEBOOM STATION MAIN TAXI RANK (Origin), NEW ROAD\B3 TEMPORARY ALLOCATED TAXI RANK (Destination) - GPTSHMATA1915(1001MY13743Y00052095)FROM DENNEBOOM STATION MAIN TAXI RANK LOAD, TURN LEFT INTO TSAMAYA ROAD ,TURN RIGHT INTO MAKHUBELA STREET, DROP OFF AND LOAD,TURN LEFT INTO SHABANGU STREET, DROP OFF AND LOAD, TURN RIGHT INTO SIBANDA STREET, DROP OFF AND LOAD, PROCEED AND TURN RIGHT INTO MASEHLE STREET, DROP OFF AND LOAD, TURN RIGHT INTO KUBONE STREET, DROP OFF AND LOAD,

RETURN

FROM KUBONE STREET, PROCEED INTO MAKHUBELA STREET, DROP OFF AND LOAD, PROCEED AND TURN LEFT INTO TSAMAYA ROAD, DROP OFF AND LOAD, TURN RIGHT INTO DENNEBOOM STATION MAIN TAXI RANK.DROP OFF AND LOAD.

7.1.1.2 DENNEBOOM STATION MAIN TAXI RANK (Origin), SANDS\KUBONE TEMPORARY ALLOCATED TAXI RANK (Destination) - GPTSHMATA1914(1001MY138AP600052094)FROM DENNEBOOM STATION MAIN TAXI RANK .TURN LEFT INTO TSAMAYA ROAD ,TURN RIGHT INTO MAKHUBELA STREET,DROP OFF AND LOAD ,JOIN KUBONE STREET,PROCEED INTO H.M PITJE STREET,TURN LEFT INTO TSOMO STREET DROP OFF AND LOAD,PROCEED TO BALEBOGENG CENTRE,DROP OFF AND LOAD.

RETURN BACK USING THE SAME ROUTES.

7.1.1.2 DENNEBOOM STATION MAIN TAXI RANK (Origin), SANDS\MASEKO TEMPORARY ALLOCATED TAXI RANK (Destination) - GPTSHMATA1913(1001MY138EEQ00052086)FROM DENNEBOOM STATION MAIN TAXI RANK .TURN RIGHT INTO TSAMAYA ROAD PROCEED AND TURN LEFT INTO DR REBEIRO DRIVE, TURN RIGHT INTO SHABANGU STREET, AND PROCEED PASS MASEKO SHOPPING CENTRE, PROCEED AND JOIN TSOMO STREET, TURN LEFT INTO SIBANDA STREET, DROP OFF AND LOAD PROCEED TO WATERKLOOF STREET.THEN JOIN TSAMAYA ROAD, DROP OFF AND LOAD, THE PROCEED TO DENNEBOOM STATION MAIN TAXI RANK,

RETURN BACK USING THE SAME ROUTES.

- 7.1.1.2 DENNEBOOM STATION MAIN TAXI RANK (Origin), MAHUBE\EXT10\EXT17 TEMPORARY ALLOCATED TAXI RANK (Destination) - GPTSHMATA1912(1001MY1000NP00052081)FROM DENNEBOOM STATION MAIN TAXI RANK .TURN RIGHT INTO TSAMAYA ROAD PROCEED AND TURN RIGHT INTO MALULEKE STREET, JOIN HANS STRYDOM,TURN LEFT IN TSAMAYA ROAD PROCEED AND TURN LEFT INTO DENNEBOOM STATION MAIN TAXI RANK.
- 7.1.1.2 DENNEBOOM STATION MAIN TAXI RANK (Origin), PHASE 5\RDP\LUSAKA\EXT1\EXT 5 TEMPORARY ALLOACTED TAXI RANK (Destination) - GPTSHMATA1911(1001MY1205RN00052079)FROM DENNEBOOM STATION MAIN TAXI RANK .TURN RIGHT INTO TSAMAYA ROAD PROCEED AND TURN RIGHT INTO SHILOBANE STREET DROP OFF AND LOAD,PROCEED TURN LEFT INTO HANS STRYDOM ROAD,PROCEED AND TURN RIGHT INTO HECTOR PIETERSON DRIVE DROP OFF AND LOAD.

RETURN BACK USING THE SAME ROUTES.

- 7.1.1.2 DENNEBOOM STATION MAIN TAXI RANK (Origin), LION BRIDGE\MOTIMALENYORA\EXT 4 TEMPORARY ALLOCATED TAXI RANK (Destination) - GPTSHMATA1910(1001MY1001MY00052076)FROM DENNEBOOM STATION MAIN TAXI RANK .TURN RIGHT INTO TSAMAYA ROAD PROCEED AND TURN RIGHT INTO PHIRI STREET PROCEED TURN LEFT INTO HINTER LAND DRIVE PROCEED AND TURN LEFT INTO BROADWAY DRIVE ,PROCEED AND JOIN PHATUDI STREET,PROCEED TURN LEFT INTO TSAMAYA ROAD ,PROCEED NAD TURN LEFT INTO THE DENNEBOOM MAIN TAXI RANK.DROP OFF AND LOAD.
- 7.1.1.2 DENNEBOOM STATION MAIN TAXI RANK (Origin), SHELL GARAGE\PHOMOLONG\EXT 6 TEMPORARY ALLOCATED TAXI RANK (Destination) - GPTSHMATA1909(1001MY1000GX00052075)FROM DENNEBOOM STATION MAIN TAXI RANK, LOAD, TURN RIGHT INTO TSAMAYA ROAD PROCEED AND TURN RIGHT INTO HINTER LAND DRIVE PROCEED AND PASS HANS STRYDOM ROAD, DROP OFF AND LOAD,PROCEED AND CHANGE INTO MOHWELERENG STREET PROCEED UP TO HANS STRYDOM ROAD DROP OFF AND LOAD.

RETURN1:

FROM MAHWELERENG TURN LEFT INTO HANS STRYDOM ROAD, PROCEED TURN RIGHT INTO HINTER LAND DRIVE, PROCEED TURN LEFT INTO TSAMAYA ROAD PROCEED TURN LEFT INTO DENNEBOOM MAIN TAXI RANK, DROP OFF AND LOAD.

7.1.1.2 DENNEBOOM STATION MAIN TAXI RANK (Origin), BUFFERZONE/IKAGENG/PHOMOLONG/MAMELODI EXTENSION 6 TEMPORARY ALLOCATED TAXI RANK (Destination) -GPTSHMATA1908(1001MY1000GX00052074)FROM DENNEBOOM STATION MAIN TAXI RANK, LOAD, TURN RIGHT INTO TSAMAYA ROAD PROCEED INTO SERAPENG STREET, PASS MAMELODI DAY HOSPITAL PROCEED ,TURN LEFT INTO MOTIMALENYORA STREET, DROP OFF AND LOAD,PROCEED AND TURN RIGHT INTO POLOMETSI STREET, DROP OFF AND LOAD,TURN RIGHT INTO MOLOKOLOKO STREET DROP OFF AND LOAD ,PROCEED TURN RIGHT INTO HINTER LAND DRIVE,PROCEED AND PASS HANS STRYDOM ROAD, DROP OFF AND LOAD,PROCEED AND CHANGE INTO MOHWELERENG STREET PROCEED UP TO HANS STRYDOM ROAD DROP OFF AND LOAD.

RETURN BACK USING THE SAME ROUTES LOAD.

7.1.1.3 DENNEBOOM/MAMELODI EAST TAXI RANK (Origin), WONDERBOOM STATION/WONDERPARK/ROSSLYN (Destination) - GPTSHMATA1931(1001MY1000N800052124)FROM DENNEBOOM/MAMELODI EAST TAXI RANK LOAD, INTO TSAMAYA ROAD PROCEED AND JOIN STORMVOEL PROCEED TURN RIGHT INTO N1 TO PIETERSBURG PROCEED TURN LEFT INTO ZAMBESI DRIVE PROCEED PASS KOLONADE, SINOVILLE PROCEED AND TURN RIGHT INTO LAVENDER ROAD, TURN LEFT INTO ONDERSTEPOORT ROAD TURN LEFT INTO M1 TO PRETORIA PROCEED UPTO WONDERBOOM STATION DROP OFF AND LOAD, TURN RIGHT INTO RACHEL DE BEER STREET PROCEED PASS THERESA PARK DROP OFF, PROCEED ON RACHEL DE BEER, PROCEED AND JOIN BRITS ROAD, CROSS OVER (R80) MABOPANE HIGHWAY TURN RIGHT INTO HEINRICH AVENUE TURN RIGHT INTO WONDERPARK SHOPPING CENTRE DROP OFF AND LOAD, FROM WONDERPARK SHOPPING CENTRE TURN LEFT INTO HEINRICH AVENUE TURN LEFT INTO BRITS ROAD PROCEED AND TURN LEFT INTO

R80 MABOPANE HIGHWAY PROCEED UNTIL AT ROSSLYN OFF RAMP TURN LEFT INTO BRITS ROAD PROCEED AND JOIN ROSSLYN ROAD INTO ROSSLYN SHOPPING CENTRE DROP OFF AND LOAD,

RETURN BACK SAME ROUTE TO WONDERBOOM STATION, TURN RIGHT INTO ONDERSTEPOORT ROAD PROCEED AND TURN RIGHT INTO LAVENDER ROAD PROCEED AND TURN LEFT INTO ZAMBESI ROAD PROCEED, PASS SINOVILLE, PASS KOLONADE PROCEED AND TURN RIGHT INTO N1 SOUTH PROCEED AND TURN LEFT INTO STORNVOEL / MAMELODI OFF RAMP PROCEED AND TURN LEFT STORMVOEL ROAD TURN RIGHT INTO MASAKHANE ROAD TURN RIGHT INTO ZASM STREET, TURN RIGHT INTO DENNEBOOM STATION DROP OFF.

7.1.1.3 DENNEBOOM/MAMELODI EAST TAXI RANK (Origin), WONDERBOOM STATION/WONDERPARK/ROSSLYN (Destination) - GPTSHMATA1931A1(1001MY1000N900052125)FROM DENNEBOOM/MAMELODI EAST TAXI RANK LOAD, INTO TSAMAYA ROAD PROCEED AND JOIN STORMVOEL PROCEED TURN RIGHT INTO N1 TO PIETERSBURG PROCEED TURN LEFT INTO ZAMBESI DRIVE PROCEED PASS KOLONADE, SINOVILLE PROCEED AND TURN RIGHT INTO LAVENDER ROAD, TURN LEFT INTO ONDERSTEPOORT, PROCEED AND PASS AKASIA, PROCEED AND JOIN BRITS ROAD PROCEED AND JOIN ROSSELYN ROAD, PROCEED STRAIGHT INTO ROSSLYN TAXI RANK DROP OFF AND LOAD.

RETURN BACK THE SAME ROUTE. DROP OFF AND LOAD.

7.1.1.3 DENNEBOOM/MAMELODI EAST TAXI RANK (Origin), HAMMANSKRAAL/KOPANONG MAIN TAXI RANK (Destination) - GPTSHMATA1928(1001MY1001N100052122)FROM DENNEBOOM STATION MAIN TAXI RANK, LOAD, TURN LEFT INTO TSAMAYA ROAD, PROCEED STRAIGHT INTO STORMVOEL STREET, PROCEED AND TURN RIGHT INTO N1 NORTH, PROCEED TURN LEFT AT WALLMANSTHAL OFF RAMP, TURN RIGHT INTO R101 NORTH, PROCEED AND CROSS DOUGLAS ROAD, PROCEED AND TURN LEFT INTO HAMMANSKRAAL/KOPANONG MAIN TAXI RANK.

FROM HAMMANSKRAAL KOPANONG MAIN TAXI RANK, LOAD, TURN RIGHT INTO HERMAN STREET, TURN RIGHT INTO R101, TURN LEFT TOWARDS WALLMANSTHAL ROAD, PROCEED AND TURN RIGHT INTO N1 SOUTH, PROCEED AND TURN LEFT INTO STORMVOEL/MAMELODI OFF RAMP, PROCEED AND TURN LEFT STORMVOEL ROAD, PROCEED AND TURN RIGHT INTO MASAKHANE ROAD, TURN RIGHT INTO ZASM STREET, PROCEE INTO DENNEBOOM MAIN TAXI RANK. OFFLOAD AND LOAD

7.1.1.3 DENNEBOOM/MAMELODI EAST TAXI RANK (Origin), MIDRAND/ALEXANDRA/SANDTON CITY (Destination) GPTSHMATA1927(1001MY1001KO10052121)FROM DENNEBOOM/MAMELODI EAST MAIN TAXI RANK, LOAD, PROCEED INTO MASAKHANE ROAD, PROCEED INTO WATLOO ROAD, PROCEED STRAIGHT INTO WATERMEYER ROAD, PROCEED AND TURN RIGHT INTO N4 WEST, PROCEED AND TURN LEFT N1 SOUTH, PROCEED AND PASS CENTURION, PROCEED TURN LEFT INTO OLD JOHANNESBURG ROAD, PROCEED AND TURN RIGHT INTO BRAKFONTEIN ROAD, PROCEED AND TURN LEFT INTO OLD JOHANNESBURG ROAD, PROCEED AND TURN RIGHT INTO R562 WEST, TURN LEFT INTO NOORDWYK LEYER ROAD, PLROCEED AND TURN LEFT INTO VODACOM BOULEVARD, OFFLOAD ONLY, TURN BACK INTO BOULEVARD ROAD, PROCEED AND TURN LEFT INTO NOORDWYK LEYER ROAD, PROCEED AND TURN LEFT INTO NEW ROAD AVENUE, PROCEED AND TURN RIGHT INTO OLD PRETORIA MAIN ROAD, PROCEED AND TURN LEFT INTO SUID STREET, PROCEED INTO MIDRAND TAXI RANK. OFFLOAD ONLY, TURN RIGHT INTO SUID STREET. TURN LEFT INTO OLD PRETORIA MAIN ROAD, PROCEED AND TURN RIGHT INTO ALLENDALE ROAD, TURN LEFT MI SOUTH PROCEED AND OFFRAMP LEFT INTO WOODMEAD ROAD, PROCEED AND TURN LEFT INTO WOODMEAD DRIVE, PROCEED AND TURN RIGHT INTO PRETORIA MAIN ROAD, PROCEED AND TURN LEFT INTO WATT AVENUE, PROCEED AND TURN LEFT INTO THIRD AVENUE, PROCEED INTO ALEXANDER MAIN TAXI RANK, OFFLOAD ONLY, PROCEED AND TURN RIGHT INTO THIRD AVENUE, PROCEED AND TURN LEFT INTO OLD PRETORIA MAIN ROAD, PROCEED AND TURN RIGHT INTO M85 (ARTRIGHT DRIVE), PROCEED AND TURN LEFT INTO KATHERINE AVENUE, TURN RIGHT SANDTON CITY MAIN TAXI RANK, OFFLOAD AND LOAD.

RETURN BACK USING SAME ROUTE.

7.1.1.3 DENNEBOOM/MAMELODI EAST TAXI RANK (Origin), CENTURION TAXI RANK (Destination) -GPTSHMATA1926(1001MY1001KT00052120)FROM DENNEBOOM/MAMELODI EAST MAIN TAXI RANK, LOAD, PROCEED INTO MASAKHANE ROAD, PROCEED INTO WATLOO ROAD, PROCEED INTO WATERMEYER ROAD, PROCEED AND TURN RIGHT INTO N4 WEST, PROCEED ANDD TURN LEFT INTO N1 SOUTH, PROCEED AND OFFRAMP LEFT INTO JOHN VOSTER DRIVE, PROCEED AND TURN RIGHT INTO LENCHEN AVENUE, TURN LEFT INTO SOUTH STREET, TURN LEFT INTO CENTURION MAIN TAXI RANK, OFFLOAD AND LOAD.

RETURN TRIP.

FROM CENTURION MAIN TAXI RANK, LOAD, TURN RIGHT INTO SOUTH STREET, PROCEED AND TURN RIGHT INTO HEUEEL STREET, PROCEED AND TURN LEFT INTO JOHN VOSTER DRIVE, PROCEED AND TURN LEFT INTO N1 NORTH, PROCEED AND TURN LEFT INTO N4 EAST, PROCEED AND TURN LEFT INTO WATERMEYER ROAD, PROCEED AINTO WATLOO ROAD, TURN LEFT INTO ZASM STREET, PROCEED AND TURN RIGHT INTO

MASAKHANE ROAD, PROCEED AND ENTER DENNEBOOM STATION MAIN TAXI RANK, OFFLOAD AND LOAD,

7.1.1.3 DENNEBOOM/MAMELODI EAST TAXI RANK (Origin), BROOKLYN TAXI RANK (Destination) -GPTSHMATA1925(1001MY1000L300052119)FROM DENNEBOOM/MAMELODI EAST TAXI RANK LOAD, PROCEED AND JOIN MASAKHANE ROAD, PROCEED AND JOIN SIMON VER MOOTEN ROAD DROP OFF AND LOAD, PROCEED AND TURN RIGHT INTO N4, TO PRETORIA, PROCEED AND TURN LEFT INTO GORDON ROAD DROP OFF AND LOAD, PROCEED AND JOIN DUNCAN ROAD DROP OFF AND LOAD, PROCEED UPTO BROOKLYN SHOPPING CENTRE TAXI RANK DROP OFF AND LOAD.

RETURN ROUTE:

FROM BROOKLYN SHOPPING CENTRE TAXI RANK LOAD, PROCEED INTO DUNCAN STREET, PROCEED AND TURN RIGHT INTO LYNWOOD ROAD DROP OFF AND LOAD, PROCEED AND TURN LEFT INTO LYNBURN ROAD DROP OFF AND LOAD, PROCEED TURN RIGHT INTO WATER MEYER STREET DROP OFF AND LOAD, PROCEED AND JOIN WATLOO ROAD, TURN LEFT INTO ZASM ROAD, PROCEED STRAIGHT INTO DENNEBOOM/MAMELODI EAST TAXI RANK.

7.1.1.3 DENNEBOOM/MAMELODI EAST TAXI RANK (Origin), ONBEKEND/WELBEKEND TEMPORARY ALLOCATED TAXI RANK (Destination) - GPTSHMATA1924(1001MY1205UD00052118)FROM DENNEBOOM/MAMELODI EAST TAXI RANK LOAD, PROCEED AND JOIN MASAKHANE ROAD, PROCEED AND JOIN SIMON VER MOOTEN ROAD DROP OFF AND LOAD, PROCEED AND TURN LEFT INTO LYWOOD ROAD DROP OFF AND LOAD, PROCEED AND TURN RIGHT INTO HANS STRYDOM ROAD DROP OFF AND LOAD, PROCEED AND TURN LEFT INTO GARSFONTEIN ROAD DROP OFF AND LOAD, PROCEED AND PASS PRETORIA EAST HOSPITAL DROP OFF AND LOAD, PASS WOODLANDS BOULEVARD, MOOIKLOOF, RIETFONTIEN, GROOTFONTEIN, TIERPOORT, PROCEED AND TURN LEFT INTO R25 TO BRONKHORSPRUIT, PROCEED AND TURN LEFT INTO M6(LYNWOOD ROAD) DROP OFF AND LOAD.

RETURN BACK THE SAME ROUTE, DROP OFF AND LOAD.

7.1.1.3 DENNEBOOM/MAMELODI EAST TAXI RANK (Origin), TEMBISA OAKMOOR TAXI RANK (Destination) -GPTSHMATA1932(1001MY1001MK10052126)FROM DENNEBOOM/MAMELODI EAST TAXI RANK LOAD, PROCEED AND JOIN MASAKHANE ROAD, PROCEED AND JOIN WATLOO ROAD, PROCEED AND JOIN WATER MEYER ROAD, TURN RIGHT INTO N4 WEST, PROCEED AND TURN LEFT INTO N1 SOUTH, PROCEED TURN LEFT INTO JAN SMUTS OFF RAMP (R21) PROCEED AND TURN LEFT INTO OLIFANTSFONTEIN OFF RAMP, TURN RIGHT OLD KEMPTON PARK ROAD DROP OFF, PROCEED STRAIGHT AND TURN LEFT INTO OLD KEMPTON PARK DROP OFF ROAD, TURN RIGHT INTO TEMBISA SOUTH ROAD DROP OFF, PROCEED AND TURN LEFT INTO BRIAN MAZIBUKO STREET DROP OFF, PROCEED STRAIGHT INTO TEMBISA OAKMOOR TAXI RANK DROP OFF AND LOAD.

RETURN BACK THE SAME ROUTE.

7.1.1.3 DENNEBOOM/MAMELODI EAST TAXI RANK (Origin), TEMBISA OAKMOOR TAXI RANK (Destination) -GPTSHMATA1932A1(1001MY1001MK10052127)FROM DENNEBOOM/MAMELODI EAST TAXI RANK LOAD, PROCEED AND JOIN MASAKHANE ROAD, PROCEED AND JOIN WATLOO ROAD, PROCEED AND JOIN WATER MEYER ROAD, TURN RIGHT INTO N4 WEST, PROCEED AND TURN LEFT INTO N1 SOUTH, PROCEED TURN LEFT INTO BOTHA AVENUE, DROP OFF AT IRENE STATION, PROCEED AND JOIN IRENE ROAD, PROCEED STRAIGHT UNTIL AT OLIFANTS FONTEIN ROAD DROP OFF, PROCEED AND PASS TEMBISA HOSPITAL DROP OFF, PROCEED AND JOIN BRIAN MAZIBUKO STREET, PROCEED STRAIGHT INTO TEMBISA OAKMOOR TAXI RANK DROP OFF AND LOAD.

RETURN BACK THE SAME ROUTE.

- 7.1.1.3 DENNEBOOM/MAMELODI EAST TAXI RANK (Origin), Cullinan (Oak Ave & R513) (Destination) -GPTSH(MATA)1930(1001QA1000Q210120460)FROM DENNEBOOM/ MAMELODI EAST TAXI RANK LOAD, TURN RIGHT INTO TSAMAYA ROAD, PROCEED AND TURN LEFT INTO BAVIAAN ROAD, PROCEED AND RIGHT INTO CULLINAN ROAD, PROCEED STRAIGHT INTO CULLINAN SHOPPING CENTRE DROP OFF AND LOAD, AND RETURN BACK SAME ROUTE TO DENNEBOOM /MAMELODI EAST TAXI RANK.
- 7.1.1.4 DENNEBOOM STATION MAIN TAXI RANK (Origin), NELLMAPIUS\EXT1,2,3,4 (Destination) -GPTSHMATA1916(1001MY1001PO00052312)FROM DENNEBOOM STATION MAIN TAXI RANK .TURN LEFT INTO MASAKHANE ROAD,JOIN SIMON VERMOOTEN ROAD,DROP OFF AND LOAD,TURN LEFT INTO PRETORIA ROAD,TURN LEFT INTO LOV DRIVE AVENUE INTO NELLMAPIUS. DROP OFF AND LOAD.

RETURN BACK THE SAME ROUTES.

1) AOGPGP0121178 2) TEPI PAULINAH MOTSWENI 8 5305100411089	3) 14544 P O RETHABILE, MAMELODI EAST, TSHWANE, 0122 MAMELODI AMALGAMATED TAXI ASSOCIATION
4) LGPGP0180999 Transfer of OL	5) 1 x 15 (Seating)
6)	Gazette Number: GPGTSHW827 (07 Apr 2017)
7.1.) Proposed List of Routes	

- 7.1.1.) Minibus taxi-type service
- 7.1.1.1. DENNEBOOM/MAMELODI EAST TAXI RANK (Origin), TEMBISA OAKMOOR TAXI RANK (Destination) -GPTSHMATA1932A1(1001MY1001MK10052127)FROM DENNEBOOM/MAMELODI EAST TAXI RANK LOAD, PROCEED AND JOIN MASAKHANE ROAD, PROCEED AND JOIN WATLOO ROAD, PROCEED AND JOIN WATER MEYER ROAD, TURN RIGHT INTO N4 WEST, PROCEED AND TURN LEFT INTO N1 SOUTH, PROCEED TURN LEFT INTO BOTHA AVENUE, DROP OFF AT IRENE STATION, PROCEED AND JOIN IRENE ROAD, PROCEED STRAIGHT UNTIL AT OLIFANTS FONTEIN ROAD DROP OFF, PROCEED AND PASS TEMBISA HOSPITAL DROP OFF, PROCEED AND JOIN BRIAN MAZIBUKO STREET, PROCEED STRAIGHT INTO TEMBISA OAKMOOR TAXI RANK DROP OFF AND LOAD.

RETURN BACK THE SAME ROUTE.

7.1.1.2. DENNEBOOM/MAMELODI EAST TAXI RANK (Origin), WONDERBOOM STATION/WONDERPARK/ROSSLYN (Destination) - GPTSHMATA1931(1001MY1000N800052124)FROM DENNEBOOM/MAMELODI EAST TAXI RANK LOAD, INTO TSAMAYA ROAD PROCEED AND JOIN STORMVOEL PROCEED TURN RIGHT INTO N1 TO PIETERSBURG PROCEED TURN LEFT INTO ZAMBESI DRIVE PROCEED PASS KOLONADE, SINOVILLE PROCEED AND TURN RIGHT INTO LAVENDER ROAD, TURN LEFT INTO ONDERSTEPOORT ROAD TURN LEFT INTO M1 TO PRETORIA PROCEED UPTO WONDERBOOM STATION DROP OFF AND LOAD, TURN RIGHT INTO RACHEL DE BEER STREET PROCEED PASS THERESA PARK DROP OFF, PROCEED ON RACHEL DE BEER, PROCEED AND JOIN BRITS ROAD, CROSS OVER (R80) MABOPANE HIGHWAY TURN RIGHT INTO HEINRICH AVENUE TURN RIGHT INTO WONDERPARK SHOPPING CENTRE DROP OFF AND LOAD, FROM WONDERPARK SHOPPING CENTRE TURN LEFT INTO HEINRICH AVENUE TURN LEFT INTO BRITS ROAD PROCEED AND TURN LEFT INTO R80 MABOPANE HIGHWAY PROCEED UNTIL AT ROSSLYN OFF RAMP TURN LEFT INTO BRITS ROAD PROCEED AND JOIN ROSSLYN ROAD INTO ROSSLYN SHOPPING CENTRE DROP OFF AND LOAD,

RETURN BACK SAME ROUTE TO WONDERBOOM STATION, TURN RIGHT INTO ONDERSTEPOORT ROAD PROCEED AND TURN RIGHT INTO LAVENDER ROAD PROCEED AND TURN LEFT INTO ZAMBESI ROAD PROCEED, PASS SINOVILLE, PASS KOLONADE PROCEED AND TURN RIGHT INTO N1 SOUTH PROCEED AND TURN LEFT INTO STORNVOEL / MAMELODI OFF RAMP PROCEED AND TURN LEFT STORMVOEL ROAD TURN RIGHT INTO MASAKHANE ROAD TURN RIGHT INTO ZASM STREET, TURN RIGHT INTO DENNEBOOM STATION DROP OFF.

7.1.1.3. DENNEBOOM/MAMELODI EAST TAXI RANK (Origin), TEMBISA OAKMOOR TAXI RANK (Destination) -GPTSHMATA1932(1001MY1001MK10052126)FROM DENNEBOOM/MAMELODI EAST TAXI RANK LOAD, PROCEED AND JOIN MASAKHANE ROAD, PROCEED AND JOIN WATLOO ROAD, PROCEED AND JOIN WATER MEYER ROAD, TURN RIGHT INTO N4 WEST, PROCEED AND TURN LEFT INTO N1 SOUTH, PROCEED TURN LEFT INTO JAN SMUTS OFF RAMP (R21) PROCEED AND TURN LEFT INTO OLIFANTSFONTEIN OFF RAMP, TURN RIGHT OLD KEMPTON PARK ROAD DROP OFF, PROCEED STRAIGHT AND TURN LEFT INTO OLD KEMPTON PARK DROP OFF ROAD, TURN RIGHT INTO TEMBISA SOUTH ROAD DROP OFF, PROCEED AND TURN LEFT INTO BRIAN MAZIBUKO STREET DROP OFF, PROCEED STRAIGHT INTO TEMBISA OAKMOOR TAXI RANK DROP OFF AND LOAD.

RETURN BACK THE SAME ROUTE.

7.1.1.4. DENNEBOOM/MAMELODI EAST TAXI RANK (Origin), ONBEKEND/WELBEKEND TEMPORARY ALLOCATED TAXI RANK (Destination) - GPTSHMATA1924(1001MY1205UD00052118)FROM DENNEBOOM/MAMELODI EAST TAXI RANK LOAD, PROCEED AND JOIN MASAKHANE ROAD, PROCEED AND JOIN SIMON VER MOOTEN ROAD DROP OFF AND LOAD, PROCEED AND TURN LEFT INTO LYWOOD ROAD DROP OFF AND LOAD, PROCEED AND TURN RIGHT INTO HANS STRYDOM ROAD DROP OFF AND LOAD, PROCEED AND TURN LEFT INTO GARSFONTEIN ROAD DROP OFF AND LOAD, PROCEED AND PASS PRETORIA EAST HOSPITAL DROP OFF AND LOAD, PASS WOODLANDS BOULEVARD, MOOIKLOOF, RIETFONTIEN, GROOTFONTEIN, TIERPOORT, PROCEED AND TURN LEFT INTO R25 TO BRONKHORSPRUIT, PROCEED AND TURN LEFT INTO M6(LYNWOOD ROAD) DROP OFF AND LOAD.

RETURN BACK THE SAME ROUTE, DROP OFF AND LOAD.

7.1.1.5. DENNEBOOM/MAMELODI EAST TAXI RANK (Origin), BROOKLYN TAXI RANK (Destination) -GPTSHMATA1925(1001MY1000L300052119)FROM DENNEBOOM/MAMELODI EAST TAXI RANK LOAD, PROCEED AND JOIN MASAKHANE ROAD, PROCEED AND JOIN SIMON VER MOOTEN ROAD DROP OFF AND LOAD, PROCEED AND TURN RIGHT INTO N4, TO PRETORIA, PROCEED AND TURN LEFT INTO GORDON ROAD DROP OFF AND LOAD, PROCEED AND JOIN DUNCAN ROAD DROP OFF AND LOAD, PROCEED UPTO BROOKLYN SHOPPING CENTRE TAXI RANK DROP OFF AND LOAD.

RETURN ROUTE:

FROM BROOKLYN SHOPPING CENTRE TAXI RANK LOAD, PROCEED INTO DUNCAN STREET, PROCEED AND TURN RIGHT INTO LYNWOOD ROAD DROP OFF AND LOAD, PROCEED AND TURN LEFT INTO LYNBURN ROAD DROP OFF AND LOAD, PROCEED TURN RIGHT INTO WATER MEYER STREET DROP OFF AND LOAD, PROCEED AND JOIN WATLOO ROAD, TURN LEFT INTO ZASM ROAD, PROCEED STRAIGHT INTO DENNEBOOM/MAMELODI EAST TAXI RANK.

7.1.1.6. DENNEBOOM/MAMELODI EAST TAXI RANK (Origin), CENTURION TAXI RANK (Destination) -GPTSHMATA1926(1001MY1001KT00052120)FROM DENNEBOOM/MAMELODI EAST MAIN TAXI RANK, LOAD, PROCEED INTO MASAKHANE ROAD, PROCEED INTO WATLOO ROAD, PROCEED INTO WATERMEYER ROAD, PROCEED AND TURN RIGHT INTO N4 WEST, PROCEED ANDD TURN LEFT INTO N1 SOUTH, PROCEED AND OFFRAMP LEFT INTO JOHN VOSTER DRIVE, PROCEED AND TURN RIGHT INTO LENCHEN AVENUE, TURN LEFT INTO SOUTH STREET, TURN LEFT INTO CENTURION MAIN TAXI RANK, OFFLOAD AND LOAD.

RETURN TRIP.

FROM CENTURION MAIN TAXI RANK, LOAD, TURN RIGHT INTO SOUTH STREET, PROCEED AND TURN RIGHT INTO HEUEEL STREET, PROCEED AND TURN LEFT INTO JOHN VOSTER DRIVE, PROCEED AND TURN LEFT INTO N1 NORTH, PROCEED AND TURN LEFT INTO N4 EAST, PROCEED AND TURN LEFT INTO WATERMEYER ROAD, PROCEED AINTO WATLOO ROAD, TURN LEFT INTO ZASM STREET, PROCEED AND TURN RIGHT INTO MASAKHANE ROAD, PROCEED AND ENTER DENNEBOOM STATION MAIN TAXI RANK, OFFLOAD AND LOAD,

7.1.1.7. DENNEBOOM/MAMELODI EAST TAXI RANK (Origin), MIDRAND/ALEXANDRA/SANDTON CITY (Destination) -GPTSHMATA1927(1001MY1001KO10052121)FROM DENNEBOOM/MAMELODI EAST MAIN TAXI RANK, LOAD, PROCEED INTO MASAKHANE ROAD, PROCEED INTO WATLOO ROAD, PROCEED STRAIGHT INTO WATERMEYER ROAD, PROCEED AND TURN RIGHT INTO N4 WEST, PROCEED AND TURN LEFT N1 SOUTH, PROCEED AND PASS CENTURION, PROCEED TURN LEFT INTO OLD JOHANNESBURG ROAD, PROCEED AND TURN RIGHT INTO BRAKFONTEIN ROAD, PROCEED AND TURN LEFT INTO OLD JOHANNESBURG ROAD. PROCEED AND TURN RIGHT INTO R562 WEST, TURN LEFT INTO NOORDWYK LEYER ROAD, PLROCEED AND TURN LEFT INTO VODACOM BOULEVARD, OFFLOAD ONLY, TURN BACK INTO BOULEVARD ROAD, PROCEED AND TURN LEFT INTO NOORDWYK LEYER ROAD, PROCEED AND TURN LEFT INTO NEW ROAD AVENUE, PROCEED AND TURN RIGHT INTO OLD PRETORIA MAIN ROAD, PROCEED AND TURN LEFT INTO SUID STREET, PROCEED INTO MIDRAND TAXI RANK, OFFLOAD ONLY, TURN RIGHT INTO SUID STREET, TURN LEFT INTO OLD PRETORIA MAIN ROAD, PROCEED AND TURN RIGHT INTO ALLENDALE ROAD, TURN LEFT MI SOUTH, PROCEED AND OFFRAMP LEFT INTO WOODMEAD ROAD, PROCEED AND TURN LEFT INTO WOODMEAD DRIVE, PROCEED AND TURN RIGHT INTO PRETORIA MAIN ROAD, PROCEED AND TURN LEFT INTO WATT AVENUE, PROCEED AND TURN LEFT INTO THIRD AVENUE, PROCEED INTO ALEXANDER MAIN TAXI RANK, OFFLOAD ONLY, PROCEED AND TURN RIGHT INTO THIRD AVENUE, PROCEED AND TURN LEFT INTO OLD PRETORIA MAIN ROAD, PROCEED AND TURN RIGHT INTO M85 (ARTRIGHT DRIVE), PROCEED AND TURN LEFT INTO KATHERINE AVENUE, TURN RIGHT SANDTON CITY MAIN TAXI RANK, OFFLOAD AND LOAD.

RETURN BACK USING SAME ROUTE.

7.1.1.8. DENNEBOOM/MAMELODI EAST TAXI RANK (Origin), HAMMANSKRAAL/KOPANONG MAIN TAXI RANK (Destination) - GPTSHMATA1928(1001MY1001N100052122)FROM DENNEBOOM STATION MAIN TAXI RANK, LOAD, TURN LEFT INTO TSAMAYA ROAD, PROCEED STRAIGHT INTO STORMVOEL STREET, PROCEED AND TURN RIGHT INTO N1 NORTH, PROCEED TURN LEFT AT WALLMANSTHAL OFF RAMP, TURN RIGHT INTO R101 NORTH, PROCEED AND CROSS DOUGLAS ROAD, PROCEED AND TURN LEFT INTO HAMMANSKRAAL/KOPANONG MAIN TAXI RANK.

FROM HAMMANSKRAAL KOPANONG MAIN TAXI RANK, LOAD, TURN RIGHT INTO HERMAN STREET, TURN RIGHT INTO R101, TURN LEFT TOWARDS WALLMANSTHAL ROAD, PROCEED AND TURN RIGHT INTO N1 SOUTH, PROCEED AND TURN LEFT INTO STORMVOEL/MAMELODI OFF RAMP, PROCEED AND TURN LEFT STORMVOEL ROAD, PROCEED AND TURN RIGHT INTO MASAKHANE ROAD, TURN RIGHT INTO ZASM STREET, PROCEE INTO DENNEBOOM MAIN TAXI RANK. OFFLOAD AND LOAD 7.1.1.9. DENNEBOOM STATION MAIN TAXI RANK (Origin), EKANGALA TEMPORARY ALLOCATED TAXI RANK (Destination) - GPTSHMATA1929(1001MY1201D410052123)FROM DENNEBOOM STATION LOAD, TURN RIGHT INTO TSAMAYA ROAD, PROCEED AND TURN LEFT INTO BAVIAAN ROAD,PROCEED AND RIGHT INTO CULLINAN ROAD, PROCEED AND PASS CULLINAN SHOPPING CENTRE, PROCEED AND TURN LEFT INTO BRONKORSPRUIT ROAD, PROCEED AND TURN RIGHT INTO EKANGALA TAXI RANK, OFFLOAD AND LOAD.

RETURN SAME ROUTE

7.1.1.1 DENNEBOOM/MAMELODI EAST TAXI RANK (Origin), WONDERBOOM STATION/WONDERPARK/ROSSLYN (Destination) - GPTSHMATA1931A1(1001MY1000N900052125)FROM DENNEBOOM/MAMELODI EAST TAXI RANK LOAD, INTO TSAMAYA ROAD PROCEED AND JOIN STORMVOEL PROCEED TURN RIGHT INTO N1 TO PIETERSBURG PROCEED TURN LEFT INTO ZAMBESI DRIVE PROCEED PASS KOLONADE, SINOVILLE PROCEED AND TURN RIGHT INTO LAVENDER ROAD, TURN LEFT INTO ONDERSTEPOORT, PROCEED AND PASS AKASIA, PROCEED AND JOIN BRITS ROAD PROCEED AND JOIN ROSSELYN ROAD, PROCEED STRAIGHT INTO ROSSLYN TAXI RANK DROP OFF AND LOAD.

RETURN BACK THE SAME ROUTE. DROP OFF AND LOAD.

7.1.1.1 DENNEBOOM STATION MAIN TAXI RANK (Origin), BUFFERZONE/IKAGENG/PHOMOLONG/MAMELODI EXTENSION 6 TEMPORARY ALLOCATED TAXI RANK (Destination) -GPTSHMATA1908(1001MY1000GX00052074)FROM DENNEBOOM STATION MAIN TAXI RANK, LOAD, TURN RIGHT INTO TSAMAYA ROAD PROCEED INTO SERAPENG STREET, PASS MAMELODI DAY HOSPITAL PROCEED ,TURN LEFT INTO MOTIMALENYORA STREET, DROP OFF AND LOAD,PROCEED AND TURN RIGHT INTO POLOMETSI STREET, DROP OFF AND LOAD,TURN RIGHT INTO MOLOKOLOKO STREET DROP OFF AND LOAD ,PROCEED TURN RIGHT INTO HINTER LAND DRIVE,PROCEED AND PASS HANS STRYDOM ROAD, DROP OFF AND LOAD,PROCEED AND CHANGE INTO MOHWELERENG STREET PROCEED UP TO HANS STRYDOM ROAD DROP OFF AND LOAD.

RETURN BACK USING THE SAME ROUTES LOAD.

7.1.1.1 DENNEBOOM STATION MAIN TAXI RANK (Origin), SHELL GARAGE\PHOMOLONG\EXT 6 TEMPORARY ALLOCATED TAXI RANK (Destination) - GPTSHMATA1909(1001MY1000GX00052075)FROM DENNEBOOM STATION MAIN TAXI RANK, LOAD, TURN RIGHT INTO TSAMAYA ROAD PROCEED AND TURN RIGHT INTO HINTER LAND DRIVE PROCEED AND PASS HANS STRYDOM ROAD, DROP OFF AND LOAD,PROCEED AND CHANGE INTO MOHWELERENG STREET PROCEED UP TO HANS STRYDOM ROAD DROP OFF AND LOAD.

RETURN1:

FROM MAHWELERENG TURN LEFT INTO HANS STRYDOM ROAD, PROCEED TURN RIGHT INTO HINTER LAND DRIVE, PROCEED TURN LEFT INTO TSAMAYA ROAD PROCEED TURN LEFT INTO DENNEBOOM MAIN TAXI RANK, DROP OFF AND LOAD.

- 7.1.1.1 DENNEBOOM STATION MAIN TAXI RANK (Origin), LION BRIDGE\MOTIMALENYORA\EXT 4 TEMPORARY ALLOCATED TAXI RANK (Destination) - GPTSHMATA1910(1001MY1001MY00052076)FROM DENNEBOOM STATION MAIN TAXI RANK .TURN RIGHT INTO TSAMAYA ROAD PROCEED AND TURN RIGHT INTO PHIRI STREET PROCEED TURN LEFT INTO HINTER LAND DRIVE PROCEED AND TURN LEFT INTO BROADWAY DRIVE ,PROCEED AND JOIN PHATUDI STREET,PROCEED TURN LEFT INTO TSAMAYA ROAD ,PROCEED NAD TURN LEFT INTO THE DENNEBOOM MAIN TAXI RANK.DROP OFF AND LOAD.
- 7.1.1.1 DENNEBOOM STATION MAIN TAXI RANK (Origin), PHASE 5\RDP\LUSAKA\EXT1\EXT 5 TEMPORARY ALLOACTED TAXI RANK (Destination) - GPTSHMATA1911(1001MY1205RN00052079)FROM DENNEBOOM STATION MAIN TAXI RANK .TURN RIGHT INTO TSAMAYA ROAD PROCEED AND TURN RIGHT INTO SHILOBANE STREET DROP OFF AND LOAD,PROCEED TURN LEFT INTO HANS STRYDOM ROAD,PROCEED AND TURN RIGHT INTO HECTOR PIETERSON DRIVE DROP OFF AND LOAD.

RETURN BACK USING THE SAME ROUTES.

7.1.1.1 DENNEBOOM STATION MAIN TAXI RANK (Origin), MAHUBE\EXT10\EXT17 TEMPORARY ALLOCATED TAXI RANK (Destination) - GPTSHMATA1912(1001MY1000NP00052081)FROM DENNEBOOM STATION MAIN TAXI RANK .TURN RIGHT INTO TSAMAYA ROAD PROCEED AND TURN RIGHT INTO MALULEKE STREET, JOIN HANS STRYDOM,TURN LEFT IN TSAMAYA ROAD PROCEED AND TURN LEFT INTO DENNEBOOM STATION MAIN TAXI RANK.

7.1.1.1 DENNEBOOM STATION MAIN TAXI RANK (Origin), SANDS\MASEKO TEMPORARY ALLOCATED TAXI RANK (Destination) - GPTSHMATA1913(1001MY138EEQ00052086)FROM DENNEBOOM STATION MAIN TAXI RANK .TURN RIGHT INTO TSAMAYA ROAD PROCEED AND TURN LEFT INTO DR REBEIRO DRIVE, TURN RIGHT INTO SHABANGU STREET, AND PROCEED PASS MASEKO SHOPPING CENTRE, PROCEED AND JOIN TSOMO STREET, TURN LEFT INTO SIBANDA STREET, DROP OFF AND LOAD PROCEED TO WATERKLOOF STREET.THEN JOIN TSAMAYA ROAD, DROP OFF AND LOAD, THE PROCEED TO DENNEBOOM STATION MAIN TAXI RANK,

RETURN BACK USING THE SAME ROUTES.

7.1.1.1 DENNEBOOM STATION MAIN TAXI RANK (Origin), SANDS\KUBONE TEMPORARY ALLOCATED TAXI RANK (Destination) - GPTSHMATA1914(1001MY138AP600052094)FROM DENNEBOOM STATION MAIN TAXI RANK .TURN LEFT INTO TSAMAYA ROAD ,TURN RIGHT INTO MAKHUBELA STREET,DROP OFF AND LOAD ,JOIN KUBONE STREET,PROCEED INTO H.M PITJE STREET,TURN LEFT INTO TSOMO STREET DROP OFF AND LOAD,PROCEED TO BALEBOGENG CENTRE,DROP OFF AND LOAD.

RETURN BACK USING THE SAME ROUTES.

7.1.1.1 DENNEBOOM STATION MAIN TAXI RANK (Origin), NEW ROAD\B3 TEMPORARY ALLOCATED TAXI RANK (Destination) - GPTSHMATA1915(1001MY13743Y00052095)FROM DENNEBOOM STATION MAIN TAXI RANK LOAD, TURN LEFT INTO TSAMAYA ROAD ,TURN RIGHT INTO MAKHUBELA STREET, DROP OFF AND LOAD,TURN LEFT INTO SHABANGU STREET, DROP OFF AND LOAD, TURN RIGHT INTO SIBANDA STREET, DROP OFF AND LOAD, PROCEED AND TURN RIGHT INTO MASEHLE STREET, DROP OFF AND LOAD, TURN RIGHT INTO KUBONE STREET, DROP OFF AND LOAD,

RETURN

FROM KUBONE STREET, PROCEED INTO MAKHUBELA STREET, DROP OFF AND LOAD, PROCEED AND TURN LEFT INTO TSAMAYA ROAD, DROP OFF AND LOAD, TURN RIGHT INTO DENNEBOOM STATION MAIN TAXI RANK.DROP OFF AND LOAD.

7.1.1.1 DENNEBOOM/MAMELODI EAST TAXI RANK (Origin), WATERKLOOF VIA HYPERAMA (INFORMALTAXI RANK) (Destination) - GPTSHMATA1917(1001MY1205O400052097)FROM DENNEBOOM/MAMELODI EAST TAXI RANK LOAD, PROCEED INTO MASAKHANE ROAD, DROP OFF AND LOAD PROCEED AND JOIN WATLOO ROAD, DROP OFF AND LOAD, PROCEED AND JOIN WATER MEYER STREET, DROP OFF AND LOAD, TURN LEFT INTO GLENWOOD ROAD, DROP OFF AND LOAD PROCEED AND TURN RIGHT INTO INGERSOL ROAD DROP OFF AND LOAD, PROCEED AND JOIN LOIS AVENUE DROP OFF AND LOAD, PROCEED STRAIGHT AND TURN RIGHT INTO HYPERAMA SHOPPING CENTRE DROP OFF AND LOAD.

RETURN BACK THE SAME ROUTE TO DENNEBOOM/ MAMELODI EAST TAXI RANK DROP OFF AND LOAD.

7.1.1.2 DENNEBOOM/MAMELODI EAST TAXI RANK (Origin), WATERKLOOF VIA LYNWOOD ROAD (BROOKLYN SHOPPING CENTRE) (Destination) - GPTSHMATA1918(1001MY1205O400052098)FROM DENNEBOOM/MAMELODI EAST TAXI RANK LOAD, PROCEED INTO MASAKHANE ROAD, PROCEED AND JOIN WATLOO ROAD, PROCEED AND JOIN WATER MEYER ROAD DROP OFF AND LOAD, PROCEED AND JOIN LYNBURG STREET DROP OFF AND LOAD, PROCEED AND TURN LEFT INTO GLENWOOD ROAD DROP OFF AND LOAD, TURN RIGHT INTO LYNWOOD ROAD DROP OFF AND LOAD, PROCEED STRAIGHT AND TURN LEFT INTO DUNCAN ROAD DROP OFF AND LOAD, TURN LEFT INTO CROWN STREET DROP OFF AND LOAD, PROCEED AND TURN RIGHT INTO BROOKLYN SHOPPING CENTRE DROP OFF AND LOAD.

RETURN BACK THE SAME ROUTE, DROP OFF AND LOAD.

7.1.1.2 DENNEBOOM/MAMELODI EAST TAXI RANK (Origin), ERASMUS KLOOF TAXI RANK (Destination) -GPTSHMATA1919(1001MY10011Q00052099)FROM DENNEBOOM/MAMELODI EAST TAXI RANK LOAD, PROCEED INTO MASAKHANE ROAD, TURN LEFT INTO SIMON VER MOOTEN ROAD DROP OFF AND LOAD, PROCEED STRAIGHT AND TURN LEFT INTO LYNWOOD ROAD DROP OFF AND LOAD, TURN RIGHT INTO HANS STRYDOM ROAD DROP OFF AND LOAD, PROCEED AND TURN LEFT INTO DELFY STREET DROP OFF AND LOAD, PROCEED AND TURN RIGHT INTO RUBEN STEIN ROAD DROP OFF AND LOAD, PROCEED STRAIGHT INTO ERASMUS KLOOF TAXI RANK DROP OFF AND LOAD.

RETURN BACK THE SAME ROUTE, AND DROPPING OFF AND LOAD.

7.1.1.2 DENNEBOOM/MAMELODI EAST TAXI RANK (Origin), SILVERLAKE TEMORARY ALLOCATED TAXI RANK (Destination) - GPTSHMATA1920(1001MY1000MM00052112)FROM DENNEBOOM/MAMELODI EAST TAXI RANK

LOAD, PROCEED AND JOIN MASAKHANE ROAD, PROCEED AND JOIN SIMON VER MOOTEN ROAD DROP OFF AND LOAD, PROCEED AND TURN LEFT INTO LYNWOOD ROAD DROP OFF AND LOAD, PROCEED AND PASS HANSDRIJDOM ROAD, PROCEED STRAIGHT INTO SILVERLAKE TEMPORARY ALLOCATED TAXI RANK DROP OFF AND LOAD.

RETURN

FROM SILVERLAKE TEMPORARY ALLOCATED TAXI RANK LOAD, PROCEED AND JOIN LYNWOOD ROAD, PROCEED STRAIGHT AND TURN RIGHT INTO SIMON VER MOOTEN ROAD DROP OFF AND LOAD, PROCEED AND JOIN ZASAM STREET DROP OFF AND LOAD, PROCEED AND TURN RIGHT INTO MASAKHANE ROAD, PROCEED INTO DENNEBOOM/MAMELODI EAST TAXI RANK.

7.1.1.2 DENNEBOOM/MAMELODI EAST TAXI RANK (Origin), SILVERLAKE TEMORARY ALLOCATED TAXI RANK (Destination) - GPTSHMATA1920A1(1001MY1000MM00052113)FROM DENNEBOOM/MAMELODI EAST TAXI RANK LOAD, PROCEED INTO MASAKHANE ROAD, PROCEED AND JOIN SIMON VER MOOTEN ROAD DROP OFF AND LOAD, PROCEED AND TURN LEFT INTO OLD PRETORIA ROAD DROP OFF AND LOAD, PROCEED AND TURN RIGHT INTO LIBERTAS ROAD DROP OFF AND LOAD, PROCEED AND TURN LEFT INTO STELLENBERG ROAD DROP OFF AND LOAD, PROCEED AND PASS HANSDRIJDOM ROAD, PROCEED INTO TRADE CENTRE DROP OFF AND LOAD.

RETURN BACK THE SAME ROUTE, DROP OFF AND LOAD.

7.1.1.2 DENNEBOOM/MAMELODI EAST TAXI RANK (Origin), CONSTANTIA PARK TEMPORARY ALLOCATED TAXI RANK (Destination) - GPTSHMATA1921(1001MY1205OE00052114)FROM DENNEBOOM/MAMELODI EAST TAXI RANK LOAD, PROCEED AND JOIN MASAKHANE ROAD, PROCEED AND JOIN SIMON VER MOOTEN ROAD DROP OFF AND LOAD, PROCEED AND TURN RIGHT INTO LYNWOOD ROAD DROP OFF AND LOAD, PROCEED AND TURN LEFT INTO GENERAL LOUIS BOTHA AVENUE DROP OFF AND LOAD, PROCEED STRAIGHT AND TURN LEFT INTO ATTER BURY ROAD DROP OFF AND LOAD, PROCEED TURN RIGHT INTO WINDSOR DRIVE DROP OFF AND LOAD, PROCEED AND TURN RIGHT INTO JAQUELINE STREET DROP OFF AND LOAD, PROCEED TURN LEFT INTO SERENE STREET DROP OFF AND LOAD, PROCEED AND TURN LEFT INTO SERENE STREET DROP OFF AND LOAD, PROCEED AND TURN LEFT INTO ISIE SMUTS STREET DROP OFF AND LOAD, PROCEED AND TURN LEFT INTO DUVERNOY STREET DROP OFF AND LOAD, PROCEED STRAIGHT INTO CONSTANTIA PARK TEMPORARY ALLOCATED TAXI RANK DROP OFF AND LOAD.

RETURN BACK THE SAME ROUTE, DROP OFF AND LOAD.

7.1.1.2 DENNEBOOM/MAMELODI EAST TAXI RANK (Origin), ELARDUSPARK VIA MORELETA PARK TEMPORARY ALLOCATED TAXI RANK (Destination) - GPTSHMATA1922(1001MY1205MT00052115)FROM DENNEBOOM/MAMELODI EAST TAXI RANK LOAD, PROCEED AND JOIN MASAKHANE ROAD, PROCEED AND JOIN WATLOO ROAD, PROCEED AND JOIN WATER MEYER STREET DROP OFF AND LOAD, PROCEED AND TURN RIGHT INTO CUSSONIA STREET DROP OFF AND LOAD, PROCEED AND TURN LEFT INTO MEIRING NAUDE STREET DROP OFF AND LOAD, PROCEED AND CROSS LYNWOOD ROAD, PROCEED STRAIGHT INTO N1 SOUTH, PROCEED STRIAGHT AND TURN LEFT INTO DELMAS OFF RAMP, TURN RIGHT INTO ELARDUS PARK SHOPPING CENTRE DROP OFF AND LOAD.

RETURN BACK THE SAME ROUTE, DROP OFF AND LOAD.

7.1.1.2 DENNEBOOM/MAMELODI EAST TAXI RANK (Origin), WOODLOANDS/MORELETA EAST TEMPORARY ALLOCATED TAXI RANK (Destination) - GPTSHMATA1923(1001MY1205MW00052116)FROM DENNEBOOM/MAMELODI EAST TAXI RANK LOAD, PROCEED AND JOIN MASAKHANE ROAD, TURN LEFT INTO SIMON VER MOOTEN ROAD DROP OFF AND LOAD, PROCEED AND TURN LEFT INTO OLD PRETORIA ROAD DROP OFF AND LOAD, PROCEED TURN RIGHT INTO LIBERTAS ROAD DROP OFF AND LOAD, PROCEED TURN LEFT INTO STELLENBERG AVENUE DROP OFF AND LOAD, PROCEED AND TURN RIGHT INTO HANS STRYDOM ROAD DROP OFF AND LOAD, PROCEED AND TURN LEFT INTO OLYMPUS DRIVE DROP OFF AND LOAD, PROCEED AND JOIN DEVILLE BOIS MARVIL DRIVE DROP OFF AND LOAD, PROCEED AND PROCEED AND PROCEED AND S BOULEVARD AND GOLF COURT DROP OFF AND LOAD, PROCEED STRAIGHT UPTO OLIVEWOOD CENTRE DROP OFF AND LOAD, PROCEED STRAIGHT UPTO ELARDUS PARK SHOPPING CENTRE DROP OFF AND LOAD.

RETURN BACK THE SAME ROUTE, DROP OFF AND LOAD.

7.1.1.2 DENNEBOOM/MAMELODI EAST TAXI RANK (Origin), MARABASTAD VIA GEZINA/SOUTPAN/CHAMBELIN (Destination) - GPTSHMATA1903A4(1001MY1001IF00052052)FROM MAMELODI EAST TAXI RANK, LOAD, TURN LEFT INTO TSAMAYA ROAD, TURN RIGHT INTO CROSS ROAD, PROCEED INTO LEDWABA STREET, PROCEED INTO SIBANDA STREET, TURN RIGHT INTO TSAMAYA ROAD, PASS DENNEBOOM TAXI RANK, PROCEED TO STORMVEOL ROAD, TURN LEFT INTO SOUTPAN ROAD, PROCEED TO DR SALVAGE ROAD, PROCEED STRAIGHT INTO BLOED STREET, OFFLOAD AND LOAD, PROCEED AND TURN RIGHT INTO JERUSALEM STREET, PROCEED AND ENTER MARABASTAD MAIN TAXI RANK, OFFLOAD AND LOAD.

RETURN USING SAME ROUTE

7.1.1.2 NELLMAPIUS TAXI RANK (Origin), MARABASTAD\JERUSELEM TAXI RANK (Destination) -GPTSHMATA1904(1000PO1001IF00052069)FROM NELLMAPIUS TOWNSHIP MAIN TAXI RANK, LOAD, PROCEED TO ALWYN STREET, TURN RIGHT INTO OLD PRETORIA STREET,TURN RIGHT INTO HANS STRYDOM, TURN RIGHT INTO N4 WEST,PROCEED TO PRETORIUS STREET, PROCEED AND TURN RIGHT INTO BOSMAN STREET,PROCEED TURN LEFT INTO BLOEDSTREET, PROCEED TURN RIGHT INTO JERUSALEM STREET, PROCEED AND ENTER JERUSALEM TAXI RANK, OFFLOAD AND LOAD.

RETURN ROUTE:

FROM JERUSALEM TAXI RANK, LOAD, PROCEED TO BOOM STREET, PROCEED AND TURN RIGHTY INTO ANDRIES STREET, PROCEED AND TUR NLEFT INTO SCHOEMAN STREET, PROCEED TO N2 EAST, PROCEED, TURN HANS STRYDOM STREET, PROCEED AN D TURN LEFT INTO OLD PRETORIA ROAD, PROCEED AND TURN ALWYN STREET, PROCEED AND ENTER NELLMAPIUS TOWN, OFFLAOD AND LOAD ALL THE WAY.

7.1.1.2 DENNEBOOM/MAMELODI EAST TAXI RANK (Origin), MARABASTAD VIA GEZINA/SOUTPAN/CHAMBELIN (Destination) - GPTSHMATA1903A2(1001MY1001IF00052045)FROM DENNEBOOM TAXI RANK, TURN RIGHT INTO TSAMAYA ROAD, PROCEED TO STORMVOEL ROAD,PROCEED TO MICHAEL BRINK, TURN LEFT INTO CHAMBERLIAN ROAD, PROCEED TURN RIGHT INTO SOUTPAN ROAD,PROCEED TO BLOED STREET, OFFLOAD ONLY, TURN RIGHT INTO JERUSALEM STREET, PROCEED AND ENTER JERUSALEM TAXI RANK, OFFLOAD AND LOAD ALL THE WAY.

RETURN ROUTE:

FROM JERUSALEM TAXI RANK, LOAD, TURN RIGHT INTO BOOM STREET, PROCEED TO DR SALVAGE, PROCEED TO SOUTPAN ROAD, PROCEED AND TURN LEFT INTO SOUTPAN, PROCEED TO STORMVOEL, PROCEED TO MASAKHANE ROAD, PROCEED AND TURN RIGHT INTO ZASM STREET, TURN RIGHT INTO MASAKHANE STREET, PROCEED AND ENTER DENNEBOOM TAXI RANK, OFFLOAD AND LOAD ALL THE WAY

7.1.1.3 DENNEBOOM/MAMELODI EAST TAXI RANK (Origin), MARABASTAD VIA GEZINA/SOUTPAN/CHAMBELIN (Destination) - GPTSHMATA1903A3(1001MY1001IF00052051)FROM MAMELODI EAST TAXI RANK, LOAD, TURN LEFT INTO TSAMAYA ROAD, TURN RIGHT INTO CROSS ROAD, PROCEED INTO LEDWABA STREET, PROCEED INTO SIBANDA STREET, TURN RIGHT INTO TSAMAYA ROAD, PASS DENNEBOOM TAXI RANK, PROCEED TO STORMVEOL ROAD, PROCEED TO MICHAEL BRINK STREET, TURN LEFT INTO D.F. MALAN, TURN RIGHT INTO H.F VERWOED DRIVE, PROCEED AND TURN RIGHT INTO DR SALVAGE ROAD, PROCEED TURN LEFT INTO BLOED STREET, PROCEED TURN RIGHT INTO JERUSALEM STREET, PROCEED AND ENTER JERUSALEM TAXI RANK, OFFLOAD AND LOAD ALL THE WAY.

RETURN ROUTE:

FROM JERUSALEM TAXI RANK, LOAD, PROCEED TO BOOM STREET, PROCEED AND TURN LEFT INTO DR SALVAGE STREET, PROCEED AND TURN LEFT INTO VOORTREKKER ROAD, PROCEED TURN RIGHT INTO FREDERIKA STREET, PROCEED AND TURN RIGHT INTO FRATES STREET, PROCEED AND TURN LEFT INTO MICHAEL BRINK, PROCEED TO STORMVOEL ROAD, PROCEED AND TURN RIGHT INTO MASAKHANE ROAD, PROCEED INTO TSAMAYA ROAD, TURN LEFT INTO SIBANDA STREET, TURN RIGHT INTO LEDWABA STREET, PROCEED INTO CROSS ROAD, PROCEED AND TURN LEFT INTO TSAMAYA ROAD, PROCEED AND ENTER MAMELODI EAST TAXI RANK, OFFLOAD AND ALL THE WAY.

7.1.1.3 NELLMAPIUS MAIN TAXI RANK (Origin), PRINSLOO TEMPORARY ALLOCATED TAXI RANK (Destination) -GPTSHMATA1905(1000PN1000LT00052070)FROM NELLMAPIUS MAIN TAXI RANK, LOAD, PROCEED TO ALWYN STREET, TURN RIGHT INTO OLD PRETORIA ROAD, PROCEED TO CHURCH STREET, PROCEED AND TUR NLEFT IJNTO PRINSLOO STREET, TURN RIGHT INTO PRETORIA STREET, PROCEED AND TURN RIGHT INTO VANDERWALT STREET, PROCEED TO BLOED TAXI RANK, OFFLOAD, PROCEED AND TURN RIGHT INTO BOOM STREET, PROCEED INTO PRINSLOO STREET, AND ENTER PRINSLOO STREET TEMPORARY RANK, OFFLOAD AND LOAD ALL THE WAY.

RETURN ROUTE:

FROM PRINSLOO STREET TEMPORARY TAXI RANK, LOAD, PROCEED AND TURN LEFT INTO CHURCH STREET, PROCEED TO OLD PRETORIA ROAD, PROCEED AND TURN LEFT INTO ALWYN STREET, AND ENTER NELLMAPIUS TAXI RANK, OFFLOAD AND LOAD ALL THE WAY.

7.1.1.3 NELLMAPIUS MAIN TAXI RANK (Origin), BOSMAN STATION TAXI RANK (Destination) -GPTSHMATA1906(1000PN10012J00052071)FROM NELLMAPIUS TAXI RANK, LOAD, PROCEED TO ALWYN STREET, TURN LEFT INTO LESEDI STREET, PROCEED TO OLD PRETORIA ROAD, TURN LEFT INTO SIMON VERMOTEN, PROCEED AND TURN RIGHT INTO N4, PROCEED TO PRETORIUS STREET, TURN LEFT INTO PAUL

KRUGER STREET, TURN RIGHT INTO SCHIDING STREET, PROCEED TO BOSMAN STATION, OFFLOAD,

RETURN BY TURNING RIGHT INTO JACOB MAREE STREET, TURN RIGHT INTO SCHOEMAN STREET, BACK INTO N4 EAST, PROCEED TURN LEFT INTO SIMON VERMOTEN, PROCEED AND TURN RIGHT INTO OLD PRETORIA ROAD, PROCEED AND ENTER NELLMAPIUS TAXI RANK, OFFLOAD AND LOAD ALL THE WAY.

7.1.1.3 NELLMAPIUS MAIN TAXI RANK (Origin), PRETORIA BLOED STREET MAIN TAXI RANK (Destination) -GPTSHMATA1907(1000PN1001OL00052072)FROM NELLMIPIUS TAXI RANK, LOAD, PROCEED INTO ALWYN STREET, TURN RIGHT INTO OLD PRETORIA ROAD, PROCEED AND TURN LEFT INTO WATERMEYER ROAD, PROCEED AND TURN RIGHT INTO N4 WEST, PROCEED TO PRETORIA STREET, PROCEED AND TURN RIGHT INTO BEATRICE STREET, PROCEEDAND TURN LEFT INTO DR SALVAGE ROAD, PROCEED TO BLOED STREET, OFFLOAD AND LOAD ALL THE WAY.

RETURN ROUTE:

FROM BLOED STREET, LOAD, TURN RIGHT INTO BOOM STREET, PROCEED AND TURN RIGHT INTO PRINSLOO STREET, PROCEED AND TURN RIGHT INOT PRINSLOO STREET, PROCEED AND TURN LEFT INTO WATERMEYER ROAD, PROCEED AND TURN RIGHT INTO PRETORIA ROAD, PROCEED AND TURN LEFT INTO ALWYN STREET, PROCEED AND ENTER NELLMAPIUS TAXI RANK, OFFLOAD AND LOAD ALL THE WAY.

7.1.1.3 NELLMAPIUS MAIN TAXI RANK (Origin), PRETORIA BLOED STREET MAIN TAXI RANK (Destination) -GPTSHMATA1907A1(1000PN10010L00052073)FROM NELLMIPIUS TAXI RANK, LOAD, PROCEED ALWYN STREET, TURN RIGHT INTO OLD PRETORIA ROAD, PROCEED TRURN RIGHT INTO SILVERTON OAKLAND ROAD, PROCEED TO STORMVOEL ROAD, PROCEED TO MICHAEL BRINK ROAD, PROCEED AND TURN LEFT INTO H.F. VERWOED DRIVE, PROCEED AND TURN RIGHT INTO DOCTOR SAVAGE ROAD, PROCEDD TO BLOED STREET RANK OFFLOAD AND LOAD ALL THE WAY.

RETURN ROUTE:

FROM BLOED STREET TAXI RANK, TURN RIGHT INTO BOOM STREET, PROCEED TO DR SALVAGE ROAD, TURN LEFT INOT VOORTREKKER ROAD, PROCEED TURN RIGHT INTO FREDERIKA STREET, PROCEED AND TURN RIGHT INTO FRATES DRIVE, TURN LEFT INTO MICHAEL BRINK STREET, PROCEED TO STORMVOEL ROAD, PROCEED AND TURN RIGHT INTO SILVERTON AUCKLAND ROAD, PROCEED AND TURN RIGHT INTO PRETORIA ROAD, PROCEED AND TURN LEFT INTO ALWYN ROAD, PROCEED AND ENTER NELLMAPIUS TAXI RANK, OFFLOAD AND LOAD ALL THE WAY.

7.1.1.3 DENNEBOOM STATION MAIN TAXI RANK (Origin), PRETORIA BLOED STREET MAIN TAXI RANK (Destination) -GPTSHMATA1901(1001MY1001OL00052037)FROM DENNEBOOM/MAMELODI EAST TAXI RANK, LOAD, TURN LEFT INTO TSAMAYA ROAD,PROCEED TO WATLOO ROAD, TURN RIGHT INTO OLD PRETORIA ROAD, PROCEED INTO CHURCH STREET, PROCEED AND TURN LEFT INTO PRINSLOO STREET,TURN RIGHT INTO PRETORIUS STREET, TURN RIGHT INTO VANDER WALT STREET, PROCEED AND TURN RIGHT INTO BLOED STREET TAXI RANK, OFFLOAD AND LOAD. OFFLOAD AND LOAD ALL THE WAY.

RETURN ROUTE:

FROM BLOED STREET MAIN TAXI RANK, LOAD, TURN RIGHT INTO PRINSLOO STREET, PROCEED AND TURN LEFT INTO VERMELEUN STREET, PROCEED INTO CHURCH STREET, PROCEED TO OLD PRETORIA ROAD, PROCEED AND TURN LEFT INTO WATLOO ROAD, TURN INTO ZASM STREET, TURN INTO MASAKHANE ROAD, PROCEED AND ENTER DENNEBOOM/ MAMELODI EAST TAXI RANK, OFFLOAD AND LOAD ALL THE WAY.

7.1.1.3 DENNEBOOM\MAMELODI MAIN TAXI RANK (Origin), PRETORIA CBD (Destination) -GPTSHMATA1901A1(1001MY1001OL00052038)ALTERNATIVE 1. FROM DENNEBOOM STATION MAIN TAXI RANK, PROCEED AND JOIN PRETORIUS STREET, COLBAYN,

PROCEED AND TURN LEFT INTO HEMILTON ROAD, TURN RIGHT IN EASLYN STREET, PROCEED TO SUNNYSIDE, JOIN SKINNER STREET, TURN RIGHT VAN DER WALT STRET, PROCEED INTO BLOED STREET, PROCEED TO BLOED STREET MAIN TAXI RANK, OFFLOAD ONLY,

RETURN ROUTE:

FROM BLOED STREET MAIN TAXI RANK, TURN RIGHT INTO BOOM STREET, TURN RIGHT INTO PRINSLOO STREET, LOAD, PROCEED AND TURN LEFT INTO SCHOEMAN STREET, PROCEED STRAIGHT INTO N4 EAST, TURN LEFT INTO WATERMEYER STREET, PROCEED STRAIGHT INTO WATLOO ROAD, PROCEED AND TURN LEFT INTO ZASM STREET, PROCEED AND TURN RIGHT INTO MASAKHANE STREET, PROCEED AND ENTER DENNEBOOM STATION MAIN TAXI RANK. OFFLOAD AND LOAD.

7.1.1.3 DENNEBOOM STATION MAIN TAXI RANK (Origin), BOSMAN STATION TAXI RANK (Destination) -GPTSHMATA1902(1001MY1001K100052041)FROM DENNEBOOM STATION MAIN TAXI RANK, LOAD, PROCEED STRAIGHT INTO MASAKHANE ROAD, PROCEED STRAIGHT INTO WATLOO ROAD, PROCEED STRAIGHT INTO WATERMEYER ROAD, PROCEED AND TURN RIGHT INTO N4 WEST, PROCEED STRAIGHT INTO PRETORIUS STREET, PROCEED AND TURN LEFT INTO GORDON ROAD, LOAD AND OFFLOAD, PROCEED AND TURN RIGHT

INTO DUNCAN STREET, OFFLOAD ONLY, PROCEED AND TURN RIGHT INTO LYNWOOD ROAD, LOAD AND OFFLOAD, PROCEED AND TURN RIGHT INTO PARK STREET, OFFLOAD, PROCEED AND PASS LOFTUS STADIUM, PROCEED AND TURN LEFT INTO ANDRIES STREET OFFLOAD PROCEED AND TURN RIGHT INTO BOSMAN STATION MAIN TAXI RANK, LOAD AND OFFLOAD.

RETURN USING SAME ROUTE:

7.1.1.3 DENNEBOOM/MAMELODI EAST TAXI RANK (Origin), MARABASTAD VIA GEZINA/SOUTPAN/CHAMBELIN (Destination) - GPTSHMATA1903(1001MY1001IF00052042)(A) FROM DENNEBOOM TAXI RANK, LOAD, TURN LEFT INTO TSAMAYA ROAD, PROCEED TO STORMVEOL ROAD, PROCEED TO MICHAEL BRINK STREET, TURN LEFT INTO D.F. MALAN, TURN RIGHT INTO H.F VERWOED DRIVE, PROCEED AND TURN RIGHT INTO DR SALVAGE ROAD, PROCEED TURN LEFT INTO BLOED STREET, PROCEED TURN RIGHT INTO JERUSALEM STREET, PROCEED AND ENTER JERUSALEM TAXI RANK, OFFLOAD AND LOAD ALL THE WAY.

RETURN ROUTE:

FROM JERUSALEM TAXI RANK, LOAD, PROCEED TO BOOM STREET, PROCEED AND TURN LEFT INTO DR SALVAGE STREET, PROCEED AND TURN LEFT INTO VOORTREKKER ROAD, PROCEED TURN RIGHT INTO FREDERIKA STREET, PROCEED AND STURN RIGHT INTO FRATES STREET, PROCED AND TURN LEFT INTO MICHAEL BRIK, PROCEED TO STORMVOEL ROAD, PROCEED AND TURN RIGHT INTO MASAKHANE ROAD, PROCEED AND TURN RIGHT INTO ZASM STREET, TURN RIGHT INTO MASAKHANE STREET, PROCEED AND ENTER DENNEBOOM TAXI RANK, OFFLOAD AND LOAD ALL THE WAY.

7.1.1.3 DENNEBOOM/MAMELODI EAST TAXI RANK (Origin), MARABASTAD VIA GEZINA/SOUTPAN/CHAMBELIN (Destination) - GPTSHMATA1903A1(1001MY1001IF00052044)FROM DENNEBOOM TAXI RANK, LOAD, TURN LEFT INTO TSAMAYA ROAD, PROCEED TO STORMVOEL, PROCEED AND TURN LEFT INTO SOUTPAN ROAD, PROCEED TO BLOED STREET, OFFLOAD ONLY, TURN RIGHT INTO JERUSALEM STREET, PROCEED AND ENTER JERUSALEM TAXI RANK, OFFLOAD AND LOAD ALL THE WAY.

RETURN ROUTE:

FROM JERUSALEM TAXI RANK, LOAD, TURN RIGHT INTO BOOM STREET, PROCEED TO DR SALVAGE, PROCEED TO SOUTPAN ROAD, PROCEED AND TURN LEFT INTO SOUTPAN, PROCEED INTO MICHAEL BRINK, PROCEED TO STORMVOEL, PROCEED TO MASAKHANE ROAD, PROCEED AND TURN RIGHT INTO ZASM STREET, TURN RIGHT INTO MASAKHANE STREET, PROCEED AND ENTER DENNEBOOM TAXI RANK, OFFLOAD AND LOAD ALL THE WAY.

7.1.1.4 DENNEBOOM STATION MAIN TAXI RANK (Origin), NELLMAPIUS\EXT1,2,3,4 (Destination) -GPTSHMATA1916(1001MY1001PO00052312)FROM DENNEBOOM STATION MAIN TAXI RANK .TURN LEFT INTO MASAKHANE ROAD,JOIN SIMON VERMOOTEN ROAD,DROP OFF AND LOAD,TURN LEFT INTO PRETORIA ROAD,TURN LEFT INTO LOV DRIVE AVENUE INTO NELLMAPIUS. DROP OFF AND LOAD.

RETURN BACK THE SAME ROUTES.

- 7.1.1.4 DENNEBOOM/MAMELODI EAST TAXI RANK (Origin), Cullinan (Oak Ave & R513) (Destination) -GPTSH(MATA)1930(1001QA1000Q210120460)FROM DENNEBOOM/ MAMELODI EAST TAXI RANK LOAD, TURN RIGHT INTO TSAMAYA ROAD, PROCEED AND TURN LEFT INTO BAVIAAN ROAD, PROCEED AND RIGHT INTO CULLINAN ROAD, PROCEED STRAIGHT INTO CULLINAN SHOPPING CENTRE DROP OFF AND LOAD, AND RETURN BACK SAME ROUTE TO DENNEBOOM /MAMELODI EAST TAXI RANK.
- 7.1.1.4 DENNEBOOM STATION MAIN TAXI RANK (Origin), DENNILTON MAIN TAXI RANK* (Destination) -GPSTH(MATA)1933 (1001MY10020G00170533)FROM DENNEBOOM/ MAMELODI EAST TAXI RANK LOAD, TURN RIGHT INTO TSAMAYA ROAD, PROCEED AND TURN LEFT INTO BAVIAAN ROAD, PROCEED STRAIGHT AND JOIN MOLOTO, PROCEED AND PASS MOLOTO VILLAGE, PROCEED AND TURN LEFT INTO KWAMHLANGA TAXI RANK, OFF LOAD AND RETURN BACK TO MOLOTO ROAD, PROCEED AND TURN RIGHT INTO DENNILTON ROAD, PROCEED AND OFFF LOAD AT MOTHETSI SHOPPING CENTER, PHILADELPHIA HOSPITAL, TURN RIGHT INTO VERINA ROAD, TURN LEFT INTO DENNILTON TAXI RANK, OFFLOAD AND LOAD.

RETURN BACK SAME ROUTE TO DENNEBOOM /MAMELODI EAST TAXI RANK.

7.1.1.4 Silverton (Old Pretoria Rd) (Origin), EASTLYN PLAZA MAIN TAXI RANK (Destination) -GPTSH(MATA)1936(1000PH1001TZ00170565)From Silverton station on Moreleta street proceed straight towards west turn right into Dykor street proceed straight, turn left into Stormvoel street proceed straight turn right into Malgas road and turn left into East Lynn taxi rank. Drop off and load all the way.
B. From Silverton station on Moreleta street towards west proceed straight turn right into Cresswell street proceed turn left into koedoespoort street proceed straight into Baviaanspoort road and turn left into Malgas street and turn left into East Lynn taxi tank. Drop off and load all the way.

7.1.1.4 Silverton (Old Pretoria Rd) (Origin), Silverton (Old Pretoria Rd) (Destination) -

GPTSH(MATA)1937(1000PH1000PH00170570)FROM SILVERTON RAILWAY STATION TO AROUND SILVERTON AREA

From Silverton station on Moreleta street towards west proceed straight turn left into Cresswell street proceed turn right into Pretoria Road proceed straight turn left into Cussonia street proceed straight turn left into Onida street proceed join Fakkel street proceed straight turn left into Moreleta street to Silverton station load and off load. Drop off and load all the way.

B. From Silverton station on Moreleta street toward west into Dykor street proceed straight turn left into Pretoria street proceed and turn right into Fakkel street proceed and turn left into President street proceed straight turn left into Van wyk street proceed straight turn left into Jansmyn street proceed and turn right into Fountain street proceed turn left into Moreleta street. Proceed up to Silverton station informal taxi rank, drop off and load all the way.

- 7.1.1.4 DENNEBOOM STATION MAIN TAXI RANK (Origin), Gapamadi (Greater Groblersdal Rural) (Destination) -GPSTH(MATA)1934 (1001MY52096L10170534)DENNEBOOM /MAMELODI EAST TAXI RANK. GA-GAPANE MAIN TAXI RANK FROM DENNEBOOM/MAMELODI EAST TAXI RANK, LOAD, TURN LEFT INTO TSAMAYA ROAD, PROCEED STRAIGHT AND JOIN STORMVOEL ROAD, TURN RIGHT INTO N1 NORTH, OFFRAMP INTO TZANEEN ROAD, PROCEED AND PASS PIETERSBURG, TURN RIGHT INTO SOLOMON DALE ROAD, PROCEED AND PASS MOEKETSI RAILWAY STATION, JOIN DUIWELKLOOF ROAD, TURN LEFT INTO MODJADJI DRIVE , TURN LEFT INTO GA-KGAPANE MAIN TAXI RANK. OFF-LOAD AND LOAD. RETURN BACK SAME ROUTE TO DENNEBOOM /MAMELODI EAST TAXI RANK.
- 7.1.1.4 DENNEBOOM\MAMELODI MAIN TAXI RANK (Origin), CENTURION TAXI RANK (Destination) -GPTSH(MATA)1935(1001P91001KT00170561)ALTERNATIVE: From N1 turn left into Rigel Avenue, turn right into Rigel Avenue proceed straight and turn left into Nepture street proceed and turn left into Orion street and turn right into Muskejaad street proceed turn right into Cliff street proceed into Skilpal street proceed and turn left into Elephant street proceed and turn left into Cliff street.

Proceed and off rand into Delmas Road turn right into Hans strydom proceed and join M10 Sunderland Ridge turn left into Kruger Avenue turn right into Hofmeyer turn left into Botha Avenue proceed and turn right into M19 Cantonment Road.

Proceed and join Rabie proceed and turn left into Jean Avenue proceed and turn right into Hendrick Verwoed Avenue. Proceed and turn left into Embarkment road proceed and turn right into Gordon Hood and turn left into Heuwel Avenue proceed and turn right into Mike Crawford street proceed into Centurion taxi rank.

RETURN ROUTE FROM CENTURION TO MAMELODI

Nellmapius to John Voster.

From Centurion main taxi rank proceed and turn right into South street proceed and turn right into Heuwel street proceed and turn left into John Voster proceed and turn left into Nellmapius road proceed straight pass R21 proceed and turn left into Delmas Road proceed and turn right into N1 north proceed and join N4 proceed and turn left into Water Meyer proceed and join Watloo Road proceed and turn right into Tsamaya Road, proceed and turn right into Denneboom main taxi rank.

7.1.1.4 DENNEBOOM\MAMELODI MAIN TAXI RANK (Origin), DE LA REY (Lyttleton Manor) (Destination) -

GPTSH(MATA)1938(1001P91372YD00170574)ALTERNATIVE

From Denneboom – Simon Ver Mooten turn left proceed – drop and load on corner Hans Strydom (M10) and R104 (Bronkhorstpruit) proceed straight drop and load into Mooiplaas A.H. proceed into Pienaarspoort A.H. area drop and load proceed and turn right on R515 (R25) Kempton park.

Proceed into Bapsfontein A.H. Road. Proceed drop & load in Donkerhoek A.H. area proceed drop/load in Boschkop A.H. area proceed drop/load in Kanana informal settlement area.

Proceed and turn left into R25 drop/load on Rietfontein A.H. area proceed drop/load in Dorstfontein A.H. area proceed drop/load in Vaalbank A.H. area. Proceed and turn left into Dela Ray street proceed turn right into Lamhan street informal taxi rank.

Return the same route drop off and load all the way.

RETURN ROUTE

From Onbekend informal taxi rank proceed straight on R25 Bronkhorstpruit Road proceed and pass corner M6 and R25 informal taxi rank proceed on R25 north and turn left into R515 (R25) proceed and turn left into R104 proceed and turn right into Hans Strydom proceed into Mamelodi East taxi rank drop off and load all the way.

7.1.1.4 DENNEBOOM/MAMELODI EAST TAXI RANK (Origin), SOSHANGUVE (SOSHANGUVE) (Destination) -

GPTSH(MATA)1936A(1001QA1000MW00170899)From Denneboom Taxi Rank in Mamelodi via Stormvoel Road into N1 High way join to Bakwena Platinum Road- join Mabopane High Way (R80) – join Commissioner Street- proceed and turn right into Buitekant Street – proceed and turn left into Rietgat Taxi Rank and back to Mamelodi using the same route off loading only.

From Rietgat Taxi rank in Soshanguve- turn right into Buitekant Street- proceed into Commissioner Street – join Mabopane High Way (R80) join Bakwena Platinum Road join N1 High Way into Stormvoel Road turn right into Denneboom Taxi rank off loading only and return back to Soshanguve using the same route. ALTERNATIVE ROUTE

From Denneboom Taxi Rank in Mamelodi turn left into Stormvoel road, proceed with Stormvoel road, turn right into N1 Pietersburg High Way proceed and turn left into Walmanstal R163 road proceed and turn right into Hammanskraal R101 road, turn right into Rooival R101 road proceed and turn right into Soutpans M35 road, proceed and turn left into Soshanguve road and turn right into Commissioner road proceed and turn right into Buitekant Street proceed and turn left

into Rietgat Taxi Rank in Soshanguve and return using the same route(back to denneboom taxi rank) in Mamelodi.

7.1.1.4 MAMELODI EAST TEMPORARY ALLOCATED TAXI RANK (Origin), ROSSLYN MAIN TAXI RANK (Destination) -GPTSH(MATA)1931A1(10024D1001Q600170903)From Mamelodi East informal Taxi Rank join Baviaan Road proceed and turn left into Zambezi/ cullinan Road proceed, drop and load at Baviaanspoort, kameeldrift, Zambezi Shopping mall, kolonade, Sinoville proceed and turn right into Lavender road, turn left into Onderstepoort, proceed and pass Akasia proceed and join Brits Road proceed and join Rosslyn road proceed and turn left into Rosslyn Shopping Centre proceed and turn left into Rosslyn Taxi Rank drop and load all the way.

1) AOGPGP0121178 2) TEPI PAULINAH MOTSWENI 9 5305100411089	 14544 P O RETHABILE, MAMELODI EAST, TSHWANE, 0122 MAMELODI AMALGAMATED TAXI
	ASSOCIATION
4) LGPGP01111130 Transfer of OL	5) 1 x 21 (Seating)
6)	Gazette Number: GPGTSHW827 (07 Apr 2017)

7.1.) Proposed List of Routes

7.1.1.) Minibus taxi-type service

7.1.1.1. DENNEBOOM/MAMELODI EAST TAXI RANK (Origin), MARABASTAD VIA GEZINA/SOUTPAN/CHAMBELIN (Destination) - GPTSHMATA1903A1(1001MY1001IF00052044)FROM DENNEBOOM TAXI RANK, LOAD, TURN LEFT INTO TSAMAYA ROAD, PROCEED TO STORMVOEL, PROCEED AND TURN LEFT INTO SOUTPAN ROAD, PROCEED TO BLOED STREET, OFFLOAD ONLY, TURN RIGHT INTO JERUSALEM STREET, PROCEED AND ENTER JERUSALEM TAXI RANK, OFFLOAD AND LOAD ALL THE WAY.

RETURN ROUTE:

FROM JERUSALEM TAXI RANK, LOAD, TURN RIGHT INTO BOOM STREET, PROCEED TO DR SALVAGE, PROCEED TO SOUTPAN ROAD, PROCEED AND TURN LEFT INTO SOUTPAN, PROCEED INTO MICHAEL BRINK, PROCEED TO STORMVOEL, PROCEED TO MASAKHANE ROAD, PROCEED AND TURN RIGHT INTO ZASM STREET, TURN RIGHT INTO MASAKHANE STREET, PROCEED AND ENTER DENNEBOOM TAXI RANK, OFFLOAD AND LOAD ALL THE WAY.

7.1.1.2. DENNEBOOM/MAMELODI EAST TAXI RANK (Origin), MARABASTAD VIA GEZINA/SOUTPAN/CHAMBELIN (Destination) - GPTSHMATA1903A2(1001MY1001IF00052045)FROM DENNEBOOM TAXI RANK, TURN RIGHT INTO TSAMAYA ROAD, PROCEED TO STORMVOEL ROAD,PROCEED TO MICHAEL BRINK, TURN LEFT INTO CHAMBERLIAN ROAD, PROCEED TURN RIGHT INTO SOUTPAN ROAD,PROCEED TO BLOED STREET, OFFLOAD ONLY, TURN RIGHT INTO JERUSALEM STREET, PROCEED AND ENTER JERUSALEM TAXI RANK, OFFLOAD AND LOAD ALL THE WAY.

RETURN ROUTE:

FROM JERUSALEM TAXI RANK, LOAD, TURN RIGHT INTO BOOM STREET, PROCEED TO DR SALVAGE, PROCEED TO SOUTPAN ROAD, PROCEED AND TURN LEFT INTO SOUTPAN, PROCEED TO STORMVOEL, PROCEED TO MASAKHANE ROAD, PROCEED AND TURN RIGHT INTO ZASM STREET, TURN RIGHT INTO MASAKHANE STREET, PROCEED AND ENTER DENNEBOOM TAXI RANK, OFFLOAD AND LOAD ALL THE WAY

7.1.1.3. DENNEBOOM STATION MAIN TAXI RANK (Origin), BOSMAN STATION TAXI RANK (Destination) -GPTSHMATA1902(1001MY1001K100052041)FROM DENNEBOOM STATION MAIN TAXI RANK, LOAD, PROCEED STRAIGHT INTO MASAKHANE ROAD, PROCEED STRAIGHT INTO WATLOO ROAD, PROCEED STRAIGHT INTO WATERMEYER ROAD, PROCEED AND TURN RIGHT INTO N4 WEST, PROCEED STRAIGHT INTO PRETORIUS STREET, PROCEED AND TURN LEFT INTO GORDON ROAD, LOAD AND OFFLOAD, PROCEED AND TURN RIGHT INTO DUNCAN STREET, OFFLOAD ONLY, PROCEED AND TURN RIGHT INTO LYNWOOD ROAD, LOAD AND OFFLOAD, PROCEED AND TURN RIGHT INTO PARK STREET, OFFLOAD, PROCEED AND PASS LOFTUS STADIUM, PROCEED AND TURN LEFT INTO ANDRIES STREET OFFLOAD PROCEED AND TURN RIGHT INTO BOSMAN STATION MAIN TAXI RANK, LOAD AND OFFLOAD.

RETURN USING SAME ROUTE:

7.1.1.4. DENNEBOOM/MAMELODI EAST TAXI RANK (Origin), MARABASTAD VIA GEZINA/SOUTPAN/CHAMBELIN (Destination) - GPTSHMATA1903(1001MY1001IF00052042)(A) FROM DENNEBOOM TAXI RANK, LOAD, TURN LEFT INTO TSAMAYA ROAD, PROCEED TO STORMVEOL ROAD, PROCEED TO MICHAEL BRINK STREET, TURN LEFT INTO D.F. MALAN, TURN RIGHT INTO H.F VERWOED DRIVE, PROCEED AND TURN RIGHT INTO DR SALVAGE ROAD, PROCEED TURN LEFT INTO BLOED STREET, PROCEED TURN RIGHT INTO JERUSALEM STREET, PROCEED AND ENTER JERUSALEM TAXI RANK, OFFLOAD AND LOAD ALL THE WAY.

RETURN ROUTE: FROM JERUSALEM TAXI RANK, LOAD, PROCEED TO BOOM STREET, PROCEED AND TURN LEFT INTO DR

SALVAGE STREET, PROCEED AND TURN LEFT INTO VOORTREKKER ROAD, PROCEED TURN RIGHT INTO FREDERIKA STREET, PROCEED AND STURN RIGHT INTO FRATES STREET, PROCED AND TURN LEFT INTO MICHAEL BRIK, PROCEED TO STORMVOEL ROAD, PROCEED AND TURN RIGHT INTO MASAKHANE ROAD, PROCEED AND TURN RIGHT INTO ZASM STREET, TURN RIGHT INTO MASAKHANE STREET, PROCEED AND ENTER DENNEBOOM TAXI RANK, OFFLOAD AND LOAD ALL THE WAY.

7.1.1.5. DENNEBOOM STATION MAIN TAXI RANK (Origin), PRETORIA BLOED STREET MAIN TAXI RANK (Destination) -GPTSHMATA1901(1001MY1001OL00052037)FROM DENNEBOOM/MAMELODI EAST TAXI RANK, LOAD, TURN LEFT INTO TSAMAYA ROAD,PROCEED TO WATLOO ROAD, TURN RIGHT INTO OLD PRETORIA ROAD, PROCEED INTO CHURCH STREET, PROCEED AND TURN LEFT INTO PRINSLOO STREET,TURN RIGHT INTO PRETORIUS STREET, TURN RIGHT INTO VANDER WALT STREET, PROCEED AND TURN RIGHT INTO BLOED STREET TAXI RANK, OFFLOAD AND LOAD. OFFLOAD AND LOAD ALL THE WAY.

RETURN ROUTE:

FROM BLOED STREET MAIN TAXI RANK, LOAD, TURN RIGHT INTO PRINSLOO STREET, PROCEED AND TURN LEFT INTO VERMELEUN STREET, PROCEED INTO CHURCH STREET, PROCEED TO OLD PRETORIA ROAD, PROCEED AND TURN LEFT INTO WATLOO ROAD, TURN INTO ZASM STREET, TURN INTO MASAKHANE ROAD, PROCEED AND ENTER DENNEBOOM/ MAMELODI EAST TAXI RANK, OFFLOAD AND LOAD ALL THE WAY.

7.1.1.6. DENNEBOOM\MAMELODI MAIN TAXI RANK (Origin), PRETORIA CBD (Destination) -GPTSHMATA1901A1(1001MY1001OL00052038)ALTERNATIVE 1. FROM DENNEBOOM STATION MAIN TAXI RANK, PROCEED AND JOIN PRETORIUS STREET, COLBAYN, PROCEED AND TURN LEFT INTO HEMILTON ROAD, TURN RIGHT IN EASLYN STREET, PROCEED TO SUNNYSIDE, JOIN SKINNER STREET, TURN RIGHT VAN DER WALT STRET, PROCEED INTO BLOED STREET, PROCEED TO BLOED STREET MAIN TAXI RANK, OFFLOAD ONLY,

RETURN ROUTE:

FROM BLOED STREET MAIN TAXI RANK, TURN RIGHT INTO BOOM STREET, TURN RIGHT INTO PRINSLOO STREET, LOAD, PROCEED AND TURN LEFT INTO SCHOEMAN STREET, PROCEED STRAIGHT INTO N4 EAST, TURN LEFT INTO WATERMEYER STREET, PROCEED STRAIGHT INTO WATLOO ROAD, PROCEED AND TURN LEFT INTO ZASM STREET, PROCEED AND TURN RIGHT INTO MASAKHANE STREET, PROCEED AND ENTER DENNEBOOM STATION MAIN TAXI RANK. OFFLOAD AND LOAD.

7.1.1.7. NELLMAPIUS MAIN TAXI RANK (Origin), PRETORIA BLOED STREET MAIN TAXI RANK (Destination) -GPTSHMATA1907(1000PN1001OL00052072)FROM NELLMIPIUS TAXI RANK, LOAD, PROCEED INTO ALWYN STREET, TURN RIGHT INTO OLD PRETORIA ROAD, PROCEED AND TURN LEFT INTO WATERMEYER ROAD, PROCEED AND TURN RIGHT INTO N4 WEST, PROCEED TO PRETORIA STREET, PROCEED AND TURN RIGHT INTO BEATRICE STREET, PROCEEDAND TURN LEFT INTO DR SALVAGE ROAD, PROCEED TO BLOED STREET, OFFLOAD AND LOAD ALL THE WAY.

RETURN ROUTE:

FROM BLOED STREET, LOAD, TURN RIGHT INTO BOOM STREET, PROCEED AND TURN RIGHT INTO PRINSLOO STREET, PROCEED AND TURN RIGHT INOT PRINSLOO STREET, PROCEED AND TURN LEFT INTO WATERMEYER ROAD, PROCEED AND TURN RIGHT INTO PRETORIA ROAD, PROCEED AND TURN LEFT INTO ALWYN STREET, PROCEED AND ENTER NELLMAPIUS TAXI RANK, OFFLOAD AND LOAD ALL THE WAY.

7.1.1.8. NELLMAPIUS MAIN TAXI RANK (Origin), PRETORIA BLOED STREET MAIN TAXI RANK (Destination) -GPTSHMATA1907A1(1000PN10010L00052073)FROM NELLMIPIUS TAXI RANK, LOAD, PROCEED ALWYN STREET, TURN RIGHT INTO OLD PRETORIA ROAD, PROCEED TRURN RIGHT INTO SILVERTON OAKLAND ROAD, PROCEED TO STORMVOEL ROAD, PROCEED TO MICHAEL BRINK ROAD, PROCEED AND TURN LEFT INTO H.F. VERWOED DRIVE, PROCEED AND TURN RIGHT INTO DOCTOR SAVAGE ROAD, PROCEDD TO BLOED STREET RANK OFFLOAD AND LOAD ALL THE WAY.

RETURN ROUTE:

FROM BLOED STREET TAXI RANK, TURN RIGHT INTO BOOM STREET, PROCEED TO DR SALVAGE ROAD, TURN LEFT INOT VOORTREKKER ROAD, PROCEED TURN RIGHT INTO FREDERIKA STREET, PROCEED AND TURN RIGHT INTO FRATES DRIVE, TURN LEFT INTO MICHAEL BRINK STREET, PROCEED TO STORMVOEL ROAD, PROCEED AND TURN RIGHT INTO SILVERTON AUCKLAND ROAD, PROCEED AND TURN RIGHT INTO PRETORIA ROAD, PROCEED AND TURN LEFT INTO ALWYN ROAD, PROCEED AND ENTER NELLMAPIUS TAXI RANK, OFFLOAD AND LOAD ALL THE WAY.

7.1.1.9. NELLMAPIUS MAIN TAXI RANK (Origin), PRINSLOO TEMPORARY ALLOCATED TAXI RANK (Destination) -GPTSHMATA1905(1000PN1000LT00052070)FROM NELLMAPIUS MAIN TAXI RANK, LOAD, PROCEED TO ALWYN STREET, TURN RIGHT INTO OLD PRETORIA ROAD, PROCEED TO CHURCH STREET, PROCEED AND TUR NLEFT IJNTO PRINSLOO STREET, TURN RIGHT INTO PRETORIA STREET, PROCEED AND TURN RIGHT INTO VANDERWALT STREET, PROCEED TO BLOED TAXI RANK, OFFLOAD, PROCEED AND TURN RIGHT INTO BOOM STREET, PROCEED INTO PRINSLOO STREET, AND ENTER PRINSLOO STREET TEMPORARY RANK, OFFLOAD AND LOAD ALL THE WAY.

RETURN ROUTE:

FROM PRINSLOO STREET TEMPORARY TAXI RANK, LOAD, PROCEED AND TURN LEFT INTO CHURCH STREET, PROCEED TO OLD PRETORIA ROAD, PROCEED AND TURN LEFT INTO ALWYN STREET, AND ENTER NELLMAPIUS TAXI RANK, OFFLOAD AND LOAD ALL THE WAY.

7.1.1.1 NELLMAPIUS MAIN TAXI RANK (Origin), BOSMAN STATION TAXI RANK (Destination) -GPTSHMATA1906(1000PN10012J00052071)FROM NELLMAPIUS TAXI RANK, LOAD, PROCEED TO ALWYN STREET, TURN LEFT INTO LESEDI STREET, PROCEED TO OLD PRETORIA ROAD, TURN LEFT INTO SIMON VERMOTEN, PROCEED AND TURN RIGHT INTO N4, PROCEED TO PRETORIUS STREET, TURN LEFT INTO PAUL KRUGER STREET,TURN RIGHT INTO SCHIDING STREET,PROCEED TO BOSMAN STATION, OFFLOAD,

RETURN BY TURNING RIGHT INTO JACOB MAREE STREET, TURN RIGHT INTO SCHOEMAN STREET, BACK INTO N4 EAST, PROCEED TURN LEFT INTO SIMON VERMOTEN, PROCEED AND TURN RIGHT INTO OLD PRETORIA ROAD, PROCEED AND ENTER NELLMAPIUS TAXI RANK, OFFLOAD AND LOAD ALL THE WAY.

7.1.1.1 DENNEBOOM/MAMELODI EAST TAXI RANK (Origin), MARABASTAD VIA GEZINA/SOUTPAN/CHAMBELIN (Destination) - GPTSHMATA1903A3(1001MY1001IF00052051)FROM MAMELODI EAST TAXI RANK, LOAD, TURN LEFT INTO TSAMAYA ROAD, TURN RIGHT INTO CROSS ROAD, PROCEED INTO LEDWABA STREET, PROCEED INTO SIBANDA STREET, TURN RIGHT INTO TSAMAYA ROAD, PASS DENNEBOOM TAXI RANK, PROCEED TO STORMVEOL ROAD, PROCEED TO MICHAEL BRINK STREET, TURN LEFT INTO D.F. MALAN, TURN RIGHT INTO H.F VERWOED DRIVE, PROCEED AND TURN RIGHT INTO DR SALVAGE ROAD, PROCEED TURN LEFT INTO BLOED STREET, PROCEED TURN RIGHT INTO JERUSALEM STREET, PROCEED AND ENTER JERUSALEM TAXI RANK, OFFLOAD AND LOAD ALL THE WAY.

RETURN ROUTE:

FROM JERUSALEM TAXI RANK, LOAD, PROCEED TO BOOM STREET, PROCEED AND TURN LEFT INTO DR SALVAGE STREET, PROCEED AND TURN LEFT INTO VOORTREKKER ROAD, PROCEED TURN RIGHT INTO FREDERIKA STREET, PROCEED AND TURN RIGHT INTO FRATES STREET, PROCEED AND TURN LEFT INTO MICHAEL BRINK, PROCEED TO STORMVOEL ROAD, PROCEED AND TURN RIGHT INTO MASAKHANE ROAD, PROCEED INTO TSAMAYA ROAD, TURN LEFT INTO SIBANDA STREET, TURN RIGHT INTO LEDWABA STREET, PROCEED INTO CROSS ROAD, PROCEED AND TURN LEFT INTO TSAMAYA ROAD, PROCEED AND ENTER MAMELODI EAST TAXI RANK, OFFLOAD AND ALL THE WAY.

7.1.1.1 DENNEBOOM/MAMELODI EAST TAXI RANK (Origin), MARABASTAD VIA GEZINA/SOUTPAN/CHAMBELIN (Destination) - GPTSHMATA1903A4(1001MY1001IF00052052)FROM MAMELODI EAST TAXI RANK, LOAD, TURN LEFT INTO TSAMAYA ROAD, TURN RIGHT INTO CROSS ROAD, PROCEED INTO LEDWABA STREET, PROCEED INTO SIBANDA STREET, TURN RIGHT INTO TSAMAYA ROAD, PASS DENNEBOOM TAXI RANK, PROCEED TO STORMVEOL ROAD, TURN LEFT INTO SOUTPAN ROAD, PROCEED TO DR SALVAGE ROAD, PROCEED STRAIGHT INTO BLOED STREET, OFFLOAD AND LOAD, PROCEED AND TURN RIGHT INTO JERUSALEM STREET, PROCEED AND ENTER MARABASTAD MAIN TAXI RANK, OFFLOAD AND LOAD.

RETURN USING SAME ROUTE

7.1.1.1 NELLMAPIUS TAXI RANK (Origin), MARABASTAD\JERUSELEM TAXI RANK (Destination) -GPTSHMATA1904(1000PO1001IF00052069)FROM NELLMAPIUS TOWNSHIP MAIN TAXI RANK, LOAD, PROCEED TO ALWYN STREET, TURN RIGHT INTO OLD PRETORIA STREET,TURN RIGHT INTO HANS STRYDOM, TURN RIGHT INTO N4 WEST,PROCEED TO PRETORIUS STREET, PROCEED AND TURN RIGHT INTO BOSMAN STREET,PROCEED TURN LEFT INTO BLOEDSTREET, PROCEED TURN RIGHT INTO JERUSALEM STREET, PROCEED AND ENTER JERUSALEM TAXI RANK, OFFLOAD AND LOAD.


RETURN ROUTE:

FROM JERUSALEM TAXI RANK, LOAD, PROCEED TO BOOM STREET, PROCEED AND TURN RIGHTY INTO ANDRIES STREET, PROCEED AND TUR NLEFT INTO SCHOEMAN STREET, PROCEED TO N2 EAST, PROCEED, TURN HANS STRYDOM STREET, PROCEED AN D TURN LEFT INTO OLD PRETORIA ROAD, PROCEED AND TURN ALWYN STREET, PROCEED AND ENTER NELLMAPIUS TOWN, OFFLAOD AND LOAD ALL THE WAY.

7.1.1.1 DENNEBOOM/MAMELODI EAST TAXI RANK (Origin), ELARDUSPARK VIA MORELETA PARK TEMPORARY ALLOCATED TAXI RANK (Destination) - GPTSHMATA1922(1001MY1205MT00052115)FROM DENNEBOOM/MAMELODI EAST TAXI RANK LOAD, PROCEED AND JOIN MASAKHANE ROAD, PROCEED AND JOIN WATLOO ROAD, PROCEED AND JOIN WATER MEYER STREET DROP OFF AND LOAD, PROCEED AND TURN RIGHT INTO CUSSONIA STREET DROP OFF AND LOAD, PROCEED AND TURN LEFT INTO MEIRING

CONTINUES ON PAGE 386 - PART 4

This gazette is also available free online at www.gpwonline.co.za



NAUDE STREET DROP OFF AND LOAD, PROCEED AND CROSS LYNWOOD ROAD, PROCEED STRAIGHT INTO N1 SOUTH, PROCEED STRIAGHT AND TURN LEFT INTO DELMAS OFF RAMP, TURN RIGHT INTO ELARDUS PARK SHOPPING CENTRE DROP OFF AND LOAD.

RETURN BACK THE SAME ROUTE, DROP OFF AND LOAD.

7.1.1.1 DENNEBOOM/MAMELODI EAST TAXI RANK (Origin), WOODLOANDS/MORELETA EAST TEMPORARY ALLOCATED TAXI RANK (Destination) - GPTSHMATA1923(1001MY1205MW00052116)FROM DENNEBOOM/MAMELODI EAST TAXI RANK LOAD, PROCEED AND JOIN MASAKHANE ROAD, TURN LEFT INTO SIMON VER MOOTEN ROAD DROP OFF AND LOAD, PROCEED AND TURN LEFT INTO OLD PRETORIA ROAD DROP OFF AND LOAD, PROCEED AND TURN LEFT INTO OLD PRETORIA ROAD DROP OFF AND LOAD, PROCEED TURN RIGHT INTO LIBERTAS ROAD DROP OFF AND LOAD, PROCEED TURN RIGHT INTO LIBERTAS ROAD DROP OFF AND LOAD, PROCEED TURN STRYDOM ROAD DROP OFF AND LOAD, PROCEED AND TURN LEFT INTO OLYMPUS DRIVE DROP OFF AND LOAD, PROCEED AND TURN LEFT INTO OLYMPUS DRIVE DROP OFF AND LOAD, PROCEED AND JOIN DEVILLE BOIS MARVIL DRIVE DROP OFF AND LOAD, PROCEED AND PROCEED AND TURN DASS WOOD LANDS BOULEVARD AND GOLF COURT DROP OFF AND LOAD, PROCEED STRAIGHT UPTO OLIVEWOOD CENTRE DROP OFF AND LOAD, PROCEED STRAIGHT UPTO ELARDUS PARK SHOPPING CENTRE DROP OFF AND LOAD.

RETURN BACK THE SAME ROUTE, DROP OFF AND LOAD.

7.1.1.1 DENNEBOOM/MAMELODI EAST TAXI RANK (Origin), SILVERLAKE TEMORARY ALLOCATED TAXI RANK (Destination) - GPTSHMATA1920A1(1001MY1000MM00052113)FROM DENNEBOOM/MAMELODI EAST TAXI RANK LOAD, PROCEED INTO MASAKHANE ROAD, PROCEED AND JOIN SIMON VER MOOTEN ROAD DROP OFF AND LOAD, PROCEED AND TURN LEFT INTO OLD PRETORIA ROAD DROP OFF AND LOAD, PROCEED AND TURN RIGHT INTO LIBERTAS ROAD DROP OFF AND LOAD, PROCEED AND TURN LEFT INTO STELLENBERG ROAD DROP OFF AND LOAD, PROCEED AND PASS HANSDRIJDOM ROAD, PROCEED INTO TRADE CENTRE DROP OFF AND LOAD.

RETURN BACK THE SAME ROUTE, DROP OFF AND LOAD.

7.1.1.1 DENNEBOOM/MAMELODI EAST TAXI RANK (Origin), CONSTANTIA PARK TEMPORARY ALLOCATED TAXI RANK (Destination) - GPTSHMATA1921(1001MY1205OE00052114)FROM DENNEBOOM/MAMELODI EAST TAXI RANK LOAD, PROCEED AND JOIN MASAKHANE ROAD, PROCEED AND JOIN SIMON VER MOOTEN ROAD DROP OFF AND LOAD, PROCEED AND TURN RIGHT INTO LYNWOOD ROAD DROP OFF AND LOAD, PROCEED AND TURN LEFT INTO GENERAL LOUIS BOTHA AVENUE DROP OFF AND LOAD, PROCEED STRAIGHT AND TURN LEFT INTO ATTER BURY ROAD DROP OFF AND LOAD, PROCEED TURN RIGHT INTO WINDSOR DRIVE DROP OFF AND LOAD, PROCEED AND TURN RIGHT INTO JAQUELINE STREET DROP OFF AND LOAD, PROCEED TURN LEFT INTO SERENE STREET DROP OFF AND LOAD, PROCEED AND TURN LEFT INTO SERENE STREET DROP OFF AND LOAD, PROCEED AND TURN LEFT INTO SILE SMUTS STREET DROP OFF AND LOAD, PROCEED AND TURN LEFT INTO DUVERNOY STREET DROP OFF AND LOAD, PROCEED STRAIGHT INTO CONSTANTIA PARK TEMPORARY ALLOCATED TAXI RANK DROP OFF AND LOAD.

RETURN BACK THE SAME ROUTE, DROP OFF AND LOAD.

7.1.1.1 DENNEBOOM/MAMELODI EAST TAXI RANK (Origin), ERASMUS KLOOF TAXI RANK (Destination) -GPTSHMATA1919(1001MY10011Q00052099)FROM DENNEBOOM/MAMELODI EAST TAXI RANK LOAD, PROCEED INTO MASAKHANE ROAD, TURN LEFT INTO SIMON VER MOOTEN ROAD DROP OFF AND LOAD, PROCEED STRAIGHT AND TURN LEFT INTO LYNWOOD ROAD DROP OFF AND LOAD, TURN RIGHT INTO HANS STRYDOM ROAD DROP OFF AND LOAD, PROCEED AND TURN LEFT INTO DELFY STREET DROP OFF AND LOAD, PROCEED AND TURN RIGHT INTO RUBEN STEIN ROAD DROP OFF AND LOAD, PROCEED STRAIGHT INTO ERASMUS KLOOF TAXI RANK DROP OFF AND LOAD.

RETURN BACK THE SAME ROUTE, AND DROPPING OFF AND LOAD.

7.1.1.1 DENNEBOOM/MAMELODI EAST TAXI RANK (Origin), SILVERLAKE TEMORARY ALLOCATED TAXI RANK (Destination) - GPTSHMATA1920(1001MY1000MM00052112)FROM DENNEBOOM/MAMELODI EAST TAXI RANK LOAD, PROCEED AND JOIN MASAKHANE ROAD, PROCEED AND JOIN SIMON VER MOOTEN ROAD DROP OFF AND LOAD, PROCEED AND TURN LEFT INTO LYNWOOD ROAD DROP OFF AND LOAD, PROCEED AND PASS HANSDRIJDOM ROAD, PROCEED STRAIGHT INTO SILVERLAKE TEMPORARY ALLOCATED TAXI RANK DROP OFF AND LOAD.

RETURN

FROM SILVERLAKE TEMPORARY ALLOCATED TAXI RANK LOAD, PROCEED AND JOIN LYNWOOD ROAD, PROCEED STRAIGHT AND TURN RIGHT INTO SIMON VER MOOTEN ROAD DROP OFF AND LOAD, PROCEED AND JOIN ZASAM STREET DROP OFF AND LOAD, PROCEED AND TURN RIGHT INTO MASAKHANE ROAD, PROCEED INTO DENNEBOOM/MAMELODI EAST TAXI RANK. 7.1.1.2 DENNEBOOM/MAMELODI EAST TAXI RANK (Origin), WATERKLOOF VIA HYPERAMA (INFORMALTAXI RANK) (Destination) - GPTSHMATA1917(1001MY1205O400052097)FROM DENNEBOOM/MAMELODI EAST TAXI RANK LOAD, PROCEED INTO MASAKHANE ROAD, DROP OFF AND LOAD PROCEED AND JOIN WATLOO ROAD, DROP OFF AND LOAD, PROCEED AND JOIN WATER MEYER STREET, DROP OFF AND LOAD, TURN LEFT INTO GLENWOOD ROAD, DROP OFF AND LOAD PROCEED AND TURN RIGHT INTO INGERSOL ROAD DROP OFF AND LOAD, PROCEED AND JOIN LOIS AVENUE DROP OFF AND LOAD, PROCEED STRAIGHT AND TURN RIGHT INTO HYPERAMA SHOPPING CENTRE DROP OFF AND LOAD.

RETURN BACK THE SAME ROUTE TO DENNEBOOM/ MAMELODI EAST TAXI RANK DROP OFF AND LOAD.

7.1.1.2 DENNEBOOM/MAMELODI EAST TAXI RANK (Origin), WATERKLOOF VIA LYNWOOD ROAD (BROOKLYN SHOPPING CENTRE) (Destination) - GPTSHMATA1918(1001MY1205O400052098)FROM DENNEBOOM/MAMELODI EAST TAXI RANK LOAD, PROCEED INTO MASAKHANE ROAD, PROCEED AND JOIN WATLOO ROAD, PROCEED AND JOIN WATER MEYER ROAD DROP OFF AND LOAD, PROCEED AND JOIN LYNBURG STREET DROP OFF AND LOAD, PROCEED AND TURN LEFT INTO GLENWOOD ROAD DROP OFF AND LOAD, TURN RIGHT INTO LYNWOOD ROAD DROP OFF AND LOAD, PROCEED STRAIGHT AND TURN LEFT INTO DUNCAN ROAD DROP OFF AND LOAD, TURN LEFT INTO CROWN STREET DROP OFF AND LOAD, PROCEED AND TURN RIGHT INTO BROOKLYN SHOPPING CENTRE DROP OFF AND LOAD.

RETURN BACK THE SAME ROUTE, DROP OFF AND LOAD.

7.1.1.2 DENNEBOOM STATION MAIN TAXI RANK (Origin), SANDS\KUBONE TEMPORARY ALLOCATED TAXI RANK (Destination) - GPTSHMATA1914(1001MY138AP600052094)FROM DENNEBOOM STATION MAIN TAXI RANK .TURN LEFT INTO TSAMAYA ROAD ,TURN RIGHT INTO MAKHUBELA STREET,DROP OFF AND LOAD ,JOIN KUBONE STREET,PROCEED INTO H.M PITJE STREET,TURN LEFT INTO TSOMO STREET DROP OFF AND LOAD,PROCEED TO BALEBOGENG CENTRE,DROP OFF AND LOAD.

RETURN BACK USING THE SAME ROUTES.

7.1.1.2 DENNEBOOM STATION MAIN TAXI RANK (Origin), NEW ROAD\B3 TEMPORARY ALLOCATED TAXI RANK (Destination) - GPTSHMATA1915(1001MY13743Y00052095)FROM DENNEBOOM STATION MAIN TAXI RANK LOAD, TURN LEFT INTO TSAMAYA ROAD ,TURN RIGHT INTO MAKHUBELA STREET, DROP OFF AND LOAD,TURN LEFT INTO SHABANGU STREET, DROP OFF AND LOAD, TURN RIGHT INTO SIBANDA STREET, DROP OFF AND LOAD, PROCEED AND TURN RIGHT INTO MASEHLE STREET, DROP OFF AND LOAD, TURN RIGHT INTO KUBONE STREET, DROP OFF AND LOAD,

RETURN

FROM KUBONE STREET, PROCEED INTO MAKHUBELA STREET, DROP OFF AND LOAD, PROCEED AND TURN LEFT INTO TSAMAYA ROAD, DROP OFF AND LOAD, TURN RIGHT INTO DENNEBOOM STATION MAIN TAXI RANK.DROP OFF AND LOAD.

- 7.1.1.2 DENNEBOOM STATION MAIN TAXI RANK (Origin), MAHUBE\EXT10\EXT17 TEMPORARY ALLOCATED TAXI RANK (Destination) - GPTSHMATA1912(1001MY1000NP00052081)FROM DENNEBOOM STATION MAIN TAXI RANK .TURN RIGHT INTO TSAMAYA ROAD PROCEED AND TURN RIGHT INTO MALULEKE STREET, JOIN HANS STRYDOM,TURN LEFT IN TSAMAYA ROAD PROCEED AND TURN LEFT INTO DENNEBOOM STATION MAIN TAXI RANK.
- 7.1.1.2 DENNEBOOM STATION MAIN TAXI RANK (Origin), SANDS\MASEKO TEMPORARY ALLOCATED TAXI RANK (Destination) - GPTSHMATA1913(1001MY138EEQ00052086)FROM DENNEBOOM STATION MAIN TAXI RANK .TURN RIGHT INTO TSAMAYA ROAD PROCEED AND TURN LEFT INTO DR REBEIRO DRIVE, TURN RIGHT INTO SHABANGU STREET, AND PROCEED PASS MASEKO SHOPPING CENTRE, PROCEED AND JOIN TSOMO STREET, TURN LEFT INTO SIBANDA STREET, DROP OFF AND LOAD PROCEED TO WATERKLOOF STREET.THEN JOIN TSAMAYA ROAD, DROP OFF AND LOAD, THE PROCEED TO DENNEBOOM STATION MAIN TAXI RANK,

RETURN BACK USING THE SAME ROUTES.

7.1.1.2 DENNEBOOM STATION MAIN TAXI RANK (Origin), LION BRIDGE\MOTIMALENYORA\EXT 4 TEMPORARY ALLOCATED TAXI RANK (Destination) - GPTSHMATA1910(1001MY1001MY00052076)FROM DENNEBOOM STATION MAIN TAXI RANK .TURN RIGHT INTO TSAMAYA ROAD PROCEED AND TURN RIGHT INTO PHIRI STREET PROCEED TURN LEFT INTO HINTER LAND DRIVE PROCEED AND TURN LEFT INTO BROADWAY DRIVE ,PROCEED AND JOIN PHATUDI STREET,PROCEED TURN LEFT INTO TSAMAYA ROAD ,PROCEED NAD TURN

LEFT INTO THE DENNEBOOM MAIN TAXI RANK.DROP OFF AND LOAD.

7.1.1.2 DENNEBOOM STATION MAIN TAXI RANK (Origin), PHASE 5\RDP\LUSAKA\EXT1\EXT 5 TEMPORARY ALLOACTED TAXI RANK (Destination) - GPTSHMATA1911(1001MY1205RN00052079)FROM DENNEBOOM STATION MAIN TAXI RANK .TURN RIGHT INTO TSAMAYA ROAD PROCEED AND TURN RIGHT INTO SHILOBANE STREET DROP OFF AND LOAD,PROCEED TURN LEFT INTO HANS STRYDOM ROAD,PROCEED AND TURN RIGHT INTO HECTOR PIETERSON DRIVE DROP OFF AND LOAD.

RETURN BACK USING THE SAME ROUTES.

7.1.1.2 DENNEBOOM STATION MAIN TAXI RANK (Origin), BUFFERZONE/IKAGENG/PHOMOLONG/MAMELODI EXTENSION 6 TEMPORARY ALLOCATED TAXI RANK (Destination) -GPTSHMATA1908(1001MY1000GX00052074)FROM DENNEBOOM STATION MAIN TAXI RANK, LOAD, TURN RIGHT INTO TSAMAYA ROAD PROCEED INTO SERAPENG STREET, PASS MAMELODI DAY HOSPITAL PROCEED ,TURN LEFT INTO MOTIMALENYORA STREET, DROP OFF AND LOAD,PROCEED AND TURN RIGHT INTO POLOMETSI STREET, DROP OFF AND LOAD,TURN RIGHT INTO MOLOKOLOKO STREET DROP OFF AND LOAD ,PROCEED TURN RIGHT INTO HINTER LAND DRIVE,PROCEED AND PASS HANS STRYDOM ROAD, DROP OFF AND LOAD,PROCEED AND CHANGE INTO MOHWELERENG STREET PROCEED UP TO HANS STRYDOM ROAD DROP OFF AND LOAD.

RETURN BACK USING THE SAME ROUTES LOAD.

7.1.1.2 DENNEBOOM STATION MAIN TAXI RANK (Origin), SHELL GARAGE\PHOMOLONG\EXT 6 TEMPORARY ALLOCATED TAXI RANK (Destination) - GPTSHMATA1909(1001MY1000GX00052075)FROM DENNEBOOM STATION MAIN TAXI RANK, LOAD, TURN RIGHT INTO TSAMAYA ROAD PROCEED AND TURN RIGHT INTO HINTER LAND DRIVE PROCEED AND PASS HANS STRYDOM ROAD, DROP OFF AND LOAD,PROCEED AND CHANGE INTO MOHWELERENG STREET PROCEED UP TO HANS STRYDOM ROAD DROP OFF AND LOAD.

RETURN1:

FROM MAHWELERENG TURN LEFT INTO HANS STRYDOM ROAD, PROCEED TURN RIGHT INTO HINTER LAND DRIVE, PROCEED TURN LEFT INTO TSAMAYA ROAD PROCEED TURN LEFT INTO DENNEBOOM MAIN TAXI RANK, DROP OFF AND LOAD.

7.1.1.3 DENNEBOOM/MAMELODI EAST TAXI RANK (Origin), WONDERBOOM STATION/WONDERPARK/ROSSLYN (Destination) - GPTSHMATA1931A1(1001MY1000N900052125)FROM DENNEBOOM/MAMELODI EAST TAXI RANK LOAD, INTO TSAMAYA ROAD PROCEED AND JOIN STORMVOEL PROCEED TURN RIGHT INTO N1 TO PIETERSBURG PROCEED TURN LEFT INTO ZAMBESI DRIVE PROCEED PASS KOLONADE, SINOVILLE PROCEED AND TURN RIGHT INTO LAVENDER ROAD, TURN LEFT INTO ONDERSTEPOORT, PROCEED AND PASS AKASIA, PROCEED AND JOIN BRITS ROAD PROCEED AND JOIN ROSSELYN ROAD, PROCEED STRAIGHT INTO ROSSLYN TAXI RANK DROP OFF AND LOAD.

RETURN BACK THE SAME ROUTE. DROP OFF AND LOAD.

7.1.1.3 DENNEBOOM/MAMELODI EAST TAXI RANK (Origin), WONDERBOOM STATION/WONDERPARK/ROSSLYN (Destination) - GPTSHMATA1931(1001MY1000N800052124)FROM DENNEBOOM/MAMELODI EAST TAXI RANK LOAD, INTO TSAMAYA ROAD PROCEED AND JOIN STORMVOEL PROCEED TURN RIGHT INTO N1 TO PIETERSBURG PROCEED TURN LEFT INTO ZAMBESI DRIVE PROCEED PASS KOLONADE, SINOVILLE PROCEED AND TURN RIGHT INTO LAVENDER ROAD, TURN LEFT INTO ONDERSTEPOORT ROAD TURN LEFT INTO M1 TO PRETORIA PROCEED UPTO WONDERBOOM STATION DROP OFF AND LOAD, TURN RIGHT INTO RACHEL DE BEER STREET PROCEED PASS THERESA PARK DROP OFF, PROCEED ON RACHEL DE BEER, PROCEED AND JOIN BRITS ROAD, CROSS OVER (R80) MABOPANE HIGHWAY TURN RIGHT INTO HEINRICH AVENUE TURN RIGHT INTO WONDERPARK SHOPPING CENTRE DROP OFF AND LOAD, FROM WONDERPARK SHOPPING CENTRE TURN LEFT INTO HEINRICH AVENUE TURN LEFT INTO BRITS ROAD PROCEED AND TURN LEFT INTO R80 MABOPANE HIGHWAY PROCEED UNTIL AT ROSSLYN OFF RAMP TURN LEFT INTO BRITS ROAD PROCEED AND JOIN ROSSLYN ROAD INTO ROSSLYN SHOPPING CENTRE DROP OFF AND LOAD,

RETURN BACK SAME ROUTE TO WONDERBOOM STATION, TURN RIGHT INTO ONDERSTEPOORT ROAD PROCEED AND TURN RIGHT INTO LAVENDER ROAD PROCEED AND TURN LEFT INTO ZAMBESI ROAD PROCEED, PASS SINOVILLE, PASS KOLONADE PROCEED AND TURN RIGHT INTO N1 SOUTH PROCEED AND TURN LEFT INTO STORNVOEL / MAMELODI OFF RAMP PROCEED AND TURN LEFT STORMVOEL ROAD TURN RIGHT INTO MASAKHANE ROAD TURN RIGHT INTO ZASM STREET, TURN RIGHT INTO DENNEBOOM STATION DROP OFF.

7.1.1.3 DENNEBOOM STATION MAIN TAXI RANK (Origin), EKANGALA TEMPORARY ALLOCATED TAXI RANK (Destination) 134

- GPTSHMATA1929(1001MY1201D410052123)FROM DENNEBOOM STATION LOAD, TURN RIGHT INTO TSAMAYA ROAD, PROCEED AND TURN LEFT INTO BAVIAAN ROAD,PROCEED AND RIGHT INTO CULLINAN ROAD, PROCEED AND PASS CULLINAN SHOPPING CENTRE, PROCEED AND TURN LEFT INTO BRONKORSPRUIT ROAD, PROCEED AND TURN RIGHT INTO EKANGALA TAXI RANK, OFFLOAD AND LOAD.

RETURN SAME ROUTE

7.1.1.3 DENNEBOOM/MAMELODI EAST TAXI RANK (Origin), HAMMANSKRAAL/KOPANONG MAIN TAXI RANK (Destination) - GPTSHMATA1928(1001MY1001N100052122)FROM DENNEBOOM STATION MAIN TAXI RANK, LOAD, TURN LEFT INTO TSAMAYA ROAD, PROCEED STRAIGHT INTO STORMVOEL STREET, PROCEED AND TURN RIGHT INTO N1 NORTH, PROCEED TURN LEFT AT WALLMANSTHAL OFF RAMP, TURN RIGHT INTO R101 NORTH, PROCEED AND CROSS DOUGLAS ROAD, PROCEED AND TURN LEFT INTO HAMMANSKRAAL/KOPANONG MAIN TAXI RANK.

FROM HAMMANSKRAAL KOPANONG MAIN TAXI RANK, LOAD, TURN RIGHT INTO HERMAN STREET, TURN RIGHT INTO R101, TURN LEFT TOWARDS WALLMANSTHAL ROAD, PROCEED AND TURN RIGHT INTO N1 SOUTH, PROCEED AND TURN LEFT INTO STORMVOEL/MAMELODI OFF RAMP, PROCEED AND TURN LEFT STORMVOEL ROAD, PROCEED AND TURN RIGHT INTO MASAKHANE ROAD, TURN RIGHT INTO ZASM STREET, PROCEE INTO DENNEBOOM MAIN TAXI RANK. OFFLOAD AND LOAD

7.1.1.3 DENNEBOOM/MAMELODI EAST TAXI RANK (Origin), CENTURION TAXI RANK (Destination) -GPTSHMATA1926(1001MY1001KT00052120)FROM DENNEBOOM/MAMELODI EAST MAIN TAXI RANK, LOAD, PROCEED INTO MASAKHANE ROAD, PROCEED INTO WATLOO ROAD, PROCEED INTO WATERMEYER ROAD, PROCEED AND TURN RIGHT INTO N4 WEST, PROCEED ANDD TURN LEFT INTO N1 SOUTH, PROCEED AND OFFRAMP LEFT INTO JOHN VOSTER DRIVE, PROCEED AND TURN RIGHT INTO LENCHEN AVENUE, TURN LEFT INTO SOUTH STREET, TURN LEFT INTO CENTURION MAIN TAXI RANK, OFFLOAD AND LOAD.

RETURN TRIP.

FROM CENTURION MAIN TAXI RANK, LOAD, TURN RIGHT INTO SOUTH STREET, PROCEED AND TURN RIGHT INTO HEUEEL STREET, PROCEED AND TURN LEFT INTO JOHN VOSTER DRIVE, PROCEED AND TURN LEFT INTO N1 NORTH, PROCEED AND TURN LEFT INTO N4 EAST, PROCEED AND TURN LEFT INTO WATERMEYER ROAD, PROCEED AINTO WATLOO ROAD, TURN LEFT INTO ZASM STREET, PROCEED AND TURN RIGHT INTO MASAKHANE ROAD, PROCEED AND ENTER DENNEBOOM STATION MAIN TAXI RANK, OFFLOAD AND LOAD,

7.1.1.3 DENNEBOOM/MAMELODI EAST TAXI RANK (Origin), MIDRAND/ALEXANDRA/SANDTON CITY (Destination) -GPTSHMATA1927(1001MY1001KO10052121)FROM DENNEBOOM/MAMELODI EAST MAIN TAXI RANK, LOAD, PROCEED INTO MASAKHANE ROAD, PROCEED INTO WATLOO ROAD, PROCEED STRAIGHT INTO WATERMEYER ROAD, PROCEED AND TURN RIGHT INTO N4 WEST, PROCEED AND TURN LEFT N1 SOUTH, PROCEED AND PASS CENTURION, PROCEED TURN LEFT INTO OLD JOHANNESBURG ROAD, PROCEED AND TURN RIGHT INTO BRAKFONTEIN ROAD, PROCEED AND TURN LEFT INTO OLD JOHANNESBURG ROAD, PROCEED AND TURN RIGHT INTO R562 WEST, TURN LEFT INTO NOORDWYK LEYER ROAD, PLROCEED AND TURN LEFT INTO VODACOM BOULEVARD, OFFLOAD ONLY, TURN BACK INTO BOULEVARD ROAD, PROCEED AND TURN LEFT INTO NOORDWYK LEYER ROAD, PROCEED AND TURN LEFT INTO NEW ROAD AVENUE PROCEED AND TURN RIGHT INTO OLD PRETORIA MAIN ROAD, PROCEED AND TURN LEFT INTO SUID STREET, PROCEED INTO MIDRAND TAXI RANK, OFFLOAD ONLY, TURN RIGHT INTO SUID STREET, TURN LEFT INTO OLD PRETORIA MAIN ROAD, PROCEED AND TURN RIGHT INTO ALLENDALE ROAD, TURN LEFT MI SOUTH, PROCEED AND OFFRAMP LEFT INTO WOODMEAD ROAD, PROCEED AND TURN LEFT INTO WOODMEAD DRIVE, PROCEED AND TURN RIGHT INTO PRETORIA MAIN ROAD, PROCEED AND TURN LEFT INTO WATT AVENUE, PROCEED AND TURN LEFT INTO THIRD AVENUE, PROCEED INTO ALEXANDER MAIN TAXI RANK, OFFLOAD ONLY, PROCEED AND TURN RIGHT INTO THIRD AVENUE, PROCEED AND TURN LEFT INTO OLD PRETORIA MAIN ROAD, PROCEED AND TURN RIGHT INTO M85 (ARTRIGHT DRIVE), PROCEED AND TURN LEFT INTO KATHERINE AVENUE, TURN RIGHT SANDTON CITY MAIN TAXI RANK, OFFLOAD AND LOAD.

RETURN BACK USING SAME ROUTE.

7.1.1.3 DENNEBOOM/MAMELODI EAST TAXI RANK (Origin), ONBEKEND/WELBEKEND TEMPORARY ALLOCATED TAXI RANK (Destination) - GPTSHMATA1924(1001MY1205UD00052118)FROM DENNEBOOM/MAMELODI EAST TAXI RANK LOAD, PROCEED AND JOIN MASAKHANE ROAD, PROCEED AND JOIN SIMON VER MOOTEN ROAD DROP OFF AND LOAD, PROCEED AND TURN LEFT INTO LYWOOD ROAD DROP OFF AND LOAD, PROCEED AND TURN RIGHT INTO HANS STRYDOM ROAD DROP OFF AND LOAD, PROCEED AND TURN LEFT INTO GARSFONTEIN ROAD DROP OFF AND LOAD, PROCEED AND PASS PRETORIA EAST HOSPITAL DROP OFF AND LOAD, PASS WOODLANDS BOULEVARD, MOOIKLOOF, RIETFONTIEN, GROOTFONTEIN, TIERPOORT, PROCEED AND TURN LEFT INTO R25 TO BRONKHORSPRUIT, PROCEED AND TURN LEFT INTO M6(LYNWOOD ROAD) DROP OFF AND LOAD. RETURN BACK THE SAME ROUTE, DROP OFF AND LOAD.

7.1.1.3 DENNEBOOM/MAMELODI EAST TAXI RANK (Origin), BROOKLYN TAXI RANK (Destination) -GPTSHMATA1925(1001MY1000L300052119)FROM DENNEBOOM/MAMELODI EAST TAXI RANK LOAD, PROCEED AND JOIN MASAKHANE ROAD, PROCEED AND JOIN SIMON VER MOOTEN ROAD DROP OFF AND LOAD, PROCEED AND TURN RIGHT INTO N4, TO PRETORIA, PROCEED AND TURN LEFT INTO GORDON ROAD DROP OFF AND LOAD, PROCEED AND JOIN DUNCAN ROAD DROP OFF AND LOAD, PROCEED UPTO BROOKLYN SHOPPING CENTRE TAXI RANK DROP OFF AND LOAD.

RETURN ROUTE:

FROM BROOKLYN SHOPPING CENTRE TAXI RANK LOAD, PROCEED INTO DUNCAN STREET, PROCEED AND TURN RIGHT INTO LYNWOOD ROAD DROP OFF AND LOAD, PROCEED AND TURN LEFT INTO LYNBURN ROAD DROP OFF AND LOAD, PROCEED TURN RIGHT INTO WATER MEYER STREET DROP OFF AND LOAD, PROCEED AND JOIN WATLOO ROAD, TURN LEFT INTO ZASM ROAD, PROCEED STRAIGHT INTO DENNEBOOM/MAMELODI EAST TAXI RANK.

7.1.1.3 DENNEBOOM/MAMELODI EAST TAXI RANK (Origin), TEMBISA OAKMOOR TAXI RANK (Destination) -GPTSHMATA1932(1001MY1001MK10052126)FROM DENNEBOOM/MAMELODI EAST TAXI RANK LOAD, PROCEED AND JOIN MASAKHANE ROAD, PROCEED AND JOIN WATLOO ROAD, PROCEED AND JOIN WATER MEYER ROAD, TURN RIGHT INTO N4 WEST, PROCEED AND TURN LEFT INTO N1 SOUTH, PROCEED TURN LEFT INTO JAN SMUTS OFF RAMP (R21) PROCEED AND TURN LEFT INTO OLIFANTSFONTEIN OFF RAMP, TURN RIGHT OLD KEMPTON PARK ROAD DROP OFF, PROCEED STRAIGHT AND TURN LEFT INTO OLD KEMPTON PARK DROP OFF ROAD, TURN RIGHT INTO TEMBISA SOUTH ROAD DROP OFF, PROCEED AND TURN LEFT INTO BRIAN MAZIBUKO STREET DROP OFF, PROCEED STRAIGHT INTO TEMBISA OAKMOOR TAXI RANK DROP OFF AND LOAD.

RETURN BACK THE SAME ROUTE.

7.1.1.3 DENNEBOOM/MAMELODI EAST TAXI RANK (Origin), TEMBISA OAKMOOR TAXI RANK (Destination) -GPTSHMATA1932A1(1001MY1001MK10052127)FROM DENNEBOOM/MAMELODI EAST TAXI RANK LOAD, PROCEED AND JOIN MASAKHANE ROAD, PROCEED AND JOIN WATLOO ROAD, PROCEED AND JOIN WATER MEYER ROAD, TURN RIGHT INTO N4 WEST, PROCEED AND TURN LEFT INTO N1 SOUTH, PROCEED TURN LEFT INTO BOTHA AVENUE, DROP OFF AT IRENE STATION, PROCEED AND JOIN IRENE ROAD, PROCEED STRAIGHT UNTIL AT OLIFANTS FONTEIN ROAD DROP OFF, PROCEED AND PASS TEMBISA HOSPITAL DROP OFF, PROCEED AND JOIN BRIAN MAZIBUKO STREET, PROCEED STRAIGHT INTO TEMBISA OAKMOOR TAXI RANK DROP OFF AND LOAD.

RETURN BACK THE SAME ROUTE.

7.1.1.4 DENNEBOOM/MAMELODI EAST TAXI RANK (Origin), SOSHANGUVE (SOSHANGUVE) (Destination) -GPTSH(MATA)1936A(1001QA1000MW00170899)From Denneboom Taxi Rank in Mamelodi via Stormvoel Road into N1 High way join to Bakwena Platinum Road- join Mabopane High Way (R80) – join Commissioner Street- proceed and turn right into Buitekant Street – proceed and turn left into Rietgat Taxi Rank and back to Mamelodi using the same route off loading only.

From Rietgat Taxi rank in Soshanguve- turn right into Buitekant Street- proceed into Commissioner Street – join Mabopane High Way (R80) join Bakwena Platinum Road join N1 High Way into Stormvoel Road turn right into Denneboom Taxi rank off loading only and return back to Soshanguve using the same route. ALTERNATIVE ROUTE

From Denneboom Taxi Rank in Mamelodi turn left into Stormvoel road, proceed with Stormvoel road, turn right into N1 Pietersburg High Way proceed and turn left into Walmanstal R163 road proceed and turn right into Hammanskraal R101 road, turn right into Rooival R101 road proceed and turn right into Soutpans M35 road, proceed and turn left into Soshanguve road and turn right into Commissioner road proceed and turn right into Buitekant Street proceed and turn left into Rietgat Taxi Rank in Soshanguve and return using the same route(back to denneboom taxi rank) in Mamelodi.

7.1.1.4 MAMELODI EAST TEMPORARY ALLOCATED TAXI RANK (Origin), ROSSLYN MAIN TAXI RANK (Destination) -GPTSH(MATA)1931A1(10024D1001Q600170903)From Mamelodi East informal Taxi Rank join Baviaan Road proceed and turn left into Zambezi/ cullinan Road proceed, drop and load at Baviaanspoort, kameeldrift, Zambezi Shopping mall, kolonade, Sinoville proceed and turn right into Lavender road, turn left into Onderstepoort, proceed and pass Akasia proceed and join Brits Road proceed and join Rosslyn road proceed and turn left into Rosslyn Shopping Centre proceed and turn left into Rosslyn Taxi Rank drop and load all the way.

7.1.1.4 Silverton (Old Pretoria Rd) (Origin), Silverton (Old Pretoria Rd) (Destination) -GPTSH(MATA)1937(1000PH1000PH00170570)FROM SILVERTON RAILWAY STATION TO AROUND SILVERTON AREA From Silverton station on Moreleta street towards west proceed straight turn left into Cresswell street proceed turn right

From Silverton station on Moreleta street towards west proceed straight turn left into Cresswell street proceed turn right 136

into Pretoria Road proceed straight turn left into Cussonia street proceed straight turn left into Onida street proceed join Fakkel street proceed straight turn left into Moreleta street to Silverton station load and off load. Drop off and load all the way.

B. From Silverton station on Moreleta street toward west into Dykor street proceed straight turn left into Pretoria street proceed and turn right into Fakkel street proceed and turn left into President street proceed straight turn left into Van wyk street proceed straight turn left into Jansmyn street proceed and turn right into Fountain street proceed turn left into Moreleta street. Proceed up to Silverton station informal taxi rank, drop off and load all the way.

7.1.1.4 DENNEBOOM\MAMELODI MAIN TAXI RANK (Origin), DE LA REY (Lyttleton Manor) (Destination) -

GPTSH(MATA)1938(1001P91372YD00170574)ALTERNATIVE

From Denneboom – Simon Ver Mooten turn left proceed – drop and load on corner Hans Strydom (M10) and R104 (Bronkhorstpruit) proceed straight drop and load into Mooiplaas A.H. proceed into Pienaarspoort A.H. area drop and load proceed and turn right on R515 (R25) Kempton park. Proceed into Bapsfontein A.H. Road. Proceed drop & load in Donkerhoek A.H. area proceed drop/load in Boschkop A.H.

Proceed into Bapsfontein A.H. Road. Proceed drop & load in Donkerhoek A.H. area proceed drop/load in Boschkop A.H. area proceed drop/load in Kanana informal settlement area.

Proceed and turn left into R25 drop/load on Rietfontein A.H. area proceed drop/load in Dorstfontein A.H. area proceed drop/load in Vaalbank A.H. area. Proceed and turn left into Dela Ray street proceed turn right into Lamhan street informal taxi rank.

Return the same route drop off and load all the way.

RETURN ROUTE

From Onbekend informal taxi rank proceed straight on R25 Bronkhorstpruit Road proceed and pass corner M6 and R25 informal taxi rank proceed on R25 north and turn left into R515 (R25) proceed and turn left into R104 proceed and turn right into Hans Strydom proceed into Mamelodi East taxi rank drop off and load all the way.

7.1.1.4 DENNEBOOM\MAMELODI MAIN TAXI RANK (Origin), CENTURION TAXI RANK (Destination) -

GPTSH(MATA)1935(1001P91001KT00170561)ALTERNATIVE: From N1 turn left into Rigel Avenue, turn right into Rigel Avenue proceed straight and turn left into Nepture street proceed and turn left into Orion street and turn right into Muskejaad street proceed turn right into Cliff street proceed into Skilpal street proceed and turn left into Elephant street proceed and turn left into Cliff street.

Proceed and off rand into Delmas Road turn right into Hans strydom proceed and join M10 Sunderland Ridge turn left into Kruger Avenue turn right into Hofmeyer turn left into Botha Avenue proceed and turn right into M19 Cantonment Road.

Proceed and join Rabie proceed and turn left into Jean Avenue proceed and turn right into Hendrick Verwoed Avenue. Proceed and turn left into Embarkment road proceed and turn right into Gordon Hood and turn left into Heuwel Avenue proceed and turn right into Mike Crawford street proceed into Centurion taxi rank.

RETURN ROUTE FROM CENTURION TO MAMELODI

Nellmapius to John Voster.

From Centurion main taxi rank proceed and turn right into South street proceed and turn right into Heuwel street proceed and turn left into John Voster proceed and turn left into Nellmapius road proceed straight pass R21 proceed and turn left into Delmas Road proceed and turn right into N1 north proceed and join N4 proceed and turn left into Water Meyer proceed and join Watloo Road proceed and turn right into Tsamaya Road, proceed and turn right into Denneboom main taxi rank.

7.1.1.4 Silverton (Old Pretoria Rd) (Origin), EASTLYN PLAZA MAIN TAXI RANK (Destination) -

GPTSH(MATA)1936(1000PH1001TZ00170565)From Silverton station on Moreleta street proceed straight towards west turn right into Dykor street proceed straight, turn left into Stormvoel street proceed straight turn right into Malgas road and turn left into East Lynn taxi rank. Drop off and load all the way.

B. From Silverton station on Moreleta street towards west proceed straight turn right into Cresswell street proceed turn left into koedoespoort street proceed straight into Baviaanspoort road and turn left into Malgas street and turn left into East Lynn taxi tank. Drop off and load all the way.

7.1.1.4 DENNEBOOM STATION MAIN TAXI RANK (Origin), DENNILTON MAIN TAXI RANK* (Destination) -GPSTH(MATA)1933 (1001MY10020G00170533)FROM DENNEBOOM/ MAMELODI EAST TAXI RANK LOAD, TURN RIGHT INTO TSAMAYA ROAD, PROCEED AND TURN LEFT INTO BAVIAAN ROAD, PROCEED STRAIGHT AND JOIN MOLOTO, PROCEED AND PASS MOLOTO VILLAGE, PROCEED AND TURN LEFT INTO KWAMHLANGA TAXI RANK, OFF LOAD AND RETURN BACK TO MOLOTO ROAD, PROCEED AND TURN RIGHT INTO DENNILTON ROAD, PROCEED AND OFFF LOAD AT MOTHETSI SHOPPING CENTER, PHILADELPHIA HOSPITAL, TURN RIGHT INTO VERINA ROAD, TURN LEFT INTO DENNILTON TAXI RANK, OFFLOAD AND LOAD.

RETURN BACK SAME ROUTE TO DENNEBOOM /MAMELODI EAST TAXI RANK.

7.1.1.4 DENNEBOOM STATION MAIN TAXI RANK (Origin), Gapamadi (Greater Groblersdal Rural) (Destination) -GPSTH(MATA)1934 (1001MY52096L10170534)DENNEBOOM /MAMELODI EAST TAXI RANK. GA-GAPANE MAIN TAXI RANK FROM DENNEBOOM/MAMELODI EAST TAXI RANK, LOAD, TURN LEFT INTO TSAMAYA ROAD, PROCEED STRAIGHT AND JOIN STORMVOEL ROAD, TURN RIGHT INTO N1 NORTH, OFFRAMP INTO TZANEEN ROAD, PROCEED AND PASS PIETERSBURG, TURN RIGHT INTO SOLOMON DALE ROAD, PROCEED AND PASS MOEKETSI RAILWAY STATION, JOIN DUIWELKLOOF ROAD, TURN LEFT INTO MODJADJI DRIVE , TURN LEFT INTO GA-KGAPANE MAIN TAXI RANK. OFF-LOAD AND LOAD. RETURN BACK SAME ROUTE TO DENNEBOOM /MAMELODI EAST TAXI RANK.

- 7.1.1.4 DENNEBOOM/MAMELODI EAST TAXI RANK (Origin), Cullinan (Oak Ave & R513) (Destination) -GPTSH(MATA)1930(1001QA1000Q210120460)FROM DENNEBOOM/ MAMELODI EAST TAXI RANK LOAD, TURN RIGHT INTO TSAMAYA ROAD, PROCEED AND TURN LEFT INTO BAVIAAN ROAD, PROCEED AND RIGHT INTO CULLINAN ROAD, PROCEED STRAIGHT INTO CULLINAN SHOPPING CENTRE DROP OFF AND LOAD,AND RETURN BACK SAME ROUTE TO DENNEBOOM /MAMELODI EAST TAXI RANK.
- 7.1.1.4 DENNEBOOM STATION MAIN TAXI RANK (Origin), NELLMAPIUS\EXT1,2,3,4 (Destination) -GPTSHMATA1916(1001MY1001PO00052312)FROM DENNEBOOM STATION MAIN TAXI RANK .TURN LEFT INTO MASAKHANE ROAD,JOIN SIMON VERMOOTEN ROAD,DROP OFF AND LOAD,TURN LEFT INTO PRETORIA ROAD,TURN LEFT INTO LOV DRIVE AVENUE INTO NELLMAPIUS. DROP OFF AND LOAD.

RETURN BACK THE SAME ROUTES.

1) AOGPGP0121179 2) TEPI PAULINAH MOTSWENI 0 5305100411089	3) 14544 P O RETHABILE, MAMELODI EAST, TSHWANE, 0122 MAMELODI AMALGAMATED TAXI ASSOCIATION
4) LGPGP0136645 Transfer of OL6)	5) 1 x 21 (Seating) Gazette Number: GPGTSHW827 (07 Apr 2017)

- 7.1.) Proposed List of Routes
- 7.1.1.) Minibus taxi-type service
- 7.1.1.1. DENNEBOOM\MAMELODI MAIN TAXI RANK (Origin), PRETORIA CBD (Destination) -GPTSHMATA1901A1(1001MY1001OL00052038)ALTERNATIVE 1. FROM DENNEBOOM STATION MAIN TAXI RANK, PROCEED AND JOIN PRETORIUS STREET, COLBAYN, PROCEED AND TURN LEFT INTO HEMILTON ROAD, TURN RIGHT IN EASLYN STREET, PROCEED TO SUNNYSIDE, JOIN SKINNER STREET, TURN RIGHT VAN DER WALT STRET, PROCEED INTO BLOED STREET, PROCEED TO BLOED STREET MAIN TAXI RANK, OFFLOAD ONLY,

RETURN ROUTE:

FROM BLOED STREET MAIN TAXI RANK, TURN RIGHT INTO BOOM STREET, TURN RIGHT INTO PRINSLOO STREET, LOAD, PROCEED AND TURN LEFT INTO SCHOEMAN STREET, PROCEED STRAIGHT INTO N4 EAST, TURN LEFT INTO WATERMEYER STREET, PROCEED STRAIGHT INTO WATLOO ROAD, PROCEED AND TURN LEFT INTO ZASM STREET, PROCEED AND TURN RIGHT INTO MASAKHANE STREET, PROCEED AND ENTER DENNEBOOM STATION MAIN TAXI RANK. OFFLOAD AND LOAD.

7.1.1.2. DENNEBOOM STATION MAIN TAXI RANK (Origin), PRETORIA BLOED STREET MAIN TAXI RANK (Destination) -GPTSHMATA1901(1001MY1001OL00052037)FROM DENNEBOOM/MAMELODI EAST TAXI RANK, LOAD, TURN LEFT INTO TSAMAYA ROAD,PROCEED TO WATLOO ROAD, TURN RIGHT INTO OLD PRETORIA ROAD, PROCEED INTO CHURCH STREET, PROCEED AND TURN LEFT INTO PRINSLOO STREET,TURN RIGHT INTO PRETORIUS STREET, TURN RIGHT INTO VANDER WALT STREET, PROCEED AND TURN RIGHT INTO BLOED STREET TAXI RANK, OFFLOAD AND LOAD. OFFLOAD AND LOAD ALL THE WAY.

RETURN ROUTE:

FROM BLOED STREET MAIN TAXI RANK, LOAD, TURN RIGHT INTO PRINSLOO STREET, PROCEED AND TURN LEFT INTO VERMELEUN STREET, PROCEED INTO CHURCH STREET, PROCEED TO OLD PRETORIA ROAD, PROCEED AND TURN LEFT INTO WATLOO ROAD, TURN INTO ZASM STREET, TURN INTO MASAKHANE ROAD, PROCEED AND ENTER DENNEBOOM/ MAMELODI EAST TAXI RANK, OFFLOAD AND LOAD ALL THE WAY.

7.1.1.3. DENNEBOOM STATION MAIN TAXI RANK (Origin), BOSMAN STATION TAXI RANK (Destination) -GPTSHMATA1902(1001MY1001K100052041)FROM DENNEBOOM STATION MAIN TAXI RANK, LOAD, PROCEED STRAIGHT INTO MASAKHANE ROAD, PROCEED STRAIGHT INTO WATLOO ROAD, PROCEED STRAIGHT INTO WATERMEYER ROAD, PROCEED AND TURN RIGHT INTO N4 WEST, PROCEED STRAIGHT INTO PRETORIUS STREET, PROCEED AND TURN LEFT INTO GORDON ROAD, LOAD AND OFFLOAD, PROCEED AND TURN RIGHT INTO DUNCAN STREET, OFFLOAD ONLY, PROCEED AND TURN RIGHT INTO LYNWOOD ROAD, LOAD AND OFFLOAD, PROCEED AND TURN RIGHT INTO PARK STREET, OFFLOAD, PROCEED AND PASS LOFTUS STADIUM, PROCEED AND TURN LEFT INTO ANDRIES STREET OFFLOAD PROCEED AND TURN RIGHT INTO BOSMAN STATION MAIN TAXI RANK, LOAD AND OFFLOAD.

RETURN USING SAME ROUTE:

7.1.1.4. DENNEBOOM/MAMELODI EAST TAXI RANK (Origin), MARABASTAD VIA GEZINA/SOUTPAN/CHAMBELIN (Destination) - GPTSHMATA1903(1001MY1001IF00052042)(A) FROM DENNEBOOM TAXI RANK, LOAD, TURN LEFT INTO TSAMAYA ROAD, PROCEED TO STORMVEOL ROAD, PROCEED TO MICHAEL BRINK STREET, TURN LEFT INTO D.F. MALAN, TURN RIGHT INTO H.F VERWOED

DRIVE, PROCEED AND TURN RIGHT INTO DR SALVAGE ROAD, PROCEED TURN LEFT INTO BLOED STREET, PROCEED TURN RIGHT INTO JERUSALEM STREET, PROCEED AND ENTER JERUSALEM TAXI RANK, OFFLOAD AND LOAD ALL THE WAY.

RETURN ROUTE:

FROM JERUSALEM TAXI RANK, LOAD, PROCEED TO BOOM STREET, PROCEED AND TURN LEFT INTO DR SALVAGE STREET, PROCEED AND TURN LEFT INTO VOORTREKKER ROAD, PROCEED TURN RIGHT INTO FREDERIKA STREET, PROCEED AND STURN RIGHT INTO FRATES STREET, PROCED AND TURN LEFT INTO MICHAEL BRIK, PROCEED TO STORMVOEL ROAD, PROCEED AND TURN RIGHT INTO MASAKHANE ROAD, PROCEED AND TURN RIGHT INTO ZASM STREET, TURN RIGHT INTO MASAKHANE STREET, PROCEED AND ENTER DENNEBOOM TAXI RANK, OFFLOAD AND LOAD ALL THE WAY.

7.1.1.5. DENNEBOOM/MAMELODI EAST TAXI RANK (Origin), MARABASTAD VIA GEZINA/SOUTPAN/CHAMBELIN (Destination) - GPTSHMATA1903A1(1001MY1001IF00052044)FROM DENNEBOOM TAXI RANK, LOAD, TURN LEFT INTO TSAMAYA ROAD, PROCEED TO STORMVOEL, PROCEED AND TURN LEFT INTO SOUTPAN ROAD, PROCEED TO BLOED STREET, OFFLOAD ONLY, TURN RIGHT INTO JERUSALEM STREET, PROCEED AND ENTER JERUSALEM TAXI RANK, OFFLOAD AND LOAD ALL THE WAY.

RETURN ROUTE:

FROM JERUSALEM TAXI RANK, LOAD, TURN RIGHT INTO BOOM STREET, PROCEED TO DR SALVAGE, PROCEED TO SOUTPAN ROAD, PROCEED AND TURN LEFT INTO SOUTPAN, PROCEED INTO MICHAEL BRINK, PROCEED TO STORMVOEL, PROCEED TO MASAKHANE ROAD, PROCEED AND TURN RIGHT INTO ZASM STREET, TURN RIGHT INTO MASAKHANE STREET, PROCEED AND ENTER DENNEBOOM TAXI RANK, OFFLOAD AND LOAD ALL THE WAY.

7.1.1.6. DENNEBOOM/MAMELODI EAST TAXI RANK (Origin), MARABASTAD VIA GEZINA/SOUTPAN/CHAMBELIN (Destination) - GPTSHMATA1903A2(1001MY1001IF00052045)FROM DENNEBOOM TAXI RANK, TURN RIGHT INTO TSAMAYA ROAD, PROCEED TO STORMVOEL ROAD,PROCEED TO MICHAEL BRINK, TURN LEFT INTO CHAMBERLIAN ROAD, PROCEED TURN RIGHT INTO SOUTPAN ROAD,PROCEED TO BLOED STREET, OFFLOAD ONLY, TURN RIGHT INTO JERUSALEM STREET, PROCEED AND ENTER JERUSALEM TAXI RANK, OFFLOAD AND LOAD ALL THE WAY.

RETURN ROUTE:

FROM JERUSALEM TAXI RANK, LOAD, TURN RIGHT INTO BOOM STREET, PROCEED TO DR SALVAGE, PROCEED TO SOUTPAN ROAD, PROCEED AND TURN LEFT INTO SOUTPAN, PROCEED TO STORMVOEL, PROCEED TO MASAKHANE ROAD, PROCEED AND TURN RIGHT INTO ZASM STREET, TURN RIGHT INTO MASAKHANE STREET, PROCEED AND ENTER DENNEBOOM TAXI RANK, OFFLOAD AND LOAD ALL THE WAY

7.1.1.7. DENNEBOOM/MAMELODI EAST TAXI RANK (Origin), MARABASTAD VIA GEZINA/SOUTPAN/CHAMBELIN (Destination) - GPTSHMATA1903A3(1001MY1001IF00052051)FROM MAMELODI EAST TAXI RANK, LOAD, TURN LEFT INTO TSAMAYA ROAD, TURN RIGHT INTO CROSS ROAD, PROCEED INTO LEDWABA STREET, PROCEED INTO SIBANDA STREET, TURN RIGHT INTO TSAMAYA ROAD, PASS DENNEBOOM TAXI RANK, PROCEED TO STORMVEOL ROAD, PROCEED TO MICHAEL BRINK STREET, TURN LEFT INTO D.F. MALAN, TURN RIGHT INTO H.F VERWOED DRIVE, PROCEED AND TURN RIGHT INTO DR SALVAGE ROAD, PROCEED TURN LEFT INTO BLOED STREET, PROCEED TURN RIGHT INTO JERUSALEM STREET, PROCEED AND ENTER JERUSALEM TAXI RANK, OFFLOAD AND LOAD ALL THE WAY.

RETURN ROUTE:

FROM JERUSALEM TAXI RANK, LOAD, PROCEED TO BOOM STREET, PROCEED AND TURN LEFT INTO DR SALVAGE STREET, PROCEED AND TURN LEFT INTO VOORTREKKER ROAD, PROCEED TURN RIGHT INTO FREDERIKA STREET, PROCEED AND TURN RIGHT INTO FRATES STREET, PROCEED AND TURN LEFT INTO MICHAEL BRINK, PROCEED TO STORMVOEL ROAD, PROCEED AND TURN RIGHT INTO MASAKHANE ROAD, PROCEED INTO TSAMAYA ROAD, TURN LEFT INTO SIBANDA STREET, TURN RIGHT INTO LEDWABA STREET, PROCEED INTO CROSS ROAD, PROCEED AND TURN LEFT INTO TSAMAYA ROAD, PROCEED AND ENTER MAMELODI EAST TAXI RANK, OFFLOAD AND ALL THE WAY.

7.1.1.8. DENNEBOOM/MAMELODI EAST TAXI RANK (Origin), MARABASTAD VIA GEZINA/SOUTPAN/CHAMBELIN (Destination) - GPTSHMATA1903A4(1001MY1001IF00052052)FROM MAMELODI EAST TAXI RANK, LOAD, TURN LEFT INTO TSAMAYA ROAD, TURN RIGHT INTO CROSS ROAD, PROCEED INTO LEDWABA STREET, PROCEED INTO SIBANDA STREET, TURN RIGHT INTO TSAMAYA ROAD, PASS DENNEBOOM TAXI RANK, PROCEED TO STORMVEOL ROAD, TURN LEFT INTO SOUTPAN ROAD, PROCEED TO DR SALVAGE ROAD, PROCEED STRAIGHT INTO BLOED STREET, OFFLOAD AND LOAD, PROCEED AND TURN RIGHT INTO JERUSALEM STREET, PROCEED AND ENTER MARABASTAD MAIN TAXI RANK, OFFLOAD AND LOAD.

RETURN USING SAME ROUTE

7.1.1.9. NELLMAPIUS TAXI RANK (Origin), MARABASTAD\JERUSELEM TAXI RANK (Destination) -

GPTSHMATA1904(1000PO1001IF00052069)FROM NELLMAPIUS TOWNSHIP MAIN TAXI RANK, LOAD, PROCEED TO ALWYN STREET, TURN RIGHT INTO OLD PRETORIA STREET, TURN RIGHT INTO HANS STRYDOM, TURN RIGHT INTO N4 WEST, PROCEED TO PRETORIUS STREET, PROCEED AND TURN RIGHT INTO BOSMAN STREET, PROCEED TURN LEFT INTO BLOEDSTREET, PROCEED TURN RIGHT INTO JERUSALEM STREET, PROCEED AND ENTER JERUSALEM TAXI RANK, OFFLOAD AND LOAD.

RETURN ROUTE:

FROM JERUSALEM TAXI RANK, LOAD, PROCEED TO BOOM STREET, PROCEED AND TURN RIGHTY INTO ANDRIES STREET, PROCEED AND TUR NLEFT INTO SCHOEMAN STREET, PROCEED TO N2 EAST, PROCEED, TURN HANS STRYDOM STREET, PROCEED AND TURN LEFT INTO OLD PRETORIA ROAD, PROCEED AND TURN ALWYN STREET, PROCEED AND ENTER NELLMAPIUS TOWN, OFFLAOD AND LOAD ALL THE WAY.

7.1.1.1 NELLMAPIUS MAIN TAXI RANK (Origin), PRINSLOO TEMPORARY ALLOCATED TAXI RANK (Destination) -GPTSHMATA1905(1000PN1000LT00052070)FROM NELLMAPIUS MAIN TAXI RANK, LOAD, PROCEED TO ALWYN STREET, TURN RIGHT INTO OLD PRETORIA ROAD, PROCEED TO CHURCH STREET, PROCEED AND TUR NLEFT IJNTO PRINSLOO STREET, TURN RIGHT INTO PRETORIA STREET, PROCEED AND TURN RIGHT INTO VANDERWALT STREET, PROCEED TO BLOED TAXI RANK, OFFLOAD, PROCEED AND TURN RIGHT INTO BOOM STREET, PROCEED INTO PRINSLOO STREET, AND ENTER PRINSLOO STREET TEMPORARY RANK, OFFLOAD AND LOAD ALL THE WAY.

RETURN ROUTE:

FROM PRINSLOO STREET TEMPORARY TAXI RANK, LOAD, PROCEED AND TURN LEFT INTO CHURCH STREET, PROCEED TO OLD PRETORIA ROAD, PROCEED AND TURN LEFT INTO ALWYN STREET, AND ENTER NELLMAPIUS TAXI RANK, OFFLOAD AND LOAD ALL THE WAY.

7.1.1.1 NELLMAPIUS MAIN TAXI RANK (Origin), BOSMAN STATION TAXI RANK (Destination) -GPTSHMATA1906(1000PN10012J00052071)FROM NELLMAPIUS TAXI RANK, LOAD, PROCEED TO ALWYN STREET, TURN LEFT INTO LESEDI STREET, PROCEED TO OLD PRETORIA ROAD, TURN LEFT INTO SIMON VERMOTEN, PROCEED AND TURN RIGHT INTO N4, PROCEED TO PRETORIUS STREET, TURN LEFT INTO PAUL KRUGER STREET,TURN RIGHT INTO SCHIDING STREET,PROCEED TO BOSMAN STATION, OFFLOAD,

RETURN BY TURNING RIGHT INTO JACOB MAREE STREET, TURN RIGHT INTO SCHOEMAN STREET, BACK INTO N4 EAST, PROCEED TURN LEFT INTO SIMON VERMOTEN, PROCEED AND TURN RIGHT INTO OLD PRETORIA ROAD, PROCEED AND ENTER NELLMAPIUS TAXI RANK, OFFLOAD AND LOAD ALL THE WAY.

7.1.1.1 NELLMAPIUS MAIN TAXI RANK (Origin), PRETORIA BLOED STREET MAIN TAXI RANK (Destination) -GPTSHMATA1907(1000PN1001OL00052072)FROM NELLMIPIUS TAXI RANK, LOAD, PROCEED INTO ALWYN STREET, TURN RIGHT INTO OLD PRETORIA ROAD, PROCEED AND TURN LEFT INTO WATERMEYER ROAD, PROCEED AND TURN RIGHT INTO N4 WEST, PROCEED TO PRETORIA STREET, PROCEED AND TURN RIGHT INTO BEATRICE STREET, PROCEEDAND TURN LEFT INTO DR SALVAGE ROAD, PROCEED TO BLOED STREET, OFFLOAD AND LOAD ALL THE WAY.

RETURN ROUTE:

FROM BLOED STREET, LOAD, TURN RIGHT INTO BOOM STREET, PROCEED AND TURN RIGHT INTO PRINSLOO STREET, PROCEED AND TURN RIGHT INOT PRINSLOO STREET, PROCEED AND TURN LEFT INTO WATERMEYER ROAD, PROCEED AND TURN RIGHT INTO PRETORIA ROAD, PROCEED AND TURN LEFT INTO ALWYN STREET, PROCEED AND ENTER NELLMAPIUS TAXI RANK, OFFLOAD AND LOAD ALL THE WAY.

7.1.1.1 NELLMAPIUS MAIN TAXI RANK (Origin), PRETORIA BLOED STREET MAIN TAXI RANK (Destination) -GPTSHMATA1907A1(1000PN10010L00052073)FROM NELLMIPIUS TAXI RANK, LOAD, PROCEED ALWYN STREET, TURN RIGHT INTO OLD PRETORIA ROAD, PROCEED TRURN RIGHT INTO SILVERTON OAKLAND ROAD, PROCEED TO STORMVOEL ROAD, PROCEED TO MICHAEL BRINK ROAD, PROCEED AND TURN LEFT INTO H.F. VERWOED DRIVE, PROCEED AND TURN RIGHT INTO DOCTOR SAVAGE ROAD, PROCEDD TO BLOED STREET RANK OFFLOAD AND LOAD ALL THE WAY.

RETURN ROUTE:

FROM BLOED STREET TAXI RANK, TURN RIGHT INTO BOOM STREET, PROCEED TO DR SALVAGE ROAD, TURN LEFT INOT VOORTREKKER ROAD, PROCEED TURN RIGHT INTO FREDERIKA STREET, PROCEED AND TURN RIGHT INTO FRATES DRIVE, TURN LEFT INTO MICHAEL BRINK STREET, PROCEED TO STORMVOEL ROAD, PROCEED AND TURN RIGHT INTO SILVERTON AUCKLAND ROAD, PROCEED AND TURN RIGHT INTO PRETORIA ROAD, PROCEED AND TURN LEFT INTO ALWYN ROAD, PROCEED AND ENTER NELLMAPIUS TAXI RANK, OFFLOAD AND LOAD ALL THE WAY.

7.1.1.1 DENNEBOOM STATION MAIN TAXI RANK (Origin), BUFFERZONE/IKAGENG/PHOMOLONG/MAMELODI EXTENSION 6 TEMPORARY ALLOCATED TAXI RANK (Destination) -GPTSHMATA1908(1001MY1000GX00052074)FROM DENNEBOOM STATION MAIN TAXI RANK, LOAD, TURN RIGHT INTO TSAMAYA ROAD PROCEED INTO SERAPENG STREET, PASS MAMELODI DAY HOSPITAL PROCEED, TURN LEFT INTO MOTIMALENYORA STREET, DROP OFF AND LOAD,PROCEED AND TURN RIGHT INTO POLOMETSI STREET, DROP OFF AND LOAD,TURN RIGHT INTO MOLOKOLOKO STREET DROP OFF AND LOAD,PROCEED TURN RIGHT INTO HINTER LAND DRIVE,PROCEED AND PASS HANS STRYDOM ROAD, DROP OFF AND LOAD,PROCEED AND CHANGE INTO MOHWELERENG STREET PROCEED UP TO HANS STRYDOM ROAD DROP OFF AND LOAD.

RETURN BACK USING THE SAME ROUTES LOAD.

7.1.1.1 DENNEBOOM STATION MAIN TAXI RANK (Origin), SHELL GARAGE\PHOMOLONG\EXT 6 TEMPORARY ALLOCATED TAXI RANK (Destination) - GPTSHMATA1909(1001MY1000GX00052075)FROM DENNEBOOM STATION MAIN TAXI RANK, LOAD, TURN RIGHT INTO TSAMAYA ROAD PROCEED AND TURN RIGHT INTO HINTER LAND DRIVE PROCEED AND PASS HANS STRYDOM ROAD, DROP OFF AND LOAD,PROCEED AND CHANGE INTO MOHWELERENG STREET PROCEED UP TO HANS STRYDOM ROAD DROP OFF AND LOAD.

RETURN1:

FROM MAHWELERENG TURN LEFT INTO HANS STRYDOM ROAD, PROCEED TURN RIGHT INTO HINTER LAND DRIVE, PROCEED TURN LEFT INTO TSAMAYA ROAD PROCEED TURN LEFT INTO DENNEBOOM MAIN TAXI RANK, DROP OFF AND LOAD.

- 7.1.1.1 DENNEBOOM STATION MAIN TAXI RANK (Origin), MAHUBE\EXT10\EXT17 TEMPORARY ALLOCATED TAXI RANK (Destination) - GPTSHMATA1912(1001MY1000NP00052081)FROM DENNEBOOM STATION MAIN TAXI RANK .TURN RIGHT INTO TSAMAYA ROAD PROCEED AND TURN RIGHT INTO MALULEKE STREET, JOIN HANS STRYDOM,TURN LEFT IN TSAMAYA ROAD PROCEED AND TURN LEFT INTO DENNEBOOM STATION MAIN TAXI RANK.
- 7.1.1.1 DENNEBOOM STATION MAIN TAXI RANK (Origin), SANDS\MASEKO TEMPORARY ALLOCATED TAXI RANK (Destination) - GPTSHMATA1913(1001MY138EEQ00052086)FROM DENNEBOOM STATION MAIN TAXI RANK .TURN RIGHT INTO TSAMAYA ROAD PROCEED AND TURN LEFT INTO DR REBEIRO DRIVE, TURN RIGHT INTO SHABANGU STREET, AND PROCEED PASS MASEKO SHOPPING CENTRE, PROCEED AND JOIN TSOMO STREET, TURN LEFT INTO SIBANDA STREET, DROP OFF AND LOAD PROCEED TO WATERKLOOF STREET.THEN JOIN TSAMAYA ROAD, DROP OFF AND LOAD, THE PROCEED TO DENNEBOOM STATION MAIN TAXI RANK,

RETURN BACK USING THE SAME ROUTES.

- 7.1.1.1 DENNEBOOM STATION MAIN TAXI RANK (Origin), LION BRIDGE\MOTIMALENYORA\EXT 4 TEMPORARY ALLOCATED TAXI RANK (Destination) - GPTSHMATA1910(1001MY1001MY00052076)FROM DENNEBOOM STATION MAIN TAXI RANK .TURN RIGHT INTO TSAMAYA ROAD PROCEED AND TURN RIGHT INTO PHIRI STREET PROCEED TURN LEFT INTO HINTER LAND DRIVE PROCEED AND TURN LEFT INTO BROADWAY DRIVE ,PROCEED AND JOIN PHATUDI STREET,PROCEED TURN LEFT INTO TSAMAYA ROAD ,PROCEED NAD TURN LEFT INTO THE DENNEBOOM MAIN TAXI RANK.DROP OFF AND LOAD.
- 7.1.1.1 DENNEBOOM STATION MAIN TAXI RANK (Origin), PHASE 5\RDP\LUSAKA\EXT1\EXT 5 TEMPORARY ALLOACTED TAXI RANK (Destination) - GPTSHMATA1911(1001MY1205RN00052079)FROM DENNEBOOM STATION MAIN TAXI RANK .TURN RIGHT INTO TSAMAYA ROAD PROCEED AND TURN RIGHT INTO SHILOBANE STREET DROP OFF AND LOAD,PROCEED TURN LEFT INTO HANS STRYDOM ROAD,PROCEED AND TURN RIGHT INTO HECTOR PIETERSON DRIVE DROP OFF AND LOAD.

RETURN BACK USING THE SAME ROUTES.

7.1.1.2 DENNEBOOM STATION MAIN TAXI RANK (Origin), SANDS\KUBONE TEMPORARY ALLOCATED TAXI RANK (Destination) - GPTSHMATA1914(1001MY138AP600052094)FROM DENNEBOOM STATION MAIN TAXI RANK .TURN LEFT INTO TSAMAYA ROAD ,TURN RIGHT INTO MAKHUBELA STREET,DROP OFF AND LOAD ,JOIN KUBONE STREET,PROCEED INTO H.M PITJE STREET,TURN LEFT INTO TSOMO STREET DROP OFF AND LOAD,PROCEED TO BALEBOGENG CENTRE,DROP OFF AND LOAD.

RETURN BACK USING THE SAME ROUTES.

396 No. 40835

7.1.1.2 DENNEBOOM STATION MAIN TAXI RANK (Origin), NEW ROAD\B3 TEMPORARY ALLOCATED TAXI RANK (Destination) - GPTSHMATA1915(1001MY13743Y00052095)FROM DENNEBOOM STATION MAIN TAXI RANK LOAD, TURN LEFT INTO TSAMAYA ROAD, TURN RIGHT INTO MAKHUBELA STREET, DROP OFF AND LOAD, TURN LEFT INTO SHABANGU STREET, DROP OFF AND LOAD, TURN RIGHT INTO SIBANDA STREET, DROP OFF AND LOAD, PROCEED AND TURN RIGHT INTO MASEHLE STREET, DROP OFF AND LOAD, TURN RIGHT INTO KUBONE STREET, DROP OFF AND LOAD,

RETURN

FROM KUBONE STREET, PROCEED INTO MAKHUBELA STREET, DROP OFF AND LOAD, PROCEED AND TURN LEFT INTO TSAMAYA ROAD, DROP OFF AND LOAD, TURN RIGHT INTO DENNEBOOM STATION MAIN TAXI RANK.DROP OFF AND LOAD.

7.1.1.2 DENNEBOOM/MAMELODI EAST TAXI RANK (Origin), ONBEKEND/WELBEKEND TEMPORARY ALLOCATED TAXI RANK (Destination) - GPTSHMATA1924(1001MY1205UD00052118)FROM DENNEBOOM/MAMELODI EAST TAXI RANK LOAD, PROCEED AND JOIN MASAKHANE ROAD, PROCEED AND JOIN SIMON VER MOOTEN ROAD DROP OFF AND LOAD, PROCEED AND TURN LEFT INTO LYWOOD ROAD DROP OFF AND LOAD, PROCEED AND TURN RIGHT INTO HANS STRYDOM ROAD DROP OFF AND LOAD, PROCEED AND TURN LEFT INTO GARSFONTEIN ROAD DROP OFF AND LOAD, PROCEED AND PASS PRETORIA EAST HOSPITAL DROP OFF AND LOAD, PASS WOODLANDS BOULEVARD, MOOIKLOOF, RIETFONTIEN, GROOTFONTEIN, TIERPOORT, PROCEED AND TURN LEFT INTO R25 TO BRONKHORSPRUIT, PROCEED AND TURN LEFT INTO M6(LYNWOOD ROAD) DROP OFF AND LOAD.

RETURN BACK THE SAME ROUTE, DROP OFF AND LOAD.

7.1.1.2 DENNEBOOM/MAMELODI EAST TAXI RANK (Origin), BROOKLYN TAXI RANK (Destination) -GPTSHMATA1925(1001MY1000L300052119)FROM DENNEBOOM/MAMELODI EAST TAXI RANK LOAD, PROCEED AND JOIN MASAKHANE ROAD, PROCEED AND JOIN SIMON VER MOOTEN ROAD DROP OFF AND LOAD, PROCEED AND TURN RIGHT INTO N4, TO PRETORIA, PROCEED AND TURN LEFT INTO GORDON ROAD DROP OFF AND LOAD, PROCEED AND JOIN DUNCAN ROAD DROP OFF AND LOAD, PROCEED UPTO BROOKLYN SHOPPING CENTRE TAXI RANK DROP OFF AND LOAD.

RETURN ROUTE:

FROM BROOKLYN SHOPPING CENTRE TAXI RANK LOAD, PROCEED INTO DUNCAN STREET, PROCEED AND TURN RIGHT INTO LYNWOOD ROAD DROP OFF AND LOAD, PROCEED AND TURN LEFT INTO LYNBURN ROAD DROP OFF AND LOAD, PROCEED TURN RIGHT INTO WATER MEYER STREET DROP OFF AND LOAD, PROCEED AND JOIN WATLOO ROAD, TURN LEFT INTO ZASM ROAD, PROCEED STRAIGHT INTO DENNEBOOM/MAMELODI EAST TAXI RANK.

7.1.1.2 DENNEBOOM/MAMELODI EAST TAXI RANK (Origin), WATERKLOOF VIA HYPERAMA (INFORMALTAXI RANK) (Destination) - GPTSHMATA1917(1001MY1205O400052097)FROM DENNEBOOM/MAMELODI EAST TAXI RANK LOAD, PROCEED INTO MASAKHANE ROAD, DROP OFF AND LOAD PROCEED AND JOIN WATLOO ROAD, DROP OFF AND LOAD, PROCEED AND JOIN WATER MEYER STREET, DROP OFF AND LOAD, TURN LEFT INTO GLENWOOD ROAD, DROP OFF AND LOAD PROCEED AND TURN RIGHT INTO INGERSOL ROAD DROP OFF AND LOAD, PROCEED AND JOIN LOIS AVENUE DROP OFF AND LOAD, PROCEED STRAIGHT AND TURN RIGHT INTO HYPERAMA SHOPPING CENTRE DROP OFF AND LOAD.

RETURN BACK THE SAME ROUTE TO DENNEBOOM/ MAMELODI EAST TAXI RANK DROP OFF AND LOAD.

7.1.1.2 DENNEBOOM/MAMELODI EAST TAXI RANK (Origin), WATERKLOOF VIA LYNWOOD ROAD (BROOKLYN SHOPPING CENTRE) (Destination) - GPTSHMATA1918(1001MY1205O400052098)FROM DENNEBOOM/MAMELODI EAST TAXI RANK LOAD, PROCEED INTO MASAKHANE ROAD, PROCEED AND JOIN WATLOO ROAD, PROCEED AND JOIN WATER MEYER ROAD DROP OFF AND LOAD, PROCEED AND JOIN LYNBURG STREET DROP OFF AND LOAD, PROCEED AND TURN LEFT INTO GLENWOOD ROAD DROP OFF AND LOAD, TURN RIGHT INTO LYNWOOD ROAD DROP OFF AND LOAD, PROCEED STRAIGHT AND TURN LEFT INTO DUNCAN ROAD DROP OFF AND LOAD, TURN LEFT INTO CROWN STREET DROP OFF AND LOAD, PROCEED AND TURN RIGHT INTO BROOKLYN SHOPPING CENTRE DROP OFF AND LOAD.

RETURN BACK THE SAME ROUTE, DROP OFF AND LOAD.

7.1.1.2 DENNEBOOM/MAMELODI EAST TAXI RANK (Origin), ERASMUS KLOOF TAXI RANK (Destination) -GPTSHMATA1919(1001MY10011Q00052099)FROM DENNEBOOM/MAMELODI EAST TAXI RANK LOAD, PROCEED INTO MASAKHANE ROAD, TURN LEFT INTO SIMON VER MOOTEN ROAD DROP OFF AND LOAD, PROCEED STRAIGHT AND TURN LEFT INTO LYNWOOD ROAD DROP OFF AND LOAD, TURN RIGHT INTO HANS STRYDOM ROAD DROP OFF AND LOAD, PROCEED AND TURN LEFT INTO DELFY STREET DROP OFF AND LOAD, PROCEED AND TURN RIGHT INTO RUBEN STEIN ROAD DROP OFF AND LOAD, PROCEED STRAIGHT INTO HANS TINTO 110

ERASMUS KLOOF TAXI RANK DROP OFF AND LOAD.

RETURN BACK THE SAME ROUTE, AND DROPPING OFF AND LOAD.

7.1.1.2 DENNEBOOM/MAMELODI EAST TAXI RANK (Origin), SILVERLAKE TEMORARY ALLOCATED TAXI RANK (Destination) - GPTSHMATA1920(1001MY1000MM00052112)FROM DENNEBOOM/MAMELODI EAST TAXI RANK LOAD, PROCEED AND JOIN MASAKHANE ROAD, PROCEED AND JOIN SIMON VER MOOTEN ROAD DROP OFF AND LOAD, PROCEED AND TURN LEFT INTO LYNWOOD ROAD DROP OFF AND LOAD, PROCEED AND PASS HANSDRIJDOM ROAD, PROCEED STRAIGHT INTO SILVERLAKE TEMPORARY ALLOCATED TAXI RANK DROP OFF AND LOAD.

RETURN

FROM SILVERLAKE TEMPORARY ALLOCATED TAXI RANK LOAD, PROCEED AND JOIN LYNWOOD ROAD, PROCEED STRAIGHT AND TURN RIGHT INTO SIMON VER MOOTEN ROAD DROP OFF AND LOAD, PROCEED AND JOIN ZASAM STREET DROP OFF AND LOAD, PROCEED AND TURN RIGHT INTO MASAKHANE ROAD, PROCEED INTO DENNEBOOM/MAMELODI EAST TAXI RANK.

7.1.1.2 DENNEBOOM/MAMELODI EAST TAXI RANK (Origin), SILVERLAKE TEMORARY ALLOCATED TAXI RANK (Destination) - GPTSHMATA1920A1(1001MY1000MM00052113)FROM DENNEBOOM/MAMELODI EAST TAXI RANK LOAD, PROCEED INTO MASAKHANE ROAD, PROCEED AND JOIN SIMON VER MOOTEN ROAD DROP OFF AND LOAD, PROCEED AND TURN LEFT INTO OLD PRETORIA ROAD DROP OFF AND LOAD, PROCEED AND TURN RIGHT INTO LIBERTAS ROAD DROP OFF AND LOAD, PROCEED AND TURN LEFT INTO STELLENBERG ROAD DROP OFF AND LOAD, PROCEED AND PASS HANSDRIJDOM ROAD, PROCEED INTO TRADE CENTRE DROP OFF AND LOAD.

RETURN BACK THE SAME ROUTE, DROP OFF AND LOAD.

7.1.1.2 DENNEBOOM/MAMELODI EAST TAXI RANK (Origin), CONSTANTIA PARK TEMPORARY ALLOCATED TAXI RANK (Destination) - GPTSHMATA1921(1001MY1205OE00052114)FROM DENNEBOOM/MAMELODI EAST TAXI RANK LOAD, PROCEED AND JOIN MASAKHANE ROAD, PROCEED AND JOIN SIMON VER MOOTEN ROAD DROP OFF AND LOAD, PROCEED AND TURN RIGHT INTO LYNWOOD ROAD DROP OFF AND LOAD, PROCEED AND TURN LEFT INTO GENERAL LOUIS BOTHA AVENUE DROP OFF AND LOAD, PROCEED STRAIGHT AND TURN LEFT INTO ATTER BURY ROAD DROP OFF AND LOAD, PROCEED TURN RIGHT INTO WINDSOR DRIVE DROP OFF AND LOAD, PROCEED AND TURN RIGHT INTO JAQUELINE STREET DROP OFF AND LOAD, PROCEED TURN LEFT INTO SERENE STREET DROP OFF AND LOAD, PROCEED AND TURN LEFT INTO SERENE STREET DROP OFF AND LOAD, PROCEED AND TURN LEFT INTO ISIE SMUTS STREET DROP OFF AND LOAD, PROCEED AND TURN LEFT INTO DUVERNOY STREET DROP OFF AND LOAD, PROCEED STRAIGHT INTO CONSTANTIA PARK TEMPORARY ALLOCATED TAXI RANK DROP OFF AND LOAD.

RETURN BACK THE SAME ROUTE, DROP OFF AND LOAD.

7.1.1.3 DENNEBOOM/MAMELODI EAST TAXI RANK (Origin), ELARDUSPARK VIA MORELETA PARK TEMPORARY ALLOCATED TAXI RANK (Destination) - GPTSHMATA1922(1001MY1205MT00052115)FROM DENNEBOOM/MAMELODI EAST TAXI RANK LOAD, PROCEED AND JOIN MASAKHANE ROAD, PROCEED AND JOIN WATLOO ROAD, PROCEED AND JOIN WATER MEYER STREET DROP OFF AND LOAD, PROCEED AND TURN RIGHT INTO CUSSONIA STREET DROP OFF AND LOAD, PROCEED AND TURN LEFT INTO MEIRING NAUDE STREET DROP OFF AND LOAD, PROCEED AND CROSS LYNWOOD ROAD, PROCEED STRAIGHT INTO N1 SOUTH, PROCEED STRIAGHT AND TURN LEFT INTO DELMAS OFF RAMP, TURN RIGHT INTO ELARDUS PARK SHOPPING CENTRE DROP OFF AND LOAD.

RETURN BACK THE SAME ROUTE, DROP OFF AND LOAD.

7.1.1.3 DENNEBOOM/MAMELODI EAST TAXI RANK (Origin), WOODLOANDS/MORELETA EAST TEMPORARY ALLOCATED TAXI RANK (Destination) - GPTSHMATA1923(1001MY1205MW00052116)FROM DENNEBOOM/MAMELODI EAST TAXI RANK LOAD, PROCEED AND JOIN MASAKHANE ROAD, TURN LEFT INTO SIMON VER MOOTEN ROAD DROP OFF AND LOAD, PROCEED AND TURN LEFT INTO OLD PRETORIA ROAD DROP OFF AND LOAD, PROCEED TURN RIGHT INTO LIBERTAS ROAD DROP OFF AND LOAD, PROCEED TURN LEFT INTO STELLENBERG AVENUE DROP OFF AND LOAD, PROCEED AND TURN RIGHT INTO HANS STRYDOM ROAD DROP OFF AND LOAD, PROCEED AND TURN LEFT INTO OLYMPUS DRIVE DROP OFF AND LOAD, PROCEED AND JOIN DEVILLE BOIS MARVIL DRIVE DROP OFF AND LOAD, PROCEED AND PASS WOOD LANDS BOULEVARD AND GOLF COURT DROP OFF AND LOAD, PROCEED STRAIGHT UPTO OLIVEWOOD CENTRE DROP OFF AND LOAD, PROCEED STRAIGHT UPTO ELARDUS PARK SHOPPING CENTRE DROP OFF AND LOAD.

RETURN BACK THE SAME ROUTE, DROP OFF AND LOAD.

7.1.1.3 DENNEBOOM/MAMELODI EAST TAXI RANK (Origin), MIDRAND/ALEXANDRA/SANDTON CITY (Destination) -GPTSHMATA1927(1001MY1001KO10052121)FROM DENNEBOOM/MAMELODI EAST MAIN TAXI RANK, LOAD, PROCEED INTO MASAKHANE ROAD, PROCEED INTO WATLOO ROAD, PROCEED STRAIGHT INTO WATERMEYER ROAD, PROCEED AND TURN RIGHT INTO N4 WEST, PROCEED AND TURN LEFT N1 SOUTH, PROCEED AND PASS CENTURION, PROCEED TURN LEFT INTO OLD JOHANNESBURG ROAD, PROCEED AND TURN RIGHT INTO BRAKFONTEIN ROAD, PROCEED AND TURN LEFT INTO OLD JOHANNESBURG ROAD, PROCEED AND TURN RIGHT INTO R562 WEST, TURN LEFT INTO NOORDWYK LEYER ROAD, PLROCEED AND TURN LEFT INTO VODACOM BOULEVARD, OFFLOAD ONLY, TURN BACK INTO BOULEVARD ROAD, PROCEED AND TURN LEFT INTO NOORDWYK LEYER ROAD, PROCEED AND TURN LEFT INTO NEW ROAD AVENUE, PROCEED AND TURN RIGHT INTO OLD PRETORIA MAIN ROAD, PROCEED AND TURN LEFT INTO SUID STREET, PROCEED INTO MIDRAND TAXI RANK, OFFLOAD ONLY, TURN RIGHT INTO SUID STREET, TURN LEFT INTO OLD PRETORIA MAIN ROAD, PROCEED AND TURN RIGHT INTO ALLENDALE ROAD, TURN LEFT MI SOUTH, PROCEED AND OFFRAMP LEFT INTO WOODMEAD ROAD, PROCEED AND TURN LEFT INTO WOODMEAD DRIVE. PROCEED AND TURN RIGHT INTO PRETORIA MAIN ROAD, PROCEED AND TURN LEFT INTO WATT AVENUE, PROCEED AND TURN LEFT INTO THIRD AVENUE, PROCEED INTO ALEXANDER MAIN TAXI RANK, OFFLOAD ONLY, PROCEED AND TURN RIGHT INTO THIRD AVENUE, PROCEED AND TURN LEFT INTO OLD PRETORIA MAIN ROAD, PROCEED AND TURN RIGHT INTO M85 (ARTRIGHT DRIVE), PROCEED AND TURN LEFT INTO KATHERINE AVENUE, TURN RIGHT SANDTON CITY MAIN TAXI RANK, OFFLOAD AND LOAD.

RETURN BACK USING SAME ROUTE.

7.1.1.3 DENNEBOOM/MAMELODI EAST TAXI RANK (Origin), CENTURION TAXI RANK (Destination) -GPTSHMATA1926(1001MY1001KT00052120)FROM DENNEBOOM/MAMELODI EAST MAIN TAXI RANK, LOAD, PROCEED INTO MASAKHANE ROAD, PROCEED INTO WATLOO ROAD, PROCEED INTO WATERMEYER ROAD, PROCEED AND TURN RIGHT INTO N4 WEST, PROCEED ANDD TURN LEFT INTO N1 SOUTH, PROCEED AND OFFRAMP LEFT INTO JOHN VOSTER DRIVE, PROCEED AND TURN RIGHT INTO LENCHEN AVENUE, TURN LEFT INTO SOUTH STREET, TURN LEFT INTO CENTURION MAIN TAXI RANK, OFFLOAD AND LOAD.

RETURN TRIP.

FROM CENTURION MAIN TAXI RANK, LOAD, TURN RIGHT INTO SOUTH STREET, PROCEED AND TURN RIGHT INTO HEUEEL STREET, PROCEED AND TURN LEFT INTO JOHN VOSTER DRIVE, PROCEED AND TURN LEFT INTO N1 NORTH, PROCEED AND TURN LEFT INTO N4 EAST, PROCEED AND TURN LEFT INTO WATERMEYER ROAD, PROCEED AINTO WATLOO ROAD, TURN LEFT INTO ZASM STREET, PROCEED AND TURN RIGHT INTO MASAKHANE ROAD, PROCEED AND ENTER DENNEBOOM STATION MAIN TAXI RANK, OFFLOAD AND LOAD,

7.1.1.3 DENNEBOOM STATION MAIN TAXI RANK (Origin), EKANGALA TEMPORARY ALLOCATED TAXI RANK (Destination) - GPTSHMATA1929(1001MY1201D410052123)FROM DENNEBOOM STATION LOAD, TURN RIGHT INTO TSAMAYA ROAD, PROCEED AND TURN LEFT INTO BAVIAAN ROAD,PROCEED AND RIGHT INTO CULLINAN ROAD, PROCEED AND PASS CULLINAN SHOPPING CENTRE, PROCEED AND TURN LEFT INTO BRONKORSPRUIT ROAD, PROCEED AND TURN RIGHT INTO EKANGALA TAXI RANK, OFFLOAD AND LOAD.

RETURN SAME ROUTE

7.1.1.3 DENNEBOOM/MAMELODI EAST TAXI RANK (Origin), HAMMANSKRAAL/KOPANONG MAIN TAXI RANK (Destination) - GPTSHMATA1928(1001MY1001N100052122)FROM DENNEBOOM STATION MAIN TAXI RANK, LOAD, TURN LEFT INTO TSAMAYA ROAD, PROCEED STRAIGHT INTO STORMVOEL STREET, PROCEED AND TURN RIGHT INTO N1 NORTH, PROCEED TURN LEFT AT WALLMANSTHAL OFF RAMP, TURN RIGHT INTO R101 NORTH, PROCEED AND CROSS DOUGLAS ROAD, PROCEED AND TURN LEFT INTO HAMMANSKRAAL/KOPANONG MAIN TAXI RANK.

FROM HAMMANSKRAAL KOPANONG MAIN TAXI RANK, LOAD, TURN RIGHT INTO HERMAN STREET, TURN RIGHT INTO R101, TURN LEFT TOWARDS WALLMANSTHAL ROAD, PROCEED AND TURN RIGHT INTO N1 SOUTH, PROCEED AND TURN LEFT INTO STORMVOEL/MAMELODI OFF RAMP, PROCEED AND TURN LEFT STORMVOEL ROAD, PROCEED AND TURN RIGHT INTO MASAKHANE ROAD, TURN RIGHT INTO ZASM STREET, PROCEE INTO DENNEBOOM MAIN TAXI RANK. OFFLOAD AND LOAD

7.1.1.3 DENNEBOOM/MAMELODI EAST TAXI RANK (Origin), WONDERBOOM STATION/WONDERPARK/ROSSLYN (Destination) - GPTSHMATA1931(1001MY1000N800052124)FROM DENNEBOOM/MAMELODI EAST TAXI RANK LOAD, INTO TSAMAYA ROAD PROCEED AND JOIN STORMVOEL PROCEED TURN RIGHT INTO N1 TO PIETERSBURG PROCEED TURN LEFT INTO ZAMBESI DRIVE PROCEED PASS KOLONADE, SINOVILLE PROCEED AND TURN RIGHT INTO LAVENDER ROAD, TURN LEFT INTO ONDERSTEPOORT ROAD TURN LEFT INTO M1 TO PRETORIA PROCEED UPTO WONDERBOOM STATION DROP OFF AND LOAD, TURN RIGHT INTO RACHEL DE BEER STREET PROCEED PASS THERESA PARK DROP OFF, PROCEED ON RACHEL DE BEER, PROCEED AND JOIN BRITS ROAD, CROSS OVER (R80) MABOPANE HIGHWAY TURN RIGHT INTO HEINRICH AVENUE TURN

RIGHT INTO WONDERPARK SHOPPING CENTRE DROP OFF AND LOAD, FROM WONDERPARK SHOPPING CENTRE TURN LEFT INTO HEINRICH AVENUE TURN LEFT INTO BRITS ROAD PROCEED AND TURN LEFT INTO R80 MABOPANE HIGHWAY PROCEED UNTIL AT ROSSLYN OFF RAMP TURN LEFT INTO BRITS ROAD PROCEED AND JOIN ROSSLYN ROAD INTO ROSSLYN SHOPPING CENTRE DROP OFF AND LOAD,

RETURN BACK SAME ROUTE TO WONDERBOOM STATION, TURN RIGHT INTO ONDERSTEPOORT ROAD PROCEED AND TURN RIGHT INTO LAVENDER ROAD PROCEED AND TURN LEFT INTO ZAMBESI ROAD PROCEED, PASS SINOVILLE, PASS KOLONADE PROCEED AND TURN RIGHT INTO N1 SOUTH PROCEED AND TURN LEFT INTO STORNVOEL / MAMELODI OFF RAMP PROCEED AND TURN LEFT STORMVOEL ROAD TURN RIGHT INTO MASAKHANE ROAD TURN RIGHT INTO ZASM STREET, TURN RIGHT INTO DENNEBOOM STATION DROP OFF.

7.1.1.3 DENNEBOOM/MAMELODI EAST TAXI RANK (Origin), WONDERBOOM STATION/WONDERPARK/ROSSLYN (Destination) - GPTSHMATA1931A1(1001MY1000N900052125)FROM DENNEBOOM/MAMELODI EAST TAXI RANK LOAD, INTO TSAMAYA ROAD PROCEED AND JOIN STORMVOEL PROCEED TURN RIGHT INTO N1 TO PIETERSBURG PROCEED TURN LEFT INTO ZAMBESI DRIVE PROCEED PASS KOLONADE, SINOVILLE PROCEED AND TURN RIGHT INTO LAVENDER ROAD, TURN LEFT INTO ONDERSTEPOORT, PROCEED AND PASS AKASIA, PROCEED AND JOIN BRITS ROAD PROCEED AND JOIN ROSSELYN ROAD, PROCEED STRAIGHT INTO ROSSLYN TAXI RANK DROP OFF AND LOAD.

RETURN BACK THE SAME ROUTE. DROP OFF AND LOAD.

7.1.1.3 DENNEBOOM/MAMELODI EAST TAXI RANK (Origin), TEMBISA OAKMOOR TAXI RANK (Destination) -GPTSHMATA1932(1001MY1001MK10052126)FROM DENNEBOOM/MAMELODI EAST TAXI RANK LOAD, PROCEED AND JOIN MASAKHANE ROAD, PROCEED AND JOIN WATLOO ROAD, PROCEED AND JOIN WATER MEYER ROAD, TURN RIGHT INTO N4 WEST, PROCEED AND TURN LEFT INTO N1 SOUTH, PROCEED TURN LEFT INTO JAN SMUTS OFF RAMP (R21) PROCEED AND TURN LEFT INTO OLIFANTSFONTEIN OFF RAMP, TURN RIGHT OLD KEMPTON PARK ROAD DROP OFF, PROCEED STRAIGHT AND TURN LEFT INTO OLD KEMPTON PARK DROP OFF ROAD, TURN RIGHT INTO TEMBISA SOUTH ROAD DROP OFF, PROCEED AND TURN LEFT INTO BRIAN MAZIBUKO STREET DROP OFF, PROCEED STRAIGHT INTO TEMBISA OAKMOOR TAXI RANK DROP OFF AND LOAD.

RETURN BACK THE SAME ROUTE.

7.1.1.3 DENNEBOOM/MAMELODI EAST TAXI RANK (Origin), TEMBISA OAKMOOR TAXI RANK (Destination) -GPTSHMATA1932A1(1001MY1001MK10052127)FROM DENNEBOOM/MAMELODI EAST TAXI RANK LOAD, PROCEED AND JOIN MASAKHANE ROAD, PROCEED AND JOIN WATLOO ROAD, PROCEED AND JOIN WATER MEYER ROAD, TURN RIGHT INTO N4 WEST, PROCEED AND TURN LEFT INTO N1 SOUTH, PROCEED TURN LEFT INTO BOTHA AVENUE, DROP OFF AT IRENE STATION, PROCEED AND JOIN IRENE ROAD, PROCEED STRAIGHT UNTIL AT OLIFANTS FONTEIN ROAD DROP OFF, PROCEED AND PASS TEMBISA HOSPITAL DROP OFF, PROCEED AND JOIN BRIAN MAZIBUKO STREET, PROCEED STRAIGHT INTO TEMBISA OAKMOOR TAXI RANK DROP OFF AND LOAD.

RETURN BACK THE SAME ROUTE.

7.1.1.4 DENNEBOOM STATION MAIN TAXI RANK (Origin), NELLMAPIUS\EXT1,2,3,4 (Destination) -GPTSHMATA1916(1001MY1001PO00052312)FROM DENNEBOOM STATION MAIN TAXI RANK .TURN LEFT INTO MASAKHANE ROAD,JOIN SIMON VERMOOTEN ROAD,DROP OFF AND LOAD,TURN LEFT INTO PRETORIA ROAD,TURN LEFT INTO LOV DRIVE AVENUE INTO NELLMAPIUS. DROP OFF AND LOAD.

RETURN BACK THE SAME ROUTES.

- 7.1.1.4 DENNEBOOM/MAMELODI EAST TAXI RANK (Origin), Cullinan (Oak Ave & R513) (Destination) -GPTSH(MATA)1930(1001QA1000Q210120460)FROM DENNEBOOM/ MAMELODI EAST TAXI RANK LOAD, TURN RIGHT INTO TSAMAYA ROAD, PROCEED AND TURN LEFT INTO BAVIAAN ROAD, PROCEED AND RIGHT INTO CULLINAN ROAD, PROCEED STRAIGHT INTO CULLINAN SHOPPING CENTRE DROP OFF AND LOAD, AND RETURN BACK SAME ROUTE TO DENNEBOOM /MAMELODI EAST TAXI RANK.
- 7.1.1.4 Silverton (Old Pretoria Rd) (Origin), EASTLYN PLAZA MAIN TAXI RANK (Destination) -GPTSH(MATA)1936(1000PH1001TZ00170565)From Silverton station on Moreleta street proceed straight towards west turn right into Dykor street proceed straight, turn left into Stormvoel street proceed straight turn right into Malgas road and turn left into East Lynn taxi rank. Drop off and load all the way.
 B. From Silverton station on Moreleta street towards west proceed straight turn right into Cresswell street proceed turn

left into koedoespoort street proceed straight into Baviaanspoort road and turn left into Malgas street and turn left into East Lynn taxi tank. Drop off and load all the way.

7.1.1.4 Silverton (Old Pretoria Rd) (Origin), Silverton (Old Pretoria Rd) (Destination) -

GPTSH(MATA)1937(1000PH1000PH00170570)FROM SILVERTON RAILWAY STATION TO AROUND SILVERTON AREA

From Silverton station on Moreleta street towards west proceed straight turn left into Cresswell street proceed turn right into Pretoria Road proceed straight turn left into Cussonia street proceed straight turn left into Onida street proceed join Fakkel street proceed straight turn left into Moreleta street to Silverton station load and off load. Drop off and load all the way.

B. From Silverton station on Moreleta street toward west into Dykor street proceed straight turn left into Pretoria street proceed and turn right into Fakkel street proceed and turn left into President street proceed straight turn left into Van wyk street proceed straight turn left into Jansmyn street proceed and turn right into Fountain street proceed turn left into Moreleta street. Proceed up to Silverton station informal taxi rank, drop off and load all the way.

7.1.1.4 DENNEBOOM\MAMELODI MAIN TAXI RANK (Origin), CENTURION TAXI RANK (Destination) -GPTSH(MATA)1935(1001P91001KT00170561)ALTERNATIVE: From N1 turn left into Rigel Avenue, turn right into Rigel Avenue proceed straight and turn left into Nepture street proceed and turn left into Orion street and turn right into Muskejaad street proceed turn right into Cliff street proceed into Skilpal street proceed and turn left into Elephant street proceed and turn left into Cliff street.

Proceed and off rand into Delmas Road turn right into Hans strydom proceed and join M10 Sunderland Ridge turn left into Kruger Avenue turn right into Hofmeyer turn left into Botha Avenue proceed and turn right into M19 Cantonment Road.

Proceed and join Rabie proceed and turn left into Jean Avenue proceed and turn right into Hendrick Verwoed Avenue. Proceed and turn left into Embarkment road proceed and turn right into Gordon Hood and turn left into Heuwel Avenue proceed and turn right into Mike Crawford street proceed into Centurion taxi rank. RETURN ROUTE FROM CENTURION TO MAMELODI

Nellmapius to John Voster.

From Centurion main taxi rank proceed and turn right into South street proceed and turn right into Heuwel street proceed and turn left into John Voster proceed and turn left into Nellmapius road proceed straight pass R21 proceed and turn left into Delmas Road proceed and turn right into N1 north proceed and join N4 proceed and turn left into Water Meyer proceed and join Watloo Road proceed and turn right into Tsamaya Road, proceed and turn right into Denneboom main taxi rank.

- 7.1.1.4 DENNEBOOM STATION MAIN TAXI RANK (Origin), Gapamadi (Greater Groblersdal Rural) (Destination) -GPSTH(MATA)1934 (1001MY52096L10170534)DENNEBOOM /MAMELODI EAST TAXI RANK. GA-GAPANE MAIN TÀXI RANK FROM DENNEBOOM/MAMELODI EAST TAXI RANK, LOAD, TURN LEFT INTO TSAMAYA ROAD, PROCEED STRAIGHT AND JOIN STORMVOEL ROAD, TURN RIGHT INTO N1 NORTH, OFFRAMP INTO TZANEEN ROAD, PROCEED AND PASS PIETERSBURG, TURN RIGHT INTO SOLOMON DALE ROAD, PROCEED AND PASS MOEKETSI RAILWAY STATION, JOIN DUIWELKLOOF ROAD, TURN LEFT INTO MODJADJI DRIVE, TURN LEFT INTO GA-KGAPANE MAIN TAXI RANK. OFF-LOAD AND LOAD. RETURN BACK SAME ROUTE TO DENNEBOOM /MAMELODI EAST TAXI RANK.
- 7.1.1.4 DENNEBOOM STATION MAIN TAXI RANK (Origin), DENNILTON MAIN TAXI RANK* (Destination) -GPSTH(MATA)1933 (1001MY10020G00170533)FROM DENNEBOOM/ MAMELODI EAST TAXI RANK LOAD, TURN RIGHT INTO TSAMAYA ROAD, PROCEED AND TURN LEFT INTO BAVIAAN ROAD, PROCEED STRAIGHT AND JOIN MOLOTO , PROCEED AND PASS MOLOTO VILLAGE, PROCEED AND TURN LEFT INTO KWAMHLANGA TAXI RANK, OFF LOAD AND RETURN BACK TO MOLOTO ROAD, PROCEED AND TURN RIGHT INTO DENNILTON ROAD, PROCEED AND OFFF LOAD AT MOTHETSI SHOPPING CENTER, PHILADELPHIA HOSPITAL, TURN RIGHT INTO VERINA ROAD, TURN LEFT INTO DENNILTON TAXI RANK, OFFLOAD AND LOAD.

RETURN BACK SAME ROUTE TO DENNEBOOM /MAMELODI EAST TAXI RANK.

7.1.1.4 DENNEBOOM/MAMELODI MAIN TAXI RANK (Origin), DE LA REY (Lyttleton Manor) (Destination) -GPTSH(MATA)1938(1001P91372YD00170574)ALTERNATIVE

From Denneboom - Simon Ver Mooten turn left proceed - drop and load on corner Hans Strydom (M10) and R104 (Bronkhorstpruit) proceed straight drop and load into Mooiplaas A.H. proceed into Pienaarspoort A.H. area drop and load proceed and turn right on R515 (R25) Kempton park.

Proceed into Bapsfontein A.H. Road. Proceed drop & load in Donkerhoek A.H. area proceed drop/load in Boschkop A.H. area proceed drop/load in Kanana informal settlement area.

Proceed and turn left into R25 drop/load on Rietfontein A.H. area proceed drop/load in Dorstfontein A.H. area proceed drop/load in Vaalbank A.H. area. Proceed and turn left into Dela Ray street proceed turn right into Lamhan street informal taxi rank.

Return the same route drop off and load all the way.

RETURN ROUTE

From Onbekend informal taxi rank proceed straight on R25 Bronkhorstpruit Road proceed and pass corner M6 and R25 informal taxi rank proceed on R25 north and turn left into R515 (R25) proceed and turn left into R104 proceed and turn right into Hans Strydom proceed into Mamelodi East taxi rank drop off and load all the way.

7.1.1.4 DENNEBOOM/MAMELODI EAST TAXI RANK (Origin), SOSHANGUVE (SOSHANGUVE) (Destination) -

GPTSH(MATA)1936A(1001QA1000MW00170899)From Denneboom Taxi Rank in Mamelodi via Stormvoel Road into N1 High way join to Bakwena Platinum Road- join Mabopane High Way (R80) – join Commissioner Street- proceed and turn right into Buitekant Street – proceed and turn left into Rietgat Taxi Rank and back to Mamelodi using the same route off loading only.

From Rietgat Taxi rank in Soshanguve- turn right into Buitekant Street- proceed into Commissioner Street – join Mabopane High Way (R80) join Bakwena Platinum Road join N1 High Way into Stormvoel Road turn right into Denneboom Taxi rank off loading only and return back to Soshanguve using the same route. ALTERNATIVE ROUTE

From Denneboom Taxi Rank in Mamelodi turn left into Stormvoel road, proceed with Stormvoel road, turn right into N1 Pietersburg High Way proceed and turn left into Walmanstal R163 road proceed and turn right into Hammanskraal R101 road, turn right into Rooival R101 road proceed and turn right into Soutpans M35 road, proceed and turn left into Soshanguve road and turn right into Commissioner road proceed and turn right into Buitekant Street proceed and turn left into Rietgat Taxi Rank in Soshanguve and return using the same route(back to denneboom taxi rank) in Mamelodi.

7.1.1.4 MAMELODI EAST TEMPORARY ALLOCATED TAXI RANK (Origin), ROSSLYN MAIN TAXI RANK (Destination) -GPTSH(MATA)1931A1(10024D1001Q600170903)From Mamelodi East informal Taxi Rank join Baviaan Road proceed and turn left into Zambezi/ cullinan Road proceed, drop and load at Baviaanspoort, kameeldrift, Zambezi Shopping mall, kolonade, Sinoville proceed and turn right into Lavender road, turn left into Onderstepoort, proceed and pass Akasia proceed and join Brits Road proceed and join Rosslyn road proceed and turn left into Rosslyn Shopping Centre proceed and turn left into Rosslyn Taxi Rank drop and load all the way.

1) AOGPGP0121179 2) TEPI PAULINAH MOTSWENI 2 5305100411089	3) 14544 P O RETHABILE, MAMELODI EAST, TSHWANE, 0122 MAMELODI AMALGAMATED TAXI ASSOCIATION
4) LGPGP0174418 Transfer of OL6)	5) 1 x 15 (Seating) Gazette Number: GPGTSHW827 (07 Apr 2017)

7.1.) Proposed List of Routes

7.1.1.) Minibus taxi-type service

7.1.1.1. DENNEBOOM/MAMELODI EAST TAXI RANK (Origin), WOODLOANDS/MORELETA EAST TEMPORARY ALLOCATED TAXI RANK (Destination) - GPTSHMATA1923(1001MY1205MW00052116)FROM DENNEBOOM/MAMELODI EAST TAXI RANK LOAD, PROCEED AND JOIN MASAKHANE ROAD, TURN LEFT INTO SIMON VER MOOTEN ROAD DROP OFF AND LOAD, PROCEED AND TURN LEFT INTO OLD PRETORIA ROAD DROP OFF AND LOAD, PROCEED TURN RIGHT INTO LIBERTAS ROAD DROP OFF AND LOAD, PROCEED TURN RIGHT INTO LIBERTAS ROAD DROP OFF AND LOAD, PROCEED TURN RIGHT INTO LIBERTAS ROAD DROP OFF AND LOAD, PROCEED TURN STRYDOM ROAD DROP OFF AND LOAD, PROCEED AND TURN LEFT INTO STELLENBERG AVENUE DROP OFF AND LOAD, PROCEED AND TURN RIGHT INTO HANS STRYDOM ROAD DROP OFF AND LOAD, PROCEED AND TURN LEFT INTO OLYMPUS DRIVE DROP OFF AND LOAD, PROCEED AND JOIN DEVILLE BOIS MARVIL DRIVE DROP OFF AND LOAD, PROCEED AND PASS WOOD LANDS BOULEVARD AND GOLF COURT DROP OFF AND LOAD, PROCEED STRAIGHT UPTO OLIVEWOOD CENTRE DROP OFF AND LOAD, PROCEED STRAIGHT UPTO OLIVEWOOD CENTRE

RETURN BACK THE SAME ROUTE, DROP OFF AND LOAD.

7.1.1.2. DENNEBOOM/MAMELODI EAST TAXI RANK (Origin), ELARDUSPARK VIA MORELETA PARK TEMPORARY ALLOCATED TAXI RANK (Destination) - GPTSHMATA1922(1001MY1205MT00052115)FROM DENNEBOOM/MAMELODI EAST TAXI RANK LOAD, PROCEED AND JOIN MASAKHANE ROAD, PROCEED AND JOIN WATLOO ROAD, PROCEED AND JOIN WATER MEYER STREET DROP OFF AND LOAD, PROCEED AND TURN RIGHT INTO CUSSONIA STREET DROP OFF AND LOAD, PROCEED AND TURN LEFT INTO MEIRING NAUDE STREET DROP OFF AND LOAD, PROCEED AND CROSS LYNWOOD ROAD, PROCEED STRAIGHT INTO N1 SOUTH, PROCEED STRIAGHT AND TURN LEFT INTO DELMAS OFF RAMP, TURN RIGHT INTO ELARDUS PARK SHOPPING CENTRE DROP OFF AND LOAD.

RETURN BACK THE SAME ROUTE, DROP OFF AND LOAD.

7.1.1.3. DENNEBOOM/MAMELODI EAST TAXI RANK (Origin), SILVERLAKE TEMORARY ALLOCATED TAXI RANK (Destination) - GPTSHMATA1920A1(1001MY1000MM00052113)FROM DENNEBOOM/MAMELODI EAST TAXI RANK LOAD, PROCEED INTO MASAKHANE ROAD, PROCEED AND JOIN SIMON VER MOOTEN ROAD DROP OFF AND LOAD, PROCEED AND TURN LEFT INTO OLD PRETORIA ROAD DROP OFF AND LOAD, PROCEED AND TURN RIGHT INTO LIBERTAS ROAD DROP OFF AND LOAD, PROCEED AND TURN LEFT INTO STELLENBERG ROAD DROP OFF AND LOAD, PROCEED AND PASS HANSDRIJDOM ROAD, PROCEED INTO TRADE CENTRE DROP OFF AND LOAD.

RETURN BACK THE SAME ROUTE, DROP OFF AND LOAD.

7.1.1.4. DENNEBOOM/MAMELODI EAST TAXI RANK (Origin), CONSTANTIA PARK TEMPORARY ALLOCATED TAXI RANK

(Destination) - GPTSHMATA1921(1001MY1205OE00052114)FROM DENNEBOOM/MAMELODI EAST TAXI RANK LOAD, PROCEED AND JOIN MASAKHANE ROAD, PROCEED AND JOIN SIMON VER MOOTEN ROAD DROP OFF AND LOAD, PROCEED AND TURN RIGHT INTO LYNWOOD ROAD DROP OFF AND LOAD, PROCEED AND TURN LEFT INTO GENERAL LOUIS BOTHA AVENUE DROP OFF AND LOAD, PROCEED STRAIGHT AND TURN LEFT INTO ATTER BURY ROAD DROP OFF AND LOAD, PROCEED TURN RIGHT INTO WINDSOR DRIVE DROP OFF AND LOAD, PROCEED AND TURN RIGHT INTO JAQUELINE STREET DROP OFF AND LOAD, PROCEED TURN LEFT INTO SERENE STREET DROP OFF AND LOAD, PROCEED AND TURN LEFT DROP OFF AND LOAD, PROCEED AND TURN LEFT INTO ISIE SMUTS STREET DROP OFF AND LOAD, PROCEED AND TURN LEFT INTO DUVERNOY STREET DROP OFF AND LOAD, PROCEED STRAIGHT INTO CONSTANTIA PARK TEMPORARY ALLOCATED TAXI RANK DROP OFF AND LOAD.

RETURN BACK THE SAME ROUTE, DROP OFF AND LOAD.

7.1.1.5. DENNEBOOM/MAMELODI EAST TAXI RANK (Origin), ERASMUS KLOOF TAXI RANK (Destination) -GPTSHMATA1919(1001MY10011Q00052099)FROM DENNEBOOM/MAMELODI EAST TAXI RANK LOAD, PROCEED INTO MASAKHANE ROAD, TURN LEFT INTO SIMON VER MOOTEN ROAD DROP OFF AND LOAD, PROCEED STRAIGHT AND TURN LEFT INTO LYNWOOD ROAD DROP OFF AND LOAD, TURN RIGHT INTO HANS STRYDOM ROAD DROP OFF AND LOAD, PROCEED AND TURN LEFT INTO DELFY STREET DROP OFF AND LOAD, PROCEED AND TURN RIGHT INTO RUBEN STEIN ROAD DROP OFF AND LOAD, PROCEED STRAIGHT INTO ERASMUS KLOOF TAXI RANK DROP OFF AND LOAD.

RETURN BACK THE SAME ROUTE, AND DROPPING OFF AND LOAD.

7.1.1.6. DENNEBOOM/MAMELODI EAST TAXI RANK (Origin), SILVERLAKE TEMORARY ALLOCATED TAXI RANK (Destination) - GPTSHMATA1920(1001MY1000MM00052112)FROM DENNEBOOM/MAMELODI EAST TAXI RANK LOAD, PROCEED AND JOIN MASAKHANE ROAD, PROCEED AND JOIN SIMON VER MOOTEN ROAD DROP OFF AND LOAD, PROCEED AND TURN LEFT INTO LYNWOOD ROAD DROP OFF AND LOAD, PROCEED AND PASS HANSDRIJDOM ROAD, PROCEED STRAIGHT INTO SILVERLAKE TEMPORARY ALLOCATED TAXI RANK DROP OFF AND LOAD.

RETURN

FROM SILVERLAKE TEMPORARY ALLOCATED TAXI RANK LOAD, PROCEED AND JOIN LYNWOOD ROAD, PROCEED STRAIGHT AND TURN RIGHT INTO SIMON VER MOOTEN ROAD DROP OFF AND LOAD, PROCEED AND JOIN ZASAM STREET DROP OFF AND LOAD, PROCEED AND TURN RIGHT INTO MASAKHANE ROAD, PROCEED INTO DENNEBOOM/MAMELODI EAST TAXI RANK.

7.1.1.7. DENNEBOOM/MAMELODI EAST TAXI RANK (Origin), WATERKLOOF VIA HYPERAMA (INFORMALTAXI RANK) (Destination) - GPTSHMATA1917(1001MY1205O400052097)FROM DENNEBOOM/MAMELODI EAST TAXI RANK LOAD, PROCEED INTO MASAKHANE ROAD, DROP OFF AND LOAD PROCEED AND JOIN WATLOO ROAD, DROP OFF AND LOAD, PROCEED AND JOIN WATER MEYER STREET, DROP OFF AND LOAD, TURN LEFT INTO GLENWOOD ROAD, DROP OFF AND LOAD PROCEED AND TURN RIGHT INTO INGERSOL ROAD DROP OFF AND LOAD, PROCEED AND JOIN LOIS AVENUE DROP OFF AND LOAD, PROCEED STRAIGHT AND TURN RIGHT INTO HYPERAMA SHOPPING CENTRE DROP OFF AND LOAD.

RETURN BACK THE SAME ROUTE TO DENNEBOOM/ MAMELODI EAST TAXI RANK DROP OFF AND LOAD.

7.1.1.8. DENNEBOOM/MAMELODI EAST TAXI RANK (Origin), WATERKLOOF VIA LYNWOOD ROAD (BROOKLYN SHOPPING CENTRE) (Destination) - GPTSHMATA1918(1001MY1205O400052098)FROM DENNEBOOM/MAMELODI EAST TAXI RANK LOAD, PROCEED INTO MASAKHANE ROAD, PROCEED AND JOIN WATLOO ROAD, PROCEED AND JOIN WATER MEYER ROAD DROP OFF AND LOAD, PROCEED AND JOIN LYNBURG STREET DROP OFF AND LOAD, PROCEED AND TURN LEFT INTO GLENWOOD ROAD DROP OFF AND LOAD, TURN RIGHT INTO LYNWOOD ROAD DROP OFF AND LOAD, PROCEED STRAIGHT AND TURN LEFT INTO DUNCAN ROAD DROP OFF AND LOAD, TURN LEFT INTO CROWN STREET DROP OFF AND LOAD, PROCEED AND TURN RIGHT INTO BROOKLYN SHOPPING CENTRE DROP OFF AND LOAD.

RETURN BACK THE SAME ROUTE, DROP OFF AND LOAD.

7.1.1.9. DENNEBOOM/MAMELODI EAST TAXI RANK (Origin), BROOKLYN TAXI RANK (Destination) -GPTSHMATA1925(1001MY1000L300052119)FROM DENNEBOOM/MAMELODI EAST TAXI RANK LOAD, PROCEED AND JOIN MASAKHANE ROAD, PROCEED AND JOIN SIMON VER MOOTEN ROAD DROP OFF AND LOAD, PROCEED AND TURN RIGHT INTO N4, TO PRETORIA, PROCEED AND TURN LEFT INTO GORDON ROAD DROP OFF AND LOAD, PROCEED AND JOIN DUNCAN ROAD DROP OFF AND LOAD, PROCEED UPTO BROOKLYN SHOPPING CENTRE TAXI RANK DROP OFF AND LOAD.

RETURN ROUTE: FROM BROOKLYN SHOPPING CENTRE TAXI RANK LOAD, PROCEED INTO DUNCAN STREET, PROCEED AND

TURN RIGHT INTO LYNWOOD ROAD DROP OFF AND LOAD, PROCEED AND TURN LEFT INTO LYNBURN ROAD DROP OFF AND LOAD, PROCEED TURN RIGHT INTO WATER MEYER STREET DROP OFF AND LOAD, PROCEED AND JOIN WATLOO ROAD, TURN LEFT INTO ZASM ROAD, PROCEED STRAIGHT INTO DENNEBOOM/MAMELODI EAST TAXI RANK.

7.1.1.1 DENNEBOOM/MAMELODI EAST TAXI RANK (Origin), ONBEKEND/WELBEKEND TEMPORARY ALLOCATED TAXI RANK (Destination) - GPTSHMATA1924(1001MY1205UD00052118)FROM DENNEBOOM/MAMELODI EAST TAXI RANK LOAD, PROCEED AND JOIN MASAKHANE ROAD, PROCEED AND JOIN SIMON VER MOOTEN ROAD DROP OFF AND LOAD, PROCEED AND TURN LEFT INTO LYWOOD ROAD DROP OFF AND LOAD, PROCEED AND TURN RIGHT INTO HANS STRYDOM ROAD DROP OFF AND LOAD, PROCEED AND TURN LEFT INTO GARSFONTEIN ROAD DROP OFF AND LOAD, PROCEED AND PASS PRETORIA EAST HOSPITAL DROP OFF AND LOAD, PASS WOODLANDS BOULEVARD, MOOIKLOOF, RIETFONTIEN, GROOTFONTEIN, TIERPOORT, PROCEED AND TURN LEFT INTO R25 TO BRONKHORSPRUIT, PROCEED AND TURN LEFT INTO M6(LYNWOOD ROAD) DROP OFF AND LOAD.

RETURN BACK THE SAME ROUTE, DROP OFF AND LOAD.

7.1.1.1 DENNEBOOM STATION MAIN TAXI RANK (Origin), SANDS\KUBONE TEMPORARY ALLOCATED TAXI RANK (Destination) - GPTSHMATA1914(1001MY138AP600052094)FROM DENNEBOOM STATION MAIN TAXI RANK .TURN LEFT INTO TSAMAYA ROAD ,TURN RIGHT INTO MAKHUBELA STREET,DROP OFF AND LOAD ,JOIN KUBONE STREET,PROCEED INTO H.M PITJE STREET,TURN LEFT INTO TSOMO STREET DROP OFF AND LOAD,PROCEED TO BALEBOGENG CENTRE,DROP OFF AND LOAD.

RETURN BACK USING THE SAME ROUTES.

7.1.1.1 DENNEBOOM STATION MAIN TAXI RANK (Origin), NEW ROAD\B3 TEMPORARY ALLOCATED TAXI RANK (Destination) - GPTSHMATA1915(1001MY13743Y00052095)FROM DENNEBOOM STATION MAIN TAXI RANK LOAD, TURN LEFT INTO TSAMAYA ROAD, TURN RIGHT INTO MAKHUBELA STREET, DROP OFF AND LOAD,TURN LEFT INTO SHABANGU STREET, DROP OFF AND LOAD, TURN RIGHT INTO SIBANDA STREET, DROP OFF AND LOAD, PROCEED AND TURN RIGHT INTO MASEHLE STREET, DROP OFF AND LOAD, TURN RIGHT INTO KUBONE STREET, DROP OFF AND LOAD,

RETURN

FROM KUBONE STREET, PROCEED INTO MAKHUBELA STREET, DROP OFF AND LOAD, PROCEED AND TURN LEFT INTO TSAMAYA ROAD, DROP OFF AND LOAD, TURN RIGHT INTO DENNEBOOM STATION MAIN TAXI RANK.DROP OFF AND LOAD.

7.1.1.1 DENNEBOOM STATION MAIN TAXI RANK (Origin), SANDS\MASEKO TEMPORARY ALLOCATED TAXI RANK (Destination) - GPTSHMATA1913(1001MY138EEQ00052086)FROM DENNEBOOM STATION MAIN TAXI RANK .TURN RIGHT INTO TSAMAYA ROAD PROCEED AND TURN LEFT INTO DR REBEIRO DRIVE, TURN RIGHT INTO SHABANGU STREET, AND PROCEED PASS MASEKO SHOPPING CENTRE, PROCEED AND JOIN TSOMO STREET, TURN LEFT INTO SIBANDA STREET, DROP OFF AND LOAD PROCEED TO WATERKLOOF STREET.THEN JOIN TSAMAYA ROAD, DROP OFF AND LOAD, THE PROCEED TO DENNEBOOM STATION MAIN TAXI RANK,

RETURN BACK USING THE SAME ROUTES.

- 7.1.1.1 DENNEBOOM STATION MAIN TAXI RANK (Origin), LION BRIDGE\MOTIMALENYORA\EXT 4 TEMPORARY ALLOCATED TAXI RANK (Destination) - GPTSHMATA1910(1001MY1001MY00052076)FROM DENNEBOOM STATION MAIN TAXI RANK .TURN RIGHT INTO TSAMAYA ROAD PROCEED AND TURN RIGHT INTO PHIRI STREET PROCEED TURN LEFT INTO HINTER LAND DRIVE PROCEED AND TURN LEFT INTO BROADWAY DRIVE ,PROCEED AND JOIN PHATUDI STREET,PROCEED TURN LEFT INTO TSAMAYA ROAD ,PROCEED NAD TURN LEFT INTO THE DENNEBOOM MAIN TAXI RANK.DROP OFF AND LOAD.
- 7.1.1.1 DENNEBOOM STATION MAIN TAXI RANK (Origin), PHASE 5\RDP\LUSAKA\EXT1\EXT 5 TEMPORARY ALLOACTED TAXI RANK (Destination) - GPTSHMATA1911(1001MY1205RN00052079)FROM DENNEBOOM STATION MAIN TAXI RANK .TURN RIGHT INTO TSAMAYA ROAD PROCEED AND TURN RIGHT INTO SHILOBANE STREET DROP OFF AND LOAD,PROCEED TURN LEFT INTO HANS STRYDOM ROAD,PROCEED AND TURN RIGHT INTO HECTOR PIETERSON DRIVE DROP OFF AND LOAD.

RETURN BACK USING THE SAME ROUTES.

7.1.1.1 DENNEBOOM STATION MAIN TAXI RANK (Origin), MAHUBE\EXT10\EXT17 TEMPORARY ALLOCATED TAXI RANK 149

(Destination) - GPTSHMATA1912(1001MY1000NP00052081)FROM DENNEBOOM STATION MAIN TAXI RANK .TURN RIGHT INTO TSAMAYA ROAD PROCEED AND TURN RIGHT INTO MALULEKE STREET, JOIN HANS STRYDOM,TURN LEFT IN TSAMAYA ROAD PROCEED AND TURN LEFT INTO DENNEBOOM STATION MAIN TAXI RANK.

7.1.1.1 DENNEBOOM STATION MAIN TAXI RANK (Origin), BUFFERZONE/IKAGENG/PHOMOLONG/MAMELODI EXTENSION 6 TEMPORARY ALLOCATED TAXI RANK (Destination) -GPTSHMATA1908(1001MY1000GX00052074)FROM DENNEBOOM STATION MAIN TAXI RANK, LOAD, TURN RIGHT INTO TSAMAYA ROAD PROCEED INTO SERAPENG STREET, PASS MAMELODI DAY HOSPITAL PROCEED ,TURN LEFT INTO MOTIMALENYORA STREET, DROP OFF AND LOAD,PROCEED AND TURN RIGHT INTO POLOMETSI STREET, DROP OFF AND LOAD,TURN RIGHT INTO MOLOKOLOKO STREET DROP OFF AND LOAD ,PROCEED TURN RIGHT INTO HINTER LAND DRIVE,PROCEED AND PASS HANS STRYDOM ROAD, DROP OFF AND LOAD,PROCEED AND CHANGE INTO MOHWELERENG STREET PROCEED UP TO HANS STRYDOM ROAD DROP OFF AND LOAD.

RETURN BACK USING THE SAME ROUTES LOAD.

7.1.1.1 DENNEBOOM STATION MAIN TAXI RANK (Origin), SHELL GARAGE\PHOMOLONG\EXT 6 TEMPORARY ALLOCATED TAXI RANK (Destination) - GPTSHMATA1909(1001MY1000GX00052075)FROM DENNEBOOM STATION MAIN TAXI RANK, LOAD, TURN RIGHT INTO TSAMAYA ROAD PROCEED AND TURN RIGHT INTO HINTER LAND DRIVE PROCEED AND PASS HANS STRYDOM ROAD, DROP OFF AND LOAD,PROCEED AND CHANGE INTO MOHWELERENG STREET PROCEED UP TO HANS STRYDOM ROAD DROP OFF AND LOAD.

RETURN1:

FROM MAHWELERENG TURN LEFT INTO HANS STRYDOM ROAD, PROCEED TURN RIGHT INTO HINTER LAND DRIVE, PROCEED TURN LEFT INTO TSAMAYA ROAD PROCEED TURN LEFT INTO DENNEBOOM MAIN TAXI RANK, DROP OFF AND LOAD.

7.1.1.1 NELLMAPIUS MAIN TAXI RANK (Origin), PRETORIA BLOED STREET MAIN TAXI RANK (Destination) -GPTSHMATA1907A1(1000PN10010L00052073)FROM NELLMIPIUS TAXI RANK, LOAD, PROCEED ALWYN STREET, TURN RIGHT INTO OLD PRETORIA ROAD, PROCEED TRURN RIGHT INTO SILVERTON OAKLAND ROAD, PROCEED TO STORMVOEL ROAD, PROCEED TO MICHAEL BRINK ROAD, PROCEED AND TURN LEFT INTO H.F. VERWOED DRIVE, PROCEED AND TURN RIGHT INTO DOCTOR SAVAGE ROAD, PROCEDD TO BLOED STREET RANK OFFLOAD AND LOAD ALL THE WAY.

RETURN ROUTE:

FROM BLOED STREET TAXI RANK, TURN RIGHT INTO BOOM STREET, PROCEED TO DR SALVAGE ROAD, TURN LEFT INOT VOORTREKKER ROAD, PROCEED TURN RIGHT INTO FREDERIKA STREET, PROCEED AND TURN RIGHT INTO FRATES DRIVE, TURN LEFT INTO MICHAEL BRINK STREET, PROCEED TO STORMVOEL ROAD, PROCEED AND TURN RIGHT INTO SILVERTON AUCKLAND ROAD, PROCEED AND TURN RIGHT INTO PRETORIA ROAD, PROCEED AND TURN LEFT INTO ALWYN ROAD, PROCEED AND ENTER NELLMAPIUS TAXI RANK, OFFLOAD AND LOAD ALL THE WAY.

7.1.1.2 NELLMAPIUS MAIN TAXI RANK (Origin), PRETORIA BLOED STREET MAIN TAXI RANK (Destination) -GPTSHMATA1907(1000PN1001OL00052072)FROM NELLMIPIUS TAXI RANK, LOAD, PROCEED INTO ALWYN STREET, TURN RIGHT INTO OLD PRETORIA ROAD, PROCEED AND TURN LEFT INTO WATERMEYER ROAD, PROCEED AND TURN RIGHT INTO N4 WEST, PROCEED TO PRETORIA STREET, PROCEED AND TURN RIGHT INTO BEATRICE STREET, PROCEEDAND TURN LEFT INTO DR SALVAGE ROAD, PROCEED TO BLOED STREET, OFFLOAD AND LOAD ALL THE WAY.

RETURN ROUTE:

FROM BLOED STREET, LOAD, TURN RIGHT INTO BOOM STREET, PROCEED AND TURN RIGHT INTO PRINSLOO STREET, PROCEED AND TURN RIGHT INOT PRINSLOO STREET, PROCEED AND TURN LEFT INTO WATERMEYER ROAD, PROCEED AND TURN RIGHT INTO PRETORIA ROAD, PROCEED AND TURN LEFT INTO ALWYN STREET, PROCEED AND ENTER NELLMAPIUS TAXI RANK, OFFLOAD AND LOAD ALL THE WAY.

7.1.1.2 NELLMAPIUS MAIN TAXI RANK (Origin), BOSMAN STATION TAXI RANK (Destination) -GPTSHMATA1906(1000PN10012J00052071)FROM NELLMAPIUS TAXI RANK, LOAD, PROCEED TO ALWYN STREET, TURN LEFT INTO LESEDI STREET, PROCEED TO OLD PRETORIA ROAD, TURN LEFT INTO SIMON VERMOTEN, PROCEED AND TURN RIGHT INTO N4, PROCEED TO PRETORIUS STREET, TURN LEFT INTO PAUL KRUGER STREET,TURN RIGHT INTO SCHIDING STREET,PROCEED TO BOSMAN STATION, OFFLOAD,

RETURN BY TURNING RIGHT INTO JACOB MAREE STREET, TURN RIGHT INTO SCHOEMAN STREET, BACK INTO N4 EAST, PROCEED TURN LEFT INTO SIMON VERMOTEN, PROCEED AND TURN RIGHT INTO OLD PRETORIA ROAD, PROCEED AND ENTER NELLMAPIUS TAXI RANK, OFFLOAD AND LOAD ALL THE WAY.

7.1.1.2 NELLMAPIUS TAXI RANK (Origin), MARABASTAD\JERUSELEM TAXI RANK (Destination) -GPTSHMATA1904(1000PO1001IF00052069)FROM NELLMAPIUS TOWNSHIP MAIN TAXI RANK, LOAD, PROCEED TO ALWYN STREET, TURN RIGHT INTO OLD PRETORIA STREET, TURN RIGHT INTO HANS STRYDOM, TURN RIGHT INTO N4 WEST, PROCEED TO PRETORIUS STREET, PROCEED AND TURN RIGHT INTO BOSMAN STREET,PROCEED TURN LEFT INTO BLOEDSTREET, PROCEED TURN RIGHT INTO JERUSALEM STREET, PROCEED AND ENTER JERUSALEM TAXI RANK, OFFLOAD AND LOAD.

RETURN ROUTE:

FROM JERUSALEM TAXI RANK, LOAD, PROCEED TO BOOM STREET, PROCEED AND TURN RIGHTY INTO ANDRIES STREET, PROCEED AND TUR NLEFT INTO SCHOEMAN STREET, PROCEED TO N2 EAST, PROCEED, TURN HANS STRYDOM STREET, PROCEED AN D TURN LEFT INTO OLD PRETORIA ROAD, PROCEED AND TURN ALWYN STREET, PROCEED AND ENTER NELLMAPIUS TOWN, OFFLAOD AND LOAD ALL THE WAY.

7.1.1.2 NELLMAPIUS MAIN TAXI RANK (Origin), PRINSLOO TEMPORARY ALLOCATED TAXI RANK (Destination) -GPTSHMATA1905(1000PN1000LT00052070)FROM NELLMAPIUS MAIN TAXI RANK, LOAD, PROCEED TO ALWYN STREET, TURN RIGHT INTO OLD PRETORIA ROAD, PROCEED TO CHURCH STREET, PROCEED AND TUR NLEFT IJNTO PRINSLOO STREET, TURN RIGHT INTO PRETORIA STREET, PROCEED AND TURN RIGHT INTO VANDERWALT STREET, PROCEED TO BLOED TAXI RANK, OFFLOAD, PROCEED AND TURN RIGHT INTO BOOM STREET, PROCEED INTO PRINSLOO STREET, AND ENTER PRINSLOO STREET TEMPORARY RANK, OFFLOAD AND LOAD ALL THE WAY.

RETURN ROUTE:

FROM PRINSLOO STREET TEMPORARY TAXI RANK, LOAD, PROCEED AND TURN LEFT INTO CHURCH STREET, PROCEED TO OLD PRETORIA ROAD, PROCEED AND TURN LEFT INTO ALWYN STREET, AND ENTER NELLMAPIUS TAXI RANK, OFFLOAD AND LOAD ALL THE WAY.

7.1.1.2 DENNEBOOM/MAMELODI EAST TAXI RANK (Origin), MARABASTAD VIA GEZINA/SOUTPAN/CHAMBELIN (Destination) - GPTSHMATA1903A4(1001MY1001IF00052052)FROM MAMELODI EAST TAXI RANK, LOAD, TURN LEFT INTO TSAMAYA ROAD, TURN RIGHT INTO CROSS ROAD, PROCEED INTO LEDWABA STREET, PROCEED INTO SIBANDA STREET, TURN RIGHT INTO TSAMAYA ROAD, PASS DENNEBOOM TAXI RANK, PROCEED TO STORMVEOL ROAD, TURN LEFT INTO SOUTPAN ROAD, PROCEED TO DR SALVAGE ROAD, PROCEED STRAIGHT INTO BLOED STREET, OFFLOAD AND LOAD, PROCEED AND TURN RIGHT INTO JERUSALEM STREET, PROCEED AND ENTER MARABASTAD MAIN TAXI RANK, OFFLOAD AND LOAD.

RETURN USING SAME ROUTE

7.1.1.2 DENNEBOOM/MAMELODI EAST TAXI RANK (Origin), MARABASTAD VIA GEZINA/SOUTPAN/CHAMBELIN (Destination) - GPTSHMATA1903A3(1001MY1001IF00052051)FROM MAMELODI EAST TAXI RANK, LOAD, TURN LEFT INTO TSAMAYA ROAD, TURN RIGHT INTO CROSS ROAD, PROCEED INTO LEDWABA STREET, PROCEED INTO SIBANDA STREET, TURN RIGHT INTO TSAMAYA ROAD, PASS DENNEBOOM TAXI RANK, PROCEED TO STORMVEOL ROAD, PROCEED TO MICHAEL BRINK STREET, TURN LEFT INTO D.F. MALAN, TURN RIGHT INTO H.F VERWOED DRIVE, PROCEED AND TURN RIGHT INTO DR SALVAGE ROAD, PROCEED TURN LEFT INTO BLOED STREET, PROCEED TURN RIGHT INTO JERUSALEM STREET, PROCEED AND ENTER JERUSALEM TAXI RANK, OFFLOAD AND LOAD ALL THE WAY.

RETURN ROUTE:

FROM JERUSALEM TAXI RANK, LOAD, PROCEED TO BOOM STREET, PROCEED AND TURN LEFT INTO DR SALVAGE STREET, PROCEED AND TURN LEFT INTO VOORTREKKER ROAD, PROCEED TURN RIGHT INTO FREDERIKA STREET, PROCEED AND TURN RIGHT INTO FRATES STREET, PROCEED AND TURN LEFT INTO MICHAEL BRINK, PROCEED TO STORMVOEL ROAD, PROCEED AND TURN RIGHT INTO MASAKHANE ROAD, PROCEED INTO TSAMAYA ROAD, TURN LEFT INTO SIBANDA STREET, TURN RIGHT INTO LEDWABA STREET, PROCEED INTO CROSS ROAD, PROCEED AND TURN LEFT INTO TSAMAYA ROAD, PROCEED AND ENTER MAMELODI EAST TAXI RANK, OFFLOAD AND ALL THE WAY.

7.1.1.2 DENNEBOOM/MAMELODI EAST TAXI RANK (Origin), MARABASTAD VIA GEZINA/SOUTPAN/CHAMBELIN (Destination) - GPTSHMATA1903A2(1001MY1001IF00052045)FROM DENNEBOOM TAXI RANK, TURN RIGHT INTO TSAMAYA ROAD, PROCEED TO STORMVOEL ROAD,PROCEED TO MICHAEL BRINK, TURN LEFT INTO CHAMBERLIAN ROAD, PROCEED TURN RIGHT INTO SOUTPAN ROAD,PROCEED TO BLOED STREET, OFFLOAD ONLY, TURN RIGHT INTO JERUSALEM STREET, PROCEED AND ENTER JERUSALEM TAXI RANK, OFFLOAD AND LOAD ALL THE WAY.

RETURN ROUTE: FROM JERUSALEM TAXI RANK, LOAD, TURN RIGHT INTO BOOM STREET, PROCEED TO DR SALVAGE,

PROCEED TO SOUTPAN ROAD, PROCEED AND TURN LEFT INTO SOUTPAN, PROCEED TO STORMVOEL, PROCEED TO MASAKHANE ROAD, PROCEED AND TURN RIGHT INTO ZASM STREET, TURN RIGHT INTO MASAKHANE STREET, PROCEED AND ENTER DENNEBOOM TAXI RANK, OFFLOAD AND LOAD ALL THE WAY

7.1.1.2 DENNEBOOM/MAMELODI EAST TAXI RANK (Origin), MARABASTAD VIA GEZINA/SOUTPAN/CHAMBELIN (Destination) - GPTSHMATA1903A1(1001MY1001IF00052044)FROM DENNEBOOM TAXI RANK, LOAD, TURN LEFT INTO TSAMAYA ROAD, PROCEED TO STORMVOEL, PROCEED AND TURN LEFT INTO SOUTPAN ROAD, PROCEED TO BLOED STREET, OFFLOAD ONLY, TURN RIGHT INTO JERUSALEM STREET, PROCEED AND ENTER JERUSALEM TAXI RANK, OFFLOAD AND LOAD ALL THE WAY.

RETURN ROUTE:

FROM JERUSALEM TAXI RANK, LOAD, TURN RIGHT INTO BOOM STREET, PROCEED TO DR SALVAGE, PROCEED TO SOUTPAN ROAD, PROCEED AND TURN LEFT INTO SOUTPAN, PROCEED INTO MICHAEL BRINK, PROCEED TO STORMVOEL, PROCEED TO MASAKHANE ROAD, PROCEED AND TURN RIGHT INTO ZASM STREET, TURN RIGHT INTO MASAKHANE STREET, PROCEED AND ENTER DENNEBOOM TAXI RANK, OFFLOAD AND LOAD ALL THE WAY.

7.1.1.2 DENNEBOOM STATION MAIN TAXI RANK (Origin), BOSMAN STATION TAXI RANK (Destination) -GPTSHMATA1902(1001MY1001K100052041)FROM DENNEBOOM STATION MAIN TAXI RANK, LOAD, PROCEED STRAIGHT INTO MASAKHANE ROAD, PROCEED STRAIGHT INTO WATLOO ROAD, PROCEED STRAIGHT INTO WATERMEYER ROAD, PROCEED AND TURN RIGHT INTO N4 WEST, PROCEED STRAIGHT INTO PRETORIUS STREET, PROCEED AND TURN LEFT INTO GORDON ROAD, LOAD AND OFFLOAD, PROCEED AND TURN RIGHT INTO DUNCAN STREET, OFFLOAD ONLY, PROCEED AND TURN RIGHT INTO LYNWOOD ROAD, LOAD AND OFFLOAD, PROCEED AND TURN RIGHT INTO PARK STREET, OFFLOAD, PROCEED AND PASS LOFTUS STADIUM, PROCEED AND TURN LEFT INTO ANDRIES STREET OFFLOAD PROCEED AND TURN RIGHT INTO BOSMAN STATION MAIN TAXI RANK, LOAD AND OFFLOAD.

RETURN USING SAME ROUTE:

7.1.1.2 DENNEBOOM/MAMELODI EAST TAXI RANK (Origin), MARABASTAD VIA GEZINA/SOUTPAN/CHAMBELIN (Destination) - GPTSHMATA1903(1001MY1001IF00052042)(A) FROM DENNEBOOM TAXI RANK, LOAD, TURN LEFT INTO TSAMAYA ROAD, PROCEED TO STORMVEOL ROAD, PROCEED TO MICHAEL BRINK STREET, TURN LEFT INTO D.F. MALAN, TURN RIGHT INTO H.F VERWOED DRIVE, PROCEED AND TURN RIGHT INTO DR SALVAGE ROAD, PROCEED TURN LEFT INTO BLOED STREET, PROCEED TURN RIGHT INTO JERUSALEM STREET, PROCEED AND ENTER JERUSALEM TAXI RANK, OFFLOAD AND LOAD ALL THE WAY.

RETURN ROUTE:

FROM JERUSALEM TAXI RANK, LOAD, PROCEED TO BOOM STREET, PROCEED AND TURN LEFT INTO DR SALVAGE STREET, PROCEED AND TURN LEFT INTO VOORTREKKER ROAD, PROCEED TURN RIGHT INTO FREDERIKA STREET, PROCEED AND STURN RIGHT INTO FRATES STREET, PROCED AND TURN LEFT INTO MICHAEL BRIK, PROCEED TO STORMVOEL ROAD, PROCEED AND TURN RIGHT INTO MASAKHANE ROAD, PROCEED AND TURN RIGHT INTO ZASM STREET, TURN RIGHT INTO MASAKHANE STREET, PROCEED AND ENTER DENNEBOOM TAXI RANK, OFFLOAD AND LOAD ALL THE WAY.

7.1.1.3 DENNEBOOM STATION MAIN TAXI RANK (Origin), PRETORIA BLOED STREET MAIN TAXI RANK (Destination) -GPTSHMATA1901(1001MY1001OL00052037)FROM DENNEBOOM/MAMELODI EAST TAXI RANK, LOAD, TURN LEFT INTO TSAMAYA ROAD,PROCEED TO WATLOO ROAD, TURN RIGHT INTO OLD PRETORIA ROAD, PROCEED INTO CHURCH STREET, PROCEED AND TURN LEFT INTO PRINSLOO STREET,TURN RIGHT INTO PRETORIUS STREET, TURN RIGHT INTO VANDER WALT STREET, PROCEED AND TURN RIGHT INTO BLOED STREET TAXI RANK, OFFLOAD AND LOAD. OFFLOAD AND LOAD ALL THE WAY.

RETURN ROUTE:

FROM BLOED STREET MAIN TAXI RANK, LOAD, TURN RIGHT INTO PRINSLOO STREET, PROCEED AND TURN LEFT INTO VERMELEUN STREET, PROCEED INTO CHURCH STREET, PROCEED TO OLD PRETORIA ROAD, PROCEED AND TURN LEFT INTO WATLOO ROAD, TURN INTO ZASM STREET, TURN INTO MASAKHANE ROAD, PROCEED AND ENTER DENNEBOOM/ MAMELODI EAST TAXI RANK, OFFLOAD AND LOAD ALL THE WAY.

7.1.1.3 DENNEBOOM\MAMELODI MAIN TAXI RANK (Origin), PRETORIA CBD (Destination) -GPTSHMATA1901A1(1001MY1001OL00052038)ALTERNATIVE 1. FROM DENNEBOOM STATION MAIN TAXI RANK, PROCEED AND JOIN PRETORIUS STREET, COLBAYN, PROCEED AND TURN LEFT INTO HEMILTON ROAD, TURN RIGHT IN EASLYN STREET, PROCEED TO SUNNYSIDE, JOIN SKINNER STREET, TURN RIGHT VAN DER WALT STRET, PROCEED INTO BLOED STREET, PROCEED TO BLOED STREET MAIN TAXI RANK, OFFLOAD ONLY,

RETURN ROUTE:

FROM BLOED STREET MAIN TAXI RANK, TURN RIGHT INTO BOOM STREET, TURN RIGHT INTO PRINSLOO STREET, LOAD, PROCEED AND TURN LEFT INTO SCHOEMAN STREET, PROCEED STRAIGHT INTO N4 EAST, TURN LEFT INTO WATERMEYER STREET, PROCEED STRAIGHT INTO WATLOO ROAD, PROCEED AND TURN LEFT INTO ZASM STREET, PROCEED AND TURN RIGHT INTO MASAKHANE STREET, PROCEED AND ENTER DENNEBOOM STATION MAIN TAXI RANK. OFFLOAD AND LOAD.

7.1.1.3 DENNEBOOM\MAMELODI MAIN TAXI RANK (Origin), DE LA REY (Lyttleton Manor) (Destination) -

GPTSH(MATA)1938(1001P91372YD00170574)ALTERNATIVE

From Denneboom – Simon Ver Mooten turn left proceed – drop and load on corner Hans Strydom (M10) and R104 (Bronkhorstpruit) proceed straight drop and load into Mooiplaas A.H. proceed into Pienaarspoort A.H. area drop and load proceed and turn right on R515 (R25) Kempton park.

Proceed into Bapsfontein A.H. Road. Proceed drop & load in Donkerhoek A.H. area proceed drop/load in Boschkop A.H. area proceed drop/load in Kanana informal settlement area.

Proceed and turn left into R25 drop/load on Rietfontein A.H. area proceed drop/load in Dorstfontein A.H. area proceed drop/load in Vaalbank A.H. area. Proceed and turn left into Dela Ray street proceed turn right into Lamhan street informal taxi rank.

Return the same route drop off and load all the way.

RETURN ROUTE

From Onbekend informal taxi rank proceed straight on R25 Bronkhorstpruit Road proceed and pass corner M6 and R25 informal taxi rank proceed on R25 north and turn left into R515 (R25) proceed and turn left into R104 proceed and turn right into Hans Strydom proceed into Mamelodi East taxi rank drop off and load all the way.

7.1.1.3 MAMELODI EAST TEMPORARY ALLOCATED TAXI RANK (Origin), ROSSLYN MAIN TAXI RANK (Destination) -GPTSH(MATA)1931A1(10024D1001Q600170903)From Mamelodi East informal Taxi Rank join Baviaan Road proceed and turn left into Zambezi/ cullinan Road proceed, drop and load at Baviaanspoort, kameeldrift, Zambezi Shopping mall, kolonade, Sinoville proceed and turn right into Lavender road, turn left into Onderstepoort, proceed and pass Akasia proceed and join Brits Road proceed and join Rosslyn road proceed and turn left into Rosslyn Shopping Centre proceed and turn left into Rosslyn Taxi Rank drop and load all the way.

7.1.1.3 DENNEBOOM/MAMELODI EAST TAXI RANK (Origin), SOSHANGUVE (SOSHANGUVE) (Destination) -

GPTSH(MATA)1936A(1001QA1000MW00170899)From Denneboom Taxi Rank in Mamelodi via Stormvoel Road into N1 High way join to Bakwena Platinum Road- join Mabopane High Way (R80) – join Commissioner Street- proceed and turn right into Buitekant Street – proceed and turn left into Rietgat Taxi Rank and back to Mamelodi using the same route off loading only.

From Rietgat Taxi rank in Soshanguve- turn right into Buitekant Street- proceed into Commissioner Street – join Mabopane High Way (R80) join Bakwena Platinum Road join N1 High Way into Stormvoel Road turn right into Denneboom Taxi rank off loading only and return back to Soshanguve using the same route. ALTERNATIVE ROUTE

From Denneboom Taxi Rank in Mamelodi turn left into Stormvoel road, proceed with Stormvoel road, turn right into N1 Pietersburg High Way proceed and turn left into Walmanstal R163 road proceed and turn right into Hammanskraal R101 road, turn right into Rooival R101 road proceed and turn right into Soutpans M35 road, proceed and turn left into Soshanguve road and turn right into Commissioner road proceed and turn right into Buitekant Street proceed and turn left into Rietgat Taxi Rank in Soshanguve and return using the same route(back to denneboom taxi rank) in Mamelodi.

7.1.1.3 DENNEBOOM STATION MAIN TAXI RANK (Origin), DENNILTON MAIN TAXI RANK* (Destination) -

GPSTH(MATA)1933 (1001MY10020G00170533) FROM DENNEBOOM/ MAMELODI EAST TAXI RANK LOAD, TURN RIGHT INTO TSAMAYA ROAD, PROCEED AND TURN LEFT INTO BAVIAAN ROAD, PROCEED STRAIGHT AND JOIN MOLOTO, PROCEED AND PASS MOLOTO VILLAGE, PROCEED AND TURN LEFT INTO KWAMHLANGA TAXI RANK, OFF LOAD AND RETURN BACK TO MOLOTO ROAD, PROCEED AND TURN RIGHT INTO DENNILTON ROAD, PROCEED AND OFFF LOAD AT MOTHETSI SHOPPING CENTER, PHILADELPHIA HOSPITAL, TURN RIGHT INTO VERINA ROAD, TURN LEFT INTO DENNILTON TAXI RANK, OFFLOAD AND LOAD.

RETURN BACK SAME ROUTE TO DENNEBOOM /MAMELODI EAST TAXI RANK.

7.1.1.3 DENNEBOOM\MAMELODI MAIN TAXI RANK (Origin), CENTURION TAXI RANK (Destination) -

GPTSH(MATA)1935(1001P91001KT00170561)ALTERNATIVE: From N1 turn left into Rigel Avenue, turn right into Rigel Avenue proceed straight and turn left into Nepture street proceed and turn left into Orion street and turn right into Muskejaad street proceed turn right into Cliff street proceed into Skilpal street proceed and turn left into Elephant street proceed and turn left into Cliff street.

Proceed and off rand into Delmas Road turn right into Hans strydom proceed and join M10 Sunderland Ridge turn left into Kruger Avenue turn right into Hofmeyer turn left into Botha Avenue proceed and turn right into M19 Cantonment Road.

Proceed and join Rabie proceed and turn left into Jean Avenue proceed and turn right into Hendrick Verwoed Avenue. Proceed and turn left into Embarkment road proceed and turn right into Gordon Hood and turn left into Heuwel Avenue proceed and turn right into Mike Crawford street proceed into Centurion taxi rank.

RETURN ROUTE FROM CENTURION TO MAMELODI

Nellmapius to John Voster.

From Centurion main taxi rank proceed and turn right into South street proceed and turn right into Heuwel street proceed and turn left into John Voster proceed and turn left into Nellmapius road proceed straight pass R21 proceed and turn left into Delmas Road proceed and turn right into N1 north proceed and join N4 proceed and turn left into Water Meyer

proceed and join Watloo Road proceed and turn right into Tsamaya Road, proceed and turn right into Denneboom main taxi rank.

7.1.1.3 DENNEBOOM STATION MAIN TAXI RANK (Origin), Gapamadi (Greater Groblersdal Rural) (Destination) -GPSTH(MATA)1934 (1001MY52096L10170534)DENNEBOOM /MAMELODI EAST TAXI RANK. GA-GAPANE MAIN TAXI RANK FROM DENNEBOOM/MAMELODI EAST TAXI RANK, LOAD, TURN LEFT INTO TSAMAYA ROAD, PROCEED STRAIGHT AND JOIN STORMVOEL ROAD, TURN RIGHT INTO N1 NORTH, OFFRAMP INTO TZANEEN ROAD, PROCEED AND PASS PIETERSBURG, TURN RIGHT INTO SOLOMON DALE ROAD, PROCEED AND PASS MOEKETSI RAILWAY STATION, JOIN DUIWELKLOOF ROAD, TURN LEFT INTO MODJADJI DRIVE , TURN LEFT INTO GA-KGAPANE MAIN TAXI RANK. OFF-LOAD AND LOAD. RETURN BACK SAME ROUTE TO DENNEBOOM /MAMELODI EAST TAXI RANK.

7.1.1.3 Silverton (Old Pretoria Rd) (Origin), EASTLYN PLAZA MAIN TAXI RANK (Destination) -GPTSH(MATA)1936(1000PH1001TZ00170565)From Silverton station on Moreleta street proceed straight towards west turn right into Dykor street proceed straight, turn left into Stormvoel street proceed straight turn right into Malgas road and turn left into East Lynn taxi rank. Drop off and load all the way.
B. From Silverton station on Moreleta street towards west proceed straight turn right into Cresswell street proceed turn left into koedoespoort street proceed straight into Baviaanspoort road and turn left into Malgas street and turn left into East Lynn taxi tank. Drop off and load all the way.

7.1.1.3 Silverton (Old Pretoria Rd) (Origin), Silverton (Old Pretoria Rd) (Destination) -GPTSH(MATA)1937(1000PH1000PH00170570)FROM SILVERTON RAILWAY STATION TO AROUND SILVERTON AREA

From Silverton station on Moreleta street towards west proceed straight turn left into Cresswell street proceed turn right into Pretoria Road proceed straight turn left into Cussonia street proceed straight turn left into Onida street proceed join Fakkel street proceed straight turn left into Moreleta street to Silverton station load and off load. Drop off and load all the way.

B. From Silverton station on Moreleta street toward west into Dykor street proceed straight turn left into Pretoria street proceed and turn right into Fakkel street proceed and turn left into President street proceed straight turn left into Van wyk street proceed straight turn left into Jansmyn street proceed and turn right into Fountain street proceed turn left into Moreleta street. Proceed up to Silverton station informal taxi rank, drop off and load all the way.

- 7.1.1.4 DENNEBOOM/MAMELODI EAST TAXI RANK (Origin), Cullinan (Oak Ave & R513) (Destination) -GPTSH(MATA)1930(1001QA1000Q210120460)FROM DENNEBOOM/ MAMELODI EAST TAXI RANK LOAD, TURN RIGHT INTO TSAMAYA ROAD, PROCEED AND TURN LEFT INTO BAVIAAN ROAD, PROCEED AND RIGHT INTO CULLINAN ROAD, PROCEED STRAIGHT INTO CULLINAN SHOPPING CENTRE DROP OFF AND LOAD,AND RETURN BACK SAME ROUTE TO DENNEBOOM /MAMELODI EAST TAXI RANK.
- 7.1.1.4 DENNEBOOM STATION MAIN TAXI RANK (Origin), NELLMAPIUS\EXT1,2,3,4 (Destination) -GPTSHMATA1916(1001MY1001PO00052312)FROM DENNEBOOM STATION MAIN TAXI RANK .TURN LEFT INTO MASAKHANE ROAD,JOIN SIMON VERMOOTEN ROAD,DROP OFF AND LOAD,TURN LEFT INTO PRETORIA ROAD,TURN LEFT INTO LOV DRIVE AVENUE INTO NELLMAPIUS. DROP OFF AND LOAD.

RETURN BACK THE SAME ROUTES.

7.1.1.4 DENNEBOOM/MAMELODI EAST TAXI RANK (Origin), TEMBISA OAKMOOR TAXI RANK (Destination) -GPTSHMATA1932A1(1001MY1001MK10052127)FROM DENNEBOOM/MAMELODI EAST TAXI RANK LOAD, PROCEED AND JOIN MASAKHANE ROAD, PROCEED AND JOIN WATLOO ROAD, PROCEED AND JOIN WATER MEYER ROAD, TURN RIGHT INTO N4 WEST, PROCEED AND TURN LEFT INTO N1 SOUTH, PROCEED TURN LEFT INTO BOTHA AVENUE, DROP OFF AT IRENE STATION, PROCEED AND JOIN IRENE ROAD, PROCEED STRAIGHT UNTIL AT OLIFANTS FONTEIN ROAD DROP OFF, PROCEED AND PASS TEMBISA HOSPITAL DROP OFF, PROCEED AND JOIN BRIAN MAZIBUKO STREET, PROCEED STRAIGHT INTO TEMBISA OAKMOOR TAXI RANK DROP OFF AND LOAD.

RETURN BACK THE SAME ROUTE.

7.1.1.4 DENNEBOOM/MAMELODI EAST TAXI RANK (Origin), TEMBISA OAKMOOR TAXI RANK (Destination) -GPTSHMATA1932(1001MY1001MK10052126)FROM DENNEBOOM/MAMELODI EAST TAXI RANK LOAD, PROCEED AND JOIN MASAKHANE ROAD, PROCEED AND JOIN WATLOO ROAD, PROCEED AND JOIN WATER MEYER ROAD, TURN RIGHT INTO N4 WEST, PROCEED AND TURN LEFT INTO N1 SOUTH, PROCEED TURN LEFT INTO JAN SMUTS OFF RAMP (R21) PROCEED AND TURN LEFT INTO OLIFANTSFONTEIN OFF RAMP, TURN RIGHT OLD KEMPTON PARK ROAD DROP OFF, PROCEED STRAIGHT AND TURN LEFT INTO OLD KEMPTON PARK DROP OFF ROAD, TURN RIGHT INTO TEMBISA SOUTH ROAD DROP OFF, PROCEED AND TURN LEFT INTO BRIAN MAZIBUKO STREET DROP OFF, PROCEED STRAIGHT INTO TEMBISA OAKMOOR TAXI RANK DROP OFF AND LOAD.

RETURN BACK THE SAME ROUTE.

7.1.1.4 DENNEBOOM/MAMELODI EAST TAXI RANK (Origin), WONDERBOOM STATION/WONDERPARK/ROSSLYN (Destination) - GPTSHMATA1931(1001MY1000N800052124)FROM DENNEBOOM/MAMELODI EAST TAXI RANK LOAD, INTO TSAMAYA ROAD PROCEED AND JOIN STORMVOEL PROCEED TURN RIGHT INTO N1 TO PIETERSBURG PROCEED TURN LEFT INTO ZAMBESI DRIVE PROCEED PASS KOLONADE, SINOVILLE PROCEED AND TURN RIGHT INTO LAVENDER ROAD, TURN LEFT INTO ONDERSTEPOORT ROAD TURN LEFT INTO M1 TO PRETORIA PROCEED UPTO WONDERBOOM STATION DROP OFF AND LOAD, TURN RIGHT INTO RACHEL DE BEER STREET PROCEED PASS THERESA PARK DROP OFF, PROCEED ON RACHEL DE BEER, PROCEED AND JOIN BRITS ROAD, CROSS OVER (R80) MABOPANE HIGHWAY TURN RIGHT INTO HEINRICH AVENUE TURN RIGHT INTO WONDERPARK SHOPPING CENTRE DROP OFF AND LOAD, FROM WONDERPARK SHOPPING CENTRE TURN LEFT INTO HEINRICH AVENUE TURN LEFT INTO BRITS ROAD PROCEED AND TURN LEFT INTO R80 MABOPANE HIGHWAY PROCEED UNTIL AT ROSSLYN OFF RAMP TURN LEFT INTO BRITS ROAD PROCEED AND JOIN ROSSLYN ROAD INTO ROSSLYN SHOPPING CENTRE DROP OFF AND LOAD,

RETURN BACK SAME ROUTE TO WONDERBOOM STATION, TURN RIGHT INTO ONDERSTEPOORT ROAD PROCEED AND TURN RIGHT INTO LAVENDER ROAD PROCEED AND TURN LEFT INTO ZAMBESI ROAD PROCEED, PASS SINOVILLE, PASS KOLONADE PROCEED AND TURN RIGHT INTO N1 SOUTH PROCEED AND TURN LEFT INTO STORNVOEL / MAMELODI OFF RAMP PROCEED AND TURN LEFT STORMVOEL ROAD TURN RIGHT INTO MASAKHANE ROAD TURN RIGHT INTO ZASM STREET, TURN RIGHT INTO DENNEBOOM STATION DROP OFF.

7.1.1.4 DENNEBOOM/MAMELODI EAST TAXI RANK (Origin), WONDERBOOM STATION/WONDERPARK/ROSSLYN (Destination) - GPTSHMATA1931A1(1001MY1000N900052125)FROM DENNEBOOM/MAMELODI EAST TAXI RANK LOAD, INTO TSAMAYA ROAD PROCEED AND JOIN STORMVOEL PROCEED TURN RIGHT INTO N1 TO PIETERSBURG PROCEED TURN LEFT INTO ZAMBESI DRIVE PROCEED PASS KOLONADE, SINOVILLE PROCEED AND TURN RIGHT INTO LAVENDER ROAD, TURN LEFT INTO ONDERSTEPOORT, PROCEED AND PASS AKASIA, PROCEED AND JOIN BRITS ROAD PROCEED AND JOIN ROSSELYN ROAD, PROCEED STRAIGHT INTO ROSSLYN TAXI RANK DROP OFF AND LOAD.

RETURN BACK THE SAME ROUTE. DROP OFF AND LOAD.

7.1.1.4 DENNEBOOM/MAMELODI EAST TAXI RANK (Origin), HAMMANSKRAAL/KOPANONG MAIN TAXI RANK (Destination) - GPTSHMATA1928(1001MY1001N100052122)FROM DENNEBOOM STATION MAIN TAXI RANK, LOAD, TURN LEFT INTO TSAMAYA ROAD, PROCEED STRAIGHT INTO STORMVOEL STREET, PROCEED AND TURN RIGHT INTO N1 NORTH, PROCEED TURN LEFT AT WALLMANSTHAL OFF RAMP, TURN RIGHT INTO R101 NORTH, PROCEED AND CROSS DOUGLAS ROAD, PROCEED AND TURN LEFT INTO HAMMANSKRAAL/KOPANONG MAIN TAXI RANK.

FROM HAMMANSKRAAL KOPANONG MAIN TAXI RANK, LOAD, TURN RIGHT INTO HERMAN STREET, TURN RIGHT INTO R101, TURN LEFT TOWARDS WALLMANSTHAL ROAD, PROCEED AND TURN RIGHT INTO N1 SOUTH, PROCEED AND TURN LEFT INTO STORMVOEL/MAMELODI OFF RAMP, PROCEED AND TURN LEFT STORMVOEL ROAD, PROCEED AND TURN RIGHT INTO MASAKHANE ROAD, TURN RIGHT INTO ZASM STREET, PROCEE INTO DENNEBOOM MAIN TAXI RANK. OFFLOAD AND LOAD

7.1.1.4 DENNEBOOM STATION MAIN TAXI RANK (Origin), EKANGALA TEMPORARY ALLOCATED TAXI RANK (Destination) - GPTSHMATA1929(1001MY1201D410052123)FROM DENNEBOOM STATION LOAD, TURN RIGHT INTO TSAMAYA ROAD, PROCEED AND TURN LEFT INTO BAVIAAN ROAD,PROCEED AND RIGHT INTO CULLINAN ROAD, PROCEED AND PASS CULLINAN SHOPPING CENTRE, PROCEED AND TURN LEFT INTO BRONKORSPRUIT ROAD, PROCEED AND TURN RIGHT INTO EKANGALA TAXI RANK, OFFLOAD AND LOAD.

RETURN SAME ROUTE

7.1.1.4 DENNEBOOM/MAMELODI EAST TAXI RANK (Origin), CENTURION TAXI RANK (Destination) -GPTSHMATA1926(1001MY1001KT00052120)FROM DENNEBOOM/MAMELODI EAST MAIN TAXI RANK, LOAD, PROCEED INTO MASAKHANE ROAD, PROCEED INTO WATLOO ROAD, PROCEED INTO WATERMEYER ROAD, PROCEED AND TURN RIGHT INTO N4 WEST, PROCEED ANDD TURN LEFT INTO N1 SOUTH, PROCEED AND OFFRAMP LEFT INTO JOHN VOSTER DRIVE, PROCEED AND TURN RIGHT INTO LENCHEN AVENUE, TURN LEFT INTO SOUTH STREET, TURN LEFT INTO CENTURION MAIN TAXI RANK, OFFLOAD AND LOAD.

RETURN TRIP.

FROM CENTURION MAIN TAXI RANK, LOAD, TURN RIGHT INTO SOUTH STREET, PROCEED AND TURN RIGHT INTO HEUEEL STREET, PROCEED AND TURN LEFT INTO JOHN VOSTER DRIVE, PROCEED AND TURN LEFT INTO N1 NORTH, PROCEED AND TURN LEFT INTO N4 EAST, PROCEED AND TURN LEFT INTO WATERMEYER ROAD, PROCEED AINTO WATLOO ROAD, TURN LEFT INTO ZASM STREET, PROCEED AND TURN RIGHT INTO

MASAKHANE ROAD, PROCEED AND ENTER DENNEBOOM STATION MAIN TAXI RANK, OFFLOAD AND LOAD,

7.1.1.4 DENNEBOOM/MAMELODI EAST TAXI RANK (Origin), MIDRAND/ALEXANDRA/SANDTON CITY (Destination) GPTSHMATA1927(1001MY1001KO10052121)FROM DENNEBOOM/MAMELODI EAST MAIN TAXI RANK. LOAD. PROCEED INTO MASAKHANE ROAD, PROCEED INTO WATLOO ROAD, PROCEED STRAIGHT INTO WATERMEYER ROAD, PROCEED AND TURN RIGHT INTO N4 WEST, PROCEED AND TURN LEFT N1 SOUTH, PROCEED AND PASS CENTURION, PROCEED TURN LEFT INTO OLD JOHANNESBURG ROAD, PROCEED AND TURN RIGHT INTO BRAKFONTEIN ROAD, PROCEED AND TURN LEFT INTO OLD JOHANNESBURG ROAD, PROCEED AND TURN RIGHT INTO R562 WEST, TURN LEFT INTO NOORDWYK LEYER ROAD, PLROCEED AND TURN LEFT INTO VODACOM BOULEVARD, OFFLOAD ONLY, TURN BACK INTO BOULEVARD ROAD, PROCEED AND TURN LEFT INTO NOORDWYK LEYER ROAD, PROCEED AND TURN LEFT INTO NEW ROAD AVENUE, PROCEED AND TURN RIGHT INTO OLD PRETORIA MAIN ROAD, PROCEED AND TURN LEFT INTO SUID STREET, PROCEED INTO MIDRAND TAXI RANK, OFFLOAD ONLY, TURN RIGHT INTO SUID STREET, TURN LEFT INTO OLD PRETORIA MAIN ROAD, PROCEED AND TURN RIGHT INTO ALLENDALE ROAD, TURN LEFT MI SOUTH, PROCEED AND OFFRAMP LEFT INTO WOODMEAD ROAD, PROCEED AND TURN LEFT INTO WOODMEAD DRIVE, PROCEED AND TURN RIGHT INTO PRETORIA MAIN ROAD, PROCEED AND TURN LEFT INTO WATT AVENUE, PROCEED AND TURN LEFT INTO THIRD AVENUE, PROCEED INTO ALEXANDER MAIN TAXI RANK, OFFLOAD ONLY, PROCEED AND TURN RIGHT INTO THIRD AVENUE, PROCEED AND TURN LEFT INTO OLD PRETORIA MAIN ROAD, PROCEED AND TURN RIGHT INTO M85 (ARTRIGHT DRIVE), PROCEED AND TURN LEFT INTO KATHERINE AVENUE, TURN RIGHT SANDTON CITY MAIN TAXI RANK, OFFLOAD AND LOAD.

RETURN BACK USING SAME ROUTE.

1) AOGPGP0121179 2) TEPI PAULINAH MOTSWENI 3 5305100411089	3) 14544 P O RETHABILE, MAMELODI EAST, TSHWANE, 0122 MAMELODI AMALGAMATED TAXI ASSOCIATION
4) LGPGP01111905 Transfer of OL6)	5) 1 x 15 (Seating) Gazette Number: GPGTSHW827 (07 Apr 2017)

7.1.) Proposed List of Routes

- 7.1.1.) Minibus taxi-type service
- 7.1.1.1. DENNEBOOM\MAMELODI MAIN TAXI RANK (Origin), PRETORIA CBD (Destination) -GPTSHMATA1901A1(1001MY1001OL00052038)ALTERNATIVE 1. FROM DENNEBOOM STATION MAIN TAXI RANK, PROCEED AND JOIN PRETORIUS STREET, COLBAYN, PROCEED AND TURN LEFT INTO HEMILTON ROAD, TURN RIGHT IN EASLYN STREET, PROCEED TO SUNNYSIDE, JOIN SKINNER STREET, TURN RIGHT VAN DER WALT STRET, PROCEED INTO BLOED STREET, PROCEED TO BLOED STREET MAIN TAXI RANK, OFFLOAD ONLY,

RETURN ROUTE:

FROM BLOED STREET MAIN TAXI RANK, TURN RIGHT INTO BOOM STREET, TURN RIGHT INTO PRINSLOO STREET, LOAD, PROCEED AND TURN LEFT INTO SCHOEMAN STREET, PROCEED STRAIGHT INTO N4 EAST, TURN LEFT INTO WATERMEYER STREET, PROCEED STRAIGHT INTO WATLOO ROAD, PROCEED AND TURN LEFT INTO ZASM STREET, PROCEED AND TURN RIGHT INTO MASAKHANE STREET, PROCEED AND ENTER DENNEBOOM STATION MAIN TAXI RANK. OFFLOAD AND LOAD.

7.1.1.2. DENNEBOOM STATION MAIN TAXI RANK (Origin), PRETORIA BLOED STREET MAIN TAXI RANK (Destination) -GPTSHMATA1901(1001MY1001OL00052037)FROM DENNEBOOM/MAMELODI EAST TAXI RANK, LOAD, TURN LEFT INTO TSAMAYA ROAD,PROCEED TO WATLOO ROAD, TURN RIGHT INTO OLD PRETORIA ROAD, PROCEED INTO CHURCH STREET, PROCEED AND TURN LEFT INTO PRINSLOO STREET,TURN RIGHT INTO PRETORIUS STREET, TURN RIGHT INTO VANDER WALT STREET, PROCEED AND TURN RIGHT INTO BLOED STREET TAXI RANK, OFFLOAD AND LOAD. OFFLOAD AND LOAD ALL THE WAY.

RETURN ROUTE:

FROM BLOED STREET MAIN TAXI RANK, LOAD, TURN RIGHT INTO PRINSLOO STREET, PROCEED AND TURN LEFT INTO VERMELEUN STREET, PROCEED INTO CHURCH STREET, PROCEED TO OLD PRETORIA ROAD, PROCEED AND TURN LEFT INTO WATLOO ROAD, TURN INTO ZASM STREET, TURN INTO MASAKHANE ROAD, PROCEED AND ENTER DENNEBOOM/ MAMELODI EAST TAXI RANK, OFFLOAD AND LOAD ALL THE WAY.

7.1.1.3. DENNEBOOM/MAMELODI EAST TAXI RANK (Origin), MARABASTAD VIA GEZINA/SOUTPAN/CHAMBELIN (Destination) - GPTSHMATA1903(1001MY1001IF00052042)(A) FROM DENNEBOOM TAXI RANK, LOAD, TURN LEFT INTO TSAMAYA ROAD, PROCEED TO STORMVEOL ROAD, PROCEED TO MICHAEL BRINK STREET, TURN LEFT INTO D.F. MALAN, TURN RIGHT INTO H.F VERWOED

DRIVE, PROCEED AND TURN RIGHT INTO DR SALVAGE ROAD, PROCEED TURN LEFT INTO BLOED STREET, PROCEED TURN RIGHT INTO JERUSALEM STREET, PROCEED AND ENTER JERUSALEM TAXI RANK, OFFLOAD AND LOAD ALL THE WAY.

RETURN ROUTE:

FROM JERUSALEM TAXI RANK, LOAD, PROCEED TO BOOM STREET, PROCEED AND TURN LEFT INTO DR SALVAGE STREET, PROCEED AND TURN LEFT INTO VOORTREKKER ROAD, PROCEED TURN RIGHT INTO FREDERIKA STREET, PROCEED AND STURN RIGHT INTO FRATES STREET, PROCED AND TURN LEFT INTO MICHAEL BRIK, PROCEED TO STORMVOEL ROAD, PROCEED AND TURN RIGHT INTO MASAKHANE ROAD, PROCEED AND TURN RIGHT INTO ZASM STREET, TURN RIGHT INTO MASAKHANE STREET, PROCEED AND ENTER DENNEBOOM TAXI RANK, OFFLOAD AND LOAD ALL THE WAY.

7.1.1.4. DENNEBOOM STATION MAIN TAXI RANK (Origin), BOSMAN STATION TAXI RANK (Destination) -GPTSHMATA1902(1001MY1001K100052041)FROM DENNEBOOM STATION MAIN TAXI RANK, LOAD, PROCEED STRAIGHT INTO MASAKHANE ROAD, PROCEED STRAIGHT INTO WATLOO ROAD, PROCEED STRAIGHT INTO WATERMEYER ROAD, PROCEED AND TURN RIGHT INTO N4 WEST, PROCEED STRAIGHT INTO PRETORIUS STREET, PROCEED AND TURN LEFT INTO GORDON ROAD, LOAD AND OFFLOAD, PROCEED AND TURN RIGHT INTO DUNCAN STREET, OFFLOAD ONLY, PROCEED AND TURN RIGHT INTO LYNWOOD ROAD, LOAD AND OFFLOAD, PROCEED AND TURN RIGHT INTO PARK STREET, OFFLOAD, PROCEED AND PASS LOFTUS STADIUM, PROCEED AND TURN LEFT INTO ANDRIES STREET OFFLOAD PROCEED AND TURN RIGHT INTO BOSMAN STATION MAIN TAXI RANK, LOAD AND OFFLOAD.

RETURN USING SAME ROUTE:

7.1.1.5. DENNEBOOM/MAMELODI EAST TAXI RANK (Origin), MARABASTAD VIA GEZINA/SOUTPAN/CHAMBELIN (Destination) - GPTSHMATA1903A1(1001MY1001IF00052044)FROM DENNEBOOM TAXI RANK, LOAD, TURN LEFT INTO TSAMAYA ROAD, PROCEED TO STORMVOEL, PROCEED AND TURN LEFT INTO SOUTPAN ROAD, PROCEED TO BLOED STREET, OFFLOAD ONLY, TURN RIGHT INTO JERUSALEM STREET, PROCEED AND ENTER JERUSALEM TAXI RANK, OFFLOAD AND LOAD ALL THE WAY.

RETURN ROUTE:

FROM JERUSALEM TAXI RANK, LOAD, TURN RIGHT INTO BOOM STREET, PROCEED TO DR SALVAGE, PROCEED TO SOUTPAN ROAD, PROCEED AND TURN LEFT INTO SOUTPAN, PROCEED INTO MICHAEL BRINK, PROCEED TO STORMVOEL, PROCEED TO MASAKHANE ROAD, PROCEED AND TURN RIGHT INTO ZASM STREET, TURN RIGHT INTO MASAKHANE STREET, PROCEED AND ENTER DENNEBOOM TAXI RANK, OFFLOAD AND LOAD ALL THE WAY.

7.1.1.6. DENNEBOOM/MAMELODI EAST TAXI RANK (Origin), MARABASTAD VIA GEZINA/SOUTPAN/CHAMBELIN (Destination) - GPTSHMATA1903A2(1001MY1001IF00052045)FROM DENNEBOOM TAXI RANK, TURN RIGHT INTO TSAMAYA ROAD, PROCEED TO STORMVOEL ROAD,PROCEED TO MICHAEL BRINK, TURN LEFT INTO CHAMBERLIAN ROAD, PROCEED TURN RIGHT INTO SOUTPAN ROAD,PROCEED TO BLOED STREET, OFFLOAD ONLY, TURN RIGHT INTO JERUSALEM STREET, PROCEED AND ENTER JERUSALEM TAXI RANK, OFFLOAD AND LOAD ALL THE WAY.

RETURN ROUTE:

FROM JERUSALEM TAXI RANK, LOAD, TURN RIGHT INTO BOOM STREET, PROCEED TO DR SALVAGE, PROCEED TO SOUTPAN ROAD, PROCEED AND TURN LEFT INTO SOUTPAN, PROCEED TO STORMVOEL, PROCEED TO MASAKHANE ROAD, PROCEED AND TURN RIGHT INTO ZASM STREET, TURN RIGHT INTO MASAKHANE STREET, PROCEED AND ENTER DENNEBOOM TAXI RANK, OFFLOAD AND LOAD ALL THE WAY

7.1.1.7. DENNEBOOM/MAMELODI EAST TAXI RANK (Origin), MARABASTAD VIA GEZINA/SOUTPAN/CHAMBELIN (Destination) - GPTSHMATA1903A3(1001MY1001IF00052051)FROM MAMELODI EAST TAXI RANK, LOAD, TURN LEFT INTO TSAMAYA ROAD, TURN RIGHT INTO CROSS ROAD, PROCEED INTO LEDWABA STREET, PROCEED INTO SIBANDA STREET, TURN RIGHT INTO TSAMAYA ROAD, PASS DENNEBOOM TAXI RANK, PROCEED TO STORMVEOL ROAD, PROCEED TO MICHAEL BRINK STREET, TURN LEFT INTO D.F. MALAN, TURN RIGHT INTO H.F VERWOED DRIVE, PROCEED AND TURN RIGHT INTO DR SALVAGE ROAD, PROCEED TURN LEFT INTO BLOED STREET, PROCEED TURN RIGHT INTO JERUSALEM STREET, PROCEED AND ENTER JERUSALEM TAXI RANK, OFFLOAD AND LOAD ALL THE WAY.

RETURN ROUTE:

FROM JERUSALEM TAXI RANK, LOAD, PROCEED TO BOOM STREET, PROCEED AND TURN LEFT INTO DR SALVAGE STREET, PROCEED AND TURN LEFT INTO VOORTREKKER ROAD, PROCEED TURN RIGHT INTO FREDERIKA STREET, PROCEED AND TURN RIGHT INTO FRATES STREET, PROCEED AND TURN LEFT INTO MICHAEL BRINK, PROCEED TO STORMVOEL ROAD, PROCEED AND TURN RIGHT INTO MASAKHANE ROAD, PROCEED INTO TSAMAYA ROAD, TURN LEFT INTO SIBANDA STREET, TURN RIGHT INTO LEDWABA STREET, PROCEED INTO CROSS ROAD, PROCEED AND TURN LEFT INTO TSAMAYA ROAD, PROCEED AND ENTER

MAMELODI EAST TAXI RANK, OFFLOAD AND ALL THE WAY.

7.1.1.8. DENNEBOOM/MAMELODI EAST TAXI RANK (Origin), MARABASTAD VIA GEZINA/SOUTPAN/CHAMBELIN (Destination) - GPTSHMATA1903A4(1001MY1001IF00052052)FROM MAMELODI EAST TAXI RANK, LOAD, TURN LEFT INTO TSAMAYA ROAD, TURN RIGHT INTO CROSS ROAD, PROCEED INTO LEDWABA STREET, PROCEED INTO SIBANDA STREET, TURN RIGHT INTO TSAMAYA ROAD, PASS DENNEBOOM TAXI RANK, PROCEED TO STORMVEOL ROAD, TURN LEFT INTO SOUTPAN ROAD, PROCEED TO DR SALVAGE ROAD, PROCEED STRAIGHT INTO BLOED STREET, OFFLOAD AND LOAD, PROCEED AND TURN RIGHT INTO JERUSALEM STREET, PROCEED AND ENTER MARABASTAD MAIN TAXI RANK, OFFLOAD AND LOAD.

RETURN USING SAME ROUTE

7.1.1.9. NELLMAPIUS MAIN TAXI RANK (Origin), PRINSLOO TEMPORARY ALLOCATED TAXI RANK (Destination) -GPTSHMATA1905(1000PN1000LT00052070)FROM NELLMAPIUS MAIN TAXI RANK, LOAD, PROCEED TO ALWYN STREET, TURN RIGHT INTO OLD PRETORIA ROAD, PROCEED TO CHURCH STREET, PROCEED AND TUR NLEFT IJNTO PRINSLOO STREET, TURN RIGHT INTO PRETORIA STREET, PROCEED AND TURN RIGHT INTO VANDERWALT STREET, PROCEED TO BLOED TAXI RANK, OFFLOAD, PROCEED AND TURN RIGHT INTO BOOM STREET, PROCEED INTO PRINSLOO STREET, AND ENTER PRINSLOO STREET TEMPORARY RANK, OFFLOAD AND LOAD ALL THE WAY.

RETURN ROUTE:

FROM PRINSLOO STREET TEMPORARY TAXI RANK, LOAD, PROCEED AND TURN LEFT INTO CHURCH STREET, PROCEED TO OLD PRETORIA ROAD, PROCEED AND TURN LEFT INTO ALWYN STREET, AND ENTER NELLMAPIUS TAXI RANK, OFFLOAD AND LOAD ALL THE WAY.

7.1.1.1 NELLMAPIUS TAXI RANK (Origin), MARABASTAD\JERUSELEM TAXI RANK (Destination) -GPTSHMATA1904(1000PO1001IF00052069)FROM NELLMAPIUS TOWNSHIP MAIN TAXI RANK, LOAD, PROCEED TO ALWYN STREET, TURN RIGHT INTO OLD PRETORIA STREET,TURN RIGHT INTO HANS STRYDOM, TURN RIGHT INTO N4 WEST,PROCEED TO PRETORIUS STREET, PROCEED AND TURN RIGHT INTO BOSMAN STREET,PROCEED TURN LEFT INTO BLOEDSTREET, PROCEED TURN RIGHT INTO JERUSALEM STREET, PROCEED AND ENTER JERUSALEM TAXI RANK, OFFLOAD AND LOAD.

RETURN ROUTE:

FROM JERUSALEM TAXI RANK, LOAD, PROCEED TO BOOM STREET, PROCEED AND TURN RIGHTY INTO ANDRIES STREET, PROCEED AND TUR NLEFT INTO SCHOEMAN STREET, PROCEED TO N2 EAST, PROCEED, TURN HANS STRYDOM STREET, PROCEED AN D TURN LEFT INTO OLD PRETORIA ROAD, PROCEED AND TURN ALWYN STREET, PROCEED AND ENTER NELLMAPIUS TOWN, OFFLAOD AND LOAD ALL THE WAY.

7.1.1.1 NELLMAPIUS MAIN TAXI RANK (Origin), BOSMAN STATION TAXI RANK (Destination) -GPTSHMATA1906(1000PN10012J00052071)FROM NELLMAPIUS TAXI RANK, LOAD, PROCEED TO ALWYN STREET, TURN LEFT INTO LESEDI STREET, PROCEED TO OLD PRETORIA ROAD, TURN LEFT INTO SIMON VERMOTEN, PROCEED AND TURN RIGHT INTO N4, PROCEED TO PRETORIUS STREET, TURN LEFT INTO PAUL KRUGER STREET,TURN RIGHT INTO SCHIDING STREET,PROCEED TO BOSMAN STATION, OFFLOAD,

RETURN BY TURNING RIGHT INTO JACOB MAREE STREET, TURN RIGHT INTO SCHOEMAN STREET, BACK INTO N4 EAST, PROCEED TURN LEFT INTO SIMON VERMOTEN, PROCEED AND TURN RIGHT INTO OLD PRETORIA ROAD, PROCEED AND ENTER NELLMAPIUS TAXI RANK, OFFLOAD AND LOAD ALL THE WAY.

7.1.1.1 NELLMAPIUS MAIN TAXI RANK (Origin), PRETORIA BLOED STREET MAIN TAXI RANK (Destination) -GPTSHMATA1907(1000PN1001OL00052072)FROM NELLMIPIUS TAXI RANK, LOAD, PROCEED INTO ALWYN STREET, TURN RIGHT INTO OLD PRETORIA ROAD, PROCEED AND TURN LEFT INTO WATERMEYER ROAD, PROCEED AND TURN RIGHT INTO N4 WEST, PROCEED TO PRETORIA STREET, PROCEED AND TURN RIGHT INTO BEATRICE STREET, PROCEEDAND TURN LEFT INTO DR SALVAGE ROAD, PROCEED TO BLOED STREET, OFFLOAD AND LOAD ALL THE WAY.

RETURN ROUTE:

FROM BLOED STREET, LOAD, TURN RIGHT INTO BOOM STREET, PROCEED AND TURN RIGHT INTO PRINSLOO STREET, PROCEED AND TURN RIGHT INOT PRINSLOO STREET, PROCEED AND TURN LEFT INTO WATERMEYER ROAD, PROCEED AND TURN RIGHT INTO PRETORIA ROAD, PROCEED AND TURN LEFT INTO ALWYN STREET, PROCEED AND ENTER NELLMAPIUS TAXI RANK, OFFLOAD AND LOAD ALL THE WAY.

7.1.1.1 DENNEBOOM STATION MAIN TAXI RANK (Origin), BUFFERZONE/IKAGENG/PHOMOLONG/MAMELODI EXTENSION 6 TEMPORARY ALLOCATED TAXI RANK (Destination) -GPTSHMATA1908(1001MY1000GX00052074)FROM DENNEBOOM STATION MAIN TAXI RANK, LOAD, TURN RIGHT

INTO TSAMAYA ROAD PROCEED INTO SERAPENG STREET, PASS MAMELODI DAY HOSPITAL PROCEED ,TURN LEFT INTO MOTIMALENYORA STREET, DROP OFF AND LOAD,PROCEED AND TURN RIGHT INTO POLOMETSI STREET, DROP OFF AND LOAD,TURN RIGHT INTO MOLOKOLOKO STREET DROP OFF AND LOAD ,PROCEED TURN RIGHT INTO HINTER LAND DRIVE,PROCEED AND PASS HANS STRYDOM ROAD, DROP OFF AND LOAD,PROCEED AND CHANGE INTO MOHWELERENG STREET PROCEED UP TO HANS STRYDOM ROAD DROP OFF AND LOAD.

RETURN BACK USING THE SAME ROUTES LOAD.

7.1.1.1 DENNEBOOM STATION MAIN TAXI RANK (Origin), SHELL GARAGE\PHOMOLONG\EXT 6 TEMPORARY ALLOCATED TAXI RANK (Destination) - GPTSHMATA1909(1001MY1000GX00052075)FROM DENNEBOOM STATION MAIN TAXI RANK, LOAD, TURN RIGHT INTO TSAMAYA ROAD PROCEED AND TURN RIGHT INTO HINTER LAND DRIVE PROCEED AND PASS HANS STRYDOM ROAD, DROP OFF AND LOAD,PROCEED AND CHANGE INTO MOHWELERENG STREET PROCEED UP TO HANS STRYDOM ROAD DROP OFF AND LOAD.

RETURN1:

FROM MAHWELERENG TURN LEFT INTO HANS STRYDOM ROAD, PROCEED TURN RIGHT INTO HINTER LAND DRIVE, PROCEED TURN LEFT INTO TSAMAYA ROAD PROCEED TURN LEFT INTO DENNEBOOM MAIN TAXI RANK, DROP OFF AND LOAD.

- 7.1.1.1 DENNEBOOM STATION MAIN TAXI RANK (Origin), MAHUBE\EXT10\EXT17 TEMPORARY ALLOCATED TAXI RANK (Destination) - GPTSHMATA1912(1001MY1000NP00052081)FROM DENNEBOOM STATION MAIN TAXI RANK .TURN RIGHT INTO TSAMAYA ROAD PROCEED AND TURN RIGHT INTO MALULEKE STREET, JOIN HANS STRYDOM,TURN LEFT IN TSAMAYA ROAD PROCEED AND TURN LEFT INTO DENNEBOOM STATION MAIN TAXI RANK.
- 7.1.1.1 DENNEBOOM STATION MAIN TAXI RANK (Origin), SANDS\MASEKO TEMPORARY ALLOCATED TAXI RANK (Destination) - GPTSHMATA1913(1001MY138EEQ00052086)FROM DENNEBOOM STATION MAIN TAXI RANK .TURN RIGHT INTO TSAMAYA ROAD PROCEED AND TURN LEFT INTO DR REBEIRO DRIVE, TURN RIGHT INTO SHABANGU STREET, AND PROCEED PASS MASEKO SHOPPING CENTRE, PROCEED AND JOIN TSOMO STREET, TURN LEFT INTO SIBANDA STREET, DROP OFF AND LOAD PROCEED TO WATERKLOOF STREET.THEN JOIN TSAMAYA ROAD, DROP OFF AND LOAD, THE PROCEED TO DENNEBOOM STATION MAIN TAXI RANK,

RETURN BACK USING THE SAME ROUTES.

- 7.1.1.1 DENNEBOOM STATION MAIN TAXI RANK (Origin), LION BRIDGE\MOTIMALENYORA\EXT 4 TEMPORARY ALLOCATED TAXI RANK (Destination) - GPTSHMATA1910(1001MY1001MY00052076)FROM DENNEBOOM STATION MAIN TAXI RANK .TURN RIGHT INTO TSAMAYA ROAD PROCEED AND TURN RIGHT INTO PHIRI STREET PROCEED TURN LEFT INTO HINTER LAND DRIVE PROCEED AND TURN LEFT INTO BROADWAY DRIVE ,PROCEED AND JOIN PHATUDI STREET,PROCEED TURN LEFT INTO TSAMAYA ROAD ,PROCEED NAD TURN LEFT INTO THE DENNEBOOM MAIN TAXI RANK.DROP OFF AND LOAD.
- 7.1.1.1 DENNEBOOM STATION MAIN TAXI RANK (Origin), PHASE 5\RDP\LUSAKA\EXT1\EXT 5 TEMPORARY ALLOACTED TAXI RANK (Destination) - GPTSHMATA1911(1001MY1205RN00052079)FROM DENNEBOOM STATION MAIN TAXI RANK .TURN RIGHT INTO TSAMAYA ROAD PROCEED AND TURN RIGHT INTO SHILOBANE STREET DROP OFF AND LOAD,PROCEED TURN LEFT INTO HANS STRYDOM ROAD,PROCEED AND TURN RIGHT INTO HECTOR PIETERSON DRIVE DROP OFF AND LOAD.

RETURN BACK USING THE SAME ROUTES.

7.1.1.1 DENNEBOOM STATION MAIN TAXI RANK (Origin), SANDS\KUBONE TEMPORARY ALLOCATED TAXI RANK (Destination) - GPTSHMATA1914(1001MY138AP600052094)FROM DENNEBOOM STATION MAIN TAXI RANK .TURN LEFT INTO TSAMAYA ROAD ,TURN RIGHT INTO MAKHUBELA STREET,DROP OFF AND LOAD ,JOIN KUBONE STREET,PROCEED INTO H.M PITJE STREET,TURN LEFT INTO TSOMO STREET DROP OFF AND LOAD,PROCEED TO BALEBOGENG CENTRE,DROP OFF AND LOAD.

RETURN BACK USING THE SAME ROUTES.

7.1.1.2 DENNEBOOM STATION MAIN TAXI RANK (Origin), NEW ROAD\B3 TEMPORARY ALLOCATED TAXI RANK (Destination) - GPTSHMATA1915(1001MY13743Y00052095)FROM DENNEBOOM STATION MAIN TAXI RANK LOAD, TURN LEFT INTO TSAMAYA ROAD ,TURN RIGHT INTO MAKHUBELA STREET, DROP OFF AND LOAD,TURN LEFT INTO SHABANGU STREET, DROP OFF AND LOAD, TURN RIGHT INTO SIBANDA STREET, DROP OFF AND LOAD, 150

PROCEED AND TURN RIGHT INTO MASEHLE STREET, DROP OFF AND LOAD, TURN RIGHT INTO KUBONE STREET, DROP OFF AND LOAD,

RETURN

FROM KUBONE STREET, PROCEED INTO MAKHUBELA STREET, DROP OFF AND LOAD, PROCEED AND TURN LEFT INTO TSAMAYA ROAD, DROP OFF AND LOAD, TURN RIGHT INTO DENNEBOOM STATION MAIN TAXI RANK.DROP OFF AND LOAD.

7.1.1.2 DENNEBOOM/MAMELODI EAST TAXI RANK (Origin), ONBEKEND/WELBEKEND TEMPORARY ALLOCATED TAXI RANK (Destination) - GPTSHMATA1924(1001MY1205UD00052118)FROM DENNEBOOM/MAMELODI EAST TAXI RANK LOAD, PROCEED AND JOIN MASAKHANE ROAD, PROCEED AND JOIN SIMON VER MOOTEN ROAD DROP OFF AND LOAD, PROCEED AND TURN LEFT INTO LYWOOD ROAD DROP OFF AND LOAD, PROCEED AND TURN RIGHT INTO HANS STRYDOM ROAD DROP OFF AND LOAD, PROCEED AND TURN LEFT INTO GARSFONTEIN ROAD DROP OFF AND LOAD, PROCEED AND PASS PRETORIA EAST HOSPITAL DROP OFF AND LOAD, PASS WOODLANDS BOULEVARD, MOOIKLOOF, RIETFONTIEN, GROOTFONTEIN, TIERPOORT, PROCEED AND TURN LEFT INTO R25 TO BRONKHORSPRUIT, PROCEED AND TURN LEFT INTO M6(LYNWOOD ROAD) DROP OFF AND LOAD.

RETURN BACK THE SAME ROUTE, DROP OFF AND LOAD.

7.1.1.2 DENNEBOOM/MAMELODI EAST TAXI RANK (Origin), WATERKLOOF VIA HYPERAMA (INFORMALTAXI RANK) (Destination) - GPTSHMATA1917(1001MY1205O400052097)FROM DENNEBOOM/MAMELODI EAST TAXI RANK LOAD, PROCEED INTO MASAKHANE ROAD, DROP OFF AND LOAD PROCEED AND JOIN WATLOO ROAD, DROP OFF AND LOAD, PROCEED AND JOIN WATER MEYER STREET, DROP OFF AND LOAD, TURN LEFT INTO GLENWOOD ROAD, DROP OFF AND LOAD PROCEED AND TURN RIGHT INTO INGERSOL ROAD DROP OFF AND LOAD, PROCEED AND JOIN LOIS AVENUE DROP OFF AND LOAD, PROCEED STRAIGHT AND TURN RIGHT INTO HYPERAMA SHOPPING CENTRE DROP OFF AND LOAD.

RETURN BACK THE SAME ROUTE TO DENNEBOOM/ MAMELODI EAST TAXI RANK DROP OFF AND LOAD.

7.1.1.2 DENNEBOOM/MAMELODI EAST TAXI RANK (Origin), WATERKLOOF VIA LYNWOOD ROAD (BROOKLYN SHOPPING CENTRE) (Destination) - GPTSHMATA1918(1001MY1205O400052098)FROM DENNEBOOM/MAMELODI EAST TAXI RANK LOAD, PROCEED INTO MASAKHANE ROAD, PROCEED AND JOIN WATLOO ROAD, PROCEED AND JOIN WATER MEYER ROAD DROP OFF AND LOAD, PROCEED AND JOIN LYNBURG STREET DROP OFF AND LOAD, PROCEED AND TURN LEFT INTO GLENWOOD ROAD DROP OFF AND LOAD, TURN RIGHT INTO LYNWOOD ROAD DROP OFF AND LOAD, PROCEED STRAIGHT AND TURN LEFT INTO DUNCAN ROAD DROP OFF AND LOAD, TURN LEFT INTO CROWN STREET DROP OFF AND LOAD, PROCEED AND TURN RIGHT INTO BROOKLYN SHOPPING CENTRE DROP OFF AND LOAD.

RETURN BACK THE SAME ROUTE, DROP OFF AND LOAD.

7.1.1.2 DENNEBOOM/MAMELODI EAST TAXI RANK (Origin), ERASMUS KLOOF TAXI RANK (Destination) -GPTSHMATA1919(1001MY10011Q00052099)FROM DENNEBOOM/MAMELODI EAST TAXI RANK LOAD, PROCEED INTO MASAKHANE ROAD, TURN LEFT INTO SIMON VER MOOTEN ROAD DROP OFF AND LOAD, PROCEED STRAIGHT AND TURN LEFT INTO LYNWOOD ROAD DROP OFF AND LOAD, TURN RIGHT INTO HANS STRYDOM ROAD DROP OFF AND LOAD, PROCEED AND TURN LEFT INTO DELFY STREET DROP OFF AND LOAD, PROCEED AND TURN RIGHT INTO RUBEN STEIN ROAD DROP OFF AND LOAD, PROCEED STRAIGHT INTO ERASMUS KLOOF TAXI RANK DROP OFF AND LOAD.

RETURN BACK THE SAME ROUTE, AND DROPPING OFF AND LOAD.

7.1.1.2 DENNEBOOM/MAMELODI EAST TAXI RANK (Origin), SILVERLAKE TEMORARY ALLOCATED TAXI RANK (Destination) - GPTSHMATA1920(1001MY1000MM00052112)FROM DENNEBOOM/MAMELODI EAST TAXI RANK LOAD, PROCEED AND JOIN MASAKHANE ROAD, PROCEED AND JOIN SIMON VER MOOTEN ROAD DROP OFF AND LOAD, PROCEED AND TURN LEFT INTO LYNWOOD ROAD DROP OFF AND LOAD, PROCEED AND PASS HANSDRIJDOM ROAD, PROCEED STRAIGHT INTO SILVERLAKE TEMPORARY ALLOCATED TAXI RANK DROP OFF AND LOAD.

RETURN

FROM SILVERLAKE TEMPORARY ALLOCATED TAXI RANK LOAD, PROCEED AND JOIN LYNWOOD ROAD, PROCEED STRAIGHT AND TURN RIGHT INTO SIMON VER MOOTEN ROAD DROP OFF AND LOAD, PROCEED AND JOIN ZASAM STREET DROP OFF AND LOAD, PROCEED AND TURN RIGHT INTO MASAKHANE ROAD, PROCEED INTO DENNEBOOM/MAMELODI EAST TAXI RANK. 7.1.1.2 DENNEBOOM/MAMELODI EAST TAXI RANK (Origin), CONSTANTIA PARK TEMPORARY ALLOCATED TAXI RANK (Destination) - GPTSHMATA1921(1001MY1205OE00052114)FROM DENNEBOOM/MAMELODI EAST TAXI RANK LOAD, PROCEED AND JOIN MASAKHANE ROAD, PROCEED AND JOIN SIMON VER MOOTEN ROAD DROP OFF AND LOAD, PROCEED AND TURN RIGHT INTO LYNWOOD ROAD DROP OFF AND LOAD, PROCEED AND TURN LEFT INTO GENERAL LOUIS BOTHA AVENUE DROP OFF AND LOAD, PROCEED STRAIGHT AND TURN LEFT INTO ATTER BURY ROAD DROP OFF AND LOAD, PROCEED TURN RIGHT INTO WINDSOR DRIVE DROP OFF AND LOAD, PROCEED AND TURN RIGHT INTO JAQUELINE STREET DROP OFF AND LOAD, PROCEED TURN LEFT INTO SERENE STREET DROP OFF AND LOAD, PROCEED AND TURN LEFT INTO SERENE STREET DROP OFF AND LOAD, PROCEED AND TURN LEFT INTO SERENE STREET DROP OFF AND LOAD, PROCEED AND TURN LEFT INTO DUVERNOY STREET DROP OFF AND LOAD, PROCEED STRAIGHT INTO CONSTANTIA PARK TEMPORARY ALLOCATED TAXI RANK DROP OFF AND LOAD.

RETURN BACK THE SAME ROUTE, DROP OFF AND LOAD.

7.1.1.2 DENNEBOOM/MAMELODI EAST TAXI RANK (Origin), ELARDUSPARK VIA MORELETA PARK TEMPORARY ALLOCATED TAXI RANK (Destination) - GPTSHMATA1922(1001MY1205MT00052115)FROM DENNEBOOM/MAMELODI EAST TAXI RANK LOAD, PROCEED AND JOIN MASAKHANE ROAD, PROCEED AND JOIN WATLOO ROAD, PROCEED AND JOIN WATER MEYER STREET DROP OFF AND LOAD, PROCEED AND TURN RIGHT INTO CUSSONIA STREET DROP OFF AND LOAD, PROCEED AND TURN LEFT INTO MEIRING NAUDE STREET DROP OFF AND LOAD, PROCEED AND CROSS LYNWOOD ROAD, PROCEED STRAIGHT INTO N1 SOUTH, PROCEED STRIAGHT AND TURN LEFT INTO DELMAS OFF RAMP, TURN RIGHT INTO ELARDUS PARK SHOPPING CENTRE DROP OFF AND LOAD.

RETURN BACK THE SAME ROUTE, DROP OFF AND LOAD.

7.1.1.2 DENNEBOOM/MAMELODI EAST TAXI RANK (Origin), WOODLOANDS/MORELETA EAST TEMPORARY ALLOCATED TAXI RANK (Destination) - GPTSHMATA1923(1001MY1205MW00052116)FROM DENNEBOOM/MAMELODI EAST TAXI RANK LOAD, PROCEED AND JOIN MASAKHANE ROAD, TURN LEFT INTO SIMON VER MOOTEN ROAD DROP OFF AND LOAD, PROCEED AND TURN LEFT INTO OLD PRETORIA ROAD DROP OFF AND LOAD, PROCEED TURN RIGHT INTO LIBERTAS ROAD DROP OFF AND LOAD, PROCEED TURN LEFT INTO STELLENBERG AVENUE DROP OFF AND LOAD, PROCEED AND TURN RIGHT INTO HANS STRYDOM ROAD DROP OFF AND LOAD, PROCEED AND TURN LEFT INTO OLYMPUS DRIVE DROP OFF AND LOAD, PROCEED AND JOIN DEVILLE BOIS MARVIL DRIVE DROP OFF AND LOAD, PROCEED AND PROCEED AND PROCEED AND S BOULEVARD AND GOLF COURT DROP OFF AND LOAD, PROCEED STRAIGHT UPTO OLIVEWOOD CENTRE DROP OFF AND LOAD, PROCEED STRAIGHT UPTO ELARDUS PARK SHOPPING CENTRE DROP OFF AND LOAD.

RETURN BACK THE SAME ROUTE, DROP OFF AND LOAD.

7.1.1.2 DENNEBOOM/MAMELODI EAST TAXI RANK (Origin), MIDRAND/ALEXANDRA/SANDTON CITY (Destination) -GPTSHMATA1927(1001MY1001KO10052121)FROM DENNEBOOM/MAMELODI EAST MAIN TAXI RANK, LOAD, PROCEED INTO MASAKHANE ROAD, PROCEED INTO WATLOO ROAD, PROCEED STRAIGHT INTO WATERMEYER ROAD, PROCEED AND TURN RIGHT INTO N4 WEST, PROCEED AND TURN LEFT N1 SOUTH, PROCEED AND PASS CENTURION, PROCEED TURN LEFT INTO OLD JOHANNESBURG ROAD, PROCEED AND TURN RIGHT INTO BRAKFONTEIN ROAD, PROCEED AND TURN LEFT INTO OLD JOHANNESBURG ROAD, PROCEED AND TURN RIGHT INTO R562 WEST, TURN LEFT INTO NOORDWYK LEYER ROAD, PLROCEED AND TURN LEFT INTO VODACOM BOULEVARD, OFFLOAD ONLY, TURN BACK INTO BOULEVARD ROAD, PROCEED AND TURN LEFT INTO NOORDWYK LEYER ROAD, PROCEED AND TURN LEFT INTO NEW ROAD AVENUE, PROCEED AND TURN RIGHT INTO OLD PRETORIA MAIN ROAD, PROCEED AND TURN LEFT INTO SUID STREET, PROCEED INTO MIDRAND TAXI RANK, OFFLOAD ONLY, TURN RIGHT INTO SUID STREET, TURN LEFT INTO OLD PRETORIA MAIN ROAD, PROCEED AND TURN RIGHT INTO ALLENDALE ROAD, TURN LEFT MI SOUTH, PROCEED AND OFFRAMP LEFT INTO WOODMEAD ROAD, PROCEED AND TURN LEFT INTO WOODMEAD DRIVE. PROCEED AND TURN RIGHT INTO PRETORIA MAIN ROAD, PROCEED AND TURN LEFT INTO WATT AVENUE, PROCEED AND TURN LEFT INTO THIRD AVENUE, PROCEED INTO ALEXANDER MAIN TAXI RANK, OFFLOAD ONLY, PROCEED AND TURN RIGHT INTO THIRD AVENUE, PROCEED AND TURN LEFT INTO OLD PRETORIA MAIN ROAD, PROCEED AND TURN RIGHT INTO M85 (ARTRIGHT DRIVE), PROCEED AND TURN LEFT INTO KATHERINE AVENUE, TURN RIGHT SANDTON CITY MAIN TAXI RANK, OFFLOAD AND LOAD.

RETURN BACK USING SAME ROUTE.

7.1.1.3 DENNEBOOM/MAMELODI EAST TAXI RANK (Origin), CENTURION TAXI RANK (Destination) -GPTSHMATA1926(1001MY1001KT00052120)FROM DENNEBOOM/MAMELODI EAST MAIN TAXI RANK, LOAD, PROCEED INTO MASAKHANE ROAD, PROCEED INTO WATLOO ROAD, PROCEED INTO WATERMEYER ROAD, PROCEED AND TURN RIGHT INTO N4 WEST, PROCEED ANDD TURN LEFT INTO N1 SOUTH, PROCEED AND OFFRAMP LEFT INTO JOHN VOSTER DRIVE, PROCEED AND TURN RIGHT INTO LENCHEN AVENUE, TURN LEFT INTO SOUTH STREET, TURN LEFT INTO CENTURION MAIN TAXI RANK, OFFLOAD AND LOAD.

RETURN TRIP.

FROM CENTURION MAIN TAXI RANK, LOAD, TURN RIGHT INTO SOUTH STREET, PROCEED AND TURN RIGHT INTO HEUEEL STREET, PROCEED AND TURN LEFT INTO JOHN VOSTER DRIVE, PROCEED AND TURN LEFT INTO N1 NORTH, PROCEED AND TURN LEFT INTO N4 EAST, PROCEED AND TURN LEFT INTO WATERMEYER ROAD, PROCEED AINTO WATLOO ROAD, TURN LEFT INTO ZASM STREET, PROCEED AND TURN RIGHT INTO MASAKHANE ROAD, PROCEED AND ENTER DENNEBOOM STATION MAIN TAXI RANK, OFFLOAD AND LOAD,

7.1.1.3 DENNEBOOM/MAMELODI EAST TAXI RANK (Origin), BROOKLYN TAXI RANK (Destination) -GPTSHMATA1925(1001MY1000L300052119)FROM DENNEBOOM/MAMELODI EAST TAXI RANK LOAD, PROCEED AND JOIN MASAKHANE ROAD, PROCEED AND JOIN SIMON VER MOOTEN ROAD DROP OFF AND LOAD, PROCEED AND TURN RIGHT INTO N4, TO PRETORIA, PROCEED AND TURN LEFT INTO GORDON ROAD DROP OFF AND LOAD, PROCEED AND JOIN DUNCAN ROAD DROP OFF AND LOAD, PROCEED UPTO BROOKLYN SHOPPING CENTRE TAXI RANK DROP OFF AND LOAD.

RETURN ROUTE:

FROM BROOKLYN SHOPPING CENTRE TAXI RANK LOAD, PROCEED INTO DUNCAN STREET, PROCEED AND TURN RIGHT INTO LYNWOOD ROAD DROP OFF AND LOAD, PROCEED AND TURN LEFT INTO LYNBURN ROAD DROP OFF AND LOAD, PROCEED TURN RIGHT INTO WATER MEYER STREET DROP OFF AND LOAD, PROCEED AND JOIN WATLOO ROAD, TURN LEFT INTO ZASM ROAD, PROCEED STRAIGHT INTO DENNEBOOM/MAMELODI EAST TAXI RANK.

7.1.1.3 DENNEBOOM/MAMELODI EAST TAXI RANK (Origin), HAMMANSKRAAL/KOPANONG MAIN TAXI RANK (Destination) - GPTSHMATA1928(1001MY1001N100052122)FROM DENNEBOOM STATION MAIN TAXI RANK, LOAD, TURN LEFT INTO TSAMAYA ROAD, PROCEED STRAIGHT INTO STORMVOEL STREET, PROCEED AND TURN RIGHT INTO N1 NORTH, PROCEED TURN LEFT AT WALLMANSTHAL OFF RAMP, TURN RIGHT INTO R101 NORTH, PROCEED AND CROSS DOUGLAS ROAD, PROCEED AND TURN LEFT INTO HAMMANSKRAAL/KOPANONG MAIN TAXI RANK.

FROM HAMMANSKRAAL KOPANONG MAIN TAXI RANK, LOAD, TURN RIGHT INTO HERMAN STREET, TURN RIGHT INTO R101, TURN LEFT TOWARDS WALLMANSTHAL ROAD, PROCEED AND TURN RIGHT INTO N1 SOUTH, PROCEED AND TURN LEFT INTO STORMVOEL/MAMELODI OFF RAMP, PROCEED AND TURN LEFT STORMVOEL ROAD, PROCEED AND TURN RIGHT INTO MASAKHANE ROAD, TURN RIGHT INTO ZASM STREET, PROCEE INTO DENNEBOOM MAIN TAXI RANK. OFFLOAD AND LOAD

7.1.1.3 DENNEBOOM/MAMELODI EAST TAXI RANK (Origin), WONDERBOOM STATION/WONDERPARK/ROSSLYN (Destination) - GPTSHMATA1931(1001MY1000N800052124)FROM DENNEBOOM/MAMELODI EAST TAXI RANK LOAD, INTO TSAMAYA ROAD PROCEED AND JOIN STORMVOEL PROCEED TURN RIGHT INTO N1 TO PIETERSBURG PROCEED TURN LEFT INTO ZAMBESI DRIVE PROCEED PASS KOLONADE, SINOVILLE PROCEED AND TURN RIGHT INTO LAVENDER ROAD, TURN LEFT INTO ONDERSTEPOORT ROAD TURN LEFT INTO M1 TO PRETORIA PROCEED UPTO WONDERBOOM STATION DROP OFF AND LOAD, TURN RIGHT INTO RACHEL DE BEER STREET PROCEED PASS THERESA PARK DROP OFF, PROCEED ON RACHEL DE BEER, PROCEED AND JOIN BRITS ROAD, CROSS OVER (R80) MABOPANE HIGHWAY TURN RIGHT INTO HEINRICH AVENUE TURN RIGHT INTO WONDERPARK SHOPPING CENTRE DROP OFF AND LOAD, FROM WONDERPARK SHOPPING CENTRE TURN LEFT INTO HEINRICH AVENUE TURN LEFT INTO BRITS ROAD PROCEED AND TURN LEFT INTO R80 MABOPANE HIGHWAY PROCEED UNTIL AT ROSSLYN OFF RAMP TURN LEFT INTO BRITS ROAD PROCEED AND JOIN ROSSLYN ROAD INTO ROSSLYN SHOPPING CENTRE DROP OFF AND LOAD,

RETURN BACK SAME ROUTE TO WONDERBOOM STATION, TURN RIGHT INTO ONDERSTEPOORT ROAD PROCEED AND TURN RIGHT INTO LAVENDER ROAD PROCEED AND TURN LEFT INTO ZAMBESI ROAD PROCEED, PASS SINOVILLE, PASS KOLONADE PROCEED AND TURN RIGHT INTO N1 SOUTH PROCEED AND TURN LEFT INTO STORNVOEL / MAMELODI OFF RAMP PROCEED AND TURN LEFT STORMVOEL ROAD TURN RIGHT INTO MASAKHANE ROAD TURN RIGHT INTO ZASM STREET, TURN RIGHT INTO DENNEBOOM STATION DROP OFF.

7.1.1.3 DENNEBOOM/MAMELODI EAST TAXI RANK (Origin), WONDERBOOM STATION/WONDERPARK/ROSSLYN (Destination) - GPTSHMATA1931A1(1001MY1000N900052125)FROM DENNEBOOM/MAMELODI EAST TAXI RANK LOAD, INTO TSAMAYA ROAD PROCEED AND JOIN STORMVOEL PROCEED TURN RIGHT INTO N1 TO PIETERSBURG PROCEED TURN LEFT INTO ZAMBESI DRIVE PROCEED PASS KOLONADE, SINOVILLE PROCEED AND TURN RIGHT INTO LAVENDER ROAD, TURN LEFT INTO ONDERSTEPOORT, PROCEED AND PASS AKASIA, PROCEED AND JOIN BRITS ROAD PROCEED AND JOIN ROSSELYN ROAD, PROCEED STRAIGHT INTO ROSSLYN TAXI RANK DROP OFF AND LOAD.

RETURN BACK THE SAME ROUTE. DROP OFF AND LOAD.

7.1.1.3 DENNEBOOM/MAMELODI EAST TAXI RANK (Origin), TEMBISA OAKMOOR TAXI RANK (Destination) -GPTSHMATA1932(1001MY1001MK10052126)FROM DENNEBOOM/MAMELODI EAST TAXI RANK LOAD, PROCEED AND JOIN MASAKHANE ROAD, PROCEED AND JOIN WATLOO ROAD, PROCEED AND JOIN WATER MEYER ROAD, TURN RIGHT INTO N4 WEST, PROCEED AND TURN LEFT INTO N1 SOUTH, PROCEED TURN LEFT INTO JAN SMUTS OFF RAMP (R21) PROCEED AND TURN LEFT INTO OLIFANTSFONTEIN OFF RAMP, TURN RIGHT OLD KEMPTON PARK ROAD DROP OFF, PROCEED STRAIGHT AND TURN LEFT INTO OLD KEMPTON PARK DROP OFF ROAD, TURN RIGHT INTO TEMBISA SOUTH ROAD DROP OFF, PROCEED AND TURN LEFT INTO BRIAN MAZIBUKO STREET DROP OFF, PROCEED STRAIGHT INTO TEMBISA OAKMOOR TAXI RANK DROP OFF AND LOAD.

RETURN BACK THE SAME ROUTE.

7.1.1.3 DENNEBOOM STATION MAIN TAXI RANK (Origin), NELLMAPIUS\EXT1,2,3,4 (Destination) -GPTSHMATA1916(1001MY1001PO00052312)FROM DENNEBOOM STATION MAIN TAXI RANK .TURN LEFT INTO MASAKHANE ROAD,JOIN SIMON VERMOOTEN ROAD,DROP OFF AND LOAD,TURN LEFT INTO PRETORIA ROAD,TURN LEFT INTO LOV DRIVE AVENUE INTO NELLMAPIUS. DROP OFF AND LOAD.

RETURN BACK THE SAME ROUTES.

7.1.1.3 DENNEBOOM/MAMELODI EAST TAXI RANK (Origin), Cullinan (Oak Ave & R513) (Destination) -GPTSH(MATA)1930(1001QA1000Q210120460)FROM DENNEBOOM/ MAMELODI EAST TAXI RANK LOAD, TURN RIGHT INTO TSAMAYA ROAD, PROCEED AND TURN LEFT INTO BAVIAAN ROAD, PROCEED AND RIGHT INTO CULLINAN ROAD, PROCEED STRAIGHT INTO CULLINAN SHOPPING CENTRE DROP OFF AND LOAD,AND RETURN BACK SAME ROUTE TO DENNEBOOM /MAMELODI EAST TAXI RANK.

1) AOGPGP0121183 2) P SIBANYONI 7205195342082	 157 3DR STREET, BELLE OMBRE, MARABASTAD,
2	0001 Zwanani Marabastad Taxi Association
4) not available New OL6)	5) 1 x 15 (Seating) Gazette Number: GPGTSHW827 (07 Apr 2017)

- 7.1.) Proposed List of Routes
- 7.1.1.) Minibus taxi-type service
- 7.1.1.1. OLIVENHOUTBOSCH TAXI RANK (Origin), PRETORIA(MARABASTAD/BELLE OMBRE) MAIN TAXI RANK (Destination) - GPTSHZMTA3801(1000JQ1001N400052233)FROM OLIVENHOUTBOSCH TEMPORARY TAXI RANK,LOAD, PROCEED TO BOHLALE STREET, TURN RIGHT INTO NALEDI STREET, TURN LEFT INTO LEGONG STREET, TURN RIGHT INTO NALEDI, TURN LEFT INTO BOHLALE STREET, PROCEED BACK TO OLIVENHOUTBOSCH TEMPORARY TAXI RANK, TURN RIGHT INTO R55, OFFLOAD AND LOAD, PROCEED STRAIGHT AND TURN LEFT INTO LOGNER STREET, TURN RIGHT INTO JOHAN, AVENUE, TURN RIGHT INTO MIMOSA STREET, LOAD AND OFF LOAD, PROCEED AND TURN RIGHT INTO R55, OFFLOAD AND LOAD, PROCEED STRAIGHT AND PASS LADIUM, TURN RIGHT INTO M2 EAST, TURN LEFT INTO BUITEKANT STREET, RIGHT INTO SOUTER STREET, PROCEED STRAIGHT INTO SCHOEMAN STREET, OFFLOAD AND LOAD, TURN LEFT INTO VANDERWALT STREET, TURN LEFT INTO BLOED STREET, OFF LOAD AND LOAD, TURN RIGHT INTO JERUSALEM STREET, OFF LOAD AND LOAD, TURN RIGHT INTO BOOM STREET, TURN LEFT INTO POTGOITER AND PRCOCEED INTO BELLE OMBRE/MARABASTAD TAXI RANK, OFF LOAD AND LOAD.

RETURN TRIP:

FROM BELLE OMBRE/MAARABATAD TAXI RANK, LOAD, PROCEED STRAIGH INTO SCHURBERT STREET, TURN RIGHT INTO M2 WEST, PROCEED AND TURN LEFT INTO MITCHELL STREET, OFFLOAD AND LOAD, PROCEED AND TURN LEFT INTO R55, PROCEED AND TURN RIGHT INTO MIMOSA STREET, TURN LEFT JOHAN AVENUE, OFF LOAD AND LOAD, TURN LEFT INTO LOCHNER STREET, OFFLOAD AND LOAD, AND TURN RIGHT INTO R55, OFFLOAD AND LOAD, PROCEED AND TURN RIGHT INTO SAAMRAND STREET, PROCEED AND ENTER OLIVENHOUTBOSCH TEMPORARY TAXI RANK.

7.1.1.2. PRETORIA(MARABASTAD/BELLE OMBRE) MAIN TAXI RANK (Origin), WIERDAPARK MAIN TAXI RANK (Destination) - GPTSHZMTA3802(1001N41000JZ00052234)FROM BELLE OMBRE /MARABASTAD TAXI RANK, LOAD, PROCEED INTO SCHUBERT STREET, PROCED AND TURN LEFT INTO R101, OFFLOAD AND LOAD, PROCEED AND TURN RIGHT INTO R114, LOAD AND OFF LOAD, TURN LEFT INTO WILLEM BOTHA STREET, TURN INTO RUIMTE STREET, OFF LOAD ONLY, TURN LEFT INTO CHRIS HOUGAARD STREET, TRUN RIGHT SUSAN STREET, TURN LEFT INTO THUINS VAN NIEKERK STREET, PROCEED STRAIGHT LOAD AND OFF LOAD, TURN RIGHT INTO ROOIHUISKRAAL ROAD, OFF LOAD AND LOAD, TURN LEFT INTO REDDENBURG STREET, OFF LOAD AND LOAD, PROCEED STRAIGHT INTO LENCHEN STREET, TURN LEFT INTO ROOIHUISKRAAL ROAD, TURN RIGHT INTO RUIMTE STREET, PROCEED STRAIGHT AND ENTER WIEDAPARK MAIN TAXI RANK, OFF LOAD AND LOAD.

RETURN TRIP:

FROM WIERDAPARK MAIN TAXI RANK, LOAD, TURN RIGHT INTO RUIMTE STREET, LEFT INTO WILLEM BOTHA STREET, TURN RIGHT INTO R114, TURN LEFT R101, OFFLOAD AND LOAD, PROCEED STRAIGHTAND TURN LEFT INTO GULFOSS STREET, RIGHT INTO WIENDELA STREET, LEFT INTO BERENITIA STREET, TURN RIGHT INTO F. JORD STREET, PROCEED AND TURN RIGHT INTO M24, PROCEED AND TURN LEFT INTO R101, PROCEED INTO POTGITER STREET, TURN RIGHT INTO JACOB MAER STREET, TURN LEFT INTO WANDERWALT STREET, OFF LOAD ONLY, TURN LEFT INTO BLOED STREET, PROCEED STRAIGHT AND TURN RIGHT INTO JERUSALEM STREET, TURN RIGHT INTO BOOM STREET, TURN LEFT INTO POTGIETER STREET, PROCEED AND ENTER BELLE OMBRE/MARABASTAD TAXI RANK, OFF LOAD AND LOAD.

7.1.1.3. PRETORIA(MARABASTAD/BELLE OMBRE) MAIN TAXI RANK (Origin), ROOIHUISKRAAL TEMPORARY RANK (Destination) - GPTSHZMTA3803(1001N41205MA00052235)FROM BELLE OMBRE TAXI RANK, LOAD, PROCEED AND ENTER INTO SCHUBERT STREET, PROCEED AND TURN RIGHT INTO N14, PROCEED STRAIGHT AND TURN RIGHT INTO LITTLETEN ROAD,LOAD AND OFF LOAD, TURN LEFT INTO R101, PROCEED LOAD AND OFF LOAD, TURN RIGHT INTO UITSIG STREET, TURN LEFT INTO MARABOE STREET, TURN RIGHT INTO HOFSANGER STREET, TURN RIGHT INTO KESTREN STREET, TURN LEFT INTO VITSIG STREET, TURN LEFT INTO ROOIHUISKRAAL ROAD, TURN RIGHT INTO BOTHRILL STREET, TURN LEFT INTO SEDRICK STREET, TURN RIGHT INTO BRADLEY STREET, TURN INTO CROSSLEY STREET, TURN LEFT KATZ STREET, LEFT INTO PORTER STREET, TURN RIGHT INTO BECKER STREET, TURN RIGHT INTO BEDFORD STREET, TURN RIGHT INTO PANORAMA STREET, LOAD AND OFF LOAD , PROCEED STRAIGHT BACK TO ROOIHUISKRAAL TEMPORAY RANK OFF LOAD AND LOAD.

RETURN TRIP:

FROM ROOIHUISKRAALTEMPORAY RANK, TURN RIGHT INTO KESTREL STREET, TURN LEFT INTO HOFSANGER STREET, TURN LEFT INTO MARABOE STREET, TURN RIGHT INTO UITSIG STREET, TURN LEFT INTO R101, LOAD AND OFF LOAD, PROCEED STRAIGHTAND TURN RIGHT INTO LITTLETEN ROAD, TURN LEFT INTO N14, PROCEED INTO POTGIETER STREET, PROCEED AND TURGHT RIGHT INTO STRUBEN STREET, TURN LEFT INTO VANDERWLT STREET, OFF LOAD AND LOAD, TURN LEFT INTO BLOED STREET, TURN RIGHT INTO JERUSALEM STREET, TURN RIGHT INTO BOOM STREET, TURN LEFT INO POTGIETER STREET, PROCEED AND ENTER BELLE OMBRE/ MARABASTAD TAXI RANK OFF LOAD AND LOAD.

7.1.1.4. OLIVENHOUTBOSCH TAXI RANK (Origin), CENTURION MAIN TAXI RANK (Destination) -GPTSHZMTA3804(1000JQ1001PY00052236)FROM OLIVENHOUTBOSCH TEMPORARY TAXI RANK, LOAD, TURN RIGHT INTO R55, TURN RIGHT INTO N14, PROCEED STRAIGHT AND TURN LEFT INTO JOHN VORSTER DRIVE OFF LOAD AND LOAD, TURN RIGHT INTO LENCHEN STREET, TURN LEFT INTO SOUTH STREET, PROCEED AND ENTER CENTURION TAXI RANK, OFF LOAD AND LOAD.

RETURN TRIP:

FROM CENTURION TAXI RANK, LOAD AND TURN RIGHT INTO SOUTH STREET, TURN RIGHT INTO AKERBOOM STREET, TURN LEFT INTO JOHN VOSTER STREET, TURN RIGHT INTO KRUGERSDORP HIGHWAY, PROCEED AND TURN LEFT INTO R55, TURN LEFT INTO SAAMRAAND STREET, PROCEED AND ENTER OLIVENHOUTBOSCH TEMPORAY TAXI RANK, OFF LOAD AND LOAD.

7.1.1.5. OLIVENHOUTBOSCH TAXI RANK (Origin), CENTURION MAIN TAXI RANK (Destination) -GPTSHZMTA3804A1(1000JQ1001PY00052237)ALTERNATIVE ROUTE:

FROM OLIVENHOUTBOSCH TEMPORARY TAXI RANK, LOAD, TURN RIGHT INTO R55, TURN RIGHT INTO LOCHNER STREET, TURN RIGHT INTO BARD STREET, LEFT R114, RIGHT INTO CHRIS HOGAARD STREET, LEFT INTO RUIMTE STREET, LOAD AND OFF LOAD, TURN RIGHT INTO WILLEM BOTHA STREET, TURN LEFT INTO HENDRIEK VERWOED STREET, PROCEED AND TURN RIGHT INTO JOHN VOSTER DRIVE, TURN LEST INTO LENCHEN STREET, TURN LEFT INTO SOUTH STREET AND ENTER THE CENTURION TAXI RANK, LOAD AND OFF LOAD.

RETURN ROUTE:

FROM CENTURION MAIN TAXI RANK, LOAD, TURN LEFT INTO LANCHEN STREET, TURN LEFT INTO SOUTH STREET, TURN LEFT INTO HENDRIEK VERWOERD STREET, OFFLOAD AND LOAD, TURN RIGTH INTO WILLEM BOTHA STREET, OFFLOAD AND LOAD, TURN LEFT INTO RUIMTE STREET, OFFLOAD AND LOAD, TURN RIGHT INTO CHRIS HOUGARD STREET, TURN LEFT INTO R114, OFFLOAD AND LOAD, TURN LEFT INTO R55, OFFLOAD AND LOAD, TURN LET INTO SAAMRAND STREET, PROCEED AND TURN LEFT INTO OLIVENHOUTSBOSCH MAIN TAXI RANK.

7.1.1.6. PRETORIA(MARABASTAD/BELLE OMBRE) MAIN TAXI RANK (Origin), KNOEPIESLANGTE K52 TEMPORARY RANK (Destination) - GPTSHZMTA3805(1001N41001PA00052238)FROM BELLE OMBRE TAXI RANK, LOAD, PROCEED AND ENTER INTO SCHUBERT STREET, PROCEED AND ENTER R101, PROCEED AND TURN RIGHT INTO M10,

TURN LEFT INTO R55, TURN RIGHT INTO MIMOSA, PROCEED STRAIGHT AND TURN RIGHT INTO K52, OFF LOAD AND LOAD. RETURN USING THE SAME ROUTE

- 7.1.1.7. PRETORIA(MARABASTAD/BELLE OMBRE) MAIN TAXI RANK (Origin), VOORTREKKERHOOGTE TEMPORARY TAXI RANK (Destination) - GPTSHZMTA3806(1001N41000K800052239)FROM BELLE OMBRE TAXI RANK, LOAD, TURN LEFT INTO BOOM STREET, TURN RIGHT INTO PRINSLOO STREET, TURN RIGHT INTO PRETORIUS STREET,LOAD AND OFF LOAD, TURN LEFT INTO SCHUBERT STREET, PROCEED INTO R101, TURN RIGHT INTO ROGER DYASON STREET, PROCEED INTO VOORTREKKER ROAD, TURN RIGHT INTO HENDRICK POTGITIER STREET, TURN LEFT INTO ALBERT STREET, TURN RIGHT INTO TOBIAS STREET, TURN LEFT INTO JAN WOLMARANS STREET, TURN RIGHT INTO TOBIAS STREET, TURN RIGHT INTO ALBERT STREET, TURN LEFT INTO ANDRIES PIETORIOUS STREET, TURN RIGHT INTO VOORTREKKER ROAD, OFFLOAD AND LOAD, TURN LEFT INTO M24, PROCEED STRAIGHT AND ENTER VOORTREKKERHOOGTE TEMPORARY TAXI RANK, OFF LOAD AND LOAD. RETURN USING THE SAME ROUTE.
- 7.1.1.8. PRETORIA(MARABASTAD/BELLE OMBRE) MAIN TAXI RANK (Origin), THE REEDS INFORMAL TAXI RANK (Destination) GPTSHZMTA3807(1001N41001KL00052240)FROM BELLE OMBER MAIN TAXI RANK, LOAD, PROCEED AND TURN RIGHT INTO MOGAL STREET, TURN LEFT INTO COWIE STREET, TURN LEFT INTO STREUBEN STREET, TURN RIGHT INTO SCHUBART STREET, PROCEED INTO R101, OFFLOAD AND LOAD, TURN RIGHT INTO M10, OFFLOAD AND LOAD, TURN LEFT INTO WILLEM BOTHA STREET, OFFLOAD AND LOAD, TURN RIGHT INTO R114, OFFLOAD AND LOAD, TURN LEFT INTO ROOIHUISKRAAL ROAD, PROCEED STRAIGHT AND TURN LEFT INTO HENDRIEK VERWOERD STREET, TURN RIGHT INTO R101, OFFLOAD AND LOAD, TURN RIGHT INTO HENDRIEK VERWOERD STREET, TURN RIGHT INTO R101, OFFLOAD AND LOAD, AND LOAD, TURN RIGHT INTO PANORAMA STREET, OFFLOAD AND LOAD, TURN RIGHT INTO R101, OFFLOAD AND LOAD, TURN RIGHT INTO PANORAMA STREET, OFFLOAD AND LOAD, TURN LEFT INTO ROOIHUIKRAAL ROAD, OFFLOAD AND LOAD, TURN RIGHT INTO PANORAMA STREET, OFFLOAD AND LOAD, TURN RIGHT INTO NAIL STREET, TURN RIGHT INTO JAN ELLIS STREET, OFFLOAD AND LOAD, TURN LEFT INTO NAIL STREET, TURN RIGHT INTO JAN ELLIS STREET, OFFLOAD AND LOAD, TURN LEFT INTO YELANDA STREET, OFFLOAD AND LOAD, TURN LEFT INTO PANORAMA STREET, PROCEED AND TURN LEFT INTO PANORAMA STREET, PROCEED TO THE REEDS INFORMAL TAXI RANK, OFFLOAD AND LOAD.

RETURN ROUTE: PROCEED WITH THE SAME ROUTE ON RETURN UNTIL R101, FROM THERE PROCEED STRAIGHT INTO POTGIETER STREET, PROCEED STRAIGHT AND ENTER BELLE OMBRE MAIN TAXI RANK, OFFLOAD AND LOAD.

- 1) AOGPGP0121184 2) SEILA MFOMADI 6402295332086
63) 3006 EXT M, SOSHANGUVE, PRETORA, 0152
Soshanguve Taxi Owners Association4) not availableNew OL5) 1 x 15 (Seating)
Gazette Number:6)GPGTSHW827 (07 Apr 2017)
- 7.1.) Proposed List of Routes
- 7.1.1.) Minibus taxi-type service
- 7.1.1.1. SOSHANGUVE RIETGAT MAIN TAXI RANK (Origin), GA-RANKUWA GEORGE MUKHARI HOSPITAL TAXI RANK (Destination) - GPTSHSOTOA3604(1000MW1000MP00051942)FROM SOSHANGUVE TRANSFER TAXI RANK, LOAD, TURN RIGHT INTO BUITEKANT STREET,TURN RIGHT INTO RUTH FIRST STREET, LEFT INTO M17, PROCEED STRAIGHT BETWEEN BLOCK TT AND EXT 1, PASS M20, PROCEED STRAIGHT BETWEEN EXT 8 AND 11, AND FUTURE EXT 15, OFFLOAD AND LOAD ALL THE WAY, TURN RIGHT INTO GA-RANKUWA/ GEORGE MUKHARI HOSPITAL TAXI RANK, OFFLOAD AND LOAD.

RETURN BACK THE SAME ROUTE ... UP UNTIL SOSHANGUVE RIETGAT MAIN TAXI RANK.

7.1.1.2. SOSHANGUVE RIETGAT MAIN TAXI RANK (Origin), PRETORIA BLOED STREET MAIN TAXI RANK (Destination) -GPTSHSOTOA3601(1000MW1001FJ00051943)FROM SOSHANGUVE RIETGART MAIN TAXI RANK, LOAD, TURN RIGHT INTO BUITEKANT STREET, PROCEED AND TURN LEFT INTO COMMISSIONER STREET, LOAD, PROCEED INTO R80, PROCEED AND WONDERPARK SHOPPING COMPLEX, PROCEED AND TURN RIGHT INTO D.F MALAN ROAD, LOAD AND OFFLOD, TURN LEFT INTO BOOM STREET, LOAD AND OFFLOAD, PROCEED AND TURN RIGHT INTO SCHUBBART STREET, LOAD AND OFFLOAD, TURN LEFT INTO VERMUELEN STREET, OFFLOAD AND LOAD, TURN LEFT INTO DU TOIT STREET, OFFLOAD AND LOAD, TURN RIGHT INTO BLOED STREET MAIN TAXI RANK. DROP OFF AND LOAD.

RETURN ROUTE

FROM PRETORIA BLOED STREET MAIN TAXI RANK, LOAD, TURN RIGHT INTO BLOED STREET, RIGHT INTO D.F. MALAN, PROCEED ON THE SAME ROUTE AS TAKEN ON FORWARD JOURNEY.

7.1.1.3. SOSHANGUVE RIETGAT MAIN TAXI RANK (Origin), PRETORIA BLOED STREET MAIN TAXI RANK (Destination) -GPTSHSOTOA3601A4(1000MW1001MX00051945)FROM SOSHANGUVE REIGART MAIN TAXI RANK, LOAD, TURN LEFT INTO BUITEKANT STREET, PROCEED TO BLOCK BB, OFF LOAD AND LOAD, PROCEED TO BLOCK FF, LOAD

AND OFF LOAD, PROCEED TO BLOCK NN, OFFLOAD AND LOAD, PROCEED TO BLOCK GG AND LL, OFFLOAD AND LOAD, PROCEED AND PASS MANGOPE HIGHWAY, PROCEED TO BLOCK JJ AND HH, LOAD AND OFFLOAD, PROCEED STRAIGHT BETWEEN APLA AND BLOCK HH, OFFLOAD AND LOAD, PROCEED STRAIGHT ALONGSIDE BLOCK HH AND ACA JOE, OFFLOAD AND LOAD, PROCEED TO KOPANONG POLICE STATION, OFFLOAD AND LOAD, PROCEED STRAIGHT ALONG BLOCK GG, OFFLOAD AND LOAD, PROCEED ALONG BLOCK FF, OFFLOAD AND LOAD, PROCEED ALONG BLOCK BB AND BLOCK DD, OFFLOAD AND LOAD, PROCEED STRAIGHT BETWEEN BLOCK AA AND CC, OFFLOAD AND LOAD, PROCEED TO BLOCK G AND F, OFFLOAD AND LOAD, PROCEED BETWEEN BLOCK F ND H, OFFLOAD AND LOAD, TURN LEFT INTO TOTAL GARAGE, OFF LOAD AND LOAD, TURN LEFT INTO COMMISSIONER STREET, OFFLOAD AND LOAD, PROCEED TO TRANSFER TAXI RANK , OFFLOAD AND LOAD, TURN RIGHT INTO R80, PROCEED AND PASS WONDERPARK SHOPPING COMPLEX, PROCEED AND TURN RIGHT INTO D.F MALAN ROAD, LOAD AND OFFLOD, TURN LEFT INTO BOOM STREET, LOAD AND OFFLOAD, PROCEED AND TURN RIGHT INTO SCHUBBART STREET, LOAD AND OFFLOAD, TURN LEFT INTO VERMUELEN STREET, OFFLOAD AND LOAD, PROCEED STRAIGHT AND OFFLOAD, TURN STREET, OFFLOAD AND LOAD, TURN RIGHT INTO BEATRICE STREET, OFFLOAD AND LOAD, TURN RIGHT INTO SOUTSPANBERG ROAD, OFFLOAD AND OFFLOAD, TURN LEFT INTO BEATRICE STREET, OFFLOAD AND LOAD, TURN RIGHT INTO BLOED STREET, PROCEED AND TURN RIGHT INTO PRETORIA BLOED STREET MAIN TAXI RANK OFF LOAD AND LOAD.

RETURN ROUTE:

FROM PRETORIA BLOED STREETMAIN TAXI RANK, LOAD, TURN RIGHT INTO BLOED STREET, PROCEED AND TURN RIGHT INTO DF MALAN DRIVE, PROCEED ON SAME ROUTE AS TAKEN WHEN COMING, UP TO RIETGAT TAXI RANK.

7.1.1.4. SOSHANGUVE RIETGAT MAIN TAXI RANK (Origin), PRETORIA BLOED STREET MAIN TAXI RANK (Destination) -GPTSHSOTOA3601A1(1000MW1001MX00051946)ALTERNATIVE ROUTE:A1 FROM MABOPANE STATION REITGART TAXI RANK, LOAD, TURN LEFT INTO BUITEKANT STREET, TURN RIGHT INTO MASHAMAITE FOURWAY STOP, PROCEED TO BLOCK BB AND FF, LOAD AND OFFLOAD, PROCEED TO BLOCK KK, LOAD AND OFFLOAD, TURN LEFT INTO SOUTPAN ROAD,LOAD AND OFFLOAD, PROCEED AND TURN RIGHT INTO SOSHANGUVE BLOCK T, LOAD AND OFFLOAD, PROCEED TO BLOCK V, LOAD AND OFFLOAD, TURN RIGHT INTO LUCAS MANGOPE HIGHWAY, TURN LEFT INTO BLOCK W AND BLOCK P, LOAD AND OFFLOAD, TURN RIGHT BETWEEN BLOCK R, LOAD AND OFFLOAD, PROCEED TO BLOCK Y AND BLOCK P, LOAD AND OFFLOAD, TURN RIGHT BETWEEN BLOCK MM AND BLOCK P, LOAD AND OFFLOAD, TURN LEFT INTO M35 (SOUTPAN ROAD), LOAD AND OFFLOAD, PROCEED AND TURN LEFT INTO R566, LOAD AND OFFLOAD, TURN RIGHT INTO LAVENDER STREET, LOAD AND OFFLOAD, TURN LEFT INTO VOORTREKKER STREET, LOAD AND OFFLOAD, TURN RIGHT INTO DOCTOR SAVAGE ROAD, OFFLOAD AND LOAD, TURN RIGHT INTO PRETORIA BLOED STREET MAIN TAXI RANK. LOAD AND OFFLOAD.

RETURN ROUTE

FROM BLOED STREET MAIN TAXI RANK. LOAD, TURN RIGHT INTO BLOED STREET, TURN RIGHT INTO VAN DER WALT STREET, TURN RIGHT INTO BOOM STREET, TURN LEFT INTO DOCTOR SAVAGE STREET, CONTINUE ON SAME ROUTE AS TAKEN WHEN COMING LOADING AND OFFLOADING FROM THIS POINT.

7.1.1.5. SOSHANGUVE RIETGAT MAIN TAXI RANK (Origin), GA-RANKUWA GEORGE MUKHARI HOSPITAL TAXI RANK (Destination) - GPTSHSOTOA3603(1000MW1000MP00051941)FROM SOSHANGUVE TRANSFER TAXI RANK, LOAD, PROCEED INTO COMMISSIONER STREET, PASS BUITEKANT STREET, PROCEED AND TURN LEFT AT WALTER'S GARAGE, LOAD AND OFFLOAD ALL THE WAY, TURN LEFT INTO LOVEDAY STREET, TURN RIGHT IN BETWEEN BLOCK C AND UX, PROCEED AND TURN LEFT INTO LUCAS MANGOPE HIGHWAY, PROCEED STRAIGHT INTO ZONE 16, PROCEED AND TURN LEFT INTO ZONE 1, TURN LEFT INTO GA-RANKUWA GEORGE MUKHARI HOSPITAL TAXI RANK, OFFLOAD AND LOAD.

RETURN BACK USING THE SAME ROUTE.....UP UNTIL SOSHANGUVE TRANSFER TEMPORARY TAXI RANK.

7.1.1.6. SOSHANGUVE RIETGAT MAIN TAXI RANK (Origin), PRETORIA BLOED STREET MAIN TAXI RANK (Destination) -GPTSHSOTOA3601A3(1000MW1001MX00051947)ALTERNATIVE ROUTE: A3 FROM SOSHANGUVE RIETGAT MAIN TAXI RANK, LOAD, TURN RIGHT INTO BUITEKANT STREET, PROCEED AND PASS COMMISSIONER STREET, TURN RIGHT INTO RUTH FIRST STREET, OFFLOAD AND LOAD, TURN LEFT INTO M17, OFFLOAD AND LOAD, PROCEED AND TURN LEFT INTO M20, PROCEED TO BLOCK XX, LOAD AND OFFLOAD, AND TURN LEFT INTO R80, PROCEED AND TURN LEFT INTO BREMMER STREET, OFFLOAD ONLY, TURN LEFT INTO WILHELEM STREET, OFFLOAD ONLY, TURN LEFT INTO CLEREMONT STREET, OFFLOAD ONLY, TURN RIGHT INTO MOET STREET, OFFLOAD, TURN RIGHT INTO D.F MALAN STREET, OFFLOAD, TURN LEFT INTO BOOM STREET, OFFLOAD AND LOAD, PROCEED AND TURN RIGHT INTO BLOE STREET, PROCEED AND TURN RIGHT INTO BLOED STREET MAIN TAXI RANK, OFFLOAD AND LOAD.

RETURN ROUTE:

FORM PRETORIA BLOED STREET MAIN TAXI RANK, LOAD, TURN RIGHT INTO BLOED STREET, TURN RIGHT INTO D.F MALAN STREET,.....PROCEED ON THE SOME ROUTE AS TAKEN WHEN COMING, UP UNTIL SOSHANGUVE REITGAT MAIN TAXI RANK,

7.1.1.7. SOSHANGUVE RIETGAT MAIN TAXI RANK (Origin), PRETORIA BLOED STREET MAIN TAXI RANK (Destination) -GPTSHSOTOA3601A2(1000MW1001MX00051948)ALTERNATIVE ROUTE A2:

FROM SOSHANGUVE RIETGAT MAIN TAXI RANK, LOAD, TURN RIGHT INTO BUITEKANT STREET, PROCEED AND PASS COMMISSIONER STREET, PROCEED ALONG SIDE BLOCK M, OFFLOAD AND LOAD, TURN RIGHT INTO RUTH FIRST, OFFLOAD AND LOAD, TURN LEFT INTO M17 CENTRAL HOUSE ROAD, OFF LOAD AND LOAD, PROCEEDAND TURN LEFT INTO M20 BETWEEN EXT.8 AND 3, PROCEED AND TURN RIGHT INTO M20, BETWEEN EXT.4,5, AND 9, PROCEED STRAIGHT INTO ROSSLYN, PASS R566 INTO DOREEN STREET, OFFLOAD AND LOAD, TURN LEFT INTO FIRST ROAD, TURN RIGHT INTO HENDRICH STREET, PROCEED AND ENTER WONERPARK SHOPPING COMPLEX, OFFLOAD AND LOAD, TURN LEFT INTO HENDRICH STREET, PROCEED AND TURN LEFT INTO R513, PROCEED STRAIGHT INTO PRETORIA NORTH, OFFLOAD AND LOAD, TURN LEFT DAN DE WIT NEL, OFFLOAD AND LOAD, TURN RIGHT INTO GERT MARITZ STREET, LOAD AND OFFLOAD, TURN LEFT INTO EMILY HOPHOUSE STREET, TURN RIGHT PRETORIA NORTH SHOPRITE CHECKERS TEMPORARY ALLOCATED TAXI RANK, OFFLOAD AND LOAD, TURN LEFT INTO FERT MARITZ STREET, TURN RIGHT INTO KOOS DE LA REY STREET, OFFLOAD AND LOAD, TURN LEFT INTO RACHEL DE BEER, PROCEED STRAIGHT INTO WONDERBOOM INFORMAL TAXI RANK, DROP OFF AND LOAD, PROCEED INTO PAUL KRUGER STREET, TURN LEFT INTO BOOM STREET, OFFLOAD ONLY, TURN RIGHT INTO ADRIES STREET, OFFLOAD ONLY, LEFT INTO VERMUELEN, OFFFLOAD ONLY, TURN LEFT INTO VAN DER WALT STREET, OFFLOAD ONLY, TURN RIGHT INTO BOOM STREET, OFFLOAD ONLY, TURN RIGHT INTO BLOED STREET, PROCEED AND TURN RIGHT INTO BLOED STREET TAXI RANK, OFFLOAD AND LOAD,

RETURN ROUTE:

FROM BLOED STREET MAIN TAXI RANK, LOAD, TURN RIGHT INTO BLOED STREET, TURN RIGHT INTO PAUL KRUGER STREET, PROCEED ON SAME ROUTE AS TAKEN WHEN COMING, UP UNTIL SOSHANGUVE REITGAT MAIN TAXI RANK.

7.1.1.8. SOSHANGUVE TRANSFER TEMPORARY TAXI RANK (Origin), WINTERVELD CHECKERS SHOPPING CENTRE (Destination) - GPTSHSOTOA3602(10010M12056F00052053)FROM SOSHANGUVE TRANSFER TEMPORARY TAXI RANK, LOAD, PROCEED STRAIGHT INTO COMMISSIONER STREET, OFFLOAD AND LOAD, PROCEED TO WALTER, OFFLOAD AND LOAD, PROCEED ALONG BLOCK E AND LEWATE POLICE STATION, OFFLOAD AND LOAD, PROCEED TO MAGATOE, OFFLOAD AND LOAD, PROCEED INTO CHECKERS SHOPPING CENTRE, OFFLOAD AND LOAD.

RETURN BACK USING THE SAME ROUTE.

7.1.1.9. SOSHANGUVE RIETGAT MAIN TAXI RANK (Origin), WONDERPARK SHOPPING COMPLEX TAXI RANK (Destination) - GPTSH(SOTOA)3607.A1(1001OK1001UM00055570)FROM SOSHANGUVE RIETGAT MAIN TAXI RANK, LOAD, TURN RIGHT INTO BUITEKANT STREET, PROCEED AND PASS COMMISSIONER STREET, PROCEED ALONG SIDE BLOCK M, OFFLOAD AND LOAD, PROCEED STAIGHT BETWENN BLOCK UU AND WW, OFFLOAD AND LOAD. TURN LEFT INTO M20, TURN RIGHT INTO BLOCK XX, PROCEED INTO BLOCK XX INFORMAL TAXI RANK, LOAD AND OFFLOAD, PROCEED AND TURN LEFT INTO M20, TURN LEFT INTO M20 BETWEEN EXT.4,5, AND 9, PROCEED STRAIGHT INTO TURN RIGHT INTO PIET PRETORIUS STREET, TURN RIGHT INTO ROSSLYN TAXI RANK, LOAD AND OFFLOAD, PROCEED AND TURN RIGHT INTO PIET PRETORIUS STREET, TURN LEFT INTO R566, TURN RIGHT INTO DOREEN STREET, OFFLOAD AND LOAD, TURN LEFT INTO FIRST ROAD, TURN RIGHT INTO HENDRICH STREET, PROCEED AND ENTER WONERPARK SHOPPING COMPLEX INFORMAL TAXI RANK. OFFLOAD AND LOAD.

RETURN USING SAME ROUTE

7.1.1.1 SOSHANGUVE RIETGAT MAIN TAXI RANK (Origin), ALL LOCAL OPERATIONS (Destination) -GPTSH(SOTOA)3608(1001OK1001UN00055571)FROM ALL SECTIONS OF SOSHNGUVE i.e. BLOCKS AA, BB, CC, DD, FF, GG, HH, JJ, KK, MM, NN, SS, TT, XX, UU, YY, WW, F, G, L, M, N, P, R, S, T, U, V, W, X, Y AND EXTENSIONS 1 – 13 AND ALL FUTURE EXTENSIONS AND RETURN.

1) AOGPGP0121185 2) JS MAHLANGU 8505275435089 4	 50808 NAKEDI STREET, MAMELODI EAST, PRETORIA, 0122 Mamelodi Local Long Distance Taxi Association
4) LGPGP0183995 Transfer of OL6)	5) 1 x 15 (Seating) Gazette Number: GPGTSHW827 (07 Apr 2017)

7.1.) Proposed List of Routes

7.1.1.) Minibus taxi-type service

7.1.1.1. DENNEBOOM STATION MAIN TAXI RANK (Origin), FALBANK MAIN TAXI RANK* (Destination) -GPTSH(MALLDTA)2008.INP(1001MY10021S00056759)FROM DENNEBOOM STATION MAIN TAXI RANK, LOAD,

TURN RIGHT INTO TSAMAYA ROAD, PROCEED AND TURN LEFT INTO HANS STRYDOM STREET, PROCEED STRAIGHT INTO R573, PROCEED AND TURN RIGHT INTO MOLOTO ROAD, PROCEED TO MOLOTO VILLAGE, OFFLOAD, PROCEED AND TURN INTO R568, PROCEED AND TURN LEFT INTO VALBANK ROAD, PROCEED AND TURN RIGHT INTO VALBANK MAIN TAXI RANK. OFFLOAD AND LOAD.

RETURN BACK USING SAME ROUTE

7.1.1.2. DENNEBOOM STATION MAIN TAXI RANK (Origin), BRONKHORSPRUIT MAIN TAXI RANK (Destination) -GPTSH(MALLDTA)2010.INP(1001MY10020800056761)FROM DENNEBOOM STATION MAIN TAXI RANK, LOAD, TURN LEFT INTO MASAKHANE ROAD, PROCEED STRAIGHT INTO WATLOO ROAD, TURN LEFT INTO CHURCH STREET, PROCEED SILVERTON, PROCEED INTO PRETORIA STREET, LOAD, PROCEED AND TURN LEFT INTO KRUGER STREET, PROCEED AND TURN RIGHT INTO BRONKHOSPRUIT MAIN TAXI RANK, OFFLAOD AND LOAD,

RETURN USING THE SAME ROUTE.

7.1.1.3. DENNEBOOM STATION MAIN TAXI RANK (Origin), MACHIDING MAIN TAXI RANK* (Destination) -GPTSH(MALLDTA)2006.INP(1001MY10021Q00056755)FROM DENNEBOOM STATION MAIN TAXI RANK, LOAD, TURN RIGHT INTO TSAMAYA ROAD, TURN LEFT INTO HANS STRYDOM ROAD, PROCEED STRAIGHT INTO R573, PROCEED AND TURN RIGHT INTO MOLOTO ROAD, PROCEED AND PASS KWA MHLANGA, PROCEED AND TURN RIGHT INTO DENILTON TAXI RANK, OFFLOAD ONLY, PROCEED AND TURN RIGHT INTO MOLOTO ROAD, PROCEED AND TURN LEFT INTO MACHIDING ROAD, PROCEED AND TURN RIGHT INTO MOLOTO ROAD, RIGHT INTO DENILTON TAXI RANK, OFFLOAD ONLY, PROCEED AND TURN RIGHT INTO MACHIDING MAIN TAXI RANK, OFFLOAD AND LOAD.

RETURN BACK USING SAME ROUTE:

7.1.1.4. DENNEBOOM STATION MAIN TAXI RANK (Origin), KWANDEBELE – KWA MHLANGA MAIN TAXI RANK* (Destination) - GPTSH(MALLDTA)2007.INP(1001MY10021R00056758)FROM DENNEBOOM STATION MAIN TAXI RANK, LOAD, TURN RIGHT INTO TSAMAYA ROAD, PROCEED AND TURN LEFT INTO HANS STRYDOM ROAD, PROCEED STRAIGHT R573, PROCEED AND TURN RIGHT INTO MOLOTO ROAD, PROCEED AND TURN LEFT INTO KWA MHLANGA TAXI RANK, OFFLOAD AND LOAD.

RETURN BACK USING SAME ROUTE.

7.1.1.5. DENNEBOOM STATION MAIN TAXI RANK (Origin), MAMELODI DENNEBOOM TAXI RANK (Destination) -GPTSH(MALLDTA)2004(1001MY1001KB00056750)FROM DENNEBOOM TAXI RANK , LOAD AND TURN RIGHT INTO TSAMAYA ROAD , OFFLOAD AND LOAD , PROCEED TO MAHUBE VALLEY , TURN RIGHT INTO BOKAMOSO ROAD , OFFLOAD AND LOAD , PROCEED AND TURN RIGHT INTO HECTOR PETERSON STREET , OFFLOAD AND LOAD , PROCEED AND TURN LEFT INTO TSAMAYA ROAD , OFFLOADN AND LOAD ALONG THE WAY ,AND TURN LEFT INTO DENNEBOOM TAXI RANK , OFFLOAD AND LOAD.

RETURN USING SAME ROUTE

- 7.1.1.6. DENNEBOOM STATION MAIN TAXI RANK (Origin), MAMELODI DENNEBOOM TAXI RANK (Destination) -GPTSH(MALLDTA)2005(1001MY1001KB00056751)FROM DENNEBOOM TAXI RANK TURN RIGHT INTO TSAMAYA ROAD, PROCEED AND TURN RIGHT INTO SHILOVANE STREET, PROCEED AND TURN LEFT INTO HANS STRYDOM STREET, PROCEED AND TURN RIGHT INTO HECTOR PETERSON, PROCEED AND PASS PHASE 5 SECTION, PROCEED TO SECTION 11, OFFLOAD AND LOAD, PROCEED TO SECTION EXTENTION 22, OFFLOAD AND LOAD AFTER TRAFFIC CIRCLE MAKE A U-TURN INTO HECTOR PETERSON AND RETURN USING THE SAME ROUTE.
- 7.1.1.7. DENNEBOOM STATION MAIN TAXI RANK (Origin), Pretorius & Van Der Waldt (Pretorius & Van Der Waldt) (Destination) - GPTSH(MALLDTA)2002(1001MY1000L800056748)FROM DENNEBOOM STATION MAIN TAXI RANK, LOAD, TURN LEFT INTO MASAKHANE ROAD, PROCEED STRAIGHT INTO WATLOO ROAD, TURN RIGHT INTO PRETORIA STREET, PROCEED TO SILVERTON, OFFLOAD AND LOAD, PROCEED STRAIGHT INTO CHURCH STREET, OFFLOAD AND LOAD, PROCEED AND TURN RIGHT INTO VAN DER WALT STREET, OFFLOAD AND LOAD.

RETURN ROUTE:

FROM PRETORIA VAN DER WALT STREET INFORMAL TAXI, LOAD, TURN RIGHT INTO BOOM STREET, TURN RIGHT INTO PRINSLOO STREET, PROCEED AND TURN LEFT INTO CHURCH STREET,...PROCEED USING THE SAME ROUTE BACK TO DENNEBOOM STATION MAIN TAXI RANK.

7.1.1.8. DENNEBOOM STATION MAIN TAXI RANK (Origin), MAMELODI DENNEBOOM TAXI RANK (Destination) -GPTSH(MALLDTA)2003(1001MY1001KB00056749)FROM DENNEBOOM TAXI RANK LOAD AND PROCEED AND TURN RIGHT INTO TSAMAYA, PROCEED AND TURN RIGHT INTO BUFFERZONE SECTION, OFFLOAD AND LOAD, PROCEED TO IKAGENG SECTION, OFFLOAD AND LOAD, PROCEED TO EXTENTION 6, OFFLOAD AND LOAD ALL THE WAY, PROCEED TO EXTENTION 5, OFFLOAD AND LOAD.

RETURN ROUTE, FROM EXTENTION 5 TO DENNEBOOOM, FROM EXTENTION FIVE LOAD, RETURN USING THE SAME ROUTE, LOADING AND OFFLOADNG ALL THE WAY.

- 7.1.1.9. DENNEBOOM STATION MAIN TAXI RANK (Origin), BELLE OMBRE MAIN TAXI RANK (Destination) -GPTSH(MALLDTA)2001(1001MY1001R900056743)FROM DENNEBOOM STATION MAIN TAXI RANK, LOAD, TURN LEFT INTO TSAMAYA ROAD, PROCEED INTO STORMVOEL ROAD, PROCEED TO WATLOO STATION, OFFLOAD AND LOAD, PROCEED TO EERSTERUS STATION, OFFLOAD AND LOAD, PROCEED TO EASTLY SHOPPING CENTER, OFFLOAD AND LOAD, PROCEED AND TURN LEFT INTO C.R SWART AVENUE, PROCEED TO KILNER PARK SHOPPING CENTER, OFFLOAD AND LOAD, PROCEED AND TURN RIGHT INTO SOUTPANSBERG ROAD, OFFLOAD AND LOAD, PROCEED TO QUEENSWOOD SHOPPING CENTER, OFFLOAD AND LOAD, PROCEED TO RIETEN DALE OLD AGE HOSPITAL, OFFLOAD AND LOAD, PROCEED STRAIGHT INTO DOCTOR SAVAGE ROAD, TURN RIGHT INTO BLOED STREET, PROCEED TO BLOED STREET TAXI RANK, OFFLOAD, PROCEED AND TURN RIGHT INTO JERUSALEM STREET, OFFLOAD, TURN RIGHT INTO BOOM STREET, OFFLOAD, PROCEED TO MARABASTAD/BELLE OMBRE MAIN TAXI RANK, OFFLOAD AND LOAD, RETURN BACK USING THE SAME ROUTE.
- 7.1.1.1 DENNEBOOM STATION MAIN TAXI RANK (Origin), BELLE OMBRE MAIN TAXI RANK (Destination) -GPTSH(MALLDTA)2001.A1(1001MY1001R900056746)FROM DENNEBOOM STATION MAIN TAXI RANK, LOAD, TURN LEFT INTO TSAMAYA ROAD, PROCEED INTO STORMVOEL ROAD, PROCEED TO WATLOO STATION, OFFLOAD AND LOAD, PROCEED TO EERSTERUS STATION, OFFLOAD AND LOAD, PROCEED TO EASTLY SHOPPING CENTER, OFFLOAD AND LOAD, PROCEED AND TURN LEFT INTO C.R SWART AVENUE, PROCEED INTO MICHEAL BRINK STREET, PROCEED TO VILLERIA, DROP OFF AN DLOAD, PROCEED TO GEZINA, DROP OFF AND LOAD, PROCEED AND TURN LEFT INTO HF VERWOERD 9TH AVENUE, DROP OFF AND LOAD, TURN RIGHT INTO DOCTOR SAVAGE ROAD, PROCEED TO HF VERWOERD HOSPITAL, DROP OFF AND LOAD, PROCEED AND TURN RIGHT INTO BLOED STREET, PROCEED TO PRINSLOO TAXI RANK, OFFLOA, PROCEED AND TURN RIGHT INTO JERUSALEM STREET, PROCEED AND TURN RIGHT INTO BOOM STREET, OFFLOAD, PROCEED TO MARABASTAD/BELLE OMBRE MAIN TAXI RANK, OFFLOAD AND LOAD,

RETURN ROUTE:

FROM MARABASTAD/BELLE OMBRE MAIN TAXI RANK, LOAD, TURN LEFT INTO BOOM STREET, TURN LEFT INTO VOORTEKKER ROAD, PROCEED AND TURN RIGHT INTO FREDERIKA STREET, OFFLOAD AND LOAD, TURN RIGHT INTO FRATES STRET, PROCEED AND TURN LEFT INTO MICHAEL BRINK STREET, OFFLOAD AND LOAD,...CONTINUE USING SAME ROUTE AS TAKEN WHEN COMING TO BELLE OMBRE, ALL THE WAY BACK TO DENNEBOOM STATIO MAIN TAXI RANK.

- 7.1.1.1 MAMELODI DENNEBOOM TAXI RANK (Origin), Akasia (Northern Pretoria) (Destination) -GPTSH(MALLDTA)2012(1001KB1201GG00170129)MAMELODI TO WONDERPARK FROM MAMELODI EAST TAXI RANK(MAHUBE) TURN RIGHT INTO HANS STRYDJOM, TURN LEFT INTO BAVIAANSPOORT WEG, PROCEED INTO ZAMBESI DRIVE, PROCEED PASS KOLONADE SHOPPING COMPLEX OFFLOADING, PROCEED PASS SINOVILLE. OFFLOAD AND PROCEED PASS WONDERBOOM STATION, OFFLOAD AND TURN LEFT INTO GERITZ MARITZ STREET, PROCEED AND TURN LEFT INTO BRITS ROAD, PROCEED AND TURN RIGHT INTO WONDERPARK SHOPPING CENTRE. OFFLOAD AND LOAD, RETURN BACK TO MAMELODI EAST (MAHUBE) TAXI RANK USING THE SAME ROUTE.
- 7.1.1.1 DENNEBOOM STATION MAIN TAXI RANK (Origin), Monsterloos (Greater Groblersdal Rural) (Destination) -GPTSH(MALLDTA)2011(1001MY520B5S10170127)FROM DENNEBOOM TAXI RANK VIA TSAMAYA ROAD, TURN LEFT AT HANS STRYDJOM ROAD, PROCEED AND JOIN R573 ROAD, TURN RIGHT AT MOLOTO ROAD, PROCEED STRAIGHT PAST KWAMHLANGA, TURN RIGHT AT MOTETI ROAD PAST PHILADELPHIA HOSPITAL. TURN LEFT AT R25 ROAD, PROCEED RIGHT AT R33 ROAD AND PROCEED PAST GROBLERSOAL THROUGH JAN VAN RIEBECK STREET, TURN LEFT AT MOTETEMA ROAD, PROCEED PAST MOTETEMA, PROCEED PAST TAFELKOP, TURN RIGHT AT R759 ROAD PROCEED AND GET INTO MONSERLUS TAXI RANK, OFFLOAD AND LOAD RETURN BACK TO DENNEBOOM TAXI RANK USING THE SAME ROUTE.
- 7.1.1.1 MAMELODI DENNEBOOM TAXI RANK (Origin), Daveyton Square (Daveyton Square) (Destination) -GPTSH(MALLDTA) 2113(1001KB1000P610195630)From Mahube Maxcity Taxi Rank turn left into M8 proceed to Hans Strydom (Solomon Mahlangu) M10 road load and offload, pass Vista University load and offload proceed to Nellmaphius load and offload proceed to Trade Centre Six Fountains load and offload , proceed turn left into Graham road M6 (Onbekend), proceed pass Silverlakes offload and turn into R25 load and offload , proceed pass Wellbekend Police Station load and offload, turn left into R50 Delmas road proceed and turn right into Hollfontein road proceed into

Ethwathwa proceed into Esselen street load and offload, proceed into the Circle turn left and proceed into SquareTaxi Rank load and offload using the same route back to Mamelodi Maxcity Taxi Rank.

On return:From Square Mall Taxi Rank turn right into Esselen street straight to the Circle Jan Heald street proceed straight to Kingsway road and turn right into Pretoria R51, proceed straight into M44 Bronkhorspruit road and turn left into Pamona M32, proceed straight into R24 and turn right, proceed into R21 to N1 North, proceed into N4 East ramp, proceed into Watermeyer off ramp North, proceed straight into Watloo road over Masakhane Bridge into Tsamaya turn right into Denneboom Taxi Rank load and offload, proceed into Tsamaya turn right and proceed to Mahube Maxcity Taxi Rank, turn back using the same route to Daveyton Square Taxi Rank.

From Square Mall Taxi Rank turn right into Esselen street straight to the Circle Jan Heald street proceed straight to Kingsway road and turn right straight to Springs road R51 turn right into M44 Bronkhorspruit road, turn left into M32 Pamona road, proceed into R23 and proceed into R21 to N1 North, proceed into Stormvoel offramp, proceed and turn right into Stormvoel road, proceed into baviaanspoort and turn left and proceed turn right into Eastlynn Satelite Taxi rank load and offload, proceed into Stormvoel road proceed load and offload pass Eersterust load and offload, proceed into Denlyn Satelite Taxi Rank load and offload, proceed into Tsamaya road turn right into Denneboom Taxi Rank load and offload, proceed to Mahube Maxcity Taxi Rank.

7.1.1.1 MAHUBE VALLEY (MAMELODI EAST) (Origin), Akasia (Northern Pretoria) (Destination) -

GPTSH(MALLDTA)2012A1(1000PR1201GG00195633)From Mamelodi East Taxi Rank (Mahube) turn left into Tsamaya Drive proceed at Balebogeng turn right into Cross Street proceed turn left into Ledwaba street proceed turn left into Sibande street proceed turn left into Tsomo Street proceed at the Traffic Circle turn left into Shabangu Street proceed at Maseko temporary allocated Taxi Rank load and turn right into Pitje Street proceed at Traffic Circle turn left into Sekhukhune Street proceed at Traffic Circle turn right into Kubone Street proceed at Traffic Circle turn left into Maphalla Street proceed at Traffic Circle load and turn left into Denneboom Drive proceed turn right at Stormvoel Road proceed turn right Jan Cotzee Street proceed at Spar Shopping Centre offload proceed at Baviaan Road turn right proceed turn left into Zambezi Drive using our original Road to Akasia and back.

7.1.1.1 MAHUBE VALLEY (MAMELODI EAST) (Origin), CENTURION CBD MAIN TAXI RANK (Destination) -GPTSH(MALLDTA)2114(1000PR1001U900195631)From Mahube Maxcity Taxi Rank turn left to Hans Strydjom Road proceed turn left into Hector Peterson Avenue proceed to Lusaka at Trafic Circle on Konyane Street offload and load and get back to Hector Peterson Road proceed into Hector Peterson Avenue proceed past Kgarara Avenue on the left proceed past Tepanyeko Avenue on the right proceed pick - up at corner at Tshukudu street next to Victory General Dealer proceed past Meetsee - A - Bophelo Primary School on the right proceed past Benjamin Seema street proceed past Maswanganye street proceed past Benjamin Seema street on the right proceed Shubane Street on the left past Napasadi Street on the right proceed past the clinic on the left past Ndwandwa Street on the right past Rev. Smith Street on the right turn left into Hans Strydjom proceed past Shilovane Street proceed past Mohwelere street / Hintercand Avenue and Vista University Campus on the right proceed past Hartherland Landfill Road on the left proceed past Nellmapuis on the right proceed past Alwyn street on the right proceed past Pretoria road (104) proceed and turn right into the N4 Pretoria highway past Gateway industrial park on the right proceed to Simon Vermooten drive off- ramp on the left past Rousseau road off - ramp on the left past Watermeyer street off -ramp on the left proceed past CSIR on the left and turn left into the (N1) Johannesburg proceed past the King highway bridge proceed past Meiring Nause (M6) off - ramp on the laft proceed past Lynnwood road off- ramp on the left past Garsfontein road bridge (M10) proceed past Rigel Avenue off-ramp on the left proceed past OR Tambo International Airport (21) proceed at (M18) Botha Avenue. From (N1) Johannesburg South proceed on (M18) Botha Avenue and turn right into Alexandra roads proceed past Jean Avenue proceed past Agri company offices on the right offload and load proceed and turn left into john Vooster Drive (M17) proceed past the engine garage on the right proceed past the highveld Spar shopping centre on the right offload and load proceed past Golf Estate on the left offload and load proceed past Golf Estate on the left offload and load past Damelin College on the right on the right and proceed past Nellmapius Raod and turn right into South downs Mall drop off and load proceed and back with John Vooster Drive (M17) to the CBD Taxi Rank, Centurion Drop Off. RETURN JOURNEY

Pick- up from the CBD Taxi Rank in Centurion turn right into Lechen Avenue and turn right into South Street past Continental Tyres and Tiger Wheel and tyre and turn right into Heuwel Street proceed and turn left into John Vooster Drive 0(M17) proceed past the Centurion gate Mall and turn left into (N1) Polokwane Highway and proceed in the same route in reverse and drop – off Lusaka at the Traffic Circle on Kenyana street.

7.1.1.1 DENNEBOOM STATION MAIN TAXI RANK (Origin), CENTURION CBD MAIN TAXI RANK (Destination) -GPTSH(MALLDTA)2117(1001MY1001U900195637)From DenneboomTaxi rank turn left into Tsamaya Road proceed at Masakhane Bridge ¡V turn left into Watloo road proceed and join Watermeyer road, turn right into N4 highway proceed and turn left into N1 Johannesburg highway ¡V proceed until John Vorster Drive offramp ¡V proceed until Lenchen Avenue North ¡V turn right and turn left into Centurion Taxi Rank and return (Back to Denneboom) turn into South street and turn left into Hendrick Verwoed (R25)street change into John Vorster drive Witbank and proceed / turn left into Watermeyer road ¡V change into Watloo road and turn left into Zasm road into Denneboom Taxi Rank. fæ ALTENATIVE ROAD FROM DENNEBOOM TO CENTURION TAXI RANK

From Denneboom Taxi rank turn left to Tsamaya road, proceed straight to Sternvoort Road _iV turn left into Petrolium road, proceed, turn right to Watloo Road, turn left into Pretoria Road proceed and turn right into Hans Strydjom road _iV proceed straight and join Delmas road join Littleton road _iV turn right into Centurion Taxi rank _iV offload and load turn right into Botha street, again go back to Denneboom Taxi Rank in Mamelodi using the same route. fæ ALTENATIVE ROAD FROM CENTURION TO DENNEBOOM TAXI RANK

Turn left into Botha Ave, proceed turn right into M10, left into Sunderland Ridge, proceed to M10 Garsfontein, proceed pass R21, proceed pass M29 proceed pass M57, proceed pass M50 Delmas Road, proceed pass M33 into Lynwood

Ridge, proceed pass M30 into Menlyn proceed pass Gildah Street proceed pass S. T. Barnard Road proceed pass M11 Atterbury Road proceed pass M6 Onbekend Road, proceed pass Silverlake, proceed to Circle pass over N4 Witbank Highway turn into Pretoria Road, proceed turn left into Simon Vermoeten Road iV proceed into Watlooo Road and turn into right into Tsamaya Road into Denneboom Taxi Rank.

7.1.1.1 DENNEBOOM/MAMELODI EAST TAXI RANK (Origin), DENNEBOOM/MAMELODI MAIN TAXI RANK (Destination) -GPTSH(MALLDTA)2115(1001QA1001P900195634)Dennboom into Tsamaya road and turn left and proceed into Stormvoel road proceed and pass Eersterus load and offload and proceed straight to East Lynn load and offload and proceed into Traffic Circle turn right into Fry Street proceed and turn left into Benswart Street proceed into Cordonia street offload and load proceed into Waverley Mall load and offload turn left into Heritzog proceed into Frates road and turn left load and offload proceed into Benswart Street turn right load and offload proceed into Voortrekker road load and offload proceed into Lavender road pass Wonderboom Junction load and offload proceed into D. F. Malan Drive proceed into Mayville mall load and offload using Van Rensberg road turn right Mansfield Ave proceed into Fred Nicholson Street load and offload proceed pass Eugen Marais Hospital load and offload proceed cross Voortrekker road load and offload turn right into Hendrick Verwoed Drive proceed and turn left into Benswart road load and offload proceed and turn left into Stormvoel road load and offload proceed pass EastLynn load and offload pass Eersterus load and offload proceed into Denneboom.

7.1.1.1 Eerste Fabrieke (Eerste Fabrieke Station) (Origin), NELLMAPIUS MAIN TAXI RANK (Destination) -GPTSH(MALLDTA)2116(1000PP1001Q900195635)EERSTE FABRIEKE TAXI RANK TO LUSAKA VIA NELLMAPUIS From Eerste Fabrieke Taxi rank proceed turn left into Alwyn Street load and offload proceed into Traffic circle load and offload turn left into Hanstrydom road load and offload proceed turn right into Hatherley road load and offload proceed into Hatherley Cemetry and surrounding sections (Areas) load and offload turn and return back to Hanstrydom turn right proceed load and offload proceed turn right into Mohwelere Street load and offload proceed turn right to Hanstrydom proceed load and offload into Mahube Valley Maxcity proceed to StoffelPark load and offload return using the same route to Eerste Fabrieke Station.

1) AOGPGP0121187 2) MT MOTALANE 8903300669089 3	 36314 LEHONG STREET, TSHWANE, T, 0122 Mamelodi Local Long Distance Taxi Association
4) LGPGP0165205 Transfer of OL	5) 1 x 14 (Seating)
6)	Gazette Number: GPGTSHW827 (07 Apr 2017)

- 7.1.) Proposed List of Routes
- 7.1.1.) Minibus taxi-type service
- 7.1.1.1. DENNEBOOM STATION MAIN TAXI RANK (Origin), BELLE OMBRE MAIN TAXI RANK (Destination) -GPTSH(MALLDTA)2001(1001MY1001R900056743)FROM DENNEBOOM STATION MAIN TAXI RANK, LOAD, TURN LEFT INTO TSAMAYA ROAD, PROCEED INTO STORMVOEL ROAD, PROCEED TO WATLOO STATION, OFFLOAD AND LOAD, PROCEED TO EERSTERUS STATION, OFFLOAD AND LOAD, PROCEED TO EASTLY SHOPPING CENTER, OFFLOAD AND LOAD, PROCEED AND TURN LEFT INTO C.R SWART AVENUE, PROCEED TO KILNER PARK SHOPPING CENTER, OFFLOAD AND LOAD, PROCEED AND TURN RIGHT INTO SOUTPANSBERG ROAD, OFFLOAD AND LOAD, PROCEED TO QUEENSWOOD SHOPPING CENTER, OFFLOAD AND LOAD, PROCEED TO RIETEN DALE OLD AGE HOSPITAL, OFFLOAD AND LOAD, PROCEED STRAIGHT INTO DOCTOR SAVAGE ROAD, TURN RIGHT INTO BLOED STREET, PROCEED TO BLOED STREET TAXI RANK, OFFLOAD, PROCEED AND TURN RIGHT INTO JERUSALEM STREET, OFFLOAD, TURN RIGHT INTO BOOM STREET, OFFLOAD, PROCEED TO MARABASTAD/BELLE OMBRE MAIN TAXI RANK, OFFLOAD AND LOAD, RETURN BACK USING THE SAME ROUTE.
- 7.1.1.2. DENNEBOOM STATION MAIN TAXI RANK (Origin), BELLE OMBRE MAIN TAXI RANK (Destination) -GPTSH(MALLDTA)2001.A1(1001MY1001R900056746)FROM DENNEBOOM STATION MAIN TAXI RANK, LOAD, TURN LEFT INTO TSAMAYA ROAD, PROCEED INTO STORMVOEL ROAD, PROCEED TO WATLOO STATION, OFFLOAD AND LOAD, PROCEED TO EERSTERUS STATION, OFFLOAD AND LOAD, PROCEED TO EASTLY SHOPPING CENTER, OFFLOAD AND LOAD, PROCEED AND TURN LEFT INTO C.R SWART AVENUE, PROCEED INTO MICHEAL BRINK STREET, PROCEED TO VILLERIA, DROP OFF AN DLOAD, PROCEED TO GEZINA, DROP OFF AND LOAD, PROCEED AND TURN LEFT INTO HF VERWOERD 9TH AVENUE, DROP OFF AND LOAD, TURN RIGHT INTO DOCTOR SAVAGE ROAD, PROCEED TO HF VERWOERD HOSPITAL, DROP OFF AND LOAD PROCEED AND TURN RIGHT INTO BLOED STREET, PROCEED TO PRINSLOO TAXI RANK, OFFLOA, PROCEED AND TURN RIGHT INTO JERUSALEM STREET, PROCEED AND TURN RIGHT INTO BOOM STREET, OFFLOAD, PROCEED TO MARABASTAD/BELLE OMBRE MAIN TAXI RANK, OFFLOAD AND LOAD,

RETURN ROUTE:

FROM MARABASTAD/BELLE OMBRE MAIN TAXI RANK, LOAD, TURN LEFT INTO BOOM STREET, TURN LEFT INTO VOORTEKKER ROAD, PROCEED AND TURN RIGHT INTO FREDERIKA STREET, OFFLOAD AND LOAD, TURN RIGHT INTO FRATES STRET, PROCEED AND TURN LEFT INTO MICHAEL BRINK STREET, OFFLOAD AND LOAD ... CONTINUE USING SAME ROUTE AS TAKEN WHEN COMING TO BELLE OMBRE, ALL THE WAY BACK TO DENNEBOOM STATIO MAIN TAXI RANK.

7.1.1.3. DENNEBOOM STATION MAIN TAXI RANK (Origin), Pretorius & Van Der Waldt (Pretorius & Van Der Waldt) (Destination) - GPTSH(MALLDTA)2002(1001MY1000L800056748)FROM DENNEBOOM STATION MAIN TAXI RANK, LOAD, TURN LEFT INTO MASAKHANE ROAD, PROCEED STRAIGHT INTO WATLOO ROAD, TURN RIGHT INTO PRETORIA STREET, PROCEED TO SILVERTON, OFFLOAD AND LOAD, PROCEED STRAIGHT INTO CHURCH STREET, OFFLOAD AND LOAD, PROCEED AND TURN RIGHT INTO VAN DER WALT STREET, OFFLOAD AND LOAD.

RETURN ROUTE:

FROM PRETORIA VAN DER WALT STREET INFORMAL TAXI, LOAD, TURN RIGHT INTO BOOM STREET, TURN RIGHT INTO PRINSLOO STREET, PROCEED AND TURN LEFT INTO CHURCH STREET,...PROCEED USING THE SAME ROUTE BACK TO DENNEBOOM STATION MAIN TAXI RANK.

7.1.1.4. DENNEBOOM STATION MAIN TAXI RANK (Origin), MAMELODI DENNEBOOM TAXI RANK (Destination) -GPTSH(MALLDTA)2003(1001MY1001KB00056749)FROM DENNEBOOM TAXI RANK LOAD AND PROCEED AND TURN RIGHT INTO TSAMAYA, PROCEED AND TURN RIGHT INTO BUFFERZONE SECTION, OFFLOAD AND LOAD, PROCEED TO IKAGENG SECTION, OFFLOAD AND LOAD, PROCEED TO EXTENTION 6, OFFLOAD AND LOAD ALL THE WAY, PROCEED TO EXTENTION 5, OFFLOAD AND LOAD.

RETURN ROUTE, FROM EXTENTION 5 TO DENNEBOOOM, FROM EXTENTION FIVE LOAD, RETURN USING THE SAME ROUTE, LOADING AND OFFLOADNG ALL THE WAY.

- 7.1.1.5. DENNEBOOM STATION MAIN TAXI RANK (Origin), MAMELODI DENNEBOOM TAXI RANK (Destination) -GPTSH(MALLDTA)2005(1001MY1001KB00056751)FROM DENNEBOOM TAXI RANK TURN RIGHT INTO TSAMAYA ROAD, PROCEED AND TURN RIGHT INTO SHILOVANE STREET, PROCEED AND TURN LEFT INTO HANS STRYDOM STREET, PROCEED AND TURN RIGHT INTO HECTOR PETERSON, PROCEED AND PASS PHASE 5 SECTION, PROCEED TO SECTION 11, OFFLOAD AND LOAD, PROCEED TO SECTION EXTENTION 22, OFFLOAD AND LOAD AFTER TRAFFIC CIRCLE MAKE A U-TURN INTO HECTOR PETERSON AND RETURN USING THE SAME ROUTE.
- 7.1.1.6. DENNEBOOM STATION MAIN TAXI RANK (Origin), MAMELODI DENNEBOOM TAXI RANK (Destination) -GPTSH(MALLDTA)2004(1001MY1001KB00056750)FROM DENNEBOOM TAXI RANK , LOAD AND TURN RIGHT INTO TSAMAYA ROAD , OFFLOAD AND LOAD , PROCEED TO MAHUBE VALLEY , TURN RIGHT INTO BOKAMOSO ROAD , OFFLOAD AND LOAD , PROCEED AND TURN RIGHT INTO HECTOR PETERSON STREET , OFFLOAD AND LOAD , PROCEED AND TURN LEFT INTO TSAMAYA ROAD , OFFLOADN AND LOAD ALONG THE WAY ,AND TURN LEFT INTO DENNEBOOM TAXI RANK , OFFLOAD AND LOAD.

RETURN USING SAME ROUTE

7.1.1.7. DENNEBOOM STATION MAIN TAXI RANK (Origin), MACHIDING MAIN TAXI RANK* (Destination) -GPTSH(MALLDTA)2006.INP(1001MY10021Q00056755)FROM DENNEBOOM STATION MAIN TAXI RANK, LOAD, TURN RIGHT INTO TSAMAYA ROAD, TURN LEFT INTO HANS STRYDOM ROAD, PROCEED STRAIGHT INTO R573, PROCEED AND TURN RIGHT INTO MOLOTO ROAD, PROCEED AND PASS KWA MHLANGA, PROCEED AND TURN RIGHT INTO DENILTON TAXI RANK, OFFLOAD ONLY, PROCEED AND TURN RIGHT INTO MOLOTO ROAD, PROCEED AND TURN LEFT INTO MACHIDING ROAD, PROCEED AND TURN RIGHT INTO MOLOTO ROAD, RIGHT INTO DENILTON TAXI RANK, OFFLOAD ONLY, PROCEED AND TURN RIGHT INTO MACHIDING MAIN TAXI RANK, OFFLOAD AND LOAD.

RETURN BACK USING SAME ROUTE:

7.1.1.8. DENNEBOOM STATION MAIN TAXI RANK (Origin), FALBANK MAIN TAXI RANK* (Destination) -GPTSH(MALLDTA)2008.INP(1001MY10021S00056759)FROM DENNEBOOM STATION MAIN TAXI RANK, LOAD, TURN RIGHT INTO TSAMAYA ROAD, PROCEED AND TURN LEFT INTO HANS STRYDOM STREET, PROCEED STRAIGHT INTO R573, PROCEED AND TURN RIGHT INTO MOLOTO ROAD, PROCEED TO MOLOTO VILLAGE, OFFLOAD, PROCEED AND TURN INTO R568, PROCEED AND TURN LEFT INTO VALBANK ROAD, PROCEED AND TURN RIGHT INTO VALBANK MAIN TAXI RANK. OFFLOAD AND LOAD.

RETURN BACK USING SAME ROUTE

7.1.1.9. DENNEBOOM STATION MAIN TAXI RANK (Origin), KWANDEBELE – KWA MHLANGA MAIN TAXI RANK* (Destination) - GPTSH(MALLDTA)2007.INP(1001MY10021R00056758)FROM DENNEBOOM STATION MAIN TAXI RANK, LOAD, TURN RIGHT INTO TSAMAYA ROAD, PROCEED AND TURN LEFT INTO HANS STRYDOM ROAD, PROCEED STRAIGHT R573, PROCEED AND TURN RIGHT INTO MOLOTO ROAD, PROCEED AND TURN LEFT

INTO KWA MHLANGA TAXI RANK, OFFLOAD AND LOAD.

RETURN BACK USING SAME ROUTE.

7.1.1.1 DENNEBOOM STATION MAIN TAXI RANK (Origin), BRONKHORSPRUIT MAIN TAXI RANK (Destination) -GPTSH(MALLDTA)2010.INP(1001MY10020800056761)FROM DENNEBOOM STATION MAIN TAXI RANK, LOAD, TURN LEFT INTO MASAKHANE ROAD, PROCEED STRAIGHT INTO WATLOO ROAD, TURN LEFT INTO CHURCH STREET, PROCEED SILVERTON, PROCEED INTO PRETORIA STREET, LOAD, PROCEED AND TURN LEFT INTO KRUGER STREET, PROCEED AND TURN RIGHT INTO BRONKHOSPRUIT MAIN TAXI RANK, OFFLAOD AND LOAD,

RETURN USING THE SAME ROUTE.

 AOGPGP0121189 2) MSANYANA AMOS 0 5306165493089 LGPGP01106107 Transfer of OL 6) 	MTSHWENI 3) 642 BURGESFORT STREET, NELLMAPIUS EXT 1, TSHWANE, 0122 5) 1 x 15 (Seating) Gazette Number: GPGTSHW827 (07 Apr 2017)
7.1.) Proposed List of Routes 7.1.1.) Tourist service	
 7.1.1.1 Area of Operation - The conveyance: National Route code: Board route code: Destination: To all tourist attractions wo Origin: From points within Gauteng. Description: Tourists and their person South Africa and return. Time Tables: On pre-arranged trips. Service conditions imposed by the Ga 1. This operating license is subject to Land Transport Regulations of 2009, Road Traffic Act 93 of 1996, Regulati the local authorities where the operat 2. A valid certificate of fitness (COF) that is, one year from the date of issu 3. The distinguishing mark issued with prescribed. 4. No daily scheduled services operat license in terms of this authority from 5. The same tourist shall embark and embarking may differ from the point of 6. Tourists travel as a group and the f same point of embarking not withstan 7. When tourists are conveyed the dri accompanying the tourists, furnishes or any other person must be registered takes place or be registered as a spe or relevant matter. 8. In the case of a vehicle transporting he/she is qualified to do so. 9. The vehicle that was approved for Entity approval 10. The authority and conditions cont NOTE: THESE CONDITIONS MUST - GPBRCTOURIST1(GPGPBRCTOU National Route code: Board route code: Destination: To all tourist attractions wo Origin: From points within Gauteng. Description: Tourists and their person South Africa and return. Time Tables: On pre-arranged trips. Service conditions imposed by the Ga 1. This operating license is subject to Land Transport Regulations of 2009, 	within the Republic of South Africa. al effects from points within Gauteng to tourist attractions within the Republic of huteng Provincial Regulatory Entity: all relevant provisions of the National Land Transport Act 05 of 2009, the National the Regulations of Gauteng Public Transport Regulatory Entity of 2011, National ons in terms of the National Road Traffic Act, 1996 and all the by-laws relevant to or operates. must be submitted to the Gauteng Provincial Regulatory Entity on an annual basis, a. the operating licence must be displayed on the vehicle at all times in the manner ing in accordance with a timetable will be undertaken by the holder of this operating any point referred to in the said authority to any other point referred to herein. disembark at the same point of embarking not withstanding that the point of f disembarking. ourists. The comprising such a group shall embark and disembark as a group at the ding that the point of embarking may differ from the point of disembarking. ver of the vehicle to which this operating license relates or any other person such tourists with information or comments with regard to any matter, such a driver d as a tourist guide for the relevant geographical area in which the conveyance cialist tour guide (section 21 of the Tourism Act) tour guide appropriate to that area a less than nine passengers the driver can also act as the tour guide provided that the operations shall not be altered without the the Gauteng Provincial Regulatory anied herein may be reviewed at any time. BE DISPLAYED WITHIN THE VEHICLE AT ALL TIMES. IRIS0204266)The conveyance: Tourist service. within the Republic of South Africa. al effects from points within Gauteng to tourist attractions within the Republic of

the local authorities where the operator operates.

2. A valid certificate of fitness (COF) must be submitted to the Gauteng Provincial Regulatory Entity on an annual basis, that is, one year from the date of issue.

3. The distinguishing mark issued with the operating licence must be displayed on the vehicle at all times in the manner prescribed.

4. No daily scheduled services operating in accordance with a timetable will be undertaken by the holder of this operating license in terms of this authority from any point referred to in the said authority to any other point referred to herein.5. The same tourist shall embark and disembark at the same point of embarking not withstanding that the point of embarking may differ from the point of disembarking.

6. Tourists travel as a group and the tourists. The comprising such a group shall embark and disembark as a group at the same point of embarking not withstanding that the point of embarking may differ from the point of disembarking.7. When tourists are conveyed the driver of the vehicle to which this operating license relates or any other person

accompanying the tourists, furnishes such tourists with information or comments with regard to any matter, such a driver or any other person must be registered as a tourist guide for the relevant geographical area in which the conveyance takes place or be registered as a specialist tour guide (section 21 of the Tourism Act) tour guide appropriate to that area or relevant matter.

8. In the case of a vehicle transporting less than nine passengers the driver can also act as the tour guide provided that he/she is gualified to do so.

9. The vehicle that was approved for the operations shall not be altered without the the Gauteng Provincial Regulatory Entity approval

10. The authority and conditions contained herein may be reviewed at any time.

NOTE: THESE CONDITIONS MUST BE DISPLAYED WITHIN THE VEHICLE AT ALL TIMES.

7.1.1.2. Area of Operation - The conveyance: Tourist service.

National Route code:

Board route code:

Destination: To all tourist attractions within the Republic of South Africa.

Origin: From points within Gauteng.

Description: Tourists and their personal effects from points within Gauteng to tourist attractions within the Republic of South Africa and return.

Time Tables: On pre-arranged trips.

Service conditions imposed by the Gauteng Provincial Regulatory Entity:

1. This operating license is subject to all relevant provisions of the National Land Transport Act 05 of 2009, the National Land Transport Regulations of 2009, the Regulations of Gauteng Public Transport Regulatory Entity of 2011, National Road Traffic Act 93 of 1996, Regulations in terms of the National Road Traffic Act, 1996 and all the by-laws relevant to the local authorities where the operator operates.

2. A valid certificate of fitness (COF) must be submitted to the Gauteng Provincial Regulatory Entity on an annual basis, that is, one year from the date of issue.

3. The distinguishing mark issued with the operating licence must be displayed on the vehicle at all times in the manner prescribed.

4. No daily scheduled services operating in accordance with a timetable will be undertaken by the holder of this operating license in terms of this authority from any point referred to in the said authority to any other point referred to herein.5. The same tourist shall embark and disembark at the same point of embarking not withstanding that the point of

embarking may differ from the point of disembarking.

6. Tourists travel as a group and the tourists. The comprising such a group shall embark and disembark as a group at the same point of embarking not withstanding that the point of embarking may differ from the point of disembarking.

7. When tourists are conveyed the driver of the vehicle to which this operating license relates or any other person accompanying the tourists, furnishes such tourists with information or comments with regard to any matter, such a driver or any other person must be registered as a tourist guide for the relevant geographical area in which the conveyance takes place or be registered as a specialist tour guide (section 21 of the Tourism Act) tour guide appropriate to that area or relevant matter.

8. In the case of a vehicle transporting less than nine passengers the driver can also act as the tour guide provided that he/she is gualified to do so.

9. The vehicle that was approved for the operations shall not be altered without the the Gauteng Provincial Regulatory Entity approval

10. The authority and conditions contained herein may be reviewed at any time.

NOTE: THESE CONDITIONS MUST BE DISPLAYED WITHIN THE VEHICLE AT ALL TIMES.

- GPBRCTOURIST2(GPGPBRCTOURIS0204268)The conveyance: Tourist service.

National Route code:

Board route code:

Destination: To all tourist attractions within the Republic of South Africa.

Origin: From points within Gauteng.

Description: Tourists and their personal effects from points within Gauteng to tourist attractions within the Republic of South Africa and return.

Time Tables: On pre-arranged trips.

Service conditions imposed by the Gauteng Provincial Regulatory Entity:

1. This operating license is subject to all relevant provisions of the National Land Transport Act 05 of 2009, the National Land Transport Regulations of 2009, the Regulations of Gauteng Public Transport Regulatory Entity of 2011, National Road Traffic Act 93 of 1996, Regulations in terms of the National Road Traffic Act, 1996 and all the by-laws relevant to the local authorities where the operator operates.

2. A valid certificate of fitness (COF) must be submitted to the Gauteng Provincial Regulatory Entity on an annual basis, that is, one year from the date of issue.

3. The distinguishing mark issued with the operating licence must be displayed on the vehicle at all times in the manner prescribed.

4. No daily scheduled services operating in accordance with a timetable will be undertaken by the holder of this operating license in terms of this authority from any point referred to in the said authority to any other point referred to herein.5. The same tourist shall embark and disembark at the same point of embarking not withstanding that the point of embarking may differ from the point of disembarking.

6. Tourists travel as a group and the tourists. The comprising such a group shall embark and disembark as a group at the same point of embarking not withstanding that the point of embarking may differ from the point of disembarking.7. When tourists are conveyed the driver of the vehicle to which this operating license relates or any other person

accompanying the tourists are conveyed the driver of the vehicle to which this operating license relates of any other person accompanying the tourists, furnishes such tourists with information or comments with regard to any matter, such a driver or any other person must be registered as a tourist guide for the relevant geographical area in which the conveyance takes place or be registered as a specialist tour guide (section 21 of the Tourism Act) tour guide appropriate to that area or relevant matter.

8. In the case of a vehicle transporting less than nine passengers the driver can also act as the tour guide provided that he/she is qualified to do so.

9. The vehicle that was approved for the operations shall not be altered without the the Gauteng Provincial Regulatory Entity approval

10. The authority and conditions contained herein may be reviewed at any time.

NOTE: THESE CONDITIONS MUST BE DISPLAYED WITHIN THE VEHICLE AT ALL TIMES.

7.1.1.3. Pretoria CBD (Pretoria) (Origin), Pretoria CBD (Pretoria) (Destination) -

GPBRCTOURIST01(1205N91205N900210397)THE CONVEYANCE OF: TOURIST SERVICES. NATIONAL ROUTE ROUTE:

BOARD ROUTE CODE: GPBRCTOURIST01

DESTINATION: To all tourist attractions within the Republic of South Africa.

ORIGIN: From points within Gauteng.

DESCRIPTION: Tourists and their personal effects from points within Gauteng to tourist attractions within the Republic of South Africa and return.

TIME-TABLE: On pre-arranged trips.

SERVICES CONDITIONS IMPOSED BY GAUTENG PROVINCIAL REGULATORY ENTITY:

This operating license is subject to all relevant provisions of the National Land Transport Act 05 of 2009, the National Land Transport Regulations of 2009, the Regulations of Gauteng Public Transport Regulatory Entity of 2011, National Road Traffic Act 93 of 1996, Regulations in terms of the National Road Traffic Act, 1996 and all the by-laws relevant to the local authorities where the operator operates.

2. A valid certificate of fitness (COF) must be submitted to the Gauteng Provincial Regulatory Entity on an annual basis, that is, one year from the date of issue.

3. The distinguishing mark issued with the operating licence must be displayed on the vehicle at all times in the manner prescribed.

4. No daily scheduled services operating in accordance with a timetable will be undertaken by the holder of this operating license in terms of this authority from any point referred to in the said authority to any other point referred to herein.
5. The same tourist shall embark and disembark at the same point of embarking not withstanding that the point of embarking may differ from the point of disembarking.

6. Tourists travel as a group and the tourists. The comprising such a group shall embark and disembark as a group at the same point of embarking not withstanding that the point of embarking may differ from the point of disembarking.

7.1.1.4. Pretoria CBD (Pretoria) (Origin), Pretoria CBD (Pretoria) (Destination) -

GPBRCTOURIST02(1205N91205N900210398)THE CONVEYANCE OF: TOURIST SERVICES.

NATIONAL ROUTE ROUTE:

BOARD ROUTE CODE:GPBRCTOURIST02

DESTINATION: To all tourist attractions within the Republic of South Africa.

ORIGIN: From points within Gauteng.

DESCRIPTION: Tourists and their personal effects from points within Gauteng to tourist attractions within the Republic of South Africa and return.

TIME-TABLE: On pre-arranged trips.

SERVICES CONDITIONS IMPOSED BY GAUTENG PROVINCIAL REGULATORY ENTITY:

This operating license is subject to all relevant provisions of the National Land Transport Act 05 of 2009, the National Land Transport Regulations of 2009, the Regulations of Gauteng Public Transport Regulatory Entity of 2011, National Road Traffic Act 93 of 1996, Regulations in terms of the National Road Traffic Act, 1996 and all the by-laws relevant to the local authorities where the operator operates.

2. A valid certificate of fitness (COF) must be submitted to the Gauteng Provincial Regulatory Entity on an annual basis, that is, one year from the date of issue.

3. The distinguishing mark issued with the operating licence must be displayed on the vehicle at all times in the manner prescribed.

4. No daily scheduled services operating in accordance with a timetable will be undertaken by the holder of this operating license in terms of this authority from any point referred to in the said authority to any other point referred to herein.5. The same tourist shall embark and disembark at the same point of embarking not withstanding that the point of embarking may differ from the point of disembarking.

6. Tourists travel as a group and the tourists. The comprising such a group shall embark and disembark as a group at the

same point of embarking not withstanding that the point of embarking may differ from the point of disembarking.

7.1.1.5. Area of Operation - The conveyance: Tourist service.

National Route code: Board route code:

Destination: To all tourist attractions within the Republic of South Africa.

Origin: From points within Gauteng.

Description: Tourists and their personal effects from points within Gauteng to tourist attractions within the Republic of South Africa and return.

Time Tables: On pre-arranged trips.

Service conditions imposed by the Gauteng Provincial Regulatory Entity:

1. This operating license is subject to all relevant provisions of the National Land Transport Act 05 of 2009, the National Land Transport Regulations of 2009, the Regulations of Gauteng Public Transport Regulatory Entity of 2011, National Road Traffic Act 93 of 1996, Regulations in terms of the National Road Traffic Act, 1996 and all the by-laws relevant to the local authorities where the operator operates.

2. A valid certificate of fitness (COF) must be submitted to the Gauteng Provincial Regulatory Entity on an annual basis, that is, one year from the date of issue.

3. The distinguishing mark issued with the operating licence must be displayed on the vehicle at all times in the manner prescribed.

4. No daily scheduled services operating in accordance with a timetable will be undertaken by the holder of this operating license in terms of this authority from any point referred to in the said authority to any other point referred to herein.5. The same tourist shall embark and disembark at the same point of embarking not withstanding that the point of embarking may differ from the point of disembarking.

6. Tourists travel as a group and the tourists. The comprising such a group shall embark and disembark as a group at the same point of embarking not withstanding that the point of embarking may differ from the point of disembarking.

7. When tourists are conveyed the driver of the vehicle to which this operating license relates or any other person accompanying the tourists, furnishes such tourists with information or comments with regard to any matter, such a driver or any other person must be registered as a tourist guide for the relevant geographical area in which the conveyance takes place or be registered as a specialist tour guide (section 21 of the Tourism Act) tour guide appropriate to that area or relevant matter.

8. In the case of a vehicle transporting less than nine passengers the driver can also act as the tour guide provided that he/she is gualified to do so.

9. The vehicle that was approved for the operations shall not be altered without the the Gauteng Provincial Regulatory Entity approval

10. The authority and conditions contained herein may be reviewed at any time.

NOTE: THESE CONDITIONS MUST BE DISPLAYED WITHIN THE VEHICLE AT ALL TIMES.

- GPBRCTOURIST(12059J12059J00204015)The conveyance: Tourist service.

National Route code:

Board route code:

Destination: To all tourist attractions within the Republic of South Africa.

Origin: From points within Gauteng.

Description: Tourists and their personal effects from points within Gauteng to tourist attractions within the Republic of South Africa and return.

Time Tables: On pre-arranged trips.

Service conditions imposed by the Gauteng Provincial Regulatory Entity:

1. This operating license is subject to all relevant provisions of the National Land Transport Act 05 of 2009, the National Land Transport Regulations of 2009, the Regulations of Gauteng Public Transport Regulatory Entity of 2011, National Road Traffic Act 93 of 1996, Regulations in terms of the National Road Traffic Act, 1996 and all the by-laws relevant to the local authorities where the operator operates.

2. A valid certificate of fitness (COF) must be submitted to the Gauteng Provincial Regulatory Entity on an annual basis, that is, one year from the date of issue.

3. The distinguishing mark issued with the operating licence must be displayed on the vehicle at all times in the manner prescribed.

No daily scheduled services operating in accordance with a timetable will be undertaken by the holder of this operating license in terms of this authority from any point referred to in the said authority to any other point referred to herein.
 The same tourist shall embark and disembark at the same point of embarking not withstanding that the point of embarking may differ from the point of disembarking.

6. Tourists travel as a group and the tourists. The comprising such a group shall embark and disembark as a group at the same point of embarking not withstanding that the point of embarking may differ from the point of disembarking.

7. When tourists are conveyed the driver of the vehicle to which this operating license relates or any other person accompanying the tourists, furnishes such tourists with information or comments with regard to any matter, such a driver or any other person must be registered as a tourist guide for the relevant geographical area in which the conveyance takes place or be registered as a specialist tour guide (section 21 of the Tourism Act) tour guide appropriate to that area or relevant matter.

8. In the case of a vehicle transporting less than nine passengers the driver can also act as the tour guide provided that he/she is qualified to do so.

9. The vehicle that was approved for the operations shall not be altered without the the Gauteng Provincial Regulatory Entity approval

10. The authority and conditions contained herein may be reviewed at any time.

NOTE: THESE CONDITIONS MUST BE DISPLAYED WITHIN THE VEHICLE AT ALL TIMES.

Association

5) 1 x 15 (Seating)

3) 141 MAHUBE VALLEY, EXTENSION 3, MAMELODI EAST, 0122 Mamelodi Local Long Distance Taxi

Gazette Number: GPGTSHW827 (07 Apr 2017)

- 1) AOGPGP0121193 2) Y.K MABOTJA 8102215469087 2
- 4) LGPGP0170499 Transfer of OL
- 6)

7.1.) Proposed List of Routes

- 7.1.1.) Minibus taxi-type service
- 7.1.1.1. DENNEBOOM STATION MAIN TAXI RANK (Origin), FALBANK MAIN TAXI RANK* (Destination) -GPTSH(MALLDTA)2008.INP(1001MY10021S00056759)FROM DENNEBOOM STATION MAIN TAXI RANK, LOAD, TURN RIGHT INTO TSAMAYA ROAD, PROCEED AND TURN LEFT INTO HANS STRYDOM STREET, PROCEED STRAIGHT INTO R573, PROCEED AND TURN RIGHT INTO MOLOTO ROAD, PROCEED TO MOLOTO VILLAGE, OFFLOAD, PROCEED AND TURN INTO R568, PROCEED AND TURN LEFT INTO VALBANK ROAD, PROCEED AND TURN RIGHT INTO VALBANK MAIN TAXI RANK. OFFLOAD AND LOAD.

RETURN BACK USING SAME ROUTE

7.1.1.2. DENNEBOOM STATION MAIN TAXI RANK (Origin), BRONKHORSPRUIT MAIN TAXI RANK (Destination) -GPTSH(MALLDTA)2010.INP(1001MY10020800056761)FROM DENNEBOOM STATION MAIN TAXI RANK, LOAD, TURN LEFT INTO MASAKHANE ROAD, PROCEED STRAIGHT INTO WATLOO ROAD, TURN LEFT INTO CHURCH STREET, PROCEED SILVERTON, PROCEED INTO PRETORIA STREET, LOAD, PROCEED AND TURN LEFT INTO KRUGER STREET, PROCEED AND TURN RIGHT INTO BRONKHOSPRUIT MAIN TAXI RANK, OFFLAOD AND LOAD,

RETURN USING THE SAME ROUTE.

7.1.1.3. DENNEBOOM STATION MAIN TAXI RANK (Origin), MACHIDING MAIN TAXI RANK* (Destination) -GPTSH(MALLDTA)2006.INP(1001MY10021Q00056755)FROM DENNEBOOM STATION MAIN TAXI RANK, LOAD, TURN RIGHT INTO TSAMAYA ROAD, TURN LEFT INTO HANS STRYDOM ROAD, PROCEED STRAIGHT INTO R573, PROCEED AND TURN RIGHT INTO MOLOTO ROAD, PROCEED AND PASS KWA MHLANGA, PROCEED AND TURN RIGHT INTO DENILTON TAXI RANK, OFFLOAD ONLY, PROCEED AND TURN RIGHT INTO MOLOTO ROAD, PROCEED AND TURN LEFT INTO MACHIDING ROAD, PROCEED AND TURN RIGHT INTO MOLOTO ROAD, RIGHT INTO DENILTON TAXI RANK, OFFLOAD ONLY, PROCEED AND TURN RIGHT INTO MACHIDING MAIN TAXI RANK, OFFLOAD AND LOAD.

RETURN BACK USING SAME ROUTE:

7.1.1.4. DENNEBOOM STATION MAIN TAXI RANK (Origin), KWANDEBELE – KWA MHLANGA MAIN TAXI RANK* (Destination) - GPTSH(MALLDTA)2007.INP(1001MY10021R00056758)FROM DENNEBOOM STATION MAIN TAXI RANK, LOAD, TURN RIGHT INTO TSAMAYA ROAD, PROCEED AND TURN LEFT INTO HANS STRYDOM ROAD, PROCEED STRAIGHT R573, PROCEED AND TURN RIGHT INTO MOLOTO ROAD, PROCEED AND TURN LEFT INTO KWA MHLANGA TAXI RANK, OFFLOAD AND LOAD.

RETURN BACK USING SAME ROUTE.

7.1.1.5. DENNEBOOM STATION MAIN TAXI RANK (Origin), MAMELODI DENNEBOOM TAXI RANK (Destination) -GPTSH(MALLDTA)2004(1001MY1001KB00056750)FROM DENNEBOOM TAXI RANK, LOAD AND TURN RIGHT INTO TSAMAYA ROAD, OFFLOAD AND LOAD, PROCEED TO MAHUBE VALLEY, TURN RIGHT INTO BOKAMOSO ROAD, OFFLOAD AND LOAD, PROCEED AND TURN RIGHT INTO HECTOR PETERSON STREET, OFFLOAD AND LOAD, PROCEED AND TURN LEFT INTO TSAMAYA ROAD, OFFLOADN AND LOAD ALONG THE WAY, AND TURN LEFT INTO DENNEBOOM TAXI RANK, OFFLOAD AND LOAD.

RETURN USING SAME ROUTE

7.1.1.6. DENNEBOOM STATION MAIN TAXI RANK (Origin), MAMELODI DENNEBOOM TAXI RANK (Destination) -GPTSH(MALLDTA)2005(1001MY1001KB00056751)FROM DENNEBOOM TAXI RANK TURN RIGHT INTO TSAMAYA ROAD, PROCEED AND TURN RIGHT INTO SHILOVANE STREET, PROCEED AND TURN LEFT INTO HANS STRYDOM STREET, PROCEED AND TURN RIGHT INTO HECTOR PETERSON, PROCEED AND PASS PHASE 5 SECTION, PROCEED TO SECTION 11, OFFLOAD AND LOAD, PROCEED TO SECTION EXTENTION 22, OFFLOAD AND LOAD AFTER TRAFFIC CIRCLE MAKE A U-TURN INTO HECTOR PETERSON AND RETURN USING THE SAME ROUTE. 7.1.1.7. DENNEBOOM STATION MAIN TAXI RANK (Origin), Pretorius & Van Der Waldt (Pretorius & Van Der Waldt) (Destination) - GPTSH(MALLDTA)2002(1001MY1000L800056748)FROM DENNEBOOM STATION MAIN TAXI RANK, LOAD, TURN LEFT INTO MASAKHANE ROAD, PROCEED STRAIGHT INTO WATLOO ROAD, TURN RIGHT INTO PRETORIA STREET, PROCEED TO SILVERTON, OFFLOAD AND LOAD, PROCEED STRAIGHT INTO CHURCH STREET, OFFLOAD AND LOAD, PROCEED AND TURN RIGHT INTO VAN DER WALT STREET, OFFLOAD AND LOAD.

RETURN ROUTE:

FROM PRETORIA VAN DER WALT STREET INFORMAL TAXI, LOAD, TURN RIGHT INTO BOOM STREET, TURN RIGHT INTO PRINSLOO STREET, PROCEED AND TURN LEFT INTO CHURCH STREET,...PROCEED USING THE SAME ROUTE BACK TO DENNEBOOM STATION MAIN TAXI RANK.

7.1.1.8. DENNEBOOM STATION MAIN TAXI RANK (Origin), MAMELODI DENNEBOOM TAXI RANK (Destination) -GPTSH(MALLDTA)2003(1001MY1001KB00056749)FROM DENNEBOOM TAXI RANK LOAD AND PROCEED AND TURN RIGHT INTO TSAMAYA, PROCEED AND TURN RIGHT INTO BUFFERZONE SECTION, OFFLOAD AND LOAD, PROCEED TO IKAGENG SECTION, OFFLOAD AND LOAD, PROCEED TO EXTENTION 6, OFFLOAD AND LOAD ALL THE WAY, PROCEED TO EXTENTION 5, OFFLOAD AND LOAD.

RETURN ROUTE, FROM EXTENTION 5 TO DENNEBOOOM, FROM EXTENTION FIVE LOAD, RETURN USING THE SAME ROUTE, LOADING AND OFFLOADNG ALL THE WAY.

- 7.1.1.9. DENNEBOOM STATION MAIN TAXI RANK (Origin), BELLE OMBRE MAIN TAXI RANK (Destination) -GPTSH(MALLDTA)2001(1001MY1001R900056743)FROM DENNEBOOM STATION MAIN TAXI RANK, LOAD, TURN LEFT INTO TSAMAYA ROAD, PROCEED INTO STORMVOEL ROAD, PROCEED TO WATLOO STATION, OFFLOAD AND LOAD, PROCEED TO EERSTERUS STATION, OFFLOAD AND LOAD, PROCEED TO EASTLY SHOPPING CENTER, OFFLOAD AND LOAD, PROCEED AND TURN LEFT INTO C.R SWART AVENUE, PROCEED TO KILNER PARK SHOPPING CENTER, OFFLOAD AND LOAD, PROCEED AND TURN RIGHT INTO SOUTPANSBERG ROAD, OFFLOAD AND LOAD, PROCEED TO QUEENSWOOD SHOPPING CENTER, OFFLOAD AND LOAD, PROCEED TO RIETEN DALE OLD AGE HOSPITAL, OFFLOAD AND LOAD, PROCEED STRAIGHT INTO DOCTOR SAVAGE ROAD, TURN RIGHT INTO BLOED STREET, PROCEED TO BLOED STREET TAXI RANK, OFFLOAD, PROCEED AND TURN RIGHT INTO JERUSALEM STREET, OFFLOAD, TURN RIGHT INTO BOOM STREET, OFFLOAD, PROCEED TO MARABASTAD/BELLE OMBRE MAIN TAXI RANK, OFFLOAD AND LOAD, RETURN BACK USING THE SAME ROUTE.
- 7.1.1.1 DENNEBOOM STATION MAIN TAXI RANK (Origin), BELLE OMBRE MAIN TAXI RANK (Destination) -GPTSH(MALLDTA)2001.A1(1001MY1001R900056746)FROM DENNEBOOM STATION MAIN TAXI RANK, LOAD, TURN LEFT INTO TSAMAYA ROAD, PROCEED INTO STORMVOEL ROAD, PROCEED TO WATLOO STATION, OFFLOAD AND LOAD, PROCEED TO EERSTERUS STATION, OFFLOAD AND LOAD, PROCEED TO EASTLY SHOPPING CENTER, OFFLOAD AND LOAD, PROCEED AND TURN LEFT INTO C.R SWART AVENUE, PROCEED INTO MICHEAL BRINK STREET, PROCEED TO VILLERIA, DROP OFF AN DLOAD, PROCEED TO GEZINA, DROP OFF AND LOAD, PROCEED AND TURN LEFT INTO H VERWOERD 9TH AVENUE, DROP OFF AND LOAD, TURN RIGHT INTO DOCTOR SAVAGE ROAD, PROCEED TO HF VERWOERD HOSPITAL, DROP OFF AND LOAD, PROCEED AND TURN RIGHT INTO BLOED STREET, PROCEED TO PRINSLOO TAXI RANK, OFFLOA, PROCEED AND TURN RIGHT INTO JERUSALEM STREET, PROCEED AND TURN RIGHT INTO BOOM STREET, OFFLOAD, PROCEED TO MARABASTAD/BELLE OMBRE MAIN TAXI RANK, OFFLOAD AND LOAD,

RETURN ROUTE:

FROM MARABASTAD/BELLE OMBRE MAIN TAXI RANK, LOAD, TURN LEFT INTO BOOM STREET, TURN LEFT INTO VOORTEKKER ROAD, PROCEED AND TURN RIGHT INTO FREDERIKA STREET, OFFLOAD AND LOAD, TURN RIGHT INTO FRATES STRET, PROCEED AND TURN LEFT INTO MICHAEL BRINK STREET, OFFLOAD AND LOAD,...CONTINUE USING SAME ROUTE AS TAKEN WHEN COMING TO BELLE OMBRE, ALL THE WAY BACK TO DENNEBOOM STATIO MAIN TAXI RANK.

7.1.1.1 DENNEBOOM STATION MAIN TAXI RANK (Origin), CENTURION CBD MAIN TAXI RANK (Destination) -GPTSH(MALLDTA)2117(1001MY1001U900195637)From DenneboomTaxi rank turn left into Tsamaya Road proceed at Masakhane Bridge ¡V turn left into Watloo road proceed and join Watermeyer road, turn right into N4 highway proceed and turn left into N1 Johannesburg highway ¡V proceed until John Vorster Drive offramp ¡V proceed until Lenchen Avenue North ¡V turn right and turn left into Centurion Taxi Rank and return (Back to Denneboom) turn into South street and turn left into Hendrick Verwoed (R25)street change into John Vorster drive Witbank and proceed / turn left into Watermeyer road ¡V change into Watloo road and turn left into Zasm road into Denneboom Taxi Rank. fæ ALTENATIVE ROAD FROM DENNEBOOM TO CENTURION TAXI RANK

From Denneboom Taxi rank turn left to Tsamaya road, proceed straight to Sternvoort Road ¡V turn left into Petrolium road, proceed, turn right to Watloo Road, turn left into Pretoria Road proceed and turn right into Hans Strydjom road ¡V proceed straight and join Delmas road join Littleton road ¡V turn right into Centurion Taxi rank ¡V offload and load turn right into Botha street, again go back to Denneboom Taxi Rank in Mamelodi using the same route.

fæ ALTENATIVE ROAD FROM CENTURION TO DENNEBOOM TAXI RANK Turn left into Botha Ave, proceed turn right into M10, left into Sunderland Ridge, proceed to M10 Garsfontein, proceed pass R21, proceed pass M29 proceed pass M57, proceed pass M50 Delmas Road, proceed pass M33 into Lynwood

pass R21, proceed pass M29 proceed pass M57, proceed pass M50 Delmas Road, proceed pass M33 into Lynwood Ridge, proceed pass M30 into Menlyn proceed pass Gildah Street proceed pass S. T. Barnard Road proceed pass M11 Atterbury Road proceed pass M6 Onbekend Road, proceed pass Silverlake, proceed to Circle pass over N4 Witbank Highway turn into Pretoria Road, proceed turn left into Simon Vermoeten Road _iV proceed into Watlooo Road and turn into right into Tsamaya Road into Denneboom Taxi Rank.

7.1.1.1 MAHUBE VALLEY (MAMELODI EAST) (Origin), CENTURION CBD MAIN TAXI RANK (Destination) -

GPTSH(MALLDTA)2114(1000PR1001U900195631)From Mahube Maxcity Taxi Rank turn left to Hans Strydjom Road proceed turn left into Hector Peterson Avenue proceed to Lusaka at Trafic Circle on Konyane Street offload and load and get back to Hector Peterson Road proceed into Hector Peterson Avenue proceed past Kgarara Avenue on the left proceed past Tepanyeko Avenue on the right proceed pick - up at corner at Tshukudu street next to Victory General Dealer proceed past Meetsee – A – Bophelo Primary School on the right proceed past Benjamin Seema street proceed past Maswanganye street proceed past Benjamin Seema street on the right proceed Shubane Street on the left past Napasadi Street on the right proceed past the clinic on the left past Ndwandwa Street on the right past Rev. Smith Street on the right turn left into Hans Strydjom proceed past Shilovane Street proceed past Mohwelere street / Hintercand Avenue and Vista University Campus on the right proceed past Hartherland Landfill Road on the left proceed past Nellmapuis on the right proceed past Alwyn street on the right proceed past Pretoria road (104) proceed and turn right into the N4 Pretoria highway past Gateway industrial park on the right proceed to Simon Vermooten drive off- ramp on the left past Rousseau road off - ramp on the left past Watermeyer street off -ramp on the left proceed past CSIR on the left and turn left into the (N1) Johannesburg proceed past the King highway bridge proceed past Meiring Nause (M6) off - ramp on the laft proceed past Lynnwood road off- ramp on the left past Garsfontein road bridge (M10) proceed past Rigel Avenue off-ramp on the left proceed past OR Tambo International Airport (21) proceed at (M18) Botha Avenue. From (N1) Johannesburg South proceed on (M18) Botha Avenue and turn right into Alexandra roads proceed past Jean Avenue proceed past Agri company offices on the right offload and load proceed and turn left into john Vooster Drive (M17) proceed past the engine garage on the right proceed past the highveld Spar shopping centre on the right offload and load proceed past Golf Estate on the left offload and load proceed past Golf Estate on the left offload and load past Damelin College on the right on the right and proceed past Nellmapius Raod and turn right into South downs Mall drop off and load proceed and back with John Vooster Drive (M17) to the CBD Taxi Rank, Centurion Drop Off. RETURN JOURNEY

Pick- up from the CBD Taxi Rank in Centurion turn right into Lechen Avenue and turn right into South Street past Continental Tyres and Tiger Wheel and tyre and turn right into Heuwel Street proceed and turn left into John Vooster Drive 0(M17) proceed past the Centurion gate Mall and turn left into (N1) Polokwane Highway and proceed in the same route in reverse and drop – off Lusaka at the Traffic Circle on Kenyana street.

7.1.1.1 MAHUBE VALLEY (MAMELODI EAST) (Origin), Akasia (Northern Pretoria) (Destination) -

GPTSH(MALLDTA)2012A1(1000PR1201GG00195633)From Mamelodi East Taxi Rank (Mahube) turn left into Tsamaya Drive proceed at Balebogeng turn right into Cross Street proceed turn left into Ledwaba street proceed turn left into Sibande street proceed turn left into Tsomo Street proceed at the Traffic Circle turn left into Shabangu Street proceed at Maseko temporary allocated Taxi Rank load and turn right into Pitje Street proceed at Traffic Circle turn left into Sekhukhune Street proceed at Traffic Circle turn right into Kubone Street proceed at Traffic Circle turn left into Maphalla Street proceed at Traffic Circle load and turn left into Denneboom Drive proceed turn right at Stormvoel Road proceed turn right Jan Cotzee Street proceed at Spar Shopping Centre offload proceed at Baviaan Road turn right proceed turn left into Zambezi Drive using our original Road to Akasia and back.

7.1.1.1 DENNEBOOM STATION MAIN TAXI RANK (Origin), Monsterloos (Greater Groblersdal Rural) (Destination) -GPTSH(MALLDTA)2011(1001MY520B5S10170127)FROM DENNEBOOM TAXI RANK VIA TSAMAYA ROAD, TURN LEFT AT HANS STRYDJOM ROAD, PROCEED AND JOIN R573 ROAD, TURN RIGHT AT MOLOTO ROAD, PROCEED STRAIGHT PAST KWAMHLANGA, TURN RIGHT AT MOTETI ROAD PAST PHILADELPHIA HOSPITAL. TURN LEFT AT R25 ROAD, PROCEED RIGHT AT R33 ROAD AND PROCEED PAST GROBLERSOAL THROUGH JAN VAN RIEBECK STREET, TURN LEFT AT MOTETEMA ROAD, PROCEED PAST MOTETEMA, PROCEED PAST TAFELKOP, TURN RIGHT AT R759 ROAD PROCEED AND GET INTO MONSERLUS TAXI RANK, OFFLOAD AND LOAD RETURN BACK TO DENNEBOOM TAXI RANK USING THE SAME ROUTE.

- 7.1.1.1 MAMELODI DENNEBOOM TAXI RANK (Origin), Akasia (Northern Pretoria) (Destination) -GPTSH(MALLDTA)2012(1001KB1201GG00170129)MAMELODI TO WONDERPARK FROM MAMELODI EAST TAXI RANK(MAHUBE) TURN RIGHT INTO HANS STRYDJOM, TURN LEFT INTO BAVIAANSPOORT WEG, PROCEED INTO ZAMBESI DRIVE, PROCEED PASS KOLONADE SHOPPING COMPLEX OFFLOADING, PROCEED PASS SINOVILLE. OFFLOAD AND PROCEED PASS WONDERBOOM STATION, OFFLOAD AND TURN LEFT INTO GERITZ MARITZ STREET, PROCEED AND TURN LEFT INTO BRITS ROAD, PROCEED AND TURN RIGHT INTO WONDERPARK SHOPPING CENTRE. OFFLOAD AND LOAD, RETURN BACK TO MAMELODI EAST (MAHUBE) TAXI RANK USING THE SAME ROUTE.
- 7.1.1.1 DENNEBOOM/MAMELODI EAST TAXI RANK (Origin), DENNEBOOM/MAMELODI MAIN TAXI RANK (Destination) -GPTSH(MALLDTA)2115(1001QA1001P900195634)Dennboom into Tsamaya road and turn left and proceed into Stormvoel road proceed and pass Eersterus load and offload and proceed straight to East Lynn load and offload and proceed into Traffic Circle turn right into Fry Street proceed and turn left into Benswart Street proceed into Cordonia

street offload and load proceed into Waverley Mall load and offload turn left into Heritzog proceed into Frates road and turn left load and offload proceed into Benswart Street turn right load and offload proceed into Voortrekker road load and offload proceed into Lavender road pass Wonderboom Junction load and offload proceed into D. F. Malan Drive proceed into Mayville mall load and offload using Van Rensberg road turn right Mansfield Ave proceed into Fred Nicholson Street load and offload proceed pass Eugen Marais Hospital load and offload proceed cross Voortrekker road load and offload turn right into Hendrick Verwoed Drive proceed and turn left into Benswart road load and offload proceed and turn left into Stormvoel road load and offload proceed pass EastLynn load and offload pass Eersterus load and offload proceed into Denneboom.

7.1.1.1 Eerste Fabrieke (Eerste Fabrieke Station) (Origin), NELLMAPIUS MAIN TAXI RANK (Destination) -GPTSH(MALLDTA)2116(1000PP1001Q900195635)EERSTE FABRIEKE TAXI RANK TO LUSAKA VIA NELLMAPUIS From Eerste Fabrieke Taxi rank proceed turn left into Alwyn Street load and offload proceed into Traffic circle load and offload turn left into Hanstrydom road load and offload proceed turn right into Hatherley road load and offload proceed into Hatherley Cemetry and surrounding sections (Areas) load and offload turn and return back to Hanstrydom turn right proceed load and offload proceed turn right into Mohwelere Street load and offload proceed turn right to Hanstrydom proceed load and offload into Mahube Valley Maxcity proceed to StoffelPark load and offload return using the same route to Eerste Fabrieke Station.

7.1.1.1 MAMELODI DENNEBOOM TAXI RANK (Origin), Daveyton Square (Daveyton Square) (Destination) -GPTSH(MALLDTA) 2113(1001KB1000P610195630)From Mahube Maxcity Taxi Rank turn left into M8 proceed to Hans Strydom (Solomon Mahlangu) M10 road load and offload, pass Vista University load and offload proceed to Nellmaphius load and offload proceed to Trade Centre Six Fountains load and offload , proceed turn left into Graham road M6 (Onbekend), proceed pass Silverlakes offload and turn into R25 load and offload , proceed pass Wellbekend Police Station load and offload, turn left into R50 Delmas road proceed and turn right into Hollfontein road proceed into Ethwathwa proceed into Esselen street load and offload, proceed into the Circle turn left and proceed into SquareTaxi Rank load and offload using the same route back to Mamelodi Maxcity Taxi Rank.

On return:From Square Mall Taxi Rank turn right into Esselen street straight to the Circle Jan Heald street proceed straight to Kingsway road and turn right into Pretoria R51, proceed straight into M44 Bronkhorspruit road and turn left into Pamona M32, proceed straight into R24 and turn right, proceed into R21 to N1 North, proceed into N4 East ramp, proceed into Watermeyer off ramp North, proceed straight into Watloo road over Masakhane Bridge into Tsamaya turn right into Denneboom Taxi Rank load and offload, proceed into Tsamaya turn right and proceed to Mahube Maxcity Taxi Rank, turn back using the same route to Daveyton Square Taxi Rank.

From Square Mall Taxi Rank turn right into Esselen street straight to the Circle Jan Heald street proceed straight to Kingsway road and turn right straight to Springs road R51 turn right into M44 Bronkhorspruit road, turn left into M32 Pamona road, proceed into R23 and proceed into R21 to N1 North, proceed into Stormvoel offramp, proceed and turn right into Stormvoel road, proceed into baviaanspoort and turn left and proceed turn right into Eastlynn Satelite Taxi rank load and offload, proceed into Stormvoel road proceed into Tsamaya road turn right into Denneboom Taxi Rank load and offload, proceed into Tsamaya and turn right, proceed to Mahube Maxcity Taxi Rank.

1) AOGPGP0121195 2) MG MAUBANE 6602020552086 9	 11282 LEDWABA STREET, MAMELODI EAST, TSHWANE, 0122 MAMELODI AMALGAMATED TAXI
4) LGPGP0111164 Transfer of OL	ASSOCIATION 5) 1 x 15 (Seating)
6)	Gazette Number: GPGTSHW827 (07 Apr 2017)

7.1.) Proposed List of Routes

7.1.1.) Minibus taxi-type service

7.1.1.1. DENNEBOOM/MAMELODI EAST TAXI RANK (Origin), TEMBISA OAKMOOR TAXI RANK (Destination) -GPTSHMATA1932A1(1001MY1001MK10052127)FROM DENNEBOOM/MAMELODI EAST TAXI RANK LOAD, PROCEED AND JOIN MASAKHANE ROAD, PROCEED AND JOIN WATLOO ROAD, PROCEED AND JOIN WATER MEYER ROAD, TURN RIGHT INTO N4 WEST, PROCEED AND TURN LEFT INTO N1 SOUTH, PROCEED TURN LEFT INTO BOTHA AVENUE, DROP OFF AT IRENE STATION, PROCEED AND JOIN IRENE ROAD, PROCEED STRAIGHT UNTIL AT OLIFANTS FONTEIN ROAD DROP OFF, PROCEED AND PASS TEMBISA HOSPITAL DROP OFF, PROCEED AND JOIN BRIAN MAZIBUKO STREET, PROCEED STRAIGHT INTO TEMBISA OAKMOOR TAXI RANK DROP OFF AND LOAD.

RETURN BACK THE SAME ROUTE.

7.1.1.2. DENNEBOOM/MAMELODI EAST TAXI RANK (Origin), BROOKLYN TAXI RANK (Destination) -GPTSHMATA1925(1001MY1000L300052119)FROM DENNEBOOM/MAMELODI EAST TAXI RANK LOAD, PROCEED AND JOIN MASAKHANE ROAD, PROCEED AND JOIN SIMON VER MOOTEN ROAD DROP OFF AND LOAD, PROCEED AND TURN RIGHT INTO N4, TO PRETORIA, PROCEED AND TURN LEFT INTO GORDON ROAD DROP OFF AND LOAD, PROCEED AND JOIN DUNCAN ROAD DROP OFF AND LOAD, PROCEED UPTO BROOKLYN

SHOPPING CENTRE TAXI RANK DROP OFF AND LOAD.

RETURN ROUTE:

FROM BROOKLYN SHOPPING CENTRE TAXI RANK LOAD, PROCEED INTO DUNCAN STREET, PROCEED AND TURN RIGHT INTO LYNWOOD ROAD DROP OFF AND LOAD, PROCEED AND TURN LEFT INTO LYNBURN ROAD DROP OFF AND LOAD, PROCEED TURN RIGHT INTO WATER MEYER STREET DROP OFF AND LOAD, PROCEED AND JOIN WATLOO ROAD, TURN LEFT INTO ZASM ROAD, PROCEED STRAIGHT INTO DENNEBOOM/MAMELODI EAST TAXI RANK.

7.1.1.3. DENNEBOOM/MAMELODI EAST TAXI RANK (Origin), CENTURION TAXI RANK (Destination) -GPTSHMATA1926(1001MY1001KT00052120)FROM DENNEBOOM/MAMELODI EAST MAIN TAXI RANK, LOAD, PROCEED INTO MASAKHANE ROAD, PROCEED INTO WATLOO ROAD, PROCEED INTO WATERMEYER ROAD, PROCEED AND TURN RIGHT INTO N4 WEST, PROCEED ANDD TURN LEFT INTO N1 SOUTH, PROCEED AND OFFRAMP LEFT INTO JOHN VOSTER DRIVE, PROCEED AND TURN RIGHT INTO LENCHEN AVENUE, TURN LEFT INTO SOUTH STREET, TURN LEFT INTO CENTURION MAIN TAXI RANK, OFFLOAD AND LOAD.

RETURN TRIP.

FROM CENTURION MAIN TAXI RANK, LOAD, TURN RIGHT INTO SOUTH STREET, PROCEED AND TURN RIGHT INTO HEUEEL STREET, PROCEED AND TURN LEFT INTO JOHN VOSTER DRIVE, PROCEED AND TURN LEFT INTO N1 NORTH, PROCEED AND TURN LEFT INTO N4 EAST, PROCEED AND TURN LEFT INTO WATERMEYER ROAD, PROCEED AINTO WATLOO ROAD, TURN LEFT INTO ZASM STREET, PROCEED AND TURN RIGHT INTO MASAKHANE ROAD, PROCEED AND ENTER DENNEBOOM STATION MAIN TAXI RANK, OFFLOAD AND LOAD,

7.1.1.4. DENNEBOOM/MAMELODI EAST TAXI RANK (Origin), MIDRAND/ALEXANDRA/SANDTON CITY (Destination) -GPTSHMATA1927(1001MY1001KO10052121)FROM DENNEBOOM/MAMELODI EAST MAIN TAXI RANK, LOAD, PROCEED INTO MASAKHANE ROAD, PROCEED INTO WATLOO ROAD, PROCEED STRAIGHT INTO WATERMEYER ROAD, PROCEED AND TURN RIGHT INTO N4 WEST, PROCEED AND TURN LEFT N1 SOUTH, PROCEED AND PASS CENTURION, PROCEED TURN LEFT INTO OLD JOHANNESBURG ROAD, PROCEED AND TURN RIGHT INTO BRAKFONTEIN ROAD, PROCEED AND TURN LEFT INTO OLD JOHANNESBURG ROAD, PROCEED AND TURN RIGHT INTO R562 WEST, TURN LEFT INTO NOORDWYK LEYER ROAD, PLROCEED AND TURN LEFT INTO VODACOM BOULEVARD, OFFLOAD ONLY, TURN BACK INTO BOULEVARD ROAD, PROCEED AND TURN LEFT INTO NOORDWYK LEYER ROAD, PROCEED AND TURN LEFT INTO NEW ROAD AVENUE PROCEED AND TURN RIGHT INTO OLD PRETORIA MAIN ROAD, PROCEED AND TURN LEFT INTO SUID STREET, PROCEED INTO MIDRAND TAXI RANK, OFFLOAD ONLY, TURN RIGHT INTO SUID STREET, TURN LEFT INTO OLD PRETORIA MAIN ROAD, PROCEED AND TURN RIGHT INTO ALLENDALE ROAD, TURN LEFT MI SOUTH, PROCEED AND OFFRAMP LEFT INTO WOODMEAD ROAD, PROCEED AND TURN LEFT INTO WOODMEAD DRIVE, PROCEED AND TURN RIGHT INTO PRETORIA MAIN ROAD. PROCEED AND TURN LEFT INTO WATT AVENUE. PROCEED AND TURN LEFT INTO THIRD AVENUE, PROCEED INTO ALEXANDER MAIN TAXI RANK, OFFLOAD ONLY, PROCEED AND TURN RIGHT INTO THIRD AVENUE, PROCEED AND TURN LEFT INTO OLD PRETORIA MAIN ROAD, PROCEED AND TURN RIGHT INTO M85 (ARTRIGHT DRIVE), PROCEED AND TURN LEFT INTO KATHERINE AVENUE, TURN RIGHT SANDTON CITY MAIN TAXI RANK, OFFLOAD AND LOAD.

RETURN BACK USING SAME ROUTE.

7.1.1.5. DENNEBOOM/MAMELODI EAST TAXI RANK (Origin), HAMMANSKRAAL/KOPANONG MAIN TAXI RANK (Destination) - GPTSHMATA1928(1001MY1001N100052122)FROM DENNEBOOM STATION MAIN TAXI RANK, LOAD, TURN LEFT INTO TSAMAYA ROAD, PROCEED STRAIGHT INTO STORMVOEL STREET, PROCEED AND TURN RIGHT INTO N1 NORTH, PROCEED TURN LEFT AT WALLMANSTHAL OFF RAMP, TURN RIGHT INTO R101 NORTH, PROCEED AND CROSS DOUGLAS ROAD, PROCEED AND TURN LEFT INTO HAMMANSKRAAL/KOPANONG MAIN TAXI RANK.

FROM HAMMANSKRAAL KOPANONG MAIN TAXI RANK, LOAD, TURN RIGHT INTO HERMAN STREET, TURN RIGHT INTO R101, TURN LEFT TOWARDS WALLMANSTHAL ROAD, PROCEED AND TURN RIGHT INTO N1 SOUTH, PROCEED AND TURN LEFT INTO STORMVOEL/MAMELODI OFF RAMP, PROCEED AND TURN LEFT STORMVOEL ROAD, PROCEED AND TURN RIGHT INTO MASAKHANE ROAD, TURN RIGHT INTO ZASM STREET, PROCEE INTO DENNEBOOM MAIN TAXI RANK. OFFLOAD AND LOAD

7.1.1.6. DENNEBOOM STATION MAIN TAXI RANK (Origin), EKANGALA TEMPORARY ALLOCATED TAXI RANK (Destination) - GPTSHMATA1929(1001MY1201D410052123)FROM DENNEBOOM STATION LOAD, TURN RIGHT INTO TSAMAYA ROAD, PROCEED AND TURN LEFT INTO BAVIAAN ROAD,PROCEED AND RIGHT INTO CULLINAN ROAD, PROCEED AND PASS CULLINAN SHOPPING CENTRE, PROCEED AND TURN LEFT INTO BRONKORSPRUIT ROAD, PROCEED AND TURN RIGHT INTO EKANGALA TAXI RANK, OFFLOAD AND LOAD.

RETURN SAME ROUTE

7.1.1.7. DENNEBOOM/MAMELODI EAST TAXI RANK (Origin), WONDERBOOM STATION/WONDERPARK/ROSSLYN (Destination) - GPTSHMATA1931(1001MY1000N800052124)FROM DENNEBOOM/MAMELODI EAST TAXI RANK LOAD, INTO TSAMAYA ROAD PROCEED AND JOIN STORMVOEL PROCEED TURN RIGHT INTO N1 TO PIETERSBURG PROCEED TURN LEFT INTO ZAMBESI DRIVE PROCEED PASS KOLONADE, SINOVILLE PROCEED AND TURN RIGHT INTO LAVENDER ROAD, TURN LEFT INTO ONDERSTEPOORT ROAD TURN LEFT INTO M1 TO PRETORIA PROCEED UPTO WONDERBOOM STATION DROP OFF AND LOAD, TURN RIGHT INTO RACHEL DE BEER STREET PROCEED PASS THERESA PARK DROP OFF, PROCEED ON RACHEL DE BEER, PROCEED AND JOIN BRITS ROAD, CROSS OVER (R80) MABOPANE HIGHWAY TURN RIGHT INTO HEINRICH AVENUE TURN RIGHT INTO WONDERPARK SHOPPING CENTRE DROP OFF AND LOAD, FROM WONDERPARK SHOPPING CENTRE TURN LEFT INTO HEINRICH AVENUE TURN LEFT INTO BRITS ROAD PROCEED AND TURN LEFT INTO R80 MABOPANE HIGHWAY PROCEED UNTIL AT ROSSLYN OFF RAMP TURN LEFT INTO BRITS ROAD PROCEED AND JOIN ROSSLYN ROAD INTO ROSSLYN SHOPPING CENTRE DROP OFF AND LOAD,

RETURN BACK SAME ROUTE TO WONDERBOOM STATION, TURN RIGHT INTO ONDERSTEPOORT ROAD PROCEED AND TURN RIGHT INTO LAVENDER ROAD PROCEED AND TURN LEFT INTO ZAMBESI ROAD PROCEED, PASS SINOVILLE, PASS KOLONADE PROCEED AND TURN RIGHT INTO N1 SOUTH PROCEED AND TURN LEFT INTO STORNVOEL / MAMELODI OFF RAMP PROCEED AND TURN LEFT STORMVOEL ROAD TURN RIGHT INTO MASAKHANE ROAD TURN RIGHT INTO ZASM STREET, TURN RIGHT INTO DENNEBOOM STATION DROP OFF.

7.1.1.8. DENNEBOOM/MAMELODI EAST TAXI RANK (Origin), WONDERBOOM STATION/WONDERPARK/ROSSLYN (Destination) - GPTSHMATA1931A1(1001MY1000N900052125)FROM DENNEBOOM/MAMELODI EAST TAXI RANK LOAD, INTO TSAMAYA ROAD PROCEED AND JOIN STORMVOEL PROCEED TURN RIGHT INTO N1 TO PIETERSBURG PROCEED TURN LEFT INTO ZAMBESI DRIVE PROCEED PASS KOLONADE, SINOVILLE PROCEED AND TURN RIGHT INTO LAVENDER ROAD, TURN LEFT INTO ONDERSTEPOORT, PROCEED AND PASS AKASIA, PROCEED AND JOIN BRITS ROAD PROCEED AND JOIN ROSSELYN ROAD, PROCEED STRAIGHT INTO ROSSLYN TAXI RANK DROP OFF AND LOAD.

RETURN BACK THE SAME ROUTE. DROP OFF AND LOAD.

7.1.1.9. DENNEBOOM/MAMELODI EAST TAXI RANK (Origin), TEMBISA OAKMOOR TAXI RANK (Destination) -GPTSHMATA1932(1001MY1001MK10052126)FROM DENNEBOOM/MAMELODI EAST TAXI RANK LOAD, PROCEED AND JOIN MASAKHANE ROAD, PROCEED AND JOIN WATLOO ROAD, PROCEED AND JOIN WATER MEYER ROAD, TURN RIGHT INTO N4 WEST, PROCEED AND TURN LEFT INTO N1 SOUTH, PROCEED TURN LEFT INTO JAN SMUTS OFF RAMP (R21) PROCEED AND TURN LEFT INTO OLIFANTSFONTEIN OFF RAMP, TURN RIGHT OLD KEMPTON PARK ROAD DROP OFF, PROCEED STRAIGHT AND TURN LEFT INTO OLD KEMPTON PARK DROP OFF ROAD, TURN RIGHT INTO TEMBISA SOUTH ROAD DROP OFF, PROCEED AND TURN LEFT INTO BRIAN MAZIBUKO STREET DROP OFF, PROCEED STRAIGHT INTO TEMBISA OAKMOOR TAXI RANK DROP OFF AND LOAD.

RETURN BACK THE SAME ROUTE.

7.1.1.1 DENNEBOOM STATION MAIN TAXI RANK (Origin), SHELL GARAGE\PHOMOLONG\EXT 6 TEMPORARY ALLOCATED TAXI RANK (Destination) - GPTSHMATA1909(1001MY1000GX00052075)FROM DENNEBOOM STATION MAIN TAXI RANK, LOAD, TURN RIGHT INTO TSAMAYA ROAD PROCEED AND TURN RIGHT INTO HINTER LAND DRIVE PROCEED AND PASS HANS STRYDOM ROAD, DROP OFF AND LOAD,PROCEED AND CHANGE INTO MOHWELERENG STREET PROCEED UP TO HANS STRYDOM ROAD DROP OFF AND LOAD.

RETURN1:

FROM MAHWELERENG TURN LEFT INTO HANS STRYDOM ROAD, PROCEED TURN RIGHT INTO HINTER LAND DRIVE, PROCEED TURN LEFT INTO TSAMAYA ROAD PROCEED TURN LEFT INTO DENNEBOOM MAIN TAXI RANK, DROP OFF AND LOAD.

- 7.1.1.1 DENNEBOOM STATION MAIN TAXI RANK (Origin), LION BRIDGE\MOTIMALENYORA\EXT 4 TEMPORARY ALLOCATED TAXI RANK (Destination) - GPTSHMATA1910(1001MY1001MY00052076)FROM DENNEBOOM STATION MAIN TAXI RANK .TURN RIGHT INTO TSAMAYA ROAD PROCEED AND TURN RIGHT INTO PHIRI STREET PROCEED TURN LEFT INTO HINTER LAND DRIVE PROCEED AND TURN LEFT INTO BROADWAY DRIVE ,PROCEED AND JOIN PHATUDI STREET,PROCEED TURN LEFT INTO TSAMAYA ROAD ,PROCEED NAD TURN LEFT INTO THE DENNEBOOM MAIN TAXI RANK.DROP OFF AND LOAD.
- 7.1.1.1 DENNEBOOM STATION MAIN TAXI RANK (Origin), PHASE 5\RDP\LUSAKA\EXT1\EXT 5 TEMPORARY ALLOACTED TAXI RANK (Destination) GPTSHMATA1911(1001MY1205RN00052079)FROM DENNEBOOM STATION MAIN TAXI

RANK .TURN RIGHT INTO TSAMAYA ROAD PROCEED AND TURN RIGHT INTO SHILOBANE STREET DROP OFF AND LOAD,PROCEED TURN LEFT INTO HANS STRYDOM ROAD,PROCEED AND TURN RIGHT INTO HECTOR PIETERSON DRIVE DROP OFF AND LOAD.

RETURN BACK USING THE SAME ROUTES.

- 7.1.1.1 DENNEBOOM STATION MAIN TAXI RANK (Origin), MAHUBE\EXT10\EXT17 TEMPORARY ALLOCATED TAXI RANK (Destination) - GPTSHMATA1912(1001MY1000NP00052081)FROM DENNEBOOM STATION MAIN TAXI RANK .TURN RIGHT INTO TSAMAYA ROAD PROCEED AND TURN RIGHT INTO MALULEKE STREET, JOIN HANS STRYDOM,TURN LEFT IN TSAMAYA ROAD PROCEED AND TURN LEFT INTO DENNEBOOM STATION MAIN TAXI RANK.
- 7.1.1.1 DENNEBOOM STATION MAIN TAXI RANK (Origin), SANDS\MASEKO TEMPORARY ALLOCATED TAXI RANK (Destination) - GPTSHMATA1913(1001MY138EEQ00052086)FROM DENNEBOOM STATION MAIN TAXI RANK .TURN RIGHT INTO TSAMAYA ROAD PROCEED AND TURN LEFT INTO DR REBEIRO DRIVE, TURN RIGHT INTO SHABANGU STREET, AND PROCEED PASS MASEKO SHOPPING CENTRE, PROCEED AND JOIN TSOMO STREET, TURN LEFT INTO SIBANDA STREET, DROP OFF AND LOAD PROCEED TO WATERKLOOF STREET.THEN JOIN TSAMAYA ROAD, DROP OFF AND LOAD, THE PROCEED TO DENNEBOOM STATION MAIN TAXI RANK,

RETURN BACK USING THE SAME ROUTES.

7.1.1.1 DENNEBOOM STATION MAIN TAXI RANK (Origin), SANDS\KUBONE TEMPORARY ALLOCATED TAXI RANK (Destination) - GPTSHMATA1914(1001MY138AP600052094)FROM DENNEBOOM STATION MAIN TAXI RANK .TURN LEFT INTO TSAMAYA ROAD ,TURN RIGHT INTO MAKHUBELA STREET,DROP OFF AND LOAD ,JOIN KUBONE STREET,PROCEED INTO H.M PITJE STREET,TURN LEFT INTO TSOMO STREET DROP OFF AND LOAD,PROCEED TO BALEBOGENG CENTRE,DROP OFF AND LOAD.

RETURN BACK USING THE SAME ROUTES.

7.1.1.1 DENNEBOOM STATION MAIN TAXI RANK (Origin), NEW ROAD\B3 TEMPORARY ALLOCATED TAXI RANK (Destination) - GPTSHMATA1915(1001MY13743Y00052095)FROM DENNEBOOM STATION MAIN TAXI RANK LOAD, TURN LEFT INTO TSAMAYA ROAD ,TURN RIGHT INTO MAKHUBELA STREET, DROP OFF AND LOAD,TURN LEFT INTO SHABANGU STREET, DROP OFF AND LOAD, TURN RIGHT INTO SIBANDA STREET, DROP OFF AND LOAD, PROCEED AND TURN RIGHT INTO MASEHLE STREET, DROP OFF AND LOAD, TURN RIGHT INTO KUBONE STREET, DROP OFF AND LOAD,

RETURN

FROM KUBONE STREET, PROCEED INTO MAKHUBELA STREET, DROP OFF AND LOAD, PROCEED AND TURN LEFT INTO TSAMAYA ROAD, DROP OFF AND LOAD, TURN RIGHT INTO DENNEBOOM STATION MAIN TAXI RANK.DROP OFF AND LOAD.

7.1.1.1 DENNEBOOM/MAMELODI EAST TAXI RANK (Origin), WATERKLOOF VIA HYPERAMA (INFORMALTAXI RANK) (Destination) - GPTSHMATA1917(1001MY1205O400052097)FROM DENNEBOOM/MAMELODI EAST TAXI RANK LOAD, PROCEED INTO MASAKHANE ROAD, DROP OFF AND LOAD PROCEED AND JOIN WATLOO ROAD, DROP OFF AND LOAD, PROCEED AND JOIN WATER MEYER STREET, DROP OFF AND LOAD, TURN LEFT INTO GLENWOOD ROAD, DROP OFF AND LOAD PROCEED AND TURN RIGHT INTO INGERSOL ROAD DROP OFF AND LOAD, PROCEED AND JOIN LOIS AVENUE DROP OFF AND LOAD, PROCEED STRAIGHT AND TURN RIGHT INTO HYPERAMA SHOPPING CENTRE DROP OFF AND LOAD.

RETURN BACK THE SAME ROUTE TO DENNEBOOM/ MAMELODI EAST TAXI RANK DROP OFF AND LOAD.

7.1.1.1 DENNEBOOM/MAMELODI EAST TAXI RANK (Origin), WATERKLOOF VIA LYNWOOD ROAD (BROOKLYN SHOPPING CENTRE) (Destination) - GPTSHMATA1918(1001MY1205O400052098)FROM DENNEBOOM/MAMELODI EAST TAXI RANK LOAD, PROCEED INTO MASAKHANE ROAD, PROCEED AND JOIN WATLOO ROAD, PROCEED AND JOIN WATER MEYER ROAD DROP OFF AND LOAD, PROCEED AND JOIN LYNBURG STREET DROP OFF AND LOAD, PROCEED AND TURN LEFT INTO GLENWOOD ROAD DROP OFF AND LOAD, TURN RIGHT INTO LYNWOOD ROAD DROP OFF AND LOAD, PROCEED STRAIGHT AND TURN LEFT INTO DUNCAN ROAD DROP OFF AND LOAD, TURN LEFT INTO CROWN STREET DROP OFF AND LOAD, PROCEED AND TURN RIGHT INTO BROOKLYN SHOPPING CENTRE DROP OFF AND LOAD.

RETURN BACK THE SAME ROUTE, DROP OFF AND LOAD.

7.1.1.1 DENNEBOOM/MAMELODI EAST TAXI RANK (Origin), ERASMUS KLOOF TAXI RANK (Destination) -GPTSHMATA1919(1001MY10011Q00052099)FROM DENNEBOOM/MAMELODI EAST TAXI RANK LOAD, PROCEED INTO MASAKHANE ROAD, TURN LEFT INTO SIMON VER MOOTEN ROAD DROP OFF AND LOAD, PROCEED STRAIGHT AND TURN LEFT INTO LYNWOOD ROAD DROP OFF AND LOAD, TURN RIGHT INTO HANS STRYDOM ROAD DROP OFF AND LOAD, PROCEED AND TURN LEFT INTO DELFY STREET DROP OFF AND LOAD, PROCEED AND TURN RIGHT INTO RUBEN STEIN ROAD DROP OFF AND LOAD, PROCEED STRAIGHT INTO ERASMUS KLOOF TAXI RANK DROP OFF AND LOAD.

RETURN BACK THE SAME ROUTE, AND DROPPING OFF AND LOAD.

7.1.1.2 DENNEBOOM/MAMELODI EAST TAXI RANK (Origin), SILVERLAKE TEMORARY ALLOCATED TAXI RANK (Destination) - GPTSHMATA1920(1001MY1000MM00052112)FROM DENNEBOOM/MAMELODI EAST TAXI RANK LOAD, PROCEED AND JOIN MASAKHANE ROAD, PROCEED AND JOIN SIMON VER MOOTEN ROAD DROP OFF AND LOAD, PROCEED AND TURN LEFT INTO LYNWOOD ROAD DROP OFF AND LOAD, PROCEED AND PASS HANSDRIJDOM ROAD, PROCEED STRAIGHT INTO SILVERLAKE TEMPORARY ALLOCATED TAXI RANK DROP OFF AND LOAD.

RETURN

FROM SILVERLAKE TEMPORARY ALLOCATED TAXI RANK LOAD, PROCEED AND JOIN LYNWOOD ROAD, PROCEED STRAIGHT AND TURN RIGHT INTO SIMON VER MOOTEN ROAD DROP OFF AND LOAD, PROCEED AND JOIN ZASAM STREET DROP OFF AND LOAD, PROCEED AND TURN RIGHT INTO MASAKHANE ROAD, PROCEED INTO DENNEBOOM/MAMELODI EAST TAXI RANK.

7.1.1.2 DENNEBOOM/MAMELODI EAST TAXI RANK (Origin), SILVERLAKE TEMORARY ALLOCATED TAXI RANK (Destination) - GPTSHMATA1920A1(1001MY1000MM00052113)FROM DENNEBOOM/MAMELODI EAST TAXI RANK LOAD, PROCEED INTO MASAKHANE ROAD, PROCEED AND JOIN SIMON VER MOOTEN ROAD DROP OFF AND LOAD, PROCEED AND TURN LEFT INTO OLD PRETORIA ROAD DROP OFF AND LOAD, PROCEED AND TURN RIGHT INTO LIBERTAS ROAD DROP OFF AND LOAD, PROCEED AND TURN LEFT INTO STELLENBERG ROAD DROP OFF AND LOAD, PROCEED AND PASS HANSDRIJDOM ROAD, PROCEED INTO TRADE CENTRE DROP OFF AND LOAD.

RETURN BACK THE SAME ROUTE, DROP OFF AND LOAD.

7.1.1.2 DENNEBOOM/MAMELODI EAST TAXI RANK (Origin), CONSTANTIA PARK TEMPORARY ALLOCATED TAXI RANK (Destination) - GPTSHMATA1921(1001MY1205OE00052114)FROM DENNEBOOM/MAMELODI EAST TAXI RANK LOAD, PROCEED AND JOIN MASAKHANE ROAD, PROCEED AND JOIN SIMON VER MOOTEN ROAD DROP OFF AND LOAD, PROCEED AND TURN RIGHT INTO LYNWOOD ROAD DROP OFF AND LOAD, PROCEED AND TURN LEFT INTO GENERAL LOUIS BOTHA AVENUE DROP OFF AND LOAD, PROCEED STRAIGHT AND TURN LEFT INTO ATTER BURY ROAD DROP OFF AND LOAD, PROCEED TURN RIGHT INTO WINDSOR DRIVE DROP OFF AND LOAD, PROCEED AND TURN RIGHT INTO JAQUELINE STREET DROP OFF AND LOAD, PROCEED TURN LEFT INTO SERENE STREET DROP OFF AND LOAD, PROCEED AND TURN LEFT INTO SERENE STREET DROP OFF AND LOAD, PROCEED AND TURN LEFT INTO SILE SMUTS STREET DROP OFF AND LOAD, PROCEED AND TURN LEFT INTO DUVERNOY STREET DROP OFF AND LOAD, PROCEED STRAIGHT INTO CONSTANTIA PARK TEMPORARY ALLOCATED TAXI RANK DROP OFF AND LOAD.

RETURN BACK THE SAME ROUTE, DROP OFF AND LOAD.

7.1.1.2 DENNEBOOM/MAMELODI EAST TAXI RANK (Origin), ELARDUSPARK VIA MORELETA PARK TEMPORARY ALLOCATED TAXI RANK (Destination) - GPTSHMATA1922(1001MY1205MT00052115)FROM DENNEBOOM/MAMELODI EAST TAXI RANK LOAD, PROCEED AND JOIN MASAKHANE ROAD, PROCEED AND JOIN WATLOO ROAD, PROCEED AND JOIN WATER MEYER STREET DROP OFF AND LOAD, PROCEED AND TURN RIGHT INTO CUSSONIA STREET DROP OFF AND LOAD, PROCEED AND TURN LEFT INTO MEIRING NAUDE STREET DROP OFF AND LOAD, PROCEED AND CROSS LYNWOOD ROAD, PROCEED STRAIGHT INTO N1 SOUTH, PROCEED STRIAGHT AND TURN LEFT INTO DELMAS OFF RAMP, TURN RIGHT INTO ELARDUS PARK SHOPPING CENTRE DROP OFF AND LOAD.

RETURN BACK THE SAME ROUTE, DROP OFF AND LOAD.

7.1.1.2 DENNEBOOM/MAMELODI EAST TAXI RANK (Origin), WOODLOANDS/MORELETA EAST TEMPORARY ALLOCATED TAXI RANK (Destination) - GPTSHMATA1923(1001MY1205MW00052116)FROM DENNEBOOM/MAMELODI EAST TAXI RANK LOAD, PROCEED AND JOIN MASAKHANE ROAD, TURN LEFT INTO SIMON VER MOOTEN ROAD DROP OFF AND LOAD, PROCEED AND TURN LEFT INTO OLD PRETORIA ROAD DROP OFF AND LOAD, PROCEED TURN RIGHT INTO LIBERTAS ROAD DROP OFF AND LOAD, PROCEED TURN LEFT INTO STELLENBERG AVENUE DROP OFF AND LOAD, PROCEED AND TURN RIGHT INTO HANS STRYDOM ROAD DROP OFF AND LOAD, PROCEED AND TURN LEFT INTO OLYMPUS DRIVE DROP OFF AND LOAD, PROCEED 184 AND JOIN DEVILLE BOIS MARVIL DRIVE DROP OFF AND LOAD, PROCEED AND PASS WOOD LANDS BOULEVARD AND GOLF COURT DROP OFF AND LOAD, PROCEED STRAIGHT UPTO OLIVEWOOD CENTRE DROP OFF AND LOAD, PROCEED STRAIGHT UPTO ELARDUS PARK SHOPPING CENTRE DROP OFF AND LOAD.

RETURN BACK THE SAME ROUTE, DROP OFF AND LOAD.

7.1.1.2 DENNEBOOM/MAMELODI EAST TAXI RANK (Origin), ONBEKEND/WELBEKEND TEMPORARY ALLOCATED TAXI RANK (Destination) - GPTSHMATA1924(1001MY1205UD00052118)FROM DENNEBOOM/MAMELODI EAST TAXI RANK LOAD, PROCEED AND JOIN MASAKHANE ROAD, PROCEED AND JOIN SIMON VER MOOTEN ROAD DROP OFF AND LOAD, PROCEED AND TURN LEFT INTO LYWOOD ROAD DROP OFF AND LOAD, PROCEED AND TURN RIGHT INTO HANS STRYDOM ROAD DROP OFF AND LOAD, PROCEED AND TURN LEFT INTO GARSFONTEIN ROAD DROP OFF AND LOAD, PROCEED AND PASS PRETORIA EAST HOSPITAL DROP OFF AND LOAD, PASS WOODLANDS BOULEVARD, MOOIKLOOF, RIETFONTIEN, GROOTFONTEIN, TIERPOORT, PROCEED AND TURN LEFT INTO R25 TO BRONKHORSPRUIT, PROCEED AND TURN LEFT INTO M6(LYNWOOD ROAD) DROP OFF AND LOAD.

RETURN BACK THE SAME ROUTE, DROP OFF AND LOAD.

7.1.1.2 NELLMAPIUS TAXI RANK (Origin), MARABASTAD\JERUSELEM TAXI RANK (Destination) -GPTSHMATA1904(1000PO1001IF00052069)FROM NELLMAPIUS TOWNSHIP MAIN TAXI RANK, LOAD, PROCEED TO ALWYN STREET, TURN RIGHT INTO OLD PRETORIA STREET,TURN RIGHT INTO HANS STRYDOM, TURN RIGHT INTO N4 WEST,PROCEED TO PRETORIUS STREET, PROCEED AND TURN RIGHT INTO BOSMAN STREET,PROCEED TURN LEFT INTO BLOEDSTREET, PROCEED TURN RIGHT INTO JERUSALEM STREET, PROCEED AND ENTER JERUSALEM TAXI RANK, OFFLOAD AND LOAD.

RETURN ROUTE:

FROM JERUSALEM TAXI RANK, LOAD, PROCEED TO BOOM STREET, PROCEED AND TURN RIGHTY INTO ANDRIES STREET, PROCEED AND TUR NLEFT INTO SCHOEMAN STREET, PROCEED TO N2 EAST, PROCEED, TURN HANS STRYDOM STREET, PROCEED AN D TURN LEFT INTO OLD PRETORIA ROAD, PROCEED AND TURN ALWYN STREET, PROCEED AND ENTER NELLMAPIUS TOWN, OFFLAOD AND LOAD ALL THE WAY.

7.1.1.2 NELLMAPIUS MAIN TAXI RANK (Origin), PRINSLOO TEMPORARY ALLOCATED TAXI RANK (Destination) -GPTSHMATA1905(1000PN1000LT00052070)FROM NELLMAPIUS MAIN TAXI RANK, LOAD, PROCEED TO ALWYN STREET, TURN RIGHT INTO OLD PRETORIA ROAD, PROCEED TO CHURCH STREET, PROCEED AND TUR NLEFT IJNTO PRINSLOO STREET, TURN RIGHT INTO PRETORIA STREET, PROCEED AND TURN RIGHT INTO VANDERWALT STREET, PROCEED TO BLOED TAXI RANK, OFFLOAD, PROCEED AND TURN RIGHT INTO BOOM STREET, PROCEED INTO PRINSLOO STREET, AND ENTER PRINSLOO STREET TEMPORARY RANK, OFFLOAD AND LOAD ALL THE WAY.

RETURN ROUTE:

FROM PRINSLOO STREET TEMPORARY TAXI RANK, LOAD, PROCEED AND TURN LEFT INTO CHURCH STREET, PROCEED TO OLD PRETORIA ROAD, PROCEED AND TURN LEFT INTO ALWYN STREET, AND ENTER NELLMAPIUS TAXI RANK, OFFLOAD AND LOAD ALL THE WAY.

7.1.1.2 DENNEBOOM/MAMELODI EAST TAXI RANK (Origin), MARABASTAD VIA GEZINA/SOUTPAN/CHAMBELIN (Destination) - GPTSHMATA1903A3(1001MY1001IF00052051)FROM MAMELODI EAST TAXI RANK, LOAD, TURN LEFT INTO TSAMAYA ROAD, TURN RIGHT INTO CROSS ROAD, PROCEED INTO LEDWABA STREET, PROCEED INTO SIBANDA STREET, TURN RIGHT INTO TSAMAYA ROAD, PASS DENNEBOOM TAXI RANK, PROCEED TO STORMVEOL ROAD, PROCEED TO MICHAEL BRINK STREET, TURN LEFT INTO D.F. MALAN, TURN RIGHT INTO H.F VERWOED DRIVE, PROCEED AND TURN RIGHT INTO DR SALVAGE ROAD, PROCEED TURN LEFT INTO BLOED STREET, PROCEED TURN RIGHT INTO JERUSALEM STREET, PROCEED AND ENTER JERUSALEM TAXI RANK, OFFLOAD AND LOAD ALL THE WAY.

RETURN ROUTE:

FROM JERUSALEM TAXI RANK, LOAD, PROCEED TO BOOM STREET, PROCEED AND TURN LEFT INTO DR SALVAGE STREET, PROCEED AND TURN LEFT INTO VOORTREKKER ROAD, PROCEED TURN RIGHT INTO FREDERIKA STREET, PROCEED AND TURN RIGHT INTO FRATES STREET, PROCEED AND TURN LEFT INTO MICHAEL BRINK, PROCEED TO STORMVOEL ROAD, PROCEED AND TURN RIGHT INTO MASAKHANE ROAD, PROCEED INTO TSAMAYA ROAD, TURN LEFT INTO SIBANDA STREET, TURN RIGHT INTO LEDWABA STREET, PROCEED INTO CROSS ROAD, PROCEED AND TURN LEFT INTO TSAMAYA ROAD, PROCEED AND ENTER MAMELODI EAST TAXI RANK, OFFLOAD AND ALL THE WAY.

7.1.1.2 DENNEBOOM/MAMELODI EAST TAXI RANK (Origin), MARABASTAD VIA GEZINA/SOUTPAN/CHAMBELIN (Destination) - GPTSHMATA1903A4(1001MY1001IF00052052)FROM MAMELODI EAST TAXI RANK, LOAD, TURN LEFT INTO TSAMAYA ROAD, TURN RIGHT INTO CROSS ROAD, PROCEED INTO LEDWABA STREET, PROCEED INTO SIBANDA STREET, TURN RIGHT INTO TSAMAYA ROAD, PASS DENNEBOOM TAXI RANK, PROCEED TO STORMVEOL ROAD, TURN LEFT INTO SOUTPAN ROAD, PROCEED TO DR SALVAGE ROAD, PROCEED STRAIGHT INTO BLOED STREET, OFFLOAD AND LOAD, PROCEED AND TURN RIGHT INTO JERUSALEM STREET, PROCEED AND ENTER MARABASTAD MAIN TAXI RANK, OFFLOAD AND LOAD.

RETURN USING SAME ROUTE

7.1.1.3 NELLMAPIUS MAIN TAXI RANK (Origin), BOSMAN STATION TAXI RANK (Destination) -GPTSHMATA1906(1000PN10012J00052071)FROM NELLMAPIUS TAXI RANK, LOAD, PROCEED TO ALWYN STREET, TURN LEFT INTO LESEDI STREET, PROCEED TO OLD PRETORIA ROAD, TURN LEFT INTO SIMON VERMOTEN, PROCEED AND TURN RIGHT INTO N4, PROCEED TO PRETORIUS STREET, TURN LEFT INTO PAUL KRUGER STREET,TURN RIGHT INTO SCHIDING STREET,PROCEED TO BOSMAN STATION, OFFLOAD,

RETURN BY TURNING RIGHT INTO JACOB MAREE STREET, TURN RIGHT INTO SCHOEMAN STREET, BACK INTO N4 EAST, PROCEED TURN LEFT INTO SIMON VERMOTEN, PROCEED AND TURN RIGHT INTO OLD PRETORIA ROAD, PROCEED AND ENTER NELLMAPIUS TAXI RANK, OFFLOAD AND LOAD ALL THE WAY.

7.1.1.3 NELLMAPIUS MAIN TAXI RANK (Origin), PRETORIA BLOED STREET MAIN TAXI RANK (Destination) -GPTSHMATA1907(1000PN1001OL00052072)FROM NELLMIPIUS TAXI RANK, LOAD, PROCEED INTO ALWYN STREET, TURN RIGHT INTO OLD PRETORIA ROAD, PROCEED AND TURN LEFT INTO WATERMEYER ROAD, PROCEED AND TURN RIGHT INTO N4 WEST, PROCEED TO PRETORIA STREET, PROCEED AND TURN RIGHT INTO BEATRICE STREET, PROCEEDAND TURN LEFT INTO DR SALVAGE ROAD, PROCEED TO BLOED STREET, OFFLOAD AND LOAD ALL THE WAY.

RETURN ROUTE:

FROM BLOED STREET, LOAD, TURN RIGHT INTO BOOM STREET, PROCEED AND TURN RIGHT INTO PRINSLOO STREET, PROCEED AND TURN RIGHT INOT PRINSLOO STREET, PROCEED AND TURN LEFT INTO WATERMEYER ROAD, PROCEED AND TURN RIGHT INTO PRETORIA ROAD, PROCEED AND TURN LEFT INTO ALWYN STREET, PROCEED AND ENTER NELLMAPIUS TAXI RANK, OFFLOAD AND LOAD ALL THE WAY.

7.1.1.3 NELLMAPIUS MAIN TAXI RANK (Origin), PRETORIA BLOED STREET MAIN TAXI RANK (Destination) -GPTSHMATA1907A1(1000PN10010L00052073)FROM NELLMIPIUS TAXI RANK, LOAD, PROCEED ALWYN STREET, TURN RIGHT INTO OLD PRETORIA ROAD, PROCEED TRURN RIGHT INTO SILVERTON OAKLAND ROAD, PROCEED TO STORMVOEL ROAD, PROCEED TO MICHAEL BRINK ROAD, PROCEED AND TURN LEFT INTO H.F. VERWOED DRIVE, PROCEED AND TURN RIGHT INTO DOCTOR SAVAGE ROAD, PROCEDD TO BLOED STREET RANK OFFLOAD AND LOAD ALL THE WAY.

RETURN ROUTE:

FROM BLOED STREET TAXI RANK, TURN RIGHT INTO BOOM STREET, PROCEED TO DR SALVAGE ROAD, TURN LEFT INOT VOORTREKKER ROAD, PROCEED TURN RIGHT INTO FREDERIKA STREET, PROCEED AND TURN RIGHT INTO FRATES DRIVE, TURN LEFT INTO MICHAEL BRINK STREET, PROCEED TO STORMVOEL ROAD, PROCEED AND TURN RIGHT INTO SILVERTON AUCKLAND ROAD, PROCEED AND TURN RIGHT INTO PRETORIA ROAD, PROCEED AND TURN LEFT INTO ALWYN ROAD, PROCEED AND ENTER NELLMAPIUS TAXI RANK, OFFLOAD AND LOAD ALL THE WAY.

7.1.1.3 DENNEBOOM STATION MAIN TAXI RANK (Origin), BUFFERZONE/IKAGENG/PHOMOLONG/MAMELODI EXTENSION 6 TEMPORARY ALLOCATED TAXI RANK (Destination) -GPTSHMATA1908(1001MY1000GX00052074)FROM DENNEBOOM STATION MAIN TAXI RANK, LOAD, TURN RIGHT INTO TSAMAYA ROAD PROCEED INTO SERAPENG STREET, PASS MAMELODI DAY HOSPITAL PROCEED ,TURN LEFT INTO MOTIMALENYORA STREET, DROP OFF AND LOAD,PROCEED AND TURN RIGHT INTO POLOMETSI STREET, DROP OFF AND LOAD,TURN RIGHT INTO MOLOKOLOKO STREET DROP OFF AND LOAD ,PROCEED TURN RIGHT INTO HINTER LAND DRIVE,PROCEED AND PASS HANS STRYDOM ROAD, DROP OFF AND LOAD,PROCEED AND CHANGE INTO MOHWELERENG STREET PROCEED UP TO HANS STRYDOM ROAD DROP OFF AND LOAD.

RETURN BACK USING THE SAME ROUTES LOAD.

7.1.1.3 DENNEBOOM STATION MAIN TAXI RANK (Origin), PRETORIA BLOED STREET MAIN TAXI RANK (Destination) -GPTSHMATA1901(1001MY1001OL00052037)FROM DENNEBOOM/MAMELODI EAST TAXI RANK, LOAD, TURN LEFT INTO TSAMAYA ROAD,PROCEED TO WATLOO ROAD, TURN RIGHT INTO OLD PRETORIA ROAD, PROCEED INTO CHURCH STREET, PROCEED AND TURN LEFT INTO PRINSLOO STREET,TURN RIGHT INTO PRETORIUS STREET, TURN RIGHT INTO VANDER WALT STREET, PROCEED AND TURN RIGHT INTO BLOED STREET TAXI RANK, OFFLOAD AND LOAD. OFFLOAD AND LOAD ALL THE WAY.

RETURN ROUTE:

FROM BLOED STREET MAIN TAXI RANK, LOAD, TURN RIGHT INTO PRINSLOO STREET, PROCEED AND TURN LEFT INTO VERMELEUN STREET, PROCEED INTO CHURCH STREET, PROCEED TO OLD PRETORIA ROAD, PROCEED AND TURN LEFT INTO WATLOO ROAD, TURN INTO ZASM STREET, TURN INTO MASAKHANE ROAD, PROCEED AND ENTER DENNEBOOM/ MAMELODI EAST TAXI RANK, OFFLOAD AND LOAD ALL THE WAY.

7.1.1.3 DENNEBOOM\MAMELODI MAIN TAXI RANK (Origin), PRETORIA CBD (Destination) -GPTSHMATA1901A1(1001MY1001OL00052038)ALTERNATIVE 1. FROM DENNEBOOM STATION MAIN TAXI RANK, PROCEED AND JOIN PRETORIUS STREET, COLBAYN, PROCEED AND TURN LEFT INTO HEMILTON ROAD, TURN RIGHT IN EASLYN STREET, PROCEED TO SUNNYSIDE, JOIN SKINNER STREET, TURN RIGHT VAN DER WALT STRET, PROCEED INTO BLOED STREET, PROCEED TO BLOED STREET MAIN TAXI RANK, OFFLOAD ONLY,

RETURN ROUTE:

FROM BLOED STREET MAIN TAXI RANK, TURN RIGHT INTO BOOM STREET, TURN RIGHT INTO PRINSLOO STREET, LOAD, PROCEED AND TURN LEFT INTO SCHOEMAN STREET, PROCEED STRAIGHT INTO N4 EAST, TURN LEFT INTO WATERMEYER STREET, PROCEED STRAIGHT INTO WATLOO ROAD, PROCEED AND TURN LEFT INTO ZASM STREET, PROCEED AND TURN RIGHT INTO MASAKHANE STREET, PROCEED AND ENTER DENNEBOOM STATION MAIN TAXI RANK. OFFLOAD AND LOAD.

7.1.1.3 DENNEBOOM STATION MAIN TAXI RANK (Origin), BOSMAN STATION TAXI RANK (Destination) -GPTSHMATA1902(1001MY1001K100052041)FROM DENNEBOOM STATION MAIN TAXI RANK, LOAD, PROCEED STRAIGHT INTO MASAKHANE ROAD, PROCEED STRAIGHT INTO WATLOO ROAD, PROCEED STRAIGHT INTO WATERMEYER ROAD, PROCEED AND TURN RIGHT INTO N4 WEST, PROCEED STRAIGHT INTO PRETORIUS STREET, PROCEED AND TURN LEFT INTO GORDON ROAD, LOAD AND OFFLOAD, PROCEED AND TURN RIGHT INTO DUNCAN STREET, OFFLOAD ONLY, PROCEED AND TURN RIGHT INTO LYNWOOD ROAD, LOAD AND OFFLOAD, PROCEED AND TURN RIGHT INTO PARK STREET, OFFLOAD, PROCEED AND PASS LOFTUS STADIUM, PROCEED AND TURN LEFT INTO ANDRIES STREET OFFLOAD PROCEED AND TURN RIGHT INTO BOSMAN STATION MAIN TAXI RANK, LOAD AND OFFLOAD.

RETURN USING SAME ROUTE:

7.1.1.3 DENNEBOOM/MAMELODI EAST TAXI RANK (Origin), MARABASTAD VIA GEZINA/SOUTPAN/CHAMBELIN (Destination) - GPTSHMATA1903(1001MY1001IF00052042)(A) FROM DENNEBOOM TAXI RANK, LOAD, TURN LEFT INTO TSAMAYA ROAD, PROCEED TO STORMVEOL ROAD, PROCEED TO MICHAEL BRINK STREET, TURN LEFT INTO D.F. MALAN, TURN RIGHT INTO H.F VERWOED DRIVE, PROCEED AND TURN RIGHT INTO DR SALVAGE ROAD, PROCEED TURN LEFT INTO BLOED STREET, PROCEED TURN RIGHT INTO JERUSALEM STREET, PROCEED AND ENTER JERUSALEM TAXI RANK, OFFLOAD AND LOAD ALL THE WAY.

RETURN ROUTE:

FROM JERUSALEM TAXI RANK, LOAD, PROCEED TO BOOM STREET, PROCEED AND TURN LEFT INTO DR SALVAGE STREET, PROCEED AND TURN LEFT INTO VOORTREKKER ROAD, PROCEED TURN RIGHT INTO FREDERIKA STREET, PROCEED AND STURN RIGHT INTO FRATES STREET, PROCED AND TURN LEFT INTO MICHAEL BRIK, PROCEED TO STORMVOEL ROAD, PROCEED AND TURN RIGHT INTO MASAKHANE ROAD, PROCEED AND TURN RIGHT INTO ZASM STREET, TURN RIGHT INTO MASAKHANE STREET, PROCEED AND ENTER DENNEBOOM TAXI RANK, OFFLOAD AND LOAD ALL THE WAY.

7.1.1.3 DENNEBOOM/MAMELODI EAST TAXI RANK (Origin), MARABASTAD VIA GEZINA/SOUTPAN/CHAMBELIN (Destination) - GPTSHMATA1903A1(1001MY1001IF00052044)FROM DENNEBOOM TAXI RANK, LOAD, TURN LEFT INTO TSAMAYA ROAD, PROCEED TO STORMVOEL, PROCEED AND TURN LEFT INTO SOUTPAN ROAD, PROCEED TO BLOED STREET, OFFLOAD ONLY, TURN RIGHT INTO JERUSALEM STREET, PROCEED AND ENTER JERUSALEM TAXI RANK, OFFLOAD AND LOAD ALL THE WAY.

RETURN ROUTE:

FROM JERUSALEM TAXI RANK, LOAD, TURN RIGHT INTO BOOM STREET, PROCEED TO DR SALVAGE, PROCEED TO SOUTPAN ROAD, PROCEED AND TURN LEFT INTO SOUTPAN, PROCEED INTO MICHAEL BRINK, PROCEED TO STORMVOEL, PROCEED TO MASAKHANE ROAD, PROCEED AND TURN RIGHT INTO ZASM STREET, TURN RIGHT INTO MASAKHANE STREET, PROCEED AND ENTER DENNEBOOM TAXI RANK, OFFLOAD AND LOAD ALL THE WAY.

7.1.1.3 DENNEBOOM/MAMELODI EAST TAXI RANK (Origin), MARABASTAD VIA GEZINA/SOUTPAN/CHAMBELIN (Destination) - GPTSHMATA1903A2(1001MY1001IF00052045)FROM DENNEBOOM TAXI RANK, TURN RIGHT INTO TSAMAYA ROAD, PROCEED TO STORMVOEL ROAD,PROCEED TO MICHAEL BRINK, TURN LEFT INTO CHAMBERLIAN ROAD, PROCEED TURN RIGHT INTO SOUTPAN ROAD,PROCEED TO BLOED STREET, OFFLOAD ONLY, TURN RIGHT INTO JERUSALEM STREET, PROCEED AND ENTER JERUSALEM TAXI RANK, OFFLOAD AND LOAD ALL THE WAY. **RETURN ROUTE:**

FROM JERUSALEM TAXI RANK, LOAD, TURN RIGHT INTO BOOM STREET, PROCEED TO DR SALVAGE, PROCEED TO SOUTPAN ROAD, PROCEED AND TURN LEFT INTO SOUTPAN, PROCEED TO STORMVOEL, PROCEED TO MASAKHANE ROAD, PROCEED AND TURN RIGHT INTO ZASM STREET, TURN RIGHT INTO MASAKHANE STREET, PROCEED AND ENTER DENNEBOOM TAXI RANK, OFFLOAD AND LOAD ALL THE WAY

7.1.1.4 DENNEBOOM STATION MAIN TAXI RANK (Origin), NELLMAPIUS\EXT1,2,3,4 (Destination) -GPTSHMATA1916(1001MY1001PO00052312)FROM DENNEBOOM STATION MAIN TAXI RANK .TURN LEFT INTO MASAKHANE ROAD,JOIN SIMON VERMOOTEN ROAD,DROP OFF AND LOAD,TURN LEFT INTO PRETORIA ROAD,TURN LEFT INTO LOV DRIVE AVENUE INTO NELLMAPIUS. DROP OFF AND LOAD.

RETURN BACK THE SAME ROUTES.

1) AOGPGP0121202 2) R PHUMUDZO 9210175939087 0	 502 GERALEE, 425 REITZ STREET, SUNNYSIDE, TSHWANE, 0002 Soshanguve Taxi Owners Association
4) not available New OL	5) 1 x 15 (Seating)
6)	Gazette Number: GPGTSHW827 (07 Apr 2017)

- 7.1.) Proposed List of Routes
- 7.1.1.) Minibus taxi-type service
- 7.1.1.1. SOSHANGUVE RIETGAT MAIN TAXI RANK (Origin), GA-RANKUWA GEORGE MUKHARI HOSPITAL TAXI RANK (Destination) - GPTSHSOTOA3603(1000MW1000MP00051941)FROM SOSHANGUVE TRANSFER TAXI RANK, LOAD, PROCEED INTO COMMISSIONER STREET, PASS BUITEKANT STREET, PROCEED AND TURN LEFT AT WALTER'S GARAGE, LOAD AND OFFLOAD ALL THE WAY, TURN LEFT INTO LOVEDAY STREET, TURN RIGHT IN BETWEEN BLOCK C AND UX, PROCEED AND TURN LEFT INTO LUCAS MANGOPE HIGHWAY, PROCEED STRAIGHT INTO ZONE 16, PROCEED AND TURN LEFT INTO ZONE 1, TURN LEFT INTO GA-RANKUWA GEORGE MUKHARI HOSPITAL TAXI RANK, OFFLOAD AND LOAD.

RETURN BACK USING THE SAME ROUTE......UP UNTIL SOSHANGUVE TRANSFER TEMPORARY TAXI RANK.

7.1.1.2. SOSHANGUVE RIETGAT MAIN TAXI RANK (Origin), GA-RANKUWA GEORGE MUKHARI HOSPITAL TAXI RANK (Destination) - GPTSHSOTOA3604(1000MW1000MP00051942)FROM SOSHANGUVE TRANSFER TAXI RANK, LOAD, TURN RIGHT INTO BUITEKANT STREET,TURN RIGHT INTO RUTH FIRST STREET, LEFT INTO M17, PROCEED STRAIGHT BETWEEN BLOCK TT AND EXT 1, PASS M20, PROCEED STRAIGHT BETWEEN EXT 8 AND 11, AND FUTURE EXT 15, OFFLOAD AND LOAD ALL THE WAY, TURN RIGHT INTO GA-RANKUWA/ GEORGE MUKHARI HOSPITAL TAXI RANK, OFFLOAD AND LOAD.

RETURN BACK THE SAME ROUTE ... UP UNTIL SOSHANGUVE RIETGAT MAIN TAXI RANK.

7.1.1.3. SOSHANGUVE RIETGAT MAIN TAXI RANK (Origin), PRETORIA BLOED STREET MAIN TAXI RANK (Destination) -GPTSHSOTOA3601(1000MW1001FJ00051943)FROM SOSHANGUVE RIETGART MAIN TAXI RANK, LOAD, TURN RIGHT INTO BUITEKANT STREET, PROCEED AND TURN LEFT INTO COMMISSIONER STREET, LOAD, PROCEED INTO R80, PROCEED AND WONDERPARK SHOPPING COMPLEX, PROCEED AND TURN RIGHT INTO D.F MALAN ROAD, LOAD AND OFFLOD, TURN LEFT INTO BOOM STREET, LOAD AND OFFLOAD, PROCEED AND TURN RIGHT INTO SCHUBBART STREET, LOAD AND OFFLOAD, TURN LEFT INTO VERMUELEN STREET, OFFLOAD AND LOAD, TURN LEFT INTO DU TOIT STREET, OFFLOAD AND LOAD, TURN RIGHT INTO BLOED STREET MAIN TAXI RANK. DROP OFF AND LOAD.

RETURN ROUTE FROM PRETORIA BLOED STREET MAIN TAXI RANK, LOAD, TURN RIGHT INTO BLOED STREET, RIGHT INTO D.F MALAN, PROCEED ON THE SAME ROUTE AS TAKEN ON FORWARD JOURNEY.

7.1.1.4. SOSHANGUVE RIETGAT MAIN TAXI RANK (Origin), PRETORIA BLOED STREET MAIN TAXI RANK (Destination) -GPTSHSOTOA3601A4(1000MW1001MX00051945)FROM SOSHANGUVE REIGART MAIN TAXI RANK, LOAD, TURN LEFT INTO BUITEKANT STREET, PROCEED TO BLOCK BB, OFF LOAD AND LOAD, PROCEED TO BLOCK FF, LOAD AND OFF LOAD, PROCEED TO BLOCK NN, OFFLOAD AND LOAD, PROCEED TO BLOCK GG AND LL, OFFLOAD AND LOAD, PROCEED AND PASS MANGOPE HIGHWAY, PROCEED TO BLOCK JJ AND HH, LOAD AND OFFLOAD, PROCEED STRAIGHT BETWEEN APLA AND BLOCK HH, OFFLOAD AND LOAD, PROCEED STRAIGHT ALONGSIDE BLOCK HH AND ACA JOE, OFFLOAD AND LOAD, PROCEED TO KOPANONG POLICE STATION, OFFLOAD AND LOAD, PROCEED STRAIGHT ALONG BLOCK GG, OFFLOAD AND LOAD, PROCEED ALONG BLOCK FF, OFFLOAD AND LOAD, PROCEED ALONG BLOCK BB AND BLOCK DD, OFFLOAD AND LOAD, PROCEED STRAIGHT BETWEEN BLOCK AA AND CC, OFFLOAD AND LOAD, PROCEED TO BLOCK G AND F, OFFLOAD AND LOAD,

PROCEED BETWEEN BLOCK F ND H, OFFLOAD AND LOAD, TURN LEFT INTO TOTAL GARAGE, OFF LOAD AND LOAD, TURN LEFT INTO COMMISSIONER STREET, OFFLOAD AND LOAD, PROCEED TO TRANSFER TAXI RANK, OFFLOAD AND LOAD, TURN RIGHT INTO R80, PROCEED AND PASS WONDERPARK SHOPPING COMPLEX, PROCEED AND TURN RIGHT INTO D.F MALAN ROAD, LOAD AND OFFLOD, TURN LEFT INTO BOOM STREET, LOAD AND OFFLOAD, PROCEED AND TURN RIGHT INTO D.F MALAN ROAD, LOAD AND OFFLOD, TURN LEFT INTO BOOM STREET, LOAD AND OFFLOAD, PROCEED AND TURN RIGHT INTO SCHUBBART STREET, LOAD AND OFFLOAD, TURN LEFT INTO VERMUELEN STREET, OFFLOAD AND LOAD, PROCEED STRAIGHT AND TURN LEFT INTO BEATRICE STREET, OFFLOAD AND LOAD, TURN LEFT INTO SOUTSPANBERG ROAD, OFFLOAD AND LOAD, PROCEED INTO DR SALVAGE ROAD,TURN RIGHT INTO BLOED STREET, PROCEED AND TURN RIGHT INTO PRETORIA BLOED STREET MAIN TAXI RANK OFF LOAD AND LOAD.

RETURN ROUTE:

FROM PRETORIA BLOED STREETMAIN TAXI RANK, LOAD, TURN RIGHT INTO BLOED STREET, PROCEED AND TURN RIGHT INTO DF MALAN DRIVE, PROCEED ON SAME ROUTE AS TAKEN WHEN COMING, UP TO RIETGAT TAXI RANK.

7.1.1.5. SOSHANGUVE RIETGAT MAIN TAXI RANK (Origin), PRETORIA BLOED STREET MAIN TAXI RANK (Destination) -GPTSHSOTOA3601A2(1000MW1001MX00051948)ALTERNATIVE ROUTE A2: FROM SOSHANGUVE RIETGAT MAIN TAXI RANK, LOAD, TURN RIGHT INTO BUITEKANT STREET, PROCEED AND PASS COMMISSIONER STREET, PROCEED ALONG SIDE BLOCK M, OFFLOAD AND LOAD, TURN RIGHT INTO RUTH FIRST, OFFLOAD AND LOAD, TURN LEFT INTO M17 CENTRAL HOUSE ROAD, OFF LOAD AND LOAD, PROCEEDAND TURN LEFT INTO M20 BETWEEN EXT.8 AND 3. PROCEED AND TURN RIGHT INTO M20. BETWEEN EXT.4,5, AND 9, PROCEED STRAIGHT INTO ROSSLYN, PASS R566 INTO DOREEN STREET, OFFLOAD AND LOAD, TURN LEFT INTO FIRST ROAD, TURN RIGHT INTO HENDRICH STREET, PROCEED AND ENTER WONERPARK SHOPPING COMPLEX, OFFLOAD AND LOAD, TURN LEFT INTO HENDRICH STREET, PROCEED AND TURN LEFT INTO R513, PROCEED STRAIGHT INTO PRETORIA NORTH, OFFLOAD AND LOAD, TURN LEFT DAN DE WIT NEL, OFFLOAD AND LOAD, TURN RIGHT INTO GERT MARITZ STREET, LOAD AND OFFLOAD, TURN LEFT INTO EMILY HOPHOUSE STREET, TURN RIGHT PRETORIA NORTH SHOPRITE CHECKERS TEMPORARY ALLOCATED TAXI RANK, OFFLOAD AND LOAD, TURN LEFT INTO FERT MARITZ STREET, TURN RIGHT INTO KOOS DE LA REY STREET, OFFLOAD AND LOAD, TURN LEFT INTO RACHEL DE BEER, PROCEED STRAIGHT INTO WONDERBOOM INFORMAL TAXI RANK, DROP OFF AND LOAD, PROCEED INTO PAUL KRUGER STREET, TURN LEFT INTO BOOM STREET, OFFLOAD ONLY, TURN RIGHT INTO ADRIES STREET, OFFLOAD ONLY, LEFT INTO VERMUELEN, OFFFLOAD ONLY, TURN LEFT INTO VAN DER WALT STREET, OFFLOAD ONLY, TURN RIGHT INTO BOOM STREET, OFFLOAD ONLY, TURN RIGHT INTO BLOED STREET, PROCEED AND TURN RIGHT INTO BLOED STREET TAXI RANK. OFFLOAD AND LOAD.

RETURN ROUTE:

FROM BLOED STREET MAIN TAXI RANK, LOAD, TURN RIGHT INTO BLOED STREET, TURN RIGHT INTO PAUL KRUGER STREET, PROCEED ON SAME ROUTE AS TAKEN WHEN COMING, UP UNTIL SOSHANGUVE REITGAT MAIN TAXI RANK.

7.1.1.6. SOSHANGUVE RIETGAT MAIN TAXI RANK (Origin), PRETORIA BLOED STREET MAIN TAXI RANK (Destination) -GPTSHSOTOA3601A1(1000MW1001MX00051946)ALTERNATIVE ROUTE:A1 FROM MABOPANE STATION REITGART TAXI RANK, LOAD, TURN LEFT INTO BUITEKANT STREET, TURN RIGHT INTO MASHAMAITE FOURWAY STOP, PROCEED TO BLOCK BB AND FF, LOAD AND OFFLOAD, PROCEED TO BLOCK KK, LOAD AND OFFLOAD, TURN LEFT INTO SOUTPAN ROAD,LOAD AND OFFLOAD, PROCEED AND TURN RIGHT INTO SOSHANGUVE BLOCK T, LOAD AND OFFLOAD, PROCEED TO BLOCK V, LOAD AND OFFLOAD, TURN RIGHT INTO LUCAS MANGOPE HIGHWAY, TURN LEFT INTO BLOCK V, LOAD AND OFFLOAD, TURN RIGHT INTO LUCAS MANGOPE HIGHWAY, TURN LEFT INTO BLOCK V AND BLOCK P, LOAD AND OFFLOAD, TURN RIGHT BETWEEN BLOCK R, LOAD AND OFFLOAD, PROCEED TO BLOCK Y AND BLOCK P, LOAD AND OFFLOAD, TURN RIGHT BETWEEN BLOCK MM AND BLOCK P, LOAD AND OFFLOAD, TURN LEFT INTO M35 (SOUTPAN ROAD), LOAD AND OFFLOAD, PROCEED AND TURN LEFT INTO R566, LOAD AND OFFLOAD, TURN RIGHT INTO LAVENDER STREET, LOAD AND OFFLOAD, TURN LEFT INTO VOORTREKKER STREET, LOAD AND OFFLOAD, TURN RIGHT INTO DOCTOR SAVAGE ROAD, OFFLOAD AND LOAD, TURN RIGHT INTO PRETORIA BLOED STREET MAIN TAXI RANK. LOAD AND OFFLOAD.

RETURN ROUTE

FROM BLOED STREET MAIN TAXI RANK. LOAD, TURN RIGHT INTO BLOED STREET, TURN RIGHT INTO VAN DER WALT STREET, TURN RIGHT INTO BOOM STREET, TURN LEFT INTO DOCTOR SAVAGE STREET, CONTINUE ON SAME ROUTE AS TAKEN WHEN COMING LOADING AND OFFLOADING FROM THIS POINT.

7.1.1.7. SOSHANGUVE RIETGAT MAIN TAXI RANK (Origin), PRETORIA BLOED STREET MAIN TAXI RANK (Destination) -GPTSHSOTOA3601A3(1000MW1001MX00051947)ALTERNATIVE ROUTE: A3 FROM SOSHANGUVE RIETGAT MAIN TAXI RANK, LOAD, TURN RIGHT INTO BUITEKANT STREET, PROCEED AND PASS COMMISSIONER STREET, TURN RIGHT INTO RUTH FIRST STREET, OFFLOAD AND LOAD, TURN LEFT INTO M17, OFFLOAD AND LOAD, PROCEED AND TURN LEFT INTO M20, PROCEED TO BLOCK XX, LOAD AND OFFLOAD, AND TURN LEFT INTO R80, PROCEED AND TURN LEFT INTO BREMMER STREET, OFFLOAD ONLY, TURN LEFT INTO WILHELEM STREET, OFFLOAD ONLY, TURN LEFT INTO CLEREMONT STREET, OFFLOAD ONLY, TURN RIGHT INTO MOET STREET, OFFLOAD, TURN RIGHT INTO D.F MALAN STREET,

OFFLOAD, TURN LEFT INTO BOOM STREET, OFFLOAD AND LOAD, PROCEED AND TURN RIGHT INTO BLOE STREET, PROCEED AND TURN RIGHT INTO BLOED STREET MAIN TAXI RANK, OFFLOAD AND LOAD.

RETURN ROUTE:

FORM PRETORIA BLOED STREET MAIN TAXI RANK, LOAD, TURN RIGHT INTO BLOED STREET, TURN RIGHT INTO D.F MALAN STREET,.....PROCEED ON THE SOME ROUTE AS TAKEN WHEN COMING, UP UNTIL SOSHANGUVE REITGAT MAIN TAXI RANK,

7.1.1.8. SOSHANGUVE TRANSFER TEMPORARY TAXI RANK (Origin), WINTERVELD CHECKERS SHOPPING CENTRE (Destination) - GPTSHSOTOA3602(10010M12056F00052053)FROM SOSHANGUVE TRANSFER TEMPORARY TAXI RANK, LOAD, PROCEED STRAIGHT INTO COMMISSIONER STREET, OFFLOAD AND LOAD, PROCEED TO WALTER, OFFLOAD AND LOAD, PROCEED ALONG BLOCK E AND LEWATE POLICE STATION, OFFLOAD AND LOAD, PROCEED TO MAGATOE, OFFLOAD AND LOAD, PROCEED INTO CHECKERS SHOPPING CENTRE, OFFLOAD AND LOAD.

RETURN BACK USING THE SAME ROUTE.

7.1.1.9. SOSHANGUVE RIETGAT MAIN TAXI RANK (Origin), WONDERPARK SHOPPING COMPLEX TAXI RANK (Destination) - GPTSH(SOTOA)3607.A1(10010K1001UM00055570)FROM SOSHANGUVE RIETGAT MAIN TAXI RANK, LOAD, TURN RIGHT INTO BUITEKANT STREET, PROCEED AND PASS COMMISSIONER STREET, PROCEED ALONG SIDE BLOCK M, OFFLOAD AND LOAD, PROCEED STAIGHT BETWENN BLOCK UU AND WW, OFFLOAD AND LOAD. TURN LEFT INTO M20, TURN RIGHT INTO BLOCK XX, PROCEED INTO BLOCK XX INFORMAL TAXI RANK, LOAD AND OFFLOAD, PROCEED AND TURN LEFT INTO M20, TURN LEFT INTO M20 BETWEEN EXT.4,5, AND 9, PROCEED STRAIGHT INTO TURN RIGHT INTO PIET PRETORIUS STREET, TURN RIGHT INTO ROSSLYN TAXI RANK, LOAD AND OFFLOAD, PROCEED AND TURN RIGHT INTO PIET PRETORIUS STREET, TURN LEFT INTO R566, TURN RIGHT INTO DOREEN STREET, OFFLOAD AND LOAD, TURN LEFT INTO FIRST ROAD, TURN RIGHT INTO HENDRICH STREET, PROCEED AND ENTER WONERPARK SHOPPING COMPLEX INFORMAL TAXI RANK. OFFLOAD AND LOAD.

RETURN USING SAME ROUTE

7.1.1.1 SOSHANGUVE RIETGAT MAIN TAXI RANK (Origin), ALL LOCAL OPERATIONS (Destination) -GPTSH(SOTOA)3608(1001OK1001UN00055571)FROM ALL SECTIONS OF SOSHNGUVE i.e. BLOCKS AA, BB, CC, DD, FF, GG, HH, JJ, KK, MM, NN, SS, TT, XX, UU, YY, WW, F, G, L, M, N, P, R, S, T, U, V, W, X, Y AND EXTENSIONS 1 – 13 AND ALL FUTURE EXTENSIONS AND RETURN.

1) AOGPGP0121202 2) RAISIBE MAGGIE MGIDI 500804031908	877 STAND 1218 BLOCK AA, SOSHANGUVE, TSHWANE,
2	0152 Soshanguve Taxi Owners Association
4) LGPGP0113967 Transfer of OL	5) 1 x 13 (Seating)
6)	Gazette Number: GPGTSHW827 (07 Apr 2017)

7.1.) Proposed List of Routes

7.1.1.) Minibus taxi-type service

7.1.1.1. SOSHANGUVE RIETGAT MAIN TAXI RANK (Origin), PRETORIA BLOED STREET MAIN TAXI RANK (Destination) -GPTSHSOTOA3601A3(1000MW1001MX00051947)ALTERNATIVE ROUTE: A3 FROM SOSHANGUVE RIETGAT MAIN TAXI RANK, LOAD, TURN RIGHT INTO BUITEKANT STREET, PROCEED AND PASS COMMISSIONER STREET, TURN RIGHT INTO RUTH FIRST STREET, OFFLOAD AND LOAD, TURN LEFT INTO M17, OFFLOAD AND LOAD, PROCEED AND TURN LEFT INTO M20, PROCEED TO BLOCK XX, LOAD AND OFFLOAD, AND TURN LEFT INTO R80, PROCEED AND TURN LEFT INTO BREMMER STREET, OFFLOAD ONLY, TURN LEFT INTO WILHELEM STREET, OFFLOAD ONLY, TURN LEFT INTO CLEREMONT STREET, OFFLOAD ONLY, TURN RIGHT INTO MOET STREET, OFFLOAD, TURN RIGHT INTO D.F MALAN STREET, OFFLOAD, TURN LEFT INTO BOOM STREET, OFFLOAD AND LOAD, PROCEED AND TURN RIGHT INTO BLOE STREET, PROCEED AND TURN RIGHT INTO BLOED STREET MAIN TAXI RANK, OFFLOAD AND LOAD.

RETURN ROUTE:

FORM PRETORIA BLOED STREET MAIN TAXI RANK, LOAD, TURN RIGHT INTO BLOED STREET, TURN RIGHT INTO D.F MALAN STREET,.....PROCEED ON THE SOME ROUTE AS TAKEN WHEN COMING, UP UNTIL SOSHANGUVE REITGAT MAIN TAXI RANK,

7.1.1.2. SOSHANGUVE RIETGAT MAIN TAXI RANK (Origin), PRETORIA BLOED STREET MAIN TAXI RANK (Destination) -GPTSHSOTOA3601A2(1000MW1001MX00051948)ALTERNATIVE ROUTE A2: FROM SOSHANGUVE RIETGAT MAIN TAXI RANK, LOAD, TURN RIGHT INTO BUITEKANT STREET, PROCEED AND PASS COMMISSIONER STREET, PROCEED ALONG SIDE BLOCK M, OFFLOAD AND LOAD, TURN RIGHT

INTO RUTH FIRST, OFFLOAD AND LOAD, TURN LEFT INTO M17 CENTRAL HOUSE ROAD, OFF LOAD AND LOAD, PROCEEDAND TURN LEFT INTO M20 BETWEEN EXT.8 AND 3, PROCEED AND TURN RIGHT INTO M20, BETWEEN EXT.4,5, AND 9, PROCEED STRAIGHT INTO ROSSLYN, PASS R566 INTO DOREEN STREET, OFFLOAD AND LOAD, TURN LEFT INTO FIRST ROAD, TURN RIGHT INTO HENDRICH STREET, PROCEED AND ENTER WONERPARK SHOPPING COMPLEX, OFFLOAD AND LOAD, TURN LEFT INTO HENDRICH STREET, PROCEED AND TURN LEFT INTO R513, PROCEED STRAIGHT INTO PRETORIA NORTH, OFFLOAD AND LOAD, TURN LEFT DAN DE WIT NEL, OFFLOAD AND LOAD, TURN RIGHT INTO GERT MARITZ STREET, LOAD AND LOAD, TURN LEFT INTO EMILY HOPHOUSE STREET, TURN RIGHT PRETORIA NORTH SHOPPITE CHECKERS TEMPORARY ALLOCATED TAXI RANK, OFFLOAD AND LOAD, TURN LEFT INTO FERT MARITZ STREET, TURN RIGHT INTO KOOS DE LA REY STREET, OFFLOAD AND LOAD, TURN LEFT INTO FERT MARITZ STREET, TURN RIGHT INTO WONDERBOOM INFORMAL TAXI RANK, DROP OFF AND LOAD, PROCEED INTO PAUL KRUGER STREET, TURN LEFT INTO BOOM STREET, OFFLOAD ONLY, TURN RIGHT INTO ADRIES STREET, OFFLOAD ONLY, LEFT INTO VERMUELEN, OFFLOAD ONLY, TURN LEFT INTO VAN DER WALT STREET, OFFLOAD ONLY, TURN RIGHT INTO VERMUELEN, OFFLOAD ONLY, TURN RIGHT INTO VAN DER WALT STREET, OFFLOAD ONLY, TURN RIGHT INTO BLOED STREET, PROCEED AND TURN RIGHT INTO BLOED STREET, OFFLOAD ONLY, TURN RIGHT INTO BLOED STREET, PROCEED AND TURN RIGHT INTO BLOED STREET, OFFLOAD ONLY, TURN RIGHT INTO BLOED STREET, PROCEED AND TURN RIGHT INTO BLOED STREET, PROCEED AND TURN RIGHT INTO BLOED STREET, PROCEED AND TURN RIGHT INTO BLOED STREET TAXI RANK, OFFLOAD AND LOAD,

RETURN ROUTE:

FROM BLOED STREET MAIN TAXI RANK, LOAD, TURN RIGHT INTO BLOED STREET, TURN RIGHT INTO PAUL KRUGER STREET, PROCEED ON SAME ROUTE AS TAKEN WHEN COMING, UP UNTIL SOSHANGUVE REITGAT MAIN TAXI RANK.

7.1.1.3. SOSHANGUVE RIETGAT MAIN TAXI RANK (Origin), PRETORIA BLOED STREET MAIN TAXI RANK (Destination) -GPTSHSOTOA3601A4(1000MW1001MX00051945)FROM SOSHANGUVE REIGART MAIN TAXI RANK, LOAD, TURN LEFT INTO BUITEKANT STREET, PROCEED TO BLOCK BB, OFF LOAD AND LOAD, PROCEED TO BLOCK FF, LOAD AND OFF LOAD, PROCEED TO BLOCK NN, OFFLOAD AND LOAD, PROCEED TO BLOCK GG AND LL, OFFLOAD AND LOAD, PROCEED AND PASS MANGOPE HIGHWAY, PROCEED TO BLOCK JJ AND HH, LOAD AND OFFLOAD, PROCEED STRAIGHT BETWEEN APLA AND BLOCK HH, OFFLOAD AND LOAD, PROCEED STRAIGHT ALONGSIDE BLOCK HH AND ACA JOE, OFFLOAD AND LOAD, PROCEED TO KOPANONG POLICE STATION, OFFLOAD AND LOAD, PROCEED STRAIGHT ALONG BLOCK GG, OFFLOAD AND LOAD, PROCEED ALONG BLOCK FF, OFFLOAD AND LOAD, PROCEED ALONG BLOCK BB AND BLOCK DD, OFFLOAD AND LOAD, PROCEED STRAIGHT BETWEEN BLOCK AA AND CC, OFFLOAD AND LOAD, PROCEED TO BLOCK G AND F, OFFLOAD AND LOAD, PROCEED BETWEEN BLOCK F ND H, OFFLOAD AND LOAD, TURN LEFT INTO TOTAL GARAGE, OFF LOAD AND LOAD, TURN LEFT INTO COMMISSIONER STREET, OFFLOAD AND LOAD, PROCEED TO TRANSFER TAXI RANK, OFFLOAD AND LOAD, TURN RIGHT INTO R80, PROCEED AND PASS WONDERPARK SHOPPING COMPLEX. PROCEED AND TURN RIGHT INTO D.F MALAN ROAD, LOAD AND OFFLOD, TURN LEFT INTO BOOM STREET, LOAD AND OFFLOAD, PROCEED AND TURN RIGHT INTO SCHUBBART STREET, LOAD AND OFFLOAD, TURN LEFT INTO VERMUELEN STREET, OFFLOAD AND LOAD, PROCEED STRAIGHT AND TURN LEFT INTO BEATRICE STREET, OFFLOAD AND LOAD, TURN LEFT INTO SOUTSPANBERG ROAD, OFFLOAD AND LOAD, PROCEED INTO DR SALVAGE ROAD, TURN RIGHT INTO BLOED STREET, PROCEED AND TURN RIGHT INTO PRETORIA BLOED STREET MAIN TAXI RANK OFF LOAD AND LOAD.

RETURN ROUTE:

FROM PRETORIA BLOED STREETMAIN TAXI RANK, LOAD, TURN RIGHT INTO BLOED STREET, PROCEED AND TURN RIGHT INTO DF MALAN DRIVE, PROCEED ON SAME ROUTE AS TAKEN WHEN COMING, UP TO RIETGAT TAXI RANK.

7.1.1.4. SOSHANGUVE RIETGAT MAIN TAXI RANK (Origin), PRETORIA BLOED STREET MAIN TAXI RANK (Destination) -GPTSHSOTOA3601A1(1000MW1001MX00051946)ALTERNATIVE ROUTE:A1 FROM MABOPANE STATION REITGART TAXI RANK, LOAD, TURN LEFT INTO BUITEKANT STREET, TURN RIGHT INTO MASHAMAITE FOURWAY STOP, PROCEED TO BLOCK BB AND FF, LOAD AND OFFLOAD, PROCEED TO BLOCK KK, LOAD AND OFFLOAD, TURN LEFT INTO SOUTPAN ROAD,LOAD AND OFFLOAD, PROCEED AND TURN RIGHT INTO SOSHANGUVE BLOCK T, LOAD AND OFFLOAD, PROCEED TO BLOCK V, LOAD AND OFFLOAD, TURN RIGHT INTO LUCAS MANGOPE HIGHWAY, TURN LEFT INTO BLOCK W AND BLOCK P, LOAD AND OFFLOAD, TURN RIGHT BETWEEN BLOCK R, LOAD AND OFFLOAD, PROCEED TO BLOCK Y AND BLOCK P, LOAD AND OFFLOAD, TURN RIGHT BETWEEN BLOCK MM AND BLOCK P, LOAD AND OFFLOAD, TURN LEFT INTO M35 (SOUTPAN ROAD), LOAD AND OFFLOAD, PROCEED AND TURN LEFT INTO R566, LOAD AND OFFLOAD, TURN RIGHT INTO LAVENDER STREET, LOAD AND OFFLOAD, TURN LEFT INTO VOORTREKKER STREET, LOAD AND OFFLOAD, TURN RIGHT INTO DOCTOR SAVAGE ROAD, OFFLOAD AND LOAD, TURN RIGHT INTO PRETORIA BLOED STREET MAIN TAXI RANK. LOAD AND OFFLOAD.

RETURN ROUTE

FROM BLOED STREET MAIN TAXI RANK. LOAD, TURN RIGHT INTO BLOED STREET, TURN RIGHT INTO VAN DER WALT STREET, TURN RIGHT INTO BOOM STREET, TURN LEFT INTO DOCTOR SAVAGE STREET, CONTINUE ON SAME ROUTE AS TAKEN WHEN COMING LOADING AND OFFLOADING FROM THIS POINT.

7.1.1.5. SOSHANGUVE RIETGAT MAIN TAXI RANK (Origin), PRETORIA BLOED STREET MAIN TAXI RANK (Destination) -GPTSHSOTOA3601(1000MW1001FJ00051943)FROM SOSHANGUVE RIETGART MAIN TAXI RANK, LOAD, TURN RIGHT INTO BUITEKANT STREET, PROCEED AND TURN LEFT INTO COMMISSIONER STREET, LOAD, PROCEED INTO R80, PROCEED AND WONDERPARK SHOPPING COMPLEX, PROCEED AND TURN RIGHT INTO D.F MALAN ROAD, LOAD AND OFFLOD, TURN LEFT INTO BOOM STREET, LOAD AND OFFLOAD, PROCEED AND TURN RIGHT INTO SCHUBBART STREET, LOAD AND OFFLOAD, TURN LEFT INTO VERMUELEN STREET, OFFLOAD AND LOAD, TURN LEFT INTO DU TOIT STREET, OFFLOAD AND LOAD, TURN RIGHT INTO BLOED STREET MAIN TAXI RANK. DROP OFF AND LOAD. RETURN ROUTE

FROM PRETORIA BLOED STREET MAIN TAXI RANK, LOAD, TURN RIGHT INTO BLOED STREET, RIGHT INTO D.F MALAN, PROCEED ON THE SAME ROUTE AS TAKEN ON FORWARD JOURNEY.

,	5 5610190148081	3) 8281 BLOCK M, MABOPANE, TSHWANE, 0190 Ga-Rankuwa United Taxi Association
4)) LNWN/A23499 Transfer of OL	5) 1 x 15 (Seating)
6)		Gazette Number: GPGTSHW827 (07 Apr 2017)
7.	.1.) Proposed List of Routes	

7.1.1.) Minibus taxi-type service

7.1.1.1. Ga-Rankuwa NU (Brits Rural) (Origin), BLOED (Pretoria CBD) (Destination) -BRCNWGUTA02(6201FP136V3N10047272) from Garankuwa Taxi Rank to Pretoria in Bloed Street Taxi Rank through Rosslyn, PTA North, Wonderboom,

Park Town, Capital Park DF Malan, Orchards, Chantelle Tereza Park, Vanderhoff, Schbbart, Paul Kruger, Andries St, Vermeulen,

Du Toit Street, Bloed Street Taxi Rank and Back.

1) AOGPGP0121207 2) J MASHILO 6501175653089 7	 98 RAMAPULANA STREET, ATTRIDGEVILLE, PRETORIA, 0008 Atteridgeville Saulsville Taxi Owners Association
4) not available New OL6)	5) 1 x 15 (Seating) Gazette Number: GPGTSHW827 (07 Apr 2017)

7.1.) Proposed List of Routes

- 7.1.1.) Minibus taxi-type service
- 7.1.1.1. MPHALANE MAIN TAXI RANK (Origin), BLOED STREET RETAIL PARK MAIN TAXI RANK (Destination) -GPTSHASTOA0201(1000K01001Q500052573)FROM MPHALANE MAIN TAXI RANK,LOAD,TURN INTO RIGHT INTO MAUNDE STREET,TURN LEFT INTO HLAHLA STREET,TURN RIGHT INTO MAREKA STREET,JOIN SEISO STREET,TURN RIGHT INTO R104, PROCEED ,DROP OFF AND LOAD,TURN LEFT INTO BOOM STREET,TURN LEFT INTO ANDRIES STREET,TURN RIGHT INTO VERMEULIN STREET,TURN LEFT INTO DU-TOIT STREET, ENTER BLOED STREET RETAIL PARK MAIN TAXI RANK.

RETURN:

FROM PRETORIA RETAIL PARK MAIN TAXI RANK,LOAD,TURN LEFT INTO BLOED STREET,TURN LEFT INTO DF MALAN ROAD,TURN RIGHT INTO R104, DROP OFF AND LOAD,PROCEED STRAIGHT,TURN LEFT INTO SEISO STREET,JOIN MAREKA STREET,TURN LEFT INTO HLAHLA STREET, TURN RIGHT MAUNDE STREET,DROP OFF AND LOAD,PROCEED INTO EXTENTION 6,7,17 DROP OFF ONLY,RETURN BACK TO MPHALANE MAIN TAXI RANK.

7.1.1.2. MPHALANE MAIN TAXI RANK (Origin), BLOED STREET RETAIL PARK MAIN TAXI RANK (Destination) -GPTSHASTOA0201A1(1000K01001Q500052574)ALTERNATIVE:A1 FROM MPHALANE MAIN TAXI RANK,LOAD,TURN RIGHT INTO R104,TURN LEFT INTO PAND ROAD,DROP OFF AND LOAD,PROCEED TO LUITUS TURN RIGHT INTO ARCADIAN,OFFRAMP INTO N4 TO KWAGAA PLAZA,JOIN VOM HAGEN STREET,TURN RIGHT DF MALN ,TURN LEFT INTO STRUBEN STREET,TURN RIGHT INTO SHURBAT STREET,TURN LEFT INTO VERMEULIN STREET,TURN LEFT INTO DU-TOIT STREET,ENTER BLOED STREET RETAIL PARK MAIN TAXI RANK.

RETURN:

FROM PRETORIA RETAIL PARK MAIN TAXI RANK,LOAD,TURN LEFT INTO BLOED STREET,TURN LEFT INTO DF MALAN ROAD,TURN LEFT INTO VOM-HAGEN STREET,JOIN N4,OFF-RAMP JOIN ARCADIAN STREET,PROCEED TURN LEFT INTO LAUTUS STREET,PASS LUITUS SECTION JOIN R104,DROP OFF,TURN LEFT INTO MASUPA STREET,ENTRE MPHALANE MAIN TAXI RANK.

7.1.1.3. MPHALANE MAIN TAXI RANK (Origin), VANDERWALT STREET TAXI RANK (Destination) -GPTSHASTOA0202(1000K01000LC00052575)FROM MPHALANE MAIN TAXI RANK,LOAD,TURN RIGHT INTO

MAUNDE STREET, TURN LEFT INTO KWAGGA ROAD, TURN RIGHT INTO SOUTER STREET, DROP OFF AND LOAD, JOIN SCHUMAN STREET, DROP OFF ONLY, PROCEED, TURN LEFT INTO DU-TOIT STREET, DROP OFF, TURN LEFT INTO PRETORIUS STREET, TURN RIGHT INTO WANDER-WALT STREET, WANDER WALT TAXI RANK.

RETURN:

FROM WANDER- WALT MAIN TAXI RANK,LOAD,TURN LEFT INTO PROES STREET,TURN LEFT INTO SCHURBAT STREET,TURN RIGHT INTO SKINNNER STREET, JOIN MICHEL STREET,DROP OFF AND LOAD,TURN LEFT INTO KWAGGA ROAD,DROP OFF AND LOAD,TURN RIHGT INTO MAUNDE STREET,ENTER MPHALANE MAIN TAXI RANK.

ALTERNATIVE RETURN:

FROM WANDER- WALT MAIN TAXI RANK,LOAD,TURN LEFT INTO PROES STREET,RIGHT INTO DF MALAN ROAD TURN LEFT INTO VOM-HAGEN STREET,JOIN N4 PROCEED INTO KWAGGA PLAZAAR,OFF-RAMP AND JOIN ACADIAN STREET,PROCEED INTO KALAFONG HOSPITAL ,DROP OFF ONLY,TURN RIGHT INTO MORWE STREET,TURN LEFT INTO KOMANE STREET,TURN RIGHT INTO RAMUSHU STREET,DROP OFF ONLY,TURN LEFT INTO SEKHU STREET,TURN RIGHT INTO RAMOKGOPA STREET,ENTER MPHALANE MAIN TAXI RANK.

7.1.1.4. ATTERIDGEVILLE MPHALANE MAIN TAXI RANK (Origin), LAUDIUM MAIN TAXI RANK (Destination) -GPTSHASTOA0203(1000JT1001QF00052576)FROM MPHALANE MAIN TAXI RANK,LOAD,TURN RIGHT INTO MAUNDE STREET,PROCEED STRAIGHT INTO ISCOR TAXI RANK DROP ONLY,ALONG THE ROUTE OF DROP OFF AND LOAD,TURN LEFT INTO KWAGA ROAD,TURN RIGHT INTO TRANSORANGE STREET,DROP OFF AND LOAD,TURN LEFT INTO KWAGA ROAD,TURN RIGHT INTO JEWEL STREET,TURN RIGHT INTO TANGERINE STREET,PROCEED STRAIGHT TO 9TH STREET,ENTER LAUDIUM MAIN TAXI RANK.

RETURN:

FROM LAUDIUM MAIN TAXI RANK,LOAD,TURN LEFT INTO JEWEL STREET,PROCEED AND TURN LEFT INTO KWAGA ROAD,TURN LEFT INTO ISCOR TAXI RANK DROP OFF AND LOAD,TURN RIGHT INTO MAUNDE STREET,DROP OFF ONLY,PROCEED AND DROP OFF INTO BRAZAVILLE,EXTENTION 6,DROP OFF ONLY,EXTERNTION 17, PHOMOLONG DROP OFF ONLY,JOIN MAUNDE STREET, ENTER MPHALANE MAIN TAXI RANK.

- 7.1.1.5. MPHALANE MAIN TAXI RANK (Origin), ISCOR MAIN TAXI RANK (Destination) -GPTSHASTOA0204(1000K01000K900052581)FROM MPHALANE MAIN TAXI RANK, TURN RIGHT INTO MAUNDE STREET, PROCEED STRAIGHT TURN LEFT INTO SEKHU STREET, TURN RIGHT INTO MORWE STREET, TURN LEFT INTO TLOU STREET, TURN RIGHT INTO R104, TURN LEFT INTO CITRON STREET, TURN LEFT INTO MAKHOSONKE STREET, TURN LEFT INTO RUTH FIRST, JOIN CITRON STREET, TURN LEFT INTO TLOU STREET, TURN RIGHT INTO MORWE STREET, TURN LEFT INTO SEKHU STREET, TURN LEFT INTO MAUNDE STREET, TURN RIGHT INTO MORWE STREET, TURN LEFT INTO SEKHU STREET, TURN LEFT INTO MAUNDE STREET, PROCEED STRAIGHT INTO ISCOR MAIN TAXI RANK, RETURN SAME ROUTE
- 7.1.1.6. ATTERIDGEVILLE MPHALANE MAIN TAXI RANK (Origin), SAUSVILLE STATION MAIN TAXI RANK (Destination) -GPTSHASTOA0205(1000JT1000K100052583)FROM ATTRIDGEVILLE MAIN TAXI RANK,LOAD,TURN LEFT INTO MAUNDE STREET,TURN RIGHT INTO MASUPA STREET,PROCEED STRAIGHT,PASS SAULSVILLE STATION,DROP OFF AND LOAD,TURN RIGHT INTO SEKHU STREET,DROP OFF AND LOAD,TURN RIGHT INTO MAUNDE STREET,ENTRE MPHALANE MAIN TAXI RANK.RETURN BACK USING THE SAME ROUTE
- 7.1.1.7. ATTERIDGEVILLE MPHALANE MAIN TAXI RANK (Origin), SAUSVILLE STATION MAIN TAXI RANK (Destination) -GPSHASTOA0205A1(1000JS1000K100052586)ALTERNATIVE:A1 FROM MPHALANE MAIN TAXI RANK ,LOAD,TURN LEFT INTO MAUNDE STREET,PROCEED STRAIGHT INTO PHOMOLONG SECTION,DROP OFF AND LOAD ,BRAZAVILLE, DROP OFF AND LOAD MABUNDA SECTION,DROP OFF AND LOAD,EXTENTION 17,DROP OFF AND LOAD,SUPERMAKET DROP OFF AND LOAD,TURN LEFT INTO MOJAJI STREET,TURN LEFT INTO TLHAKOLE STREET,TURN RIGHT INTO CHAUKE STREET, PROCEED TURN LEFT INTO MASUPA STREET,PROCEED STRAIGHT INTO SAUSVILLE STATION.RETUN BACK SAME ROUTE. BACK TO MPHALANE MAIN TAXI RANK.
- 7.1.1.8. MPHALANE MAIN TAXI RANK (Origin), KALAFONG HOSPITAL TAXI RANK (Destination) -GPTSHASTOA0206(1000K01000K300052588)FROM MPHALANE MAIN TAXI RANK, ,TURN LEFT INTO MAUNDE STREET,TURN LEFT INTO KHOZA STREET,DROP OFF AND LOAD,PROCEED STRAIGHT TO TECHNICAL,DROP OFF AND LOAD,TURN RIGHT INTO KALAFONG MAIN TAXI RANK,RETURN BACK SAME ROUTE TO MPHALANE MAIN TAXI RANK
- 7.1.1.9. MPHALANE MAIN TAXI RANK (Origin), KALAFONG HOSPITAL TAXI RANK (Destination) -GPTSHASTOA0206A1(1000K01000K300052589)ALTERNATIVE A1: FROM MPHALANE MAIN TAXI RANK,LOAD,TURN RIGHT INTO MAUNDE STREET,DROP OFF AND LOAD,TURN LEFT INTO HLAHLA STREET,TURN RIGHT INTO MAREKA STREET,JOIN SEEISO STREET,DFROP OFF AND LOAD,TURN RIGHT INTO KALAFONG HOSPITAL,DROP OFF AND LOAD,RETURN BACK SAME ROUTE TO

MPHALANE MAIN TAXI RANK

7.1.1.1 MPHALANE MAIN TAXI RANK (Origin), LAUDIUM MAIN TAXI RANK (Destination) -GPTSHASTOA0207(1000K01001QF00052590)FROM MPHALANE MAIN TAXI RANK,LOAD,TURN INTO RIGHT INTO MAUNDE STREET,DROP OFF AND LOAD,TURN RIGHT INTO KWAGA ROAD,TURN RIGHT INTO SCHURINEBERG STREET,ENTRE LADIUM MAIN TAXI RANK

RETURN:

FROM LAUDIUM MAIN TAXI RANK,LOAD,TURN RIGHT INTO SCHURINEBERG STREET,TURN LEFT INTO KWAGA ROAD,TURN LEFT INTO MAUNDE STREET,DROP OFF AND LOAD,PROCEED INTO EXTENTION 6,7,17,DROP OFF AND LOAD,RETURN BACK TO MPHALANE MAIN TAXI RANK.

- 7.1.1.1 MPHALANE MAIN TAXI RANK (Origin), ATTERIDGEVILLE STATION TAXI RANK (Destination) -GPTSHASTOA0208(1000K01000JT00052592)FROM MPHALANE MAIN TAXI RANK,TURN RIGHT INTO MAUNDE STREET,TURN RIGHT INTO HLAHLA STREER,PROCEED STRAIGHT TURN LEFT INTO LETSWALO STREET,TURN LEFT INTO MADIBA STREET,DROP OFF AND LOAD,TURN RIGHT INTO MAGOMBANE STREET,TURN LEFT INTO MAUNDE STREET,TURN RIGHT INTO HLAHLA STREET,PROCEED STRIAGHT INTO MORWE STREET,TURN RIGHT ENTER ATTRIDGEVILLE STATION,DROP OFF AND LOAD,RETURN BACK SAME ROUTE BACK TO MPHALANE MAIN TAXI RANK.
- 7.1.1.1 MPHALANE MAIN TAXI RANK (Origin), EXTENSION 6,7&17;RAZAVILLE;PHOMOLONG (Destination) -GPTSHASTOA0209(1000K01000GX00052593)FROM MPHALANE MAIN TAXI RANK,TURN LEFT INTO MAUNDE STREET,PROCEED,PASS PHOMOLONG SECTION,DROP OFF AND LOAD,BRAZAVILLE,SUPERMARKET DROP OFF AND LOAD,TURN LEFT INTO MASUPA STREET,TURN RIGHT INTO RAMOKGOPA STREET DROP OFF AND LOAD,TURN LEFT INTO KOMANE STREET,TURN RIGHT INTO MORWE STREET,RETURN BACK SAME ROUTE TO MPHALANE MAIN TAXI RANK.
- 7.1.1.1 MPHALANE MAIN TAXI RANK (Origin), PRETORIA RETAIL PARK MAIN TAXI RANK (Destination) -GPTSHASTOA0210(1000K01001MX00052594)FROM MPHALANE MAIN TAXI RANK,TURN LEFT INTO MASUPA STREET,TURN RIGHT INTO CHURCH STREET (R104),TURN LEFT INTO DF MALAN ROAD,TURN RIGHT INTO BOOM STREET,TURN LEFT INTO MARABASTARD MAIN TAXI RANK,DROP OFF ONLY,TURN RIGHT INTO ANDRIES STREET,TURN LEFT INTO VERMEULIN STREET,TURN LEFT INTO VANDER-WALT MAIN TAXI RANK.

RETURN:

FROM WANDER- WALT MAIN TAXI RANK,LOAD,TURN LEFT INTO PROED STREET,RIGHT INTO DF MALAN ROAD,OFF-RAMP INTO T.U.T,TURN LEFT INTO VAN-DEMBERG STREET,TURN RIGHT INTO STAATSARTILLERIE STREET,TURN LEFT INTO DUPLESSI STREET,TURN LEFT INTO ALBERTINO STREET,TURN RIGHT INTO MOKEL STREET,TURN LEFT INTO SECHARACHANG STREET,TURN RIGHT INTO N4,OFFRAMP INTO ARCADIAN STREET,TURN LEFT INTO LAUTUS STREET,PROCEED TO LAUTUAS EXTENTION,TURN RIGHT JOIN R104,TURN LEFT INTO MASUPA STREET,TURN RIGHT INTO MAUNDE STREET,JOIN R511,TURN LEFT INTO R512,TURN LEFT INTO R104, PROCEED INTO BROEDERSTROOM TAXI RANK,DROP OFF AND LOAD,PROCEED AND TURN RIGHT INTO MPHALANE MAIN TAXI RANK.

1) AOGPGP0121211 2) MP TSHABALALA 7502130584087 6	 5691 EXTENTION 4, SOSHANGUVE SOUTH, SOSHANGUVE, 0152 Soshanguve Taxi Owners
	Association
4) not available New OL	5) 1 x 15 (Seating)
6)	Gazette Number: GPGTSHW827 (07 Apr 2017)

- 7.1.) Proposed List of Routes
- 7.1.1.) Minibus taxi-type service
- 7.1.1.1. SOSHANGUVE RIETGAT MAIN TAXI RANK (Origin), PRETORIA BLOED STREET MAIN TAXI RANK (Destination) -GPTSHSOTOA3601(1000MW1001FJ00051943)FROM SOSHANGUVE RIETGART MAIN TAXI RANK, LOAD, TURN RIGHT INTO BUITEKANT STREET, PROCEED AND TURN LEFT INTO COMMISSIONER STREET, LOAD, PROCEED INTO R80, PROCEED AND WONDERPARK SHOPPING COMPLEX, PROCEED AND TURN RIGHT INTO D.F MALAN ROAD, LOAD AND OFFLOD, TURN LEFT INTO BOOM STREET, LOAD AND OFFLOAD, PROCEED AND TURN RIGHT INTO SCHUBBART STREET, LOAD AND OFFLOAD, TURN LEFT INTO VERMUELEN STREET, OFFLOAD AND LOAD, TURN LEFT INTO DU TOIT STREET, OFFLOAD AND LOAD, TURN RIGHT INTO BLOED STREET MAIN TAXI RANK. DROP OFF AND LOAD.

RETURN ROUTE

FROM PRETORIA BLOED STREET MAIN TAXI RANK, LOAD, TURN RIGHT INTO BLOED STREET, RIGHT INTO D.F. MALAN, PROCEED ON THE SAME ROUTE AS TAKEN ON FORWARD JOURNEY.

7.1.1.2. SOSHANGUVE RIETGAT MAIN TAXI RANK (Origin), PRETORIA BLOED STREET MAIN TAXI RANK (Destination) -GPTSHSOTOA3601A4(1000MW1001MX00051945)FROM SOSHANGUVE REIGART MAIN TAXI RANK, LOAD, TURN LEFT INTO BUITEKANT STREET, PROCEED TO BLOCK BB, OFF LOAD AND LOAD, PROCEED TO BLOCK FF, LOAD AND OFF LOAD, PROCEED TO BLOCK NN, OFFLOAD AND LOAD, PROCEED TO BLOCK GG AND LL, OFFLOAD AND LOAD, PROCEED AND PASS MANGOPE HIGHWAY, PROCEED TO BLOCK JJ AND HH, LOAD AND OFFLOAD, PROCEED STRAIGHT BETWEEN APLA AND BLOCK HH, OFFLOAD AND LOAD, PROCEED STRAIGHT ALONGSIDE BLOCK HH AND ACA JOE, OFFLOAD AND LOAD, PROCEED TO KOPANONG POLICE STATION, OFFLOAD AND LOAD, PROCEED STRAIGHT ALONG BLOCK GG, OFFLOAD AND LOAD, PROCEED ALONG BLOCK FF, OFFLOAD AND LOAD, PROCEED ALONG BLOCK BB AND BLOCK DD, OFFLOAD AND LOAD, PROCEED STRAIGHT BETWEEN BLOCK AA AND CC, OFFLOAD AND LOAD, PROCEED TO BLOCK G AND F, OFFLOAD AND LOAD, PROCEED BETWEEN BLOCK F ND H, OFFLOAD AND LOAD, TURN LEFT INTO TOTAL GARAGE, OFF LOAD AND LOAD, TURN LEFT INTO COMMISSIONER STREET, OFFLOAD AND LOAD, PROCEED TO TRANSFER TAXI RANK , OFFLOAD AND LOAD, TURN RIGHT INTO R80, PROCEED AND PASS WONDERPARK SHOPPING COMPLEX, PROCEED AND TURN RIGHT INTO D.F MALAN ROAD, LOAD AND OFFLOD, TURN LEFT INTO BOOM STREET, LOAD AND OFFLOAD, PROCEED AND TURN RIGHT INTO SCHUBBART STREET, LOAD AND OFFLOAD, TURN LEFT INTO VERMUELEN STREET, OFFLOAD AND LOAD, PROCEED STRAIGHT AND TURN LEFT INTO BEATRICE STREET, OFFLOAD AND LOAD, TURN LEFT INTO SOUTSPANBERG ROAD, OFFLOAD AND LOAD, PROCEED INTO DR SALVAGE ROAD, TURN RIGHT INTO BLOED STREET, PROCEED AND TURN RIGHT INTO PRETORIA BLOED STREET MAIN TAXI RANK OFF LOAD AND LOAD.

RETURN ROUTE:

FROM PRETORIA BLOED STREETMAIN TAXI RANK, LOAD, TURN RIGHT INTO BLOED STREET, PROCEED AND TURN RIGHT INTO DF MALAN DRIVE, PROCEED ON SAME ROUTE AS TAKEN WHEN COMING, UP TO RIETGAT TAXI RANK.

7.1.1.3. SOSHANGUVE RIETGAT MAIN TAXI RANK (Origin), GA-RANKUWA GEORGE MUKHARI HOSPITAL TAXI RANK (Destination) - GPTSHSOTOA3603(1000MW1000MP00051941)FROM SOSHANGUVE TRANSFER TAXI RANK, LOAD, PROCEED INTO COMMISSIONER STREET, PASS BUITEKANT STREET, PROCEED AND TURN LEFT AT WALTER'S GARAGE, LOAD AND OFFLOAD ALL THE WAY, TURN LEFT INTO LOVEDAY STREET, TURN RIGHT IN BETWEEN BLOCK C AND UX, PROCEED AND TURN LEFT INTO LUCAS MANGOPE HIGHWAY, PROCEED STRAIGHT INTO ZONE 16, PROCEED AND TURN LEFT INTO ZONE 1, TURN LEFT INTO GA-RANKUWA GEORGE MUKHARI HOSPITAL TAXI RANK, OFFLOAD AND LOAD.

RETURN BACK USING THE SAME ROUTE......UP UNTIL SOSHANGUVE TRANSFER TEMPORARY TAXI RANK.

7.1.1.4. SOSHANGUVE RIETGAT MAIN TAXI RANK (Origin), GA-RANKUWA GEORGE MUKHARI HOSPITAL TAXI RANK (Destination) - GPTSHSOTOA3604(1000MW1000MP00051942)FROM SOSHANGUVE TRANSFER TAXI RANK, LOAD, TURN RIGHT INTO BUITEKANT STREET,TURN RIGHT INTO RUTH FIRST STREET, LEFT INTO M17, PROCEED STRAIGHT BETWEEN BLOCK TT AND EXT 1, PASS M20, PROCEED STRAIGHT BETWEEN EXT 8 AND 11, AND FUTURE EXT 15, OFFLOAD AND LOAD ALL THE WAY, TURN RIGHT INTO GA-RANKUWA/ GEORGE MUKHARI HOSPITAL TAXI RANK, OFFLOAD AND LOAD.

RETURN BACK THE SAME ROUTE ... UP UNTIL SOSHANGUVE RIETGAT MAIN TAXI RANK.

7.1.1.5. SOSHANGUVE RIETGAT MAIN TAXI RANK (Origin), PRETORIA BLOED STREET MAIN TAXI RANK (Destination) -GPTSHSOTOA3601A1(1000MW1001MX00051946)ALTERNATIVE ROUTE:A1 FROM MABOPANE STATION REITGART TAXI RANK, LOAD, TURN LEFT INTO BUITEKANT STREET, TURN RIGHT INTO MASHAMAITE FOURWAY STOP, PROCEED TO BLOCK BB AND FF, LOAD AND OFFLOAD, PROCEED TO BLOCK KK, LOAD AND OFFLOAD, TURN LEFT INTO SOUTPAN ROAD,LOAD AND OFFLOAD, PROCEED AND TURN RIGHT INTO SOSHANGUVE BLOCK T, LOAD AND OFFLOAD, PROCEED TO BLOCK V, LOAD AND OFFLOAD, TURN RIGHT INTO LUCAS MANGOPE HIGHWAY, TURN LEFT INTO BLOCK W AND BLOCK P, LOAD AND OFFLOAD, TURN RIGHT BETWEEN BLOCK R, LOAD AND OFFLOAD, PROCEED TO BLOCK Y AND BLOCK P, LOAD AND OFFLOAD, TURN RIGHT BETWEEN BLOCK MM AND BLOCK P, LOAD AND OFFLOAD, TURN LEFT INTO M35 (SOUTPAN ROAD), LOAD AND OFFLOAD, PROCEED AND TURN LEFT INTO R566, LOAD AND OFFLOAD, TURN RIGHT INTO LAVENDER STREET, LOAD AND OFFLOAD, TURN LEFT INTO VOORTREKKER STREET, LOAD AND OFFLOAD, TURN RIGHT INTO DOCTOR SAVAGE ROAD, OFFLOAD AND LOAD, TURN RIGHT INTO PRETORIA BLOED STREET MAIN TAXI RANK. LOAD AND OFFLOAD.

RETURN ROUTE

FROM BLOED STREET MAIN TAXI RANK. LOAD, TURN RIGHT INTO BLOED STREET, TURN RIGHT INTO VAN DER WALT STREET, TURN RIGHT INTO BOOM STREET, TURN LEFT INTO DOCTOR SAVAGE STREET, CONTINUE ON SAME ROUTE AS TAKEN WHEN COMING LOADING AND OFFLOADING FROM THIS POINT.

7.1.1.6. SOSHANGUVE RIETGAT MAIN TAXI RANK (Origin), PRETORIA BLOED STREET MAIN TAXI RANK (Destination) - GPTSHSOTOA3601A3(1000MW1001MX00051947)ALTERNATIVE ROUTE: A3

FROM SOSHANGUVE RIETGAT MAIN TAXI RANK, LOAD, TURN RIGHT INTO BUITEKANT STREET, PROCEED AND PASS COMMISSIONER STREET, TURN RIGHT INTO RUTH FIRST STREET, OFFLOAD AND LOAD, TURN LEFT INTO M17, OFFLOAD AND LOAD, PROCEED AND TURN LEFT INTO M20, PROCEED TO BLOCK XX, LOAD AND OFFLOAD, AND TURN LEFT INTO R80, PROCEED AND TURN LEFT INTO BREMMER STREET, OFFLOAD ONLY, TURN LEFT INTO WILHELEM STREET, OFFLOAD ONLY, TURN LEFT INTO CLEREMONT STREET, OFFLOAD ONLY, TURN RIGHT INTO MOET STREET, OFFLOAD, TURN RIGHT INTO D.F MALAN STREET, OFFLOAD, TURN LEFT INTO BOOM STREET, OFFLOAD AND LOAD, PROCEED AND TURN RIGHT INTO BLOE STREET, PROCEED AND TURN RIGHT INTO BLOED STREET MAIN TAXI RANK, OFFLOAD AND LOAD.

RETURN ROUTE:

FORM PRETORIA BLOED STREET MAIN TAXI RANK, LOAD, TURN RIGHT INTO BLOED STREET, TURN RIGHT INTO D.F MALAN STREET,.....PROCEED ON THE SOME ROUTE AS TAKEN WHEN COMING, UP UNTIL SOSHANGUVE REITGAT MAIN TAXI RANK,

7.1.1.7. SOSHANGUVE RIETGAT MAIN TAXI RANK (Origin), PRETORIA BLOED STREET MAIN TAXI RANK (Destination) - GPTSHSOTOA3601A2(1000MW1001MX00051948)ALTERNATIVE ROUTE A2:

FROM SOSHANGUVE RIETGAT MAIN TAXI RANK, LOAD, TURN RIGHT INTO BUITEKANT STREET, PROCEED AND PASS COMMISSIONER STREET, PROCEED ALONG SIDE BLOCK M, OFFLOAD AND LOAD, TURN RIGHT INTO RUTH FIRST, OFFLOAD AND LOAD, TURN LEFT INTO M17 CENTRAL HOUSE ROAD, OFF LOAD AND LOAD, PROCEEDAND TURN LEFT INTO M20 BETWEEN EXT.8 AND 3, PROCEED AND TURN RIGHT INTO M20, BETWEEN EXT.4.5, AND 9, PROCEED STRAIGHT INTO ROSSLYN, PASS R566 INTO DOREEN STREET, OFFLOAD AND LOAD, TURN LEFT INTO FIRST ROAD, TURN RIGHT INTO HENDRICH STREET, PROCEED AND ENTER WONERPARK SHOPPING COMPLEX, OFFLOAD AND LOAD, TURN LEFT INTO HENDRICH STREET, PROCEED AND TURN LEFT INTO R513, PROCEED STRAIGHT INTO PRETORIA NORTH, OFFLOAD AND LOAD, TURN LEFT DAN DE WIT NEL, OFFLOAD AND LOAD, TURN RIGHT INTO GERT MARITZ STREET, LOAD AND OFFLOAD, TURN LEFT INTO EMILY HOPHOUSE STREET, TURN RIGHT PRETORIA NORTH SHOPRITE CHECKERS TEMPORARY ALLOCATED TAXI RANK, OFFLOAD AND LOAD, TURN LEFT INTO FERT MARITZ STREET, TURN RIGHT INTO KOOS DE LA REY STREET, OFFLOAD AND LOAD, TURN LEFT INTO RACHEL DE BEER, PROCEED STRAIGHT INTO WONDERBOOM INFORMAL TAXI RANK, DROP OFF AND LOAD, PROCEED INTO PAUL KRUGER STREET, TURN LEFT INTO BOOM STREET, OFFLOAD ONLY, TURN RIGHT INTO ADRIES STREET, OFFLOAD ONLY, LEFT INTO VERMUELEN, OFFFLOAD ONLY, TURN LEFT INTO VAN DER WALT STREET, OFFLOAD ONLY, TURN RIGHT INTO BOOM STREET, OFFLOAD ONLY, TURN RIGHT INTO BLOED STREET, PROCEED AND TURN RIGHT INTO BLOED STREET TAXI RANK, OFFLOAD AND LOAD,

RETURN ROUTE:

FROM BLOED STREET MAIN TAXI RANK, LOAD, TURN RIGHT INTO BLOED STREET, TURN RIGHT INTO PAUL KRUGER STREET, PROCEED ON SAME ROUTE AS TAKEN WHEN COMING, UP UNTIL SOSHANGUVE REITGAT MAIN TAXI RANK.

7.1.1.8. SOSHANGUVE TRANSFER TEMPORARY TAXI RANK (Origin), WINTERVELD CHECKERS SHOPPING CENTRE (Destination) - GPTSHSOTOA3602(10010M12056F00052053)FROM SOSHANGUVE TRANSFER TEMPORARY TAXI RANK, LOAD, PROCEED STRAIGHT INTO COMMISSIONER STREET, OFFLOAD AND LOAD, PROCEED TO WALTER, OFFLOAD AND LOAD,PROCEED ALONG BLOCK E AND LEWATE POLICE STATION, OFFLOAD AND LOAD, PROCEED TO MAGATOE, OFFLOAD AND LOAD, PROCEED INTO CHECKERS SHOPPING CENTRE, OFFLOAD AND LOAD.

RETURN BACK USING THE SAME ROUTE.

7.1.1.9. SOSHANGUVE RIETGAT MAIN TAXI RANK (Origin), WONDERPARK SHOPPING COMPLEX TAXI RANK (Destination) - GPTSH(SOTOA)3607.A1(10010K1001UM00055570)FROM SOSHANGUVE RIETGAT MAIN TAXI RANK, LOAD, TURN RIGHT INTO BUITEKANT STREET, PROCEED AND PASS COMMISSIONER STREET, PROCEED ALONG SIDE BLOCK M, OFFLOAD AND LOAD, PROCEED STAIGHT BETWENN BLOCK UU AND WW, OFFLOAD AND LOAD. TURN LEFT INTO M20, TURN RIGHT INTO BLOCK XX, PROCEED INTO BLOCK XX INFORMAL TAXI RANK, LOAD AND OFFLOAD, PROCEED AND TURN LEFT INTO M20, TURN LEFT INTO M20 BETWEEN EXT.4,5, AND 9, PROCEED STRAIGHT INTO TURN RIGHT INTO PIET PRETORIUS STREET, TURN RIGHT INTO ROSSLYN TAXI RANK, LOAD AND OFFLOAD, PROCEED AND TURN RIGHT INTO PIET PRETORIUS STREET, TURN LEFT INTO R566, TURN RIGHT INTO DOREEN STREET, OFFLOAD AND LOAD, TURN LEFT INTO FIRST ROAD, TURN RIGHT INTO HENDRICH STREET, PROCEED AND ENTER WONERPARK SHOPPING COMPLEX INFORMAL TAXI RANK. OFFLOAD AND LOAD.

RETURN USING SAME ROUTE

7.1.1.1 SOSHANGUVE RIETGAT MAIN TAXI RANK (Origin), ALL LOCAL OPERATIONS (Destination) -GPTSH(SOTOA)3608(10010K1001UN00055571)FROM ALL SECTIONS OF SOSHNGUVE i.e. BLOCKS AA, BB, CC, DD, FF, GG, HH, JJ, KK, MM, NN, SS, TT, XX, UU, YY, WW, F, G, L, M, N, P, R, S, T, U, V, W, X, Y AND EXTENSIONS 1 – 13 AND ALL FUTURE EXTENSIONS AND RETURN.

Gazette Number: GPGTSHW827 (07 Apr 2017)

- 1) AOGPGP0121211 2) MP TSHABALALA 7502130584087
 3) 5691 EXTENTION 4, SOSHANGUVE SOUTH, SOSHANGUVE, 0152 Soshanguve Taxi Owners Association

 4) not available
 New OL
 5) 1 x 15 (Seating)
- 6)

7.1.) Proposed List of Routes

7.1.1.) Minibus taxi-type service

- 7.1.1.1. SOSHANGUVE RIETGAT MAIN TAXI RANK (Origin), ALL LOCAL OPERATIONS (Destination) -GPTSH(SOTOA)3608(1001OK1001UN00055571)FROM ALL SECTIONS OF SOSHNGUVE i.e. BLOCKS AA, BB, CC, DD, FF, GG, HH, JJ, KK, MM, NN, SS, TT, XX, UU, YY, WW, F, G, L, M, N, P, R, S, T, U, V, W, X, Y AND EXTENSIONS 1 – 13 AND ALL FUTURE EXTENSIONS AND RETURN.
- 7.1.1.2. SOSHANGUVE RIETGAT MAIN TAXI RANK (Origin), WONDERPARK SHOPPING COMPLEX TAXI RANK (Destination) - GPTSH(SOTOA)3607.A1(10010K1001UM00055570)FROM SOSHANGUVE RIETGAT MAIN TAXI RANK, LOAD, TURN RIGHT INTO BUITEKANT STREET, PROCEED AND PASS COMMISSIONER STREET, PROCEED ALONG SIDE BLOCK M, OFFLOAD AND LOAD, PROCEED STAIGHT BETWENN BLOCK UU AND WW, OFFLOAD AND LOAD. TURN LEFT INTO M20, TURN RIGHT INTO BLOCK XX, PROCEED INTO BLOCK XX INFORMAL TAXI RANK, LOAD AND OFFLOAD, PROCEED AND TURN LEFT INTO M20, TURN LEFT INTO M20 BETWEEN EXT.4,5, AND 9, PROCEED STRAIGHT INTO TURN RIGHT INTO PIET PRETORIUS STREET, TURN RIGHT INTO ROSSLYN TAXI RANK, LOAD AND OFFLOAD, PROCEED AND TURN RIGHT INTO PIET PRETORIUS STREET, TURN LEFT INTO R566, TURN RIGHT INTO DOREEN STREET, OFFLOAD AND LOAD, TURN LEFT INTO FIRST ROAD, TURN RIGHT INTO HENDRICH STREET, PROCEED AND ENTER WONERPARK SHOPPING COMPLEX INFORMAL TAXI RANK. OFFLOAD AND LOAD.

RETURN USING SAME ROUTE

7.1.1.3. SOSHANGUVE TRANSFER TEMPORARY TAXI RANK (Origin), WINTERVELD CHECKERS SHOPPING CENTRE (Destination) - GPTSHSOTOA3602(10010M12056F00052053)FROM SOSHANGUVE TRANSFER TEMPORARY TAXI RANK, LOAD, PROCEED STRAIGHT INTO COMMISSIONER STREET, OFFLOAD AND LOAD, PROCEED TO WALTER, OFFLOAD AND LOAD, PROCEED ALONG BLOCK E AND LEWATE POLICE STATION, OFFLOAD AND LOAD, PROCEED TO MAGATOE, OFFLOAD AND LOAD, PROCEED INTO CHECKERS SHOPPING CENTRE, OFFLOAD AND LOAD.

RETURN BACK USING THE SAME ROUTE.

7.1.1.4. SOSHANGUVE RIETGAT MAIN TAXI RANK (Origin), PRETORIA BLOED STREET MAIN TAXI RANK (Destination) -GPTSHSOTOA3601A2(1000MW1001MX00051948)ALTERNATIVE ROUTE A2: FROM SOSHANGUVE RIETGAT MAIN TAXI RANK, LOAD, TURN RIGHT INTO BUITEKANT STREET, PROCEED AND PASS COMMISSIONER STREET, PROCEED ALONG SIDE BLOCK M, OFFLOAD AND LOAD, TURN RIGHT INTO RUTH FIRST, OFFLOAD AND LOAD, TURN LEFT INTO M17 CENTRAL HOUSE ROAD, OFF LOAD AND LOAD, PROCEEDAND TURN LEFT INTO M20 BETWEEN EXT.8 AND 3, PROCEED AND TURN RIGHT INTO M20, BETWEEN EXT.4,5, AND 9, PROCEED STRAIGHT INTO ROSSLYN, PASS R566 INTO DOREEN STREET, OFFLOAD AND LOAD, TURN LEFT INTO FIRST ROAD, TURN RIGHT INTO HENDRICH STREET, PROCEED AND ENTER WONERPARK SHOPPING COMPLEX, OFFLOAD AND LOAD, TURN LEFT INTO HENDRICH STREET, PROCEED AND TURN LEFT INTO R513, PROCEED STRAIGHT INTO PRETORIA NORTH, OFFLOAD AND LOAD, TURN LEFT DAN DE WIT NEL, OFFLOAD AND LOAD, TURN RIGHT INTO GERT MARITZ STREET, LOAD AND OFFLOAD, TURN LEFT INTO EMILY HOPHOUSE STREET, TURN RIGHT PRETORIA NORTH SHOPRITE CHECKERS TEMPORARY ALLOCATED TAXI RANK, OFFLOAD AND LOAD, TURN LEFT INTO FERT MARITZ STREET, TURN RIGHT INTO KOOS DE LA REY STREET, OFFLOAD AND LOAD, TURN LEFT INTO RACHEL DE BEER, PROCEED STRAIGHT INTO WONDERBOOM INFORMAL TAXI RANK, DROP OFF AND LOAD, PROCEED INTO PAUL KRUGER STREET TURN LEFT INTO BOOM STREET, OFFLOAD ONLY, TURN RIGHT INTO ADRIES STREET, OFFLOAD ONLY, LEFT INTO VERMUELEN, OFFFLOAD ONLY, TURN LEFT INTO VAN DER WALT STREET, OFFLOAD ONLY, TURN RIGHT INTO BOOM STREET, OFFLOAD ONLY, TURN RIGHT INTO BLOED STREET, PROCEED AND TURN RIGHT INTO BLOED STREET TAXI RANK, OFFLOAD AND LOAD,

RETURN ROUTE:

FROM BLOED STREET MAIN TAXI RANK, LOAD, TURN RIGHT INTO BLOED STREET, TURN RIGHT INTO PAUL KRUGER STREET, PROCEED ON SAME ROUTE AS TAKEN WHEN COMING, UP UNTIL SOSHANGUVE REITGAT MAIN TAXI RANK.

7.1.1.5. SOSHANGUVE RIETGAT MAIN TAXI RANK (Origin), PRETORIA BLOED STREET MAIN TAXI RANK (Destination) -GPTSHSOTOA3601A3(1000MW1001MX00051947)ALTERNATIVE ROUTE: A3

FROM SOSHANGUVE RIETGAT MAIN TAXI RANK, LOAD, TURN RIGHT INTO BUITEKANT STREET, PROCEED AND PASS COMMISSIONER STREET, TURN RIGHT INTO RUTH FIRST STREET, OFFLOAD AND LOAD, TURN LEFT INTO M17, OFFLOAD AND LOAD, PROCEED AND TURN LEFT INTO M20, PROCEED TO BLOCK XX, LOAD AND OFFLOAD, AND TURN LEFT INTO R80, PROCEED AND TURN LEFT INTO BREMMER STREET, OFFLOAD ONLY, TURN LEFT INTO WILHELEM STREET, OFFLOAD ONLY, TURN LEFT INTO CLEREMONT STREET, OFFLOAD ONLY, TURN RIGHT INTO MOET STREET, OFFLOAD, TURN RIGHT INTO D.F MALAN STREET, OFFLOAD, TURN LEFT INTO BOOM STREET, OFFLOAD AND LOAD, PROCEED AND TURN RIGHT INTO BLOE STREET, PROCEED AND TURN RIGHT INTO BLOED STREET MAIN TAXI RANK, OFFLOAD AND LOAD.

RETURN ROUTE:

FORM PRETORIA BLOED STREET MAIN TAXI RANK, LOAD, TURN RIGHT INTO BLOED STREET, TURN RIGHT INTO D.F MALAN STREET,.....PROCEED ON THE SOME ROUTE AS TAKEN WHEN COMING, UP UNTIL SOSHANGUVE REITGAT MAIN TAXI RANK,

7.1.1.6. SOSHANGUVE RIETGAT MAIN TAXI RANK (Origin), PRETORIA BLOED STREET MAIN TAXI RANK (Destination) - GPTSHSOTOA3601A1(1000MW1001MX00051946)ALTERNATIVE ROUTE:A1

FROM MABOPANE STATION REITGART TAXI RANK, LOAD, TURN LEFT INTO BUITEKANT STREET, TURN RIGHT INTO MASHAMAITE FOURWAY STOP, PROCEED TO BLOCK BB AND FF, LOAD AND OFFLOAD, PROCEED TO BLOCK KK, LOAD AND OFFLOAD, TURN LEFT INTO SOUTPAN ROAD,LOAD AND OFFLOAD, PROCEED AND TURN RIGHT INTO SOSHANGUVE BLOCK T, LOAD AND OFFLOAD, PROCEED TO BLOCK V, LOAD AND OFFLOAD, TURN RIGHT INTO LUCAS MANGOPE HIGHWAY, TURN LEFT INTO BLOCK V, LOAD AND BLOCK P, LOAD AND OFFLOAD, TURN RIGHT BETWEEN BLOCK X AND BLOCK R, LOAD AND OFFLOAD, PROCEED TO BLOCK Y AND BLOCK P, LOAD AND OFFLOAD, TURN RIGHT BETWEEN BLOCK MM AND BLOCK P, LOAD AND OFFLOAD, TURN LEFT INTO M35 (SOUTPAN ROAD), LOAD AND OFFLOAD, PROCEED AND TURN LEFT INTO R566, LOAD AND OFFLOAD, TURN RIGHT INTO LAVENDER STREET, LOAD AND OFFLOAD, TURN LEFT INTO VOORTREKKER STREET, LOAD AND OFFLOAD, TURN RIGHT INTO DOCTOR SAVAGE ROAD, OFFLOAD AND LOAD, TURN RIGHT INTO PRETORIA BLOED STREET MAIN TAXI RANK. LOAD AND OFFLOAD.

RETURN ROUTE

FROM BLOED STREET MAIN TAXI RANK. LOAD, TURN RIGHT INTO BLOED STREET, TURN RIGHT INTO VAN DER WALT STREET, TURN RIGHT INTO BOOM STREET, TURN LEFT INTO DOCTOR SAVAGE STREET, CONTINUE ON SAME ROUTE AS TAKEN WHEN COMING LOADING AND OFFLOADING FROM THIS POINT.

7.1.1.7. SOSHANGUVE RIETGAT MAIN TAXI RANK (Origin), GA-RANKUWA GEORGE MUKHARI HOSPITAL TAXI RANK (Destination) - GPTSHSOTOA3604(1000MW1000MP00051942)FROM SOSHANGUVE TRANSFER TAXI RANK, LOAD, TURN RIGHT INTO BUITEKANT STREET,TURN RIGHT INTO RUTH FIRST STREET, LEFT INTO M17, PROCEED STRAIGHT BETWEEN BLOCK TT AND EXT 1, PASS M20, PROCEED STRAIGHT BETWEEN EXT 8 AND 11, AND FUTURE EXT 15, OFFLOAD AND LOAD ALL THE WAY, TURN RIGHT INTO GA-RANKUWA/ GEORGE MUKHARI HOSPITAL TAXI RANK, OFFLOAD AND LOAD.

RETURN BACK THE SAME ROUTE ... UP UNTIL SOSHANGUVE RIETGAT MAIN TAXI RANK.

7.1.1.8. SOSHANGUVE RIETGAT MAIN TAXI RANK (Origin), GA-RANKUWA GEORGE MUKHARI HOSPITAL TAXI RANK (Destination) - GPTSHSOTOA3603(1000MW1000MP00051941)FROM SOSHANGUVE TRANSFER TAXI RANK, LOAD, PROCEED INTO COMMISSIONER STREET, PASS BUITEKANT STREET, PROCEED AND TURN LEFT AT WALTER'S GARAGE, LOAD AND OFFLOAD ALL THE WAY, TURN LEFT INTO LOVEDAY STREET, TURN RIGHT IN BETWEEN BLOCK C AND UX, PROCEED AND TURN LEFT INTO LUCAS MANGOPE HIGHWAY, PROCEED STRAIGHT INTO ZONE 16, PROCEED AND TURN LEFT INTO ZONE 1, TURN LEFT INTO GA-RANKUWA GEORGE MUKHARI HOSPITAL TAXI RANK, OFFLOAD AND LOAD.

RETURN BACK USING THE SAME ROUTE.....UP UNTIL SOSHANGUVE TRANSFER TEMPORARY TAXI RANK.

7.1.1.9. SOSHANGUVE RIETGAT MAIN TAXI RANK (Origin), PRETORIA BLOED STREET MAIN TAXI RANK (Destination) GPTSHSOTOA3601A4(1000MW1001MX00051945)FROM SOSHANGUVE REIGART MAIN TAXI RANK, LOAD, TURN LEFT INTO BUITEKANT STREET, PROCEED TO BLOCK BB, OFF LOAD AND LOAD, PROCEED TO BLOCK FF, LOAD AND OFF LOAD, PROCEED TO BLOCK NN, OFFLOAD AND LOAD, PROCEED TO BLOCK GG AND LL, OFFLOAD AND LOAD, PROCEED AND PASS MANGOPE HIGHWAY, PROCEED TO BLOCK JJ AND HH, LOAD AND OFFLOAD, PROCEED STRAIGHT BETWEEN APLA AND BLOCK HH, OFFLOAD AND LOAD, PROCEED STRAIGHT ALONGSIDE BLOCK HH AND ACA JOE, OFFLOAD AND LOAD, PROCEED TO KOPANONG POLICE STATION, OFFLOAD AND LOAD, PROCEED STRAIGHT ALONG BLOCK GG, OFFLOAD AND LOAD, PROCEED ALONG BLOCK FF, OFFLOAD AND LOAD, PROCEED ALONG BLOCK BB AND BLOCK DD, OFFLOAD AND LOAD, PROCEED STRAIGHT BETWEEN BLOCK AA AND CC, OFFLOAD AND LOAD, PROCEED TO BLOCK G AND F, OFFLOAD AND LOAD, PROCEED BETWEEN BLOCK F ND H, OFFLOAD AND LOAD, TURN LEFT INTO TOTAL GARAGE, OFF LOAD AND LOAD, TURN LEFT INTO COMMISSIONER STREET, OFFLOAD AND LOAD, PROCEED TO TRANSFER TAXI RANK, OFFLOAD AND LOAD, TURN RIGHT INTO R80, PROCEED AND PASS WONDERPARK SHOPPING COMPLEX, PROCEED AND TURN RIGHT INTO D.F MALAN ROAD, LOAD AND OFFLOD, TURN LEFT INTO BOOM STREET, LOAD AND OFFLOAD, PROCEED AND TURN RIGHT INTO SCHUBBART STREET, LOAD AND OFFLOAD, TURN 198

LEFT INTO VERMUELEN STREET. OFFLOAD AND LOAD. PROCEED STRAIGHT AND TURN LEFT INTO BEATRICE STREET, OFFLOAD AND LOAD, TURN LEFT INTO SOUTSPANBERG ROAD, OFFLOAD AND LOAD, PROCEED INTO DR SALVAGE ROAD, TURN RIGHT INTO BLOED STREET, PROCEED AND TURN RIGHT INTO PRETORIA BLOED STREET MAIN TAXI RANK OFF LOAD AND LOAD.

RETURN ROUTE:

FROM PRETORIA BLOED STREETMAIN TAXI RANK, LOAD, TURN RIGHT INTO BLOED STREET, PROCEED AND TURN RIGHT INTO DF MALAN DRIVE, PROCEED ON SAME ROUTE AS TAKEN WHEN COMING, UP TO RIETGAT TAXI RANK.

7.1.1.1 SOSHANGUVE RIETGAT MAIN TAXI RANK (Origin), PRETORIA BLOED STREET MAIN TAXI RANK (Destination) -GPTSHSOTOA3601(1000MW1001FJ00051943)FROM SOSHANGUVE RIETGART MAIN TAXI RANK, LOAD, TURN RIGHT INTO BUITEKANT STREET, PROCEED AND TURN LEFT INTO COMMISSIONER STREET, LOAD, PROCEED INTO R80, PROCEED AND WONDERPARK SHOPPING COMPLEX, PROCEED AND TURN RIGHT INTO D.F MALAN ROAD, LOAD AND OFFLOD, TURN LEFT INTO BOOM STREET, LOAD AND OFFLOAD, PROCEED AND TURN RIGHT INTO SCHUBBART STREET, LOAD AND OFFLOAD, TURN LEFT INTO VERMUELEN STREET, OFFLOAD AND LOAD, TURN LEFT INTO DU TOIT STREET, OFFLOAD AND LOAD, TURN RIGHT INTO BLOED STREET MAIN TAXI RANK. DROP OFF AND LOAD.

RETURN ROUTE

FROM PRETORIA BLOED STREET MAIN TAXI RANK, LOAD, TURN RIGHT INTO BLOED STREET, RIGHT INTO D.F. MALAN, PROCEED ON THE SAME ROUTE AS TAKEN ON FORWARD JOURNEY.

1) AOGPGP0121211 2) S LEBAKA 6711245274085 9	 8174 KOLOBE STR, ATTERIDGEVILLE, PRETORIA, 0008 Atteridgeville Saulsville Taxi Owners Association
4) not available New OL	5) 1 x 15 (Seating)
6)	Gazette Number: GPGTSHW827 (07 Apr 2017)

7.1.) Proposed List of Routes

- 7.1.1.) Minibus taxi-type service
- 7.1.1.1. ATTERIDGEVILLE MPHALANE MAIN TAXI RANK (Origin), LAUDIUM MAIN TAXI RANK (Destination) -GPTSHASTOA0203(1000JT1001QF00052576)FROM MPHALANE MAIN TAXI RANK, LOAD, TURN RIGHT INTO MAUNDE STREET, PROCEED STRAIGHT INTO ISCOR TAXI RANK DROP ONLY, ALONG THE ROUTE OF DROP OFF AND LOAD, TURN LEFT INTO KWAGA ROAD, TURN RIGHT INTO TRANSORANGE STREET, DROP OFF AND LOAD, TURN LEFT INTO KWAGA ROAD, TURN RIGHT INTO JEWEL STREET, TURN RIGHT INTO TANGERINE STREET, PROCEED STRAIGHT TO 9TH STREET, ENTER LAUDIUM MAIN TAXI RANK.

RETURN:

FROM LAUDIUM MAIN TAXI RANK, LOAD, TURN LEFT INTO JEWEL STREET, PROCEED AND TURN LEFT INTO KWAGA ROAD, TURN LEFT INTO ISCOR TAXI RANK DROP OFF AND LOAD, TURN RIGHT INTO MAUNDE STREET, DROP OFF ONLY, PROCEED AND DROP OFF INTO BRAZAVILLE, EXTENTION 6, DROP OFF ONLY, EXTERNTION 17, PHOMOLONG DROP OFF ONLY, JOIN MAUNDE STREET, ENTER MPHALANE MAIN TAXI RANK.

- 7.1.1.2. MPHALANE MAIN TAXI RANK (Origin), ISCOR MAIN TAXI RANK (Destination) -GPTSHASTOA0204(1000K01000K900052581)FROM MPHALANE MAIN TAXI RANK, TURN RIGHT INTO MAUNDE STREET, PROCEED STRAIGHT TURN LEFT INTO SEKHU STREET, TURN RIGHT INTO MORWE STREET, TURN LEFT INTO TLOU STREET. TURN RIGHT INTO R104. TURN LEFT INTO CITRON STREET. TURN LEFT INTO MAKHOSONKE STREET, TURN LEFT INTO RUTH FIRST, JOIN CITRON STREET, TURN LEFT INTO TLOU STREET, TURN RIGHT INTO MORWE STREET, TURN LEFT INTO SEKHU STREET, TUNR LEFT INTO MAUNDE STREET, PROCEED STRAIGHT INTO ISCOR MAIN TAXI RANK, RETURN SAME ROUTE
- 7.1.1.3. MPHALANE MAIN TAXI RANK (Origin), BLOED STREET RETAIL PARK MAIN TAXI RANK (Destination) -GPTSHASTOA0201A1(1000K01001Q500052574)ALTERNATIVE:A1 FROM MPHALANE MAIN TAXI RANK, LOAD, TURN RIGHT INTO R104, TURN LEFT INTO PAND ROAD, DROP OFF AND LOAD, PROCEED TO LUITUS TURN RIGHT INTO ARCADIAN, OFFRAMP INTO N4 TO KWAGAA PLAZA, JOIN VOM HAGEN STREET, TURN RIGHT DF MALN, TURN LEFT INTO STRUBEN STREET, TURN RIGHT INTO SHURBAT STREET, TURN LEFT INTO VERMEULIN STREET, TURN LEFT INTO DU-TOIT STREET, ENTER BLOED STREET RETAIL PARK MAIN TAXI RANK.

RETURN:

FROM PRETORIA RETAIL PARK MAIN TAXI RANK, LOAD, TURN LEFT INTO BLOED STREET, TURN LEFT INTO DF

MALAN ROAD, TURN LEFT INTO VOM-HAGEN STREET, JOIN N4, OFF-RAMP JOIN ARCADIAN STREET, PROCEED TURN LEFT INTO LAUTUS STREET, PASS LUITUS SECTION JOIN R104, DROP OFF, TURN LEFT INTO MASUPA STREET, ENTRE MPHALANE MAIN TAXI RANK.

7.1.1.4. MPHALANE MAIN TAXI RANK (Origin), VANDERWALT STREET TAXI RANK (Destination) -GPTSHASTOA0202(1000K01000LC00052575)FROM MPHALANE MAIN TAXI RANK,LOAD,TURN RIGHT INTO MAUNDE STREET,TURN LEFT INTO KWAGGA ROAD,TURN RIGHT INTO SOUTER STREET,DROP OFF AND LOAD,JOIN SCHUMAN STREET,DROP OFF ONLY,PROCEED ,TURN LEFT INTO DU-TOIT STREET,DROP OFF,TURN LEFT INTO PRETORIUS STREET,TURN RIGHT INTO WANDER-WALT STREET, WANDER WALT TAXI RANK.

RETURN:

FROM WANDER- WALT MAIN TAXI RANK,LOAD,TURN LEFT INTO PROES STREET,TURN LEFT INTO SCHURBAT STREET,TURN RIGHT INTO SKINNNER STREET, JOIN MICHEL STREET,DROP OFF AND LOAD,TURN LEFT INTO KWAGGA ROAD,DROP OFF AND LOAD,TURN RIHGT INTO MAUNDE STREET,ENTER MPHALANE MAIN TAXI RANK.

ALTERNATIVE RETURN:

FROM WANDER- WALT MAIN TAXI RANK,LOAD,TURN LEFT INTO PROES STREET,RIGHT INTO DF MALAN ROAD TURN LEFT INTO VOM-HAGEN STREET,JOIN N4 PROCEED INTO KWAGGA PLAZAAR,OFF-RAMP AND JOIN ACADIAN STREET,PROCEED INTO KALAFONG HOSPITAL ,DROP OFF ONLY,TURN RIGHT INTO MORWE STREET,TURN LEFT INTO KOMANE STREET,TURN RIGHT INTO RAMUSHU STREET,DROP OFF ONLY,TURN LEFT INTO SEKHU STREET,TURN RIGHT INTO RAMOKGOPA STREET,ENTER MPHALANE MAIN TAXI RANK.

7.1.1.5. MPHALANE MAIN TAXI RANK (Origin), BLOED STREET RETAIL PARK MAIN TAXI RANK (Destination) -GPTSHASTOA0201(1000K01001Q500052573)FROM MPHALANE MAIN TAXI RANK,LOAD,TURN INTO RIGHT INTO MAUNDE STREET,TURN LEFT INTO HLAHLA STREET,TURN RIGHT INTO MAREKA STREET,JOIN SEISO STREET,TURN RIGHT INTO R104, PROCEED ,DROP OFF AND LOAD,TURN LEFT INTO BOOM STREET,TURN LEFT INTO ANDRIES STREET,TURN RIGHT INTO VERMEULIN STREET,TURN LEFT INTO DU-TOIT STREET, ENTER BLOED STREET RETAIL PARK MAIN TAXI RANK.

RETURN:

FROM PRETORIA RETAIL PARK MAIN TAXI RANK,LOAD,TURN LEFT INTO BLOED STREET,TURN LEFT INTO DF MALAN ROAD,TURN RIGHT INTO R104, DROP OFF AND LOAD,PROCEED STRAIGHT,TURN LEFT INTO SEISO STREET,JOIN MAREKA STREET,TURN LEFT INTO HLAHLA STREET, TURN RIGHT MAUNDE STREET,DROP OFF AND LOAD,PROCEED INTO EXTENTION 6,7,17 DROP OFF ONLY,RETURN BACK TO MPHALANE MAIN TAXI RANK.

7.1.1.6. MPHALANE MAIN TAXI RANK (Origin), PRETORIA RETAIL PARK MAIN TAXI RANK (Destination) -GPTSHASTOA0210(1000K01001MX00052594)FROM MPHALANE MAIN TAXI RANK,TURN LEFT INTO MASUPA STREET,TURN RIGHT INTO CHURCH STREET (R104),TURN LEFT INTO DF MALAN ROAD,TURN RIGHT INTO BOOM STREET,TURN LEFT INTO MARABASTARD MAIN TAXI RANK,DROP OFF ONLY,TURN RIGHT INTO ANDRIES STREET,TURN LEFT INTO VERMEULIN STREET,TURN LEFT INTO VANDER-WALT MAIN TAXI RANK.

RETURN:

FROM WANDER- WALT MAIN TAXI RANK,LOAD,TURN LEFT INTO PROED STREET,RIGHT INTO DF MALAN ROAD,OFF-RAMP INTO T.U.T,TURN LEFT INTO VAN-DEMBERG STREET,TURN RIGHT INTO STAATSARTILLERIE STREET,TURN LEFT INTO DUPLESSI STREET,TURN LEFT INTO ALBERTINO STREET,TURN RIGHT INTO MOKEL STREET,TURN LEFT INTO SECHARACHANG STREET,TURN RIGHT INTO N4,OFFRAMP INTO ARCADIAN STREET,TURN LEFT INTO LAUTUS STREET,PROCEED TO LAUTUAS EXTENTION,TURN RIGHT JOIN R104,TURN LEFT INTO MASUPA STREET,TURN RIGHT INTO MAUNDE STREET,JOIN R511,TURN LEFT INTO R512,TURN LEFT INTO R104, PROCEED INTO BROEDERSTROOM TAXI RANK,DROP OFF AND LOAD,PROCEED AND TURN RIGHT INTO MPHALANE MAIN TAXI RANK.

- 7.1.1.7. ATTERIDGEVILLE MPHALANE MAIN TAXI RANK (Origin), SAUSVILLE STATION MAIN TAXI RANK (Destination) -GPTSHASTOA0205(1000JT1000K100052583)FROM ATTRIDGEVILLE MAIN TAXI RANK,LOAD,TURN LEFT INTO MAUNDE STREET,TURN RIGHT INTO MASUPA STREET,PROCEED STRAIGHT,PASS SAULSVILLE STATION,DROP OFF AND LOAD,TURN RIGHT INTO SEKHU STREET,DROP OFF AND LOAD,TURN RIGHT INTO MAUNDE STREET,ENTRE MPHALANE MAIN TAXI RANK.RETURN BACK USING THE SAME ROUTE
- 7.1.1.8. ATTERIDGEVILLE MPHALANE MAIN TAXI RANK (Origin), SAUSVILLE STATION MAIN TAXI RANK (Destination) -GPSHASTOA0205A1(1000JS1000K100052586)ALTERNATIVE:A1 FROM MPHALANE MAIN TAXI RANK ,LOAD,TURN LEFT INTO MAUNDE STREET,PROCEED STRAIGHT INTO PHOMOLONG SECTION,DROP OFF AND LOAD ,BRAZAVILLE, DROP OFF AND LOAD MABUNDA SECTION,DROP OFF AND LOAD,EXTENTION 17,DROP OFF AND LOAD,SUPERMAKET DROP OFF AND LOAD,TURN LEFT INTO MOJAJI STREET,TURN LEFT INTO TLHAKOLE STREET,TURN RIGHT INTO CHAUKE STREET, PROCEED TURN LEFT INTO MASUPA STREET,PROCEED STRAIGHT INTO SAUSVILLE STATION.RETUN BACK SAME ROUTE. BACK TO MPHALANE MAIN TAXI RANK.

- 7.1.1.9. MPHALANE MAIN TAXI RANK (Origin), KALAFONG HOSPITAL TAXI RANK (Destination) -GPTSHASTOA0206(1000K01000K300052588)FROM MPHALANE MAIN TAXI RANK, ,TURN LEFT INTO MAUNDE STREET,TURN LEFT INTO KHOZA STREET,DROP OFF AND LOAD,PROCEED STRAIGHT TO TECHNICAL,DROP OFF AND LOAD,TURN RIGHT INTO KALAFONG MAIN TAXI RANK,RETURN BACK SAME ROUTE TO MPHALANE MAIN TAXI RANK
- 7.1.1.1 MPHALANE MAIN TAXI RANK (Origin), KALAFONG HOSPITAL TAXI RANK (Destination) -GPTSHASTOA0206A1(1000K01000K300052589)ALTERNATIVE A1: FROM MPHALANE MAIN TAXI RANK,LOAD,TURN RIGHT INTO MAUNDE STREET,DROP OFF AND LOAD,TURN LEFT INTO HLAHLA STREET,TURN RIGHT INTO MAREKA STREET,JOIN SEEISO STREET,DFROP OFF AND LOAD,TURN RIGHT INTO KALAFONG HOSPITAL,DROP OFF AND LOAD,RETURN BACK SAME ROUTE TO MPHALANE MAIN TAXI RANK
- 7.1.1.1 MPHALANE MAIN TAXI RANK (Origin), LAUDIUM MAIN TAXI RANK (Destination) -GPTSHASTOA0207(1000K01001QF00052590)FROM MPHALANE MAIN TAXI RANK,LOAD,TURN INTO RIGHT INTO MAUNDE STREET,DROP OFF AND LOAD,TURN RIGHT INTO KWAGA ROAD,TURN RIGHT INTO SCHURINEBERG STREET,ENTRE LADIUM MAIN TAXI RANK

RETURN:

FROM LAUDIUM MAIN TAXI RANK,LOAD,TURN RIGHT INTO SCHURINEBERG STREET,TURN LEFT INTO KWAGA ROAD,TURN LEFT INTO MAUNDE STREET,DROP OFF AND LOAD,PROCEED INTO EXTENTION 6,7,17,DROP OFF AND LOAD,RETURN BACK TO MPHALANE MAIN TAXI RANK.

- 7.1.1.1 MPHALANE MAIN TAXI RANK (Origin), ATTERIDGEVILLE STATION TAXI RANK (Destination) -GPTSHASTOA0208(1000K01000JT00052592)FROM MPHALANE MAIN TAXI RANK,TURN RIGHT INTO MAUNDE STREET,TURN RIGHT INTO HLAHLA STREER,PROCEED STRAIGHT TURN LEFT INTO LETSWALO STREET,TURN LEFT INTO MADIBA STREET,DROP OFF AND LOAD,TURN RIGHT INTO MAGOMBANE STREET,TURN LEFT INTO MAUNDE STREET,TURN RIGHT INTO HLAHLA STREET,PROCEED STRIAGHT INTO MORWE STREET,TURN LEFT INTO RIGHT ENTER ATTRIDGEVILLE STATION,DROP OFF AND LOAD,RETURN BACK SAME ROUTE BACK TO MPHALANE MAIN TAXI RANK.
- 7.1.1.1 MPHALANE MAIN TAXI RANK (Origin), EXTENSION 6,7&17;RAZAVILLE;PHOMOLONG (Destination) -GPTSHASTOA0209(1000K01000GX00052593)FROM MPHALANE MAIN TAXI RANK,TURN LEFT INTO MAUNDE STREET,PROCEED,PASS PHOMOLONG SECTION,DROP OFF AND LOAD,BRAZAVILLE,SUPERMARKET DROP OFF AND LOAD,TURN LEFT INTO MASUPA STREET,TURN RIGHT INTO RAMOKGOPA STREET DROP OFF AND LOAD,TURN LEFT INTO KOMANE STREET,TURN RIGHT INTO MORWE STREET,RETURN BACK SAME ROUTE TO MPHALANE MAIN TAXI RANK.

1) AOGPGP0121212 2) S LEBAKA 6711245274085

4) not available New OL

6)

3) 8174 KOLOBE STR, ATTERIDGEVILLE, PRETORIA, 0008 Atteridgeville Saulsville Taxi Owners Association
5) 1 x 15 (Seating)
Gazette Number: GPGTSHW827 (07 Apr 2017)

7.1.) Proposed List of Routes

- 7.1.1.) Minibus taxi-type service
- 7.1.1.1. MPHALANE MAIN TAXI RANK (Origin), ATTERIDGEVILLE STATION TAXI RANK (Destination) -GPTSHASTOA0208(1000K01000JT00052592)FROM MPHALANE MAIN TAXI RANK,TURN RIGHT INTO MAUNDE STREET,TURN RIGHT INTO HLAHLA STREER,PROCEED STRAIGHT TURN LEFT INTO LETSWALO STREET,TURN LEFT INTO MADIBA STREET,DROP OFF AND LOAD,TURN RIGHT INTO MAGOMBANE STREET,TURN LEFT INTO MAUNDE STREET,TURN RIGHT INTO HLAHLA STREET,PROCEED STRIAGHT INTO MORWE STREET,TURN LEFT INTO RIGHT ENTER ATTRIDGEVILLE STATION,DROP OFF AND LOAD,RETURN BACK SAME ROUTE BACK TO MPHALANE MAIN TAXI RANK.
- 7.1.1.2. MPHALANE MAIN TAXI RANK (Origin), EXTENSION 6,7&17;RAZAVILLE;PHOMOLONG (Destination) -GPTSHASTOA0209(1000K01000GX00052593)FROM MPHALANE MAIN TAXI RANK,TURN LEFT INTO MAUNDE STREET,PROCEED,PASS PHOMOLONG SECTION,DROP OFF AND LOAD,BRAZAVILLE,SUPERMARKET DROP OFF AND LOAD,TURN LEFT INTO MASUPA STREET,TURN RIGHT INTO RAMOKGOPA STREET DROP OFF AND LOAD,TURN LEFT INTO KOMANE STREET,TURN RIGHT INTO MORWE STREET,RETURN BACK SAME ROUTE TO MPHALANE MAIN TAXI RANK.
- 7.1.1.3. MPHALANE MAIN TAXI RANK (Origin), KALAFONG HOSPITAL TAXI RANK (Destination) -

GPTSHASTOA0206A1(1000K01000K300052589)ALTERNATIVE A1:

FROM MPHALANE MAIN TAXI RANK, LOAD, TURN RIGHT INTO MAUNDE STREET, DROP OFF AND LOAD, TURN LEFT INTO HLAHLA STREET, TURN RIGHT INTO MAREKA STREET, JOIN SEEISO STREET, DFROP OFF AND LOAD, TURN RIGHT INTO KALAFONG HOSPITAL, DROP OFF AND LOAD, RETURN BACK SAME ROUTE TO MPHALANE MAIN TAXI RANK

7.1.1.4. MPHALANE MAIN TAXI RANK (Origin), LAUDIUM MAIN TAXI RANK (Destination) -GPTSHASTOA0207(1000K01001QF00052590)FROM MPHALANE MAIN TAXI RANK,LOAD,TURN INTO RIGHT INTO MAUNDE STREET,DROP OFF AND LOAD,TURN RIGHT INTO KWAGA ROAD,TURN RIGHT INTO SCHURINEBERG STREET,ENTRE LADIUM MAIN TAXI RANK

RETURN:

FROM LAUDIUM MAIN TAXI RANK,LOAD,TURN RIGHT INTO SCHURINEBERG STREET,TURN LEFT INTO KWAGA ROAD,TURN LEFT INTO MAUNDE STREET,DROP OFF AND LOAD,PROCEED INTO EXTENTION 6,7,17,DROP OFF AND LOAD,RETURN BACK TO MPHALANE MAIN TAXI RANK.

- 7.1.1.5. ATTERIDGEVILLE MPHALANE MAIN TAXI RANK (Origin), SAUSVILLE STATION MAIN TAXI RANK (Destination) -GPSHASTOA0205A1(1000JS1000K100052586)ALTERNATIVE:A1 FROM MPHALANE MAIN TAXI RANK ,LOAD,TURN LEFT INTO MAUNDE STREET,PROCEED STRAIGHT INTO PHOMOLONG SECTION,DROP OFF AND LOAD ,BRAZAVILLE, DROP OFF AND LOAD MABUNDA SECTION,DROP OFF AND LOAD,EXTENTION 17,DROP OFF AND LOAD,SUPERMAKET DROP OFF AND LOAD,TURN LEFT INTO MOJAJI STREET,TURN LEFT INTO TLHAKOLE STREET,TURN RIGHT INTO CHAUKE STREET, PROCEED TURN LEFT INTO MASUPA STREET,PROCEED STRAIGHT INTO SAUSVILLE STATION.RETUN BACK SAME ROUTE. BACK TO MPHALANE MAIN TAXI RANK.
- 7.1.1.6. MPHALANE MAIN TAXI RANK (Origin), KALAFONG HOSPITAL TAXI RANK (Destination) -GPTSHASTOA0206(1000K01000K300052588)FROM MPHALANE MAIN TAXI RANK, ,TURN LEFT INTO MAUNDE STREET,TURN LEFT INTO KHOZA STREET,DROP OFF AND LOAD,PROCEED STRAIGHT TO TECHNICAL,DROP OFF AND LOAD,TURN RIGHT INTO KALAFONG MAIN TAXI RANK,RETURN BACK SAME ROUTE TO MPHALANE MAIN TAXI RANK
- 7.1.1.7. MPHALANE MAIN TAXI RANK (Origin), PRETORIA RETAIL PARK MAIN TAXI RANK (Destination) -GPTSHASTOA0210(1000K01001MX00052594)FROM MPHALANE MAIN TAXI RANK,TURN LEFT INTO MASUPA STREET,TURN RIGHT INTO CHURCH STREET (R104),TURN LEFT INTO DF MALAN ROAD,TURN RIGHT INTO BOOM STREET,TURN LEFT INTO MARABASTARD MAIN TAXI RANK,DROP OFF ONLY,TURN RIGHT INTO ANDRIES STREET,TURN LEFT INTO VERMEULIN STREET,TURN LEFT INTO VANDER-WALT MAIN TAXI RANK.

RETURN:

FROM WANDER- WALT MAIN TAXI RANK,LOAD,TURN LEFT INTO PROED STREET,RIGHT INTO DF MALAN ROAD,OFF-RAMP INTO T.U.T,TURN LEFT INTO VAN-DEMBERG STREET,TURN RIGHT INTO STAATSARTILLERIE STREET,TURN LEFT INTO DUPLESSI STREET,TURN LEFT INTO ALBERTINO STREET,TURN RIGHT INTO MOKEL STREET,TURN LEFT INTO SECHARACHANG STREET,TURN RIGHT INTO N4,OFFRAMP INTO ARCADIAN STREET,TURN LEFT INTO LAUTUS STREET,PROCEED TO LAUTUAS EXTENTION,TURN RIGHT JOIN R104,TURN LEFT INTO MASUPA STREET,TURN RIGHT INTO MAUNDE STREET,JOIN R511,TURN LEFT INTO R512,TURN LEFT INTO R104, PROCEED INTO BROEDERSTROOM TAXI RANK,DROP OFF AND LOAD,PROCEED AND TURN RIGHT INTO MPHALANE MAIN TAXI RANK.

7.1.1.8. MPHALANE MAIN TAXI RANK (Origin), BLOED STREET RETAIL PARK MAIN TAXI RANK (Destination) -GPTSHASTOA0201(1000K01001Q500052573)FROM MPHALANE MAIN TAXI RANK,LOAD,TURN INTO RIGHT INTO MAUNDE STREET,TURN LEFT INTO HLAHLA STREET,TURN RIGHT INTO MAREKA STREET,JOIN SEISO STREET,TURN RIGHT INTO R104, PROCEED ,DROP OFF AND LOAD,TURN LEFT INTO BOOM STREET,TURN LEFT INTO ANDRIES STREET,TURN RIGHT INTO VERMEULIN STREET,TURN LEFT INTO DU-TOIT STREET, ENTER BLOED STREET RETAIL PARK MAIN TAXI RANK.

RETURN:

FROM PRETORIA RETAIL PARK MAIN TAXI RANK,LOAD,TURN LEFT INTO BLOED STREET,TURN LEFT INTO DF MALAN ROAD,TURN RIGHT INTO R104, DROP OFF AND LOAD,PROCEED STRAIGHT,TURN LEFT INTO SEISO STREET,JOIN MAREKA STREET,TURN LEFT INTO HLAHLA STREET, TURN RIGHT MAUNDE STREET,DROP OFF AND LOAD ,PROCEED INTO EXTENTION 6,7,17 DROP OFF ONLY,RETURN BACK TO MPHALANE MAIN TAXI RANK.

7.1.1.9. MPHALANE MAIN TAXI RANK (Origin), BLOED STREET RETAIL PARK MAIN TAXI RANK (Destination) -GPTSHASTOA0201A1(1000K01001Q500052574)ALTERNATIVE:A1 FROM MPHALANE MAIN TAXI RANK,LOAD,TURN RIGHT INTO R104,TURN LEFT INTO PAND ROAD,DROP OFF AND LOAD,PROCEED TO LUITUS TURN RIGHT INTO ARCADIAN,OFFRAMP INTO N4 TO KWAGAA PLAZA,JOIN VOM HAGEN STREET,TURN RIGHT DF MALN ,TURN LEFT INTO STRUBEN STREET,TURN RIGHT INTO SHURBAT STREET,TURN LEFT INTO VERMEULIN STREET,TURN LEFT INTO DU-TOIT STREET,ENTER BLOED STREET RETAIL PARK MAIN TAXI RANK.

RETURN:

FROM PRETORIA RETAIL PARK MAIN TAXI RANK,LOAD,TURN LEFT INTO BLOED STREET,TURN LEFT INTO DF MALAN ROAD,TURN LEFT INTO VOM-HAGEN STREET,JOIN N4,OFF-RAMP JOIN ARCADIAN STREET,PROCEED TURN LEFT INTO LAUTUS STREET,PASS LUITUS SECTION JOIN R104,DROP OFF,TURN LEFT INTO MASUPA STREET,ENTRE MPHALANE MAIN TAXI RANK.

7.1.1.1 MPHALANE MAIN TAXI RANK (Origin), VANDERWALT STREET TAXI RANK (Destination) -GPTSHASTOA0202(1000K01000LC00052575)FROM MPHALANE MAIN TAXI RANK,LOAD,TURN RIGHT INTO MAUNDE STREET,TURN LEFT INTO KWAGGA ROAD,TURN RIGHT INTO SOUTER STREET,DROP OFF AND LOAD,JOIN SCHUMAN STREET,DROP OFF ONLY,PROCEED ,TURN LEFT INTO DU-TOIT STREET,DROP OFF,TURN LEFT INTO PRETORIUS STREET,TURN RIGHT INTO WANDER-WALT STREET, WANDER WALT TAXI RANK.

RETURN:

FROM WANDER- WALT MAIN TAXI RANK,LOAD,TURN LEFT INTO PROES STREET,TURN LEFT INTO SCHURBAT STREET,TURN RIGHT INTO SKINNNER STREET, JOIN MICHEL STREET,DROP OFF AND LOAD,TURN LEFT INTO KWAGGA ROAD,DROP OFF AND LOAD,TURN RIHGT INTO MAUNDE STREET,ENTER MPHALANE MAIN TAXI RANK.

ALTERNATIVE RETURN:

FROM WANDER- WALT MAIN TAXI RANK,LOAD,TURN LEFT INTO PROES STREET,RIGHT INTO DF MALAN ROAD TURN LEFT INTO VOM-HAGEN STREET,JOIN N4 PROCEED INTO KWAGGA PLAZAAR,OFF-RAMP AND JOIN ACADIAN STREET,PROCEED INTO KALAFONG HOSPITAL ,DROP OFF ONLY,TURN RIGHT INTO MORWE STREET,TURN LEFT INTO KOMANE STREET,TURN RIGHT INTO RAMUSHU STREET,DROP OFF ONLY,TURN LEFT INTO SEKHU STREET,TURN RIGHT INTO RAMOKGOPA STREET,ENTER MPHALANE MAIN TAXI RANK.

7.1.1.1 ATTERIDGEVILLE MPHALANE MAIN TAXI RANK (Origin), LAUDIUM MAIN TAXI RANK (Destination) -GPTSHASTOA0203(1000JT1001QF00052576)FROM MPHALANE MAIN TAXI RANK,LOAD,TURN RIGHT INTO MAUNDE STREET,PROCEED STRAIGHT INTO ISCOR TAXI RANK DROP ONLY,ALONG THE ROUTE OF DROP OFF AND LOAD,TURN LEFT INTO KWAGA ROAD,TURN RIGHT INTO TRANSORANGE STREET,DROP OFF AND LOAD,TURN LEFT INTO KWAGA ROAD,TURN RIGHT INTO JEWEL STREET,TURN RIGHT INTO TANGERINE STREET,PROCEED STRAIGHT TO 9TH STREET,ENTER LAUDIUM MAIN TAXI RANK.

RETURN:

FROM LAUDIUM MAIN TAXI RANK,LOAD,TURN LEFT INTO JEWEL STREET,PROCEED AND TURN LEFT INTO KWAGA ROAD,TURN LEFT INTO ISCOR TAXI RANK DROP OFF AND LOAD,TURN RIGHT INTO MAUNDE STREET,DROP OFF ONLY,PROCEED AND DROP OFF INTO BRAZAVILLE,EXTENTION 6,DROP OFF ONLY,EXTERNTION 17, PHOMOLONG DROP OFF ONLY,JOIN MAUNDE STREET, ENTER MPHALANE MAIN TAXI RANK.

- 7.1.1.1 MPHALANE MAIN TAXI RANK (Origin), ISCOR MAIN TAXI RANK (Destination) -GPTSHASTOA0204(1000K01000K900052581)FROM MPHALANE MAIN TAXI RANK,TURN RIGHT INTO MAUNDE STREET,PROCEED STRAIGHT TURN LEFT INTO SEKHU STREET,TURN RIGHT INTO MORWE STREET,TURN LEFT INTO TLOU STREET,TURN RIGHT INTO R104,TURN LEFT INTO CITRON STREET,TURN LEFT INTO MAKHOSONKE STREET,TURN LEFT INTO RUTH FIRST,JOIN CITRON STREET,TURN LEFT INTO TLOU STREET,TURN RIGHT INTO MORWE STREET,TURN LEFT INTO SEKHU STREET,TURN LEFT INTO MAUNDE STREET,TURN RIGHT INTO MORWE STREET,TURN LEFT INTO SEKHU STREET,TURN LEFT INTO MAUNDE STREET,PROCEED STRAIGHT INTO ISCOR MAIN TAXI RANK, RETURN SAME ROUTE
- 7.1.1.1 ATTERIDGEVILLE MPHALANE MAIN TAXI RANK (Origin), SAUSVILLE STATION MAIN TAXI RANK (Destination) -GPTSHASTOA0205(1000JT1000K100052583)FROM ATTRIDGEVILLE MAIN TAXI RANK,LOAD,TURN LEFT INTO MAUNDE STREET,TURN RIGHT INTO MASUPA STREET,PROCEED STRAIGHT,PASS SAULSVILLE STATION,DROP OFF AND LOAD,TURN RIGHT INTO SEKHU STREET,DROP OFF AND LOAD,TURN RIGHT INTO MAUNDE STREET,ENTRE MPHALANE MAIN TAXI RANK.RETURN BACK USING THE SAME ROUTE

1) AOGPGP0121213 2) M.D DIPHOFA 8210085962089	3) BLOCK 5 ROOM1, MAMELODI EAST, TSHWANE,
5	0122 Mamelodi Local Long Distance Taxi Association
4) LGPGP0163399 Transfer of OL6)	5) 1 x 15 (Seating) Gazette Number: GPGTSHW827 (07 Apr 2017)

7.1.) Proposed List of Routes

7.1.1.) Minibus taxi-type service

7.1.1.1. DENNEBOOM STATION MAIN TAXI RANK (Origin), BELLE OMBRE MAIN TAXI RANK (Destination) -

GPTSH(MALLDTA)2001(1001MY1001R900056743)FROM DENNEBOOM STATION MAIN TAXI RANK, LOAD, TURN LEFT INTO TSAMAYA ROAD, PROCEED INTO STORMVOEL ROAD, PROCEED TO WATLOO STATION, OFFLOAD AND LOAD, PROCEED TO EERSTERUS STATION, OFFLOAD AND LOAD, PROCEED TO EASTLY SHOPPING CENTER, OFFLOAD AND LOAD, PROCEED AND TURN LEFT INTO C.R SWART AVENUE, PROCEED TO KILNER PARK SHOPPING CENTER, OFFLOAD AND LOAD, PROCEED AND TURN LEFT INTO C.R SWART AVENUE, PROCEED TO KILNER PARK SHOPPING CENTER, OFFLOAD AND LOAD, PROCEED TO QUEENSWOOD SHOPPING CENTER, OFFLOAD AND LOAD, PROCEED TO QUEENSWOOD SHOPPING CENTER, OFFLOAD AND LOAD, PROCEED TO RIETEN DALE OLD AGE HOSPITAL, OFFLOAD AND LOAD, PROCEED STRAIGHT INTO DOCTOR SAVAGE ROAD, TURN RIGHT INTO BLOED STREET, PROCEED TO BLOED STREET TAXI RANK, OFFLOAD, PROCEED AND TURN RIGHT INTO JERUSALEM STREET, OFFLOAD, TURN RIGHT INTO BOOM STREET, OFFLOAD, PROCEED TO MARABASTAD/BELLE OMBRE MAIN TAXI RANK, OFFLOAD AND LOAD, RETURN BACK USING THE SAME ROUTE.

7.1.1.2. DENNEBOOM STATION MAIN TAXI RANK (Origin), BELLE OMBRE MAIN TAXI RANK (Destination) -GPTSH(MALLDTA)2001.A1(1001MY1001R900056746)FROM DENNEBOOM STATION MAIN TAXI RANK, LOAD, TURN LEFT INTO TSAMAYA ROAD, PROCEED INTO STORMVOEL ROAD, PROCEED TO WATLOO STATION, OFFLOAD AND LOAD, PROCEED TO EERSTERUS STATION, OFFLOAD AND LOAD, PROCEED TO EASTLY SHOPPING CENTER, OFFLOAD AND LOAD, PROCEED AND TURN LEFT INTO C.R SWART AVENUE, PROCEED INTO MICHEAL BRINK STREET, PROCEED TO VILLERIA, DROP OFF AN DLOAD, PROCEED TO GEZINA, DROP OFF AND LOAD, PROCEED AND TURN LEFT INTO HVERWOERD 9TH AVENUE, DROP OFF AND LOAD, TURN RIGHT INTO DOCTOR SAVAGE ROAD, PROCEED TO HF VERWOERD HOSPITAL, DROP OFF AND LOAD, PROCEED AND TURN RIGHT INTO BLOED STREET, PROCEED TO PRINSLOO TAXI RANK, OFFLOA, PROCEED AND TURN RIGHT INTO JERUSALEM STREET, PROCEED AND TURN RIGHT INTO BOOM STREET, OFFLOAD, PROCEED TO MARABASTAD/BELLE OMBRE MAIN TAXI RANK, OFFLOAD AND LOAD,

RETURN ROUTE:

FROM MARABASTAD/BELLE OMBRE MAIN TAXI RANK, LOAD, TURN LEFT INTO BOOM STREET, TURN LEFT INTO VOORTEKKER ROAD, PROCEED AND TURN RIGHT INTO FREDERIKA STREET, OFFLOAD AND LOAD, TURN RIGHT INTO FRATES STRET, PROCEED AND TURN LEFT INTO MICHAEL BRINK STREET, OFFLOAD AND LOAD,...CONTINUE USING SAME ROUTE AS TAKEN WHEN COMING TO BELLE OMBRE, ALL THE WAY BACK TO DENNEBOOM STATIO MAIN TAXI RANK.

7.1.1.3. DENNEBOOM STATION MAIN TAXI RANK (Origin), Pretorius & Van Der Waldt (Pretorius & Van Der Waldt) (Destination) - GPTSH(MALLDTA)2002(1001MY1000L800056748)FROM DENNEBOOM STATION MAIN TAXI RANK, LOAD, TURN LEFT INTO MASAKHANE ROAD, PROCEED STRAIGHT INTO WATLOO ROAD, TURN RIGHT INTO PRETORIA STREET, PROCEED TO SILVERTON, OFFLOAD AND LOAD, PROCEED STRAIGHT INTO CHURCH STREET, OFFLOAD AND LOAD, PROCEED AND TURN RIGHT INTO VAN DER WALT STREET, OFFLOAD AND LOAD.

RETURN ROUTE:

FROM PRETORIA VAN DER WALT STREET INFORMAL TAXI, LOAD, TURN RIGHT INTO BOOM STREET, TURN RIGHT INTO PRINSLOO STREET, PROCEED AND TURN LEFT INTO CHURCH STREET,...PROCEED USING THE SAME ROUTE BACK TO DENNEBOOM STATION MAIN TAXI RANK.

7.1.1.4. DENNEBOOM STATION MAIN TAXI RANK (Origin), MAMELODI DENNEBOOM TAXI RANK (Destination) -GPTSH(MALLDTA)2003(1001MY1001KB00056749)FROM DENNEBOOM TAXI RANK LOAD AND PROCEED AND TURN RIGHT INTO TSAMAYA, PROCEED AND TURN RIGHT INTO BUFFERZONE SECTION, OFFLOAD AND LOAD, PROCEED TO IKAGENG SECTION, OFFLOAD AND LOAD, PROCEED TO EXTENTION 6, OFFLOAD AND LOAD ALL THE WAY, PROCEED TO EXTENTION 5, OFFLOAD AND LOAD.

RETURN ROUTE, FROM EXTENTION 5 TO DENNEBOOOM, FROM EXTENTION FIVE LOAD, RETURN USING THE SAME ROUTE, LOADING AND OFFLOADNG ALL THE WAY.

7.1.1.5. DENNEBOOM STATION MAIN TAXI RANK (Origin), MAMELODI DENNEBOOM TAXI RANK (Destination) -GPTSH(MALLDTA)2004(1001MY1001KB00056750)FROM DENNEBOOM TAXI RANK , LOAD AND TURN RIGHT INTO TSAMAYA ROAD , OFFLOAD AND LOAD , PROCEED TO MAHUBE VALLEY , TURN RIGHT INTO BOKAMOSO ROAD , OFFLOAD AND LOAD , PROCEED AND TURN RIGHT INTO HECTOR PETERSON STREET , OFFLOAD AND LOAD , PROCEED AND TURN LEFT INTO TSAMAYA ROAD , OFFLOADN AND LOAD ALONG THE WAY ,AND TURN LEFT INTO DENNEBOOM TAXI RANK , OFFLOAD AND LOAD.

RETURN USING SAME ROUTE

7.1.1.6. DENNEBOOM STATION MAIN TAXI RANK (Origin), MAMELODI DENNEBOOM TAXI RANK (Destination) -GPTSH(MALLDTA)2005(1001MY1001KB00056751)FROM DENNEBOOM TAXI RANK TURN RIGHT INTO TSAMAYA ROAD , PROCEED AND TURN RIGHT INTO SHILOVANE STREET , PROCEED AND TURN LEFT INTO HANS STRYDOM STREET , PROCEED AND TURN RIGHT INTO HECTOR PETERSON , PROCEED AND PASS PHASE 5 SECTION , PROCEED TO SECTION 11 ,OFFLOAD AND LOAD , PROCEED TO SECTION EXTENTION 22 ,

OFFLOAD AND LOAD AFTER TRAFFIC CIRCLE MAKE A U-TURN INTO HECTOR PETERSON AND RETURN USING THE SAME ROUTE.

7.1.1.7. DENNEBOOM STATION MAIN TAXI RANK (Origin), FALBANK MAIN TAXI RANK* (Destination) -GPTSH(MALLDTA)2008.INP(1001MY10021S00056759)FROM DENNEBOOM STATION MAIN TAXI RANK, LOAD, TURN RIGHT INTO TSAMAYA ROAD, PROCEED AND TURN LEFT INTO HANS STRYDOM STREET, PROCEED STRAIGHT INTO R573, PROCEED AND TURN RIGHT INTO MOLOTO ROAD, PROCEED TO MOLOTO VILLAGE, OFFLOAD, PROCEED AND TURN INTO R568, PROCEED AND TURN LEFT INTO VALBANK ROAD, PROCEED AND TURN RIGHT INTO VALBANK MAIN TAXI RANK. OFFLOAD AND LOAD.

RETURN BACK USING SAME ROUTE

7.1.1.8. DENNEBOOM STATION MAIN TAXI RANK (Origin), BRONKHORSPRUIT MAIN TAXI RANK (Destination) -GPTSH(MALLDTA)2010.INP(1001MY10020800056761)FROM DENNEBOOM STATION MAIN TAXI RANK, LOAD, TURN LEFT INTO MASAKHANE ROAD, PROCEED STRAIGHT INTO WATLOO ROAD, TURN LEFT INTO CHURCH STREET, PROCEED SILVERTON, PROCEED INTO PRETORIA STREET, LOAD, PROCEED AND TURN LEFT INTO KRUGER STREET, PROCEED AND TURN RIGHT INTO BRONKHOSPRUIT MAIN TAXI RANK, OFFLAOD AND LOAD,

RETURN USING THE SAME ROUTE.

7.1.1.9. DENNEBOOM STATION MAIN TAXI RANK (Origin), MACHIDING MAIN TAXI RANK* (Destination) -GPTSH(MALLDTA)2006.INP(1001MY10021Q00056755)FROM DENNEBOOM STATION MAIN TAXI RANK, LOAD, TURN RIGHT INTO TSAMAYA ROAD, TURN LEFT INTO HANS STRYDOM ROAD, PROCEED STRAIGHT INTO R573, PROCEED AND TURN RIGHT INTO MOLOTO ROAD, PROCEED AND PASS KWA MHLANGA, PROCEED AND TURN RIGHT INTO DENILTON TAXI RANK, OFFLOAD ONLY, PROCEED AND TURN RIGHT INTO MOLOTO ROAD, PROCEED AND TURN LEFT INTO MACHIDING ROAD, PROCEED AND TURN RIGHT INTO MOLOTO ROAD, RIGHT INTO DENILTON TAXI RANK, OFFLOAD ONLY, PROCEED AND TURN RIGHT INTO MACHIDING MAIN TAXI RANK, OFFLOAD AND LOAD.

RETURN BACK USING SAME ROUTE:

7.1.1.1 DENNEBOOM STATION MAIN TAXI RANK (Origin), KWANDEBELE – KWA MHLANGA MAIN TAXI RANK* (Destination) - GPTSH(MALLDTA)2007.INP(1001MY10021R00056758)FROM DENNEBOOM STATION MAIN TAXI RANK, LOAD, TURN RIGHT INTO TSAMAYA ROAD, PROCEED AND TURN LEFT INTO HANS STRYDOM ROAD, PROCEED STRAIGHT R573, PROCEED AND TURN RIGHT INTO MOLOTO ROAD, PROCEED AND TURN LEFT INTO KWA MHLANGA TAXI RANK, OFFLOAD AND LOAD.

RETURN BACK USING SAME ROUTE.

- 7.1.1.1 DENNEBOOM STATION MAIN TAXI RANK (Origin), Monsterloos (Greater Groblersdal Rural) (Destination) -GPTSH(MALLDTA)2011(1001MY520B5S10170127)FROM DENNEBOOM TAXI RANK VIA TSAMAYA ROAD, TURN LEFT AT HANS STRYDJOM ROAD, PROCEED AND JOIN R573 ROAD, TURN RIGHT AT MOLOTO ROAD, PROCEED STRAIGHT PAST KWAMHLANGA, TURN RIGHT AT MOTETI ROAD PAST PHILADELPHIA HOSPITAL. TURN LEFT AT R25 ROAD, PROCEED RIGHT AT R33 ROAD AND PROCEED PAST GROBLERSOAL THROUGH JAN VAN RIEBECK STREET, TURN LEFT AT MOTETEMA ROAD, PROCEED PAST MOTETEMA, PROCEED PAST TAFELKOP, TURN RIGHT AT R759 ROAD PROCEED AND GET INTO MONSERLUS TAXI RANK, OFFLOAD AND LOAD RETURN BACK TO DENNEBOOM TAXI RANK USING THE SAME ROUTE.
- 7.1.1.1 MAMELODI DENNEBOOM TAXI RANK (Origin), Akasia (Northern Pretoria) (Destination) -GPTSH(MALLDTA)2012(1001KB1201GG00170129)MAMELODI TO WONDERPARK FROM MAMELODI EAST TAXI RANK(MAHUBE) TURN RIGHT INTO HANS STRYDJOM, TURN LEFT INTO BAVIAANSPOORT WEG, PROCEED INTO ZAMBESI DRIVE, PROCEED PASS KOLONADE SHOPPING COMPLEX OFFLOADING, PROCEED PASS SINOVILLE. OFFLOAD AND PROCEED PASS WONDERBOOM STATION, OFFLOAD AND TURN LEFT INTO GERITZ MARITZ STREET, PROCEED AND TURN LEFT INTO BRITS ROAD, PROCEED AND TURN RIGHT INTO WONDERPARK SHOPPING CENTRE. OFFLOAD AND LOAD, RETURN BACK TO MAMELODI EAST (MAHUBE) TAXI RANK USING THE SAME ROUTE.

1) AOGPGP0121217 2) JN MALAKA 6607165660081 6 3) 636 BLOCK SS, SOSHANGUVE, PRETORIA, 0152 PRETORIA RANDBURG SOSHANGUVE TAXI ASSOCIATION

4) not available New OL

6)

5) 1 x 15 (Seating) Gazette Number: GPGTSHW827 (07 Apr 2017)

7.1.) Proposed List of Routes

7.1.1.) Minibus taxi-type service

7.1.1.1. BELLE OMBRE STATION MAIN TAXI RANK (Origin), MIDRAND BLUEHILLS TEMPORARY ALLOCATED TAXI RANK (Destination) - GPTSH(PRSTA)2902A1(1001RA1001RC10164580)FROM PRETORIA BELLE OMBRE MAIN TAXI RANK, LOAD, TURN LEFT INTO COWIE STREET, PROCEED AND TURN RIGHT INTO CHURCH STREET, TURN LEFT INTO QUAGGA ROAD, PROCEED STRAIGHT INTO R55 TO ISCOR, LOAD, PROCEED TO LAUDIUM, LOAD, PROCEED AND TURN LEFT INTO WIERDE ROAD, LOAD AND OFFLOAD, PROCEED INTO ELDO GLEN, DROP OFF AND LOAD, TURN RIGHT INTO WILLEM BOTHA STREET DROP OFF AND LOAD, MAKE A U-TURN ON WILLEM BOTHA, PROCEED AND TURN LEFT INTO R55, OFFLOAD AND LOAD, PROCEED AND TURNN RIGHT INTO SUNDERLAND RIDGE ELIMAN STREET INFORMAL TAXI RANK, DROP OFF AND LOAD, MAKE A U-TURN ON ELIMAN STREET, PROCEED AND TURN RIGHT INTO R55, PROCEED AND TURN RIGHT INTO MIMOSA STREET, PROCEED TO MOOI PLAAS INFORMAL SETTLEMENT, DROP OFF AND LOAD, MAKE A U-TURN ON MIMOSA STREET, PROCEED AND TURN RIGHT INTO JOHAN STREET, DROP OFF AND LOAD , TURN LEFT INTO LOCHER ROAD, DROP OFF AND LOAD, TURN RIGHT INTO R55, DROP OFF AND LOAD, PROCEED TURN RIGHT INTO OLIEVENHOUTBOSCH ROAD, PROCEED INTO OLIEVENHOUTBOSCH EXTENSION 1 UP TO 26, DROP OFF AND LOAD, MAKE A U-TURN ON OLIEVENHOUTBOSCH ROAD, TURN RIGHT INTO R55, DROP OFF AND LOAD, PROCEED AND TURN RIGHT INTO BLUEHILLS INFORMAL TAXI RANK, LOAD AND OFFLOAD, PROCEED AND TURN LEFT INTO R55. PROCEED AND TURN LEFT INTO OLIEVENHOUTBOSCH TEMPORARY ALLOCATED TAXI RANK, LOAD AND OFFLOAD, TURN RIGHT INTO R55, PROCEED AND TURN RIGHT INTO R114, OFFLOAD AND LOAD, TURN RIHGT INTO ALETA AVENUE, DROP OFF AND LOAD, TURN LEFT INTO LOUISE ROAD, DROP OFF AND LOAD, TURN RIGHT INTO ROOIHUISKRAAL ROAD, TURN LEFT INTO HENDRIEK VERWOERD ROAD, OFFLOAD AND LOAD TURN LEFT INTO ESCOURT AVENUE, OFFLOAD AND LOAD, TURN RIGHT INTO R101 (OLD JOHANNESBURG ROAD) TURN LEFT INTO LENCHEN AVENUE NORTH, WILLEN BOTHA, JOHN FOSTER DRIVE INTO CENTURION CENTRAL BUSINESS DISTRICT (CBD) TAXI RANK, OFF LOAD AND LOAD. PROCEED BACK TO R101 AND INTO GATEWAY INFORMAL TAXI RANK INTO M31 TURN LEFT INTO ROOIHUISKRAAL ROAD, PROCEED AND ENTER THE REEDS PICK N PAY, OFFLOAD AND LOAD, TURN RIGHT INTO ROOIHUISKRAAL ROAD, TURN RIGHT INTO SAMRAND ROAD, PROCEED AND ENTER OLIEVENHOUTBOSCH MAIN TAXI RANK. DROP OFF AND LOAD. PROCEED BACK TO PRETORIA BELLE OMBRE MAIN TAXI RANK USING THE SAME ROUTE

7.1.1.2. PRETORIA DAIRY MALL MAIN TAXI RANK (Origin), BARAGWANATH HOSPITAL MAIN TAXI RANK (Destination) -GPTSHPRSTA2907A1(1001YH1001S310174257)FROM PRETORIA PROCEED STRAIGHT AND JOIN N1 TOWARDS JOHANNESBURG, PROCEED AND JOIN M1, PROCEED AND OFFRAMP INTO OLD POTCHEFSTROOM ROAD TO BARAGWANATH HOSPITAL TAXI RANK AND RETURN VIA UNISA, RETURN BACK THE SAME ROUTE. MARABASTAD TAXI RANK STRAIGHT AND JOIN N1 TOWARDS JOHANNESBURG, PROCEED AND JOIN M1, PROCEED AND OFFRAMP INTO OLD POTCHEFSTROOM ROAD TO BARAGWANATH HOSPITAL TAXI RANK AND RETURN VIA UNISA, RETURN BACK THE SAME ROUTE FROM BARAGWANATH TAXI RANK TO SOSHANGUVE VIA UNISA, SUNNYSIDE OR CENTRAL PRISON IN POTGIETER STREET TO VIA BROWN STREET, MARABASTAD TO SOSHANGUVE STATION,

7.1.1.3. BELLE OMBRE MAIN TAXI RANK (Origin), OLIVAENHOUTBOSCH TEMPORARY ALLOCATED TAXI RANK (Destination) - GPTSHPRSTA2902A2(1001R910024C10175824)FROM PRETORIA BELLE OMBRE MAIN TAXI RANK, LOAD, TURN LEFT INTO COWIE STREET, PROCEED AND TURN RIGHT INTO CHURCH STREET, TURN LEFT INTO QUAGGA ROAD, PROCEED STRAIGHT INTO R55, PROCEED TO ISCOR, LOAD, PROCEED TO LAUDIUM, LOAD, PROCEED AND TURN LEFT INTO WIERDER ROAD, LOAD AND OFFLOAD, PROCEED INTO ELDO GLEN, DROP OFF AND LOAD, TURN RIGHT INTO WILLEM BOTHA STREET, DROP OFF AND LOAD, MAKE A U-TURN ON WILLEM BOTHA, PROCEED AND TURN LEFT INTO R55, OFFLOAD AND LOAD, PROCEED AND TURN RIGHT INTO SUNDERLAND RIDGE ELIMAN STREET INFORMAL TAXI RANK, DROP OFF AND LOAD, MAKE A U-TURN ON ELIMAN STREET, PROCEED AND TURN RIGHT INTO R55, PROCEED AND TURN RIGHT INTO MIMOSA STREET, PROCEED TO MOOI PLASS INFORMAL SETTLEMENT, DROP OFF AND LOAD, MAKE A U-TURN ON MIMOSA STREET, PROCEED AND TURN RIGHT INTO JOHAN STREET, DROP OFF AND LOAD, TURN LEFT INTO LOCHER ROAD, DROP OFF AND LOAD, TURN RIGHT INTO R55, DROP OFF AND LOAD, PROCEED TURN RIGHT INTO OLIVENHOUTBOSCH ROAD, PROCEED INTO OLIVENHOUTBOSCH EXTENSION 1 UP TO 26, DROP OFF AND LOAD, MAKE A U-TURN ON OLVENHOUTBOSCH ROAD, TURN RIGHT INTO R55, DROP OFF AND LOAD PROCEED AND TURN RIGHT INTO BLUE HILLS INFORMAL TAXI RANK, LOAD AN OFFLOAD, PROCEED AND TURN LEFT INTO R55, PROCEED AND TURN LEFT INTO OLIVENHOUTBOSCH TEMPORARY ALLOCATED RANK. LOAD AND OFFLOAD, TURN RIGHT INTO R55, PROCEED AND TURN RIGHT INTO R114, CRHIMTE WEG OFFLOAD AND LOAD, TURN RIGHT INTO ALETA AVENUE, WIERDA PARK TAXI RANK DROP OFF AND LOAD, TURN LEFT INTO LOUISE ROAD, DROP OFF AND LOAD, TURN RIGHT INTO ROOIHUISKRAAL ROAD, TURN LEFT INTO HENDRIEK VERWOERD ROAD, OFFLOAD AND LOAD, TURN LEFT INTO ESCOURT AVENUE, OFFLOAD AND LOAD, TURN RIGHT INTO R101 (OLD JOHANNESBURG ROAD) TURN LEFT INTO GATEWAY INFORMAL TAXI RANK, PROCEED WITH R101 AND TURN RIGHT INTO M31, TURN LEFT INTO ROOIHUISKRAAL ROAD, PROCEED AND ENTER THE REEDS PICK N PAY, OFFLOAD AND LOAD, TURN RIGHT INTO ROOIHUISKRAAL ROAD, TURN RIGHT INTO SAMRAND ROAD, PROCEED AND ENTER OLIVENHOUTBOSCH MAIN TAXI RANK, DROP OFF AND 206

LOAD.

PROCEED BACK TO PRETORIA BELLE OMBRE MAIN TAXI RANK USING SAME ROUTE

7.1.1.4. BELLE OMBRE MAIN TAXI RANK (Origin), DIEPSLOOT MAIN TAXI RANK (Destination) -GPTSH(PRSTA)2905.A1(1001R91001RE10121814)FROM BELLE OMBRE MAIN TAXI RANK, LOAD, TURN LEFT INTO COWIE STREET, TURN LEFT INTO BOOM STREET, TURN RIGHT INTO SCHUBART STREET, PROCEED STRAIGHT INTO R28, PROCEED AND TURN LEFT INTO N14, TURN RIGHT INTO R55, TURN RIGHT INTO R114, DROP OFF AND LOAD, TURN RIGHT INTO GARDENER ROSS WEST STREET, PROCEED INTO WIERDAPARK MAIN TAXI RANK, DROP OFF AND LOAD, PROCEED AND TURN LEFT INTO R114, PROCCED TO KNOPPIESLAAGTE SECTION, DROP OFF AND LOAD, TURN LEFT NTO R511, TURN RIGHT INTO DIEPLOOT SECTIONS, DROP OFF, PROCEED AND ENTER DIEPSLOOT MAIN TAXI RANK. DROP OFF AND LOAD

PROCEED BACK TO PRETORIA BELLE OMBRE MAIN TAXI RANK USING SAME ROUTE

- 7.1.1.5. BELLE OMBRE MAIN TAXI RANK (Origin), DIEPSLOOT MAIN TAXI RANK (Destination) -GPTSHPRSTA2905(1001RE1001RF00052711)FROM BELLE OMBRE MAIN TAXI RANK, LOAD, TURN LEFT INTO COWIE STREET, TURN LEFT INTO BOOM STREET, TURN RIGHT INTO SCHUBART STREET, PROCEED STRAIGHT INTO R28, PROCEED AND TURN LEFT INTO N14, TURN LEFT INTO R55, PROCEED AND TURN RIGHT INTO MIDRAND BLUE HILLS TAXI RANK, OFFLOAD AND LOAD, PROCEED AND TURN LEFT INTO OLD PRETORIA ROAD, PROCEED AND STRAIGHT INTO NEW ROAD, PROCEED AND PASS THORNTON SHOPPING CENTER, TURN LEFT INTO ARTHUR AVENUE, TURN RIGHT INTO R562, TURN LEFT INTO R55, TURN RIGHT INTO DIEPSLOOT EXTENTIONS, OFFLOAD, PROCEED TO DIEPSLOOT MAIN TAXI RANK, OFFLOAD AND LOAD.
- 7.1.1.6. BELLE OMBRE STATION MAIN TAXI RANK (Origin), MIDRAND BLUEHILLS TEMPORARY ALLOCATED TAXI RANK (Destination) - GPTSHPRSTA2902(1001RA1001RC10052707)FROM PRETORIA BELLE OMBRE MAIN TAXI RANK, LOAD, TURN LEFT INTO COWIE STREET, PROCEED AND TURN RIGHT INTO CHURCH STREET, TURN LEFT INTO QUAGGA ROAD, PROCEED STRAIGHT INTO R55, PROCEED TO ISCOR, LOAD, PROCEED TO LAUDIUM, LOAD, PROCEED AND TURN LEFT INTO WIERDER ROAD, LOAD AND OFFLOAD, PROCEED INTO ELDO GLEN. DROP OFF AND LOAD, TURN RIGHT INTO WILLEM BOTHA STREET, DROP OFF AND LOAD, MAKE A U-TURN ON WILLEM BOTHA, PROCEED AND TURN LEFT INTO R55, OFFLOAD AND LOAD, PROCEED AND TURN RIGHT INTO SUNDERLAND RIDGE ELIMAN STREET INFORMAL TAXI RANK, DROP OFF AND LOAD, MAKE A U-TURN ON ELIMAN STREET, PROCEED AND TURN RIGHT INTO R55, PROCEED AND TURN RIGHT INTO MIMOSA STREET, PROCEED TO MOOI PLASS INFORMAL SETTLEMENT, DROP OFF AND LOAD, MAKE A U-TURN ON MIMOSA STREET, PROCEED AND TURN RIGHT INTO JOHAN STREET, DROP OFF AND LOAD, TURN LEFT INTO LOCHER ROAD, DROP OFF AND LOAD, TURN RIGHT INTO R55, DROP OFF AND LOAD, PROCEED TURN RIGHT INTO OLIVENHOUTBOSCH ROAD, PROCEED INTO OLIVENHOUTBOSCH EXTENSION 1 UP TO 26, DROP OFF AND LOAD, MAKE A U-TURN ON OLVENHOUTBOSCH ROAD, TURN RIGHT INTO R55, DROP OFF AND LOAD, PROCEED AND TURN RIGHT INTO BLUE HILLS INFORMAL TAXI RANK, LOAD AN OFFLOAD, PROCEED AND TURN LEFT INTO R55, PROCEED AND TURN LEFT INTO OLIVENHOUTBOSCH TEMPORARY ALLOCATED RANK, LOAD AND OFFLOAD, TURN RIGHT INTO R55, PROCEED AND TURN RIGHT INTO R114, OFFLOAD AND LOAD, TURN RIGHT INTO ALETA AVENUE, DROP OFF, TURN LEFT INTO LOUISE ROAD, DROP OFF AND LOAD, TURN RIGHT INTO ROOIHUISKRAAL ROAD, TURN LEFT INTO HENDRIEK VERWOERD ROAD, OFFLOAD AND LOAD, TURN LEFT INTO ESCOURT AVENUE, OFFLOAD AND LOAD, TURN RIGHT INTO R101 (OLD JOHANNESBURG ROAD) TURN LEFT INTO GATEWAY INFORMAL TAXI RANK, PROCEED WITH R101 AND TURN RIGHT INTO M31, TURN LEFT INTO ROOIHUISKRAAL ROAD, PROCEED AND ENTER THE REEDS PICK N PAY, OFFLOAD AND LOAD, TURN RIGHT INTO ROOIHUISKRAAL ROAD, TURN RIGHT INTO SAMRAND ROAD, PROCEED AND ENTER OLIVENHOUTBOSCH MAIN TAXI RANK, DROP OFF AND LOAD.

PROCEED BACK TO PRETORIA BELLE OMBRE MAIN TAXI RANK USING SAME ROUTE

7.1.1.7. BELLE OMBRE MAIN TAXI RANK (Origin), MIDRAND BLUEHILLS TEMPORARY ALLOCATED TAXI RANK (Destination) - GPTSHPRSTA2902A1(1001R91001RC10052708)ALTERNATIVE ROUTE: FROM BELLE OMBRE MAIN TAXI RANK, LOAD, TURN LEFT INTO COWIE STREET, TURN LEFT INTO BOOM STREET, TURN RIGHT INTO SCHUBART STREET, PROCEED STRAIGHT INTO R28, PROCEED AND TURN LEFT INTO N14, TURN LEFT INTO R55, PROCEED AND TURN LEFT INTO OLIVENHOUTBOSCH INFORMAL TAXI RANK, OFFLOAD AND LOAD,

PROCEED BACK TO PRETORIA BELLE OMBRE MAIN TAXI RANK USING SAME ROUTE

RETURN ROUTE: (....TOUT)

FROM OLIVENHOUTBOSCH INFORMAL TAXI RANK, TURN RIGHT INTO R55, TURN LEFT INTO N14, PROCEED AND TURN LEFT INTO N1 SOUTH, OFFRAMP AND TURN LEFT INTO OLD JOHANNESBURG ROAD, TURN LEFT INTO MIDSTREAM ROAD, PROCEED AND MAKE A U-TURN ON MIDSTREAM ROAD, OFFLOAD AND LOAD AT MIDTREAM INFORMAL TAXI RANK, PROCEED AND TURN RIGHT INTO OLD JOHANNESBURG ROAD, TURN RIGHT INTO N1 NORTH, PROCEED AND TURN LEFT INTO N14 WEST, PROCEED AND TURN LEFT INTO R55, TURN RIGHT INTO OLIVENHOUTBOSCH ROAD, LOAD AND OFFLOAD, PROCEED TO OLIVENHOUTBOSCH EXTENSION 1 – 26, MAKE A U-TURN ON OLIVENHOUTBOSCH ROAD, PROCEED AND ENTER OLIVEHOUTBOSCH

INFORMAL TAXI RANK, OFFLOAD.

PROCEED AND RETURN BACK TO PRETORIA USING SAME ROUTE:

7.1.1.8. SOSHANGUVE RIETGAT MAIN TAXI RANK (Origin), RANDBURG MAIN TAXI RANK (Destination) -GPTSHPRSTA2903(10010K1001RB10052709)FROM SOSHANGUVE RIETGAT MAIN TAXI RANK, LOAD, TURN RIGHT INTO BUITEKANT STREET, TURN LEFT INTO COMMISIONER STREET, PROCEED INTO MABOPANE HIGH WAY (R80), TURN LEFT INTO DASPOORT TUNNEL ROAD, TURN LEFT INTO TRANSORANGE ROAD, TURN RIGHT INTO QUAGGA ROAD, PROCEED STRAIGHT INTO JOIN R55, LOAD ONLY, PROCEED STRAIGHT TURN RIGHT INTO R511,DROP OF AND LOAD, PROCEED TO ERASMIA, OFFLOAD AND LOAD, PROCEED TO GEHARDSVILLE, OFFLOAD AND LOAD, PROCEED TO LAEZONIA, DROP OFF AND LOAD, PROCEED AND TURN INTO DIEPSLOOT MAIN TAXI RANK, OFFLOAD ONLY, RETURN AND TURN RIGHT INTO R511, PROCEED AND TURN INTO DIEPSLOOT EXTENTIONS 1, 2, 4, 5, 7, DROP OFF ONLY, PROCEED STRAIGHT TO FOURWAYS CROSSING, DROP OFF ONLY, PROCEED STRAIGHT INTO WILLIAM NICOL, DROP OFF ONLY, TURN RIGHT INTO HENDRIEK VERWOERD STREET, OFFLOAD ONLY, TURN RIGHT INTO BIG BEN MAIN TAXI RANK DROP OFF ONLY, PROCEED AND TURN LEFT INTO JAN SMUTS AVENUE, PROCEED AND TURN RIGHT INTO (HILL TOP TAXI RANK)RANDBURG MAIN TAXI RANK. DROP OFF AND LOAD.

RETURN:

FROM RANDBURG MAIN TAXI RANK, LOAD, TURN LEFT INTO JAN SMUTS AVENUE, TURN RIGHT INTO HENDRIEK VERWOERD STREET, PROCEED AND TURN LEFT INTO BIG BEN MAIN TAXI RANK, LOAD ONLY, PROCEED AND TURN LEFT INTO HENDRIEK VERWOERD STREET, PROCEED AND TURN LEFT INTO, WILLIAM NICOL STREET, PROCEED AND STRAIGHT AND JOIN R511, LOAD AT FOURWAYS CROSSING, TURN LEFT INTO DIEPSLOOT MAIN TAXI RANK, LOAD, PROCEED STRAIGHT INTO R511, PROCEED TO LAEZONIA, DROP OFF AND LOAD, PROCEED TO GEHARDSVILLE, DROP OFF AND LOAD, PROCEED STRAIGHT INTO M26, PROCEED TO ERASMIA, DROP OFF AND LOAD, TURN LEFT INTO R55, DROP OFF ONLY, PROCEED INTO LAUDIUM, DROP OFF ONLY, PROCEED TO ISCOR, DROP OFF ONLY, PROCEED STRAIGHT INTO QUAGGA ROAD, TURN LEFT INTO TRANSORANGE ROAD, PROCEED STRAIGHT INTO DASPOORT TUNNEL ROAD, TURN RIGHT INTO R80 (MABOPANE HIGHWAY), PROCEED STRAIGHT INTO COMMISSIONER STREET, OFFLOAD, TURN RIGHT INTO BUITEKANT STREET, OFFLOAD, TURN LEFT INTO RIETGAT TAXI RANK, OFFLOAD AND LOAD,

7.1.1.9. BELLE OMBRE MAIN TAXI RANK (Origin), KOEDOE KAFFE INFORMAL TAXI RANK (Destination) -GPTSHPRSTA2904(1001R91001RD10052710)FROM BELLE OMBRE MARABASTAD MAIN TAXI RANK, LOAD TURN LEFT INTO COWIE STREET,PROCEED STRAIGHT INTO CHURCH STREET TURN RIGHTN INTO CHURCH STREET,TURN LEFT INTO QUAGGA ROAD, PROCEED STRAIGHT INTO JOIN R55, LOAD ONLY, PROCEED STRAIGHT TURN RIGHT INTO R511,DROP OF AND LOAD, PROCEED TO ERASMIA, OFFLOAD AND LOAD, PROCEED TO GEHARDSVILLE, OFFLOAD AND LOAD, PROCEED TO LAEZONIA, DROP OFF AND LOAD, TURN RIGHT INTO R114, PROCEED AND OFFLOAD ONLY, PROCEED AND TURN LEFT INTO BEYERS NAUDE ROAD, PROCEED AND TURN LEFT INTO KOEDOE KAFFE (HONEYDEW)INFORMAL TAXI RANK, OFFLOAD AND LOAD,

RETURN BACK USING SAME ROUTE:

7.1.1.1 PRETORIA BELLE OMBRE MAIN TAXI RANK (Origin), RANDBURG MAIN TAXI RANK (Destination) -GPTSHPRSTA2901(1001N41001NU10052704)FROM PRETORIA BELLE OMBRE MAINTAXI RANK ,LOAD TURN LEFT INTO COWIE STREET,PROCEED STRAIGHT INTO CHURCH STREET TURN RIGHT INTO CHURCH STREET,TURN LEFT INTO QUAGGA ROAD, PROCEED STRAIGHT INTO JOIN R55, LOAD ONLY, PROCEED STRAIGHT TURN RIGHT INTO R511,DROP OF AND LOAD, PROCEED TO ERASMIA, OFFLOAD AND LOAD, PROCEED TO GEHARDSVILLE, OFFLOAD AND LOAD, PROCEED TO LAEZONIA, DROP OFF AND LOAD, PROCEED AND TURN INTO DIEPSLOOT MAIN TAXI RANK, OFFLOAD ONLY, PROCEED STRAIGHT TO R511, PROCEED TO DIEPSLLOT EXTENTIONS 1, 2, 4, 5, 7, DROP OFF ONLY, PROCEED STRAIGHT TO FOURWAYS CROSSING, DROP OFF ONLY, PROCEED STRAIGHT INTO WILLIAM NICOL, DROP OFF ONLY, TURN RIGHT INTO HENDRIEK VERWOERD STREET, OFFLOAD ONLY, TURN RIGHT INTO BIG BEN MAIN TAXI RANK DROP OFF ONLY, PROCEED AND TURN LEFT INTO JAN SMUTS AVENUE, PROCEED AND TURN RIGHT INTO (HILL TOP TAXI RANK)RANDBURG MAIN TAXI RANK . DROP OFF AND LOAD.

RETURN:

FROM RANDBURG MAIN TAXI RANK , LOAD, TURN LEFT INTO JAN SMUTS AVENUE, TURN RIGHT INTO HENDRIEK VERWOERD STREET, PROCEED AND TURN LEFT INTO BIG BEN MAIN TAXI RANK, LOAD ONLY, PROCEED AND TURN LEFT INTO HENDRIEK VERWOERD STREET, PROCEED AND TURN LEFT INTO, WILLIAM NICOL STREET, PROCEED AND STRAIGHT AND JOIN R511, LOAD AT FOURWAYS CROSSING, TURN LEFT INTO DIEPSLOOT MAIN TAXI RANK, LOAD, PROCEED STRAIGHT INTO R511, PROCEED TO LAEZONIA, DROP OFF AND LOAD, PROCEED TO GEHARDSVILLE, DROP OFF AND LOAD, PROCEED STRAIGHT INTO M26, PROCEED TO ERASMIA, DROP OFF AND LOAD, TURN LEFT INTO R55, DROP OFF ONLY, PROCEED INTO LAUDIUM, DROP OFF ONLY, PROCEED TO ISCOR, DROP OFF ONLY, PROCEED STRAIGHT INTO, QUAGGA ROAD, TURN RIGHT INTO CHURCH STREET, DROP OFF ONLY, PROCEED AND TURN LEFT INTO POTGITER STREET, DROP OFF

ONLY, TURN RIGHT INTO VERMEULEN, DROP OFF ONLY, TURN LEFT INTO DUTOIT STREET, DROP OFF, PROCEED STRAIGHT BLOED STREET, PROCEED TO BLOED STREET MAIN TAXI RANK, OFFLOAD AND LOAD, PROCEED AND TURN RIGHT INTO POTGITER STREET, OFFLOAD, PROCEED AND ENTER INTO BELLE OMBRE MAIN TAXI RANK, OFFLOAD AND LOAD.

7.1.1.1 BELLE OMBRE MAIN TAXI RANK (Origin), RANDBURG MAIN TAXI RANK (Destination) -

GPTSHPRSTA2901A1(1001R91001RB10052706)ALTERNATIVE:A1 FROM PRETORIA BELLE OMBRE MAIN TAXI RANK, LOAD, TURN LEFT INTO COWIE STREET, PROCEED AND TURN RIGHT INTO CHURCH STREET, TURN LEFT INTO QUAGGA ROAD, PROCEED STRAIGHT INTO R55, LOAD AT ISCOR, PROCEED TO LAUDIUM, LOAD, PROCEED AND TURN RIGHT INTO SUNDERLAND RIDGE ELIMAN STREET INFORMAL TAXI RANK, DROP AND LOAD, PROCEED WITH R55, TURN RIGHT INTO MIMOSA ROAD, PROCEED INTO MOOI PLAS INFORMAL SETTLEMENT, DROP OFF AND LOAD, MAKE A U-TURN ON MIMOSSA ROAD, PROCEED AND TURN RIGHT INTO R55, PROCEED TO HEUWELOORD, DROP OFF AND LOAD, PROCEED INTO BLUEHILLS INFORMAL TAXI RANK, DROP ONLY, PROCEED AND TURN RIGHT INTO MINOSTA OFF ONLY, PROCEED LEEUKOP CORRECTIONAL SERVICES, DROP ONLY, PROCEED STRAIGHT INTO HENDRIEK VERWOERD DRIVE, TURN RIGHT BIG BEN MAIN TAXI RANK, DROP OFF, PROCEED STRAIGHT INTO HENDRIEK VERWOERD DRIVE, TURN RIGHT INTO JOIN JAN SMUTS AVENUE, PROCEED AND TURN RIGHT INTO RANDBURG MALL MAIN TAXI RANK, DROP OFF AND LOAD,

RETURN ROUTE:

FROM RANDBURG MAIN TAXI RANK , LOAD, TURN LEFT INTO JAN SMUTS AVENUE, TURN RIGHT INTO HENDRIEK VERWOERD STREET, PROCEED AND TURN LEFT INTO BIG BEN MAIN TAXI RANK, LOAD ONLY, PROCEED AND TURN LEFT INTO HENDRIEK VERWOERD STREET, PROCEED AND TURN LEFT INTO, WILLIAM NICOL STREET, PROCEED AND STRAIGHT AND JOIN R511, LOAD AT FOURWAYS CROSSING, TURN LEFT INTO DIEPSLOOT MAIN TAXI RANK, LOAD, PROCEED STRAIGHT INTO R511, PROCEED TO LAEZONIA, DROP OFF AND LOAD, PROCEED TO GEHARDSVILLE, DROP OFF AND LOAD, PROCEED STRAIGHT INTO M26, PROCEED TO ERASMIA, DROP OFF AND LOAD, TURN LEFT INTO R55, DROP OFF ONLY, PROCEED INTO LAUDIUM, DROP OFF ONLY, PROCEED TO ISCOR, DROP OFF ONLY, PROCEED STRAIGHT INTO, QUAGGA ROAD, TURN RIGHT INTO CHURCH STREET, DROP OFF ONLY, PROCEED AND TURN LEFT INTO POTGITER STREET, DROP OFF ONLY, TURN RIGHT INTO VERMEULEN, DROP OFF ONLY, TURN LEFT INTO DUTOIT STREET, DROP OFF, PROCEED STRAIGHT BLOED STREET, PROCEED TO BLOED STREET MAIN TAXI RANK, OFFLOAD AND LOAD, PROCEED AND TURN RIGHT INTO POTGITER STREET, OFFLOAD, PROCEED AND ENTER INTO BELLE OMBRE MAIN TAXI RANK, OFFLOAD AND LOAD.

1) AOGPGP012121	7 2) JACOB ITUMELENG NTSOOE	3) 214 BLOCK TT, SOSHANGUVE, TSHWANE, 0152
7	9208235500089	SIMUNYE TAXI ASSOCIATION
 4) not available 6) 	New OL	5) 1 x 15 (Seating) Gazette Number: GPGTSHW827 (07 Apr 2017)

7.1.) Proposed List of Routes

7.1.1.) Minibus taxi-type service

7.1.1.1. BELLE OMBRE MAIN TAXI RANK (Origin), Burgersfort Taxi Rank (Destination) -

GPTSH(SITA)3401(1001R95000ZA10120851)FROM BELLE OMBRE RANK LOAD, TURN RIGHT INTO SHUBART STREET, TURN LEFT INTO SCHOEMAN STREET AND JOIN N4, PROCEED STRAIGHTAND OFF RAMP IN MIDDLEBURG R35, TURN RIGHT INTO ROSENEKAL OFF LOAD, PROCEED STRAIGHT ON R555, TO STEEL POORT OFF LOAD, TURN RIGHT INTO R37, PROCEED STRAIGHT AND TURN LEFT INTO BURGERSFORT TAXI RANK DROP OFF AND LOAD AND RETURN BACK SAME ROUTE STRAIGHT INTO PRETORUIS STREET TURN LEFT INTO MANDELA STREET AND TURN RIGHT INTO SKINNER STREET, AND TURN RIGHT INTO ANDRIES STREET, TURN RIGHT INTO SCHEIDING STREET, AND TURN RIGHT INTO BOSMAN STREET, OFF LOAD AND TURN LEFT INTO PRETORIUS STREET, TURN RIGHT INTO POTGIETER STREET AND PROCEED STREAGHT INTO POTGIETER STREET AND PROCEED STRAIGHT INTO BELLE OMBRE TAXI RANK

7.1.1.2. BELLE OMBRE MAIN TAXI RANK (Origin), Giyani Taxi Rank (Destination) -

GPTSH(SITA)3402(1001R95001EP10120852)FROM GIYANE TAXI RANK LOAD, TURN RIGHT INTO SHIRBART STREET, TURN LEFT INTO SCHOEMAN STREET, JOIN N1 NORTH, PROCEED STRAIGHT INTO BAKWENA PLAZA TOLL GATE, PROCEED STRAIGHT INTO CAROUSEL PLAZA, TURN LEFT INTO R101 IN VAN RENSBURG, PROCEED STRAIGHT INTO PHIPHIRUST, PROCEED ON N1 THROUGH PIETERSBURG, OFF RAMP INTO GROBLERS STREET TURN LEFT INTO MARKET STEET, JOIN N1 STREET TO MATOKS, OFF LOAD AT MASUBELELE TAXI RANK PROCEED STRAIGHT INTO RAMOKGOPA ROAD, OFF RAMP INTO MOEKETSI ROAD, JOIN R81, PROCEED STRAIGHT INTO GIYANE SHELL GARAGE AND PROCEED STRAIGHT INTO GIYANE TAXI RANK OFF LOAD AND LOAD AND RETURN BACK SAME ROUTE UNTIL N1, JOIN N2 NORTH PRETORIA STREET AND TURN LEFT INTO NELSON MANDELA DRIVE, TURN RIGHT INTO SKINNER STREET, TURN LEFT INTO ANDRIES STREET, TURN RIGHT INTO SCHEIDING STREET, TURN RIGH INTO BOSMAN STREET OFF LOAD,

TURN LEFT INTO PRETIORIUS STREET, TURN RIGHT INTO POTGIETER STREET, OFF LOAD AT BELLE OMBRE TAXI RANK.

- 7.1.1.3. PRETORIA BLOED STREET MAIN TAXI RANK (Origin), Marapyane (Dr J S Moroka Rural) (Destination) -GPTSH(SITA)3403(10010L8201M610120853)FROM PRETORIA BLOED WEST TAXI RANK LOAD, TURN LEFT INTO VAN DER WALT AND TURN RIGHT INTO BOOM STREET, TURN LEFT INTO DR SALVAGE, PROCEED STRAIGHT INTO SOUTPAN ROAD, TURN LEFT INTO C.R. SWART AVENUE, TURN RIGHT INTO STORMVOEL, TURN LEFT INTO N1 NORTH, OFF RAMP INTO PIENAARS RIVER TURN RIGHT INTO RUST DER VENTER, TURN LEFT INTO PANKOP VILLAGE, OFF LOAD, PROCEED STRAIGHT UNTIL PHAKE VILLAGE, OFF LOAD PROCEED STRAIGHT UNTIL MAMEHLAKE VILLAGE, OFF LOAD PROCEED STRAIGHT UNTIL NOKANENG VILLAGE OFF LOAD, PROCEED UNTIL SIABE VILLAGE OFF LOAD PROCEED STRAIGHT AND TURN RIGHT INTO MARAPIYANE TAXI RANK, OFF LOAD AND LAOD AND RETURN BACK THE SAME ROUT UNTIL PRINSLOO STREET. TURN RIGHT INTO BLOED STREET TURN RIGHT INTO RIET STREET, TURN RIGHTI INTO WALKER STREET TURN INTO SCHEIDING STREET AND PROCEED STRAIGHT INTO BOSMAN STREET OFF LOAD AND TURN LEFT INTO BLOED STREET PROCEED STRAIGHT AND TURN RIGHT INTO JERUSALEM STREET OFF LOAD AND TURN RIGHT INTO BOOM STRRET TURN LEFT INTO POTGIETER STREET, PROCEED INTO BELL OMBRE STREET OFF LOAD AND RETURN TO BOOM STREET TURN RIGHT INTO BLOED WEST TAXI RANK.
- 7.1.1.4. HAMMANSKRAAL/KOPANONG MAIN TAXI RANK (Origin), Marapyane (Dr J S Moroka Rural) (Destination) -GPTSH(SITA)3304(1001Q08201M610195969)FROM HAMMANSKRAAL TAXI RANK TURN LEFT INTO MAMAKARA ROAD. TURN LEFT INTO RUSTE IWTER ROAD, TURN RIGHT INTO PANKOP ROAD, OFFLOAD AND PROCEED AND OFFLOAD IN PHAKE, PROCEED TO MAMETHLAKE AND OFFLOAD, PROCEED TO NOKENG AND OFFLOAD, TURN LEFT TOWARDS GA-SEABE AND OFFLOAD, TURN RIGHT TOWARDS GREENSIDE OFFLOAD AND PROCEED TO MARAPYANE, TURN RIGHT INTO MARAPYANE TAXI RANK OOFLOAD AND LOAD. RETURN THE SAME WAY BACK TO HAMMANSKRAAL TAXI RANK.
- 7.1.1.5. BELLE OMBRE MAIN TAXI RANK (Origin), Giyani Taxi Rank (Destination) -GPTSH(SITA)3305(1001R95001EP10195971)FROM BELLE OMBRE TAXI RANK LOAD, TURN RIGHT INTO SCHUBART STREET, TURN LEFT INTO SCHOEMAN STREET, PROCEED STRAIGHT AND JOIN N1 NORTH, PROCEED STRAIGHT INTO BAKWENA PLAZA TOLL GATE, PROCEED STAIGHT INTO CAROUSEL PLAZA, TURNLEFT INMTO R101, IN VAN RENSBURG, PROCEED STRAIGHT INTO PHIPHIRUST, PROCEED STRAIGHT ON N1 THROUGH PIETERSBURG, OFF RAMP INTO GROBLERS STREET, TURTNNLEFT INTO MARKET STREET, PROCEED STAIGHT AND JOIN N1, TO MATOKS DROP OFF, AT MASUBELELE TAXI RANK, PROCEED STRAIGHT WITH RAMPOKGOPA ROAD.OFF RAMP INTO MOEKETSI ROAD PROCEED STRAIGHT AND JOIN R81, PROCEED STRAIGHT INTO GIYANE SHELL GARAGE DROP OFF, PROCEED STRAIGHT INTO GIYANE TAXI RANK DROP OFF AND LOAD. RETURN ROUTE: RETURN BACK SAME ROUTE UNTIL N1, PROCEED STRAIGHT AND JOIN N1, PROCEED STRAIGHT AND JOIN TO BELLE NM2 NORTH, NORTH PRETORIA STREET, TURN LEFT INTYO NELSON MANDELA DRIVE, TURN RIGHT INTO SKINNERT STREET, TURN LEFT INTO ANDRIES STREET, TURN RIGHT INTO SCHEIDING STREET, TURN RIGHT INTO BOSMAN STREET, DROP OFF, AT BELLE OMBRE TAXI RANK.
- 7.1.1.6. BELLE OMBRE MAIN TAXI RANK (Origin), Hoedspruit (Drakensberg Rural) (Destination) -GPTSH(SITA)3302(1001R95209C510195973)FROM BELLE OMBRE TAXI RANK LOAD,TURN LEFT INTO BOOM STREET, PROCEED AND JOIN EDMOND STREET, TURN RIGHT INTO MANDELA DRIVE, TURN LEFT INTO SCHOEMAN STREET AD JOIN N14 HIGH WAY TOWARDS WITBANK AND TURN LEFT INTO BELLFAST AND RIHGT INTO DULLSTROOM ROAD AND PROCEED LYDENBURG, PROCEED TO OHRIGSTAD, PROCEED AND PASS THROUGH JG STRYDOM TUNNEL AND LEFT INTO TZANEEN ROAD, TURN LEFT INTO THE OAKS TAXI RANK FOOLOAD AND LOAD, RETURN THE SAME ROUTE UNTIL N4 AND JOIN PRETORIA STREET, TURN LEFT INTO PRISLOO STREET, TURN RIHGT NITO READ STREET, TURN RIGHT INTO WALKER STREET STREET THEN PROCEED INTO AND RIGHT INTO SCHEDING STREET, PROCEED INTO BOSMAN STREET, OFFLOAD AND TURN LEFT INTOBLOED STREET AND RIGHT INTO JERUSALEM STREET, OFFLOAD AND TURN RIGHT INTO BOOM STREET, TURN LEFT INTO POTGIETER STREET AND STRAIGHT INTO BELLE OMBRE TAXI RANK OFFLOAD AND LOAD.
- 7.1.1.7. HAMMANSKRAAL/KOPANONG MAIN TAXI RANK (Origin), Marapyane (Dr J S Moroka Rural) (Destination) -GPTSH(SITA)3304A(1001Q08201M610196053)FROM HAMMANSKRAAL TAXI RANK TURN LEFT INTO MAMAKARA ROAD. TURN RIGHT INTO R101, PROCEED STRAIGHT AND JOIN PIENAARS, TURN RIGHT INTO RUST DE WINTER ROAD, TURN LEFT INTO PANKOP ROAD, PROCEED STRAIGHT OFF LOADING AND LOAD ALL THE WAY UNTIL MARAPYANE TAXI RANK OFF-LOAD AND LOAD AND BACK THE SAME ROUTE.
- 7.1.1.8. BLOED STREET TAXI RANK (Origin), NATALSPRUIT HOSPITAL TAXI RANK (Destination) -GTSH(SITA)3306(10010510024510197754)FROM BLOED MALL TAXI RANK TURN RIGHT INTO BLOED STR, AND TURN LEFT INTO THABO SEHUME (ANDRIES) STR. PROCEED INTO NELSON MANDELA DRIVE, JOIN M3, JOIN N14 AT THE TRAFFIC LIGHTS TURN RIGHT, IMMEDIATELY TURN LEFT INTO N14. PROCEED INTO N1(JHB) PROCEED ALONG N1 (JHB) INTO N3, TURN LEFT INTO OLD HEIDELBURG RD, AND TURN RIGHT INTO BLACK REEF RD. TURN RIGHT, PROCEED WITH BLACK REEF RD. JOIN KGOTSO STR, PROCEED INTO NATALSPRUIT TAXI RANK DROP –OFF AND LOAD. RETURN THE SAME ROUTE.

ALTERNATIVE ROUTE: FROM BLOED MALL TAXI RANK TURN RIGHT INTO BLOED STR, AND LEFT INTO THABO SEHUME (ANDRIES) STR. PROCEED INTO NELSON MANDELA DRIVE, JOIN R21. PROCEED AND JOIN R24 (JHB) JOIN N3. TURN LEFT INTO OLD HEIDELBURG RD, AND TURN RIGHT INTO BLACK REEF RD, TURN RIGHT . PROCEED WITH BLACK REEF RD. JOIN KGOTSO STR, PROCEED INTO NATALSPRUIT TAXI RANK DROP-OFF AND LOAD.

7.1.1.9. BLOED STREET TAXI RANK (Origin), Esangweni (Esangweni) (Destination) -

GTSH(SITA)3307(1001051000)B10197755)FROM BLOED MALL TAXI RANK TURN RIGHT INTO BLOED STR, AND TURN LEFT INTO SCHUBART STR. PROCEED TO CORRECTIONAL SERVICES. PROCEED WITH BEN SCHOEMAN HIGHWAY. JOIN N14, PROCEED INTO N1(JHB) OFF –RAMP INTO ALLAN ROAD. PROCEED INTO MODDERFONTEIN RD. PROCEED AND TURN LEFT INTO E.T MDAKA AVENUE, TURN LEFT INTO MADUNA DRIVE. TURN LEFT INTO NYATHI STR. TURN LEFT INTO ANDREW MAPHETO DRIVE. TURN RIGHT INTO BENDI STR. TURN LEFT INTO THITENG / ESANGWENI TAXI RANK. DROP-OFF AND LOAD.RETURN THE SAME ROUTE.

FROM BLOED TAXI RANK TURN RIGHT INTO BLOED STR, TURN LEFT INTO ANDRIES STR. PROCEED AND TURN RIGHT INTO NELSON MANDELA DRIVE. PROCEED INTO M18 (CENTURION). TURN RIGHT INTO EUFEES RD (M7) IMMEDIATELY TURN LEFT INTO M14. PROCEED INTO N1 (JHB) OFF-RAMP INTO ERASMUS (OLD JHB RD). PROCEED AND TURN RIGHT INTO BRAKFONTEIN RD. (R562). PROCEED AND TURN RIGHT INTO MODDERFONTEIN RD. PROCEED AND TURN LEFT INTO E.T MDAKA AVENUE. TURN LEFT INTO MADUNA DRIVE . TURN LEFT INTO NYATHI STR. TURN LEFT INTO ANDREW MAPHETO DRIVE . TURN RIGHT INTO BENDI STR. TURN LEFT INTO THITENG / ESANGWENI TAXI RANK DROP –OFF AND LOAD.

ALTERNATIVE ROUTE: FROM BLOED MALL TAXI RANK TURN RIGHT INTO BLOED STR, TURN LEFT INTO THABO SEHUME (ANDRIES) STR. PROCEED TO M18 (OLIFANTSFONTEIN RD) TURN RIGHT INTO R562 (MIDRAND). PROCEED AND TURN LEFT INTO INDUSTRIAL RD. PROCEED INTO RTJ NAMANE DR. PROCEED AND RIGHT INTO ANDREW MAPHETO DR. PROCEED AND TURN LEFT INTO BENJAMIN STR. PROCEED AND TURN LEFT INTO THITENG TAXI RANK DROP-OFF AND LOAD.

1) AOGPGP0121218 2) D T MAHLANGU 6911285272086 0		3 2) D T MAHLANGU 6911285272086	 22 CHABANGU STREET, ATTERDGEVILLE, TSHWANE, 0008 Atteridgeville Saulsville Taxi Owners Association
	 4) not available 6) 	New OL	5) 1 x 15 (Seating) Gazette Number: GPGTSHW827 (07 Apr 2017)
	0)		Gazette Number. Gr GrGrW027 (Gr Api 2017)

7.1.) Proposed List of Routes

7.1.1.) Minibus taxi-type service

7.1.1.1. ATTERIDGEVILLE MPHALANE MAIN TAXI RANK (Origin), LAUDIUM MAIN TAXI RANK (Destination) -GPTSHASTOA0203(1000JT1001QF00052576)FROM MPHALANE MAIN TAXI RANK,LOAD,TURN RIGHT INTO MAUNDE STREET,PROCEED STRAIGHT INTO ISCOR TAXI RANK DROP ONLY,ALONG THE ROUTE OF DROP OFF AND LOAD,TURN LEFT INTO KWAGA ROAD,TURN RIGHT INTO TRANSORANGE STREET,DROP OFF AND LOAD,TURN LEFT INTO KWAGA ROAD,TURN RIGHT INTO JEWEL STREET,TURN RIGHT INTO TANGERINE STREET,PROCEED STRAIGHT TO 9TH STREET,ENTER LAUDIUM MAIN TAXI RANK.

RETURN:

FROM LAUDIUM MAIN TAXI RANK,LOAD,TURN LEFT INTO JEWEL STREET,PROCEED AND TURN LEFT INTO KWAGA ROAD,TURN LEFT INTO ISCOR TAXI RANK DROP OFF AND LOAD,TURN RIGHT INTO MAUNDE STREET,DROP OFF ONLY,PROCEED AND DROP OFF INTO BRAZAVILLE,EXTENTION 6,DROP OFF ONLY,EXTERNTION 17, PHOMOLONG DROP OFF ONLY,JOIN MAUNDE STREET, ENTER MPHALANE MAIN TAXI RANK.

7.1.1.2. MPHALANE MAIN TAXI RANK (Origin), ISCOR MAIN TAXI RANK (Destination) -GPTSHASTOA0204(1000K01000K900052581)FROM MPHALANE MAIN TAXI RANK,TURN RIGHT INTO MAUNDE STREET,PROCEED STRAIGHT TURN LEFT INTO SEKHU STREET,TURN RIGHT INTO MORWE STREET,TURN LEFT INTO TLOU STREET,TURN RIGHT INTO R104,TURN LEFT INTO CITRON STREET,TURN LEFT INTO MAKHOSONKE STREET,TURN LEFT INTO RUTH FIRST,JOIN CITRON STREET,TURN LEFT INTO TLOU STREET,TURN RIGHT INTO MORWE STREET,TURN LEFT INTO SEKHU STREET,TURN LEFT INTO MAUNDE STREET,PROCEED STRAIGHT INTO ISCOR MAIN TAXI RANK, RETURN SAME ROUTE

7.1.1.3. ATTERIDGEVILLE MPHALANE MAIN TAXI RANK (Origin), SAUSVILLE STATION MAIN TAXI RANK (Destination) -

GPTSHASTOA0205(1000JT1000K100052583)FROM ATTRIDGEVILLE MAIN TAXI RANK,LOAD,TURN LEFT INTO MAUNDE STREET,TURN RIGHT INTO MASUPA STREET,PROCEED STRAIGHT,PASS SAULSVILLE STATION,DROP OFF AND LOAD,TURN RIGHT INTO SEKHU STREET,DROP OFF AND LOAD,TURN RIGHT INTO MAUNDE STREET,ENTRE MPHALANE MAIN TAXI RANK.RETURN BACK USING THE SAME ROUTE

- 7.1.1.4. ATTERIDGEVILLE MPHALANE MAIN TAXI RANK (Origin), SAUSVILLE STATION MAIN TAXI RANK (Destination) -GPSHASTOA0205A1(1000JS1000K100052586)ALTERNATIVE:A1 FROM MPHALANE MAIN TAXI RANK ,LOAD,TURN LEFT INTO MAUNDE STREET,PROCEED STRAIGHT INTO PHOMOLONG SECTION,DROP OFF AND LOAD ,BRAZAVILLE, DROP OFF AND LOAD MABUNDA SECTION,DROP OFF AND LOAD,EXTENTION 17,DROP OFF AND LOAD,SUPERMAKET DROP OFF AND LOAD,TURN LEFT INTO MOJAJI STREET,TURN LEFT INTO TLHAKOLE STREET,TURN RIGHT INTO CHAUKE STREET, PROCEED TURN LEFT INTO MASUPA STREET,PROCEED STRAIGHT INTO SAUSVILLE STATION.RETUN BACK SAME ROUTE. BACK TO MPHALANE MAIN TAXI RANK.
- 7.1.1.5. MPHALANE MAIN TAXI RANK (Origin), BLOED STREET RETAIL PARK MAIN TAXI RANK (Destination) -GPTSHASTOA0201(1000K01001Q500052573)FROM MPHALANE MAIN TAXI RANK,LOAD,TURN INTO RIGHT INTO MAUNDE STREET,TURN LEFT INTO HLAHLA STREET,TURN RIGHT INTO MAREKA STREET,JOIN SEISO STREET,TURN RIGHT INTO R104, PROCEED ,DROP OFF AND LOAD,TURN LEFT INTO BOOM STREET,TURN LEFT INTO ANDRIES STREET,TURN RIGHT INTO VERMEULIN STREET,TURN LEFT INTO DU-TOIT STREET, ENTER BLOED STREET RETAIL PARK MAIN TAXI RANK.

RETURN:

FROM PRETORIA RETAIL PARK MAIN TAXI RANK,LOAD,TURN LEFT INTO BLOED STREET,TURN LEFT INTO DF MALAN ROAD,TURN RIGHT INTO R104, DROP OFF AND LOAD,PROCEED STRAIGHT,TURN LEFT INTO SEISO STREET,JOIN MAREKA STREET,TURN LEFT INTO HLAHLA STREET, TURN RIGHT MAUNDE STREET,DROP OFF AND LOAD ,PROCEED INTO EXTENTION 6,7,17 DROP OFF ONLY,RETURN BACK TO MPHALANE MAIN TAXI RANK.

7.1.1.6. MPHALANE MAIN TAXI RANK (Origin), BLOED STREET RETAIL PARK MAIN TAXI RANK (Destination) -GPTSHASTOA0201A1(1000K01001Q500052574)ALTERNATIVE:A1 FROM MPHALANE MAIN TAXI RANK,LOAD,TURN RIGHT INTO R104,TURN LEFT INTO PAND ROAD,DROP OFF AND LOAD,PROCEED TO LUITUS TURN RIGHT INTO ARCADIAN,OFFRAMP INTO N4 TO KWAGAA PLAZA,JOIN VOM HAGEN STREET,TURN RIGHT DF MALN ,TURN LEFT INTO STRUBEN STREET,TURN RIGHT INTO SHURBAT STREET,TURN LEFT INTO VERMEULIN STREET,TURN LEFT INTO DU-TOIT STREET,ENTER BLOED STREET RETAIL PARK MAIN TAXI RANK.

RETURN:

FROM PRETORIA RETAIL PARK MAIN TAXI RANK,LOAD,TURN LEFT INTO BLOED STREET,TURN LEFT INTO DF MALAN ROAD,TURN LEFT INTO VOM-HAGEN STREET,JOIN N4,OFF-RAMP JOIN ARCADIAN STREET,PROCEED TURN LEFT INTO LAUTUS STREET,PASS LUITUS SECTION JOIN R104,DROP OFF,TURN LEFT INTO MASUPA STREET,ENTRE MPHALANE MAIN TAXI RANK.

7.1.1.7. MPHALANE MAIN TAXI RANK (Origin), VANDERWALT STREET TAXI RANK (Destination) -GPTSHASTOA0202(1000K01000LC00052575)FROM MPHALANE MAIN TAXI RANK,LOAD,TURN RIGHT INTO MAUNDE STREET,TURN LEFT INTO KWAGGA ROAD,TURN RIGHT INTO SOUTER STREET,DROP OFF AND LOAD,JOIN SCHUMAN STREET,DROP OFF ONLY,PROCEED ,TURN LEFT INTO DU-TOIT STREET,DROP OFF,TURN LEFT INTO PRETORIUS STREET,TURN RIGHT INTO WANDER-WALT STREET, WANDER WALT TAXI RANK.

RETURN:

FROM WANDER- WALT MAIN TAXI RANK,LOAD,TURN LEFT INTO PROES STREET,TURN LEFT INTO SCHURBAT STREET,TURN RIGHT INTO SKINNNER STREET, JOIN MICHEL STREET,DROP OFF AND LOAD,TURN LEFT INTO KWAGGA ROAD,DROP OFF AND LOAD,TURN RIHGT INTO MAUNDE STREET,ENTER MPHALANE MAIN TAXI RANK.

ALTERNATIVE RETURN:

FROM WANDER- WALT MAIN TAXI RANK,LOAD,TURN LEFT INTO PROES STREET,RIGHT INTO DF MALAN ROAD TURN LEFT INTO VOM-HAGEN STREET,JOIN N4 PROCEED INTO KWAGGA PLAZAAR,OFF-RAMP AND JOIN ACADIAN STREET,PROCEED INTO KALAFONG HOSPITAL ,DROP OFF ONLY,TURN RIGHT INTO MORWE STREET,TURN LEFT INTO KOMANE STREET,TURN RIGHT INTO RAMUSHU STREET,DROP OFF ONLY,TURN LEFT INTO SEKHU STREET,TURN RIGHT INTO RAMOKGOPA STREET,ENTER MPHALANE MAIN TAXI RANK.

7.1.1.8. MPHALANE MAIN TAXI RANK (Origin), EXTENSION 6,7&17;RAZAVILLE;PHOMOLONG (Destination) -GPTSHASTOA0209(1000K01000GX00052593)FROM MPHALANE MAIN TAXI RANK,TURN LEFT INTO MAUNDE STREET,PROCEED,PASS PHOMOLONG SECTION,DROP OFF AND LOAD,BRAZAVILLE,SUPERMARKET DROP OFF AND LOAD,TURN LEFT INTO MASUPA STREET,TURN RIGHT INTO RAMOKGOPA STREET DROP OFF AND LOAD,TURN LEFT INTO KOMANE STREET,TURN RIGHT INTO MORWE STREET,RETURN BACK SAME ROUTE TO MPHALANE MAIN TAXI RANK. 7.1.1.9. MPHALANE MAIN TAXI RANK (Origin), PRETORIA RETAIL PARK MAIN TAXI RANK (Destination) -GPTSHASTOA0210(1000K01001MX00052594)FROM MPHALANE MAIN TAXI RANK,TURN LEFT INTO MASUPA STREET,TURN RIGHT INTO CHURCH STREET (R104),TURN LEFT INTO DF MALAN ROAD,TURN RIGHT INTO BOOM STREET,TURN LEFT INTO MARABASTARD MAIN TAXI RANK,DROP OFF ONLY,TURN RIGHT INTO ANDRIES STREET,TURN LEFT INTO VERMEULIN STREET,TURN LEFT INTO VANDER-WALT MAIN TAXI RANK.

RETURN:

FROM WANDER- WALT MAIN TAXI RANK,LOAD,TURN LEFT INTO PROED STREET,RIGHT INTO DF MALAN ROAD,OFF-RAMP INTO T.U.T,TURN LEFT INTO VAN-DEMBERG STREET,TURN RIGHT INTO STAATSARTILLERIE STREET,TURN LEFT INTO DUPLESSI STREET,TURN LEFT INTO ALBERTINO STREET,TURN RIGHT INTO MOKEL STREET,TURN LEFT INTO SECHARACHANG STREET,TURN RIGHT INTO N4,OFFRAMP INTO ARCADIAN STREET,TURN LEFT INTO LAUTUS STREET,PROCEED TO LAUTUAS EXTENTION,TURN RIGHT JOIN R104,TURN LEFT INTO MASUPA STREET,TURN RIGHT INTO MAUNDE STREET,JOIN R511,TURN LEFT INTO R512,TURN LEFT INTO R104, PROCEED INTO BROEDERSTROOM TAXI RANK,DROP OFF AND LOAD,PROCEED AND TURN RIGHT INTO MPHALANE MAIN TAXI RANK.

7.1.1.1 MPHALANE MAIN TAXI RANK (Origin), LAUDIUM MAIN TAXI RANK (Destination) -GPTSHASTOA0207(1000K01001QF00052590)FROM MPHALANE MAIN TAXI RANK,LOAD,TURN INTO RIGHT INTO MAUNDE STREET,DROP OFF AND LOAD,TURN RIGHT INTO KWAGA ROAD,TURN RIGHT INTO SCHURINEBERG STREET,ENTRE LADIUM MAIN TAXI RANK

RETURN:

FROM LAUDIUM MAIN TAXI RANK,LOAD,TURN RIGHT INTO SCHURINEBERG STREET,TURN LEFT INTO KWAGA ROAD,TURN LEFT INTO MAUNDE STREET,DROP OFF AND LOAD,PROCEED INTO EXTENTION 6,7,17,DROP OFF AND LOAD,RETURN BACK TO MPHALANE MAIN TAXI RANK.

- 7.1.1.1 MPHALANE MAIN TAXI RANK (Origin), ATTERIDGEVILLE STATION TAXI RANK (Destination) -GPTSHASTOA0208(1000K01000JT00052592)FROM MPHALANE MAIN TAXI RANK,TURN RIGHT INTO MAUNDE STREET,TURN RIGHT INTO HLAHLA STREER,PROCEED STRAIGHT TURN LEFT INTO LETSWALO STREET,TURN LEFT INTO MADIBA STREET,DROP OFF AND LOAD,TURN RIGHT INTO MAGOMBANE STREET,TURN LEFT INTO MAUNDE STREET,TURN RIGHT INTO HLAHLA STREET,PROCEED STRIAGHT INTO MORWE STREET,TURN RIGHT ENTER ATTRIDGEVILLE STATION,DROP OFF AND LOAD,RETURN BACK SAME ROUTE BACK TO MPHALANE MAIN TAXI RANK.
- 7.1.1.1 MPHALANE MAIN TAXI RANK (Origin), KALAFONG HOSPITAL TAXI RANK (Destination) -GPTSHASTOA0206(1000K01000K300052588)FROM MPHALANE MAIN TAXI RANK, ,TURN LEFT INTO MAUNDE STREET,TURN LEFT INTO KHOZA STREET,DROP OFF AND LOAD,PROCEED STRAIGHT TO TECHNICAL,DROP OFF AND LOAD,TURN RIGHT INTO KALAFONG MAIN TAXI RANK,RETURN BACK SAME ROUTE TO MPHALANE MAIN TAXI RANK
- 7.1.1.1 MPHALANE MAIN TAXI RANK (Origin), KALAFONG HOSPITAL TAXI RANK (Destination) -GPTSHASTOA0206A1(1000K01000K300052589)ALTERNATIVE A1: FROM MPHALANE MAIN TAXI RANK,LOAD,TURN RIGHT INTO MAUNDE STREET,DROP OFF AND LOAD,TURN LEFT INTO HLAHLA STREET,TURN RIGHT INTO MAREKA STREET,JOIN SEEISO STREET,DFROP OFF AND LOAD,TURN RIGHT INTO KALAFONG HOSPITAL,DROP OFF AND LOAD,RETURN BACK SAME ROUTE TO MPHALANE MAIN TAXI RANK

 AOGPGP01212 1 not available 	20 2) Abram Matsobane Molekwa 5710215857086 New OL	 3) 1957 Block A, Mabopane, MABOPANE, 0190 Mabopane Winterveldt Klipgat Taxi Association 5) 1 x 15 (Seating)
6)		Gazette Number: GPGTSHW827 (07 Apr 2017)
7.1.) Proposed List of Routes7.1.1.) Minibus taxi-type service		
7.1.1.1. Mabopane railway Station Taxi Rank(Brits) (Origin), Klipgat (Brits Rural) (Destination) - BRCNWMAWIKTA03(6000ZC62062N00047261)From Mabopane railway station taxi rank through Odi prison to Klips and back. ALTERNATIVE From Mabopane railway station taxi rank through Ipeleng Multipurpose Centre,Morula Sun turn right to Odi hospital t Klipgat and back.		

7.1.1.2. Mabopane railway Station Taxi Rank(Brits) (Origin), Ga-Rankuwa NU (Brits Rural) (Destination) -BRCNWMAWIKTA01(6000ZC6201FP00047255) From Mabopane railway station taxi rank through Winterveld at Ipeleng,turn left into Mangope highway to Zone Morula Sun,Hebron, Zone 16,Ramogodi,Zone 1 to George Mokhari hospital and back.

ALTERNATIVE 1

From Mabopane railway station taxi rank through Odi prison, Extention U,oDI hospital turn right into Hebron road, Zone 15, Garankuwa shopping complex, Sakkies road, Zone 2 to George Mokhari hospital and back.

ALTERNATIVE 2

From Mabopane railway station taxi rank through Soshanguve, M17 at George Mokhari hospital and back.

7.1.1.3. Mabopane railway Station Taxi Rank(Brits) (Origin), Winterveld (Destination) -BRCNEMAWIKTA02(6000ZC1100MW10047258)From Mabopane Railway Station Taxi Rank through Makgatho,Flats,Nkuna,Checkers to Makaunyane and back.

ALTERNATIVE 1

From Mabopane railway taxi rank through Manamelong School, Pinkies, Seloane, Mabitsela, Phalama, slovo and back.

ALTERNATIVE 2

From Mabopane ailway station taxi rank through Jakalas, Maloka, Nonyane and back

ALTERNATIVE 3

From Mabopane railway taxi rank through Cosmos,Boekenhout office,turn right at Anglican church straight toWinterveldt,Beirut,Slovo,Lebanon,Block U through Malatlheng to Terminus and back.

- 7.1.1.4. Mabopane railway Station Taxi Rank(Brits) (Origin), Rosslyn(Main Rank) (Piet Pretorius) (Destination) -BRCNWMAWIKTA05(6000ZC1000MV10047306)From Mabopane Railway Station taxi rank through M17,turn left into Rosslyn road, to Rosslyn taxi rank and back.
- 7.1.1.5. Mabopane railway Station Taxi Rank(Brits) (Origin), Brits Taxi Rank (Destination) -BRCNWMAWIKTA06(6000ZC6000Z800047428)From Mabopane Railway Station taxi rank through M17 Turn left into Rosslyn road turn right into Brits road to Brits taxi Rank.

ALTERNATIVE ROUTE

From Mabopane Railway station through Morula Sun, Hebron, Ga Rankuwa, through Zone 16, Ramogodi turn right into Brits road to Brits Taxi rank and back.

7.1.1.6. Mabopane railway Station Taxi Rank(Brits) (Origin), Mafikeng (Destination) -BRCNWMAWIKTA07(6000ZC6100OI10054639)FROM MABOPANE RAILWAY STATION THROUGH M17, TURN LEFT INTO ROSSLYN ROAD AT GA RANKUWA T JUNCTION, TURN RIGHT INTO BRITS ROAD, TURN LEFT INTO HAARTEBEES ROAD TURN RIGHT INTO BAKWENA PLATINUM MINE HIGHWAY THROUGH RUSTERNBURG, SWARTRUGGENS, ZEERUST TO MAFIKENG TAXI RANK AND BACK. ALTERNATIVE ROUTE FROM MABOPANE RAILWAY STATION TRHOUGH M17 TURN LEFT INTO ROSSLYN ROAD AT GA-RANKUWA T JUNCTION, TURN RIGHT INTO BRITS ROAD, HARTEBEES ROAD, BAKWENA PLATINUM HIGHWAY, TURN LEFT INTO OLD RUSTERNBURG ROAD, REX ROADD, TURN LEFT INTO DERBY ROAD, RIGHT INTO KOSTER ROAD THROUGH LICHTERNBURG, ROOIGROND TO MAFIKENG TAXI RANK AND BACK.

7.1.1.7. Mabopane railway Station Taxi Rank(Brits) (Origin), Bloed Street Taxi Rank(Pretoria) (Destination) -BRCNWMAWIKTA08(6000ZC10010010047802)From various parts of Winterveldt and Mabopane through Sun Valley,M17 into Ruth First into R80 Mabopane Highway, join Wellem street ,Claremont street to Moot street, DF Malan street, Schubart street,Vermeulen street,DU Toit street,Beatrix street,Bloed street to Bloed street taxi rank and back. ALTENATIVE 1

From Mabopane to Pretoria through Sun valley,M17 into Ruth First join Bremmer street into Wellem street connecting Claremont street to Moot street,DF Malan street into Bloed street to Bloed street taxi rank and back. ALTERNATIVE 2

From Mabopane through Onderstepoort, Pretoria North into DF Malan, Boom street, Andries street, Du Toit street into Bloed street taxi rank.

ALTERNATIVE 3

From Mabopane through Onderstepoort into DF Malan, Boom street, PAUL kruger street, Andries street, Du Toit street into Bloed street to Bloed street taxi rank and back.

ALTERNATIVE 4

Mabopane railway station taxi rank through M17, Ruth First turn right into Mabopane highway, turn left into N4 through N1 turn left into Atterbury turn left Menlyn Shopping Centre.

From Mabopane railway station rank through Sun Valley,M17,Ruth First turn right to Mabopane Highway, turn left into Witbank highway N4,N1,turn into Lyn East turn off into Stormvoel street,Denneboon railway station to Mamelodi and back.

1) AOGPGP0121220 2) MF MASEMOLA 6401305318085

3) 1697 EXT, SOSHANGUVE, PRETORIA, 0152

34) not available New OL

6)

Soshanguve Taxi Owners Association 5) 1 x 15 (Seating) Gazette Number: GPGTSHW827 (07 Apr 2017)

7.1.) Proposed List of Routes

7.1.1.) Minibus taxi-type service

7.1.1.1. SOSHANGUVE RIETGAT MAIN TAXI RANK (Origin), WONDERPARK SHOPPING COMPLEX TAXI RANK (Destination) - GPTSH(SOTOA)3607.A1(10010K1001UM00055570)FROM SOSHANGUVE RIETGAT MAIN TAXI RANK, LOAD, TURN RIGHT INTO BUITEKANT STREET, PROCEED AND PASS COMMISSIONER STREET, PROCEED ALONG SIDE BLOCK M, OFFLOAD AND LOAD, PROCEED STAIGHT BETWENN BLOCK UU AND WW, OFFLOAD AND LOAD. TURN LEFT INTO M20, TURN RIGHT INTO BLOCK XX, PROCEED INTO BLOCK XX INFORMAL TAXI RANK, LOAD AND OFFLOAD, PROCEED AND TURN LEFT INTO M20, TURN LEFT INTO M20 BETWEEN EXT.4,5, AND 9, PROCEED STRAIGHT INTO TURN RIGHT INTO PIET PRETORIUS STREET, TURN RIGHT INTO ROSSLYN TAXI RANK, LOAD AND OFFLOAD, PROCEED AND TURN RIGHT INTO PIET PRETORIUS STREET, TURN LEFT INTO R566, TURN RIGHT INTO DOREEN STREET, OFFLOAD AND LOAD, TURN LEFT INTO FIRST ROAD, TURN RIGHT INTO HENDRICH STREET, PROCEED AND ENTER WONERPARK SHOPPING COMPLEX INFORMAL TAXI RANK. OFFLOAD AND LOAD.

RETURN USING SAME ROUTE

- 7.1.1.2. SOSHANGUVE RIETGAT MAIN TAXI RANK (Origin), ALL LOCAL OPERATIONS (Destination) -GPTSH(SOTOA)3608(1001OK1001UN00055571)FROM ALL SECTIONS OF SOSHNGUVE i.e. BLOCKS AA, BB, CC, DD, FF, GG, HH, JJ, KK, MM, NN, SS, TT, XX, UU, YY, WW, F, G, L, M, N, P, R, S, T, U, V, W, X, Y AND EXTENSIONS 1 – 13 AND ALL FUTURE EXTENSIONS AND RETURN.
- 7.1.1.3. SOSHANGUVE RIETGAT MAIN TAXI RANK (Origin), PRETORIA BLOED STREET MAIN TAXI RANK (Destination) -GPTSHSOTOA3601(1000MW1001FJ00051943)FROM SOSHANGUVE RIETGART MAIN TAXI RANK, LOAD, TURN RIGHT INTO BUITEKANT STREET, PROCEED AND TURN LEFT INTO COMMISSIONER STREET, LOAD, PROCEED INTO R80, PROCEED AND WONDERPARK SHOPPING COMPLEX, PROCEED AND TURN RIGHT INTO D.F MALAN ROAD, LOAD AND OFFLOD, TURN LEFT INTO BOOM STREET, LOAD AND OFFLOAD, PROCEED AND TURN RIGHT INTO SCHUBBART STREET, LOAD AND OFFLOAD, TURN LEFT INTO VERMUELEN STREET, OFFLOAD AND LOAD, TURN LEFT INTO DU TOIT STREET, OFFLOAD AND LOAD, TURN RIGHT INTO BLOED STREET MAIN TAXI RANK. DROP OFF AND LOAD.

RETURN ROUTE

FROM PRETORIA BLOED STREET MAIN TAXI RANK, LOAD, TURN RIGHT INTO BLOED STREET, RIGHT INTO D.F MALAN, PROCEED ON THE SAME ROUTE AS TAKEN ON FORWARD JOURNEY.

7.1.1.4. SOSHANGUVE RIETGAT MAIN TAXI RANK (Origin), GA-RANKUWA GEORGE MUKHARI HOSPITAL TAXI RANK (Destination) - GPTSHSOTOA3604(1000MW1000MP00051942)FROM SOSHANGUVE TRANSFER TAXI RANK, LOAD, TURN RIGHT INTO BUITEKANT STREET,TURN RIGHT INTO RUTH FIRST STREET, LEFT INTO M17, PROCEED STRAIGHT BETWEEN BLOCK TT AND EXT 1, PASS M20, PROCEED STRAIGHT BETWEEN EXT 8 AND 11, AND FUTURE EXT 15, OFFLOAD AND LOAD ALL THE WAY, TURN RIGHT INTO GA-RANKUWA/ GEORGE MUKHARI HOSPITAL TAXI RANK, OFFLOAD AND LOAD.

RETURN BACK THE SAME ROUTE ... UP UNTIL SOSHANGUVE RIETGAT MAIN TAXI RANK.

7.1.1.5. SOSHANGUVE RIETGAT MAIN TAXI RANK (Origin), GA-RANKUWA GEORGE MUKHARI HOSPITAL TAXI RANK (Destination) - GPTSHSOTOA3603(1000MW1000MP00051941)FROM SOSHANGUVE TRANSFER TAXI RANK, LOAD, PROCEED INTO COMMISSIONER STREET, PASS BUITEKANT STREET, PROCEED AND TURN LEFT AT WALTER'S GARAGE, LOAD AND OFFLOAD ALL THE WAY, TURN LEFT INTO LOVEDAY STREET, TURN RIGHT IN BETWEEN BLOCK C AND UX, PROCEED AND TURN LEFT INTO LUCAS MANGOPE HIGHWAY, PROCEED STRAIGHT INTO ZONE 16, PROCEED AND TURN LEFT INTO ZONE 1, TURN LEFT INTO GA-RANKUWA GEORGE MUKHARI HOSPITAL TAXI RANK, OFFLOAD AND LOAD.

RETURN BACK USING THE SAME ROUTE.....UP UNTIL SOSHANGUVE TRANSFER TEMPORARY TAXI RANK.

7.1.1.6. SOSHANGUVE RIETGAT MAIN TAXI RANK (Origin), PRETORIA BLOED STREET MAIN TAXI RANK (Destination) -GPTSHSOTOA3601A1(1000MW1001MX00051946)ALTERNATIVE ROUTE:A1 FROM MABOPANE STATION REITGART TAXI RANK, LOAD, TURN LEFT INTO BUITEKANT STREET, TURN RIGHT INTO MASHAMAITE FOURWAY STOP, PROCEED TO BLOCK BB AND FF, LOAD AND OFFLOAD, PROCEED TO BLOCK KK, LOAD AND OFFLOAD, TURN LEFT INTO SOUTPAN ROAD,LOAD AND OFFLOAD, PROCEED AND TURN RIGHT INTO SOSHANGUVE BLOCK T, LOAD AND OFFLOAD, PROCEED TO BLOCK V, LOAD AND OFFLOAD, TURN RIGHT INTO LUCAS MANGOPE HIGHWAY, TURN LEFT INTO BLOCK W AND BLOCK S, PROCEED STRAIGHT BETWEEN BLOCK X AND BLOCK R, LOAD AND OFFLOAD, PROCEED TO BLOCK Y AND

BLOCK P, LOAD AND OFFLOAD, TURN RIGHT BETWEEN BLOCK MM AND BLOCK P, LOAD AND OFFLOAD, TURN LEFT INTO M35 (SOUTPAN ROAD), LOAD AND OFFLOAD, PROCEED AND TURN LEFT INTO R566, LOAD AND OFFLOAD, TURN RIGHT INTO LAVENDER STREET, LOAD AND OFFLOAD, TURN LEFT INTO VOORTREKKER STREET, LOAD AND OFFLOAD, TURN RIGHT INTO DOCTOR SAVAGE ROAD, OFFLOAD AND LOAD, TURN RIGHT INTO PRETORIA BLOED STREET MAIN TAXI RANK. LOAD AND OFFLOAD.

RETURN ROUTE

FROM BLOED STREET MAIN TAXI RANK. LOAD, TURN RIGHT INTO BLOED STREET, TURN RIGHT INTO VAN DER WALT STREET, TURN RIGHT INTO BOOM STREET, TURN LEFT INTO DOCTOR SAVAGE STREET, CONTINUE ON SAME ROUTE AS TAKEN WHEN COMING LOADING AND OFFLOADING FROM THIS POINT.

7.1.1.7. SOSHANGUVE RIETGAT MAIN TAXI RANK (Origin), PRETORIA BLOED STREET MAIN TAXI RANK (Destination) -GPTSHSOTOA3601A2(1000MW1001MX00051948)ALTERNATIVE ROUTE A2: FROM SOSHANGUVE RIETGAT MAIN TAXI RANK, LOAD, TURN RIGHT INTO BUITEKANT STREET, PROCEED AND PASS COMMISSIONER STREET, PROCEED ALONG SIDE BLOCK M, OFFLOAD AND LOAD, TURN RIGHT INTO RUTH FIRST, OFFLOAD AND LOAD, TURN LEFT INTO M17 CENTRAL HOUSE ROAD, OFF LOAD AND LOAD, PROCEEDAND TURN LEFT INTO M20 BETWEEN EXT.8 AND 3, PROCEED AND TURN RIGHT INTO M20, BETWEEN EXT.4.5, AND 9, PROCEED STRAIGHT INTO ROSSLYN, PASS R566 INTO DOREEN STREET, OFFLOAD AND LOAD, TURN LEFT INTO FIRST ROAD, TURN RIGHT INTO HENDRICH STREET, PROCEED AND ENTER WONERPARK SHOPPING COMPLEX, OFFLOAD AND LOAD, TURN LEFT INTO HENDRICH STREET, PROCEED AND TURN LEFT INTO R513, PROCEED STRAIGHT INTO PRETORIA NORTH, OFFLOAD AND LOAD, TURN LEFT DAN DE WIT NEL, OFFLOAD AND LOAD, TURN RIGHT INTO GERT MARITZ STREET, LOAD AND OFFLOAD, TURN LEFT INTO EMILY HOPHOUSE STREET, TURN RIGHT PRETORIA NORTH SHOPRITE CHECKERS TEMPORARY ALLOCATED TAXI RANK, OFFLOAD AND LOAD, TURN LEFT INTO FERT MARITZ STREET, TURN RIGHT INTO KOOS DE LA REY STREET, OFFLOAD AND LOAD, TURN LEFT INTO RACHEL DE BEER, PROCEED STRAIGHT INTO WONDERBOOM INFORMAL TAXI RANK, DROP OFF AND LOAD, PROCEED INTO PAUL KRUGER STREET. TURN LEFT INTO BOOM STREET, OFFLOAD ONLY, TURN RIGHT INTO ADRIES STREET, OFFLOAD ONLY, LEFT INTO VERMUELEN, OFFFLOAD ONLY, TURN LEFT INTO VAN DER WALT STREET, OFFLOAD ONLY, TURN RIGHT INTO BOOM STREET, OFFLOAD ONLY, TURN RIGHT INTO BLOED STREET, PROCEED AND TURN RIGHT INTO BLOED STREET TAXI RANK, OFFLOAD AND LOAD,

RETURN ROUTE:

FROM BLOED STREET MAIN TAXI RANK, LOAD, TURN RIGHT INTO BLOED STREET, TURN RIGHT INTO PAUL KRUGER STREET, PROCEED ON SAME ROUTE AS TAKEN WHEN COMING, UP UNTIL SOSHANGUVE REITGAT MAIN TAXI RANK.

7.1.1.8. SOSHANGUVE RIETGAT MAIN TAXI RANK (Origin), PRETORIA BLOED STREET MAIN TAXI RANK (Destination) -GPTSHSOTOA3601A4(1000MW1001MX00051945)FROM SOSHANGUVE REIGART MAIN TAXI RANK, LOAD, TURN LEFT INTO BUITEKANT STREET, PROCEED TO BLOCK BB, OFF LOAD AND LOAD, PROCEED TO BLOCK FF, LOAD AND OFF LOAD, PROCEED TO BLOCK NN, OFFLOAD AND LOAD, PROCEED TO BLOCK GG AND LL, OFFLOAD AND LOAD, PROCEED AND PASS MANGOPE HIGHWAY, PROCEED TO BLOCK JJ AND HH, LOAD AND OFFLOAD, PROCEED STRAIGHT BETWEEN APLA AND BLOCK HH, OFFLOAD AND LOAD, PROCEED STRAIGHT ALONGSIDE BLOCK HH AND ACA JOE, OFFLOAD AND LOAD, PROCEED TO KOPANONG POLICE STATION, OFFLOAD AND LOAD, PROCEED STRAIGHT ALONG BLOCK GG, OFFLOAD AND LOAD, PROCEED ALONG BLOCK FF, OFFLOAD AND LOAD, PROCEED ALONG BLOCK BB AND BLOCK DD, OFFLOAD AND LOAD, PROCEED STRAIGHT BETWEEN BLOCK AA AND CC, OFFLOAD AND LOAD, PROCEED TO BLOCK G AND F, OFFLOAD AND LOAD, PROCEED BETWEEN BLOCK F ND H, OFFLOAD AND LOAD, TURN LEFT INTO TOTAL GARAGE, OFF LOAD AND LOAD, TURN LEFT INTO COMMISSIONER STREET, OFFLOAD AND LOAD, PROCEED TO TRANSFER TAXI RANK, OFFLOAD AND LOAD, TURN RIGHT INTO R80, PROCEED AND PASS WONDERPARK SHOPPING COMPLEX, PROCEED AND TURN RIGHT INTO D.F MALAN ROAD, LOAD AND OFFLOD, TURN LEFT INTO BOOM STREET LOAD AND OFFLOAD, PROCEED AND TURN RIGHT INTO SCHUBBART STREET, LOAD AND OFFLOAD, TURN LEFT INTO VERMUELEN STREET, OFFLOAD AND LOAD, PROCEED STRAIGHT AND TURN LEFT INTO BEATRICE STREET, OFFLOAD AND LOAD, TURN LEFT INTO SOUTSPANBERG ROAD, OFFLOAD AND LOAD, PROCEED INTO DR SALVAGE ROAD, TURN RIGHT INTO BLOED STREET, PROCEED AND TURN RIGHT INTO PRETORIA BLOED STREET MAIN TAXI RANK OFF LOAD AND LOAD.

RETURN ROUTE:

FROM PRETORIA BLOED STREETMAIN TAXI RANK, LOAD, TURN RIGHT INTO BLOED STREET, PROCEED AND TURN RIGHT INTO DF MALAN DRIVE, PROCEED ON SAME ROUTE AS TAKEN WHEN COMING, UP TO RIETGAT TAXI RANK.

7.1.1.9. SOSHANGUVE RIETGAT MAIN TAXI RANK (Origin), PRETORIA BLOED STREET MAIN TAXI RANK (Destination) -GPTSHSOTOA3601A3(1000MW1001MX00051947)ALTERNATIVE ROUTE: A3 FROM SOSHANGUVE RIETGAT MAIN TAXI RANK, LOAD, TURN RIGHT INTO BUITEKANT STREET, PROCEED AND PASS COMMISSIONER STREET, TURN RIGHT INTO RUTH FIRST STREET, OFFLOAD AND LOAD, TURN LEFT INTO M17, OFFLOAD AND LOAD, PROCEED AND TURN LEFT INTO M20, PROCEED TO BLOCK XX, LOAD AND OFFLOAD, AND TURN LEFT INTO R80, PROCEED AND TURN LEFT INTO BREMMER STREET, OFFLOAD

ONLY, TURN LEFT INTO WILHELEM STREET, OFFLOAD ONLY, TURN LEFT INTO CLEREMONT STREET, OFFLOAD ONLY, TURN RIGHT INTO MOET STREET, OFFLOAD, TURN RIGHT INTO D.F MALAN STREET, OFFLOAD, TURN LEFT INTO BOOM STREET, OFFLOAD AND LOAD, PROCEED AND TURN RIGHT INTO BLOE STREET, PROCEED AND TURN RIGHT INTO BLOED STREET MAIN TAXI RANK, OFFLOAD AND LOAD.

RETURN ROUTE:

FORM PRETORIA BLOED STREET MAIN TAXI RANK, LOAD, TURN RIGHT INTO BLOED STREET, TURN RIGHT INTO D.F MALAN STREET,.....PROCEED ON THE SOME ROUTE AS TAKEN WHEN COMING, UP UNTIL SOSHANGUVE REITGAT MAIN TAXI RANK,

7.1.1.1 SOSHANGUVE TRANSFER TEMPORARY TAXI RANK (Origin), WINTERVELD CHECKERS SHOPPING CENTRE (Destination) - GPTSHSOTOA3602(10010M12056F00052053)FROM SOSHANGUVE TRANSFER TEMPORARY TAXI RANK, LOAD, PROCEED STRAIGHT INTO COMMISSIONER STREET, OFFLOAD AND LOAD, PROCEED TO WALTER, OFFLOAD AND LOAD,PROCEED ALONG BLOCK E AND LEWATE POLICE STATION, OFFLOAD AND LOAD, PROCEED TO MAGATOE, OFFLOAD AND LOAD, PROCEED INTO CHECKERS SHOPPING CENTRE, OFFLOAD AND LOAD.

RETURN BACK USING THE SAME ROUTE.

1) AOGPGP0121223 2) KGOMOTSO EDMOND MASIPA	3) UNIT 2 STAND 3178, TEMBA, HAMMANSKRAAL,
7 8511205753088 4) LGPGP0113607 Transfer of OL	0407 HAMMANSKRAAL TAXI ORGANISATION 5) 1 x 15 (Seating)
6)	Gazette Number: GPGTSHW827 (07 Apr 2017)

7.1.) Proposed List of Routes

7.1.1.) Minibus taxi-type service

7.1.1.1. PRETORIA BLOED STREET RETAIL PARK MAIN TAXI RANK (Origin), Marapyane (Dr J S Moroka Rural) (Destination) - GPTSHHATO1404INP(1001MX8201M610051891)FROM PRETORIA BLOED STREET RETAIL PARK MAIN TAXI RANK, LOAD, TURN RIGHT INTO BOOM STREET, TURN LEFT INTO DOCTOR SAVAGE ROAD, PROCEED INTO SOUTPAN ROAD, PROCEED AND TURN LEFT INTO C.R SWART ROAD, TURN RIGHT INTO STORMVOEL ROAD, TURN LEFT INTO N1 NORTH, PROCEED AND TURN LEFT INTO WALLMANSTHALL PETROPORT, DROP OFF AND LOAD, PROCEED BACK INTO N1 NORTH, PROCEED AND OFFRAMP LEFT INTO HERMAN STREET, TURN LEFT INTO RUS DE VENTER ROAD, PROCEED AND TURN LEFT INTO PIENAAS RIVIER ROAD, TURN RIGHT INTO PANKOP ROAD, OFFLOAD, PROCEED TO PHAKE 1, OFFLOAD ONLY, PROCEED TO PHAKE 2, OFFLOAD ONLY, PROCEED TO MAMETLAKE, OFFLOAD ONLY, PROCEED AND TURN INTO NOKANENG ROAD, OFFLOAD ONLY, PROCEED TO SEABE, DROP OFF ONLY, PROCEED TO GREENSIDE, OFFLOAD ONLY, PROCEED AND TURN RIGHT INTO MARAPYANE MAIN TAXI RANK. OFFLOAD AND LOAD

RETURN ROUTE:

FROM MARAPYANE MAIN TAXI RANK, LOAD, TURN LEFT INTO MARAPYANE ROAD, PROCEED TO GREENSIDE, LOAD, PROCEED TO SEABE, LOAD, PROCEED TO NOKANENG, LOAD, PROCEED AND TURN RIGHT INTO MAMETHLAKE ROAD, LOAD, PROCEED TO PHAKE 2, LOAD AND OFFLOAD, PROCEED TO PHAKE 1, LOAD AND OFFLOAD, PROCEED TO PANKOP, LOAD AND OFFLOAD, PROCEED AND TURN LEFT INTO PINAS RIVIER ROAD, PROCEED AND TURN RIGHT INTO RUS DE VENTER ROAD, PROCEED AND TURN LEFT INTO PINAS RIVIER ROAD, PROCEED TO AND TURN RIGHT INTO RUS DE VENTER ROAD, PROCEED AND OFFRAMP INTO WALLMANSTHALL PETROPORT, OFFLOAD AND LOAD, PROCEED BACK ONTO N1 SOUTH, PROCEED AND OFFRAMP RIGHT INTO STORMVOEL ROAD, OFFLOAD ONLY, PROCEED INTO C.R SWART ROAD, TURN RIGHT INTO SOUTPAN ROAD, OFFLOAD ONLY, PROCEED AND TURN LEFT INTO HEMALTON ROAD, OFFLOAD ONLY, PROCEED AND TURN RIGHT INTO PROES STREET, OFFLOAD ONLY, TURN RIGHT INTO VAN DER WALT STREET, OFFLOAD ONLY, PROCEED AND TURN LEFT INTO VAN DER WALT STREET, OFFLOAD ONLY, PROCEED AND TURN LEFT INTO VAN DER WALT STREET, OFFLOAD ONLY, PROCEED AND TURN RIGHT INTO VAN DER WALT STREET, OFFLOAD ONLY, PROCEED AND TURN RIGHT INTO VAN DER WALT STREET, OFFLOAD ONLY, PROCEED AND TURN LEFT INTO VAN DER WALT STREET, OFFLOAD ONLY, PROCEED AND TURN LEFT INTO VAN DER WALT STREET, OFFLOAD ONLY, PROCEED AND TURN LEFT INTO VAN DER WALT STREET, OFFLOAD ONLY, PROCEED AND TURN LEFT INTO VAN DER WALT STREET, OFFLOAD ONLY, PROCEED AND TURN LEFT INTO VAN DER WALT STREET, OFFLOAD ONLY, PROCEED AND TURN LEFT INTO BLOED STREET RETAIL PARK MAIN TAXI RANK. DROP OFF AND LOAD.

7.1.1.2. PRETORIA BLOED STREET RETAIL PARK MAIN TAXI RANK (Origin), Makapanstad Taxi Rank (Destination) -GPTSHHATO1408INP(1001MX60011H10051892)FROM PRETORIA BLOED STREET RETAIL PARK MAIN TAXI RANK, LOAD, TURN RIGHT INTO BLOED STREET, TURN RIGHT INTO PAUL KRUGER STREET, PROCEED AND TURN LEFT INTO ONDERSTEPOORT ROAD, TURN RIGHT INTO SOUTPAN ROAD, PROCEED AND PASS SOSHANGUVE BLOCK XX, PROCEED TO MOTLE VILLAGE OFFLOAD ONLY, PROCEED MOEKA, OFFLOAD, PROCEED TO SWARTDAM, OFFLOAD, TURN LEFT INTO HAMMANSKRAAL ROAD, OFFLOAD, TURN LEFT INTO MAKAPANSTAD TAXI RANK. DROP OFF AND LOAD.

RETURN ROUTE:

FROM MAKAPANSTAD MAIN TAXI RANK, LOAD, TURN RIGHT INTO SWARTDAM ROAD, LOAD, PROCEED TO MOEKA, LOAD, PROCEED TO MOTLE, LOAD, PROCEED AND PASS SOSHANGUVE BLOCK XX, PROCEED AND TURN LEFT INTO ONDERSTEPOORT, OFFLOAD, TURN RIGHT INTO PAUL KRUGER STREET, OFFLOAD, PROCEED AND TURN LEFT INTO BOOM STREET, PROCEED AND TURN RIGHT INTO BLOED STREET RETAIL PARK MAIN TAXI RANK.LOAD AND OFFLOAD.

7.1.1.3. BLOED STREET TAXI RANK (Origin), Warmbad (Warmbad) (Destination) -GPTSHHATO1409INP(1001055201KC10051893)FROM PRETORIA BLOED STREET RETAIL PARK MAIN TAXI RANK, LOAD, TURN RIGHT INTO BLOED STREET, PROCEED AND TURN RIGHT INTO PAUL KRUGER STREET, PROCEED AND TURN RIGHT ONDERSTEPOORT ROAD, TURN LEFT INTO R101, PROCEED TO BON ACCORD, LOAD AND OFFLOAD, PROCEED TO PYRAMID, LOAD AND OFFLOAD, PROCEED TO VAFONTEIN, LOAD AND OFFLOAD, PROCEED TO PETRONELLA, LOAD AND OFFLOAD, PROCEED AND PASS HAMMANSKRAAL, PROCEED AND PASS MAROKULUNG VILLAGE, PROCEED AND PASS CAROUSELVILLE, PROCEED TO PIENAARSRIVIER, OFFLOAD, PROCEED TO RADIUM, OFFLOAD, PROCEED TO WARMBAD AND TURN LEFT INTO VOORTREKKER ROAD, TURN LEFT INTO BELLA BELLA MAIN TAXI RANK, OFFLOAD AND LAOD.

RETURN USING SAME ROUTE:

7.1.1.4. PRETORIA BLOED STREET RETAIL PARK MAIN TAXI RANK (Origin), Makapanstad Taxi Rank (Destination) -GPTSHHATO1408A1INP(1001MX60011H10051894)ALTERNATIVE ROUTE: A1 FROM PRETORIA BLOED STREET RETAIL PARK MAIN TAXI RANK, LOAD, TURN RIGHT INTO BLOED STREET, PROCEED AND TURN RIGHT INTO PAUL KRUGER STREET, PROCEED ON PAUL KRUGER/MANSFIELD AVENUE, TURN RIGHT INTO ONDERSTEPOORT ROAD (R566), TURN LEFT INTO R101, PROCEED AND PASS BON ACCORD, PASS PYRAMID, PASS VAFONTEIN, PASS PETRONELLA, PASS HAMMANSKRAAL, TURN LEFT INTO, KUDUBE ROAD, PROCEED AND PASS HAMMANSKRAAL POLICE STATION, PASS KANANA, TURN RIGHT INTO MAKAPANSTAD ROAD, PROCEED AND PASS TEMBA EXTENSION D, PROCEED AND PASS MAJANENG, PROCEED AND PASS BOSPLAAS WEST, OFFLOAD, PROCEED TO DANHOUSE, OFFLOAD, PROCEED DERTIG, OFFLOAD, PROCEED TO LEFATHLENG, OFFLOAD ONLY, PROCEED TO MATHIBESTAD, OFFLOAD, PROCEED TO MAKAPANSTAD, OFFLOAD, PROCEED AND ENTER MAKAPANSTAD MAIN TAXI RANK, OFFLOAD AND LOAD

RETURN USING THE SAME ROUTE.

7.1.1.5. HAMMANSKRAAL MAIN TAXI RANK (Origin), Kwamahlanga (Destination) -

GPTSHHATO1410INP(1001N18100BA10051895)FROM HAMMANSKRAAL MAIN TAXI RANK, LOAD, TURN RIGHT INTO DOUGLARENS ROAD, TURN RIGHT INTO HERMAN STREET, TURN LEFT INTO R101, PROCEED INTO PIENAARSRIVIER ROAD, TURN RIGHT INTO RAS DE VENTE ROAD, PROCEED AND TURN RIGHT INTO BRONKHONSPRUIT ROAD, TURN LEFT INTO MOLOTO ROAD, PROCEED AND TURN LEFT INTO KWA-MHLANGA MAIN TAXI RANK, OFFLOAD AND LOAD.

RETURN USING SAME ROUTE

1) AOGPGP0121242 2) SP MTSHWENI 6911025496086	3) P.O BOX 2024, EKANGALA, TSHWANE, 1021
5	SAKHILE EKANGALA TAXI ASSOCIATION
4) LGPGP0183398 Transfer of OL6)	5) 1 x 15 (Seating) Gazette Number: GPGTSHW827 (07 Apr 2017)

7.1.) Proposed List of Routes

7.1.1.) Minibus taxi-type service

7.1.1.1. EKANGALA TEMPORARY ALLOCATED TAXI RANK (Origin), Kwamhlanga (Kwamahlanga) (Destination) -GPTSH(SETA)3215.INP(1002088201D610119571)FROM KWAMHLANGA MAIN TAXI RANK, LOAD, TURN LEFT INTO EKANGALA MAIN ROAD, TURN RIGHT INTO R568, LOAD AND OFFLOAD, PROCEED STRAIGHT AND PASS MOLOTO ROAD FOUR WAY STOP, TURN RIGHT INTO KWA MHLANGA FOURWAY STOP. OFFLOAD AND LOAD.

RETURN BACK USING THE SAME ROUTE.

7.1.1.2. BRONKHORSPRUIT MAIN TAXI RANK (Origin), Dennilton (Greater Groblersdal Rural) (Destination) -GPTSH(SETA)3208.INP(1002088200UX10119565)FROM BRONKHORSPRUIT MAIN TAXI RANK, LOAD, TURN LEFT INTO LANHAM STREET, PROCEED AND TURN LEFT INTO CHURCH STREET, TURN LEFT INTO R25, OFFLOAD AND LOAD, PROCEED STRAIGHT TO DENNILTON MAIN TAXI RANK, OFFLOAD AND LOAD,

RETURN BACK THE SAME ROUTE.

7.1.1.3. BRONKHORSPRUIT MAIN TAXI RANK (Origin), Delmas (Delmas) (Destination) -GPTSH(SETA)3209.INP(1002088205RT10119567)FROM BRONKHOSPRUIT MAIN TAXI RANK, LOAD, TURN LEFT INTO LANHAM STREET, TURN LEFT INTO DELAREY STREET, TURN RIGHT INTO R25, PROCEED AND TURN LEFT INTO R42, PROCEED STRAIGHT TO WAAIKRAAL FOUR–WAY STOP, OFFLOAD, PROCEED TURN LEFT INTO R50, OFFLOAD ONLY, PROCEED AND TURN RIGHT INTO SAREL CILLIERS STREET, OFFLOAD ONLY,

PROCEED AND TURN RIGHT INTO DELMAS MAIN TAXI RANK.

RETURN THE SAME ROUTE.

FROM DELMAS MAIN TAXI RANK, LOAD, TURN LEFT INTO SAMUEL ROAD, TURN RIGHT VAN DER WALT STREET, PROCEED STRAIGHT INTO R42, OFFLOAD AND LOAD, PROCEED AND TURN RIGHT INTO R24, OFFLOAD AND LOAD, PROCEED AND TURN LET INTO DELAREY STREET, OFFLOAD, TURN RIGHT INTO LENHAM STREET, OFFLOAD, PROCEED AND TURN LEFT INTO SHORT STREET, PROCEED AND TURN RIGHT INTO DELMAS MAIN TAXI RANK. OFFLOAD AND LOAD.

7.1.1.4. BRONKHORSPRUIT MAIN TAXI RANK (Origin), Witbank (Witbank) (Destination) -GPTSH(SETA)3210.INP(1002088203FF10119568)3210 FROM BRONKHORSPRUIT MAIN TAXI RANK, LOAD, TURN LEFT INTO LANHAM STREET, TURN LEFT INTO DELAREY STREET, TURN RIGHT INTO R25, TURN LEFT INTO N4 EAST, PROCEED AND OFFRAMP LEFT INTO OGIES WERENA ROAD, PROCEED INTO EDDES STREET, PROCEED AND TURN RIGHT INTI WITBANK MAIN TAXI RANK. OFFLOAD AND LOAD.

RETURN USING SAME ROUTE.

7.1.1.5. BRONKHORSPRUIT MAIN TAXI RANK (Origin), KAALFONTEIN MAIN TAXI RANK (Destination) -GPTSH(SETA)3201(10020810020700057412)FROM BRONKOSTPRUIT MAIN TAXI RANK, LOAD TURN LEFT INTO LANHAM STREET, TURN LEFT INTO DELAREY STREET, TURN RIGHT INTO R25, PROCEED STRAIGHT TO BABSFONTEIN ROAD, OFFLOAD AND LOAD, PROCEED TO FOUR-WAY STOP JUNCTION TURN RIGHT INTO R50, OFFLOAD ONLY, TURN LEFT INTO R25 (KEMPTON PARK ROAD), TUNR LEFT INTO OLD PRETORIA ROAD, OFFLOAD ONLY, PROCEED AND TURN RIGHT INTO KAALFONTEIN STATION MAIN TAXI RANK, PICK UP AND DROP OFF.

RETURN BACK THE SAME ROUTE.

7.1.1.6. BRONKHORSPRUIT MAIN TAXI RANK (Origin), PRETORIA BLOED STREET RETAIL PARK MAIN TAXI RANK (Destination) - GPTSH(SETA)3202(1002081001MX00057413)FROM BRONKHORSPRUIT MAIN TAXI RANK, LOAD, TURN RIGHT INTO LANHAM STREET, TURN RIGHT INTO CHURCH STREET, PROCEED INTO R104, PROCEED INTO SILVERTON, OFFOAD ONLY, PROCEED INTO CHURCH STREET, DROP OFF ONLY, TURN LEFT INTO PRINSLOO STREET, DROP OFF, TURN RIGHT INTO PRETORIUS STREET, OFFLOAD, TURN RIGHT INTO VAN DER WALT STREET, DROP OFF, TURN RIGHT INTO BOOM STREET, OFFLOAD, TURN RIGHT INTO BLOED STREET, PROCEED AND ENTER PRETORIA BLOED STREET RETAIL PARK MAIN TAXI RANK. OFFLOAD AND LOAD.

RETURN:

FROM PRETORIA BLOED STREET RETAIL MAIN TAXI RANK, LOAD, TURN RIGHT INTO BLOED STREET, TURN RIGHT INTO VANDER WALT STREET, TURN RIGHT INTO BOOM STREET, TURN RIGHT INTO PRINSLOO STREET, TURN RIGHT INTO CHURCH STREET, PROCEED STRAIGHT TO SILVERTON, OFFLOAD AND LOAD, PROCEED STRAIGHT INTO R104, PROCEED STRAIGHT TO BRONKHOSPRUIT, PROCEED INTO CHURCH STREET, PROCEED AND TURN LEFT INTO LENHAM STREET, TURN LEFT INTO SHORT STREET, TURN RIGHT BRONKHOSPRUIT MAIN TAXI RANK

7.1.1.7. EKANGALA TEMPORARY ALLOCATED RANK (Origin), PRETORIA BLOED STREET RETAIL PARK MAIN TAXI RANK (Destination) - GPTSH(SETA)3203(10022W1001MX00057415)FROM EKANGALA TEMPORARY ALLOCATED TAXI RANK, LOAD, TURN LEFT INTO EKANGALA MAIN ROAD, TURN LEFT INTO R568, PROCEED AND PASS RETHABISENG FOUR-WAY STOP, PROCEED AND TURN RIGHT INTO N4 WEST, PROCEED INTO PRETORIUS STREET, OFFLOAD ONLY, TURN RIGHT INTO VAN DER WALT STREET, DROP OFF, TURN RIGHT INTO BOOM STREET, DROP OFF, TURN RIGHT INTO BLOED STREET, DROP OFF, PROCEED AND ENTER PRETORIA BLOED STREET RETAIL PARK MAIN TAXI RANK. OFFLOAD AND LOAD

RETURN:

FROM PRETORIA BLOED STREET RETAIL MAIN TAXI RANK, LOAD, TURN RIGHT INTO BLOED STREET, TURN RIGHT INTO VANDER WALT STREET, TURN RIGHT INTO BOOM STREET, TURN RIGHT INTO PRINSLOO STREET, TURN LEFT INTO SCHOEMAN STREET, PROCEED INTO N4 EAST, PROCEED AND OFFF-RAMP INTO R568, OFFLOAD AND LOAD, TURN RIGHT INTO R104, OFFLOAD AND LOAD, PROCEED STRAIGHT INTO CHURCH STREET, TURN LEFT INTO LANHAM STREET, DRPOP OFF, PROCEED INTO R513 (EKANDUSTRIAL ROAD), PROCEED, TURN RIGHT INTO R568, PROCEED TO RETHABISENG TOWNSHIP, OFFLOAD AND LOAD, ROAD(R568), PROCEED AND TURN RIGHT INTO ENNKANGALA MAIN ROAD, OFFLOAD AND LOAD, PROCEED AND TURN RIGHT INTO EKANGALA TEMPORARY ALLOCATED TAXI RANK. OFFLOAD AND LOAD.

7.1.1.8. EKANGALA TEMPORARY ALLOCATED RANK (Origin), DENNEBOOM STATION MAIN TAXI RANK (Destination) -GPTSH(SETA)3204(10022W1001MY00057416)FROM EKANGALA TEMPORARY ALLOCATED MAIN TAXI RANK, LOAD, TURN LEFT INTO R568, PROCEED TO RETHABISENG FOUR–WAYS STOP AND TURN RIGHT INTO R513,

PROCEED TO CULLINAN FOUR-WAY STOP, OFFLOAD ONLY, TURN LEFT INTO M10, PROCEED AND TURN RIGHT INTO TSAMAYA ROAD, OFFFLOAD, PROCEED AND ENTER DENNEBOOM STATION MAIN TAXI RANK.

RETURN USING THE SAME ROUTE. PICK UP AT CULLINAN FOUR-WAY STOP ON RETURN TO EKANGALA TEMPORARY ALLOCATED TAXI RANK.

7.1.1.9. EKANGALA TEMPORARY ALLOCATED RANK (Origin), JOHANNESBURG NOORD STREET TEMPORARY ALLOCATED TAXI RANK (Destination) - GPTSH(SETA)3205(10022W1001ND10057417)FROM ENKANGALA TEMPORARY ALLOCATED RANK, LOAD, TURN LEFT INTO ENKANGALA MAIN ROAD, TURN LEFT INTO R568, PROCEED STRAIGHT PASS RETHABISENG TOWNSHIP, TURN RIGHT INTO R25, PROCEED AND PASS BAPSFONTEIN, TURN RIGHT INTO R50, TURN LEFT INTO R25, PROCEED STRAIGHT R24, PROCEED AND TURN LEFT INTO WEST N12, PROCEED AND TURN LEFT INTO EASTGATE SHOPPING MALL, DROP OFF, PROCEED AND JOIN BEZUIDENHOUT ROAD, DROP OFF, TURN RIGHT INTO CORNELIUS STREET, DROP OFF, PROCEED TO JEPPE STATION, OFFLOAD, PROCEED STRAIGHT AND JOIN COMMISIONER STREET, DROP OFF, TURN RIGHT INTO VAN WELIG STREET, PROCEED AND ENTER JOHANNESBURG NOORT STREET MAIN TAXI RANK/JACK MINCER MAIN TAXI RANK. OFFLOAD AND LOAD.

RETURN :

FROM JOHANNESBURG NOORD STREET/JACK MINCER MAIN TAXI RANK, LOAD, TURN LEFT INTO KLEIM STREET, PROCEED AND TURN LEFT INTO PRESIDENT STREET, PICK UP AT CORNER PRESIDENT AND MOOI STREETS, PROCEED AND TURN RIGHT INTO MARKET STREET, TURN LEFT CORNELIUS STREET, PROCEED AND TURN LEFT INTO BEZUIDENHOUT STREET, PROCEED AND PASS EASTGATE SHOPPING MALL, PROCEED AND JOIN N12 EAST ,TURN LEFT INTO R24, PROCEED AND CROSS ISANDO HIGH WAY, TURN LEFT INTO R25, PROCEED TO BAPSFONTEIN, OFFLOAD AND LOAD, TURN RIGHT INTO R50, OFFLOAD AND LOAD, TURN LEFT INTO R25, DROP OFF AND LOAD, TURN LEFT INTO R568, DROP OFF AND LOAD, PROCEED TO RETHABISENG, OFFLOAD AND LOAD, PROCEED AND TURN RIGHT INTO EKANGALA MAIN ROAD, PROCEED AND TURN RIGHT INTO EKANGALA TEMPORARY ALLOCATED TAXI RANK.

7.1.1.1 BRONKHORSPRUIT MAIN TAXI RANK (Origin), EKANGALA TEMPORARY ALLOCATED RANK (Destination) -GPTSH(SETA)3206(10020810022W00057418)FROM BRONKHORSPRUIT MAIN TAXI RANK, LOAD, TURN RIGHT INTO SHORT STREET, TURN LEFT INTO LANHAM STREET, PROCEED TO R513 (INDUSTRIAL ROAD), PROCEED AND TURN RIGHT INTO R568, DROP OFF AND LOAD, PROCEED TO RETHABISENG FOUR-WAY STOP, OFFLOAD AND LAOD, TURN RIGHT INTO EKANGALA ROAD, OFFLOAD AND LOAD, PROCEED TO EXTENTION 1,F,H,G,I, OFFLOAD AND LOAD, PROCEED AND TURN LEFT INTO R568, TURN LEFT INTO EKANGALA MAIN ROAD, PROCEED AND TURN RIGHT INTO EKANAGALA TEMPORARY ALLOCATED TAXI RANK

RETURN BACK THE SAME ROUTE

7.1.1.1 BRONKHORSPRUIT MAIN TAXI RANK (Origin), BENONI PHELI MAIN TAXI RANK (Destination) -GPTSH(SETA)3207(1002081001QR10057420)FROM BRONKHORSPRUIT MAIN TAXI RANK, LOAD, TURN LEFT INTO LANHAM ROAD, TURN LEFT INTO DELAREY STREET, TURN RIGHT INTO R25, PROCEED TO BABSFONTEIN, OFFLOAD, PROCEED STRAIGHT AND JOIN R51, OFFLOAD ONLY, PROCEED STRAIGHT AND JOIN PRETORIA ROAD, OFFLOAD, PROCEED STRAIGHT INTO M45, OFFLOAD, TURN RIGHT INTO VOORTREKKER STREET, OFFLOAD, TURN LEFT INTO THE BENONI (PHELI) MAIN TAXI RANK. OFFLOAD AND LOAD.

RETURN USING THE SAME ROUTE.

7.1.1.1 BRONKHORSPRUIT MAIN TAXI RANK (Origin), Kwamhlanga (Kwamahlanga) (Destination) -GPTSH(SETA)3216(1002088201D610119573)FROM BRONKHOSPRUIT MAIN TAXI RANK, LOAD, TURN LEFT INTO LANHAM STREET, PROCEED INTO R513, PROCEED AND TURN RIGHT INTO R568, PROCEED STRAIGHT AND PASS MOLOTO ROAD FOUR WAY STOP, TURN RIGHT INTO KWA MHLANGA FOURWAY STOP. OFFLOAD AND LOAD.

RETURN USING SAME ROUTE.

1) AOGPGP0121242 2) DJ PHUKUBYE 6008065819085 9 3) SS CLUSTER PINE AVENUE, HEUWELOORD, TSHWANE, 0157 PRETORIA RANDBURG

5) 1 x 15 (Seating)

SOSHANGUVE TAXI ASSOCIATION

Gazette Number: GPGTSHW827 (07 Apr 2017)

4) LGPGP0134958 Transfer of OL

6)

7.1.) Proposed List of Routes

7.1.1.) Minibus taxi-type service

7.1.1.1. BELLE OMBRE MAIN TAXI RANK (Origin), RANDBURG MAIN TAXI RANK (Destination) -GPTSHPRSTA2901A1(1001R91001RB10052706)ALTERNATIVE:A1

FROM PRETORIA BELLE OMBRE MAIN TAXI RANK, LOAD, TURN LEFT INTO COWIE STREET, PROCEED AND TURN RIGHT INTO CHURCH STREET, TURN LEFT INTO QUAGGA ROAD, PROCEED STRAIGHT INTO R55, LOAD AT ISCOR, PROCEED TO LAUDIUM, LOAD, PROCEED AND TURN RIGHT INTO SUNDERLAND RIDGE ELIMAN STREET INFORMAL TAXI RANK, DROP AND LOAD, PROCEED WITH R55, TURN RIGHT INTO MIMOSA ROAD, PROCEED INTO MOOI PLAS INFORMAL SETTLEMENT, DROP OFF AND LOAD, MAKE A U-TURN ON MIMOSSA ROAD, PROCEED AND TURN RIGHT INTO R55, PROCEED TO HEUWELOORD, DROP OFF AND LOAD, PROCEED INTO BLUEHILLS INFORMAL TAXI RANK, DROP ONLY, PROCEED AND TURN RIGHT INTO MAIN STREET, DROP OFF ONLY, PROCEED LEEUKOP CORRECTIONAL SERVICES, DROP ONLY, PROCEED STRAIGHT INTO HENDRIEK VERWOERD DRIVE, TURN RIGHT BIG BEN MAIN TAXI RANK, DROP OFF, PROCEED STRAIGHT INTO HENDRIEK VERWOERD DRIVE, TURN RIGHT INTO JOIN JAN SMUTS AVENUE , PROCEED AND TURN RIGHT INTO RANDBURG MALL MAIN TAXI RANK, DROP OFF AND LOAD,

RETURN ROUTE:

FROM RANDBURG MAIN TAXI RANK, LOAD, TURN LEFT INTO JAN SMUTS AVENUE, TURN RIGHT INTO HENDRIEK VERWOERD STREET, PROCEED AND TURN LEFT INTO BIG BEN MAIN TAXI RANK, LOAD ONLY, PROCEED AND TURN LEFT INTO HENDRIEK VERWOERD STREET, PROCEED AND TURN LEFT INTO, WILLIAM NICOL STREET, PROCEED AND STRAIGHT AND JOIN R511, LOAD AT FOURWAYS CROSSING, TURN LEFT INTO DIEPSLOOT MAIN TAXI RANK, LOAD, PROCEED STRAIGHT INTO R511, PROCEED TO LAEZONIA, DROP OFF AND LOAD, PROCEED TO GEHARDSVILLE, DROP OFF AND LOAD, PROCEED STRAIGHT INTO M26, PROCEED TO ERASMIA, DROP OFF AND LOAD, TURN LEFT INTO R55, DROP OFF ONLY, PROCEED INTO LAUDIUM, DROP OFF ONLY, PROCEED TO ISCOR, DROP OFF ONLY, PROCEED STRAIGHT INTO, QUAGGA ROAD, TURN RIGHT INTO CHURCH STREET, DROP OFF ONLY, PROCEED AND TURN LEFT INTO POTGITER STREET, DROP OFF ONLY, TURN RIGHT INTO VERMEULEN, DROP OFF ONLY, TURN LEFT INTO DUTOIT STREET, DROP OFF, PROCEED STRAIGHT BLOED STREET, PROCEED TO BLOED STREET MAIN TAXI RANK, OFFLOAD AND LOAD, PROCEED AND TURN RIGHT INTO POTGITER STREET, OFFLOAD, PROCEED AND ENTER INTO BELLE OMBRE MAIN TAXI RANK, OFFLOAD AND LOAD.

7.1.1.2. BELLE OMBRE STATION MAIN TAXI RANK (Origin), MIDRAND BLUEHILLS TEMPORARY ALLOCATED TAXI RANK (Destination) - GPTSHPRSTA2902(1001RA1001RC10052707)FROM PRETORIA BELLE OMBRE MAIN TAXI RANK, LOAD, TURN LEFT INTO COWIE STREET, PROCEED AND TURN RIGHT INTO CHURCH STREET, TURN LEFT INTO QUAGGA ROAD, PROCEED STRAIGHT INTO R55, PROCEED TO ISCOR, LOAD, PROCEED TO LAUDIUM, LOAD, PROCEED AND TURN LEFT INTO WIERDER ROAD, LOAD AND OFFLOAD, PROCEED INTO ELDO GLEN, DROP OFF AND LOAD, TURN RIGHT INTO WILLEM BOTHA STREET, DROP OFF AND LOAD, MAKE A U-TURN ON WILLEM BOTHA, PROCEED AND TURN LEFT INTO R55, OFFLOAD AND LOAD, PROCEED AND TURN RIGHT INTO SUNDERLAND RIDGE ELIMAN STREET INFORMAL TAXI RANK, DROP OFF AND LOAD, MAKE A U-TURN ON ELIMAN STREET, PROCEED AND TURN RIGHT INTO R55, PROCEED AND TURN RIGHT INTO MIMOSA STREET. PROCEED TO MOOI PLASS INFORMAL SETTLEMENT, DROP OFF AND LOAD, MAKE A U-TURN ON MIMOSA STREET, PROCEED AND TURN RIGHT INTO JOHAN STREET, DROP OFF AND LOAD, TURN LEFT INTO LOCHER ROAD, DROP OFF AND LOAD, TURN RIGHT INTO R55, DROP OFF AND LOAD, PROCEED TURN RIGHT INTO OLIVENHOUTBOSCH ROAD, PROCEED INTO OLIVENHOUTBOSCH EXTENSION 1 UP TO 26, DROP OFF AND LOAD, MAKE A U-TURN ON OLVENHOUTBOSCH ROAD, TURN RIGHT INTO R55, DROP OFF AND LOAD, PROCEED AND TURN RIGHT INTO BLUE HILLS INFORMAL TAXI RANK, LOAD AN OFFLOAD, PROCEED AND TURN LEFT INTO R55, PROCEED AND TURN LEFT INTO OLIVENHOUTBOSCH TEMPORARY ALLOCATED RANK, LOAD AND OFFLOAD, TURN RIGHT INTO R55, PROCEED AND TURN RIGHT INTO R114, OFFLOAD AND LOAD, TURN RIGHT INTO ALETA AVENUE, DROP OFF, TURN LEFT INTO LOUISE ROAD, DROP OFF AND LOAD, TURN RIGHT INTO ROOIHUISKRAAL ROAD, TURN LEFT INTO HENDRIEK VERWOERD ROAD, OFFLOAD AND LOAD, TURN LEFT INTO ESCOURT AVENUE, OFFLOAD AND LOAD, TURN RIGHT INTO R101 (OLD JOHANNESBURG ROAD) TURN LEFT INTO GATEWAY INFORMAL TAXI RANK, PROCEED WITH R101 AND TURN RIGHT INTO M31, TURN LEFT INTO ROOIHUISKRAAL ROAD, PROCEED AND ENTER THE REEDS PICK N PAY, OFFLOAD AND LOAD, TURN RIGHT INTO ROOIHUISKRAAL ROAD, TURN RIGHT INTO SAMRAND ROAD, PROCEED AND ENTER OLIVENHOUTBOSCH MAIN TAXI RANK, DROP OFF AND LOAD.

PROCEED BACK TO PRETORIA BELLE OMBRE MAIN TAXI RANK USING SAME ROUTE

7.1.1.3. BELLE OMBRE MAIN TAXI RANK (Origin), KOEDOE KAFFE INFORMAL TAXI RANK (Destination) -GPTSHPRSTA2904(1001R91001RD10052710)FROM BELLE OMBRE MARABASTAD MAIN TAXI RANK, LOAD TURN LEFT INTO COWIE STREET,PROCEED STRAIGHT INTO CHURCH STREET TURN RIGHTN INTO CHURCH STREET,TURN LEFT INTO QUAGGA ROAD, PROCEED STRAIGHT INTO JOIN R55, LOAD ONLY, PROCEED

STRAIGHT TURN RIGHT INTO R511,DROP OF AND LOAD, PROCEED TO ERASMIA, OFFLOAD AND LOAD, PROCEED TO GEHARDSVILLE, OFFLOAD AND LOAD, PROCEED TO LAEZONIA, DROP OFF AND LOAD, TURN RIGHT INTO R114, PROCEED AND OFFLOAD ONLY, PROCEED AND TURN LEFT INTO BEYERS NAUDE ROAD, PROCEED AND TURN LEFT INTO KOEDOE KAFFE (HONEYDEW)INFORMAL TAXI RANK, OFFLOAD AND LOAD,

RETURN BACK USING SAME ROUTE:

- 7.1.1.4. BELLE OMBRE MAIN TAXI RANK (Origin), DIEPSLOOT MAIN TAXI RANK (Destination) -GPTSHPRSTA2905(1001RE1001RF00052711)FROM BELLE OMBRE MAIN TAXI RANK, LOAD, TURN LEFT INTO COWIE STREET, TURN LEFT INTO BOOM STREET, TURN RIGHT INTO SCHUBART STREET, PROCEED STRAIGHT INTO R28, PROCEED AND TURN LEFT INTO N14, TURN LEFT INTO R55, PROCEED AND TURN RIGHT INTO MIDRAND BLUE HILLS TAXI RANK, OFFLOAD AND LOAD, PROCEED AND TURN LEFT INTO OLD PRETORIA ROAD, PROCEED AND STRAIGHT INTO NEW ROAD, PROCEED AND PASS THORNTON SHOPPING CENTER, TURN LEFT INTO ARTHUR AVENUE, TURN RIGHT INTO R562, TURN LEFT INTO R55, TURN RIGHT INTO DIEPSLOOT EXTENTIONS, OFFLOAD, PROCEED TO DIEPSLOOT MAIN TAXI RANK, OFFLOAD AND LOAD.
- 7.1.1.5. BELLE OMBRE MAIN TAXI RANK (Origin), MIDRAND BLUEHILLS TEMPORARY ALLOCATED TAXI RANK (Destination) - GPTSHPRSTA2902A1(1001R91001RC10052708)ALTERNATIVE ROUTE: FROM BELLE OMBRE MAIN TAXI RANK, LOAD, TURN LEFT INTO COWIE STREET, TURN LEFT INTO BOOM STREET, TURN RIGHT INTO SCHUBART STREET, PROCEED STRAIGHT INTO R28, PROCEED AND TURN LEFT INTO N14, TURN LEFT INTO R55, PROCEED AND TURN LEFT INTO OLIVENHOUTBOSCH INFORMAL TAXI RANK, OFFLOAD AND LOAD.

PROCEED BACK TO PRETORIA BELLE OMBRE MAIN TAXI RANK USING SAME ROUTE

RETURN ROUTE: (....TOUT....)

FROM OLIVENHOUTBOSCH INFORMAL TAXI RANK, TURN RIGHT INTO R55, TURN LEFT INTO N14, PROCEED AND TURN LEFT INTO N1 SOUTH, OFFRAMP AND TURN LEFT INTO OLD JOHANNESBURG ROAD, TURN LEFT INTO MIDSTREAM ROAD, PROCEED AND MAKE A U-TURN ON MIDSTREAM ROAD, OFFLOAD AND LOAD AT MIDTREAM INFORMAL TAXI RANK, PROCEED AND TURN RIGHT INTO OLD JOHANNESBURG ROAD, TURN RIGHT INTO N1 NORTH, PROCEED AND TURN LEFT INTO N14 WEST, PROCEED AND TURN LEFT INTO R55, TURN RIGHT INTO OLIVENHOUTBOSCH ROAD, LOAD AND OFFLOAD, PROCEED TO OLIVENHOUTBOSCH EXTENSION 1 – 26, MAKE A U-TURN ON OLIVENHOUTBOSCH ROAD, PROCEED AND ENTER OLIVEHOUTBOSCH INFORMAL TAXI RANK, OFFLOAD.

PROCEED AND RETURN BACK TO PRETORIA USING SAME ROUTE:

7.1.1.6. SOSHANGUVE RIETGAT MAIN TAXI RANK (Origin), RANDBURG MAIN TAXI RANK (Destination) -GPTSHPRSTA2903(10010K1001RB10052709)FROM SOSHANGUVE RIETGAT MAIN TAXI RANK, LOAD, TURN RIGHT INTO BUITEKANT STREET, TURN LEFT INTO COMMISIONER STREET, PROCEED INTO MABOPANE HIGH WAY (R80), TURN LEFT INTO DASPOORT TUNNEL ROAD, TURN LEFT INTO TRANSORANGE ROAD, TURN RIGHT INTO QUAGGA ROAD, PROCEED STRAIGHT INTO JOIN R55, LOAD ONLY, PROCEED STRAIGHT TURN RIGHT INTO R511,DROP OF AND LOAD, PROCEED TO ERASMIA, OFFLOAD AND LOAD, PROCEED TO GEHARDSVILLE, OFFLOAD AND LOAD, PROCEED TO LAEZONIA, DROP OFF AND LOAD, PROCEED AND TURN INTO DIEPSLOOT MAIN TAXI RANK, OFFLOAD ONLY, RETURN AND TURN RIGHT INTO R511, PROCEED TO DIEPSLLOT EXTENTIONS 1, 2, 4, 5, 7, DROP OFF ONLY, PROCEED STRAIGHT TO FOURWAYS CROSSING, DROP OFF ONLY, PROCEED STRAIGHT INTO WILLIAM NICOL, DROP OFF ONLY, TURN RIGHT INTO HENDRIEK VERWOERD STREET, OFFLOAD ONLY, TURN RIGHT INTO BIG BEN MAIN TAXI RANK DROP OFF ONLY, PROCEED AND TURN LEFT INTO JAN SMUTS AVENUE, PROCEED AND TURN RIGHT INTO (HILL TOP TAXI RANK)RANDBURG MAIN TAXI RANK . DROP OFF AND LOAD.

RETURN:

FROM RANDBURG MAIN TAXI RANK , LOAD, TURN LEFT INTO JAN SMUTS AVENUE, TURN RIGHT INTO HENDRIEK VERWOERD STREET, PROCEED AND TURN LEFT INTO BIG BEN MAIN TAXI RANK, LOAD ONLY, PROCEED AND TURN LEFT INTO HENDRIEK VERWOERD STREET, PROCEED AND TURN LEFT INTO, WILLIAM NICOL STREET, PROCEED AND STRAIGHT AND JOIN R511, LOAD AT FOURWAYS CROSSING, TURN LEFT INTO DIEPSLOOT MAIN TAXI RANK, LOAD, PROCEED STRAIGHT INTO R511, PROCEED TO LAEZONIA, DROP OFF AND LOAD, PROCEED TO GEHARDSVILLE, DROP OFF AND LOAD, PROCEED STRAIGHT INTO M26, PROCEED TO ERASMIA, DROP OFF AND LOAD, TURN LEFT INTO R55, DROP OFF ONLY, PROCEED INTO LAUDIUM, DROP OFF ONLY, PROCEED TO ISCOR, DROP OFF ONLY, PROCEED STRAIGHT INTO QUAGGA ROAD, TURN LEFT INTO TRANSORANGE ROAD, PROCEED STRAIGHT INTO DASPOORT TUNNEL ROAD, TURN RIGHT INTO R80 (MABOPANE HIGHWAY), PROCEED STRAIGHT INTO COMMISSIONER STREET, OFFLOAD, TURN RIGHT INTO BUITEKANT STREET, OFFLOAD, TURN LEFT INTO RIETGAT TAXI RANK, OFFLOAD AND LOAD,

7.1.1.7. PRETORIA BELLE OMBRE MAIN TAXI RANK (Origin), RANDBURG MAIN TAXI RANK (Destination) -GPTSHPRSTA2901(1001N41001NU10052704)FROM PRETORIA BELLE OMBRE MAINTAXI RANK ,LOAD TURN

LEFT INTO COWIE STREET, PROCEED STRAIGHT INTO CHURCH STREET TURN RIGHT INTO CHURCH STREET, TURN LEFT INTO QUAGGA ROAD, PROCEED STRAIGHT INTO JOIN R55, LOAD ONLY, PROCEED STRAIGHT TURN RIGHT INTO R511, DROP OF AND LOAD, PROCEED TO ERASMIA, OFFLOAD AND LOAD, PROCEED TO GEHARDSVILLE, OFFLOAD AND LOAD, PROCEED TO LAEZONIA, DROP OFF AND LOAD, PROCEED AND TURN INTO DIEPSLOOT MAIN TAXI RANK, OFFLOAD ONLY, RETURN AND TURN RIGHT INTO R511, PROCEED TO DIEPSLLOT EXTENTIONS 1, 2, 4, 5, 7, DROP OFF ONLY, PROCEED STRAIGHT TO FOURWAYS CROSSING, DROP OFF ONLY, PROCEED STRAIGHT INTO WILLIAM NICOL, DROP OFF ONLY, TURN RIGHT INTO HENDRIEK VERWOERD STREET, OFFLOAD ONLY, TURN RIGHT INTO BIG BEN MAIN TAXI RANK DROP OFF ONLY, PROCEED AND TURN LEFT INTO JAN SMUTS AVENUE, PROCEED AND TURN RIGHT INTO (HILL TOP TAXI RANK)RANDBURG MAIN TAXI RANK . DROP OFF AND LOAD.

RETURN:

FROM RANDBURG MAIN TAXI RANK , LOAD, TURN LEFT INTO JAN SMUTS AVENUE, TURN RIGHT INTO HENDRIEK VERWOERD STREET, PROCEED AND TURN LEFT INTO BIG BEN MAIN TAXI RANK, LOAD ONLY, PROCEED AND TURN LEFT INTO HENDRIEK VERWOERD STREET, PROCEED AND TURN LEFT INTO, WILLIAM NICOL STREET, PROCEED AND STRAIGHT AND JOIN R511, LOAD AT FOURWAYS CROSSING, TURN LEFT INTO DIEPSLOOT MAIN TAXI RANK, LOAD, PROCEED STRAIGHT INTO R511, PROCEED TO LAEZONIA, DROP OFF AND LOAD, PROCEED TO GEHARDSVILLE, DROP OFF AND LOAD, PROCEED STRAIGHT INTO M26, PROCEED TO ERASMIA, DROP OFF AND LOAD, TURN LEFT INTO R55, DROP OFF ONLY, PROCEED INTO LAUDIUM, DROP OFF ONLY, PROCEED TO ISCOR, DROP OFF ONLY, PROCEED STRAIGHT INTO, QUAGGA ROAD, TURN RIGHT INTO CHURCH STREET, DROP OFF ONLY, PROCEED AND TURN LEFT INTO POTGITER STREET, DROP OFF ONLY, TURN RIGHT INTO VERMEULEN, DROP OFF ONLY, TURN LEFT INTO DUTOIT STREET, DROP OFF, PROCEED STRAIGHT BLOED STREET, PROCEED TO BLOED STREET MAIN TAXI RANK, OFFLOAD AND LOAD, PROCEED AND TURN RIGHT INTO POTGITER STREET, OFFLOAD, PROCEED AND ENTER INTO BELLE OMBRE MAIN TAXI RANK, OFFLOAD AND LOAD.

7.1.1.8. BELLE OMBRE MAIN TAXI RANK (Origin), DIEPSLOOT MAIN TAXI RANK (Destination) -GPTSH(PRSTA)2905.A1(1001R91001RE10121814)FROM BELLE OMBRE MAIN TAXI RANK, LOAD, TURN LEFT INTO COWIE STREET, TURN LEFT INTO BOOM STREET, TURN RIGHT INTO SCHUBART STREET, PROCEED STRAIGHT INTO R28, PROCEED AND TURN LEFT INTO N14, TURN RIGHT INTO R55, TURN RIGHT INTO R114, DROP OFF AND LOAD, TURN RIGHT INTO GARDENER ROSS WEST STREET, PROCEED INTO WIERDAPARK MAIN TAXI RANK, DROP OFF AND LOAD, PROCEED AND TURN LEFT INTO R114, PROCCED TO KNOPPIESLAAGTE SECTION, DROP OFF AND LOAD, TURN LEFT NTO R511, TURN RIGHT INTO DIEPLOOT SECTIONS, DROP OFF, PROCEED AND ENTER DIEPSLOOT MAIN TAXI RANK. DROP OFF AND LOAD

PROCEED BACK TO PRETORIA BELLE OMBRE MAIN TAXI RANK USING SAME ROUTE

1) AOGPGP0121243 2) GAOGAKWE JULIUS BANTSIJANG 9 8107225359087	3) 604 ANGELBI - 104 JOHNSTON STREET, SUNNYSIDE, TSHWANE, 0002 SOSHANGUVE LOCAL & LONG DISTANCE TAXI ASSOCIATION
4) not available New OL6)	5) 1 x 15 (Seating) Gazette Number: GPGTSHW827 (07 Apr 2017)

7.1.) Proposed List of Routes

7.1.1.) Minibus taxi-type service

7.1.1.1. SOSHANGUVE RIETGAT MAIN TAXI RANK (Origin), SOSHANGUVE BLOCK F, G AND H. (TRANSFER) (Destination) -GPTSH(SOLLDTA)3501(1001OK10020W00056661)FROM RIETGAT MAIN TAXI RANK, LOAD, TURN RIGHT INTO BUITEKANT STREET, TURN LEFT INTO F WEST ROUTE, PROCEED STRAIGHT, TURN LEFT INTO OLD OFFICE ROAD, AT 3 WAY STOP TURN LEFT INTO TOTAL GARAGE ROAD BLOCK F, PROCEED STRAIGHT BETWEEN BLOCK F AND H, PROCEED STRAIGHT PASS FALALA UNTIL ENGEN GARAGE, BLOCK CC. RETURN BACK LOADING AND OFFLOADING, TURN LEFT INTO VILAKAZI ROAD, PROCEED STRAIGHT AND TURN RIGHT INTO COLLEGE ROAD PROCEED STRAIGHT UNTIL TRANSFER, DROP OFF AND LOAD ALONG THE ROUTE.

RETURN BACK THE SAME ROUTE TO RIETGAT MAIN TAXI RANK.

7.1.1.2. SOSHANGUVE RIETGAT MAIN TAXI RANK (Origin), SOSHANGUVE BLOCK F, G AND H. (TRANSFER) (Destination) - GPTSH(SOLLDTA)3501.A1(1001OK10020W00056663)ALTERNATIVE :A1

FROM RIETGAT MAIN TAXI RANK, LOAD, PROCEED STRAIGHT INTO CARAVAN ROAD, TURN RIGHT INTO BLOCK AA, DROP OFF AND LOAD, PROCEED INTO NYATHIKAZI ROAD. DROP OFF AND LOAD, PROCEED AND TURN LEFT INTO BUITEKANT STREET, DROP OFF AND LOAD, TURN LEFT INTO F WEST ROAD, DROP OFF AND LOAD, PROCEED STRAIGHT AND TURN LEFT INTO OLD OFFICE ROAD, AT 3 WAY STOP TURN LEFT INTO TOTAL GARAGE ROAD BLOCK F, PROCEED STRAIGHT BETWEEN BLOCK F AND H, PROCEED STRAIGHT PASS FALALA UNTIL ENGEN GARAGE, BLOCK CC. RETURN BACK LOADING AND OFFLOADING, TURN LEFT INTO

VILAKAZI ROAD, PROCEED STRAIGHT AND TURN RIGHT INTO COLLEGE ROAD PROCEED STRAIGHT UNTIL TRANSFER, DROP OFF AND LOAD ALONG THE ROUTE.

7.1.1.3. RIET-GAT TAXI RANK (MABOPANE) (Origin), SOSHANGUVE BLOCK K, L AND M ENDING AT CIRCUIT OFFICE (Destination) - GPTSH(SOLLDTA)3501.A3(1001KJ10020X00056672)ALTERNATIVE:3 FROM RIETGAT MAIN TAXI RANK, LOAD, TURN RIGHT INTO BUITERKANT STREET, PROCEED AND TURN RIGHT INTO BLOCK K, DROP OFF AND LOAD, PROCEED STRAIGHT INTO BLOCK M, DROP OFF AND LOAD, PROCEED UNTIL SOSHANGUVE TSHWANE UNIVERSITY OF TECHNOLOGY, DROP OFF AND LOAD, TURN RIGHT INTO T.U.T ROAD, PROCEED UNTIL CIRCUIT OFFICE, DROP OFF AND LOAD.

RETURN:

FROM CIRUIT OFFICE, LOAD, PROCEED STRAIGHT UNTIL T.U.T MAIN GATE, DROP OFF AND LOAD, PROCEED AND TURN RIGHT INTO PHILLIP ROAD, TURN RIGHT INTO BLOCK V V, PROCEED WITHIN BLOCK V V, TURN RIGHT INTO PHILLIP ROAD, PROCEED UNTIL TRANSFER ROAD, DROP OFF AND LOAD, PROCEED STRAIGHT AND RETURN BACK TO RIERGAT MAIN TAXI RANK.

7.1.1.4. RIET-GAT TAXI RANK (MABOPANE) (Origin), SOSHANGUVE BLOCK K, L AND M ENDING AT CIRCUIT OFFICE (Destination) - GPTSH(SOLLDTA)3501.A4(1001KJ10020X00056674)ALTERNATIVE:A4 FROM RIETGAT MAIN TAXI RANK, LOAD, TURN RIGHT INTO BUITERKANT STREET, PROCEED AND TURN RIGHT UNTIL BLOCK K (POWER STATION) PROCEED WITHIN BLOCK K, PROCEED AND PASS MASHIGO FUNERAL UNDERTAKER, PROCEED TURN RIGHT AT KALALA SHOPPING CENTRE (HILTOP), PROCEED STRAIGHT UNTIL T.JUNCTION AND TURN LEFT INTO T.U.T ROAD, TURN RIGHT AND PROCEED TOWARDS T.U.T MAIN GATE, PROCEED AND TURN LEFT INTO PHILLIP ROAD, DROP OFF AND LOAD, TURN RIGHT INTO BLOCK V V, PROCEED WITHIN BLOCK V V, TURN RIGHT INTO PHILLIP ROAD, PROCEED UNTIL TRANSFER ROAD, DROP OFF AND LOAD, DROPECED STRAIGHT AND DETURN DACK TO DIEDCAT MAIN TAXI DANK

PROCEED STRAIGHT AND RETURN BACK TO RIERGAT MAIN TAXI RANK.

7.1.1.5. RIET-GAT TAXI RANK (MABOPANE) (Origin), ROSSLYN MAIN TAXI RANK (Destination) -GPTSH(SOLLDTA)3502(1001KJ1001Q600056680)NO INFORMATION ON ARTA FORM

FROM REITGAT MAIN TAXI RANK, LOAD, TURN RIGHT INTO BUITERKANT STREET, PROCEED AND PASS COMMISIONER STREET, TURN RIGHT INTO RUTH FIRST STREET, TURN LEFT INTO M17, TURN LEFT INTO M20 (HEBRON ROAD), PROCEED AND TURN RIGHT INTO M20 (ROSSLYN ROAD), TURN RIGHT INTO KITSHOFF STREET, DROP OFF ONLY, TURN LEFT INTO PIET RAUTERNBACH STREET, DROP OFF ONLY, TURN LEFT INTO R566, DROP OFF, TURN RIGHT INTO HARDIE MULLER STREET, DROP OFF, PROCEED AND TURN RIGHT INTO FRANCE DU TOIT STREET, DROP OFF, PROCEED UNTIL BMW FACTORY, DROP OFF, TURN RIGHT INTO COR DELFOS STREET, DROP OFF, TURN RIGHT INTO HENDRIC VAN ECK STREET, DROP OFF, PROCEED AND TURN RIGHT INTO ERNEST OPPENHEIMER STREET, DROP OFF, PROCEED AND TURN RIGHT INTO HILIUM STREET, DROP OFF, PROCEED AND TURN RIGHT INTO M20 (ROSSLYN ROAD), PROCEED AND TURN RIGHT INTO PIET PRETORIUS STREET, PROCEED AND TURN RIGHT INTO M20 (ROSSLYN ROAD), PROCEED AND TURN RIGHT INTO PIET PRETORIUS STREET, PROCEED AND TURN RIGHT INTO ROSSLYN MAIN TAXI RANK, DROP OFF AND LOAD. RETURN

FROM ROSSLYN MAIN TAXI RANK, TURN LEFT INTO PIET PRETORIUS STREET, TURN LEFT INTO M20 ROSSLYN ROAD, PROCEED AND TURN LEFT M20 (HEBRON ROAD), TURN RIGHT INTO M17, PROCEED AND TURN RIGHT INTO RUTH FIRST ROAD, TURN LEFT INTO BUITEKANT STREET, PROCEED STRAIGHT TO RIETGAT MAIN TAXI RANK DROP OFF AND LOAD.

7.1.1.6. RIET-GAT TAXI RANK (MABOPANE) (Origin), AKASIA STATION MAIN TAXI RANK (Destination) -GPTSH(SOLLDTA)3503(1001KJ10020Y00056685)FROM RIETGAT MAIN TAXI RANK, LOAD, TURN RIGHT INTO BUITEKANT STREET, PROCEED AND PASS COMMISIONER STREET, TURN RIGHT INTO RUTH FIRST STREET, TURN LEFT INTO M17, TURN LEFT INTO M20 (HEBRON ROAD), PROCEED AND TURN RIGHT INTO M20 (ROSSLYN ROAD), TURN RIGHT INTO PIET PRETORIUS STREET, PROCEED AND TURN LEFT INTO DE-WAAL STREET, TURN RIGHT INTO DOREEN LAAN STREEET, PROCEED AND TURN LEFT INTO FRED OTTO STREET, PROCEED AND ENTER AKASIA STATION MAIN TAXI RANK, DROP OFF AND LOAD.

RETURN USING SAME ROUTE

7.1.1.7. RIET-GAT TAXI RANK (MABOPANE) (Origin), PRETORIA BLOED STREET RETAIL PARK MAIN TAXI RANK (Destination) - GPTSH(SOLLDTA)3505(1001KJ1001MX00056687)FROM RIETGAT MAIN TAXI RANK, LOAD, TURN RIGHT INTO BUITERKANT STREET, PROCEED AND TURN LEFT INTO COMMISIONER STREET, PROCEED STRAIGHT INTO R80, PROCEED STRAIGHT AND TURN RIGHT INTO DF MALAN ROAD, TURN LEFT INTO BOOM STREET, OFFLOAD, TURN RIGH INTO SCHURBAT STREET, DROP OFF ONLY, TURN LEFT INTO VERMEULEN STREET, DROP OFF, TURN LEFT INTO VAN DER- WALT STREET, DROP OFF ONLY, TURN RIGHT INTO BOOM STREET, DROP OFF, TURN RIGHT INTO PRINSLO STREET, TURN RIGHT INTO BLOED STREET, PROCEED AND TURN RIGHT INTO BLOED STREET RETAIL PARK MAIN TAXI RANK. DROP OFF AND LOAD.

RETURN :

FROM BLOED MAIN TAXI RANK, LOAD, TURN RIGHT INTO BLOED STREET, TURN RIGHT INTO DF MALAN ROAD, TURN LEFT INTO R80, PROCEED STRAIGHT INTO COMMISSIONER STREET, PROCEED AND TURN RIGHT INTO BUITERKANT STREET, PROCEED AND TURN LEFT IINTO RIETGAT MAIN TAXI RANK. DROP OFF.

7.1.1.8. RIET-GAT TAXI RANK (MABOPANE) (Origin), PRETORIA BLOED STREET RETAIL PARK MAIN TAXI RANK (Destination) - GPTSH(SOLLDTA)3505.A1(1001KJ1001MX00056690)A1 ALTERNATIVE:A1 FROM RIETGAT MAIN TAXI RANK, LOAD, TURN RIGHT INTO BUITERKANT STREET, PROCEED AND TURN LEFT INTO COMMISIONER STREET, PROCEED STRAIGHT INTO R80, PROCEED STRAIGHT AND TURN RIGHT INTO DF MALAN ROAD, TURN LEFT INTO BOOM STREET, OFFLOAD, TURN RIGHT INTO SCHUBARD STREET, OFFLOAD, TURN LEFT INTO VERMEULEN STREET, OFFLOAD, TURN LEFT INTO DU TOIT STREET, OFFLOAD, PROCEED AND TURN LEFT INTO BLOED STREET, OFFLOAD, PROCEED AND TURN RIGHT INTO BLOED STREET RETAIL PARK MAIN TAXI RANK, DROP OFF AND LOAD.

RETURN :

FROM BLOED MAIN TAXI RANK, LOAD, TURN RIGHT INTO BLOED STREET, TURN RIGHT INTO DF MALAN ROAD, TURN LEFT INTO R80, PROCEED STRAIGHT INTO COMMISSIONER STREET, PROCEED AND TURN RIGHT INTO BUITERKANT STREET, PROCEED AND TURN LEFT IINTO RIETGAT MAIN TAXI RANK. DROP OFF.

7.1.1.9. RIET-GAT TAXI RANK (MABOPANE) (Origin), WONDERPARK SHOPPING COMPLEX TAXI RANK (Destination) -GPTSH(SOLLDTA)3504(1001KJ1001UM00056697)FROM RIETGAT MAIN TAXI RANK, LOAD, TURN RIGHT INTO BUITEKANT STREET, PROCEED AND PASS COMMISIONER STREET, TURN RIGHT INTO RUTH FIRST STREET, TURN LEFT INTO M17, TURN LEFT INTO M20 (HEBRON ROAD), PROCEED AND TURN RIGHT INTO M20 (ROSSLYN ROAD), TURN RIGHT INTO PIET PRETORIUS STREET, PROCEED AND TURN LEFT INTO DE-WAAL STREET, TURN RIGHT INTO DOREEN LAAN STREEET, TURN LEFT INTO FIRST AVENUE, TURN RIGHT INTO REGINALD LAAN STREET, TURN LEFT INTO DALE LAAN, DROP OFF AND LOAD, PROCEED TO AKASIA MUNICIPALITY OFFICES, OFFLOAD AND LOAD, TURN RIGHT INTO HENDRICK STREET, TURN LEFT INTO WONDERPARK SHOPPING COMPLEX, OFFLOAD AND LOAD.

RETURN BACK USING THE SAME ROUTE.

7.1.1.1 RIET-GAT TAXI RANK (MABOPANE) (Origin), PRETORIA BLOED STREET RETAIL PARK MAIN TAXI RANK (Destination) - GPTSH(SOLLDTA)3505.A4(1001KJ1001MX00056702)ALTERNATIVE:A4 FROM RIETGAT MAIN TAXI RANK, LOAD, TURN RIGHT INTO BUITERKANT STREET, PROCEED AND TURN LEFT INTO COMMISIONER STREET, PROCEED STRAIGHT INTO R80, PROCEED AND TURN RIGHT INTO DF MALAN ROAD, TURN LEFT INTO BOOM STREET, OFFLOAD, PROCEED AND TURN RIGHT INTO PAUL KRUGER, OFFOAD, TURNLEFT INTO VERMEULIN STREET, OFFLOAD, TURN LEFT INTO VANDER WALT STREET, OFFLOAD, TURN RIGHT INTO BOOM STREET, OFFLOAD, TURN RIGHT INTO PRINSLO STREET, PROCEED AND TURN RIGHT INTO BLOED STREET RATEIL PARK MAIN TAXI RANK.

RETURN :

FROM BLOED MAIN TAXI RANK, LOAD, TURN RIGHT INTO BLOED STREET, TURN RIGHT INTO DF MALAN ROAD, TURN LEFT INTO R80, PROCEED STRAIGHT INTO COMMISSIONER STREET, PROCEED AND TURN RIGHT INTO BUITERKANT STREET, PROCEED AND TURN LEFT IINTO RIETGAT MAIN TAXI RANK. DROP OFF.

7.1.1.1 RIET-GAT TAXI RANK (MABOPANE) (Origin), PRETORIA BLOED STREET RETAIL PARK MAIN TAXI RANK (Destination) - GPTSH(SOLLDTA)3505.A5(1001KJ1001MX00056709)ALTERNATIVE :A5 FROM RIETGAT MAIN TAXI RANK, LOAD, TURN RIGHT INTO BUITERKANT STREET, PROCEED AND TURN LEFT INTO COMMISIONER STREET, PROCEED STRAIGHT INTO R80, PROCEED AND OFF-RAMP LEFT INTO BREMMER STREET, OFFLOAD, PROCEED AND TURN LEFT INTO MOOT STREET, OFFLOAD, TURN RIGHT INTO DF MALAN ROAD, OFFLOAD, PROCEED AND TURN LEFT INTO BOOM STREET, OFFLOAD, PROCEED AND TURN RIGHT INTO PRINSLO STREET, OFFLOAD, TURN RIGHT INTO BLOED STREET, PROCEED AND TURN RIGHT INTO BLOED STREET MAIN TAXI RANK.

RETURN :

FROM BLOED MAIN TAXI RANK, LOAD, TURN RIGHT INTO BLOED STREET, TURN RIGHT INTO DF MALAN ROAD, TURN LEFT INTO R80, PROCEED STRAIGHT INTO COMMISSIONER STREET, PROCEED AND TURN RIGHT INTO BUITERKANT STREET, PROCEED AND TURN LEFT IINTO RIETGAT MAIN TAXI RANK. DROP OFF.

7.1.1.1 RIET-GAT TAXI RANK (MABOPANE) (Origin), SOSHANGUVE BLOCK HH (Destination) -GPTSH(SOLLDTA)3510(1001KJ10021100056710)FROM RIETGAT MAIN TAXI RANK, LOAD, TURN LEFT INTO BUITEKANT STREET, PROCEED TO BLOCK IA TO FF, DROP OFF AND LOAD, PROCEED TO BLOCK LL AND GG, OFFLOAD AND LOAD, PROCEED TO BLOCK JJ AND HH, DROP OFF AND LOAD, TURN RIGHT INTO BLOCK HH,

DROP OFF AND LOAD,

RETURN:

FROM SOSHANGUVE BLOCK HH, LOAD, PROCEED AND TURN LEFT INTO LERATO BOTTLE STORE ROAD, OFFLOAD AND LOAD, TURN LEFT INTO BUITEKANT STREET, LOAD AND OFFLOAD, PROCEED AND TURN RIGHT INTO RIETGAT MAIN TAXI RANK.

7.1.1.1 SOSHANGUVE RIETGAT MAIN TAXI RANK (Origin), SOSHANGUVE BLOCK F, G AND H. (TRANSFER) (Destination) -GPTSH(SOLLDTA)3501.A2(10010K10020W00056711)ALTERNATIVE : FROM REITGAT MAIN TAXI RANK, LOAD, TURN RIGHT INTO BUITEKANT STREET, TURN LEFT AT GARDEN CENTRE, PROCEED STRAIGHT AND TURN LEFT INTO TOTAL GARAGE ROAD, PROCEED AND TURN RIGHT INTO HALALA ROAD, TURN RIGHT INTO COLLEGE ROAD. PROCEED STRAIGHT UNTIL TRANSFER, DROP OFF AND LOAD ALONG THE ROUTE.

RETURN BACK THE SAME ROUTE TO RIETGAT MAIN TAXI RANK.

7.1.1.1 RIET-GAT TAXI RANK (MABOPANE) (Origin), PRETORIA BLOED STREET RETAIL PARK MAIN TAXI RANK (Destination) - GPTSH(SOLLDTA)3505.A2(1001KJ1001MX00056712)ALTERNATIVE: FROM RIETGAT MAIN TAXI RANK, LOAD, TURN RIGHT INTO BUITERKANT STREET, PROCEED AND TURN LEFT INTO COMMISIONER STREET, PROCEED STRAIGHT INTO R80, PROCEED STRAIGHT AND TURN RIGHT INTO DF MALAN, TURN LEFT INTO BOOM STREET, DROP OFF, TURN RIGH INTO SCHURBAT STREET, DROP OFF ONLY, TURN LEFT INTO VERMEULEN STREET, DROP OFF, PROCEED STRAIGHT AND TURN LEFT INTO BEATRIX STREET, DROP OFF, TURN RIGHT INTO DR SAVAGE ROAD, DROP OFF, PROCEED AND TURN RIGHT INTO BLOED STREET, DROP OFF, PROCEED AND TURN RIGHT INTO BLOED STREET, DROP OFF, AND LOAD.

RETURN :

FROM BLOED MAIN TAXI RANK, LOAD, TURN RIGHT INTO BLOED STREET, TURN RIGHT INTO DF MALAN ROAD, TURN LEFT INTO R80, PROCEED STRAIGHT INTO COMMISSIONER STREET, PROCEED AND TURN RIGHT INTO BUITERKANT STREET, PROCEED AND TURN LEFT IINTO RIETGAT MAIN TAXI RANK. DROP OFF.

7.1.1.1 RIET-GAT TAXI RANK (MABOPANE) (Origin), PRETORIA BLOED STREET RETAIL PARK MAIN TAXI RANK (Destination) - GPTSH(SOLLDTA)3505.A3(1001KJ1001MX00056713)ALTERNATIVE : FROM RIETGAT MAIN TAXI RANK, LOAD, TURN RIGHT INTO BUITERKANT STREET, PROCEED AND TURN LEFT INTO COMMISIONER STREET, PROCEED UNTIL R80, PROCEED STRAIGHT AND TURN RIGHT INTO DF MALAN ROAD, TURN LEFT INTO BOOM STREET, OFFLOAD, TURN RIGHT INTO SCHURBAT STREET, DROP OFF ONLY, TURN LEFT INTO VERMEULEN STREET, OFFLOAD, PROCEED AND TURN LEFT INTO BEATRIX STREET, OFFLOAD, PROCEED AND TURN LEFT INTO PROES STREET, OFFLOAD, TURN RIGHT INTO DU TOIT STREET, OFFLOAD, PROCEED STRAIGHT AND JOIN BLOED STREET, TURN RIGHT INTO BLOED STREET MAIN TAXI RANK. DROP OFF AND LOAD.

RETURN :

FROM BLOED MAIN TAXI RANK, LOAD, TURN RIGHT INTO BLOED STREET, TURN RIGHT INTO DF MALAN ROAD, TURN LEFT INTO R80, PROCEED STRAIGHT INTO COMMISSIONER STREET, PROCEED AND TURN RIGHT INTO BUITERKANT STREET, PROCEED AND TURN LEFT IINTO RIETGAT MAIN TAXI RANK. DROP OFF.

7.1.1.1 RIET-GAT TAXI RANK (MABOPANE) (Origin), PRETORIA BELLE OMBRE MAIN TAXI RANK (Destination) -GPTSH(SOLLDTA)3506(1001KJ1001R800056714)FROM RIETGAT MAIN TAXI RANK, LOAD, TURN RIGHT INTO BUITERKANT STREET, PROCEED AND TURN LEFT INTO COMMISIONER STREET, PROCEED STRAIGHT INTO R80, OFF RAMP AND TURN LEFT INTO BREMMER STREET, OFFLOAD, PROCEED AND TURN LEFT INTO MOOT STREET, OFFLOAD, TURN RIGHT INTO DF MALAN ROAD, OFFLOAD, PROCEED AND TURN LEFT INTO BOOM STREET, OFFLOAD, PROCEED AND TURN LEFT INTO PORTGITER STREET, OFFLOAD, PROCEED AND TURN RIGHT INTO BELLE OMBRE PLAZA MAIN TAXI RANK, DROP OFF AND LOAD.

RETURN :

FROM BELLE OMBRE PLAZA MAIN TAXI RANK, LOAD, PROCEED STRAIGHT INTO SCHUBARD STREET, TURN RIGHT INTO BLOED STREET, PROCEED AND TURN RIGHT INTO DF MALAN ROAD, PROCEED AND TURN LEFT INTO R80, PROCEED STRAIGHT INTO COMMISSIONER STREET, OFFLOAD, PROCEED AND TURN RIGHT INTO BUITERKANT STREET, OFFLOAD, PROCEED AND TURN LEFT INTO RIETGAT MAIN TAXI RANK.

7.1.1.1 RIET-GAT TAXI RANK (MABOPANE) (Origin), BELLE OMBRE STATION MAIN TAXI RANK (Destination) -GPTSH(SOLLDTA)3506.A1(1001KJ1001RA00056715)ALTERNATIVE: FROM RIETGAT MAIN TAXI RANK, LOAD, TURN RIGHT INTO BUITERKANT STREET, PROCEED AND TURN LEFT INTO COMMISIONER STREET, PROCEED STAIGHT INTO R80, OFF RAMP AND TURN LEFT INTO BREMMER STREET, OFFLOAD, PROCEED AND TURN LEFT INTO MOOT STREET, OFFLOAD, TURN RIGHT INTO DF MALAN ROAD, OFFLOAD, PROCEED AND TURN LEFT INTO BOOM STREET, OFFLOAD, PROCEED AND TURN LEFT INTO

COWIE STREET, PROCEED AND TURN RIGHT INTO BELLE OMBRE STATION MAIN TAXI RANK, DROP OFF AND LOAD.

RETURN:

FROM BELLE OMBRE MAIN TAXI RANK, LOAD, TURN LEFT INTO COWIE STREET, TURN RIGHT INTO BLOED STREET, PROCEED AND TURN RIGHT INTO DF MALAN ROAD, TURN LEFT INTO MABOPANE HIGH-WAY (R80), PROCEED STAIGHT INTO COMMISIONER STREET, OFFLOAD, PROCEED AND TURN RIGHT INTO BUITERKANT STREET, OFFLOAD, PROCEED AND TURN LEFT INTO RIETGAT MAIN TAXI RANK, DROP OFF AND LOAD.

7.1.1.1 RIET-GAT TAXI RANK (MABOPANE) (Origin), PRETORIA BLOED STREET RETAIL PARK MAIN TAXI RANK (Destination) - GPTSH(SOLLDTA)3507(1001KJ1001MX00056716)FROM RIETGAT MAIN TAXI RANK, LOAD, TURN RIGHT INTO BUITERKANT STREET, PROCEEED AND TURN LEFT INTO COMMISIONER STREET, PROCEED STRAIGHT INTO R80, TURN LEFT INTO MOPANE ROAD, TURN RIGHT INTO SOUTPAN ROAD (M35), OFFLOAD, PROCEEED TO ONDERSTERPOORT HOSPITAL, OFFLOAD, TURN LEFT INTO R566, PROCEED AND TURN RIGHT INTO M1 SOUTH, PROCEED TO PRETORIA ROAD, DROP OFF AND LOAD, PROCEED AND TURN RIGHT INTO PAUL KRUGER STREET, OFFLOAD AND LOAD, TURN LEFT INTO BOOM STREET, OFFLOAD, TURN RIGHT INTO PRINSLOO STREET, OFFLOAD, TURN RIGHT INTO BLOED STREET, PROCEED AND TURN RIGHT INTO STREET MAIN TAXI RANK, DROP OFF AND LOAD.

RETURN:

FROM BLOED STREET MAIN TAXI RANK, LOAD, TURN RIGHT INTO BLOED STREET, TURN RIGHT INTO PAUL KRUGER STREET, PROCEED STRAIGHT INTO MANSFIELD ROAD OR PAULKRUGER STREET, OFFLOAD, PROCEED AND STRAIGHT INTO DF MALAN ROAD, TURN LEFT INTO R566, TURN RIGHT INTO M35 (SOUTPAN ROAD), OFFLOAD, TURN LEFT INTO MOPANE ROAD, OFFLOAD, TURN RIGHT INTO COMMISIONER STREET, OFFLOAD, PROCEED AND TURN RIGHT INTO BUITERKANT STREET, OFFLOAD, PROCEED AND TURN LEFT INTO RIETGAT MAIN TAXI RANK.

7.1.1.1 RIET-GAT TAXI RANK (MABOPANE) (Origin), PRETORIA BLOED STREET RETAIL PARK MAIN TAXI RANK (Destination) - GPTSH(SOLLDTA)3507.A1(1001KJ1001MX00056717)ALTERNATIVE: FROM RIETGAT MAIN TAXI RANK, LOAD, TURN RIGHT INTO BUITERKANT STREET, PROCEEED, TURN LEFT INTO COMMISIONER STREET, PROCEED STRAIGHT INTO R80, TURN LEFT INTO MOPANE ROAD, TURN RIGHT INTO SOUTPAN ROAD (M35), OFFLOAD, PROCEED TO ONDERSTERPOORT HOSPITAL, OFFLOAD, TURN LEFT INTO R556, PROCEED AND TURN RIGHT INTO M1, PROCEED AND PASS PRETORIA ROAD, DROP OFF AND LOAD, PROCEED AND TURN RIGHT INTO PAUL KRUGER STREET, DROP OFF AND LOAD, PROCEED AND TURN LEFT INTO VERMEULIN STREET, OFFLOAD, TURN LEFT INTO VAN DER WALT STREET, OFFLOAD, TURN RIGHT INTO BOOM STREET, OFFLOAD, TURN RIGHT INTO PRINSLOO STREET, OFFLOAD, PROCEED AND TURN RIGHT INTO BLOED STREET RETAIL PARK MAIN TAXI RANK, DROP OFF AND LOAD.

RETURN:

FROM BLOED STREET MAIN TAXI RANK, LOAD, TURN RIGHT INTO BLOED STREET, TURN RIGHT INTO PAUL KRUGER STREET, PROCEED STRAIGHT INTO MANSFIELD ROAD OR PAUL KRUGER STREET, PROCEED STRAIGHT INTO DF MALAN ROAD, TURN LEFT INTO R566, TURN RIGHT INTO M35 SOUTPAN ROAD, OFFLOAD, TURN LEFT INTO MOPANE ROAD, OFFLOAD, TURN RIGHT INTO COMMISIONER STREET, OFFLOAD, PROCEED AND TURN RIGHT INTO BUITERKANT STREET OFFLOAD, PROCEED AND TURN LEFT INTO RIETGAT MAIN TAXI RANK.

ALTERNATIVE RETURN:

FROM BLOED STREET MAIN TAXI RANK, LOAD, TURN RIGHT INTO BLOED STREET, TURN RIGHT INTO PAUL KRUGER STREET, PROCEED STRAIGHT INTO MANSFIELD ROAD OR PAULKRUGER STREET, PROCEED STRAIGHT INTO DF MALAN ROAD, TURN LEFT INTO R566, PROCEED STRAIGHT AND TURN LEFT INTO R80, PROCEED STRAIGHT INTO COMMISINER STREET, OFFLOAD, TURN RIGHT INTO BUITERKANT STREET, OFFLOAD, PROCEED AND TURN LEFT INTO RIETGAT MAIN TAXI RANK.

7.1.1.2 RIET-GAT TAXI RANK (MABOPANE) (Origin), PRETORIA BLOED STREET RETAIL PARK MAIN TAXI RANK (Destination) - GPTSH(SOLLDTA)3507.A3(1001KJ1001MX00056719)ALTERNATIVE: FROM RIETGAT MAIN TAXI RANK, LOAD, TURN RIGHT INTO BUITEKANT STREET, PROCEED AND TURN LEFT INTO RUTH FIRST ROAD, PROCEED TO BLOCK UU, WW, LKK, LOAD, PROCEED AND TURN LEFT INTO MOL, LOAD, TURN RIGHT INTO BLOCK XX, LOAD, TURN RIGHT INTO THAPELO KHUNGWANA FUNERAL PARLOUR, LOAD, TURN RIGHT WITHIN BLOCK XX AND PROCEED TO WHITE HOUSE, LOAD, PROCEED TO BIG TIME CELL C, LOAD, TURN RIGHT INTO LETLAPENG PASSAGE, LOAD, TURN LEFT NEXT TO MASHIPISANE SHOP, LOAD, TURN RIGHT INTO UMPHOKO STREET, LAOD, TURN RIGHT INTO UMPHOKO STREET, LAOD, TURN RIGHT INTO MUPHAFA STREET, LAOD, TURN LEFT INTO RETHUSASECHABA TUCK SHOP, LOAD, PROCEED TO THANDABANTU TUCK SHOP, LOAD, TURN AT PAULINE TACK SHOP, LOAD, TURN RIGHT INTO BOOM STREET, OFFLOAD, TURN RIGHT INTO BLOED STREET, OFFLOAD, TURN RIGHT INTO BLOED STREET, OFFLOAD, TURN RIGHT INTO BLOED STREET MAIN TAXI RANK. OFFLOAD AND LOAD.

RETURN:

FROM BLOED STREET MAIN TAXI RANK, LOAD, TURN RIGHT INTO BLOED STREET, TURN RIGHT INTO DF MALAN ROAD, TURN LEFT INTO R80, PROCEED AND TURN LEFT INTO M20 (HEBRON ROAD), TURN LEFT INTO BLOCK XX, OFFLOAD, TURN RIGHT INTO THAPELO KHUNGWANA FUNERAL PARLOUR, OFFLOAD, TURN RIGHT AND PROCEED STRAIGHT TO WHITE HOUSE, OFFLOAD, PROCEED TO BIG TIME CELL C, OFFLOAD, TURN RIGHT AND TURN LEFT INTO LETLAPENG, OFFLOAD, TURN LEFT NEXT TO MASHIPISANE SHOP, OFFLOAD, TURN RIGHT INTO UMPHOKO STREET, OFFLOAD, TURN RIGHT INTO UMPHAFA STREET, OFFLOAD, TURN LEFT AND RIGHT INTO RETHUSASECHABA TUCK SHOP, OFFLOAD, PROCEED TO THANDABANTU TUCK SHOP OFFLOAD, MAKE A U-TURN TURN AT PAULINE TACK SHOP, TURN LEFT INTO M20, PROCEED AND TURN RIGHT INTO BLCKS UU AND WW, PROCEED STRAIGHT INTO BUITEKANT STREET, PROCEED AND CROSS COMMISSIONER STREET, PROCEED AND TURN LEFT INTO RIETGAT MAIN TAXI RANK. OFFLOAD AND LOAD.

7.1.1.2 SOSHANGUVE RIETGAT MAIN TAXI RANK (Origin), SOSHANGUVE BLOCK NN (Destination) -GPTSH(SOLLDTA)3508(1001OK10020200056720)FROM SOSHANGUVE RIETGAT MAIN TAXI RANK, LOAD, TURN LEFT INTO BUITEKANT STREET, PROCEED AND TURN LEFT INTO MASHAMAITE ROAD, TURN RIGHT INTO BUS DEPOT ROAD, TURN LEFT INTO BLOCK NN, DROP OFF AND LOAD,

RETURN

FROM SOSHANGUVE BLOCK NN, LOAD, TURN RIGHT INTO LUCAS MANGOPE HIGH-WAY, DROP OFF AND LOAD, TURN RIGHT INTO BUITEKANT STREET, TURN RIGHT INTO SOSHANGUVE RIETGAT MAIN TAXI RANK.

7.1.1.2 SOSHANGUVE RIETGAT MAIN TAXI RANK (Origin), SOSHANGUVE APLA SECTION (Destination) -GPTSH(SOLLDTA)3509(10010K10021000056721)FROM RIETGAT MAIN TAXI RANK, LOAD, TURN LEFT INTO BUITEKANT STREET, PROCEED STRAIGHT TO BLOCK IA AND FF, DROP OFF AND LOAD, PROCEED TO BLOCK LL AND GG, DROP OFF AND LOAD, PROCEED TO BLOCK JJ AND HH, DROP OFF AND LOAD, TURN LEFT INTO BLOCK JJ, PROCEED STRAIGHT UNTIL SOSHANGUVE APLA SECTION, DROP OFF AND LOAD,

RETURN BACK USING THE SAME ROUTE

7.1.1.2 RIET-GAT TAXI RANK (MABOPANE) (Origin), SOSHANGUVE BLOCK F, G AND H. (TRANSFER) (Destination) -GPTSH(SOLLDTA)3511(1001KJ10020W00056722)3511 FROM REITGAT MAIN TAXI RANK, LOAD, TURN RIGHT INTO BUITERKANT STREET, DROP OFF AND LOAD, TURN LEFT INTO GARDEN CENTER ROAD, OFFLOAD AND LOAD, PROCEED BETWEEN BLOCK AA AND F, OFFLOAD AND LOAD, TURN LEFT INTO TOTAL GARAGE ROAD, OFFLOAD AND LOAD, TURN RIGHT INTO HALALA ROAD, DROP OFF AND LOAD, PROCEED AND TURN RIGHT INTO COLLEGE ROAD, PROCEED UNTIL TRANSFER, OFFLOAD AND LOAD.

RETURN BACK THE SAME ROUTE

7.1.1.2 RIET-GAT TAXI RANK (MABOPANE) (Origin), SOSHANGUVE BLOCK F, G AND H. (TRANSFER) (Destination) -GPTSH(SOLLDTA)3512(1001KJ10020W00056726)FROM SOSHANGUVE REITGAT MAIN TAXI RANK, LOAD, PROCEED STRAIGHT INTO CARAVAN ROAD, TURN LEFT INTO SOSHANGUVE BLOCK BB, PROCEED ACROSS FOURWAY STOP, PROCEED INTO BLOCK DD, OFFLOAD AND OFFLOAD, PROCEED AND MAKE A U-TURN AT CIRCLE, OFFLOAD AND LOAD.

RETURN USING SAME ROUTE:

3512.A1 ALTERNATIVE:A1

FROM SOSHANGUVE RIETGAT MAIN TAXI RANK, LOAD, PROCEED STRAIGHT INTO CARAVAN ROAD, OFFLOAD AND LOAD, TURN LEFT BETWEEN BLOCK BB AND DD, OFFLOAD AND LOAD, TURN RIGHT INTO BLOCK DD, OFFLOAD AND LOAD, PROCEED AND MAKE AU-TURN AT END OF ROAD CIRCLE, DROP OFF AND LOAD,

RETURN

FROM BLOCK DD END OF ROAD CIRCLE, PROCEED AND TURN RIGHT BETWEEN BLOCK DD AND BB, OFFLOAD AND LOAD, PROCEED AND TURN LEFT INTO MASHAMAITE GARAGE ROAD, OFFLOAD AND LOAD, PROCEED AND TURN LEFT INTO BUITERKANT STREET, PROCEED AND TURN RIGHT INTO RIETGAT MAIN TAXI RANK, OFFLOAD AND LOAD.

7.1.1.2 RIET-GAT TAXI RANK (MABOPANE) (Origin), SOSHANGUVE BLOCK P AND Y (Destination) -GPTSH(SOLLDTA)3513(1001KJ10021200056728)FROM SOSHANGUVE RETGAT MAIN TAXI RANK, LOAD, TURN LEFT INTO BUITEKANT STREET, PROCEED AND TURN RIGHT IN TO MASHAMAITE GARAGE ROAD, OFFLOAD AND LOAD, PROCEED AND TURN RIGHT INTO BLOCK SS, OFFLOAD AND LOAD, PROCEED STRAIGHT AND TURN LEFT INTO BLOCK P, OFFLOAD AND LOAD, PROCEED STRAIGHT INTO BLOCK Y, DROP OFF AND LOAD, TURN LEFT WITHIN BLOCK Y, OFFLOAD AND LOAD,

RETURN

FROM SOSHANGUVE BLOCK Y, LOAD, PROCEED INTO BLOCK P, TURN LEFT INTO MASHAMAITE ROAD, OFFLOAD AND LOAD, TURN LEFT INTO BUITERKANT STREET, OFFLOAD AND LOAD, PROCEED AND TURN RIGHT INTO RIETGAT MAIN TAXI RANK, DROP OFF AND LOAD.

7.1.1.2 RIET-GAT TAXI RANK (MABOPANE) (Origin), SOSHANGUVE BLOCK MM (Destination) -GPTSH(SOLLDTA)3514(1001KJ10021300056729)FROM SOSHANGUVE RETGAT MAIN TAXI RANK, LOAD, TURN LEFT INTO BUITEKANT STREET, PROCEED AND TURN RIGHT IN TO MASHAMAITE GARAGE ROAD, OFFLOAD AND LOAD, PROCEED AND TURN RIGHT INTO BLOCK SS, OFFLOAD AND LOAD, PROCEED STRAIGHT AND TURN LEFT INTO BLOCK P, OFFLOAD AND LOAD, PROCEED STRAIGHT INTO BLOCK Y, DROP OFF AND LOAD, TURN LEFT WITHIN BLOCK Y, OFFLOAD AND LOAD, PROCEED STRAIGHT AND TURN LEFT AT INTERSECTION, TURN LEFT INTO BLOCK MM, DROP OFF AND LOAD WITHIN BLOCK MM.

RETURN USING SAME ROUTE (OFFLOAD AND LOAD ALL THE WAY)

- 7.1.1.2 RIET-GAT TAXI RANK (MABOPANE) (Origin), SOSHANGUVE BLOCK KK, R, S, X AND P (Destination) -GPTSH(SOLLDTA)3515(1001KJ10021400056731)FROM RIETGAT MAIN TAXI RANK, LOAD, PROCEED AND TURN LEFT INTO BUITEKANT STREET, TURN RIGHT INTO MASHAMAITE ROAD, PROCEED TO BLOCK KK, OFFLOAD AND LOAD, TURN LEFT INTO BLOCK KK, TURN LEFT INTO SOUTPAN ROAD, PROCEED AND TURN RIGHT BETWEEEN BLOCK S AND R, OFFLOAD AND LOAD, PROCEED AND TURN RIGHT BETWEEEN BLOCK R AND X, OFFLOAD AND LOAD, PROCEED AND TURN RIGHT BETWEEEN BLOCK R AND LOAD, PROCEED AND CROSS SOUTPAN ROAD, PROCEED STRAIGHT INTO MASHAMAITE ROAD, TURN LEFT INTO BUITEKANT STREET, OFFLOAD AND LOAD, PROCEED AND TURN RIGHT INTO MASHAMAITE ROAD, TURN LEFT INTO BUITEKANT STREET, OFFLOAD AND LOAD, PROCEED AND TURN RIGHT INTO RIETGAT MAIN TAXI RANK.
- 7.1.1.2 RIET-GAT TAXI RANK (MABOPANE) (Origin), SOSHANGUVE BLOCK X (Destination) -GPTSH(SOLLDTA)3516(1001KJ10021500056733)FROM RIETGAT MAIN TAXI RANK, LOAD, TURN LEFT INTO BUITEKANT STREET, TURN RIGHT INTO MASHAMAITE ROAD, OFFLOAD AND LOAD, PROCEED TO BLOCK KK, OFFLAOD AND LOAD, PROCEED AND TURN LEFT INTO M35, PROCEED AND TURN RIGHT BETWEEN BLOCK S AND R, PROCEED STRAIGHT AND ENTER SOSHANGUVE BLOLCK X, PROCEED AND CIRCULATE WITHIN BLOCK X, OFFLOAD AND LOAD,

RETURN WITH THE SAME ROUTE BACK TO RIETGAT TAXI RANK, OFFLOADING AND LOAD ALL THE WAY.

7.1.1.2 RIET-GAT TAXI RANK (MABOPANE) (Origin), SOSHANGUVE BLOCK S AND W (Destination) -GPTSH(SOLLDTA)3517(1001KJ10021600056734)FROM RIETGAT MAIN TAXI RANK, LOAD, PROCEED AND TURN LEFT INTO BUITEKANT STREET, TURN RIGHT INTO MASHAMAITE ROAD, PROCEED TO KK, OFFLOAD AND LOAD, PROCEED AND TURN LEFT INTO SOUTPAN ROAD (M35), OFFLOAD AND LOAD, TURN RIGHT AND PROCEED BETWEEN BLOCK S AND R, OFFLOAD AND LOAD, TURN LEFT BETWEEN BLOCK S AND W, PROCEED AND TURN RIGHT INTO BLOCK W, OFFLOAD AND LOAD,

RETURN

FROM SOSHANGUVE BLOCK S AND W, LOAD, PROCEED AND TURN RIGHT BETWEEN S AND R, OFFLOAD AND LOAD, PROCEED AND TURN LEFT INTO SOUTPAN ROAD, OFFLOAD AND LOAD, TURN RIGHT INTO MASHAMAITE ROAD, OFFLOAD AND LOAD, TURN RIGHT INTO BUITEKANT ROAD, OFFLOAD AND LOAD, PROCEED AND TURN RIGHT INTO RIETGAT MAIN TAXI RANK, OFFLOAD AND LOAD

7.1.1.3 RIET-GAT TAXI RANK (MABOPANE) (Origin), SOSHANGUVE BLOCK FF, GG AND PP (Destination) -GPTSH(SOLLDTA)3518(1001KJ10021700056735)FROM RIETGAT MAIN TAXI RANK, LOAD, PROCEED AND TURN LEFT INTO BUITEKANT STREET, PROCEED AND TURN RIGHT INTO MASHAMAITE STREET, OFFLOAD AND LOAD, TURN LEFT INTO BLOCK FF, OFFLOAD AND LOAD, PROCEED AND TURN LEFT BETWEEN BLOCK FF AND GG, OFFLOAD AND LAOD, TURN RIGHT INTO BLOCK GG, OFFLOAD AND LOAD, PROCEED AND TURN RIGHT MANGOPE HIGHWAY, PROCEED AND TURN LEFT BETWEEN BLOCK HH AND CHRIS- HANI, OFFLOAD AND LOAD, PROCEED AND TURN RIGHT INTO BLOCK PP, OFFLOAD AND LOAD,

RETURN

FROM SOSHANGUVE CHRIS HANI (BLOCK PP), LOAD, PROCEED TO BLOCK HH, OFFLOAD AND LOAD, TURN LEFT BETWEEN BLOCK HH AND JJ, OFFLOAD AND LOAD, PROCEED STRAIGHT INTO BUITEKANT STREET, OFFLOAD AND LOAD, PROCEED AND TURN RIGHT INTO RIETGAT MAIN TAXI RANK, OFFLOAD AND LOAD.

7.1.1.3 RIET-GAT TAXI RANK (MABOPANE) (Origin), SOSHANGUVE BLOCK T AND V (Destination) -GPTSH(SOLLDTA)3519(1001KJ10021800056736)FROM RIETGAT MAIN TAXI RANK, LOAD, PROCEED AND TURN LEFT INTO BUITEKANT STREET, PROCEED AND TURN RIGHT INTO MASHAMAITE STREET, PROCEED AND TURN LEFT INTO SOUTPAN ROAD, PROCEED STRAIGHT UNTIL STOOTSKOOL, OFFLOAD AND LOAD, TURN RIGHT INTO HAMMANSKRAAL ROAD, TURN LEFT INTO BLOCK T, OFFLOAD AND LOAD, PROCEED AND TURN RIGHT INTO BLOCK V, OFFLOAD AND LOAD,

RETURN

FROM SOSHANGUVE BLOCK V, PROCEED AND TURN RIGHT INTO HAMMANSKRAAL ROAD, PROCEED AND TURN LEFT INTO BLOCKS W, R, X, Y, P, S, MM, OFFLOAD AND LOD, TURN RIGHT INTO SOUTPAN ROAD, TURN LEFT INTO MASHAMAITE ROAD, PROCEED STRAIGHT AND TURN RIGHT INTO RIETGAT MAIN TAXI RANK, OFFLOAD AND LOAD, ALL THE WAY.

7.1.1.3 RIET-GAT TAXI RANK (MABOPANE) (Origin), SOSHANGUVE BLOCK T AND V (Destination) -GPTSH(SOLLDTA)3520(1001KJ10021800056737)FROM RIETGAT MAIN TAXI RANK, LOAD, TURN LEFT INTO BUITEKANT STREET, PROCEED AND TURN RIGHT INTO MASHAMAITE ROAD, PROCEED STRAIGHT UNTIL BLOCK DD CROSSROAD, TURN LEFT INTO BLOCK FF OUTLINE, PROCEED AND TURN RIGHT INTO HAMMANSKRAL ROAD, PROCEED AND TURN LEFT INTO BLOCK T, OFFLOAD AND LOAD, PROCEED AND TURN RIGHT INTO BLOCK V, PROCEED AND TURN RIGHT INTO HAMMANSKRAAL ROAD,

RETURN

ROM SOSHANGUVE BLOCK V, PROCEED AND TURN RIGHT INTO HAMMANSKRAAL ROAD, PROCEED AND TURN LEFT INTO BLOCKS W, R, X, Y, P, S, MM, OFFLOAD AND LOD, TURN RIGHT INTO SOUTPAN ROAD, TURN LEFT INTO MASHAMAITE ROAD, PROCEED STRAIGHT AND TURN RIGHT INTO RIETGAT MAIN TAXI RANK, OFFLOAD AND LOAD, ALL THE WAY.

- 7.1.1.3 RIET-GAT TAXI RANK (MABOPANE) (Origin), SOUTPAN TEMPORARY ALLOCATED TAXI RANK (Destination) -GPTSH(SOLLDTA)3521(1001KJ10021900056738)FROM RIETGAT MAIN TAXI RANK, LOAD, PROCEED AND TURN LEFT INTO BUITEKANT STREET, PROCEED AND TURN RIGHT INTO MASHAMAITE ROAD, PROCEED STRAIGHT UNTIL BLOCK DD CROSSROAD, TURN LEFT INTO BLOCK FF OUTLINE, PROCEED AND TURN RIGHT INTO HAMMANSKRAL ROAD, TURN LEFT INTO M35, PROCEED STRAIGHT UNTIL SOUTPAN TRADING STORE, OFFLOAD AND LOAD, TURN RIGHT INTO SOSHANGUVE SOUTPAN SECTION, PROCEED TO SOUTPAN TEMPORARY ALLOCATED TAXI RANK, DROP OFF AND LOAD. RETURN USING SAME ROUTE:
- 7.1.1.3 RIET-GAT TAXI RANK (MABOPANE) (Origin), GA-RANKUWA MAIN TAXI RANK (Destination) -GPTSH(SOLLDTA)3522(1001KJ10021A00056739)FROM RIETGAT MAIN TAXI RANK, LOAD, TURN RIGHT INTO BUITERKANT STREET, PROCEED AND TURN RIGHT INTO COMMISIONER STREET, PROCEED UNTIL WALTER GARAGE, TURN LEFT BETWEEN BLOCK A AND B, DROP OFF ONLY, PROCEED INTO GARANKUWA ZONE 16, PROCEED TO RAMOGODU SECTION, OFFLOAD, TURN LEFT INTO TAILUS STATION, OFFLOAD, PROCEED AND TURN RIGHT INTO HOSPITAL ROAD, OFFLOAD, PROCEED AND TURN LEFT INTO GEORGE MOKHARI HOSPITAL MAIN TAXI RANK, DROP OFF AND LOAD.

RETURN BACK THE SAME ROUTE.

- 7.1.1.3 RIET-GAT TAXI RANK (MABOPANE) (Origin), GA-RANKUWA GEORGE MUKHARI HOSPITAL TAXI RANK (Destination) - GPTSH(SOLLDTA)3522.A1(1001KJ1001ON00056740)ALTERNATIVE: FROM RIETGAT MAIN TAXI RANK, LOAD, TURN RIGHT INTO BUITERKANT STREET, PROCEED AND TURN RIGHT INTO COMMISIONER STREET, PROCEED UNTIL WALTER GARAGE, TURN LEFT BETWEEN BLOCK A AND B, PROCEED UNTIL OLD BUS TERMINUS, TURN LEFT AND PROCEED AND PROCEED AND TURN RIGHT INTO LOVEDAY STREET AT TRAFFIC CIRCLE, TURN LEFT INTO MORULA SUN ROAD, PROCEED TO HEBRON ROAD, DROP OFF ONLY, PROCEED AND TURN LEFT INTO OK SHOPPING CENTRE, DROP OFF ONLY, PROCEED STRAIGHT AND JOIN GEORGE MOKHARI ROAD, PROCEED STRAIGHT AND TURN LEFT INTO GEORGE MOKHARI HOSPITAL MAIN TAXI RANK. DROP OFF AND LOAD, RETURN BACK USING SAME ROUTE.
- 7.1.1.3 RIET-GAT TAXI RANK (MABOPANE) (Origin), Ga-Rankuwa Hospital (Ga-Rankuwa) (Destination) -GPTSH(SOLLDTA)3522.A2(1001KJ1000MP00056741)ALTERNATIVE: FROM REITGAT MAIN TAXI RANK, LOAD, TURN RIGHT INTO BUITERKANT STREET, TURN RIGHT INTO RUTH FIRST ROAD, TURN LEFT INTO M17, PROCEED STRAIGHT AND TURN RIGHT INTO GEORGE MOKHARI ROAD, PROCEED AND TURN RIGHT INTO GEORGE MOKHARI MAIN TAXI RANK ENTER MAIN TAXI RANK, DROP OFF AND LOAD,

RETURN BACK USING THE SAME ROUTE.

7.1.1.3 RIET-GAT TAXI RANK (MABOPANE) (Origin), SOSHANGUVE EXTENSION 10 (Destination) -GPTSH(SOLLDTA)3523(1001KJ10021B00056742)FROM REITGAT MAIN TAXI RANK, LOAD, TURN RIGHT INTO BUITEKANT STREET, TURN RIGHT INTO RUTH FIRST ROAD, TURN LEFT INTO M17, TURN LEFT INTO BLOCK TT SHOPPING COMPLEX, PROCEED TO REFITLHILEPELE PRIMARY SCHOOL, OFFLOAD AND LOAD, TURN RIGHT INTO COLLEN TAVERN, OFFLOAD AND LOAD, TURN LEFT INTO MADIBA PRIMARY SCHOOL, OFFLOAD AND LOAD, PROCEED AND PASS DITAUNG SECTION NEXT TO ZCC CHURCH, TURN RIGHT INTO EXTENTION 3, OFFLOAD AND LOAD, PROCEED STRAIGHT UNTIL M20 CROSS ROAD, TURN RIGHT INTO KOPANONG RAILWAY

STATION, DROP OFF AND LOAD, TURN RIGHT INTO SOSHANGUVE EXTENTION 4, DROP OFF AND LOAD, PROCEED TO PHOMOLONG STATION, OFFLOAD AND LOAD, TURN LEFT INTO M20, PROCEED UNTIL SOSHANGUVE EXTENTION 5, DROP OFF AND LOAD, TURN LEFT INTO SOSHANGUVE EXTENTION 9, DROP OFF AND LOAD, TURN RIGHT INTO EXTENTION 10, DROP OFF AND LOAD, PROCEED STRAIGHT AND PASS TUMISANG DAY CARE CENTRE, PROCEED TO BOIPELO DAY CARE CENTRE, DROP OFF AND LOAD, PROCEED TO KGETHEGO DAY CARE CENTRE, DROP OFF AND LOAD, PROCEED TO AYANDA PRIMARY SCHOOL, OFFLOAD AND LOAD, PROCEED TO NEW SOUTH AFRICA HARDWARE, OFFLOAD AND LOAD, TURN LEFT INTO SOSHANGUVE EXTENTION 2, OFFLOAD AND LOAD, PROCEED AND TURN RIGHT INTO ITUMELENG PRIMARY SCHOOL ROAD, DROP OFF AND LOAD, TURN LEFT INTO SEKHIKHUNI STREET, PROCEED STRAIGHT AND JOIN M17, DROP OFF AND LOAD,

RETURN BACK THE SAME ROUTE

- 7.1.1.3 RIET-GAT TAXI RANK (MABOPANE) (Origin), SOSHANGUVE EXTENTION 10, 12 AND 13 (Destination) -GPTSH(SOLLDTA)3523.A1(1001KJ10021C00056744)ALTERNATIVE: FROM RIETGAT MAIN TAXI RANK, LOAD, TURN RIGHT INTO BUITERKANT STREET, TURN RIGHT INTO RUTH FIRST STREET, OFFLOAD AND LOAD, TURN LEFT INTO M17, OFFLOAD AND LOAD, PROCEED STRAIGHT BETWEEN BLOCK TT AND EXTENTION 1, OFFLOAD AND LOAD, PROCEED AND TURN LEFT IKNTO HEBRON ROAD, OFFLOAD AND LOAD, TURN LEFT INTO EXTENTION 13 AND 12, DROP OFF AND LOAD, PROCEED AND TURN LEFT INTO EXTENTION 10, DROP OFF AND LOAD, PROCEED AND TURN RIGHT INTO KGETHEGO DAY CARE CENTRE ROAD, OFFLOAD AND LOAD, PROCEED TO AYANDA DAY CARE CENTRE, OFFLOAD AND LOAD, RETURN BACK USING THE SAME ROUTE.
- 7.1.1.3 RIET-GAT TAXI RANK (MABOPANE) (Origin), SOSHANGUVE EXTENTION 1 (Destination) -GPTSH(SOLLDTA)3523.A2(1001KJ10021D00056745)ALTERNATIVE: FROM RIETGAT MAIN TAXI RANK, LOAD, TURN RIGHT INTO BUITERKANT STREET, TURN RIGHT INTO RUTH FIRST ROAD, TURN LEFT INTO M17, TURN RIGHT AT FOURWAY STOP, PROCEED AND ENTER EXTENTION 1, DROP OFF AND LOAD, RETURN:

FROM SOSHANGUVE EXTENSION 1, LOAD, PROCEED STRAIGHT INTO HEBRON ROAD, OFFLOAD AND LOAD, PROCEED AND TURN LEFT INTO M17, PROCEED AND TURN RIGHT INTO RUTH FIRST ROAD, PROCEED AND TURN LEFT INTO BUITEKANT STREET, PROCEED AND TURN LEFT INTO RIETGAT MAIN TAXI RANK,

7.1.1.4 RIET-GAT TAXI RANK (MABOPANE) (Origin), WONDERBOOM STATION MAIN TAXI RANK (Destination) -GPTSH(SOLLDTA)3524(1001KJ1001U300056747)FROM RIETGAT MAIN TAXI RANK, LOAD, TURN RIGHT INTO BUITERKANT STREET, TURN LEFT INTO COMMISIONER STREET, OFF- RAMP INTO R566 (ROSSLYN ROAD), TURN RIGHT INTO WILLEM KRUYWAGEL ROAD, DROP OFF AND LOAD, PROCEED AND TURN LEFT INTO DAAN DEWAT NEL ROAD, OFFLOAD AND LOAD, PROCEED AND TURN LEFT INTO GERRIET MARITZ STREET, OFFLOAD AND LOAD, PROCEED AND TO OK SHOPPING COMPLEX, OFFLOAD AND LOAD, PROCEED INTO GERITZ MARITZ STREET, OFFLOAD AND LOAD, TURN RIGHT INTO KOOS DELAREY STREET, OFFLAOD AND LOAD, TURN LEFT INTO RACHEL- DE BEER STREET, DROP OFF AND LOAD, PROCEED UNTIL WONDERBOOOM STATION MAIN TAXI RANK, DROP OFF AND LOAD.

RETURN:

FROM WONERBOOM MAIN TAXI RANK, LOAD, TURN RIGHT INTO RACHEL DE-BEER STREET, TURN LEFT INTO KOOS DELAREY ROAD, PROCEED AND TURN RIGHT INTO DAAN DE-WET NEL SREET, TURN LEFT INTO WILLEM KRYWAGEL ROAD, TURN RIGHT AND JOIN R566, PROCEED AND ON RAMP LEFT ONTO R80, PROCED INTO COMMISSIONER STREET, OFFLOAD, TURN RIGHT INTO BUITERKANT STREET, OFFLOAD, PROCEED AND TURN LEFT INTO RIETGAT MAIN TAXI RANK, OFFLOAD AND LAOD,

7.1.1.4 RIET-GAT TAXI RANK (MABOPANE) (Origin), SOSHANGUVE BLOCK NN (Destination) -

GPTSH(SOLLDTA)3512.A1(1001KJ10020Z00057152)ALTERNATIVE:A1 FROM SOSHANGUVE RIETGAT MAIN TAXI RANK, LOAD, PROCEED STRAIGHT INTO CARAVAN ROAD, OFFLOAD AND LOAD, TURN LEFT BETWEEN BLOCK BB AND DD, OFFLOAD AND LOAD, TURN RIGHT INTO BLOCK DD, OFFLOAD AND LOAD, PROCEED AND MAKE A U-TURN AT END OF ROAD CIRCLE, DROP OFF AND LOAD,

RETURN

FROM BLOCK DD END OF ROAD CIRCLE, PROCEED AND TURN RIGHT BETWEEN BLOCK DD AND BB, OFFLOAD AND LOAD, PROCEED AND TURN LEFT INTO MASHAMAITE GARAGE ROAD, OFFLOAD AND LOAD, PROCEED AND TURN LEFT INTO BUITERKANT STREET, PROCEED AND TURN RIGHT INTO RIETGAT MAIN TAXI RANK, OFFLOAD AND LOAD.

7.1.1.4 SOSHANGUVE RIETGAT MAIN TAXI RANK (Origin), polokwane pick `n pay taxi rank (Pietersburg) (Destination) -GPTSH(SOLLDTA)3525.INP(10010K520AJX10119560)FROM RIETGAT TAXI RANK LOAD, TURN LEFT INTO BUITEKANT STREET, TURN RIGHT INTO MASHMAID STREET, PROCEED STRAIGHT AND TURN LEFT INTO

OUTLINE ROAD, PROCEED AND TURN RIGHT INTO LUCAS MANGOPE ROAD, PROCEED STRAIGHT UNTIL HAMMANSKRAAL AND TURN RIGHT INTO SAPS COLLEGE ROAD AND TURN RIGHT INTO R101, TURN LEFT INTO SECOND ROBOTS, PROCEED STRAIGHT AND TURN LEFT INTO N1 NORTH, PROCEED STRAIGHT AND PASS MANZOLE, MANTSOLE, OFF RAMP INTO MOKGOPONG, ON R101, PROCEED STRAIGHT ON MOKOPANE ON THABO MBEKI ROAD, PROCEED STRAIGHT ON R101 UNTIL POLOKWANE TURN LEFT INTO BOK STREET PROCEED STRAIGHT AND TURN RIGHT INTO RISSIK STREET,TURN RIGHT INTO PAUL KRUGER STREET UNTIL POLOKWANE PICK'N PAY TAXI RANK DROP OFF AND LOAD AND RETURN BACK SAME ROUTE TO RIETGAT TAXI RANK.

- 7.1.1.4 SOSHANGUVE RIETGAT MAIN TAXI RANK (Origin), polokwane pick `n pay taxi rank (Pietersburg) (Destination) -GPTSH(SOLLDTA)3525.A1.INP(1001OK520AJX10119561)FROM RIETGAT TAXI RANK LOAD, TURN LEFT INTO BUITEKANT STREET, TURN RIGHT INTO MASHMAID STREET, PROCEED STRAIGHT AND TURN LEFT INTO OUTLINE ROAD, PROCEED AND TURN RIGHT INTO LUCAS MANGOPE ROAD, PROCEED STRAIGHT UNTIL HAMMANSKRAAL, PROCEED STRAIGHT ON LUCAS MANGOPE TURN RIGHT INTO TEMBA SHOPPING COMPLEX AND TURN RIGHT AN DPROCEED STRAIGHT SND TURN LEFT INTO R101, PASS MOKOPONG, PROCEED STRAIGHT ON MOKOPANE ON THABO MBEKI ROAD, PROCEED STRAIGHT ON R101 UNTIL POLOKWANE TURN LEFT INTO BOK STREET PROCEED STRAIGHT AND TURN RIGHT INTO RISSIK STREET, TURN RIGHT INTO PAUL KRUGER STREET UNTIL POLOKWANE PICK'N PAY TAXI RANK DROP OFF AND LOAD AND RETURN BACK SAME ROUTE TO RIETGAT TAXI RANK.
- 7.1.1.4 SOSHANGUVE RIETGAT MAIN TAXI RANK (Origin), polokwane pick `n pay taxi rank (Pietersburg) (Destination) -GPTSH(SOLLDTA)3525.A2.INP(1001OK520AJX10119562)FROM RIETGAT TAXI RANK LOAD, TURN LEFT INTO BUITEKANT STREET, TURN LEFT INTO COMMISIONER STREET, TURN LEFT INTI MOPANE STREET TUTN LEFT INTO ROOIVAAL ROAD, TURN LEFT INTO BUILT ROAD, TURN LEFT INTO LESHOF ROAD, TURN LEFT INTO WARMBATH ROAD TURN LEFT INTO MARRY HILL ROAD, TURN LEFT INTO N1 NORTH, PROCEED STRAIGHT INTO POLOKWANE PICK'N PAY TAXI RANK AND RETURN BACK SAME ROUTE TO RIETGAT TAXI RANK.
- 7.1.1.4 SOSHANGUVE RIETGAT MAIN TAXI RANK (Origin), Giyani Taxi Rank (Destination) -GPTSH(SOLLDTA)3526.INP(1001OK520AJX10119563)FROM RIETGAT TAXI RANK LOAD,TURN TURN LEFT INTO BUITEKANT STREET, TURN RIGHT INTO MASHMAID STREET, PROCEED STRAIGHT AND TURN LEFT INTO OUTLINE ROAD, PROCEED AND TURN RIGHT INTO LUCAS MANGOPE ROAD, PROCEED STRAIGHT UNTIL HAMMANSKRAAL AND TURN RIGHT INTO SAPS COLLEGE ROAD AND TURN RIGHT INTO R101, TURN LEFT INTO SECOND ROBOTS, PROCEED STRAIGHT AND TURN LEFT INTO N1 NORTH, PROCEED STRAIGHT AND PASS MANZOLE, MANTSOLE, OFF RAMP INTO MOKGOPONG, ON R101, PROCEED STRAIGHT ON MOKOPANE ON THABO MBEKI ROAD,PROCEED STRAIGHT ON R101 UNTIL POLOKWANE, PROCEED STRAIGHT IN GROBLER STREET, TURN LEFT INTO MOEKETSI ROAD, PROCEED STRIGHT INTO MAPALOLE AND PROCEED STRAIGHT INTO MAPAPATI VILLAGE, TURN RIGHT INTO GIYANE TAXI RANK LOFF LOAD AND LOAD AND RETURN BACK SAME ROUTE TO RIETGAT TAXI RANK.
- 7.1.1.4 SOSHANGUVE RIETGAT MAIN TAXI RANK (Origin), Kwamhlanga NU (Kwamahlanga) (Destination) -GPTSH(SOLLDTA)3527(1001OK8201D510119564)3527 FROM RIETGAT TAXI RANK LOAD TURN RIGHT INTO BUITEKANT STREET TURN LEFT INTO COMMISIONER TURNLEFT INTO MOPANE ROAD, TURN RIGHT INTO M35 SOUTPAN ROAD, TRUN LEFT INTO ROOIVAAL ROAD, TURN LEFT INTI WARMBATH ROAD, TURN LEFT INTO VAALMASDAL ROAD AND PASS VAALMANSDAL MILITARY BASE, PROCEED STRAIGHT AND TURN RIGHT INTO 573 ROAD MOLOTO ROAD, PROCEED STRAIGHT AND PASS MOLOTO PROCEED AND TURN INTO KWAMHLANGA TAXI RANK FROP OFF AND LOAD AND RETURN BACK SAME ROUTE TO RIETGAT TAXI RANK.

 AOGPGP01212 	44 2) KUWANA SIMON TLOU 700726566	7088) 538 EXT 21 MAMELODI, MAMELODI EAST,
0		TSHWANE, 0122 Mamelodi Local Long Distance Taxi
		Association
not available	New OL	5) 1 x 15 (Seating)
6)		Gazette Number: GPGTSHW827 (07 Apr 2017)
,		

^{7.1.)} Proposed List of Routes

7.1.1.) Minibus taxi-type service

7.1.1.1. DENNEBOOM STATION MAIN TAXI RANK (Origin), BRONKHORSPRUIT MAIN TAXI RANK (Destination) -GPTSH(MALLDTA)2010.INP(1001MY10020800056761)FROM DENNEBOOM STATION MAIN TAXI RANK, LOAD, TURN LEFT INTO MASAKHANE ROAD, PROCEED STRAIGHT INTO WATLOO ROAD, TURN LEFT INTO CHURCH STREET, PROCEED SILVERTON, PROCEED INTO PRETORIA STREET, LOAD, PROCEED AND TURN LEFT INTO KRUGER STREET, PROCEED AND TURN RIGHT INTO BRONKHOSPRUIT MAIN TAXI RANK, OFFLAOD AND LOAD,

RETURN USING THE SAME ROUTE.

- 7.1.1.2. DENNEBOOM STATION MAIN TAXI RANK (Origin), MAMELODI DENNEBOOM TAXI RANK (Destination) -GPTSH(MALLDTA)2005(1001MY1001KB00056751)FROM DENNEBOOM TAXI RANK TURN RIGHT INTO TSAMAYA ROAD, PROCEED AND TURN RIGHT INTO SHILOVANE STREET, PROCEED AND TURN LEFT INTO HANS STRYDOM STREET, PROCEED AND TURN RIGHT INTO HECTOR PETERSON, PROCEED AND PASS PHASE 5 SECTION, PROCEED TO SECTION 11, OFFLOAD AND LOAD, PROCEED TO SECTION EXTENTION 22, OFFLOAD AND LOAD AFTER TRAFFIC CIRCLE MAKE A U-TURN INTO HECTOR PETERSON AND RETURN USING THE SAME ROUTE.
- 7.1.1.3. DENNEBOOM STATION MAIN TAXI RANK (Origin), MACHIDING MAIN TAXI RANK* (Destination) -GPTSH(MALLDTA)2006.INP(1001MY10021Q00056755)FROM DENNEBOOM STATION MAIN TAXI RANK, LOAD, TURN RIGHT INTO TSAMAYA ROAD, TURN LEFT INTO HANS STRYDOM ROAD, PROCEED STRAIGHT INTO R573, PROCEED AND TURN RIGHT INTO MOLOTO ROAD, PROCEED AND PASS KWA MHLANGA, PROCEED AND TURN RIGHT INTO DENILTON TAXI RANK, OFFLOAD ONLY, PROCEED AND TURN RIGHT INTO MOLOTO ROAD, PROCEED AND TURN LEFT INTO MACHIDING ROAD, PROCEED AND TURN RIGHT INTO MOLOTO ROAD, RIGHT INTO DENILTON TAXI RANK, OFFLOAD ONLY, PROCEED AND TURN RIGHT INTO MACHIDING MAIN TAXI RANK, OFFLOAD AND LOAD.

RETURN BACK USING SAME ROUTE:

7.1.1.4. DENNEBOOM STATION MAIN TAXI RANK (Origin), KWANDEBELE – KWA MHLANGA MAIN TAXI RANK* (Destination) - GPTSH(MALLDTA)2007.INP(1001MY10021R00056758)FROM DENNEBOOM STATION MAIN TAXI RANK, LOAD, TURN RIGHT INTO TSAMAYA ROAD, PROCEED AND TURN LEFT INTO HANS STRYDOM ROAD, PROCEED STRAIGHT R573, PROCEED AND TURN RIGHT INTO MOLOTO ROAD, PROCEED AND TURN LEFT INTO KWA MHLANGA TAXI RANK, OFFLOAD AND LOAD.

RETURN BACK USING SAME ROUTE.

7.1.1.5. DENNEBOOM STATION MAIN TAXI RANK (Origin), FALBANK MAIN TAXI RANK* (Destination) -GPTSH(MALLDTA)2008.INP(1001MY10021S00056759)FROM DENNEBOOM STATION MAIN TAXI RANK, LOAD, TURN RIGHT INTO TSAMAYA ROAD, PROCEED AND TURN LEFT INTO HANS STRYDOM STREET, PROCEED STRAIGHT INTO R573, PROCEED AND TURN RIGHT INTO MOLOTO ROAD, PROCEED TO MOLOTO VILLAGE, OFFLOAD, PROCEED AND TURN INTO R568, PROCEED AND TURN LEFT INTO VALBANK ROAD, PROCEED AND TURN RIGHT INTO VALBANK MAIN TAXI RANK. OFFLOAD AND LOAD.

RETURN BACK USING SAME ROUTE

7.1.1.6. DENNEBOOM STATION MAIN TAXI RANK (Origin), Pretorius & Van Der Waldt (Pretorius & Van Der Waldt) (Destination) - GPTSH(MALLDTA)2002(1001MY1000L800056748)FROM DENNEBOOM STATION MAIN TAXI RANK, LOAD, TURN LEFT INTO MASAKHANE ROAD, PROCEED STRAIGHT INTO WATLOO ROAD, TURN RIGHT INTO PRETORIA STREET, PROCEED TO SILVERTON, OFFLOAD AND LOAD, PROCEED STRAIGHT INTO CHURCH STREET, OFFLOAD AND LOAD, PROCEED AND TURN RIGHT INTO VAN DER WALT STREET, OFFLOAD AND LOAD.

RETURN ROUTE:

FROM PRETORIA VAN DER WALT STREET INFORMAL TAXI, LOAD, TURN RIGHT INTO BOOM STREET, TURN RIGHT INTO PRINSLOO STREET, PROCEED AND TURN LEFT INTO CHURCH STREET,...PROCEED USING THE SAME ROUTE BACK TO DENNEBOOM STATION MAIN TAXI RANK.

7.1.1.7. DENNEBOOM STATION MAIN TAXI RANK (Origin), BELLE OMBRE MAIN TAXI RANK (Destination) -GPTSH(MALLDTA)2001.A1(1001MY1001R900056746)FROM DENNEBOOM STATION MAIN TAXI RANK, LOAD, TURN LEFT INTO TSAMAYA ROAD, PROCEED INTO STORMVOEL ROAD, PROCEED TO WATLOO STATION, OFFLOAD AND LOAD, PROCEED TO EERSTERUS STATION, OFFLOAD AND LOAD, PROCEED TO EASTLY SHOPPING CENTER, OFFLOAD AND LOAD, PROCEED AND TURN LEFT INTO C.R SWART AVENUE, PROCEED INTO MICHEAL BRINK STREET, PROCEED TO VILLERIA, DROP OFF AN DLOAD, PROCEED TO GEZINA, DROP OFF AND LOAD, PROCEED AND TURN LEFT INTO HF VERWOERD 9TH AVENUE, DROP OFF AND LOAD, TURN RIGHT INTO DOCTOR SAVAGE ROAD, PROCEED TO HF VERWOERD HOSPITAL, DROP OFF AND LOAD, PROCEED AND TURN RIGHT INTO BLOED STREET, PROCEED TO PRINSLOO TAXI RANK, OFFLOA, PROCEED AND TURN RIGHT INTO JERUSALEM STREET, PROCEED AND TURN RIGHT INTO BOOM STREET, OFFLOAD, PROCEED TO MARABASTAD/BELLE OMBRE MAIN TAXI RANK, OFFLOAD AND LOAD,

RETURN ROUTE:

FROM MARABASTAD/BELLE OMBRE MAIN TAXI RANK, LOAD, TURN LEFT INTO BOOM STREET, TURN LEFT INTO VOORTEKKER ROAD, PROCEED AND TURN RIGHT INTO FREDERIKA STREET, OFFLOAD AND LOAD, TURN RIGHT INTO FRATES STRET, PROCEED AND TURN LEFT INTO MICHAEL BRINK STREET, OFFLOAD AND

LOAD,...CONTINUE USING SAME ROUTE AS TAKEN WHEN COMING TO BELLE OMBRE, ALL THE WAY BACK TO DENNEBOOM STATIO MAIN TAXI RANK.

7.1.1.8. DENNEBOOM STATION MAIN TAXI RANK (Origin), MAMELODI DENNEBOOM TAXI RANK (Destination) -GPTSH(MALLDTA)2003(1001MY1001KB00056749)FROM DENNEBOOM TAXI RANK LOAD AND PROCEED AND TURN RIGHT INTO TSAMAYA, PROCEED AND TURN RIGHT INTO BUFFERZONE SECTION, OFFLOAD AND LOAD, PROCEED TO IKAGENG SECTION, OFFLOAD AND LOAD, PROCEED TO EXTENTION 6, OFFLOAD AND LOAD ALL THE WAY, PROCEED TO EXTENTION 5, OFFLOAD AND LOAD.

RETURN ROUTE, FROM EXTENTION 5 TO DENNEBOOOM, FROM EXTENTION FIVE LOAD, RETURN USING THE SAME ROUTE, LOADING AND OFFLOADNG ALL THE WAY.

7.1.1.9. DENNEBOOM STATION MAIN TAXI RANK (Origin), MAMELODI DENNEBOOM TAXI RANK (Destination) -GPTSH(MALLDTA)2004(1001MY1001KB00056750)FROM DENNEBOOM TAXI RANK, LOAD AND TURN RIGHT INTO TSAMAYA ROAD, OFFLOAD AND LOAD, PROCEED TO MAHUBE VALLEY, TURN RIGHT INTO BOKAMOSO ROAD, OFFLOAD AND LOAD, PROCEED AND TURN RIGHT INTO HECTOR PETERSON STREET, OFFLOAD AND LOAD, PROCEED AND TURN LEFT INTO TSAMAYA ROAD, OFFLOADN AND LOAD ALONG THE WAY, AND TURN LEFT INTO DENNEBOOM TAXI RANK, OFFLOAD AND LOAD.

RETURN USING SAME ROUTE

- 7.1.1.1 DENNEBOOM STATION MAIN TAXI RANK (Origin), BELLE OMBRE MAIN TAXI RANK (Destination) -GPTSH(MALLDTA)2001(1001MY1001R900056743)FROM DENNEBOOM STATION MAIN TAXI RANK, LOAD, TURN LEFT INTO TSAMAYA ROAD, PROCEED INTO STORMVOEL ROAD, PROCEED TO WATLOO STATION, OFFLOAD AND LOAD, PROCEED TO EERSTERUS STATION, OFFLOAD AND LOAD, PROCEED TO EASTLY SHOPPING CENTER, OFFLOAD AND LOAD, PROCEED AND TURN LEFT INTO C.R SWART AVENUE, PROCEED TO KILNER PARK SHOPPING CENTER, OFFLOAD AND LOAD, PROCEED AND TURN RIGHT INTO SOUTPANSBERG ROAD, OFFLOAD AND LOAD, PROCEED TO QUEENSWOOD SHOPPING CENTER, OFFLOAD AND LOAD, PROCEED TO RIETEN DALE OLD AGE HOSPITAL, OFFLOAD AND LOAD, PROCEED STRAIGHT INTO DOCTOR SAVAGE ROAD, TURN RIGHT INTO BLOED STREET, PROCEED TO BLOED STREET TAXI RANK, OFFLOAD, PROCEED AND TURN RIGHT INTO JERUSALEM STREET, OFFLOAD, TURN RIGHT INTO BOOM STREET, OFFLOAD, PROCEED TO MARABASTAD/BELLE OMBRE MAIN TAXI RANK, OFFLOAD AND LOAD, RETURN BACK USING THE SAME ROUTE.
- 7.1.1.1 DENNEBOOM STATION MAIN TAXI RANK (Origin), Monsterloos (Greater Groblersdal Rural) (Destination) -GPTSH(MALLDTA)2011(1001MY520B5S10170127)FROM DENNEBOOM TAXI RANK VIA TSAMAYA ROAD, TURN LEFT AT HANS STRYDJOM ROAD, PROCEED AND JOIN R573 ROAD, TURN RIGHT AT MOLOTO ROAD, PROCEED STRAIGHT PAST KWAMHLANGA, TURN RIGHT AT MOTETI ROAD PAST PHILADELPHIA HOSPITAL. TURN LEFT AT R25 ROAD, PROCEED RIGHT AT R33 ROAD AND PROCEED PAST GROBLERSOAL THROUGH JAN VAN RIEBECK STREET, TURN LEFT AT MOTETEMA ROAD, PROCEED PAST MOTETEMA, PROCEED PAST TAFELKOP, TURN RIGHT AT R759 ROAD PROCEED AND GET INTO MONSERLUS TAXI RANK, OFFLOAD AND LOAD RETURN BACK TO DENNEBOOM TAXI RANK USING THE SAME ROUTE.
- 7.1.1.1 MAMELODI DENNEBOOM TAXI RANK (Origin), Akasia (Northern Pretoria) (Destination) -GPTSH(MALLDTA)2012(1001KB1201GG00170129)MAMELODI TO WONDERPARK FROM MAMELODI EAST TAXI RANK(MAHUBE) TURN RIGHT INTO HANS STRYDJOM, TURN LEFT INTO BAVIAANSPOORT WEG, PROCEED INTO ZAMBESI DRIVE, PROCEED PASS KOLONADE SHOPPING COMPLEX OFFLOADING, PROCEED PASS SINOVILLE. OFFLOAD AND PROCEED PASS WONDERBOOM STATION, OFFLOAD AND TURN LEFT INTO GERITZ MARITZ STREET, PROCEED AND TURN LEFT INTO BRITS ROAD, PROCEED AND TURN RIGHT INTO WONDERPARK SHOPPING CENTRE. OFFLOAD AND LOAD, RETURN BACK TO MAMELODI EAST (MAHUBE) TAXI RANK USING THE SAME ROUTE.
- 7.1.1.1 MAMELODI DENNEBOOM TAXI RANK (Origin), Daveyton Square (Daveyton Square) (Destination) -GPTSH(MALLDTA) 2113(1001KB1000P610195630)From Mahube Maxcity Taxi Rank turn left into M8 proceed to Hans Strydom (Solomon Mahlangu) M10 road load and offload, pass Vista University load and offload proceed to Nellmaphius load and offload proceed to Trade Centre Six Fountains load and offload , proceed turn left into Graham road M6 (Onbekend), proceed pass Silverlakes offload and turn into R25 load and offload , proceed pass Wellbekend Police Station load and offload, turn left into R50 Delmas road proceed and turn right into Hollfontein road proceed into Ethwathwa proceed into Esselen street load and offload, proceed into the Circle turn left and proceed into SquareTaxi Rank load and offload using the same route back to Mamelodi Maxcity Taxi Rank. On return:From Square Mall Taxi Rank turn right into Pretoria R51, proceed straight to the Circle Jan Heald street proceed straight to Kingsway road and turn right, proceed into R21 to N1 North, proceed into N4 East ramp, proceed into Watermeyer off ramp North, proceed straight into Watloo road over Masakhane Bridge into Tsamaya turn right into Denneboom Taxi Rank load and offload, proceed into Tsamaya turn right and proceed to Mahube Maxcity Taxi 234

Rank, turn back using the same route to Daveyton Square Taxi Rank. Alternative Route

From Square Mall Taxi Rank turn right into Esselen street straight to the Circle Jan Heald street proceed straight to Kingsway road and turn right straight to Springs road R51 turn right into M44 Bronkhorspruit road, turn left into M32 Pamona road, proceed into R23 and proceed into R21 to N1 North, proceed into Stormvoel offramp, proceed and turn right into Stormvoel road, proceed into baviaanspoort and turn left and proceed turn right into Eastlynn Satelite Taxi rank load and offload, proceed into Stormvoel road proceed load and offload pass Eersterust load and offload, proceed into Denlyn Satelite Taxi Rank load and offload, proceed into Tsamaya road turn right into Denneboom Taxi Rank load and offload, proceed to Mahube Maxcity Taxi Rank.

7.1.1.1 MAHUBE VALLEY (MAMELODI EAST) (Origin), CENTURION CBD MAIN TAXI RANK (Destination) -

GPTSH(MALLDTA)2114(1000PR1001U900195631)From Mahube Maxcity Taxi Rank turn left to Hans Strydjom Road proceed turn left into Hector Peterson Avenue proceed to Lusaka at Trafic Circle on Konyane Street offload and load and get back to Hector Peterson Road proceed into Hector Peterson Avenue proceed past Kgarara Avenue on the left proceed past Tepanyeko Avenue on the right proceed pick - up at corner at Tshukudu street next to Victory General Dealer proceed past Meetsee - A - Bophelo Primary School on the right proceed past Benjamin Seema street proceed past Maswanganye street proceed past Benjamin Seema street on the right proceed Shubane Street on the left past Napasadi Street on the right proceed past the clinic on the left past Ndwandwa Street on the right past Rev. Smith Street on the right turn left into Hans Strydjom proceed past Shilovane Street proceed past Mohwelere street / Hintercand Avenue and Vista University Campus on the right proceed past Hartherland Landfill Road on the left proceed past Nellmapuis on the right proceed past Alwyn street on the right proceed past Pretoria road (104) proceed and turn right into the N4 Pretoria highway past Gateway industrial park on the right proceed to Simon Vermooten drive off- ramp on the left past Rousseau road off - ramp on the left past Watermeyer street off -ramp on the left proceed past CSIR on the left and turn left into the (N1) Johannesburg proceed past the King highway bridge proceed past Meiring Nause (M6) off - ramp on the laft proceed past Lynnwood road off- ramp on the left past Garsfontein road bridge (M10) proceed past Rigel Avenue off-ramp on the left proceed past OR Tambo International Airport (21) proceed at (M18) Botha Avenue. From (N1) Johannesburg South proceed on (M18) Botha Avenue and turn right into Alexandra roads proceed past Jean Avenue proceed past Agri company offices on the right offload and load proceed and turn left into john Vooster Drive (M17) proceed past the engine garage on the right proceed past the highveld Spar shopping centre on the right offload and load proceed past Golf Estate on the left offload and load proceed past Golf Estate on the left offload and load past Damelin College on the right on the right and proceed past Nellmapius Raod and turn right into South downs Mall drop off and load proceed and back with John Vooster Drive (M17) to the CBD Taxi Rank, Centurion Drop Off. **RETURN JOURNEY**

Pick- up from the CBD Taxi Rank in Centurion turn right into Lechen Avenue and turn right into South Street past Continental Tyres and Tiger Wheel and tyre and turn right into Heuwel Street proceed and turn left into John Vooster Drive 0(M17) proceed past the Centurion gate Mall and turn left into (N1) Polokwane Highway and proceed in the same route in reverse and drop – off Lusaka at the Traffic Circle on Kenyana street.

7.1.1.1 MAHUBE VALLEY (MAMELODI EAST) (Origin), Akasia (Northern Pretoria) (Destination) -

GPTSH(MALLDTA)2012A1(1000PR1201GG00195633)From Mamelodi East Taxi Rank (Mahube) turn left into Tsamaya Drive proceed at Balebogeng turn right into Cross Street proceed turn left into Ledwaba street proceed turn left into Sibande street proceed turn left into Tsomo Street proceed at the Traffic Circle turn left into Shabangu Street proceed at Maseko temporary allocated Taxi Rank load and turn right into Pitje Street proceed at Traffic Circle turn left into Sekhukhune Street proceed at Traffic Circle turn right into Kubone Street proceed at Traffic Circle turn left into Maphalla Street proceed at Traffic Circle load and turn left into Denneboom Drive proceed turn right at Stormvoel Road proceed turn right Jan Cotzee Street proceed at Spar Shopping Centre offload proceed at Baviaan Road turn right proceed turn left into Zambezi Drive using our original Road to Akasia and back.

- 7.1.1.1 DENNEBOOM/MAMELODI EAST TAXI RANK (Origin), DENNEBOOM/MAMELODI MAIN TAXI RANK (Destination) -GPTSH(MALLDTA)2115(1001QA1001P900195634)Dennboom into Tsamaya road and turn left and proceed into Stormvoel road proceed and pass Eersterus load and offload and proceed straight to East Lynn load and offload and proceed into Traffic Circle turn right into Fry Street proceed and turn left into Benswart Street proceed into Cordonia street offload and load proceed into Waverley Mall load and offload turn left into Heritzog proceed into Frates road and turn left load and offload proceed into Benswart Street turn right load and offload proceed into Voortrekker road load and offload proceed into Lavender road pass Wonderboom Junction load and offload proceed into Fred Nicholson Street load and offload proceed pass Eugen Marais Hospital load and offload proceed cross Voortrekker road load and offload turn right into Hendrick Verwoed Drive proceed and turn left into Benswart road load and offload proceed and turn left into Stormvoel road load and offload proceed pass EastLynn load and offload pass Eersterus load and offload proceed into Denneboom.
- 7.1.1.1 Eerste Fabrieke (Eerste Fabrieke Station) (Origin), NELLMAPIUS MAIN TAXI RANK (Destination) -GPTSH(MALLDTA)2116(1000PP1001Q900195635)EERSTE FABRIEKE TAXI RANK TO LUSAKA VIA NELLMAPUIS From Eerste Fabrieke Taxi rank proceed turn left into Alwyn Street load and offload proceed into Traffic circle load and offload turn left into Hanstrydom road load and offload proceed turn right into Hatherley road load and offload proceed into Hatherley Cemetry and surrounding sections (Areas) load and offload turn and return back to Hanstrydom turn right proceed load and offload proceed turn right into Mohwelere Street load and offload proceed turn right to Hanstrydom proceed load and offload into Mahube Valley Maxcity proceed to StoffelPark load and offload return using the same route to Eerste Fabrieke Station.

490 No. 40835

7.1.1.1 DENNEBOOM STATION MAIN TAXI RANK (Origin), CENTURION CBD MAIN TAXI RANK (Destination) -GPTSH(MALLDTA)2117(1001MY1001U900195637)From DenneboomTaxi rank turn left into Tsamaya Road proceed at Masakhane Bridge ¡V turn left into Watloo road proceed and join Watermeyer road, turn right into N4 highway proceed and turn left into N1 Johannesburg highway ¡V proceed until John Vorster Drive offramp ¡V proceed until Lenchen Avenue North ¡V turn right and turn left into Centurion Taxi Rank and return (Back to Denneboom) turn into South street and turn left into Hendrick Verwoed (R25)street change into John Vorster drive Witbank and proceed / turn left into Watermeyer road ¡V change into Watloo road and turn left into Zasm road into Denneboom Taxi Rank. fæ ALTENATIVE ROAD FROM DENNEBOOM TO CENTURION TAXI RANK

From Denneboom Taxi rank turn left to Tsamaya road, proceed straight to Sternvoort Road ¡V turn left into Petrolium road, proceed, turn right to Watloo Road, turn left into Pretoria Road proceed and turn right into Hans Strydjom road ¡V proceed straight and join Delmas road join Littleton road ¡V turn right into Centurion Taxi rank ¡V offload and load turn right into Botha street, again go back to Denneboom Taxi Rank in Mamelodi using the same route.

fæ ALTENATIVE ROAD FROM CENTURION TO DENNEBOOM TAXI RANK

Turn left into Botha Ave, proceed turn right into M10, left into Sunderland Ridge, proceed to M10 Garsfontein, proceed pass R21, proceed pass M29 proceed pass M57, proceed pass M50 Delmas Road, proceed pass M33 into Lynwood Ridge, proceed pass M30 into Menlyn proceed pass Gildah Street proceed pass S. T. Barnard Road proceed pass M11 Atterbury Road proceed pass M6 Onbekend Road, proceed pass Silverlake, proceed to Circle pass over N4 Witbank Highway turn into Pretoria Road, proceed turn left into Simon Vermoeten Road ¡V proceed into Watlooo Road and turn into right into Tsamaya Road into Denneboom Taxi Rank.

1) AOGPGP0121245 2) MERRIAM NOMBI RUITERS 4 6905250318080	 1664 SOSHANGUVE, BLOCK UU, PRETORIA, 0152 Pretoria Mabopane Pietersburg Taxi Association
	1 0
4) not available New OL	5) 1 x 21 (Seating)
6)	Gazette Number: GPGTSHW827 (07 Apr 2017)
7.1.) Proposed List of Routes	

7.1.1.) Minibus taxi-type service

7.1.1.1. Dairy Mall (Bosmam Str) (Origin), Pietersburg Industrial (Pietersburg) (Destination) -GPTSH(PMPTA)2701(1000L052083S10138202)FROM DAIRY MALL CENTRE TURN INTO BOSMAN STREET & RIGHT INTO SCHOEMAN STREET, TURN LEFT INTO N1 NORTH FREEWAY & PRCEED STRAIGHT, TURN LEFT INTO NABOOMSPRUIT, DRIVE THROUGH N1 TO MOKOPANE (POTGIETERSRUS). PASS MOKOPANE TOWN TO POLOKWANE ON N1 STILL. INTO GROBELAAR STREET, TURN LEFT INTO DAHL ST & RIGHT INTO EXCELSIOR ST, OFFLOAD & PROCEED ON THE SAME STREET, TURN RIGHT INTO PRESIDENT KRUGER ST TO THE RANK TO OFFLOAD. BACK ON THE SAME ROUTE TO PRETORIA & RIGHT INTO STORMVOEL RD (M8). LEFT INTO C.R. SWART HIGHWAY & TURN RIGHT INTO M5 SOUTPANBURG RD, PROCEED STRAIGHT INTO BLOED ST, TURN LEFT INTO ANDRIES ST & RJGHT INTO SCHEIDING ST, TURN RIGHT INTO BOSMAN ST & LEFT INTO THE DAIRY MALL CENTRE TAXI RANK. THE PURPOSE FOR DRIVING THROUGH THE STREETS IS TO OFFLOAD.

- 7.1.1.2. BOSMAN STREET/ DAIRY MALL TAXI RANK (Origin), Komatipoort (Komatiepoort) (Destination) -GPTSH(PMPTA)2723(1001XR8201E110141488)BOSMAN (DAIRY MALL TAXI RANK) - KOMATIPOORT KOMATIPOORTFROM DAIRY MALL CENTRE TURN LEFT INTO BOSMAN STREET AND RIGHT INTO SCHOEMAN STREET, PROCEED STRAIGHT INTO N4 PASS THE FOLLOWING TOWNS BROKONSPRUIT, WITBANK, MIDDLEBURG, BELFAST, WATERVAL BOVEN, NELSPRUIT ,KWANYAMAZANE, MATSULU, MALELANE & HECTORSPRUIT INTO KOMATIPOORT TURN LEFT INTO THE TAXI RANK. RETURN TO PRETORIA ON THE SAME ROUTE.
- 7.1.1.3. BOSMAN STREET/ DAIRY MALL TAXI RANK (Origin), DAVEYTON MAIN TAXI RANK (Destination) -GPTSH(PMPTA)2909(1001XR1001K010141489)BOSMAN (DAIRY MALL TAXI RANK)DAVEYTON START AT DAIRY MALL CENTRE SITUATED ON C/O BOSMAN STREET AND JACOB MARE STREET. DRIVE INTO BOSMAN STREET TURN RIGHT INTO JACOB MARE STREET THEN TURN RIGHT AGAIN INTO ANDRIES STREET. TURN RIGHT INTO VAN BOESHOTEN AVENUE, PROCEED INTO R21 (JAN SMUTS HIGHWAY). OFF-RAMP INTO R23 (OLIFANTSFORNTEIN ROAD), TURN INTO ELMA STREET, BIRCH ROAD, M32 ZESFONTEIN ROAD, PRETORIA ROAD, GERDENHUIS ROAD, KERK STREET, LURIE ROAD, TUNTON ROAD, EISLEN STREET INTO DAVEYTON TAXI RANK. BACK TO PRETORIA ON THE SAME ROUTE INTO V/D WALT ST INTO BLOED ST TURN LEFT INTO ANDRIES ST. TURN RIGHT INTO SCHEIDING ST THEN RIGHT INTO BOSMAN ST & LEFT INTO DAIRY MALL TAXI RANK.
- 7.1.1.4. MABOPANE STATION MAIN TAXI RANK (Origin), Rustenburg Taxi Rank(Rustenburg) (Destination) -GPTSH(PMPTA)2722(1001T96000YJ10141490)FROM MABOPANE STATION INTO M17 TURN LEFT INTO HOSPITAL ROAD THEN RIGHT INTO R566. TURN LEFT INTO R512 THEN RIGHT INTO N4 FREEWAY TO THE WEST, OFFRAMP ON R24 TO THE RIGHT THEN TURNS LEFT INTO NELSON MANDELA DRIVE. DRIVE THROUGH THE TOWN ON THAT STREET TURN RIGHT INTO BETHLEHEM DRIVE THEN TURN LEFT INTO THE RANK AND OFFLOAD.

INTO 566. TURN LEFT INTO HOSPITAL ROAD THEN RIGHT INTO M17 TO MABOPANE STATION TAXI RANK.

RETURN TO MABOPANE: - TURN LEFT INTO BETHLEHEM DRIVE THEN RIGHT INTO OLIVER TAMBO DRIVE. TURN RIGHT INTO BOSCH STREET, TURN LEFT INTO FATIMA BAYAT DRIVE AND TURN RIGHT INTO R24 TO KRUGERSDORP. TURN LEFT INTO N4 TO THE EASTERN DIRECTION. OFFRAMP TO R512 THEN TURN RIGHT

- 7.1.1.5. MABOPANE STATION MAIN TAXI RANK (Origin), polokwane pick `n pay taxi rank (Pietersburg) (Destination) -GPTSH(PMPTA)2721(1001T9520AJX10141809)MABOPANE PIETERSBURG FROM MABOPANE TO HAMMANSKRAAL TURN LEFT INTO R101 TO PIENAARSRIVIER TO JOIN N1 TO THE NORTH & PRCEED STRAIGHT, TURN LEFT INTO NABOOMSPRUIT, DRIVE THROUGH N1 TO MOKOPANE (POTGIETERSRUS). PASS MOKOPANE TOWN TO POLOKWANE [VEHICLE MAY USE N1 FREEWAY PENDING ON PASENGERS OFFLOADING] . INTO GROBELAAR STREET, TURN LEFT INTO DAHL ST & RIGHT INTO EXCELSIOR ST, OFFLOAD & PROCEED ON THE SAME STREET, TURN RIGHT INTO PRESIDENT KRUGER ST TO THE RANK TO OFFLOAD. BACK ON THE SAME ROUTE TO MABOPANE STATION .
- 7.1.1.6. BOSMAN STATION TAXI RANK (Origin), Makhado (Louis Trichardt Rural) (Destination) -GPTSH(PMPTA)2719(1001PF5209EZ10141813)FROM DAIRYMALL CENTRE TURN LEFT INTO BOSMAN STREETAND RIGHT INTO SCHOEMAN STREET, TURN LEFT INTO N1 NORTH FREE WAY AND PROCEED STRAIGHT, TURN LEFT INTO NABOOMSPRUIT, DRIVE THROUGH N1 TO MOKOPANE PREVIOUSLY CALLED POTGIETERSRUS. PASS MOKOPANE TOWN INTO POLOKWANE THROUGH N1 AND INTO GROBELAAR STREET, TURN LEFT INTO LANDROS MAREE STREET AND REJOINT N1 TO THE NORTH, PASS MATOKS INTO MAKHADO.

TURN RIGHT INTO KINGFISHER STREET ANED LEFT INTO BONGENI TAXI RANK OFFLOADAND LOAD BACK THE SAME ROUTE TO TSHEWANE AND RIGHT INTO M8 STORMVOEL ROAD, LEFT INTO C.R SWART HIGHWAY AND TURN RIGHT INTO M5 SOUTPANSBURG, PROCEED STRAIGHT INTO DR SAVAGE STREET AND RIGHT INTO BLOED STREET, TURN LEFT INTO ANDREIES STREET AND RIGHT INTO SCHEIDING STREET, TURN RIGHT INTO BOSMAN STREET ANS LEFT INTO BOSMAN TAXI RANK.

- 7.1.1.7. Dairy Mall (Bosmam Str) (Origin), RANDFONTEIN MAIN TAXI RANK (Destination) -GPTSH(PMPTA)2702(1000L01001G510141960)FROM DAIRY MALL CENTRE INTO BOSMAN ST TURN LEFT INTO JACOB MARE ST LEFT AGAIN INTO SCHUBART (R101). IT WILL AUTOMATICALLY TURN INTO BEN SCHOEMAN HIGHWAY (R28), OFF RAMP INTO N14 TO THE WEST. INTO R28 PAARDEKRAAL DR. TURN LEFT INTO VOORTREKKER RD THEN RIGHT INTO FREDERICK COOPER DR, PROCEED INTO CHAMDOR RD THEN RIGHT INTO ERASMUS ST & INTO LEOPARDVLEI TAXI RANK TO OFFLOAD. BACK ON THE SAME ROUTE INTO R28 PAARDEKRAAL DR. PROCEED INTO MARKET ST & TURN RIGHT INTO KRUGERSDORP TAXI RANK TO OFFLOAD. BACK ON MARKET ST TURN RIGHT INTOMAIN REEF RD. TURN RIGHT INTO CEMETERY ROAD THEN TURN LEFT INTO RAILWAY ST RIGHT INTO 6TH ST THEN RIGHT INTO STATION ST AND TURN RIGHT INTO SUTHERLAND AVE INTO THE RANDFONTEIN TAXI RANK. RETURN BACK TO PRETORIA ON THE SAME ROUTE, ENTER THE TOWN WITH R101 POTGIETER ST. TURN RIGHT INTO BOSMAN ST & LEFT INTO DAIRY MALL TAXI RANK.
- 7.1.1.8. Dairy Mall (Bosmam Str) (Origin), BENONI STATION TAXI RANK (Destination) -GPTSH(PMPTA)2704(1000L01000P110141961)FROM DAIRY MALL CENTRE INTO BOSMAN ST TURN RIGHT INTO JACOB MARE ST RIGHT INTO ANDRIES ST TURN RIGHT INTO VAN BOESHOTENST AVE, PROCEED INTO R21 JAN SMUTS HIGHWAY. OFF RAMP INTO R25 THEN HIGH RD , GREAT NORTH RD BUNYANE ST , ST HARPUR AVE, LIVERPOOL ST LUTTON RD , INTO BENONI TAXI RANK. BACK TO PTA ON THE SAME ROUTE INTO V/D WALT ST INTO BLOED ST TURN LEFT INTO ANDRIES ST. TURN RIGHT INTO SCHEIDING ST THEN RIGHT INTO BOSMAN ST & LEFT INTO DAIRY MALL TAXI RANK.
- 7.1.1.9. Dairy Mall (Bosmam Str) (Origin), Ellisras (Ellisras) (Destination) -GPTSH(PMPTA)2706(1000L05201KK10141968)FROM DAIRY MALL CENTRE INTO BOSMAN ST & RIGHT INTO SCHOEMAN ST, TURN LEFT TO N1 NORTH TURN LEFT INTO R33 INTO MODIMOLLE ON POTGIETER ST & PROCEED R33 TO VAALWATER PROCEED AGAIN ON R33 TO ELLISRUS TURN RIGHT INTO R517 LEFT INTO ELLISRUS LONG DIST TAXI RANK. BACK ON THE SAME ROUTE TO PRETORIA & RIGHT INTO STORMVOEL RD (M8). LEFT INTO C.R. SWART HIGHWAY & TURN RIGHT INTO M5 SOUTPANBURG RD, PROCEED STRAIGHT INTO BLOED ST, TURN LEFT INTO ANDRIES ST & RJGHT INTO SCHEIDING ST, TURN RIGHT INTO BOSMAN ST & LEFT INTO THE DAIRY MALL CENTRE TAXI RANK. THE PURPOSE FOR DRIVING THROUGH THE STREETS IS TO OFFLOAD.
- 7.1.1.1 Dairy Mall (Bosmam Str) (Origin), Vryburg (Vryburg) (Destination) -GPTSH(PMPTA)2708(1000L062015Y10141969)START AT DAIRY MALL CENTRE SITUATED ON C/O BOSMAN STREET AND JACOB MARE STREET. DRIVE INTO BOSMAN STREET TURN LEFT INTO JACOB MARE STREET THEN TURN LEFT AGAIN INTO R101 SCHUBART STREET. IT WILL AUTOMATICALLY TURN INTO R28 – BEN SCHOEMAN HIGHWAY OFFRAMP TO JOIN N14 TO THE EASTERN DIRECTION TILL YOU TURN RIGHT ON N14 TO VENTERSDORPL PASS THE FOLLOWING TOWNS ON THE SAME ROUTE: COLIGNY, BESIESVLEI, SANNIESHOF, AND DELAREYVILLE. STILL ON THE SAME ROUTE UNTIL YOU REACH A T-JUNCTION TURN RIGHT INTO R34 INTO VRYBURG. TURN LEFT INTO MOLOPE ROAD THEN RIGHT INTO THE TAXI RANK. PASSENGERS MAY BE OFFLOADED ONT ROUTE AND NO PASSENGERS MAY BE LOADED ON THE ROUTE. LOAD AND RETURN ON THE SAME ROUTE BACK TO PRETORIA, ENTER THE TOWN WITH R101- POTGIETER STREET. TURN RIGHT ON BOOM STREET TO THE EAST, TURN RIGHT INTO BLOED STREET. DRIVE INTO THE RANK TO OFF-LOAD AND

BACK INTO BLOED STREET TURN LEFT INTO ANDRIES STREET. TURN RIGHT INTO SCHEIDING STREET THEN TURN RIGHT INTO JACOB MARE STREET. BOSMAN STREET AND LEFT INTO THE RANK.

ALTERNATIVE ROUTE TO VRYBURG

START AT DAIRY MALL CENTRE SITUATED ON THE C/O BOSMAN STREET AND JACOB MARE STREET. DRIVE INTO BOSMAN STREET TURN LEFT ON R104-CHURCH STREET TO THE EAST. PROCEED STRAIGHT ON THE SAME ROUTE INTO R27. TURN LEFT INTO R560. TURN LEFT ON R24 INTO MAGALIES TURN RIGHT INTO P47-2 TO DERBY AND PROCEED STRAIGHT THROUGH P47-2 TO KOSTER. TURN LEFT INTO R52 TO LITCHENBURG. TURN LEFT INTO R505 AND RIGHT BACK TO R52 PROCEED TO BESIESVLEI. TURN RIGHT INTO N14 PASSING THE SANNIESHOF & DELAREYVILLE ON THAT ROUTE. STILL ON THE SAME ROUTE UNTIL YOU REACH A T-JUNCTION TURN RIGHT INTO R34 INTO VRYBURG. TURN LEFT INTO MOLOPE ROAD THEN RIGHT INTO THE TAXI RANK. LOAD AND RETURN ON THE SAME ROUTE BACK TO PRETORIA, ENTRE THE TOWN WITH R104 – CHURCH STREET TURN LEFT INTO DF MALAN DRIVE. TURN RIGHT INTO BLOED STREET. DRIVE INTO THE RANK TO OFF-LOAD AND BACK INTO BLOED STREET TURN LEFT INTO ANDRIES STREET. TURN RIGHT INTO RIGHT INTO RIGHT BOSMAN STREET AND LEFT INTO ANDRIES STREET. TURN RIGHT INTO RIGHT INTO RIGHT BOSMAN STREET AND LEFT INTO ANDRIES STREET. TURN RIGHT INTO RIGHT INTO RIGHT BOSMAN STREET AND LEFT INTO ANDRIES STREET. TURN RIGHT INTO RIGHT INTO RIGHT BOSMAN STREET AND LEFT INTO ANDRIES STREET. TURN RIGHT INTO RIGHT INTO RIGHT BOSMAN STREET AND LEFT INTO ANDRIES STREET. TURN RIGHT INTO RIGHT INTO RIGHT INTO RIGHT BOSMAN STREET AND LEFT INTO ANDRIES STREET. TURN RIGHT INTO RIGHT INTO RIGHT INTO RIGHT BOSMAN STREET AND LEFT INTO THE RANK.

7.1.1.1 Dairy Mall (Bosmam Str) (Origin), Fetakgomo Rural (Destination) -

GPTSH(PMPTA)2709(1000L051005L10141971)BOSMAN (DAIRY MALL TAXI RANK) APPEL/GA-NKOANA FROM DAIRY MALL CENTRE INTO BOSMAN ST & RIGHT INTO SCHOEMAN ST, TURN LEFT TO N1 NORTH RIGHT TO ZAMBEZI DR LEFT TO MOLOTO RD (R573) PASS MOLOTO ,KWA-MHLANGA, KWAGGAFONTEIN,SIYABUSWA. PROCEED STRAIGHT THROUGH MARBLE HALL PROCEED INTO 1ST ST TURN RIGHT FICUSS ST PROCEED STRAIGHT ON THE GRAVEL ROAD TO APEL (GA-NKOANA) VILLAGE TAXI RANK. BACK ON THE SAME ROUTE TO PRETORIA & RIGHT INTO STORMVOEL RD (M8). LEFT INTO C.R. SWART HIGHWAY & TURN RIGHT INTO M5 SOUTPANBURG RD, PROCEED STRAIGHT INTO BLOED ST, TURN LEFT INTO ANDRIES ST & RJGHT INTO SCHEIDING ST, TURN RIGHT INTO BOSMAN ST & LEFT INTO THE DAIRY MALL CENTRE TAXI RANK. THE PURPOSE FOR DRIVING THROUGH THE STREETS IS TO OFFLOAD.

7.1.1.1 Dairy Mall (Bosmam Str) (Origin), Kimberley Taxi Rank (Destination) -GPTSH(PMPTA)2710(1000L090011V10141972)FROM DAIRY MALL CENTRE INTO BOSMAN ST TURN LEFT INTO JACOB MARE ST LEFT AGAIN INTO SCHUBART (R101). IT WILL AUTOMATICALLY TURN INTO BEN SCHOEMAN HIGHWAY (R28), OFF RAMP INTO N14 TO THE WEST. INTO R28 PAARDEKRAAL DR. THEN TURN RIGHT INTO MAIN REEF ROAD TTHROUGH RANDFONTEIN TURN RIGHT INTO N12 PASSING THROUGH POTCHESTROOM,KLERKSDORP, WOLMARANSSTAD,BLOEMHOF,CHRISTIANA, WARRENTON INTO KIMBERLY USING THE EASIEST STREETS TO THE LONG DISTANCE TAXI RANK. BACK ON THE SAME ROUTE TO PRETORIA.

7.1.1.1 Dairy Mall (Bosmam Str) (Origin), Tzaneen (Tzaneen) (Destination) -GPTSH(PMPTA)2711(1000L05208Q010141973)FROM DAIRY MALL CENTRE TURN LEFT INTO BOSMAN STREET AND RIGHT INTO SCHOEMAN STREET, TURN LEFT INTO N1 TO MOKOPANE (POTGIETERSRUS), PASS MAKOPANE TOWN INTO POLOKWANE THROUHG N1, PROCEED INTO GROBLER STREET, PROCEED INTO R71, PROCEED INTO BOYNE, OFF LOAD AND PROCEED TO HANNEBURG OFFLOAD AND PROCEED INTO MAKGOBASKLOOF, PROCEEED STRAIGHT THROUGH R71 TO TZANEEN AND TURN LEFT INTO AGATTA STREET, TURN RIHGT INTO CLAUDE WEATLEY STREET, TURN RIHGT INTO PICK N' PAY PUSELA TAXI RANK, OFF LOAD AND RETURN BACK THE SAME UNTIL TURN RIHGT INTO M8 STORMVOEL ROAD PRETORIA, TURN LEFT INTO CR SWART HIGH WAY AND TURN RIHGT INTO M5 SOUTPANSBURG, PROCEED STRAIHGT INTO DR. SAVAGE STREET AND RIGHT INTO BLOED STREET, TURN LEFT INTO ANDRIES STREET AND TURN RIGHT INTO SCHEIDING STREET, TURN RIGHT INTO BOSMAN AND LEFT INTO BOSMAN TAXI RANK

ALTERNATIVE ROUTE

FROM DAIRY MALL CENTER TURN LEFT INTO BOSMAN STREET AND RIGHT INTO SCHOEMAN STREET, TURN LEFT INTO N1 NORTH FREE WAY AND PROCEED STRAIGHT, TURN LEFT INTO NABOOMSPRUIT, DRIVE THROUGH N1 TO MOKOPANE PREVIOUSLY CALLED POTGIETERSRUS. PASS MOKOPANE TOWN INTO POLOKWANE THROUGH N1 AND INTO GLOBERLAAR STREET, PROCEED STRAIGHT INTO R56, PROCEED STRAIGHT AND DROP OFF AT GA-SEKGOPO VILLAGE, PROCEED STRAIGHT INTO MOEKETSI VILLAGE, PROCEED STRAIGHT AND DROP OFF AT GA-SEKGOPO VILLAGE, PROCEED STRAIGHT INTO MOEKETSI VILLAGE, PROCEED STRAIGHT AND TURN LEFT INTO MODJADJI'S KRILL ROUTE, PROCEED AND TURN LEFT INTO GAKGAPANE VILLAGE, DROP OFF, RETURN TO MODJADJI'S KRILL ROUTE, PROCEED AND TURN LEFT INTO GAKGAPANE VILLAGE, DROP OFF, RETURN TO MODJADJI'S KLOOF, PROCEED STRAIGHT AND TURN LEFT INTO MODJADJI'S KLOOF, PROCEED STRAIGHT AND TURN LEFT INTO MODJADJI'S KLOOF, PROCEED STRAIGHT AND TURN LEFT INTO DANNIE JOUBERT STREET IN TZANEEN, TURN LEFT INTO AGATHA STREET PROCEED NORTHWARDS, AND TURN RIGHT INTO CLAUDE WHEATLEY STREET, AND TURN INTO PICK N PAY PUSELA TAXI RANK, OFF LOAD AND RETURN BACK THE SAME ROUTE TO PRETORIA AND TURN RIGHT INTO M8 STORMVOEL ROAD, LEFT INTO C.R SWART HIGH WAY AND TURN RIGHT INTO MS SOUTPANSBURG, PROCEED STRAIGHT INTO DR. SAVAGE STREET AND RIGHT INTO BOSMAN STREET, TURN LEFT INTO ANDRIES STREET AND RIGHT INTO DR. SCHEIDING STREET, TURN RIGHT INTO BOSMAN STREET AND TURN LEFT INTO BOSMAN TAXI RANK. THE PURPOSE OF DRIVING THROUGH THE ABOVE

7.1.1.1 Dairy Mall (Bosmam Str) (Origin), Bushbuckridge (Bushbuckridge Rural) (Destination) -

GPTSH(PMPTA)2712(1000L0820AMP10141974)FROM DAIRY MALL CENTRE TURN LEFT INTO BOSMAN STREET AND RIGHT INTO SCHOEMAN STREET, PROCEED STRAIGHT AND PASS THE FOLLOWING TOWNS BROKONSPRUIT, WITBANK, MIDDLEBURG, BELFAST, WATERVAL BOVEN, INTO NELSPRUIT THROUGH N4 AND TURN LEFT INTO GENERAL DAN PIENAAR(R40) AND TURN RIGHT INTO ANDREW STREET AND INTO HERSHAL STREET AND PROCEED INTO ANDREW STREET AND RIGHT INTO GENERAL DAN PIENAAR (R40) INTO WHITE RIVER PROCEED INTO KRUGER PARK STREET AND TURN RIGHT INTO THEO KLEINHANS STREET AND RIGHT INTO THE TAXI RANK. OFFLOAD AND BACK TO THEO KLEINHANS STREET (R538) PROCEED STRAIGHT INTO HAZYVIEW AND THE ROAD TURNS TO R40 AND PROCEED STRAIGHT WITH R40 PASS MARITI ON THE SAME ROUTE INTO BUSHBUCKRIDGE ON THAT ROUTE AND TURN LEFT INTO MAHIA TAXI RANK. PROCEED THROUGH R40 TO ACKON HOEK OFFLOAD AND LOAD BACK.

FROM BUSHBUCKRIDGE

INTO R40 VIA THE SAME ROUTE INTO WHITE RIVER TIL MIDDLEBURG TURN RIGHT TO FONTEIN ROAD. TURN LEFT INTO R555 AND OFFLOAD. TURN LEFT INTO KERK STREET AND PROCEED ON MIDDLEBURG ROAD R555 THEN INTO VOORTREKKER ROAD TURN RIGHT INTO MAIN STREET TURN RIGHT INTO EADIE STREET INTO THE TAXI RANK. BACK ON EADIE STREET AND PROCEED ON R555 INTO N4 TO THE WEST OF PRETORIA. OFFRAM ON R25 TO THE RIGHT. TURN LEFT INTO R104 –CHRUCH STREET AND OFFLOAD INSIDE THE TAXI RANK. PROCEED WITH R104 (CHURCH STREET) THEN TURN LEFT TO N4 INTO PRETORIUS STREET. TURN RIGHT INTO VAN DER WALT STREET OFFLOAD ON THE CORNER OF BLOED STREET AND TURN LEFT INTO BLOED STREET. TURN LEFT INTO SCHUBART STREET. AND LEFT INTO JACOB MARE, RIGHT INTO DAIRY MALL TAXI RANK.

ALTERNATIVE ROUTE

FROM BUSHBUCKRIDGE ON R533 AND INTO GRASKOP AND ROCKY RAPID STREET OUT ON R533. TURN LEFT INTO R36 LYDENBURG WITH VILJOEN STREET BACK INTO R36 LYDENBURG WITH VILJOEN STREET BACK INTO R36 LYDENBURG WITH VILJOEN STREET BACK INTO R36 TURN RIGHT R540 TO DULLSTROOM AND ON THE SAME ROUTE TO BELFAST IN VOORTREKKER STREET AND TURN LEFT INTO VERMOOTER STREET (R33) AND RIGHT INTO N4.

- 7.1.1.1 Dairy Mall (Bosmam Str) (Origin), Lebowakgomo (Lepelle-Nkumpi Rural) (Destination) -GPTSH(PMPTA)2713(1000L052097V10141976)FROM DAIRY MALL CENTRE INTO BOSMAN ST TURN RIGHT INTO SCHOEMAN ST, TURN LEFT INTO N1 NORTH & PROCEED STRAIGHT TURN RIGHT R55 TO CONDRINGTON PASSING SETTLERS, TUINPLAAS, ROEDTAN, OFFLOAD ZEBIDIELA TAXI RANK. PROCEED TO LEBOWAKGOMO[ZONE F] TAXI RANK OFFLOAD & PROCEED TO[ZONEO A] TAXI RANK. BACK ON THE SAME ROUTE TO PRETORIA & RIGHT INTO STORMVOEL RD (M8). LEFT INTO C.R. SWART HIGHWAY & TURN RIGHT INTO M5 SOUTPANBURG RD, PROCEED STRAIGHTINTO BLOED ST, TURN LEFT INTO ANDRIES ST & RJGHT INTO SCHEIDING ST, TURN RIGHT INTO BOSMAN ST & LEFT INTO THE DAIRY MALL CENTRE TAXI RANK. THE PURPOSE FOR DRIVING THROUGH THE STREETS IS TO OFFLOAD.
- 7.1.1.1 Dairy Mall (Bosmam Str) (Origin), Giyani Taxi Rank (Destination) -GPTSH(PMPTA)2715(1000L05001EP10141977)FROM DAIRY MALL CENTRE TURN INTO BOSMAN STREET & RIGHT INTO SCHOEMAN STREET, TURN LEFT INTO N1 NORTH FREEWAY & PRCEED STRAIGHT, TURN LEFT INTO NABOOMSPRUIT, DRIVE THROUGH N1 TO MOKOPANE (POTGIETERSRUS). PASS MOKOPANE TOWN TO POLOKWANE ON N1 STILL. INTO GROBELAAR STREET, TURN LEFT INTO R81 PROCEED STRAIGHT INTO THABAMOOPO, TURN RIGHT TO R36 & LEFT TO R81. STRAIGHT TO GIYANI TOWN TURN RIGHT INTO MAIN STREET RIGHT INTO THE GIYANI TAXI RANK. BACK ON THE SAME ROUTE TO PRETORIA & RIGHT INTO STORMVOEL RD (M8). LEFT INTO C.R. SWART HIGHWAY & TURN RIGHT INTO M5 SOUTPANBURG RD, PROCEED STRAIGHTINTO BLOED ST, TURN LEFT INTO ANDRIES ST & RJGHT INTO SCHEIDING ST, TURN RIGHT INTO BOSMAN ST & LEFT INTO THE DAIRY MALL CENTRE TAXI RANK. THE PURPOSE FOR DRIVING THROUGH THE STREETS IS TO OFFLOAD.
- 7.1.1.1 Dairy Mall (Bosmam Str) (Origin), Ladybrand (Ladybrand) (Destination) -GPTSH(PMPTA)2716(1000L072012T10141978)BOSMAN (DAIRY MALL TAXI RANK)- FICKSBURG START AT DAIRY MALL CENTRE SITUATED ON C/O BOSMAN STREET AND JACOB MARE STREET. DRIVE INTO BOSMAN STREET TURN LEFT INTO JACOB MARE STREET THEN TURN LEFT AGAIN INTO R101 0 SCHUBART STREET. IT WILL AUTOMATICALLY TURN INTO R28 – BEN SCHOEMAN HIGHWAY TURN LEFT INTO N3 AND TURN RIGHT INTO N12 AND TURN LEFT INTO R59 PROCEED STRAIGHT PASS VEREENIGING AND TURN LEFT INTO R716, TURN RIGHT INTO R82, THEN LEFT INTO R57 PASS HEILBRON TO PIETERSTEIN AND RIGHT INTO R707 PASS LENDLEY AND ARLINGTON INTO N5 AND RIGHT INTO R70 TO ROSENDAAL TAOWN RIGHT INTO R26 AND TURN LEFT INTO EINDE STREET AND LEFT INTO FICKSBURG TAXI RANK. OFFLOAD AND LOADBACK ON THE SAME ROUTE BACK TO PRETORIA, ENTER THE TOWN WITH R101 – POTGIETER STREET. TURN RIGHT INTO BOOM STREET TO THE EAST, TURN RIGHT INTO BLOED STREET. DRIVE INTO THE RANK TO OFFLOAD AND BACK INTO BLOED STREET TURN LEFT INTO ANDRIES STREET. TURN RIGHT INTO SCHEDING STREET THEN TURN RIGHT INTO BOSMAN STREET AND LEFT INTO THE TAXI RANK.

ALTERNATIVE ROUTE

FROM PETURS STEYN PROCEED ON R57 REITZ AND TURN RIGHT INTO R26 TO BETHLEHAEM THEN PROCEED THROUGH KLOOF ROAD TO R26 INTO FOURIESBURG. PASS FOURISBURG THROUGH R26 TO FICKSBURG. ALTERNATIVE:

START AT DAIRY MALL CENTER SITUATED ON BOSMAN STREET AND JACOB MARE STREET. DRIVE INTO BOSMAN STREET TURN LEFT INTO JACOB MARE STREET AND TURN LEFT AGAIN INTO R101 SCHUBART STREET

IT WILL AUTOMATICALLY TURN INTO R28-BEN SCHOEMAN HIGH WAY THEN TURN LEFT INTO N3 AND TURN RIGHT INTO N12 AND TURN LEFT INTO R59 PROCEED STRAIGHT AND PASS VEREENIGING AND TURN LEFT INTO R716, TURN RIGHT INTO R82, THEN LEFT INTO R57 PASS HEILBRON TO PIETER STEIN AND RIGHT INTO R707 PASS LENDLEY AND ARLINGTON INTO N5 AND RIGHT INTO R70 TO ROSENDAAL TOWN AND TURN RIGHT INTO R26 AND TURN LEFT INTO EINDE STREET AND LEFT INTO FICKSBURG TAXI RANK. OFF LOAD AND LOAD BACK ON THE SAME ROUTE BACK TO PRETORIA, ENTER THE TOWN WITH THE R101 POTGIETER STREET. TURN RIGHT ON BOOM STREET TO THE EAST, TURN RIGHT INTO BLOED STREET. DRIVE INTO THE RANK TO OFF LOAD AND BACK TO BLOED STREET TURN LEFT INTO ANDRIES STREET. TURN RIGHT INTO SCHEINDING STREET THEN TURN RIGHT INTO BOSMAN STREET AND LEFT INTO THE RANK.

ALTERNATIVE:

FROM PETRUS STEYN PROCEED ONR57 REITZ AND TURN RIGHT INTO R26 TO BETHLEHEM THEN PROCEED THROUGH KLOOF ROAD TO R26 INTO FOURIESBURG. PASS FOURIESBURG THROUGH R26 TO FICKSBURG.

7.1.1.1 Dairy Mall (Bosmam Str) (Origin), GERMISTON STATION MAIN TAXI RANK (Destination) -

GPTSH(PMPTA)2703(1000L01001N310141980)FROM DAIRY MALL CENTRE INTO BOSMAN ST TURN LEFT INTO JACOB MARE ST LEFT AGAIN INTO SCHUBART (R101). IT WILL AUTOMATICALLY TURN INTO BEN SCHOEMAN HIGHWAY (R28), OFF RAMP INTO N3 & OFFRAMP TO M2. TURN RIGHT INTO REFINERY RD TURN LEFT INTO JACK ST & WILL PROCEED INTO PARK AVE & TURN RIGHT INTO RAILWAY ST & LEFT INTO GERMISTON TAXI RANK. RETURN BACK TO PRETORIA. INTO 1ST AVE TURN RIGHT INTO LELLPOIDT ST TURN LEFT INTO PARK. PROCEED INTO JACK ST INTO M2 THEN INTO N3 NORTH. JOIN N1 NORHT INTO R28(BEN SCHOEMAN HIGHWAY) INTO R101 POTGIETER ST.

TURN RIGHT INTO BOOM ST INTO BLOED ST TURN LEFT INTO ANDRIES ST. TURN RIGHT INTO SCHEIDING ST THEN RIGHT INTO BOSMAN ST & LEFT INTO DAIRY MALL TAXI RANK.

1) AOGPGP0121249 2) SE PETEKE 6003090698083	 2786 UNIT 2, TEMBA, PRETORIA, 0407 Great North
2	Taxi Association
4) not available New OL6)	5) 1 x 21 (Seating) Gazette Number: GPGTSHW827 (07 Apr 2017)

7.1.) Proposed List of Routes

7.1.1.) Minibus taxi-type service

7.1.1.1. HAMMANSKRAAL/KOPANONG MAIN TAXI RANK (Origin), mokopane (Potgietersrus/Mokopane) (Destination) -GPTSH(GNTA)1310(1001Q0520ALH10143213)FROM HAMMASKRAAL TAXI RANK (KOPANONG) LOAD. TURN LEFT INTO R101 (OLD WARMBATHS ROAD) PROCEED TO PIENAARSRIVIER, LOAD, TURN RIGHT INTO RUST DE WINTER ROAD AND TURN RIGHT TO N1 NORTH AND PROCEED TO NABOOMSPUIT, OFF-LOAD, PROCEED WITH R101 TO POTGIETERUST THROUGH THABO MBEKI, OFF-LOAD AND PROCEED TO TOLL GATE AND PROCEED WITH N1 TO GROBLER STREET, TURN LEFT INTO MARKET STREET, TURN LEFT INTO EXCELSIOR STREET AND TURN RIGHT INTO INDIAN CENTRE TAXI RANK, OFF- LOAD AND LOAD. RETURN ROUTE FROM INDIAN CENTRE TAXI RANK: TURN LEFT INTO EXCELSIOR STREET AND TURN RIGHT INTO LANDROS MARE STREET, TURN RIGHT INTO THABO MBEKI STREET, PROCEED STRAIGHT INTO N1 SOUTH. PROCEED TO R101 SOUTH AND STRAIGHT INTO POTGIETERUST. OFF-LOAD AND LOAD PROCEED ON R101 TO NABOOMSPRUIT OFF-LOAD AND LOAD AND PROCEED WITH R101 SOUTH, TURN INTO N1 SOUTH THROUGH TO KRASKOP TOLL PLAZA, OFF-RAMP AT PIENAARSRIVIER AND TURN LEFT INTO RUST DE WINTERROAD, OFF-LOAD AND PICK UP AT PIENAARSRIVIER, TURN LEFT INTO R101 SOUTH AND PROCEED TO HAMMANSKRAAL, TURN RIGHT INTO HAMMANSKRAAL TAXI (KOPANONG) RANK, OFF-LOAD AND LOAD

7.1.1.2. PRETORIA STATION (Origin), Polokwane Indian Centre Taxi rank (Destination) -

GPTSH(GNTA)1309(1001R750023G10143211)FROM PRETORIA STATION (BOSMAN) TAXI RANK LOAD, TURN LEFT INTO BOSMAN STREET AND TURN RIGHT INTO SCHOEMAN STREET AND PROCEED TO N1. TURN LEFT INTO N1 NORTH, TURN LEFT INTO R101 AND PROCEED TO NABOOMSPRUIT OFF-LOAD AND ON LOAD. PROCEED WITH R101 TO MOKOPANE/POTGIETERUST, THROUGH THABO MBEKI AND TURN RIGHT INTO NELSON MANDELA STREET, TURN LEFT INTO RABIE STREET AND PROCEED INTO RABIE STREET TAXI RANK OFF-LOAD AND LOAD

RETURN ROUTE FROM RABIE STREET TAXI RANK TURN RIGHT INTO NELSON MANDELA STREET, TURN LEFT INTO THABO MBEKI DRIVE AND PROCEED SOUTH INTO R101 AND PROCEED TO NABOOMSPRUIT, PROCEED

WITH R101 TO N1 SOUTH THROUGH KRASKOP TOLL PLAZA, CAROUSEL TOLL PLAZA AND PHUMLANI TOLL PLAZA TO EASTLYNNE OFF- LOAD, TURN RIGHT INTO STORMVOEL ROAD, TURN LEFT INTO CR SWART DRIVE, TURN RIGHT INTO SOUTPANSBERG ROAD, PROCEED STRAIGHT TO DR. SALVAGE TURN TO LEFT INTO PRINSLOO STREET, OFF-LOAD, PROCEED STRAIGHT INTO BOSMAN STREET AND TURN LEF INTO BOSMAN STATION TAXI RANK, OFF-LOAD AND LOAD.

7.1.1.3. HAMMANSKRAAL/KOPANONG MAIN TAXI RANK (Origin), Zebediela (Lepelle-Nkumpi Rural) (Destination) -GPTSH(GNTA)1308(1001Q052089Y10058413)FROM HAMMANSKRAAL KOPANONG TAXI RANK, LOAD, TURN LEFT INTO R101 (OLD WARMBATHS ROAD) AND PROCEED THROUGH PIENAARSRIVIER, PROCEED TO CORDRINGHTON AND TURN RIGHT INTO R516 (SETTLERS / MARBLEHALL ROAD), TURN LEFT TO CRECY FARM, PROCEED AND TURN RIGHT INTO R591 (NABOOMSPRUIT/ ROETAN ROAD), TURN RIGHT INTO N11 SOUTH AND PROCEED TO ROETAN, TURN LEFT INTO R519, PROCEED AND PASS EMMERPAN, PROCEED AND ENTER ZEBEDIELA, TURN RIGHT INTO DISCO TAXI RANK. OFFLOAD AND LOAD. PASSENGERS TO BE (OFF-LOADED) AND PICKED-UP AT CRECY AND ROETAN.

RETURN TO HAMMANSKRAAL KOPANONG TAXI RANK USING THE SAME ROUTE. OFF-LOADING AND PROCEEDING TO MABOPANE TAXI RANK TO OFF-LOAD ONLYAND RETURN TO HAMMANSKRAAL (KOPANONG) TAXI RANK

7.1.1.4. PRETORIA STATION MAIN TAXI RANK (Origin), Indian centre Polokwane (Pietersburg) (Destination) -GPTSH(GNTA)1302(1001RO520AJY10058409)FROM PRETORIA STATION (BOSMAN) TAXI RANK LOAD, TURN LEFT INTO BOSMAN STREET AND TURN RIGHT INTO SCHOEMAN STREET AND PROCEED TO N1, TURN LEFT INTO N1 NORTH, TURN LEFT INTO R101 AND PROCEED TO NABOOMSPRUIT OFF-LOAD AND LOAD, PROCEED WITH R101TO POTGIETERSRUST OFF-LOAD AND LOAD, AND PROCEED WITH R101 TURN LEFT INTO N1NORTH AT THE TOLL GATE AND PROCEED WITH N1 TO GROBLER STREET TURN LEFT INTO MARKET STREET, TURN LEFT INTO EXCELSIOR STREET AND TURN RIGHT INTO INDIAN CENTRE TAXI RANK OFF-LOAD AND LOAD

RETURN ROUTE:FROM INDIAN CENTRE TAXI RANK TURN LEFT INTO EXCELSIOR STREET,TURN RIGHT INTO LANDROOS MARE STREET,TURN RIGHT INTO THABO MBEKI STREET, PROCEED STRAIGHT INTO N1 SOUTH, PROCEED STRAIGHT TO POTGIETERSRUST ON R101 OFF-LOAD AND LOAD,PROCEED TO NABOOMSPRUIT ON R101 OFF-LOAD AND LOAD PROCEED WITH R101 SOUTH,TURN RIGHT INTO N1 SOUTH AND PROCEED TO EASTLYNNE OFF-LOAD,TURN RIGHT INTO STORVOEL ROAD,TURN LEFT INTO C.R.SWART DRIVE,TURN RIGHT INTO SOUTPANSBERG ROAD,PROCEED STRAIGHT TO DR.SALVAGE, TURN LEFT INTO PRINSLOO STREET OFF LOAD, PROCEED TO SCHEIDING,TURN RIGHT, PROCEED STRAIGHT INTO BOSMAN STREET AND TURN LEFT INT

- 7.1.1.5. HAMMANSKRAAL/KOPANONG MAIN TAXI RANK (Origin), Kwamhlanga (Kwamahlanga) (Destination) -GPTSH(GNTA)1304(1001Q08201D610058410)FROM HAMMANSKRAAL (KOPANONG) TAXI RANK LOAD, TURN LEFT INTO R101 NORTH (OLD WARMBATHS ROAD) AND PROCEED TO PIENAARSRIVIER LOAD, TURN RIGHT INTO RUST DE WINTER ROAD, PROCEED STRAIGHT INTO EASTWARD, TURN RIGHT INTO BRONKHORSTSPRUIT ROAD, PROCEED STRAIGHT UNTIL R573 (MOLOTO ROAD), TURN LEFT AND PROCEED STRAIGHT INTO KWA NDEBELE, TURN LEFT INTO KWA MHLANGA TAXI RANK DROP OFF AND LOAD. THE RETURN ROUTE: TURN INTO R573, TURN RIGHT INTO BRONKHORSTSPRUIT ROAD AND PROCEED TO RUST DE WINTER ROAD, TURN LEFT AND PROCEED TO PIENAARSRIVIER, OFF-LOAD AND LOAD, TURN LEFT INTO R101 SOUTH TO HAMMANSKRAAL, TURN RIGHT INTO HAMMANSKRAAL (KOPANONG) TAXI RANK OFF-LOAD AND LOAD.
- 7.1.1.6. HAMMANSKRAAL/KOPANONG MAIN TAXI RANK (Origin), Mokopane (Potgietersrus/Mokopane) (Destination) -GPTSH(GNTA)1305(1001Q0520ANO10058411)FROM HAMMANSKRAAL TAXI RANK (KOPANONG)LOAD,TURN LEFT INTO R101 (OLD WARMBATHS ROAD) PROCEED TO PIENAARSRIVIER LOAD, TURN RIGHT INTO RUST DE WENTER ROAD AND TURN RIGHT TO N1 NORTH,TURN LEFT INTO R101 AND PROCEED TO NABOOMSPRUIT OFF-LOAD, PROCEED WITH R101 TO POTGIETERSRUST THROUGH THABO MBEKI AND TURN LEFT INTO NELSON MANDELA STREET,TURN RIGHT INTO RUITER STREET, TURN LEFT INTO SHOPRITE TAXI RANK AT MOKOPANE OFF-LOAD AND LOAD.

RETURN ROUTE BACK:FROM POTGIETERSRUS SHOPRITE TAXI RANK TURN LEFT INTO PRETORIUS STREET,TURN LEFT INTO NELSON MANDELA STREET TURN RIGHT INTO THABO MBEKI ROAD, PROCEED BACK TO NABOOMSPRUIT ON R101 OFF-LOADING AND PICKING-UP AND PROCEED TO N1 SOUTH THROUGH KRANSKOP TOLL PLAZA, OFF RAMP AT PIERNAARSRIVIER,TURN LEFT INTO RUST DE WINTER ROAD OFF-LOAD AT PIERNAARSRIVIER,TURN LEFT INTO R101 SOUTH, AND PROCEED TO HAMMANSKRAAL TURN RIGHT INTO HAMMANSKRAAL (KOPANONG) TAXI RANK OFF-LOAD AND LOAD

7.1.1.7. HAMMANSKRAAL/KOPANONG MAIN TAXI RANK (Origin), Bungeni (Louis Trichardt Rural) (Destination) -GPTSH(GNTA)1306(1001Q05208T510058412)FROM HAMMANSKRAAL TAXI RANK LOAD, FROM HAMMANSKRAAL (KOPANONG) TAXI RANK LOAD, TURN LEFT INTO R101, PROCEED STRAIGHT INTO PIENAARSRIVIER, TURN RIGHT INTO RUST DE WINTER ROAD, TURN RIGHT INTO N1 NORTH THROUGH KRANSKOP TOLL PLAZA TURN

LEFT INTO R101, PROCEED STRAIGHT INTO NABOOMSPRUIT, THROUGH THABO MBEKI, PROCEED STRAIGHT ON R101 TO POTGIETERSRUST, PROCEED STRAIGHT INTO PIETERSBURG, TURN LEFT AT THE TOLL GATE INTO N1 NORTH AND INTO GROBLER STREET, TURN LEFT INTO LANDROOS MARE STREET, PROCEED TO N1 NORTH THROUGH CAPRICON TOLL PLAZA TOWARDS MAKHADO (LOUISTRICHARDT) AND TURN RIGHT INTO R578 THROUGH ELIM AND TURN LEFT INTO BUNGENI TAXI RANK OFF-LOAD AND LOAD.

RETURN ROUTE:FROM BUNGENI TAXI RANK TURN RIGHT INTO R578 THROUGH ELIM AND TURN LEFT INTO N1 SOUTH AND PROCEED TO PIETERSBURG THROUGH CAPRICON TOLL PLAZA AND INTO MARKET STREET AND TURN LEFT AT THABO MBEKI STREET, PROCEED TO N1 SOUTH, TURN LEFT INTO R101 TO POTGIETERSRUST AND PROCEED THROUGH THABO MBEKI SOUTH BACK INTO R101 TO NABOOMSPRUIT PROCEED STRAIGHT INTO R101,TURN RIGHT INTO N1 SOUTH THROUGH KRANSKOP TOLL PLAZA,TURN LEFT INTO PIENAARSRIVIER TURN LEFT INTO RUST DE WINTER ROAD AND LEFT INTO R101 PROCEED STRAIGHT INTO HAMMANSKRAAL TURN RIGHT INTO HAMMANSKRAAL (KOPANONG) TAXI RANK OFF-LOAD AND LOAD.

- 7.1.1.8. HAMMANSKRAAL/KOPANONG MAIN TAXI RANK (Origin), PIENAARSRIVIER INFORMAL TAXI RANK (Destination) -GPTSHGNTA1307(1001041000KV00052244)FROM HAMMANS KRAAL/KOPANONG MAIN TAXI RANK, LOAD,PROCEED STRAIGHT INTO HERMAN STREET, TURN LEFT INTO R101 NORTH (OLD WARMBATHS ROAD), PROCEED TO RAMOTSE TOWNSHIP, OFFLOAD AND LOAD, PROCEED TO BABELEGI INDUSTRIAL CROSS, OFFLOAD AND LOAD, PROCEED TO CAROUSEL, OFFLOAD AND LOAD, PROCEED TO MAUBANE CROSS, OFFLOAD AND LOAD, PROCEED TO PIENAARSRIVIER, TURN RIGHT INTO RUST DE WINTER ROAD, TURN RIGHT INTO PIENAARS RIVIER TOWNSHIP INFORMAL TAXI RANK, OFFLOAD AND LOAD. RETURN USING THE SAME ROUTE BACK TO HAMMANSKRAAL/KOPANONG MAIN TAXI RANK.
- 7.1.1.9. HAMMANSKRAAL/KOPANONG MAIN TAXI RANK (Origin), GERMISTON STATION MAIN TAXI RANK (Destination) -GPTSHGNTA1301(1001Q01001N200052242)FROM HAMMANSKRAAL MAIN TAXI RANK, LOAD, PROCEED STRAIGHT INTO HERMANS STREET, PROCEED AND CROSS R101 (OLD WORMBATHS ROAD), PROCEED STRAIGHT INTO RUST DE WINTER ROAD, TURN RIGHT INTO NI SOUTH, PROCEED TURN LEFT INTO R21, OFFRAMP INTO R562 AND TURN RIGHT INTO R562, PROCEED AND TURN LEFT INTO M57, PROCEED TO OARKMORE STATION, OFFLOAD ONLY, PROCEED TO KEMPTON PARK, OFFLOAD ONLY, PROCEED, PROCEED AND TURN RIGHT INTO R21, PROCEED AND ONRAMP ONTO N12 SOUTH, TURN LEFT INTO M2 EAST, PROCEED AND TURN RIGHT REFINERY ROAD, TURN LEFT INTO JACK STREET, PROCEED STRAIGHT INTO PARK STREET, TURN RIGHT INTO RAILWAY STREET, TURN LEFT INTO PLANTATION STREET, PROCEED STRAIGHT INTO GERMISTON STATION MAIN TAXI RANK, OFFLOAD AND LOAD.

RETURN ROUTE:

FROM GERMISTON STATION MAIN TAXI RANK, LOAD, PROCEED INTO PLANTATION ROAD, TURN RIGHT INTO HIGH STREET, TURN LEFT INTO PARK STREET, PROCEED STRAIGHT INTO JACK STREET, PROCEED AND ONRAMP ONTO M2 WEST, TURN LEFT INTO N12 NORTH, PROCEED AND OFFRAMP LEFT INTO R24, PROCEED STRAIGHT INTO R21, TURN RIGHT AND ONRAMP ONTO N1 NORTH, PROCEED AND OFFRAMP INTO MURAYHILL TOLL GATE ROAD, TURN LEFT INTO MURAYHILL ROAD, PROCEED AND TURN RIGHT INTO R101, PROCEED TO HAMMANSKRAAL, TURN LEFT INTO HAMMAN STREET, PROCEED AND ENTER HAMMANSKRAAL/KOPANONG MAIN TAXI RANK, OFFLOAD AN LOAD

7.1.1.1 HAMMANSKRAAL/KOPANONG MAIN TAXI RANK (Origin), KEKANA GARDENS TEMPORARY ALLOCATED TAXI RANK (Destination) - GPTSHGNTA1303(1001O41001N000052243)FROM HAMMANSKRAAL/KOPANONG MAIN TAXI RANK, LOAD, PROCEED INTO HAMMAN STREET, PROCEED AND CROSS R101, PROCEED STRAIGHT INTO RAS DE WINTER ROAD, TURN RIGHT INTO BLARIOT STREET, OFFLOAD AND LOAD, TURN LEFT INTO DAIMLER STREET, OFFLOAD AND LOAD, TURN RIGHT INTO AISSEL STREET, OFFLOAD AND LOAD, TURN LEFT INTO EDDISON STREET, OFFLOAD AND LOAD, TURN RIGHT INTO HARRYFORD STREET, OFFLOAD AND LOAD, TURN RIGHT INTO RUST DE WINTER ROAD, PROCEED AND CROSS N1, PROCEED TO REFILWE OFFLOAD AND LOAD, PROCEED AND TURN RIGHT KEKANA GARDENS INFORMAL TAXI RANK, OFFOAD AND LOAD.

RETURN ROUTE:

FROM KEKANA GARDENS INFORMAL TAXI RANK, LOAD, TURN RIGHT INTO RUST DE WINTER ROAD, OFFLOAD AND LOAD, PROCEED AND TURN LEFT INTO HARRYFORD STREET, OFFLOAD AND LOAD, TURN RIGHT EDDISON STREET, OFFLOAD AND LOAD, TURN RIGHT INTO EISSEL STREET, OFFLOAD AND LOAD, TURN LEFT INTO DAIMLER STREET, OFFLOAD AND LOAD, PROCEED AND TURN RIGHT INTO BLARIOT STREET, OFFLOAD AND LOAD, TURN LEFT INTO RUST DE WINTER ROAD, PROCEED AND CROSS R101, PROCEED STRAIGHT INTO HAMMAN STREET, PROCEED STRAIGHT AND ENTER HAMMANSKRAAL/KOPANONG MAIN TAXI RANK. OFFLOAD AND LOAD.

1) AOGPGP0121249 2) SJ NJOMO 5002215396087 3

4) not available New OL

6)

3) P.O BOX 1525, HAMMANSKRAAL, NW, 0400 Great North Taxi Association
5) 1 x 21 (Seating)
Gazette Number: GPGTSHW827 (07 Apr 2017)

- 7.1.) Proposed List of Routes
- 7.1.1.) Minibus taxi-type service
- 7.1.1.1. HAMMANSKRAAL/KOPANONG MAIN TAXI RANK (Origin), KEKANA GARDENS TEMPORARY ALLOCATED TAXI RANK (Destination) - GPTSHGNTA1303(1001O41001N000052243)FROM HAMMANSKRAAL/KOPANONG MAIN TAXI RANK, LOAD, PROCEED INTO HAMMAN STREET, PROCEED AND CROSS R101, PROCEED STRAIGHT INTO RAS DE WINTER ROAD, TURN RIGHT INTO BLARIOT STREET, OFFLOAD AND LOAD, TURN LEFT INTO DAIMLER STREET, OFFLOAD AND LOAD, TURN RIGHT INTO AISSEL STREET, OFFLOAD AND LOAD, TURN LEFT INTO EDDISON STREET, OFFLOAD AND LOAD, TURN RIGHT INTO HARRYFORD STREET, OFFLOAD AND LOAD, TURN RIGHT INTO RUST DE WINTER ROAD, PROCEED AND CROSS N1, PROCEED TO REFILWE OFFLOAD AND LOAD, PROCEED AND TURN RIGHT KEKANA GARDENS INFORMAL TAXI RANK, OFFOAD AND LOAD.

RETURN ROUTE:

FROM KEKANA GARDENS INFORMAL TAXI RANK, LOAD, TURN RIGHT INTO RUST DE WINTER ROAD, OFFLOAD AND LOAD, PROCEED AND TURN LEFT INTO HARRYFORD STREET, OFFLOAD AND LOAD, TURN RIGHT EDDISON STREET, OFFLOAD AND LOAD, TURN RIGHT INTO EISSEL STREET, OFFLOAD AND LOAD, TURN LEFT INTO DAIMLER STREET, OFFLOAD AND LOAD, PROCEED AND TURN RIGHT INTO BLARIOT STREET, OFFLOAD AND LOAD, TURN LEFT INTO RUST DE WINTER ROAD, PROCEED AND CROSS R101, PROCEED STRAIGHT INTO HAMMAN STREET, PROCEED STRAIGHT AND ENTER HAMMANSKRAAL/KOPANONG MAIN TAXI RANK. OFFLOAD AND LOAD.

- 7.1.1.2. HAMMANSKRAAL/KOPANONG MAIN TAXI RANK (Origin), PIENAARSRIVIER INFORMAL TAXI RANK (Destination) -GPTSHGNTA1307(1001041000KV00052244)FROM HAMMANS KRAAL/KOPANONG MAIN TAXI RANK, LOAD,PROCEED STRAIGHT INTO HERMAN STREET, TURN LEFT INTO R101 NORTH (OLD WARMBATHS ROAD), PROCEED TO RAMOTSE TOWNSHIP, OFFLOAD AND LOAD, PROCEED TO BABELEGI INDUSTRIAL CROSS, OFFLOAD AND LOAD, PROCEED TO CAROUSEL, OFFLOAD AND LOAD, PROCEED TO MAUBANE CROSS, OFFLOAD AND LOAD, PROCEED TO PIENAARSRIVIER, TURN RIGHT INTO RUST DE WINTER ROAD, TURN RIGHT INTO PIENAARS RIVIER TOWNSHIP INFORMAL TAXI RANK, OFFLOAD AND LOAD. RETURN USING THE SAME ROUTE BACK TO HAMMANSKRAAL/KOPANONG MAIN TAXI RANK.
- 7.1.1.3. HAMMANSKRAAL/KOPANONG MAIN TAXI RANK (Origin), GERMISTON STATION MAIN TAXI RANK (Destination) -GPTSHGNTA1301(1001Q01001N200052242)FROM HAMMANSKRAAL MAIN TAXI RANK, LOAD, PROCEED STRAIGHT INTO HERMANS STREET, PROCEED AND CROSS R101 (OLD WORMBATHS ROAD), PROCEED STRAIGHT INTO RUST DE WINTER ROAD, TURN RIGHT INTO NI SOUTH, PROCEED TURN LEFT INTO R21, OFFRAMP INTO R562 AND TURN RIGHT INTO R562, PROCEED AND TURN LEFT INTO M57, PROCEED TO OARKMORE STATION, OFFLOAD ONLY, PROCEED TO KEMPTON PARK, OFFLOAD ONLY, PROCEED, PROCEED AND TURN RIGHT INTO R21, PROCEED AND ONRAMP ONTO N12 SOUTH, TURN LEFT INTO M2 EAST, PROCEED AND TURN RIGHT REFINERY ROAD, TURN LEFT INTO JACK STREET, PROCEED STRAIGHT INTO PARK STREET, TURN RIGHT INTO RAILWAY STREET, TURN LEFT INTO PLANTATION STREET, PROCEED STRAIGHT INTO GERMISTON STATION MAIN TAXI RANK, OFFLOAD AND LOAD.

RETURN ROUTE:

FROM GERMISTON STATION MAIN TAXI RANK, LOAD, PROCEED INTO PLANTATION ROAD, TURN RIGHT INTO HIGH STREET, TURN LEFT INTO PARK STREET, PROCEED STRAIGHT INTO JACK STREET, PROCEED AND ONRAMP ONTO M2 WEST, TURN LEFT INTO N12 NORTH, PROCEED AND OFFRAMP LEFT INTO R24, PROCEED STRAIGHT INTO R21, TURN RIGHT AND ONRAMP ONTO N1 NORTH, PROCEED AND OFFRAMP INTO MURAYHILL TOLL GATE ROAD, TURN LEFT INTO MURAYHILL ROAD, PROCEED AND TURN RIGHT INTO R101, PROCEED TO HAMMANSKRAAL, TURN LEFT INTO HAMMAN STREET, PROCEED AND ENTER HAMMANSKRAAL/KOPANONG MAIN TAXI RANK, OFFLOAD AN LOAD

7.1.1.4. HAMMANSKRAAL/KOPANONG MAIN TAXI RANK (Origin), Bungeni (Louis Trichardt Rural) (Destination) -GPTSH(GNTA)1306(1001Q05208T510058412)FROM HAMMANSKRAAL TAXI RANK LOAD, FROM HAMMANSKRAAL (KOPANONG) TAXI RANK LOAD, TURN LEFT INTO R101, PROCEED STRAIGHT INTO PIENAARSRIVIER, TURN RIGHT INTO RUST DE WINTER ROAD, TURN RIGHT INTO N1 NORTH THROUGH KRANSKOP TOLL PLAZA TURN LEFT INTO R101, PROCEED STRAIGHT INTO NABOOMSPRUIT, THROUGH THABO MBEKI, PROCEED STRAIGHT ON R101 TO POTGIETERSRUST, PROCEED STRAIGHT INTO PIETERSBURG, TURN LEFT AT THE TOLL GATE INTO N1 NORTH AND INTO GROBLER STREET, TURN LEFT INTO LANDROOS MARE STREET, PROCEED TO N1 NORTH THROUGH CAPRICON TOLL PLAZA TOWARDS MAKHADO (LOUISTRICHARDT) AND TURN RIGHT INTO R578 THROUGH ELIM AND TURN LEFT INTO BUNGENI TAXI RANK OFF-LOAD AND LOAD.

RETURN ROUTE:FROM BUNGENI TAXI RANK TURN RIGHT INTO R578 THROUGH ELIM AND TURN LEFT INTO N1 SOUTH AND PROCEED TO PIETERSBURG THROUGH CAPRICON TOLL PLAZA AND INTO MARKET STREET AND TURN LEFT AT THABO MBEKI STREET, PROCEED TO N1 SOUTH, TURN LEFT INTO R101 TO POTGIETERSRUST AND PROCEED THROUGH THABO MBEKI SOUTH BACK INTO R101 TO NABOOMSPRUIT PROCEED STRAIGHT INTO R101,TURN RIGHT INTO N1 SOUTH THROUGH KRANSKOP TOLL PLAZA,TURN LEFT INTO PIENAARSRIVIER TURN LEFT INTO RUST DE WINTER ROAD AND LEFT INTO R101 PROCEED STRAIGHT INTO HAMMANSKRAAL TURN RIGHT INTO HAMMANSKRAAL (KOPANONG) TAXI RANK OFF-LOAD AND LOAD. 7.1.1.5. HAMMANSKRAAL/KOPANONG MAIN TAXI RANK (Origin), Zebediela (Lepelle-Nkumpi Rural) (Destination) -GPTSH(GNTA)1308(1001Q052089Y10058413)FROM HAMMANSKRAAL KOPANONG TAXI RANK, LOAD, TURN LEFT INTO R101 (OLD WARMBATHS ROAD) AND PROCEED THROUGH PIENAARSRIVIER, PROCEED TO CORDRINGHTON AND TURN RIGHT INTO R516 (SETTLERS / MARBLEHALL ROAD), TURN LEFT TO CRECY FARM, PROCEED AND TURN RIGHT INTO R591 (NABOOMSPRUIT/ ROETAN ROAD), TURN RIGHT INTO N11 SOUTH AND PROCEED TO ROETAN, TURN LEFT INTO R519, PROCEED AND PASS EMMERPAN, PROCEED AND ENTER ZEBEDIELA, TURN RIGHT INTO DISCO TAXI RANK. OFFLOAD AND LOAD. PASSENGERS TO BE (OFF-LOADED) AND PICKED-UP AT CRECY AND ROETAN.

RETURN TO HAMMANSKRAAL KOPANONG TAXI RANK USING THE SAME ROUTE. OFF-LOADING AND PROCEEDING TO MABOPANE TAXI RANK TO OFF-LOAD ONLYAND RETURN TO HAMMANSKRAAL (KOPANONG) TAXI RANK

- 7.1.1.6. HAMMANSKRAAL/KOPANONG MAIN TAXI RANK (Origin), Kwamhlanga (Kwamahlanga) (Destination) -GPTSH(GNTA)1304(1001Q08201D610058410)FROM HAMMANSKRAAL (KOPANONG) TAXI RANK LOAD, TURN LEFT INTO R101 NORTH (OLD WARMBATHS ROAD) AND PROCEED TO PIENAARSRIVIER LOAD, TURN RIGHT INTO RUST DE WINTER ROAD, PROCEED STRAIGHT INTO EASTWARD, TURN RIGHT INTO BRONKHORSTSPRUIT ROAD, PROCEED STRAIGHT UNTIL R573 (MOLOTO ROAD), TURN LEFT AND PROCEED STRAIGHT INTO KWA NDEBELE, TURN LEFT INTO KWA MHLANGA TAXI RANK DROP OFF AND LOAD. THE RETURN ROUTE: TURN INTO R573, TURN RIGHT INTO BRONKHORSTSPRUIT ROAD AND PROCEED TO RUST DE WINTER ROAD, TURN LEFT AND PROCEED TO PIENAARSRIVIER, OFF-LOAD AND LOAD, TURN LEFT INTO R101 SOUTH TO HAMMANSKRAAL, TURN RIGHT INTO HAMMANSKRAAL (KOPANONG) TAXI RANK OFF-LOAD AND LOAD.
- 7.1.1.7. HAMMANSKRAAL/KOPANONG MAIN TAXI RANK (Origin), Mokopane (Potgietersrus/Mokopane) (Destination) -GPTSH(GNTA)1305(1001Q0520ANO10058411)FROM HAMMANSKRAAL TAXI RANK (KOPANONG)LOAD,TURN LEFT INTO R101 (OLD WARMBATHS ROAD) PROCEED TO PIENAARSRIVIER LOAD, TURN RIGHT INTO RUST DE WENTER ROAD AND TURN RIGHT TO N1 NORTH,TURN LEFT INTO R101 AND PROCEED TO NABOOMSPRUIT OFF-LOAD, PROCEED WITH R101 TO POTGIETERSRUST THROUGH THABO MBEKI AND TURN LEFT INTO NELSON MANDELA STREET,TURN RIGHT INTO RUITER STREET, TURN LEFT INTO SHOPRITE TAXI RANK AT MOKOPANE OFF-LOAD AND LOAD.

RETURN ROUTE BACK: FROM POTGIETERSRUS SHOPRITE TAXI RANK TURN LEFT INTO PRETORIUS STREET, TURN LEFT INTO NELSON MANDELA STREET TURN RIGHT INTO THABO MBEKI ROAD, PROCEED BACK TO NABOOMSPRUIT ON R101 OFF-LOADING AND PICKING-UP AND PROCEED TO N1 SOUTH THROUGH KRANSKOP TOLL PLAZA, OFF RAMP AT PIERNAARSRIVIER, TURN LEFT INTO RUST DE WINTER ROAD OFF-LOAD AT PIERNAARSRIVIER, TURN LEFT INTO R101 SOUTH, AND PROCEED TO HAMMANSKRAAL TURN RIGHT INTO HAMMANSKRAAL (KOPANONG) TAXI RANK OFF-LOAD AND LOAD

7.1.1.8. PRETORIA STATION MAIN TAXI RANK (Origin), Indian centre Polokwane (Pietersburg) (Destination) -GPTSH(GNTA)1302(1001RO520AJY10058409)FROM PRETORIA STATION (BOSMAN) TAXI RANK LOAD, TURN LEFT INTO BOSMAN STREET AND TURN RIGHT INTO SCHOEMAN STREET AND PROCEED TO N1, TURN LEFT INTO N1 NORTH, TURN LEFT INTO R101 AND PROCEED TO NABOOMSPRUIT OFF-LOAD AND LOAD, PROCEED WITH R101TO POTGIETERSRUST OFF-LOAD AND LOAD, AND PROCEED WITH R101 TURN LEFT INTO N1NORTH AT THE TOLL GATE AND PROCEED WITH N1 TO GROBLER STREET TURN LEFT INTO MARKET STREET, TURN LEFT INTO EXCELSIOR STREET AND TURN RIGHT INTO INDIAN CENTRE TAXI RANK OFF-LOAD AND LOAD

RETURN ROUTE:FROM INDIAN CENTRE TAXI RANK TURN LEFT INTO EXCELSIOR STREET,TURN RIGHT INTO LANDROOS MARE STREET,TURN RIGHT INTO THABO MBEKI STREET, PROCEED STRAIGHT INTO N1 SOUTH, PROCEED STRAIGHT TO POTGIETERSRUST ON R101 OFF-LOAD AND LOAD,PROCEED TO NABOOMSPRUIT ON R101 OFF-LOAD AND LOAD PROCEED WITH R101 SOUTH,TURN RIGHT INTO N1 SOUTH AND PROCEED TO EASTLYNNE OFF-LOAD,TURN RIGHT INTO STORVOEL ROAD,TURN LEFT INTO C.R.SWART DRIVE,TURN RIGHT INTO SOUTPANSBERG ROAD,PROCEED STRAIGHT TO DR.SALVAGE, TURN LEFT INTO PRINSLOO STREET OFF LOAD, PROCEED TO SCHEIDING,TURN RIGHT, PROCEED STRAIGHT INTO BOSMAN STREET AND TURN LEFT INTO BOSMAN STREET AND TURN LEFT INTO BOSMAN STREET AND TURN LEFT INTO ROBMAN STREET AND TURN LEFT INTO SOUTPANSIES AND TAXI RANK OFF-LOAD AND LOAD.

7.1.1.9. HAMMANSKRAAL/KOPANONG MAIN TAXI RANK (Origin), mokopane (Potgietersrus/Mokopane) (Destination) -GPTSH(GNTA)1310(1001Q0520ALH10143213)FROM HAMMASKRAAL TAXI RANK (KOPANONG) LOAD, TURN LEFT INTO R101 (OLD WARMBATHS ROAD) PROCEED TO PIENAARSRIVIER, LOAD, TURN RIGHT INTO RUST DE WINTER ROAD AND TURN RIGHT TO N1 NORTH AND PROCEED TO NABOOMSPUIT, OFF-LOAD, PROCEED WITH R101 TO POTGIETERUST THROUGH THABO MBEKI, OFF-LOAD AND PROCEED TO TOLL GATE AND PROCEED WITH N1 TO GROBLER STREET, TURN LEFT INTO MARKET STREET, TURN LEFT INTO EXCELSIOR STREET AND TURN RIGHT INTO INDIAN CENTRE TAXI RANK, OFF- LOAD AND LOAD. RETURN ROUTE FROM INDIAN CENTRE TAXI RANK: TURN LEFT INTO EXCELSIOR STREET AND TURN RIGHT INTO LANDROS MARE STREET, TURN RIGHT INTO THABO MBEKI STREET, PROCEED STRAIGHT INTO N1 SOUTH. PROCEED TO R101 SOUTH AND STRAIGHT INTO POTGIETERUST. OFF-LOAD AND LOAD PROCEED ON

R101 TO NABOOMSPRUIT OFF-LOAD AND LOAD AND PROCEED WITH R101 SOUTH, TURN INTO N1 SOUTH THROUGH TO KRASKOP TOLL PLAZA, OFF-RAMP AT PIENAARSRIVIER AND TURN LEFT INTO RUST DE WINTERROAD, OFF-LOAD AND PICK UP AT PIENAARSRIVIER, TURN LEFT INTO R101 SOUTH AND PROCEED TO HAMMANSKRAAL, TURN RIGHT INTO HAMMANSKRAAL TAXI (KOPANONG) RANK, OFF-LOAD AND LOAD

7.1.1.1 PRETORIA STATION (Origin), Polokwane Indian Centre Taxi rank (Destination) -

GPTSH(GNTA)1309(1001R750023G10143211)FROM PRETORIA STATION (BOSMAN) TAXI RANK LOAD, TURN LEFT INTO BOSMAN STREET AND TURN RIGHT INTO SCHOEMAN STREET AND PROCEED TO N1. TURN LEFT INTO N1 NORTH, TURN LEFT INTO R101 AND PROCEED TO NABOOMSPRUIT OFF-LOAD AND ON LOAD. PROCEED WITH R101 TO MOKOPANE/POTGIETERUST, THROUGH THABO MBEKI AND TURN RIGHT INTO NELSON MANDELA STREET, TURN LEFT INTO RABIE STREET AND PROCEED INTO RABIE STREET TAXI RANK OFF-LOAD AND LOAD. RETURN ROUTE FROM RABIE STREET TAXI RANK TURN RIGHT INTO NELSON MANDELA STREET, TURN LEFT INTO THABO MBEKI DRIVE AND PROCEED SOUTH INTO R101 AND PROCEED TO NABOOMSPRUIT, PROCEED WITH R101 TO N1 SOUTH THROUGH KRASKOP TOLL PLAZA, CAROUSEL TOLL PLAZA AND PHUMLANI TOLL PLAZA TO EASTLYNNE OFF- LOAD, TURN RIGHT INTO STORMVOEL ROAD, TURN LEFT INTO CR SWART DRIVE, TURN RIGHT INTO SOUTPANSBERG ROAD, PROCEED STRAIGHT TO DR. SALVAGE TURN TO LEFT INTO PRINSLOO STREET, OFF-LOAD, AND LOAD.

1) AOGPGP012125	0 2) Emmanuel Poni Mputla 680522	57330843) P. O .Box 1106, Temba, Temba, 0407 Temba Taxi	
7		Association	
4) LNWN/A58738	Transfer of OL	5) 1 x 15 (Seating)	
6)		Gazette Number: GPGTSHW827 (07 Apr 2017)	

7.1.) Proposed List of Routes

7.1.1.) Minibus taxi-type service

7.1.1.1. Kopanong Shopping Complex (Origin), Temba NU (Moretele Rural) (Destination) -GPTSH(TTA)3902(1001DE1201GD00152882)FROM KOPANONG SHOPPING COMPLEX TAXI RANK TURN LEFT INTO HARRY GWALA STREET, PROCEED STRAIHGT TO TEMBA, PASS THROUGH KANANA VILLGE (LEHWELERENG), TEMBA VILLAGE, TAMBO VILLAGE, UNIT D VILLAGE, UNIT 5,6 AND 7, ROCKVILL, LEBONENG, MAJANENG, LEPHENG VILLAGE, SUURMAN VILLAGE (TWEEFONTEIN), DILOPYE, DRYGIN, BOSPLAAS EAST AND WEST, BABEGI, PROCEED AND JOIN R101 TO CAROUSEL, RAMOTSE, SEKAMPANENG, MAROKONG, POSION 9 AND 12, REFILWE, KEKANA GARDENS, RENS TOWN, MANDELA VILLAGE, PIENAARS RIVIER, MAUBANE VILLAGE, GREEN SIDE, ONE AND TEN, OPPERMAN, THULWE, PRISKA, POTOANE AND TEMBA CITY SHOPPING COMPLEX RETURN BACK THE SAME ROUTE.

- 7.1.1.2. Kopanong Shopping Complex (Origin), Makapanstad Taxi Rank (Destination) -GPTSH(TTA)3901(1001DE10011H00152883)FROM KOPANONG SHOPPING COMPLEX TAXI RANK TURN LEFT INTO HARRY GWALA STREET, PROCEED STRAIHGT TO TEMBA, PASS THROUGH MAJANENG, BABELEGI, BOSPLAAS EAST, PROCEED TO DAN HOUSE VILLAGE, THOUGH MATHIBE STAD,AND PROCEED TO MAKANSTAD TAXI RANK AND RETURN BACK THE SAME ROUTE KOPANONG SHOPPING COMLEX TAXI RANK
- 7.1.1.3. Makapanstad Taxi Rank (Origin), HAMMANSKRAAL MAIN TAXI RANK (Destination) -GPTSH(TTA)3903(10011H1001N110152884)From Makapanstad Taxi rank through Mathibistad,Dertig,Dan house bosplaas, Majaneng,Temba city ,Kopanong to Hammanskraal taxi rank and return

1) AOGPGP0121251 2) SJ NJOMO 5002215396087	 P.O BOX 1525, HAMMANSKRAAL, NW, 0400 Great
7	North Taxi Association
4) LGPGP0158910 Transfer of OL6)	5) 1 x 15 (Seating) Gazette Number: GPGTSHW827 (07 Apr 2017)

7.1.) Proposed List of Routes

7.1.1.) Minibus taxi-type service

7.1.1.1. PRETORIA STATION MAIN TAXI RANK (Origin), Indian centre Polokwane (Pietersburg) (Destination) -GPTSH(GNTA)1302(1001RO520AJY10058409)FROM PRETORIA STATION (BOSMAN) TAXI RANK LOAD, TURN LEFT INTO BOSMAN STREET AND TURN RIGHT INTO SCHOEMAN STREET AND PROCEED TO N1, TURN LEFT INTO N1 NORTH, TURN LEFT INTO R101 AND PROCEED TO NABOOMSPRUIT OFF-LOAD AND LOAD, PROCEED WITH R101TO POTGIETERSRUST OFF-LOAD AND LOAD, AND PROCEED WITH R101 TURN LEFT INTO N1NORTH AT THE TOLL GATE AND PROCEED WITH N1 TO GROBLER STREET TURN LEFT INTO MARKET STREET, TURN LEFT INTO EXCELSIOR STREET AND TURN RIGHT INTO INDIAN CENTRE TAXI RANK OFF-LOAD AND LOAD RETURN ROUTE:FROM INDIAN CENTRE TAXI RANK TURN LEFT INTO EXCELSIOR STREET,TURN RIGHT INTO LANDROOS MARE STREET,TURN RIGHT INTO THABO MBEKI STREET, PROCEED STRAIGHT INTO N1 SOUTH, PROCEED STRAIGHT TO POTGIETERSRUST ON R101 OFF-LOAD AND LOAD,PROCEED TO NABOOMSPRUIT ON R101 OFF-LOAD AND LOAD PROCEED WITH R101 SOUTH,TURN RIGHT INTO N1 SOUTH AND PROCEED TO EASTLYNNE OFF-LOAD,TURN RIGHT INTO STORVOEL ROAD,TURN LEFT INTO C.R.SWART DRIVE,TURN RIGHT INTO SOUTPANSBERG ROAD,PROCEED STRAIGHT TO DR.SALVAGE, TURN LEFT INTO PRINSLOO STREET OFF LOAD, PROCEED TO SCHEIDING,TURN RIGHT, PROCEED STRAIGHT INTO BOSMAN STREET AND TURN LEFT INTO BOSMAN STREET AND TURN BOSMAN STREET AND TURN LEFT INTO BOSMAN STREET AND TURN BOSMAN STREET BOSMAN STREET AND TURN BOSMAN S

- 7.1.1.2. HAMMANSKRAAL/KOPANONG MAIN TAXI RANK (Origin), Kwamhlanga (Kwamahlanga) (Destination) -GPTSH(GNTA)1304(1001Q08201D610058410)FROM HAMMANSKRAAL (KOPANONG) TAXI RANK LOAD, TURN LEFT INTO R101 NORTH (OLD WARMBATHS ROAD) AND PROCEED TO PIENAARSRIVIER LOAD, TURN RIGHT INTO RUST DE WINTER ROAD, PROCEED STRAIGHT INTO EASTWARD, TURN RIGHT INTO BRONKHORSTSPRUIT ROAD, PROCEED STRAIGHT UNTIL R573 (MOLOTO ROAD), TURN LEFT AND PROCEED STRAIGHT INTO KWA NDEBELE, TURN LEFT INTO KWA MHLANGA TAXI RANK DROP OFF AND LOAD. THE RETURN ROUTE: TURN INTO R573, TURN RIGHT INTO BRONKHORSTSPRUIT ROAD AND PROCEED TO RUST DE WINTER ROAD, TURN LEFT AND PROCEED TO PIENAARSRIVIER, OFF-LOAD AND LOAD, TURN LEFT INTO R101 SOUTH TO HAMMANSKRAAL, TURN RIGHT INTO HAMMANSKRAAL (KOPANONG) TAXI RANK OFF-LOAD AND LOAD.
- 7.1.1.3. HAMMANSKRAAL/KOPANONG MAIN TAXI RANK (Origin), Mokopane (Potgietersrus/Mokopane) (Destination) -GPTSH(GNTA)1305(1001Q0520ANO10058411)FROM HAMMANSKRAAL TAXI RANK (KOPANONG)LOAD,TURN LEFT INTO R101 (OLD WARMBATHS ROAD) PROCEED TO PIENAARSRIVIER LOAD, TURN RIGHT INTO RUST DE WENTER ROAD AND TURN RIGHT TO N1 NORTH,TURN LEFT INTO R101 AND PROCEED TO NABOOMSPRUIT OFF-LOAD, PROCEED WITH R101 TO POTGIETERSRUST THROUGH THABO MBEKI AND TURN LEFT INTO NELSON MANDELA STREET,TURN RIGHT INTO RUITER STREET, TURN LEFT INTO SHOPRITE TAXI RANK AT MOKOPANE OFF-LOAD AND LOAD.

RETURN ROUTE BACK:FROM POTGIETERSRUS SHOPRITE TAXI RANK TURN LEFT INTO PRETORIUS STREET,TURN LEFT INTO NELSON MANDELA STREET TURN RIGHT INTO THABO MBEKI ROAD, PROCEED BACK TO NABOOMSPRUIT ON R101 OFF-LOADING AND PICKING-UP AND PROCEED TO N1 SOUTH THROUGH KRANSKOP TOLL PLAZA, OFF RAMP AT PIERNAARSRIVIER,TURN LEFT INTO RUST DE WINTER ROAD OFF-LOAD AT PIERNAARSRIVIER,TURN LEFT INTO R101 SOUTH, AND PROCEED TO HAMMANSKRAAL TURN RIGHT INTO HAMMANSKRAAL (KOPANONG) TAXI RANK OFF-LOAD AND LOAD

7.1.1.4. HAMMANSKRAAL/KOPANONG MAIN TAXI RANK (Origin), Bungeni (Louis Trichardt Rural) (Destination) -GPTSH(GNTA)1306(1001Q05208T510058412)FROM HAMMANSKRAAL TAXI RANK LOAD, FROM HAMMANSKRAAL (KOPANONG) TAXI RANK LOAD, TURN LEFT INTO R101, PROCEED STRAIGHT INTO PIENAARSRIVIER, TURN RIGHT INTO RUST DE WINTER ROAD, TURN RIGHT INTO N1 NORTH THROUGH KRANSKOP TOLL PLAZA TURN LEFT INTO R101, PROCEED STRAIGHT INTO NABOOMSPRUIT, THROUGH THABO MBEKI, PROCEED STRAIGHT ON R101 TO POTGIETERSRUST, PROCEED STRAIGHT INTO PIETERSBURG, TURN LEFT AT THE TOLL GATE INTO N1 NORTH AND INTO GROBLER STREET, TURN LEFT INTO LANDROOS MARE STREET, PROCEED TO N1 NORTH THROUGH CAPRICON TOLL PLAZA TOWARDS MAKHADO (LOUISTRICHARDT) AND TURN RIGHT INTO R578 THROUGH ELIM AND TURN LEFT INTO BUNGENI TAXI RANK OFF-LOAD AND LOAD.

RETURN ROUTE:FROM BUNGENI TAXI RANK TURN RIGHT INTO R578 THROUGH ELIM AND TURN LEFT INTO N1 SOUTH AND PROCEED TO PIETERSBURG THROUGH CAPRICON TOLL PLAZA AND INTO MARKET STREET AND TURN LEFT AT THABO MBEKI STREET, PROCEED TO N1 SOUTH, TURN LEFT INTO R101 TO POTGIETERSRUST AND PROCEED THROUGH THABO MBEKI SOUTH BACK INTO R101 TO NABOOMSPRUIT PROCEED STRAIGHT INTO R101,TURN RIGHT INTO N1 SOUTH THROUGH KRANSKOP TOLL PLAZA,TURN LEFT INTO PIENAARSRIVIER TURN LEFT INTO RUST DE WINTER ROAD AND LEFT INTO R101 PROCEED STRAIGHT INTO HAMMANSKRAAL TURN RIGHT INTO HAMMANSKRAAL (KOPANONG) TAXI RANK OFF-LOAD AND LOAD.

7.1.1.5. HAMMANSKRAAL/KOPANONG MAIN TAXI RANK (Origin), Zebediela (Lepelle-Nkumpi Rural) (Destination) -GPTSH(GNTA)1308(1001Q052089Y10058413)FROM HAMMANSKRAAL KOPANONG TAXI RANK, LOAD, TURN LEFT INTO R101 (OLD WARMBATHS ROAD) AND PROCEED THROUGH PIENAARSRIVIER, PROCEED TO CORDRINGHTON AND TURN RIGHT INTO R516 (SETTLERS / MARBLEHALL ROAD), TURN LEFT TO CRECY FARM, PROCEED AND TURN RIGHT INTO R591 (NABOOMSPRUIT/ ROETAN ROAD), TURN RIGHT INTO N11 SOUTH AND PROCEED TO ROETAN, TURN LEFT INTO R519, PROCEED AND PASS EMMERPAN, PROCEED AND ENTER ZEBEDIELA, TURN RIGHT INTO DISCO TAXI RANK. OFFLOAD AND LOAD. PASSENGERS TO BE (OFF-LOADED) AND PICKED-UP AT CRECY AND ROETAN.

RETURN TO HAMMANSKRAAL KOPANONG TAXI RANK USING THE SAME ROUTE. OFF-LOADING AND PROCEEDING TO MABOPANE TAXI RANK TO OFF-LOAD ONLYAND RETURN TO HAMMANSKRAAL (KOPANONG) TAXI RANK

5) 1 x 15 (Seating)

3) 665 MAHUBE VALLEY, MAMELODI, TSHWANE, 0122

MAMELODI AMALGAMATED TAXI ASSOCIATION

Gazette Number: GPGTSHW827 (07 Apr 2017)

- 1) AOGPGP0121252 2) MAISHE FRANS RAMAWELA 0 8403045802087
- 4) LGPGP0156780 Transfer of OL
- 6)
- 7.1.) Proposed List of Routes
- 7.1.1.) Minibus taxi-type service
- 7.1.1.1. DENNEBOOM STATION MAIN TAXI RANK (Origin), PRETORIA BLOED STREET MAIN TAXI RANK (Destination) -GPTSHMATA1901(1001MY1001OL00052037)FROM DENNEBOOM/MAMELODI EAST TAXI RANK, LOAD, TURN LEFT INTO TSAMAYA ROAD,PROCEED TO WATLOO ROAD, TURN RIGHT INTO OLD PRETORIA ROAD, PROCEED INTO CHURCH STREET, PROCEED AND TURN LEFT INTO PRINSLOO STREET,TURN RIGHT INTO PRETORIUS STREET, TURN RIGHT INTO VANDER WALT STREET, PROCEED AND TURN RIGHT INTO BLOED STREET TAXI RANK, OFFLOAD AND LOAD. OFFLOAD AND LOAD ALL THE WAY.

RETURN ROUTE:

FROM BLOED STREET MAIN TAXI RANK, LOAD, TURN RIGHT INTO PRINSLOO STREET, PROCEED AND TURN LEFT INTO VERMELEUN STREET, PROCEED INTO CHURCH STREET, PROCEED TO OLD PRETORIA ROAD, PROCEED AND TURN LEFT INTO WATLOO ROAD, TURN INTO ZASM STREET, TURN INTO MASAKHANE ROAD, PROCEED AND ENTER DENNEBOOM/ MAMELODI EAST TAXI RANK, OFFLOAD AND LOAD ALL THE WAY.

7.1.1.2. DENNEBOOM\MAMELODI MAIN TAXI RANK (Origin), PRETORIA CBD (Destination) -GPTSHMATA1901A1(1001MY1001OL00052038)ALTERNATIVE 1. FROM DENNEBOOM STATION MAIN TAXI RANK, PROCEED AND JOIN PRETORIUS STREET, COLBAYN, PROCEED AND TURN LEFT INTO HEMILTON ROAD, TURN RIGHT IN EASLYN STREET, PROCEED TO SUNNYSIDE, JOIN SKINNER STREET, TURN RIGHT VAN DER WALT STRET, PROCEED INTO BLOED STREET, PROCEED TO BLOED STREET MAIN TAXI RANK, OFFLOAD ONLY,

RETURN ROUTE:

FROM BLOED STREET MAIN TAXI RANK, TURN RIGHT INTO BOOM STREET, TURN RIGHT INTO PRINSLOO STREET, LOAD, PROCEED AND TURN LEFT INTO SCHOEMAN STREET, PROCEED STRAIGHT INTO N4 EAST, TURN LEFT INTO WATERMEYER STREET, PROCEED STRAIGHT INTO WATLOO ROAD, PROCEED AND TURN LEFT INTO ZASM STREET, PROCEED AND TURN RIGHT INTO MASAKHANE STREET, PROCEED AND ENTER DENNEBOOM STATION MAIN TAXI RANK. OFFLOAD AND LOAD.

7.1.1.3. DENNEBOOM STATION MAIN TAXI RANK (Origin), BOSMAN STATION TAXI RANK (Destination) -GPTSHMATA1902(1001MY1001K100052041)FROM DENNEBOOM STATION MAIN TAXI RANK, LOAD, PROCEED STRAIGHT INTO MASAKHANE ROAD, PROCEED STRAIGHT INTO WATLOO ROAD, PROCEED STRAIGHT INTO WATERMEYER ROAD, PROCEED AND TURN RIGHT INTO N4 WEST, PROCEED STRAIGHT INTO PRETORIUS STREET, PROCEED AND TURN LEFT INTO GORDON ROAD, LOAD AND OFFLOAD, PROCEED AND TURN RIGHT INTO DUNCAN STREET, OFFLOAD ONLY, PROCEED AND TURN RIGHT INTO LYNWOOD ROAD, LOAD AND OFFLOAD, PROCEED AND TURN RIGHT INTO PARK STREET, OFFLOAD, PROCEED AND TURN RIGHT INTO STADIUM, PROCEED AND TURN LEFT INTO ANDRIES STREET OFFLOAD PROCEED AND TURN RIGHT INTO BOSMAN STATION MAIN TAXI RANK, LOAD AND OFFLOAD.

RETURN USING SAME ROUTE:

7.1.1.4. DENNEBOOM/MAMELODI EAST TAXI RANK (Origin), MARABASTAD VIA GEZINA/SOUTPAN/CHAMBELIN (Destination) - GPTSHMATA1903(1001MY1001IF00052042)(A) FROM DENNEBOOM TAXI RANK, LOAD, TURN LEFT INTO TSAMAYA ROAD, PROCEED TO STORMVEOL ROAD, PROCEED TO MICHAEL BRINK STREET, TURN LEFT INTO D.F. MALAN, TURN RIGHT INTO H.F VERWOED DRIVE, PROCEED AND TURN RIGHT INTO DR SALVAGE ROAD, PROCEED TURN LEFT INTO BLOED STREET, PROCEED TURN RIGHT INTO JERUSALEM STREET, PROCEED AND ENTER JERUSALEM TAXI RANK, OFFLOAD AND LOAD ALL THE WAY.

RETURN ROUTE:

FROM JERUSALEM TAXI RANK, LOAD, PROCEED TO BOOM STREET, PROCEED AND TURN LEFT INTO DR SALVAGE STREET, PROCEED AND TURN LEFT INTO VOORTREKKER ROAD, PROCEED TURN RIGHT INTO FREDERIKA STREET, PROCEED AND STURN RIGHT INTO FRATES STREET, PROCED AND TURN LEFT INTO MICHAEL BRIK, PROCEED TO STORMVOEL ROAD, PROCEED AND TURN RIGHT INTO MASAKHANE ROAD, PROCEED AND TURN RIGHT INTO ZASM STREET, TURN RIGHT INTO MASAKHANE STREET, PROCEED AND ENTER DENNEBOOM TAXI RANK, OFFLOAD AND LOAD ALL THE WAY.

7.1.1.5. DENNEBOOM/MAMELODI EAST TAXI RANK (Origin), MARABASTAD VIA GEZINA/SOUTPAN/CHAMBELIN (Destination) - GPTSHMATA1903A1(1001MY1001IF00052044)FROM DENNEBOOM TAXI RANK, LOAD, TURN LEFT

INTO TSAMAYA ROAD, PROCEED TO STORMVOEL, PROCEED AND TURN LEFT INTO SOUTPAN ROAD, PROCEED TO BLOED STREET, OFFLOAD ONLY, TURN RIGHT INTO JERUSALEM STREET, PROCEED AND ENTER JERUSALEM TAXI RANK, OFFLOAD AND LOAD ALL THE WAY.

RETURN ROUTE:

FROM JERUSALEM TAXI RANK, LOAD, TURN RIGHT INTO BOOM STREET, PROCEED TO DR SALVAGE, PROCEED TO SOUTPAN ROAD, PROCEED AND TURN LEFT INTO SOUTPAN, PROCEED INTO MICHAEL BRINK, PROCEED TO STORMVOEL, PROCEED TO MASAKHANE ROAD, PROCEED AND TURN RIGHT INTO ZASM STREET, TURN RIGHT INTO MASAKHANE STREET, PROCEED AND ENTER DENNEBOOM TAXI RANK, OFFLOAD AND LOAD ALL THE WAY.

7.1.1.6. DENNEBOOM/MAMELODI EAST TAXI RANK (Origin), MARABASTAD VIA GEZINA/SOUTPAN/CHAMBELIN (Destination) - GPTSHMATA1903A2(1001MY1001IF00052045)FROM DENNEBOOM TAXI RANK, TURN RIGHT INTO TSAMAYA ROAD, PROCEED TO STORMVOEL ROAD,PROCEED TO MICHAEL BRINK, TURN LEFT INTO CHAMBERLIAN ROAD, PROCEED TURN RIGHT INTO SOUTPAN ROAD,PROCEED TO BLOED STREET, OFFLOAD ONLY, TURN RIGHT INTO JERUSALEM STREET, PROCEED AND ENTER JERUSALEM TAXI RANK, OFFLOAD AND LOAD ALL THE WAY.

RETURN ROUTE:

FROM JERUSALEM TAXI RANK, LOAD, TURN RIGHT INTO BOOM STREET, PROCEED TO DR SALVAGE, PROCEED TO SOUTPAN ROAD, PROCEED AND TURN LEFT INTO SOUTPAN, PROCEED TO STORMVOEL, PROCEED TO MASAKHANE ROAD, PROCEED AND TURN RIGHT INTO ZASM STREET, TURN RIGHT INTO MASAKHANE STREET, PROCEED AND ENTER DENNEBOOM TAXI RANK, OFFLOAD AND LOAD ALL THE WAY

7.1.1.7. DENNEBOOM/MAMELODI EAST TAXI RANK (Origin), MARABASTAD VIA GEZINA/SOUTPAN/CHAMBELIN (Destination) - GPTSHMATA1903A3(1001MY1001IF00052051)FROM MAMELODI EAST TAXI RANK, LOAD, TURN LEFT INTO TSAMAYA ROAD, TURN RIGHT INTO CROSS ROAD, PROCEED INTO LEDWABA STREET, PROCEED INTO SIBANDA STREET, TURN RIGHT INTO TSAMAYA ROAD, PASS DENNEBOOM TAXI RANK, PROCEED TO STORMVEOL ROAD, PROCEED TO MICHAEL BRINK STREET, TURN LEFT INTO D.F. MALAN, TURN RIGHT INTO H.F VERWOED DRIVE, PROCEED AND TURN RIGHT INTO DR SALVAGE ROAD, PROCEED TURN LEFT INTO BLOED STREET, PROCEED TURN RIGHT INTO JERUSALEM STREET, PROCEED AND ENTER JERUSALEM TAXI RANK, OFFLOAD AND LOAD ALL THE WAY.

RETURN ROUTE:

FROM JERUSALEM TAXI RANK, LOAD, PROCEED TO BOOM STREET, PROCEED AND TURN LEFT INTO DR SALVAGE STREET, PROCEED AND TURN LEFT INTO VOORTREKKER ROAD, PROCEED TURN RIGHT INTO FREDERIKA STREET, PROCEED AND TURN RIGHT INTO FRATES STREET, PROCEED AND TURN LEFT INTO MICHAEL BRINK, PROCEED TO STORMVOEL ROAD, PROCEED AND TURN RIGHT INTO MASAKHANE ROAD, PROCEED INTO TSAMAYA ROAD, TURN LEFT INTO SIBANDA STREET, TURN RIGHT INTO LEDWABA STREET, PROCEED INTO CROSS ROAD, PROCEED AND TURN LEFT INTO TSAMAYA ROAD, PROCEED AND ENTER MAMELODI EAST TAXI RANK, OFFLOAD AND ALL THE WAY.

7.1.1.8. DENNEBOOM/MAMELODI EAST TAXI RANK (Origin), MARABASTAD VIA GEZINA/SOUTPAN/CHAMBELIN (Destination) - GPTSHMATA1903A4(1001MY1001IF00052052)FROM MAMELODI EAST TAXI RANK, LOAD, TURN LEFT INTO TSAMAYA ROAD, TURN RIGHT INTO CROSS ROAD, PROCEED INTO LEDWABA STREET, PROCEED INTO SIBANDA STREET, TURN RIGHT INTO TSAMAYA ROAD, PASS DENNEBOOM TAXI RANK, PROCEED TO STORMVEOL ROAD, TURN LEFT INTO SOUTPAN ROAD, PROCEED TO DR SALVAGE ROAD, PROCEED STRAIGHT INTO BLOED STREET, OFFLOAD AND LOAD, PROCEED AND TURN RIGHT INTO JERUSALEM STREET, PROCEED AND ENTER MARABASTAD MAIN TAXI RANK, OFFLOAD AND LOAD.

RETURN USING SAME ROUTE

7.1.1.9. NELLMAPIUS TAXI RANK (Origin), MARABASTAD\JERUSELEM TAXI RANK (Destination) -GPTSHMATA1904(1000PO1001IF00052069)FROM NELLMAPIUS TOWNSHIP MAIN TAXI RANK, LOAD, PROCEED TO ALWYN STREET, TURN RIGHT INTO OLD PRETORIA STREET,TURN RIGHT INTO HANS STRYDOM, TURN RIGHT INTO N4 WEST,PROCEED TO PRETORIUS STREET, PROCEED AND TURN RIGHT INTO BOSMAN STREET,PROCEED TURN LEFT INTO BLOEDSTREET, PROCEED TURN RIGHT INTO JERUSALEM STREET, PROCEED AND ENTER JERUSALEM TAXI RANK, OFFLOAD AND LOAD.

RETURN ROUTE:

FROM JERUSALEM TAXI RANK, LOAD, PROCEED TO BOOM STREET, PROCEED AND TURN RIGHTY INTO ANDRIES STREET, PROCEED AND TUR NLEFT INTO SCHOEMAN STREET, PROCEED TO N2 EAST, PROCEED, TURN HANS STRYDOM STREET, PROCEED AND TURN LEFT INTO OLD PRETORIA ROAD, PROCEED AND TURN ALWYN STREET, PROCEED AND ENTER NELLMAPIUS TOWN, OFFLAOD AND LOAD ALL THE WAY.

7.1.1.1 NELLMAPIUS MAIN TAXI RANK (Origin), PRINSLOO TEMPORARY ALLOCATED TAXI RANK (Destination) -GPTSHMATA1905(1000PN1000LT00052070)FROM NELLMAPIUS MAIN TAXI RANK, LOAD, PROCEED TO ALWYN STREET, TURN RIGHT INTO OLD PRETORIA ROAD, PROCEED TO CHURCH STREET, PROCEED AND TUR NLEFT IJNTO PRINSLOO STREET, TURN RIGHT INTO PRETORIA STREET, PROCEED AND TURN RIGHT INTO VANDERWALT STREET, PROCEED TO BLOED TAXI RANK, OFFLOAD, PROCEED AND TURN RIGHT INTO BOOM STREET, PROCEED INTO PRINSLOO STREET, AND ENTER PRINSLOO STREET TEMPORARY RANK, OFFLOAD AND LOAD ALL THE WAY.

RETURN ROUTE:

FROM PRINSLOO STREET TEMPORARY TAXI RANK, LOAD, PROCEED AND TURN LEFT INTO CHURCH STREET, PROCEED TO OLD PRETORIA ROAD, PROCEED AND TURN LEFT INTO ALWYN STREET, AND ENTER NELLMAPIUS TAXI RANK, OFFLOAD AND LOAD ALL THE WAY.

7.1.1.1 NELLMAPIUS MAIN TAXI RANK (Origin), BOSMAN STATION TAXI RANK (Destination) -GPTSHMATA1906(1000PN10012J00052071)FROM NELLMAPIUS TAXI RANK, LOAD, PROCEED TO ALWYN STREET, TURN LEFT INTO LESEDI STREET, PROCEED TO OLD PRETORIA ROAD, TURN LEFT INTO SIMON VERMOTEN, PROCEED AND TURN RIGHT INTO N4, PROCEED TO PRETORIUS STREET, TURN LEFT INTO PAUL KRUGER STREET,TURN RIGHT INTO SCHIDING STREET,PROCEED TO BOSMAN STATION, OFFLOAD,

RETURN BY TURNING RIGHT INTO JACOB MAREE STREET, TURN RIGHT INTO SCHOEMAN STREET, BACK INTO N4 EAST, PROCEED TURN LEFT INTO SIMON VERMOTEN, PROCEED AND TURN RIGHT INTO OLD PRETORIA ROAD, PROCEED AND ENTER NELLMAPIUS TAXI RANK, OFFLOAD AND LOAD ALL THE WAY.

7.1.1.1 NELLMAPIUS MAIN TAXI RANK (Origin), PRETORIA BLOED STREET MAIN TAXI RANK (Destination) -GPTSHMATA1907(1000PN1001OL00052072)FROM NELLMIPIUS TAXI RANK, LOAD, PROCEED INTO ALWYN STREET, TURN RIGHT INTO OLD PRETORIA ROAD, PROCEED AND TURN LEFT INTO WATERMEYER ROAD, PROCEED AND TURN RIGHT INTO N4 WEST, PROCEED TO PRETORIA STREET, PROCEED AND TURN RIGHT INTO BEATRICE STREET, PROCEEDAND TURN LEFT INTO DR SALVAGE ROAD, PROCEED TO BLOED STREET, OFFLOAD AND LOAD ALL THE WAY.

RETURN ROUTE:

FROM BLOED STREET, LOAD, TURN RIGHT INTO BOOM STREET, PROCEED AND TURN RIGHT INTO PRINSLOO STREET, PROCEED AND TURN RIGHT INOT PRINSLOO STREET, PROCEED AND TURN LEFT INTO WATERMEYER ROAD, PROCEED AND TURN RIGHT INTO PRETORIA ROAD, PROCEED AND TURN LEFT INTO ALWYN STREET, PROCEED AND ENTER NELLMAPIUS TAXI RANK, OFFLOAD AND LOAD ALL THE WAY.

7.1.1.1 NELLMAPIUS MAIN TAXI RANK (Origin), PRETORIA BLOED STREET MAIN TAXI RANK (Destination) -GPTSHMATA1907A1(1000PN10010L00052073)FROM NELLMIPIUS TAXI RANK, LOAD, PROCEED ALWYN STREET, TURN RIGHT INTO OLD PRETORIA ROAD, PROCEED TRURN RIGHT INTO SILVERTON OAKLAND ROAD, PROCEED TO STORMVOEL ROAD, PROCEED TO MICHAEL BRINK ROAD, PROCEED AND TURN LEFT INTO H.F. VERWOED DRIVE, PROCEED AND TURN RIGHT INTO DOCTOR SAVAGE ROAD, PROCEDD TO BLOED STREET RANK OFFLOAD AND LOAD ALL THE WAY.

RETURN ROUTE:

FROM BLOED STREET TAXI RANK, TURN RIGHT INTO BOOM STREET, PROCEED TO DR SALVAGE ROAD, TURN LEFT INOT VOORTREKKER ROAD, PROCEED TURN RIGHT INTO FREDERIKA STREET, PROCEED AND TURN RIGHT INTO FRATES DRIVE, TURN LEFT INTO MICHAEL BRINK STREET, PROCEED TO STORMVOEL ROAD, PROCEED AND TURN RIGHT INTO SILVERTON AUCKLAND ROAD, PROCEED AND TURN RIGHT INTO PRETORIA ROAD, PROCEED AND TURN LEFT INTO ALWYN ROAD, PROCEED AND ENTER NELLMAPIUS TAXI RANK, OFFLOAD AND LOAD ALL THE WAY.

7.1.1.1 DENNEBOOM STATION MAIN TAXI RANK (Origin), BUFFERZONE/IKAGENG/PHOMOLONG/MAMELODI EXTENSION 6 TEMPORARY ALLOCATED TAXI RANK (Destination) -GPTSHMATA1908(1001MY1000GX00052074)FROM DENNEBOOM STATION MAIN TAXI RANK, LOAD, TURN RIGHT INTO TSAMAYA ROAD PROCEED INTO SERAPENG STREET, PASS MAMELODI DAY HOSPITAL PROCEED ,TURN LEFT INTO MOTIMALENYORA STREET, DROP OFF AND LOAD,PROCEED AND TURN RIGHT INTO POLOMETSI STREET, DROP OFF AND LOAD,TURN RIGHT INTO MOLOKOLOKO STREET DROP OFF AND LOAD ,PROCEED TURN RIGHT INTO HINTER LAND DRIVE,PROCEED AND PASS HANS STRYDOM ROAD, DROP OFF AND LOAD,PROCEED AND CHANGE INTO MOHWELERENG STREET PROCEED UP TO HANS STRYDOM ROAD DROP OFF AND LOAD.

RETURN BACK USING THE SAME ROUTES LOAD.

7.1.1.1 DENNEBOOM STATION MAIN TAXI RANK (Origin), SHELL GARAGE\PHOMOLONG\EXT 6 TEMPORARY

ALLOCATED TAXI RANK (Destination) - GPTSHMATA1909(1001MY1000GX00052075)FROM DENNEBOOM STATION MAIN TAXI RANK, LOAD, TURN RIGHT INTO TSAMAYA ROAD PROCEED AND TURN RIGHT INTO HINTER LAND DRIVE PROCEED AND PASS HANS STRYDOM ROAD, DROP OFF AND LOAD,PROCEED AND CHANGE INTO MOHWELERENG STREET PROCEED UP TO HANS STRYDOM ROAD DROP OFF AND LOAD.

RETURN1:

FROM MAHWELERENG TURN LEFT INTO HANS STRYDOM ROAD, PROCEED TURN RIGHT INTO HINTER LAND DRIVE, PROCEED TURN LEFT INTO TSAMAYA ROAD PROCEED TURN LEFT INTO DENNEBOOM MAIN TAXI RANK, DROP OFF AND LOAD.

- 7.1.1.1 DENNEBOOM STATION MAIN TAXI RANK (Origin), LION BRIDGE\MOTIMALENYORA\EXT 4 TEMPORARY ALLOCATED TAXI RANK (Destination) - GPTSHMATA1910(1001MY1001MY00052076)FROM DENNEBOOM STATION MAIN TAXI RANK .TURN RIGHT INTO TSAMAYA ROAD PROCEED AND TURN RIGHT INTO PHIRI STREET PROCEED TURN LEFT INTO HINTER LAND DRIVE PROCEED AND TURN LEFT INTO BROADWAY DRIVE ,PROCEED AND JOIN PHATUDI STREET,PROCEED TURN LEFT INTO TSAMAYA ROAD ,PROCEED NAD TURN LEFT INTO THE DENNEBOOM MAIN TAXI RANK.DROP OFF AND LOAD.
- 7.1.1.1 DENNEBOOM STATION MAIN TAXI RANK (Origin), PHASE 5\RDP\LUSAKA\EXT1\EXT 5 TEMPORARY ALLOACTED TAXI RANK (Destination) - GPTSHMATA1911(1001MY1205RN00052079)FROM DENNEBOOM STATION MAIN TAXI RANK .TURN RIGHT INTO TSAMAYA ROAD PROCEED AND TURN RIGHT INTO SHILOBANE STREET DROP OFF AND LOAD,PROCEED TURN LEFT INTO HANS STRYDOM ROAD,PROCEED AND TURN RIGHT INTO HECTOR PIETERSON DRIVE DROP OFF AND LOAD.

RETURN BACK USING THE SAME ROUTES.

- 7.1.1.1 DENNEBOOM STATION MAIN TAXI RANK (Origin), MAHUBE\EXT10\EXT17 TEMPORARY ALLOCATED TAXI RANK (Destination) GPTSHMATA1912(1001MY1000NP00052081)FROM DENNEBOOM STATION MAIN TAXI RANK .TURN RIGHT INTO TSAMAYA ROAD PROCEED AND TURN RIGHT INTO MALULEKE STREET, JOIN HANS STRYDOM,TURN LEFT IN TSAMAYA ROAD PROCEED AND TURN LEFT INTO DENNEBOOM STATION MAIN TAXI RANK.
- 7.1.1.1 DENNEBOOM STATION MAIN TAXI RANK (Origin), SANDS\MASEKO TEMPORARY ALLOCATED TAXI RANK (Destination) - GPTSHMATA1913(1001MY138EEQ00052086)FROM DENNEBOOM STATION MAIN TAXI RANK .TURN RIGHT INTO TSAMAYA ROAD PROCEED AND TURN LEFT INTO DR REBEIRO DRIVE, TURN RIGHT INTO SHABANGU STREET, AND PROCEED PASS MASEKO SHOPPING CENTRE, PROCEED AND JOIN TSOMO STREET, TURN LEFT INTO SIBANDA STREET, DROP OFF AND LOAD PROCEED TO WATERKLOOF STREET.THEN JOIN TSAMAYA ROAD, DROP OFF AND LOAD, THE PROCEED TO DENNEBOOM STATION MAIN TAXI RANK,

RETURN BACK USING THE SAME ROUTES.

7.1.1.2 DENNEBOOM STATION MAIN TAXI RANK (Origin), SANDS\KUBONE TEMPORARY ALLOCATED TAXI RANK (Destination) - GPTSHMATA1914(1001MY138AP600052094)FROM DENNEBOOM STATION MAIN TAXI RANK .TURN LEFT INTO TSAMAYA ROAD ,TURN RIGHT INTO MAKHUBELA STREET,DROP OFF AND LOAD ,JOIN KUBONE STREET,PROCEED INTO H.M PITJE STREET,TURN LEFT INTO TSOMO STREET DROP OFF AND LOAD,PROCEED TO BALEBOGENG CENTRE,DROP OFF AND LOAD.

RETURN BACK USING THE SAME ROUTES.

7.1.1.2 DENNEBOOM STATION MAIN TAXI RANK (Origin), NEW ROAD\B3 TEMPORARY ALLOCATED TAXI RANK (Destination) - GPTSHMATA1915(1001MY13743Y00052095)FROM DENNEBOOM STATION MAIN TAXI RANK LOAD, TURN LEFT INTO TSAMAYA ROAD, TURN RIGHT INTO MAKHUBELA STREET, DROP OFF AND LOAD, TURN LEFT INTO SHABANGU STREET, DROP OFF AND LOAD, TURN RIGHT INTO SIBANDA STREET, DROP OFF AND LOAD, PROCEED AND TURN RIGHT INTO MASEHLE STREET, DROP OFF AND LOAD, TURN RIGHT INTO KUBONE STREET, DROP OFF AND LOAD,

RETURN

FROM KUBONE STREET, PROCEED INTO MAKHUBELA STREET, DROP OFF AND LOAD, PROCEED AND TURN LEFT INTO TSAMAYA ROAD, DROP OFF AND LOAD, TURN RIGHT INTO DENNEBOOM STATION MAIN TAXI RANK.DROP OFF AND LOAD.

7.1.1.2 DENNEBOOM/MAMELODI EAST TAXI RANK (Origin), WATERKLOOF VIA HYPERAMA (INFORMALTAXI RANK) 250 (Destination) - GPTSHMATA1917(1001MY1205O400052097)FROM DENNEBOOM/MAMELODI EAST TAXI RANK LOAD, PROCEED INTO MASAKHANE ROAD, DROP OFF AND LOAD PROCEED AND JOIN WATLOO ROAD, DROP OFF AND LOAD, PROCEED AND JOIN WATER MEYER STREET, DROP OFF AND LOAD, TURN LEFT INTO GLENWOOD ROAD, DROP OFF AND LOAD PROCEED AND TURN RIGHT INTO INGERSOL ROAD DROP OFF AND LOAD, PROCEED AND JOIN LOIS AVENUE DROP OFF AND LOAD, PROCEED STRAIGHT AND TURN RIGHT INTO HYPERAMA SHOPPING CENTRE DROP OFF AND LOAD.

RETURN BACK THE SAME ROUTE TO DENNEBOOM/ MAMELODI EAST TAXI RANK DROP OFF AND LOAD.

7.1.1.2 DENNEBOOM/MAMELODI EAST TAXI RANK (Origin), WATERKLOOF VIA LYNWOOD ROAD (BROOKLYN SHOPPING CENTRE) (Destination) - GPTSHMATA1918(1001MY1205O400052098)FROM DENNEBOOM/MAMELODI EAST TAXI RANK LOAD, PROCEED INTO MASAKHANE ROAD, PROCEED AND JOIN WATLOO ROAD, PROCEED AND JOIN WATER MEYER ROAD DROP OFF AND LOAD, PROCEED AND JOIN LYNBURG STREET DROP OFF AND LOAD, PROCEED AND TURN LEFT INTO GLENWOOD ROAD DROP OFF AND LOAD, TURN RIGHT INTO LYNWOOD ROAD DROP OFF AND LOAD, PROCEED STRAIGHT AND TURN LEFT INTO DUNCAN ROAD DROP OFF AND LOAD, TURN LEFT INTO CROWN STREET DROP OFF AND LOAD, PROCEED AND TURN RIGHT INTO BROOKLYN SHOPPING CENTRE DROP OFF AND LOAD.

RETURN BACK THE SAME ROUTE, DROP OFF AND LOAD.

7.1.1.2 DENNEBOOM/MAMELODI EAST TAXI RANK (Origin), ERASMUS KLOOF TAXI RANK (Destination) -GPTSHMATA1919(1001MY10011Q00052099)FROM DENNEBOOM/MAMELODI EAST TAXI RANK LOAD, PROCEED INTO MASAKHANE ROAD, TURN LEFT INTO SIMON VER MOOTEN ROAD DROP OFF AND LOAD, PROCEED STRAIGHT AND TURN LEFT INTO LYNWOOD ROAD DROP OFF AND LOAD, TURN RIGHT INTO HANS STRYDOM ROAD DROP OFF AND LOAD, PROCEED AND TURN LEFT INTO DELFY STREET DROP OFF AND LOAD, PROCEED AND TURN RIGHT INTO RUBEN STEIN ROAD DROP OFF AND LOAD, PROCEED STRAIGHT INTO ERASMUS KLOOF TAXI RANK DROP OFF AND LOAD.

RETURN BACK THE SAME ROUTE, AND DROPPING OFF AND LOAD.

7.1.1.2 DENNEBOOM/MAMELODI EAST TAXI RANK (Origin), SILVERLAKE TEMORARY ALLOCATED TAXI RANK (Destination) - GPTSHMATA1920(1001MY1000MM00052112)FROM DENNEBOOM/MAMELODI EAST TAXI RANK LOAD, PROCEED AND JOIN MASAKHANE ROAD, PROCEED AND JOIN SIMON VER MOOTEN ROAD DROP OFF AND LOAD, PROCEED AND TURN LEFT INTO LYNWOOD ROAD DROP OFF AND LOAD, PROCEED AND PASS HANSDRIJDOM ROAD, PROCEED STRAIGHT INTO SILVERLAKE TEMPORARY ALLOCATED TAXI RANK DROP OFF AND LOAD.

RETURN

FROM SILVERLAKE TEMPORARY ALLOCATED TAXI RANK LOAD, PROCEED AND JOIN LYNWOOD ROAD, PROCEED STRAIGHT AND TURN RIGHT INTO SIMON VER MOOTEN ROAD DROP OFF AND LOAD, PROCEED AND JOIN ZASAM STREET DROP OFF AND LOAD, PROCEED AND TURN RIGHT INTO MASAKHANE ROAD, PROCEED INTO DENNEBOOM/MAMELODI EAST TAXI RANK.

7.1.1.2 DENNEBOOM/MAMELODI EAST TAXI RANK (Origin), SILVERLAKE TEMORARY ALLOCATED TAXI RANK (Destination) - GPTSHMATA1920A1(1001MY1000MM00052113)FROM DENNEBOOM/MAMELODI EAST TAXI RANK LOAD, PROCEED INTO MASAKHANE ROAD, PROCEED AND JOIN SIMON VER MOOTEN ROAD DROP OFF AND LOAD, PROCEED AND TURN LEFT INTO OLD PRETORIA ROAD DROP OFF AND LOAD, PROCEED AND TURN RIGHT INTO LIBERTAS ROAD DROP OFF AND LOAD, PROCEED AND TURN LEFT INTO STELLENBERG ROAD DROP OFF AND LOAD, PROCEED AND PASS HANSDRIJDOM ROAD, PROCEED INTO TRADE CENTRE DROP OFF AND LOAD.

RETURN BACK THE SAME ROUTE, DROP OFF AND LOAD.

7.1.1.2 DENNEBOOM/MAMELODI EAST TAXI RANK (Origin), CONSTANTIA PARK TEMPORARY ALLOCATED TAXI RANK (Destination) - GPTSHMATA1921(1001MY1205OE00052114)FROM DENNEBOOM/MAMELODI EAST TAXI RANK LOAD, PROCEED AND JOIN MASAKHANE ROAD, PROCEED AND JOIN SIMON VER MOOTEN ROAD DROP OFF AND LOAD, PROCEED AND TURN RIGHT INTO LYNWOOD ROAD DROP OFF AND LOAD, PROCEED AND TURN LEFT INTO GENERAL LOUIS BOTHA AVENUE DROP OFF AND LOAD, PROCEED STRAIGHT AND TURN LEFT INTO ATTER BURY ROAD DROP OFF AND LOAD, PROCEED TURN RIGHT INTO JAQUELINE STREET DROP OFF AND LOAD, PROCEED TURN LEFT INTO SERENE STREET DROP OFF AND LOAD, PROCEED AND TURN LEFT INTO SERENE STREET DROP OFF AND LOAD, PROCEED TURN LEFT INTO SERENE STREET DROP OFF AND LOAD, PROCEED AND TURN LEFT INTO SERENE STREET DROP OFF AND LOAD, PROCEED AND TURN LEFT INTO SERENE STREET DROP OFF AND LOAD, PROCEED AND TURN LEFT INTO SERENE STREET DROP OFF AND LOAD, PROCEED AND TURN LEFT INTO SERENE STREET DROP OFF AND LOAD, PROCEED AND TURN LEFT INTO SERENE STREET DROP OFF AND LOAD, PROCEED AND TURN LEFT INTO SERENE STREET DROP OFF AND LOAD, PROCEED AND TURN LEFT INTO DUVERNOY STREET DROP OFF AND LOAD, PROCEED AND TURN LEFT INTO CONSTANTIA PARK TEMPORARY ALLOCATED TAXI RANK DROP OFF AND LOAD.

RETURN BACK THE SAME ROUTE, DROP OFF AND LOAD.

7.1.1.2 DENNEBOOM/MAMELODI EAST TAXI RANK (Origin), ELARDUSPARK VIA MORELETA PARK TEMPORARY ALLOCATED TAXI RANK (Destination) - GPTSHMATA1922(1001MY1205MT00052115)FROM DENNEBOOM/MAMELODI EAST TAXI RANK LOAD, PROCEED AND JOIN MASAKHANE ROAD, PROCEED AND JOIN WATLOO ROAD, PROCEED AND JOIN WATER MEYER STREET DROP OFF AND LOAD, PROCEED AND TURN RIGHT INTO CUSSONIA STREET DROP OFF AND LOAD, PROCEED AND TURN LEFT INTO MEIRING NAUDE STREET DROP OFF AND LOAD, PROCEED AND CROSS LYNWOOD ROAD, PROCEED STRAIGHT INTO N1 SOUTH, PROCEED STRIAGHT AND TURN LEFT INTO DELMAS OFF RAMP, TURN RIGHT INTO ELARDUS PARK SHOPPING CENTRE DROP OFF AND LOAD.

RETURN BACK THE SAME ROUTE, DROP OFF AND LOAD.

7.1.1.2 DENNEBOOM/MAMELODI EAST TAXI RANK (Origin), WOODLOANDS/MORELETA EAST TEMPORARY ALLOCATED TAXI RANK (Destination) - GPTSHMATA1923(1001MY1205MW00052116)FROM DENNEBOOM/MAMELODI EAST TAXI RANK LOAD, PROCEED AND JOIN MASAKHANE ROAD, TURN LEFT INTO SIMON VER MOOTEN ROAD DROP OFF AND LOAD, PROCEED AND TURN LEFT INTO OLD PRETORIA ROAD DROP OFF AND LOAD, PROCEED TURN RIGHT INTO LIBERTAS ROAD DROP OFF AND LOAD, PROCEED TURN LEFT INTO STELLENBERG AVENUE DROP OFF AND LOAD, PROCEED AND TURN RIGHT INTO HANS STRYDOM ROAD DROP OFF AND LOAD, PROCEED AND TURN LEFT INTO OLYMPUS DRIVE DROP OFF AND LOAD, PROCEED AND JOIN DEVILLE BOIS MARVIL DRIVE DROP OFF AND LOAD, PROCEED AND PROCEED AND PROCEED AND S BOULEVARD AND GOLF COURT DROP OFF AND LOAD, PROCEED STRAIGHT UPTO OLIVEWOOD CENTRE DROP OFF AND LOAD, PROCEED STRAIGHT UPTO ELARDUS PARK SHOPPING CENTRE DROP OFF AND LOAD.

RETURN BACK THE SAME ROUTE, DROP OFF AND LOAD.

7.1.1.3 DENNEBOOM/MAMELODI EAST TAXI RANK (Origin), ONBEKEND/WELBEKEND TEMPORARY ALLOCATED TAXI RANK (Destination) - GPTSHMATA1924(1001MY1205UD00052118)FROM DENNEBOOM/MAMELODI EAST TAXI RANK LOAD, PROCEED AND JOIN MASAKHANE ROAD, PROCEED AND JOIN SIMON VER MOOTEN ROAD DROP OFF AND LOAD, PROCEED AND TURN LEFT INTO LYWOOD ROAD DROP OFF AND LOAD, PROCEED AND TURN RIGHT INTO HANS STRYDOM ROAD DROP OFF AND LOAD, PROCEED AND TURN LEFT INTO GARSFONTEIN ROAD DROP OFF AND LOAD, PROCEED AND PASS PRETORIA EAST HOSPITAL DROP OFF AND LOAD, PASS WOODLANDS BOULEVARD, MOOIKLOOF, RIETFONTIEN, GROOTFONTEIN, TIERPOORT, PROCEED AND TURN LEFT INTO R25 TO BRONKHORSPRUIT, PROCEED AND TURN LEFT INTO M6(LYNWOOD ROAD) DROP OFF AND LOAD.

RETURN BACK THE SAME ROUTE, DROP OFF AND LOAD.

7.1.1.3 DENNEBOOM/MAMELODI EAST TAXI RANK (Origin), BROOKLYN TAXI RANK (Destination) -

GPTSHMATA1925(1001MY1000L300052119)FROM DENNEBOOM/MAMELODI EAST TAXI RANK LOAD, PROCEED AND JOIN MASAKHANE ROAD, PROCEED AND JOIN SIMON VER MOOTEN ROAD DROP OFF AND LOAD, PROCEED AND TURN RIGHT INTO N4, TO PRETORIA, PROCEED AND TURN LEFT INTO GORDON ROAD DROP OFF AND LOAD, PROCEED AND JOIN DUNCAN ROAD DROP OFF AND LOAD, PROCEED UPTO BROOKLYN SHOPPING CENTRE TAXI RANK DROP OFF AND LOAD.

RETURN ROUTE:

FROM BROOKLYN SHOPPING CENTRE TAXI RANK LOAD, PROCEED INTO DUNCAN STREET, PROCEED AND TURN RIGHT INTO LYNWOOD ROAD DROP OFF AND LOAD, PROCEED AND TURN LEFT INTO LYNBURN ROAD DROP OFF AND LOAD, PROCEED TURN RIGHT INTO WATER MEYER STREET DROP OFF AND LOAD, PROCEED AND JOIN WATLOO ROAD, TURN LEFT INTO ZASM ROAD, PROCEED STRAIGHT INTO DENNEBOOM/MAMELODI EAST TAXI RANK.

7.1.1.3 DENNEBOOM/MAMELODI EAST TAXI RANK (Origin), CENTURION TAXI RANK (Destination) -GPTSHMATA1926(1001MY1001KT00052120)FROM DENNEBOOM/MAMELODI EAST MAIN TAXI RANK, LOAD, PROCEED INTO MASAKHANE ROAD, PROCEED INTO WATLOO ROAD, PROCEED INTO WATERMEYER ROAD, PROCEED AND TURN RIGHT INTO N4 WEST, PROCEED ANDD TURN LEFT INTO N1 SOUTH, PROCEED AND OFFRAMP LEFT INTO JOHN VOSTER DRIVE, PROCEED AND TURN RIGHT INTO LENCHEN AVENUE, TURN LEFT INTO SOUTH STREET, TURN LEFT INTO CENTURION MAIN TAXI RANK, OFFLOAD AND LOAD.

RETURN TRIP.

FROM CENTURION MAIN TAXI RANK, LOAD, TURN RIGHT INTO SOUTH STREET, PROCEED AND TURN RIGHT INTO HEUEEL STREET, PROCEED AND TURN LEFT INTO JOHN VOSTER DRIVE, PROCEED AND TURN LEFT INTO N1 NORTH, PROCEED AND TURN LEFT INTO N4 EAST, PROCEED AND TURN LEFT INTO WATERMEYER ROAD, PROCEED AINTO WATLOO ROAD, TURN LEFT INTO ZASM STREET, PROCEED AND TURN RIGHT INTO MASAKHANE ROAD, PROCEED AND ENTER DENNEBOOM STATION MAIN TAXI RANK, OFFLOAD AND LOAD,

7.1.1.3 DENNEBOOM/MAMELODI EAST TAXI RANK (Origin), TEMBISA OAKMOOR TAXI RANK (Destination) -GPTSHMATA1932A1(1001MY1001MK10052127)FROM DENNEBOOM/MAMELODI EAST TAXI RANK LOAD, PROCEED AND JOIN MASAKHANE ROAD, PROCEED AND JOIN WATLOO ROAD, PROCEED AND JOIN WATER MEYER ROAD, TURN RIGHT INTO N4 WEST, PROCEED AND TURN LEFT INTO N1 SOUTH, PROCEED TURN LEFT INTO BOTHA AVENUE, DROP OFF AT IRENE STATION, PROCEED AND JOIN IRENE ROAD, PROCEED STRAIGHT UNTIL AT OLIFANTS FONTEIN ROAD DROP OFF, PROCEED AND PASS TEMBISA HOSPITAL DROP OFF, PROCEED AND JOIN BRIAN MAZIBUKO STREET, PROCEED STRAIGHT INTO TEMBISA OAKMOOR TAXI RANK DROP OFF AND LOAD.

RETURN BACK THE SAME ROUTE.

7.1.1.3 DENNEBOOM STATION MAIN TAXI RANK (Origin), NELLMAPIUS\EXT1,2,3,4 (Destination) -GPTSHMATA1916(1001MY1001PO00052312)FROM DENNEBOOM STATION MAIN TAXI RANK .TURN LEFT INTO MASAKHANE ROAD,JOIN SIMON VERMOOTEN ROAD,DROP OFF AND LOAD,TURN LEFT INTO PRETORIA ROAD,TURN LEFT INTO LOV DRIVE AVENUE INTO NELLMAPIUS. DROP OFF AND LOAD.

RETURN BACK THE SAME ROUTES.

7.1.1.3 DENNEBOOM/MAMELODI EAST TAXI RANK (Origin), MIDRAND/ALEXANDRA/SANDTON CITY (Destination) -GPTSHMATA1927(1001MY1001KO10052121)FROM DENNEBOOM/MAMELODI EAST MAIN TAXI RANK, LOAD, PROCEED INTO MASAKHANE ROAD, PROCEED INTO WATLOO ROAD, PROCEED STRAIGHT INTO WATERMEYER ROAD, PROCEED AND TURN RIGHT INTO N4 WEST, PROCEED AND TURN LEFT N1 SOUTH, PROCEED AND PASS CENTURION, PROCEED TURN LEFT INTO OLD JOHANNESBURG ROAD, PROCEED AND TURN RIGHT INTO BRAKFONTEIN ROAD. PROCEED AND TURN LEFT INTO OLD JOHANNESBURG ROAD. PROCEED AND TURN RIGHT INTO R562 WEST, TURN LEFT INTO NOORDWYK LEYER ROAD, PLROCEED AND TURN LEFT INTO VODACOM BOULEVARD, OFFLOAD ONLY, TURN BACK INTO BOULEVARD ROAD, PROCEED AND TURN LEFT INTO NOORDWYK LEYER ROAD, PROCEED AND TURN LEFT INTO NEW ROAD AVENUE. PROCEED AND TURN RIGHT INTO OLD PRETORIA MAIN ROAD, PROCEED AND TURN LEFT INTO SUID STREET, PROCEED INTO MIDRAND TAXI RANK, OFFLOAD ONLY, TURN RIGHT INTO SUID STREET, TURN LEFT INTO OLD PRETORIA MAIN ROAD, PROCEED AND TURN RIGHT INTO ALLENDALE ROAD, TURN LEFT MI SOUTH, PROCEED AND OFFRAMP LEFT INTO WOODMEAD ROAD, PROCEED AND TURN LEFT INTO WOODMEAD DRIVE, PROCEED AND TURN RIGHT INTO PRETORIA MAIN ROAD, PROCEED AND TURN LEFT INTO WATT AVENUE, PROCEED AND TURN LEFT INTO THIRD AVENUE, PROCEED INTO ALEXANDER MAIN TAXI RANK, OFFLOAD ONLY, PROCEED AND TURN RIGHT INTO THIRD AVENUE, PROCEED AND TURN LEFT INTO OLD PRETORIA MAIN ROAD, PROCEED AND TURN RIGHT INTO M85 (ARTRIGHT DRIVE), PROCEED AND TURN LEFT INTO KATHERINE AVENUE, TURN RIGHT SANDTON CITY MAIN TAXI RANK, OFFLOAD AND LOAD.

RETURN BACK USING SAME ROUTE.

7.1.1.3 DENNEBOOM/MAMELODI EAST TAXI RANK (Origin), HAMMANSKRAAL/KOPANONG MAIN TAXI RANK (Destination) - GPTSHMATA1928(1001MY1001N100052122)FROM DENNEBOOM STATION MAIN TAXI RANK, LOAD, TURN LEFT INTO TSAMAYA ROAD, PROCEED STRAIGHT INTO STORMVOEL STREET, PROCEED AND TURN RIGHT INTO N1 NORTH, PROCEED TURN LEFT AT WALLMANSTHAL OFF RAMP, TURN RIGHT INTO R101 NORTH, PROCEED AND CROSS DOUGLAS ROAD, PROCEED AND TURN LEFT INTO HAMMANSKRAAL/KOPANONG MAIN TAXI RANK.

FROM HAMMANSKRAAL KOPANONG MAIN TAXI RANK, LOAD, TURN RIGHT INTO HERMAN STREET, TURN RIGHT INTO R101, TURN LEFT TOWARDS WALLMANSTHAL ROAD, PROCEED AND TURN RIGHT INTO N1 SOUTH, PROCEED AND TURN LEFT INTO STORMVOEL/MAMELODI OFF RAMP, PROCEED AND TURN LEFT STORMVOEL ROAD, PROCEED AND TURN RIGHT INTO MASAKHANE ROAD, TURN RIGHT INTO ZASM STREET, PROCEE INTO DENNEBOOM MAIN TAXI RANK. OFFLOAD AND LOAD

7.1.1.3 DENNEBOOM STATION MAIN TAXI RANK (Origin), EKANGALA TEMPORARY ALLOCATED TAXI RANK (Destination) - GPTSHMATA1929(1001MY1201D410052123)FROM DENNEBOOM STATION LOAD, TURN RIGHT INTO TSAMAYA ROAD, PROCEED AND TURN LEFT INTO BAVIAAN ROAD,PROCEED AND RIGHT INTO CULLINAN ROAD, PROCEED AND PASS CULLINAN SHOPPING CENTRE, PROCEED AND TURN LEFT INTO BRONKORSPRUIT ROAD, PROCEED AND TURN RIGHT INTO EKANGALA TAXI RANK, OFFLOAD AND LOAD.

RETURN SAME ROUTE

7.1.1.3 DENNEBOOM/MAMELODI EAST TAXI RANK (Origin), WONDERBOOM STATION/WONDERPARK/ROSSLYN (Destination) - GPTSHMATA1931(1001MY1000N800052124)FROM DENNEBOOM/MAMELODI EAST TAXI RANK LOAD, INTO TSAMAYA ROAD PROCEED AND JOIN STORMVOEL PROCEED TURN RIGHT INTO N1 TO

PIETERSBURG PROCEED TURN LEFT INTO ZAMBESI DRIVE PROCEED PASS KOLONADE, SINOVILLE PROCEED AND TURN RIGHT INTO LAVENDER ROAD, TURN LEFT INTO ONDERSTEPOORT ROAD TURN LEFT INTO M1 TO PRETORIA PROCEED UPTO WONDERBOOM STATION DROP OFF AND LOAD, TURN RIGHT INTO RACHEL DE BEER STREET PROCEED PASS THERESA PARK DROP OFF, PROCEED ON RACHEL DE BEER, PROCEED AND JOIN BRITS ROAD, CROSS OVER (R80) MABOPANE HIGHWAY TURN RIGHT INTO HEINRICH AVENUE TURN RIGHT INTO WONDERPARK SHOPPING CENTRE DROP OFF AND LOAD, FROM WONDERPARK SHOPPING CENTRE TURN LEFT INTO HEINRICH AVENUE TURN LEFT INTO BRITS ROAD PROCEED AND TURN LEFT INTO R80 MABOPANE HIGHWAY PROCEED UNTIL AT ROSSLYN OFF RAMP TURN LEFT INTO BRITS ROAD PROCEED AND JOIN ROSSLYN ROAD INTO ROSSLYN SHOPPING CENTRE DROP OFF AND LOAD,

RETURN BACK SAME ROUTE TO WONDERBOOM STATION, TURN RIGHT INTO ONDERSTEPOORT ROAD PROCEED AND TURN RIGHT INTO LAVENDER ROAD PROCEED AND TURN LEFT INTO ZAMBESI ROAD PROCEED, PASS SINOVILLE, PASS KOLONADE PROCEED AND TURN RIGHT INTO N1 SOUTH PROCEED AND TURN LEFT INTO STORNVOEL / MAMELODI OFF RAMP PROCEED AND TURN LEFT STORMVOEL ROAD TURN RIGHT INTO MASAKHANE ROAD TURN RIGHT INTO ZASM STREET, TURN RIGHT INTO DENNEBOOM STATION DROP OFF.

7.1.1.3 DENNEBOOM/MAMELODI EAST TAXI RANK (Origin), WONDERBOOM STATION/WONDERPARK/ROSSLYN (Destination) - GPTSHMATA1931A1(1001MY1000N900052125)FROM DENNEBOOM/MAMELODI EAST TAXI RANK LOAD, INTO TSAMAYA ROAD PROCEED AND JOIN STORMVOEL PROCEED TURN RIGHT INTO N1 TO PIETERSBURG PROCEED TURN LEFT INTO ZAMBESI DRIVE PROCEED PASS KOLONADE, SINOVILLE PROCEED AND TURN RIGHT INTO LAVENDER ROAD, TURN LEFT INTO ONDERSTEPOORT, PROCEED AND PASS AKASIA, PROCEED AND JOIN BRITS ROAD PROCEED AND JOIN ROSSELYN ROAD, PROCEED STRAIGHT INTO ROSSLYN TAXI RANK DROP OFF AND LOAD.

RETURN BACK THE SAME ROUTE. DROP OFF AND LOAD.

7.1.1.4 DENNEBOOM/MAMELODI EAST TAXI RANK (Origin), TEMBISA OAKMOOR TAXI RANK (Destination) -GPTSHMATA1932(1001MY1001MK10052126)FROM DENNEBOOM/MAMELODI EAST TAXI RANK LOAD, PROCEED AND JOIN MASAKHANE ROAD, PROCEED AND JOIN WATLOO ROAD, PROCEED AND JOIN WATER MEYER ROAD, TURN RIGHT INTO N4 WEST, PROCEED AND TURN LEFT INTO N1 SOUTH, PROCEED TURN LEFT INTO JAN SMUTS OFF RAMP (R21) PROCEED AND TURN LEFT INTO OLIFANTSFONTEIN OFF RAMP, TURN RIGHT OLD KEMPTON PARK ROAD DROP OFF, PROCEED STRAIGHT AND TURN LEFT INTO OLD KEMPTON PARK DROP OFF ROAD, TURN RIGHT INTO TEMBISA SOUTH ROAD DROP OFF, PROCEED AND TURN LEFT INTO BRIAN MAZIBUKO STREET DROP OFF, PROCEED STRAIGHT INTO TEMBISA OAKMOOR TAXI RANK DROP OFF AND LOAD.

RETURN BACK THE SAME ROUTE.

- 7.1.1.4 MAMELODI EAST TEMPORARY ALLOCATED TAXI RANK (Origin), ROSSLYN MAIN TAXI RANK (Destination) -GPTSH(MATA)1931A1(10024D1001Q600170903)From Mamelodi East informal Taxi Rank join Baviaan Road proceed and turn left into Zambezi/ cullinan Road proceed, drop and load at Baviaanspoort, kameeldrift, Zambezi Shopping mall, kolonade, Sinoville proceed and turn right into Lavender road, turn left into Onderstepoort, proceed and pass Akasia proceed and join Brits Road proceed and join Rosslyn road proceed and turn left into Rosslyn Shopping Centre proceed and turn left into Rosslyn Taxi Rank drop and load all the way.
- 7.1.1.4 DENNEBOOM\MAMELODI MAIN TAXI RANK (Origin), DE LA REY (Lyttleton Manor) (Destination) -GPTSH(MATA)1938(1001P91372YD00170574)ALTERNATIVE

From Denneboom – Simon Ver Mooten turn left proceed – drop and load on corner Hans Strydom (M10) and R104 (Bronkhorstpruit) proceed straight drop and load into Mooiplaas A.H. proceed into Pienaarspoort A.H. area drop and load proceed and turn right on R515 (R25) Kempton park.

Proceed into Bapsfontein A.H. Road. Proceed drop & load in Donkerhoek A.H. area proceed drop/load in Boschkop A.H. area proceed drop/load in Kanana informal settlement area.

Proceed and turn left into R25 drop/load on Rietfontein A.H. area proceed drop/load in Dorstfontein A.H. area proceed drop/load in Vaalbank A.H. area. Proceed and turn left into Dela Ray street proceed turn right into Lamhan street informal taxi rank.

Return the same route drop off and load all the way.

RETURN ROUTE

From Onbekend informal taxi rank proceed straight on R25 Bronkhorstpruit Road proceed and pass corner M6 and R25 informal taxi rank proceed on R25 north and turn left into R515 (R25) proceed and turn left into R104 proceed and turn right into Hans Strydom proceed into Mamelodi East taxi rank drop off and load all the way.

7.1.1.4 DENNEBOOM/MAMELODI EAST TAXI RANK (Origin), SOSHANGUVE (SOSHANGUVE) (Destination) -GPTSH(MATA)1936A(1001QA1000MW00170899)From Denneboom Taxi Rank in Mamelodi via Stormvoel Road into N1 High way join to Bakwena Platinum Road- join Mabopane High Way (R80) – join Commissioner Street- proceed and turn right into Buitekant Street – proceed and turn left into Rietgat Taxi Rank and back to Mamelodi using the same route off

loading only.

From Rietgat Taxi rank in Soshanguve- turn right into Buitekant Street- proceed into Commissioner Street - join Mabopane High Way (R80) join Bakwena Platinum Road join N1 High Way into Stormvoel Road turn right into Denneboom Taxi rank off loading only and return back to Soshanguve using the same route. ALTERNATIVE ROUTE

From Denneboom Taxi Rank in Mamelodi turn left into Stormvoel road, proceed with Stormvoel road, turn right into N1 Pietersburg High Way proceed and turn left into Walmanstal R163 road proceed and turn right into Hammanskraal R101 road, turn right into Rooival R101 road proceed and turn right into Soutpans M35 road, proceed and turn left into Soshanguve road and turn right into Commissioner road proceed and turn right into Buitekant Street proceed and turn left into Rietgat Taxi Rank in Soshanguve and return using the same route(back to denneboom taxi rank) in Mamelodi.

- 7.1.1.4 DENNEBOOM STATION MAIN TAXI RANK (Origin), Gapamadi (Greater Groblersdal Rural) (Destination) -(1001MY52096L10170534)DENNEBOOM /MAMELODI EAST TAXÍ RANK. GPSTH(MATA)1934 GÁ-GAPANE MAIN TAXI RANK FROM DENNEBOOM/MAMELODI EAST TAXI RANK, LOAD, TURN LEFT INTO TSAMAYA ROAD, PROCEED STRAIGHT AND JOIN STORMVOEL ROAD, TURN RIGHT INTO N1 NORTH, OFFRAMP INTO TZANEEN ROAD, PROCEED AND PASS PIETERSBURG, TURN RIGHT INTO SOLOMON DALE ROAD, PROCEED AND PASS MOEKETSI RAILWAY STATION, JOIN DUIWELKLOOF ROAD, TURN LEFT INTO MODJADJI DRIVE , TURN LEFT INTO GA-KGAPANE MAIN TAXI RANK. OFF-LOAD AND LOAD. RETURN BACK SAME ROUTE TO DENNEBOOM /MAMELODI EAST TAXI RANK.
- 7.1.1.4 DENNEBOOM STATION MAIN TAXI RANK (Origin), DENNILTON MAIN TAXI RANK* (Destination) -GPSTH(MATA)1933 (1001MY10020G00170533) FROM DENNEBOOM/ MAMELODI EAST TAXI RANK LOAD, TURN RIGHT INTO TSAMAYA ROAD, PROCEED AND TURN LEFT INTO BAVIAAN ROAD, PROCEED STRAIGHT AND JOIN MOLOTO, PROCEED AND PASS MOLOTO VILLAGE, PROCEED AND TURN LEFT INTO KWAMHLANGA TAXI RANK, OFF LOAD AND RETURN BACK TO MOLOTO ROAD, PROCEED AND TURN RIGHT INTO DENNILTON ROAD, PROCEED AND OFFF LOAD AT MOTHETSI SHOPPING CENTER, PHILADELPHIA HOSPITAL, TURN RIGHT INTO VERINA ROAD, TURN LEFT INTO DENNILTON TAXI RANK, OFFLOAD AND LOAD.

RETURN BACK SAME ROUTE TO DENNEBOOM /MAMELODI EAST TAXI RANK.

7.1.1.4 DENNEBOOM/MAMELODI MAIN TAXI RANK (Origin), CENTURION TAXI RANK (Destination) -

GPTSH(MATA)1935(1001P91001KT00170561)ALTERNATIVE: From N1 turn left into Rigel Avenue, turn right into Rigel Avenue proceed straight and turn left into Nepture street proceed and turn left into Orion street and turn right into Muskejaad street proceed turn right into Cliff street proceed into Skilpal street proceed and turn left into Elephant street proceed and turn left into Cliff street.

Proceed and off rand into Delmas Road turn right into Hans strydom proceed and join M10 Sunderland Ridge turn left into Kruger Avenue turn right into Hofmeyer turn left into Botha Avenue proceed and turn right into M19 Cantonment Road

Proceed and join Rabie proceed and turn left into Jean Avenue proceed and turn right into Hendrick Verwoed Avenue. Proceed and turn left into Embarkment road proceed and turn right into Gordon Hood and turn left into Heuwel Avenue proceed and turn right into Mike Crawford street proceed into Centurion taxi rank. RETURN ROUTE FROM CENTURION TO MAMELODI

Nellmapius to John Voster.

From Centurion main taxi rank proceed and turn right into South street proceed and turn right into Heuwel street proceed and turn left into John Voster proceed and turn left into Nellmapius road proceed straight pass R21 proceed and turn left into Delmas Road proceed and turn right into N1 north proceed and join N4 proceed and turn left into Water Meyer proceed and join Watloo Road proceed and turn right into Tsamaya Road, proceed and turn right into Denneboom main taxi rank.

7.1.1.4 Silverton (Old Pretoria Rd) (Origin), Silverton (Old Pretoria Rd) (Destination) -

GPTSH(MATA)1937(1000PH1000PH00170570)FROM SILVERTON RAILWAY STATION TO AROUND SILVERTON AREA

From Silverton station on Moreleta street towards west proceed straight turn left into Cresswell street proceed turn right into Pretoria Road proceed straight turn left into Cussonia street proceed straight turn left into Onida street proceed join Fakkel street proceed straight turn left into Moreleta street to Silverton station load and off load. Drop off and load all the way

B. From Silverton station on Moreleta street toward west into Dykor street proceed straight turn left into Pretoria street proceed and turn right into Fakkel street proceed and turn left into President street proceed straight turn left into Van wyk street proceed straight turn left into Jansmyn street proceed and turn right into Fountain street proceed turn left into Moreleta street. Proceed up to Silverton station informal taxi rank, drop off and load all the way.

7.1.1.4 Silverton (Old Pretoria Rd) (Origin), EASTLYN PLAZA MAIN TAXI RANK (Destination) -GPTSH(MATA)1936(1000PH1001TZ00170565)From Silverton station on Moreleta street proceed straight towards west turn right into Dykor street proceed straight, turn left into Stormvoel street proceed straight turn right into Malgas road and turn left into East Lynn taxi rank. Drop off and load all the way.

B. From Silverton station on Moreleta street towards west proceed straight turn right into Cresswell street proceed turn left into koedoespoort street proceed straight into Baviaanspoort road and turn left into Malgas street and turn left into East Lynn taxi tank. Drop off and load all the way.

7.1.1.4 DENNEBOOM/MAMELODI EAST TAXI RANK (Origin), Cullinan (Oak Ave & R513) (Destination) -

GPTSH(MATA)1930(1001QA1000Q210120460)FROM DENNEBOOM/ MAMELODI EAST TAXI RANK LOAD, TURN RIGHT INTO TSAMAYA ROAD, PROCEED AND TURN LEFT INTO BAVIAAN ROAD, PROCEED AND RIGHT INTO CULLINAN ROAD, PROCEED STRAIGHT INTO CULLINAN SHOPPING CENTRE DROP OFF AND LOAD,AND RETURN BACK SAME ROUTE TO DENNEBOOM /MAMELODI EAST TAXI RANK.

1) AOGPGP0121253 9	2) L MASOMBUKA 8412035557080	PRETORIA, 0	DU STREET, OLIEVENHOUTBOSCH, 187 PRETORIA RANDBURG E TAXI ASSOCIATION
 not available) 	New OL	5) 1 x 15 (Seating	

7.1.) Proposed List of Routes

7.1.1.) Minibus taxi-type service

7.1.1.1. BELLE OMBRE MAIN TAXI RANK (Origin), DIEPSLOOT MAIN TAXI RANK (Destination) -GPTSH(PRSTA)2905.A1(1001R91001RE10121814)FROM BELLE OMBRE MAIN TAXI RANK, LOAD, TURN LEFT INTO COWIE STREET, TURN LEFT INTO BOOM STREET, TURN RIGHT INTO SCHUBART STREET, PROCEED STRAIGHT INTO R28, PROCEED AND TURN LEFT INTO N14, TURN RIGHT INTO R55, TURN RIGHT INTO R114, DROP OFF AND LOAD, TURN RIGHT INTO GARDENER ROSS WEST STREET, PROCEED INTO WIERDAPARK MAIN TAXI RANK, DROP OFF AND LOAD, PROCEED AND TURN LEFT INTO R114, PROCCED TO KNOPPIESLAAGTE SECTION, DROP OFF AND LOAD, TURN LEFT NTO R511, TURN RIGHT INTO DIEPLOOT SECTIONS, DROP OFF, PROCEED AND ENTER DIEPSLOOT MAIN TAXI RANK. DROP OFF AND LOAD

PROCEED BACK TO PRETORIA BELLE OMBRE MAIN TAXI RANK USING SAME ROUTE

7.1.1.2. PRETORIA BELLE OMBRE MAIN TAXI RANK (Origin), RANDBURG MAIN TAXI RANK (Destination) -GPTSHPRSTA2901(1001N41001NU10052704)FROM PRETORIA BELLE OMBRE MAINTAXI RANK ,LOAD TURN LEFT INTO COWIE STREET,PROCEED STRAIGHT INTO CHURCH STREET TURN RIGHT INTO CHURCH STREET,TURN LEFT INTO QUAGGA ROAD, PROCEED STRAIGHT INTO JOIN R55, LOAD ONLY, PROCEED STRAIGHT TURN RIGHT INTO R511,DROP OF AND LOAD, PROCEED TO ERASMIA, OFFLOAD AND LOAD, PROCEED TO GEHARDSVILLE, OFFLOAD AND LOAD, PROCEED TO LAEZONIA, DROP OFF AND LOAD, PROCEED AND TURN INTO DIEPSLOOT MAIN TAXI RANK, OFFLOAD ONLY, RETURN AND TURN RIGHT INTO R511, PROCEED TO DIEPSLLOT EXTENTIONS 1, 2, 4, 5, 7, DROP OFF ONLY, PROCEED STRAIGHT TO FOURWAYS CROSSING, DROP OFF ONLY, PROCEED STRAIGHT INTO WILLIAM NICOL, DROP OFF ONLY, TURN RIGHT INTO HENDRIEK VERWOERD STREET, OFFLOAD ONLY, TURN RIGHT INTO BIG BEN MAIN TAXI RANK DROP OFF ONLY, PROCEED AND TURN LEFT INTO JAN SMUTS AVENUE, PROCEED AND TURN RIGHT INTO (HILL TOP TAXI RANK)RANDBURG MAIN TAXI RANK . DROP OFF AND LOAD.

RETURN:

FROM RANDBURG MAIN TAXI RANK , LOAD, TURN LEFT INTO JAN SMUTS AVENUE, TURN RIGHT INTO HENDRIEK VERWOERD STREET, PROCEED AND TURN LEFT INTO BIG BEN MAIN TAXI RANK, LOAD ONLY, PROCEED AND TURN LEFT INTO HENDRIEK VERWOERD STREET, PROCEED AND TURN LEFT INTO, WILLIAM NICOL STREET, PROCEED AND STRAIGHT AND JOIN R511, LOAD AT FOURWAYS CROSSING, TURN LEFT INTO DIEPSLOOT MAIN TAXI RANK, LOAD, PROCEED STRAIGHT INTO R511, PROCEED TO LAEZONIA, DROP OFF AND LOAD, PROCEED TO GEHARDSVILLE, DROP OFF AND LOAD, PROCEED STRAIGHT INTO M26, PROCEED TO ERASMIA, DROP OFF AND LOAD, TURN LEFT INTO R55, DROP OFF ONLY, PROCEED INTO LAUDIUM, DROP OFF ONLY, PROCEED TO ISCOR, DROP OFF ONLY, PROCEED STRAIGHT INTO, QUAGGA ROAD, TURN RIGHT INTO CHURCH STREET, DROP OFF ONLY, PROCEED AND TURN LEFT INTO POTGITER STREET, DROP OFF ONLY, TURN RIGHT INTO VERMEULEN, DROP OFF ONLY, TURN LEFT INTO DUTOIT STREET, DROP OFF, PROCEED STRAIGHT BLOED STREET, PROCEED TO BLOED STREET MAIN TAXI RANK, OFFLOAD AND LOAD, PROCEED AND TURN RIGHT INTO POTGITER STREET, OFFLOAD, PROCEED AND ENTER INTO BELLE OMBRE MAIN TAXI RANK, OFFLOAD AND LOAD.

7.1.1.3. BELLE OMBRE MAIN TAXI RANK (Origin), KOEDOE KAFFE INFORMAL TAXI RANK (Destination) -GPTSHPRSTA2904(1001R91001RD10052710)FROM BELLE OMBRE MARABASTAD MAIN TAXI RANK, LOAD TURN LEFT INTO COWIE STREET,PROCEED STRAIGHT INTO CHURCH STREET TURN RIGHTN INTO CHURCH STREET,TURN LEFT INTO QUAGGA ROAD, PROCEED STRAIGHT INTO JOIN R55, LOAD ONLY, PROCEED STRAIGHT TURN RIGHT INTO R511,DROP OF AND LOAD, PROCEED TO ERASMIA, OFFLOAD AND LOAD, PROCEED TO GEHARDSVILLE, OFFLOAD AND LOAD, PROCEED TO LAEZONIA, DROP OFF AND LOAD, TURN RIGHT INTO R114, PROCEED AND OFFLOAD ONLY, PROCEED AND TURN LEFT INTO BEYERS NAUDE ROAD, PROCEED AND TURN LEFT INTO KOEDOE KAFFE (HONEYDEW)INFORMAL TAXI RANK, OFFLOAD AND LOAD,

RETURN BACK USING SAME ROUTE:

- 7.1.1.4. BELLE OMBRE MAIN TAXI RANK (Origin), DIEPSLOOT MAIN TAXI RANK (Destination) -GPTSHPRSTA2905(1001RE1001RF00052711)FROM BELLE OMBRE MAIN TAXI RANK, LOAD, TURN LEFT INTO COWIE STREET, TURN LEFT INTO BOOM STREET, TURN RIGHT INTO SCHUBART STREET, PROCEED STRAIGHT INTO R28, PROCEED AND TURN LEFT INTO N14, TURN LEFT INTO R55, PROCEED AND TURN RIGHT INTO MIDRAND BLUE HILLS TAXI RANK, OFFLOAD AND LOAD, PROCEED AND TURN LEFT INTO OLD PRETORIA ROAD, PROCEED AND STRAIGHT INTO NEW ROAD, PROCEED AND PASS THORNTON SHOPPING CENTER, TURN LEFT INTO ARTHUR AVENUE, TURN RIGHT INTO R562, TURN LEFT INTO R55, TURN RIGHT INTO DIEPSLOOT EXTENTIONS, OFFLOAD, PROCEED TO DIEPSLOOT MAIN TAXI RANK, OFFLOAD AND LOAD.
- 7.1.1.5. BELLE OMBRE MAIN TAXI RANK (Origin), RANDBURG MAIN TAXI RANK (Destination) -GPTSHPRSTA2901A1(1001R91001RB10052706)ALTERNATIVE:A1 FROM PRETORIA BELLE OMBRE MAIN TAXI RANK, LOAD, TURN LEFT INTO COWIE STREET, PROCEED AND TURN RIGHT INTO CHURCH STREET, TURN LEFT INTO QUAGGA ROAD, PROCEED STRAIGHT INTO R55, LOAD AT ISCOR, PROCEED TO LAUDIUM, LOAD, PROCEED AND TURN RIGHT INTO SUNDERLAND RIDGE ELIMAN STREET INFORMAL TAXI RANK, DROP AND LOAD, PROCEED WITH R55, TURN RIGHT INTO MIMOSA ROAD, PROCEED INTO MOOI PLAS INFORMAL SETTLEMENT, DROP OFF AND LOAD, MAKE A U-TURN ON MIMOSSA ROAD, PROCEED AND TURN RIGHT INTO R55, PROCEED TO HEUWELOORD, DROP OFF AND LOAD, PROCEED INTO BLUEHILLS INFORMAL TAXI RANK, DROP ONLY, PROCEED AND TURN RIGHT INTO MAIN STREET, DROP OFF ONLY, PROCEED LEEUKOP CORRECTIONAL SERVICES, DROP ONLY, PROCEED STRAIGHT INTO HENDRIEK VERWOERD DRIVE, TURN RIGHT BIG BEN MAIN TAXI RANK, DROP OFF, PROCEED STRAIGHT INTO HENDRIEK VERWOERD DRIVE, TURN LEFT INTO JOIN JAN SMUTS AVENUE, PROCEED AND TURN RIGHT INTO RANDBURG MALL MAIN TAXI RANK, DROP OFF AND LOAD,

RETURN ROUTE:

FROM RANDBURG MAIN TAXI RANK, LOAD, TURN LEFT INTO JAN SMUTS AVENUE, TURN RIGHT INTO HENDRIEK VERWOERD STREET, PROCEED AND TURN LEFT INTO BIG BEN MAIN TAXI RANK, LOAD ONLY, PROCEED AND TURN LEFT INTO HENDRIEK VERWOERD STREET, PROCEED AND TURN LEFT INTO, WILLIAM NICOL STREET, PROCEED AND STRAIGHT AND JOIN R511, LOAD AT FOURWAYS CROSSING, TURN LEFT INTO DIEPSLOOT MAIN TAXI RANK, LOAD, PROCEED STRAIGHT INTO R511, PROCEED TO LAEZONIA, DROP OFF AND LOAD, PROCEED TO GEHARDSVILLE, DROP OFF AND LOAD, PROCEED STRAIGHT INTO M26, PROCEED TO ERASMIA, DROP OFF AND LOAD, TURN LEFT INTO R55, DROP OFF ONLY, PROCEED INTO LAUDIUM, DROP OFF ONLY, PROCEED TO ISCOR, DROP OFF ONLY, PROCEED STRAIGHT INTO, QUAGGA ROAD, TURN RIGHT INTO CHURCH STREET, DROP OFF ONLY, PROCEED AND TURN LEFT INTO POTGITER STREET, DROP OFF ONLY, TURN RIGHT INTO VERMEULEN, DROP OFF ONLY, TURN LEFT INTO DUTOIT STREET, DROP OFF, PROCEED STRAIGHT BLOED STREET, PROCEED TO BLOED STREET MAIN TAXI RANK, OFFLOAD AND LOAD, PROCEED AND TURN RIGHT INTO POTGITER STREET, OFFLOAD, PROCEED AND ENTER INTO BELLE OMBRE MAIN TAXI RANK, OFFLOAD AND LOAD.


7.1.1.6. BELLE OMBRE STATION MAIN TAXI RANK (Origin), MIDRAND BLUEHILLS TEMPORARY ALLOCATED TAXI RANK (Destination) - GPTSHPRSTA2902(1001RA1001RC10052707)FROM PRETORIA BELLE OMBRE MAIN TAXI RANK, LOAD, TURN LEFT INTO COWIE STREET, PROCEED AND TURN RIGHT INTO CHURCH STREET, TURN LEFT INTO QUAGGA ROAD, PROCEED STRAIGHT INTO R55, PROCEED TO ISCOR, LOAD, PROCEED TO LAUDIUM, LOAD, PROCEED AND TURN LEFT INTO WIERDER ROAD, LOAD AND OFFLOAD, PROCEED INTO ELDO GLEN, DROP OFF AND LOAD, TURN RIGHT INTO WILLEM BOTHA STREET, DROP OFF AND LOAD, MAKE A U-TURN ON WILLEM BOTHA, PROCEED AND TURN LEFT INTO R55, OFFLOAD AND LOAD, PROCEED AND TURN RIGHT INTO SUNDERLAND RIDGE ELIMAN STREET INFORMAL TAXI RANK, DROP OFF AND LOAD, MAKE A U-TURN ON ELIMAN STREET, PROCEED AND TURN RIGHT INTO R55, PROCEED AND TURN RIGHT INTO MIMOSA STREET, PROCEED TO MOOI PLASS INFORMAL SETTLEMENT, DROP OFF AND LOAD, MAKE A U-TURN ON MIMOSA STREET, PROCEED AND TURN RIGHT INTO JOHAN STREET, DROP OFF AND LOAD, TURN LEFT INTO LOCHER ROAD, DROP OFF AND LOAD, TURN RIGHT INTO R55, DROP OFF AND LOAD, PROCEED TURN RIGHT INTO OLIVENHOUTBOSCH ROAD, PROCEED INTO OLIVENHOUTBOSCH EXTENSION 1 UP TO 26, DROP OFF AND LOAD, MAKE A U-TURN ON OLVENHOUTBOSCH ROAD, TURN RIGHT INTO R55, DROP OFF AND LOAD, PROCEED AND TURN RIGHT INTO BLUE HILLS INFORMAL TAXI RANK, LOAD AN OFFLOAD, PROCEED AND TURN LEFT INTO R55, PROCEED AND TURN LEFT INTO OLIVENHOUTBOSCH TEMPORARY ALLOCATED RANK. LOAD AND OFFLOAD, TURN RIGHT INTO R55, PROCEED AND TURN RIGHT INTO R114, OFFLOAD AND LOAD, TURN RIGHT INTO ALETA AVENUE, DROP OFF, TURN LEFT INTO LOUISE ROAD, DROP OFF AND LOAD, TURN RIGHT INTO ROOIHUISKRAAL ROAD, TURN LEFT INTO HENDRIEK VERWOERD ROAD, OFFLOAD AND LOAD, TURN LEFT INTO ESCOURT AVENUE, OFFLOAD AND LOAD, TURN RIGHT INTO R101 (OLD JOHANNESBURG ROAD) TURN LEFT INTO GATEWAY INFORMAL TAXI RANK, PROCEED WITH R101 AND TURN RIGHT INTO M31, TURN LEFT INTO ROOIHUISKRAAL ROAD, PROCEED AND ENTER THE REEDS PICK N PAY, OFFLOAD AND LOAD, TURN RIGHT INTO ROOIHUISKRAAL ROAD, TURN RIGHT INTO SAMRAND ROAD, PROCEED AND ENTER OLIVENHOUTBOSCH MAIN TAXI RANK, DROP OFF AND LOAD.

PROCEED BACK TO PRETORIA BELLE OMBRE MAIN TAXI RANK USING SAME ROUTE

7.1.1.7. BELLE OMBRE MAIN TAXI RANK (Origin), MIDRAND BLUEHILLS TEMPORARY ALLOCATED TAXI RANK (Destination) - GPTSHPRSTA2902A1(1001R91001RC10052708)ALTERNATIVE ROUTE:

CONTINUES ON PAGE 514 - PART 5

This gazette is also available free online at www.gpwonline.co.za



FROM BELLE OMBRE MAIN TAXI RANK, LOAD, TURN LEFT INTO COWIE STREET, TURN LEFT INTO BOOM STREET, TURN RIGHT INTO SCHUBART STREET, PROCEED STRAIGHT INTO R28, PROCEED AND TURN LEFT INTO N14, TURN LEFT INTO R55, PROCEED AND TURN LEFT INTO OLIVENHOUTBOSCH INFORMAL TAXI RANK, OFFLOAD AND LOAD,

PROCEED BACK TO PRETORIA BELLE OMBRE MAIN TAXI RANK USING SAME ROUTE

RETURN ROUTE: (....TOUT....)

FROM OLIVENHOUTBOSCH INFORMAL TAXI RANK, TURN RIGHT INTO R55, TURN LEFT INTO N14, PROCEED AND TURN LEFT INTO N1 SOUTH, OFFRAMP AND TURN LEFT INTO OLD JOHANNESBURG ROAD, TURN LEFT INTO MIDSTREAM ROAD, PROCEED AND MAKE A U-TURN ON MIDSTREAM ROAD, OFFLOAD AND LOAD AT MIDTREAM INFORMAL TAXI RANK, PROCEED AND TURN RIGHT INTO OLD JOHANNESBURG ROAD, TURN RIGHT INTO N1 NORTH, PROCEED AND TURN LEFT INTO N14 WEST, PROCEED AND TURN LEFT INTO R55, TURN RIGHT INTO OLIVENHOUTBOSCH ROAD, LOAD AND OFFLOAD, PROCEED TO OLIVENHOUTBOSCH EXTENSION 1 – 26, MAKE A U-TURN ON OLIVENHOUTBOSCH ROAD, PROCEED AND ENTER OLIVEHOUTBOSCH INFORMAL TAXI RANK, OFFLOAD.

PROCEED AND RETURN BACK TO PRETORIA USING SAME ROUTE:

7.1.1.8. SOSHANGUVE RIETGAT MAIN TAXI RANK (Origin), RANDBURG MAIN TAXI RANK (Destination) -GPTSHPRSTA2903(10010K1001RB10052709)FROM SOSHANGUVE RIETGAT MAIN TAXI RANK, LOAD, TURN RIGHT INTO BUITEKANT STREET, TURN LEFT INTO COMMISIONER STREET, PROCEED INTO MABOPANE HIGH WAY (R80), TURN LEFT INTO DASPOORT TUNNEL ROAD, TURN LEFT INTO TRANSORANGE ROAD, TURN RIGHT INTO QUAGGA ROAD, PROCEED STRAIGHT INTO JOIN R55, LOAD ONLY, PROCEED STRAIGHT TURN RIGHT INTO R511,DROP OF AND LOAD, PROCEED TO ERASMIA, OFFLOAD AND LOAD, PROCEED TO GEHARDSVILLE, OFFLOAD AND LOAD, PROCEED TO LAEZONIA, DROP OFF AND LOAD, PROCEED AND TURN INTO DIEPSLOOT MAIN TAXI RANK, OFFLOAD ONLY, RETURN AND TURN RIGHT INTO R511, PROCEED TO DIEPSLLOT EXTENTIONS 1, 2, 4, 5, 7, DROP OFF ONLY, PROCEED STRAIGHT TO FOURWAYS CROSSING, DROP OFF ONLY, PROCEED STRAIGHT INTO WILLIAM NICOL, DROP OFF ONLY, TURN RIGHT INTO HENDRIEK VERWOERD STREET, OFFLOAD ONLY, TURN RIGHT INTO BIG BEN MAIN TAXI RANK DROP OFF ONLY, PROCEED AND TURN LEFT INTO JAN SMUTS AVENUE, PROCEED AND TURN RIGHT INTO (HILL TOP TAXI RANK)RANDBURG MAIN TAXI RANK . DROP OFF AND LOAD.

RETURN:

FROM RANDBURG MAIN TAXI RANK, LOAD, TURN LEFT INTO JAN SMUTS AVENUE, TURN RIGHT INTO HENDRIEK VERWOERD STREET, PROCEED AND TURN LEFT INTO BIG BEN MAIN TAXI RANK, LOAD ONLY, PROCEED AND TURN LEFT INTO HENDRIEK VERWOERD STREET, PROCEED AND TURN LEFT INTO, WILLIAM NICOL STREET, PROCEED AND STRAIGHT AND JOIN R511, LOAD AT FOURWAYS CROSSING, TURN LEFT INTO DIEPSLOOT MAIN TAXI RANK, LOAD, PROCEED STRAIGHT INTO R511, PROCEED TO LAEZONIA, DROP OFF AND LOAD, PROCEED TO GEHARDSVILLE, DROP OFF AND LOAD, PROCEED STRAIGHT INTO M26, PROCEED TO ERASMIA, DROP OFF AND LOAD, TURN LEFT INTO R55, DROP OFF ONLY, PROCEED INTO LAUDIUM, DROP OFF ONLY, PROCEED TO ISCOR, DROP OFF ONLY, PROCEED STRAIGHT INTO QUAGGA ROAD, TURN LEFT INTO TRANSORANGE ROAD, PROCEED STRAIGHT INTO DASPOORT TUNNEL ROAD, TURN RIGHT INTO R80 (MABOPANE HIGHWAY), PROCEED STRAIGHT INTO COMMISSIONER STREET, OFFLOAD, TURN RIGHT INTO BUITEKANT STREET, OFFLOAD, TURN LEFT INTO RIETGAT TAXI RANK, OFFLOAD AND LOAD,

7.1.1.9. BELLE OMBRE STATION MAIN TAXI RANK (Origin), MIDRAND BLUEHILLS TEMPORARY ALLOCATED TAXI RANK (Destination) - GPTSH(PRSTA)2902A1(1001RA1001RC10164580)FROM PRETORIA BELLE OMBRE MAIN TAXI RANK, LOAD, TURN LEFT INTO COWIE STREET, PROCEED AND TURN RIGHT INTO CHURCH STREET, TURN LEFT INTO QUAGGA ROAD, PROCEED STRAIGHT INTO R55 TO ISCOR, LOAD, PROCEED TO LAUDIUM, LOAD, PROCEED AND TURN LEFT INTO WIERDE ROAD, LOAD AND OFFLOAD, PROCEED INTO ELDO GLEN, DROP OFF AND LOAD, TURN RIGHT INTO WILLEM BOTHA STREET DROP OFF AND LOAD, MAKE A U-TURN ON WILLEM BOTHA, PROCEED AND TURN LEFT INTO R55, OFFLOAD AND LOAD, PROCEED AND TURNN RIGHT INTO SUNDERLAND RIDGE ELIMAN STREET INFORMAL TAXI RANK, DROP OFF AND LOAD, MAKE A U-TURN ON ELIMAN STREET, PROCEED AND TURN RIGHT INTO R55, PROCEED AND TURN RIGHT INTO MIMOSA STREET, PROCEED TO MOOI PLAAS INFORMAL SETTLEMENT, DROP OFF AND LOAD, MAKE A U-TURN ON MIMOSA STREET, PROCEED AND TURN RIGHT INTO JOHAN STREET, DROP OFF AND LOAD , TURN LEFT INTO LOCHER ROAD, DROP OFF AND LOAD, TURN RIGHT INTO R55, DROP OFF AND LOAD, PROCEED TURN RIGHT INTO OLIEVENHOUTBOSCH ROAD, PROCEED INTO OLIEVENHOUTBOSCH EXTENSION 1 UP TO 26, DROP OFF AND LOAD, MAKE A U-TURN ON OLIEVENHOUTBOSCH ROAD, TURN RIGHT INTO R55, DROP OFF AND LOAD, PROCEED AND TURN RIGHT INTO BLUEHILLS INFORMAL TAXI RANK, LOAD AND OFFLOAD, PROCEED AND TURN LEFT INTO R55, PROCEED AND TURN LEFT INTO OLIEVENHOUTBOSCH TEMPORARY ALLOCATED TAXI RANK, LOAD AND OFFLOAD, TURN RIGHT INTO R55, PROCEED AND TURN RIGHT INTO R114, OFFLOAD AND LOAD, TURN RIHGT INTO ALETA AVENUE, DROP OFF AND LOAD, TURN LEFT INTO LOUISE ROAD, DROP OFF AND LOAD, TURN RIGHT INTO ROOIHUISKRAAL ROAD, TURN LEFT INTO HENDRIEK VERWOERD ROAD, OFFLOAD AND LOAD TURN LEFT INTO ESCOURT AVENUE, OFFLOAD AND LOAD, TURN RIGHT INTO R101 (OLD JOHANNESBURG ROAD) TURN LEFT INTO LENCHEN AVENUE NORTH, WILLEN BOTHA, 258

JOHN FOSTER DRIVE INTO CENTURION CENTRAL BUSINESS DISTRICT (CBD) TAXI RANK, OFF LOAD AND LOAD, PROCEED BACK TO R101 AND INTO GATEWAY INFORMAL TAXI RANK INTO M31 TURN LEFT INTO ROOIHUISKRAAL ROAD, PROCEED AND ENTER THE REEDS PICK N PAY, OFFLOAD AND LOAD, TURN RIGHT INTO ROOIHUISKRAAL ROAD, TURN RIGHT INTO SAMRAND ROAD, PROCEED AND ENTER OLIEVENHOUTBOSCH MAIN TAXI RANK, DROP OFF AND LOAD. PROCEED BACK TO PRETORIA BELLE OMBRE MAIN TAXI RANK USING THE SAME ROUTE

- 7.1.1.1 PRETORIA DAIRY MALL MAIN TAXI RANK (Origin), BARAGWANATH HOSPITAL MAIN TAXI RANK (Destination) -GPTSHPRSTA2907A1(1001YH1001S310174257)FROM PRETORIA PROCEED STRAIGHT AND JOIN N1 TOWARDS JOHANNESBURG, PROCEED AND JOIN M1, PROCEED AND OFFRAMP INTO OLD POTCHEFSTROOM ROAD TO BARAGWANATH HOSPITAL TAXI RANK AND RETURN VIA UNISA, RETURN BACK THE SAME ROUTE. MARABASTAD TAXI RANK STRAIGHT AND JOIN N1 TOWARDS JOHANNESBURG, PROCEED AND JOIN M1, PROCEED AND OFFRAMP INTO OLD POTCHEFSTROOM ROAD TO BARAGWANATH HOSPITAL TAXI RANK AND RETURN VIA UNISA, RETURN BACK THE SAME ROUTE FROM BARAGWANATH TAXI RANK TO SOSHANGUVE VIA UNISA, SUNNYSIDE OR CENTRAL PRISON IN POTGIETER STREET TO VIA BROWN STREET, MARABASTAD TO SOSHANGUVE STATION,
- 7.1.1.1 BELLE OMBRE MAIN TAXI RANK (Origin), OLIVAENHOUTBOSCH TEMPORARY ALLOCATED TAXI RANK (Destination) - GPTSHPRSTA2902A2(1001R910024C10175824)FROM PRETORIA BELLE OMBRE MAIN TAXI RANK, LOAD, TURN LEFT INTO COWIE STREET, PROCEED AND TURN RIGHT INTO CHURCH STREET, TURN LEFT INTO QUAGGA ROAD, PROCEED STRAIGHT INTO R55, PROCEED TO ISCOR, LOAD, PROCEED TO LAUDIUM, LOAD, PROCEED AND TURN LEFT INTO WIERDER ROAD, LOAD AND OFFLOAD, PROCEED INTO ELDO GLEN, DROP OFF AND LOAD, TURN RIGHT INTO WILLEM BOTHA STREET, DROP OFF AND LOAD, MAKE A U-TURN ON WILLEM BOTHA, PROCEED AND TURN LEFT INTO R55, OFFLOAD AND LOAD, PROCEED AND TURN RIGHT INTO SUNDERLAND RIDGE ELIMAN STREET INFORMAL TAXI RANK, DROP OFF AND LOAD, MAKE A U-TURN ON ELIMAN STREET, PROCEED AND TURN RIGHT INTO R55, PROCEED AND TURN RIGHT INTO MIMOSA STREET, PROCEED TO MOOI PLASS INFORMAL SETTLEMENT, DROP OFF AND LOAD, MAKE A U-TURN ON MIMOSA STREET, PROCEED AND TURN RIGHT INTO JOHAN STREET, DROP OFF AND LOAD, TURN LEFT INTO LOCHER ROAD, DROP OFF AND LOAD, TURN RIGHT INTO R55, DROP OFF AND LOAD, PROCEED TURN RIGHT INTO OLIVENHOUTBOSCH ROAD, PROCEED INTO OLIVENHOUTBOSCH EXTENSION 1 UP TO 26, DROP OFF AND LOAD, MAKE A U-TURN ON OLVENHOUTBOSCH ROAD, TURN RIGHT INTO R55, DROP OFF AND LOAD, PROCEED AND TURN RIGHT INTO BLUE HILLS INFORMAL TAXI RANK, LOAD AN OFFLOAD, PROCEED AND TURN LEFT INTO R55, PROCEED AND TURN LEFT INTO OLIVENHOUTBOSCH TEMPORARY ALLOCATED RANK, LOAD AND OFFLOAD, TURN RIGHT INTO R55, PROCEED AND TURN RIGHT INTO R114, CRHIMTE WEG OFFLOAD AND LOAD, TURN RIGHT INTO ALETA AVENUE, WIERDA PARK TAXI RANK DROP OFF AND LOAD, TURN LEFT INTO LOUISE ROAD, DROP OFF AND LOAD, TURN RIGHT INTO ROOIHUISKRAAL ROAD, TURN LEFT INTO HENDRIEK VERWOERD ROAD, OFFLOAD AND LOAD, TURN LEFT INTO ESCOURT AVENUE, OFFLOAD AND LOAD, TURN RIGHT INTO R101 (OLD JOHANNESBURG ROAD) TURN LEFT INTO GATEWAY INFORMAL TAXI RANK, PROCEED WITH R101 AND TURN RIGHT INTO M31, TURN LEFT INTO ROOIHUISKRAAL ROAD, PROCEED AND ENTER THE REEDS PICK N PAY, OFFLOAD AND LOAD, TURN RIGHT INTO ROOIHUISKRAAL ROAD, TURN RIGHT INTO SAMRAND ROAD, PROCEED AND ENTER OLIVENHOUTBOSCH MAIN TAXI RANK, DROP OFF AND LOAD.

PROCEED BACK TO PRETORIA BELLE OMBRE MAIN TAXI RANK USING SAME ROUTE

1) AOGPGP0121254 2) KT MAGAHLA 8304175930088	3) 40466 EXT 20, MAMELODI EAST, TSHWANE, 0122
0	BOSEKA BOEJA TAXI ASSOCIATION
4) not available New OL6)	5) 1 x 21 (Seating) Gazette Number: GPGTSHW827 (07 Apr 2017)

- 7.1.) Proposed List of Routes
- 7.1.1.) Minibus taxi-type service
- 7.1.1.1. DENNEBOOM STATION MAIN TAXI RANK (Origin), GA MASEMOLA TAXI RANK* (Destination) -GPTSH(BBLDTA)0702(1001MY1001Z910056511)FROM DENNEBOOM TAXI RANK TURN RIGHT INTO TSAMAYA ROAD, PROCEED INTO WARDRIFT ROAD, TURN RIGHT INTO MOLOTO ROAD, PROCEED INTO MHLANGA ROAD, PROCEED STRAIGHT TO MOTETI, PASS SIYABUSWA, TURN LEFT AND ENTER MARBLE HALL TAXI RANK, OFFLOAD AND LOAD, TURN LEFT INTO MATLALA ROAD, PROCEED STRAIGHT TO MASEMOLA VILLAGE OFFLOAD AND LOAD

AND RETURN BACK THE SAME ROUTE.

7.1.1.2. DENNEBOOM STATION MAIN TAXI RANK (Origin), JANE FURSE MAIN TAXI RANK* (Destination) -GPTSH(BBLDTA)0703(1001MY1001ZA10056512)FROM DENNEBOOM MAIN TAXI RANK, LOAD, TURN RIGHT INTO

TSAMAYA ROAD.PROCEED AND ENTER WARDRIFT ROAD. TURN RIGHT INTO MOLOTO ROAD.TURN RIGHT INTO DENNELTON ROAD, TURN LEFT GROBLERSDAL TOWN, PROCEED AND TURN LEFT INTO MONSTERLOSS ROAD, PROCEED AND TURN LEFT INTO NEBO ROAD, PROCEED AND ENTER PHOKWANE AND OFFLOAD AND RETURN AND JOIN NEBO ROAD TO JANEFURSE TAXI RANK. OFFLOAD AND LOAD. RETURN BACK THE SAME ROUTE.

7.1.1.3. BOSMAN STATION TAXI RANK (Origin), APEL MAIN TAXI RANK* (Destination) -GPTSH(BBLDTA)0704(1001PF1001Z810056513)FROM BOSMAN MAIN TAXI RANK, LOAD, TURN RIGHT INTO JACOB MAERS STR, TURN LEFT INTO BEETRICE STREET, PROCEED INTO N4, TURN LEFT INTO BRONKHOSPRUIT, PROCEED TO VERENA, DENNELTON TOWN, PROCEED STRAIGHT AND ENTER GROBERSDAL, PROCEED TO MOTETEMA, AND ENTER TAFELKOP AND PROCEED STRAIGHT AND ENTER MONSTERLOSS, TURN LEFT VLEISBOOM, PROCEED TO PHOKWANE, PROCEED TO GLENCOWIE, RIVERSIDE ENTER JANEFURSE TAXI RANK, DROP OFF AND LOAD. RETURN BACK THE SAME ROUTE

- 1) AOGPGP0121254 2) S.D THOMO 5408315695080 3) P.O.BOX 1171, EKANGALA, EKANGALA, 1021 3 5) 1 x 15 (Seating)
- 4) not available New OL

6)

- 7.1.) Proposed List of Routes
- 7.1.1.) Minibus taxi-type service
- 7.1.1.1. EKANGALA TEMPORARY ALLOCATED TAXI RANK (Origin), Kwamhlanga (Kwamahlanga) (Destination) -GPTSH(SETA)3215.INP(1002088201D610119571)FROM KWAMHLANGA MAIN TAXI RANK, LOAD, TURN LEFT INTO EKANGALA MAIN ROAD, TURN RIGHT INTO R568, LOAD AND OFFLOAD, PROCEED STRAIGHT AND PASS MOLOTO ROAD FOUR WAY STOP, TURN RIGHT INTO KWA MHLANGA FOURWAY STOP. OFFLOAD AND LOAD.

SAKHILE EKANGALA TAXI ASSOCIATION

Gazette Number: GPGTSHW827 (07 Apr 2017)

RETURN BACK USING THE SAME ROUTE.

7.1.1.2. BRONKHORSPRUIT MAIN TAXI RANK (Origin), Dennilton (Greater Groblersdal Rural) (Destination) -GPTSH(SETA)3208.INP(1002088200UX10119565)FROM BRONKHORSPRUIT MAIN TAXI RANK, LOAD, TURN LEFT INTO LANHAM STREET, PROCEED AND TURN LEFT INTO CHURCH STREET, TURN LEFT INTO R25, OFFLOAD AND LOAD, PROCEED STRAIGHT TO DENNILTON MAIN TAXI RANK, OFFLOAD AND LOAD,

RETURN BACK THE SAME ROUTE.

7.1.1.3. BRONKHORSPRUIT MAIN TAXI RANK (Origin), Delmas (Delmas) (Destination) -

GPTSH(SETA)3209.INP(1002088205RT10119567)FROM BRONKHOSPRUIT MAIN TAXI RANK, LOAD, TURN LEFT INTO LANHAM STREET, TURN LEFT INTO DELAREY STREET, TURN RIGHT INTO R25, PROCEED AND TURN LEFT INTO R42, PROCEED STRAIGHT TO WAAIKRAAL FOUR-WAY STOP, OFFLOAD, PROCEED TURN LEFT INTO R50, OFFLOAD ONLY, PROCEED AND TURN RIGHT INTO SAREL CILLIERS STREET, OFFLOAD ONLY, PROCEED AND TURN RIGHT INTO DELMAS MAIN TAXI RANK.

RETURN THE SAME ROUTE.

FROM DELMAS MAIN TAXI RANK, LOAD, TURN LEFT INTO SAMUEL ROAD, TURN RIGHT VAN DER WALT STREET, PROCEED STRAIGHT INTO R42, OFFLOAD AND LOAD, PROCEED AND TURN RIGHT INTO R24, OFFLOAD AND LOAD, PROCEED AND TURN LET INTO DELAREY STREET, OFFLOAD, TURN RIGHT INTO LENHAM STREET, OFFLOAD, PROCEED AND TURN LEFT INTO SHORT STREET, PROCEED AND TURN RIGHT INTO DELMAS MAIN TAXI RANK. OFFLOAD AND LOAD.

7.1.1.4. BRONKHORSPRUIT MAIN TAXI RANK (Origin), Witbank (Witbank) (Destination) -GPTSH(SETA)3210.INP(1002088203FF10119568)3210 FROM BRONKHORSPRUIT MAIN TAXI RANK, LOAD, TURN LEFT INTO LANHAM STREET, TURN LEFT INTO DELAREY STREET, TURN RIGHT INTO R25, TURN LEFT INTO N4 EAST, PROCEED AND OFFRAMP LEFT INTO OGIES WERENA ROAD, PROCEED INTO EDDES STREET, PROCEED AND TURN RIGHT INTI WITBANK MAIN TAXI RANK. OFFLOAD AND LOAD.

RETURN USING SAME ROUTE.

7.1.1.5. BRONKHORSPRUIT MAIN TAXI RANK (Origin), Kwamhlanga (Kwamahlanga) (Destination) -GPTSH(SETA)3216(1002088201D610119573)FROM BRONKHOSPRUIT MAIN TAXI RANK, LOAD, TURN LEFT INTO LANHAM STREET, PROCEED INTO R513, PROCEED AND TURN RIGHT INTO R568, PROCEED STRAIGHT AND PASS MOLOTO ROAD FOUR WAY STOP, TURN RIGHT INTO KWA MHLANGA FOURWAY STOP. OFFLOAD AND LOAD.

RETURN USING SAME ROUTE.

7.1.1.6. BRONKHORSPRUIT MAIN TAXI RANK (Origin), KAALFONTEIN MAIN TAXI RANK (Destination) -GPTSH(SETA)3201(10020810020700057412)FROM BRONKOSTPRUIT MAIN TAXI RANK, LOAD TURN LEFT INTO LANHAM STREET, TURN LEFT INTO DELAREY STREET, TURN RIGHT INTO R25, PROCEED STRAIGHT TO BABSFONTEIN ROAD, OFFLOAD AND LOAD, PROCEED TO FOUR-WAY STOP JUNCTION TURN RIGHT INTO R50, OFFLOAD ONLY, TURN LEFT INTO R25 (KEMPTON PARK ROAD), TUNR LEFT INTO OLD PRETORIA ROAD, OFFLOAD ONLY, PROCEED AND TURN RIGHT INTO KAALFONTEIN STATION MAIN TAXI RANK, PICK UP AND DROP OFF.

RETURN BACK THE SAME ROUTE.

7.1.1.7. BRONKHORSPRUIT MAIN TAXI RANK (Origin), PRETORIA BLOED STREET RETAIL PARK MAIN TAXI RANK (Destination) - GPTSH(SETA)3202(1002081001MX00057413)FROM BRONKHORSPRUIT MAIN TAXI RANK, LOAD, TURN RIGHT INTO LANHAM STREET, TURN RIGHT INTO CHURCH STREET, PROCEED INTO R104, PROCEED INTO SILVERTON, OFFOAD ONLY, PROCEED INTO CHURCH STREET, DROP OFF ONLY, TURN LEFT INTO PRINSLOO STREET, DROP OFF, TURN RIGHT INTO PRETORIUS STREET, OFFLOAD, TURN RIGHT INTO VAN DER WALT STREET, DROP OFF, TURN RIGHT INTO BOOM STREET, OFFLOAD, TURN RIGHT INTO BLOED STREET, PROCEED AND ENTER PRETORIA BLOED STREET RETAIL PARK MAIN TAXI RANK. OFFLOAD AND LOAD.

RETURN:

FROM PRETORIA BLOED STREET RETAIL MAIN TAXI RANK, LOAD, TURN RIGHT INTO BLOED STREET, TURN RIGHT INTO VANDER WALT STREET, TURN RIGHT INTO BOOM STREET, TURN RIGHT INTO PRINSLOO STREET, TURN RIGHT INTO CHURCH STREET, PROCEED STRAIGHT TO SILVERTON, OFFLOAD AND LOAD, PROCEED STRAIGHT INTO R104, PROCEED STRAIGHT TO BRONKHOSPRUIT, PROCEED INTO CHURCH STREET, PROCEED AND TURN LEFT INTO LENHAM STREET, TURN LEFT INTO SHORT STREET, TURN RIGHT BRONKHOSPRUIT MAIN TAXI RANK

7.1.1.8. EKANGALA TEMPORARY ALLOCATED RANK (Origin), PRETORIA BLOED STREET RETAIL PARK MAIN TAXI RANK (Destination) - GPTSH(SETA)3203(10022W1001MX00057415)FROM EKANGALA TEMPORARY ALLOCATED TAXI RANK, LOAD, TURN LEFT INTO EKANGALA MAIN ROAD, TURN LEFT INTO R568, PROCEED AND PASS RETHABISENG FOUR-WAY STOP, PROCEED AND TURN RIGHT INTO N4 WEST, PROCEED INTO PRETORIUS STREET, OFFLOAD ONLY, TURN RIGHT INTO VAN DER WALT STREET, DROP OFF, TURN RIGHT INTO BOOM STREET, DROP OFF, TURN RIGHT INTO BLOED STREET, DROP OFF, PROCEED AND ENTER PRETORIA BLOED STREET RETAIL PARK MAIN TAXI RANK. OFFLOAD AND LOAD

RETURN:

FROM PRETORIA BLOED STREET RETAIL MAIN TAXI RANK, LOAD, TURN RIGHT INTO BLOED STREET, TURN RIGHT INTO VANDER WALT STREET, TURN RIGHT INTO BOOM STREET, TURN RIGHT INTO PRINSLOO STREET, TURN LEFT INTO SCHOEMAN STREET, PROCEED INTO N4 EAST, PROCEED AND OFFF-RAMP INTO R568, OFFLOAD AND LOAD, TURN RIGHT INTO R104, OFFLOAD AND LOAD, PROCEED STRAIGHT INTO CHURCH STREET, TURN LEFT INTO LANHAM STREET, DRPOP OFF, PROCEED INTO R513 (EKANDUSTRIAL ROAD), PROCEED, TURN RIGHT INTO R568, PROCEED TO RETHABISENG TOWNSHIP, OFFLOAD AND LOAD, ROAD(R568), PROCEED AND TURN RIGHT INTO ENNKANGALA MAIN ROAD, OFFLOAD AND LOAD, PROCEED AND TURN RIGHT INTO EKANGALA TEMPORARY ALLOCATED TAXI RANK. OFFLOAD AND LOAD.

7.1.1.9. EKANGALA TEMPORARY ALLOCATED RANK (Origin), DENNEBOOM STATION MAIN TAXI RANK (Destination) -GPTSH(SETA)3204(10022W1001MY00057416)FROM EKANGALA TEMPORARY ALLOCATED MAIN TAXI RANK, LOAD, TURN LEFT INTO R568, PROCEED TO RETHABISENG FOUR–WAYS STOP AND TURN RIGHT INTO R513, PROCEED TO CULLINAN FOUR-WAY STOP, OFFLOAD ONLY, TURN LEFT INTO M10, PROCEED AND TURN RIGHT INTO TSAMAYA ROAD, OFFFLOAD , PROCEED AND ENTER DENNEBOOM STATION MAIN TAXI RANK.

RETURN USING THE SAME ROUTE. PICK UP AT CULLINAN FOUR-WAY STOP ON RETURN TO EKANGALA TEMPORARY ALLOCATED TAXI RANK.

7.1.1.1 EKANGALA TEMPORARY ALLOCATED RANK (Origin), JOHANNESBURG NOORD STREET TEMPORARY ALLOCATED TAXI RANK (Destination) - GPTSH(SETA)3205(10022W1001ND10057417)FROM ENKANGALA TEMPORARY ALLOCATED RANK, LOAD, TURN LEFT INTO ENKANGALA MAIN ROAD, TURN LEFT INTO R568, PROCEED STRAIGHT PASS RETHABISENG TOWNSHIP, TURN RIGHT INTO R25, PROCEED AND PASS BAPSFONTEIN, TURN RIGHT INTO R50, TURN LEFT INTO R25, PROCEED STRAIGHT R24, PROCEED AND TURN LEFT INTO WEST N12, PROCEED AND TURN LEFT INTO EASTGATE SHOPPING MALL, DROP OFF, PROCEED AND JOIN BEZUIDENHOUT ROAD, DROP OFF, TURN RIGHT INTO CORNELIUS STREET, DROP OFF, TURN TO JEPPE STATION, OFFLOAD, PROCEED STRAIGHT AND JOIN COMMISIONER STREET, DROP OFF, TURN

RIGHT INTO VAN WELIG STREET, PROCEED AND ENTER JOHANNESBURG NOORT STREET MAIN TAXI RANK/JACK MINCER MAIN TAXI RANK. OFFLOAD AND LOAD.

RETURN:

FROM JOHANNESBURG NOORD STREET/JACK MINCER MAIN TAXI RANK, LOAD, TURN LEFT INTO KLEIM STREET, PROCEED AND TURN LEFT INTO PRESIDENT STREET, PICK UP AT CORNER PRESIDENT AND MOOI STREETS, PROCEED AND TURN RIGHT INTO MARKET STREET, TURN LEFT CORNELIUS STREET, PROCEED AND TURN LEFT INTO BEZUIDENHOUT STREET, PROCEED AND PASS EASTGATE SHOPPING MALL, PROCEED AND JOIN N12 EAST, TURN LEFT INTO R24, PROCEED AND CROSS ISANDO HIGH WAY, TURN LEFT INTO R25, PROCEED TO BAPSFONTEIN, OFFLOAD AND LOAD, TURN RIGHT INTO R50, OFFLOAD AND LOAD, TURN LEFT INTO R25, DROP OFF AND LOAD, TURN LEFT INTO R568, DROP OFF AND LOAD, PROCEED TO RETHABISENG, OFFLOAD AND LOAD, PROCEED AND TURN RIGHT INTO EKANGALA MAIN ROAD, PROCEED AND TURN RIGHT INTO R4NGALA TEMPORARY ALLOCATED TAXI RANK.

7.1.1.1 BRONKHORSPRUIT MAIN TAXI RANK (Origin), EKANGALA TEMPORARY ALLOCATED RANK (Destination) -GPTSH(SETA)3206(10020810022W00057418)FROM BRONKHORSPRUIT MAIN TAXI RANK, LOAD, TURN RIGHT INTO SHORT STREET, TURN LEFT INTO LANHAM STREET, PROCEED TO R513 (INDUSTRIAL ROAD), PROCEED AND TURN RIGHT INTO R568, DROP OFF AND LOAD, PROCEED TO RETHABISENG FOUR-WAY STOP, OFFLOAD AND LAOD, TURN RIGHT INTO EKANGALA ROAD, OFFLOAD AND LOAD, PROCEED TO EXTENTION 1,F,H,G,I, OFFLOAD AND LOAD, PROCEED AND TURN LEFT INTO R568, TURN LEFT INTO EKANGALA MAIN ROAD, PROCEED AND TURN RIGHT INTO EKANAGALA TEMPORARY ALLOCATED TAXI RANK

RETURN BACK THE SAME ROUTE

7.1.1.1 BRONKHORSPRUIT MAIN TAXI RANK (Origin), BENONI PHELI MAIN TAXI RANK (Destination) -GPTSH(SETA)3207(1002081001QR10057420)FROM BRONKHORSPRUIT MAIN TAXI RANK, LOAD, TURN LEFT INTO LANHAM ROAD, TURN LEFT INTO DELAREY STREET, TURN RIGHT INTO R25, PROCEED TO BABSFONTEIN, OFFLOAD, PROCEED STRAIGHT AND JOIN R51, OFFLOAD ONLY, PROCEED STRAIGHT AND JOIN PRETORIA ROAD, OFFLOAD, PROCEED STRAIGHT INTO M45, OFFLOAD, TURN RIGHT INTO VOORTREKKER STREET, OFFLOAD, TURN LEFT INTO THE BENONI (PHELI) MAIN TAXI RANK. OFFLOAD AND LOAD.

RETURN USING THE SAME ROUTE.

1) AOGPGP0121254 2) ND MALAPANE 7303120781084

4) not available New OL

6)

6

7.1.) Proposed List of Routes

7.1.1.) Minibus taxi-type service

7.1.1.1. MPHALANE MAIN TAXI RANK (Origin), EXTENSION 6,7&17;RAZAVILLE;PHOMOLONG (Destination) -GPTSHASTOA0209(1000K01000GX00052593)FROM MPHALANE MAIN TAXI RANK,TURN LEFT INTO MAUNDE STREET,PROCEED,PASS PHOMOLONG SECTION,DROP OFF AND LOAD,BRAZAVILLE,SUPERMARKET DROP OFF AND LOAD,TURN LEFT INTO MASUPA STREET,TURN RIGHT INTO RAMOKGOPA STREET DROP OFF AND LOAD,TURN LEFT INTO KOMANE STREET,TURN RIGHT INTO MORWE STREET,RETURN BACK SAME ROUTE TO MPHALANE MAIN TAXI RANK.

5) 1 x 15 (Seating)

 5321 SECTION P, MAMELODI WEST, PRETORIA, 0122 Atteridgeville Saulsville Taxi Owners Association

Gazette Number: GPGTSHW827 (07 Apr 2017)

7.1.1.2. MPHALANE MAIN TAXI RANK (Origin), PRETORIA RETAIL PARK MAIN TAXI RANK (Destination) -GPTSHASTOA0210(1000K01001MX00052594)FROM MPHALANE MAIN TAXI RANK,TURN LEFT INTO MASUPA STREET,TURN RIGHT INTO CHURCH STREET (R104),TURN LEFT INTO DF MALAN ROAD,TURN RIGHT INTO BOOM STREET,TURN LEFT INTO MARABASTARD MAIN TAXI RANK,DROP OFF ONLY,TURN RIGHT INTO ANDRIES STREET,TURN LEFT INTO VERMEULIN STREET,TURN LEFT INTO VANDER-WALT MAIN TAXI RANK.

RETURN:

FROM WANDER- WALT MAIN TAXI RANK,LOAD,TURN LEFT INTO PROED STREET,RIGHT INTO DF MALAN ROAD,OFF-RAMP INTO T.U.T,TURN LEFT INTO VAN-DEMBERG STREET,TURN RIGHT INTO STAATSARTILLERIE STREET,TURN LEFT INTO DUPLESSI STREET,TURN LEFT INTO ALBERTINO STREET,TURN RIGHT INTO MOKEL

STREET, TURN LEFT INTO SECHARACHANG STREET, TURN RIGHT INTO N4, OFFRAMP INTO ARCADIAN STREET, TURN LEFT INTO LAUTUS STREET, PROCEED TO LAUTUAS EXTENTION, TURN RIGHT JOIN R104, TURN LEFT INTO MASUPA STREET, TURN RIGHT INTO MAUNDE STREET, JOIN R511, TURN LEFT INTO R512, TURN LEFT INTO R104, PROCEED INTO BROEDERSTROOM TAXI RANK, DROP OFF AND LOAD, PROCEED AND TURN RIGHT INTO MPHALANE MAIN TAXI RANK.

7.1.1.3. MPHALANE MAIN TAXI RANK (Origin), LAUDIUM MAIN TAXI RANK (Destination) -GPTSHASTOA0207(1000K01001QF00052590)FROM MPHALANE MAIN TAXI RANK,LOAD,TURN INTO RIGHT INTO MAUNDE STREET,DROP OFF AND LOAD,TURN RIGHT INTO KWAGA ROAD,TURN RIGHT INTO SCHURINEBERG STREET,ENTRE LADIUM MAIN TAXI RANK

RETURN:

FROM LAUDIUM MAIN TAXI RANK,LOAD,TURN RIGHT INTO SCHURINEBERG STREET,TURN LEFT INTO KWAGA ROAD,TURN LEFT INTO MAUNDE STREET,DROP OFF AND LOAD,PROCEED INTO EXTENTION 6,7,17,DROP OFF AND LOAD,RETURN BACK TO MPHALANE MAIN TAXI RANK.

- 7.1.1.4. MPHALANE MAIN TAXI RANK (Origin), ATTERIDGEVILLE STATION TAXI RANK (Destination) -GPTSHASTOA0208(1000K01000JT00052592)FROM MPHALANE MAIN TAXI RANK, TURN RIGHT INTO MAUNDE STREET, TURN RIGHT INTO HLAHLA STREER, PROCEED STRAIGHT TURN LEFT INTO LETSWALO STREET, TURN LEFT INTO MADIBA STREET, DROP OFF AND LOAD, TURN RIGHT INTO MAGOMBANE STREET, TURN LEFT INTO MAUNDE STREET, TURN RIGHT INTO HLAHLA STREET, PROCEED STRIAGHT INTO MORWE STREET, TURN RIGHT ENTER ATTRIDGEVILLE STATION, DROP OFF AND LOAD, RETURN BACK SAME ROUTE BACK TO MPHALANE MAIN TAXI RANK.
- 7.1.1.5. MPHALANE MAIN TAXI RANK (Origin), KALAFONG HOSPITAL TAXI RANK (Destination) -GPTSHASTOA0206(1000K01000K300052588)FROM MPHALANE MAIN TAXI RANK, ,TURN LEFT INTO MAUNDE STREET,TURN LEFT INTO KHOZA STREET,DROP OFF AND LOAD,PROCEED STRAIGHT TO TECHNICAL,DROP OFF AND LOAD,TURN RIGHT INTO KALAFONG MAIN TAXI RANK,RETURN BACK SAME ROUTE TO MPHALANE MAIN TAXI RANK
- 7.1.1.6. MPHALANE MAIN TAXI RANK (Origin), KALAFONG HOSPITAL TAXI RANK (Destination) -GPTSHASTOA0206A1(1000K01000K300052589)ALTERNATIVE A1: FROM MPHALANE MAIN TAXI RANK,LOAD,TURN RIGHT INTO MAUNDE STREET,DROP OFF AND LOAD,TURN LEFT INTO HLAHLA STREET,TURN RIGHT INTO MAREKA STREET,JOIN SEEISO STREET,DFROP OFF AND LOAD,TURN RIGHT INTO KALAFONG HOSPITAL,DROP OFF AND LOAD,RETURN BACK SAME ROUTE TO MPHALANE MAIN TAXI RANK
- 7.1.1.7. MPHALANE MAIN TAXI RANK (Origin), BLOED STREET RETAIL PARK MAIN TAXI RANK (Destination) -GPTSHASTOA0201(1000K01001Q500052573)FROM MPHALANE MAIN TAXI RANK,LOAD,TURN INTO RIGHT INTO MAUNDE STREET,TURN LEFT INTO HLAHLA STREET,TURN RIGHT INTO MAREKA STREET,JOIN SEISO STREET,TURN RIGHT INTO R104, PROCEED ,DROP OFF AND LOAD,TURN LEFT INTO BOOM STREET,TURN LEFT INTO ANDRIES STREET,TURN RIGHT INTO VERMEULIN STREET,TURN LEFT INTO DU-TOIT STREET, ENTER BLOED STREET RETAIL PARK MAIN TAXI RANK.

RETURN:

FROM PRETORIA RETAIL PARK MAIN TAXI RANK,LOAD,TURN LEFT INTO BLOED STREET,TURN LEFT INTO DF MALAN ROAD,TURN RIGHT INTO R104, DROP OFF AND LOAD,PROCEED STRAIGHT,TURN LEFT INTO SEISO STREET,JOIN MAREKA STREET,TURN LEFT INTO HLAHLA STREET, TURN RIGHT MAUNDE STREET,DROP OFF AND LOAD ,PROCEED INTO EXTENTION 6,7,17 DROP OFF ONLY,RETURN BACK TO MPHALANE MAIN TAXI RANK.

7.1.1.8. MPHALANE MAIN TAXI RANK (Origin), BLOED STREET RETAIL PARK MAIN TAXI RANK (Destination) -GPTSHASTOA0201A1(1000K01001Q500052574)ALTERNATIVE:A1 FROM MPHALANE MAIN TAXI RANK,LOAD,TURN RIGHT INTO R104,TURN LEFT INTO PAND ROAD,DROP OFF AND LOAD,PROCEED TO LUITUS TURN RIGHT INTO ARCADIAN,OFFRAMP INTO N4 TO KWAGAA PLAZA,JOIN VOM HAGEN STREET,TURN RIGHT DF MALN ,TURN LEFT INTO STRUBEN STREET,TURN RIGHT INTO SHURBAT STREET,TURN LEFT INTO VERMEULIN STREET,TURN LEFT INTO DU-TOIT STREET,ENTER BLOED STREET RETAIL PARK MAIN TAXI RANK.

RETURN:

FROM PRETORIA RETAIL PARK MAIN TAXI RANK,LOAD,TURN LEFT INTO BLOED STREET,TURN LEFT INTO DF MALAN ROAD,TURN LEFT INTO VOM-HAGEN STREET,JOIN N4,OFF-RAMP JOIN ARCADIAN STREET,PROCEED TURN LEFT INTO LAUTUS STREET,PASS LUITUS SECTION JOIN R104,DROP OFF,TURN LEFT INTO MASUPA STREET,ENTRE MPHALANE MAIN TAXI RANK.

7.1.1.9. MPHALANE MAIN TAXI RANK (Origin), VANDERWALT STREET TAXI RANK (Destination) -GPTSHASTOA0202(1000K01000LC00052575)FROM MPHALANE MAIN TAXI RANK,LOAD,TURN RIGHT INTO

MAUNDE STREET, TURN LEFT INTO KWAGGA ROAD, TURN RIGHT INTO SOUTER STREET, DROP OFF AND LOAD, JOIN SCHUMAN STREET, DROP OFF ONLY, PROCEED, TURN LEFT INTO DU-TOIT STREET, DROP OFF, TURN LEFT INTO PRETORIUS STREET, TURN RIGHT INTO WANDER-WALT STREET, WANDER WALT TAXI RANK.

RETURN:

FROM WANDER- WALT MAIN TAXI RANK,LOAD,TURN LEFT INTO PROES STREET,TURN LEFT INTO SCHURBAT STREET,TURN RIGHT INTO SKINNNER STREET, JOIN MICHEL STREET,DROP OFF AND LOAD,TURN LEFT INTO KWAGGA ROAD,DROP OFF AND LOAD,TURN RIHGT INTO MAUNDE STREET,ENTER MPHALANE MAIN TAXI RANK.

ALTERNATIVE RETURN:

FROM WANDER- WALT MAIN TAXI RANK,LOAD,TURN LEFT INTO PROES STREET,RIGHT INTO DF MALAN ROAD TURN LEFT INTO VOM-HAGEN STREET,JOIN N4 PROCEED INTO KWAGGA PLAZAAR,OFF-RAMP AND JOIN ACADIAN STREET,PROCEED INTO KALAFONG HOSPITAL ,DROP OFF ONLY,TURN RIGHT INTO MORWE STREET,TURN LEFT INTO KOMANE STREET,TURN RIGHT INTO RAMUSHU STREET,DROP OFF ONLY,TURN LEFT INTO SEKHU STREET,TURN RIGHT INTO RAMOKGOPA STREET,ENTER MPHALANE MAIN TAXI RANK.

7.1.1.1 ATTERIDGEVILLE MPHALANE MAIN TAXI RANK (Origin), LAUDIUM MAIN TAXI RANK (Destination) -GPTSHASTOA0203(1000JT1001QF00052576)FROM MPHALANE MAIN TAXI RANK,LOAD,TURN RIGHT INTO MAUNDE STREET,PROCEED STRAIGHT INTO ISCOR TAXI RANK DROP ONLY,ALONG THE ROUTE OF DROP OFF AND LOAD,TURN LEFT INTO KWAGA ROAD,TURN RIGHT INTO TRANSORANGE STREET,DROP OFF AND LOAD,TURN LEFT INTO KWAGA ROAD,TURN RIGHT INTO JEWEL STREET,TURN RIGHT INTO TANGERINE STREET,PROCEED STRAIGHT TO 9TH STREET,ENTER LAUDIUM MAIN TAXI RANK.

RETURN:

FROM LAUDIUM MAIN TAXI RANK,LOAD,TURN LEFT INTO JEWEL STREET,PROCEED AND TURN LEFT INTO KWAGA ROAD,TURN LEFT INTO ISCOR TAXI RANK DROP OFF AND LOAD,TURN RIGHT INTO MAUNDE STREET,DROP OFF ONLY,PROCEED AND DROP OFF INTO BRAZAVILLE,EXTENTION 6,DROP OFF ONLY,EXTERNTION 17, PHOMOLONG DROP OFF ONLY,JOIN MAUNDE STREET, ENTER MPHALANE MAIN TAXI RANK.

- 7.1.1.1 MPHALANE MAIN TAXI RANK (Origin), ISCOR MAIN TAXI RANK (Destination) -GPTSHASTOA0204(1000K01000K900052581)FROM MPHALANE MAIN TAXI RANK, TURN RIGHT INTO MAUNDE STREET, PROCEED STRAIGHT TURN LEFT INTO SEKHU STREET, TURN RIGHT INTO MORWE STREET, TURN LEFT INTO TLOU STREET, TURN RIGHT INTO R104, TURN LEFT INTO CITRON STREET, TURN LEFT INTO MAKHOSONKE STREET, TURN LEFT INTO RUTH FIRST, JOIN CITRON STREET, TURN LEFT INTO TLOU STREET, TURN RIGHT INTO MORWE STREET, TURN LEFT INTO SEKHU STREET, TURN LEFT INTO MAUNDE STREET, TURN RIGHT INTO MORWE STREET, TURN LEFT INTO SEKHU STREET, TURN LEFT INTO MAUNDE STREET, PROCEED STRAIGHT INTO ISCOR MAIN TAXI RANK, RETURN SAME ROUTE
- 7.1.1.1 ATTERIDGEVILLE MPHALANE MAIN TAXI RANK (Origin), SAUSVILLE STATION MAIN TAXI RANK (Destination) -GPTSHASTOA0205(1000JT1000K100052583)FROM ATTRIDGEVILLE MAIN TAXI RANK,LOAD,TURN LEFT INTO MAUNDE STREET,TURN RIGHT INTO MASUPA STREET,PROCEED STRAIGHT,PASS SAULSVILLE STATION,DROP OFF AND LOAD,TURN RIGHT INTO SEKHU STREET,DROP OFF AND LOAD,TURN RIGHT INTO MAUNDE STREET,ENTRE MPHALANE MAIN TAXI RANK.RETURN BACK USING THE SAME ROUTE

7.1.1.1 ATTERIDGEVILLE MPHALANE MAIN TAXI RANK (Origin), SAUSVILLE STATION MAIN TAXI RANK (Destination) -GPSHASTOA0205A1(1000JS1000K100052586)ALTERNATIVE:A1 FROM MPHALANE MAIN TAXI RANK ,LOAD,TURN LEFT INTO MAUNDE STREET,PROCEED STRAIGHT INTO PHOMOLONG SECTION,DROP OFF AND LOAD ,BRAZAVILLE, DROP OFF AND LOAD MABUNDA SECTION,DROP OFF AND LOAD,EXTENTION 17,DROP OFF AND LOAD,SUPERMAKET DROP OFF AND LOAD,TURN LEFT INTO MOJAJI STREET,TURN LEFT INTO TLHAKOLE STREET,TURN RIGHT INTO CHAUKE STREET, PROCEED TURN LEFT INTO MASUPA STREET,PROCEED STRAIGHT INTO SAUSVILLE STATION.RETUN BACK SAME ROUTE. BACK TO MPHALANE MAIN TAXI RANK.

1) AOGPGP0121256 2) 6	SM VILAKAZI 7806175598088	, ,	WIERDA PARK, TSHWANE, 0001 IDBURG SOSHANGUVE TAXI
4) not availableNo6)		5) 1 x 15 (Seating) Gazette Number:	GPGTSHW827 (07 Apr 2017)

7.1.) Proposed List of Routes

7.1.1.) Minibus taxi-type service

7.1.1.1. PRETORIA BELLE OMBRE MAIN TAXI RANK (Origin), RANDBURG MAIN TAXI RANK (Destination) -GPTSHPRSTA2901(1001N41001NU10052704)FROM PRETORIA BELLE OMBRE MAINTAXI RANK ,LOAD TURN LEFT INTO COWIE STREET,PROCEED STRAIGHT INTO CHURCH STREET TURN RIGHT INTO CHURCH STREET,TURN LEFT INTO QUAGGA ROAD, PROCEED STRAIGHT INTO JOIN R55, LOAD ONLY, PROCEED STRAIGHT TURN RIGHT INTO R511,DROP OF AND LOAD, PROCEED TO ERASMIA, OFFLOAD AND LOAD, PROCEED TO GEHARDSVILLE, OFFLOAD AND LOAD, PROCEED TO LAEZONIA, DROP OFF AND LOAD, PROCEED TO JURN INTO DIEPSLOOT MAIN TAXI RANK, OFFLOAD ONLY, RETURN AND TURN RIGHT INTO R511, PROCEED TO DIEPSLLOT EXTENTIONS 1, 2, 4, 5, 7, DROP OFF ONLY, PROCEED STRAIGHT TO FOURWAYS CROSSING, DROP OFF ONLY, PROCEED STRAIGHT INTO WILLIAM NICOL, DROP OFF ONLY, TURN RIGHT INTO HENDRIEK VERWOERD STREET, OFFLOAD ONLY, TURN RIGHT INTO BIG BEN MAIN TAXI RANK DROP OFF ONLY, PROCEED AND TURN LEFT INTO JAN SMUTS AVENUE, PROCEED AND TURN RIGHT INTO (HILL TOP TAXI RANK)RANDBURG MAIN TAXI RANK . DROP OFF AND LOAD.

RETURN:

FROM RANDBURG MAIN TAXI RANK , LOAD, TURN LEFT INTO JAN SMUTS AVENUE, TURN RIGHT INTO HENDRIEK VERWOERD STREET, PROCEED AND TURN LEFT INTO BIG BEN MAIN TAXI RANK, LOAD ONLY, PROCEED AND TURN LEFT INTO HENDRIEK VERWOERD STREET, PROCEED AND TURN LEFT INTO, WILLIAM NICOL STREET, PROCEED AND STRAIGHT AND JOIN R511, LOAD AT FOURWAYS CROSSING, TURN LEFT INTO DIEPSLOOT MAIN TAXI RANK, LOAD, PROCEED STRAIGHT INTO R511, PROCEED TO LAEZONIA, DROP OFF AND LOAD, PROCEED TO GEHARDSVILLE, DROP OFF AND LOAD, PROCEED STRAIGHT INTO M26, PROCEED TO ERASMIA, DROP OFF AND LOAD, TURN LEFT INTO R55, DROP OFF ONLY, PROCEED INTO LAUDIUM, DROP OFF ONLY, PROCEED TO ISCOR, DROP OFF ONLY, PROCEED STRAIGHT INTO, QUAGGA ROAD, TURN RIGHT INTO CHURCH STREET, DROP OFF ONLY, PROCEED AND TURN LEFT INTO POTGITER STREET, DROP OFF ONLY, TURN RIGHT INTO VERMEULEN, DROP OFF ONLY, TURN LEFT INTO DUTOIT STREET, DROP OFF, PROCEED STRAIGHT BLOED STREET, PROCEED TO BLOED STREET MAIN TAXI RANK, OFFLOAD AND LOAD, PROCEED AND TURN RIGHT INTO POTGITER STREET, OFFLOAD, PROCEED AND ENTER INTO BELLE OMBRE MAIN TAXI RANK, OFFLOAD AND LOAD.

7.1.1.2. BELLE OMBRE MAIN TAXI RANK (Origin), RANDBURG MAIN TAXI RANK (Destination) -

GPTSHPRSTA2901A1(1001R91001RB10052706)ALTERNATIVE:A1

FROM PRETORIA BELLE OMBRE MAIN TAXI RANK, LOAD, TURN LEFT INTO COWIE STREET, PROCEED AND TURN RIGHT INTO CHURCH STREET, TURN LEFT INTO QUAGGA ROAD, PROCEED STRAIGHT INTO R55, LOAD AT ISCOR, PROCEED TO LAUDIUM, LOAD, PROCEED AND TURN RIGHT INTO SUNDERLAND RIDGE ELIMAN STREET INFORMAL TAXI RANK, DROP AND LOAD, PROCEED WITH R55, TURN RIGHT INTO MIMOSA ROAD, PROCEED INTO MOOI PLAS INFORMAL SETTLEMENT, DROP OFF AND LOAD, MAKE A U-TURN ON MIMOSSA ROAD, PROCEED AND TURN RIGHT INTO R55, PROCEED TO HEUWELOORD, DROP OFF AND LOAD, PROCEED INTO BLUEHILLS INFORMAL TAXI RANK, DROP ONLY, PROCEED AND TURN RIGHT INTO MINOSSA PROF ONLY, PROCEED LEEUKOP CORRECTIONAL SERVICES, DROP ONLY, PROCEED STRAIGHT INTO HENDRIEK VERWOERD DRIVE, TURN RIGHT BIG BEN MAIN TAXI RANK, DROP OFF, PROCEED STRAIGHT INTO HENDRIEK VERWOERD DRIVE, TURN RIGHT INTO JOIN JAN SMUTS AVENUE, PROCEED AND TURN RIGHT INTO RANDBURG MALL MAIN TAXI RANK, DROP OFF AND LOAD,

RETURN ROUTE:

FROM RANDBURG MAIN TAXI RANK , LOAD, TURN LEFT INTO JAN SMUTS AVENUE, TURN RIGHT INTO HENDRIEK VERWOERD STREET, PROCEED AND TURN LEFT INTO BIG BEN MAIN TAXI RANK, LOAD ONLY, PROCEED AND TURN LEFT INTO HENDRIEK VERWOERD STREET, PROCEED AND TURN LEFT INTO, WILLIAM NICOL STREET, PROCEED AND STRAIGHT AND JOIN R511, LOAD AT FOURWAYS CROSSING, TURN LEFT INTO DIEPSLOOT MAIN TAXI RANK, LOAD, PROCEED STRAIGHT INTO R511, PROCEED TO LAEZONIA, DROP OFF AND LOAD, PROCEED TO GEHARDSVILLE, DROP OFF AND LOAD, PROCEED STRAIGHT INTO M26, PROCEED TO ERASMIA, DROP OFF AND LOAD, TURN LEFT INTO R55, DROP OFF ONLY, PROCEED INTO LAUDIUM, DROP OFF ONLY, PROCEED TO ISCOR, DROP OFF ONLY, PROCEED STRAIGHT INTO, QUAGGA ROAD, TURN RIGHT INTO CHURCH STREET, DROP OFF ONLY, PROCEED AND TURN LEFT INTO POTGITER STREET, DROP OFF ONLY, TURN RIGHT INTO VERMEULEN, DROP OFF ONLY, TURN LEFT INTO DUTOIT STREET, DROP OFF, PROCEED STRAIGHT BLOED STREET, PROCEED TO BLOED STREET MAIN TAXI RANK, OFFLOAD AND LOAD, PROCEED AND TURN RIGHT INTO POTGITER STREET, OFFLOAD, PROCEED AND ENTER INTO BELLE OMBRE MAIN TAXI RANK, OFFLOAD AND LOAD.

7.1.1.3. BELLE OMBRE STATION MAIN TAXI RANK (Origin), MIDRAND BLUEHILLS TEMPORARY ALLOCATED TAXI RANK (Destination) - GPTSH(PRSTA)2902A1(1001RA1001RC10164580)FROM PRETORIA BELLE OMBRE MAIN TAXI RANK,LOAD,TURN LEFT INTO COWIE STREET, PROCEED AND TURN RIGHT INTO CHURCH STREET, TURN LEFT INTO QUAGGA ROAD, PROCEED STRAIGHT INTO R55 TO ISCOR, LOAD, PROCEED TO LAUDIUM, LOAD, PROCEED AND TURN LEFT INTO WIERDE ROAD, LOAD AND OFFLOAD, PROCEED INTO ELDO GLEN, DROP OFF AND LOAD, TURN RIGHT INTO WILLEM BOTHA STREET DROP OFF AND LOAD, MAKE A U-TURN ON WILLEM BOTHA, PROCEED AND TURN LEFT INTO SUNDERLAND RIDGE ELIMAN STREET INFORMAL TAXI RANK, DROP OFF AND LOAD, MAKE A U-TURN ON ELIMAN STREET, PROCEED AND TURN RIGHT INTO SUNDERLAND RIDGE ELIMAN STREET INFORMAL TAXI RANK, DROP OFF AND LOAD, MAKE A U-TURN ON ELIMAN STREET, PROCEED AND TURN RIGHT INTO R55, PROCEED AND TURN RIGHT

INTO MIMOSA STREET, PROCEED TO MOOI PLAAS INFORMAL SETTLEMENT, DROP OFF AND LOAD, MAKE A U-TURN ON MIMOSA STREET, PROCEED AND TURN RIGHT INTO JOHAN STREET, DROP OFF AND LOAD , TURN LEFT INTO LOCHER ROAD, DROP OFF AND LOAD, TURN RIGHT INTO R55, DROP OFF AND LOAD, PROCEED TURN RIGHT INTO OLIEVENHOUTBOSCH ROAD, PROCEED INTO OLIEVENHOUTBOSCH EXTENSION 1 UP TO 26, DROP OFF AND LOAD, MAKE A U-TURN ON OLIEVENHOUTBOSCH ROAD, TURN RIGHT INTO R55, DROP OFF AND LOAD, PROCEED AND TURN RIGHT INTO BLUEHILLS INFORMAL TAXI RANK, LOAD AND OFFLOAD, PROCEED AND TURN LEFT INTO R55. PROCEED AND TURN LEFT INTO OLIEVENHOUTBOSCH TEMPORARY ALLOCATED TAXI RANK, LOAD AND OFFLOAD, TURN RIGHT INTO R55, PROCEED AND TURN RIGHT INTO R114, OFFLOAD AND LOAD, TURN RIHGT INTO ALETA AVENUE, DROP OFF AND LOAD, TURN LEFT INTO LOUISE ROAD, DROP OFF AND LOAD, TURN RIGHT INTO ROOIHUISKRAAL ROAD, TURN LEFT INTO HENDRIEK VERWOERD ROAD, OFFLOAD AND LOAD TURN LEFT INTO ESCOURT AVENUE, OFFLOAD AND LOAD, TURN RIGHT INTO R101 (OLD JOHANNESBURG ROAD) TURN LEFT INTO LENCHEN AVENUE NORTH, WILLEN BOTHA, JOHN FOSTER DRIVE INTO CENTURION CENTRAL BUSINESS DISTRICT (CBD) TAXI RANK, OFF LOAD AND LOAD, PROCEED BACK TO R101 AND INTO GATEWAY INFORMAL TAXI RANK INTO M31 TURN LEFT INTO ROOIHUISKRAAL ROAD, PROCEED AND ENTER THE REEDS PICK N PAY, OFFLOAD AND LOAD, TURN RIGHT INTO ROOIHUISKRAAL ROAD, TURN RIGHT INTO SAMRAND ROAD, PROCEED AND ENTER OLIEVENHOUTBOSCH MAIN TAXI RANK, DROP OFF AND LOAD. PROCEED BACK TO PRETORIA BELLE OMBRE MAIN TAXI RANK USING THE SAME ROUTE

7.1.1.4. SOSHANGUVE RIETGAT MAIN TAXI RANK (Origin), RANDBURG MAIN TAXI RANK (Destination) -GPTSHPRSTA2903(10010K1001RB10052709)FROM SOSHANGUVE RIETGAT MAIN TAXI RANK, LOAD, TURN RIGHT INTO BUITEKANT STREET, TURN LEFT INTO COMMISIONER STREET, PROCEED INTO MABOPANE HIGH WAY (R80), TURN LEFT INTO DASPOORT TUNNEL ROAD, TURN LEFT INTO TRANSORANGE ROAD, TURN RIGHT INTO QUAGGA ROAD, PROCEED STRAIGHT INTO JOIN R55, LOAD ONLY, PROCEED STRAIGHT TURN RIGHT INTO R511,DROP OF AND LOAD, PROCEED TO ERASMIA, OFFLOAD AND LOAD, PROCEED TO GEHARDSVILLE, OFFLOAD AND LOAD, PROCEED TO LAEZONIA, DROP OFF AND LOAD, PROCEED AND TURN INTO DIEPSLOOT MAIN TAXI RANK, OFFLOAD ONLY, RETURN AND TURN RIGHT INTO R511, PROCEED TO DIEPSLLOT EXTENTIONS 1, 2, 4, 5, 7, DROP OFF ONLY, PROCEED STRAIGHT TO FOURWAYS CROSSING, DROP OFF ONLY, PROCEED STRAIGHT INTO WILLIAM NICOL, DROP OFF ONLY, TURN RIGHT INTO HENDRIEK VERWOERD STREET, OFFLOAD ONLY, TURN RIGHT INTO BIG BEN MAIN TAXI RANK DROP OFF ONLY, PROCEED AND TURN LEFT INTO JAN SMUTS AVENUE, PROCEED AND TURN RIGHT INTO (HILL TOP TAXI RANK)RANDBURG MAIN TAXI RANK . DROP OFF AND LOAD.

RETURN:

FROM RANDBURG MAIN TAXI RANK, LOAD, TURN LEFT INTO JAN SMUTS AVENUE, TURN RIGHT INTO HENDRIEK VERWOERD STREET, PROCEED AND TURN LEFT INTO BIG BEN MAIN TAXI RANK, LOAD ONLY, PROCEED AND TURN LEFT INTO HENDRIEK VERWOERD STREET, PROCEED AND TURN LEFT INTO, WILLIAM NICOL STREET, PROCEED AND STRAIGHT AND JOIN R511, LOAD AT FOURWAYS CROSSING, TURN LEFT INTO DIEPSLOOT MAIN TAXI RANK, LOAD, PROCEED STRAIGHT INTO R511, PROCEED TO LAEZONIA, DROP OFF AND LOAD, PROCEED TO GEHARDSVILLE, DROP OFF AND LOAD, PROCEED STRAIGHT INTO M26, PROCEED TO ERASMIA, DROP OFF AND LOAD, TURN LEFT INTO R55, DROP OFF ONLY, PROCEED INTO LAUDIUM, DROP OFF ONLY, PROCEED TO ISCOR, DROP OFF ONLY, PROCEED STRAIGHT INTO QUAGGA ROAD, TURN LEFT INTO TRANSORANGE ROAD, PROCEED STRAIGHT INTO DASPOORT TUNNEL ROAD, TURN RIGHT INTO R80 (MABOPANE HIGHWAY), PROCEED STRAIGHT INTO COMMISSIONER STREET, OFFLOAD, TURN RIGHT INTO BUITEKANT STREET, OFFLOAD, TURN LEFT INTO RIETGAT TAXI RANK, OFFLOAD AND LOAD,

7.1.1.5. BELLE OMBRE MAIN TAXI RANK (Origin), KOEDOE KAFFE INFORMAL TAXI RANK (Destination) -GPTSHPRSTA2904(1001R91001RD10052710)FROM BELLE OMBRE MARABASTAD MAIN TAXI RANK, LOAD TURN LEFT INTO COWIE STREET,PROCEED STRAIGHT INTO CHURCH STREET TURN RIGHTN INTO CHURCH STREET,TURN LEFT INTO QUAGGA ROAD, PROCEED STRAIGHT INTO JOIN R55, LOAD ONLY, PROCEED STRAIGHT TURN RIGHT INTO R511,DROP OF AND LOAD, PROCEED TO ERASMIA, OFFLOAD AND LOAD, PROCEED TO GEHARDSVILLE, OFFLOAD AND LOAD, PROCEED TO LAEZONIA, DROP OFF AND LOAD, TURN RIGHT INTO R114, PROCEED AND OFFLOAD ONLY, PROCEED AND TURN LEFT INTO BEYERS NAUDE ROAD, PROCEED AND TURN LEFT INTO KOEDOE KAFFE (HONEYDEW)INFORMAL TAXI RANK, OFFLOAD AND LOAD,

RETURN BACK USING SAME ROUTE:

7.1.1.6. BELLE OMBRE STATION MAIN TAXI RANK (Origin), MIDRAND BLUEHILLS TEMPORARY ALLOCATED TAXI RANK (Destination) - GPTSHPRSTA2902(1001RA1001RC10052707)FROM PRETORIA BELLE OMBRE MAIN TAXI RANK, LOAD, TURN LEFT INTO COWIE STREET, PROCEED AND TURN RIGHT INTO CHURCH STREET, TURN LEFT INTO QUAGGA ROAD, PROCEED STRAIGHT INTO R55, PROCEED TO ISCOR, LOAD, PROCEED TO LAUDIUM, LOAD, PROCEED AND TURN LEFT INTO WIERDER ROAD, LOAD AND OFFLOAD, PROCEED INTO ELDO GLEN, DROP OFF AND LOAD, TURN RIGHT INTO WILLEM BOTHA STREET, DROP OFF AND LOAD, MAKE A U-TURN ON WILLEM BOTHA, PROCEED AND TURN LEFT INTO R55, OFFLOAD AND LOAD, PROCEED AND TURN RIGHT INTO SUNDERLAND RIDGE ELIMAN STREET INFORMAL TAXI RANK, DROP OFF AND LOAD, MAKE A U-TURN ON ELIMAN STREET, PROCEED AND TURN RIGHT INTO R55, PROCEED AND TURN RIGHT INTO MIMOSA STREET, PROCEED TO MOOI PLASS INFORMAL SETTLEMENT, DROP OFF AND LOAD, MAKE A U-TURN ON MIMOSA

STREET, PROCEED AND TURN RIGHT INTO JOHAN STREET, DROP OFF AND LOAD, TURN LEFT INTO LOCHER ROAD, DROP OFF AND LOAD, TURN RIGHT INTO R55, DROP OFF AND LOAD, PROCEED TURN RIGHT INTO OLIVENHOUTBOSCH ROAD, PROCEED INTO OLIVENHOUTBOSCH EXTENSION 1 UP TO 26, DROP OFF AND LOAD,MAKE A U-TURN ON OLVENHOUTBOSCH ROAD, TURN RIGHT INTO R55, DROP OFF AND LOAD, PROCEED AND TURN RIGHT INTO BLUE HILLS INFORMAL TAXI RANK, LOAD AN OFFLOAD, PROCEED AND TURN LEFT INTO R55, PROCEED AND TURN LEFT INTO OLIVENHOUTBOSCH TEMPORARY ALLOCATED RANK, LOAD AND OFFLOAD, TURN RIGHT INTO R55, PROCEED AND TURN RIGHT INTO R114, OFFLOAD AND LOAD, TURN RIGHT INTO ALETA AVENUE, DROP OFF, TURN LEFT INTO LOUISE ROAD, DROP OFF AND LOAD, TURN RIGHT INTO ROOIHUISKRAAL ROAD, TURN LEFT INTO HENDRIEK VERWOERD ROAD, OFFLOAD AND LOAD, TURN LEFT INTO ESCOURT AVENUE, OFFLOAD AND LOAD, TURN RIGHT INTO R101 (OLD JOHANNESBURG ROAD) TURN LEFT INTO GATEWAY INFORMAL TAXI RANK, PROCEED WITH R101 AND TURN RIGHT INTO M31, TURN LEFT INTO ROOIHUISKRAAL ROAD, PROCEED AND ENTER THE REEDS PICK N PAY, OFFLOAD AND LOAD, TURN RIGHT INTO ROOIHUISKRAAL ROAD, PROCEED AND ENTER THE REEDS PICK N PAY, OFFLOAD AND LOAD, TURN LEFT INTO ROOIHUISKRAAL ROAD, PROCEED AND ENTER THE REEDS PICK N PAY, OFFLOAD AND LOAD, TURN LEFT INTO ROOIHUISKRAAL ROAD, PROCEED AND ENTER THE REEDS PICK N PAY, OFFLOAD AND LOAD, TURN LEFT INTO ROOIHUISKRAAL ROAD, PROCEED AND ENTER THE REEDS PICK N PAY, OFFLOAD AND LOAD, TURN LEFT INTO ROOIHUISKRAAL ROAD, PROCEED AND ENTER THE REEDS PICK N PAY, OFFLOAD AND LOAD, TURN RIGHT INTO ROOIHUISKRAAL ROAD, PROCEED AND ENTER THE REEDS PICK N PAY, OFFLOAD AND LOAD, TURN RIGHT INTO ROOIHUISKRAAL ROAD, TURN RIGHT INTO SAMRAND ROAD, PROCEED AND ENTER OLIVENHOUTBOSCH MAIN TAXI RANK, DROP OFF AND LOAD.

PROCEED BACK TO PRETORIA BELLE OMBRE MAIN TAXI RANK USING SAME ROUTE

7.1.1.7. BELLE OMBRE MAIN TAXI RANK (Origin), MIDRAND BLUEHILLS TEMPORARY ALLOCATED TAXI RANK (Destination) - GPTSHPRSTA2902A1(1001R91001RC10052708)ALTERNATIVE ROUTE: FROM BELLE OMBRE MAIN TAXI RANK, LOAD, TURN LEFT INTO COWIE STREET, TURN LEFT INTO BOOM STREET, TURN RIGHT INTO SCHUBART STREET, PROCEED STRAIGHT INTO R28, PROCEED AND TURN LEFT INTO N14, TURN LEFT INTO R55, PROCEED AND TURN LEFT INTO OLIVENHOUTBOSCH INFORMAL TAXI RANK, OFFLOAD AND LOAD,

PROCEED BACK TO PRETORIA BELLE OMBRE MAIN TAXI RANK USING SAME ROUTE

RETURN ROUTE: (....TOUT....)

FROM OLIVENHOUTBOSCH INFORMAL TAXI RANK, TURN RIGHT INTO R55, TURN LEFT INTO N14, PROCEED AND TURN LEFT INTO N1 SOUTH, OFFRAMP AND TURN LEFT INTO OLD JOHANNESBURG ROAD, TURN LEFT INTO MIDSTREAM ROAD, PROCEED AND MAKE A U-TURN ON MIDSTREAM ROAD, OFFLOAD AND LOAD AT MIDTREAM INFORMAL TAXI RANK, PROCEED AND TURN RIGHT INTO OLD JOHANNESBURG ROAD, TURN RIGHT INTO N1 NORTH, PROCEED AND TURN LEFT INTO N14 WEST, PROCEED AND TURN LEFT INTO R55, TURN RIGHT INTO OLIVENHOUTBOSCH ROAD, LOAD AND OFFLOAD, PROCEED TO OLIVENHOUTBOSCH EXTENSION 1 – 26, MAKE A U-TURN ON OLIVENHOUTBOSCH ROAD, PROCEED AND ENTER OLIVEHOUTBOSCH INFORMAL TAXI RANK, OFFLOAD.

PROCEED AND RETURN BACK TO PRETORIA USING SAME ROUTE:

7.1.1.8. BELLE OMBRE MAIN TAXI RANK (Origin), DIEPSLOOT MAIN TAXI RANK (Destination) -

GPTSHPRSTA2905(1001RE1001RF00052711)FROM BELLE OMBRE MAIN TAXI RANK, LOAD, TURN LEFT INTO COWIE STREET, TURN LEFT INTO BOOM STREET, TURN RIGHT INTO SCHUBART STREET, PROCEED STRAIGHT INTO R28, PROCEED AND TURN LEFT INTO N14, TURN LEFT INTO R55, PROCEED AND TURN RIGHT INTO MIDRAND BLUE HILLS TAXI RANK, OFFLOAD AND LOAD, PROCEED AND TURN LEFT INTO OLD PRETORIA ROAD, PROCEED AND STRAIGHT INTO NEW ROAD, PROCEED AND PASS THORNTON SHOPPING CENTER, TURN LEFT INTO ARTHUR AVENUE, TURN RIGHT INTO R562, TURN LEFT INTO R55, TURN RIGHT INTO DIEPSLOOT EXTENTIONS, OFFLOAD, PROCEED TO DIEPSLOOT MAIN TAXI RANK, OFFLOAD AND LOAD.

- 7.1.1.9. PRETORIA DAIRY MALL MAIN TAXI RANK (Origin), BARAGWANATH HOSPITAL MAIN TAXI RANK (Destination) -GPTSHPRSTA2907A1(1001YH1001S310174257)FROM PRETORIA PROCEED STRAIGHT AND JOIN N1 TOWARDS JOHANNESBURG, PROCEED AND JOIN M1, PROCEED AND OFFRAMP INTO OLD POTCHEFSTROOM ROAD TO BARAGWANATH HOSPITAL TAXI RANK AND RETURN VIA UNISA, RETURN BACK THE SAME ROUTE. MARABASTAD TAXI RANK STRAIGHT AND JOIN N1 TOWARDS JOHANNESBURG, PROCEED AND JOIN M1, PROCEED AND OFFRAMP INTO OLD POTCHEFSTROOM ROAD TO BARAGWANATH HOSPITAL TAXI RANK AND RETURN VIA UNISA, RETURN BACK THE SAME ROUTE FROM BARAGWANATH TAXI RANK TO SOSHANGUVE VIA UNISA, SUNNYSIDE OR CENTRAL PRISON IN POTGIETER STREET TO VIA BROWN STREET, MARABASTAD TO SOSHANGUVE STATION,
- 7.1.1.1 BELLE OMBRE MAIN TAXI RANK (Origin), OLIVAENHOUTBOSCH TEMPORARY ALLOCATED TAXI RANK (Destination) - GPTSHPRSTA2902A2(1001R910024C10175824)FROM PRETORIA BELLE OMBRE MAIN TAXI RANK, LOAD, TURN LEFT INTO COWIE STREET, PROCEED AND TURN RIGHT INTO CHURCH STREET, TURN LEFT INTO QUAGGA ROAD, PROCEED STRAIGHT INTO R55, PROCEED TO ISCOR, LOAD, PROCEED TO LAUDIUM, LOAD, PROCEED AND TURN LEFT INTO WIERDER ROAD, LOAD AND OFFLOAD, PROCEED INTO ELDO GLEN, DROP OFF AND LOAD, TURN RIGHT INTO WILLEM BOTHA STREET, DROP OFF AND LOAD, MAKE A U-TURN ON WILLEM BOTHA, PROCEED AND TURN LEFT INTO R55, OFFLOAD AND LOAD, PROCEED AND TURN RIGHT INTO SUNDERLAND RIDGE ELIMAN STREET INFORMAL TAXI RANK, DROP OFF AND LOAD, MAKE A U-TURN ON ELIMAN STREET, PROCEED AND TURN RIGHT INTO R55, PROCEED AND TURN RIGHT INTO MIMOSA STREET,

PROCEED TO MOOI PLASS INFORMAL SETTLEMENT. DROP OFF AND LOAD. MAKE A U-TURN ON MIMOSA STREET, PROCEED AND TURN RIGHT INTO JOHAN STREET, DROP OFF AND LOAD, TURN LEFT INTO LOCHER ROAD, DROP OFF AND LOAD, TURN RIGHT INTO R55, DROP OFF AND LOAD, PROCEED TURN RIGHT INTO OLIVENHOUTBOSCH ROAD, PROCEED INTO OLIVENHOUTBOSCH EXTENSION 1 UP TO 26, DROP OFF AND LOAD, MAKE A U-TURN ON OLVENHOUTBOSCH ROAD, TURN RIGHT INTO R55, DROP OFF AND LOAD, PROCEED AND TURN RIGHT INTO BLUE HILLS INFORMAL TAXI RANK, LOAD AN OFFLOAD, PROCEED AND TURN LEFT INTO R55, PROCEED AND TURN LEFT INTO OLIVENHOUTBOSCH TEMPORARY ALLOCATED RANK. LOAD AND OFFLOAD, TURN RIGHT INTO R55, PROCEED AND TURN RIGHT INTO R114, CRHIMTE WEG OFFLOAD AND LOAD, TURN RIGHT INTO ALETA AVENUE, WIERDA PARK TAXI RANK DROP OFF AND LOAD, TURN LEFT INTO LOUISE ROAD, DROP OFF AND LOAD, TURN RIGHT INTO ROOIHUISKRAAL ROAD, TURN LEFT INTO HENDRIEK VERWOERD ROAD, OFFLOAD AND LOAD, TURN LEFT INTO ESCOURT AVENUE, OFFLOAD AND LOAD, TURN RIGHT INTO R101 (OLD JOHANNESBURG ROAD) TURN LEFT INTO GATEWAY INFORMAL TAXI RANK, PROCEED WITH R101 AND TURN RIGHT INTO M31, TURN LEFT INTO ROOIHUISKRAAL ROAD, PROCEED AND ENTER THE REEDS PICK N PAY, OFFLOAD AND LOAD, TURN RIGHT INTO ROOIHUISKRAAL ROAD, TURN RIGHT INTO SAMRAND ROAD, PROCEED AND ENTER OLIVENHOUTBOSCH MAIN TAXI RANK, DROP OFF AND LOAD.

PROCEED BACK TO PRETORIA BELLE OMBRE MAIN TAXI RANK USING SAME ROUTE

7.1.1.1 BELLE OMBRE MAIN TAXI RANK (Origin), DIEPSLOOT MAIN TAXI RANK (Destination) -GPTSH(PRSTA)2905.A1(1001R91001RE10121814)FROM BELLE OMBRE MAIN TAXI RANK, LOAD, TURN LEFT INTO COWIE STREET, TURN LEFT INTO BOOM STREET, TURN RIGHT INTO SCHUBART STREET, PROCEED STRAIGHT INTO R28, PROCEED AND TURN LEFT INTO N14, TURN RIGHT INTO R55, TURN RIGHT INTO R114, DROP OFF AND LOAD, TURN RIGHT INTO GARDENER ROSS WEST STREET, PROCEED INTO WIERDAPARK MAIN TAXI RANK, DROP OFF AND LOAD, PROCEED AND TURN LEFT INTO R114, PROCCED TO KNOPPIESLAAGTE SECTION, DROP OFF AND LOAD, TURN LEFT NTO R511, TURN RIGHT INTO DIEPLOOT SECTIONS, DROP OFF, PROCEED AND ENTER DIEPSLOOT MAIN TAXI RANK. DROP OFF AND LOAD

PROCEED BACK TO PRETORIA BELLE OMBRE MAIN TAXI RANK USING SAME ROUTE

1) AOGPGP0121261 2) LF NOKO 7402225542084	3) 6854 EXTENTION 3, TSHWANE, PRETORIA, 0152
6	ERASMUS AKASIA TAXI ASSOCIATION
 4) not available New OL 6) 	5) 1 x 15 (Seating) Gazette Number: GPGTSHW827 (07 Apr 2017)

- 7.1.) Proposed List of Routes
- 7.1.1.) Minibus taxi-type service
- 7.1.1.1. ERASMUS MAIN TAXI RANK (Origin), PRETORIA MARABASTAD STATION MAIN TAXI RANK (Destination) -GPTSH(EATA)1102(1001QJ1001QC00168184)FROM ERASMUS MAIN TAXI RANK, LOAD, TURN RIGHT INTO M20, TURN LEFT INTO SEKOKO ROAD, PROCEED AND TURN LEFT INTO M17, TURN LEFT INTO BLOCK TT, PROCEED THROUGH EXTENTIONS 2,3 & 4, TURN LEFT INTO M20. PROCEED STRAIGHT AND CROSS R566 INTERSECTION, PROCEED AND INTO DOREEN AVENUE, TURN LEFT INTO DAN DE WET NEL ROAD, TURN LEFT INTO GERT MARITZ STREET, PROCEED AND TURN RIGHT KOOS DE LA REY STREET, TURN LEFT INTO RACHEL DE BEER STREET, TURN RIGHT INTO PAUL KRUGER STREET, PROCEED AND TURN RIGHT INTO DF MALAN ROAD, TURN LEFT INOT BOOM STREET, TURN LEFT INTO POTGITER STREET, PROCEED AND ENTER PRETORIA MARABASTAD MAIN TAXI RANK.DROP OFF AND LOAD. PASSENGERS TO BE LOADED AND OFFLOADED ALONG THE ROUTE.

RETURN ROUTE:

FROM PRETORIA MARABASTAD MAIN TAXI RANK, LOAD, TURN LEFT INTO BOOM STREET, TURN LEFT INTO PAUL KRUGER STREET, PROCEED AND TURN LEFT INTO RACHEL DE BEER STREET, TURN LEFT INTO BRITS ROAD, TURN RIGHT INTO DOREEN AVENUE, PROCEED STRAIGHT INTO M20, PROCEED AND CROSS M35, PROCEED INTO EXTENTIONS 2 AND 4, PROCEED INTO BLOCK TT, TURN LEFT INTO M17, TURN RIGHT INTO M20, PROCEED AND TURN LEFT INTO ERASMUS MAIN TAXI RANK. DROP OFF AND LOAD PASSENGERS WILL BE PICKED UP ALONG THE ROUTE:

ALTERNATIVE A1

FROM ERASMUS MAIN TAXI RANK, LOAD, TURN RIGHT INTO M20, PROCEED TO ROSSLYN, TURN LEFT INTO R566, TURN RIGHT INTO PAUL KRUGER STREET, TURN LEFT INTO VERMOELEN STREET, TURN LEFT INTO BETRIX STREET, TURN LEFT INTO SOUTPANSBERG STREET, TURN LEFT INTO DOCTOR SAVAGE STREET, TURN RIGHT INTO BLOED STREET, PROCEED AND TURN RIGHT INTO POTGITER, PROCEED AND ENTER INTO PRETORIA MARABASTAD MAIN TAXI RANK. DROP OFF AND LOAD PASSENGERS WILL BE PICKED UP AND DROPPED OFF ALONG THE ROUTE.

RETURN ROUTE:

7.1.1.2. ERASMUS MAIN TAXI RANK (Origin), PRETORIA BLOED STREET MAIN TAXI RANK (Destination) -GPTSH(EATA)1104(1001QJ10010L00168185)

FROM ERASMUS MAIN TAXI RANK, LOAD, TURN RIGHT INTO M20, PROCEED AND CROSS M17 INTERSECTION, TURN RIGHT INTO AYANDA SCHOOL ROAD, PROCEED INTO EXTENTIONS 8, 9 AND 10, PROCEED AND TURN RIGHT INTO M20, TURN LEFT INTO R566, TURN LEFT INTO R80, PROCEED AND TURN LEFT INTO R55, TURN LEFT INTO WILLEM STREET, TURN LEFT INTO CLEREMONT STREET, TURN LEFT INTO MOOT STREET, TURN RIGHT INTO DF MALAN ROAD, TURN LEFT INTO BOOM STREET, TURN RIGHT INTO SCHUBBAT STREET TURN LEFT INTO VERMOELEN STREET, TURN LEFT INTO DU TOIT STREET, TURN LEFT INTO BLOED STREET, PROCEED AND TURN RIGHT INTO PRETORIA BLOED STREET MAIN TAXI RANK. DROP OFF AND LOAD

PASSENGERS WILL BE PICKED UP AND DROPPED OFF ALONG THIS ROUTE EXCEPT ON R80 AND R55 ROADS.

RETURN ROUTE:

FROM PRETORIA BLOED STREET MAIN TAXI RANK, LOAD, TURN RIGHT INTO BLOED STREET, TURN RIGHT INTO PAUL KRUGER STREET, TURN LEFT INTO R566, TURN RIGHT INTO M20, TURN LEFT INTO AYANDA SCHOOL ROAD, TURN LEFT INTO M20, PROCEED AND TURN LEFT INTO ERASMUS MAIN TAXI RANK.

PASSENGERS WILL BE PICKED UP AND DROPPED OFF ALONG THIS ROUTE EXCEPT ON R80 AND R55 ROADS.

ALTERNATIVE RETURN ROUTE:A1

FROM PRETORIA BLOED STREET MAIN TAXI RANK, LOAD, TURN RIGHT INTO BLOED STREET, PROCEED AND TURN RIGHT INTO DF MALAN, TURN LEFT INTO R80, TURN LEFT INTO HEBRON ROAD, PROCEED AND TURN LEFT INTO ERASMUS MAIN TAXI RANK. DROP OFF AND LOAD.

PASSENGERS WILL BE PICKED UP AND DROPPED OFF ALONG THIS ROUTE EXCEPT ON R80 AND R55 ROADS.

7.1.1.3. ERASMUS MAIN TAXI RANK (Origin), WONDERBOOM STATION MAIN TAXI RANK (Destination) -GPTSH(EATA)1109(1001QJ1001U300168187)FROM ERASMUS TAXI RANK TURN LEFT INTO M20, PROCEED AND JOIN DOREEN AVENUE IN ROSSLYN AND TURN LEFT INTO R566, TURN RIGHT INTO PAUL KRUGER STREET, TURN LEFT INTO LAVENDER ROAD, PROCEED AND TURN LEFT INTO WONDERBOOM JUNCTION MALL. ALTERNATIVE1: FROM ERASMUS TAXI RANK TURN LEFT INTO M20, PROCEED AND JOIN DOREEN AVENUE, TURN LEFT INTO R566, TURN LEFT INTO LAVENDER ROAD, PROCEED AND TURN RIGHT INTO WONDERBOOM JUNCTION MALL. RETURN ROUTE: FROM WONDERBOOM JUNCTION TURN RIGHT INTO LAVENDER ROAD, TURN RIGHT INTO

RETURN ROUTE: FROM WONDERBOOM JUNCTION TURN RIGHT INTO LAVENDER ROAD, TURN RIGHT INTO PAUL KRUGER STREET, PROCEED STRAIGHT AND TURN LEFT INTO R566, TURN RIGHT INTO DOREEN AVENUE, PROCEED STRAIGHT AND TURN LEFT INTO M20 AND LEFT INTO ERASMUS TAXI RANK / FROM WONDERBOOM JUNCTION TURN RIGHT INTO LAVENDER ROAD AND LEFT INTO R566, TURN LEFT INTO DOREEN AVENUE, PROCEED STRAIGHT AND TURN LEFT INTO M20 AND LEFT INTO ERASMUS TAXI RANK

- 7.1.1.4. ERASMUS MAIN TAXI RANK (Origin), PRETORIA NORTH SHOPPING CENTRE MAIN TAXI RANK (Destination) -GPTSH(EATA)1108(1001QJ1001Q700168188)FROM ERASMUS TAXI RANK TURN LEFT INTO M20, TURN RIGHT INTO DOREEN AVENUE, TURN RIGHT INTO DAN DE WET NEL ROAD, PROCEED AND JOIN ORCHARDS STREET, TURN RIGHT INTO MISPEL AVENUE, PROCEED AND JOIN RAILWAY AVENUE THROUGH EXTENTION 21,22,23,42,43,46,47 AND 48 INTO LONGMORE STREET, TURN LEFT INTO HULTON STREET, TURN RIGHT INTO DOREEN ROAD, TURN LEFT INTO FIRST AVENUERIGHT INTO HEINRICK AVENUE, LEFT INTO R513, PROCEED TO RACHEL DE BEER THROUGH TO KAREN PARK, THERESA PARK TO FLORAUNA INTO PRETORIA NORTH, TURN LEFT INTO KOOS DE LA REY STREET AND LEFT INTO GERRIT MARITZ STREET, PROCEED INTO DAN DE WET NEL ROAD AND RIGHT INTO DOREEN AVENUE, PROCEED INTO M20 AND TURN LEFT INTO ERASMUS TAXI RANK
- 7.1.1.5. ERASMUS MAIN TAXI RANK (Origin), STEVE BIKO HOSPITAL TAXI RANK (Destination) -GPTSH(EATA)1107(1001QJ10024B00168191)FROM ERASMUS TAXI RANK TURN LEFT INTO M20, PROCEED AND TURN LEFT INTO M17, PROCEED STRAIGHT AND TURN LEFT INTO GA-RANKUWA ROAD, PROCEED STRAIGHT AND TURN RIGHT INTO R566, PROCEED AND TURN LEFT INTO M17, TURN LEFT VAN DER HOFF STREET, TURN RIGHT INTO DF MALAN DRIVE, TURN LEFT INTO BOOM STREET, TURN LEFT INTO DR. SAVAGE DRIVE, TURN LEFT INTO VOORTREKKER ROAD, PROCEED INTO STEVE BIKO ACADEMIC HOSPITAL, RETURN BACK THE SAME ROUTE.

ALTERNATIVE1: FROM ERASMUS TAXI RANK TURN LEFT INTO M20, PROCEED AND TURN LEFT INTO R556, TURN RIGHT INTO PAUL KRUGER STREET, TURN LEFT INTO LOUIS TRICHARDT STREET, TURN RIGHT INTO VOORTREKKER STREET AND PROCEED STRAIGHT AND TURN RIGHT INTO STEVE BIKO ACADEMIC HOSPITAL. RETURN ROUTE: FROM STEVE BIKO LOAD, TURN LEFT INTO VOORTREKKER STREET, TURN LEFT INTO LOUIS TRICHARDT STREET, TURN RIGHT INTO PAUL KRUGER, TURN RIGHT INTO R566, TURN RIGHT INTO DOREEN AVENUE AND LEFT INTO M20, LEFT INTO ERASMUS TAXI RANK

7.1.1.6. ERASMUS MAIN TAXI RANK (Origin), Central City(ok) (Central City(ok)) (Destination) -

GPTSH(EATA)1106(1001QJ1000N000168192)FROM ERASMUS TAXI RANK TURN LEFT INTO M20, PROCEED AND TURN LEFT INTO M17, PROCEED STRAIGHT AND TURN LEFT INTO CENTRAL CITY TAXI RANK, ALTERNATIVELY PROCEED FROM M20 TO MANGOPE HIGH-WAY, PROCEED STRAIGHT AND TURN RIGHT AT IPELENG TRAFFIC DEPARTMENT, TURN RIGHT INTO M17, TURN RIGHT INTO CENTRAL CITY TAXI RANK, RETURN BACK THE SAME ROUTE.

7.1.1.7. ERASMUS MAIN TAXI RANK (Origin), Brits Taxi Rank (Destination) -GPTSH(EATA)1105(1001QJ6000Z810169663)FROM ERASMUS TAXI RANK TURN LEFT INTO M20, PROCEED AND TURN RIGHT INTO M17, TURN RIGHT INTO R566, PROCEED AND TURN LEFT INTO BEHRENS AVENUE, PROCEED STRAIGHT AND TURN LEFT INTO BEHRENS TAXI RANK BRITS

ALTERNATIVE RETURN ROUTE:A1

FROM ERASMUS TAXI RANK TURN LEFT INTO M20, PROCEED STRAIGHT TO MANGOPE, HEBRON, KGABALATSANE, RABOKALA, OSKRAAL, CENTREVILLE TO LETLHABILE, TURN LEFT INTO LETLHABILE NEW ROAD, TURN RIGHT INTO R566, RIGHT INTO R511 AND LEFT INTO PIENAAR STREET, TURN LEFT INTO BEHRENS AVENUE TO BEHRENS TAXI RANK, RETURN BACK THE SAME ROUTE.

7.1.1.8. ROSSLYN MAIN TAXI RANK (Origin), ERASMUS MAIN TAXI RANK (Destination) -GPTSHEATA1101(1001Q610011Q00052225)FROM ROSSLYN TAXI RANK, LOAD TURN LEFT INTO PIET PRETORIUS STREET, PROCEED AND TURN LEFT INTO M20, PROCEED AND CROSS M17, PROCEED AND TURN LEFT INTO ERUSMUS TAXI RANK. DROP OFF AND LOAD PICK UP AND DROP OFF ALONG THE ROUTE.

RETURN ROUTE:

FROM ERASMUS TAXI RANK, LOAD, TIRN RIGHT INTO M20, PROCEED AND CROSS M17, PROCEED AND TURN RIGHT INTO KITSHOF STREET, TURN LEFT INTO PIET RAUTEMBACH STREET, TURN LEFT INTO R566, TURN RIGHT INTO HAARDE MULLER STREET, TURN RIGHT INTO WILLIAM HOY STREET, TURN LEFT INTO HENDRIEK VAN DER BIJL STREET, TURN LEFT INTO HENDRIEK VAN ECK STREET, TURN RIGHT INTO HAARDE MULLER STREET, MAKE A U-TURN AT ROSSLYN STATION, BACK ONTO HAARDE MULLER STREET, TURN LEFT INTO HENDRIEK VAN ECK STREET, TURN RIGHT INTO HEARDE STREET, TURN RIGHT INTO HEARDE MULLER STREET, TURN AT ROSSLYN STATION, BACK ONTO HAARDE MULLER STREET, TURN LEFT INTO HENDRIEK VAN ECK STREET, TURN EFT INTO HEARDE STREET, TURN RIGHT INTO FRED STRAIGHT AND TURN RIGHT INTO ERNEST OPPENHEIMER STREET, TURN RIGHT INTO R566, PROCEED AND TURN LEFT INTO M20, TURN RIGHT INTO FRED OTTO STREET, MAKE A U-TURN AT AKASIA STATION AND REJOIN FRED OTTO STREET, TURN LEFT INTO DEVAAL STREET, PROCEED UNTIL YOU ENTER ROSSLYN TAXI RANK. DROP OFF AND LOAD PICK UP AND DROP OFF ALONG THE ROUTE

7.1.1.9. ERASMUS MAIN TAXI RANK (Origin), ROSSLYN MAIN TAXI RANK (Destination) -

GPTSHEATA1103(10011Q1001Q600052226)FROM ERASMUS TAXÌ RANK, LOAD, TURN RIGHT INTO M20, PROCEED AND CROSS M17, PROCEED AND TURN RIGHT INTO KITSHOF STREET, TURN LEFT INTO PIET RAUTEMBACH STREET, TURN LEFT INTO R566, TURN RIGHT INTO HAARDE MULLER STREET, TURN RIGHT INTO WILLIAM HOY STREET, TURN LEFT INTO HENDRIEK VAN DER BIJL STREET, TURN LEFT INTO HENDRIEK VAN ECK STREET, TURN RIGHT INTO HAARDE MULLER STREET, MAKE A U-TURN AT ROSSLYN STATION, BACK ONTO HAARDE MULLER STREET, TURN LEFT INTO HENDRIEK VAN ECK STREET, PROCEED STRAIGHT AND TURN RIGHT INTO ERNEST OPPENHEIMER STREET, TURN RIGHT INTO R566, PROCEED AND TURN LEFT INTO M20, TURN RIGHT INTO FRED OTTO STREET, MAKE A U-TURN AT AKASIA STATION AND REJOIN FRED OTTO STREET, TURN LEFT INTO DEVAAL STREET, PROCEED UNTIL YOU ENTER ROSSLYN TAXI RANK. DROP OFF AND LOAD

PICK UP AND DROP OFF ALONG THE ROUTE

RETURN ROUTE: FROM ROSSLYN TAXI RANK, LOAD, TURN LEFT INTO PIET PRETORIUS STREET, PROCEED AND TURN LEFT INTO M20, PROCEED AND CROSS M17, PROCEED AND TURN LEFT INTO ERUSMUS MAIN TAXI RANK. PICK UP AND DROP OFF PICK UP AND DROP OFF ALONG THE ROUTE

1) AOGPGP0121262 2) K.P. DITSHEGO 9207285378081 1	 3872 RASEROKA STREET, MAMELODI WEST, TSHWANE, 0122 Mamelodi Local Long Distance Taxi Association
4) LGPGP0196456 Transfer of OL	5) 1 x 15 (Seating)
6)	Gazette Number: GPGTSHW827 (07 Apr 2017)
7.4.) Dropped List of Deutes	

7.1.) Proposed List of Routes

7.1.1.) Minibus taxi-type service

7.1.1.1. DENNEBOOM STATION MAIN TAXI RANK (Origin), BRONKHORSPRUIT MAIN TAXI RANK (Destination) -GPTSH(MALLDTA)2010.INP(1001MY10020800056761)FROM DENNEBOOM STATION MAIN TAXI RANK, LOAD, TURN LEFT INTO MASAKHANE ROAD, PROCEED STRAIGHT INTO WATLOO ROAD, TURN LEFT INTO CHURCH

STREET, PROCEED SILVERTON, PROCEED INTO PRETORIA STREET, LOAD, PROCEED AND TURN LEFT INTO KRUGER STREET, PROCEED AND TURN RIGHT INTO BRONKHOSPRUIT MAIN TAXI RANK, OFFLAOD AND LOAD,

RETURN USING THE SAME ROUTE.

- 7.1.1.2. DENNEBOOM STATION MAIN TAXI RANK (Origin), BELLE OMBRE MAIN TAXI RANK (Destination) -GPTSH(MALLDTA)2001(1001MY1001R900056743)FROM DENNEBOOM STATION MAIN TAXI RANK, LOAD, TURN LEFT INTO TSAMAYA ROAD, PROCEED INTO STORMVOEL ROAD, PROCEED TO WATLOO STATION, OFFLOAD AND LOAD, PROCEED TO EERSTERUS STATION, OFFLOAD AND LOAD, PROCEED TO EASTLY SHOPPING CENTER, OFFLOAD AND LOAD, PROCEED AND TURN LEFT INTO C.R SWART AVENUE, PROCEED TO KILNER PARK SHOPPING CENTER, OFFLOAD AND LOAD, PROCEED AND TURN RIGHT INTO SOUTPANSBERG ROAD, OFFLOAD AND LOAD, PROCEED TO QUEENSWOOD SHOPPING CENTER, OFFLOAD AND LOAD, PROCEED TO RIETEN DALE OLD AGE HOSPITAL, OFFLOAD AND LOAD, PROCEED STRAIGHT INTO DOCTOR SAVAGE ROAD, TURN RIGHT INTO BLOED STREET, PROCEED TO BLOED STREET TAXI RANK, OFFLOAD, PROCEED AND TURN RIGHT INTO JERUSALEM STREET, OFFLOAD, TURN RIGHT INTO BOOM STREET, OFFLOAD, PROCEED TO MARABASTAD/BELLE OMBRE MAIN TAXI RANK, OFFLOAD AND LOAD, RETURN BACK USING THE SAME ROUTE.
- 7.1.1.3. DENNEBOOM STATION MAIN TAXI RANK (Origin), BELLE OMBRE MAIN TAXI RANK (Destination) -GPTSH(MALLDTA)2001.A1(1001MY1001R900056746)FROM DENNEBOOM STATION MAIN TAXI RANK, LOAD, TURN LEFT INTO TSAMAYA ROAD, PROCEED INTO STORMVOEL ROAD, PROCEED TO WATLOO STATION, OFFLOAD AND LOAD, PROCEED TO EERSTERUS STATION, OFFLOAD AND LOAD, PROCEED TO EASTLY SHOPPING CENTER, OFFLOAD AND LOAD, PROCEED AND TURN LEFT INTO C.R SWART AVENUE, PROCEED INTO MICHEAL BRINK STREET, PROCEED TO VILLERIA, DROP OFF AN DLOAD, PROCEED TO GEZINA, DROP OFF AND LOAD, PROCEED AND TURN LEFT INTO HVERWOERD 9TH AVENUE, DROP OFF AND LOAD, TURN RIGHT INTO DOCTOR SAVAGE ROAD, PROCEED TO HF VERWOERD HOSPITAL, DROP OFF AND LOAD, PROCEED AND TURN RIGHT INTO BLOED STREET, PROCEED TO PRINSLOO TAXI RANK, OFFLOA, PROCEED AND TURN RIGHT INTO JERUSALEM STREET, PROCEED AND TURN RIGHT INTO BOOM STREET, OFFLOAD, PROCEED TO MARABASTAD/BELLE OMBRE MAIN TAXI RANK, OFFLOAD AND LOAD,

RETURN ROUTE:

FROM MARABASTAD/BELLE OMBRE MAIN TAXI RANK, LOAD, TURN LEFT INTO BOOM STREET, TURN LEFT INTO VOORTEKKER ROAD, PROCEED AND TURN RIGHT INTO FREDERIKA STREET, OFFLOAD AND LOAD, TURN RIGHT INTO FRATES STRET, PROCEED AND TURN LEFT INTO MICHAEL BRINK STREET, OFFLOAD AND LOAD,...CONTINUE USING SAME ROUTE AS TAKEN WHEN COMING TO BELLE OMBRE, ALL THE WAY BACK TO DENNEBOOM STATIO MAIN TAXI RANK.

7.1.1.4. DENNEBOOM STATION MAIN TAXI RANK (Origin), Pretorius & Van Der Waldt (Pretorius & Van Der Waldt) (Destination) - GPTSH(MALLDTA)2002(1001MY1000L800056748)FROM DENNEBOOM STATION MAIN TAXI RANK, LOAD, TURN LEFT INTO MASAKHANE ROAD, PROCEED STRAIGHT INTO WATLOO ROAD, TURN RIGHT INTO PRETORIA STREET, PROCEED TO SILVERTON, OFFLOAD AND LOAD, PROCEED STRAIGHT INTO CHURCH STREET, OFFLOAD AND LOAD, PROCEED AND TURN RIGHT INTO VAN DER WALT STREET, OFFLOAD AND LOAD.

RETURN ROUTE:

FROM PRETORIA VAN DER WALT STREET INFORMAL TAXI, LOAD, TURN RIGHT INTO BOOM STREET, TURN RIGHT INTO PRINSLOO STREET, PROCEED AND TURN LEFT INTO CHURCH STREET,...PROCEED USING THE SAME ROUTE BACK TO DENNEBOOM STATION MAIN TAXI RANK.

1) AOGPGP0121274 2) AJ SITHOLE 7512125394087 7	 17/18 FLAMINGO BUILDING, MAMELODI EAST, PRETORIA, 0122 Mamelodi Local Long Distance Taxi Association
4) LGPGP0132444 Transfer of OL6)	5) 1 x 14 (Seating) Gazette Number: GPGTSHW827 (07 Apr 2017)

7.1.) Proposed List of Routes

7.1.1.) Minibus taxi-type service

7.1.1.1. DENNEBOOM STATION MAIN TAXI RANK (Origin), Pretorius & Van Der Waldt (Pretorius & Van Der Waldt) (Destination) - GPTSH(MALLDTA)2002(1001MY1000L800056748)FROM DENNEBOOM STATION MAIN TAXI RANK, LOAD, TURN LEFT INTO MASAKHANE ROAD, PROCEED STRAIGHT INTO WATLOO ROAD, TURN RIGHT INTO PRETORIA STREET, PROCEED TO SILVERTON, OFFLOAD AND LOAD, PROCEED STRAIGHT INTO CHURCH STREET, OFFLOAD AND LOAD, PROCEED AND TURN RIGHT INTO VAN DER WALT STREET, OFFLOAD AND LOAD. **RETURN ROUTE:**

FROM PRETORIA VAN DER WALT STREET INFORMAL TAXI, LOAD, TURN RIGHT INTO BOOM STREET, TURN RIGHT INTO PRINSLOO STREET, PROCEED AND TURN LEFT INTO CHURCH STREET,...PROCEED USING THE SAME ROUTE BACK TO DENNEBOOM STATION MAIN TAXI RANK.

7.1.1.2. DENNEBOOM STATION MAIN TAXI RANK (Origin), BELLE OMBRE MAIN TAXI RANK (Destination) -GPTSH(MALLDTA)2001.A1(1001MY1001R900056746)FROM DENNEBOOM STATION MAIN TAXI RANK, LOAD, TURN LEFT INTO TSAMAYA ROAD, PROCEED INTO STORMVOEL ROAD, PROCEED TO WATLOO STATION, OFFLOAD AND LOAD, PROCEED TO EERSTERUS STATION, OFFLOAD AND LOAD, PROCEED TO EASTLY SHOPPING CENTER, OFFLOAD AND LOAD, PROCEED AND TURN LEFT INTO C.R SWART AVENUE, PROCEED INTO MICHEAL BRINK STREET, PROCEED TO VILLERIA, DROP OFF AN DLOAD, PROCEED TO GEZINA, DROP OFF AND LOAD, PROCEED AND TURN LEFT INTO HVERWOERD 9TH AVENUE, DROP OFF AND LOAD, TURN RIGHT INTO DOCTOR SAVAGE ROAD, PROCEED TO HF VERWOERD HOSPITAL, DROP OFF AND LOAD, PROCEED AND TURN RIGHT INTO BLOED STREET, PROCEED TO PRINSLOO TAXI RANK, OFFLOA, PROCEED AND TURN RIGHT INTO JERUSALEM STREET, PROCEED AND TURN RIGHT INTO BOOM STREET, OFFLOAD, PROCEED TO MARABASTAD/BELLE OMBRE MAIN TAXI RANK, OFFLOAD AND LOAD,

RETURN ROUTE:

FROM MARABASTAD/BELLE OMBRE MAIN TAXI RANK, LOAD, TURN LEFT INTO BOOM STREET, TURN LEFT INTO VOORTEKKER ROAD, PROCEED AND TURN RIGHT INTO FREDERIKA STREET, OFFLOAD AND LOAD, TURN RIGHT INTO FRATES STRET, PROCEED AND TURN LEFT INTO MICHAEL BRINK STREET, OFFLOAD AND LOAD,...CONTINUE USING SAME ROUTE AS TAKEN WHEN COMING TO BELLE OMBRE, ALL THE WAY BACK TO DENNEBOOM STATIO MAIN TAXI RANK.

- 7.1.1.3. DENNEBOOM STATION MAIN TAXI RANK (Origin), BELLE OMBRE MAIN TAXI RANK (Destination) -GPTSH(MALLDTA)2001(1001MY1001R900056743)FROM DENNEBOOM STATION MAIN TAXI RANK, LOAD, TURN LEFT INTO TSAMAYA ROAD, PROCEED INTO STORMVOEL ROAD, PROCEED TO WATLOO STATION, OFFLOAD AND LOAD, PROCEED TO EERSTERUS STATION, OFFLOAD AND LOAD, PROCEED TO EASTLY SHOPPING CENTER, OFFLOAD AND LOAD, PROCEED AND TURN LEFT INTO C.R SWART AVENUE, PROCEED TO KILNER PARK SHOPPING CENTER, OFFLOAD AND LOAD, PROCEED AND TURN RIGHT INTO SOUTPANSBERG ROAD, OFFLOAD AND LOAD, PROCEED TO QUEENSWOOD SHOPPING CENTER, OFFLOAD AND LOAD, PROCEED TO RIETEN DALE OLD AGE HOSPITAL, OFFLOAD AND LOAD, PROCEED STRAIGHT INTO DOCTOR SAVAGE ROAD, TURN RIGHT INTO BLOED STREET, PROCEED TO BLOED STREET TAXI RANK, OFFLOAD, PROCEED AND TURN RIGHT INTO JERUSALEM STREET, OFFLOAD, TURN RIGHT INTO BOOM STREET, OFFLOAD, PROCEED TO MARABASTAD/BELLE OMBRE MAIN TAXI RANK, OFFLOAD AND LOAD, RETURN BACK USING THE SAME ROUTE.
- 7.1.1.4. DENNEBOOM STATION MAIN TAXI RANK (Origin), MAMELODI DENNEBOOM TAXI RANK (Destination) -GPTSH(MALLDTA)2003(1001MY1001KB00056749)FROM DENNEBOOM TAXI RANK LOAD AND PROCEED AND TURN RIGHT INTO TSAMAYA, PROCEED AND TURN RIGHT INTO BUFFERZONE SECTION, OFFLOAD AND LOAD, PROCEED TO IKAGENG SECTION, OFFLOAD AND LOAD, PROCEED TO EXTENTION 6, OFFLOAD AND LOAD ALL THE WAY, PROCEED TO EXTENTION 5, OFFLOAD AND LOAD.

RETURN ROUTE, FROM EXTENTION 5 TO DENNEBOOOM, FROM EXTENTION FIVE LOAD, RETURN USING THE SAME ROUTE, LOADING AND OFFLOADNG ALL THE WAY.

7.1.1.5. DENNEBOOM STATION MAIN TAXI RANK (Origin), MAMELODI DENNEBOOM TAXI RANK (Destination) -GPTSH(MALLDTA)2004(1001MY1001KB00056750)FROM DENNEBOOM TAXI RANK , LOAD AND TURN RIGHT INTO TSAMAYA ROAD , OFFLOAD AND LOAD , PROCEED TO MAHUBE VALLEY , TURN RIGHT INTO BOKAMOSO ROAD , OFFLOAD AND LOAD , PROCEED AND TURN RIGHT INTO HECTOR PETERSON STREET , OFFLOAD AND LOAD , PROCEED AND TURN LEFT INTO TSAMAYA ROAD , OFFLOADN AND LOAD ALONG THE WAY ,AND TURN LEFT INTO DENNEBOOM TAXI RANK , OFFLOAD AND LOAD.

RETURN USING SAME ROUTE

7.1.1.6. DENNEBOOM STATION MAIN TAXI RANK (Origin), MAMELODI DENNEBOOM TAXI RANK (Destination) -GPTSH(MALLDTA)2005(1001MY1001KB00056751)FROM DENNEBOOM TAXI RANK TURN RIGHT INTO TSAMAYA ROAD, PROCEED AND TURN RIGHT INTO SHILOVANE STREET, PROCEED AND TURN LEFT INTO HANS STRYDOM STREET, PROCEED AND TURN RIGHT INTO HECTOR PETERSON, PROCEED AND PASS PHASE 5 SECTION, PROCEED TO SECTION 11, OFFLOAD AND LOAD, PROCEED TO SECTION EXTENTION 22, OFFLOAD AND LOAD AFTER TRAFFIC CIRCLE MAKE A U-TURN INTO HECTOR PETERSON AND RETURN USING THE SAME ROUTE. 5) 1 x 15 (Seating)

3) STAND 1715, MABOPANE - U, TSHWANE, 0190

Gazette Number: GPGTSHW827 (07 Apr 2017)

Soshanguve Taxi Owners Association

- 1) AOGPGP0121280 2) BENNET BOITUMELO LUTHULI 0 8009065494083
- 4) LGPGP0154106 Transfer of OL
- 6)
- 7.1.) Proposed List of Routes
- 7.1.1.) Minibus taxi-type service
- 7.1.1.1. SOSHANGUVE RIETGAT MAIN TAXI RANK (Origin), WONDERPARK SHOPPING COMPLEX TAXI RANK (Destination) - GPTSH(SOTOA)3607(10010K1001UM00055569)FROM SOSHANGUVE RIETGAT MAIN TAXI RANK, LOAD, TURN RIGHT INTO BUITEKANT STREET, PROCEED AND PASS COMMISSIONER STREET, PROCEED ALONG SIDE BLOCK M, OFFLOAD AND LOAD, TURN RIGHT INTO RUTH FIRST, OFFLOAD AND LOAD, TURN LEFT INTO M17 CENTRAL HOUSE ROAD, OFF LOAD AND LOAD, PROCEED AND TURN LEFT INTO M20 BETWEEN EXT.8 AND 3, PROCEED AND TURN RIGHT INTO M20, BETWEEN EXT.4,5, AND 9, PROCEED STRAIGHT INTO TURN RIGHT INTO PIET PRETORIUS STREET, TURN RIGHT INTO ROSSLYN TAXI RANK, LOAD AND OFFLOAD, PROCEED AND TURN RIGHT INTO PIET PRETORIUS STREET, TURN LEFT INTO R566, TURN RIGHT INTO DOREEN STREET, OFFLOAD AND LOAD, TURN LEFT INTO FIRST ROAD, TURN RIGHT INTO DOREEN STREET, PROCEED AND ENTER WONERPARK SHOPPING COMPLEX INFORMAL TAXI RANK. OFFLOAD AND LOAD.
- 7.1.1.2. SOSHANGUVE RIETGAT MAIN TAXI RANK (Origin), WONDERPARK SHOPPING COMPLEX TAXI RANK (Destination) - GPTSH(SOTOA)3607.A1(10010K1001UM00055570)FROM SOSHANGUVE RIETGAT MAIN TAXI RANK, LOAD, TURN RIGHT INTO BUITEKANT STREET, PROCEED AND PASS COMMISSIONER STREET, PROCEED ALONG SIDE BLOCK M, OFFLOAD AND LOAD, PROCEED STAIGHT BETWENN BLOCK UU AND WW, OFFLOAD AND LOAD. TURN LEFT INTO M20, TURN RIGHT INTO BLOCK XX, PROCEED INTO BLOCK XX INFORMAL TAXI RANK, LOAD AND OFFLOAD, PROCEED AND TURN LEFT INTO M20, TURN LEFT INTO M20 BETWEEN EXT.4,5, AND 9, PROCEED STRAIGHT INTO TURN RIGHT INTO PIET PRETORIUS STREET, TURN RIGHT INTO ROSSLYN TAXI RANK, LOAD AND OFFLOAD, PROCEED AND TURN RIGHT INTO PIET PRETORIUS STREET, TURN LEFT INTO R566, TURN RIGHT INTO DOREEN STREET, OFFLOAD AND LOAD, TURN LEFT INTO FIRST ROAD, TURN RIGHT INTO HENDRICH STREET, PROCEED AND ENTER WONERPARK SHOPPING COMPLEX INFORMAL TAXI RANK. OFFLOAD AND LOAD.

RETURN USING SAME ROUTE

7.1.1.3. SOSHANGUVE RIETGAT MAIN TAXI RANK (Origin), ALL LOCAL OPERATIONS (Destination) -GPTSH(SOTOA)3608(1001OK1001UN00055571)FROM ALL SECTIONS OF SOSHNGUVE i.e. BLOCKS AA, BB, CC, DD, FF, GG, HH, JJ, KK, MM, NN, SS, TT, XX, UU, YY, WW, F, G, L, M, N, P, R, S, T, U, V, W, X, Y AND EXTENSIONS 1 – 13 AND ALL FUTURE EXTENSIONS AND RETURN.

7.1.1.4. SOSHANGUVE RIETGAT MAIN TAXI RANK (Origin), GA-RANKUWA GEORGE MUKHARI HOSPITAL TAXI RANK (Destination) - GPTSHSOTOA3603(1000MW1000MP00051941)FROM SOSHANGUVE TRANSFER TAXI RANK, LOAD, PROCEED INTO COMMISSIONER STREET, PASS BUITEKANT STREET, PROCEED AND TURN LEFT AT WALTER'S GARAGE, LOAD AND OFFLOAD ALL THE WAY, TURN LEFT INTO LOVEDAY STREET, TURN RIGHT IN BETWEEN BLOCK C AND UX, PROCEED AND TURN LEFT INTO LUCAS MANGOPE HIGHWAY, PROCEED STRAIGHT INTO ZONE 16, PROCEED AND TURN LEFT INTO ZONE 1, TURN LEFT INTO GA-RANKUWA GEORGE MUKHARI HOSPITAL TAXI RANK, OFFLOAD AND LOAD.

RETURN BACK USING THE SAME ROUTE......UP UNTIL SOSHANGUVE TRANSFER TEMPORARY TAXI RANK.

7.1.1.5. SOSHANGUVE RIETGAT MAIN TAXI RANK (Origin), GA-RANKUWA GEORGE MUKHARI HOSPITAL TAXI RANK (Destination) - GPTSHSOTOA3604(1000MW1000MP00051942)FROM SOSHANGUVE TRANSFER TAXI RANK, LOAD, TURN RIGHT INTO BUITEKANT STREET,TURN RIGHT INTO RUTH FIRST STREET, LEFT INTO M17, PROCEED STRAIGHT BETWEEN BLOCK TT AND EXT 1, PASS M20, PROCEED STRAIGHT BETWEEN EXT 8 AND 11, AND FUTURE EXT 15, OFFLOAD AND LOAD ALL THE WAY, TURN RIGHT INTO GA-RANKUWA/ GEORGE MUKHARI HOSPITAL TAXI RANK, OFFLOAD AND LOAD.

RETURN BACK THE SAME ROUTE ... UP UNTIL SOSHANGUVE RIETGAT MAIN TAXI RANK.

7.1.1.6. SOSHANGUVE TRANSFER TEMPORARY TAXI RANK (Origin), WINTERVELD CHECKERS SHOPPING CENTRE (Destination) - GPTSHSOTOA3602(10010M12056F00052053)FROM SOSHANGUVE TRANSFER TEMPORARY TAXI RANK, LOAD, PROCEED STRAIGHT INTO COMMISSIONER STREET, OFFLOAD AND LOAD, PROCEED TO WALTER, OFFLOAD AND LOAD,PROCEED ALONG BLOCK E AND LEWATE POLICE STATION, OFFLOAD AND LOAD, PROCEED TO MAGATOE, OFFLOAD AND LOAD, PROCEED INTO CHECKERS SHOPPING CENTRE, OFFLOAD AND LOAD. RETURN BACK USING THE SAME ROUTE.

1) AOG 2	PGP0121280 2) VIRGINIA SIBONGILE MITHI 8603290765083	 50 GALANGAL STREET, LOTUS GARDENS, TSHWANE, 0008 Atteridgeville Saulsville Taxi Owners Association
4) LGP 6)	GP0110172 Transfer of OL	5) 1 x 15 (Seating) Gazette Number: GPGTSHW827 (07 Apr 2017)
7.1.) Pr	oposed List of Routes	
7.1.1.)	Minibus taxi-type service	
7.1.1.1.	MAUNDE STREET, TURN LEFT INTO KWAGO LOAD, JOIN SCHUMAN STREET, DROP OFF	ERWALT STREET TAXI RANK (Destination) -)FROM MPHALANE MAIN TAXI RANK,LOAD,TURN RIGHT INTO GA ROAD,TURN RIGHT INTO SOUTER STREET,DROP OFF AND DNLY,PROCEED ,TURN LEFT INTO DU-TOIT STREET,DROP ,TURN RIGHT INTO WANDER-WALT STREET, WANDER WALT TAXI
	STREET, TURN RIGHT INTO SKINNNER STR	DAD,TURN LEFT INTO PROES STREET,TURN LEFT INTO SCHURBAT EET, JOIN MICHEL STREET,DROP OFF AND LOAD,TURN LEFT INTO N RIHGT INTO MAUNDE STREET,ENTER MPHALANE MAIN TAXI
	TURN LEFT INTO VOM-HAGEN STREET, JOH ACADIAN STREET, PROCEED INTO KALAFO STREET, TURN LEFT INTO KOMANE STREET	DAD,TURN LEFT INTO PROES STREET,RIGHT INTO DF MALAN ROAD N N4 PROCEED INTO KWAGGA PLAZAAR,OFF-RAMP AND JOIN NG HOSPITAL ,DROP OFF ONLY,TURN RIGHT INTO MORWE T,TURN RIGHT INTO RAMUSHU STREET,DROP OFF ONLY,TURN TO RAMOKGOPA STREET,ENTER MPHALANE MAIN
7.1.1.2.	GPTSHASTOA0201(1000K01001Q500052573 MAUNDE STREET,TURN LEFT INTO HLAHLA STREET,TURN RIGHT INTO R104, PROCEEL	D STREET RETAIL PARK MAIN TAXI RANK (Destination) -)FROM MPHALANE MAIN TAXI RANK,LOAD,TURN INTO RIGHT INTO A STREET,TURN RIGHT INTO MAREKA STREET,JOIN SEISO D, DROP OFF AND LOAD,TURN LEFT INTO BOOM STREET,TURN INTO VERMEULIN STREET,TURN LEFT INTO DU-TOIT STREET, TAXI RANK.
	MALAN ROAD, TURN RIGHT INTO R104, DR STREET, JOIN MAREKA STREET, TURN LEFT	RANK,LOAD,TURN LEFT INTO BLOED STREET,TURN LEFT INTO DF OP OFF AND LOAD,PROCEED STRAIGHT ,TURN LEFT INTO SEISO INTO HLAHLA STREET, TURN RIGHT MAUNDE STREET,DROP OFF ,17 DROP OFF ONLY,RETURN BACK TO MPHALANE MAIN TAXI
7.1.1.3.	GPTSHASTOA0201A1(1000K01001Q5000525 FROM MPHALANE MAIN TAXI RANK,LOAD,T AND LOAD,PROCEED TO LUITUS TURN RIG VOM HAGEN STREET,TURN RIGHT DF MAL	D STREET RETAIL PARK MAIN TAXI RANK (Destination) - 574)ALTERNATIVE:A1 "URN RIGHT INTO R104,TURN LEFT INTO PAND ROAD,DROP OFF 5HT INTO ARCADIAN,OFFRAMP INTO N4 TO KWAGAA PLAZA,JOIN N ,TURN LEFT INTO STRUBEN STREET,TURN RIGHT INTO SHURBAT EET,TURN LEFT INTO DU-TOIT STREET,ENTER BLOED STREET
	MALAN ROAD, TURN LEFT INTO VOM-HAGE	RANK,LOAD,TURN LEFT INTO BLOED STREET,TURN LEFT INTO DF EN STREET,JOIN N4,OFF-RAMP JOIN ARCADIAN STREET,PROCEED JITUS SECTION JOIN R104,DROP OFF,TURN LEFT INTO MASUPA IK.
7.1.1.4.	GPSHASTOA0205A1(1000JS1000K10005258 FROM MPHALANE MAIN TAXI RANK ,LOAD, PHOMOLONG SECTION,DROP OFF AND LO OFF AND LOAD,EXTENTION 17,DROP OFF A MOJAJI STREET,TURN LEFT INTO TLHAKOL	ANK (Origin), SAUSVILLE STATION MAIN TAXI RANK (Destination) - 6)ALTERNATIVE:A1 TURN LEFT INTO MAUNDE STREET,PROCEED STRAIGHT INTO AD ,BRAZAVILLE, DROP OFF AND LOAD MABUNDA SECTION,DROP AND LOAD,SUPERMAKET DROP OFF AND LOAD,TURN LEFT INTO LE STREET,TURN RIGHT INTO CHAUKE STREET, PROCEED TURN RAIGHT INTO SAUSVILLE STATION.RETUN BACK SAME ROUTE.

7.1.1.5. ATTERIDGEVILLE MPHALANE MAIN TAXI RANK (Origin), LAUDIUM MAIN TAXI RANK (Destination) -GPTSHASTOA0203(1000JT1001QF00052576)FROM MPHALANE MAIN TAXI RANK,LOAD,TURN RIGHT INTO MAUNDE STREET,PROCEED STRAIGHT INTO ISCOR TAXI RANK DROP ONLY,ALONG THE ROUTE OF DROP OFF AND LOAD,TURN LEFT INTO KWAGA ROAD,TURN RIGHT INTO TRANSORANGE STREET,DROP OFF AND LOAD,TURN LEFT INTO KWAGA ROAD,TURN RIGHT INTO JEWEL STREET,TURN RIGHT INTO TANGERINE STREET,PROCEED STRAIGHT TO 9TH STREET,ENTER LAUDIUM MAIN TAXI RANK.

RETURN:

FROM LAUDIUM MAIN TAXI RANK,LOAD,TURN LEFT INTO JEWEL STREET,PROCEED AND TURN LEFT INTO KWAGA ROAD,TURN LEFT INTO ISCOR TAXI RANK DROP OFF AND LOAD,TURN RIGHT INTO MAUNDE STREET,DROP OFF ONLY,PROCEED AND DROP OFF INTO BRAZAVILLE,EXTENTION 6,DROP OFF ONLY,EXTERNTION 17, PHOMOLONG DROP OFF ONLY,JOIN MAUNDE STREET, ENTER MPHALANE MAIN TAXI RANK.

- 7.1.1.6. MPHALANE MAIN TAXI RANK (Origin), ISCOR MAIN TAXI RANK (Destination) -GPTSHASTOA0204(1000K01000K900052581)FROM MPHALANE MAIN TAXI RANK,TURN RIGHT INTO MAUNDE STREET,PROCEED STRAIGHT TURN LEFT INTO SEKHU STREET,TURN RIGHT INTO MORWE STREET,TURN LEFT INTO TLOU STREET,TURN RIGHT INTO R104,TURN LEFT INTO CITRON STREET,TURN LEFT INTO MAKHOSONKE STREET,TURN LEFT INTO RUTH FIRST,JOIN CITRON STREET,TURN LEFT INTO TLOU STREET,TURN RIGHT INTO MORWE STREET,TURN LEFT INTO SEKHU STREET,TURN LEFT INTO MAUNDE STREET,PROCEED STRAIGHT INTO ISCOR MAIN TAXI RANK, RETURN SAME ROUTE
- 7.1.1.7. MPHALANE MAIN TAXI RANK (Origin), EXTENSION 6,7&17;RAZAVILLE;PHOMOLONG (Destination) -GPTSHASTOA0209(1000K01000GX00052593)FROM MPHALANE MAIN TAXI RANK,TURN LEFT INTO MAUNDE STREET,PROCEED,PASS PHOMOLONG SECTION,DROP OFF AND LOAD,BRAZAVILLE,SUPERMARKET DROP OFF AND LOAD,TURN LEFT INTO MASUPA STREET,TURN RIGHT INTO RAMOKGOPA STREET DROP OFF AND LOAD,TURN LEFT INTO KOMANE STREET,TURN RIGHT INTO MORWE STREET,RETURN BACK SAME ROUTE TO MPHALANE MAIN TAXI RANK.
- 7.1.1.8. MPHALANE MAIN TAXI RANK (Origin), PRETORIA RETAIL PARK MAIN TAXI RANK (Destination) -GPTSHASTOA0210(1000K01001MX00052594)FROM MPHALANE MAIN TAXI RANK,TURN LEFT INTO MASUPA STREET,TURN RIGHT INTO CHURCH STREET (R104),TURN LEFT INTO DF MALAN ROAD,TURN RIGHT INTO BOOM STREET,TURN LEFT INTO MARABASTARD MAIN TAXI RANK,DROP OFF ONLY,TURN RIGHT INTO ANDRIES STREET,TURN LEFT INTO VERMEULIN STREET,TURN LEFT INTO VANDER-WALT MAIN TAXI RANK.

RETURN:

FROM WANDER- WALT MAIN TAXI RANK,LOAD,TURN LEFT INTO PROED STREET,RIGHT INTO DF MALAN ROAD,OFF-RAMP INTO T.U.T,TURN LEFT INTO VAN-DEMBERG STREET,TURN RIGHT INTO STAATSARTILLERIE STREET,TURN LEFT INTO DUPLESSI STREET,TURN LEFT INTO ALBERTINO STREET,TURN RIGHT INTO MOKEL STREET,TURN LEFT INTO SECHARACHANG STREET,TURN RIGHT INTO N4,OFFRAMP INTO ARCADIAN STREET,TURN LEFT INTO LAUTUS STREET,PROCEED TO LAUTUAS EXTENTION,TURN RIGHT JOIN R104,TURN LEFT INTO MASUPA STREET,TURN RIGHT INTO MAUNDE STREET,JOIN R511,TURN LEFT INTO R512,TURN LEFT INTO R104, PROCEED INTO BROEDERSTROOM TAXI RANK,DROP OFF AND LOAD,PROCEED AND TURN RIGHT INTO MPHALANE MAIN TAXI RANK.

- 7.1.1.9. MPHALANE MAIN TAXI RANK (Origin), ATTERIDGEVILLE STATION TAXI RANK (Destination) -GPTSHASTOA0208(1000K01000JT00052592)FROM MPHALANE MAIN TAXI RANK,TURN RIGHT INTO MAUNDE STREET,TURN RIGHT INTO HLAHLA STREER,PROCEED STRAIGHT TURN LEFT INTO LETSWALO STREET,TURN LEFT INTO MADIBA STREET,DROP OFF AND LOAD,TURN RIGHT INTO MAGOMBANE STREET,TURN LEFT INTO MAUNDE STREET,TURN RIGHT INTO HLAHLA STREET,PROCEED STRIAGHT INTO MORWE STREET,TURN RIGHT ENTER ATTRIDGEVILLE STATION,DROP OFF AND LOAD,RETURN BACK SAME ROUTE BACK TO MPHALANE MAIN TAXI RANK.
- 7.1.1.1 MPHALANE MAIN TAXI RANK (Origin), KALAFONG HOSPITAL TAXI RANK (Destination) -GPTSHASTOA0206A1(1000K01000K300052589)ALTERNATIVE A1: FROM MPHALANE MAIN TAXI RANK,LOAD,TURN RIGHT INTO MAUNDE STREET,DROP OFF AND LOAD,TURN LEFT INTO HLAHLA STREET,TURN RIGHT INTO MAREKA STREET,JOIN SEEISO STREET,DFROP OFF AND LOAD,TURN RIGHT INTO KALAFONG HOSPITAL,DROP OFF AND LOAD,RETURN BACK SAME ROUTE TO MPHALANE MAIN TAXI RANK
- 7.1.1.1 ATTERIDGEVILLE MPHALANE MAIN TAXI RANK (Origin), SAUSVILLE STATION MAIN TAXI RANK (Destination) -GPTSHASTOA0205(1000JT1000K100052583)FROM ATTRIDGEVILLE MAIN TAXI RANK,LOAD,TURN LEFT INTO MAUNDE STREET,TURN RIGHT INTO MASUPA STREET,PROCEED STRAIGHT,PASS SAULSVILLE

STATION, DROP OFF AND LOAD, TURN RIGHT INTO SEKHU STREET, DROP OFF AND LOAD, TURN RIGHT INTO MAUNDE STREET, ENTRE MPHALANE MAIN TAXI RANK.RETURN BACK USING THE SAME ROUTE

7.1.1.1 MPHALANE MAIN TAXI RANK (Origin), KALAFONG HOSPITAL TAXI RANK (Destination) -GPTSHASTOA0206(1000K01000K300052588)FROM MPHALANE MAIN TAXI RANK, ,TURN LEFT INTO MAUNDE STREET,TURN LEFT INTO KHOZA STREET,DROP OFF AND LOAD,PROCEED STRAIGHT TO TECHNICAL,DROP OFF AND LOAD,TURN RIGHT INTO KALAFONG MAIN TAXI RANK,RETURN BACK SAME ROUTE TO MPHALANE MAIN TAXI RANK

7.1.1.1 MPHALANE MAIN TAXI RANK (Origin), LAUDIUM MAIN TAXI RANK (Destination) -GPTSHASTOA0207(1000K01001QF00052590)FROM MPHALANE MAIN TAXI RANK,LOAD,TURN INTO RIGHT INTO MAUNDE STREET,DROP OFF AND LOAD,TURN RIGHT INTO KWAGA ROAD,TURN RIGHT INTO SCHURINEBERG STREET,ENTRE LADIUM MAIN TAXI RANK

RETURN:

FROM LAUDIUM MAIN TAXI RANK,LOAD,TURN RIGHT INTO SCHURINEBERG STREET,TURN LEFT INTO KWAGA ROAD,TURN LEFT INTO MAUNDE STREET,DROP OFF AND LOAD,PROCEED INTO EXTENTION 6,7,17,DROP OFF AND LOAD,RETURN BACK TO MPHALANE MAIN TAXI RANK.

1) AOGPGP0121289 2) SR SELETISHA 6211056040089 8	3) 7622 SUNVALLEY, MABOPANE, TSHWANE, 0190 MABOPANE WINTERVELDT KLIPGAT TAXI ASSOCIATION
4) not available New OL	5) 1 x 15 (Seating)
6)	Gazette Number: GPGTSHW827 (07 Apr 2017)
7.1.) Proposed List of Routes	
7.1.1.) Minibus taxi-type service	
 7.1.1.1. Mabopane railway Station Taxi Rank(Brits) (Origin), KI GPTSH(MAWIKTA)4503(1000ZC12062N00152893)M From Mabopane railway station taxi rank through C ALTERNATIVE From Mabopane railway station taxi rank through Ipele klipgat and back 	abopane railway Station taxi rank(Brits) Klipgat(Brits rural)
Checkers to Makaunyane and back. ALTERNATIVE 1 From Mabopane railway taxi rank through Manamelon ALTERNATIVE 2 From Mabopane railway station taxi rank through Jaka ALTERNATIVE 3	om Mabopane railway taxi rank through Makgatho,Flats,Nkuna, g School,Pinkies,Seloane,Mabitsela,Phalane,Slovo and back Ias,Maloka,Nonyane and back mos,Boekenhout office,turn right at Anglican church straight to
Mabopane Highway joinWellen street,Claremont street street.DU Toit street,Beatrix street,Bloed street to Bloe ALTERNATIVE 1 From Mabopane to Pretoria through Sun valley,M17 in Claremont street to Moot street,DF Malan street into B ALTERNATIVE 2 From mabopane through onderstepoort Pretoria north street to bloed street taxi rank. ALTERNATIVE 3 From Mabopane through onderstepoort into DF Malan bloed street to bloed street taxi rank and back. ALTERNATIVE 4 Mabopane railway station taxi rank through M17,Ruth turn left into Atterbury turn left Menlyn Shopping Centu From Mabopane railway station rank through Sun valle	abopane railway Station Taxi Rank(Brits) Bloed Street Taxi d Mabopane through Sun valley,M17 into Ruth First into R80 et to Moot street, DF Malan street,Schubart street,Vermuelen ed street taxi rank and back. to Ruth First join Bremmer street into Wellen street connecting loed street to Bloed street Taxi Rank and back. into DF Malan,Boom street,andries street,du toit street into bloed ,Boom street, paul kruger street,andries street,du doit street into First turn right into mabopane highway,turn left into N4 through N1
	270

7.1.1.4. MABOPANE STATION MAIN TAXI RANK (Origin), Brits Taxi Rank (Destination) -

GPTSH(PSTA)4502(1001T91000Z810152754)From Mabopane Railway Station taxi rank through M17 Turn left into Rosslyn road turn right into Brits road to Brits taxi rank.

ALTERNATIVE ROUTE

From Mabopane railway station through Morula Sun, Hebron, Garankuwa through zone 16 Ramogodi turn right into Brits road to Brits Taxi rank and back.

7.1.1.5. MABOPANE STATION MAIN TAXI RANK (Origin), Mafikeng Taxi Rank (Destination) -

GPTSH(MAWIKTA)4504(1001T96000YX10152755)From Mabopane railway station through M17 turn left into Rosslyn road at Garankuwa T junction, turn right into brits road, turn left into haartebees road turn right into Bakwena Platinum Mine highway through Rusternburg, Swartruggens, Zeerust to Mafikeng taxi Rank and Back. ALTERNATIVE ROUTE From Mabopane railway station through M17 turn left into rosslyn road at Garankuwa T junction.turn right into Brits

road,hartebeest road,bakwena Platinum highway,turn left into old rusternburg road,rex road,turn left into derby road,right into koster road through lichternburg, rooigrond to Mafikeng taxi rank and back.

1) AOGPGP0121290 2) SR SELETISHA 6211056040089 3) 7622 SUNVALLEY, MABOPANE, TSHWANE, 0190 MABOPANE WINTERVELDT KLIPGAT TAXI ASSOCIATION 4) not available New OL 5) 1 x 15 (Seating) 6) Gazette Number: GPGTSHW827 (07 Apr 2017)

7.1.) Proposed List of Routes

- 7.1.1.) Minibus taxi-type service
- 7.1.1.1. Mabopane railway Station Taxi Rank(Brits) (Origin), Winterveldt Ward11 (Winterveld) (Destination) -GPTSH(MAWIKTA)4505(1000ZC12056F10153016)From Mabopane railway taxi rank through Makgatho, Flats, Nkuna, Checkers to Makaunyane and back.
 - ALTERNATIVE 1

From Mabopane railway taxi rank through Manamelong School, Pinkies, Seloane, Mabitsela, Phalane, Slovo and back **ALTERNATIVE 2**

From Mabopane railway station taxi rank through Jakalas, Maloka, Nonyane and back **ALTERNATIVE 3**

From Mabopane railway station taxi rank through Cosmos, Boekenhout office, turn right at Anglican church straight to winterveldt,Beirut,Slovo,Lebanon,Block U through malathleng to Terminus and back.

7.1.1.2. Mabopane railway Station Taxi Rank(Brits) (Origin), Klipgat (Brits Rural) (Destination) -

GPTSH(MAWIKTA)4503(1000ZC12062N00152893)Mabopane railway Station taxi rank(Brits) Klipgat(Brits rural) From Mabopane railway station taxi rank through Odi prison to klipgat and back.

ALTERNATIVĖ

From Mabopane railway station taxi rank through Ipeleng Multipurpose centre Morula sun turn right into Odi hospital to klipgat and back

7.1.1.3. MABOPANE STATION MAIN TAXI RANK (Origin), Mafikeng Taxi Rank (Destination) -

GPTSH(MAWIKTA)4504(1001T96000YX10152755)From Mabopane railway station through M17 turn left into Rosslyn road at Garankuwa T junction, turn right into brits road, turn left into haartebees road turn right into Bakwena Platinum Mine highway through Rusternburg, Swartruggens, Zeerust to Mafikeng taxi Rank and Back. ALTERNATIVE ROUTE

From Mabopane railway station through M17 turn left into rosslyn road at Garankuwa T junction, turn right into Brits road,hartebeest road,bakwena Platinum highway,turn left into old rusternburg road,rex road,turn left into derby road,right into koster road through lichternburg, rooigrond to Mafikeng taxi rank and back.

7.1.1.4. MABOPANE STATION TAXI RANK (Origin), BLOED STREET TAXI RANK (Destination) -GPTSH(MAWIKTA)4501(1001QI1001O500152753)Mabopane railway Station Taxi Rank(Brits) Bloed Street Taxi Rank(Pretoria) From various parts of Winterveldt and Mabopane through Sun valley,M17 into Ruth First into R80 Mabopane Highway joinWellen street, Claremont street to Moot street, DF Malan street, Schubart street, Vermuelen street.DU Toit street,Beatrix street,Bloed street to Bloed street taxi rank and back.

ALTERNATIVE 1

From Mabopane to Pretoria through Sun valley,M17 into Ruth First join Bremmer street into Wellen street connecting Claremont street to Moot street, DF Malan street into Bloed street to Bloed street Taxi Rank and back. **ALTERNATIVE 2**

From mabopane through onderstepoort Pretoria north into DF Malan, Boom street, and ries street, du toit street into bloed street to bloed street taxi rank.

ALTERNATIVE 3

From Mabopane through onderstepoort into DF Malan, Boom street, paul kruger street, andries street, du doit street into bloed street to bloed street taxi rank and back.

ALTERNATIVE 4

Mabopane railway station taxi rank through M17,Ruth First turn right into mabopane highway,turn left into N4 through N1

turn left into Atterbury turn left Menlyn Shopping Centre. From Mabopane railway station rank through Sun valley,M17 Ruth first turn right to mabopane highway,turn left into Witbank highway N4,N1 turn into lyn east turn off into Stormvoel street, Denneboom railway station to mamelodi and back. 7.1.1.5. MABOPANE STATION MAIN TAXI RANK (Origin), Brits Taxi Rank (Destination) -GPTSH(PSTA)4502(1001T91000Z810152754)From Mabopane Railway Station taxi rank through M17 Turn left into Rosslyn road turn right into Brits road to Brits taxi rank. ALTERNATIVE ROUTE From Mabopane railway station through Morula Sun, Hebron, Garankuwa through zone 16 Ramogodi turn right into Brits road to Brits Taxi rank and back. 1) AOGPGP0121292 2) Bongane Annah Mbowane 3) P.O.BOX 8106, Pretoria, Pretoria, 0001 Mabopane 4708190201081 Winterveldt Klipgat Taxi Association 4) not available New OI 5) 1 x 15 (Seating) Gazette Number: GPGTSHW827 (07 Apr 2017) 6) 7.1.) Proposed List of Routes 7.1.1.) Minibus taxi-type service 7.1.1.1. Mabopane railway Station Taxi Rank(Brits) (Origin), Ga-Rankuwa NU (Brits Rural) (Destination) -BRCNWMAWIKTA01(6000ZC6201FP00047255) From Mabopane railway station taxi rank through Winterveld at Ipeleng,turn left into Mangope highway to Zone Morula Sun, Hebron, Zone 16, Ramogodi, Zone 1 to George Mokhari hospital and back. **ALTERNATIVE 1** From Mabopane railway station taxi rank through Odi prison, Extention U,oDI hospital turn right into Hebron road, Zone 15, Garankuwa shopping complex, Sakkies road, Zone 2 to George Mokhari hospital and back. AI TERNATIVE 2 From Mabopane railway station taxi rank through Soshanguve, M17 at George Mokhari hospital and back. 7.1.1.2. Mabopane railway Station Taxi Rank(Brits) (Origin), Winterveld (Destination) -BRCNEMAWIKTA02(6000ZC1100MW10047258)From Mabopane Railway Station Taxi Rank through Makgatho, Flats, Nkuna, Checkers to Makaunyane and back. **ALTERNATIVE 1** From Mabopane railway taxi rank through Manamelong School, Pinkies, Seloane, Mabitsela, Phalama, slovo and back. **ALTERNATIVE 2** From Mabopane ailway station taxi rank through Jakalas, Maloka, Nonyane and back AI TERNATIVE 3 From Mabopane railway taxi rank through Cosmos, Boekenhout office, turn right at Anglican church straight toWinterveldt,Beirut,Slovo,Lebanon,Block U through Malatlheng to Terminus and back. 7.1.1.3. Mabopane railway Station Taxi Rank(Brits) (Origin), Klipgat (Brits Rural) (Destination) -BRCNWMAWIKTA03(6000ZC62062N00047261)From Mabopane railway station taxi rank through Odi prison to Klipgat and back. **ALTERNATIVE** From Mabopane railway station taxi rank through Ipeleng Multipurpose Centre, Morula Sun turn right to Odi hospital to Klipgat and back. 7.1.1.4. Mabopane railway Station Taxi Rank(Brits) (Origin), Rosslyn(Main Rank) (Piet Pretorius) (Destination) -BRCNWMAWIKTA05(6000ZC1000MV10047306)From Mabopane Railway Station taxi rank through M17, turn left into Rosslyn road, to Rosslyn taxi rank and back. 7.1.1.5. Mabopane railway Station Taxi Rank(Brits) (Origin), Brits Taxi Rank (Destination) -BRCNWMAWIKTA06(6000ZC6000Z800047428)From Mabopane Railway Station taxi rank through M17 Turn left into Rosslyn road turn right into Brits road to Brits taxi Rank. ALTERNATIVE ROUTE From Mabopane Railway station through Morula Sun, Hebron, Ga Rankuwa, through Zone 16, Ramogodi turn right into Brits road to Brits Taxi rank and back. 7.1.1.6. Mabopane railway Station Taxi Rank(Brits) (Origin), Bloed Street Taxi Rank(Pretoria) (Destination) -BRCNWMAWIKTA08(6000ZC10010010047802)From various parts of Winterveldt and Mabopane through Sun Valley,M17 into Ruth First into R80 Mabopane Highway, join Wellem street ,Claremont street to Moot street, DF Malan

street, Schubart street, Vermeulen street, DU Toit street, Beatrix street, Bloed street to Bloed street taxi rank and back. ALTENATIVE 1

From Mabopane to Pretoria through Sun valley,M17 into Ruth First join Bremmer street into Wellem street connecting Claremont street to Moot street,DF Malan street into Bloed street to Bloed street taxi rank and back. ALTERNATIVE 2

From Mabopane through Onderstepoort, Pretoria North into DF Malan, Boom street, Andries street, Du Toit street into Bloed street to Bloed street taxi rank.

ALTERNATIVE 3

From Mabopane through Onderstepoort into DF Malan,Boom street,PAUL kruger street,Andries street,Du Toit street into Bloed street taxi rank and back.

ALTERNATIVE 4

Mabopane railway station taxi rank through M17, Ruth First turn right into Mabopane highway, turn left into N4 through N1 turn left into Atterbury turn left Menlyn Shopping Centre.

From Mabopane railway station rank through Sun Valley,M17,Ruth First turn right to Mabopane Highway, turn left into Witbank highway N4,N1,turn into Lyn East turn off into Stormvoel street,Denneboon railway station to Mamelodi and back.

7.1.1.7. Mabopane railway Station Taxi Rank(Brits) (Origin), Mafikeng (Destination) -

BRCNWMAWIKTA07(6000ZC6100O110054639)FROM MABOPANE RAILWAY STATION THROUGH M17, TURN LEFT INTO ROSSLYN ROAD AT GA RANKUWA T JUNCTION, TURN RIGHT INTO BRITS ROAD, TURN LEFT INTO HAARTEBEES ROAD TURN RIGHT INTO BAKWENA PLATINUM MINE HIGHWAY THROUGH RUSTERNBURG, SWARTRUGGENS, ZEERUST TO MAFIKENG TAXI RANK AND BACK. ALTERNATIVE ROUTE FROM MABOPANE RAILWAY STATION TRHOUGH M17 TURN LEFT INTO ROSSLYN ROAD AT GA-RANKUWA T JUNCTION, TURN RIGHT INTO BRITS ROAD, HARTEBEES ROAD, BAKWENA PLATINUM HIGHWAY, TURN LEFT INTO OLD RUSTERNBURG ROAD, REX ROADD, TURN LEFT INTO DERBY ROAD, RIGHT INTO KOSTER ROAD THROUGH LICHTERNBURG, ROOIGROND TO MAFIKENG TAXI RANK AND BACK.

1) AOGPGP0121293 2) CT MAKWENG 8503026179080	3) 36720 EXT22, MAMELODI EAST, TSHWANE, 0122
8	MAMELODI AMALGAMATED TAXI ASSOCIATION
4) LGPGP0168925 Transfer of OL6)	5) 1 x 15 (Seating) Gazette Number: GPGTSHW827 (07 Apr 2017)

7.1.) Proposed List of Routes

- 7.1.1.) Minibus taxi-type service
- 7.1.1.1. DENNEBOOM/MAMELODI EAST TAXI RANK (Origin), MARABASTAD VIA GEZINA/SOUTPAN/CHAMBELIN (Destination) - GPTSHMATA1903A4(1001MY1001IF00052052)FROM MAMELODI EAST TAXI RANK, LOAD, TURN LEFT INTO TSAMAYA ROAD, TURN RIGHT INTO CROSS ROAD, PROCEED INTO LEDWABA STREET, PROCEED INTO SIBANDA STREET, TURN RIGHT INTO TSAMAYA ROAD, PASS DENNEBOOM TAXI RANK, PROCEED TO STORMVEOL ROAD, TURN LEFT INTO SOUTPAN ROAD, PROCEED TO DR SALVAGE ROAD, PROCEED STRAIGHT INTO BLOED STREET, OFFLOAD AND LOAD, PROCEED AND TURN RIGHT INTO JERUSALEM STREET, PROCEED AND ENTER MARABASTAD MAIN TAXI RANK, OFFLOAD AND LOAD.

RETURN USING SAME ROUTE

7.1.1.2. DENNEBOOM/MAMELODI EAST TAXI RANK (Origin), MARABASTAD VIA GEZINA/SOUTPAN/CHAMBELIN (Destination) - GPTSHMATA1903A3(1001MY1001IF00052051)FROM MAMELODI EAST TAXI RANK, LOAD, TURN LEFT INTO TSAMAYA ROAD, TURN RIGHT INTO CROSS ROAD, PROCEED INTO LEDWABA STREET, PROCEED INTO SIBANDA STREET, TURN RIGHT INTO TSAMAYA ROAD, PASS DENNEBOOM TAXI RANK, PROCEED TO STORMVEOL ROAD, PROCEED TO MICHAEL BRINK STREET, TURN LEFT INTO D.F. MALAN, TURN RIGHT INTO H.F VERWOED DRIVE, PROCEED AND TURN RIGHT INTO DR SALVAGE ROAD, PROCEED TURN LEFT INTO BLOED STREET, PROCEED TURN RIGHT INTO JERUSALEM STREET, PROCEED AND ENTER JERUSALEM TAXI RANK, OFFLOAD AND LOAD ALL THE WAY.

RETURN ROUTE:

FROM JERUSALEM TAXI RANK, LOAD, PROCEED TO BOOM STREET, PROCEED AND TURN LEFT INTO DR SALVAGE STREET, PROCEED AND TURN LEFT INTO VOORTREKKER ROAD, PROCEED TURN RIGHT INTO FREDERIKA STREET, PROCEED AND TURN RIGHT INTO FRATES STREET, PROCEED AND TURN LEFT INTO MICHAEL BRINK, PROCEED TO STORMVOEL ROAD, PROCEED AND TURN RIGHT INTO MASAKHANE ROAD, PROCEED INTO TSAMAYA ROAD, TURN LEFT INTO SIBANDA STREET, TURN RIGHT INTO LEDWABA STREET, PROCEED INTO CROSS ROAD, PROCEED AND TURN LEFT INTO TSAMAYA ROAD, PROCEED AND ENTER MAMELODI EAST TAXI RANK, OFFLOAD AND ALL THE WAY.

7.1.1.3. DENNEBOOM/MAMELODI EAST TAXI RANK (Origin), MARABASTAD VIA GEZINA/SOUTPAN/CHAMBELIN

(Destination) - GPTSHMATA1903A2(1001MY1001IF00052045)FROM DENNEBOOM TAXI RANK, TURN RIGHT INTO TSAMAYA ROAD, PROCEED TO STORMVOEL ROAD,PROCEED TO MICHAEL BRINK, TURN LEFT INTO CHAMBERLIAN ROAD, PROCEED TURN RIGHT INTO SOUTPAN ROAD,PROCEED TO BLOED STREET, OFFLOAD ONLY, TURN RIGHT INTO JERUSALEM STREET, PROCEED AND ENTER JERUSALEM TAXI RANK, OFFLOAD AND LOAD ALL THE WAY.

RETURN ROUTE:

FROM JERUSALEM TAXI RANK, LOAD, TURN RIGHT INTO BOOM STREET, PROCEED TO DR SALVAGE, PROCEED TO SOUTPAN ROAD, PROCEED AND TURN LEFT INTO SOUTPAN, PROCEED TO STORMVOEL, PROCEED TO MASAKHANE ROAD, PROCEED AND TURN RIGHT INTO ZASM STREET, TURN RIGHT INTO MASAKHANE STREET, PROCEED AND ENTER DENNEBOOM TAXI RANK, OFFLOAD AND LOAD ALL THE WAY

7.1.1.4. DENNEBOOM/MAMELODI EAST TAXI RANK (Origin), MARABASTAD VIA GEZINA/SOUTPAN/CHAMBELIN (Destination) - GPTSHMATA1903A1(1001MY1001IF00052044)FROM DENNEBOOM TAXI RANK, LOAD, TURN LEFT INTO TSAMAYA ROAD, PROCEED TO STORMVOEL, PROCEED AND TURN LEFT INTO SOUTPAN ROAD, PROCEED TO BLOED STREET, OFFLOAD ONLY, TURN RIGHT INTO JERUSALEM STREET, PROCEED AND ENTER JERUSALEM TAXI RANK, OFFLOAD AND LOAD ALL THE WAY.

RETURN ROUTE:

FROM JERUSALEM TAXI RANK, LOAD, TURN RIGHT INTO BOOM STREET, PROCEED TO DR SALVAGE, PROCEED TO SOUTPAN ROAD, PROCEED AND TURN LEFT INTO SOUTPAN, PROCEED INTO MICHAEL BRINK, PROCEED TO STORMVOEL, PROCEED TO MASAKHANE ROAD, PROCEED AND TURN RIGHT INTO ZASM STREET, TURN RIGHT INTO MASAKHANE STREET, PROCEED AND ENTER DENNEBOOM TAXI RANK, OFFLOAD AND LOAD ALL THE WAY.

7.1.1.5. DENNEBOOM/MAMELODI EAST TAXI RANK (Origin), MARABASTAD VIA GEZINA/SOUTPAN/CHAMBELIN (Destination) - GPTSHMATA1903(1001MY1001IF00052042)(A) FROM DENNEBOOM TAXI RANK, LOAD, TURN LEFT INTO TSAMAYA ROAD, PROCEED TO STORMVEOL ROAD, PROCEED TO MICHAEL BRINK STREET, TURN LEFT INTO D.F. MALAN, TURN RIGHT INTO H.F VERWOED DRIVE, PROCEED AND TURN RIGHT INTO DR SALVAGE ROAD, PROCEED TURN LEFT INTO BLOED STREET, PROCEED TURN RIGHT INTO JERUSALEM STREET, PROCEED AND ENTER JERUSALEM TAXI RANK, OFFLOAD AND LOAD ALL THE WAY.

RETURN ROUTE:

FROM JERUSALEM TAXI RANK, LOAD, PROCEED TO BOOM STREET, PROCEED AND TURN LEFT INTO DR SALVAGE STREET, PROCEED AND TURN LEFT INTO VOORTREKKER ROAD, PROCEED TURN RIGHT INTO FREDERIKA STREET, PROCEED AND STURN RIGHT INTO FRATES STREET, PROCED AND TURN LEFT INTO MICHAEL BRIK, PROCEED TO STORMVOEL ROAD, PROCEED AND TURN RIGHT INTO MASAKHANE ROAD, PROCEED AND TURN RIGHT INTO ZASM STREET, TURN RIGHT INTO MASAKHANE STREET, PROCEED AND ENTER DENNEBOOM TAXI RANK, OFFLOAD AND LOAD ALL THE WAY.

7.1.1.6. DENNEBOOM/MAMELODI MAIN TAXI RANK (Origin), PRETORIA CBD (Destination) -GPTSHMATA1901A1(1001MY1001OL00052038)ALTERNATIVE 1. FROM DENNEBOOM STATION MAIN TAXI RANK, PROCEED AND JOIN PRETORIUS STREET, COLBAYN, PROCEED AND TURN LEFT INTO HEMILTON ROAD, TURN RIGHT IN EASLYN STREET, PROCEED TO SUNNYSIDE, JOIN SKINNER STREET, TURN RIGHT VAN DER WALT STRET, PROCEED INTO BLOED STREET, PROCEED TO BLOED STREET MAIN TAXI RANK, OFFLOAD ONLY,

RETURN ROUTE:

FROM BLOED STREET MAIN TAXI RANK, TURN RIGHT INTO BOOM STREET, TURN RIGHT INTO PRINSLOO STREET, LOAD, PROCEED AND TURN LEFT INTO SCHOEMAN STREET, PROCEED STRAIGHT INTO N4 EAST, TURN LEFT INTO WATERMEYER STREET, PROCEED STRAIGHT INTO WATLOO ROAD, PROCEED AND TURN LEFT INTO ZASM STREET, PROCEED AND TURN RIGHT INTO MASAKHANE STREET, PROCEED AND ENTER DENNEBOOM STATION MAIN TAXI RANK. OFFLOAD AND LOAD.

7.1.1.7. DENNEBOOM STATION MAIN TAXI RANK (Origin), BOSMAN STATION TAXI RANK (Destination) -GPTSHMATA1902(1001MY1001K100052041)FROM DENNEBOOM STATION MAIN TAXI RANK, LOAD, PROCEED STRAIGHT INTO MASAKHANE ROAD, PROCEED STRAIGHT INTO WATLOO ROAD, PROCEED STRAIGHT INTO WATERMEYER ROAD, PROCEED AND TURN RIGHT INTO N4 WEST, PROCEED STRAIGHT INTO PRETORIUS STREET, PROCEED AND TURN LEFT INTO GORDON ROAD, LOAD AND OFFLOAD, PROCEED AND TURN RIGHT INTO DUNCAN STREET, OFFLOAD ONLY, PROCEED AND TURN RIGHT INTO LYNWOOD ROAD, LOAD AND OFFLOAD, PROCEED AND TURN RIGHT INTO PARK STREET, OFFLOAD, PROCEED AND TURN RIGHT STADIUM, PROCEED AND TURN LEFT INTO ANDRIES STREET OFFLOAD PROCEED AND TURN RIGHT INTO BOSMAN STATION MAIN TAXI RANK, LOAD AND OFFLOAD.

RETURN USING SAME ROUTE:

7.1.1.8. DENNEBOOM STATION MAIN TAXI RANK (Origin), PRETORIA BLOED STREET MAIN TAXI RANK (Destination) -GPTSHMATA1901(1001MY1001OL00052037)FROM DENNEBOOM/MAMELODI EAST TAXI RANK, LOAD, TURN LEFT INTO TSAMAYA ROAD,PROCEED TO WATLOO ROAD, TURN RIGHT INTO OLD PRETORIA ROAD, PROCEED INTO CHURCH STREET, PROCEED AND TURN LEFT INTO PRINSLOO STREET,TURN RIGHT INTO PRETORIUS STREET, TURN RIGHT INTO VANDER WALT STREET, PROCEED AND TURN RIGHT INTO BLOED STREET TAXI RANK, OFFLOAD AND LOAD. OFFLOAD AND LOAD ALL THE WAY.

RETURN ROUTE:

FROM BLOED STREET MAIN TAXI RANK, LOAD, TURN RIGHT INTO PRINSLOO STREET, PROCEED AND TURN LEFT INTO VERMELEUN STREET, PROCEED INTO CHURCH STREET, PROCEED TO OLD PRETORIA ROAD, PROCEED AND TURN LEFT INTO WATLOO ROAD, TURN INTO ZASM STREET, TURN INTO MASAKHANE ROAD, PROCEED AND ENTER DENNEBOOM/ MAMELODI EAST TAXI RANK, OFFLOAD AND LOAD ALL THE WAY.

7.1.1.9. NELLMAPIUS TAXI RANK (Origin), MARABASTAD\JERUSELEM TAXI RANK (Destination) -GPTSHMATA1904(1000PO1001IF00052069)FROM NELLMAPIUS TOWNSHIP MAIN TAXI RANK, LOAD, PROCEED TO ALWYN STREET, TURN RIGHT INTO OLD PRETORIA STREET,TURN RIGHT INTO HANS STRYDOM, TURN RIGHT INTO N4 WEST,PROCEED TO PRETORIUS STREET, PROCEED AND TURN RIGHT INTO BOSMAN STREET,PROCEED TURN LEFT INTO BLOEDSTREET, PROCEED TURN RIGHT INTO JERUSALEM STREET, PROCEED AND ENTER JERUSALEM TAXI RANK, OFFLOAD AND LOAD.

RETURN ROUTE:

FROM JERUSALEM TAXI RANK, LOAD, PROCEED TO BOOM STREET, PROCEED AND TURN RIGHTY INTO ANDRIES STREET, PROCEED AND TUR NLEFT INTO SCHOEMAN STREET, PROCEED TO N2 EAST, PROCEED, TURN HANS STRYDOM STREET, PROCEED AND TURN LEFT INTO OLD PRETORIA ROAD, PROCEED AND TURN ALWYN STREET, PROCEED AND ENTER NELLMAPIUS TOWN, OFFLAOD AND LOAD ALL THE WAY.

7.1.1.1 NELLMAPIUS MAIN TAXI RANK (Origin), PRINSLOO TEMPORARY ALLOCATED TAXI RANK (Destination) -GPTSHMATA1905(1000PN1000LT00052070)FROM NELLMAPIUS MAIN TAXI RANK, LOAD, PROCEED TO ALWYN STREET, TURN RIGHT INTO OLD PRETORIA ROAD, PROCEED TO CHURCH STREET, PROCEED AND TUR NLEFT IJNTO PRINSLOO STREET, TURN RIGHT INTO PRETORIA STREET, PROCEED AND TURN RIGHT INTO VANDERWALT STREET, PROCEED TO BLOED TAXI RANK, OFFLOAD, PROCEED AND TURN RIGHT INTO BOOM STREET, PROCEED INTO PRINSLOO STREET, AND ENTER PRINSLOO STREET TEMPORARY RANK, OFFLOAD AND LOAD ALL THE WAY.

RETURN ROUTE:

FROM PRINSLOO STREET TEMPORARY TAXI RANK, LOAD, PROCEED AND TURN LEFT INTO CHURCH STREET, PROCEED TO OLD PRETORIA ROAD, PROCEED AND TURN LEFT INTO ALWYN STREET, AND ENTER NELLMAPIUS TAXI RANK, OFFLOAD AND LOAD ALL THE WAY.

7.1.1.1 NELLMAPIUS MAIN TAXI RANK (Origin), BOSMAN STATION TAXI RANK (Destination) -GPTSHMATA1906(1000PN10012J00052071)FROM NELLMAPIUS TAXI RANK, LOAD, PROCEED TO ALWYN STREET, TURN LEFT INTO LESEDI STREET, PROCEED TO OLD PRETORIA ROAD, TURN LEFT INTO SIMON VERMOTEN, PROCEED AND TURN RIGHT INTO N4, PROCEED TO PRETORIUS STREET, TURN LEFT INTO PAUL KRUGER STREET,TURN RIGHT INTO SCHIDING STREET,PROCEED TO BOSMAN STATION, OFFLOAD,

RETURN BY TURNING RIGHT INTO JACOB MAREE STREET, TURN RIGHT INTO SCHOEMAN STREET, BACK INTO N4 EAST, PROCEED TURN LEFT INTO SIMON VERMOTEN, PROCEED AND TURN RIGHT INTO OLD PRETORIA ROAD, PROCEED AND ENTER NELLMAPIUS TAXI RANK, OFFLOAD AND LOAD ALL THE WAY.

7.1.1.1 NELLMAPIUS MAIN TAXI RANK (Origin), PRETORIA BLOED STREET MAIN TAXI RANK (Destination) -GPTSHMATA1907(1000PN1001OL00052072)FROM NELLMIPIUS TAXI RANK, LOAD, PROCEED INTO ALWYN STREET, TURN RIGHT INTO OLD PRETORIA ROAD, PROCEED AND TURN LEFT INTO WATERMEYER ROAD, PROCEED AND TURN RIGHT INTO N4 WEST, PROCEED TO PRETORIA STREET, PROCEED AND TURN RIGHT INTO BEATRICE STREET, PROCEEDAND TURN LEFT INTO DR SALVAGE ROAD, PROCEED TO BLOED STREET, OFFLOAD AND LOAD ALL THE WAY.

RETURN ROUTE:

FROM BLOED STREET, LOAD, TURN RIGHT INTO BOOM STREET, PROCEED AND TURN RIGHT INTO PRINSLOO STREET, PROCEED AND TURN RIGHT INOT PRINSLOO STREET, PROCEED AND TURN LEFT INTO WATERMEYER ROAD, PROCEED AND TURN RIGHT INTO PRETORIA ROAD, PROCEED AND TURN LEFT INTO ALWYN STREET, PROCEED AND ENTER NELLMAPIUS TAXI RANK, OFFLOAD AND LOAD ALL THE WAY.

7.1.1.1 DENNEBOOM STATION MAIN TAXI RANK (Origin), SHELL GARAGE\PHOMOLONG\EXT 6 TEMPORARY ALLOCATED TAXI RANK (Destination) - GPTSHMATA1909(1001MY1000GX00052075)FROM DENNEBOOM STATION MAIN TAXI RANK, LOAD, TURN RIGHT INTO TSAMAYA ROAD PROCEED AND TURN RIGHT INTO HINTER LAND

DRIVE PROCEED AND PASS HANS STRYDOM ROAD, DROP OFF AND LOAD, PROCEED AND CHANGE INTO MOHWELERENG STREET PROCEED UP TO HANS STRYDOM ROAD DROP OFF AND LOAD.

RETURN1:

FROM MAHWELERENG TURN LEFT INTO HANS STRYDOM ROAD, PROCEED TURN RIGHT INTO HINTER LAND DRIVE, PROCEED TURN LEFT INTO TSAMAYA ROAD PROCEED TURN LEFT INTO DENNEBOOM MAIN TAXI RANK, DROP OFF AND LOAD.

7.1.1.1 NELLMAPIUS MAIN TAXI RANK (Origin), PRETORIA BLOED STREET MAIN TAXI RANK (Destination) -GPTSHMATA1907A1(1000PN10010L00052073)FROM NELLMIPIUS TAXI RANK, LOAD, PROCEED ALWYN STREET, TURN RIGHT INTO OLD PRETORIA ROAD, PROCEED TRURN RIGHT INTO SILVERTON OAKLAND ROAD, PROCEED TO STORMVOEL ROAD, PROCEED TO MICHAEL BRINK ROAD, PROCEED AND TURN LEFT INTO H.F. VERWOED DRIVE, PROCEED AND TURN RIGHT INTO DOCTOR SAVAGE ROAD, PROCEDD TO BLOED STREET RANK OFFLOAD AND LOAD ALL THE WAY.

RETURN ROUTE:

FROM BLOED STREET TAXI RANK, TURN RIGHT INTO BOOM STREET, PROCEED TO DR SALVAGE ROAD, TURN LEFT INOT VOORTREKKER ROAD, PROCEED TURN RIGHT INTO FREDERIKA STREET, PROCEED AND TURN RIGHT INTO FRATES DRIVE, TURN LEFT INTO MICHAEL BRINK STREET, PROCEED TO STORMVOEL ROAD, PROCEED AND TURN RIGHT INTO SILVERTON AUCKLAND ROAD, PROCEED AND TURN RIGHT INTO PRETORIA ROAD, PROCEED AND TURN LEFT INTO ALWYN ROAD, PROCEED AND ENTER NELLMAPIUS TAXI RANK, OFFLOAD AND LOAD ALL THE WAY.

7.1.1.1 DENNEBOOM STATION MAIN TAXI RANK (Origin), BUFFERZONE/IKAGENG/PHOMOLONG/MAMELODI EXTENSION 6 TEMPORARY ALLOCATED TAXI RANK (Destination) -GPTSHMATA1908(1001MY1000GX00052074)FROM DENNEBOOM STATION MAIN TAXI RANK, LOAD, TURN RIGHT INTO TSAMAYA ROAD PROCEED INTO SERAPENG STREET, PASS MAMELODI DAY HOSPITAL PROCEED ,TURN LEFT INTO MOTIMALENYORA STREET, DROP OFF AND LOAD,PROCEED AND TURN RIGHT INTO POLOMETSI STREET, DROP OFF AND LOAD,TURN RIGHT INTO MOLOKOLOKO STREET DROP OFF AND LOAD ,PROCEED TURN RIGHT INTO HINTER LAND DRIVE,PROCEED AND PASS HANS STRYDOM ROAD, DROP OFF AND LOAD,PROCEED AND CHANGE INTO MOHWELERENG STREET PROCEED UP TO HANS STRYDOM ROAD DROP OFF AND LOAD.

RETURN BACK USING THE SAME ROUTES LOAD.

7.1.1.1 DENNEBOOM STATION MAIN TAXI RANK (Origin), NEW ROAD\B3 TEMPORARY ALLOCATED TAXI RANK (Destination) - GPTSHMATA1915(1001MY13743Y00052095)FROM DENNEBOOM STATION MAIN TAXI RANK LOAD, TURN LEFT INTO TSAMAYA ROAD ,TURN RIGHT INTO MAKHUBELA STREET, DROP OFF AND LOAD,TURN LEFT INTO SHABANGU STREET, DROP OFF AND LOAD, TURN RIGHT INTO SIBANDA STREET, DROP OFF AND LOAD, PROCEED AND TURN RIGHT INTO MASEHLE STREET, DROP OFF AND LOAD, TURN RIGHT INTO KUBONE STREET, DROP OFF AND LOAD,

RETURN

FROM KUBONE STREET, PROCEED INTO MAKHUBELA STREET, DROP OFF AND LOAD, PROCEED AND TURN LEFT INTO TSAMAYA ROAD, DROP OFF AND LOAD, TURN RIGHT INTO DENNEBOOM STATION MAIN TAXI RANK.DROP OFF AND LOAD.

7.1.1.1 DENNEBOOM/MAMELODI EAST TAXI RANK (Origin), WATERKLOOF VIA HYPERAMA (INFORMALTAXI RANK) (Destination) - GPTSHMATA1917(1001MY1205O400052097)FROM DENNEBOOM/MAMELODI EAST TAXI RANK LOAD, PROCEED INTO MASAKHANE ROAD, DROP OFF AND LOAD PROCEED AND JOIN WATLOO ROAD, DROP OFF AND LOAD, PROCEED AND JOIN WATER MEYER STREET, DROP OFF AND LOAD, TURN LEFT INTO GLENWOOD ROAD, DROP OFF AND LOAD PROCEED AND TURN RIGHT INTO INGERSOL ROAD DROP OFF AND LOAD, PROCEED AND JOIN LOIS AVENUE DROP OFF AND LOAD, PROCEED STRAIGHT AND TURN RIGHT INTO HYPERAMA SHOPPING CENTRE DROP OFF AND LOAD.

RETURN BACK THE SAME ROUTE TO DENNEBOOM/ MAMELODI EAST TAXI RANK DROP OFF AND LOAD.

7.1.1.1 DENNEBOOM STATION MAIN TAXI RANK (Origin), SANDS\MASEKO TEMPORARY ALLOCATED TAXI RANK (Destination) - GPTSHMATA1913(1001MY138EEQ00052086)FROM DENNEBOOM STATION MAIN TAXI RANK .TURN RIGHT INTO TSAMAYA ROAD PROCEED AND TURN LEFT INTO DR REBEIRO DRIVE, TURN RIGHT INTO SHABANGU STREET, AND PROCEED PASS MASEKO SHOPPING CENTRE, PROCEED AND JOIN TSOMO STREET, TURN LEFT INTO SIBANDA STREET, DROP OFF AND LOAD PROCEED TO WATERKLOOF STREET.THEN JOIN TSAMAYA ROAD, DROP OFF AND LOAD, THE PROCEED TO DENNEBOOM STATION MAIN TAXI RANK,

RETURN BACK USING THE SAME ROUTES.

7.1.1.1 DENNEBOOM STATION MAIN TAXI RANK (Origin), SANDS\KUBONE TEMPORARY ALLOCATED TAXI RANK (Destination) - GPTSHMATA1914(1001MY138AP600052094)FROM DENNEBOOM STATION MAIN TAXI RANK .TURN LEFT INTO TSAMAYA ROAD ,TURN RIGHT INTO MAKHUBELA STREET,DROP OFF AND LOAD ,JOIN KUBONE STREET,PROCEED INTO H.M PITJE STREET,TURN LEFT INTO TSOMO STREET DROP OFF AND LOAD,PROCEED TO BALEBOGENG CENTRE,DROP OFF AND LOAD.

RETURN BACK USING THE SAME ROUTES.

7.1.1.2 DENNEBOOM STATION MAIN TAXI RANK (Origin), PHASE 5\RDP\LUSAKA\EXT1\EXT 5 TEMPORARY ALLOACTED TAXI RANK (Destination) - GPTSHMATA1911(1001MY1205RN00052079)FROM DENNEBOOM STATION MAIN TAXI RANK .TURN RIGHT INTO TSAMAYA ROAD PROCEED AND TURN RIGHT INTO SHILOBANE STREET DROP OFF AND LOAD,PROCEED TURN LEFT INTO HANS STRYDOM ROAD,PROCEED AND TURN RIGHT INTO HECTOR PIETERSON DRIVE DROP OFF AND LOAD.

RETURN BACK USING THE SAME ROUTES.

- 7.1.1.2 DENNEBOOM STATION MAIN TAXI RANK (Origin), LION BRIDGE\MOTIMALENYORA\EXT 4 TEMPORARY ALLOCATED TAXI RANK (Destination) - GPTSHMATA1910(1001MY1001MY00052076)FROM DENNEBOOM STATION MAIN TAXI RANK .TURN RIGHT INTO TSAMAYA ROAD PROCEED AND TURN RIGHT INTO PHIRI STREET PROCEED TURN LEFT INTO HINTER LAND DRIVE PROCEED AND TURN LEFT INTO BROADWAY DRIVE ,PROCEED AND JOIN PHATUDI STREET,PROCEED TURN LEFT INTO TSAMAYA ROAD ,PROCEED NAD TURN LEFT INTO THE DENNEBOOM MAIN TAXI RANK.DROP OFF AND LOAD.
- 7.1.1.2 DENNEBOOM STATION MAIN TAXI RANK (Origin), MAHUBE\EXT10\EXT17 TEMPORARY ALLOCATED TAXI RANK (Destination) - GPTSHMATA1912(1001MY1000NP00052081)FROM DENNEBOOM STATION MAIN TAXI RANK .TURN RIGHT INTO TSAMAYA ROAD PROCEED AND TURN RIGHT INTO MALULEKE STREET, JOIN HANS STRYDOM,TURN LEFT IN TSAMAYA ROAD PROCEED AND TURN LEFT INTO DENNEBOOM STATION MAIN TAXI RANK.
- 7.1.1.2 DENNEBOOM/MAMELODI EAST TAXI RANK (Origin), ONBEKEND/WELBEKEND TEMPORARY ALLOCATED TAXI RANK (Destination) - GPTSHMATA1924(1001MY1205UD00052118)FROM DENNEBOOM/MAMELODI EAST TAXI RANK LOAD, PROCEED AND JOIN MASAKHANE ROAD, PROCEED AND JOIN SIMON VER MOOTEN ROAD DROP OFF AND LOAD, PROCEED AND TURN LEFT INTO LYWOOD ROAD DROP OFF AND LOAD, PROCEED AND TURN RIGHT INTO HANS STRYDOM ROAD DROP OFF AND LOAD, PROCEED AND TURN LEFT INTO GARSFONTEIN ROAD DROP OFF AND LOAD, PROCEED AND PASS PRETORIA EAST HOSPITAL DROP OFF AND LOAD, PASS WOODLANDS BOULEVARD, MOOIKLOOF, RIETFONTIEN, GROOTFONTEIN, TIERPOORT, PROCEED AND TURN LEFT INTO R25 TO BRONKHORSPRUIT, PROCEED AND TURN LEFT INTO M6(LYNWOOD ROAD) DROP OFF AND LOAD.

RETURN BACK THE SAME ROUTE, DROP OFF AND LOAD.

7.1.1.2 DENNEBOOM/MAMELODI EAST TAXI RANK (Origin), WOODLOANDS/MORELETA EAST TEMPORARY ALLOCATED TAXI RANK (Destination) - GPTSHMATA1923(1001MY1205MW00052116)FROM DENNEBOOM/MAMELODI EAST TAXI RANK LOAD, PROCEED AND JOIN MASAKHANE ROAD, TURN LEFT INTO SIMON VER MOOTEN ROAD DROP OFF AND LOAD, PROCEED AND TURN LEFT INTO OLD PRETORIA ROAD DROP OFF AND LOAD, PROCEED TURN RIGHT INTO LIBERTAS ROAD DROP OFF AND LOAD, PROCEED TURN LEFT INTO STELLENBERG AVENUE DROP OFF AND LOAD, PROCEED AND TURN RIGHT INTO HANS STRYDOM ROAD DROP OFF AND LOAD, PROCEED AND TURN LEFT INTO OLYMPUS DRIVE DROP OFF AND LOAD, PROCEED AND JOIN DEVILLE BOIS MARVIL DRIVE DROP OFF AND LOAD, PROCEED AND PROCEED AND PROCEED BOULEVARD AND GOLF COURT DROP OFF AND LOAD, PROCEED STRAIGHT UPTO OLIVEWOOD CENTRE DROP OFF AND LOAD, PROCEED STRAIGHT UPTO ELARDUS PARK SHOPPING CENTRE DROP OFF AND LOAD.

RETURN BACK THE SAME ROUTE, DROP OFF AND LOAD.

7.1.1.2 DENNEBOOM/MAMELODI EAST TAXI RANK (Origin), ELARDUSPARK VIA MORELETA PARK TEMPORARY ALLOCATED TAXI RANK (Destination) - GPTSHMATA1922(1001MY1205MT00052115)FROM DENNEBOOM/MAMELODI EAST TAXI RANK LOAD, PROCEED AND JOIN MASAKHANE ROAD, PROCEED AND JOIN WATLOO ROAD, PROCEED AND JOIN WATER MEYER STREET DROP OFF AND LOAD, PROCEED AND TURN RIGHT INTO CUSSONIA STREET DROP OFF AND LOAD, PROCEED AND TURN LEFT INTO MEIRING NAUDE STREET DROP OFF AND LOAD, PROCEED AND CROSS LYNWOOD ROAD, PROCEED STRAIGHT INTO N1 SOUTH, PROCEED STRIAGHT AND TURN LEFT INTO DELMAS OFF RAMP, TURN RIGHT INTO ELARDUS 283 PARK SHOPPING CENTRE DROP OFF AND LOAD.

RETURN BACK THE SAME ROUTE, DROP OFF AND LOAD.

7.1.1.2 DENNEBOOM/MAMELODI EAST TAXI RANK (Origin), CONSTANTIA PARK TEMPORARY ALLOCATED TAXI RANK (Destination) - GPTSHMATA1921(1001MY1205OE00052114)FROM DENNEBOOM/MAMELODI EAST TAXI RANK LOAD, PROCEED AND JOIN MASAKHANE ROAD, PROCEED AND JOIN SIMON VER MOOTEN ROAD DROP OFF AND LOAD, PROCEED AND TURN RIGHT INTO LYNWOOD ROAD DROP OFF AND LOAD, PROCEED AND TURN LEFT INTO GENERAL LOUIS BOTHA AVENUE DROP OFF AND LOAD, PROCEED STRAIGHT AND TURN LEFT INTO ATTER BURY ROAD DROP OFF AND LOAD, PROCEED TURN RIGHT INTO WINDSOR DRIVE DROP OFF AND LOAD, PROCEED AND TURN RIGHT INTO JAQUELINE STREET DROP OFF AND LOAD, PROCEED TURN LEFT INTO SERENE STREET DROP OFF AND LOAD, PROCEED AND TURN LEFT INTO SERENE STREET DROP OFF AND LOAD, PROCEED AND TURN LEFT INTO ISIE SMUTS STREET DROP OFF AND LOAD, PROCEED AND TURN LEFT INTO DUVERNOY STREET DROP OFF AND LOAD, PROCEED STRAIGHT INTO CONSTANTIA PARK TEMPORARY ALLOCATED TAXI RANK DROP OFF AND LOAD.

RETURN BACK THE SAME ROUTE, DROP OFF AND LOAD.

7.1.1.2 DENNEBOOM/MAMELODI EAST TAXI RANK (Origin), SILVERLAKE TEMORARY ALLOCATED TAXI RANK (Destination) - GPTSHMATA1920A1(1001MY1000MM00052113)FROM DENNEBOOM/MAMELODI EAST TAXI RANK LOAD, PROCEED INTO MASAKHANE ROAD, PROCEED AND JOIN SIMON VER MOOTEN ROAD DROP OFF AND LOAD, PROCEED AND TURN LEFT INTO OLD PRETORIA ROAD DROP OFF AND LOAD, PROCEED AND TURN RIGHT INTO LIBERTAS ROAD DROP OFF AND LOAD, PROCEED AND TURN LEFT INTO STELLENBERG ROAD DROP OFF AND LOAD, PROCEED AND PASS HANSDRIJDOM ROAD, PROCEED INTO TRADE CENTRE DROP OFF AND LOAD.

RETURN BACK THE SAME ROUTE, DROP OFF AND LOAD.

7.1.1.2 DENNEBOOM/MAMELODI EAST TAXI RANK (Origin), SILVERLAKE TEMORARY ALLOCATED TAXI RANK (Destination) - GPTSHMATA1920(1001MY1000MM00052112)FROM DENNEBOOM/MAMELODI EAST TAXI RANK LOAD, PROCEED AND JOIN MASAKHANE ROAD, PROCEED AND JOIN SIMON VER MOOTEN ROAD DROP OFF AND LOAD, PROCEED AND TURN LEFT INTO LYNWOOD ROAD DROP OFF AND LOAD, PROCEED AND PASS HANSDRIJDOM ROAD, PROCEED STRAIGHT INTO SILVERLAKE TEMPORARY ALLOCATED TAXI RANK DROP OFF AND LOAD.

RETURN

FROM SILVERLAKE TEMPORARY ALLOCATED TAXI RANK LOAD, PROCEED AND JOIN LYNWOOD ROAD, PROCEED STRAIGHT AND TURN RIGHT INTO SIMON VER MOOTEN ROAD DROP OFF AND LOAD, PROCEED AND JOIN ZASAM STREET DROP OFF AND LOAD, PROCEED AND TURN RIGHT INTO MASAKHANE ROAD, PROCEED INTO DENNEBOOM/MAMELODI EAST TAXI RANK.

7.1.1.2 DENNEBOOM/MAMELODI EAST TAXI RANK (Origin), ERASMUS KLOOF TAXI RANK (Destination) -GPTSHMATA1919(1001MY10011Q00052099)FROM DENNEBOOM/MAMELODI EAST TAXI RANK LOAD, PROCEED INTO MASAKHANE ROAD, TURN LEFT INTO SIMON VER MOOTEN ROAD DROP OFF AND LOAD, PROCEED STRAIGHT AND TURN LEFT INTO LYNWOOD ROAD DROP OFF AND LOAD, TURN RIGHT INTO HANS STRYDOM ROAD DROP OFF AND LOAD, PROCEED AND TURN LEFT INTO DELFY STREET DROP OFF AND LOAD, PROCEED AND TURN RIGHT INTO RUBEN STEIN ROAD DROP OFF AND LOAD, PROCEED STRAIGHT INTO ERASMUS KLOOF TAXI RANK DROP OFF AND LOAD.

RETURN BACK THE SAME ROUTE, AND DROPPING OFF AND LOAD.

7.1.1.3 DENNEBOOM/MAMELODI EAST TAXI RANK (Origin), WATERKLOOF VIA LYNWOOD ROAD (BROOKLYN SHOPPING CENTRE) (Destination) - GPTSHMATA1918(1001MY1205O400052098)FROM DENNEBOOM/MAMELODI EAST TAXI RANK LOAD, PROCEED INTO MASAKHANE ROAD, PROCEED AND JOIN WATLOO ROAD, PROCEED AND JOIN WATER MEYER ROAD DROP OFF AND LOAD, PROCEED AND JOIN LYNBURG STREET DROP OFF AND LOAD, PROCEED AND TURN LEFT INTO GLENWOOD ROAD DROP OFF AND LOAD, TURN RIGHT INTO LYNWOOD ROAD DROP OFF AND LOAD, PROCEED STRAIGHT AND TURN LEFT INTO DUNCAN ROAD DROP OFF AND LOAD, TURN LEFT INTO CROWN STREET DROP OFF AND LOAD, PROCEED AND TURN RIGHT INTO BROOKLYN SHOPPING CENTRE DROP OFF AND LOAD.

RETURN BACK THE SAME ROUTE, DROP OFF AND LOAD.

7.1.1.3 DENNEBOOM STATION MAIN TAXI RANK (Origin), NELLMAPIUS\EXT1,2,3,4 (Destination) -GPTSHMATA1916(1001MY1001PO00052312)FROM DENNEBOOM STATION MAIN TAXI RANK .TURN LEFT INTO MASAKHANE ROAD,JOIN SIMON VERMOOTEN ROAD,DROP OFF AND LOAD,TURN LEFT INTO PRETORIA

ROAD, TURN LEFT INTO LOV DRIVE AVENUE INTO NELLMAPIUS. DROP OFF AND LOAD.

RETURN BACK THE SAME ROUTES.

7.1.1.3 DENNEBOOM/MAMELODI EAST TAXI RANK (Origin), TEMBISA OAKMOOR TAXI RANK (Destination) -GPTSHMATA1932A1(1001MY1001MK10052127)FROM DENNEBOOM/MAMELODI EAST TAXI RANK LOAD, PROCEED AND JOIN MASAKHANE ROAD, PROCEED AND JOIN WATLOO ROAD, PROCEED AND JOIN WATER MEYER ROAD, TURN RIGHT INTO N4 WEST, PROCEED AND TURN LEFT INTO N1 SOUTH, PROCEED TURN LEFT INTO BOTHA AVENUE, DROP OFF AT IRENE STATION, PROCEED AND JOIN IRENE ROAD, PROCEED STRAIGHT UNTIL AT OLIFANTS FONTEIN ROAD DROP OFF, PROCEED AND PASS TEMBISA HOSPITAL DROP OFF, PROCEED AND JOIN BRIAN MAZIBUKO STREET, PROCEED STRAIGHT INTO TEMBISA OAKMOOR TAXI RANK DROP OFF AND LOAD.

RETURN BACK THE SAME ROUTE.

7.1.1.3 DENNEBOOM/MAMELODI EAST TAXI RANK (Origin), TEMBISA OAKMOOR TAXI RANK (Destination) -GPTSHMATA1932(1001MY1001MK10052126)FROM DENNEBOOM/MAMELODI EAST TAXI RANK LOAD, PROCEED AND JOIN MASAKHANE ROAD, PROCEED AND JOIN WATLOO ROAD, PROCEED AND JOIN WATER MEYER ROAD, TURN RIGHT INTO N4 WEST, PROCEED AND TURN LEFT INTO N1 SOUTH, PROCEED TURN LEFT INTO JAN SMUTS OFF RAMP (R21) PROCEED AND TURN LEFT INTO OLIFANTSFONTEIN OFF RAMP, TURN RIGHT OLD KEMPTON PARK ROAD DROP OFF, PROCEED STRAIGHT AND TURN LEFT INTO OLD KEMPTON PARK DROP OFF ROAD, TURN RIGHT INTO TEMBISA SOUTH ROAD DROP OFF, PROCEED AND TURN LEFT INTO BRIAN MAZIBUKO STREET DROP OFF, PROCEED STRAIGHT INTO TEMBISA OAKMOOR TAXI RANK DROP OFF AND LOAD.

RETURN BACK THE SAME ROUTE.

7.1.1.3 DENNEBOOM/MAMELODI EAST TAXI RANK (Origin), BROOKLYN TAXI RANK (Destination) -GPTSHMATA1925(1001MY1000L300052119)FROM DENNEBOOM/MAMELODI EAST TAXI RANK LOAD, PROCEED AND JOIN MASAKHANE ROAD, PROCEED AND JOIN SIMON VER MOOTEN ROAD DROP OFF AND LOAD, PROCEED AND TURN RIGHT INTO N4, TO PRETORIA, PROCEED AND TURN LEFT INTO GORDON ROAD DROP OFF AND LOAD, PROCEED AND JOIN DUNCAN ROAD DROP OFF AND LOAD, PROCEED UPTO BROOKLYN SHOPPING CENTRE TAXI RANK DROP OFF AND LOAD.

RETURN ROUTE:

FROM BROOKLYN SHOPPING CENTRE TAXI RANK LOAD, PROCEED INTO DUNCAN STREET, PROCEED AND TURN RIGHT INTO LYNWOOD ROAD DROP OFF AND LOAD, PROCEED AND TURN LEFT INTO LYNBURN ROAD DROP OFF AND LOAD, PROCEED TURN RIGHT INTO WATER MEYER STREET DROP OFF AND LOAD, PROCEED AND JOIN WATLOO ROAD, TURN LEFT INTO ZASM ROAD, PROCEED STRAIGHT INTO DENNEBOOM/MAMELODI EAST TAXI RANK.

7.1.1.3 DENNEBOOM/MAMELODI EAST TAXI RANK (Origin), CENTURION TAXI RANK (Destination) -GPTSHMATA1926(1001MY1001KT00052120)FROM DENNEBOOM/MAMELODI EAST MAIN TAXI RANK, LOAD, PROCEED INTO MASAKHANE ROAD, PROCEED INTO WATLOO ROAD, PROCEED INTO WATERMEYER ROAD, PROCEED AND TURN RIGHT INTO N4 WEST, PROCEED ANDD TURN LEFT INTO N1 SOUTH, PROCEED AND OFFRAMP LEFT INTO JOHN VOSTER DRIVE, PROCEED AND TURN RIGHT INTO LENCHEN AVENUE, TURN LEFT INTO SOUTH STREET, TURN LEFT INTO CENTURION MAIN TAXI RANK, OFFLOAD AND LOAD.

RETURN TRIP.

FROM CENTURION MAIN TAXI RANK, LOAD, TURN RIGHT INTO SOUTH STREET, PROCEED AND TURN RIGHT INTO HEUEEL STREET, PROCEED AND TURN LEFT INTO JOHN VOSTER DRIVE, PROCEED AND TURN LEFT INTO N1 NORTH, PROCEED AND TURN LEFT INTO N4 EAST, PROCEED AND TURN LEFT INTO WATERMEYER ROAD, PROCEED AINTO WATLOO ROAD, TURN LEFT INTO ZASM STREET, PROCEED AND TURN RIGHT INTO MASAKHANE ROAD, PROCEED AND ENTER DENNEBOOM STATION MAIN TAXI RANK, OFFLOAD AND LOAD,

7.1.1.3 DENNEBOOM/MAMELODI EAST TAXI RANK (Origin), MIDRAND/ALEXANDRA/SANDTON CITY (Destination) -GPTSHMATA1927(1001MY1001KO10052121)FROM DENNEBOOM/MAMELODI EAST MAIN TAXI RANK, LOAD, PROCEED INTO MASAKHANE ROAD, PROCEED INTO WATLOO ROAD, PROCEED STRAIGHT INTO WATERMEYER ROAD, PROCEED AND TURN RIGHT INTO N4 WEST, PROCEED AND TURN LEFT N1 SOUTH, PROCEED AND PASS CENTURION, PROCEED TURN LEFT INTO OLD JOHANNESBURG ROAD, PROCEED AND TURN RIGHT INTO BRAKFONTEIN ROAD, PROCEED AND TURN LEFT INTO OLD JOHANNESBURG ROAD, PROCEED AND TURN RIGHT INTO R562 WEST, TURN LEFT INTO NOORDWYK LEYER ROAD, PLROCEED AND 285 TURN LEFT INTO VODACOM BOULEVARD, OFFLOAD ONLY, TURN BACK INTO BOULEVARD ROAD, PROCEED AND TURN LEFT INTO NOORDWYK LEYER ROAD, PROCEED AND TURN LEFT INTO NEW ROAD AVENUE, PROCEED AND TURN RIGHT INTO OLD PRETORIA MAIN ROAD, PROCEED AND TURN LEFT INTO SUID STREET, PROCEED INTO MIDRAND TAXI RANK, OFFLOAD ONLY, TURN RIGHT INTO SUID STREET, TURN LEFT INTO OLD PRETORIA MAIN ROAD, PROCEED AND TURN RIGHT INTO ALLENDALE ROAD, TURN LEFT MI SOUTH, PROCEED AND OFFRAMP LEFT INTO WOODMEAD ROAD, PROCEED AND TURN LEFT INTO WOODMEAD DRIVE, PROCEED AND TURN RIGHT INTO PRETORIA MAIN ROAD, PROCEED AND TURN LEFT INTO WOODMEAD DRIVE, PROCEED AND TURN RIGHT INTO PRETORIA MAIN ROAD, PROCEED AND TURN LEFT INTO WATT AVENUE, PROCEED AND TURN RIGHT INTO THIRD AVENUE, PROCEED INTO ALEXANDER MAIN TAXI RANK, OFFLOAD ONLY, PROCEED AND TURN RIGHT INTO THIRD AVENUE, PROCEED AND TURN LEFT INTO OLD PRETORIA MAIN ROAD, PROCEED AND TURN RIGHT INTO M85 (ARTRIGHT DRIVE), PROCEED AND TURN LEFT INTO KATHERINE AVENUE, TURN RIGHT SANDTON CITY MAIN TAXI RANK, OFFLOAD AND LOAD.

RETURN BACK USING SAME ROUTE.

7.1.1.3 DENNEBOOM/MAMELODI EAST TAXI RANK (Origin), WONDERBOOM STATION/WONDERPARK/ROSSLYN (Destination) - GPTSHMATA1931A1(1001MY1000N900052125)FROM DENNEBOOM/MAMELODI EAST TAXI RANK LOAD, INTO TSAMAYA ROAD PROCEED AND JOIN STORMVOEL PROCEED TURN RIGHT INTO N1 TO PIETERSBURG PROCEED TURN LEFT INTO ZAMBESI DRIVE PROCEED PASS KOLONADE, SINOVILLE PROCEED AND TURN RIGHT INTO LAVENDER ROAD, TURN LEFT INTO ONDERSTEPOORT, PROCEED AND PASS AKASIA, PROCEED AND JOIN BRITS ROAD PROCEED AND JOIN ROSSELYN ROAD, PROCEED STRAIGHT INTO ROSSLYN TAXI RANK DROP OFF AND LOAD.

RETURN BACK THE SAME ROUTE. DROP OFF AND LOAD.

7.1.1.3 DENNEBOOM/MAMELODI EAST TAXI RANK (Origin), WONDERBOOM STATION/WONDERPARK/ROSSLYN (Destination) - GPTSHMATA1931(1001MY1000N800052124)FROM DENNEBOOM/MAMELODI EAST TAXI RANK LOAD, INTO TSAMAYA ROAD PROCEED AND JOIN STORMVOEL PROCEED TURN RIGHT INTO N1 TO PIETERSBURG PROCEED TURN LEFT INTO ZAMBESI DRIVE PROCEED PASS KOLONADE, SINOVILLE PROCEED AND TURN RIGHT INTO LAVENDER ROAD, TURN LEFT INTO ONDERSTEPOORT ROAD TURN LEFT INTO M1 TO PRETORIA PROCEED UPTO WONDERBOOM STATION DROP OFF AND LOAD, TURN RIGHT INTO RACHEL DE BEER STREET PROCEED PASS THERESA PARK DROP OFF, PROCEED ON RACHEL DE BEER, PROCEED AND JOIN BRITS ROAD, CROSS OVER (R80) MABOPANE HIGHWAY TURN RIGHT INTO HEINRICH AVENUE TURN RIGHT INTO WONDERPARK SHOPPING CENTRE DROP OFF AND LOAD, FROM WONDERPARK SHOPPING CENTRE TURN LEFT INTO HEINRICH AVENUE TURN LEFT INTO BRITS ROAD PROCEED AND TURN LEFT INTO R80 MABOPANE HIGHWAY PROCEED UNTIL AT ROSSLYN OFF RAMP TURN LEFT INTO BRITS ROAD PROCEED AND JOIN ROSSLYN ROAD INTO ROSSLYN SHOPPING CENTRE DROP OFF AND LOAD,

RETURN BACK SAME ROUTE TO WONDERBOOM STATION, TURN RIGHT INTO ONDERSTEPOORT ROAD PROCEED AND TURN RIGHT INTO LAVENDER ROAD PROCEED AND TURN LEFT INTO ZAMBESI ROAD PROCEED, PASS SINOVILLE, PASS KOLONADE PROCEED AND TURN RIGHT INTO N1 SOUTH PROCEED AND TURN LEFT INTO STORNVOEL / MAMELODI OFF RAMP PROCEED AND TURN LEFT STORMVOEL ROAD TURN RIGHT INTO MASAKHANE ROAD TURN RIGHT INTO ZASM STREET, TURN RIGHT INTO DENNEBOOM STATION DROP OFF.

7.1.1.3 DENNEBOOM/MAMELODI EAST TAXI RANK (Origin), HAMMANSKRAAL/KOPANONG MAIN TAXI RANK (Destination) - GPTSHMATA1928(1001MY1001N100052122)FROM DENNEBOOM STATION MAIN TAXI RANK, LOAD, TURN LEFT INTO TSAMAYA ROAD, PROCEED STRAIGHT INTO STORMVOEL STREET, PROCEED AND TURN RIGHT INTO N1 NORTH, PROCEED TURN LEFT AT WALLMANSTHAL OFF RAMP, TURN RIGHT INTO R101 NORTH, PROCEED AND CROSS DOUGLAS ROAD, PROCEED AND TURN LEFT INTO HAMMANSKRAAL/KOPANONG MAIN TAXI RANK.

FROM HAMMANSKRAAL KOPANONG MAIN TAXI RANK, LOAD, TURN RIGHT INTO HERMAN STREET, TURN RIGHT INTO R101, TURN LEFT TOWARDS WALLMANSTHAL ROAD, PROCEED AND TURN RIGHT INTO N1 SOUTH, PROCEED AND TURN LEFT INTO STORMVOEL/MAMELODI OFF RAMP, PROCEED AND TURN LEFT STORMVOEL ROAD, PROCEED AND TURN RIGHT INTO MASAKHANE ROAD, TURN RIGHT INTO ZASM STREET, PROCEE INTO DENNEBOOM MAIN TAXI RANK. OFFLOAD AND LOAD

7.1.1.4 DENNEBOOM STATION MAIN TAXI RANK (Origin), EKANGALA TEMPORARY ALLOCATED TAXI RANK (Destination) - GPTSHMATA1929(1001MY1201D410052123)FROM DENNEBOOM STATION LOAD, TURN RIGHT INTO TSAMAYA ROAD, PROCEED AND TURN LEFT INTO BAVIAAN ROAD,PROCEED AND RIGHT INTO CULLINAN ROAD, PROCEED AND PASS CULLINAN SHOPPING CENTRE, PROCEED AND TURN LEFT INTO BRONKORSPRUIT ROAD, PROCEED AND TURN RIGHT INTO EKANGALA TAXI RANK, OFFLOAD AND LOAD.

RETURN SAME ROUTE

- 7.1.1.4 DENNEBOOM/MAMELODI EAST TAXI RANK (Origin), Cullinan (Oak Ave & R513) (Destination) -GPTSH(MATA)1930(1001QA1000Q210120460)FROM DENNEBOOM/ MAMELODI EAST TAXI RANK LOAD, TURN RIGHT INTO TSAMAYA ROAD, PROCEED AND TURN LEFT INTO BAVIAAN ROAD, PROCEED AND RIGHT INTO CULLINAN ROAD, PROCEED STRAIGHT INTO CULLINAN SHOPPING CENTRE DROP OFF AND LOAD,AND RETURN BACK SAME ROUTE TO DENNEBOOM /MAMELODI EAST TAXI RANK.
- 7.1.1.4 DENNEBOOM/MAMELODI EAST TAXI RANK (Origin), SOSHANGUVE (SOSHANGUVE) (Destination) -GPTSH(MATA)1936A(1001QA1000MW00170899)From Denneboom Taxi Rank in Mamelodi via Stormvoel Road into N1 High way join to Bakwena Platinum Road- join Mabopane High Way (R80) – join Commissioner Street- proceed and turn right into Buitekant Street – proceed and turn left into Rietgat Taxi Rank and back to Mamelodi using the same route off loading only.

From Rietgat Taxi rank in Soshanguve- turn right into Buitekant Street- proceed into Commissioner Street – join Mabopane High Way (R80) join Bakwena Platinum Road join N1 High Way into Stormvoel Road turn right into Denneboom Taxi rank off loading only and return back to Soshanguve using the same route. ALTERNATIVE ROUTE

From Denneboom Taxi Rank in Mamelodi turn left into Stormvoel road, proceed with Stormvoel road, turn right into N1 Pietersburg High Way proceed and turn left into Walmanstal R163 road proceed and turn right into Hammanskraal R101 road, turn right into Rooival R101 road proceed and turn right into Soutpans M35 road, proceed and turn left into Soshanguve road and turn right into Commissioner road proceed and turn right into Buitekant Street proceed and turn left into Rietgat Taxi Rank in Soshanguve and return using the same route(back to denneboom taxi rank) in Mamelodi.

- 7.1.1.4 MAMELODI EAST TEMPORARY ALLOCATED TAXI RANK (Origin), ROSSLYN MAIN TAXI RANK (Destination) -GPTSH(MATA)1931A1(10024D1001Q600170903)From Mamelodi East informal Taxi Rank join Baviaan Road proceed and turn left into Zambezi/ cullinan Road proceed, drop and load at Baviaanspoort, kameeldrift, Zambezi Shopping mall, kolonade, Sinoville proceed and turn right into Lavender road, turn left into Onderstepoort, proceed and pass Akasia proceed and join Brits Road proceed and join Rosslyn road proceed and turn left into Rosslyn Shopping Centre proceed and turn left into Rosslyn Taxi Rank drop and load all the way.
- 7.1.1.4 DENNEBOOM STATION MAIN TAXI RANK (Origin), DENNILTON MAIN TAXI RANK* (Destination) -GPSTH(MATA)1933 (1001MY10020G00170533)FROM DENNEBOOM/ MAMELODI EAST TAXI RANK LOAD, TURN RIGHT INTO TSAMAYA ROAD, PROCEED AND TURN LEFT INTO BAVIAAN ROAD, PROCEED STRAIGHT AND JOIN MOLOTO, PROCEED AND PASS MOLOTO VILLAGE, PROCEED AND TURN LEFT INTO KWAMHLANGA TAXI RANK, OFF LOAD AND RETURN BACK TO MOLOTO ROAD, PROCEED AND TURN RIGHT INTO DENNILTON ROAD, PROCEED AND OFFF LOAD AT MOTHETSI SHOPPING CENTER, PHILADELPHIA HOSPITAL, TURN RIGHT INTO VERINA ROAD, TURN LEFT INTO DENNILTON TAXI RANK, OFFLOAD AND LOAD.

RETURN BACK SAME ROUTE TO DENNEBOOM /MAMELODI EAST TAXI RANK.

- 7.1.1.4 DENNEBOOM STATION MAIN TAXI RANK (Origin), Gapamadi (Greater Groblersdal Rural) (Destination) -GPSTH(MATA)1934 (1001MY52096L10170534)DENNEBOOM /MAMELODI EAST TAXI RANK. GA-GAPANE MAIN TAXI RANK FROM DENNEBOOM/MAMELODI EAST TAXI RANK, LOAD, TURN LEFT INTO TSAMAYA ROAD, PROCEED STRAIGHT AND JOIN STORMVOEL ROAD, TURN RIGHT INTO N1 NORTH, OFFRAMP INTO TZANEEN ROAD, PROCEED AND PASS PIETERSBURG, TURN RIGHT INTO SOLOMON DALE ROAD, PROCEED AND PASS MOEKETSI RAILWAY STATION, JOIN DUIWELKLOOF ROAD, TURN LEFT INTO MODJADJI DRIVE , TURN LEFT INTO GA-KGAPANE MAIN TAXI RANK. OFF-LOAD AND LOAD. RETURN BACK SAME ROUTE TO DENNEBOOM /MAMELODI EAST TAXI RANK.
- 7.1.1.4 Silverton (Old Pretoria Rd) (Origin), Silverton (Old Pretoria Rd) (Destination) -GPTSH(MATA)1937(1000PH1000PH00170570)FROM SILVERTON RAILWAY STATION TO AROUND SILVERTON AREA

From Silverton station on Moreleta street towards west proceed straight turn left into Cresswell street proceed turn right into Pretoria Road proceed straight turn left into Cussonia street proceed straight turn left into Onida street proceed join Fakkel street proceed straight turn left into Moreleta street to Silverton station load and off load. Drop off and load all the way.

B. From Silverton station on Moreleta street toward west into Dykor street proceed straight turn left into Pretoria street proceed and turn right into Fakkel street proceed and turn left into President street proceed straight turn left into Van wyk street proceed straight turn left into Jansmyn street proceed and turn right into Fountain street proceed turn left into Moreleta street. Proceed up to Silverton station informal taxi rank, drop off and load all the way.

7.1.1.4 DENNEBOOM\MAMELODI MAIN TAXI RANK (Origin), DE LA REY (Lyttleton Manor) (Destination) -GPTSH(MATA)1938(1001P91372YD00170574)ALTERNATIVE

From Denneboom – Simon Ver Mooten turn left proceed – drop and load on corner Hans Strydom (M10) and R104 (Bronkhorstpruit) proceed straight drop and load into Mooiplaas A.H. proceed into Pienaarspoort A.H. area drop and load proceed and turn right on R515 (R25) Kempton park.

Proceed into Bapsfontein A.H. Road. Proceed drop & load in Donkerhoek A.H. area proceed drop/load in Boschkop A.H. area proceed drop/load in Kanana informal settlement area.

Proceed and turn left into R25 drop/load on Rietfontein A.H. area proceed drop/load in Dorstfontein A.H. area proceed drop/load in Vaalbank A.H. area. Proceed and turn left into Dela Ray street proceed turn right into Lamhan street informal taxi rank.

Return the same route drop off and load all the way. **RETURN ROUTE**

From Onbekend informal taxi rank proceed straight on R25 Bronkhorstpruit Road proceed and pass corner M6 and R25 informal taxi rank proceed on R25 north and turn left into R515 (R25) proceed and turn left into R104 proceed and turn right into Hans Strydom proceed into Mamelodi East taxi rank drop off and load all the way.

7.1.1.4 DENNEBOOM\MAMELODI MAIN TAXI RANK (Origin), CENTURION TAXI RANK (Destination) -

GPTSH(MATA)1935(1001P91001KT00170561)ALTERNATIVE: From N1 turn left into Rigel Avenue, turn right into Rigel Avenue proceed straight and turn left into Nepture street proceed and turn left into Orion street and turn right into Muskejaad street proceed turn right into Cliff street proceed into Skilpal street proceed and turn left into Elephant street proceed and turn left into Cliff street.

Proceed and off rand into Delmas Road turn right into Hans strydom proceed and join M10 Sunderland Ridge turn left into Kruger Avenue turn right into Hofmeyer turn left into Botha Avenue proceed and turn right into M19 Cantonment Road

Proceed and join Rabie proceed and turn left into Jean Avenue proceed and turn right into Hendrick Verwoed Avenue. Proceed and turn left into Embarkment road proceed and turn right into Gordon Hood and turn left into Heuwel Avenue proceed and turn right into Mike Crawford street proceed into Centurion taxi rank.

RETURN ROUTE FROM CENTURION TO MAMELODI

Nellmapius to John Voster.

From Centurion main taxi rank proceed and turn right into South street proceed and turn right into Heuwel street proceed and turn left into John Voster proceed and turn left into Nellmapius road proceed straight pass R21 proceed and turn left into Delmas Road proceed and turn right into N1 north proceed and join N4 proceed and turn left into Water Meyer proceed and join Watloo Road proceed and turn right into Tsamaya Road, proceed and turn right into Denneboom main taxi rank.

7.1.1.4 Silverton (Old Pretoria Rd) (Origin), EASTLYN PLAZA MAIN TAXI RANK (Destination) -

GPTSH(MATA)1936(1000PH1001TZ00170565)From Silverton station on Moreleta street proceed straight towards west turn right into Dykor street proceed straight, turn left into Stormvoel street proceed straight turn right into Malgas road and turn left into East Lynn taxi rank. Drop off and load all the way.

B. From Silverton station on Moreleta street towards west proceed straight turn right into Cresswell street proceed turn left into koedoespoort street proceed straight into Baviaanspoort road and turn left into Malgas street and turn left into East Lynn taxi tank. Drop off and load all the way.

1) AOGPGP0121316 2) NDAHENI JOYCE MAKHUBELE 3) 3716 PHOMOLONG, ATTERIDGEVILLE WEST, 7112120515081 TSHWANE, 0008 Atteridgeville Saulsville Taxi Owners 6 Association 4) LGPGP0138694 Transfer of OL 5) 1 x 15 (Seating) Gazette Number: GPGTSHW827 (07 Apr 2017)

6)

- 7.1.) Proposed List of Routes
- 7.1.1.) Minibus taxi-type service
- 7.1.1.1. MPHALANE MAIN TAXI RANK (Origin), ISCOR MAIN TAXI RANK (Destination) -GPTSHASTOA0204(1000K01000K900052581)FROM MPHALANE MAIN TAXI RANK, TURN RIGHT INTO MAUNDE STREET, PROCEED STRAIGHT TURN LEFT INTO SEKHU STREET, TURN RIGHT INTO MORWE STREET, TURN LEFT INTO TLOU STREET, TURN RIGHT INTO R104, TURN LEFT INTO CITRON STREET, TURN LEFT INTO MAKHOSONKE STREET, TURN LEFT INTO RUTH FIRST, JOIN CITRON STREET, TURN LEFT INTO TLOU STREET, TURN RIGHT INTO MORWE STREET, TURN LEFT INTO SEKHU STREET, TUNR LEFT INTO MAUNDE STREET, PROCEED STRAIGHT INTO ISCOR MAIN TAXI RANK, **RETURN SAME ROUTE**
- 7.1.1.2. ATTERIDGEVILLE MPHALANE MAIN TAXI RANK (Origin), SAUSVILLE STATION MAIN TAXI RANK (Destination) -GPTSHASTOA0205(1000JT1000K100052583)FROM ATTRIDGEVILLE MAIN TAXI RANK, LOAD, TURN LEFT INTO MAUNDE STREET, TURN RIGHT INTO MASUPA STREET, PROCEED STRAIGHT, PASS SAULSVILLE STATION, DROP OFF AND LOAD, TURN RIGHT INTO SEKHU STREET, DROP OFF AND LOAD, TURN RIGHT INTO MAUNDE STREET, ENTRE MPHALANE MAIN TAXI RANK RETURN BACK USING THE SAME ROUTE
- 7.1.1.3. ATTERIDGEVILLE MPHALANE MAIN TAXI RANK (Origin), SAUSVILLE STATION MAIN TAXI RANK (Destination) -GPSHASTOA0205A1(1000JS1000K100052586)ALTERNATIVE:A1 FROM MPHALANE MAIN TAXI RANK LOAD TURN LEFT INTO MAUNDE STREET PROCEED STRAIGHT INTO PHOMOLONG SECTION, DROP OFF AND LOAD , BRAZAVILLE, DROP OFF AND LOAD MABUNDA SECTION, DROP OFF AND LOAD, EXTENTION 17, DROP OFF AND LOAD, SUPERMAKET DROP OFF AND LOAD, TURN LEFT INTO MOJAJI STREET, TURN LEFT INTO TLHAKOLE STREET, TURN RIGHT INTO CHAUKE STREET, PROCEED TURN LEFT INTO MASUPA STREET, PROCEED STRAIGHT INTO SAUSVILLE STATION. RETUN BACK SAME ROUTE. BACK TO MPHALANE MAIN TAXI RANK.
- 7.1.1.4. ATTERIDGEVILLE MPHALANE MAIN TAXI RANK (Origin), LAUDIUM MAIN TAXI RANK (Destination) -

GPTSHASTOA0203(1000JT1001QF00052576)FROM MPHALANE MAIN TAXI RANK,LOAD,TURN RIGHT INTO MAUNDE STREET,PROCEED STRAIGHT INTO ISCOR TAXI RANK DROP ONLY,ALONG THE ROUTE OF DROP OFF AND LOAD,TURN LEFT INTO KWAGA ROAD,TURN RIGHT INTO TRANSORANGE STREET,DROP OFF AND LOAD,TURN LEFT INTO KWAGA ROAD,TURN RIGHT INTO JEWEL STREET,TURN RIGHT INTO TANGERINE STREET,PROCEED STRAIGHT TO 9TH STREET,ENTER LAUDIUM MAIN TAXI RANK.

RETURN:

FROM LAUDIUM MAIN TAXI RANK,LOAD,TURN LEFT INTO JEWEL STREET,PROCEED AND TURN LEFT INTO KWAGA ROAD,TURN LEFT INTO ISCOR TAXI RANK DROP OFF AND LOAD,TURN RIGHT INTO MAUNDE STREET,DROP OFF ONLY,PROCEED AND DROP OFF INTO BRAZAVILLE,EXTENTION 6,DROP OFF ONLY,EXTERNTION 17, PHOMOLONG DROP OFF ONLY,JOIN MAUNDE STREET, ENTER MPHALANE MAIN TAXI RANK.

7.1.1.5. MPHALANE MAIN TAXI RANK (Origin), BLOED STREET RETAIL PARK MAIN TAXI RANK (Destination) -GPTSHASTOA0201(1000K01001Q500052573)FROM MPHALANE MAIN TAXI RANK,LOAD,TURN INTO RIGHT INTO MAUNDE STREET,TURN LEFT INTO HLAHLA STREET,TURN RIGHT INTO MAREKA STREET,JOIN SEISO STREET,TURN RIGHT INTO R104, PROCEED ,DROP OFF AND LOAD,TURN LEFT INTO BOOM STREET,TURN LEFT INTO ANDRIES STREET,TURN RIGHT INTO VERMEULIN STREET,TURN LEFT INTO DU-TOIT STREET, ENTER BLOED STREET RETAIL PARK MAIN TAXI RANK.

RETURN:

FROM PRETORIA RETAIL PARK MAIN TAXI RANK,LOAD,TURN LEFT INTO BLOED STREET,TURN LEFT INTO DF MALAN ROAD,TURN RIGHT INTO R104, DROP OFF AND LOAD,PROCEED STRAIGHT,TURN LEFT INTO SEISO STREET,JOIN MAREKA STREET,TURN LEFT INTO HLAHLA STREET, TURN RIGHT MAUNDE STREET,DROP OFF AND LOAD ,PROCEED INTO EXTENTION 6,7,17 DROP OFF ONLY,RETURN BACK TO MPHALANE MAIN TAXI RANK.

7.1.1.6. MPHALANE MAIN TAXI RANK (Origin), BLOED STREET RETAIL PARK MAIN TAXI RANK (Destination) -GPTSHASTOA0201A1(1000K01001Q500052574)ALTERNATIVE:A1 FROM MPHALANE MAIN TAXI RANK,LOAD,TURN RIGHT INTO R104,TURN LEFT INTO PAND ROAD,DROP OFF AND LOAD,PROCEED TO LUITUS TURN RIGHT INTO ARCADIAN,OFFRAMP INTO N4 TO KWAGAA PLAZA,JOIN VOM HAGEN STREET,TURN RIGHT DF MALN ,TURN LEFT INTO STRUBEN STREET,TURN RIGHT INTO SHURBAT STREET,TURN LEFT INTO VERMEULIN STREET,TURN LEFT INTO DU-TOIT STREET,ENTER BLOED STREET RETAIL PARK MAIN TAXI RANK.

RETURN:

FROM PRETORIA RETAIL PARK MAIN TAXI RANK,LOAD,TURN LEFT INTO BLOED STREET,TURN LEFT INTO DF MALAN ROAD,TURN LEFT INTO VOM-HAGEN STREET,JOIN N4,OFF-RAMP JOIN ARCADIAN STREET,PROCEED TURN LEFT INTO LAUTUS STREET,PASS LUITUS SECTION JOIN R104,DROP OFF,TURN LEFT INTO MASUPA STREET,ENTRE MPHALANE MAIN TAXI RANK.

7.1.1.7. MPHALANE MAIN TAXI RANK (Origin), VANDERWALT STREET TAXI RANK (Destination) -GPTSHASTOA0202(1000K01000LC00052575)FROM MPHALANE MAIN TAXI RANK,LOAD,TURN RIGHT INTO MAUNDE STREET,TURN LEFT INTO KWAGGA ROAD,TURN RIGHT INTO SOUTER STREET,DROP OFF AND LOAD,JOIN SCHUMAN STREET,DROP OFF ONLY,PROCEED ,TURN LEFT INTO DU-TOIT STREET,DROP OFF,TURN LEFT INTO PRETORIUS STREET,TURN RIGHT INTO WANDER-WALT STREET, WANDER WALT TAXI RANK.

RETURN:

FROM WANDER- WALT MAIN TAXI RANK,LOAD,TURN LEFT INTO PROES STREET,TURN LEFT INTO SCHURBAT STREET,TURN RIGHT INTO SKINNNER STREET, JOIN MICHEL STREET,DROP OFF AND LOAD,TURN LEFT INTO KWAGGA ROAD,DROP OFF AND LOAD,TURN RIHGT INTO MAUNDE STREET,ENTER MPHALANE MAIN TAXI RANK.

ALTERNATIVE RETURN:

FROM WANDER- WALT MAIN TAXI RANK,LOAD,TURN LEFT INTO PROES STREET,RIGHT INTO DF MALAN ROAD TURN LEFT INTO VOM-HAGEN STREET,JOIN N4 PROCEED INTO KWAGGA PLAZAAR,OFF-RAMP AND JOIN ACADIAN STREET,PROCEED INTO KALAFONG HOSPITAL ,DROP OFF ONLY,TURN RIGHT INTO MORWE STREET,TURN LEFT INTO KOMANE STREET,TURN RIGHT INTO RAMUSHU STREET,DROP OFF ONLY,TURN LEFT INTO SEKHU STREET,TURN RIGHT INTO RAMOKGOPA STREET,ENTER MPHALANE MAIN TAXI RANK.

7.1.1.8. MPHALANE MAIN TAXI RANK (Origin), LAUDIUM MAIN TAXI RANK (Destination) -

GPTSHASTOA0207(1000K01001QF00052590)FROM MPHALANE MÀIN TAXI RÁNK,LOAD,TURN INTO RIGHT INTO MAUNDE STREET,DROP OFF AND LOAD,TURN RIGHT INTO KWAGA ROAD,TURN RIGHT INTO SCHURINEBERG STREET,ENTRE LADIUM MAIN TAXI RANK

RETURN:

FROM LAUDIUM MAIN TAXI RANK, LOAD, TURN RIGHT INTO SCHURINEBERG STREET, TURN LEFT INTO KWAGA

ROAD, TURN LEFT INTO MAUNDE STREET, DROP OFF AND LOAD, PROCEED INTO EXTENTION 6,7,17, DROP OFF AND LOAD, RETURN BACK TO MPHALANE MAIN TAXI RANK.

- 7.1.1.9. MPHALANE MAIN TAXI RANK (Origin), KALAFONG HOSPITAL TAXI RANK (Destination) -GPTSHASTOA0206(1000K01000K300052588)FROM MPHALANE MAIN TAXI RANK, ,TURN LEFT INTO MAUNDE STREET,TURN LEFT INTO KHOZA STREET,DROP OFF AND LOAD,PROCEED STRAIGHT TO TECHNICAL,DROP OFF AND LOAD,TURN RIGHT INTO KALAFONG MAIN TAXI RANK,RETURN BACK SAME ROUTE TO MPHALANE MAIN TAXI RANK
- 7.1.1.1 MPHALANE MAIN TAXI RANK (Origin), KALAFONG HOSPITAL TAXI RANK (Destination) -GPTSHASTOA0206A1(1000K01000K300052589)ALTERNATIVE A1: FROM MPHALANE MAIN TAXI RANK,LOAD,TURN RIGHT INTO MAUNDE STREET,DROP OFF AND LOAD,TURN LEFT INTO HLAHLA STREET,TURN RIGHT INTO MAREKA STREET,JOIN SEEISO STREET,DFROP OFF AND LOAD,TURN RIGHT INTO KALAFONG HOSPITAL,DROP OFF AND LOAD,RETURN BACK SAME ROUTE TO MPHALANE MAIN TAXI RANK
- 7.1.1.1 MPHALANE MAIN TAXI RANK (Origin), ATTERIDGEVILLE STATION TAXI RANK (Destination) -GPTSHASTOA0208(1000K01000JT00052592)FROM MPHALANE MAIN TAXI RANK,TURN RIGHT INTO MAUNDE STREET,TURN RIGHT INTO HLAHLA STREER,PROCEED STRAIGHT TURN LEFT INTO LETSWALO STREET,TURN LEFT INTO MADIBA STREET,DROP OFF AND LOAD,TURN RIGHT INTO MAGOMBANE STREET,TURN LEFT INTO MAUNDE STREET,TURN RIGHT INTO HLAHLA STREET,PROCEED STRIAGHT INTO MORWE STREET,TURN RIGHT ENTER ATTRIDGEVILLE STATION,DROP OFF AND LOAD,RETURN BACK SAME ROUTE BACK TO MPHALANE MAIN TAXI RANK.
- 7.1.1.1 MPHALANE MAIN TAXI RANK (Origin), EXTENSION 6,7&17;RAZAVILLE;PHOMOLONG (Destination) -GPTSHASTOA0209(1000K01000GX00052593)FROM MPHALANE MAIN TAXI RANK,TURN LEFT INTO MAUNDE STREET,PROCEED,PASS PHOMOLONG SECTION,DROP OFF AND LOAD,BRAZAVILLE,SUPERMARKET DROP OFF AND LOAD,TURN LEFT INTO MASUPA STREET,TURN RIGHT INTO RAMOKGOPA STREET DROP OFF AND LOAD,TURN LEFT INTO KOMANE STREET,TURN RIGHT INTO MORWE STREET,RETURN BACK SAME ROUTE TO MPHALANE MAIN TAXI RANK.
- 7.1.1.1 MPHALANE MAIN TAXI RANK (Origin), PRETORIA RETAIL PARK MAIN TAXI RANK (Destination) -GPTSHASTOA0210(1000K01001MX00052594)FROM MPHALANE MAIN TAXI RANK,TURN LEFT INTO MASUPA STREET,TURN RIGHT INTO CHURCH STREET (R104),TURN LEFT INTO DF MALAN ROAD,TURN RIGHT INTO BOOM STREET,TURN LEFT INTO MARABASTARD MAIN TAXI RANK,DROP OFF ONLY,TURN RIGHT INTO ANDRIES STREET,TURN LEFT INTO VERMEULIN STREET,TURN LEFT INTO VANDER-WALT MAIN TAXI RANK.

RETURN:

FROM WANDER- WALT MAIN TAXI RANK,LOAD,TURN LEFT INTO PROED STREET,RIGHT INTO DF MALAN ROAD,OFF-RAMP INTO T.U.T,TURN LEFT INTO VAN-DEMBERG STREET,TURN RIGHT INTO STAATSARTILLERIE STREET,TURN LEFT INTO DUPLESSI STREET,TURN LEFT INTO ALBERTINO STREET,TURN RIGHT INTO MOKEL STREET,TURN LEFT INTO SECHARACHANG STREET,TURN RIGHT INTO N4,OFFRAMP INTO ARCADIAN STREET,TURN LEFT INTO LAUTUS STREET,PROCEED TO LAUTUAS EXTENTION,TURN RIGHT JOIN R104,TURN LEFT INTO MASUPA STREET,TURN RIGHT INTO MAUNDE STREET,JOIN R511,TURN LEFT INTO R512,TURN LEFT INTO R104, PROCEED INTO BROEDERSTROOM TAXI RANK,DROP OFF AND LOAD,PROCEED AND TURN RIGHT INTO MPHALANE MAIN TAXI RANK.

1) AOGPGP0121341	2) RAMANALEDI TUMELO NTSHABELEN	G) 37253 MAHARELA CRESCENT, MAMELODI,	
9	8811036246082	TSHWANE, 0122 MAMELODI AMALGAMATED TAXI	
		ASSOCIATION	
4) LGPGP0184286	Transfer of OL	5) 1 x 15 (Seating)	
6)		Gazette Number: GPGTSHW827 (07 Apr 2017)	

7.1.) Proposed List of Routes

7.1.1.) Minibus taxi-type service

7.1.1.1. DENNEBOOM/MAMELODI EAST TAXI RANK (Origin), WATERKLOOF VIA HYPERAMA (INFORMALTAXI RANK) (Destination) - GPTSHMATA1917(1001MY1205O400052097)FROM DENNEBOOM/MAMELODI EAST TAXI RANK LOAD, PROCEED INTO MASAKHANE ROAD, DROP OFF AND LOAD PROCEED AND JOIN WATLOO ROAD, DROP OFF AND LOAD, PROCEED AND JOIN WATER MEYER STREET, DROP OFF AND LOAD, TURN LEFT INTO GLENWOOD ROAD, DROP OFF AND LOAD PROCEED AND TURN RIGHT INTO INGERSOL ROAD DROP OFF AND LOAD, PROCEED AND JOIN LOIS AVENUE DROP OFF AND LOAD, PROCEED STRAIGHT AND TURN RIGHT INTO HYPERAMA SHOPPING CENTRE DROP OFF AND LOAD. RETURN BACK THE SAME ROUTE TO DENNEBOOM/ MAMELODI EAST TAXI RANK DROP OFF AND LOAD.

7.1.1.2. DENNEBOOM/MAMELODI EAST TAXI RANK (Origin), WATERKLOOF VIA LYNWOOD ROAD (BROOKLYN SHOPPING CENTRE) (Destination) - GPTSHMATA1918(1001MY1205O400052098)FROM DENNEBOOM/MAMELODI EAST TAXI RANK LOAD, PROCEED INTO MASAKHANE ROAD, PROCEED AND JOIN WATLOO ROAD, PROCEED AND JOIN WATER MEYER ROAD DROP OFF AND LOAD, PROCEED AND JOIN LYNBURG STREET DROP OFF AND LOAD, PROCEED AND TURN LEFT INTO GLENWOOD ROAD DROP OFF AND LOAD, TURN RIGHT INTO LYNWOOD ROAD DROP OFF AND LOAD, PROCEED STRAIGHT AND TURN LEFT INTO DUNCAN ROAD DROP OFF AND LOAD, TURN LEFT INTO CROWN STREET DROP OFF AND LOAD, PROCEED AND TURN RIGHT INTO BROOKLYN SHOPPING CENTRE DROP OFF AND LOAD.

RETURN BACK THE SAME ROUTE, DROP OFF AND LOAD.

7.1.1.3. DENNEBOOM/MAMELODI EAST TAXI RANK (Origin), ERASMUS KLOOF TAXI RANK (Destination) -GPTSHMATA1919(1001MY10011Q00052099)FROM DENNEBOOM/MAMELODI EAST TAXI RANK LOAD, PROCEED INTO MASAKHANE ROAD, TURN LEFT INTO SIMON VER MOOTEN ROAD DROP OFF AND LOAD, PROCEED STRAIGHT AND TURN LEFT INTO LYNWOOD ROAD DROP OFF AND LOAD, TURN RIGHT INTO HANS STRYDOM ROAD DROP OFF AND LOAD, PROCEED AND TURN LEFT INTO DELFY STREET DROP OFF AND LOAD, PROCEED AND TURN RIGHT INTO RUBEN STEIN ROAD DROP OFF AND LOAD, PROCEED STRAIGHT INTO ERASMUS KLOOF TAXI RANK DROP OFF AND LOAD.

RETURN BACK THE SAME ROUTE, AND DROPPING OFF AND LOAD.

7.1.1.4. DENNEBOOM/MAMELODI EAST TAXI RANK (Origin), SILVERLAKE TEMORARY ALLOCATED TAXI RANK (Destination) - GPTSHMATA1920(1001MY1000MM00052112)FROM DENNEBOOM/MAMELODI EAST TAXI RANK LOAD, PROCEED AND JOIN MASAKHANE ROAD, PROCEED AND JOIN SIMON VER MOOTEN ROAD DROP OFF AND LOAD, PROCEED AND TURN LEFT INTO LYNWOOD ROAD DROP OFF AND LOAD, PROCEED AND PASS HANSDRIJDOM ROAD, PROCEED STRAIGHT INTO SILVERLAKE TEMPORARY ALLOCATED TAXI RANK DROP OFF AND LOAD.

RETURN

FROM SILVERLAKE TEMPORARY ALLOCATED TAXI RANK LOAD, PROCEED AND JOIN LYNWOOD ROAD, PROCEED STRAIGHT AND TURN RIGHT INTO SIMON VER MOOTEN ROAD DROP OFF AND LOAD, PROCEED AND JOIN ZASAM STREET DROP OFF AND LOAD, PROCEED AND TURN RIGHT INTO MASAKHANE ROAD, PROCEED INTO DENNEBOOM/MAMELODI EAST TAXI RANK.

7.1.1.5. DENNEBOOM/MAMELODI EAST TAXI RANK (Origin), SILVERLAKE TEMORARY ALLOCATED TAXI RANK (Destination) - GPTSHMATA1920A1(1001MY1000MM00052113)FROM DENNEBOOM/MAMELODI EAST TAXI RANK LOAD, PROCEED INTO MASAKHANE ROAD, PROCEED AND JOIN SIMON VER MOOTEN ROAD DROP OFF AND LOAD, PROCEED AND TURN LEFT INTO OLD PRETORIA ROAD DROP OFF AND LOAD, PROCEED AND TURN RIGHT INTO LIBERTAS ROAD DROP OFF AND LOAD, PROCEED AND TURN LEFT INTO STELLENBERG ROAD DROP OFF AND LOAD, PROCEED AND PASS HANSDRIJDOM ROAD, PROCEED INTO TRADE CENTRE DROP OFF AND LOAD.

RETURN BACK THE SAME ROUTE, DROP OFF AND LOAD.

7.1.1.6. DENNEBOOM/MAMELODI EAST TAXI RANK (Origin), CONSTANTIA PARK TEMPORARY ALLOCATED TAXI RANK (Destination) - GPTSHMATA1921(1001MY1205OE00052114)FROM DENNEBOOM/MAMELODI EAST TAXI RANK LOAD, PROCEED AND JOIN MASAKHANE ROAD, PROCEED AND JOIN SIMON VER MOOTEN ROAD DROP OFF AND LOAD, PROCEED AND TURN RIGHT INTO LYNWOOD ROAD DROP OFF AND LOAD, PROCEED AND TURN LEFT INTO GENERAL LOUIS BOTHA AVENUE DROP OFF AND LOAD, PROCEED STRAIGHT AND TURN LEFT INTO ATTER BURY ROAD DROP OFF AND LOAD, PROCEED TURN RIGHT INTO WINDSOR DRIVE DROP OFF AND LOAD, PROCEED AND TURN RIGHT INTO JAQUELINE STREET DROP OFF AND LOAD, PROCEED TURN LEFT INTO SERENE STREET DROP OFF AND LOAD, PROCEED AND TURN LEFT INTO SERENE STREET DROP OFF AND LOAD, PROCEED AND TURN LEFT INTO SERENE STREET DROP OFF AND LOAD, PROCEED AND TURN LEFT INTO DUVERNOY STREET DROP OFF AND LOAD, PROCEED STRAIGHT INTO CONSTANTIA PARK TEMPORARY ALLOCATED TAXI RANK DROP OFF AND LOAD.

RETURN BACK THE SAME ROUTE, DROP OFF AND LOAD.

7.1.1.7. DENNEBOOM/MAMELODI EAST TAXI RANK (Origin), ELARDUSPARK VIA MORELETA PARK TEMPORARY ALLOCATED TAXI RANK (Destination) - GPTSHMATA1922(1001MY1205MT00052115)FROM DENNEBOOM/MAMELODI EAST TAXI RANK LOAD, PROCEED AND JOIN MASAKHANE ROAD, PROCEED AND JOIN WATLOO ROAD, PROCEED AND JOIN WATER MEYER STREET DROP OFF AND LOAD, PROCEED AND TURN RIGHT INTO CUSSONIA STREET DROP OFF AND LOAD, PROCEED AND TURN LEFT INTO MEIRING

NAUDE STREET DROP OFF AND LOAD, PROCEED AND CROSS LYNWOOD ROAD, PROCEED STRAIGHT INTO N1 SOUTH, PROCEED STRIAGHT AND TURN LEFT INTO DELMAS OFF RAMP, TURN RIGHT INTO ELARDUS PARK SHOPPING CENTRE DROP OFF AND LOAD.

RETURN BACK THE SAME ROUTE, DROP OFF AND LOAD.

7.1.1.8. DENNEBOOM/MAMELODI EAST TAXI RANK (Origin), WOODLOANDS/MORELETA EAST TEMPORARY ALLOCATED TAXI RANK (Destination) - GPTSHMATA1923(1001MY1205MW00052116)FROM DENNEBOOM/MAMELODI EAST TAXI RANK LOAD, PROCEED AND JOIN MASAKHANE ROAD, TURN LEFT INTO SIMON VER MOOTEN ROAD DROP OFF AND LOAD, PROCEED AND TURN LEFT INTO OLD PRETORIA ROAD DROP OFF AND LOAD, PROCEED TURN RIGHT INTO LIBERTAS ROAD DROP OFF AND LOAD, PROCEED TURN LEFT INTO STELLENBERG AVENUE DROP OFF AND LOAD, PROCEED AND TURN RIGHT INTO HANS STRYDOM ROAD DROP OFF AND LOAD, PROCEED AND TURN LEFT INTO OLYMPUS DRIVE DROP OFF AND LOAD, PROCEED AND JOIN DEVILLE BOIS MARVIL DRIVE DROP OFF AND LOAD, PROCEED AND PROCEED AND PROCEED AND S BOULEVARD AND GOLF COURT DROP OFF AND LOAD, PROCEED STRAIGHT UPTO OLIVEWOOD CENTRE DROP OFF AND LOAD, PROCEED STRAIGHT UPTO ELARDUS PARK SHOPPING CENTRE DROP OFF AND LOAD.

RETURN BACK THE SAME ROUTE, DROP OFF AND LOAD.

7.1.1.9. DENNEBOOM/MAMELODI EAST TAXI RANK (Origin), ONBEKEND/WELBEKEND TEMPORARY ALLOCATED TAXI RANK (Destination) - GPTSHMATA1924(1001MY1205UD00052118)FROM DENNEBOOM/MAMELODI EAST TAXI RANK LOAD, PROCEED AND JOIN MASAKHANE ROAD, PROCEED AND JOIN SIMON VER MOOTEN ROAD DROP OFF AND LOAD, PROCEED AND TURN LEFT INTO LYWOOD ROAD DROP OFF AND LOAD, PROCEED AND TURN RIGHT INTO HANS STRYDOM ROAD DROP OFF AND LOAD, PROCEED AND TURN LEFT INTO GARSFONTEIN ROAD DROP OFF AND LOAD, PROCEED AND PASS PRETORIA EAST HOSPITAL DROP OFF AND LOAD, PASS WOODLANDS BOULEVARD, MOOIKLOOF, RIETFONTIEN, GROOTFONTEIN, TIERPOORT, PROCEED AND TURN LEFT INTO R25 TO BRONKHORSPRUIT, PROCEED AND TURN LEFT INTO M6(LYNWOOD ROAD) DROP OFF AND LOAD.

RETURN BACK THE SAME ROUTE, DROP OFF AND LOAD.

7.1.1.1 DENNEBOOM/MAMELODI EAST TAXI RANK (Origin), BROOKLYN TAXI RANK (Destination) -GPTSHMATA1925(1001MY1000L300052119)FROM DENNEBOOM/MAMELODI EAST TAXI RANK LOAD, PROCEED AND JOIN MASAKHANE ROAD, PROCEED AND JOIN SIMON VER MOOTEN ROAD DROP OFF AND LOAD, PROCEED AND TURN RIGHT INTO N4, TO PRETORIA, PROCEED AND TURN LEFT INTO GORDON ROAD DROP OFF AND LOAD, PROCEED AND JOIN DUNCAN ROAD DROP OFF AND LOAD, PROCEED UPTO BROOKLYN SHOPPING CENTRE TAXI RANK DROP OFF AND LOAD.

RETURN ROUTE:

FROM BROOKLYN SHOPPING CENTRE TAXI RANK LOAD, PROCEED INTO DUNCAN STREET, PROCEED AND TURN RIGHT INTO LYNWOOD ROAD DROP OFF AND LOAD, PROCEED AND TURN LEFT INTO LYNBURN ROAD DROP OFF AND LOAD, PROCEED TURN RIGHT INTO WATER MEYER STREET DROP OFF AND LOAD, PROCEED AND JOIN WATLOO ROAD, TURN LEFT INTO ZASM ROAD, PROCEED STRAIGHT INTO DENNEBOOM/MAMELODI EAST TAXI RANK.

7.1.1.1 DENNEBOOM STATION MAIN TAXI RANK (Origin), PHASE 5\RDP\LUSAKA\EXT1\EXT 5 TEMPORARY ALLOACTED TAXI RANK (Destination) - GPTSHMATA1911(1001MY1205RN00052079)FROM DENNEBOOM STATION MAIN TAXI RANK .TURN RIGHT INTO TSAMAYA ROAD PROCEED AND TURN RIGHT INTO SHILOBANE STREET DROP OFF AND LOAD,PROCEED TURN LEFT INTO HANS STRYDOM ROAD,PROCEED AND TURN RIGHT INTO HECTOR PIETERSON DRIVE DROP OFF AND LOAD.

RETURN BACK USING THE SAME ROUTES.

- 7.1.1.1 DENNEBOOM STATION MAIN TAXI RANK (Origin), MAHUBE\EXT10\EXT17 TEMPORARY ALLOCATED TAXI RANK (Destination) - GPTSHMATA1912(1001MY1000NP00052081)FROM DENNEBOOM STATION MAIN TAXI RANK .TURN RIGHT INTO TSAMAYA ROAD PROCEED AND TURN RIGHT INTO MALULEKE STREET, JOIN HANS STRYDOM,TURN LEFT IN TSAMAYA ROAD PROCEED AND TURN LEFT INTO DENNEBOOM STATION MAIN TAXI RANK.
- 7.1.1.1 DENNEBOOM STATION MAIN TAXI RANK (Origin), SHELL GARAGE\PHOMOLONG\EXT 6 TEMPORARY ALLOCATED TAXI RANK (Destination) - GPTSHMATA1909(1001MY1000GX00052075)FROM DENNEBOOM STATION MAIN TAXI RANK, LOAD, TURN RIGHT INTO TSAMAYA ROAD PROCEED AND TURN RIGHT INTO HINTER LAND DRIVE PROCEED AND PASS HANS STRYDOM ROAD, DROP OFF AND LOAD,PROCEED AND CHANGE INTO MOHWELERENG STREET PROCEED UP TO HANS STRYDOM ROAD DROP OFF AND LOAD.

RETURN1:

FROM MAHWELERENG TURN LEFT INTO HANS STRYDOM ROAD, PROCEED TURN RIGHT INTO HINTER LAND DRIVE, PROCEED TURN LEFT INTO TSAMAYA ROAD PROCEED TURN LEFT INTO DENNEBOOM MAIN TAXI RANK, DROP OFF AND LOAD.

- 7.1.1.1 DENNEBOOM STATION MAIN TAXI RANK (Origin), LION BRIDGE\MOTIMALENYORA\EXT 4 TEMPORARY ALLOCATED TAXI RANK (Destination) - GPTSHMATA1910(1001MY1001MY00052076)FROM DENNEBOOM STATION MAIN TAXI RANK .TURN RIGHT INTO TSAMAYA ROAD PROCEED AND TURN RIGHT INTO PHIRI STREET PROCEED TURN LEFT INTO HINTER LAND DRIVE PROCEED AND TURN LEFT INTO BROADWAY DRIVE ,PROCEED AND JOIN PHATUDI STREET,PROCEED TURN LEFT INTO TSAMAYA ROAD ,PROCEED NAD TURN LEFT INTO THE DENNEBOOM MAIN TAXI RANK.DROP OFF AND LOAD.
- 7.1.1.1 DENNEBOOM STATION MAIN TAXI RANK (Origin), SANDS\MASEKO TEMPORARY ALLOCATED TAXI RANK (Destination) - GPTSHMATA1913(1001MY138EEQ00052086)FROM DENNEBOOM STATION MAIN TAXI RANK .TURN RIGHT INTO TSAMAYA ROAD PROCEED AND TURN LEFT INTO DR REBEIRO DRIVE, TURN RIGHT INTO SHABANGU STREET, AND PROCEED PASS MASEKO SHOPPING CENTRE, PROCEED AND JOIN TSOMO STREET, TURN LEFT INTO SIBANDA STREET, DROP OFF AND LOAD PROCEED TO WATERKLOOF STREET.THEN JOIN TSAMAYA ROAD, DROP OFF AND LOAD, THE PROCEED TO DENNEBOOM STATION MAIN TAXI RANK,

RETURN BACK USING THE SAME ROUTES.

7.1.1.1 DENNEBOOM STATION MAIN TAXI RANK (Origin), SANDS\KUBONE TEMPORARY ALLOCATED TAXI RANK (Destination) - GPTSHMATA1914(1001MY138AP600052094)FROM DENNEBOOM STATION MAIN TAXI RANK .TURN LEFT INTO TSAMAYA ROAD ,TURN RIGHT INTO MAKHUBELA STREET,DROP OFF AND LOAD ,JOIN KUBONE STREET,PROCEED INTO H.M PITJE STREET,TURN LEFT INTO TSOMO STREET DROP OFF AND LOAD,PROCEED TO BALEBOGENG CENTRE,DROP OFF AND LOAD.

RETURN BACK USING THE SAME ROUTES.

7.1.1.1 DENNEBOOM STATION MAIN TAXI RANK (Origin), NEW ROAD\B3 TEMPORARY ALLOCATED TAXI RANK (Destination) - GPTSHMATA1915(1001MY13743Y00052095)FROM DENNEBOOM STATION MAIN TAXI RANK LOAD, TURN LEFT INTO TSAMAYA ROAD ,TURN RIGHT INTO MAKHUBELA STREET, DROP OFF AND LOAD,TURN LEFT INTO SHABANGU STREET, DROP OFF AND LOAD, TURN RIGHT INTO SIBANDA STREET, DROP OFF AND LOAD, PROCEED AND TURN RIGHT INTO MASEHLE STREET, DROP OFF AND LOAD, TURN RIGHT INTO KUBONE STREET, DROP OFF AND LOAD,

RETURN

FROM KUBONE STREET, PROCEED INTO MAKHUBELA STREET, DROP OFF AND LOAD, PROCEED AND TURN LEFT INTO TSAMAYA ROAD, DROP OFF AND LOAD, TURN RIGHT INTO DENNEBOOM STATION MAIN TAXI RANK.DROP OFF AND LOAD.

7.1.1.1 NELLMAPIUS MAIN TAXI RANK (Origin), PRETORIA BLOED STREET MAIN TAXI RANK (Destination) -GPTSHMATA1907A1(1000PN1001OL00052073)FROM NELLMIPIUS TAXI RANK, LOAD, PROCEED ALWYN STREET, TURN RIGHT INTO OLD PRETORIA ROAD, PROCEED TRURN RIGHT INTO SILVERTON OAKLAND ROAD, PROCEED TO STORMVOEL ROAD, PROCEED TO MICHAEL BRINK ROAD, PROCEED AND TURN LEFT INTO H.F. VERWOED DRIVE, PROCEED AND TURN RIGHT INTO DOCTOR SAVAGE ROAD, PROCEDD TO BLOED STREET RANK OFFLOAD AND LOAD ALL THE WAY.

RETURN ROUTE:

FROM BLOED STREET TAXI RANK, TURN RIGHT INTO BOOM STREET, PROCEED TO DR SALVAGE ROAD, TURN LEFT INOT VOORTREKKER ROAD, PROCEED TURN RIGHT INTO FREDERIKA STREET, PROCEED AND TURN RIGHT INTO FRATES DRIVE, TURN LEFT INTO MICHAEL BRINK STREET, PROCEED TO STORMVOEL ROAD, PROCEED AND TURN RIGHT INTO SILVERTON AUCKLAND ROAD, PROCEED AND TURN RIGHT INTO PRETORIA ROAD, PROCEED AND TURN LEFT INTO ALWYN ROAD, PROCEED AND ENTER NELLMAPIUS TAXI RANK, OFFLOAD AND LOAD ALL THE WAY.

7.1.1.1 NELLMAPIUS MAIN TAXI RANK (Origin), PRETORIA BLOED STREET MAIN TAXI RANK (Destination) -GPTSHMATA1907(1000PN1001OL00052072)FROM NELLMIPIUS TAXI RANK, LOAD, PROCEED INTO ALWYN STREET, TURN RIGHT INTO OLD PRETORIA ROAD, PROCEED AND TURN LEFT INTO WATERMEYER ROAD, PROCEED AND TURN RIGHT INTO N4 WEST, PROCEED TO PRETORIA STREET, PROCEED AND TURN RIGHT INTO BEATRICE STREET, PROCEEDAND TURN LEFT INTO DR SALVAGE ROAD, PROCEED TO BLOED STREET, OFFLOAD AND LOAD ALL THE WAY.

RETURN ROUTE:

FROM BLOED STREET, LOAD, TURN RIGHT INTO BOOM STREET, PROCEED AND TURN RIGHT INTO PRINSLOO STREET, PROCEED AND TURN RIGHT INOT PRINSLOO STREET, PROCEED AND TURN LEFT INTO WATERMEYER ROAD, PROCEED AND TURN RIGHT INTO PRETORIA ROAD, PROCEED AND TURN LEFT INTO ALWYN STREET, PROCEED AND ENTER NELLMAPIUS TAXI RANK, OFFLOAD AND LOAD ALL THE WAY.

7.1.1.2 DENNEBOOM STATION MAIN TAXI RANK (Origin), BUFFERZONE/IKAGENG/PHOMOLONG/MAMELODI EXTENSION 6 TEMPORARY ALLOCATED TAXI RANK (Destination) -GPTSHMATA1908(1001MY1000GX00052074)FROM DENNEBOOM STATION MAIN TAXI RANK, LOAD, TURN RIGHT INTO TSAMAYA ROAD PROCEED INTO SERAPENG STREET, PASS MAMELODI DAY HOSPITAL PROCEED ,TURN LEFT INTO MOTIMALENYORA STREET, DROP OFF AND LOAD,PROCEED AND TURN RIGHT INTO POLOMETSI STREET, DROP OFF AND LOAD,TURN RIGHT INTO MOLOKOLOKO STREET DROP OFF AND LOAD,PROCEED TURN RIGHT INTO HINTER LAND DRIVE,PROCEED AND PASS HANS STRYDOM ROAD, DROP OFF AND LOAD,PROCEED AND CHANGE INTO MOHWELERENG STREET PROCEED UP TO HANS STRYDOM ROAD DROP OFF AND LOAD.

RETURN BACK USING THE SAME ROUTES LOAD.

7.1.1.2 NELLMAPIUS MAIN TAXI RANK (Origin), BOSMAN STATION TAXI RANK (Destination) -GPTSHMATA1906(1000PN10012J00052071)FROM NELLMAPIUS TAXI RANK, LOAD, PROCEED TO ALWYN STREET, TURN LEFT INTO LESEDI STREET, PROCEED TO OLD PRETORIA ROAD, TURN LEFT INTO SIMON VERMOTEN, PROCEED AND TURN RIGHT INTO N4, PROCEED TO PRETORIUS STREET, TURN LEFT INTO PAUL KRUGER STREET,TURN RIGHT INTO SCHIDING STREET,PROCEED TO BOSMAN STATION, OFFLOAD,

RETURN BY TURNING RIGHT INTO JACOB MAREE STREET, TURN RIGHT INTO SCHOEMAN STREET, BACK INTO N4 EAST, PROCEED TURN LEFT INTO SIMON VERMOTEN, PROCEED AND TURN RIGHT INTO OLD PRETORIA ROAD, PROCEED AND ENTER NELLMAPIUS TAXI RANK, OFFLOAD AND LOAD ALL THE WAY.

7.1.1.2 NELLMAPIUS MAIN TAXI RANK (Origin), PRINSLOO TEMPORARY ALLOCATED TAXI RANK (Destination) -GPTSHMATA1905(1000PN1000LT00052070)FROM NELLMAPIUS MAIN TAXI RANK, LOAD, PROCEED TO ALWYN STREET, TURN RIGHT INTO OLD PRETORIA ROAD, PROCEED TO CHURCH STREET, PROCEED AND TUR NLEFT IJNTO PRINSLOO STREET, TURN RIGHT INTO PRETORIA STREET, PROCEED AND TURN RIGHT INTO VANDERWALT STREET, PROCEED TO BLOED TAXI RANK, OFFLOAD, PROCEED AND TURN RIGHT INTO BOOM STREET, PROCEED INTO PRINSLOO STREET, AND ENTER PRINSLOO STREET TEMPORARY RANK, OFFLOAD AND LOAD ALL THE WAY.

RETURN ROUTE:

FROM PRINSLOO STREET TEMPORARY TAXI RANK, LOAD, PROCEED AND TURN LEFT INTO CHURCH STREET, PROCEED TO OLD PRETORIA ROAD, PROCEED AND TURN LEFT INTO ALWYN STREET, AND ENTER NELLMAPIUS TAXI RANK, OFFLOAD AND LOAD ALL THE WAY.

7.1.1.2 NELLMAPIUS TAXI RANK (Origin), MARABASTAD\JERUSELEM TAXI RANK (Destination) -GPTSHMATA1904(1000PO1001)F00052069)FROM NELLMAPIUS TOWNSHIP MAIN TAXI RANK, LOAD, PROCEED TO ALWYN STREET, TURN RIGHT INTO OLD PRETORIA STREET, TURN RIGHT INTO HANS STRYDOM, TURN RIGHT INTO N4 WEST, PROCEED TO PRETORIUS STREET, PROCEED AND TURN RIGHT INTO BOSMAN STREET,PROCEED TURN LEFT INTO BLOEDSTREET, PROCEED TURN RIGHT INTO JERUSALEM STREET, PROCEED AND ENTER JERUSALEM TAXI RANK, OFFLOAD AND LOAD.

RETURN ROUTE:

FROM JERUSALEM TAXI RANK, LOAD, PROCEED TO BOOM STREET, PROCEED AND TURN RIGHTY INTO ANDRIES STREET, PROCEED AND TUR NLEFT INTO SCHOEMAN STREET, PROCEED TO N2 EAST, PROCEED, TURN HANS STRYDOM STREET, PROCEED AND TURN LEFT INTO OLD PRETORIA ROAD, PROCEED AND TURN ALWYN STREET, PROCEED AND ENTER NELLMAPIUS TOWN, OFFLAOD AND LOAD ALL THE WAY.

7.1.1.2 DENNEBOOM STATION MAIN TAXI RANK (Origin), PRETORIA BLOED STREET MAIN TAXI RANK (Destination) -GPTSHMATA1901(1001MY1001OL00052037)FROM DENNEBOOM/MAMELODI EAST TAXI RANK, LOAD, TURN LEFT INTO TSAMAYA ROAD,PROCEED TO WATLOO ROAD, TURN RIGHT INTO OLD PRETORIA ROAD, PROCEED INTO CHURCH STREET, PROCEED AND TURN LEFT INTO PRINSLOO STREET,TURN RIGHT INTO PRETORIUS STREET, TURN RIGHT INTO VANDER WALT STREET, PROCEED AND TURN RIGHT INTO BLOED STREET TAXI RANK, OFFLOAD AND LOAD. OFFLOAD AND LOAD ALL THE WAY.

RETURN ROUTE:

FROM BLOED STREET MAIN TAXI RANK, LOAD, TURN RIGHT INTO PRINSLOO STREET, PROCEED AND TURN LEFT INTO VERMELEUN STREET, PROCEED INTO CHURCH STREET, PROCEED TO OLD PRETORIA ROAD,

PROCEED AND TURN LEFT INTO WATLOO ROAD, TURN INTO ZASM STREET, TURN INTO MASAKHANE ROAD, PROCEED AND ENTER DENNEBOOM/ MAMELODI EAST TAXI RANK, OFFLOAD AND LOAD ALL THE WAY.

7.1.1.2 DENNEBOOM\MAMELODI MAIN TAXI RANK (Origin), PRETORIA CBD (Destination) -GPTSHMATA1901A1(1001MY1001OL00052038)ALTERNATIVE 1. FROM DENNEBOOM STATION MAIN TAXI RANK, PROCEED AND JOIN PRETORIUS STREET, COLBAYN, PROCEED AND TURN LEFT INTO HEMILTON ROAD, TURN RIGHT IN EASLYN STREET, PROCEED TO SUNNYSIDE, JOIN SKINNER STREET, TURN RIGHT VAN DER WALT STRET, PROCEED INTO BLOED STREET, PROCEED TO BLOED STREET MAIN TAXI RANK, OFFLOAD ONLY,

RETURN ROUTE:

FROM BLOED STREET MAIN TAXI RANK, TURN RIGHT INTO BOOM STREET, TURN RIGHT INTO PRINSLOO STREET, LOAD, PROCEED AND TURN LEFT INTO SCHOEMAN STREET, PROCEED STRAIGHT INTO N4 EAST, TURN LEFT INTO WATERMEYER STREET, PROCEED STRAIGHT INTO WATLOO ROAD, PROCEED AND TURN LEFT INTO ZASM STREET, PROCEED AND TURN RIGHT INTO MASAKHANE STREET, PROCEED AND ENTER DENNEBOOM STATION MAIN TAXI RANK. OFFLOAD AND LOAD.

7.1.1.2 DENNEBOOM STATION MAIN TAXI RANK (Origin), BOSMAN STATION TAXI RANK (Destination) -GPTSHMATA1902(1001MY1001K100052041)FROM DENNEBOOM STATION MAIN TAXI RANK, LOAD, PROCEED STRAIGHT INTO MASAKHANE ROAD, PROCEED STRAIGHT INTO WATLOO ROAD, PROCEED STRAIGHT INTO WATERMEYER ROAD, PROCEED AND TURN RIGHT INTO N4 WEST, PROCEED STRAIGHT INTO PRETORIUS STREET, PROCEED AND TURN LEFT INTO GORDON ROAD, LOAD AND OFFLOAD, PROCEED AND TURN RIGHT INTO DUNCAN STREET, OFFLOAD ONLY, PROCEED AND TURN RIGHT INTO LYNWOOD ROAD, LOAD AND OFFLOAD, PROCEED AND TURN RIGHT INTO PARK STREET, OFFLOAD, PROCEED AND PASS LOFTUS STADIUM, PROCEED AND TURN LEFT INTO ANDRIES STREET OFFLOAD PROCEED AND TURN RIGHT INTO BOSMAN STATION MAIN TAXI RANK, LOAD AND OFFLOAD.

RETURN USING SAME ROUTE:

7.1.1.2 DENNEBOOM/MAMELODI EAST TAXI RANK (Origin), MARABASTAD VIA GEZINA/SOUTPAN/CHAMBELIN (Destination) - GPTSHMATA1903(1001MY1001IF00052042)(A) FROM DENNEBOOM TAXI RANK, LOAD, TURN LEFT INTO TSAMAYA ROAD, PROCEED TO STORMVEOL ROAD, PROCEED TO MICHAEL BRINK STREET, TURN LEFT INTO D.F. MALAN, TURN RIGHT INTO H.F VERWOED DRIVE, PROCEED AND TURN RIGHT INTO DR SALVAGE ROAD, PROCEED TURN LEFT INTO BLOED STREET, PROCEED TURN RIGHT INTO JERUSALEM STREET, PROCEED AND ENTER JERUSALEM TAXI RANK, OFFLOAD AND LOAD ALL THE WAY.

RETURN ROUTE:

FROM JERUSALEM TAXI RANK, LOAD, PROCEED TO BOOM STREET, PROCEED AND TURN LEFT INTO DR SALVAGE STREET, PROCEED AND TURN LEFT INTO VOORTREKKER ROAD, PROCEED TURN RIGHT INTO FREDERIKA STREET, PROCEED AND STURN RIGHT INTO FRATES STREET, PROCED AND TURN LEFT INTO MICHAEL BRIK, PROCEED TO STORMVOEL ROAD, PROCEED AND TURN RIGHT INTO MASAKHANE ROAD, PROCEED AND TURN RIGHT INTO ZASM STREET, TURN RIGHT INTO MASAKHANE STREET, PROCEED AND ENTER DENNEBOOM TAXI RANK, OFFLOAD AND LOAD ALL THE WAY.

7.1.1.2 DENNEBOOM/MAMELODI EAST TAXI RANK (Origin), MARABASTAD VIA GEZINA/SOUTPAN/CHAMBELIN (Destination) - GPTSHMATA1903A1(1001MY1001IF00052044)FROM DENNEBOOM TAXI RANK, LOAD, TURN LEFT INTO TSAMAYA ROAD, PROCEED TO STORMVOEL, PROCEED AND TURN LEFT INTO SOUTPAN ROAD, PROCEED TO BLOED STREET, OFFLOAD ONLY, TURN RIGHT INTO JERUSALEM STREET, PROCEED AND ENTER JERUSALEM TAXI RANK, OFFLOAD AND LOAD ALL THE WAY.

RETURN ROUTE:

FROM JERUSALEM TAXI RANK, LOAD, TURN RIGHT INTO BOOM STREET, PROCEED TO DR SALVAGE, PROCEED TO SOUTPAN ROAD, PROCEED AND TURN LEFT INTO SOUTPAN, PROCEED INTO MICHAEL BRINK, PROCEED TO STORMVOEL, PROCEED TO MASAKHANE ROAD, PROCEED AND TURN RIGHT INTO ZASM STREET, TURN RIGHT INTO MASAKHANE STREET, PROCEED AND ENTER DENNEBOOM TAXI RANK, OFFLOAD AND LOAD ALL THE WAY.

7.1.1.2 DENNEBOOM/MAMELODI EAST TAXI RANK (Origin), MARABASTAD VIA GEZINA/SOUTPAN/CHAMBELIN (Destination) - GPTSHMATA1903A2(1001MY1001IF00052045)FROM DENNEBOOM TAXI RANK, TURN RIGHT INTO TSAMAYA ROAD, PROCEED TO STORMVOEL ROAD,PROCEED TO MICHAEL BRINK, TURN LEFT INTO CHAMBERLIAN ROAD, PROCEED TURN RIGHT INTO SOUTPAN ROAD,PROCEED TO BLOED STREET, OFFLOAD ONLY, TURN RIGHT INTO JERUSALEM STREET, PROCEED AND ENTER JERUSALEM TAXI RANK, OFFLOAD AND LOAD ALL THE WAY.

RETURN ROUTE: FROM JERUSALEM TAXI RANK, LOAD, TURN RIGHT INTO BOOM STREET, PROCEED TO DR SALVAGE,

PROCEED TO SOUTPAN ROAD, PROCEED AND TURN LEFT INTO SOUTPAN, PROCEED TO STORMVOEL, PROCEED TO MASAKHANE ROAD, PROCEED AND TURN RIGHT INTO ZASM STREET, TURN RIGHT INTO MASAKHANE STREET, PROCEED AND ENTER DENNEBOOM TAXI RANK, OFFLOAD AND LOAD ALL THE WAY

7.1.1.3 DENNEBOOM/MAMELODI EAST TAXI RANK (Origin), MARABASTAD VIA GEZINA/SOUTPAN/CHAMBELIN (Destination) - GPTSHMATA1903A3(1001MY1001IF00052051)FROM MAMELODI EAST TAXI RANK, LOAD, TURN LEFT INTO TSAMAYA ROAD, TURN RIGHT INTO CROSS ROAD, PROCEED INTO LEDWABA STREET, PROCEED INTO SIBANDA STREET, TURN RIGHT INTO TSAMAYA ROAD, PASS DENNEBOOM TAXI RANK, PROCEED TO STORMVEOL ROAD, PROCEED TO MICHAEL BRINK STREET, TURN LEFT INTO D.F. MALAN, TURN RIGHT INTO H.F VERWOED DRIVE, PROCEED AND TURN RIGHT INTO DR SALVAGE ROAD, PROCEED TURN LEFT INTO BLOED STREET, PROCEED TURN RIGHT INTO JERUSALEM STREET, PROCEED AND ENTER JERUSALEM TAXI RANK, OFFLOAD AND LOAD ALL THE WAY.

RETURN ROUTE:

FROM JERUSALEM TAXI RANK, LOAD, PROCEED TO BOOM STREET, PROCEED AND TURN LEFT INTO DR SALVAGE STREET, PROCEED AND TURN LEFT INTO VOORTREKKER ROAD, PROCEED TURN RIGHT INTO FREDERIKA STREET, PROCEED AND TURN RIGHT INTO FRATES STREET, PROCEED AND TURN LEFT INTO MICHAEL BRINK, PROCEED TO STORMVOEL ROAD, PROCEED AND TURN RIGHT INTO MASAKHANE ROAD, PROCEED INTO TSAMAYA ROAD, TURN LEFT INTO SIBANDA STREET, TURN RIGHT INTO LEDWABA STREET, PROCEED INTO CROSS ROAD, PROCEED AND TURN LEFT INTO TSAMAYA ROAD, PROCEED AND ENTER MAMELODI EAST TAXI RANK, OFFLOAD AND ALL THE WAY.

7.1.1.3 DENNEBOOM/MAMELODI EAST TAXI RANK (Origin), MARABASTAD VIA GEZINA/SOUTPAN/CHAMBELIN (Destination) - GPTSHMATA1903A4(1001MY1001IF00052052)FROM MAMELODI EAST TAXI RANK, LOAD, TURN LEFT INTO TSAMAYA ROAD, TURN RIGHT INTO CROSS ROAD, PROCEED INTO LEDWABA STREET, PROCEED INTO SIBANDA STREET, TURN RIGHT INTO TSAMAYA ROAD, PASS DENNEBOOM TAXI RANK, PROCEED TO STORMVEOL ROAD, TURN LEFT INTO SOUTPAN ROAD, PROCEED TO DR SALVAGE ROAD, PROCEED STRAIGHT INTO BLOED STREET, OFFLOAD AND LOAD, PROCEED AND TURN RIGHT INTO JERUSALEM STREET, PROCEED AND ENTER MARABASTAD MAIN TAXI RANK, OFFLOAD AND LOAD.

RETURN USING SAME ROUTE

7.1.1.3 DENNEBOOM/MAMELODI EAST TAXI RANK (Origin), WONDERBOOM STATION/WONDERPARK/ROSSLYN (Destination) - GPTSHMATA1931A1(1001MY1000N900052125)FROM DENNEBOOM/MAMELODI EAST TAXI RANK LOAD, INTO TSAMAYA ROAD PROCEED AND JOIN STORMVOEL PROCEED TURN RIGHT INTO N1 TO PIETERSBURG PROCEED TURN LEFT INTO ZAMBESI DRIVE PROCEED PASS KOLONADE, SINOVILLE PROCEED AND TURN RIGHT INTO LAVENDER ROAD, TURN LEFT INTO ONDERSTEPOORT, PROCEED AND PASS AKASIA, PROCEED AND JOIN BRITS ROAD PROCEED AND JOIN ROSSELYN ROAD, PROCEED STRAIGHT INTO ROSSLYN TAXI RANK DROP OFF AND LOAD.

RETURN BACK THE SAME ROUTE. DROP OFF AND LOAD.

7.1.1.3 DENNEBOOM/MAMELODI EAST TAXI RANK (Origin), TEMBISA OAKMOOR TAXI RANK (Destination) -GPTSHMATA1932(1001MY1001MK10052126)FROM DENNEBOOM/MAMELODI EAST TAXI RANK LOAD, PROCEED AND JOIN MASAKHANE ROAD, PROCEED AND JOIN WATLOO ROAD, PROCEED AND JOIN WATER MEYER ROAD, TURN RIGHT INTO N4 WEST, PROCEED AND TURN LEFT INTO N1 SOUTH, PROCEED TURN LEFT INTO JAN SMUTS OFF RAMP (R21) PROCEED AND TURN LEFT INTO OLIFANTSFONTEIN OFF RAMP, TURN RIGHT OLD KEMPTON PARK ROAD DROP OFF, PROCEED STRAIGHT AND TURN LEFT INTO OLD KEMPTON PARK DROP OFF ROAD, TURN RIGHT INTO TEMBISA SOUTH ROAD DROP OFF, PROCEED AND TURN LEFT INTO BRIAN MAZIBUKO STREET DROP OFF, PROCEED STRAIGHT INTO TEMBISA OAKMOOR TAXI RANK DROP OFF AND LOAD.

RETURN BACK THE SAME ROUTE.

7.1.1.3 DENNEBOOM/MAMELODI EAST TAXI RANK (Origin), TEMBISA OAKMOOR TAXI RANK (Destination) -GPTSHMATA1932A1(1001MY1001MK10052127)FROM DENNEBOOM/MAMELODI EAST TAXI RANK LOAD, PROCEED AND JOIN MASAKHANE ROAD, PROCEED AND JOIN WATLOO ROAD, PROCEED AND JOIN WATER MEYER ROAD, TURN RIGHT INTO N4 WEST, PROCEED AND TURN LEFT INTO N1 SOUTH, PROCEED TURN LEFT INTO BOTHA AVENUE, DROP OFF AT IRENE STATION, PROCEED AND JOIN IRENE ROAD, PROCEED STRAIGHT UNTIL AT OLIFANTS FONTEIN ROAD DROP OFF, PROCEED AND PASS TEMBISA HOSPITAL DROP OFF, PROCEED AND JOIN BRIAN MAZIBUKO STREET, PROCEED STRAIGHT INTO TEMBISA OAKMOOR TAXI RANK DROP OFF AND LOAD. RETURN BACK THE SAME ROUTE.

7.1.1.3 DENNEBOOM STATION MAIN TAXI RANK (Origin), NELLMAPIUS\EXT1,2,3,4 (Destination) -GPTSHMATA1916(1001MY1001PO00052312)FROM DENNEBOOM STATION MAIN TAXI RANK .TURN LEFT INTO MASAKHANE ROAD,JOIN SIMON VERMOOTEN ROAD,DROP OFF AND LOAD,TURN LEFT INTO PRETORIA ROAD,TURN LEFT INTO LOV DRIVE AVENUE INTO NELLMAPIUS. DROP OFF AND LOAD.

RETURN BACK THE SAME ROUTES.

7.1.1.3 DENNEBOOM/MAMELODI EAST TAXI RANK (Origin), HAMMANSKRAAL/KOPANONG MAIN TAXI RANK (Destination) - GPTSHMATA1928(1001MY1001N100052122)FROM DENNEBOOM STATION MAIN TAXI RANK, LOAD, TURN LEFT INTO TSAMAYA ROAD, PROCEED STRAIGHT INTO STORMVOEL STREET, PROCEED AND TURN RIGHT INTO N1 NORTH, PROCEED TURN LEFT AT WALLMANSTHAL OFF RAMP, TURN RIGHT INTO R101 NORTH, PROCEED AND CROSS DOUGLAS ROAD, PROCEED AND TURN LEFT INTO HAMMANSKRAAL/KOPANONG MAIN TAXI RANK.

FROM HAMMANSKRAAL KOPANONG MAIN TAXI RANK, LOAD, TURN RIGHT INTO HERMAN STREET, TURN RIGHT INTO R101, TURN LEFT TOWARDS WALLMANSTHAL ROAD, PROCEED AND TURN RIGHT INTO N1 SOUTH, PROCEED AND TURN LEFT INTO STORMVOEL/MAMELODI OFF RAMP, PROCEED AND TURN LEFT STORMVOEL ROAD, PROCEED AND TURN RIGHT INTO MASAKHANE ROAD, TURN RIGHT INTO ZASM STREET, PROCEE INTO DENNEBOOM MAIN TAXI RANK. OFFLOAD AND LOAD

7.1.1.3 DENNEBOOM STATION MAIN TAXI RANK (Origin), EKANGALA TEMPORARY ALLOCATED TAXI RANK (Destination) - GPTSHMATA1929(1001MY1201D410052123)FROM DENNEBOOM STATION LOAD, TURN RIGHT INTO TSAMAYA ROAD, PROCEED AND TURN LEFT INTO BAVIAAN ROAD,PROCEED AND RIGHT INTO CULLINAN ROAD, PROCEED AND PASS CULLINAN SHOPPING CENTRE, PROCEED AND TURN LEFT INTO BRONKORSPRUIT ROAD, PROCEED AND TURN RIGHT INTO EKANGALA TAXI RANK, OFFLOAD AND LOAD.

RETURN SAME ROUTE

7.1.1.3 DENNEBOOM/MAMELODI EAST TAXI RANK (Origin), WONDERBOOM STATION/WONDERPARK/ROSSLYN (Destination) - GPTSHMATA1931(1001MY1000N800052124)FROM DENNEBOOM/MAMELODI EAST TAXI RANK LOAD, INTO TSAMAYA ROAD PROCEED AND JOIN STORMVOEL PROCEED TURN RIGHT INTO N1 TO PIETERSBURG PROCEED TURN LEFT INTO ZAMBESI DRIVE PROCEED PASS KOLONADE, SINOVILLE PROCEED AND TURN RIGHT INTO LAVENDER ROAD, TURN LEFT INTO ONDERSTEPOORT ROAD TURN LEFT INTO M1 TO PRETORIA PROCEED UPTO WONDERBOOM STATION DROP OFF AND LOAD, TURN RIGHT INTO RACHEL DE BEER STREET PROCEED PASS THERESA PARK DROP OFF, PROCEED ON RACHEL DE BEER, PROCEED AND JOIN BRITS ROAD, CROSS OVER (R80) MABOPANE HIGHWAY TURN RIGHT INTO HEINRICH AVENUE TURN RIGHT INTO WONDERPARK SHOPPING CENTRE DROP OFF AND LOAD, FROM WONDERPARK SHOPPING CENTRE TURN LEFT INTO HEINRICH AVENUE TURN LEFT INTO BRITS ROAD PROCEED AND TURN LEFT INTO R80 MABOPANE HIGHWAY PROCEED UNTIL AT ROSSLYN OFF RAMP TURN LEFT INTO BRITS ROAD PROCEED AND JOIN ROSSLYN ROAD INTO ROSSLYN SHOPPING CENTRE DROP OFF AND LOAD,

RETURN BACK SAME ROUTE TO WONDERBOOM STATION, TURN RIGHT INTO ONDERSTEPOORT ROAD PROCEED AND TURN RIGHT INTO LAVENDER ROAD PROCEED AND TURN LEFT INTO ZAMBESI ROAD PROCEED, PASS SINOVILLE, PASS KOLONADE PROCEED AND TURN RIGHT INTO N1 SOUTH PROCEED AND TURN LEFT INTO STORNVOEL / MAMELODI OFF RAMP PROCEED AND TURN LEFT STORMVOEL ROAD TURN RIGHT INTO MASAKHANE ROAD TURN RIGHT INTO ZASM STREET, TURN RIGHT INTO DENNEBOOM STATION DROP OFF.

7.1.1.3 DENNEBOOM/MAMELODI EAST TAXI RANK (Origin), CENTURION TAXI RANK (Destination) -GPTSHMATA1926(1001MY1001KT00052120)FROM DENNEBOOM/MAMELODI EAST MAIN TAXI RANK, LOAD, PROCEED INTO MASAKHANE ROAD, PROCEED INTO WATLOO ROAD, PROCEED INTO WATERMEYER ROAD, PROCEED AND TURN RIGHT INTO N4 WEST, PROCEED ANDD TURN LEFT INTO N1 SOUTH, PROCEED AND OFFRAMP LEFT INTO JOHN VOSTER DRIVE, PROCEED AND TURN RIGHT INTO LENCHEN AVENUE, TURN LEFT INTO SOUTH STREET, TURN LEFT INTO CENTURION MAIN TAXI RANK, OFFLOAD AND LOAD.

RETURN TRIP.

FROM CENTURION MAIN TAXI RANK, LOAD, TURN RIGHT INTO SOUTH STREET, PROCEED AND TURN RIGHT INTO HEUEEL STREET, PROCEED AND TURN LEFT INTO JOHN VOSTER DRIVE, PROCEED AND TURN LEFT INTO N1 NORTH, PROCEED AND TURN LEFT INTO N4 EAST, PROCEED AND TURN LEFT INTO WATERMEYER ROAD, PROCEED AINTO WATLOO ROAD, TURN LEFT INTO ZASM STREET, PROCEED AND TURN RIGHT INTO MASAKHANE ROAD, PROCEED AND ENTER DENNEBOOM STATION MAIN TAXI RANK, OFFLOAD AND LOAD, 7.1.1.4 DENNEBOOM/MAMELODI EAST TAXI RANK (Origin), MIDRAND/ALEXANDRA/SANDTON CITY (Destination) GPTSHMATA1927(1001MY1001KO10052121)FROM DENNEBOOM/MAMELODI EAST MAIN TAXI RANK, LOAD, PROCEED INTO MASAKHANE ROAD, PROCEED INTO WATLOO ROAD, PROCEED STRAIGHT INTO WATERMEYER ROAD, PROCEED AND TURN RIGHT INTO N4 WEST, PROCEED AND TURN LEFT N1 SOUTH, PROCEED AND PASS CENTURION. PROCEED TURN LEFT INTO OLD JOHANNESBURG ROAD. PROCEED AND TURN RIGHT INTO BRAKFONTEIN ROAD, PROCEED AND TURN LEFT INTO OLD JOHANNESBURG ROAD, PROCEED AND TURN RIGHT INTO R562 WEST, TURN LEFT INTO NOORDWYK LEYER ROAD, PLROCEED AND TURN LEFT INTO VODACOM BOULEVARD, OFFLOAD ONLY, TURN BACK INTO BOULEVARD ROAD, PROCEED AND TURN LEFT INTO NOORDWYK LEYER ROAD, PROCEED AND TURN LEFT INTO NEW ROAD AVENUE, PROCEED AND TURN RIGHT INTO OLD PRETORIA MAIN ROAD, PROCEED AND TURN LEFT INTO SUID STREET, PROCEED INTO MIDRAND TAXI RANK, OFFLOAD ONLY, TURN RIGHT INTO SUID STREET, TURN LEFT INTO OLD PRETORIA MAIN ROAD, PROCEED AND TURN RIGHT INTO ALLENDALE ROAD, TURN LEFT MI SOUTH, PROCEED AND OFFRAMP LEFT INTO WOODMEAD ROAD, PROCEED AND TURN LEFT INTO WOODMEAD DRIVE, PROCEED AND TURN RIGHT INTO PRETORIA MAIN ROAD, PROCEED AND TURN LEFT INTO WATT AVENUE, PROCEED AND TURN LEFT INTO THIRD AVENUE, PROCEED INTO ALEXANDER MAIN TAXI RANK, OFFLOAD ONLY, PROCEED AND TURN RIGHT INTO THIRD AVENUE, PROCEED AND TURN LEFT INTO OLD PRETORIA MAIN ROAD, PROCEED AND TURN RIGHT INTO M85 (ARTRIGHT DRIVE), PROCEED AND TURN LEFT INTO KATHERINE AVENUE, TURN RIGHT SANDTON CITY MAIN TAXI RANK, OFFLOAD AND LOAD.

RETURN BACK USING SAME ROUTE.

7.1.1.4 Silverton (Old Pretoria Rd) (Origin), EASTLYN PLAZA MAIN TAXI RANK (Destination) -GPTSH(MATA)1936(1000PH1001TZ00170565)From Silverton station on Moreleta street proceed straight towards west turn right into Dykor street proceed straight, turn left into Stormvoel street proceed straight turn right into Malgas road and turn left into East Lynn taxi rank. Drop off and load all the way.

B. From Silverton station on Moreleta street towards west proceed straight turn right into Cresswell street proceed turn left into koedoespoort street proceed straight into Baviaanspoort road and turn left into Malgas street and turn left into East Lynn taxi tank. Drop off and load all the way.

7.1.1.4 Silverton (Old Pretoria Rd) (Origin), Silverton (Old Pretoria Rd) (Destination) -

GPTSH(MATA)1937(1000PH1000PH00170570)FROM SILVERTON RAILWAY STATION TO AROUND SILVERTON AREA

From Silverton station on Moreleta street towards west proceed straight turn left into Cresswell street proceed turn right into Pretoria Road proceed straight turn left into Cussonia street proceed straight turn left into Onida street proceed join Fakkel street proceed straight turn left into Moreleta street to Silverton station load and off load. Drop off and load all the way.

B. From Silverton station on Moreleta street toward west into Dykor street proceed straight turn left into Pretoria street proceed and turn right into Fakkel street proceed and turn left into President street proceed straight turn left into Van wyk street proceed straight turn left into Jansmyn street proceed and turn right into Fountain street proceed turn left into Moreleta street. Proceed up to Silverton station informal taxi rank, drop off and load all the way.

7.1.1.4 DENNEBOOM STATION MAIN TAXI RANK (Origin), Gapamadi (Greater Groblersdal Rural) (Destination) -GPSTH(MATA)1934 (1001MY52096L10170534)DENNEBOOM /MAMELODI EAST TAXI RANK. GA-GAPANE MAIN TAXI RANK FROM DENNEBOOM/MAMELODI EAST TAXI RANK, LOAD, TURN LEFT INTO TSAMAYA ROAD, PROCEED STRAIGHT AND JOIN STORMVOEL ROAD, TURN RIGHT INTO N1 NORTH, OFFRAMP INTO TZANEEN ROAD, PROCEED AND PASS PIETERSBURG, TURN RIGHT INTO SOLOMON DALE ROAD, PROCEED AND PASS MOEKETSI RAILWAY STATION, JOIN DUIWELKLOOF ROAD, TURN LEFT INTO MODJADJI DRIVE , TURN LEFT INTO GA-KGAPANE MAIN TAXI RANK. OFF-LOAD AND LOAD. RETURN BACK SAME ROUTE TO DENNEBOOM /MAMELODI EAST TAXI RANK.

7.1.1.4 DENNEBOOM\MAMELODI MAIN TAXI RANK (Origin), CENTURION TAXI RANK (Destination) -

GPTSH(MATA)1935(1001P91001KT00170561)ALTERNATIVE: From N1 turn left into Rigel Avenue, turn right into Rigel Avenue proceed straight and turn left into Nepture street proceed and turn left into Orion street and turn right into Muskejaad street proceed turn right into Cliff street proceed into Skilpal street proceed and turn left into Elephant street proceed and turn left into Cliff street.

Proceed and off rand into Delmas Road turn right into Hans strydom proceed and join M10 Sunderland Ridge turn left into Kruger Avenue turn right into Hofmeyer turn left into Botha Avenue proceed and turn right into M19 Cantonment Road.

Proceed and join Rabie proceed and turn left into Jean Avenue proceed and turn right into Hendrick Verwoed Avenue. Proceed and turn left into Embarkment road proceed and turn right into Gordon Hood and turn left into Heuwel Avenue proceed and turn right into Mike Crawford street proceed into Centurion taxi rank.

RETURN ROUTE FROM CENTURION TO MAMELODI

Nellmapius to John Voster.

From Centurion main taxi rank proceed and turn right into South street proceed and turn right into Heuwel street proceed and turn left into John Voster proceed and turn left into Nellmapius road proceed straight pass R21 proceed and turn left into Delmas Road proceed and turn right into N1 north proceed and join N4 proceed and turn left into Water Meyer proceed and join Watloo Road proceed and turn right into Tsamaya Road, proceed and turn right into Denneboom main

taxi rank.

7.1.1.4 DENNEBOOM STATION MAIN TAXI RANK (Origin), DENNILTON MAIN TAXI RANK* (Destination) -GPSTH(MATA)1933 (1001MY10020G00170533)FROM DENNEBOOM/ MAMELODI EAST TAXI RANK LOAD, TURN RIGHT INTO TSAMAYA ROAD, PROCEED AND TURN LEFT INTO BAVIAAN ROAD, PROCEED STRAIGHT AND JOIN MOLOTO, PROCEED AND PASS MOLOTO VILLAGE, PROCEED AND TURN LEFT INTO KWAMHLANGA TAXI RANK, OFF LOAD AND RETURN BACK TO MOLOTO ROAD, PROCEED AND TURN RIGHT INTO DENNILTON ROAD, PROCEED AND OFFF LOAD AT MOTHETSI SHOPPING CENTER, PHILADELPHIA HOSPITAL, TURN RIGHT INTO VERINA ROAD, TURN LEFT INTO DENNILTON TAXI RANK, OFFLOAD AND LOAD.

RETURN BACK SAME ROUTE TO DENNEBOOM /MAMELODI EAST TAXI RANK.

7.1.1.4 DENNEBOOM\MAMELODI MAIN TAXI RANK (Origin), DE LA REY (Lyttleton Manor) (Destination) -

GPTSH(MATA)1938(1001P91372YD00170574)ALTERNATIVE

From Denneboom – Simon Ver Mooten turn left proceed – drop and load on corner Hans Strydom (M10) and R104 (Bronkhorstpruit) proceed straight drop and load into Mooiplaas A.H. proceed into Pienaarspoort A.H. area drop and load proceed and turn right on R515 (R25) Kempton park.

Proceed into Bapsfontein A.H. Road. Proceed drop & load in Donkerhoek A.H. area proceed drop/load in Boschkop A.H. area proceed drop/load in Kanana informal settlement area.

Proceed and turn left into R25 drop/load on Rietfontein A.H. area proceed drop/load in Dorstfontein A.H. area proceed drop/load in Vaalbank A.H. area. Proceed and turn left into Dela Ray street proceed turn right into Lamhan street informal taxi rank.

Return the same route drop off and load all the way.

RETURN ROUTE

From Onbekend informal taxi rank proceed straight on R25 Bronkhorstpruit Road proceed and pass corner M6 and R25 informal taxi rank proceed on R25 north and turn left into R515 (R25) proceed and turn left into R104 proceed and turn right into Hans Strydom proceed into Mamelodi East taxi rank drop off and load all the way.

7.1.1.4 DENNEBOOM/MAMELODI EAST TAXI RANK (Origin), SOSHANGUVE (SOSHANGUVE) (Destination) -

GPTSH(MATA)1936A(1001QA1000MW00170899) From Denneboom Taxi Rank in Mamelodi via Stormvoel Road into N1 High way join to Bakwena Platinum Road- join Mabopane High Way (R80) – join Commissioner Street- proceed and turn right into Buitekant Street – proceed and turn left into Rietgat Taxi Rank and back to Mamelodi using the same route off loading only.

From Rietgat Taxi rank in Soshanguve- turn right into Buitekant Street- proceed into Commissioner Street – join Mabopane High Way (R80) join Bakwena Platinum Road join N1 High Way into Stormvoel Road turn right into Denneboom Taxi rank off loading only and return back to Soshanguve using the same route. ALTERNATIVE ROUTE

From Denneboom Taxi Rank in Mamelodi turn left into Stormvoel road, proceed with Stormvoel road, turn right into N1 Pietersburg High Way proceed and turn left into Walmanstal R163 road proceed and turn right into Hammanskraal R101 road, turn right into Rooival R101 road proceed and turn right into Soutpans M35 road, proceed and turn left into Soshanguve road and turn right into Commissioner road proceed and turn right into Buitekant Street proceed and turn left into Rietgat Taxi Rank in Soshanguve and return using the same route(back to denneboom taxi rank) in Mamelodi.

- 7.1.1.4 MAMELODI EAST TEMPORARY ALLOCATED TAXI RANK (Origin), ROSSLYN MAIN TAXI RANK (Destination) -GPTSH(MATA)1931A1(10024D1001Q600170903)From Mamelodi East informal Taxi Rank join Baviaan Road proceed and turn left into Zambezi/ cullinan Road proceed, drop and load at Baviaanspoort, kameeldrift, Zambezi Shopping mall, kolonade, Sinoville proceed and turn right into Lavender road, turn left into Onderstepoort, proceed and pass Akasia proceed and join Brits Road proceed and join Rosslyn road proceed and turn left into Rosslyn Shopping Centre proceed and turn left into Rosslyn Taxi Rank drop and load all the way.
- 7.1.1.4 DENNEBOOM/MAMELODI EAST TAXI RANK (Origin), Cullinan (Oak Ave & R513) (Destination) -GPTSH(MATA)1930(1001QA1000Q210120460)FROM DENNEBOOM/ MAMELODI EAST TAXI RANK LOAD, TURN RIGHT INTO TSAMAYA ROAD, PROCEED AND TURN LEFT INTO BAVIAAN ROAD, PROCEED AND RIGHT INTO CULLINAN ROAD, PROCEED STRAIGHT INTO CULLINAN SHOPPING CENTRE DROP OFF AND LOAD, AND RETURN BACK SAME ROUTE TO DENNEBOOM /MAMELODI EAST TAXI RANK.

3) 6767/40 STAND EXT 1, MAHUBE VALLEY,

Gazette Number: GPGTSHW827 (07 Apr 2017)

ASSOCIATION

5) 1 x 13 (Seating)

TSHWANE, 0002 MAMELODI AMALGAMATED TAXI

1) AOGPGP0121343 2)	HLENGANI SOLLY MACEBELE
9	7706285319088

4) LGPGP0111225 Transfer of OL

6)

7.1.) Proposed List of Routes

7.1.1.) Minibus taxi-type service

7.1.1.1. DENNEBOOM/MAMELODI EAST TAXI RANK (Origin), MARABASTAD VIA GEZINA/SOUTPAN/CHAMBELIN (Destination) - GPTSHMATA1903A4(1001MY1001IF00052052)FROM MAMELODI EAST TAXI RANK, LOAD, TURN

LEFT INTO TSAMAYA ROAD, TURN RIGHT INTO CROSS ROAD, PROCEED INTO LEDWABA STREET, PROCEED INTO SIBANDA STREET, TURN RIGHT INTO TSAMAYA ROAD, PASS DENNEBOOM TAXI RANK, PROCEED TO STORMVEOL ROAD, TURN LEFT INTO SOUTPAN ROAD, PROCEED TO DR SALVAGE ROAD, PROCEED STRAIGHT INTO BLOED STREET, OFFLOAD AND LOAD, PROCEED AND TURN RIGHT INTO JERUSALEM STREET, PROCEED AND ENTER MARABASTAD MAIN TAXI RANK, OFFLOAD AND LOAD.

RETURN USING SAME ROUTE

7.1.1.2. DENNEBOOM/MAMELODI EAST TAXI RANK (Origin), MARABASTAD VIA GEZINA/SOUTPAN/CHAMBELIN (Destination) - GPTSHMATA1903A2(1001MY1001IF00052045)FROM DENNEBOOM TAXI RANK, TURN RIGHT INTO TSAMAYA ROAD, PROCEED TO STORMVOEL ROAD,PROCEED TO MICHAEL BRINK, TURN LEFT INTO CHAMBERLIAN ROAD, PROCEED TURN RIGHT INTO SOUTPAN ROAD,PROCEED TO BLOED STREET, OFFLOAD ONLY, TURN RIGHT INTO JERUSALEM STREET, PROCEED AND ENTER JERUSALEM TAXI RANK, OFFLOAD AND LOAD ALL THE WAY.

RETURN ROUTE:

FROM JERUSALEM TAXI RANK, LOAD, TURN RIGHT INTO BOOM STREET, PROCEED TO DR SALVAGE, PROCEED TO SOUTPAN ROAD, PROCEED AND TURN LEFT INTO SOUTPAN, PROCEED TO STORMVOEL, PROCEED TO MASAKHANE ROAD, PROCEED AND TURN RIGHT INTO ZASM STREET, TURN RIGHT INTO MASAKHANE STREET, PROCEED AND ENTER DENNEBOOM TAXI RANK, OFFLOAD AND LOAD ALL THE WAY

7.1.1.3. DENNEBOOM/MAMELODI EAST TAXI RANK (Origin), MARABASTAD VIA GEZINA/SOUTPAN/CHAMBELIN (Destination) - GPTSHMATA1903A3(1001MY1001IF00052051)FROM MAMELODI EAST TAXI RANK, LOAD, TURN LEFT INTO TSAMAYA ROAD, TURN RIGHT INTO CROSS ROAD, PROCEED INTO LEDWABA STREET, PROCEED INTO SIBANDA STREET, TURN RIGHT INTO TSAMAYA ROAD, PASS DENNEBOOM TAXI RANK, PROCEED TO STORMVEOL ROAD, PROCEED TO MICHAEL BRINK STREET, TURN LEFT INTO D.F. MALAN, TURN RIGHT INTO H.F VERWOED DRIVE, PROCEED AND TURN RIGHT INTO DR SALVAGE ROAD, PROCEED TURN LEFT INTO BLOED STREET, PROCEED TURN RIGHT INTO JERUSALEM STREET, PROCEED AND ENTER JERUSALEM TAXI RANK, OFFLOAD AND LOAD ALL THE WAY.

RETURN ROUTE:

FROM JERUSALEM TAXI RANK, LOAD, PROCEED TO BOOM STREET, PROCEED AND TURN LEFT INTO DR SALVAGE STREET, PROCEED AND TURN LEFT INTO VOORTREKKER ROAD, PROCEED TURN RIGHT INTO FREDERIKA STREET, PROCEED AND TURN RIGHT INTO FRATES STREET, PROCEED AND TURN LEFT INTO MICHAEL BRINK, PROCEED TO STORMVOEL ROAD, PROCEED AND TURN RIGHT INTO MASAKHANE ROAD, PROCEED INTO TSAMAYA ROAD, TURN LEFT INTO SIBANDA STREET, TURN RIGHT INTO LEDWABA STREET, PROCEED INTO CROSS ROAD, PROCEED AND TURN LEFT INTO TSAMAYA ROAD, PROCEED AND ENTER MAMELODI EAST TAXI RANK, OFFLOAD AND ALL THE WAY.

7.1.1.4. DENNEBOOM/MAMELODI EAST TAXI RANK (Origin), MARABASTAD VIA GEZINA/SOUTPAN/CHAMBELIN (Destination) - GPTSHMATA1903(1001MY1001IF00052042)(A) FROM DENNEBOOM TAXI RANK, LOAD, TURN LEFT INTO TSAMAYA ROAD, PROCEED TO STORMVEOL ROAD, PROCEED TO MICHAEL BRINK STREET, TURN LEFT INTO D.F. MALAN, TURN RIGHT INTO H.F VERWOED DRIVE, PROCEED AND TURN RIGHT INTO DR SALVAGE ROAD, PROCEED TURN LEFT INTO BLOED STREET, PROCEED TURN RIGHT INTO JERUSALEM STREET, PROCEED AND ENTER JERUSALEM TAXI RANK, OFFLOAD AND LOAD ALL THE WAY.

RETURN ROUTE:

FROM JERUSALEM TAXI RANK, LOAD, PROCEED TO BOOM STREET, PROCEED AND TURN LEFT INTO DR SALVAGE STREET, PROCEED AND TURN LEFT INTO VOORTREKKER ROAD, PROCEED TURN RIGHT INTO FREDERIKA STREET, PROCEED AND STURN RIGHT INTO FRATES STREET, PROCED AND TURN LEFT INTO MICHAEL BRIK, PROCEED TO STORMVOEL ROAD, PROCEED AND TURN RIGHT INTO MASAKHANE ROAD, PROCEED AND TURN RIGHT INTO ZASM STREET, TURN RIGHT INTO MASAKHANE STREET, PROCEED AND ENTER DENNEBOOM TAXI RANK, OFFLOAD AND LOAD ALL THE WAY.

7.1.1.5. DENNEBOOM/MAMELODI EAST TAXI RANK (Origin), MARABASTAD VIA GEZINA/SOUTPAN/CHAMBELIN (Destination) - GPTSHMATA1903A1(1001MY1001IF00052044)FROM DENNEBOOM TAXI RANK, LOAD, TURN LEFT INTO TSAMAYA ROAD, PROCEED TO STORMVOEL, PROCEED AND TURN LEFT INTO SOUTPAN ROAD, PROCEED TO BLOED STREET, OFFLOAD ONLY, TURN RIGHT INTO JERUSALEM STREET, PROCEED AND ENTER JERUSALEM TAXI RANK, OFFLOAD AND LOAD ALL THE WAY.

RETURN ROUTE:

FROM JERUSALEM TAXI RANK, LOAD, TURN RIGHT INTO BOOM STREET, PROCEED TO DR SALVAGE, PROCEED TO SOUTPAN ROAD, PROCEED AND TURN LEFT INTO SOUTPAN, PROCEED INTO MICHAEL BRINK, PROCEED TO STORMVOEL, PROCEED TO MASAKHANE ROAD, PROCEED AND TURN RIGHT INTO ZASM

STREET, TURN RIGHT INTO MASAKHANE STREET, PROCEED AND ENTER DENNEBOOM TAXI RANK, OFFLOAD AND LOAD ALL THE WAY.

7.1.1.6. DENNEBOOM\MAMELODI MAIN TAXI RANK (Origin), PRETORIA CBD (Destination) -GPTSHMATA1901A1(1001MY1001OL00052038)ALTERNATIVE 1. FROM DENNEBOOM STATION MAIN TAXI RANK, PROCEED AND JOIN PRETORIUS STREET, COLBAYN, PROCEED AND TURN LEFT INTO HEMILTON ROAD, TURN RIGHT IN EASLYN STREET, PROCEED TO SUNNYSIDE, JOIN SKINNER STREET, TURN RIGHT VAN DER WALT STRET, PROCEED INTO BLOED STREET, PROCEED TO BLOED STREET MAIN TAXI RANK, OFFLOAD ONLY,

RETURN ROUTE:

FROM BLOED STREET MAIN TAXI RANK, TURN RIGHT INTO BOOM STREET, TURN RIGHT INTO PRINSLOO STREET, LOAD, PROCEED AND TURN LEFT INTO SCHOEMAN STREET, PROCEED STRAIGHT INTO N4 EAST, TURN LEFT INTO WATERMEYER STREET, PROCEED STRAIGHT INTO WATLOO ROAD, PROCEED AND TURN LEFT INTO ZASM STREET, PROCEED AND TURN RIGHT INTO MASAKHANE STREET, PROCEED AND ENTER DENNEBOOM STATION MAIN TAXI RANK. OFFLOAD AND LOAD.

7.1.1.7. DENNEBOOM STATION MAIN TAXI RANK (Origin), BOSMAN STATION TAXI RANK (Destination) -GPTSHMATA1902(1001MY1001K100052041)FROM DENNEBOOM STATION MAIN TAXI RANK, LOAD, PROCEED STRAIGHT INTO MASAKHANE ROAD, PROCEED STRAIGHT INTO WATLOO ROAD, PROCEED STRAIGHT INTO WATERMEYER ROAD, PROCEED AND TURN RIGHT INTO N4 WEST, PROCEED STRAIGHT INTO PRETORIUS STREET, PROCEED AND TURN LEFT INTO GORDON ROAD, LOAD AND OFFLOAD, PROCEED AND TURN RIGHT INTO DUNCAN STREET, OFFLOAD ONLY, PROCEED AND TURN RIGHT INTO LYNWOOD ROAD, LOAD AND OFFLOAD, PROCEED AND TURN RIGHT INTO PARK STREET, OFFLOAD, PROCEED AND PASS LOFTUS STADIUM, PROCEED AND TURN LEFT INTO ANDRIES STREET OFFLOAD PROCEED AND TURN RIGHT INTO BOSMAN STATION MAIN TAXI RANK, LOAD AND OFFLOAD.

RETURN USING SAME ROUTE:

7.1.1.8. DENNEBOOM STATION MAIN TAXI RANK (Origin), PRETORIA BLOED STREET MAIN TAXI RANK (Destination) -GPTSHMATA1901(1001MY1001OL00052037)FROM DENNEBOOM/MAMELODI EAST TAXI RANK, LOAD, TURN LEFT INTO TSAMAYA ROAD,PROCEED TO WATLOO ROAD, TURN RIGHT INTO OLD PRETORIA ROAD, PROCEED INTO CHURCH STREET, PROCEED AND TURN LEFT INTO PRINSLOO STREET,TURN RIGHT INTO PRETORIUS STREET, TURN RIGHT INTO VANDER WALT STREET, PROCEED AND TURN RIGHT INTO BLOED STREET TAXI RANK, OFFLOAD AND LOAD. OFFLOAD AND LOAD ALL THE WAY.

RETURN ROUTE:

FROM BLOED STREET MAIN TAXI RANK, LOAD, TURN RIGHT INTO PRINSLOO STREET, PROCEED AND TURN LEFT INTO VERMELEUN STREET, PROCEED INTO CHURCH STREET, PROCEED TO OLD PRETORIA ROAD, PROCEED AND TURN LEFT INTO WATLOO ROAD, TURN INTO ZASM STREET, TURN INTO MASAKHANE ROAD, PROCEED AND ENTER DENNEBOOM/ MAMELODI EAST TAXI RANK, OFFLOAD AND LOAD ALL THE WAY.

7.1.1.9. NELLMAPIUS MAIN TAXI RANK (Origin), PRINSLOO TEMPORARY ALLOCATED TAXI RANK (Destination) -GPTSHMATA1905(1000PN1000LT00052070)FROM NELLMAPIUS MAIN TAXI RANK, LOAD, PROCEED TO ALWYN STREET, TURN RIGHT INTO OLD PRETORIA ROAD, PROCEED TO CHURCH STREET, PROCEED AND TUR NLEFT IJNTO PRINSLOO STREET, TURN RIGHT INTO PRETORIA STREET, PROCEED AND TURN RIGHT INTO VANDERWALT STREET, PROCEED TO BLOED TAXI RANK, OFFLOAD, PROCEED AND TURN RIGHT INTO BOOM STREET, PROCEED INTO PRINSLOO STREET, AND ENTER PRINSLOO STREET TEMPORARY RANK, OFFLOAD AND LOAD ALL THE WAY.

RETURN ROUTE:

FROM PRINSLOO STREET TEMPORARY TAXI RANK, LOAD, PROCEED AND TURN LEFT INTO CHURCH STREET, PROCEED TO OLD PRETORIA ROAD, PROCEED AND TURN LEFT INTO ALWYN STREET, AND ENTER NELLMAPIUS TAXI RANK, OFFLOAD AND LOAD ALL THE WAY.

7.1.1.1 NELLMAPIUS TAXI RANK (Origin), MARABASTAD\JERUSELEM TAXI RANK (Destination) -GPTSHMATA1904(1000PO1001IF00052069)FROM NELLMAPIUS TOWNSHIP MAIN TAXI RANK, LOAD, PROCEED TO ALWYN STREET, TURN RIGHT INTO OLD PRETORIA STREET,TURN RIGHT INTO HANS STRYDOM, TURN RIGHT INTO N4 WEST,PROCEED TO PRETORIUS STREET, PROCEED AND TURN RIGHT INTO BOSMAN STREET,PROCEED TURN LEFT INTO BLOEDSTREET, PROCEED TURN RIGHT INTO JERUSALEM STREET, PROCEED AND ENTER JERUSALEM TAXI RANK, OFFLOAD AND LOAD.

RETURN ROUTE:

FROM JERUSALEM TAXI RANK, LOAD, PROCEED TO BOOM STREET, PROCEED AND TURN RIGHTY INTO ANDRIES STREET, PROCEED AND TUR NLEFT INTO SCHOEMAN STREET, PROCEED TO N2 EAST, PROCEED, TURN HANS STRYDOM STREET, PROCEED AN D TURN LEFT INTO OLD PRETORIA ROAD, PROCEED AND TURN ALWYN STREET, PROCEED AND ENTER NELLMAPIUS TOWN, OFFLAOD AND LOAD ALL THE WAY.

7.1.1.1 NELLMAPIUS MAIN TAXI RANK (Origin), BOSMAN STATION TAXI RANK (Destination) -GPTSHMATA1906(1000PN10012J00052071)FROM NELLMAPIUS TAXI RANK, LOAD, PROCEED TO ALWYN

STREET, TURN LEFT INTO LESEDI STREET, PROCEED TO OLD PRETORIA ROAD, TURN LEFT INTO SIMON VERMOTEN, PROCEED AND TURN RIGHT INTO N4, PROCEED TO PRETORIUS STREET, TURN LEFT INTO PAUL KRUGER STREET.TURN RIGHT INTO SCHIDING STREET.PROCEED TO BOSMAN STATION. OFFLOAD.

RETURN BY TURNING RIGHT INTO JACOB MAREE STREET, TURN RIGHT INTO SCHOEMAN STREET, BACK INTO N4 EAST, PROCEED TURN LEFT INTO SIMON VERMOTEN, PROCEED AND TURN RIGHT INTO OLD PRETORIA ROAD, PROCEED AND ENTER NELLMAPIUS TAXI RANK, OFFLOAD AND LOAD ALL THE WAY.

7.1.1.1 NELLMAPIUS MAIN TAXI RANK (Origin), PRETORIA BLOED STREET MAIN TAXI RANK (Destination) -GPTSHMATA1907(1000PN10010L00052072)FROM NELLMIPIUS TAXI RANK, LOAD, PROCEED INTO ALWYN STREET, TURN RIGHT INTO OLD PRETORIA ROAD, PROCEED AND TURN LEFT INTO WATERMEYER ROAD, PROCEED AND TURN RIGHT INTO N4 WEST, PROCEED TO PRETORIA STREET, PROCEED AND TURN RIGHT INTO BEATRICE STREET, PROCEEDAND TURN LEFT INTO DR SALVAGE ROAD, PROCEED TO BLOED STREET, OFFLOAD AND LOAD ALL THE WAY.

RETURN ROUTE:

FROM BLOED STREET, LOAD, TURN RIGHT INTO BOOM STREET, PROCEED AND TURN RIGHT INTO PRINSLOO STREET, PROCEED AND TURN RIGHT INOT PRINSLOO STREET, PROCEED AND TURN LEFT INTO WATERMEYER ROAD, PROCEED AND TURN RIGHT INTO PRETORIA ROAD, PROCEED AND TURN LEFT INTO ALWYN STREET, PROCEED AND ENTER NELLMAPIUS TAXI RANK, OFFLOAD AND LOAD ALL THE WAY.

7.1.1.1 DENNEBOOM STATION MAIN TAXI RANK (Origin), SHELL GARAGE\PHOMOLONG\EXT 6 TEMPORARY ALLOCATED TAXI RANK (Destination) - GPTSHMATA1909(1001MY1000GX00052075)FROM DENNEBOOM STATION MAIN TAXI RANK, LOAD, TURN RIGHT INTO TSAMAYA ROAD PROCEED AND TURN RIGHT INTO HINTER LAND DRIVE PROCEED AND PASS HANS STRYDOM ROAD, DROP OFF AND LOAD, PROCEED AND CHANGE INTO MOHWELERENG STREET PROCEED UP TO HANS STRYDOM ROAD DROP OFF AND LOAD.

RETURN1:

FROM MAHWELERENG TURN LEFT INTO HANS STRYDOM ROAD. PROCEED TURN RIGHT INTO HINTER LAND DRIVE, PROCEED TURN LEFT INTO TSAMAYA ROAD PROCEED TURN LEFT INTO DENNEBOOM MAIN TAXI RANK, DROP OFF AND LOAD.

7.1.1.1 NELLMAPIUS MAIN TAXI RANK (Origin), PRETORIA BLOED STREET MAIN TAXI RANK (Destination) -GPTSHMATA1907A1(1000PN10010L00052073)FROM NELLMIPIUS TAXI RANK, LOAD, PROCEED ALWYN STREET, TURN RIGHT INTO OLD PRETORIA ROAD, PROCEED TRURN RIGHT INTO SILVERTON OAKLAND ROAD, PROCEED TO STORMVOEL ROAD, PROCEED TO MICHAEL BRINK ROAD, PROCEED AND TURN LEFT INTO H.F. VERWOED DRIVE, PROCEED AND TURN RIGHT INTO DOCTOR SAVAGE ROAD, PROCEDD TO BLOED STREET RANK OFFLOAD AND LOAD ALL THE WAY.

RETURN ROUTE

FROM BLOED STREET TAXI RANK, TURN RIGHT INTO BOOM STREET, PROCEED TO DR SALVAGE ROAD, TURN LEFT INOT VOORTREKKER ROAD, PROCEED TURN RIGHT INTO FREDERIKA STREET, PROCEED AND TURN RIGHT INTO FRATES DRIVE, TURN LEFT INTO MICHAEL BRINK STREET, PROCEED TO STORMVOEL ROAD, PROCEED AND TURN RIGHT INTO SILVERTON AUCKLAND ROAD, PROCEED AND TURN RIGHT INTO PRETORIA ROAD, PROCEED AND TURN LEFT INTO ALWYN ROAD, PROCEED AND ENTER NELLMAPIUS TAXI RANK, OFFLOAD AND LOAD ALL THE WAY.

7.1.1.1 DENNEBOOM STATION MAIN TAXI RANK (Origin), BUFFERZONE/IKAGENG/PHOMOLONG/MAMELODI EXTENSION 6 TEMPORARY ALLOCATED TAXI RANK (Destination) -GPTSHMATA1908(1001MY1000GX00052074)FROM DENNEBOOM STATION MAIN TAXI RANK, LOAD, TURN RIGHT INTO TSAMAYA ROAD PROCEED INTO SERAPENG STREET, PASS MAMELODI DAY HOSPITAL PROCEED ,TURN LEFT INTO MOTIMALENYORA STREET, DROP OFF AND LOAD, PROCEED AND TURN RIGHT INTO POLOMETSI STREET, DROP OFF AND LOAD, TURN RIGHT INTO MOLOKOLOKO STREET DROP OFF AND LOAD, PROCEED TURN RIGHT INTO HINTER LAND DRIVE PROCEED AND PASS HANS STRYDOM ROAD. DROP OFF AND LOAD PROCEED AND CHANGE INTO MOHWELERENG STREET PROCEED UP TO HANS STRYDOM ROAD DROP OFF AND LOAD.

RETURN BACK USING THE SAME ROUTES LOAD.

7.1.1.1 DENNEBOOM/MAMELODI EAST TAXI RANK (Origin), WATERKLOOF VIA HYPERAMA (INFORMALTAXI RANK) (Destination) - GPTSHMATA1917(1001MY1205O400052097)FROM DENNEBOOM/MAMELODI EAST TAXI RANK

LOAD, PROCEED INTO MASAKHANE ROAD, DROP OFF AND LOAD PROCEED AND JOIN WATLOO ROAD, DROP OFF AND LOAD, PROCEED AND JOIN WATER MEYER STREET, DROP OFF AND LOAD, TURN LEFT INTO GLENWOOD ROAD, DROP OFF AND LOAD PROCEED AND TURN RIGHT INTO INGERSOL ROAD DROP OFF AND LOAD, PROCEED AND JOIN LOIS AVENUE DROP OFF AND LOAD, PROCEED STRAIGHT AND TURN RIGHT INTO HYPERAMA SHOPPING CENTRE DROP OFF AND LOAD.

RETURN BACK THE SAME ROUTE TO DENNEBOOM/ MAMELODI EAST TAXI RANK DROP OFF AND LOAD.

7.1.1.1 DENNEBOOM STATION MAIN TAXI RANK (Origin), NEW ROAD\B3 TEMPORARY ALLOCATED TAXI RANK (Destination) - GPTSHMATA1915(1001MY13743Y00052095)FROM DENNEBOOM STATION MAIN TAXI RANK LOAD, TURN LEFT INTO TSAMAYA ROAD, TURN RIGHT INTO MAKHUBELA STREET, DROP OFF AND LOAD, TURN LEFT INTO SHABANGU STREET, DROP OFF AND LOAD, TURN RIGHT INTO SIBANDA STREET, DROP OFF AND LOAD, PROCEED AND TURN RIGHT INTO MASEHLE STREET, DROP OFF AND LOAD, TURN RIGHT INTO KUBONE STREET, DROP OFF AND LOAD,

RETURN

FROM KUBONE STREET, PROCEED INTO MAKHUBELA STREET, DROP OFF AND LOAD, PROCEED AND TURN LEFT INTO TSAMAYA ROAD, DROP OFF AND LOAD, TURN RIGHT INTO DENNEBOOM STATION MAIN TAXI RANK.DROP OFF AND LOAD.

7.1.1.1 DENNEBOOM STATION MAIN TAXI RANK (Origin), SANDS\KUBONE TEMPORARY ALLOCATED TAXI RANK (Destination) - GPTSHMATA1914(1001MY138AP600052094)FROM DENNEBOOM STATION MAIN TAXI RANK .TURN LEFT INTO TSAMAYA ROAD ,TURN RIGHT INTO MAKHUBELA STREET,DROP OFF AND LOAD ,JOIN KUBONE STREET,PROCEED INTO H.M PITJE STREET,TURN LEFT INTO TSOMO STREET DROP OFF AND LOAD,PROCEED TO BALEBOGENG CENTRE,DROP OFF AND LOAD.

RETURN BACK USING THE SAME ROUTES.

7.1.1.1 DENNEBOOM STATION MAIN TAXI RANK (Origin), SANDS\MASEKO TEMPORARY ALLOCATED TAXI RANK (Destination) - GPTSHMATA1913(1001MY138EEQ00052086)FROM DENNEBOOM STATION MAIN TAXI RANK .TURN RIGHT INTO TSAMAYA ROAD PROCEED AND TURN LEFT INTO DR REBEIRO DRIVE, TURN RIGHT INTO SHABANGU STREET, AND PROCEED PASS MASEKO SHOPPING CENTRE, PROCEED AND JOIN TSOMO STREET, TURN LEFT INTO SIBANDA STREET, DROP OFF AND LOAD PROCEED TO WATERKLOOF STREET.THEN JOIN TSAMAYA ROAD, DROP OFF AND LOAD, THE PROCEED TO DENNEBOOM STATION MAIN TAXI RANK,

RETURN BACK USING THE SAME ROUTES.

- 7.1.1.2 DENNEBOOM STATION MAIN TAXI RANK (Origin), LION BRIDGE\MOTIMALENYORA\EXT 4 TEMPORARY ALLOCATED TAXI RANK (Destination) - GPTSHMATA1910(1001MY1001MY00052076)FROM DENNEBOOM STATION MAIN TAXI RANK .TURN RIGHT INTO TSAMAYA ROAD PROCEED AND TURN RIGHT INTO PHIRI STREET PROCEED TURN LEFT INTO HINTER LAND DRIVE PROCEED AND TURN LEFT INTO BROADWAY DRIVE ,PROCEED AND JOIN PHATUDI STREET,PROCEED TURN LEFT INTO TSAMAYA ROAD ,PROCEED NAD TURN LEFT INTO THE DENNEBOOM MAIN TAXI RANK.DROP OFF AND LOAD.
- 7.1.1.2 DENNEBOOM STATION MAIN TAXI RANK (Origin), PHASE 5\RDP\LUSAKA\EXT1\EXT 5 TEMPORARY ALLOACTED TAXI RANK (Destination) - GPTSHMATA1911(1001MY1205RN00052079)FROM DENNEBOOM STATION MAIN TAXI RANK .TURN RIGHT INTO TSAMAYA ROAD PROCEED AND TURN RIGHT INTO SHILOBANE STREET DROP OFF AND LOAD,PROCEED TURN LEFT INTO HANS STRYDOM ROAD,PROCEED AND TURN RIGHT INTO HECTOR PIETERSON DRIVE DROP OFF AND LOAD.

RETURN BACK USING THE SAME ROUTES.

- 7.1.1.2 DENNEBOOM STATION MAIN TAXI RANK (Origin), MAHUBE\EXT10\EXT17 TEMPORARY ALLOCATED TAXI RANK (Destination) - GPTSHMATA1912(1001MY1000NP00052081)FROM DENNEBOOM STATION MAIN TAXI RANK .TURN RIGHT INTO TSAMAYA ROAD PROCEED AND TURN RIGHT INTO MALULEKE STREET, JOIN HANS STRYDOM,TURN LEFT IN TSAMAYA ROAD PROCEED AND TURN LEFT INTO DENNEBOOM STATION MAIN TAXI RANK.
- 7.1.1.2 DENNEBOOM/MAMELODI EAST TAXI RANK (Origin), ONBEKEND/WELBEKEND TEMPORARY ALLOCATED TAXI RANK (Destination) - GPTSHMATA1924(1001MY1205UD00052118)FROM DENNEBOOM/MAMELODI EAST TAXI RANK LOAD, PROCEED AND JOIN MASAKHANE ROAD, PROCEED AND JOIN SIMON VER MOOTEN ROAD DROP 303

OFF AND LOAD, PROCEED AND TURN LEFT INTO LYWOOD ROAD DROP OFF AND LOAD, PROCEED AND TURN RIGHT INTO HANS STRYDOM ROAD DROP OFF AND LOAD, PROCEED AND TURN LEFT INTO GARSFONTEIN ROAD DROP OFF AND LOAD, PROCEED AND PASS PRETORIA EAST HOSPITAL DROP OFF AND LOAD, PASS WOODLANDS BOULEVARD, MOOIKLOOF, RIETFONTIEN, GROOTFONTEIN, TIERPOORT, PROCEED AND TURN LEFT INTO R25 TO BRONKHORSPRUIT, PROCEED AND TURN LEFT INTO M6(LYNWOOD ROAD) DROP OFF AND LOAD.

RETURN BACK THE SAME ROUTE, DROP OFF AND LOAD.

7.1.1.2 DENNEBOOM/MAMELODI EAST TAXI RANK (Origin), CONSTANTIA PARK TEMPORARY ALLOCATED TAXI RANK (Destination) - GPTSHMATA1921(1001MY1205OE00052114)FROM DENNEBOOM/MAMELODI EAST TAXI RANK LOAD, PROCEED AND JOIN MASAKHANE ROAD, PROCEED AND JOIN SIMON VER MOOTEN ROAD DROP OFF AND LOAD, PROCEED AND TURN RIGHT INTO LYNWOOD ROAD DROP OFF AND LOAD, PROCEED AND TURN LEFT INTO GENERAL LOUIS BOTHA AVENUE DROP OFF AND LOAD, PROCEED STRAIGHT AND TURN LEFT INTO ATTER BURY ROAD DROP OFF AND LOAD, PROCEED TURN RIGHT INTO WINDSOR DRIVE DROP OFF AND LOAD, PROCEED AND TURN RIGHT INTO JAQUELINE STREET DROP OFF AND LOAD, PROCEED TURN LEFT INTO SERENE STREET DROP OFF AND LOAD, PROCEED AND TURN LEFT INTO SERENE STREET DROP OFF AND LOAD, PROCEED AND TURN LEFT INTO SERENE STREET DROP OFF AND LOAD, PROCEED AND TURN LEFT INTO ISIE SMUTS STREET DROP OFF AND LOAD, PROCEED AND TURN LEFT INTO DUVERNOY STREET DROP OFF AND LOAD, PROCEED STRAIGHT INTO CONSTANTIA PARK TEMPORARY ALLOCATED TAXI RANK DROP OFF AND LOAD.

RETURN BACK THE SAME ROUTE, DROP OFF AND LOAD.

7.1.1.2 DENNEBOOM/MAMELODI EAST TAXI RANK (Origin), SILVERLAKE TEMORARY ALLOCATED TAXI RANK (Destination) - GPTSHMATA1920A1(1001MY1000MM00052113)FROM DENNEBOOM/MAMELODI EAST TAXI RANK LOAD, PROCEED INTO MASAKHANE ROAD, PROCEED AND JOIN SIMON VER MOOTEN ROAD DROP OFF AND LOAD, PROCEED AND TURN LEFT INTO OLD PRETORIA ROAD DROP OFF AND LOAD, PROCEED AND TURN RIGHT INTO LIBERTAS ROAD DROP OFF AND LOAD, PROCEED AND TURN LEFT INTO STELLENBERG ROAD DROP OFF AND LOAD, PROCEED AND PASS HANSDRIJDOM ROAD, PROCEED INTO TRADE CENTRE DROP OFF AND LOAD.

RETURN BACK THE SAME ROUTE, DROP OFF AND LOAD.

7.1.1.2 DENNEBOOM/MAMELODI EAST TAXI RANK (Origin), ELARDUSPARK VIA MORELETA PARK TEMPORARY ALLOCATED TAXI RANK (Destination) - GPTSHMATA1922(1001MY1205MT00052115)FROM DENNEBOOM/MAMELODI EAST TAXI RANK LOAD, PROCEED AND JOIN MASAKHANE ROAD, PROCEED AND JOIN WATLOO ROAD, PROCEED AND JOIN WATER MEYER STREET DROP OFF AND LOAD, PROCEED AND TURN RIGHT INTO CUSSONIA STREET DROP OFF AND LOAD, PROCEED AND TURN LEFT INTO MEIRING NAUDE STREET DROP OFF AND LOAD, PROCEED AND CROSS LYNWOOD ROAD, PROCEED STRAIGHT INTO N1 SOUTH, PROCEED STRIAGHT AND TURN LEFT INTO DELMAS OFF RAMP, TURN RIGHT INTO ELARDUS PARK SHOPPING CENTRE DROP OFF AND LOAD.

RETURN BACK THE SAME ROUTE, DROP OFF AND LOAD.

7.1.1.2 DENNEBOOM/MAMELODI EAST TAXI RANK (Origin), WOODLOANDS/MORELETA EAST TEMPORARY ALLOCATED TAXI RANK (Destination) - GPTSHMATA1923(1001MY1205MW00052116)FROM DENNEBOOM/MAMELODI EAST TAXI RANK LOAD, PROCEED AND JOIN MASAKHANE ROAD, TURN LEFT INTO SIMON VER MOOTEN ROAD DROP OFF AND LOAD, PROCEED AND TURN LEFT INTO OLD PRETORIA ROAD DROP OFF AND LOAD, PROCEED TURN RIGHT INTO LIBERTAS ROAD DROP OFF AND LOAD, PROCEED TURN LEFT INTO STELLENBERG AVENUE DROP OFF AND LOAD, PROCEED AND TURN RIGHT INTO HANS STRYDOM ROAD DROP OFF AND LOAD, PROCEED AND TURN LEFT INTO OLYMPUS DRIVE DROP OFF AND LOAD, PROCEED AND JOIN DEVILLE BOIS MARVIL DRIVE DROP OFF AND LOAD, PROCEED AND PASS WOOD LANDS BOULEVARD AND GOLF COURT DROP OFF AND LOAD, PROCEED STRAIGHT UPTO OLIVEWOOD CENTRE DROP OFF AND LOAD, PROCEED STRAIGHT UPTO ELARDUS PARK SHOPPING CENTRE DROP OFF AND LOAD.

RETURN BACK THE SAME ROUTE, DROP OFF AND LOAD.

7.1.1.2 DENNEBOOM/MAMELODI EAST TAXI RANK (Origin), ERASMUS KLOOF TAXI RANK (Destination) -GPTSHMATA1919(1001MY10011Q00052099)FROM DENNEBOOM/MAMELODI EAST TAXI RANK LOAD, PROCEED INTO MASAKHANE ROAD, TURN LEFT INTO SIMON VER MOOTEN ROAD DROP OFF AND LOAD, PROCEED STRAIGHT AND TURN LEFT INTO LYNWOOD ROAD DROP OFF AND LOAD, TURN RIGHT INTO HANS STRYDOM ROAD DROP OFF AND LOAD, PROCEED AND TURN LEFT INTO DELFY STREET DROP OFF AND LOAD, PROCEED AND TURN RIGHT INTO RUBEN STEIN ROAD DROP OFF AND LOAD, PROCEED STRAIGHT INTO ERASMUS KLOOF TAXI RANK DROP OFF AND LOAD.

RETURN BACK THE SAME ROUTE, AND DROPPING OFF AND LOAD.

7.1.1.2 DENNEBOOM/MAMELODI EAST TAXI RANK (Origin), SILVERLAKE TEMORARY ALLOCATED TAXI RANK (Destination) - GPTSHMATA1920(1001MY1000MM00052112)FROM DENNEBOOM/MAMELODI EAST TAXI RANK LOAD, PROCEED AND JOIN MASAKHANE ROAD, PROCEED AND JOIN SIMON VER MOOTEN ROAD DROP OFF AND LOAD, PROCEED AND TURN LEFT INTO LYNWOOD ROAD DROP OFF AND LOAD, PROCEED AND PASS HANSDRIJDOM ROAD, PROCEED STRAIGHT INTO SILVERLAKE TEMPORARY ALLOCATED TAXI RANK DROP OFF AND LOAD.

RETURN

FROM SILVERLAKE TEMPORARY ALLOCATED TAXI RANK LOAD, PROCEED AND JOIN LYNWOOD ROAD, PROCEED STRAIGHT AND TURN RIGHT INTO SIMON VER MOOTEN ROAD DROP OFF AND LOAD, PROCEED AND JOIN ZASAM STREET DROP OFF AND LOAD, PROCEED AND TURN RIGHT INTO MASAKHANE ROAD, PROCEED INTO DENNEBOOM/MAMELODI EAST TAXI RANK.

7.1.1.3 DENNEBOOM/MAMELODI EAST TAXI RANK (Origin), WATERKLOOF VIA LYNWOOD ROAD (BROOKLYN SHOPPING CENTRE) (Destination) - GPTSHMATA1918(1001MY1205O400052098)FROM DENNEBOOM/MAMELODI EAST TAXI RANK LOAD, PROCEED INTO MASAKHANE ROAD, PROCEED AND JOIN WATLOO ROAD, PROCEED AND JOIN WATER MEYER ROAD DROP OFF AND LOAD, PROCEED AND JOIN LYNBURG STREET DROP OFF AND LOAD, PROCEED AND TURN LEFT INTO GLENWOOD ROAD DROP OFF AND LOAD, TURN RIGHT INTO LYNWOOD ROAD DROP OFF AND LOAD, PROCEED STRAIGHT AND TURN LEFT INTO DUNCAN ROAD DROP OFF AND LOAD, TURN LEFT INTO CROWN STREET DROP OFF AND LOAD, PROCEED AND TURN RIGHT INTO BROOKLYN SHOPPING CENTRE DROP OFF AND LOAD.

RETURN BACK THE SAME ROUTE, DROP OFF AND LOAD.

7.1.1.3 DENNEBOOM/MAMELODI EAST TAXI RANK (Origin), CENTURION TAXI RANK (Destination) -GPTSHMATA1926(1001MY1001KT00052120)FROM DENNEBOOM/MAMELODI EAST MAIN TAXI RANK, LOAD, PROCEED INTO MASAKHANE ROAD, PROCEED INTO WATLOO ROAD, PROCEED INTO WATERMEYER ROAD, PROCEED AND TURN RIGHT INTO N4 WEST, PROCEED ANDD TURN LEFT INTO N1 SOUTH, PROCEED AND OFFRAMP LEFT INTO JOHN VOSTER DRIVE, PROCEED AND TURN RIGHT INTO LENCHEN AVENUE, TURN LEFT INTO SOUTH STREET, TURN LEFT INTO CENTURION MAIN TAXI RANK, OFFLOAD AND LOAD.

RETURN TRIP.

FROM CENTURION MAIN TAXI RANK, LOAD, TURN RIGHT INTO SOUTH STREET, PROCEED AND TURN RIGHT INTO HEUEEL STREET, PROCEED AND TURN LEFT INTO JOHN VOSTER DRIVE, PROCEED AND TURN LEFT INTO N1 NORTH, PROCEED AND TURN LEFT INTO N4 EAST, PROCEED AND TURN LEFT INTO WATERMEYER ROAD, PROCEED AINTO WATLOO ROAD, TURN LEFT INTO ZASM STREET, PROCEED AND TURN RIGHT INTO MASAKHANE ROAD, PROCEED AND ENTER DENNEBOOM STATION MAIN TAXI RANK, OFFLOAD AND LOAD,

7.1.1.3 DENNEBOOM/MAMELODI EAST TAXI RANK (Origin), MIDRAND/ALEXANDRA/SANDTON CITY (Destination) -GPTSHMATA1927(1001MY1001KO10052121)FROM DENNEBOOM/MAMELODI EAST MAIN TAXI RANK, LOAD, PROCEED INTO MASAKHANE ROAD, PROCEED INTO WATLOO ROAD, PROCEED STRAIGHT INTO WATERMEYER ROAD, PROCEED AND TURN RIGHT INTO N4 WEST, PROCEED AND TURN LEFT N1 SOUTH, PROCEED AND PASS CENTURION, PROCEED TURN LEFT INTO OLD JOHANNESBURG ROAD, PROCEED AND TURN RIGHT INTO BRAKFONTEIN ROAD, PROCEED AND TURN LEFT INTO OLD JOHANNESBURG ROAD, PROCEED AND TURN RIGHT INTO R562 WEST, TURN LEFT INTO NOORDWYK LEYER ROAD, PLROCEED AND TURN LEFT INTO VODACOM BOULEVARD, OFFLOAD ONLY, TURN BACK INTO BOULEVARD ROAD, PROCEED AND TURN LEFT INTO NOORDWYK LEYER ROAD, PROCEED AND TURN LEFT INTO NEW ROAD AVENUE, PROCEED AND TURN RIGHT INTO OLD PRETORIA MAIN ROAD, PROCEED AND TURN LEFT INTO SUID STREET, PROCEED INTO MIDRAND TAXI RANK, OFFLOAD ONLY, TURN RIGHT INTO SUID STREET, TURN LEFT INTO OLD PRETORIA MAIN ROAD, PROCEED AND TURN RIGHT INTO ALLENDALE ROAD, TURN LEFT MI SOUTH, PROCEED AND OFFRAMP LEFT INTO WOODMEAD ROAD, PROCEED AND TURN LEFT INTO WOODMEAD DRIVE, PROCEED AND TURN RIGHT INTO PRETORIA MAIN ROAD, PROCEED AND TURN LEFT INTO WATT AVENUE, PROCEED AND TURN LEFT INTO THIRD AVENUE, PROCEED INTO ALEXANDER MAIN TAXI RANK, OFFLOAD ONLY, PROCEED AND TURN RIGHT INTO THIRD AVENUE, PROCEED AND TURN LEFT INTO OLD PRETORIA MAIN ROAD, PROCEED AND TURN RIGHT INTO M85 (ARTRIGHT DRIVE), PROCEED AND TURN LEFT INTO KATHERINE AVENUE, TURN RIGHT SANDTON CITY MAIN TAXI RANK, OFFLOAD AND LOAD.

RETURN BACK USING SAME ROUTE.

7.1.1.3 DENNEBOOM/MAMELODI EAST TAXI RANK (Origin), BROOKLYN TAXI RANK (Destination) -GPTSHMATA1925(1001MY1000L300052119)FROM DENNEBOOM/MAMELODI EAST TAXI RANK LOAD, PROCEED AND JOIN MASAKHANE ROAD, PROCEED AND JOIN SIMON VER MOOTEN ROAD DROP OFF AND LOAD, PROCEED AND TURN RIGHT INTO N4, TO PRETORIA, PROCEED AND TURN LEFT INTO GORDON ROAD DROP

OFF AND LOAD, PROCEED AND JOIN DUNCAN ROAD DROP OFF AND LOAD, PROCEED UPTO BROOKLYN SHOPPING CENTRE TAXI RANK DROP OFF AND LOAD.

RETURN ROUTE:

FROM BROOKLYN SHOPPING CENTRE TAXI RANK LOAD, PROCEED INTO DUNCAN STREET, PROCEED AND TURN RIGHT INTO LYNWOOD ROAD DROP OFF AND LOAD, PROCEED AND TURN LEFT INTO LYNBURN ROAD DROP OFF AND LOAD, PROCEED TURN RIGHT INTO WATER MEYER STREET DROP OFF AND LOAD, PROCEED AND JOIN WATLOO ROAD, TURN LEFT INTO ZASM ROAD, PROCEED STRAIGHT INTO DENNEBOOM/MAMELODI EAST TAXI RANK.

7.1.1.3 DENNEBOOM/MAMELODI EAST TAXI RANK (Origin), WONDERBOOM STATION/WONDERPARK/ROSSLYN (Destination) - GPTSHMATA1931(1001MY1000N800052124)FROM DENNEBOOM/MAMELODI EAST TAXI RANK LOAD, INTO TSAMAYA ROAD PROCEED AND JOIN STORMVOEL PROCEED TURN RIGHT INTO N1 TO PIETERSBURG PROCEED TURN LEFT INTO ZAMBESI DRIVE PROCEED PASS KOLONADE, SINOVILLE PROCEED AND TURN RIGHT INTO LAVENDER ROAD, TURN LEFT INTO ONDERSTEPOORT ROAD TURN LEFT INTO M1 TO PRETORIA PROCEED UPTO WONDERBOOM STATION DROP OFF AND LOAD, TURN RIGHT INTO RACHEL DE BEER STREET PROCEED PASS THERESA PARK DROP OFF, PROCEED ON RACHEL DE BEER, PROCEED AND JOIN BRITS ROAD, CROSS OVER (R80) MABOPANE HIGHWAY TURN RIGHT INTO HEINRICH AVENUE TURN RIGHT INTO WONDERPARK SHOPPING CENTRE DROP OFF AND LOAD, FROM WONDERPARK SHOPPING CENTRE TURN LEFT INTO HEINRICH AVENUE TURN LEFT INTO BRITS ROAD PROCEED AND TURN LEFT INTO R80 MABOPANE HIGHWAY PROCEED UNTIL AT ROSSLYN OFF RAMP TURN LEFT INTO BRITS ROAD PROCEED AND JOIN ROSSLYN ROAD INTO ROSSLYN SHOPPING CENTRE DROP OFF AND LOAD,

RETURN BACK SAME ROUTE TO WONDERBOOM STATION, TURN RIGHT INTO ONDERSTEPOORT ROAD PROCEED AND TURN RIGHT INTO LAVENDER ROAD PROCEED AND TURN LEFT INTO ZAMBESI ROAD PROCEED, PASS SINOVILLE, PASS KOLONADE PROCEED AND TURN RIGHT INTO N1 SOUTH PROCEED AND TURN LEFT INTO STORNVOEL / MAMELODI OFF RAMP PROCEED AND TURN LEFT STORMVOEL ROAD TURN RIGHT INTO MASAKHANE ROAD TURN RIGHT INTO ZASM STREET, TURN RIGHT INTO DENNEBOOM STATION DROP OFF.

7.1.1.3 DENNEBOOM/MAMELODI EAST TAXI RANK (Origin), WONDERBOOM STATION/WONDERPARK/ROSSLYN (Destination) - GPTSHMATA1931A1(1001MY1000N900052125)FROM DENNEBOOM/MAMELODI EAST TAXI RANK LOAD, INTO TSAMAYA ROAD PROCEED AND JOIN STORMVOEL PROCEED TURN RIGHT INTO N1 TO PIETERSBURG PROCEED TURN LEFT INTO ZAMBESI DRIVE PROCEED PASS KOLONADE, SINOVILLE PROCEED AND TURN RIGHT INTO LAVENDER ROAD, TURN LEFT INTO ONDERSTEPOORT, PROCEED AND PASS AKASIA, PROCEED AND JOIN BRITS ROAD PROCEED AND JOIN ROSSELYN ROAD, PROCEED STRAIGHT INTO ROSSLYN TAXI RANK DROP OFF AND LOAD.

RETURN BACK THE SAME ROUTE. DROP OFF AND LOAD.

7.1.1.3 DENNEBOOM/MAMELODI EAST TAXI RANK (Origin), HAMMANSKRAAL/KOPANONG MAIN TAXI RANK (Destination) - GPTSHMATA1928(1001MY1001N100052122)FROM DENNEBOOM STATION MAIN TAXI RANK, LOAD, TURN LEFT INTO TSAMAYA ROAD, PROCEED STRAIGHT INTO STORMVOEL STREET, PROCEED AND TURN RIGHT INTO N1 NORTH, PROCEED TURN LEFT AT WALLMANSTHAL OFF RAMP, TURN RIGHT INTO R101 NORTH, PROCEED AND CROSS DOUGLAS ROAD, PROCEED AND TURN LEFT INTO HAMMANSKRAAL/KOPANONG MAIN TAXI RANK.

FROM HAMMANSKRAAL KOPANONG MAIN TAXI RANK, LOAD, TURN RIGHT INTO HERMAN STREET, TURN RIGHT INTO R101, TURN LEFT TOWARDS WALLMANSTHAL ROAD, PROCEED AND TURN RIGHT INTO N1 SOUTH, PROCEED AND TURN LEFT INTO STORMVOEL/MAMELODI OFF RAMP, PROCEED AND TURN LEFT STORMVOEL ROAD, PROCEED AND TURN RIGHT INTO MASAKHANE ROAD, TURN RIGHT INTO ZASM STREET, PROCEE INTO DENNEBOOM MAIN TAXI RANK. OFFLOAD AND LOAD

7.1.1.3 DENNEBOOM STATION MAIN TAXI RANK (Origin), EKANGALA TEMPORARY ALLOCATED TAXI RANK (Destination) - GPTSHMATA1929(1001MY1201D410052123)FROM DENNEBOOM STATION LOAD, TURN RIGHT INTO TSAMAYA ROAD, PROCEED AND TURN LEFT INTO BAVIAAN ROAD,PROCEED AND RIGHT INTO CULLINAN ROAD, PROCEED AND PASS CULLINAN SHOPPING CENTRE, PROCEED AND TURN LEFT INTO BRONKORSPRUIT ROAD, PROCEED AND TURN RIGHT INTO EKANGALA TAXI RANK, OFFLOAD AND LOAD.

RETURN SAME ROUTE

7.1.1.3 DENNEBOOM STATION MAIN TAXI RANK (Origin), NELLMAPIUS\EXT1,2,3,4 (Destination) -GPTSHMATA1916(1001MY1001PO00052312)FROM DENNEBOOM STATION MAIN TAXI RANK .TURN LEFT INTO MASAKHANE ROAD,JOIN SIMON VERMOOTEN ROAD,DROP OFF AND LOAD,TURN LEFT INTO PRETORIA ROAD,TURN LEFT INTO LOV DRIVE AVENUE INTO NELLMAPIUS. DROP OFF AND LOAD.

RETURN BACK THE SAME ROUTES.

7.1.1.3 DENNEBOOM/MAMELODI EAST TAXI RANK (Origin), TEMBISA OAKMOOR TAXI RANK (Destination) -GPTSHMATA1932A1(1001MY1001MK10052127)FROM DENNEBOOM/MAMELODI EAST TAXI RANK LOAD, PROCEED AND JOIN MASAKHANE ROAD, PROCEED AND JOIN WATLOO ROAD, PROCEED AND JOIN WATER MEYER ROAD, TURN RIGHT INTO N4 WEST, PROCEED AND TURN LEFT INTO N1 SOUTH, PROCEED TURN LEFT INTO BOTHA AVENUE, DROP OFF AT IRENE STATION, PROCEED AND JOIN IRENE ROAD, PROCEED STRAIGHT UNTIL AT OLIFANTS FONTEIN ROAD DROP OFF, PROCEED AND PASS TEMBISA HOSPITAL DROP OFF, PROCEED AND JOIN BRIAN MAZIBUKO STREET, PROCEED STRAIGHT INTO TEMBISA OAKMOOR TAXI RANK DROP OFF AND LOAD.

RETURN BACK THE SAME ROUTE.

7.1.1.4 DENNEBOOM/MAMELODI EAST TAXI RANK (Origin), TEMBISA OAKMOOR TAXI RANK (Destination) -GPTSHMATA1932(1001MY1001MK10052126)FROM DENNEBOOM/MAMELODI EAST TAXI RANK LOAD, PROCEED AND JOIN MASAKHANE ROAD, PROCEED AND JOIN WATLOO ROAD, PROCEED AND JOIN WATER MEYER ROAD, TURN RIGHT INTO N4 WEST, PROCEED AND TURN LEFT INTO N1 SOUTH, PROCEED TURN LEFT INTO JAN SMUTS OFF RAMP (R21) PROCEED AND TURN LEFT INTO OLIFANTSFONTEIN OFF RAMP, TURN RIGHT OLD KEMPTON PARK ROAD DROP OFF, PROCEED STRAIGHT AND TURN LEFT INTO OLD KEMPTON PARK DROP OFF ROAD, TURN RIGHT INTO TEMBISA SOUTH ROAD DROP OFF, PROCEED AND TURN LEFT INTO BRIAN MAZIBUKO STREET DROP OFF, PROCEED STRAIGHT INTO TEMBISA OAKMOOR TAXI RANK DROP OFF AND LOAD.

1) AOGPGP0121355 2) Elphina Mantlhwa Somo 4506060741083) Stand 213 B, Itireleng Section, Mogogelo, 0400

RETURN BACK THE SAME ROUTE.

2				sterus Taxi Association
4) not a	ivailable	New OL	5) 1 x 15 (Seating)	
6)			Gazette Number:	GPGTSHW827 (07 Apr 2017)
7.1.) Pr	oposed List	of Routes		
7.1.1.)	Minibus taxi-	type service		
7.1.1.1.	Kopanong t	hrough Kanana, Durabuild road, Ter nkwater, Refentse,Mogogelo, Eerste	nba Magistrate court, Sekam	ETA01(6001DE1100CC10046914)From Ipaneng,Tambo village,unit 7,unit 5,Suurman, opane Railway station and back with the
7.1.1.2.	BRCNWSE KANANA D AN,DILOPY	URABILD ROAD, TEMBA MAGISTR	OM KOPAŃÒNG TAXI RAŃ ATE COURT,TAMBO VILLA FERUS,F4,TURN LEFT INTO	ÌK IN HAMMÁNSKRAAL THROUGH GE ,SKAMPANENG ,UNIT 7 ,5 SUUR D SOUTPAN ROUTE AND PROCEED
7.1.1.3.	GPTSH(SE TURN LEF PROCEED PROCEED SEKAMPAI OUTLINE I TO UNIT 5 PROCEED PROCEED NROCEED INTO SHEL PASS BLO	T INTO ÈUDUBE ROAD, PROCEEI AND JOIN DURABUILD ROAD AND TO TEMBA VILLAGE, OFFLOAD A NENG OFFLODING AND LOAD, PR DROP OFF AND LOAD PROCEED S ,SURUMANE PASS DILOPYE,STIN TO MOGOGELO VILLAGE DROP O TO EERSTIRUS VILLAGE DROP O TO EERSTIRUS VILLAGE DROP O , PASS SOUTPAN ROAD, DROP OFF @ BLOCK V, BLOCK R .L GARAGE DROP OFF,	FROM KOPANONG SHOPP O AND PASS KANANA OFF O PROCEED TO TEMBA M/ ND LOAD, PROCEED TO OCEED PASS UNIT 7 DRO STRAIGHT JKWATER ,REFENTSE RDF OFF AND LOAD, FF AND LOAD, PROCEED DROP OFF ONLY, PROCE G DROP OFF, TURN RIGH	ING COMPLEX TURN LEFT INTO R101,

7.1.1.4. Kopanong (Kopanong Center(Ruth First Rd)) (Origin), MABOPANE STATION MAIN TAXI RANK (Destination) -GPTSH(SETA)3901A1(1000NT1001T900151750)MAIN TAXI RANK FROM KOPANONG SHOPPING COMPLEX TURN LEFT INTO R101,TURN LEFT INTO KUDUBE ROAD PROCEED TO KANANA VILLAGE DROP OF AND LOAD ,

PROCEED STRAIGHT TO SURUMANE VILLAGE PASS DILOPYE, STINKWATER VILLAGE, REFENTSE RDP HOUSES, DROP OFF AND LOAD PROCEED TO MOGOGELO VILLAGE DROP OFF AND LOAD, PROCEED TO EERSTERUST VILLAGE DROP OFF AND LOAD, PROCEED STRAIGHT TO F4 VILLAGE DROP OF AND LOAD, PASS SOUTPAN VILLAGE DROP OFF AND LOAD, TURN LEFT INTO SOUTPAN ROAD PROCEED STRAIGHT DROP OFF BLOCK V, BLOCK R DROP OFF, TURN RIGHT INTO BLOCK KK DROP OFF PROCEED STRAIGHT TO BLOCK DD DROP OFF BLOCK BB DROP OFF AND TURN LEFT INTO MANGOPE HIGHWAY DROP OFF PROCEED TO MABOPANE RAILWAY MAIN TAXI RANK. RETURN BACK SAME WAY TO KOPANONG SHOPPING COMPLEX

- 7.1.1.5. Kopanong (Kopanong Center(Ruth First Rd)) (Origin), Rosslyn(Main Rank) (Piet Pretorius) (Destination) -GPTSH(SETA)3902(1000NT1000MV00151751)FROM KOPANONG SHOPPING COMPLEX TURN LEFT INTO R101,TURN LEFT INTO KUDUBE ROAD PROCEED TO KANANA VILLAGE DROP OF AND LOAD , PROCEED STRAIGHT TO SUURMAN VILLAGE PASS DILOPYE ,STINKWATER VILLAGE ,REFENTSE RDP HOUSES, DROP OFF AND LOAD PROCEED TO MOGOGELO VILLAGE DROP OFF AND LOAD, PROCEED TO EERSTERUST VILLAGE DROP OFF AND LOAD ,PROCEED STRAIGHT TO F4 VILLAGE DROP OF AND LOAD, PASS SOUTPAN VILLAGE DROP OFF AND LOAD ,TURN LEFT INTO SOUTPAN ROAD PROCEED STRAIGHT DROP OFF BLOCK V, BLOCK R DROP OFF, TURN LEFT INTO SOUTPAN ROAD PROCEED STRAIGHT INTO SOSHANGUVE HIGHWAYDROP OFF TURN RIGHT INTO ROSSLYN PIET PRETORIUS MAIN TAXI RANK RETURN BACK SAME WAY TO KOPANONG SHOPPING COMPLEX HAMANKRAAL
- 7.1.1.6. Kopanong (Kopanong Center(Ruth First Rd)) (Origin), Mafikeng Taxi Rank (Destination) -GPTSH(SETA)3903A1(1000NT6000YX10151752)FROM KOPANONG SHOPPING COMPLEX TURN LEFT INTO R101,TURN LEFT INTO KUDUBE ROAD PROCEED TO KANANA VILLAGE DROP OF AND LOAD , PROCEED STRAIGHT TO SUURMAN VILLAGE PASS DILOPYE, STINKWATER VILLAGE , REFENTSE RDP HOUSES, DROP OFF AND LOAD PROCEED TO MOGOGELO VILLAGE DROP OFF AND LOAD, PROCEED TO EERSTERUS VILLAGE DROP OFF AND LOAD ,PROCEED STRAIGHT TO F4 VILLAGE DROP OF AND LOAD, PASS SOUTPAN VILLAGE DROP OFF AND LOAD ,TURN LEFT INTO SOUTPAN ROAD PROCEED STRAIGHT DROP OFF BLOCK V, BLOCK R DROP OFF, TURN LEFT INTO SOUTPAN ROAD PROCEED STRAIGHT INTO SOSHANGUVE HIGHWAY TURN RIGHT INTO ROSSLYN PROCEED STRAIGHT TO BRITS (R526) DROP OFF, PROCEED STRAIGHT TO N4 IN RUSTENBURG DROP OFF PROCEED AND TURN LEFT INTO MANDELA DRIVE IN MAFIKENG TURN LEFT INTO LUCHTENBURG DROP OFF PROCEED STRAIGHT INTO MANDELA DRIVE IN MAFIKENG TURN LEFT INTO HATCHARD STREET PROCEED INTO MAFIKENG MAIN TAXI RANK RETURN BACK SAME ROUTE
- 7.1.1.7. Kopanong (Kopanong Center(Ruth First Rd)) (Origin), Mafikeng Taxi Rank (Destination) -GPTSH(SETA)3903(1000NT6000YX10151753)KOPANONG SHOPPING COMPLEX TURN LEFT INTO R101,TURN LEFT INTO KUDUBE ROAD PROCEED TO KANANA VILLAGE DROP OF AND LOAD, PROCEED STRAIGHT TO SUURMAN VILLAGE PASS DILOPYE ,STINKWATER VILLAGE ,REFENTSE RDP HOUSES, DROP OFF AND LOAD PROCEED TO MOGOGELO VILLAGE DROP OFF AND LOAD, PROCEED TO EERSTERUST VILLAGE DROP OFF AND LOAD ,PROCEED STRAIGHT TO F4 VILLAGE DROP OF AND LOAD, PASS SOUTPAN VILLAGE DROP OFF AND LOAD ,PROCEED STRAIGHT TO F4 VILLAGE DROP OF AND LOAD, PASS SOUTPAN VILLAGE DROP OFF, TURN LEFT INTO SOUTPAN ROAD PROCEED STRAIGHT DROP OFF BLOCK V, BLOCK R DROP OFF, TURN LEFT INTO SOUTPAN ROAD PROCEED STRAIGHT INTO SOSHANGUVE HIGHWAY TURN RIGHT INTO ROSSLYN PROCEED STRAIGHT TO BRITS (R526) DROP OFF, PROCEED STRAIGHT TO N4 IN RUSTENBURG DROP OFF PASS SWARTREGENS DROP OFF,PASS ZEERUST DROP OFF, TURN LEFT INTO HATCHARD STREET PROCEED INTO MAFIKENG MAIN TAXI RANK RETURN BACK SAME WAY TO KOPANONG SHOPPING COMPLEX (HAMMANSKRAAL)
- 7.1.1.8. STINKWATER (Origin), BLOED STREET TAXI RANK (Destination) -GPTSH(SETA)3904(1001T510010500151754)FROM STINKWATER TEMPORARY ALLOCATION TURN RIGHT INTO MASHIGO GARAGE PROCEED STRAIGHT TO RDP REFENTSE DROP OFF AND LOAD,PASS MOGOGELO DROP OFF AND LOAD, PASS EERSTERUST DROP OFF AND LOAD,F4 DROP OFF AND LOAD,PASS SOUTPAN VILLAGE DROP OFF AND LOAD, PASS SOUTPAN ROAD, PROCEED STRAIGHT INTO PAUL KRUGER STREET DROP OFF, TURN LEFT INTO ANDRIES STREET DROP OFF TURN LEFT INTO VERMUELEN STREET TURN LEFT INTO BEATRIX STREET, TURN LEFT INTO SOUTPANSBERG- WEG ROAD PROCEED STRAIGHT INTO BLOED MAIN TAXI RANK, RETURN BACK SAME ROUTE TO STINKWATER TEMPORARY ALLOCATION
- 7.1.1.9. STINKWATER (Origin), BLOED STREET TAXI RANK (Destination) GPTSH(SETA)3904 A1(1001T510010500151755)FROM STINKWATER TEMPORARY ALLOCATION TURN RIGHT INTO MASHIGO GARAGE PROCEED STRAIGHT TO RDP REFENTSE DROP OFF AND LOAD PROCEED STRAIGHT TO DILOPYE VILLAGE LOAD PASS SUURMAN VILLAGE LOAD,SEKAMPANENG VILLAGE LOAD,THAMBO VILLE LOAD ,TURN RIGHT INTO DURABUILD ROAD LOAD,PROCEED AND TURN RIGHT INTO KANANA VILLAGE LOAD, PROCEED TO R101 ROAD DROP OFF ONLY, TURN RIGHT INTO PAUL KRUGER DROP OFF TURN LEFT INTO BOOM STREET DROP OFF, TURN RIGHT INTO SURBTH STREET, TURN LEFT INTO VERMUELEN DROP OFF ONLY,TURN LEFT INTO DU-TOIT STREET TURN LEFT INTO BLOED STREET TURN RIGHT INTO POTGIETER STREET, PROCEED STRAIGHT INTO
- 7.1.1.1 STINKWATER (Origin), BELLE OMBRE MAIN TAXI RANK (Destination) -

GPTSH(SETA)3905(1001T51001R900151757)FROM STINKWATER TEMPORARY ALLOCATION TURN RIGHT INTO MASHIGO GARAGE PROCEED STRAIGHT TO RDP REFENTSE DROP OFF AND LOAD PROCEED STRAIGHT TO DILOPYE VILLAGE LOAD PASS SUURMAN VILLAGE LOAD,SEKAMPANENG VILLAGE LOAD,THAMBO VILLE LOAD,TURN RIGHT INTO DURABUILD ROAD LOAD,PROCEED AND TURN RIGHT INTO KANANA VILLAGE LOAD, PROCEED TO R101 ROAD DROP OFF ONLY, TURN RIGHT INTO PAUL KRUGER DROP OFF TURN LEFT INTO BOOM STREET DROP OFF, TURN RIGHT INTO SURBTH STREET, TURN LEFT INTO VERMUELEN DROP OFF ONLY,TURN LEFT INTO BLOED STREET AND BLOED STREET TAXI RANK TURN RIGHT INTO POTGIETER STREET,INTO BELLE OMBRE TAXI RANK AND RETURN THE SAME ROUTE TO STINKWATER.

Association

5) 1 x 15 (Seating)

3) 2494 KOPORO CRESCENT, NELLMAPIUS X6,

TSHWANE, 0122 Soshanguve Taxi Owners

Gazette Number: GPGTSHW827 (07 Apr 2017)

1) AOGPGP0121361 2) T.R TSEKA 8505045487089 9

4) LGPGP01109473 Transfer of OL

6)

7.1.) Proposed List of Routes

7.1.1.) Minibus taxi-type service

- 7.1.1.1. SOSHANGUVE RIETGAT MAIN TAXI RANK (Origin), ALL LOCAL OPERATIONS (Destination) -GPTSH(SOTOA)3608(1001OK1001UN00055571)FROM ALL SECTIONS OF SOSHNGUVE i.e. BLOCKS AA, BB, CC, DD, FF, GG, HH, JJ, KK, MM, NN, SS, TT, XX, UU, YY, WW, F, G, L, M, N, P, R, S, T, U, V, W, X, Y AND EXTENSIONS 1 – 13 AND ALL FUTURE EXTENSIONS AND RETURN.
- 7.1.1.2. SOSHANGUVE RIETGAT MAIN TAXI RANK (Origin), WONDERPARK SHOPPING COMPLEX TAXI RANK (Destination) - GPTSH(SOTOA)3607.A1(10010K1001UM00055570)FROM SOSHANGUVE RIETGAT MAIN TAXI RANK, LOAD, TURN RIGHT INTO BUITEKANT STREET, PROCEED AND PASS COMMISSIONER STREET, PROCEED ALONG SIDE BLOCK M, OFFLOAD AND LOAD, PROCEED STAIGHT BETWENN BLOCK UU AND WW, OFFLOAD AND LOAD. TURN LEFT INTO M20, TURN RIGHT INTO BLOCK XX, PROCEED INTO BLOCK XX INFORMAL TAXI RANK, LOAD AND OFFLOAD, PROCEED AND TURN LEFT INTO M20, TURN LEFT INTO M20 BETWEEN EXT.4,5, AND 9, PROCEED STRAIGHT INTO TURN RIGHT INTO PIET PRETORIUS STREET, TURN RIGHT INTO ROSSLYN TAXI RANK, LOAD AND OFFLOAD, PROCEED AND TURN RIGHT INTO PIET PRETORIUS STREET, TURN LEFT INTO R566, TURN RIGHT INTO DOREEN STREET, OFFLOAD AND LOAD, TURN LEFT INTO FIRST ROAD, TURN RIGHT INTO HENDRICH STREET, PROCEED AND ENTER WONERPARK SHOPPING COMPLEX INFORMAL TAXI RANK. OFFLOAD AND LOAD.

RETURN USING SAME ROUTE

7.1.1.3. SOSHANGUVE RIETGAT MAIN TAXI RANK (Origin), PRETORIA BLOED STREET MAIN TAXI RANK (Destination) -GPTSHSOTOA3601A3(1000MW1001MX00051947)ALTERNATIVE ROUTE: A3 FROM SOSHANGUVE RIETGAT MAIN TAXI RANK, LOAD, TURN RIGHT INTO BUITEKANT STREET, PROCEED AND PASS COMMISSIONER STREET, TURN RIGHT INTO RUTH FIRST STREET, OFFLOAD AND LOAD, TURN LEFT INTO M17, OFFLOAD AND LOAD, PROCEED AND TURN LEFT INTO M20, PROCEED TO BLOCK XX, LOAD AND OFFLOAD, AND TURN LEFT INTO R80, PROCEED AND TURN LEFT INTO BREMMER STREET, OFFLOAD ONLY, TURN LEFT INTO WILHELEM STREET, OFFLOAD ONLY, TURN LEFT INTO CLEREMONT STREET, OFFLOAD ONLY, TURN RIGHT INTO MOET STREET, OFFLOAD, TURN RIGHT INTO D.F MALAN STREET, OFFLOAD, TURN LEFT INTO BOOM STREET, OFFLOAD AND LOAD, PROCEED AND TURN RIGHT INTO BLOE STREET, PROCEED AND TURN RIGHT INTO BLOED STREET MAIN TAXI RANK, OFFLOAD AND LOAD.

RETURN ROUTE: FORM PRETORIA BLOED STREET MAIN TAXI RANK, LOAD, TURN RIGHT INTO BLOED STREET, TURN RIGHT INTO D.F MALAN STREET,.....PROCEED ON THE SOME ROUTE AS TAKEN WHEN COMING, UP UNTIL SOSHANGUVE REITGAT MAIN TAXI RANK,

7.1.1.4. SOSHANGUVE RIETGAT MAIN TAXI RANK (Origin), PRETORIA BLOED STREET MAIN TAXI RANK (Destination) -GPTSHSOTOA3601A2(1000MW1001MX00051948)ALTERNATIVE ROUTE A2: FROM SOSHANGUVE RIETGAT MAIN TAXI RANK, LOAD, TURN RIGHT INTO BUITEKANT STREET, PROCEED AND PASS COMMISSIONER STREET, PROCEED ALONG SIDE BLOCK M, OFFLOAD AND LOAD, TURN RIGHT INTO RUTH FIRST, OFFLOAD AND LOAD, TURN LEFT INTO M17 CENTRAL HOUSE ROAD, OFF LOAD AND LOAD, PROCEEDAND TURN LEFT INTO M20 BETWEEN EXT.8 AND 3, PROCEED AND TURN RIGHT INTO M20, BETWEEN EXT.4,5, AND 9, PROCEED STRAIGHT INTO ROSSLYN, PASS R566 INTO DOREEN STREET, OFFLOAD AND LOAD, TURN LEFT INTO FIRST ROAD, TURN RIGHT INTO HENDRICH STREET, PROCEED AND ENTER WONERPARK SHOPPING COMPLEX, OFFLOAD AND LOAD, TURN LEFT INTO HENDRICH STREET, PROCEED AND TURN LEFT INTO R513, PROCEED STRAIGHT INTO PRETORIA NORTH, OFFLOAD AND LOAD, TURN LEFT DAN DE WIT NEL, OFFLOAD AND LOAD, TURN RIGHT INTO GERT MARITZ STREET, LOAD AND OFFLOAD, TURN

LEFT INTO EMILY HOPHOUSE STREET, TURN RIGHT PRETORIA NORTH SHOPRITE CHECKERS TEMPORARY ALLOCATED TAXI RANK, OFFLOAD AND LOAD, TURN LEFT INTO FERT MARITZ STREET, TURN RIGHT INTO KOOS DE LA REY STREET, OFFLOAD AND LOAD, TURN LEFT INTO RACHEL DE BEER, PROCEED STRAIGHT INTO WONDERBOOM INFORMAL TAXI RANK, DROP OFF AND LOAD, PROCEED INTO PAUL KRUGER STREET, TURN LEFT INTO BOOM STREET, OFFLOAD ONLY, TURN RIGHT INTO ADRIES STREET, OFFLOAD ONLY, LEFT INTO VERMUELEN, OFFFLOAD ONLY, TURN LEFT INTO VAN DER WALT STREET, OFFLOAD ONLY, TURN RIGHT INTO BOOM STREET, OFFLOAD ONLY, TURN RIGHT INTO BLOED STREET, PROCEED AND TURN RIGHT INTO BLOED STREET TAXI RANK, OFFLOAD AND LOAD,

RETURN ROUTE:

FROM BLOED STREET MAIN TAXI RANK, LOAD, TURN RIGHT INTO BLOED STREET, TURN RIGHT INTO PAUL KRUGER STREET, PROCEED ON SAME ROUTE AS TAKEN WHEN COMING, UP UNTIL SOSHANGUVE REITGAT MAIN TAXI RANK.

7.1.1.5. SOSHANGUVE RIETGAT MAIN TAXI RANK (Origin), PRETORIA BLOED STREET MAIN TAXI RANK (Destination) -GPTSHSOTOA3601A4(1000MW1001MX00051945)FROM SOSHANGUVE REIGART MAIN TAXI RANK, LOAD, TURN LEFT INTO BUITEKANT STREET, PROCEED TO BLOCK BB, OFF LOAD AND LOAD, PROCEED TO BLOCK FF, LOAD AND OFF LOAD, PROCEED TO BLOCK NN, OFFLOAD AND LOAD, PROCEED TO BLOCK GG AND LL, OFFLOAD AND LOAD, PROCEED AND PASS MANGOPE HIGHWAY, PROCEED TO BLOCK JJ AND HH, LOAD AND OFFLOAD, PROCEED STRAIGHT BETWEEN APLA AND BLOCK HH, OFFLOAD AND LOAD, PROCEED STRAIGHT ALONGSIDE BLOCK HH AND ACA JOE, OFFLOAD AND LOAD, PROCEED TO KOPANONG POLICE STATION, OFFLOAD AND LOAD, PROCEED STRAIGHT ALONG BLOCK GG, OFFLOAD AND LOAD, PROCEED ALONG BLOCK FF, OFFLOAD AND LOAD, PROCEED ALONG BLOCK BB AND BLOCK DD, OFFLOAD AND LOAD, PROCEED STRAIGHT BETWEEN BLOCK AA AND CC, OFFLOAD AND LOAD, PROCEED TO BLOCK G AND F, OFFLOAD AND LOAD, PROCEED BETWEEN BLOCK F ND H, OFFLOAD AND LOAD, TURN LEFT INTO TOTAL GARAGE, OFF LOAD AND LOAD, TURN LEFT INTO COMMISSIONER STREET, OFFLOAD AND LOAD, PROCEED TO TRANSFER TAXI RANK, OFFLOAD AND LOAD, TURN RIGHT INTO R80, PROCEED AND PASS WONDERPARK SHOPPING COMPLEX, PROCEED AND TURN RIGHT INTO D.F MALAN ROAD, LOAD AND OFFLOD, TURN LEFT INTO BOOM STREET, LOAD AND OFFLOAD, PROCEED AND TURN RIGHT INTO SCHUBBART STREET, LOAD AND OFFLOAD, TURN LEFT INTO VERMUELEN STREET, OFFLOAD AND LOAD, PROCEED STRAIGHT AND TURN LEFT INTO BEATRICE STREET, OFFLOAD AND LOAD, TURN LEFT INTO SOUTSPANBERG ROAD, OFFLOAD AND LOAD, PROCEED INTO DR SALVAGE ROAD, TURN RIGHT INTO BLOED STREET, PROCEED AND TURN RIGHT INTO PRETORIA BLOED STREET MAIN TAXI RANK OFF LOAD AND LOAD.

RETURN ROUTE:

FROM PRETORIA BLOED STREETMAIN TAXI RANK, LOAD, TURN RIGHT INTO BLOED STREET, PROCEED AND TURN RIGHT INTO DF MALAN DRIVE, PROCEED ON SAME ROUTE AS TAKEN WHEN COMING, UP TO RIETGAT TAXI RANK.

7.1.1.6. SOSHANGUVE RIETGAT MAIN TAXI RANK (Origin), PRETORIA BLOED STREET MAIN TAXI RANK (Destination) -GPTSHSOTOA3601A1(1000MW1001MX00051946)ALTERNATIVE ROUTE:A1 FROM MABOPANE STATION REITGART TAXI RANK, LOAD, TURN LEFT INTO BUITEKANT STREET, TURN RIGHT INTO MASHAMAITE FOURWAY STOP, PROCEED TO BLOCK BB AND FF, LOAD AND OFFLOAD, PROCEED TO BLOCK KK, LOAD AND OFFLOAD, TURN LEFT INTO SOUTPAN ROAD,LOAD AND OFFLOAD, PROCEED AND TURN RIGHT INTO SOSHANGUVE BLOCK T, LOAD AND OFFLOAD, PROCEED TO BLOCK V, LOAD AND OFFLOAD, TURN RIGHT INTO LUCAS MANGOPE HIGHWAY, TURN LEFT INTO BLOCK W AND BLOCK S, PROCEED STRAIGHT BETWEEN BLOCK X AND BLOCK R, LOAD AND OFFLOAD, PROCEED TO BLOCK Y AND BLOCK P, LOAD AND OFFLOAD, TURN RIGHT BETWEEN BLOCK MM AND BLOCK P, LOAD AND OFFLOAD, TURN LEFT INTO M35 (SOUTPAN ROAD), LOAD AND OFFLOAD, PROCEED AND TURN LEFT INTO R566, LOAD AND OFFLOAD, TURN RIGHT INTO LAVENDER STREET, LOAD AND OFFLOAD, TURN LEFT INTO VOORTREKKER STREET, LOAD AND OFFLOAD, TURN RIGHT INTO DOCTOR SAVAGE ROAD, OFFLOAD AND LOAD, TURN RIGHT INTO PRETORIA BLOED STREET MAIN TAXI RANK. LOAD AND OFFLOAD.

RETURN ROUTE FROM BLOED STREET MAIN TAXI RANK. LOAD, TURN RIGHT INTO BLOED STREET, TURN RIGHT INTO VAN DER WALT STREET, TURN RIGHT INTO BOOM STREET, TURN LEFT INTO DOCTOR SAVAGE STREET, CONTINUE ON SAME ROUTE AS TAKEN WHEN COMING LOADING AND OFFLOADING FROM THIS POINT.

7.1.1.7. SOSHANGUVE RIETGAT MAIN TAXI RANK (Origin), GA-RANKUWA GEORGE MUKHARI HOSPITAL TAXI RANK (Destination) - GPTSHSOTOA3604(1000MW1000MP00051942)FROM SOSHANGUVE TRANSFER TAXI RANK, LOAD, TURN RIGHT INTO BUITEKANT STREET,TURN RIGHT INTO RUTH FIRST STREET, LEFT INTO M17, PROCEED STRAIGHT BETWEEN BLOCK TT AND EXT 1, PASS M20, PROCEED STRAIGHT BETWEEN EXT 8 AND 11, AND FUTURE EXT 15, OFFLOAD AND LOAD ALL THE WAY, TURN RIGHT INTO GA-RANKUWA/ GEORGE MUKHARI HOSPITAL TAXI RANK, OFFLOAD AND LOAD.

RETURN BACK THE SAME ROUTE ... UP UNTIL SOSHANGUVE RIETGAT MAIN TAXI RANK.

7.1.1.8. SOSHANGUVE RIETGAT MAIN TAXI RANK (Origin), PRETORIA BLOED STREET MAIN TAXI RANK (Destination) -GPTSHSOTOA3601(1000MW1001FJ00051943)FROM SOSHANGUVE RIETGART MAIN TAXI RANK, LOAD, TURN RIGHT INTO BUITEKANT STREET, PROCEED AND TURN LEFT INTO COMMISSIONER STREET, LOAD, PROCEED INTO R80, PROCEED AND WONDERPARK SHOPPING COMPLEX, PROCEED AND TURN RIGHT INTO D.F MALAN ROAD, LOAD AND OFFLOD, TURN LEFT INTO BOOM STREET, LOAD AND OFFLOAD, PROCEED AND TURN RIGHT INTO SCHUBBART STREET, LOAD AND OFFLOAD, TURN LEFT INTO VERMUELEN STREET, OFFLOAD AND LOAD, TURN LEFT INTO DU TOIT STREET, OFFLOAD AND LOAD, TURN RIGHT INTO BLOED STREET MAIN TAXI RANK. DROP OFF AND LOAD.

RETURN ROUTE

FROM PRETORIA BLOED STREET MAIN TAXI RANK, LOAD, TURN RIGHT INTO BLOED STREET, RIGHT INTO D.F MALAN, PROCEED ON THE SAME ROUTE AS TAKEN ON FORWARD JOURNEY.

7.1.1.9. SOSHANGUVE RIETGAT MAIN TAXI RANK (Origin), GA-RANKUWA GEORGE MUKHARI HOSPITAL TAXI RANK (Destination) - GPTSHSOTOA3603(1000MW1000MP00051941)FROM SOSHANGUVE TRANSFER TAXI RANK, LOAD, PROCEED INTO COMMISSIONER STREET, PASS BUITEKANT STREET, PROCEED AND TURN LEFT AT WALTER'S GARAGE, LOAD AND OFFLOAD ALL THE WAY, TURN LEFT INTO LOVEDAY STREET, TURN RIGHT IN BETWEEN BLOCK C AND UX, PROCEED AND TURN LEFT INTO LUCAS MANGOPE HIGHWAY, PROCEED STRAIGHT INTO ZONE 16, PROCEED AND TURN LEFT INTO ZONE 1, TURN LEFT INTO GA-RANKUWA GEORGE MUKHARI HOSPITAL TAXI RANK, OFFLOAD AND LOAD.

RETURN BACK USING THE SAME ROUTE..... UP UNTIL SOSHANGUVE TRANSFER TEMPORARY TAXI RANK.

7.1.1.1 SOSHANGUVE TRANSFER TEMPORARY TAXI RANK (Origin), WINTERVELD CHECKERS SHOPPING CENTRE (Destination) - GPTSHSOTOA3602(10010M12056F00052053)FROM SOSHANGUVE TRANSFER TEMPORARY TAXI RANK, LOAD, PROCEED STRAIGHT INTO COMMISSIONER STREET, OFFLOAD AND LOAD, PROCEED TO WALTER, OFFLOAD AND LOAD,PROCEED ALONG BLOCK E AND LEWATE POLICE STATION, OFFLOAD AND LOAD, PROCEED TO MAGATOE, OFFLOAD AND LOAD, PROCEED INTO CHECKERS SHOPPING CENTRE, OFFLOAD AND LOAD.

RETURN BACK USING THE SAME ROUTE.

1) AOGPGP0121371 2) MATOME HARY PHEEHA	3) 30942 MAMELODI, MAMELODI EAST, TSHWANE,
6 7410155402088	0122 MAMELODI AMALGAMATED TAXI ASSOCIATION
4) LGPGP0167800 Transfer of OL	5) 1 x 15 (Seating)
6)	Gazette Number: GPGTSHW827 (07 Apr 2017)

7.1.) Proposed List of Routes

7.1.1.) Minibus taxi-type service

7.1.1.1. DENNEBOOM/MAMELODI EAST TAXI RANK (Origin), MARABASTAD VIA GEZINA/SOUTPAN/CHAMBELIN (Destination) - GPTSHMATA1903A4(1001MY1001IF00052052)FROM MAMELODI EAST TAXI RANK, LOAD, TURN LEFT INTO TSAMAYA ROAD, TURN RIGHT INTO CROSS ROAD, PROCEED INTO LEDWABA STREET, PROCEED INTO SIBANDA STREET, TURN RIGHT INTO TSAMAYA ROAD, PASS DENNEBOOM TAXI RANK, PROCEED TO STORMVEOL ROAD, TURN LEFT INTO SOUTPAN ROAD, PROCEED TO DR SALVAGE ROAD, PROCEED STRAIGHT INTO BLOED STREET, OFFLOAD AND LOAD, PROCEED AND TURN RIGHT INTO JERUSALEM STREET, PROCEED AND ENTER MARABASTAD MAIN TAXI RANK, OFFLOAD AND LOAD.

RETURN USING SAME ROUTE

7.1.1.2. DENNEBOOM/MAMELODI EAST TAXI RANK (Origin), MARABASTAD VIA GEZINA/SOUTPAN/CHAMBELIN (Destination) - GPTSHMATA1903A3(1001MY1001IF00052051)FROM MAMELODI EAST TAXI RANK, LOAD, TURN LEFT INTO TSAMAYA ROAD, TURN RIGHT INTO CROSS ROAD, PROCEED INTO LEDWABA STREET, PROCEED INTO SIBANDA STREET, TURN RIGHT INTO TSAMAYA ROAD, PASS DENNEBOOM TAXI RANK, PROCEED TO STORMVEOL ROAD, PROCEED TO MICHAEL BRINK STREET, TURN LEFT INTO D.F. MALAN, TURN RIGHT INTO H.F VERWOED DRIVE, PROCEED AND TURN RIGHT INTO DR SALVAGE ROAD, PROCEED TURN LEFT INTO BLOED STREET, PROCEED TURN RIGHT INTO JERUSALEM STREET, PROCEED AND ENTER JERUSALEM TAXI RANK, OFFLOAD AND LOAD ALL THE WAY.

RETURN ROUTE:

FROM JERUSALEM TAXI RANK, LOAD, PROCEED TO BOOM STREET, PROCEED AND TURN LEFT INTO DR SALVAGE STREET, PROCEED AND TURN LEFT INTO VOORTREKKER ROAD, PROCEED TURN RIGHT INTO FREDERIKA STREET, PROCEED AND TURN RIGHT INTO FRATES STREET, PROCEED AND TURN LEFT INTO

MICHAEL BRINK, PROCEED TO STORMVOEL ROAD, PROCEED AND TURN RIGHT INTO MASAKHANE ROAD, PROCEED INTO TSAMAYA ROAD, TURN LEFT INTO SIBANDA STREET, TURN RIGHT INTO LEDWABA STREET, PROCEED INTO CROSS ROAD, PROCEED AND TURN LEFT INTO TSAMAYA ROAD, PROCEED AND ENTER MAMELODI EAST TAXI RANK, OFFLOAD AND ALL THE WAY.

7.1.1.3. DENNEBOOM/MAMELODI EAST TAXI RANK (Origin), MARABASTAD VIA GEZINA/SOUTPAN/CHAMBELIN (Destination) - GPTSHMATA1903(1001MY1001IF00052042)(A) FROM DENNEBOOM TAXI RANK, LOAD, TURN LEFT INTO TSAMAYA ROAD, PROCEED TO STORMVEOL ROAD, PROCEED TO MICHAEL BRINK STREET, TURN LEFT INTO D.F. MALAN, TURN RIGHT INTO H.F VERWOED DRIVE, PROCEED AND TURN RIGHT INTO DR SALVAGE ROAD, PROCEED TURN LEFT INTO BLOED STREET, PROCEED TURN RIGHT INTO JERUSALEM STREET, PROCEED AND ENTER JERUSALEM TAXI RANK, OFFLOAD AND LOAD ALL THE WAY.

RETURN ROUTE:

FROM JERUSALEM TAXI RANK, LOAD, PROCEED TO BOOM STREET, PROCEED AND TURN LEFT INTO DR SALVAGE STREET, PROCEED AND TURN LEFT INTO VOORTREKKER ROAD, PROCEED TURN RIGHT INTO FREDERIKA STREET, PROCEED AND STURN RIGHT INTO FRATES STREET, PROCED AND TURN LEFT INTO MICHAEL BRIK, PROCEED TO STORMVOEL ROAD, PROCEED AND TURN RIGHT INTO MASAKHANE ROAD, PROCEED AND TURN RIGHT INTO ZASM STREET, TURN RIGHT INTO MASAKHANE STREET, PROCEED AND ENTER DENNEBOOM TAXI RANK, OFFLOAD AND LOAD ALL THE WAY.

7.1.1.4. DENNEBOOM STATION MAIN TAXI RANK (Origin), BOSMAN STATION TAXI RANK (Destination) -GPTSHMATA1902(1001MY1001K100052041)FROM DENNEBOOM STATION MAIN TAXI RANK, LOAD, PROCEED STRAIGHT INTO MASAKHANE ROAD, PROCEED STRAIGHT INTO WATLOO ROAD, PROCEED STRAIGHT INTO WATERMEYER ROAD, PROCEED AND TURN RIGHT INTO N4 WEST, PROCEED STRAIGHT INTO PRETORIUS STREET, PROCEED AND TURN LEFT INTO GORDON ROAD, LOAD AND OFFLOAD, PROCEED AND TURN RIGHT INTO DUNCAN STREET, OFFLOAD ONLY, PROCEED AND TURN RIGHT INTO LYNWOOD ROAD, LOAD AND OFFLOAD, PROCEED AND TURN RIGHT INTO PARK STREET, OFFLOAD, PROCEED AND PASS LOFTUS STADIUM, PROCEED AND TURN LEFT INTO ANDRIES STREET OFFLOAD PROCEED AND TURN RIGHT INTO BOSMAN STATION MAIN TAXI RANK, LOAD AND OFFLOAD.

RETURN USING SAME ROUTE:

7.1.1.5. DENNEBOOM/MAMELODI EAST TAXI RANK (Origin), MARABASTAD VIA GEZINA/SOUTPAN/CHAMBELIN (Destination) - GPTSHMATA1903A2(1001MY1001IF00052045)FROM DENNEBOOM TAXI RANK, TURN RIGHT INTO TSAMAYA ROAD, PROCEED TO STORMVOEL ROAD,PROCEED TO MICHAEL BRINK, TURN LEFT INTO CHAMBERLIAN ROAD, PROCEED TURN RIGHT INTO SOUTPAN ROAD,PROCEED TO BLOED STREET, OFFLOAD ONLY, TURN RIGHT INTO JERUSALEM STREET, PROCEED AND ENTER JERUSALEM TAXI RANK, OFFLOAD AND LOAD ALL THE WAY.

RETURN ROUTE:

FROM JERUSALEM TAXI RANK, LOAD, TURN RIGHT INTO BOOM STREET, PROCEED TO DR SALVAGE, PROCEED TO SOUTPAN ROAD, PROCEED AND TURN LEFT INTO SOUTPAN, PROCEED TO STORMVOEL, PROCEED TO MASAKHANE ROAD, PROCEED AND TURN RIGHT INTO ZASM STREET, TURN RIGHT INTO MASAKHANE STREET, PROCEED AND ENTER DENNEBOOM TAXI RANK, OFFLOAD AND LOAD ALL THE WAY

7.1.1.6. DENNEBOOM/MAMELODI EAST TAXI RANK (Origin), MARABASTAD VIA GEZINA/SOUTPAN/CHAMBELIN (Destination) - GPTSHMATA1903A1(1001MY1001IF00052044)FROM DENNEBOOM TAXI RANK, LOAD, TURN LEFT INTO TSAMAYA ROAD, PROCEED TO STORMVOEL, PROCEED AND TURN LEFT INTO SOUTPAN ROAD, PROCEED TO BLOED STREET, OFFLOAD ONLY, TURN RIGHT INTO JERUSALEM STREET, PROCEED AND ENTER JERUSALEM TAXI RANK, OFFLOAD AND LOAD ALL THE WAY.

RETURN ROUTE:

FROM JERUSALEM TAXI RANK, LOAD, TURN RIGHT INTO BOOM STREET, PROCEED TO DR SALVAGE, PROCEED TO SOUTPAN ROAD, PROCEED AND TURN LEFT INTO SOUTPAN, PROCEED INTO MICHAEL BRINK, PROCEED TO STORMVOEL, PROCEED TO MASAKHANE ROAD, PROCEED AND TURN RIGHT INTO ZASM STREET, TURN RIGHT INTO MASAKHANE STREET, PROCEED AND ENTER DENNEBOOM TAXI RANK, OFFLOAD AND LOAD ALL THE WAY.

7.1.1.7. DENNEBOOM STATION MAIN TAXI RANK (Origin), PRETORIA BLOED STREET MAIN TAXI RANK (Destination) -GPTSHMATA1901(1001MY1001OL00052037)FROM DENNEBOOM/MAMELODI EAST TAXI RANK, LOAD, TURN LEFT INTO TSAMAYA ROAD,PROCEED TO WATLOO ROAD, TURN RIGHT INTO OLD PRETORIA ROAD, PROCEED INTO CHURCH STREET, PROCEED AND TURN LEFT INTO PRINSLOO STREET,TURN RIGHT INTO PRETORIUS STREET, TURN RIGHT INTO VANDER WALT STREET, PROCEED AND TURN RIGHT INTO BLOED STREET TAXI RANK, OFFLOAD AND LOAD. OFFLOAD AND LOAD ALL THE WAY. **RETURN ROUTE:**

FROM BLOED STREET MAIN TAXI RANK, LOAD, TURN RIGHT INTO PRINSLOO STREET, PROCEED AND TURN LEFT INTO VERMELEUN STREET, PROCEED INTO CHURCH STREET, PROCEED TO OLD PRETORIA ROAD, PROCEED AND TURN LEFT INTO WATLOO ROAD, TURN INTO ZASM STREET, TURN INTO MASAKHANE ROAD, PROCEED AND ENTER DENNEBOOM/ MAMELODI EAST TAXI RANK, OFFLOAD AND LOAD ALL THE WAY.

7.1.1.8. DENNEBOOM\MAMELODI MAIN TAXI RANK (Origin), PRETORIA CBD (Destination) -GPTSHMATA1901A1(1001MY1001OL00052038)ALTERNATIVE 1. FROM DENNEBOOM STATION MAIN TAXI RANK, PROCEED AND JOIN PRETORIUS STREET, COLBAYN, PROCEED AND TURN LEFT INTO HEMILTON ROAD, TURN RIGHT IN EASLYN STREET, PROCEED TO SUNNYSIDE, JOIN SKINNER STREET, TURN RIGHT VAN DER WALT STRET, PROCEED INTO BLOED STREET, PROCEED TO BLOED STREET MAIN TAXI RANK, OFFLOAD ONLY,

RETURN ROUTE:

FROM BLOED STREET MAIN TAXI RANK, TURN RIGHT INTO BOOM STREET, TURN RIGHT INTO PRINSLOO STREET, LOAD, PROCEED AND TURN LEFT INTO SCHOEMAN STREET, PROCEED STRAIGHT INTO N4 EAST, TURN LEFT INTO WATERMEYER STREET, PROCEED STRAIGHT INTO WATLOO ROAD, PROCEED AND TURN LEFT INTO ZASM STREET, PROCEED AND TURN RIGHT INTO MASAKHANE STREET, PROCEED AND ENTER DENNEBOOM STATION MAIN TAXI RANK. OFFLOAD AND LOAD.

- 7.1.1.9. DENNEBOOM STATION MAIN TAXI RANK (Origin), MAHUBE\EXT10\EXT17 TEMPORARY ALLOCATED TAXI RANK (Destination) - GPTSHMATA1912(1001MY1000NP00052081)FROM DENNEBOOM STATION MAIN TAXI RANK .TURN RIGHT INTO TSAMAYA ROAD PROCEED AND TURN RIGHT INTO MALULEKE STREET, JOIN HANS STRYDOM,TURN LEFT IN TSAMAYA ROAD PROCEED AND TURN LEFT INTO DENNEBOOM STATION MAIN TAXI RANK.
- 7.1.1.1 DENNEBOOM STATION MAIN TAXI RANK (Origin), SANDS\MASEKO TEMPORARY ALLOCATED TAXI RANK (Destination) - GPTSHMATA1913(1001MY138EEQ00052086)FROM DENNEBOOM STATION MAIN TAXI RANK .TURN RIGHT INTO TSAMAYA ROAD PROCEED AND TURN LEFT INTO DR REBEIRO DRIVE, TURN RIGHT INTO SHABANGU STREET, AND PROCEED PASS MASEKO SHOPPING CENTRE, PROCEED AND JOIN TSOMO STREET, TURN LEFT INTO SIBANDA STREET, DROP OFF AND LOAD PROCEED TO WATERKLOOF STREET.THEN JOIN TSAMAYA ROAD, DROP OFF AND LOAD, THE PROCEED TO DENNEBOOM STATION MAIN TAXI RANK,

RETURN BACK USING THE SAME ROUTES.

- 7.1.1.1 DENNEBOOM STATION MAIN TAXI RANK (Origin), LION BRIDGE\MOTIMALENYORA\EXT 4 TEMPORARY ALLOCATED TAXI RANK (Destination) - GPTSHMATA1910(1001MY1001MY00052076)FROM DENNEBOOM STATION MAIN TAXI RANK .TURN RIGHT INTO TSAMAYA ROAD PROCEED AND TURN RIGHT INTO PHIRI STREET PROCEED TURN LEFT INTO HINTER LAND DRIVE PROCEED AND TURN LEFT INTO BROADWAY DRIVE ,PROCEED AND JOIN PHATUDI STREET,PROCEED TURN LEFT INTO TSAMAYA ROAD ,PROCEED NAD TURN LEFT INTO THE DENNEBOOM MAIN TAXI RANK.DROP OFF AND LOAD.
- 7.1.1.1 DENNEBOOM STATION MAIN TAXI RANK (Origin), PHASE 5\RDP\LUSAKA\EXT11\EXT 5 TEMPORARY ALLOACTED TAXI RANK (Destination) - GPTSHMATA1911(1001MY1205RN00052079)FROM DENNEBOOM STATION MAIN TAXI RANK .TURN RIGHT INTO TSAMAYA ROAD PROCEED AND TURN RIGHT INTO SHILOBANE STREET DROP OFF AND LOAD,PROCEED TURN LEFT INTO HANS STRYDOM ROAD,PROCEED AND TURN RIGHT INTO HECTOR PIETERSON DRIVE DROP OFF AND LOAD.

RETURN BACK USING THE SAME ROUTES.

7.1.1.1 DENNEBOOM STATION MAIN TAXI RANK (Origin), SANDS\KUBONE TEMPORARY ALLOCATED TAXI RANK (Destination) - GPTSHMATA1914(1001MY138AP600052094)FROM DENNEBOOM STATION MAIN TAXI RANK .TURN LEFT INTO TSAMAYA ROAD ,TURN RIGHT INTO MAKHUBELA STREET,DROP OFF AND LOAD ,JOIN KUBONE STREET,PROCEED INTO H.M PITJE STREET,TURN LEFT INTO TSOMO STREET DROP OFF AND LOAD,PROCEED TO BALEBOGENG CENTRE,DROP OFF AND LOAD.

RETURN BACK USING THE SAME ROUTES.

7.1.1.1 DENNEBOOM STATION MAIN TAXI RANK (Origin), NEW ROAD\B3 TEMPORARY ALLOCATED TAXI RANK (Destination) - GPTSHMATA1915(1001MY13743Y00052095)FROM DENNEBOOM STATION MAIN TAXI RANK LOAD, TURN LEFT INTO TSAMAYA ROAD ,TURN RIGHT INTO MAKHUBELA STREET, DROP OFF AND LOAD,TURN LEFT INTO SHABANGU STREET, DROP OFF AND LOAD, TURN RIGHT INTO SIBANDA STREET, DROP OFF AND LOAD, PROCEED AND TURN RIGHT INTO MASEHLE STREET, DROP OFF AND LOAD, TURN RIGHT INTO KUBONE

STREET, DROP OFF AND LOAD,

RETURN

FROM KUBONE STREET, PROCEED INTO MAKHUBELA STREET, DROP OFF AND LOAD, PROCEED AND TURN LEFT INTO TSAMAYA ROAD, DROP OFF AND LOAD, TURN RIGHT INTO DENNEBOOM STATION MAIN TAXI RANK.DROP OFF AND LOAD.

7.1.1.1 NELLMAPIUS MAIN TAXI RANK (Origin), PRETORIA BLOED STREET MAIN TAXI RANK (Destination) -GPTSHMATA1907(1000PN1001OL00052072)FROM NELLMIPIUS TAXI RANK, LOAD, PROCEED INTO ALWYN STREET, TURN RIGHT INTO OLD PRETORIA ROAD, PROCEED AND TURN LEFT INTO WATERMEYER ROAD, PROCEED AND TURN RIGHT INTO N4 WEST, PROCEED TO PRETORIA STREET, PROCEED AND TURN RIGHT INTO BEATRICE STREET, PROCEEDAND TURN LEFT INTO DR SALVAGE ROAD, PROCEED TO BLOED STREET, OFFLOAD AND LOAD ALL THE WAY.

RETURN ROUTE:

FROM BLOED STREET, LOAD, TURN RIGHT INTO BOOM STREET, PROCEED AND TURN RIGHT INTO PRINSLOO STREET, PROCEED AND TURN RIGHT INOT PRINSLOO STREET, PROCEED AND TURN LEFT INTO WATERMEYER ROAD, PROCEED AND TURN RIGHT INTO PRETORIA ROAD, PROCEED AND TURN LEFT INTO ALWYN STREET, PROCEED AND ENTER NELLMAPIUS TAXI RANK, OFFLOAD AND LOAD ALL THE WAY.

7.1.1.1 DENNEBOOM STATION MAIN TAXI RANK (Origin), BUFFERZONE/IKAGENG/PHOMOLONG/MAMELODI EXTENSION 6 TEMPORARY ALLOCATED TAXI RANK (Destination) -GPTSHMATA1908(1001MY1000GX00052074)FROM DENNEBOOM STATION MAIN TAXI RANK, LOAD, TURN RIGHT INTO TSAMAYA ROAD PROCEED INTO SERAPENG STREET, PASS MAMELODI DAY HOSPITAL PROCEED ,TURN LEFT INTO MOTIMALENYORA STREET, DROP OFF AND LOAD,PROCEED AND TURN RIGHT INTO POLOMETSI STREET, DROP OFF AND LOAD,TURN RIGHT INTO MOLOKOLOKO STREET DROP OFF AND LOAD,PROCEED TURN RIGHT INTO HINTER LAND DRIVE,PROCEED AND PASS HANS STRYDOM ROAD, DROP OFF AND LOAD,PROCEED AND CHANGE INTO MOHWELERENG STREET PROCEED UP TO HANS STRYDOM ROAD DROP OFF AND LOAD.

RETURN BACK USING THE SAME ROUTES LOAD.

7.1.1.1 DENNEBOOM STATION MAIN TAXI RANK (Origin), SHELL GARAGE\PHOMOLONG\EXT 6 TEMPORARY ALLOCATED TAXI RANK (Destination) - GPTSHMATA1909(1001MY1000GX00052075)FROM DENNEBOOM STATION MAIN TAXI RANK, LOAD, TURN RIGHT INTO TSAMAYA ROAD PROCEED AND TURN RIGHT INTO HINTER LAND DRIVE PROCEED AND PASS HANS STRYDOM ROAD, DROP OFF AND LOAD,PROCEED AND CHANGE INTO MOHWELERENG STREET PROCEED UP TO HANS STRYDOM ROAD DROP OFF AND LOAD.

RETURN1:

FROM MAHWELERENG TURN LEFT INTO HANS STRYDOM ROAD, PROCEED TURN RIGHT INTO HINTER LAND DRIVE, PROCEED TURN LEFT INTO TSAMAYA ROAD PROCEED TURN LEFT INTO DENNEBOOM MAIN TAXI RANK, DROP OFF AND LOAD.

7.1.1.1 NELLMAPIUS MAIN TAXI RANK (Origin), PRINSLOO TEMPORARY ALLOCATED TAXI RANK (Destination) -GPTSHMATA1905(1000PN1000LT00052070)FROM NELLMAPIUS MAIN TAXI RANK, LOAD, PROCEED TO ALWYN STREET, TURN RIGHT INTO OLD PRETORIA ROAD, PROCEED TO CHURCH STREET, PROCEED AND TUR NLEFT IJNTO PRINSLOO STREET, TURN RIGHT INTO PRETORIA STREET, PROCEED AND TURN RIGHT INTO VANDERWALT STREET, PROCEED TO BLOED TAXI RANK, OFFLOAD, PROCEED AND TURN RIGHT INTO BOOM STREET, PROCEED INTO PRINSLOO STREET, AND ENTER PRINSLOO STREET TEMPORARY RANK, OFFLOAD AND LOAD ALL THE WAY.

RETURN ROUTE:

FROM PRINSLOO STREET TEMPORARY TAXI RANK, LOAD, PROCEED AND TURN LEFT INTO CHURCH STREET, PROCEED TO OLD PRETORIA ROAD, PROCEED AND TURN LEFT INTO ALWYN STREET, AND ENTER NELLMAPIUS TAXI RANK, OFFLOAD AND LOAD ALL THE WAY.

7.1.1.1 NELLMAPIUS MAIN TAXI RANK (Origin), BOSMAN STATION TAXI RANK (Destination) -GPTSHMATA1906(1000PN10012J00052071)FROM NELLMAPIUS TAXI RANK, LOAD, PROCEED TO ALWYN STREET, TURN LEFT INTO LESEDI STREET, PROCEED TO OLD PRETORIA ROAD, TURN LEFT INTO SIMON VERMOTEN, PROCEED AND TURN RIGHT INTO N4, PROCEED TO PRETORIUS STREET, TURN LEFT INTO PAUL KRUGER STREET,TURN RIGHT INTO SCHIDING STREET,PROCEED TO BOSMAN STATION, OFFLOAD,

RETURN BY TURNING RIGHT INTO JACOB MAREE STREET, TURN RIGHT INTO SCHOEMAN STREET, BACK INTO N4 EAST, PROCEED TURN LEFT INTO SIMON VERMOTEN, PROCEED AND TURN RIGHT INTO OLD

PRETORIA ROAD, PROCEED AND ENTER NELLMAPIUS TAXI RANK, OFFLOAD AND LOAD ALL THE WAY.

7.1.1.2 NELLMAPIUS TAXI RANK (Origin), MARABASTAD\JERUSELEM TAXI RANK (Destination) -GPTSHMATA1904(1000PO1001IF00052069)FROM NELLMAPIUS TOWNSHIP MAIN TAXI RANK, LOAD, PROCEED TO ALWYN STREET, TURN RIGHT INTO OLD PRETORIA STREET,TURN RIGHT INTO HANS STRYDOM, TURN RIGHT INTO N4 WEST,PROCEED TO PRETORIUS STREET, PROCEED AND TURN RIGHT INTO BOSMAN STREET,PROCEED TURN LEFT INTO BLOEDSTREET, PROCEED TURN RIGHT INTO JERUSALEM STREET, PROCEED AND ENTER JERUSALEM TAXI RANK, OFFLOAD AND LOAD.

RETURN ROUTE:

FROM JERUSALEM TAXI RANK, LOAD, PROCEED TO BOOM STREET, PROCEED AND TURN RIGHTY INTO ANDRIES STREET, PROCEED AND TUR NLEFT INTO SCHOEMAN STREET, PROCEED TO N2 EAST, PROCEED, TURN HANS STRYDOM STREET, PROCEED AND TURN LEFT INTO OLD PRETORIA ROAD, PROCEED AND TURN ALWYN STREET, PROCEED AND ENTER NELLMAPIUS TOWN, OFFLAOD AND LOAD ALL THE WAY.

7.1.1.2 DENNEBOOM/MAMELODI EAST TAXI RANK (Origin), WATERKLOOF VIA HYPERAMA (INFORMALTAXI RANK) (Destination) - GPTSHMATA1917(1001MY1205O400052097)FROM DENNEBOOM/MAMELODI EAST TAXI RANK LOAD, PROCEED INTO MASAKHANE ROAD, DROP OFF AND LOAD PROCEED AND JOIN WATLOO ROAD, DROP OFF AND LOAD, PROCEED AND JOIN WATER MEYER STREET, DROP OFF AND LOAD, TURN LEFT INTO GLENWOOD ROAD, DROP OFF AND LOAD PROCEED AND TURN RIGHT INTO INGERSOL ROAD DROP OFF AND LOAD, PROCEED AND JOIN LOIS AVENUE DROP OFF AND LOAD, PROCEED STRAIGHT AND TURN RIGHT INTO HYPERAMA SHOPPING CENTRE DROP OFF AND LOAD.

RETURN BACK THE SAME ROUTE TO DENNEBOOM/ MAMELODI EAST TAXI RANK DROP OFF AND LOAD.

7.1.1.2 DENNEBOOM/MAMELODI EAST TAXI RANK (Origin), WATERKLOOF VIA LYNWOOD ROAD (BROOKLYN SHOPPING CENTRE) (Destination) - GPTSHMATA1918(1001MY1205O400052098)FROM DENNEBOOM/MAMELODI EAST TAXI RANK LOAD, PROCEED INTO MASAKHANE ROAD, PROCEED AND JOIN WATLOO ROAD, PROCEED AND JOIN WATER MEYER ROAD DROP OFF AND LOAD, PROCEED AND JOIN LYNBURG STREET DROP OFF AND LOAD, PROCEED AND TURN LEFT INTO GLENWOOD ROAD DROP OFF AND LOAD, TURN RIGHT INTO LYNWOOD ROAD DROP OFF AND LOAD, PROCEED STRAIGHT AND TURN LEFT INTO DUNCAN ROAD DROP OFF AND LOAD, TURN LEFT INTO CROWN STREET DROP OFF AND LOAD, PROCEED AND TURN RIGHT INTO BROOKLYN SHOPPING CENTRE DROP OFF AND LOAD.

RETURN BACK THE SAME ROUTE, DROP OFF AND LOAD.

7.1.1.2 DENNEBOOM/MAMELODI EAST TAXI RANK (Origin), ERASMUS KLOOF TAXI RANK (Destination) -GPTSHMATA1919(1001MY10011Q00052099)FROM DENNEBOOM/MAMELODI EAST TAXI RANK LOAD, PROCEED INTO MASAKHANE ROAD, TURN LEFT INTO SIMON VER MOOTEN ROAD DROP OFF AND LOAD, PROCEED STRAIGHT AND TURN LEFT INTO LYNWOOD ROAD DROP OFF AND LOAD, TURN RIGHT INTO HANS STRYDOM ROAD DROP OFF AND LOAD, PROCEED AND TURN LEFT INTO DELFY STREET DROP OFF AND LOAD, PROCEED AND TURN RIGHT INTO RUBEN STEIN ROAD DROP OFF AND LOAD, PROCEED STRAIGHT INTO ERASMUS KLOOF TAXI RANK DROP OFF AND LOAD.

RETURN BACK THE SAME ROUTE, AND DROPPING OFF AND LOAD.

7.1.1.2 DENNEBOOM/MAMELODI EAST TAXI RANK (Origin), SILVERLAKE TEMORARY ALLOCATED TAXI RANK (Destination) - GPTSHMATA1920(1001MY1000MM00052112)FROM DENNEBOOM/MAMELODI EAST TAXI RANK LOAD, PROCEED AND JOIN MASAKHANE ROAD, PROCEED AND JOIN SIMON VER MOOTEN ROAD DROP OFF AND LOAD, PROCEED AND TURN LEFT INTO LYNWOOD ROAD DROP OFF AND LOAD, PROCEED AND PASS HANSDRIJDOM ROAD, PROCEED STRAIGHT INTO SILVERLAKE TEMPORARY ALLOCATED TAXI RANK DROP OFF AND LOAD.

RETURN

FROM SILVERLAKE TEMPORARY ALLOCATED TAXI RANK LOAD, PROCEED AND JOIN LYNWOOD ROAD, PROCEED STRAIGHT AND TURN RIGHT INTO SIMON VER MOOTEN ROAD DROP OFF AND LOAD, PROCEED AND JOIN ZASAM STREET DROP OFF AND LOAD, PROCEED AND TURN RIGHT INTO MASAKHANE ROAD, PROCEED INTO DENNEBOOM/MAMELODI EAST TAXI RANK.

7.1.1.2 DENNEBOOM/MAMELODI EAST TAXI RANK (Origin), ELARDUSPARK VIA MORELETA PARK TEMPORARY ALLOCATED TAXI RANK (Destination) - GPTSHMATA1922(1001MY1205MT00052115)FROM DENNEBOOM/MAMELODI EAST TAXI RANK LOAD, PROCEED AND JOIN MASAKHANE ROAD, PROCEED AND JOIN WATLOO ROAD, PROCEED AND JOIN WATER MEYER STREET DROP OFF AND LOAD, PROCEED AND TURN RIGHT INTO CUSSONIA STREET DROP OFF AND LOAD, PROCEED AND TURN LEFT INTO MEIRING

NAUDE STREET DROP OFF AND LOAD, PROCEED AND CROSS LYNWOOD ROAD, PROCEED STRAIGHT INTO N1 SOUTH, PROCEED STRIAGHT AND TURN LEFT INTO DELMAS OFF RAMP, TURN RIGHT INTO ELARDUS PARK SHOPPING CENTRE DROP OFF AND LOAD.

RETURN BACK THE SAME ROUTE, DROP OFF AND LOAD.

7.1.1.2 DENNEBOOM/MAMELODI EAST TAXI RANK (Origin), CONSTANTIA PARK TEMPORARY ALLOCATED TAXI RANK (Destination) - GPTSHMATA1921(1001MY1205OE00052114)FROM DENNEBOOM/MAMELODI EAST TAXI RANK LOAD, PROCEED AND JOIN MASAKHANE ROAD, PROCEED AND JOIN SIMON VER MOOTEN ROAD DROP OFF AND LOAD, PROCEED AND TURN RIGHT INTO LYNWOOD ROAD DROP OFF AND LOAD, PROCEED AND TURN LEFT INTO GENERAL LOUIS BOTHA AVENUE DROP OFF AND LOAD, PROCEED STRAIGHT AND TURN LEFT INTO ATTER BURY ROAD DROP OFF AND LOAD, PROCEED TURN RIGHT INTO WINDSOR DRIVE DROP OFF AND LOAD, PROCEED AND TURN RIGHT INTO JAQUELINE STREET DROP OFF AND LOAD, PROCEED TURN LEFT INTO SERENE STREET DROP OFF AND LOAD, PROCEED AND TURN LEFT INTO SERENE STREET DROP OFF AND LOAD, PROCEED AND TURN LEFT INTO ISIE SMUTS STREET DROP OFF AND LOAD, PROCEED AND TURN LEFT INTO DUVERNOY STREET DROP OFF AND LOAD, PROCEED STRAIGHT INTO CONSTANTIA PARK TEMPORARY ALLOCATED TAXI RANK DROP OFF AND LOAD.

RETURN BACK THE SAME ROUTE, DROP OFF AND LOAD.

7.1.1.2 DENNEBOOM/MAMELODI EAST TAXI RANK (Origin), WOODLOANDS/MORELETA EAST TEMPORARY ALLOCATED TAXI RANK (Destination) - GPTSHMATA1923(1001MY1205MW00052116)FROM DENNEBOOM/MAMELODI EAST TAXI RANK LOAD, PROCEED AND JOIN MASAKHANE ROAD, TURN LEFT INTO SIMON VER MOOTEN ROAD DROP OFF AND LOAD, PROCEED AND TURN LEFT INTO OLD PRETORIA ROAD DROP OFF AND LOAD, PROCEED TURN RIGHT INTO LIBERTAS ROAD DROP OFF AND LOAD, PROCEED TURN RIGHT INTO LIBERTAS ROAD DROP OFF AND LOAD, PROCEED TURN RIGHT INTO LIBERTAS ROAD DROP OFF AND LOAD, PROCEED TURN STELLENBERG AVENUE DROP OFF AND LOAD, PROCEED AND TURN RIGHT INTO HANS STRYDOM ROAD DROP OFF AND LOAD, PROCEED AND TURN LEFT INTO OLYMPUS DRIVE DROP OFF AND LOAD, PROCEED AND JOIN DEVILLE BOIS MARVIL DRIVE DROP OFF AND LOAD, PROCEED AND PROCEED AND PROCEED AND SOULEVARD AND GOLF COURT DROP OFF AND LOAD, PROCEED STRAIGHT UPTO OLIVEWOOD CENTRE DROP OFF AND LOAD, PROCEED STRAIGHT UPTO ELARDUS PARK SHOPPING CENTRE DROP OFF AND LOAD.

RETURN BACK THE SAME ROUTE, DROP OFF AND LOAD.

7.1.1.2 DENNEBOOM/MAMELODI EAST TAXI RANK (Origin), ONBEKEND/WELBEKEND TEMPORARY ALLOCATED TAXI RANK (Destination) - GPTSHMATA1924(1001MY1205UD00052118)FROM DENNEBOOM/MAMELODI EAST TAXI RANK LOAD, PROCEED AND JOIN MASAKHANE ROAD, PROCEED AND JOIN SIMON VER MOOTEN ROAD DROP OFF AND LOAD, PROCEED AND TURN LEFT INTO LYWOOD ROAD DROP OFF AND LOAD, PROCEED AND TURN RIGHT INTO HANS STRYDOM ROAD DROP OFF AND LOAD, PROCEED AND TURN LEFT INTO GARSFONTEIN ROAD DROP OFF AND LOAD, PROCEED AND PASS PRETORIA EAST HOSPITAL DROP OFF AND LOAD, PASS WOODLANDS BOULEVARD, MOOIKLOOF, RIETFONTIEN, GROOTFONTEIN, TIERPOORT, PROCEED AND TURN LEFT INTO R25 TO BRONKHORSPRUIT, PROCEED AND TURN LEFT INTO M6(LYNWOOD ROAD) DROP OFF AND LOAD.

RETURN BACK THE SAME ROUTE, DROP OFF AND LOAD.

7.1.1.2 DENNEBOOM/MAMELODI EAST TAXI RANK (Origin), BROOKLYN TAXI RANK (Destination) -GPTSHMATA1925(1001MY1000L300052119)FROM DENNEBOOM/MAMELODI EAST TAXI RANK LOAD, PROCEED AND JOIN MASAKHANE ROAD, PROCEED AND JOIN SIMON VER MOOTEN ROAD DROP OFF AND LOAD, PROCEED AND TURN RIGHT INTO N4, TO PRETORIA, PROCEED AND TURN LEFT INTO GORDON ROAD DROP OFF AND LOAD, PROCEED AND JOIN DUNCAN ROAD DROP OFF AND LOAD, PROCEED UPTO BROOKLYN SHOPPING CENTRE TAXI RANK DROP OFF AND LOAD.

RETURN ROUTE:

FROM BROOKLYN SHOPPING CENTRE TAXI RANK LOAD, PROCEED INTO DUNCAN STREET, PROCEED AND TURN RIGHT INTO LYNWOOD ROAD DROP OFF AND LOAD, PROCEED AND TURN LEFT INTO LYNBURN ROAD DROP OFF AND LOAD, PROCEED TURN RIGHT INTO WATER MEYER STREET DROP OFF AND LOAD, PROCEED AND JOIN WATLOO ROAD, TURN LEFT INTO ZASM ROAD, PROCEED STRAIGHT INTO DENNEBOOM/MAMELODI EAST TAXI RANK.

7.1.1.3 DENNEBOOM/MAMELODI EAST TAXI RANK (Origin), TEMBISA OAKMOOR TAXI RANK (Destination) -GPTSHMATA1932(1001MY1001MK10052126)FROM DENNEBOOM/MAMELODI EAST TAXI RANK LOAD, PROCEED AND JOIN MASAKHANE ROAD, PROCEED AND JOIN WATLOO ROAD, PROCEED AND JOIN WATER MEYER ROAD, TURN RIGHT INTO N4 WEST, PROCEED AND TURN LEFT INTO N1 SOUTH, PROCEED TURN LEFT INTO JAN SMUTS OFF RAMP (R21) PROCEED AND TURN LEFT INTO OLIFANTSFONTEIN OFF RAMP, TURN RIGHT OLD KEMPTON PARK ROAD DROP OFF, PROCEED STRAIGHT AND TURN LEFT INTO OLD KEMPTON PARK DROP OFF ROAD, TURN RIGHT INTO TEMBISA SOUTH ROAD DROP OFF, PROCEED AND TURN LEFT INTO BRIAN MAZIBUKO STREET DROP OFF, PROCEED STRAIGHT INTO TEMBISA OAKMOOR TAXI RANK DROP OFF

AND LOAD.

RETURN BACK THE SAME ROUTE.

7.1.1.3 DENNEBOOM STATION MAIN TAXI RANK (Origin), NELLMAPIUS\EXT1,2,3,4 (Destination) -GPTSHMATA1916(1001MY1001PO00052312)FROM DENNEBOOM STATION MAIN TAXI RANK .TURN LEFT INTO MASAKHANE ROAD,JOIN SIMON VERMOOTEN ROAD,DROP OFF AND LOAD,TURN LEFT INTO PRETORIA ROAD,TURN LEFT INTO LOV DRIVE AVENUE INTO NELLMAPIUS. DROP OFF AND LOAD.

RETURN BACK THE SAME ROUTES.

7.1.1.3 DENNEBOOM/MAMELODI EAST TAXI RANK (Origin), HAMMANSKRAAL/KOPANONG MAIN TAXI RANK (Destination) - GPTSHMATA1928(1001MY1001N100052122)FROM DENNEBOOM STATION MAIN TAXI RANK, LOAD, TURN LEFT INTO TSAMAYA ROAD, PROCEED STRAIGHT INTO STORMVOEL STREET, PROCEED AND TURN RIGHT INTO N1 NORTH, PROCEED TURN LEFT AT WALLMANSTHAL OFF RAMP, TURN RIGHT INTO R101 NORTH, PROCEED AND CROSS DOUGLAS ROAD, PROCEED AND TURN LEFT INTO HAMMANSKRAAL/KOPANONG MAIN TAXI RANK.

FROM HAMMANSKRAAL KOPANONG MAIN TAXI RANK, LOAD, TURN RIGHT INTO HERMAN STREET, TURN RIGHT INTO R101, TURN LEFT TOWARDS WALLMANSTHAL ROAD, PROCEED AND TURN RIGHT INTO N1 SOUTH, PROCEED AND TURN LEFT INTO STORMVOEL/MAMELODI OFF RAMP, PROCEED AND TURN LEFT STORMVOEL ROAD, PROCEED AND TURN RIGHT INTO MASAKHANE ROAD, TURN RIGHT INTO ZASM STREET, PROCEE INTO DENNEBOOM MAIN TAXI RANK. OFFLOAD AND LOAD

7.1.1.3 DENNEBOOM/MAMELODI EAST TAXI RANK (Origin), WONDERBOOM STATION/WONDERPARK/ROSSLYN (Destination) - GPTSHMATA1931(1001MY1000N800052124)FROM DENNEBOOM/MAMELODI EAST TAXI RANK LOAD, INTO TSAMAYA ROAD PROCEED AND JOIN STORMVOEL PROCEED TURN RIGHT INTO N1 TO PIETERSBURG PROCEED TURN LEFT INTO ZAMBESI DRIVE PROCEED PASS KOLONADE, SINOVILLE PROCEED AND TURN RIGHT INTO LAVENDER ROAD, TURN LEFT INTO ONDERSTEPOORT ROAD TURN LEFT INTO M1 TO PRETORIA PROCEED UPTO WONDERBOOM STATION DROP OFF AND LOAD, TURN RIGHT INTO RACHEL DE BEER STREET PROCEED PASS THERESA PARK DROP OFF, PROCEED ON RACHEL DE BEER, PROCEED AND JOIN BRITS ROAD, CROSS OVER (R80) MABOPANE HIGHWAY TURN RIGHT INTO HEINRICH AVENUE TURN RIGHT INTO WONDERPARK SHOPPING CENTRE DROP OFF AND LOAD, FROM WONDERPARK SHOPPING CENTRE TURN LEFT INTO HEINRICH AVENUE TURN LEFT INTO BRITS ROAD PROCEED AND TURN LEFT INTO R80 MABOPANE HIGHWAY PROCEED UNTIL AT ROSSLYN OFF RAMP TURN LEFT INTO BRITS ROAD PROCEED AND JOIN ROSSLYN ROAD INTO ROSSLYN SHOPPING CENTRE DROP OFF AND LOAD,

RETURN BACK SAME ROUTE TO WONDERBOOM STATION, TURN RIGHT INTO ONDERSTEPOORT ROAD PROCEED AND TURN RIGHT INTO LAVENDER ROAD PROCEED AND TURN LEFT INTO ZAMBESI ROAD PROCEED, PASS SINOVILLE, PASS KOLONADE PROCEED AND TURN RIGHT INTO N1 SOUTH PROCEED AND TURN LEFT INTO STORNVOEL / MAMELODI OFF RAMP PROCEED AND TURN LEFT STORMVOEL ROAD TURN RIGHT INTO MASAKHANE ROAD TURN RIGHT INTO ZASM STREET, TURN RIGHT INTO DENNEBOOM STATION DROP OFF.

7.1.1.3 DENNEBOOM/MAMELODI EAST TAXI RANK (Origin), WONDERBOOM STATION/WONDERPARK/ROSSLYN (Destination) - GPTSHMATA1931A1(1001MY1000N900052125)FROM DENNEBOOM/MAMELODI EAST TAXI RANK LOAD, INTO TSAMAYA ROAD PROCEED AND JOIN STORMVOEL PROCEED TURN RIGHT INTO N1 TO PIETERSBURG PROCEED TURN LEFT INTO ZAMBESI DRIVE PROCEED PASS KOLONADE, SINOVILLE PROCEED AND TURN RIGHT INTO LAVENDER ROAD, TURN LEFT INTO ONDERSTEPOORT, PROCEED AND PASS AKASIA, PROCEED AND JOIN BRITS ROAD PROCEED AND JOIN ROSSELYN ROAD, PROCEED STRAIGHT INTO ROSSLYN TAXI RANK DROP OFF AND LOAD.

RETURN BACK THE SAME ROUTE. DROP OFF AND LOAD.

7.1.1.3 DENNEBOOM/MAMELODI EAST TAXI RANK (Origin), MIDRAND/ALEXANDRA/SANDTON CITY (Destination) -GPTSHMATA1927(1001MY1001KO10052121)FROM DENNEBOOM/MAMELODI EAST MAIN TAXI RANK, LOAD, PROCEED INTO MASAKHANE ROAD, PROCEED INTO WATLOO ROAD, PROCEED STRAIGHT INTO WATERMEYER ROAD, PROCEED AND TURN RIGHT INTO N4 WEST, PROCEED AND TURN LEFT N1 SOUTH, PROCEED AND PASS CENTURION, PROCEED TURN LEFT INTO OLD JOHANNESBURG ROAD, PROCEED AND TURN RIGHT INTO BRAKFONTEIN ROAD, PROCEED AND TURN LEFT INTO OLD JOHANNESBURG ROAD, PROCEED AND TURN RIGHT INTO R562 WEST, TURN LEFT INTO NOORDWYK LEYER ROAD, PLROCEED AND TURN LEFT INTO VODACOM BOULEVARD, OFFLOAD ONLY, TURN BACK INTO BOULEVARD ROAD, PROCEED AND TURN LEFT INTO NOORDWYK LEYER ROAD, PROCEED AND TURN LEFT INTO NEW ROAD AVENUE, PROCEED AND TURN RIGHT INTO OLD PRETORIA MAIN ROAD, PROCEED AND TURN LEFT INTO SUID STREET,

PROCEED INTO MIDRAND TAXI RANK, OFFLOAD ONLY, TURN RIGHT INTO SUID STREET, TURN LEFT INTO OLD PRETORIA MAIN ROAD, PROCEED AND TURN RIGHT INTO ALLENDALE ROAD, TURN LEFT MI SOUTH, PROCEED AND OFFRAMP LEFT INTO WOODMEAD ROAD, PROCEED AND TURN LEFT INTO WOODMEAD DRIVE, PROCEED AND TURN RIGHT INTO PRETORIA MAIN ROAD, PROCEED AND TURN LEFT INTO WATT AVENUE, PROCEED AND TURN LEFT INTO THIRD AVENUE, PROCEED INTO ALEXANDER MAIN TAXI RANK, OFFLOAD ONLY, PROCEED AND TURN RIGHT INTO THIRD AVENUE, PROCEED AND TURN LEFT INTO OLD PRETORIA MAIN ROAD, PROCEED AND TURN RIGHT INTO THIRD AVENUE, PROCEED AND TURN LEFT INTO OLD PRETORIA MAIN ROAD, PROCEED AND TURN RIGHT INTO M85 (ARTRIGHT DRIVE), PROCEED AND TURN LEFT INTO KATHERINE AVENUE, TURN RIGHT SANDTON CITY MAIN TAXI RANK, OFFLOAD AND LOAD.

RETURN BACK USING SAME ROUTE.

7.1.1.3 DENNEBOOM/MAMELODI EAST TAXI RANK (Origin), CENTURION TAXI RANK (Destination) -GPTSHMATA1926(1001MY1001KT00052120)FROM DENNEBOOM/MAMELODI EAST MAIN TAXI RANK, LOAD, PROCEED INTO MASAKHANE ROAD, PROCEED INTO WATLOO ROAD, PROCEED INTO WATERMEYER ROAD, PROCEED AND TURN RIGHT INTO N4 WEST, PROCEED ANDD TURN LEFT INTO N1 SOUTH, PROCEED AND OFFRAMP LEFT INTO JOHN VOSTER DRIVE, PROCEED AND TURN RIGHT INTO LENCHEN AVENUE, TURN LEFT INTO SOUTH STREET, TURN LEFT INTO CENTURION MAIN TAXI RANK, OFFLOAD AND LOAD.

RETURN TRIP.

FROM CENTURION MAIN TAXI RANK, LOAD, TURN RIGHT INTO SOUTH STREET, PROCEED AND TURN RIGHT INTO HEUEEL STREET, PROCEED AND TURN LEFT INTO JOHN VOSTER DRIVE, PROCEED AND TURN LEFT INTO N1 NORTH, PROCEED AND TURN LEFT INTO N4 EAST, PROCEED AND TURN LEFT INTO WATERMEYER ROAD, PROCEED AINTO WATLOO ROAD, TURN LEFT INTO ZASM STREET, PROCEED AND TURN RIGHT INTO MASAKHANE ROAD, PROCEED AND ENTER DENNEBOOM STATION MAIN TAXI RANK, OFFLOAD AND LOAD,

7.1.1.3 DENNEBOOM/MAMELODI EAST TAXI RANK (Origin), Cullinan (Oak Ave & R513) (Destination) -GPTSH(MATA)1930(1001QA1000Q210120460)FROM DENNEBOOM/ MAMELODI EAST TAXI RANK LOAD, TURN RIGHT INTO TSAMAYA ROAD, PROCEED AND TURN LEFT INTO BAVIAAN ROAD, PROCEED AND RIGHT INTO CULLINAN ROAD, PROCEED STRAIGHT INTO CULLINAN SHOPPING CENTRE DROP OFF AND LOAD,AND RETURN BACK SAME ROUTE TO DENNEBOOM /MAMELODI EAST TAXI RANK.

1) AOG 7	GPGP0121379 2) NM JIYANE 6702100718084	3) 16613 MAMELODI EAST, PO RETHABILE, PRETORIA, 0122 JERUSALEM UNITED LONG DISTANCE TAXI ASSOCIATION
4) not a	available New OL	5) 1 x 21 (Seating)
6)		Gazette Number: GPGTSHW827 (07 Apr 2017)
7.1.) Pr	roposed List of Routes	
7.1.1.)	Minibus taxi-type service	
7.1.1.1.	Johannesburg South (Destination) - GP0048(1209ZM8	3100NK10044089)BELLE OMBRE - EASTERN SURBUBS
7.1.1.2.	Johannesburg South (Destination) - GP0114(7204XO8	100NK10044124)MARABASTAD - GROBELAARSDAL
7.1.1.3.	Marabastad (Kroonstad) (Origin), Kwamhlanga (Kwam GP0131(7204XO8201D610044136)MARABASTAD - H	
7.1.1.4.	Marabastad (Kroonstad) (Origin), Siyabuswa (Dr J S M GP0132(7204XO8201MS10044137)MARABASTAD -	
7.1.1.5.	Marabastad (Kroonstad) (Origin), Middelburg (Middelb GP0065(7204XO32006610044106)MARABASTAD - N	
7.1.1.6.	Marabastad (Kroonstad) (Origin), Moreleta Park (Preto GP0085(7204XO1205MW10044112)MARABASTAD -	
7.1.1.7.	Marabastad (Kroonstad) (Origin), Vaalbank (Dr J S Mo GP0113(7204XO8201M810044123)MARABASTAD - '	
7.1.1.8.	JERUSÀLEM, TURN RÌGHT INTO BOOM STREÉT TU	g - MP (Destination) - M MARABASTAD TAXI RANK ,LOAD TURN RIGHT INTO IRN RIGHT INTO SCHUBART STREET,JOIN N4,TURN LEFT TREET,TURN RIGHT INTO BRONKHORSTPRUIT TAXI RANK 318

DROP OFF AND TURN RIGHT AND JOIN R25, PROCEED STRAIGHT INTO WITBANK, TURN LEFT INTO EDDIE STREET, TURN RIGHT INTO LEYLAND STREET, INTO WITBANK TAXI RANK DROP OFF AND RETURN TO N4 AND PROCEED STRAIGHT INTO MIDDLEBURG TAXI RANK DROP OFF AND LOAD.

RETURN BACK SAME ROUTE UNTIL PRETORIUS STREET AND TURN RIGHT INTO PRINCESS PARK STREET,TURN LEFT INTO CHURCH STREET,TURN RIGHT INTO COWIE STREET TURN LEFT INTO BLOED STREET, TURN RIGHT INTO JERUSALEM TAXI RANK TO MARABASTAD TAXI RANK.

7.1.1.9. MARABASTAD MAIN TAXI RANK (Origin), Vaalbank (Dr J S Moroka Rural) (Destination) -GPTSH(JULDTA)1502(1001IF8201D610058415)FROM MARABAASTAD TAXI RANK LOAD,TURN RIGHT INTO GRAND STREET,JOIN STRUBEN STREET,TURN LEFT INTO BEATRIX STREET, TURN RIGHT INTO SOUTPAN ROAD,TURN LFT INTO C.R. SWART STREET,TURN RIGHT INTO STORMVOEL ROAD,TURN LEFT INTO N1,OFF RAMP INTO ZAMBEZI, TURN LEFT INTO R573 MOLOTO ROAD, JOIN R568(R115 BATALLION ROAD)TURN LEFT INTO D2906, TURN RIGHT INTO VAAL BANK TAXI RANK DROP OFF AND LOAD.

RETURN BACK THE SAME ROUTE TO MARABASTAD TAXI RANK.

7.1.1.1 MARABASTAD MAIN TAXI RANK (Origin), Groblersdal (Groblersdal) (Destination) -GPTSH(JULDTA)1503(1001IF8201NM10058416)FROM MARABASTAD TAXI RANK LOAD,TURN LEFT INTO JERUSALEM STREET,TURN RIGHT INTO GRAND STREET,TURN RIGHT INTO COWIE STREET,TURN LEFT INTO STRUEBEN STREET,TURN LEFT INTO BEATRIX STREET, AND TURN RIGHT INTO SOUTPAN ROAD,TURN LEFT INTO C.R. SWART STREET, TURN RIGHT INTO STORMVOEL STREET, TURN LEFT INTO N1, OFF RAMP INTO ZAMBEZI ROAD,TURN RIGHT AND JOIN R573 MOLOTO ROAD, TURN RIGHT INTO 0856, TURN LEFT INTO P951(R25 ROAD),TURN RIGHT INTO VAN RIEBEECK STREET,TURN RIGHT INTO VOORTREKKER STREET , TURN LEFT INTO KLIP STREET,TURN LEFT INTO GROBLERSDAL TAXI RANK DROP OFF AND LOAD AND RETURN BACK TO KLIPSTREET AND TURN RIGHT INTO VAN RIEBEECK STREET AND TURN RIGHT INTO MOSTERLOOS TAXI RANK.

7.1.1.1 MARABASTAD MAIN TAXI RANK (Origin), Kwamhlanga (Kwamahlanga) (Destination) -GPTSH(JULDTA)1504(1001IF8201D610058417)FROM MARABASTAD TAXI RANK LOAD, TURN RIGHT INTO BOOM STREET PROCEED STRAIGHT INTO SOUTPAN STREET, TURN LEFT INTO C. R. SWART STREET, TURN RIGHT INTO STORMVOEL ROAD, TURN LEFT INTO BAVANSPOORT AND PROCEED STRAIGHT INTO R573 MOLOTO

RETURN BACK SAME ROUTE TO MARABASTAD TAXI RANK.

7.1.1.1 MARABASTAD MAIN TAXI RANK (Origin), Siyabuswa (Dr J S Moroka Rural) (Destination) -GPTSH(JULDTA)1505(1001IF8201MS10058418)FROM MARASTAD TAXI RANK LOAD,TURN RIGHT INTO BOOM STREET PROCEED STRAIGHT INTO SOUTPAN STREET, TURN LEFT INTO C. R. SWART STREET,TURN RIGHT INTO STORMVOEL ROAD,TURN LEFT INTO BAVANS POORT AND PROCEED STRAIGHT INTO R573 MOLOTO ROAD,TURN RIGHT INTO KWAGGAFONTEIN TAXI RANK DROP OFF, AND BACK TO R573 MOLOTO ROAD AND TURN RIGHT INTO KGOBOKWANE TAXI RANK DROP OFF AND BACK TO R573 MOLOTO ROAD,TURN LEFT INTO SIYABUSWA TAXI RANK DROP OFF AND LOAD AND RETURN BACK SAME ROUTE UNTIL SOUTPAN STREET JOINING DR. SALVAGE STREET,TURN RIGHT INTO BLOED STRET, TURN RIGHT INTO JERUSALEM STREET IN MARABASTED TAXI RANK.

ROAD, TURN LEFT INTO R568 (115 BATALLION ROAD)AND TURN RIGHT INTO KWAMHLANGA TAXI RANK DROP

1) AOGPGP0121387 2) MP MOLOBELA 6809075464089 2	3) 12334 TSAKANE STREET, MAMELODI EAST, PRETORIA, 0122 MAMELODI AMALGAMATED TAXI ASSOCIATION
4) not available New OL6)	5) 1 x 15 (Seating) Gazette Number: GPGTSHW827 (07 Apr 2017)

7.1.) Proposed List of Routes

7.1.1.) Minibus taxi-type service

OFF AND LOAD.

7.1.1.1. DENNEBOOM STATION MAIN TAXI RANK (Origin), PRETORIA BLOED STREET MAIN TAXI RANK (Destination) -GPTSHMATA1901(1001MY1001OL00052037)FROM DENNEBOOM/MAMELODI EAST TAXI RANK, LOAD, TURN LEFT INTO TSAMAYA ROAD,PROCEED TO WATLOO ROAD, TURN RIGHT INTO OLD PRETORIA ROAD, PROCEED INTO CHURCH STREET, PROCEED AND TURN LEFT INTO PRINSLOO STREET,TURN RIGHT INTO PRETORIUS STREET, TURN RIGHT INTO VANDER WALT STREET, PROCEED AND TURN RIGHT INTO BLOED STREET TAXI RANK, OFFLOAD AND LOAD. OFFLOAD AND LOAD ALL THE WAY.

RETURN ROUTE:

FROM BLOED STREET MAIN TAXI RANK, LOAD, TURN RIGHT INTO PRINSLOO STREET, PROCEED AND TURN LEFT INTO VERMELEUN STREET, PROCEED INTO CHURCH STREET, PROCEED TO OLD PRETORIA ROAD, PROCEED AND TURN LEFT INTO WATLOO ROAD, TURN INTO ZASM STREET, TURN INTO MASAKHANE ROAD, PROCEED AND ENTER DENNEBOOM/ MAMELODI EAST TAXI RANK, OFFLOAD AND LOAD ALL THE WAY.

7.1.1.2. DENNEBOOM/MAMELODI EAST TAXI RANK (Origin), MARABASTAD VIA GEZINA/SOUTPAN/CHAMBELIN (Destination) - GPTSHMATA1903A4(1001MY1001IF00052052)FROM MAMELODI EAST TAXI RANK, LOAD, TURN LEFT INTO TSAMAYA ROAD, TURN RIGHT INTO CROSS ROAD, PROCEED INTO LEDWABA STREET, PROCEED INTO SIBANDA STREET, TURN RIGHT INTO TSAMAYA ROAD, PASS DENNEBOOM TAXI RANK, PROCEED TO STORMVEOL ROAD, TURN LEFT INTO SOUTPAN ROAD, PROCEED TO DR SALVAGE ROAD, PROCEED STRAIGHT INTO BLOED STREET, OFFLOAD AND LOAD, PROCEED AND TURN RIGHT INTO JERUSALEM STREET, PROCEED AND ENTER MARABASTAD MAIN TAXI RANK, OFFLOAD AND LOAD.

RETURN USING SAME ROUTE

7.1.1.3. NELLMAPIUS TAXI RANK (Origin), MARABASTAD\JERUSELEM TAXI RANK (Destination) -GPTSHMATA1904(1000PO1001IF00052069)FROM NELLMAPIUS TOWNSHIP MAIN TAXI RANK, LOAD, PROCEED TO ALWYN STREET, TURN RIGHT INTO OLD PRETORIA STREET,TURN RIGHT INTO HANS STRYDOM, TURN RIGHT INTO N4 WEST,PROCEED TO PRETORIUS STREET, PROCEED AND TURN RIGHT INTO BOSMAN STREET,PROCEED TURN LEFT INTO BLOEDSTREET, PROCEED TURN RIGHT INTO JERUSALEM STREET, PROCEED AND ENTER JERUSALEM TAXI RANK, OFFLOAD AND LOAD.

RETURN ROUTE:

FROM JERUSALEM TAXI RANK, LOAD, PROCEED TO BOOM STREET, PROCEED AND TURN RIGHTY INTO ANDRIES STREET, PROCEED AND TUR NLEFT INTO SCHOEMAN STREET, PROCEED TO N2 EAST, PROCEED, TURN HANS STRYDOM STREET, PROCEED AND TURN LEFT INTO OLD PRETORIA ROAD, PROCEED AND TURN ALWYN STREET, PROCEED AND ENTER NELLMAPIUS TOWN, OFFLAOD AND LOAD ALL THE WAY.

7.1.1.4. NELLMAPIUS MAIN TAXI RANK (Origin), PRINSLOO TEMPORARY ALLOCATED TAXI RANK (Destination) -GPTSHMATA1905(1000PN1000LT00052070)FROM NELLMAPIUS MAIN TAXI RANK, LOAD, PROCEED TO ALWYN STREET, TURN RIGHT INTO OLD PRETORIA ROAD, PROCEED TO CHURCH STREET, PROCEED AND TUR NLEFT IJNTO PRINSLOO STREET, TURN RIGHT INTO PRETORIA STREET, PROCEED AND TURN RIGHT INTO VANDERWALT STREET, PROCEED TO BLOED TAXI RANK, OFFLOAD, PROCEED AND TURN RIGHT INTO BOOM STREET, PROCEED INTO PRINSLOO STREET, AND ENTER PRINSLOO STREET TEMPORARY RANK, OFFLOAD AND LOAD ALL THE WAY.

RETURN ROUTE:

FROM PRINSLOO STREET TEMPORARY TAXI RANK, LOAD, PROCEED AND TURN LEFT INTO CHURCH STREET, PROCEED TO OLD PRETORIA ROAD, PROCEED AND TURN LEFT INTO ALWYN STREET, AND ENTER NELLMAPIUS TAXI RANK, OFFLOAD AND LOAD ALL THE WAY.

7.1.1.5. DENNEBOOM\MAMELODI MAIN TAXI RANK (Origin), PRETORIA CBD (Destination) -GPTSHMATA1901A1(1001MY1001OL00052038)ALTERNATIVE 1. FROM DENNEBOOM STATION MAIN TAXI RANK, PROCEED AND JOIN PRETORIUS STREET, COLBAYN, PROCEED AND TURN LEFT INTO HEMILTON ROAD, TURN RIGHT IN EASLYN STREET, PROCEED TO SUNNYSIDE, JOIN SKINNER STREET, TURN RIGHT VAN DER WALT STRET, PROCEED INTO BLOED STREET, PROCEED TO BLOED STREET MAIN TAXI RANK, OFFLOAD ONLY,

RETURN ROUTE:

FROM BLOED STREET MAIN TAXI RANK, TURN RIGHT INTO BOOM STREET, TURN RIGHT INTO PRINSLOO STREET, LOAD, PROCEED AND TURN LEFT INTO SCHOEMAN STREET, PROCEED STRAIGHT INTO N4 EAST, TURN LEFT INTO WATERMEYER STREET, PROCEED STRAIGHT INTO WATLOO ROAD, PROCEED AND TURN LEFT INTO ZASM STREET, PROCEED AND TURN RIGHT INTO MASAKHANE STREET, PROCEED AND ENTER DENNEBOOM STATION MAIN TAXI RANK. OFFLOAD AND LOAD.

7.1.1.6. DENNEBOOM STATION MAIN TAXI RANK (Origin), BOSMAN STATION TAXI RANK (Destination) -GPTSHMATA1902(1001MY1001K100052041)FROM DENNEBOOM STATION MAIN TAXI RANK, LOAD, PROCEED STRAIGHT INTO MASAKHANE ROAD, PROCEED STRAIGHT INTO WATLOO ROAD, PROCEED STRAIGHT INTO WATERMEYER ROAD, PROCEED AND TURN RIGHT INTO N4 WEST, PROCEED STRAIGHT INTO PRETORIUS STREET, PROCEED AND TURN LEFT INTO GORDON ROAD, LOAD AND OFFLOAD, PROCEED AND TURN RIGHT INTO DUNCAN STREET, OFFLOAD ONLY, PROCEED AND TURN RIGHT INTO LYNWOOD ROAD, LOAD AND OFFLOAD, PROCEED AND TURN RIGHT INTO PARK STREET, OFFLOAD, PROCEED AND PASS LOFTUS STADIUM, PROCEED AND TURN LEFT INTO ANDRIES STREET OFFLOAD PROCEED AND TURN RIGHT INTO BOSMAN STATION MAIN TAXI RANK, LOAD AND OFFLOAD.

RETURN USING SAME ROUTE:

7.1.1.7. DENNEBOOM/MAMELODI EAST TAXI RANK (Origin), MARABASTAD VIA GEZINA/SOUTPAN/CHAMBELIN (Destination) - GPTSHMATA1903(1001MY1001IF00052042)(A)

FROM DENNEBOOM TAXI RANK, LOAD, TURN LEFT INTO TSAMAYA ROAD, PROCEED TO STORMVEOL ROAD, PROCEED TO MICHAEL BRINK STREET, TURN LEFT INTO D.F. MALAN, TURN RIGHT INTO H.F VERWOED DRIVE, PROCEED AND TURN RIGHT INTO DR SALVAGE ROAD, PROCEED TURN LEFT INTO BLOED STREET, PROCEED TURN RIGHT INTO JERUSALEM STREET, PROCEED AND ENTER JERUSALEM TAXI RANK, OFFLOAD AND LOAD ALL THE WAY.

RETURN ROUTE:

FROM JERUSALEM TAXI RANK, LOAD, PROCEED TO BOOM STREET, PROCEED AND TURN LEFT INTO DR SALVAGE STREET, PROCEED AND TURN LEFT INTO VOORTREKKER ROAD, PROCEED TURN RIGHT INTO FREDERIKA STREET, PROCEED AND STURN RIGHT INTO FRATES STREET, PROCED AND TURN LEFT INTO MICHAEL BRIK, PROCEED TO STORMVOEL ROAD, PROCEED AND TURN RIGHT INTO MASAKHANE ROAD, PROCEED AND TURN RIGHT INTO ZASM STREET, TURN RIGHT INTO MASAKHANE STREET, PROCEED AND ENTER DENNEBOOM TAXI RANK, OFFLOAD AND LOAD ALL THE WAY.

7.1.1.8. DENNEBOOM/MAMELODI EAST TAXI RANK (Origin), MARABASTAD VIA GEZINA/SOUTPAN/CHAMBELIN (Destination) - GPTSHMATA1903A1(1001MY1001IF00052044)FROM DENNEBOOM TAXI RANK, LOAD, TURN LEFT INTO TSAMAYA ROAD, PROCEED TO STORMVOEL, PROCEED AND TURN LEFT INTO SOUTPAN ROAD, PROCEED TO BLOED STREET, OFFLOAD ONLY, TURN RIGHT INTO JERUSALEM STREET, PROCEED AND ENTER JERUSALEM TAXI RANK, OFFLOAD AND LOAD ALL THE WAY.

RETURN ROUTE:

FROM JERUSALEM TAXI RANK, LOAD, TURN RIGHT INTO BOOM STREET, PROCEED TO DR SALVAGE, PROCEED TO SOUTPAN ROAD, PROCEED AND TURN LEFT INTO SOUTPAN, PROCEED INTO MICHAEL BRINK, PROCEED TO STORMVOEL, PROCEED TO MASAKHANE ROAD, PROCEED AND TURN RIGHT INTO ZASM STREET, TURN RIGHT INTO MASAKHANE STREET, PROCEED AND ENTER DENNEBOOM TAXI RANK, OFFLOAD AND LOAD ALL THE WAY.

7.1.1.9. DENNEBOOM/MAMELODI EAST TAXI RANK (Origin), MARABASTAD VIA GEZINA/SOUTPAN/CHAMBELIN (Destination) - GPTSHMATA1903A2(1001MY1001IF00052045)FROM DENNEBOOM TAXI RANK, TURN RIGHT INTO TSAMAYA ROAD, PROCEED TO STORMVOEL ROAD,PROCEED TO MICHAEL BRINK, TURN LEFT INTO CHAMBERLIAN ROAD, PROCEED TURN RIGHT INTO SOUTPAN ROAD,PROCEED TO BLOED STREET, OFFLOAD ONLY, TURN RIGHT INTO JERUSALEM STREET, PROCEED AND ENTER JERUSALEM TAXI RANK, OFFLOAD AND LOAD ALL THE WAY.

RETURN ROUTE:

FROM JERUSALEM TAXI RANK, LOAD, TURN RIGHT INTO BOOM STREET, PROCEED TO DR SALVAGE, PROCEED TO SOUTPAN ROAD, PROCEED AND TURN LEFT INTO SOUTPAN, PROCEED TO STORMVOEL, PROCEED TO MASAKHANE ROAD, PROCEED AND TURN RIGHT INTO ZASM STREET, TURN RIGHT INTO MASAKHANE STREET, PROCEED AND ENTER DENNEBOOM TAXI RANK, OFFLOAD AND LOAD ALL THE WAY

7.1.1.1 DENNEBOOM/MAMELODI EAST TAXI RANK (Origin), MARABASTAD VIA GEZINA/SOUTPAN/CHAMBELIN (Destination) - GPTSHMATA1903A3(1001MY1001IF00052051)FROM MAMELODI EAST TAXI RANK, LOAD, TURN LEFT INTO TSAMAYA ROAD, TURN RIGHT INTO CROSS ROAD, PROCEED INTO LEDWABA STREET, PROCEED INTO SIBANDA STREET, TURN RIGHT INTO TSAMAYA ROAD, PASS DENNEBOOM TAXI RANK, PROCEED TO STORMVEOL ROAD, PROCEED TO MICHAEL BRINK STREET, TURN LEFT INTO D.F. MALAN, TURN RIGHT INTO H.F VERWOED DRIVE, PROCEED AND TURN RIGHT INTO DR SALVAGE ROAD, PROCEED TURN LEFT INTO BLOED STREET, PROCEED TURN RIGHT INTO JERUSALEM STREET, PROCEED AND ENTER JERUSALEM TAXI RANK, OFFLOAD AND LOAD ALL THE WAY.

RETURN ROUTE:

FROM JERUSALEM TAXI RANK, LOAD, PROCEED TO BOOM STREET, PROCEED AND TURN LEFT INTO DR SALVAGE STREET, PROCEED AND TURN LEFT INTO VOORTREKKER ROAD, PROCEED TURN RIGHT INTO FREDERIKA STREET, PROCEED AND TURN RIGHT INTO FRATES STREET, PROCEED AND TURN LEFT INTO MICHAEL BRINK, PROCEED TO STORMVOEL ROAD, PROCEED AND TURN RIGHT INTO MASAKHANE ROAD, PROCEED INTO TSAMAYA ROAD, TURN LEFT INTO SIBANDA STREET, TURN RIGHT INTO LEDWABA STREET, PROCEED INTO CROSS ROAD, PROCEED AND TURN LEFT INTO TSAMAYA ROAD, PROCEED AND ENTER MAMELODI EAST TAXI RANK, OFFLOAD AND ALL THE WAY.

7.1.1.1 NELLMAPIUS MAIN TAXI RANK (Origin), BOSMAN STATION TAXI RANK (Destination) -

GPTSHMATA1906(1000PN10012)00052071)FROM NELLMAPIUS TAXI RÀNK, LOAD, PROCEED TO ALWYN STREET, TURN LEFT INTO LESEDI STREET, PROCEED TO OLD PRETORIA ROAD, TURN LEFT INTO SIMON VERMOTEN, PROCEED AND TURN RIGHT INTO N4, PROCEED TO PRETORIUS STREET, TURN LEFT INTO PAUL

KRUGER STREET, TURN RIGHT INTO SCHIDING STREET, PROCEED TO BOSMAN STATION, OFFLOAD,

RETURN BY TURNING RIGHT INTO JACOB MAREE STREET, TURN RIGHT INTO SCHOEMAN STREET, BACK INTO N4 EAST, PROCEED TURN LEFT INTO SIMON VERMOTEN, PROCEED AND TURN RIGHT INTO OLD PRETORIA ROAD, PROCEED AND ENTER NELLMAPIUS TAXI RANK, OFFLOAD AND LOAD ALL THE WAY.

7.1.1.1 NELLMAPIUS MAIN TAXI RANK (Origin), PRETORIA BLOED STREET MAIN TAXI RANK (Destination) -GPTSHMATA1907(1000PN1001OL00052072)FROM NELLMIPIUS TAXI RANK, LOAD, PROCEED INTO ALWYN STREET, TURN RIGHT INTO OLD PRETORIA ROAD, PROCEED AND TURN LEFT INTO WATERMEYER ROAD, PROCEED AND TURN RIGHT INTO N4 WEST, PROCEED TO PRETORIA STREET, PROCEED AND TURN RIGHT INTO BEATRICE STREET, PROCEEDAND TURN LEFT INTO DR SALVAGE ROAD, PROCEED TO BLOED STREET, OFFLOAD AND LOAD ALL THE WAY.

RETURN ROUTE:

FROM BLOED STREET, LOAD, TURN RIGHT INTO BOOM STREET, PROCEED AND TURN RIGHT INTO PRINSLOO STREET, PROCEED AND TURN RIGHT INOT PRINSLOO STREET, PROCEED AND TURN LEFT INTO WATERMEYER ROAD, PROCEED AND TURN RIGHT INTO PRETORIA ROAD, PROCEED AND TURN LEFT INTO ALWYN STREET, PROCEED AND ENTER NELLMAPIUS TAXI RANK, OFFLOAD AND LOAD ALL THE WAY.

7.1.1.1 NELLMAPIUS MAIN TAXI RANK (Origin), PRETORIA BLOED STREET MAIN TAXI RANK (Destination) -GPTSHMATA1907A1(1000PN10010L00052073)FROM NELLMIPIUS TAXI RANK, LOAD, PROCEED ALWYN STREET, TURN RIGHT INTO OLD PRETORIA ROAD, PROCEED TRURN RIGHT INTO SILVERTON OAKLAND ROAD, PROCEED TO STORMVOEL ROAD, PROCEED TO MICHAEL BRINK ROAD, PROCEED AND TURN LEFT INTO H.F. VERWOED DRIVE, PROCEED AND TURN RIGHT INTO DOCTOR SAVAGE ROAD, PROCEDD TO BLOED STREET RANK OFFLOAD AND LOAD ALL THE WAY.

RETURN ROUTE:

FROM BLOED STREET TAXI RANK, TURN RIGHT INTO BOOM STREET, PROCEED TO DR SALVAGE ROAD, TURN LEFT INOT VOORTREKKER ROAD, PROCEED TURN RIGHT INTO FREDERIKA STREET, PROCEED AND TURN RIGHT INTO FRATES DRIVE, TURN LEFT INTO MICHAEL BRINK STREET, PROCEED TO STORMVOEL ROAD, PROCEED AND TURN RIGHT INTO SILVERTON AUCKLAND ROAD, PROCEED AND TURN RIGHT INTO PRETORIA ROAD, PROCEED AND TURN LEFT INTO ALWYN ROAD, PROCEED AND ENTER NELLMAPIUS TAXI RANK, OFFLOAD AND LOAD ALL THE WAY.

7.1.1.1 DENNEBOOM STATION MAIN TAXI RANK (Origin), BUFFERZONE/IKAGENG/PHOMOLONG/MAMELODI EXTENSION 6 TEMPORARY ALLOCATED TAXI RANK (Destination) -GPTSHMATA1908(1001MY1000GX00052074)FROM DENNEBOOM STATION MAIN TAXI RANK, LOAD, TURN RIGHT INTO TSAMAYA ROAD PROCEED INTO SERAPENG STREET, PASS MAMELODI DAY HOSPITAL PROCEED ,TURN LEFT INTO MOTIMALENYORA STREET, DROP OFF AND LOAD,PROCEED AND TURN RIGHT INTO POLOMETSI STREET, DROP OFF AND LOAD,TURN RIGHT INTO MOLOKOLOKO STREET DROP OFF AND LOAD,PROCEED TURN RIGHT INTO HINTER LAND DRIVE,PROCEED AND PASS HANS STRYDOM ROAD, DROP OFF AND LOAD,PROCEED AND CHANGE INTO MOHWELERENG STREET PROCEED UP TO HANS STRYDOM ROAD DROP OFF AND LOAD.

RETURN BACK USING THE SAME ROUTES LOAD.

7.1.1.1 DENNEBOOM STATION MAIN TAXI RANK (Origin), SHELL GARAGE\PHOMOLONG\EXT 6 TEMPORARY ALLOCATED TAXI RANK (Destination) - GPTSHMATA1909(1001MY1000GX00052075)FROM DENNEBOOM STATION MAIN TAXI RANK, LOAD, TURN RIGHT INTO TSAMAYA ROAD PROCEED AND TURN RIGHT INTO HINTER LAND DRIVE PROCEED AND PASS HANS STRYDOM ROAD, DROP OFF AND LOAD,PROCEED AND CHANGE INTO MOHWELERENG STREET PROCEED UP TO HANS STRYDOM ROAD DROP OFF AND LOAD.

RETURN1:

FROM MAHWELERENG TURN LEFT INTO HANS STRYDOM ROAD, PROCEED TURN RIGHT INTO HINTER LAND DRIVE, PROCEED TURN LEFT INTO TSAMAYA ROAD PROCEED TURN LEFT INTO DENNEBOOM MAIN TAXI RANK, DROP OFF AND LOAD.

7.1.1.1 DENNEBOOM STATION MAIN TAXI RANK (Origin), LION BRIDGE\MOTIMALENYORA\EXT 4 TEMPORARY ALLOCATED TAXI RANK (Destination) - GPTSHMATA1910(1001MY1001MY00052076)FROM DENNEBOOM STATION MAIN TAXI RANK .TURN RIGHT INTO TSAMAYA ROAD PROCEED AND TURN RIGHT INTO PHIRI STREET PROCEED TURN LEFT INTO HINTER LAND DRIVE PROCEED AND TURN LEFT INTO BROADWAY DRIVE ,PROCEED AND JOIN PHATUDI STREET,PROCEED TURN LEFT INTO TSAMAYA ROAD ,PROCEED NAD TURN LEFT INTO THE DENNEBOOM MAIN TAXI RANK.DROP OFF AND LOAD. 7.1.1.1 DENNEBOOM STATION MAIN TAXI RANK (Origin), PHASE 5\RDP\LUSAKA\EXT11\EXT 5 TEMPORARY ALLOACTED TAXI RANK (Destination) - GPTSHMATA1911(1001MY1205RN00052079)FROM DENNEBOOM STATION MAIN TAXI RANK .TURN RIGHT INTO TSAMAYA ROAD PROCEED AND TURN RIGHT INTO SHILOBANE STREET DROP OFF AND LOAD,PROCEED TURN LEFT INTO HANS STRYDOM ROAD,PROCEED AND TURN RIGHT INTO HECTOR PIETERSON DRIVE DROP OFF AND LOAD.

RETURN BACK USING THE SAME ROUTES.

- 7.1.1.1 DENNEBOOM STATION MAIN TAXI RANK (Origin), MAHUBE\EXT10\EXT17 TEMPORARY ALLOCATED TAXI RANK (Destination) - GPTSHMATA1912(1001MY1000NP00052081)FROM DENNEBOOM STATION MAIN TAXI RANK .TURN RIGHT INTO TSAMAYA ROAD PROCEED AND TURN RIGHT INTO MALULEKE STREET, JOIN HANS STRYDOM,TURN LEFT IN TSAMAYA ROAD PROCEED AND TURN LEFT INTO DENNEBOOM STATION MAIN TAXI RANK.
- 7.1.1.1 DENNEBOOM STATION MAIN TAXI RANK (Origin), NEW ROAD\B3 TEMPORARY ALLOCATED TAXI RANK (Destination) - GPTSHMATA1915(1001MY13743Y00052095)FROM DENNEBOOM STATION MAIN TAXI RANK LOAD, TURN LEFT INTO TSAMAYA ROAD ,TURN RIGHT INTO MAKHUBELA STREET, DROP OFF AND LOAD,TURN LEFT INTO SHABANGU STREET, DROP OFF AND LOAD, TURN RIGHT INTO SIBANDA STREET, DROP OFF AND LOAD, PROCEED AND TURN RIGHT INTO MASEHLE STREET, DROP OFF AND LOAD, TURN RIGHT INTO KUBONE STREET, DROP OFF AND LOAD,

RETURN

FROM KUBONE STREET, PROCEED INTO MAKHUBELA STREET, DROP OFF AND LOAD, PROCEED AND TURN LEFT INTO TSAMAYA ROAD, DROP OFF AND LOAD, TURN RIGHT INTO DENNEBOOM STATION MAIN TAXI RANK.DROP OFF AND LOAD.

7.1.1.2 DENNEBOOM/MAMELODI EAST TAXI RANK (Origin), WATERKLOOF VIA HYPERAMA (INFORMALTAXI RANK) (Destination) - GPTSHMATA1917(1001MY1205O400052097)FROM DENNEBOOM/MAMELODI EAST TAXI RANK LOAD, PROCEED INTO MASAKHANE ROAD, DROP OFF AND LOAD PROCEED AND JOIN WATLOO ROAD, DROP OFF AND LOAD, PROCEED AND JOIN WATER MEYER STREET, DROP OFF AND LOAD, TURN LEFT INTO GLENWOOD ROAD, DROP OFF AND LOAD PROCEED AND TURN RIGHT INTO INGERSOL ROAD DROP OFF AND LOAD, PROCEED AND JOIN LOIS AVENUE DROP OFF AND LOAD, PROCEED STRAIGHT AND TURN RIGHT INTO HYPERAMA SHOPPING CENTRE DROP OFF AND LOAD.

RETURN BACK THE SAME ROUTE TO DENNEBOOM/ MAMELODI EAST TAXI RANK DROP OFF AND LOAD.

7.1.1.2 DENNEBOOM/MAMELODI EAST TAXI RANK (Origin), WATERKLOOF VIA LYNWOOD ROAD (BROOKLYN SHOPPING CENTRE) (Destination) - GPTSHMATA1918(1001MY1205O400052098)FROM DENNEBOOM/MAMELODI EAST TAXI RANK LOAD, PROCEED INTO MASAKHANE ROAD, PROCEED AND JOIN WATLOO ROAD, PROCEED AND JOIN WATER MEYER ROAD DROP OFF AND LOAD, PROCEED AND JOIN LYNBURG STREET DROP OFF AND LOAD, PROCEED AND TURN LEFT INTO GLENWOOD ROAD DROP OFF AND LOAD, TURN RIGHT INTO LYNWOOD ROAD DROP OFF AND LOAD, PROCEED STRAIGHT AND TURN LEFT INTO DUNCAN ROAD DROP OFF AND LOAD, TURN LEFT INTO CROWN STREET DROP OFF AND LOAD, PROCEED AND TURN RIGHT INTO BROOKLYN SHOPPING CENTRE DROP OFF AND LOAD.

RETURN BACK THE SAME ROUTE, DROP OFF AND LOAD.

7.1.1.2 DENNEBOOM/MAMELODI EAST TAXI RANK (Origin), ERASMUS KLOOF TAXI RANK (Destination) -GPTSHMATA1919(1001MY10011Q00052099)FROM DENNEBOOM/MAMELODI EAST TAXI RANK LOAD, PROCEED INTO MASAKHANE ROAD, TURN LEFT INTO SIMON VER MOOTEN ROAD DROP OFF AND LOAD, PROCEED STRAIGHT AND TURN LEFT INTO LYNWOOD ROAD DROP OFF AND LOAD, TURN RIGHT INTO HANS STRYDOM ROAD DROP OFF AND LOAD, PROCEED AND TURN LEFT INTO DELFY STREET DROP OFF AND LOAD, PROCEED AND TURN RIGHT INTO RUBEN STEIN ROAD DROP OFF AND LOAD, PROCEED STRAIGHT INTO ERASMUS KLOOF TAXI RANK DROP OFF AND LOAD.

RETURN BACK THE SAME ROUTE, AND DROPPING OFF AND LOAD.

7.1.1.2 DENNEBOOM/MAMELODI EAST TAXI RANK (Origin), TEMBISA OAKMOOR TAXI RANK (Destination) -GPTSHMATA1932A1(1001MY1001MK10052127)FROM DENNEBOOM/MAMELODI EAST TAXI RANK LOAD, PROCEED AND JOIN MASAKHANE ROAD, PROCEED AND JOIN WATLOO ROAD, PROCEED AND JOIN WATER MEYER ROAD, TURN RIGHT INTO N4 WEST, PROCEED AND TURN LEFT INTO N1 SOUTH, PROCEED TURN LEFT INTO BOTHA AVENUE, DROP OFF AT IRENE STATION, PROCEED AND JOIN IRENE ROAD, PROCEED STRAIGHT UNTIL AT OLIFANTS FONTEIN ROAD DROP OFF, PROCEED AND PASS TEMBISA HOSPITAL DROP OFF,

PROCEED AND JOIN BRIAN MAZIBUKO STREET, PROCEED STRAIGHT INTO TEMBISA OAKMOOR TAXI RANK DROP OFF AND LOAD.

RETURN BACK THE SAME ROUTE.

7.1.1.2 DENNEBOOM/MAMELODI EAST TAXI RANK (Origin), WONDERBOOM STATION/WONDERPARK/ROSSLYN (Destination) - GPTSHMATA1931A1(1001MY1000N900052125)FROM DENNEBOOM/MAMELODI EAST TAXI RANK LOAD, INTO TSAMAYA ROAD PROCEED AND JOIN STORMVOEL PROCEED TURN RIGHT INTO N1 TO PIETERSBURG PROCEED TURN LEFT INTO ZAMBESI DRIVE PROCEED PASS KOLONADE, SINOVILLE PROCEED AND TURN RIGHT INTO LAVENDER ROAD, TURN LEFT INTO ONDERSTEPOORT, PROCEED AND PASS AKASIA, PROCEED AND JOIN BRITS ROAD PROCEED AND JOIN ROSSELYN ROAD, PROCEED STRAIGHT INTO ROSSLYN TAXI RANK DROP OFF AND LOAD.

RETURN BACK THE SAME ROUTE. DROP OFF AND LOAD.

7.1.1.2 DENNEBOOM/MAMELODI EAST TAXI RANK (Origin), TEMBISA OAKMOOR TAXI RANK (Destination) -GPTSHMATA1932(1001MY1001MK10052126)FROM DENNEBOOM/MAMELODI EAST TAXI RANK LOAD, PROCEED AND JOIN MASAKHANE ROAD, PROCEED AND JOIN WATLOO ROAD, PROCEED AND JOIN WATER MEYER ROAD, TURN RIGHT INTO N4 WEST, PROCEED AND TURN LEFT INTO N1 SOUTH, PROCEED TURN LEFT INTO JAN SMUTS OFF RAMP (R21) PROCEED AND TURN LEFT INTO OLIFANTSFONTEIN OFF RAMP, TURN RIGHT OLD KEMPTON PARK ROAD DROP OFF, PROCEED STRAIGHT AND TURN LEFT INTO OLD KEMPTON PARK DROP OFF ROAD, TURN RIGHT INTO TEMBISA SOUTH ROAD DROP OFF, PROCEED AND TURN LEFT INTO BRIAN MAZIBUKO STREET DROP OFF, PROCEED STRAIGHT INTO TEMBISA OAKMOOR TAXI RANK DROP OFF AND LOAD.

RETURN BACK THE SAME ROUTE.

7.1.1.2 DENNEBOOM/MAMELODI EAST TAXI RANK (Origin), MIDRAND/ALEXANDRA/SANDTON CITY (Destination) -GPTSHMATA1927(1001MY1001KO10052121)FROM DENNEBOOM/MAMELODI EAST MAIN TAXI RANK, LOAD, PROCEED INTO MASAKHANE ROAD, PROCEED INTO WATLOO ROAD, PROCEED STRAIGHT INTO WATERMEYER ROAD, PROCEED AND TURN RIGHT INTO N4 WEST, PROCEED AND TURN LEFT N1 SOUTH, PROCEED AND PASS CENTURION, PROCEED TURN LEFT INTO OLD JOHANNESBURG ROAD, PROCEED AND TURN RIGHT INTO BRAKFONTEIN ROAD, PROCEED AND TURN LEFT INTO OLD JOHANNESBURG ROAD, PROCEED AND TURN RIGHT INTO R562 WEST, TURN LEFT INTO NOORDWYK LEYER ROAD, PLROCEED AND TURN LEFT INTO VODACOM BOULEVARD, OFFLOAD ONLY, TURN BACK INTO BOULEVARD ROAD, PROCEED AND TURN LEFT INTO NOORDWYK LEYER ROAD, PROCEED AND TURN LEFT INTO NEW ROAD AVENUE, PROCEED AND TURN RIGHT INTO OLD PRETORIA MAIN ROAD, PROCEED AND TURN LEFT INTO SUID STREET, PROCEED INTO MIDRAND TAXI RANK, OFFLOAD ONLY, TURN RIGHT INTO SUID STREET, TURN LEFT INTO OLD PRETORIA MAIN ROAD, PROCEED AND TURN RIGHT INTO ALLENDALE ROAD, TURN LEFT MI SOUTH, PROCEED AND OFFRAMP LEFT INTO WOODMEAD ROAD, PROCEED AND TURN LEFT INTO WOODMEAD DRIVE, PROCEED AND TURN RIGHT INTO PRETORIA MAIN ROAD, PROCEED AND TURN LEFT INTO WATT AVENUE, PROCEED AND TURN LEFT INTO THIRD AVENUE, PROCEED INTO ALEXANDER MAIN TAXI RANK, OFFLOAD ONLY, PROCEED AND TURN RIGHT INTO THIRD AVENUE, PROCEED AND TURN LEFT INTO OLD PRETORIA MAIN ROAD, PROCEED AND TURN RIGHT INTO M85 (ARTRIGHT DRIVE), PROCEED AND TURN LEFT INTO KATHERINE AVENUE, TURN RIGHT SANDTON CITY MAIN TAXI RANK, OFFLOAD AND LOAD.

RETURN BACK USING SAME ROUTE.

7.1.1.2 DENNEBOOM/MAMELODI EAST TAXI RANK (Origin), HAMMANSKRAAL/KOPANONG MAIN TAXI RANK (Destination) - GPTSHMATA1928(1001MY1001N100052122)FROM DENNEBOOM STATION MAIN TAXI RANK, LOAD, TURN LEFT INTO TSAMAYA ROAD, PROCEED STRAIGHT INTO STORMVOEL STREET, PROCEED AND TURN RIGHT INTO N1 NORTH, PROCEED TURN LEFT AT WALLMANSTHAL OFF RAMP, TURN RIGHT INTO R101 NORTH, PROCEED AND CROSS DOUGLAS ROAD, PROCEED AND TURN LEFT INTO HAMMANSKRAAL/KOPANONG MAIN TAXI RANK.

FROM HAMMANSKRAAL KOPANONG MAIN TAXI RANK, LOAD, TURN RIGHT INTO HERMAN STREET, TURN RIGHT INTO R101, TURN LEFT TOWARDS WALLMANSTHAL ROAD, PROCEED AND TURN RIGHT INTO N1 SOUTH, PROCEED AND TURN LEFT INTO STORMVOEL/MAMELODI OFF RAMP, PROCEED AND TURN LEFT STORMVOEL ROAD, PROCEED AND TURN RIGHT INTO MASAKHANE ROAD, TURN RIGHT INTO ZASM STREET, PROCEE INTO DENNEBOOM MAIN TAXI RANK. OFFLOAD AND LOAD

7.1.1.2 DENNEBOOM STATION MAIN TAXI RANK (Origin), EKANGALA TEMPORARY ALLOCATED TAXI RANK (Destination) - GPTSHMATA1929(1001MY1201D410052123)FROM DENNEBOOM STATION LOAD, TURN RIGHT INTO TSAMAYA ROAD, PROCEED AND TURN LEFT INTO BAVIAAN ROAD,PROCEED AND RIGHT INTO CULLINAN ROAD,

PROCEED AND PASS CULLINAN SHOPPING CENTRE, PROCEED AND TURN LEFT INTO BRONKORSPRUIT ROAD, PROCEED AND TURN RIGHT INTO EKANGALA TAXI RANK, OFFLOAD AND LOAD .

RETURN SAME ROUTE

7.1.1.2 DENNEBOOM/MAMELODI EAST TAXI RANK (Origin), WONDERBOOM STATION/WONDERPARK/ROSSLYN (Destination) - GPTSHMATA1931(1001MY1000N800052124)FROM DENNEBOOM/MAMELODI EAST TAXI RANK LOAD, INTO TSAMAYA ROAD PROCEED AND JOIN STORMVOEL PROCEED TURN RIGHT INTO N1 TO PIETERSBURG PROCEED TURN LEFT INTO ZAMBESI DRIVE PROCEED PASS KOLONADE, SINOVILLE PROCEED AND TURN RIGHT INTO LAVENDER ROAD, TURN LEFT INTO ONDERSTEPOORT ROAD TURN LEFT INTO M1 TO PRETORIA PROCEED UPTO WONDERBOOM STATION DROP OFF AND LOAD, TURN RIGHT INTO RACHEL DE BEER STREET PROCEED PASS THERESA PARK DROP OFF, PROCEED ON RACHEL DE BEER, PROCEED AND JOIN BRITS ROAD, CROSS OVER (R80) MABOPANE HIGHWAY TURN RIGHT INTO HEINRICH AVENUE TURN RIGHT INTO WONDERPARK SHOPPING CENTRE DROP OFF AND LOAD, FROM WONDERPARK SHOPPING CENTRE TURN LEFT INTO HEINRICH AVENUE TURN LEFT INTO BRITS ROAD PROCEED AND TURN LEFT INTO R80 MABOPANE HIGHWAY PROCEED UNTIL AT ROSSLYN OFF RAMP TURN LEFT INTO BRITS ROAD PROCEED AND JOIN ROSSLYN ROAD INTO ROSSLYN SHOPPING CENTRE DROP OFF AND LOAD,

RETURN BACK SAME ROUTE TO WONDERBOOM STATION, TURN RIGHT INTO ONDERSTEPOORT ROAD PROCEED AND TURN RIGHT INTO LAVENDER ROAD PROCEED AND TURN LEFT INTO ZAMBESI ROAD PROCEED, PASS SINOVILLE, PASS KOLONADE PROCEED AND TURN RIGHT INTO N1 SOUTH PROCEED AND TURN LEFT INTO STORNVOEL / MAMELODI OFF RAMP PROCEED AND TURN LEFT STORMVOEL ROAD TURN RIGHT INTO MASAKHANE ROAD TURN RIGHT INTO ZASM STREET, TURN RIGHT INTO DENNEBOOM STATION DROP OFF.

7.1.1.3 DENNEBOOM/MAMELODI EAST TAXI RANK (Origin), SILVERLAKE TEMORARY ALLOCATED TAXI RANK (Destination) - GPTSHMATA1920(1001MY1000MM00052112)FROM DENNEBOOM/MAMELODI EAST TAXI RANK LOAD, PROCEED AND JOIN MASAKHANE ROAD, PROCEED AND JOIN SIMON VER MOOTEN ROAD DROP OFF AND LOAD, PROCEED AND TURN LEFT INTO LYNWOOD ROAD DROP OFF AND LOAD, PROCEED AND PASS HANSDRIJDOM ROAD, PROCEED STRAIGHT INTO SILVERLAKE TEMPORARY ALLOCATED TAXI RANK DROP OFF AND LOAD.

RETURN

FROM SILVERLAKE TEMPORARY ALLOCATED TAXI RANK LOAD, PROCEED AND JOIN LYNWOOD ROAD, PROCEED STRAIGHT AND TURN RIGHT INTO SIMON VER MOOTEN ROAD DROP OFF AND LOAD, PROCEED AND JOIN ZASAM STREET DROP OFF AND LOAD, PROCEED AND TURN RIGHT INTO MASAKHANE ROAD, PROCEED INTO DENNEBOOM/MAMELODI EAST TAXI RANK.

7.1.1.3 DENNEBOOM/MAMELODI EAST TAXI RANK (Origin), SILVERLAKE TEMORARY ALLOCATED TAXI RANK (Destination) - GPTSHMATA1920A1(1001MY1000MM00052113)FROM DENNEBOOM/MAMELODI EAST TAXI RANK LOAD, PROCEED INTO MASAKHANE ROAD, PROCEED AND JOIN SIMON VER MOOTEN ROAD DROP OFF AND LOAD, PROCEED AND TURN LEFT INTO OLD PRETORIA ROAD DROP OFF AND LOAD, PROCEED AND TURN RIGHT INTO LIBERTAS ROAD DROP OFF AND LOAD, PROCEED AND TURN LEFT INTO STELLENBERG ROAD DROP OFF AND LOAD, PROCEED AND PASS HANSDRIJDOM ROAD, PROCEED INTO TRADE CENTRE DROP OFF AND LOAD.

RETURN BACK THE SAME ROUTE, DROP OFF AND LOAD.

7.1.1.3 DENNEBOOM/MAMELODI EAST TAXI RANK (Origin), CONSTANTIA PARK TEMPORARY ALLOCATED TAXI RANK (Destination) - GPTSHMATA1921(1001MY1205OE00052114)FROM DENNEBOOM/MAMELODI EAST TAXI RANK LOAD, PROCEED AND JOIN MASAKHANE ROAD, PROCEED AND JOIN SIMON VER MOOTEN ROAD DROP OFF AND LOAD, PROCEED AND TURN RIGHT INTO LYNWOOD ROAD DROP OFF AND LOAD, PROCEED AND TURN LEFT INTO GENERAL LOUIS BOTHA AVENUE DROP OFF AND LOAD, PROCEED STRAIGHT AND TURN LEFT INTO ATTER BURY ROAD DROP OFF AND LOAD, PROCEED TURN RIGHT INTO WINDSOR DRIVE DROP OFF AND LOAD, PROCEED AND TURN RIGHT INTO JAQUELINE STREET DROP OFF AND LOAD, PROCEED TURN LEFT INTO SERENE STREET DROP OFF AND LOAD, PROCEED AND TURN LEFT INTO SERENE STREET DROP OFF AND LOAD, PROCEED AND TURN LEFT INTO ISIE SMUTS STREET DROP OFF AND LOAD, PROCEED AND TURN LEFT INTO DUVERNOY STREET DROP OFF AND LOAD, PROCEED STRAIGHT INTO CONSTANTIA PARK TEMPORARY ALLOCATED TAXI RANK DROP OFF AND LOAD.

RETURN BACK THE SAME ROUTE, DROP OFF AND LOAD.

7.1.1.3 DENNEBOOM/MAMELODI EAST TAXI RANK (Origin), ELARDUSPARK VIA MORELETA PARK TEMPORARY ALLOCATED TAXI RANK (Destination) - GPTSHMATA1922(1001MY1205MT00052115)FROM DENNEBOOM/MAMELODI EAST TAXI RANK LOAD, PROCEED AND JOIN MASAKHANE ROAD, PROCEED AND JOIN WATLOO ROAD, PROCEED AND JOIN WATER MEYER STREET DROP OFF AND LOAD, PROCEED AND

TURN RIGHT INTO CUSSONIA STREET DROP OFF AND LOAD, PROCEED AND TURN LEFT INTO MEIRING NAUDE STREET DROP OFF AND LOAD, PROCEED AND CROSS LYNWOOD ROAD, PROCEED STRAIGHT INTO N1 SOUTH, PROCEED STRIAGHT AND TURN LEFT INTO DELMAS OFF RAMP, TURN RIGHT INTO ELARDUS PARK SHOPPING CENTRE DROP OFF AND LOAD.

RETURN BACK THE SAME ROUTE, DROP OFF AND LOAD.

7.1.1.3 DENNEBOOM/MAMELODI EAST TAXI RANK (Origin), WOODLOANDS/MORELETA EAST TEMPORARY ALLOCATED TAXI RANK (Destination) - GPTSHMATA1923(1001MY1205MW00052116)FROM DENNEBOOM/MAMELODI EAST TAXI RANK LOAD, PROCEED AND JOIN MASAKHANE ROAD, TURN LEFT INTO SIMON VER MOOTEN ROAD DROP OFF AND LOAD, PROCEED AND TURN LEFT INTO OLD PRETORIA ROAD DROP OFF AND LOAD, PROCEED AND TURN LEFT INTO OLD PRETORIA ROAD DROP OFF AND LOAD, PROCEED TURN RIGHT INTO LIBERTAS ROAD DROP OFF AND LOAD, PROCEED TURN RIGHT INTO LIBERTAS ROAD DROP OFF AND LOAD, PROCEED TURN LEFT INTO STELLENBERG AVENUE DROP OFF AND LOAD, PROCEED AND TURN RIGHT INTO HANS STRYDOM ROAD DROP OFF AND LOAD, PROCEED AND TURN LEFT INTO OLYMPUS DRIVE DROP OFF AND LOAD, PROCEED AND JOIN DEVILLE BOIS MARVIL DRIVE DROP OFF AND LOAD, PROCEED AND PROCEED AND PROCEED AND SOULEVARD AND GOLF COURT DROP OFF AND LOAD, PROCEED STRAIGHT UPTO OLIVEWOOD CENTRE DROP OFF AND LOAD, PROCEED STRAIGHT UPTO ELARDUS PARK SHOPPING CENTRE DROP OFF AND LOAD.

RETURN BACK THE SAME ROUTE, DROP OFF AND LOAD.

7.1.1.3 DENNEBOOM/MAMELODI EAST TAXI RANK (Origin), ONBEKEND/WELBEKEND TEMPORARY ALLOCATED TAXI RANK (Destination) - GPTSHMATA1924(1001MY1205UD00052118)FROM DENNEBOOM/MAMELODI EAST TAXI RANK LOAD, PROCEED AND JOIN MASAKHANE ROAD, PROCEED AND JOIN SIMON VER MOOTEN ROAD DROP OFF AND LOAD, PROCEED AND TURN LEFT INTO LYWOOD ROAD DROP OFF AND LOAD, PROCEED AND TURN RIGHT INTO HANS STRYDOM ROAD DROP OFF AND LOAD, PROCEED AND TURN LEFT INTO GARSFONTEIN ROAD DROP OFF AND LOAD, PROCEED AND PASS PRETORIA EAST HOSPITAL DROP OFF AND LOAD, PASS WOODLANDS BOULEVARD, MOOIKLOOF, RIETFONTIEN, GROOTFONTEIN, TIERPOORT, PROCEED AND TURN LEFT INTO R25 TO BRONKHORSPRUIT, PROCEED AND TURN LEFT INTO M6(LYNWOOD ROAD) DROP OFF AND LOAD.

RETURN BACK THE SAME ROUTE, DROP OFF AND LOAD.

7.1.1.3 DENNEBOOM/MAMELODI EAST TAXI RANK (Origin), BROOKLYN TAXI RANK (Destination) -GPTSHMATA1925(1001MY1000L300052119)FROM DENNEBOOM/MAMELODI EAST TAXI RANK LOAD, PROCEED AND JOIN MASAKHANE ROAD, PROCEED AND JOIN SIMON VER MOOTEN ROAD DROP OFF AND LOAD, PROCEED AND TURN RIGHT INTO N4, TO PRETORIA, PROCEED AND TURN LEFT INTO GORDON ROAD DROP OFF AND LOAD, PROCEED AND JOIN DUNCAN ROAD DROP OFF AND LOAD, PROCEED UPTO BROOKLYN SHOPPING CENTRE TAXI RANK DROP OFF AND LOAD.

RETURN ROUTE:

FROM BROOKLYN SHOPPING CENTRE TAXI RANK LOAD, PROCEED INTO DUNCAN STREET, PROCEED AND TURN RIGHT INTO LYNWOOD ROAD DROP OFF AND LOAD, PROCEED AND TURN LEFT INTO LYNBURN ROAD DROP OFF AND LOAD, PROCEED TURN RIGHT INTO WATER MEYER STREET DROP OFF AND LOAD, PROCEED AND JOIN WATLOO ROAD, TURN LEFT INTO ZASM ROAD, PROCEED STRAIGHT INTO DENNEBOOM/MAMELODI EAST TAXI RANK.

7.1.1.3 DENNEBOOM/MAMELODI EAST TAXI RANK (Origin), CENTURION TAXI RANK (Destination) -GPTSHMATA1926(1001MY1001KT00052120)FROM DENNEBOOM/MAMELODI EAST MAIN TAXI RANK, LOAD, PROCEED INTO MASAKHANE ROAD, PROCEED INTO WATLOO ROAD, PROCEED INTO WATERMEYER ROAD, PROCEED AND TURN RIGHT INTO N4 WEST, PROCEED ANDD TURN LEFT INTO N1 SOUTH, PROCEED AND OFFRAMP LEFT INTO JOHN VOSTER DRIVE, PROCEED AND TURN RIGHT INTO LENCHEN AVENUE, TURN LEFT INTO SOUTH STREET, TURN LEFT INTO CENTURION MAIN TAXI RANK, OFFLOAD AND LOAD.

RETURN TRIP.

FROM CENTURION MAIN TAXI RANK, LOAD, TURN RIGHT INTO SOUTH STREET, PROCEED AND TURN RIGHT INTO HEUEEL STREET, PROCEED AND TURN LEFT INTO JOHN VOSTER DRIVE, PROCEED AND TURN LEFT INTO N1 NORTH, PROCEED AND TURN LEFT INTO N4 EAST, PROCEED AND TURN LEFT INTO WATERMEYER ROAD, PROCEED AINTO WATLOO ROAD, TURN LEFT INTO ZASM STREET, PROCEED AND TURN RIGHT INTO MASAKHANE ROAD, PROCEED AND ENTER DENNEBOOM STATION MAIN TAXI RANK, OFFLOAD AND LOAD,

7.1.1.3 DENNEBOOM STATION MAIN TAXI RANK (Origin), NELLMAPIUS\EXT1,2,3,4 (Destination) -GPTSHMATA1916(1001MY1001PO00052312)FROM DENNEBOOM STATION MAIN TAXI RANK .TURN LEFT INTO MASAKHANE ROAD,JOIN SIMON VERMOOTEN ROAD,DROP OFF AND LOAD,TURN LEFT INTO PRETORIA ROAD,TURN LEFT INTO LOV DRIVE AVENUE INTO NELLMAPIUS. DROP OFF AND LOAD.

RETURN BACK THE SAME ROUTES.

7.1.1.3 DENNEBOOM STATION MAIN TAXI RANK (Origin), DENNILTON MAIN TAXI RANK* (Destination) -GPSTH(MATA)1933 (1001MY10020G00170533)FROM DENNEBOOM/ MAMELODI EAST TAXI RANK LOAD, TURN RIGHT INTO TSAMAYA ROAD, PROCEED AND TURN LEFT INTO BAVIAAN ROAD, PROCEED STRAIGHT AND JOIN MOLOTO, PROCEED AND PASS MOLOTO VILLAGE, PROCEED AND TURN LEFT INTO KWAMHLANGA TAXI RANK, OFF LOAD AND RETURN BACK TO MOLOTO ROAD, PROCEED AND TURN RIGHT INTO DENNILTON ROAD, PROCEED AND OFFF LOAD AT MOTHETSI SHOPPING CENTER, PHILADELPHIA HOSPITAL, TURN RIGHT INTO VERINA ROAD, TURN LEFT INTO DENNILTON TAXI RANK, OFFLOAD AND LOAD.

RETURN BACK SAME ROUTE TO DENNEBOOM /MAMELODI EAST TAXI RANK.

- 7.1.1.4 Silverton (Old Pretoria Rd) (Origin), EASTLYN PLAZA MAIN TAXI RANK (Destination) -GPTSH(MATA)1936(1000PH1001TZ00170565)From Silverton station on Moreleta street proceed straight towards west turn right into Dykor street proceed straight, turn left into Stormvoel street proceed straight turn right into Malgas road and turn left into East Lynn taxi rank. Drop off and load all the way.
 B. From Silverton station on Moreleta street towards west proceed straight turn right into Cresswell street proceed turn left into koedoespoort street proceed straight into Baviaanspoort road and turn left into Malgas street and turn left into East Lynn taxi tank. Drop off and load all the way.
- 7.1.1.4 Silverton (Old Pretoria Rd) (Origin), Silverton (Old Pretoria Rd) (Destination) -GPTSH(MATA)1937(1000PH1000PH00170570)FROM SILVERTON RAILWAY STATION TO AROUND SILVERTON AREA From Silverton station on Moreleta street towards west proceed straight turn left into Cresswell street proceed turn right

into Pretoria Road proceed straight turn left into Cussonia street proceed straight turn left into Onida street proceed join Fakkel street proceed straight turn left into Moreleta street to Silverton station load and off load. Drop off and load all the way.

B. From Silverton station on Moreleta street toward west into Dykor street proceed straight turn left into Pretoria street proceed and turn right into Fakkel street proceed and turn left into President street proceed straight turn left into Van wyk street proceed straight turn left into Jansmyn street proceed and turn right into Fountain street proceed turn left into Moreleta street. Proceed up to Silverton station informal taxi rank, drop off and load all the way.

- 1) AOGPGP0121387 2) M MUSAREVA 7108125189088
53) 71XOPO PLACE, NELLMAPHIUS, PRETORIA, 0123
Mamelodi Local Long Distance Taxi Association4) not availableNew OL5) 1 x 14 (Seating)6)GPGTSHW827 (07 Apr 2017)
- 7.1.) Proposed List of Routes
- 7.1.1.) Minibus taxi-type service

7.1.1.1. DENNEBOOM STATION MAIN TAXI RANK (Origin), Monsterloos (Greater Groblersdal Rural) (Destination) -GPTSH(MALLDTA)2011(1001MY520B5S10170127)FROM DENNEBOOM TAXI RANK VIA TSAMAYA ROAD, TURN LEFT AT HANS STRYDJOM ROAD, PROCEED AND JOIN R573 ROAD, TURN RIGHT AT MOLOTO ROAD, PROCEED STRAIGHT PAST KWAMHLANGA, TURN RIGHT AT MOTETI ROAD PAST PHILADELPHIA HOSPITAL. TURN LEFT AT R25 ROAD, PROCEED RIGHT AT R33 ROAD AND PROCEED PAST GROBLERSOAL THROUGH JAN VAN RIEBECK STREET, TURN LEFT AT MOTETEMAR ROAD, PROCEED PAST MOTETEMA, PROCEED PAST

TAFELKOP, TURN RIGHT AT R759 ROAD PROCEED AND GET INTO MONSERLUS TAXI RANK, OFFLOAD AND LOAD RETURN BACK TO DENNEBOOM TAXI RANK USING THE SAME ROUTE.

- 7.1.1.2. MAMELODI DENNEBOOM TAXI RANK (Origin), Akasia (Northern Pretoria) (Destination) -GPTSH(MALLDTA)2012(1001KB1201GG00170129)MAMELODI TO WONDERPARK FROM MAMELODI EAST TAXI RANK(MAHUBE) TURN RIGHT INTO HANS STRYDJOM, TURN LEFT INTO BAVIAANSPOORT WEG, PROCEED INTO ZAMBESI DRIVE, PROCEED PASS KOLONADE SHOPPING COMPLEX OFFLOADING, PROCEED PASS SINOVILLE. OFFLOAD AND PROCEED PASS WONDERBOOM STATION, OFFLOAD AND TURN LEFT INTO GERITZ MARITZ STREET, PROCEED AND TURN LEFT INTO BRITS ROAD, PROCEED AND TURN RIGHT INTO WONDERPARK SHOPPING CENTRE. OFFLOAD AND LOAD, RETURN BACK TO MAMELODI EAST (MAHUBE) TAXI RANK USING THE SAME ROUTE.
- 7.1.1.3. DENNEBOOM STATION MAIN TAXI RANK (Origin), FALBANK MAIN TAXI RANK* (Destination) -GPTSH(MALLDTA)2008.INP(1001MY10021S00056759)FROM DENNEBOOM STATION MAIN TAXI RANK, LOAD, TURN RIGHT INTO TSAMAYA ROAD, PROCEED AND TURN LEFT INTO HANS STRYDOM STREET, PROCEED STRAIGHT INTO R573, PROCEED AND TURN RIGHT INTO MOLOTO ROAD, PROCEED TO MOLOTO VILLAGE, OFFLOAD, PROCEED AND TURN INTO R568, PROCEED AND TURN LEFT INTO VALBANK ROAD, PROCEED AND TURN RIGHT INTO VALBANK MAIN TAXI RANK. OFFLOAD AND LOAD.

RETURN BACK USING SAME ROUTE

7.1.1.4. DENNEBOOM STATION MAIN TAXI RANK (Origin), BRONKHORSPRUIT MAIN TAXI RANK (Destination) -GPTSH(MALLDTA)2010.INP(1001MY10020800056761)FROM DENNEBOOM STATION MAIN TAXI RANK, LOAD, TURN LEFT INTO MASAKHANE ROAD, PROCEED STRAIGHT INTO WATLOO ROAD, TURN LEFT INTO CHURCH STREET, PROCEED SILVERTON, PROCEED INTO PRETORIA STREET, LOAD, PROCEED AND TURN LEFT INTO KRUGER STREET, PROCEED AND TURN RIGHT INTO BRONKHOSPRUIT MAIN TAXI RANK, OFFLAOD AND LOAD,

RETURN USING THE SAME ROUTE.

7.1.1.5. DENNEBOOM STATION MAIN TAXI RANK (Origin), MACHIDING MAIN TAXI RANK* (Destination) -GPTSH(MALLDTA)2006.INP(1001MY10021Q00056755)FROM DENNEBOOM STATION MAIN TAXI RANK, LOAD, TURN RIGHT INTO TSAMAYA ROAD, TURN LEFT INTO HANS STRYDOM ROAD, PROCEED STRAIGHT INTO R573, PROCEED AND TURN RIGHT INTO MOLOTO ROAD, PROCEED AND PASS KWA MHLANGA, PROCEED AND TURN RIGHT INTO DENILTON TAXI RANK, OFFLOAD ONLY, PROCEED AND TURN RIGHT INTO MOLOTO ROAD, PROCEED AND TURN LEFT INTO MACHIDING ROAD, PROCEED AND TURN RIGHT INTO MACHIDING MAIN TAXI RANK, OFFLOAD AND LOAD.

RETURN BACK USING SAME ROUTE:

7.1.1.6. DENNEBOOM STATION MAIN TAXI RANK (Origin), KWANDEBELE – KWA MHLANGA MAIN TAXI RANK* (Destination) - GPTSH(MALLDTA)2007.INP(1001MY10021R00056758)FROM DENNEBOOM STATION MAIN TAXI RANK, LOAD, TURN RIGHT INTO TSAMAYA ROAD, PROCEED AND TURN LEFT INTO HANS STRYDOM ROAD, PROCEED STRAIGHT R573, PROCEED AND TURN RIGHT INTO MOLOTO ROAD, PROCEED AND TURN LEFT INTO KWA MHLANGA TAXI RANK, OFFLOAD AND LOAD.

RETURN BACK USING SAME ROUTE.

- 7.1.1.7. DENNEBOOM STATION MAIN TAXI RANK (Origin), BELLE OMBRE MAIN TAXI RANK (Destination) -GPTSH(MALLDTA)2001(1001MY1001R900056743)FROM DENNEBOOM STATION MAIN TAXI RANK, LOAD, TURN LEFT INTO TSAMAYA ROAD, PROCEED INTO STORMVOEL ROAD, PROCEED TO WATLOO STATION, OFFLOAD AND LOAD, PROCEED TO EERSTERUS STATION, OFFLOAD AND LOAD, PROCEED TO EASTLY SHOPPING CENTER, OFFLOAD AND LOAD, PROCEED AND TURN LEFT INTO C.R SWART AVENUE, PROCEED TO KILNER PARK SHOPPING CENTER, OFFLOAD AND LOAD, PROCEED AND TURN RIGHT INTO SOUTPANSBERG ROAD, OFFLOAD AND LOAD, PROCEED TO QUEENSWOOD SHOPPING CENTER, OFFLOAD AND LOAD, PROCEED TO RIETEN DALE OLD AGE HOSPITAL, OFFLOAD AND LOAD, PROCEED STRAIGHT INTO DOCTOR SAVAGE ROAD, TURN RIGHT INTO BLOED STREET, PROCEED TO BLOED STREET TAXI RANK, OFFLOAD, PROCEED AND TURN RIGHT INTO JERUSALEM STREET, OFFLOAD, TURN RIGHT INTO BOOM STREET, OFFLOAD, PROCEED TO MARABASTAD/BELLE OMBRE MAIN TAXI RANK, OFFLOAD AND LOAD, RETURN BACK USING THE SAME ROUTE.
- 7.1.1.8. DENNEBOOM STATION MAIN TAXI RANK (Origin), MAMELODI DENNEBOOM TAXI RANK (Destination) -GPTSH(MALLDTA)2004(1001MY1001KB00056750)FROM DENNEBOOM TAXI RANK , LOAD AND TURN RIGHT INTO TSAMAYA ROAD , OFFLOAD AND LOAD , PROCEED TO MAHUBE VALLEY , TURN RIGHT INTO BOKAMOSO ROAD , OFFLOAD AND LOAD , PROCEED AND TURN RIGHT INTO HECTOR PETERSON STREET , OFFLOAD AND LOAD , PROCEED AND TURN LEFT INTO TSAMAYA ROAD , OFFLOADN AND LOAD ALONG THE WAY ,AND TURN LEFT INTO DENNEBOOM TAXI RANK , OFFLOAD AND LOAD.

RETURN USING SAME ROUTE

- 7.1.1.9. DENNEBOOM STATION MAIN TAXI RANK (Origin), MAMELODI DENNEBOOM TAXI RANK (Destination) -GPTSH(MALLDTA)2005(1001MY1001KB00056751)FROM DENNEBOOM TAXI RANK TURN RIGHT INTO TSAMAYA ROAD, PROCEED AND TURN RIGHT INTO SHILOVANE STREET, PROCEED AND TURN LEFT INTO HANS STRYDOM STREET, PROCEED AND TURN RIGHT INTO HECTOR PETERSON, PROCEED AND PASS PHASE 5 SECTION, PROCEED TO SECTION 11, OFFLOAD AND LOAD, PROCEED TO SECTION EXTENTION 22, OFFLOAD AND LOAD AFTER TRAFFIC CIRCLE MAKE A U-TURN INTO HECTOR PETERSON AND RETURN USING THE SAME ROUTE.
- 7.1.1.1 DENNEBOOM STATION MAIN TAXI RANK (Origin), BELLE OMBRE MAIN TAXI RANK (Destination) -GPTSH(MALLDTA)2001.A1(1001MY1001R900056746)FROM DENNEBOOM STATION MAIN TAXI RANK, LOAD, TURN LEFT INTO TSAMAYA ROAD, PROCEED INTO STORMVOEL ROAD, PROCEED TO WATLOO STATION,

OFFLOAD AND LOAD, PROCEED TO EERSTERUS STATION, OFFLOAD AND LOAD, PROCEED TO EASTLY SHOPPING CENTER, OFFLOAD AND LOAD, PROCEED AND TURN LEFT INTO C.R SWART AVENUE, PROCEED INTO MICHEAL BRINK STREET, PROCEED TO VILLERIA, DROP OFF AN DLOAD, PROCEED TO GEZINA, DROP OFF AND LOAD, PROCEED AND TURN LEFT INTO HF VERWOERD 9TH AVENUE, DROP OFF AND LOAD, TURN RIGHT INTO DOCTOR SAVAGE ROAD, PROCEED TO HF VERWOERD HOSPITAL, DROP OFF AND LOAD, PROCEED AND TURN RIGHT INTO BLOED STREET, PROCEED TO PRINSLOO TAXI RANK, OFFLOA, PROCEED AND TURN RIGHT INTO JERUSALEM STREET, PROCEED AND TURN RIGHT INTO BOOM STREET, OFFLOAD, PROCEED TO MARABASTAD/BELLE OMBRE MAIN TAXI RANK, OFFLOAD AND LOAD,

RETURN ROUTE:

FROM MARABASTAD/BELLE OMBRE MAIN TAXI RANK, LOAD, TURN LEFT INTO BOOM STREET, TURN LEFT INTO VOORTEKKER ROAD, PROCEED AND TURN RIGHT INTO FREDERIKA STREET, OFFLOAD AND LOAD, TURN RIGHT INTO FRATES STRET, PROCEED AND TURN LEFT INTO MICHAEL BRINK STREET, OFFLOAD AND LOAD,...CONTINUE USING SAME ROUTE AS TAKEN WHEN COMING TO BELLE OMBRE, ALL THE WAY BACK TO DENNEBOOM STATIO MAIN TAXI RANK.

7.1.1.1 DENNEBOOM STATION MAIN TAXI RANK (Origin), Pretorius & Van Der Waldt (Pretorius & Van Der Waldt) (Destination) - GPTSH(MALLDTA)2002(1001MY1000L800056748)FROM DENNEBOOM STATION MAIN TAXI RANK, LOAD, TURN LEFT INTO MASAKHANE ROAD, PROCEED STRAIGHT INTO WATLOO ROAD, TURN RIGHT INTO PRETORIA STREET, PROCEED TO SILVERTON, OFFLOAD AND LOAD, PROCEED STRAIGHT INTO CHURCH STREET, OFFLOAD AND LOAD, PROCEED AND TURN RIGHT INTO VAN DER WALT STREET, OFFLOAD AND LOAD.

RETURN ROUTE:

FROM PRETORIA VAN DER WALT STREET INFORMAL TAXI, LOAD, TURN RIGHT INTO BOOM STREET, TURN RIGHT INTO PRINSLOO STREET, PROCEED AND TURN LEFT INTO CHURCH STREET,...PROCEED USING THE SAME ROUTE BACK TO DENNEBOOM STATION MAIN TAXI RANK.

7.1.1.1 DENNEBOOM STATION MAIN TAXI RANK (Origin), MAMELODI DENNEBOOM TAXI RANK (Destination) -GPTSH(MALLDTA)2003(1001MY1001KB00056749)FROM DENNEBOOM TAXI RANK LOAD AND PROCEED AND TURN RIGHT INTO TSAMAYA, PROCEED AND TURN RIGHT INTO BUFFERZONE SECTION, OFFLOAD AND LOAD, PROCEED TO IKAGENG SECTION, OFFLOAD AND LOAD, PROCEED TO EXTENTION 6, OFFLOAD AND LOAD ALL THE WAY, PROCEED TO EXTENTION 5, OFFLOAD AND LOAD.

RETURN ROUTE, FROM EXTENTION 5 TO DENNEBOOOM, FROM EXTENTION FIVE LOAD, RETURN USING THE SAME ROUTE, LOADING AND OFFLOADNG ALL THE WAY.

7.1.1.1 MAMELODI DENNEBOOM TAXI RANK (Origin), Daveyton Square (Daveyton Square) (Destination) -GPTSH(MALLDTA) 2113(1001KB1000P610195630)From Mahube Maxcity Taxi Rank turn left into M8 proceed to Hans Strydom (Solomon Mahlangu) M10 road load and offload, pass Vista University load and offload proceed to Nellmaphius load and offload proceed to Trade Centre Six Fountains load and offload , proceed turn left into Graham road M6 (Onbekend), proceed pass Silverlakes offload and turn into R25 load and offload , proceed pass Wellbekend Police Station load and offload, turn left into R50 Delmas road proceed and turn right into Hollfontein road proceed into Ethwathwa proceed into Esselen street load and offload, proceed into the Circle turn left and proceed into SquareTaxi Rank load and offload using the same route back to Mamelodi Maxcity Taxi Rank.

On return:From Square Mall Taxi Rank turn right into Esselen street straight to the Circle Jan Heald street proceed straight to Kingsway road and turn right into Pretoria R51, proceed straight into M44 Bronkhorspruit road and turn left into Pamona M32, proceed straight into R24 and turn right, proceed into R21 to N1 North, proceed into N4 East ramp, proceed into Watermeyer off ramp North, proceed straight into Watloo road over Masakhane Bridge into Tsamaya turn right into Denneboom Taxi Rank load and offload, proceed into Tsamaya turn right and proceed to Mahube Maxcity Taxi Rank, turn back using the same route to Daveyton Square Taxi Rank.

From Square Mall Taxi Rank turn right into Esselen street straight to the Circle Jan Heald street proceed straight to Kingsway road and turn right straight to Springs road R51 turn right into M44 Bronkhorspruit road, turn left into M32 Pamona road, proceed into R23 and proceed into R21 to N1 North, proceed into Stormvoel offramp, proceed and turn right into Stormvoel road, proceed into baviaanspoort and turn left and proceed turn right into Eastlynn Satelite Taxi rank load and offload, proceed into Stormvoel road proceed load and offload pass Eersterust load and offload, proceed into Denlyn Satelite Taxi Rank load and offload, proceed into Tsamaya road turn right into Denneboom Taxi Rank load and offload, proceed to Mahube Maxcity Taxi Rank.

7.1.1.1 MAHUBE VALLEY (MAMELODI EAST) (Origin), CENTURION CBD MAIN TAXI RANK (Destination) -

GPTSH(MALLDTA)2114(1000PR1001U900195631)From Mahube Maxcity Taxi Rank turn left to Hans Strydjom Road proceed turn left into Hector Peterson Avenue proceed to Lusaka at Trafic Circle on Konyane Street offload and load and get back to Hector Peterson Road proceed into Hector Peterson Avenue proceed past Kgarara Avenue on the left proceed past Tepanyeko Avenue on the right proceed pick – up at corner at Tshukudu street next to Victory General Dealer proceed past Meetsee – A – Bophelo Primary School on the right proceed past Benjamin Seema street proceed past Maswanganye street proceed past Benjamin Seema street on the left past

Napasadi Street on the right proceed past the clinic on the left past Ndwandwa Street on the right past Rev. Smith Street on the right turn left into Hans Strydjom proceed past Shilovane Street proceed past Mohwelere street / Hintercand Avenue and Vista University Campus on the right proceed past Hartherland Landfill Road on the left proceed past Nellmapuis on the right proceed past Alwyn street on the right proceed past Pretoria road (104) proceed and turn right into the N4 Pretoria highway past Gateway industrial park on the right proceed to Simon Vermooten drive off- ramp on the left past Rousseau road off - ramp on the left past Watermeyer street off -ramp on the left proceed past CSIR on the left and turn left into the (N1) Johannesburg proceed past the King highway bridge proceed past Meiring Nause (M6) off - ramp on the laft proceed past Lynnwood road off- ramp on the left past Garsfontein road bridge (M10) proceed past Rigel Avenue off-ramp on the left proceed past OR Tambo International Airport (21) proceed at (M18) Botha Avenue. From (N1) Johannesburg South proceed on (M18) Botha Avenue and turn right into Alexandra roads proceed past Jean Avenue proceed past Agri company offices on the right offload and load proceed and turn left into john Vooster Drive (M17) proceed past the engine garage on the right proceed past the highveld Spar shopping centre on the right offload and load proceed past Golf Estate on the left offload and load proceed past Golf Estate on the left offload and load past Damelin College on the right on the right and proceed past Nellmapius Raod and turn right into South downs Mall drop off and load proceed and back with John Vooster Drive (M17) to the CBD Taxi Rank, Centurion Drop Off. RETURN JOURNEY

Pick- up from the CBD Taxi Rank in Centurion turn right into Lechen Avenue and turn right into South Street past Continental Tyres and Tiger Wheel and tyre and turn right into Heuwel Street proceed and turn left into John Vooster Drive 0(M17) proceed past the Centurion gate Mall and turn left into (N1) Polokwane Highway and proceed in the same route in reverse and drop – off Lusaka at the Traffic Circle on Kenyana street.

7.1.1.1 Eerste Fabrieke (Eerste Fabrieke Station) (Origin), NELLMAPIUS MAIN TAXI RANK (Destination) -GPTSH(MALLDTA)2116(1000PP1001Q900195635)EERSTE FABRIEKE TAXI RANK TO LUSAKA VIA NELLMAPUIS From Eerste Fabrieke Taxi rank proceed turn left into Alwyn Street load and offload proceed into Traffic circle load and offload turn left into Hanstrydom road load and offload proceed turn right into Hatherley road load and offload proceed into Hatherley Cemetry and surrounding sections (Areas) load and offload turn and return back to Hanstrydom turn right proceed load and offload proceed turn right into Mohwelere Street load and offload proceed turn right to Hanstrydom proceed load and offload into Mahube Valley Maxcity proceed to StoffelPark load and offload return using the same route to Eerste Fabrieke Station.

7.1.1.1 DENNEBOOM STATION MAIN TAXI RANK (Origin), CENTURION CBD MAIN TAXI RANK (Destination) -GPTSH(MALLDTA)2117(1001MY1001U900195637)From DenneboomTaxi rank turn left into Tsamaya Road proceed at Masakhane Bridge ¡V turn left into Watloo road proceed and join Watermeyer road, turn right into N4 highway proceed and turn left into N1 Johannesburg highway ¡V proceed until John Vorster Drive offramp ¡V proceed until Lenchen Avenue North ¡V turn right and turn left into Centurion Taxi Rank and return (Back to Denneboom) turn into South street and turn left into Hendrick Verwoed (R25)street change into John Vorster drive Witbank and proceed / turn left into Watermeyer road ¡V change into Watloo road and turn left into Zasm road into Denneboom Taxi Rank. fæ ALTENATIVE ROAD FROM DENNEBOOM TO CENTURION TAXI RANK

From Denneboom Taxi rank turn left to Tsamaya road, proceed straight to Sternvoort Road ¡V turn left into Petrolium road, proceed, turn right to Watloo Road, turn left into Pretoria Road proceed and turn right into Hans Strydjom road ¡V proceed straight and join Delmas road join Littleton road ¡V turn right into Centurion Taxi rank ¡V offload and load turn right into Botha street, again go back to Denneboom Taxi Rank in Mamelodi using the same route.

Turn left into Botha Ave, proceed turn right into M10, left into Sunderland Ridge, proceed to M10 Garsfontein, proceed pass R21, proceed pass M29 proceed pass M57, proceed pass M50 Delmas Road, proceed pass M33 into Lynwood Ridge, proceed pass M30 into Menlyn proceed pass Gildah Street proceed pass S. T. Barnard Road proceed pass M11 Atterbury Road proceed pass M6 Onbekend Road, proceed pass Silverlake, proceed to Circle pass over N4 Witbank Highway turn into Pretoria Road, proceed turn left into Simon Vermoeten Road ¡V proceed into Watlooo Road and turn into right into Tsamaya Road into Denneboom Taxi Rank.

7.1.1.1 MAHUBE VALLEY (MAMELODI EAST) (Origin), Akasia (Northern Pretoria) (Destination) -

GPTSH(MALLDTA)2012A1(1000PR1201GG00195633)From Mamelodi East Taxi Rank (Mahube) turn left into Tsamaya Drive proceed at Balebogeng turn right into Cross Street proceed turn left into Ledwaba street proceed turn left into Sibande street proceed turn left into Tsomo Street proceed at the Traffic Circle turn left into Shabangu Street proceed at Maseko temporary allocated Taxi Rank load and turn right into Pitje Street proceed at Traffic Circle turn left into Sekhukhune Street proceed at Traffic Circle turn right into Kubone Street proceed at Traffic Circle turn left into Maphalla Street proceed at Traffic Circle load and turn left into Denneboom Drive proceed turn right at Stormvoel Road proceed turn right Jan Cotzee Street proceed at Spar Shopping Centre offload proceed at Baviaan Road turn right proceed turn left into Zambezi Drive using our original Road to Akasia and back.

7.1.1.1 DENNEBOOM/MAMELODI EAST TAXI RANK (Origin), DENNEBOOM/MAMELODI MAIN TAXI RANK (Destination) -GPTSH(MALLDTA)2115(1001QA1001P900195634)Dennboom into Tsamaya road and turn left and proceed into Stormvoel road proceed and pass Eersterus load and offload and proceed straight to East Lynn load and offload and proceed into Traffic Circle turn right into Fry Street proceed and turn left into Benswart Street proceed into Cordonia street offload and load proceed into Waverley Mall load and offload turn left into Heritzog proceed into Frates road and turn left load and offload proceed into Benswart Street turn right load and offload proceed into Voortrekker road load and offload proceed into Lavender road pass Wonderboom Junction load and offload proceed into Fred Nicholson Street load and offload proceed pass Eugen Marais Hospital load and offload proceed cross Voortrekker road load and offload and offload offload proceed pass Eugen Marais Hospital load and offload proceed cross Voortrekker road load and offload offload proceed pass Eugen Marais Hospital load and offload proceed cross Voortrekker road load and offload offload proceed pass Eugen Marais Hospital load and offload proceed cross Voortrekker road load and offload offload proceed pass Eugen Marais Hospital load and offload proceed cross Voortrekker road load and offload offload proceed pass Eugen Marais Hospital load and offload proceed cross Voortrekker road load and offload offload proceed pass Eugen Marais Hospital load and offload proceed cross Voortrekker road load and offload street load and offload proceed pass Eugen Marais Hospital load and offload proceed cross Voortrekker road load and offload proceed pass Eugen Marais Hospital load and offload proceed cross Voortrekker road load and offload proceed pass Eugen Marais Hospital load and offload proceed cross Voortrekker road load and offload proceed pass Eugen Marais Hospital load and offload proceed cross Voortrekker road load and offload proceed pass Eugen Marais Hospital Pagenter Pagenter Pa

turn right into Hendrick Verwoed Drive proceed and turn left into Benswart road load and offload proceed and turn left into Stormvoel road load and offload proceed pass EastLynn load and offload pass Eersterus load and offload proceed into Denneboom.

1) AOGPGP012139 4	6 2) ZINHLE NICOLIN MOTHA 9003271343084	3) 7281/3 BLOCK VV, SOSHANGUVE EAST, TSHWANE, 0152 SOSHANGUVE LOCAL & LONG DISTANCE TAXI ASSOCIATION		
 4) not available 6) 	New OL	5) 1 x 15 (Seating) Gazette Number: GPGTSHW827 (07 Apr 2017)		

7.1.) Proposed List of Routes

7.1.1.) Minibus taxi-type service

7.1.1.1. RIET-GAT TAXI RANK (MABOPANE) (Origin), SOSHANGUVE BLOCK P AND Y (Destination) -GPTSH(SOLLDTA)3513(1001KJ10021200056728)FROM SOSHANGUVE RETGAT MAIN TAXI RANK, LOAD, TURN LEFT INTO BUITEKANT STREET, PROCEED AND TURN RIGHT IN TO MASHAMAITE GARAGE ROAD, OFFLOAD AND LOAD, PROCEED AND TURN RIGHT INTO BLOCK SS, OFFLOAD AND LOAD, PROCEED STRAIGHT AND TURN LEFT INTO BLOCK P, OFFLOAD AND LOAD, PROCEED STRAIGHT INTO BLOCK Y, DROP OFF AND LOAD, TURN LEFT WITHIN BLOCK Y, OFFLOAD AND LOAD,

RETURN

FROM SOSHANGUVE BLOCK Y, LOAD, PROCEED INTO BLOCK P, TURN LEFT INTO MASHAMAITE ROAD, OFFLOAD AND LOAD, TURN LEFT INTO BUITERKANT STREET, OFFLOAD AND LOAD, PROCEED AND TURN RIGHT INTO RIETGAT MAIN TAXI RANK, DROP OFF AND LOAD.

7.1.1.2. RIET-GAT TAXI RANK (MABOPANE) (Origin), SOSHANGUVE BLOCK F, G AND H. (TRANSFER) (Destination) -GPTSH(SOLLDTA)3511(1001KJ10020W00056722)3511 FROM REITGAT MAIN TAXI RANK, LOAD, TURN RIGHT INTO BUITERKANT STREET, DROP OFF AND LOAD, TURN LEFT INTO GARDEN CENTER ROAD, OFFLOAD AND LOAD, PROCEED BETWEEN BLOCK AA AND F, OFFLOAD AND LOAD, TURN LEFT INTO TOTAL GARAGE ROAD, OFFLOAD AND LOAD, TURN RIGHT INTO HALALA ROAD, DROP OFF AND LOAD, PROCEED AND TURN RIGHT INTO COLLEGE ROAD, PROCEED UNTIL TRANSFER, OFFLOAD AND LOAD.

RETURN BACK THE SAME ROUTE

7.1.1.3. RIET-GAT TAXI RANK (MABOPANE) (Origin), SOSHANGUVE BLOCK F, G AND H. (TRANSFER) (Destination) -GPTSH(SOLLDTA)3512(1001KJ10020W00056726)FROM SOSHANGUVE REITGAT MAIN TAXI RANK, LOAD, PROCEED STRAIGHT INTO CARAVAN ROAD, TURN LEFT INTO SOSHANGUVE BLOCK BB, PROCEED ACROSS FOURWAY STOP, PROCEED INTO BLOCK DD, OFFLOAD AND OFFLOAD, PROCEED AND MAKE A U-TURN AT CIRCLE, OFFLOAD AND LOAD.

RETURN USING SAME ROUTE:

3512.A1 ALTERNATIVE:A1

FROM SOSHANGUVE RIETGAT MAIN TAXI RANK, LOAD, PROCEED STRAIGHT INTO CARAVAN ROAD, OFFLOAD AND LOAD, TURN LEFT BETWEEN BLOCK BB AND DD, OFFLOAD AND LOAD, TURN RIGHT INTO BLOCK DD, OFFLOAD AND LOAD, PROCEED AND MAKE AU-TURN AT END OF ROAD CIRCLE, DROP OFF AND LOAD,

RETURN

FROM BLOCK DD END OF ROAD CIRCLE, PROCEED AND TURN RIGHT BETWEEN BLOCK DD AND BB, OFFLOAD AND LOAD, PROCEED AND TURN LEFT INTO MASHAMAITE GARAGE ROAD, OFFLOAD AND LOAD, PROCEED AND TURN LEFT INTO BUITERKANT STREET, PROCEED AND TURN RIGHT INTO RIETGAT MAIN TAXI RANK, OFFLOAD AND LOAD.

7.1.1.4. SOSHANGUVE RIETGAT MAIN TAXI RANK (Origin), SOSHANGUVE BLOCK NN (Destination) -GPTSH(SOLLDTA)3508(1001OK10020200056720)FROM SOSHANGUVE RIETGAT MAIN TAXI RANK, LOAD, TURN LEFT INTO BUITEKANT STREET, PROCEED AND TURN LEFT INTO MASHAMAITE ROAD, TURN RIGHT INTO BUS DEPOT ROAD, TURN LEFT INTO BLOCK NN, DROP OFF AND LOAD,

RETURN

FROM SOSHANGUVE BLOCK NN, LOAD, TURN RIGHT INTO LUCAS MANGOPE HIGH-WAY, DROP OFF AND LOAD, TURN RIGHT INTO BUITEKANT STREET, TURN RIGHT INTO SOSHANGUVE RIETGAT MAIN TAXI RANK.

7.1.1.5. SOSHANGUVE RIETGAT MAIN TAXI RANK (Origin), SOSHANGUVE APLA SECTION (Destination) -GPTSH(SOLLDTA)3509(10010K10021000056721)FROM RIETGAT MAIN TAXI RANK, LOAD, TURN LEFT INTO BUITEKANT STREET, PROCEED STRAIGHT TO BLOCK IA AND FF, DROP OFF AND LOAD, PROCEED TO BLOCK

LL AND GG, DROP OFF AND LOAD, PROCEED TO BLOCK JJ AND HH, DROP OFF AND LOAD, TURN LEFT INTO BLOCK JJ, PROCEED STRAIGHT UNTIL SOSHANGUVE APLA SECTION, DROP OFF AND LOAD,

RETURN BACK USING THE SAME ROUTE

7.1.1.6. RIET-GAT TAXI RANK (MABOPANE) (Origin), PRETORIA BLOED STREET RETAIL PARK MAIN TAXI RANK (Destination) - GPTSH(SOLLDTA)3507.A1(1001KJ1001MX00056717)ALTERNATIVE:

FROM RIETGAT MAIN TAXI RANK, LOAD, TURN RIGHT INTO BUITERKANT STREET, PROCEEED, TURN LEFT INTO COMMISIONER STREET, PROCEED STRAIGHT INTO R80, TURN LEFT INTO MOPANE ROAD, TURN RIGHT INTO SOUTPAN ROAD (M35), OFFLOAD, PROCEEED TO ONDERSTERPOORT HOSPITAL, OFFLOAD, TURN LEFT INTO R556, PROCEED AND TURN RIGHT INTO M1, PROCEED AND PASS PRETORIA ROAD, DROP OFF AND LOAD, PROCEED AND TURN RIGHT INTO PAUL KRUGER STREET, DROP OFF AND LOAD, PROCEED AND TURN LEFT INTO VERMEULIN STREET, OFFLOAD, TURN LEFT INTO VAN DER WALT STREET, OFFLOAD, TURN RIGHT INTO BOOM STREET, OFFLOAD, TURN RIGHT INTO PRINSLOO STREET, OFFLOAD, PROCEED AND TURN RIGHT INTO BLOED STREET RETAIL PARK MAIN TAXI RANK, DROP OFF AND LOAD.

RETURN:

FROM BLOED STREET MAIN TAXI RANK, LOAD, TURN RIGHT INTO BLOED STREET, TURN RIGHT INTO PAUL KRUGER STREET, PROCEED STRAIGHT INTO MANSFIELD ROAD OR PAUL KRUGER STREET, PROCEED STRAIGHT INTO DF MALAN ROAD, TURN LEFT INTO R566, TURN RIGHT INTO M35 SOUTPAN ROAD, OFFLOAD, TURN LEFT INTO MOPANE ROAD, OFFLOAD, TURN RIGHT INTO COMMISIONER STREET, OFFLOAD, PROCEED AND TURN RIGHT INTO BUITERKANT STREET OFFLOAD, PROCEED AND TURN LEFT INTO RIETGAT MAIN TAXI RANK.

ALTERNATIVE RETURN:

FROM BLOED STREET MAIN TAXI RANK, LOAD, TURN RIGHT INTO BLOED STREET, TURN RIGHT INTO PAUL KRUGER STREET, PROCEED STRAIGHT INTO MANSFIELD ROAD OR PAULKRUGER STREET, PROCEED STRAIGHT INTO DF MALAN ROAD, TURN LEFT INTO R566, PROCEED STRAIGHT AND TURN LEFT INTO R80, PROCEED STRAIGHT INTO COMMISINER STREET, OFFLOAD, TURN RIGHT INTO BUITERKANT STREET, OFFLOAD, PROCEED AND TURN LEFT INTO RIETGAT MAIN TAXI RANK.

7.1.1.7. RIET-GAT TAXI RANK (MABOPANE) (Origin), PRETORIA BLOED STREET RETAIL PARK MAIN TAXI RANK (Destination) - GPTSH(SOLLDTA)3507.A3(1001KJ1001MX00056719)ALTERNATIVE:

FROM RIETGAT MAIN TAXI RANK, LOAD, TURN RIGHT INTO BUITEKANT STREET, PROCEED AND TURN LEFT INTO RUTH FIRST ROAD, PROCEED TO BLOCK UU, WW, LKK, LOAD, PROCEED AND TURN LEFT INTO M20, LOAD, TURN RIGHT INTO BLOCK XX, LOAD, TURN RIGHT INTO THAPELO KHUNGWANA FUNERAL PARLOUR, LOAD, TURN RIGHT WITHIN BLOCK XX AND PROCEED TO WHITE HOUSE, LOAD, PROCEED TO BIG TIME CELL C, LOAD, TURN RIGHT INTO LETLAPENG PASSAGE, LOAD, TURN LEFT NEXT TO MASHIPISANE SHOP, LOAD, TURN RIGHT INTO UMPHOKO STREET, LAOD, TURN RIGHT INTO UMPHAFA STREET, LAOD, TURN LEFT INTO RETHUSASECHABA TUCK SHOP, LOAD, PROCEED TO THANDABANTU TUCK SHOP, LOAD, TURN AT PAULINE TACK SHOP, LOAD, TURN RIGHT INTO M20, TURN LEFT INTO R80, PROCEED AND TURN RIGHT INTO DF MALAN ROAD, TURN LEFT INTO BOOM STREET, OFFLOAD, TURN RIGHT INTO PRINSLOO STREET, OFFLOAD, TURN RIGHT INTO BLOED STREET, OFFLOAD, PROCEED AND TURN RIGHT INTO BLOED STREET MAIN TAXI RANK. OFFLOAD AND LOAD.

RETURN:

FROM BLOED STREET MAIN TAXI RANK, LOAD, TURN RIGHT INTO BLOED STREET, TURN RIGHT INTO DF MALAN ROAD, TURN LEFT INTO R80, PROCEED AND TURN LEFT INTO M20 (HEBRON ROAD), TURN LEFT INTO BLOCK XX, OFFLOAD, TURN RIGHT INTO THAPELO KHUNGWANA FUNERAL PARLOUR, OFFLOAD, TURN RIGHT AND PROCEED STRAIGHT TO WHITE HOUSE, OFFLOAD, PROCEED TO BIG TIME CELL C, OFFLOAD, TURN RIGHT AND TURN LEFT INTO LETLAPENG, OFFLOAD, TURN LEFT NEXT TO MASHIPISANE SHOP, OFFLOAD, TURN RIGHT INTO UMPHOKO STREET, OFFLOAD, TURN RIGHT INTO UMPHAFA STREET, OFFLOAD, TURN LEFT AND RIGHT INTO RETHUSASECHABA TUCK SHOP, OFFLOAD, PROCEED TO THANDABANTU TUCK SHOP OFFLOAD, MAKE A U-TURN TURN AT PAULINE TACK SHOP, TURN LEFT INTO M20, PROCEED AND TURN RIGHT INTO BLCKS UU AND WW, PROCEED STRAIGHT INTO BUITEKANT STREET, PROCEED AND CROSS COMMISSIONER STREET, PROCEED AND TURN LEFT INTO RIETGAT MAIN TAXI RANK. OFFLOAD AND LOAD.

7.1.1.8. RIET-GAT TAXI RANK (MABOPANE) (Origin), BELLE OMBRE STATION MAIN TAXI RANK (Destination) -GPTSH(SOLLDTA)3506.A1(1001KJ1001RA00056715)ALTERNATIVE: FROM RIETGAT MAIN TAXI RANK, LOAD, TURN RIGHT INTO BUITERKANT STREET, PROCEED AND TURN LEFT

INTO COMMISIONER STREET, PROCEED STAIGHT INTO R80, OFF RAMP AND TURN LEFT INTO BREMMER STREET, OFFLOAD, PROCEED AND TURN LEFT INTO MOOT STREET, OFFLOAD, TURN RIGHT INTO DF MALAN ROAD, OFFLOAD, PROCEED AND TURN LEFT INTO BOOM STREET, OFFLOAD, PROCEED AND TURN LEFT INTO COWIE STREET, PROCEED AND TURN RIGHT INTO BELLE OMBRE STATION MAIN TAXI RANK, DROP OFF AND LOAD. RETURN:

FROM BELLE OMBRE MAIN TAXI RANK, LOAD, TURN LEFT INTO COWIE STREET, TURN RIGHT INTO BLOED STREET, PROCEED AND TURN RIGHT INTO DF MALAN ROAD, TURN LEFT INTO MABOPANE HIGH-WAY (R80), PROCEED STAIGHT INTO COMMISIONER STREET, OFFLOAD, PROCEED AND TURN RIGHT INTO BUITERKANT STREET, OFFLOAD, PROCEED AND TURN LEFT INTO RIETGAT MAIN TAXI RANK, DROP OFF AND LOAD.

7.1.1.9. RIET-GAT TAXI RANK (MABOPANE) (Origin), PRETORIA BLOED STREET RETAIL PARK MAIN TAXI RANK (Destination) - GPTSH(SOLLDTA)3507(1001KJ1001MX00056716)FROM RIETGAT MAIN TAXI RANK, LOAD, TURN RIGHT INTO BUITERKANT STREET, PROCEEED AND TURN LEFT INTO COMMISIONER STREET, PROCEED STRAIGHT INTO R80, TURN LEFT INTO MOPANE ROAD, TURN RIGHT INTO SOUTPAN ROAD (M35), OFFLOAD, PROCEEED TO ONDERSTERPOORT HOSPITAL, OFFLOAD, TURN LEFT INTO R566, PROCEED AND TURN RIGHT INTO M1 SOUTH, PROCEED TO PRETORIA ROAD, DROP OFF AND LOAD, PROCEED AND TURN RIGHT INTO PAUL KRUGER STREET, OFFLOAD AND LOAD, TURN LEFT INTO BOOM STREET, OFFLOAD, TURN RIGHT INTO PRINSLOO STREET, OFFLOAD, TURN RIGHT INTO BLOED STREET, PROCEED AND TURN RIGHT INTO BLOED STREET MAIN TAXI RANK, DROP OFF AND LOAD.

RETURN:

FROM BLOED STREET MAIN TAXI RANK, LOAD, TURN RIGHT INTO BLOED STREET, TURN RIGHT INTO PAUL KRUGER STREET, PROCEED STRAIGHT INTO MANSFIELD ROAD OR PAULKRUGER STREET, OFFLOAD, PROCEED AND STRAIGHT INTO DF MALAN ROAD, TURN LEFT INTO R566, TURN RIGHT INTO M35 (SOUTPAN ROAD), OFFLOAD, TURN LEFT INTO MOPANE ROAD, OFFLOAD, TURN RIGHT INTO COMMISIONER STREET, OFFLOAD, PROCEED AND TURN RIGHT INTO BUITERKANT STREET, OFFLOAD, PROCEED AND TURN LEFT INTO RIETGAT MAIN TAXI RANK.

7.1.1.1 RIET-GAT TAXI RANK (MABOPANE) (Origin), PRETORIA BLOED STREET RETAIL PARK MAIN TAXI RANK (Destination) - GPTSH(SOLLDTA)3505.A3(1001KJ1001MX00056713)ALTERNATIVE : FROM RIETGAT MAIN TAXI RANK, LOAD, TURN RIGHT INTO BUITERKANT STREET, PROCEED AND TURN LEFT INTO COMMISIONER STREET, PROCEED UNTIL R80, PROCEED STRAIGHT AND TURN RIGHT INTO DF MALAN ROAD, TURN LEFT INTO BOOM STREET, OFFLOAD, TURN RIGHT INTO SCHURBAT STREET, DROP OFF ONLY, TURN LEFT INTO VERMEULEN STREET, OFFLOAD, PROCEED AND TURN LEFT INTO BEATRIX STREET, OFFLOAD, PROCEED AND TURN LEFT INTO PROES STREET, OFFLOAD, TURN RIGHT INTO DU TOIT STREET, OFFLOAD, PROCEED STRAIGHT AND JOIN BLOED STREET, TURN RIGHT INTO BLOED STREET MAIN TAXI RANK. DROP OFF AND LOAD.

RETURN :

FROM BLOED MAIN TAXI RANK, LOAD, TURN RIGHT INTO BLOED STREET, TURN RIGHT INTO DF MALAN ROAD, TURN LEFT INTO R80, PROCEED STRAIGHT INTO COMMISSIONER STREET, PROCEED AND TURN RIGHT INTO BUITERKANT STREET, PROCEED AND TURN LEFT IINTO RIETGAT MAIN TAXI RANK. DROP OFF.

7.1.1.1 RIET-GAT TAXI RANK (MABOPANE) (Origin), PRETORIA BELLE OMBRE MAIN TAXI RANK (Destination) -GPTSH(SOLLDTA)3506(1001KJ1001R800056714)FROM RIETGAT MAIN TAXI RANK, LOAD, TURN RIGHT INTO BUITERKANT STREET, PROCEED AND TURN LEFT INTO COMMISIONER STREET, PROCEED STRAIGHT INTO R80, OFF RAMP AND TURN LEFT INTO BREMMER STREET, OFFLOAD, PROCEED AND TURN LEFT INTO MOOT STREET, OFFLOAD, TURN RIGHT INTO DF MALAN ROAD, OFFLOAD, PROCEED AND TURN LEFT INTO BOOM STREET, OFFLOAD, PROCEED AND TURN LEFT INTO PORTGITER STREET, OFFLOAD, PROCEED AND TURN RIGHT INTO BELLE OMBRE PLAZA MAIN TAXI RANK, DROP OFF AND LOAD.

RETURN :

FROM BELLE OMBRE PLAZA MAIN TAXI RANK, LOAD, PROCEED STRAIGHT INTO SCHUBARD STREET, TURN RIGHT INTO BLOED STREET, PROCEED AND TURN RIGHT INTO DF MALAN ROAD, PROCEED AND TURN LEFT INTO R80, PROCEED STRAIGHT INTO COMMISSIONER STREET, OFFLOAD, PROCEED AND TURN RIGHT INTO BUITERKANT STREET, OFFLOAD, PROCEED AND TURN LEFT INTO RIETGAT MAIN TAXI RANK.

7.1.1.1 SOSHANGUVE RIETGAT MAIN TAXI RANK (Origin), SOSHANGUVE BLOCK F, G AND H. (TRANSFER) (Destination) -GPTSH(SOLLDTA)3501.A2(10010K10020W00056711)ALTERNATIVE : FROM REITGAT MAIN TAXI RANK, LOAD, TURN RIGHT INTO BUITEKANT STREET, TURN LEFT AT GARDEN CENTRE, PROCEED STRAIGHT AND TURN LEFT INTO TOTAL GARAGE ROAD, PROCEED AND TURN RIGHT INTO HALALA ROAD, TURN RIGHT INTO COLLEGE ROAD. PROCEED STRAIGHT UNTIL TRANSFER, DROP OFF AND LOAD ALONG THE ROUTE.

RETURN BACK THE SAME ROUTE TO RIETGAT MAIN TAXI RANK.

7.1.1.1 RIET-GAT TAXI RANK (MABOPANE) (Origin), PRETORIA BLOED STREET RETAIL PARK MAIN TAXI RANK (Destination) - GPTSH(SOLLDTA)3505.A2(1001KJ1001MX00056712)ALTERNATIVE: FROM RIETGAT MAIN TAXI RANK, LOAD, TURN RIGHT INTO BUITERKANT STREET, PROCEED AND TURN LEFT INTO COMMISIONER STREET, PROCEED STRAIGHT INTO R80, PROCEED STRAIGHT AND TURN RIGHT INTO DF

MALAN, TURN LEFT INTO BOOM STREET, DROP OFF, TURN RIGH INTO SCHURBAT STREET, DROP OFF ONLY, TURN LEFT INTO VERMEULEN STREET, DROP OFF, PROCEED STRAIGHT AND TURN LEFT INTO BEATRIX STREET, DROP OFF, TURN RIGHT INTO DR SAVAGE ROAD, DROP OFF, PROCEED AND TURN RIGHT INTO BLOED STREET, DROP OFF, PROCEED AND TURN RIGHT INTO BLOED STREET MAIN TAXI RANK, DROP OFF AND LOAD.

RETURN :

FROM BLOED MAIN TAXI RANK, LOAD, TURN RIGHT INTO BLOED STREET, TURN RIGHT INTO DF MALAN ROAD, TURN LEFT INTO R80, PROCEED STRAIGHT INTO COMMISSIONER STREET, PROCEED AND TURN RIGHT INTO BUITERKANT STREET, PROCEED AND TURN LEFT IINTO RIETGAT MAIN TAXI RANK. DROP OFF.

7.1.1.1 RIET-GAT TAXI RANK (MABOPANE) (Origin), PRETORIA BLOED STREET RETAIL PARK MAIN TAXI RANK (Destination) - GPTSH(SOLLDTA)3505.A5(1001KJ1001MX00056709)ALTERNATIVE :A5 FROM RIETGAT MAIN TAXI RANK, LOAD, TURN RIGHT INTO BUITERKANT STREET, PROCEED AND TURN LEFT INTO COMMISIONER STREET, PROCEED STRAIGHT INTO R80, PROCEED AND OFF-RAMP LEFT INTO BREMMER STREET, OFFLOAD, PROCEED AND TURN LEFT INTO MOOT STREET, OFFLOAD, TURN RIGHT INTO DF MALAN ROAD, OFFLOAD, PROCEED AND TURN LEFT INTO BOOM STREET, OFFLOAD, PROCEED AND TURN RIGHT INTO PRINSLO STREET, OFFLOAD, TURN RIGHT INTO BLOED STREET, PROCEED AND TURN RIGHT INTO BLOED STREET MAIN TAXI RANK.

RETURN :

FROM BLOED MAIN TAXI RANK, LOAD, TURN RIGHT INTO BLOED STREET, TURN RIGHT INTO DF MALAN ROAD, TURN LEFT INTO R80, PROCEED STRAIGHT INTO COMMISSIONER STREET, PROCEED AND TURN RIGHT INTO BUITERKANT STREET, PROCEED AND TURN LEFT IINTO RIETGAT MAIN TAXI RANK. DROP OFF.

7.1.1.1 RIET-GAT TAXI RANK (MABOPANE) (Origin), SOSHANGUVE BLOCK HH (Destination) -GPTSH(SOLLDTA)3510(1001KJ10021100056710)FROM RIETGAT MAIN TAXI RANK, LOAD, TURN LEFT INTO BUITEKANT STREET, PROCEED TO BLOCK IA TO FF, DROP OFF AND LOAD, PROCEED TO BLOCK LL AND GG, OFFLOAD AND LOAD, PROCEED TO BLOCK JJ AND HH, DROP OFF AND LOAD, TURN RIGHT INTO BLOCK HH, DROP OFF AND LOAD,

RETURN:

FROM SOSHANGUVE BLOCK HH, LOAD, PROCEED AND TURN LEFT INTO LERATO BOTTLE STORE ROAD, OFFLOAD AND LOAD, TURN LEFT INTO BUITEKANT STREET, LOAD AND OFFLOAD, PROCEED AND TURN RIGHT INTO RIETGAT MAIN TAXI RANK.

7.1.1.1 RIET-GAT TAXI RANK (MABOPANE) (Origin), WONDERPARK SHOPPING COMPLEX TAXI RANK (Destination) -GPTSH(SOLLDTA)3504(1001KJ1001UM00056697)FROM RIETGAT MAIN TAXI RANK, LOAD, TURN RIGHT INTO BUITEKANT STREET, PROCEED AND PASS COMMISIONER STREET, TURN RIGHT INTO RUTH FIRST STREET, TURN LEFT INTO M17, TURN LEFT INTO M20 (HEBRON ROAD), PROCEED AND TURN RIGHT INTO M20 (ROSSLYN ROAD), TURN RIGHT INTO PIET PRETORIUS STREET, PROCEED AND TURN LEFT INTO DE-WAAL STREET, TURN RIGHT INTO DOREEN LAAN STREEET, TURN LEFT INTO FIRST AVENUE, TURN RIGHT INTO REGINALD LAAN STREET, TURN LEFT INTO DALE LAAN, DROP OFF AND LOAD, PROCEED TO AKASIA MUNICIPALITY OFFICES, OFFLOAD AND LOAD, TURN RIGHT INTO HENDRICK STREET, TURN LEFT INTO WONDERPARK SHOPPING COMPLEX, OFFLOAD AND LOAD.

RETURN BACK USING THE SAME ROUTE.

7.1.1.1 RIET-GAT TAXI RANK (MABOPANE) (Origin), PRETORIA BLOED STREET RETAIL PARK MAIN TAXI RANK (Destination) - GPTSH(SOLLDTA)3505.A4(1001KJ1001MX00056702)ALTERNATIVE:A4 FROM RIETGAT MAIN TAXI RANK, LOAD, TURN RIGHT INTO BUITERKANT STREET, PROCEED AND TURN LEFT INTO COMMISIONER STREET, PROCEED STRAIGHT INTO R80, PROCEED AND TURN RIGHT INTO DF MALAN ROAD, TURN LEFT INTO BOOM STREET, OFFLOAD, PROCEED AND TURN RIGHT INTO PAUL KRUGER, OFFOAD, TURNLEFT INTO VERMEULIN STREET, OFFLOAD, TURN LEFT INTO VANDER WALT STREET, OFFLOAD, TURN RIGHT INTO BOOM STREET, OFFLOAD, TURN RIGHT INTO PRINSLO STREET, PROCEED AND TURN RIGHT INTO BLOED STREET RATEIL PARK MAIN TAXI RANK.

RETURN :

FROM BLOED MAIN TAXI RANK, LOAD, TURN RIGHT INTO BLOED STREET, TURN RIGHT INTO DF MALAN ROAD, TURN LEFT INTO R80, PROCEED STRAIGHT INTO COMMISSIONER STREET, PROCEED AND TURN RIGHT INTO BUITERKANT STREET, PROCEED AND TURN LEFT IINTO RIETGAT MAIN TAXI RANK. DROP OFF.

7.1.1.1 RIET-GAT TAXI RANK (MABOPANE) (Origin), PRETORIA BLOED STREET RETAIL PARK MAIN TAXI RANK

(Destination) - GPTSH(SOLLDTA)3505(1001KJ1001MX00056687)FROM RIETGAT MAIN TAXI RANK, LOAD, TURN RIGHT INTO BUITERKANT STREET, PROCEED AND TURN LEFT INTO COMMISIONER STREET, PROCEED STRAIGHT INTO R80, PROCEED STRAIGHT AND TURN RIGHT INTO DF MALAN ROAD, TURN LEFT INTO BOOM STREET, OFFLOAD, TURN RIGH INTO SCHURBAT STREET, DROP OFF ONLY, TURN LEFT INTO VERMEULEN STREET, DROP OFF, TURN LEFT INTO VAN DER- WALT STREET, DROP OFF ONLY, TURN RIGHT INTO BOOM STREET, DROP OFF, TURN RIGHT INTO PRINSLO STREET, TURN RIGHT INTO BLOED STREET, PROCEED AND TURN RIGHT INTO BLOED STREET RETAIL PARK MAIN TAXI RANK. DROP OFF AND LOAD.

RETURN :

FROM BLOED MAIN TAXI RANK, LOAD, TURN RIGHT INTO BLOED STREET, TURN RIGHT INTO DF MALAN ROAD, TURN LEFT INTO R80, PROCEED STRAIGHT INTO COMMISSIONER STREET, PROCEED AND TURN RIGHT INTO BUITERKANT STREET, PROCEED AND TURN LEFT IINTO RIETGAT MAIN TAXI RANK. DROP OFF.

7.1.1.1 RIET-GAT TAXI RANK (MABOPANE) (Origin), PRETORIA BLOED STREET RETAIL PARK MAIN TAXI RANK (Destination) - GPTSH(SOLLDTA)3505.A1(1001KJ1001MX00056690)A1 ALTERNATIVE:A1 FROM RIETGAT MAIN TAXI RANK, LOAD, TURN RIGHT INTO BUITERKANT STREET, PROCEED AND TURN LEFT INTO COMMISIONER STREET, PROCEED STRAIGHT INTO R80, PROCEED STRAIGHT AND TURN RIGHT INTO DF MALAN ROAD, TURN LEFT INTO BOOM STREET, OFFLOAD, TURN RIGHT INTO SCHUBARD STREET, OFFLOAD, TURN LEFT INTO VERMEULEN STREET, OFFLOAD, TURN LEFT INTO DU TOIT STREET, OFFLOAD, PROCEED AND TURN LEFT INTO BLOED STREET, OFFLOAD, PROCEED AND TURN RIGHT INTO BLOED STREET RETAIL PARK MAIN TAXI RANK, DROP OFF AND LOAD.

RETURN :

FROM BLOED MAIN TAXI RANK, LOAD, TURN RIGHT INTO BLOED STREET, TURN RIGHT INTO DF MALAN ROAD, TURN LEFT INTO R80, PROCEED STRAIGHT INTO COMMISSIONER STREET, PROCEED AND TURN RIGHT INTO BUITERKANT STREET, PROCEED AND TURN LEFT IINTO RIETGAT MAIN TAXI RANK. DROP OFF.

7.1.1.2 RIET-GAT TAXI RANK (MABOPANE) (Origin), ROSSLYN MAIN TAXI RANK (Destination) -

GPTSH(SOLLDTA)3502(1001KJ1001Q600056680)NO INFORMATION ON ARTA FORM FROM REITGAT MAIN TAXI RANK, LOAD, TURN RIGHT INTO BUITERKANT STREET, PROCEED AND PASS COMMISIONER STREET, TURN RIGHT INTO RUTH FIRST STREET, TURN LEFT INTO M17, TURN LEFT INTO M20 (HEBRON ROAD), PROCEED AND TURN RIGHT INTO M20 (ROSSLYN ROAD), TURN RIGHT INTO KITSHOFF STREET, DROP OFF ONLY, TURN LEFT INTO PIET RAUTERNBACH STREET, DROP OFF ONLY, TURN LEFT INTO R566, DROP OFF, TURN RIGHT INTO HARDIE MULLER STREET, DROP OFF, PROCEED AND TURN RIGHT INTO FRANCE DU TOIT STREET, DROP OFF, PROCEED UNTIL BMW FACTORY, DROP OFF, TURN RIGHT INTO COR DELFOS STREET, DROP OFF, TURN RIGHT INTO HENDRIC VAN ECK STREET, DROP OFF, PROCEED AND TURN RIGHT INTO ERNEST OPPENHEIMER STREET, DROP OFF, PROCEED AND TURN RIGHT INTO COR DELFOS STREET, DROP OFF, TURN RIGHT INTO M20 (ROSSLYN ROAD), PROCEED AND TURN RIGHT INTO PIET PRETORIUS STREET, PROCEED AND TURN RIGHT INTO M20 (ROSSLYN ROAD), PROCEED AND TURN RIGHT INTO PIET PRETORIUS STREET, PROCEED AND TURN RIGHT INTO ROSSLYN MAIN TAXI RANK, DROP OFF AND LOAD. RETURN

FROM ROSSLYN MAIN TAXI RANK, TURN LEFT INTO PIET PRETORIUS STREET, TURN LEFT INTO M20 ROSSLYN ROAD, PROCEED AND TURN LEFT M20 (HEBRON ROAD), TURN RIGHT INTO M17, PROCEED AND TURN RIGHT INTO RUTH FIRST ROAD, TURN LEFT INTO BUITEKANT STREET, PROCEED STRAIGHT TO RIETGAT MAIN TAXI RANK DROP OFF AND LOAD.

7.1.1.2 RIET-GAT TAXI RANK (MABOPANE) (Origin), AKASIA STATION MAIN TAXI RANK (Destination) -GPTSH(SOLLDTA)3503(1001KJ10020Y00056685)FROM RIETGAT MAIN TAXI RANK, LOAD, TURN RIGHT INTO BUITEKANT STREET, PROCEED AND PASS COMMISIONER STREET, TURN RIGHT INTO RUTH FIRST STREET, TURN LEFT INTO M17, TURN LEFT INTO M20 (HEBRON ROAD), PROCEED AND TURN RIGHT INTO M20 (ROSSLYN ROAD), TURN RIGHT INTO PIET PRETORIUS STREET, PROCEED AND TURN LEFT INTO DE-WAAL STREET, TURN RIGHT INTO DOREEN LAAN STREEET, PROCEED AND TURN LEFT INTO FRED OTTO STREET, PROCEED AND ENTER AKASIA STATION MAIN TAXI RANK, DROP OFF AND LOAD.

RETURN USING SAME ROUTE

7.1.1.2 RIET-GAT TAXI RANK (MABOPANE) (Origin), SOSHANGUVE BLOCK K, L AND M ENDING AT CIRCUIT OFFICE (Destination) - GPTSH(SOLLDTA)3501.A3(1001KJ10020X00056672)ALTERNATIVE:3 FROM RIETGAT MAIN TAXI RANK, LOAD, TURN RIGHT INTO BUITERKANT STREET, PROCEED AND TURN RIGHT INTO BLOCK K, DROP OFF AND LOAD, PROCEED STRAIGHT INTO BLOCK M, DROP OFF AND LOAD, PROCEED UNTIL SOSHANGUVE TSHWANE UNIVERSITY OF TECHNOLOGY, DROP OFF AND LOAD, TURN RIGHT INTO T.U.T ROAD, PROCEED UNTIL CIRCUIT OFFICE, DROP OFF AND LOAD.

RETURN:

FROM CIRUIT OFFICE, LOAD, PROCEED STRAIGHT UNTIL T.U.T MAIN GATE, DROP OFF AND LOAD, PROCEED AND TURN RIGHT INTO PHILLIP ROAD, TURN RIGHT INTO BLOCK V V, PROCEED WITHIN BLOCK V V, TURN

RIGHT INTO PHILLIP ROAD. PROCEED UNTIL TRANSFER ROAD. DROP OFF AND LOAD. PROCEED STRAIGHT AND RETURN BACK TO RIERGAT MAIN TAXI RANK.

7.1.1.2 RIET-GAT TAXI RANK (MABOPANE) (Origin), SOSHANGUVE BLOCK K, L AND M ENDING AT CIRCUIT OFFICE (Destination) - GPTSH(SOLLDTA)3501.A4(1001KJ10020X00056674)ALTERNATIVE:A4 FROM RIETGAT MAIN TAXI RANK, LOAD, TURN RIGHT INTO BUITERKANT STREET, PROCEED AND TURN RIGHT UNTIL BLOCK K (POWER STATION) PROCEED WITHIN BLOCK K, PROCEED AND PASS MASHIGO FUNERAL UNDERTAKER, PROCEED TURN RIGHT AT KALALA SHOPPING CENTRE (HILTOP), PROCEED STRAIGHT UNTIL T.JUNCTION AND TURN LEFT INTO T.U.T ROAD, TURN RIGHT AND PROCEED TOWARDS T.U.T MAIN GATE, PROCEED AND TURN LEFT INTO PHILLIP ROAD, DROP OFF AND LOAD, TURN RIGHT INTO BLOCK V V, PROCEED WITHIN BLOCK V V, TURN RIGHT INTO PHILLIP ROAD, PROCEED UNTIL TRANSFER ROAD, DROP OFF AND LOAD,

PROCEED STRAIGHT AND RETURN BACK TO RIERGAT MAIN TAXI RANK.

7.1.1.2 SOSHANGUVE RIETGAT MAIN TAXI RANK (Origin), SOSHANGUVE BLOCK F, G AND H. (TRANSFER) (Destination) -GPTSH(SOLLDTA)3501(1001OK10020W00056661)FROM RIETGAT MAIN TAXI RANK, LOAD, TURN RIGHT INTO BUITEKANT STREET, TURN LEFT INTO F WEST ROUTE, PROCEED STRAIGHT, TURN LEFT INTO OLD OFFICE ROAD, AT 3 WAY STOP TURN LEFT INTO TOTAL GARAGE ROAD BLOCK F, PROCEED STRAIGHT BETWEEN BLOCK F AND H, PROCEED STRAIGHT PASS FALALA UNTIL ENGEN GARAGE, BLOCK CC. RETURN BACK LOADING AND OFFLOADING. TURN LEFT INTO VILAKAZI ROAD. PROCEED STRAIGHT AND TURN RIGHT INTO COLLEGE ROAD PROCEED STRAIGHT UNTIL TRANSFER, DROP OFF AND LOAD ALONG THE ROUTE.

RETURN BACK THE SAME ROUTE TO RIETGAT MAIN TAXI RANK.

7.1.1.2 SOSHANGUVE RIETGAT MAIN TAXI RANK (Origin), SOSHANGUVE BLOCK F, G AND H. (TRANSFER) (Destination) -GPTSH(SOLLDTA)3501.A1(1001OK10020W00056663)ALTERNATIVE :A1

FROM RIETGAT MAIN TAXI RANK, LOAD, PROCEED STRAIGHT INTO CARAVAN ROAD, TURN RIGHT INTO BLOCK AA, DROP OFF AND LOAD, PROCEED INTO NYATHIKAZI ROAD. DROP OFF AND LOAD, PROCEED AND TURN LEFT INTO BUITEKANT STREET, DROP OFF AND LOAD, TURN LEFT INTO F WEST ROAD, DROP OFF AND LOAD, PROCEED STRAIGHT AND TURN LEFT INTO OLD OFFICE ROAD, AT 3 WAY STOP TURN LEFT INTO TOTAL GARAGE ROAD BLOCK F, PROCEED STRAIGHT BETWEEN BLOCK F AND H, PROCEED STRAIGHT PASS FALALA UNTIL ENGEN GARAGE, BLOCK CC. RETURN BACK LOADING AND OFFLOADING, TURN LEFT INTO VILAKAZI ROAD, PROCEED STRAIGHT AND TURN RIGHT INTO COLLEGE ROAD PROCEED STRAIGHT UNTIL TRANSFER, DROP OFF AND LOAD ALONG THE ROUTE.

7.1.1.2 RIET-GAT TAXI RANK (MABOPANE) (Origin), WONDERBOOM STATION MAIN TAXI RANK (Destination) -GPTSH(SOLLDTA)3524(1001KJ1001U300056747)FROM RIETGAT MAIN TAXI RANK, LOAD, TURN RIGHT INTO BUITERKANT STREET, TURN LEFT INTO COMMISIONER STREET, OFF- RAMP INTO R566 (ROSSLYN ROAD), TURN RIGHT INTO WILLEM KRUYWAGEL ROAD, DROP OFF AND LOAD, PROCEED AND TURN LEFT INTO DAAN DEWAT NEL ROAD, OFFLOAD AND LOAD, PROCEED AND TURN LEFT INTO GERRIET MARITZ STREET, OFFLOAD AND LOAD, PROCEED AND TO OK SHOPPING COMPLEX, OFFLOAD AND LOAD, PROCEED INTO GERITZ MARITZ STREET, OFFLOAD AND LOAD, TURN RIGHT INTO KOOS DELAREY STREET, OFFLAOD AND LOAD, TURN LEFT INTO RACHEL- DE BEER STREET, DROP OFF AND LOAD, PROCEED UNTIL WONDERBOOOM STATION MAIN TAXI RANK, DROP OFF AND LOAD.

RFTURN:

FROM WONERBOOM MAIN TAXI RANK, LOAD, TURN RIGHT INTO RACHEL DE-BEER STREET, TURN LEFT INTO KOOS DELAREY ROAD. PROCEED AND TURN RIGHT INTO DAAN DE-WET NEL SREET, TURN LEFT INTO WILLEM KRYWAGEL ROAD, TURN RIGHT AND JOIN R566, PROCEED AND ON RAMP LEFT ONTO R80, PROCED INTO COMMISSIONER STREET, OFFLOAD, TURN RIGHT INTO BUITERKANT STREET, OFFLOAD, PROCEED AND TURN LEFT INTO RIETGAT MAIN TAXI RANK, OFFLOAD AND LAOD,

- 7.1.1.2 RIET-GAT TAXI RANK (MABOPANE) (Origin), SOSHANGUVE EXTENTION 10, 12 AND 13 (Destination) -GPTSH(SOLLDTA)3523.A1(1001KJ10021C00056744)ALTERNATIVE: FROM RIETGAT MAIN TAXI RANK, LOAD, TURN RIGHT INTO BUITERKANT STREET, TURN RIGHT INTO RUTH FIRST STREET, OFFLOAD AND LOAD, TURN LEFT INTO M17, OFFLOAD AND LOAD, PROCEED STRAIGHT BETWEEN BLOCK TT AND EXTENTION 1, OFFLOAD AND LOAD, PROCEED AND TURN LEFT IKNTO HEBRON ROAD, OFFLOAD AND LOAD, TURN LEFT INTO EXTENTION 13 AND 12, DROP OFF AND LOAD, PROCEED AND TURN LEFT INTO EXTENTION 10, DROP OFF AND LOAD, PROCEED AND TURN RIGHT INTO KGETHEGO DAY CARE CENTRE ROAD, OFFLOAD AND LOAD, PROCEED TO AYANDA DAY CARE CENTRE, OFFLOAD AND LOAD, RETURN BACK USING THE SAME ROUTE.
- 7.1.1.2 RIET-GAT TAXI RANK (MABOPANE) (Origin), SOSHANGUVE EXTENTION 1 (Destination) -

GPTSH(SOLLDTA)3523.A2(1001KJ10021D00056745)ALTERNATIVE:

FROM RIETGAT MAIN TAXI RANK, LOAD, TURN RIGHT INTO BUITERKANT STREET, TURN RIGHT INTO RUTH FIRST ROAD, TURN LEFT INTO M17, TURN RIGHT AT FOURWAY STOP, PROCEED AND ENTER EXTENTION 1, DROP OFF AND LOAD,

RETURN:

FROM SOSHANGUVE EXTENSION 1, LOAD, PROCEED STRAIGHT INTO HEBRON ROAD, OFFLOAD AND LOAD, PROCEED AND TURN LEFT INTO M17, PROCEED AND TURN RIGHT INTO RUTH FIRST ROAD, PROCEED AND TURN LEFT INTO BUITEKANT STREET, PROCEED AND TURN LEFT INTO RIETGAT MAIN TAXI RANK,

7.1.1.2 RIET-GAT TAXI RANK (MABOPANE) (Origin), SOSHANGUVE BLOCK MM (Destination) -GPTSH(SOLLDTA)3514(1001KJ10021300056729)FROM SOSHANGUVE RETGAT MAIN TAXI RANK, LOAD, TURN LEFT INTO BUITEKANT STREET, PROCEED AND TURN RIGHT IN TO MASHAMAITE GARAGE ROAD, OFFLOAD AND LOAD, PROCEED AND TURN RIGHT INTO BLOCK SS, OFFLOAD AND LOAD, PROCEED STRAIGHT AND TURN LEFT INTO BLOCK P, OFFLOAD AND LOAD, PROCEED STRAIGHT INTO BLOCK Y, DROP OFF AND LOAD, TURN LEFT WITHIN BLOCK Y, OFFLOAD AND LOAD, PROCEED STRAIGHT AND TURN LEFT AT INTERSECTION, TURN LEFT INTO BLOCK MM, DROP OFF AND LOAD WITHIN BLOCK MM.

RETURN USING SAME ROUTE (OFFLOAD AND LOAD ALL THE WAY)

7.1.1.3 RIET-GAT TAXI RANK (MABOPANE) (Origin). SOSHANGUVE EXTENSION 10 (Destination) -GPTSH(SOLLDTA)3523(1001KJ10021B00056742)FROM REITGAT MAIN TAXI RANK, LOAD, TURN RIGHT INTO BUITEKANT STREET, TURN RIGHT INTO RUTH FIRST ROAD, TURN LEFT INTO M17, TURN LEFT INTO BLOCK TT SHOPPING COMPLEX, PROCEED TO REFITLHILEPELE PRIMARY SCHOOL, OFFLOAD AND LOAD, TURN RIGHT INTO COLLEN TAVERN, OFFLOAD AND LOAD, TURN LEFT INTO MADIBA PRIMARY SCHOOL, OFFLOAD AND LOAD, PROCEED AND PASS DITAUNG SECTION NEXT TO ZCC CHURCH, TURN RIGHT INTO EXTENTION 3, OFFLOAD AND LOAD, PROCEED STRAIGHT UNTIL M20 CROSS ROAD, TURN RIGHT INTO KOPANONG RAILWAY STATION, DROP OFF AND LOAD, TURN RIGHT INTO SOSHANGUVE EXTENTION 4, DROP OFF AND LOAD. PROCEED TO PHOMOLONG STATION, OFFLOAD AND LOAD, TURN LEFT INTO M20, PROCEED UNTIL SOSHANGUVE EXTENTION 5, DROP OFF AND LOAD, TURN LEFT INTO SOSHANGUVE EXTENTION 9, DROP OFF AND LOAD, TURN RIGHT INTO EXTENTION 10, DROP OFF AND LOAD, PROCEED STRAIGHT AND PASS TUMISANG DAY CARE CENTRE, PROCEED TO BOIPELO DAY CARE CENTRE, DROP OFF AND LOAD, PROCEED TO KGETHEGO DAY CARE CENTRE, DROP OFF AND LOAD, PROCEED TO AYANDA PRIMARY SCHOOL, OFFLOAD AND LOAD, PROCEED TO NEW SOUTH AFRICA HARDWARE, OFFLOAD AND LOAD, TURN LEFT INTO SOSHANGUVE EXTENTION 2, OFFLOAD AND LOAD, PROCEED AND TURN RIGHT INTO ITUMELENG PRIMARY SCHOOL ROAD, DROP OFF AND LOAD, TURN LEFT INTO SEKHIKHUNI STREET, PROCEED STRAIGHT AND JOIN M17. DROP OFF AND LOAD.

RETURN BACK THE SAME ROUTE

- 7.1.1.3 RIET-GAT TAXI RANK (MABOPANE) (Origin), GA-RANKUWA GEORGE MUKHARI HOSPITAL TAXI RANK (Destination) - GPTSH(SOLLDTA)3522.A1(1001KJ1001ON00056740)ALTERNATIVE: FROM RIETGAT MAIN TAXI RANK, LOAD, TURN RIGHT INTO BUITERKANT STREET, PROCEED AND TURN RIGHT INTO COMMISIONER STREET, PROCEED UNTIL WALTER GARAGE, TURN LEFT BETWEEN BLOCK A AND B, PROCEED UNTIL OLD BUS TERMINUS, TURN LEFT AND PROCEED AND PROCEED AND TURN RIGHT INTO LOVEDAY STREET AT TRAFFIC CIRCLE, TURN LEFT INTO MORULA SUN ROAD, PROCEED TO HEBRON ROAD, DROP OFF ONLY, PROCEED AND TURN LEFT INTO OK SHOPPING CENTRE, DROP OFF ONLY, PROCEED STRAIGHT AND JOIN GEORGE MOKHARI ROAD, PROCEED STRAIGHT AND TURN LEFT INTO GEORGE MOKHARI HOSPITAL MAIN TAXI RANK. DROP OFF AND LOAD, RETURN BACK USING SAME ROUTE.
- 7.1.1.3 RIET-GAT TAXI RANK (MABOPANE) (Origin), Ga-Rankuwa Hospital (Ga-Rankuwa) (Destination) -GPTSH(SOLLDTA)3522.A2(1001KJ1000MP00056741)ALTERNATIVE: FROM REITGAT MAIN TAXI RANK, LOAD, TURN RIGHT INTO BUITERKANT STREET, TURN RIGHT INTO RUTH FIRST ROAD, TURN LEFT INTO M17, PROCEED STRAIGHT AND TURN RIGHT INTO GEORGE MOKHARI ROAD, PROCEED AND TURN RIGHT INTO GEORGE MOKHARI MAIN TAXI RANK ENTER MAIN TAXI RANK, DROP OFF AND LOAD,

RETURN BACK USING THE SAME ROUTE.

7.1.1.3 RIET-GAT TAXI RANK (MABOPANE) (Origin), SOUTPAN TEMPORARY ALLOCATED TAXI RANK (Destination) -GPTSH(SOLLDTA)3521(1001KJ10021900056738)FROM RIETGAT MAIN TAXI RANK, LOAD, PROCEED AND TURN LEFT INTO BUITEKANT STREET, PROCEED AND TURN RIGHT INTO MASHAMAITE ROAD, PROCEED STRAIGHT UNTIL BLOCK DD CROSSROAD, TURN LEFT INTO BLOCK FF OUTLINE, PROCEED AND TURN RIGHT INTO HAMMANSKRAL ROAD, TURN LEFT INTO M35, PROCEED STRAIGHT UNTIL SOUTPAN TRADING STORE, OFFLOAD AND LOAD, TURN RIGHT INTO SOSHANGUVE SOUTPAN SECTION, PROCEED TO SOUTPAN TEMPORARY ALLOCATED TAXI RANK, DROP OFF AND LOAD. RETURN USING SAME ROUTE:

7.1.1.3 RIET-GAT TAXI RANK (MABOPANE) (Origin), GA-RANKUWA MAIN TAXI RANK (Destination) -GPTSH(SOLLDTA)3522(1001KJ10021A00056739)FROM RIETGAT MAIN TAXI RANK, LOAD, TURN RIGHT INTO BUITERKANT STREET, PROCEED AND TURN RIGHT INTO COMMISIONER STREET, PROCEED UNTIL WALTER GARAGE, TURN LEFT BETWEEN BLOCK A AND B, DROP OFF ONLY, PROCEED INTO GARANKUWA ZONE 16, PROCEED TO RAMOGODU SECTION, OFFLOAD, TURN LEFT INTO TAILUS STATION, OFFLOAD, PROCEED AND TURN RIGHT INTO HOSPITAL ROAD, OFFLOAD, PROCEED AND TURN LEFT INTO GEORGE MOKHARI HOSPITAL MAIN TAXI RANK, DROP OFF AND LOAD.

RETURN BACK THE SAME ROUTE.

7.1.1.3 RIET-GAT TAXI RANK (MABOPANE) (Origin), SOSHANGUVE BLOCK T AND V (Destination) -GPTSH(SOLLDTA)3519(1001KJ10021800056736)FROM RIETGAT MAIN TAXI RANK, LOAD, PROCEED AND TURN LEFT INTO BUITEKANT STREET, PROCEED AND TURN RIGHT INTO MASHAMAITE STREET, PROCEED AND TURN LEFT INTO SOUTPAN ROAD, PROCEED STRAIGHT UNTIL STOOTSKOOL, OFFLOAD AND LOAD, TURN RIGHT INTO HAMMANSKRAAL ROAD, TURN LEFT INTO BLOCK T, OFFLOAD AND LOAD, PROCEED AND TURN RIGHT INTO BLOCK V, OFFLOAD AND LOAD,

RETURN

FROM SOSHANGUVE BLOCK V, PROCEED AND TURN RIGHT INTO HAMMANSKRAAL ROAD, PROCEED AND TURN LEFT INTO BLOCKS W, R, X, Y, P, S, MM, OFFLOAD AND LOD, TURN RIGHT INTO SOUTPAN ROAD, TURN LEFT INTO MASHAMAITE ROAD, PROCEED STRAIGHT AND TURN RIGHT INTO RIETGAT MAIN TAXI RANK, OFFLOAD AND LOAD, ALL THE WAY.

7.1.1.3 RIET-GAT TAXI RANK (MABOPANE) (Origin), SOSHANGUVE BLOCK T AND V (Destination) -GPTSH(SOLLDTA)3520(1001KJ10021800056737)FROM RIETGAT MAIN TAXI RANK, LOAD, TURN LEFT INTO BUITEKANT STREET, PROCEED AND TURN RIGHT INTO MASHAMAITE ROAD, PROCEED STRAIGHT UNTIL BLOCK DD CROSSROAD, TURN LEFT INTO BLOCK FF OUTLINE, PROCEED AND TURN RIGHT INTO HAMMANSKRAL ROAD, PROCEED AND TURN LEFT INTO BLOCK T, OFFLOAD AND LOAD, PROCEED AND TURN RIGHT INTO BLOCK V, PROCEED AND TURN RIGHT INTO HAMMANSKRAAL ROAD,

RETURN

ROM SOSHANGUVE BLOCK V, PROCEED AND TURN RIGHT INTO HAMMANSKRAAL ROAD, PROCEED AND TURN LEFT INTO BLOCKS W, R, X, Y, P, S, MM, OFFLOAD AND LOD, TURN RIGHT INTO SOUTPAN ROAD, TURN LEFT INTO MASHAMAITE ROAD, PROCEED STRAIGHT AND TURN RIGHT INTO RIETGAT MAIN TAXI RANK, OFFLOAD AND LOAD, ALL THE WAY.

7.1.1.3 RIET-GAT TAXI RANK (MABOPANE) (Origin), SOSHANGUVE BLOCK S AND W (Destination) -GPTSH(SOLLDTA)3517(1001KJ10021600056734)FROM RIETGAT MAIN TAXI RANK, LOAD, PROCEED AND TURN LEFT INTO BUITEKANT STREET, TURN RIGHT INTO MASHAMAITE ROAD, PROCEED TO KK, OFFLOAD AND LOAD, PROCEED AND TURN LEFT INTO SOUTPAN ROAD (M35), OFFLOAD AND LOAD, TURN RIGHT AND PROCEED BETWEEN BLOCK S AND R, OFFLOAD AND LOAD, TURN LEFT BETWEEN BLOCK S AND W, PROCEED AND TURN RIGHT INTO BLOCK W, OFFLOAD AND LOAD,

RETURN

FROM SOSHANGUVE BLOCK S AND W, LOAD, PROCEED AND TURN RIGHT BETWEEN S AND R, OFFLOAD AND LOAD, PROCEED AND TURN LEFT INTO SOUTPAN ROAD, OFFLOAD AND LOAD, TURN RIGHT INTO MASHAMAITE ROAD, OFFLOAD AND LOAD, TURN RIGHT INTO BUITEKANT ROAD, OFFLOAD AND LOAD, PROCEED AND TURN RIGHT INTO RIETGAT MAIN TAXI RANK, OFFLOAD AND LOAD

7.1.1.3 RIET-GAT TAXI RANK (MABOPANE) (Origin), SOSHANGUVE BLOCK FF, GG AND PP (Destination) -GPTSH(SOLLDTA)3518(1001KJ10021700056735)FROM RIETGAT MAIN TAXI RANK, LOAD, PROCEED AND TURN LEFT INTO BUITEKANT STREET, PROCEED AND TURN RIGHT INTO MASHAMAITE STREET, OFFLOAD AND LOAD, TURN LEFT INTO BLOCK FF, OFFLOAD AND LOAD, PROCEED AND TURN LEFT BETWEEN BLOCK FF AND GG, OFFLOAD AND LAOD, TURN RIGHT INTO BLOCK GG, OFFLOAD AND LOAD, PROCEED AND TURN RIGHT MANGOPE HIGHWAY, PROCEED AND TURN LEFT BETWEEN BLOCK HH AND CHRIS- HANI, OFFLOAD AND LOAD, PROCEED AND TURN RIGHT INTO BLOCK PP, OFFLOAD AND LOAD,

RETURN

FROM SOSHANGUVE CHRIS HANI (BLOCK PP), LOAD, PROCEED TO BLOCK HH, OFFLOAD AND LOAD, TURN LEFT BETWEEN BLOCK HH AND JJ, OFFLOAD AND LOAD, PROCEED STRAIGHT INTO BUITEKANT STREET, OFFLOAD AND LOAD, PROCEED AND TURN RIGHT INTO RIETGAT MAIN TAXI RANK, OFFLOAD AND LOAD.

7.1.1.3 RIET-GAT TAXI RANK (MABOPANE) (Origin), SOSHANGUVE BLOCK KK, R, S, X AND P (Destination) -

GPTSH(SOLLDTA)3515(1001KJ10021400056731)FROM RIETGAT MAIN TAXI RANK, LOAD, PROCEED AND TURN LEFT INTO BUITEKANT STREET, TURN RIGHT INTO MASHAMAITE ROAD, PROCEED TO BLOCK KK, OFFLOAD AND LOAD, TURN LEFT INTO BLOCK KK, TURN LEFT INTO SOUTPAN ROAD, PROCEED AND TURN RIGHT BETWEEEN BLOCK S AND R, OFFLOAD AND LOAD, PROCEED AND TURN RIGHT BETWEEEN BLOCK S AND R, OFFLOAD AND LOAD, PROCEED AND TURN RIGHT BETWEEEN BLOCK R AND X, OFFLOAD AND LOAD, PROCEED AND TURN RIGHT BETWEEEN BLOCK S SOUTPAN ROAD, PROCEED STRAIGHT INTO MASHAMAITE ROAD, TURN LEFT INTO BUITEKANT STREET, OFFLOAD AND LOAD, PROCEED AND TURN RIGHT INTO MASHAMAITE ROAD, TURN LEFT INTO BUITEKANT STREET, OFFLOAD AND LOAD, PROCEED AND TURN RIGHT INTO RIETGAT MAIN TAXI RANK.

7.1.1.4 RIET-GAT TAXI RANK (MABOPANE) (Origin), SOSHANGUVE BLOCK X (Destination) -GPTSH(SOLLDTA)3516(1001KJ10021500056733)FROM RIETGAT MAIN TAXI RANK, LOAD, TURN LEFT INTO BUITEKANT STREET, TURN RIGHT INTO MASHAMAITE ROAD, OFFLOAD AND LOAD, PROCEED TO BLOCK KK, OFFLAOD AND LOAD, PROCEED AND TURN LEFT INTO M35, PROCEED AND TURN RIGHT BETWEEN BLOCK S AND R, PROCEED STRAIGHT AND ENTER SOSHANGUVE BLOLCK X, PROCEED AND CIRCULATE WITHIN BLOCK X, OFFLOAD AND LOAD,

RETURN WITH THE SAME ROUTE BACK TO RIETGAT TAXI RANK, OFFLOADING AND LOAD ALL THE WAY.

7.1.1.4 RIET-GAT TAXI RANK (MABOPANE) (Origin), SOSHANGUVE BLOCK NN (Destination) -GPTSH(SOLLDTA)3512.A1(1001KJ10020200057152)ALTERNATIVE:A1 FROM SOSHANGUVE RIETGAT MAIN TAXI RANK, LOAD, PROCEED STRAIGHT INTO CARAVAN ROAD, OFFLOAD AND LOAD, TURN LEFT BETWEEN BLOCK BB AND DD, OFFLOAD AND LOAD, TURN RIGHT INTO BLOCK DD, OFFLOAD AND LOAD, PROCEED AND MAKE A U-TURN AT END OF ROAD CIRCLE, DROP OFF AND LOAD,

RETURN

FROM BLOCK DD END OF ROAD CIRCLE, PROCEED AND TURN RIGHT BETWEEN BLOCK DD AND BB, OFFLOAD AND LOAD, PROCEED AND TURN LEFT INTO MASHAMAITE GARAGE ROAD, OFFLOAD AND LOAD, PROCEED AND TURN LEFT INTO BUITERKANT STREET, PROCEED AND TURN RIGHT INTO RIETGAT MAIN TAXI RANK, OFFLOAD AND LOAD.

- 7.1.1.4 SOSHANGUVE RIETGAT MAIN TAXI RANK (Origin), polokwane pick `n pay taxi rank (Pietersburg) (Destination) -GPTSH(SOLLDTA)3525.A1.INP(1001OK520AJX10119561)FROM RIETGAT TAXI RANK LOAD, TURN LEFT INTO BUITEKANT STREET, TURN RIGHT INTO MASHMAID STREET, PROCEED STRAIGHT AND TURN LEFT INTO OUTLINE ROAD, PROCEED AND TURN RIGHT INTO LUCAS MANGOPE ROAD, PROCEED STRAIGHT UNTIL HAMMANSKRAAL, PROCEED STRAIGHT ON LUCAS MANGOPE TURN RIGHT INTO TEMBA SHOPPING COMPLEX AND TURN RIGHT AN DPROCEED STRAIGHT ON LUCAS MANGOPE TURN RIGHT INTO TEMBA SHOPPING COMPLEX AND TURN RIGHT AN DPROCEED STRAIGHT SND TURN LEFT INTO R101, PASS MOKOPONG, PROCEED STRAIGHT ON MOKOPANE ON THABO MBEKI ROAD, PROCEED STRAIGHT ON R101 UNTIL POLOKWANE TURN LEFT INTO BOK STREET PROCEED STRAIGHT AND TURN RIGHT INTO RISSIK STREET, TURN RIGHT INTO PAUL KRUGER STREET UNTIL POLOKWANE PICK'N PAY TAXI RANK DROP OFF AND LOAD AND RETURN BACK SAME ROUTE TO RIETGAT TAXI RANK.
- 7.1.1.4 SOSHANGUVE RIETGAT MAIN TAXI RANK (Origin), polokwane pick 'n pay taxi rank (Pietersburg) (Destination) -GPTSH(SOLLDTA)3525.A2.INP(1001OK520AJX10119562)FROM RIETGAT TAXI RANK LOAD, TURN LEFT INTO BUITEKANT STREET, TURN LEFT INTO COMMISIONER STREET, TURN LEFT INTI MOPANE STREET TUTN LEFT INTO ROOIVAAL ROAD, TURN LEFT INTO BUILT ROAD, TURN LEFT INTO LESHOF ROAD, TURN LEFT INTO WARMBATH ROAD TURN LEFT INTO MARRY HILL ROAD, TURN LEFT INTO N1 NORTH, PROCEED STRAIGHT INTO POLOKWANE PICK'N PAY TAXI RANK AND RETURN BACK SAME ROUTE TO RIETGAT TAXI RANK.
- 7.1.1.4 SOSHANGUVE RIETGAT MAIN TAXI RANK (Origin), polokwane pick `n pay taxi rank (Pietersburg) (Destination) -GPTSH(SOLLDTA)3525.INP(1001OK520AJX10119560)FROM RIETGAT TAXI RANK LOAD, TURN LEFT INTO BUITEKANT STREET, TURN RIGHT INTO MASHMAID STREET, PROCEED STRAIGHT AND TURN LEFT INTO OUTLINE ROAD, PROCEED AND TURN RIGHT INTO LUCAS MANGOPE ROAD, PROCEED STRAIGHT UNTIL HAMMANSKRAAL AND TURN RIGHT INTO SAPS COLLEGE ROAD AND TURN RIGHT INTO R101, TURN LEFT INTO SECOND ROBOTS, PROCEED STRAIGHT AND TURN LEFT INTO N1 NORTH, PROCEED STRAIGHT AND PASS MANZOLE, MANTSOLE, OFF RAMP INTO MOKGOPONG, ON R101, PROCEED STRAIGHT ON MOKOPANE ON THABO MBEKI ROAD, PROCEED STRAIGHT ON R101 UNTIL POLOKWANE TURN LEFT INTO BOK STREET PROCEED STRAIGHT AND TURN RIGHT INTO RISSIK STREET,TURN RIGHT INTO PAUL KRUGER STREET UNTIL POLOKWANE PICK'N PAY TAXI RANK DROP OFF AND LOAD AND RETURN BACK SAME ROUTE TO RIETGAT TAXI RANK.
- 7.1.1.4 SOSHANGUVE RIETGAT MAIN TAXI RANK (Origin), Giyani Taxi Rank (Destination) -GPTSH(SOLLDTA)3526.INP(10010K520AJX10119563)FROM RIETGAT TAXI RANK LOAD, TURN TURN LEFT INTO BUITEKANT STREET, TURN RIGHT INTO MASHMAID STREET, PROCEED STRAIGHT AND TURN LEFT INTO OUTLINE ROAD, PROCEED AND TURN RIGHT INTO LUCAS MANGOPE ROAD, PROCEED STRAIGHT UNTIL HAMMANSKRAAL AND TURN RIGHT INTO SAPS COLLEGE ROAD AND TURN RIGHT INTO R101, TURN LEFT INTO SECOND ROBOTS, PROCEED STRAIGHT AND TURN LEFT INTO N1 NORTH, PROCEED STRAIGHT AND 339

PASS MANZOLE, MANTSOLE, OFF RAMP INTO MOKGOPONG, ON R101, PROCEED STRAIGHT ON MOKOPANE ON THABO MBEKI ROAD, PROCEED STRAIGHT ON R101 UNTIL POLOKWANE, PROCEED STRIGHT IN GROBLER STREET, TURN LEFT INTO MOEKETSI ROAD, PROCEED STRIGHT INTO MAPALOLE AND PROCEED STRAIGHT INTO MAPAPATI VILLAGE, TURN RIGHT INTO GIYANE TAXI RANK LOFF LOAD AND LOAD AND RETURN BACK SAME ROUTE TO RIETGAT TAXI RANK.

7.1.1.4 SOSHANGUVE RIETGAT MAIN TAXI RANK (Origin), Kwamhlanga NU (Kwamahlanga) (Destination) -GPTSH(SOLLDTA)3527(10010K8201D510119564)3527 FROM RIETGAT TAXI RANK LOAD TURN RIGHT INTO BUITEKANT STREET TURN LEFT INTO COMMISIONER TURNLEFT INTO MOPANE ROAD, TURN RIGHT INTO M35 SOUTPAN ROAD, TRUN LEFT INTO ROOIVAAL ROAD, TURN LEFT INTI WARMBATH ROAD, TURN LEFT INTO VAALMASDAL ROAD AND PASS VAALMANSDAL MILITARY BASE, PROCEED STRAIGHT AND TURN RIGHT INTO 573 ROAD MOLOTO ROAD, PROCEED STRAIGHT AND PASS MOLOTO PROCEED AND TURN INTO KWAMHLANGA TAXI RANK FROP OFF AND LOAD AND RETURN BACK SAME ROUTE TO RIETGAT TAXI RANK.

1) AOGPGP01213	98 2) VHALAUDZI TRANSPORT SERVI	CES 3) 5972 EXT 6, SOSHANGUVE SOUTH, TSHWANE,
4	2014 /159450 /07	0152 Soshanguve Taxi Owners Association
not available	New OL	5) 1 x 15 (Seating)
6)		Gazette Number: GPGTSHW827 (07 Apr 2017)

- 7.1.) Proposed List of Routes
- 7.1.1.) Minibus taxi-type service
- 7.1.1.1. SOSHANGUVE RIETGAT MAIN TAXI RANK (Origin), WONDERPARK SHOPPING COMPLEX TAXI RANK (Destination) - GPTSH(SOTOA)3607.A1(10010K1001UM00055570)FROM SOSHANGUVE RIETGAT MAIN TAXI RANK, LOAD, TURN RIGHT INTO BUITEKANT STREET, PROCEED AND PASS COMMISSIONER STREET, PROCEED ALONG SIDE BLOCK M, OFFLOAD AND LOAD, PROCEED STAIGHT BETWENN BLOCK UU AND WW, OFFLOAD AND LOAD. TURN LEFT INTO M20, TURN RIGHT INTO BLOCK XX, PROCEED INTO BLOCK XX INFORMAL TAXI RANK, LOAD AND OFFLOAD, PROCEED AND TURN LEFT INTO M20, TURN LEFT INTO M20 BETWEEN EXT.4,5, AND 9, PROCEED STRAIGHT INTO TURN RIGHT INTO PIET PRETORIUS STREET, TURN RIGHT INTO ROSSLYN TAXI RANK, LOAD AND OFFLOAD, PROCEED AND TURN RIGHT INTO PIET PRETORIUS STREET, TURN LEFT INTO R566, TURN RIGHT INTO DOREEN STREET, OFFLOAD AND LOAD, TURN LEFT INTO FIRST ROAD, TURN RIGHT INTO HENDRICH STREET, PROCEED AND ENTER WONERPARK SHOPPING COMPLEX INFORMAL TAXI RANK. OFFLOAD AND LOAD.

RETURN USING SAME ROUTE

- 7.1.1.2. SOSHANGUVE RIETGAT MAIN TAXI RANK (Origin), ALL LOCAL OPERATIONS (Destination) -GPTSH(SOTOA)3608(1001OK1001UN00055571)FROM ALL SECTIONS OF SOSHNGUVE i.e. BLOCKS AA, BB, CC, DD, FF, GG, HH, JJ, KK, MM, NN, SS, TT, XX, UU, YY, WW, F, G, L, M, N, P, R, S, T, U, V, W, X, Y AND EXTENSIONS 1 – 13 AND ALL FUTURE EXTENSIONS AND RETURN.
- 7.1.1.3. SOSHANGUVE TRANSFER TEMPORARY TAXI RANK (Origin), WINTERVELD CHECKERS SHOPPING CENTRE (Destination) - GPTSHSOTOA3602(10010M12056F00052053)FROM SOSHANGUVE TRANSFER TEMPORARY TAXI RANK, LOAD, PROCEED STRAIGHT INTO COMMISSIONER STREET, OFFLOAD AND LOAD, PROCEED TO WALTER, OFFLOAD AND LOAD,PROCEED ALONG BLOCK E AND LEWATE POLICE STATION, OFFLOAD AND LOAD, PROCEED TO MAGATOE, OFFLOAD AND LOAD, PROCEED INTO CHECKERS SHOPPING CENTRE, OFFLOAD AND LOAD.

RETURN BACK USING THE SAME ROUTE.

7.1.1.4. SOSHANGUVE RIETGAT MAIN TAXI RANK (Origin), PRETORIA BLOED STREET MAIN TAXI RANK (Destination) -GPTSHSOTOA3601A2(1000MW1001MX00051948)ALTERNATIVE ROUTE A2: FROM SOSHANGUVE RIETGAT MAIN TAXI RANK, LOAD, TURN RIGHT INTO BUITEKANT STREET, PROCEED AND PASS COMMISSIONER STREET, PROCEED ALONG SIDE BLOCK M, OFFLOAD AND LOAD, TURN RIGHT INTO RUTH FIRST, OFFLOAD AND LOAD, TURN LEFT INTO M17 CENTRAL HOUSE ROAD, OFF LOAD AND LOAD, PROCEEDAND TURN LEFT INTO M20 BETWEEN EXT.8 AND 3, PROCEED AND TURN RIGHT INTO M20, BETWEEN EXT.4,5, AND 9, PROCEED STRAIGHT INTO ROSSLYN, PASS R566 INTO DOREEN STREET, OFFLOAD AND LOAD, TURN LEFT INTO FIRST ROAD, TURN RIGHT INTO HENDRICH STREET, PROCEED AND ENTER WONERPARK SHOPPING COMPLEX, OFFLOAD AND LOAD, TURN LEFT INTO HENDRICH STREET, PROCEED AND TURN LEFT INTO R513, PROCEED STRAIGHT INTO PRETORIA NORTH, OFFLOAD AND LOAD, TURN LEFT DAN DE WIT NEL, OFFLOAD AND LOAD, TURN RIGHT INTO GERT MARITZ STREET, LOAD AND OFFLOAD, TURN LEFT INTO EMILY HOPHOUSE STREET, TURN RIGHT PRETORIA NORTH SHOPRITE CHECKERS TEMPORARY ALLOCATED TAXI RANK, OFFLOAD AND LOAD, TURN LEFT INTO FRET MARITZ STREET, TURN RIGHT INTO KOOS DE LA REY STREET, OFFLOAD AND LOAD, TURN LEFT INTO FRET MARITZ STREET, TURN RIGHT INTO KOOS DE LA REY STREET, OFFLOAD AND LOAD, TURN LEFT INTO FRET MARITZ STREET, TURN RIGHT INTO KOOS DE LA REY STREET, OFFLOAD AND LOAD, TURN LEFT INTO FRET MARITZ STREET, TURN RIGHT INTO KOOS DE LA REY STREET, OFFLOAD AND LOAD, TURN LEFT INTO FRET MARITZ STREET, TURN RIGHT INTO KOOS DE LA REY STREET, OFFLOAD AND LOAD, TURN LEFT INTO FRET MARITZ STREET, TURN RIGHT INTO KOOS DE LA REY STREET, OFFLOAD AND LOAD, TURN LEFT INTO FRET MARITZ STREET, TURN RIGHT INTO WONDERBOOM INFORMAL TAXI RANK, DROP OFF AND LOAD, PROCEED INTO PAUL KRUGER STREET, 340 TURN LEFT INTO BOOM STREET, OFFLOAD ONLY, TURN RIGHT INTO ADRIES STREET, OFFLOAD ONLY, LEFT INTO VERMUELEN, OFFLOAD ONLY, TURN LEFT INTO VAN DER WALT STREET, OFFLOAD ONLY, TURN RIGHT INTO BOOM STREET, OFFLOAD ONLY, TURN RIGHT INTO BLOED STREET, PROCEED AND TURN RIGHT INTO BLOED STREET TAXI RANK, OFFLOAD AND LOAD,

RETURN ROUTE: FROM BLOED STREET MAIN TAXI RANK, LOAD, TURN RIGHT INTO BLOED STREET, TURN RIGHT INTO PAUL KRUGER STREET, PROCEED ON SAME ROUTE AS TAKEN WHEN COMING, UP UNTIL SOSHANGUVE REITGAT MAIN TAXI RANK.

7.1.1.5. SOSHANGUVE RIETGAT MAIN TAXI RANK (Origin), GA-RANKUWA GEORGE MUKHARI HOSPITAL TAXI RANK (Destination) - GPTSHSOTOA3603(1000MW1000MP00051941)FROM SOSHANGUVE TRANSFER TAXI RANK, LOAD, PROCEED INTO COMMISSIONER STREET, PASS BUITEKANT STREET, PROCEED AND TURN LEFT AT WALTER'S GARAGE, LOAD AND OFFLOAD ALL THE WAY, TURN LEFT INTO LOVEDAY STREET, TURN RIGHT IN BETWEEN BLOCK C AND UX, PROCEED AND TURN LEFT INTO LUCAS MANGOPE HIGHWAY, PROCEED STRAIGHT INTO ZONE 16, PROCEED AND TURN LEFT INTO ZONE 1, TURN LEFT INTO GA-RANKUWA GEORGE MUKHARI HOSPITAL TAXI RANK, OFFLOAD AND LOAD.

RETURN BACK USING THE SAME ROUTE......UP UNTIL SOSHANGUVE TRANSFER TEMPORARY TAXI RANK.

7.1.1.6. SOSHANGUVE RIETGAT MAIN TAXI RANK (Origin), GA-RANKUWA GEORGE MUKHARI HOSPITAL TAXI RANK (Destination) - GPTSHSOTOA3604(1000MW1000MP00051942)FROM SOSHANGUVE TRANSFER TAXI RANK, LOAD, TURN RIGHT INTO BUITEKANT STREET,TURN RIGHT INTO RUTH FIRST STREET, LEFT INTO M17, PROCEED STRAIGHT BETWEEN BLOCK TT AND EXT 1, PASS M20, PROCEED STRAIGHT BETWEEN EXT 8 AND 11, AND FUTURE EXT 15, OFFLOAD AND LOAD ALL THE WAY, TURN RIGHT INTO GA-RANKUWA/ GEORGE MUKHARI HOSPITAL TAXI RANK, OFFLOAD AND LOAD.

RETURN BACK THE SAME ROUTE ... UP UNTIL SOSHANGUVE RIETGAT MAIN TAXI RANK.

7.1.1.7. SOSHANGUVE RIETGAT MAIN TAXI RANK (Origin), PRETORIA BLOED STREET MAIN TAXI RANK (Destination) -GPTSHSOTOA3601A1(1000MW1001MX00051946)ALTERNATIVE ROUTE:A1 FROM MABOPANE STATION REITGART TAXI RANK, LOAD, TURN LEFT INTO BUITEKANT STREET, TURN RIGHT INTO MASHAMAITE FOURWAY STOP, PROCEED TO BLOCK BB AND FF, LOAD AND OFFLOAD, PROCEED TO BLOCK KK, LOAD AND OFFLOAD, TURN LEFT INTO SOUTPAN ROAD,LOAD AND OFFLOAD, PROCEED AND TURN RIGHT INTO SOSHANGUVE BLOCK T, LOAD AND OFFLOAD, PROCEED TO BLOCK V, LOAD AND OFFLOAD, TURN RIGHT INTO LUCAS MANGOPE HIGHWAY, TURN LEFT INTO BLOCK W AND BLOCK P, LOAD AND OFFLOAD, TURN RIGHT BETWEEN BLOCK R, LOAD AND OFFLOAD, PROCEED TO BLOCK Y AND BLOCK P, LOAD AND OFFLOAD, TURN RIGHT BETWEEN BLOCK MM AND BLOCK P, LOAD AND OFFLOAD, TURN LEFT INTO M35 (SOUTPAN ROAD), LOAD AND OFFLOAD, PROCEED AND TURN LEFT INTO R566, LOAD AND OFFLOAD, TURN RIGHT INTO LAVENDER STREET, LOAD AND OFFLOAD, TURN LEFT INTO VOORTREKKER STREET, LOAD AND OFFLOAD, TURN RIGHT INTO DOCTOR SAVAGE ROAD, OFFLOAD AND LOAD, TURN RIGHT INTO PRETORIA BLOED STREET MAIN TAXI RANK. LOAD AND OFFLOAD.

RETURN ROUTE

FROM BLOED STREET MAIN TAXI RANK. LOAD, TURN RIGHT INTO BLOED STREET, TURN RIGHT INTO VAN DER WALT STREET, TURN RIGHT INTO BOOM STREET, TURN LEFT INTO DOCTOR SAVAGE STREET, CONTINUE ON SAME ROUTE AS TAKEN WHEN COMING LOADING AND OFFLOADING FROM THIS POINT.

7.1.1.8. SOSHANGUVE RIETGAT MAIN TAXI RANK (Origin), PRETORIA BLOED STREET MAIN TAXI RANK (Destination) -GPTSHSOTOA3601A3(1000MW1001MX00051947)ALTERNATIVE ROUTE: A3 FROM SOSHANGUVE RIETGAT MAIN TAXI RANK, LOAD, TURN RIGHT INTO BUITEKANT STREET, PROCEED AND PASS COMMISSIONER STREET, TURN RIGHT INTO RUTH FIRST STREET, OFFLOAD AND LOAD, TURN LEFT INTO M17, OFFLOAD AND LOAD, PROCEED AND TURN LEFT INTO M20, PROCEED TO BLOCK XX, LOAD AND OFFLOAD, AND TURN LEFT INTO R80, PROCEED AND TURN LEFT INTO BREMMER STREET, OFFLOAD ONLY, TURN LEFT INTO WILHELEM STREET, OFFLOAD ONLY, TURN LEFT INTO CLEREMONT STREET, OFFLOAD ONLY, TURN RIGHT INTO MOET STREET, OFFLOAD, TURN RIGHT INTO D.F MALAN STREET, OFFLOAD, TURN LEFT INTO BOOM STREET, OFFLOAD AND LOAD, PROCEED AND TURN RIGHT INTO BLOE STREET, PROCEED AND TURN RIGHT INTO BLOED STREET MAIN TAXI RANK, OFFLOAD AND LOAD.

RETURN ROUTE:

FORM PRETORIA BLOED STREET MAIN TAXI RANK, LOAD, TURN RIGHT INTO BLOED STREET, TURN RIGHT INTO D.F MALAN STREET,.....PROCEED ON THE SOME ROUTE AS TAKEN WHEN COMING, UP UNTIL SOSHANGUVE REITGAT MAIN TAXI RANK,

7.1.1.9. SOSHANGUVE RIETGAT MAIN TAXI RANK (Origin), PRETORIA BLOED STREET MAIN TAXI RANK (Destination) -GPTSHSOTOA3601(1000MW1001FJ00051943)FROM SOSHANGUVE RIETGART MAIN TAXI RANK, LOAD, TURN

RIGHT INTO BUITEKANT STREET, PROCEED AND TURN LEFT INTO COMMISSIONER STREET, LOAD, PROCEED INTO R80, PROCEED AND WONDERPARK SHOPPING COMPLEX, PROCEED AND TURN RIGHT INTO D.F MALAN ROAD, LOAD AND OFFLOD, TURN LEFT INTO BOOM STREET, LOAD AND OFFLOAD, PROCEED AND TURN RIGHT INTO SCHUBBART STREET, LOAD AND OFFLOAD, TURN LEFT INTO VERMUELEN STREET, OFFLOAD AND LOAD, TURN LEFT INTO DU TOIT STREET, OFFLOAD AND LOAD, TURN RIGHT INTO BLOED STREET MAIN TAXI RANK. DROP OFF AND LOAD.

RETURN ROUTE

FROM PRETORIA BLOED STREET MAIN TAXI RANK, LOAD, TURN RIGHT INTO BLOED STREET, RIGHT INTO D.F. MALAN, PROCEED ON THE SAME ROUTE AS TAKEN ON FORWARD JOURNEY.

7.1.1.1 SOSHANGUVE RIETGAT MAIN TAXI RANK (Origin), PRETORIA BLOED STREET MAIN TAXI RANK (Destination) -GPTSHSOTOA3601A4(1000MW1001MX00051945)FROM SOSHANGUVE REIGART MAIN TAXI RANK, LOAD, TURN LEFT INTO BUITEKANT STREET, PROCEED TO BLOCK BB, OFF LOAD AND LOAD, PROCEED TO BLOCK FF, LOAD AND OFF LOAD, PROCEED TO BLOCK NN, OFFLOAD AND LOAD, PROCEED TO BLOCK GG AND LL, OFFLOAD AND LOAD, PROCEED AND PASS MANGOPE HIGHWAY, PROCEED TO BLOCK JJ AND HH, LOAD AND OFFLOAD, PROCEED STRAIGHT BETWEEN APLA AND BLOCK HH, OFFLOAD AND LOAD, PROCEED STRAIGHT ALONGSIDE BLOCK HH AND ACA JOE, OFFLOAD AND LOAD, PROCEED TO KOPANONG POLICE STATION, OFFLOAD AND LOAD, PROCEED STRAIGHT ALONG BLOCK GG, OFFLOAD AND LOAD, PROCEED ALONG BLOCK FF, OFFLOAD AND LOAD, PROCEED ALONG BLOCK BB AND BLOCK DD, OFFLOAD AND LOAD, PROCEED STRAIGHT BETWEEN BLOCK AA AND CC, OFFLOAD AND LOAD, PROCEED TO BLOCK G AND F, OFFLOAD AND LOAD, PROCEED BETWEEN BLOCK F ND H, OFFLOAD AND LOAD, TURN LEFT INTO TOTAL GARAGE, OFF LOAD AND LOAD, TURN LEFT INTO COMMISSIONER STREET, OFFLOAD AND LOAD, PROCEED TO TRANSFER TAXI RANK , OFFLOAD AND LOAD, TURN RIGHT INTO R80, PROCEED AND PASS WONDERPARK SHOPPING COMPLEX, PROCEED AND TURN RIGHT INTO D.F MALAN ROAD, LOAD AND OFFLOD, TURN LEFT INTO BOOM STREET, LOAD AND OFFLOAD, PROCEED AND TURN RIGHT INTO SCHUBBART STREET, LOAD AND OFFLOAD, TURN LEFT INTO VERMUELEN STREET, OFFLOAD AND LOAD, PROCEED STRAIGHT AND TURN LEFT INTO BEATRICE STREET, OFFLOAD AND LOAD, TURN LEFT INTO SOUTSPANBERG ROAD, OFFLOAD AND LOAD, PROCEED INTO DR SALVAGE ROAD, TURN RIGHT INTO BLOED STREET, PROCEED AND TURN RIGHT INTO PRETORIA BLOED STREET MAIN TAXI RANK OFF LOAD AND LOAD.

RETURN ROUTE:

FROM PRETORIA BLOED STREETMAIN TAXI RANK, LOAD, TURN RIGHT INTO BLOED STREET, PROCEED AND TURN RIGHT INTO DF MALAN DRIVE, PROCEED ON SAME ROUTE AS TAKEN WHEN COMING, UP TO RIETGAT TAXI RANK.

1) AOGPGP01213 0	99 2) Abram Sipho Monamudi 59011156	89083) Box 286, Temba, Temba, 0407 Temba Taxi Association
 4) not available 6) 	New OL	5) 1 x 15 (Seating) Gazette Number: GPGTSHW827 (07 Apr 2017)
7.1.) Proposed Lis	t of Routes	

7.1.1.) Minibus taxi-type service

- 7.1.1.1. Kopanong Shopping Complex (Origin), Temba NU (Moretele Rural) (Destination) -BRCNWTEMBA01(6001DE6201GD00046613)KOPANONG TAXI RANK THROUGH MAJANENG, LEPHENGVILLE, TWEEFONTEIN, DILOPYE, DRYGIN, MAROKOLONG, RAMOTSE, RENSTOWN, BOSPLAAS EAST ANS WEST CAROUSEL BABELEGI, SEKAMPANG, THABOVILLE, MANDELA VILLAGE POSITION 12,9, KEKANA GARDEN, LEHWELERENG KANANA, PIENAARSRIVIER, OPPERMAN THULWE, PRIEKA POTONE TO TEMBA CITY AND BACK. THE CORRECT ROUTE IS.
- 7.1.1.2. Kopanong Shopping Complex (Origin), Makapanstad (Moretele Rural) (Destination) -BRCNWTEMBA02(6001DE62056000046614)KOPANONG SHOPPING CENTER TAXI RANK THROUGH TEMBA CITY TAXI RANK, BOSPLAAS EAST, MAJANENG,BABELEGI, DAN HOUSE, DERTIG, MATHIBESTAD TO MAKAPANSTAD TAXI RANK AND RETURN.
- 7.1.1.3. Kopanong Shopping Complex (Origin), Temba NU (Moretele Rural) (Destination) -GPTSH(TTA)3902(1001DE1201GD00152882)FROM KOPANONG SHOPPING COMPLEX TAXI RANK TURN LEFT INTO HARRY GWALA STREET, PROCEED STRAIHGT TO TEMBA, PASS THROUGH KANANA VILLGE (LEHWELERENG), TEMBA VILLAGE, TAMBO VILLAGE, UNIT D VILLAGE, UNIT 5,6 AND 7, ROCKVILL, LEBONENG, MAJANENG, LEPHENG VILLAGE, SUURMAN VILLAGE (TWEEFONTEIN), DILOPYE, DRYGIN, BOSPLAAS EAST AND WEST, BABEGI, PROCEED AND JOIN R101 TO CAROUSEL, RAMOTSE, SEKAMPANENG, MAROKONG, POSION 9 AND 12, REFILWE, KEKANA GARDENS, RENS TOWN, MANDELA VILLAGE, PIENAARS RIVIER, MAUBANE VILLAGE, GREEN SIDE, ONE AND TEN, OPPERMAN, THULWE, PRISKA, POTOANE AND TEMBA CITY SHOPPING COMPLEX RETURN BACK THE SAME ROUTE.

- 7.1.1.4. Kopanong Shopping Complex (Origin), Makapanstad Taxi Rank (Destination) -GPTSH(TTA)3901(1001DE10011H00152883)FROM KOPANONG SHOPPING COMPLEX TAXI RANK TURN LEFT INTO HARRY GWALA STREET, PROCEED STRAIHGT TO TEMBA, PASS THROUGH MAJANENG, BABELEGI, BOSPLAAS EAST, PROCEED TO DAN HOUSE VILLAGE, THOUGH MATHIBE STAD,AND PROCEED TO MAKANSTAD TAXI RANK AND RETURN BACK THE SAME ROUTE KOPANONG SHOPPING COMLEX TAXI RANK
- 7.1.1.5. Makapanstad Taxi Rank (Origin), HAMMANSKRAAL MAIN TAXI RANK (Destination) -GPTSH(TTA)3903(10011H1001N110152884)From Makapanstad Taxi rank through Mathibistad,Dertig,Dan house bosplaas, Majaneng,Temba city ,Kopanong to Hammanskraal taxi rank and return
- 7.1.1.6. TEMBA MAGISTRATE COURT TAXI RANK (Origin), Rustenburg Taxi Rank(Rustenburg) (Destination) -GPTSH(TTA)3904(1001T66000YJ10199129)FROM TEMBA CITY TAXI RANK, TAMBOVILLE, SEKAMPANENG, SUURMAN, DILOPYE, STINKWATER,EERSTERUS F4, SOUTPAN, SOSHANGUVE, BAKWENA HIGHWAY (R4), RUSTENBURG TAXI RANK AND RETURN,ALTERNATIVE ROUTE: TEMBA CITY TAXI RANK THROUGH JUBILEE MALL AND KOPANONG TAXI RANK, INTO R101 PASS PETRONELLA, PASS VASFONTEIN, PASS PYRAMID, TURN LEFT AT BONACCORD INTO N4, BAKWENA HIGHWAY PROCEED TO RUSTENBURG LOAD/OFF LOAD AT RUSTENBURG AND RETURN USING THE SAME ROUTE TO TEMBA CITY TAXI RANK
- 7.1.1.7. TEMBA CITY (TEMBA) (Origin), Mmabatho Shopping Centre Terminus (Destination) -GPTSH(TTA)3905(1000NS60017G10199132)FROM TEMBA CITY TAXI RANK, INTO M17 ROAD PROCEED STRAIGHT PASS SEKAMPANENG, SUURMAN, DILOPYE, STINKWATER, EERSTERUS F4, SOUTPAN, SOSHANGUVE, WINTERVELDT, MABOPANE, HEBRON, GA-RANKUWA TURN RIGHT INTO R566 PROCEED STRAIGHT TO BRITS TURN RIGHT INTO N4 BAKWENA INTO N4 RUSTENBURG LOAD/OFF LOAD, SWARTRUGGENS, ZEERUST M17, MAFIKENG. ALTERNATIVE ROUTE: TEMBA CITY TAXI RANK, THROUGH JUBILEEMALL, KOPANONG TAXI RANK, INTO R101, PASS PETRONELLA, PASS VASFONTEIN, PASS PYRAMID, TURN LEFT AT BONACCORD, INTO N4 BAKWEN HIGHWAY, PROCEED TO RUSTENBURG, LOAD/OFF LOAD PROCEED TO SWARTRUGGENS LOAD/OFF LOAD, PROCEED TO ZEERUST LOAD/OFF LOAD, PROCEED TO MAFIKENG LOAD/OFF LOAD RETURN USING SAME ROUTE RUSTENBURG FROM N4 TURN LEFT AT RUSTENBURG, INTO R52 KRUGERDORP ROAD PROCEED STRAIGHT TURN RIGHT PROCEED STRAIGHT TO DERBY, TURN RIGHT INTO DERBY LOAD/OFF LOAD, PROCEED STRAIGHT INTO R52 TO KOSTER LOAD/OFF LOAD, PROCEED WITH R52 TO LICHTENBURG, TURN RIGHT TO MAFIKENG ROAD, PASS ITSOSENG OFF RAMP PROCEED TO ROOIGROND PRISON LOAD/OFF LOAD, PROCEED INTO MAFIKENG, TURN RIGHT INTO VRYBURG ROAD, TURN RIGHT TO MMABATHO TAXI RANK AND RETURN USING THE SAME ROUTE.
- 7.1.1.8. TEMBA CITY (TEMBA) (Origin), MABOPANE STATION TAXI RANK (Destination) -GPTSH(TTA)3906(1000NS1001QI00199133)FROM TEMBA CITY TAXI RANK, TAMBOVILLE TURN INTO M17 SEKAMPANENG LOAD/OFF LOAD, SUURMAN LOAD/OFF LOAD, DILOPYE LOAD/OFF LOAD, STINKWATER LOAD /OFF LOAD, EERSTERUS LOAD/OFF LOAD, F4, TURN LEFT INTO SOUTPAN ROAD, PROCEED RIGHT INTO SOSHANGUVE OFF LOAD, PROCEED STRAIGHT TO MABOPANE STATION TAXI RANK AND RETURN.
- 7.1.1.9. TEMBA CITY (TEMBA) (Origin), Kwamhlanga (Kwamahlanga) (Destination) -GPTSH(TTA)3907(1000NS8201D610199135)FROM TEMBA CITY RANK THROUGH JUBILEE MALL, RENBRO CENTRE, RUST DE VENTER, RENSTOWN, PROCEED STRAIGHT TO RUSTE VENTER ROAD, LOAD /OFF LOAD PORTION 12,/REFILWE, KEKANA GARDENS, KWALATA LODGE, KLIPDRIFT P SCHOOL, MPHIHLO MILLING, MONGENA GAME LODGE, SAFARI MALL/ELIFE P SCHOOL, DIDIMALA LODGE, DE WAGEN DRIFT, DOOREN SHOP, TURN LEFT INTO KORWE LODGE, ROOIBANK KALLAAGTE, MOLOTO MALL, MOLOTO ROAD LOAD/OFF LOAD AND PROCEED TO MHLANGA SHOPPING CENTRE AND RETURN.
- 7.1.1.1 Makapanstad (Moretele Rural) (Origin), Hammanskraal (Hammanskraal) (Destination) -BRCNWMAUTA13(62056O1204R310047740)From Makapanstad taxi rank throught Mathibistad , Dertig, Danhouse, Bosplaas, Majaneng, Temba City,Kopanong to Hammanskraal taxi rank and return.

9

4) not available New OL

6)

3) STAND NO 150, NELLMAPIAS, PRETORIA, 0122 Mamelodi Local Long Distance Taxi Association
5) 1 x 15 (Seating)
Gazette Number: GPGTSHW827 (07 Apr 2017)

7.1.) Proposed List of Routes

7.1.1.) Minibus taxi-type service

7.1.1.1. DENNEBOOM STATION MAIN TAXI RANK (Origin), BRONKHORSPRUIT MAIN TAXI RANK (Destination) -

GPTSH(MALLDTA)2010.INP(1001MY10020800056761)FROM DENNEBOOM STATION MAIN TAXI RANK, LOAD, TURN LEFT INTO MASAKHANE ROAD, PROCEED STRAIGHT INTO WATLOO ROAD, TURN LEFT INTO CHURCH STREET, PROCEED SILVERTON, PROCEED INTO PRETORIA STREET, LOAD, PROCEED AND TURN LEFT INTO KRUGER STREET, PROCEED AND TURN RIGHT INTO BRONKHOSPRUIT MAIN TAXI RANK, OFFLAOD AND LOAD,

RETURN USING THE SAME ROUTE.

7.1.1.2. DENNEBOOM STATION MAIN TAXI RANK (Origin), FALBANK MAIN TAXI RANK* (Destination) -GPTSH(MALLDTA)2008.INP(1001MY10021S00056759)FROM DENNEBOOM STATION MAIN TAXI RANK, LOAD, TURN RIGHT INTO TSAMAYA ROAD, PROCEED AND TURN LEFT INTO HANS STRYDOM STREET, PROCEED STRAIGHT INTO R573, PROCEED AND TURN RIGHT INTO MOLOTO ROAD, PROCEED TO MOLOTO VILLAGE, OFFLOAD, PROCEED AND TURN INTO R568, PROCEED AND TURN LEFT INTO VALBANK ROAD, PROCEED AND TURN RIGHT INTO VALBANK MAIN TAXI RANK. OFFLOAD AND LOAD.

RETURN BACK USING SAME ROUTE

7.1.1.3. DENNEBOOM STATION MAIN TAXI RANK (Origin), KWANDEBELE – KWA MHLANGA MAIN TAXI RANK* (Destination) - GPTSH(MALLDTA)2007.INP(1001MY10021R00056758)FROM DENNEBOOM STATION MAIN TAXI RANK, LOAD, TURN RIGHT INTO TSAMAYA ROAD, PROCEED AND TURN LEFT INTO HANS STRYDOM ROAD, PROCEED STRAIGHT R573, PROCEED AND TURN RIGHT INTO MOLOTO ROAD, PROCEED AND TURN LEFT INTO KWA MHLANGA TAXI RANK, OFFLOAD AND LOAD.

RETURN BACK USING SAME ROUTE.

7.1.1.4. DENNEBOOM STATION MAIN TAXI RANK (Origin), MACHIDING MAIN TAXI RANK* (Destination) -GPTSH(MALLDTA)2006.INP(1001MY10021Q00056755)FROM DENNEBOOM STATION MAIN TAXI RANK, LOAD, TURN RIGHT INTO TSAMAYA ROAD, TURN LEFT INTO HANS STRYDOM ROAD, PROCEED STRAIGHT INTO R573, PROCEED AND TURN RIGHT INTO MOLOTO ROAD, PROCEED AND PASS KWA MHLANGA, PROCEED AND TURN RIGHT INTO DENILTON TAXI RANK, OFFLOAD ONLY, PROCEED AND TURN RIGHT INTO MOLOTO ROAD, PROCEED AND TURN LEFT INTO MACHIDING ROAD, PROCEED AND TURN RIGHT INTO MACHIDING MAIN TAXI RANK, OFFLOAD AND LOAD.

RETURN BACK USING SAME ROUTE:

- 7.1.1.5. DENNEBOOM STATION MAIN TAXI RANK (Origin), BELLE OMBRE MAIN TAXI RANK (Destination) -GPTSH(MALLDTA)2001(1001MY1001R900056743)FROM DENNEBOOM STATION MAIN TAXI RANK, LOAD, TURN LEFT INTO TSAMAYA ROAD, PROCEED INTO STORMVOEL ROAD, PROCEED TO WATLOO STATION, OFFLOAD AND LOAD, PROCEED TO EERSTERUS STATION, OFFLOAD AND LOAD, PROCEED TO EASTLY SHOPPING CENTER, OFFLOAD AND LOAD, PROCEED AND TURN LEFT INTO C.R SWART AVENUE, PROCEED TO KILNER PARK SHOPPING CENTER, OFFLOAD AND LOAD, PROCEED AND TURN RIGHT INTO SOUTPANSBERG ROAD, OFFLOAD AND LOAD, PROCEED TO QUEENSWOOD SHOPPING CENTER, OFFLOAD AND LOAD, PROCEED TO RIETEN DALE OLD AGE HOSPITAL, OFFLOAD AND LOAD, PROCEED STRAIGHT INTO DOCTOR SAVAGE ROAD, TURN RIGHT INTO BLOED STREET, PROCEED TO BLOED STREET TAXI RANK, OFFLOAD, PROCEED AND TURN RIGHT INTO JERUSALEM STREET, OFFLOAD, TURN RIGHT INTO BOOM STREET, OFFLOAD, PROCEED TO MARABASTAD/BELLE OMBRE MAIN TAXI RANK, OFFLOAD AND LOAD, RETURN BACK USING THE SAME ROUTE.
- 7.1.1.6. DENNEBOOM STATION MAIN TAXI RANK (Origin), BELLE OMBRE MAIN TAXI RANK (Destination) -GPTSH(MALLDTA)2001.A1(1001MY1001R900056746)FROM DENNEBOOM STATION MAIN TAXI RANK, LOAD, TURN LEFT INTO TSAMAYA ROAD, PROCEED INTO STORMVOEL ROAD, PROCEED TO WATLOO STATION, OFFLOAD AND LOAD, PROCEED TO EERSTERUS STATION, OFFLOAD AND LOAD, PROCEED TO EASTLY SHOPPING CENTER, OFFLOAD AND LOAD, PROCEED AND TURN LEFT INTO C.R SWART AVENUE, PROCEED INTO MICHEAL BRINK STREET, PROCEED TO VILLERIA, DROP OFF AN DLOAD, PROCEED TO GEZINA, DROP OFF AND LOAD, PROCEED AND TURN LEFT INTO HF VERWOERD 9TH AVENUE, DROP OFF AND LOAD, TURN RIGHT INTO DOCTOR SAVAGE ROAD, PROCEED TO HF VERWOERD HOSPITAL, DROP OFF AND LOAD, PROCEED AND TURN RIGHT INTO BLOED STREET, PROCEED TO PRINSLOO TAXI RANK, OFFLOA, PROCEED AND TURN RIGHT INTO JERUSALEM STREET, PROCEED AND TURN RIGHT INTO BOOM STREET, OFFLOAD, PROCEED TO MARABASTAD/BELLE OMBRE MAIN TAXI RANK, OFFLOAD AND LOAD,

RETURN ROUTE:

FROM MARABASTAD/BELLE OMBRE MAIN TAXI RANK, LOAD, TURN LEFT INTO BOOM STREET, TURN LEFT INTO VOORTEKKER ROAD, PROCEED AND TURN RIGHT INTO FREDERIKA STREET, OFFLOAD AND LOAD, TURN RIGHT INTO FRATES STRET, PROCEED AND TURN LEFT INTO MICHAEL BRINK STREET, OFFLOAD AND LOAD,...CONTINUE USING SAME ROUTE AS TAKEN WHEN COMING TO BELLE OMBRE, ALL THE WAY BACK TO DENNEBOOM STATIO MAIN TAXI RANK.

7.1.1.7. DENNEBOOM STATION MAIN TAXI RANK (Origin), MAMELODI DENNEBOOM TAXI RANK (Destination) -GPTSH(MALLDTA)2003(1001MY1001KB00056749)FROM DENNEBOOM TAXI RANK LOAD AND PROCEED AND TURN RIGHT INTO TSAMAYA, PROCEED AND TURN RIGHT INTO BUFFERZONE SECTION, OFFLOAD AND LOAD, PROCEED TO IKAGENG SECTION, OFFLOAD AND LOAD, PROCEED TO EXTENTION 6, OFFLOAD AND LOAD ALL THE WAY, PROCEED TO EXTENTION 5, OFFLOAD AND LOAD.

RETURN ROUTE, FROM EXTENTION 5 TO DENNEBOOOM, FROM EXTENTION FIVE LOAD, RETURN USING THE SAME ROUTE, LOADING AND OFFLOADNG ALL THE WAY.

7.1.1.8. DENNEBOOM STATION MAIN TAXI RANK (Origin), MAMELODI DENNEBOOM TAXI RANK (Destination) -GPTSH(MALLDTA)2005(1001MY1001KB00056751)FROM DENNEBOOM TAXI RANK TURN RIGHT INTO TSAMAYA ROAD , PROCEED AND TURN RIGHT INTO SHILOVANE STREET , PROCEED AND TURN LEFT INTO HANS STRYDOM STREET , PROCEED AND TURN RIGHT INTO HECTOR PETERSON , PROCEED AND PASS PHASE 5 SECTION , PROCEED TO SECTION 11 ,OFFLOAD AND LOAD , PROCEED TO SECTION EXTENTION 22 , OFFLOAD AND LOAD AFTER TRAFFIC CIRCLE MAKE A U-TURN INTO HECTOR PETERSON AND RETURN USING THE SAME ROUTE.

7.1.1.9. DENNEBOOM STATION MAIN TAXI RANK (Origin), MAMELODI DENNEBOOM TAXI RANK (Destination) -GPTSH(MALLDTA)2004(1001MY1001KB00056750)FROM DENNEBOOM TAXI RANK , LOAD AND TURN RIGHT INTO TSAMAYA ROAD , OFFLOAD AND LOAD , PROCEED TO MAHUBE VALLEY , TURN RIGHT INTO BOKAMOSO ROAD , OFFLOAD AND LOAD , PROCEED AND TURN RIGHT INTO HECTOR PETERSON STREET , OFFLOAD AND LOAD , PROCEED AND TURN LEFT INTO TSAMAYA ROAD , OFFLOADN AND LOAD ALONG THE WAY ,AND TURN LEFT INTO DENNEBOOM TAXI RANK , OFFLOAD AND LOAD.

RETURN USING SAME ROUTE

7.1.1.1 DENNEBOOM STATION MAIN TAXI RANK (Origin), Pretorius & Van Der Waldt (Pretorius & Van Der Waldt) (Destination) - GPTSH(MALLDTA)2002(1001MY1000L800056748)FROM DENNEBOOM STATION MAIN TAXI RANK, LOAD, TURN LEFT INTO MASAKHANE ROAD, PROCEED STRAIGHT INTO WATLOO ROAD, TURN RIGHT INTO PRETORIA STREET, PROCEED TO SILVERTON, OFFLOAD AND LOAD, PROCEED STRAIGHT INTO CHURCH STREET, OFFLOAD AND LOAD, PROCEED AND TURN RIGHT INTO VAN DER WALT STREET, OFFLOAD AND LOAD.

RETURN ROUTE:

FROM PRETORIA VAN DER WALT STREET INFORMAL TAXI, LOAD, TURN RIGHT INTO BOOM STREET, TURN RIGHT INTO PRINSLOO STREET, PROCEED AND TURN LEFT INTO CHURCH STREET,...PROCEED USING THE SAME ROUTE BACK TO DENNEBOOM STATION MAIN TAXI RANK.

- 7.1.1.1 MAMELODI DENNEBOOM TAXI RANK (Origin), Akasia (Northern Pretoria) (Destination) -GPTSH(MALLDTA)2012(1001KB1201GG00170129)MAMELODI TO WONDERPARK FROM MAMELODI EAST TAXI RANK(MAHUBE) TURN RIGHT INTO HANS STRYDJOM, TURN LEFT INTO BAVIAANSPOORT WEG, PROCEED INTO ZAMBESI DRIVE, PROCEED PASS KOLONADE SHOPPING COMPLEX OFFLOADING, PROCEED PASS SINOVILLE. OFFLOAD AND PROCEED PASS WONDERBOOM STATION, OFFLOAD AND TURN LEFT INTO GERITZ MARITZ STREET, PROCEED AND TURN LEFT INTO BRITS ROAD, PROCEED AND TURN RIGHT INTO WONDERPARK SHOPPING CENTRE. OFFLOAD AND LOAD, RETURN BACK TO MAMELODI EAST (MAHUBE) TAXI RANK USING THE SAME ROUTE.
- 7.1.1.1 DENNEBOOM STATION MAIN TAXI RANK (Origin), Monsterloos (Greater Groblersdal Rural) (Destination) -GPTSH(MALLDTA)2011(1001MY520B5S10170127)FROM DENNEBOOM TAXI RANK VIA TSAMAYA ROAD, TURN LEFT AT HANS STRYDJOM ROAD, PROCEED AND JOIN R573 ROAD, TURN RIGHT AT MOLOTO ROAD, PROCEED STRAIGHT PAST KWAMHLANGA, TURN RIGHT AT MOTETI ROAD PAST PHILADELPHIA HOSPITAL. TURN LEFT AT R25 ROAD, PROCEED RIGHT AT R33 ROAD AND PROCEED PAST GROBLERSOAL THROUGH JAN VAN RIEBECK STREET, TURN LEFT AT MOTETEMA ROAD, PROCEED PAST MOTETEMA, PROCEED PAST TAFELKOP, TURN RIGHT AT R759 ROAD PROCEED AND GET INTO MONSERLUS TAXI RANK, OFFLOAD AND LOAD RETURN BACK TO DENNEBOOM TAXI RANK USING THE SAME ROUTE.
- 7.1.1.1 DENNEBOOM/MAMELODI EAST TAXI RANK (Origin), DENNEBOOM/MAMELODI MAIN TAXI RANK (Destination) -GPTSH(MALLDTA)2115(1001QA1001P900195634)Dennboom into Tsamaya road and turn left and proceed into Stormvoel road proceed and pass Eersterus load and offload and proceed straight to East Lynn load and offload and proceed into Traffic Circle turn right into Fry Street proceed and turn left into Benswart Street proceed into Cordonia street offload and load proceed into Waverley Mall load and offload turn left into Heritzog proceed into Frates road and 345

turn left load and offload proceed into Benswart Street turn right load and offload proceed into Voortrekker road load and offload proceed into Lavender road pass Wonderboom Junction load and offload proceed into D. F. Malan Drive proceed into Mayville mall load and offload using Van Rensberg road turn right Mansfield Ave proceed into Fred Nicholson Street load and offload proceed pass Eugen Marais Hospital load and offload proceed cross Voortrekker road load and offload turn right into Hendrick Verwoed Drive proceed and turn left into Benswart road load and offload proceed and turn left into Stormvoel road load and offload proceed pass EastLynn load and offload pass Eersterus load and offload proceed into Denneboom.

7.1.1.1 MAHUBE VALLEY (MAMELODI EAST) (Origin), Akasia (Northern Pretoria) (Destination) -GPTSH(MALLDTA)2012A1(1000PR1201GG00195633)From Mamelodi East Taxi Rank (Mahube) turn left into Tsamaya Drive proceed at Balebogeng turn right into Cross Street proceed turn left into Ledwaba street proceed turn left into Sibande street proceed turn left into Tsomo Street proceed at the Traffic Circle turn left into Shabangu Street proceed at Maseko temporary allocated Taxi Rank load and turn right into Pitje Street proceed at Traffic Circle turn left into Sekhukhune Street proceed at Traffic Circle turn right into Kubone Street proceed at Traffic Circle turn left into Maphalla Street proceed at Traffic Circle load and turn left into Denneboom Drive proceed turn right at Stormvoel Road proceed turn right Jan Cotzee Street proceed at Spar Shopping Centre offload proceed at Baviaan Road turn right proceed turn left into Zambezi Drive using our original Road to Akasia and back.

7.1.1.1 DENNEBOOM STATION MAIN TAXI RANK (Origin), CENTURION CBD MAIN TAXI RANK (Destination) -GPTSH(MALLDTA)2117(1001MY1001U900195637)From DenneboomTaxi rank turn left into Tsamaya Road proceed at Masakhane Bridge ¡V turn left into Watloo road proceed and join Watermeyer road, turn right into N4 highway proceed and turn left into N1 Johannesburg highway ¡V proceed until John Vorster Drive offramp ¡V proceed until Lenchen Avenue North ¡V turn right and turn left into Centurion Taxi Rank and return (Back to Denneboom) turn into South street and turn left into Hendrick Verwoed (R25)street change into John Vorster drive Witbank and proceed / turn left into Watermeyer road ¡V change into Watloo road and turn left into Zasm road into Denneboom Taxi Rank. fæ ALTENATIVE ROAD FROM DENNEBOOM TO CENTURION TAXI RANK From Denneboom Taxi rank turn left to Tsamaya road, proceed straight to Sternvoort Road ¡V turn left into Petrolium road, proceed, turn right to Watloo Road, turn left into Pretoria Road proceed and turn right into Hans Strydjom road ¡V proceed straight and join Delmas road join Littleton road ¡V turn right into Centurion Taxi rank ¡V offload and load turn right into Botha street, again go back to Denneboom Taxi Rank in Mamelodi using the same route.

fæ ALTENATIVE ROAD FROM CENTURION TO DENNEBOOM TAXI RANK Turn left into Botha Ave, proceed turn right into M10, left into Sunderland Ridge, proceed to M10 Garsfontein, proceed pass R21, proceed pass M29 proceed pass M57, proceed pass M50 Delmas Road, proceed pass M33 into Lynwood Ridge, proceed pass M30 into Menlyn proceed pass Gildah Street proceed pass S. T. Barnard Road proceed pass M11 Atterbury Road proceed pass M6 Onbekend Road, proceed pass Silverlake, proceed to Circle pass over N4 Witbank Highway turn into Pretoria Road, proceed turn left into Simon Vermoeten Road ¡V proceed into Watlooo Road and turn into right into Tsamaya Road into Denneboom Taxi Rank.

7.1.1.1 Eerste Fabrieke (Eerste Fabrieke Station) (Origin), NELLMAPIUS MAIN TAXI RANK (Destination) -GPTSH(MALLDTA)2116(1000PP1001Q900195635)EERSTE FABRIEKE TAXI RANK TO LUSAKA VIA NELLMAPUIS From Eerste Fabrieke Taxi rank proceed turn left into Alwyn Street load and offload proceed into Traffic circle load and offload turn left into Hanstrydom road load and offload proceed turn right into Hatherley road load and offload proceed into Hatherley Cemetry and surrounding sections (Areas) load and offload turn and return back to Hanstrydom turn right proceed load and offload proceed turn right into Mohwelere Street load and offload proceed turn right to Hanstrydom proceed load and offload into Mahube Valley Maxcity proceed to StoffelPark load and offload return using the same route to Eerste Fabrieke Station.

7.1.1.1 MAHUBE VALLEY (MAMELODI EAST) (Origin), CENTURION CBD MAIN TAXI RANK (Destination) -GPTSH(MALLDTA)2114(1000PR1001Ú900195631)From Mahube Maxcity Taxi Rank turn left to Hans Strydjom Road proceed turn left into Hector Peterson Avenue proceed to Lusaka at Trafic Circle on Konyane Street offload and load and get back to Hector Peterson Road proceed into Hector Peterson Avenue proceed past Kgarara Avenue on the left proceed past Tepanyeko Avenue on the right proceed pick - up at corner at Tshukudu street next to Victory General Dealer proceed past Meetsee - A - Bophelo Primary School on the right proceed past Benjamin Seema street proceed past Maswanganye street proceed past Benjamin Seema street on the right proceed Shubane Street on the left past Napasadi Street on the right proceed past the clinic on the left past Ndwandwa Street on the right past Rev. Smith Street on the right turn left into Hans Strydjom proceed past Shilovane Street proceed past Mohwelere street / Hintercand Avenue and Vista University Campus on the right proceed past Hartherland Landfill Road on the left proceed past Nellmapuis on the right proceed past Alwyn street on the right proceed past Pretoria road (104) proceed and turn right into the N4 Pretoria highway past Gateway industrial park on the right proceed to Simon Vermooten drive off- ramp on the left past Rousseau road off - ramp on the left past Watermeyer street off -ramp on the left proceed past CSIR on the left and turn left into the (N1) Johannesburg proceed past the King highway bridge proceed past Meiring Nause (M6) off - ramp on the laft proceed past Lynnwood road off- ramp on the left past Garsfontein road bridge (M10) proceed past Rigel Avenue off-ramp on the left proceed past OR Tambo International Airport (21) proceed at (M18) Botha Avenue. From (N1) Johannesburg South proceed on (M18) Botha Avenue and turn right into Alexandra roads proceed past Jean Avenue proceed past Agri company offices on the right offload and load proceed and turn left into john Vooster Drive (M17) proceed past the engine garage on the right proceed past the highveld Spar shopping centre on the right offload and load proceed past Golf Estate on the left offload and load proceed past Golf Estate on the left offload and load past Damelin College on the right on the right and proceed past Nellmapius Raod and turn right into South downs Mall drop off and load proceed and back with John Vooster Drive (M17) to the CBD Taxi Rank, Centurion Drop Off.

RETURN JOURNEY

Pick- up from the CBD Taxi Rank in Centurion turn right into Lechen Avenue and turn right into South Street past Continental Tyres and Tiger Wheel and tyre and turn right into Heuwel Street proceed and turn left into John Vooster Drive 0(M17) proceed past the Centurion gate Mall and turn left into (N1) Polokwane Highway and proceed in the same route in reverse and drop – off Lusaka at the Traffic Circle on Kenyana street.

7.1.1.1 MAMELODI DENNEBOOM TAXI RANK (Origin), Daveyton Square (Daveyton Square) (Destination) -

GPTSH(MALLDTA) 2113(1001KB1000P610195630)From Mahube Maxcity Taxi Rank turn left into M8 proceed to Hans Strydom (Solomon Mahlangu) M10 road load and offload, pass Vista University load and offload proceed to Nellmaphius load and offload proceed to Trade Centre Six Fountains load and offload, proceed turn left into Graham road M6 (Onbekend), proceed pass Silverlakes offload and turn into R25 load and offload, proceed pass Wellbekend Police Station load and offload, turn left into R50 Delmas road proceed and turn right into Hollfontein road proceed into Ethwathwa proceed into Esselen street load and offload, proceed into the Circle turn left and proceed into SquareTaxi Rank load and offload using the same route back to Mamelodi Maxcity Taxi Rank.

On return: From Square Mall Taxi Rank turn right into Esselen street straight to the Circle Jan Heald street proceed straight to Kingsway road and turn right into Pretoria R51, proceed straight into M44 Bronkhorspruit road and turn left into Pamona M32, proceed straight into R24 and turn right, proceed into R21 to N1 North, proceed into N4 East ramp, proceed into Watermeyer off ramp North, proceed straight into Watloo road over Masakhane Bridge into Tsamaya turn right into Denneboom Taxi Rank load and offload, proceed into Tsamaya turn right and proceed to Mahube Maxcity Taxi Rank, turn back using the same route to Daveyton Square Taxi Rank.

From Square Mall Taxi Rank turn right into Esselen street straight to the Circle Jan Heald street proceed straight to Kingsway road and turn right straight to Springs road R51 turn right into M44 Bronkhorspruit road, turn left into M32 Pamona road, proceed into R23 and proceed into R21 to N1 North, proceed into Stormvoel offramp, proceed and turn right into Stormvoel road, proceed into baviaanspoort and turn left and proceed turn right into Eastlynn Satelite Taxi rank load and offload, proceed into Stormvoel road proceed load and offload pass Eersterust load and offload, proceed into Denlyn Satelite Taxi Rank load and offload, proceed into Tsamaya road turn right into Denneboom Taxi Rank load and offload, proceed to Mahube Maxcity Taxi Rank.

ASSOCIATION

5) 1 x 15 (Seating)

3) 2076 SECTION G, MAMELODI WEST, TSHWANE,

0122 MAMELODI AMALGAMATED TAXI

Gazette Number: GPGTSHW827 (07 Apr 2017)

1) AOGPGP0121412 2) BUTIKI JOHANNES SIBANYONI 6 6310225634085

4) LGPGP0117347 Transfer of OL

6)

- 7.1.) Proposed List of Routes
- 7.1.1.) Minibus taxi-type service
- 7.1.1.1. DENNEBOOM/MAMELODI EAST TAXI RANK (Origin), ONBEKEND/WELBEKEND TEMPORARY ALLOCATED TAXI RANK (Destination) - GPTSHMATA1924(1001MY1205UD00052118)FROM DENNEBOOM/MAMELODI EAST TAXI RANK LOAD, PROCEED AND JOIN MASAKHANE ROAD, PROCEED AND JOIN SIMON VER MOOTEN ROAD DROP OFF AND LOAD, PROCEED AND TURN LEFT INTO LYWOOD ROAD DROP OFF AND LOAD, PROCEED AND TURN RIGHT INTO HANS STRYDOM ROAD DROP OFF AND LOAD, PROCEED AND TURN LEFT INTO GARSFONTEIN ROAD DROP OFF AND LOAD, PROCEED AND PASS PRETORIA EAST HOSPITAL DROP OFF AND LOAD, PASS WOODLANDS BOULEVARD, MOOIKLOOF, RIETFONTIEN, GROOTFONTEIN, TIERPOORT, PROCEED AND TURN LEFT INTO R25 TO BRONKHORSPRUIT, PROCEED AND TURN LEFT INTO M6(LYNWOOD ROAD) DROP OFF AND LOAD.

RETURN BACK THE SAME ROUTE, DROP OFF AND LOAD.

7.1.1.2. DENNEBOOM/MAMELODI EAST TAXI RANK (Origin), CONSTANTIA PARK TEMPORARY ALLOCATED TAXI RANK (Destination) - GPTSHMATA1921(1001MY1205OE00052114)FROM DENNEBOOM/MAMELODI EAST TAXI RANK LOAD, PROCEED AND JOIN MASAKHANE ROAD, PROCEED AND JOIN SIMON VER MOOTEN ROAD DROP OFF AND LOAD, PROCEED AND TURN RIGHT INTO LYNWOOD ROAD DROP OFF AND LOAD, PROCEED AND TURN LEFT INTO GENERAL LOUIS BOTHA AVENUE DROP OFF AND LOAD, PROCEED STRAIGHT AND TURN LEFT INTO ATTER BURY ROAD DROP OFF AND LOAD, PROCEED TURN RIGHT INTO WINDSOR DRIVE DROP OFF AND LOAD, PROCEED AND TURN RIGHT INTO JAQUELINE STREET DROP OFF AND LOAD, PROCEED TURN LEFT INTO SERENE STREET DROP OFF AND LOAD, PROCEED AND TURN LEFT INTO SERENE STREET DROP OFF AND LOAD, PROCEED AND TURN LEFT INTO SERENE STREET DROP OFF AND LOAD, PROCEED AND TURN LEFT INTO DUVERNOY STREET DROP OFF AND LOAD, PROCEED STRAIGHT INTO CONSTANTIA PARK TEMPORARY ALLOCATED TAXI RANK DROP OFF AND LOAD.

RETURN BACK THE SAME ROUTE, DROP OFF AND LOAD.

7.1.1.3. DENNEBOOM/MAMELODI EAST TAXI RANK (Origin), SILVERLAKE TEMORARY ALLOCATED TAXI RANK (Destination) - GPTSHMATA1920A1(1001MY1000MM00052113)FROM DENNEBOOM/MAMELODI EAST TAXI RANK LOAD, PROCEED INTO MASAKHANE ROAD, PROCEED AND JOIN SIMON VER MOOTEN ROAD DROP OFF AND LOAD, PROCEED AND TURN LEFT INTO OLD PRETORIA ROAD DROP OFF AND LOAD, PROCEED AND TURN

RIGHT INTO LIBERTAS ROAD DROP OFF AND LOAD, PROCEED AND TURN LEFT INTO STELLENBERG ROAD DROP OFF AND LOAD, PROCEED AND PASS HANSDRIJDOM ROAD, PROCEED INTO TRADE CENTRE DROP OFF AND LOAD.

RETURN BACK THE SAME ROUTE, DROP OFF AND LOAD.

7.1.1.4. DENNEBOOM/MAMELODI EAST TAXI RANK (Origin), WOODLOANDS/MORELETA EAST TEMPORARY ALLOCATED TAXI RANK (Destination) - GPTSHMATA1923(1001MY1205MW00052116)FROM DENNEBOOM/MAMELODI EAST TAXI RANK LOAD, PROCEED AND JOIN MASAKHANE ROAD, TURN LEFT INTO SIMON VER MOOTEN ROAD DROP OFF AND LOAD, PROCEED AND TURN LEFT INTO OLD PRETORIA ROAD DROP OFF AND LOAD, PROCEED AND TURN LEFT INTO OLD PRETORIA ROAD DROP OFF AND LOAD, PROCEED TURN RIGHT INTO LIBERTAS ROAD DROP OFF AND LOAD, PROCEED TURN RIGHT INTO LIBERTAS ROAD DROP OFF AND LOAD, PROCEED TURN STELLENBERG AVENUE DROP OFF AND LOAD, PROCEED AND TURN RIGHT INTO HANS STRYDOM ROAD DROP OFF AND LOAD, PROCEED AND TURN LEFT INTO OLYMPUS DRIVE DROP OFF AND LOAD, PROCEED AND JOIN DEVILLE BOIS MARVIL DRIVE DROP OFF AND LOAD, PROCEED AND PROCEED AND TURN RIGHT UPTO OLIVEWOOD CENTRE DROP OFF AND LOAD, PROCEED STRAIGHT UPTO ELARDUS PARK SHOPPING CENTRE DROP OFF AND LOAD.

RETURN BACK THE SAME ROUTE, DROP OFF AND LOAD.

7.1.1.5. DENNEBOOM/MAMELODI EAST TAXI RANK (Origin), ELARDUSPARK VIA MORELETA PARK TEMPORARY ALLOCATED TAXI RANK (Destination) - GPTSHMATA1922(1001MY1205MT00052115)FROM DENNEBOOM/MAMELODI EAST TAXI RANK LOAD, PROCEED AND JOIN MASAKHANE ROAD, PROCEED AND JOIN WATLOO ROAD, PROCEED AND JOIN WATER MEYER STREET DROP OFF AND LOAD, PROCEED AND TURN RIGHT INTO CUSSONIA STREET DROP OFF AND LOAD, PROCEED AND TURN LEFT INTO MEIRING NAUDE STREET DROP OFF AND LOAD, PROCEED AND CROSS LYNWOOD ROAD, PROCEED STRAIGHT INTO N1 SOUTH, PROCEED STRIAGHT AND TURN LEFT INTO DELMAS OFF RAMP, TURN RIGHT INTO ELARDUS PARK SHOPPING CENTRE DROP OFF AND LOAD.

RETURN BACK THE SAME ROUTE, DROP OFF AND LOAD.

7.1.1.6. DENNEBOOM/MAMELODI EAST TAXI RANK (Origin), ERASMUS KLOOF TAXI RANK (Destination) -GPTSHMATA1919(1001MY10011Q00052099)FROM DENNEBOOM/MAMELODI EAST TAXI RANK LOAD, PROCEED INTO MASAKHANE ROAD, TURN LEFT INTO SIMON VER MOOTEN ROAD DROP OFF AND LOAD, PROCEED STRAIGHT AND TURN LEFT INTO LYNWOOD ROAD DROP OFF AND LOAD, TURN RIGHT INTO HANS STRYDOM ROAD DROP OFF AND LOAD, PROCEED AND TURN LEFT INTO DELFY STREET DROP OFF AND LOAD, PROCEED AND TURN RIGHT INTO RUBEN STEIN ROAD DROP OFF AND LOAD, PROCEED STRAIGHT INTO ERASMUS KLOOF TAXI RANK DROP OFF AND LOAD.

RETURN BACK THE SAME ROUTE, AND DROPPING OFF AND LOAD.

7.1.1.7. DENNEBOOM/MAMELODI EAST TAXI RANK (Origin), SILVERLAKE TEMORARY ALLOCATED TAXI RANK (Destination) - GPTSHMATA1920(1001MY1000MM00052112)FROM DENNEBOOM/MAMELODI EAST TAXI RANK LOAD, PROCEED AND JOIN MASAKHANE ROAD, PROCEED AND JOIN SIMON VER MOOTEN ROAD DROP OFF AND LOAD, PROCEED AND TURN LEFT INTO LYNWOOD ROAD DROP OFF AND LOAD, PROCEED AND PASS HANSDRIJDOM ROAD, PROCEED STRAIGHT INTO SILVERLAKE TEMPORARY ALLOCATED TAXI RANK DROP OFF AND LOAD.

RETURN

FROM SILVERLAKE TEMPORARY ALLOCATED TAXI RANK LOAD, PROCEED AND JOIN LYNWOOD ROAD, PROCEED STRAIGHT AND TURN RIGHT INTO SIMON VER MOOTEN ROAD DROP OFF AND LOAD, PROCEED AND JOIN ZASAM STREET DROP OFF AND LOAD, PROCEED AND TURN RIGHT INTO MASAKHANE ROAD, PROCEED INTO DENNEBOOM/MAMELODI EAST TAXI RANK.

7.1.1.8. DENNEBOOM/MAMELODI EAST TAXI RANK (Origin), WATERKLOOF VIA LYNWOOD ROAD (BROOKLYN SHOPPING CENTRE) (Destination) - GPTSHMATA1918(1001MY1205O400052098)FROM DENNEBOOM/MAMELODI EAST TAXI RANK LOAD, PROCEED INTO MASAKHANE ROAD, PROCEED AND JOIN WATLOO ROAD, PROCEED AND JOIN WATER MEYER ROAD DROP OFF AND LOAD, PROCEED AND JOIN LYNBURG STREET DROP OFF AND LOAD, PROCEED AND TURN LEFT INTO GLENWOOD ROAD DROP OFF AND LOAD, TURN RIGHT INTO LYNWOOD ROAD DROP OFF AND LOAD, PROCEED STRAIGHT AND TURN LEFT INTO DUNCAN ROAD DROP OFF AND LOAD, TURN LEFT INTO CROWN STREET DROP OFF AND LOAD, PROCEED AND TURN RIGHT INTO BROOKLYN SHOPPING CENTRE DROP OFF AND LOAD.

RETURN BACK THE SAME ROUTE, DROP OFF AND LOAD.

7.1.1.9. NELLMAPIUS TAXI RANK (Origin), MARABASTAD\JERUSELEM TAXI RANK (Destination) -

GPTSHMATA1904(1000PO1001IF00052069)FROM NELLMAPIUS TOWNSHIP MAIN TAXI RANK, LOAD, PROCEED TO ALWYN STREET, TURN RIGHT INTO OLD PRETORIA STREET, TURN RIGHT INTO HANS STRYDOM, TURN RIGHT INTO N4 WEST, PROCEED TO PRETORIUS STREET, PROCEED AND TURN RIGHT INTO BOSMAN STREET, PROCEED TURN LEFT INTO BLOEDSTREET, PROCEED TURN RIGHT INTO JERUSALEM STREET, PROCEED AND ENTER JERUSALEM TAXI RANK, OFFLOAD AND LOAD.

RETURN ROUTE:

FROM JERUSALEM TAXI RANK, LOAD, PROCEED TO BOOM STREET, PROCEED AND TURN RIGHTY INTO ANDRIES STREET, PROCEED AND TUR NLEFT INTO SCHOEMAN STREET, PROCEED TO N2 EAST, PROCEED, TURN HANS STRYDOM STREET, PROCEED AND TURN LEFT INTO OLD PRETORIA ROAD, PROCEED AND TURN ALWYN STREET, PROCEED AND ENTER NELLMAPIUS TOWN, OFFLAOD AND LOAD ALL THE WAY.

7.1.1.1 NELLMAPIUS MAIN TAXI RANK (Origin), PRINSLOO TEMPORARY ALLOCATED TAXI RANK (Destination) -GPTSHMATA1905(1000PN1000LT00052070)FROM NELLMAPIUS MAIN TAXI RANK, LOAD, PROCEED TO ALWYN STREET, TURN RIGHT INTO OLD PRETORIA ROAD, PROCEED TO CHURCH STREET, PROCEED AND TUR NLEFT IJNTO PRINSLOO STREET, TURN RIGHT INTO PRETORIA STREET, PROCEED AND TURN RIGHT INTO VANDERWALT STREET, PROCEED TO BLOED TAXI RANK, OFFLOAD, PROCEED AND TURN RIGHT INTO BOOM STREET, PROCEED INTO PRINSLOO STREET, AND ENTER PRINSLOO STREET TEMPORARY RANK, OFFLOAD AND LOAD ALL THE WAY.

RETURN ROUTE:

FROM PRINSLOO STREET TEMPORARY TAXI RANK, LOAD, PROCEED AND TURN LEFT INTO CHURCH STREET, PROCEED TO OLD PRETORIA ROAD, PROCEED AND TURN LEFT INTO ALWYN STREET, AND ENTER NELLMAPIUS TAXI RANK, OFFLOAD AND LOAD ALL THE WAY.

7.1.1.1 NELLMAPIUS MAIN TAXI RANK (Origin), BOSMAN STATION TAXI RANK (Destination) -GPTSHMATA1906(1000PN10012J00052071)FROM NELLMAPIUS TAXI RANK, LOAD, PROCEED TO ALWYN STREET, TURN LEFT INTO LESEDI STREET, PROCEED TO OLD PRETORIA ROAD, TURN LEFT INTO SIMON VERMOTEN, PROCEED AND TURN RIGHT INTO N4, PROCEED TO PRETORIUS STREET, TURN LEFT INTO PAUL KRUGER STREET,TURN RIGHT INTO SCHIDING STREET,PROCEED TO BOSMAN STATION, OFFLOAD,

RETURN BY TURNING RIGHT INTO JACOB MAREE STREET, TURN RIGHT INTO SCHOEMAN STREET, BACK INTO N4 EAST, PROCEED TURN LEFT INTO SIMON VERMOTEN, PROCEED AND TURN RIGHT INTO OLD PRETORIA ROAD, PROCEED AND ENTER NELLMAPIUS TAXI RANK, OFFLOAD AND LOAD ALL THE WAY.

7.1.1.1 NELLMAPIUS MAIN TAXI RANK (Origin), PRETORIA BLOED STREET MAIN TAXI RANK (Destination) -GPTSHMATA1907(1000PN10010L00052072)FROM NELLMIPIUS TAXI RANK, LOAD, PROCEED INTO ALWYN STREET, TURN RIGHT INTO OLD PRETORIA ROAD, PROCEED AND TURN LEFT INTO WATERMEYER ROAD, PROCEED AND TURN RIGHT INTO N4 WEST, PROCEED TO PRETORIA STREET, PROCEED AND TURN RIGHT INTO BEATRICE STREET, PROCEEDAND TURN LEFT INTO DR SALVAGE ROAD, PROCEED TO BLOED STREET, OFFLOAD AND LOAD ALL THE WAY.

RETURN ROUTE:

FROM BLOED STREET, LOAD, TURN RIGHT INTO BOOM STREET, PROCEED AND TURN RIGHT INTO PRINSLOO STREET, PROCEED AND TURN RIGHT INOT PRINSLOO STREET, PROCEED AND TURN LEFT INTO WATERMEYER ROAD, PROCEED AND TURN RIGHT INTO PRETORIA ROAD, PROCEED AND TURN LEFT INTO ALWYN STREET, PROCEED AND ENTER NELLMAPIUS TAXI RANK, OFFLOAD AND LOAD ALL THE WAY.

7.1.1.1 DENNEBOOM STATION MAIN TAXI RANK (Origin), SHELL GARAGE\PHOMOLONG\EXT 6 TEMPORARY ALLOCATED TAXI RANK (Destination) - GPTSHMATA1909(1001MY1000GX00052075)FROM DENNEBOOM STATION MAIN TAXI RANK, LOAD, TURN RIGHT INTO TSAMAYA ROAD PROCEED AND TURN RIGHT INTO HINTER LAND DRIVE PROCEED AND PASS HANS STRYDOM ROAD, DROP OFF AND LOAD,PROCEED AND CHANGE INTO MOHWELERENG STREET PROCEED UP TO HANS STRYDOM ROAD DROP OFF AND LOAD.

RETURN1:

FROM MAHWELERENG TURN LEFT INTO HANS STRYDOM ROAD, PROCEED TURN RIGHT INTO HINTER LAND DRIVE, PROCEED TURN LEFT INTO TSAMAYA ROAD PROCEED TURN LEFT INTO DENNEBOOM MAIN TAXI RANK, DROP OFF AND LOAD.

7.1.1.1 NELLMAPIUS MAIN TAXI RANK (Origin), PRETORIA BLOED STREET MAIN TAXI RANK (Destination) -GPTSHMATA1907A1(1000PN10010L00052073)FROM NELLMIPIUS TAXI RANK, LOAD, PROCEED ALWYN STREET, TURN RIGHT INTO OLD PRETORIA ROAD, PROCEED TRURN RIGHT INTO SILVERTON OAKLAND ROAD, PROCEED TO STORMVOEL ROAD, PROCEED TO MICHAEL BRINK ROAD, PROCEED AND TURN LEFT INTO H.F. VERWOED DRIVE, PROCEED AND TURN RIGHT INTO DOCTOR SAVAGE ROAD, PROCEDD TO BLOED STREET

RANK OFFLOAD AND LOAD ALL THE WAY.

RETURN ROUTE:

FROM BLOED STREET TAXI RANK, TURN RIGHT INTO BOOM STREET, PROCEED TO DR SALVAGE ROAD, TURN LEFT INOT VOORTREKKER ROAD, PROCEED TURN RIGHT INTO FREDERIKA STREET, PROCEED AND TURN RIGHT INTO FRATES DRIVE, TURN LEFT INTO MICHAEL BRINK STREET, PROCEED TO STORMVOEL ROAD, PROCEED AND TURN RIGHT INTO SILVERTON AUCKLAND ROAD, PROCEED AND TURN RIGHT INTO PRETORIA ROAD, PROCEED AND TURN LEFT INTO ALWYN ROAD, PROCEED AND ENTER NELLMAPIUS TAXI RANK, OFFLOAD AND LOAD ALL THE WAY.

7.1.1.1 DENNEBOOM STATION MAIN TAXI RANK (Origin), BUFFERZONE/IKAGENG/PHOMOLONG/MAMELODI EXTENSION 6 TEMPORARY ALLOCATED TAXI RANK (Destination) -GPTSHMATA1908(1001MY1000GX00052074)FROM DENNEBOOM STATION MAIN TAXI RANK, LOAD, TURN RIGHT INTO TSAMAYA ROAD PROCEED INTO SERAPENG STREET, PASS MAMELODI DAY HOSPITAL PROCEED ,TURN LEFT INTO MOTIMALENYORA STREET, DROP OFF AND LOAD,PROCEED AND TURN RIGHT INTO POLOMETSI STREET, DROP OFF AND LOAD,TURN RIGHT INTO MOLOKOLOKO STREET DROP OFF AND LOAD,PROCEED TURN RIGHT INTO HINTER LAND DRIVE,PROCEED AND PASS HANS STRYDOM ROAD, DROP OFF AND LOAD,PROCEED AND CHANGE INTO MOHWELERENG STREET PROCEED UP TO HANS STRYDOM ROAD DROP OFF AND LOAD.

RETURN BACK USING THE SAME ROUTES LOAD.

7.1.1.1 DENNEBOOM STATION MAIN TAXI RANK (Origin), SANDS\KUBONE TEMPORARY ALLOCATED TAXI RANK (Destination) - GPTSHMATA1914(1001MY138AP600052094)FROM DENNEBOOM STATION MAIN TAXI RANK .TURN LEFT INTO TSAMAYA ROAD ,TURN RIGHT INTO MAKHUBELA STREET,DROP OFF AND LOAD ,JOIN KUBONE STREET,PROCEED INTO H.M PITJE STREET,TURN LEFT INTO TSOMO STREET DROP OFF AND LOAD,PROCEED TO BALEBOGENG CENTRE,DROP OFF AND LOAD.

RETURN BACK USING THE SAME ROUTES.

7.1.1.1 DENNEBOOM STATION MAIN TAXI RANK (Origin), SANDS\MASEKO TEMPORARY ALLOCATED TAXI RANK (Destination) - GPTSHMATA1913(1001MY138EEQ00052086)FROM DENNEBOOM STATION MAIN TAXI RANK .TURN RIGHT INTO TSAMAYA ROAD PROCEED AND TURN LEFT INTO DR REBEIRO DRIVE, TURN RIGHT INTO SHABANGU STREET, AND PROCEED PASS MASEKO SHOPPING CENTRE, PROCEED AND JOIN TSOMO STREET, TURN LEFT INTO SIBANDA STREET, DROP OFF AND LOAD PROCEED TO WATERKLOOF STREET.THEN JOIN TSAMAYA ROAD, DROP OFF AND LOAD, THE PROCEED TO DENNEBOOM STATION MAIN TAXI RANK,

RETURN BACK USING THE SAME ROUTES.

7.1.1.1 DENNEBOOM STATION MAIN TAXI RANK (Origin), NEW ROAD\B3 TEMPORARY ALLOCATED TAXI RANK (Destination) - GPTSHMATA1915(1001MY13743Y00052095)FROM DENNEBOOM STATION MAIN TAXI RANK LOAD, TURN LEFT INTO TSAMAYA ROAD, TURN RIGHT INTO MAKHUBELA STREET, DROP OFF AND LOAD, TURN LEFT INTO SHABANGU STREET, DROP OFF AND LOAD, TURN RIGHT INTO SIBANDA STREET, DROP OFF AND LOAD, PROCEED AND TURN RIGHT INTO MASEHLE STREET, DROP OFF AND LOAD, TURN RIGHT INTO KUBONE STREET, DROP OFF AND LOAD,

RETURN

FROM KUBONE STREET, PROCEED INTO MAKHUBELA STREET, DROP OFF AND LOAD, PROCEED AND TURN LEFT INTO TSAMAYA ROAD, DROP OFF AND LOAD, TURN RIGHT INTO DENNEBOOM STATION MAIN TAXI RANK.DROP OFF AND LOAD.

7.1.1.1 DENNEBOOM/MAMELODI EAST TAXI RANK (Origin), WATERKLOOF VIA HYPERAMA (INFORMALTAXI RANK) (Destination) - GPTSHMATA1917(1001MY1205O400052097)FROM DENNEBOOM/MAMELODI EAST TAXI RANK LOAD, PROCEED INTO MASAKHANE ROAD, DROP OFF AND LOAD PROCEED AND JOIN WATLOO ROAD, DROP OFF AND LOAD, PROCEED AND JOIN WATER MEYER STREET, DROP OFF AND LOAD, TURN LEFT INTO GLENWOOD ROAD, DROP OFF AND LOAD PROCEED AND TURN RIGHT INTO INGERSOL ROAD DROP OFF AND LOAD, PROCEED AND JOIN LOIS AVENUE DROP OFF AND LOAD, PROCEED STRAIGHT AND TURN RIGHT INTO HYPERAMA SHOPPING CENTRE DROP OFF AND LOAD.

RETURN BACK THE SAME ROUTE TO DENNEBOOM/ MAMELODI EAST TAXI RANK DROP OFF AND LOAD.

7.1.1.2 DENNEBOOM STATION MAIN TAXI RANK (Origin), LION BRIDGE\MOTIMALENYORA\EXT 4 TEMPORARY

ALLOCATED TAXI RANK (Destination) - GPTSHMATA1910(1001MY1001MY00052076)FROM DENNEBOOM STATION MAIN TAXI RANK .TURN RIGHT INTO TSAMAYA ROAD PROCEED AND TURN RIGHT INTO PHIRI STREET PROCEED TURN LEFT INTO HINTER LAND DRIVE PROCEED AND TURN LEFT INTO BROADWAY DRIVE ,PROCEED AND JOIN PHATUDI STREET,PROCEED TURN LEFT INTO TSAMAYA ROAD ,PROCEED NAD TURN LEFT INTO THE DENNEBOOM MAIN TAXI RANK.DROP OFF AND LOAD.

7.1.1.2 DENNEBOOM STATION MAIN TAXI RANK (Origin), PHASE 5\RDP\LUSAKA\EXT1\EXT 5 TEMPORARY ALLOACTED TAXI RANK (Destination) - GPTSHMATA1911(1001MY1205RN00052079)FROM DENNEBOOM STATION MAIN TAXI RANK .TURN RIGHT INTO TSAMAYA ROAD PROCEED AND TURN RIGHT INTO SHILOBANE STREET DROP OFF AND LOAD,PROCEED TURN LEFT INTO HANS STRYDOM ROAD,PROCEED AND TURN RIGHT INTO HECTOR PIETERSON DRIVE DROP OFF AND LOAD.

RETURN BACK USING THE SAME ROUTES.

- 7.1.1.2 DENNEBOOM STATION MAIN TAXI RANK (Origin), MAHUBE\EXT10\EXT17 TEMPORARY ALLOCATED TAXI RANK (Destination) - GPTSHMATA1912(1001MY1000NP00052081)FROM DENNEBOOM STATION MAIN TAXI RANK .TURN RIGHT INTO TSAMAYA ROAD PROCEED AND TURN RIGHT INTO MALULEKE STREET, JOIN HANS STRYDOM,TURN LEFT IN TSAMAYA ROAD PROCEED AND TURN LEFT INTO DENNEBOOM STATION MAIN TAXI RANK.
- 7.1.1.2 DENNEBOOM STATION MAIN TAXI RANK (Origin), PRETORIA BLOED STREET MAIN TAXI RANK (Destination) -GPTSHMATA1901(1001MY1001OL00052037)FROM DENNEBOOM/MAMELODI EAST TAXI RANK, LOAD, TURN LEFT INTO TSAMAYA ROAD,PROCEED TO WATLOO ROAD, TURN RIGHT INTO OLD PRETORIA ROAD, PROCEED INTO CHURCH STREET, PROCEED AND TURN LEFT INTO PRINSLOO STREET,TURN RIGHT INTO PRETORIUS STREET, TURN RIGHT INTO VANDER WALT STREET, PROCEED AND TURN RIGHT INTO BLOED STREET TAXI RANK, OFFLOAD AND LOAD. OFFLOAD AND LOAD ALL THE WAY.

RETURN ROUTE:

FROM BLOED STREET MAIN TAXI RANK, LOAD, TURN RIGHT INTO PRINSLOO STREET, PROCEED AND TURN LEFT INTO VERMELEUN STREET, PROCEED INTO CHURCH STREET, PROCEED TO OLD PRETORIA ROAD, PROCEED AND TURN LEFT INTO WATLOO ROAD, TURN INTO ZASM STREET, TURN INTO MASAKHANE ROAD, PROCEED AND ENTER DENNEBOOM/ MAMELODI EAST TAXI RANK, OFFLOAD AND LOAD ALL THE WAY.

7.1.1.2 DENNEBOOM/MAMELODI EAST TAXI RANK (Origin), MARABASTAD VIA GEZINA/SOUTPAN/CHAMBELIN (Destination) - GPTSHMATA1903A1(1001MY1001IF00052044)FROM DENNEBOOM TAXI RANK, LOAD, TURN LEFT INTO TSAMAYA ROAD, PROCEED TO STORMVOEL, PROCEED AND TURN LEFT INTO SOUTPAN ROAD, PROCEED TO BLOED STREET, OFFLOAD ONLY, TURN RIGHT INTO JERUSALEM STREET, PROCEED AND ENTER JERUSALEM TAXI RANK, OFFLOAD AND LOAD ALL THE WAY.

RETURN ROUTE:

FROM JERUSALEM TAXI RANK, LOAD, TURN RIGHT INTO BOOM STREET, PROCEED TO DR SALVAGE, PROCEED TO SOUTPAN ROAD, PROCEED AND TURN LEFT INTO SOUTPAN, PROCEED INTO MICHAEL BRINK, PROCEED TO STORMVOEL, PROCEED TO MASAKHANE ROAD, PROCEED AND TURN RIGHT INTO ZASM STREET, TURN RIGHT INTO MASAKHANE STREET, PROCEED AND ENTER DENNEBOOM TAXI RANK, OFFLOAD AND LOAD ALL THE WAY.

7.1.1.2 DENNEBOOM/MAMELODI EAST TAXI RANK (Origin), MARABASTAD VIA GEZINA/SOUTPAN/CHAMBELIN (Destination) - GPTSHMATA1903(1001MY1001IF00052042)(A) FROM DENNEBOOM TAXI RANK, LOAD, TURN LEFT INTO TSAMAYA ROAD, PROCEED TO STORMVEOL ROAD, PROCEED TO MICHAEL BRINK STREET, TURN LEFT INTO D.F. MALAN, TURN RIGHT INTO H.F VERWOED DRIVE, PROCEED AND TURN RIGHT INTO DR SALVAGE ROAD, PROCEED TURN LEFT INTO BLOED STREET, PROCEED TURN RIGHT INTO JERUSALEM STREET, PROCEED AND ENTER JERUSALEM TAXI RANK, OFFLOAD AND LOAD ALL THE WAY.

RETURN ROUTE:

FROM JERUSALEM TAXI RANK, LOAD, PROCEED TO BOOM STREET, PROCEED AND TURN LEFT INTO DR SALVAGE STREET, PROCEED AND TURN LEFT INTO VOORTREKKER ROAD, PROCEED TURN RIGHT INTO FREDERIKA STREET, PROCEED AND STURN RIGHT INTO FRATES STREET, PROCED AND TURN LEFT INTO MICHAEL BRIK, PROCEED TO STORMVOEL ROAD, PROCEED AND TURN RIGHT INTO MASAKHANE ROAD, PROCEED AND TURN RIGHT INTO ZASM STREET, TURN RIGHT INTO MASAKHANE STREET, PROCEED AND ENTER DENNEBOOM TAXI RANK, OFFLOAD AND LOAD ALL THE WAY.

7.1.1.2 DENNEBOOM STATION MAIN TAXI RANK (Origin), BOSMAN STATION TAXI RANK (Destination) -GPTSHMATA1902(1001MY1001K100052041)FROM DENNEBOOM STATION MAIN TAXI RANK, LOAD, PROCEED

STRAIGHT INTO MASAKHANE ROAD, PROCEED STRAIGHT INTO WATLOO ROAD, PROCEED STRAIGHT INTO WATERMEYER ROAD, PROCEED AND TURN RIGHT INTO N4 WEST, PROCEED STRAIGHT INTO PRETORIUS STREET, PROCEED AND TURN LEFT INTO GORDON ROAD, LOAD AND OFFLOAD, PROCEED AND TURN RIGHT INTO DUNCAN STREET, OFFLOAD ONLY, PROCEED AND TURN RIGHT INTO LYNWOOD ROAD, LOAD AND OFFLOAD, PROCEED AND TURN RIGHT INTO PARK STREET, OFFLOAD, PROCEED AND PASS LOFTUS STADIUM, PROCEED AND TURN LEFT INTO ANDRIES STREET OFFLOAD PROCEED AND TURN RIGHT INTO BOSMAN STATION MAIN TAXI RANK, LOAD AND OFFLOAD.

RETURN USING SAME ROUTE:

7.1.1.2 DENNEBOOM/MAMELODI MAIN TAXI RANK (Origin), PRETORIA CBD (Destination) -GPTSHMATA1901A1(1001MY1001OL00052038)ALTERNATIVE 1. FROM DENNEBOOM STATION MAIN TAXI RANK, PROCEED AND JOIN PRETORIUS STREET, COLBAYN, PROCEED AND TURN LEFT INTO HEMILTON ROAD, TURN RIGHT IN EASLYN STREET, PROCEED TO SUNNYSIDE, JOIN SKINNER STREET, TURN RIGHT VAN DER WALT STRET, PROCEED INTO BLOED STREET, PROCEED TO BLOED STREET MAIN TAXI RANK, OFFLOAD ONLY,

RETURN ROUTE:

FROM BLOED STREET MAIN TAXI RANK, TURN RIGHT INTO BOOM STREET, TURN RIGHT INTO PRINSLOO STREET, LOAD, PROCEED AND TURN LEFT INTO SCHOEMAN STREET, PROCEED STRAIGHT INTO N4 EAST, TURN LEFT INTO WATERMEYER STREET, PROCEED STRAIGHT INTO WATLOO ROAD, PROCEED AND TURN LEFT INTO ZASM STREET, PROCEED AND TURN RIGHT INTO MASAKHANE STREET, PROCEED AND ENTER DENNEBOOM STATION MAIN TAXI RANK. OFFLOAD AND LOAD.

7.1.1.2 DENNEBOOM/MAMELODI EAST TAXI RANK (Origin), MARABASTAD VIA GEZINA/SOUTPAN/CHAMBELIN (Destination) - GPTSHMATA1903A3(1001MY1001IF00052051)FROM MAMELODI EAST TAXI RANK, LOAD, TURN LEFT INTO TSAMAYA ROAD, TURN RIGHT INTO CROSS ROAD, PROCEED INTO LEDWABA STREET, PROCEED INTO SIBANDA STREET, TURN RIGHT INTO TSAMAYA ROAD, PASS DENNEBOOM TAXI RANK, PROCEED TO STORMVEOL ROAD, PROCEED TO MICHAEL BRINK STREET, TURN LEFT INTO D.F. MALAN, TURN RIGHT INTO H.F VERWOED DRIVE, PROCEED AND TURN RIGHT INTO DR SALVAGE ROAD, PROCEED TURN LEFT INTO BLOED STREET, PROCEED TURN RIGHT INTO JERUSALEM STREET, PROCEED AND ENTER JERUSALEM TAXI RANK, OFFLOAD AND LOAD ALL THE WAY.

RETURN ROUTE:

FROM JERUSALEM TAXI RANK, LOAD, PROCEED TO BOOM STREET, PROCEED AND TURN LEFT INTO DR SALVAGE STREET, PROCEED AND TURN LEFT INTO VOORTREKKER ROAD, PROCEED TURN RIGHT INTO FREDERIKA STREET, PROCEED AND TURN RIGHT INTO FRATES STREET, PROCEED AND TURN LEFT INTO MICHAEL BRINK, PROCEED TO STORMVOEL ROAD, PROCEED AND TURN RIGHT INTO MASAKHANE ROAD, PROCEED INTO TSAMAYA ROAD, TURN LEFT INTO SIBANDA STREET, TURN RIGHT INTO LEDWABA STREET, PROCEED INTO CROSS ROAD, PROCEED AND TURN LEFT INTO TSAMAYA ROAD, PROCEED AND ENTER MAMELODI EAST TAXI RANK, OFFLOAD AND ALL THE WAY.

7.1.1.2 DENNEBOOM/MAMELODI EAST TAXI RANK (Origin), MARABASTAD VIA GEZINA/SOUTPAN/CHAMBELIN (Destination) - GPTSHMATA1903A2(1001MY1001IF00052045)FROM DENNEBOOM TAXI RANK, TURN RIGHT INTO TSAMAYA ROAD, PROCEED TO STORMVOEL ROAD,PROCEED TO MICHAEL BRINK, TURN LEFT INTO CHAMBERLIAN ROAD, PROCEED TURN RIGHT INTO SOUTPAN ROAD,PROCEED TO BLOED STREET, OFFLOAD ONLY, TURN RIGHT INTO JERUSALEM STREET, PROCEED AND ENTER JERUSALEM TAXI RANK, OFFLOAD AND LOAD ALL THE WAY.

RETURN ROUTE:

FROM JERUSALEM TAXI RANK, LOAD, TURN RIGHT INTO BOOM STREET, PROCEED TO DR SALVAGE, PROCEED TO SOUTPAN ROAD, PROCEED AND TURN LEFT INTO SOUTPAN, PROCEED TO STORMVOEL, PROCEED TO MASAKHANE ROAD, PROCEED AND TURN RIGHT INTO ZASM STREET, TURN RIGHT INTO MASAKHANE STREET, PROCEED AND ENTER DENNEBOOM TAXI RANK, OFFLOAD AND LOAD ALL THE WAY

7.1.1.3 DENNEBOOM/MAMELODI EAST TAXI RANK (Origin), MARABASTAD VIA GEZINA/SOUTPAN/CHAMBELIN (Destination) - GPTSHMATA1903A4(1001MY1001IF00052052)FROM MAMELODI EAST TAXI RANK, LOAD, TURN LEFT INTO TSAMAYA ROAD, TURN RIGHT INTO CROSS ROAD, PROCEED INTO LEDWABA STREET, PROCEED INTO SIBANDA STREET, TURN RIGHT INTO TSAMAYA ROAD, PASS DENNEBOOM TAXI RANK, PROCEED TO STORMVEOL ROAD, TURN LEFT INTO SOUTPAN ROAD, PROCEED TO DR SALVAGE ROAD, PROCEED STRAIGHT INTO BLOED STREET, OFFLOAD AND LOAD, PROCEED AND TURN RIGHT INTO JERUSALEM STREET, PROCEED AND ENTER MARABASTAD MAIN TAXI RANK, OFFLOAD AND LOAD.

RETURN USING SAME ROUTE

7.1.1.3 DENNEBOOM/MAMELODI EAST TAXI RANK (Origin), MIDRAND/ALEXANDRA/SANDTON CITY (Destination) -

GPTSHMATA1927(1001MY1001KO10052121)FROM DENNEBOOM/MAMELODI EAST MAIN TAXI RANK. LOAD. PROCEED INTO MASAKHANE ROAD, PROCEED INTO WATLOO ROAD, PROCEED STRAIGHT INTO WATERMEYER ROAD, PROCEED AND TURN RIGHT INTO N4 WEST, PROCEED AND TURN LEFT N1 SOUTH, PROCEED AND PASS CENTURION, PROCEED TURN LEFT INTO OLD JOHANNESBURG ROAD, PROCEED AND TURN RIGHT INTO BRAKFONTEIN ROAD, PROCEED AND TURN LEFT INTO OLD JOHANNESBURG ROAD, PROCEED AND TURN RIGHT INTO R562 WEST, TURN LEFT INTO NOORDWYK LEYER ROAD, PLROCEED AND TURN LEFT INTO VODACOM BOULEVARD, OFFLOAD ONLY, TURN BACK INTO BOULEVARD ROAD, PROCEED AND TURN LEFT INTO NOORDWYK LEYER ROAD, PROCEED AND TURN LEFT INTO NEW ROAD AVENUE, PROCEED AND TURN RIGHT INTO OLD PRETORIA MAIN ROAD, PROCEED AND TURN LEFT INTO SUID STREET, PROCEED INTO MIDRAND TAXI RANK, OFFLOAD ONLY, TURN RIGHT INTO SUID STREET, TURN LEFT INTO OLD PRETORIA MAIN ROAD, PROCEED AND TURN RIGHT INTO ALLENDALE ROAD, TURN LEFT MI SOUTH, PROCEED AND OFFRAMP LEFT INTO WOODMEAD ROAD, PROCEED AND TURN LEFT INTO WOODMEAD DRIVE, PROCEED AND TURN RIGHT INTO PRETORIA MAIN ROAD, PROCEED AND TURN LEFT INTO WATT AVENUE, PROCEED AND TURN LEFT INTO THIRD AVENUE, PROCEED INTO ALEXANDER MAIN TAXI RANK, OFFLOAD ONLY, PROCEED AND TURN RIGHT INTO THIRD AVENUE, PROCEED AND TURN LEFT INTO OLD PRETORIA MAIN ROAD, PROCEED AND TURN RIGHT INTO M85 (ARTRIGHT DRIVE), PROCEED AND TURN LEFT INTO KATHERINE AVENUE, TURN RIGHT SANDTON CITY MAIN TAXI RANK, OFFLOAD AND LOAD.

RETURN BACK USING SAME ROUTE.

7.1.1.3 DENNEBOOM/MAMELODI EAST TAXI RANK (Origin), BROOKLYN TAXI RANK (Destination) -GPTSHMATA1925(1001MY1000L300052119)FROM DENNEBOOM/MAMELODI EAST TAXI RANK LOAD, PROCEED AND JOIN MASAKHANE ROAD, PROCEED AND JOIN SIMON VER MOOTEN ROAD DROP OFF AND LOAD, PROCEED AND TURN RIGHT INTO N4, TO PRETORIA, PROCEED AND TURN LEFT INTO GORDON ROAD DROP OFF AND LOAD, PROCEED AND JOIN DUNCAN ROAD DROP OFF AND LOAD, PROCEED UPTO BROOKLYN SHOPPING CENTRE TAXI RANK DROP OFF AND LOAD.

RETURN ROUTE:

FROM BROOKLYN SHOPPING CENTRE TAXI RANK LOAD, PROCEED INTO DUNCAN STREET, PROCEED AND TURN RIGHT INTO LYNWOOD ROAD DROP OFF AND LOAD, PROCEED AND TURN LEFT INTO LYNBURN ROAD DROP OFF AND LOAD, PROCEED TURN RIGHT INTO WATER MEYER STREET DROP OFF AND LOAD, PROCEED AND JOIN WATLOO ROAD, TURN LEFT INTO ZASM ROAD, PROCEED STRAIGHT INTO DENNEBOOM/MAMELODI EAST TAXI RANK.

7.1.1.3 DENNEBOOM/MAMELODI EAST TAXI RANK (Origin), CENTURION TAXI RANK (Destination) -GPTSHMATA1926(1001MY1001KT00052120)FROM DENNEBOOM/MAMELODI EAST MAIN TAXI RANK, LOAD, PROCEED INTO MASAKHANE ROAD, PROCEED INTO WATLOO ROAD, PROCEED INTO WATERMEYER ROAD, PROCEED AND TURN RIGHT INTO N4 WEST, PROCEED ANDD TURN LEFT INTO N1 SOUTH, PROCEED AND OFFRAMP LEFT INTO JOHN VOSTER DRIVE, PROCEED AND TURN RIGHT INTO LENCHEN AVENUE, TURN LEFT INTO SOUTH STREET, TURN LEFT INTO CENTURION MAIN TAXI RANK, OFFLOAD AND LOAD.

RETURN TRIP.

FROM CENTURION MAIN TAXI RANK, LOAD, TURN RIGHT INTO SOUTH STREET, PROCEED AND TURN RIGHT INTO HEUEEL STREET, PROCEED AND TURN LEFT INTO JOHN VOSTER DRIVE, PROCEED AND TURN LEFT INTO N1 NORTH, PROCEED AND TURN LEFT INTO N4 EAST, PROCEED AND TURN LEFT INTO WATERMEYER ROAD, PROCEED AINTO WATLOO ROAD, TURN LEFT INTO ZASM STREET, PROCEED AND TURN RIGHT INTO MASAKHANE ROAD, PROCEED AND ENTER DENNEBOOM STATION MAIN TAXI RANK, OFFLOAD AND LOAD,

7.1.1.3 DENNEBOOM/MAMELODI EAST TAXI RANK (Origin), WONDERBOOM STATION/WONDERPARK/ROSSLYN (Destination) - GPTSHMATA1931(1001MY1000N800052124)FROM DENNEBOOM/MAMELODI EAST TAXI RANK LOAD, INTO TSAMAYA ROAD PROCEED AND JOIN STORMVOEL PROCEED TURN RIGHT INTO N1 TO PIETERSBURG PROCEED TURN LEFT INTO ZAMBESI DRIVE PROCEED PASS KOLONADE, SINOVILLE PROCEED AND TURN RIGHT INTO LAVENDER ROAD, TURN LEFT INTO ONDERSTEPOORT ROAD TURN LEFT INTO M1 TO PRETORIA PROCEED UPTO WONDERBOOM STATION DROP OFF AND LOAD, TURN RIGHT INTO RACHEL DE BEER STREET PROCEED PASS THERESA PARK DROP OFF, PROCEED ON RACHEL DE BEER, PROCEED AND JOIN BRITS ROAD, CROSS OVER (R80) MABOPANE HIGHWAY TURN RIGHT INTO HEINRICH AVENUE TURN RIGHT INTO WONDERPARK SHOPPING CENTRE DROP OFF AND LOAD, FROM WONDERPARK SHOPPING CENTRE TURN LEFT INTO HEINRICH AVENUE TURN LEFT INTO BRITS ROAD PROCEED AND TURN LEFT INTO R80 MABOPANE HIGHWAY PROCEED UNTIL AT ROSSLYN OFF RAMP TURN LEFT INTO BRITS ROAD PROCEED AND JOIN ROSSLYN ROAD INTO ROSSLYN SHOPPING CENTRE DROP OFF AND LOAD,

RETURN BACK SAME ROUTE TO WONDERBOOM STATION, TURN RIGHT INTO ONDERSTEPOORT ROAD PROCEED AND TURN RIGHT INTO LAVENDER ROAD PROCEED AND TURN LEFT INTO ZAMBESI ROAD PROCEED, PASS SINOVILLE, PASS KOLONADE PROCEED AND TURN RIGHT INTO N1 SOUTH PROCEED AND TURN LEFT INTO STORNVOEL / MAMELODI OFF RAMP PROCEED AND TURN LEFT STORMVOEL ROAD TURN 252 RIGHT INTO MASAKHANE ROAD TURN RIGHT INTO ZASM STREET, TURN RIGHT INTO DENNEBOOM STATION DROP OFF.

7.1.1.3 DENNEBOOM/MAMELODI EAST TAXI RANK (Origin), WONDERBOOM STATION/WONDERPARK/ROSSLYN (Destination) - GPTSHMATA1931A1(1001MY1000N900052125)FROM DENNEBOOM/MAMELODI EAST TAXI RANK LOAD, INTO TSAMAYA ROAD PROCEED AND JOIN STORMVOEL PROCEED TURN RIGHT INTO N1 TO PIETERSBURG PROCEED TURN LEFT INTO ZAMBESI DRIVE PROCEED PASS KOLONADE, SINOVILLE PROCEED AND TURN RIGHT INTO LAVENDER ROAD, TURN LEFT INTO ONDERSTEPOORT, PROCEED AND PASS AKASIA, PROCEED AND JOIN BRITS ROAD PROCEED AND JOIN ROSSELYN ROAD, PROCEED STRAIGHT INTO ROSSLYN TAXI RANK DROP OFF AND LOAD.

RETURN BACK THE SAME ROUTE. DROP OFF AND LOAD.

7.1.1.3 DENNEBOOM/MAMELODI EAST TAXI RANK (Origin), HAMMANSKRAAL/KOPANONG MAIN TAXI RANK (Destination) - GPTSHMATA1928(1001MY1001N100052122)FROM DENNEBOOM STATION MAIN TAXI RANK, LOAD, TURN LEFT INTO TSAMAYA ROAD, PROCEED STRAIGHT INTO STORMVOEL STREET, PROCEED AND TURN RIGHT INTO N1 NORTH, PROCEED TURN LEFT AT WALLMANSTHAL OFF RAMP, TURN RIGHT INTO R101 NORTH, PROCEED AND CROSS DOUGLAS ROAD, PROCEED AND TURN LEFT INTO HAMMANSKRAAL/KOPANONG MAIN TAXI RANK.

FROM HAMMANSKRAAL KOPANONG MAIN TAXI RANK, LOAD, TURN RIGHT INTO HERMAN STREET, TURN RIGHT INTO R101, TURN LEFT TOWARDS WALLMANSTHAL ROAD, PROCEED AND TURN RIGHT INTO N1 SOUTH, PROCEED AND TURN LEFT INTO STORMVOEL/MAMELODI OFF RAMP, PROCEED AND TURN LEFT STORMVOEL ROAD, PROCEED AND TURN RIGHT INTO MASAKHANE ROAD, TURN RIGHT INTO ZASM STREET, PROCEE INTO DENNEBOOM MAIN TAXI RANK. OFFLOAD AND LOAD

7.1.1.3 DENNEBOOM STATION MAIN TAXI RANK (Origin), EKANGALA TEMPORARY ALLOCATED TAXI RANK (Destination) - GPTSHMATA1929(1001MY1201D410052123)FROM DENNEBOOM STATION LOAD, TURN RIGHT INTO TSAMAYA ROAD, PROCEED AND TURN LEFT INTO BAVIAAN ROAD,PROCEED AND RIGHT INTO CULLINAN ROAD, PROCEED AND PASS CULLINAN SHOPPING CENTRE, PROCEED AND TURN LEFT INTO BRONKORSPRUIT ROAD, PROCEED AND TURN RIGHT INTO EKANGALA TAXI RANK, OFFLOAD AND LOAD.

RETURN SAME ROUTE

7.1.1.3 DENNEBOOM STATION MAIN TAXI RANK (Origin), NELLMAPIUS\EXT1,2,3,4 (Destination) -GPTSHMATA1916(1001MY1001PO00052312)FROM DENNEBOOM STATION MAIN TAXI RANK .TURN LEFT INTO MASAKHANE ROAD,JOIN SIMON VERMOOTEN ROAD,DROP OFF AND LOAD,TURN LEFT INTO PRETORIA ROAD,TURN LEFT INTO LOV DRIVE AVENUE INTO NELLMAPIUS. DROP OFF AND LOAD.

RETURN BACK THE SAME ROUTES.

7.1.1.3 DENNEBOOM/MAMELODI EAST TAXI RANK (Origin), TEMBISA OAKMOOR TAXI RANK (Destination) -GPTSHMATA1932A1(1001MY1001MK10052127)FROM DENNEBOOM/MAMELODI EAST TAXI RANK LOAD, PROCEED AND JOIN MASAKHANE ROAD, PROCEED AND JOIN WATLOO ROAD, PROCEED AND JOIN WATER MEYER ROAD, TURN RIGHT INTO N4 WEST, PROCEED AND TURN LEFT INTO N1 SOUTH, PROCEED TURN LEFT INTO BOTHA AVENUE, DROP OFF AT IRENE STATION, PROCEED AND JOIN IRENE ROAD, PROCEED STRAIGHT UNTIL AT OLIFANTS FONTEIN ROAD DROP OFF, PROCEED AND PASS TEMBISA HOSPITAL DROP OFF, PROCEED AND JOIN BRIAN MAZIBUKO STREET, PROCEED STRAIGHT INTO TEMBISA OAKMOOR TAXI RANK DROP OFF AND LOAD.

RETURN BACK THE SAME ROUTE.

7.1.1.4 DENNEBOOM/MAMELODI EAST TAXI RANK (Origin), TEMBISA OAKMOOR TAXI RANK (Destination) -GPTSHMATA1932(1001MY1001MK10052126)FROM DENNEBOOM/MAMELODI EAST TAXI RANK LOAD, PROCEED AND JOIN MASAKHANE ROAD, PROCEED AND JOIN WATLOO ROAD, PROCEED AND JOIN WATER MEYER ROAD, TURN RIGHT INTO N4 WEST, PROCEED AND TURN LEFT INTO N1 SOUTH, PROCEED TURN LEFT INTO JAN SMUTS OFF RAMP (R21) PROCEED AND TURN LEFT INTO OLIFANTSFONTEIN OFF RAMP, TURN RIGHT OLD KEMPTON PARK ROAD DROP OFF, PROCEED STRAIGHT AND TURN LEFT INTO OLD KEMPTON PARK DROP OFF ROAD, TURN RIGHT INTO TEMBISA SOUTH ROAD DROP OFF, PROCEED AND TURN LEFT INTO BRIAN MAZIBUKO STREET DROP OFF, PROCEED STRAIGHT INTO TEMBISA OAKMOOR TAXI RANK DROP OFF AND LOAD.

RETURN BACK THE SAME ROUTE.

5) 1 x 15 (Seating)

Gazette Number: GPGTSHW827 (07 Apr 2017)

- 1) AOGPGP0121412 2) MAMATJIE SHABANGU 760511035708**3**) PO BOX 99984, GARSFONTEIN, TSHWANE, 0042 7 ELARDUS PARK TAXI ASSOCIATION
- 4) LGPGP0111617 Transfer of OL
- 6)
- 7.1.) Proposed List of Routes
- 7.1.1.) Minibus taxi-type service
- 7.1.1.1. DR SAVAGE MAIN TAXI RANK. (Origin), ELARDUS PARK 7 ELEVEN SHOPPING CENTER INFORMAL TAXI RANK. (Destination) - GPTSH(EPTA)1001(1001U41001U500054799)FROM DOCTOR SAVAGE MAIN TAXI RANK, LOAD. TURN RIGHT INTO PRINSLOO STREET, PROCEED AND TURN LEFT INTO JACOB MAREE STREET, OFFLOAD AND LOAD, PROCEED INTO RISSIK STREET, OFFLOAD AND LOAD , PROCEED TO WALKER STREET, OFFLOAD AND LOAD , TURN RIGHT INTO QUEEN WELLEMINAH STREET, PROCEED STRAGHT AND TURN RIGHT INTO TITUS STREET, OFFLOAD AND LOAD, PROCEED AND TURN LEFT INTO GEORGE STORER STREET , OFFLOAD AND LOAD, PROCEED AND TURN RIGHT INTO QUEEN WILLEMINAH, OFFLOAD AND LOAD , PROCEED AND TURN LEFT RIGEL AVENUE, OFFLOAD AND LOAD , PROCEED AND TURN RIGHT INTO ERIDANUS STREET OFFLOAD AND LOAD , PROCEED AND TURN RIGHT INTO SKILPAD STREET, OFFLOAD AND LOAD , PROCEED AND TURN LEFT INTO ELEPHANT STREET , PROCEED AND TURN RIGHT INTO ORION STREET , PROCEED AND TURN RIGHT INTO MUSKETJAAT, OFFLOAD AND LOAD, PROCEED AND TURN LEFT INTO CLIFF AVENUE OFFLOAD AND LOAD , PROCEED AND TURN RIGHT KOEDOESNEK STREET , OFFLOAD AND LOAD , PROCEED AND TURN LEFT INTO HANS STRYDOM DRIVE , OFFLOAD AND LOAD , PROCEED AND TURN RIGHT INTO BOEING STREET, OFFLOAD AND LOAD, PROCEED AND TURN LEFT INTO ALLEN DALE STREET, OFFLOAD AND LOAD , PROCEED AND TURN LEFT INTO ALOETE STREET, OFFLOAD AND LOAD , PROCEED AND TURN LEFT VISCOT STREET, OFFLOAD AND LOAD, PROCEED AND TURN LEFT INTO PIERING STREET, OFFLOAD AND LOAD , PROCEED INTO DEVILLEBOSMAREE STREET , DROP OFF AND LOAD , PROCEED AND TURN RIGHT INTO 7 ELVEN SHOPPING CENTRE INFORMAL TAXI RANK IN ELARDUS PARK, OFFLOAD AND LOAD .

RETURN TO DR SAVAGE USING THE SAME ROUTE.

7.1.1.2. DR SAVAGE MAIN TAXI RANK. (Origin), ELARDUS PARK 7 ELEVEN SHOPPING CENTER INFORMAL TAXI RANK. (Destination) - GPTSH(EPTA)1001.A1(1001U41001U500054800)FROM DOCTOR SAVAGE MAIN TAXI RANK, LOAD, TURN RIGHT INTO PRINSLOO STREET, TURN LEFT INTO DOCTOR MANDELA DRIVE, TURN LEFT INTO R21, PROCEED AND TURN LEFT INTO HANS STRYDOM DRIVE, OFFLOAD AND LOAD, PROCEED STRAIGHT WITH HANS STRYDOM AND TURN LEFT INTO ELARDUS PARK INFORMAL TAXI RANK, OFFLOAD AND LOAD.

RETURN USING SAME ROUTE

7.1.1.3. DR SAVAGE MAIN TAXI RANK. (Origin), ERUSMASKLOOF BARNARD STREET INFORMAL TAXI RANK. (Destination) - GPTSH(EPTA)1002(1001U41001U600054801)FROM DR SAVAGE TAXI RANK, TURN RIGHT INTO PRINSLOO STREET, TURN LEFT INTO JACOB MARE, OFFLOAD AND LOAD, PROCEED INTO RISSIK STREET, PROCEED INTO WALKER STREET, OFFLOAD AND LOAD, PROCEED AND TURN RIGHT INTO QUEEN WELLEMINA ,PROCEED AND TURN RIGHT INTO TOTIUS STREET, OFFLOAD AND LOAD, PROCEED AND TURN LEFT INTO GEORGE STORRAR, OFFLOAD AND LOAD, PROCEED AND TURN RIGHT INTO QUEEN WILLEMIAH, OFFLOAD AND LOAD, PROCEED AND TURN LEFT INTO RIGEL AVENUE NORTH, OFFLOAD AND LOAD PROCEED AND TURN RIGHT INTO NOSOB STREET, PROCEED AND TURN RIGHT INTO LOUIS STREET OFF LOAD AND LOAD, PROCEED INTO REUBEN STEYN, PROCEED AND TURN RIGHT INTO PEDI STREET, OFFLOAD AND LOAD, PROCEED AND TURN RIGHT INTO KLIPBANK STREET, OFFLOAD AND LOAD, PROCEED AND TURN LEFT INTO BARNARD STREET, OFFLOAD AND LOAD.

RETURN ROUTE ERUSMASKLOOF TO DR SAVAGE. RETURN USING THE SAME ROUTE

7.1.1.4. DR SAVAGE MAIN TAXI RANK. (Origin), PIERRE VAN REYNEVELD INFORMAL TAXI RANK (Destination) -GPTSH(EPTA)1003(1001U41001U700054802)FROM DR SAVAGE TAXI RANK,LOAD, TURN RIGHT INTO PRINSLOO STREET, PROCEED AND TURN LEFT INTO JACOB MAREE STREET, OFFLOAD AND LOAD, PROCEED AND JOIN RISSIK STREET, OFFLOAD AND LOAD, PROCEED TO WALKER STREET, OFFLOAD AND LOAD, PROCEED AND TURN RIGHT INTO QUEEN WILLEMINAH STREET, OFFLOAD AND LOAD, PROCEED AND TURN RIGHT INTO TITUS STREET, OFFLOAD AND LOAD, PROCEED AND TURN LEFT INTO GEORGE STORER ROAD, OFFLOAD AND LOAD, PROCEED AND TURN RIGHT INTO QUEEN WILLEMINAH, OFFLOAD AND LOAD, PROCEED AND TURN LEFT INTO RIGEL STREET, OFFLOAD AND LOAD, PROCEED AND TURN RIGHT INTO RIDANUS, OFFLOAD AND LOAD, PROCEED AND TURN RIGHT INTO SKILPAD STREET, OFFLOAD AND LOAD, PROCEED TO CLIFF STREET, OFFLOAD AND LOAD, PROCEED AND TURN RIGHT INTO KIERRIE

KLAPPER STREET, OFFLOAD AND LOAD, PROCEED INTO PIERIE VAN RYNEVELD ROAD, OFFLOAD AND LOAD, PROCEED TURN RIGHT INTO HERTZOG STREET, OFFLOAD AND LOAD, PROCEED AND TURN LEFT INTO DANIE PIENAAR STREET, OFFLOAD AND LOAD, PROCEED AND TURN LEFT INTO PIERRE VAN RYNEVELD TEMPORARY TAXI RANK, OFFLOAD AND LOAD.

RETURN BACK TO DR SAVAGE TAXI RANK USING THE SAME ROUTE

7.1.1.5. DR SAVAGE MAIN TAXI RANK. (Origin), PIERRE VAN REYNEVELD INFORMAL TAXI RANK (Destination) -GPTSH(EPTA)1003.A1(1001U41001U700054803)ALTERNATIVE ROUTE A1: FROM DR SAVAGE TAXI RANK ,LOAD, TURN RIGHT INTO PRINSLOO, PROCEED AND TURN LEFT INTO JACOB MAREE STREET , OFFLOAD AND LOAD , PROCEED AND JOIN RISSIK STREET , OFFLOAD AND LOAD , PROCEED TO WALKER STREET , OFFLOAD AND LOAD , PROCEED AND TURN RIGHT INTO QUEEN WILLEMINAH STREET, OFFLOAD AND LOAD , PROCEED AND TURN RIGHT INTO QUEEN WILLEMINAH STREET, OFFLOAD AND LOAD , PROCEED AND TURN RIGHT INTO GUEEN NULLEMINAH STREET, OFFLOAD AND LOAD , PROCEED AND TURN RIGHT INTO TITUS STREET , OFFLOAD AND LOAD , PROCEED AND TURN LEFT INTO GEORGE STORER ROAD , OFFLOAD AND LOAD , PROCEED AND TURN RIGHT INTO QUEEN WILLEMINAH STREET , OFFLOAD AND LOAD , PROCEED AND TURN LEFT INTO RIGEL STREET , OFFLOAD AND LOAD , PROCEEDAND TURN RIGHT INTO ERIDANUS STREET, OFFLOAD AND LOAD , PROCEED AND TURN RIGHT INTO SKILPAD STREET , OFFLOAD AND LOAD , PROCEED AND TURN LEFT INTO ELEPHANT STREET , OFFLOAD AND LOAD , PROCEED AND TURN RIGHT INTO ORION STREET , OFFLOAD AND LOAD , PROCEED ANDRIGHT INTO MUSKEJAAT STREET , OFFLOAD AND LOAD, PROCEED AND TURN LEFT INTO CLIFF ROAD , OFFLOAD AND LOAD , PROCEED AND TURN RIGHT KIERRIE KLAPPER STREET , OFFLOAD AND LOAD , PROCEED INTO PIERRE VAN RYNEVELD ROAD TEMPORARY TAXI RANK , OFFLOAD AND LOAD .

RETURN BACK TO DR SAVAGE USING THE SAME ROUTE

7.1.1.6. DR SAVAGE MAIN TAXI RANK. (Origin), WATERKLOOF HEIGHTS CLUB STREET INFORMAL TAXI RANK (Destination) - GPTSH(EPTA)1004(1001U41001U800054804)FROM DR SAVAGE TAXI RANK LOAD, TURN RIGHT INTO PRINSLOO STREET, PROCEED TO JACOB MAREE, OFFLOAD AND LOAD, PROCEED AND JOIN RISSIK STREET, OFFLOAD AND LOAD, PROCEED INTO WALKER STREET, OFFLOAD AND LOAD, PROCEED AND TURN RIGHT INTO QUEEN WILLEMINAH STREET, OFFLOAD AND LOAD, PROCEED AND TURN RIGHT INTO TITUS STREET, OFFLOAD AND LOAD, PROCEED AND TURN LEFT INTO GEORGE STORER STREET, OFFLOAD AND LOAD, PROCEED AND TURN RIGHT INTO QUEEN WILLEMINAH STREET, OFFLOAD AND LOAD, PROCEED AND TURN LEFT INTO RIGEL STREET, OFFLOAD AND LOAD, PROCEED AND TURN LEFT INTO RIGHT INTO STREET, OFFLOAD AND LOAD, PROCEED INTO QUEEN WILLEMINAH STREET, OFFLOAD AND LOAD, PROCEED AND TURN LEFT INTO RIGEL STREET, OFFLOAD AND LOAD, PROCEED AND TURN LEFT INTO RIGHT INTO STREET, OFFLOAD AND LOAD, PROCEED INTO TAURUS STREET, OFFLOAD AND LOAD, PROCEED AND TURN RIGHT INTO FORBES STREET, OFFLOAD AND LOAD, PROCEED INTO CLUB STREET INFORMAL TAXI RANK, OFFLOAD AND LOAD.

RETURN ROUTE FROM CLUB STREET INFORMAL RANK TO DR SAVAGE TAXI RANK

RETURN USING THE SAME ROUTE

1) AOGPGP0121414 2) PJ MOOPI 5401050341085	 6327 ZONE 5 TLOBORO STREET, GA-RANKUWA,
9	TSHWANE, 0208 Ga-Rankuwa United Taxi Association
4) not available New OL	5) 1 x 21 (Seating)
6)	Gazette Number: GPGTSHW827 (07 Apr 2017)

7.1.) Proposed List of Routes

7.1.1.) Minibus taxi-type service

- 7.1.1.1. Ga-Rankuwa NU (Brits Rural) (Origin), Mothutlung Taxi Rank(Brits) (Destination) -BRCNW09(6201FP60010C00047761)From Ga-Rankuwa Taxi Rank to Mothutlung Taxi Rank and return.
- 7.1.1.2. Ga-Rankuwa NU (Brits Rural) (Origin), Mabopane railway Station Taxi Rank(Brits) (Destination) -BRCNWGUTA10(6201FP6000ZC00047800)From Ga-rankuwa hospital taxi rank through Zones 1,2,3,4,5,6,7,8 and Ga-rankuwa Heights,Ga-rankuwa view (RDP)Hebron, Morula View,Block B through Lovedy street,Terminus to Walter Garage,Lebanon,Malatlheng,Manamelong School to Mabopane Railway Station taxi rank and back.

ALTERNATIVE

From Ga-rankuwa hospital taxi rank through M17, Soshanguve to Mabopane station taxi rank and back.

7.1.1.3. Ga-Rankuwa NU (Brits Rural) (Origin), Rietgat (Brits Rural) (Destination) -BRCNWGUTA04(6201FP6201FN00047431)From G arankuwa Hospitaal Taxi Rank through Zone1,2,3,4,5,6,7,8,9,17 Ga Rankuwa View (RDP),Hebron,Morula Sun,Morola View,Block B,through Loveday, Terminus,Walter garage, lebanon,molatlhegi,Manamelong, toMabopane Station ,G a Rankuwa Hospital via m17 into Ruth 1st through Block L Vilakazi or Total Garage through Block F to Rietgat Taxi Rank 7.1.1.4. Ga-Rankuwa NU (Brits Rural) (Origin), Van Der Waldt & Bloed (Van Der Waldt & Bloed) (Destination) -BRCNWGUTA03(6201FP1000LF10047307)From Ga-Rankuwa Taxi Rank to Pretoria Taxi Rank via Rosslyn, Orchards, Wonderpark via Pretoria North, Wonderboom, Park Town, Marabastad to Pretoria Taxi Rank(Van Der Waldt Street) and return.

ALTERNATIVE 1 From Ga-rankuwa taxi rank through klerksoord, Wonderboom, D.F. Malan drive, Boom street, Schubart street, Paul Kruger street, Andries street, into Vermeulen street, Beatrix street, Du Toit street into Bloed street to Bloed Street taxi rank and back.

7.1.1.5. Ga-Rankuwa NU (Brits Rural) (Origin), Mabopane railway Station Taxi Rank(Brits) (Destination) -BRCNWGUTA01(6201FP6000ZC00047262) From Ga- Rankuwa Taxi Rank to Mabopane Railway Station through Zones 1,2,3,4,5,6,7,8 Ga-Rankuwa Heights,Ga Rankuwa View (RDP)Hebron,Morula sun,Morula View,Block B through Loveday Street, Terminus to Walter Garage, Lebanon, Malatlheng, Manamelong School to Mabopne Railway Station and return Alternative

From Ga-Rankuwa Taxi Rank through M17 to Soshanguve and back.

- 7.1.1.6. Ga-Rankuwa NU (Brits Rural) (Origin), Brits Taxi Rank (Destination) BRCNWGUTA05(6201FP6000Z800047268)From Ga-Rankuwa Taxi Rank and areas within Ga-Rankuwa TLC jurisdiction to Brits through Mothutlung to Brits Taxi Rank through Brits Road to Zenex Garage turn right to Brits Taxi Rank and return.
- 7.1.1.7. Ga-Rankuwa NU (Brits Rural) (Origin), Rustenburg Taxi Rank(Rustenburg) (Destination) -BRCNWGUTA06(6201FP6000YJ10047269)From De-Wildt railway station to Rustenburg via Marikana
- 7.1.1.8. Ga-Rankuwa NU (Brits Rural) (Origin), Mafikeng Taxi Rank (Destination) -BRCNWGUTA07(6201FP6000YX10047271)From Garankuwa Taxi Rank,Kgware Road to De- Wildt,Brits Road to Rustenburg, Zeerust, Swartruggens, Mafikeng through Derby, Koster, Lichtenburg to Mafikeng Taxi Rank and back.
- 7.1.1.9. Ga-Rankuwa NU (Brits Rural) (Origin), Mafikeng Taxi Rank (Destination) -GPTSH(GUTA)4001(1201FP60000YX10152885)FROM GA-RANKUWA TAXI RANK TURN LEFT INTO PILANE STREET. PROCEED STRAIHGT AND TURN LEFT INTO KGWARE ROAD (M21), TURN RIGHT INTO (OLD N4) ROAD, PROCEED TO SPOORWEG R566, TURN RIGHT HERWOED (R511), TURN LEFT PIENAAR STREET, TURN LEFT DEWITS STREET INTO BRITS TAXI RANK OFFLOAD/LOAD BACK INTO RUGTER STREET, TURN RIGHT INTO(N4) PROCEEDTHROUGH SHELL ULTRA CITY MARIKANA TOLL PLAZA OFF RAMP(R30), NELSON MANDELA DRIVE, TURN RIGHT BOSCH STREET, PROCEED TURN LEFT. PRESS MBEKI STREET STRAIGHT INTO RUSTERNBURG TAXI RANK OFFLOAD /LOAD AND BACK INTO WATSONIA STREET, BACK INTO RUSTERNBURG KLOOF(N4), PROCEED STRAIGHT MOGWASE (R566)HIGHWAY LOST CITY (R566) PROCEED STRAIGHT INTO SWARTRUGENS (N4), TURN INTO (R509) PROCEED STRAIGHT TO TAXI RANK OFFLOAD, PROCEED STRAIGHT INTO (N4) HIGHWAY MAIN STREET TO MAFIKENG TURN LEFT GERRIT MARITS , TURN LEFT TO SHIPPART STREET (R49) TURN RIGHT INTO RISSIK STREET INTO MAFIKENG TAXI RANK AND RETURN THE SAME THE SAME ROUTE.
- 7.1.1.1 Ga-Rankuwa NU (Brits Rural) (Origin), Mafikeng Taxi Rank (Destination) -GPTSH(GUTA)4001A1(1201FP6000YX10152886)FROM GARANKUWA TAXI RANK THROUGH PILANE STREET TURN LEFT KGWARE ROAD , JUMP OLD (N4) HIGHWAY , DE WILD (R566) ROAD PROCEED STRAIGHT BRITS (R512) ROAD PROCEED STRAIGHT MARIKANA TOLL PLAZA , PROCEED STRAIGHT RUSTERNBURG (R513) TURN LEFT KOSTER ROAD (R52) PROCEED STRAIGHT LICHTENBURG(R503) TURN RIGHT RISSIK STREET TURN RIGHT GERRIT MARITS(R18) DRIVE PROCEED STRAIGHT TURN LEFT ROOIGROUND (ITSOSENG)DRIVE TURN RIGHT BAKERVILLE (505) RÓAD TURN RIGHT INTO SHIPPORT (R49) TURN LEFT INTO SLURRY RÓAD INTO MAFIKENG TAXI RANK OFFLOAD/LOAD BACK INTO MOFOLO STREET LEFT INTO VALLEY STRAIGHT PROCEED TO MMABATHO TAXI RANK OFFLOAD/LOAD RETURN THE SAME ROUTE.
- 7.1.1.1 Ga-Rankuwa NU (Brits Rural) (Origin), Rustenburg Taxi Rank(Rustenburg) (Destination) -GPTSH(GUTA)4002(1201FP6000YJ10152887)FROM GARANKUWA TAXI RANK TURN LEFT INTO PILANE STREET TURN LEFT INTO KGWARI ROAD (M21), TURN RIGHT INTO DE WILD (R566) ROAD PROCEED STRAIGHT BOKFONTEIN STREET TURN LEFT(R30) ROAD TURN RIGHT INTO (N4) FREEWAY NEXT TO SHELL GARAGE POROCEED STRAIGHT MOOI NOOI TOLL PLAZA, PROCEED INTO (N4) HIGHWAY INTO (R30) ROAD TURN LEFT ENGINE GARAGE ,LEFT INTO NELSON MANDELA DRIVE, STRAIGHT BETWEEN TWO BP GARAGE TURN LEFT, INTO MALAN STREET LEFT INTO RUSTERNBURG TAXI RANK OFFLOAD/LOAD AND RETURN THE SAME ROUTE.
- 7.1.1.1 Ga-Rankuwa NU (Brits Rural) (Origin), Rustenburg Taxi Rank(Rustenburg) (Destination) -GPTSH(GUTA)4002A1(1201FP6000YJ10152888)FROM GARANKUWA TAXI RANK MOLOTLE STREET TURN LEFT PILANE STREET TURN LEFT INTO KWARI ROAD(M21) PROCEED UP TO SKIETFONTEIN BUTCHERY TURN RIGHT INTO SILKAATSNEK STREET TURN LEFT XANADU ROAD(R512) PELINDABA TOLL PLAZA BROEDESTROOM ROAD(R512) TURN LEFT INTO (R512) TUNNEL PROCEED STRAIGHT NEXT TO IFAFA MALL TURN LEFT ECO-PARK STREET TURN RIGHT WESTLAKE STREET PROCEED STRAIGHT INTO RIETFONTEIN(CHARLES STREET) TURN RIGHT INTO BYEKOS STREET (R514) BEETHOVEN STREET (R511) TURN LEFT RUSTERNBURG ROAD THEN INTO SCOTT STREET HAKUNA MATATA TUNNEL NEXT TO ENGINE GARAGE PROCEED STRAIGHT(R512) ROAD TYHEN INTO MOOI NOOI ROAD(R104), BUFFELSFONTEIN STREET INTO MAJAKANENI STREET STRAIGHT INTO ELANDSDRIF ROAD (R104) AND PROCEED ALONG (R104) INTO

(N4) FREEWAY OFFRAMP.TURN INTO VALENCIA STREET(R24) TURN RIGHT WATERVAL ROAD (R30) TURN LEFT MOLEM STREET INTO NELSON MANDELA DRIVE TURN RIGHT MALAN STREET LEFT INTO RUSTERNBURG TAXI RANK OFFLOAD/LOAD RETURN THE SAME ROUTE.

- 7.1.1.1 Ga-Rankuwa NU (Brits Rural) (Origin), Brits Taxi Rank (Destination) -GPTSH(GUTA)4004(1201FP1000Z800152889)FROM GOERGE MUKHARI HOSPITAL TAXI RANK LOAD,TURN RIGHT INTO PILANE STREET AND LEFT PROCEED STRAIGHT AND TURN LEFT INTO KGWARE ROAD PROCEED AND TURN RIGHT INTO (R566) PROCEED STRAIGHT INTO INDUSTRIAL SITE TURN RIGHT INTO KROKODIL DRIFT AVENUE PROCEED AND TURN RIGHT INTO PIET-PRETORIUS STREET PROCEED AND TURN LEFT INTO TARF STREET PROCEED AND TURN LEFT INTO MARTHINUS RUS STREET DROP OFF PROCEED TURN RIGHT INTO BRITS HENDRICK VERWOED AVENUE PROCEED STRAIGHT AND TURN RIGHT INTO PIETARAR STREET BRITS C.B.D DROP OFF GO BACK AND JOIN CROCODILE,TURN RIGHT PROCEED,TURN LEFT INTO PIENAAR STREET BRITS C.B.D DROP OFF PROCEED AND TURN LEFT INTO BEHRENSSTREET PROCEED TURN RRIGHT INTO BEHRENS GARAGE ,TAXI RANK DROP OFF/LOAD TURN RIGHT INTO BEHRENS STREET TURN LEFT INTO RAILWAY STREET PROCEED AND TURN RIGHT INTO RAILWAY LINE,TURN LEFT INTO MSTREET PROCEED,STOP SIGN TURN INTO CAREL STREET PROCEED AND TURN LEFT INTO CROCODILE STREET PROCEED,ROBOT TURN RIGHT INTO HENDRIK VERWOED AVENUE GO BACK TO GARANKUWA USING THE SAME ROUTE.
- 7.1.1.1 Ga-Rankuwa NU (Brits Rural) (Origin), Mabopane railway Station Taxi Rank(Brits) (Destination) -GPTSH(GUTA)4005(1201FP1000ZC00152890)FROM GARANKUWA TAXI RANK, LOAD, TURN LEFT INTO MOLOTLEGI STREET. TURN RIGHT INTO GARANKUWA SHOPPING COMPLEX. DROPOFF/LOAD. TURN INTO Various ZONES (1,2,3,4,5,6,7,8,15RDP,16 & 20) TURN BACK INTO MOLOTLEGI STREET PROCEED AND TURN RIGHT INTO LUCAS MANGOPE DRIVE (M21) DROP OFF/LOAD PROCEED THROUGH TSUNAMI VILLAGE.DROP OFF/LOAD PROCEED INTO UNIT 17 DROP OFF/LOAD PROCEED INTO GARANKUWA INDUSTRIAL SITE DOP OFF/LOAD.PROCEED INTO HEBRON DROP OFF/LOAD PROCEED INTO ODI HOSPITAL DROP OFF/LOAD. PROCEED STRAIGHT WITH ODINBURG ROAD, PROCEED TO KLIPGAT TAXI RAK OFFLOAD, BACK TO ODINBURG ROAD TURN LEFT TO ODI PRESON STREET, TURN BACK INTO LUCAS MANGOPE DRIVE PROCEED INTO MORULA SUN DROP OFF/LOAD PROCEED INTO MABOPANE TOWNSHIP DROP OFF/LOAD PROCEED TURN LEFT INTO LUCAS MANGOPE ROAD DROP OFF/LOAD PROCEED TO LEBANON STREET. TURN RIGHT INTO NGAKA MASEKO HIGH SCHOOL, DROP OFF/LOAD PROCEED TURN RIGHT MATHLENG STREET ,DROP OFF/LOAD PROCEED INTO SIAMISANG PRIMARY SCHOOL DROP OFF/LOAD. PROCEED AND TURN RIGHT AND LEFT DROP OFF/LOAD PROCEED INTO MABOPANE SHOPPING COMPLEX DROP OFF. PROCEED AND TURN RIGHT INTO MABOPANE STATION TAXI RANK.DROP OFF/LOAD TURN BACK THE SAME ROUTE TO GARANKUWA.
- 7.1.1.1 Ga-Rankuwa NU (Brits Rural) (Origin), BLOED STREET TAXI RANK (Destination) -GPTSH(GUTA)4007(1201FP10010510152891)FROM GARANKUWA HOSPITAL TAXI RANK INTO PILANE PILANE STREET,TURN RIGHT INTO MOLOTLEGI,TURN RIGHT INTO(R566)ROSSLYN ROAD PROCEED STRAIGHT,TURN RIGHT INTO DOREEN ROAD(M20) SPAR COMPLEX.TURN LEFT TO DAAN DE WET NEL DRIVE INTO FIRST STREET TO PRETORIA NORTH INTO GERRIT MARITZ, TURN RIGHT KOOS DE LANEY DROP OFF/LOAD TURN LEFT PRESIDENT STEYN,TURN RIGHT TO RACHEL DE BEER STREET DROP OFF/LOAD,PAUL KRUGER TO WONDERBOOM DROP OFF/LOAD, DF MALAN(M1) DRIVE.TURN LEFT TO LAVENDER DRIVE,MAKRO TO LOUIS TRIECHARTT STREET, TO FRED NICHOLSON STREET, FRANCINAHSTREET, VOORTREKKER STREET, Y-JUNCTION,HF VERWOED STREET TO VOORTREKKER STREET(M5), DR SAVAGE STREET,SOUTPANSBERG STREET,BOOM STREET DROP OFF/LOAD AND TURN RIGHT INTO PRINSLOO STREET,TURN LEFT TO VAN DER WALDT STREET AND TO BLOED STREET TAXI RANK.
- 7.1.1.1 Ga-Rankuwa NU (Brits Rural) (Origin), Mothutlung Taxi Rank(Brits) (Destination) -GPTSH(GUTA)4003(1201FP10010C00152892)FROM GARANKUWA OK TAXI RANK,LOAD,TURN RIGHT AND LEFT INTO KGWARE ROAD PROCEED STRAIGHT INTO ZONE 16,JEALOUS DOWN TURN RIGHT PROCEED-STRAIGHT INTO MMAKAU DROP OFF AND LOAD,PROCEED STRAIGHT TO MOUMONG DROP OFF/LOAD TURN RIGHT INTO MOTHUTLUNG DROPOFF/LOAD,PROCEED TO ENGEN GARAGE TURN LEFT DROP OFF/LOAD. PROCEED STRAIGHT AND TURN RIGHT DROP OFF/ LOAD,PROCEED STRAIGHT TO STOP SIGN,TURN RIGHT DROP OFF/LOAD.PROCEED STRAIGHT BACK TO GARANKUWA SAME ROUTE.
- 7.1.1.1 Ga-Rankuwa Zone1 (Ga Rankuwa) (Origin), Soshanguve (Northern Pretoria) (Destination) -GPTSH(GUTA)4006(12062012055T00202094)GARANKUWA TAXI RANK TO SOSHANGUVE:FROM GARANKUWA TAXI RANK AND GEORGE MUKHARI HOSPITAL LOAD AND TURN LEFT PASS MEDUNSA AND MEDUNSA STATION.PROCEED AND TURN LEFT INTO (M17) DROP OFF/LOAD.PROCEED INTO EXTENSION 10 AND 11 DROP OFF/LOAD. PROCEED INTO T.T EXTENSION DROP OFF/LOAD. PROCEED INTO SOSHANGUVE EXT UU AND WW DROP OFF/LOAD. PROCEED TURN LEFT INTO BUITEKANT ROAD (LEBALENG) DROP OFF/LOAD PROCEED, TURN LEFT INTO SOSHANGUVE BLUE MAIN TAXI RANK DROP OFF/LOAD TURN BACK SAME ROUTE TO GARANKUWA TAXI RANK AND GEORGE MUKHARI HOSPITAL.
- 7.1.1.1 GA-RANKUWA MAIN TAXI RANK (Origin), Bloed Street Taxi Rank(Pretoria) (Destination) -GPTSH(GUTA)4013(10021A10010O00202146)From Ga-rankuwa taxi rank to Pretoria Bloed Street Taxi rank via Rosslyn, Orchards, Chantelle, WonderPark, Tereza Park, PTA North, Wonderboom, Park town, DF Malan, Capital Park, Paul Kruger St, Andries St, Vermeulen St, Du Toit St, Bloed Street Taxi Rank and Back.

PRETORIA, PRETORIA, 1852

Gazette Number: GPGTSHW827 (07 Apr 2017)

7.1.1.1 Ga-Rankuwa Taxi Rank(Ga-Rankuwa) (Origin), Van Der Waldt & Bloed (Van Der Waldt & Bloed) (Destination) -GPTSH(GUTA)4014(1000ZJ1000LF00202147)From Ga-Rankuwa taxi Rank to Pretoria Taxi Rank (Van der Walt Street) via Rosslyn, Orchards, WonderPark via R80, VanderHoff St, Marabastad to Pretoria Taxi Rank-Van Der Walt Street and return.ALTERNATIVE 1. From Ga-Rankuwa taxi Rank through Klersroord, Wonderboom, D.F. Malan drive, Boom Street, Schubart street, Paul Kruger, Andries street, into Vermeulen Street, Beatrix Street, Du Toit street into Bloed Street to Bloede Street Taxi Rank and Back.

1) AOGPGP0121417 2) S.S SEKWAKWA 8607205249083	3) 582 BATES ROAD, PRETORIA, PRETORIA, 185
5	Mamelodi Local Long Distance Taxi Association
4) not available New OL	5) 1 x 15 (Seating)

6)

7.1.) Proposed List of Routes

7.1.1.) Minibus taxi-type service

- 7.1.1.1. DENNEBOOM STATION MAIN TAXI RANK (Origin), Monsterloos (Greater Groblersdal Rural) (Destination) -GPTSH(MALLDTA)2011(1001MY520B5S10170127)FROM DENNEBOOM TAXI RANK VIA TSAMAYA ROAD, TURN LEFT AT HANS STRYDJOM ROAD. PROCEED AND JOIN R573 ROAD, TURN RIGHT AT MOLOTO ROAD, PROCEED STRAIGHT PAST KWAMHLANGA, TURN RIGHT AT MOTETI ROAD PAST PHILADELPHIA HOSPITAL. TURN LEFT AT R25 ROAD, PROCEED RIGHT AT R33 ROAD AND PROCEED PAST GROBLERSOAL THROUGH JAN VAN RIEBECK STREET, TURN LEFT AT MOTETEMA ROAD, PROCEED PAST MOTETEMA, PROCEED PAST TAFELKOP, TURN RIGHT AT R759 ROAD PROCEED AND GET INTO MONSERLUS TAXI RANK, OFFLOAD AND LOAD RETURN BACK TO DENNEBOOM TAXI RANK USING THE SAME ROUTE.
- 7.1.1.2. MAMELODI DENNEBOOM TAXI RANK (Origin), Akasia (Northern Pretoria) (Destination) -GPTSH(MALLDTA)2012(1001KB1201GG00170129)MAMELODI TO WONDERPARK FROM MAMELODI EAST TAXI RANK(MAHUBE) TURN RIGHT INTO HANS STRYDJOM, TURN LEFT INTO BAVIAANSPOORT WEG, PROCEED INTO ZAMBESI DRIVE, PROCEED PASS KOLONADE SHOPPING COMPLEX OFFLOADING, PROCEED PASS SINOVILLE. OFFLOAD AND PROCEED PASS WONDERBOOM STATION. OFFLOAD AND TURN LEFT INTO GERITZ MARITZ STREET, PROCEED AND TURN LEFT INTO BRITS ROAD, PROCEED AND TURN RIGHT INTO WONDERPARK SHOPPING CENTRE. OFFLOAD AND LOAD, RETURN BACK TO MAMELODI EAST (MAHUBE) TAXI RANK USING THE SAME ROUTE.
- 7.1.1.3. DENNEBOOM STATION MAIN TAXI RANK (Origin), Pretorius & Van Der Waldt (Pretorius & Van Der Waldt) (Destination) - GPTSH(MALLDTA)2002(1001MY1000L800056748)FROM DENNEBOOM STATION MAIN TAXI RANK, LOAD, TURN LEFT INTO MASAKHANE ROAD, PROCEED STRAIGHT INTO WATLOO ROAD, TURN RIGHT INTO PRETORIA STREET, PROCEED TO SILVERTON, OFFLOAD AND LOAD, PROCEED STRAIGHT INTO CHURCH STREET, OFFLOAD AND LOAD, PROCEED AND TURN RIGHT INTO VAN DER WALT STREET, OFFLOAD AND LOAD.

RETURN ROUTE

FROM PRETORIA VAN DER WALT STREET INFORMAL TAXI, LOAD, TURN RIGHT INTO BOOM STREET, TURN RIGHT INTO PRINSLOO STREET, PROCEED AND TURN LEFT INTO CHURCH STREET, ... PROCEED USING THE SAME ROUTE BACK TO DENNEBOOM STATION MAIN TAXI RANK.

7.1.1.4. DENNEBOOM STATION MAIN TAXI RANK (Origin), MAMELODI DENNEBOOM TAXI RANK (Destination) -GPTSH(MALLDTA)2004(1001MY1001KB00056750)FROM DENNEBOOM TAXI RANK , LOAD AND TURN RIGHT INTO TSAMAYA ROAD, OFFLOAD AND LOAD, PROCEED TO MAHUBE VALLEY, TURN RIGHT INTO BOKAMOSO ROAD, OFFLOAD AND LOAD, PROCEED AND TURN RIGHT INTO HECTOR PETERSON STREET, OFFLOAD AND LOAD , PROCEED AND TURN LEFT INTO TSAMAYA ROAD , OFFLOADN AND LOAD ALONG THE WAY ,AND TURN LEFT INTO DENNEBOOM TAXI RANK, OFFLOAD AND LOAD.

RETURN USING SAME ROUTE

7.1.1.5. DENNEBOOM STATION MAIN TAXI RANK (Origin), MAMELODI DENNEBOOM TAXI RANK (Destination) -GPTSH(MALLDTA)2005(1001MY1001KB00056751)FROM DENNEBOOM TAXI RANK TURN RIGHT INTO TSAMAYA ROAD , PROCEED AND TURN RIGHT INTO SHILOVANE STREET , PROCEED AND TURN LEFT INTO HANS STRYDOM STREET , PROCEED AND TURN RIGHT INTO HECTOR PETERSON , PROCEED AND PASS PHASE 5 SECTION , PROCEED TO SECTION 11 , OFFLOAD AND LOAD , PROCEED TO SECTION EXTENTION 22 , OFFLOAD AND LOAD AFTER TRAFFIC CIRCLE MAKE A U-TURN INTO HECTOR PETERSON AND RETURN USING THE SAME ROUTE.

7.1.1.6. DENNEBOOM STATION MAIN TAXI RANK (Origin), MAMELODI DENNEBOOM TAXI RANK (Destination) -GPTSH(MALLDTA)2003(1001MY1001KB00056749)FROM DENNEBOOM TAXI RANK LOAD AND PROCEED AND TURN RIGHT INTO TSAMAYA, PROCEED AND TURN RIGHT INTO BUFFERZONE SECTION, OFFLOAD AND LOAD, PROCEED TO IKAGENG SECTION, OFFLOAD AND LOAD, PROCEED TO EXTENTION 6, OFFLOAD AND LOAD ALL THE WAY, PROCEED TO EXTENTION 5, OFFLOAD AND LOAD.

RETURN ROUTE, FROM EXTENTION 5 TO DENNEBOOOM, FROM EXTENTION FIVE LOAD, RETURN USING THE SAME ROUTE, LOADING AND OFFLOADNG ALL THE WAY.

7.1.1.7. DENNEBOOM STATION MAIN TAXI RANK (Origin), BELLE OMBRE MAIN TAXI RANK (Destination) -GPTSH(MALLDTA)2001.A1(1001MY1001R900056746)FROM DENNEBOOM STATION MAIN TAXI RANK, LOAD, TURN LEFT INTO TSAMAYA ROAD, PROCEED INTO STORMVOEL ROAD, PROCEED TO WATLOO STATION, OFFLOAD AND LOAD, PROCEED TO EERSTERUS STATION, OFFLOAD AND LOAD, PROCEED TO EASTLY SHOPPING CENTER, OFFLOAD AND LOAD, PROCEED AND TURN LEFT INTO C.R SWART AVENUE, PROCEED INTO MICHEAL BRINK STREET, PROCEED TO VILLERIA, DROP OFF AN DLOAD, PROCEED TO GEZINA, DROP OFF AND LOAD, PROCEED AND TURN LEFT INTO HF VERWOERD 9TH AVENUE, DROP OFF AND LOAD, TURN RIGHT INTO DOCTOR SAVAGE ROAD, PROCEED TO HF VERWOERD HOSPITAL, DROP OFF AND LOAD, PROCEED AND TURN RIGHT INTO BLOED STREET, PROCEED TO PRINSLOO TAXI RANK, OFFLOA, PROCEED AND TURN RIGHT INTO JERUSALEM STREET, PROCEED AND TURN RIGHT INTO BOOM STREET, OFFLOAD, PROCEED TO MARABASTAD/BELLE OMBRE MAIN TAXI RANK, OFFLOAD AND LOAD,

RETURN ROUTE:

FROM MARABASTAD/BELLE OMBRE MAIN TAXI RANK, LOAD, TURN LEFT INTO BOOM STREET, TURN LEFT INTO VOORTEKKER ROAD, PROCEED AND TURN RIGHT INTO FREDERIKA STREET, OFFLOAD AND LOAD, TURN RIGHT INTO FRATES STRET, PROCEED AND TURN LEFT INTO MICHAEL BRINK STREET, OFFLOAD AND LOAD,...CONTINUE USING SAME ROUTE AS TAKEN WHEN COMING TO BELLE OMBRE, ALL THE WAY BACK TO DENNEBOOM STATIO MAIN TAXI RANK.

- 7.1.1.8. DENNEBOOM STATION MAIN TAXI RANK (Origin), BELLE OMBRE MAIN TAXI RANK (Destination) -GPTSH(MALLDTA)2001(1001MY1001R900056743)FROM DENNEBOOM STATION MAIN TAXI RANK, LOAD, TURN LEFT INTO TSAMAYA ROAD, PROCEED INTO STORMVOEL ROAD, PROCEED TO WATLOO STATION, OFFLOAD AND LOAD, PROCEED TO EERSTERUS STATION, OFFLOAD AND LOAD, PROCEED TO EASTLY SHOPPING CENTER, OFFLOAD AND LOAD, PROCEED AND TURN LEFT INTO C.R SWART AVENUE, PROCEED TO KILNER PARK SHOPPING CENTER, OFFLOAD AND LOAD, PROCEED AND TURN RIGHT INTO SOUTPANSBERG ROAD, OFFLOAD AND LOAD, PROCEED TO QUEENSWOOD SHOPPING CENTER, OFFLOAD AND LOAD, PROCEED TO RIETEN DALE OLD AGE HOSPITAL, OFFLOAD AND LOAD, PROCEED STRAIGHT INTO DOCTOR SAVAGE ROAD, TURN RIGHT INTO BLOED STREET, PROCEED TO BLOED STREET TAXI RANK, OFFLOAD, PROCEED AND TURN RIGHT INTO JERUSALEM STREET, OFFLOAD, TURN RIGHT INTO BOOM STREET, OFFLOAD, PROCEED TO MARABASTAD/BELLE OMBRE MAIN TAXI RANK, OFFLOAD AND LOAD, RETURN BACK USING THE SAME ROUTE.
- 7.1.1.9. DENNEBOOM STATION MAIN TAXI RANK (Origin), MACHIDING MAIN TAXI RANK* (Destination) -GPTSH(MALLDTA)2006.INP(1001MY10021Q00056755)FROM DENNEBOOM STATION MAIN TAXI RANK, LOAD, TURN RIGHT INTO TSAMAYA ROAD, TURN LEFT INTO HANS STRYDOM ROAD, PROCEED STRAIGHT INTO R573, PROCEED AND TURN RIGHT INTO MOLOTO ROAD, PROCEED AND PASS KWA MHLANGA, PROCEED AND TURN RIGHT INTO DENILTON TAXI RANK, OFFLOAD ONLY, PROCEED AND TURN RIGHT INTO MOLOTO ROAD, PROCEED AND TURN LEFT INTO MACHIDING ROAD, PROCEED AND TURN RIGHT INTO MACHIDING MAIN TAXI RANK, OFFLOAD AND LOAD.

RETURN BACK USING SAME ROUTE:

7.1.1.1 DENNEBOOM STATION MAIN TAXI RANK (Origin), KWANDEBELE – KWA MHLANGA MAIN TAXI RANK* (Destination) - GPTSH(MALLDTA)2007.INP(1001MY10021R00056758)FROM DENNEBOOM STATION MAIN TAXI RANK, LOAD, TURN RIGHT INTO TSAMAYA ROAD, PROCEED AND TURN LEFT INTO HANS STRYDOM ROAD, PROCEED STRAIGHT R573, PROCEED AND TURN RIGHT INTO MOLOTO ROAD, PROCEED AND TURN LEFT INTO KWA MHLANGA TAXI RANK, OFFLOAD AND LOAD.

RETURN BACK USING SAME ROUTE.

7.1.1.1 DENNEBOOM STATION MAIN TAXI RANK (Origin), FALBANK MAIN TAXI RANK* (Destination) -GPTSH(MALLDTA)2008.INP(1001MY10021S00056759)FROM DENNEBOOM STATION MAIN TAXI RANK, LOAD, TURN RIGHT INTO TSAMAYA ROAD, PROCEED AND TURN LEFT INTO HANS STRYDOM STREET, PROCEED STRAIGHT INTO R573, PROCEED AND TURN RIGHT INTO MOLOTO ROAD, PROCEED TO MOLOTO VILLAGE, OFFLOAD, PROCEED AND TURN INTO R568, PROCEED AND TURN LEFT INTO VALBANK ROAD, PROCEED AND

TURN RIGHT INTO VALBANK MAIN TAXI RANK. OFFLOAD AND LOAD.

RETURN BACK USING SAME ROUTE

7.1.1.1 DENNEBOOM STATION MAIN TAXI RANK (Origin), BRONKHORSPRUIT MAIN TAXI RANK (Destination) -GPTSH(MALLDTA)2010.INP(1001MY10020800056761)FROM DENNEBOOM STATION MAIN TAXI RANK, LOAD, TURN LEFT INTO MASAKHANE ROAD, PROCEED STRAIGHT INTO WATLOO ROAD, TURN LEFT INTO CHURCH STREET, PROCEED SILVERTON, PROCEED INTO PRETORIA STREET, LOAD, PROCEED AND TURN LEFT INTO KRUGER STREET, PROCEED AND TURN RIGHT INTO BRONKHOSPRUIT MAIN TAXI RANK, OFFLAOD AND LOAD,

RETURN USING THE SAME ROUTE.

7.1.1.1 DENNEBOOM STATION MAIN TAXI RANK (Origin), CENTURION CBD MAIN TAXI RANK (Destination) -GPTSH(MALLDTA)2117(1001MY1001U900195637)From DenneboomTaxi rank turn left into Tsamaya Road proceed at Masakhane Bridge ¡V turn left into Watloo road proceed and join Watermeyer road, turn right into N4 highway proceed and turn left into N1 Johannesburg highway ¡V proceed until John Vorster Drive offramp ¡V proceed until Lenchen Avenue North ¡V turn right and turn left into Centurion Taxi Rank and return (Back to Denneboom) turn into South street and turn left into Hendrick Verwoed (R25)street change into John Vorster drive Witbank and proceed / turn left into Watermeyer road ¡V change into Watloo road and turn left into Zasm road into Denneboom Taxi Rank. fæ ALTENATIVE ROAD FROM DENNEBOOM TO CENTURION TAXI RANK

From Denneboom Taxi rank turn left to Tsamaya road, proceed straight to Sternvoort Road iV turn left into Petrolium road, proceed, turn right to Watloo Road, turn left into Pretoria Road proceed and turn right into Hans Strydjom road iV proceed straight and join Delmas road join Littleton road iV turn right into Centurion Taxi rank iV offload and load turn right into Botha street, again go back to Denneboom Taxi Rank in Mamelodi using the same route. fæ ALTENATIVE ROAD FROM CENTURION TO DENNEBOOM TAXI RANK

Turn left into Botha Ave, proceed turn right into M10, left into Sunderland Ridge, proceed to M10 Garsfontein, proceed pass R21, proceed pass M29 proceed pass M57, proceed pass M50 Delmas Road, proceed pass M33 into Lynwood Ridge, proceed pass M30 into Menlyn proceed pass Gildah Street proceed pass S. T. Barnard Road proceed pass M11 Atterbury Road proceed pass M6 Onbekend Road, proceed pass Silverlake, proceed to Circle pass over N4 Witbank Highway turn into Pretoria Road, proceed turn left into Simon Vermoeten Road ¡V proceed into Watlooo Road and turn into right into Tsamaya Road into Denneboom Taxi Rank.

7.1.1.1 MAMELODI DENNEBOOM TAXI RANK (Origin), Daveyton Square (Daveyton Square) (Destination) -

GPTSH(MALLDTA) 2113(1001KB1000P610195630)From Mahube Maxcity Taxi Rank turn left into M8 proceed to Hans Strydom (Solomon Mahlangu) M10 road load and offload, pass Vista University load and offload proceed to Nellmaphius load and offload proceed to Trade Centre Six Fountains load and offload , proceed turn left into Graham road M6 (Onbekend), proceed pass Silverlakes offload and turn into R25 load and offload , proceed pass Wellbekend Police Station load and offload, turn left into R50 Delmas road proceed and turn right into Hollfontein road proceed into Ethwathwa proceed into Esselen street load and offload, proceed into the Circle turn left and proceed into SquareTaxi Rank load and offload using the same route back to Mamelodi Maxcity Taxi Rank.

On return:From Square Mall Taxi Rank turn right into Esselen street straight to the Circle Jan Heald street proceed straight to Kingsway road and turn right into Pretoria R51, proceed straight into M44 Bronkhorspruit road and turn left into Pamona M32, proceed straight into R24 and turn right, proceed into R21 to N1 North, proceed into N4 East ramp, proceed into Watermeyer off ramp North, proceed straight into Watloo road over Masakhane Bridge into Tsamaya turn right into Denneboom Taxi Rank load and offload, proceed into Tsamaya turn right and proceed to Mahube Maxcity Taxi Rank, turn back using the same route to Daveyton Square Taxi Rank.

From Square Mall Taxi Rank turn right into Esselen street straight to the Circle Jan Heald street proceed straight to Kingsway road and turn right straight to Springs road R51 turn right into M44 Bronkhorspruit road, turn left into M32 Pamona road, proceed into R23 and proceed into R21 to N1 North, proceed into Stormvoel offramp, proceed and turn right into Stormvoel road, proceed into baviaanspoort and turn left and proceed turn right into Eastlynn Satelite Taxi rank load and offload, proceed into Stormvoel road proceed load and offload pass Eersterust load and offload, proceed into Denlyn Satelite Taxi Rank load and offload, proceed into Tsamaya road turn right into Denneboom Taxi Rank load and offload, proceed to Mahube Maxcity Taxi Rank.

7.1.1.1 MAHUBE VALLEY (MAMELODI EAST) (Origin), CENTURION CBD MAIN TAXI RANK (Destination) -

GPTSH(MALLDTA)2114(1000PR1001U900195631)From Mahube Maxcity Taxi Rank turn left to Hans Strydjom Road proceed turn left into Hector Peterson Avenue proceed to Lusaka at Trafic Circle on Konyane Street offload and load and get back to Hector Peterson Road proceed into Hector Peterson Avenue proceed past Kgarara Avenue on the left proceed past Tepanyeko Avenue on the right proceed pick – up at corner at Tshukudu street next to Victory General Dealer proceed past Meetsee – A – Bophelo Primary School on the right proceed past Benjamin Seema street proceed past Maswanganye street proceed past Benjamin Seema street on the right proceed Shubane Street on the left past Napasadi Street on the right proceed past the clinic on the left past Ndwandwa Street on the right past Rev. Smith Street on the right turn left into Hans Strydjom proceed past Shilovane Street proceed past Mohwelere street / Hintercand Avenue and Vista University Campus on the right proceed past Hartherland Landfill Road on the left proceed past Nellmapuis on the right proceed past Alwyn street on the right proceed to Simon Vermooten drive off- ramp on the left past Rousseau road off – ramp on the left past Watermeyer street off –ramp on the left proceed past CSIR on the

left and turn left into the (N1) Johannesburg proceed past the King highway bridge proceed past Meiring Nause (M6) off – ramp on the laft proceed past Lynnwood road off- ramp on the left past Garsfontein road bridge (M10) proceed past Rigel Avenue off-ramp on the left proceed past OR Tambo International Airport (21) proceed at (M18) Botha Avenue. From (N1) Johannesburg South proceed on (M18) Botha Avenue and turn right into Alexandra roads proceed past Jean Avenue proceed past Agri company offices on the right offload and load proceed and turn left into john Vooster Drive (M17) proceed past Golf Estate on the left offload and load proceed past Golf Estate on the left offload and load proceed past Golf Estate on the right and proceed past Nellmapius Raod and turn right into South downs Mall drop off and load proceed and back with John Vooster Drive (M17) to the CBD Taxi Rank, Centurion Drop Off. RETURN JOURNEY

Pick- up from the CBD Taxi Rank in Centurion turn right into Lechen Avenue and turn right into South Street past Continental Tyres and Tiger Wheel and tyre and turn right into Heuwel Street proceed and turn left into John Vooster Drive 0(M17) proceed past the Centurion gate Mall and turn left into (N1) Polokwane Highway and proceed in the same route in reverse and drop – off Lusaka at the Traffic Circle on Kenyana street.

- 7.1.1.1 DENNEBOOM/MAMELODI EAST TAXI RANK (Origin), DENNEBOOM/MAMELODI MAIN TAXI RANK (Destination) -GPTSH(MALLDTA)2115(1001QA1001P900195634)Dennboom into Tsamaya road and turn left and proceed into Stormvoel road proceed and pass Eersterus load and offload and proceed straight to East Lynn load and offload and proceed into Traffic Circle turn right into Fry Street proceed and turn left into Benswart Street proceed into Cordonia street offload and load proceed into Waverley Mall load and offload turn left into Heritzog proceed into Frates road and turn left load and offload proceed into Benswart Street turn right load and offload proceed into D. F. Malan Drive proceed into Mayville mall load and offload using Van Rensberg road turn right Mansfield Ave proceed into Fred Nicholson Street load and offload proceed pass Eugen Marais Hospital load and offload proceed cross Voortrekker road load and offload turn right into Hendrick Verwoed Drive proceed and turn left into Benswart road load and offload proceed and turn left into Stormvoel road load and offload proceed pass EastLynn load and offload pass Eersterus load and offload proceed into Treed into Denneboom.
- 7.1.1.1 Eerste Fabrieke (Eerste Fabrieke Station) (Origin), NELLMAPIUS MAIN TAXI RANK (Destination) -GPTSH(MALLDTA)2116(1000PP1001Q900195635)EERSTE FABRIEKE TAXI RANK TO LUSAKA VIA NELLMAPUIS From Eerste Fabrieke Taxi rank proceed turn left into Alwyn Street load and offload proceed into Traffic circle load and offload turn left into Hanstrydom road load and offload proceed turn right into Hatherley road load and offload proceed into Hatherley Cemetry and surrounding sections (Areas) load and offload turn and return back to Hanstrydom turn right proceed load and offload proceed turn right into Mohwelere Street load and offload proceed turn right to Hanstrydom proceed load and offload into Mahube Valley Maxcity proceed to StoffelPark load and offload return using the same route to Eerste Fabrieke Station.
- 7.1.1.1 MAHUBE VALLEY (MAMELODI EAST) (Origin), Akasia (Northern Pretoria) (Destination) -GPTSH(MALLDTA)2012A1(1000PR1201GG00195633)From Mamelodi East Taxi Rank (Mahube) turn left into Tsamaya Drive proceed at Balebogeng turn right into Cross Street proceed turn left into Ledwaba street proceed turn left into Sibande street proceed turn left into Tsomo Street proceed at the Traffic Circle turn left into Shabangu Street proceed at Maseko temporary allocated Taxi Rank load and turn right into Pitje Street proceed at Traffic Circle turn left into Sekhukhune Street proceed at Traffic Circle turn right into Kubone Street proceed at Traffic Circle turn left into Maphalla Street proceed at Traffic Circle load and turn left into Denneboom Drive proceed turn right at Stormvoel Road proceed turn right Jan Cotzee Street proceed at Spar Shopping Centre offload proceed at Baviaan Road turn right proceed turn left into Zambezi Drive using our original Road to Akasia and back.
- 1) AOGPGP0121417 2) J.J MAHLANGU 6801016849080
63) P.O BOX 1385, MAMELODI, PRETORIA, 0001
Mamelodi Local Long Distance Taxi Association4) not availableNew OL5) 1 x 21 (Seating)
- 6)
- 7.1.) Proposed List of Routes
- 7.1.1.) Minibus taxi-type service
- 7.1.1.1. DENNEBOOM STATION MAIN TAXI RANK (Origin), BRONKHORSPRUIT MAIN TAXI RANK (Destination) -GPTSH(MALLDTA)2010.INP(1001MY10020800056761)FROM DENNEBOOM STATION MAIN TAXI RANK, LOAD, TURN LEFT INTO MASAKHANE ROAD, PROCEED STRAIGHT INTO WATLOO ROAD, TURN LEFT INTO CHURCH STREET, PROCEED SILVERTON, PROCEED INTO PRETORIA STREET, LOAD, PROCEED AND TURN LEFT INTO KRUGER STREET, PROCEED AND TURN RIGHT INTO BRONKHOSPRUIT MAIN TAXI RANK, OFFLAOD AND LOAD,

Gazette Number: GPGTSHW827 (07 Apr 2017)

RETURN USING THE SAME ROUTE.

7.1.1.2. DENNEBOOM STATION MAIN TAXI RANK (Origin), MACHIDING MAIN TAXI RANK* (Destination) -GPTSH(MALLDTA)2006.INP(1001MY10021Q00056755)FROM DENNEBOOM STATION MAIN TAXI RANK, LOAD, TURN RIGHT INTO TSAMAYA ROAD, TURN LEFT INTO HANS STRYDOM ROAD, PROCEED STRAIGHT INTO R573,

362

This gazette is also available free online at www.gpwonline.co.za

PROCEED AND TURN RIGHT INTO MOLOTO ROAD, PROCEED AND PASS KWA MHLANGA, PROCEED AND TURN RIGHT INTO DENILTON TAXI RANK, OFFLOAD ONLY, PROCEED AND TURN RIGHT INTO MOLOTO ROAD, PROCEED AND TURN LEFT INTO MACHIDING ROAD, PROCEED AND TURN RIGHT INTO MACHIDING MAIN TAXI RANK, OFFLOAD AND LOAD.

RETURN BACK USING SAME ROUTE:

7.1.1.3. DENNEBOOM STATION MAIN TAXI RANK (Origin), KWANDEBELE – KWA MHLANGA MAIN TAXI RANK* (Destination) - GPTSH(MALLDTA)2007.INP(1001MY10021R00056758)FROM DENNEBOOM STATION MAIN TAXI RANK, LOAD, TURN RIGHT INTO TSAMAYA ROAD, PROCEED AND TURN LEFT INTO HANS STRYDOM ROAD, PROCEED STRAIGHT R573, PROCEED AND TURN RIGHT INTO MOLOTO ROAD, PROCEED AND TURN LEFT INTO KWA MHLANGA TAXI RANK, OFFLOAD AND LOAD.

RETURN BACK USING SAME ROUTE.

7.1.1.4. DENNEBOOM STATION MAIN TAXI RANK (Origin), FALBANK MAIN TAXI RANK* (Destination) -GPTSH(MALLDTA)2008.INP(1001MY10021S00056759)FROM DENNEBOOM STATION MAIN TAXI RANK, LOAD, TURN RIGHT INTO TSAMAYA ROAD, PROCEED AND TURN LEFT INTO HANS STRYDOM STREET, PROCEED STRAIGHT INTO R573, PROCEED AND TURN RIGHT INTO MOLOTO ROAD, PROCEED TO MOLOTO VILLAGE, OFFLOAD, PROCEED AND TURN INTO R568, PROCEED AND TURN LEFT INTO VALBANK ROAD, PROCEED AND TURN RIGHT INTO VALBANK MAIN TAXI RANK. OFFLOAD AND LOAD.

RETURN BACK USING SAME ROUTE

- 7.1.1.5. DENNEBOOM STATION MAIN TAXI RANK (Origin), BELLE OMBRE MAIN TAXI RANK (Destination) -GPTSH(MALLDTA)2001(1001MY1001R900056743)FROM DENNEBOOM STATION MAIN TAXI RANK, LOAD, TURN LEFT INTO TSAMAYA ROAD, PROCEED INTO STORMVOEL ROAD, PROCEED TO WATLOO STATION, OFFLOAD AND LOAD, PROCEED TO EERSTERUS STATION, OFFLOAD AND LOAD, PROCEED TO EASTLY SHOPPING CENTER, OFFLOAD AND LOAD, PROCEED AND TURN LEFT INTO C.R SWART AVENUE, PROCEED TO KILNER PARK SHOPPING CENTER, OFFLOAD AND LOAD, PROCEED AND TURN RIGHT INTO SOUTPANSBERG ROAD, OFFLOAD AND LOAD, PROCEED TO QUEENSWOOD SHOPPING CENTER, OFFLOAD AND LOAD, PROCEED TO RIETEN DALE OLD AGE HOSPITAL, OFFLOAD AND LOAD, PROCEED STRAIGHT INTO DOCTOR SAVAGE ROAD, TURN RIGHT INTO BLOED STREET, PROCEED TO BLOED STREET TAXI RANK, OFFLOAD, PROCEED AND TURN RIGHT INTO JERUSALEM STREET, OFFLOAD, TURN RIGHT INTO BOOM STREET, OFFLOAD, PROCEED TO MARABASTAD/BELLE OMBRE MAIN TAXI RANK, OFFLOAD AND LOAD, RETURN BACK USING THE SAME ROUTE.
- 7.1.1.6. DENNEBOOM STATION MAIN TAXI RANK (Origin), BELLE OMBRE MAIN TAXI RANK (Destination) -GPTSH(MALLDTA)2001.A1(1001MY1001R900056746)FROM DENNEBOOM STATION MAIN TAXI RANK, LOAD, TURN LEFT INTO TSAMAYA ROAD, PROCEED INTO STORMVOEL ROAD, PROCEED TO WATLOO STATION, OFFLOAD AND LOAD, PROCEED TO EERSTERUS STATION, OFFLOAD AND LOAD, PROCEED TO EASTLY SHOPPING CENTER, OFFLOAD AND LOAD, PROCEED AND TURN LEFT INTO C.R SWART AVENUE, PROCEED INTO MICHEAL BRINK STREET, PROCEED TO VILLERIA, DROP OFF AN DLOAD, PROCEED TO GEZINA, DROP OFF AND LOAD, PROCEED AND TURN LEFT INTO HVERWOERD 9TH AVENUE, DROP OFF AND LOAD, TURN RIGHT INTO DOCTOR SAVAGE ROAD, PROCEED TO HF VERWOERD HOSPITAL, DROP OFF AND LOAD, PROCEED AND TURN RIGHT INTO BLOED STREET, PROCEED TO PRINSLOO TAXI RANK, OFFLOA, PROCEED AND TURN RIGHT INTO JERUSALEM STREET, PROCEED AND TURN RIGHT INTO BOOM STREET, OFFLOAD, PROCEED TO MARABASTAD/BELLE OMBRE MAIN TAXI RANK, OFFLOAD AND LOAD,

RETURN ROUTE:

FROM MARABASTAD/BELLE OMBRE MAIN TAXI RANK, LOAD, TURN LEFT INTO BOOM STREET, TURN LEFT INTO VOORTEKKER ROAD, PROCEED AND TURN RIGHT INTO FREDERIKA STREET, OFFLOAD AND LOAD, TURN RIGHT INTO FRATES STRET, PROCEED AND TURN LEFT INTO MICHAEL BRINK STREET, OFFLOAD AND LOAD,...CONTINUE USING SAME ROUTE AS TAKEN WHEN COMING TO BELLE OMBRE, ALL THE WAY BACK TO DENNEBOOM STATIO MAIN TAXI RANK.

7.1.1.7. DENNEBOOM STATION MAIN TAXI RANK (Origin), Pretorius & Van Der Waldt (Pretorius & Van Der Waldt) (Destination) - GPTSH(MALLDTA)2002(1001MY1000L800056748)FROM DENNEBOOM STATION MAIN TAXI RANK, LOAD, TURN LEFT INTO MASAKHANE ROAD, PROCEED STRAIGHT INTO WATLOO ROAD, TURN RIGHT INTO PRETORIA STREET, PROCEED TO SILVERTON, OFFLOAD AND LOAD, PROCEED STRAIGHT INTO CHURCH STREET, OFFLOAD AND LOAD, PROCEED AND TURN RIGHT INTO VAN DER WALT STREET, OFFLOAD AND LOAD.

RETURN ROUTE: FROM PRETORIA VAN DER WALT STREET INFORMAL TAXI, LOAD, TURN RIGHT INTO BOOM STREET, TURN

RIGHT INTO PRINSLOO STREET, PROCEED AND TURN LEFT INTO CHURCH STREET,...PROCEED USING THE SAME ROUTE BACK TO DENNEBOOM STATION MAIN TAXI RANK.

7.1.1.8. DENNEBOOM STATION MAIN TAXI RANK (Origin), MAMELODI DENNEBOOM TAXI RANK (Destination) -GPTSH(MALLDTA)2005(1001MY1001KB00056751)FROM DENNEBOOM TAXI RANK TURN RIGHT INTO TSAMAYA ROAD, PROCEED AND TURN RIGHT INTO SHILOVANE STREET, PROCEED AND TURN LEFT INTO HANS STRYDOM STREET, PROCEED AND TURN RIGHT INTO HECTOR PETERSON, PROCEED AND PASS PHASE 5 SECTION, PROCEED TO SECTION 11, OFFLOAD AND LOAD, PROCEED TO SECTION EXTENTION 22, OFFLOAD AND LOAD AFTER TRAFFIC CIRCLE MAKE A U-TURN INTO HECTOR PETERSON AND RETURN USING THE SAME ROUTE.

7.1.1.9. DENNEBOOM STATION MAIN TAXI RANK (Origin), MAMELODI DENNEBOOM TAXI RANK (Destination) -GPTSH(MALLDTA)2003(1001MY1001KB00056749)FROM DENNEBOOM TAXI RANK LOAD AND PROCEED AND TURN RIGHT INTO TSAMAYA, PROCEED AND TURN RIGHT INTO BUFFERZONE SECTION, OFFLOAD AND LOAD, PROCEED TO IKAGENG SECTION, OFFLOAD AND LOAD, PROCEED TO EXTENTION 6, OFFLOAD AND LOAD ALL THE WAY, PROCEED TO EXTENTION 5, OFFLOAD AND LOAD.

RETURN ROUTE, FROM EXTENTION 5 TO DENNEBOOOM, FROM EXTENTION FIVE LOAD, RETURN USING THE SAME ROUTE, LOADING AND OFFLOADNG ALL THE WAY.

7.1.1.1 DENNEBOOM STATION MAIN TAXI RANK (Origin), MAMELODI DENNEBOOM TAXI RANK (Destination) -GPTSH(MALLDTA)2004(1001MY1001KB00056750)FROM DENNEBOOM TAXI RANK , LOAD AND TURN RIGHT INTO TSAMAYA ROAD , OFFLOAD AND LOAD , PROCEED TO MAHUBE VALLEY , TURN RIGHT INTO BOKAMOSO ROAD , OFFLOAD AND LOAD , PROCEED AND TURN RIGHT INTO HECTOR PETERSON STREET , OFFLOAD AND LOAD , PROCEED AND TURN LEFT INTO TSAMAYA ROAD , OFFLOADN AND LOAD ALONG THE WAY ,AND TURN LEFT INTO DENNEBOOM TAXI RANK , OFFLOAD AND LOAD.

RETURN USING SAME ROUTE

7.1.1.1 DENNEBOOM STATION MAIN TAXI RANK (Origin), Monsterloos (Greater Groblersdal Rural) (Destination) -GPTSH(MALLDTA)2011(1001MY520B5S10170127)FROM DENNEBOOM TAXI RANK VIA TSAMAYA ROAD, TURN LEFT AT HANS STRYDJOM ROAD, PROCEED AND JOIN R573 ROAD, TURN RIGHT AT MOLOTO ROAD, PROCEED STRAIGHT PAST KWAMHLANGA, TURN RIGHT AT MOTETI ROAD PAST PHILADELPHIA HOSPITAL. TURN LEFT AT R25 ROAD, PROCEED RIGHT AT R33 ROAD AND PROCEED PAST GROBLERSOAL THROUGH JAN VAN RIEBECK STREET, TURN LEFT AT MOTETEMA ROAD, PROCEED PAST MOTETEMA, PROCEED PAST TAFELKOP, TURN RIGHT AT R759 ROAD PROCEED AND GET INTO MONSERLUS TAXI RANK, OFFLOAD AND LOAD RETURN BACK TO DENNEBOOM TAXI RANK USING THE SAME ROUTE.

- 7.1.1.1 MAMELODI DENNEBOOM TAXI RANK (Origin), Akasia (Northern Pretoria) (Destination) -GPTSH(MALLDTA)2012(1001KB1201GG00170129)MAMELODI TO WONDERPARK FROM MAMELODI EAST TAXI RANK(MAHUBE) TURN RIGHT INTO HANS STRYDJOM, TURN LEFT INTO BAVIAANSPOORT WEG, PROCEED INTO ZAMBESI DRIVE, PROCEED PASS KOLONADE SHOPPING COMPLEX OFFLOADING, PROCEED PASS SINOVILLE. OFFLOAD AND PROCEED PASS WONDERBOOM STATION, OFFLOAD AND TURN LEFT INTO GERITZ MARITZ STREET, PROCEED AND TURN LEFT INTO BRITS ROAD, PROCEED AND TURN RIGHT INTO WONDERPARK SHOPPING CENTRE. OFFLOAD AND LOAD, RETURN BACK TO MAMELODI EAST (MAHUBE) TAXI RANK USING THE SAME ROUTE.
- 7.1.1.1 MAHUBE VALLEY (MAMELODI EAST) (Origin), Akasia (Northern Pretoria) (Destination) -GPTSH(MALLDTA)2012A1(1000PR1201GG00195633)From Mamelodi East Taxi Rank (Mahube) turn left into Tsamaya Drive proceed at Balebogeng turn right into Cross Street proceed turn left into Ledwaba street proceed turn left into Sibande street proceed turn left into Tsomo Street proceed at the Traffic Circle turn left into Shabangu Street proceed at Maseko temporary allocated Taxi Rank load and turn right into Pitje Street proceed at Traffic Circle turn left into Sekhukhune Street proceed at Traffic Circle turn right into Kubone Street proceed at Traffic Circle turn left into Maphalla Street proceed at Traffic Circle load and turn left into Denneboom Drive proceed turn right at Stormvoel Road proceed turn right Jan Cotzee Street proceed at Spar Shopping Centre offload proceed at Baviaan Road turn right proceed turn left into Zambezi Drive using our original Road to Akasia and back.
- 7.1.1.1 Eerste Fabrieke (Eerste Fabrieke Station) (Origin), NELLMAPIUS MAIN TAXI RANK (Destination) -GPTSH(MALLDTA)2116(1000PP1001Q900195635)EERSTE FABRIEKE TAXI RANK TO LUSAKA VIA NELLMAPUIS From Eerste Fabrieke Taxi rank proceed turn left into Alwyn Street load and offload proceed into Traffic circle load and offload turn left into Hanstrydom road load and offload proceed turn right into Hatherley road load and offload proceed into Hatherley Cemetry and surrounding sections (Areas) load and offload turn and return back to Hanstrydom turn right proceed load and offload proceed turn right into Mohwelere Street load and offload proceed turn right to Hanstrydom

proceed load and offload into Mahube Valley Maxcity proceed to StoffelPark load and offload return using the same route to Eerste Fabrieke Station.

7.1.1.1 MAHUBE VALLEY (MAMELODI EAST) (Origin), CENTURION CBD MAIN TAXI RANK (Destination) -GPTSH(MALLDTA)2114(1000PR1001U900195631)From Mahube Maxcity Taxi Rank turn left to Hans Strydjom Road proceed turn left into Hector Peterson Avenue proceed to Lusaka at Trafic Circle on Konyane Street offload and load and get back to Hector Peterson Road proceed into Hector Peterson Avenue proceed past Kgarara Avenue on the left proceed past Tepanyeko Avenue on the right proceed pick - up at corner at Tshukudu street next to Victory General Dealer proceed past Meetsee - A - Bophelo Primary School on the right proceed past Benjamin Seema street proceed past Maswanganye street proceed past Benjamin Seema street on the right proceed Shubane Street on the left past Napasadi Street on the right proceed past the clinic on the left past Ndwandwa Street on the right past Rev. Smith Street on the right turn left into Hans Strydjom proceed past Shilovane Street proceed past Mohwelere street / Hintercand Avenue and Vista University Campus on the right proceed past Hartherland Landfill Road on the left proceed past Nellmapuis on the right proceed past Alwyn street on the right proceed past Pretoria road (104) proceed and turn right into the N4 Pretoria highway past Gateway industrial park on the right proceed to Simon Vermooten drive off- ramp on the left past Rousseau road off - ramp on the left past Watermeyer street off -ramp on the left proceed past CSIR on the left and turn left into the (N1) Johannesburg proceed past the King highway bridge proceed past Meiring Nause (M6) off - ramp on the laft proceed past Lynnwood road off- ramp on the left past Garsfontein road bridge (M10) proceed past Rigel Avenue off-ramp on the left proceed past OR Tambo International Airport (21) proceed at (M18) Botha Avenue. From (N1) Johannesburg South proceed on (M18) Botha Avenue and turn right into Alexandra roads proceed past Jean Avenue proceed past Agri company offices on the right offload and load proceed and turn left into john Vooster Drive (M17) proceed past the engine garage on the right proceed past the highveld Spar shopping centre on the right offload and load proceed past Golf Estate on the left offload and load proceed past Golf Estate on the left offload and load past Damelin College on the right on the right and proceed past Nellmapius Raod and turn right into South downs Mall drop off and load proceed and back with John Vooster Drive (M17) to the CBD Taxi Rank, Centurion Drop Off. **RETURN JOURNEY**

Pick- up from the CBD Taxi Rank in Centurion turn right into Lechen Avenue and turn right into South Street past Continental Tyres and Tiger Wheel and tyre and turn right into Heuwel Street proceed and turn left into John Vooster Drive 0(M17) proceed past the Centurion gate Mall and turn left into (N1) Polokwane Highway and proceed in the same route in reverse and drop – off Lusaka at the Traffic Circle on Kenyana street.

7.1.1.1 MAMELODI DENNEBOOM TAXI RANK (Origin), Daveyton Square (Daveyton Square) (Destination) -

GPTSH(MALLDTA) 2113(1001KB1000P610195630)From Mahube Maxcity Taxi Rank turn left into M8 proceed to Hans Strydom (Solomon Mahlangu) M10 road load and offload, pass Vista University load and offload proceed to Nellmaphius load and offload proceed to Trade Centre Six Fountains load and offload , proceed turn left into Graham road M6 (Onbekend), proceed pass Silverlakes offload and turn into R25 load and offload , proceed pass Wellbekend Police Station load and offload, turn left into R50 Delmas road proceed and turn right into Hollfontein road proceed into Ethwathwa proceed into Esselen street load and offload, proceed into the Circle turn left and proceed into SquareTaxi Rank load and offload using the same route back to Mamelodi Maxcity Taxi Rank.

On return:From Square Mall Taxi Rank turn right into Esselen street straight to the Circle Jan Heald street proceed straight to Kingsway road and turn right into Pretoria R51, proceed straight into M44 Bronkhorspruit road and turn left into Pamona M32, proceed straight into R24 and turn right, proceed into R21 to N1 North, proceed into N4 East ramp, proceed into Watermeyer off ramp North, proceed straight into Watloo road over Masakhane Bridge into Tsamaya turn right into Denneboom Taxi Rank load and offload, proceed into Tsamaya turn right and proceed to Mahube Maxcity Taxi Rank, turn back using the same route to Daveyton Square Taxi Rank.

From Square Mall Taxi Rank turn right into Esselen street straight to the Circle Jan Heald street proceed straight to Kingsway road and turn right straight to Springs road R51 turn right into M44 Bronkhorspruit road, turn left into M32 Pamona road, proceed into R23 and proceed into R21 to N1 North, proceed into Stormvoel offramp, proceed and turn right into Stormvoel road, proceed into baviaanspoort and turn left and proceed turn right into Eastlynn Satelite Taxi rank load and offload, proceed into Stormvoel road proceed load and offload pass Eersterust load and offload, proceed into Denlyn Satelite Taxi Rank load and offload, proceed into Tsamaya road turn right into Denneboom Taxi Rank load and offload, proceed to Mahube Maxcity Taxi Rank.

- 7.1.1.1 DENNEBOOM/MAMELODI EAST TAXI RANK (Origin), DENNEBOOM/MAMELODI MAIN TAXI RANK (Destination) -GPTSH(MALLDTA)2115(1001QA1001P900195634)Dennboom into Tsamaya road and turn left and proceed into Stormvoel road proceed and pass Eersterus load and offload and proceed straight to East Lynn load and offload and proceed into Traffic Circle turn right into Fry Street proceed and turn left into Benswart Street proceed into Cordonia street offload and load proceed into Waverley Mall load and offload turn left into Heritzog proceed into Frates road and turn left load and offload proceed into Benswart Street turn right load and offload proceed into Voortrekker road load and offload proceed into Lavender road pass Wonderboom Junction load and offload proceed into Fred Nicholson Street load and offload proceed pass Eugen Marais Hospital load and offload proceed cross Voortrekker road load and offload turn right into Hendrick Verwoed Drive proceed and turn left into Benswart road load and offload proceed and turn left into Stormvoel road load and offload proceed pass EastLynn load and offload pass Eersterus load and offload proceed into Denneboom.
- 7.1.1.1 DENNEBOOM STATION MAIN TAXI RANK (Origin), CENTURION CBD MAIN TAXI RANK (Destination) GPTSH(MALLDTA)2117(1001MY1001U900195637)From DenneboomTaxi rank turn left into Tsamaya Road proceed at

Masakhane Bridge ¡V turn left into Watloo road proceed and join Watermeyer road, turn right into N4 highway proceed and turn left into N1 Johannesburg highway ¡V proceed until John Vorster Drive offramp ¡V proceed until Lenchen Avenue North ¡V turn right and turn left into Centurion Taxi Rank and return (Back to Denneboom) turn into South street and turn left into Hendrick Verwoed (R25)street change into John Vorster drive Witbank and proceed / turn left into Watermeyer road ¡V change into Wateo road and turn left into Zasm road into Denneboom Taxi Rank.

fæ ALTENATIVE ROAD FROM DENNEBOOM TO CENTURION TAXI RANK From Denneboom Taxi rank turn left to Tsamaya road, proceed straight to Sternvoort Road ¡V turn left into Petrolium road, proceed, turn right to Watloo Road, turn left into Pretoria Road proceed and turn right into Hans Strydjom road ¡V proceed straight and join Delmas road join Littleton road ¡V turn right into Centurion Taxi rank ¡V offload and load turn right into Botha street, again go back to Denneboom Taxi Rank in Mamelodi using the same route. fæ ALTENATIVE ROAD FROM CENTURION TO DENNEBOOM TAXI RANK

Turn left into Botha Ave, proceed turn right into M10, left into Sunderland Ridge, proceed to M10 Garsfontein, proceed pass R21, proceed pass M29 proceed pass M57, proceed pass M50 Delmas Road, proceed pass M33 into Lynwood Ridge, proceed pass M30 into Menlyn proceed pass Gildah Street proceed pass S. T. Barnard Road proceed pass M11 Atterbury Road proceed pass M6 Onbekend Road, proceed pass Silverlake, proceed to Circle pass over N4 Witbank Highway turn into Pretoria Road, proceed turn left into Simon Vermoeten Road ¡V proceed into Watlooo Road and turn into right into Tsamaya Road into Denneboom Taxi Rank.

 AOGPGP0121417 2) F.K. MTHOMBENI 7010080912084 7
 not available New OL
 Mew OL
 1 x 15 (Seating)
 Gazette Number: GPGTSHW827 (07 Apr 2017)

7.1.) Proposed List of Routes

- 7.1.1.) Minibus taxi-type service
- 7.1.1.1. DENNEBOOM STATION MAIN TAXI RANK (Origin), Monsterloos (Greater Groblersdal Rural) (Destination) -GPTSH(MALLDTA)2011(1001MY520B5S10170127)FROM DENNEBOOM TAXI RANK VIA TSAMAYA ROAD, TURN LEFT AT HANS STRYDJOM ROAD, PROCEED AND JOIN R573 ROAD, TURN RIGHT AT MOLOTO ROAD, PROCEED STRAIGHT PAST KWAMHLANGA, TURN RIGHT AT MOTETI ROAD PAST PHILADELPHIA HOSPITAL. TURN LEFT AT R25 ROAD, PROCEED RIGHT AT R33 ROAD AND PROCEED PAST GROBLERSOAL THROUGH JAN VAN RIEBECK STREET, TURN LEFT AT MOTETEMA ROAD, PROCEED PAST MOTETEMA, PROCEED PAST TAFELKOP, TURN RIGHT AT R759 ROAD PROCEED AND GET INTO MONSERLUS TAXI RANK, OFFLOAD AND LOAD RETURN BACK TO DENNEBOOM TAXI RANK USING THE SAME ROUTE.
- 7.1.1.2. MAMELODI DENNEBOOM TAXI RANK (Origin), Akasia (Northern Pretoria) (Destination) -GPTSH(MALLDTA)2012(1001KB1201GG00170129)MAMELODI TO WONDERPARK FROM MAMELODI EAST TAXI RANK(MAHUBE) TURN RIGHT INTO HANS STRYDJOM, TURN LEFT INTO BAVIAANSPOORT WEG, PROCEED INTO ZAMBESI DRIVE, PROCEED PASS KOLONADE SHOPPING COMPLEX OFFLOADING, PROCEED PASS SINOVILLE. OFFLOAD AND PROCEED PASS WONDERBOOM STATION, OFFLOAD AND TURN LEFT INTO GERITZ MARITZ STREET, PROCEED AND TURN LEFT INTO BRITS ROAD, PROCEED AND TURN RIGHT INTO WONDERPARK SHOPPING CENTRE. OFFLOAD AND LOAD, RETURN BACK TO MAMELODI EAST (MAHUBE) TAXI RANK USING THE SAME ROUTE.
- 7.1.1.3. DENNEBOOM STATION MAIN TAXI RANK (Origin), MAMELODI DENNEBOOM TAXI RANK (Destination) -GPTSH(MALLDTA)2004(1001MY1001KB00056750)FROM DENNEBOOM TAXI RANK , LOAD AND TURN RIGHT INTO TSAMAYA ROAD , OFFLOAD AND LOAD , PROCEED TO MAHUBE VALLEY , TURN RIGHT INTO BOKAMOSO ROAD , OFFLOAD AND LOAD , PROCEED AND TURN RIGHT INTO HECTOR PETERSON STREET , OFFLOAD AND LOAD , PROCEED AND TURN LEFT INTO TSAMAYA ROAD , OFFLOADN AND LOAD ALONG THE WAY ,AND TURN LEFT INTO DENNEBOOM TAXI RANK , OFFLOAD AND LOAD.

RETURN USING SAME ROUTE

7.1.1.4. DENNEBOOM STATION MAIN TAXI RANK (Origin), MAMELODI DENNEBOOM TAXI RANK (Destination) -GPTSH(MALLDTA)2003(1001MY1001KB00056749)FROM DENNEBOOM TAXI RANK LOAD AND PROCEED AND TURN RIGHT INTO TSAMAYA, PROCEED AND TURN RIGHT INTO BUFFERZONE SECTION, OFFLOAD AND LOAD, PROCEED TO IKAGENG SECTION, OFFLOAD AND LOAD, PROCEED TO EXTENTION 6, OFFLOAD AND LOAD ALL THE WAY, PROCEED TO EXTENTION 5, OFFLOAD AND LOAD.

RETURN ROUTE, FROM EXTENTION 5 TO DENNEBOOOM, FROM EXTENTION FIVE LOAD, RETURN USING THE SAME ROUTE, LOADING AND OFFLOADNG ALL THE WAY.

7.1.1.5. DENNEBOOM STATION MAIN TAXI RANK (Origin), MAMELODI DENNEBOOM TAXI RANK (Destination) -GPTSH(MALLDTA)2005(1001MY1001KB00056751)FROM DENNEBOOM TAXI RANK TURN RIGHT INTO TSAMAYA ROAD , PROCEED AND TURN RIGHT INTO SHILOVANE STREET , PROCEED AND TURN LEFT INTO HANS

STRYDOM STREET, PROCEED AND TURN RIGHT INTO HECTOR PETERSON, PROCEED AND PASS PHASE 5 SECTION, PROCEED TO SECTION 11, OFFLOAD AND LOAD, PROCEED TO SECTION EXTENTION 22, OFFLOAD AND LOAD AFTER TRAFFIC CIRCLE MAKE A U-TURN INTO HECTOR PETERSON AND RETURN USING THE SAME ROUTE.

7.1.1.6. DENNEBOOM STATION MAIN TAXI RANK (Origin), Pretorius & Van Der Waldt (Pretorius & Van Der Waldt) (Destination) - GPTSH(MALLDTA)2002(1001MY1000L800056748)FROM DENNEBOOM STATION MAIN TAXI RANK, LOAD, TURN LEFT INTO MASAKHANE ROAD, PROCEED STRAIGHT INTO WATLOO ROAD, TURN RIGHT INTO PRETORIA STREET, PROCEED TO SILVERTON, OFFLOAD AND LOAD, PROCEED STRAIGHT INTO CHURCH STREET, OFFLOAD AND LOAD, PROCEED AND TURN RIGHT INTO VAN DER WALT STREET, OFFLOAD AND LOAD.

RETURN ROUTE:

FROM PRETORIA VAN DER WALT STREET INFORMAL TAXI, LOAD, TURN RIGHT INTO BOOM STREET, TURN RIGHT INTO PRINSLOO STREET, PROCEED AND TURN LEFT INTO CHURCH STREET,...PROCEED USING THE SAME ROUTE BACK TO DENNEBOOM STATION MAIN TAXI RANK.

7.1.1.7. DENNEBOOM STATION MAIN TAXI RANK (Origin), BELLE OMBRE MAIN TAXI RANK (Destination) -GPTSH(MALLDTA)2001.A1(1001MY1001R900056746)FROM DENNEBOOM STATION MAIN TAXI RANK, LOAD, TURN LEFT INTO TSAMAYA ROAD, PROCEED INTO STORMVOEL ROAD, PROCEED TO WATLOO STATION, OFFLOAD AND LOAD, PROCEED TO EERSTERUS STATION, OFFLOAD AND LOAD, PROCEED TO EASTLY SHOPPING CENTER, OFFLOAD AND LOAD, PROCEED AND TURN LEFT INTO C.R SWART AVENUE, PROCEED INTO MICHEAL BRINK STREET, PROCEED TO VILLERIA, DROP OFF AN DLOAD, PROCEED TO GEZINA, DROP OFF AND LOAD, PROCEED AND TURN LEFT INTO HF VERWOERD 9TH AVENUE, DROP OFF AND LOAD, TURN RIGHT INTO DOCTOR SAVAGE ROAD, PROCEED TO HF VERWOERD HOSPITAL, DROP OFF AND LOAD, PROCEED AND TURN RIGHT INTO BLOED STREET, PROCEED TO PRINSLOO TAXI RANK, OFFLOA, PROCEED AND TURN RIGHT INTO JERUSALEM STREET, PROCEED AND TURN RIGHT INTO BOOM STREET, OFFLOAD, PROCEED TO MARABASTAD/BELLE OMBRE MAIN TAXI RANK, OFFLOAD AND LOAD,

RETURN ROUTE:

FROM MARABASTAD/BELLE OMBRE MAIN TAXI RANK, LOAD, TURN LEFT INTO BOOM STREET, TURN LEFT INTO VOORTEKKER ROAD, PROCEED AND TURN RIGHT INTO FREDERIKA STREET, OFFLOAD AND LOAD, TURN RIGHT INTO FRATES STRET, PROCEED AND TURN LEFT INTO MICHAEL BRINK STREET, OFFLOAD AND LOAD,...CONTINUE USING SAME ROUTE AS TAKEN WHEN COMING TO BELLE OMBRE, ALL THE WAY BACK TO DENNEBOOM STATIO MAIN TAXI RANK.

- 7.1.1.8. DENNEBOOM STATION MAIN TAXI RANK (Origin), BELLE OMBRE MAIN TAXI RANK (Destination) -GPTSH(MALLDTA)2001(1001MY1001R900056743)FROM DENNEBOOM STATION MAIN TAXI RANK, LOAD, TURN LEFT INTO TSAMAYA ROAD, PROCEED INTO STORMVOEL ROAD, PROCEED TO WATLOO STATION, OFFLOAD AND LOAD, PROCEED TO EERSTERUS STATION, OFFLOAD AND LOAD, PROCEED TO EASTLY SHOPPING CENTER, OFFLOAD AND LOAD, PROCEED AND TURN LEFT INTO C.R SWART AVENUE, PROCEED TO KILNER PARK SHOPPING CENTER, OFFLOAD AND LOAD, PROCEED AND TURN RIGHT INTO SOUTPANSBERG ROAD, OFFLOAD AND LOAD, PROCEED TO QUEENSWOOD SHOPPING CENTER, OFFLOAD AND LOAD, PROCEED TO RIETEN DALE OLD AGE HOSPITAL, OFFLOAD AND LOAD, PROCEED STRAIGHT INTO DOCTOR SAVAGE ROAD, TURN RIGHT INTO BLOED STREET, PROCEED TO BLOED STREET TAXI RANK, OFFLOAD, PROCEED AND TURN RIGHT INTO JERUSALEM STREET, OFFLOAD, TURN RIGHT INTO BOOM STREET, OFFLOAD, PROCEED TO MARABASTAD/BELLE OMBRE MAIN TAXI RANK, OFFLOAD AND LOAD, RETURN BACK USING THE SAME ROUTE.
- 7.1.1.9. DENNEBOOM STATION MAIN TAXI RANK (Origin), FALBANK MAIN TAXI RANK* (Destination) -GPTSH(MALLDTA)2008.INP(1001MY10021S00056759)FROM DENNEBOOM STATION MAIN TAXI RANK, LOAD, TURN RIGHT INTO TSAMAYA ROAD, PROCEED AND TURN LEFT INTO HANS STRYDOM STREET, PROCEED STRAIGHT INTO R573, PROCEED AND TURN RIGHT INTO MOLOTO ROAD, PROCEED TO MOLOTO VILLAGE, OFFLOAD, PROCEED AND TURN INTO R568, PROCEED AND TURN LEFT INTO VALBANK ROAD, PROCEED AND TURN RIGHT INTO VALBANK MAIN TAXI RANK. OFFLOAD AND LOAD.

RETURN BACK USING SAME ROUTE

7.1.1.1 DENNEBOOM STATION MAIN TAXI RANK (Origin), KWANDEBELE – KWA MHLANGA MAIN TAXI RANK* (Destination) - GPTSH(MALLDTA)2007.INP(1001MY10021R00056758)FROM DENNEBOOM STATION MAIN TAXI RANK, LOAD, TURN RIGHT INTO TSAMAYA ROAD, PROCEED AND TURN LEFT INTO HANS STRYDOM ROAD, PROCEED STRAIGHT R573, PROCEED AND TURN RIGHT INTO MOLOTO ROAD, PROCEED AND TURN LEFT INTO KWA MHLANGA TAXI RANK, OFFLOAD AND LOAD.

RETURN BACK USING SAME ROUTE.

7.1.1.1 DENNEBOOM STATION MAIN TAXI RANK (Origin), MACHIDING MAIN TAXI RANK* (Destination) -GPTSH(MALLDTA)2006.INP(1001MY10021Q00056755)FROM DENNEBOOM STATION MAIN TAXI RANK, LOAD, TURN RIGHT INTO TSAMAYA ROAD, TURN LEFT INTO HANS STRYDOM ROAD, PROCEED STRAIGHT INTO R573, PROCEED AND TURN RIGHT INTO MOLOTO ROAD, PROCEED AND PASS KWA MHLANGA, PROCEED AND TURN RIGHT INTO DENILTON TAXI RANK, OFFLOAD ONLY, PROCEED AND TURN RIGHT INTO MOLOTO ROAD, PROCEED AND TURN LEFT INTO MACHIDING ROAD, PROCEED AND TURN RIGHT INTO MOLOTO ROAD, PROCEED AND TURN LEFT INTO MACHIDING ROAD, PROCEED AND TURN RIGHT INTO MACHIDING MAIN TAXI RANK, OFFLOAD AND LOAD.

RETURN BACK USING SAME ROUTE:

7.1.1.1 DENNEBOOM STATION MAIN TAXI RANK (Origin), BRONKHORSPRUIT MAIN TAXI RANK (Destination) -GPTSH(MALLDTA)2010.INP(1001MY10020800056761)FROM DENNEBOOM STATION MAIN TAXI RANK, LOAD, TURN LEFT INTO MASAKHANE ROAD, PROCEED STRAIGHT INTO WATLOO ROAD, TURN LEFT INTO CHURCH STREET, PROCEED SILVERTON, PROCEED INTO PRETORIA STREET, LOAD, PROCEED AND TURN LEFT INTO KRUGER STREET, PROCEED AND TURN RIGHT INTO BRONKHOSPRUIT MAIN TAXI RANK, OFFLAOD AND LOAD,

RETURN USING THE SAME ROUTE.

7.1.1.1 DENNEBOOM STATION MAIN TAXI RANK (Origin), CENTURION CBD MAIN TAXI RANK (Destination) -GPTSH(MALLDTA)2117(1001MY1001U900195637)From DenneboomTaxi rank turn left into Tsamaya Road proceed at Masakhane Bridge ¡V turn left into Watloo road proceed and join Watermeyer road, turn right into N4 highway proceed and turn left into N1 Johannesburg highway ¡V proceed until John Vorster Drive offramp ¡V proceed until Lenchen Avenue North ¡V turn right and turn left into Centurion Taxi Rank and return (Back to Denneboom) turn into South street and turn left into Hendrick Verwoed (R25)street change into John Vorster drive Witbank and proceed / turn left into Watermeyer road ¡V change into Watloo road and turn left into Zasm road into Denneboom Taxi Rank. fæ ALTENATIVE ROAD FROM DENNEBOOM TO CENTURION TAXI RANK

From Denneboom Taxi rank turn left to Tsamaya road, proceed straight to Sternvoort Road _iV turn left into Petrolium road, proceed, turn right to Watloo Road, turn left into Pretoria Road proceed and turn right into Hans Strydjom road _iV proceed straight and join Delmas road join Littleton road _iV turn right into Centurion Taxi rank _iV offload and load turn right into Botha street, again go back to Denneboom Taxi Rank in Mamelodi using the same route. *f*æ ALTENATIVE ROAD FROM CENTURION TO DENNEBOOM TAXI RANK

Turn left into Botha Ave, proceed turn right into M10, left into Sunderland Ridge, proceed to M10 Garsfontein, proceed pass R21, proceed pass M29 proceed pass M57, proceed pass M50 Delmas Road, proceed pass M33 into Lynwood Ridge, proceed pass M30 into Menlyn proceed pass Gildah Street proceed pass S. T. Barnard Road proceed pass M11 Atterbury Road proceed pass M6 Onbekend Road, proceed pass Silverlake, proceed to Circle pass over N4 Witbank Highway turn into Pretoria Road, proceed turn left into Simon Vermoeten Road ¡V proceed into Watlooo Road and turn into right into Tsamaya Road into Denneboom Taxi Rank.

7.1.1.1 MAMELODI DENNEBOOM TAXI RANK (Origin), Daveyton Square (Daveyton Square) (Destination) -

GPTSH(MALLDTA) 2113(1001KB1000P610195630)From Mahube Maxcity Taxi Rank turn left into M8 proceed to Hans Strydom (Solomon Mahlangu) M10 road load and offload, pass Vista University load and offload proceed to Nellmaphius load and offload proceed to Trade Centre Six Fountains load and offload , proceed turn left into Graham road M6 (Onbekend), proceed pass Silverlakes offload and turn into R25 load and offload , proceed pass Wellbekend Police Station load and offload, turn left into R50 Delmas road proceed and turn right into Hollfontein road proceed into Ethwathwa proceed into Esselen street load and offload, proceed into the Circle turn left and proceed into SquareTaxi Rank load and offload using the same route back to Mamelodi Maxcity Taxi Rank.

On return:From Square Mall Taxi Rank turn right into Esselen street straight to the Circle Jan Heald street proceed straight to Kingsway road and turn right into Pretoria R51, proceed straight into M44 Bronkhorspruit road and turn left into Pamona M32, proceed straight into R24 and turn right, proceed into R21 to N1 North, proceed into N4 East ramp, proceed into Watermeyer off ramp North, proceed straight into Watloo road over Masakhane Bridge into Tsamaya turn right into Denneboom Taxi Rank load and offload, proceed into Tsamaya turn right and proceed to Mahube Maxcity Taxi Rank, turn back using the same route to Daveyton Square Taxi Rank.

From Square Mall Taxi Rank turn right into Esselen street straight to the Circle Jan Heald street proceed straight to Kingsway road and turn right straight to Springs road R51 turn right into M44 Bronkhorspruit road, turn left into M32 Pamona road, proceed into R23 and proceed into R21 to N1 North, proceed into Stormvoel offramp, proceed and turn right into Stormvoel road, proceed into baviaanspoort and turn left and proceed turn right into Eastlynn Satelite Taxi rank load and offload, proceed into Stormvoel road proceed into Tsamaya road turn right into Denneboom Taxi Rank load and offload, proceed to Mahube Maxcity Taxi Rank.

7.1.1.1 MAHUBE VALLEY (MAMELODI EAST) (Origin), CENTURION CBD MAIN TAXI RANK (Destination) -GPTSH(MALLDTA)2114(1000PR1001U900195631)From Mahube Maxcity Taxi Rank turn left to Hans Strydjom Road proceed turn left into Hector Peterson Avenue proceed to Lusaka at Trafic Circle on Konyane Street offload and load and

get back to Hector Peterson Road proceed into Hector Peterson Avenue proceed past Kgarara Avenue on the left proceed past Tepanyeko Avenue on the right proceed pick - up at corner at Tshukudu street next to Victory General Dealer proceed past Meetsee - A - Bophelo Primary School on the right proceed past Benjamin Seema street proceed past Maswanganye street proceed past Benjamin Seema street on the right proceed Shubane Street on the left past Napasadi Street on the right proceed past the clinic on the left past Ndwandwa Street on the right past Rev. Smith Street on the right turn left into Hans Strydjom proceed past Shilovane Street proceed past Mohwelere street / Hintercand Avenue and Vista University Campus on the right proceed past Hartherland Landfill Road on the left proceed past Nellmapuis on the right proceed past Alwyn street on the right proceed past Pretoria road (104) proceed and turn right into the N4 Pretoria highway past Gateway industrial park on the right proceed to Simon Vermooten drive off- ramp on the left past Rousseau road off - ramp on the left past Watermeyer street off -ramp on the left proceed past CSIR on the left and turn left into the (N1) Johannesburg proceed past the King highway bridge proceed past Meiring Nause (M6) off - ramp on the laft proceed past Lynnwood road off- ramp on the left past Garsfontein road bridge (M10) proceed past Rigel Avenue off-ramp on the left proceed past OR Tambo International Airport (21) proceed at (M18) Botha Avenue. From (N1) Johannesburg South proceed on (M18) Botha Avenue and turn right into Alexandra roads proceed past Jean Avenue proceed past Agri company offices on the right offload and load proceed and turn left into john Vooster Drive (M17) proceed past the engine garage on the right proceed past the highveld Spar shopping centre on the right offload and load proceed past Golf Estate on the left offload and load proceed past Golf Estate on the left offload and load past Damelin College on the right on the right and proceed past Nellmapius Raod and turn right into South downs Mall drop off and load proceed and back with John Vooster Drive (M17) to the CBD Taxi Rank, Centurion Drop Off. RETURN JOURNEY

Pick- up from the CBD Taxi Rank in Centurion turn right into Lechen Avenue and turn right into South Street past Continental Tyres and Tiger Wheel and tyre and turn right into Heuwel Street proceed and turn left into John Vooster Drive 0(M17) proceed past the Centurion gate Mall and turn left into (N1) Polokwane Highway and proceed in the same route in reverse and drop – off Lusaka at the Traffic Circle on Kenyana street.

7.1.1.1 Eerste Fabrieke (Eerste Fabrieke Station) (Origin), NELLMAPIUS MAIN TAXI RANK (Destination) -GPTSH(MALLDTA)2116(1000PP1001Q900195635)EERSTE FABRIEKE TAXI RANK TO LUSAKA VIA NELLMAPUIS From Eerste Fabrieke Taxi rank proceed turn left into Alwyn Street load and offload proceed into Traffic circle load and offload turn left into Hanstrydom road load and offload proceed turn right into Hatherley road load and offload proceed into Hatherley Cemetry and surrounding sections (Areas) load and offload turn and return back to Hanstrydom turn right proceed load and offload proceed turn right into Mohwelere Street load and offload proceed turn right to Hanstrydom proceed load and offload into Mahube Valley Maxcity proceed to StoffelPark load and offload return using the same route to Eerste Fabrieke Station.

- 7.1.1.1 MAHUBE VALLEY (MAMELODI EAST) (Origin), Akasia (Northern Pretoria) (Destination) -GPTSH(MALLDTA)2012A1(1000PR1201GG00195633)From Mamelodi East Taxi Rank (Mahube) turn left into Tsamaya Drive proceed at Balebogeng turn right into Cross Street proceed turn left into Ledwaba street proceed turn left into Sibande street proceed turn left into Tsomo Street proceed at the Traffic Circle turn left into Shabangu Street proceed at Maseko temporary allocated Taxi Rank load and turn right into Pitje Street proceed at Traffic Circle turn left into Sekhukhune Street proceed at Traffic Circle turn right into Kubone Street proceed at Traffic Circle turn left into Maphalla Street proceed at Traffic Circle load and turn left into Denneboom Drive proceed turn right at Stormvoel Road proceed turn right Jan Cotzee Street proceed at Spar Shopping Centre offload proceed at Baviaan Road turn right proceed turn left into Zambezi Drive using our original Road to Akasia and back.
- 7.1.1.1 DENNEBOOM/MAMELODI EAST TAXI RANK (Origin), DENNEBOOM/MAMELODI MAIN TAXI RANK (Destination) -GPTSH(MALLDTA)2115(1001QA1001P900195634)Dennboom into Tsamaya road and turn left and proceed into Stormvoel road proceed and pass Eersterus load and offload and proceed straight to East Lynn load and offload and proceed into Traffic Circle turn right into Fry Street proceed and turn left into Benswart Street proceed into Cordonia street offload and load proceed into Waverley Mall load and offload turn left into Heritzog proceed into Frates road and turn left load and offload proceed into Benswart Street turn right load and offload proceed into Voortrekker road load and offload proceed into Lavender road pass Wonderboom Junction load and offload proceed into Fred Nicholson Street load and offload proceed pass Eugen Marais Hospital load and offload proceed cross Voortrekker road load and offload turn right into Hendrick Verwoed Drive proceed and turn left into Benswart road load and offload and offload turn right into Hendrick Verwoed Drive proceed and turn left into Benswart road load and offload proceed into June Tright into Hendrick Verwoed Drive proceed and turn left into Benswart road load and offload proceed into Drive proceed into Stormvoel road load and offload proceed pass EastLynn load and offload pass Eersterus load and offload proceed into Denneboom.

1) AOGPGP0121417 2) RF SEBOTHOMA 5805010957089	3) 1789 MAMELODI GARDENS, MAMELODI, TSHWANE,
8	0122 Mamelodi Local Long Distance Taxi Association
4) not available New OL	5) 1 x 15 (Seating)
6)	Gazette Number: GPGTSHW827 (07 Apr 2017)

7.1.) Proposed List of Routes

7.1.1.) Minibus taxi-type service

7.1.1.1. DENNEBOOM STATION MAIN TAXI RANK (Origin), BRONKHORSPRUIT MAIN TAXI RANK (Destination) -GPTSH(MALLDTA)2010.INP(1001MY10020800056761)FROM DENNEBOOM STATION MAIN TAXI RANK, LOAD,

TURN LEFT INTO MASAKHANE ROAD, PROCEED STRAIGHT INTO WATLOO ROAD, TURN LEFT INTO CHURCH STREET, PROCEED SILVERTON, PROCEED INTO PRETORIA STREET, LOAD, PROCEED AND TURN LEFT INTO KRUGER STREET, PROCEED AND TURN RIGHT INTO BRONKHOSPRUIT MAIN TAXI RANK, OFFLAOD AND LOAD,

RETURN USING THE SAME ROUTE.

7.1.1.2. DENNEBOOM STATION MAIN TAXI RANK (Origin), MACHIDING MAIN TAXI RANK* (Destination) -GPTSH(MALLDTA)2006.INP(1001MY10021Q00056755)FROM DENNEBOOM STATION MAIN TAXI RANK, LOAD, TURN RIGHT INTO TSAMAYA ROAD, TURN LEFT INTO HANS STRYDOM ROAD, PROCEED STRAIGHT INTO R573, PROCEED AND TURN RIGHT INTO MOLOTO ROAD, PROCEED AND PASS KWA MHLANGA, PROCEED AND TURN RIGHT INTO DENILTON TAXI RANK, OFFLOAD ONLY, PROCEED AND TURN RIGHT INTO MOLOTO ROAD, PROCEED AND TURN LEFT INTO MACHIDING ROAD, PROCEED AND TURN RIGHT INTO MOLOTO ROAD, RIGHT INTO DENILTON TAXI RANK, OFFLOAD ONLY, PROCEED AND TURN RIGHT INTO MACHIDING MAIN TAXI RANK, OFFLOAD AND LOAD.

RETURN BACK USING SAME ROUTE:

7.1.1.3. DENNEBOOM STATION MAIN TAXI RANK (Origin), KWANDEBELE – KWA MHLANGA MAIN TAXI RANK* (Destination) - GPTSH(MALLDTA)2007.INP(1001MY10021R00056758)FROM DENNEBOOM STATION MAIN TAXI RANK, LOAD, TURN RIGHT INTO TSAMAYA ROAD, PROCEED AND TURN LEFT INTO HANS STRYDOM ROAD, PROCEED STRAIGHT R573, PROCEED AND TURN RIGHT INTO MOLOTO ROAD, PROCEED AND TURN LEFT INTO KWA MHLANGA TAXI RANK, OFFLOAD AND LOAD.

RETURN BACK USING SAME ROUTE.

7.1.1.4. DENNEBOOM STATION MAIN TAXI RANK (Origin), FALBANK MAIN TAXI RANK* (Destination) -GPTSH(MALLDTA)2008.INP(1001MY10021S00056759)FROM DENNEBOOM STATION MAIN TAXI RANK, LOAD, TURN RIGHT INTO TSAMAYA ROAD, PROCEED AND TURN LEFT INTO HANS STRYDOM STREET, PROCEED STRAIGHT INTO R573, PROCEED AND TURN RIGHT INTO MOLOTO ROAD, PROCEED TO MOLOTO VILLAGE, OFFLOAD, PROCEED AND TURN INTO R568, PROCEED AND TURN LEFT INTO VALBANK ROAD, PROCEED AND TURN RIGHT INTO VALBANK MAIN TAXI RANK. OFFLOAD AND LOAD.

RETURN BACK USING SAME ROUTE

- 7.1.1.5. DENNEBOOM STATION MAIN TAXI RANK (Origin), BELLE OMBRE MAIN TAXI RANK (Destination) -GPTSH(MALLDTA)2001(1001MY1001R900056743)FROM DENNEBOOM STATION MAIN TAXI RANK, LOAD, TURN LEFT INTO TSAMAYA ROAD, PROCEED INTO STORMVOEL ROAD, PROCEED TO WATLOO STATION, OFFLOAD AND LOAD, PROCEED TO EERSTERUS STATION, OFFLOAD AND LOAD, PROCEED TO EASTLY SHOPPING CENTER, OFFLOAD AND LOAD, PROCEED AND TURN LEFT INTO C.R SWART AVENUE, PROCEED TO KILNER PARK SHOPPING CENTER, OFFLOAD AND LOAD, PROCEED AND TURN RIGHT INTO SOUTPANSBERG ROAD, OFFLOAD AND LOAD, PROCEED TO QUEENSWOOD SHOPPING CENTER, OFFLOAD AND LOAD, PROCEED TO RIETEN DALE OLD AGE HOSPITAL, OFFLOAD AND LOAD, PROCEED STRAIGHT INTO DOCTOR SAVAGE ROAD, TURN RIGHT INTO BLOED STREET, PROCEED TO BLOED STREET TAXI RANK, OFFLOAD, PROCEED AND TURN RIGHT INTO JERUSALEM STREET, OFFLOAD, TURN RIGHT INTO BOOM STREET, OFFLOAD, PROCEED TO MARABASTAD/BELLE OMBRE MAIN TAXI RANK, OFFLOAD AND LOAD, RETURN BACK USING THE SAME ROUTE.
- 7.1.1.6. DENNEBOOM STATION MAIN TAXI RANK (Origin), BELLE OMBRE MAIN TAXI RANK (Destination) -GPTSH(MALLDTA)2001.A1(1001MY1001R900056746)FROM DENNEBOOM STATION MAIN TAXI RANK, LOAD, TURN LEFT INTO TSAMAYA ROAD, PROCEED INTO STORMVOEL ROAD, PROCEED TO WATLOO STATION, OFFLOAD AND LOAD, PROCEED TO EERSTERUS STATION, OFFLOAD AND LOAD, PROCEED TO EASTLY SHOPPING CENTER, OFFLOAD AND LOAD, PROCEED AND TURN LEFT INTO C.R SWART AVENUE, PROCEED INTO MICHEAL BRINK STREET, PROCEED TO VILLERIA, DROP OFF AN DLOAD, PROCEED TO GEZINA, DROP OFF AND LOAD, PROCEED AND TURN LEFT INTO HVERWOERD 9TH AVENUE, DROP OFF AND LOAD, TURN RIGHT INTO DOCTOR SAVAGE ROAD, PROCEED TO HF VERWOERD HOSPITAL, DROP OFF AND LOAD, PROCEED AND TURN RIGHT INTO BLOED STREET, PROCEED TO PRINSLOO TAXI RANK, OFFLOAD, AND TURN RIGHT INTO JERUSALEM STREET, PROCEED AND TURN RIGHT INTO BOOM STREET, OFFLOAD, PROCEED TO MARABASTAD/BELLE OMBRE MAIN TAXI RANK, OFFLOAD AND LOAD,

RETURN ROUTE:

FROM MARABASTAD/BELLE OMBRE MAIN TAXI RANK, LOAD, TURN LEFT INTO BOOM STREET, TURN LEFT INTO VOORTEKKER ROAD, PROCEED AND TURN RIGHT INTO FREDERIKA STREET, OFFLOAD AND LOAD, TURN RIGHT INTO FRATES STRET, PROCEED AND TURN LEFT INTO MICHAEL BRINK STREET, OFFLOAD AND LOAD,...CONTINUE USING SAME ROUTE AS TAKEN WHEN COMING TO BELLE OMBRE, ALL THE WAY BACK TO DENNEBOOM STATIO MAIN TAXI RANK.

7.1.1.7. DENNEBOOM STATION MAIN TAXI RANK (Origin), Pretorius & Van Der Waldt (Pretorius & Van Der Waldt) (Destination) - GPTSH(MALLDTA)2002(1001MY1000L800056748)FROM DENNEBOOM STATION MAIN TAXI RANK, LOAD, TURN LEFT INTO MASAKHANE ROAD, PROCEED STRAIGHT INTO WATLOO ROAD, TURN RIGHT INTO PRETORIA STREET, PROCEED TO SILVERTON, OFFLOAD AND LOAD, PROCEED STRAIGHT INTO CHURCH STREET, OFFLOAD AND LOAD, PROCEED AND TURN RIGHT INTO VAN DER WALT STREET, OFFLOAD AND LOAD.

RETURN ROUTE:

FROM PRETORIA VAN DER WALT STREET INFORMAL TAXI, LOAD, TURN RIGHT INTO BOOM STREET, TURN RIGHT INTO PRINSLOO STREET, PROCEED AND TURN LEFT INTO CHURCH STREET,...PROCEED USING THE SAME ROUTE BACK TO DENNEBOOM STATION MAIN TAXI RANK.

7.1.1.8. DENNEBOOM STATION MAIN TAXI RANK (Origin), MAMELODI DENNEBOOM TAXI RANK (Destination) -GPTSH(MALLDTA)2003(1001MY1001KB00056749)FROM DENNEBOOM TAXI RANK LOAD AND PROCEED AND TURN RIGHT INTO TSAMAYA, PROCEED AND TURN RIGHT INTO BUFFERZONE SECTION, OFFLOAD AND LOAD, PROCEED TO IKAGENG SECTION, OFFLOAD AND LOAD, PROCEED TO EXTENTION 6, OFFLOAD AND LOAD ALL THE WAY, PROCEED TO EXTENTION 5, OFFLOAD AND LOAD.

RETURN ROUTE, FROM EXTENTION 5 TO DENNEBOOOM, FROM EXTENTION FIVE LOAD, RETURN USING THE SAME ROUTE, LOADING AND OFFLOADNG ALL THE WAY.

- 7.1.1.9. DENNEBOOM STATION MAIN TAXI RANK (Origin), MAMELODI DENNEBOOM TAXI RANK (Destination) -GPTSH(MALLDTA)2005(1001MY1001KB00056751)FROM DENNEBOOM TAXI RANK TURN RIGHT INTO TSAMAYA ROAD, PROCEED AND TURN RIGHT INTO SHILOVANE STREET, PROCEED AND TURN LEFT INTO HANS STRYDOM STREET, PROCEED AND TURN RIGHT INTO HECTOR PETERSON, PROCEED AND PASS PHASE 5 SECTION, PROCEED TO SECTION 11, OFFLOAD AND LOAD, PROCEED TO SECTION EXTENTION 22, OFFLOAD AND LOAD AFTER TRAFFIC CIRCLE MAKE A U-TURN INTO HECTOR PETERSON AND RETURN USING THE SAME ROUTE.
- 7.1.1.1 DENNEBOOM STATION MAIN TAXI RANK (Origin), MAMELODI DENNEBOOM TAXI RANK (Destination) -GPTSH(MALLDTA)2004(1001MY1001KB00056750)FROM DENNEBOOM TAXI RANK , LOAD AND TURN RIGHT INTO TSAMAYA ROAD , OFFLOAD AND LOAD , PROCEED TO MAHUBE VALLEY , TURN RIGHT INTO BOKAMOSO ROAD , OFFLOAD AND LOAD , PROCEED AND TURN RIGHT INTO HECTOR PETERSON STREET , OFFLOAD AND LOAD , PROCEED AND TURN LEFT INTO TSAMAYA ROAD , OFFLOADN AND LOAD ALONG THE WAY ,AND TURN LEFT INTO DENNEBOOM TAXI RANK , OFFLOAD AND LOAD.

RETURN USING SAME ROUTE

- 7.1.1.1 MAMELODI DENNEBOOM TAXI RANK (Origin), Akasia (Northern Pretoria) (Destination) -GPTSH(MALLDTA)2012(1001KB1201GG00170129)MAMELODI TO WONDERPARK FROM MAMELODI EAST TAXI RANK(MAHUBE) TURN RIGHT INTO HANS STRYDJOM, TURN LEFT INTO BAVIAANSPOORT WEG, PROCEED INTO ZAMBESI DRIVE, PROCEED PASS KOLONADE SHOPPING COMPLEX OFFLOADING, PROCEED PASS SINOVILLE. OFFLOAD AND PROCEED PASS WONDERBOOM STATION, OFFLOAD AND TURN LEFT INTO GERITZ MARITZ STREET, PROCEED AND TURN LEFT INTO BRITS ROAD, PROCEED AND TURN RIGHT INTO WONDERPARK SHOPPING CENTRE. OFFLOAD AND LOAD, RETURN BACK TO MAMELODI EAST (MAHUBE) TAXI RANK USING THE SAME ROUTE.
- 7.1.1.1 DENNEBOOM STATION MAIN TAXI RANK (Origin), Monsterloos (Greater Groblersdal Rural) (Destination) -GPTSH(MALLDTA)2011(1001MY520B5S10170127)FROM DENNEBOOM TAXI RANK VIA TSAMAYA ROAD, TURN LEFT AT HANS STRYDJOM ROAD, PROCEED AND JOIN R573 ROAD, TURN RIGHT AT MOLOTO ROAD, PROCEED STRAIGHT PAST KWAMHLANGA, TURN RIGHT AT MOTETI ROAD PAST PHILADELPHIA HOSPITAL. TURN LEFT AT R25 ROAD, PROCEED RIGHT AT R33 ROAD AND PROCEED PAST GROBLERSOAL THROUGH JAN VAN RIEBECK STREET, TURN LEFT AT MOTETEMA ROAD, PROCEED PAST MOTETEMA, PROCEED PAST TAFELKOP, TURN RIGHT AT R759 ROAD PROCEED AND GET INTO MONSERLUS TAXI RANK, OFFLOAD AND LOAD RETURN BACK TO DENNEBOOM TAXI RANK USING THE SAME ROUTE.
- 7.1.1.1 DENNEBOOM/MAMELODI EAST TAXI RANK (Origin), DENNEBOOM/MAMELODI MAIN TAXI RANK (Destination) -GPTSH(MALLDTA)2115(1001QA1001P900195634)Dennboom into Tsamaya road and turn left and proceed into Stormvoel road proceed and pass Eersterus load and offload and proceed straight to East Lynn load and offload and proceed into Traffic Circle turn right into Fry Street proceed and turn left into Benswart Street proceed into Cordonia street offload and load proceed into Waverley Mall load and offload turn left into Heritzog proceed into Frates road and turn left load and offload proceed into Benswart Street turn right load and offload proceed into Voortrekker road load and

offload proceed into Lavender road pass Wonderboom Junction load and offload proceed into D. F. Malan Drive proceed into Mayville mall load and offload using Van Rensberg road turn right Mansfield Ave proceed into Fred Nicholson Street load and offload proceed pass Eugen Marais Hospital load and offload proceed cross Voortrekker road load and offload turn right into Hendrick Verwoed Drive proceed and turn left into Benswart road load and offload proceed and turn left into Stormvoel road load and offload proceed pass EastLynn load and offload pass Eersterus load and offload proceed into Denneboom.

7.1.1.1 Eerste Fabrieke (Eerste Fabrieke Station) (Origin), NELLMAPIUS MAIN TAXI RANK (Destination) -GPTSH(MALLDTA)2116(1000PP1001Q900195635)EERSTE FABRIEKE TAXI RANK TO LUSAKA VIA NELLMAPUIS From Eerste Fabrieke Taxi rank proceed turn left into Alwyn Street load and offload proceed into Traffic circle load and offload turn left into Hanstrydom road load and offload proceed turn right into Hatherley road load and offload proceed into Hatherley Cemetry and surrounding sections (Areas) load and offload turn and return back to Hanstrydom turn right proceed load and offload proceed turn right into Mohwelere Street load and offload proceed turn right to Hanstrydom proceed load and offload into Mahube Valley Maxcity proceed to StoffelPark load and offload return using the same route to Eerste Fabrieke Station.

7.1.1.1 MAMELODI DENNEBOOM TAXI RANK (Origin), Daveyton Square (Daveyton Square) (Destination) -

GPTSH(MALLDTA) 2113(1001KB1000P610195630)From Mahube Maxcity Taxi Rank turn left into M8 proceed to Hans Strydom (Solomon Mahlangu) M10 road load and offload, pass Vista University load and offload proceed to Nellmaphius load and offload proceed to Trade Centre Six Fountains load and offload , proceed turn left into Graham road M6 (Onbekend), proceed pass Silverlakes offload and turn into R25 load and offload , proceed pass Wellbekend Police Station load and offload, turn left into R50 Delmas road proceed and turn right into Hollfontein road proceed into Ethwathwa proceed into Esselen street load and offload, proceed into the Circle turn left and proceed into SquareTaxi Rank load and offload using the same route back to Mamelodi Maxcity Taxi Rank.

On return:From Square Mall Taxi Rank turn right into Esselen street straight to the Circle Jan Heald street proceed straight to Kingsway road and turn right into Pretoria R51, proceed straight into M44 Bronkhorspruit road and turn left into Pamona M32, proceed straight into R24 and turn right, proceed into R21 to N1 North, proceed into N4 East ramp, proceed into Watermeyer off ramp North, proceed straight into Watloo road over Masakhane Bridge into Tsamaya turn right into Denneboom Taxi Rank load and offload, proceed into Tsamaya turn right and proceed to Mahube Maxcity Taxi Rank, turn back using the same route to Daveyton Square Taxi Rank.

From Square Mall Taxi Rank turn right into Esselen street straight to the Circle Jan Heald street proceed straight to Kingsway road and turn right straight to Springs road R51 turn right into M44 Bronkhorspruit road, turn left into M32 Pamona road, proceed into R23 and proceed into R21 to N1 North, proceed into Stormvoel offramp, proceed and turn right into Stormvoel road, proceed into baviaanspoort and turn left and proceed turn right into Eastlynn Satelite Taxi rank load and offload, proceed into Stormvoel road proceed load and offload pass Eersterust load and offload, proceed into Denlyn Satelite Taxi Rank load and offload, proceed into Tsamaya road turn right into Denneboom Taxi Rank load and offload, proceed to Mahube Maxcity Taxi Rank.

7.1.1.1 MAHUBE VALLEY (MAMELODI EAST) (Origin), CENTURION CBD MAIN TAXI RANK (Destination) -GPTSH(MALLDTA)2114(1000PR1001U900195631)From Mahube Maxcity Taxi Rank turn left to Hans Strydjom Road proceed turn left into Hector Peterson Avenue proceed to Lusaka at Trafic Circle on Konyane Street offload and load and get back to Hector Peterson Road proceed into Hector Peterson Avenue proceed past Kgarara Avenue on the left proceed past Tepanyeko Avenue on the right proceed pick - up at corner at Tshukudu street next to Victory General Dealer proceed past Meetsee – A – Bophelo Primary School on the right proceed past Benjamin Seema street proceed past Maswanganye street proceed past Benjamin Seema street on the right proceed Shubane Street on the left past Napasadi Street on the right proceed past the clinic on the left past Ndwandwa Street on the right past Rev. Smith Street on the right turn left into Hans Strydjom proceed past Shilovane Street proceed past Mohwelere street / Hintercand Avenue and Vista University Campus on the right proceed past Hartherland Landfill Road on the left proceed past Nellmapuis on the right proceed past Alwyn street on the right proceed past Pretoria road (104) proceed and turn right into the N4 Pretoria highway past Gateway industrial park on the right proceed to Simon Vermooten drive off- ramp on the left past Rousseau road off - ramp on the left past Watermeyer street off -ramp on the left proceed past CSIR on the left and turn left into the (N1) Johannesburg proceed past the King highway bridge proceed past Meiring Nause (M6) off ramp on the laft proceed past Lynnwood road off- ramp on the left past Garsfontein road bridge (M10) proceed past Rigel Avenue off-ramp on the left proceed past OR Tambo International Airport (21) proceed at (M18) Botha Avenue. From (N1) Johannesburg South proceed on (M18) Botha Avenue and turn right into Alexandra roads proceed past Jean Avenue proceed past Agri company offices on the right offload and load proceed and turn left into john Vooster Drive (M17) proceed past the engine garage on the right proceed past the highveld Spar shopping centre on the right offload and load proceed past Golf Estate on the left offload and load proceed past Golf Estate on the left offload and load past Damelin College on the right on the right and proceed past Nellmapius Raod and turn right into South downs Mall drop off and load proceed and back with John Vooster Drive (M17) to the CBD Taxi Rank, Centurion Drop Off. RETURN JOURNEY

Pick- up from the CBD Taxi Rank in Centurion turn right into Lechen Avenue and turn right into South Street past Continental Tyres and Tiger Wheel and tyre and turn right into Heuwel Street proceed and turn left into John Vooster Drive 0(M17) proceed past the Centurion gate Mall and turn left into (N1) Polokwane Highway and proceed in the same route in reverse and drop – off Lusaka at the Traffic Circle on Kenyana street.

7.1.1.1 MAHUBE VALLEY (MAMELODI EAST) (Origin), Akasia (Northern Pretoria) (Destination) -GPTSH(MALLDTA)2012A1(1000PR1201GG00195633)From Mamelodi East Taxi Rank (Mahube) turn left into Tsamaya

Drive proceed at Balebogeng turn right into Cross Street proceed turn left into Ledwaba street proceed turn left into Sibande street proceed turn left into Tsomo Street proceed at the Traffic Circle turn left into Shabangu Street proceed at Maseko temporary allocated Taxi Rank load and turn right into Pitje Street proceed at Traffic Circle turn left into Sekhukhune Street proceed at Traffic Circle turn left into Maphalla Street proceed at Traffic Circle load and turn left into Denneboom Drive proceed turn right at Stormvoel Road proceed turn right Jan Cotzee Street proceed at Spar Shopping Centre offload proceed at Baviaan Road turn right proceed turn left into Zambezi Drive using our original Road to Akasia and back.

7.1.1.1 DENNEBOOM STATION MAIN TAXI RANK (Origin), CENTURION CBD MAIN TAXI RANK (Destination) -GPTSH(MALLDTA)2117(1001MY1001U900195637)From DenneboomTaxi rank turn left into Tsamaya Road proceed at Masakhane Bridge ¡V turn left into Watloo road proceed and join Watermeyer road, turn right into N4 highway proceed and turn left into N1 Johannesburg highway ¡V proceed until John Vorster Drive offramp ¡V proceed until Lenchen Avenue North ¡V turn right and turn left into Centurion Taxi Rank and return (Back to Denneboom) turn into South street and turn left into Hendrick Verwoed (R25)street change into John Vorster drive Witbank and proceed / turn left into Watermeyer road ¡V change into Watloo road and turn left into Zasm road into Denneboom Taxi Rank. fæ ALTENATIVE ROAD FROM DENNEBOOM TO CENTURION TAXI RANK

From Denneboom Taxi rank turn left to Tsamaya road, proceed straight to Sternvoort Road ¡V turn left into Petrolium road, proceed, turn right to Watloo Road, turn left into Pretoria Road proceed and turn right into Hans Strydjom road ¡V proceed straight and join Delmas road join Littleton road ¡V turn right into Centurion Taxi rank ¡V offload and load turn right into Botha street, again go back to Denneboom Taxi Rank in Mamelodi using the same route.

Turn left into Botha Ave, proceed turn right into M10, left into Sunderland Ridge, proceed to M10 Garsfontein, proceed pass R21, proceed pass M29 proceed pass M57, proceed pass M50 Delmas Road, proceed pass M33 into Lynwood Ridge, proceed pass M30 into Menlyn proceed pass Gildah Street proceed pass S. T. Barnard Road proceed pass M11 Atterbury Road proceed pass M6 Onbekend Road, proceed pass Silverlake, proceed to Circle pass over N4 Witbank Highway turn into Pretoria Road, proceed turn left into Simon Vermoeten Road ¡V proceed into Watlooo Road and turn into right into Tsamaya Road into Denneboom Taxi Rank.

1) AOGPGP0121423 2) BB MALULEKA 721114551408 4	5 3) 291 BOSPLAAS WEST, TEMBA, PRETORIA, 0409 GAMOKONE STINKWATER HAMMANSKRAAL TAXI ASSOCIATION.
4) not available New OL6)	5) 1 x 15 (Seating) Gazette Number: GPGTSHW827 (07 Apr 2017)

- 7.1.) Proposed List of Routes
- 7.1.1.) Minibus taxi-type service
- 7.1.1.1. BLOED STREET TAXI RANK (Origin), STINKWATER (Destination) -

GPTSHGSHTA1203(1001051001T500054683)FROM BLOED STREET MAIN TAXI RANK,LOAD, PROCEED AND TURN RIGHT INTO PAUL KRUGER STREET, OFFLOAD AND LOAD, PROCEED TO WONDERBOOM, OFFLOAD AND LOAD, PROCEED INTO ONDERSTEPOORT, INTO LEFT INTO ROSSLYN ROAD, TURN RIGHT INTO ROSSLYN ROAD ,OFFLOAD AND LOAD, TURN RIGHT INTO SOUTPAN ROAD,PROCEED TO BLOCK R, OFFLOAD AND LOAD, TURN RIGHT INTO KUDUBE ROAD, OFFLOAD AND LOAD, PROCEED TO BLOCK T, OFFLOAD AND LOAD, PROCEED TO F4, PROCEED TO EERSTERUS, OFFLOAD AND LOAD, PROCEED TO MOGOGELO, OFFLOAD AND LOAD, PROCEED TO STINKWATER, OFFLOAD AND LOAD, PROCEED TO REFENTSE RDP SETLEMENT, OFFLOAD AND LOAD, PROCEED TO DILOPYE SUURMAN SKAMPANENG, OFF LOAD AND LOAD, PROCEED TO KANANA OFFLAOD AND LAOD.

RETURN BACK THE SAME WAY TO BLOED STREET MAIN TAXI I RANK.

7.1.1.2. BAZAAR MAIN TAXI RANK (Origin), MAKAPANSTAD MAIN TAXI RANK (Destination) -

GPTSH(GSHTA)1202(1001TA1001T400054323)FROM BAZAAR TAXI RANK,LOAD, PROCEED TO SEVENTH STREET,PROCEED AND TURN LEFT INTO BOOM STREET,PROCEED AND TURN LEFT INTO PAUL KRUGER STREET, PROCEED TO WONDERBOOM, OFFLOAD AND LOAD, PROCEED AND TURN LEFT INTO ROSSLYN ROAD, TURN RIGHT INTO SOUTPAN ROAD,OFFLOAD AND LOAD, PROCEED TO BLOCK R,OFFLOAD AND LOAD,PROCEED TO BLOCK V,OFFLOAD AND LOAD, PROCEED TO MOTLE, OFFLOAD AND LOAD, PROCEED TO SWARTDAM, OFFLOAD AND LOAD, PROCEED TO MAKAPANSTAD TAXI RANK, OFFLOAD AND LOAD.

RETURN BACK THE SAME ROUTE TO BAZAAR.

7.1.1.3. KOPANONG TAXI RANK (Origin), MABOPANE STATION MAIN TAXI RANK (Destination) -GPTSH(GSHTA)1205(1001T81001T900054324)FROM KOPANONG TAXI RANK, LOAD, PROCEED AND TURN LEFT INTO R101, TURN LEFT INTO KUDUBE ROAD, PROCEED TO KANAKA, OFFLOAD AND LOAD,PROCEED TO SEKAMPANENG, DROP OFF AND LOAD, PROCEED TO SUURMAN, DROP OFF AND LOAD, PROCEED TO DILOPYE DROP OFF AND LOAD, PROCEED TO STINKWATER ,DROP OFF AND LOAD, PROCEED TO EESTERUS

DROP OFF AND LOAD, PROCEED TO F4 DROP OFF AND LOAD PROCEED TO MABOPANE TAXI RANK DROP OFF AND LOAD RETURN BACK THE SAME ROUTE

7.1.1.4. SOUTPAN MAIN TAXI RANK (Origin), TEMBA MAGISTRATE COURT TAXI RANK (Destination) -GPTSH(GSHTA)1204(1001T71001T600054325)FROM SOUTPAN TAXI RANK,LOAD, PROCEED TO SOUTPAN ROAD, PROCEED STRAIGHT TO MOTLE,OFFLOAD AND LOAD, PROCEED TO MOGOGELE,OFFLOAD AND LOAD, PROCEEDAND TURN LEFT INTO STINKWATER,OFFLOAD AND LAOD, PROCEED TO DILOPYE,OFFLOAD AND LAOD, PROCEED TO SUURMAN,OFFLOAD AND LOAD, PROCEED TO SEKAMPANENG,OFFLOAD AND LOAD, PROCEED TO TEMBA MAGISTRATE COURT, OFFLOAD AND LOAD.

RETURN THE SAME ROUTE.

- 7.1.1.5. MARABASTAD MAIN TAXI RANK (Origin), HAMMANSKRAAL/(TEMBA CITY) MAIN TAXI RANK (Destination) -GPTSHGSHTA1201(1001IF1001MW00052375)FROM MARABASTAD TAXI RANK, LOAD, PROCEED TO SÉVENTH STREET, TURN RIGHT INTO BLOED STREET, TURN RIGHTI INTO D.F. MALAN STREET, PROCEED AND TURN LEFT INTO PAULKRUGER STREET TURN RIGHT INTO (ROSSLYN ROAD) R101, PROCEED AND TURN LEFT TO HAMMANSKRAAL ROAD, OFFLOAD, , , PROCEED AND TURN LEFT INTO KUDUBE ROAD, PROCEED AND TURN RIGHT INTO JUBILEE ROAD, OFFLOAD, PROCEED TO TEMBA CITY SHOPPING CENTRE TEMPORARY ALLOCATED RANK, OFFLOAD, RETURN BACK TO JUBILEE ROAD AND TURN LEFT INTO KUDUBE ROAD, PROCEED AND TURN RIGHT INTO R101, PASS HAMMANSKRAAL TAXI RANK, PROCEED WITH R101 UNTIL ROSSLYN ROAD, OFFLOAD AND LOAD, PROCEED AND TURN LEFT INTO PAUL KRUGER STREET, OFFLOAD AND LOAD, PROCEED TO WONDERBOOM OFFLOAD AND LOAD, PROCEED AND TURN RIGHT INTO D.F MALAN STREET, OFFLOAD AND LAOD, TURN LEFT INTO BOOM STREET, OFFLOAD, PROCEED AND TURN RIGHT INTO SCHURBART STREET, OFFLAOD, PROCEED AND TURN LEFT INTO VERMULEN STREET, OFFLOAD, PROCEED AND TURN LEFT INTO BEATRIX STREET, OFFLOAD, TURN LEFT INTO PROES STREET, PROCEED AND TURN RIGHT INTO DU TOIT STREET, PROCEED AND TURN LEFT INTO BLOED STREET, PROCEED AND TURN RIGHT INTO VADERWALDT STREET. PROCEED AND ENTER BLOED STREET TAXI RANK. OFFLOAD AND LOAD. NO LOADING OF PASSENGERS ON RETURN TRIP AT HAMMANSKRAAL TAXI RANK AND ON THE ROUTE IN HAMMANSKRAAL.
- 7.1.1.6. MARABASTAD MAIN TAXI RANK (Origin), Newcastle Taxi Rank (Destination) -GPTSH(GSHTA)1206-INP(1001IF20018Z10175862)FROM MARABASTAD BAZAAR TAXI RANK LOAD, TURN LEFT TO SEVENTH STREET, TURN LEFT INTO BOOM STREET, TURN RIGHT TO SCHUBART STREET, TURN LEFT TO SKINNER STREET, TURN RIGHT TO PAUL KRUGER STREET, TURN RIGHT TO SCHEIDING STREET, PROCEED TO BOSMAN STREET, TURN LEFT TO JACOB MARIE LOAD AT BOSMAN STATION TAXI RANK, PROCEED ON JACOB MARIE AND TURN LEFT TO N1, PROCEED TO M1 SOUTH AND PROCEED TO N1, ,TURN LEFT INTO M2 EAST,TURN LEFT INTO N3, PROCEED AND TURN LEFT INTO R26 IN VILLIERS,TURN RIGHT INTO R103,PROCEED AND TURN LEFT INTO R543,TURN RIGHT INTO NEWCASTLE ROAD,PROCEED AND TURN RIGHT INTO VOLKRUST ROAD,TURN RIGHT INTO MURCHISON STREET,TURN RIGHT INTO VOORTREKKER ROAD, PROCEED AND ENTER NEWCASTLE MAIN TAXI RANK,DROP OFF AND LOAD, RETURN BACK USING THE SAME ROUTE
- 7.1.1.7. MARABASTAD MAIN TAXI RANK (Origin), Umtata Main Rank (Destination) -GPTSH(GSHTA)1207-INP(1001IF30014B10175863)FROM MARABASTAD BAZAAR TAXI RANK LOAD, TURN LEFT TO SEVENTH STREET, TURN LEFT INTO BOOM STREET, TURN RIGHT TO SCHUBART STREET, TURN LEFT TO SKINNER STREET, TURN RIGHT TO PAUL KRUGER STREET, TURN RIGHT TO SCHEIDING STREET, PROCEED TO BOSMAN STREET, TURN LEFT TO JACOB MARIE LOAD AT BOSMAN STATION TAXI RANK, PROCEED ON JACOB MARIE AND TURN LEFT TO N1, PROCEED TO M1 SOUTH AND PROCEED TO JOIN N1. TOWARDS JOHANNESBURG, TAKE THE EXIT TOWARDS EASTERN BYPASS/N3, KEEP LEFT TOWARDS N3 EAST AND JOIN N3 EAST TOWARDS HEIDELBURG/DURBAN/ N17 SPRINGS, PROCEED STRAIGHT AND PASS HEIDELBERG, VILLIERS, WARDEN, HARRISMITH, ESCOURT, MOOI RIVER, HOWICK, PROCEED STRAIGHT AND TURN RIGHT INTO CITY STREET AT PETERMARITZBURG, PROCEED AND TURN LEFT INTO CHURCH STREET, PROCEED AND TURN RIGHT INTO R56, PROCEED STRAIGHT PASS RICHMOND, IXOPO,UMZIMKHULU DROP OFF AND PROCEED STRAIGHT TO KOKSATAD DROP OFF, PROCEED TO MATATIELE DROP OFF, AND RETURN TO KOKSTAD PROCEED AND JOIN N2 TOWARDS MT AYLIFF DROP OFF, MT FRERE DROP OFF, QUMBU DROP OFF, TSOLO DROP OFF PROCEED STRAIGHT INTO MADEIRA STREET, TURN LEFT INTO EAGLE STREET TEMPORALY ALLOCATED TAXI RANK, LOAD AND RETURN THE SAME ROUTE.
- 7.1.1.8. HAMMANSKRAAL MAIN TAXI RANK (Origin), Thabazimbi (Thabazimbi) (Destination) -GPTSH(GSHTA)1208-INP(1001N15201JO10175864)FROM HAMMANSKRAAL TAXI RANK TO R101 ,PROCEED TURN LEFT AT BONACORD ,PROCEED TURN RIGHT TO N4 ROAD PROCEED,TURN LEFT TO ROSLYN R566 , TURN LEFT AGAIN, PROCEED ROSLYN, PROCEED STRAIGHT TO DE WILDT SETTLEMENT LOAD AND OFF LOAD,PROCEED TO BRITS AND TURN RIGHT AT R512, HENDRICVERVOED AVENUE, TURN RIGHT AT CROCODILE STREET TO BRITS TAXI RANK, LOAD AND OFF LOAD,RETURN SAME ROAD TO R566 PROCEED,TURN LEFT TO N4 ROAD PROCEED ,OFF RAMP AT SUN CITY ROAD,PROCEED, TURN RIGHT TO MAJAKANENG ROAD,PROCEED AND TURN RIGHT AT FOUR WAY STOP,JOIN NORTHEM ROAD, PROCEED TILL NORTHEM TAXI RANK , LOAD AND OFF LOAD,PROCEED TO THOMELA TAXI RANK , LOAD AND OFF LOAD,

PROCEED TO THABAZIMBI TAXI RANK, LOAD AND OFF LOAD. RETURN SAME ROADS LOAD AND OFF LOAD.

7.1.1.9. MARABASTAD MAIN TAXI RANK (Origin), Umtata Main Rank (Destination) -GPTSH(GSHTA)1207A(1001IF30014B10178613)FROM MARABASTAD BAZAAR TAXI RANK LOAD, TURN LEFT TO SEVENTH STREET, TURN LEFT INTO BOOM STREET, TURN RIGHT TO SCHUBART STREET, TURN LEFT TO SKINNER STREET, TURN RIGHT TO PAUL KRUGER STREET, TURN RIGHT TO SCHEIDING STREET, PROCEED TO BOSMAN STREET, TURN LEFT TO JACOB MARIE LOAD AT BOSMAN STATION TAXI RANK, PROCEED ON JACOB MARIE AND TURN LEFT TO N1, PROCEED TO M1 SOUTH AND PROCEED TO JOIN N1. PROCEED AND PASS KROONSTAD, VENTERSBURG, WELKOM, PROCCED TO WYNBURG, PROCEED TO BLOEMFONTEIN, OFFRAMP AND JOIN N6, PROCEED TO RIEDERSBURG DROP OFF, PROCEED AND PASS SMITHFIELD, ROUXVILLE, ALIWAL NORTH DROP OFF ALL THE WAY, PROCEED AND TURN LEFT INTO R56, PROCEED TO LADYGREY, BARKLEY EAST PROCEED TO ELLIOT OFF RAMP ALL THE WAY, PROCEED TO ENGCOBO, TURN LEFT INTO R61, TURN RIGHT INTO MADEIRA STREET, TURN LEFT INTO EAGLE STREET TEMPORARY ALLOCATED TAXI RANK, OFFLOAD AND LOAD. RETURN BACK THE SAME ROUTE.

- 7.1.1.1 MARABASTAD MAIN TAXI RANK (Origin), Moria City (Polokwane Rural) (Destination) -GPTSH(GSHTA)1208A(1001IF520AI810178617)FROM MARABASTAD TAXI RANK LOAD, PROCEED AND TURN LEFT INTO SENTH STREET, TURN LEFT TO BOOM STREET, PROCEED AND TURN LEFT INTO PAUL KRUGER STREET, TURN RIGHT INTO ROSSLYN ROAD, TURN LEFT INTO R101, PROCEED AND TURN LEFT INTO HAMMANSKRAAL TAXI RANK, LOAD AND OFFLOAD, PROCEED TO JOIN N1 NORTH, PROCEED TO MOKOPANE TAXI RANK OFFLOAD, PROCEED AND JOIN N1 AGAIN TO POLOKWANE, OFFRAMP INTO GROBLER STREET, PROCEED STRAIGHT TO MORIA CITY AND RETURN BACK THE SAME ROUTE
- 7.1.1.1 MARABASTAD MAIN TAXI RANK (Origin), Postmasburg Taxi Rank (Destination) -GPTSH(GSHTA)1289INP(1001IF9001DM10181013)FROM MARABASTAD TAXI RANK, LOAD, PROCEED TO SEVENTH STREET, TURN RIGHT INTO BLOED
 STREET, TURN RIGHTI INTO N1, TURN LEFT INTO N14 PROCEED STRAIGHT AND TURN RIGHT INTO KRUGERSDORP TO VENTERSDORP (N.WEST)PROCEED WITH N14 TO OLIFANTSHOEK, PROCEED STRAGHT TO POSTMASBURG TAXI RANK.
 ALTINATIVE ROUTE: FROM N1 TURN LEFT INTO N12, PROCEED AND OFFRAMP INTO R54, PROCEED TO BLOEMHOFF, PROCEED STRAIGHT TO WARRENTON, PROCEED AND TURN RIGHT INTO R374 TO BAKLY WEST, TURN RIGHT INTO R31 TO KURUMAN, PROCEED TO POSTMASBURG TAXI RANK OFF-LOAD AND LOAD, RETURN BACK THE SAME ROUTE.
 No. Route Description Route Name National Route Code Board Route Code Route Nodes Printed

1) AOGPGP0121425 2) JL MOTHWA 7503035856083 0	3) 73516 EXTENTION 22, MAMELODI EAST, PRETORIA, 0122 MAMELODI AMALGAMATED TAXI ASSOCIATION
4) not available New OL6)	5) 1 x 15 (Seating) Gazette Number: GPGTSHW827 (07 Apr 2017)

7.1.) Proposed List of Routes

7.1.1.) Minibus taxi-type service

7.1.1.1. NELLMAPIUS MAIN TAXI RANK (Origin), BOSMAN STATION TAXI RANK (Destination) -GPTSHMATA1906(1000PN10012J00052071)FROM NELLMAPIUS TAXI RANK, LOAD, PROCEED TO ALWYN STREET, TURN LEFT INTO LESEDI STREET, PROCEED TO OLD PRETORIA ROAD, TURN LEFT INTO SIMON VERMOTEN, PROCEED AND TURN RIGHT INTO N4, PROCEED TO PRETORIUS STREET, TURN LEFT INTO PAUL KRUGER STREET,TURN RIGHT INTO SCHIDING STREET,PROCEED TO BOSMAN STATION, OFFLOAD,

RETURN BY TURNING RIGHT INTO JACOB MAREE STREET, TURN RIGHT INTO SCHOEMAN STREET, BACK INTO N4 EAST, PROCEED TURN LEFT INTO SIMON VERMOTEN, PROCEED AND TURN RIGHT INTO OLD PRETORIA ROAD, PROCEED AND ENTER NELLMAPIUS TAXI RANK, OFFLOAD AND LOAD ALL THE WAY.

7.1.1.2. DENNEBOOM STATION MAIN TAXI RANK (Origin), PRETORIA BLOED STREET MAIN TAXI RANK (Destination) -GPTSHMATA1901(1001MY10010L00052037)FROM DENNEBOOM/MAMELODI EAST TAXI RANK, LOAD, TURN LEFT INTO TSAMAYA ROAD,PROCEED TO WATLOO ROAD, TURN RIGHT INTO OLD PRETORIA ROAD, PROCEED INTO CHURCH STREET, PROCEED AND TURN LEFT INTO PRINSLOO STREET,TURN RIGHT INTO PRETORIUS STREET, TURN RIGHT INTO VANDER WALT STREET, PROCEED AND TURN RIGHT INTO BLOED STREET TAXI RANK, OFFLOAD AND LOAD. OFFLOAD AND LOAD ALL THE WAY.

RETURN ROUTE: FROM BLOED STREET MAIN TAXI RANK, LOAD, TURN RIGHT INTO PRINSLOO STREET, PROCEED AND TURN LEFT INTO VERMELEUN STREET, PROCEED INTO CHURCH STREET, PROCEED TO OLD PRETORIA ROAD, PROCEED AND TURN LEFT INTO WATLOO ROAD, TURN INTO ZASM STREET, TURN INTO MASAKHANE ROAD, PROCEED AND ENTER DENNEBOOM/ MAMELODI EAST TAXI RANK, OFFLOAD AND LOAD ALL THE WAY.

7.1.1.3. NELLMAPIUS TAXI RANK (Origin), MARABASTAD\JERUSELEM TAXI RANK (Destination) -

GPTSHMATA1904(1000PO1001IF00052069)FROM NELLMAPIUS TOWNSHIP MAIN TAXI RANK, LOAD, PROCEED TO ALWYN STREET, TURN RIGHT INTO OLD PRETORIA STREET, TURN RIGHT INTO HANS STRYDOM, TURN RIGHT INTO N4 WEST, PROCEED TO PRETORIUS STREET, PROCEED AND TURN RIGHT INTO BOSMAN STREET, PROCEED TURN LEFT INTO BLOEDSTREET, PROCEED TURN RIGHT INTO JERUSALEM STREET, PROCEED AND ENTER JERUSALEM TAXI RANK, OFFLOAD AND LOAD.

RETURN ROUTE:

FROM JERUSALEM TAXI RANK, LOAD, PROCEED TO BOOM STREET, PROCEED AND TURN RIGHTY INTO ANDRIES STREET, PROCEED AND TUR NLEFT INTO SCHOEMAN STREET, PROCEED TO N2 EAST, PROCEED, TURN HANS STRYDOM STREET, PROCEED AND TURN LEFT INTO OLD PRETORIA ROAD, PROCEED AND TURN ALWYN STREET, PROCEED AND ENTER NELLMAPIUS TOWN, OFFLAOD AND LOAD ALL THE WAY.

7.1.1.4. NELLMAPIUS MAIN TAXI RANK (Origin), PRINSLOO TEMPORARY ALLOCATED TAXI RANK (Destination) -GPTSHMATA1905(1000PN1000LT00052070)FROM NELLMAPIUS MAIN TAXI RANK, LOAD, PROCEED TO ALWYN STREET, TURN RIGHT INTO OLD PRETORIA ROAD, PROCEED TO CHURCH STREET, PROCEED AND TUR NLEFT IJNTO PRINSLOO STREET, TURN RIGHT INTO PRETORIA STREET, PROCEED AND TURN RIGHT INTO VANDERWALT STREET, PROCEED TO BLOED TAXI RANK, OFFLOAD, PROCEED AND TURN RIGHT INTO BOOM STREET, PROCEED INTO PRINSLOO STREET, AND ENTER PRINSLOO STREET TEMPORARY RANK, OFFLOAD AND LOAD ALL THE WAY.

RETURN ROUTE:

FROM PRINSLOO STREET TEMPORARY TAXI RANK, LOAD, PROCEED AND TURN LEFT INTO CHURCH STREET, PROCEED TO OLD PRETORIA ROAD, PROCEED AND TURN LEFT INTO ALWYN STREET, AND ENTER NELLMAPIUS TAXI RANK, OFFLOAD AND LOAD ALL THE WAY.

7.1.1.5. DENNEBOOM/MAMELODI EAST TAXI RANK (Origin), MARABASTAD VIA GEZINA/SOUTPAN/CHAMBELIN (Destination) - GPTSHMATA1903A4(1001MY1001IF00052052)FROM MAMELODI EAST TAXI RANK, LOAD, TURN LEFT INTO TSAMAYA ROAD, TURN RIGHT INTO CROSS ROAD, PROCEED INTO LEDWABA STREET, PROCEED INTO SIBANDA STREET, TURN RIGHT INTO TSAMAYA ROAD, PASS DENNEBOOM TAXI RANK, PROCEED TO STORMVEOL ROAD, TURN LEFT INTO SOUTPAN ROAD, PROCEED TO DR SALVAGE ROAD, PROCEED STRAIGHT INTO BLOED STREET, OFFLOAD AND LOAD, PROCEED AND TURN RIGHT INTO JERUSALEM STREET, PROCEED AND ENTER MARABASTAD MAIN TAXI RANK, OFFLOAD AND LOAD.

RETURN USING SAME ROUTE

7.1.1.6. DENNEBOOM/MAMELODI EAST TAXI RANK (Origin), MARABASTAD VIA GEZINA/SOUTPAN/CHAMBELIN (Destination) - GPTSHMATA1903A3(1001MY1001IF00052051)FROM MAMELODI EAST TAXI RANK, LOAD, TURN LEFT INTO TSAMAYA ROAD, TURN RIGHT INTO CROSS ROAD, PROCEED INTO LEDWABA STREET, PROCEED INTO SIBANDA STREET, TURN RIGHT INTO TSAMAYA ROAD, PASS DENNEBOOM TAXI RANK, PROCEED TO STORMVEOL ROAD, PROCEED TO MICHAEL BRINK STREET, TURN LEFT INTO D.F. MALAN, TURN RIGHT INTO H.F VERWOED DRIVE, PROCEED AND TURN RIGHT INTO DR SALVAGE ROAD, PROCEED TURN LEFT INTO BLOED STREET, PROCEED TURN RIGHT INTO JERUSALEM STREET, PROCEED AND ENTER JERUSALEM TAXI RANK, OFFLOAD AND LOAD ALL THE WAY.

RETURN ROUTE:

FROM JERUSALEM TAXI RANK, LOAD, PROCEED TO BOOM STREET, PROCEED AND TURN LEFT INTO DR SALVAGE STREET, PROCEED AND TURN LEFT INTO VOORTREKKER ROAD, PROCEED TURN RIGHT INTO FREDERIKA STREET, PROCEED AND TURN RIGHT INTO FRATES STREET, PROCEED AND TURN LEFT INTO MICHAEL BRINK, PROCEED TO STORMVOEL ROAD, PROCEED AND TURN RIGHT INTO MASAKHANE ROAD, PROCEED INTO TSAMAYA ROAD, TURN LEFT INTO SIBANDA STREET, TURN RIGHT INTO LEDWABA STREET, PROCEED INTO CROSS ROAD, PROCEED AND TURN LEFT INTO TSAMAYA ROAD, PROCEED AND ENTER MAMELODI EAST TAXI RANK, OFFLOAD AND ALL THE WAY.

7.1.1.7. DENNEBOOM/MAMELODI EAST TAXI RANK (Origin), MARABASTAD VIA GEZINA/SOUTPAN/CHAMBELIN (Destination) - GPTSHMATA1903A2(1001MY1001IF00052045)FROM DENNEBOOM TAXI RANK, TURN RIGHT INTO TSAMAYA ROAD, PROCEED TO STORMVOEL ROAD,PROCEED TO MICHAEL BRINK, TURN LEFT INTO CHAMBERLIAN ROAD, PROCEED TURN RIGHT INTO SOUTPAN ROAD,PROCEED TO BLOED STREET, OFFLOAD ONLY, TURN RIGHT INTO JERUSALEM STREET, PROCEED AND ENTER JERUSALEM TAXI RANK, OFFLOAD AND LOAD ALL THE WAY.

RETURN ROUTE: FROM JERUSALEM TAXI RANK, LOAD, TURN RIGHT INTO BOOM STREET, PROCEED TO DR SALVAGE,

PROCEED TO SOUTPAN ROAD, PROCEED AND TURN LEFT INTO SOUTPAN, PROCEED TO STORMVOEL, PROCEED TO MASAKHANE ROAD, PROCEED AND TURN RIGHT INTO ZASM STREET, TURN RIGHT INTO MASAKHANE STREET, PROCEED AND ENTER DENNEBOOM TAXI RANK, OFFLOAD AND LOAD ALL THE WAY

7.1.1.8. DENNEBOOM/MAMELODI EAST TAXI RANK (Origin), MARABASTAD VIA GEZINA/SOUTPAN/CHAMBELIN (Destination) - GPTSHMATA1903A1(1001MY1001IF00052044)FROM DENNEBOOM TAXI RANK, LOAD, TURN LEFT INTO TSAMAYA ROAD, PROCEED TO STORMVOEL, PROCEED AND TURN LEFT INTO SOUTPAN ROAD, PROCEED TO BLOED STREET, OFFLOAD ONLY, TURN RIGHT INTO JERUSALEM STREET, PROCEED AND ENTER JERUSALEM TAXI RANK, OFFLOAD AND LOAD ALL THE WAY.

RETURN ROUTE:

FROM JERUSALEM TAXI RANK, LOAD, TURN RIGHT INTO BOOM STREET, PROCEED TO DR SALVAGE, PROCEED TO SOUTPAN ROAD, PROCEED AND TURN LEFT INTO SOUTPAN, PROCEED INTO MICHAEL BRINK, PROCEED TO STORMVOEL, PROCEED TO MASAKHANE ROAD, PROCEED AND TURN RIGHT INTO ZASM STREET, TURN RIGHT INTO MASAKHANE STREET, PROCEED AND ENTER DENNEBOOM TAXI RANK, OFFLOAD AND LOAD ALL THE WAY.

7.1.1.9. DENNEBOOM\MAMELODI MAIN TAXI RANK (Origin), PRETORIA CBD (Destination) -GPTSHMATA1901A1(1001MY1001OL00052038)ALTERNATIVE 1. FROM DENNEBOOM STATION MAIN TAXI RANK, PROCEED AND JOIN PRETORIUS STREET, COLBAYN, PROCEED AND TURN LEFT INTO HEMILTON ROAD, TURN RIGHT IN EASLYN STREET, PROCEED TO SUNNYSIDE, JOIN SKINNER STREET, TURN RIGHT VAN DER WALT STRET, PROCEED INTO BLOED STREET, PROCEED TO BLOED STREET MAIN TAXI RANK, OFFLOAD ONLY,

RETURN ROUTE:

FROM BLOED STREET MAIN TAXI RANK, TURN RIGHT INTO BOOM STREET, TURN RIGHT INTO PRINSLOO STREET, LOAD, PROCEED AND TURN LEFT INTO SCHOEMAN STREET, PROCEED STRAIGHT INTO N4 EAST, TURN LEFT INTO WATERMEYER STREET, PROCEED STRAIGHT INTO WATLOO ROAD, PROCEED AND TURN LEFT INTO ZASM STREET, PROCEED AND TURN RIGHT INTO MASAKHANE STREET, PROCEED AND ENTER DENNEBOOM STATION MAIN TAXI RANK. OFFLOAD AND LOAD.

7.1.1.1 DENNEBOOM STATION MAIN TAXI RANK (Origin), BOSMAN STATION TAXI RANK (Destination) -GPTSHMATA1902(1001MY1001K100052041)FROM DENNEBOOM STATION MAIN TAXI RANK, LOAD, PROCEED STRAIGHT INTO MASAKHANE ROAD, PROCEED STRAIGHT INTO WATLOO ROAD, PROCEED STRAIGHT INTO WATERMEYER ROAD, PROCEED AND TURN RIGHT INTO N4 WEST, PROCEED STRAIGHT INTO PRETORIUS STREET, PROCEED AND TURN LEFT INTO GORDON ROAD, LOAD AND OFFLOAD, PROCEED AND TURN RIGHT INTO DUNCAN STREET, OFFLOAD ONLY, PROCEED AND TURN RIGHT INTO LYNWOOD ROAD, LOAD AND OFFLOAD, PROCEED AND TURN RIGHT INTO PARK STREET, OFFLOAD, PROCEED AND PASS LOFTUS STADIUM, PROCEED AND TURN LEFT INTO ANDRIES STREET OFFLOAD PROCEED AND TURN RIGHT INTO BOSMAN STATION MAIN TAXI RANK, LOAD AND OFFLOAD.

RETURN USING SAME ROUTE:

7.1.1.1 DENNEBOOM/MAMELODI EAST TAXI RANK (Origin), MARABASTAD VIA GEZINA/SOUTPAN/CHAMBELIN (Destination) - GPTSHMATA1903(1001MY1001IF00052042)(A) FROM DENNEBOOM TAXI RANK, LOAD, TURN LEFT INTO TSAMAYA ROAD, PROCEED TO STORMVEOL ROAD, PROCEED TO MICHAEL BRINK STREET, TURN LEFT INTO D.F. MALAN, TURN RIGHT INTO H.F VERWOED DRIVE, PROCEED AND TURN RIGHT INTO DR SALVAGE ROAD, PROCEED TURN LEFT INTO BLOED STREET, PROCEED TURN RIGHT INTO JERUSALEM STREET, PROCEED AND ENTER JERUSALEM TAXI RANK, OFFLOAD AND LOAD ALL THE WAY.

RETURN ROUTE:

FROM JERUSALEM TAXI RANK, LOAD, PROCEED TO BOOM STREET, PROCEED AND TURN LEFT INTO DR SALVAGE STREET, PROCEED AND TURN LEFT INTO VOORTREKKER ROAD, PROCEED TURN RIGHT INTO FREDERIKA STREET, PROCEED AND STURN RIGHT INTO FRATES STREET, PROCED AND TURN LEFT INTO MICHAEL BRIK, PROCEED TO STORMVOEL ROAD, PROCEED AND TURN RIGHT INTO MASAKHANE ROAD, PROCEED AND TURN RIGHT INTO ZASM STREET, TURN RIGHT INTO MASAKHANE STREET, PROCEED AND ENTER DENNEBOOM TAXI RANK, OFFLOAD AND LOAD ALL THE WAY.

7.1.1.1 DENNEBOOM STATION MAIN TAXI RANK (Origin), NELLMAPIUS\EXT1,2,3,4 (Destination) -GPTSHMATA1916(1001MY1001PO00052312)FROM DENNEBOOM STATION MAIN TAXI RANK .TURN LEFT INTO MASAKHANE ROAD,JOIN SIMON VERMOOTEN ROAD,DROP OFF AND LOAD,TURN LEFT INTO PRETORIA ROAD,TURN LEFT INTO LOV DRIVE AVENUE INTO NELLMAPIUS. DROP OFF AND LOAD.

RETURN BACK THE SAME ROUTES.

- 7.1.1.1 DENNEBOOM STATION MAIN TAXI RANK (Origin), Gapamadi (Greater Groblersdal Rural) (Destination) -GPSTH(MATA)1934 (1001MY52096L10170534)DENNEBOOM /MAMELODI EAST TAXI RANK. GA-GAPANE MAIN TAXI RANK FROM DENNEBOOM/MAMELODI EAST TAXI RANK, LOAD, TURN LEFT INTO TSAMAYA ROAD, PROCEED STRAIGHT AND JOIN STORMVOEL ROAD, TURN RIGHT INTO N1 NORTH, OFFRAMP INTO TZANEEN ROAD, PROCEED AND PASS PIETERSBURG, TURN RIGHT INTO SOLOMON DALE ROAD, PROCEED AND PASS MOEKETSI RAILWAY STATION, JOIN DUIWELKLOOF ROAD, TURN LEFT INTO MODJADJI DRIVE , TURN LEFT INTO GA-KGAPANE MAIN TAXI RANK. OFF-LOAD AND LOAD. RETURN BACK SAME ROUTE TO DENNEBOOM /MAMELODI EAST TAXI RANK.
- 7.1.1.1 DENNEBOOM STATION MAIN TAXI RANK (Origin), DENNILTON MAIN TAXI RANK* (Destination) -GPSTH(MATA)1933 (1001MY10020G00170533)FROM DENNEBOOM/ MAMELODI EAST TAXI RANK LOAD, TURN RIGHT INTO TSAMAYA ROAD, PROCEED AND TURN LEFT INTO BAVIAAN ROAD, PROCEED STRAIGHT AND JOIN MOLOTO, PROCEED AND PASS MOLOTO VILLAGE, PROCEED AND TURN LEFT INTO KWAMHLANGA TAXI RANK, OFF LOAD AND RETURN BACK TO MOLOTO ROAD, PROCEED AND TURN RIGHT INTO DENNILTON ROAD, PROCEED AND OFFF LOAD AT MOTHETSI SHOPPING CENTER, PHILADELPHIA HOSPITAL, TURN RIGHT INTO VERINA ROAD, TURN LEFT INTO DENNILTON TAXI RANK, OFFLOAD AND LOAD.

RETURN BACK SAME ROUTE TO DENNEBOOM /MAMELODI EAST TAXI RANK.

7.1.1.1 DENNEBOOM\MAMELODI MAIN TAXI RANK (Origin), CENTURION TAXI RANK (Destination) -GPTSH(MATA)1935(1001P91001KT00170561)ALTERNATIVE: From N1 turn left into Rigel Avenue, turn right into Rigel Avenue proceed straight and turn left into Nepture street proceed and turn left into Orion street and turn right into Muskejaad street proceed turn right into Cliff street proceed into Skilpal street proceed and turn left into Elephant street proceed and turn left into Cliff street.

Proceed and off rand into Delmas Road turn right into Hans strydom proceed and join M10 Sunderland Ridge turn left into Kruger Avenue turn right into Hofmeyer turn left into Botha Avenue proceed and turn right into M19 Cantonment Road.

Proceed and join Rabie proceed and turn left into Jean Avenue proceed and turn right into Hendrick Verwoed Avenue. Proceed and turn left into Embarkment road proceed and turn right into Gordon Hood and turn left into Heuwel Avenue proceed and turn right into Mike Crawford street proceed into Centurion taxi rank. RETURN ROUTE FROM CENTURION TO MAMELODI

Nellmapius to John Voster

From Centurion main taxi rank proceed and turn right into South street proceed and turn right into Heuwel street proceed and turn left into John Voster proceed and turn left into Nellmapius road proceed straight pass R21 proceed and turn left into Delmas Road proceed and turn right into N1 north proceed and join N4 proceed and turn left into Water Meyer proceed and join Watloo Road proceed and turn right into Tsamaya Road, proceed and turn right into Denneboom main taxi rank.

7.1.1.1 Silverton (Old Pretoria Rd) (Origin), EASTLYN PLAZA MAIN TAXI RANK (Destination) -

GPTSH(MATA)1936(1000PH1001TZ00170565)From Silverton station on Moreleta street proceed straight towards west turn right into Dykor street proceed straight, turn left into Stormvoel street proceed straight turn right into Malgas road and turn left into East Lynn taxi rank. Drop off and load all the way.

B. From Silverton station on Moreleta street towards west proceed straight turn right into Cresswell street proceed turn left into koedoespoort street proceed straight into Baviaanspoort road and turn left into Malgas street and turn left into East Lynn taxi tank. Drop off and load all the way.

7.1.1.1 Silverton (Old Pretoria Rd) (Origin), Silverton (Old Pretoria Rd) (Destination) -

GPTSH(MATA)1937(1000PH1000PH00170570)FROM SILVERTON RAILWAY STATION TO AROUND SILVERTON AREA

From Silverton station on Moreleta street towards west proceed straight turn left into Cresswell street proceed turn right into Pretoria Road proceed straight turn left into Cussonia street proceed straight turn left into Onida street proceed join Fakkel street proceed straight turn left into Moreleta street to Silverton station load and off load. Drop off and load all the way.

B. From Silverton station on Moreleta street toward west into Dykor street proceed straight turn left into Pretoria street proceed and turn right into Fakkel street proceed and turn left into President street proceed straight turn left into Van wyk street proceed straight turn left into Jansmyn street proceed and turn right into Fountain street proceed turn left into Moreleta street. Proceed up to Silverton station informal taxi rank, drop off and load all the way.

7.1.1.1 DENNEBOOM\MAMELODI MAIN TAXI RANK (Origin), DE LA REY (Lyttleton Manor) (Destination) -

GPTSH(MATA)1938(1001P91372YD00170574)ALTERNATIVE

From Denneboom – Simon Ver Mooten turn left proceed – drop and load on corner Hans Strydom (M10) and R104 (Bronkhorstpruit) proceed straight drop and load into Mooiplaas A.H. proceed into Pienaarspoort A.H. area drop and load proceed and turn right on R515 (R25) Kempton park.

Proceed into Bapsfontein A.H. Road. Proceed drop & load in Donkerhoek A.H. area proceed drop/load in Boschkop A.H. area proceed drop/load in Kanana informal settlement area.

Proceed and turn left into R25 drop/load on Rietfontein A.H. area proceed drop/load in Dorstfontein A.H. area proceed drop/load in Vaalbank A.H. area. Proceed and turn left into Dela Ray street proceed turn right into Lamhan street informal taxi rank.

Return the same route drop off and load all the way. RETURN ROUTE

From Onbekend informal taxi rank proceed straight on R25 Bronkhorstpruit Road proceed and pass corner M6 and R25 informal taxi rank proceed on R25 north and turn left into R515 (R25) proceed and turn left into R104 proceed and turn right into Hans Strydom proceed into Mamelodi East taxi rank drop off and load all the way.

7.1.1.1 DENNEBOOM/MAMELODI EAST TAXI RANK (Origin), SOSHANGUVE (SOSHANGUVE) (Destination) -GPTSH(MATA)1936A(1001QA1000MW00170899)From Denneboom Taxi Rank in Mamelodi via Stormvoel Road into N1 High way join to Bakwena Platinum Road- join Mabopane High Way (R80) – join Commissioner Street- proceed and turn right into Buitekant Street – proceed and turn left into Rietgat Taxi Rank and back to Mamelodi using the same route off loading only.

From Rietgat Taxi rank in Soshanguve- turn right into Buitekant Street- proceed into Commissioner Street – join Mabopane High Way (R80) join Bakwena Platinum Road join N1 High Way into Stormvoel Road turn right into Denneboom Taxi rank off loading only and return back to Soshanguve using the same route. ALTERNATIVE ROUTE

From Denneboom Taxi Rank in Mamelodi turn left into Stormvoel road, proceed with Stormvoel road, turn right into N1 Pietersburg High Way proceed and turn left into Walmanstal R163 road proceed and turn right into Hammanskraal R101 road, turn right into Rooival R101 road proceed and turn right into Soutpans M35 road, proceed and turn left into Soshanguve road and turn right into Commissioner road proceed and turn right into Buitekant Street proceed and turn left into Rietgat Taxi Rank in Soshanguve and return using the same route(back to denneboom taxi rank) in Mamelodi.

- 7.1.1.2 MAMELODI EAST TEMPORARY ALLOCATED TAXI RANK (Origin), ROSSLYN MAIN TAXI RANK (Destination) -GPTSH(MATA)1931A1(10024D1001Q600170903)From Mamelodi East informal Taxi Rank join Baviaan Road proceed and turn left into Zambezi/ cullinan Road proceed, drop and load at Baviaanspoort, kameeldrift, Zambezi Shopping mall, kolonade, Sinoville proceed and turn right into Lavender road, turn left into Onderstepoort, proceed and pass Akasia proceed and join Brits Road proceed and join Rosslyn road proceed and turn left into Rosslyn Shopping Centre proceed and turn left into Rosslyn Taxi Rank drop and load all the way.
- 7.1.1.2 DENNEBOOM/MAMELODI EAST TAXI RANK (Origin), BROOKLYN TAXI RANK (Destination) -GPTSHMATA1925(1001MY1000L300052119)FROM DENNEBOOM/MAMELODI EAST TAXI RANK LOAD, PROCEED AND JOIN MASAKHANE ROAD, PROCEED AND JOIN SIMON VER MOOTEN ROAD DROP OFF AND LOAD, PROCEED AND TURN RIGHT INTO N4, TO PRETORIA, PROCEED AND TURN LEFT INTO GORDON ROAD DROP OFF AND LOAD, PROCEED AND JOIN DUNCAN ROAD DROP OFF AND LOAD, PROCEED UPTO BROOKLYN SHOPPING CENTRE TAXI RANK DROP OFF AND LOAD.

RETURN ROUTE:

FROM BROOKLYN SHOPPING CENTRE TAXI RANK LOAD, PROCEED INTO DUNCAN STREET, PROCEED AND TURN RIGHT INTO LYNWOOD ROAD DROP OFF AND LOAD, PROCEED AND TURN LEFT INTO LYNBURN ROAD DROP OFF AND LOAD, PROCEED TURN RIGHT INTO WATER MEYER STREET DROP OFF AND LOAD, PROCEED AND JOIN WATLOO ROAD, TURN LEFT INTO ZASM ROAD, PROCEED STRAIGHT INTO DENNEBOOM/MAMELODI EAST TAXI RANK.

7.1.1.2 DENNEBOOM/MAMELODI EAST TAXI RANK (Origin), CENTURION TAXI RANK (Destination) -GPTSHMATA1926(1001MY1001KT00052120)FROM DENNEBOOM/MAMELODI EAST MAIN TAXI RANK, LOAD, PROCEED INTO MASAKHANE ROAD, PROCEED INTO WATLOO ROAD, PROCEED INTO WATERMEYER ROAD, PROCEED AND TURN RIGHT INTO N4 WEST, PROCEED ANDD TURN LEFT INTO N1 SOUTH, PROCEED AND OFFRAMP LEFT INTO JOHN VOSTER DRIVE, PROCEED AND TURN RIGHT INTO LENCHEN AVENUE, TURN LEFT INTO SOUTH STREET, TURN LEFT INTO CENTURION MAIN TAXI RANK, OFFLOAD AND LOAD.

RETURN TRIP.

FROM CENTURION MAIN TAXI RANK, LOAD, TURN RIGHT INTO SOUTH STREET, PROCEED AND TURN RIGHT INTO HEUEEL STREET, PROCEED AND TURN LEFT INTO JOHN VOSTER DRIVE, PROCEED AND TURN LEFT INTO N1 NORTH, PROCEED AND TURN LEFT INTO N4 EAST, PROCEED AND TURN LEFT INTO WATERMEYER ROAD, PROCEED AINTO WATLOO ROAD, TURN LEFT INTO ZASM STREET, PROCEED AND TURN RIGHT INTO MASAKHANE ROAD, PROCEED AND ENTER DENNEBOOM STATION MAIN TAXI RANK, OFFLOAD AND LOAD,

7.1.1.2 DENNEBOOM/MAMELODI EAST TAXI RANK (Origin), WOODLOANDS/MORELETA EAST TEMPORARY ALLOCATED TAXI RANK (Destination) - GPTSHMATA1923(1001MY1205MW00052116)FROM DENNEBOOM/MAMELODI EAST TAXI RANK LOAD, PROCEED AND JOIN MASAKHANE ROAD, TURN LEFT INTO SIMON VER MOOTEN ROAD DROP OFF AND LOAD, PROCEED AND TURN LEFT INTO OLD PRETORIA ROAD DROP OFF AND LOAD, PROCEED AND TURN LEFT INTO OLD PRETORIA ROAD DROP OFF AND LOAD, PROCEED TURN RIGHT INTO LIBERTAS ROAD DROP OFF AND LOAD, PROCEED TURN RIGHT INTO LIBERTAS ROAD DROP OFF AND LOAD, PROCEED TURN RIGHT INTO STELLENBERG AVENUE DROP OFF AND LOAD, PROCEED AND TURN RIGHT INTO HANS STRYDOM ROAD DROP OFF AND LOAD, PROCEED AND TURN LEFT INTO OLYMPUS DRIVE DROP OFF AND LOAD, PROCEED AND JOIN DEVILLE BOIS MARVIL DRIVE DROP OFF AND LOAD, PROCEED AND PROCEED AND PROCEED AND SBOULEVARD AND GOLF COURT DROP OFF AND LOAD, PROCEED STRAIGHT UPTO OLIVEWOOD CENTRE DROP OFF AND LOAD, PROCEED STRAIGHT UPTO ELARDUS PARK SHOPPING CENTRE DROP OFF AND LOAD.

RETURN BACK THE SAME ROUTE, DROP OFF AND LOAD.

7.1.1.2 DENNEBOOM/MAMELODI EAST TAXI RANK (Origin), ONBEKEND/WELBEKEND TEMPORARY ALLOCATED TAXI RANK (Destination) - GPTSHMATA1924(1001MY1205UD00052118)FROM DENNEBOOM/MAMELODI EAST TAXI RANK LOAD, PROCEED AND JOIN MASAKHANE ROAD, PROCEED AND JOIN SIMON VER MOOTEN ROAD DROP OFF AND LOAD, PROCEED AND TURN LEFT INTO LYWOOD ROAD DROP OFF AND LOAD, PROCEED AND TURN RIGHT INTO HANS STRYDOM ROAD DROP OFF AND LOAD, PROCEED AND TURN LEFT INTO GARSFONTEIN ROAD DROP OFF AND LOAD, PROCEED AND PASS PRETORIA EAST HOSPITAL DROP OFF AND LOAD, PASS WOODLANDS BOULEVARD, MOOIKLOOF, RIETFONTIEN, GROOTFONTEIN, TIERPOORT, PROCEED AND TURN LEFT INTO R25 TO BRONKHORSPRUIT, PROCEED AND TURN LEFT INTO M6(LYNWOOD ROAD) DROP OFF AND LOAD.

RETURN BACK THE SAME ROUTE, DROP OFF AND LOAD.

7.1.1.2 DENNEBOOM/MAMELODI EAST TAXI RANK (Origin), SILVERLAKE TEMORARY ALLOCATED TAXI RANK (Destination) - GPTSHMATA1920A1(1001MY1000MM00052113)FROM DENNEBOOM/MAMELODI EAST TAXI RANK LOAD, PROCEED INTO MASAKHANE ROAD, PROCEED AND JOIN SIMON VER MOOTEN ROAD DROP OFF AND LOAD, PROCEED AND TURN LEFT INTO OLD PRETORIA ROAD DROP OFF AND LOAD, PROCEED AND TURN RIGHT INTO LIBERTAS ROAD DROP OFF AND LOAD, PROCEED AND TURN LEFT INTO STELLENBERG ROAD DROP OFF AND LOAD, PROCEED AND PASS HANSDRIJDOM ROAD, PROCEED INTO TRADE CENTRE DROP OFF AND LOAD.

RETURN BACK THE SAME ROUTE, DROP OFF AND LOAD.

7.1.1.2 DENNEBOOM/MAMELODI EAST TAXI RANK (Origin), CONSTANTIA PARK TEMPORARY ALLOCATED TAXI RANK (Destination) - GPTSHMATA1921(1001MY1205OE00052114)FROM DENNEBOOM/MAMELODI EAST TAXI RANK LOAD, PROCEED AND JOIN MASAKHANE ROAD, PROCEED AND JOIN SIMON VER MOOTEN ROAD DROP OFF AND LOAD, PROCEED AND TURN RIGHT INTO LYNWOOD ROAD DROP OFF AND LOAD, PROCEED AND TURN LEFT INTO GENERAL LOUIS BOTHA AVENUE DROP OFF AND LOAD, PROCEED STRAIGHT AND TURN LEFT INTO ATTER BURY ROAD DROP OFF AND LOAD, PROCEED TURN RIGHT INTO WINDSOR DRIVE DROP OFF AND LOAD, PROCEED AND TURN RIGHT INTO JAQUELINE STREET DROP OFF AND LOAD, PROCEED TURN LEFT INTO SERENE STREET DROP OFF AND LOAD, PROCEED AND TURN LEFT INTO SERENE STREET DROP OFF AND LOAD, PROCEED AND TURN LEFT INTO ISIE SMUTS STREET DROP OFF AND LOAD, PROCEED AND TURN LEFT INTO DUVERNOY STREET DROP OFF AND LOAD, PROCEED STRAIGHT INTO CONSTANTIA PARK TEMPORARY ALLOCATED TAXI RANK DROP OFF AND LOAD.

RETURN BACK THE SAME ROUTE, DROP OFF AND LOAD.

7.1.1.2 DENNEBOOM/MAMELODI EAST TAXI RANK (Origin), ELARDUSPARK VIA MORELETA PARK TEMPORARY ALLOCATED TAXI RANK (Destination) - GPTSHMATA1922(1001MY1205MT00052115)FROM DENNEBOOM/MAMELODI EAST TAXI RANK LOAD, PROCEED AND JOIN MASAKHANE ROAD, PROCEED AND JOIN WATLOO ROAD, PROCEED AND JOIN WATER MEYER STREET DROP OFF AND LOAD, PROCEED AND TURN RIGHT INTO CUSSONIA STREET DROP OFF AND LOAD, PROCEED AND TURN LEFT INTO MEIRING NAUDE STREET DROP OFF AND LOAD, PROCEED AND CROSS LYNWOOD ROAD, PROCEED STRAIGHT INTO N1 SOUTH, PROCEED STRIAGHT AND TURN LEFT INTO DELMAS OFF RAMP, TURN RIGHT INTO ELARDUS PARK SHOPPING CENTRE DROP OFF AND LOAD.

RETURN BACK THE SAME ROUTE, DROP OFF AND LOAD.

7.1.1.2 DENNEBOOM/MAMELODI EAST TAXI RANK (Origin), SILVERLAKE TEMORARY ALLOCATED TAXI RANK (Destination) - GPTSHMATA1920(1001MY1000MM00052112)FROM DENNEBOOM/MAMELODI EAST TAXI RANK LOAD, PROCEED AND JOIN MASAKHANE ROAD, PROCEED AND JOIN SIMON VER MOOTEN ROAD DROP OFF AND LOAD, PROCEED AND TURN LEFT INTO LYNWOOD ROAD DROP OFF AND LOAD, PROCEED AND PASS HANSDRIJDOM ROAD, PROCEED STRAIGHT INTO SILVERLAKE TEMPORARY ALLOCATED TAXI RANK DROP OFF AND LOAD.

RETURN

FROM SILVERLAKE TEMPORARY ALLOCATED TAXI RANK LOAD, PROCEED AND JOIN LYNWOOD ROAD, PROCEED STRAIGHT AND TURN RIGHT INTO SIMON VER MOOTEN ROAD DROP OFF AND LOAD, PROCEED AND JOIN ZASAM STREET DROP OFF AND LOAD, PROCEED AND TURN RIGHT INTO MASAKHANE ROAD, PROCEED INTO DENNEBOOM/MAMELODI EAST TAXI RANK.

7.1.1.2 DENNEBOOM STATION MAIN TAXI RANK (Origin), EKANGALA TEMPORARY ALLOCATED TAXI RANK (Destination) - GPTSHMATA1929(1001MY1201D410052123)FROM DENNEBOOM STATION LOAD, TURN RIGHT INTO TSAMAYA ROAD, PROCEED AND TURN LEFT INTO BAVIAAN ROAD,PROCEED AND RIGHT INTO CULLINAN ROAD, PROCEED AND PASS CULLINAN SHOPPING CENTRE, PROCEED AND TURN LEFT INTO BRONKORSPRUIT ROAD, PROCEED AND TURN RIGHT INTO EKANGALA TAXI RANK, OFFLOAD AND LOAD.

RETURN SAME ROUTE

7.1.1.3 DENNEBOOM/MAMELODI EAST TAXI RANK (Origin), WONDERBOOM STATION/WONDERPARK/ROSSLYN (Destination) - GPTSHMATA1931(1001MY1000N800052124)FROM DENNEBOOM/MAMELODI EAST TAXI RANK LOAD, INTO TSAMAYA ROAD PROCEED AND JOIN STORMVOEL PROCEED TURN RIGHT INTO N1 TO PIETERSBURG PROCEED TURN LEFT INTO ZAMBESI DRIVE PROCEED PASS KOLONADE, SINOVILLE PROCEED AND TURN RIGHT INTO LAVENDER ROAD, TURN LEFT INTO ONDERSTEPOORT ROAD TURN LEFT INTO M1 TO PRETORIA PROCEED UPTO WONDERBOOM STATION DROP OFF AND LOAD, TURN RIGHT INTO RACHEL DE BEER STREET PROCEED PASS THERESA PARK DROP OFF, PROCEED ON RACHEL DE BEER, PROCEED AND JOIN BRITS ROAD, CROSS OVER (R80) MABOPANE HIGHWAY TURN RIGHT INTO HEINRICH AVENUE TURN RIGHT INTO WONDERPARK SHOPPING CENTRE DROP OFF AND LOAD, FROM WONDERPARK SHOPPING CENTRE TURN LEFT INTO HEINRICH AVENUE TURN LEFT INTO BRITS ROAD PROCEED AND TURN LEFT INTO R80 MABOPANE HIGHWAY PROCEED UNTIL AT ROSSLYN OFF RAMP TURN LEFT INTO BRITS ROAD PROCEED AND JOIN ROSSLYN ROAD INTO ROSSLYN SHOPPING CENTRE DROP OFF AND LOAD,

RETURN BACK SAME ROUTE TO WONDERBOOM STATION, TURN RIGHT INTO ONDERSTEPOORT ROAD PROCEED AND TURN RIGHT INTO LAVENDER ROAD PROCEED AND TURN LEFT INTO ZAMBESI ROAD PROCEED, PASS SINOVILLE, PASS KOLONADE PROCEED AND TURN RIGHT INTO N1 SOUTH PROCEED AND TURN LEFT INTO STORNVOEL / MAMELODI OFF RAMP PROCEED AND TURN LEFT STORMVOEL ROAD TURN RIGHT INTO MASAKHANE ROAD TURN RIGHT INTO ZASM STREET, TURN RIGHT INTO DENNEBOOM STATION DROP OFF.

7.1.1.3 DENNEBOOM/MAMELODI EAST TAXI RANK (Origin), WONDERBOOM STATION/WONDERPARK/ROSSLYN (Destination) - GPTSHMATA1931A1(1001MY1000N900052125)FROM DENNEBOOM/MAMELODI EAST TAXI RANK LOAD, INTO TSAMAYA ROAD PROCEED AND JOIN STORMVOEL PROCEED TURN RIGHT INTO N1 TO PIETERSBURG PROCEED TURN LEFT INTO ZAMBESI DRIVE PROCEED PASS KOLONADE, SINOVILLE PROCEED AND TURN RIGHT INTO LAVENDER ROAD, TURN LEFT INTO ONDERSTEPOORT, PROCEED AND PASS AKASIA, PROCEED AND JOIN BRITS ROAD PROCEED AND JOIN ROSSELYN ROAD, PROCEED STRAIGHT INTO ROSSLYN TAXI RANK DROP OFF AND LOAD.

RETURN BACK THE SAME ROUTE. DROP OFF AND LOAD.

7.1.1.3 DENNEBOOM/MAMELODI EAST TAXI RANK (Origin), MIDRAND/ALEXANDRA/SANDTON CITY (Destination) -GPTSHMATA1927(1001MY1001KO10052121)FROM DENNEBOOM/MAMELODI EAST MAIN TAXI RANK, LOAD, PROCEED INTO MASAKHANE ROAD, PROCEED INTO WATLOO ROAD, PROCEED STRAIGHT INTO WATERMEYER ROAD, PROCEED AND TURN RIGHT INTO N4 WEST, PROCEED AND TURN LEFT N1 SOUTH, PROCEED AND PASS CENTURION, PROCEED TURN LEFT INTO OLD JOHANNESBURG ROAD, PROCEED AND TURN RIGHT INTO BRAKFONTEIN ROAD, PROCEED AND TURN LEFT INTO OLD JOHANNESBURG ROAD. PROCEED AND TURN RIGHT INTO R562 WEST, TURN LEFT INTO NOORDWYK LEYER ROAD, PLROCEED AND TURN LEFT INTO VODACOM BOULEVARD, OFFLOAD ONLY, TURN BACK INTO BOULEVARD ROAD, PROCEED AND TURN LEFT INTO NOORDWYK LEYER ROAD, PROCEED AND TURN LEFT INTO NEW ROAD AVENUE, PROCEED AND TURN RIGHT INTO OLD PRETORIA MAIN ROAD, PROCEED AND TURN LEFT INTO SUID STREET, PROCEED INTO MIDRAND TAXI RANK, OFFLOAD ONLY, TURN RIGHT INTO SUID STREET, TURN LEFT INTO OLD PRETORIA MAIN ROAD, PROCEED AND TURN RIGHT INTO ALLENDALE ROAD, TURN LEFT MI SOUTH, PROCEED AND OFFRAMP LEFT INTO WOODMEAD ROAD, PROCEED AND TURN LEFT INTO WOODMEAD DRIVE, PROCEED AND TURN RIGHT INTO PRETORIA MAIN ROAD, PROCEED AND TURN LEFT INTO WATT AVENUE, PROCEED AND TURN LEFT INTO THIRD AVENUE, PROCEED INTO ALEXANDER MAIN TAXI RANK, OFFLOAD ONLY, PROCEED AND TURN RIGHT INTO THIRD AVENUE, PROCEED AND TURN LEFT INTO OLD PRETORIA MAIN ROAD, PROCEED AND TURN RIGHT INTO M85 (ARTRIGHT DRIVE), PROCEED AND TURN LEFT INTO KATHERINE AVENUE, TURN RIGHT SANDTON CITY MAIN TAXI RANK, OFFLOAD AND LOAD.

RETURN BACK USING SAME ROUTE.

7.1.1.3 DENNEBOOM/MAMELODI EAST TAXI RANK (Origin), HAMMANSKRAAL/KOPANONG MAIN TAXI RANK (Destination) - GPTSHMATA1928(1001MY1001N100052122)FROM DENNEBOOM STATION MAIN TAXI RANK, LOAD, TURN LEFT INTO TSAMAYA ROAD, PROCEED STRAIGHT INTO STORMVOEL STREET, PROCEED AND TURN RIGHT INTO N1 NORTH, PROCEED TURN LEFT AT WALLMANSTHAL OFF RAMP, TURN RIGHT INTO R101 NORTH, PROCEED AND CROSS DOUGLAS ROAD, PROCEED AND TURN LEFT INTO HAMMANSKRAAL/KOPANONG MAIN TAXI RANK.

FROM HAMMANSKRAAL KOPANONG MAIN TAXI RANK, LOAD, TURN RIGHT INTO HERMAN STREET, TURN RIGHT INTO R101, TURN LEFT TOWARDS WALLMANSTHAL ROAD, PROCEED AND TURN RIGHT INTO N1 SOUTH, PROCEED AND TURN LEFT INTO STORMVOEL/MAMELODI OFF RAMP, PROCEED AND TURN LEFT STORMVOEL ROAD, PROCEED AND TURN RIGHT INTO MASAKHANE ROAD, TURN RIGHT INTO ZASM STREET, PROCEE INTO DENNEBOOM MAIN TAXI RANK. OFFLOAD AND LOAD

7.1.1.3 DENNEBOOM/MAMELODI EAST TAXI RANK (Origin), TEMBISA OAKMOOR TAXI RANK (Destination) -GPTSHMATA1932(1001MY1001MK10052126)FROM DENNEBOOM/MAMELODI EAST TAXI RANK LOAD, PROCEED AND JOIN MASAKHANE ROAD, PROCEED AND JOIN WATLOO ROAD, PROCEED AND JOIN WATER MEYER ROAD, TURN RIGHT INTO N4 WEST, PROCEED AND TURN LEFT INTO N1 SOUTH, PROCEED TURN LEFT INTO JAN SMUTS OFF RAMP (R21) PROCEED AND TURN LEFT INTO OLIFANTSFONTEIN OFF RAMP, TURN RIGHT OLD KEMPTON PARK ROAD DROP OFF, PROCEED STRAIGHT AND TURN LEFT INTO OLD KEMPTON PARK DROP OFF ROAD, TURN RIGHT INTO TEMBISA SOUTH ROAD DROP OFF, PROCEED AND TURN LEFT INTO BRIAN MAZIBUKO STREET DROP OFF, PROCEED STRAIGHT INTO TEMBISA OAKMOOR TAXI RANK DROP OFF AND LOAD.

RETURN BACK THE SAME ROUTE.

7.1.1.3 DENNEBOOM/MAMELODI EAST TAXI RANK (Origin), TEMBISA OAKMOOR TAXI RANK (Destination) -GPTSHMATA1932A1(1001MY1001MK10052127)FROM DENNEBOOM/MAMELODI EAST TAXI RANK LOAD, PROCEED AND JOIN MASAKHANE ROAD, PROCEED AND JOIN WATLOO ROAD, PROCEED AND JOIN WATER MEYER ROAD, TURN RIGHT INTO N4 WEST, PROCEED AND TURN LEFT INTO N1 SOUTH, PROCEED TURN LEFT INTO BOTHA AVENUE, DROP OFF AT IRENE STATION, PROCEED AND JOIN IRENE ROAD, PROCEED STRAIGHT UNTIL AT OLIFANTS FONTEIN ROAD DROP OFF, PROCEED AND PASS TEMBISA HOSPITAL DROP OFF, PROCEED AND JOIN BRIAN MAZIBUKO STREET, PROCEED STRAIGHT INTO TEMBISA OAKMOOR TAXI RANK DROP OFF AND LOAD.

RETURN BACK THE SAME ROUTE.

- 7.1.1.3 DENNEBOOM/MAMELODI EAST TAXI RANK (Origin), Cullinan (Oak Ave & R513) (Destination) -GPTSH(MATA)1930(1001QA1000Q210120460)FROM DENNEBOOM/ MAMELODI EAST TAXI RANK LOAD, TURN RIGHT INTO TSAMAYA ROAD, PROCEED AND TURN LEFT INTO BAVIAAN ROAD, PROCEED AND RIGHT INTO CULLINAN ROAD, PROCEED STRAIGHT INTO CULLINAN SHOPPING CENTRE DROP OFF AND LOAD, AND RETURN BACK SAME ROUTE TO DENNEBOOM /MAMELODI EAST TAXI RANK.
- 7.1.1.3 DENNEBOOM/MAMELODI EAST TAXI RANK (Origin), ERASMUS KLOOF TAXI RANK (Destination) -GPTSHMATA1919(1001MY10011Q00052099)FROM DENNEBOOM/MAMELODI EAST TAXI RANK LOAD, PROCEED INTO MASAKHANE ROAD, TURN LEFT INTO SIMON VER MOOTEN ROAD DROP OFF AND LOAD, PROCEED STRAIGHT AND TURN LEFT INTO LYNWOOD ROAD DROP OFF AND LOAD, TURN RIGHT INTO HANS STRYDOM ROAD DROP OFF AND LOAD, PROCEED AND TURN LEFT INTO DELFY STREET DROP OFF AND LOAD, PROCEED AND TURN RIGHT INTO RUBEN STEIN ROAD DROP OFF AND LOAD, PROCEED STRAIGHT INTO ERASMUS KLOOF TAXI RANK DROP OFF AND LOAD.

RETURN BACK THE SAME ROUTE, AND DROPPING OFF AND LOAD.

7.1.1.3 DENNEBOOM/MAMELODI EAST TAXI RANK (Origin), WATERKLOOF VIA LYNWOOD ROAD (BROOKLYN SHOPPING CENTRE) (Destination) - GPTSHMATA1918(1001MY1205O400052098)FROM DENNEBOOM/MAMELODI EAST TAXI RANK LOAD, PROCEED INTO MASAKHANE ROAD, PROCEED AND JOIN WATLOO ROAD, PROCEED AND JOIN WATER MEYER ROAD DROP OFF AND LOAD, PROCEED AND JOIN LYNBURG STREET DROP OFF AND LOAD, PROCEED AND TURN LEFT INTO GLENWOOD ROAD DROP OFF AND LOAD, TURN RIGHT INTO LYNWOOD ROAD DROP OFF AND LOAD, PROCEED STRAIGHT AND TURN LEFT INTO DUNCAN ROAD DROP OFF AND LOAD, TURN LEFT INTO CROWN STREET DROP OFF AND LOAD, PROCEED AND TURN RIGHT INTO BROOKLYN SHOPPING CENTRE DROP OFF AND LOAD.

RETURN BACK THE SAME ROUTE, DROP OFF AND LOAD.

7.1.1.3 DENNEBOOM/MAMELODI EAST TAXI RANK (Origin), WATERKLOOF VIA HYPERAMA (INFORMALTAXI RANK) (Destination) - GPTSHMATA1917(1001MY1205O400052097)FROM DENNEBOOM/MAMELODI EAST TAXI RANK LOAD, PROCEED INTO MASAKHANE ROAD, DROP OFF AND LOAD PROCEED AND JOIN WATLOO ROAD, DROP OFF AND LOAD, PROCEED AND JOIN WATER MEYER STREET, DROP OFF AND LOAD, TURN LEFT INTO GLENWOOD ROAD, DROP OFF AND LOAD PROCEED AND TURN RIGHT INTO INGERSOL ROAD DROP OFF AND LOAD, PROCEED AND JOIN LOIS AVENUE DROP OFF AND LOAD, PROCEED STRAIGHT AND TURN RIGHT INTO HYPERAMA SHOPPING CENTRE DROP OFF AND LOAD.

RETURN BACK THE SAME ROUTE TO DENNEBOOM/ MAMELODI EAST TAXI RANK DROP OFF AND LOAD.

7.1.1.4 DENNEBOOM STATION MAIN TAXI RANK (Origin), NEW ROAD\B3 TEMPORARY ALLOCATED TAXI RANK

(Destination) - GPTSHMATA1915(1001MY13743Y00052095)FROM DENNEBOOM STATION MAIN TAXI RANK LOAD, TURN LEFT INTO TSAMAYA ROAD ,TURN RIGHT INTO MAKHUBELA STREET, DROP OFF AND LOAD,TURN LEFT INTO SHABANGU STREET, DROP OFF AND LOAD, TURN RIGHT INTO SIBANDA STREET, DROP OFF AND LOAD, PROCEED AND TURN RIGHT INTO MASEHLE STREET, DROP OFF AND LOAD, TURN RIGHT INTO KUBONE STREET, DROP OFF AND LOAD,

RETURN

FROM KUBONE STREET, PROCEED INTO MAKHUBELA STREET, DROP OFF AND LOAD, PROCEED AND TURN LEFT INTO TSAMAYA ROAD, DROP OFF AND LOAD, TURN RIGHT INTO DENNEBOOM STATION MAIN TAXI RANK.DROP OFF AND LOAD.

- 7.1.1.4 DENNEBOOM STATION MAIN TAXI RANK (Origin), LION BRIDGE\MOTIMALENYORA\EXT 4 TEMPORARY ALLOCATED TAXI RANK (Destination) - GPTSHMATA1910(1001MY1001MY00052076)FROM DENNEBOOM STATION MAIN TAXI RANK .TURN RIGHT INTO TSAMAYA ROAD PROCEED AND TURN RIGHT INTO PHIRI STREET PROCEED TURN LEFT INTO HINTER LAND DRIVE PROCEED AND TURN LEFT INTO BROADWAY DRIVE ,PROCEED AND JOIN PHATUDI STREET,PROCEED TURN LEFT INTO TSAMAYA ROAD ,PROCEED NAD TURN LEFT INTO THE DENNEBOOM MAIN TAXI RANK.DROP OFF AND LOAD.
- 7.1.1.4 DENNEBOOM STATION MAIN TAXI RANK (Origin), PHASE 5\RDP\LUSAKA\EXT1\EXT 5 TEMPORARY ALLOACTED TAXI RANK (Destination) - GPTSHMATA1911(1001MY1205RN00052079)FROM DENNEBOOM STATION MAIN TAXI RANK .TURN RIGHT INTO TSAMAYA ROAD PROCEED AND TURN RIGHT INTO SHILOBANE STREET DROP OFF AND LOAD,PROCEED TURN LEFT INTO HANS STRYDOM ROAD,PROCEED AND TURN RIGHT INTO HECTOR PIETERSON DRIVE DROP OFF AND LOAD.

RETURN BACK USING THE SAME ROUTES.

- 7.1.1.4 DENNEBOOM STATION MAIN TAXI RANK (Origin), MAHUBE\EXT10\EXT17 TEMPORARY ALLOCATED TAXI RANK (Destination) - GPTSHMATA1912(1001MY1000NP00052081)FROM DENNEBOOM STATION MAIN TAXI RANK .TURN RIGHT INTO TSAMAYA ROAD PROCEED AND TURN RIGHT INTO MALULEKE STREET, JOIN HANS STRYDOM,TURN LEFT IN TSAMAYA ROAD PROCEED AND TURN LEFT INTO DENNEBOOM STATION MAIN TAXI RANK.
- 7.1.1.4 DENNEBOOM STATION MAIN TAXI RANK (Origin), SANDS\MASEKO TEMPORARY ALLOCATED TAXI RANK (Destination) - GPTSHMATA1913(1001MY138EEQ00052086)FROM DENNEBOOM STATION MAIN TAXI RANK .TURN RIGHT INTO TSAMAYA ROAD PROCEED AND TURN LEFT INTO DR REBEIRO DRIVE, TURN RIGHT INTO SHABANGU STREET, AND PROCEED PASS MASEKO SHOPPING CENTRE, PROCEED AND JOIN TSOMO STREET, TURN LEFT INTO SIBANDA STREET, DROP OFF AND LOAD PROCEED TO WATERKLOOF STREET.THEN JOIN TSAMAYA ROAD, DROP OFF AND LOAD, THE PROCEED TO DENNEBOOM STATION MAIN TAXI RANK,

RETURN BACK USING THE SAME ROUTES.

7.1.1.4 DENNEBOOM STATION MAIN TAXI RANK (Origin), SANDS\KUBONE TEMPORARY ALLOCATED TAXI RANK (Destination) - GPTSHMATA1914(1001MY138AP600052094)FROM DENNEBOOM STATION MAIN TAXI RANK .TURN LEFT INTO TSAMAYA ROAD ,TURN RIGHT INTO MAKHUBELA STREET,DROP OFF AND LOAD ,JOIN KUBONE STREET,PROCEED INTO H.M PITJE STREET,TURN LEFT INTO TSOMO STREET DROP OFF AND LOAD,PROCEED TO BALEBOGENG CENTRE,DROP OFF AND LOAD.


RETURN BACK USING THE SAME ROUTES.

7.1.1.4 DENNEBOOM STATION MAIN TAXI RANK (Origin), BUFFERZONE/IKAGENG/PHOMOLONG/MAMELODI EXTENSION 6 TEMPORARY ALLOCATED TAXI RANK (Destination) -GPTSHMATA1908(1001MY1000GX00052074)FROM DENNEBOOM STATION MAIN TAXI RANK, LOAD, TURN RIGHT INTO TSAMAYA ROAD PROCEED INTO SERAPENG STREET, PASS MAMELODI DAY HOSPITAL PROCEED, TURN LEFT INTO MOTIMALENYORA STREET, DROP OFF AND LOAD,PROCEED AND TURN RIGHT INTO POLOMETSI STREET, DROP OFF AND LOAD,TURN RIGHT INTO MOLOKOLOKO STREET DROP OFF AND LOAD,PROCEED TURN RIGHT INTO HINTER LAND DRIVE,PROCEED AND PASS HANS STRYDOM ROAD, DROP OFF AND LOAD,PROCEED AND CHANGE INTO MOHWELERENG STREET PROCEED UP TO HANS STRYDOM ROAD DROP OFF AND LOAD.

RETURN BACK USING THE SAME ROUTES LOAD.

CONTINUES ON PAGE 642 - PART 6

This gazette is also available free online at www.gpwonline.co.za



7.1.1.4 DENNEBOOM STATION MAIN TAXI RANK (Origin), SHELL GARAGE\PHOMOLONG\EXT 6 TEMPORARY ALLOCATED TAXI RANK (Destination) - GPTSHMATA1909(1001MY1000GX00052075)FROM DENNEBOOM STATION MAIN TAXI RANK, LOAD, TURN RIGHT INTO TSAMAYA ROAD PROCEED AND TURN RIGHT INTO HINTER LAND DRIVE PROCEED AND PASS HANS STRYDOM ROAD, DROP OFF AND LOAD,PROCEED AND CHANGE INTO MOHWELERENG STREET PROCEED UP TO HANS STRYDOM ROAD DROP OFF AND LOAD.

RETURN1:

FROM MAHWELERENG TURN LEFT INTO HANS STRYDOM ROAD, PROCEED TURN RIGHT INTO HINTER LAND DRIVE, PROCEED TURN LEFT INTO TSAMAYA ROAD PROCEED TURN LEFT INTO DENNEBOOM MAIN TAXI RANK, DROP OFF AND LOAD.

7.1.1.4 NELLMAPIUS MAIN TAXI RANK (Origin), PRETORIA BLOED STREET MAIN TAXI RANK (Destination) -GPTSHMATA1907(1000PN1001OL00052072)FROM NELLMIPIUS TAXI RANK, LOAD, PROCEED INTO ALWYN STREET, TURN RIGHT INTO OLD PRETORIA ROAD, PROCEED AND TURN LEFT INTO WATERMEYER ROAD, PROCEED AND TURN RIGHT INTO N4 WEST, PROCEED TO PRETORIA STREET, PROCEED AND TURN RIGHT INTO BEATRICE STREET, PROCEEDAND TURN LEFT INTO DR SALVAGE ROAD, PROCEED TO BLOED STREET, OFFLOAD AND LOAD ALL THE WAY.

RETURN ROUTE:

FROM BLOED STREET, LOAD, TURN RIGHT INTO BOOM STREET, PROCEED AND TURN RIGHT INTO PRINSLOO STREET, PROCEED AND TURN RIGHT INOT PRINSLOO STREET, PROCEED AND TURN LEFT INTO WATERMEYER ROAD, PROCEED AND TURN RIGHT INTO PRETORIA ROAD, PROCEED AND TURN LEFT INTO ALWYN STREET, PROCEED AND ENTER NELLMAPIUS TAXI RANK, OFFLOAD AND LOAD ALL THE WAY.

7.1.1.4 NELLMAPIUS MAIN TAXI RANK (Origin), PRETORIA BLOED STREET MAIN TAXI RANK (Destination) -GPTSHMATA1907A1(1000PN10010L00052073)FROM NELLMIPIUS TAXI RANK, LOAD, PROCEED ALWYN STREET, TURN RIGHT INTO OLD PRETORIA ROAD, PROCEED TRURN RIGHT INTO SILVERTON OAKLAND ROAD, PROCEED TO STORMVOEL ROAD, PROCEED TO MICHAEL BRINK ROAD, PROCEED AND TURN LEFT INTO H.F. VERWOED DRIVE, PROCEED AND TURN RIGHT INTO DOCTOR SAVAGE ROAD, PROCEDD TO BLOED STREET RANK OFFLOAD AND LOAD ALL THE WAY.

RETURN ROUTE:

FROM BLOED STREET TAXI RANK, TURN RIGHT INTO BOOM STREET, PROCEED TO DR SALVAGE ROAD, TURN LEFT INOT VOORTREKKER ROAD, PROCEED TURN RIGHT INTO FREDERIKA STREET, PROCEED AND TURN RIGHT INTO FRATES DRIVE, TURN LEFT INTO MICHAEL BRINK STREET, PROCEED TO STORMVOEL ROAD, PROCEED AND TURN RIGHT INTO SILVERTON AUCKLAND ROAD, PROCEED AND TURN RIGHT INTO PRETORIA ROAD, PROCEED AND TURN LEFT INTO ALWYN ROAD, PROCEED AND ENTER NELLMAPIUS TAXI RANK, OFFLOAD AND LOAD ALL THE WAY.

3) STAND 987, VEZUBUHLE, KWAMHLANG, 1022

Gazette Number: GPGTSHW827 (07 Apr 2017)

Menlyn Taxi Association

5) 1 x 15 (Seating)

1) AOGPGP0121426 2) MMABAENG ROSINA MASHIGO 5 6106280446088

4) not available New OL

6)

7.1.) Proposed List of Routes

7.1.1.) Minibus taxi-type service

7.1.1.1. BELLE OMBRE STATION MAIN TAXI RANK (Origin), GASFONTEIN MAIN TAXI RANK (Destination) -GPTSHMEPTA2302(1001RA1001UI00055451)FROM BELLE-OMBRE STATION MAIN TAXI RANK, LOAD, PROCEED INTO SCHUBART STREET, TURN LEFT INTO STRUBEN STREET, PROCEED AND TURN RIGHT INTO PRINSLOO STREET SUB-RANK, PROCEED WITH PRINSLOO STREET AND TURN LEFT INTO SCHOEMAN STREET, JOIN PARK STREET, LOAD AND OFF-LOAD, TURN RIGHT INTO KIRKNNESS STREET, LOAD AND OFF-LOAD, TURN LEFT INTO LYNWOOD ROAD, LOAD AND OFF-LOAD, PROCEED WITH LYNWOOD ROAD AND TURN RIGHT INTO GLENWOOD, ROAD LOAD AND OFF-LOAD, JOIN JACQUELINE ROAD AND PROCEED TO GARSFONTEIN EXTENSION 10 TAXI RANK, DROP OFF AND LOAD.

RETURN USING SAME ROUTE.

7.1.1.2. BELLE OMBRE STATION MAIN TAXI RANK (Origin), FARIE GLEN MAIN TAXI RANK (Destination) -GPTSHMEPTA2303(1001RA1001UJ00055453)FROM BELLE-OMBRE STATION MAIN TAXI RANK, LOAD, PROCEED INTO SCHUBART STREET, TURN LEFT INTO STRUBEN STREET, PROCEED AND TURN RIGHT INTO PRINSLOO STREET SUB-RANK, PROCEED WITH PRINSLOO STREET AND TURN LEFT INTO SCHOEMAN STREET, JOIN PARK STREET, LOAD AND OFF-LOAD, TURN RIGHT INTO KIRKNNESS STREET, LOAD AND OFF-LOAD, TURN RIGHT INTO KIRKNNESS STREET, LOAD AND OFF-LOAD, TURN RIGHT INTO KIRKNNESS STREET, LOAD AND OFF-LOAD, TURN

LEFT INTO LYNWOOD ROAD, LOAD AND OFF-LOAD, PROCEED WITH LYNWOOD ROAD AND TURN RIGHT INTO ATTERBURY ROAD, OFFLOAD AND LOAD, TURN LEFT INTO CLIFFENDALE ROAD, PROCEED TO OLD FARM ROAD, TURN RIGHT INTO OBERON STREET, LOAD AND OFF-LOAD, TURN LEFT INTO ATTERBURY ROAD, LOAD AND OFF-LOAD, TURN RIGHT INTO HANS STRYDOM DRIVE. PROCEED AND TURN RIGHT INTO ATTEBURY ROAD. SAME ROUTE OPPOSITE TO BELLE-OMBRE

USING THE SAME ROUTE UP TO SKINNER STREET. PROCEED WITH SKINNER STREET AND TURN RIGHT INTO VAN DER WALT STREET. PROCEED AND TURN LEFT INTO BLOED STREET. PROCEED AND TURN LEFT INTO JERUSALEM STREET. PROCEED AND TURN RIGHT INTO BOOM STREET. PROCEED AND TURN LEFT INTO BELLE-OMBRE STATION MAIN TAXI RANK.

7.1.1.3. BELLE OMBRE STATION MAIN TAXI RANK (Origin), CONSTANTIA PARK TAXI RANK (Destination) -GPTSHMEPTA2304(1001RA1001UK00055454)FROM BELLE-OMBRE STATION MAIN TAXI RANK, LOAD, PROCEED INTO SCHUBART STREET, TURN LEFT INTO STRUBEN STREET, PROCEED AND TURN RIGHT INTO TO PRINSLOO STREET SUB-RANK, PROCEED WITH PRINSLOO STREET, TURN LEFT INTO RISSIK STREET, LOAD AND OFF-LOAD, PROCEED WITH RISSIK STREET INTO WALKER STREET, LOAD AND OFF-LOAD, PROCEED TO CHARLES STREET, TURN RIGHT INTO FERHESEN STREET, LOAD AND OFF-LOAD AT BROOKLYN SQUARE, JOIN WATERKLOOF ROAD AND TURN LEFT INTO ALBERT STREET, TURN RIGHT INTO DELY ROAD, LOAD AND OFF-LOAD, PROCEED TO LOIS STREET AND TURN LEFT INTO ROSSLYN STREET, LOAD AND OFF-LOAD, TURN RIGHT AT GEN-LOUIS BOTHA DRIVE, TURN LEFT INTO ISSISMUTS STREET, LOAD AND OFF-LOAD, TURN LEFT INTO GARSFONTEIN ROAD, PROCEED TO DELY ROAD, ENTER CONSTANTIA PARK TAXI RANK, OFFLOAD AND LOAD,

FOLLOW THE SAME ROUTE BACK TO BELLE-OMBRE VIA VAN DER WALT STREET, TURN LEFT INTO BLOED STREET, PROCEED AND JOIN JERUSALEM STREET. PROCEED AND TURN RIGHT INTO BOOM STREET. TURN LEFT INTO POTGIETER STREET, PROCEED INTO BELLE OMBRE STATION MAIN TAXI RANK.

- 7.1.1.4. BELLE OMBRE STATION MAIN TAXI RANK (Origin), MORELETA PARK TAXI RANK (Destination) -GPTSHMEPTA2305(1001RA1001UL00055456)FROM BELLE-OMBRE STATION MAIN TAXI RANK, LOAD, JOIN SCHUBART STREET, TURN LEFT INTO STRUBEN STREET, PROCEED AND TURN RIGHT INTO TO PRINSLOO STREET SUB-RANK, PROCEED AND TURN LEFT INTO RISSIK STREET, LOAD AND OFF-LOAD PROCEED TO WALKER STREET, LOAD AND OFF-LOAD, PROCEED TO CHARLES STREET, LOAD AND OFF-LOAD, TURN RIGHT INTO ATTERBURY ROAD, LOAD AND OFF-LOAD AT MENLYN CENTRE, TURN RIGHT INTO LOIS STREET, TURN LEFT INTO GARSFONTEIN ROAD, LOAD AND OFF-LOAD, TURN RIGHT INTO RUBENSTEIN ROAD, LOAD AND OFF-LOAD, TURN LEFT INTO WEKKER STREET, LOAD AND OFF-LOAD, TURN RIGHT INTO JACQUES STREET, TURN LEFT INTO RUBENSTEIN ROAD, LOAD AND OFF-LOAD, TURN LEFT INTO HANS STRYDOM STREET, TURN LEFT INTO GEN. LOUIS BOTHA AVENUE, LOAD AND OFF-LOAD, TURN LEFT INTO GARSFONTEIN ROAD, TURN RIGHT INTO LOIS STREET, PROCEED INTO GARSFONTEIN ROAD AND OFF-LOAD, TURN LEFT INTO WEKKER, LOAD AND OFF-LOAD, TURN LEFT INTO GARSFONTEIN ROAD, LOAD AND OFF-LOAD, TURN LEFT INTO RUBENSTEIN ROAD, LOAD AND OFF-LOAD, TURN LEFT INTO GARSFONTEIN ROAD, LOAD AND OFF-LOAD, TURN LEFT INTO GARSFONTEIN ROAD, LOAD AND OFF-LOAD, TURN LEFT INTO GARSFONTEIN ROAD, TURN RIGHT INTO LOIS STREET, PROCEED INTO GARSFONTEIN ROAD TO MOOIKLOOF RIDGE, LOAD AND OFF-LOAD.
- 7.1.1.5. BELLE OMBRE MAIN TAXI RANK (Origin), WILLOWS SHOPPING COMPLEX INFORMAL TAXI RANK (Destination) -GPTSH(MEPTA)2301(1001R91001R300058565)FROM BELLE OMBRE STATION MAINTAXI RANK, LOAD; PROCEED INTO PRINSLOO STREET SUB-RANK, PROCEED WITH PRINSLOO STREET, TURN LEFT INTO SCHOEMAN STREET, JOIN PARK STREET, LOAD AND OFF-LOAD, PROCEED WITH PARK STREET INTO BURNETT STREET OR TURN RIGHT INTO KIRKNESS STREET, LOAD AND OFF-LOAD, TURN LEFT INTO LYNWOOD STREET, LOAD AND OFF-LOAD, PROCEED WITH LYNWOOD ROAD, TURN RIGHT INTO SIMON VERMOOTEN STREET, TURN RIGHT INTO ROSSOUW STREET OR PROCEED STRAIGHT WITH LYNWOOD ROAD TO WAPADRAND.

THE SAME ROUTE BACK TO BELLE-OMBRE. USING SKINNER STREET, TURN RIGHT INTO VAN DER WALT STREET. PROCEED AND TURN LEFT INTO BLOED STREET. PROCEED INTO JERUSALEM STREET. TURN RIGHT INTO BOOM STREET AND TURN LEFT INTO POTGIETER STREET; PROCEED INTO BELLE-OMBRE STATION MAIN TAXI RANK.

7.1.1.6. LYNWOODRIDGE SHOPPING CENTRE TAXI RANK (TEMPORARY ALLOCATED RANK) (Origin), BELLE OMBRE MAIN TAXI RANK (Destination) - GPTSHBOTA0601(1000MH1001KK00052437)FROM LYNWOODRIDGE SHOPPING CENTRE MAIN TAXI RANK, LOAD, TURN LEFT INTO KERKNESS STREET, PROCEED AND TURN LEFT INTO FRESIA STREET, TURN LEFT INTO JACOSON DRIVE, TURN RIGHT INTO LYNWOOD ROAD, PROCEED STRAIGHT, OFFLOAD AND LOAD UNTIL EASTWOOD STREET, TURN RIGHT AND LEFT INTO PARK STREET, OFFLOAD AND LOAD, PROCEED AND TURN LEFT INTO NELSON MANDELA DRIVE, PROCEED UNTIL WALKER STREET, TURN RIGHT INTO VANDER WALT STREET,(EXCHANGE PASSENGERS), PROCEED STRAIGHT UNTIL BLOED STREET, OFFLOAD AND LOAD, OTHER PROCEED LEFT WITH VISAGIE STREET, AND TURN RIGHT INTO POTGIETER STREET, TURN LEFT INTO BLOED STREET, TUR NRIGHT INTO JERUSALEM STREET, OFFLOAD AND LOAD, TURN RIGHT INTO BOOM STREET, PROCEED STRAIGHT AND TURN LEFT INTO POTGIETER STREET, PROCEED AND ENTER BELLE OMBRE TAXI RANK,OFFLOAD AND LOAD.

RETURN ROUTE:

FROM BELLE OMBRE MAIN TAXI RANK, LOAD, TURN LEFT INTO BOOM STREET, PROCEED INTO SCHUBAART STREET, LEFT INTO STREUBEN STREET, LOAD, TURN RIGHT INTO DU TOIT STREET, TURN RIGHT INTO NELSON MANDELA DRIVE, PROCEED AND TURN LEFT INTO SCHOEMAN STREET, TURN RIGHT INTO PARK STREET, OFFLOAD AND LOAD, TURN RIGHT INTO BENNET STREET, OFFLOAD AND LOAD, PROCEED AND TURN RIGHT INTO DUNKELD STREET, OFFLOAD AND LOAD, TURN RIGHT INTO DUNKELD STREET, OFFLOAD AND LOAD, TURN RIGHT INTO DUNKELD STREET, OFFLOAD AND LOAD, PROCEED AND TURN RIGHT INTO LYNWOOD ROAD, OFFLOAD AND LOAD, PROCEED AND TURN RTIGHT INTO M11, TURN LEFT INTO M10, TURN LEFT INTO M6 LYNWOOD ROAD, OFFLOAD AND LOAD, TURN RIGHT INTO JACOBSON DRIVE, TURN RIGHT INTO FRESSIA AND ENTER LYNWOOD SHOPPING CENTRE MAIN TAXI RANK. DROP OFF AND LOAD.

7.1.1.7. LYNWOODRIDGE SHOPPING CENTRE TAXI RANK (TEMPORARY ALLOCATED RANK) (Origin), BOSCHKOP TEMPORARY ALLOCATED TAXI RANK (Destination) - GPTSHBOTA0602(1000MH1000MI00052438)FROM LYNWOOD TEMPORARY ALLOCATED TAXI RANK, LOAD, TURN LEFT TO FREESIE STREET, TURN LEFT INTO JACKOBSON DRIVE, TURN LEFT INTO M6 (LYNNWOOD ROAD), PROCEED STRAIGHT TO ZWAVESPORT, OFFLOAD AND LOAD ALONG THE WAY, PROCEED STRAIGHT TO TIEGERPOORT PLOTS, OFFLOAD AND LOAD, PROCEED AND TURN RIGHT INTO R25, TURN LEFT INTO GTA SHOPPING CENTRE, OFFLOAD AND LOAD,

RETURN ROUTE.

FROM BOSCHKOP TEMPORARY ALLOCATED TAXI RANK, LOAD, PROCEED INTO R25, TURN LEFT TO R515, PROCEED AND TURN LEFT INTO R631, OFFLOAD AND LOAD, PROCEED TO TIERGERPOORT PLOTS, OFFLOAD AND LOAD, PROCEED STRAIGHT TO ZWAVESPORT, OFFLOAD AND LOAD, PROCEED STRAIGHT TO BOSCHKOP POLICE STATION, OFFLOAD AND LOAD, PROCEED STRAIGHT TO MOOIPLAAS, OFFLOAD AND LOAD, PROCEED STRAIGHT TO M6 WAPADRAND, OFFLOAD AND LOAD, PROCEED STRAIGHT TO LYNNWOOD SHOPPING CENTRE, OFFLOAD AND LOAD.

7.1.1.8. LYNNWOOD TEMPORARY ALLOCATED RANK (Origin), MOOIKLOOF TEMPORARY ALLOCATED TAXI RANK (Destination) - GPTSHBOTA0603(1000MH1001MC00052439)FROM LYNNWOOD TEMPORARY ALLOCATED TAXI RANK, LOAD, TURN LEFT INTO FRASIEER STREET, TURN LEFT INTO JACKOBSON DRIVE, TURN LEFT INTO M6 LYNNWOOD ROAD, OFFLOAD AND LOAD, TURN RIGHT INTO M10 (HANS STRYDOM ROAD), OFFLOAD AND LOAD, PROCEED AND TURN LEFT INTO M11, OFFLOAD AND LOAD, PROCEED TO MOOIKLOOF, OFFLOAD AND LOAD. RETURN ROUTE

FROM MOOIKLOOF JOIN M11, PRECEDE STRAIGHT INTO M6 (LYNNWOOD ROAD), OFFLOAD AND ROAD, PROCEED AND TURN RIGHT INTO LYNNWOOD SHOPPING CENTRE.

7.1.1.9. LYNWOODRIDGE SHOPPING CENTRE TAXI RANK (TEMPORARY ALLOCATED RANK) (Origin), SILVERLAKE TEMPORARY ALLOCATED TAXI RANK (Destination) - GPTSHBOTA0604(1000MH1001PS00052440)FROM LYNNWOOD SHOPPING CENTER TEMPORARY ALLOCATED TAXI RANK, LOAD, TURN LEFT INTO FRASIEER STREET, TURN LEFT INTO JACOBSON DRIVE, TURN LEFT INTO M6, OFFLOAD ONLY, TURN LEFT INTO SIMON VERMOOTEN, OFFLOAD AND LOAD, PROCEED AND TURN RIGHT INTO FURROW WEG, OFFLOAD AND LOAD, TURN LEFT VERGELEGEN, TURN RIGHT INTO STELLBURG WEG, OFFLOAD AND LAOD, TURN LEFT INTO HANS STRIJDOM, TURN RIGHT INTO VON BACKSTROM PROCEED AND ENTER SILVER LAKES SHOPPING CENTRE, OFFLOAD AND LOAD.

RETURN ROUTE

FROM SILVERLAKES TURN LEFT INTO M10 (HANS STRYDOM), TURN RIGHT INTO STELLEBURG WEG, TURN LEFT INTO VERGELEGEN, TURN RIGHT INTO FURROW WEG, TURN LEFT INTO SIMON VERMOTEN, TURN RIGHT INTO M6 LYNNWOOD ROAD, OFF-LOAD AND LOAD, PROCEED AND TURN RIGHT INTO JACOBSON ROAD, TURN RIGHT INTO FRASIEER STREET, PROCEED INTO LYNNWOOD SHOPPING CENTRE TEMPORARY ALLOCATED TAXI RANK, OFFLOAD AND LOAD.

1) AOGPGP0121427 2) EJ MAKHUBEDU 6010045486084

6

4) not available New OL

6)

3) 27792 EXT 5, MAMELODI EAST, MAMELODI, 0122 MAMELODI AMALGAMATED TAXI ASSOCIATION
5) 1 x 15 (Seating)
Gazette Number: GPGTSHW827 (07 Apr 2017)

7.1.) Proposed List of Routes

7.1.1.) Minibus taxi-type service

7.1.1.1. NELLMAPIUS MAIN TAXI RANK (Origin), BOSMAN STATION TAXI RANK (Destination) -GPTSHMATA1906(1000PN10012J00052071)FROM NELLMAPIUS TAXI RANK, LOAD, PROCEED TO ALWYN STREET, TURN LEFT INTO LESEDI STREET, PROCEED TO OLD PRETORIA ROAD, TURN LEFT INTO SIMON

VERMOTEN, PROCEED AND TURN RIGHT INTO N4, PROCEED TO PRETORIUS STREET, TURN LEFT INTO PAUL KRUGER STREET,TURN RIGHT INTO SCHIDING STREET,PROCEED TO BOSMAN STATION, OFFLOAD,

RETURN BY TURNING RIGHT INTO JACOB MAREE STREET, TURN RIGHT INTO SCHOEMAN STREET, BACK INTO N4 EAST, PROCEED TURN LEFT INTO SIMON VERMOTEN, PROCEED AND TURN RIGHT INTO OLD PRETORIA ROAD, PROCEED AND ENTER NELLMAPIUS TAXI RANK, OFFLOAD AND LOAD ALL THE WAY.

7.1.1.2. DENNEBOOM/MAMELODI EAST TAXI RANK (Origin), MARABASTAD VIA GEZINA/SOUTPAN/CHAMBELIN (Destination) - GPTSHMATA1903(1001MY1001IF00052042)(A) FROM DENNEBOOM TAXI RANK, LOAD, TURN LEFT INTO TSAMAYA ROAD, PROCEED TO STORMVEOL ROAD, PROCEED TO MICHAEL BRINK STREET, TURN LEFT INTO D.F. MALAN, TURN RIGHT INTO H.F VERWOED DRIVE, PROCEED AND TURN RIGHT INTO DR SALVAGE ROAD, PROCEED TURN LEFT INTO BLOED STREET, PROCEED TURN RIGHT INTO JERUSALEM STREET, PROCEED AND ENTER JERUSALEM TAXI RANK, OFFLOAD AND LOAD ALL THE WAY.

RETURN ROUTE:

FROM JERUSALEM TAXI RANK, LOAD, PROCEED TO BOOM STREET, PROCEED AND TURN LEFT INTO DR SALVAGE STREET, PROCEED AND TURN LEFT INTO VOORTREKKER ROAD, PROCEED TURN RIGHT INTO FREDERIKA STREET, PROCEED AND STURN RIGHT INTO FRATES STREET, PROCED AND TURN LEFT INTO MICHAEL BRIK, PROCEED TO STORMVOEL ROAD, PROCEED AND TURN RIGHT INTO MASAKHANE ROAD, PROCEED AND TURN RIGHT INTO ZASM STREET, TURN RIGHT INTO MASAKHANE STREET, PROCEED AND ENTER DENNEBOOM TAXI RANK, OFFLOAD AND LOAD ALL THE WAY.

7.1.1.3. DENNEBOOM STATION MAIN TAXI RANK (Origin), BOSMAN STATION TAXI RANK (Destination) -GPTSHMATA1902(1001MY1001K100052041)FROM DENNEBOOM STATION MAIN TAXI RANK, LOAD, PROCEED STRAIGHT INTO MASAKHANE ROAD, PROCEED STRAIGHT INTO WATLOO ROAD, PROCEED STRAIGHT INTO WATERMEYER ROAD, PROCEED AND TURN RIGHT INTO N4 WEST, PROCEED STRAIGHT INTO PRETORIUS STREET, PROCEED AND TURN LEFT INTO GORDON ROAD, LOAD AND OFFLOAD, PROCEED AND TURN RIGHT INTO DUNCAN STREET, OFFLOAD ONLY, PROCEED AND TURN RIGHT INTO LYNWOOD ROAD, LOAD AND OFFLOAD, PROCEED AND TURN RIGHT INTO PARK STREET, OFFLOAD, PROCEED AND PASS LOFTUS STADIUM, PROCEED AND TURN LEFT INTO ANDRIES STREET OFFLOAD PROCEED AND TURN RIGHT INTO BOSMAN STATION MAIN TAXI RANK, LOAD AND OFFLOAD.

RETURN USING SAME ROUTE:

7.1.1.4. DENNEBOOM\MAMELODI MAIN TAXI RANK (Origin), PRETORIA CBD (Destination) -

GPTSHMATA1901A1(1001MY1001OL00052038)ALTERNATIVE 1. FROM DENNEBOOM STATION MAIN TAXI RANK, PROCEED AND JOIN PRETORIUS STREET, COLBAYN, PROCEED AND TURN LEFT INTO HEMILTON ROAD, TURN RIGHT IN EASLYN STREET, PROCEED TO SUNNYSIDE, JOIN SKINNER STREET, TURN RIGHT VAN DER WALT STRET, PROCEED INTO BLOED STREET, PROCEED TO BLOED STREET MAIN TAXI RANK, OFFLOAD ONLY,

RETURN ROUTE:

FROM BLOED STREET MAIN TAXI RANK, TURN RIGHT INTO BOOM STREET, TURN RIGHT INTO PRINSLOO STREET, LOAD, PROCEED AND TURN LEFT INTO SCHOEMAN STREET, PROCEED STRAIGHT INTO N4 EAST, TURN LEFT INTO WATERMEYER STREET, PROCEED STRAIGHT INTO WATLOO ROAD, PROCEED AND TURN LEFT INTO ZASM STREET, PROCEED AND TURN RIGHT INTO MASAKHANE STREET, PROCEED AND ENTER DENNEBOOM STATION MAIN TAXI RANK. OFFLOAD AND LOAD.

7.1.1.5. DENNEBOOM STATION MAIN TAXI RANK (Origin), PRETORIA BLOED STREET MAIN TAXI RANK (Destination) -GPTSHMATA1901(1001MY1001OL00052037)FROM DENNEBOOM/MAMELODI EAST TAXI RANK, LOAD, TURN LEFT INTO TSAMAYA ROAD,PROCEED TO WATLOO ROAD, TURN RIGHT INTO OLD PRETORIA ROAD, PROCEED INTO CHURCH STREET, PROCEED AND TURN LEFT INTO PRINSLOO STREET,TURN RIGHT INTO PRETORIUS STREET, TURN RIGHT INTO VANDER WALT STREET, PROCEED AND TURN RIGHT INTO BLOED STREET TAXI RANK, OFFLOAD AND LOAD. OFFLOAD AND LOAD ALL THE WAY.

RETURN ROUTE:

FROM BLOED STREET MAIN TAXI RANK, LOAD, TURN RIGHT INTO PRINSLOO STREET, PROCEED AND TURN LEFT INTO VERMELEUN STREET, PROCEED INTO CHURCH STREET, PROCEED TO OLD PRETORIA ROAD, PROCEED AND TURN LEFT INTO WATLOO ROAD, TURN INTO ZASM STREET, TURN INTO MASAKHANE ROAD, PROCEED AND ENTER DENNEBOOM/ MAMELODI EAST TAXI RANK, OFFLOAD AND LOAD ALL THE WAY.

7.1.1.6. DENNEBOOM/MAMELODI EAST TAXI RANK (Origin), MARABASTAD VIA GEZINA/SOUTPAN/CHAMBELIN (Destination) - GPTSHMATA1903A2(1001MY1001IF00052045)FROM DENNEBOOM TAXI RANK, TURN RIGHT INTO TSAMAYA ROAD, PROCEED TO STORMVOEL ROAD,PROCEED TO MICHAEL BRINK, TURN LEFT INTO CHAMBERLIAN ROAD, PROCEED TURN RIGHT INTO SOUTPAN ROAD,PROCEED TO BLOED STREET, OFFLOAD ONLY, TURN RIGHT INTO JERUSALEM STREET, PROCEED AND ENTER JERUSALEM TAXI RANK, OFFLOAD AND

LOAD ALL THE WAY.

RETURN ROUTE:

FROM JERUSALEM TAXI RANK, LOAD, TURN RIGHT INTO BOOM STREET, PROCEED TO DR SALVAGE, PROCEED TO SOUTPAN ROAD, PROCEED AND TURN LEFT INTO SOUTPAN, PROCEED TO STORMVOEL, PROCEED TO MASAKHANE ROAD, PROCEED AND TURN RIGHT INTO ZASM STREET, TURN RIGHT INTO MASAKHANE STREET, PROCEED AND ENTER DENNEBOOM TAXI RANK, OFFLOAD AND LOAD ALL THE WAY

7.1.1.7. DENNEBOOM/MAMELODI EAST TAXI RANK (Origin), MARABASTAD VIA GEZINA/SOUTPAN/CHAMBELIN (Destination) - GPTSHMATA1903A1(1001MY1001IF00052044)FROM DENNEBOOM TAXI RANK, LOAD, TURN LEFT INTO TSAMAYA ROAD, PROCEED TO STORMVOEL, PROCEED AND TURN LEFT INTO SOUTPAN ROAD, PROCEED TO BLOED STREET, OFFLOAD ONLY, TURN RIGHT INTO JERUSALEM STREET, PROCEED AND ENTER JERUSALEM TAXI RANK, OFFLOAD AND LOAD ALL THE WAY.

RETURN ROUTE:

FROM JERUSALEM TAXI RANK, LOAD, TURN RIGHT INTO BOOM STREET, PROCEED TO DR SALVAGE, PROCEED TO SOUTPAN ROAD, PROCEED AND TURN LEFT INTO SOUTPAN, PROCEED INTO MICHAEL BRINK, PROCEED TO STORMVOEL, PROCEED TO MASAKHANE ROAD, PROCEED AND TURN RIGHT INTO ZASM STREET, TURN RIGHT INTO MASAKHANE STREET, PROCEED AND ENTER DENNEBOOM TAXI RANK, OFFLOAD AND LOAD ALL THE WAY.

7.1.1.8. DENNEBOOM/MAMELODI EAST TAXI RANK (Origin), MARABASTAD VIA GEZINA/SOUTPAN/CHAMBELIN (Destination) - GPTSHMATA1903A3(1001MY1001IF00052051)FROM MAMELODI EAST TAXI RANK, LOAD, TURN LEFT INTO TSAMAYA ROAD, TURN RIGHT INTO CROSS ROAD, PROCEED INTO LEDWABA STREET, PROCEED INTO SIBANDA STREET, TURN RIGHT INTO TSAMAYA ROAD, PASS DENNEBOOM TAXI RANK, PROCEED TO STORMVEOL ROAD, PROCEED TO MICHAEL BRINK STREET, TURN LEFT INTO D.F. MALAN, TURN RIGHT INTO H.F VERWOED DRIVE, PROCEED AND TURN RIGHT INTO DR SALVAGE ROAD, PROCEED TURN LEFT INTO BLOED STREET, PROCEED TURN RIGHT INTO JERUSALEM STREET, PROCEED AND ENTER JERUSALEM TAXI RANK, OFFLOAD AND LOAD ALL THE WAY.

RETURN ROUTE:

FROM JERUSALEM TAXI RANK, LOAD, PROCEED TO BOOM STREET, PROCEED AND TURN LEFT INTO DR SALVAGE STREET, PROCEED AND TURN LEFT INTO VOORTREKKER ROAD, PROCEED TURN RIGHT INTO FREDERIKA STREET, PROCEED AND TURN RIGHT INTO FRATES STREET, PROCEED AND TURN LEFT INTO MICHAEL BRINK, PROCEED TO STORMVOEL ROAD, PROCEED AND TURN RIGHT INTO MASAKHANE ROAD, PROCEED INTO TSAMAYA ROAD, TURN LEFT INTO SIBANDA STREET, TURN RIGHT INTO LEDWABA STREET, PROCEED INTO CROSS ROAD, PROCEED AND TURN LEFT INTO TSAMAYA ROAD, PROCEED AND ENTER MAMELODI EAST TAXI RANK, OFFLOAD AND ALL THE WAY.

7.1.1.9. DENNEBOOM/MAMELODI EAST TAXI RANK (Origin), MARABASTAD VIA GEZINA/SOUTPAN/CHAMBELIN (Destination) - GPTSHMATA1903A4(1001MY1001IF00052052)FROM MAMELODI EAST TAXI RANK, LOAD, TURN LEFT INTO TSAMAYA ROAD, TURN RIGHT INTO CROSS ROAD, PROCEED INTO LEDWABA STREET, PROCEED INTO SIBANDA STREET, TURN RIGHT INTO TSAMAYA ROAD, PASS DENNEBOOM TAXI RANK, PROCEED TO STORMVEOL ROAD, TURN LEFT INTO SOUTPAN ROAD, PROCEED TO DR SALVAGE ROAD, PROCEED STRAIGHT INTO BLOED STREET, OFFLOAD AND LOAD, PROCEED AND TURN RIGHT INTO JERUSALEM STREET, PROCEED AND ENTER MARABASTAD MAIN TAXI RANK, OFFLOAD AND LOAD.

RETURN USING SAME ROUTE

7.1.1.1 NELLMAPIUS MAIN TAXI RANK (Origin), PRINSLOO TEMPORARY ALLOCATED TAXI RANK (Destination) -GPTSHMATA1905(1000PN1000LT00052070)FROM NELLMAPIUS MAIN TAXI RANK, LOAD, PROCEED TO ALWYN STREET, TURN RIGHT INTO OLD PRETORIA ROAD, PROCEED TO CHURCH STREET, PROCEED AND TUR NLEFT IJNTO PRINSLOO STREET, TURN RIGHT INTO PRETORIA STREET, PROCEED AND TURN RIGHT INTO VANDERWALT STREET, PROCEED TO BLOED TAXI RANK, OFFLOAD, PROCEED AND TURN RIGHT INTO BOOM STREET, PROCEED INTO PRINSLOO STREET, AND ENTER PRINSLOO STREET TEMPORARY RANK, OFFLOAD AND LOAD ALL THE WAY.

RETURN ROUTE:

FROM PRINSLOO STREET TEMPORARY TAXI RANK, LOAD, PROCEED AND TURN LEFT INTO CHURCH STREET, PROCEED TO OLD PRETORIA ROAD, PROCEED AND TURN LEFT INTO ALWYN STREET, AND ENTER NELLMAPIUS TAXI RANK, OFFLOAD AND LOAD ALL THE WAY.

7.1.1.1 NELLMAPIUS TAXI RANK (Origin), MARABASTAD\JERUSELEM TAXI RANK (Destination) -GPTSHMATA1904(1000PO1001IF00052069)FROM NELLMAPIUS TOWNSHIP MAIN TAXI RANK, LOAD, PROCEED

TO ALWYN STREET, TURN RIGHT INTO OLD PRETORIA STREET, TURN RIGHT INTO HANS STRYDOM, TURN RIGHT INTO N4 WEST, PROCEED TO PRETORIUS STREET, PROCEED AND TURN RIGHT INTO BOSMAN STREET, PROCEED TURN LEFT INTO BLOEDSTREET, PROCEED TURN RIGHT INTO JERUSALEM STREET, PROCEED AND ENTER JERUSALEM TAXI RANK, OFFLOAD AND LOAD.

RETURN ROUTE:

FROM JERUSALEM TAXI RANK, LOAD, PROCEED TO BOOM STREET, PROCEED AND TURN RIGHTY INTO ANDRIES STREET, PROCEED AND TUR NLEFT INTO SCHOEMAN STREET, PROCEED TO N2 EAST, PROCEED, TURN HANS STRYDOM STREET, PROCEED AN D TURN LEFT INTO OLD PRETORIA ROAD, PROCEED AND TURN ALWYN STREET, PROCEED AND ENTER NELLMAPIUS TOWN, OFFLAOD AND LOAD ALL THE WAY.

7.1.1.1 DENNEBOOM STATION MAIN TAXI RANK (Origin), NELLMAPIUS\EXT1,2,3,4 (Destination) -GPTSHMATA1916(1001MY1001PO00052312)FROM DENNEBOOM STATION MAIN TAXI RANK .TURN LEFT INTO MASAKHANE ROAD,JOIN SIMON VERMOOTEN ROAD,DROP OFF AND LOAD,TURN LEFT INTO PRETORIA ROAD,TURN LEFT INTO LOV DRIVE AVENUE INTO NELLMAPIUS. DROP OFF AND LOAD.

RETURN BACK THE SAME ROUTES.

7.1.1.1 DENNEBOOM\MAMELODI MAIN TAXI RANK (Origin), DE LA REY (Lyttleton Manor) (Destination) -

GPTSH(MATA)1938(1001P91372YD00170574)ALTERNATIVE

From Denneboom – Simon Ver Mooten turn left proceed – drop and load on corner Hans Strydom (M10) and R104 (Bronkhorstpruit) proceed straight drop and load into Mooiplaas A.H. proceed into Pienaarspoort A.H. area drop and load proceed and turn right on R515 (R25) Kempton park. Proceed into Bapsfontein A.H. Road. Proceed drop & load in Donkerhoek A.H. area proceed drop/load in Boschkop A.H.

Proceed into Bapsfontein A.H. Road. Proceed drop & load in Donkerhoek A.H. area proceed drop/load in Boschkop A.H. area proceed drop/load in Kanana informal settlement area.

Proceed and turn left into R25 drop/load on Rietfontein A.H. area proceed drop/load in Dorstfontein A.H. area proceed drop/load in Vaalbank A.H. area. Proceed and turn left into Dela Ray street proceed turn right into Lamhan street informal taxi rank.

Return the same route drop off and load all the way.

RETURN ROUTE

From Onbekend informal taxi rank proceed straight on R25 Bronkhorstpruit Road proceed and pass corner M6 and R25 informal taxi rank proceed on R25 north and turn left into R515 (R25) proceed and turn left into R104 proceed and turn right into Hans Strydom proceed into Mamelodi East taxi rank drop off and load all the way.

- 7.1.1.1 MAMELODI EAST TEMPORARY ALLOCATED TAXI RANK (Origin), ROSSLYN MAIN TAXI RANK (Destination) -GPTSH(MATA)1931A1(10024D1001Q600170903)From Mamelodi East informal Taxi Rank join Baviaan Road proceed and turn left into Zambezi/ cullinan Road proceed, drop and load at Baviaanspoort, kameeldrift, Zambezi Shopping mall, kolonade, Sinoville proceed and turn right into Lavender road, turn left into Onderstepoort, proceed and pass Akasia proceed and join Brits Road proceed and join Rosslyn road proceed and turn left into Rosslyn Shopping Centre proceed and turn left into Rosslyn Taxi Rank drop and load all the way.
- 7.1.1.1 DENNEBOOM/MAMELODI EAST TAXI RANK (Origin), SOSHANGUVE (SOSHANGUVE) (Destination) -GPTSH(MATA)1936A(1001QA1000MW00170899)From Denneboom Taxi Rank in Mamelodi via Stormvoel Road into N1 High way join to Bakwena Platinum Road- join Mabopane High Way (R80) – join Commissioner Street- proceed and turn right into Buitekant Street – proceed and turn left into Rietgat Taxi Rank and back to Mamelodi using the same route off loading only.

From Rietgat Taxi rank in Soshanguve- turn right into Buitekant Street- proceed into Commissioner Street – join Mabopane High Way (R80) join Bakwena Platinum Road join N1 High Way into Stormvoel Road turn right into Denneboom Taxi rank off loading only and return back to Soshanguve using the same route. ALTERNATIVE ROUTE

From Denneboom Taxi Rank in Mamelodi turn left into Stormvoel road, proceed with Stormvoel road, turn right into N1 Pietersburg High Way proceed and turn left into Walmanstal R163 road proceed and turn right into Hammanskraal R101 road, turn right into Rooival R101 road proceed and turn right into Soutpans M35 road, proceed and turn left into Soshanguve road and turn right into Commissioner road proceed and turn right into Buitekant Street proceed and turn left into Rietgat Taxi Rank in Soshanguve and return using the same route(back to denneboom taxi rank) in Mamelodi.

7.1.1.1 Silverton (Old Pretoria Rd) (Origin), EASTLYN PLAZA MAIN TAXI RANK (Destination) -GPTSH(MATA)1936(1000PH1001TZ00170565)From Silverton station on Moreleta street proceed straight towards west turn right into Dykor street proceed straight, turn left into Stormvoel street proceed straight turn right into Malgas road and turn left into East Lynn taxi rank. Drop off and load all the way.
B. From Silverton station on Moreleta street towards west proceed straight turn right into Cresswell street proceed turn left into koedoespoort street proceed straight into Baviaanspoort road and turn left into Malgas street and turn left into East Lynn taxi tank. Drop off and load all the way.

7.1.1.1 Silverton (Old Pretoria Rd) (Origin), Silverton (Old Pretoria Rd) (Destination) -GPTSH(MATA)1937(1000PH1000PH00170570)FROM SILVERTON RAILWAY STATION TO AROUND SILVERTON AREA

From Silverton station on Moreleta street towards west proceed straight turn left into Cresswell street proceed turn right 389

into Pretoria Road proceed straight turn left into Cussonia street proceed straight turn left into Onida street proceed join Fakkel street proceed straight turn left into Moreleta street to Silverton station load and off load. Drop off and load all the way.

B. From Silverton station on Moreleta street toward west into Dykor street proceed straight turn left into Pretoria street proceed and turn right into Fakkel street proceed and turn left into President street proceed straight turn left into Van wyk street proceed straight turn left into Jansmyn street proceed and turn right into Fountain street proceed turn left into Moreleta street. Proceed up to Silverton station informal taxi rank, drop off and load all the way.

7.1.1.1 DENNEBOOM\MAMELODI MAIN TAXI RANK (Origin), CENTURION TAXI RANK (Destination) -

GPTSH(MATA)1935(1001P91001KT00170561)ALTERNATIVE: From N1 turn left into Rigel Avenue, turn right into Rigel Avenue proceed straight and turn left into Nepture street proceed and turn left into Orion street and turn right into Muskejaad street proceed turn right into Cliff street proceed into Skilpal street proceed and turn left into Elephant street proceed and turn left into Cliff street.

Proceed and off rand into Delmas Road turn right into Hans strydom proceed and join M10 Sunderland Ridge turn left into Kruger Avenue turn right into Hofmeyer turn left into Botha Avenue proceed and turn right into M19 Cantonment Road.

Proceed and join Rabie proceed and turn left into Jean Avenue proceed and turn right into Hendrick Verwoed Avenue. Proceed and turn left into Embarkment road proceed and turn right into Gordon Hood and turn left into Heuwel Avenue proceed and turn right into Mike Crawford street proceed into Centurion taxi rank.

RETURN ROUTE FROM CENTURION TO MAMELODI

Nellmapius to John Voster.

From Centurion main taxi rank proceed and turn right into South street proceed and turn right into Heuwel street proceed and turn left into John Voster proceed and turn left into Nellmapius road proceed straight pass R21 proceed and turn left into Delmas Road proceed and turn right into N1 north proceed and join N4 proceed and turn left into Water Meyer proceed and join Watloo Road proceed and turn right into Tsamaya Road, proceed and turn right into Denneboom main taxi rank.

7.1.1.1 DENNEBOOM STATION MAIN TAXI RANK (Origin), DENNILTON MAIN TAXI RANK* (Destination) -GPSTH(MATA)1933 (1001MY10020G00170533)FROM DENNEBOOM/ MAMELODI EAST TAXI RANK LOAD, TURN RIGHT INTO TSAMAYA ROAD, PROCEED AND TURN LEFT INTO BAVIAAN ROAD, PROCEED STRAIGHT AND JOIN MOLOTO, PROCEED AND PASS MOLOTO VILLAGE, PROCEED AND TURN LEFT INTO KWAMHLANGA TAXI RANK, OFF LOAD AND RETURN BACK TO MOLOTO ROAD, PROCEED AND TURN RIGHT INTO DENNILTON ROAD, PROCEED AND OFFF LOAD AT MOTHETSI SHOPPING CENTER, PHILADELPHIA HOSPITAL, TURN RIGHT INTO VERINA ROAD, TURN LEFT INTO DENNILTON TAXI RANK, OFFLOAD AND LOAD.

RETURN BACK SAME ROUTE TO DENNEBOOM /MAMELODI EAST TAXI RANK.

- 7.1.1.2 DENNEBOOM STATION MAIN TAXI RANK (Origin), Gapamadi (Greater Groblersdal Rural) (Destination) -GPSTH(MATA)1934 (1001MY52096L10170534)DENNEBOOM /MAMELODI EAST TAXI RANK. GA-GAPANE MAIN TAXI RANK FROM DENNEBOOM/MAMELODI EAST TAXI RANK, LOAD, TURN LEFT INTO TSAMAYA ROAD, PROCEED STRAIGHT AND JOIN STORMVOEL ROAD, TURN RIGHT INTO N1 NORTH, OFFRAMP INTO TZANEEN ROAD, PROCEED AND PASS PIETERSBURG, TURN RIGHT INTO SOLOMON DALE ROAD, PROCEED AND PASS MOEKETSI RAILWAY STATION, JOIN DUIWELKLOOF ROAD, TURN LEFT INTO MODJADJI DRIVE , TURN LEFT INTO GA-KGAPANE MAIN TAXI RANK. OFF-LOAD AND LOAD. RETURN BACK SAME ROUTE TO DENNEBOOM /MAMELODI EAST TAXI RANK.
- 7.1.1.2 DENNEBOOM/MAMELODI EAST TAXI RANK (Origin), TEMBISA OAKMOOR TAXI RANK (Destination) -GPTSHMATA1932A1(1001MY1001MK10052127)FROM DENNEBOOM/MAMELODI EAST TAXI RANK LOAD, PROCEED AND JOIN MASAKHANE ROAD, PROCEED AND JOIN WATLOO ROAD, PROCEED AND JOIN WATER MEYER ROAD, TURN RIGHT INTO N4 WEST, PROCEED AND TURN LEFT INTO N1 SOUTH, PROCEED TURN LEFT INTO BOTHA AVENUE, DROP OFF AT IRENE STATION, PROCEED AND JOIN IRENE ROAD, PROCEED STRAIGHT UNTIL AT OLIFANTS FONTEIN ROAD DROP OFF, PROCEED AND PASS TEMBISA HOSPITAL DROP OFF, PROCEED AND JOIN BRIAN MAZIBUKO STREET, PROCEED STRAIGHT INTO TEMBISA OAKMOOR TAXI RANK DROP OFF AND LOAD.

RETURN BACK THE SAME ROUTE.

7.1.1.2 DENNEBOOM/MAMELODI EAST TAXI RANK (Origin), TEMBISA OAKMOOR TAXI RANK (Destination) -GPTSHMATA1932(1001MY1001MK10052126)FROM DENNEBOOM/MAMELODI EAST TAXI RANK LOAD, PROCEED AND JOIN MASAKHANE ROAD, PROCEED AND JOIN WATLOO ROAD, PROCEED AND JOIN WATER MEYER ROAD, TURN RIGHT INTO N4 WEST, PROCEED AND TURN LEFT INTO N1 SOUTH, PROCEED TURN LEFT INTO JAN SMUTS OFF RAMP (R21) PROCEED AND TURN LEFT INTO OLIFANTSFONTEIN OFF RAMP, TURN RIGHT OLD KEMPTON PARK ROAD DROP OFF, PROCEED STRAIGHT AND TURN LEFT INTO OLD KEMPTON PARK DROP OFF ROAD, TURN RIGHT INTO TEMBISA SOUTH ROAD DROP OFF, PROCEED AND TURN LEFT INTO BRIAN MAZIBUKO STREET DROP OFF, PROCEED STRAIGHT INTO TEMBISA OAKMOOR TAXI RANK DROP OFF AND LOAD.

RETURN BACK THE SAME ROUTE.

7.1.1.2 DENNEBOOM/MAMELODI EAST TAXI RANK (Origin), WONDERBOOM STATION/WONDERPARK/ROSSLYN (Destination) - GPTSHMATA1931A1(1001MY1000N900052125)FROM DENNEBOOM/MAMELODI EAST TAXI RANK LOAD, INTO TSAMAYA ROAD PROCEED AND JOIN STORMVOEL PROCEED TURN RIGHT INTO N1 TO PIETERSBURG PROCEED TURN LEFT INTO ZAMBESI DRIVE PROCEED PASS KOLONADE, SINOVILLE PROCEED AND TURN RIGHT INTO LAVENDER ROAD, TURN LEFT INTO ONDERSTEPOORT, PROCEED AND PASS AKASIA, PROCEED AND JOIN BRITS ROAD PROCEED AND JOIN ROSSELYN ROAD, PROCEED STRAIGHT INTO ROSSLYN TAXI RANK DROP OFF AND LOAD.

RETURN BACK THE SAME ROUTE. DROP OFF AND LOAD.

7.1.1.2 DENNEBOOM/MAMELODI EAST TAXI RANK (Origin), HAMMANSKRAAL/KOPANONG MAIN TAXI RANK (Destination) - GPTSHMATA1928(1001MY1001N100052122)FROM DENNEBOOM STATION MAIN TAXI RANK, LOAD, TURN LEFT INTO TSAMAYA ROAD, PROCEED STRAIGHT INTO STORMVOEL STREET, PROCEED AND TURN RIGHT INTO N1 NORTH, PROCEED TURN LEFT AT WALLMANSTHAL OFF RAMP, TURN RIGHT INTO R101 NORTH, PROCEED AND CROSS DOUGLAS ROAD, PROCEED AND TURN LEFT INTO HAMMANSKRAAL/KOPANONG MAIN TAXI RANK.

FROM HAMMANSKRAAL KOPANONG MAIN TAXI RANK, LOAD, TURN RIGHT INTO HERMAN STREET, TURN RIGHT INTO R101, TURN LEFT TOWARDS WALLMANSTHAL ROAD, PROCEED AND TURN RIGHT INTO N1 SOUTH, PROCEED AND TURN LEFT INTO STORMVOEL/MAMELODI OFF RAMP, PROCEED AND TURN LEFT STORMVOEL ROAD, PROCEED AND TURN RIGHT INTO MASAKHANE ROAD, TURN RIGHT INTO ZASM STREET, PROCEE INTO DENNEBOOM MAIN TAXI RANK. OFFLOAD AND LOAD

7.1.1.2 DENNEBOOM STATION MAIN TAXI RANK (Origin), EKANGALA TEMPORARY ALLOCATED TAXI RANK (Destination) - GPTSHMATA1929(1001MY1201D410052123)FROM DENNEBOOM STATION LOAD, TURN RIGHT INTO TSAMAYA ROAD, PROCEED AND TURN LEFT INTO BAVIAAN ROAD,PROCEED AND RIGHT INTO CULLINAN ROAD, PROCEED AND PASS CULLINAN SHOPPING CENTRE, PROCEED AND TURN LEFT INTO BRONKORSPRUIT ROAD, PROCEED AND TURN RIGHT INTO EKANGALA TAXI RANK, OFFLOAD AND LOAD.

RETURN SAME ROUTE

7.1.1.2 DENNEBOOM/MAMELODI EAST TAXI RANK (Origin), MIDRAND/ALEXANDRA/SANDTON CITY (Destination) -GPTSHMATA1927(1001MY1001KO10052121)FROM DENNEBOOM/MAMELODI EAST MAIN TAXI RANK, LOAD, PROCEED INTO MASAKHANE ROAD, PROCEED INTO WATLOO ROAD, PROCEED STRAIGHT INTO WATERMEYER ROAD, PROCEED AND TURN RIGHT INTO N4 WEST, PROCEED AND TURN LEFT N1 SOUTH, PROCEED AND PASS CENTURION, PROCEED TURN LEFT INTO OLD JOHANNESBURG ROAD, PROCEED AND TURN RIGHT INTO BRAKFONTEIN ROAD, PROCEED AND TURN LEFT INTO OLD JOHANNESBURG ROAD. PROCEED AND TURN RIGHT INTO R562 WEST, TURN LEFT INTO NOORDWYK LEYER ROAD, PLROCEED AND TURN LEFT INTO VODACOM BOULEVARD, OFFLOAD ONLY, TURN BACK INTO BOULEVARD ROAD, PROCEED AND TURN LEFT INTO NOORDWYK LEYER ROAD, PROCEED AND TURN LEFT INTO NEW ROAD AVENUE, PROCEED AND TURN RIGHT INTO OLD PRETORIA MAIN ROAD, PROCEED AND TURN LEFT INTO SUID STREET, PROCEED INTO MIDRAND TAXI RANK, OFFLOAD ONLY, TURN RIGHT INTO SUID STREET, TURN LEFT INTO OLD PRETORIA MAIN ROAD, PROCEED AND TURN RIGHT INTO ALLENDALE ROAD, TURN LEFT MI SOUTH. PROCEED AND OFFRAMP LEFT INTO WOODMEAD ROAD, PROCEED AND TURN LEFT INTO WOODMEAD DRIVE. PROCEED AND TURN RIGHT INTO PRETORIA MAIN ROAD, PROCEED AND TURN LEFT INTO WATT AVENUE, PROCEED AND TURN LEFT INTO THIRD AVENUE, PROCEED INTO ALEXANDER MAIN TAXI RANK, OFFLOAD ONLY, PROCEED AND TURN RIGHT INTO THIRD AVENUE, PROCEED AND TURN LEFT INTO OLD PRETORIA MAIN ROAD, PROCEED AND TURN RIGHT INTO M85 (ARTRIGHT DRIVE), PROCEED AND TURN LEFT INTO KATHERINE AVENUE, TURN RIGHT SANDTON CITY MAIN TAXI RANK, OFFLOAD AND LOAD.

RETURN BACK USING SAME ROUTE.

7.1.1.2 DENNEBOOM/MAMELODI EAST TAXI RANK (Origin), WONDERBOOM STATION/WONDERPARK/ROSSLYN (Destination) - GPTSHMATA1931(1001MY1000N800052124)FROM DENNEBOOM/MAMELODI EAST TAXI RANK LOAD, INTO TSAMAYA ROAD PROCEED AND JOIN STORMVOEL PROCEED TURN RIGHT INTO N1 TO PIETERSBURG PROCEED TURN LEFT INTO ZAMBESI DRIVE PROCEED PASS KOLONADE, SINOVILLE PROCEED AND TURN RIGHT INTO LAVENDER ROAD, TURN LEFT INTO ONDERSTEPOORT ROAD TURN LEFT INTO M1 TO PRETORIA PROCEED UPTO WONDERBOOM STATION DROP OFF AND LOAD, TURN RIGHT INTO RACHEL DE BEER STREET PROCEED PASS THERESA PARK DROP OFF, PROCEED ON RACHEL DE BEER, PROCEED AND JOIN BRITS ROAD, CROSS OVER (R80) MABOPANE HIGHWAY TURN RIGHT INTO HEINRICH AVENUE TURN RIGHT INTO WONDERPARK SHOPPING CENTRE DROP OFF AND LOAD, FROM WONDERPARK SHOPPING CENTRE TURN LEFT INTO HEINRICH AVENUE TURN LEFT INTO BRITS ROAD PROCEED AND TURN LEFT INTO R80 MABOPANE HIGHWAY PROCEED UNTIL AT ROSSLYN OFF RAMP TURN LEFT INTO BRITS ROAD PROCEED AND JOIN ROSSLYN ROAD INTO ROSSLYN SHOPPING CENTRE DROP OFF AND LOAD, RETURN BACK SAME ROUTE TO WONDERBOOM STATION, TURN RIGHT INTO ONDERSTEPOORT ROAD PROCEED AND TURN RIGHT INTO LAVENDER ROAD PROCEED AND TURN LEFT INTO ZAMBESI ROAD PROCEED, PASS SINOVILLE, PASS KOLONADE PROCEED AND TURN RIGHT INTO N1 SOUTH PROCEED AND TURN LEFT INTO STORNVOEL / MAMELODI OFF RAMP PROCEED AND TURN LEFT STORMVOEL ROAD TURN RIGHT INTO MASAKHANE ROAD TURN RIGHT INTO ZASM STREET, TURN RIGHT INTO DENNEBOOM STATION DROP OFF.

7.1.1.2 DENNEBOOM/MAMELODI EAST TAXI RANK (Origin), SILVERLAKE TEMORARY ALLOCATED TAXI RANK (Destination) - GPTSHMATA1920(1001MY1000MM00052112)FROM DENNEBOOM/MAMELODI EAST TAXI RANK LOAD, PROCEED AND JOIN MASAKHANE ROAD, PROCEED AND JOIN SIMON VER MOOTEN ROAD DROP OFF AND LOAD, PROCEED AND TURN LEFT INTO LYNWOOD ROAD DROP OFF AND LOAD, PROCEED AND PASS HANSDRIJDOM ROAD, PROCEED STRAIGHT INTO SILVERLAKE TEMPORARY ALLOCATED TAXI RANK DROP OFF AND LOAD.

RETURN

FROM SILVERLAKE TEMPORARY ALLOCATED TAXI RANK LOAD, PROCEED AND JOIN LYNWOOD ROAD, PROCEED STRAIGHT AND TURN RIGHT INTO SIMON VER MOOTEN ROAD DROP OFF AND LOAD, PROCEED AND JOIN ZASAM STREET DROP OFF AND LOAD, PROCEED AND TURN RIGHT INTO MASAKHANE ROAD, PROCEED INTO DENNEBOOM/MAMELODI EAST TAXI RANK.

7.1.1.2 DENNEBOOM/MAMELODI EAST TAXI RANK (Origin), ELARDUSPARK VIA MORELETA PARK TEMPORARY ALLOCATED TAXI RANK (Destination) - GPTSHMATA1922(1001MY1205MT00052115)FROM DENNEBOOM/MAMELODI EAST TAXI RANK LOAD, PROCEED AND JOIN MASAKHANE ROAD, PROCEED AND JOIN WATLOO ROAD, PROCEED AND JOIN WATER MEYER STREET DROP OFF AND LOAD, PROCEED AND TURN RIGHT INTO CUSSONIA STREET DROP OFF AND LOAD, PROCEED AND TURN LEFT INTO MEIRING NAUDE STREET DROP OFF AND LOAD, PROCEED AND CROSS LYNWOOD ROAD, PROCEED STRAIGHT INTO N1 SOUTH, PROCEED STRIAGHT AND TURN LEFT INTO DELMAS OFF RAMP, TURN RIGHT INTO ELARDUS PARK SHOPPING CENTRE DROP OFF AND LOAD.

RETURN BACK THE SAME ROUTE, DROP OFF AND LOAD.

7.1.1.3 DENNEBOOM/MAMELODI EAST TAXI RANK (Origin), SILVERLAKE TEMORARY ALLOCATED TAXI RANK (Destination) - GPTSHMATA1920A1(1001MY1000MM00052113)FROM DENNEBOOM/MAMELODI EAST TAXI RANK LOAD, PROCEED INTO MASAKHANE ROAD, PROCEED AND JOIN SIMON VER MOOTEN ROAD DROP OFF AND LOAD, PROCEED AND TURN LEFT INTO OLD PRETORIA ROAD DROP OFF AND LOAD, PROCEED AND TURN RIGHT INTO LIBERTAS ROAD DROP OFF AND LOAD, PROCEED AND TURN LEFT INTO STELLENBERG ROAD DROP OFF AND LOAD, PROCEED AND PASS HANSDRIJDOM ROAD, PROCEED INTO TRADE CENTRE DROP OFF AND LOAD.

RETURN BACK THE SAME ROUTE, DROP OFF AND LOAD.

7.1.1.3 DENNEBOOM/MAMELODI EAST TAXI RANK (Origin), CONSTANTIA PARK TEMPORARY ALLOCATED TAXI RANK (Destination) - GPTSHMATA1921(1001MY1205OE00052114)FROM DENNEBOOM/MAMELODI EAST TAXI RANK LOAD, PROCEED AND JOIN MASAKHANE ROAD, PROCEED AND JOIN SIMON VER MOOTEN ROAD DROP OFF AND LOAD, PROCEED AND TURN RIGHT INTO LYNWOOD ROAD DROP OFF AND LOAD, PROCEED AND TURN LEFT INTO GENERAL LOUIS BOTHA AVENUE DROP OFF AND LOAD, PROCEED STRAIGHT AND TURN LEFT INTO ATTER BURY ROAD DROP OFF AND LOAD, PROCEED TURN RIGHT INTO WINDSOR DRIVE DROP OFF AND LOAD, PROCEED AND TURN RIGHT INTO JAQUELINE STREET DROP OFF AND LOAD, PROCEED TURN LEFT INTO SERENE STREET DROP OFF AND LOAD, PROCEED AND TURN LEFT INTO SERENE STREET DROP OFF AND LOAD, PROCEED AND TURN LEFT INTO ISIE SMUTS STREET DROP OFF AND LOAD, PROCEED AND TURN LEFT INTO DUVERNOY STREET DROP OFF AND LOAD, PROCEED STRAIGHT INTO CONSTANTIA PARK TEMPORARY ALLOCATED TAXI RANK DROP OFF AND LOAD.

RETURN BACK THE SAME ROUTE, DROP OFF AND LOAD.

7.1.1.3 DENNEBOOM/MAMELODI EAST TAXI RANK (Origin), ONBEKEND/WELBEKEND TEMPORARY ALLOCATED TAXI RANK (Destination) - GPTSHMATA1924(1001MY1205UD00052118)FROM DENNEBOOM/MAMELODI EAST TAXI RANK LOAD, PROCEED AND JOIN MASAKHANE ROAD, PROCEED AND JOIN SIMON VER MOOTEN ROAD DROP OFF AND LOAD, PROCEED AND TURN LEFT INTO LYWOOD ROAD DROP OFF AND LOAD, PROCEED AND TURN RIGHT INTO HANS STRYDOM ROAD DROP OFF AND LOAD, PROCEED AND TURN LEFT INTO GARSFONTEIN ROAD DROP OFF AND LOAD, PROCEED AND PASS PRETORIA EAST HOSPITAL DROP OFF AND LOAD, PASS WOODLANDS BOULEVARD, MOOIKLOOF, RIETFONTIEN, GROOTFONTEIN, TIERPOORT, PROCEED AND TURN LEFT INTO R25 TO BRONKHORSPRUIT, PROCEED AND TURN LEFT INTO M6(LYNWOOD ROAD) DROP OFF AND LOAD.

RETURN BACK THE SAME ROUTE, DROP OFF AND LOAD.

7.1.1.3 DENNEBOOM/MAMELODI EAST TAXI RANK (Origin), WOODLOANDS/MORELETA EAST TEMPORARY ALLOCATED TAXI RANK (Destination) - GPTSHMATA1923(1001MY1205MW00052116)FROM DENNEBOOM/MAMELODI EAST TAXI RANK LOAD, PROCEED AND JOIN MASAKHANE ROAD, TURN LEFT INTO SIMON VER MOOTEN ROAD DROP OFF AND LOAD, PROCEED AND TURN LEFT INTO OLD PRETORIA ROAD DROP OFF AND LOAD, PROCEED TURN RIGHT INTO LIBERTAS ROAD DROP OFF AND LOAD, PROCEED TURN LEFT INTO STELLENBERG AVENUE DROP OFF AND LOAD, PROCEED AND TURN RIGHT INTO HANS STRYDOM ROAD DROP OFF AND LOAD, PROCEED AND TURN LEFT INTO OLYMPUS DRIVE DROP OFF AND LOAD, PROCEED AND JOIN DEVILLE BOIS MARVIL DRIVE DROP OFF AND LOAD, PROCEED AND PASS WOOD LANDS BOULEVARD AND GOLF COURT DROP OFF AND LOAD, PROCEED STRAIGHT UPTO OLIVEWOOD CENTRE DROP OFF AND LOAD, PROCEED STRAIGHT UPTO ELARDUS PARK SHOPPING CENTRE DROP OFF AND LOAD.

RETURN BACK THE SAME ROUTE, DROP OFF AND LOAD.

7.1.1.3 DENNEBOOM/MAMELODI EAST TAXI RANK (Origin), CENTURION TAXI RANK (Destination) -

GPTSHMATA1926(1001MY1001KT00052120)FROM DENNEBOOM/MAMELODI EAST MAIN TAXI RANK, LOAD, PROCEED INTO MASAKHANE ROAD, PROCEED INTO WATLOO ROAD, PROCEED INTO WATERMEYER ROAD, PROCEED AND TURN RIGHT INTO N4 WEST, PROCEED ANDD TURN LEFT INTO N1 SOUTH, PROCEED AND OFFRAMP LEFT INTO JOHN VOSTER DRIVE, PROCEED AND TURN RIGHT INTO LENCHEN AVENUE, TURN LEFT INTO SOUTH STREET, TURN LEFT INTO CENTURION MAIN TAXI RANK, OFFLOAD AND LOAD.

RETURN TRIP.

FROM CENTURION MAIN TAXI RANK, LOAD, TURN RIGHT INTO SOUTH STREET, PROCEED AND TURN RIGHT INTO HEUEEL STREET, PROCEED AND TURN LEFT INTO JOHN VOSTER DRIVE, PROCEED AND TURN LEFT INTO N1 NORTH, PROCEED AND TURN LEFT INTO N4 EAST, PROCEED AND TURN LEFT INTO WATERMEYER ROAD, PROCEED AINTO WATLOO ROAD, TURN LEFT INTO ZASM STREET, PROCEED AND TURN RIGHT INTO MASAKHANE ROAD, PROCEED AND ENTER DENNEBOOM STATION MAIN TAXI RANK, OFFLOAD AND LOAD,

7.1.1.3 DENNEBOOM/MAMELODI EAST TAXI RANK (Origin), BROOKLYN TAXI RANK (Destination) -GPTSHMATA1925(1001MY1000L300052119)FROM DENNEBOOM/MAMELODI EAST TAXI RANK LOAD, PROCEED AND JOIN MASAKHANE ROAD, PROCEED AND JOIN SIMON VER MOOTEN ROAD DROP OFF AND LOAD, PROCEED AND TURN RIGHT INTO N4, TO PRETORIA, PROCEED AND TURN LEFT INTO GORDON ROAD DROP OFF AND LOAD, PROCEED AND JOIN DUNCAN ROAD DROP OFF AND LOAD, PROCEED UPTO BROOKLYN SHOPPING CENTRE TAXI RANK DROP OFF AND LOAD.

RETURN ROUTE:

FROM BROOKLYN SHOPPING CENTRE TAXI RANK LOAD, PROCEED INTO DUNCAN STREET, PROCEED AND TURN RIGHT INTO LYNWOOD ROAD DROP OFF AND LOAD, PROCEED AND TURN LEFT INTO LYNBURN ROAD DROP OFF AND LOAD, PROCEED TURN RIGHT INTO WATER MEYER STREET DROP OFF AND LOAD, PROCEED AND JOIN WATLOO ROAD, TURN LEFT INTO ZASM ROAD, PROCEED STRAIGHT INTO DENNEBOOM/MAMELODI EAST TAXI RANK.

- 7.1.1.3 DENNEBOOM/MAMELODI EAST TAXI RANK (Origin), Cullinan (Oak Ave & R513) (Destination) -GPTSH(MATA)1930(1001QA1000Q210120460)FROM DENNEBOOM/ MAMELODI EAST TAXI RANK LOAD, TURN RIGHT INTO TSAMAYA ROAD, PROCEED AND TURN LEFT INTO BAVIAAN ROAD, PROCEED AND RIGHT INTO CULLINAN ROAD, PROCEED STRAIGHT INTO CULLINAN SHOPPING CENTRE DROP OFF AND LOAD, AND RETURN BACK SAME ROUTE TO DENNEBOOM /MAMELODI EAST TAXI RANK.
- 7.1.1.3 NELLMAPIUS MAIN TAXI RANK (Origin), PRETORIA BLOED STREET MAIN TAXI RANK (Destination) -GPTSHMATA1907A1(1000PN10010L00052073)FROM NELLMIPIUS TAXI RANK, LOAD, PROCEED ALWYN STREET, TURN RIGHT INTO OLD PRETORIA ROAD, PROCEED TRURN RIGHT INTO SILVERTON OAKLAND ROAD, PROCEED TO STORMVOEL ROAD, PROCEED TO MICHAEL BRINK ROAD, PROCEED AND TURN LEFT INTO H.F. VERWOED DRIVE, PROCEED AND TURN RIGHT INTO DOCTOR SAVAGE ROAD, PROCEDD TO BLOED STREET RANK OFFLOAD AND LOAD ALL THE WAY.

RETURN ROUTE:

FROM BLOED STREET TAXI RANK, TURN RIGHT INTO BOOM STREET, PROCEED TO DR SALVAGE ROAD, TURN LEFT INOT VOORTREKKER ROAD, PROCEED TURN RIGHT INTO FREDERIKA STREET, PROCEED AND TURN RIGHT INTO FRATES DRIVE, TURN LEFT INTO MICHAEL BRINK STREET, PROCEED TO STORMVOEL ROAD, PROCEED AND TURN RIGHT INTO SILVERTON AUCKLAND ROAD, PROCEED AND TURN RIGHT INTO PRETORIA ROAD, PROCEED AND TURN LEFT INTO ALWYN ROAD, PROCEED AND ENTER NELLMAPIUS TAXI RANK, OFFLOAD AND LOAD ALL THE WAY. 7.1.1.3 NELLMAPIUS MAIN TAXI RANK (Origin), PRETORIA BLOED STREET MAIN TAXI RANK (Destination) -GPTSHMATA1907(1000PN1001OL00052072)FROM NELLMIPIUS TAXI RANK, LOAD, PROCEED INTO ALWYN STREET, TURN RIGHT INTO OLD PRETORIA ROAD, PROCEED AND TURN LEFT INTO WATERMEYER ROAD, PROCEED AND TURN RIGHT INTO N4 WEST, PROCEED TO PRETORIA STREET, PROCEED AND TURN RIGHT INTO BEATRICE STREET, PROCEEDAND TURN LEFT INTO DR SALVAGE ROAD, PROCEED TO BLOED STREET, OFFLOAD AND LOAD ALL THE WAY.

RETURN ROUTE:

FROM BLOED STREET, LOAD, TURN RIGHT INTO BOOM STREET, PROCEED AND TURN RIGHT INTO PRINSLOO STREET, PROCEED AND TURN RIGHT INOT PRINSLOO STREET, PROCEED AND TURN LEFT INTO WATERMEYER ROAD, PROCEED AND TURN RIGHT INTO PRETORIA ROAD, PROCEED AND TURN LEFT INTO ALWYN STREET, PROCEED AND ENTER NELLMAPIUS TAXI RANK, OFFLOAD AND LOAD ALL THE WAY.

7.1.1.3 DENNEBOOM STATION MAIN TAXI RANK (Origin), SHELL GARAGE\PHOMOLONG\EXT 6 TEMPORARY ALLOCATED TAXI RANK (Destination) - GPTSHMATA1909(1001MY1000GX00052075)FROM DENNEBOOM STATION MAIN TAXI RANK, LOAD, TURN RIGHT INTO TSAMAYA ROAD PROCEED AND TURN RIGHT INTO HINTER LAND DRIVE PROCEED AND PASS HANS STRYDOM ROAD, DROP OFF AND LOAD,PROCEED AND CHANGE INTO MOHWELERENG STREET PROCEED UP TO HANS STRYDOM ROAD DROP OFF AND LOAD.

RETURN1:

FROM MAHWELERENG TURN LEFT INTO HANS STRYDOM ROAD, PROCEED TURN RIGHT INTO HINTER LAND DRIVE, PROCEED TURN LEFT INTO TSAMAYA ROAD PROCEED TURN LEFT INTO DENNEBOOM MAIN TAXI RANK, DROP OFF AND LOAD.

7.1.1.4 DENNEBOOM STATION MAIN TAXI RANK (Origin), BUFFERZONE/IKAGENG/PHOMOLONG/MAMELODI EXTENSION 6 TEMPORARY ALLOCATED TAXI RANK (Destination) -GPTSHMATA1908(1001MY1000GX00052074)FROM DENNEBOOM STATION MAIN TAXI RANK, LOAD, TURN RIGHT INTO TSAMAYA ROAD PROCEED INTO SERAPENG STREET, PASS MAMELODI DAY HOSPITAL PROCEED ,TURN LEFT INTO MOTIMALENYORA STREET, DROP OFF AND LOAD,PROCEED AND TURN RIGHT INTO POLOMETSI STREET, DROP OFF AND LOAD,TURN RIGHT INTO MOLOKOLOKO STREET DROP OFF AND LOAD,PROCEED TURN RIGHT INTO HINTER LAND DRIVE,PROCEED AND PASS HANS STRYDOM ROAD, DROP OFF AND LOAD,PROCEED AND CHANGE INTO MOHWELERENG STREET PROCEED UP TO HANS STRYDOM ROAD DROP OFF AND LOAD.

RETURN BACK USING THE SAME ROUTES LOAD.

7.1.1.4 DENNEBOOM STATION MAIN TAXI RANK (Origin), SANDS\KUBONE TEMPORARY ALLOCATED TAXI RANK (Destination) - GPTSHMATA1914(1001MY138AP600052094)FROM DENNEBOOM STATION MAIN TAXI RANK .TURN LEFT INTO TSAMAYA ROAD ,TURN RIGHT INTO MAKHUBELA STREET,DROP OFF AND LOAD ,JOIN KUBONE STREET,PROCEED INTO H.M PITJE STREET,TURN LEFT INTO TSOMO STREET DROP OFF AND LOAD,PROCEED TO BALEBOGENG CENTRE,DROP OFF AND LOAD.

RETURN BACK USING THE SAME ROUTES.

- 7.1.1.4 DENNEBOOM STATION MAIN TAXI RANK (Origin), MAHUBE\EXT10\EXT17 TEMPORARY ALLOCATED TAXI RANK (Destination) - GPTSHMATA1912(1001MY1000NP00052081)FROM DENNEBOOM STATION MAIN TAXI RANK .TURN RIGHT INTO TSAMAYA ROAD PROCEED AND TURN RIGHT INTO MALULEKE STREET, JOIN HANS STRYDOM,TURN LEFT IN TSAMAYA ROAD PROCEED AND TURN LEFT INTO DENNEBOOM STATION MAIN TAXI RANK.
- 7.1.1.4 DENNEBOOM STATION MAIN TAXI RANK (Origin), LION BRIDGE\MOTIMALENYORA\EXT 4 TEMPORARY ALLOCATED TAXI RANK (Destination) - GPTSHMATA1910(1001MY1001MY00052076)FROM DENNEBOOM STATION MAIN TAXI RANK .TURN RIGHT INTO TSAMAYA ROAD PROCEED AND TURN RIGHT INTO PHIRI STREET PROCEED TURN LEFT INTO HINTER LAND DRIVE PROCEED AND TURN LEFT INTO BROADWAY DRIVE ,PROCEED AND JOIN PHATUDI STREET,PROCEED TURN LEFT INTO TSAMAYA ROAD ,PROCEED NAD TURN LEFT INTO THE DENNEBOOM MAIN TAXI RANK.DROP OFF AND LOAD.
- 7.1.1.4 DENNEBOOM STATION MAIN TAXI RANK (Origin), PHASE 5\RDP\LUSAKA\EXT1\EXT 5 TEMPORARY ALLOACTED TAXI RANK (Destination) - GPTSHMATA1911(1001MY1205RN00052079)FROM DENNEBOOM STATION MAIN TAXI RANK .TURN RIGHT INTO TSAMAYA ROAD PROCEED AND TURN RIGHT INTO SHILOBANE STREET DROP OFF AND LOAD,PROCEED TURN LEFT INTO HANS STRYDOM ROAD,PROCEED AND TURN RIGHT INTO HECTOR PIETERSON DRIVE DROP OFF AND LOAD.

RETURN BACK USING THE SAME ROUTES.

7.1.1.4 DENNEBOOM STATION MAIN TAXI RANK (Origin), SANDS\MASEKO TEMPORARY ALLOCATED TAXI RANK (Destination) - GPTSHMATA1913(1001MY138EEQ00052086)FROM DENNEBOOM STATION MAIN TAXI RANK .TURN RIGHT INTO TSAMAYA ROAD PROCEED AND TURN LEFT INTO DR REBEIRO DRIVE, TURN RIGHT INTO SHABANGU STREET, AND PROCEED PASS MASEKO SHOPPING CENTRE, PROCEED AND JOIN TSOMO STREET, TURN LEFT INTO SIBANDA STREET, DROP OFF AND LOAD PROCEED TO WATERKLOOF STREET.THEN JOIN TSAMAYA ROAD, DROP OFF AND LOAD, THE PROCEED TO DENNEBOOM STATION MAIN TAXI RANK,

RETURN BACK USING THE SAME ROUTES.

7.1.1.4 DENNEBOOM/MAMELODI EAST TAXI RANK (Origin), WATERKLOOF VIA HYPERAMA (INFORMALTAXI RANK) (Destination) - GPTSHMATA1917(1001MY1205O400052097)FROM DENNEBOOM/MAMELODI EAST TAXI RANK LOAD, PROCEED INTO MASAKHANE ROAD, DROP OFF AND LOAD PROCEED AND JOIN WATLOO ROAD, DROP OFF AND LOAD, PROCEED AND JOIN WATER MEYER STREET, DROP OFF AND LOAD, TURN LEFT INTO GLENWOOD ROAD, DROP OFF AND LOAD PROCEED AND TURN RIGHT INTO INGERSOL ROAD DROP OFF AND LOAD, PROCEED AND JOIN LOIS AVENUE DROP OFF AND LOAD, PROCEED STRAIGHT AND TURN RIGHT INTO HYPERAMA SHOPPING CENTRE DROP OFF AND LOAD.

RETURN BACK THE SAME ROUTE TO DENNEBOOM/ MAMELODI EAST TAXI RANK DROP OFF AND LOAD.

7.1.1.4 DENNEBOOM STATION MAIN TAXI RANK (Origin), NEW ROAD\B3 TEMPORARY ALLOCATED TAXI RANK (Destination) - GPTSHMATA1915(1001MY13743Y00052095)FROM DENNEBOOM STATION MAIN TAXI RANK LOAD, TURN LEFT INTO TSAMAYA ROAD, TURN RIGHT INTO MAKHUBELA STREET, DROP OFF AND LOAD, TURN LEFT INTO SHABANGU STREET, DROP OFF AND LOAD, TURN RIGHT INTO SIBANDA STREET, DROP OFF AND LOAD, PROCEED AND TURN RIGHT INTO MASEHLE STREET, DROP OFF AND LOAD, TURN RIGHT INTO KUBONE STREET, DROP OFF AND LOAD,

RETURN

FROM KUBONE STREET, PROCEED INTO MAKHUBELA STREET, DROP OFF AND LOAD, PROCEED AND TURN LEFT INTO TSAMAYA ROAD, DROP OFF AND LOAD, TURN RIGHT INTO DENNEBOOM STATION MAIN TAXI RANK.DROP OFF AND LOAD.

7.1.1.4 DENNEBOOM/MAMELODI EAST TAXI RANK (Origin), WATERKLOOF VIA LYNWOOD ROAD (BROOKLYN SHOPPING CENTRE) (Destination) - GPTSHMATA1918(1001MY1205O400052098)FROM DENNEBOOM/MAMELODI EAST TAXI RANK LOAD, PROCEED INTO MASAKHANE ROAD, PROCEED AND JOIN WATLOO ROAD, PROCEED AND JOIN WATER MEYER ROAD DROP OFF AND LOAD, PROCEED AND JOIN LYNBURG STREET DROP OFF AND LOAD, PROCEED AND TURN LEFT INTO GLENWOOD ROAD DROP OFF AND LOAD, TURN RIGHT INTO LYNWOOD ROAD DROP OFF AND LOAD, PROCEED STRAIGHT AND TURN LEFT INTO DUNCAN ROAD DROP OFF AND LOAD, TURN LEFT INTO CROWN STREET DROP OFF AND LOAD, PROCEED AND TURN RIGHT INTO BROOKLYN SHOPPING CENTRE DROP OFF AND LOAD.

RETURN BACK THE SAME ROUTE, DROP OFF AND LOAD.

7.1.1.4 DENNEBOOM/MAMELODI EAST TAXI RANK (Origin), ERASMUS KLOOF TAXI RANK (Destination) -GPTSHMATA1919(1001MY10011Q00052099)FROM DENNEBOOM/MAMELODI EAST TAXI RANK LOAD, PROCEED INTO MASAKHANE ROAD, TURN LEFT INTO SIMON VER MOOTEN ROAD DROP OFF AND LOAD, PROCEED STRAIGHT AND TURN LEFT INTO LYNWOOD ROAD DROP OFF AND LOAD. TURN RIGHT INTO HANS STRYDOM ROAD DROP OFF AND LOAD. PROCEED AND TURN LEFT INTO DELFY STREET DROP OFF AND LOAD. PROCEED AND TURN RIGHT INTO RUBEN STEIN ROAD DROP OFF AND LOAD, PROCEED STRAIGHT INTO ERASMUS KLOOF TAXI RANK DROP OFF AND LOAD.

RETURN BACK THE SAME ROUTE, AND DROPPING OFF AND LOAD.

1)	AOGPGP0121427 2)	LETLHOGONOLO PIET NJOMO

8408255930080 8 New OL

4) not available

6)

7.1.) Proposed List of Routes

3) 1638 UNIT 1, TEMBA, HAMMANSKRAAL, 0407 Great North Taxi Association 5) 1 x 21 (Seating) Gazette Number: GPGTSHW827 (07 Apr 2017)

- 7.1.1.) Minibus taxi-type service
- 7.1.1.1. PRETORIA STATION (Origin), Polokwane Indian Centre Taxi rank (Destination) -

GPTSH(GNTA)1309(1001R750023G10143211)FROM PRETORIA STATION (BOSMAN) TAXI RANK LOAD, TURN LEFT INTO BOSMAN STREET AND TURN RIGHT INTO SCHOEMAN STREET AND PROCEED TO N1. TURN LEFT INTO N1 NORTH, TURN LEFT INTO R101 AND PROCEED TO NABOOMSPRUIT OFF-LOAD AND ON LOAD. PROCEED WITH R101 TO MOKOPANE/POTGIETERUST, THROUGH THABO MBEKI AND TURN RIGHT INTO NELSON MANDELA STREET, TURN LEFT INTO RABIE STREET AND PROCEED INTO RABIE STREET TAXI RANK OFF-LOAD AND LOAD. RETURN ROUTE FROM RABIE STREET TAXI RANK TURN RIGHT INTO NELSON MANDELA STREET, TURN LEFT INTO THABO MBEKI DRIVE AND PROCEED SOLITH INTO R101 AND PROCEED TO NABOOMSPRUIT PROCEED

INTO THABO MBEKI DRIVE AND PROCEED SOUTH INTO R101 AND PROCEED TO NABOOMSPRUIT, PROCEED WITH R101 TO N1 SOUTH THROUGH KRASKOP TOLL PLAZA, CAROUSEL TOLL PLAZA AND PHUMLANI TOLL PLAZA TO EASTLYNNE OFF- LOAD, TURN RIGHT INTO STORMVOEL ROAD, TURN LEFT INTO CR SWART DRIVE, TURN RIGHT INTO SOUTPANSBERG ROAD, PROCEED STRAIGHT TO DR. SALVAGE TURN TO LEFT INTO PRINSLOO STREET, OFF-LOAD, PROCEED STRAIGHT INTO BOSMAN STREET AND TURN LEF INTO BOSMAN STATION TAXI RANK, OFF-LOAD AND LOAD.

- 7.1.1.2. HAMMANSKRAAL/KOPANONG MAIN TAXI RANK (Origin), mokopane (Potgietersrus/Mokopane) (Destination) -GPTSH(GNTA)1310(1001Q0520ALH10143213)FROM HAMMASKRAAL TAXI RANK (KOPANONG) LOAD, TURN LEFT INTO R101 (OLD WARMBATHS ROAD) PROCEED TO PIENAARSRIVIER, LOAD, TURN RIGHT INTO RUST DE WINTER ROAD AND TURN RIGHT TO N1 NORTH AND PROCEED TO NABOOMSPUIT, OFF-LOAD, PROCEED WITH R101 TO POTGIETERUST THROUGH THABO MBEKI, OFF-LOAD AND PROCEED TO TOLL GATE AND PROCEED WITH N1 TO GROBLER STREET, TURN LEFT INTO MARKET STREET, TURN LEFT INTO EXCELSIOR STREET AND TURN RIGHT INTO INDIAN CENTRE TAXI RANK, OFF- LOAD AND LOAD. RETURN ROUTE FROM INDIAN CENTRE TAXI RANK: TURN LEFT INTO EXCELSIOR STREET AND TURN RIGHT INTO LANDROS MARE STREET, TURN RIGHT INTO THABO MBEKI STREET, PROCEED STRAIGHT INTO N1 SOUTH. PROCEED TO R101 SOUTH AND STRAIGHT INTO POTGIETERUST. OFF-LOAD AND LOAD PROCEED ON R101 TO NABOOMSPRUIT OFF-LOAD AND LOAD AND PROCEED WITH R101 SOUTH, TURN INTO N1 SOUTH THROUGH TO KRASKOP TOLL PLAZA, OFF-RAMP AT PIENAARSRIVIER AND TURN LEFT INTO RUST DE WINTERROAD, OFF-LOAD AND PICK UP AT PIENAARSRIVIER, TURN LEFT INTO R101 SOUTH AND PROCEED TO HAMMANSKRAAL, TURN RIGHT INTO HAMMANSKRAAL TAXI (KOPANONG) RANK, OFF-LOAD AND LOAD
- 7.1.1.3. HAMMANSKRAAL/KOPANONG MAIN TAXI RANK (Origin), Zebediela (Lepelle-Nkumpi Rural) (Destination) -GPTSH(GNTA)1308(1001Q052089Y10058413)FROM HAMMANSKRAAL KOPANONG TAXI RANK, LOAD, TURN LEFT INTO R101 (OLD WARMBATHS ROAD) AND PROCEED THROUGH PIENAARSRIVIER, PROCEED TO CORDRINGHTON AND TURN RIGHT INTO R516 (SETTLERS / MARBLEHALL ROAD), TURN LEFT TO CRECY FARM, PROCEED AND TURN RIGHT INTO R591 (NABOOMSPRUIT/ ROETAN ROAD), TURN RIGHT INTO N11 SOUTH AND PROCEED TO ROETAN, TURN LEFT INTO R519, PROCEED AND PASS EMMERPAN, PROCEED AND ENTER ZEBEDIELA, TURN RIGHT INTO DISCO TAXI RANK. OFFLOAD AND LOAD. PASSENGERS TO BE (OFF-LOADED) AND PICKED-UP AT CRECY AND ROETAN.

RETURN TO HAMMANSKRAAL KOPANONG TAXI RANK USING THE SAME ROUTE. OFF-LOADING AND PROCEEDING TO MABOPANE TAXI RANK TO OFF-LOAD ONLYAND RETURN TO HAMMANSKRAAL (KOPANONG) TAXI RANK

7.1.1.4. PRETORIA STATION MAIN TAXI RANK (Origin), Indian centre Polokwane (Pietersburg) (Destination) -GPTSH(GNTA)1302(1001RO520AJY10058409)FROM PRETORIA STATION (BOSMAN) TAXI RANK LOAD, TURN LEFT INTO BOSMAN STREET AND TURN RIGHT INTO SCHOEMAN STREET AND PROCEED TO N1, TURN LEFT INTO N1 NORTH, TURN LEFT INTO R101 AND PROCEED TO NABOOMSPRUIT OFF-LOAD AND LOAD, PROCEED WITH R101TO POTGIETERSRUST OFF-LOAD AND LOAD, AND PROCEED WITH R101 TURN LEFT INTO N1NORTH AT THE TOLL GATE AND PROCEED WITH N1 TO GROBLER STREET TURN LEFT INTO MARKET STREET, TURN LEFT INTO EXCELSIOR STREET AND TURN RIGHT INTO INDIAN CENTRE TAXI RANK OFF-LOAD AND LOAD

RETURN ROUTE:FROM INDIAN CENTRE TAXI RANK TURN LEFT INTO EXCELSIOR STREET, TURN RIGHT INTO LANDROOS MARE STREET, TURN RIGHT INTO THABO MBEKI STREET, PROCEED STRAIGHT INTO N1 SOUTH, PROCEED STRAIGHT TO POTGIETERSRUST ON R101 OFF-LOAD AND LOAD, PROCEED TO NABOOMSPRUIT ON R101 OFF-LOAD AND LOAD PROCEED WITH R101 SOUTH, TURN RIGHT INTO N1 SOUTH AND PROCEED TO EASTLYNNE OFF-LOAD, TURN RIGHT INTO STORVOEL ROAD, TURN LEFT INTO C.R.SWART DRIVE, TURN RIGHT INTO SOUTPANSBERG ROAD, PROCEED STRAIGHT TO DR.SALVAGE, TURN LEFT INTO PRINSLOO STREET OFF LOAD, PROCEED TO SCHEIDING, TURN RIGHT, PROCEED STRAIGHT INTO BOSMAN STREET AND TURN LEFT INTO BOSMAN STREET AND TURN

7.1.1.5. HAMMANSKRAAL/KOPANONG MAIN TAXI RANK (Origin), Kwamhlanga (Kwamahlanga) (Destination) -GPTSH(GNTA)1304(1001Q08201D610058410)FROM HAMMANSKRAAL (KOPANONG) TAXI RANK LOAD, TURN LEFT INTO R101 NORTH (OLD WARMBATHS ROAD) AND PROCEED TO PIENAARSRIVIER LOAD, TURN RIGHT INTO RUST DE WINTER ROAD, PROCEED STRAIGHT INTO EASTWARD, TURN RIGHT INTO BRONKHORSTSPRUIT ROAD, PROCEED STRAIGHT UNTIL R573 (MOLOTO ROAD), TURN LEFT AND PROCEED STRAIGHT INTO KWA NDEBELE, TURN LEFT INTO KWA MHLANGA TAXI RANK DROP OFF AND LOAD. THE RETURN ROUTE: TURN INTO R573, TURN RIGHT INTO BRONKHORSTSPRUIT ROAD AND PROCEED TO RUST DE WINTER ROAD, TURN LEFT AND PROCEED TO PIENAARSRIVIER, OFF-LOAD AND LOAD, TURN LEFT

INTO R101 SOUTH TO HAMMANSKRAAL, TURN RIGHT INTO HAMMANSKRAAL (KOPANONG) TAXI RANK OFF-LOAD AND LOAD.

7.1.1.6. HAMMANSKRAAL/KOPANONG MAIN TAXI RANK (Origin), Mokopane (Potgietersrus/Mokopane) (Destination) -GPTSH(GNTA)1305(1001Q0520ANO10058411)FROM HAMMANSKRAAL TAXI RANK (KOPANONG)LOAD,TURN LEFT INTO R101 (OLD WARMBATHS ROAD) PROCEED TO PIENAARSRIVIER LOAD, TURN RIGHT INTO RUST DE WENTER ROAD AND TURN RIGHT TO N1 NORTH,TURN LEFT INTO R101 AND PROCEED TO NABOOMSPRUIT OFF-LOAD, PROCEED WITH R101 TO POTGIETERSRUST THROUGH THABO MBEKI AND TURN LEFT INTO NELSON MANDELA STREET,TURN RIGHT INTO RUITER STREET, TURN LEFT INTO SHOPRITE TAXI RANK AT MOKOPANE OFF-LOAD AND LOAD.

RETURN ROUTE BACK: FROM POTGIETERSRUS SHOPRITE TAXI RANK TURN LEFT INTO PRETORIUS STREET, TURN LEFT INTO NELSON MANDELA STREET TURN RIGHT INTO THABO MBEKI ROAD, PROCEED BACK TO NABOOMSPRUIT ON R101 OFF-LOADING AND PICKING-UP AND PROCEED TO N1 SOUTH THROUGH KRANSKOP TOLL PLAZA, OFF RAMP AT PIERNAARSRIVIER, TURN LEFT INTO RUST DE WINTER ROAD OFF-LOAD AT PIERNAARSRIVIER, TURN LEFT INTO R101 SOUTH, AND PROCEED TO HAMMANSKRAAL TURN RIGHT INTO HAMMANSKRAAL (KOPANONG) TAXI RANK OFF-LOAD AND LOAD

7.1.1.7. HAMMANSKRAAL/KOPANONG MAIN TAXI RANK (Origin), Bungeni (Louis Trichardt Rural) (Destination) -GPTSH(GNTA)1306(1001Q05208T510058412)FROM HAMMANSKRAAL TAXI RANK LOAD, FROM HAMMANSKRAAL (KOPANONG) TAXI RANK LOAD, TURN LEFT INTO R101, PROCEED STRAIGHT INTO PIENAARSRIVIER, TURN RIGHT INTO RUST DE WINTER ROAD, TURN RIGHT INTO N1 NORTH THROUGH KRANSKOP TOLL PLAZA TURN LEFT INTO R101, PROCEED STRAIGHT INTO NABOOMSPRUIT, THROUGH THABO MBEKI, PROCEED STRAIGHT ON R101 TO POTGIETERSRUST, PROCEED STRAIGHT INTO PIETERSBURG, TURN LEFT AT THE TOLL GATE INTO N1 NORTH AND INTO GROBLER STREET, TURN LEFT INTO LANDROOS MARE STREET, PROCEED TO N1 NORTH THROUGH CAPRICON TOLL PLAZA TOWARDS MAKHADO (LOUISTRICHARDT) AND TURN RIGHT INTO R578 THROUGH ELIM AND TURN LEFT INTO BUNGENI TAXI RANK OFF-LOAD AND LOAD.

RETURN ROUTE:FROM BUNGENI TAXI RANK TURN RIGHT INTO R578 THROUGH ELIM AND TURN LEFT INTO N1 SOUTH AND PROCEED TO PIETERSBURG THROUGH CAPRICON TOLL PLAZA AND INTO MARKET STREET AND TURN LEFT AT THABO MBEKI STREET, PROCEED TO N1 SOUTH, TURN LEFT INTO R101 TO POTGIETERSRUST AND PROCEED THROUGH THABO MBEKI SOUTH BACK INTO R101 TO NABOOMSPRUIT PROCEED STRAIGHT INTO R101,TURN RIGHT INTO N1 SOUTH THROUGH KRANSKOP TOLL PLAZA,TURN LEFT INTO PIENAARSRIVIER TURN LEFT INTO RUST DE WINTER ROAD AND LEFT INTO R101 PROCEED STRAIGHT INTO HAMMANSKRAAL TURN RIGHT INTO HAMMANSKRAAL (KOPANONG) TAXI RANK OFF-LOAD AND LOAD.

7.1.1.8. HAMMANSKRAAL/KOPANONG MAIN TAXI RANK (Origin), GERMISTON STATION MAIN TAXI RANK (Destination) -GPTSHGNTA1301(1001Q01001N200052242)FROM HAMMANSKRAAL MAIN TAXI RANK, LOAD, PROCEED STRAIGHT INTO HERMANS STREET, PROCEED AND CROSS R101 (OLD WORMBATHS ROAD), PROCEED STRAIGHT INTO RUST DE WINTER ROAD, TURN RIGHT INTO NI SOUTH, PROCEED TURN LEFT INTO R21, OFFRAMP INTO R562 AND TURN RIGHT INTO R562, PROCEED AND TURN LEFT INTO M57, PROCEED TO OARKMORE STATION, OFFLOAD ONLY, PROCEED TO KEMPTON PARK, OFFLOAD ONLY, PROCEED, PROCEED AND TURN RIGHT INTO R21, PROCEED AND ONRAMP ONTO N12 SOUTH, TURN LEFT INTO M2 EAST, PROCEED AND TURN RIGHT REFINERY ROAD, TURN LEFT INTO JACK STREET, PROCEED STRAIGHT INTO PARK STREET, TURN RIGHT INTO RAILWAY STREET, TURN LEFT INTO PLANTATION STREET, PROCEED STRAIGHT INTO GERMISTON STATION MAIN TAXI RANK, OFFLOAD AND LOAD.

RETURN ROUTE:

FROM GERMISTON STATION MAIN TAXI RANK, LOAD, PROCEED INTO PLANTATION ROAD, TURN RIGHT INTO HIGH STREET, TURN LEFT INTO PARK STREET, PROCEED STRAIGHT INTO JACK STREET, PROCEED AND ONRAMP ONTO M2 WEST, TURN LEFT INTO N12 NORTH, PROCEED AND OFFRAMP LEFT INTO R24, PROCEED STRAIGHT INTO R21, TURN RIGHT AND ONRAMP ONTO N1 NORTH, PROCEED AND OFFRAMP INTO MURAYHILL TOLL GATE ROAD, TURN LEFT INTO MURAYHILL ROAD, PROCEED AND TURN RIGHT INTO R101, PROCEED TO HAMMANSKRAAL, TURN LEFT INTO HAMMAN STREET, PROCEED AND ENTER HAMMANSKRAAL/KOPANONG MAIN TAXI RANK, OFFLOAD AN LOAD

7.1.1.9. HAMMANSKRAAL/KOPANONG MAIN TAXI RANK (Origin), KEKANA GARDENS TEMPORARY ALLOCATED TAXI RANK (Destination) - GPTSHGNTA1303(1001041001N000052243)FROM HAMMANSKRAAL/KOPANONG MAIN TAXI RANK, LOAD, PROCEED INTO HAMMAN STREET, PROCEED AND CROSS R101, PROCEED STRAIGHT INTO RAS DE WINTER ROAD, TURN RIGHT INTO BLARIOT STREET, OFFLOAD AND LOAD, TURN LEFT INTO DAIMLER STREET, OFFLOAD AND LOAD, TURN RIGHT INTO AISSEL STREET, OFFLOAD AND LOAD, TURN LEFT INTO EDDISON STREET, OFFLOAD AND LOAD, TURN RIGHT INTO AISSEL STREET, OFFLOAD AND LOAD, TURN LEFT INTO RIGHT INTO RUST DE WINTER ROAD, PROCEED AND CROSS N1, PROCEED TO REFILWE OFFLOAD AND LOAD, PROCEED AND TURN RIGHT KEKANA GARDENS INFORMAL TAXI RANK, OFFOAD AND LOAD.

RETURN ROUTE:

FROM KEKANA GARDENS INFORMAL TAXI RANK, LOAD, TURN RIGHT INTO RUST DE WINTER ROAD, OFFLOAD AND LOAD, PROCEED AND TURN LEFT INTO HARRYFORD STREET, OFFLOAD AND LOAD, TURN RIGHT EDDISON STREET, OFFLOAD AND LOAD, TURN RIGHT INTO EISSEL STREET, OFFLOAD AND LOAD, TURN LEFT INTO DAIMLER STREET, OFFLOAD AND LOAD, PROCEED AND TURN RIGHT INTO BLARIOT STREET, OFFLOAD AND LOAD, TURN LEFT INTO RUST DE WINTER ROAD, PROCEED AND CROSS R101, PROCEED STRAIGHT INTO HAMMAN STREET, PROCEED STRAIGHT AND ENTER HAMMANSKRAAL/KOPANONG MAIN TAXI RANK. OFFLOAD AND LOAD.

- 7.1.1.1 HAMMANSKRAAL/KOPANONG MAIN TAXI RANK (Origin), PIENAARSRIVIER INFORMAL TAXI RANK (Destination) -GPTSHGNTA1307(1001041000KV00052244)FROM HAMMANS KRAAL/KOPANONG MAIN TAXI RANK, LOAD,PROCEED STRAIGHT INTO HERMAN STREET, TURN LEFT INTO R101 NORTH (OLD WARMBATHS ROAD), PROCEED TO RAMOTSE TOWNSHIP, OFFLOAD AND LOAD, PROCEED TO BABELEGI INDUSTRIAL CROSS, OFFLOAD AND LOAD, PROCEED TO CAROUSEL, OFFLOAD AND LOAD, PROCEED TO MAUBANE CROSS, OFFLOAD AND LOAD, PROCEED TO PIENAARSRIVIER, TURN RIGHT INTO RUST DE WINTER ROAD, TURN RIGHT INTO PIENAARS RIVIER TOWNSHIP INFORMAL TAXI RANK, OFFLOAD AND LOAD. RETURN USING THE SAME ROUTE BACK TO HAMMANSKRAAL/KOPANONG MAIN TAXI RANK.
- 1) AOGPGP0121429 2) MODIANE LEVIS MODISHA
0 76013055240823) 42 KGAUDI TSEKE STREET, MAMELODI EAST,
TSHWANE, 0122 Mamelodi Local Long Distance Taxi
Association4) LGPGP01110874 Transfer of OL5) 1 x 15 (Seating)6)Gazette Number: GPGTSHW827 (07 Apr 2017)
- 7.1.) Proposed List of Routes

7.1.1.) Minibus taxi-type service

7.1.1.1. DENNEBOOM STATION MAIN TAXI RANK (Origin), CENTURION CBD MAIN TAXI RANK (Destination) -GPTSH(MALLDTA)2117(1001MY1001U900195637)From DenneboomTaxi rank turn left into Tsamaya Road proceed at Masakhane Bridge ¡V turn left into Watloo road proceed and join Watermeyer road, turn right into N4 highway proceed and turn left into N1 Johannesburg highway ¡V proceed until John Vorster Drive offramp ¡V proceed until Lenchen Avenue North ¡V turn right and turn left into Centurion Taxi Rank and return (Back to Denneboom) turn into South street and turn left into Hendrick Verwoed (R25)street change into John Vorster drive Witbank and proceed / turn left into Watermeyer road ¡V change into Watloo road and turn left into Zasm road into Denneboom Taxi Rank. fæ ALTENATIVE ROAD FROM DENNEBOOM TO CENTURION TAXI RANK

From Denneboom Taxi rank turn left to Tsamaya road, proceed straight to Sternvoort Road _iV turn left into Petrolium road, proceed, turn right to Watloo Road, turn left into Pretoria Road proceed and turn right into Hans Strydjom road _iV proceed straight and join Delmas road join Littleton road _iV turn right into Centurion Taxi rank _iV offload and load turn right into Botha street, again go back to Denneboom Taxi Rank in Mamelodi using the same route. fæ ALTENATIVE ROAD FROM CENTURION TO DENNEBOOM TAXI RANK

Turn left into Botha Ave, proceed turn right into M10, left into Sunderland Ridge, proceed to M10 Garsfontein, proceed pass R21, proceed pass M29 proceed pass M57, proceed pass M50 Delmas Road, proceed pass M33 into Lynwood Ridge, proceed pass M30 into Menlyn proceed pass Gildah Street proceed pass S. T. Barnard Road proceed pass M11 Atterbury Road proceed pass M6 Onbekend Road, proceed pass Silverlake, proceed to Circle pass over N4 Witbank Highway turn into Pretoria Road, proceed turn left into Simon Vermoeten Road ¡V proceed into Watlooo Road and turn into right into Tsamaya Road into Denneboom Taxi Rank.

- 7.1.1.2. Eerste Fabrieke (Eerste Fabrieke Station) (Origin), NELLMAPIUS MAIN TAXI RANK (Destination) -GPTSH(MALLDTA)2116(1000PP1001Q900195635)EERSTE FABRIEKE TAXI RANK TO LUSAKA VIA NELLMAPUIS From Eerste Fabrieke Taxi rank proceed turn left into Alwyn Street load and offload proceed into Traffic circle load and offload turn left into Hanstrydom road load and offload proceed turn right into Hatherley road load and offload proceed into Hatherley Cemetry and surrounding sections (Areas) load and offload turn and return back to Hanstrydom turn right proceed load and offload proceed turn right into Mohwelere Street load and offload proceed turn right to Hanstrydom proceed load and offload into Mahube Valley Maxcity proceed to StoffelPark load and offload return using the same route to Eerste Fabrieke Station.
- 7.1.1.3. DENNEBOOM STATION MAIN TAXI RANK (Origin), MACHIDING MAIN TAXI RANK* (Destination) -GPTSH(MALLDTA)2006.INP(1001MY10021Q00056755)FROM DENNEBOOM STATION MAIN TAXI RANK, LOAD, TURN RIGHT INTO TSAMAYA ROAD, TURN LEFT INTO HANS STRYDOM ROAD, PROCEED STRAIGHT INTO R573, PROCEED AND TURN RIGHT INTO MOLOTO ROAD, PROCEED AND PASS KWA MHLANGA, PROCEED AND TURN RIGHT INTO DENILTON TAXI RANK, OFFLOAD ONLY, PROCEED AND TURN RIGHT INTO MOLOTO ROAD, PROCEED AND TURN LEFT INTO MACHIDING ROAD, PROCEED AND TURN RIGHT INTO MOLOTO ROAD, RIGHT INTO DENILTON TAXI RANK, OFFLOAD ONLY, PROCEED AND TURN RIGHT INTO MACHIDING MAIN TAXI RANK, OFFLOAD AND LOAD.

RETURN BACK USING SAME ROUTE:

7.1.1.4. DENNEBOOM STATION MAIN TAXI RANK (Origin), KWANDEBELE – KWA MHLANGA MAIN TAXI RANK* (Destination) - GPTSH(MALLDTA)2007.INP(1001MY10021R00056758)FROM DENNEBOOM STATION MAIN TAXI RANK, LOAD, TURN RIGHT INTO TSAMAYA ROAD, PROCEED AND TURN LEFT INTO HANS STRYDOM ROAD, PROCEED STRAIGHT R573, PROCEED AND TURN RIGHT INTO MOLOTO ROAD, PROCEED AND TURN LEFT INTO KWA MHLANGA TAXI RANK, OFFLOAD AND LOAD.

RETURN BACK USING SAME ROUTE.

7.1.1.5. DENNEBOOM STATION MAIN TAXI RANK (Origin), FALBANK MAIN TAXI RANK* (Destination) -GPTSH(MALLDTA)2008.INP(1001MY10021S00056759)FROM DENNEBOOM STATION MAIN TAXI RANK, LOAD, TURN RIGHT INTO TSAMAYA ROAD, PROCEED AND TURN LEFT INTO HANS STRYDOM STREET, PROCEED STRAIGHT INTO R573, PROCEED AND TURN RIGHT INTO MOLOTO ROAD, PROCEED TO MOLOTO VILLAGE, OFFLOAD, PROCEED AND TURN INTO R568, PROCEED AND TURN LEFT INTO VALBANK ROAD, PROCEED AND TURN RIGHT INTO VALBANK MAIN TAXI RANK. OFFLOAD AND LOAD.

RETURN BACK USING SAME ROUTE

7.1.1.6. DENNEBOOM STATION MAIN TAXI RANK (Origin), MAMELODI DENNEBOOM TAXI RANK (Destination) -GPTSH(MALLDTA)2003(1001MY1001KB00056749)FROM DENNEBOOM TAXI RANK LOAD AND PROCEED AND TURN RIGHT INTO TSAMAYA, PROCEED AND TURN RIGHT INTO BUFFERZONE SECTION, OFFLOAD AND LOAD, PROCEED TO IKAGENG SECTION, OFFLOAD AND LOAD, PROCEED TO EXTENTION 6, OFFLOAD AND LOAD ALL THE WAY, PROCEED TO EXTENTION 5, OFFLOAD AND LOAD.

RETURN ROUTE, FROM EXTENTION 5 TO DENNEBOOOM, FROM EXTENTION FIVE LOAD, RETURN USING THE SAME ROUTE, LOADING AND OFFLOADNG ALL THE WAY.

- 7.1.1.7. DENNEBOOM STATION MAIN TAXI RANK (Origin), MAMELODI DENNEBOOM TAXI RANK (Destination) -GPTSH(MALLDTA)2005(1001MY1001KB00056751)FROM DENNEBOOM TAXI RANK TURN RIGHT INTO TSAMAYA ROAD , PROCEED AND TURN RIGHT INTO SHILOVANE STREET , PROCEED AND TURN LEFT INTO HANS STRYDOM STREET , PROCEED AND TURN RIGHT INTO HECTOR PETERSON , PROCEED AND PASS PHASE 5 SECTION , PROCEED TO SECTION 11 ,OFFLOAD AND LOAD , PROCEED TO SECTION EXTENTION 22 , OFFLOAD AND LOAD AFTER TRAFFIC CIRCLE MAKE A U-TURN INTO HECTOR PETERSON AND RETURN USING THE SAME ROUTE.
- 7.1.1.8. DENNEBOOM STATION MAIN TAXI RANK (Origin), MAMELODI DENNEBOOM TAXI RANK (Destination) -GPTSH(MALLDTA)2004(1001MY1001KB00056750)FROM DENNEBOOM TAXI RANK, LOAD AND TURN RIGHT INTO TSAMAYA ROAD, OFFLOAD AND LOAD, PROCEED TO MAHUBE VALLEY, TURN RIGHT INTO BOKAMOSO ROAD, OFFLOAD AND LOAD, PROCEED AND TURN RIGHT INTO HECTOR PETERSON STREET, OFFLOAD AND LOAD, PROCEED AND TURN LEFT INTO TSAMAYA ROAD, OFFLOADN AND LOAD ALONG THE WAY, AND TURN LEFT INTO DENNEBOOM TAXI RANK, OFFLOAD AND LOAD.

RETURN USING SAME ROUTE

- 7.1.1.9. DENNEBOOM STATION MAIN TAXI RANK (Origin), BELLE OMBRE MAIN TAXI RANK (Destination) -GPTSH(MALLDTA)2001(1001MY1001R900056743)FROM DENNEBOOM STATION MAIN TAXI RANK, LOAD, TURN LEFT INTO TSAMAYA ROAD, PROCEED INTO STORMVOEL ROAD, PROCEED TO WATLOO STATION, OFFLOAD AND LOAD, PROCEED TO EERSTERUS STATION, OFFLOAD AND LOAD, PROCEED TO EASTLY SHOPPING CENTER, OFFLOAD AND LOAD, PROCEED AND TURN LEFT INTO C.R SWART AVENUE, PROCEED TO KILNER PARK SHOPPING CENTER, OFFLOAD AND LOAD, PROCEED AND TURN RIGHT INTO SOUTPANSBERG ROAD, OFFLOAD AND LOAD, PROCEED TO QUEENSWOOD SHOPPING CENTER, OFFLOAD AND LOAD, PROCEED TO RIETEN DALE OLD AGE HOSPITAL, OFFLOAD AND LOAD, PROCEED STRAIGHT INTO DOCTOR SAVAGE ROAD, TURN RIGHT INTO BLOED STREET, PROCEED TO BLOED STREET TAXI RANK, OFFLOAD, PROCEED AND TURN RIGHT INTO JERUSALEM STREET, OFFLOAD, TURN RIGHT INTO BOOM STREET, OFFLOAD, PROCEED TO MARABASTAD/BELLE OMBRE MAIN TAXI RANK, OFFLOAD AND LOAD, RETURN BACK USING THE SAME ROUTE.
- 7.1.1.1 DENNEBOOM STATION MAIN TAXI RANK (Origin), BELLE OMBRE MAIN TAXI RANK (Destination) -GPTSH(MALLDTA)2001.A1(1001MY1001R900056746)FROM DENNEBOOM STATION MAIN TAXI RANK, LOAD, TURN LEFT INTO TSAMAYA ROAD, PROCEED INTO STORMVOEL ROAD, PROCEED TO WATLOO STATION, OFFLOAD AND LOAD, PROCEED TO EERSTERUS STATION, OFFLOAD AND LOAD, PROCEED TO EASTLY SHOPPING CENTER, OFFLOAD AND LOAD, PROCEED AND TURN LEFT INTO C.R SWART AVENUE, PROCEED INTO MICHEAL BRINK STREET, PROCEED TO VILLERIA, DROP OFF AN DLOAD, PROCEED TO GEZINA, DROP

OFF AND LOAD, PROCEED AND TURN LEFT INTO HF VERWOERD 9TH AVENUE, DROP OFF AND LOAD, TURN RIGHT INTO DOCTOR SAVAGE ROAD, PROCEED TO HF VERWOERD HOSPITAL, DROP OFF AND LOAD, PROCEED AND TURN RIGHT INTO BLOED STREET, PROCEED TO PRINSLOO TAXI RANK, OFFLOA, PROCEED AND TURN RIGHT INTO JERUSALEM STREET, PROCEED AND TURN RIGHT INTO BOOM STREET, OFFLOAD, PROCEED TO MARABASTAD/BELLE OMBRE MAIN TAXI RANK, OFFLOAD AND LOAD,

RETURN ROUTE:

FROM MARABASTAD/BELLE OMBRE MAIN TAXI RANK, LOAD, TURN LEFT INTO BOOM STREET, TURN LEFT INTO VOORTEKKER ROAD, PROCEED AND TURN RIGHT INTO FREDERIKA STREET, OFFLOAD AND LOAD, TURN RIGHT INTO FRATES STRET, PROCEED AND TURN LEFT INTO MICHAEL BRINK STREET, OFFLOAD AND LOAD,...CONTINUE USING SAME ROUTE AS TAKEN WHEN COMING TO BELLE OMBRE, ALL THE WAY BACK TO DENNEBOOM STATIO MAIN TAXI RANK.

7.1.1.1 DENNEBOOM STATION MAIN TAXI RANK (Origin), Pretorius & Van Der Waldt (Pretorius & Van Der Waldt) (Destination) - GPTSH(MALLDTA)2002(1001MY1000L800056748)FROM DENNEBOOM STATION MAIN TAXI RANK, LOAD, TURN LEFT INTO MASAKHANE ROAD, PROCEED STRAIGHT INTO WATLOO ROAD, TURN RIGHT INTO PRETORIA STREET, PROCEED TO SILVERTON, OFFLOAD AND LOAD, PROCEED STRAIGHT INTO CHURCH STREET, OFFLOAD AND LOAD, PROCEED AND TURN RIGHT INTO VAN DER WALT STREET, OFFLOAD AND LOAD.

RETURN ROUTE:

FROM PRETORIA VAN DER WALT STREET INFORMAL TAXI, LOAD, TURN RIGHT INTO BOOM STREET, TURN RIGHT INTO PRINSLOO STREET, PROCEED AND TURN LEFT INTO CHURCH STREET,...PROCEED USING THE SAME ROUTE BACK TO DENNEBOOM STATION MAIN TAXI RANK.

7.1.1.1 MAMELODI DENNEBOOM TAXI RANK (Origin), Daveyton Square (Daveyton Square) (Destination) -GPTSH(MALLDTA) 2113(1001KB1000P610195630)From Mahube Maxcity Taxi Rank turn left into M8 proceed to Hans Strydom (Solomon Mahlangu) M10 road load and offload, pass Vista University load and offload proceed to Nellmaphius load and offload proceed to Trade Centre Six Fountains load and offload , proceed turn left into Graham road M6 (Onbekend), proceed pass Silverlakes offload and turn into R25 load and offload , proceed pass Wellbekend Police Station load and offload, turn left into R50 Delmas road proceed and turn right into Hollfontein road proceed into Ethwathwa proceed into Esselen street load and offload, proceed into the Circle turn left and proceed into SquareTaxi Rank load and offload using the same route back to Mamelodi Maxcity Taxi Rank.

On return:From Square Mall Taxi Rank turn right into Esselen street straight to the Circle Jan Heald street proceed straight to Kingsway road and turn right into Pretoria R51, proceed straight into M44 Bronkhorspruit road and turn left into Pamona M32, proceed straight into R24 and turn right, proceed into R21 to N1 North, proceed into N4 East ramp, proceed into Watermeyer off ramp North, proceed straight into Watloo road over Masakhane Bridge into Tsamaya turn right into Denneboom Taxi Rank load and offload, proceed into Tsamaya turn right and proceed to Mahube Maxcity Taxi Rank, turn back using the same route to Daveyton Square Taxi Rank.

From Square Mall Taxi Rank turn right into Esselen street straight to the Circle Jan Heald street proceed straight to Kingsway road and turn right straight to Springs road R51 turn right into M44 Bronkhorspruit road, turn left into M32 Pamona road, proceed into R23 and proceed into R21 to N1 North, proceed into Stormvoel offramp, proceed and turn right into Stormvoel road, proceed into baviaanspoort and turn left and proceed turn right into Eastlynn Satelite Taxi rank load and offload, proceed into Stormvoel road proceed load and offload pass Eersterust load and offload, proceed into Denlyn Satelite Taxi Rank load and offload, proceed into Tsamaya road turn right into Denneboom Taxi Rank load and offload, proceed to Mahube Maxcity Taxi Rank.

7.1.1.1 MAHUBE VALLEY (MAMELODI EAST) (Origin), CENTURION CBD MAIN TAXI RANK (Destination) -

GPTSH(MALLDTA)2114(1000PR1001U900195631)From Mahube Maxcity Taxi Rank turn left to Hans Strydjom Road proceed turn left into Hector Peterson Avenue proceed to Lusaka at Trafic Circle on Konyane Street offload and load and get back to Hector Peterson Road proceed into Hector Peterson Avenue proceed past Kgarara Avenue on the left proceed past Tepanyeko Avenue on the right proceed pick - up at corner at Tshukudu street next to Victory General Dealer proceed past Meetsee - A - Bophelo Primary School on the right proceed past Benjamin Seema street proceed past Maswanganye street proceed past Benjamin Seema street on the right proceed Shubane Street on the left past Napasadi Street on the right proceed past the clinic on the left past Ndwandwa Street on the right past Rev. Smith Street on the right turn left into Hans Strydjom proceed past Shilovane Street proceed past Mohwelere street / Hintercand Avenue and Vista University Campus on the right proceed past Hartherland Landfill Road on the left proceed past Nellmapuis on the right proceed past Alwyn street on the right proceed past Pretoria road (104) proceed and turn right into the N4 Pretoria highway past Gateway industrial park on the right proceed to Simon Vermooten drive off- ramp on the left past Rousseau road off - ramp on the left past Watermeyer street off -ramp on the left proceed past CSIR on the left and turn left into the (N1) Johannesburg proceed past the King highway bridge proceed past Meiring Nause (M6) off - ramp on the laft proceed past Lynnwood road off- ramp on the left past Garsfontein road bridge (M10) proceed past Rigel Avenue off-ramp on the left proceed past OR Tambo International Airport (21) proceed at (M18) Botha Avenue. From (N1) Johannesburg South proceed on (M18) Botha Avenue and turn right into Alexandra roads proceed past Jean Avenue proceed past Agri company offices on the right offload and load proceed and turn left into john Vooster Drive (M17) proceed past the engine garage on the right proceed past the highveld Spar shopping centre on the right offload and load proceed past Golf Estate on the left offload and load proceed past Golf Estate on the left offload and load past 400

Damelin College on the right on the right and proceed past Nellmapius Raod and turn right into South downs Mall drop off and load proceed and back with John Vooster Drive (M17) to the CBD Taxi Rank, Centurion Drop Off. RETURN JOURNEY

Pick- up from the CBD Taxi Rank in Centurion turn right into Lechen Avenue and turn right into South Street past Continental Tyres and Tiger Wheel and tyre and turn right into Heuwel Street proceed and turn left into John Vooster Drive 0(M17) proceed past the Centurion gate Mall and turn left into (N1) Polokwane Highway and proceed in the same route in reverse and drop – off Lusaka at the Traffic Circle on Kenyana street.

7.1.1.1 MAHUBE VALLEY (MAMELODI EAST) (Origin), Akasia (Northern Pretoria) (Destination) -GPTSH(MALLDTA)2012A1(1000PR1201GG00195633)From Mamelodi East Taxi Rank (Mahube) turn left into Tsamaya Drive proceed at Balebogeng turn right into Cross Street proceed turn left into Ledwaba street proceed turn left into Sibande street proceed turn left into Tsomo Street proceed at the Traffic Circle turn left into Shabangu Street proceed at Maseko temporary allocated Taxi Rank load and turn right into Pitje Street proceed at Traffic Circle turn left into Sekhukhune Street proceed at Traffic Circle turn right into Kubone Street proceed at Traffic Circle turn left into Maphalla Street proceed at Traffic Circle load and turn left into Denneboom Drive proceed turn right at Stormvoel Road proceed turn right Jan Cotzee Street proceed at Spar Shopping Centre offload proceed at Baviaan Road turn right proceed turn left into Zambezi Drive using our original Road to Akasia and back.

- 7.1.1.1 DENNEBOOM/MAMELODI EAST TAXI RANK (Origin), DENNEBOOM/MAMELODI MAIN TAXI RANK (Destination) -GPTSH(MALLDTA)2115(1001QA1001P900195634)Dennboom into Tsamaya road and turn left and proceed into Stormvoel road proceed and pass Eersterus load and offload and proceed straight to East Lynn load and offload and proceed into Traffic Circle turn right into Fry Street proceed and turn left into Benswart Street proceed into Cordonia street offload and load proceed into Waverley Mall load and offload turn left into Heritzog proceed into Frates road and turn left load and offload proceed into Benswart Street turn right load and offload proceed into D. F. Malan Drive proceed into Mayville mall load and offload using Van Rensberg road turn right Mansfield Ave proceed into Fred Nicholson Street load and offload proceed pass Eugen Marais Hospital load and offload proceed cross Voortrekker road load and offload turn right into Hendrick Verwoed Drive proceed and turn left into Benswart road load and offload proceed into turn left into Stormvoel road load and offload proceed pass EastLynn load and offload pass Eersterus load and offload proceed into Denneboom.
- 7.1.1.1 MAMELODI DENNEBOOM TAXI RANK (Origin), Akasia (Northern Pretoria) (Destination) -GPTSH(MALLDTA)2012(1001KB1201GG00170129)MAMELODI TO WONDERPARK FROM MAMELODI EAST TAXI RANK(MAHUBE) TURN RIGHT INTO HANS STRYDJOM, TURN LEFT INTO BAVIAANSPOORT WEG, PROCEED INTO ZAMBESI DRIVE, PROCEED PASS KOLONADE SHOPPING COMPLEX OFFLOADING, PROCEED PASS SINOVILLE. OFFLOAD AND PROCEED PASS WONDERBOOM STATION, OFFLOAD AND TURN LEFT INTO GERITZ MARITZ STREET, PROCEED AND TURN LEFT INTO BRITS ROAD, PROCEED AND TURN RIGHT INTO WONDERPARK SHOPPING CENTRE. OFFLOAD AND LOAD, RETURN BACK TO MAMELODI EAST (MAHUBE) TAXI RANK USING THE SAME ROUTE.
- 7.1.1.1 DENNEBOOM STATION MAIN TAXI RANK (Origin), Monsterloos (Greater Groblersdal Rural) (Destination) -GPTSH(MALLDTA)2011(1001MY520B5S10170127)FROM DENNEBOOM TAXI RANK VIA TSAMAYA ROAD, TURN LEFT AT HANS STRYDJOM ROAD, PROCEED AND JOIN R573 ROAD, TURN RIGHT AT MOLOTO ROAD, PROCEED STRAIGHT PAST KWAMHLANGA, TURN RIGHT AT MOTETI ROAD PAST PHILADELPHIA HOSPITAL. TURN LEFT AT R25 ROAD, PROCEED RIGHT AT R33 ROAD AND PROCEED PAST GROBLERSOAL THROUGH JAN VAN RIEBECK STREET, TURN LEFT AT MOTETEMA ROAD, PROCEED PAST MOTETEMA, PROCEED PAST TAFELKOP, TURN RIGHT AT R759 ROAD PROCEED AND GET INTO MONSERLUS TAXI RANK, OFFLOAD AND LOAD RETURN BACK TO DENNEBOOM TAXI RANK USING THE SAME ROUTE.

1) AOGPGP0121442 2) AN Masupye 6609075778086	 3210 BLOCK B, MABOPANE, TSHWANE, 0190
4	Mabopane Winterveldt Klipgat Taxi Association
4) LNWN/A24349 Transfer of OL6)	5) 1 x 14 (Seating) Gazette Number: GPGTSHW827 (07 Apr 2017)

7.1.) Proposed List of Routes

7.1.1.) Minibus taxi-type service

7.1.1.1. Mabopane railway Station Taxi Rank(Brits) (Origin), Bloed Street Taxi Rank(Pretoria) (Destination) -BRCNWMAWIKTA08(6000ZC10010010047802)From various parts of Winterveldt and Mabopane through Sun Valley,M17 into Ruth First into R80 Mabopane Highway, join Wellem street, Claremont street to Moot street, DF Malan street, Schubart street,Vermeulen street,DU Toit street,Bloed street to Bloed street taxi rank and back. ALTENATIVE 1

From Mabopane to Pretoria through Sun valley,M17 into Ruth First join Bremmer street into Wellem street connecting Claremont street to Moot street,DF Malan street into Bloed street to Bloed street taxi rank and back. ALTERNATIVE 2

From Mabopane through Onderstepoort, Pretoria North into DF Malan, Boom street, Andries street, Du Toit street into

Bloed street to Bloed street taxi rank.

ALTERNATIVE 3

From Mabopane through Onderstepoort into DF Malan, Boom street, PAUL kruger street, Andries street, Du Toit street into Bloed street taxi rank and back.

ALTERNATIVE 4

Mabopane railway station taxi rank through M17, Ruth First turn right into Mabopane highway,turn left into N4 through N1 turn left into Atterbury turn left Menlyn Shopping Centre.

From Mabopane railway station rank through Sun Valley,M17,Ruth First turn right to Mabopane Highway, turn left into Witbank highway N4,N1,turn into Lyn East turn off into Stormvoel street,Denneboon railway station to Mamelodi and back.

1) AOGPGP0121444 2) PHELADI ESTHER KOPEDI	3) 33 LEON, CLARINA, TSHWANE, 0182 Soshanguve
9 7210230381087	Taxi Owners Association
4) LGPGP0168676 Transfer of OL	5) 1 x 13 (Seating)
6)	Gazette Number: GPGTSHW827 (07 Apr 2017)

7.1.) Proposed List of Routes

7.1.1.) Minibus taxi-type service

7.1.1.1. SOSHANGUVE RIETGAT MAIN TAXI RANK (Origin), PRETORIA BLOED STREET MAIN TAXI RANK (Destination) -GPTSHSOTOA3601A1(1000MW1001MX00051946)ALTERNATIVE ROUTE:A1 FROM MABOPANE STATION REITGART TAXI RANK, LOAD, TURN LEFT INTO BUITEKANT STREET, TURN RIGHT INTO MASHAMAITE FOURWAY STOP, PROCEED TO BLOCK BB AND FF, LOAD AND OFFLOAD, PROCEED TO BLOCK KK, LOAD AND OFFLOAD, TURN LEFT INTO SOUTPAN ROAD,LOAD AND OFFLOAD, PROCEED AND TURN RIGHT INTO SOSHANGUVE BLOCK T, LOAD AND OFFLOAD, PROCEED TO BLOCK V, LOAD AND OFFLOAD, TURN RIGHT INTO LUCAS MANGOPE HIGHWAY, TURN LEFT INTO BLOCK V, LOAD AND OFFLOAD, TURN RIGHT INTO LUCAS MANGOPE HIGHWAY, TURN LEFT INTO BLOCK V, LOAD AND BLOCK P, LOAD AND OFFLOAD, TURN RIGHT BETWEEN BLOCK R, LOAD AND OFFLOAD, PROCEED TO BLOCK Y AND BLOCK P, LOAD AND OFFLOAD, TURN RIGHT BETWEEN BLOCK MM AND BLOCK P, LOAD AND OFFLOAD, TURN LEFT INTO M35 (SOUTPAN ROAD), LOAD AND OFFLOAD, PROCEED AND TURN LEFT INTO R566, LOAD AND OFFLOAD, TURN RIGHT INTO LAVENDER STREET, LOAD AND OFFLOAD, TURN LEFT INTO VOORTREKKER STREET, LOAD AND OFFLOAD, TURN RIGHT INTO DOCTOR SAVAGE ROAD, OFFLOAD AND LOAD, TURN RIGHT INTO PRETORIA BLOED STREET MAIN TAXI RANK. LOAD AND OFFLOAD.

RETURN ROUTE

FROM BLOED STREET MAIN TAXI RANK. LOAD, TURN RIGHT INTO BLOED STREET, TURN RIGHT INTO VAN DER WALT STREET, TURN RIGHT INTO BOOM STREET, TURN LEFT INTO DOCTOR SAVAGE STREET, CONTINUE ON SAME ROUTE AS TAKEN WHEN COMING LOADING AND OFFLOADING FROM THIS POINT.

7.1.1.2. SOSHANGUVE RIETGAT MAIN TAXI RANK (Origin), PRETORIA BLOED STREET MAIN TAXI RANK (Destination) -GPTSHSOTOA3601A2(1000MW1001MX00051948)ALTERNATIVE ROUTE A2: FROM SOSHANGUVE RIETGAT MAIN TAXI RANK, LOAD, TURN RIGHT INTO BUITEKANT STREET, PROCEED AND PASS COMMISSIONER STREET, PROCEED ALONG SIDE BLOCK M, OFFLOAD AND LOAD, TURN RIGHT INTO RUTH FIRST, OFFLOAD AND LOAD, TURN LEFT INTO M17 CENTRAL HOUSE ROAD, OFF LOAD AND LOAD, PROCEEDAND TURN LEFT INTO M20 BETWEEN EXT.8 AND 3, PROCEED AND TURN RIGHT INTO M20, BETWEEN EXT.4.5. AND 9. PROCEED STRAIGHT INTO ROSSLYN, PASS R566 INTO DOREEN STREET, OFFLOAD AND LOAD, TURN LEFT INTO FIRST ROAD, TURN RIGHT INTO HENDRICH STREET, PROCEED AND ENTER WONERPARK SHOPPING COMPLEX, OFFLOAD AND LOAD, TURN LEFT INTO HENDRICH STREET, PROCEED AND TURN LEFT INTO R513, PROCEED STRAIGHT INTO PRETORIA NORTH, OFFLOAD AND LOAD, TURN LEFT DAN DE WIT NEL, OFFLOAD AND LOAD, TURN RIGHT INTO GERT MARITZ STREET, LOAD AND OFFLOAD, TURN LEFT INTO EMILY HOPHOUSE STREET, TURN RIGHT PRETORIA NORTH SHOPRITE CHECKERS TEMPORARY ALLOCATED TAXI RANK, OFFLOAD AND LOAD, TURN LEFT INTO FERT MARITZ STREET, TURN RIGHT INTO KOOS DE LA REY STREET, OFFLOAD AND LOAD, TURN LEFT INTO RACHEL DE BEER, PROCEED STRAIGHT INTO WONDERBOOM INFORMAL TAXI RANK, DROP OFF AND LOAD, PROCEED INTO PAUL KRUGER STREET, TURN LEFT INTO BOOM STREET, OFFLOAD ONLY, TURN RIGHT INTO ADRIES STREET, OFFLOAD ONLY, LEFT INTO VERMUELEN, OFFFLOAD ONLY, TURN LEFT INTO VAN DER WALT STREET, OFFLOAD ONLY, TURN RIGHT INTO BOOM STREET, OFFLOAD ONLY, TURN RIGHT INTO BLOED STREET, PROCEED AND TURN RIGHT INTO BLOED STREET TAXI RANK, OFFLOAD AND LOAD,

RETURN ROUTE:

FROM BLOED STREET MAIN TAXI RANK, LOAD, TURN RIGHT INTO BLOED STREET, TURN RIGHT INTO PAUL KRUGER STREET, PROCEED ON SAME ROUTE AS TAKEN WHEN COMING, UP UNTIL SOSHANGUVE REITGAT MAIN TAXI RANK.

7.1.1.3. SOSHANGUVE RIETGAT MAIN TAXI RANK (Origin), PRETORIA BLOED STREET MAIN TAXI RANK (Destination) -GPTSHSOTOA3601A3(1000MW1001MX00051947)ALTERNATIVE ROUTE: A3 FROM SOSHANGUVE RIETGAT MAIN TAXI RANK, LOAD, TURN RIGHT INTO BUITEKANT STREET, PROCEED

AND PASS COMMISSIONER STREET, TURN RIGHT INTO RUTH FIRST STREET, OFFLOAD AND LOAD, TURN LEFT INTO M17, OFFLOAD AND LOAD, PROCEED AND TURN LEFT INTO M20, PROCEED TO BLOCK XX, LOAD AND OFFLOAD, AND TURN LEFT INTO R80, PROCEED AND TURN LEFT INTO BREMMER STREET, OFFLOAD ONLY, TURN LEFT INTO WILHELEM STREET, OFFLOAD ONLY, TURN LEFT INTO CLEREMONT STREET, OFFLOAD ONLY, TURN RIGHT INTO MOET STREET, OFFLOAD, TURN RIGHT INTO D.F MALAN STREET, OFFLOAD, TURN LEFT INTO BLOEM STREET, OFFLOAD AND LOAD, PROCEED AND TURN RIGHT INTO BLOE STREET, PROCEED AND TURN RIGHT INTO BLOE STREET, PROCEED AND TURN RIGHT INTO BLOED STREET MAIN TAXI RANK, OFFLOAD AND LOAD.

RETURN ROUTE:

FORM PRETORIA BLOED STREET MAIN TAXI RANK, LOAD, TURN RIGHT INTO BLOED STREET, TURN RIGHT INTO D.F MALAN STREET,.....PROCEED ON THE SOME ROUTE AS TAKEN WHEN COMING, UP UNTIL SOSHANGUVE REITGAT MAIN TAXI RANK,

7.1.1.4. SOSHANGUVE RIETGAT MAIN TAXI RANK (Origin), PRETORIA BLOED STREET MAIN TAXI RANK (Destination) -GPTSHSOTOA3601(1000MW1001FJ00051943)FROM SOSHANGUVE RIETGART MAIN TAXI RANK, LOAD, TURN RIGHT INTO BUITEKANT STREET, PROCEED AND TURN LEFT INTO COMMISSIONER STREET, LOAD, PROCEED INTO R80, PROCEED AND WONDERPARK SHOPPING COMPLEX, PROCEED AND TURN RIGHT INTO D.F MALAN ROAD, LOAD AND OFFLOD, TURN LEFT INTO BOOM STREET, LOAD AND OFFLOAD, PROCEED AND TURN RIGHT INTO SCHUBBART STREET, LOAD AND OFFLOAD, TURN LEFT INTO VERMUELEN STREET, OFFLOAD AND LOAD, TURN LEFT INTO DU TOIT STREET, OFFLOAD AND LOAD, TURN RIGHT INTO BLOED STREET MAIN TAXI RANK. DROP OFF AND LOAD.

RETURN ROUTE

FROM PRETORIA BLOED STREET MAIN TAXI RANK, LOAD, TURN RIGHT INTO BLOED STREET, RIGHT INTO D.F. MALAN, PROCEED ON THE SAME ROUTE AS TAKEN ON FORWARD JOURNEY.

7.1.1.5. SOSHANGUVE RIETGAT MAIN TAXI RANK (Origin), PRETORIA BLOED STREET MAIN TAXI RANK (Destination) -GPTSHSOTOA3601A4(1000MW1001MX00051945)FROM SOSHANGUVE REIGART MAIN TAXI RANK, LOAD, TURN LEFT INTO BUITEKANT STREET, PROCEED TO BLOCK BB, OFF LOAD AND LOAD, PROCEED TO BLOCK FF, LOAD AND OFF LOAD, PROCEED TO BLOCK NN, OFFLOAD AND LOAD, PROCEED TO BLOCK GG AND LL, OFFLOAD AND LOAD, PROCEED AND PASS MANGOPE HIGHWAY, PROCEED TO BLOCK JJ AND HH, LOAD AND OFFLOAD, PROCEED STRAIGHT BETWEEN APLA AND BLOCK HH, OFFLOAD AND LOAD, PROCEED STRAIGHT ALONGSIDE BLOCK HH AND ACA JOE, OFFLOAD AND LOAD, PROCEED TO KOPANONG POLICE STATION, OFFLOAD AND LOAD, PROCEED STRAIGHT ALONG BLOCK GG, OFFLOAD AND LOAD, PROCEED ALONG BLOCK FF, OFFLOAD AND LOAD, PROCEED ALONG BLOCK BB AND BLOCK DD, OFFLOAD AND LOAD, PROCEED STRAIGHT BETWEEN BLOCK AA AND CC, OFFLOAD AND LOAD, PROCEED TO BLOCK G AND F, OFFLOAD AND LOAD, PROCEED BETWEEN BLOCK F ND H, OFFLOAD AND LOAD, TURN LEFT INTO TOTAL GARAGE, OFF LOAD AND LOAD, TURN LEFT INTO COMMISSIONER STREET, OFFLOAD AND LOAD, PROCEED TO TRANSFER TAXI RANK, OFFLOAD AND LOAD, TURN RIGHT INTO R80, PROCEED AND PASS WONDERPARK SHOPPING COMPLEX. PROCEED AND TURN RIGHT INTO D.F MALAN ROAD, LOAD AND OFFLOD, TURN LEFT INTO BOOM STREET. LOAD AND OFFLOAD, PROCEED AND TURN RIGHT INTO SCHUBBART STREET, LOAD AND OFFLOAD, TURN LEFT INTO VERMUELEN STREET, OFFLOAD AND LOAD, PROCEED STRAIGHT AND TURN LEFT INTO BEATRICE STREET, OFFLOAD AND LOAD, TURN LEFT INTO SOUTSPANBERG ROAD, OFFLOAD AND LOAD, PROCEED INTO DR SALVAGE ROAD, TURN RIGHT INTO BLOED STREET, PROCEED AND TURN RIGHT INTO PRETORIA BLOED STREET MAIN TAXI RANK OFF LOAD AND LOAD.

RETURN ROUTE:

FROM PRETORIA BLOED STREETMAIN TAXI RANK, LOAD, TURN RIGHT INTO BLOED STREET, PROCEED AND TURN RIGHT INTO DF MALAN DRIVE, PROCEED ON SAME ROUTE AS TAKEN WHEN COMING, UP TO RIETGAT TAXI RANK.

1) AOGPGP0121449 2) TJ MATSIMELA 8005155746085	3) 522 ANDRIES STR 406 NYAZA FLAT, PRETORIA,
7	TSHWANE, 0122 MAMELODI AMALGAMATED TAXI
4) LGPGP0112832 Transfer of OL6)	ASSOCIATION 5) 1 x 15 (Seating) Gazette Number: GPGTSHW827 (07 Apr 2017)

7.1.) Proposed List of Routes

7.1.1.) Minibus taxi-type service

7.1.1.1. NELLMAPIUS MAIN TAXI RANK (Origin), PRINSLOO TEMPORARY ALLOCATED TAXI RANK (Destination) -GPTSHMATA1905(1000PN1000LT00052070)FROM NELLMAPIUS MAIN TAXI RANK, LOAD, PROCEED TO ALWYN STREET, TURN RIGHT INTO OLD PRETORIA ROAD, PROCEED TO CHURCH STREET, PROCEED AND TUR NLEFT IJNTO PRINSLOO STREET, TURN RIGHT INTO PRETORIA STREET, PROCEED AND TURN RIGHT INTO VANDERWALT STREET, PROCEED TO BLOED TAXI RANK, OFFLOAD, PROCEED AND TURN RIGHT INTO BOOM

STREET, PROCEED INTO PRINSLOO STREET, AND ENTER PRINSLOO STREET TEMPORARY RANK, OFFLOAD AND LOAD ALL THE WAY.

RETURN ROUTE:

FROM PRINSLOO STREET TEMPORARY TAXI RANK, LOAD, PROCEED AND TURN LEFT INTO CHURCH STREET, PROCEED TO OLD PRETORIA ROAD, PROCEED AND TURN LEFT INTO ALWYN STREET, AND ENTER NELLMAPIUS TAXI RANK, OFFLOAD AND LOAD ALL THE WAY.

7.1.1.2. NELLMAPIUS MAIN TAXI RANK (Origin), BOSMAN STATION TAXI RANK (Destination) -GPTSHMATA1906(1000PN10012J00052071)FROM NELLMAPIUS TAXI RANK, LOAD, PROCEED TO ALWYN STREET, TURN LEFT INTO LESEDI STREET, PROCEED TO OLD PRETORIA ROAD, TURN LEFT INTO SIMON VERMOTEN, PROCEED AND TURN RIGHT INTO N4, PROCEED TO PRETORIUS STREET, TURN LEFT INTO PAUL KRUGER STREET,TURN RIGHT INTO SCHIDING STREET,PROCEED TO BOSMAN STATION, OFFLOAD,

RETURN BY TURNING RIGHT INTO JACOB MAREE STREET, TURN RIGHT INTO SCHOEMAN STREET, BACK INTO N4 EAST, PROCEED TURN LEFT INTO SIMON VERMOTEN, PROCEED AND TURN RIGHT INTO OLD PRETORIA ROAD, PROCEED AND ENTER NELLMAPIUS TAXI RANK, OFFLOAD AND LOAD ALL THE WAY.

7.1.1.3. DENNEBOOM/MAMELODI EAST TAXI RANK (Origin), MARABASTAD VIA GEZINA/SOUTPAN/CHAMBELIN (Destination) - GPTSHMATA1903A4(1001MY1001IF00052052)FROM MAMELODI EAST TAXI RANK, LOAD, TURN LEFT INTO TSAMAYA ROAD, TURN RIGHT INTO CROSS ROAD, PROCEED INTO LEDWABA STREET, PROCEED INTO SIBANDA STREET, TURN RIGHT INTO TSAMAYA ROAD, PASS DENNEBOOM TAXI RANK, PROCEED TO STORMVEOL ROAD, TURN LEFT INTO SOUTPAN ROAD, PROCEED TO DR SALVAGE ROAD, PROCEED STRAIGHT INTO BLOED STREET, OFFLOAD AND LOAD, PROCEED AND TURN RIGHT INTO JERUSALEM STREET, PROCEED AND ENTER MARABASTAD MAIN TAXI RANK, OFFLOAD AND LOAD.

RETURN USING SAME ROUTE

7.1.1.4. NELLMAPIUS TAXI RANK (Origin), MARABASTAD\JERUSELEM TAXI RANK (Destination) -GPTSHMATA1904(1000PO1001IF00052069)FROM NELLMAPIUS TOWNSHIP MAIN TAXI RANK, LOAD, PROCEED TO ALWYN STREET, TURN RIGHT INTO OLD PRETORIA STREET,TURN RIGHT INTO HANS STRYDOM, TURN RIGHT INTO N4 WEST, PROCEED TO PRETORIUS STREET, PROCEED AND TURN RIGHT INTO BOSMAN STREET,PROCEED TURN LEFT INTO BLOEDSTREET, PROCEED TURN RIGHT INTO JERUSALEM STREET, PROCEED AND ENTER JERUSALEM TAXI RANK, OFFLOAD AND LOAD.

RETURN ROUTE:

FROM JERUSALEM TAXI RANK, LOAD, PROCEED TO BOOM STREET, PROCEED AND TURN RIGHTY INTO ANDRIES STREET, PROCEED AND TUR NLEFT INTO SCHOEMAN STREET, PROCEED TO N2 EAST, PROCEED, TURN HANS STRYDOM STREET, PROCEED AND TURN LEFT INTO OLD PRETORIA ROAD, PROCEED AND TURN ALWYN STREET, PROCEED AND ENTER NELLMAPIUS TOWN, OFFLAOD AND LOAD ALL THE WAY.

7.1.1.5. DENNEBOOM/MAMELODI EAST TAXI RANK (Origin), MARABASTAD VIA GEZINA/SOUTPAN/CHAMBELIN (Destination) - GPTSHMATA1903A2(1001MY1001IF00052045)FROM DENNEBOOM TAXI RANK, TURN RIGHT INTO TSAMAYA ROAD, PROCEED TO STORMVOEL ROAD,PROCEED TO MICHAEL BRINK, TURN LEFT INTO CHAMBERLIAN ROAD, PROCEED TURN RIGHT INTO SOUTPAN ROAD,PROCEED TO BLOED STREET, OFFLOAD ONLY, TURN RIGHT INTO JERUSALEM STREET, PROCEED AND ENTER JERUSALEM TAXI RANK, OFFLOAD AND LOAD ALL THE WAY.

RETURN ROUTE:

FROM JERUSALEM TAXI RANK, LOAD, TURN RIGHT INTO BOOM STREET, PROCEED TO DR SALVAGE, PROCEED TO SOUTPAN ROAD, PROCEED AND TURN LEFT INTO SOUTPAN, PROCEED TO STORMVOEL, PROCEED TO MASAKHANE ROAD, PROCEED AND TURN RIGHT INTO ZASM STREET, TURN RIGHT INTO MASAKHANE STREET, PROCEED AND ENTER DENNEBOOM TAXI RANK, OFFLOAD AND LOAD ALL THE WAY

7.1.1.6. DENNEBOOM/MAMELODI EAST TAXI RANK (Origin), MARABASTAD VIA GEZINA/SOUTPAN/CHAMBELIN (Destination) - GPTSHMATA1903A3(1001MY1001IF00052051)FROM MAMELODI EAST TAXI RANK, LOAD, TURN LEFT INTO TSAMAYA ROAD, TURN RIGHT INTO CROSS ROAD, PROCEED INTO LEDWABA STREET, PROCEED INTO SIBANDA STREET, TURN RIGHT INTO TSAMAYA ROAD, PASS DENNEBOOM TAXI RANK, PROCEED TO STORMVEOL ROAD, PROCEED TO MICHAEL BRINK STREET, TURN LEFT INTO D.F. MALAN, TURN RIGHT INTO H.F VERWOED DRIVE, PROCEED AND TURN RIGHT INTO DR SALVAGE ROAD, PROCEED TURN LEFT INTO BLOED STREET, PROCEED TURN RIGHT INTO JERUSALEM STREET, PROCEED AND ENTER JERUSALEM TAXI RANK, OFFLOAD AND LOAD ALL THE WAY.

RETURN ROUTE:

FROM JERUSALEM TAXI RANK, LOAD, PROCEED TO BOOM STREET, PROCEED AND TURN LEFT INTO DR SALVAGE STREET, PROCEED AND TURN LEFT INTO VOORTREKKER ROAD, PROCEED TURN RIGHT INTO FREDERIKA STREET, PROCEED AND TURN RIGHT INTO FRATES STREET, PROCEED AND TURN LEFT INTO MICHAEL BRINK, PROCEED TO STORMVOEL ROAD, PROCEED AND TURN RIGHT INTO MASAKHANE ROAD, PROCEED INTO TSAMAYA ROAD, TURN LEFT INTO SIBANDA STREET, TURN RIGHT INTO LEDWABA STREET, PROCEED INTO CROSS ROAD, PROCEED AND TURN LEFT INTO TSAMAYA ROAD, PROCEED AND ENTER MAMELODI EAST TAXI RANK, OFFLOAD AND ALL THE WAY.

7.1.1.7. DENNEBOOM/MAMELODI EAST TAXI RANK (Origin), MARABASTAD VIA GEZINA/SOUTPAN/CHAMBELIN (Destination) - GPTSHMATA1903(1001MY1001IF00052042)(A) FROM DENNEBOOM TAXI RANK, LOAD, TURN LEFT INTO TSAMAYA ROAD, PROCEED TO STORMVEOL ROAD, PROCEED TO MICHAEL BRINK STREET, TURN LEFT INTO D.F. MALAN, TURN RIGHT INTO H.F VERWOED DRIVE, PROCEED AND TURN RIGHT INTO DR SALVAGE ROAD, PROCEED TURN LEFT INTO BLOED STREET, PROCEED TURN RIGHT INTO JERUSALEM STREET, PROCEED AND ENTER JERUSALEM TAXI RANK, OFFLOAD AND LOAD ALL THE WAY.

RETURN ROUTE:

FROM JERUSALEM TAXI RANK, LOAD, PROCEED TO BOOM STREET, PROCEED AND TURN LEFT INTO DR SALVAGE STREET, PROCEED AND TURN LEFT INTO VOORTREKKER ROAD, PROCEED TURN RIGHT INTO FREDERIKA STREET, PROCEED AND STURN RIGHT INTO FRATES STREET, PROCED AND TURN LEFT INTO MICHAEL BRIK, PROCEED TO STORMVOEL ROAD, PROCEED AND TURN RIGHT INTO MASAKHANE ROAD, PROCEED AND TURN RIGHT INTO ZASM STREET, TURN RIGHT INTO MASAKHANE STREET, PROCEED AND ENTER DENNEBOOM TAXI RANK, OFFLOAD AND LOAD ALL THE WAY.

7.1.1.8. DENNEBOOM/MAMELODI EAST TAXI RANK (Origin), MARABASTAD VIA GEZINA/SOUTPAN/CHAMBELIN (Destination) - GPTSHMATA1903A1(1001MY1001IF00052044)FROM DENNEBOOM TAXI RANK, LOAD, TURN LEFT INTO TSAMAYA ROAD, PROCEED TO STORMVOEL, PROCEED AND TURN LEFT INTO SOUTPAN ROAD, PROCEED TO BLOED STREET, OFFLOAD ONLY, TURN RIGHT INTO JERUSALEM STREET, PROCEED AND ENTER JERUSALEM TAXI RANK, OFFLOAD AND LOAD ALL THE WAY.

RETURN ROUTE:

FROM JERUSALEM TAXI RANK, LOAD, TURN RIGHT INTO BOOM STREET, PROCEED TO DR SALVAGE, PROCEED TO SOUTPAN ROAD, PROCEED AND TURN LEFT INTO SOUTPAN, PROCEED INTO MICHAEL BRINK, PROCEED TO STORMVOEL, PROCEED TO MASAKHANE ROAD, PROCEED AND TURN RIGHT INTO ZASM STREET, TURN RIGHT INTO MASAKHANE STREET, PROCEED AND ENTER DENNEBOOM TAXI RANK, OFFLOAD AND LOAD ALL THE WAY.

7.1.1.9. DENNEBOOM STATION MAIN TAXI RANK (Origin), BOSMAN STATION TAXI RANK (Destination) -GPTSHMATA1902(1001MY1001K100052041)FROM DENNEBOOM STATION MAIN TAXI RANK, LOAD, PROCEED STRAIGHT INTO MASAKHANE ROAD, PROCEED STRAIGHT INTO WATLOO ROAD, PROCEED STRAIGHT INTO WATERMEYER ROAD, PROCEED AND TURN RIGHT INTO N4 WEST, PROCEED STRAIGHT INTO PRETORIUS STREET, PROCEED AND TURN LEFT INTO GORDON ROAD, LOAD AND OFFLOAD, PROCEED AND TURN RIGHT INTO DUNCAN STREET, OFFLOAD ONLY, PROCEED AND TURN RIGHT INTO LYNWOOD ROAD, LOAD AND OFFLOAD, PROCEED AND TURN RIGHT INTO PARK STREET, OFFLOAD, PROCEED AND PASS LOFTUS STADIUM, PROCEED AND TURN LEFT INTO ANDRIES STREET OFFLOAD PROCEED AND TURN RIGHT INTO BOSMAN STATION MAIN TAXI RANK, LOAD AND OFFLOAD.

RETURN USING SAME ROUTE:

7.1.1.1 DENNEBOOM\MAMELODI MAIN TAXI RANK (Origin), PRETORIA CBD (Destination) -GPTSHMATA1901A1(1001MY1001OL00052038)ALTERNATIVE 1. FROM DENNEBOOM STATION MAIN TAXI RANK, PROCEED AND JOIN PRETORIUS STREET, COLBAYN, PROCEED AND TURN LEFT INTO HEMILTON ROAD, TURN RIGHT IN EASLYN STREET, PROCEED TO SUNNYSIDE, JOIN SKINNER STREET, TURN RIGHT VAN DER WALT STRET, PROCEED INTO BLOED STREET, PROCEED TO BLOED STREET MAIN TAXI RANK, OFFLOAD ONLY,

RETURN ROUTE:

FROM BLOED STREET MAIN TAXI RANK, TURN RIGHT INTO BOOM STREET, TURN RIGHT INTO PRINSLOO STREET, LOAD, PROCEED AND TURN LEFT INTO SCHOEMAN STREET, PROCEED STRAIGHT INTO N4 EAST, TURN LEFT INTO WATERMEYER STREET, PROCEED STRAIGHT INTO WATLOO ROAD, PROCEED AND TURN LEFT INTO ZASM STREET, PROCEED AND TURN RIGHT INTO MASAKHANE STREET, PROCEED AND ENTER DENNEBOOM STATION MAIN TAXI RANK. OFFLOAD AND LOAD.

7.1.1.1 DENNEBOOM STATION MAIN TAXI RANK (Origin), PRETORIA BLOED STREET MAIN TAXI RANK (Destination) -GPTSHMATA1901(1001MY1001OL00052037)FROM DENNEBOOM/MAMELODI EAST TAXI RANK, LOAD, TURN LEFT INTO TSAMAYA ROAD,PROCEED TO WATLOO ROAD, TURN RIGHT INTO OLD PRETORIA ROAD, PROCEED INTO CHURCH STREET, PROCEED AND TURN LEFT INTO PRINSLOO STREET,TURN RIGHT INTO

PRETORIUS STREET, TURN RIGHT INTO VANDER WALT STREET, PROCEED AND TURN RIGHT INTO BLOED STREET TAXI RANK, OFFLOAD AND LOAD. OFFLOAD AND LOAD ALL THE WAY.

RETURN ROUTE:

FROM BLOED STREET MAIN TAXI RANK, LOAD, TURN RIGHT INTO PRINSLOO STREET, PROCEED AND TURN LEFT INTO VERMELEUN STREET, PROCEED INTO CHURCH STREET, PROCEED TO OLD PRETORIA ROAD, PROCEED AND TURN LEFT INTO WATLOO ROAD, TURN INTO ZASM STREET, TURN INTO MASAKHANE ROAD, PROCEED AND ENTER DENNEBOOM/ MAMELODI EAST TAXI RANK, OFFLOAD AND LOAD ALL THE WAY.

7.1.1.1 DENNEBOOM STATION MAIN TAXI RANK (Origin), NELLMAPIUS\EXT1,2,3,4 (Destination) -GPTSHMATA1916(1001MY1001PO00052312)FROM DENNEBOOM STATION MAIN TAXI RANK .TURN LEFT INTO MASAKHANE ROAD,JOIN SIMON VERMOOTEN ROAD,DROP OFF AND LOAD,TURN LEFT INTO PRETORIA ROAD,TURN LEFT INTO LOV DRIVE AVENUE INTO NELLMAPIUS. DROP OFF AND LOAD.

RETURN BACK THE SAME ROUTES.

7.1.1.1 DENNEBOOM/MAMELODI EAST TAXI RANK (Origin), TEMBISA OAKMOOR TAXI RANK (Destination) -GPTSHMATA1932(1001MY1001MK10052126)FROM DENNEBOOM/MAMELODI EAST TAXI RANK LOAD, PROCEED AND JOIN MASAKHANE ROAD, PROCEED AND JOIN WATLOO ROAD, PROCEED AND JOIN WATER MEYER ROAD, TURN RIGHT INTO N4 WEST, PROCEED AND TURN LEFT INTO N1 SOUTH, PROCEED TURN LEFT INTO JAN SMUTS OFF RAMP (R21) PROCEED AND TURN LEFT INTO OLIFANTSFONTEIN OFF RAMP, TURN RIGHT OLD KEMPTON PARK ROAD DROP OFF, PROCEED STRAIGHT AND TURN LEFT INTO OLD KEMPTON PARK DROP OFF ROAD, TURN RIGHT INTO TEMBISA SOUTH ROAD DROP OFF, PROCEED AND TURN LEFT INTO BRIAN MAZIBUKO STREET DROP OFF, PROCEED STRAIGHT INTO TEMBISA OAKMOOR TAXI RANK DROP OFF AND LOAD.

RETURN BACK THE SAME ROUTE.

7.1.1.1 DENNEBOOM/MAMELODI EAST TAXI RANK (Origin), TEMBISA OAKMOOR TAXI RANK (Destination) -GPTSHMATA1932A1(1001MY1001MK10052127)FROM DENNEBOOM/MAMELODI EAST TAXI RANK LOAD, PROCEED AND JOIN MASAKHANE ROAD, PROCEED AND JOIN WATLOO ROAD, PROCEED AND JOIN WATER MEYER ROAD, TURN RIGHT INTO N4 WEST, PROCEED AND TURN LEFT INTO N1 SOUTH, PROCEED TURN LEFT INTO BOTHA AVENUE, DROP OFF AT IRENE STATION, PROCEED AND JOIN IRENE ROAD, PROCEED STRAIGHT UNTIL AT OLIFANTS FONTEIN ROAD DROP OFF, PROCEED AND PASS TEMBISA HOSPITAL DROP OFF, PROCEED AND JOIN BRIAN MAZIBUKO STREET, PROCEED STRAIGHT INTO TEMBISA OAKMOOR TAXI RANK DROP OFF AND LOAD.

RETURN BACK THE SAME ROUTE.

7.1.1.1 DENNEBOOM/MAMELODI EAST TAXI RANK (Origin), WONDERBOOM STATION/WONDERPARK/ROSSLYN (Destination) - GPTSHMATA1931(1001MY1000N800052124)FROM DENNEBOOM/MAMELODI EAST TAXI RANK LOAD, INTO TSAMAYA ROAD PROCEED AND JOIN STORMVOEL PROCEED TURN RIGHT INTO N1 TO PIETERSBURG PROCEED TURN LEFT INTO ZAMBESI DRIVE PROCEED PASS KOLONADE, SINOVILLE PROCEED AND TURN RIGHT INTO LAVENDER ROAD, TURN LEFT INTO ONDERSTEPOORT ROAD TURN LEFT INTO M1 TO PRETORIA PROCEED UPTO WONDERBOOM STATION DROP OFF AND LOAD, TURN RIGHT INTO RACHEL DE BEER STREET PROCEED PASS THERESA PARK DROP OFF, PROCEED ON RACHEL DE BEER, PROCEED AND JOIN BRITS ROAD, CROSS OVER (R80) MABOPANE HIGHWAY TURN RIGHT INTO HEINRICH AVENUE TURN RIGHT INTO WONDERPARK SHOPPING CENTRE DROP OFF AND LOAD, FROM WONDERPARK SHOPPING CENTRE TURN LEFT INTO HEINRICH AVENUE TURN LEFT INTO BRITS ROAD PROCEED AND TURN LEFT INTO R80 MABOPANE HIGHWAY PROCEED UNTIL AT ROSSLYN OFF RAMP TURN LEFT INTO BRITS ROAD PROCEED AND JOIN ROSSLYN ROAD INTO ROSSLYN SHOPPING CENTRE DROP OFF AND LOAD,

RETURN BACK SAME ROUTE TO WONDERBOOM STATION, TURN RIGHT INTO ONDERSTEPOORT ROAD PROCEED AND TURN RIGHT INTO LAVENDER ROAD PROCEED AND TURN LEFT INTO ZAMBESI ROAD PROCEED, PASS SINOVILLE, PASS KOLONADE PROCEED AND TURN RIGHT INTO N1 SOUTH PROCEED AND TURN LEFT INTO STORNVOEL / MAMELODI OFF RAMP PROCEED AND TURN LEFT STORMVOEL ROAD TURN RIGHT INTO MASAKHANE ROAD TURN RIGHT INTO ZASM STREET, TURN RIGHT INTO DENNEBOOM STATION DROP OFF.

7.1.1.1 DENNEBOOM/MAMELODI EAST TAXI RANK (Origin), WONDERBOOM STATION/WONDERPARK/ROSSLYN (Destination) - GPTSHMATA1931A1(1001MY1000N900052125)FROM DENNEBOOM/MAMELODI EAST TAXI RANK LOAD, INTO TSAMAYA ROAD PROCEED AND JOIN STORMVOEL PROCEED TURN RIGHT INTO N1 TO PIETERSBURG PROCEED TURN LEFT INTO ZAMBESI DRIVE PROCEED PASS KOLONADE, SINOVILLE PROCEED AND TURN RIGHT INTO LAVENDER ROAD, TURN LEFT INTO ONDERSTEPOORT, PROCEED AND PASS AKASIA,

PROCEED AND JOIN BRITS ROAD PROCEED AND JOIN ROSSELYN ROAD, PROCEED STRAIGHT INTO ROSSLYN TAXI RANK DROP OFF AND LOAD.

RETURN BACK THE SAME ROUTE. DROP OFF AND LOAD.

7.1.1.1 DENNEBOOM/MAMELODI EAST TAXI RANK (Origin), HAMMANSKRAAL/KOPANONG MAIN TAXI RANK (Destination) - GPTSHMATA1928(1001MY1001N100052122)FROM DENNEBOOM STATION MAIN TAXI RANK, LOAD, TURN LEFT INTO TSAMAYA ROAD, PROCEED STRAIGHT INTO STORMVOEL STREET, PROCEED AND TURN RIGHT INTO N1 NORTH, PROCEED TURN LEFT AT WALLMANSTHAL OFF RAMP, TURN RIGHT INTO R101 NORTH, PROCEED AND CROSS DOUGLAS ROAD, PROCEED AND TURN LEFT INTO HAMMANSKRAAL/KOPANONG MAIN TAXI RANK.

FROM HAMMANSKRAAL KOPANONG MAIN TAXI RANK, LOAD, TURN RIGHT INTO HERMAN STREET, TURN RIGHT INTO R101, TURN LEFT TOWARDS WALLMANSTHAL ROAD, PROCEED AND TURN RIGHT INTO N1 SOUTH, PROCEED AND TURN LEFT INTO STORMVOEL/MAMELODI OFF RAMP, PROCEED AND TURN LEFT STORMVOEL ROAD, PROCEED AND TURN RIGHT INTO MASAKHANE ROAD, TURN RIGHT INTO ZASM STREET, PROCEE INTO DENNEBOOM MAIN TAXI RANK. OFFLOAD AND LOAD

7.1.1.1 DENNEBOOM STATION MAIN TAXI RANK (Origin), EKANGALA TEMPORARY ALLOCATED TAXI RANK (Destination) - GPTSHMATA1929(1001MY1201D410052123)FROM DENNEBOOM STATION LOAD, TURN RIGHT INTO TSAMAYA ROAD, PROCEED AND TURN LEFT INTO BAVIAAN ROAD,PROCEED AND RIGHT INTO CULLINAN ROAD, PROCEED AND PASS CULLINAN SHOPPING CENTRE, PROCEED AND TURN LEFT INTO BRONKORSPRUIT ROAD, PROCEED AND TURN RIGHT INTO EKANGALA TAXI RANK, OFFLOAD AND LOAD.

RETURN SAME ROUTE

7.1.1.1 DENNEBOOM/MAMELODI EAST TAXI RANK (Origin), CENTURION TAXI RANK (Destination) -GPTSHMATA1926(1001MY1001KT00052120)FROM DENNEBOOM/MAMELODI EAST MAIN TAXI RANK, LOAD, PROCEED INTO MASAKHANE ROAD, PROCEED INTO WATLOO ROAD, PROCEED INTO WATERMEYER ROAD, PROCEED AND TURN RIGHT INTO N4 WEST, PROCEED ANDD TURN LEFT INTO N1 SOUTH, PROCEED AND OFFRAMP LEFT INTO JOHN VOSTER DRIVE, PROCEED AND TURN RIGHT INTO LENCHEN AVENUE, TURN LEFT INTO SOUTH STREET, TURN LEFT INTO CENTURION MAIN TAXI RANK, OFFLOAD AND LOAD.

RETURN TRIP.

FROM CENTURION MAIN TAXI RANK, LOAD, TURN RIGHT INTO SOUTH STREET, PROCEED AND TURN RIGHT INTO HEUEEL STREET, PROCEED AND TURN LEFT INTO JOHN VOSTER DRIVE, PROCEED AND TURN LEFT INTO N1 NORTH, PROCEED AND TURN LEFT INTO N4 EAST, PROCEED AND TURN LEFT INTO WATERMEYER ROAD, PROCEED AINTO WATLOO ROAD, TURN LEFT INTO ZASM STREET, PROCEED AND TURN RIGHT INTO MASAKHANE ROAD, PROCEED AND ENTER DENNEBOOM STATION MAIN TAXI RANK, OFFLOAD AND LOAD,

7.1.1.2 DENNEBOOM/MAMELODI EAST TAXI RANK (Origin), MIDRAND/ALEXANDRA/SANDTON CITY (Destination) -GPTSHMATA1927(1001MY1001KO10052121)FROM DENNEBOOM/MAMELODI EAST MAIN TAXI RANK, LOAD, PROCEED INTO MASAKHANE ROAD, PROCEED INTO WATLOO ROAD, PROCEED STRAIGHT INTO WATERMEYER ROAD, PROCEED AND TURN RIGHT INTO N4 WEST, PROCEED AND TURN LEFT N1 SOUTH, PROCEED AND PASS CENTURION, PROCEED TURN LEFT INTO OLD JOHANNESBURG ROAD, PROCEED AND TURN RIGHT INTO BRAKFONTEIN ROAD, PROCEED AND TURN LEFT INTO OLD JOHANNESBURG ROAD, PROCEED AND TURN RIGHT INTO R562 WEST, TURN LEFT INTO NOORDWYK LEYER ROAD, PLROCEED AND TURN LEFT INTO VODACOM BOULEVARD, OFFLOAD ONLY, TURN BACK INTO BOULEVARD ROAD, PROCEED AND TURN LEFT INTO NOORDWYK LEYER ROAD, PROCEED AND TURN LEFT INTO NEW ROAD AVENUE, PROCEED AND TURN RIGHT INTO OLD PRETORIA MAIN ROAD, PROCEED AND TURN LEFT INTO SUID STREET, PROCEED INTO MIDRAND TAXI RANK, OFFLOAD ONLY, TURN RIGHT INTO SUID STREET, TURN LEFT INTO OLD PRETORIA MAIN ROAD, PROCEED AND TURN RIGHT INTO ALLENDALE ROAD, TURN LEFT MI SOUTH, PROCEED AND OFFRAMP LEFT INTO WOODMEAD ROAD, PROCEED AND TURN LEFT INTO WOODMEAD DRIVE, PROCEED AND TURN RIGHT INTO PRETORIA MAIN ROAD, PROCEED AND TURN LEFT INTO WATT AVENUE, PROCEED AND TURN LEFT INTO THIRD AVENUE, PROCEED INTO ALEXANDER MAIN TAXI RANK, OFFLOAD ONLY, PROCEED AND TURN RIGHT INTO THIRD AVENUE, PROCEED AND TURN LEFT INTO OLD PRETORIA MAIN ROAD, PROCEED AND TURN RIGHT INTO M85 (ARTRIGHT DRIVE), PROCEED AND TURN LEFT INTO KATHERINE AVENUE, TURN RIGHT SANDTON CITY MAIN TAXI RANK, OFFLOAD AND LOAD.

RETURN BACK USING SAME ROUTE.

7.1.1.2 DENNEBOOM/MAMELODI EAST TAXI RANK (Origin), ONBEKEND/WELBEKEND TEMPORARY ALLOCATED TAXI RANK (Destination) - GPTSHMATA1924(1001MY1205UD00052118)FROM DENNEBOOM/MAMELODI EAST TAXI

RANK LOAD, PROCEED AND JOIN MASAKHANE ROAD, PROCEED AND JOIN SIMON VER MOOTEN ROAD DROP OFF AND LOAD, PROCEED AND TURN LEFT INTO LYWOOD ROAD DROP OFF AND LOAD, PROCEED AND TURN RIGHT INTO HANS STRYDOM ROAD DROP OFF AND LOAD, PROCEED AND TURN LEFT INTO GARSFONTEIN ROAD DROP OFF AND LOAD, PROCEED AND PASS PRETORIA EAST HOSPITAL DROP OFF AND LOAD, PASS WOODLANDS BOULEVARD, MOOIKLOOF, RIETFONTIEN, GROOTFONTEIN, TIERPOORT, PROCEED AND TURN LEFT INTO R25 TO BRONKHORSPRUIT, PROCEED AND TURN LEFT INTO M6(LYNWOOD ROAD) DROP OFF AND LOAD.

RETURN BACK THE SAME ROUTE, DROP OFF AND LOAD.

7.1.1.2 DENNEBOOM/MAMELODI EAST TAXI RANK (Origin), BROOKLYN TAXI RANK (Destination) -GPTSHMATA1925(1001MY1000L300052119)FROM DENNEBOOM/MAMELODI EAST TAXI RANK LOAD, PROCEED AND JOIN MASAKHANE ROAD, PROCEED AND JOIN SIMON VER MOOTEN ROAD DROP OFF AND LOAD, PROCEED AND TURN RIGHT INTO N4, TO PRETORIA, PROCEED AND TURN LEFT INTO GORDON ROAD DROP OFF AND LOAD, PROCEED AND JOIN DUNCAN ROAD DROP OFF AND LOAD, PROCEED UPTO BROOKLYN SHOPPING CENTRE TAXI RANK DROP OFF AND LOAD.

RETURN ROUTE:

FROM BROOKLYN SHOPPING CENTRE TAXI RANK LOAD, PROCEED INTO DUNCAN STREET, PROCEED AND TURN RIGHT INTO LYNWOOD ROAD DROP OFF AND LOAD, PROCEED AND TURN LEFT INTO LYNBURN ROAD DROP OFF AND LOAD, PROCEED TURN RIGHT INTO WATER MEYER STREET DROP OFF AND LOAD, PROCEED AND JOIN WATLOO ROAD, TURN LEFT INTO ZASM ROAD, PROCEED STRAIGHT INTO DENNEBOOM/MAMELODI EAST TAXI RANK.

7.1.1.2 DENNEBOOM/MAMELODI EAST TAXI RANK (Origin), ELARDUSPARK VIA MORELETA PARK TEMPORARY ALLOCATED TAXI RANK (Destination) - GPTSHMATA1922(1001MY1205MT00052115)FROM DENNEBOOM/MAMELODI EAST TAXI RANK LOAD, PROCEED AND JOIN MASAKHANE ROAD, PROCEED AND JOIN WATLOO ROAD, PROCEED AND JOIN WATER MEYER STREET DROP OFF AND LOAD, PROCEED AND TURN RIGHT INTO CUSSONIA STREET DROP OFF AND LOAD, PROCEED AND TURN LEFT INTO MEIRING NAUDE STREET DROP OFF AND LOAD, PROCEED AND CROSS LYNWOOD ROAD, PROCEED STRAIGHT INTO N1 SOUTH, PROCEED STRIAGHT AND TURN LEFT INTO DELMAS OFF RAMP, TURN RIGHT INTO ELARDUS PARK SHOPPING CENTRE DROP OFF AND LOAD.

RETURN BACK THE SAME ROUTE, DROP OFF AND LOAD.

7.1.1.2 DENNEBOOM/MAMELODI EAST TAXI RANK (Origin), WOODLOANDS/MORELETA EAST TEMPORARY ALLOCATED TAXI RANK (Destination) - GPTSHMATA1923(1001MY1205MW00052116)FROM DENNEBOOM/MAMELODI EAST TAXI RANK LOAD, PROCEED AND JOIN MASAKHANE ROAD, TURN LEFT INTO SIMON VER MOOTEN ROAD DROP OFF AND LOAD, PROCEED AND TURN LEFT INTO OLD PRETORIA ROAD DROP OFF AND LOAD, PROCEED TURN RIGHT INTO LIBERTAS ROAD DROP OFF AND LOAD, PROCEED TURN LEFT INTO STELLENBERG AVENUE DROP OFF AND LOAD, PROCEED AND TURN RIGHT INTO HANS STRYDOM ROAD DROP OFF AND LOAD, PROCEED AND TURN LEFT INTO OLYMPUS DRIVE DROP OFF AND LOAD, PROCEED AND JOIN DEVILLE BOIS MARVIL DRIVE DROP OFF AND LOAD, PROCEED AND PASS WOOD LANDS BOULEVARD AND GOLF COURT DROP OFF AND LOAD, PROCEED STRAIGHT UPTO OLIVEWOOD CENTRE DROP OFF AND LOAD, PROCEED STRAIGHT UPTO ELARDUS PARK SHOPPING CENTRE DROP OFF AND LOAD.

RETURN BACK THE SAME ROUTE, DROP OFF AND LOAD.

7.1.1.2 DENNEBOOM/MAMELODI EAST TAXI RANK (Origin), ERASMUS KLOOF TAXI RANK (Destination) -GPTSHMATA1919(1001MY10011Q00052099)FROM DENNEBOOM/MAMELODI EAST TAXI RANK LOAD, PROCEED INTO MASAKHANE ROAD, TURN LEFT INTO SIMON VER MOOTEN ROAD DROP OFF AND LOAD, PROCEED STRAIGHT AND TURN LEFT INTO LYNWOOD ROAD DROP OFF AND LOAD, TURN RIGHT INTO HANS STRYDOM ROAD DROP OFF AND LOAD, PROCEED AND TURN LEFT INTO DELFY STREET DROP OFF AND LOAD, PROCEED AND TURN RIGHT INTO RUBEN STEIN ROAD DROP OFF AND LOAD, PROCEED STRAIGHT INTO ERASMUS KLOOF TAXI RANK DROP OFF AND LOAD.

RETURN BACK THE SAME ROUTE, AND DROPPING OFF AND LOAD.

7.1.1.2 DENNEBOOM/MAMELODI EAST TAXI RANK (Origin), SILVERLAKE TEMORARY ALLOCATED TAXI RANK (Destination) - GPTSHMATA1920(1001MY1000MM00052112)FROM DENNEBOOM/MAMELODI EAST TAXI RANK LOAD, PROCEED AND JOIN MASAKHANE ROAD, PROCEED AND JOIN SIMON VER MOOTEN ROAD DROP OFF AND LOAD, PROCEED AND TURN LEFT INTO LYNWOOD ROAD DROP OFF AND LOAD, PROCEED AND PASS HANSDRIJDOM ROAD, PROCEED STRAIGHT INTO SILVERLAKE TEMPORARY ALLOCATED TAXI RANK DROP OFF AND LOAD.

RETURN

FROM SILVERLAKE TEMPORARY ALLOCATED TAXI RANK LOAD, PROCEED AND JOIN LYNWOOD ROAD, PROCEED STRAIGHT AND TURN RIGHT INTO SIMON VER MOOTEN ROAD DROP OFF AND LOAD, PROCEED AND JOIN ZASAM STREET DROP OFF AND LOAD, PROCEED AND TURN RIGHT INTO MASAKHANE ROAD, PROCEED INTO DENNEBOOM/MAMELODI EAST TAXI RANK.

7.1.1.2 DENNEBOOM/MAMELODI EAST TAXI RANK (Origin), SILVERLAKE TEMORARY ALLOCATED TAXI RANK (Destination) - GPTSHMATA1920A1(1001MY1000MM00052113)FROM DENNEBOOM/MAMELODI EAST TAXI RANK LOAD, PROCEED INTO MASAKHANE ROAD, PROCEED AND JOIN SIMON VER MOOTEN ROAD DROP OFF AND LOAD, PROCEED AND TURN LEFT INTO OLD PRETORIA ROAD DROP OFF AND LOAD, PROCEED AND TURN RIGHT INTO LIBERTAS ROAD DROP OFF AND LOAD, PROCEED AND TURN LEFT INTO STELLENBERG ROAD DROP OFF AND LOAD, PROCEED AND PASS HANSDRIJDOM ROAD, PROCEED INTO TRADE CENTRE DROP OFF AND LOAD.

RETURN BACK THE SAME ROUTE, DROP OFF AND LOAD.

7.1.1.2 DENNEBOOM/MAMELODI EAST TAXI RANK (Origin), CONSTANTIA PARK TEMPORARY ALLOCATED TAXI RANK (Destination) - GPTSHMATA1921(1001MY1205OE00052114)FROM DENNEBOOM/MAMELODI EAST TAXI RANK LOAD, PROCEED AND JOIN MASAKHANE ROAD, PROCEED AND JOIN SIMON VER MOOTEN ROAD DROP OFF AND LOAD, PROCEED AND TURN RIGHT INTO LYNWOOD ROAD DROP OFF AND LOAD, PROCEED AND TURN LEFT INTO GENERAL LOUIS BOTHA AVENUE DROP OFF AND LOAD, PROCEED STRAIGHT AND TURN LEFT INTO ATTER BURY ROAD DROP OFF AND LOAD, PROCEED TURN RIGHT INTO JAQUELINE STREET DROP OFF AND LOAD, PROCEED TURN LEFT INTO SERENE STREET DROP OFF AND LOAD, PROCEED TURN LEFT INTO SERENE STREET DROP OFF AND LOAD, PROCEED TURN LEFT INTO SERENE STREET DROP OFF AND LOAD, PROCEED TURN STREET DROP OFF AND LOAD, PROCEED TURN STREET DROP OFF AND LOAD, PROCEED AND TURN LEFT INTO SERENE STREET DROP OFF AND LOAD, PROCEED AND TURN LEFT INTO SERENE STREET DROP OFF AND LOAD, PROCEED AND TURN LEFT INTO SERENE STREET DROP OFF AND LOAD, PROCEED AND TURN LEFT INTO SERENE STREET DROP OFF AND LOAD, PROCEED AND TURN LEFT INTO SERENE STREET DROP OFF AND LOAD, PROCEED AND TURN LEFT INTO DUVERNOY STREET DROP OFF AND LOAD, PROCEED AND TURN LEFT INTO CONSTANTIA PARK TEMPORARY ALLOCATED TAXI RANK DROP OFF AND LOAD.

RETURN BACK THE SAME ROUTE, DROP OFF AND LOAD.

7.1.1.2 DENNEBOOM STATION MAIN TAXI RANK (Origin), BUFFERZONE/IKAGENG/PHOMOLONG/MAMELODI EXTENSION 6 TEMPORARY ALLOCATED TAXI RANK (Destination) -GPTSHMATA1908(1001MY1000GX00052074)FROM DENNEBOOM STATION MAIN TAXI RANK, LOAD, TURN RIGHT INTO TSAMAYA ROAD PROCEED INTO SERAPENG STREET, PASS MAMELODI DAY HOSPITAL PROCEED ,TURN LEFT INTO MOTIMALENYORA STREET, DROP OFF AND LOAD,PROCEED AND TURN RIGHT INTO POLOMETSI STREET, DROP OFF AND LOAD,TURN RIGHT INTO MOLOKOLOKO STREET DROP OFF AND LOAD ,PROCEED TURN RIGHT INTO HINTER LAND DRIVE,PROCEED AND PASS HANS STRYDOM ROAD, DROP OFF AND LOAD,PROCEED AND CHANGE INTO MOHWELERENG STREET PROCEED UP TO HANS STRYDOM ROAD DROP OFF AND LOAD.

RETURN BACK USING THE SAME ROUTES LOAD.

7.1.1.3 DENNEBOOM STATION MAIN TAXI RANK (Origin), SHELL GARAGE\PHOMOLONG\EXT 6 TEMPORARY ALLOCATED TAXI RANK (Destination) - GPTSHMATA1909(1001MY1000GX00052075)FROM DENNEBOOM STATION MAIN TAXI RANK, LOAD, TURN RIGHT INTO TSAMAYA ROAD PROCEED AND TURN RIGHT INTO HINTER LAND DRIVE PROCEED AND PASS HANS STRYDOM ROAD, DROP OFF AND LOAD,PROCEED AND CHANGE INTO MOHWELERENG STREET PROCEED UP TO HANS STRYDOM ROAD DROP OFF AND LOAD.

RETURN1:

FROM MAHWELERENG TURN LEFT INTO HANS STRYDOM ROAD, PROCEED TURN RIGHT INTO HINTER LAND DRIVE, PROCEED TURN LEFT INTO TSAMAYA ROAD PROCEED TURN LEFT INTO DENNEBOOM MAIN TAXI RANK, DROP OFF AND LOAD.

7.1.1.3 NELLMAPIUS MAIN TAXI RANK (Origin), PRETORIA BLOED STREET MAIN TAXI RANK (Destination) -GPTSHMATA1907(1000PN10010L00052072)FROM NELLMIPIUS TAXI RANK, LOAD, PROCEED INTO ALWYN STREET, TURN RIGHT INTO OLD PRETORIA ROAD, PROCEED AND TURN LEFT INTO WATERMEYER ROAD, PROCEED AND TURN RIGHT INTO N4 WEST, PROCEED TO PRETORIA STREET, PROCEED AND TURN RIGHT INTO BEATRICE STREET, PROCEEDAND TURN LEFT INTO DR SALVAGE ROAD, PROCEED TO BLOED STREET, OFFLOAD AND LOAD ALL THE WAY.

RETURN ROUTE:

FROM BLOED STREET, LOAD, TURN RIGHT INTO BOOM STREET, PROCEED AND TURN RIGHT INTO PRINSLOO STREET, PROCEED AND TURN RIGHT INOT PRINSLOO STREET, PROCEED AND TURN LEFT INTO WATERMEYER ROAD, PROCEED AND TURN RIGHT INTO PRETORIA ROAD, PROCEED AND TURN LEFT INTO ALWYN STREET, PROCEED AND ENTER NELLMAPIUS TAXI RANK, OFFLOAD AND LOAD ALL THE WAY. 7.1.1.3 NELLMAPIUS MAIN TAXI RANK (Origin), PRETORIA BLOED STREET MAIN TAXI RANK (Destination) -GPTSHMATA1907A1(1000PN10010L00052073)FROM NELLMIPIUS TAXI RANK, LOAD, PROCEED ALWYN STREET, TURN RIGHT INTO OLD PRETORIA ROAD, PROCEED TRURN RIGHT INTO SILVERTON OAKLAND ROAD, PROCEED TO STORMVOEL ROAD, PROCEED TO MICHAEL BRINK ROAD, PROCEED AND TURN LEFT INTO H.F. VERWOED DRIVE, PROCEED AND TURN RIGHT INTO DOCTOR SAVAGE ROAD, PROCEDD TO BLOED STREET RANK OFFLOAD AND LOAD ALL THE WAY.

RETURN ROUTE:

FROM BLOED STREET TAXI RANK, TURN RIGHT INTO BOOM STREET, PROCEED TO DR SALVAGE ROAD, TURN LEFT INOT VOORTREKKER ROAD, PROCEED TURN RIGHT INTO FREDERIKA STREET, PROCEED AND TURN RIGHT INTO FRATES DRIVE, TURN LEFT INTO MICHAEL BRINK STREET, PROCEED TO STORMVOEL ROAD, PROCEED AND TURN RIGHT INTO SILVERTON AUCKLAND ROAD, PROCEED AND TURN RIGHT INTO PRETORIA ROAD, PROCEED AND TURN LEFT INTO ALWYN ROAD, PROCEED AND ENTER NELLMAPIUS TAXI RANK, OFFLOAD AND LOAD ALL THE WAY.

7.1.1.3 DENNEBOOM/MAMELODI EAST TAXI RANK (Origin), WATERKLOOF VIA HYPERAMA (INFORMALTAXI RANK) (Destination) - GPTSHMATA1917(1001MY1205O400052097)FROM DENNEBOOM/MAMELODI EAST TAXI RANK LOAD, PROCEED INTO MASAKHANE ROAD, DROP OFF AND LOAD PROCEED AND JOIN WATLOO ROAD, DROP OFF AND LOAD, PROCEED AND JOIN WATER MEYER STREET, DROP OFF AND LOAD, TURN LEFT INTO GLENWOOD ROAD, DROP OFF AND LOAD PROCEED AND TURN RIGHT INTO INGERSOL ROAD DROP OFF AND LOAD, PROCEED AND JOIN LOIS AVENUE DROP OFF AND LOAD, PROCEED STRAIGHT AND TURN RIGHT INTO HYPERAMA SHOPPING CENTRE DROP OFF AND LOAD.

RETURN BACK THE SAME ROUTE TO DENNEBOOM/ MAMELODI EAST TAXI RANK DROP OFF AND LOAD.

7.1.1.3 DENNEBOOM/MAMELODI EAST TAXI RANK (Origin), WATERKLOOF VIA LYNWOOD ROAD (BROOKLYN SHOPPING CENTRE) (Destination) - GPTSHMATA1918(1001MY1205O400052098)FROM DENNEBOOM/MAMELODI EAST TAXI RANK LOAD, PROCEED INTO MASAKHANE ROAD, PROCEED AND JOIN WATLOO ROAD, PROCEED AND JOIN WATER MEYER ROAD DROP OFF AND LOAD, PROCEED AND JOIN LYNBURG STREET DROP OFF AND LOAD, PROCEED AND TURN LEFT INTO GLENWOOD ROAD DROP OFF AND LOAD, TURN RIGHT INTO LYNWOOD ROAD DROP OFF AND LOAD, PROCEED STRAIGHT AND TURN LEFT INTO DUNCAN ROAD DROP OFF AND LOAD, TURN LEFT INTO CROWN STREET DROP OFF AND LOAD, PROCEED AND TURN RIGHT INTO BROOKLYN SHOPPING CENTRE DROP OFF AND LOAD.

RETURN BACK THE SAME ROUTE, DROP OFF AND LOAD.

7.1.1.3 DENNEBOOM STATION MAIN TAXI RANK (Origin), SANDS\KUBONE TEMPORARY ALLOCATED TAXI RANK (Destination) - GPTSHMATA1914(1001MY138AP600052094)FROM DENNEBOOM STATION MAIN TAXI RANK .TURN LEFT INTO TSAMAYA ROAD ,TURN RIGHT INTO MAKHUBELA STREET,DROP OFF AND LOAD ,JOIN KUBONE STREET,PROCEED INTO H.M PITJE STREET,TURN LEFT INTO TSOMO STREET DROP OFF AND LOAD,PROCEED TO BALEBOGENG CENTRE,DROP OFF AND LOAD.

RETURN BACK USING THE SAME ROUTES.

7.1.1.3 DENNEBOOM STATION MAIN TAXI RANK (Origin), NEW ROAD\B3 TEMPORARY ALLOCATED TAXI RANK (Destination) - GPTSHMATA1915(1001MY13743Y00052095)FROM DENNEBOOM STATION MAIN TAXI RANK LOAD, TURN LEFT INTO TSAMAYA ROAD, TURN RIGHT INTO MAKHUBELA STREET, DROP OFF AND LOAD, TURN LEFT INTO SHABANGU STREET, DROP OFF AND LOAD, TURN RIGHT INTO SIBANDA STREET, DROP OFF AND LOAD, PROCEED AND TURN RIGHT INTO MASEHLE STREET, DROP OFF AND LOAD, TURN RIGHT INTO KUBONE STREET, DROP OFF AND LOAD,

RETURN

FROM KUBONE STREET, PROCEED INTO MAKHUBELA STREET, DROP OFF AND LOAD, PROCEED AND TURN LEFT INTO TSAMAYA ROAD, DROP OFF AND LOAD, TURN RIGHT INTO DENNEBOOM STATION MAIN TAXI RANK.DROP OFF AND LOAD.

7.1.1.3 DENNEBOOM STATION MAIN TAXI RANK (Origin), LION BRIDGE\MOTIMALENYORA\EXT 4 TEMPORARY ALLOCATED TAXI RANK (Destination) - GPTSHMATA1910(1001MY1001MY00052076)FROM DENNEBOOM STATION MAIN TAXI RANK .TURN RIGHT INTO TSAMAYA ROAD PROCEED AND TURN RIGHT INTO PHIRI STREET PROCEED TURN LEFT INTO HINTER LAND DRIVE PROCEED AND TURN LEFT INTO BROADWAY DRIVE ,PROCEED AND JOIN PHATUDI STREET,PROCEED TURN LEFT INTO TSAMAYA ROAD ,PROCEED NAD TURN LEFT INTO THE DENNEBOOM MAIN TAXI RANK.DROP OFF AND LOAD. 7.1.1.3 DENNEBOOM STATION MAIN TAXI RANK (Origin), PHASE 5\RDP\LUSAKA\EXT11\EXT 5 TEMPORARY ALLOACTED TAXI RANK (Destination) - GPTSHMATA1911(1001MY1205RN00052079)FROM DENNEBOOM STATION MAIN TAXI RANK .TURN RIGHT INTO TSAMAYA ROAD PROCEED AND TURN RIGHT INTO SHILOBANE STREET DROP OFF AND LOAD,PROCEED TURN LEFT INTO HANS STRYDOM ROAD,PROCEED AND TURN RIGHT INTO HECTOR PIETERSON DRIVE DROP OFF AND LOAD.

RETURN BACK USING THE SAME ROUTES.

- 7.1.1.3 DENNEBOOM STATION MAIN TAXI RANK (Origin), MAHUBE\EXT10\EXT17 TEMPORARY ALLOCATED TAXI RANK (Destination) - GPTSHMATA1912(1001MY1000NP00052081)FROM DENNEBOOM STATION MAIN TAXI RANK .TURN RIGHT INTO TSAMAYA ROAD PROCEED AND TURN RIGHT INTO MALULEKE STREET, JOIN HANS STRYDOM,TURN LEFT IN TSAMAYA ROAD PROCEED AND TURN LEFT INTO DENNEBOOM STATION MAIN TAXI RANK.
- 7.1.1.4 DENNEBOOM STATION MAIN TAXI RANK (Origin), SANDS\MASEKO TEMPORARY ALLOCATED TAXI RANK (Destination) - GPTSHMATA1913(1001MY138EEQ00052086)FROM DENNEBOOM STATION MAIN TAXI RANK .TURN RIGHT INTO TSAMAYA ROAD PROCEED AND TURN LEFT INTO DR REBEIRO DRIVE, TURN RIGHT INTO SHABANGU STREET, AND PROCEED PASS MASEKO SHOPPING CENTRE, PROCEED AND JOIN TSOMO STREET, TURN LEFT INTO SIBANDA STREET, DROP OFF AND LOAD PROCEED TO WATERKLOOF STREET.THEN JOIN TSAMAYA ROAD, DROP OFF AND LOAD, THE PROCEED TO DENNEBOOM STATION MAIN TAXI RANK,

RETURN BACK USING THE SAME ROUTES.

1) AOGPGP0121493 2) T.R TSEKA 8505045487089 3	3) 2494 KOPORO CRESCENT, NELLMAPIUS X6, TSHWANE, 0122 MAMELODI AMALGAMATED TAXI ASSOCIATION
4) LGPGP01113606 Transfer of OL6)	5) 1 x 15 (Seating) Gazette Number: GPGTSHW827 (07 Apr 2017)

7.1.) Proposed List of Routes

- 7.1.1.) Minibus taxi-type service
- 7.1.1.1. DENNEBOOM STATION MAIN TAXI RANK (Origin), PRETORIA BLOED STREET MAIN TAXI RANK (Destination) -GPTSHMATA1901(1001MY1001OL00052037)FROM DENNEBOOM/MAMELODI EAST TAXI RANK, LOAD, TURN LEFT INTO TSAMAYA ROAD,PROCEED TO WATLOO ROAD, TURN RIGHT INTO OLD PRETORIA ROAD, PROCEED INTO CHURCH STREET, PROCEED AND TURN LEFT INTO PRINSLOO STREET,TURN RIGHT INTO PRETORIUS STREET, TURN RIGHT INTO VANDER WALT STREET, PROCEED AND TURN RIGHT INTO BLOED STREET TAXI RANK, OFFLOAD AND LOAD. OFFLOAD AND LOAD ALL THE WAY.

RETURN ROUTE:

FROM BLOED STREET MAIN TAXI RANK, LOAD, TURN RIGHT INTO PRINSLOO STREET, PROCEED AND TURN LEFT INTO VERMELEUN STREET, PROCEED INTO CHURCH STREET, PROCEED TO OLD PRETORIA ROAD, PROCEED AND TURN LEFT INTO WATLOO ROAD, TURN INTO ZASM STREET, TURN INTO MASAKHANE ROAD, PROCEED AND ENTER DENNEBOOM/ MAMELODI EAST TAXI RANK, OFFLOAD AND LOAD ALL THE WAY.

7.1.1.2. DENNEBOOM STATION MAIN TAXI RANK (Origin), BOSMAN STATION TAXI RANK (Destination) -GPTSHMATA1902(1001MY1001K100052041)FROM DENNEBOOM STATION MAIN TAXI RANK, LOAD, PROCEED STRAIGHT INTO MASAKHANE ROAD, PROCEED STRAIGHT INTO WATLOO ROAD, PROCEED STRAIGHT INTO WATERMEYER ROAD, PROCEED AND TURN RIGHT INTO N4 WEST, PROCEED STRAIGHT INTO PRETORIUS STREET, PROCEED AND TURN LEFT INTO GORDON ROAD, LOAD AND OFFLOAD, PROCEED AND TURN RIGHT INTO DUNCAN STREET, OFFLOAD ONLY, PROCEED AND TURN RIGHT INTO LYNWOOD ROAD, LOAD AND OFFLOAD, PROCEED AND TURN RIGHT INTO PARK STREET, OFFLOAD, PROCEED AND PASS LOFTUS STADIUM, PROCEED AND TURN LEFT INTO ANDRIES STREET OFFLOAD PROCEED AND TURN RIGHT INTO BOSMAN STATION MAIN TAXI RANK, LOAD AND OFFLOAD.

RETURN USING SAME ROUTE:

7.1.1.3. DENNEBOOM\MAMELODI MAIN TAXI RANK (Origin), PRETORIA CBD (Destination) -GPTSHMATA1901A1(1001MY1001OL00052038)ALTERNATIVE 1. FROM DENNEBOOM STATION MAIN TAXI RANK, PROCEED AND JOIN PRETORIUS STREET, COLBAYN, PROCEED AND TURN LEFT INTO HEMILTON ROAD, TURN RIGHT IN EASLYN STREET, PROCEED TO SUNNYSIDE, JOIN SKINNER STREET, TURN RIGHT VAN DER WALT STRET, PROCEED INTO BLOED STREET, PROCEED TO BLOED STREET MAIN TAXI RANK, OFFLOAD ONLY,

RETURN ROUTE:

FROM BLOED STREET MAIN TAXI RANK, TURN RIGHT INTO BOOM STREET, TURN RIGHT INTO PRINSLOO STREET, LOAD, PROCEED AND TURN LEFT INTO SCHOEMAN STREET, PROCEED STRAIGHT INTO N4 EAST, TURN LEFT INTO WATERMEYER STREET, PROCEED STRAIGHT INTO WATLOO ROAD, PROCEED AND TURN LEFT INTO ZASM STREET, PROCEED AND TURN RIGHT INTO MASAKHANE STREET, PROCEED AND ENTER DENNEBOOM STATION MAIN TAXI RANK. OFFLOAD AND LOAD.

7.1.1.4. DENNEBOOM/MAMELODI EAST TAXI RANK (Origin), MARABASTAD VIA GEZINA/SOUTPAN/CHAMBELIN (Destination) - GPTSHMATA1903A1(1001MY1001IF00052044)FROM DENNEBOOM TAXI RANK, LOAD, TURN LEFT INTO TSAMAYA ROAD, PROCEED TO STORMVOEL, PROCEED AND TURN LEFT INTO SOUTPAN ROAD, PROCEED TO BLOED STREET, OFFLOAD ONLY, TURN RIGHT INTO JERUSALEM STREET, PROCEED AND ENTER JERUSALEM TAXI RANK, OFFLOAD AND LOAD ALL THE WAY.

RETURN ROUTE:

FROM JERUSALEM TAXI RANK, LOAD, TURN RIGHT INTO BOOM STREET, PROCEED TO DR SALVAGE, PROCEED TO SOUTPAN ROAD, PROCEED AND TURN LEFT INTO SOUTPAN, PROCEED INTO MICHAEL BRINK, PROCEED TO STORMVOEL, PROCEED TO MASAKHANE ROAD, PROCEED AND TURN RIGHT INTO ZASM STREET, TURN RIGHT INTO MASAKHANE STREET, PROCEED AND ENTER DENNEBOOM TAXI RANK, OFFLOAD AND LOAD ALL THE WAY.

7.1.1.5. DENNEBOOM/MAMELODI EAST TAXI RANK (Origin), MARABASTAD VIA GEZINA/SOUTPAN/CHAMBELIN (Destination) - GPTSHMATA1903(1001MY1001IF00052042)(A) FROM DENNEBOOM TAXI RANK, LOAD, TURN LEFT INTO TSAMAYA ROAD, PROCEED TO STORMVEOL ROAD, PROCEED TO MICHAEL BRINK STREET, TURN LEFT INTO D.F. MALAN, TURN RIGHT INTO H.F VERWOED DRIVE, PROCEED AND TURN RIGHT INTO DR SALVAGE ROAD, PROCEED TURN LEFT INTO BLOED STREET, PROCEED TURN RIGHT INTO JERUSALEM STREET, PROCEED AND ENTER JERUSALEM TAXI RANK, OFFLOAD AND LOAD ALL THE WAY.

RETURN ROUTE:

FROM JERUSALEM TAXI RANK, LOAD, PROCEED TO BOOM STREET, PROCEED AND TURN LEFT INTO DR SALVAGE STREET, PROCEED AND TURN LEFT INTO VOORTREKKER ROAD, PROCEED TURN RIGHT INTO FREDERIKA STREET, PROCEED AND STURN RIGHT INTO FRATES STREET, PROCED AND TURN LEFT INTO MICHAEL BRIK, PROCEED TO STORMVOEL ROAD, PROCEED AND TURN RIGHT INTO MASAKHANE ROAD, PROCEED AND TURN RIGHT INTO ZASM STREET, TURN RIGHT INTO MASAKHANE STREET, PROCEED AND ENTER DENNEBOOM TAXI RANK, OFFLOAD AND LOAD ALL THE WAY.

7.1.1.6. DENNEBOOM/MAMELODI EAST TAXI RANK (Origin), MARABASTAD VIA GEZINA/SOUTPAN/CHAMBELIN (Destination) - GPTSHMATA1903A3(1001MY1001IF00052051)FROM MAMELODI EAST TAXI RANK, LOAD, TURN LEFT INTO TSAMAYA ROAD, TURN RIGHT INTO CROSS ROAD, PROCEED INTO LEDWABA STREET, PROCEED INTO SIBANDA STREET, TURN RIGHT INTO TSAMAYA ROAD, PASS DENNEBOOM TAXI RANK, PROCEED TO STORMVEOL ROAD, PROCEED TO MICHAEL BRINK STREET, TURN LEFT INTO D.F. MALAN, TURN RIGHT INTO H.F VERWOED DRIVE, PROCEED AND TURN RIGHT INTO DR SALVAGE ROAD, PROCEED TURN LEFT INTO BLOED STREET, PROCEED TURN RIGHT INTO JERUSALEM STREET, PROCEED AND ENTER JERUSALEM TAXI RANK, OFFLOAD AND LOAD ALL THE WAY.

RETURN ROUTE:

FROM JERUSALEM TAXI RANK, LOAD, PROCEED TO BOOM STREET, PROCEED AND TURN LEFT INTO DR SALVAGE STREET, PROCEED AND TURN LEFT INTO VOORTREKKER ROAD, PROCEED TURN RIGHT INTO FREDERIKA STREET, PROCEED AND TURN RIGHT INTO FRATES STREET, PROCEED AND TURN LEFT INTO MICHAEL BRINK, PROCEED TO STORMVOEL ROAD, PROCEED AND TURN RIGHT INTO MASAKHANE ROAD, PROCEED INTO TSAMAYA ROAD, TURN LEFT INTO SIBANDA STREET, TURN RIGHT INTO LEDWABA STREET, PROCEED INTO CROSS ROAD, PROCEED AND TURN LEFT INTO TSAMAYA ROAD, PROCEED AND ENTER MAMELODI EAST TAXI RANK, OFFLOAD AND ALL THE WAY.

7.1.1.7. DENNEBOOM/MAMELODI EAST TAXI RANK (Origin), MARABASTAD VIA GEZINA/SOUTPAN/CHAMBELIN (Destination) - GPTSHMATA1903A2(1001MY1001IF00052045)FROM DENNEBOOM TAXI RANK, TURN RIGHT INTO TSAMAYA ROAD, PROCEED TO STORMVOEL ROAD,PROCEED TO MICHAEL BRINK, TURN LEFT INTO CHAMBERLIAN ROAD, PROCEED TURN RIGHT INTO SOUTPAN ROAD,PROCEED TO BLOED STREET, OFFLOAD ONLY, TURN RIGHT INTO JERUSALEM STREET, PROCEED AND ENTER JERUSALEM TAXI RANK, OFFLOAD AND LOAD ALL THE WAY.

RETURN ROUTE:

FROM JERUSALEM TAXI RANK, LOAD, TURN RIGHT INTO BOOM STREET, PROCEED TO DR SALVAGE, PROCEED TO SOUTPAN ROAD, PROCEED AND TURN LEFT INTO SOUTPAN, PROCEED TO STORMVOEL, PROCEED TO MASAKHANE ROAD, PROCEED AND TURN RIGHT INTO ZASM STREET, TURN RIGHT INTO

MASAKHANE STREET, PROCEED AND ENTER DENNEBOOM TAXI RANK, OFFLOAD AND LOAD ALL THE WAY

7.1.1.8. NELLMAPIUS TAXI RANK (Origin), MARABASTAD\JERUSELEM TAXI RANK (Destination) -GPTSHMATA1904(1000PO1001IF00052069)FROM NELLMAPIUS TOWNSHIP MAIN TAXI RANK, LOAD, PROCEED TO ALWYN STREET, TURN RIGHT INTO OLD PRETORIA STREET,TURN RIGHT INTO HANS STRYDOM, TURN RIGHT INTO N4 WEST,PROCEED TO PRETORIUS STREET, PROCEED AND TURN RIGHT INTO BOSMAN STREET,PROCEED TURN LEFT INTO BLOEDSTREET, PROCEED TURN RIGHT INTO JERUSALEM STREET, PROCEED AND ENTER JERUSALEM TAXI RANK, OFFLOAD AND LOAD.

RETURN ROUTE:

FROM JERUSALEM TAXI RANK, LOAD, PROCEED TO BOOM STREET, PROCEED AND TURN RIGHTY INTO ANDRIES STREET, PROCEED AND TUR NLEFT INTO SCHOEMAN STREET, PROCEED TO N2 EAST, PROCEED, TURN HANS STRYDOM STREET, PROCEED AN D TURN LEFT INTO OLD PRETORIA ROAD, PROCEED AND TURN ALWYN STREET, PROCEED AND ENTER NELLMAPIUS TOWN, OFFLAOD AND LOAD ALL THE WAY.

7.1.1.9. DENNEBOOM/MAMELODI EAST TAXI RANK (Origin), MARABASTAD VIA GEZINA/SOUTPAN/CHAMBELIN (Destination) - GPTSHMATA1903A4(1001MY1001IF00052052)FROM MAMELODI EAST TAXI RANK, LOAD, TURN LEFT INTO TSAMAYA ROAD, TURN RIGHT INTO CROSS ROAD, PROCEED INTO LEDWABA STREET, PROCEED INTO SIBANDA STREET, TURN RIGHT INTO TSAMAYA ROAD, PASS DENNEBOOM TAXI RANK, PROCEED TO STORMVEOL ROAD, TURN LEFT INTO SOUTPAN ROAD, PROCEED TO DR SALVAGE ROAD, PROCEED STRAIGHT INTO BLOED STREET, OFFLOAD AND LOAD, PROCEED AND TURN RIGHT INTO JERUSALEM STREET, PROCEED AND ENTER MARABASTAD MAIN TAXI RANK, OFFLOAD AND LOAD.

RETURN USING SAME ROUTE

7.1.1.1 NELLMAPIUS MAIN TAXI RANK (Origin), BOSMAN STATION TAXI RANK (Destination) -GPTSHMATA1906(1000PN10012J00052071)FROM NELLMAPIUS TAXI RANK, LOAD, PROCEED TO ALWYN STREET, TURN LEFT INTO LESEDI STREET, PROCEED TO OLD PRETORIA ROAD, TURN LEFT INTO SIMON VERMOTEN, PROCEED AND TURN RIGHT INTO N4, PROCEED TO PRETORIUS STREET, TURN LEFT INTO PAUL KRUGER STREET,TURN RIGHT INTO SCHIDING STREET,PROCEED TO BOSMAN STATION, OFFLOAD,

RETURN BY TURNING RIGHT INTO JACOB MAREE STREET, TURN RIGHT INTO SCHOEMAN STREET, BACK INTO N4 EAST, PROCEED TURN LEFT INTO SIMON VERMOTEN, PROCEED AND TURN RIGHT INTO OLD PRETORIA ROAD, PROCEED AND ENTER NELLMAPIUS TAXI RANK, OFFLOAD AND LOAD ALL THE WAY.

7.1.1.1 NELLMAPIUS MAIN TAXI RANK (Origin), PRINSLOO TEMPORARY ALLOCATED TAXI RANK (Destination) -GPTSHMATA1905(1000PN1000LT00052070)FROM NELLMAPIUS MAIN TAXI RANK, LOAD, PROCEED TO ALWYN STREET, TURN RIGHT INTO OLD PRETORIA ROAD, PROCEED TO CHURCH STREET, PROCEED AND TUR NLEFT IJNTO PRINSLOO STREET, TURN RIGHT INTO PRETORIA STREET, PROCEED AND TURN RIGHT INTO VANDERWALT STREET, PROCEED TO BLOED TAXI RANK, OFFLOAD, PROCEED AND TURN RIGHT INTO BOOM STREET, PROCEED INTO PRINSLOO STREET, AND ENTER PRINSLOO STREET TEMPORARY RANK, OFFLOAD AND LOAD ALL THE WAY.

RETURN ROUTE:

FROM PRINSLOO STREET TEMPORARY TAXI RANK, LOAD, PROCEED AND TURN LEFT INTO CHURCH STREET, PROCEED TO OLD PRETORIA ROAD, PROCEED AND TURN LEFT INTO ALWYN STREET, AND ENTER NELLMAPIUS TAXI RANK, OFFLOAD AND LOAD ALL THE WAY.

7.1.1.1 DENNEBOOM STATION MAIN TAXI RANK (Origin), SANDS\MASEKO TEMPORARY ALLOCATED TAXI RANK (Destination) - GPTSHMATA1913(1001MY138EEQ00052086)FROM DENNEBOOM STATION MAIN TAXI RANK .TURN RIGHT INTO TSAMAYA ROAD PROCEED AND TURN LEFT INTO DR REBEIRO DRIVE, TURN RIGHT INTO SHABANGU STREET, AND PROCEED PASS MASEKO SHOPPING CENTRE, PROCEED AND JOIN TSOMO STREET, TURN LEFT INTO SIBANDA STREET, DROP OFF AND LOAD PROCEED TO WATERKLOOF STREET.THEN JOIN TSAMAYA ROAD, DROP OFF AND LOAD, THE PROCEED TO DENNEBOOM STATION MAIN TAXI RANK,

RETURN BACK USING THE SAME ROUTES.

7.1.1.1 DENNEBOOM STATION MAIN TAXI RANK (Origin), MAHUBE\EXT10\EXT17 TEMPORARY ALLOCATED TAXI RANK (Destination) - GPTSHMATA1912(1001MY1000NP00052081)FROM DENNEBOOM STATION MAIN TAXI RANK .TURN RIGHT INTO TSAMAYA ROAD PROCEED AND TURN RIGHT INTO MALULEKE STREET, JOIN HANS STRYDOM,TURN LEFT IN TSAMAYA ROAD PROCEED AND TURN LEFT INTO DENNEBOOM STATION MAIN TAXI RANK. 7.1.1.1 DENNEBOOM STATION MAIN TAXI RANK (Origin), PHASE 5\RDP\LUSAKA\EXT11\EXT 5 TEMPORARY ALLOACTED TAXI RANK (Destination) - GPTSHMATA1911(1001MY1205RN00052079)FROM DENNEBOOM STATION MAIN TAXI RANK .TURN RIGHT INTO TSAMAYA ROAD PROCEED AND TURN RIGHT INTO SHILOBANE STREET DROP OFF AND LOAD,PROCEED TURN LEFT INTO HANS STRYDOM ROAD,PROCEED AND TURN RIGHT INTO HECTOR PIETERSON DRIVE DROP OFF AND LOAD.

RETURN BACK USING THE SAME ROUTES.

- 7.1.1.1 DENNEBOOM STATION MAIN TAXI RANK (Origin), LION BRIDGE\MOTIMALENYORA\EXT 4 TEMPORARY ALLOCATED TAXI RANK (Destination) - GPTSHMATA1910(1001MY1001MY00052076)FROM DENNEBOOM STATION MAIN TAXI RANK .TURN RIGHT INTO TSAMAYA ROAD PROCEED AND TURN RIGHT INTO PHIRI STREET PROCEED TURN LEFT INTO HINTER LAND DRIVE PROCEED AND TURN LEFT INTO BROADWAY DRIVE ,PROCEED AND JOIN PHATUDI STREET,PROCEED TURN LEFT INTO TSAMAYA ROAD ,PROCEED NAD TURN LEFT INTO THE DENNEBOOM MAIN TAXI RANK.DROP OFF AND LOAD.
- 7.1.1.1 DENNEBOOM STATION MAIN TAXI RANK (Origin), NEW ROAD\B3 TEMPORARY ALLOCATED TAXI RANK (Destination) - GPTSHMATA1915(1001MY13743Y00052095)FROM DENNEBOOM STATION MAIN TAXI RANK LOAD, TURN LEFT INTO TSAMAYA ROAD, TURN RIGHT INTO MAKHUBELA STREET, DROP OFF AND LOAD, TURN LEFT INTO SHABANGU STREET, DROP OFF AND LOAD, TURN RIGHT INTO SIBANDA STREET, DROP OFF AND LOAD, PROCEED AND TURN RIGHT INTO MASEHLE STREET, DROP OFF AND LOAD, TURN RIGHT INTO KUBONE STREET, DROP OFF AND LOAD,

RETURN

FROM KUBONE STREET, PROCEED INTO MAKHUBELA STREET, DROP OFF AND LOAD, PROCEED AND TURN LEFT INTO TSAMAYA ROAD, DROP OFF AND LOAD, TURN RIGHT INTO DENNEBOOM STATION MAIN TAXI RANK.DROP OFF AND LOAD.

7.1.1.1 DENNEBOOM STATION MAIN TAXI RANK (Origin), SANDS\KUBONE TEMPORARY ALLOCATED TAXI RANK (Destination) - GPTSHMATA1914(1001MY138AP600052094)FROM DENNEBOOM STATION MAIN TAXI RANK .TURN LEFT INTO TSAMAYA ROAD ,TURN RIGHT INTO MAKHUBELA STREET,DROP OFF AND LOAD ,JOIN KUBONE STREET,PROCEED INTO H.M PITJE STREET,TURN LEFT INTO TSOMO STREET DROP OFF AND LOAD,PROCEED TO BALEBOGENG CENTRE,DROP OFF AND LOAD.

RETURN BACK USING THE SAME ROUTES.

7.1.1.1 DENNEBOOM/MAMELODI EAST TAXI RANK (Origin), WATERKLOOF VIA LYNWOOD ROAD (BROOKLYN SHOPPING CENTRE) (Destination) - GPTSHMATA1918(1001MY1205O400052098)FROM DENNEBOOM/MAMELODI EAST TAXI RANK LOAD, PROCEED INTO MASAKHANE ROAD, PROCEED AND JOIN WATLOO ROAD, PROCEED AND JOIN WATER MEYER ROAD DROP OFF AND LOAD, PROCEED AND JOIN LYNBURG STREET DROP OFF AND LOAD, PROCEED AND TURN LEFT INTO GLENWOOD ROAD DROP OFF AND LOAD, TURN RIGHT INTO LYNWOOD ROAD DROP OFF AND LOAD, PROCEED STRAIGHT AND TURN LEFT INTO DUNCAN ROAD DROP OFF AND LOAD, TURN LEFT INTO CROWN STREET DROP OFF AND LOAD, PROCEED AND TURN RIGHT INTO BROOKLYN SHOPPING CENTRE DROP OFF AND LOAD.

RETURN BACK THE SAME ROUTE, DROP OFF AND LOAD.

7.1.1.1 DENNEBOOM/MAMELODI EAST TAXI RANK (Origin), WATERKLOOF VIA HYPERAMA (INFORMALTAXI RANK) (Destination) - GPTSHMATA1917(1001MY1205O400052097)FROM DENNEBOOM/MAMELODI EAST TAXI RANK LOAD, PROCEED INTO MASAKHANE ROAD, DROP OFF AND LOAD PROCEED AND JOIN WATLOO ROAD, DROP OFF AND LOAD, PROCEED AND JOIN WATER MEYER STREET, DROP OFF AND LOAD, TURN LEFT INTO GLENWOOD ROAD, DROP OFF AND LOAD PROCEED AND TURN RIGHT INTO INGERSOL ROAD DROP OFF AND LOAD, PROCEED AND JOIN LOIS AVENUE DROP OFF AND LOAD, PROCEED STRAIGHT AND TURN RIGHT INTO HYPERAMA SHOPPING CENTRE DROP OFF AND LOAD.

RETURN BACK THE SAME ROUTE TO DENNEBOOM/ MAMELODI EAST TAXI RANK DROP OFF AND LOAD.

7.1.1.2 DENNEBOOM/MAMELODI EAST TAXI RANK (Origin), ERASMUS KLOOF TAXI RANK (Destination) -GPTSHMATA1919(1001MY10011Q00052099)FROM DENNEBOOM/MAMELODI EAST TAXI RANK LOAD, PROCEED INTO MASAKHANE ROAD, TURN LEFT INTO SIMON VER MOOTEN ROAD DROP OFF AND LOAD, PROCEED STRAIGHT AND TURN LEFT INTO LYNWOOD ROAD DROP OFF AND LOAD, TURN RIGHT INTO HANS STRYDOM ROAD DROP OFF AND LOAD, PROCEED AND TURN LEFT INTO DELFY STREET DROP OFF AND LOAD, PROCEED AND TURN RIGHT INTO RUBEN STEIN ROAD DROP OFF AND LOAD, PROCEED STRAIGHT INTO

ERASMUS KLOOF TAXI RANK DROP OFF AND LOAD.

RETURN BACK THE SAME ROUTE, AND DROPPING OFF AND LOAD.

7.1.1.2 NELLMAPIUS MAIN TAXI RANK (Origin), PRETORIA BLOED STREET MAIN TAXI RANK (Destination) -GPTSHMATA1907A1(1000PN10010L00052073)FROM NELLMIPIUS TAXI RANK, LOAD, PROCEED ALWYN STREET, TURN RIGHT INTO OLD PRETORIA ROAD, PROCEED TRURN RIGHT INTO SILVERTON OAKLAND ROAD, PROCEED TO STORMVOEL ROAD, PROCEED TO MICHAEL BRINK ROAD, PROCEED AND TURN LEFT INTO H.F. VERWOED DRIVE, PROCEED AND TURN RIGHT INTO DOCTOR SAVAGE ROAD, PROCEDD TO BLOED STREET RANK OFFLOAD AND LOAD ALL THE WAY.

RETURN ROUTE:

FROM BLOED STREET TAXI RANK, TURN RIGHT INTO BOOM STREET, PROCEED TO DR SALVAGE ROAD, TURN LEFT INOT VOORTREKKER ROAD, PROCEED TURN RIGHT INTO FREDERIKA STREET, PROCEED AND TURN RIGHT INTO FRATES DRIVE, TURN LEFT INTO MICHAEL BRINK STREET, PROCEED TO STORMVOEL ROAD, PROCEED AND TURN RIGHT INTO SILVERTON AUCKLAND ROAD, PROCEED AND TURN RIGHT INTO PRETORIA ROAD, PROCEED AND TURN LEFT INTO ALWYN ROAD, PROCEED AND ENTER NELLMAPIUS TAXI RANK, OFFLOAD AND LOAD ALL THE WAY.

7.1.1.2 NELLMAPIUS MAIN TAXI RANK (Origin), PRETORIA BLOED STREET MAIN TAXI RANK (Destination) -GPTSHMATA1907(1000PN10010L00052072)FROM NELLMIPIUS TAXI RANK, LOAD, PROCEED INTO ALWYN STREET, TURN RIGHT INTO OLD PRETORIA ROAD, PROCEED AND TURN LEFT INTO WATERMEYER ROAD, PROCEED AND TURN RIGHT INTO N4 WEST, PROCEED TO PRETORIA STREET, PROCEED AND TURN RIGHT INTO BEATRICE STREET, PROCEEDAND TURN LEFT INTO DR SALVAGE ROAD, PROCEED TO BLOED STREET, OFFLOAD AND LOAD ALL THE WAY.

RETURN ROUTE:

FROM BLOED STREET, LOAD, TURN RIGHT INTO BOOM STREET, PROCEED AND TURN RIGHT INTO PRINSLOO STREET, PROCEED AND TURN RIGHT INOT PRINSLOO STREET, PROCEED AND TURN LEFT INTO WATERMEYER ROAD, PROCEED AND TURN RIGHT INTO PRETORIA ROAD, PROCEED AND TURN LEFT INTO ALWYN STREET, PROCEED AND ENTER NELLMAPIUS TAXI RANK, OFFLOAD AND LOAD ALL THE WAY.

7.1.1.2 DENNEBOOM STATION MAIN TAXI RANK (Origin), SHELL GARAGE\PHOMOLONG\EXT 6 TEMPORARY ALLOCATED TAXI RANK (Destination) - GPTSHMATA1909(1001MY1000GX00052075)FROM DENNEBOOM STATION MAIN TAXI RANK, LOAD, TURN RIGHT INTO TSAMAYA ROAD PROCEED AND TURN RIGHT INTO HINTER LAND DRIVE PROCEED AND PASS HANS STRYDOM ROAD, DROP OFF AND LOAD,PROCEED AND CHANGE INTO MOHWELERENG STREET PROCEED UP TO HANS STRYDOM ROAD DROP OFF AND LOAD.

RETURN1:

FROM MAHWELERENG TURN LEFT INTO HANS STRYDOM ROAD, PROCEED TURN RIGHT INTO HINTER LAND DRIVE, PROCEED TURN LEFT INTO TSAMAYA ROAD PROCEED TURN LEFT INTO DENNEBOOM MAIN TAXI RANK, DROP OFF AND LOAD.

7.1.1.2 DENNEBOOM STATION MAIN TAXI RANK (Origin), BUFFERZONE/IKAGENG/PHOMOLONG/MAMELODI EXTENSION 6 TEMPORARY ALLOCATED TAXI RANK (Destination) -GPTSHMATA1908(1001MY1000GX00052074)FROM DENNEBOOM STATION MAIN TAXI RANK, LOAD, TURN RIGHT INTO TSAMAYA ROAD PROCEED INTO SERAPENG STREET, PASS MAMELODI DAY HOSPITAL PROCEED ,TURN LEFT INTO MOTIMALENYORA STREET, DROP OFF AND LOAD,PROCEED AND TURN RIGHT INTO POLOMETSI STREET, DROP OFF AND LOAD,TURN RIGHT INTO MOLOKOLOKO STREET DROP OFF AND LOAD ,PROCEED TURN RIGHT INTO HINTER LAND DRIVE,PROCEED AND PASS HANS STRYDOM ROAD, DROP OFF AND LOAD,PROCEED AND CHANGE INTO MOHWELERENG STREET PROCEED UP TO HANS STRYDOM ROAD DROP OFF AND LOAD.

RETURN BACK USING THE SAME ROUTES LOAD.

7.1.1.2 DENNEBOOM/MAMELODI EAST TAXI RANK (Origin), CONSTANTIA PARK TEMPORARY ALLOCATED TAXI RANK (Destination) - GPTSHMATA1921(1001MY1205OE00052114)FROM DENNEBOOM/MAMELODI EAST TAXI RANK LOAD, PROCEED AND JOIN MASAKHANE ROAD, PROCEED AND JOIN SIMON VER MOOTEN ROAD DROP OFF AND LOAD, PROCEED AND TURN RIGHT INTO LYNWOOD ROAD DROP OFF AND LOAD, PROCEED AND TURN LEFT INTO GENERAL LOUIS BOTHA AVENUE DROP OFF AND LOAD, PROCEED STRAIGHT AND TURN LEFT INTO ATTER BURY ROAD DROP OFF AND LOAD, PROCEED TURN RIGHT INTO JAQUELINE STREET DROP OFF AND LOAD, PROCEED TURN LEFT INTO SERENE STREET DROP OFF AND LOAD, PROCEED AND TURN LEFT INTO SERENE STREET DROP OFF AND LOAD, PROCEED AND TURN LEFT INTO SERENE STREET DROP OFF AND LOAD, PROCEED AND TURN LEFT INTO SERENE STREET DROP OFF AND LOAD, PROCEED AND TURN LEFT INTO SERENE STREET DROP OFF AND LOAD, PROCEED AND TURN LEFT INTO SERENE STREET DROP OFF AND LOAD, PROCEED AND TURN LEFT INTO SERENE STREET DROP OFF AND LOAD, PROCEED AND TURN LEFT INTO SERENE STREET DROP OFF AND LOAD, PROCEED AND TURN LEFT INTO DIVERNOY STREET DROP OFF AND LOAD, PROCEED AND TURN LEFT INTO DIVERNOY STREET DROP OFF AND LOAD, PROCEED AND TURN LEFT INTO DIVERNOY STREET DROP OFF AND LOAD.

RETURN BACK THE SAME ROUTE, DROP OFF AND LOAD.

7.1.1.2 DENNEBOOM/MAMELODI EAST TAXI RANK (Origin), SILVERLAKE TEMORARY ALLOCATED TAXI RANK (Destination) - GPTSHMATA1920(1001MY1000MM00052112)FROM DENNEBOOM/MAMELODI EAST TAXI RANK LOAD, PROCEED AND JOIN MASAKHANE ROAD, PROCEED AND JOIN SIMON VER MOOTEN ROAD DROP OFF AND LOAD, PROCEED AND TURN LEFT INTO LYNWOOD ROAD DROP OFF AND LOAD, PROCEED AND PASS HANSDRIJDOM ROAD, PROCEED STRAIGHT INTO SILVERLAKE TEMPORARY ALLOCATED TAXI RANK DROP OFF AND LOAD.

RETURN

FROM SILVERLAKE TEMPORARY ALLOCATED TAXI RANK LOAD, PROCEED AND JOIN LYNWOOD ROAD, PROCEED STRAIGHT AND TURN RIGHT INTO SIMON VER MOOTEN ROAD DROP OFF AND LOAD, PROCEED AND JOIN ZASAM STREET DROP OFF AND LOAD, PROCEED AND TURN RIGHT INTO MASAKHANE ROAD, PROCEED INTO DENNEBOOM/MAMELODI EAST TAXI RANK.

7.1.1.2 DENNEBOOM/MAMELODI EAST TAXI RANK (Origin), WOODLOANDS/MORELETA EAST TEMPORARY ALLOCATED TAXI RANK (Destination) - GPTSHMATA1923(1001MY1205MW00052116)FROM DENNEBOOM/MAMELODI EAST TAXI RANK LOAD, PROCEED AND JOIN MASAKHANE ROAD, TURN LEFT INTO SIMON VER MOOTEN ROAD DROP OFF AND LOAD, PROCEED AND TURN LEFT INTO OLD PRETORIA ROAD DROP OFF AND LOAD, PROCEED TURN RIGHT INTO LIBERTAS ROAD DROP OFF AND LOAD, PROCEED TURN LEFT INTO STELLENBERG AVENUE DROP OFF AND LOAD, PROCEED AND TURN RIGHT INTO HANS STRYDOM ROAD DROP OFF AND LOAD, PROCEED AND TURN LEFT INTO OLYMPUS DRIVE DROP OFF AND LOAD, PROCEED AND JOIN DEVILLE BOIS MARVIL DRIVE DROP OFF AND LOAD, PROCEED AND PROCEED AND TURN RIGHT UPTO OLIVEWOOD CENTRE DROP OFF AND LOAD, PROCEED STRAIGHT UPTO ELARDUS PARK SHOPPING CENTRE DROP OFF AND LOAD.

RETURN BACK THE SAME ROUTE, DROP OFF AND LOAD.

7.1.1.2 DENNEBOOM/MAMELODI EAST TAXI RANK (Origin), SILVERLAKE TEMORARY ALLOCATED TAXI RANK (Destination) - GPTSHMATA1920A1(1001MY1000MM00052113)FROM DENNEBOOM/MAMELODI EAST TAXI RANK LOAD, PROCEED INTO MASAKHANE ROAD, PROCEED AND JOIN SIMON VER MOOTEN ROAD DROP OFF AND LOAD, PROCEED AND TURN LEFT INTO OLD PRETORIA ROAD DROP OFF AND LOAD, PROCEED AND TURN RIGHT INTO LIBERTAS ROAD DROP OFF AND LOAD, PROCEED AND TURN LEFT INTO STELLENBERG ROAD DROP OFF AND LOAD, PROCEED AND PASS HANSDRIJDOM ROAD, PROCEED INTO TRADE CENTRE DROP OFF AND LOAD.

RETURN BACK THE SAME ROUTE, DROP OFF AND LOAD.

7.1.1.2 DENNEBOOM/MAMELODI EAST TAXI RANK (Origin), BROOKLYN TAXI RANK (Destination) -GPTSHMATA1925(1001MY1000L300052119)FROM DENNEBOOM/MAMELODI EAST TAXI RANK LOAD, PROCEED AND JOIN MASAKHANE ROAD, PROCEED AND JOIN SIMON VER MOOTEN ROAD DROP OFF AND LOAD, PROCEED AND TURN RIGHT INTO N4, TO PRETORIA, PROCEED AND TURN LEFT INTO GORDON ROAD DROP OFF AND LOAD, PROCEED AND JOIN DUNCAN ROAD DROP OFF AND LOAD, PROCEED UPTO BROOKLYN SHOPPING CENTRE TAXI RANK DROP OFF AND LOAD.

RETURN ROUTE:

FROM BROOKLYN SHOPPING CENTRE TAXI RANK LOAD, PROCEED INTO DUNCAN STREET, PROCEED AND TURN RIGHT INTO LYNWOOD ROAD DROP OFF AND LOAD, PROCEED AND TURN LEFT INTO LYNBURN ROAD DROP OFF AND LOAD, PROCEED TURN RIGHT INTO WATER MEYER STREET DROP OFF AND LOAD, PROCEED AND JOIN WATLOO ROAD, TURN LEFT INTO ZASM ROAD, PROCEED STRAIGHT INTO DENNEBOOM/MAMELODI EAST TAXI RANK.

7.1.1.3 DENNEBOOM/MAMELODI EAST TAXI RANK (Origin), ELARDUSPARK VIA MORELETA PARK TEMPORARY ALLOCATED TAXI RANK (Destination) - GPTSHMATA1922(1001MY1205MT00052115)FROM DENNEBOOM/MAMELODI EAST TAXI RANK LOAD, PROCEED AND JOIN MASAKHANE ROAD, PROCEED AND JOIN WATLOO ROAD, PROCEED AND JOIN WATER MEYER STREET DROP OFF AND LOAD, PROCEED AND TURN RIGHT INTO CUSSONIA STREET DROP OFF AND LOAD, PROCEED AND TURN LEFT INTO MEIRING NAUDE STREET DROP OFF AND LOAD, PROCEED AND CROSS LYNWOOD ROAD, PROCEED STRAIGHT INTO N1 SOUTH, PROCEED STRIAGHT AND TURN LEFT INTO DELMAS OFF RAMP, TURN RIGHT INTO ELARDUS PARK SHOPPING CENTRE DROP OFF AND LOAD.

RETURN BACK THE SAME ROUTE, DROP OFF AND LOAD.

7.1.1.3 DENNEBOOM/MAMELODI EAST TAXI RANK (Origin), MIDRAND/ALEXANDRA/SANDTON CITY (Destination) -GPTSHMATA1927(1001MY1001KO10052121)FROM DENNEBOOM/MAMELODI EAST MAIN TAXI RANK, LOAD, PROCEED INTO MASAKHANE ROAD, PROCEED INTO WATLOO ROAD, PROCEED STRAIGHT INTO WATERMEYER ROAD, PROCEED AND TURN RIGHT INTO N4 WEST, PROCEED AND TURN LEFT N1 SOUTH, PROCEED AND PASS CENTURION, PROCEED TURN LEFT INTO OLD JOHANNESBURG ROAD, PROCEED AND TURN RIGHT INTO BRAKFONTEIN ROAD, PROCEED AND TURN LEFT INTO OLD JOHANNESBURG ROAD. PROCEED AND TURN RIGHT INTO R562 WEST, TURN LEFT INTO NOORDWYK LEYER ROAD, PLROCEED AND TURN LEFT INTO VODACOM BOULEVARD, OFFLOAD ONLY, TURN BACK INTO BOULEVARD ROAD, PROCEED AND TURN LEFT INTO NOORDWYK LEYER ROAD, PROCEED AND TURN LEFT INTO NEW ROAD AVENUE, PROCEED AND TURN RIGHT INTO OLD PRETORIA MAIN ROAD, PROCEED AND TURN LEFT INTO SUID STREET, PROCEED INTO MIDRAND TAXI RANK, OFFLOAD ONLY, TURN RIGHT INTO SUID STREET, TURN LEFT INTO OLD PRETORIA MAIN ROAD, PROCEED AND TURN RIGHT INTO ALLENDALE ROAD, TURN LEFT MI SOUTH, PROCEED AND OFFRAMP LEFT INTO WOODMEAD ROAD, PROCEED AND TURN LEFT INTO WOODMEAD DRIVE. PROCEED AND TURN RIGHT INTO PRETORIA MAIN ROAD, PROCEED AND TURN LEFT INTO WATT AVENUE, PROCEED AND TURN LEFT INTO THIRD AVENUE, PROCEED INTO ALEXANDER MAIN TAXI RANK, OFFLOAD ONLY, PROCEED AND TURN RIGHT INTO THIRD AVENUE, PROCEED AND TURN LEFT INTO OLD PRETORIA MAIN ROAD, PROCEED AND TURN RIGHT INTO M85 (ARTRIGHT DRIVE), PROCEED AND TURN LEFT INTO KATHERINE AVENUE, TURN RIGHT SANDTON CITY MAIN TAXI RANK, OFFLOAD AND LOAD.

RETURN BACK USING SAME ROUTE.

7.1.1.3 DENNEBOOM/MAMELODI EAST TAXI RANK (Origin), CENTURION TAXI RANK (Destination) -GPTSHMATA1926(1001MY1001KT00052120)FROM DENNEBOOM/MAMELODI EAST MAIN TAXI RANK, LOAD, PROCEED INTO MASAKHANE ROAD, PROCEED INTO WATLOO ROAD, PROCEED INTO WATERMEYER ROAD, PROCEED AND TURN RIGHT INTO N4 WEST, PROCEED ANDD TURN LEFT INTO N1 SOUTH, PROCEED AND OFFRAMP LEFT INTO JOHN VOSTER DRIVE, PROCEED AND TURN RIGHT INTO LENCHEN AVENUE, TURN LEFT INTO SOUTH STREET, TURN LEFT INTO CENTURION MAIN TAXI RANK, OFFLOAD AND LOAD.

RETURN TRIP.

FROM CENTURION MAIN TAXI RANK, LOAD, TURN RIGHT INTO SOUTH STREET, PROCEED AND TURN RIGHT INTO HEUEEL STREET, PROCEED AND TURN LEFT INTO JOHN VOSTER DRIVE, PROCEED AND TURN LEFT INTO N1 NORTH, PROCEED AND TURN LEFT INTO N4 EAST, PROCEED AND TURN LEFT INTO WATERMEYER ROAD, PROCEED AINTO WATLOO ROAD, TURN LEFT INTO ZASM STREET, PROCEED AND TURN RIGHT INTO MASAKHANE ROAD, PROCEED AND ENTER DENNEBOOM STATION MAIN TAXI RANK, OFFLOAD AND LOAD,

7.1.1.3 DENNEBOOM/MAMELODI EAST TAXI RANK (Origin), ONBEKEND/WELBEKEND TEMPORARY ALLOCATED TAXI RANK (Destination) - GPTSHMATA1924(1001MY1205UD00052118)FROM DENNEBOOM/MAMELODI EAST TAXI RANK LOAD, PROCEED AND JOIN MASAKHANE ROAD, PROCEED AND JOIN SIMON VER MOOTEN ROAD DROP OFF AND LOAD, PROCEED AND TURN LEFT INTO LYWOOD ROAD DROP OFF AND LOAD, PROCEED AND TURN RIGHT INTO HANS STRYDOM ROAD DROP OFF AND LOAD, PROCEED AND TURN LEFT INTO GARSFONTEIN ROAD DROP OFF AND LOAD, PROCEED AND PASS PRETORIA EAST HOSPITAL DROP OFF AND LOAD, PASS WOODLANDS BOULEVARD, MOOIKLOOF, RIETFONTIEN, GROOTFONTEIN, TIERPOORT, PROCEED AND TURN LEFT INTO R25 TO BRONKHORSPRUIT, PROCEED AND TURN LEFT INTO M6(LYNWOOD ROAD) DROP OFF AND LOAD.

RETURN BACK THE SAME ROUTE, DROP OFF AND LOAD.

7.1.1.3 DENNEBOOM STATION MAIN TAXI RANK (Origin), EKANGALA TEMPORARY ALLOCATED TAXI RANK (Destination) - GPTSHMATA1929(1001MY1201D410052123)FROM DENNEBOOM STATION LOAD, TURN RIGHT INTO TSAMAYA ROAD, PROCEED AND TURN LEFT INTO BAVIAAN ROAD,PROCEED AND RIGHT INTO CULLINAN ROAD, PROCEED AND PASS CULLINAN SHOPPING CENTRE, PROCEED AND TURN LEFT INTO BRONKORSPRUIT ROAD, PROCEED AND TURN RIGHT INTO EKANGALA TAXI RANK, OFFLOAD AND LOAD.

RETURN SAME ROUTE

7.1.1.3 DENNEBOOM/MAMELODI EAST TAXI RANK (Origin), HAMMANSKRAAL/KOPANONG MAIN TAXI RANK (Destination) - GPTSHMATA1928(1001MY1001N100052122)FROM DENNEBOOM STATION MAIN TAXI RANK, LOAD, TURN LEFT INTO TSAMAYA ROAD, PROCEED STRAIGHT INTO STORMVOEL STREET, PROCEED AND TURN RIGHT INTO N1 NORTH, PROCEED TURN LEFT AT WALLMANSTHAL OFF RAMP, TURN RIGHT INTO R101 NORTH, PROCEED AND CROSS DOUGLAS ROAD, PROCEED AND TURN LEFT INTO HAMMANSKRAAL/KOPANONG MAIN TAXI RANK.

FROM HAMMANSKRAAL KOPANONG MAIN TAXI RANK, LOAD, TURN RIGHT INTO HERMAN STREET, TURN RIGHT INTO R101, TURN LEFT TOWARDS WALLMANSTHAL ROAD, PROCEED AND TURN RIGHT INTO N1 SOUTH, PROCEED AND TURN LEFT INTO STORMVOEL/MAMELODI OFF RAMP, PROCEED AND TURN LEFT

STORMVOEL ROAD, PROCEED AND TURN RIGHT INTO MASAKHANE ROAD, TURN RIGHT INTO ZASM STREET, PROCEE INTO DENNEBOOM MAIN TAXI RANK. OFFLOAD AND LOAD

7.1.1.3 DENNEBOOM/MAMELODI EAST TAXI RANK (Origin), WONDERBOOM STATION/WONDERPARK/ROSSLYN (Destination) - GPTSHMATA1931A1(1001MY1000N900052125)FROM DENNEBOOM/MAMELODI EAST TAXI RANK LOAD, INTO TSAMAYA ROAD PROCEED AND JOIN STORMVOEL PROCEED TURN RIGHT INTO N1 TO PIETERSBURG PROCEED TURN LEFT INTO ZAMBESI DRIVE PROCEED PASS KOLONADE, SINOVILLE PROCEED AND TURN RIGHT INTO LAVENDER ROAD, TURN LEFT INTO ONDERSTEPOORT, PROCEED AND PASS AKASIA, PROCEED AND JOIN BRITS ROAD PROCEED AND JOIN ROSSELYN ROAD, PROCEED STRAIGHT INTO ROSSLYN TAXI RANK DROP OFF AND LOAD.

RETURN BACK THE SAME ROUTE. DROP OFF AND LOAD.

7.1.1.3 DENNEBOOM/MAMELODI EAST TAXI RANK (Origin), WONDERBOOM STATION/WONDERPARK/ROSSLYN (Destination) - GPTSHMATA1931(1001MY1000N800052124)FROM DENNEBOOM/MAMELODI EAST TAXI RANK LOAD, INTO TSAMAYA ROAD PROCEED AND JOIN STORMVOEL PROCEED TURN RIGHT INTO N1 TO PIETERSBURG PROCEED TURN LEFT INTO ZAMBESI DRIVE PROCEED PASS KOLONADE, SINOVILLE PROCEED AND TURN RIGHT INTO LAVENDER ROAD, TURN LEFT INTO ONDERSTEPOORT ROAD TURN LEFT INTO M1 TO PRETORIA PROCEED UPTO WONDERBOOM STATION DROP OFF AND LOAD, TURN RIGHT INTO RACHEL DE BEER STREET PROCEED PASS THERESA PARK DROP OFF, PROCEED ON RACHEL DE BEER, PROCEED AND JOIN BRITS ROAD, CROSS OVER (R80) MABOPANE HIGHWAY TURN RIGHT INTO HEINRICH AVENUE TURN RIGHT INTO WONDERPARK SHOPPING CENTRE DROP OFF AND LOAD, FROM WONDERPARK SHOPPING CENTRE TURN LEFT INTO HEINRICH AVENUE TURN LEFT INTO BRITS ROAD PROCEED AND TURN LEFT INTO R80 MABOPANE HIGHWAY PROCEED UNTIL AT ROSSLYN OFF RAMP TURN LEFT INTO BRITS ROAD PROCEED AND JOIN ROSSLYN ROAD INTO ROSSLYN SHOPPING CENTRE DROP OFF AND LOAD,

RETURN BACK SAME ROUTE TO WONDERBOOM STATION, TURN RIGHT INTO ONDERSTEPOORT ROAD PROCEED AND TURN RIGHT INTO LAVENDER ROAD PROCEED AND TURN LEFT INTO ZAMBESI ROAD PROCEED, PASS SINOVILLE, PASS KOLONADE PROCEED AND TURN RIGHT INTO N1 SOUTH PROCEED AND TURN LEFT INTO STORNVOEL / MAMELODI OFF RAMP PROCEED AND TURN LEFT STORMVOEL ROAD TURN RIGHT INTO MASAKHANE ROAD TURN RIGHT INTO ZASM STREET, TURN RIGHT INTO DENNEBOOM STATION DROP OFF.

7.1.1.3 DENNEBOOM/MAMELODI EAST TAXI RANK (Origin), TEMBISA OAKMOOR TAXI RANK (Destination) -GPTSHMATA1932A1(1001MY1001MK10052127)FROM DENNEBOOM/MAMELODI EAST TAXI RANK LOAD, PROCEED AND JOIN MASAKHANE ROAD, PROCEED AND JOIN WATLOO ROAD, PROCEED AND JOIN WATER MEYER ROAD, TURN RIGHT INTO N4 WEST, PROCEED AND TURN LEFT INTO N1 SOUTH, PROCEED TURN LEFT INTO BOTHA AVENUE, DROP OFF AT IRENE STATION, PROCEED AND JOIN IRENE ROAD, PROCEED STRAIGHT UNTIL AT OLIFANTS FONTEIN ROAD DROP OFF, PROCEED AND PASS TEMBISA HOSPITAL DROP OFF, PROCEED AND JOIN BRIAN MAZIBUKO STREET, PROCEED STRAIGHT INTO TEMBISA OAKMOOR TAXI RANK DROP OFF AND LOAD.

RETURN BACK THE SAME ROUTE.

7.1.1.3 DENNEBOOM/MAMELODI EAST TAXI RANK (Origin), TEMBISA OAKMOOR TAXI RANK (Destination) -GPTSHMATA1932(1001MY1001MK10052126)FROM DENNEBOOM/MAMELODI EAST TAXI RANK LOAD, PROCEED AND JOIN MASAKHANE ROAD, PROCEED AND JOIN WATLOO ROAD, PROCEED AND JOIN WATER MEYER ROAD, TURN RIGHT INTO N4 WEST, PROCEED AND TURN LEFT INTO N1 SOUTH, PROCEED TURN LEFT INTO JAN SMUTS OFF RAMP (R21) PROCEED AND TURN LEFT INTO OLIFANTSFONTEIN OFF RAMP, TURN RIGHT OLD KEMPTON PARK ROAD DROP OFF, PROCEED STRAIGHT AND TURN LEFT INTO OLD KEMPTON PARK DROP OFF ROAD, TURN RIGHT INTO TEMBISA SOUTH ROAD DROP OFF, PROCEED AND TURN LEFT INTO BRIAN MAZIBUKO STREET DROP OFF, PROCEED STRAIGHT INTO TEMBISA OAKMOOR TAXI RANK DROP OFF AND LOAD.

RETURN BACK THE SAME ROUTE.

7.1.1.4 DENNEBOOM STATION MAIN TAXI RANK (Origin), NELLMAPIUS\EXT1,2,3,4 (Destination) -GPTSHMATA1916(1001MY1001PO00052312)FROM DENNEBOOM STATION MAIN TAXI RANK .TURN LEFT INTO MASAKHANE ROAD,JOIN SIMON VERMOOTEN ROAD,DROP OFF AND LOAD,TURN LEFT INTO PRETORIA ROAD,TURN LEFT INTO LOV DRIVE AVENUE INTO NELLMAPIUS. DROP OFF AND LOAD.

RETURN BACK THE SAME ROUTES.

- AOGPGP0121494 2) BK MAHLANGU 6704015593081
 AOGPGP0121494 2) BK MAHLANGU 6704015593081
 S2 SIMPHIWE STREET, MAMELODI EAST, TSHWANE, 0122 MAMELODI AMALGAMATED TAXI ASSOCIATION
 LGPGP01107342 Transfer of OL
 1 x 15 (Seating)
 Gazette Number: GPGTSHW827 (07 Apr 2017)
- 7.1.) Proposed List of Routes
- 7.1.1.) Minibus taxi-type service
- 7.1.1.1. NELLMAPIUS MAIN TAXI RANK (Origin), BOSMAN STATION TAXI RANK (Destination) -GPTSHMATA1906(1000PN10012J00052071)FROM NELLMAPIUS TAXI RANK, LOAD, PROCEED TO ALWYN STREET, TURN LEFT INTO LESEDI STREET, PROCEED TO OLD PRETORIA ROAD, TURN LEFT INTO SIMON VERMOTEN, PROCEED AND TURN RIGHT INTO N4, PROCEED TO PRETORIUS STREET, TURN LEFT INTO PAUL KRUGER STREET,TURN RIGHT INTO SCHIDING STREET,PROCEED TO BOSMAN STATION, OFFLOAD,

RETURN BY TURNING RIGHT INTO JACOB MAREE STREET, TURN RIGHT INTO SCHOEMAN STREET, BACK INTO N4 EAST, PROCEED TURN LEFT INTO SIMON VERMOTEN, PROCEED AND TURN RIGHT INTO OLD PRETORIA ROAD, PROCEED AND ENTER NELLMAPIUS TAXI RANK, OFFLOAD AND LOAD ALL THE WAY.

7.1.1.2. NELLMAPIUS MAIN TAXI RANK (Origin), PRINSLOO TEMPORARY ALLOCATED TAXI RANK (Destination) -GPTSHMATA1905(1000PN1000LT00052070)FROM NELLMAPIUS MAIN TAXI RANK, LOAD, PROCEED TO ALWYN STREET, TURN RIGHT INTO OLD PRETORIA ROAD, PROCEED TO CHURCH STREET, PROCEED AND TUR NLEFT IJNTO PRINSLOO STREET, TURN RIGHT INTO PRETORIA STREET, PROCEED AND TURN RIGHT INTO VANDERWALT STREET, PROCEED TO BLOED TAXI RANK, OFFLOAD, PROCEED AND TURN RIGHT INTO BOOM STREET, PROCEED INTO PRINSLOO STREET, AND ENTER PRINSLOO STREET TEMPORARY RANK, OFFLOAD AND LOAD ALL THE WAY.

RETURN ROUTE:

FROM PRINSLOO STREET TEMPORARY TAXI RANK, LOAD, PROCEED AND TURN LEFT INTO CHURCH STREET, PROCEED TO OLD PRETORIA ROAD, PROCEED AND TURN LEFT INTO ALWYN STREET, AND ENTER NELLMAPIUS TAXI RANK, OFFLOAD AND LOAD ALL THE WAY.

7.1.1.3. DENNEBOOM/MAMELODI EAST TAXI RANK (Origin), MARABASTAD VIA GEZINA/SOUTPAN/CHAMBELIN (Destination) - GPTSHMATA1903A4(1001MY1001IF00052052)FROM MAMELODI EAST TAXI RANK, LOAD, TURN LEFT INTO TSAMAYA ROAD, TURN RIGHT INTO CROSS ROAD, PROCEED INTO LEDWABA STREET, PROCEED INTO SIBANDA STREET, TURN RIGHT INTO TSAMAYA ROAD, PASS DENNEBOOM TAXI RANK, PROCEED TO STORMVEOL ROAD, TURN LEFT INTO SOUTPAN ROAD, PROCEED TO DR SALVAGE ROAD, PROCEED STRAIGHT INTO BLOED STREET, OFFLOAD AND LOAD, PROCEED AND TURN RIGHT INTO JERUSALEM STREET, PROCEED AND ENTER MARABASTAD MAIN TAXI RANK, OFFLOAD AND LOAD.

RETURN USING SAME ROUTE

7.1.1.4. NELLMAPIUS TAXI RANK (Origin), MARABASTAD\JERUSELEM TAXI RANK (Destination) -GPTSHMATA1904(1000PO1001IF00052069)FROM NELLMAPIUS TOWNSHIP MAIN TAXI RANK, LOAD, PROCEED TO ALWYN STREET, TURN RIGHT INTO OLD PRETORIA STREET,TURN RIGHT INTO HANS STRYDOM, TURN RIGHT INTO N4 WEST,PROCEED TO PRETORIUS STREET, PROCEED AND TURN RIGHT INTO BOSMAN STREET,PROCEED TURN LEFT INTO BLOEDSTREET, PROCEED TURN RIGHT INTO JERUSALEM STREET, PROCEED AND ENTER JERUSALEM TAXI RANK, OFFLOAD AND LOAD.

RETURN ROUTE:

FROM JERUSALEM TAXI RANK, LOAD, PROCEED TO BOOM STREET, PROCEED AND TURN RIGHTY INTO ANDRIES STREET, PROCEED AND TUR NLEFT INTO SCHOEMAN STREET, PROCEED TO N2 EAST, PROCEED, TURN HANS STRYDOM STREET, PROCEED AN D TURN LEFT INTO OLD PRETORIA ROAD, PROCEED AND TURN ALWYN STREET, PROCEED AND ENTER NELLMAPIUS TOWN, OFFLAOD AND LOAD ALL THE WAY.

7.1.1.5. DENNEBOOM/MAMELODI EAST TAXI RANK (Origin), MARABASTAD VIA GEZINA/SOUTPAN/CHAMBELIN (Destination) - GPTSHMATA1903A3(1001MY1001IF00052051)FROM MAMELODI EAST TAXI RANK, LOAD, TURN LEFT INTO TSAMAYA ROAD, TURN RIGHT INTO CROSS ROAD, PROCEED INTO LEDWABA STREET, PROCEED INTO SIBANDA STREET, TURN RIGHT INTO TSAMAYA ROAD, PASS DENNEBOOM TAXI RANK, PROCEED TO STORMVEOL ROAD, PROCEED TO MICHAEL BRINK STREET, TURN LEFT INTO D.F. MALAN, TURN RIGHT INTO H.F VERWOED DRIVE, PROCEED AND TURN RIGHT INTO DR SALVAGE ROAD, PROCEED TURN LEFT INTO BLOED STREET, PROCEED TURN RIGHT INTO JERUSALEM STREET, PROCEED AND ENTER JERUSALEM TAXI RANK, OFFLOAD AND LOAD ALL THE WAY.

RETURN ROUTE:

FROM JERUSALEM TAXI RANK, LOAD, PROCEED TO BOOM STREET, PROCEED AND TURN LEFT INTO DR SALVAGE STREET, PROCEED AND TURN LEFT INTO VOORTREKKER ROAD, PROCEED TURN RIGHT INTO FREDERIKA STREET, PROCEED AND TURN RIGHT INTO FRATES STREET, PROCEED AND TURN LEFT INTO MICHAEL BRINK, PROCEED TO STORMVOEL ROAD, PROCEED AND TURN RIGHT INTO MASAKHANE ROAD, PROCEED INTO TSAMAYA ROAD, TURN LEFT INTO SIBANDA STREET, TURN RIGHT INTO LEDWABA STREET, PROCEED INTO CROSS ROAD, PROCEED AND TURN LEFT INTO TSAMAYA ROAD, PROCEED AND ENTER MAMELODI EAST TAXI RANK, OFFLOAD AND ALL THE WAY.

7.1.1.6. DENNEBOOM/MAMELODI EAST TAXI RANK (Origin), MARABASTAD VIA GEZINA/SOUTPAN/CHAMBELIN (Destination) - GPTSHMATA1903A2(1001MY1001IF00052045)FROM DENNEBOOM TAXI RANK, TURN RIGHT INTO TSAMAYA ROAD, PROCEED TO STORMVOEL ROAD,PROCEED TO MICHAEL BRINK, TURN LEFT INTO CHAMBERLIAN ROAD, PROCEED TURN RIGHT INTO SOUTPAN ROAD,PROCEED TO BLOED STREET, OFFLOAD ONLY, TURN RIGHT INTO JERUSALEM STREET, PROCEED AND ENTER JERUSALEM TAXI RANK, OFFLOAD AND LOAD ALL THE WAY.

RETURN ROUTE:

FROM JERUSALEM TAXI RANK, LOAD, TURN RIGHT INTO BOOM STREET, PROCEED TO DR SALVAGE, PROCEED TO SOUTPAN ROAD, PROCEED AND TURN LEFT INTO SOUTPAN, PROCEED TO STORMVOEL, PROCEED TO MASAKHANE ROAD, PROCEED AND TURN RIGHT INTO ZASM STREET, TURN RIGHT INTO MASAKHANE STREET, PROCEED AND ENTER DENNEBOOM TAXI RANK, OFFLOAD AND LOAD ALL THE WAY

7.1.1.7. DENNEBOOM/MAMELODI EAST TAXI RANK (Origin), MARABASTAD VIA GEZINA/SOUTPAN/CHAMBELIN (Destination) - GPTSHMATA1903A1(1001MY1001IF00052044)FROM DENNEBOOM TAXI RANK, LOAD, TURN LEFT INTO TSAMAYA ROAD, PROCEED TO STORMVOEL, PROCEED AND TURN LEFT INTO SOUTPAN ROAD, PROCEED TO BLOED STREET, OFFLOAD ONLY, TURN RIGHT INTO JERUSALEM STREET, PROCEED AND ENTER JERUSALEM TAXI RANK, OFFLOAD AND LOAD ALL THE WAY.

RETURN ROUTE:

FROM JERUSALEM TAXI RANK, LOAD, TURN RIGHT INTO BOOM STREET, PROCEED TO DR SALVAGE, PROCEED TO SOUTPAN ROAD, PROCEED AND TURN LEFT INTO SOUTPAN, PROCEED INTO MICHAEL BRINK, PROCEED TO STORMVOEL, PROCEED TO MASAKHANE ROAD, PROCEED AND TURN RIGHT INTO ZASM STREET, TURN RIGHT INTO MASAKHANE STREET, PROCEED AND ENTER DENNEBOOM TAXI RANK, OFFLOAD AND LOAD ALL THE WAY.

7.1.1.8. DENNEBOOM\MAMELODI MAIN TAXI RANK (Origin), PRETORIA CBD (Destination) -GPTSHMATA1901A1(1001MY1001OL00052038)ALTERNATIVE 1. FROM DENNEBOOM STATION MAIN TAXI RANK, PROCEED AND JOIN PRETORIUS STREET, COLBAYN, PROCEED AND TURN LEFT INTO HEMILTON ROAD, TURN RIGHT IN EASLYN STREET, PROCEED TO SUNNYSIDE, JOIN SKINNER STREET, TURN RIGHT VAN DER WALT STRET, PROCEED INTO BLOED STREET, PROCEED TO BLOED STREET MAIN TAXI RANK, OFFLOAD ONLY,

RETURN ROUTE:

FROM BLOED STREET MAIN TAXI RANK, TURN RIGHT INTO BOOM STREET, TURN RIGHT INTO PRINSLOO STREET, LOAD, PROCEED AND TURN LEFT INTO SCHOEMAN STREET, PROCEED STRAIGHT INTO N4 EAST, TURN LEFT INTO WATERMEYER STREET, PROCEED STRAIGHT INTO WATLOO ROAD, PROCEED AND TURN LEFT INTO ZASM STREET, PROCEED AND TURN RIGHT INTO MASAKHANE STREET, PROCEED AND ENTER DENNEBOOM STATION MAIN TAXI RANK. OFFLOAD AND LOAD.

7.1.1.9. DENNEBOOM STATION MAIN TAXI RANK (Origin), BOSMAN STATION TAXI RANK (Destination) -GPTSHMATA1902(1001MY1001K100052041)FROM DENNEBOOM STATION MAIN TAXI RANK, LOAD, PROCEED STRAIGHT INTO MASAKHANE ROAD, PROCEED STRAIGHT INTO WATLOO ROAD, PROCEED STRAIGHT INTO WATERMEYER ROAD, PROCEED AND TURN RIGHT INTO N4 WEST, PROCEED STRAIGHT INTO PRETORIUS STREET, PROCEED AND TURN LEFT INTO GORDON ROAD, LOAD AND OFFLOAD, PROCEED AND TURN RIGHT INTO DUNCAN STREET, OFFLOAD ONLY, PROCEED AND TURN RIGHT INTO LYNWOOD ROAD, LOAD AND OFFLOAD, PROCEED AND TURN RIGHT INTO PARK STREET, OFFLOAD, PROCEED AND TURN RIGHT STADIUM, PROCEED AND TURN LEFT INTO ANDRIES STREET OFFLOAD PROCEED AND TURN RIGHT INTO BOSMAN STATION MAIN TAXI RANK, LOAD AND OFFLOAD.

RETURN USING SAME ROUTE:

7.1.1.1 DENNEBOOM/MAMELODI EAST TAXI RANK (Origin), MARABASTAD VIA GEZINA/SOUTPAN/CHAMBELIN (Destination) - GPTSHMATA1903(1001MY1001IF00052042)(A) FROM DENNEBOOM TAXI RANK, LOAD, TURN LEFT INTO TSAMAYA ROAD, PROCEED TO STORMVEOL ROAD, PROCEED TO MICHAEL BRINK STREET, TURN LEFT INTO D.F. MALAN, TURN RIGHT INTO H.F VERWOED DRIVE, PROCEED AND TURN RIGHT INTO DR SALVAGE ROAD, PROCEED TURN LEFT INTO BLOED STORET,

PROCEED TURN RIGHT INTO JERUSALEM STREET, PROCEED AND ENTER JERUSALEM TAXI RANK, OFFLOAD AND LOAD ALL THE WAY.

RETURN ROUTE:

FROM JERUSALEM TAXI RANK, LOAD, PROCEED TO BOOM STREET, PROCEED AND TURN LEFT INTO DR SALVAGE STREET, PROCEED AND TURN LEFT INTO VOORTREKKER ROAD, PROCEED TURN RIGHT INTO FREDERIKA STREET, PROCEED AND STURN RIGHT INTO FRATES STREET, PROCED AND TURN LEFT INTO MICHAEL BRIK, PROCEED TO STORMVOEL ROAD, PROCEED AND TURN RIGHT INTO MASAKHANE ROAD, PROCEED AND TURN RIGHT INTO ZASM STREET, TURN RIGHT INTO MASAKHANE STREET, PROCEED AND ENTER DENNEBOOM TAXI RANK, OFFLOAD AND LOAD ALL THE WAY.

7.1.1.1 DENNEBOOM STATION MAIN TAXI RANK (Origin), PRETORIA BLOED STREET MAIN TAXI RANK (Destination) -GPTSHMATA1901(1001MY1001OL00052037)FROM DENNEBOOM/MAMELODI EAST TAXI RANK, LOAD, TURN LEFT INTO TSAMAYA ROAD,PROCEED TO WATLOO ROAD, TURN RIGHT INTO OLD PRETORIA ROAD, PROCEED INTO CHURCH STREET, PROCEED AND TURN LEFT INTO PRINSLOO STREET,TURN RIGHT INTO PRETORIUS STREET, TURN RIGHT INTO VANDER WALT STREET, PROCEED AND TURN RIGHT INTO BLOED STREET TAXI RANK, OFFLOAD AND LOAD. OFFLOAD AND LOAD ALL THE WAY.

RETURN ROUTE:

FROM BLOED STREET MAIN TAXI RANK, LOAD, TURN RIGHT INTO PRINSLOO STREET, PROCEED AND TURN LEFT INTO VERMELEUN STREET, PROCEED INTO CHURCH STREET, PROCEED TO OLD PRETORIA ROAD, PROCEED AND TURN LEFT INTO WATLOO ROAD, TURN INTO ZASM STREET, TURN INTO MASAKHANE ROAD, PROCEED AND ENTER DENNEBOOM/ MAMELODI EAST TAXI RANK, OFFLOAD AND LOAD ALL THE WAY.

7.1.1.1 DENNEBOOM STATION MAIN TAXI RANK (Origin), NELLMAPIUS\EXT1,2,3,4 (Destination) -GPTSHMATA1916(1001MY1001PO00052312)FROM DENNEBOOM STATION MAIN TAXI RANK .TURN LEFT INTO MASAKHANE ROAD,JOIN SIMON VERMOOTEN ROAD,DROP OFF AND LOAD,TURN LEFT INTO PRETORIA ROAD,TURN LEFT INTO LOV DRIVE AVENUE INTO NELLMAPIUS. DROP OFF AND LOAD.

RETURN BACK THE SAME ROUTES.

7.1.1.1 DENNEBOOM STATION MAIN TAXI RANK (Origin), DENNILTON MAIN TAXI RANK* (Destination) -GPSTH(MATA)1933 (1001MY10020G00170533)FROM DENNEBOOM/ MAMELODI EAST TAXI RANK LOAD, TURN RIGHT INTO TSAMAYA ROAD, PROCEED AND TURN LEFT INTO BAVIAAN ROAD, PROCEED STRAIGHT AND JOIN MOLOTO, PROCEED AND PASS MOLOTO VILLAGE, PROCEED AND TURN LEFT INTO KWAMHLANGA TAXI RANK, OFF LOAD AND RETURN BACK TO MOLOTO ROAD, PROCEED AND TURN RIGHT INTO DENNILTON ROAD, PROCEED AND OFFF LOAD AT MOTHETSI SHOPPING CENTER, PHILADELPHIA HOSPITAL, TURN RIGHT INTO VERINA ROAD, TURN LEFT INTO DENNILTON TAXI RANK, OFFLOAD AND LOAD.

RETURN BACK SAME ROUTE TO DENNEBOOM /MAMELODI EAST TAXI RANK.

- 7.1.1.1 DENNEBOOM STATION MAIN TAXI RANK (Origin), Gapamadi (Greater Groblersdal Rural) (Destination) -GPSTH(MATA)1934 (1001MY52096L10170534)DENNEBOOM /MAMELODI EAST TAXI RANK. GA-GAPANE MAIN TAXI RANK FROM DENNEBOOM/MAMELODI EAST TAXI RANK, LOAD, TURN LEFT INTO TSAMAYA ROAD, PROCEED STRAIGHT AND JOIN STORMVOEL ROAD, TURN RIGHT INTO N1 NORTH, OFFRAMP INTO TZANEEN ROAD, PROCEED AND PASS PIETERSBURG, TURN RIGHT INTO SOLOMON DALE ROAD, PROCEED AND PASS MOEKETSI RAILWAY STATION, JOIN DUIWELKLOOF ROAD, TURN LEFT INTO MODJADJI DRIVE , TURN LEFT INTO GA-KGAPANE MAIN TAXI RANK. OFF-LOAD AND LOAD. RETURN BACK SAME ROUTE TO DENNEBOOM /MAMELODI EAST TAXI RANK.
- 7.1.1.1 DENNEBOOM\MAMELODI MAIN TAXI RANK (Origin), CENTURION TAXI RANK (Destination) -

GPTSH(MATA)1935(1001P91001KT00170561)ALTERNATIVE: From N1 turn left into Rigel Avenue, turn right into Rigel Avenue proceed straight and turn left into Nepture street proceed and turn left into Orion street and turn right into Muskejaad street proceed turn right into Cliff street proceed into Skilpal street proceed and turn left into Elephant street proceed and turn left into Cliff street.

Proceed and off rand into Delmas Road turn right into Hans strydom proceed and join M10 Sunderland Ridge turn left into Kruger Avenue turn right into Hofmeyer turn left into Botha Avenue proceed and turn right into M19 Cantonment Road.

Proceed and join Rabie proceed and turn left into Jean Avenue proceed and turn right into Hendrick Verwoed Avenue. Proceed and turn left into Embarkment road proceed and turn right into Gordon Hood and turn left into Heuwel Avenue proceed and turn right into Mike Crawford street proceed into Centurion taxi rank.

RETURN ROUTE FROM CENTURION TO MAMELODI

Nellmapius to John Voster.

From Centurion main taxi rank proceed and turn right into South street proceed and turn right into Heuwel street proceed and turn left into John Voster proceed and turn left into Nellmapius road proceed straight pass R21 proceed and turn left into Delmas Road proceed and turn right into N1 north proceed and join N4 proceed and turn left into Water Meyer proceed and join Watloo Road proceed and turn right into Tsamaya Road, proceed and turn right into Denneboom main

taxi rank.

7.1.1.1 Silverton (Old Pretoria Rd) (Origin), EASTLYN PLAZA MAIN TAXI RANK (Destination) -

GPTSH(MATA)1936(1000PH1001TZ00170565)From Silverton station on Moreleta street proceed straight towards west turn right into Dykor street proceed straight, turn left into Stormvoel street proceed straight turn right into Malgas road and turn left into East Lynn taxi rank. Drop off and load all the way.

B. From Silverton station on Moreleta street towards west proceed straight turn right into Cresswell street proceed turn left into koedoespoort street proceed straight into Baviaanspoort road and turn left into Malgas street and turn left into East Lynn taxi tank. Drop off and load all the way.

7.1.1.1 Silverton (Old Pretoria Rd) (Origin), Silverton (Old Pretoria Rd) (Destination) -

GPTSH(MATA)1937(1000PH1000PH00170570)FROM SILVERTON RAILWAY STATION TO AROUND SILVERTON AREA

From Silverton station on Moreleta street towards west proceed straight turn left into Cresswell street proceed turn right into Pretoria Road proceed straight turn left into Cussonia street proceed straight turn left into Onida street proceed join Fakkel street proceed straight turn left into Moreleta street to Silverton station load and off load. Drop off and load all the way.

B. From Silverton station on Moreleta street toward west into Dykor street proceed straight turn left into Pretoria street proceed and turn right into Fakkel street proceed and turn left into President street proceed straight turn left into Van wyk street proceed straight turn left into Jansmyn street proceed and turn right into Fountain street proceed turn left into Moreleta street. Proceed up to Silverton station informal taxi rank, drop off and load all the way.

7.1.1.1 DENNEBOOM/MAMELODI MAIN TAXI RANK (Origin), DE LA REY (Lyttleton Manor) (Destination) -

GPTSH(MATA)1938(1001P91372YD00170574)ALTERNATIVE

From Denneboom – Simon Ver Mooten turn left proceed – drop and load on corner Hans Strydom (M10) and R104 (Bronkhorstpruit) proceed straight drop and load into Mooiplaas A.H. proceed into Pienaarspoort A.H. area drop and load proceed and turn right on R515 (R25) Kempton park.

Proceed into Bapsfontein A.H. Road. Proceed drop & load in Donkerhoek A.H. area proceed drop/load in Boschkop A.H. area proceed drop/load in Kanana informal settlement area.

Proceed and turn left into R25 drop/load on Rietfontein A.H. area proceed drop/load in Dorstfontein A.H. area proceed drop/load in Vaalbank A.H. area. Proceed and turn left into Dela Ray street proceed turn right into Lamhan street informal taxi rank.

Return the same route drop off and load all the way.

RETURN ROUTE

From Onbekend informal taxi rank proceed straight on R25 Bronkhorstpruit Road proceed and pass corner M6 and R25 informal taxi rank proceed on R25 north and turn left into R515 (R25) proceed and turn left into R104 proceed and turn right into Hans Strydom proceed into Mamelodi East taxi rank drop off and load all the way.

7.1.1.1 DENNEBOOM/MAMELODI EAST TAXI RANK (Origin), SOSHANGUVE (SOSHANGUVE) (Destination) -GPTSH(MATA)1936A(1001QA1000MW00170899)From Denneboom Taxi Rank in Mamelodi via Stormvoel Road into N1 High way join to Bakwena Platinum Road- join Mabopane High Way (R80) – join Commissioner Street- proceed and turn right into Buitekant Street – proceed and turn left into Rietgat Taxi Rank and back to Mamelodi using the same route off loading only.

From Rietgat Taxi rank in Soshanguve- turn right into Buitekant Street- proceed into Commissioner Street – join Mabopane High Way (R80) join Bakwena Platinum Road join N1 High Way into Stormvoel Road turn right into Denneboom Taxi rank off loading only and return back to Soshanguve using the same route. ALTERNATIVE ROUTE

From Denneboom Taxi Rank in Mamelodi turn left into Stormvoel road, proceed with Stormvoel road, turn right into N1 Pietersburg High Way proceed and turn left into Walmanstal R163 road proceed and turn right into Hammanskraal R101 road, turn right into Rooival R101 road proceed and turn right into Soutpans M35 road, proceed and turn left into Soshanguve road and turn right into Commissioner road proceed and turn right into Buitekant Street proceed and turn left into Rietgat Taxi Rank in Soshanguve and return using the same route(back to denneboom taxi rank) in Mamelodi.

- 7.1.1.2 MAMELODI EAST TEMPORARY ALLOCATED TAXI RANK (Origin), ROSSLYN MAIN TAXI RANK (Destination) -GPTSH(MATA)1931A1(10024D1001Q600170903)From Mamelodi East informal Taxi Rank join Baviaan Road proceed and turn left into Zambezi/ cullinan Road proceed, drop and load at Baviaanspoort, kameeldrift, Zambezi Shopping mall, kolonade, Sinoville proceed and turn right into Lavender road, turn left into Onderstepoort, proceed and pass Akasia proceed and join Brits Road proceed and join Rosslyn road proceed and turn left into Rosslyn Shopping Centre proceed and turn left into Rosslyn Taxi Rank drop and load all the way.
- 7.1.1.2 DENNEBOOM/MAMELODI EAST TAXI RANK (Origin), TEMBISA OAKMOOR TAXI RANK (Destination) -GPTSHMATA1932A1(1001MY1001MK10052127)FROM DENNEBOOM/MAMELODI EAST TAXI RANK LOAD, PROCEED AND JOIN MASAKHANE ROAD, PROCEED AND JOIN WATLOO ROAD, PROCEED AND JOIN WATER MEYER ROAD, TURN RIGHT INTO N4 WEST, PROCEED AND TURN LEFT INTO N1 SOUTH, PROCEED TURN LEFT INTO BOTHA AVENUE, DROP OFF AT IRENE STATION, PROCEED AND JOIN IRENE ROAD, PROCEED STRAIGHT UNTIL AT OLIFANTS FONTEIN ROAD DROP OFF, PROCEED AND PASS TEMBISA HOSPITAL DROP OFF, PROCEED AND JOIN BRIAN MAZIBUKO STREET, PROCEED STRAIGHT INTO TEMBISA OAKMOOR TAXI RANK DROP OFF AND LOAD.

RETURN BACK THE SAME ROUTE.

7.1.1.2 DENNEBOOM/MAMELODI EAST TAXI RANK (Origin), TEMBISA OAKMOOR TAXI RANK (Destination) -GPTSHMATA1932(1001MY1001MK10052126)FROM DENNEBOOM/MAMELODI EAST TAXI RANK LOAD, PROCEED AND JOIN MASAKHANE ROAD, PROCEED AND JOIN WATLOO ROAD, PROCEED AND JOIN WATER MEYER ROAD, TURN RIGHT INTO N4 WEST, PROCEED AND TURN LEFT INTO N1 SOUTH, PROCEED TURN LEFT INTO JAN SMUTS OFF RAMP (R21) PROCEED AND TURN LEFT INTO OLIFANTSFONTEIN OFF RAMP, TURN RIGHT OLD KEMPTON PARK ROAD DROP OFF, PROCEED STRAIGHT AND TURN LEFT INTO OLD KEMPTON PARK DROP OFF ROAD, TURN RIGHT INTO TEMBISA SOUTH ROAD DROP OFF, PROCEED AND TURN LEFT INTO BRIAN MAZIBUKO STREET DROP OFF, PROCEED STRAIGHT INTO TEMBISA OAKMOOR TAXI RANK DROP OFF AND LOAD.

RETURN BACK THE SAME ROUTE.

7.1.1.2 DENNEBOOM/MAMELODI EAST TAXI RANK (Origin), WONDERBOOM STATION/WONDERPARK/ROSSLYN (Destination) - GPTSHMATA1931A1(1001MY1000N900052125)FROM DENNEBOOM/MAMELODI EAST TAXI RANK LOAD, INTO TSAMAYA ROAD PROCEED AND JOIN STORMVOEL PROCEED TURN RIGHT INTO N1 TO PIETERSBURG PROCEED TURN LEFT INTO ZAMBESI DRIVE PROCEED PASS KOLONADE, SINOVILLE PROCEED AND TURN RIGHT INTO LAVENDER ROAD, TURN LEFT INTO ONDERSTEPOORT, PROCEED AND PASS AKASIA, PROCEED AND JOIN BRITS ROAD PROCEED AND JOIN ROSSELYN ROAD, PROCEED STRAIGHT INTO ROSSLYN TAXI RANK DROP OFF AND LOAD.

RETURN BACK THE SAME ROUTE. DROP OFF AND LOAD.

7.1.1.2 DENNEBOOM/MAMELODI EAST TAXI RANK (Origin), WONDERBOOM STATION/WONDERPARK/ROSSLYN (Destination) - GPTSHMATA1931(1001MY1000N800052124)FROM DENNEBOOM/MAMELODI EAST TAXI RANK LOAD, INTO TSAMAYA ROAD PROCEED AND JOIN STORMVOEL PROCEED TURN RIGHT INTO N1 TO PIETERSBURG PROCEED TURN LEFT INTO ZAMBESI DRIVE PROCEED PASS KOLONADE, SINOVILLE PROCEED AND TURN RIGHT INTO LAVENDER ROAD, TURN LEFT INTO ONDERSTEPOORT ROAD TURN LEFT INTO M1 TO PRETORIA PROCEED UPTO WONDERBOOM STATION DROP OFF AND LOAD, TURN RIGHT INTO RACHEL DE BEER STREET PROCEED PASS THERESA PARK DROP OFF, PROCEED ON RACHEL DE BEER, PROCEED AND JOIN BRITS ROAD, CROSS OVER (R80) MABOPANE HIGHWAY TURN RIGHT INTO HEINRICH AVENUE TURN RIGHT INTO WONDERPARK SHOPPING CENTRE DROP OFF AND LOAD, FROM WONDERPARK SHOPPING CENTRE TURN LEFT INTO HEINRICH AVENUE TURN LEFT INTO BRITS ROAD PROCEED AND TURN LEFT INTO R80 MABOPANE HIGHWAY PROCEED UNTIL AT ROSSLYN OFF RAMP TURN LEFT INTO BRITS ROAD PROCEED AND JOIN ROSSLYN ROAD INTO ROSSLYN SHOPPING CENTRE DROP OFF AND LOAD,

RETURN BACK SAME ROUTE TO WONDERBOOM STATION, TURN RIGHT INTO ONDERSTEPOORT ROAD PROCEED AND TURN RIGHT INTO LAVENDER ROAD PROCEED AND TURN LEFT INTO ZAMBESI ROAD PROCEED, PASS SINOVILLE, PASS KOLONADE PROCEED AND TURN RIGHT INTO N1 SOUTH PROCEED AND TURN LEFT INTO STORNVOEL / MAMELODI OFF RAMP PROCEED AND TURN LEFT STORMVOEL ROAD TURN RIGHT INTO MASAKHANE ROAD TURN RIGHT INTO ZASM STREET, TURN RIGHT INTO DENNEBOOM STATION DROP OFF.

7.1.1.2 DENNEBOOM/MAMELODI EAST TAXI RANK (Origin), HAMMANSKRAAL/KOPANONG MAIN TAXI RANK (Destination) - GPTSHMATA1928(1001MY1001N100052122)FROM DENNEBOOM STATION MAIN TAXI RANK, LOAD, TURN LEFT INTO TSAMAYA ROAD, PROCEED STRAIGHT INTO STORMVOEL STREET, PROCEED AND TURN RIGHT INTO N1 NORTH, PROCEED TURN LEFT AT WALLMANSTHAL OFF RAMP, TURN RIGHT INTO R101 NORTH, PROCEED AND CROSS DOUGLAS ROAD, PROCEED AND TURN LEFT INTO HAMMANSKRAAL/KOPANONG MAIN TAXI RANK.

FROM HAMMANSKRAAL KOPANONG MAIN TAXI RANK, LOAD, TURN RIGHT INTO HERMAN STREET, TURN RIGHT INTO R101, TURN LEFT TOWARDS WALLMANSTHAL ROAD, PROCEED AND TURN RIGHT INTO N1 SOUTH, PROCEED AND TURN LEFT INTO STORMVOEL/MAMELODI OFF RAMP, PROCEED AND TURN LEFT STORMVOEL ROAD, PROCEED AND TURN RIGHT INTO MASAKHANE ROAD, TURN RIGHT INTO ZASM STREET, PROCEE INTO DENNEBOOM MAIN TAXI RANK. OFFLOAD AND LOAD

7.1.1.2 DENNEBOOM STATION MAIN TAXI RANK (Origin), EKANGALA TEMPORARY ALLOCATED TAXI RANK (Destination) - GPTSHMATA1929(1001MY1201D410052123)FROM DENNEBOOM STATION LOAD, TURN RIGHT INTO TSAMAYA ROAD, PROCEED AND TURN LEFT INTO BAVIAAN ROAD,PROCEED AND RIGHT INTO CULLINAN ROAD, PROCEED AND PASS CULLINAN SHOPPING CENTRE, PROCEED AND TURN LEFT INTO BRONKORSPRUIT ROAD, PROCEED AND TURN RIGHT INTO EKANGALA TAXI RANK, OFFLOAD AND LOAD.

RETURN SAME ROUTE

7.1.1.2 DENNEBOOM/MAMELODI EAST TAXI RANK (Origin), CENTURION TAXI RANK (Destination) -

GPTSHMATA1926(1001MY1001KT00052120)FROM DENNEBOOM/MAMELODI EAST MAIN TAXI RANK, LOAD, PROCEED INTO MASAKHANE ROAD, PROCEED INTO WATLOO ROAD, PROCEED INTO WATERMEYER ROAD, PROCEED AND TURN RIGHT INTO N4 WEST, PROCEED ANDD TURN LEFT INTO N1 SOUTH, PROCEED AND OFFRAMP LEFT INTO JOHN VOSTER DRIVE, PROCEED AND TURN RIGHT INTO LENCHEN AVENUE, TURN LEFT INTO SOUTH STREET, TURN LEFT INTO CENTURION MAIN TAXI RANK, OFFLOAD AND LOAD.

RETURN TRIP.

FROM CENTURION MAIN TAXI RANK, LOAD, TURN RIGHT INTO SOUTH STREET, PROCEED AND TURN RIGHT INTO HEUEEL STREET, PROCEED AND TURN LEFT INTO JOHN VOSTER DRIVE, PROCEED AND TURN LEFT INTO N1 NORTH, PROCEED AND TURN LEFT INTO N4 EAST, PROCEED AND TURN LEFT INTO WATERMEYER ROAD, PROCEED AINTO WATLOO ROAD, TURN LEFT INTO ZASM STREET, PROCEED AND TURN RIGHT INTO MASAKHANE ROAD, PROCEED AND ENTER DENNEBOOM STATION MAIN TAXI RANK, OFFLOAD AND LOAD,

7.1.1.2 DENNEBOOM/MAMELODI EAST TAXI RANK (Origin), MIDRAND/ALEXANDRA/SANDTON CITY (Destination) -GPTSHMATA1927(1001MY1001KO10052121)FROM DENNEBOOM/MAMELODI EAST MAIN TAXI RANK, LOAD, PROCEED INTO MASAKHANE ROAD, PROCEED INTO WATLOO ROAD, PROCEED STRAIGHT INTO WATERMEYER ROAD, PROCEED AND TURN RIGHT INTO N4 WEST, PROCEED AND TURN LEFT N1 SOUTH, PROCEED AND PASS CENTURION, PROCEED TURN LEFT INTO OLD JOHANNESBURG ROAD, PROCEED AND TURN RIGHT INTO BRAKFONTEIN ROAD, PROCEED AND TURN LEFT INTO OLD JOHANNESBURG ROAD, PROCEED AND TURN RIGHT INTO R562 WEST, TURN LEFT INTO NOORDWYK LEYER ROAD, PLROCEED AND TURN LEFT INTO VODACOM BOULEVARD, OFFLOAD ONLY, TURN BACK INTO BOULEVARD ROAD, PROCEED AND TURN LEFT INTO NOORDWYK LEYER ROAD, PROCEED AND TURN LEFT INTO NEW ROAD AVENUE. PROCEED AND TURN RIGHT INTO OLD PRETORIA MAIN ROAD, PROCEED AND TURN LEFT INTO SUID STREET, PROCEED INTO MIDRAND TAXI RANK, OFFLOAD ONLY, TURN RIGHT INTO SUID STREET, TURN LEFT INTO OLD PRETORIA MAIN ROAD, PROCEED AND TURN RIGHT INTO ALLENDALE ROAD, TURN LEFT MI SOUTH, PROCEED AND OFFRAMP LEFT INTO WOODMEAD ROAD, PROCEED AND TURN LEFT INTO WOODMEAD DRIVE, PROCEED AND TURN RIGHT INTO PRETORIA MAIN ROAD, PROCEED AND TURN LEFT INTO WATT AVENUE, PROCEED AND TURN LEFT INTO THIRD AVENUE, PROCEED INTO ALEXANDER MAIN TAXI RANK, OFFLOAD ONLY, PROCEED AND TURN RIGHT INTO THIRD AVENUE, PROCEED AND TURN LEFT INTO OLD PRETORIA MAIN ROAD, PROCEED AND TURN RIGHT INTO M85 (ARTRIGHT DRIVE), PROCEED AND TURN LEFT INTO KATHERINE AVENUE, TURN RIGHT SANDTON CITY MAIN TAXI RANK, OFFLOAD AND LOAD.

RETURN BACK USING SAME ROUTE.

7.1.1.2 DENNEBOOM/MAMELODI EAST TAXI RANK (Origin), BROOKLYN TAXI RANK (Destination) -GPTSHMATA1925(1001MY1000L300052119)FROM DENNEBOOM/MAMELODI EAST TAXI RANK LOAD, PROCEED AND JOIN MASAKHANE ROAD, PROCEED AND JOIN SIMON VER MOOTEN ROAD DROP OFF AND LOAD, PROCEED AND TURN RIGHT INTO N4, TO PRETORIA, PROCEED AND TURN LEFT INTO GORDON ROAD DROP OFF AND LOAD, PROCEED AND JOIN DUNCAN ROAD DROP OFF AND LOAD, PROCEED UPTO BROOKLYN SHOPPING CENTRE TAXI RANK DROP OFF AND LOAD.

RETURN ROUTE:

FROM BROOKLYN SHOPPING CENTRE TAXI RANK LOAD, PROCEED INTO DUNCAN STREET, PROCEED AND TURN RIGHT INTO LYNWOOD ROAD DROP OFF AND LOAD, PROCEED AND TURN LEFT INTO LYNBURN ROAD DROP OFF AND LOAD, PROCEED TURN RIGHT INTO WATER MEYER STREET DROP OFF AND LOAD, PROCEED AND JOIN WATLOO ROAD, TURN LEFT INTO ZASM ROAD, PROCEED STRAIGHT INTO DENNEBOOM/MAMELODI EAST TAXI RANK.

7.1.1.3 DENNEBOOM/MAMELODI EAST TAXI RANK (Origin), ONBEKEND/WELBEKEND TEMPORARY ALLOCATED TAXI RANK (Destination) - GPTSHMATA1924(1001MY1205UD00052118)FROM DENNEBOOM/MAMELODI EAST TAXI RANK LOAD, PROCEED AND JOIN MASAKHANE ROAD, PROCEED AND JOIN SIMON VER MOOTEN ROAD DROP OFF AND LOAD, PROCEED AND TURN LEFT INTO LYWOOD ROAD DROP OFF AND LOAD, PROCEED AND TURN RIGHT INTO HANS STRYDOM ROAD DROP OFF AND LOAD, PROCEED AND TURN LEFT INTO GARSFONTEIN ROAD DROP OFF AND LOAD, PROCEED AND PASS PRETORIA EAST HOSPITAL DROP OFF AND LOAD, PASS WOODLANDS BOULEVARD, MOOIKLOOF, RIETFONTIEN, GROOTFONTEIN, TIERPOORT, PROCEED AND TURN LEFT INTO R25 TO BRONKHORSPRUIT, PROCEED AND TURN LEFT INTO M6(LYNWOOD ROAD) DROP OFF AND LOAD.

RETURN BACK THE SAME ROUTE, DROP OFF AND LOAD.

7.1.1.3 DENNEBOOM/MAMELODI EAST TAXI RANK (Origin), SILVERLAKE TEMORARY ALLOCATED TAXI RANK (Destination) - GPTSHMATA1920A1(1001MY1000MM00052113)FROM DENNEBOOM/MAMELODI EAST TAXI RANK LOAD, PROCEED INTO MASAKHANE ROAD, PROCEED AND JOIN SIMON VER MOOTEN ROAD DROP OFF AND

LOAD, PROCEED AND TURN LEFT INTO OLD PRETORIA ROAD DROP OFF AND LOAD, PROCEED AND TURN RIGHT INTO LIBERTAS ROAD DROP OFF AND LOAD, PROCEED AND TURN LEFT INTO STELLENBERG ROAD DROP OFF AND LOAD, PROCEED AND PASS HANSDRIJDOM ROAD, PROCEED INTO TRADE CENTRE DROP OFF AND LOAD.

RETURN BACK THE SAME ROUTE, DROP OFF AND LOAD.

7.1.1.3 DENNEBOOM/MAMELODI EAST TAXI RANK (Origin), WOODLOANDS/MORELETA EAST TEMPORARY ALLOCATED TAXI RANK (Destination) - GPTSHMATA1923(1001MY1205MW00052116)FROM DENNEBOOM/MAMELODI EAST TAXI RANK LOAD, PROCEED AND JOIN MASAKHANE ROAD, TURN LEFT INTO SIMON VER MOOTEN ROAD DROP OFF AND LOAD, PROCEED AND TURN LEFT INTO OLD PRETORIA ROAD DROP OFF AND LOAD, PROCEED TURN RIGHT INTO LIBERTAS ROAD DROP OFF AND LOAD, PROCEED TURN LEFT INTO STELLENBERG AVENUE DROP OFF AND LOAD, PROCEED AND TURN RIGHT INTO HANS STRYDOM ROAD DROP OFF AND LOAD, PROCEED AND TURN LEFT INTO OLYMPUS DRIVE DROP OFF AND LOAD, PROCEED AND JOIN DEVILLE BOIS MARVIL DRIVE DROP OFF AND LOAD, PROCEED AND PROCEED AND TURN RIGHT UPTO OLIVEWOOD CENTRE DROP OFF AND LOAD, PROCEED STRAIGHT UPTO ELARDUS PARK SHOPPING CENTRE DROP OFF AND LOAD.

RETURN BACK THE SAME ROUTE, DROP OFF AND LOAD.

7.1.1.3 DENNEBOOM/MAMELODI EAST TAXI RANK (Origin), ELARDUSPARK VIA MORELETA PARK TEMPORARY ALLOCATED TAXI RANK (Destination) - GPTSHMATA1922(1001MY1205MT00052115)FROM DENNEBOOM/MAMELODI EAST TAXI RANK LOAD, PROCEED AND JOIN MASAKHANE ROAD, PROCEED AND JOIN WATLOO ROAD, PROCEED AND JOIN WATER MEYER STREET DROP OFF AND LOAD, PROCEED AND TURN RIGHT INTO CUSSONIA STREET DROP OFF AND LOAD, PROCEED AND TURN LEFT INTO MEIRING NAUDE STREET DROP OFF AND LOAD, PROCEED AND CROSS LYNWOOD ROAD, PROCEED STRAIGHT INTO N1 SOUTH, PROCEED STRIAGHT AND TURN LEFT INTO DELMAS OFF RAMP, TURN RIGHT INTO ELARDUS PARK SHOPPING CENTRE DROP OFF AND LOAD.

RETURN BACK THE SAME ROUTE, DROP OFF AND LOAD.

7.1.1.3 DENNEBOOM/MAMELODI EAST TAXI RANK (Origin), SILVERLAKE TEMORARY ALLOCATED TAXI RANK (Destination) - GPTSHMATA1920(1001MY1000MM00052112)FROM DENNEBOOM/MAMELODI EAST TAXI RANK LOAD, PROCEED AND JOIN MASAKHANE ROAD, PROCEED AND JOIN SIMON VER MOOTEN ROAD DROP OFF AND LOAD, PROCEED AND TURN LEFT INTO LYNWOOD ROAD DROP OFF AND LOAD, PROCEED AND PASS HANSDRIJDOM ROAD, PROCEED STRAIGHT INTO SILVERLAKE TEMPORARY ALLOCATED TAXI RANK DROP OFF AND LOAD.

RETURN

FROM SILVERLAKE TEMPORARY ALLOCATED TAXI RANK LOAD, PROCEED AND JOIN LYNWOOD ROAD, PROCEED STRAIGHT AND TURN RIGHT INTO SIMON VER MOOTEN ROAD DROP OFF AND LOAD, PROCEED AND JOIN ZASAM STREET DROP OFF AND LOAD, PROCEED AND TURN RIGHT INTO MASAKHANE ROAD, PROCEED INTO DENNEBOOM/MAMELODI EAST TAXI RANK.

7.1.1.3 DENNEBOOM/MAMELODI EAST TAXI RANK (Origin), CONSTANTIA PARK TEMPORARY ALLOCATED TAXI RANK (Destination) - GPTSHMATA1921(1001MY1205OE00052114)FROM DENNEBOOM/MAMELODI EAST TAXI RANK LOAD, PROCEED AND JOIN MASAKHANE ROAD, PROCEED AND JOIN SIMON VER MOOTEN ROAD DROP OFF AND LOAD, PROCEED AND TURN RIGHT INTO LYNWOOD ROAD DROP OFF AND LOAD, PROCEED AND TURN LEFT INTO GENERAL LOUIS BOTHA AVENUE DROP OFF AND LOAD, PROCEED STRAIGHT AND TURN LEFT INTO ATTER BURY ROAD DROP OFF AND LOAD, PROCEED TURN RIGHT INTO WINDSOR DRIVE DROP OFF AND LOAD, PROCEED AND TURN RIGHT INTO JAQUELINE STREET DROP OFF AND LOAD, PROCEED TURN LEFT INTO SERENE STREET DROP OFF AND LOAD, PROCEED AND TURN LEFT INTO SERENE STREET DROP OFF AND LOAD, PROCEED AND TURN LEFT INTO SERENE STREET DROP OFF AND LOAD, PROCEED AND TURN LEFT INTO DUVERNOY STREET DROP OFF AND LOAD, PROCEED STRAIGHT INTO CONSTANTIA PARK TEMPORARY ALLOCATED TAXI RANK DROP OFF AND LOAD.

RETURN BACK THE SAME ROUTE, DROP OFF AND LOAD.

7.1.1.3 DENNEBOOM STATION MAIN TAXI RANK (Origin), BUFFERZONE/IKAGENG/PHOMOLONG/MAMELODI EXTENSION 6 TEMPORARY ALLOCATED TAXI RANK (Destination) -GPTSHMATA1908(1001MY1000GX00052074)FROM DENNEBOOM STATION MAIN TAXI RANK, LOAD, TURN RIGHT INTO TSAMAYA ROAD PROCEED INTO SERAPENG STREET, PASS MAMELODI DAY HOSPITAL PROCEED ,TURN LEFT INTO MOTIMALENYORA STREET, DROP OFF AND LOAD,PROCEED AND TURN RIGHT INTO POLOMETSI STREET, DROP OFF AND LOAD,TURN RIGHT INTO MOLOKOLOKO STREET DROP OFF AND LOAD, PROCEED TURN RIGHT INTO HINTER LAND DRIVE,PROCEED AND PASS HANS STRYDOM ROAD, DROP OFF AND LOAD,PROCEED AND CHANGE INTO MOHWELERENG STREET PROCEED UP TO HANS STRYDOM ROAD DROP

OFF AND LOAD.

RETURN BACK USING THE SAME ROUTES LOAD.

7.1.1.3 DENNEBOOM STATION MAIN TAXI RANK (Origin), SHELL GARAGE\PHOMOLONG\EXT 6 TEMPORARY ALLOCATED TAXI RANK (Destination) - GPTSHMATA1909(1001MY1000GX00052075)FROM DENNEBOOM STATION MAIN TAXI RANK, LOAD, TURN RIGHT INTO TSAMAYA ROAD PROCEED AND TURN RIGHT INTO HINTER LAND DRIVE PROCEED AND PASS HANS STRYDOM ROAD, DROP OFF AND LOAD,PROCEED AND CHANGE INTO MOHWELERENG STREET PROCEED UP TO HANS STRYDOM ROAD DROP OFF AND LOAD.

RETURN1:

FROM MAHWELERENG TURN LEFT INTO HANS STRYDOM ROAD, PROCEED TURN RIGHT INTO HINTER LAND DRIVE, PROCEED TURN LEFT INTO TSAMAYA ROAD PROCEED TURN LEFT INTO DENNEBOOM MAIN TAXI RANK, DROP OFF AND LOAD.

7.1.1.3 NELLMAPIUS MAIN TAXI RANK (Origin), PRETORIA BLOED STREET MAIN TAXI RANK (Destination) -GPTSHMATA1907A1(1000PN10010L00052073)FROM NELLMIPIUS TAXI RANK, LOAD, PROCEED ALWYN STREET, TURN RIGHT INTO OLD PRETORIA ROAD, PROCEED TRURN RIGHT INTO SILVERTON OAKLAND ROAD, PROCEED TO STORMVOEL ROAD, PROCEED TO MICHAEL BRINK ROAD, PROCEED AND TURN LEFT INTO H.F. VERWOED DRIVE, PROCEED AND TURN RIGHT INTO DOCTOR SAVAGE ROAD, PROCEDD TO BLOED STREET RANK OFFLOAD AND LOAD ALL THE WAY.

RETURN ROUTE:

FROM BLOED STREET TAXI RANK, TURN RIGHT INTO BOOM STREET, PROCEED TO DR SALVAGE ROAD, TURN LEFT INOT VOORTREKKER ROAD, PROCEED TURN RIGHT INTO FREDERIKA STREET, PROCEED AND TURN RIGHT INTO FRATES DRIVE, TURN LEFT INTO MICHAEL BRINK STREET, PROCEED TO STORMVOEL ROAD, PROCEED AND TURN RIGHT INTO SILVERTON AUCKLAND ROAD, PROCEED AND TURN RIGHT INTO PRETORIA ROAD, PROCEED AND TURN LEFT INTO ALWYN ROAD, PROCEED AND ENTER NELLMAPIUS TAXI RANK, OFFLOAD AND LOAD ALL THE WAY.

7.1.1.3 NELLMAPIUS MAIN TAXI RANK (Origin), PRETORIA BLOED STREET MAIN TAXI RANK (Destination) -GPTSHMATA1907(1000PN1001OL00052072)FROM NELLMIPIUS TAXI RANK, LOAD, PROCEED INTO ALWYN STREET, TURN RIGHT INTO OLD PRETORIA ROAD, PROCEED AND TURN LEFT INTO WATERMEYER ROAD, PROCEED AND TURN RIGHT INTO N4 WEST, PROCEED TO PRETORIA STREET, PROCEED AND TURN RIGHT INTO BEATRICE STREET, PROCEEDAND TURN LEFT INTO DR SALVAGE ROAD, PROCEED TO BLOED STREET, OFFLOAD AND LOAD ALL THE WAY.

RETURN ROUTE:

FROM BLOED STREET, LOAD, TURN RIGHT INTO BOOM STREET, PROCEED AND TURN RIGHT INTO PRINSLOO STREET, PROCEED AND TURN RIGHT INOT PRINSLOO STREET, PROCEED AND TURN LEFT INTO WATERMEYER ROAD, PROCEED AND TURN RIGHT INTO PRETORIA ROAD, PROCEED AND TURN LEFT INTO ALWYN STREET, PROCEED AND ENTER NELLMAPIUS TAXI RANK, OFFLOAD AND LOAD ALL THE WAY.

7.1.1.4 DENNEBOOM/MAMELODI EAST TAXI RANK (Origin), ERASMUS KLOOF TAXI RANK (Destination) -GPTSHMATA1919(1001MY10011Q00052099)FROM DENNEBOOM/MAMELODI EAST TAXI RANK LOAD, PROCEED INTO MASAKHANE ROAD, TURN LEFT INTO SIMON VER MOOTEN ROAD DROP OFF AND LOAD, PROCEED STRAIGHT AND TURN LEFT INTO LYNWOOD ROAD DROP OFF AND LOAD, TURN RIGHT INTO HANS STRYDOM ROAD DROP OFF AND LOAD, PROCEED AND TURN LEFT INTO DELFY STREET DROP OFF AND LOAD, PROCEED AND TURN RIGHT INTO RUBEN STEIN ROAD DROP OFF AND LOAD, PROCEED STRAIGHT INTO ERASMUS KLOOF TAXI RANK DROP OFF AND LOAD.

RETURN BACK THE SAME ROUTE, AND DROPPING OFF AND LOAD.

7.1.1.4 DENNEBOOM/MAMELODI EAST TAXI RANK (Origin), WATERKLOOF VIA LYNWOOD ROAD (BROOKLYN SHOPPING CENTRE) (Destination) - GPTSHMATA1918(1001MY1205O400052098)FROM DENNEBOOM/MAMELODI EAST TAXI RANK LOAD, PROCEED INTO MASAKHANE ROAD, PROCEED AND JOIN WATLOO ROAD, PROCEED AND JOIN WATER MEYER ROAD DROP OFF AND LOAD, PROCEED AND JOIN LYNBURG STREET DROP OFF AND LOAD, PROCEED AND TURN LEFT INTO GLENWOOD ROAD DROP OFF AND LOAD, TURN RIGHT INTO LYNWOOD ROAD DROP OFF AND LOAD, PROCEED STRAIGHT AND TURN LEFT INTO DUNCAN ROAD DROP OFF AND LOAD, TURN LEFT INTO CROWN STREET DROP OFF AND LOAD, PROCEED AND TURN RIGHT INTO BROOKLYN SHOPPING CENTRE DROP OFF AND LOAD.

RETURN BACK THE SAME ROUTE, DROP OFF AND LOAD.

7.1.1.4 DENNEBOOM STATION MAIN TAXI RANK (Origin), NEW ROAD\B3 TEMPORARY ALLOCATED TAXI RANK (Destination) - GPTSHMATA1915(1001MY13743Y00052095)FROM DENNEBOOM STATION MAIN TAXI RANK LOAD, TURN LEFT INTO TSAMAYA ROAD ,TURN RIGHT INTO MAKHUBELA STREET, DROP OFF AND LOAD,TURN LEFT INTO SHABANGU STREET, DROP OFF AND LOAD, TURN RIGHT INTO SIBANDA STREET, DROP OFF AND LOAD, PROCEED AND TURN RIGHT INTO MASEHLE STREET, DROP OFF AND LOAD, TURN RIGHT INTO KUBONE STREET, DROP OFF AND LOAD,

RETURN

FROM KUBONE STREET, PROCEED INTO MAKHUBELA STREET, DROP OFF AND LOAD, PROCEED AND TURN LEFT INTO TSAMAYA ROAD, DROP OFF AND LOAD, TURN RIGHT INTO DENNEBOOM STATION MAIN TAXI RANK.DROP OFF AND LOAD.

7.1.1.4 DENNEBOOM/MAMELODI EAST TAXI RANK (Origin), WATERKLOOF VIA HYPERAMA (INFORMALTAXI RANK) (Destination) - GPTSHMATA1917(1001MY1205O400052097)FROM DENNEBOOM/MAMELODI EAST TAXI RANK LOAD, PROCEED INTO MASAKHANE ROAD, DROP OFF AND LOAD PROCEED AND JOIN WATLOO ROAD, DROP OFF AND LOAD, PROCEED AND JOIN WATER MEYER STREET, DROP OFF AND LOAD, TURN LEFT INTO GLENWOOD ROAD, DROP OFF AND LOAD PROCEED AND TURN RIGHT INTO INGERSOL ROAD DROP OFF AND LOAD, PROCEED AND JOIN LOIS AVENUE DROP OFF AND LOAD, PROCEED STRAIGHT AND TURN RIGHT INTO HYPERAMA SHOPPING CENTRE DROP OFF AND LOAD.

RETURN BACK THE SAME ROUTE TO DENNEBOOM/ MAMELODI EAST TAXI RANK DROP OFF AND LOAD.

- 7.1.1.4 DENNEBOOM STATION MAIN TAXI RANK (Origin), LION BRIDGE\MOTIMALENYORA\EXT 4 TEMPORARY ALLOCATED TAXI RANK (Destination) - GPTSHMATA1910(1001MY1001MY00052076)FROM DENNEBOOM STATION MAIN TAXI RANK .TURN RIGHT INTO TSAMAYA ROAD PROCEED AND TURN RIGHT INTO PHIRI STREET PROCEED TURN LEFT INTO HINTER LAND DRIVE PROCEED AND TURN LEFT INTO BROADWAY DRIVE ,PROCEED AND JOIN PHATUDI STREET,PROCEED TURN LEFT INTO TSAMAYA ROAD ,PROCEED NAD TURN LEFT INTO THE DENNEBOOM MAIN TAXI RANK.DROP OFF AND LOAD.
- 7.1.1.4 DENNEBOOM STATION MAIN TAXI RANK (Origin), PHASE 5\RDP\LUSAKA\EXT1\EXT 5 TEMPORARY ALLOACTED TAXI RANK (Destination) - GPTSHMATA1911(1001MY1205RN00052079)FROM DENNEBOOM STATION MAIN TAXI RANK .TURN RIGHT INTO TSAMAYA ROAD PROCEED AND TURN RIGHT INTO SHILOBANE STREET DROP OFF AND LOAD,PROCEED TURN LEFT INTO HANS STRYDOM ROAD,PROCEED AND TURN RIGHT INTO HECTOR PIETERSON DRIVE DROP OFF AND LOAD.

RETURN BACK USING THE SAME ROUTES.

7.1.1.4 DENNEBOOM STATION MAIN TAXI RANK (Origin), SANDS\KUBONE TEMPORARY ALLOCATED TAXI RANK (Destination) - GPTSHMATA1914(1001MY138AP600052094)FROM DENNEBOOM STATION MAIN TAXI RANK .TURN LEFT INTO TSAMAYA ROAD ,TURN RIGHT INTO MAKHUBELA STREET,DROP OFF AND LOAD ,JOIN KUBONE STREET,PROCEED INTO H.M PITJE STREET,TURN LEFT INTO TSOMO STREET DROP OFF AND LOAD,PROCEED TO BALEBOGENG CENTRE,DROP OFF AND LOAD.

RETURN BACK USING THE SAME ROUTES.

7.1.1.4 DENNEBOOM STATION MAIN TAXI RANK (Origin), SANDS\MASEKO TEMPORARY ALLOCATED TAXI RANK (Destination) - GPTSHMATA1913(1001MY138EEQ00052086)FROM DENNEBOOM STATION MAIN TAXI RANK .TURN RIGHT INTO TSAMAYA ROAD PROCEED AND TURN LEFT INTO DR REBEIRO DRIVE, TURN RIGHT INTO SHABANGU STREET, AND PROCEED PASS MASEKO SHOPPING CENTRE, PROCEED AND JOIN TSOMO STREET, TURN LEFT INTO SIBANDA STREET, DROP OFF AND LOAD PROCEED TO WATERKLOOF STREET.THEN JOIN TSAMAYA ROAD, DROP OFF AND LOAD, THE PROCEED TO DENNEBOOM STATION MAIN TAXI RANK,

RETURN BACK USING THE SAME ROUTES.

- 7.1.1.4 DENNEBOOM STATION MAIN TAXI RANK (Origin), MAHUBE\EXT10\EXT17 TEMPORARY ALLOCATED TAXI RANK (Destination) - GPTSHMATA1912(1001MY1000NP00052081)FROM DENNEBOOM STATION MAIN TAXI RANK .TURN RIGHT INTO TSAMAYA ROAD PROCEED AND TURN RIGHT INTO MALULEKE STREET, JOIN HANS STRYDOM,TURN LEFT IN TSAMAYA ROAD PROCEED AND TURN LEFT INTO DENNEBOOM STATION MAIN TAXI RANK.
- 7.1.1.4 DENNEBOOM/MAMELODI EAST TAXI RANK (Origin), Cullinan (Oak Ave & R513) (Destination) -

GPTSH(MATA)1930(1001QA1000Q210120460)FROM DENNEBOOM/ MAMELODI EAST TAXI RANK LOAD, TURN RIGHT INTO TSAMAYA ROAD, PROCEED AND TURN LEFT INTO BAVIAAN ROAD, PROCEED AND RIGHT INTO CULLINAN ROAD, PROCEED STRAIGHT INTO CULLINAN SHOPPING CENTRE DROP OFF AND LOAD,AND RETURN BACK SAME ROUTE TO DENNEBOOM /MAMELODI EAST TAXI RANK.

1) AOGPGP0121500 2) TJ MATSIMELA 8005155746085 5	3) 522 ANDRIES STR 406 NYAZA FLAT, PRETORIA, TSHWANE, 0122 MAMELODI AMALGAMATED TAXI ASSOCIATION
4) LGPGP0141350 Transfer of OL6)	5) 1 x 21 (Seating) Gazette Number: GPGTSHW827 (07 Apr 2017)

7.1.) Proposed List of Routes

7.1.1.) Minibus taxi-type service

7.1.1.1. DENNEBOOM STATION MAIN TAXI RANK (Origin), PRETORIA BLOED STREET MAIN TAXI RANK (Destination) -GPTSHMATA1901(1001MY1001OL00052037)FROM DENNEBOOM/MAMELODI EAST TAXI RANK, LOAD, TURN LEFT INTO TSAMAYA ROAD,PROCEED TO WATLOO ROAD, TURN RIGHT INTO OLD PRETORIA ROAD, PROCEED INTO CHURCH STREET, PROCEED AND TURN LEFT INTO PRINSLOO STREET,TURN RIGHT INTO PRETORIUS STREET, TURN RIGHT INTO VANDER WALT STREET, PROCEED AND TURN RIGHT INTO BLOED STREET TAXI RANK, OFFLOAD AND LOAD. OFFLOAD AND LOAD ALL THE WAY.

RETURN ROUTE:

FROM BLOED STREET MAIN TAXI RANK, LOAD, TURN RIGHT INTO PRINSLOO STREET, PROCEED AND TURN LEFT INTO VERMELEUN STREET, PROCEED INTO CHURCH STREET, PROCEED TO OLD PRETORIA ROAD, PROCEED AND TURN LEFT INTO WATLOO ROAD, TURN INTO ZASM STREET, TURN INTO MASAKHANE ROAD, PROCEED AND ENTER DENNEBOOM/ MAMELODI EAST TAXI RANK, OFFLOAD AND LOAD ALL THE WAY.

7.1.1.2. DENNEBOOM/MAMELODI EAST TAXI RANK (Origin), MARABASTAD VIA GEZINA/SOUTPAN/CHAMBELIN (Destination) - GPTSHMATA1903A4(1001MY1001IF00052052)FROM MAMELODI EAST TAXI RANK, LOAD, TURN LEFT INTO TSAMAYA ROAD, TURN RIGHT INTO CROSS ROAD, PROCEED INTO LEDWABA STREET, PROCEED INTO SIBANDA STREET, TURN RIGHT INTO TSAMAYA ROAD, PASS DENNEBOOM TAXI RANK, PROCEED TO STORMVEOL ROAD, TURN LEFT INTO SOUTPAN ROAD, PROCEED TO DR SALVAGE ROAD, PROCEED STRAIGHT INTO BLOED STREET, OFFLOAD AND LOAD, PROCEED AND TURN RIGHT INTO JERUSALEM STREET, PROCEED AND ENTER MARABASTAD MAIN TAXI RANK, OFFLOAD AND LOAD.

RETURN USING SAME ROUTE

7.1.1.3. DENNEBOOM/MAMELODI EAST TAXI RANK (Origin), MARABASTAD VIA GEZINA/SOUTPAN/CHAMBELIN (Destination) - GPTSHMATA1903A2(1001MY1001IF00052045)FROM DENNEBOOM TAXI RANK, TURN RIGHT INTO TSAMAYA ROAD, PROCEED TO STORMVOEL ROAD,PROCEED TO MICHAEL BRINK, TURN LEFT INTO CHAMBERLIAN ROAD, PROCEED TURN RIGHT INTO SOUTPAN ROAD,PROCEED TO BLOED STREET, OFFLOAD ONLY, TURN RIGHT INTO JERUSALEM STREET, PROCEED AND ENTER JERUSALEM TAXI RANK, OFFLOAD AND LOAD ALL THE WAY.

RETURN ROUTE:

FROM JERUSALEM TAXI RANK, LOAD, TURN RIGHT INTO BOOM STREET, PROCEED TO DR SALVAGE, PROCEED TO SOUTPAN ROAD, PROCEED AND TURN LEFT INTO SOUTPAN, PROCEED TO STORMVOEL, PROCEED TO MASAKHANE ROAD, PROCEED AND TURN RIGHT INTO ZASM STREET, TURN RIGHT INTO MASAKHANE STREET, PROCEED AND ENTER DENNEBOOM TAXI RANK, OFFLOAD AND LOAD ALL THE WAY

7.1.1.4. DENNEBOOM/MAMELODI EAST TAXI RANK (Origin), MARABASTAD VIA GEZINA/SOUTPAN/CHAMBELIN (Destination) - GPTSHMATA1903A3(1001MY1001IF00052051)FROM MAMELODI EAST TAXI RANK, LOAD, TURN LEFT INTO TSAMAYA ROAD, TURN RIGHT INTO CROSS ROAD, PROCEED INTO LEDWABA STREET, PROCEED INTO SIBANDA STREET, TURN RIGHT INTO TSAMAYA ROAD, PASS DENNEBOOM TAXI RANK, PROCEED TO STORMVEOL ROAD, PROCEED TO MICHAEL BRINK STREET, TURN LEFT INTO D.F. MALAN, TURN RIGHT INTO H.F VERWOED DRIVE, PROCEED AND TURN RIGHT INTO DR SALVAGE ROAD, PROCEED TURN LEFT INTO BLOED STREET, PROCEED TURN RIGHT INTO JERUSALEM STREET, PROCEED AND ENTER JERUSALEM TAXI RANK, OFFLOAD AND LOAD ALL THE WAY.

RETURN ROUTE:

FROM JERUSALEM TAXI RANK, LOAD, PROCEED TO BOOM STREET, PROCEED AND TURN LEFT INTO DR SALVAGE STREET, PROCEED AND TURN LEFT INTO VOORTREKKER ROAD, PROCEED TURN RIGHT INTO FREDERIKA STREET, PROCEED AND TURN RIGHT INTO FRATES STREET, PROCEED AND TURN LEFT INTO

MICHAEL BRINK, PROCEED TO STORMVOEL ROAD, PROCEED AND TURN RIGHT INTO MASAKHANE ROAD, PROCEED INTO TSAMAYA ROAD, TURN LEFT INTO SIBANDA STREET, TURN RIGHT INTO LEDWABA STREET, PROCEED INTO CROSS ROAD, PROCEED AND TURN LEFT INTO TSAMAYA ROAD, PROCEED AND ENTER MAMELODI EAST TAXI RANK, OFFLOAD AND ALL THE WAY.

7.1.1.5. DENNEBOOM\MAMELODI MAIN TAXI RANK (Origin), PRETORIA CBD (Destination) -GPTSHMATA1901A1(1001MY1001OL00052038)ALTERNATIVE 1. FROM DENNEBOOM STATION MAIN TAXI RANK, PROCEED AND JOIN PRETORIUS STREET, COLBAYN, PROCEED AND TURN LEFT INTO HEMILTON ROAD, TURN RIGHT IN EASLYN STREET, PROCEED TO SUNNYSIDE, JOIN SKINNER STREET, TURN RIGHT VAN DER WALT STRET, PROCEED INTO BLOED STREET, PROCEED TO BLOED STREET MAIN TAXI RANK, OFFLOAD ONLY,

RETURN ROUTE:

FROM BLOED STREET MAIN TAXI RANK, TURN RIGHT INTO BOOM STREET, TURN RIGHT INTO PRINSLOO STREET, LOAD, PROCEED AND TURN LEFT INTO SCHOEMAN STREET, PROCEED STRAIGHT INTO N4 EAST, TURN LEFT INTO WATERMEYER STREET, PROCEED STRAIGHT INTO WATLOO ROAD, PROCEED AND TURN LEFT INTO ZASM STREET, PROCEED AND TURN RIGHT INTO MASAKHANE STREET, PROCEED AND ENTER DENNEBOOM STATION MAIN TAXI RANK. OFFLOAD AND LOAD.

7.1.1.6. DENNEBOOM STATION MAIN TAXI RANK (Origin), BOSMAN STATION TAXI RANK (Destination) -GPTSHMATA1902(1001MY1001K100052041)FROM DENNEBOOM STATION MAIN TAXI RANK, LOAD, PROCEED STRAIGHT INTO MASAKHANE ROAD, PROCEED STRAIGHT INTO WATLOO ROAD, PROCEED STRAIGHT INTO WATERMEYER ROAD, PROCEED AND TURN RIGHT INTO N4 WEST, PROCEED STRAIGHT INTO PRETORIUS STREET, PROCEED AND TURN LEFT INTO GORDON ROAD, LOAD AND OFFLOAD, PROCEED AND TURN RIGHT INTO DUNCAN STREET, OFFLOAD ONLY, PROCEED AND TURN RIGHT INTO LYNWOOD ROAD, LOAD AND OFFLOAD, PROCEED AND TURN RIGHT INTO PARK STREET, OFFLOAD, PROCEED AND PASS LOFTUS STADIUM, PROCEED AND TURN LEFT INTO ANDRIES STREET OFFLOAD PROCEED AND TURN RIGHT INTO BOSMAN STATION MAIN TAXI RANK, LOAD AND OFFLOAD.

RETURN USING SAME ROUTE:

7.1.1.7. DENNEBOOM/MAMELODI EAST TAXI RANK (Origin), MARABASTAD VIA GEZINA/SOUTPAN/CHAMBELIN (Destination) - GPTSHMATA1903(1001MY1001IF00052042)(A) FROM DENNEBOOM TAXI RANK, LOAD, TURN LEFT INTO TSAMAYA ROAD, PROCEED TO STORMVEOL ROAD, PROCEED TO MICHAEL BRINK STREET, TURN LEFT INTO D.F. MALAN, TURN RIGHT INTO H.F VERWOED DRIVE, PROCEED AND TURN RIGHT INTO DR SALVAGE ROAD, PROCEED TURN LEFT INTO BLOED STREET, PROCEED TURN RIGHT INTO JERUSALEM STREET, PROCEED AND ENTER JERUSALEM TAXI RANK, OFFLOAD AND LOAD ALL THE WAY.

RETURN ROUTE:

FROM JERUSALEM TAXI RANK, LOAD, PROCEED TO BOOM STREET, PROCEED AND TURN LEFT INTO DR SALVAGE STREET, PROCEED AND TURN LEFT INTO VOORTREKKER ROAD, PROCEED TURN RIGHT INTO FREDERIKA STREET, PROCEED AND STURN RIGHT INTO FRATES STREET, PROCED AND TURN LEFT INTO MICHAEL BRIK, PROCEED TO STORMVOEL ROAD, PROCEED AND TURN RIGHT INTO MASAKHANE ROAD, PROCEED AND TURN RIGHT INTO ZASM STREET, TURN RIGHT INTO MASAKHANE STREET, PROCEED AND ENTER DENNEBOOM TAXI RANK, OFFLOAD AND LOAD ALL THE WAY.

7.1.1.8. DENNEBOOM/MAMELODI EAST TAXI RANK (Origin), MARABASTAD VIA GEZINA/SOUTPAN/CHAMBELIN (Destination) - GPTSHMATA1903A1(1001MY1001IF00052044)FROM DENNEBOOM TAXI RANK, LOAD, TURN LEFT INTO TSAMAYA ROAD, PROCEED TO STORMVOEL, PROCEED AND TURN LEFT INTO SOUTPAN ROAD, PROCEED TO BLOED STREET, OFFLOAD ONLY, TURN RIGHT INTO JERUSALEM STREET, PROCEED AND ENTER JERUSALEM TAXI RANK, OFFLOAD AND LOAD ALL THE WAY.

RETURN ROUTE:

FROM JERUSALEM TAXI RANK, LOAD, TURN RIGHT INTO BOOM STREET, PROCEED TO DR SALVAGE, PROCEED TO SOUTPAN ROAD, PROCEED AND TURN LEFT INTO SOUTPAN, PROCEED INTO MICHAEL BRINK, PROCEED TO STORMVOEL, PROCEED TO MASAKHANE ROAD, PROCEED AND TURN RIGHT INTO ZASM STREET, TURN RIGHT INTO MASAKHANE STREET, PROCEED AND ENTER DENNEBOOM TAXI RANK, OFFLOAD AND LOAD ALL THE WAY.

7.1.1.9. DENNEBOOM STATION MAIN TAXI RANK (Origin), MAHUBE\EXT10\EXT17 TEMPORARY ALLOCATED TAXI RANK (Destination) - GPTSHMATA1912(1001MY1000NP00052081)FROM DENNEBOOM STATION MAIN TAXI RANK .TURN RIGHT INTO TSAMAYA ROAD PROCEED AND TURN RIGHT INTO MALULEKE STREET, JOIN HANS STRYDOM,TURN LEFT IN TSAMAYA ROAD PROCEED AND TURN LEFT INTO DENNEBOOM STATION MAIN TAXI RANK.

7.1.1.1 DENNEBOOM STATION MAIN TAXI RANK (Origin), PHASE 5\RDP\LUSAKA\EXT1\EXT 5 TEMPORARY ALLOACTED TAXI RANK (Destination) - GPTSHMATA1911(1001MY1205RN00052079)FROM DENNEBOOM STATION MAIN TAXI RANK .TURN RIGHT INTO TSAMAYA ROAD PROCEED AND TURN RIGHT INTO SHILOBANE STREET DROP OFF AND LOAD,PROCEED TURN LEFT INTO HANS STRYDOM ROAD,PROCEED AND TURN RIGHT INTO HECTOR PIETERSON DRIVE DROP OFF AND LOAD.

RETURN BACK USING THE SAME ROUTES.

7.1.1.1 DENNEBOOM/MAMELODI EAST TAXI RANK (Origin), WATERKLOOF VIA HYPERAMA (INFORMALTAXI RANK) (Destination) - GPTSHMATA1917(1001MY1205O400052097)FROM DENNEBOOM/MAMELODI EAST TAXI RANK LOAD, PROCEED INTO MASAKHANE ROAD, DROP OFF AND LOAD PROCEED AND JOIN WATLOO ROAD, DROP OFF AND LOAD, PROCEED AND JOIN WATER MEYER STREET, DROP OFF AND LOAD, TURN LEFT INTO GLENWOOD ROAD, DROP OFF AND LOAD PROCEED AND TURN RIGHT INTO INGERSOL ROAD DROP OFF AND LOAD, PROCEED AND JOIN LOIS AVENUE DROP OFF AND LOAD, PROCEED STRAIGHT AND TURN RIGHT INTO HYPERAMA SHOPPING CENTRE DROP OFF AND LOAD.

RETURN BACK THE SAME ROUTE TO DENNEBOOM/ MAMELODI EAST TAXI RANK DROP OFF AND LOAD.

7.1.1.1 DENNEBOOM STATION MAIN TAXI RANK (Origin), NEW ROAD\B3 TEMPORARY ALLOCATED TAXI RANK (Destination) - GPTSHMATA1915(1001MY13743Y00052095)FROM DENNEBOOM STATION MAIN TAXI RANK LOAD, TURN LEFT INTO TSAMAYA ROAD ,TURN RIGHT INTO MAKHUBELA STREET, DROP OFF AND LOAD,TURN LEFT INTO SHABANGU STREET, DROP OFF AND LOAD, TURN RIGHT INTO SIBANDA STREET, DROP OFF AND LOAD, PROCEED AND TURN RIGHT INTO MASEHLE STREET, DROP OFF AND LOAD, TURN RIGHT INTO KUBONE STREET, DROP OFF AND LOAD,

RETURN

FROM KUBONE STREET, PROCEED INTO MAKHUBELA STREET, DROP OFF AND LOAD, PROCEED AND TURN LEFT INTO TSAMAYA ROAD, DROP OFF AND LOAD, TURN RIGHT INTO DENNEBOOM STATION MAIN TAXI RANK.DROP OFF AND LOAD.

7.1.1.1 DENNEBOOM STATION MAIN TAXI RANK (Origin), SANDS\MASEKO TEMPORARY ALLOCATED TAXI RANK (Destination) - GPTSHMATA1913(1001MY138EEQ00052086)FROM DENNEBOOM STATION MAIN TAXI RANK .TURN RIGHT INTO TSAMAYA ROAD PROCEED AND TURN LEFT INTO DR REBEIRO DRIVE, TURN RIGHT INTO SHABANGU STREET, AND PROCEED PASS MASEKO SHOPPING CENTRE, PROCEED AND JOIN TSOMO STREET, TURN LEFT INTO SIBANDA STREET, DROP OFF AND LOAD PROCEED TO WATERKLOOF STREET.THEN JOIN TSAMAYA ROAD, DROP OFF AND LOAD, THE PROCEED TO DENNEBOOM STATION MAIN TAXI RANK,

RETURN BACK USING THE SAME ROUTES.

7.1.1.1 DENNEBOOM STATION MAIN TAXI RANK (Origin), SANDS\KUBONE TEMPORARY ALLOCATED TAXI RANK (Destination) - GPTSHMATA1914(1001MY138AP600052094)FROM DENNEBOOM STATION MAIN TAXI RANK .TURN LEFT INTO TSAMAYA ROAD ,TURN RIGHT INTO MAKHUBELA STREET,DROP OFF AND LOAD ,JOIN KUBONE STREET,PROCEED INTO H.M PITJE STREET,TURN LEFT INTO TSOMO STREET DROP OFF AND LOAD,PROCEED TO BALEBOGENG CENTRE,DROP OFF AND LOAD.

RETURN BACK USING THE SAME ROUTES.

7.1.1.1 DENNEBOOM STATION MAIN TAXI RANK (Origin), BUFFERZONE/IKAGENG/PHOMOLONG/MAMELODI EXTENSION 6 TEMPORARY ALLOCATED TAXI RANK (Destination) -GPTSHMATA1908(1001MY1000GX00052074)FROM DENNEBOOM STATION MAIN TAXI RANK, LOAD, TURN RIGHT INTO TSAMAYA ROAD PROCEED INTO SERAPENG STREET, PASS MAMELODI DAY HOSPITAL PROCEED ,TURN LEFT INTO MOTIMALENYORA STREET, DROP OFF AND LOAD,PROCEED AND TURN RIGHT INTO POLOMETSI STREET, DROP OFF AND LOAD,TURN RIGHT INTO MOLOKOLOKO STREET DROP OFF AND LOAD ,PROCEED TURN RIGHT INTO HINTER LAND DRIVE,PROCEED AND PASS HANS STRYDOM ROAD, DROP OFF AND LOAD,PROCEED AND CHANGE INTO MOHWELERENG STREET PROCEED UP TO HANS STRYDOM ROAD DROP OFF AND LOAD.

RETURN BACK USING THE SAME ROUTES LOAD.

7.1.1.1 NELLMAPIUS MAIN TAXI RANK (Origin), PRETORIA BLOED STREET MAIN TAXI RANK (Destination) -GPTSHMATA1907A1(1000PN10010L00052073)FROM NELLMIPIUS TAXI RANK, LOAD, PROCEED ALWYN STREET, TURN RIGHT INTO OLD PRETORIA ROAD, PROCEED TRURN RIGHT INTO SILVERTON OAKLAND ROAD,

PROCEED TO STORMVOEL ROAD, PROCEED TO MICHAEL BRINK ROAD, PROCEED AND TURN LEFT INTO H.F. VERWOED DRIVE, PROCEED AND TURN RIGHT INTO DOCTOR SAVAGE ROAD, PROCEDD TO BLOED STREET RANK OFFLOAD AND LOAD ALL THE WAY.

RETURN ROUTE:

FROM BLOED STREET TAXI RANK, TURN RIGHT INTO BOOM STREET, PROCEED TO DR SALVAGE ROAD, TURN LEFT INOT VOORTREKKER ROAD, PROCEED TURN RIGHT INTO FREDERIKA STREET, PROCEED AND TURN RIGHT INTO FRATES DRIVE, TURN LEFT INTO MICHAEL BRINK STREET, PROCEED TO STORMVOEL ROAD, PROCEED AND TURN RIGHT INTO SILVERTON AUCKLAND ROAD, PROCEED AND TURN RIGHT INTO PRETORIA ROAD, PROCEED AND TURN LEFT INTO ALWYN ROAD, PROCEED AND ENTER NELLMAPIUS TAXI RANK, OFFLOAD AND LOAD ALL THE WAY.

7.1.1.1 DENNEBOOM STATION MAIN TAXI RANK (Origin), SHELL GARAGE\PHOMOLONG\EXT 6 TEMPORARY ALLOCATED TAXI RANK (Destination) - GPTSHMATA1909(1001MY1000GX00052075)FROM DENNEBOOM STATION MAIN TAXI RANK, LOAD, TURN RIGHT INTO TSAMAYA ROAD PROCEED AND TURN RIGHT INTO HINTER LAND DRIVE PROCEED AND PASS HANS STRYDOM ROAD, DROP OFF AND LOAD,PROCEED AND CHANGE INTO MOHWELERENG STREET PROCEED UP TO HANS STRYDOM ROAD DROP OFF AND LOAD.

RETURN1:

FROM MAHWELERENG TURN LEFT INTO HANS STRYDOM ROAD, PROCEED TURN RIGHT INTO HINTER LAND DRIVE, PROCEED TURN LEFT INTO TSAMAYA ROAD PROCEED TURN LEFT INTO DENNEBOOM MAIN TAXI RANK, DROP OFF AND LOAD.

- 7.1.1.1 DENNEBOOM STATION MAIN TAXI RANK (Origin), LION BRIDGE\MOTIMALENYORA\EXT 4 TEMPORARY ALLOCATED TAXI RANK (Destination) - GPTSHMATA1910(1001MY1001MY00052076)FROM DENNEBOOM STATION MAIN TAXI RANK .TURN RIGHT INTO TSAMAYA ROAD PROCEED AND TURN RIGHT INTO PHIRI STREET PROCEED TURN LEFT INTO HINTER LAND DRIVE PROCEED AND TURN LEFT INTO BROADWAY DRIVE ,PROCEED AND JOIN PHATUDI STREET,PROCEED TURN LEFT INTO TSAMAYA ROAD ,PROCEED NAD TURN LEFT INTO THE DENNEBOOM MAIN TAXI RANK.DROP OFF AND LOAD.
- 7.1.1.1 NELLMAPIUS MAIN TAXI RANK (Origin), PRETORIA BLOED STREET MAIN TAXI RANK (Destination) -GPTSHMATA1907(1000PN1001OL00052072)FROM NELLMIPIUS TAXI RANK, LOAD, PROCEED INTO ALWYN STREET, TURN RIGHT INTO OLD PRETORIA ROAD, PROCEED AND TURN LEFT INTO WATERMEYER ROAD, PROCEED AND TURN RIGHT INTO N4 WEST, PROCEED TO PRETORIA STREET, PROCEED AND TURN RIGHT INTO BEATRICE STREET, PROCEEDAND TURN LEFT INTO DR SALVAGE ROAD, PROCEED TO BLOED STREET, OFFLOAD AND LOAD ALL THE WAY.

RETURN ROUTE:

FROM BLOED STREET, LOAD, TURN RIGHT INTO BOOM STREET, PROCEED AND TURN RIGHT INTO PRINSLOO STREET, PROCEED AND TURN RIGHT INOT PRINSLOO STREET, PROCEED AND TURN LEFT INTO WATERMEYER ROAD, PROCEED AND TURN RIGHT INTO PRETORIA ROAD, PROCEED AND TURN LEFT INTO ALWYN STREET, PROCEED AND ENTER NELLMAPIUS TAXI RANK, OFFLOAD AND LOAD ALL THE WAY.

7.1.1.2 NELLMAPIUS MAIN TAXI RANK (Origin), BOSMAN STATION TAXI RANK (Destination) -GPTSHMATA1906(1000PN10012J00052071)FROM NELLMAPIUS TAXI RANK, LOAD, PROCEED TO ALWYN STREET, TURN LEFT INTO LESEDI STREET, PROCEED TO OLD PRETORIA ROAD, TURN LEFT INTO SIMON VERMOTEN, PROCEED AND TURN RIGHT INTO N4, PROCEED TO PRETORIUS STREET, TURN LEFT INTO PAUL KRUGER STREET,TURN RIGHT INTO SCHIDING STREET,PROCEED TO BOSMAN STATION, OFFLOAD,

RETURN BY TURNING RIGHT INTO JACOB MAREE STREET, TURN RIGHT INTO SCHOEMAN STREET, BACK INTO N4 EAST, PROCEED TURN LEFT INTO SIMON VERMOTEN, PROCEED AND TURN RIGHT INTO OLD PRETORIA ROAD, PROCEED AND ENTER NELLMAPIUS TAXI RANK, OFFLOAD AND LOAD ALL THE WAY.

7.1.1.2 NELLMAPIUS MAIN TAXI RANK (Origin), PRINSLOO TEMPORARY ALLOCATED TAXI RANK (Destination) -GPTSHMATA1905(1000PN1000LT00052070)FROM NELLMAPIUS MAIN TAXI RANK, LOAD, PROCEED TO ALWYN STREET, TURN RIGHT INTO OLD PRETORIA ROAD, PROCEED TO CHURCH STREET, PROCEED AND TUR NLEFT IJNTO PRINSLOO STREET, TURN RIGHT INTO PRETORIA STREET, PROCEED AND TURN RIGHT INTO VANDERWALT STREET, PROCEED TO BLOED TAXI RANK, OFFLOAD, PROCEED AND TURN RIGHT INTO BOOM STREET, PROCEED INTO PRINSLOO STREET, AND ENTER PRINSLOO STREET TEMPORARY RANK, OFFLOAD AND LOAD ALL THE WAY.

RETURN ROUTE:

FROM PRINSLOO STREET TEMPORARY TAXI RANK, LOAD, PROCEED AND TURN LEFT INTO CHURCH STREET, PROCEED TO OLD PRETORIA ROAD, PROCEED AND TURN LEFT INTO ALWYN STREET, AND ENTER NELLMAPIUS TAXI RANK, OFFLOAD AND LOAD ALL THE WAY.

7.1.1.2 NELLMAPIUS TAXI RANK (Origin), MARABASTAD\JERUSELEM TAXI RANK (Destination) -GPTSHMATA1904(1000PO1001IF00052069)FROM NELLMAPIUS TOWNSHIP MAIN TAXI RANK, LOAD, PROCEED TO ALWYN STREET, TURN RIGHT INTO OLD PRETORIA STREET,TURN RIGHT INTO HANS STRYDOM, TURN RIGHT INTO N4 WEST,PROCEED TO PRETORIUS STREET, PROCEED AND TURN RIGHT INTO BOSMAN STREET,PROCEED TURN LEFT INTO BLOEDSTREET, PROCEED TURN RIGHT INTO JERUSALEM STREET, PROCEED AND ENTER JERUSALEM TAXI RANK, OFFLOAD AND LOAD.

RETURN ROUTE:

FROM JERUSALEM TAXI RANK, LOAD, PROCEED TO BOOM STREET, PROCEED AND TURN RIGHTY INTO ANDRIES STREET, PROCEED AND TUR NLEFT INTO SCHOEMAN STREET, PROCEED TO N2 EAST, PROCEED, TURN HANS STRYDOM STREET, PROCEED AND TURN LEFT INTO OLD PRETORIA ROAD, PROCEED AND TURN ALWYN STREET, PROCEED AND ENTER NELLMAPIUS TOWN, OFFLAOD AND LOAD ALL THE WAY.

7.1.1.2 DENNEBOOM/MAMELODI EAST TAXI RANK (Origin), WATERKLOOF VIA LYNWOOD ROAD (BROOKLYN SHOPPING CENTRE) (Destination) - GPTSHMATA1918(1001MY1205O400052098)FROM DENNEBOOM/MAMELODI EAST TAXI RANK LOAD, PROCEED INTO MASAKHANE ROAD, PROCEED AND JOIN WATLOO ROAD, PROCEED AND JOIN WATER MEYER ROAD DROP OFF AND LOAD, PROCEED AND JOIN LYNBURG STREET DROP OFF AND LOAD, PROCEED AND TURN LEFT INTO GLENWOOD ROAD DROP OFF AND LOAD, TURN RIGHT INTO LYNWOOD ROAD DROP OFF AND LOAD, PROCEED STRAIGHT AND TURN LEFT INTO DUNCAN ROAD DROP OFF AND LOAD, TURN LEFT INTO CROWN STREET DROP OFF AND LOAD, PROCEED AND TURN RIGHT INTO BROOKLYN SHOPPING CENTRE DROP OFF AND LOAD.

RETURN BACK THE SAME ROUTE, DROP OFF AND LOAD.

7.1.1.2 DENNEBOOM/MAMELODI EAST TAXI RANK (Origin), ERASMUS KLOOF TAXI RANK (Destination) -GPTSHMATA1919(1001MY10011Q00052099)FROM DENNEBOOM/MAMELODI EAST TAXI RANK LOAD, PROCEED INTO MASAKHANE ROAD, TURN LEFT INTO SIMON VER MOOTEN ROAD DROP OFF AND LOAD, PROCEED STRAIGHT AND TURN LEFT INTO LYNWOOD ROAD DROP OFF AND LOAD, TURN RIGHT INTO HANS STRYDOM ROAD DROP OFF AND LOAD, PROCEED AND TURN LEFT INTO DELFY STREET DROP OFF AND LOAD, PROCEED AND TURN RIGHT INTO RUBEN STEIN ROAD DROP OFF AND LOAD, PROCEED STRAIGHT INTO ERASMUS KLOOF TAXI RANK DROP OFF AND LOAD.

RETURN BACK THE SAME ROUTE, AND DROPPING OFF AND LOAD.

7.1.1.2 DENNEBOOM/MAMELODI EAST TAXI RANK (Origin), SILVERLAKE TEMORARY ALLOCATED TAXI RANK (Destination) - GPTSHMATA1920(1001MY1000MM00052112)FROM DENNEBOOM/MAMELODI EAST TAXI RANK LOAD, PROCEED AND JOIN MASAKHANE ROAD, PROCEED AND JOIN SIMON VER MOOTEN ROAD DROP OFF AND LOAD, PROCEED AND TURN LEFT INTO LYNWOOD ROAD DROP OFF AND LOAD, PROCEED AND PASS HANSDRIJDOM ROAD, PROCEED STRAIGHT INTO SILVERLAKE TEMPORARY ALLOCATED TAXI RANK DROP OFF AND LOAD.

RETURN

FROM SILVERLAKE TEMPORARY ALLOCATED TAXI RANK LOAD, PROCEED AND JOIN LYNWOOD ROAD, PROCEED STRAIGHT AND TURN RIGHT INTO SIMON VER MOOTEN ROAD DROP OFF AND LOAD, PROCEED AND JOIN ZASAM STREET DROP OFF AND LOAD, PROCEED AND TURN RIGHT INTO MASAKHANE ROAD, PROCEED INTO DENNEBOOM/MAMELODI EAST TAXI RANK.

7.1.1.2 DENNEBOOM/MAMELODI EAST TAXI RANK (Origin), ELARDUSPARK VIA MORELETA PARK TEMPORARY ALLOCATED TAXI RANK (Destination) - GPTSHMATA1922(1001MY1205MT00052115)FROM DENNEBOOM/MAMELODI EAST TAXI RANK LOAD, PROCEED AND JOIN MASAKHANE ROAD, PROCEED AND JOIN WATLOO ROAD, PROCEED AND JOIN WATER MEYER STREET DROP OFF AND LOAD, PROCEED AND TURN RIGHT INTO CUSSONIA STREET DROP OFF AND LOAD, PROCEED AND TURN LEFT INTO MEIRING NAUDE STREET DROP OFF AND LOAD, PROCEED AND CROSS LYNWOOD ROAD, PROCEED STRAIGHT INTO N1 SOUTH, PROCEED STRIAGHT AND TURN LEFT INTO DELMAS OFF RAMP, TURN RIGHT INTO ELARDUS PARK SHOPPING CENTRE DROP OFF AND LOAD.

RETURN BACK THE SAME ROUTE, DROP OFF AND LOAD.

7.1.1.2 DENNEBOOM/MAMELODI EAST TAXI RANK (Origin), WOODLOANDS/MORELETA EAST TEMPORARY ALLOCATED TAXI RANK (Destination) - GPTSHMATA1923(1001MY1205MW00052116)FROM DENNEBOOM/MAMELODI EAST TAXI RANK LOAD, PROCEED AND JOIN MASAKHANE ROAD, TURN LEFT INTO SIMON VER MOOTEN ROAD DROP OFF AND LOAD, PROCEED AND TURN LEFT INTO OLD PRETORIA ROAD DROP OFF AND LOAD, PROCEED TURN RIGHT INTO LIBERTAS ROAD DROP OFF AND LOAD, PROCEED TURN LEFT INTO

STELLENBERG AVENUE DROP OFF AND LOAD, PROCEED AND TURN RIGHT INTO HANS STRYDOM ROAD DROP OFF AND LOAD, PROCEED AND TURN LEFT INTO OLYMPUS DRIVE DROP OFF AND LOAD, PROCEED AND JOIN DEVILLE BOIS MARVIL DRIVE DROP OFF AND LOAD, PROCEED AND PASS WOOD LANDS BOULEVARD AND GOLF COURT DROP OFF AND LOAD, PROCEED STRAIGHT UPTO OLIVEWOOD CENTRE DROP OFF AND LOAD, PROCEED STRAIGHT UPTO ELARDUS PARK SHOPPING CENTRE DROP OFF AND LOAD.

RETURN BACK THE SAME ROUTE, DROP OFF AND LOAD.

7.1.1.2 DENNEBOOM/MAMELODI EAST TAXI RANK (Origin), SILVERLAKE TEMORARY ALLOCATED TAXI RANK (Destination) - GPTSHMATA1920A1(1001MY1000MM00052113)FROM DENNEBOOM/MAMELODI EAST TAXI RANK LOAD, PROCEED INTO MASAKHANE ROAD, PROCEED AND JOIN SIMON VER MOOTEN ROAD DROP OFF AND LOAD, PROCEED AND TURN LEFT INTO OLD PRETORIA ROAD DROP OFF AND LOAD, PROCEED AND TURN RIGHT INTO LIBERTAS ROAD DROP OFF AND LOAD, PROCEED AND TURN LEFT INTO STELLENBERG ROAD DROP OFF AND LOAD, PROCEED AND PASS HANSDRIJDOM ROAD, PROCEED INTO TRADE CENTRE DROP OFF AND LOAD.

RETURN BACK THE SAME ROUTE, DROP OFF AND LOAD.

7.1.1.2 DENNEBOOM/MAMELODI EAST TAXI RANK (Origin), CONSTANTIA PARK TEMPORARY ALLOCATED TAXI RANK (Destination) - GPTSHMATA1921(1001MY1205OE00052114)FROM DENNEBOOM/MAMELODI EAST TAXI RANK LOAD, PROCEED AND JOIN MASAKHANE ROAD, PROCEED AND JOIN SIMON VER MOOTEN ROAD DROP OFF AND LOAD, PROCEED AND TURN RIGHT INTO LYNWOOD ROAD DROP OFF AND LOAD, PROCEED AND TURN LEFT INTO GENERAL LOUIS BOTHA AVENUE DROP OFF AND LOAD, PROCEED STRAIGHT AND TURN LEFT INTO ATTER BURY ROAD DROP OFF AND LOAD, PROCEED TURN RIGHT INTO WINDSOR DRIVE DROP OFF AND LOAD, PROCEED AND TURN RIGHT INTO JAQUELINE STREET DROP OFF AND LOAD, PROCEED TURN LEFT INTO SERENE STREET DROP OFF AND LOAD, PROCEED AND TURN LEFT INTO SERENE STREET DROP OFF AND LOAD, PROCEED AND TURN LEFT INTO SERENE STREET DROP OFF AND LOAD, PROCEED AND TURN LEFT INTO ISIE SMUTS STREET DROP OFF AND LOAD, PROCEED AND TURN LEFT INTO DUVERNOY STREET DROP OFF AND LOAD, PROCEED STRAIGHT INTO CONSTANTIA PARK TEMPORARY ALLOCATED TAXI RANK DROP OFF AND LOAD.

RETURN BACK THE SAME ROUTE, DROP OFF AND LOAD.

7.1.1.3 DENNEBOOM/MAMELODI EAST TAXI RANK (Origin), ONBEKEND/WELBEKEND TEMPORARY ALLOCATED TAXI RANK (Destination) - GPTSHMATA1924(1001MY1205UD00052118)FROM DENNEBOOM/MAMELODI EAST TAXI RANK LOAD, PROCEED AND JOIN MASAKHANE ROAD, PROCEED AND JOIN SIMON VER MOOTEN ROAD DROP OFF AND LOAD, PROCEED AND TURN LEFT INTO LYWOOD ROAD DROP OFF AND LOAD, PROCEED AND TURN RIGHT INTO HANS STRYDOM ROAD DROP OFF AND LOAD, PROCEED AND TURN LEFT INTO GARSFONTEIN ROAD DROP OFF AND LOAD, PROCEED AND PASS PRETORIA EAST HOSPITAL DROP OFF AND LOAD, PASS WOODLANDS BOULEVARD, MOOIKLOOF, RIETFONTIEN, GROOTFONTEIN, TIERPOORT, PROCEED AND TURN LEFT INTO R25 TO BRONKHORSPRUIT, PROCEED AND TURN LEFT INTO M6(LYNWOOD ROAD) DROP OFF AND LOAD.

RETURN BACK THE SAME ROUTE, DROP OFF AND LOAD.

- 7.1.1.3 DENNEBOOM STATION MAIN TAXI RANK (Origin), Gapamadi (Greater Groblersdal Rural) (Destination) -GPSTH(MATA)1934 (1001MY52096L10170534)DENNEBOOM /MAMELODI EAST TAXI RANK. GA-GAPANE MAIN TAXI RANK FROM DENNEBOOM/MAMELODI EAST TAXI RANK, LOAD, TURN LEFT INTO TSAMAYA ROAD, PROCEED STRAIGHT AND JOIN STORMVOEL ROAD, TURN RIGHT INTO N1 NORTH, OFFRAMP INTO TZANEEN ROAD, PROCEED AND PASS PIETERSBURG, TURN RIGHT INTO SOLOMON DALE ROAD, PROCEED AND PASS MOEKETSI RAILWAY STATION, JOIN DUIWELKLOOF ROAD, TURN LEFT INTO MODJADJI DRIVE , TURN LEFT INTO GA-KGAPANE MAIN TAXI RANK. OFF-LOAD AND LOAD. RETURN BACK SAME ROUTE TO DENNEBOOM /MAMELODI EAST TAXI RANK.
- 7.1.1.3 DENNEBOOM STATION MAIN TAXI RANK (Origin), DENNILTON MAIN TAXI RANK* (Destination) -GPSTH(MATA)1933 (1001MY10020G00170533)FROM DENNEBOOM/ MAMELODI EAST TAXI RANK LOAD, TURN RIGHT INTO TSAMAYA ROAD, PROCEED AND TURN LEFT INTO BAVIAAN ROAD, PROCEED STRAIGHT AND JOIN MOLOTO, PROCEED AND PASS MOLOTO VILLAGE, PROCEED AND TURN LEFT INTO KWAMHLANGA TAXI RANK, OFF LOAD AND RETURN BACK TO MOLOTO ROAD, PROCEED AND TURN RIGHT INTO DENNILTON ROAD, PROCEED AND OFFF LOAD AT MOTHETSI SHOPPING CENTER, PHILADELPHIA HOSPITAL, TURN RIGHT INTO VERINA ROAD, TURN LEFT INTO DENNILTON TAXI RANK, OFFLOAD AND LOAD.

RETURN BACK SAME ROUTE TO DENNEBOOM /MAMELODI EAST TAXI RANK.

 7.1.1.3 Silverton (Old Pretoria Rd) (Origin), Silverton (Old Pretoria Rd) (Destination) -GPTSH(MATA)1937(1000PH1000PH00170570)FROM SILVERTON RAILWAY STATION TO AROUND SILVERTON AREA
 From Silverton station on Moreleta street towards west proceed straight turn left into Cresswell street proceed turn right into Pretoria Road proceed straight turn left into Cussonia street proceed straight turn left into Onida street proceed join

Fakkel street proceed straight turn left into Moreleta street to Silverton station load and off load. Drop off and load all the way.

B. From Silverton station on Moreleta street toward west into Dykor street proceed straight turn left into Pretoria street proceed and turn right into Fakkel street proceed and turn left into President street proceed straight turn left into Van wyk street proceed straight turn left into Jansmyn street proceed and turn right into Fountain street proceed turn left into Moreleta street. Proceed up to Silverton station informal taxi rank, drop off and load all the way.

7.1.1.3 DENNEBOOM\MAMELODI MAIN TAXI RANK (Origin), DE LA REY (Lyttleton Manor) (Destination) -

GPTSH(MATA)1938(1001P91372YD00170574)ALTERNATIVE

From Denneboom – Simon Ver Mooten turn left proceed – drop and load on corner Hans Strydom (M10) and R104 (Bronkhorstpruit) proceed straight drop and load into Mooiplaas A.H. proceed into Pienaarspoort A.H. area drop and load proceed and turn right on R515 (R25) Kempton park.

Proceed into Bapsfontein A.H. Road. Proceed drop & load in Donkerhoek A.H. area proceed drop/load in Boschkop A.H. area proceed drop/load in Kanana informal settlement area.

Proceed and turn left into R25 drop/load on Rietfontein A.H. area proceed drop/load in Dorstfontein A.H. area proceed drop/load in Vaalbank A.H. area. Proceed and turn left into Dela Ray street proceed turn right into Lamhan street informal taxi rank.

Return the same route drop off and load all the way.

RETURN ROUTE

From Onbekend informal taxi rank proceed straight on R25 Bronkhorstpruit Road proceed and pass corner M6 and R25 informal taxi rank proceed on R25 north and turn left into R515 (R25) proceed and turn left into R104 proceed and turn right into Hans Strydom proceed into Mamelodi East taxi rank drop off and load all the way.

7.1.1.3 DENNEBOOM\MAMELODI MAIN TAXI RANK (Origin), CENTURION TAXI RANK (Destination) -

GPTSH(MATA)1935(1001P91001KT00170561)ALTERNATIVE: From N1 turn left into Rigel Avenue, turn right into Rigel Avenue proceed straight and turn left into Nepture street proceed and turn left into Orion street and turn right into Muskejaad street proceed turn right into Cliff street proceed into Skilpal street proceed and turn left into Elephant street proceed and turn left into Cliff street.

Proceed and off rand into Delmas Road turn right into Hans strydom proceed and join M10 Sunderland Ridge turn left into Kruger Avenue turn right into Hofmeyer turn left into Botha Avenue proceed and turn right into M19 Cantonment Road.

Proceed and join Rabie proceed and turn left into Jean Avenue proceed and turn right into Hendrick Verwoed Avenue. Proceed and turn left into Embarkment road proceed and turn right into Gordon Hood and turn left into Heuwel Avenue proceed and turn right into Mike Crawford street proceed into Centurion taxi rank.

RETURN ROUTE FROM CENTURION TO MAMELODI

Nellmapius to John Voster.

From Centurion main taxi rank proceed and turn right into South street proceed and turn right into Heuwel street proceed and turn left into John Voster proceed and turn left into Nellmapius road proceed straight pass R21 proceed and turn left into Delmas Road proceed and turn right into N1 north proceed and join N4 proceed and turn left into Water Meyer proceed and join Watloo Road proceed and turn right into Tsamaya Road, proceed and turn right into Denneboom main taxi rank.

7.1.1.3 Silverton (Old Pretoria Rd) (Origin), EASTLYN PLAZA MAIN TAXI RANK (Destination) -

GPTSH(MATA)1936(1000PH1001TZ00170565)From Silverton station on Moreleta street proceed straight towards west turn right into Dykor street proceed straight, turn left into Stormvoel street proceed straight turn right into Malgas road and turn left into East Lynn taxi rank. Drop off and load all the way.

B. From Silverton station on Moreleta street towards west proceed straight turn right into Cresswell street proceed turn left into koedoespoort street proceed straight into Baviaanspoort road and turn left into Malgas street and turn left into East Lynn taxi tank. Drop off and load all the way.

7.1.1.3 DENNEBOOM/MAMELODI EAST TAXI RANK (Origin), SOSHANGUVE (SOSHANGUVE) (Destination) -

GPTSH(MATA)1936A(1001QA1000MW00170899) From Denneboom Taxi Rank in Mamelodi via Stormvoel Road into N1 High way join to Bakwena Platinum Road- join Mabopane High Way (R80) – join Commissioner Street- proceed and turn right into Buitekant Street – proceed and turn left into Rietgat Taxi Rank and back to Mamelodi using the same route off loading only.

From Rietgat Taxi rank in Soshanguve- turn right into Buitekant Street- proceed into Commissioner Street – join Mabopane High Way (R80) join Bakwena Platinum Road join N1 High Way into Stormvoel Road turn right into Denneboom Taxi rank off loading only and return back to Soshanguve using the same route. ALTERNATIVE ROUTE

From Denneboom Taxi Rank in Mamelodi turn left into Stormvoel road, proceed with Stormvoel road, turn right into N1 Pietersburg High Way proceed and turn left into Walmanstal R163 road proceed and turn right into Hammanskraal R101 road, turn right into Rooival R101 road proceed and turn right into Soutpans M35 road, proceed and turn left into Soshanguve road and turn right into Commissioner road proceed and turn right into Buitekant Street proceed and turn left into Rietgat Taxi Rank in Soshanguve and return using the same route(back to denneboom taxi rank) in Mamelodi.

7.1.1.3 MAMELODI EAST TEMPORARY ALLOCATED TAXI RANK (Origin), ROSSLYN MAIN TAXI RANK (Destination) -GPTSH(MATA)1931A1(10024D1001Q600170903)From Mamelodi East informal Taxi Rank join Baviaan Road proceed and turn left into Zambezi/ cullinan Road proceed, drop and load at Baviaanspoort, kameeldrift, Zambezi Shopping mall, kolonade, Sinoville proceed and turn right into Lavender road, turn left into Onderstepoort, proceed and pass Akasia proceed and join Brits Road proceed and join Rosslyn road proceed and turn left into Rosslyn Shopping Centre proceed

and turn left into Rosslyn Taxi Rank drop and load all the way.

- 7.1.1.3 DENNEBOOM/MAMELODI EAST TAXI RANK (Origin), Cullinan (Oak Ave & R513) (Destination) -GPTSH(MATA)1930(1001QA1000Q210120460)FROM DENNEBOOM/ MAMELODI EAST TAXI RANK LOAD, TURN RIGHT INTO TSAMAYA ROAD, PROCEED AND TURN LEFT INTO BAVIAAN ROAD, PROCEED AND RIGHT INTO CULLINAN ROAD, PROCEED STRAIGHT INTO CULLINAN SHOPPING CENTRE DROP OFF AND LOAD,AND RETURN BACK SAME ROUTE TO DENNEBOOM /MAMELODI EAST TAXI RANK.
- 7.1.1.4 DENNEBOOM/MAMELODI EAST TAXI RANK (Origin), BROOKLYN TAXI RANK (Destination) -GPTSHMATA1925(1001MY1000L300052119)FROM DENNEBOOM/MAMELODI EAST TAXI RANK LOAD, PROCEED AND JOIN MASAKHANE ROAD, PROCEED AND JOIN SIMON VER MOOTEN ROAD DROP OFF AND LOAD, PROCEED AND TURN RIGHT INTO N4, TO PRETORIA, PROCEED AND TURN LEFT INTO GORDON ROAD DROP OFF AND LOAD, PROCEED AND JOIN DUNCAN ROAD DROP OFF AND LOAD, PROCEED UPTO BROOKLYN SHOPPING CENTRE TAXI RANK DROP OFF AND LOAD.

RETURN ROUTE:

FROM BROOKLYN SHOPPING CENTRE TAXI RANK LOAD, PROCEED INTO DUNCAN STREET, PROCEED AND TURN RIGHT INTO LYNWOOD ROAD DROP OFF AND LOAD, PROCEED AND TURN LEFT INTO LYNBURN ROAD DROP OFF AND LOAD, PROCEED TURN RIGHT INTO WATER MEYER STREET DROP OFF AND LOAD, PROCEED AND JOIN WATLOO ROAD, TURN LEFT INTO ZASM ROAD, PROCEED STRAIGHT INTO DENNEBOOM/MAMELODI EAST TAXI RANK.

7.1.1.4 DENNEBOOM/MAMELODI EAST TAXI RANK (Origin), CENTURION TAXI RANK (Destination) -GPTSHMATA1926(1001MY1001KT00052120)FROM DENNEBOOM/MAMELODI EAST MAIN TAXI RANK, LOAD, PROCEED INTO MASAKHANE ROAD, PROCEED INTO WATLOO ROAD, PROCEED INTO WATERMEYER ROAD, PROCEED AND TURN RIGHT INTO N4 WEST, PROCEED ANDD TURN LEFT INTO N1 SOUTH, PROCEED AND OFFRAMP LEFT INTO JOHN VOSTER DRIVE, PROCEED AND TURN RIGHT INTO LENCHEN AVENUE, TURN LEFT INTO SOUTH STREET, TURN LEFT INTO CENTURION MAIN TAXI RANK, OFFLOAD AND LOAD.

RETURN TRIP.

FROM CENTURION MAIN TAXI RANK, LOAD, TURN RIGHT INTO SOUTH STREET, PROCEED AND TURN RIGHT INTO HEUEEL STREET, PROCEED AND TURN LEFT INTO JOHN VOSTER DRIVE, PROCEED AND TURN LEFT INTO N1 NORTH, PROCEED AND TURN LEFT INTO N4 EAST, PROCEED AND TURN LEFT INTO WATERMEYER ROAD, PROCEED AINTO WATLOO ROAD, TURN LEFT INTO ZASM STREET, PROCEED AND TURN RIGHT INTO MASAKHANE ROAD, PROCEED AND ENTER DENNEBOOM STATION MAIN TAXI RANK, OFFLOAD AND LOAD,

7.1.1.4 DENNEBOOM/MAMELODI EAST TAXI RANK (Origin), MIDRAND/ALEXANDRA/SANDTON CITY (Destination) -GPTSHMATA1927(1001MY1001KO10052121)FROM DENNEBOOM/MAMELODI EAST MAIN TAXI RANK, LOAD, PROCEED INTO MASAKHANE ROAD, PROCEED INTO WATLOO ROAD, PROCEED STRAIGHT INTO WATERMEYER ROAD, PROCEED AND TURN RIGHT INTO N4 WEST, PROCEED AND TURN LEFT N1 SOUTH, PROCEED AND PASS CENTURION, PROCEED TURN LEFT INTO OLD JOHANNESBURG ROAD, PROCEED AND TURN RIGHT INTO BRAKFONTEIN ROAD, PROCEED AND TURN LEFT INTO OLD JOHANNESBURG ROAD. PROCEED AND TURN RIGHT INTO R562 WEST, TURN LEFT INTO NOORDWYK LEYER ROAD, PLROCEED AND TURN LEFT INTO VODACOM BOULEVARD, OFFLOAD ONLY, TURN BACK INTO BOULEVARD ROAD, PROCEED AND TURN LEFT INTO NOORDWYK LEYER ROAD, PROCEED AND TURN LEFT INTO NEW ROAD AVENUE, PROCEED AND TURN RIGHT INTO OLD PRETORIA MAIN ROAD, PROCEED AND TURN LEFT INTO SUID STREET, PROCEED INTO MIDRAND TAXI RANK, OFFLOAD ONLY, TURN RIGHT INTO SUID STREET, TURN LEFT INTO OLD PRETORIA MAIN ROAD, PROCEED AND TURN RIGHT INTO ALLENDALE ROAD, TURN LEFT MI SOUTH, PROCEED AND OFFRAMP LEFT INTO WOODMEAD ROAD, PROCEED AND TURN LEFT INTO WOODMEAD DRIVE, PROCEED AND TURN RIGHT INTO PRETORIA MAIN ROAD, PROCEED AND TURN LEFT INTO WATT AVENUE, PROCEED AND TURN LEFT INTO THIRD AVENUE, PROCEED INTO ALEXANDER MAIN TAXI RANK, OFFLOAD ONLY, PROCEED AND TURN RIGHT INTO THIRD AVENUE, PROCEED AND TURN LEFT INTO OLD PRETORIA MAIN ROAD, PROCEED AND TURN RIGHT INTO M85 (ARTRIGHT DRIVE), PROCEED AND TURN LEFT INTO KATHERINE AVENUE, TURN RIGHT SANDTON CITY MAIN TAXI RANK, OFFLOAD AND LOAD.

RETURN BACK USING SAME ROUTE.

7.1.1.4 DENNEBOOM/MAMELODI EAST TAXI RANK (Origin), HAMMANSKRAAL/KOPANONG MAIN TAXI RANK (Destination) - GPTSHMATA1928(1001MY1001N100052122)FROM DENNEBOOM STATION MAIN TAXI RANK, LOAD, TURN LEFT INTO TSAMAYA ROAD, PROCEED STRAIGHT INTO STORMVOEL STREET, PROCEED AND TURN RIGHT INTO N1 NORTH, PROCEED TURN LEFT AT WALLMANSTHAL OFF RAMP, TURN RIGHT INTO R101 NORTH, PROCEED AND CROSS DOUGLAS ROAD, PROCEED AND TURN LEFT INTO HAMMANSKRAAL/KOPANONG MAIN TAXI RANK. FROM HAMMANSKRAAL KOPANONG MAIN TAXI RANK, LOAD, TURN RIGHT INTO HERMAN STREET, TURN RIGHT INTO R101, TURN LEFT TOWARDS WALLMANSTHAL ROAD, PROCEED AND TURN RIGHT INTO N1 SOUTH, PROCEED AND TURN LEFT INTO STORMVOEL/MAMELODI OFF RAMP, PROCEED AND TURN LEFT STORMVOEL ROAD, PROCEED AND TURN RIGHT INTO MASAKHANE ROAD, TURN RIGHT INTO ZASM STREET, PROCEE INTO DENNEBOOM MAIN TAXI RANK. OFFLOAD AND LOAD

7.1.1.4 DENNEBOOM STATION MAIN TAXI RANK (Origin), EKANGALA TEMPORARY ALLOCATED TAXI RANK (Destination) - GPTSHMATA1929(1001MY1201D410052123)FROM DENNEBOOM STATION LOAD, TURN RIGHT INTO TSAMAYA ROAD, PROCEED AND TURN LEFT INTO BAVIAAN ROAD,PROCEED AND RIGHT INTO CULLINAN ROAD, PROCEED AND PASS CULLINAN SHOPPING CENTRE, PROCEED AND TURN LEFT INTO BRONKORSPRUIT ROAD, PROCEED AND TURN RIGHT INTO EKANGALA TAXI RANK, OFFLOAD AND LOAD.

RETURN SAME ROUTE

7.1.1.4 DENNEBOOM/MAMELODI EAST TAXI RANK (Origin), WONDERBOOM STATION/WONDERPARK/ROSSLYN (Destination) - GPTSHMATA1931(1001MY1000N800052124)FROM DENNEBOOM/MAMELODI EAST TAXI RANK LOAD, INTO TSAMAYA ROAD PROCEED AND JOIN STORMVOEL PROCEED TURN RIGHT INTO N1 TO PIETERSBURG PROCEED TURN LEFT INTO ZAMBESI DRIVE PROCEED PASS KOLONADE, SINOVILLE PROCEED AND TURN RIGHT INTO LAVENDER ROAD, TURN LEFT INTO ONDERSTEPOORT ROAD TURN LEFT INTO M1 TO PRETORIA PROCEED UPTO WONDERBOOM STATION DROP OFF AND LOAD, TURN RIGHT INTO RACHEL DE BEER STREET PROCEED PASS THERESA PARK DROP OFF, PROCEED ON RACHEL DE BEER, PROCEED AND JOIN BRITS ROAD, CROSS OVER (R80) MABOPANE HIGHWAY TURN RIGHT INTO HEINRICH AVENUE TURN RIGHT INTO WONDERPARK SHOPPING CENTRE DROP OFF AND LOAD, FROM WONDERPARK SHOPPING CENTRE TURN LEFT INTO HEINRICH AVENUE TURN LEFT INTO BRITS ROAD PROCEED AND TURN LEFT INTO R80 MABOPANE HIGHWAY PROCEED UNTIL AT ROSSLYN OFF RAMP TURN LEFT INTO BRITS ROAD PROCEED AND JOIN ROSSLYN ROAD INTO ROSSLYN SHOPPING CENTRE DROP OFF AND LOAD,

RETURN BACK SAME ROUTE TO WONDERBOOM STATION, TURN RIGHT INTO ONDERSTEPOORT ROAD PROCEED AND TURN RIGHT INTO LAVENDER ROAD PROCEED AND TURN LEFT INTO ZAMBESI ROAD PROCEED, PASS SINOVILLE, PASS KOLONADE PROCEED AND TURN RIGHT INTO N1 SOUTH PROCEED AND TURN LEFT INTO STORNVOEL / MAMELODI OFF RAMP PROCEED AND TURN LEFT STORMVOEL ROAD TURN RIGHT INTO MASAKHANE ROAD TURN RIGHT INTO ZASM STREET, TURN RIGHT INTO DENNEBOOM STATION DROP OFF.

7.1.1.4 DENNEBOOM/MAMELODI EAST TAXI RANK (Origin), WONDERBOOM STATION/WONDERPARK/ROSSLYN (Destination) - GPTSHMATA1931A1(1001MY1000N900052125)FROM DENNEBOOM/MAMELODI EAST TAXI RANK LOAD, INTO TSAMAYA ROAD PROCEED AND JOIN STORMVOEL PROCEED TURN RIGHT INTO N1 TO PIETERSBURG PROCEED TURN LEFT INTO ZAMBESI DRIVE PROCEED PASS KOLONADE, SINOVILLE PROCEED AND TURN RIGHT INTO LAVENDER ROAD, TURN LEFT INTO ONDERSTEPOORT, PROCEED AND PASS AKASIA, PROCEED AND JOIN BRITS ROAD PROCEED AND JOIN ROSSELYN ROAD, PROCEED STRAIGHT INTO ROSSLYN TAXI RANK DROP OFF AND LOAD.

RETURN BACK THE SAME ROUTE. DROP OFF AND LOAD.

7.1.1.4 DENNEBOOM/MAMELODI EAST TAXI RANK (Origin), TEMBISA OAKMOOR TAXI RANK (Destination) -GPTSHMATA1932(1001MY1001MK10052126)FROM DENNEBOOM/MAMELODI EAST TAXI RANK LOAD, PROCEED AND JOIN MASAKHANE ROAD, PROCEED AND JOIN WATLOO ROAD, PROCEED AND JOIN WATER MEYER ROAD, TURN RIGHT INTO N4 WEST, PROCEED AND TURN LEFT INTO N1 SOUTH, PROCEED TURN LEFT INTO JAN SMUTS OFF RAMP (R21) PROCEED AND TURN LEFT INTO OLIFANTSFONTEIN OFF RAMP, TURN RIGHT OLD KEMPTON PARK ROAD DROP OFF, PROCEED STRAIGHT AND TURN LEFT INTO OLD KEMPTON PARK DROP OFF ROAD, TURN RIGHT INTO TEMBISA SOUTH ROAD DROP OFF, PROCEED AND TURN LEFT INTO BRIAN MAZIBUKO STREET DROP OFF, PROCEED STRAIGHT INTO TEMBISA OAKMOOR TAXI RANK DROP OFF AND LOAD.

RETURN BACK THE SAME ROUTE.

7.1.1.4 DENNEBOOM/MAMELODI EAST TAXI RANK (Origin), TEMBISA OAKMOOR TAXI RANK (Destination) -GPTSHMATA1932A1(1001MY1001MK10052127)FROM DENNEBOOM/MAMELODI EAST TAXI RANK LOAD, PROCEED AND JOIN MASAKHANE ROAD, PROCEED AND JOIN WATLOO ROAD, PROCEED AND JOIN WATER MEYER ROAD, TURN RIGHT INTO N4 WEST, PROCEED AND TURN LEFT INTO N1 SOUTH, PROCEED TURN LEFT INTO BOTHA AVENUE, DROP OFF AT IRENE STATION, PROCEED AND JOIN IRENE ROAD, PROCEED STRAIGHT UNTIL AT OLIFANTS FONTEIN ROAD DROP OFF, PROCEED AND PASS TEMBISA HOSPITAL DROP OFF, PROCEED AND JOIN BRIAN MAZIBUKO STREET, PROCEED STRAIGHT INTO TEMBISA OAKMOOR TAXI RANK DROP OFF AND LOAD.

RETURN BACK THE SAME ROUTE.

7.1.1.4 DENNEBOOM STATION MAIN TAXI RANK (Origin), NELLMAPIUS\EXT1,2,3,4 (Destination) -GPTSHMATA1916(1001MY1001PO00052312)FROM DENNEBOOM STATION MAIN TAXI RANK .TURN LEFT INTO MASAKHANE ROAD,JOIN SIMON VERMOOTEN ROAD,DROP OFF AND LOAD,TURN LEFT INTO PRETORIA ROAD,TURN LEFT INTO LOV DRIVE AVENUE INTO NELLMAPIUS. DROP OFF AND LOAD.

RETURN BACK THE SAME ROUTES.

1) AOGPGP0121554 7	2) MASILU FREDDY MASHAPA 6701016484088	3) 26816 MOYO STRRET, MAMELODI EAST, PRETORIA, 0122 MAMELODI AMALGAMATED TAXI ASSOCIATION
 4) not available 6) 	New OL	5) 1 x 15 (Seating) Gazette Number: GPGTSHW827 (07 Apr 2017)

7.1.) Proposed List of Routes

7.1.1.) Minibus taxi-type service

7.1.1.1. DENNEBOOM STATION MAIN TAXI RANK (Origin), PRETORIA BLOED STREET MAIN TAXI RANK (Destination) -GPTSHMATA1901(1001MY1001OL00052037)FROM DENNEBOOM/MAMELODI EAST TAXI RANK, LOAD, TURN LEFT INTO TSAMAYA ROAD,PROCEED TO WATLOO ROAD, TURN RIGHT INTO OLD PRETORIA ROAD, PROCEED INTO CHURCH STREET, PROCEED AND TURN LEFT INTO PRINSLOO STREET,TURN RIGHT INTO PRETORIUS STREET, TURN RIGHT INTO VANDER WALT STREET, PROCEED AND TURN RIGHT INTO BLOED STREET TAXI RANK, OFFLOAD AND LOAD. OFFLOAD AND LOAD ALL THE WAY.

RETURN ROUTE:

FROM BLOED STREET MAIN TAXI RANK, LOAD, TURN RIGHT INTO PRINSLOO STREET, PROCEED AND TURN LEFT INTO VERMELEUN STREET, PROCEED INTO CHURCH STREET, PROCEED TO OLD PRETORIA ROAD, PROCEED AND TURN LEFT INTO WATLOO ROAD, TURN INTO ZASM STREET, TURN INTO MASAKHANE ROAD, PROCEED AND ENTER DENNEBOOM/ MAMELODI EAST TAXI RANK, OFFLOAD AND LOAD ALL THE WAY.

7.1.1.2. DENNEBOOM\MAMELODI MAIN TAXI RANK (Origin), PRETORIA CBD (Destination) -

GPTSHMATA1901A1(1001MY1001OL00052038)ALTERNATIVE 1. FROM DENNEBOOM STATION MAIN TAXI RANK, PROCEED AND JOIN PRETORIUS STREET, COLBAYN, PROCEED AND TURN LEFT INTO HEMILTON ROAD, TURN RIGHT IN EASLYN STREET, PROCEED TO SUNNYSIDE, JOIN SKINNER STREET, TURN RIGHT VAN DER WALT STRET, PROCEED INTO BLOED STREET, PROCEED TO BLOED STREET MAIN TAXI RANK, OFFLOAD ONLY,

RETURN ROUTE:

FROM BLOED STREET MAIN TAXI RANK, TURN RIGHT INTO BOOM STREET, TURN RIGHT INTO PRINSLOO STREET, LOAD, PROCEED AND TURN LEFT INTO SCHOEMAN STREET, PROCEED STRAIGHT INTO N4 EAST, TURN LEFT INTO WATERMEYER STREET, PROCEED STRAIGHT INTO WATLOO ROAD, PROCEED AND TURN LEFT INTO ZASM STREET, PROCEED AND TURN RIGHT INTO MASAKHANE STREET, PROCEED AND ENTER DENNEBOOM STATION MAIN TAXI RANK. OFFLOAD AND LOAD.

7.1.1.3. DENNEBOOM STATION MAIN TAXI RANK (Origin), BOSMAN STATION TAXI RANK (Destination) -GPTSHMATA1902(1001MY1001K100052041)FROM DENNEBOOM STATION MAIN TAXI RANK, LOAD, PROCEED STRAIGHT INTO MASAKHANE ROAD, PROCEED STRAIGHT INTO WATLOO ROAD, PROCEED STRAIGHT INTO WATERMEYER ROAD, PROCEED AND TURN RIGHT INTO N4 WEST, PROCEED STRAIGHT INTO PRETORIUS STREET, PROCEED AND TURN LEFT INTO GORDON ROAD, LOAD AND OFFLOAD, PROCEED AND TURN RIGHT INTO DUNCAN STREET, OFFLOAD ONLY, PROCEED AND TURN RIGHT INTO LYNWOOD ROAD, LOAD AND OFFLOAD, PROCEED AND TURN RIGHT INTO PARK STREET, OFFLOAD, PROCEED AND TURN RIGHT STADIUM, PROCEED AND TURN LEFT INTO ANDRIES STREET OFFLOAD PROCEED AND TURN RIGHT INTO BOSMAN STATION MAIN TAXI RANK, LOAD AND OFFLOAD.

RETURN USING SAME ROUTE:

7.1.1.4. DENNEBOOM/MAMELODI EAST TAXI RANK (Origin), MARABASTAD VIA GEZINA/SOUTPAN/CHAMBELIN (Destination) - GPTSHMATA1903(1001MY1001IF00052042)(A) FROM DENNEBOOM TAXI RANK, LOAD, TURN LEFT INTO TSAMAYA ROAD, PROCEED TO STORMVEOL ROAD, PROCEED TO MICHAEL BRINK STREET, TURN LEFT INTO D.F. MALAN, TURN RIGHT INTO H.F VERWOED DRIVE, PROCEED AND TURN RIGHT INTO DR SALVAGE ROAD, PROCEED TURN LEFT INTO BLOED STREET, PROCEED TURN RIGHT INTO JERUSALEM STREET, PROCEED AND ENTER JERUSALEM TAXI RANK, OFFLOAD AND LOAD ALL THE WAY. **RETURN ROUTE:**

FROM JERUSALEM TAXI RANK, LOAD, PROCEED TO BOOM STREET, PROCEED AND TURN LEFT INTO DR SALVAGE STREET, PROCEED AND TURN LEFT INTO VOORTREKKER ROAD, PROCEED TURN RIGHT INTO FREDERIKA STREET, PROCEED AND STURN RIGHT INTO FRATES STREET, PROCED AND TURN LEFT INTO MICHAEL BRIK, PROCEED TO STORMVOEL ROAD, PROCEED AND TURN RIGHT INTO MASAKHANE ROAD, PROCEED AND TURN RIGHT INTO ZASM STREET, TURN RIGHT INTO MASAKHANE STREET, PROCEED AND ENTER DENNEBOOM TAXI RANK, OFFLOAD AND LOAD ALL THE WAY.

7.1.1.5. DENNEBOOM/MAMELODI EAST TAXI RANK (Origin), MARABASTAD VIA GEZINA/SOUTPAN/CHAMBELIN (Destination) - GPTSHMATA1903A1(1001MY1001IF00052044)FROM DENNEBOOM TAXI RANK, LOAD, TURN LEFT INTO TSAMAYA ROAD, PROCEED TO STORMVOEL, PROCEED AND TURN LEFT INTO SOUTPAN ROAD, PROCEED TO BLOED STREET, OFFLOAD ONLY, TURN RIGHT INTO JERUSALEM STREET, PROCEED AND ENTER JERUSALEM TAXI RANK, OFFLOAD AND LOAD ALL THE WAY.

RETURN ROUTE:

FROM JERUSALEM TAXI RANK, LOAD, TURN RIGHT INTO BOOM STREET, PROCEED TO DR SALVAGE, PROCEED TO SOUTPAN ROAD, PROCEED AND TURN LEFT INTO SOUTPAN, PROCEED INTO MICHAEL BRINK, PROCEED TO STORMVOEL, PROCEED TO MASAKHANE ROAD, PROCEED AND TURN RIGHT INTO ZASM STREET, TURN RIGHT INTO MASAKHANE STREET, PROCEED AND ENTER DENNEBOOM TAXI RANK, OFFLOAD AND LOAD ALL THE WAY.

7.1.1.6. DENNEBOOM/MAMELODI EAST TAXI RANK (Origin), MARABASTAD VIA GEZINA/SOUTPAN/CHAMBELIN (Destination) - GPTSHMATA1903A2(1001MY1001IF00052045)FROM DENNEBOOM TAXI RANK, TURN RIGHT INTO TSAMAYA ROAD, PROCEED TO STORMVOEL ROAD,PROCEED TO MICHAEL BRINK, TURN LEFT INTO CHAMBERLIAN ROAD, PROCEED TURN RIGHT INTO SOUTPAN ROAD,PROCEED TO BLOED STREET, OFFLOAD ONLY, TURN RIGHT INTO JERUSALEM STREET, PROCEED AND ENTER JERUSALEM TAXI RANK, OFFLOAD AND LOAD ALL THE WAY.

RETURN ROUTE:

FROM JERUSALEM TAXI RANK, LOAD, TURN RIGHT INTO BOOM STREET, PROCEED TO DR SALVAGE, PROCEED TO SOUTPAN ROAD, PROCEED AND TURN LEFT INTO SOUTPAN, PROCEED TO STORMVOEL, PROCEED TO MASAKHANE ROAD, PROCEED AND TURN RIGHT INTO ZASM STREET, TURN RIGHT INTO MASAKHANE STREET, PROCEED AND ENTER DENNEBOOM TAXI RANK, OFFLOAD AND LOAD ALL THE WAY

7.1.1.7. DENNEBOOM/MAMELODI EAST TAXI RANK (Origin), MARABASTAD VIA GEZINA/SOUTPAN/CHAMBELIN (Destination) - GPTSHMATA1903A3(1001MY1001IF00052051)FROM MAMELODI EAST TAXI RANK, LOAD, TURN LEFT INTO TSAMAYA ROAD, TURN RIGHT INTO CROSS ROAD, PROCEED INTO LEDWABA STREET, PROCEED INTO SIBANDA STREET, TURN RIGHT INTO TSAMAYA ROAD, PASS DENNEBOOM TAXI RANK, PROCEED TO STORMVEOL ROAD, PROCEED TO MICHAEL BRINK STREET, TURN LEFT INTO D.F. MALAN, TURN RIGHT INTO H.F VERWOED DRIVE, PROCEED AND TURN RIGHT INTO DR SALVAGE ROAD, PROCEED TURN LEFT INTO BLOED STREET, PROCEED TURN RIGHT INTO JERUSALEM STREET, PROCEED AND ENTER JERUSALEM TAXI RANK, OFFLOAD AND LOAD ALL THE WAY.

RETURN ROUTE:

FROM JERUSALEM TAXI RANK, LOAD, PROCEED TO BOOM STREET, PROCEED AND TURN LEFT INTO DR SALVAGE STREET, PROCEED AND TURN LEFT INTO VOORTREKKER ROAD, PROCEED TURN RIGHT INTO FREDERIKA STREET, PROCEED AND TURN RIGHT INTO FRATES STREET, PROCEED AND TURN LEFT INTO MICHAEL BRINK, PROCEED TO STORMVOEL ROAD, PROCEED AND TURN RIGHT INTO MASAKHANE ROAD, PROCEED INTO TSAMAYA ROAD, TURN LEFT INTO SIBANDA STREET, TURN RIGHT INTO LEDWABA STREET, PROCEED INTO CROSS ROAD, PROCEED AND TURN LEFT INTO TSAMAYA ROAD, PROCEED AND ENTER MAMELODI EAST TAXI RANK, OFFLOAD AND ALL THE WAY.

7.1.1.8. DENNEBOOM/MAMELODI EAST TAXI RANK (Origin), MARABASTAD VIA GEZINA/SOUTPAN/CHAMBELIN (Destination) - GPTSHMATA1903A4(1001MY1001IF00052052)FROM MAMELODI EAST TAXI RANK, LOAD, TURN LEFT INTO TSAMAYA ROAD, TURN RIGHT INTO CROSS ROAD, PROCEED INTO LEDWABA STREET, PROCEED INTO SIBANDA STREET, TURN RIGHT INTO TSAMAYA ROAD, PASS DENNEBOOM TAXI RANK, PROCEED TO STORMVEOL ROAD, TURN LEFT INTO SOUTPAN ROAD, PROCEED TO DR SALVAGE ROAD, PROCEED STRAIGHT INTO BLOED STREET, OFFLOAD AND LOAD, PROCEED AND TURN RIGHT INTO JERUSALEM STREET, PROCEED AND ENTER MARABASTAD MAIN TAXI RANK, OFFLOAD AND LOAD.

RETURN USING SAME ROUTE

7.1.1.9. NELLMAPIUS TAXI RANK (Origin), MARABASTAD\JERUSELEM TAXI RANK (Destination) -

GPTSHMATA1904(1000PO1001IF00052069)FROM NELLMAPIUS TOWNSHIP MAIN TAXI RANK, LOAD, PROCEED TO ALWYN STREET, TURN RIGHT INTO OLD PRETORIA STREET, TURN RIGHT INTO HANS STRYDOM, TURN RIGHT INTO N4 WEST, PROCEED TO PRETORIUS STREET, PROCEED AND TURN RIGHT INTO BOSMAN STREET, PROCEED TURN LEFT INTO BLOEDSTREET, PROCEED TURN RIGHT INTO JERUSALEM STREET, PROCEED AND ENTER JERUSALEM TAXI RANK, OFFLOAD AND LOAD.

RETURN ROUTE:

FROM JERUSALEM TAXI RANK, LOAD, PROCEED TO BOOM STREET, PROCEED AND TURN RIGHTY INTO ANDRIES STREET, PROCEED AND TUR NLEFT INTO SCHOEMAN STREET, PROCEED TO N2 EAST, PROCEED, TURN HANS STRYDOM STREET, PROCEED AND TURN LEFT INTO OLD PRETORIA ROAD, PROCEED AND TURN ALWYN STREET, PROCEED AND ENTER NELLMAPIUS TOWN, OFFLAOD AND LOAD ALL THE WAY.

7.1.1.1 NELLMAPIUS MAIN TAXI RANK (Origin), PRINSLOO TEMPORARY ALLOCATED TAXI RANK (Destination) -GPTSHMATA1905(1000PN1000LT00052070)FROM NELLMAPIUS MAIN TAXI RANK, LOAD, PROCEED TO ALWYN STREET, TURN RIGHT INTO OLD PRETORIA ROAD, PROCEED TO CHURCH STREET, PROCEED AND TUR NLEFT IJNTO PRINSLOO STREET, TURN RIGHT INTO PRETORIA STREET, PROCEED AND TURN RIGHT INTO VANDERWALT STREET, PROCEED TO BLOED TAXI RANK, OFFLOAD, PROCEED AND TURN RIGHT INTO BOOM STREET, PROCEED INTO PRINSLOO STREET, AND ENTER PRINSLOO STREET TEMPORARY RANK, OFFLOAD AND LOAD ALL THE WAY.

RETURN ROUTE:

FROM PRINSLOO STREET TEMPORARY TAXI RANK, LOAD, PROCEED AND TURN LEFT INTO CHURCH STREET, PROCEED TO OLD PRETORIA ROAD, PROCEED AND TURN LEFT INTO ALWYN STREET, AND ENTER NELLMAPIUS TAXI RANK, OFFLOAD AND LOAD ALL THE WAY.

7.1.1.1 DENNEBOOM STATION MAIN TAXI RANK (Origin), SANDS\MASEKO TEMPORARY ALLOCATED TAXI RANK (Destination) - GPTSHMATA1913(1001MY138EEQ00052086)FROM DENNEBOOM STATION MAIN TAXI RANK .TURN RIGHT INTO TSAMAYA ROAD PROCEED AND TURN LEFT INTO DR REBEIRO DRIVE, TURN RIGHT INTO SHABANGU STREET, AND PROCEED PASS MASEKO SHOPPING CENTRE, PROCEED AND JOIN TSOMO STREET, TURN LEFT INTO SIBANDA STREET, DROP OFF AND LOAD PROCEED TO WATERKLOOF STREET.THEN JOIN TSAMAYA ROAD, DROP OFF AND LOAD, THE PROCEED TO DENNEBOOM STATION MAIN TAXI RANK,

RETURN BACK USING THE SAME ROUTES.

7.1.1.1 DENNEBOOM STATION MAIN TAXI RANK (Origin), SANDS\KUBONE TEMPORARY ALLOCATED TAXI RANK (Destination) - GPTSHMATA1914(1001MY138AP600052094)FROM DENNEBOOM STATION MAIN TAXI RANK .TURN LEFT INTO TSAMAYA ROAD ,TURN RIGHT INTO MAKHUBELA STREET,DROP OFF AND LOAD ,JOIN KUBONE STREET,PROCEED INTO H.M PITJE STREET,TURN LEFT INTO TSOMO STREET DROP OFF AND LOAD,PROCEED TO BALEBOGENG CENTRE,DROP OFF AND LOAD.

RETURN BACK USING THE SAME ROUTES.

7.1.1.1 DENNEBOOM STATION MAIN TAXI RANK (Origin), PHASE 5\RDP\LUSAKA\EXT1\EXT 5 TEMPORARY ALLOACTED TAXI RANK (Destination) - GPTSHMATA1911(1001MY1205RN00052079)FROM DENNEBOOM STATION MAIN TAXI RANK .TURN RIGHT INTO TSAMAYA ROAD PROCEED AND TURN RIGHT INTO SHILOBANE STREET DROP OFF AND LOAD,PROCEED TURN LEFT INTO HANS STRYDOM ROAD,PROCEED AND TURN RIGHT INTO HECTOR PIETERSON DRIVE DROP OFF AND LOAD.

RETURN BACK USING THE SAME ROUTES.

- 7.1.1.1 DENNEBOOM STATION MAIN TAXI RANK (Origin), LION BRIDGE\MOTIMALENYORA\EXT 4 TEMPORARY ALLOCATED TAXI RANK (Destination) - GPTSHMATA1910(1001MY1001MY00052076)FROM DENNEBOOM STATION MAIN TAXI RANK .TURN RIGHT INTO TSAMAYA ROAD PROCEED AND TURN RIGHT INTO PHIRI STREET PROCEED TURN LEFT INTO HINTER LAND DRIVE PROCEED AND TURN LEFT INTO BROADWAY DRIVE ,PROCEED AND JOIN PHATUDI STREET,PROCEED TURN LEFT INTO TSAMAYA ROAD ,PROCEED NAD TURN LEFT INTO THE DENNEBOOM MAIN TAXI RANK.DROP OFF AND LOAD.
- 7.1.1.1 DENNEBOOM STATION MAIN TAXI RANK (Origin), MAHUBE\EXT10\EXT17 TEMPORARY ALLOCATED TAXI RANK (Destination) GPTSHMATA1912(1001MY1000NP00052081)FROM DENNEBOOM STATION MAIN TAXI RANK .TURN RIGHT INTO TSAMAYA ROAD PROCEED AND TURN RIGHT INTO MALULEKE STREET, JOIN HANS STRYDOM,TURN LEFT IN TSAMAYA ROAD PROCEED AND TURN LEFT INTO DENNEBOOM STATION MAIN TAXI RANK.

7.1.1.1 DENNEBOOM STATION MAIN TAXI RANK (Origin), NEW ROAD\B3 TEMPORARY ALLOCATED TAXI RANK (Destination) - GPTSHMATA1915(1001MY13743Y00052095)FROM DENNEBOOM STATION MAIN TAXI RANK LOAD, TURN LEFT INTO TSAMAYA ROAD, TURN RIGHT INTO MAKHUBELA STREET, DROP OFF AND LOAD, TURN LEFT INTO SHABANGU STREET, DROP OFF AND LOAD, TURN RIGHT INTO SIBANDA STREET, DROP OFF AND LOAD, PROCEED AND TURN RIGHT INTO MASEHLE STREET, DROP OFF AND LOAD, TURN RIGHT INTO KUBONE STREET, DROP OFF AND LOAD,

RETURN

FROM KUBONE STREET, PROCEED INTO MAKHUBELA STREET, DROP OFF AND LOAD, PROCEED AND TURN LEFT INTO TSAMAYA ROAD, DROP OFF AND LOAD, TURN RIGHT INTO DENNEBOOM STATION MAIN TAXI RANK.DROP OFF AND LOAD.

7.1.1.1 DENNEBOOM/MAMELODI EAST TAXI RANK (Origin), WATERKLOOF VIA HYPERAMA (INFORMALTAXI RANK) (Destination) - GPTSHMATA1917(1001MY1205O400052097)FROM DENNEBOOM/MAMELODI EAST TAXI RANK LOAD, PROCEED INTO MASAKHANE ROAD, DROP OFF AND LOAD PROCEED AND JOIN WATLOO ROAD, DROP OFF AND LOAD, PROCEED AND JOIN WATER MEYER STREET, DROP OFF AND LOAD, TURN LEFT INTO GLENWOOD ROAD, DROP OFF AND LOAD PROCEED AND TURN RIGHT INTO INGERSOL ROAD DROP OFF AND LOAD, PROCEED AND JOIN LOIS AVENUE DROP OFF AND LOAD, PROCEED STRAIGHT AND TURN RIGHT INTO HYPERAMA SHOPPING CENTRE DROP OFF AND LOAD.

RETURN BACK THE SAME ROUTE TO DENNEBOOM/ MAMELODI EAST TAXI RANK DROP OFF AND LOAD.

7.1.1.1 DENNEBOOM/MAMELODI EAST TAXI RANK (Origin), WATERKLOOF VIA LYNWOOD ROAD (BROOKLYN SHOPPING CENTRE) (Destination) - GPTSHMATA1918(1001MY1205O400052098)FROM DENNEBOOM/MAMELODI EAST TAXI RANK LOAD, PROCEED INTO MASAKHANE ROAD, PROCEED AND JOIN WATLOO ROAD, PROCEED AND JOIN WATER MEYER ROAD DROP OFF AND LOAD, PROCEED AND JOIN LYNBURG STREET DROP OFF AND LOAD, PROCEED AND TURN LEFT INTO GLENWOOD ROAD DROP OFF AND LOAD, TURN RIGHT INTO LYNWOOD ROAD DROP OFF AND LOAD, PROCEED STRAIGHT AND TURN LEFT INTO DUNCAN ROAD DROP OFF AND LOAD, TURN LEFT INTO CROWN STREET DROP OFF AND LOAD, PROCEED AND TURN RIGHT INTO BROOKLYN SHOPPING CENTRE DROP OFF AND LOAD.

RETURN BACK THE SAME ROUTE, DROP OFF AND LOAD.

7.1.1.1 DENNEBOOM/MAMELODI EAST TAXI RANK (Origin), ERASMUS KLOOF TAXI RANK (Destination) -GPTSHMATA1919(1001MY10011Q00052099)FROM DENNEBOOM/MAMELODI EAST TAXI RANK LOAD, PROCEED INTO MASAKHANE ROAD, TURN LEFT INTO SIMON VER MOOTEN ROAD DROP OFF AND LOAD, PROCEED STRAIGHT AND TURN LEFT INTO LYNWOOD ROAD DROP OFF AND LOAD, TURN RIGHT INTO HANS STRYDOM ROAD DROP OFF AND LOAD, PROCEED AND TURN LEFT INTO DELFY STREET DROP OFF AND LOAD, PROCEED AND TURN RIGHT INTO RUBEN STEIN ROAD DROP OFF AND LOAD, PROCEED STRAIGHT INTO ERASMUS KLOOF TAXI RANK DROP OFF AND LOAD.

RETURN BACK THE SAME ROUTE, AND DROPPING OFF AND LOAD.

- 7.1.1.2 DENNEBOOM/MAMELODI EAST TAXI RANK (Origin), Cullinan (Oak Ave & R513) (Destination) -GPTSH(MATA)1930(1001QA1000Q210120460)FROM DENNEBOOM/ MAMELODI EAST TAXI RANK LOAD, TURN RIGHT INTO TSAMAYA ROAD, PROCEED AND TURN LEFT INTO BAVIAAN ROAD, PROCEED AND RIGHT INTO CULLINAN ROAD, PROCEED STRAIGHT INTO CULLINAN SHOPPING CENTRE DROP OFF AND LOAD, AND RETURN BACK SAME ROUTE TO DENNEBOOM /MAMELODI EAST TAXI RANK.
- 7.1.1.2 NELLMAPIUS MAIN TAXI RANK (Origin), BOSMAN STATION TAXI RANK (Destination) -GPTSHMATA1906(1000PN10012J00052071)FROM NELLMAPIUS TAXI RANK, LOAD, PROCEED TO ALWYN STREET, TURN LEFT INTO LESEDI STREET, PROCEED TO OLD PRETORIA ROAD, TURN LEFT INTO SIMON VERMOTEN, PROCEED AND TURN RIGHT INTO N4, PROCEED TO PRETORIUS STREET, TURN LEFT INTO PAUL KRUGER STREET,TURN RIGHT INTO SCHIDING STREET,PROCEED TO BOSMAN STATION, OFFLOAD,

RETURN BY TURNING RIGHT INTO JACOB MAREE STREET, TURN RIGHT INTO SCHOEMAN STREET, BACK INTO N4 EAST, PROCEED TURN LEFT INTO SIMON VERMOTEN, PROCEED AND TURN RIGHT INTO OLD PRETORIA ROAD, PROCEED AND ENTER NELLMAPIUS TAXI RANK, OFFLOAD AND LOAD ALL THE WAY.

7.1.1.2 NELLMAPIUS MAIN TAXI RANK (Origin), PRETORIA BLOED STREET MAIN TAXI RANK (Destination) -GPTSHMATA1907(1000PN1001OL00052072)FROM NELLMIPIUS TAXI RANK, LOAD, PROCEED INTO ALWYN STREET, TURN RIGHT INTO OLD PRETORIA ROAD, PROCEED AND TURN LEFT INTO WATERMEYER ROAD,

PROCEED AND TURN RIGHT INTO N4 WEST, PROCEED TO PRETORIA STREET, PROCEED AND TURN RIGHT INTO BEATRICE STREET, PROCEEDAND TURN LEFT INTO DR SALVAGE ROAD, PROCEED TO BLOED STREET, OFFLOAD AND LOAD ALL THE WAY.

RETURN ROUTE:

FROM BLOED STREET, LOAD, TURN RIGHT INTO BOOM STREET, PROCEED AND TURN RIGHT INTO PRINSLOO STREET, PROCEED AND TURN RIGHT INOT PRINSLOO STREET, PROCEED AND TURN LEFT INTO WATERMEYER ROAD, PROCEED AND TURN RIGHT INTO PRETORIA ROAD, PROCEED AND TURN LEFT INTO ALWYN STREET, PROCEED AND ENTER NELLMAPIUS TAXI RANK, OFFLOAD AND LOAD ALL THE WAY.

7.1.1.2 DENNEBOOM STATION MAIN TAXI RANK (Origin), SHELL GARAGE\PHOMOLONG\EXT 6 TEMPORARY ALLOCATED TAXI RANK (Destination) - GPTSHMATA1909(1001MY1000GX00052075)FROM DENNEBOOM STATION MAIN TAXI RANK, LOAD, TURN RIGHT INTO TSAMAYA ROAD PROCEED AND TURN RIGHT INTO HINTER LAND DRIVE PROCEED AND PASS HANS STRYDOM ROAD, DROP OFF AND LOAD,PROCEED AND CHANGE INTO MOHWELERENG STREET PROCEED UP TO HANS STRYDOM ROAD DROP OFF AND LOAD.

RETURN1:

FROM MAHWELERENG TURN LEFT INTO HANS STRYDOM ROAD, PROCEED TURN RIGHT INTO HINTER LAND DRIVE, PROCEED TURN LEFT INTO TSAMAYA ROAD PROCEED TURN LEFT INTO DENNEBOOM MAIN TAXI RANK, DROP OFF AND LOAD.

7.1.1.2 NELLMAPIUS MAIN TAXI RANK (Origin), PRETORIA BLOED STREET MAIN TAXI RANK (Destination) -GPTSHMATA1907A1(1000PN10010L00052073)FROM NELLMIPIUS TAXI RANK, LOAD, PROCEED ALWYN STREET, TURN RIGHT INTO OLD PRETORIA ROAD, PROCEED TRURN RIGHT INTO SILVERTON OAKLAND ROAD, PROCEED TO STORMVOEL ROAD, PROCEED TO MICHAEL BRINK ROAD, PROCEED AND TURN LEFT INTO H.F. VERWOED DRIVE, PROCEED AND TURN RIGHT INTO DOCTOR SAVAGE ROAD, PROCEDD TO BLOED STREET RANK OFFLOAD AND LOAD ALL THE WAY.

RETURN ROUTE:

FROM BLOED STREET TAXI RANK, TURN RIGHT INTO BOOM STREET, PROCEED TO DR SALVAGE ROAD, TURN LEFT INOT VOORTREKKER ROAD, PROCEED TURN RIGHT INTO FREDERIKA STREET, PROCEED AND TURN RIGHT INTO FRATES DRIVE, TURN LEFT INTO MICHAEL BRINK STREET, PROCEED TO STORMVOEL ROAD, PROCEED AND TURN RIGHT INTO SILVERTON AUCKLAND ROAD, PROCEED AND TURN RIGHT INTO PRETORIA ROAD, PROCEED AND TURN LEFT INTO ALWYN ROAD, PROCEED AND ENTER NELLMAPIUS TAXI RANK, OFFLOAD AND LOAD ALL THE WAY.

7.1.1.2 DENNEBOOM STATION MAIN TAXI RANK (Origin), BUFFERZONE/IKAGENG/PHOMOLONG/MAMELODI EXTENSION 6 TEMPORARY ALLOCATED TAXI RANK (Destination) -GPTSHMATA1908(1001MY1000GX00052074)FROM DENNEBOOM STATION MAIN TAXI RANK, LOAD, TURN RIGHT INTO TSAMAYA ROAD PROCEED INTO SERAPENG STREET, PASS MAMELODI DAY HOSPITAL PROCEED ,TURN LEFT INTO MOTIMALENYORA STREET, DROP OFF AND LOAD,PROCEED AND TURN RIGHT INTO POLOMETSI STREET, DROP OFF AND LOAD,TURN RIGHT INTO MOLOKOLOKO STREET DROP OFF AND LOAD ,PROCEED TURN RIGHT INTO HINTER LAND DRIVE,PROCEED AND PASS HANS STRYDOM ROAD, DROP OFF AND LOAD,PROCEED AND CHANGE INTO MOHWELERENG STREET PROCEED UP TO HANS STRYDOM ROAD DROP OFF AND LOAD.

RETURN BACK USING THE SAME ROUTES LOAD.

7.1.1.2 DENNEBOOM/MAMELODI EAST TAXI RANK (Origin), SILVERLAKE TEMORARY ALLOCATED TAXI RANK (Destination) - GPTSHMATA1920A1(1001MY1000MM00052113)FROM DENNEBOOM/MAMELODI EAST TAXI RANK LOAD, PROCEED INTO MASAKHANE ROAD, PROCEED AND JOIN SIMON VER MOOTEN ROAD DROP OFF AND LOAD, PROCEED AND TURN LEFT INTO OLD PRETORIA ROAD DROP OFF AND LOAD, PROCEED AND TURN RIGHT INTO LIBERTAS ROAD DROP OFF AND LOAD, PROCEED AND TURN LEFT INTO STELLENBERG ROAD DROP OFF AND LOAD, PROCEED AND PASS HANSDRIJDOM ROAD, PROCEED INTO TRADE CENTRE DROP OFF AND LOAD.

RETURN BACK THE SAME ROUTE, DROP OFF AND LOAD.

7.1.1.2 DENNEBOOM/MAMELODI EAST TAXI RANK (Origin), SILVERLAKE TEMORARY ALLOCATED TAXI RANK (Destination) - GPTSHMATA1920(1001MY1000MM00052112)FROM DENNEBOOM/MAMELODI EAST TAXI RANK LOAD, PROCEED AND JOIN MASAKHANE ROAD, PROCEED AND JOIN SIMON VER MOOTEN ROAD DROP OFF AND LOAD, PROCEED AND TURN LEFT INTO LYNWOOD ROAD DROP OFF AND LOAD, PROCEED AND PASS HANSDRIJDOM ROAD, PROCEED STRAIGHT INTO SILVERLAKE TEMPORARY ALLOCATED TAXI RANK DROP OFF AND LOAD.

RETURN

FROM SILVERLAKE TEMPORARY ALLOCATED TAXI RANK LOAD, PROCEED AND JOIN LYNWOOD ROAD, PROCEED STRAIGHT AND TURN RIGHT INTO SIMON VER MOOTEN ROAD DROP OFF AND LOAD, PROCEED AND JOIN ZASAM STREET DROP OFF AND LOAD, PROCEED AND TURN RIGHT INTO MASAKHANE ROAD, PROCEED INTO DENNEBOOM/MAMELODI EAST TAXI RANK.

7.1.1.2 DENNEBOOM/MAMELODI EAST TAXI RANK (Origin), ELARDUSPARK VIA MORELETA PARK TEMPORARY ALLOCATED TAXI RANK (Destination) - GPTSHMATA1922(1001MY1205MT00052115)FROM DENNEBOOM/MAMELODI EAST TAXI RANK LOAD, PROCEED AND JOIN MASAKHANE ROAD, PROCEED AND JOIN WATLOO ROAD, PROCEED AND JOIN WATER MEYER STREET DROP OFF AND LOAD, PROCEED AND TURN RIGHT INTO CUSSONIA STREET DROP OFF AND LOAD, PROCEED AND TURN LEFT INTO MEIRING NAUDE STREET DROP OFF AND LOAD, PROCEED AND CROSS LYNWOOD ROAD, PROCEED STRAIGHT INTO N1 SOUTH, PROCEED STRIAGHT AND TURN LEFT INTO DELMAS OFF RAMP, TURN RIGHT INTO ELARDUS PARK SHOPPING CENTRE DROP OFF AND LOAD.

RETURN BACK THE SAME ROUTE, DROP OFF AND LOAD.

7.1.1.2 DENNEBOOM/MAMELODI EAST TAXI RANK (Origin), WOODLOANDS/MORELETA EAST TEMPORARY ALLOCATED TAXI RANK (Destination) - GPTSHMATA1923(1001MY1205MW00052116)FROM DENNEBOOM/MAMELODI EAST TAXI RANK LOAD, PROCEED AND JOIN MASAKHANE ROAD, TURN LEFT INTO SIMON VER MOOTEN ROAD DROP OFF AND LOAD, PROCEED AND TURN LEFT INTO OLD PRETORIA ROAD DROP OFF AND LOAD, PROCEED TURN RIGHT INTO LIBERTAS ROAD DROP OFF AND LOAD, PROCEED TURN LEFT INTO STELLENBERG AVENUE DROP OFF AND LOAD, PROCEED AND TURN RIGHT INTO HANS STRYDOM ROAD DROP OFF AND LOAD, PROCEED AND TURN LEFT INTO OLYMPUS DRIVE DROP OFF AND LOAD, PROCEED AND JOIN DEVILLE BOIS MARVIL DRIVE DROP OFF AND LOAD, PROCEED AND PASS WOOD LANDS BOULEVARD AND GOLF COURT DROP OFF AND LOAD, PROCEED STRAIGHT UPTO OLIVEWOOD CENTRE DROP OFF AND LOAD, PROCEED STRAIGHT UPTO ELARDUS PARK SHOPPING CENTRE DROP OFF AND LOAD.

RETURN BACK THE SAME ROUTE, DROP OFF AND LOAD.

7.1.1.3 DENNEBOOM/MAMELODI EAST TAXI RANK (Origin), CONSTANTIA PARK TEMPORARY ALLOCATED TAXI RANK (Destination) - GPTSHMATA1921(1001MY1205OE00052114)FROM DENNEBOOM/MAMELODI EAST TAXI RANK LOAD, PROCEED AND JOIN MASAKHANE ROAD, PROCEED AND JOIN SIMON VER MOOTEN ROAD DROP OFF AND LOAD, PROCEED AND TURN RIGHT INTO LYNWOOD ROAD DROP OFF AND LOAD, PROCEED AND TURN LEFT INTO GENERAL LOUIS BOTHA AVENUE DROP OFF AND LOAD, PROCEED STRAIGHT AND TURN LEFT INTO ATTER BURY ROAD DROP OFF AND LOAD, PROCEED TURN RIGHT INTO WINDSOR DRIVE DROP OFF AND LOAD, PROCEED AND TURN RIGHT INTO JAQUELINE STREET DROP OFF AND LOAD, PROCEED TURN LEFT INTO SERENE STREET DROP OFF AND LOAD, PROCEED AND TURN LEFT INTO SERENE STREET DROP OFF AND LOAD, PROCEED AND TURN LEFT INTO SERENE STREET DROP OFF AND LOAD, PROCEED AND TURN LEFT INTO ISIE SMUTS STREET DROP OFF AND LOAD, PROCEED AND TURN LEFT INTO DUVERNOY STREET DROP OFF AND LOAD, PROCEED STRAIGHT INTO CONSTANTIA PARK TEMPORARY ALLOCATED TAXI RANK DROP OFF AND LOAD.

RETURN BACK THE SAME ROUTE, DROP OFF AND LOAD.

7.1.1.3 DENNEBOOM/MAMELODI EAST TAXI RANK (Origin), ONBEKEND/WELBEKEND TEMPORARY ALLOCATED TAXI RANK (Destination) - GPTSHMATA1924(1001MY1205UD00052118)FROM DENNEBOOM/MAMELODI EAST TAXI RANK LOAD, PROCEED AND JOIN MASAKHANE ROAD, PROCEED AND JOIN SIMON VER MOOTEN ROAD DROP OFF AND LOAD, PROCEED AND TURN LEFT INTO LYWOOD ROAD DROP OFF AND LOAD, PROCEED AND TURN RIGHT INTO HANS STRYDOM ROAD DROP OFF AND LOAD, PROCEED AND TURN LEFT INTO GARSFONTEIN ROAD DROP OFF AND LOAD, PROCEED AND PASS PRETORIA EAST HOSPITAL DROP OFF AND LOAD, PASS WOODLANDS BOULEVARD, MOOIKLOOF, RIETFONTIEN, GROOTFONTEIN, TIERPOORT, PROCEED AND TURN LEFT INTO R25 TO BRONKHORSPRUIT, PROCEED AND TURN LEFT INTO M6(LYNWOOD ROAD) DROP OFF AND LOAD.

RETURN BACK THE SAME ROUTE, DROP OFF AND LOAD.

7.1.1.3 DENNEBOOM/MAMELODI EAST TAXI RANK (Origin), BROOKLYN TAXI RANK (Destination) -GPTSHMATA1925(1001MY1000L300052119)FROM DENNEBOOM/MAMELODI EAST TAXI RANK LOAD, PROCEED AND JOIN MASAKHANE ROAD, PROCEED AND JOIN SIMON VER MOOTEN ROAD DROP OFF AND LOAD, PROCEED AND TURN RIGHT INTO N4, TO PRETORIA, PROCEED AND TURN LEFT INTO GORDON ROAD DROP OFF AND LOAD, PROCEED AND JOIN DUNCAN ROAD DROP OFF AND LOAD, PROCEED UPTO BROOKLYN SHOPPING CENTRE TAXI RANK DROP OFF AND LOAD.

RETURN ROUTE:

FROM BROOKLYN SHOPPING CENTRE TAXI RANK LOAD, PROCEED INTO DUNCAN STREET, PROCEED AND TURN RIGHT INTO LYNWOOD ROAD DROP OFF AND LOAD, PROCEED AND TURN LEFT INTO LYNBURN ROAD DROP OFF AND LOAD, PROCEED TURN RIGHT INTO WATER MEYER STREET DROP OFF AND LOAD, PROCEED

AND JOIN WATLOO ROAD, TURN LEFT INTO ZASM ROAD, PROCEED STRAIGHT INTO DENNEBOOM/MAMELODI EAST TAXI RANK.

7.1.1.3 DENNEBOOM/MAMELODI EAST TAXI RANK (Origin), CENTURION TAXI RANK (Destination) -GPTSHMATA1926(1001MY1001KT00052120)FROM DENNEBOOM/MAMELODI EAST MAIN TAXI RANK, LOAD, PROCEED INTO MASAKHANE ROAD, PROCEED INTO WATLOO ROAD, PROCEED INTO WATERMEYER ROAD, PROCEED AND TURN RIGHT INTO N4 WEST, PROCEED ANDD TURN LEFT INTO N1 SOUTH, PROCEED AND OFFRAMP LEFT INTO JOHN VOSTER DRIVE, PROCEED AND TURN RIGHT INTO LENCHEN AVENUE, TURN LEFT INTO SOUTH STREET, TURN LEFT INTO CENTURION MAIN TAXI RANK, OFFLOAD AND LOAD.

RETURN TRIP.

FROM CENTURION MAIN TAXI RANK, LOAD, TURN RIGHT INTO SOUTH STREET, PROCEED AND TURN RIGHT INTO HEUEEL STREET, PROCEED AND TURN LEFT INTO JOHN VOSTER DRIVE, PROCEED AND TURN LEFT INTO N1 NORTH, PROCEED AND TURN LEFT INTO N4 EAST, PROCEED AND TURN LEFT INTO WATERMEYER ROAD, PROCEED AINTO WATLOO ROAD, TURN LEFT INTO ZASM STREET, PROCEED AND TURN RIGHT INTO MASAKHANE ROAD, PROCEED AND ENTER DENNEBOOM STATION MAIN TAXI RANK, OFFLOAD AND LOAD,

7.1.1.3 DENNEBOOM/MAMELODI EAST TAXI RANK (Origin), MIDRAND/ALEXANDRA/SANDTON CITY (Destination) -GPTSHMATA1927(1001MY1001KO10052121)FROM DENNEBOOM/MAMELODI EAST MAIN TAXI RANK, LOAD, PROCEED INTO MASAKHANE ROAD, PROCEED INTO WATLOO ROAD, PROCEED STRAIGHT INTO WATERMEYER ROAD, PROCEED AND TURN RIGHT INTO N4 WEST, PROCEED AND TURN LEFT N1 SOUTH, PROCEED AND PASS CENTURION, PROCEED TURN LEFT INTO OLD JOHANNESBURG ROAD, PROCEED AND TURN RIGHT INTO BRAKFONTEIN ROAD, PROCEED AND TURN LEFT INTO OLD JOHANNESBURG ROAD, PROCEED AND TURN RIGHT INTO R562 WEST, TURN LEFT INTO NOORDWYK LEYER ROAD, PLROCEED AND TURN LEFT INTO VODACOM BOULEVARD, OFFLOAD ONLY, TURN BACK INTO BOULEVARD ROAD, PROCEED AND TURN LEFT INTO NOORDWYK LEYER ROAD, PROCEED AND TURN LEFT INTO NEW ROAD AVENUE PROCEED AND TURN RIGHT INTO OLD PRETORIA MAIN ROAD, PROCEED AND TURN LEFT INTO SUID STREET, PROCEED INTO MIDRAND TAXI RANK, OFFLOAD ONLY, TURN RIGHT INTO SUID STREET, TURN LEFT INTO OLD PRETORIA MAIN ROAD, PROCEED AND TURN RIGHT INTO ALLENDALE ROAD, TURN LEFT MI SOUTH, PROCEED AND OFFRAMP LEFT INTO WOODMEAD ROAD, PROCEED AND TURN LEFT INTO WOODMEAD DRIVE, PROCEED AND TURN RIGHT INTO PRETORIA MAIN ROAD, PROCEED AND TURN LEFT INTO WATT AVENUE, PROCEED AND TURN LEFT INTO THIRD AVENUE, PROCEED INTO ALEXANDER MAIN TAXI RANK, OFFLOAD ONLY, PROCEED AND TURN RIGHT INTO THIRD AVENUE, PROCEED AND TURN LEFT INTO OLD PRETORIA MAIN ROAD, PROCEED AND TURN RIGHT INTO M85 (ARTRIGHT DRIVE), PROCEED AND TURN LEFT INTO KATHERINE AVENUE, TURN RIGHT SANDTON CITY MAIN TAXI RANK, OFFLOAD AND LOAD.

RETURN BACK USING SAME ROUTE.

7.1.1.3 DENNEBOOM/MAMELODI EAST TAXI RANK (Origin), HAMMANSKRAAL/KOPANONG MAIN TAXI RANK (Destination) - GPTSHMATA1928(1001MY1001N100052122)FROM DENNEBOOM STATION MAIN TAXI RANK, LOAD, TURN LEFT INTO TSAMAYA ROAD, PROCEED STRAIGHT INTO STORMVOEL STREET, PROCEED AND TURN RIGHT INTO N1 NORTH, PROCEED TURN LEFT AT WALLMANSTHAL OFF RAMP, TURN RIGHT INTO R101 NORTH, PROCEED AND CROSS DOUGLAS ROAD, PROCEED AND TURN LEFT INTO HAMMANSKRAAL/KOPANONG MAIN TAXI RANK.

FROM HAMMANSKRAAL KOPANONG MAIN TAXI RANK, LOAD, TURN RIGHT INTO HERMAN STREET, TURN RIGHT INTO R101, TURN LEFT TOWARDS WALLMANSTHAL ROAD, PROCEED AND TURN RIGHT INTO N1 SOUTH, PROCEED AND TURN LEFT INTO STORMVOEL/MAMELODI OFF RAMP, PROCEED AND TURN LEFT STORMVOEL ROAD, PROCEED AND TURN RIGHT INTO MASAKHANE ROAD, TURN RIGHT INTO ZASM STREET, PROCEE INTO DENNEBOOM MAIN TAXI RANK. OFFLOAD AND LOAD

7.1.1.3 DENNEBOOM/MAMELODI EAST TAXI RANK (Origin), WONDERBOOM STATION/WONDERPARK/ROSSLYN (Destination) - GPTSHMATA1931(1001MY1000N800052124)FROM DENNEBOOM/MAMELODI EAST TAXI RANK LOAD, INTO TSAMAYA ROAD PROCEED AND JOIN STORMVOEL PROCEED TURN RIGHT INTO N1 TO PIETERSBURG PROCEED TURN LEFT INTO ZAMBESI DRIVE PROCEED PASS KOLONADE, SINOVILLE PROCEED AND TURN RIGHT INTO LAVENDER ROAD, TURN LEFT INTO ONDERSTEPOORT ROAD TURN LEFT INTO M1 TO PRETORIA PROCEED UPTO WONDERBOOM STATION DROP OFF AND LOAD, TURN RIGHT INTO RACHEL DE BEER STREET PROCEED PASS THERESA PARK DROP OFF, PROCEED ON RACHEL DE BEER, PROCEED AND JOIN BRITS ROAD, CROSS OVER (R80) MABOPANE HIGHWAY TURN RIGHT INTO HEINRICH AVENUE TURN RIGHT INTO WONDERPARK SHOPPING CENTRE DROP OFF AND LOAD, FROM WONDERPARK SHOPPING CENTRE TURN LEFT INTO HEINRICH AVENUE TURN LEFT INTO BRITS ROAD PROCEED AND TURN LEFT INTO R80 MABOPANE HIGHWAY PROCEED UNTIL AT ROSSLYN OFF RAMP TURN LEFT INTO BRITS ROAD PROCEED AND JOIN ROSSLYN ROAD INTO ROSSLYN SHOPPING CENTRE DROP OFF AND LOAD, RETURN BACK SAME ROUTE TO WONDERBOOM STATION, TURN RIGHT INTO ONDERSTEPOORT ROAD PROCEED AND TURN RIGHT INTO LAVENDER ROAD PROCEED AND TURN LEFT INTO ZAMBESI ROAD PROCEED, PASS SINOVILLE, PASS KOLONADE PROCEED AND TURN RIGHT INTO N1 SOUTH PROCEED AND TURN LEFT INTO STORNVOEL / MAMELODI OFF RAMP PROCEED AND TURN LEFT STORMVOEL ROAD TURN RIGHT INTO MASAKHANE ROAD TURN RIGHT INTO ZASM STREET, TURN RIGHT INTO DENNEBOOM STATION DROP OFF.

7.1.1.3 DENNEBOOM STATION MAIN TAXI RANK (Origin), EKANGALA TEMPORARY ALLOCATED TAXI RANK (Destination) - GPTSHMATA1929(1001MY1201D410052123)FROM DENNEBOOM STATION LOAD, TURN RIGHT INTO TSAMAYA ROAD, PROCEED AND TURN LEFT INTO BAVIAAN ROAD,PROCEED AND RIGHT INTO CULLINAN ROAD, PROCEED AND PASS CULLINAN SHOPPING CENTRE, PROCEED AND TURN LEFT INTO BRONKORSPRUIT ROAD, PROCEED AND TURN RIGHT INTO EKANGALA TAXI RANK, OFFLOAD AND LOAD.

RETURN SAME ROUTE

7.1.1.3 DENNEBOOM/MAMELODI EAST TAXI RANK (Origin), WONDERBOOM STATION/WONDERPARK/ROSSLYN (Destination) - GPTSHMATA1931A1(1001MY1000N900052125)FROM DENNEBOOM/MAMELODI EAST TAXI RANK LOAD, INTO TSAMAYA ROAD PROCEED AND JOIN STORMVOEL PROCEED TURN RIGHT INTO N1 TO PIETERSBURG PROCEED TURN LEFT INTO ZAMBESI DRIVE PROCEED PASS KOLONADE, SINOVILLE PROCEED AND TURN RIGHT INTO LAVENDER ROAD, TURN LEFT INTO ONDERSTEPOORT, PROCEED AND PASS AKASIA, PROCEED AND JOIN BRITS ROAD PROCEED AND JOIN ROSSELYN ROAD, PROCEED STRAIGHT INTO ROSSLYN TAXI RANK DROP OFF AND LOAD.

RETURN BACK THE SAME ROUTE. DROP OFF AND LOAD.

7.1.1.3 DENNEBOOM/MAMELODI EAST TAXI RANK (Origin), TEMBISA OAKMOOR TAXI RANK (Destination) -GPTSHMATA1932(1001MY1001MK10052126)FROM DENNEBOOM/MAMELODI EAST TAXI RANK LOAD, PROCEED AND JOIN MASAKHANE ROAD, PROCEED AND JOIN WATLOO ROAD, PROCEED AND JOIN WATER MEYER ROAD, TURN RIGHT INTO N4 WEST, PROCEED AND TURN LEFT INTO N1 SOUTH, PROCEED TURN LEFT INTO JAN SMUTS OFF RAMP (R21) PROCEED AND TURN LEFT INTO OLIFANTSFONTEIN OFF RAMP, TURN RIGHT OLD KEMPTON PARK ROAD DROP OFF, PROCEED STRAIGHT AND TURN LEFT INTO OLD KEMPTON PARK DROP OFF ROAD, TURN RIGHT INTO TEMBISA SOUTH ROAD DROP OFF, PROCEED AND TURN LEFT INTO BRIAN MAZIBUKO STREET DROP OFF, PROCEED STRAIGHT INTO TEMBISA OAKMOOR TAXI RANK DROP OFF AND LOAD.

RETURN BACK THE SAME ROUTE.

7.1.1.4 DENNEBOOM/MAMELODI EAST TAXI RANK (Origin), TEMBISA OAKMOOR TAXI RANK (Destination) -GPTSHMATA1932A1(1001MY1001MK10052127)FROM DENNEBOOM/MAMELODI EAST TAXI RANK LOAD, PROCEED AND JOIN MASAKHANE ROAD, PROCEED AND JOIN WATLOO ROAD, PROCEED AND JOIN WATER MEYER ROAD, TURN RIGHT INTO N4 WEST, PROCEED AND TURN LEFT INTO N1 SOUTH, PROCEED TURN LEFT INTO BOTHA AVENUE, DROP OFF AT IRENE STATION, PROCEED AND JOIN IRENE ROAD, PROCEED STRAIGHT UNTIL AT OLIFANTS FONTEIN ROAD DROP OFF, PROCEED AND PASS TEMBISA HOSPITAL DROP OFF, PROCEED AND JOIN BRIAN MAZIBUKO STREET, PROCEED STRAIGHT INTO TEMBISA OAKMOOR TAXI RANK DROP OFF AND LOAD.

RETURN BACK THE SAME ROUTE.

- 7.1.1.4 Silverton (Old Pretoria Rd) (Origin), EASTLYN PLAZA MAIN TAXI RANK (Destination) -GPTSH(MATA)1936(1000PH1001TZ00170565)From Silverton station on Moreleta street proceed straight towards west turn right into Dykor street proceed straight, turn left into Stormvoel street proceed straight turn right into Malgas road and turn left into East Lynn taxi rank. Drop off and load all the way.
 B. From Silverton station on Moreleta street towards west proceed straight turn right into Cresswell street proceed turn left into koedoespoort street proceed straight into Baviaanspoort road and turn left into Malgas street and turn left into East Lynn taxi tank. Drop off and load all the way.
- 7.1.1.4 Silverton (Old Pretoria Rd) (Origin), Silverton (Old Pretoria Rd) (Destination) -GPTSH(MATA)1937(1000PH1000PH00170570)FROM SILVERTON RAILWAY STATION TO AROUND SILVERTON AREA
 Even Silverton station on Merclate street towards west presend streight turn left into Crosswell street presend turn right

From Silverton station on Moreleta street towards west proceed straight turn left into Cresswell street proceed turn right into Pretoria Road proceed straight turn left into Cussonia street proceed straight turn left into Onida street proceed join Fakkel street proceed straight turn left into Moreleta street to Silverton station load and off load. Drop off and load all the way.

B. From Silverton station on Moreleta street toward west into Dykor street proceed straight turn left into Pretoria street 444 proceed and turn right into Fakkel street proceed and turn left into President street proceed straight turn left into Van wyk street proceed straight turn left into Jansmyn street proceed and turn right into Fountain street proceed turn left into Moreleta street. Proceed up to Silverton station informal taxi rank, drop off and load all the way.

7.1.1.4 DENNEBOOM STATION MAIN TAXI RANK (Origin), Gapamadi (Greater Groblersdal Rural) (Destination) -GPSTH(MATA)1934 (1001MY52096L10170534)DENNEBOOM /MAMELODI EAST TAXI RANK. GÁ-GAPANE MAIN TÀXI RANK FROM DENNEBOOM/MAMELODI EAST TAXI RANK, LOAD, TURN LEFT INTO TSAMAYA ROAD, PROCEED STRAIGHT AND JOIN STORMVOEL ROAD, TURN RIGHT INTO N1 NORTH, OFFRAMP INTO TZANEEN ROAD, PROCEED AND PASS PIETERSBURG, TURN RIGHT INTO SOLOMON DALE ROAD, PROCEED AND PASS MOEKETSI RAILWAY STATION, JOIN DUIWELKLOOF ROAD, TURN LEFT INTO MODJADJI DRIVE, TURN LEFT INTO GA-KGAPANE MAIN TAXI RANK. OFF-LOAD AND LOAD. RETURN BACK SAME ROUTE TO DENNEBOOM /MAMELODI EAST TAXI RANK.

7.1.1.4 DENNEBOOM\MAMELODI MAIN TAXI RANK (Origin), CENTURION TAXI RANK (Destination) -

GPTSH(MATA)1935(1001P91001KT00170561)ALTERNATIVE: From N1 turn left into Rigel Avenue, turn right into Rigel Avenue proceed straight and turn left into Nepture street proceed and turn left into Orion street and turn right into Muskejaad street proceed turn right into Cliff street proceed into Skilpal street proceed and turn left into Elephant street proceed and turn left into Cliff street.

Proceed and off rand into Delmas Road turn right into Hans strydom proceed and join M10 Sunderland Ridge turn left into Kruger Avenue turn right into Hofmeyer turn left into Botha Avenue proceed and turn right into M19 Cantonment Road.

Proceed and join Rabie proceed and turn left into Jean Avenue proceed and turn right into Hendrick Verwoed Avenue. Proceed and turn left into Embarkment road proceed and turn right into Gordon Hood and turn left into Heuwel Avenue proceed and turn right into Mike Crawford street proceed into Centurion taxi rank. RETURN ROUTE FROM CENTURION TO MAMELODI

Nellmapius to John Voster.

From Centurion main taxi rank proceed and turn right into South street proceed and turn right into Heuwel street proceed and turn left into John Voster proceed and turn left into Nellmapius road proceed straight pass R21 proceed and turn left into Delmas Road proceed and turn right into N1 north proceed and join N4 proceed and turn left into Water Meyer proceed and join Watloo Road proceed and turn right into Tsamaya Road, proceed and turn right into Denneboom main . taxi rank.

- 7.1.1.4 DENNEBOOM\MAMELODI MAIN TAXI RANK (Origin), DE LA REY (Lyttleton Manor) (Destination) -
 - GPTSH(MATA)1938(1001P91372YD00170574)ALTERNATIVE

From Denneboom - Simon Ver Mooten turn left proceed - drop and load on corner Hans Strydom (M10) and R104 (Bronkhorstpruit) proceed straight drop and load into Mooiplaas A.H. proceed into Pienaarspoort A.H. area drop and load proceed and turn right on R515 (R25) Kempton park. Proceed into Bapsfontein A.H. Road. Proceed drop & load in Donkerhoek A.H. area proceed drop/load in Boschkop A.H.

area proceed drop/load in Kanana informal settlement area.

Proceed and turn left into R25 drop/load on Rietfontein A.H. area proceed drop/load in Dorstfontein A.H. area proceed drop/load in Vaalbank A.H. area. Proceed and turn left into Dela Ray street proceed turn right into Lamhan street informal taxi rank

Return the same route drop off and load all the way.

RETURN ROUTE

From Onbekend informal taxi rank proceed straight on R25 Bronkhorstpruit Road proceed and pass corner M6 and R25 informal taxi rank proceed on R25 north and turn left into R515 (R25) proceed and turn left into R104 proceed and turn right into Hans Strydom proceed into Mamelodi East taxi rank drop off and load all the way.

7.1.1.4 DENNEBOOM/MAMELODI EAST TAXI RANK (Origin), SOSHANGUVE (SOSHANGUVE) (Destination) -

GPTSH(MATA)1936A(1001QA1000MW00170899)From Denneboom Taxi Rank in Mamelodi via Stormvoel Road into N1 High way join to Bakwena Platinum Road- join Mabopane High Way (R80) - join Commissioner Street- proceed and turn right into Buitekant Street – proceed and turn left into Rietgat Taxi Rank and back to Mamelodi using the same route off loading only.

From Rietgat Taxi rank in Soshanguve- turn right into Buitekant Street- proceed into Commissioner Street - join Mabopane High Way (R80) join Bakwena Platinum Road join N1 High Way into Stormvoel Road turn right into Denneboom Taxi rank off loading only and return back to Soshanguve using the same route. ALTERNATIVE ROUTE

From Denneboom Taxi Rank in Mamelodi turn left into Stormvoel road, proceed with Stormvoel road, turn right into N1 Pietersburg High Way proceed and turn left into Walmanstal R163 road proceed and turn right into Hammanskraal R101 road, turn right into Rooival R101 road proceed and turn right into Soutpans M35 road, proceed and turn left into Soshanguve road and turn right into Commissioner road proceed and turn right into Buitekant Street proceed and turn left into Rietgat Taxi Rank in Soshanguve and return using the same route(back to denneboom taxi rank) in Mamelodi.

7.1.1.4 MAMELODI EAST TEMPORARY ALLOCATED TAXI RANK (Origin), ROSSLYN MAIN TAXI RANK (Destination) -GPTSH(MATA)1931A1(10024D1001Q600170903)From Mamelodi East informal Taxi Rank join Baviaan Road proceed and turn left into Zambezi/ cullinan Road proceed, drop and load at Baviaanspoort, kameeldrift, Zambezi Shopping mall, kolonade, Sinoville proceed and turn right into Lavender road, turn left into Onderstepoort, proceed and pass Akasia proceed and join Brits Road proceed and join Rosslyn road proceed and turn left into Rosslyn Shopping Centre proceed and turn left into Rosslyn Taxi Rank drop and load all the way.

7.1.1.4 DENNEBOOM STATION MAIN TAXI RANK (Origin), NELLMAPIUS\EXT1,2,3,4 (Destination) -GPTSHMATA1916(1001MY1001PO00052312)FROM DENNEBOOM STATION MAIN TAXI RANK .TURN LEFT INTO MASAKHANE ROAD,JOIN SIMON VERMOOTEN ROAD,DROP OFF AND LOAD,TURN LEFT INTO PRETORIA ROAD,TURN LEFT INTO LOV DRIVE AVENUE INTO NELLMAPIUS. DROP OFF AND LOAD.

RETURN BACK THE SAME ROUTES.

7.1.1.4 DENNEBOOM STATION MAIN TAXI RANK (Origin), DENNILTON MAIN TAXI RANK* (Destination) -GPSTH(MATA)1933 (1001MY10020G00170533)FROM DENNEBOOM/ MAMELODI EAST TAXI RANK LOAD, TURN RIGHT INTO TSAMAYA ROAD, PROCEED AND TURN LEFT INTO BAVIAAN ROAD, PROCEED STRAIGHT AND JOIN MOLOTO, PROCEED AND PASS MOLOTO VILLAGE, PROCEED AND TURN LEFT INTO KWAMHLANGA TAXI RANK, OFF LOAD AND RETURN BACK TO MOLOTO ROAD, PROCEED AND TURN RIGHT INTO DENNILTON ROAD, PROCEED AND OFFF LOAD AT MOTHETSI SHOPPING CENTER, PHILADELPHIA HOSPITAL, TURN RIGHT INTO VERINA ROAD, TURN LEFT INTO DENNILTON TAXI RANK, OFFLOAD AND LOAD.

RETURN BACK SAME ROUTE TO DENNEBOOM /MAMELODI EAST TAXI RANK.

1) AOGPGP0121554	2) MASILU FREDDY MASHAPA	3) 26816 MOYO STRRET, MAMELODI EAST,
8	6701016484088	PRETORIA, 0122 MAMELODI AMALGAMATED TAXI
 4) not available 6) 	New OL	ASSOCIATION 5) 1 x 15 (Seating) Gazette Number: GPGTSHW827 (07 Apr 2017)

7.1.) Proposed List of Routes

- 7.1.1.) Minibus taxi-type service
- 7.1.1.1. NELLMAPIUS MAIN TAXI RANK (Origin), PRINSLOO TEMPORARY ALLOCATED TAXI RANK (Destination) -GPTSHMATA1905(1000PN1000LT00052070)FROM NELLMAPIUS MAIN TAXI RANK, LOAD, PROCEED TO ALWYN STREET, TURN RIGHT INTO OLD PRETORIA ROAD, PROCEED TO CHURCH STREET, PROCEED AND TUR NLEFT IJNTO PRINSLOO STREET, TURN RIGHT INTO PRETORIA STREET, PROCEED AND TURN RIGHT INTO VANDERWALT STREET, PROCEED TO BLOED TAXI RANK, OFFLOAD, PROCEED AND TURN RIGHT INTO BOOM STREET, PROCEED INTO PRINSLOO STREET, AND ENTER PRINSLOO STREET TEMPORARY RANK, OFFLOAD AND LOAD ALL THE WAY.

RETURN ROUTE:

FROM PRINSLOO STREET TEMPORARY TAXI RANK, LOAD, PROCEED AND TURN LEFT INTO CHURCH STREET, PROCEED TO OLD PRETORIA ROAD, PROCEED AND TURN LEFT INTO ALWYN STREET, AND ENTER NELLMAPIUS TAXI RANK, OFFLOAD AND LOAD ALL THE WAY.

7.1.1.2. NELLMAPIUS TAXI RANK (Origin), MARABASTAD\JERUSELEM TAXI RANK (Destination) -GPTSHMATA1904(1000PO1001IF00052069)FROM NELLMAPIUS TOWNSHIP MAIN TAXI RANK, LOAD, PROCEED TO ALWYN STREET, TURN RIGHT INTO OLD PRETORIA STREET, TURN RIGHT INTO HANS STRYDOM, TURN RIGHT INTO N4 WEST, PROCEED TO PRETORIUS STREET, PROCEED AND TURN RIGHT INTO BOSMAN STREET,PROCEED TURN LEFT INTO BLOEDSTREET, PROCEED TURN RIGHT INTO JERUSALEM STREET, PROCEED AND ENTER JERUSALEM TAXI RANK, OFFLOAD AND LOAD.

RETURN ROUTE:

FROM JERUSALEM TAXI RANK, LOAD, PROCEED TO BOOM STREET, PROCEED AND TURN RIGHTY INTO ANDRIES STREET, PROCEED AND TUR NLEFT INTO SCHOEMAN STREET, PROCEED TO N2 EAST, PROCEED, TURN HANS STRYDOM STREET, PROCEED AND TURN LEFT INTO OLD PRETORIA ROAD, PROCEED AND TURN ALWYN STREET, PROCEED AND ENTER NELLMAPIUS TOWN, OFFLAOD AND LOAD ALL THE WAY.

7.1.1.3. DENNEBOOM/MAMELODI EAST TAXI RANK (Origin), MARABASTAD VIA GEZINA/SOUTPAN/CHAMBELIN (Destination) - GPTSHMATA1903A4(1001MY1001IF00052052)FROM MAMELODI EAST TAXI RANK, LOAD, TURN LEFT INTO TSAMAYA ROAD, TURN RIGHT INTO CROSS ROAD, PROCEED INTO LEDWABA STREET, PROCEED INTO SIBANDA STREET, TURN RIGHT INTO TSAMAYA ROAD, PASS DENNEBOOM TAXI RANK, PROCEED TO STORMVEOL ROAD, TURN LEFT INTO SOUTPAN ROAD, PROCEED TO DR SALVAGE ROAD, PROCEED STRAIGHT INTO BLOED STREET, OFFLOAD AND LOAD, PROCEED AND TURN RIGHT INTO JERUSALEM STREET, PROCEED AND ENTER MARABASTAD MAIN TAXI RANK, OFFLOAD AND LOAD.

RETURN USING SAME ROUTE

7.1.1.4. DENNEBOOM/MAMELODI EAST TAXI RANK (Origin), MARABASTAD VIA GEZINA/SOUTPAN/CHAMBELIN (Destination) - GPTSHMATA1903A3(1001MY1001IF00052051)FROM MAMELODI EAST TAXI RANK, LOAD, TURN

LEFT INTO TSAMAYA ROAD, TURN RIGHT INTO CROSS ROAD, PROCEED INTO LEDWABA STREET, PROCEED INTO SIBANDA STREET, TURN RIGHT INTO TSAMAYA ROAD, PASS DENNEBOOM TAXI RANK, PROCEED TO STORMVEOL ROAD, PROCEED TO MICHAEL BRINK STREET, TURN LEFT INTO D.F. MALAN, TURN RIGHT INTO H.F VERWOED DRIVE, PROCEED AND TURN RIGHT INTO DR SALVAGE ROAD, PROCEED TURN LEFT INTO BLOED STREET, PROCEED TURN RIGHT INTO JERUSALEM STREET, PROCEED AND ENTER JERUSALEM TAXI RANK, OFFLOAD AND LOAD ALL THE WAY.

RETURN ROUTE:

FROM JERUSALEM TAXI RANK, LOAD, PROCEED TO BOOM STREET, PROCEED AND TURN LEFT INTO DR SALVAGE STREET, PROCEED AND TURN LEFT INTO VOORTREKKER ROAD, PROCEED TURN RIGHT INTO FREDERIKA STREET, PROCEED AND TURN RIGHT INTO FRATES STREET, PROCEED AND TURN LEFT INTO MICHAEL BRINK, PROCEED TO STORMVOEL ROAD, PROCEED AND TURN RIGHT INTO MASAKHANE ROAD, PROCEED INTO TSAMAYA ROAD, TURN LEFT INTO SIBANDA STREET, TURN RIGHT INTO LEDWABA STREET, PROCEED INTO CROSS ROAD, PROCEED AND TURN LEFT INTO TSAMAYA ROAD, PROCEED AND ENTER MAMELODI EAST TAXI RANK, OFFLOAD AND ALL THE WAY.

7.1.1.5. DENNEBOOM/MAMELODI EAST TAXI RANK (Origin), MARABASTAD VIA GEZINA/SOUTPAN/CHAMBELIN (Destination) - GPTSHMATA1903A2(1001MY1001IF00052045)FROM DENNEBOOM TAXI RANK, TURN RIGHT INTO TSAMAYA ROAD, PROCEED TO STORMVOEL ROAD,PROCEED TO MICHAEL BRINK, TURN LEFT INTO CHAMBERLIAN ROAD, PROCEED TURN RIGHT INTO SOUTPAN ROAD,PROCEED TO BLOED STREET, OFFLOAD ONLY, TURN RIGHT INTO JERUSALEM STREET, PROCEED AND ENTER JERUSALEM TAXI RANK, OFFLOAD AND LOAD ALL THE WAY.

RETURN ROUTE:

FROM JERUSALEM TAXI RANK, LOAD, TURN RIGHT INTO BOOM STREET, PROCEED TO DR SALVAGE, PROCEED TO SOUTPAN ROAD, PROCEED AND TURN LEFT INTO SOUTPAN, PROCEED TO STORMVOEL, PROCEED TO MASAKHANE ROAD, PROCEED AND TURN RIGHT INTO ZASM STREET, TURN RIGHT INTO MASAKHANE STREET, PROCEED AND ENTER DENNEBOOM TAXI RANK, OFFLOAD AND LOAD ALL THE WAY

7.1.1.6. DENNEBOOM/MAMELODI EAST TAXI RANK (Origin), MARABASTAD VIA GEZINA/SOUTPAN/CHAMBELIN (Destination) - GPTSHMATA1903A1(1001MY1001IF00052044)FROM DENNEBOOM TAXI RANK, LOAD, TURN LEFT INTO TSAMAYA ROAD, PROCEED TO STORMVOEL, PROCEED AND TURN LEFT INTO SOUTPAN ROAD, PROCEED TO BLOED STREET, OFFLOAD ONLY, TURN RIGHT INTO JERUSALEM STREET, PROCEED AND ENTER JERUSALEM TAXI RANK, OFFLOAD AND LOAD ALL THE WAY.

RETURN ROUTE:

FROM JERUSALEM TAXI RANK, LOAD, TURN RIGHT INTO BOOM STREET, PROCEED TO DR SALVAGE, PROCEED TO SOUTPAN ROAD, PROCEED AND TURN LEFT INTO SOUTPAN, PROCEED INTO MICHAEL BRINK, PROCEED TO STORMVOEL, PROCEED TO MASAKHANE ROAD, PROCEED AND TURN RIGHT INTO ZASM STREET, TURN RIGHT INTO MASAKHANE STREET, PROCEED AND ENTER DENNEBOOM TAXI RANK, OFFLOAD AND LOAD ALL THE WAY.

7.1.1.7. DENNEBOOM/MAMELODI EAST TAXI RANK (Origin), MARABASTAD VIA GEZINA/SOUTPAN/CHAMBELIN (Destination) - GPTSHMATA1903(1001MY1001IF00052042)(A) FROM DENNEBOOM TAXI RANK, LOAD, TURN LEFT INTO TSAMAYA ROAD, PROCEED TO STORMVEOL ROAD, PROCEED TO MICHAEL BRINK STREET, TURN LEFT INTO D.F. MALAN, TURN RIGHT INTO H.F VERWOED DRIVE, PROCEED AND TURN RIGHT INTO DR SALVAGE ROAD, PROCEED TURN LEFT INTO BLOED STREET, PROCEED TURN RIGHT INTO JERUSALEM STREET, PROCEED AND ENTER JERUSALEM TAXI RANK, OFFLOAD AND LOAD ALL THE WAY.

RETURN ROUTE:

FROM JERUSALEM TAXI RANK, LOAD, PROCEED TO BOOM STREET, PROCEED AND TURN LEFT INTO DR SALVAGE STREET, PROCEED AND TURN LEFT INTO VOORTREKKER ROAD, PROCEED TURN RIGHT INTO FREDERIKA STREET, PROCEED AND STURN RIGHT INTO FRATES STREET, PROCED AND TURN LEFT INTO MICHAEL BRIK, PROCEED TO STORMVOEL ROAD, PROCEED AND TURN RIGHT INTO MASAKHANE ROAD, PROCEED AND TURN RIGHT INTO ZASM STREET, TURN RIGHT INTO MASAKHANE STREET, PROCEED AND ENTER DENNEBOOM TAXI RANK, OFFLOAD AND LOAD ALL THE WAY.

7.1.1.8. DENNEBOOM STATION MAIN TAXI RANK (Origin), BOSMAN STATION TAXI RANK (Destination) -GPTSHMATA1902(1001MY1001K100052041)FROM DENNEBOOM STATION MAIN TAXI RANK, LOAD, PROCEED STRAIGHT INTO MASAKHANE ROAD, PROCEED STRAIGHT INTO WATLOO ROAD, PROCEED STRAIGHT INTO WATERMEYER ROAD, PROCEED AND TURN RIGHT INTO N4 WEST, PROCEED STRAIGHT INTO PRETORIUS STREET, PROCEED AND TURN LEFT INTO GORDON ROAD, LOAD AND OFFLOAD, PROCEED AND TURN RIGHT INTO DUNCAN STREET, OFFLOAD ONLY, PROCEED AND TURN RIGHT INTO LYNWOOD ROAD, LOAD AND OFFLOAD, PROCEED AND TURN RIGHT INTO PARK STREET, OFFLOAD, PROCEED AND PASS LOFTUS

STADIUM, PROCEED AND TURN LEFT INTO ANDRIES STREET OFFLOAD PROCEED AND TURN RIGHT INTO BOSMAN STATION MAIN TAXI RANK, LOAD AND OFFLOAD.

RETURN USING SAME ROUTE:

7.1.1.9. DENNEBOOM\MAMELODI MAIN TAXI RANK (Origin), PRETORIA CBD (Destination) -GPTSHMATA1901A1(1001MY1001OL00052038)ALTERNATIVE 1. FROM DENNEBOOM STATION MAIN TAXI RANK, PROCEED AND JOIN PRETORIUS STREET, COLBAYN, PROCEED AND TURN LEFT INTO HEMILTON ROAD, TURN RIGHT IN EASLYN STREET, PROCEED TO SUNNYSIDE, JOIN SKINNER STREET, TURN RIGHT VAN DER WALT STRET, PROCEED INTO BLOED STREET, PROCEED TO BLOED STREET MAIN TAXI RANK, OFFLOAD ONLY,

RETURN ROUTE:

FROM BLOED STREET MAIN TAXI RANK, TURN RIGHT INTO BOOM STREET, TURN RIGHT INTO PRINSLOO STREET, LOAD, PROCEED AND TURN LEFT INTO SCHOEMAN STREET, PROCEED STRAIGHT INTO N4 EAST, TURN LEFT INTO WATERMEYER STREET, PROCEED STRAIGHT INTO WATLOO ROAD, PROCEED AND TURN LEFT INTO ZASM STREET, PROCEED AND TURN RIGHT INTO MASAKHANE STREET, PROCEED AND ENTER DENNEBOOM STATION MAIN TAXI RANK. OFFLOAD AND LOAD.

7.1.1.1 DENNEBOOM STATION MAIN TAXI RANK (Origin), PRETORIA BLOED STREET MAIN TAXI RANK (Destination) -GPTSHMATA1901(1001MY1001OL00052037)FROM DENNEBOOM/MAMELODI EAST TAXI RANK, LOAD, TURN LEFT INTO TSAMAYA ROAD,PROCEED TO WATLOO ROAD, TURN RIGHT INTO OLD PRETORIA ROAD, PROCEED INTO CHURCH STREET, PROCEED AND TURN LEFT INTO PRINSLOO STREET,TURN RIGHT INTO PRETORIUS STREET, TURN RIGHT INTO VANDER WALT STREET, PROCEED AND TURN RIGHT INTO BLOED STREET TAXI RANK, OFFLOAD AND LOAD. OFFLOAD AND LOAD ALL THE WAY.

RETURN ROUTE:

FROM BLOED STREET MAIN TAXI RANK, LOAD, TURN RIGHT INTO PRINSLOO STREET, PROCEED AND TURN LEFT INTO VERMELEUN STREET, PROCEED INTO CHURCH STREET, PROCEED TO OLD PRETORIA ROAD, PROCEED AND TURN LEFT INTO WATLOO ROAD, TURN INTO ZASM STREET, TURN INTO MASAKHANE ROAD, PROCEED AND ENTER DENNEBOOM/ MAMELODI EAST TAXI RANK, OFFLOAD AND LOAD ALL THE WAY.

7.1.1.1 DENNEBOOM STATION MAIN TAXI RANK (Origin), DENNILTON MAIN TAXI RANK* (Destination) -GPSTH(MATA)1933 (1001MY10020G00170533)FROM DENNEBOOM/ MAMELODI EAST TAXI RANK LOAD, TURN RIGHT INTO TSAMAYA ROAD, PROCEED AND TURN LEFT INTO BAVIAAN ROAD, PROCEED STRAIGHT AND JOIN MOLOTO, PROCEED AND PASS MOLOTO VILLAGE, PROCEED AND TURN LEFT INTO KWAMHLANGA TAXI RANK, OFF LOAD AND RETURN BACK TO MOLOTO ROAD, PROCEED AND TURN RIGHT INTO DENNILTON ROAD, PROCEED AND OFFF LOAD AT MOTHETSI SHOPPING CENTER, PHILADELPHIA HOSPITAL, TURN RIGHT INTO VERINA ROAD, TURN LEFT INTO DENNILTON TAXI RANK, OFFLOAD AND LOAD.

RETURN BACK SAME ROUTE TO DENNEBOOM /MAMELODI EAST TAXI RANK.

7.1.1.1 DENNEBOOM STATION MAIN TAXI RANK (Origin), NELLMAPIUS\EXT1,2,3,4 (Destination) -GPTSHMATA1916(1001MY1001PO00052312)FROM DENNEBOOM STATION MAIN TAXI RANK .TURN LEFT INTO MASAKHANE ROAD,JOIN SIMON VERMOOTEN ROAD,DROP OFF AND LOAD,TURN LEFT INTO PRETORIA ROAD,TURN LEFT INTO LOV DRIVE AVENUE INTO NELLMAPIUS. DROP OFF AND LOAD.

RETURN BACK THE SAME ROUTES.

7.1.1.1 DENNEBOOM/MAMELODI EAST TAXI RANK (Origin), SOSHANGUVE (SOSHANGUVE) (Destination) -GPTSH(MATA)1936A(1001QA1000MW00170899)From Denneboom Taxi Rank in Mamelodi via Stormvoel Road into N1 High way join to Bakwena Platinum Road- join Mabopane High Way (R80) – join Commissioner Street- proceed and turn right into Buitekant Street – proceed and turn left into Rietgat Taxi Rank and back to Mamelodi using the same route off loading only.

From Rietgat Taxi rank in Soshanguve- turn right into Buitekant Street- proceed into Commissioner Street – join Mabopane High Way (R80) join Bakwena Platinum Road join N1 High Way into Stormvoel Road turn right into Denneboom Taxi rank off loading only and return back to Soshanguve using the same route. ALTERNATIVE ROUTE

From Denneboom Taxi Rank in Mamelodi turn left into Stormvoel road, proceed with Stormvoel road, turn right into N1 Pietersburg High Way proceed and turn left into Walmanstal R163 road proceed and turn right into Hammanskraal R101 road, turn right into Rooival R101 road proceed and turn right into Soutpans M35 road, proceed and turn left into Soshanguve road and turn right into Commissioner road proceed and turn right into Buitekant Street proceed and turn left into Rietgat Taxi Rank in Soshanguve and return using the same route(back to denneboom taxi rank) in Mamelodi.

7.1.1.1 MAMELODI EAST TEMPORARY ALLOCATED TAXI RANK (Origin), ROSSLYN MAIN TAXI RANK (Destination) -GPTSH(MATA)1931A1(10024D1001Q600170903)From Mamelodi East informal Taxi Rank join Baviaan Road proceed and turn left into Zambezi/ cullinan Road proceed, drop and load at Baviaanspoort, kameeldrift, Zambezi Shopping mall, kolonade, Sinoville proceed and turn right into Lavender road, turn left into Onderstepoort, proceed and pass Akasia

proceed and join Brits Road proceed and join Rosslyn road proceed and turn left into Rosslyn Shopping Centre proceed and turn left into Rosslyn Taxi Rank drop and load all the way.

7.1.1.1 DENNEBOOM\MAMELODI MAIN TAXI RANK (Origin), CENTURION TAXI RANK (Destination) -

GPTSH(MATA)1935(1001P91001KT00170561)ALTERNATIVE: From N1 turn left into Rigel Avenue, turn right into Rigel Avenue proceed straight and turn left into Nepture street proceed and turn left into Orion street and turn right into Muskejaad street proceed turn right into Cliff street proceed into Skilpal street proceed and turn left into Elephant street proceed and turn left into Cliff street.

Proceed and off rand into Delmas Road turn right into Hans strydom proceed and join M10 Sunderland Ridge turn left into Kruger Avenue turn right into Hofmeyer turn left into Botha Avenue proceed and turn right into M19 Cantonment Road.

Proceed and join Rabie proceed and turn left into Jean Avenue proceed and turn right into Hendrick Verwoed Avenue. Proceed and turn left into Embarkment road proceed and turn right into Gordon Hood and turn left into Heuwel Avenue proceed and turn right into Mike Crawford street proceed into Centurion taxi rank. RETURN ROUTE FROM CENTURION TO MAMELODI

Nellmapius to John Voster.

From Centurion main taxi rank proceed and turn right into South street proceed and turn right into Heuwel street proceed and turn left into John Voster proceed and turn left into Nellmapius road proceed straight pass R21 proceed and turn left into Delmas Road proceed and turn right into N1 north proceed and join N4 proceed and turn left into Water Meyer proceed and join Watloo Road proceed and turn right into Tsamaya Road, proceed and turn right into Denneboom main taxi rank.

 7.1.1.1 Silverton (Old Pretoria Rd) (Origin), EASTLYN PLAZA MAIN TAXI RANK (Destination) -GPTSH(MATA)1936(1000PH1001TZ00170565)From Silverton station on Moreleta street proceed straight towards west turn right into Dykor street proceed straight, turn left into Stormvoel street proceed straight turn right into Malgas road and turn left into East Lynn taxi rank. Drop off and load all the way.
 B. From Silverton station on Moreleta street towards west proceed straight turn right into Cresswell street proceed turn

B. From Silverton station on Moreleta street towards west proceed straight turn right into Cresswell street proceed turn left into koedoespoort street proceed straight into Baviaanspoort road and turn left into Malgas street and turn left into East Lynn taxi tank. Drop off and load all the way.

7.1.1.1 DENNEBOOM STATION MAIN TAXI RANK (Origin), Gapamadi (Greater Groblersdal Rural) (Destination) -GPSTH(MATA)1934 (1001MY52096L10170534)DENNEBOOM /MAMELODI EAST TAXI RANK. GA-GAPANE MAIN TAXI RANK FROM DENNEBOOM/MAMELODI EAST TAXI RANK, LOAD, TURN LEFT INTO TSAMAYA ROAD, PROCEED STRAIGHT AND JOIN STORMVOEL ROAD, TURN RIGHT INTO N1 NORTH, OFFRAMP INTO TZANEEN ROAD, PROCEED AND PASS PIETERSBURG, TURN RIGHT INTO SOLOMON DALE ROAD, PROCEED AND PASS MOEKETSI RAILWAY STATION, JOIN DUIWELKLOOF ROAD, TURN LEFT INTO MODJADJI DRIVE , TURN LEFT INTO GA-KGAPANE MAIN TAXI RANK. OFF-LOAD AND LOAD. RETURN BACK SAME ROUTE TO DENNEBOOM /MAMELODI EAST TAXI RANK.

7.1.1.1 Silverton (Old Pretoria Rd) (Origin), Silverton (Old Pretoria Rd) (Destination) -GPTSH(MATA)1937(1000PH1000PH00170570)FROM SILVERTON RAILWAY STATION TO AROUND SILVERTON AREA

From Silverton station on Moreleta street towards west proceed straight turn left into Cresswell street proceed turn right into Pretoria Road proceed straight turn left into Cussonia street proceed straight turn left into Onida street proceed join Fakkel street proceed straight turn left into Moreleta street to Silverton station load and off load. Drop off and load all the way.

B. From Silverton station on Moreleta street toward west into Dykor street proceed straight turn left into Pretoria street proceed and turn right into Fakkel street proceed and turn left into President street proceed straight turn left into Van wyk street proceed straight turn left into Jansmyn street proceed and turn right into Fountain street proceed turn left into Moreleta street. Proceed up to Silverton station informal taxi rank, drop off and load all the way.

7.1.1.1 DENNEBOOM/MAMELODI MAIN TAXI RANK (Origin), DE LA REY (Lyttleton Manor) (Destination) -

GPTSH(MATA)1938(1001P91372YD00170574)ALTERNATIVE

From Denneboom – Simon Ver Mooten turn left proceed – drop and load on corner Hans Strydom (M10) and R104 (Bronkhorstpruit) proceed straight drop and load into Mooiplaas A.H. proceed into Pienaarspoort A.H. area drop and load proceed and turn right on R515 (R25) Kempton park.

Proceed into Bapsfontein A.H. Road. Proceed drop & load in Donkerhoek A.H. area proceed drop/load in Boschkop A.H. area proceed drop/load in Kanana informal settlement area.

Proceed and turn left into R25 drop/load on Rietfontein A.H. area proceed drop/load in Dorstfontein A.H. area proceed drop/load in Vaalbank A.H. area. Proceed and turn left into Dela Ray street proceed turn right into Lamhan street informal taxi rank.

Return the same route drop off and load all the way.

RETURN ROUTE

From Onbekend informal taxi rank proceed straight on R25 Bronkhorstpruit Road proceed and pass corner M6 and R25 informal taxi rank proceed on R25 north and turn left into R515 (R25) proceed and turn left into R104 proceed and turn right into Hans Strydom proceed into Mamelodi East taxi rank drop off and load all the way.

7.1.1.2 DENNEBOOM/MAMELODI EAST TAXI RANK (Origin), TEMBISA OAKMOOR TAXI RANK (Destination) -GPTSHMATA1932(1001MY1001MK10052126)FROM DENNEBOOM/MAMELODI EAST TAXI RANK LOAD, PROCEED AND JOIN MASAKHANE ROAD, PROCEED AND JOIN WATLOO ROAD, PROCEED AND JOIN WATER MEYER

ROAD, TURN RIGHT INTO N4 WEST, PROCEED AND TURN LEFT INTO N1 SOUTH, PROCEED TURN LEFT INTO JAN SMUTS OFF RAMP (R21) PROCEED AND TURN LEFT INTO OLIFANTSFONTEIN OFF RAMP, TURN RIGHT OLD KEMPTON PARK ROAD DROP OFF, PROCEED STRAIGHT AND TURN LEFT INTO OLD KEMPTON PARK DROP OFF ROAD, TURN RIGHT INTO TEMBISA SOUTH ROAD DROP OFF, PROCEED AND TURN LEFT INTO BRIAN MAZIBUKO STREET DROP OFF, PROCEED STRAIGHT INTO TEMBISA OAKMOOR TAXI RANK DROP OFF AND LOAD.

RETURN BACK THE SAME ROUTE.

7.1.1.2 DENNEBOOM/MAMELODI EAST TAXI RANK (Origin), TEMBISA OAKMOOR TAXI RANK (Destination) -GPTSHMATA1932A1(1001MY1001MK10052127)FROM DENNEBOOM/MAMELODI EAST TAXI RANK LOAD, PROCEED AND JOIN MASAKHANE ROAD, PROCEED AND JOIN WATLOO ROAD, PROCEED AND JOIN WATER MEYER ROAD, TURN RIGHT INTO N4 WEST, PROCEED AND TURN LEFT INTO N1 SOUTH, PROCEED TURN LEFT INTO BOTHA AVENUE, DROP OFF AT IRENE STATION, PROCEED AND JOIN IRENE ROAD, PROCEED STRAIGHT UNTIL AT OLIFANTS FONTEIN ROAD DROP OFF, PROCEED AND PASS TEMBISA HOSPITAL DROP OFF, PROCEED AND JOIN BRIAN MAZIBUKO STREET, PROCEED STRAIGHT INTO TEMBISA OAKMOOR TAXI RANK DROP OFF AND LOAD.

RETURN BACK THE SAME ROUTE.

7.1.1.2 DENNEBOOM/MAMELODI EAST TAXI RANK (Origin), WONDERBOOM STATION/WONDERPARK/ROSSLYN (Destination) - GPTSHMATA1931A1(1001MY1000N900052125)FROM DENNEBOOM/MAMELODI EAST TAXI RANK LOAD, INTO TSAMAYA ROAD PROCEED AND JOIN STORMVOEL PROCEED TURN RIGHT INTO N1 TO PIETERSBURG PROCEED TURN LEFT INTO ZAMBESI DRIVE PROCEED PASS KOLONADE, SINOVILLE PROCEED AND TURN RIGHT INTO LAVENDER ROAD, TURN LEFT INTO ONDERSTEPOORT, PROCEED AND PASS AKASIA, PROCEED AND JOIN BRITS ROAD PROCEED AND JOIN ROSSELYN ROAD, PROCEED STRAIGHT INTO ROSSLYN TAXI RANK DROP OFF AND LOAD.

RETURN BACK THE SAME ROUTE. DROP OFF AND LOAD.

7.1.1.2 DENNEBOOM/MAMELODI EAST TAXI RANK (Origin), WONDERBOOM STATION/WONDERPARK/ROSSLYN (Destination) - GPTSHMATA1931(1001MY1000N800052124)FROM DENNEBOOM/MAMELODI EAST TAXI RANK LOAD, INTO TSAMAYA ROAD PROCEED AND JOIN STORMVOEL PROCEED TURN RIGHT INTO N1 TO PIETERSBURG PROCEED TURN LEFT INTO ZAMBESI DRIVE PROCEED PASS KOLONADE, SINOVILLE PROCEED AND TURN RIGHT INTO LAVENDER ROAD, TURN LEFT INTO ONDERSTEPOORT ROAD TURN LEFT INTO M1 TO PRETORIA PROCEED UPTO WONDERBOOM STATION DROP OFF AND LOAD, TURN RIGHT INTO RACHEL DE BEER STREET PROCEED PASS THERESA PARK DROP OFF, PROCEED ON RACHEL DE BEER, PROCEED AND JOIN BRITS ROAD, CROSS OVER (R80) MABOPANE HIGHWAY TURN RIGHT INTO HEINRICH AVENUE TURN RIGHT INTO WONDERPARK SHOPPING CENTRE DROP OFF AND LOAD, FROM WONDERPARK SHOPPING CENTRE TURN LEFT INTO HEINRICH AVENUE TURN LEFT INTO BRITS ROAD PROCEED AND TURN LEFT INTO R80 MABOPANE HIGHWAY PROCEED UNTIL AT ROSSLYN OFF RAMP TURN LEFT INTO BRITS ROAD PROCEED AND JOIN ROSSLYN ROAD INTO ROSSLYN SHOPPING CENTRE DROP OFF AND LOAD,

RETURN BACK SAME ROUTE TO WONDERBOOM STATION, TURN RIGHT INTO ONDERSTEPOORT ROAD PROCEED AND TURN RIGHT INTO LAVENDER ROAD PROCEED AND TURN LEFT INTO ZAMBESI ROAD PROCEED, PASS SINOVILLE, PASS KOLONADE PROCEED AND TURN RIGHT INTO N1 SOUTH PROCEED AND TURN LEFT INTO STORNVOEL / MAMELODI OFF RAMP PROCEED AND TURN LEFT STORMVOEL ROAD TURN RIGHT INTO MASAKHANE ROAD TURN RIGHT INTO ZASM STREET, TURN RIGHT INTO DENNEBOOM STATION DROP OFF.

7.1.1.2 DENNEBOOM STATION MAIN TAXI RANK (Origin), EKANGALA TEMPORARY ALLOCATED TAXI RANK (Destination) - GPTSHMATA1929(1001MY1201D410052123)FROM DENNEBOOM STATION LOAD, TURN RIGHT INTO TSAMAYA ROAD, PROCEED AND TURN LEFT INTO BAVIAAN ROAD,PROCEED AND RIGHT INTO CULLINAN ROAD, PROCEED AND PASS CULLINAN SHOPPING CENTRE, PROCEED AND TURN LEFT INTO BRONKORSPRUIT ROAD, PROCEED AND TURN RIGHT INTO EKANGALA TAXI RANK, OFFLOAD AND LOAD.

RETURN SAME ROUTE

7.1.1.2 DENNEBOOM/MAMELODI EAST TAXI RANK (Origin), HAMMANSKRAAL/KOPANONG MAIN TAXI RANK (Destination) - GPTSHMATA1928(1001MY1001N100052122)FROM DENNEBOOM STATION MAIN TAXI RANK, LOAD, TURN LEFT INTO TSAMAYA ROAD, PROCEED STRAIGHT INTO STORMVOEL STREET, PROCEED AND TURN RIGHT INTO N1 NORTH, PROCEED TURN LEFT AT WALLMANSTHAL OFF RAMP, TURN RIGHT INTO R101 NORTH, PROCEED AND CROSS DOUGLAS ROAD, PROCEED AND TURN LEFT INTO HAMMANSKRAAL/KOPANONG MAIN TAXI RANK.

FROM HAMMANSKRAAL KOPANONG MAIN TAXI RANK, LOAD, TURN RIGHT INTO HERMAN STREET, TURN RIGHT INTO R101, TURN LEFT TOWARDS WALLMANSTHAL ROAD, PROCEED AND TURN RIGHT INTO N1 SOUTH, PROCEED AND TURN LEFT INTO STORMVOEL/MAMELODI OFF RAMP, PROCEED AND TURN LEFT STORMVOEL ROAD, PROCEED AND TURN RIGHT INTO MASAKHANE ROAD, TURN RIGHT INTO ZASM STREET, PROCEE INTO DENNEBOOM MAIN TAXI RANK. OFFLOAD AND LOAD

7.1.1.2 DENNEBOOM/MAMELODI EAST TAXI RANK (Origin), MIDRAND/ALEXANDRA/SANDTON CITY (Destination) -GPTSHMATA1927(1001MY1001KO10052121)FROM DENNEBOOM/MAMELODI EAST MAIN TAXI RANK, LOAD, PROCEED INTO MASAKHANE ROAD, PROCEED INTO WATLOO ROAD, PROCEED STRAIGHT INTO WATERMEYER ROAD, PROCEED AND TURN RIGHT INTO N4 WEST, PROCEED AND TURN LEFT N1 SOUTH, PROCEED AND PASS CENTURION, PROCEED TURN LEFT INTO OLD JOHANNESBURG ROAD, PROCEED AND TURN RIGHT INTO BRAKFONTEIN ROAD, PROCEED AND TURN LEFT INTO OLD JOHANNESBURG ROAD, PROCEED AND TURN RIGHT INTO R562 WEST, TURN LEFT INTO NOORDWYK LEYER ROAD, PLROCEED AND TURN LEFT INTO VODACOM BOULEVARD, OFFLOAD ONLY, TURN BACK INTO BOULEVARD ROAD, PROCEED AND TURN LEFT INTO NOORDWYK LEYER ROAD, PROCEED AND TURN LEFT INTO NEW ROAD AVENUE, PROCEED AND TURN RIGHT INTO OLD PRETORIA MAIN ROAD, PROCEED AND TURN LEFT INTO SUID STREET, PROCEED INTO MIDRAND TAXI RANK, OFFLOAD ONLY, TURN RIGHT INTO SUID STREET, TURN LEFT INTO OLD PRETORIA MAIN ROAD, PROCEED AND TURN RIGHT INTO ALLENDALE ROAD, TURN LEFT MI SOUTH, PROCEED AND OFFRAMP LEFT INTO WOODMEAD ROAD, PROCEED AND TURN LEFT INTO WOODMEAD DRIVE, PROCEED AND TURN RIGHT INTO PRETORIA MAIN ROAD, PROCEED AND TURN LEFT INTO WATT AVENUE, PROCEED AND TURN LEFT INTO THIRD AVENUE, PROCEED INTO ALEXANDER MAIN TAXI RANK, OFFLOAD ONLY, PROCEED AND TURN RIGHT INTO THIRD AVENUE, PROCEED AND TURN LEFT INTO OLD PRETORIA MAIN ROAD, PROCEED AND TURN RIGHT INTO M85 (ARTRIGHT DRIVE), PROCEED AND TURN LEFT INTO KATHERINE AVENUE, TURN RIGHT SANDTON CITY MAIN TAXI RANK, OFFLOAD AND LOAD.

RETURN BACK USING SAME ROUTE.

7.1.1.2 DENNEBOOM/MAMELODI EAST TAXI RANK (Origin), CENTURION TAXI RANK (Destination) -GPTSHMATA1926(1001MY1001KT00052120)FROM DENNEBOOM/MAMELODI EAST MAIN TAXI RANK, LOAD, PROCEED INTO MASAKHANE ROAD, PROCEED INTO WATLOO ROAD, PROCEED INTO WATERMEYER ROAD, PROCEED AND TURN RIGHT INTO N4 WEST, PROCEED ANDD TURN LEFT INTO N1 SOUTH, PROCEED AND OFFRAMP LEFT INTO JOHN VOSTER DRIVE, PROCEED AND TURN RIGHT INTO LENCHEN AVENUE, TURN LEFT INTO SOUTH STREET, TURN LEFT INTO CENTURION MAIN TAXI RANK, OFFLOAD AND LOAD.

RETURN TRIP.

FROM CENTURION MAIN TAXI RANK, LOAD, TURN RIGHT INTO SOUTH STREET, PROCEED AND TURN RIGHT INTO HEUEEL STREET, PROCEED AND TURN LEFT INTO JOHN VOSTER DRIVE, PROCEED AND TURN LEFT INTO N1 NORTH, PROCEED AND TURN LEFT INTO N4 EAST, PROCEED AND TURN LEFT INTO WATERMEYER ROAD, PROCEED AINTO WATLOO ROAD, TURN LEFT INTO ZASM STREET, PROCEED AND TURN RIGHT INTO MASAKHANE ROAD, PROCEED AND ENTER DENNEBOOM STATION MAIN TAXI RANK, OFFLOAD AND LOAD,

7.1.1.2 DENNEBOOM/MAMELODI EAST TAXI RANK (Origin), BROOKLYN TAXI RANK (Destination) -GPTSHMATA1925(1001MY1000L300052119)FROM DENNEBOOM/MAMELODI EAST TAXI RANK LOAD, PROCEED AND JOIN MASAKHANE ROAD, PROCEED AND JOIN SIMON VER MOOTEN ROAD DROP OFF AND LOAD, PROCEED AND TURN RIGHT INTO N4, TO PRETORIA, PROCEED AND TURN LEFT INTO GORDON ROAD DROP OFF AND LOAD, PROCEED AND JOIN DUNCAN ROAD DROP OFF AND LOAD, PROCEED UPTO BROOKLYN SHOPPING CENTRE TAXI RANK DROP OFF AND LOAD.

RETURN ROUTE:

FROM BROOKLYN SHOPPING CENTRE TAXI RANK LOAD, PROCEED INTO DUNCAN STREET, PROCEED AND TURN RIGHT INTO LYNWOOD ROAD DROP OFF AND LOAD, PROCEED AND TURN LEFT INTO LYNBURN ROAD DROP OFF AND LOAD, PROCEED TURN RIGHT INTO WATER MEYER STREET DROP OFF AND LOAD, PROCEED AND JOIN WATLOO ROAD, TURN LEFT INTO ZASM ROAD, PROCEED STRAIGHT INTO DENNEBOOM/MAMELODI EAST TAXI RANK.

7.1.1.2 DENNEBOOM/MAMELODI EAST TAXI RANK (Origin), ONBEKEND/WELBEKEND TEMPORARY ALLOCATED TAXI RANK (Destination) - GPTSHMATA1924(1001MY1205UD00052118)FROM DENNEBOOM/MAMELODI EAST TAXI RANK LOAD, PROCEED AND JOIN MASAKHANE ROAD, PROCEED AND JOIN SIMON VER MOOTEN ROAD DROP OFF AND LOAD, PROCEED AND TURN LEFT INTO LYWOOD ROAD DROP OFF AND LOAD, PROCEED AND TURN RIGHT INTO HANS STRYDOM ROAD DROP OFF AND LOAD, PROCEED AND TURN LEFT INTO GARSFONTEIN ROAD DROP OFF AND LOAD, PROCEED AND PASS PRETORIA EAST HOSPITAL DROP OFF AND LOAD, PASS WOODLANDS BOULEVARD, MOOIKLOOF, RIETFONTIEN, GROOTFONTEIN, TIERPOORT, PROCEED AND TURN LEFT INTO R25 TO BRONKHORSPRUIT, PROCEED AND TURN LEFT INTO M6(LYNWOOD ROAD) DROP OFF AND

LOAD.

RETURN BACK THE SAME ROUTE, DROP OFF AND LOAD.

7.1.1.3 DENNEBOOM/MAMELODI EAST TAXI RANK (Origin), WOODLOANDS/MORELETA EAST TEMPORARY ALLOCATED TAXI RANK (Destination) - GPTSHMATA1923(1001MY1205MW00052116)FROM DENNEBOOM/MAMELODI EAST TAXI RANK LOAD, PROCEED AND JOIN MASAKHANE ROAD, TURN LEFT INTO SIMON VER MOOTEN ROAD DROP OFF AND LOAD, PROCEED AND TURN LEFT INTO OLD PRETORIA ROAD DROP OFF AND LOAD, PROCEED TURN RIGHT INTO LIBERTAS ROAD DROP OFF AND LOAD, PROCEED TURN LEFT INTO STELLENBERG AVENUE DROP OFF AND LOAD, PROCEED AND TURN LEFT INTO OLYMPUS DRIVE DROP OFF AND LOAD, PROCEED AND TURN LEFT INTO OLYMPUS DRIVE DROP OFF AND LOAD, PROCEED AND JOIN DEVILLE BOIS MARVIL DRIVE DROP OFF AND LOAD, PROCEED AND PROCEED AND PROCEED AND SOULEVARD AND GOLF COURT DROP OFF AND LOAD, PROCEED STRAIGHT UPTO OLIVEWOOD CENTRE DROP OFF AND LOAD, PROCEED STRAIGHT UPTO ELARDUS PARK SHOPPING CENTRE DROP OFF AND LOAD.

RETURN BACK THE SAME ROUTE, DROP OFF AND LOAD.

7.1.1.3 DENNEBOOM/MAMELODI EAST TAXI RANK (Origin), ELARDUSPARK VIA MORELETA PARK TEMPORARY ALLOCATED TAXI RANK (Destination) - GPTSHMATA1922(1001MY1205MT00052115)FROM DENNEBOOM/MAMELODI EAST TAXI RANK LOAD, PROCEED AND JOIN MASAKHANE ROAD, PROCEED AND JOIN WATLOO ROAD, PROCEED AND JOIN WATER MEYER STREET DROP OFF AND LOAD, PROCEED AND TURN RIGHT INTO CUSSONIA STREET DROP OFF AND LOAD, PROCEED AND TURN LEFT INTO MEIRING NAUDE STREET DROP OFF AND LOAD, PROCEED AND CROSS LYNWOOD ROAD, PROCEED STRAIGHT INTO N1 SOUTH, PROCEED STRIAGHT AND TURN LEFT INTO DELMAS OFF RAMP, TURN RIGHT INTO ELARDUS PARK SHOPPING CENTRE DROP OFF AND LOAD.

RETURN BACK THE SAME ROUTE, DROP OFF AND LOAD.

7.1.1.3 DENNEBOOM/MAMELODI EAST TAXI RANK (Origin), CONSTANTIA PARK TEMPORARY ALLOCATED TAXI RANK (Destination) - GPTSHMATA1921(1001MY1205OE00052114)FROM DENNEBOOM/MAMELODI EAST TAXI RANK LOAD, PROCEED AND JOIN MASAKHANE ROAD, PROCEED AND JOIN SIMON VER MOOTEN ROAD DROP OFF AND LOAD, PROCEED AND TURN RIGHT INTO LYNWOOD ROAD DROP OFF AND LOAD, PROCEED AND TURN LEFT INTO GENERAL LOUIS BOTHA AVENUE DROP OFF AND LOAD, PROCEED STRAIGHT AND TURN LEFT INTO ATTER BURY ROAD DROP OFF AND LOAD, PROCEED TURN RIGHT INTO WINDSOR DRIVE DROP OFF AND LOAD, PROCEED AND TURN RIGHT INTO JAQUELINE STREET DROP OFF AND LOAD, PROCEED TURN LEFT INTO SERENE STREET DROP OFF AND LOAD, PROCEED AND TURN LEFT INTO SERENE STREET DROP OFF AND LOAD, PROCEED AND TURN LEFT INTO SERENE STREET DROP OFF AND LOAD, PROCEED AND TURN LEFT INTO ISIE SMUTS STREET DROP OFF AND LOAD, PROCEED AND TURN LEFT INTO DUVERNOY STREET DROP OFF AND LOAD, PROCEED STRAIGHT INTO CONSTANTIA PARK TEMPORARY ALLOCATED TAXI RANK DROP OFF AND LOAD.

RETURN BACK THE SAME ROUTE, DROP OFF AND LOAD.

7.1.1.3 DENNEBOOM/MAMELODI EAST TAXI RANK (Origin), SILVERLAKE TEMORARY ALLOCATED TAXI RANK (Destination) - GPTSHMATA1920(1001MY1000MM00052112)FROM DENNEBOOM/MAMELODI EAST TAXI RANK LOAD, PROCEED AND JOIN MASAKHANE ROAD, PROCEED AND JOIN SIMON VER MOOTEN ROAD DROP OFF AND LOAD, PROCEED AND TURN LEFT INTO LYNWOOD ROAD DROP OFF AND LOAD, PROCEED AND PASS HANSDRIJDOM ROAD, PROCEED STRAIGHT INTO SILVERLAKE TEMPORARY ALLOCATED TAXI RANK DROP OFF AND LOAD.

RETURN

FROM SILVERLAKE TEMPORARY ALLOCATED TAXI RANK LOAD, PROCEED AND JOIN LYNWOOD ROAD, PROCEED STRAIGHT AND TURN RIGHT INTO SIMON VER MOOTEN ROAD DROP OFF AND LOAD, PROCEED AND JOIN ZASAM STREET DROP OFF AND LOAD, PROCEED AND TURN RIGHT INTO MASAKHANE ROAD, PROCEED INTO DENNEBOOM/MAMELODI EAST TAXI RANK.

7.1.1.3 DENNEBOOM/MAMELODI EAST TAXI RANK (Origin), SILVERLAKE TEMORARY ALLOCATED TAXI RANK (Destination) - GPTSHMATA1920A1(1001MY1000MM00052113)FROM DENNEBOOM/MAMELODI EAST TAXI RANK LOAD, PROCEED INTO MASAKHANE ROAD, PROCEED AND JOIN SIMON VER MOOTEN ROAD DROP OFF AND LOAD, PROCEED AND TURN LEFT INTO OLD PRETORIA ROAD DROP OFF AND LOAD, PROCEED AND TURN RIGHT INTO LIBERTAS ROAD DROP OFF AND LOAD, PROCEED AND TURN LEFT INTO STELLENBERG ROAD DROP OFF AND LOAD, PROCEED AND PASS HANSDRIJDOM ROAD, PROCEED INTO TRADE CENTRE DROP OFF AND LOAD.

RETURN BACK THE SAME ROUTE, DROP OFF AND LOAD.

7.1.1.3 DENNEBOOM STATION MAIN TAXI RANK (Origin), BUFFERZONE/IKAGENG/PHOMOLONG/MAMELODI

EXTENSION 6 TEMPORARY ALLOCATED TAXI RANK (Destination) -

GPTSHMATA1908(1001MY1000GX00052074)FROM DENNEBOOM STATION MAIN TAXI RANK, LOAD, TURN RIGHT INTO TSAMAYA ROAD PROCEED INTO SERAPENG STREET, PASS MAMELODI DAY HOSPITAL PROCEED ,TURN LEFT INTO MOTIMALENYORA STREET, DROP OFF AND LOAD,PROCEED AND TURN RIGHT INTO POLOMETSI STREET, DROP OFF AND LOAD,TURN RIGHT INTO MOLOKOLOKO STREET DROP OFF AND LOAD ,PROCEED TURN RIGHT INTO HINTER LAND DRIVE,PROCEED AND PASS HANS STRYDOM ROAD, DROP OFF AND LOAD,PROCEED AND CHANGE INTO MOHWELERENG STREET PROCEED UP TO HANS STRYDOM ROAD DROP OFF AND LOAD.

RETURN BACK USING THE SAME ROUTES LOAD.

7.1.1.3 DENNEBOOM STATION MAIN TAXI RANK (Origin), SHELL GARAGE\PHOMOLONG\EXT 6 TEMPORARY ALLOCATED TAXI RANK (Destination) - GPTSHMATA1909(1001MY1000GX00052075)FROM DENNEBOOM STATION MAIN TAXI RANK, LOAD, TURN RIGHT INTO TSAMAYA ROAD PROCEED AND TURN RIGHT INTO HINTER LAND DRIVE PROCEED AND PASS HANS STRYDOM ROAD, DROP OFF AND LOAD,PROCEED AND CHANGE INTO MOHWELERENG STREET PROCEED UP TO HANS STRYDOM ROAD DROP OFF AND LOAD.

RETURN1:

FROM MAHWELERENG TURN LEFT INTO HANS STRYDOM ROAD, PROCEED TURN RIGHT INTO HINTER LAND DRIVE, PROCEED TURN LEFT INTO TSAMAYA ROAD PROCEED TURN LEFT INTO DENNEBOOM MAIN TAXI RANK, DROP OFF AND LOAD.

7.1.1.3 NELLMAPIUS MAIN TAXI RANK (Origin), PRETORIA BLOED STREET MAIN TAXI RANK (Destination) -GPTSHMATA1907(1000PN10010L00052072)FROM NELLMIPIUS TAXI RANK, LOAD, PROCEED INTO ALWYN STREET, TURN RIGHT INTO OLD PRETORIA ROAD, PROCEED AND TURN LEFT INTO WATERMEYER ROAD, PROCEED AND TURN RIGHT INTO N4 WEST, PROCEED TO PRETORIA STREET, PROCEED AND TURN RIGHT INTO BEATRICE STREET, PROCEEDAND TURN LEFT INTO DR SALVAGE ROAD, PROCEED TO BLOED STREET, OFFLOAD AND LOAD ALL THE WAY.

RETURN ROUTE:

FROM BLOED STREET, LOAD, TURN RIGHT INTO BOOM STREET, PROCEED AND TURN RIGHT INTO PRINSLOO STREET, PROCEED AND TURN RIGHT INOT PRINSLOO STREET, PROCEED AND TURN LEFT INTO WATERMEYER ROAD, PROCEED AND TURN RIGHT INTO PRETORIA ROAD, PROCEED AND TURN LEFT INTO ALWYN STREET, PROCEED AND ENTER NELLMAPIUS TAXI RANK, OFFLOAD AND LOAD ALL THE WAY.

7.1.1.3 NELLMAPIUS MAIN TAXI RANK (Origin), PRETORIA BLOED STREET MAIN TAXI RANK (Destination) -GPTSHMATA1907A1(1000PN10010L00052073)FROM NELLMIPIUS TAXI RANK, LOAD, PROCEED ALWYN STREET, TURN RIGHT INTO OLD PRETORIA ROAD, PROCEED TRURN RIGHT INTO SILVERTON OAKLAND ROAD, PROCEED TO STORMVOEL ROAD, PROCEED TO MICHAEL BRINK ROAD, PROCEED AND TURN LEFT INTO H.F. VERWOED DRIVE, PROCEED AND TURN RIGHT INTO DOCTOR SAVAGE ROAD, PROCEDD TO BLOED STREET RANK OFFLOAD AND LOAD ALL THE WAY.

RETURN ROUTE:

FROM BLOED STREET TAXI RANK, TURN RIGHT INTO BOOM STREET, PROCEED TO DR SALVAGE ROAD, TURN LEFT INOT VOORTREKKER ROAD, PROCEED TURN RIGHT INTO FREDERIKA STREET, PROCEED AND TURN RIGHT INTO FRATES DRIVE, TURN LEFT INTO MICHAEL BRINK STREET, PROCEED TO STORMVOEL ROAD, PROCEED AND TURN RIGHT INTO SILVERTON AUCKLAND ROAD, PROCEED AND TURN RIGHT INTO PRETORIA ROAD, PROCEED AND TURN LEFT INTO ALWYN ROAD, PROCEED AND ENTER NELLMAPIUS TAXI RANK, OFFLOAD AND LOAD ALL THE WAY.

7.1.1.3 NELLMAPIUS MAIN TAXI RANK (Origin), BOSMAN STATION TAXI RANK (Destination) -GPTSHMATA1906(1000PN10012J00052071)FROM NELLMAPIUS TAXI RANK, LOAD, PROCEED TO ALWYN STREET, TURN LEFT INTO LESEDI STREET, PROCEED TO OLD PRETORIA ROAD, TURN LEFT INTO SIMON VERMOTEN, PROCEED AND TURN RIGHT INTO N4, PROCEED TO PRETORIUS STREET, TURN LEFT INTO PAUL KRUGER STREET,TURN RIGHT INTO SCHIDING STREET,PROCEED TO BOSMAN STATION, OFFLOAD,

RETURN BY TURNING RIGHT INTO JACOB MAREE STREET, TURN RIGHT INTO SCHOEMAN STREET, BACK INTO N4 EAST, PROCEED TURN LEFT INTO SIMON VERMOTEN, PROCEED AND TURN RIGHT INTO OLD PRETORIA ROAD, PROCEED AND ENTER NELLMAPIUS TAXI RANK, OFFLOAD AND LOAD ALL THE WAY.

7.1.1.4 DENNEBOOM/MAMELODI EAST TAXI RANK (Origin), ERASMUS KLOOF TAXI RANK (Destination) -GPTSHMATA1919(1001MY10011Q00052099)FROM DENNEBOOM/MAMELODI EAST TAXI RANK LOAD, PROCEED INTO MASAKHANE ROAD, TURN LEFT INTO SIMON VER MOOTEN ROAD DROP OFF AND LOAD, PROCEED STRAIGHT AND TURN LEFT INTO LYNWOOD ROAD DROP OFF AND LOAD, TURN RIGHT INTO HANS STRYDOM ROAD DROP OFF AND LOAD, PROCEED AND TURN LEFT INTO DELFY STREET DROP OFF AND LOAD,

PROCEED AND TURN RIGHT INTO RUBEN STEIN ROAD DROP OFF AND LOAD, PROCEED STRAIGHT INTO ERASMUS KLOOF TAXI RANK DROP OFF AND LOAD.

RETURN BACK THE SAME ROUTE, AND DROPPING OFF AND LOAD.

7.1.1.4 DENNEBOOM/MAMELODI EAST TAXI RANK (Origin), WATERKLOOF VIA LYNWOOD ROAD (BROOKLYN SHOPPING CENTRE) (Destination) - GPTSHMATA1918(1001MY1205O400052098)FROM DENNEBOOM/MAMELODI EAST TAXI RANK LOAD, PROCEED INTO MASAKHANE ROAD, PROCEED AND JOIN WATLOO ROAD, PROCEED AND JOIN WATER MEYER ROAD DROP OFF AND LOAD, PROCEED AND JOIN LYNBURG STREET DROP OFF AND LOAD, PROCEED AND TURN LEFT INTO GLENWOOD ROAD DROP OFF AND LOAD, TURN RIGHT INTO LYNWOOD ROAD DROP OFF AND LOAD, PROCEED STRAIGHT AND TURN LEFT INTO DUNCAN ROAD DROP OFF AND LOAD, TURN LEFT INTO CROWN STREET DROP OFF AND LOAD, PROCEED AND TURN RIGHT INTO BROOKLYN SHOPPING CENTRE DROP OFF AND LOAD.

RETURN BACK THE SAME ROUTE, DROP OFF AND LOAD.

7.1.1.4 DENNEBOOM/MAMELODI EAST TAXI RANK (Origin), WATERKLOOF VIA HYPERAMA (INFORMALTAXI RANK) (Destination) - GPTSHMATA1917(1001MY1205O400052097)FROM DENNEBOOM/MAMELODI EAST TAXI RANK LOAD, PROCEED INTO MASAKHANE ROAD, DROP OFF AND LOAD PROCEED AND JOIN WATLOO ROAD, DROP OFF AND LOAD, PROCEED AND JOIN WATER MEYER STREET, DROP OFF AND LOAD, TURN LEFT INTO GLENWOOD ROAD, DROP OFF AND LOAD PROCEED AND TURN RIGHT INTO INGERSOL ROAD DROP OFF AND LOAD, PROCEED AND JOIN LOIS AVENUE DROP OFF AND LOAD, PROCEED STRAIGHT AND TURN RIGHT INTO HYPERAMA SHOPPING CENTRE DROP OFF AND LOAD.

RETURN BACK THE SAME ROUTE TO DENNEBOOM/ MAMELODI EAST TAXI RANK DROP OFF AND LOAD.

7.1.1.4 DENNEBOOM STATION MAIN TAXI RANK (Origin), NEW ROAD\B3 TEMPORARY ALLOCATED TAXI RANK (Destination) - GPTSHMATA1915(1001MY13743Y00052095)FROM DENNEBOOM STATION MAIN TAXI RANK LOAD, TURN LEFT INTO TSAMAYA ROAD ,TURN RIGHT INTO MAKHUBELA STREET, DROP OFF AND LOAD,TURN LEFT INTO SHABANGU STREET, DROP OFF AND LOAD, TURN RIGHT INTO SIBANDA STREET, DROP OFF AND LOAD, PROCEED AND TURN RIGHT INTO MASEHLE STREET, DROP OFF AND LOAD, TURN RIGHT INTO KUBONE STREET, DROP OFF AND LOAD,

RETURN

FROM KUBONE STREET, PROCEED INTO MAKHUBELA STREET, DROP OFF AND LOAD, PROCEED AND TURN LEFT INTO TSAMAYA ROAD, DROP OFF AND LOAD, TURN RIGHT INTO DENNEBOOM STATION MAIN TAXI RANK.DROP OFF AND LOAD.

- 7.1.1.4 DENNEBOOM STATION MAIN TAXI RANK (Origin), MAHUBE\EXT10\EXT17 TEMPORARY ALLOCATED TAXI RANK (Destination) - GPTSHMATA1912(1001MY1000NP00052081)FROM DENNEBOOM STATION MAIN TAXI RANK .TURN RIGHT INTO TSAMAYA ROAD PROCEED AND TURN RIGHT INTO MALULEKE STREET, JOIN HANS STRYDOM,TURN LEFT IN TSAMAYA ROAD PROCEED AND TURN LEFT INTO DENNEBOOM STATION MAIN TAXI RANK.
- 7.1.1.4 DENNEBOOM STATION MAIN TAXI RANK (Origin), LION BRIDGE\MOTIMALENYORA\EXT 4 TEMPORARY ALLOCATED TAXI RANK (Destination) - GPTSHMATA1910(1001MY1001MY00052076)FROM DENNEBOOM STATION MAIN TAXI RANK .TURN RIGHT INTO TSAMAYA ROAD PROCEED AND TURN RIGHT INTO PHIRI STREET PROCEED TURN LEFT INTO HINTER LAND DRIVE PROCEED AND TURN LEFT INTO BROADWAY DRIVE ,PROCEED AND JOIN PHATUDI STREET,PROCEED TURN LEFT INTO TSAMAYA ROAD ,PROCEED NAD TURN LEFT INTO THE DENNEBOOM MAIN TAXI RANK.DROP OFF AND LOAD.
- 7.1.1.4 DENNEBOOM STATION MAIN TAXI RANK (Origin), SANDS\MASEKO TEMPORARY ALLOCATED TAXI RANK (Destination) - GPTSHMATA1913(1001MY138EEQ00052086)FROM DENNEBOOM STATION MAIN TAXI RANK .TURN RIGHT INTO TSAMAYA ROAD PROCEED AND TURN LEFT INTO DR REBEIRO DRIVE, TURN RIGHT INTO SHABANGU STREET, AND PROCEED PASS MASEKO SHOPPING CENTRE, PROCEED AND JOIN TSOMO STREET, TURN LEFT INTO SIBANDA STREET, DROP OFF AND LOAD PROCEED TO WATERKLOOF STREET.THEN JOIN TSAMAYA ROAD, DROP OFF AND LOAD, THE PROCEED TO DENNEBOOM STATION MAIN TAXI RANK,

RETURN BACK USING THE SAME ROUTES.

7.1.1.4 DENNEBOOM STATION MAIN TAXI RANK (Origin), SANDS\KUBONE TEMPORARY ALLOCATED TAXI RANK

(Destination) - GPTSHMATA1914(1001MY138AP600052094)FROM DENNEBOOM STATION MAIN TAXI RANK .TURN LEFT INTO TSAMAYA ROAD ,TURN RIGHT INTO MAKHUBELA STREET,DROP OFF AND LOAD ,JOIN KUBONE STREET,PROCEED INTO H.M PITJE STREET,TURN LEFT INTO TSOMO STREET DROP OFF AND LOAD,PROCEED TO BALEBOGENG CENTRE,DROP OFF AND LOAD.

RETURN BACK USING THE SAME ROUTES.

7.1.1.4 DENNEBOOM STATION MAIN TAXI RANK (Origin), PHASE 5\RDP\LUSAKA\EXT1\EXT 5 TEMPORARY ALLOACTED TAXI RANK (Destination) - GPTSHMATA1911(1001MY1205RN00052079)FROM DENNEBOOM STATION MAIN TAXI RANK .TURN RIGHT INTO TSAMAYA ROAD PROCEED AND TURN RIGHT INTO SHILOBANE STREET DROP OFF AND LOAD,PROCEED TURN LEFT INTO HANS STRYDOM ROAD,PROCEED AND TURN RIGHT INTO HECTOR PIETERSON DRIVE DROP OFF AND LOAD.

RETURN BACK USING THE SAME ROUTES.

7.1.1.4 DENNEBOOM/MAMELODI EAST TAXI RANK (Origin), Cullinan (Oak Ave & R513) (Destination) -GPTSH(MATA)1930(1001QA1000Q210120460)FROM DENNEBOOM/ MAMELODI EAST TAXI RANK LOAD, TURN RIGHT INTO TSAMAYA ROAD, PROCEED AND TURN LEFT INTO BAVIAAN ROAD, PROCEED AND RIGHT INTO CULLINAN ROAD, PROCEED STRAIGHT INTO CULLINAN SHOPPING CENTRE DROP OFF AND LOAD, AND RETURN BACK SAME ROUTE TO DENNEBOOM /MAMELODI EAST TAXI RANK.

JOHANNESBURG

Address to which representations must be submitted: The Secretary, Local Road Transportation Board, 11 Diagonal Street, Johannesburg, and the respective applicant.

Adres waarheen vertoë gerig moet word: Die Sekretaris, Plaaslike Padvervoerraad, 11 Diagonalstraat, Johannesburg, en die betrokke applikant.

Full particulars in respect of each application are open to inspection at the Local Road Transportation Board's office.

Volle besonderhede ten opsigte van elke aansoek lê ter insae by die Plaaslike Padvervoerraad se kantoor.

TRP AMEND 28

- 1) AOGPGP0119206 2) MORAKA AMOS MOKOBI 6 7503235323082
- 4) LGPGP0121368 Amendment of Route
- 6)
- 7.1.) Proposed List of Routes
- 7.1.1.) Minibus taxi-type service

- 3) 6873 EXT 8, IVORY PARK, MIDRAND, 1685 Ivory Park Taxi Association
 5) 1 x 14 (Seating)
 - Gazette Number: AMEND 28 (24 Nov 2016)
- 7.1.1.1. IVORY PARK EXTENSION 2 (EMTHONJENI TAXI RANK) EXTENSION 3 KOPANONG TAXI RANK (Origin), Ivory Park (Midrand / Ivory Park) (Destination) - GPCOJ(IPTA)2515(1001MV1001MS10120812)FROM IVORY PARK 2 (MTHONJENI TAXI RANK) LOAD, TURN LEFT INTO MASAKHANE STREET, TURN LEFT INTO MASAKHANE STREET DROP OFF AND LOAD, TURN LEFT INTO FREEDOM DRIVE DROP OFF AND LOAD ALONG THE ROUTE, TURN RIGHT INTO DLAMINI DRIVE DROP OFF AND LOAD, PROCEED STRAIGHT INTO SWAZI INN TAXI RANK DROP OFF AND LOAD, PROCEED STRAIGHT INTO UMNOTHO DRIVE DROP OFF AND LOAD, TURN RIGHT INTO FREEDOM DRIVE, PROCEED TO KOPANONG TAXI RANK TAXI RANK.

RETURN ROUTE: RETURN SAME ROUTE UNTIL IVORY PARK 2 (MTHONJENI TAXI RANK), PROCEED STRAIGHT INTO BOSHOFF STREET.

- 7.1.1.2. IVORY PARK EXTENSION 2 (EMTHONJENI TAXI RANK) EXTENSION 3 KOPANONG TAXI RANK (Origin), PHOMOLONG TAXI RANK (Destination) - GPCOJ(IPTA)2516(1001MV1001MS10120813)FROM IVORY PARK 2 (MTHONJENI TAXI RANK) LOAD, TURN LEFT INTO MASAKHANE STREET, TURN LEFT INTO BOSHOFF STREET, TURN RIGHT INTO PETREL STREET, TURN LEFT INTO FALCON STREET, TURN RIGHT INTO FREEDOM DRIVE, TURN LEFT INTO MODDERFONTEIN DRIVE, PROCEED TO MAYIBUYE TAXI RANK DROP OFF AND LOAD , TURN LEFT INTO E.T. MDAKA STREET INTO PHOMOLONG TAXI RANK DROP OFF AND LOAD AND RETURN BACK SAME ROUTE TO IVORY PARK 2 (MTHONJENI TAXI RANK).
- 7.1.1.3. Ivory Park(15) (Ivory 15) (Origin), WINNIE MANDELA TAXI RANK (Destination) -GPCOJ(IPTA)2517(1000JK1001SO10120828)FROM TSHENELENG TEMPORARY ALLOCATED TAXI RANK LOAD,TURN LEFT INTO MAROKANE DRIVE DROP OFF AND LOAD,TURN RIGHT INO R562 OLIFANTSFONTEIN ROAD.,TURN RIGHT INTO MADIBA DRIVE DROP OFF AND LOAD,TURN LEFT INTO FLINT MAZIBUKO DRIVE,DROP OFF AND LOAD,RETURNN TO MAZIBUKO DRIVE,TURN LEFT INTO SOLOMON MAHLANGU,TURN LEFT INTO MAROKANE DRIVE,INTO TSHENELONG TAXI RANK DROP OFF AND LOAD.
- 7.1.1.4. IVORY PARK EXTENSION 2 (EMTHONJENI TAXI RANK) EXTENSION 3 KOPANONG TAXI RANK (Origin), Clayville (Midrand/Rabie Ridge/Ivory Park) (Destination) - GPCOJ(IPTA)2518(1001MV1205M010120829)FROM IVORY PARK 2 (MTHONJENI TAXI RANK) LOAD, TURN LEFT INTO 29 SEPTEMBER STREET, TURN RIGHT INTO K111, TURN RIGHT INTO R562 OLIFANTSFONTEIN ROAD, TURN LEFT INTO OLIFANTSFONTEIN STREET, TURN LEFT INTO REGINALD STREET, DROP OFF AND LOAD ALONG THE ROUTE , TURN RIGHT INTO PORCELAIN ROAD, PROCEED TO PREMIER ROAD, TURN RIGHT INTO GLEN AVENUE, TURN LEFT INTO CLAYVILLE TAXI RANK DROP OFF AND LOAD.

RETURN ROUTE :FROM TAXI RANK,TURN RIGHT INTO MAIN ROAD,TURN RIGHT INTO OLIFANSFONTEIN STREET,TURN RIGHT INTO R562,TURN LEF INTO K111,TURN LEFT INTO 29 SEPTEMBER STREET INTO IVORY PARK 2 (MTHONJENI TAXI RANK).

- 7.1.1.5. IVORY PARK EXTENSION 2 (EMTHONJENI TAXI RANK) EXTENSION 3 KOPANONG TAXI RANK (Origin), MIDRAND MAIN TAXI RANK (Destination) - GPCOJ(IPTA)2519(1001MV1001KO00120830)FROM IVORY PARK 2 (MTHONJENI TAXI RANK) LOAD, TURN LEFT INTO 29 SEPTEMBER STREET, TURN LEFT INTO K111, TURN RIGHT INTO MODDERFONTEIN ROAD M38, TURN LEFT INTO DALE ROAD, PROCEED AND JOIN CHURCH STREET, TURN LEFT INTO GRAND CENTRAL BLVD, TURN LEFT INTO MARKET STREET, TURN RIGHT INTO MIDRAND TAXI RANK DROP OFF AND LOAD. RETURN ROUTE: RETURN BACK SAME ROUTE UNTIL K111, TURN RIGHT INTO BOSHOFF, TURN LEFT INTO MASAKHANE STREET, AND TURN LEFT INTO IVORY PARK 2 (MTHONJENI TAXI RANK).
- 7.1.1.6. IVORY PARK EXTENSION 2 (EMTHONJENI TAXI RANK) EXTENSION 3 KOPANONG TAXI RANK (Origin), ALEXANDRA PAN AFRICA TAXI RANK (Destination) - GPCOJ(IPTA)2520(1001MV1001NM00120831)FROM IVORY PARK 2 (MTHONJENI TAXI RANK) LOAD,TURN LEFT INTO 29 SEPTEMBER STREET,TURN LEFT INTO K111, TURN 1

LEFT INTO MODDERFONTEIN ROAD M38, TURN RIGHT INTO DANE ROAD, TURN RIGHT INTO ALLANDALE ROAD, TURN LEFT INTO OLD PRETORIA ROAD, TURN LEFT INTO WATT AVENUE, TURN LEFT INTO PAN AFRICAN TAXI DROP OFF AND LOAD.

RETURN ROUTE :TURN RIGHT INTO OLD PRETORIA ROAD,TURN RIGHT INTO ALLANDALE ROAD ,TURN LEFT INTO DANE ROAD,PROCEED STRAIGHT INTO FREEDOM DRIVE,TURN LEFT INTO FALCON STREET,TURN RIGHT INTO PETREL STREET,TURN LEFT INTO BOSHOFF STREET,TURN RIGHT INTO MASKHANE STREET DROP OFF AND LOAD,TURN LEFT INTO IVORY PARK 2 (MTHONJENI TAXI RANK).

7.1.1.7. IVORY PARK EXTENSION 2 (EMTHONJENI TAXI RANK) EXTENSION 3 KOPANONG TAXI RANK (Origin), Johannesburg CBD (Central Region) (Destination) - GPCOJ(IPTA)2521(1001MV1205GJ00120832)FROM IVORY PARK 2 (MTHONJENI TAXI RANK) LOAD,TURN LEFT INTO 29 SEPTEMBER STREET,TURN LEFT INTO K111,TURN LEFT INTO MODDERFONTEIN ROAD M38,TURN RIGHT INTO DANE ROAD,TURN RIGHT INTO ALLANDALE ROAD,TURN LEFT INTO N1, PROCEED STRAIGHT INTO M1 SOUTH,TURN LEFT INTO JOE SLOVO DRIVE,TURN RIGHT INTO LOUIS BOTHA DRIVE,PROCEED STRAIGHT INTO WILLIE STREET,TURN LEFT INTO CLAIM STREET,TURN RIGHT INTO HANCOCK STREET DROP OFF AND LOAD.

RETURN ROUTE : FROM TAXI RANK, TURN RIGHT INTO TWIST STREET, TURN LEFT INTO BRUCE STREET, TURN RIGHT INTO CLAYDON PLACE, PROCEED STRAIGHT INTO WILLIE STREET, PROCEED STRAIGHT INTO LOIUS BOTHA, TURN LEFT INTO JOE SLOVO DRVE , TURN RIGHT INTO M1, TURN RIGHT INTO ALLANDALE ROAD, TURN LEFT INTO DANE ROAD, PROCEED STRAIGHT INTO FREEDOM DRIVE, TURN LEFT INTO FALCON STREET, TURN RIGHT INTO PETREL STREET, TURN LEFT INTO BOSHOFF STREET, TURN RIGHT INTO MASAKHANE STREET DROP OFF AND LOAD, TURN LEFT INTO IVORY PARK 2 (MTHONJENI TAXI RANK).

7.1.1.8. IVORY PARK EXTENSION 2 (EMTHONJENI TAXI RANK) EXTENSION 3 KOPANONG TAXI RANK (Origin), KEMPTON PARK MAIN TAXI RANK (Destination) - GPCOJ(IPTA)2523(1001MV1001N710120833)FROM IVORY PARK 2 (MTHONJENI TAXI RANK) LOAD, TURN LEFT INTO 29 SEPTEMBER STREET, TURN LEFT INTO K111, TURN LEFT INTO MODDERFONTEIN ROAD, TURN RIGHT INTO ANDREW MAPHETO DRIVE, PROCEED STRAIGHT INTO ZUURFONTEIN ROAD, PROCEED STRAIGHT AND JOIN C.R.SWART ROAD, TURN RIGHT INTO PRETORIA ROAD, TURN RIGHT INTO KEMPTON PARK T AXI RANK DROP OFF AND LOAD.

RETURN ROUTE :RETURN BACK SAME ROUTE UNTIL FREDOM DRIVE, TURN LEFT INTO FALCON STREET, TURN RIGHT INTO PETREL STREET, TURN LEFT INTO BOSHOFF STREET, TURN RIGHT INTO MASAKHANE STREET DROP OFF AND LOAD, TURN LEFT INTO IVORY PARK 2 (MTHONJENI TAXI RANK).

7.1.1.9. IVORY PARK EXTENSION 2 (EMTHONJENI TAXI RANK) EXTENSION 3 KOPANONG TAXI RANK (Origin), EDENVALE EASTLEIGH COMMUTERS TAXI RANK (Destination) -GPCOJ(IPTA)2524(1001MV1001MD10120834)FROM MTHONJENI TAXI RANK LOAD,TURN LEFT INTO 29 SEPTEMBER STREET,TURN LEFT INTO K111, TURN LEFT INTO MODDERFONTEIN ROAD,TURN RIGHT INTO ANDREW MAPHETO DRIVE,PROCEED STRAIGHT INTO ZUURFONTEIN ROAD,PROCEED STRAIGHT AND JOIN C.R.SWART ROAD,TURN RIGHT INTO PRETORIA ROAD,TURN RIGHT INTO KEMPTON PARK T AXI RANK DROP OFF AND LOAD.

RETURN ROUTE :RETURN BACK SAME ROUTE UNTIL FREDOM DRIVE, TURN LEFT INTO FALCON STREET,TURN RIGHT INTO PETREL STREET,TURN LEFT INTO BOSHOFF STREET,TURN RIGHT INTO MASAKHANE STREET DROP OFF AND LOAD,TURN LEFT INTO MTHONJENI TAXI RANK.

7.1.1.1 IVORY PARK EXTENSION 2 (EMTHONJENI TAXI RANK) EXTENSION 3 KOPANONG TAXI RANK (Origin), RANDBURG MAIN TAXI RANK (Destination) - GPCOJ(IPTA)2527(1001MV1001RB00120838)2527 FROM KOPANONG TAXI RANK, LOAD, TURN RIGHT INTO RIVERSIDE TURN LEFT TO K111, TURN LEFT INTO MODDERFONTEIN ROAD TURN RIGHT DANE ROAD, TURN RIGHT INTO ALLENDALE ROAD, TURN LEFT INTO N1 SOUTH, PROCEED AND TURN LEFT WILLAM NICHOL DRIVE, TURN RIGHT INTO MAIN ROAD PROCEED INTO HENDRICK VER WOED ROAD, TURN RIGHT JAN SMATS AVENUE TURN RIGHT INTO RANDBURG MALL TAXI RANK DROP OFF AND LOAD.

RETURN ROUTE: RETURN BACK THE SAME ROUTE UNTIL DANE ROAD, PROCEED WITH FREEDOM DRIVE PROCEED STRAIGHT INTO KOPANONG TAXI RANK.

7.1.1.1 MIDRAND MAIN TAXI RANK @ HALFWAY HOUSE (Origin), GERMISTON STATION MAIN TAXI RANK (Destination) -GPCOJ(IPTA)2528(1001KN1001N310120840)FROM MIDRAND HALFWAY HOUSE TAXI RANK, LOAD, TURN RIGHT INTO SOUTH STREET TURN LEFT INTO OLD POTGIETER ROAD, TURN RIGHT INTO ALLENDALE ROAD, TURN LEFT INTO N1 SOUTH PROCEED STRAIGHT AND JOIN N3, PROCEED ON N3, OFF RAMP IN M2 EAST PROCEED AND TURN RIGHT INTO REFINERY ROAD, TURN LEFT INTO JACK STREET PROCEED AND JOIN AND PARK ROAD, AND TURN RIGHT INTO RAILWAY ROAD THEN TURN LEFT INTO GERMISTON STATION TAXI RANK DROP

OFF AND LOAD.

RETURN ROUTE: RETURN THE SAME ROUTE UNTIL MIDRAND HALFWAY HOUSE TAXI RANK OFF LOAD, PROCEED, TURN LEFT INTO CHURCH STREET, PROCEED AND JOIN DALE, TURN RIGHT INTO MODDERFONTEIN ROAD M38, TURN LEFT INTO FREEDOM DRIVE, TURN LEFT INTO FALCON STREET, TURN RIGHT INTO PETREL STREET, TURN LEFT INTO BOSHOOF STREET, TURN RIGHT INTO MASAKHANE DRIVE TURN LEFT INTO IVORY PARK 2 (MTHONJENI TAXI RANK).

7.1.1.1 Kanana Ext 5(Rabie Ridge) (Ext 5) (Origin), MIDRAND MAIN TAXI RANK (Destination) -GPCOJ(IPTA)2525(1000J71001KO00120841)FROM KANANA TAXI RANK LOAD,TURN LEFT INTO STRANDLOPPER STREET,TURN LEFT INTO FREEDOM DRIVE,TURN RIGHT INTO MODDERFONTEIN DRIVE,TURN LEFT INTO DALE ROAD,PROCEED STRAIGHT INTO CHURCH STREET,TURN LEFT INTO GRAND CENTRAL BLVD,PROCEED STRAIGHT INTO MARKET STREET,PROCEED INTO MIDRAND TAXI RETURN BACK SAME ROUTE UNTIL ALLANDALE ROAD,RANK DROP OFF AND LOAD.

RETURN ROUTE: RETURN BACK SAME ROUTE UNTIL MOPDDERFONTEIN ROAD, TURN LEF INTO CHURCH STREET, AND TURN LEFT INTO STRANDLOPPER STREET INTO TAXI RANK.

7.1.1.1 IVORY PARK EXTENSION 2 (EMTHONJENI TAXI RANK) EXTENSION 3 KOPANONG TAXI RANK (Origin), SANDTON TAXI RANK (Destination) - GPCOJ(IPTA)2526(1001MV1001NO00120844)FROM WINNIE MANDELA TAXI RANK LOAD, TURN RIGHT INTO RIVERSIDE STREET,TURN LEFT INTO K111,TURN LEFT INTO MODDERFONTEIN ROAD M38, TURN RIGHT INTO DANE ROAD,TURN RIGHT INTO ALLANDALE ROAD,TURN LEFT INTO N1,OFF RAMP INTO RIVONIA ROAD,PROCEED STRAIGHT AND TURN RIGHT INTO SANTON DRIVE INTO SANDTON TAXI RANK DROP OFF AND LOAD.

RETURN ROUTE: FROM TAXI RANK, TURN LEFT INTO SANTON DRIVE, PROCEED STRAIGHT INTO KATHERINE DRIVE, TURN RIGHT INTO GRAYSTONE DRIVE, TURN LEFT INTO M1 NORTH, PROCEED STRAIGHT INTO M1 NORTH, TURN RIGHT INTO ALLANDALE OFF RAMP, TURN LEFT INTO DALE ROAD, PROCEED STRAIGHT INTO FREEDOM DRIVE DROP OFF, INTO KOPANONG TAXI RANK.

- 7.1.1.1 IVORY PARK KOPANONG TAXI RANK (Origin), Emthonjeni (Umthonjeni) (Destination) GPCOJ(IPTA)2501A4 (1000DR1000JF00194120)KOPANONG TAXI RANK IVORY PARK EXTENTION 3 EMTHOJENI TAXI RANK FROM KOPANONG TAXI RANK TURN RIGHT INTORIVERSIDE STREET, TURN RIGHT AND LEFT INTO R562, TURN LEFT INTO OLIFANTSFONTEIN ROAD, TURN LEFT INTO LEVER ROAD TO SUB RANK ON LEVER ROAD PROCEED AND TURN RIGHT INTO OLIFANTS ROAD, TURN RIGHT INTO MODDERFONTEIN, TURN LEFT INTO K111 AND RIGHT INTO 21 SEPTEMBER, TURN RIGHT INTO MASAKHANE AND RIGHT INTO EMTHONJENI TAXI RANK
- 7.1.1.1 WINNIE MANDELA TAXI RANK (Origin), Clayville (Midrand/Rabie Ridge/Ivory Park) (Destination) -GPCOJ(IPTA)2514(1001SO1205M000120811)FROM WINNIE MANDELA TAXI RANK LOAD, TURN LEFT INTO MADIBA DRIVE, TURN LEFT INTO R562, TURN RIGHT INTO OLIFANTSFONTEIN ROAD, TURN LEFT INTO REGINALD STREET, TURN RIGHT INTO PORCELAIN ROAD, TURN RIGHT INTO GLEN AVENUE, TURN RIGHT INTO PREMIER ROAD, INTO CLAYVILLE TEMPORARY ALLOCATED TAXI RANK DROP OFF AND LOAD.

RETURN ROUTE: FROM PREMIER STREET, TURN RIGHT INTO GLEN STREET, PROCEED STRAIGHT INTO MAIN ROAD , TURN RIGHT INTO R562, TURN LEFT INTO MADIBA DRIVE, TURN RIGHT INTO SOLOMON MAHLANGU STREET INTO WINNIE MANDELA TAXI RANK.

- 7.1.1.1 WINNIE MANDELA TAXI RANK (Origin), KEMPTON PARK MAIN TAXI RANK (Destination) -GPCOJ(IPTA)2510(1001SO1001N700120807)FROM WINNIE MANDELA TAXI RANK LOAD, TURN LEFT INTO MADIBA DRIVE, TURN RIGHT INTO R562, TURN RIGHT INTO PRETORIA ROAD M57, PROCEED STRAIGHT AND TURN RIGHT INTO KEMPTON PARK TAXI RANK DROP OFF AND LOAD AND RETURN BACK SAME ROUTE TO WINNIE MANDELA TAXI RANK.
- 7.1.1.1 WINNIE MANDELA TAXI RANK (Origin), MIDRAND MAIN TAXI RANK (Destination) -GPCOJ(IPTA)2512(1001SO1001KO10120809)FROM WINNIE MANDELA TAXI RANK LOAD, TURN LEFT INTO MADIBA DRIVE, TURN LEFT INTO R562, TURN INTO OLIFANTSFONTEIN ROAD, TURN LEFT INTO OLD JOHANNESBURG ROAD, PROCEED STRAIGHT INTO K101, TURN LEFT INTO OLD PRETORIA ROAD, TURN LEFT INTO CHURCH STREET, TURN RIGHT INTO MARKET STREET, PROCEED STRAIGHT INTO MIDRAND TAXI RANK.

RETURN ROUTE: RETURN BACK SAME ROUTE UNTIL R562, TURN RIGHT INTO MAROKANE DRIVE, TURN LEFT INTO SOLOMON MAHLANGU, AND TURN LEFT INTO MADIBA DRIVE INTO WINNIE MANDELA TAXI RANK.

- 7.1.1.1 MIDRAND MAIN TAXI RANK (Origin), KEMPTON PARK MAIN TAXI RANK (Destination) -GPCOJ(IPTA)2513(1001KO1001N710120810)FROM MIDRAND TAXI RANK LOAD, TURN LEFT INTO MARKET STREET, PROCEED STRAIGHT INTO GALLAGHER AVENUE, TURN RIGHT INTO RICHADRS DRIVE, TURN LEFT INTO LE ROUX AVENUE, TURN RIGHT INTO K101, TURN LEFT INTO ALLANDALE ROAD M39, PROCEED STRAIGHT INTO CLOROKOP ROAD, TURN RIGHT INTO ZUURFONTEIN ROAD, PROCEED STRAIGHT INTO C.R.SWART ROAD, TURN RIGHT INTO PRETORIA ROAD, TURN RIGHT INTO KEMPTON PARK TAXI RANK DROP OFF AND LOAD AND RETURN BACK SAME ROUTE TO MIDRAND TAXI RANK.
- 7.1.1.1 IVORY PARK EXTENSION 2 (EMTHONJENI TAXI RANK) EXTENSION 3 KOPANONG TAXI RANK (Origin), WINNIE MANDELA TAXI RANK (Destination) - GPCOJ(IPTA)2509(1001MV1001SO10120806)FROM KOPANONG TAXI RANK LOAD, TURN LEFT INTO FREEDOM DRIVE, PROCEED STRAIGHT AND JOIN SOLOMON MAHLANGU DRIVE, TURN LEFT INTO MADIBA DRIVE, TURN LEFT INTO WINNIE MANDELA TAXI RANK DROP OFF AND LOAD AND RETURN BACK SAME ROUTE TO KOPANONG TAXI RANK.
- 7.1.1.2 IVORY PARK EXTENSION 2 (EMTHONJENI TAXI RANK) EXTENSION 3 KOPANONG TAXI RANK (Origin), EDENVALE EASTLEIGH COMMUTERS TAXI RANK (Destination) -GPCOJ(IPTA)2511(1001MV1001MD10120808)FROM WINNIE MANDELA TAXI RANK LOAD, TURN RIGHT INTO RIVERSIDE STREET, TURN LEFT INTO K111, TURN LEFT INTO MODDERFONTEIN ROAD M38, PROCEED STRAIGHT INTO ZUURFONTEIN ROAD, TURN LEFT INTO MODDERFONTEIN ROAD R25, TURN LEFT INTO LAURIE ROAD, PROCEED STRAIGHT INTO BETSCHANA ROAD, TURN LEFT INTO TERRACE ROAD, TURN LEFT INTO PALLISAR ROAD TURN LEFT INTO WEST ROAD INTO EDENVALE EASTLEIGH TAXI RANK DROP OFF AND LOAD.

RETURN ROUTE: BACK SAME ROUTE UNTIL ZUURFONTEIN ROAD, PROCEED STRAIGHT INTO ANDREW MAPHETHO DRIVE, TURN LEFT INTO MODDERFONTEIN ROAD M38, TURN RIGHT INTO K111, TURN RIGHT INTO PEKWA STREET, TURN LEFT INTO FREEDOM DRIVE INTO KOPANONG TAXI RANK.

7.1.1.2 IVORY PARK EXTENSION 2 (EMTHONJENI TAXI RANK) EXTENSION 3 KOPANONG TAXI RANK (Origin), MIDRAND MAIN TAXI RANK (Destination) - GPCOJ(IPTA)2503(1001MV1001KO00120790)FROM KOPANONG TAXI RANK(IVORY PARK 3) LOAD TURN RIGHT INTO RIVERSIDE ROAD,TURN LEFT INTO K111,TURN RIGHT INTO MODDERFONTEIN ROAD M38,TURN LEFT INTO DALE ROAD,PROCEED STRAIGHT AND JOIN CHURCH STREET,TURN LEFT INTO MARKET STREET,INTO MIDRAND TAXI RANK DROP OFF AND LOAD.

RETURN ROUTE: FROM TAXI RANK TURN RIGHT INTO MARKET STREET, TURN RIGHT INTO CHURCHB STREET, PROCEED STRAIGHT INTO DALE ROAD, TURN RIGHT INTO MODDERFONTEIN ROAD, TURN LEFT INTO K111,TURN RIGHT INTO PEKWA STREET, TURN LEFT INTO FREEDOM DRIVE, INTO KOPANONG TAXI RANK.

7.1.1.2 IVORY PARK EXTENSION 2 (EMTHONJENI TAXI RANK) EXTENSION 3 KOPANONG TAXI RANK (Origin), Pan Africa (Third & Second) (Destination) - GPCOJ(IPTA)2504(1001MV1000HL00120791)FROM KOPANONG TAXI RANK(IVORY PARK 3) LOAD TURN RIGHT INTO RIVERSIDE ROAD,TURN LEFT INTO K111,TURN LEFT INTO MODDERFONTEIN ROAD M38,TURN RIGHT INTO DANE ROAD,TURN RIGHT INTO ALLANDALE ROAD,TURN LEFT INTO OLD PRETORIA ROAD,TURN LEFT INTO WATT AVENUE,TURN LEFT INTO PAN AFRICAN TAXI DROP OFF AND LOAD.

RETURN ROUTE: FROM TAXI RANK, TURN RIGHT INTO OLD PRETORIA ROAD, TURN RIGHT INTO ALLANDALE ROAD, TURN LEFT INTO DANE ROAD, PROCEED STRAIGHT INTO FREEDOM DRIVE, PROCEED STRAIGHT INTO KOPANONG TAXI RANK.

7.1.1.2 IVORY PARK EXTENSION 2 (EMTHONJENI TAXI RANK) EXTENSION 3 KOPANONG TAXI RANK (Origin), HANCOCK (Johannesburg CBD) (Destination) - GPCOJ(IPTA)2505(1001MV135KFS00120802)FROM KOPANONG TAXI RANK(IVORY PARK 3) LOAD TURN RIGHT INTO RIVERSIDE ROAD,TURN LEFT INTO K111, TURN LEFT INTO MODDERFONTEIN ROAD M38,TURN RIGHT INTO DANE ROAD,TURN RIGHT INTO ALLANDALE ROAD,TURN LEFT

INTO N1, PROCEED STRAIGHT INTO M1,TURN LEFT INTO JOE SLOVO DRIVE,TURN RIGHT INTO LOUIS BOTHA DRIVE,PROCEED STRAIGHT INTO WILLIE STREET,TURN LEFT INTO CLAIM STREET,TURN RIGHT INTO HANCOCK STREET DROP OFF AND LOAD.

RETURN ROUTE: FROM TAXI RANK, TURN RIGHT INTO TWIST STREET, TURN LEFT INTO BRUCE STREET, TURN RIGHT INTO CLAYDON PLACE, PROCEED STRAIGHT INTO WILLIE STREET, PROCEED STRAIGHT INTO LOIUS BOTHA, TURN LEFT INTO JOE SLOVO DRVE, TURN RIGHT INTO M1, TURN RIGHT INTO ALLANDALE ROAD, TURN LEFT INTO DANE ROAD, PROCEED STRAIGHT INTO FREEDOM DRIVE INTO KOPANONG TAXI RANK (IVORY PARK 3).

7.1.1.2 IVORY PARK EXTENSION 2 (EMTHONJENI TAXI RANK) EXTENSION 3 KOPANONG TAXI RANK (Origin), KEMPTON PARK MAIN TAXI RANK (Destination) - GPCOJ(IPTA)2508(1001MV1001KR00120805)FROM KOPANONG TAXI RANK LOAD, TURN RIGHT INTO RIVERSIDE STREET, TURN LEFT INTO K111, TURN LEFT INTO MODDERFONTEIN ROAD, TURN RIGHT INTO ANDREW MAPHETO DRIVE, PROCEED STRAIGHT INTO ZUURFONTEIN ROAD, PROCEED STRAIGHT AND JOIN C.R.SWART ROAD, TURN RIGHT INTO PRETORIA ROAD, TURN RIGHT INTO KEMPTON PARK TAXI RANK DROP OFF AND LOAD,

RETURN ROUTE: FROM TAXI RANK,TURN LEFT INTO OLD PRETORIA ROAD, TURN LEFT INTO SAM MOLELE DRIVE SOUTH TURN RIGHT INTO SAM MOLELE DRIVE, TURN RIGHT INTO ANDREW MAPHETO DRIVE,TURN LEFT INTO D.R. MAROKANE DRIVE, TURN LEFT INTO FREEDOM DRIVE,TURN RIGHT INTO KOPANONG TAXI RANK.

7.1.1.2 IVORY PARK EXTENSION 2 (EMTHONJENI TAXI RANK) EXTENSION 3 KOPANONG TAXI RANK (Origin), OLIFANTSFONTEIN (R562) (Pretoria-Midrand) (Destination) - GPCOJ(IPTA)2502(1001MV135MCE00120789)FROM KOPANONG TAXI RANK(IVORY PARK 3) LOAD TURN LEFT INTO FREEDOM DRIVE, TURN LEFT INTO MAROKANE DRIVE, TURN LEFT INTO R562, TURN RIGHT INTO OLIFANTSFONTEIN ROAD, TURN LEFT INTO REGINALD STREET, TURN RIGHT INTO PORCELAIN ROAD, TURN RIGHT INTO GLEN AVENUE, TURN RIGHT INTO PREMIER ROAD, PROCEED STRAIGHT INTO OLIFANTSFONTEIN TAXI RANK DROP OFF AND LOAD.

RETURN ROUTE: FROM TAXI RANK, TURN LEFT INTO PARK STREET, TURN RIGHT INTO GLEN ROAD, PROCEED STRAIGHT AND JOIN MAIN ROAD, TURN RIGHT INTO R562, TURN LEFT INTO MAROKANE DRIVE, TURN RIGHT INTO FREEDOM DRIVE, TURN RIGHT INTO KOPANONG TAXI RANK.

7.1.1.2 Ebony Park (Midrand / Ivory Park) (Origin), RANDBURG MALL TAXI RANK @ JAN SMUTS & HENDRICK VERWOERD DRIVE (Destination) - GPCOJ(IPTA)2506(1205JP1001L800120803)FROM EBONY PARK TEMPORARY ALLOCATED TAXI RANK LOAD, TURN RIGHT INTO K111, TURN LEFT INTO MODDERFONTEIN ROAD M38, TURN RIGHT INTO DANE ROAD, TURN RIGHT INTO ALLANDALE ROAD, TURN LEFT INTO N1, OFF RAMP INTO WILLIAM NICOLE DRIVE, TURN RIGHT INTO MAIN ROAD, PROCEED STRAIGHT INTO HENDRICK VERWOERD ROAD, TURN RIGHT INTO JAN SMUTS AVENUE, TURN RIGHT INTO RANDBURG MALL TAXI RANK DROP OFF AND LOAD.

RETURN ROUTE: FROM TAXI RANK TURN LEFT INTO JAN SMUTS AVENUE, PROCEED STRAIGHT INTO HENDRICK VERWOERD, PROCEED STRAIGHT INTO MAIN ROAD, TURN LEFT INTO WILLIAM NICOLE DRIVE, TURN RIGHT INTO N1, TURN RIGHT INTO ALLANDALE ROAD, TURN LEFT INTO K101, TURN RIGHT INTO DALE ROAD, TURN RIGHT INTO ARCHERFISH DRIVE, TURN RIGHT INTO ACASIA STREET, PROCEED STRAIGHT INTO EBONY PARK TEMPORARY ALLOCATED TAXI RANK.

7.1.1.2 Ebony Park (Midrand / Ivory Park) (Origin), SANDTON TAXI RANK (Destination) -GPCOJ(IPTA)2507(1205JP1001NO00120804)FROM EBONY PARK TEMPORARY ALLOCATED TAXI RANK LOAD, TURN RIGHT INTO K111,TURN LEFT INTO MODDERFONTEIN ROAD M38,TURN RIGHT INTO DANE ROAD,TURN RIGHT INTO ALLANDALE ROAD, TURN LEFT INTO N1,OFF RAMP INTO RIVONIA ROAD, PROCEED STRAIGHT AND TURN RIGHT INTO SANTON DRIVE INTO SANTON TAXI RANK DROP OFF AND LOAD.

RETURN ROUTE: FROM TAXI RANK, TURN LEFT INTO SANTON DRIVE, PROCEED STRAIGHT INTO KATHERINE DRIVE, TURN RIGHT INTO GRAYSTONE DRIVE, TURN LEFT INTO M1, PROCEED STRAIGHT INTO M1 NORTH, TURN RIGHT INTO ALLANDALE OFF RAMP, TURN LEFT INTO K101, TURN LEFT INTO DALE ROAD, PROCEED STRAIGHT AND TURN RIGHT INTO ACHERFISH STREET, TURN RIGHT INTO ACASIA STREET, INTO EBONY PARK TEMPORARY ALLOCATED TAXI RANK.

7.1.1.2 OLIFANTSFONTEIN (Pretoria-Midrand) (Origin), OLIFANTSFONTEIN (Erand) (Destination) -GPCOJ(IPTA)2501(1001KO136V3W10120215)FROM OLIFANTSFONTEIN SHOPPING MALL TAXI RANK LOAD, TURN RIGHT INTO MAIN ROAD, TURN LEFT INTO LOD PRETORIA ROAD, TURN RIGHT INTO PORCELAIN

ROAD, TURN RIGHT INTO M57, TURN RIGHT INTO APOLLO ROAD, TURN LEFT INTO STERKFONTEIN TEMPORARY ALLOCATED TAXI RANK(GOMORO) DROP OFF AND LOAD.

RETURN ROUTE: FROM TEMPORARY ALLOCATED TAXI RANK TURN LEFT INTO DOORNKLOOF EAST ROAD, TURN LEFT INTO M57, AND RETURN BACK SAME ROUTE TO OLIFANTSFONTEIN SHOPPING MALL TAXI RANK.

- 7.2.) Current List of Routes
- 7.2.1.) Minibus taxi-type service
- 7.2.1.1. IVORY PARK EXTENSION 2 (EMTHONJENI TAXI RANK) EXTENSION 3 KOPANONG TAXI RANK (Origin), OLIFANTSFONTEIN (R562) (Pretoria-Midrand) (Destination) - GPCOJ(IPTA)2502(1001MV135MCE00120789)FROM KOPANONG TAXI RANK(IVORY PARK 3) LOAD TURN LEFT INTO FREEDOM DRIVE,TURN LEFT INTO MAROKANE DRIVE,TURN LEFT INTO R562 ,TURN RIGHT INTO OLIFANTSFONTEIN ROAD,TURN LEFT INTO REGINALD STREET,TURN RIGHT INTO PORCELAIN ROAD,TURN RIGHT INTO GLEN AVENUE,TURN RIGHT INTO PREMIER ROAD,PROCEED STRAIGHT INTO OLIFANTSFONTEIN TAXI RANK DROP OFF AND LOAD.

RETURN ROUTE: FROM TAXI RANK, TURN LEFT INTO PARK STREET, TURN RIGHT INTO GLEN ROAD, PROCEED STRAIGHT AND JOIN MAIN ROAD, TURN RIGHT INTO R562, TURN LEFT INTO MAROKANE DRIVE, TURN RIGHT INTO FREEDOM DRIVE, TURN RIGHT INTO KOPANONG TAXI RANK.

- 1) AOGPGP0120169 2) LM SEGODI 5306140755089 8
- 4) LGPGP0123440 Amendment of Route
- 6)

Ivory Park Taxi Association 5) 1 x 15 (Seating) Gazette Number: AMEND 28 (24 Nov 2016)

3) P.O BOX397, OLIFANTSFONTEIN, MIDRAND, 1665

- 7.1.) Proposed List of Routes
- 7.1.1.) Minibus taxi-type service
- 7.1.1.1. IVORY PARK EXTENSION 2 (EMTHONJENI TAXI RANK) EXTENSION 3 KOPANONG TAXI RANK (Origin), Ivory Park (Midrand / Ivory Park) (Destination) - GPCOJ(IPTA)2515(1001MV1001MS10120812)FROM IVORY PARK 2 (MTHONJENI TAXI RANK) LOAD, TURN LEFT INTO MASAKHANE STREET, TURN LEFT INTO MASAKHANE STREET DROP OFF AND LOAD, TURN LEFT INTO FREEDOM DRIVE DROP OFF AND LOAD ALONG THE ROUTE, TURN RIGHT INTO DLAMINI DRIVE DROP OFF AND LOAD, PROCEED STRAIGHT INTO SWAZI INN TAXI RANK DROP OFF AND LOAD ,PROCEED STRAIGHT INTO UMNOTHO DRIVE DROP OFF AND LOAD, TURN RIGHT INTO FREEDOM DRIVE, PROCEED TO KOPANONG TAXI RANK TAXI RANK.

RETURN ROUTE: RETURN SAME ROUTE UNTIL IVORY PARK 2 (MTHONJENI TAXI RANK), PROCEED STRAIGHT INTO BOSHOFF STREET.

- 7.1.1.2. IVORY PARK EXTENSION 2 (EMTHONJENI TAXI RANK) EXTENSION 3 KOPANONG TAXI RANK (Origin), PHOMOLONG TAXI RANK (Destination) - GPCOJ(IPTA)2516(1001MV1001MS10120813)FROM IVORY PARK 2 (MTHONJENI TAXI RANK) LOAD, TURN LEFT INTO MASAKHANE STREET, TURN LEFT INTO BOSHOFF STREET, TURN RIGHT INTO PETREL STREET, TURN LEFT INTO FALCON STREET, TURN RIGHT INTO FREEDOM DRIVE, TURN LEFT INTO MODDERFONTEIN DRIVE, PROCEED TO MAYIBUYE TAXI RANK DROP OFF AND LOAD , TURN LEFT INTO E.T. MDAKA STREET INTO PHOMOLONG TAXI RANK DROP OFF AND LOAD AND RETURN BACK SAME ROUTE TO IVORY PARK 2 (MTHONJENI TAXI RANK).
- 7.1.1.3. Ivory Park(15) (Ivory 15) (Origin), WINNIE MANDELA TAXI RANK (Destination) -GPCOJ(IPTA)2517(1000JK1001SO10120828)FROM TSHENELENG TEMPORARY ALLOCATED TAXI RANK LOAD,TURN LEFT INTO MAROKANE DRIVE DROP OFF AND LOAD,TURN RIGHT INO R562 OLIFANTSFONTEIN ROAD.,TURN RIGHT INTO MADIBA DRIVE DROP OFF AND LOAD,TURN LEFT INTO FLINT MAZIBUKO DRIVE,DROP OFF AND LOAD,RETURNN TO MAZIBUKO DRIVE,TURN LEFT INTO SOLOMON MAHLANGU,TURN LEFT INTO MAROKANE DRIVE,INTO TSHENELONG TAXI RANK DROP OFF AND LOAD.
- 7.1.1.4. IVORY PARK EXTENSION 2 (EMTHONJENI TAXI RANK) EXTENSION 3 KOPANONG TAXI RANK (Origin), Clayville (Midrand/Rabie Ridge/Ivory Park) (Destination) - GPCOJ(IPTA)2518(1001MV1205M010120829)FROM IVORY PARK 2 (MTHONJENI TAXI RANK) LOAD, TURN LEFT INTO 29 SEPTEMBER STREET, TURN RIGHT INTO K111, TURN RIGHT INTO R562 OLIFANTSFONTEIN ROAD, TURN LEFT INTO OLIFANTSFONTEIN STREET, TURN LEFT INTO REGINALD STREET, DROP OFF AND LOAD ALONG THE ROUTE , TURN RIGHT INTO PORCELAIN ROAD, PROCEED TO PREMIER ROAD, TURN RIGHT INTO GLEN AVENUE, TURN LEFT INTO CLAYVILLE TAXI

RANK DROP OFF AND LOAD.

RETURN ROUTE :FROM TAXI RANK,TURN RIGHT INTO MAIN ROAD,TURN RIGHT INTO OLIFANSFONTEIN STREET,TURN RIGHT INTO R562,TURN LEF INTO K111,TURN LEFT INTO 29 SEPTEMBER STREET INTO IVORY PARK 2 (MTHONJENI TAXI RANK).

7.1.1.5. IVORY PARK EXTENSION 2 (EMTHONJENI TAXI RANK) EXTENSION 3 KOPANONG TAXI RANK (Origin), ALEXANDRA PAN AFRICA TAXI RANK (Destination) - GPCOJ(IPTA)2520(1001MV1001NM00120831)FROM IVORY PARK 2 (MTHONJENI TAXI RANK) LOAD,TURN LEFT INTO 29 SEPTEMBER STREET,TURN LEFT INTO K111, TURN LEFT INTO MODDERFONTEIN ROAD M38,TURN RIGHT INTO DANE ROAD,TURN RIGHT INTO ALLANDALE ROAD,TURN LEFT INTO OLD PRETORIA ROAD,TURN LEFT INTO WATT AVENUE,TURN LEFT INTO PAN AFRICAN TAXI DROP OFF AND LOAD.

RETURN ROUTE :TURN RIGHT INTO OLD PRETORIA ROAD,TURN RIGHT INTO ALLANDALE ROAD ,TURN LEFT INTO DANE ROAD,PROCEED STRAIGHT INTO FREEDOM DRIVE,TURN LEFT INTO FALCON STREET,TURN RIGHT INTO PETREL STREET,TURN LEFT INTO BOSHOFF STREET,TURN RIGHT INTO MASKHANE STREET DROP OFF AND LOAD,TURN LEFT INTO IVORY PARK 2 (MTHONJENI TAXI RANK).

7.1.1.6. IVORY PARK EXTENSION 2 (EMTHONJENI TAXI RANK) EXTENSION 3 KOPANONG TAXI RANK (Origin), Johannesburg CBD (Central Region) (Destination) - GPCOJ(IPTA)2521(1001MV1205GJ00120832)FROM IVORY PARK 2 (MTHONJENI TAXI RANK) LOAD,TURN LEFT INTO 29 SEPTEMBER STREET,TURN LEFT INTO K111,TURN LEFT INTO MODDERFONTEIN ROAD M38,TURN RIGHT INTO DANE ROAD,TURN RIGHT INTO ALLANDALE ROAD,TURN LEFT INTO N1, PROCEED STRAIGHT INTO M1 SOUTH,TURN LEFT INTO JOE SLOVO DRIVE,TURN RIGHT INTO LOUIS BOTHA DRIVE,PROCEED STRAIGHT INTO WILLIE STREET,TURN LEFT INTO CLAIM STREET,TURN RIGHT INTO HANCOCK STREET DROP OFF AND LOAD.

RETURN ROUTE : FROM TAXI RANK, TURN RIGHT INTO TWIST STREET, TURN LEFT INTO BRUCE STREET, TURN RIGHT INTO CLAYDON PLACE, PROCEED STRAIGHT INTO WILLIE STREET, PROCEED STRAIGHT INTO LOIUS BOTHA, TURN LEFT INTO JOE SLOVO DRVE , TURN RIGHT INTO M1, TURN RIGHT INTO ALLANDALE ROAD, TURN LEFT INTO DANE ROAD, PROCEED STRAIGHT INTO FREEDOM DRIVE, TURN LEFT INTO FALCON STREET, TURN RIGHT INTO PETREL STREET, TURN LEFT INTO BOSHOFF STREET, TURN RIGHT INTO MASAKHANE STREET DROP OFF AND LOAD, TURN LEFT INTO IVORY PARK 2 (MTHONJENI TAXI RANK).

7.1.1.7. IVORY PARK EXTENSION 2 (EMTHONJENI TAXI RANK) EXTENSION 3 KOPANONG TAXI RANK (Origin), KEMPTON PARK MAIN TAXI RANK (Destination) - GPCOJ(IPTA)2523(1001MV1001N710120833)FROM IVORY PARK 2 (MTHONJENI TAXI RANK) LOAD, TURN LEFT INTO 29 SEPTEMBER STREET, TURN LEFT INTO K111, TURN LEFT INTO MODDERFONTEIN ROAD, TURN RIGHT INTO ANDREW MAPHETO DRIVE, PROCEED STRAIGHT INTO ZUURFONTEIN ROAD, PROCEED STRAIGHT AND JOIN C.R.SWART ROAD, TURN RIGHT INTO PRETORIA ROAD, TURN RIGHT INTO KEMPTON PARK T AXI RANK DROP OFF AND LOAD.

RETURN ROUTE :RETURN BACK SAME ROUTE UNTIL FREDOM DRIVE, TURN LEFT INTO FALCON STREET, TURN RIGHT INTO PETREL STREET, TURN LEFT INTO BOSHOFF STREET, TURN RIGHT INTO MASAKHANE STREET DROP OFF AND LOAD, TURN LEFT INTO IVORY PARK 2 (MTHONJENI TAXI RANK).

7.1.1.8. IVORY PARK EXTENSION 2 (EMTHONJENI TAXI RANK) EXTENSION 3 KOPANONG TAXI RANK (Origin), EDENVALE EASTLEIGH COMMUTERS TAXI RANK (Destination) -GPCOJ(IPTA)2524(1001MV1001MD10120834)FROM MTHONJENI TAXI RANK LOAD,TURN LEFT INTO 29 SEPTEMBER STREET,TURN LEFT INTO K111, TURN LEFT INTO MODDERFONTEIN ROAD,TURN RIGHT INTO ANDREW MAPHETO DRIVE,PROCEED STRAIGHT INTO ZUURFONTEIN ROAD,PROCEED STRAIGHT AND JOIN C.R.SWART ROAD,TURN RIGHT INTO PRETORIA ROAD,TURN RIGHT INTO KEMPTON PARK T AXI RANK DROP OFF AND LOAD.

RETURN ROUTE :RETURN BACK SAME ROUTE UNTIL FREDOM DRIVE, TURN LEFT INTO FALCON STREET,TURN RIGHT INTO PETREL STREET,TURN LEFT INTO BOSHOFF STREET,TURN RIGHT INTO MASAKHANE STREET DROP OFF AND LOAD,TURN LEFT INTO MTHONJENI TAXI RANK.

7.1.1.9. MIDRAND MAIN TAXI RANK (Origin), KEMPTON PARK MAIN TAXI RANK (Destination) -GPCOJ(IPTA)2513(1001KO1001N710120810)FROM MIDRAND TAXI RANK LOAD, TURN LEFT INTO MARKET STREET, PROCEED STRAIGHT INTO GALLAGHER AVENUE, TURN RIGHT INTO RICHADRS DRIVE, TURN LEFT INTO LE ROUX AVENUE, TURN RIGHT INTO K101, TURN LEFT INTO ALLANDALE ROAD M39, PROCEED STRAIGHT INTO CLOROKOP ROAD, TURN RIGHT INTO ZUURFONTEIN ROAD, PROCEED STRAIGHT INTO C.R.SWART ROAD, TURN RIGHT INTO PRETORIA ROAD, TURN RIGHT INTO KEMPTON PARK TAXI RANK DROP OFF AND LOAD AND RETURN BACK SAME ROUTE TO MIDRAND TAXI RANK.

7.1.1.1 WINNIE MANDELA TAXI RANK (Origin), MIDRAND MAIN TAXI RANK (Destination) -

GPCOJ(IPTA)2512(1001SO1001KO10120809)FROM WINNIE MANDELA TAXI RANK LOAD, TURN LEFT INTO MADIBA DRIVE,TURN LEFT INTO R562,TURN INTO OLIFANTSFONTEIN ROAD,TURN LEFT INTO OLD JOHANNESBURG ROAD,PROCEED STRAIGHT INTO K101,TURN LEFT INTO OLD PRETORIA ROAD,TURN LEFT INTO CHURCH STREET,TURN RIGHT INTO MARKET STREET,PROCEED STRAIGHT INTO MIDRAND TAXI RANK.

RETURN ROUTE: RETURN BACK SAME ROUTE UNTIL R562, TURN RIGHT INTO MAROKANE DRIVE, TURN LEFT INTO SOLOMON MAHLANGU, AND TURN LEFT INTO MADIBA DRIVE INTO WINNIE MANDELA TAXI RANK.

7.1.1.1 WINNIE MANDELA TAXI RANK (Origin), Clayville (Midrand/Rabie Ridge/Ivory Park) (Destination) -GPCOJ(IPTA)2514(1001SO1205M000120811)FROM WINNIE MANDELA TAXI RANK LOAD, TURN LEFT INTO MADIBA DRIVE, TURN LEFT INTO R562, TURN RIGHT INTO OLIFANTSFONTEIN ROAD, TURN LEFT INTO REGINALD STREET, TURN RIGHT INTO PORCELAIN ROAD, TURN RIGHT INTO GLEN AVENUE, TURN RIGHT INTO PREMIER ROAD, INTO CLAYVILLE TEMPORARY ALLOCATED TAXI RANK DROP OFF AND LOAD.

RETURN ROUTE: FROM PREMIER STREET, TURN RIGHT INTO GLEN STREET, PROCEED STRAIGHT INTO MAIN ROAD , TURN RIGHT INTO R562, TURN LEFT INTO MADIBA DRIVE, TURN RIGHT INTO SOLOMON MAHLANGU STREET INTO WINNIE MANDELA TAXI RANK.

- 7.1.1.1 WINNIE MANDELA TAXI RANK (Origin), KEMPTON PARK MAIN TAXI RANK (Destination) -GPCOJ(IPTA)2510(1001SO1001N700120807)FROM WINNIE MANDELA TAXI RANK LOAD, TURN LEFT INTO MADIBA DRIVE, TURN RIGHT INTO R562, TURN RIGHT INTO PRETORIA ROAD M57, PROCEED STRAIGHT AND TURN RIGHT INTO KEMPTON PARK TAXI RANK DROP OFF AND LOAD AND RETURN BACK SAME ROUTE TO WINNIE MANDELA TAXI RANK.
- 7.1.1.1 IVORY PARK EXTENSION 2 (EMTHONJENI TAXI RANK) EXTENSION 3 KOPANONG TAXI RANK (Origin), EDENVALE EASTLEIGH COMMUTERS TAXI RANK (Destination) -GPCOJ(IPTA)2511(1001MV1001MD10120808)FROM WINNIE MANDELA TAXI RANK LOAD, TURN RIGHT INTO RIVERSIDE STREET, TURN LEFT INTO K111, TURN LEFT INTO MODDERFONTEIN ROAD M38, PROCEED STRAIGHT INTO ZUURFONTEIN ROAD, TURN LEFT INTO MODDERFONTEIN ROAD R25, TURN LEFT INTO LAURIE ROAD, PROCEED STRAIGHT INTO BETSCHANA ROAD, TURN LEFT INTO TERRACE ROAD, TURN LEFT INTO PALLISAR ROAD TURN LEFT INTO WEST ROAD INTO EDENVALE EASTLEIGH TAXI RANK DROP OFF AND LOAD.

RETURN ROUTE: BACK SAME ROUTE UNTIL ZUURFONTEIN ROAD, PROCEED STRAIGHT INTO ANDREW MAPHETHO DRIVE, TURN LEFT INTO MODDERFONTEIN ROAD M38, TURN RIGHT INTO K111, TURN RIGHT INTO PEKWA STREET, TURN LEFT INTO FREEDOM DRIVE INTO KOPANONG TAXI RANK.

7.1.1.1 IVORY PARK EXTENSION 2 (EMTHONJENI TAXI RANK) EXTENSION 3 KOPANONG TAXI RANK (Origin), KEMPTON PARK MAIN TAXI RANK (Destination) - GPCOJ(IPTA)2508(1001MV1001KR00120805)FROM KOPANONG TAXI RANK LOAD, TURN RIGHT INTO RIVERSIDE STREET, TURN LEFT INTO K111, TURN LEFT INTO MODDERFONTEIN ROAD, TURN RIGHT INTO ANDREW MAPHETO DRIVE, PROCEED STRAIGHT INTO ZUURFONTEIN ROAD, PROCEED STRAIGHT AND JOIN C.R.SWART ROAD, TURN RIGHT INTO PRETORIA ROAD, TURN RIGHT INTO KEMPTON PARK TAXI RANK DROP OFF AND LOAD,

RETURN ROUTE: FROM TAXI RANK, TURN LEFT INTO OLD PRETORIA ROAD, TURN LEFT INTO SAM MOLELE DRIVE SOUTH TURN RIGHT INTO SAM MOLELE DRIVE, TURN RIGHT INTO ANDREW MAPHETO DRIVE, TURN LEFT INTO D.R. MAROKANE DRIVE, TURN LEFT INTO FREEDOM DRIVE, TURN RIGHT INTO KOPANONG TAXI RANK.

7.1.1.1 IVORY PARK EXTENSION 2 (EMTHONJENI TAXI RANK) EXTENSION 3 KOPANONG TAXI RANK (Origin), WINNIE MANDELA TAXI RANK (Destination) - GPCOJ(IPTA)2509(1001MV1001SO10120806)FROM KOPANONG TAXI RANK LOAD, TURN LEFT INTO FREEDOM DRIVE, PROCEED STRAIGHT AND JOIN SOLOMON MAHLANGU DRIVE, TURN LEFT INTO MADIBA DRIVE, TURN LEFT INTO WINNIE MANDELA TAXI RANK DROP OFF AND LOAD AND RETURN BACK SAME ROUTE TO KOPANONG TAXI RANK. 7.1.1.1 IVORY PARK EXTENSION 2 (EMTHONJENI TAXI RANK) EXTENSION 3 KOPANONG TAXI RANK (Origin), RANDBURG MAIN TAXI RANK (Destination) - GPCOJ(IPTA)2527(1001MV1001RB00120838)2527 FROM KOPANONG TAXI RANK, LOAD, TURN RIGHT INTO RIVERSIDE TURN LEFT TO K111, TURN LEFT INTO MODDERFONTEIN ROAD TURN RIGHT DANE ROAD, TURN RIGHT INTO ALLENDALE ROAD, TURN LEFT INTO N1 SOUTH, PROCEED AND TURN LEFT WILLAM NICHOL DRIVE, TURN RIGHT INTO MAIN ROAD PROCEED INTO HENDRICK VER WOED ROAD, TURN RIGHT JAN SMATS AVENUE TURN RIGHT INTO RANDBURG MALL TAXI RANK DROP OFF AND LOAD.

RETURN ROUTE: RETURN BACK THE SAME ROUTE UNTIL DANE ROAD, PROCEED WITH FREEDOM DRIVE PROCEED STRAIGHT INTO KOPANONG TAXI RANK.

7.1.1.1 MIDRAND MAIN TAXI RANK @ HALFWAY HOUSE (Origin), GERMISTON STATION MAIN TAXI RANK (Destination) -GPCOJ(IPTA)2528(1001KN1001N310120840)FROM MIDRAND HALFWAY HOUSE TAXI RANK, LOAD, TURN RIGHT INTO SOUTH STREET TURN LEFT INTO OLD POTGIETER ROAD, TURN RIGHT INTO ALLENDALE ROAD, TURN LEFT INTO N1 SOUTH PROCEED STRAIGHT AND JOIN N3, PROCEED ON N3, OFF RAMP IN M2 EAST PROCEED AND TURN RIGHT INTO REFINERY ROAD, TURN LEFT INTO JACK STREET PROCEED AND JOIN AND PARK ROAD, AND TURN RIGHT INTO RAILWAY ROAD THEN TURN LEFT INTO GERMISTON STATION TAXI RANK DROP OFF AND LOAD.

RETURN ROUTE: RETURN THE SAME ROUTE UNTIL MIDRAND HALFWAY HOUSE TAXI RANK OFF LOAD, PROCEED, TURN LEFT INTO CHURCH STREET, PROCEED AND JOIN DALE, TURN RIGHT INTO MODDERFONTEIN ROAD M38, TURN LEFT INTO FREEDOM DRIVE, TURN LEFT INTO FALCON STREET, TURN RIGHT INTO PETREL STREET, TURN LEFT INTO BOSHOOF STREET, TURN RIGHT INTO MASAKHANE DRIVE TURN LEFT INTO IVORY PARK 2 (MTHONJENI TAXI RANK).

7.1.1.1 Kanana Ext 5(Rabie Ridge) (Ext 5) (Origin), MIDRAND MAIN TAXI RANK (Destination) -GPCOJ(IPTA)2525(1000J71001KO00120841)FROM KANANA TAXI RANK LOAD,TURN LEFT INTO STRANDLOPPER STREET,TURN LEFT INTO FREEDOM DRIVE,TURN RIGHT INTO MODDERFONTEIN DRIVE,TURN LEFT INTO DALE ROAD,PROCEED STRAIGHT INTO CHURCH STREET,TURN LEFT INTO GRAND CENTRAL BLVD,PROCEED STRAIGHT INTO MARKET STREET,PROCEED INTO MIDRAND TAXI RETURN BACK SAME ROUTE UNTIL ALLANDALE ROAD,RANK DROP OFF AND LOAD.

RETURN ROUTE: RETURN BACK SAME ROUTE UNTIL MOPDDERFONTEIN ROAD, TURN LEF INTO CHURCH STREET, AND TURN LEFT INTO STRANDLOPPER STREET INTO TAXI RANK.

7.1.1.1 IVORY PARK EXTENSION 2 (EMTHONJENI TAXI RANK) EXTENSION 3 KOPANONG TAXI RANK (Origin), SANDTON TAXI RANK (Destination) - GPCOJ(IPTA)2526(1001MV1001NO00120844)FROM WINNIE MANDELA TAXI RANK LOAD, TURN RIGHT INTO RIVERSIDE STREET,TURN LEFT INTO K111,TURN LEFT INTO MODDERFONTEIN ROAD M38, TURN RIGHT INTO DANE ROAD,TURN RIGHT INTO ALLANDALE ROAD,TURN LEFT INTO N1,OFF RAMP INTO RIVONIA ROAD,PROCEED STRAIGHT AND TURN RIGHT INTO SANTON DRIVE INTO SANDTON TAXI RANK DROP OFF AND LOAD.

RETURN ROUTE: FROM TAXI RANK,TURN LEFT INTO SANTON DRIVE,PROCEED STRAIGHT INTO KATHERINE DRIVE,TURN RIGHT INTO GRAYSTONE DRIVE,TURN LEFT INTO M1 NORTH,PROCEED STRAIGHT INTO M1 NORTH,TURN RIGHT INTO ALLANDALE OFF RAMP,TURN LEFT INTO DALE ROAD,PROCEED STRAIGHT INTO FREEDOM DRIVE DROP OFF,INTO KOPANONG TAXI RANK.

7.1.1.2 IVORY PARK EXTENSION 2 (EMTHONJENI TAXI RANK) EXTENSION 3 KOPANONG TAXI RANK (Origin), MIDRAND MAIN TAXI RANK (Destination) - GPCOJ(IPTA)2519(1001MV1001KO00120830)FROM IVORY PARK 2 (MTHONJENI TAXI RANK) LOAD,TURN LEFT INTO 29 SEPTEMBER STREET,TURN LEFT INTO K111,TURN RIGHT INTO MODDERFONTEIN ROAD M38,TURN LEFT INTO DALE ROAD,PROCEED AND JOIN CHURCH STREET,TURN LEFT INTO GRAND CENTRAL BLVD,TURN LEFT INTO MARKET STREET,TURN RIGHT INTO MIDRAND TAXI RANK DROP OFF AND LOAD. RETURN ROUTE: RETURN BACK SAME ROUTE UNTIL K111, TURN RIGHT INTO BOSHOFF, TURN LEFT INTO MASAKHANE STREET, AND TURN LEFT INTO IVORY PARK 2 (MTHONJENI TAXI RANK).

7.1.1.2 IVORY PARK EXTENSION 2 (EMTHONJENI TAXI RANK) EXTENSION 3 KOPANONG TAXI RANK (Origin), OLIFANTSFONTEIN (R562) (Pretoria-Midrand) (Destination) - GPCOJ(IPTA)2502(1001MV135MCE00120789)FROM KOPANONG TAXI RANK(IVORY PARK 3) LOAD TURN LEFT INTO FREEDOM DRIVE,TURN LEFT INTO MAROKANE DRIVE,TURN LEFT INTO R562 ,TURN RIGHT INTO OLIFANTSFONTEIN ROAD,TURN LEFT INTO REGINALD STREET,TURN RIGHT INTO PORCELAIN ROAD,TURN RIGHT INTO GLEN AVENUE,TURN RIGHT INTO PREMIER ROAD,PROCEED STRAIGHT INTO OLIFANTSFONTEIN TAXI RANK DROP OFF AND LOAD.

RETURN ROUTE: FROM TAXI RANK, TURN LEFT INTO PARK STREET, TURN RIGHT INTO GLEN ROAD, PROCEED STRAIGHT AND JOIN MAIN ROAD, TURN RIGHT INTO R562, TURN LEFT INTO MAROKANE DRIVE, TURN RIGHT INTO FREEDOM DRIVE, TURN RIGHT INTO KOPANONG TAXI RANK.

7.1.1.2 IVORY PARK EXTENSION 2 (EMTHONJENI TAXI RANK) EXTENSION 3 KOPANONG TAXI RANK (Origin), MIDRAND MAIN TAXI RANK (Destination) - GPCOJ(IPTA)2503(1001MV1001KO00120790)FROM KOPANONG TAXI RANK(IVORY PARK 3) LOAD TURN RIGHT INTO RIVERSIDE ROAD,TURN LEFT INTO K111,TURN RIGHT INTO MODDERFONTEIN ROAD M38,TURN LEFT INTO DALE ROAD,PROCEED STRAIGHT AND JOIN CHURCH STREET,TURN LEFT INTO MARKET STREET,INTO MIDRAND TAXI RANK DROP OFF AND LOAD.

RETURN ROUTE: FROM TAXI RANK TURN RIGHT INTO MARKET STREET, TURN RIGHT INTO CHURCHB STREET, PROCEED STRAIGHT INTO DALE ROAD, TURN RIGHT INTO MODDERFONTEIN ROAD, TURN LEFT INTO K111,TURN RIGHT INTO PEKWA STREET, TURN LEFT INTO FREEDOM DRIVE, INTO KOPANONG TAXI RANK.

7.1.1.2 IVORY PARK EXTENSION 2 (EMTHONJENI TAXI RANK) EXTENSION 3 KOPANONG TAXI RANK (Origin), Pan Africa (Third & Second) (Destination) - GPCOJ(IPTA)2504(1001MV1000HL00120791)FROM KOPANONG TAXI RANK(IVORY PARK 3) LOAD TURN RIGHT INTO RIVERSIDE ROAD,TURN LEFT INTO K111,TURN LEFT INTO MODDERFONTEIN ROAD M38,TURN RIGHT INTO DANE ROAD,TURN RIGHT INTO ALLANDALE ROAD,TURN LEFT INTO OLD PRETORIA ROAD,TURN LEFT INTO WATT AVENUE,TURN LEFT INTO PAN AFRICAN TAXI DROP OFF AND LOAD.

RETURN ROUTE: FROM TAXI RANK, TURN RIGHT INTO OLD PRETORIA ROAD, TURN RIGHT INTO ALLANDALE ROAD, TURN LEFT INTO DANE ROAD, PROCEED STRAIGHT INTO FREEDOM DRIVE, PROCEED STRAIGHT INTO KOPANONG TAXI RANK.

7.1.1.2 IVORY PARK EXTENSION 2 (EMTHONJENI TAXI RANK) EXTENSION 3 KOPANONG TAXI RANK (Origin), HANCOCK (Johannesburg CBD) (Destination) - GPCOJ(IPTA)2505(1001MV135KFS00120802)FROM KOPANONG TAXI RANK(IVORY PARK 3) LOAD TURN RIGHT INTO RIVERSIDE ROAD,TURN LEFT INTO K111, TURN LEFT INTO MODDERFONTEIN ROAD M38,TURN RIGHT INTO DANE ROAD,TURN RIGHT INTO ALLANDALE ROAD,TURN LEFT INTO N1, PROCEED STRAIGHT INTO M1,TURN LEFT INTO JOE SLOVO DRIVE,TURN RIGHT INTO LOUIS BOTHA DRIVE,PROCEED STRAIGHT INTO WILLIE STREET,TURN LEFT INTO CLAIM STREET,TURN RIGHT INTO HANCOCK STREET DROP OFF AND LOAD.

RETURN ROUTE: FROM TAXI RANK, TURN RIGHT INTO TWIST STREET, TURN LEFT INTO BRUCE STREET, TURN RIGHT INTO CLAYDON PLACE, PROCEED STRAIGHT INTO WILLIE STREET, PROCEED STRAIGHT INTO LOIUS BOTHA, TURN LEFT INTO JOE SLOVO DRVE, TURN RIGHT INTO M1, TURN RIGHT INTO ALLANDALE ROAD, TURN LEFT INTO DANE ROAD, PROCEED STRAIGHT INTO FREEDOM DRIVE INTO KOPANONG TAXI RANK (IVORY PARK 3).

7.1.1.2 Ebony Park (Midrand / Ivory Park) (Origin), RANDBURG MALL TAXI RANK @ JAN SMUTS & HENDRICK VERWOERD DRIVE (Destination) - GPCOJ(IPTA)2506(1205JP1001L800120803)FROM EBONY PARK TEMPORARY ALLOCATED TAXI RANK LOAD, TURN RIGHT INTO K111, TURN LEFT INTO MODDERFONTEIN ROAD M38, TURN RIGHT INTO DANE ROAD, TURN RIGHT INTO ALLANDALE ROAD, TURN LEFT INTO N1, OFF RAMP INTO WILLIAM NICOLE DRIVE, TURN RIGHT INTO MAIN ROAD, PROCEED STRAIGHT INTO HENDRICK VERWOERD ROAD, TURN RIGHT INTO JAN SMUTS AVENUE, TURN RIGHT INTO RANDBURG MALL TAXI RANK DROP OFF AND LOAD.

RETURN ROUTE: FROM TAXI RANK TURN LEFT INTO JAN SMUTS AVENUE, PROCEED STRAIGHT INTO HENDRICK VERWOERD, PROCEED STRAIGHT INTO MAIN ROAD, TURN LEFT INTO WILLIAM NICOLE DRIVE, TURN RIGHT INTO N1, TURN RIGHT INTO ALLANDALE ROAD, TURN LEFT INTO K101, TURN RIGHT INTO DALE ROAD, TURN RIGHT INTO ARCHERFISH DRIVE, TURN RIGHT INTO ACASIA STREET, PROCEED STRAIGHT INTO EBONY PARK TEMPORARY ALLOCATED TAXI RANK.

7.1.1.2 Ebony Park (Midrand / Ivory Park) (Origin), SANDTON TAXI RANK (Destination) -

GPCOJ(IPTA)2507(1205JP1001NO00120804)FROM EBONY PARK TEMPORARY ALLOCATED TAXI RANK LOAD, TURN RIGHT INTO K111,TURN LEFT INTO MODDERFONTEIN ROAD M38,TURN RIGHT INTO DANE ROAD,TURN RIGHT INTO ALLANDALE ROAD, TURN LEFT INTO N1,OFF RAMP INTO RIVONIA ROAD, PROCEED STRAIGHT AND TURN RIGHT INTO SANTON DRIVE INTO SANTON TAXI RANK DROP OFF AND LOAD.

RETURN ROUTE: FROM TAXI RANK, TURN LEFT INTO SANTON DRIVE, PROCEED STRAIGHT INTO KATHERINE DRIVE, TURN RIGHT INTO GRAYSTONE DRIVE, TURN LEFT INTO M1, PROCEED STRAIGHT INTO M1 NORTH, TURN RIGHT INTO ALLANDALE OFF RAMP, TURN LEFT INTO K101, TURN LEFT INTO DALE ROAD, PROCEED STRAIGHT AND TURN RIGHT INTO ACHERFISH STREET, TURN RIGHT INTO ACASIA STREET, INTO EBONY PARK TEMPORARY ALLOCATED TAXI RANK.

7.1.1.2 OLIFANTSFONTEIN (Pretoria-Midrand) (Origin), OLIFANTSFONTEIN (Erand) (Destination) -GPCOJ(IPTA)2501(1001KO136V3W10120215)FROM OLIFANTSFONTEIN SHOPPING MALL TAXI RANK LOAD, TURN RIGHT INTO MAIN ROAD,TURN LEFT INTO LOD PRETORIA ROAD,TURN RIGHT INTO PORCELAIN ROAD,TURN RIGHT INTO M57,TURN RIGHT INTO APOLLO ROAD,TURN LEFT INTO STERKFONTEIN TEMPORARY ALLOCATED TAXI RANK(GOMORO) DROP OFF AND LOAD.

RETURN ROUTE: FROM TEMPORARY ALLOCATED TAXI RANK TURN LEFT INTO DOORNKLOOF EAST ROAD, TURN LEFT INTO M57, AND RETURN BACK SAME ROUTE TO OLIFANTSFONTEIN SHOPPING MALL TAXI RANK.

7.2.) Current List of Routes

7.2.1.) Minibus taxi-type service

7.2.1.1. IVORY PARK EXTENSION 2 (EMTHONJENI TAXI RANK) EXTENSION 3 KOPANONG TAXI RANK (Origin), MIDRAND MAIN TAXI RANK (Destination) - GPCOJ(IPTA)2519(1001MV1001KO00120830)FROM IVORY PARK 2 (MTHONJENI TAXI RANK) LOAD, TURN LEFT INTO 29 SEPTEMBER STREET, TURN LEFT INTO K111, TURN RIGHT INTO MODDERFONTEIN ROAD M38, TURN LEFT INTO DALE ROAD, PROCEED AND JOIN CHURCH STREET, TURN LEFT INTO GRAND CENTRAL BLVD, TURN LEFT INTO MARKET STREET, TURN RIGHT INTO MIDRAND TAXI RANK DROP OFF AND LOAD.

RETURN ROUTE: RETURN BACK SAME ROUTE UNTIL K111, TURN RIGHT INTO BOSHOFF, TURN LEFT INTO MASAKHANE STREET, AND TURN LEFT INTO IVORY PARK 2 (MTHONJENI TAXI RANK).

 1) AOGPGP012051	9 2) TITUS NKOPODI LETSWALO	3) 826 ATLAS STR, KLIPFONTEIN VIEW, MIDRAND,
´ 9		1685 ALEXANDRA TAXI ASSOCIATION
4) LGPGP017745	Amendment of Route	5) 1 x 14 (Seating)
6)		Gazette Number: AMEND 28 (24 Nov 2016)

7.1.) Proposed List of Routes

7.1.1.) Minibus taxi-type service

7.1.1.1. ALEXANDRA MAIN TAXI RANK @ 15TH AVENUE (Origin), MIDRAND MAIN TAXI RANK @ HALFWAY HOUSE (Destination) - GPCOJATA0337(1001KI1001KN00051475)FROM ALEXANDRA MAIN TAXI RANK @ 15TH AVENUE, RIGHT INTO ROOSEVELDT STREET, RIGHT INTO WATT STREET, INTO PAN AFRICA TAXI RANK, LEFT INTO 3RD STREET, RIGHT INTO WATT STREET, RIGHT INTO PRETORIA MAIN ROAD, VIA KELVIN, LEFT INTO ALLANDALE ROAD, RIGHT INTO PRETORIA MAIN ROAD, RIGHT INTO MAIN STREET AT MIDRAND MAIN TAXI RANK (OFF-LOAD), BACK TO MAIN STREET, RIGHT INTO OLD PRETORIA ROAD, RIGHT INTO GRAND CENTRAL (OFF-LOAD), BACK TO MAIN STREET, RIGHT INTO OLD PRETORIA ROAD, RIGHT INTO GRAND CENTRAL (OFF-LOAD, INTO COPERATE, RIGHT INTO OLD PRETORIA ROAD, RIGHT INTO GRAND CENTRAL OFF-LOAD PASSENGERS), BACK TO PRETORIA MAIN ROAD, LEFT INTO COPERATE PARK, BACK TO MAIN PRETORIA ROAD, INTO COPERATE PARK NORTH, RETURN TO MAIN PRETORIA ROAD, RIGHT INTO OLIFANTS ROAD, LEFT INTO LEVER ROAD IN NOORDWYK, LEFT INTO VODA WORLD, LEFT INTO LE ROUX AVENUE, PROCEED TO CRESWALD STREET, PROCEED TO MIDWAY SHOPPING CENTRE, PROCEED VORNA VALLEY, BACK TO LEVER ROAD, INTO LE ROUX TO HALFWAY HOUSE MAIN TAXI RANK IN MIDRAND.

RETURN JOURNEY: AS DESCRIBED ABOVE IN REVERSE.

7.1.1.2. ALEXANDRA MAIN TAXI RANK @ 15TH AVENUE (Origin), ALEXANDRA LOCAL OPERATIONS (Destination) -GPCOJATA0327(1001KI1001L900051483)FROM ALEXANDRA MAIN TAXI RANK AT 15TH AVENUE ALEXANDRA VIA THE FOLLOWING ROUTES TO PAN AFRICA: SELBOURNE STREET, INTO JOE NHLANHLA STREET, VASCO DA GAM, MALBORO, ROOSEVELT, EASTBANK, TSUTSUMANI VILLAGE AND LONDON ROAD, AND BACK INTO THE RANK AT 15TH AVENUE RANK, IN REVERSE.

- 7.1.1.3. MIDRAND MAIN TAXI RANK @ HALFWAY HOUSE (Origin), CENTURION TAXI RANK (Destination) -GPCOJATA0305(1001KN1001KT10051455)FROM HALFWAY TAXI RANK, RIGHT INTO OLD PRETORIA MAIN ROAD , RIGHT INTO BRAKFONTEIN ROAD, BACK INTO OLD JOHANNESBURG ROAD (R101), RIGHT INTO ROOIHUISKRAAL AVENUE INTO SHOPPING CENTRE , BACK INTO OLD JOHANNESBURG ROAD, RIGHT INTO SAREL BAARD STREET (M25), DROP OFF AND PICK UP AT VICKI DRIVE (CICULAR), BACK INTO SAREL STREET (M25), RIGHT INTO OLD JOHANNESBURG ROAD (R101), RIGHT INTO LENCHEN-AVENUE, PROCCED INTO LENCHEN-AVENUE NORTH, PROCEED INTO SUID STREET, LEFT INTO THE BUS AND TAXI TERMINAL IN CENTURION AND RETURN VIA THE SAME ROUTE IN REVERSE.
- 7.1.1.4. ALEXANDRA MAIN TAXI RANK @ 15TH AVENUE (Origin), REEDS SHOPPING CENTRE IN ROOIHUISKRAAL (Destination) - GPCOJATA0303(1001KI1001KL10051454)FROM ALEXANDRA MAIN TAXI RANK AT 15TH AVENUE, TURN RIGHT INTO ROOSEVELT, TURN LEFT INTO WATT STREET VIA PAN AFRICA TAXI RANK, BACK INTO WATT STREET, TURN RIGHT INTO MAIN PRETORIA ROAD, TURN LEFT INTO MALBORO AVENUE, TURN RIGHT INTO N1 NORTH, TURN LEFT INTO ROOI HUISKRAAL OFF RAMP (121) OLD JOHANNESBURG ROAD (R101), TURN LEFT INTO UITSIG AVENUE, TURN LEFT INTO ROOI HUISKRAAL AVENUE, THE REEDS MALL TAXI RANK AND RETURN VIA THE SAME ROUTE IN REVERSE.
- 7.1.1.5. MIDRAND MAIN TAXI RANK @ HALFWAY HOUSE (Origin), BELLE OMBRE BUS AND TAXI TERMINUS (Destination) -GPCOJATA0307(1001KN1001KK10051469)FROM MIDRAND MAIN TAXI RANK, TURN RIGHT INTO MAIN STREET, TURN RIGHT INTO PRETORIA MAIN ROAD, TURN RIGHT INTO BRAKFONTEIN ROAD, PROCEED TO HIGHVELD CBD AREA, BACK INTO OLD JOHANNESBURG ROAD, TURN RIGHT INTO ROOIHUISKRAAL INTO THE SHOPPING COMPLEX, BACK INTO OLD JOHANNESBURG ROAD, VIA VALHALLA, PROCEED TO VOORTREKKER HOOGTE, INTO POTGIETER STREET, INTO BELLE OMBRE TAXI AND BUS TERMINALS. RETURN JOURNEY INTO SCHUBART STREET INTO THE SAME ROUTE DESCRIBED ABOVE.
- 7.1.1.6. MIDRAND MAIN TAXI RANK @ HALFWAY HOUSE (Origin), RIET-GAT TAXI RANK (MABOPANE) (Destination) -GPCOJATA0333(1001KN1001KJ10051470)FROM MIDRAND TAXI RANK, LOAD, TURN RIGHT INTO SOUTH STREET, tURN RIGHT INTO OLD PRETORIA MAIN ROAD, PROCEED STRAIGHT INTO VALLALA VOORTREKKER HOOGTER, PROCEED STRAIGHT INTO POTGIETER STREET, TURN LEFT BLOED STREET, TURN RIGHT INTO DF MALAN DRIVE WEST, TURN LEFT INTO R80 (MABOPANE HIGHWAY), PROCEED AND TURN LEFT INTO MABOPANE STATION REITGAT TAXI RANK, DROP OFF AND LOAD
- 7.1.1.7. SANDTON MAIN TAXI RANK @ 5TH STREET (Origin), BELLE OMBRE BUS AND TAXI TERMINUS (Destination) -GPCOJATA0311(1001KU1001KK10051472)FROM SANDTON MAIN TAXI RANK AT 5TH STREET, INTO KATHRINE STREET TURN RIGHT INTO MARLBORO DRIVE, TURN LEFT INTO N1 NORTH PROCEED INTO POTGIETER STREET, INTO BELLE OMBRE TAXI AND BUS AND TERMINALS.

RETURN JOURNEY : INTO SCHUBART AND INTO N1 NO SOUTH, TURN LEFT INTO ROODEPOORT HIGHWAY, TURN LEFT INTO RIVONIA OFF-RAMP INTO RIVONIA ROAD VIA RIVONIA MORNING SIDE , TURN RIGHT INTO SANDTON TAXI RANK.

- 7.1.1.8. ALEXANDRA MAIN TAXI RANK @ 15TH AVENUE (Origin), GATEWAY/CENTURION MAIN TAXI RANK (Destination) -GPCOJATA0304(1001KI1001KM10051481)FROM ALEXANDRA MAIN TAXI RANK AT 15TH AVENUE, TURN RIGHT INTO ROOSEVELDT, TURN LEFT INTO WATT STREET, VIA PAN AFRICA TAXI RANK, TURN RIGHT INTO MAIN PRETORIA ROAD VIA HALFWAY HOUSE TAXI RANK TURN INTO MAIN PRETORIA ROAD, TURN RIGHT INTO BRAKFONTEIN ROAD OFF-LOAD PROCEED INTO HIGHVELD CBD AREA, BACK INTO OLD JOHANESSBURG ROAD, TURN RIGHT INTO ROOIHUISKRAAL AVENUE, TURN INTO SHOPPING COMPLEX IN CENTURION, BACK TO OLD JOHANNESBURG ROAD TURN RIGHT INTO AT VICKI DRIVE CICULAR), BACK TO SAREL BAARD STREET (M25), (OFF LOAD AND PICK UP AT VICKI DRIVE CICULAR), BACK TO SAREL BAARD STREET (M25), BACK TO OLD JOHANESSBURG ROAD (101), RIGHT INTO LENCHEN-AVENUE, PROCEED INTO LENCHEN-AVENUE NORTH, INTO SUID STREET, LEFT INTO THE EXISTING TAXI RANK IN CENTURION AND RETURN VIA THE SAME ROUTE IN REVERSE.
- 7.1.1.9. ALEXANDRA MAIN TAXI RANK @ 15TH AVENUE (Origin), RIET-GAT TAXI RANK (MABOPANE) (Destination) -GPCOJATA0301(1001KI1001KJ10051486)FROM ALEXANDRA MAIN TAXI RANK AT 15TH AVENUE, RIGHT INTO ROOSEVELT, INTO WATT STREET, VIA PAN AFRICA TAXI RANK, BACK TO INTO MAIN PRETORIA ROAD VIA

HALFWAY HOUSE INTO OLD JOHANNESBURG ROAD VIA VALHALLA AND VOORTREKKER HOOGTE INTO POTGIETER STREET. TURN LEFT INTO BLOED STREET, TURN RIGHT INTO D.F MALAN DRIVE WEST, LEFT INTO R80, LEFT CURVE AND PROCEED STRAIGHT INTO R80, TURN RIGHT INTO MABOPANE STATION INTO RIET-GAT TAXI RANK, RETURN VIA THE SAME ROUTE IN REVERSE.

- 7.1.1.1 ALEXANDRA MAIN TAXI RANK @ 15TH AVENUE (Origin), BELLE OMBRE BUS AND TAXI TERMINUS (Destination) -GPCOJATA0302(1001KI1001KK10051487)FROM ALEXANDRA MAIN TAXI RANK AT 15TH AVENUE, TURN RIGHT INTO ROOSEVELDT STREET, INTO WATT STREET, VIA PAN AFRICA TAXI RANK, BACK INTO WATT STREET, TURN LEFT INTO MAIN PRETORIA ROAD VIA HALFWAY HOUSE, INTO OLD JOHANESSBURG ROAD VIA VALHALLA, VIA VOORTREKKER HOOGTE INTO POTGIETER STREET, TURN RIGHT INTO SCHUBART STREET, INTO BELLE OMBRE BUS AND TAXI TERMINUS, RETURN VIA SCHUBART STREET, TURN RIGHT INTO STRUBEN STREET, TURN RIGHT INTO POTGIETER STREET AND RETURN VIA THE SAME ROUTE IN REVERSE.
- 7.1.1.1 JOHANNESBURG PARK CENTRAL TAXI RANK/JACK MINCER (Origin), CENTURION TAXI RANK (Destination) -GPCOJATA0310(1001KS1001KT10051459)FROM JOHANNESBURG PARK CENTRAL TAXI RANK, LEFT INTO TWIST STREET, TURN RIGHT CLARENDON PLACE, PROCEED INTO LOUIS BOTHA AVENUE, LEFT INTO HOUGHTON DRIVE, PROCEED TO JOE SLOVO DRIVE PROCEED INTO N1 NORTH, RIGHT INTO OLIFANTSFONTEIN OFF RAMP, LEFT INTO OLD PRETORIA ROAD, RIGHT BRAKFONTEIN ROAD, PROCEED INTO HIGHVELD CBD AREA, BACK INTO OLD PRETORIA ROAD, BACK INTO OLD JOHANESSBURG ROAD, RIGHT INTO ROOIHUIS KRAAL AVE INTO THE SHOPPING COMPLEX, BACK INTO OLD JOHANNESBURG ROAD R101, RIGHT INTO SAREL BAAND STREET, M25,PROCEED VICKI DRIVE (CICULAR), SAREL STREET (M25),RIGHT INTO OLD JOHANESSBURG ROAD, (R101), RIGHT INTO LENCHEN AVENUE, NORTH, SUID STREET, TO CENTURION EXISTING TAXI RANK AND RETURN VIA THE SAME ROUTE.
- 7.2.) Current List of Routes
- 7.2.1.) Minibus taxi-type service
- 7.2.1.1. ALEXANDRA MAIN TAXI RANK @ 15TH AVENUE (Origin), ALEXANDRA LOCAL OPERATIONS (Destination) -GPCOJATA0327(1001KI1001L900051483)FROM ALEXANDRA MAIN TAXI RANK AT 15TH AVENUE ALEXANDRA VIA THE FOLLOWING ROUTES TO PAN AFRICA: SELBOURNE STREET, INTO JOE NHLANHLA STREET, VASCO DA GAM, MALBORO, ROOSEVELT, EASTBANK, TSUTSUMANI VILLAGE AND LONDON ROAD, AND BACK INTO THE RANK AT 15TH AVENUE RANK, IN REVERSE.
- 7.2.1.2. ALEXANDRA MAIN TAXI RANK @ 15TH AVENUE (Origin), MIDRAND MAIN TAXI RANK @ HALFWAY HOUSE (Destination) - GPCOJATA0337(1001KI1001KN00051475)FROM ALEXANDRA MAIN TAXI RANK @ 15TH AVENUE, RIGHT INTO ROOSEVELDT STREET, RIGHT INTO WATT STREET, INTO PAN AFRICA TAXI RANK, LEFT INTO 3RD STREET, RIGHT INTO WATT STREET, RIGHT INTO PRETORIA MAIN ROAD, VIA KELVIN, LEFT INTO ALLANDALE ROAD, RIGHT INTO PRETORIA MAIN ROAD, RIGHT INTO MAIN STREET AT MIDRAND MAIN TAXI RANK (OFF-LOAD), BACK TO MAIN STREET, RIGHT INTO OLD PRETORIA ROAD, RIGHT INTO GRAND CENTRAL (OFF-LOAD), BACK TO MAIN STREET, RIGHT INTO OLD PRETORIA ROAD, RIGHT INTO GRAND CENTRAL (OFF-LOAD, NICO COPERATE, RIGHT INTO OLD PRETORIA ROAD, RIGHT INTO GRAND CENTRAL OFF-LOAD, INTO COPERATE PARK NORTH, RETURN TO MAIN PRETORIA ROAD, RIGHT INTO OLIFANTS ROAD, LEFT INTO LEVER ROAD IN NOORDWYK, LEFT INTO VODA WORLD, LEFT INTO LE ROUX AVENUE, PROCEED TO CRESWALD STREET, PROCEED TO MIDWAY SHOPPING CENTRE, PROCEED VORNA VALLEY, BACK TO LEVER ROAD, INTO LE ROUX TO HALFWAY HOUSE MAIN TAXI RANK IN MIDRAND.

RETURN JOURNEY: AS DESCRIBED ABOVE IN REVERSE.

 AOGPGP0120580 2) MTG Molebatsi 6108045676082 6 	3) PO BOX 269, ALEXANDRA, JOHANNESBURG, 2090 ALEXANDRA TAXI ASSOCIATION
4) LGPGP018062 Amendment of Route6)	5) 1 x 15 (Seating) Gazette Number: AMEND 28 (24 Nov 2016)

7.1.) Proposed List of Routes

7.1.1.) Minibus taxi-type service

7.1.1.1. ALEXANDRA MAIN TAXI RANK @ 15TH AVENUE (Origin), DOORNFONEIN BUS AND TAXI TERMINALS (RANK) (Destination) - GPCOJATA0314(1001KI1001KX00051488)FROM ALEXANDRA MAIN TAXI RANK AT 15TH AVENUE, TURN RIGHT INTO ROOSEVELDT, RIGHT INTO WATT STREET, PROCEED TO PAN AFRICA TAXI RANK TURN LEFT INTO 3RD STREET, TURN RIGHT INTO WATT STREET, TURN LEFT INTO MAIN PRETORIA ROAD PROCEED INTO LOUIS BOTHA AVENUE, TURN LEFT INTO JOE SLOVO DRIVE, LEFT INTO ST ANDREWS STREET, TURN RIGHT INTO BUS AND TAXI TERMINALS IN DOORFONTEIN.

RETURN JOURNEY: TURN RIGHT INTO CHARLES STREET, BACK INTO JOE SLOVO, RETURN JOUNEY AS

DESCRIBED ABOVE IN REVERSE.

7.1.1.2. ALEXANDRA MAIN TAXI RANK @ 15TH AVENUE (Origin), JOHANNESBURG PARK CENTRAL TAXI RANK/JACK MINCER (Destination) - GPCOJATA0326(1001KI1001KS00051476)FROM ALEXANDRA MAIN TAXI RANK @ 15TH AVENUE, RIGHT INTO ROOSEVELDT, RIGHT INTO WATT STREET INTO PAN AFRICA TAXI RANK, LEFT INTO 3RD STREET, RIGHT INTO WATT STREET, LEFT INTO MAIN PRETORIA ROAD PROCEED INTO LOUIS BOTHA AVENUE VIA BALFOUR SHOPPING CENTRE VIA ORANGE GROVE VIA YEOVILLE PROCEED TO CLAREDON PLACE PROCEED TO KLEIN STREET, LEFT INTO BREE STREET, LEFT INTO TWIST STREET INTO JACK MINCER/PARK CENTRAL TAXI RANK.

RETURN JOURNEY: TURN LEFT INTO TWIST INTO CLAREDON PLACE THEN USE THE SAME ROUTE AS ABOVE.

ALTERNATIVE RETURN JOURNEY:

FROM JACK MINCER, LEFT INTO TWIST, TURN RIGHT INTO CLAREDON PLACE, PROCEED TO LOUIS BOTHA, TURN LEFT INTO HOUGHTON DRIVE, PROCEED TO JOE SLOVO DRIVE, RIGHT INTO N1 SOUTH INTO N1 NORTH, OFF-RAMP INTO GREYSTON DRIVE, TURN RIGHT INTO GREYSTON DRIVE, PROCEED TO RAUTENBACH STREET, LEFT INTO FOX STREET, RIGHT INTO THORA CRESENT, LEFT MAIN PRETORIA ROAD, RIGHT INTO 4TH STREET IN MALBORO, RIGHT INTO 1ST AVENUE, LEFT INTO VASCO DA GAMA, RIGHT INTO 16TH AVENUE, RIGHT INTO SELBOURNE STREET INTO 15 TH AVENUE MAIN TAXI RANK.

7.1.1.3. ALEXANDRA MAIN TAXI RANK @ 15TH AVENUE (Origin), DENVER BUS AND TAXI TERMINUS @ MAIN REEF ROAD (Destination) - GPCOJATA0335(1001KI1001LC10051477)FROM ALEXANDRA MAIN TAXI RANK @ 15TH AVENUE, TURN RIGHT INTO ROOSEVELDT STREET, RIGHT INTO WATT STREET, INTO PAN AFRICA TAXI RANK, LEFT INTO 3RD STREET, RIGHT INTO WATT STREET, INTO MAIN PRETORIA ROAD, PROCEED TO LOUIS BOTHA, TURN , LEFT INTO ACORN AVENUE, LEFT INTO ST PETER ROAD, PROCEED TO BEZUIDENHOUT STREET, PROCEED ECKSTEIN STREET, PROCEED INNES STREET, PROCEED INTO OBSERVATORY AVENUE, JOINING THE CURVE, 5TH STREET, INTO KITCHENER AVENUE, PROCEED TO MARATHON STREET, RIGHT INTO JULES STREET, THEN LEFT INTO 1ST STREET, PROCEED INTO MAIN REEF IN DENVER PROCEED THROUGH TO LOWER GERMISTON(OFF-LOAD AND PICK-UP)

RETURN: USE SAME ROAD UNTIL PAN AFRICA TAXI RANK, LEFT INTO 2ND STREET, PROCEED INTO SELBOURNE, LEFT TO 12TH AVENUE, RIGHT INTO SELBOURNE NORTH, RIGHT INTO 15TH AVENUE, LEFT INTO SELBOURNE, RIGHT TO 18TH AVENUE, LEFT TO ROOSEVELDT VIA EASTBANK, VIA FAR EASTBANK, RIGHT INOT FAR EASTBANK DRIVE,LEFT INTO SOUTH AFRICA CRESCENT IN TSUTSUMANI VILLAGE. BACK TO TAXI RANK IN 15TH AVENUE.

7.1.1.4. ALEXANDRA MAIN TAXI RANK @ 15TH AVENUE (Origin), JOHANNESBURG TEMPORARY ALLOCATED TAXI RANK @ CNR ALBERT & DELVERS STREET (Destination) - GPCOJATA0324(1001KI1001L600051484)FROM ALEXANDRA MAIN TAXI RANK AT 15TH AVENUE, RIGHT INTO ROOSEVELDT STREET, RIGHT INTO WATT STREET INTO PAN AFRICA TAXI RANK, LEFT INTO 3RD STREET, RIGHT INTO WATT STREET, LEFT INTO MAIN PRETORIA ROAD, PROCEED TO LOUIS BOTHA AVENUE, PROCEED TO CLARENDON PLACE, PROCEED TO KLEIN STREET, PROCEED INTO VON WILLIEGH STREET, LEFT INTO JOHANNESBURG TEMPOARY ALLOCATED TAXI RANK @ CORNER OF ALBERT AND DELVERS STREET).

RETURN JOURNEY, WITH THE SAME ROUTE UP TO PAN AFRICA TAXI RANK, LEFT INTO 2ND STREET, PROCEED TO SELBOURNE STREET, LEFT INTO 12TH AVENUE, RIGHT INTO SELBOURNE NORTH, RIGHT INTO 15TH AVENUE, LEFT INTO SELBOURNE, RIGHT INTO 18TH AVENUE, LEFT INTO ROOSEVELDT VIA EASTBANK, FAR EASTBANK, RIGHT INTO FAR EASTBANK DRIVE, LEFT INTO SOUTH AFRICA CRESCENT IN TSUTSUMANI VILLAGE, BACK USING SAME ROUTE TO 15TH AVENUE TAXI RANK.

7.1.1.5. MIDRAND MAIN TAXI RANK @ HALFWAY HOUSE (Origin), CENTURION TAXI RANK (Destination) -GPCOJATA0305(1001KN1001KT10051455)FROM HALFWAY TAXI RANK, RIGHT INTO OLD PRETORIA MAIN ROAD , RIGHT INTO BRAKFONTEIN ROAD, BACK INTO OLD JOHANNESBURG ROAD (R101), RIGHT INTO ROOIHUISKRAAL AVENUE INTO SHOPPING CENTRE , BACK INTO OLD JOHANNESBURG ROAD, RIGHT INTO SAREL BAARD STREET (M25), DROP OFF AND PICK UP AT VICKI DRIVE (CICULAR), BACK INTO SAREL STREET (M25), RIGHT INTO OLD JOHANNESBURG ROAD (R101), RIGHT INTO LENCHEN-AVENUE, PROCCED INTO LENCHEN-AVENUE NORTH, PROCEED INTO SUID STREET, LEFT INTO THE BUS AND TAXI TERMINAL IN CENTURION AND RETURN VIA THE SAME ROUTE IN REVERSE.

- 7.1.1.6. JOHANNESBURG PARK CENTRAL TAXI RANK/JACK MINCER (Origin), MIDRAND MAIN TAXI RANK @ HALFWAY HOUSE (Destination) - GPCOJATA0339(1001KS1001KN00051463)FROM JOHANNESBURG PARK CENTRAL TAXI RANK/ JACK MINCER IN NOORD STREET INTO TWIST STREET, INTO CLARENDON PLACE, INTO LOUIS BOTHA AVENUE, INTO HOUGHTON DRIVE, INTO N1 NORTH. RIGHT MALBORO DRIVE, LEFT INTO MAIN PRETORIA ROAD VIA KELVIN, RIGHT INTO GIBSON DRIVE, INTO BUCCLEUCH SHOPPING CENTRE, BACK INTO MAIN PRETORIA ROAD, RIGHT INTO WOODMEAD DRIVE, RIGHT INTO WOODMEAD SHOPPING CENTRE (OFF-LOAD & PICK-UP PASSENGERS), BACK INTO WOODMEAD DRIVE, TURN RIGHT INTO R564, WOODMEAD NORTH, TURN LEFT INTO MAIN PRETORIA ROAD, TURN LEFT INTO ALLANDALE DRIVE, TURN RIGHT INTO BEKKER STREET, INTO WATERFALL PARK (OFF-LOAD & PICK-UP PASSENGERS), PROCEED INTO VORNA VALLEY SHOPPING CENTRE, BACK INTO LEVER ROAD, PROCEED TO HALFWAY SHOPPING CENTRE, BACK TO LEVER ROAD, INTO MIDWAY SHOPPING CENTRE, PROCEED TO SUPER SPAR SHOPPING CENTRE, PROCEED TO CARLSWALD SURBURB, BACK INTO LEVER ROAD, PROCEED TO MIDWAY SHOPPING CENTRE, PROCEED INTO VODA WORLD, THEN PROCEED TO NOORDWYK SHOPPING CENTRE, BACK INTO LEVER ROAD, INTO LE ROUX AVE. VIA CENETARY CENTRE, INTO GRAND CENTRAL (OFF-LOAD & PICK UP PASSENGERS), BACK INTO RICHARDS AVENUE, VIA GALLAGER ESTATE, TURN INTO MAIN PRETORIA ROAD, INTO HALFWAY HOUSE TAXI RANK, TURN RIGHT INTO MAIN PRETORIA ROAD VIA CROWTHRONE, BACK INTO MAIN PRETORIA ROAD, INTO COOPERATE PARK INDUSTRY, BACK TO PRETORIA ROAD INTO COOPERATES PARK NORTH, TURN RIGHT INTO SAMRAND PARK, TURN LEFT INTO OLIEVENHOUTBOSCH VIA KOSMOSDAL INDUSTRY (PICK UP & OFF-LOAD), INTO SAMRAND INDUSTRIAL AREA, BACK WITH THE SAME ROUTE TO JOHANNESBURG IN REVERSE.
- 7.1.1.7. JOHANNESBURG PARK CENTRAL TAXI RANK/JACK MINCER (Origin), NORWOOD BUS AND TAXI TERMINAL AT ATHOL AND HAMLIN STREET (Destination) - GPCOJATA0321(1001KS1001L300051464)FROM JOHANNESBURG PARK CENTRAL TAXI RANK/ JACK MINCER TAXI RANK, LEFT INTO TWIST STREET, INTO CLAREDON PLACE, LOUIS BOTHA, TURN LEFT INTO OSBORN DRIVE, TURN RIGHT INTO GRANT AVENUE, PROCEED INTO 6TH AVENUE, TURN RIGHT INTO NORWOOD SHOPPING CENTRE, BACK INTO 6TH AVENUE, TURN RIGHT INTO HAMLIN EXTENSION, TURN INTO BUS AND TAXI TERMINAL AT ATHOL ROAD, BACK INTO HAMLIN STREET, TURN RIGHT INTO SCOTTS STREET (OFF-LOAD & PICK UP PASSENGERS), BACK INTO HAMLIN STREET, INTO BUS & TAXI TERMINAL AND RETURN VIA THE SAME ROUTE IN REVERSE.
- 7.1.1.8. ALEXANDRA MAIN TAXI RANK @ 15TH AVENUE (Origin), MIDRAND MAIN TAXI RANK @ HALFWAY HOUSE (Destination) - GPCOJATA0337(1001KI1001KN00051475)FROM ALEXANDRA MAIN TAXI RANK @ 15TH AVENUE, RIGHT INTO ROOSEVELDT STREET, RIGHT INTO WATT STREET, INTO PAN AFRICA TAXI RANK, LEFT INTO 3RD STREET, RIGHT INTO WATT STREET, RIGHT INTO PRETORIA MAIN ROAD, VIA KELVIN, LEFT INTO ALLANDALE ROAD, RIGHT INTO PRETORIA MAIN ROAD, RIGHT INTO PRETORIA MAIN STREET AT MIDRAND MAIN TAXI RANK (OFF-LOAD), BACK TO MAIN STREET, RIGHT INTO OLD PRETORIA ROAD, RIGHT INTO GRAND CENTRAL (OFF-LOAD), BACK TO MAIN STREET, RIGHT INTO OLD PRETORIA ROAD, RIGHT INTO GRAND CENTRAL (OFF-LOAD, INTO COOPERATE, RIGHT INTO OLD PRETORIA ROAD, RIGHT INTO GRAND CENTRAL OFF-LOAD, INTO COOPERATE PARK NORTH, RETURN TO MAIN PRETORIA ROAD, RIGHT INTO OLIFANTS ROAD, LEFT INTO LEVER ROAD IN NOORDWYK, LEFT INTO VODA WORLD, LEFT INTO LE ROUX AVENUE, PROCEED TO CRESWALD STREET, PROCEED TO MIDWAY SHOPPING CENTRE, PROCEED VORNA VALLEY, BACK TO LEVER ROAD, INTO LE ROUX TO HALFWAY HOUSE MAIN TAXI RANK IN MIDRAND.

RETURN JOURNEY: AS DESCRIBED ABOVE IN REVERSE.

- 7.2.) Current List of Routes
- 7.2.1.) Minibus taxi-type service
- 7.2.1.1. ALEXANDRA MAIN TAXI RANK @ 15TH AVENUE (Origin), JOHANNESBURG TEMPORARY ALLOCATED TAXI RANK @ CNR ALBERT & DELVERS STREET (Destination) - GPCOJATA0324(1001KI1001L600051484)FROM ALEXANDRA MAIN TAXI RANK AT 15TH AVENUE, RIGHT INTO ROOSEVELDT STREET, RIGHT INTO WATT STREET INTO PAN AFRICA TAXI RANK, LEFT INTO 3RD STREET, RIGHT INTO WATT STREET, LEFT INTO MAIN PRETORIA ROAD, PROCEED TO LOUIS BOTHA AVENUE, PROCEED TO CLARENDON PLACE, PROCEED TO KLEIN STREET, PROCEED INTO VON WILLIEGH STREET, LEFT INTO JOHANNESBURG TEMPOARY ALLOCATED TAXI RANK @ CORNER OF ALBERT AND DELVERS STREET).

RETURN JOURNEY, WITH THE SAME ROUTE UP TO PAN AFRICA TAXI RANK, LEFT INTO 2ND STREET, PROCEED TO SELBOURNE STREET, LEFT INTO 12TH AVENUE, RIGHT INTO SELBOURNE NORTH, RIGHT INTO 15TH AVENUE, LEFT INTO SELBOURNE, RIGHT INTO 18TH AVENUE, LEFT INTO ROOSEVELDT VIA EASTBANK, FAR EASTBANK, RIGHT INTO FAR EASTBANK DRIVE, LEFT INTO SOUTH AFRICA CRESCENT IN TSUTSUMANI VILLAGE, BACK USING SAME ROUTE TO 15TH AVENUE TAXI RANK.

7.2.1.2. ALEXANDRA MAIN TAXI RANK @ 15TH AVENUE (Origin), DENVER BUS AND TAXI TERMINUS @ MAIN REEF ROAD (Destination) - GPCOJATA0335(1001KI1001LC10051477)FROM ALEXANDRA MAIN TAXI RANK @ 15TH AVENUE, TURN RIGHT INTO ROOSEVELDT STREET, RIGHT INTO WATT STREET, INTO PAN AFRICA TAXI RANK, LEFT INTO 3RD STREET, RIGHT INTO WATT STREET, INTO MAIN PRETORIA ROAD, PROCEED TO LOUIS BOTHA, TURN, LEFT INTO ACORN AVENUE, LEFT INTO ST PETER ROAD, PROCEED TO BEZUIDENHOUT STREET, PROCEED ECKSTEIN STREET, PROCEED INNES STREET, PROCEED INTO OBSERVATORY AVENUE, JOINING THE CURVE, 5TH STREET, INTO KITCHENER AVENUE, PROCEED TO MARATHON STREET, RIGHT INTO JULES STREET, THEN LEFT INTO 1ST STREET, PROCEED INTO MAIN REEF IN DENVER PROCEED THROUGH TO LOWER GERMISTON(OFF-LOAD AND PICK-UP)

RETURN: USE SAME ROAD UNTIL PAN AFRICA TAXI RANK, LEFT INTO 2ND STREET, PROCEED INTO SELBOURNE, LEFT TO 12TH AVENUE, RIGHT INTO SELBOURNE NORTH, RIGHT INTO 15TH AVENUE, LEFT INTO SELBOURNE, RIGHT TO 18TH AVENUE, LEFT TO ROOSEVELDT VIA EASTBANK, VIA FAR EASTBANK, RIGHT INOT FAR EASTBANK DRIVE,LEFT INTO SOUTH AFRICA CRESCENT IN TSUTSUMANI VILLAGE. BACK TO TAXI RANK IN 15TH AVENUE.

7.2.1.3. ALEXANDRA MAIN TAXI RANK @ 15TH AVENUE (Origin), JOHANNESBURG PARK CENTRAL TAXI RANK/JACK MINCER (Destination) - GPCOJATA0326(1001KI1001KS00051476)FROM ALEXANDRA MAIN TAXI RANK @ 15TH AVENUE, RIGHT INTO ROOSEVELDT, RIGHT INTO WATT STREET INTO PAN AFRICA TAXI RANK, LEFT INTO 3RD STREET, RIGHT INTO WATT STREET, LEFT INTO MAIN PRETORIA ROAD PROCEED INTO LOUIS BOTHA AVENUE VIA BALFOUR SHOPPING CENTRE VIA ORANGE GROVE VIA YEOVILLE PROCEED TO CLAREDON PLACE PROCEED TO KLEIN STREET, LEFT INTO BREE STREET, LEFT INTO TWIST STREET INTO JACK MINCER/PARK CENTRAL TAXI RANK.

RETURN JOURNEY: TURN LEFT INTO TWIST INTO CLAREDON PLACE THEN USE THE SAME ROUTE AS ABOVE.

ALTERNATIVE RETURN JOURNEY:

FROM JACK MINCER, LEFT INTO TWIST, TURN RIGHT INTO CLAREDON PLACE, PROCEED TO LOUIS BOTHA, TURN LEFT INTO HOUGHTON DRIVE, PROCEED TO JOE SLOVO DRIVE, RIGHT INTO N1 SOUTH INTO N1 NORTH, OFF-RAMP INTO GREYSTON DRIVE, TURN RIGHT INTO GREYSTON DRIVE, PROCEED TO RAUTENBACH STREET, LEFT INTO FOX STREET, RIGHT INTO THORA CRESENT, LEFT MAIN PRETORIA ROAD, RIGHT INTO 4TH STREET IN MALBORO, RIGHT INTO 1ST AVENUE, LEFT INTO VASCO DA GAMA, RIGHT INTO 16TH AVENUE, RIGHT INTO SELBOURNE STREET INTO 15 TH AVENUE MAIN TAXI RANK.

7.2.1.4. ALEXANDRA MAIN TAXI RANK @ 15TH AVENUE (Origin), DOORNFONEIN BUS AND TAXI TERMINALS (RANK) (Destination) - GPCOJATA0314(1001KI1001KX00051488)FROM ALEXANDRA MAIN TAXI RANK AT 15TH AVENUE, TURN RIGHT INTO ROOSEVELDT, RIGHT INTO WATT STREET, PROCEED TO PAN AFRICA TAXI RANK TURN LEFT INTO 3RD STREET, TURN RIGHT INTO WATT STREET, TURN LEFT INTO MAIN PRETORIA ROAD PROCEED INTO LOUIS BOTHA AVENUE, TURN LEFT INTO JOE SLOVO DRIVE, LEFT INTO ST ANDREWS STREET, TURN RIGHT INTO BUS AND TAXI TERMINALS IN DOORFONTEIN.

RETURN JOURNEY: TURN RIGHT INTO CHARLES STREET, BACK INTO JOE SLOVO, RETURN JOUNEY AS DESCRIBED ABOVE IN REVERSE.

QUEENSTOWN

Address to which representations must be submitted: Department of Roads & Transport, Province of the Eastern Cape, Private Bag X7185, Queenstown, 5320, South Africa.

1) AOECCHLB13300 2) MTAKATENJWA NTOYAPHI

1 7012085469086

4) not available New OL6)

3) P.O. BOX 20, NEW TOWN, ELLIOT, 5460 Elliot Taxi Association
5) 1 x 15 (Seating)

Gazette Number: CHRIS HANI-10 (10 Apr 2017)

- 7.1.) Proposed List of Routes
- 7.1.1.) Minibus taxi-type service
- 7.1.1.1. Elliot (Origin), Cala (Destination) ecbrcchd004(31005431002G00045982)From authorized Elliot Rank, along R396 to Cala Rank and return.
- 7.1.1.2. Elliot (Origin), Ugie (Destination) ecbrcchd005(3100543100L810045983)From authorized Elliot Rank, along R56 to Ugie Rank and return.
- 7.1.1.3. Elliot (Origin), Engcobo (Destination) ecbrcchd006(31005431005D10045984)From authorized Elliot Rank, unmarked road via Cala Pass to Engcobo and return.
- 7.1.1.4. Elliot (Origin), Indwe (Destination) ecbrcchd007(31005431008I10045985)From authorized Elliot Rank, along R56 to Indwe Rank and return.
- 7.1.1.5. Elliot (Origin), Barkly East (Destination) ecbrcchd008(31005431000U10045986)From authorized Elliot Rank, along R58 to Barkly East Rank and return. (May be operated in reverse direction)
- 7.1.1.6. Elliot (Origin), Cape Town CBD (City of Cape Town) (Destination) ecbrcchd009(3100544209SS10045987)From authorized Elliot Rank, along R56 via Molteno to Middelburg, along N9 to N10 turn-off to Hanover, then along N1 via Beaufort West and Laingsburg to authorized Cape Town Rank and return.
- 7.1.1.7. Elliot (Origin), Johannesburg Other (Johannesburg South) (Destination) ecbrcchd010(31005412059J10045988)From authorized Elliot Rank, along R58 via Aliwal North then along N6 through Smithfield, join the N1 and bypass Bloemfontein, along N1 to Kroonstad, along R76 via Orkney to Klerksdorp, along N12 via Potchefstroom to authorized Johannesburg Rank and return.
- 7.1.1.8. Elliot (Origin), Rustenburg (Destination) ecbrcchd249(3100546100IN10048009)From Elliot Taxi rank to Barkley East, Aliwal North, Bloemfontein, Welkom, Klerksdorp, Ventersdorp, Rustenburg and return.
- 7.1.1.9. Elliot (Origin), Cape Town CBD (City of Cape Town) (Destination) ecbrcchd246(3100544209SS10048010)From Elliot Taxi rank to Engcobo, join R61 to Tsomo, Ngqamakwe, join N2 to East London, King William's Town, Grahamstown, Port Elizabeth, Cape Town and return.
- 7.1.1.1 Elliot (Origin), Port Elizabeth (Destination) ecbrcchd248(3100543100NP10048011)From Elliot taxi rank to Queenstown, Fort Beaufort, Grahamstown, Port Elizabeth and return.
- 7.1.1.1 Elliot (Origin), Pietermaritzburg (PMB/Msunduzi) (Destination) ecbrcchd245(31005422068T10048012)From Elliot taxi rank to Ugie, Maclear, Tsolo, Ioin N2 to Durban, Pietermaritzburg and return.
- 7.1.1.1 Elliot (Origin), Cape Town CBD (City of Cape Town) (Destination) ecbrcchd247(3100544209SS10048013)From Elliot to Queenstown, Tarkastad, Cradock, Graaff Reinet, Aberdeen, Beaufort West, Cape Town and return.

1) AOECCHLB13300 2) Nolundi Petronel Mvamveki	3) P.O. BOX 506, COFIMVABA, COFIMVABA, 5380
2 7304140885087	COFIMVABA TAXI ASSOCIATION
4) not available New OL	5) 1 x 15 (Seating)
6)	Gazette Number: CHRIS HANI-10 (10 Apr 2017)

7.1.) Proposed List of Routes

- 7.1.1.) Minibus taxi-type service
- 7.1.1.1. Cofimvaba (Origin), Cape Town CBD (City of Cape Town) (Destination) ecbrcud116(3100394209SS10047001)Taxi passengers and their personal effects from Cofimvaba taxi rank join R61 and N6 to Queenstown, Tarkastad, Cradock, Graafreinet join N9 to Arbdeen, Beaufort West, Langeen, Lainsburg, Tourism, Deperence, Worcester, Paarl, Khayelitsha, Langa, Gugulethu, Nyanga, Capetown and return the same route
- 7.1.1.2. Cofimvaba (Origin), Durban Metro (Destination) ecbrcud117(31003921004R10047002)From Cofimvaba taxi rank join R61 to Ngcobo, Umthatha, join N2 via Tsolo to Qumbu, Mt Frere, Mt'Ayliff, Kokstad, Umzimkhulu join R56 to Durban.
- 7.1.1.3. Cofimvaba (Origin), Pretoria (Destination) ecbrcud118(3100391100HM10047005)From Cofimvaba taxi rank join R61 and N6 to Queenstown, Jamestown Aliwal North, Rouxville, Smithfield, Reedersburg, Bloemfontein, Welkom, Orkney, Klerksdorp, Rustenburg, join N1 to Johannesburg, Kroonstad, Parys, Vereeniging, Sasol, Pretoria and retun.

- 7.1.1.4. Cofimvaba (Origin), East London (Destination) ecbrcud119(31003931004U10047006)From Cofimvaba taxi rank join R61 and T36 to Tsomo, Ngqamakwe, Ndabakazi, join N2 to Kei River to East London and return.
- 7.1.1.5. Cofimvaba (Origin), Butterworth (Destination) ecbrcud120(31003931002F10047007)From Cofimvaba taxi rank join R61 and T36 to Tsomo, NNdabakazi to Butterworth and return.
- 7.1.1.6. Cofimvaba (Origin), King Williams Town (Destination) ecbrcud121(31003931009P10047008)From Cofimvaba taxi rank join R61 and N6 to Cathcart, Stutterheim to King William's town and return
- 7.1.1.7. Cofimvaba (Origin), Port Elizabeth (Destination) ecbrcud122(3100393100NP10047009)From Cofimvaba taxi rank join T61 and N6 to Cathcart, Seymour, Fort Beafort, Grahamstown join N2 to Port Elizabeth and return on the same route with passengers.
- 7.1.1.8. Cofimvaba Taxi Rank (Origin), JOHANNESBURG PARK CITY MAIN TAXI RANK (Destination) ecbrcud12210(3001E61001S010222036)From Cofimvaba Taxi Rank join R61 via Queenstown pick up and drop off then join N6 to Jamestown via Aliwal North, Rouxville, Smithfield, Redersburg, Bloemfontein, turn right to Hayer Road drop off in Bloemfontein Train Station, pick up, turn right and join Raymond Mhlaba Street, join N1 via Winburg, Ventersburg, Kroonstad, join Villiers Street to Johannesburg Park City Taxi Rank, drop off and load and return back the same route to Cofimvaba Taxi Rank or from Cofimvaba join R61 to Ngcobo turn left then proceed to Cala, Elliot, Indwe, join R58 to Barkly East via Lady Gray, turn right to R392 via Herschel, join R726 to Zastrol, Van Standers, Wepener, Hope House, Ladybrand, Clocoland, Fixburg, join R26 via Fouriesburg, Bethlehem, Twelling, Villiers, join N3 via Hidleburg,Germiston, Bosburg, Albarton to Johannesburg Park Station Taxi Rank, drop off and load and return back the same route to Cofimvaba Taxi Rank
- 7.1.1.9. Cofimvaba Taxi Rank (Origin), Cape Town Taxi Rank(Cape Town) (Destination) ecbrcud12211(3001E64000WB10222038)From Cofimvaba Taxi Rank join R61 via Queenstown pick up at BP Garage, join R67 via Sada, pick up and proceed to Seymour, Fort Beaufort, via Grahamstown, join N2 to Port Elizabeth, Humansdorp, Plettenberg Bay, Knysna, George, Moselbay, drop off and pick up via Hiddleburg, drop off via Swelendam drop off, join R60 to Robertson, drop off and pick up join N2 to Caledon, drop off, join R320 via Harimanus drop off via Hawston, join N2 to Board river via Grabouw, Somerset West, Firgrove to Cape Town allocated Taxi Rank drop off and load and return back pick up from all allocated Taxi Ranks to Cofimvaba Taxi Rank.
- 7.1.1.1 Cofimvaba Taxi Rank (Origin), Rustenburg Taxi Rank(Rustenburg) (Destination) ecbrcud12212(3001E66000YJ10222039)From Cofimvaba Taxi Rank join R61 via Queenstown pick up at Train Station, via Jamestown, Aliwal North pick at Engine Garage, Rouxville, Smithfield, pass Riederburg, turn left take N1 via Bloemfontein, turn left join R30 via Brandfort, pass Theunissen, join R73 via Virginia Taxi Rank via Thabong, join R34 via Odendaalsrus, drop off at Taxi Rank via Bothaville, Orkney, drop off at Engine Garage via Kleksdorp Mines drop off, via Ventersdorp, via Derby turn left to R52 Rustenburg Mines, join M4 Marikana, via Brits, Bob Mines, Siza, Jabula, Ntabeni No. 6, No. 8, join R510 Northam drop off and return to Rustenburg Taxi Rank drop off and pick up from all drop offs and return back to Cofimvaba pick up from all Taxi Ranks.
- 7.1.1.1 Cofimvaba Taxi Rank (Origin), Welkom (Destination) ecbrcud12213(3001E67100MF10222040)From Cofimvaba Taxi Rank join R61 via Queenstown, pick up at Rail Way Station, join N6 via Jamestown pick up at Caltex Garage, via Aliwal North, pick at Engine Garage, via Rouxville, Smithfield, Reddersburg, Church Street, drop off Majakathatha Taxi Rank join Havery Road drop off at Rail Way Station, pick up join Raymond Mhlaba, join N1 turn left to R30 via Brandfort, drop off via Theunissen drop off at the Garage via Virginia Taxi Rank drop off, join R73 at Welkom Mines drop off, Thabong drop off, Kutlwanong drop off, Seplas drop off, Welkom Taxi Rank drop off and pick up and return back the same route to Cofimvaba pick up from all drop off points.
- 7.1.1.1 Cofimvaba Taxi Rank (Origin), CARLETONVILLE MAIN TAXI RANK (Destination) ecbrcud12214(3001E610000M10222042)From Cofimvaba Taxi Rank, join R61 via Queenstown join N6, via Jamestown, Rouxville, Smithfield, Reddersburg, Church Street via Bloemfontein, turn right to Raymond Mhlaba Street, proceed to N1 pass Verkeerdevier, via Winberg, drop off at Total Garage, proceed straight via Venterburg, via Kroonstad, join R721 via Vredefort, proceed to Parys, join R53 via Potchefstroom, join R500 via Vanderbijlpark, proceed and join R59 via Vereeniging, drop off, proceed to Sebokeng, drop off, join N12 via Lenasia, drop off and proceed to Westonaria, drop off and proceed to Fochville, drop off proceed to Carletonville Taxi Rank drop off join R500 Randfontein drop off, join N14 via Roodepoort, drop off and back to Carletonville Taxi Rank load and return to Cofimvaba (load to all pick up points and authorized taxi ranks)
- 7.1.1.1 Cofimvaba Taxi Rank (Origin), Middelburg MP (Destination) ecbrcud12215(3001E68100DN10235551)From Cofimvaba Taxi Rank join R61 via Queenstown pick at BP Garage via Jamestown, Aliwal North, Rouxville turn right R726 via Zastrom, Van Standerson, Wepener, Hobhouse, turn left to R709 via Thabanchu, join M8 Tweespruit, Lady Brand, clocoland, join R703 via Ficksburg, join R26 via Fouriesburg, Bethlehem, join M5 via Harrismith, turn left to Warden, join R34 via Vrede, join R546 via Standerton drop off at Temporary Rank, join R23 to Heidelberg, Nigel, join M17 via Springs, Delmas Taxi Rank drop off join M12 to Ogies Temporary Taxi Rank drop off join R545 to Kriel Taxi Rank drop off join R544 Emalahleni, Middelburg Taxi Rank drop off join N4 Secunda Taxi Rank drop off and pick up and return back to Cofimvaba and pick up from drop offs taxi Rank

 1) AOE 4	CCHLB13301 2) BULUMKO MOLLMAN STEMELE 6308085577089	3) 834 KATIKATI LOCATION, CATHCART, CATHCART, 5310 QUEENSTOWN UNCEDO TAXI ASSOCIATION
4) not a 6)	available New OL	5) 1 x 15 (Seating) Gazette Number: CHRIS HANI-10 (10 Apr 2017)
,		
,	roposed List of Routes Minibus taxi-type service	
,	51	brcchd108(3100HT3100HT00046119)From authorized Queenstown
7.1.1.1.	Rank, along Victoria Road to Mlungisi and return.	
7.1.1.2.	Queenstown (Origin), Ilinge (Queenstown) (Destinati Queenstown rank, along N6 to Lessyton, Ezibeleni a	ion) - ecbrcchd109(3100HT320AGM00046120)From authorized nd llinge and return.
7.1.1.3.	Queenstown (Origin), Thornhill (Tsolwana Rural) (De Queenstown Rank, along R61 to Thornhill Rank and	estination) - ecbrcchd110(3100HT3200IJ10046121)From authorized return.
7.1.1.4.	Queenstown (Origin), Whittlesea/Sada (Destination) Queenstown Rank, along N6, join R67 to authorized	 - ecbrcchd111(3100HT3100MO00046122)From authorized Whittlesea Rank and return.
7.1.1.5.	Queenstown (Origin), Cofimvaba (Destination) - ecbr Rank, along N6, join R61 to Cofimvaba Rank and ret	rcchd112(3100HT31003910046123)From authorized Queenstown turn.
7.1.1.6.		prcchd113(3100HT31002F10046124)From authorized Queenstown amakwe to Ndabakazi junction, join N2 to authorized Butterworth
7.1.1.7.	Queenstown (Origin), Tarkastad (Destination) - ecbro Rank, along R61 to Tarkastad and return.	cchd114(3100HT3100KJ10046125)From authorized Queenstown
7.1.1.8.	Queenstown (Origin), Cradock (Destination) - ecbrcc Rank, along R61 via Tarkastad to Cradock and return	hd115(3100HT31003H10046126)From authorized Queenstown n.
7.1.1.9.		on) - ecbrcchd116(3100HT31009P10046127)From authorized 46 to authorized King Williams Town Rank and return.
7.1.1.1		stination) - ecbrcchd117(3100HT3204IW10046128)From authorized 46 to King Williams Town, along N2 to authorized Mdantsane Rank
7.1.1.1		brcchd118(3100HT31004U10046129)From authorized Queenstown essway, along Fitzpatrick Road to authorized East London Rank and
7.1.1.1	Queenstown (Origin), Lady Frere (Destination) - ecbr Rank, along N6, join R396 to authorized Lady Frere	rcchd119(3100HT3100BC10046130)From authorized Queenstown Rank and return.
7.1.1.1	Queenstown (Origin), Dordrecht (Destination) - ecbro Rank, along R392 to authorized Dordrecht Rank and	cchd120(3100HT31004H10046131)From authorized Queenstown I return.
7.1.1.1	Queenstown (Origin), Sterkstroom (Destination) - ecl Rank, along N6, join R56 to authorized Sterkstroom	brcchd121(3100HT3100K210046132)From authorized Queenstown Rank and return.
7.1.1.1	Queenstown (Origin), Steynsburg (Destination) - ecb Rank, along N6, join R56 via Molteno to authorized S	orcchd122(3100HT3100K310046133)From authorized Queenstown Steynsburg Rank and return.
7.1.1.1	Queenstown (Origin), Burgersdorp (Destination) - ec Rank, along N6, join R56 to Molteno, along R397 to	brcchd123(3100HT31002C10046134)From authorized Queenstown authorized Burgersdorp Rank and return.
7114	Queensteur (Qrisin) Dert Elizabeth (Destination)	achraphd124/2100UT2100ND10046125)From outhorized

- 7.1.1.1 Queenstown (Origin), Port Elizabeth (Destination) ecbrcchd124(3100HT3100NP10046135)From authorized Queenstown Rank, along N6 to R61, along R61 to R67, along R67 via Whittlesea, join N2 via Grahamstown to authorized Port Elizabeth Rank and return.
- 7.1.1.1 Queenstown (Origin), George (Destination) ecbrcchd125(3100HT41006410046136)From authorized Queenstown Rank, along N6 to R61, along R61 to R67, along R67 via Whittlesea, join N2 via Grahamstown, Port Elizabeth and Knysna to authorized George Rank and return.
- 7.1.1.1 Queenstown (Origin), George (Destination) ecbrcchd126(3100HT41006410046137)From authorized Queenstown Rank, along N6, along R61 via Cradock, join N9, along N9 via Graaff Reinet and Uniondale, join N12, along N12 to authorized

George Rank and return.

- 7.1.1.2 Queenstown (Origin), Mosselbay (Destination) ecbrcchd127(3100HT4100EE10046139)From authorized Queenstown Rank, along N6 to R61, along R61 to R67, along R67 via Whittlesea, join N2 via Grahamstown, Port Elizabeth and George to authorized Mosselbay Rank and return.
- 7.1.1.2 Queenstown (Origin), Mosselbay (Destination) ecbrcchd128(3100HT4100EE10046140)From authorized Queenstown Rank, along N6, along R61 via Cradock, join N9, along N9 via Graaff Reinet and Uniondale, join N12, along N12 to George, along N2 to authorized Mosselbay Rank and return.
- 7.1.1.2 Queenstown (Origin), Cape Town CBD (City of Cape Town) (Destination) ecbrcchd129(3100HT4209SS10046141)From authorized Queenstown Rank, along N6, join R61, join R67 via Whittlesea, join N2 via Grahamstown and Somerset West to authorized Cape Town Rank and return.
- 7.1.1.2 Queenstown (Origin), Cape Town CBD (City of Cape Town) (Destination) ecbrcchd130(3100HT4209SS10046142)From authorized Queenstown Rank, along N6, join R61 via Cradock, join N9 via Graaff-Reinet and Uniondale, join N12 to Geoge, along N2 via Mossel Bay and Somerset West to authorized Cape Town Rank and return.
- 7.1.1.2 Queenstown (Origin), Cape Town CBD (City of Cape Town) (Destination) ecbrcchd131(3100HT4209SS10046143)From authorized Queenstown Rank, along N6, join R61 via Cradock, join N9 to Aberdeen, along R61 to Beaufort West, along N1 via Laingsburg and Paarl to authorized Cape Town Rank and return.
- 7.1.1.2 Queenstown (Origin), Sterkspruit (Destination) ecbrcchd132(3100HT3100K110046144)From authorized Queenstown Rank, along N6 via Jamestown to Aliwal North, along R58, along R392 via Herschel to authorized Sterkspruit Rank and return.
- 7.1.1.2 Queenstown (Origin), Welkom (Destination) ecbrcchd133(3100HT7100MF10046145)From authorized Queenstown Rank, along N6 via Aliwal North to Bloemfontein, along R30 via Theunissen to authorized Welkom Rank and return.
- 7.1.1.2 Queenstown (Origin), Johannesburg Other (Johannesburg South) (Destination) ecbrcchd134(3100HT12059J10046147)From authorized Queenstown Rank, along N6 via Aliwal North and Smithfield, join the N1 and bypass Bloemfontein, along N1 via Kroonstad and the Kroonval Toll Gate to authorized Johannesburg Rank and return.
- 7.1.1.2 Queenstown (Origin), Johannesburg Other (Johannesburg South) (Destination) ecbrcchd135(3100HT12059J10046148)From authorized Queenstown Rank, along N6 via Aliwal North to Bloemfontein, along R30 via Theunissen and Orkney to Klerksdorp, along N12 via Potchefstroom to authorized Johannesburg Rank and return.
- 7.1.1.2 Queenstown (Origin), Umtata (Destination) ecbrcchd136(3100HT3100LI10046149)From authorized Queenstown Rank, along N6, along R61, join Tsomo Raod via Nqamakwe to Ndabakazi junction, join N2, join Tsomo Raod via Nqamakwe to Ndabakazi junction, join N2 via Butterworth to authorized Umtata Rank and return.
- 7.1.1.3 Queenstown (Origin), Umtata (Destination) ecbrcchd137(3100HT3100LI10046150)From authorized Queenstown Rank, along N6, along R61 via Cofimvaba and Engcobo to authorized Umtata Rank and return.
- 7.1.1.3 Queenstown (Origin), Durban CBD (Durban Metro) (Destination) ecbrcchd138(3100HT2206LS10046151)From authorized Queenstown Rank, along N6, along R61 via Cofimvaba to Umtata, along N2 via Qumbu and Mount Frere, bypassing Kokstad, along R56 via Umzimkulu and Pietermaritzburg, along N3 to authorized Durban Rank and return.
- 7.1.1.3 Queenstown Taxi Rank (Origin), Cape Town Taxi Rank(Cape Town) (Destination) ecbrcchd1391(30012K4000WB10219226)From authorised Queenstown taxi rank join R61 via Tarkastad,Cradock,join N9 via Graaf-Reinet,Aberdeen,turn right and join R61 via Beaufort West,join N1 via Laingsburg,Worcester, Wellington,Paarl,Durbanville,Milnerton,Kraaifontein,Kuilsriver,Stellenbosch,or via Fort Beaufort,Grahamstown,on N2,via Port Elizaneth,Humansdorp,Plettenbergbay,Swellendam,join,R318 via Montagu,Robertson,Aston, Villiersdorp,Caledon,join N2 via Cansbaai, Hermanus, Grabouw,Somerset West,Strand,Ceres,Wellington,Bolalnd areas, Khayelitsha taxi rank drop and pickup,Nyanga taxi rank drop Phillip taxi rank drop,Langa taxi rank drop or join R367 via Molteno,Burgersdorp,Bethuli,join N1 via Richmond,Middleburg join N10 via Hannover,De Aar,Beaufort West to Cape Town Down Station drop and pickup and return on the same route or from ?Queenstown taxi rand alongN6 via Stutterhem join R346 to King Williamstown, along N2 via Port Elizabeth,Mosselbay and Mosselbay and Somerset West to Cape Town Down Station taxi rank drop and pickup and return on the same route
- 7.1.1.3 Queenstown Taxi Rank (Origin), Durban Taxi Rank (Destination) ecbrcchd1392(30012K20018410219227)From Queenstown taxi rank along N6 join R396 via Lsdy Frere,Cala, join R56 via Elliot,Ugie, Maclear, Mt.Fletcher Matatiele, Cederville,Kokstad,join R56 via UMzimkhulu,Harding,Port Shepstone,Richmond and Durban,Brook street taxi rank drop and pickup and return on the same route
- 7.1.1.3 Queenstown Taxi Rank (Origin), Upington Taxi Rank (Destination) ecbrcchd1393(30012K9001BT10219229)From

Queenstown taxi rank along N6 join R56 via Sterkstroom, Molteno, Steynsburg, middleburg, Colesburg, turn to Hannover, De-Aar, Brixtown, Prieska, Grobelaar Shoop to Uppington taxi rank or along N6 join R61 via Tarkastad, Cradock Middleburg, Colesburg to Uppington taxi rank and return on the same route

- 7.1.1.3 Queenstown Taxi Rank (Origin), Umtata Main Rank (Destination) ecbrcchd1394(30012K30014B10219230)From Queenstown taxi rank along N6 join R61 via Cofimvaba, join Tsomo Road, via Ngqamakwe to Ndabakazi junction join N2 via Butterworth, Idutywa to Umtata taxi rank and back on the same route
- 7.1.1.3 Queenstown Taxi Rank (Origin), Bloemfontein (Destination) ecbrcchd1395(30012K71001G10219231)From Queenstown taxi rank along N6 via Jamestown, Aliwal Noth Rouxville ,Smithfield ,Reddersburg to Bloemfontein Bastioin Square taxi rank drop and pickup and return on the same route

7.1.1.3 Queenstown Taxi Rank (Origin), Witbank (Destination) - ecbrcchd1396(30012K8100MX10219233)From Queenstown taxi rank,along N6 via Jamestown,Aliwal North,Rouxvile,join Smithfield,Reddersburg,Bloemfontein,drop and pickup at Baston Square taxi or join N8 via Kimberly,join N1 via Ventersburg,Kroonstad,or join R26 via Zastron,Wepener,join N1 via Ventersburg,Kroonstad,or join R26 via Zastron,Wepener,join R10 via Virginia,Welkom,Odendaalsrus,Bothaville,Orkney,Stillfontein,Klerksdorp,Ventersdorp,Rustenburg,or via Potchefstroom,Sasolburg,Sebokeng,Vanderbylpark,Litchenburg,Swartruggen,or take R26 via Hobhouse,LadyBrand,Ficksburg,Bethlehem,Harrismith,Vrede,Standerton,Ermelo,take N17,via Batplas,Barberton,Bethal,Secunda drop and pickup at Secunda taxi rank,join R35 via Middleburg,Nelsprui,or join R26 via Senekal,Petrustein,Helbron,Vereeniging,Meyerton,Alberton,Germiston,Boksburg,Benoni, Brakpan,Springs,Kempton Park,Tembisa,Sandton,Randburg,Krugersdorp,Roodepoort,Randfontein,Johannesburg,drop and pickup,at Park Station,Soweto,Bekkersdaal,Carltonvile,Rustenburg,Marikana, Brits,Garankuwa,Mabopane,Temba,Warmbath,Modimolle, Polokwane,Musina,or join N4 via Komatipoort to Witbank Ulda Road taxi rank drop and pickup and return on the same

7.1.1.3 Queenstown Taxi Rank (Origin), Cala (Destination) - ecbrcchd1390(30012K31002G10219225)From authorised Queenstown taxi rank along N6 join R396 via Lady Frere to Cala taxi rank Mtata road drop and pickup and return on the same route

> 3) 313 ZONE 1, EZIBELENI, QUEENSTOWN, 5320 QUEENSTOWN UNCEDO TAXI ASSOCIATION

Gazette Number: CHRIS HANI-10 (10 Apr 2017)

1)	AOECCHLB13302 2)	SM TYUTU	5606055838089
----	------------------	----------	---------------

2 4) not available New OL

route

6)

7.1.) Proposed List of Routes

- 7.1.1.) Minibus taxi-type service
- 7.1.1.1. Queenstown Taxi Rank (Origin), Cala (Destination) ecbrcchd1390(30012K31002G10219225)From authorised Queenstown taxi rank along N6 join R396 via Lady Frere to Cala taxi rank Mtata road drop and pickup and return on the same route

5) 1 x 6 (Seating)

7.1.1.2. Queenstown Taxi Rank (Origin), Cape Town Taxi Rank(Cape Town) (Destination) -

Cape Town Down Station taxi rank drop and pickup and return on the same route

ecbrcchd1391(30012K4000WB10219226)From authorised Queenstown taxi rank join R61 via Tarkastad,Cradock,join N9 via Graaf-Reinet,Aberdeen,turn right and join R61 via Beaufort West,join N1 via Laingsburg,Worcester, Wellington,Paarl,Durbanville,Milnerton,Kraaifontein,Kuilsriver,Stellenbosch,or via Fort Beaufort,Grahamstown,on N2,via Port Elizaneth,Humansdorp,Plettenbergbay,Swellendam,join Wilderness,Geoge,Mosselbay,riverdale,Heidelberg,Swellendam,join,R318 via Montagu,Robertson,Aston, Villiersdorp,Caledon,join N2 via Cansbaai, Hermanus, Grabouw,Somerset West,Strand,Ceres,Wellington,Bolalnd areas, Khayelitsha taxi rank drop and pickup,Nyanga taxi rank drop Phillip taxi rank drop,Langa taxi rank drop or join R367 via Molteno,Burgersdorp,Bethuli,join N1 via Richmond,Middleburg join N10 via Hannover,De Aar,Beaufort West to Cape Town Down Station drop and pickup and return on the same route or from ?Queenstown taxi rand alongN6 via Stutterhem join R346 to King Williamstown, along N2 via Port Elizabeth.Mosselbay and Mosselbay and Somerset West to

7.1.1.3. Queenstown Taxi Rank (Origin), Witbank (Destination) - ecbrcchd1396(30012K8100MX10219233)From Queenstown taxi rank, along N6 via Jamestown, Aliwal North, Rouxvile, join Smithfield, Reddersburg, Bloemfontein, drop and pickup at Baston Square taxi or join N8 via Kimberly, join N1 via Ventersburg, Kroonstad, or join R26 via Zastron, Wepener, join N1 via Ventersburg, Kroonstad, or join R26 via Zastron, Wepener, join R702 via Dewersdorp, or via Brandford, Theunissen, join R30 via Virginia, Welkom, Odendaalsrus, Bothaville, Orkney, Stillfontein, Klerksdorp, Ventersdorp, Rustenburg, or via Potchefstroom, Sasolburg, Sebokeng, Vanderbylpark, Litchenburg, Swartruggen, or take R26 via Hobhouse, LadyBrand, Ficksburg, Bethlehem, Harrismith, Vrede, Standerton, Ermelo, take N17, via Batplas, Barberton, Bethla, Secunda drop and pickup at Secunda taxi rank, join R35 via Middleburg, Nelsprui, or join R26 via, Hobhouse, Tweespruit, join R705 via Senekal, Petrustein, Helbron, Vereeniging, Meyerton, Alberton, Germiston, Boksburg, Benoni, Brakpan, Springs, Kempton Park, Tembisa, Sandton, Randburg, Krugersdorp, Roodepoort, Randfontein, Johannesburg, drop and pickup, at Park Station, Soweto, Bekkersdaal, Carltonvile, Rustenburg, Marikana, Brits, Garankuwa, Mabopane, Temba, Warmbath, Modimolle,

Polokwane,Musina,or join N4 via Komatipoort to Witbank Ulda Road taxi rank drop and pickup and return on the same route

- 7.1.1.4. Queenstown Taxi Rank (Origin), Umtata Main Rank (Destination) ecbrcchd1394(30012K30014B10219230)From Queenstown taxi rank along N6 join R61 via Cofimvaba, join Tsomo Road, via Ngqamakwe to Ndabakazi junction join N2 via Butterworth, Idutywa to Umtata taxi rank and back on the same route
- 7.1.1.5. Queenstown Taxi Rank (Origin), Bloemfontein (Destination) ecbrcchd1395(30012K71001G10219231)From Queenstown taxi rank along N6 via Jamestown, Aliwal Noth Rouxville ,Smithfield ,Reddersburg to Bloemfontein Bastioin Square taxi rank drop and pickup and return on the same route
- 7.1.1.6. Queenstown Taxi Rank (Origin), Durban Taxi Rank (Destination) ecbrcchd1392(30012K20018410219227)From Queenstown taxi rank along N6 join R396 via Lsdy Frere,Cala, join R56 via Elliot,Ugie, Maclear, Mt.Fletcher Matatiele, Cederville,Kokstad,join R56 via UMzimkhulu,Harding,Port Shepstone,Richmond and Durban,Brook street taxi rank drop and pickup and return on the same route
- 7.1.1.7. Queenstown Taxi Rank (Origin), Upington Taxi Rank (Destination) ecbrcchd1393(30012K9001BT10219229)From Queenstown taxi rank along N6 join R56 via Sterkstroom, Molteno,Steynsburg, middleburg, Colesburg,turn to Hannover, De-Aar, Brixtown, Prieska,Grobelaar Shoop to Uppington taxi rank or along N6 join R61 via Tarkastad,Cradock Middleburg,Colesburg to Uppington taxi rank and return on the same route
- 7.1.1.8. Queenstown (Origin), Durban CBD (Durban Metro) (Destination) ecbrcchd138(3100HT2206LS10046151)From authorized Queenstown Rank, along N6, along R61 via Cofimvaba to Umtata, along N2 via Qumbu and Mount Frere, bypassing Kokstad, along R56 via Umzimkulu and Pietermaritzburg, along N3 to authorized Durban Rank and return.
- 7.1.1.9. Queenstown (Origin), Umtata (Destination) ecbrcchd136(3100HT3100LI10046149)From authorized Queenstown Rank, along N6, along R61, join Tsomo Raod via Nqamakwe to Ndabakazi junction, join N2, join Tsomo Raod via Nqamakwe to Ndabakazi junction, join N2 via Butterworth to authorized Umtata Rank and return.
- 7.1.1.1 Queenstown (Origin), Umtata (Destination) ecbrcchd137(3100HT3100L110046150)From authorized Queenstown Rank, along N6, along R61 via Cofimvaba and Engcobo to authorized Umtata Rank and return.
- 7.1.1.1 Queenstown (Origin), Johannesburg Other (Johannesburg South) (Destination) ecbrcchd134(3100HT12059J10046147)From authorized Queenstown Rank, along N6 via Aliwal North and Smithfield, join the N1 and bypass Bloemfontein, along N1 via Kroonstad and the Kroonval Toll Gate to authorized Johannesburg Rank and return.
- 7.1.1.1 Queenstown (Origin), Johannesburg Other (Johannesburg South) (Destination) ecbrcchd135(3100HT12059J10046148)From authorized Queenstown Rank, along N6 via Aliwal North to Bloemfontein, along R30 via Theunissen and Orkney to Klerksdorp, along N12 via Potchefstroom to authorized Johannesburg Rank and return.
- 7.1.1.1 Queenstown (Origin), Sterkspruit (Destination) ecbrcchd132(3100HT3100K110046144)From authorized Queenstown Rank, along N6 via Jamestown to Aliwal North, along R58, along R392 via Herschel to authorized Sterkspruit Rank and return.
- 7.1.1.1 Queenstown (Origin), Welkom (Destination) ecbrcchd133(3100HT7100MF10046145)From authorized Queenstown Rank, along N6 via Aliwal North to Bloemfontein, along R30 via Theunissen to authorized Welkom Rank and return.
- 7.1.1.1 Queenstown (Origin), Queenstown (Destination) ecbrcchd108(3100HT3100HT00046119)From authorized Queenstown Rank, along Victoria Road to Mlungisi and return.
- 7.1.1.1 Queenstown (Origin), Ilinge (Queenstown) (Destination) ecbrcchd109(3100HT320AGM00046120)From authorized Queenstown rank, along N6 to Lessyton, Ezibeleni and Ilinge and return.
- 7.1.1.1 Queenstown (Origin), Thornhill (Tsolwana Rural) (Destination) ecbrcchd110(3100HT3200IJ10046121)From authorized Queenstown Rank, along R61 to Thornhill Rank and return.
- 7.1.1.1 Queenstown (Origin), Whittlesea/Sada (Destination) ecbrcchd111(3100HT3100MO00046122)From authorized Queenstown Rank, along N6, join R67 to authorized Whittlesea Rank and return.
- 7.1.1.1 Queenstown (Origin), Cofimvaba (Destination) ecbrcchd112(3100HT31003910046123)From authorized Queenstown Rank, along N6, join R61 to Cofimvaba Rank and return.
- 7.1.1.2 Queenstown (Origin), Butterworth (Destination) ecbrcchd113(3100HT31002F10046124)From authorized Queenstown Rank, along N6, along R61, join Tsomo Raod via Nqamakwe to Ndabakazi junction, join N2 to authorized Butterworth Rank and return.
- 7.1.1.2 Queenstown (Origin), Tarkastad (Destination) ecbrcchd114(3100HT3100KJ10046125)From authorized Queenstown

Rank, along R61 to Tarkastad and return.

- 7.1.1.2 Queenstown (Origin), Cradock (Destination) ecbrcchd115(3100HT31003H10046126)From authorized Queenstown Rank, along R61 via Tarkastad to Cradock and return.
- 7.1.1.2 Queenstown (Origin), King Williams Town (Destination) ecbrcchd116(3100HT31009P10046127)From authorized Queenstown Rank, along N6 to Stutterheim, join R346 to authorized King Williams Town Rank and return.
- 7.1.1.2 Queenstown (Origin), Mdantsane (East London) (Destination) ecbrcchd117(3100HT3204IW10046128)From authorized Queenstown Rank, along N6 to Stutterheim, join R346 to King Williams Town, along N2 to authorized Mdantsane Rank and return.
- 7.1.1.2 Queenstown (Origin), East London (Destination) ecbrcchd118(3100HT31004U10046129)From authorized Queenstown Rank, along N6 via Stutterheim, join Northeast Expressway, along Fitzpatrick Road to authorized East London Rank and return.
- 7.1.1.2 Queenstown (Origin), Lady Frere (Destination) ecbrcchd119(3100HT3100BC10046130)From authorized Queenstown Rank, along N6, join R396 to authorized Lady Frere Rank and return.
- 7.1.1.2 Queenstown (Origin), Dordrecht (Destination) ecbrcchd120(3100HT31004H10046131)From authorized Queenstown Rank, along R392 to authorized Dordrecht Rank and return.
- 7.1.1.2 Queenstown (Origin), Sterkstroom (Destination) ecbrcchd121(3100HT3100K210046132)From authorized Queenstown Rank, along N6, join R56 to authorized Sterkstroom Rank and return.
- 7.1.1.2 Queenstown (Origin), Steynsburg (Destination) ecbrcchd122(3100HT3100K310046133)From authorized Queenstown Rank, along N6, join R56 via Molteno to authorized Steynsburg Rank and return.
- 7.1.1.3 Queenstown (Origin), Burgersdorp (Destination) ecbrcchd123(3100HT31002C10046134)From authorized Queenstown Rank, along N6, join R56 to Molteno, along R397 to authorized Burgersdorp Rank and return.
- 7.1.1.3 Queenstown (Origin), Port Elizabeth (Destination) ecbrcchd124(3100HT3100NP10046135)From authorized Queenstown Rank, along N6 to R61, along R61 to R67, along R67 via Whittlesea, join N2 via Grahamstown to authorized Port Elizabeth Rank and return.
- 7.1.1.3 Queenstown (Origin), George (Destination) ecbrcchd125(3100HT41006410046136)From authorized Queenstown Rank, along N6 to R61, along R61 to R67, along R67 via Whittlesea, join N2 via Grahamstown, Port Elizabeth and Knysna to authorized George Rank and return.
- 7.1.1.3 Queenstown (Origin), George (Destination) ecbrcchd126(3100HT41006410046137)From authorized Queenstown Rank, along N6, along R61 via Cradock, join N9, along N9 via Graaff Reinet and Uniondale, join N12, along N12 to authorized George Rank and return.
- 7.1.1.3 Queenstown (Origin), Mosselbay (Destination) ecbrcchd127(3100HT4100EE10046139)From authorized Queenstown Rank, along N6 to R61, along R61 to R67, along R67 via Whittlesea, join N2 via Grahamstown, Port Elizabeth and George to authorized Mosselbay Rank and return.
- 7.1.1.3 Queenstown (Origin), Mosselbay (Destination) ecbrcchd128(3100HT4100EE10046140)From authorized Queenstown Rank, along N6, along R61 via Cradock, join N9, along N9 via Graaff Reinet and Uniondale, join N12, along N12 to George, along N2 to authorized Mosselbay Rank and return.
- 7.1.1.3 Queenstown (Origin), Cape Town CBD (City of Cape Town) (Destination) ecbrcchd129(3100HT4209SS10046141)From authorized Queenstown Rank, along N6, join R61, join R67 via Whittlesea, join N2 via Grahamstown and Somerset West to authorized Cape Town Rank and return.
- 7.1.1.3 Queenstown (Origin), Cape Town CBD (City of Cape Town) (Destination) ecbrcchd130(3100HT4209SS10046142)From authorized Queenstown Rank, along N6, join R61 via Cradock, join N9 via Graaff-Reinet and Uniondale, join N12 to Geoge, along N2 via Mossel Bay and Somerset West to authorized Cape Town Rank and return.
- 7.1.1.3 Queenstown (Origin), Cape Town CBD (City of Cape Town) (Destination) ecbrcchd131(3100HT4209SS10046143)From authorized Queenstown Rank, along N6, join R61 via Cradock, join N9 to Aberdeen, along R61 to Beaufort West, along N1 via Laingsburg and Paarl to authorized Cape Town Rank and return.

1) AOECCHLB133	022) MBUYISE	O ZEKELO 6502175692085 3) P.O. BOX 4, N	IGCOBO, NGCOBO, 5050 United
4		Engcobo Taxi	Association
not available	New OL	5) 1 x 15 (Seating	g)
6)		Gazette Number:	CHRIS HANI-10 (10 Apr 2017)

Culou (10/10). 0/11/10/19/10/19/20/1/

7.1.) Proposed List of Routes

ς,

7.1.1.) Minibus taxi-type service

- 7.1.1.1. Engcobo (Origin), Kokstad (Destination) ecbrcchd238(31005D21009Z10047010)Passengers and their personal effects from Ngcobo join R61 to Umthatha join N2 to Tsolo, Qumbu, Mt'Frere, Mt' Ayliff, Kokstad, Mgababa and return
- 7.1.1.2. Engcobo (Origin), Paarl (Destination) ecbrcchd239(31005D4100GH10047011)From Ngcobo taxi rank join R61 to Tsomo, Cofimvaba, Queenstown, Tarkatad, Cradock, Graafreinet, Arbedeen, Beaufort West, Lynsburg, Toiseriver, Wocester, Paarl and return
- 7.1.1.3. Engcobo (Origin), Cape Town CBD (City of Cape Town) (Destination) ecbrcchd240(31005D4209SS10047012)From Ngcobo taxi rank join R61 to Umthatha via Mqanduli, join N2 to Idutywa, Butterworth, East London, King Williams'town, Grahamstown, Port Elizabeth, Cape Town and return.
- 7.1.1.4. Engcobo (Origin), Bizana (Destination) ecbrcchd241(31005D31001F10047013)From Ngcobo taxi rank join R61 to Umthatha Lebode, Ngqeleni, Port St Johns, Flagstaff, Bizana and return
- 7.1.1.5. Engcobo (Origin), Pretoria (Destination) ecbrcchd242(31005D1100HM10047014)From Ngcobo taxi rank join N1 to Bloemfontein, Germiston, Johannesburg, Pretoria and return.
- 7.1.1.6. Engcobo (Origin), Pietermaritzburg (PMB/Msunduzi) (Destination) ecbrcchd243(31005D22068T10047015)From Ngcobo taxi rank join R61 to Umthatha join N2 to Umzimkhulu join R56 to Matatiele, Mt'Fletcher, Ixhopo, Richmond, Pietermaritzburg and return
- 7.1.1.7. Engcobo (Origin), Welkom (Via Point 1), Rustenburg (Via Point 2), Klerksdorp (Destination) ecbrcchd244(31005D61009S10047016)From Ngcobo taxi rank join R30 to Welkom, Rusternburg, Klerksdorp and return on the same route
- 7.1.1.8. Engcobo (Origin), Durban Taxi Rank (Destination) ecbrcchd2440(31005D20018410200557)From Engcobo Taxi Rang towards Mqanduli via Idutywa, Port St Johns, Lusikisiki, Flagstaff, Bizana, Port Edward or via Bulwa, Underberg, Bethlehem, Villiers, Standerton or towards Umtata via Tsolo Qumbu, Mount Frere, Mount Ayliff, Kokstad, Umzimkulu, Ixopo, Pietermaritzburg or via Portshepston to Durban and return either way.
- 7.1.1.9. Engcobo (Origin), Cape Town Taxi Rank(Cape Town) (Destination) ecbrcchd2441(31005D4000WB10200558)From Engcobo Taxi Rank via Tsomo, Cofimvaba, Queenstown, take R61 via Tarkastad, Cradock join Graaff-Reinet, Aberdeen, Bloemfontein, Leeu-Gamka, Laingsburg, Toiseriver, Worcester, Paarl take N6 via Cathcart, Stutterheim, King William's Town, East London, Port Alfred, Alexandria, or join R67 via Whittlesea, Fort Beaufort, Grahamstown, join N2 via Port Elizabeth, Humansdorp, Plettenberg bay, Knysna, Wilderness, George, Mosselbay, Riversdale, Heideberg, Swellendam via Montagu or join R72 via Durbanville, Bellville, Milnerton, Kraaifontein, Kuilsriver, Stellenbosch join N2 via Caledon, Campsbay, Grabouw, Somerset west, Strand or join R397 via Molteno, Burgersdorp, Bethuli, Steynsberg, Middleburg or join N9 via Willowmore, Uniondale join N12 via Oudtshoorn, join R62 via Ladysmith, via Ceres, Wellington, Boland area, Khayelitsha, Nyanga, Phillipi, Langa to Cape Town and return either way.
- 7.1.1.1 Engcobo (Origin), JOHANNESBURG PARK CITY MAIN TAXI RANK (Destination) ecbrcchd2442(31005D1001S010200559)From Engcobo via Elliot, Barkly East, Lady Grey, Sterkspruit, Zastron, Wepener, Hobhouse, Tweespruit, Verkeerdevlei, join N1 via Lady Brand, Clocolan, Wellington, Senekal, Heilbron, Sasolburg, Vereeniging, Natalspruit, Germiston, Voslorus, Daveyton, Witbank or via Indwe, Dordrecht, Jamestown, Aliwal North, Rouxville, Smithfield, Redersburg, Bloemfontein, join N1 via Wynburg, Ventersburg, Kroonstad, Pretoria, Polokwane, or via Brandfort, Theunissen, Welkom, Virginia, Orkney, Klerksdorp, Ventersdorp, Rustenburg, Northern, Thabazimbi, Liphalele, or via Parys, Fochville Carletonville to Johannesburg and return either way

1) AOECCHLB13302 2) A. LISANI 7706225982086	3) P.O. BOX 4, ENGCOBO, ENGCOBO, 5050 United
5	Engcobo Taxi Association
4) LECCHLB90177 Amendment of Route6)	5) 1 x 15 (Seating) Gazette Number: CHRIS HANI-10 (10 Apr 2017)

7.1.) Proposed List of Routes

7.1.1.) Minibus taxi-type service

- 7.1.1.1. Engcobo (Origin), Kokstad (Destination) ecbrcchd238(31005D21009Z10047010)Passengers and their personal effects from Ngcobo join R61 to Umthatha join N2 to Tsolo, Qumbu, Mt'Frere, Mt' Ayliff, Kokstad, Mgababa and return
- 7.1.1.2. Engcobo (Origin), Paarl (Destination) ecbrcchd239(31005D4100GH10047011)From Ngcobo taxi rank join R61 to Tsomo, Cofimvaba, Queenstown, Tarkatad, Cradock, Graafreinet, Arbedeen, Beaufort West, Lynsburg, Toiseriver, Wocester, Paarl and return

- 7.1.1.3. Engcobo (Origin), Bizana (Destination) ecbrcchd241(31005D31001F10047013)From Ngcobo taxi rank join R61 to Umthatha Lebode, Ngqeleni, Port St Johns, Flagstaff, Bizana and return
- 7.1.1.4. Engcobo (Origin), Cape Town CBD (City of Cape Town) (Destination) ecbrcchd240(31005D4209SS10047012)From Ngcobo taxi rank join R61 to Umthatha via Mqanduli, join N2 to Idutywa, Butterworth, East London, King Williams'town, Grahamstown, Port Elizabeth, Cape Town and return.
- 7.1.1.5. Engcobo (Origin), Pietermaritzburg (PMB/Msunduzi) (Destination) ecbrcchd243(31005D22068T10047015)From Ngcobo taxi rank join R61 to Umthatha join N2 to Umzimkhulu join R56 to Matatiele, Mt'Fletcher, Ixhopo, Richmond, Pietermaritzburg and return
- 7.1.1.6. Engcobo (Origin), Pretoria (Destination) ecbrcchd242(31005D1100HM10047014)From Ngcobo taxi rank join N1 to Bloemfontein, Germiston, Johannesburg, Pretoria and return.
- 7.1.1.7. Engcobo (Origin), Welkom (Via Point 1), Rustenburg (Via Point 2), Klerksdorp (Destination) ecbrcchd244(31005D61009S10047016)From Ngcobo taxi rank join R30 to Welkom, Rusternburg, Klerksdorp and return on the same route
- 7.1.1.8. Engcobo (Origin), Durban Taxi Rank (Destination) ecbrcchd2440(31005D20018410200557)From Engcobo Taxi Rang towards Mqanduli via Idutywa, Port St Johns, Lusikisiki, Flagstaff, Bizana, Port Edward or via Bulwa, Underberg, Bethlehem, Villiers, Standerton or towards Umtata via Tsolo Qumbu, Mount Frere, Mount Ayliff, Kokstad, Umzimkulu, Ixopo, Pietermaritzburg or via Portshepston to Durban and return either way.
- 7.1.1.9. Engcobo (Origin), Cape Town Taxi Rank(Cape Town) (Destination) ecbrcchd2441(31005D4000WB10200558)From Engcobo Taxi Rank via Tsomo, Cofimvaba, Queenstown, take R61 via Tarkastad, Cradock join Graaff-Reinet, Aberdeen, Bloemfontein, Leeu-Gamka, Laingsburg, Toiseriver, Worcester, Paarl take N6 via Cathcart, Stutterheim, King William's Town, East London, Port Alfred, Alexandria, or join R67 via Whittlesea, Fort Beaufort, Grahamstown, join N2 via Port Elizabeth, Humansdorp, Plettenberg bay, Knysna, Wilderness, George, Mosselbay, Riversdale, Heideberg, Swellendam via Montagu or join R72 via Durbanville, Bellville, Milnerton, Kraaifontein, Kuilsriver, Stellenbosch join N2 via Caledon, Campsbay, Grabouw, Somerset west, Strand or join R397 via Molteno, Burgersdorp, Bethuli, Steynsberg, Middleburg or join N9 via Willowmore, Uniondale join N12 via Oudtshoorn, join R62 via Ladysmith, via Ceres, Wellington, Boland area, Khayelitsha, Nyanga, Phillipi, Langa to Cape Town and return either way.
- 7.1.1.1 Engcobo (Origin), JOHANNESBURG PARK CITY MAIN TAXI RANK (Destination) ecbrcchd2442(31005D1001S010200559)From Engcobo via Elliot, Barkly East, Lady Grey, Sterkspruit, Zastron, Wepener, Hobhouse, Tweespruit, Verkeerdevlei, join N1 via Lady Brand, Clocolan, Wellington, Senekal, Heilbron, Sasolburg, Vereeniging, Natalspruit, Germiston, Voslorus, Daveyton, Witbank or via Indwe, Dordrecht, Jamestown, Aliwal North, Rouxville, Smithfield, Redersburg, Bloemfontein, join N1 via Wynburg, Ventersburg, Kroonstad, Pretoria, Polokwane, or via Brandfort, Theunissen, Welkom, Virginia, Orkney, Klerksdorp, Ventersdorp, Rustenburg, Northern, Thabazimbi, Liphalele, or via Parys, Fochville Carletonville to Johannesburg and return either way
- 7.2.) Current List of Routes
- 7.2.1.) Minibus taxi-type service
- 7.2.1.1. Engcobo (Origin), Cape Town Taxi Rank(Cape Town) (Destination) ecbrcchd2441(31005D4000WB10200558)From Engcobo Taxi Rank via Tsomo, Cofimvaba, Queenstown, take R61 via Tarkastad, Cradock join Graaff-Reinet, Aberdeen, Bloemfontein, Leeu-Gamka, Laingsburg, Toiseriver, Worcester, Paarl take N6 via Cathcart, Stutterheim, King William's Town, East London, Port Alfred, Alexandria, or join R67 via Whittlesea, Fort Beaufort, Grahamstown, join N2 via Port Elizabeth, Humansdorp, Plettenberg bay, Knysna, Wilderness, George, Mosselbay, Riversdale, Heideberg, Swellendam via Montagu or join R72 via Durbanville, Bellville, Milnerton, Kraaifontein, Kuilsriver, Stellenbosch join N2 via Caledon, Campsbay, Grabouw, Somerset west, Strand or join R397 via Molteno, Burgersdorp, Bethuli, Steynsberg, Middleburg or join N9 via Willowmore, Uniondale join N12 via Oudtshoorn, join R62 via Ladysmith, via Ceres, Wellington, Boland area, Khayelitsha, Nyanga, Phillipi, Langa to Cape Town and return either way.
- 7.2.1.2. Engcobo (Origin), Welkom (Via Point 1), Rustenburg (Via Point 2), Klerksdorp (Destination) ecbrcchd244(31005D61009S10047016)From Ngcobo taxi rank join R30 to Welkom, Rusternburg, Klerksdorp and return on the same route
- 7.2.1.3. Engcobo (Origin), Durban Taxi Rank (Destination) ecbrcchd2440(31005D20018410200557)From Engcobo Taxi Rang towards Mqanduli via Idutywa, Port St Johns, Lusikisiki, Flagstaff, Bizana, Port Edward or via Bulwa, Underberg, Bethlehem, Villiers, Standerton or towards Umtata via Tsolo Qumbu, Mount Frere, Mount Ayliff, Kokstad, Umzimkulu, Ixopo, Pietermaritzburg or via Portshepston to Durban and return either way.
- 7.2.1.4. Engcobo (Origin), Pietermaritzburg (PMB/Msunduzi) (Destination) ecbrcchd243(31005D22068T10047015)From Ngcobo taxi rank join R61 to Umthatha join N2 to Umzimkhulu join R56 to Matatiele, Mt'Fletcher, Ixhopo, Richmond, Pietermaritzburg and return
- 7.2.1.5. Engcobo (Origin), Cape Town CBD (City of Cape Town) (Destination) ecbrcchd240(31005D4209SS10047012)From

Ngcobo taxi rank join R61 to Umthatha via Mqanduli, join N2 to Idutywa, Butterworth, East London, King Williams'town, Grahamstown, Port Elizabeth, Cape Town and return.

- 7.2.1.6. Engcobo (Origin), Pretoria (Destination) ecbrcchd242(31005D1100HM10047014)From Ngcobo taxi rank join N1 to Bloemfontein, Germiston, Johannesburg, Pretoria and return.
- 7.2.1.7. Engcobo (Origin), Bizana (Destination) ecbrcchd241(31005D31001F10047013)From Ngcobo taxi rank join R61 to Umthatha Lebode, Ngqeleni, Port St Johns, Flagstaff, Bizana and return
- 7.2.1.8. Engcobo (Origin), Paarl (Destination) ecbrcchd239(31005D4100GH10047011)From Ngcobo taxi rank join R61 to Tsomo, Cofimvaba, Queenstown, Tarkatad, Cradock, Graafreinet, Arbedeen, Beaufort West, Lynsburg, Toiseriver, Wocester, Paarl and return
- 7.2.1.9. Engcobo (Origin), Kokstad (Destination) ecbrcchd238(31005D21009Z10047010)Passengers and their personal effects from Ngcobo join R61 to Umthatha join N2 to Tsolo, Qumbu, Mt'Frere, Mt' Ayliff, Kokstad, Mgababa and return

1) AOECCHLB13302 2) M.C. MDAKA 7307095787083 6	 P.O. BOX 67, ENGCOBO, ENGCOBO, 5050 United Engcobo Taxi Association
4) not available New OL	5) 1 x 15 (Seating)
6)	Gazette Number: CHRIS HANI-10 (10 Apr 2017)

7.1.) Proposed List of Routes

- 7.1.1.) Minibus taxi-type service
- 7.1.1.1. Engcobo (Origin), Paarl (Destination) ecbrcchd239(31005D4100GH10047011)From Ngcobo taxi rank join R61 to Tsomo, Cofimvaba, Queenstown, Tarkatad, Cradock, Graafreinet, Arbedeen, Beaufort West, Lynsburg, Toiseriver, Wocester, Paarl and return
- 7.1.1.2. Engcobo (Origin), Cape Town CBD (City of Cape Town) (Destination) ecbrcchd240(31005D4209SS10047012)From Ngcobo taxi rank join R61 to Umthatha via Mqanduli, join N2 to Idutywa, Butterworth, East London, King Williams'town, Grahamstown, Port Elizabeth, Cape Town and return.
- 7.1.1.3. Engcobo (Origin), Bizana (Destination) ecbrcchd241(31005D31001F10047013)From Ngcobo taxi rank join R61 to Umthatha Lebode, Ngqeleni, Port St Johns, Flagstaff, Bizana and return
- 7.1.1.4. Engcobo (Origin), Pretoria (Destination) ecbrcchd242(31005D1100HM10047014)From Ngcobo taxi rank join N1 to Bloemfontein, Germiston, Johannesburg, Pretoria and return.
- 7.1.1.5. Engcobo (Origin), Pietermaritzburg (PMB/Msunduzi) (Destination) ecbrcchd243(31005D22068T10047015)From Ngcobo taxi rank join R61 to Umthatha join N2 to Umzimkhulu join R56 to Matatiele, Mt'Fletcher, Ixhopo, Richmond, Pietermaritzburg and return
- 7.1.1.6. Engcobo (Origin), Welkom (Via Point 1), Rustenburg (Via Point 2), Klerksdorp (Destination) ecbrcchd244(31005D61009S10047016)From Ngcobo taxi rank join R30 to Welkom, Rusternburg, Klerksdorp and return on the same route
- 7.1.1.7. Engcobo (Origin), Kokstad (Destination) ecbrcchd238(31005D21009Z10047010)Passengers and their personal effects from Ngcobo join R61 to Umthatha join N2 to Tsolo, Qumbu, Mt'Frere, Mt' Ayliff, Kokstad, Mgababa and return
- 7.1.1.8. Engcobo (Origin), Durban Taxi Rank (Destination) ecbrcchd2440(31005D20018410200557)From Engcobo Taxi Rang towards Mqanduli via Idutywa, Port St Johns, Lusikisiki, Flagstaff, Bizana, Port Edward or via Bulwa, Underberg, Bethlehem, Villiers, Standerton or towards Umtata via Tsolo Qumbu, Mount Frere, Mount Ayliff, Kokstad, Umzimkulu, Ixopo, Pietermaritzburg or via Portshepston to Durban and return either way.
- 7.1.1.9. Engcobo (Origin), Cape Town Taxi Rank(Cape Town) (Destination) ecbrcchd2441(31005D4000WB10200558)From Engcobo Taxi Rank via Tsomo, Cofimvaba, Queenstown, take R61 via Tarkastad, Cradock join Graaff-Reinet, Aberdeen, Bloemfontein, Leeu-Gamka, Laingsburg, Toiseriver, Worcester, Paarl take N6 via Cathcart, Stutterheim, King William's Town, East London, Port Alfred, Alexandria, or join R67 via Whittlesea, Fort Beaufort, Grahamstown, join N2 via Port Elizabeth, Humansdorp, Plettenberg bay, Knysna, Wilderness, George, Mosselbay, Riversdale, Heideberg, Swellendam via Montagu or join R72 via Durbanville, Bellville, Milnerton, Kraaifontein, Kuilsriver, Stellenbosch join N2 via Caledon, Campsbay, Grabouw, Somerset west, Strand or join R397 via Molteno, Burgersdorp, Bethuli, Steynsberg, Middleburg or join N9 via Willowmore, Uniondale join N12 via Oudtshoorn, join R62 via Ladysmith, via Ceres, Wellington, Boland area, Khayelitsha, Nyanga, Phillipi, Langa to Cape Town and return either way.
- 7.1.1.1 Engcobo (Origin), JOHANNESBURG PARK CITY MAIN TAXI RANK (Destination) ecbrcchd2442(31005D1001S010200559)From Engcobo via Elliot, Barkly East, Lady Grey, Sterkspruit, Zastron, Wepener, Hobhouse, Tweespruit, Verkeerdevlei, join N1 via Lady Brand, Clocolan, Wellington, Senekal, Heilbron,

Sasolburg, Vereeniging, Natalspruit, Germiston, Voslorus, Daveyton, Witbank or via Indwe, Dordrecht, Jamestown, Aliwal North, Rouxville, Smithfield, Redersburg, Bloemfontein, join N1 via Wynburg, Ventersburg, Kroonstad, Pretoria, Polokwane, or via Brandfort, Theunissen, Welkom, Virginia, Orkney, Klerksdorp, Ventersdorp, Rustenburg, Northern, Thabazimbi, Liphalele, or via Parys, Fochville Carletonville to Johannesburg and return either way

1) AOECCHLB13306 2) Xolani Prusente 7303275996081	3) P.O BOX 43, DORDRECHT, DORDRECHT, 5435
0	Dordrecht Taxi Association
4) not available New OL6)	5) 1 x 15 (Seating) Gazette Number: CHRIS HANI-10 (10 Apr 2017)

7.1.) Proposed List of Routes

7.1.1.) Minibus taxi-type service

7.1.1.1. Dordrecht (Origin), Dordrecht (Destination) - ecbrcchd259(31004H31004H00056044)From Dordrecht Taxi Rank, left into Grey Street, which becomes R392 to Mhlanga turn-off, right along unmarked gravel road for about 5KM to Mhlanga demarcated stops. Option to pick up passengers and return to Dordrecht or to onlly set down passengers and then continue to Rossouw as per Rossouw route

7.1.1.2. Dordrecht (Origin), Dordrecht (Destination) - ecbrcchd260(31004H31004H00056045)Return from Mhlanga to R392, right along R392, right into the R64 to Rossouw demarcated stops and return to Dordrecht

7.1.1.3. Dordrecht (Origin), Dordrecht (Destination) - ecbrcchd261(31004H31004H00056047)From Dordrecht Taxi Rank, along Grey Street, which bacomes R392, left into R64 to the farms and return

- 7.1.1.4. Dordrecht (Origin), Dordrecht (Destination) ecbrcchd262(31004H31004H00056048)From Dordrecht Taxi Rank along Grey Street, right into Church Street to Sinako Location and return
- 7.1.1.5. Dordrecht (Origin), Langa (Ndabeni) (Destination) ecbrcchd263(31004H1000Z310056051)From Dordrecht Taxi Rank, left into Grey Street to 3-way stop, left into R56 through Molteno to Middleburg, along R398 to N1 turn-off, along N1 through Richmond, Three Sisters, Worcester and Paarl to Cape Town, Langa Taxi Rank and Return
- 7.1.1.6. Dordrecht (Origin), Johannesburg Taxi Rank (Destination) ecbrcchd264(31004H1000Z310056059)From Dordrecht Taxi Rank, left into Grey Street to 3-way stop, left into R56 to Gimbar Bridge, join N6 through Jamestown and Reddersburg to Bloemfontein, join the N1, then the R30 through Virginia, Welkom, Bothaville, Orkney and Klerksdorp, then along the N12 hrough Potchefstroom to Johannesburg Taxi Rank as per agreement. Option to return to Dordrecht or to continue via the N1 to Pretoria Taxi Rank as per agreement and return to Dordrecht.
- 7.1.1.7. Dordrecht (Origin), Langa (Ndabeni) (Destination) ecbrcchd265(31004H1000Z310056060)From Dordrecht Taxi Rank,right into Grey Street, along R392, along R396 to Queenstown, then along R61 to Cradock, along N10 to Addo Road, along N2 through Port Elizabeth, Mossel Bay, Somerset West to Cape Town, Langa Taxi Rank and return.

1) AOECCHLB133062) T. Takayi 6306155878080	 P.O.Box 57, Englobo, Englobo, 5050 United Engcobo
1	Taxi Association
4) not available New OL6)	5) 1 x 21 (Seating) Gazette Number: CHRIS HANI-10 (10 Apr 2017)

7.1.) Proposed List of Routes

7.1.1.) Minibus taxi-type service

- 7.1.1.1. Engcobo (Origin), Cape Town CBD (City of Cape Town) (Destination) ecbrcchd240(31005D4209SS10047012)From Ngcobo taxi rank join R61 to Umthatha via Mqanduli, join N2 to Idutywa, Butterworth, East London, King Williams'town, Grahamstown, Port Elizabeth, Cape Town and return.
- 7.1.1.2. Engcobo (Origin), Bizana (Destination) ecbrcchd241(31005D31001F10047013)From Ngcobo taxi rank join R61 to Umthatha Lebode, Ngqeleni, Port St Johns, Flagstaff, Bizana and return
- 7.1.1.3. Engcobo (Origin), Kokstad (Destination) ecbrcchd238(31005D21009Z10047010)Passengers and their personal effects from Ngcobo join R61 to Umthatha join N2 to Tsolo, Qumbu, Mt'Frere, Mt' Ayliff, Kokstad, Mgababa and return
- 7.1.1.4. Engcobo (Origin), Paarl (Destination) ecbrcchd239(31005D4100GH10047011)From Ngcobo taxi rank join R61 to Tsomo, Cofimvaba, Queenstown, Tarkatad, Cradock, Graafreinet, Arbedeen, Beaufort West, Lynsburg, Toiseriver, Wocester, Paarl and return
- 7.1.1.5. Engcobo (Origin), Durban Taxi Rank (Destination) ecbrcchd2440(31005D20018410200557)From Engcobo Taxi Rang towards Mqanduli via Idutywa, Port St Johns, Lusikisiki, Flagstaff, Bizana, Port Edward or via Bulwa, Underberg, Bethlehem, Villiers, Standerton or towards Umtata via Tsolo Qumbu, Mount Frere, Mount Ayliff, Kokstad, Umzimkulu,

Ixopo, Pietermaritzburg or via Portshepston to Durban and return either way.

- 7.1.1.6. Engcobo (Origin), Cape Town Taxi Rank(Cape Town) (Destination) ecbrcchd2441(31005D4000WB10200558)From Engcobo Taxi Rank via Tsomo, Cofimvaba, Queenstown, take R61 via Tarkastad, Cradock join Graaff-Reinet, Aberdeen, Bloemfontein, Leeu-Gamka, Laingsburg, Toiseriver, Worcester, Paarl take N6 via Cathcart, Stutterheim, King William's Town, East London, Port Alfred, Alexandria, or join R67 via Whittlesea, Fort Beaufort, Grahamstown, join N2 via Port Elizabeth, Humansdorp, Plettenberg bay, Knysna, Wilderness, George, Mosselbay, Riversdale, Heideberg, Swellendam via Montagu or join R72 via Durbanville, Bellville, Milnerton, Kraaifontein, Kuilsriver, Stellenbosch join N2 via Caledon, Campsbay, Grabouw, Somerset west, Strand or join R397 via Molteno, Burgersdorp, Bethuli, Steynsberg, Middleburg or join N9 via Willowmore, Uniondale join N12 via Oudtshoorn, join R62 via Ladysmith, via Ceres, Wellington, Boland area, Khayelitsha, Nyanga, Phillipi, Langa to Cape Town and return either way.
- 7.1.1.7. Engcobo (Origin), JOHANNESBURG PARK CITY MAIN TAXI RANK (Destination) ecbrcchd2442(31005D1001S010200559)From Engcobo via Elliot, Barkly East, Lady Grey, Sterkspruit, Zastron, Wepener, Hobhouse, Tweespruit, Verkeerdevlei, join N1 via Lady Brand, Clocolan, Wellington, Senekal, Heilbron, Sasolburg, Vereeniging, Natalspruit, Germiston, Voslorus, Daveyton, Witbank or via Indwe, Dordrecht, Jamestown, Aliwal North, Rouxville, Smithfield, Redersburg, Bloemfontein, join N1 via Wynburg, Ventersburg, Kroonstad, Pretoria, Polokwane, or via Brandfort, Theunissen, Welkom, Virginia, Orkney, Klerksdorp, Ventersdorp, Rustenburg, Northern, Thabazimbi, Liphalele, or via Parys, Fochville Carletonville to Johannesburg and return either way
- 7.1.1.8. Engcobo (Origin), Welkom (Via Point 1), Rustenburg (Via Point 2), Klerksdorp (Destination) ecbrcchd244(31005D61009S10047016)From Ngcobo taxi rank join R30 to Welkom, Rusternburg, Klerksdorp and return on the same route
- 7.1.1.9. Engcobo (Origin), Pretoria (Destination) ecbrcchd242(31005D1100HM10047014)From Ngcobo taxi rank join N1 to Bloemfontein, Germiston, Johannesburg, Pretoria and return.
- 7.1.1.1 Engcobo (Origin), Pietermaritzburg (PMB/Msunduzi) (Destination) ecbrcchd243(31005D22068T10047015)From Ngcobo taxi rank join R61 to Umthatha join N2 to Umzimkhulu join R56 to Matatiele, Mt'Fletcher, Ixhopo, Richmond, Pietermaritzburg and return

1) AOECCHLB13306 2) N MAHESHANA-MKWAMBI 2 7506270864084	3) GERMISTON, GERMISTON, GERMISTON, 1400
4) not available New OL6)	5) 1 x 13 (Seating) Gazette Number: CHRIS HANI-10 (10 Apr 2017)
7.1) Proposed List of Pourtos	

7.1.) Proposed List of Routes

7.1.1.) Charter service

7.1.1.1. Queenstown (Origin), Queenstown (Destination) - ecbrcchdchar003(3100HT3100HT00132880)The conveyence of persons and their personal effects on pre-arranged trips from Lukhanji municipality to points within RSA and return back

1) AOECCHLB13315 2) BADUDULE LENNOX MALOTE 1 6610065910085	3) P.O COGLAN, ENGCOBO, 5050
4) not available New OL6)	5) 1 x 28 (Seating) Gazette Number: CHRIS HANI-10 (10 Apr 2017)
7.1.) Proposed List of Routes	

7.1.1.) Educational Transport

7.1.1.1. Engcobo Rural (Origin), Engcobo (Destination) - ecbrcchdedu141(31005E31005D00226165)The conveyance of leaners and their personal effect from Mvala (Engcobo rural to Zulu J.S.S. and return with the same route

7.1.2.) Charter service

7.1.2.1. Engcobo (Origin), Engcobo (Destination) - ecbrcchdchar019(31005D31005D00136379)The conveyence of persons and their personal effects on pre-arranged trips from from Engcobo to points within RSA and return back.

1) AOECCHLB133162) SM Mbutuma 7312035172081	 P O Box 276, Engcobo, EC, 5050 United Engcobo Taxi
3	Association
4) not available New OL6)	5) 1 x 13 (Seating) Gazette Number: CHRIS HANI-10 (10 Apr 2017)

7.1.) Proposed List of Routes

- 7.1.1.) Minibus taxi-type service
- 7.1.1.1. Engcobo (Origin), Durban Taxi Rank (Destination) ecbrcchd2440(31005D20018410200557)From Engcobo Taxi Rang towards Mqanduli via Idutywa, Port St Johns, Lusikisiki, Flagstaff, Bizana, Port Edward or via Bulwa, Underberg, Bethlehem, Villiers, Standerton or towards Umtata via Tsolo Qumbu, Mount Frere, Mount Ayliff, Kokstad, Umzimkulu, Ixopo, Pietermaritzburg or via Portshepston to Durban and return either way.
- 7.1.1.2. Engcobo (Origin), Cape Town Taxi Rank(Cape Town) (Destination) ecbrcchd2441(31005D4000WB10200558)From Engcobo Taxi Rank via Tsomo, Cofimvaba, Queenstown, take R61 via Tarkastad, Cradock join Graaff-Reinet, Aberdeen, Bloemfontein, Leeu-Gamka, Laingsburg, Toiseriver, Worcester, Paarl take N6 via Cathcart, Stutterheim, King William's Town, East London, Port Alfred, Alexandria, or join R67 via Whittlesea, Fort Beaufort, Grahamstown, join N2 via Port Elizabeth, Humansdorp, Plettenberg bay, Knysna, Wilderness, George, Mosselbay, Riversdale, Heideberg, Swellendam via Montagu or join R72 via Durbanville, Bellville, Milnerton, Kraaifontein, Kuilsriver, Stellenbosch join N2 via Caledon, Campsbay, Grabouw, Somerset west, Strand or join R397 via Molteno, Burgersdorp, Bethuli, Steynsberg, Middleburg or join N9 via Willowmore, Uniondale join N12 via Oudtshoorn, join R62 via Ladysmith, via Ceres, Wellington, Boland area, Khayelitsha, Nyanga, Phillipi, Langa to Cape Town and return either way.
- 7.1.1.3. Engcobo (Origin), JOHANNESBURG PARK CITY MAIN TAXI RANK (Destination) ecbrcchd2442(31005D1001S010200559)From Engcobo via Elliot, Barkly East, Lady Grey, Sterkspruit, Zastron, Wepener, Hobhouse, Tweespruit, Verkeerdevlei, join N1 via Lady Brand, Clocolan, Wellington, Senekal, Heilbron, Sasolburg, Vereeniging, Natalspruit, Germiston, Voslorus, Daveyton, Witbank or via Indwe, Dordrecht, Jamestown, Aliwal North, Rouxville, Smithfield, Redersburg, Bloemfontein, join N1 via Wynburg, Ventersburg, Kroonstad, Pretoria, Polokwane, or via Brandfort, Theunissen, Welkom, Virginia, Orkney, Klerksdorp, Ventersdorp, Rustenburg, Northern, Thabazimbi, Liphalele, or via Parys, Fochville Carletonville to Johannesburg and return either way
- 7.1.1.4. Engcobo (Origin), Kokstad (Destination) ecbrcchd238(31005D21009Z10047010)Passengers and their personal effects from Ngcobo join R61 to Umthatha join N2 to Tsolo, Qumbu, Mt'Frere, Mt' Ayliff, Kokstad, Mgababa and return
- 7.1.1.5. Engcobo (Origin), Paarl (Destination) ecbrcchd239(31005D4100GH10047011)From Ngcobo taxi rank join R61 to Tsomo, Cofimvaba, Queenstown, Tarkatad, Cradock, Graafreinet, Arbedeen, Beaufort West, Lynsburg, Toiseriver, Wocester, Paarl and return
- 7.1.1.6. Engcobo (Origin), Cape Town CBD (City of Cape Town) (Destination) ecbrcchd240(31005D4209SS10047012)From Ngcobo taxi rank join R61 to Umthatha via Mqanduli, join N2 to Idutywa, Butterworth, East London, King Williams'town, Grahamstown, Port Elizabeth, Cape Town and return.
- 7.1.1.7. Engcobo (Origin), Bizana (Destination) ecbrcchd241(31005D31001F10047013)From Ngcobo taxi rank join R61 to Umthatha Lebode, Ngqeleni, Port St Johns, Flagstaff, Bizana and return
- 7.1.1.8. Engcobo (Origin), Pretoria (Destination) ecbrcchd242(31005D1100HM10047014)From Ngcobo taxi rank join N1 to Bloemfontein, Germiston, Johannesburg, Pretoria and return.
- 7.1.1.9. Engcobo (Origin), Pietermaritzburg (PMB/Msunduzi) (Destination) ecbrcchd243(31005D22068T10047015)From Ngcobo taxi rank join R61 to Umthatha join N2 to Umzimkhulu join R56 to Matatiele, Mt'Fletcher, Ixhopo, Richmond, Pietermaritzburg and return

- 7.1.1.1 Engcobo (Origin), Welkom (Via Point 1), Rustenburg (Via Point 2), Klerksdorp (Destination) ecbrcchd244(31005D61009S10047016)From Ngcobo taxi rank join R30 to Welkom, Rusternburg, Klerksdorp and return on the same route
- 1) AOECCHLB13316 2) M P APLENI 7505295579081
53) P.O BOX 670, QUEENSTOWN, QUEENSTOWN, 5320
MACHIBINI-ILINGE TAXI ORGANISATION4) not availableNew OL5) 1 x 15 (Seating)6)Gazette Number:CHRIS HANI-10 (10 Apr 2017)
- 7.1.) Proposed List of Routes
- 7.1.1.) Minibus taxi-type service
- 7.1.1.1. Machibini (Origin), Messina (Destination) ecbrochd0722(3001DR5100DI10209172)From Machibini taking DR08571 and join N6/R61 via Queenstown, Jamestown, Aliwal North, Rouxville, Smithfield, Reddersberg, via Mangaung, Bloemfontein, join N1 via Kroonstad, Viljoenskroon, Vanderbijlpark, Vereeniging, Sharpville, Sebokeng, Evaton, Helderberg, Nigel, Devos, Alberton, Carletonville, Germiston, Springs, Benoni, Delmas, Johannesburg, join M1 via Soweto, Roodeport, Randfontein, Randburg, Krufersdorp, Britz, Mahikeng, Marikana, Rustenburg, Notham, or join R41 via Lady Frere, Cala join R56 via Elliot, turn left near Spar and join R58 via Barkley East, Lady Grey, Aliwal North, or join R41 and turn right and join R56 towards Dordrecht, Indwe, Elliot, or from R58 turn rigth towards Herschel, via Sterkspruit, Zastron, or join R30 cia Ventersdorp, Coligny, Koster, Lichtenburg, Bakerville, Mafikeng, Notham, Gambly, Marikana, via Rustenburg, Makgolwaneng, Thabazimbi, Modintle, or join R21 via Kempton Park, Tembisa, Pretoria, Ga-Rankuwa, Mabopane, Soshanguve, Marokolng, Temba, Bela-Bela, Morgophong, Mokopane, Seshego, Tzaneen, Duivelskloof, Soekmekaar, or via Brandfort, Theunissen, Virginia, Welkom, Oendalsrus, Alanridge, Vredfort, Parys, Vierfontein, Orkney, Klerksdorp, Stilfontein, Potchefstroom, Delmas, Ogies, Westonoria, Orange Farm, Johannesburg, join N1 via Polokwana, Makhado, Thohoyandou or join Road towards Thaba Nchu, via Botshabelo, or join join R26 via Zastron, Wepenaar, join R701 via Hobhouse, Ladybrandt, Chlokolan, Ficksburg, Fourisburg, Clarens, Kestel, Bethelehem, Waden, Reitz, Cornelia, Villiers, Standerton, Morgenza, Emerlo, Bethal, Hendriena, Stoffberg, Globlersdal, Malherble's Halt, Roedlan, Zebediela, Tzaneen, Duivelskloof, Soekmekaar, Makhado, Thohoyandou to Messina, drop off and pick up and return either way on the same route.
- 7.1.1.2. Machibini (Origin), Cape Town Taxi Rank(Cape Town) (Destination) ecbrochd0723(3001DR4000WB10209173)From Machibini taking DR08571 join N6/R61 via Queenstown, via King William's Town, Peddie, Grahamstown, Port Elizabeth, Jeffrey's Bay, Humansdorp, Storms River, Plettenberg Bay, Knysna, Wilderness, George, Mossel Bay, Riversdale, Herdelberg, Swellendam, via Montagu, Robertson, Ashton, Villiersdorp, Gransbaai, Macassar, via Khayelitsha, Phillipi, (Joe Gqabi Rank), via Nyanga Rank, drop off, Gugulethu, Langa Rank drop off or from R61 join R67 towards Whittlesea via Fort Beaufort, Adelaide, Bedford, Cookhouse, Somerset East, join N9 via Abardeen, Graaff-Reinet, Beaufort West, Laingsburg, Worcester, Paarl, Belville, Kuilsrivier, Mfuleni, Delft, Khayelitsha, Phillipi, Nyanga, Gufulethu, Langa or join R61 via Queenstown, Tarkastad, Cradock, join N1 via Graaff-Reinet or join N6 towards Jamestown, turn left and join R397 via Sterkstroom, Molteno, Burgersdorp, Bethulie, join R56 via Steynsburg, Middleburg, join N10 via Hanover, De Aar, Britstown, Priska, Upington, join N14 via Springbok, join N7 via Malmesbury, Danoon, Tygerburg, Milnerton, Houtbay, Simonstown to Cape Town Taxi Rank, drop off and pick up and return either way on the same route.
- 7.1.1.3. Machibini (Origin), Durban Taxi Rank (Destination) ecbrochd0724(3001DR20018410209174)From Machibini taking DR08571 join R61 via Cofimvaba, Ngcobo or via Tsomo, Ngqamakhwe, via Butterworth, Idutywa, Mthatha, Tsolo, Qumbu, Mount Frere, Mount Ayliff, Kokstad, Harding, Portshepstone, Scotburough, Umgababa, Manzimtoti, Cleremont, Umlazi or join R61 Mthatha, via Port St Johns, Lusikisiki, Flagstaff, Bizana, Margate, Port Shepstone or join R54 from Kokstad via Mzimkhulu, Ixopo, Richmond, Pietermaritzburg, join N3 via Pinetown or join R41 via Lady Frere, Cala join R56 via Elliot, Ugie, Maclear, Mount Fletcher, Matatiele, Kokstad, Harding, Port Shepstone, Scotburough, Umgababa, Manzimtoti, Cleremont, Umlazi to Durban Taxi Rank, drop off and pick up and return either way on the same route.
- 7.1.1.4. Machibini (Origin), Queenstown (Destination) ecbrcochd0725(3001DR3100HT00209175)From Machibini, Mamfeneni, Mampondweni, Kopisi, Strongyard, Fransbury, Mtebele, Tyutyutyu taking DR08571, via Ilinge, join R61 to Queenstown drop off and pick up and return on the same route.
- 7.1.1.5. Machibini (Origin), Lady Frere (Destination) ecbrochd0726(3001DR3100BC10209176)From Machibini, Mamfeneni, Mampondweni, Kopisi, Strongyard, Fransbury, Mtebele, Tyutyutyu, taking DR08571 join R41 to Lady Frere, drop off and pick up and return on the same route.
- 1) AOECCHLB13316 2) TA NDOYIYA 5810215581080

4) not available New OL

7.1.) Proposed List of Routes

7.1.1.) Minibus taxi-type service

3) 1369 ZONE 3, EZIBELENI, EZIBELENI, 5320 QUEENSTOWN UNCEDO TAXI ASSOCIATION
5) 1 x 15 (Seating)
Gazette Number: CHRIS HANI-10 (10 Apr 2017)

⁶⁾

- 7.1.1.1. Queenstown Taxi Rank (Origin), Cala (Destination) ecbrcchd1390(30012K31002G10219225)From authorised Queenstown taxi rank along N6 join R396 via Lady Frere to Cala taxi rank Mtata road drop and pickup and return on the same route
- 7.1.1.2. Queenstown Taxi Rank (Origin), Cape Town Taxi Rank(Cape Town) (Destination) ecbrcchd1391(30012K4000WB10219226)From authorised Queenstown taxi rank join R61 via Tarkastad,Cradock,join N9 via Graaf-Reinet,Aberdeen,turn right and join R61 via Beaufort West,join N1 via Laingsburg,Worcester, Wellington,Paarl,Durbanville,Milnerton,Kraaifontein,Kuilsriver,Stellenbosch,or via Fort Beaufort,Grahamstown,on N2,via Port Elizaneth,Humansdorp,Plettenbergbay,Swellendam,join Wilderness,Geoge,Mosselbay,riverdale,Heidelberg,Swellendam,join,R318 via Montagu,Robertson,Aston, Villiersdorp,Caledon,join N2 via Cansbaai, Hermanus, Grabouw,Somerset West,Strand,Ceres,Wellington,Bolalnd areas, Khayelitsha taxi rank drop and pickup,Nyanga taxi rank drop Phillip taxi rank drop,Langa taxi rank drop or join R367 via Molteno,Burgersdorp,Bethuli,join N1 via Richmond,Middleburg join N10 via Hannover,De Aar,Beaufort West to Cape Town Down Station drop and pickup and return on the same route or from ?Queenstown taxi rand alongN6 via Stutterhem join R346 to King Williamstown, along N2 via Port Elizabeth,Mosselbay and Mosselbay and Somerset West to Cape Town Down Station taxi rank drop and pickup and return on the same route
- 7.1.1.3. Queenstown Taxi Rank (Origin), Durban Taxi Rank (Destination) ecbrcchd1392(30012K20018410219227)From Queenstown taxi rank along N6 join R396 via Lsdy Frere,Cala, join R56 via Elliot,Ugie, Maclear, Mt.Fletcher Matatiele, Cederville,Kokstad,join R56 via UMzimkhulu,Harding,Port Shepstone,Richmond and Durban,Brook street taxi rank drop and pickup and return on the same route
- 7.1.1.4. Queenstown Taxi Rank (Origin), Upington Taxi Rank (Destination) ecbrcchd1393(30012K9001BT10219229)From Queenstown taxi rank along N6 join R56 via Sterkstroom, Molteno, Steynsburg, middleburg, Colesburg, turn to Hannover, De-Aar, Brixtown, Prieska, Grobelaar Shoop to Uppington taxi rank or along N6 join R61 via Tarkastad, Cradock Middleburg, Colesburg to Uppington taxi rank and return on the same route
- 7.1.1.5. Queenstown Taxi Rank (Origin), Umtata Main Rank (Destination) ecbrcchd1394(30012K30014B10219230)From Queenstown taxi rank along N6 join R61 via Cofimvaba, join Tsomo Road, via Ngqamakwe to Ndabakazi junction join N2 via Butterworth, Idutywa to Umtata taxi rank and back on the same route
- 7.1.1.6. Queenstown Taxi Rank (Origin), Bloemfontein (Destination) ecbrcchd1395(30012K71001G10219231)From Queenstown taxi rank along N6 via Jamestown, Aliwal Noth Rouxville ,Smithfield ,Reddersburg to Bloemfontein Bastioin Square taxi rank drop and pickup and return on the same route
- 7.1.1.7. Queenstown Taxi Rank (Origin), Witbank (Destination) ecbrcchd1396(30012K8100MX10219233)From Queenstown taxi rank,along N6 via Jamestown,Aliwal North,Rouxvile,join Smithfield,Reddersburg,Bloemfontein,drop and pickup at Baston Square taxi or join N8 via Kimberly,join N1 via Ventersburg,Kroonstad,or join R26 via Zastron,Wepener,join N1 via Ventersburg,Kroonstad,or join R26 via Zastron,Wepener,join R702 via Dewersdorp,or via Brandford, Theunissen,join R30 via Virginia,Welkom,Odendaalsrus,Bothaville,Orkney,Stillfontein,Klerksdorp,Ventersdorp,Rustenburg,or via Potchefstroom,Sasolburg,Sebokeng,Vanderbylpark,Litchenburg,Swartruggen,or take R26 via Hobhouse,LadyBrand,Ficksburg,Bethlehem,Harrismith,Vrede,Standerton,Ermelo,take N17,via Batplas,Barberton,Bethal,Secunda drop and pickup at Secunda taxi rank,join R35 via Middleburg,Nelsprui,or join R26 via,Hobhouse,Tweespruit, join R705 via Senekal,Petrustein,Helbron,Vereeniging,Meyerton,Alberton,Germiston,Boksburg,Benoni, Brakpan,Springs,Kempton Park,Tembisa,Sandton,Randburg,Krugersdorp,Roodepoort,Randfontein,Johannesburg,drop and pickup,at Park Station,Soweto,Bekkersdaal,Carltonvile,Rustenburg,Marikana, Brits,Garankuwa,Mabopane,Temba,Warmbath,Modimolle, Polokwane,Musina,or join N4 via Komatipoort to Witbank Ulda Road taxi rank drop and pickup and return on the same route
- 7.1.1.8. Queenstown (Origin), Queenstown (Destination) ecbrcchd108(3100HT3100HT00046119)From authorized Queenstown Rank, along Victoria Road to Mlungisi and return.
- 7.1.1.9. Queenstown (Origin), Ilinge (Queenstown) (Destination) ecbrcchd109(3100HT320AGM00046120)From authorized Queenstown rank, along N6 to Lessyton, Ezibeleni and Ilinge and return.
- 7.1.1.1 Queenstown (Origin), Thornhill (Tsolwana Rural) (Destination) ecbrcchd110(3100HT3200IJ10046121)From authorized Queenstown Rank, along R61 to Thornhill Rank and return.
- 7.1.1.1 Queenstown (Origin), Whittlesea/Sada (Destination) ecbrcchd111(3100HT3100MO00046122)From authorized Queenstown Rank, along N6, join R67 to authorized Whittlesea Rank and return.
- 7.1.1.1 Queenstown (Origin), Cofimvaba (Destination) ecbrcchd112(3100HT31003910046123)From authorized Queenstown Rank, along N6, join R61 to Cofimvaba Rank and return.
- 7.1.1.1 Queenstown (Origin), Butterworth (Destination) ecbrcchd113(3100HT31002F10046124)From authorized Queenstown Rank, along N6, along R61, join Tsomo Raod via Nqamakwe to Ndabakazi junction, join N2 to authorized Butterworth Rank and return.

- 7.1.1.1 Queenstown (Origin), Tarkastad (Destination) ecbrcchd114(3100HT3100KJ10046125)From authorized Queenstown Rank, along R61 to Tarkastad and return.
- 7.1.1.1 Queenstown (Origin), Cradock (Destination) ecbrcchd115(3100HT31003H10046126)From authorized Queenstown Rank, along R61 via Tarkastad to Cradock and return.
- 7.1.1.1 Queenstown (Origin), King Williams Town (Destination) ecbrcchd116(3100HT31009P10046127)From authorized Queenstown Rank, along N6 to Stutterheim, join R346 to authorized King Williams Town Rank and return.
- 7.1.1.1 Queenstown (Origin), Mdantsane (East London) (Destination) ecbrcchd117(3100HT3204IW10046128)From authorized Queenstown Rank, along N6 to Stutterheim, join R346 to King Williams Town, along N2 to authorized Mdantsane Rank and return.
- 7.1.1.1 Queenstown (Origin), East London (Destination) ecbrcchd118(3100HT31004U10046129)From authorized Queenstown Rank, along N6 via Stutterheim, join Northeast Expressway, along Fitzpatrick Road to authorized East London Rank and return.
- 7.1.1.1 Queenstown (Origin), Lady Frere (Destination) ecbrcchd119(3100HT3100BC10046130)From authorized Queenstown Rank, along N6, join R396 to authorized Lady Frere Rank and return.
- 7.1.1.2 Queenstown (Origin), Dordrecht (Destination) ecbrcchd120(3100HT31004H10046131)From authorized Queenstown Rank, along R392 to authorized Dordrecht Rank and return.
- 7.1.1.2 Queenstown (Origin), Sterkstroom (Destination) ecbrcchd121(3100HT3100K210046132)From authorized Queenstown Rank, along N6, join R56 to authorized Sterkstroom Rank and return.
- 7.1.1.2 Queenstown (Origin), Steynsburg (Destination) ecbrcchd122(3100HT3100K310046133)From authorized Queenstown Rank, along N6, join R56 via Molteno to authorized Steynsburg Rank and return.
- 7.1.1.2 Queenstown (Origin), Burgersdorp (Destination) ecbrcchd123(3100HT31002C10046134)From authorized Queenstown Rank, along N6, join R56 to Molteno, along R397 to authorized Burgersdorp Rank and return.
- 7.1.1.2 Queenstown (Origin), Port Elizabeth (Destination) ecbrcchd124(3100HT3100NP10046135)From authorized Queenstown Rank, along N6 to R61, along R61 to R67, along R67 via Whittlesea, join N2 via Grahamstown to authorized Port Elizabeth Rank and return.
- 7.1.1.2 Queenstown (Origin), George (Destination) ecbrcchd125(3100HT41006410046136)From authorized Queenstown Rank, along N6 to R61, along R61 to R67, along R67 via Whittlesea, join N2 via Grahamstown, Port Elizabeth and Knysna to authorized George Rank and return.
- 7.1.1.2 Queenstown (Origin), George (Destination) ecbrcchd126(3100HT41006410046137)From authorized Queenstown Rank, along N6, along R61 via Cradock, join N9, along N9 via Graaff Reinet and Uniondale, join N12, along N12 to authorized George Rank and return.
- 7.1.1.2 Queenstown (Origin), Mosselbay (Destination) ecbrcchd127(3100HT4100EE10046139)From authorized Queenstown Rank, along N6 to R61, along R61 to R67, along R67 via Whittlesea, join N2 via Grahamstown, Port Elizabeth and George to authorized Mosselbay Rank and return.
- 7.1.1.2 Queenstown (Origin), Mosselbay (Destination) ecbrcchd128(3100HT4100EE10046140)From authorized Queenstown Rank, along N6, along R61 via Cradock, join N9, along N9 via Graaff Reinet and Uniondale, join N12, along N12 to George, along N2 to authorized Mosselbay Rank and return.
- 7.1.1.2 Queenstown (Origin), Cape Town CBD (City of Cape Town) (Destination) ecbrcchd129(3100HT4209SS10046141)From authorized Queenstown Rank, along N6, join R61, join R67 via Whittlesea, join N2 via Grahamstown and Somerset West to authorized Cape Town Rank and return.
- 7.1.1.3 Queenstown (Origin), Cape Town CBD (City of Cape Town) (Destination) ecbrcchd130(3100HT4209SS10046142)From authorized Queenstown Rank, along N6, join R61 via Cradock, join N9 via Graaff-Reinet and Uniondale, join N12 to Geoge, along N2 via Mossel Bay and Somerset West to authorized Cape Town Rank and return.
- 7.1.1.3 Queenstown (Origin), Cape Town CBD (City of Cape Town) (Destination) ecbrcchd131(3100HT4209SS10046143)From authorized Queenstown Rank, along N6, join R61 via Cradock, join N9 to Aberdeen, along R61 to Beaufort West, along N1 via Laingsburg and Paarl to authorized Cape Town Rank and return.
- 7.1.1.3 Queenstown (Origin), Sterkspruit (Destination) ecbrcchd132(3100HT3100K110046144)From authorized Queenstown Rank, along N6 via Jamestown to Aliwal North, along R58, along R392 via Herschel to authorized Sterkspruit Rank and return.
- 7.1.1.3 Queenstown (Origin), Welkom (Destination) ecbrcchd133(3100HT7100MF10046145) From authorized Queenstown

Rank, along N6 via Aliwal North to Bloemfontein, along R30 via Theunissen to authorized Welkom Rank and return.

- 7.1.1.3 Queenstown (Origin), Johannesburg Other (Johannesburg South) (Destination) ecbrcchd134(3100HT12059J10046147)From authorized Queenstown Rank, along N6 via Aliwal North and Smithfield, join the N1 and bypass Bloemfontein, along N1 via Kroonstad and the Kroonval Toll Gate to authorized Johannesburg Rank and return.
- 7.1.1.3 Queenstown (Origin), Johannesburg Other (Johannesburg South) (Destination) ecbrcchd135(3100HT12059J10046148)From authorized Queenstown Rank, along N6 via Aliwal North to Bloemfontein, along R30 via Theunissen and Orkney to Klerksdorp, along N12 via Potchefstroom to authorized Johannesburg Rank and return.
- 7.1.1.3 Queenstown (Origin), Umtata (Destination) ecbrcchd136(3100HT3100LI10046149)From authorized Queenstown Rank, along N6, along R61, join Tsomo Raod via Nqamakwe to Ndabakazi junction, join N2, join Tsomo Raod via Nqamakwe to Ndabakazi junction, join N2 via Butterworth to authorized Umtata Rank and return.
- 7.1.1.3 Queenstown (Origin), Umtata (Destination) ecbrcchd137(3100HT3100LI10046150)From authorized Queenstown Rank, along N6, along R61 via Cofimvaba and Engcobo to authorized Umtata Rank and return.
- 7.1.1.3 Queenstown (Origin), Durban CBD (Durban Metro) (Destination) ecbrcchd138(3100HT2206LS10046151)From authorized Queenstown Rank, along N6, along R61 via Cofimvaba to Umtata, along N2 via Qumbu and Mount Frere, bypassing Kokstad, along R56 via Umzimkulu and Pietermaritzburg, along N3 to authorized Durban Rank and return.

1) AOECCHLB13317 2	2) GC Madrati 7303275937085	 1044 Tambo Village, Queenstown, Queenstown, 5326 QUEENSTOWN UNCEDO TAXI ASSOCIATION
 4) not available 6) 	New OL	5) 1 x 21 (Seating) Gazette Number: CHRIS HANI-10 (10 Apr 2017)

7.1.) Proposed List of Routes

7.1.1.) Minibus taxi-type service

- 7.1.1.1. Queenstown (Origin), Queenstown (Destination) ecbrcchd108(3100HT3100HT00046119)From authorized Queenstown Rank, along Victoria Road to Mlungisi and return.
- 7.1.1.2. Queenstown (Origin), Ilinge (Queenstown) (Destination) ecbrcchd109(3100HT320AGM00046120)From authorized Queenstown rank, along N6 to Lessyton, Ezibeleni and Ilinge and return.
- 7.1.1.3. Queenstown (Origin), Thornhill (Tsolwana Rural) (Destination) ecbrcchd110(3100HT3200IJ10046121)From authorized Queenstown Rank, along R61 to Thornhill Rank and return.
- 7.1.1.4. Queenstown (Origin), Whittlesea/Sada (Destination) ecbrcchd111(3100HT3100MO00046122)From authorized Queenstown Rank, along N6, join R67 to authorized Whittlesea Rank and return.
- 7.1.1.5. Queenstown (Origin), Cofimvaba (Destination) ecbrcchd112(3100HT31003910046123)From authorized Queenstown Rank, along N6, join R61 to Cofimvaba Rank and return.
- 7.1.1.6. Queenstown (Origin), Butterworth (Destination) ecbrcchd113(3100HT31002F10046124)From authorized Queenstown Rank, along N6, along R61, join Tsomo Raod via Nqamakwe to Ndabakazi junction, join N2 to authorized Butterworth Rank and return.
- 7.1.1.7. Queenstown (Origin), Tarkastad (Destination) ecbrcchd114(3100HT3100KJ10046125)From authorized Queenstown Rank, along R61 to Tarkastad and return.
- 7.1.1.8. Queenstown (Origin), Cradock (Destination) ecbrcchd115(3100HT31003H10046126)From authorized Queenstown Rank, along R61 via Tarkastad to Cradock and return.
- 7.1.1.9. Queenstown (Origin), King Williams Town (Destination) ecbrcchd116(3100HT31009P10046127)From authorized Queenstown Rank, along N6 to Stutterheim, join R346 to authorized King Williams Town Rank and return.
- 7.1.1.1 Queenstown (Origin), Mdantsane (East London) (Destination) ecbrcchd117(3100HT3204IW10046128)From authorized Queenstown Rank, along N6 to Stutterheim, join R346 to King Williams Town, along N2 to authorized Mdantsane Rank and return.
- 7.1.1.1 Queenstown (Origin), East London (Destination) ecbrcchd118(3100HT31004U10046129)From authorized Queenstown Rank, along N6 via Stutterheim, join Northeast Expressway, along Fitzpatrick Road to authorized East London Rank and return.

- 7.1.1.1 Queenstown (Origin), Lady Frere (Destination) ecbrcchd119(3100HT3100BC10046130)From authorized Queenstown Rank, along N6, join R396 to authorized Lady Frere Rank and return.
- 7.1.1.1 Queenstown (Origin), Dordrecht (Destination) ecbrcchd120(3100HT31004H10046131)From authorized Queenstown Rank, along R392 to authorized Dordrecht Rank and return.
- 7.1.1.1 Queenstown (Origin), Sterkstroom (Destination) ecbrcchd121(3100HT3100K210046132)From authorized Queenstown Rank, along N6, join R56 to authorized Sterkstroom Rank and return.
- 7.1.1.1 Queenstown (Origin), Steynsburg (Destination) ecbrcchd122(3100HT3100K310046133)From authorized Queenstown Rank, along N6, join R56 via Molteno to authorized Steynsburg Rank and return.
- 7.1.1.1 Queenstown (Origin), Burgersdorp (Destination) ecbrcchd123(3100HT31002C10046134)From authorized Queenstown Rank, along N6, join R56 to Molteno, along R397 to authorized Burgersdorp Rank and return.
- 7.1.1.1 Queenstown (Origin), Port Elizabeth (Destination) ecbrcchd124(3100HT3100NP10046135)From authorized Queenstown Rank, along N6 to R61, along R61 to R67, along R67 via Whittlesea, join N2 via Grahamstown to authorized Port Elizabeth Rank and return.
- 7.1.1.1 Queenstown (Origin), George (Destination) ecbrcchd125(3100HT41006410046136)From authorized Queenstown Rank, along N6 to R61, along R61 to R67, along R67 via Whittlesea, join N2 via Grahamstown, Port Elizabeth and Knysna to authorized George Rank and return.
- 7.1.1.1 Queenstown (Origin), George (Destination) ecbrcchd126(3100HT41006410046137)From authorized Queenstown Rank, along N6, along R61 via Cradock, join N9, along N9 via Graaff Reinet and Uniondale, join N12, along N12 to authorized George Rank and return.
- 7.1.1.2 Queenstown (Origin), Mosselbay (Destination) ecbrcchd127(3100HT4100EE10046139)From authorized Queenstown Rank, along N6 to R61, along R61 to R67, along R67 via Whittlesea, join N2 via Grahamstown, Port Elizabeth and George to authorized Mosselbay Rank and return.
- 7.1.1.2 Queenstown (Origin), Mosselbay (Destination) ecbrcchd128(3100HT4100EE10046140)From authorized Queenstown Rank, along N6, along R61 via Cradock, join N9, along N9 via Graaff Reinet and Uniondale, join N12, along N12 to George, along N2 to authorized Mosselbay Rank and return.
- 7.1.1.2 Queenstown (Origin), Cape Town CBD (City of Cape Town) (Destination) ecbrcchd129(3100HT4209SS10046141)From authorized Queenstown Rank, along N6, join R61, join R67 via Whittlesea, join N2 via Grahamstown and Somerset West to authorized Cape Town Rank and return.
- 7.1.1.2 Queenstown (Origin), Cape Town CBD (City of Cape Town) (Destination) ecbrcchd130(3100HT4209SS10046142)From authorized Queenstown Rank, along N6, join R61 via Cradock, join N9 via Graaff-Reinet and Uniondale, join N12 to Geoge, along N2 via Mossel Bay and Somerset West to authorized Cape Town Rank and return.
- 7.1.1.2 Queenstown (Origin), Cape Town CBD (City of Cape Town) (Destination) ecbrcchd131(3100HT4209SS10046143)From authorized Queenstown Rank, along N6, join R61 via Cradock, join N9 to Aberdeen, along R61 to Beaufort West, along N1 via Laingsburg and Paarl to authorized Cape Town Rank and return.
- 7.1.1.2 Queenstown (Origin), Sterkspruit (Destination) ecbrcchd132(3100HT3100K110046144)From authorized Queenstown Rank, along N6 via Jamestown to Aliwal North, along R58, along R392 via Herschel to authorized Sterkspruit Rank and return.
- 7.1.1.2 Queenstown (Origin), Welkom (Destination) ecbrcchd133(3100HT7100MF10046145)From authorized Queenstown Rank, along N6 via Aliwal North to Bloemfontein, along R30 via Theunissen to authorized Welkom Rank and return.
- 7.1.1.2 Queenstown (Origin), Johannesburg Other (Johannesburg South) (Destination) ecbrcchd134(3100HT12059J10046147)From authorized Queenstown Rank, along N6 via Aliwal North and Smithfield, join the N1 and bypass Bloemfontein, along N1 via Kroonstad and the Kroonval Toll Gate to authorized Johannesburg Rank and return.
- 7.1.1.2 Queenstown (Origin), Johannesburg Other (Johannesburg South) (Destination) ecbrcchd135(3100HT12059J10046148)From authorized Queenstown Rank, along N6 via Aliwal North to Bloemfontein, along R30 via Theunissen and Orkney to Klerksdorp, along N12 via Potchefstroom to authorized Johannesburg Rank and return.
- 7.1.1.2 Queenstown (Origin), Umtata (Destination) ecbrcchd136(3100HT3100LI10046149)From authorized Queenstown Rank, along N6, along R61, join Tsomo Raod via Nqamakwe to Ndabakazi junction, join N2, join Tsomo Raod via Nqamakwe to Ndabakazi junction, join N2 via Butterworth to authorized Umtata Rank and return.
- 7.1.1.3 Queenstown (Origin), Umtata (Destination) ecbrcchd137(3100HT3100LI10046150) From authorized Queenstown Rank,

along N6, along R61 via Cofimvaba and Engcobo to authorized Umtata Rank and return.

- 7.1.1.3 Queenstown (Origin), Durban CBD (Durban Metro) (Destination) ecbrcchd138(3100HT2206LS10046151)From authorized Queenstown Rank, along N6, along R61 via Cofimvaba to Umtata, along N2 via Qumbu and Mount Frere, bypassing Kokstad, along R56 via Umzimkulu and Pietermaritzburg, along N3 to authorized Durban Rank and return.
- 7.1.1.3 Queenstown Taxi Rank (Origin), Cala (Destination) ecbrcchd1390(30012K31002G10219225)From authorised Queenstown taxi rank along N6 join R396 via Lady Frere to Cala taxi rank Mtata road drop and pickup and return on the same route
- 7.1.1.3 Queenstown Taxi Rank (Origin), Cape Town Taxi Rank(Cape Town) (Destination) ecbrcchd1391(30012K4000WB10219226)From authorised Queenstown taxi rank join R61 via Tarkastad,Cradock,join N9 via Graaf-Reinet,Aberdeen,turn right and join R61 via Beaufort West,join N1 via Laingsburg,Worcester, Wellington,Paarl,Durbanville,Milnerton,Kraaifontein,Kuilsriver,Stellenbosch,or via Fort Beaufort,Grahamstown,on N2,via Port Elizaneth,Humansdorp,Plettenbergbay,Swellendam,join Wilderness,Geoge,Mosselbay,riverdale,Heidelberg,Swellendam,join,R318 via Montagu,Robertson,Aston, Villiersdorp,Caledon,join N2 via Cansbaai, Hermanus, Grabouw,Somerset West,Strand,Ceres,Wellington,Bolalnd areas, Khayelitsha taxi rank drop and pickup,Nyanga taxi rank drop Phillip taxi rank drop,Langa taxi rank drop or join R367 via Molteno,Burgersdorp,Bethuli,join N1 via Richmond,Middleburg join N10 via Hannover,De Aar,Beaufort West to Cape Town Down Station drop and pickup and return on the same route or from ?Queenstown taxi rand alongN6 via Stutterhem join R346 to King Williamstown, along N2 via Port Elizabeth,Mosselbay and Mosselbay and Somerset West to Cape Town Down Station taxi rank drop and pickup and return on the same route
- 7.1.1.3 Queenstown Taxi Rank (Origin), Durban Taxi Rank (Destination) ecbrcchd1392(30012K20018410219227)From Queenstown taxi rank along N6 join R396 via Lsdy Frere,Cala, join R56 via Elliot,Ugie, Maclear, Mt.Fletcher Matatiele, Cederville,Kokstad,join R56 via UMzimkhulu,Harding,Port Shepstone,Richmond and Durban,Brook street taxi rank drop and pickup and return on the same route
- 7.1.1.3 Queenstown Taxi Rank (Origin), Upington Taxi Rank (Destination) ecbrcchd1393(30012K9001BT10219229)From Queenstown taxi rank along N6 join R56 via Sterkstroom, Molteno,Steynsburg, middleburg, Colesburg,turn to Hannover, De-Aar, Brixtown, Prieska,Grobelaar Shoop to Uppington taxi rank or along N6 join R61 via Tarkastad,Cradock Middleburg,Colesburg to Uppington taxi rank and return on the same route
- 7.1.1.3 Queenstown Taxi Rank (Origin), Umtata Main Rank (Destination) ecbrcchd1394(30012K30014B10219230)From Queenstown taxi rank along N6 join R61 via Cofimvaba, join Tsomo Road, via Ngqamakwe to Ndabakazi junction join N2 via Butterworth, Idutywa to Umtata taxi rank and back on the same route
- 7.1.1.3 Queenstown Taxi Rank (Origin), Bloemfontein (Destination) ecbrcchd1395(30012K71001G10219231)From Queenstown taxi rank along N6 via Jamestown, Aliwal Noth Rouxville ,Smithfield ,Reddersburg to Bloemfontein Bastioin Square taxi rank drop and pickup and return on the same route
- 7.1.1.3 Queenstown Taxi Rank (Origin), Witbank (Destination) ecbrcchd1396(30012K8100MX10219233)From Queenstown taxi rank,along N6 via Jamestown,Aliwal North,Rouxvile,join Smithfield,Reddersburg,Bloemfontein,drop and pickup at Baston Square taxi or join N8 via Kimberly,join N1 via Ventersburg,Kroonstad,or join R26 via Zastron,Wepener,join N1 via Ventersburg,Kroonstad,or join R26 via Zastron,Wepener,join R30 via Virginia,Welkom,Odendaalsrus,Bothaville,Orkney,Stillfontein,Klerksdorp,Ventersdorp,Rustenburg,or via Potchefstroom,Sasolburg,Sebokeng,Vanderbylpark,Litchenburg,Swartruggen,or take R26 via Hobhouse,LadyBrand,Ficksburg,Bethlehem,Harrismith,Vrede,Standerton,Ermelo,take N17,via Batplas,Barberton,Bethal,Secunda drop and pickup at Secunda taxi rank,join R35 via Middleburg,Nelsprui,or join R26 via,Hobhouse,Tweespruit, join R705 via Senekal,Petrustein,Helbron,Vereeniging,Meyerton,Alberton,Germiston,Boksburg,Benoni, Brakpan,Springs,Kempton Park,Tembisa,Sandton,Randburg,Krugersdorp,Rodepoort,Randfontein,Johannesburg,drop and pickup,at Park Station,Soweto,Bekkersdaal,Carltonvile,Rustenburg,Marikana, Brits,Garankuwa,Mabopane,Temba,Warmbath,Modimolle, Polokwane,Musina,or join N4 via Komatipoort to Witbank Ulda Road taxi rank drop and pickup and return on the same route

1) AOECCHLB13321 2) LULAMILE JAMES MSILA

- 4 5703105860088
- 4) not available New OL6)

- 3) P.O BOX 803, QUEENSTOWN, QUEENSTOWN, 5320 QUEENSTOWN UNCEDO TAXI ASSOCIATION
 5) 1 x 6 (Seating)
- Gazette Number: CHRIS HANI-10 (10 Apr 2017)

7.1.) Proposed List of Routes

- 7.1.1.) Minibus taxi-type service
- 7.1.1.1. Queenstown (Origin), Queenstown (Destination) ecbrcchd108(3100HT3100HT00046119)From authorized Queenstown Rank, along Victoria Road to Mlungisi and return.
- 7.1.1.2. Queenstown (Origin), Ilinge (Queenstown) (Destination) ecbrcchd109(3100HT320AGM00046120)From authorized Queenstown rank, along N6 to Lessyton, Ezibeleni and Ilinge and return.
- 7.1.1.3. Queenstown (Origin), Thornhill (Tsolwana Rural) (Destination) ecbrcchd110(3100HT3200IJ10046121)From authorized Queenstown Rank, along R61 to Thornhill Rank and return.
- 7.1.1.4. Queenstown (Origin), Whittlesea/Sada (Destination) ecbrcchd111(3100HT3100MO00046122)From authorized Queenstown Rank, along N6, join R67 to authorized Whittlesea Rank and return.
- 7.1.1.5. Queenstown (Origin), Cofimvaba (Destination) ecbrcchd112(3100HT31003910046123)From authorized Queenstown Rank, along N6, join R61 to Cofimvaba Rank and return.
- 7.1.1.6. Queenstown (Origin), Butterworth (Destination) ecbrcchd113(3100HT31002F10046124)From authorized Queenstown Rank, along N6, along R61, join Tsomo Raod via Nqamakwe to Ndabakazi junction, join N2 to authorized Butterworth Rank and return.
- 7.1.1.7. Queenstown (Origin), Tarkastad (Destination) ecbrcchd114(3100HT3100KJ10046125)From authorized Queenstown Rank, along R61 to Tarkastad and return.
- 7.1.1.8. Queenstown (Origin), Cradock (Destination) ecbrcchd115(3100HT31003H10046126)From authorized Queenstown Rank, along R61 via Tarkastad to Cradock and return.
- 7.1.1.9. Queenstown (Origin), King Williams Town (Destination) ecbrcchd116(3100HT31009P10046127)From authorized Queenstown Rank, along N6 to Stutterheim, join R346 to authorized King Williams Town Rank and return.
- 7.1.1.1 Queenstown (Origin), Mdantsane (East London) (Destination) ecbrcchd117(3100HT3204IW10046128)From authorized Queenstown Rank, along N6 to Stutterheim, join R346 to King Williams Town, along N2 to authorized Mdantsane Rank and return.
- 7.1.1.1 Queenstown (Origin), East London (Destination) ecbrcchd118(3100HT31004U10046129)From authorized Queenstown Rank, along N6 via Stutterheim, join Northeast Expressway, along Fitzpatrick Road to authorized East London Rank and return.
- 7.1.1.1 Queenstown (Origin), Lady Frere (Destination) ecbrcchd119(3100HT3100BC10046130)From authorized Queenstown Rank, along N6, join R396 to authorized Lady Frere Rank and return.
- 7.1.1.1 Queenstown (Origin), Dordrecht (Destination) ecbrcchd120(3100HT31004H10046131)From authorized Queenstown Rank, along R392 to authorized Dordrecht Rank and return.
- 7.1.1.1 Queenstown (Origin), Sterkstroom (Destination) ecbrcchd121(3100HT3100K210046132)From authorized Queenstown Rank, along N6, join R56 to authorized Sterkstroom Rank and return.
- 7.1.1.1 Queenstown (Origin), Steynsburg (Destination) ecbrcchd122(3100HT3100K310046133)From authorized Queenstown Rank, along N6, join R56 via Molteno to authorized Steynsburg Rank and return.
- 7.1.1.1 Queenstown (Origin), Burgersdorp (Destination) ecbrcchd123(3100HT31002C10046134)From authorized Queenstown Rank, along N6, join R56 to Molteno, along R397 to authorized Burgersdorp Rank and return.
- 7.1.1.1 Queenstown (Origin), Port Elizabeth (Destination) ecbrcchd124(3100HT3100NP10046135)From authorized Queenstown Rank, along N6 to R61, along R61 to R67, along R67 via Whittlesea, join N2 via Grahamstown to authorized Port Elizabeth Rank and return.
- 7.1.1.1 Queenstown (Origin), George (Destination) ecbrcchd125(3100HT41006410046136)From authorized Queenstown Rank, along N6 to R61, along R61 to R67, along R67 via Whittlesea, join N2 via Grahamstown, Port Elizabeth and Knysna to authorized George Rank and return.
- 7.1.1.1 Queenstown (Origin), George (Destination) ecbrcchd126(3100HT41006410046137)From authorized Queenstown Rank, along N6, along R61 via Cradock, join N9, along N9 via Graaff Reinet and Uniondale, join N12, along N12 to authorized

George Rank and return.

- 7.1.1.2 Queenstown (Origin), Mosselbay (Destination) ecbrcchd127(3100HT4100EE10046139)From authorized Queenstown Rank, along N6 to R61, along R61 to R67, along R67 via Whittlesea, join N2 via Grahamstown, Port Elizabeth and George to authorized Mosselbay Rank and return.
- 7.1.1.2 Queenstown (Origin), Mosselbay (Destination) ecbrcchd128(3100HT4100EE10046140)From authorized Queenstown Rank, along N6, along R61 via Cradock, join N9, along N9 via Graaff Reinet and Uniondale, join N12, along N12 to George, along N2 to authorized Mosselbay Rank and return.
- 7.1.1.2 Queenstown (Origin), Cape Town CBD (City of Cape Town) (Destination) ecbrcchd129(3100HT4209SS10046141)From authorized Queenstown Rank, along N6, join R61, join R67 via Whittlesea, join N2 via Grahamstown and Somerset West to authorized Cape Town Rank and return.
- 7.1.1.2 Queenstown (Origin), Cape Town CBD (City of Cape Town) (Destination) ecbrcchd130(3100HT4209SS10046142)From authorized Queenstown Rank, along N6, join R61 via Cradock, join N9 via Graaff-Reinet and Uniondale, join N12 to Geoge, along N2 via Mossel Bay and Somerset West to authorized Cape Town Rank and return.
- 7.1.1.2 Queenstown (Origin), Cape Town CBD (City of Cape Town) (Destination) ecbrcchd131(3100HT4209SS10046143)From authorized Queenstown Rank, along N6, join R61 via Cradock, join N9 to Aberdeen, along R61 to Beaufort West, along N1 via Laingsburg and Paarl to authorized Cape Town Rank and return.
- 7.1.1.2 Queenstown (Origin), Sterkspruit (Destination) ecbrcchd132(3100HT3100K110046144)From authorized Queenstown Rank, along N6 via Jamestown to Aliwal North, along R58, along R392 via Herschel to authorized Sterkspruit Rank and return.
- 7.1.1.2 Queenstown (Origin), Welkom (Destination) ecbrcchd133(3100HT7100MF10046145)From authorized Queenstown Rank, along N6 via Aliwal North to Bloemfontein, along R30 via Theunissen to authorized Welkom Rank and return.
- 7.1.1.2 Queenstown (Origin), Johannesburg Other (Johannesburg South) (Destination) ecbrcchd134(3100HT12059J10046147)From authorized Queenstown Rank, along N6 via Aliwal North and Smithfield, join the N1 and bypass Bloemfontein, along N1 via Kroonstad and the Kroonval Toll Gate to authorized Johannesburg Rank and return.
- 7.1.1.2 Queenstown (Origin), Johannesburg Other (Johannesburg South) (Destination) ecbrcchd135(3100HT12059J10046148)From authorized Queenstown Rank, along N6 via Aliwal North to Bloemfontein, along R30 via Theunissen and Orkney to Klerksdorp, along N12 via Potchefstroom to authorized Johannesburg Rank and return.
- 7.1.1.2 Queenstown (Origin), Umtata (Destination) ecbrcchd136(3100HT3100LI10046149)From authorized Queenstown Rank, along N6, along R61, join Tsomo Raod via Nqamakwe to Ndabakazi junction, join N2, join Tsomo Raod via Nqamakwe to Ndabakazi junction, join N2 via Butterworth to authorized Umtata Rank and return.
- 7.1.1.3 Queenstown (Origin), Umtata (Destination) ecbrcchd137(3100HT3100LI10046150)From authorized Queenstown Rank, along N6, along R61 via Cofimvaba and Engcobo to authorized Umtata Rank and return.
- 7.1.1.3 Queenstown (Origin), Durban CBD (Durban Metro) (Destination) ecbrcchd138(3100HT2206LS10046151)From authorized Queenstown Rank, along N6, along R61 via Cofimvaba to Umtata, along N2 via Qumbu and Mount Frere, bypassing Kokstad, along R56 via Umzimkulu and Pietermaritzburg, along N3 to authorized Durban Rank and return.
- 7.1.1.3 Queenstown Taxi Rank (Origin), Cala (Destination) ecbrcchd1390(30012K31002G10219225)From authorised Queenstown taxi rank along N6 join R396 via Lady Frere to Cala taxi rank Mtata road drop and pickup and return on the same route
- 7.1.1.3 Queenstown Taxi Rank (Origin), Cape Town Taxi Rank(Cape Town) (Destination) ecbrcchd1391(30012K4000WB10219226)From authorised Queenstown taxi rank join R61 via Tarkastad,Cradock,join N9 via Graaf-Reinet,Aberdeen,turn right and join R61 via Beaufort West,join N1 via Laingsburg,Worcester, Wellington,Paarl,Durbanville,Milnerton,Kraaifontein,Kuilsriver,Stellenbosch,or via Fort Beaufort,Grahamstown,on N2,via Port Elizaneth,Humansdorp,Plettenbergbay,Swellendam,join,R318 via Montagu,Robertson,Aston, Villiersdorp,Caledon,join N2 via Cansbaai, Hermanus, Grabouw,Somerset West,Strand,Ceres,Wellington,Bolalnd areas, Khayelitsha taxi rank drop and pickup,Nyanga taxi rank drop Phillip taxi rank drop,Langa taxi rank drop or join R367 via Molteno,Burgersdorp,Bettuli,join N1 via Richmond,Middleburg join N10 via Hannover,De Aar,Beaufort West to Cape Town Down Station drop and pickup and return on the same route or from ?Queenstown taxi rand alongN6 via Stutterhem join R346 to King Williamstown, along N2 via Port Elizabeth,Mosselbay and Mosselbay and Somerset West to Cape Town Down Station taxi rank drop and pickup and return on the same route
- 7.1.1.3 Queenstown Taxi Rank (Origin), Durban Taxi Rank (Destination) ecbrcchd1392(30012K20018410219227)From Queenstown taxi rank along N6 join R396 via Lsdy Frere,Cala, join R56 via Elliot,Ugie, Maclear, Mt.Fletcher Matatiele,

Cederville,Kokstad,join R56 via UMzimkhulu,Harding,Port Shepstone,Richmond and Durban,Brook street taxi rank drop and pickup and return on the same route

- 7.1.1.3 Queenstown Taxi Rank (Origin), Upington Taxi Rank (Destination) ecbrcchd1393(30012K9001BT10219229)From Queenstown taxi rank along N6 join R56 via Sterkstroom, Molteno,Steynsburg, middleburg, Colesburg,turn to Hannover, De-Aar, Brixtown, Prieska,Grobelaar Shoop to Uppington taxi rank or along N6 join R61 via Tarkastad,Cradock Middleburg,Colesburg to Uppington taxi rank and return on the same route
- 7.1.1.3 Queenstown Taxi Rank (Origin), Umtata Main Rank (Destination) ecbrcchd1394(30012K30014B10219230)From Queenstown taxi rank along N6 join R61 via Cofimvaba, join Tsomo Road, via Ngqamakwe to Ndabakazi junction join N2 via Butterworth, Idutywa to Umtata taxi rank and back on the same route
- 7.1.1.3 Queenstown Taxi Rank (Origin), Bloemfontein (Destination) ecbrcchd1395(30012K71001G10219231)From Queenstown taxi rank along N6 via Jamestown, Aliwal Noth Rouxville ,Smithfield ,Reddersburg to Bloemfontein Bastioin Square taxi rank drop and pickup and return on the same route

7.1.1.3 Queenstown Taxi Rank (Origin), Witbank (Destination) - ecbrcchd1396(30012K8100MX10219233)From Queenstown taxi rank,along N6 via Jamestown,Aliwal North,Rouxvile,join Smithfield,Reddersburg,Bloemfontein,drop and pickup at Baston Square taxi or join N8 via Kimberly,join N1 via Ventersburg,Kroonstad,or join R26 via Zastron,Wepener,join N1 via Ventersburg,Kroonstad,or join R26 via Zastron,Wepener,join R702 via Dewersdorp,or via Brandford, Theunissen,join R30 via Virginia,Welkom,Odendaalsrus,Bothaville,Orkney,Stillfontein,Klerksdorp,Ventersdorp,Rustenburg,or via Potchefstroom,Sasolburg,Sebokeng,Vanderbylpark,Litchenburg,Swartruggen,or take R26 via Hobhouse,LadyBrand,Ficksburg,Bethlehem,Harrismith,Vrede,Standerton,Ermelo,take N17,via Batplas,Barberton,Bethal,Secunda drop and pickup at Secunda taxi rank,join R35 via Middleburg,Nelsprui,or join R26 via,Hobhouse,Tweespruit, join R705 via Senekal,Petrustein,Helbron,Vereeniging,Meyerton,Alberton,Germiston,Boksburg,Benoni, Brakpan,Springs,Kempton Park,Tembisa,Sandton,Randburg,Krugersdorp,Roodepoort,Randfontein,Johannesburg,drop and pickup,at Park Station,Soweto,Bekkersdaal,Carltonvile,Rustenburg,Marikana, Brits,Garankuwa,Mabopane,Temba,Warmbath,Modimolle, Polokwane,Musina,or join N4 via Komatipoort to Witbank Ulda Road taxi rank drop and pickup and return on the same

1) AOECCHLB13321 2) LULAMILE JAMES MSILA 5 5703105860088

4) not available New OL

6)

- 7.1.) Proposed List of Routes
- 7.1.1.) Minibus taxi-type service
- 7.1.1.1. Queenstown (Origin), Queenstown (Destination) ecbrcchd108(3100HT3100HT00046119)From authorized Queenstown Rank, along Victoria Road to Mlungisi and return.

5) 1 x 6 (Seating)

3) P.O BOX 803, QUEENSTOWN, QUEENSTOWN, 5320 QUEENSTOWN UNCEDO TAXI ASSOCIATION

Gazette Number: CHRIS HANI-10 (10 Apr 2017)

- 7.1.1.2. Queenstown (Origin), Ilinge (Queenstown) (Destination) ecbrcchd109(3100HT320AGM00046120)From authorized Queenstown rank, along N6 to Lessyton, Ezibeleni and Ilinge and return.
- 7.1.1.3. Queenstown (Origin), Thornhill (Tsolwana Rural) (Destination) ecbrcchd110(3100HT3200IJ10046121)From authorized Queenstown Rank, along R61 to Thornhill Rank and return.
- 7.1.1.4. Queenstown (Origin), Whittlesea/Sada (Destination) ecbrcchd111(3100HT3100MO00046122)From authorized Queenstown Rank, along N6, join R67 to authorized Whittlesea Rank and return.
- 7.1.1.5. Queenstown (Origin), Cofimvaba (Destination) ecbrcchd112(3100HT31003910046123)From authorized Queenstown Rank, along N6, join R61 to Cofimvaba Rank and return.
- 7.1.1.6. Queenstown (Origin), Butterworth (Destination) ecbrcchd113(3100HT31002F10046124)From authorized Queenstown Rank, along N6, along R61, join Tsomo Raod via Nqamakwe to Ndabakazi junction, join N2 to authorized Butterworth Rank and return.
- 7.1.1.7. Queenstown (Origin), Tarkastad (Destination) ecbrcchd114(3100HT3100KJ10046125)From authorized Queenstown Rank, along R61 to Tarkastad and return.
- 7.1.1.8. Queenstown (Origin), Cradock (Destination) ecbrcchd115(3100HT31003H10046126)From authorized Queenstown Rank, along R61 via Tarkastad to Cradock and return.
- 7.1.1.9. Queenstown (Origin), King Williams Town (Destination) ecbrcchd116(3100HT31009P10046127)From authorized Queenstown Rank, along N6 to Stutterheim, join R346 to authorized King Williams Town Rank and return.

route

- 7.1.1.1 Queenstown (Origin), Mdantsane (East London) (Destination) ecbrcchd117(3100HT3204IW10046128)From authorized Queenstown Rank, along N6 to Stutterheim, join R346 to King Williams Town, along N2 to authorized Mdantsane Rank and return.
- 7.1.1.1 Queenstown (Origin), East London (Destination) ecbrcchd118(3100HT31004U10046129)From authorized Queenstown Rank, along N6 via Stutterheim, join Northeast Expressway, along Fitzpatrick Road to authorized East London Rank and return.
- 7.1.1.1 Queenstown (Origin), Lady Frere (Destination) ecbrcchd119(3100HT3100BC10046130)From authorized Queenstown Rank, along N6, join R396 to authorized Lady Frere Rank and return.
- 7.1.1.1 Queenstown (Origin), Dordrecht (Destination) ecbrcchd120(3100HT31004H10046131)From authorized Queenstown Rank, along R392 to authorized Dordrecht Rank and return.
- 7.1.1.1 Queenstown (Origin), Sterkstroom (Destination) ecbrcchd121(3100HT3100K210046132)From authorized Queenstown Rank, along N6, join R56 to authorized Sterkstroom Rank and return.
- 7.1.1.1 Queenstown (Origin), Steynsburg (Destination) ecbrcchd122(3100HT3100K310046133)From authorized Queenstown Rank, along N6, join R56 via Molteno to authorized Steynsburg Rank and return.
- 7.1.1.1 Queenstown (Origin), Burgersdorp (Destination) ecbrcchd123(3100HT31002C10046134)From authorized Queenstown Rank, along N6, join R56 to Molteno, along R397 to authorized Burgersdorp Rank and return.
- 7.1.1.1 Queenstown (Origin), Port Elizabeth (Destination) ecbrcchd124(3100HT3100NP10046135)From authorized Queenstown Rank, along N6 to R61, along R61 to R67, along R67 via Whittlesea, join N2 via Grahamstown to authorized Port Elizabeth Rank and return.
- 7.1.1.1 Queenstown (Origin), George (Destination) ecbrcchd125(3100HT41006410046136)From authorized Queenstown Rank, along N6 to R61, along R61 to R67, along R67 via Whittlesea, join N2 via Grahamstown, Port Elizabeth and Knysna to authorized George Rank and return.
- 7.1.1.1 Queenstown (Origin), George (Destination) ecbrcchd126(3100HT41006410046137)From authorized Queenstown Rank, along N6, along R61 via Cradock, join N9, along N9 via Graaff Reinet and Uniondale, join N12, along N12 to authorized George Rank and return.
- 7.1.1.2 Queenstown (Origin), Mosselbay (Destination) ecbrcchd127(3100HT4100EE10046139)From authorized Queenstown Rank, along N6 to R61, along R61 to R67, along R67 via Whittlesea, join N2 via Grahamstown, Port Elizabeth and George to authorized Mosselbay Rank and return.
- 7.1.1.2 Queenstown (Origin), Mosselbay (Destination) ecbrcchd128(3100HT4100EE10046140)From authorized Queenstown Rank, along N6, along R61 via Cradock, join N9, along N9 via Graaff Reinet and Uniondale, join N12, along N12 to George, along N2 to authorized Mosselbay Rank and return.
- 7.1.1.2 Queenstown (Origin), Cape Town CBD (City of Cape Town) (Destination) ecbrcchd129(3100HT4209SS10046141)From authorized Queenstown Rank, along N6, join R61, join R67 via Whittlesea, join N2 via Grahamstown and Somerset West to authorized Cape Town Rank and return.
- 7.1.1.2 Queenstown (Origin), Cape Town CBD (City of Cape Town) (Destination) ecbrcchd130(3100HT4209SS10046142)From authorized Queenstown Rank, along N6, join R61 via Cradock, join N9 via Graaff-Reinet and Uniondale, join N12 to Geoge, along N2 via Mossel Bay and Somerset West to authorized Cape Town Rank and return.
- 7.1.1.2 Queenstown (Origin), Cape Town CBD (City of Cape Town) (Destination) ecbrcchd131(3100HT4209SS10046143)From authorized Queenstown Rank, along N6, join R61 via Cradock, join N9 to Aberdeen, along R61 to Beaufort West, along N1 via Laingsburg and Paarl to authorized Cape Town Rank and return.
- 7.1.1.2 Queenstown (Origin), Sterkspruit (Destination) ecbrcchd132(3100HT3100K110046144)From authorized Queenstown Rank, along N6 via Jamestown to Aliwal North, along R58, along R392 via Herschel to authorized Sterkspruit Rank and return.
- 7.1.1.2 Queenstown (Origin), Welkom (Destination) ecbrcchd133(3100HT7100MF10046145)From authorized Queenstown Rank, along N6 via Aliwal North to Bloemfontein, along R30 via Theunissen to authorized Welkom Rank and return.
- 7.1.1.2 Queenstown (Origin), Johannesburg Other (Johannesburg South) (Destination) ecbrcchd134(3100HT12059J10046147)From authorized Queenstown Rank, along N6 via Aliwal North and Smithfield, join the N1 and bypass Bloemfontein, along N1 via Kroonstad and the Kroonval Toll Gate to authorized Johannesburg Rank and return.
- 7.1.1.2 Queenstown (Origin), Johannesburg Other (Johannesburg South) (Destination) ecbrcchd135(3100HT12059J10046148)From authorized Queenstown Rank, along N6 via Aliwal North to Bloemfontein,

along R30 via Theunissen and Orkney to Klerksdorp, along N12 via Potchefstroom to authorized Johannesburg Rank and return.

- 7.1.1.2 Queenstown (Origin), Umtata (Destination) ecbrcchd136(3100HT3100LI10046149)From authorized Queenstown Rank, along N6, along R61, join Tsomo Raod via Nqamakwe to Ndabakazi junction, join N2, join Tsomo Raod via Nqamakwe to Ndabakazi junction, join N2 via Butterworth to authorized Umtata Rank and return.
- 7.1.1.3 Queenstown (Origin), Umtata (Destination) ecbrcchd137(3100HT3100LI10046150)From authorized Queenstown Rank, along N6, along R61 via Cofimvaba and Engcobo to authorized Umtata Rank and return.
- 7.1.1.3 Queenstown (Origin), Durban CBD (Durban Metro) (Destination) ecbrcchd138(3100HT2206LS10046151)From authorized Queenstown Rank, along N6, along R61 via Cofimvaba to Umtata, along N2 via Qumbu and Mount Frere, bypassing Kokstad, along R56 via Umzimkulu and Pietermaritzburg, along N3 to authorized Durban Rank and return.
- 7.1.1.3 Queenstown Taxi Rank (Origin), Cala (Destination) ecbrcchd1390(30012K31002G10219225)From authorised Queenstown taxi rank along N6 join R396 via Lady Frere to Cala taxi rank Mtata road drop and pickup and return on the same route
- 7.1.1.3 Queenstown Taxi Rank (Origin), Cape Town Taxi Rank(Cape Town) (Destination) ecbrcchd1391(30012K4000WB10219226)From authorised Queenstown taxi rank join R61 via Tarkastad,Cradock,join N9 via Graaf-Reinet,Aberdeen,turn right and join R61 via Beaufort West,join N1 via Laingsburg,Worcester, Wellington,Paarl,Durbanville,Milnerton,Kraaifontein,Kuilsriver,Stellenbosch,or via Fort Beaufort,Grahamstown,on N2,via Port Elizaneth,Humansdorp,Plettenbergbay,Swellendam,join,R318 via Montagu,Robertson,Aston, Villiersdorp,Caledon,join N2 via Cansbaai, Hermanus, Grabouw,Somerset West,Strand,Ceres,Wellington,Bolalnd areas, Khayelitsha taxi rank drop and pickup,Nyanga taxi rank drop Phillip taxi rank drop,Langa taxi rank drop or join R367 via Molteno,Burgersdorp,Bethuli,join N1 via Richmond,Middleburg join N10 via Hannover,De Aar,Beaufort West to Cape Town Down Station drop and pickup and return on the same route or from ?Queenstown taxi rand alongN6 via Stutterhem join R346 to King Williamstown, along N2 via Port Elizabeth,Mosselbay and Mosselbay and Somerset West to Cape Town Down Station taxi rank drop and pickup and return on the same route
- 7.1.1.3 Queenstown Taxi Rank (Origin), Durban Taxi Rank (Destination) ecbrcchd1392(30012K20018410219227)From Queenstown taxi rank along N6 join R396 via Lsdy Frere, Cala, join R56 via Elliot, Ugie, Maclear, Mt. Fletcher Matatiele, Cederville, Kokstad, join R56 via UMzimkhulu, Harding, Port Shepstone, Richmond and Durban, Brook street taxi rank drop and pickup and return on the same route
- 7.1.1.3 Queenstown Taxi Rank (Origin), Upington Taxi Rank (Destination) ecbrcchd1393(30012K9001BT10219229)From Queenstown taxi rank along N6 join R56 via Sterkstroom, Molteno, Steynsburg, middleburg, Colesburg, turn to Hannover, De-Aar, Brixtown, Prieska, Grobelaar Shoop to Uppington taxi rank or along N6 join R61 via Tarkastad, Cradock Middleburg, Colesburg to Uppington taxi rank and return on the same route
- 7.1.1.3 Queenstown Taxi Rank (Origin), Umtata Main Rank (Destination) ecbrcchd1394(30012K30014B10219230)From Queenstown taxi rank along N6 join R61 via Cofimvaba, join Tsomo Road, via Ngqamakwe to Ndabakazi junction join N2 via Butterworth, Idutywa to Umtata taxi rank and back on the same route
- 7.1.1.3 Queenstown Taxi Rank (Origin), Bloemfontein (Destination) ecbrcchd1395(30012K71001G10219231)From Queenstown taxi rank along N6 via Jamestown, Aliwal Noth Rouxville ,Smithfield ,Reddersburg to Bloemfontein Bastioin Square taxi rank drop and pickup and return on the same route
- 7.1.1.3 Queenstown Taxi Rank (Origin), Witbank (Destination) ecbrcchd1396(30012K8100MX10219233)From Queenstown taxi rank,along N6 via Jamestown,Aliwal North,Rouxvile,join Smithfield,Reddersburg,Bloemfontein,drop and pickup at Baston Square taxi or join N8 via Kimberly,join N1 via Ventersburg,Kroonstad,or join R26 via Zastron,Wepener,join N1 via Ventersburg,Kroonstad,or join R26 via Zastron,Wepener,join R702 via Dewersdorp,or via Brandford, Theunissen,join R30 via Virginia,Welkom,Odendaalsrus,Bothaville,Orkney,Stillfontein,Klerksdorp,Ventersdorp,Rustenburg,or via Potchefstroom,Sasolburg,Sebokeng,Vanderbylpark,Litchenburg,Swartruggen,or take R26 via Hobhouse,LadyBrand,Ficksburg,Bethlehem,Harrismith,Vrede,Standerton,Ermelo,take N17,via Batplas,Barberton,Bethal,Secunda drop and pickup at Secunda taxi rank,join R35 via Middleburg,Nelsprui,or join R26 via,Hobhouse,Tweespruit, join R705 via Senekal,Petrustein,Helbron,Vereeniging,Meyerton,Alberton,Germiston,Boksburg,Benoni, Brakpan,Springs,Kempton Park,Tembisa,Sandton,Randburg,Krugersdorp,Roodepoort,Randfontein,Johannesburg,drop and pickup,at Park Station,Soweto,Bekkersdaal,Carltonvile,Rustenburg,Marikana, Brits,Garankuwa,Mabopane,Temba,Warmbath,Modimolle, Polokwane,Musina,or join N4 via Komatipoort to Witbank Ulda Road taxi rank drop and pickup and return on the same route
- 1) AOECCHLB13322 2) LULAMILE JAMES MSILA 2 5703105860088
- 4) not available New OL
- 6)

- 3) P.O BOX 803, QUEENSTOWN, QUEENSTOWN, 5320 QUEENSTOWN UNCEDO TAXI ASSOCIATION
 5) 1 x 6 (Seating)
- Gazette Number: CHRIS HANI-10 (10 Apr 2017)

ς,

7.1.) Proposed List of Routes

7.1.1.) Minibus taxi-type service

- 7.1.1.1. Queenstown (Origin), Ilinge (Queenstown) (Destination) ecbrcchd109(3100HT320AGM00046120)From authorized Queenstown rank, along N6 to Lessyton, Ezibeleni and Ilinge and return.
- 7.1.1.2. Queenstown (Origin), Thornhill (Tsolwana Rural) (Destination) ecbrcchd110(3100HT3200IJ10046121)From authorized Queenstown Rank, along R61 to Thornhill Rank and return.
- 7.1.1.3. Queenstown (Origin), Whittlesea/Sada (Destination) ecbrcchd111(3100HT3100MO00046122)From authorized Queenstown Rank, along N6, join R67 to authorized Whittlesea Rank and return.
- 7.1.1.4. Queenstown (Origin), Cofimvaba (Destination) ecbrcchd112(3100HT31003910046123)From authorized Queenstown Rank, along N6, join R61 to Cofimvaba Rank and return.
- 7.1.1.5. Queenstown (Origin), Butterworth (Destination) ecbrcchd113(3100HT31002F10046124)From authorized Queenstown Rank, along N6, along R61, join Tsomo Raod via Nqamakwe to Ndabakazi junction, join N2 to authorized Butterworth Rank and return.
- 7.1.1.6. Queenstown (Origin), Tarkastad (Destination) ecbrcchd114(3100HT3100KJ10046125)From authorized Queenstown Rank, along R61 to Tarkastad and return.
- 7.1.1.7. Queenstown (Origin), Cradock (Destination) ecbrcchd115(3100HT31003H10046126)From authorized Queenstown Rank, along R61 via Tarkastad to Cradock and return.
- 7.1.1.8. Queenstown (Origin), King Williams Town (Destination) ecbrcchd116(3100HT31009P10046127)From authorized Queenstown Rank, along N6 to Stutterheim, join R346 to authorized King Williams Town Rank and return.
- 7.1.1.9. Queenstown (Origin), Mdantsane (East London) (Destination) ecbrcchd117(3100HT3204IW10046128)From authorized Queenstown Rank, along N6 to Stutterheim, join R346 to King Williams Town, along N2 to authorized Mdantsane Rank and return.
- 7.1.1.1 Queenstown (Origin), East London (Destination) ecbrcchd118(3100HT31004U10046129)From authorized Queenstown Rank, along N6 via Stutterheim, join Northeast Expressway, along Fitzpatrick Road to authorized East London Rank and return.
- 7.1.1.1 Queenstown (Origin), Lady Frere (Destination) ecbrcchd119(3100HT3100BC10046130)From authorized Queenstown Rank, along N6, join R396 to authorized Lady Frere Rank and return.
- 7.1.1.1 Queenstown (Origin), Dordrecht (Destination) ecbrcchd120(3100HT31004H10046131)From authorized Queenstown Rank, along R392 to authorized Dordrecht Rank and return.
- 7.1.1.1 Queenstown (Origin), Sterkstroom (Destination) ecbrcchd121(3100HT3100K210046132)From authorized Queenstown Rank, along N6, join R56 to authorized Sterkstroom Rank and return.
- 7.1.1.1 Queenstown (Origin), Steynsburg (Destination) ecbrcchd122(3100HT3100K310046133)From authorized Queenstown Rank, along N6, join R56 via Molteno to authorized Steynsburg Rank and return.
- 7.1.1.1 Queenstown (Origin), Burgersdorp (Destination) ecbrcchd123(3100HT31002C10046134)From authorized Queenstown Rank, along N6, join R56 to Molteno, along R397 to authorized Burgersdorp Rank and return.
- 7.1.1.1 Queenstown (Origin), Port Elizabeth (Destination) ecbrcchd124(3100HT3100NP10046135)From authorized Queenstown Rank, along N6 to R61, along R61 to R67, along R67 via Whittlesea, join N2 via Grahamstown to authorized Port Elizabeth Rank and return.
- 7.1.1.1 Queenstown (Origin), George (Destination) ecbrcchd125(3100HT41006410046136)From authorized Queenstown Rank, along N6 to R61, along R61 to R67, along R67 via Whittlesea, join N2 via Grahamstown, Port Elizabeth and Knysna to authorized George Rank and return.
- 7.1.1.1 Queenstown (Origin), George (Destination) ecbrcchd126(3100HT41006410046137)From authorized Queenstown Rank, along N6, along R61 via Cradock, join N9, along N9 via Graaff Reinet and Uniondale, join N12, along N12 to authorized George Rank and return.
- 7.1.1.1 Queenstown (Origin), Mosselbay (Destination) ecbrcchd127(3100HT4100EE10046139)From authorized Queenstown Rank, along N6 to R61, along R61 to R67, along R67 via Whittlesea, join N2 via Grahamstown, Port Elizabeth and George to authorized Mosselbay Rank and return.
- 7.1.1.2 Queenstown (Origin), Mosselbay (Destination) ecbrcchd128(3100HT4100EE10046140)From authorized Queenstown

Rank, along N6, along R61 via Cradock, join N9, along N9 via Graaff Reinet and Uniondale, join N12, along N12 to George, along N2 to authorized Mosselbay Rank and return.

- 7.1.1.2 Queenstown Taxi Rank (Origin), Umtata Main Rank (Destination) ecbrcchd1394(30012K30014B10219230)From Queenstown taxi rank along N6 join R61 via Cofimvaba, join Tsomo Road, via Ngqamakwe to Ndabakazi junction join N2 via Butterworth, Idutywa to Umtata taxi rank and back on the same route
- 7.1.1.2 Queenstown Taxi Rank (Origin), Bloemfontein (Destination) ecbrcchd1395(30012K71001G10219231)From Queenstown taxi rank along N6 via Jamestown, Aliwal Noth Rouxville ,Smithfield ,Reddersburg to Bloemfontein Bastioin Square taxi rank drop and pickup and return on the same route
- 7.1.1.2 Queenstown (Origin), Umtata (Destination) ecbrcchd137(3100HT3100LI10046150)From authorized Queenstown Rank, along N6, along R61 via Cofimvaba and Engcobo to authorized Umtata Rank and return.
- 7.1.1.2 Queenstown Taxi Rank (Origin), Witbank (Destination) ecbrcchd1396(30012K8100MX10219233)From Queenstown taxi rank, along N6 via Jamestown, Aliwal North, Rouxvile, join Smithfield, Reddersburg, Bloemfontein, drop and pickup at Baston Square taxi or join N8 via Kimberly, join N1 via Ventersburg, Kroonstad, or join R26 via Zastron, Wepener, join R10 via Ventersburg, Kroonstad, or join R26 via Zastron, Wepener, join R702 via Dewersdorp, or via Brandford, Theunissen, join R30 via Virginia, Welkom, Odendaalsrus, Bothaville, Orkney, Stillfontein, Klerksdorp, Ventersdorp, Rustenburg, or via Potchefstroom, Sasolburg, Sebokeng, Vanderbylpark, Litchenburg, Swartruggen, or take R26 via Hobhouse, LadyBrand, Ficksburg, Bethlehem, Harrismith, Vrede, Standerton, Ermelo, take N17, via Batplas, Barberton, Bethal, Secunda drop and pickup at Secunda taxi rank, join R35 via Middleburg, Nelsprui, or join R26 via, Hobhouse, Tweespruit, join R705 via Senekal, Petrustein, Helbron, Vereeniging, Meyerton, Alberton, Germiston, Boksburg, Benoni, Brakpan, Springs, Kempton Park, Tembisa, Sandton, Randburg, Krugersdorp, Roodepoort, Randfontein, Johannesburg, drop and pickup, at Park Station, Soweto, Bekkersdaal, Carltonvile, Rustenburg, Marikana, Brits, Garankuwa, Mabopane, Temba, Warmbath, Modimolle, Polokwane, Musina, or join N4 via Komatipoort to Witbank Ulda Road taxi rank drop and pickup and return on the same route
- 7.1.1.2 Queenstown Taxi Rank (Origin), Durban Taxi Rank (Destination) ecbrcchd1392(30012K20018410219227)From Queenstown taxi rank along N6 join R396 via Lsdy Frere,Cala, join R56 via Elliot,Ugie, Maclear, Mt.Fletcher Matatiele, Cederville,Kokstad,join R56 via UMzimkhulu,Harding,Port Shepstone,Richmond and Durban,Brook street taxi rank drop and pickup and return on the same route
- 7.1.1.2 Queenstown Taxi Rank (Origin), Upington Taxi Rank (Destination) ecbrcchd1393(30012K9001BT10219229)From Queenstown taxi rank along N6 join R56 via Sterkstroom, Molteno,Steynsburg, middleburg, Colesburg,turn to Hannover, De-Aar, Brixtown, Prieska,Grobelaar Shoop to Uppington taxi rank or along N6 join R61 via Tarkastad,Cradock Middleburg,Colesburg to Uppington taxi rank and return on the same route
- 7.1.1.2 Queenstown Taxi Rank (Origin), Cala (Destination) ecbrcchd1390(30012K31002G10219225)From authorised Queenstown taxi rank along N6 join R396 via Lady Frere to Cala taxi rank Mtata road drop and pickup and return on the same route
- 7.1.1.2 Queenstown Taxi Rank (Origin), Cape Town Taxi Rank(Cape Town) (Destination) ecbrcchd1391(30012K4000WB10219226)From authorised Queenstown taxi rank join R61 via Tarkastad,Cradock,join N9 via Graaf-Reinet,Aberdeen,turn right and join R61 via Beaufort West,join N1 via Laingsburg,Worcester, Wellington,Paarl,Durbanville,Milnerton,Kraaifontein,Kuilsriver,Stellenbosch,or via Fort Beaufort,Grahamstown,on N2,via Port Elizaneth,Humansdorp,Plettenbergbay,Swellendam,join,R318 via Montagu,Robertson,Aston, Villiersdorp,Caledon,join N2 via Cansbaai, Hermanus, Grabouw,Somerset West,Strand,Ceres,Wellington,Bolalnd areas, Khayelitsha taxi rank drop and pickup,Nyanga taxi rank drop Phillip taxi rank drop,Langa taxi rank drop or join R367 via Molteno,Burgersdorp,Bethuli,join N1 via Richmond,Middleburg join N10 via Hannover,De Aar,Beaufort West to Cape Town Down Station drop and pickup and return on the same route or from ?Queenstown taxi rand alongN6 via Stutterhem join R346 to King Williamstown, along N2 via Port Elizabeth,Mosselbay and Mosselbay and Somerset West to Cape Town Down Station taxi rank drop and pickup and return on the same route
- 7.1.1.2 Queenstown (Origin), Queenstown (Destination) ecbrcchd108(3100HT3100HT00046119)From authorized Queenstown Rank, along Victoria Road to Mlungisi and return.
- 7.1.1.3 Queenstown (Origin), Durban CBD (Durban Metro) (Destination) ecbrcchd138(3100HT2206LS10046151)From authorized Queenstown Rank, along N6, along R61 via Cofimvaba to Umtata, along N2 via Qumbu and Mount Frere, bypassing Kokstad, along R56 via Umzimkulu and Pietermaritzburg, along N3 to authorized Durban Rank and return.
- 7.1.1.3 Queenstown (Origin), Cape Town CBD (City of Cape Town) (Destination) ecbrcchd129(3100HT4209SS10046141)From authorized Queenstown Rank, along N6, join R61, join R67 via Whittlesea, join N2 via Grahamstown and Somerset West to authorized Cape Town Rank and return.
- 7.1.1.3 Queenstown (Origin), Cape Town CBD (City of Cape Town) (Destination) ecbrcchd130(3100HT4209SS10046142)From authorized Queenstown Rank, along N6, join R61 via Cradock, join N9 via Graaff-Reinet and Uniondale, join N12 to

Geoge, along N2 via Mossel Bay and Somerset West to authorized Cape Town Rank and return.

- 7.1.1.3 Queenstown (Origin), Cape Town CBD (City of Cape Town) (Destination) ecbrcchd131(3100HT4209SS10046143)From authorized Queenstown Rank, along N6, join R61 via Cradock, join N9 to Aberdeen, along R61 to Beaufort West, along N1 via Laingsburg and Paarl to authorized Cape Town Rank and return.
- 7.1.1.3 Queenstown (Origin), Sterkspruit (Destination) ecbrcchd132(3100HT3100K110046144)From authorized Queenstown Rank, along N6 via Jamestown to Aliwal North, along R58, along R392 via Herschel to authorized Sterkspruit Rank and return.
- 7.1.1.3 Queenstown (Origin), Welkom (Destination) ecbrcchd133(3100HT7100MF10046145)From authorized Queenstown Rank, along N6 via Aliwal North to Bloemfontein, along R30 via Theunissen to authorized Welkom Rank and return.
- 7.1.1.3 Queenstown (Origin), Johannesburg Other (Johannesburg South) (Destination) ecbrcchd134(3100HT12059J10046147)From authorized Queenstown Rank, along N6 via Aliwal North and Smithfield, join the N1 and bypass Bloemfontein, along N1 via Kroonstad and the Kroonval Toll Gate to authorized Johannesburg Rank and return.
- 7.1.1.3 Queenstown (Origin), Johannesburg Other (Johannesburg South) (Destination) ecbrcchd135(3100HT12059J10046148)From authorized Queenstown Rank, along N6 via Aliwal North to Bloemfontein, along R30 via Theunissen and Orkney to Klerksdorp, along N12 via Potchefstroom to authorized Johannesburg Rank and return.
- 7.1.1.3 Queenstown (Origin), Umtata (Destination) ecbrcchd136(3100HT3100LI10046149)From authorized Queenstown Rank, along N6, along R61, join Tsomo Raod via Nqamakwe to Ndabakazi junction, join N2, join Tsomo Raod via Nqamakwe to Ndabakazi junction, join N2 via Butterworth to authorized Umtata Rank and return.

1) AOECCHLB133	222) Gamijikile Johnse	n Yawa 65080458680866) 20 Box 237, Engcobo, Eastern Cape, 5050 United
3		Engcobo Taxi Association
not available	New OL	5) 1 x 15 (Seating)
6)		Gazette Number: CHRIS HANI-10 (10 Apr 2017)

7.1.) Proposed List of Routes

7.1.1.) Minibus taxi-type service

- 7.1.1.1. Engcobo (Origin), Kokstad (Destination) ecbrcchd238(31005D21009Z10047010)Passengers and their personal effects from Ngcobo join R61 to Umthatha join N2 to Tsolo, Qumbu, Mt'Frere, Mt' Ayliff, Kokstad, Mgababa and return
- 7.1.1.2. Engcobo (Origin), Paarl (Destination) ecbrcchd239(31005D4100GH10047011)From Ngcobo taxi rank join R61 to Tsomo, Cofimvaba, Queenstown, Tarkatad, Cradock, Graafreinet, Arbedeen, Beaufort West, Lynsburg, Toiseriver, Wocester, Paarl and return
- 7.1.1.3. Engcobo (Origin), Cape Town CBD (City of Cape Town) (Destination) ecbrcchd240(31005D4209SS10047012)From Ngcobo taxi rank join R61 to Umthatha via Mqanduli, join N2 to Idutywa, Butterworth, East London, King Williams'town, Grahamstown, Port Elizabeth, Cape Town and return.
- 7.1.1.4. Engcobo (Origin), Bizana (Destination) ecbrcchd241(31005D31001F10047013)From Ngcobo taxi rank join R61 to Umthatha Lebode, Ngqeleni, Port St Johns, Flagstaff, Bizana and return
- 7.1.1.5. Engcobo (Origin), Pretoria (Destination) ecbrcchd242(31005D1100HM10047014)From Ngcobo taxi rank join N1 to Bloemfontein, Germiston, Johannesburg, Pretoria and return.
- 7.1.1.6. Engcobo (Origin), Pietermaritzburg (PMB/Msunduzi) (Destination) ecbrcchd243(31005D22068T10047015)From Ngcobo taxi rank join R61 to Umthatha join N2 to Umzimkhulu join R56 to Matatiele, Mt'Fletcher, Ixhopo, Richmond, Pietermaritzburg and return
- 7.1.1.7. Engcobo (Origin), Welkom (Via Point 1), Rustenburg (Via Point 2), Klerksdorp (Destination) ecbrcchd244(31005D61009S10047016)From Ngcobo taxi rank join R30 to Welkom, Rusternburg, Klerksdorp and return on the same route
- 7.1.1.8. Engcobo (Origin), Durban Taxi Rank (Destination) ecbrcchd2440(31005D20018410200557)From Engcobo Taxi Rang towards Mqanduli via Idutywa, Port St Johns, Lusikisiki, Flagstaff, Bizana, Port Edward or via Bulwa, Underberg, Bethlehem, Villiers, Standerton or towards Umtata via Tsolo Qumbu, Mount Frere, Mount Ayliff, Kokstad, Umzimkulu, Ixopo, Pietermaritzburg or via Portshepston to Durban and return either way.
- 7.1.1.9. Engcobo (Origin), Cape Town Taxi Rank(Cape Town) (Destination) ecbrcchd2441(31005D4000WB10200558)From Engcobo Taxi Rank via Tsomo, Cofimvaba, Queenstown, take R61 via Tarkastad, Cradock join Graaff-Reinet, Aberdeen,

Bloemfontein, Leeu-Gamka, Laingsburg, Toiseriver, Worcester, Paarl take N6 via Cathcart, Stutterheim, King William's Town, East London, Port Alfred, Alexandria, or join R67 via Whittlesea, Fort Beaufort, Grahamstown, join N2 via Port Elizabeth, Humansdorp, Plettenberg bay, Knysna, Wilderness, George, Mosselbay, Riversdale, Heideberg, Swellendam via Montagu or join R72 via Durbanville, Bellville, Milnerton, Kraaifontein, Kuilsriver, Stellenbosch join N2 via Caledon, Campsbay, Grabouw, Somerset west, Strand or join R397 via Molteno, Burgersdorp, Bethuli, Steynsberg, Middleburg or join N9 via Willowmore, Uniondale join N12 via Oudtshoorn, join R62 via Ladysmith, via Ceres, Wellington, Boland area, Khayelitsha, Nyanga, Phillipi, Langa to Cape Town and return either way.

7.1.1.1 Engcobo (Origin), JOHANNESBURG PARK CITY MAIN TAXI RANK (Destination) ecbrcchd2442(31005D1001S010200559)From Engcobo via Elliot, Barkly East, Lady Grey, Sterkspruit, Zastron, Wepener, Hobhouse, Tweespruit, Verkeerdevlei, join N1 via Lady Brand, Clocolan, Wellington, Senekal, Heilbron, Sasolburg, Vereeniging, Natalspruit, Germiston, Voslorus, Daveyton, Witbank or via Indwe, Dordrecht, Jamestown, Aliwal North, Rouxville, Smithfield, Redersburg, Bloemfontein, join N1 via Wynburg, Ventersburg, Kroonstad, Pretoria, Polokwane, or via Brandfort, Theunissen, Welkom, Virginia, Orkney, Klerksdorp, Ventersdorp, Rustenburg, Northern, Thabazimbi, Liphalele, or via Parys, Fochville Carletonville to Johannesburg and return either way

1) AOECCHLB13330 2) MW WAYINI 5411025411087 4	3) 2812 HARARE STREET, UNIFOUND EXTENSION, QUEENSTOWN, 5320 QUEENSTOWN UNCEDO TAXI ASSOCIATION
4) not available New OL6)	5) 1 x 6 (Seating) Gazette Number: CHRIS HANI-10 (10 Apr 2017)

7.1.) Proposed List of Routes

- 7.1.1.) Minibus taxi-type service
- 7.1.1.1. Queenstown (Origin), Umtata (Destination) ecbrcchd137(3100HT3100L110046150)From authorized Queenstown Rank, along N6, along R61 via Cofimvaba and Engcobo to authorized Umtata Rank and return.
- 7.1.1.2. Queenstown (Origin), Durban CBD (Durban Metro) (Destination) ecbrcchd138(3100HT2206LS10046151)From authorized Queenstown Rank, along N6, along R61 via Cofimvaba to Umtata, along N2 via Qumbu and Mount Frere, bypassing Kokstad, along R56 via Umzimkulu and Pietermaritzburg, along N3 to authorized Durban Rank and return.
- 7.1.1.3. Queenstown Taxi Rank (Origin), Cala (Destination) ecbrcchd1390(30012K31002G10219225)From authorised Queenstown taxi rank along N6 join R396 via Lady Frere to Cala taxi rank Mtata road drop and pickup and return on the same route
- 7.1.1.4. Queenstown Taxi Rank (Origin), Cape Town Taxi Rank(Cape Town) (Destination) ecbrcchd1391(30012K4000WB10219226)From authorised Queenstown taxi rank join R61 via Tarkastad,Cradock,join N9 via Graaf-Reinet,Aberdeen,turn right and join R61 via Beaufort West,join N1 via Laingsburg,Worcester, Wellington,Paarl,Durbanville,Milnerton,Kraaifontein,Kuilsriver,Stellenbosch,or via Fort Beaufort,Grahamstown,on N2,via Port Elizaneth,Humansdorp,Plettenbergbay,Swellendam,join,R318 via Montagu,Robertson,Aston, Villiersdorp,Caledon,join N2 via Cansbai, Hermanus, Grabouw,Somerset West,Strand,Ceres,Wellington,Bolalnd areas, Khayelitsha taxi rank drop and pickup,Nyanga taxi rank drop Phillip taxi rank drop,Langa taxi rank drop or join R367 via Molteno,Burgersdorp,Bethuli,join N1 via Richmond,Middleburg join N10 via Hannover,De Aar,Beaufort West to Cape Town Down Station drop and pickup and return on the same route or from ?Queenstown taxi rand alongN6 via Stutterhem join R346 to King Williamstown, along N2 via Port Elizabeth,Mosselbay and Mosselbay and Somerset West to Cape Town Down Station taxi rank drop and pickup and return on the same route
- 7.1.1.5. Queenstown Taxi Rank (Origin), Durban Taxi Rank (Destination) ecbrcchd1392(30012K20018410219227)From Queenstown taxi rank along N6 join R396 via Lsdy Frere,Cala, join R56 via Elliot,Ugie, Maclear, Mt.Fletcher Matatiele, Cederville,Kokstad,join R56 via UMzimkhulu,Harding,Port Shepstone,Richmond and Durban,Brook street taxi rank drop and pickup and return on the same route
- 7.1.1.6. Queenstown Taxi Rank (Origin), Upington Taxi Rank (Destination) ecbrcchd1393(30012K9001BT10219229)From Queenstown taxi rank along N6 join R56 via Sterkstroom, Molteno,Steynsburg, middleburg, Colesburg,turn to Hannover, De-Aar, Brixtown, Prieska,Grobelaar Shoop to Uppington taxi rank or along N6 join R61 via Tarkastad,Cradock Middleburg,Colesburg to Uppington taxi rank and return on the same route
- 7.1.1.7. Queenstown Taxi Rank (Origin), Umtata Main Rank (Destination) ecbrcchd1394(30012K30014B10219230)From Queenstown taxi rank along N6 join R61 via Cofimvaba, join Tsomo Road, via Ngqamakwe to Ndabakazi junction join N2 via Butterworth, Idutywa to Umtata taxi rank and back on the same route
- 7.1.1.8. Queenstown Taxi Rank (Origin), Bloemfontein (Destination) ecbrcchd1395(30012K71001G10219231)From Queenstown taxi rank along N6 via Jamestown, Aliwal Noth Rouxville ,Smithfield ,Reddersburg to Bloemfontein Bastioin Square taxi rank drop and pickup and return on the same route
- 7.1.1.9. Queenstown Taxi Rank (Origin), Witbank (Destination) ecbrcchd1396(30012K8100MX10219233)From Queenstown taxi

rank,along N6 via Jamestown,Aliwal North,Rouxvile,join Smithfield,Reddersburg,Bloemfontein,drop and pickup at Baston Square taxi or join N8 via Kimberly,join N1 via Ventersburg,Kroonstad,or join R26 via Zastron,Wepener,join N1 via Ventersburg,Kroonstad,or join R26 via Zastron,Wepener,join R702 via Dewersdorp,or via Brandford, Theunissen,join R30 via Virginia,Welkom,Odendaalsrus,Bothaville,Orkney,Stillfontein,Klerksdorp,Ventersdorp,Rustenburg,or via Potchefstroom,Sasolburg,Sebokeng,Vanderbylpark,Litchenburg,Swartruggen,or take R26 via Hobhouse,LadyBrand,Ficksburg,Bethlehem,Harrismith,Vrede,Standerton,Ermelo,take N17,via Batplas,Barberton,Bethal,Secunda drop and pickup at Secunda taxi rank,join R35 via Middleburg,Nelsprui,or join R26 via,Hobhouse,Tweespruit, join R705 via Senekal,Petrustein,Helbron,Vereeniging,Meyerton,Alberton,Germiston,Boksburg,Benoni, Brakpan,Springs,Kempton Park,Tembisa,Sandton,Randburg,Krugersdorp,Roodepoort,Randfontein,Johannesburg,drop and pickup,at Park Station,Soweto,Bekkersdaal,Carltonvile,Rustenburg,Marikana, Brits,Garankuwa,Mabopane,Temba,Warmbath,Modimolle, Polokwane,Musina,or join N4 via Komatipoort to Witbank Ulda Road taxi rank drop and pickup and return on the same route

- 7.1.1.1 Queenstown (Origin), Johannesburg Other (Johannesburg South) (Destination) ecbrcchd135(3100HT12059J10046148)From authorized Queenstown Rank, along N6 via Aliwal North to Bloemfontein, along R30 via Theunissen and Orkney to Klerksdorp, along N12 via Potchefstroom to authorized Johannesburg Rank and return.
- 7.1.1.1 Queenstown (Origin), Umtata (Destination) ecbrcchd136(3100HT3100LI10046149)From authorized Queenstown Rank, along N6, along R61, join Tsomo Raod via Nqamakwe to Ndabakazi junction, join N2, join Tsomo Raod via Nqamakwe to Ndabakazi junction, join N2 via Butterworth to authorized Umtata Rank and return.
- 7.1.1.1 Queenstown (Origin), Welkom (Destination) ecbrcchd133(3100HT7100MF10046145)From authorized Queenstown Rank, along N6 via Aliwal North to Bloemfontein, along R30 via Theunissen to authorized Welkom Rank and return.
- 7.1.1.1 Queenstown (Origin), Johannesburg Other (Johannesburg South) (Destination) ecbrcchd134(3100HT12059J10046147)From authorized Queenstown Rank, along N6 via Aliwal North and Smithfield, join the N1 and bypass Bloemfontein, along N1 via Kroonstad and the Kroonval Toll Gate to authorized Johannesburg Rank and return.
- 7.1.1.1 Queenstown (Origin), Cape Town CBD (City of Cape Town) (Destination) ecbrcchd131(3100HT4209SS10046143)From authorized Queenstown Rank, along N6, join R61 via Cradock, join N9 to Aberdeen, along R61 to Beaufort West, along N1 via Laingsburg and Paarl to authorized Cape Town Rank and return.
- 7.1.1.1 Queenstown (Origin), Sterkspruit (Destination) ecbrcchd132(3100HT3100K110046144)From authorized Queenstown Rank, along N6 via Jamestown to Aliwal North, along R58, along R392 via Herschel to authorized Sterkspruit Rank and return.
- 7.1.1.1 Queenstown (Origin), Cape Town CBD (City of Cape Town) (Destination) ecbrcchd129(3100HT4209SS10046141)From authorized Queenstown Rank, along N6, join R61, join R67 via Whittlesea, join N2 via Grahamstown and Somerset West to authorized Cape Town Rank and return.
- 7.1.1.1 Queenstown (Origin), Cape Town CBD (City of Cape Town) (Destination) ecbrcchd130(3100HT4209SS10046142)From authorized Queenstown Rank, along N6, join R61 via Cradock, join N9 via Graaff-Reinet and Uniondale, join N12 to Geoge, along N2 via Mossel Bay and Somerset West to authorized Cape Town Rank and return.
- 7.1.1.1 Queenstown (Origin), Queenstown (Destination) ecbrcchd108(3100HT3100HT00046119)From authorized Queenstown Rank, along Victoria Road to Mlungisi and return.
- 7.1.1.1 Queenstown (Origin), Ilinge (Queenstown) (Destination) ecbrcchd109(3100HT320AGM00046120)From authorized Queenstown rank, along N6 to Lessyton, Ezibeleni and Ilinge and return.
- 7.1.1.2 Queenstown (Origin), Thornhill (Tsolwana Rural) (Destination) ecbrcchd110(3100HT3200IJ10046121)From authorized Queenstown Rank, along R61 to Thornhill Rank and return.
- 7.1.1.2 Queenstown (Origin), Whittlesea/Sada (Destination) ecbrcchd111(3100HT3100MO00046122)From authorized Queenstown Rank, along N6, join R67 to authorized Whittlesea Rank and return.
- 7.1.1.2 Queenstown (Origin), Cofimvaba (Destination) ecbrcchd112(3100HT31003910046123)From authorized Queenstown Rank, along N6, join R61 to Cofimvaba Rank and return.
- 7.1.1.2 Queenstown (Origin), Butterworth (Destination) ecbrcchd113(3100HT31002F10046124)From authorized Queenstown Rank, along N6, along R61, join Tsomo Raod via Nqamakwe to Ndabakazi junction, join N2 to authorized Butterworth Rank and return.
- 7.1.1.2 Queenstown (Origin), Tarkastad (Destination) ecbrcchd114(3100HT3100KJ10046125)From authorized Queenstown Rank, along R61 to Tarkastad and return.

- 7.1.1.2 Queenstown (Origin), Mosselbay (Destination) ecbrcchd127(3100HT4100EE10046139)From authorized Queenstown Rank, along N6 to R61, along R61 to R67, along R67 via Whittlesea, join N2 via Grahamstown, Port Elizabeth and George to authorized Mosselbay Rank and return.
- 7.1.1.2 Queenstown (Origin), Mosselbay (Destination) ecbrcchd128(3100HT4100EE10046140)From authorized Queenstown Rank, along N6, along R61 via Cradock, join N9, along N9 via Graaff Reinet and Uniondale, join N12, along N12 to George, along N2 to authorized Mosselbay Rank and return.
- 7.1.1.2 Queenstown (Origin), George (Destination) ecbrcchd125(3100HT41006410046136)From authorized Queenstown Rank, along N6 to R61, along R61 to R67, along R67 via Whittlesea, join N2 via Grahamstown, Port Elizabeth and Knysna to authorized George Rank and return.
- 7.1.1.2 Queenstown (Origin), George (Destination) ecbrcchd126(3100HT41006410046137)From authorized Queenstown Rank, along N6, along R61 via Cradock, join N9, along N9 via Graaff Reinet and Uniondale, join N12, along N12 to authorized George Rank and return.
- 7.1.1.2 Queenstown (Origin), Burgersdorp (Destination) ecbrcchd123(3100HT31002C10046134)From authorized Queenstown Rank, along N6, join R56 to Molteno, along R397 to authorized Burgersdorp Rank and return.
- 7.1.1.3 Queenstown (Origin), Port Elizabeth (Destination) ecbrcchd124(3100HT3100NP10046135)From authorized Queenstown Rank, along N6 to R61, along R61 to R67, along R67 via Whittlesea, join N2 via Grahamstown to authorized Port Elizabeth Rank and return.
- 7.1.1.3 Queenstown (Origin), Sterkstroom (Destination) ecbrcchd121(3100HT3100K210046132)From authorized Queenstown Rank, along N6, join R56 to authorized Sterkstroom Rank and return.
- 7.1.1.3 Queenstown (Origin), Steynsburg (Destination) ecbrcchd122(3100HT3100K310046133)From authorized Queenstown Rank, along N6, join R56 via Molteno to authorized Steynsburg Rank and return.
- 7.1.1.3 Queenstown (Origin), Lady Frere (Destination) ecbrcchd119(3100HT3100BC10046130)From authorized Queenstown Rank, along N6, join R396 to authorized Lady Frere Rank and return.
- 7.1.1.3 Queenstown (Origin), Dordrecht (Destination) ecbrcchd120(3100HT31004H10046131)From authorized Queenstown Rank, along R392 to authorized Dordrecht Rank and return.
- 7.1.1.3 Queenstown (Origin), Mdantsane (East London) (Destination) ecbrcchd117(3100HT3204IW10046128)From authorized Queenstown Rank, along N6 to Stutterheim, join R346 to King Williams Town, along N2 to authorized Mdantsane Rank and return.
- 7.1.1.3 Queenstown (Origin), East London (Destination) ecbrcchd118(3100HT31004U10046129)From authorized Queenstown Rank, along N6 via Stutterheim, join Northeast Expressway, along Fitzpatrick Road to authorized East London Rank and return.
- 7.1.1.3 Queenstown (Origin), Cradock (Destination) ecbrcchd115(3100HT31003H10046126)From authorized Queenstown Rank, along R61 via Tarkastad to Cradock and return.
- 7.1.1.3 Queenstown (Origin), King Williams Town (Destination) ecbrcchd116(3100HT31009P10046127)From authorized Queenstown Rank, along N6 to Stutterheim, join R346 to authorized King Williams Town Rank and return.

1) AOECCHLB1333	31 2) MANELISI NOFEMELA 58060759970	0853) P.O. BOX 803, QUEENSTOWN, QUEENSTOWN, 5320	
4		QUEENSTOWN UNCEDO TAXI ASSOCIATION	
not available	New OL	5) 1 x 15 (Seating)	
6)		Gazette Number: CHRIS HANI-10 (10 Apr 2017)	

- 7.1.) Proposed List of Routes
- 7.1.1.) Minibus taxi-type service
- 7.1.1.1. Queenstown (Origin), Cofimvaba (Destination) ecbrcchd112(3100HT31003910046123)From authorized Queenstown Rank, along N6, join R61 to Cofimvaba Rank and return.
- 7.1.1.2. Queenstown (Origin), Butterworth (Destination) ecbrcchd113(3100HT31002F10046124)From authorized Queenstown Rank, along N6, along R61, join Tsomo Raod via Nqamakwe to Ndabakazi junction, join N2 to authorized Butterworth Rank and return.
- 7.1.1.3. Queenstown (Origin), Thornhill (Tsolwana Rural) (Destination) ecbrcchd110(3100HT3200IJ10046121)From authorized Queenstown Rank, along R61 to Thornhill Rank and return.

- 7.1.1.4. Queenstown (Origin), Whittlesea/Sada (Destination) ecbrcchd111(3100HT3100MO00046122)From authorized Queenstown Rank, along N6, join R67 to authorized Whittlesea Rank and return.
- 7.1.1.5. Queenstown (Origin), Mosselbay (Destination) ecbrcchd128(3100HT4100EE10046140)From authorized Queenstown Rank, along N6, along R61 via Cradock, join N9, along N9 via Graaff Reinet and Uniondale, join N12, along N12 to George, along N2 to authorized Mosselbay Rank and return.
- 7.1.1.6. Queenstown (Origin), Cape Town CBD (City of Cape Town) (Destination) ecbrcchd129(3100HT4209SS10046141)From authorized Queenstown Rank, along N6, join R61, join R67 via Whittlesea, join N2 via Grahamstown and Somerset West to authorized Cape Town Rank and return.
- 7.1.1.7. Queenstown (Origin), George (Destination) ecbrcchd126(3100HT41006410046137)From authorized Queenstown Rank, along N6, along R61 via Cradock, join N9, along N9 via Graaff Reinet and Uniondale, join N12, along N12 to authorized George Rank and return.
- 7.1.1.8. Queenstown (Origin), Mosselbay (Destination) ecbrcchd127(3100HT4100EE10046139)From authorized Queenstown Rank, along N6 to R61, along R61 to R67, along R67 via Whittlesea, join N2 via Grahamstown, Port Elizabeth and George to authorized Mosselbay Rank and return.
- 7.1.1.9. Queenstown (Origin), Port Elizabeth (Destination) ecbrcchd124(3100HT3100NP10046135)From authorized Queenstown Rank, along N6 to R61, along R61 to R67, along R67 via Whittlesea, join N2 via Grahamstown to authorized Port Elizabeth Rank and return.
- 7.1.1.1 Queenstown (Origin), George (Destination) ecbrcchd125(3100HT41006410046136)From authorized Queenstown Rank, along N6 to R61, along R61 to R67, along R67 via Whittlesea, join N2 via Grahamstown, Port Elizabeth and Knysna to authorized George Rank and return.
- 7.1.1.1 Queenstown (Origin), Steynsburg (Destination) ecbrcchd122(3100HT3100K310046133)From authorized Queenstown Rank, along N6, join R56 via Molteno to authorized Steynsburg Rank and return.
- 7.1.1.1 Queenstown (Origin), Burgersdorp (Destination) ecbrcchd123(3100HT31002C10046134)From authorized Queenstown Rank, along N6, join R56 to Molteno, along R397 to authorized Burgersdorp Rank and return.
- 7.1.1.1 Queenstown (Origin), Dordrecht (Destination) ecbrcchd120(3100HT31004H10046131)From authorized Queenstown Rank, along R392 to authorized Dordrecht Rank and return.
- 7.1.1.1 Queenstown (Origin), Sterkstroom (Destination) ecbrcchd121(3100HT3100K210046132)From authorized Queenstown Rank, along N6, join R56 to authorized Sterkstroom Rank and return.
- 7.1.1.1 Queenstown (Origin), East London (Destination) ecbrcchd118(3100HT31004U10046129)From authorized Queenstown Rank, along N6 via Stutterheim, join Northeast Expressway, along Fitzpatrick Road to authorized East London Rank and return.
- 7.1.1.1 Queenstown (Origin), Lady Frere (Destination) ecbrcchd119(3100HT3100BC10046130)From authorized Queenstown Rank, along N6, join R396 to authorized Lady Frere Rank and return.
- 7.1.1.1 Queenstown (Origin), King Williams Town (Destination) ecbrcchd116(3100HT31009P10046127)From authorized Queenstown Rank, along N6 to Stutterheim, join R346 to authorized King Williams Town Rank and return.
- 7.1.1.1 Queenstown (Origin), Mdantsane (East London) (Destination) ecbrcchd117(3100HT3204IW10046128)From authorized Queenstown Rank, along N6 to Stutterheim, join R346 to King Williams Town, along N2 to authorized Mdantsane Rank and return.
- 7.1.1.1 Queenstown (Origin), Tarkastad (Destination) ecbrcchd114(3100HT3100KJ10046125)From authorized Queenstown Rank, along R61 to Tarkastad and return.
- 7.1.1.2 Queenstown (Origin), Cradock (Destination) ecbrcchd115(3100HT31003H10046126)From authorized Queenstown Rank, along R61 via Tarkastad to Cradock and return.
- 7.1.1.2 Queenstown (Origin), Durban CBD (Durban Metro) (Destination) ecbrcchd138(3100HT2206LS10046151)From authorized Queenstown Rank, along N6, along R61 via Cofimvaba to Umtata, along N2 via Qumbu and Mount Frere, bypassing Kokstad, along R56 via Umzimkulu and Pietermaritzburg, along N3 to authorized Durban Rank and return.
- 7.1.1.2 Queenstown (Origin), Queenstown (Destination) ecbrcchd108(3100HT3100HT00046119)From authorized Queenstown Rank, along Victoria Road to Mlungisi and return.
- 7.1.1.2 Queenstown (Origin), Ilinge (Queenstown) (Destination) ecbrcchd109(3100HT320AGM00046120)From authorized Queenstown rank, along N6 to Lessyton, Ezibeleni and Ilinge and return.

- 7.1.1.2 Queenstown Taxi Rank (Origin), Cala (Destination) ecbrcchd1390(30012K31002G10219225)From authorised Queenstown taxi rank along N6 join R396 via Lady Frere to Cala taxi rank Mtata road drop and pickup and return on the same route
- 7.1.1.2 Queenstown (Origin), Umtata (Destination) ecbrcchd136(3100HT3100LI10046149)From authorized Queenstown Rank, along N6, along R61, join Tsomo Raod via Nqamakwe to Ndabakazi junction, join N2, join Tsomo Raod via Nqamakwe to Ndabakazi junction, join N2 via Butterworth to authorized Umtata Rank and return.
- 7.1.1.2 Queenstown (Origin), Umtata (Destination) ecbrcchd137(3100HT3100L110046150)From authorized Queenstown Rank, along N6, along R61 via Cofimvaba and Engcobo to authorized Umtata Rank and return.
- 7.1.1.2 Queenstown (Origin), Johannesburg Other (Johannesburg South) (Destination) ecbrcchd134(3100HT12059J10046147)From authorized Queenstown Rank, along N6 via Aliwal North and Smithfield, join the N1 and bypass Bloemfontein, along N1 via Kroonstad and the Kroonval Toll Gate to authorized Johannesburg Rank and return.
- 7.1.1.2 Queenstown (Origin), Johannesburg Other (Johannesburg South) (Destination) ecbrcchd135(3100HT12059J10046148)From authorized Queenstown Rank, along N6 via Aliwal North to Bloemfontein, along R30 via Theunissen and Orkney to Klerksdorp, along N12 via Potchefstroom to authorized Johannesburg Rank and return.
- 7.1.1.2 Queenstown (Origin), Sterkspruit (Destination) ecbrcchd132(3100HT3100K110046144)From authorized Queenstown Rank, along N6 via Jamestown to Aliwal North, along R58, along R392 via Herschel to authorized Sterkspruit Rank and return.
- 7.1.1.3 Queenstown (Origin), Welkom (Destination) ecbrcchd133(3100HT7100MF10046145)From authorized Queenstown Rank, along N6 via Aliwal North to Bloemfontein, along R30 via Theunissen to authorized Welkom Rank and return.
- 7.1.1.3 Queenstown (Origin), Cape Town CBD (City of Cape Town) (Destination) ecbrcchd130(3100HT4209SS10046142)From authorized Queenstown Rank, along N6, join R61 via Cradock, join N9 via Graaff-Reinet and Uniondale, join N12 to Geoge, along N2 via Mossel Bay and Somerset West to authorized Cape Town Rank and return.
- 7.1.1.3 Queenstown (Origin), Cape Town CBD (City of Cape Town) (Destination) ecbrcchd131(3100HT4209SS10046143)From authorized Queenstown Rank, along N6, join R61 via Cradock, join N9 to Aberdeen, along R61 to Beaufort West, along N1 via Laingsburg and Paarl to authorized Cape Town Rank and return.
- 7.1.1.3 Queenstown Taxi Rank (Origin), Cape Town Taxi Rank(Cape Town) (Destination) ecbrcchd1391(30012K4000WB10219226)From authorised Queenstown taxi rank join R61 via Tarkastad,Cradock,join N9 via Graaf-Reinet,Aberdeen,turn right and join R61 via Beaufort West,join N1 via Laingsburg,Worcester, Wellington,Paarl,Durbanville,Milnerton,Kraaifontein,Kuilsriver,Stellenbosch,or via Fort Beaufort,Grahamstown,on N2,via Port Elizaneth,Humansdorp,Plettenbergbay,Swellendam,join Wilderness,Geoge,Mosselbay,riverdale,Heidelberg,Swellendam,join,R318 via Montagu,Robertson,Aston, Villiersdorp,Caledon,join N2 via Cansbaai, Hermanus, Grabouw,Somerset West,Strand,Ceres,Wellington,Bolalnd areas, Khayelitsha taxi rank drop and pickup,Nyanga taxi rank drop Phillip taxi rank drop,Langa taxi rank drop or join R367 via Molteno,Burgersdorp,Bethuli,join N1 via Richmond,Middleburg join N10 via Hannover,De Aar,Beaufort West to Cape Town Down Station drop and pickup and return on the same route or from ?Queenstown taxi rand alongN6 via Stutterhem join R346 to King Williamstown, along N2 via Port Elizabeth,Mosselbay and Mosselbay and Somerset West to Cape Town Down Station taxi rank drop and pickup and return on the same route
- 7.1.1.3 Queenstown Taxi Rank (Origin), Durban Taxi Rank (Destination) ecbrcchd1392(30012K20018410219227)From Queenstown taxi rank along N6 join R396 via Lsdy Frere,Cala, join R56 via Elliot,Ugie, Maclear, Mt.Fletcher Matatiele, Cederville,Kokstad,join R56 via UMzimkhulu,Harding,Port Shepstone,Richmond and Durban,Brook street taxi rank drop and pickup and return on the same route
- 7.1.1.3 Queenstown Taxi Rank (Origin), Upington Taxi Rank (Destination) ecbrcchd1393(30012K9001BT10219229)From Queenstown taxi rank along N6 join R56 via Sterkstroom, Molteno, Steynsburg, middleburg, Colesburg, turn to Hannover, De-Aar, Brixtown, Prieska, Grobelaar Shoop to Uppington taxi rank or along N6 join R61 via Tarkastad, Cradock Middleburg, Colesburg to Uppington taxi rank and return on the same route
- 7.1.1.3 Queenstown Taxi Rank (Origin), Umtata Main Rank (Destination) ecbrcchd1394(30012K30014B10219230)From Queenstown taxi rank along N6 join R61 via Cofimvaba, join Tsomo Road, via Ngqamakwe to Ndabakazi junction join N2 via Butterworth, Idutywa to Umtata taxi rank and back on the same route
- 7.1.1.3 Queenstown Taxi Rank (Origin), Bloemfontein (Destination) ecbrcchd1395(30012K71001G10219231)From Queenstown taxi rank along N6 via Jamestown, Aliwal Noth Rouxville ,Smithfield ,Reddersburg to Bloemfontein Bastioin Square taxi rank drop and pickup and return on the same route
- 7.1.1.3 Queenstown Taxi Rank (Origin), Witbank (Destination) ecbrcchd1396(30012K8100MX10219233)From Queenstown taxi rank,along N6 via Jamestown,Aliwal North,Rouxvile,join Smithfield,Reddersburg,Bloemfontein,drop and pickup at Baston

Square taxi or join N8 via Kimberly,join N1 via Ventersburg,Kroonstad,or join R26 via Zastron,Wepener,join N1 via Ventersburg,Kroonstad,or join R26 via Zastron,Wepener,join R702 via Dewersdorp,or via Brandford, Theunissen,join R30 via Virginia,Welkom,Odendaalsrus,Bothaville,Orkney,Stillfontein,Klerksdorp,Ventersdorp,Rustenburg,or via Potchefstroom,Sasolburg,Sebokeng,Vanderbylpark,Litchenburg,Swartruggen,or take R26 via Hobhouse,LadyBrand,Ficksburg,Bethlehem,Harrismith,Vrede,Standerton,Ermelo,take N17,via

Batplas,Barberton,Bethal,Secunda drop and pickup at Secunda taxi rank,join R35 via Middleburg,Nelsprui,or join R26 via,Hobhouse,Tweespruit, join R705 via

Senekal,Petrustein,Helbron,Vereeniging,Meyerton,Alberton,Germiston,Boksburg,Benoni, Brakpan,Springs,Kempton Park,Tembisa,Sandton,Randburg,Krugersdorp,Roodepoort,Randfontein,Johannesburg,drop and pickup,at Park Station,Soweto,Bekkersdaal,Carltonvile,Rustenburg,Marikana, Brits,Garankuwa,Mabopane,Temba,Warmbath,Modimolle, Polokwane,Musina,or join N4 via Komatipoort to Witbank Ulda Road taxi rank drop and pickup and return on the same route 1) AOECCHLB13334 2) MORRIAT MNQANQENI 4705015448083) P O BOX 310, ENGCOBO, ENGCOBO, 5050 United 9 Engcobo Taxi Association

4) not available New OL

5) 1 x 15 (Seating) Gazette Number: CHRIS HANI-10 (10 Apr 2017)

6)

7.1.) Proposed List of Routes

7.1.1.) Minibus taxi-type service

- 7.1.1.1. Engcobo (Origin), Kokstad (Destination) ecbrcchd238(31005D21009Z10047010)Passengers and their personal effects from Ngcobo join R61 to Umthatha join N2 to Tsolo, Qumbu, Mt'Frere, Mt' Ayliff, Kokstad, Mgababa and return
- 7.1.1.2. Engcobo (Origin), Paarl (Destination) ecbrcchd239(31005D4100GH10047011)From Ngcobo taxi rank join R61 to Tsomo, Cofimvaba, Queenstown, Tarkatad, Cradock, Graafreinet, Arbedeen, Beaufort West, Lynsburg, Toiseriver, Wocester, Paarl and return
- 7.1.1.3. Engcobo (Origin), Cape Town CBD (City of Cape Town) (Destination) ecbrcchd240(31005D4209SS10047012)From Ngcobo taxi rank join R61 to Umthatha via Mqanduli, join N2 to Idutywa, Butterworth, East London, King Williams'town, Grahamstown, Port Elizabeth, Cape Town and return.
- 7.1.1.4. Engcobo (Origin), Bizana (Destination) ecbrcchd241(31005D31001F10047013)From Ngcobo taxi rank join R61 to Umthatha Lebode, Ngqeleni, Port St Johns, Flagstaff, Bizana and return
- 7.1.1.5. Engcobo (Origin), Pretoria (Destination) ecbrcchd242(31005D1100HM10047014)From Ngcobo taxi rank join N1 to Bloemfontein, Germiston, Johannesburg, Pretoria and return.
- 7.1.1.6. Engcobo (Origin), Pietermaritzburg (PMB/Msunduzi) (Destination) ecbrcchd243(31005D22068T10047015)From Ngcobo taxi rank join R61 to Umthatha join N2 to Umzimkhulu join R56 to Matatiele, Mt'Fletcher, Ixhopo, Richmond, Pietermaritzburg and return
- 7.1.1.7. Engcobo (Origin), Welkom (Via Point 1), Rustenburg (Via Point 2), Klerksdorp (Destination) ecbrcchd244(31005D61009S10047016)From Ngcobo taxi rank join R30 to Welkom, Rusternburg, Klerksdorp and return on the same route
- 7.1.1.8. Engcobo (Origin), Durban Taxi Rank (Destination) ecbrcchd2440(31005D20018410200557)From Engcobo Taxi Rang towards Mqanduli via Idutywa, Port St Johns, Lusikisiki, Flagstaff, Bizana, Port Edward or via Bulwa, Underberg, Bethlehem, Villiers, Standerton or towards Umtata via Tsolo Qumbu, Mount Frere, Mount Ayliff, Kokstad, Umzimkulu, Ixopo, Pietermaritzburg or via Portshepston to Durban and return either way.
- 7.1.1.9. Engcobo (Origin), Cape Town Taxi Rank(Cape Town) (Destination) ecbrcchd2441(31005D4000WB10200558)From Engcobo Taxi Rank via Tsomo, Cofimvaba, Queenstown, take R61 via Tarkastad, Cradock join Graaff-Reinet, Aberdeen, Bloemfontein, Leeu-Gamka, Laingsburg, Toiseriver, Worcester, Paarl take N6 via Cathcart, Stutterheim, King William's Town, East London, Port Alfred, Alexandria, or join R67 via Whittlesea, Fort Beaufort, Grahamstown, join N2 via Port Elizabeth, Humansdorp, Plettenberg bay, Knysna, Wilderness, George, Mosselbay, Riversdale, Heideberg, Swellendam via Montagu or join R72 via Durbanville, Bellville, Milnerton, Kraaifontein, Kuilsriver, Stellenbosch join N2 via Caledon, Campsbay, Grabouw, Somerset west, Strand or join R397 via Molteno, Burgersdorp, Bethuli, Steynsberg, Middleburg or join N9 via Willowmore, Uniondale join N12 via Oudtshoorn, join R62 via Ladysmith, via Ceres, Wellington, Boland area, Khayelitsha, Nyanga, Phillipi, Langa to Cape Town and return either way.
- 7.1.1.1 Engcobo (Origin), JOHANNESBURG PARK CITY MAIN TAXI RANK (Destination) ecbrcchd2442(31005D1001S010200559)From Engcobo via Elliot, Barkly East, Lady Grey, Sterkspruit, Zastron, Wepener, Hobhouse, Tweespruit, Verkeerdevlei, join N1 via Lady Brand, Clocolan, Wellington, Senekal, Heilbron, Sasolburg, Vereeniging, Natalspruit, Germiston, Voslorus, Daveyton, Witbank or via Indwe, Dordrecht, Jamestown, Aliwal North, Rouxville, Smithfield, Redersburg, Bloemfontein, join N1 via Wynburg, Ventersburg, Kroonstad, Pretoria, Polokwane, or via Brandfort, Theunissen, Welkom, Virginia, Orkney, Klerksdorp, Ventersdorp, Rustenburg, Northern, Thabazimbi, Liphalele, or via Parys, Fochville Carletonville to Johannesburg and return either way

O BOX 79, LADY FRERE, 5410
k 6 (Seating)
tte Number: CHRIS HANI-10 (10 Apr 2017)

7.1.) Proposed List of Routes

7.1.1.) Charter service

7.1.1.1. Lady Frere (Origin), Lady Frere (Destination) - ecbrcchdchar002(3100BC3100BC00132877)The conveyence of persons and their personal effects on pre-arranged trips from Lady Frere to points within RSA and return back

1) AOECCHLB13348 2) 3	NOMALADY CHRISTINA SIMAKADE 6710260549082	3) P.O BOX 79, LA	ADY FRERE, 5410
4) not availableNo6)	ew OL	5) 1 x 6 (Seating) Gazette Number:	CHRIS HANI-10 (10 Apr 2017)
7.1.) Proposed List of R 7.1.1.) Charter service	outes		
7.1.1.1. Lady Frere (Ori	gin), Lady Frere (Destination) - ecbrcchd nal effects on pre-arranged trips from La		00BC00132877)The conveyence of persons thin RSA and return back
1) AOECCHLB133482) 5	MPHAKAMISI CLIFFORD NOFEMELA 6001025557085	3) PRIVATE BAG	X2431, KOMANI, 5323
-	ew OL	5) 1 x 6 (Seating) Gazette Number:	CHRIS HANI-10 (10 Apr 2017)
7.1.) Proposed List of R 7.1.1.) Charter service	outes		
7.1.1.1. Queenstown (C	Drigin), Queenstown (Destination) - ecbro eir personal effects on pre-arranged trips		T3100HT00132880)The conveyence of cipality to points within RSA and return back
1) AOECCHLB133482) 7	ZIKHONA MAPASA 8606061136087	3) P.O BOX 187, C	COFIMVABA, 5403
•	ew OL	5) 1 x 28 (Seating) Gazette Number:	CHRIS HANI-10 (10 Apr 2017)
7.1.) Proposed List of R 7.1.1.) Charter service	outes		
	, Tsomo (Destination) - ecbrcchdchar004 s on pre-arranged trips from Ntsika yethu		32882)The conveyence of persons and their its within RSA and return back
1) AOECCHLB13352 2) 6	BANTU MABHUTI ELIAS MBANDA 6709245373089		, Lingelihle, Cradock, 5880 Cradock Taxi Association
 4) not available No 6) 	ew OL	5) 1 x 15 (Seating) Gazette Number:	CHRIS HANI-10 (10 Apr 2017)
7.1.) Proposed List of R7.1.1.) Minibus taxi-type			
into Sikulu Str, Str into Eluxolw turn into Hospit	n), Cradock (Destination) - ecbrcwd063(3 into Ntenetyana Str into Ernest Tali veni Str into Bantom Str, Michausdal; turr al Str into Voortrekker rd into Adderley S rank and return via the same route.	n into Main Str onto F	
Str into Stocker into Kudu Str in straight up Erne into Ntenetyana	stroom Str into Hospital Str (N1, Port Èli to Steenbok Str into Sharon Str into Ban est Tali Str into Ntenetyana Str into Sikuli	izabeth Rd) onto R61 tom Str over to Eluxo u Str, U-turn at the ju	5368)From Beeren Str taxi rank into Church 1 (Qeenstown Rd) into Main Str, Michausdal olweni Str into Ernest Tali Rd and U-turn unction of Sikulu Str straight back to Sikulu Str ckenstroom Str into Market Str into Adderley
Eluxolweni str o		Garage, Tarkastad	0045369)From Eluxolweni Str taxi rank into (pick up & drop off) proceed to Komani Str
7.1.1.4. Cradock (Origir			H30012M10045423)From Eluxolweni Str taxi
Dimbaza Shop	weni str onto N10 then onto R63 via Bec oing Centre (pick Up & drop off) proceed proceed to Uncedo taxi rank in Buffalo S	to Uncedo taxi rank	in Buffalo Str, King William's Town (pick up

- 7.1.1.5. Cradock (Origin), Siwalala Taxi Rank (Destination) ecbrcwd067(31003H30014I10045424)From Eluxolweni Str taxi rank, into Eluxolweni Str onto N10 then onto R61 via Tarkastad, Queenstown, Cofimvaba, Tsomo, Ngqamakwe onto N2 via Idutywa to Madeira taxi rank, Umtata (pick up & drop off) and return via the same route.
- 7.1.1.6. Cradock (Origin), Port Elizabeth (Destination) ecbrcwd068(31003H3100NP10045425)From Eluxolweni Str taxi rank, into Eluxolweni Str onto N10, pass Cookhouse, Middleton,Paterson then join N2 pass Motherwell to Njoli Square taxi rank, Kwazakhele, Port Elizabeth (pick up & drop off) and return via the same route.

Or From Eluxolweni Str taxi rank, into Eluxolweni Str onto N10, pass Cookhouse, Middleton, Paterson then join N2 onto M4 into Strand Str to Norwich taxi rank, Port Elizabeth (pick up & drop off) and return via the same route.

- 7.1.1.7. Cradock (Origin), Graaff-Reinet (Destination) ecbrcwd069(31003H31006B10045426)From Eluxolweni Str taxi rank, into Eluxolweni Str onto N10 and join R32 pass Baroda and Fish River to Middelburg , opposite Post Office (pick up & drop off) U-turn and onto the R32 to Goedhals Square taxi rank, Graaff-Reinet (pick up & drop off) and return via the same route.
- 7.1.1.8. Cradock (Origin), Steynsburg (Destination) ecbrcwd070(31003H3100K310045427)From Eluxolweni Str taxi rank join the R390 to Hofmeyr, opposite the Post Office, Main Str (pick up & drop off) proceed to Niel Str taxi rank, Steynsburg (pick up & drop off) and ruturn via the same route.
- 7.1.1.9. Cradock (Origin), Somerset East (Destination) ecbrcwd071(31003H3100JI10045428)From Eluxolweni Str taxi rank onto N10 to Cookhouse taxi rank (pick up & drop off) onto R63 to Charles Str taxi rank, Somerset East (pick up & drop off) and return via the same route.
- 7.1.1.1 Cradock (Origin), George (Destination) ecbrcwd072(31003H41006410045429)From Eluxolweni Str taxi rank into Eluxolweni Str onto N10 join R61 to Goedhals Square taxi rank, Graaff-Reinet (pick up & drop off), join N9 pass Aberdeen, Willowmore, Uniondale to Uncedo taxi rank at Cradock Str, George (pick up & drop off) and return via the same route.
- 7.1.1.1 Cradock (Origin), Khayelitsha (Khayelitsha) (Destination) ecbrcwd073(31003H4200P910045430)From Eluxolweni Str taxi rank into Eluxolweni Str onto N10 join R61 to Goedhals Square taxi rank, Graaff-Reinet (pick up & drop off), join N9 pass Aberdeen, proceed via Beaufort West, join the N1 via Laingsburg, Worcester, to Trek taxi rank, Khayelitsha, Cape Town (pick up & drop off) and return via the same route.

1) AOECCHLB13352 2) SM MABECE 5801165878089 8	3) P O BOX 476, WHITTLESEA, WHITTLESEA, 5360 WHITTLESEA UNCEDO SERVICE TAXI
4) not available New OL	ASSOCIATION 5) 1 x 15 (Seating)
6)	Gazette Number: CHRIS HANI-10 (10 Apr 2017)


7.1.) Proposed List of Routes

7.1.1.) Minibus taxi-type service

- 7.1.1.1. Whittlesea/Sada (Origin), Whittlesea/Sada (Destination) ecbrcchd215(3100MO3100MO00046238)From authorized Whittlesea Rank, along R67 to Sada and Ekuphumleni and return.
- 7.1.1.2. Whittlesea/Sada (Origin), Lady Frere (Destination) ecbrcchd216(3100MO3100BC10046239)From authorized Whittlesea Rank, along R67, join R61 to Queenstown, along R396 to authorized Lady Frere Rank and return.
- 7.1.1.3. Whittlesea/Sada (Origin), Butterworth (Destination) ecbrcchd217(3100MO31002F10046240)From authorized Whittlesea Rank, along R67, join R345 to Cathcart, along R351, join R61 via Tsomo and Nqamakwe, join N2 to authorized Butterworth Rank and return.
- 7.1.1.4. Whittlesea/Sada (Origin), East London (Destination) ecbrcchd218(3100MO31004U10046241)From authorized Whittlesea Rank, along R67, join R345 to Cathcart, along N6, join Northeast Expressway to authorized East London Rank and return.
- 7.1.1.5. Whittlesea/Sada (Origin), Fort Beaufort (Destination) ecbrcchd219(3100MO31005Q10046242)From authorized Whittlesea Rank, along R67 to authorized Fort Beaufort Rank and return.
- 7.1.1.6. Whittlesea/Sada (Origin), Grahamstown (Destination) ecbrcchd220(3100MO31006E10046243)From authorized Whittlesea Rank, along R67 via Fort Beaufort, join N2 to authorized Grahamstown Rank and return.
- 7.1.1.7. Whittlesea/Sada (Origin), George (Destination) ecbrcchd222(3100MO41006410046244)From authorized Whittlesea Rank, along R67, join R61 via Cradock, join N9, along N9 via Graaff Reinet and Uniondale, join N12, along N12 to authorized George Rank and return.

CONTINUES ON PAGE 770 - PART 7

This gazette is also available free online at www.gpwonline.co.za



- 7.1.1.8. Whittlesea/Sada (Origin), George (Destination) ecbrcchd221(3100MO41006410046245)From authorized Whittlesea Rank, along R67 via Fort Beaufort, join N2 via Grahamstown, Port Elizabeth and Knysna to authorized George Rank and return.
- 7.1.1.9. Whittlesea/Sada (Origin), Cape Town CBD (City of Cape Town) (Destination) ecbrcchd223(3100MO4209SS10046246)From authorized Whittlesea Rank, along R67, join R61 via Cradock, join N9, along N9 via Graaff Reinet and Uniondale, join N12 towards George, join N2 towards Mosselbay, Somerset West to authorized Cape Town Rank ONLY off-loading on demarcated taxi stops WITHOUT loading and return the same route backwards.
- 7.1.1.1 Whittlesea/Sada (Origin), Umtata (Destination) ecbrcchd224(3100MO3100L110046247)From authorized Whittlesea Rank, along R67, join R345 to Cathcart, join R351, along R61, join Tsomo Raod via Nqamakwe to Ndabakazi junction, join N2, join Tsomo Raod via Nqamakwe to Ndabakazi junction, join N2 via Butterworth to authorized Umtata Rank and return.
- 7.1.1.1 Whittlesea/Sada (Origin), Umtata (Destination) ecbrcchd225(3100MO3100LI10046248)From authorized Whittlesea Rank, along R67, join R345 to Cathcart, along R351, join R61 via Engcobo to authorized Umtata Rank and return.
- 7.1.1.1 Whittlesea/Sada (Origin), PARK CITY MAIN TAXI RANK (Johannesburg) (Destination) ecbrcch510(3100MO1000Z710138491)From authorized whittlesea rank along R67 join R61 towards Queenstown and join N6 towards James town, Alwal North, Rouxville,Smithfield, Reddersburg, bypass Bloemfontein join N1 towards Kroonstad to authorized rank in Johannesburg ONL off-loading WITHOUT loadind enroute and return the same rooute backwards
- 7.1.1.1 Whittlesea (Uncedo) (Origin), Queenstown Taxi Rank (Destination) ecbrccd511(30012K3100MO00138503)From authorized Whittlesea rank joining R61 to authorized Queenstown rank off-loading and loading passengers on designated taxi stops enroute to the destination and return the same route backwards WITHOUT Loading enroute.
- 7.1.1.1 Whittlesea (Uncedo) (Origin), King Williams Town (Destination) ecbrccd512(3001DU31009P10138505)From authorized Whittlesea rank, along R67 join R345 towards Carthcart turn right and join N6 towards Stutterheim turn right and join R346 to authorized King William's Town rank ONLY off-loading passengers on demarcated taxi stops WITHOUT loading enroute to the destination and return the same route backwards
- 7.1.1.1 Whittlesea (Hewu) (Origin), Durban Taxi Rank (Destination) ecbrccd501(3001DS20018410201386)From Whittlesea Taxi Rank join R66 via Queenstown, join R392 via Dordrecht, Maclear, Tsolo, join N2, join R61 via Cofimvaba, Engcobo, Umtata, Tsomo, Ngqamakwe, Ndabakazi, join N2 via Butterworth, Idutywa, Tsolo, Qumbu, Mount Frere, Mount Ayliff, Kokstad, join R56 via UMzimkhulu, Harding, Port Shepstone, Umzinto, Ixopo, Amanzimtoti, Isipingo, Umlazi, via Richmond, Pietermaritzburg to Durban and return either way on the same routes.
- 7.1.1.1 Whittlesea (Hewu) (Origin), MESSINA TAXI RANK (Destination) ecbrccd502(3001DS5001CQ10201387)From Whittlesea Taxi Rank join R67 via Queenstown, join N6 via Jamestown, Aliwal North, Rouxville, Smithfield, Reddersburg, Bloemfontein, join N1 via Ventersburg, Kroonstad or join R26 via Zastron, Wepener, join R702 via Dewetsdorp, or via Branford, Theunissen, join R30 via Virginia, Welkom, Odendaalsrus, Bothaville, Orkney, Stilfontein, Klerksdorp, Ventersdorp, Rustenburg or via Potchefstroom, Sasolburg, Sebokeng, Vandebylpark, Lichtenburg, Swartruggens, or take R26 via Hobhouse, Ladybrand, Ficksburg, Fouriesburg, Bethlehem, Harrismith, Vrede, Standerton, Ermelo, take N17 via Batplas, Barberton, Bethal, Secunda, join R35 via Middelburg, Nelspruit, or join R26 via Hobhouse, Tweespruit, join R707 via Senekal, Petrustein, Helbron, Vereeniging, Meyerton, Alberton, Germiston, Boksburg, Benoni, Brakpan, Springs, Kempton Park, Tembisa, Sandton, Randburg, Krugersdorp, Roodepoort, Randfontein, Johannesburg, Soweto, Westonaria, Carletonville, Rustenburg, Marikana, Britz, Garankuwa, Mabopane, Themba, Wambath, Modimolle, Polokwane to Musina and return either way on the same route.
- 7.1.1.1 Whittlesea (Hewu) (Origin), Cape Town Taxi Rank(Cape Town) (Destination) ecbrccd503(3001DS4000WB10201388)From Whittlesea Taxi Rank via Queenstown join R61 via Tarkastad, Cradock, join N9 via Graaff-Reinet, Aberdeen, turn right and join R61 via Beaufort West, join N1 via Laingsburg, Worcester, Wellington, Paarl, Durbanville, Milnerton, Kraaifontein, Kuilsriver, Stellenbosch, or via Fort Beaufort, Grahamstown join N2 via Port Elizabeth, Humansdorp, Plettenbergbay, Knysna, Wilderness, George, Mosselbay, Riversdale, Heidelberg, Swellendam, join R318 via Montagu, Robertson, Ashton, Villersdorp, Caledon, join N2 via Cansbaai, Hermanus, Grabouw, Somerset West, Strand, Ceres, Wellington, Boland Areas, Khayelitsha, Nyanga, Phillipi, Langa or join R397 via Molteno, Burgersdorp, Bethuli, join N1 via Richmond, Middleburg join N10 via Hannover, join N1 via Richmond, De Aar, Beaufort West to Cape Town and return either way on the same route.

9

4) not available
 6)

COFIMVABA, 5380 5) 1 x 21 (Seating) Gazette Number: CHRIS HANI-10 (10 Apr 2017)

7.1.) Proposed List of Routes

New OL

¹⁾ AOECCHLB13352 2) VUYO DERICK NTAMBO 7407185522083 QAMATA A/A, SECRETS HILL LOCATION,

7.1.1.) Charter service

7.1.1.1. Cofimvaba (Origin), Cofimvaba (Destination) - ecbrcchdchar013(31003931003900135998)The conveyence of persons and their personal effects on pre-arranged trips from Cofimvaba to points within RSA and return back. No passengers to be picked up on the route

1) AOECCHLB13353 2) VUYO DERICK NTAMBO 7407	1855220 83 QAMATA A/A, SECRETS HILL LOCATION, COFIMVABA, 5380
4) not available New OL	5) 1×21 (Seating)
6)	Gazette Number: CHRIS HANI-10 (10 Apr 2017)
7.1.) Proposed List of Routes	
7.1.1.) Charter service	
	cbrcchdchar013(31003931003900135998)The conveyence of persons from Cofimvaba to points within RSA and return back. No passengers to
1) AOECCHLB13353 2) . LIGHT OF THE WORLD MISS 1 11440099H0004	3) p.o box 2662, komani, 5322
4) not available New OL	5) 1 x 13 (Seating)
6)	Gazette Number: CHRIS HANI-10 (10 Apr 2017)
7.1.) Proposed List of Routes7.1.1.) Charter service	
) - ecbrcchdchar003(3100HT3100HT00132880)The conveyence of ged trips from Lukhanji municipality to points within RSA and return back

1) AOECCHLB133312) NOBUNTU NOMALAWAZANA MPHEFUB) LANTI A/A, COFIMVABA, COFIMVABA, 5380 1 5809030233083 COFIMVABA TAXI ASSOCIATION

4) LECCHLB19271 Transfer of OL

6)

COFIMVABA TAXI ASSOCIATION 5) 1 x 13 (Seating)

Gazette Number: CHRIS HANI-10 (10 Apr 2017)

Gazette Number: CHRIS HANI-10 (10 Apr 2017)

7.1.) Proposed List of Routes

7.1.1.) Minibus taxi-type service

- 7.1.1.1. Cofimvaba (Origin), King Williams Town (Destination) ecbrcud121(31003931009P10047008)From Cofimvaba taxi rank join R61 and N6 to Cathcart, Stutterheim to King William's town and return
- 7.1.1.2. Cofimvaba (Origin), Port Elizabeth (Destination) ecbrcud122(3100393100NP10047009)From Cofimvaba taxi rank join T61 and N6 to Cathcart, Seymour, Fort Beafort, Grahamstown join N2 to Port Elizabeth and return on the same route with passengers.
- 7.1.1.3. Cofimvaba (Origin), Cape Town CBD (City of Cape Town) (Destination) ecbrcud116(3100394209SS10047001)Taxi passengers and their personal effects from Cofimvaba taxi rank join R61 and N6 to Queenstown, Tarkastad, Cradock, Graafreinet join N9 to Arbdeen, Beaufort West, Langeen, Lainsburg, Tourism, Deperence, Worcester, Paarl, Khayelitsha, Langa, Gugulethu, Nyanga, Capetown and return the same route
- 7.1.1.4. Cofimvaba (Origin), Durban Metro (Destination) ecbrcud117(31003921004R10047002)From Cofimvaba taxi rank join R61 to Ngcobo, Umthatha, join N2 via Tsolo to Qumbu, Mt Frere, Mt'Ayliff, Kokstad, Umzimkhulu join R56 to Durban.
- 7.1.1.5. Cofimvaba (Origin), Pretoria (Destination) ecbrcud118(3100391100HM10047005)From Cofimvaba taxi rank join R61 and N6 to Queenstown, Jamestown Aliwal North, Rouxville, Smithfield, Reedersburg, Bloemfontein, Welkom, Orkney, Klerksdorp, Rustenburg, join N1 to Johannesburg, Kroonstad, Parys, Vereeniging, Sasol, Pretoria and retun.
- 7.1.1.6. Cofimvaba (Origin), East London (Destination) ecbrcud119(31003931004U10047006)From Cofimvaba taxi rank join R61 and T36 to Tsomo, Ngqamakwe, Ndabakazi, join N2 to Kei River to East London and return.
- 7.1.1.7. Cofimvaba (Origin), Butterworth (Destination) ecbrcud120(31003931002F10047007)From Cofimvaba taxi rank join R61 and T36 to Tsomo, NNdabakazi to Butterworth and return.

1) AOECCHLB13337	2) NOBUNTU NOMALAWAZANA MPHE	FUB) LANTI A/A, COFIMVABA, COFIMVABA, 5380
5	5809030233083	COFIMVABA TAXI ASSOCIATION
4) LECCHLB86529	Transfer of OL	5) 1 x 15 (Seating)

6)

7.1.) Proposed List of Routes

- 7.1.1.) Minibus taxi-type service
- 7.1.1.1. Cofimvaba (Origin), Cape Town CBD (City of Cape Town) (Destination) ecbrcud116(3100394209SS10047001)Taxi passengers and their personal effects from Cofimvaba taxi rank join R61 and N6 to Queenstown, Tarkastad, Cradock, Graafreinet join N9 to Arbdeen, Beaufort West, Langeen, Lainsburg, Tourism, Deperence, Worcester, Paarl, Khayelitsha, Langa, Gugulethu, Nyanga, Capetown and return the same route
- 7.1.1.2. Cofimvaba (Origin), Durban Metro (Destination) ecbrcud117(31003921004R10047002)From Cofimvaba taxi rank join R61 to Ngcobo, Umthatha, join N2 via Tsolo to Qumbu, Mt Frere, Mt'Ayliff, Kokstad, Umzimkhulu join R56 to Durban.
- 7.1.1.3. Cofimvaba (Origin), Pretoria (Destination) ecbrcud118(3100391100HM10047005)From Cofimvaba taxi rank join R61 and N6 to Queenstown, Jamestown Aliwal North, Rouxville, Smithfield, Reedersburg, Bloemfontein, Welkom, Orkney, Klerksdorp, Rustenburg, join N1 to Johannesburg, Kroonstad, Parys, Vereeniging, Sasol, Pretoria and retun.
- 7.1.1.4. Cofimvaba (Origin), East London (Destination) ecbrcud119(31003931004U10047006)From Cofimvaba taxi rank join R61 and T36 to Tsomo, Ngqamakwe, Ndabakazi, join N2 to Kei River to East London and return.
- 7.1.1.5. Cofimvaba (Origin), Butterworth (Destination) ecbrcud120(31003931002F10047007)From Cofimvaba taxi rank join R61 and T36 to Tsomo, NNdabakazi to Butterworth and return.
- 7.1.1.6. Cofimvaba (Origin), King Williams Town (Destination) ecbrcud121(31003931009P10047008)From Cofimvaba taxi rank join R61 and N6 to Cathcart, Stutterheim to King William's town and return
- 7.1.1.7. Cofimvaba (Origin), Port Elizabeth (Destination) ecbrcud122(3100393100NP10047009)From Cofimvaba taxi rank join T61 and N6 to Cathcart, Seymour, Fort Beafort, Grahamstown join N2 to Port Elizabeth and return on the same route with passengers.

1) AOECCHLB13332 2) MASIKHANGELE SAM 7306185526088 3) P.O. BOX 98, LADY FRERE, LADY FRERE, 5410 Lady 2 Frere Taxi Association

not available New OL

6)

5) 1 x 15 (Seating) Gazette Number: CHRIS HANI-10 (10 Apr 2017)

Gazette Number: CHI

7.1.) Proposed List of Routes

7.1.1.) Minibus taxi-type service

- 7.1.1.1. Lady Frere (Origin), Askeaton (Emalahleni Rural) (Destination) ecbrcchd046(3100BC320AGP00046024)From authorized Lady Frere Rank, along R396 to Mkapusi, Driver's Drift and Askeaton and return.
- 7.1.1.2. Lady Frere (Origin), Bolotwa (Destination) ecbrcchd047(3100BC3100NY10046025)From authorized Lady Frere Rank, along R396, join unmarked gravel road to Bolotwa and return.
- 7.1.1.3. Lady Frere (Origin), Indwe (Destination) ecbrcchd048(3100BC31008I00046026)From authorized Lady Frere Rank, along R396, join secondary road to Indwe Rank and return.
- 7.1.1.4. Lady Frere (Origin), Cofimvaba (Destination) ecbrcchd049(3100BC31003910046027)From authorized Lady Frere Rank, along R396, join unmarked gravel road, join R61 to Cofimvaba Rank and return.
- 7.1.1.5. Lady Frere (Origin), Queenstown (Destination) ecbrcchd050(3100BC3100HT10046028)From authorized Lady Frere Rank, along R396 to authorized Queenstown Rank and return.
- 7.1.1.6. Lady Frere (Origin), King Williams Town (Destination) ecbrcchd051(3100BC31009P10046029)From authorized Lady Frere Rank, along R396 to Queenstown, along N6 to Stutterheim, along R346 to authorized King Williams Town Rank and return.
- 7.1.1.7. Lady Frere (Origin), East London (Destination) ecbrcchd052(3100BC31004U10046030)From authorized Lady Frere Rank, along R396 to Queenstown, along N6, join Northeast Expressway to authorized East London Rank and return.
- 7.1.1.8. Lady Frere (Origin), Cala (Destination) ecbrcchd053(3100BC31002G10046031)From authorized Lady Frere Rank, along R396 to Cala Rank and return.
- 7.1.1.9. Lady Frere (Origin), Umtata (Destination) ecbrcchd054(3100BC3100L110046032)From authorized Lady Frere Rank, along R396, join unmarked gravel road to R61 via Cofimvaba to authorized Umtata Rank and return.
- 7.1.1.1 Lady Frere (Origin), Sterkspruit (Destination) ecbrcchd055(3100BC3100K110046033)From authorized Lady Frere Rank, along R396 to Elliot, along R58 via Barkly East, join R392 to authorized Sterkspruit Rank and return.
- 7.1.1.1 Lady Frere (Origin), Port Elizabeth (Destination) ecbrcchd056(3100BC3100NP10046034)From authorized Lady Frere Rank, along R396 to Queenstown, along N6 via Stutterheim, join R346 to King Williams Town, along N2 via Grahamstown to authorized Port Elizabeth Rank and return.
- 7.1.1.1 Lady Frere (Origin), George (Destination) ecbrcchd057(3100BC41006410046035)From authorized Lady Frere Rank, along R396 to Queenstown, along N6 via Stutterheim, join R346 to King Williams Town, along N2 via Grahamstown, Port Elizabeth and Knysna to authorized George Rank and return.
- 7.1.1.1 Lady Frere (Origin), Mosselbay (Destination) ecbrcchd058(3100BC4100EE10046036)From authorized Lady Frere Rank, along R396 to Queenstown, along N6 via Stutterheim, join R346 to King Williams Town, along N2 via Port Elizabeth and George to authorized Mosselbay Rank and return.
- 7.1.1.1 Lady Frere (Origin), Paarl (Destination) ecbrcchd059(3100BC4100GH10046037)From authorized Lady Frere Rank, along R396 to Queenstown, along N6, along R61 via Cradock, join N9 to Aberdeen, along R61 to Beaufort West, along N1 via Laingsburg to authorized Paarl Rank and return.
- 7.1.1.1 Lady Frere (Origin), Cape Town CBD (City of Cape Town) (Destination) ecbrcchd060(3100BC4209SS10046038)From authorized Lady Frere Rank, along R396 to Queenstown, along N6 via Stutterheim, join R346 to King Williams Town, along N2 via Port Elizabeth, Mosselbay and Somerset West to authorized Cape Town Rank and return.
- 7.1.1.1 Lady Frere (Origin), Cape Town CBD (City of Cape Town) (Destination) ecbrcchd061(3100BC4209SS10046039)From authorized Lady Frere Rank, along R396 to Queenstown, along N6, along R61 via Cradock, join N9 to Aberdeen, along R61 to Beaufort West, along N1 via Laingsburg and Paarl to authorized Cape Town Rank and return.
- 7.1.1.1 Lady Frere (Origin), Welkom (Destination) ecbrcchd062(3100BC7100MF10046040)From authorized Lady Frere Rank, along R396 to Elliot, along R58 via Barkley East to Aliwal North, along N6 to Bloemfontein, along R30 via Theunissen to authorized Welkom Rank and return.
- 7.1.1.1 Lady Frere (Origin), Johannesburg Other (Johannesburg South) (Destination) ecbrcchd063(3100BC12059J10046041)From authorized Lady Frere Rank, along R396 to Elliot, along R58 via Barkley

East to Aliwal North, along N6, join N1 bypassing Bloemfontein via Kroonstad and Vanderbijlpark to authorized Johannesburg Rank and return.

- 7.1.1.1 Lady Frere (Origin), Johannesburg Other (Johannesburg South) (Destination) ecbrcchd064(3100BC12059J10046042)From authorized Lady Frere Rank, along R396 to Elliot, along R58 via Barkley East to Aliwal North, along N6 to Bloemfontein, along R30 via Theunissen and Orkney to Klerksdorp, along N12 via Potchefstroom to authorized Johannesburg Rank and return.
- 7.1.1.2 Lady Frere (Origin), Durban Metro (Destination) ecbrcchd065(3100BC21004R10046043)From authorized Lady Frere Rank, along unmarked gravel road, along R61 via Cofimvaba to Umtata, along N2 via Port Shepstone to authorized Durban Rank and return.
- 7.1.1.2 Lady Frere (Origin), Musina Rural (Destination) ecbrcchd0650(3100BC5100EP10199027)From Lady Frere Taxi Rank join R396 via Queenstown, join N6 via Jamestown, Aliwal North, Rouxville, Smithfield, Reddersburg, Bloemfontein, or join N8 via Kimberley, join N1 via Ventersburg, Kroonstad, or join R26 via Zastron, Wepener, join R702 vis Dewetsdorp, or join R26 via Hobhouse, Tweespruit, join R707 via Senekal, Petrustein, Helbron, Vereeniging, Meyerton, Alberton, Germiston, Boksburg, Benoni, Brakpan, Springs, Kempton Park, Tembisa, Sandton, Randburg, Krugersdorp, Randfontein, Johannesburg, Soweto, Westonaria, Carletonville, Rustenburg, or join R30 via Virginia, Welkom, Odendaalrus, Bothaville, Orkney, Stilfontein, Kleksdorp, Potchestroom, Sasolburg, Sebokeng, Vandebilpark, Lichtenburg, Swartruggens, Pretoria, or join R26 via Hobhouse, Lady Brand, Ficksburg, Fourisburg, Bethlehem, Harrismith, Vrede, Standerton, Ermelo, join N17 via Bethal, Secunda, Middelburg, join N4 via Komatipoort, or join R392 via Dordrecht, Indwe, Cala, join R56 via Elliot, Ugie, Maclear, Mount Fletcher, Matatiele, Kokstad, or join R61 via Cofimvaba, Engcobo, or join R409 via Tsomo, join N2 via Butterworth, Idutywa, Umtata, Tsolo, Qumbu, Kokstad, join R56 via Umzimkulu, Harding, Port Shepstone, Richmond, Durban, Richards Bay, Howick, Escourt, Ladysmith, or via Marikana, Britz, Garankuwa, Mabopane, Themba, Warmbath, Madimolle, Polokwane, Mokopane to Musina and return either way
- 7.1.1.2 Lady Frere Taxi Rank (Origin), Cape Town Taxi Rank(Cape Town) (Destination) ecbrcchd0651(30014K4000WB10199034)From Lady Frere Taxi Rank join R396 via Queenstown, join R61 via Tarkastad, Cradock, join N9 via GraafF-Reinet, Aberdeen, or join N6 via Cartcath, Stuttereim, King William's Town, Bisho, East London, join R72 via Port Alfred, Alexandria, or join R61 via Beafort West, join N1 via Lainsburg, Worcester, Wellington, Paarl, Durbanville, Bellville, Milnerton, Kraaifontein, Kuilsriver, Stellenbosch, or join R67 via Whittlesea, Fort Beaufort, Grahamstown, join N2 via Port Elizabeth, Humansdorp, Plettenberg Bay, Knysna, Wilderness, George, Mosselbay, Riversdale, Heidelberg, Swellendam, join R60 via Montagu, or join R318 via Ashton, Villiersdorp, join N2 via Caledon, Cansbaai, Hermanus, Grabouw, Somerset West, Strand, or join R397 via Molteno, Burgersdorp, Bethulie, join R56 via Stynsburg, Middelburg, Hanover, De Aar, Britstown, Upington, Springbok, Malmersbury, Houtbay, Simonstown, or join N9 via Arbedeen, Willowmore, Uniondale, join N12 via Oudshoorn, join R62 via Ladysmith or via Ceres, Wellington, Boland Areas, Khayelitsha, Nyanga, Phillipi, Langa to Cape Town and return either way.
- 7.1.1.2 Lady Frere AA (Lady Frere) (Origin), Lady Frere Taxi Rank (Destination) ecbrcchd0652(3201IO30014K00199035)From Percy, Trust, Hala No. 1 Hala No. 2 or join Secondary Road towards Indwe or unmarked gravel road via Maqashu, Ezingqolweni, Lower Ndonga, Seplan, Lubisi, Askeaton, or from Ngcuka, Ngqoko, Bengu, Lanti, Mbinzana, Luqolo, Rwantsana, Tshatshu, Nkolonga, Sikhwanqeni, Nqiningana, Bolotwa, Mpotulo, Xonxa, Kundulu, Gqebenya, Matyantya, Macibini, Mckaysnek, Dubeni, Mtsheko, or from Cacadu, Mount Arthur, Makapusi, Jojweni, Vaalbank, Zingquthu, Swartwater, Qoqodala, Tsembeyi, Buffeldorrens, Mgqukhwebe, Bankies, Mhlanga, Macubeni, Guba, Maqubela, Greyspan, Cumakala, Ngqanda to Lady Frere and return either way.

1) AOECCHLB13347 2) NAQU KNOWLEDGE MNQANQENI	3) P.O. BOX 4, ENGCOBO, ENGCOBO, 5050 United
4 6806106099082	Engcobo Taxi Association
4) LECCHLB89208 Amendment of Route	5) 1 x 15 (Seating)
6)	Gazette Number: CHRIS HANI-10 (10 Apr 2017)

- 7.1.) Proposed List of Routes
- 7.1.1.) Minibus taxi-type service
- 7.1.1.1. Engcobo (Origin), Kokstad (Destination) ecbrcchd238(31005D21009Z10047010)Passengers and their personal effects from Ngcobo join R61 to Umthatha join N2 to Tsolo, Qumbu, Mt'Frere, Mt' Ayliff, Kokstad, Mgababa and return
- 7.1.1.2. Engcobo (Origin), Paarl (Destination) ecbrcchd239(31005D4100GH10047011)From Ngcobo taxi rank join R61 to Tsomo, Cofimvaba, Queenstown, Tarkatad, Cradock, Graafreinet, Arbedeen, Beaufort West, Lynsburg, Toiseriver, Wocester, Paarl and return
- 7.1.1.3. Engcobo (Origin), Cape Town CBD (City of Cape Town) (Destination) ecbrcchd240(31005D4209SS10047012)From Ngcobo taxi rank join R61 to Umthatha via Mqanduli, join N2 to Idutywa, Butterworth, East London, King Williams'town, Grahamstown, Port Elizabeth, Cape Town and return.
- 7.1.1.4. Engcobo (Origin), Bizana (Destination) ecbrcchd241(31005D31001F10047013)From Ngcobo taxi rank join R61 to Umthatha Lebode, Ngqeleni, Port St Johns, Flagstaff, Bizana and return

- 7.1.1.5. Engcobo (Origin), Pretoria (Destination) ecbrcchd242(31005D1100HM10047014)From Ngcobo taxi rank join N1 to Bloemfontein, Germiston, Johannesburg, Pretoria and return.
- 7.1.1.6. Engcobo (Origin), Pietermaritzburg (PMB/Msunduzi) (Destination) ecbrcchd243(31005D22068T10047015)From Ngcobo taxi rank join R61 to Umthatha join N2 to Umzimkhulu join R56 to Matatiele, Mt'Fletcher, Ixhopo, Richmond, Pietermaritzburg and return
- 7.1.1.7. Engcobo (Origin), Welkom (Via Point 1), Rustenburg (Via Point 2), Klerksdorp (Destination) ecbrcchd244(31005D61009S10047016)From Ngcobo taxi rank join R30 to Welkom, Rusternburg, Klerksdorp and return on the same route
- 7.1.1.8. Engcobo (Origin), Durban Taxi Rank (Destination) ecbrcchd2440(31005D20018410200557)From Engcobo Taxi Rang towards Mqanduli via Idutywa, Port St Johns, Lusikisiki, Flagstaff, Bizana, Port Edward or via Bulwa, Underberg, Bethlehem, Villiers, Standerton or towards Umtata via Tsolo Qumbu, Mount Frere, Mount Ayliff, Kokstad, Umzimkulu, Ixopo, Pietermaritzburg or via Portshepston to Durban and return either way.
- 7.1.1.9. Engcobo (Origin), Cape Town Taxi Rank(Cape Town) (Destination) ecbrcchd2441(31005D4000WB10200558)From Engcobo Taxi Rank via Tsomo, Cofimvaba, Queenstown, take R61 via Tarkastad, Cradock join Graaff-Reinet, Aberdeen, Bloemfontein, Leeu-Gamka, Laingsburg, Toiseriver, Worcester, Paarl take N6 via Cathcart, Stutterheim, King William's Town, East London, Port Alfred, Alexandria, or join R67 via Whittlesea, Fort Beaufort, Grahamstown, join N2 via Port Elizabeth, Humansdorp, Plettenberg bay, Knysna, Wilderness, George, Mosselbay, Riversdale, Heideberg, Swellendam via Montagu or join R72 via Durbanville, Bellville, Milnerton, Kraaifontein, Kuilsriver, Stellenbosch join N2 via Caledon, Campsbay, Grabouw, Somerset west, Strand or join R397 via Molteno, Burgersdorp, Bethuli, Steynsberg, Middleburg or join N9 via Willowmore, Uniondale join N12 via Oudtshoorn, join R62 via Ladysmith, via Ceres, Wellington, Boland area, Khayelitsha, Nyanga, Phillipi, Langa to Cape Town and return either way.
- 7.2.) Current List of Routes
- 7.2.1.) Minibus taxi-type service
- 7.2.1.1. Engcobo (Origin), Kokstad (Destination) ecbrcchd238(31005D21009Z10047010)Passengers and their personal effects from Ngcobo join R61 to Umthatha join N2 to Tsolo, Qumbu, Mt'Frere, Mt' Ayliff, Kokstad, Mgababa and return
- 7.2.1.2. Engcobo (Origin), Paarl (Destination) ecbrcchd239(31005D4100GH10047011)From Ngcobo taxi rank join R61 to Tsomo, Cofimvaba, Queenstown, Tarkatad, Cradock, Graafreinet, Arbedeen, Beaufort West, Lynsburg, Toiseriver, Wocester, Paarl and return
- 7.2.1.3. Engcobo (Origin), Cape Town CBD (City of Cape Town) (Destination) ecbrcchd240(31005D4209SS10047012)From Ngcobo taxi rank join R61 to Umthatha via Mqanduli, join N2 to Idutywa, Butterworth, East London, King Williams'town, Grahamstown, Port Elizabeth, Cape Town and return.
- 7.2.1.4. Engcobo (Origin), Bizana (Destination) ecbrcchd241(31005D31001F10047013)From Ngcobo taxi rank join R61 to Umthatha Lebode, Ngqeleni, Port St Johns, Flagstaff, Bizana and return
- 7.2.1.5. Engcobo (Origin), Pretoria (Destination) ecbrcchd242(31005D1100HM10047014)From Ngcobo taxi rank join N1 to Bloemfontein, Germiston, Johannesburg, Pretoria and return.
- 7.2.1.6. Engcobo (Origin), Pietermaritzburg (PMB/Msunduzi) (Destination) ecbrcchd243(31005D22068T10047015)From Ngcobo taxi rank join R61 to Umthatha join N2 to Umzimkhulu join R56 to Matatiele, Mt'Fletcher, Ixhopo, Richmond, Pietermaritzburg and return
- 7.2.1.7. Engcobo (Origin), Welkom (Via Point 1), Rustenburg (Via Point 2), Klerksdorp (Destination) ecbrcchd244(31005D61009S10047016)From Ngcobo taxi rank join R30 to Welkom, Rusternburg, Klerksdorp and return on the same route
- 7.2.1.8. Engcobo (Origin), Durban Taxi Rank (Destination) ecbrcchd2440(31005D20018410200557)From Engcobo Taxi Rang towards Mqanduli via Idutywa, Port St Johns, Lusikisiki, Flagstaff, Bizana, Port Edward or via Bulwa, Underberg, Bethlehem, Villiers, Standerton or towards Umtata via Tsolo Qumbu, Mount Frere, Mount Ayliff, Kokstad, Umzimkulu, Ixopo, Pietermaritzburg or via Portshepston to Durban and return either way.
- 7.2.1.9. Engcobo (Origin), Cape Town Taxi Rank(Cape Town) (Destination) ecbrcchd2441(31005D4000WB10200558)From Engcobo Taxi Rank via Tsomo, Cofimvaba, Queenstown, take R61 via Tarkastad, Cradock join Graaff-Reinet, Aberdeen, Bloemfontein, Leeu-Gamka, Laingsburg, Toiseriver, Worcester, Paarl take N6 via Cathcart, Stutterheim, King William's Town, East London, Port Alfred, Alexandria, or join R67 via Whittlesea, Fort Beaufort, Grahamstown, join N2 via Port Elizabeth, Humansdorp, Plettenberg bay, Knysna, Wilderness, George, Mosselbay, Riversdale, Heideberg, Swellendam via Montagu or join R72 via Durbanville, Bellville, Milnerton, Kraaifontein, Kuilsriver, Stellenbosch join N2 via Caledon, Campsbay, Grabouw, Somerset west, Strand or join R397 via Molteno, Burgersdorp, Bethuli, Steynsberg, Middleburg or join N9 via Willowmore, Uniondale join N12 via Oudtshoorn, join R62 via Ladysmith, via Ceres, Wellington, Boland area, Khayelitsha, Nyanga, Phillipi, Langa to Cape Town and return either way.

1) AOECCHLB1334	7 2) MAKOSANDILE CAIPHUS	3) NOBOKWE A/A, COFIMVABA, COFIMVABA, 5380
5	NDLAZULWANA 5203035942080	COFIMVABA TAXI ASSOCIATION
 4) not available 6) 	New OL	5) 1 x 9 (Seating) Gazette Number: CHRIS HANI-10 (10 Apr 2017)

7.1.) Proposed List of Routes

7.1.1.) Minibus taxi-type service

- 7.1.1.1. Cofimvaba Taxi Rank (Origin), JOHANNESBURG PARK CITY MAIN TAXI RANK (Destination) -
- ecbrcud12210(3001E61001S010222036)From Cofimvaba Taxi Rank join R61 via Queenstown pick up and drop off then join N6 to Jamestown via Aliwal North, Rouxville, Smithfield, Redersburg, Bloemfontein, turn right to Hayer Road drop off in Bloemfontein Train Station, pick up, turn right and join Raymond Mhlaba Street, join N1 via Winburg, Ventersburg, Kroonstad, join Villiers Street to Johannesburg Park City Taxi Rank, drop off and load and return back the same route to Cofimvaba Taxi Rank or from Cofimvaba join R61 to Ngcobo turn left then proceed to Cala, Elliot, Indwe, join R58 to Barkly East via Lady Gray, turn right to R392 via Herschel, join R726 to Zastrol, Van Standers, Wepener, Hope House, Ladybrand, Clocoland, Fixburg, join R26 via Fouriesburg, Bethlehem, Twelling, Villiers, join N3 via Hidleburg,Germiston, Bosburg, Albarton to Johannesburg Park Station Taxi Rank, drop off and load and return back the same route to Cofimvaba Taxi Rank
- 7.1.1.2. Cofimvaba Taxi Rank (Origin), Cape Town Taxi Rank(Cape Town) (Destination) ecbrcud12211(3001E64000WB10222038)From Cofimvaba Taxi Rank join R61 via Queenstown pick up at BP Garage, join R67 via Sada, pick up and proceed to Seymour, Fort Beaufort, via Grahamstown, join N2 to Port Elizabeth, Humansdorp, Plettenberg Bay, Knysna, George, Moselbay, drop off and pick up via Hiddleburg, drop off via Swelendam drop off, join R60 to Robertson, drop off and pick up join N2 to Caledon, drop off, join R320 via Harimanus drop off via Hawston, join N2 to Board river via Grabouw, Somerset West, Firgrove to Cape Town allocated Taxi Rank drop off and load and return back pick up from all allocated Taxi Ranks to Cofimvaba Taxi Rank.
- 7.1.1.3. Cofimvaba Taxi Rank (Origin), Rustenburg Taxi Rank(Rustenburg) (Destination) ecbrcud12212(3001E66000YJ10222039)From Cofimvaba Taxi Rank join R61 via Queenstown pick up at Train Station, via Jamestown, Aliwal North pick at Engine Garage, Rouxville, Smithfield, pass Riederburg, turn left take N1 via Bloemfontein, turn left join R30 via Brandfort, pass Theunissen, join R73 via Virginia Taxi Rank via Thabong, join R34 via Odendaalsrus, drop off at Taxi Rank via Bothaville, Orkney, drop off at Engine Garage via Kleksdorp Mines drop off, via Ventersdorp, via Derby turn left to R52 Rustenburg Mines, join M4 Marikana, via Brits, Bob Mines, Siza, Jabula, Ntabeni No. 6, No. 8, join R510 Northam drop off and return to Rustenburg Taxi Rank drop off and pick up from all drop offs and return back to Cofimvaba pick up from all Taxi Ranks.
- 7.1.1.4. Cofimvaba Taxi Rank (Origin), Welkom (Destination) ecbrcud12213(3001E67100MF10222040)From Cofimvaba Taxi Rank join R61 via Queenstown, pick up at Rail Way Station, join N6 via Jamestown pick up at Caltex Garage, via Aliwal North, pick at Engine Garage, via Rouxville, Smithfield, Reddersburg, Church Street, drop off Majakathatha Taxi Rank join Havery Road drop off at Rail Way Station, pick up join Raymond Mhlaba, join N1 turn left to R30 via Brandfort, drop off via Theunissen drop off at the Garage via Virginia Taxi Rank drop off, join R73 at Welkom Mines drop off, Thabong drop off, Kutlwanong drop off, Seplas drop off, Welkom Taxi Rank drop off and pick up and return back the same route to Cofimvaba pick up from all drop off points.
- 7.1.1.5. Cofimvaba Taxi Rank (Origin), CARLETONVILLE MAIN TAXI RANK (Destination) ecbrcud12214(3001E610000M10222042)From Cofimvaba Taxi Rank, join R61 via Queenstown join N6, via Jamestown, Rouxville, Smithfield, Reddersburg, Church Street via Bloemfontein, turn right to Raymond Mhlaba Street, proceed to N1 pass Verkeerdevier, via Winberg, drop off at Total Garage, proceed straight via Venterburg, via Kroonstad, join R721 via Vredefort, proceed to Parys, join R53 via Potchefstroom, join R500 via Vanderbijlpark, proceed and join R59 via Vereeniging, drop off, proceed to Sebokeng, drop off, join N12 via Lenasia, drop off and proceed to Westonaria, drop off and proceed to Fochville, drop off proceed to Carletonville Taxi Rank drop off join R500 Randfontein drop off, join N14 via Roodepoort, drop off and back to Carletonville Taxi Rank load and return to Cofimvaba (load to all pick up points and authorized taxi ranks)
- 7.1.1.6. Cofimvaba Taxi Rank (Origin), Middelburg MP (Destination) ecbrcud12215(3001E68100DN10235551)From Cofimvaba Taxi Rank join R61 via Queenstown pick at BP Garage via Jamestown, Aliwal North, Rouxville turn right R726 via Zastrom, Van Standerson, Wepener, Hobhouse, turn left to R709 via Thabanchu, join M8 Tweespruit, Lady Brand, clocoland, join R703 via Ficksburg, join R26 via Fouriesburg, Bethlehem, join M5 via Harrismith, turn left to Warden, join R34 via Vrede, join R546 via Standerton drop off at Temporary Rank, join R23 to Heidelberg, Nigel, join M17 via Springs, Delmas Taxi Rank drop off join M12 to Ogies Temporary Taxi Rank drop off join R545 to Kriel Taxi Rank drop off join R544 Emalahleni, Middelburg Taxi Rank drop off join N4 Secunda Taxi Rank drop off and pick up and return back to Cofimvaba and pick up from drop offs taxi Rank
- 7.1.1.7. Cofimvaba (Origin), King Williams Town (Destination) ecbrcud121(31003931009P10047008)From Cofimvaba taxi rank join R61 and N6 to Cathcart, Stutterheim to King William's town and return
- 7.1.1.8. Cofimvaba (Origin), Port Elizabeth (Destination) ecbrcud122(3100393100NP10047009)From Cofimvaba taxi rank join

T61 and N6 to Cathcart, Seymour, Fort Beafort, Grahamstown join N2 to Port Elizabeth and return on the same route with passengers.

- 7.1.1.9. Cofimvaba (Origin), Cape Town CBD (City of Cape Town) (Destination) ecbrcud116(3100394209SS10047001)Taxi passengers and their personal effects from Cofimvaba taxi rank join R61 and N6 to Queenstown, Tarkastad, Cradock, Graafreinet join N9 to Arbdeen, Beaufort West, Langeen, Lainsburg, Tourism, Deperence, Worcester, Paarl, Khayelitsha, Langa, Gugulethu, Nyanga, Capetown and return the same route
- 7.1.1.1 Cofimvaba (Origin), Durban Metro (Destination) ecbrcud117(31003921004R10047002)From Cofimvaba taxi rank join R61 to Ngcobo, Umthatha, join N2 via Tsolo to Qumbu, Mt Frere, Mt'Ayliff, Kokstad, Umzimkhulu join R56 to Durban.
- 7.1.1.1 Cofimvaba (Origin), Pretoria (Destination) ecbrcud118(3100391100HM10047005)From Cofimvaba taxi rank join R61 and N6 to Queenstown, Jamestown Aliwal North, Rouxville, Smithfield, Reedersburg, Bloemfontein, Welkom, Orkney, Klerksdorp, Rustenburg, join N1 to Johannesburg, Kroonstad, Parys, Vereeniging, Sasol, Pretoria and retun.
- 7.1.1.1 Cofimvaba (Origin), East London (Destination) ecbrcud119(31003931004U10047006)From Cofimvaba taxi rank join R61 and T36 to Tsomo, Ngqamakwe, Ndabakazi, join N2 to Kei River to East London and return.
- 7.1.1.1 Cofimvaba (Origin), Butterworth (Destination) ecbrcud120(31003931002F10047007)From Cofimvaba taxi rank join R61 and T36 to Tsomo, NNdabakazi to Butterworth and return.

6	47 2) MFUNDO THIOPHAS NDAMANE 8809195672080	3) P.O BOX 79, L/	ADY FRERE, 5410
4) not available	New OL	5) 1 x 6 (Seating)	
5)		Gazette Number:	CHRIS HANI-10 (10 Apr 2017)
7.1.) Proposed Lis	t of Routes		
7.1.1.) Charter sei	rvice		
	e (Origin), Lady Frere (Destination) - ecbrccl bersonal effects on pre-arranged trips from f		00BC00136001)The conveyence of persons nts within RSA and return back.
1) AOECCHLB133 0	49 2) . IMIVUYO TRADING AND PROJECT 8606061136087	rs 3) p.o box 187, (COFIMVABA, 5403
 not available 	New OL	5) 1 x 39 (Seating)	
6)		Gazette Number:	CHRIS HANI-10 (10 Apr 2017)
7.1.) Proposed Lis	t of Routes		
, ,			
7.1.1.) Charter sei	VICE		
, 7.1.1.1. Tsomo (O	rigin), Tsomo (Destination) - ecbrcchdchar0		32882)The conveyence of persons and their
, 7.1.1.1. Tsomo (O			
, 7.1.1.1. Tsomo (O	rigin), Tsomo (Destination) - ecbrcchdchar0		
personal e	rigin), Tsomo (Destination) - ecbrcchdchar0	hu municipality to poin 3) 324 ZONE 2, E	nts within RSA and return back
7.1.1.1. Tsomo (O personal e 1) AOECCHLB133 2	rigin), Tsomo (Destination) - ecbrcchdchar0 effects on pre-arranged trips from Ntsika yeth 49 2) MLUNGISI MVUBU 8809165401080	hu municipality to poin 3) 324 ZONE 2, E QUEENSTOWN	nts within RSA and return back ZIBELENI, QUEENSTOWN, 5326 N UNCEDO TAXI ASSOCIATION
7.1.1.1. Tsomo (O personal e 1) AOECCHLB133 2 4) LECCHLB16574	rigin), Tsomo (Destination) - ecbrcchdchar0 effects on pre-arranged trips from Ntsika yeth 49 2) MLUNGISI MVUBU 8809165401080	 a) 324 ZONE 2, E. QUEENSTOWN b) 1 x 15 (Seating) 	nts within RSA and return back ZIBELENI, QUEENSTOWN, 5326 N UNCEDO TAXI ASSOCIATION
7.1.1.1. Tsomo (O personal e 1) AOECCHLB133 2 4) LECCHLB16574	rigin), Tsomo (Destination) - ecbrcchdchar0 effects on pre-arranged trips from Ntsika yeth 49 2) MLUNGISI MVUBU 8809165401080	 a) 324 ZONE 2, E. QUEENSTOWN b) 1 x 15 (Seating) 	nts within RSA and return back ZIBELENI, QUEENSTOWN, 5326 N UNCEDO TAXI ASSOCIATION
 7.1.1.1. Tsomo (O personal e 1) AOECCHLB133 2 4) LECCHLB16574 5) 7.1.) Proposed Lis 	rigin), Tsomo (Destination) - ecbrcchdchar0 effects on pre-arranged trips from Ntsika yeth 49 2) MLUNGISI MVUBU 8809165401080 4 Transfer of OL t of Routes	 a) 324 ZONE 2, E. QUEENSTOWN b) 1 x 15 (Seating) 	nts within RSA and return back ZIBELENI, QUEENSTOWN, 5326 N UNCEDO TAXI ASSOCIATION
 7.1.1.1. Tsomo (O personal e 1) AOECCHLB133 2 4) LECCHLB16574 6) 7.1.) Proposed Lis 7.1.1.) Minibus tax 	rigin), Tsomo (Destination) - ecbrcchdchar0 effects on pre-arranged trips from Ntsika yet 49 2) MLUNGISI MVUBU 8809165401080 Transfer of OL t of Routes ki-type service	 a) 324 ZONE 2, E. a) 324 ZONE 2, E. a) QUEENSTOWN b) 1 x 15 (Seating) b) Gazette Number: 	nts within RSA and return back ZIBELENI, QUEENSTOWN, 5326 N UNCEDO TAXI ASSOCIATION) CHRIS HANI-10 (10 Apr 2017)
 7.1.1.1. Tsomo (O personal e 1) AOECCHLB133 2 4) LECCHLB16574 6) 7.1.) Proposed Lis 7.1.1. Queensto 	rigin), Tsomo (Destination) - ecbrcchdchar0 effects on pre-arranged trips from Ntsika yet 49 2) MLUNGISI MVUBU 8809165401080 Transfer of OL t of Routes ki-type service	 a) 324 ZONE 2, E. a) 324 ZONE 2, E. a) QUEENSTOWN b) 1 x 15 (Seating) b) Gazette Number: 	nts within RSA and return back ZIBELENI, QUEENSTOWN, 5326 N UNCEDO TAXI ASSOCIATION
 7.1.1.1. Tsomo (O personal e 7.1.1.1. Tsomo (O personal e 1) AOECCHLB133 2 4) LECCHLB16574 6) 7.1.1) Proposed Lis 7.1.1.1. Queensto Rank, alor 7.1.1.2. Queensto 	rigin), Tsomo (Destination) - ecbrcchdchar0 effects on pre-arranged trips from Ntsika yet 49 2) MLUNGISI MVUBU 8809165401080 4 Transfer of OL t of Routes ki-type service wn (Origin), Queenstown (Destination) - ecb	 a) 324 ZONE 2, E. QUEENSTOWN b) 1 x 15 (Seating) Gazette Number: b) rcchd108(3100HT310 n) - ecbrcchd109(3100) 	nts within RSA and return back ZIBELENI, QUEENSTOWN, 5326 N UNCEDO TAXI ASSOCIATION) CHRIS HANI-10 (10 Apr 2017) 00HT00046119)From authorized Queenstown
7.1.1.1. Tsomo (O personal e 1) AOECCHLB133 2 4) LECCHLB16574 5) 7.1.1) Proposed Lis 7.1.1.1 Queensto Rank, alou 7.1.1.2. Queensto Queensto 7.1.1.3. Queensto	rigin), Tsomo (Destination) - ecbrcchdchar0 effects on pre-arranged trips from Ntsika yeth 49 2) MLUNGISI MVUBU 8809165401080 4 Transfer of OL t of Routes ki-type service wn (Origin), Queenstown (Destination) - ecb ng Victoria Road to Mlungisi and return. wn (Origin), Ilinge (Queenstown) (Destinatio wn rank, along N6 to Lessyton, Ezibeleni an	 a) 324 ZONE 2, E QUEENSTOWN b) 1 x 15 (Seating) Gazette Number: b) 1 x 15 (Seating) Gazette Number: c) 1 x 15 (Seating) Gazette Number: c) 1 x 15 (Seating) Gazette Number: c) 1 x 15 (Seating) Gazette Number: 	nts within RSA and return back ZIBELENI, QUEENSTOWN, 5326 N UNCEDO TAXI ASSOCIATION) CHRIS HANI-10 (10 Apr 2017) 00HT00046119)From authorized Queenstown
 7.1.1.1. Tsomo (O personal e personal e 1) AOECCHLB133 2 4) LECCHLB16574 5) 7.1.1) Proposed Lis 7.1.1.1. Queensto Rank, alor 7.1.1.2. Queensto Queensto 7.1.1.3. Queensto 7.1.1.4. Queensto 	rigin), Tsomo (Destination) - ecbrcchdchar0 effects on pre-arranged trips from Ntsika yeth 49 2) MLUNGISI MVUBU 8809165401080 4 Transfer of OL t of Routes ki-type service wn (Origin), Queenstown (Destination) - ecb ng Victoria Road to Mlungisi and return. wn (Origin), llinge (Queenstown) (Destinatio wn rank, along N6 to Lessyton, Ezibeleni an wn (Origin), Thornhill (Tsolwana Rural) (Des	a) 324 ZONE 2, E QUEENSTOWN 5) 1 x 15 (Seating Gazette Number: n) - ecbrcchd109(310) d llinge and return. stination) - ecbrcchd11 eturn.	nts within RSA and return back ZIBELENI, QUEENSTOWN, 5326 N UNCEDO TAXI ASSOCIATION) CHRIS HANI-10 (10 Apr 2017) 0HT00046119)From authorized Queenstown 0HT320AGM00046120)From authorized 0(3100HT3200IJ10046121)From authorized

Rank, along N6, join R61 to Cofimvaba Rank and return.

- 7.1.1.6. Queenstown (Origin), Butterworth (Destination) ecbrcchd113(3100HT31002F10046124)From authorized Queenstown Rank, along N6, along R61, join Tsomo Raod via Nqamakwe to Ndabakazi junction, join N2 to authorized Butterworth Rank and return.
- 7.1.1.7. Queenstown (Origin), Tarkastad (Destination) ecbrcchd114(3100HT3100KJ10046125)From authorized Queenstown Rank, along R61 to Tarkastad and return.
- 7.1.1.8. Queenstown (Origin), Cradock (Destination) ecbrcchd115(3100HT31003H10046126)From authorized Queenstown Rank, along R61 via Tarkastad to Cradock and return.
- 7.1.1.9. Queenstown (Origin), King Williams Town (Destination) ecbrcchd116(3100HT31009P10046127)From authorized Queenstown Rank, along N6 to Stutterheim, join R346 to authorized King Williams Town Rank and return.
- 7.1.1.1 Queenstown (Origin), Mdantsane (East London) (Destination) ecbrcchd117(3100HT3204IW10046128)From authorized Queenstown Rank, along N6 to Stutterheim, join R346 to King Williams Town, along N2 to authorized Mdantsane Rank and return.
- 7.1.1.1 Queenstown (Origin), East London (Destination) ecbrcchd118(3100HT31004U10046129)From authorized Queenstown Rank, along N6 via Stutterheim, join Northeast Expressway, along Fitzpatrick Road to authorized East London Rank and return.
- 7.1.1.1 Queenstown (Origin), Lady Frere (Destination) ecbrcchd119(3100HT3100BC10046130)From authorized Queenstown Rank, along N6, join R396 to authorized Lady Frere Rank and return.
- 7.1.1.1 Queenstown (Origin), Dordrecht (Destination) ecbrcchd120(3100HT31004H10046131)From authorized Queenstown Rank, along R392 to authorized Dordrecht Rank and return.
- 7.1.1.1 Queenstown (Origin), Sterkstroom (Destination) ecbrcchd121(3100HT3100K210046132)From authorized Queenstown Rank, along N6, join R56 to authorized Sterkstroom Rank and return.
- 7.1.1.1 Queenstown (Origin), Steynsburg (Destination) ecbrcchd122(3100HT3100K310046133)From authorized Queenstown Rank, along N6, join R56 via Molteno to authorized Steynsburg Rank and return.
- 7.1.1.1 Queenstown (Origin), Burgersdorp (Destination) ecbrcchd123(3100HT31002C10046134)From authorized Queenstown Rank, along N6, join R56 to Molteno, along R397 to authorized Burgersdorp Rank and return.
- 7.1.1.1 Queenstown (Origin), Port Elizabeth (Destination) ecbrcchd124(3100HT3100NP10046135)From authorized Queenstown Rank, along N6 to R61, along R61 to R67, along R67 via Whittlesea, join N2 via Grahamstown to authorized Port Elizabeth Rank and return.
- 7.1.1.1 Queenstown (Origin), George (Destination) ecbrcchd125(3100HT41006410046136)From authorized Queenstown Rank, along N6 to R61, along R61 to R67, along R67 via Whittlesea, join N2 via Grahamstown, Port Elizabeth and Knysna to authorized George Rank and return.
- 7.1.1.1 Queenstown (Origin), George (Destination) ecbrcchd126(3100HT41006410046137)From authorized Queenstown Rank, along N6, along R61 via Cradock, join N9, along N9 via Graaff Reinet and Uniondale, join N12, along N12 to authorized George Rank and return.
- 7.1.1.2 Queenstown (Origin), Mosselbay (Destination) ecbrcchd127(3100HT4100EE10046139)From authorized Queenstown Rank, along N6 to R61, along R61 to R67, along R67 via Whittlesea, join N2 via Grahamstown, Port Elizabeth and George to authorized Mosselbay Rank and return.
- 7.1.1.2 Queenstown (Origin), Mosselbay (Destination) ecbrcchd128(3100HT4100EE10046140)From authorized Queenstown Rank, along N6, along R61 via Cradock, join N9, along N9 via Graaff Reinet and Uniondale, join N12, along N12 to George, along N2 to authorized Mosselbay Rank and return.
- 7.1.1.2 Queenstown (Origin), Cape Town CBD (City of Cape Town) (Destination) ecbrcchd129(3100HT4209SS10046141)From authorized Queenstown Rank, along N6, join R61, join R67 via Whittlesea, join N2 via Grahamstown and Somerset West to authorized Cape Town Rank and return.
- 7.1.1.2 Queenstown (Origin), Cape Town CBD (City of Cape Town) (Destination) ecbrcchd130(3100HT4209SS10046142)From authorized Queenstown Rank, along N6, join R61 via Cradock, join N9 via Graaff-Reinet and Uniondale, join N12 to Geoge, along N2 via Mossel Bay and Somerset West to authorized Cape Town Rank and return.
- 7.1.1.2 Queenstown (Origin), Cape Town CBD (City of Cape Town) (Destination) ecbrcchd131(3100HT4209SS10046143)From authorized Queenstown Rank, along N6, join R61 via Cradock, join N9 to Aberdeen, along R61 to Beaufort West, along N1 via Laingsburg and Paarl to authorized Cape Town Rank and return.

- 7.1.1.2 Queenstown (Origin), Sterkspruit (Destination) ecbrcchd132(3100HT3100K110046144)From authorized Queenstown Rank, along N6 via Jamestown to Aliwal North, along R58, along R392 via Herschel to authorized Sterkspruit Rank and return.
- 7.1.1.2 Queenstown (Origin), Welkom (Destination) ecbrcchd133(3100HT7100MF10046145)From authorized Queenstown Rank, along N6 via Aliwal North to Bloemfontein, along R30 via Theunissen to authorized Welkom Rank and return.
- 7.1.1.2 Queenstown (Origin), Johannesburg Other (Johannesburg South) (Destination) ecbrcchd134(3100HT12059J10046147)From authorized Queenstown Rank, along N6 via Aliwal North and Smithfield, join the N1 and bypass Bloemfontein, along N1 via Kroonstad and the Kroonval Toll Gate to authorized Johannesburg Rank and return.
- 7.1.1.2 Queenstown (Origin), Johannesburg Other (Johannesburg South) (Destination) ecbrcchd135(3100HT12059J10046148)From authorized Queenstown Rank, along N6 via Aliwal North to Bloemfontein, along R30 via Theunissen and Orkney to Klerksdorp, along N12 via Potchefstroom to authorized Johannesburg Rank and return.
- 7.1.1.2 Queenstown (Origin), Umtata (Destination) ecbrcchd136(3100HT3100LI10046149)From authorized Queenstown Rank, along N6, along R61, join Tsomo Raod via Nqamakwe to Ndabakazi junction, join N2, join Tsomo Raod via Nqamakwe to Ndabakazi junction, join N2 via Butterworth to authorized Umtata Rank and return.
- 7.1.1.3 Queenstown (Origin), Umtata (Destination) ecbrcchd137(3100HT3100LI10046150)From authorized Queenstown Rank, along N6, along R61 via Cofimvaba and Engcobo to authorized Umtata Rank and return.
- 7.1.1.3 Queenstown (Origin), Durban CBD (Durban Metro) (Destination) ecbrcchd138(3100HT2206LS10046151)From authorized Queenstown Rank, along N6, along R61 via Cofimvaba to Umtata, along N2 via Qumbu and Mount Frere, bypassing Kokstad, along R56 via Umzimkulu and Pietermaritzburg, along N3 to authorized Durban Rank and return.

3) P.O. BOX 4. ENGCOBO, ENGCOBO, 5050 United

Gazette Number: CHRIS HANI-10 (10 Apr 2017)

Engcobo Taxi Association

5) 1 x 14 (Seating)

1)	AOECCHI B13352 2)	J. NYANGAZA 6901066127088	
		0. INTANGAZA 000 1000 127000	

7

4) not available New OL

6)

7.1.) Proposed List of Routes

7.1.1.) Minibus taxi-type service

7.1.1.1. Engcobo (Origin), JOHANNESBURG PARK CITY MAIN TAXI RANK (Destination) ecbrcchd2442(31005D1001S010200559)From Engcobo via Elliot, Barkly East, Lady Grey, Sterkspruit, Zastron, Wepener, Hobhouse, Tweespruit, Verkeerdevlei, join N1 via Lady Brand, Clocolan, Wellington, Senekal, Heilbron, Sasolburg, Vereeniging, Natalspruit, Germiston, Voslorus, Daveyton, Witbank or via Indwe, Dordrecht, Jamestown, Aliwal North, Rouxville, Smithfield, Redersburg, Bloemfontein, join N1 via Wynburg, Ventersburg, Kroonstad, Pretoria, Polokwane, or via Brandfort, Theunissen, Welkom, Virginia, Orkney, Klerksdorp, Ventersdorp, Rustenburg, Northern, Thabazimbi, Liphalele, or via Parys, Fochville Carletonville to Johannesburg and return either way

7.1.1.2. Engcobo (Origin), Welkom (Via Point 1), Rustenburg (Via Point 2), Klerksdorp (Destination) ecbrcchd244(31005D61009S10047016)From Ngcobo taxi rank join R30 to Welkom, Rusternburg, Klerksdorp and return on the same route

7.1.1.3. Engcobo (Origin), Paarl (Destination) - ecbrcchd239(31005D4100GH10047011)From Ngcobo taxi rank join R61 to Tsomo, Cofimvaba, Queenstown, Tarkatad, Cradock, Graafreinet, Arbedeen, Beaufort West, Lynsburg, Toiseriver, Wocester, Paarl and return

7.1.1.4. Engcobo (Origin), Cape Town CBD (City of Cape Town) (Destination) - ecbrcchd240(31005D4209SS10047012)From Ngcobo taxi rank join R61 to Umthatha via Mqanduli, join N2 to Idutywa, Butterworth, East London, King Williams'town, Grahamstown, Port Elizabeth, Cape Town and return.

7.1.1.5. Engcobo (Origin), Bizana (Destination) - ecbrcchd241(31005D31001F10047013)From Ngcobo taxi rank join R61 to Umthatha Lebode, Ngqeleni, Port St Johns, Flagstaff, Bizana and return

7.1.1.6. Engcobo (Origin), Kokstad (Destination) - ecbrcchd238(31005D21009Z10047010)Passengers and their personal effects from Ngcobo join R61 to Umthatha join N2 to Tsolo, Qumbu, Mt'Frere, Mt' Ayliff, Kokstad, Mgababa and return

7.1.1.7. Engcobo (Origin), Cape Town Taxi Rank(Cape Town) (Destination) - ecbrcchd2441(31005D4000WB10200558)From Engcobo Taxi Rank via Tsomo, Cofimvaba, Queenstown, take R61 via Tarkastad, Cradock join Graaff-Reinet, Aberdeen, Bloemfontein, Leeu-Gamka, Laingsburg, Toiseriver, Worcester, Paarl take N6 via Cathcart, Stutterheim, King William's Town, East London, Port Alfred, Alexandria, or join R67 via Whittlesea, Fort Beaufort, Grahamstown, join N2 via Port Elizabeth, Humansdorp, Plettenberg bay, Knysna, Wilderness, George, Mosselbay, Riversdale, Heideberg, Swellendam via Montagu or join R72 via Durbanville, Bellville, Milnerton, Kraaifontein, Kuilsriver, Stellenbosch join N2 via Caledon, Campsbay, Grabouw, Somerset west, Strand or join R397 via Molteno, Burgersdorp, Bethuli, Steynsberg, Middleburg or join N9 via Willowmore, Uniondale join N12 via Oudtshoorn, join R62 via Ladysmith, via Ceres, Wellington, Boland area, Khayelitsha, Nyanga, Phillipi, Langa to Cape Town and return either way.

7.1.1.8. Engcobo (Origin), Durban Taxi Rank (Destination) - ecbrcchd2440(31005D20018410200557)From Engcobo Taxi Rang towards Mqanduli via Idutywa, Port St Johns, Lusikisiki, Flagstaff, Bizana, Port Edward or via Bulwa, Underberg, Bethlehem, Villiers, Standerton or towards Umtata via Tsolo Qumbu, Mount Frere, Mount Ayliff, Kokstad, Umzimkulu, Ixopo, Pietermaritzburg or via Portshepston to Durban and return either way.

7.1.1.9. Engcobo (Origin), Pietermaritzburg (PMB/Msunduzi) (Destination) - ecbrcchd243(31005D22068T10047015)From Ngcobo taxi rank join R61 to Umthatha join N2 to Umzimkhulu join R56 to Matatiele, Mt'Fletcher, Ixhopo, Richmond, Pietermaritzburg and return

7.1.1.1 Engcobo (Origin), Pretoria (Destination) - ecbrcchd242(31005D1100HM10047014)From Ngcobo taxi rank join N1 to Bloemfontein, Germiston, Johannesburg, Pretoria and return.

1) AOECCHLB13357 2) BJ NAIDOO 6703045377085 0	 R403 WHITE CITY, QUEENSTOWN, QUEENSTOWN, 5320 QUEENSTOWN UNCEDO TAXI ASSOCIATION
4) not available New OL	5) 1 x 6 (Seating)
6)	Gazette Number: CHRIS HANI-10 (10 Apr 2017)

7.1.) Proposed List of Routes

7.1.1.) Minibus taxi-type service

7.1.1.1. Queenstown Taxi Rank (Origin), Durban Taxi Rank (Destination) - ecbrcchd1392(30012K20018410219227)From Queenstown taxi rank along N6 join R396 via Lsdy Frere,Cala, join R56 via Elliot,Ugie, Maclear, Mt.Fletcher Matatiele, Cederville,Kokstad,join R56 via UMzimkhulu,Harding,Port Shepstone,Richmond and Durban,Brook street taxi rank drop

and pickup and return on the same route

- 7.1.1.2. Queenstown Taxi Rank (Origin), Upington Taxi Rank (Destination) ecbrcchd1393(30012K9001BT10219229)From Queenstown taxi rank along N6 join R56 via Sterkstroom, Molteno, Steynsburg, middleburg, Colesburg, turn to Hannover, De-Aar, Brixtown, Prieska, Grobelaar Shoop to Uppington taxi rank or along N6 join R61 via Tarkastad, Cradock Middleburg, Colesburg to Uppington taxi rank and return on the same route
- 7.1.1.3. Queenstown Taxi Rank (Origin), Umtata Main Rank (Destination) ecbrcchd1394(30012K30014B10219230)From Queenstown taxi rank along N6 join R61 via Cofimvaba, join Tsomo Road, via Ngqamakwe to Ndabakazi junction join N2 via Butterworth, Idutywa to Umtata taxi rank and back on the same route
- 7.1.1.4. Queenstown Taxi Rank (Origin), Cala (Destination) ecbrcchd1390(30012K31002G10219225)From authorised Queenstown taxi rank along N6 join R396 via Lady Frere to Cala taxi rank Mtata road drop and pickup and return on the same route
- 7.1.1.5. Queenstown Taxi Rank (Origin), Cape Town Taxi Rank(Cape Town) (Destination) ecbrcchd1391(30012K4000WB10219226)From authorised Queenstown taxi rank join R61 via Tarkastad,Cradock,join N9 via Graaf-Reinet,Aberdeen,turn right and join R61 via Beaufort West,join N1 via Laingsburg,Worcester, Wellington,Paarl,Durbanville,Milnerton,Kraaifontein,Kuilsriver,Stellenbosch,or via Fort Beaufort,Grahamstown,on N2,via Port Elizaneth,Humansdorp,Plettenbergbay,Swellendam,join Wilderness,Geoge,Mosselbay,riverdale,Heidelberg,Swellendam,join,R318 via Montagu,Robertson,Aston, Villiersdorp,Caledon,join N2 via Cansbaai, Hermanus, Grabouw,Somerset West,Strand,Ceres,Wellington,Bolalnd areas, Khayelitsha taxi rank drop and pickup,Nyanga taxi rank drop Phillip taxi rank drop,Langa taxi rank drop or join R367 via Molteno,Burgersdorp,Bethuli,join N1 via Richmond,Middleburg join N10 via Hannover,De Aar,Beaufort West to Cape Town Down Station drop and pickup and return on the same route or from ?Queenstown taxi rand alongN6 via Stutterhem join R346 to King Williamstown, along N2 via Port Elizabeth,Mosselbay and Mosselbay and Somerset West to Cape Town Down Station taxi rank drop and pickup and return on the same route
- 7.1.1.6. Queenstown Taxi Rank (Origin), Bloemfontein (Destination) ecbrcchd1395(30012K71001G10219231)From Queenstown taxi rank along N6 via Jamestown, Aliwal Noth Rouxville ,Smithfield ,Reddersburg to Bloemfontein Bastioin Square taxi rank drop and pickup and return on the same route
- 7.1.1.7. Queenstown Taxi Rank (Origin), Witbank (Destination) ecbrcchd1396(30012K8100MX10219233)From Queenstown taxi rank,along N6 via Jamestown,Aliwal North,Rouxvile,join Smithfield,Reddersburg,Bloemfontein,drop and pickup at Baston Square taxi or join N8 via Kimberly,join N1 via Ventersburg,Kroonstad,or join R26 via Zastron,Wepener,join N1 via Ventersburg,Kroonstad,or join R26 via Zastron,Wepener,join R30 via Virginia,Welkom,Odendaalsrus,Bothaville,Orkney,Stillfontein,Klerksdorp,Ventersdorp,Rustenburg,or via Potchefstroom,Sasolburg,Sebokeng,Vanderbylpark,Litchenburg,Swartruggen,or take R26 via Hobhouse,LadyBrand,Ficksburg,Bethlehem,Harrismith,Vrede,Standerton,Ermelo,take N17,via Batplas,Barberton,Bethal,Secunda drop and pickup at Secunda taxi rank,join R35 via Middleburg,Nelsprui,or join R26 via,Hobhouse,Tweespruit, join R705 via Senekal,Petrustein,Helbron,Vereeniging,Meyerton,Alberton,Germiston,Boksburg,Grop and pickup, at Park Station,Soweto,Bekkersdaal,Carltonvile,Rustenburg,Marikana, Brits,Garankuwa,Mabopane,Temba,Warmbath,Modimolle, Polokwane,Musina,or join N4 via Komatipoort to Witbank Ulda Road taxi rank drop and pickup and return on the same route
- 7.1.1.8. Queenstown (Origin), Cofimvaba (Destination) ecbrcchd112(3100HT31003910046123)From authorized Queenstown Rank, along N6, join R61 to Cofimvaba Rank and return.
- 7.1.1.9. Queenstown (Origin), Whittlesea/Sada (Destination) ecbrcchd111(3100HT3100MO00046122)From authorized Queenstown Rank, along N6, join R67 to authorized Whittlesea Rank and return.
- 7.1.1.1 Queenstown (Origin), Thornhill (Tsolwana Rural) (Destination) ecbrcchd110(3100HT3200IJ10046121)From authorized Queenstown Rank, along R61 to Thornhill Rank and return.
- 7.1.1.1 Queenstown (Origin), Ilinge (Queenstown) (Destination) ecbrcchd109(3100HT320AGM00046120)From authorized Queenstown rank, along N6 to Lessyton, Ezibeleni and Ilinge and return.
- 7.1.1.1 Queenstown (Origin), Umtata (Destination) ecbrcchd137(3100HT3100LI10046150)From authorized Queenstown Rank, along N6, along R61 via Cofimvaba and Engcobo to authorized Umtata Rank and return.
- 7.1.1.1 Queenstown (Origin), Durban CBD (Durban Metro) (Destination) ecbrcchd138(3100HT2206LS10046151)From authorized Queenstown Rank, along N6, along R61 via Cofimvaba to Umtata, along N2 via Qumbu and Mount Frere, bypassing Kokstad, along R56 via Umzimkulu and Pietermaritzburg, along N3 to authorized Durban Rank and return.
- 7.1.1.1 Queenstown (Origin), Queenstown (Destination) ecbrcchd108(3100HT3100HT00046119)From authorized Queenstown Rank, along Victoria Road to Mlungisi and return.

- 7.1.1.1 Queenstown (Origin), Butterworth (Destination) ecbrcchd113(3100HT31002F10046124)From authorized Queenstown Rank, along N6, along R61, join Tsomo Raod via Nqamakwe to Ndabakazi junction, join N2 to authorized Butterworth Rank and return.
- 7.1.1.1 Queenstown (Origin), Tarkastad (Destination) ecbrcchd114(3100HT3100KJ10046125)From authorized Queenstown Rank, along R61 to Tarkastad and return.
- 7.1.1.1 Queenstown (Origin), Cradock (Destination) ecbrcchd115(3100HT31003H10046126)From authorized Queenstown Rank, along R61 via Tarkastad to Cradock and return.
- 7.1.1.1 Queenstown (Origin), King Williams Town (Destination) ecbrcchd116(3100HT31009P10046127)From authorized Queenstown Rank, along N6 to Stutterheim, join R346 to authorized King Williams Town Rank and return.
- 7.1.1.1 Queenstown (Origin), Mdantsane (East London) (Destination) ecbrcchd117(3100HT3204IW10046128)From authorized Queenstown Rank, along N6 to Stutterheim, join R346 to King Williams Town, along N2 to authorized Mdantsane Rank and return.
- 7.1.1.2 Queenstown (Origin), East London (Destination) ecbrcchd118(3100HT31004U10046129)From authorized Queenstown Rank, along N6 via Stutterheim, join Northeast Expressway, along Fitzpatrick Road to authorized East London Rank and return.
- 7.1.1.2 Queenstown (Origin), Lady Frere (Destination) ecbrcchd119(3100HT3100BC10046130)From authorized Queenstown Rank, along N6, join R396 to authorized Lady Frere Rank and return.
- 7.1.1.2 Queenstown (Origin), Dordrecht (Destination) ecbrcchd120(3100HT31004H10046131)From authorized Queenstown Rank, along R392 to authorized Dordrecht Rank and return.
- 7.1.1.2 Queenstown (Origin), Sterkstroom (Destination) ecbrcchd121(3100HT3100K210046132)From authorized Queenstown Rank, along N6, join R56 to authorized Sterkstroom Rank and return.
- 7.1.1.2 Queenstown (Origin), Steynsburg (Destination) ecbrcchd122(3100HT3100K310046133)From authorized Queenstown Rank, along N6, join R56 via Molteno to authorized Steynsburg Rank and return.
- 7.1.1.2 Queenstown (Origin), Burgersdorp (Destination) ecbrcchd123(3100HT31002C10046134)From authorized Queenstown Rank, along N6, join R56 to Molteno, along R397 to authorized Burgersdorp Rank and return.
- 7.1.1.2 Queenstown (Origin), Port Elizabeth (Destination) ecbrcchd124(3100HT3100NP10046135)From authorized Queenstown Rank, along N6 to R61, along R61 to R67, along R67 via Whittlesea, join N2 via Grahamstown to authorized Port Elizabeth Rank and return.
- 7.1.1.2 Queenstown (Origin), George (Destination) ecbrcchd125(3100HT41006410046136)From authorized Queenstown Rank, along N6 to R61, along R61 to R67, along R67 via Whittlesea, join N2 via Grahamstown, Port Elizabeth and Knysna to authorized George Rank and return.
- 7.1.1.2 Queenstown (Origin), George (Destination) ecbrcchd126(3100HT41006410046137)From authorized Queenstown Rank, along N6, along R61 via Cradock, join N9, along N9 via Graaff Reinet and Uniondale, join N12, along N12 to authorized George Rank and return.
- 7.1.1.2 Queenstown (Origin), Mosselbay (Destination) ecbrcchd127(3100HT4100EE10046139)From authorized Queenstown Rank, along N6 to R61, along R61 to R67, along R67 via Whittlesea, join N2 via Grahamstown, Port Elizabeth and George to authorized Mosselbay Rank and return.
- 7.1.1.3 Queenstown (Origin), Mosselbay (Destination) ecbrcchd128(3100HT4100EE10046140)From authorized Queenstown Rank, along N6, along R61 via Cradock, join N9, along N9 via Graaff Reinet and Uniondale, join N12, along N12 to George, along N2 to authorized Mosselbay Rank and return.
- 7.1.1.3 Queenstown (Origin), Cape Town CBD (City of Cape Town) (Destination) ecbrcchd129(3100HT4209SS10046141)From authorized Queenstown Rank, along N6, join R61, join R67 via Whittlesea, join N2 via Grahamstown and Somerset West to authorized Cape Town Rank and return.
- 7.1.1.3 Queenstown (Origin), Cape Town CBD (City of Cape Town) (Destination) ecbrcchd130(3100HT4209SS10046142)From authorized Queenstown Rank, along N6, join R61 via Cradock, join N9 via Graaff-Reinet and Uniondale, join N12 to Geoge, along N2 via Mossel Bay and Somerset West to authorized Cape Town Rank and return.
- 7.1.1.3 Queenstown (Origin), Cape Town CBD (City of Cape Town) (Destination) ecbrcchd131(3100HT4209SS10046143)From authorized Queenstown Rank, along N6, join R61 via Cradock, join N9 to Aberdeen, along R61 to Beaufort West, along N1 via Laingsburg and Paarl to authorized Cape Town Rank and return.
- 7.1.1.3 Queenstown (Origin), Sterkspruit (Destination) ecbrcchd132(3100HT3100K110046144)From authorized Queenstown

Rank, along N6 via Jamestown to Aliwal North, along R58, along R392 via Herschel to authorized Sterkspruit Rank and return.

- 7.1.1.3 Queenstown (Origin), Welkom (Destination) ecbrcchd133(3100HT7100MF10046145)From authorized Queenstown Rank, along N6 via Aliwal North to Bloemfontein, along R30 via Theunissen to authorized Welkom Rank and return.
- 7.1.1.3 Queenstown (Origin), Johannesburg Other (Johannesburg South) (Destination) ecbrcchd134(3100HT12059J10046147)From authorized Queenstown Rank, along N6 via Aliwal North and Smithfield, join the N1 and bypass Bloemfontein, along N1 via Kroonstad and the Kroonval Toll Gate to authorized Johannesburg Rank and return.
- 7.1.1.3 Queenstown (Origin), Johannesburg Other (Johannesburg South) (Destination) ecbrcchd135(3100HT12059J10046148)From authorized Queenstown Rank, along N6 via Aliwal North to Bloemfontein, along R30 via Theunissen and Orkney to Klerksdorp, along N12 via Potchefstroom to authorized Johannesburg Rank and return.
- 7.1.1.3 Queenstown (Origin), Umtata (Destination) ecbrcchd136(3100HT3100LI10046149)From authorized Queenstown Rank, along N6, along R61, join Tsomo Raod via Nqamakwe to Ndabakazi junction, join N2, join Tsomo Raod via Nqamakwe to Ndabakazi junction, join N2 via Butterworth to authorized Umtata Rank and return.

1) AOECCHLB13357 2) BJ NAIDOO 6703045377085	 R403 WHITE CITY, QUEENSTOWN, QUEENSTOWN,
2	5320 QUEENSTOWN UNCEDO TAXI ASSOCIATION
4) not available New OL6)	5) 1 x 6 (Seating) Gazette Number: CHRIS HANI-10 (10 Apr 2017)

7.1.) Proposed List of Routes

7.1.1.) Minibus taxi-type service

- 7.1.1.1. Queenstown (Origin), Queenstown (Destination) ecbrcchd108(3100HT3100HT00046119)From authorized Queenstown Rank, along Victoria Road to Mlungisi and return.
- 7.1.1.2. Queenstown (Origin), Ilinge (Queenstown) (Destination) ecbrcchd109(3100HT320AGM00046120)From authorized Queenstown rank, along N6 to Lessyton, Ezibeleni and Ilinge and return.
- 7.1.1.3. Queenstown (Origin), Thornhill (Tsolwana Rural) (Destination) ecbrcchd110(3100HT3200IJ10046121)From authorized Queenstown Rank, along R61 to Thornhill Rank and return.
- 7.1.1.4. Queenstown (Origin), Whittlesea/Sada (Destination) ecbrcchd111(3100HT3100MO00046122)From authorized Queenstown Rank, along N6, join R67 to authorized Whittlesea Rank and return.
- 7.1.1.5. Queenstown (Origin), Cofimvaba (Destination) ecbrcchd112(3100HT31003910046123)From authorized Queenstown Rank, along N6, join R61 to Cofimvaba Rank and return.
- 7.1.1.6. Queenstown (Origin), Butterworth (Destination) ecbrcchd113(3100HT31002F10046124)From authorized Queenstown Rank, along N6, along R61, join Tsomo Raod via Nqamakwe to Ndabakazi junction, join N2 to authorized Butterworth Rank and return.
- 7.1.1.7. Queenstown (Origin), Tarkastad (Destination) ecbrcchd114(3100HT3100KJ10046125)From authorized Queenstown Rank, along R61 to Tarkastad and return.
- 7.1.1.8. Queenstown (Origin), Cradock (Destination) ecbrcchd115(3100HT31003H10046126)From authorized Queenstown Rank, along R61 via Tarkastad to Cradock and return.
- 7.1.1.9. Queenstown (Origin), King Williams Town (Destination) ecbrcchd116(3100HT31009P10046127)From authorized Queenstown Rank, along N6 to Stutterheim, join R346 to authorized King Williams Town Rank and return.
- 7.1.1.1 Queenstown (Origin), Mdantsane (East London) (Destination) ecbrcchd117(3100HT3204IW10046128)From authorized Queenstown Rank, along N6 to Stutterheim, join R346 to King Williams Town, along N2 to authorized Mdantsane Rank and return.
- 7.1.1.1 Queenstown (Origin), East London (Destination) ecbrcchd118(3100HT31004U10046129)From authorized Queenstown Rank, along N6 via Stutterheim, join Northeast Expressway, along Fitzpatrick Road to authorized East London Rank and return.
- 7.1.1.1 Queenstown (Origin), Lady Frere (Destination) ecbrcchd119(3100HT3100BC10046130)From authorized Queenstown Rank, along N6, join R396 to authorized Lady Frere Rank and return.

- 7.1.1.1 Queenstown (Origin), Dordrecht (Destination) ecbrcchd120(3100HT31004H10046131)From authorized Queenstown Rank, along R392 to authorized Dordrecht Rank and return.
- 7.1.1.1 Queenstown (Origin), Sterkstroom (Destination) ecbrcchd121(3100HT3100K210046132)From authorized Queenstown Rank, along N6, join R56 to authorized Sterkstroom Rank and return.
- 7.1.1.1 Queenstown (Origin), Steynsburg (Destination) ecbrcchd122(3100HT3100K310046133)From authorized Queenstown Rank, along N6, join R56 via Molteno to authorized Steynsburg Rank and return.
- 7.1.1.1 Queenstown (Origin), Burgersdorp (Destination) ecbrcchd123(3100HT31002C10046134)From authorized Queenstown Rank, along N6, join R56 to Molteno, along R397 to authorized Burgersdorp Rank and return.
- 7.1.1.1 Queenstown (Origin), Port Elizabeth (Destination) ecbrcchd124(3100HT3100NP10046135)From authorized Queenstown Rank, along N6 to R61, along R61 to R67, along R67 via Whittlesea, join N2 via Grahamstown to authorized Port Elizabeth Rank and return.
- 7.1.1.1 Queenstown (Origin), George (Destination) ecbrcchd125(3100HT41006410046136)From authorized Queenstown Rank, along N6 to R61, along R61 to R67, along R67 via Whittlesea, join N2 via Grahamstown, Port Elizabeth and Knysna to authorized George Rank and return.
- 7.1.1.1 Queenstown (Origin), George (Destination) ecbrcchd126(3100HT41006410046137)From authorized Queenstown Rank, along N6, along R61 via Cradock, join N9, along N9 via Graaff Reinet and Uniondale, join N12, along N12 to authorized George Rank and return.
- 7.1.1.2 Queenstown (Origin), Mosselbay (Destination) ecbrcchd127(3100HT4100EE10046139)From authorized Queenstown Rank, along N6 to R61, along R61 to R67, along R67 via Whittlesea, join N2 via Grahamstown, Port Elizabeth and George to authorized Mosselbay Rank and return.
- 7.1.1.2 Queenstown (Origin), Mosselbay (Destination) ecbrcchd128(3100HT4100EE10046140)From authorized Queenstown Rank, along N6, along R61 via Cradock, join N9, along N9 via Graaff Reinet and Uniondale, join N12, along N12 to George, along N2 to authorized Mosselbay Rank and return.
- 7.1.1.2 Queenstown (Origin), Cape Town CBD (City of Cape Town) (Destination) ecbrcchd129(3100HT4209SS10046141)From authorized Queenstown Rank, along N6, join R61, join R67 via Whittlesea, join N2 via Grahamstown and Somerset West to authorized Cape Town Rank and return.
- 7.1.1.2 Queenstown (Origin), Cape Town CBD (City of Cape Town) (Destination) ecbrcchd130(3100HT4209SS10046142)From authorized Queenstown Rank, along N6, join R61 via Cradock, join N9 via Graaff-Reinet and Uniondale, join N12 to Geoge, along N2 via Mossel Bay and Somerset West to authorized Cape Town Rank and return.
- 7.1.1.2 Queenstown (Origin), Cape Town CBD (City of Cape Town) (Destination) ecbrcchd131(3100HT4209SS10046143)From authorized Queenstown Rank, along N6, join R61 via Cradock, join N9 to Aberdeen, along R61 to Beaufort West, along N1 via Laingsburg and Paarl to authorized Cape Town Rank and return.
- 7.1.1.2 Queenstown (Origin), Sterkspruit (Destination) ecbrcchd132(3100HT3100K110046144)From authorized Queenstown Rank, along N6 via Jamestown to Aliwal North, along R58, along R392 via Herschel to authorized Sterkspruit Rank and return.
- 7.1.1.2 Queenstown (Origin), Welkom (Destination) ecbrcchd133(3100HT7100MF10046145)From authorized Queenstown Rank, along N6 via Aliwal North to Bloemfontein, along R30 via Theunissen to authorized Welkom Rank and return.
- 7.1.1.2 Queenstown (Origin), Johannesburg Other (Johannesburg South) (Destination) ecbrcchd134(3100HT12059J10046147)From authorized Queenstown Rank, along N6 via Aliwal North and Smithfield, join the N1 and bypass Bloemfontein, along N1 via Kroonstad and the Kroonval Toll Gate to authorized Johannesburg Rank and return.
- 7.1.1.2 Queenstown (Origin), Johannesburg Other (Johannesburg South) (Destination) ecbrcchd135(3100HT12059J10046148)From authorized Queenstown Rank, along N6 via Aliwal North to Bloemfontein, along R30 via Theunissen and Orkney to Klerksdorp, along N12 via Potchefstroom to authorized Johannesburg Rank and return.
- 7.1.1.2 Queenstown (Origin), Umtata (Destination) ecbrcchd136(3100HT3100LI10046149)From authorized Queenstown Rank, along N6, along R61, join Tsomo Raod via Nqamakwe to Ndabakazi junction, join N2, join Tsomo Raod via Nqamakwe to Ndabakazi junction, join N2 via Butterworth to authorized Umtata Rank and return.
- 7.1.1.3 Queenstown (Origin), Umtata (Destination) ecbrcchd137(3100HT3100LI10046150)From authorized Queenstown Rank, along N6, along R61 via Cofimvaba and Engcobo to authorized Umtata Rank and return.
- 7.1.1.3 Queenstown Taxi Rank (Origin), Cape Town Taxi Rank(Cape Town) (Destination) -

ecbrcchd1391(30012K4000WB10219226)From authorised Queenstown taxi rank join R61 via Tarkastad,Cradock,join N9 via Graaf-Reinet,Aberdeen,turn right and join R61 via Beaufort West,join N1 via Laingsburg,Worcester, Wellington,Paarl,Durbanville,Milnerton,Kraaifontein,Kuilsriver,Stellenbosch,or via Fort Beaufort,Grahamstown,on N2,via Port Elizaneth,Humansdorp,Plettenbergbay,Swellendam,join

Wilderness, Geoge, Mosselbay, riverdale, Heidelberg, Swellendam, join, R318 via Montagu, Robertson, Aston, Villiersdorp, Caledon, join N2 via Cansbaai, Hermanus, Grabouw, Somerset West, Strand, Ceres, Wellington, Bolalnd areas, Khayelitsha taxi rank drop and pickup, Nyanga taxi rank drop Phillip taxi rank drop, Langa taxi rank drop or join R367 via Molteno, Burgersdorp, Bethuli, join N1 via Richmond, Middleburg join N10 via Hannover, De Aar, Beaufort West to Cape Town Down Station drop and pickup and return on the same route or from ?Queenstown taxi rand alongN6 via Stutterhem join R346 to King Williamstown, along N2 via Port Elizabeth, Mosselbay and Mosselbay and Somerset West to Cape Town Down Station taxi rank drop and pickup and return on the same route

- 7.1.1.3 Queenstown Taxi Rank (Origin), Durban Taxi Rank (Destination) ecbrcchd1392(30012K20018410219227)From Queenstown taxi rank along N6 join R396 via Lsdy Frere, Cala, join R56 via Elliot, Ugie, Maclear, Mt.Fletcher Matatiele, Cederville, Kokstad, join R56 via UMzimkhulu, Harding, Port Shepstone, Richmond and Durban, Brook street taxi rank drop and pickup and return on the same route
- 7.1.1.3 Queenstown Taxi Rank (Origin), Upington Taxi Rank (Destination) ecbrcchd1393(30012K9001BT10219229)From Queenstown taxi rank along N6 join R56 via Sterkstroom, Molteno,Steynsburg, middleburg, Colesburg,turn to Hannover, De-Aar, Brixtown, Prieska,Grobelaar Shoop to Uppington taxi rank or along N6 join R61 via Tarkastad,Cradock Middleburg,Colesburg to Uppington taxi rank and return on the same route
- 7.1.1.3 Queenstown Taxi Rank (Origin), Umtata Main Rank (Destination) ecbrcchd1394(30012K30014B10219230)From Queenstown taxi rank along N6 join R61 via Cofimvaba, join Tsomo Road, via Ngqamakwe to Ndabakazi junction join N2 via Butterworth, Idutywa to Umtata taxi rank and back on the same route
- 7.1.1.3 Queenstown Taxi Rank (Origin), Bloemfontein (Destination) ecbrcchd1395(30012K71001G10219231)From Queenstown taxi rank along N6 via Jamestown, Aliwal Noth Rouxville ,Smithfield ,Reddersburg to Bloemfontein Bastioin Square taxi rank drop and pickup and return on the same route
- 7.1.1.3 Queenstown Taxi Rank (Origin), Witbank (Destination) ecbrcchd1396(30012K8100MX10219233)From Queenstown taxi rank, along N6 via Jamestown, Aliwal North, Rouxvile, join Smithfield, Reddersburg, Bloemfontein, drop and pickup at Baston Square taxi or join N8 via Kimberly, join N1 via Ventersburg, Kroonstad, or join R26 via Zastron, Wepener, join R702 via Dewersdorp, or via Brandford, Theunissen, join R30 via Virginia, Welkom, Odendaalsrus, Bothaville, Orkney, Stillfontein, Klerksdorp, Ventersdorp, Rustenburg, or via Potchefstroom, Sasolburg, Sebokeng, Vanderbylpark, Litchenburg, Swartruggen, or take R26 via Hobhouse, LadyBrand, Ficksburg, Bethlehem, Harrismith, Vrede, Standerton, Ermelo, take N17, via Batplas, Barberton, Bethla, Secunda drop and pickup at Secunda taxi rank, join R35 via Middleburg, Nelsprui, or join R26 via, Hobhouse, Tweespruit, join R705 via Senekal, Petrustein, Helbron, Vereeniging, Meyerton, Alberton, Germiston, Boksburg, Benoni, Brakpan, Springs, Kempton Park, Tembisa, Sandton, Randburg, Krugersdorp, Roodepoort, Randfontein, Johannesburg, drop and pickup, at Park Station, Soweto, Bekkersdaal, Carltonvile, Rustenburg, Marikana, Brits, Garankuwa, Mabopane, Temba, Warmbath, Modimolle, Polokwane, Musina, or join N4 via Komatipoort to Witbank Ulda Road taxi rank drop and pickup and return on the same route
- 7.1.1.3 Queenstown Taxi Rank (Origin), Cala (Destination) ecbrcchd1390(30012K31002G10219225)From authorised Queenstown taxi rank along N6 join R396 via Lady Frere to Cala taxi rank Mtata road drop and pickup and return on the same route
- 7.1.1.3 Queenstown (Origin), Durban CBD (Durban Metro) (Destination) ecbrcchd138(3100HT2206LS10046151)From authorized Queenstown Rank, along N6, along R61 via Cofimvaba to Umtata, along N2 via Qumbu and Mount Frere, bypassing Kokstad, along R56 via Umzimkulu and Pietermaritzburg, along N3 to authorized Durban Rank and return.

1) AOECCHLB13357 2) BJ NAIDOO 6703045377085	3) R403 WHITE CITY, QUEENSTOWN, QUEENSTOWN,
6	5320 QUEENSTOWN UNCEDO TAXI ASSOCIATION
4) not available New OL6)	5) 1 x 6 (Seating) Gazette Number: CHRIS HANI-10 (10 Apr 2017)

7.1.) Proposed List of Routes

7.1.1.) Minibus taxi-type service

- 7.1.1.1. Queenstown (Origin), Durban CBD (Durban Metro) (Destination) ecbrcchd138(3100HT2206LS10046151)From authorized Queenstown Rank, along N6, along R61 via Cofimvaba to Umtata, along N2 via Qumbu and Mount Frere, bypassing Kokstad, along R56 via Umzimkulu and Pietermaritzburg, along N3 to authorized Durban Rank and return.
- 7.1.1.2. Queenstown Taxi Rank (Origin), Bloemfontein (Destination) ecbrcchd1395(30012K71001G10219231)From Queenstown taxi rank along N6 via Jamestown, Aliwal Noth Rouxville ,Smithfield ,Reddersburg to Bloemfontein Bastioin Square taxi rank drop and pickup and return on the same route

- 7.1.1.3. Queenstown Taxi Rank (Origin), Witbank (Destination) ecbrcchd1396(30012K8100MX10219233)From Queenstown taxi rank,along N6 via Jamestown,Aliwal North,Rouxvile,join Smithfield,Reddersburg,Bloemfontein,drop and pickup at Baston Square taxi or join N8 via Kimberly,join N1 via Ventersburg,Kroonstad,or join R26 via Zastron,Wepener,join N1 via Ventersburg,Kroonstad,or join R26 via Zastron,Wepener,join R30 via Virginia,Welkom,Odendaalsrus,Bothaville,Orkney,Stillfontein,Klerksdorp,Ventersdorp,Rustenburg,or via Potchefstroom,Sasolburg,Sebokeng,Vanderbylpark,Litchenburg,Swartruggen,or take R26 via Hobhouse,LadyBrand,Ficksburg,Bethlehem,Harrismith,Vrede,Standerton,Ermelo,take N17,via Batplas,Barberton,Bethal,Secunda drop and pickup at Secunda taxi rank,join R35 via Middleburg,Nelsprui,or join R26 via,Hobhouse,Tweespruit, join R705 via Senekal,Petrustein,Helbron,Vereeniging,Meyerton,Alberton,Germiston,Boksburg,Benoni, Brakpan,Springs,Kempton Park,Tembisa,Sandton,Randburg,Krugersdorp,Roodepoort,Randfontein,Johannesburg,drop and pickup,at Park Station,Soweto,Bekkersdaal,Carltonvile,Rustenburg,Marikana, Brits,Garankuwa,Mabopane,Temba,Warmbath,Modimolle, Polokwane,Musina,or join N4 via Komatipoort to Witbank Ulda Road taxi rank drop and pickup and return on the same route
- 7.1.1.4. Queenstown Taxi Rank (Origin), Cala (Destination) ecbrcchd1390(30012K31002G10219225)From authorised Queenstown taxi rank along N6 join R396 via Lady Frere to Cala taxi rank Mtata road drop and pickup and return on the same route
- 7.1.1.5. Queenstown Taxi Rank (Origin), Cape Town Taxi Rank(Cape Town) (Destination) ecbrcchd1391(30012K4000WB10219226)From authorised Queenstown taxi rank join R61 via Tarkastad,Cradock,join N9 via Graaf-Reinet,Aberdeen,turn right and join R61 via Beaufort West,join N1 via Laingsburg,Worcester, Wellington,Paarl,Durbanville,Milnerton,Kraaifontein,Kuilsriver,Stellenbosch,or via Fort Beaufort,Grahamstown,on N2,via Port Elizaneth,Humansdorp,Plettenbergbay,Swellendam,join,R318 via Montagu,Robertson,Aston, Villiersdorp,Caledon,join N2 via Cansbaai, Hermanus, Grabouw,Somerset West,Strand,Ceres,Wellington,Bolalnd areas, Khayelitsha taxi rank drop and pickup,Nyanga taxi rank drop Phillip taxi rank drop,Langa taxi rank drop or join R367 via Molteno,Burgersdorp,Bethuli,join N1 via Richmond,Middleburg join N10 via Hannover,De Aar,Beaufort West to Cape Town Down Station drop and pickup and return on the same route or from ?Queenstown taxi rand alongN6 via Stutterhem join R346 to King Williamstown, along N2 via Port Elizabeth,Mosselbay and Mosselbay and Somerset West to Cape Town Down Station taxi rank drop and pickup and return on the same route
- 7.1.1.6. Queenstown Taxi Rank (Origin), Durban Taxi Rank (Destination) ecbrcchd1392(30012K20018410219227)From Queenstown taxi rank along N6 join R396 via Lsdy Frere,Cala, join R56 via Elliot,Ugie, Maclear, Mt.Fletcher Matatiele, Cederville,Kokstad,join R56 via UMzimkhulu,Harding,Port Shepstone,Richmond and Durban,Brook street taxi rank drop and pickup and return on the same route
- 7.1.1.7. Queenstown Taxi Rank (Origin), Upington Taxi Rank (Destination) ecbrcchd1393(30012K9001BT10219229)From Queenstown taxi rank along N6 join R56 via Sterkstroom, Molteno,Steynsburg, middleburg, Colesburg,turn to Hannover, De-Aar, Brixtown, Prieska,Grobelaar Shoop to Uppington taxi rank or along N6 join R61 via Tarkastad,Cradock Middleburg,Colesburg to Uppington taxi rank and return on the same route
- 7.1.1.8. Queenstown Taxi Rank (Origin), Umtata Main Rank (Destination) ecbrcchd1394(30012K30014B10219230)From Queenstown taxi rank along N6 join R61 via Cofimvaba, join Tsomo Road, via Ngqamakwe to Ndabakazi junction join N2 via Butterworth, Idutywa to Umtata taxi rank and back on the same route
- 7.1.1.9. Queenstown (Origin), Johannesburg Other (Johannesburg South) (Destination) ecbrcchd134(3100HT12059J10046147)From authorized Queenstown Rank, along N6 via Aliwal North and Smithfield, join the N1 and bypass Bloemfontein, along N1 via Kroonstad and the Kroonval Toll Gate to authorized Johannesburg Rank and return.
- 7.1.1.1 Queenstown (Origin), Johannesburg Other (Johannesburg South) (Destination) ecbrcchd135(3100HT12059J10046148)From authorized Queenstown Rank, along N6 via Aliwal North to Bloemfontein, along R30 via Theunissen and Orkney to Klerksdorp, along N12 via Potchefstroom to authorized Johannesburg Rank and return.
- 7.1.1.1 Queenstown (Origin), Umtata (Destination) ecbrcchd136(3100HT3100LI10046149)From authorized Queenstown Rank, along N6, along R61, join Tsomo Raod via Nqamakwe to Ndabakazi junction, join N2, join Tsomo Raod via Nqamakwe to Ndabakazi junction, join N2 via Butterworth to authorized Umtata Rank and return.
- 7.1.1.1 Queenstown (Origin), Umtata (Destination) ecbrcchd137(3100HT3100LI10046150)From authorized Queenstown Rank, along N6, along R61 via Cofimvaba and Engcobo to authorized Umtata Rank and return.
- 7.1.1.1 Queenstown (Origin), Queenstown (Destination) ecbrcchd108(3100HT3100HT00046119)From authorized Queenstown Rank, along Victoria Road to Mlungisi and return.
- 7.1.1.1 Queenstown (Origin), Ilinge (Queenstown) (Destination) ecbrcchd109(3100HT320AGM00046120)From authorized Queenstown rank, along N6 to Lessyton, Ezibeleni and Ilinge and return.

- 7.1.1.1 Queenstown (Origin), Thornhill (Tsolwana Rural) (Destination) ecbrcchd110(3100HT3200IJ10046121)From authorized Queenstown Rank, along R61 to Thornhill Rank and return.
- 7.1.1.1 Queenstown (Origin), Whittlesea/Sada (Destination) ecbrcchd111(3100HT3100MO00046122)From authorized Queenstown Rank, along N6, join R67 to authorized Whittlesea Rank and return.
- 7.1.1.1 Queenstown (Origin), Cofimvaba (Destination) ecbrcchd112(3100HT31003910046123)From authorized Queenstown Rank, along N6, join R61 to Cofimvaba Rank and return.
- 7.1.1.1 Queenstown (Origin), Butterworth (Destination) ecbrcchd113(3100HT31002F10046124)From authorized Queenstown Rank, along N6, along R61, join Tsomo Raod via Nqamakwe to Ndabakazi junction, join N2 to authorized Butterworth Rank and return.
- 7.1.1.1 Queenstown (Origin), Tarkastad (Destination) ecbrcchd114(3100HT3100KJ10046125)From authorized Queenstown Rank, along R61 to Tarkastad and return.
- 7.1.1.2 Queenstown (Origin), Cradock (Destination) ecbrcchd115(3100HT31003H10046126)From authorized Queenstown Rank, along R61 via Tarkastad to Cradock and return.
- 7.1.1.2 Queenstown (Origin), King Williams Town (Destination) ecbrcchd116(3100HT31009P10046127)From authorized Queenstown Rank, along N6 to Stutterheim, join R346 to authorized King Williams Town Rank and return.
- 7.1.1.2 Queenstown (Origin), Mdantsane (East London) (Destination) ecbrcchd117(3100HT3204IW10046128)From authorized Queenstown Rank, along N6 to Stutterheim, join R346 to King Williams Town, along N2 to authorized Mdantsane Rank and return.
- 7.1.1.2 Queenstown (Origin), East London (Destination) ecbrcchd118(3100HT31004U10046129)From authorized Queenstown Rank, along N6 via Stutterheim, join Northeast Expressway, along Fitzpatrick Road to authorized East London Rank and return.
- 7.1.1.2 Queenstown (Origin), Lady Frere (Destination) ecbrcchd119(3100HT3100BC10046130)From authorized Queenstown Rank, along N6, join R396 to authorized Lady Frere Rank and return.
- 7.1.1.2 Queenstown (Origin), Dordrecht (Destination) ecbrcchd120(3100HT31004H10046131)From authorized Queenstown Rank, along R392 to authorized Dordrecht Rank and return.
- 7.1.1.2 Queenstown (Origin), Sterkstroom (Destination) ecbrcchd121(3100HT3100K210046132)From authorized Queenstown Rank, along N6, join R56 to authorized Sterkstroom Rank and return.
- 7.1.1.2 Queenstown (Origin), Steynsburg (Destination) ecbrcchd122(3100HT3100K310046133)From authorized Queenstown Rank, along N6, join R56 via Molteno to authorized Steynsburg Rank and return.
- 7.1.1.2 Queenstown (Origin), Burgersdorp (Destination) ecbrcchd123(3100HT31002C10046134)From authorized Queenstown Rank, along N6, join R56 to Molteno, along R397 to authorized Burgersdorp Rank and return.
- 7.1.1.2 Queenstown (Origin), Port Elizabeth (Destination) ecbrcchd124(3100HT3100NP10046135)From authorized Queenstown Rank, along N6 to R61, along R61 to R67, along R67 via Whittlesea, join N2 via Grahamstown to authorized Port Elizabeth Rank and return.
- 7.1.1.3 Queenstown (Origin), George (Destination) ecbrcchd125(3100HT41006410046136)From authorized Queenstown Rank, along N6 to R61, along R61 to R67, along R67 via Whittlesea, join N2 via Grahamstown, Port Elizabeth and Knysna to authorized George Rank and return.
- 7.1.1.3 Queenstown (Origin), George (Destination) ecbrcchd126(3100HT41006410046137)From authorized Queenstown Rank, along N6, along R61 via Cradock, join N9, along N9 via Graaff Reinet and Uniondale, join N12, along N12 to authorized George Rank and return.
- 7.1.1.3 Queenstown (Origin), Mosselbay (Destination) ecbrcchd127(3100HT4100EE10046139)From authorized Queenstown Rank, along N6 to R61, along R61 to R67, along R67 via Whittlesea, join N2 via Grahamstown, Port Elizabeth and George to authorized Mosselbay Rank and return.
- 7.1.1.3 Queenstown (Origin), Mosselbay (Destination) ecbrcchd128(3100HT4100EE10046140)From authorized Queenstown Rank, along N6, along R61 via Cradock, join N9, along N9 via Graaff Reinet and Uniondale, join N12, along N12 to George, along N2 to authorized Mosselbay Rank and return.
- 7.1.1.3 Queenstown (Origin), Cape Town CBD (City of Cape Town) (Destination) ecbrcchd129(3100HT4209SS10046141)From authorized Queenstown Rank, along N6, join R61, join R67 via Whittlesea, join N2 via Grahamstown and Somerset West to authorized Cape Town Rank and return.

- 7.1.1.3 Queenstown (Origin), Cape Town CBD (City of Cape Town) (Destination) ecbrcchd130(3100HT4209SS10046142)From authorized Queenstown Rank, along N6, join R61 via Cradock, join N9 via Graaff-Reinet and Uniondale, join N12 to Geoge, along N2 via Mossel Bay and Somerset West to authorized Cape Town Rank and return.
- 7.1.1.3 Queenstown (Origin), Cape Town CBD (City of Cape Town) (Destination) ecbrcchd131(3100HT4209SS10046143)From authorized Queenstown Rank, along N6, join R61 via Cradock, join N9 to Aberdeen, along R61 to Beaufort West, along N1 via Laingsburg and Paarl to authorized Cape Town Rank and return.
- 7.1.1.3 Queenstown (Origin), Sterkspruit (Destination) ecbrcchd132(3100HT3100K110046144)From authorized Queenstown Rank, along N6 via Jamestown to Aliwal North, along R58, along R392 via Herschel to authorized Sterkspruit Rank and return.
- 7.1.1.3 Queenstown (Origin), Welkom (Destination) ecbrcchd133(3100HT7100MF10046145)From authorized Queenstown Rank, along N6 via Aliwal North to Bloemfontein, along R30 via Theunissen to authorized Welkom Rank and return.

1) AOECCHLB13357 2) LINDILE CHRISLER NYANGWE 7 6906105795084	3) MC BRIDE VILLAGE, QUEENSTOWN, QUEENSTOWN, 5320 QUEENSTOWN UNCEDO TAXI ASSOCIATION
4) not available New OL6)	5) 1 x 6 (Seating) Gazette Number: CHRIS HANI-10 (10 Apr 2017)

7.1.) Proposed List of Routes

- 7.1.1.) Minibus taxi-type service
- 7.1.1.1. Queenstown (Origin), Queenstown (Destination) ecbrcchd108(3100HT3100HT00046119)From authorized Queenstown Rank, along Victoria Road to Mlungisi and return.
- 7.1.1.2. Queenstown (Origin), Ilinge (Queenstown) (Destination) ecbrcchd109(3100HT320AGM00046120)From authorized Queenstown rank, along N6 to Lessyton, Ezibeleni and Ilinge and return.
- 7.1.1.3. Queenstown (Origin), Thornhill (Tsolwana Rural) (Destination) ecbrcchd110(3100HT3200IJ10046121)From authorized Queenstown Rank, along R61 to Thornhill Rank and return.
- 7.1.1.4. Queenstown (Origin), Whittlesea/Sada (Destination) ecbrcchd111(3100HT3100MO00046122)From authorized Queenstown Rank, along N6, join R67 to authorized Whittlesea Rank and return.
- 7.1.1.5. Queenstown (Origin), Cofimvaba (Destination) ecbrcchd112(3100HT31003910046123)From authorized Queenstown Rank, along N6, join R61 to Cofimvaba Rank and return.
- 7.1.1.6. Queenstown (Origin), Butterworth (Destination) ecbrcchd113(3100HT31002F10046124)From authorized Queenstown Rank, along N6, along R61, join Tsomo Raod via Nqamakwe to Ndabakazi junction, join N2 to authorized Butterworth Rank and return.
- 7.1.1.7. Queenstown (Origin), Tarkastad (Destination) ecbrcchd114(3100HT3100KJ10046125)From authorized Queenstown Rank, along R61 to Tarkastad and return.
- 7.1.1.8. Queenstown (Origin), Cradock (Destination) ecbrcchd115(3100HT31003H10046126)From authorized Queenstown Rank, along R61 via Tarkastad to Cradock and return.
- 7.1.1.9. Queenstown (Origin), King Williams Town (Destination) ecbrcchd116(3100HT31009P10046127)From authorized Queenstown Rank, along N6 to Stutterheim, join R346 to authorized King Williams Town Rank and return.
- 7.1.1.1 Queenstown (Origin), Mdantsane (East London) (Destination) ecbrcchd117(3100HT3204IW10046128)From authorized Queenstown Rank, along N6 to Stutterheim, join R346 to King Williams Town, along N2 to authorized Mdantsane Rank and return.
- 7.1.1.1 Queenstown (Origin), East London (Destination) ecbrcchd118(3100HT31004U10046129)From authorized Queenstown Rank, along N6 via Stutterheim, join Northeast Expressway, along Fitzpatrick Road to authorized East London Rank and return.
- 7.1.1.1 Queenstown (Origin), Lady Frere (Destination) ecbrcchd119(3100HT3100BC10046130)From authorized Queenstown Rank, along N6, join R396 to authorized Lady Frere Rank and return.
- 7.1.1.1 Queenstown (Origin), Dordrecht (Destination) ecbrcchd120(3100HT31004H10046131)From authorized Queenstown Rank, along R392 to authorized Dordrecht Rank and return.
- 7.1.1.1 Queenstown (Origin), Sterkstroom (Destination) ecbrcchd121(3100HT3100K210046132) From authorized Queenstown

Rank, along N6, join R56 to authorized Sterkstroom Rank and return.

- 7.1.1.1 Queenstown (Origin), Steynsburg (Destination) ecbrcchd122(3100HT3100K310046133)From authorized Queenstown Rank, along N6, join R56 via Molteno to authorized Steynsburg Rank and return.
- 7.1.1.1 Queenstown (Origin), Burgersdorp (Destination) ecbrcchd123(3100HT31002C10046134)From authorized Queenstown Rank, along N6, join R56 to Molteno, along R397 to authorized Burgersdorp Rank and return.
- 7.1.1.1 Queenstown (Origin), Port Elizabeth (Destination) ecbrcchd124(3100HT3100NP10046135)From authorized Queenstown Rank, along N6 to R61, along R61 to R67, along R67 via Whittlesea, join N2 via Grahamstown to authorized Port Elizabeth Rank and return.
- 7.1.1.1 Queenstown (Origin), George (Destination) ecbrcchd125(3100HT41006410046136)From authorized Queenstown Rank, along N6 to R61, along R61 to R67, along R67 via Whittlesea, join N2 via Grahamstown, Port Elizabeth and Knysna to authorized George Rank and return.
- 7.1.1.1 Queenstown (Origin), George (Destination) ecbrcchd126(3100HT41006410046137)From authorized Queenstown Rank, along N6, along R61 via Cradock, join N9, along N9 via Graaff Reinet and Uniondale, join N12, along N12 to authorized George Rank and return.
- 7.1.1.2 Queenstown (Origin), Mosselbay (Destination) ecbrcchd127(3100HT4100EE10046139)From authorized Queenstown Rank, along N6 to R61, along R61 to R67, along R67 via Whittlesea, join N2 via Grahamstown, Port Elizabeth and George to authorized Mosselbay Rank and return.
- 7.1.1.2 Queenstown (Origin), Mosselbay (Destination) ecbrcchd128(3100HT4100EE10046140)From authorized Queenstown Rank, along N6, along R61 via Cradock, join N9, along N9 via Graaff Reinet and Uniondale, join N12, along N12 to George, along N2 to authorized Mosselbay Rank and return.
- 7.1.1.2 Queenstown (Origin), Cape Town CBD (City of Cape Town) (Destination) ecbrcchd129(3100HT4209SS10046141)From authorized Queenstown Rank, along N6, join R61, join R67 via Whittlesea, join N2 via Grahamstown and Somerset West to authorized Cape Town Rank and return.
- 7.1.1.2 Queenstown (Origin), Cape Town CBD (City of Cape Town) (Destination) ecbrcchd130(3100HT4209SS10046142)From authorized Queenstown Rank, along N6, join R61 via Cradock, join N9 via Graaff-Reinet and Uniondale, join N12 to Geoge, along N2 via Mossel Bay and Somerset West to authorized Cape Town Rank and return.
- 7.1.1.2 Queenstown (Origin), Cape Town CBD (City of Cape Town) (Destination) ecbrcchd131(3100HT4209SS10046143)From authorized Queenstown Rank, along N6, join R61 via Cradock, join N9 to Aberdeen, along R61 to Beaufort West, along N1 via Laingsburg and Paarl to authorized Cape Town Rank and return.
- 7.1.1.2 Queenstown (Origin), Sterkspruit (Destination) ecbrcchd132(3100HT3100K110046144)From authorized Queenstown Rank, along N6 via Jamestown to Aliwal North, along R58, along R392 via Herschel to authorized Sterkspruit Rank and return.
- 7.1.1.2 Queenstown (Origin), Welkom (Destination) ecbrcchd133(3100HT7100MF10046145)From authorized Queenstown Rank, along N6 via Aliwal North to Bloemfontein, along R30 via Theunissen to authorized Welkom Rank and return.
- 7.1.1.2 Queenstown (Origin), Johannesburg Other (Johannesburg South) (Destination) ecbrcchd134(3100HT12059J10046147)From authorized Queenstown Rank, along N6 via Aliwal North and Smithfield, join the N1 and bypass Bloemfontein, along N1 via Kroonstad and the Kroonval Toll Gate to authorized Johannesburg Rank and return.
- 7.1.1.2 Queenstown (Origin), Umtata (Destination) ecbrcchd137(3100HT3100LI10046150)From authorized Queenstown Rank, along N6, along R61 via Cofimvaba and Engcobo to authorized Umtata Rank and return.
- 7.1.1.2 Queenstown (Origin), Durban CBD (Durban Metro) (Destination) ecbrcchd138(3100HT2206LS10046151)From authorized Queenstown Rank, along N6, along R61 via Cofimvaba to Umtata, along N2 via Qumbu and Mount Frere, bypassing Kokstad, along R56 via Umzimkulu and Pietermaritzburg, along N3 to authorized Durban Rank and return.
- 7.1.1.3 Queenstown (Origin), Johannesburg Other (Johannesburg South) (Destination) ecbrcchd135(3100HT12059J10046148)From authorized Queenstown Rank, along N6 via Aliwal North to Bloemfontein, along R30 via Theunissen and Orkney to Klerksdorp, along N12 via Potchefstroom to authorized Johannesburg Rank and return.
- 7.1.1.3 Queenstown (Origin), Umtata (Destination) ecbrcchd136(3100HT3100LI10046149)From authorized Queenstown Rank, along N6, along R61, join Tsomo Raod via Nqamakwe to Ndabakazi junction, join N2, join Tsomo Raod via Nqamakwe to Ndabakazi junction, join N2 via Butterworth to authorized Umtata Rank and return.
- 7.1.1.3 Queenstown Taxi Rank (Origin), Umtata Main Rank (Destination) ecbrcchd1394(30012K30014B10219230)From

Queenstown taxi rank along N6 join R61 via Cofimvaba, join Tsomo Road, via Ngqamakwe to Ndabakazi junction join N2 via Butterworth, Idutywa to Umtata taxi rank and back on the same route

- 7.1.1.3 Queenstown Taxi Rank (Origin), Bloemfontein (Destination) ecbrcchd1395(30012K71001G10219231)From Queenstown taxi rank along N6 via Jamestown, Aliwal Noth Rouxville ,Smithfield ,Reddersburg to Bloemfontein Bastioin Square taxi rank drop and pickup and return on the same route
- 7.1.1.3 Queenstown Taxi Rank (Origin), Durban Taxi Rank (Destination) ecbrcchd1392(30012K20018410219227)From Queenstown taxi rank along N6 join R396 via Lsdy Frere,Cala, join R56 via Elliot,Ugie, Maclear, Mt.Fletcher Matatiele, Cederville,Kokstad,join R56 via UMzimkhulu,Harding,Port Shepstone,Richmond and Durban,Brook street taxi rank drop and pickup and return on the same route
- 7.1.1.3 Queenstown Taxi Rank (Origin), Upington Taxi Rank (Destination) ecbrcchd1393(30012K9001BT10219229)From Queenstown taxi rank along N6 join R56 via Sterkstroom, Molteno,Steynsburg, middleburg, Colesburg,turn to Hannover, De-Aar, Brixtown, Prieska,Grobelaar Shoop to Uppington taxi rank or along N6 join R61 via Tarkastad,Cradock Middleburg,Colesburg to Uppington taxi rank and return on the same route
- 7.1.1.3 Queenstown Taxi Rank (Origin), Cala (Destination) ecbrcchd1390(30012K31002G10219225)From authorised Queenstown taxi rank along N6 join R396 via Lady Frere to Cala taxi rank Mtata road drop and pickup and return on the same route
- 7.1.1.3 Queenstown Taxi Rank (Origin), Cape Town Taxi Rank(Cape Town) (Destination) ecbrcchd1391(30012K4000WB10219226)From authorised Queenstown taxi rank join R61 via Tarkastad,Cradock,join N9 via Graaf-Reinet,Aberdeen,turn right and join R61 via Beaufort West,join N1 via Laingsburg,Worcester, Wellington,Paarl,Durbanville,Milnerton,Kraaifontein,Kuilsriver,Stellenbosch,or via Fort Beaufort,Grahamstown,on N2,via Port Elizaneth,Humansdorp,Plettenbergbay,Swellendam,join Wilderness,Geoge,Mosselbay,riverdale,Heidelberg,Swellendam,join,R318 via Montagu,Robertson,Aston, Villiersdorp,Caledon,join N2 via Cansbaai, Hermanus, Grabouw,Somerset West,Strand,Ceres,Wellington,Bolalnd areas, Khayelitsha taxi rank drop and pickup,Nyanga taxi rank drop Phillip taxi rank drop,Langa taxi rank drop or join R367 via Molteno,Burgersdorp,Bethuli,join N1 via Richmond,Middleburg join N10 via Hannover,De Aar,Beaufort West to Cape Town Down Station drop and pickup and return on the same route or from ?Queenstown taxi rand alongN6 via Stutterhem join R346 to King Williamstown, along N2 via Port Elizabeth,Mosselbay and Mosselbay and Somerset West to Cape Town Down Station taxi rank drop and pickup and return on the same route
- 7.1.1.3 Queenstown Taxi Rank (Origin), Witbank (Destination) ecbrcchd1396(30012K8100MX10219233)From Queenstown taxi rank,along N6 via Jamestown,Aliwal North,Rouxvile,join Smithfield,Reddersburg,Bloemfontein,drop and pickup at Baston Square taxi or join N8 via Kimberly,join N1 via Ventersburg,Kroonstad,or join R26 via Zastron,Wepener,join N1 via Ventersburg,Kroonstad,or join R26 via Zastron,Wepener,join R30 via Virginia,Welkom,Odendaalsrus,Bothaville,Orkney,Stillfontein,Klerksdorp,Ventersdorp,Rustenburg,or via Potchefstroom,Sasolburg,Sebokeng,Vanderbylpark,Litchenburg,Swartruggen,or take R26 via Hobhouse,LadyBrand,Ficksburg,Bethlehem,Harrismith,Vrede,Standerton,Ermelo,take N17,via Batplas,Barberton,Bethal,Secunda drop and pickup at Secunda taxi rank,join R35 via Middleburg,Nelsprui,or join R26 via,Hobhouse,Tweespruit, join R705 via Senekal,Petrustein,Helbron,Vereeniging,Meyerton,Alberton,Germiston,Boksburg,Benoni, Brakpan,Springs,Kempton Park,Tembisa,Sandton,Randburg,Krugersdorp,Roodepoort,Randfontein,Johannesburg,drop and pickup, at Park Station,Soweto,Bekkersdaal,Carltonvile,Rustenburg,Marikana, Brits,Garankuwa,Mabopane,Temba,Warmbath,Modimolle, Polokwane,Musina,or join N4 via Komatipoort to Witbank Ulda Road taxi rank drop and pickup and return on the same route

- 1) AOECCHLB13365 2) S.A. RASHULA 7512256454080 3
- 4) not available New OL
- 6)

- Engcobo Taxi Association 5) 1 x 6 (Seating)
 - Gazette Number: CHRIS HANI00020 (20 Apr 2017)

3) P.O. BOX 4, ENGCOBO, ENGCOBO, 5050 United

- 7.1.) Proposed List of Routes
- 7.1.1.) Minibus taxi-type service
- 7.1.1.1. Engcobo (Origin), Kokstad (Destination) ecbrcchd238(31005D21009Z10047010)Passengers and their personal effects from Ngcobo join R61 to Umthatha join N2 to Tsolo, Qumbu, Mt'Frere, Mt' Ayliff, Kokstad, Mgababa and return
- 7.1.1.2. Engcobo (Origin), Paarl (Destination) ecbrcchd239(31005D4100GH10047011)From Ngcobo taxi rank join R61 to Tsomo, Cofimvaba, Queenstown, Tarkatad, Cradock, Graafreinet, Arbedeen, Beaufort West, Lynsburg, Toiseriver, Wocester, Paarl and return
- 7.1.1.3. Engcobo (Origin), Cape Town CBD (City of Cape Town) (Destination) ecbrcchd240(31005D4209SS10047012)From Ngcobo taxi rank join R61 to Umthatha via Mqanduli, join N2 to Idutywa, Butterworth, East London, King Williams'town, Grahamstown, Port Elizabeth, Cape Town and return.
- 7.1.1.4. Engcobo (Origin), Bizana (Destination) ecbrcchd241(31005D31001F10047013)From Ngcobo taxi rank join R61 to Umthatha Lebode, Ngqeleni, Port St Johns, Flagstaff, Bizana and return
- 7.1.1.5. Engcobo (Origin), Pretoria (Destination) ecbrcchd242(31005D1100HM10047014)From Ngcobo taxi rank join N1 to Bloemfontein, Germiston, Johannesburg, Pretoria and return.
- 7.1.1.6. Engcobo (Origin), Pietermaritzburg (PMB/Msunduzi) (Destination) ecbrcchd243(31005D22068T10047015)From Ngcobo taxi rank join R61 to Umthatha join N2 to Umzimkhulu join R56 to Matatiele, Mt'Fletcher, Ixhopo, Richmond, Pietermaritzburg and return
- 7.1.1.7. Engcobo (Origin), Welkom (Via Point 1), Rustenburg (Via Point 2), Klerksdorp (Destination) ecbrcchd244(31005D61009S10047016)From Ngcobo taxi rank join R30 to Welkom, Rusternburg, Klerksdorp and return on the same route
- 7.1.1.8. Engcobo (Origin), Durban Taxi Rank (Destination) ecbrcchd2440(31005D20018410200557)From Engcobo Taxi Rang towards Mqanduli via Idutywa, Port St Johns, Lusikisiki, Flagstaff, Bizana, Port Edward or via Bulwa, Underberg, Bethlehem, Villiers, Standerton or towards Umtata via Tsolo Qumbu, Mount Frere, Mount Ayliff, Kokstad, Umzimkulu, Ixopo, Pietermaritzburg or via Portshepston to Durban and return either way.
- 7.1.1.9. Engcobo (Origin), Cape Town Taxi Rank(Cape Town) (Destination) ecbrcchd2441(31005D4000WB10200558)From Engcobo Taxi Rank via Tsomo, Cofimvaba, Queenstown, take R61 via Tarkastad, Cradock join Graaff-Reinet, Aberdeen, Bloemfontein, Leeu-Gamka, Laingsburg, Toiseriver, Worcester, Paarl take N6 via Cathcart, Stutterheim, King William's Town, East London, Port Alfred, Alexandria, or join R67 via Whittlesea, Fort Beaufort, Grahamstown, join N2 via Port Elizabeth, Humansdorp, Plettenberg bay, Knysna, Wilderness, George, Mosselbay, Riversdale, Heideberg, Swellendam via Montagu or join R72 via Durbanville, Bellville, Milnerton, Kraaifontein, Kuilsriver, Stellenbosch join N2 via Caledon, Campsbay, Grabouw, Somerset west, Strand or join R397 via Molteno, Burgersdorp, Bethuli, Steynsberg, Middleburg or join N9 via Willowmore, Uniondale join N12 via Oudtshoorn, join R62 via Ladysmith, via Ceres, Wellington, Boland area, Khayelitsha, Nyanga, Phillipi, Langa to Cape Town and return either way.
- 7.1.1.1 Engcobo (Origin), JOHANNESBURG PARK CITY MAIN TAXI RANK (Destination) ecbrcchd2442(31005D1001S010200559)From Engcobo via Elliot, Barkly East, Lady Grey, Sterkspruit, Zastron, Wepener, Hobhouse, Tweespruit, Verkeerdevlei, join N1 via Lady Brand, Clocolan, Wellington, Senekal, Heilbron, Sasolburg, Vereeniging, Natalspruit, Germiston, Voslorus, Daveyton, Witbank or via Indwe, Dordrecht, Jamestown, Aliwal North, Rouxville, Smithfield, Redersburg, Bloemfontein, join N1 via Wynburg, Ventersburg, Kroonstad, Pretoria, Polokwane, or via Brandfort, Theunissen, Welkom, Virginia, Orkney, Klerksdorp, Ventersdorp, Rustenburg, Northern, Thabazimbi, Liphalele, or via Parys, Fochville Carletonville to Johannesburg and return either way

1) AOECCHLB13374 0	2) MLUNGISI MVUBU 8809165401080	, ,	ZIBELENI, QUEENSTOWN, 5326 I UNCEDO TAXI ASSOCIATION
 4) not available 6) 	New OL	5) 1 x 13 (Seating) Gazette Number: CHRIS HANI00020 (20 Apr 2017)	

7.1.) Proposed List of Routes

7.1.1.) Minibus taxi-type service

7.1.1.1. Queenstown (Origin), Queenstown (Destination) - ecbrcchd108(3100HT3100HT00046119)From authorized Queenstown Rank, along Victoria Road to Mlungisi and return.

- 7.1.1.2. Queenstown (Origin), Ilinge (Queenstown) (Destination) ecbrcchd109(3100HT320AGM00046120)From authorized Queenstown rank, along N6 to Lessyton, Ezibeleni and Ilinge and return.
- 7.1.1.3. Queenstown (Origin), Thornhill (Tsolwana Rural) (Destination) ecbrcchd110(3100HT3200IJ10046121)From authorized Queenstown Rank, along R61 to Thornhill Rank and return.
- 7.1.1.4. Queenstown (Origin), Whittlesea/Sada (Destination) ecbrcchd111(3100HT3100MO00046122)From authorized Queenstown Rank, along N6, join R67 to authorized Whittlesea Rank and return.
- 7.1.1.5. Queenstown (Origin), Cofimvaba (Destination) ecbrcchd112(3100HT31003910046123)From authorized Queenstown Rank, along N6, join R61 to Cofimvaba Rank and return.
- 7.1.1.6. Queenstown (Origin), Butterworth (Destination) ecbrcchd113(3100HT31002F10046124)From authorized Queenstown Rank, along N6, along R61, join Tsomo Raod via Nqamakwe to Ndabakazi junction, join N2 to authorized Butterworth Rank and return.
- 7.1.1.7. Queenstown (Origin), Tarkastad (Destination) ecbrcchd114(3100HT3100KJ10046125)From authorized Queenstown Rank, along R61 to Tarkastad and return.
- 7.1.1.8. Queenstown (Origin), Cradock (Destination) ecbrcchd115(3100HT31003H10046126)From authorized Queenstown Rank, along R61 via Tarkastad to Cradock and return.
- 7.1.1.9. Queenstown (Origin), King Williams Town (Destination) ecbrcchd116(3100HT31009P10046127)From authorized Queenstown Rank, along N6 to Stutterheim, join R346 to authorized King Williams Town Rank and return.
- 7.1.1.1 Queenstown (Origin), Mdantsane (East London) (Destination) ecbrcchd117(3100HT3204IW10046128)From authorized Queenstown Rank, along N6 to Stutterheim, join R346 to King Williams Town, along N2 to authorized Mdantsane Rank and return.
- 7.1.1.1 Queenstown (Origin), East London (Destination) ecbrcchd118(3100HT31004U10046129)From authorized Queenstown Rank, along N6 via Stutterheim, join Northeast Expressway, along Fitzpatrick Road to authorized East London Rank and return.
- 7.1.1.1 Queenstown (Origin), Lady Frere (Destination) ecbrcchd119(3100HT3100BC10046130)From authorized Queenstown Rank, along N6, join R396 to authorized Lady Frere Rank and return.
- 7.1.1.1 Queenstown (Origin), Dordrecht (Destination) ecbrcchd120(3100HT31004H10046131)From authorized Queenstown Rank, along R392 to authorized Dordrecht Rank and return.
- 7.1.1.1 Queenstown (Origin), Sterkstroom (Destination) ecbrcchd121(3100HT3100K210046132)From authorized Queenstown Rank, along N6, join R56 to authorized Sterkstroom Rank and return.
- 7.1.1.1 Queenstown (Origin), Steynsburg (Destination) ecbrcchd122(3100HT3100K310046133)From authorized Queenstown Rank, along N6, join R56 via Molteno to authorized Steynsburg Rank and return.
- 7.1.1.1 Queenstown (Origin), Burgersdorp (Destination) ecbrcchd123(3100HT31002C10046134)From authorized Queenstown Rank, along N6, join R56 to Molteno, along R397 to authorized Burgersdorp Rank and return.
- 7.1.1.1 Queenstown (Origin), Port Elizabeth (Destination) ecbrcchd124(3100HT3100NP10046135)From authorized Queenstown Rank, along N6 to R61, along R61 to R67, along R67 via Whittlesea, join N2 via Grahamstown to authorized Port Elizabeth Rank and return.
- 7.1.1.1 Queenstown (Origin), George (Destination) ecbrcchd125(3100HT41006410046136)From authorized Queenstown Rank, along N6 to R61, along R61 to R67, along R67 via Whittlesea, join N2 via Grahamstown, Port Elizabeth and Knysna to authorized George Rank and return.
- 7.1.1.1 Queenstown (Origin), George (Destination) ecbrcchd126(3100HT41006410046137)From authorized Queenstown Rank, along N6, along R61 via Cradock, join N9, along N9 via Graaff Reinet and Uniondale, join N12, along N12 to authorized George Rank and return.
- 7.1.1.2 Queenstown (Origin), Mosselbay (Destination) ecbrcchd127(3100HT4100EE10046139)From authorized Queenstown Rank, along N6 to R61, along R61 to R67, along R67 via Whittlesea, join N2 via Grahamstown, Port Elizabeth and George to authorized Mosselbay Rank and return.
- 7.1.1.2 Queenstown (Origin), Mosselbay (Destination) ecbrcchd128(3100HT4100EE10046140)From authorized Queenstown Rank, along N6, along R61 via Cradock, join N9, along N9 via Graaff Reinet and Uniondale, join N12, along N12 to George, along N2 to authorized Mosselbay Rank and return.
- 7.1.1.2 Queenstown (Origin), Cape Town CBD (City of Cape Town) (Destination) ecbrcchd129(3100HT4209SS10046141)From

authorized Queenstown Rank, along N6, join R61, join R67 via Whittlesea, join N2 via Grahamstown and Somerset West to authorized Cape Town Rank and return.

- 7.1.1.2 Queenstown (Origin), Cape Town CBD (City of Cape Town) (Destination) ecbrcchd130(3100HT4209SS10046142)From authorized Queenstown Rank, along N6, join R61 via Cradock, join N9 via Graaff-Reinet and Uniondale, join N12 to Geoge, along N2 via Mossel Bay and Somerset West to authorized Cape Town Rank and return.
- 7.1.1.2 Queenstown (Origin), Cape Town CBD (City of Cape Town) (Destination) ecbrcchd131(3100HT4209SS10046143)From authorized Queenstown Rank, along N6, join R61 via Cradock, join N9 to Aberdeen, along R61 to Beaufort West, along N1 via Laingsburg and Paarl to authorized Cape Town Rank and return.
- 7.1.1.2 Queenstown (Origin), Sterkspruit (Destination) ecbrcchd132(3100HT3100K110046144)From authorized Queenstown Rank, along N6 via Jamestown to Aliwal North, along R58, along R392 via Herschel to authorized Sterkspruit Rank and return.
- 7.1.1.2 Queenstown (Origin), Welkom (Destination) ecbrcchd133(3100HT7100MF10046145)From authorized Queenstown Rank, along N6 via Aliwal North to Bloemfontein, along R30 via Theunissen to authorized Welkom Rank and return.
- 7.1.1.2 Queenstown (Origin), Johannesburg Other (Johannesburg South) (Destination) ecbrcchd134(3100HT12059J10046147)From authorized Queenstown Rank, along N6 via Aliwal North and Smithfield, join the N1 and bypass Bloemfontein, along N1 via Kroonstad and the Kroonval Toll Gate to authorized Johannesburg Rank and return.
- 7.1.1.2 Queenstown (Origin), Johannesburg Other (Johannesburg South) (Destination) ecbrcchd135(3100HT12059J10046148)From authorized Queenstown Rank, along N6 via Aliwal North to Bloemfontein, along R30 via Theunissen and Orkney to Klerksdorp, along N12 via Potchefstroom to authorized Johannesburg Rank and return.
- 7.1.1.2 Queenstown (Origin), Umtata (Destination) ecbrcchd136(3100HT3100LI10046149)From authorized Queenstown Rank, along N6, along R61, join Tsomo Raod via Nqamakwe to Ndabakazi junction, join N2, join Tsomo Raod via Nqamakwe to Ndabakazi junction, join N2 via Butterworth to authorized Umtata Rank and return.
- 7.1.1.3 Queenstown (Origin), Umtata (Destination) ecbrcchd137(3100HT3100L110046150)From authorized Queenstown Rank, along N6, along R61 via Cofimvaba and Engcobo to authorized Umtata Rank and return.
- 7.1.1.3 Queenstown (Origin), Durban CBD (Durban Metro) (Destination) ecbrcchd138(3100HT2206LS10046151)From authorized Queenstown Rank, along N6, along R61 via Cofimvaba to Umtata, along N2 via Qumbu and Mount Frere, bypassing Kokstad, along R56 via Umzimkulu and Pietermaritzburg, along N3 to authorized Durban Rank and return.
- 7.1.1.3 Queenstown Taxi Rank (Origin), Cala (Destination) ecbrcchd1390(30012K31002G10219225)From authorised Queenstown taxi rank along N6 join R396 via Lady Frere to Cala taxi rank Mtata road drop and pickup and return on the same route
- 7.1.1.3 Queenstown Taxi Rank (Origin), Cape Town Taxi Rank(Cape Town) (Destination) ecbrcchd1391(30012K4000WB10219226)From authorised Queenstown taxi rank join R61 via Tarkastad,Cradock,join N9 via Graaf-Reinet,Aberdeen,turn right and join R61 via Beaufort West,join N1 via Laingsburg,Worcester, Wellington,Paarl,Durbanville,Milnerton,Kraaifontein,Kuilsriver,Stellenbosch,or via Fort Beaufort,Grahamstown,on N2,via Port Elizaneth,Humansdorp,Plettenbergbay,Swellendam,join Wilderness,Geoge,Mosselbay,riverdale,Heidelberg,Swellendam,join,R318 via Montagu,Robertson,Aston, Villiersdorp,Caledon,join N2 via Cansbaai, Hermanus, Grabouw,Somerset West,Strand,Ceres,Wellington,Bolalnd areas, Khayelitsha taxi rank drop and pickup,Nyanga taxi rank drop Phillip taxi rank drop,Langa taxi rank drop or join R367 via Molteno,Burgersdorp,Bethuli,join N1 via Richmond,Middleburg join N10 via Hannover,De Aar,Beaufort West to Cape Town Down Station drop and pickup and return on the same route or from ?Queenstown taxi rand alongN6 via Stutterhem join R346 to King Williamstown, along N2 via Port Elizabeth,Mosselbay and Mosselbay and Somerset West to Cape Town Down Station taxi rank drop and pickup and return on the same route
- 7.1.1.3 Queenstown Taxi Rank (Origin), Durban Taxi Rank (Destination) ecbrcchd1392(30012K20018410219227)From Queenstown taxi rank along N6 join R396 via Lsdy Frere, Cala, join R56 via Elliot, Ugie, Maclear, Mt.Fletcher Matatiele, Cederville, Kokstad, join R56 via UMzimkhulu, Harding, Port Shepstone, Richmond and Durban, Brook street taxi rank drop and pickup and return on the same route
- 7.1.1.3 Queenstown Taxi Rank (Origin), Upington Taxi Rank (Destination) ecbrcchd1393(30012K9001BT10219229)From Queenstown taxi rank along N6 join R56 via Sterkstroom, Molteno, Steynsburg, middleburg, Colesburg, turn to Hannover, De-Aar, Brixtown, Prieska, Grobelaar Shoop to Uppington taxi rank or along N6 join R61 via Tarkastad, Cradock Middleburg, Colesburg to Uppington taxi rank and return on the same route
- 7.1.1.3 Queenstown Taxi Rank (Origin), Umtata Main Rank (Destination) ecbrcchd1394(30012K30014B10219230)From Queenstown taxi rank along N6 join R61 via Cofimvaba, join Tsomo Road, via Ngqamakwe to Ndabakazi junction join N2 via Butterworth, Idutywa to Umtata taxi rank and back on the same route

- 7.1.1.3 Queenstown Taxi Rank (Origin), Bloemfontein (Destination) ecbrcchd1395(30012K71001G10219231)From Queenstown taxi rank along N6 via Jamestown, Aliwal Noth Rouxville ,Smithfield ,Reddersburg to Bloemfontein Bastioin Square taxi rank drop and pickup and return on the same route
- 7.1.1.3 Queenstown Taxi Rank (Origin), Witbank (Destination) ecbrcchd1396(30012K8100MX10219233)From Queenstown taxi rank, along N6 via Jamestown, Aliwal North, Rouxvile, join Smithfield, Reddersburg, Bloemfontein, drop and pickup at Baston Square taxi or join N8 via Kimberly, join N1 via Ventersburg, Kroonstad, or join R26 via Zastron, Wepener, join R10 via Ventersburg, Kroonstad, or join R26 via Zastron, Wepener, join R702 via Dewersdorp, or via Brandford, Theunissen, join R30 via Virginia, Welkom, Odendaalsrus, Bothaville, Orkney, Stillfontein, Klerksdorp, Ventersdorp, Rustenburg, or via Potchefstroom, Sasolburg, Sebokeng, Vanderbylpark, Litchenburg, Swartruggen, or take R26 via Hobhouse, LadyBrand, Ficksburg, Bethlehem, Harrismith, Vrede, Standerton, Ermelo, take N17, via Batplas, Barberton, Bethal, Secunda drop and pickup at Secunda taxi rank, join R35 via Middleburg, Nelsprui, or join R26 via, Hobhouse, Tweespruit, join R705 via Senekal, Petrustein, Helbron, Vereeniging, Meyerton, Alberton, Germiston, Boksburg, Benoni, Brakpan, Springs, Kempton Park, Tembisa, Sandton, Randburg, Krugersdorp, Roodepoort, Randfontein, Johannesburg, drop and pickup, at Park Station, Soweto, Bekkersdaal, Carltonvile, Rustenburg, Marikana, Brits, Garankuwa, Mabopane, Temba, Warmbath, Modimolle, Polokwane, Musina, or join N4 via Komatipoort to Witbank Ulda Road taxi rank drop and pickup and return on the same route
- 1) AOECCHLB13390 2) N R MADONONO 5706030931080
63) P. O. BOX 670, QUEENSTOWN, QUEENSTOWN,
5320 MACHIBINI-ILINGE TAXI ORGANISATION4) not availableNew OL5) 1 x 15 (Seating)6)Gazette Number:CHRIS HANI00020 (20 Apr 2017)
- 7.1.) Proposed List of Routes
- 7.1.1.) Minibus taxi-type service
- 7.1.1.1. Machibini (Origin), Messina (Destination) ecbrochd0722(3001DR5100DI10209172)From Machibini taking DR08571 and join N6/R61 via Queenstown, Jamestown, Aliwal North, Rouxville, Smithfield, Reddersberg, via Mangaung, Bloemfontein, join N1 via Kroonstad, Viljoenskroon, Vanderbijlpark, Vereeniging, Sharpville, Sebokeng, Evaton, Helderberg, Nigel, Devos, Alberton, Carletonville, Germiston, Springs, Benoni, Delmas, Johannesburg, join M1 via Soweto, Roodeport, Randfontein, Randburg, Krufersdorp, Britz, Mahikeng, Marikana, Rustenburg, Notham, or join R41 via Lady Frere, Cala join R56 via Elliot, turn left near Spar and join R58 via Barkley East, Lady Grey, Aliwal North, or join R41 and turn right and join R56 towards Dordrecht, Indwe, Elliot, or from R58 turn right towards Herschel, via Sterkspruit, Zastron, or join R30 cia Ventersdorp, Coligny, Koster, Lichtenburg, Bakerville, Mafikeng, Notham, Gambly, Marikana, via Rustenburg, Makgolwaneng, Thabazimbi, Modintle, or join R21 via Kempton Park, Tembisa, Pretoria, Ga-Rankuwa, Mabopane, Soshanguve, Marokolng, Temba, Bela-Bela, Morgophong, Mokopane, Seshego, Tzaneen, Duivelskloof, Soekmekaar, or via Brandfort, Theunissen, Virginia, Welkom, Oendalsrus, Alanridge, Vredfort, Parys, Vierfontein, Orkney, Klerksdorp, Stilfontein, Potchefstroom, Delmas, Ogies, Westonoria, Orange Farm, Johannesburg, join N1 via Polokwana, Makhado, Thohoyandou or join Road towards Thaba Nchu, via Botshabelo, or join join R26 via Zastron, Wepenaar, join R701 via Hobhouse, Ladybrandt, Chlokolan, Ficksburg, Fourisburg, Clarens, Kestel, Bethelehem, Waden, Reitz, Cornelia, Villiers, Standerton, Morgenza, Emerlo, Bethal, Hendriena, Stoffberg, Globlersdal, Malherble's Halt, Roedlan, Zebediela, Tzaneen, Duivelskloof, Soekmekaar, Makhado, Thohoyandou to Messina, drop off and pick up and return either way on the same route.
- 7.1.1.2. Machibini (Origin), Cape Town Taxi Rank(Cape Town) (Destination) ecbrochd0723(3001DR4000WB10209173)From Machibini taking DR08571 join N6/R61 via Queenstown, via King William's Town, Peddie, Grahamstown, Port Elizabeth, Jeffrey's Bay, Humansdorp, Storms River, Plettenberg Bay, Knysna, Wilderness, George, Mossel Bay, Riversdale, Herdelberg, Swellendam, via Montagu, Robertson, Ashton, Villiersdorp, Gransbaai, Macassar, via Khayelitsha, Phillipi, (Joe Gqabi Rank), via Nyanga Rank, drop off, Gugulethu, Langa Rank drop off or from R61 join R67 towards Whittlesea via Fort Beaufort, Adelaide, Bedford, Cookhouse, Somerset East, join N9 via Abardeen, Graaff-Reinet, Beaufort West, Laingsburg, Worcester, Paarl, Belville, Kuilsrivier, Mfuleni, Delft, Khayelitsha, Phillipi, Nyanga, Gufulethu, Langa or join R61 via Queenstown, Tarkastad, Cradock, join N1 via Graaff-Reinet or join N6 towards Jamestown, turn left and join R397 via Sterkstroom, Molteno, Burgersdorp, Bethulie, join R56 via Steynsburg, Middleburg, join N10 via Hanover, De Aar, Britstown, Priska, Upington, join N14 via Springbok, join N7 via Malmesbury, Danoon, Tygerburg, Milnerton, Houtbay, Simonstown to Cape Town Taxi Rank, drop off and pick up and return either way on the same route.
- 7.1.1.3. Machibini (Origin), Durban Taxi Rank (Destination) ecbrochd0724(3001DR20018410209174)From Machibini taking DR08571 join R61 via Cofimvaba, Ngcobo or via Tsomo, Ngqamakhwe, via Butterworth, Idutywa, Mthatha, Tsolo, Qumbu, Mount Frere, Mount Ayliff, Kokstad, Harding, Portshepstone, Scotburough, Umgababa, Manzimtoti, Cleremont, Umlazi or join R61 Mthatha, via Port St Johns, Lusikisiki, Flagstaff, Bizana, Margate, Port Shepstone or join R54 from Kokstad via Mzimkhulu, Ixopo, Richmond, Pietermaritzburg, join N3 via Pinetown or join R41 via Lady Frere, Cala join R56 via Elliot, Ugie, Maclear, Mount Fletcher, Matatiele, Kokstad, Harding, Port Shepstone, Scotburough, Umgababa, Manzimtoti, Cleremont, Umlazi to Durban Taxi Rank, drop off and pick up and return either way on the same route.
- 7.1.1.4. Machibini (Origin), Queenstown (Destination) ecbrcochd0725(3001DR3100HT00209175)From Machibini, Mamfeneni, Mampondweni, Kopisi, Strongyard, Fransbury, Mtebele, Tyutyutyu taking DR08571, via Ilinge, join R61 to Queenstown drop off and pick up and return on the same route.

7.1.1.5. Machibini (Origin), Lady Frere (Destination) - ecbrochd0726(3001DR3100BC10209176)From Machibini, Mamfeneni, Mampondweni, Kopisi, Strongyard, Fransbury, Mtebele, Tyutyutyu, taking DR08571 join R41 to Lady Frere, drop off and pick up and return on the same route.

1) AOECCHLB13405 2) 0) MZIKAYISE SOYEKO 780120589508	33)		EET, QUEENSTOWN, , 5319 QUEENSTOWN UNCEDO TAXI
4) not availableN6)	ew OL		1 x 6 (Seating)	CHRIS HANI00020 (20 Apr 2017)
7.1.) Proposed List of R	Routes			

7.1.1.) Minibus taxi-type service

- 7.1.1.1. Queenstown Taxi Rank (Origin), Cala (Destination) ecbrcchd1390(30012K31002G10219225)From authorised Queenstown taxi rank along N6 join R396 via Lady Frere to Cala taxi rank Mtata road drop and pickup and return on the same route
- 7.1.1.2. Queenstown Taxi Rank (Origin), Cape Town Taxi Rank(Cape Town) (Destination) ecbrcchd1391(30012K4000WB10219226)From authorised Queenstown taxi rank join R61 via Tarkastad,Cradock,join N9 via Graaf-Reinet,Aberdeen,turn right and join R61 via Beaufort West,join N1 via Laingsburg,Worcester, Wellington,Paarl,Durbanville,Milnerton,Kraaifontein,Kuilsriver,Stellenbosch,or via Fort Beaufort,Grahamstown,on N2,via Port Elizaneth,Humansdorp,Plettenbergbay,Swellendam,join,R318 via Montagu,Robertson,Aston, Villiersdorp,Caledon,join N2 via Cansbaai, Hermanus, Grabouw,Somerset West,Strand,Ceres,Wellington,Bolalnd areas, Khayelitsha taxi rank drop and pickup,Nyanga taxi rank drop Phillip taxi rank drop,Langa taxi rank drop or join R367 via Molteno,Burgersdorp,Bethuli,join N1 via Richmond,Middleburg join N10 via Hannover,De Aar,Beaufort West to Cape Town Down Station drop and pickup and return on the same route or from ?Queenstown taxi rand alongN6 via Stutterhem join R346 to King Williamstown, along N2 via Port Elizabeth,Mosselbay and Mosselbay and Somerset West to Cape Town Down Station taxi rank drop and pickup and return on the same route
- 7.1.1.3. Queenstown Taxi Rank (Origin), Durban Taxi Rank (Destination) ecbrcchd1392(30012K20018410219227)From Queenstown taxi rank along N6 join R396 via Lsdy Frere,Cala, join R56 via Elliot,Ugie, Maclear, Mt.Fletcher Matatiele, Cederville,Kokstad,join R56 via UMzimkhulu,Harding,Port Shepstone,Richmond and Durban,Brook street taxi rank drop and pickup and return on the same route
- 7.1.1.4. Queenstown Taxi Rank (Origin), Upington Taxi Rank (Destination) ecbrcchd1393(30012K9001BT10219229)From Queenstown taxi rank along N6 join R56 via Sterkstroom, Molteno,Steynsburg, middleburg, Colesburg,turn to Hannover, De-Aar, Brixtown, Prieska,Grobelaar Shoop to Uppington taxi rank or along N6 join R61 via Tarkastad,Cradock Middleburg,Colesburg to Uppington taxi rank and return on the same route
- 7.1.1.5. Queenstown Taxi Rank (Origin), Umtata Main Rank (Destination) ecbrcchd1394(30012K30014B10219230)From Queenstown taxi rank along N6 join R61 via Cofimvaba, join Tsomo Road, via Ngqamakwe to Ndabakazi junction join N2 via Butterworth, Idutywa to Umtata taxi rank and back on the same route
- 7.1.1.6. Queenstown (Origin), Mdantsane (East London) (Destination) ecbrcchd117(3100HT3204IW10046128)From authorized Queenstown Rank, along N6 to Stutterheim, join R346 to King Williams Town, along N2 to authorized Mdantsane Rank and return.
- 7.1.1.7. Queenstown (Origin), East London (Destination) ecbrcchd118(3100HT31004U10046129)From authorized Queenstown Rank, along N6 via Stutterheim, join Northeast Expressway, along Fitzpatrick Road to authorized East London Rank and return.
- 7.1.1.8. Queenstown (Origin), Lady Frere (Destination) ecbrcchd119(3100HT3100BC10046130)From authorized Queenstown Rank, along N6, join R396 to authorized Lady Frere Rank and return.
- 7.1.1.9. Queenstown (Origin), Dordrecht (Destination) ecbrcchd120(3100HT31004H10046131)From authorized Queenstown Rank, along R392 to authorized Dordrecht Rank and return.
- 7.1.1.1 Queenstown (Origin), Queenstown (Destination) ecbrcchd108(3100HT3100HT00046119)From authorized Queenstown Rank, along Victoria Road to Mlungisi and return.
- 7.1.1.1 Queenstown Taxi Rank (Origin), Bloemfontein (Destination) ecbrcchd1395(30012K71001G10219231)From Queenstown taxi rank along N6 via Jamestown, Aliwal Noth Rouxville ,Smithfield ,Reddersburg to Bloemfontein Bastioin Square taxi rank drop and pickup and return on the same route
- 7.1.1.1 Queenstown Taxi Rank (Origin), Witbank (Destination) ecbrcchd1396(30012K8100MX10219233)From Queenstown taxi rank,along N6 via Jamestown,Aliwal North,Rouxvile,join Smithfield,Reddersburg,Bloemfontein,drop and pickup at Baston

Square taxi or join N8 via Kimberly, join N1 via Ventersburg, Kroonstad, or join R26 via Zastron, Wepener, join N1 via Ventersburg, Kroonstad, or join R26 via Zastron, Wepener, join R702 via Dewersdorp, or via Brandford, Theunissen, join R30 via Virginia, Welkom, Odendaalsrus, Bothaville, Orkney, Stillfontein, Klerksdorp, Ventersdorp, Rustenburg, or via Potchefstroom, Sasolburg, Sebokeng, Vanderbylpark, Litchenburg, Swartruggen, or take R26 via Hobhouse, LadyBrand, Ficksburg, Bethlehem, Harrismith, Vrede, Standerton, Ermelo, take N17, via Batplas, Barberton, Bethal, Secunda drop and pickup at Secunda taxi rank, join R35 via Middleburg, Nelsprui, or join R26 via, Hobhouse, Tweespruit, join R705 via Senekal, Petrustein, Helbron, Vereeniging, Meyerton, Alberton, Germiston, Boksburg, Benoni, Brakpan, Springs, Kempton Park, Tembisa, Sandton, Randburg, Krugersdorp, Roodepoort, Randfontein, Johannesburg, drop and pickup, at Park Station, Soweto, Bekkersdaal, Carltonvile, Rustenburg, Marikana, Brits, Garankuwa, Mabopane, Temba, Warmbath, Modimolle, Polokwane, Musina, or join N4 via Komatipoort to Witbank Ulda Road taxi rank drop and pickup and return on the same route

- 7.1.1.1 Queenstown (Origin), Ilinge (Queenstown) (Destination) ecbrcchd109(3100HT320AGM00046120)From authorized Queenstown rank, along N6 to Lessyton, Ezibeleni and Ilinge and return.
- 7.1.1.1 Queenstown (Origin), Thornhill (Tsolwana Rural) (Destination) ecbrcchd110(3100HT3200IJ10046121)From authorized Queenstown Rank, along R61 to Thornhill Rank and return.
- 7.1.1.1 Queenstown (Origin), Whittlesea/Sada (Destination) ecbrcchd111(3100HT3100MO00046122)From authorized Queenstown Rank, along N6, join R67 to authorized Whittlesea Rank and return.
- 7.1.1.1 Queenstown (Origin), Cofimvaba (Destination) ecbrcchd112(3100HT31003910046123)From authorized Queenstown Rank, along N6, join R61 to Cofimvaba Rank and return.
- 7.1.1.1 Queenstown (Origin), Butterworth (Destination) ecbrcchd113(3100HT31002F10046124)From authorized Queenstown Rank, along N6, along R61, join Tsomo Raod via Nqamakwe to Ndabakazi junction, join N2 to authorized Butterworth Rank and return.
- 7.1.1.1 Queenstown (Origin), Tarkastad (Destination) ecbrcchd114(3100HT3100KJ10046125)From authorized Queenstown Rank, along R61 to Tarkastad and return.
- 7.1.1.1 Queenstown (Origin), Cradock (Destination) ecbrcchd115(3100HT31003H10046126)From authorized Queenstown Rank, along R61 via Tarkastad to Cradock and return.
- 7.1.1.2 Queenstown (Origin), King Williams Town (Destination) ecbrcchd116(3100HT31009P10046127)From authorized Queenstown Rank, along N6 to Stutterheim, join R346 to authorized King Williams Town Rank and return.
- 7.1.1.2 Queenstown (Origin), Sterkstroom (Destination) ecbrcchd121(3100HT3100K210046132)From authorized Queenstown Rank, along N6, join R56 to authorized Sterkstroom Rank and return.
- 7.1.1.2 Queenstown (Origin), Steynsburg (Destination) ecbrcchd122(3100HT3100K310046133)From authorized Queenstown Rank, along N6, join R56 via Molteno to authorized Steynsburg Rank and return.
- 7.1.1.2 Queenstown (Origin), Burgersdorp (Destination) ecbrcchd123(3100HT31002C10046134)From authorized Queenstown Rank, along N6, join R56 to Molteno, along R397 to authorized Burgersdorp Rank and return.
- 7.1.1.2 Queenstown (Origin), Port Elizabeth (Destination) ecbrcchd124(3100HT3100NP10046135)From authorized Queenstown Rank, along N6 to R61, along R61 to R67, along R67 via Whittlesea, join N2 via Grahamstown to authorized Port Elizabeth Rank and return.
- 7.1.1.2 Queenstown (Origin), George (Destination) ecbrcchd125(3100HT41006410046136)From authorized Queenstown Rank, along N6 to R61, along R61 to R67, along R67 via Whittlesea, join N2 via Grahamstown, Port Elizabeth and Knysna to authorized George Rank and return.
- 7.1.1.2 Queenstown (Origin), George (Destination) ecbrcchd126(3100HT41006410046137)From authorized Queenstown Rank, along N6, along R61 via Cradock, join N9, along N9 via Graaff Reinet and Uniondale, join N12, along N12 to authorized George Rank and return.
- 7.1.1.2 Queenstown (Origin), Mosselbay (Destination) ecbrcchd127(3100HT4100EE10046139)From authorized Queenstown Rank, along N6 to R61, along R61 to R67, along R67 via Whittlesea, join N2 via Grahamstown, Port Elizabeth and George to authorized Mosselbay Rank and return.
- 7.1.1.2 Queenstown (Origin), Mosselbay (Destination) ecbrcchd128(3100HT4100EE10046140)From authorized Queenstown Rank, along N6, along R61 via Cradock, join N9, along N9 via Graaff Reinet and Uniondale, join N12, along N12 to George, along N2 to authorized Mosselbay Rank and return.
- 7.1.1.2 Queenstown (Origin), Cape Town CBD (City of Cape Town) (Destination) ecbrcchd129(3100HT4209SS10046141)From authorized Queenstown Rank, along N6, join R61, join R67 via Whittlesea, join N2 via Grahamstown and Somerset West

to authorized Cape Town Rank and return.

- 7.1.1.3 Queenstown (Origin), Cape Town CBD (City of Cape Town) (Destination) ecbrcchd130(3100HT4209SS10046142)From authorized Queenstown Rank, along N6, join R61 via Cradock, join N9 via Graaff-Reinet and Uniondale, join N12 to Geoge, along N2 via Mossel Bay and Somerset West to authorized Cape Town Rank and return.
- 7.1.1.3 Queenstown (Origin), Cape Town CBD (City of Cape Town) (Destination) ecbrcchd131(3100HT4209SS10046143)From authorized Queenstown Rank, along N6, join R61 via Cradock, join N9 to Aberdeen, along R61 to Beaufort West, along N1 via Laingsburg and Paarl to authorized Cape Town Rank and return.
- 7.1.1.3 Queenstown (Origin), Sterkspruit (Destination) ecbrcchd132(3100HT3100K110046144)From authorized Queenstown Rank, along N6 via Jamestown to Aliwal North, along R58, along R392 via Herschel to authorized Sterkspruit Rank and return.
- 7.1.1.3 Queenstown (Origin), Welkom (Destination) ecbrcchd133(3100HT7100MF10046145)From authorized Queenstown Rank, along N6 via Aliwal North to Bloemfontein, along R30 via Theunissen to authorized Welkom Rank and return.
- 7.1.1.3 Queenstown (Origin), Johannesburg Other (Johannesburg South) (Destination) ecbrcchd134(3100HT12059J10046147)From authorized Queenstown Rank, along N6 via Aliwal North and Smithfield, join the N1 and bypass Bloemfontein, along N1 via Kroonstad and the Kroonval Toll Gate to authorized Johannesburg Rank and return.
- 7.1.1.3 Queenstown (Origin), Johannesburg Other (Johannesburg South) (Destination) ecbrcchd135(3100HT12059J10046148)From authorized Queenstown Rank, along N6 via Aliwal North to Bloemfontein, along R30 via Theunissen and Orkney to Klerksdorp, along N12 via Potchefstroom to authorized Johannesburg Rank and return.
- 7.1.1.3 Queenstown (Origin), Umtata (Destination) ecbrcchd136(3100HT3100LI10046149)From authorized Queenstown Rank, along N6, along R61, join Tsomo Raod via Nqamakwe to Ndabakazi junction, join N2, join Tsomo Raod via Nqamakwe to Ndabakazi junction, join N2 via Butterworth to authorized Umtata Rank and return.
- 7.1.1.3 Queenstown (Origin), Umtata (Destination) ecbrcchd137(3100HT3100LI10046150)From authorized Queenstown Rank, along N6, along R61 via Cofimvaba and Engcobo to authorized Umtata Rank and return.
- 7.1.1.3 Queenstown (Origin), Durban CBD (Durban Metro) (Destination) ecbrcchd138(3100HT2206LS10046151)From authorized Queenstown Rank, along N6, along R61 via Cofimvaba to Umtata, along N2 via Qumbu and Mount Frere, bypassing Kokstad, along R56 via Umzimkulu and Pietermaritzburg, along N3 to authorized Durban Rank and return.

1) AOECCHLB13405 2) MZIKAYISE SOYEKO 7801205895083 3) 64	46 KOBI STREET, QUEENSTOWN,
1 QL	JEENSTOWN, 5319 QUEENSTOWN UNCEDO TAXI
AS	SSOCIATION
4) not available New OL 5) 1 >	< 6 (Seating)
6) Gazet	tte Number: CHRIS HANI00020 (20 Apr 2017)

7.1.) Proposed List of Routes

7.1.1.) Minibus taxi-type service

- 7.1.1.1. Queenstown (Origin), King Williams Town (Destination) ecbrcchd116(3100HT31009P10046127)From authorized Queenstown Rank, along N6 to Stutterheim, join R346 to authorized King Williams Town Rank and return.
- 7.1.1.2. Queenstown (Origin), Mdantsane (East London) (Destination) ecbrcchd117(3100HT3204IW10046128)From authorized Queenstown Rank, along N6 to Stutterheim, join R346 to King Williams Town, along N2 to authorized Mdantsane Rank and return.
- 7.1.1.3. Queenstown (Origin), Tarkastad (Destination) ecbrcchd114(3100HT3100KJ10046125)From authorized Queenstown Rank, along R61 to Tarkastad and return.
- 7.1.1.4. Queenstown (Origin), Cradock (Destination) ecbrcchd115(3100HT31003H10046126)From authorized Queenstown Rank, along R61 via Tarkastad to Cradock and return.
- 7.1.1.5. Queenstown (Origin), Cofimvaba (Destination) ecbrcchd112(3100HT31003910046123)From authorized Queenstown Rank, along N6, join R61 to Cofimvaba Rank and return.
- 7.1.1.6. Queenstown (Origin), Butterworth (Destination) ecbrcchd113(3100HT31002F10046124)From authorized Queenstown Rank, along N6, along R61, join Tsomo Raod via Nqamakwe to Ndabakazi junction, join N2 to authorized Butterworth Rank and return.

- 7.1.1.7. Queenstown (Origin), Thornhill (Tsolwana Rural) (Destination) ecbrcchd110(3100HT3200IJ10046121)From authorized Queenstown Rank, along R61 to Thornhill Rank and return.
- 7.1.1.8. Queenstown (Origin), Whittlesea/Sada (Destination) ecbrcchd111(3100HT3100MO00046122)From authorized Queenstown Rank, along N6, join R67 to authorized Whittlesea Rank and return.
- 7.1.1.9. Queenstown (Origin), Queenstown (Destination) ecbrcchd108(3100HT3100HT00046119)From authorized Queenstown Rank, along Victoria Road to Mlungisi and return.
- 7.1.1.1 Queenstown (Origin), Ilinge (Queenstown) (Destination) ecbrcchd109(3100HT320AGM00046120)From authorized Queenstown rank, along N6 to Lessyton, Ezibeleni and Ilinge and return.
- 7.1.1.1 Queenstown (Origin), Port Elizabeth (Destination) ecbrcchd124(3100HT3100NP10046135)From authorized Queenstown Rank, along N6 to R61, along R61 to R67, along R67 via Whittlesea, join N2 via Grahamstown to authorized Port Elizabeth Rank and return.
- 7.1.1.1 Queenstown (Origin), George (Destination) ecbrcchd125(3100HT41006410046136)From authorized Queenstown Rank, along N6 to R61, along R61 to R67, along R67 via Whittlesea, join N2 via Grahamstown, Port Elizabeth and Knysna to authorized George Rank and return.
- 7.1.1.1 Queenstown (Origin), Mosselbay (Destination) ecbrcchd128(3100HT4100EE10046140)From authorized Queenstown Rank, along N6, along R61 via Cradock, join N9, along N9 via Graaff Reinet and Uniondale, join N12, along N12 to George, along N2 to authorized Mosselbay Rank and return.
- 7.1.1.1 Queenstown (Origin), Cape Town CBD (City of Cape Town) (Destination) ecbrcchd129(3100HT4209SS10046141)From authorized Queenstown Rank, along N6, join R61, join R67 via Whittlesea, join N2 via Grahamstown and Somerset West to authorized Cape Town Rank and return.
- 7.1.1.1 Queenstown (Origin), George (Destination) ecbrcchd126(3100HT41006410046137)From authorized Queenstown Rank, along N6, along R61 via Cradock, join N9, along N9 via Graaff Reinet and Uniondale, join N12, along N12 to authorized George Rank and return.
- 7.1.1.1 Queenstown (Origin), Mosselbay (Destination) ecbrcchd127(3100HT4100EE10046139)From authorized Queenstown Rank, along N6 to R61, along R61 to R67, along R67 via Whittlesea, join N2 via Grahamstown, Port Elizabeth and George to authorized Mosselbay Rank and return.
- 7.1.1.1 Queenstown (Origin), Umtata (Destination) ecbrcchd136(3100HT3100LI10046149)From authorized Queenstown Rank, along N6, along R61, join Tsomo Raod via Nqamakwe to Ndabakazi junction, join N2, join Tsomo Raod via Nqamakwe to Ndabakazi junction, join N2 via Butterworth to authorized Umtata Rank and return.
- 7.1.1.1 Queenstown (Origin), Umtata (Destination) ecbrcchd137(3100HT3100LI10046150)From authorized Queenstown Rank, along N6, along R61 via Cofimvaba and Engcobo to authorized Umtata Rank and return.
- 7.1.1.1 Queenstown (Origin), Johannesburg Other (Johannesburg South) (Destination) ecbrcchd134(3100HT12059J10046147)From authorized Queenstown Rank, along N6 via Aliwal North and Smithfield, join the N1 and bypass Bloemfontein, along N1 via Kroonstad and the Kroonval Toll Gate to authorized Johannesburg Rank and return.
- 7.1.1.2 Queenstown (Origin), Johannesburg Other (Johannesburg South) (Destination) ecbrcchd135(3100HT12059J10046148)From authorized Queenstown Rank, along N6 via Aliwal North to Bloemfontein, along R30 via Theunissen and Orkney to Klerksdorp, along N12 via Potchefstroom to authorized Johannesburg Rank and return.
- 7.1.1.2 Queenstown (Origin), Sterkspruit (Destination) ecbrcchd132(3100HT3100K110046144)From authorized Queenstown Rank, along N6 via Jamestown to Aliwal North, along R58, along R392 via Herschel to authorized Sterkspruit Rank and return.
- 7.1.1.2 Queenstown (Origin), Welkom (Destination) ecbrcchd133(3100HT7100MF10046145)From authorized Queenstown Rank, along N6 via Aliwal North to Bloemfontein, along R30 via Theunissen to authorized Welkom Rank and return.
- 7.1.1.2 Queenstown (Origin), Cape Town CBD (City of Cape Town) (Destination) ecbrcchd130(3100HT4209SS10046142)From authorized Queenstown Rank, along N6, join R61 via Cradock, join N9 via Graaff-Reinet and Uniondale, join N12 to Geoge, along N2 via Mossel Bay and Somerset West to authorized Cape Town Rank and return.
- 7.1.1.2 Queenstown (Origin), Cape Town CBD (City of Cape Town) (Destination) ecbrcchd131(3100HT4209SS10046143)From authorized Queenstown Rank, along N6, join R61 via Cradock, join N9 to Aberdeen, along R61 to Beaufort West, along N1 via Laingsburg and Paarl to authorized Cape Town Rank and return.
- 7.1.1.2 Queenstown (Origin), Dordrecht (Destination) ecbrcchd120(3100HT31004H10046131)From authorized Queenstown

Rank, along R392 to authorized Dordrecht Rank and return.

- 7.1.1.2 Queenstown (Origin), Sterkstroom (Destination) ecbrcchd121(3100HT3100K210046132)From authorized Queenstown Rank, along N6, join R56 to authorized Sterkstroom Rank and return.
- 7.1.1.2 Queenstown (Origin), East London (Destination) ecbrcchd118(3100HT31004U10046129)From authorized Queenstown Rank, along N6 via Stutterheim, join Northeast Expressway, along Fitzpatrick Road to authorized East London Rank and return.
- 7.1.1.2 Queenstown (Origin), Lady Frere (Destination) ecbrcchd119(3100HT3100BC10046130)From authorized Queenstown Rank, along N6, join R396 to authorized Lady Frere Rank and return.
- 7.1.1.2 Queenstown (Origin), Steynsburg (Destination) ecbrcchd122(3100HT3100K310046133)From authorized Queenstown Rank, along N6, join R56 via Molteno to authorized Steynsburg Rank and return.
- 7.1.1.3 Queenstown (Origin), Burgersdorp (Destination) ecbrcchd123(3100HT31002C10046134)From authorized Queenstown Rank, along N6, join R56 to Molteno, along R397 to authorized Burgersdorp Rank and return.
- 7.1.1.3 Queenstown Taxi Rank (Origin), Bloemfontein (Destination) ecbrcchd1395(30012K71001G10219231)From Queenstown taxi rank along N6 via Jamestown, Aliwal Noth Rouxville ,Smithfield ,Reddersburg to Bloemfontein Bastioin Square taxi rank drop and pickup and return on the same route
- 7.1.1.3 Queenstown Taxi Rank (Origin), Witbank (Destination) ecbrcchd1396(30012K8100MX10219233)From Queenstown taxi rank, along N6 via Jamestown, Aliwal North, Rouxvile, join Smithfield, Reddersburg, Bloemfontein, drop and pickup at Baston Square taxi or join N8 via Kimberly, join N1 via Ventersburg, Kroonstad, or join R26 via Zastron, Wepener, join R10 via Ventersburg, Kroonstad, or join R26 via Zastron, Wepener, join R702 via Dewersdorp, or via Brandford, Theunissen, join R30 via Virginia, Welkom, Odendaalsrus, Bothaville, Orkney, Stillfontein, Klerksdorp, Ventersdorp, Rustenburg, or via Potchefstroom, Sasolburg, Sebokeng, Vanderbylpark, Litchenburg, Swartruggen, or take R26 via Hobhouse, LadyBrand, Ficksburg, Bethlehem, Harrismith, Vrede, Standerton, Ermelo, take N17, via Batplas, Barberton, Bethal, Secunda drop and pickup at Secunda taxi rank, join R35 via Middleburg, Nelsprui, or join R26 via, Hobhouse, Tweespruit, join R705 via Senekal, Petrustein, Helbron, Vereeniging, Meyerton, Alberton, Germiston, Boksburg, Benoni, Brakpan, Springs, Kempton Park, Tembisa, Sandton, Randburg, Krugersdorp, Roodepoort, Randfontein, Johannesburg, drop and pickup, at Park Station, Soweto, Bekkersdaal, Carltonvile, Rustenburg, Marikana, Brits, Garankuwa, Mabopane, Temba, Warmbath, Modimolle, Polokwane, Musina, or join N4 via Komatipoort to Witbank Ulda Road taxi rank drop and pickup and return on the same route
- 7.1.1.3 Queenstown Taxi Rank (Origin), Upington Taxi Rank (Destination) ecbrcchd1393(30012K9001BT10219229)From Queenstown taxi rank along N6 join R56 via Sterkstroom, Molteno, Steynsburg, middleburg, Colesburg, turn to Hannover, De-Aar, Brixtown, Prieska, Grobelaar Shoop to Uppington taxi rank or along N6 join R61 via Tarkastad, Cradock Middleburg, Colesburg to Uppington taxi rank and return on the same route
- 7.1.1.3 Queenstown Taxi Rank (Origin), Umtata Main Rank (Destination) ecbrcchd1394(30012K30014B10219230)From Queenstown taxi rank along N6 join R61 via Cofimvaba, join Tsomo Road, via Ngqamakwe to Ndabakazi junction join N2 via Butterworth, Idutywa to Umtata taxi rank and back on the same route
- 7.1.1.3 Queenstown Taxi Rank (Origin), Cape Town Taxi Rank(Cape Town) (Destination) ecbrcchd1391(30012K4000WB10219226)From authorised Queenstown taxi rank join R61 via Tarkastad,Cradock,join N9 via Graaf-Reinet,Aberdeen,turn right and join R61 via Beaufort West,join N1 via Laingsburg,Worcester, Wellington,Paarl,Durbanville,Milnerton,Kraaifontein,Kuilsriver,Stellenbosch,or via Fort Beaufort,Grahamstown,on N2,via Port Elizaneth,Humansdorp,Plettenbergbay,Swellendam,join Wilderness,Geoge,Mosselbay,riverdale,Heidelberg,Swellendam,join,R318 via Montagu,Robertson,Aston, Villiersdorp,Caledon,join N2 via Cansbaai, Hermanus, Grabouw,Somerset West,Strand,Ceres,Wellington,Bolalnd areas, Khayelitsha taxi rank drop and pickup,Nyanga taxi rank drop Phillip taxi rank drop,Langa taxi rank drop or join R367 via Molteno,Burgersdorp,Bethuli,join N1 via Richmond,Middleburg join N10 via Hannover,De Aar,Beaufort West to Cape Town Down Station drop and pickup and return on the same route or from ?Queenstown taxi rand alongN6 via Stutterhem join R346 to King Williamstown, along N2 via Port Elizabeth,Mosselbay and Mosselbay and Somerset West to Cape Town Down Station taxi rank drop and pickup and return on the same route
- 7.1.1.3 Queenstown Taxi Rank (Origin), Durban Taxi Rank (Destination) ecbrcchd1392(30012K20018410219227)From Queenstown taxi rank along N6 join R396 via Lsdy Frere,Cala, join R56 via Elliot,Ugie, Maclear, Mt.Fletcher Matatiele, Cederville,Kokstad,join R56 via UMzimkhulu,Harding,Port Shepstone,Richmond and Durban,Brook street taxi rank drop and pickup and return on the same route
- 7.1.1.3 Queenstown Taxi Rank (Origin), Cala (Destination) ecbrcchd1390(30012K31002G10219225)From authorised Queenstown taxi rank along N6 join R396 via Lady Frere to Cala taxi rank Mtata road drop and pickup and return on the same route
- 7.1.1.3 Queenstown (Origin), Durban CBD (Durban Metro) (Destination) ecbrcchd138(3100HT2206LS10046151)From

authorized Queenstown Rank, along N6, along R61 via Cofimvaba to Umtata, along N2 via Qumbu and Mount Frere, bypassing Kokstad, along R56 via Umzimkulu and Pietermaritzburg, along N3 to authorized Durban Rank and return.

1) AOECCHLB13405 2) MZIKAYISE SOYEKO 7801205895083 3) 6446 KOBI STREET, QUEENSTOWN, 2 QUEENSTOWN, 5319 QUEENSTOWN UNCEDO TAXI ASSOCIATION					
4) not a	vailable New C	N	5) 1×6 (Seating)		
6)			Gazette Number:	CHRIS HANI00020 (20 Apr 2017)	
,	oposed List of Route Minibus taxi-type ser				
,	51				
7.1.1.1.	Queenstown taxi ra		join Tsomo Road, v	1394(30012K30014B10219230)From ia Ngqamakwe to Ndabakazi junction join N2	
7.1.1.2.	.2. Queenstown Taxi Rank (Origin), Bloemfontein (Destination) - ecbrcchd1395(30012K71001G10219231)From Queenstown taxi rank along N6 via Jamestown, Aliwal Noth Rouxville ,Smithfield ,Reddersburg to Bloemfontein Bastioin Square taxi rank drop and pickup and return on the same route				
7.1.1.3.	rank,along N6 via Ja Square taxi or join N Ventersburg,Kroons via Virginia,Welkom Potchefstroom,Sasc Hobhouse,LadyBrai Batplas,Barberton,E via,Hobhouse,Twee Senekal,Petrustein, Park,Tembisa,Sand Station,Soweto,Bek	amestown, Aliwal North, Rouxvile, join N8 via Kimberly, join N1 via Ventersbu stad, or join R26 via Zastron, Wepener N, Odendaalsrus, Bothaville, Orkney, Sti Diburg, Sebokeng, Vanderbylpark, Litch nd, Ficksburg, Bethlehem, Harrismith, V Bethal, Secunda drop and pickup at S sepruit, join R705 via Helbron, Vereeniging, Meyerton, Alber Iton, Randburg, Krugersdorp, Roodepo kersdaal, Carltonvile, Rustenburg, Mar	Smithfield,Redderst urg,Kroonstad,or joir ;join R702 via Dewe Ilfontein,Klerksdorp, henburg,Swartrugge /rede,Standerton,Err ecunda taxi rank,joir ton,Germiston,Boks hort,Randfontein,Joh ikana, Brits,Garanku	n,or take R26 via melo,take N17,via n R35 via Middleburg,Nelsprui,or join R26 burg,Benoni, Brakpan,Springs,Kempton	
7.1.1.4.		n), Queenstown (Destination) - ecbroo a Road to Mlungisi and return.	chd108(3100HT310	0HT00046119)From authorized Queenstown	
7.1.1.5.		n), Ilinge (Queenstown) (Destination) along N6 to Lessyton, Ezibeleni and I		HT320AGM00046120)From authorized	
7.1.1.6.		n), Thornhill (Tsolwana Rural) (Destin along R61 to Thornhill Rank and retu		0(3100HT3200IJ10046121)From authorized	
7.1.1.7.		n), Whittlesea/Sada (Destination) - ec along N6, join R67 to authorized Wh			
7.1.1.8.		n), Cofimvaba (Destination) - ecbrcch n R61 to Cofimvaba Rank and return.		910046123)From authorized Queenstown	
7.1.1.9.	Queenstown (Origir Rank, along N6, alo Rank and return.	n), Butterworth (Destination) - ecbrccl ng R61, join Tsomo Raod via Nqama	nd113(3100HT3100 akwe to Ndabakazi ji	2F10046124)From authorized Queenstown unction, join N2 to authorized Butterworth	
7.1.1.1		n), Tarkastad (Destination) - ecbrccho Tarkastad and return.	3114(3100HT3100K	J10046125)From authorized Queenstown	
7.1.1.1		n), Cradock (Destination) - ecbrcchd1 a Tarkastad to Cradock and return.	15(3100HT31003H ²	10046126)From authorized Queenstown	
7.1.1.1		n), King Williams Town (Destination) - along N6 to Stutterheim, join R346 to		HT31009P10046127)From authorized illiams Town Rank and return.	
7.1.1.1				(3100HT3204IW10046128)From authorized n, along N2 to authorized Mdantsane Rank	

- 7.1.1.1 Queenstown (Origin), East London (Destination) ecbrcchd118(3100HT31004U10046129)From authorized Queenstown Rank, along N6 via Stutterheim, join Northeast Expressway, along Fitzpatrick Road to authorized East London Rank and return.
- 7.1.1.1 Queenstown (Origin), Lady Frere (Destination) ecbrcchd119(3100HT3100BC10046130)From authorized Queenstown Rank, along N6, join R396 to authorized Lady Frere Rank and return.
- 7.1.1.1 Queenstown (Origin), Dordrecht (Destination) ecbrcchd120(3100HT31004H10046131)From authorized Queenstown Rank, along R392 to authorized Dordrecht Rank and return.
- 7.1.1.1 Queenstown (Origin), Sterkstroom (Destination) ecbrcchd121(3100HT3100K210046132)From authorized Queenstown Rank, along N6, join R56 to authorized Sterkstroom Rank and return.
- 7.1.1.1 Queenstown (Origin), Steynsburg (Destination) ecbrcchd122(3100HT3100K310046133)From authorized Queenstown Rank, along N6, join R56 via Molteno to authorized Steynsburg Rank and return.
- 7.1.1.1 Queenstown (Origin), Burgersdorp (Destination) ecbrcchd123(3100HT31002C10046134)From authorized Queenstown Rank, along N6, join R56 to Molteno, along R397 to authorized Burgersdorp Rank and return.
- 7.1.1.2 Queenstown (Origin), Port Elizabeth (Destination) ecbrcchd124(3100HT3100NP10046135)From authorized Queenstown Rank, along N6 to R61, along R61 to R67, along R67 via Whittlesea, join N2 via Grahamstown to authorized Port Elizabeth Rank and return.
- 7.1.1.2 Queenstown (Origin), George (Destination) ecbrcchd125(3100HT41006410046136)From authorized Queenstown Rank, along N6 to R61, along R61 to R67, along R67 via Whittlesea, join N2 via Grahamstown, Port Elizabeth and Knysna to authorized George Rank and return.
- 7.1.1.2 Queenstown (Origin), George (Destination) ecbrcchd126(3100HT41006410046137)From authorized Queenstown Rank, along N6, along R61 via Cradock, join N9, along N9 via Graaff Reinet and Uniondale, join N12, along N12 to authorized George Rank and return.
- 7.1.1.2 Queenstown (Origin), Mosselbay (Destination) ecbrcchd127(3100HT4100EE10046139)From authorized Queenstown Rank, along N6 to R61, along R61 to R67, along R67 via Whittlesea, join N2 via Grahamstown, Port Elizabeth and George to authorized Mosselbay Rank and return.
- 7.1.1.2 Queenstown (Origin), Mosselbay (Destination) ecbrcchd128(3100HT4100EE10046140)From authorized Queenstown Rank, along N6, along R61 via Cradock, join N9, along N9 via Graaff Reinet and Uniondale, join N12, along N12 to George, along N2 to authorized Mosselbay Rank and return.
- 7.1.1.2 Queenstown (Origin), Cape Town CBD (City of Cape Town) (Destination) ecbrcchd129(3100HT4209SS10046141)From authorized Queenstown Rank, along N6, join R61, join R67 via Whittlesea, join N2 via Grahamstown and Somerset West to authorized Cape Town Rank and return.
- 7.1.1.2 Queenstown (Origin), Cape Town CBD (City of Cape Town) (Destination) ecbrcchd130(3100HT4209SS10046142)From authorized Queenstown Rank, along N6, join R61 via Cradock, join N9 via Graaff-Reinet and Uniondale, join N12 to Geoge, along N2 via Mossel Bay and Somerset West to authorized Cape Town Rank and return.
- 7.1.1.2 Queenstown (Origin), Cape Town CBD (City of Cape Town) (Destination) ecbrcchd131(3100HT4209SS10046143)From authorized Queenstown Rank, along N6, join R61 via Cradock, join N9 to Aberdeen, along R61 to Beaufort West, along N1 via Laingsburg and Paarl to authorized Cape Town Rank and return.
- 7.1.1.2 Queenstown (Origin), Sterkspruit (Destination) ecbrcchd132(3100HT3100K110046144)From authorized Queenstown Rank, along N6 via Jamestown to Aliwal North, along R58, along R392 via Herschel to authorized Sterkspruit Rank and return.
- 7.1.1.2 Queenstown (Origin), Welkom (Destination) ecbrcchd133(3100HT7100MF10046145)From authorized Queenstown Rank, along N6 via Aliwal North to Bloemfontein, along R30 via Theunissen to authorized Welkom Rank and return.
- 7.1.1.3 Queenstown (Origin), Johannesburg Other (Johannesburg South) (Destination) ecbrcchd134(3100HT12059J10046147)From authorized Queenstown Rank, along N6 via Aliwal North and Smithfield, join the N1 and bypass Bloemfontein, along N1 via Kroonstad and the Kroonval Toll Gate to authorized Johannesburg Rank and return.
- 7.1.1.3 Queenstown (Origin), Johannesburg Other (Johannesburg South) (Destination) ecbrcchd135(3100HT12059J10046148)From authorized Queenstown Rank, along N6 via Aliwal North to Bloemfontein, along R30 via Theunissen and Orkney to Klerksdorp, along N12 via Potchefstroom to authorized Johannesburg Rank and return.
- 7.1.1.3 Queenstown (Origin), Umtata (Destination) ecbrcchd136(3100HT3100LI10046149) From authorized Queenstown Rank,

along N6, along R61, join Tsomo Raod via Nqamakwe to Ndabakazi junction, join N2, join Tsomo Raod via Nqamakwe to Ndabakazi junction, join N2 via Butterworth to authorized Umtata Rank and return.

- 7.1.1.3 Queenstown (Origin), Umtata (Destination) ecbrcchd137(3100HT3100LI10046150)From authorized Queenstown Rank, along N6, along R61 via Cofimvaba and Engcobo to authorized Umtata Rank and return.
- 7.1.1.3 Queenstown (Origin), Durban CBD (Durban Metro) (Destination) ecbrcchd138(3100HT2206LS10046151)From authorized Queenstown Rank, along N6, along R61 via Cofimvaba to Umtata, along N2 via Qumbu and Mount Frere, bypassing Kokstad, along R56 via Umzimkulu and Pietermaritzburg, along N3 to authorized Durban Rank and return.
- 7.1.1.3 Queenstown Taxi Rank (Origin), Cala (Destination) ecbrcchd1390(30012K31002G10219225)From authorised Queenstown taxi rank along N6 join R396 via Lady Frere to Cala taxi rank Mtata road drop and pickup and return on the same route
- 7.1.1.3 Queenstown Taxi Rank (Origin), Cape Town Taxi Rank(Cape Town) (Destination) ecbrcchd1391(30012K4000WB10219226)From authorised Queenstown taxi rank join R61 via Tarkastad,Cradock,join N9 via Graaf-Reinet,Aberdeen,turn right and join R61 via Beaufort West,join N1 via Laingsburg,Worcester, Wellington,Paarl,Durbanville,Milnerton,Kraaifontein,Kuilsriver,Stellenbosch,or via Fort Beaufort,Grahamstown,on N2,via Port Elizaneth,Humansdorp,Plettenbergbay,Swellendam,join Wilderness,Geoge,Mosselbay,riverdale,Heidelberg,Swellendam,join,R318 via Montagu,Robertson,Aston, Villiersdorp,Caledon,join N2 via Cansbaai, Hermanus, Grabouw,Somerset West,Strand,Ceres,Wellington,Bolalnd areas, Khayelitsha taxi rank drop and pickup,Nyanga taxi rank drop Phillip taxi rank drop,Langa taxi rank drop or join R367 via Molteno,Burgersdorp,Bethuli,join N1 via Richmond,Middleburg join N10 via Hannover,De Aar,Beaufort West to Cape Town Down Station drop and pickup and return on the same route or from ?Queenstown taxi rand alongN6 via Stutterhem join R346 to King Williamstown, along N2 via Port Elizabeth,Mosselbay and Mosselbay and Somerset West to Cape Town Down Station taxi rank drop and pickup and return on the same route
- 7.1.1.3 Queenstown Taxi Rank (Origin), Durban Taxi Rank (Destination) ecbrcchd1392(30012K20018410219227)From Queenstown taxi rank along N6 join R396 via Lsdy Frere,Cala, join R56 via Elliot,Ugie, Maclear, Mt.Fletcher Matatiele, Cederville,Kokstad,join R56 via UMzimkhulu,Harding,Port Shepstone,Richmond and Durban,Brook street taxi rank drop and pickup and return on the same route
- 7.1.1.3 Queenstown Taxi Rank (Origin), Upington Taxi Rank (Destination) ecbrcchd1393(30012K9001BT10219229)From Queenstown taxi rank along N6 join R56 via Sterkstroom, Molteno, Steynsburg, middleburg, Colesburg, turn to Hannover, De-Aar, Brixtown, Prieska, Grobelaar Shoop to Uppington taxi rank or along N6 join R61 via Tarkastad, Cradock Middleburg, Colesburg to Uppington taxi rank and return on the same route

1) AOECCHLB13405 2) BONGANI, JACK MVAYO 7003016063080 P.O BOX 266, ENGCOBO, ENGCOBO, 5050 Engcobo				
3		Bus Association		
not available	New OL	5) 1 x 21 (Seating)		
6)		Gazette Number: CHRIS HANI00020 (20 Apr 2017)		

7.1.) Proposed List of Routes

7.1.1.) Bus-type-service

- 7.1.1.1. Engcobo (Origin), Johannesburg Other (Johannesburg South) (Destination) ecbrcchdbus005(31005D12059J10136005)The conveyence of bus passengers and their personal effects Engcobo join Join R61 to Indwe, Dordrecht, Jamestown, Aliwal North along N1 to Smithfield, Rouxville, Reddersburg, Dewetsdorp straight to Bloemfontein, Kroonstad, Vereeninging, Baragwanath, Johannesburg to Natalspruit
- 7.1.1.2. Engcobo (Origin), Johannesburg Other (Johannesburg South) (Destination) ecbrcchdbus014(31005D12059J10136377)The conveyence of bus passengers and their personal effects from Engcobo join Join R61 to Indwe, Dordrecht, Jamestown, Aliwal North along N6 to Smithfield, Bloemfontein, Kroonstad, to Johannesburg park station to Pola park bus rank.
- 7.1.1.3. Engcobo (Origin), Vredenburg (West Coast Peninsula) (Destination) ecbrcchdbus016(31005D4200IR10140142)Persons and their personal effects on a particular bus route from Engcobo along R61 to Cofimvaba, join N6 to Queentown joining R61 via Cradock, join N9 via Graff-Reinett to Aberdeen, join R61 to Beaufort West, join N1 via Laingsburg, Toise River, De Doorns, Worcester, Paarl, Cape Town, Velddrift to Vredenburg bus rank and return along the same route in the opposite direction.
- 7.1.1.4. Engcobo (Origin), Philippi (City of Cape Town) (Destination) ecbrcchdbus003(31005D4209J210133745)Persons and their personal effects on a particular bus route from Engcobo along R61 to Cofimvaba, join N6 to Queentown joining R61 via Cradock, join N9 via Graff-Reinett to Aberdeen, join R61 to Beaufort West, join N1 via Laingsburg towards Paarl, join R300 to Stock Road to Joe Gqabi Bus rank and return along the same route in the opposite direction.

3) P.O. BOX 74271, ENGCOBO, ENGCOBO, 5050

Gazette Number: CHRIS HANI00020 (20 Apr 2017)

Engcobo Bus Association

5) 1 x 21 (Seating)

1) AOECCHLB13405 2) NELL FETILE 6003165736081

New OL

4

4) not available

6)

7.1.) Proposed List of Routes

7.1.1.) Bus-type-service

- 7.1.1.1. Engcobo (Origin), Philippi (City of Cape Town) (Destination) ecbrcchdbus003(31005D4209J210133745)Persons and their personal effects on a particular bus route from Engcobo along R61 to Cofimvaba, join N6 to Queentown joining R61 via Cradock, join N9 via Graff-Reinett to Aberdeen, join R61 to Beaufort West, join N1 via Laingsburg towards Paarl, join R300 to Stock Road to Joe Gqabi Bus rank and return along the same route in the opposite direction.
- 7.1.1.2. Engcobo (Origin), Johannesburg Other (Johannesburg South) (Destination) ecbrcchdbus005(31005D12059J10136005)The conveyence of bus passengers and their personal effects Engcobo join Join R61 to Indwe , Dordrecht, Jamestown, Aliwal North along N1 to Smithfield, Rouxville, Reddersburg, Dewetsdorp straight to Bloemfontein, Kroonstad, Vereeninging, Baragwanath, Johannesburg to Natalspruit
- 7.1.1.3. Engcobo (Origin), Johannesburg Other (Johannesburg South) (Destination) ecbrcchdbus014(31005D12059J10136377)The conveyence of bus passengers and their personal effects from Engcobo join Join R61 to Indwe, Dordrecht, Jamestown, Aliwal North along N6 to Smithfield, Bloemfontein, Kroonstad, to Johannesburg park station to Pola park bus rank.
- 7.1.1.4. Engcobo (Origin), Vredenburg (West Coast Peninsula) (Destination) ecbrcchdbus016(31005D4200IR10140142)Persons and their personal effects on a particular bus route from Engcobo along R61 to Cofimvaba, join N6 to Queentown joining R61 via Cradock, join N9 via Graff-Reinett to Aberdeen, join R61 to Beaufort West, join N1 via Laingsburg, Toise River, De Doorns, Worcester, Paarl, Cape Town, Velddrift to Vredenburg bus rank and return along the same route in the opposite direction.

1) AOECCHLB134052) PATRI 5	CK MAFF MRAJI 67041254670853) NO.6 MONTAQUE, VICTORIA PARK, QUEENSTOWN, 5320
4) not available New OL	5) 1 x 15 (Seating)
6)	Gazette Number: CHRIS HANI00020 (20 Apr 2017)
7.1.) Proposed List of Routes 7.1.1.) Charter service	

7.1.1.1. Queenstown (Origin), Queenstown (Destination) - ecbrcchdchar003(3100HT3100HT00132880)The conveyence of persons and their personal effects on pre-arranged trips from Lukhanji municipality to points within RSA and return back

1) AOE 1	CCHLB13389	2) NGXAKINI ELLIOT BOOI 69010267150	QUEENSTOWN	I TELL VILLAGE, QUEENSTOWN, , 5320 QUEENSTOWN UNCEDO TAXI
4) not a 6)	vailable	New OL	ASSOCIATION 5) 1 x 6 (Seating) Gazette Number:	CHRIS HANI00020 (20 Apr 2017)
,	oposed List o Minibus taxi-t			
7.1.1.1.		n (Origin), Queenstown (Destination) - ecbrco Victoria Road to Mlungisi and return.	chd108(3100HT3100	0HT00046119)From authorized Queenstown
7.1.1.2.		n (Origin), llinge (Queenstown) (Destination) n rank, along N6 to Lessyton, Ezibeleni and l		HT320AGM00046120)From authorized
7.1.1.3.		n (Origin), Thornhill (Tsolwana Rural) (Destin n Rank, along R61 to Thornhill Rank and retu		0(3100HT3200IJ10046121)From authorized
7.1.1.4.		n (Origin), Whittlesea/Sada (Destination) - ec n Rank, along N6, join R67 to authorized Whi		
7.1.1.5.		n (Origin), Cofimvaba (Destination) - ecbrcch N6, join R61 to Cofimvaba Rank and return.		910046123)From authorized Queenstown
7.1.1.6.		n (Origin), Butterworth (Destination) - ecbrcch N6, along R61, join Tsomo Raod via Nqama turn.		
7.1.1.7.		n (Origin), Tarkastad (Destination) - ecbrcchd R61 to Tarkastad and return.	1114(3100HT3100K	J10046125)From authorized Queenstown
7.1.1.8.		n (Origin), Mdantsane (East London) (Destina n Rank, along N6 to Stutterheim, join R346 to		
7.1.1.9.				04U10046129)From authorized Queenstown < Road to authorized East London Rank and
7.1.1.1		n (Origin), Lady Frere (Destination) - ecbrcch N6, join R396 to authorized Lady Frere Ran		C10046130)From authorized Queenstown
7.1.1.1		n (Origin), Dordrecht (Destination) - ecbrcchd R392 to authorized Dordrecht Rank and retu		110046131)From authorized Queenstown
7.1.1.1		n (Origin), Sterkstroom (Destination) - ecbrcc N6, join R56 to authorized Sterkstroom Ran	`	K210046132)From authorized Queenstown
7.1.1.1		n (Origin), Steynsburg (Destination) - ecbrcch N6, join R56 via Molteno to authorized Steyn	`	,
7.1.1.1		n (Origin), Burgersdorp (Destination) - ecbrcc N6, join R56 to Molteno, along R397 to auth		2C10046134)From authorized Queenstown Rank and return.
7.1.1.1	Queenstowr	n (Origin), Port Elizabeth (Destination) - ecbro n Rank, along N6 to R61, along R61 to R67, Port Elizabeth Rank and return.		
7.1.1.1	along N6 to	n (Origin), George (Destination) - ecbrcchd12 R61, along R61 to R67, along R67 via Whitt George Rank and return.		0046136)From authorized Queenstown Rank, rahamstown, Port Elizabeth and Knysna to
7.1.1.1	along N6, al	n (Origin), George (Destination) - ecbrcchd12 ong R61 via Cradock, join N9, along N9 via (k and return.		0046137)From authorized Queenstown Rank, niondale, join N12, along N12 to authorized
7.1.1.1	Rank, along	n (Origin), Mosselbay (Destination) - ecbrcch N6 to R61, along R61 to R67, along R67 via uthorized Mosselbay Rank and return.		

- 7.1.1.1 Queenstown (Origin), Mosselbay (Destination) ecbrcchd128(3100HT4100EE10046140)From authorized Queenstown Rank, along N6, along R61 via Cradock, join N9, along N9 via Graaff Reinet and Uniondale, join N12, along N12 to George, along N2 to authorized Mosselbay Rank and return.
- 7.1.1.2 Queenstown (Origin), Cape Town CBD (City of Cape Town) (Destination) ecbrcchd129(3100HT4209SS10046141)From authorized Queenstown Rank, along N6, join R61, join R67 via Whittlesea, join N2 via Grahamstown and Somerset West to authorized Cape Town Rank and return.
- 7.1.1.2 Queenstown (Origin), Cape Town CBD (City of Cape Town) (Destination) ecbrcchd130(3100HT4209SS10046142)From authorized Queenstown Rank, along N6, join R61 via Cradock, join N9 via Graaff-Reinet and Uniondale, join N12 to Geoge, along N2 via Mossel Bay and Somerset West to authorized Cape Town Rank and return.
- 7.1.1.2 Queenstown (Origin), Cape Town CBD (City of Cape Town) (Destination) ecbrcchd131(3100HT4209SS10046143)From authorized Queenstown Rank, along N6, join R61 via Cradock, join N9 to Aberdeen, along R61 to Beaufort West, along N1 via Laingsburg and Paarl to authorized Cape Town Rank and return.
- 7.1.1.2 Queenstown (Origin), Sterkspruit (Destination) ecbrcchd132(3100HT3100K110046144)From authorized Queenstown Rank, along N6 via Jamestown to Aliwal North, along R58, along R392 via Herschel to authorized Sterkspruit Rank and return.
- 7.1.1.2 Queenstown (Origin), Welkom (Destination) ecbrcchd133(3100HT7100MF10046145)From authorized Queenstown Rank, along N6 via Aliwal North to Bloemfontein, along R30 via Theunissen to authorized Welkom Rank and return.
- 7.1.1.2 Queenstown (Origin), Johannesburg Other (Johannesburg South) (Destination) ecbrcchd134(3100HT12059J10046147)From authorized Queenstown Rank, along N6 via Aliwal North and Smithfield, join the N1 and bypass Bloemfontein, along N1 via Kroonstad and the Kroonval Toll Gate to authorized Johannesburg Rank and return.
- 7.1.1.2 Queenstown (Origin), Johannesburg Other (Johannesburg South) (Destination) ecbrcchd135(3100HT12059J10046148)From authorized Queenstown Rank, along N6 via Aliwal North to Bloemfontein, along R30 via Theunissen and Orkney to Klerksdorp, along N12 via Potchefstroom to authorized Johannesburg Rank and return.
- 7.1.1.2 Queenstown (Origin), Umtata (Destination) ecbrcchd136(3100HT3100LI10046149)From authorized Queenstown Rank, along N6, along R61, join Tsomo Raod via Nqamakwe to Ndabakazi junction, join N2, join Tsomo Raod via Nqamakwe to Ndabakazi junction, join N2 via Butterworth to authorized Umtata Rank and return.
- 7.1.1.2 Queenstown (Origin), Umtata (Destination) ecbrcchd137(3100HT3100L110046150)From authorized Queenstown Rank, along N6, along R61 via Cofimvaba and Engcobo to authorized Umtata Rank and return.
- 7.1.1.2 Queenstown (Origin), Durban CBD (Durban Metro) (Destination) ecbrcchd138(3100HT2206LS10046151)From authorized Queenstown Rank, along N6, along R61 via Cofimvaba to Umtata, along N2 via Qumbu and Mount Frere, bypassing Kokstad, along R56 via Umzimkulu and Pietermaritzburg, along N3 to authorized Durban Rank and return.
- 7.1.1.3 Queenstown Taxi Rank (Origin), Cala (Destination) ecbrcchd1390(30012K31002G10219225)From authorised Queenstown taxi rank along N6 join R396 via Lady Frere to Cala taxi rank Mtata road drop and pickup and return on the same route
- 7.1.1.3 Queenstown Taxi Rank (Origin), Cape Town Taxi Rank(Cape Town) (Destination) ecbrcchd1391(30012K4000WB10219226)From authorised Queenstown taxi rank join R61 via Tarkastad,Cradock,join N9 via Graaf-Reinet,Aberdeen,turn right and join R61 via Beaufort West,join N1 via Laingsburg,Worcester, Wellington,Paarl,Durbanville,Milnerton,Kraaifontein,Kuilsriver,Stellenbosch,or via Fort Beaufort,Grahamstown,on N2,via Port Elizaneth,Humansdorp,Plettenbergbay,Swellendam,join,R318 via Montagu,Robertson,Aston, Wilderness,Geoge,Mosselbay,riverdale,Heidelberg,Swellendam,join,R318 via Montagu,Robertson,Aston, Villiersdorp,Caledon,join N2 via Cansbaai, Hermanus, Grabouw,Somerset West,Strand,Ceres,Wellington,Bolalnd areas, Khayelitsha taxi rank drop and pickup,Nyanga taxi rank drop Phillip taxi rank drop,Langa taxi rank drop or join R367 via Molteno,Burgersdorp,Bethuli,join N1 via Richmond,Middleburg join N10 via Hannover,De Aar,Beaufort West to Cape Town Down Station drop and pickup and return on the same route or from ?Queenstown taxi rand alongN6 via Stutterhem join R346 to King Williamstown, along N2 via Port Elizabeth,Mosselbay and Mosselbay and Somerset West to Cape Town Down Station taxi rank drop and pickup and return on the same route
- 7.1.1.3 Queenstown Taxi Rank (Origin), Durban Taxi Rank (Destination) ecbrcchd1392(30012K20018410219227)From Queenstown taxi rank along N6 join R396 via Lsdy Frere,Cala, join R56 via Elliot,Ugie, Maclear, Mt.Fletcher Matatiele, Cederville,Kokstad,join R56 via UMzimkhulu,Harding,Port Shepstone,Richmond and Durban,Brook street taxi rank drop and pickup and return on the same route
- 7.1.1.3 Queenstown Taxi Rank (Origin), Upington Taxi Rank (Destination) ecbrcchd1393(30012K9001BT10219229)From Queenstown taxi rank along N6 join R56 via Sterkstroom, Molteno, Steynsburg, middleburg, Colesburg, turn to Hannover, De-Aar, Brixtown, Prieska, Grobelaar Shoop to Uppington taxi rank or along N6 join R61 via Tarkastad, Cradock

Middleburg, Colesburg to Uppington taxi rank and return on the same route

- 7.1.1.3 Queenstown Taxi Rank (Origin), Umtata Main Rank (Destination) ecbrcchd1394(30012K30014B10219230)From Queenstown taxi rank along N6 join R61 via Cofimvaba, join Tsomo Road, via Ngqamakwe to Ndabakazi junction join N2 via Butterworth, Idutywa to Umtata taxi rank and back on the same route
- 7.1.1.3 Queenstown Taxi Rank (Origin), Bloemfontein (Destination) ecbrcchd1395(30012K71001G10219231)From Queenstown taxi rank along N6 via Jamestown, Aliwal Noth Rouxville ,Smithfield ,Reddersburg to Bloemfontein Bastioin Square taxi rank drop and pickup and return on the same route

7.1.1.3 Queenstown Taxi Rank (Origin), Witbank (Destination) - ecbrcchd1396(30012K8100MX10219233)From Queenstown taxi rank, along N6 via Jamestown, Aliwal North, Rouxvile, join Smithfield, Reddersburg, Bloemfontein, drop and pickup at Baston Square taxi or join N8 via Kimberly, join N1 via Ventersburg, Kroonstad, or join R26 via Zastron, Wepener, join R10 via Ventersburg, Kroonstad, or join R26 via Zastron, Wepener, join R702 via Dewersdorp, or via Brandford, Theunissen, join R30 via Virginia, Welkom, Odendaalsrus, Bothaville, Orkney, Stillfontein, Klerksdorp, Ventersdorp, Rustenburg, or via Potchefstroom, Sasolburg, Sebokeng, Vanderbylpark, Litchenburg, Swartruggen, or take R26 via Hobhouse, LadyBrand, Ficksburg, Bethlehem, Harrismith, Vrede, Standerton, Ermelo, take N17, via Batplas, Barberton, Bethla, Secunda drop and pickup at Secunda taxi rank, join R35 via Middleburg, Nelsprui, or join R26 via, Hobhouse, Tweespruit, join R705 via Senekal, Petrustein, Helbron, Vereeniging, Meyerton, Alberton, Germiston, Boksburg, Benoni, Brakpan, Springs, Kempton Park, Tembisa, Sandton, Randburg, Krugersdorp, Roodepoort, Randfontein, Johannesburg, drop and pickup, at Park Station, Soweto, Bekkersdaal, Carltonvile, Rustenburg, Marikana, Brits, Garankuwa, Mabopane, Temba, Warmbath, Modimolle, Polokwane, Musina, or join N4 via Komatipoort to Witbank Ulda Road taxi rank drop and pickup and return on the same route

- 7.1.1.3 Queenstown (Origin), Cradock (Destination) ecbrcchd115(3100HT31003H10046126)From authorized Queenstown Rank, along R61 via Tarkastad to Cradock and return.
- 7.1.1.3 Queenstown (Origin), King Williams Town (Destination) ecbrcchd116(3100HT31009P10046127)From authorized Queenstown Rank, along N6 to Stutterheim, join R346 to authorized King Williams Town Rank and return.

1) AOECCHLB13389 2) M GOLOGOLO 4809175608082 4		 PO BOX 347, QUEENSTOWN, QUEENSTOWN, 5320 Vaalbank Taxi Association 	
not available	New OL	5) 1 x 15 (Seating)	
6)		Gazette Number: CHRIS HANI00020 (20 Apr 2017)	

7.1.) Proposed List of Routes

7.1.1.) Minibus taxi-type service

- 7.1.1.1. Queenstown (Origin), King Williams Town (Destination) ecbrcchd116(3100HT31009P10046127)From authorized Queenstown Rank, along N6 to Stutterheim, join R346 to authorized King Williams Town Rank and return.
- 7.1.1.2. Queenstown (Origin), Mosselbay (Destination) ecbrcchd127(3100HT4100EE10046139)From authorized Queenstown Rank, along N6 to R61, along R61 to R67, along R67 via Whittlesea, join N2 via Grahamstown, Port Elizabeth and George to authorized Mosselbay Rank and return.
- 7.1.1.3. Queenstown (Origin), Mosselbay (Destination) ecbrcchd128(3100HT4100EE10046140)From authorized Queenstown Rank, along N6, along R61 via Cradock, join N9, along N9 via Graaff Reinet and Uniondale, join N12, along N12 to George, along N2 to authorized Mosselbay Rank and return.
- 7.1.1.4. Queenstown (Origin), Cape Town CBD (City of Cape Town) (Destination) ecbrcchd129(3100HT4209SS10046141)From authorized Queenstown Rank, along N6, join R61, join R67 via Whittlesea, join N2 via Grahamstown and Somerset West to authorized Cape Town Rank and return.
- 7.1.1.5. Queenstown (Origin), Cape Town CBD (City of Cape Town) (Destination) ecbrcchd130(3100HT4209SS10046142)From authorized Queenstown Rank, along N6, join R61 via Cradock, join N9 via Graaff-Reinet and Uniondale, join N12 to Geoge, along N2 via Mossel Bay and Somerset West to authorized Cape Town Rank and return.
- 7.1.1.6. Queenstown (Origin), Cape Town CBD (City of Cape Town) (Destination) ecbrcchd131(3100HT4209SS10046143)From authorized Queenstown Rank, along N6, join R61 via Cradock, join N9 to Aberdeen, along R61 to Beaufort West, along N1 via Laingsburg and Paarl to authorized Cape Town Rank and return.
- 7.1.1.7. Queenstown (Origin), Sterkspruit (Destination) ecbrcchd132(3100HT3100K110046144)From authorized Queenstown Rank, along N6 via Jamestown to Aliwal North, along R58, along R392 via Herschel to authorized Sterkspruit Rank and return.
- 7.1.1.8. Queenstown (Origin), Welkom (Destination) ecbrcchd133(3100HT7100MF10046145) From authorized Queenstown

Rank, along N6 via Aliwal North to Bloemfontein, along R30 via Theunissen to authorized Welkom Rank and return.

- 7.1.1.9. Queenstown (Origin), Johannesburg Other (Johannesburg South) (Destination) ecbrcchd134(3100HT12059J10046147)From authorized Queenstown Rank, along N6 via Aliwal North and Smithfield, join the N1 and bypass Bloemfontein, along N1 via Kroonstad and the Kroonval Toll Gate to authorized Johannesburg Rank and return.
- 7.1.1.1 Queenstown (Origin), George (Destination) ecbrcchd125(3100HT41006410046136)From authorized Queenstown Rank, along N6 to R61, along R61 to R67, along R67 via Whittlesea, join N2 via Grahamstown, Port Elizabeth and Knysna to authorized George Rank and return.
- 7.1.1.1 Queenstown (Origin), George (Destination) ecbrcchd126(3100HT41006410046137)From authorized Queenstown Rank, along N6, along R61 via Cradock, join N9, along N9 via Graaff Reinet and Uniondale, join N12, along N12 to authorized George Rank and return.
- 7.1.1.1 Queenstown (Origin), Burgersdorp (Destination) ecbrcchd123(3100HT31002C10046134)From authorized Queenstown Rank, along N6, join R56 to Molteno, along R397 to authorized Burgersdorp Rank and return.
- 7.1.1.1 Queenstown (Origin), Port Elizabeth (Destination) ecbrcchd124(3100HT3100NP10046135)From authorized Queenstown Rank, along N6 to R61, along R61 to R67, along R67 via Whittlesea, join N2 via Grahamstown to authorized Port Elizabeth Rank and return.
- 7.1.1.1 Queenstown (Origin), Sterkstroom (Destination) ecbrcchd121(3100HT3100K210046132)From authorized Queenstown Rank, along N6, join R56 to authorized Sterkstroom Rank and return.
- 7.1.1.1 Queenstown (Origin), Steynsburg (Destination) ecbrcchd122(3100HT3100K310046133)From authorized Queenstown Rank, along N6, join R56 via Molteno to authorized Steynsburg Rank and return.
- 7.1.1.1 Queenstown (Origin), East London (Destination) ecbrcchd118(3100HT31004U10046129)From authorized Queenstown Rank, along N6 via Stutterheim, join Northeast Expressway, along Fitzpatrick Road to authorized East London Rank and return.
- 7.1.1.1 Queenstown (Origin), Lady Frere (Destination) ecbrcchd119(3100HT3100BC10046130)From authorized Queenstown Rank, along N6, join R396 to authorized Lady Frere Rank and return.
- 7.1.1.1 Queenstown (Origin), Tarkastad (Destination) ecbrcchd114(3100HT3100KJ10046125)From authorized Queenstown Rank, along R61 to Tarkastad and return.
- 7.1.1.1 Queenstown (Origin), Cofimvaba (Destination) ecbrcchd112(3100HT31003910046123)From authorized Queenstown Rank, along N6, join R61 to Cofimvaba Rank and return.
- 7.1.1.2 Queenstown (Origin), Butterworth (Destination) ecbrcchd113(3100HT31002F10046124)From authorized Queenstown Rank, along N6, along R61, join Tsomo Raod via Nqamakwe to Ndabakazi junction, join N2 to authorized Butterworth Rank and return.
- 7.1.1.2 Queenstown (Origin), Johannesburg Other (Johannesburg South) (Destination) ecbrcchd135(3100HT12059J10046148)From authorized Queenstown Rank, along N6 via Aliwal North to Bloemfontein, along R30 via Theunissen and Orkney to Klerksdorp, along N12 via Potchefstroom to authorized Johannesburg Rank and return.
- 7.1.1.2 Queenstown (Origin), Umtata (Destination) ecbrcchd136(3100HT3100LI10046149)From authorized Queenstown Rank, along N6, along R61, join Tsomo Raod via Nqamakwe to Ndabakazi junction, join N2, join Tsomo Raod via Nqamakwe to Ndabakazi junction, join N2 via Butterworth to authorized Umtata Rank and return.
- 7.1.1.2 Queenstown (Origin), Umtata (Destination) ecbrcchd137(3100HT3100L110046150)From authorized Queenstown Rank, along N6, along R61 via Cofimvaba and Engcobo to authorized Umtata Rank and return.
- 7.1.1.2 Queenstown (Origin), Durban CBD (Durban Metro) (Destination) ecbrcchd138(3100HT2206LS10046151)From authorized Queenstown Rank, along N6, along R61 via Cofimvaba to Umtata, along N2 via Qumbu and Mount Frere, bypassing Kokstad, along R56 via Umzimkulu and Pietermaritzburg, along N3 to authorized Durban Rank and return.
- 7.1.1.2 Queenstown (Origin), Johannesburg Other (Johannesburg South) (Destination) ecbrcchd214(3100HT12059J10046236)From authorized Queenstown Rank, along N6 via Aliwal North to Rouxville, along R26 via Wepener, Bethlehem, Frankfort, Vanderbijlpark and Vereeniging to authorized Johannesburg Rank and return.
- 7.1.1.2 Queenstown (Origin), Ezibeleni AA (Queenstown) (Destination) ecbrcchd211(3100HT32041500046233)From authorized Queenstown rank, along N6 to Lessyton and Ezibeleni and return.
- 7.1.1.2 Queenstown (Origin), Molteno (Destination) ecbrcchd213(3100HT3100E510046235)From authorized Queenstown

Rank, along N6, join R56 to Molteno and return.

7.1.1.2 Lady Frere Taxi Rank (Origin), Cape Town Taxi Rank(Cape Town) (Destination) -

ecbrcchd2120(30014K4000WB10200424)From Vaalbank Taxi Rank via Lady Frere join R396 via Queenstown, take R61 via Tarkastad, Cradock, join N9 via Graaff-Reinet, Aberdeen, or join N6 via Cathcart, Stutterheim, King William's Town, East London, Port Alfred, Alexandria, or join R67 via Whittlesea, Fort Beaufort, Grahamstown, join N2 via Port Elizabeth, Humansdorp, Plettenberg Bay, Knysna, Wilderness, George, Mosselbay, Riversdale, Heideberg, Swellendam, via Montagu, or join R72 via Durbanville, Bellville, Milnerton, Kraaifontein, Kuilsriver, Stellenbosch, or join R318 via Ashton, Villersdorp, join N2 via Caledon, Cansbaai, Grabouw, Somerset West, Strand or join R397 via Molteno, Burgersdorp, Bethuli, join R56 via Steynsburg, Middleburg, De Aar, Britstown, Upington, Springbok, Malmasberry, Houtbay, Simonstown or join N9 via Arbedeen, Willmore, Uniondale, join N12 via Oudtshoorn, join R62 via Ladysmith, or via Ceres, Wellington, Boland Areas, Khayelitsha, Nyanga, Phillipi, Langa to Cape Town and return either way.

- 7.1.1.2 Lady Frere Taxi Rank (Origin), MESSINA TAXI RANK (Destination) ecbrcchd2121(30014K5001CQ10200436)From Vaalbank Taxi Rank via Lady Frere join R396 via Queenstown via Jamestown, Aliwal North, Rouxville, Smithfield, Redderburg, Bloemfontein, or join N8 via Kimberley, join N1 via Ventersburg, Kroonstad, or join R26 via Zastron, Wepener, join R702 via Dewetsdorp or join R26 via Hobhouse, Tweespruit, join R707 via Senekal, Petrustein, Helbrow, Vereeniging, Meyerton, Alberton, Germiston, Boksburg, Benoni, Brakpan, Springs, Kemptonpark, Tembisa, Sandton, Randburg, Krugersdorp, Randfontein, Johannesburg, Soweto, Westonaria, Carletonville, Rustenburg, or join R30 via Virginia, Welkom, Odendaalsrus, Bothaville, Orkney, Stilfontein, Klerksdorp, Potchefstroom, Sasolburg, Sebokeng, Vanderbeilpark, Lichtenburg, Swartruggens, Pretoria, or join R26 via Hobhouse, Lady Brand, Ficksburg, Fouriesburg, Bethlehem, Harrismith, Vrede, Standerton, Ermelo, join N17 via Bethal, Secunda, Middleburg, join N4 via Komatipoort, or join R392 via Dordrecht, Indwe, Cala, join R56 via Elliot, Ugie, Maclear, Mount Fletcher, Matatiele, Kokstad, or join R56 towards Umzimkulu, Harding, Portshepston, Richmond, Durban, Richardsbay, Howick, Escourt, Ladysmith, or via Marikana, Britz, Garankuwa, Mabopane, Themba, Wambath, Modimolle, Polokwane to Musina and return either way.
- 7.1.1.3 Lady Frere AA (Lady Frere) (Origin), Lady Frere Taxi Rank (Destination) ecbrcchd2122(3201IO30014K00200439)From Jojweni, Zigquthu, Zwartwater, Qoqodala, Tsembeyi, Buffeldorrens, Mgqukhwebe, Bankies, Mhlanga, Macubeni, Guba, Maqubela, Greyspan, Cumakala, Ngqanda, Zingcaceni, Manyosi, Bhoqo, Ngonyama, Dubeni, Matyhantya, Makhapusi, Percy, Trust, Hala No. 1, Hala No. 2, or join second road towards Indwe, or unmarked gravel road via Maqashu, Ezingqolweni, Lower Ndonga, Soplan, Lubisi, Askenton, or via Ngcuka, Ngqoko, Bengu, Lanti, Mbinzana, Luqololo, Rwantsana, Tshatshu, Nkolonga, Sikhwanqeni, Nqiningana, Bolotwa, Mpotulo, Xonxa, Kundulu, Gqebenya, Cacadu, Mount Authur to Vaalbank Taxi Rank and return either way.
- 7.1.1.3 Queenstown (Origin), Vaalbank (Queenstown) (Destination) ecbrcchd212(3100HT320AGR00047758)From authorized Queenstown Rank, along N6 to Vaalbank and return (May operate in reverse direction).

1) AOECCHLB133892) MANELISI LUFUTA 8609215641085 8	3) P.O. BOX 468, WHITTLESEA, WHITTLESEA, 5360 WHITTLESEA UNCEDO SERVICE TAXI ASSOCIATION
4) not available New OL6)	5) 1 x 6 (Seating) Gazette Number: CHRIS HANI00020 (20 Apr 2017)

7.1.) Proposed List of Routes

7.1.1.) Minibus taxi-type service

- 7.1.1.1. Whittlesea (Hewu) (Origin), MESSINA TAXI RANK (Destination) ecbrccd502(3001DS5001CQ10201387)From Whittlesea Taxi Rank join R67 via Queenstown, join N6 via Jamestown, Aliwal North, Rouxville, Smithfield, Reddersburg, Bloemfontein, join N1 via Ventersburg, Kroonstad or join R26 via Zastron, Wepener, join R702 via Dewetsdorp, or via Branford, Theunissen, join R30 via Virginia, Welkom, Odendaalsrus, Bothaville, Orkney, Stilfontein, Klerksdorp, Ventersdorp, Rustenburg or via Potchefstroom, Sasolburg, Sebokeng, Vandebylpark, Lichtenburg, Swartruggens, or take R26 via Hobhouse, Ladybrand, Ficksburg, Fouriesburg, Bethlehem, Harrismith, Vrede, Standerton, Ermelo, take N17 via Batplas, Barberton, Bethal, Secunda, join R35 via Middelburg, Nelspruit, or join R26 via Hobhouse, Tweespruit, join R707 via Senekal, Petrustein, Helbron, Vereeniging, Meyerton, Alberton, Germiston, Boksburg, Benoni, Brakpan, Springs, Kempton Park, Tembisa, Sandton, Randburg, Krugersdorp, Roodepoort, Randfontein, Johannesburg, Soweto, Westonaria, Carletonville, Rustenburg, Marikana, Britz, Garankuwa, Mabopane, Themba, Wambath, Modimolle, Polokwane to Musina and return either way on the same route.
- 7.1.1.2. Whittlesea (Hewu) (Origin), Cape Town Taxi Rank(Cape Town) (Destination) -

ecbrccd503(3001DS4000WB10201388)From Whittlesea Taxi Rank via Queenstown join R61 via Tarkastad, Cradock, join N9 via Graaff-Reinet, Aberdeen, turn right and join R61 via Beaufort West, join N1 via Laingsburg, Worcester, Wellington, Paarl, Durbanville, Milnerton, Kraaifontein, Kuilsriver, Stellenbosch, or via Fort Beaufort, Grahamstown join N2 via Port Elizabeth, Humansdorp, Plettenbergbay, Knysna, Wilderness, George, Mosselbay, Riversdale, Heidelberg, Swellendam, join R318 via Montagu, Robertson, Ashton, Villersdorp, Caledon, join N2 via Cansbaai, Hermanus, Grabouw, Somerset West, Strand, Ceres, Wellington, Boland Areas, Khayelitsha, Nyanga, Phillipi, Langa or join R397 via Molteno, Burgersdorp, Bethuli, join N1 via Richmond, Middleburg join N10 via Hannover, join N1 via Richmond, De Aar, Beaufort West to Cape Town and return either way on the same route.

- 7.1.1.3. Whittlesea/Sada (Origin), Whittlesea/Sada (Destination) ecbrcchd215(3100MO3100MO00046238)From authorized Whittlesea Rank, along R67 to Sada and Ekuphumleni and return.
- 7.1.1.4. Whittlesea/Sada (Origin), Lady Frere (Destination) ecbrcchd216(3100MO3100BC10046239)From authorized Whittlesea Rank, along R67, join R61 to Queenstown, along R396 to authorized Lady Frere Rank and return.
- 7.1.1.5. Whittlesea/Sada (Origin), Butterworth (Destination) ecbrcchd217(3100MO31002F10046240)From authorized Whittlesea Rank, along R67, join R345 to Cathcart, along R351, join R61 via Tsomo and Nqamakwe, join N2 to authorized Butterworth Rank and return.
- 7.1.1.6. Whittlesea/Sada (Origin), East London (Destination) ecbrcchd218(3100MO31004U10046241)From authorized Whittlesea Rank, along R67, join R345 to Cathcart, along N6, join Northeast Expressway to authorized East London Rank and return.
- 7.1.1.7. Whittlesea/Sada (Origin), Fort Beaufort (Destination) ecbrcchd219(3100MO31005Q10046242)From authorized Whittlesea Rank, along R67 to authorized Fort Beaufort Rank and return.
- 7.1.1.8. Whittlesea/Sada (Origin), Grahamstown (Destination) ecbrcchd220(3100MO31006E10046243)From authorized Whittlesea Rank, along R67 via Fort Beaufort, join N2 to authorized Grahamstown Rank and return.
- 7.1.1.9. Whittlesea/Sada (Origin), George (Destination) ecbrcchd222(3100MO41006410046244)From authorized Whittlesea Rank, along R67, join R61 via Cradock, join N9, along N9 via Graaff Reinet and Uniondale, join N12, along N12 to authorized George Rank and return.
- 7.1.1.1 Whittlesea/Sada (Origin), George (Destination) ecbrcchd221(3100MO41006410046245)From authorized Whittlesea Rank, along R67 via Fort Beaufort, join N2 via Grahamstown, Port Elizabeth and Knysna to authorized George Rank and return.
- 7.1.1.1 Whittlesea/Sada (Origin), Cape Town CBD (City of Cape Town) (Destination) ecbrcchd223(3100MO4209SS10046246)From authorized Whittlesea Rank, along R67, join R61 via Cradock, join N9, along N9 via Graaff Reinet and Uniondale, join N12 towards George, join N2 towards Mosselbay, Somerset West to authorized Cape Town Rank ONLY off-loading on demarcated taxi stops WITHOUT loading and return the same route backwards.
- 7.1.1.1 Whittlesea/Sada (Origin), Umtata (Destination) ecbrcchd224(3100MO3100LI10046247)From authorized Whittlesea Rank, along R67, join R345 to Cathcart, join R351, along R61, join Tsomo Raod via Nqamakwe to Ndabakazi junction, join N2, join Tsomo Raod via Nqamakwe to Ndabakazi junction, join N2 via Butterworth to authorized Umtata Rank and return.
- 7.1.1.1 Whittlesea/Sada (Origin), Umtata (Destination) ecbrcchd225(3100MO3100LI10046248)From authorized Whittlesea Rank, along R67, join R345 to Cathcart, along R351, join R61 via Engcobo to authorized Umtata Rank and return.
- 7.1.1.1 Whittlesea/Sada (Origin), PARK CITY MAIN TAXI RANK (Johannesburg) (Destination) ecbrcch510(3100MO1000Z710138491)From authorized whittlesea rank along R67 join R61 towards Queenstown and join N6 towards James town, Alwal North, Rouxville,Smithfield, Reddersburg, bypass Bloemfontein join N1 towards Kroonstad to authorized rank in Johannesburg ONL off-loading WITHOUT loadind enroute and return the same rooute backwards
- 7.1.1.1 Whittlesea (Uncedo) (Origin), Queenstown Taxi Rank (Destination) ecbrccd511(30012K3100MO00138503)From authorized Whittlesea rank joining R61 to authorized Queenstown rank off-loading and loading passengers on designated taxi stops enroute to the destination and return the same route backwards WITHOUT Loading enroute.
- 7.1.1.1 Whittlesea (Uncedo) (Origin), King Williams Town (Destination) ecbrccd512(3001DU31009P10138505)From authorized Whittlesea rank, along R67 join R345 towards Carthcart turn right and join N6 towards Stutterheim turn right and join R346 to authorized King William's Town rank ONLY off-loading passengers on demarcated taxi stops WITHOUT loading enroute to the destination and return the same route backwards
- 7.1.1.1 Whittlesea (Hewu) (Origin), Durban Taxi Rank (Destination) ecbrccd501(3001DS20018410201386)From Whittlesea Taxi Rank join R66 via Queenstown, join R392 via Dordrecht, Maclear, Tsolo, join N2, join R61 via Cofimvaba, Engcobo, Umtata, Tsomo, Ngqamakwe, Ndabakazi, join N2 via Butterworth, Idutywa, Tsolo, Qumbu, Mount Frere, Mount Ayliff, Kokstad, join R56 via UMzimkhulu, Harding, Port Shepstone, Umzinto, Ixopo, Amanzimtoti, Isipingo, Umlazi, via Richmond, Pietermaritzburg to Durban and return either way on the same routes.

1) AOECCHLB13390 2) SIZWE SAM BUDA 7806255563085 1		3) BACCLES VILLAGE, NTABETHEMBA, QUEENSTOWN, 5365 QUEENSTOWN UNCEDO TAXI ASSOCIATION	
4) not available	New OL	5) 1 x 15 (Seating)	~

Gazette Number: CHRIS HANI00020 (20 Apr 2017)

6)

7.1.) Proposed List of Routes

- 7.1.1.) Minibus taxi-type service
- 7.1.1.1. Queenstown (Origin), Johannesburg Other (Johannesburg South) (Destination) ecbrcchd134(3100HT12059J10046147)From authorized Queenstown Rank, along N6 via Aliwal North and Smithfield, join the N1 and bypass Bloemfontein, along N1 via Kroonstad and the Kroonval Toll Gate to authorized Johannesburg Rank and return.
- 7.1.1.2. Queenstown (Origin), Johannesburg Other (Johannesburg South) (Destination) ecbrcchd135(3100HT12059J10046148)From authorized Queenstown Rank, along N6 via Aliwal North to Bloemfontein, along R30 via Theunissen and Orkney to Klerksdorp, along N12 via Potchefstroom to authorized Johannesburg Rank and return.
- 7.1.1.3. Queenstown (Origin), Sterkspruit (Destination) ecbrcchd132(3100HT3100K110046144)From authorized Queenstown Rank, along N6 via Jamestown to Aliwal North, along R58, along R392 via Herschel to authorized Sterkspruit Rank and return.
- 7.1.1.4. Queenstown (Origin), Welkom (Destination) ecbrcchd133(3100HT7100MF10046145)From authorized Queenstown Rank, along N6 via Aliwal North to Bloemfontein, along R30 via Theunissen to authorized Welkom Rank and return.
- 7.1.1.5. Queenstown (Origin), Cape Town CBD (City of Cape Town) (Destination) ecbrcchd130(3100HT4209SS10046142)From authorized Queenstown Rank, along N6, join R61 via Cradock, join N9 via Graaff-Reinet and Uniondale, join N12 to Geoge, along N2 via Mossel Bay and Somerset West to authorized Cape Town Rank and return.
- 7.1.1.6. Queenstown (Origin), Cape Town CBD (City of Cape Town) (Destination) ecbrcchd131(3100HT4209SS10046143)From authorized Queenstown Rank, along N6, join R61 via Cradock, join N9 to Aberdeen, along R61 to Beaufort West, along N1 via Laingsburg and Paarl to authorized Cape Town Rank and return.
- 7.1.1.7. Queenstown (Origin), Mosselbay (Destination) ecbrcchd128(3100HT4100EE10046140)From authorized Queenstown Rank, along N6, along R61 via Cradock, join N9, along N9 via Graaff Reinet and Uniondale, join N12, along N12 to George, along N2 to authorized Mosselbay Rank and return.
- 7.1.1.8. Queenstown (Origin), Cape Town CBD (City of Cape Town) (Destination) ecbrcchd129(3100HT4209SS10046141)From authorized Queenstown Rank, along N6, join R61, join R67 via Whittlesea, join N2 via Grahamstown and Somerset West to authorized Cape Town Rank and return.
- 7.1.1.9. Queenstown (Origin), Lady Frere (Destination) ecbrcchd119(3100HT3100BC10046130)From authorized Queenstown Rank, along N6, join R396 to authorized Lady Frere Rank and return.
- 7.1.1.1 Queenstown (Origin), Dordrecht (Destination) ecbrcchd120(3100HT31004H10046131)From authorized Queenstown Rank, along R392 to authorized Dordrecht Rank and return.
- 7.1.1.1 Queenstown (Origin), Sterkstroom (Destination) ecbrcchd121(3100HT3100K210046132)From authorized Queenstown Rank, along N6, join R56 to authorized Sterkstroom Rank and return.
- 7.1.1.1 Queenstown (Origin), Steynsburg (Destination) ecbrcchd122(3100HT3100K310046133)From authorized Queenstown Rank, along N6, join R56 via Molteno to authorized Steynsburg Rank and return.
- 7.1.1.1 Queenstown (Origin), Burgersdorp (Destination) ecbrcchd123(3100HT31002C10046134)From authorized Queenstown Rank, along N6, join R56 to Molteno, along R397 to authorized Burgersdorp Rank and return.
- 7.1.1.1 Queenstown (Origin), Port Elizabeth (Destination) ecbrcchd124(3100HT3100NP10046135)From authorized Queenstown Rank, along N6 to R61, along R61 to R67, along R67 via Whittlesea, join N2 via Grahamstown to authorized Port Elizabeth Rank and return.
- 7.1.1.1 Queenstown (Origin), George (Destination) ecbrcchd125(3100HT41006410046136)From authorized Queenstown Rank, along N6 to R61, along R61 to R67, along R67 via Whittlesea, join N2 via Grahamstown, Port Elizabeth and Knysna to authorized George Rank and return.
- 7.1.1.1 Queenstown (Origin), Cradock (Destination) ecbrcchd115(3100HT31003H10046126)From authorized Queenstown Rank, along R61 via Tarkastad to Cradock and return.
- 7.1.1.1 Queenstown (Origin), King Williams Town (Destination) ecbrcchd116(3100HT31009P10046127)From authorized Queenstown Rank, along N6 to Stutterheim, join R346 to authorized King Williams Town Rank and return.
- 7.1.1.1 Queenstown (Origin), George (Destination) ecbrcchd126(3100HT41006410046137)From authorized Queenstown Rank, along N6, along R61 via Cradock, join N9, along N9 via Graaff Reinet and Uniondale, join N12, along N12 to authorized

George Rank and return.

- 7.1.1.1 Queenstown (Origin), Mosselbay (Destination) ecbrcchd127(3100HT4100EE10046139)From authorized Queenstown Rank, along N6 to R61, along R61 to R67, along R67 via Whittlesea, join N2 via Grahamstown, Port Elizabeth and George to authorized Mosselbay Rank and return.
- 7.1.1.2 Queenstown (Origin), Butterworth (Destination) ecbrcchd113(3100HT31002F10046124)From authorized Queenstown Rank, along N6, along R61, join Tsomo Raod via Nqamakwe to Ndabakazi junction, join N2 to authorized Butterworth Rank and return.
- 7.1.1.2 Queenstown (Origin), Tarkastad (Destination) ecbrcchd114(3100HT3100KJ10046125)From authorized Queenstown Rank, along R61 to Tarkastad and return.
- 7.1.1.2 Queenstown (Origin), Mdantsane (East London) (Destination) ecbrcchd117(3100HT3204IW10046128)From authorized Queenstown Rank, along N6 to Stutterheim, join R346 to King Williams Town, along N2 to authorized Mdantsane Rank and return.
- 7.1.1.2 Queenstown (Origin), East London (Destination) ecbrcchd118(3100HT31004U10046129)From authorized Queenstown Rank, along N6 via Stutterheim, join Northeast Expressway, along Fitzpatrick Road to authorized East London Rank and return.
- 7.1.1.2 Queenstown (Origin), Queenstown (Destination) ecbrcchd108(3100HT3100HT00046119)From authorized Queenstown Rank, along Victoria Road to Mlungisi and return.
- 7.1.1.2 Queenstown (Origin), Ilinge (Queenstown) (Destination) ecbrcchd109(3100HT320AGM00046120)From authorized Queenstown rank, along N6 to Lessyton, Ezibeleni and Ilinge and return.
- 7.1.1.2 Queenstown (Origin), Thornhill (Tsolwana Rural) (Destination) ecbrcchd110(3100HT3200IJ10046121)From authorized Queenstown Rank, along R61 to Thornhill Rank and return.
- 7.1.1.2 Queenstown (Origin), Whittlesea/Sada (Destination) ecbrcchd111(3100HT3100MO00046122)From authorized Queenstown Rank, along N6, join R67 to authorized Whittlesea Rank and return.
- 7.1.1.2 Queenstown (Origin), Cofimvaba (Destination) ecbrcchd112(3100HT31003910046123)From authorized Queenstown Rank, along N6, join R61 to Cofimvaba Rank and return.
- 7.1.1.2 Queenstown Taxi Rank (Origin), Cala (Destination) ecbrcchd1390(30012K31002G10219225)From authorised Queenstown taxi rank along N6 join R396 via Lady Frere to Cala taxi rank Mtata road drop and pickup and return on the same route
- 7.1.1.3 Queenstown Taxi Rank (Origin), Cape Town Taxi Rank(Cape Town) (Destination) ecbrcchd1391(30012K4000WB10219226)From authorised Queenstown taxi rank join R61 via Tarkastad,Cradock,join N9 via Graaf-Reinet,Aberdeen,turn right and join R61 via Beaufort West,join N1 via Laingsburg,Worcester, Wellington,Paarl,Durbanville,Milnerton,Kraaifontein,Kuilsriver,Stellenbosch,or via Fort Beaufort,Grahamstown,on N2,via Port Elizaneth,Humansdorp,Plettenbergbay,Swellendam,join,R318 via Montagu,Robertson,Aston, Villiersdorp,Caledon,join N2 via Cansbaai, Hermanus, Grabouw,Somerset West,Strand,Ceres,Wellington,Bolalnd areas, Khayelitsha taxi rank drop and pickup,Nyanga taxi rank drop Phillip taxi rank drop,Langa taxi rank drop or join R367 via Molteno,Burgersdorp,Bethuli,join N1 via Richmond,Middleburg join N10 via Hannover,De Aar,Beaufort West to Cape Town Down Station drop and pickup and return on the same route or from ?Queenstown taxi rand alongN6 via Stutterhem join R346 to King Williamstown, along N2 via Port Elizabeth,Mosselbay and Mosselbay and Somerset West to Cape Town Down Station taxi rank drop and pickup and return on the same route
- 7.1.1.3 Queenstown Taxi Rank (Origin), Durban Taxi Rank (Destination) ecbrcchd1392(30012K20018410219227)From Queenstown taxi rank along N6 join R396 via Lsdy Frere, Cala, join R56 via Elliot, Ugie, Maclear, Mt. Fletcher Matatiele, Cederville, Kokstad, join R56 via UMzimkhulu, Harding, Port Shepstone, Richmond and Durban, Brook street taxi rank drop and pickup and return on the same route
- 7.1.1.3 Queenstown Taxi Rank (Origin), Upington Taxi Rank (Destination) ecbrcchd1393(30012K9001BT10219229)From Queenstown taxi rank along N6 join R56 via Sterkstroom, Molteno, Steynsburg, middleburg, Colesburg, turn to Hannover, De-Aar, Brixtown, Prieska, Grobelaar Shoop to Uppington taxi rank or along N6 join R61 via Tarkastad, Cradock Middleburg, Colesburg to Uppington taxi rank and return on the same route
- 7.1.1.3 Queenstown Taxi Rank (Origin), Umtata Main Rank (Destination) ecbrcchd1394(30012K30014B10219230)From Queenstown taxi rank along N6 join R61 via Cofimvaba, join Tsomo Road, via Ngqamakwe to Ndabakazi junction join N2 via Butterworth, Idutywa to Umtata taxi rank and back on the same route
- 7.1.1.3 Queenstown Taxi Rank (Origin), Bloemfontein (Destination) ecbrcchd1395(30012K71001G10219231)From Queenstown taxi rank along N6 via Jamestown, Aliwal Noth Rouxville ,Smithfield ,Reddersburg to Bloemfontein Bastioin

Square taxi rank drop and pickup and return on the same route

7.1.1.3 Queenstown Taxi Rank (Origin), Witbank (Destination) - ecbrcchd1396(30012K8100MX10219233)From Queenstown taxi rank,along N6 via Jamestown,Aliwal North,Rouxvile,join Smithfield,Reddersburg,Bloemfontein,drop and pickup at Baston Square taxi or join N8 via Kimberly,join N1 via Ventersburg,Kroonstad,or join R26 via Zastron,Wepener,join N1 via Ventersburg,Kroonstad,or join R26 via Zastron,Wepener,join R30 via Virginia,Welkom,Odendaalsrus,Bothaville,Orkney,Stillfontein,Klerksdorp,Ventersdorp,Rustenburg,or via Potchefstroom,Sasolburg,Sebokeng,Vanderbylpark,Litchenburg,Swartruggen,or take R26 via Hobhouse,LadyBrand,Ficksburg,Bethlehem,Harrismith,Vrede,Standerton,Ermelo,take N17,via Batplas,Barberton,Bethal,Secunda drop and pickup at Secunda taxi rank,join R35 via Middleburg,Nelsprui,or join R26 via Senekal,Petrustein,Helbron,Vereeniging,Meyerton,Alberton,Germiston,Boksburg,Benoni, Brakpan,Springs,Kempton Park,Tembisa,Sandton,Randburg,Krugersdorp,Roodepoort,Randfontein,Johannesburg,drop and pickup,at Park Station,Soweto,Bekkersdaal,Carltonvile,Rustenburg,Marikana, Brits,Garankuwa,Mabopane,Temba,Warmbath,Modimolle, Polokwane,Musina,or join N4 via Komatipoort to Witbank Ulda Road taxi rank drop and pickup and return on the same route

- 7.1.1.3 Queenstown (Origin), Durban CBD (Durban Metro) (Destination) ecbrcchd138(3100HT2206LS10046151)From authorized Queenstown Rank, along N6, along R61 via Cofimvaba to Umtata, along N2 via Qumbu and Mount Frere, bypassing Kokstad, along R56 via Umzimkulu and Pietermaritzburg, along N3 to authorized Durban Rank and return.
- 7.1.1.3 Queenstown (Origin), Umtata (Destination) ecbrcchd136(3100HT3100LI10046149)From authorized Queenstown Rank, along N6, along R61, join Tsomo Raod via Nqamakwe to Ndabakazi junction, join N2, join Tsomo Raod via Nqamakwe to Ndabakazi junction, join N2 via Butterworth to authorized Umtata Rank and return.
- 7.1.1.3 Queenstown (Origin), Umtata (Destination) ecbrcchd137(3100HT3100LI10046150)From authorized Queenstown Rank, along N6, along R61 via Cofimvaba and Engcobo to authorized Umtata Rank and return.

1) AOECCHLB13390 2) SIZWE SAM BUDA 7806255563085 3	3) BACCLES VILLAGE, NTABETHEMBA, QUEENSTOWN, 5365 QUEENSTOWN UNCEDO TAXI ASSOCIATION
4) not available New OL6)	5) 1 x 15 (Seating) Gazette Number: CHRIS HANI00020 (20 Apr 2017)

7.1.) Proposed List of Routes

- 7.1.1.) Minibus taxi-type service
- 7.1.1.1. Queenstown Taxi Rank (Origin), Bloemfontein (Destination) ecbrcchd1395(30012K71001G10219231)From Queenstown taxi rank along N6 via Jamestown, Aliwal Noth Rouxville ,Smithfield ,Reddersburg to Bloemfontein Bastioin Square taxi rank drop and pickup and return on the same route
- 7.1.1.2. Queenstown Taxi Rank (Origin), Witbank (Destination) ecbrcchd1396(30012K8100MX10219233)From Queenstown taxi rank,along N6 via Jamestown,Aliwal North,Rouxvile,join Smithfield,Reddersburg,Bloemfontein,drop and pickup at Baston Square taxi or join N8 via Kimberly,join N1 via Ventersburg,Kroonstad,or join R26 via Zastron,Wepener,join N1 via Ventersburg,Kroonstad,or join R26 via Zastron,Wepener,join R702 via Dewersdorp,or via Brandford, Theunissen,join R30 via Virginia,Welkom,Odendaalsrus,Bothaville,Orkney,Stillfontein,Klerksdorp,Ventersdorp,Rustenburg,or via Potchefstroom,Sasolburg,Sebokeng,Vanderbylpark,Litchenburg,Swartruggen,or take R26 via Hobhouse,LadyBrand,Ficksburg,Bethlehem,Harrismith,Vrede,Standerton,Ermelo,take N17,via Batplas,Barberton,Bethal,Secunda drop and pickup at Secunda taxi rank,join R35 via Middleburg,Nelsprui,or join R26 via,Hobhouse,Tweespruit, join R705 via Senekal,Petrustein,Helbron,Vereeniging,Meyerton,Alberton,Germiston,Boksburg,Benoni, Brakpan,Springs,Kempton Park,Tembisa,Sandton,Randburg,Krugersdorp,Roodepoort,Randfontein,Johannesburg,drop and pickup,at Park Station,Soweto,Bekkersdaal,Carltonvile,Rustenburg,Marikana, Brits,Garankuwa,Mabopane,Temba,Warmbath,Modimolle, Polokwane,Musina,or join N4 via Komatipoort to Witbank Ulda Road taxi rank drop and pickup and return on the same route
- 7.1.1.3. Queenstown Taxi Rank (Origin), Upington Taxi Rank (Destination) ecbrcchd1393(30012K9001BT10219229)From Queenstown taxi rank along N6 join R56 via Sterkstroom, Molteno,Steynsburg, middleburg, Colesburg,turn to Hannover, De-Aar, Brixtown, Prieska,Grobelaar Shoop to Uppington taxi rank or along N6 join R61 via Tarkastad,Cradock Middleburg,Colesburg to Uppington taxi rank and return on the same route
- 7.1.1.4. Queenstown Taxi Rank (Origin), Umtata Main Rank (Destination) ecbrcchd1394(30012K30014B10219230)From Queenstown taxi rank along N6 join R61 via Cofimvaba, join Tsomo Road, via Ngqamakwe to Ndabakazi junction join N2 via Butterworth, Idutywa to Umtata taxi rank and back on the same route
- 7.1.1.5. Queenstown Taxi Rank (Origin), Cape Town Taxi Rank(Cape Town) (Destination) ecbrcchd1391(30012K4000WB10219226)From authorised Queenstown taxi rank join R61 via Tarkastad,Cradock,join N9 via Graaf-Reinet,Aberdeen,turn right and join R61 via Beaufort West,join N1 via Laingsburg,Worcester,

Wellington, Paarl, Durbanville, Milnerton, Kraaifontein, Kuilsriver, Stellenbosch, or via Fort Beaufort, Grahamstown, on N2, via Port Elizaneth, Humansdorp, Plettenbergbay, Swellendam, join

Wilderness, Geoge, Mosselbay, riverdale, Heidelberg, Swellendam, join, R318 via Montagu, Robertson, Aston, Villiersdorp, Caledon, join N2 via Cansbaai, Hermanus, Grabouw, Somerset West, Strand, Ceres, Wellington, Bolalnd areas, Khayelitsha taxi rank drop and pickup, Nyanga taxi rank drop Phillip taxi rank drop, Langa taxi rank drop or join R367 via Molteno, Burgersdorp, Bethuli, join N1 via Richmond, Middleburg join N10 via Hannover, De Aar, Beaufort West to Cape Town Down Station drop and pickup and return on the same route or from ?Queenstown taxi rand alongN6 via Stutterhem join R346 to King Williamstown, along N2 via Port Elizabeth, Mosselbay and Mosselbay and Somerset West to Cape Town Down Station taxi rank drop and pickup and return on the same route

- 7.1.1.6. Queenstown Taxi Rank (Origin), Durban Taxi Rank (Destination) ecbrcchd1392(30012K20018410219227)From Queenstown taxi rank along N6 join R396 via Lsdy Frere,Cala, join R56 via Elliot,Ugie, Maclear, Mt.Fletcher Matatiele, Cederville,Kokstad,join R56 via UMzimkhulu,Harding,Port Shepstone,Richmond and Durban,Brook street taxi rank drop and pickup and return on the same route
- 7.1.1.7. Queenstown (Origin), Durban CBD (Durban Metro) (Destination) ecbrcchd138(3100HT2206LS10046151)From authorized Queenstown Rank, along N6, along R61 via Cofimvaba to Umtata, along N2 via Qumbu and Mount Frere, bypassing Kokstad, along R56 via Umzimkulu and Pietermaritzburg, along N3 to authorized Durban Rank and return.
- 7.1.1.8. Queenstown Taxi Rank (Origin), Cala (Destination) ecbrcchd1390(30012K31002G10219225)From authorised Queenstown taxi rank along N6 join R396 via Lady Frere to Cala taxi rank Mtata road drop and pickup and return on the same route
- 7.1.1.9. Queenstown (Origin), Queenstown (Destination) ecbrcchd108(3100HT3100HT00046119)From authorized Queenstown Rank, along Victoria Road to Mlungisi and return.
- 7.1.1.1 Queenstown (Origin), Ilinge (Queenstown) (Destination) ecbrcchd109(3100HT320AGM00046120)From authorized Queenstown rank, along N6 to Lessyton, Ezibeleni and Ilinge and return.
- 7.1.1.1 Queenstown (Origin), Thornhill (Tsolwana Rural) (Destination) ecbrcchd110(3100HT3200IJ10046121)From authorized Queenstown Rank, along R61 to Thornhill Rank and return.
- 7.1.1.1 Queenstown (Origin), Whittlesea/Sada (Destination) ecbrcchd111(3100HT3100MO00046122)From authorized Queenstown Rank, along N6, join R67 to authorized Whittlesea Rank and return.
- 7.1.1.1 Queenstown (Origin), Cofimvaba (Destination) ecbrcchd112(3100HT31003910046123)From authorized Queenstown Rank, along N6, join R61 to Cofimvaba Rank and return.
- 7.1.1.1 Queenstown (Origin), Butterworth (Destination) ecbrcchd113(3100HT31002F10046124)From authorized Queenstown Rank, along N6, along R61, join Tsomo Raod via Nqamakwe to Ndabakazi junction, join N2 to authorized Butterworth Rank and return.
- 7.1.1.1 Queenstown (Origin), Tarkastad (Destination) ecbrcchd114(3100HT3100KJ10046125)From authorized Queenstown Rank, along R61 to Tarkastad and return.
- 7.1.1.1 Queenstown (Origin), Cradock (Destination) ecbrcchd115(3100HT31003H10046126)From authorized Queenstown Rank, along R61 via Tarkastad to Cradock and return.
- 7.1.1.1 Queenstown (Origin), King Williams Town (Destination) ecbrcchd116(3100HT31009P10046127)From authorized Queenstown Rank, along N6 to Stutterheim, join R346 to authorized King Williams Town Rank and return.
- 7.1.1.1 Queenstown (Origin), Mdantsane (East London) (Destination) ecbrcchd117(3100HT3204IW10046128)From authorized Queenstown Rank, along N6 to Stutterheim, join R346 to King Williams Town, along N2 to authorized Mdantsane Rank and return.
- 7.1.1.1 Queenstown (Origin), East London (Destination) ecbrcchd118(3100HT31004U10046129)From authorized Queenstown Rank, along N6 via Stutterheim, join Northeast Expressway, along Fitzpatrick Road to authorized East London Rank and return.
- 7.1.1.2 Queenstown (Origin), Lady Frere (Destination) ecbrcchd119(3100HT3100BC10046130)From authorized Queenstown Rank, along N6, join R396 to authorized Lady Frere Rank and return.
- 7.1.1.2 Queenstown (Origin), Dordrecht (Destination) ecbrcchd120(3100HT31004H10046131)From authorized Queenstown Rank, along R392 to authorized Dordrecht Rank and return.
- 7.1.1.2 Queenstown (Origin), Sterkstroom (Destination) ecbrcchd121(3100HT3100K210046132)From authorized Queenstown Rank, along N6, join R56 to authorized Sterkstroom Rank and return.
- 7.1.1.2 Queenstown (Origin), Steynsburg (Destination) ecbrcchd122(3100HT3100K310046133) From authorized Queenstown

Rank, along N6, join R56 via Molteno to authorized Steynsburg Rank and return.

- 7.1.1.2 Queenstown (Origin), Burgersdorp (Destination) ecbrcchd123(3100HT31002C10046134)From authorized Queenstown Rank, along N6, join R56 to Molteno, along R397 to authorized Burgersdorp Rank and return.
- 7.1.1.2 Queenstown (Origin), Port Elizabeth (Destination) ecbrcchd124(3100HT3100NP10046135)From authorized Queenstown Rank, along N6 to R61, along R61 to R67, along R67 via Whittlesea, join N2 via Grahamstown to authorized Port Elizabeth Rank and return.
- 7.1.1.2 Queenstown (Origin), George (Destination) ecbrcchd125(3100HT41006410046136)From authorized Queenstown Rank, along N6 to R61, along R61 to R67, along R67 via Whittlesea, join N2 via Grahamstown, Port Elizabeth and Knysna to authorized George Rank and return.
- 7.1.1.2 Queenstown (Origin), George (Destination) ecbrcchd126(3100HT41006410046137)From authorized Queenstown Rank, along N6, along R61 via Cradock, join N9, along N9 via Graaff Reinet and Uniondale, join N12, along N12 to authorized George Rank and return.
- 7.1.1.2 Queenstown (Origin), Mosselbay (Destination) ecbrcchd127(3100HT4100EE10046139)From authorized Queenstown Rank, along N6 to R61, along R61 to R67, along R67 via Whittlesea, join N2 via Grahamstown, Port Elizabeth and George to authorized Mosselbay Rank and return.
- 7.1.1.2 Queenstown (Origin), Mosselbay (Destination) ecbrcchd128(3100HT4100EE10046140)From authorized Queenstown Rank, along N6, along R61 via Cradock, join N9, along N9 via Graaff Reinet and Uniondale, join N12, along N12 to George, along N2 to authorized Mosselbay Rank and return.
- 7.1.1.3 Queenstown (Origin), Cape Town CBD (City of Cape Town) (Destination) ecbrcchd129(3100HT4209SS10046141)From authorized Queenstown Rank, along N6, join R61, join R67 via Whittlesea, join N2 via Grahamstown and Somerset West to authorized Cape Town Rank and return.
- 7.1.1.3 Queenstown (Origin), Cape Town CBD (City of Cape Town) (Destination) ecbrcchd130(3100HT4209SS10046142)From authorized Queenstown Rank, along N6, join R61 via Cradock, join N9 via Graaff-Reinet and Uniondale, join N12 to Geoge, along N2 via Mossel Bay and Somerset West to authorized Cape Town Rank and return.
- 7.1.1.3 Queenstown (Origin), Cape Town CBD (City of Cape Town) (Destination) ecbrcchd131(3100HT4209SS10046143)From authorized Queenstown Rank, along N6, join R61 via Cradock, join N9 to Aberdeen, along R61 to Beaufort West, along N1 via Laingsburg and Paarl to authorized Cape Town Rank and return.
- 7.1.1.3 Queenstown (Origin), Sterkspruit (Destination) ecbrcchd132(3100HT3100K110046144)From authorized Queenstown Rank, along N6 via Jamestown to Aliwal North, along R58, along R392 via Herschel to authorized Sterkspruit Rank and return.
- 7.1.1.3 Queenstown (Origin), Welkom (Destination) ecbrcchd133(3100HT7100MF10046145)From authorized Queenstown Rank, along N6 via Aliwal North to Bloemfontein, along R30 via Theunissen to authorized Welkom Rank and return.
- 7.1.1.3 Queenstown (Origin), Johannesburg Other (Johannesburg South) (Destination) ecbrcchd134(3100HT12059J10046147)From authorized Queenstown Rank, along N6 via Aliwal North and Smithfield, join the N1 and bypass Bloemfontein, along N1 via Kroonstad and the Kroonval Toll Gate to authorized Johannesburg Rank and return.
- 7.1.1.3 Queenstown (Origin), Johannesburg Other (Johannesburg South) (Destination) ecbrcchd135(3100HT12059J10046148)From authorized Queenstown Rank, along N6 via Aliwal North to Bloemfontein, along R30 via Theunissen and Orkney to Klerksdorp, along N12 via Potchefstroom to authorized Johannesburg Rank and return.
- 7.1.1.3 Queenstown (Origin), Umtata (Destination) ecbrcchd136(3100HT3100LI10046149)From authorized Queenstown Rank, along N6, along R61, join Tsomo Raod via Nqamakwe to Ndabakazi junction, join N2, join Tsomo Raod via Nqamakwe to Ndabakazi junction, join N2 via Butterworth to authorized Umtata Rank and return.
- 7.1.1.3 Queenstown (Origin), Umtata (Destination) ecbrcchd137(3100HT3100LI10046150)From authorized Queenstown Rank, along N6, along R61 via Cofimvaba and Engcobo to authorized Umtata Rank and return.

 AOECCHLB1340 	042) Mkhanyiseli (Sokhatsha 65121756280888) P.O.Box 513, Lady Frere, Lady Frere, 5460 Vaalbank
5		Taxi Association
not available	New OL	5) 1 x 15 (Seating)
6)		Gazette Number: CHRIS HANI00020 (20 Apr 2017)

7.1.) Proposed List of Routes

7.1.1.) Minibus taxi-type service

- 7.1.1.1. Queenstown (Origin), Cofimvaba (Destination) ecbrcchd112(3100HT31003910046123)From authorized Queenstown Rank, along N6, join R61 to Cofimvaba Rank and return.
- 7.1.1.2. Queenstown (Origin), Butterworth (Destination) ecbrcchd113(3100HT31002F10046124)From authorized Queenstown Rank, along N6, along R61, join Tsomo Raod via Nqamakwe to Ndabakazi junction, join N2 to authorized Butterworth Rank and return.
- 7.1.1.3. Queenstown (Origin), East London (Destination) ecbrcchd118(3100HT31004U10046129)From authorized Queenstown Rank, along N6 via Stutterheim, join Northeast Expressway, along Fitzpatrick Road to authorized East London Rank and return.
- 7.1.1.4. Queenstown (Origin), Lady Frere (Destination) ecbrcchd119(3100HT3100BC10046130)From authorized Queenstown Rank, along N6, join R396 to authorized Lady Frere Rank and return.
- 7.1.1.5. Queenstown (Origin), Tarkastad (Destination) ecbrcchd114(3100HT3100KJ10046125)From authorized Queenstown Rank, along R61 to Tarkastad and return.
- 7.1.1.6. Queenstown (Origin), Mosselbay (Destination) ecbrcchd127(3100HT4100EE10046139)From authorized Queenstown Rank, along N6 to R61, along R61 to R67, along R67 via Whittlesea, join N2 via Grahamstown, Port Elizabeth and George to authorized Mosselbay Rank and return.
- 7.1.1.7. Queenstown (Origin), King Williams Town (Destination) ecbrcchd116(3100HT31009P10046127)From authorized Queenstown Rank, along N6 to Stutterheim, join R346 to authorized King Williams Town Rank and return.
- 7.1.1.8. Queenstown (Origin), George (Destination) ecbrcchd125(3100HT41006410046136)From authorized Queenstown Rank, along N6 to R61, along R61 to R67, along R67 via Whittlesea, join N2 via Grahamstown, Port Elizabeth and Knysna to authorized George Rank and return.
- 7.1.1.9. Queenstown (Origin), George (Destination) ecbrcchd126(3100HT41006410046137)From authorized Queenstown Rank, along N6, along R61 via Cradock, join N9, along N9 via Graaff Reinet and Uniondale, join N12, along N12 to authorized George Rank and return.
- 7.1.1.1 Queenstown (Origin), Burgersdorp (Destination) ecbrcchd123(3100HT31002C10046134)From authorized Queenstown Rank, along N6, join R56 to Molteno, along R397 to authorized Burgersdorp Rank and return.
- 7.1.1.1 Queenstown (Origin), Port Elizabeth (Destination) ecbrcchd124(3100HT3100NP10046135)From authorized Queenstown Rank, along N6 to R61, along R61 to R67, along R67 via Whittlesea, join N2 via Grahamstown to authorized Port Elizabeth Rank and return.
- 7.1.1.1 Queenstown (Origin), Sterkstroom (Destination) ecbrcchd121(3100HT3100K210046132)From authorized Queenstown Rank, along N6, join R56 to authorized Sterkstroom Rank and return.
- 7.1.1.1 Queenstown (Origin), Steynsburg (Destination) ecbrcchd122(3100HT3100K310046133)From authorized Queenstown Rank, along N6, join R56 via Molteno to authorized Steynsburg Rank and return.
- 7.1.1.1 Queenstown (Origin), Cape Town CBD (City of Cape Town) (Destination) ecbrcchd129(3100HT4209SS10046141)From authorized Queenstown Rank, along N6, join R61, join R67 via Whittlesea, join N2 via Grahamstown and Somerset West to authorized Cape Town Rank and return.
- 7.1.1.1 Queenstown (Origin), Mosselbay (Destination) ecbrcchd128(3100HT4100EE10046140)From authorized Queenstown Rank, along N6, along R61 via Cradock, join N9, along N9 via Graaff Reinet and Uniondale, join N12, along N12 to George, along N2 to authorized Mosselbay Rank and return.
- 7.1.1.1 Queenstown (Origin), Cape Town CBD (City of Cape Town) (Destination) ecbrcchd131(3100HT4209SS10046143)From authorized Queenstown Rank, along N6, join R61 via Cradock, join N9 to Aberdeen, along R61 to Beaufort West, along N1 via Laingsburg and Paarl to authorized Cape Town Rank and return.
- 7.1.1.1 Queenstown (Origin), Cape Town CBD (City of Cape Town) (Destination) ecbrcchd130(3100HT4209SS10046142)From authorized Queenstown Rank, along N6, join R61 via Cradock, join N9 via Graaff-Reinet and Uniondale, join N12 to Geoge, along N2 via Mossel Bay and Somerset West to authorized Cape Town Rank and return.
- 7.1.1.1 Queenstown (Origin), Welkom (Destination) ecbrcchd133(3100HT7100MF10046145)From authorized Queenstown Rank, along N6 via Aliwal North to Bloemfontein, along R30 via Theunissen to authorized Welkom Rank and return.
- 7.1.1.1 Queenstown (Origin), Sterkspruit (Destination) ecbrcchd132(3100HT3100K110046144)From authorized Queenstown Rank, along N6 via Jamestown to Aliwal North, along R58, along R392 via Herschel to authorized Sterkspruit Rank and return.

- 7.1.1.2 Queenstown (Origin), Johannesburg Other (Johannesburg South) (Destination) ecbrcchd135(3100HT12059J10046148)From authorized Queenstown Rank, along N6 via Aliwal North to Bloemfontein, along R30 via Theunissen and Orkney to Klerksdorp, along N12 via Potchefstroom to authorized Johannesburg Rank and return.
- 7.1.1.2 Queenstown (Origin), Johannesburg Other (Johannesburg South) (Destination) ecbrcchd134(3100HT12059J10046147)From authorized Queenstown Rank, along N6 via Aliwal North and Smithfield, join the N1 and bypass Bloemfontein, along N1 via Kroonstad and the Kroonval Toll Gate to authorized Johannesburg Rank and return.
- 7.1.1.2 Queenstown (Origin), Umtata (Destination) ecbrcchd137(3100HT3100L110046150)From authorized Queenstown Rank, along N6, along R61 via Cofimvaba and Engcobo to authorized Umtata Rank and return.
- 7.1.1.2 Queenstown (Origin), Umtata (Destination) ecbrcchd136(3100HT3100LI10046149)From authorized Queenstown Rank, along N6, along R61, join Tsomo Raod via Nqamakwe to Ndabakazi junction, join N2, join Tsomo Raod via Nqamakwe to Ndabakazi junction, join N2 via Butterworth to authorized Umtata Rank and return.
- 7.1.1.2 Queenstown (Origin), Ezibeleni AA (Queenstown) (Destination) ecbrcchd211(3100HT32041500046233)From authorized Queenstown rank, along N6 to Lessyton and Ezibeleni and return.
- 7.1.1.2 Queenstown (Origin), Durban CBD (Durban Metro) (Destination) ecbrcchd138(3100HT2206LS10046151)From authorized Queenstown Rank, along N6, along R61 via Cofimvaba to Umtata, along N2 via Qumbu and Mount Frere, bypassing Kokstad, along R56 via Umzimkulu and Pietermaritzburg, along N3 to authorized Durban Rank and return.
- 7.1.1.2 Lady Frere Taxi Rank (Origin), MESSINA TAXI RANK (Destination) ecbrcchd2121(30014K5001CQ10200436)From Vaalbank Taxi Rank via Lady Frere join R396 via Queenstown via Jamestown, Aliwal North, Rouxville, Smithfield, Redderburg, Bloemfontein, or join N8 via Kimberley, join N1 via Ventersburg, Kroonstad, or join R26 via Zastron, Wepener, join R702 via Dewetsdorp or join R26 via Hobhouse, Tweespruit, join R707 via Senekal, Petrustein, Helbrow, Vereeniging, Meyerton, Alberton, Germiston, Boksburg, Benoni, Brakpan, Springs, Kemptonpark, Tembisa, Sandton, Randburg, Krugersdorp, Randfontein, Johannesburg, Soweto, Westonaria, Carletonville, Rustenburg, or join R30 via Virginia, Welkom, Odendaalsrus, Bothaville, Orkney, Stilfontein, Klerksdorp, Potchefstroom, Sasolburg, Sebokeng, Vanderbeilpark, Lichtenburg, Swartruggens, Pretoria, or join R26 via Hobhouse, Lady Brand, Ficksburg, Fouriesburg, Bethlehem, Harrismith, Vrede, Standerton, Ermelo, join N17 via Bethal, Secunda, Middleburg, join N4 via Komatipoort, or join R392 via Dordrecht, Indwe, Cala, join R56 via Elliot, Ugie, Maclear, Mount Fletcher, Matatiele, Kokstad, or join R56 towards Umzimkulu, Harding, Portshepston, Richmond, Durban, Richardsbay, Howick, Escourt, Ladysmith, or via Marikana, Britz, Garankuwa, Mabopane, Themba, Wambath, Modimolle, Polokwane to Musina and return either way.
- 7.1.1.2 Lady Frere AA (Lady Frere) (Origin), Lady Frere Taxi Rank (Destination) ecbrcchd2122(3201IO30014K00200439)From Jojweni, Zigquthu, Zwartwater, Qoqodala, Tsembeyi, Buffeldorrens, Mgqukhwebe, Bankies, Mhlanga, Macubeni, Guba, Maqubela, Greyspan, Cumakala, Ngqanda, Zingcaceni, Manyosi, Bhoqo, Ngonyama, Dubeni, Matyhantya, Makhapusi, Percy, Trust, Hala No. 1, Hala No. 2, or join second road towards Indwe, or unmarked gravel road via Maqashu, Ezingqolweni, Lower Ndonga, Soplan, Lubisi, Askenton, or via Ngcuka, Ngqoko, Bengu, Lanti, Mbinzana, Luqololo, Rwantsana, Tshatshu, Nkolonga, Sikhwanqeni, Nqiningana, Bolotwa, Mpotulo, Xonxa, Kundulu, Gqebenya, Cacadu, Mount Authur to Vaalbank Taxi Rank and return either way.
- 7.1.1.2 Queenstown (Origin), Molteno (Destination) ecbrcchd213(3100HT3100E510046235)From authorized Queenstown Rank, along N6, join R56 to Molteno and return.
- 7.1.1.2 Queenstown (Origin), Johannesburg Other (Johannesburg South) (Destination) ecbrcchd214(3100HT12059J10046236)From authorized Queenstown Rank, along N6 via Aliwal North to Rouxville, along R26 via Wepener, Bethlehem, Frankfort, Vanderbijlpark and Vereeniging to authorized Johannesburg Rank and return.
- 7.1.1.3 Queenstown (Origin), Vaalbank (Queenstown) (Destination) ecbrcchd212(3100HT320AGR00047758)From authorized Queenstown Rank, along N6 to Vaalbank and return (May operate in reverse direction).
- 7.1.1.3 Lady Frere Taxi Rank (Origin), Cape Town Taxi Rank(Cape Town) (Destination) ecbrcchd2120(30014K4000WB10200424)From Vaalbank Taxi Rank via Lady Frere join R396 via Queenstown, take R61 via Tarkastad, Cradock, join N9 via Graaff-Reinet, Aberdeen, or join N6 via Cathcart, Stutterheim, King William's Town, East London, Port Alfred, Alexandria, or join R67 via Whittlesea, Fort Beaufort, Grahamstown, join N2 via Port Elizabeth, Humansdorp, Plettenberg Bay, Knysna, Wilderness, George, Mosselbay, Riversdale, Heideberg, Swellendam, via Montagu, or join R72 via Durbanville, Bellville, Milnerton, Kraaifontein, Kuilsriver, Stellenbosch, or join R318 via Ashton, Villersdorp, join N2 via Caledon, Cansbaai, Grabouw, Somerset West, Strand or join R397 via Molteno, Burgersdorp, Bethuli, join R56 via Steynsburg, Middleburg, De Aar, Britstown, Upington, Springbok, Malmasberry, Houtbay, Simonstown or join N9 via Arbedeen, Willmore, Uniondale, join N12 via Oudtshoorn, join R62 via Ladysmith, or via Ceres, Wellington, Boland Areas, Khayelitsha, Nyanga, Phillipi, Langa to Cape Town and return either way.

1) AOECCHLB13404 2) N ZICINA 7112241300082

3) P.O BOX 506, COFIMVABA, COFIMVABA, 5380

7 4) not available New OL

6)

COFIMVABA TAXI ASSOCIATION 5) 1 x 13 (Seating) Gazette Number: CHRIS HANI00020 (20 Apr 2017)

7.1.) Proposed List of Routes

7.1.1.) Minibus taxi-type service

7.1.1.1. Cofimvaba Taxi Rank (Origin), JOHANNESBURG PARK CITY MAIN TAXI RANK (Destination) -

ecbrcud12210(3001E61001S010222036)From Cofimvaba Taxi Rank join R61 via Queenstown pick up and drop off then join N6 to Jamestown via Aliwal North, Rouxville, Smithfield, Redersburg, Bloemfontein, turn right to Hayer Road drop off in Bloemfontein Train Station, pick up, turn right and join Raymond Mhlaba Street, join N1 via Winburg, Ventersburg, Kroonstad, join Villiers Street to Johannesburg Park City Taxi Rank, drop off and load and return back the same route to Cofimvaba Taxi Rank or from Cofimvaba join R61 to Ngcobo turn left then proceed to Cala, Elliot, Indwe, join R58 to Barkly East via Lady Gray, turn right to R392 via Herschel, join R726 to Zastrol, Van Standers, Wepener, Hope House, Ladybrand, Clocoland, Fixburg, join R26 via Fouriesburg, Bethlehem, Twelling, Villiers, join N3 via Hidleburg, Germiston, Bosburg, Albarton to Johannesburg Park Station Taxi Rank, drop off and load and return back the same route to Cofimvaba Taxi Rank

- 7.1.1.2. Cofimvaba Taxi Rank (Origin), Cape Town Taxi Rank(Cape Town) (Destination) ecbrcud12211(3001E64000WB10222038)From Cofimvaba Taxi Rank join R61 via Queenstown pick up at BP Garage, join R67 via Sada, pick up and proceed to Seymour, Fort Beaufort, via Grahamstown, join N2 to Port Elizabeth, Humansdorp, Plettenberg Bay, Knysna, George, Moselbay, drop off and pick up via Hiddleburg, drop off via Swelendam drop off, join R60 to Robertson, drop off and pick up join N2 to Caledon, drop off, join R320 via Harimanus drop off via Hawston, join N2 to Board river via Grabouw, Somerset West, Firgrove to Cape Town allocated Taxi Rank drop off and load and return back pick up from all allocated Taxi Ranks to Cofimvaba Taxi Rank.
- 7.1.1.3. Cofimvaba Taxi Rank (Origin), Rustenburg Taxi Rank(Rustenburg) (Destination) ecbrcud12212(3001E66000YJ10222039)From Cofimvaba Taxi Rank join R61 via Queenstown pick up at Train Station, via Jamestown, Aliwal North pick at Engine Garage, Rouxville, Smithfield, pass Riederburg, turn left take N1 via Bloemfontein, turn left join R30 via Brandfort, pass Theunissen, join R73 via Virginia Taxi Rank via Thabong, join R34 via Odendaalsrus, drop off at Taxi Rank via Bothaville, Orkney, drop off at Engine Garage via Kleksdorp Mines drop off, via Ventersdorp, via Derby turn left to R52 Rustenburg Mines, join M4 Marikana, via Brits, Bob Mines, Siza, Jabula, Ntabeni No. 6, No. 8, join R510 Northam drop off and return to Rustenburg Taxi Rank drop off and pick up from all drop offs and return back to Cofimvaba pick up from all Taxi Ranks.
- 7.1.1.4. Cofimvaba Taxi Rank (Origin), Welkom (Destination) ecbrcud12213(3001E67100MF10222040)From Cofimvaba Taxi Rank join R61 via Queenstown, pick up at Rail Way Station, join N6 via Jamestown pick up at Caltex Garage, via Aliwal North, pick at Engine Garage, via Rouxville, Smithfield, Reddersburg, Church Street, drop off Majakathatha Taxi Rank join Havery Road drop off at Rail Way Station, pick up join Raymond Mhlaba, join N1 turn left to R30 via Brandfort, drop off via Theunissen drop off at the Garage via Virginia Taxi Rank drop off, join R73 at Welkom Mines drop off, Thabong drop off, Kutlwanong drop off, Seplas drop off, Welkom Taxi Rank drop off and pick up and return back the same route to Cofimvaba pick up from all drop off points.
- 7.1.1.5. Cofimvaba Taxi Rank (Origin), CARLETONVILLE MAIN TAXI RANK (Destination) ecbrcud12214(3001E610000M10222042)From Cofimvaba Taxi Rank, join R61 via Queenstown join N6, via Jamestown, Rouxville, Smithfield, Reddersburg, Church Street via Bloemfontein, turn right to Raymond Mhlaba Street, proceed to N1 pass Verkeerdevier, via Winberg, drop off at Total Garage, proceed straight via Venterburg, via Kroonstad, join R721 via Vredefort, proceed to Parys, join R53 via Potchefstroom, join R500 via Vanderbijlpark, proceed and join R59 via Vereeniging, drop off, proceed to Sebokeng, drop off, join N12 via Lenasia, drop off and proceed to Westonaria, drop off and proceed to Fochville, drop off proceed to Carletonville Taxi Rank drop off join R500 Randfontein drop off, join N14 via Roodepoort, drop off and back to Carletonville Taxi Rank load and return to Cofimvaba (load to all pick up points and authorized taxi ranks)
- 7.1.1.6. Cofimvaba Taxi Rank (Origin), Middelburg MP (Destination) ecbrcud12215(3001E68100DN10235551)From Cofimvaba Taxi Rank join R61 via Queenstown pick at BP Garage via Jamestown, Aliwal North, Rouxville turn right R726 via Zastrom, Van Standerson, Wepener, Hobhouse, turn left to R709 via Thabanchu, join M8 Tweespruit, Lady Brand, clocoland, join R703 via Ficksburg, join R26 via Fouriesburg, Bethlehem, join M5 via Harrismith, turn left to Warden, join R34 via Vrede, join R546 via Standerton drop off at Temporary Rank, join R23 to Heidelberg, Nigel, join M17 via Springs, Delmas Taxi Rank drop off join M12 to Ogies Temporary Taxi Rank drop off join R545 to Kriel Taxi Rank drop off join R544 Emalahleni, Middelburg Taxi Rank drop off join N4 Secunda Taxi Rank drop off and pick up and return back to Cofimvaba and pick up from drop offs taxi Rank
- 7.1.1.7. Cofimvaba (Origin), Cape Town CBD (City of Cape Town) (Destination) ecbrcud116(3100394209SS10047001)Taxi passengers and their personal effects from Cofimvaba taxi rank join R61 and N6 to Queenstown, Tarkastad, Cradock, Graafreinet join N9 to Arbdeen, Beaufort West, Langeen, Lainsburg, Tourism, Deperence, Worcester, Paarl, Khayelitsha, Langa, Gugulethu, Nyanga, Capetown and return the same route
- 7.1.1.8. Cofimvaba (Origin), Durban Metro (Destination) ecbrcud117(31003921004R10047002)From Cofimvaba taxi rank join R61 to Ngcobo, Umthatha, join N2 via Tsolo to Qumbu, Mt Frere, Mt'Ayliff, Kokstad, Umzimkhulu join R56 to Durban.

- 7.1.1.9. Cofimvaba (Origin), Pretoria (Destination) ecbrcud118(3100391100HM10047005)From Cofimvaba taxi rank join R61 and N6 to Queenstown, Jamestown Aliwal North, Rouxville, Smithfield, Reedersburg, Bloemfontein, Welkom, Orkney, Klerksdorp, Rustenburg, join N1 to Johannesburg, Kroonstad, Parys, Vereeniging, Sasol, Pretoria and retun.
- 7.1.1.1 Cofimvaba (Origin), East London (Destination) ecbrcud119(31003931004U10047006)From Cofimvaba taxi rank join R61 and T36 to Tsomo, Ngqamakwe, Ndabakazi, join N2 to Kei River to East London and return.
- 7.1.1.1 Cofimvaba (Origin), Butterworth (Destination) ecbrcud120(31003931002F10047007)From Cofimvaba taxi rank join R61 and T36 to Tsomo, NNdabakazi to Butterworth and return.
- 7.1.1.1 Cofimvaba (Origin), King Williams Town (Destination) ecbrcud121(31003931009P10047008)From Cofimvaba taxi rank join R61 and N6 to Cathcart, Stutterheim to King William's town and return
- 7.1.1.1 Cofimvaba (Origin), Port Elizabeth (Destination) ecbrcud122(3100393100NP10047009)From Cofimvaba taxi rank join T61 and N6 to Cathcart, Seymour, Fort Beafort, Grahamstown join N2 to Port Elizabeth and return on the same route with passengers.

5) 1 x 6 (Seating)

3) 11 ZONE 2, MAHLUTSAN STREET, EZIBELENI, 5320

QUEENSTOWN UNCEDO TAXI ASSOCIATION

Gazette Number: CHRIS HANI16 (16 May 2017)

- 1) AOECCHLB13414 2) JZ QOLO 5807025164081
- 4

4) not available New OL

6)

- 7.1.) Proposed List of Routes7.1.1.) Minibus taxi-type service
- 7.1.1.1. Queenstown (Origin), Queenstown (Destination) ecbrcchd108(3100HT3100HT00046119)From authorized Queenstown Rank, along Victoria Road to Mlungisi and return.
- 7.1.1.2. Queenstown (Origin), Ilinge (Queenstown) (Destination) ecbrcchd109(3100HT320AGM00046120)From authorized Queenstown rank, along N6 to Lessyton, Ezibeleni and Ilinge and return.
- 7.1.1.3. Queenstown (Origin), Thornhill (Tsolwana Rural) (Destination) ecbrcchd110(3100HT3200IJ10046121)From authorized Queenstown Rank, along R61 to Thornhill Rank and return.
- 7.1.1.4. Queenstown (Origin), Whittlesea/Sada (Destination) ecbrcchd111(3100HT3100MO00046122)From authorized Queenstown Rank, along N6, join R67 to authorized Whittlesea Rank and return.
- 7.1.1.5. Queenstown (Origin), Cofimvaba (Destination) ecbrcchd112(3100HT31003910046123)From authorized Queenstown Rank, along N6, join R61 to Cofimvaba Rank and return.
- 7.1.1.6. Queenstown (Origin), Butterworth (Destination) ecbrcchd113(3100HT31002F10046124)From authorized Queenstown Rank, along N6, along R61, join Tsomo Raod via Nqamakwe to Ndabakazi junction, join N2 to authorized Butterworth Rank and return.
- 7.1.1.7. Queenstown (Origin), Tarkastad (Destination) ecbrcchd114(3100HT3100KJ10046125)From authorized Queenstown Rank, along R61 to Tarkastad and return.
- 7.1.1.8. Queenstown (Origin), Cradock (Destination) ecbrcchd115(3100HT31003H10046126)From authorized Queenstown Rank, along R61 via Tarkastad to Cradock and return.
- 7.1.1.9. Queenstown (Origin), King Williams Town (Destination) ecbrcchd116(3100HT31009P10046127)From authorized Queenstown Rank, along N6 to Stutterheim, join R346 to authorized King Williams Town Rank and return.
- 7.1.1.1 Queenstown (Origin), Mdantsane (East London) (Destination) ecbrcchd117(3100HT3204IW10046128)From authorized Queenstown Rank, along N6 to Stutterheim, join R346 to King Williams Town, along N2 to authorized Mdantsane Rank and return.
- 7.1.1.1 Queenstown (Origin), East London (Destination) ecbrcchd118(3100HT31004U10046129)From authorized Queenstown Rank, along N6 via Stutterheim, join Northeast Expressway, along Fitzpatrick Road to authorized East London Rank and return.
- 7.1.1.1 Queenstown (Origin), Lady Frere (Destination) ecbrcchd119(3100HT3100BC10046130)From authorized Queenstown Rank, along N6, join R396 to authorized Lady Frere Rank and return.
- 7.1.1.1 Queenstown (Origin), Dordrecht (Destination) ecbrcchd120(3100HT31004H10046131)From authorized Queenstown Rank, along R392 to authorized Dordrecht Rank and return.
- 7.1.1.1 Queenstown (Origin), Sterkstroom (Destination) ecbrcchd121(3100HT3100K210046132)From authorized Queenstown Rank, along N6, join R56 to authorized Sterkstroom Rank and return.
- 7.1.1.1 Queenstown (Origin), Steynsburg (Destination) ecbrcchd122(3100HT3100K310046133)From authorized Queenstown Rank, along N6, join R56 via Molteno to authorized Steynsburg Rank and return.
- 7.1.1.1 Queenstown (Origin), Burgersdorp (Destination) ecbrcchd123(3100HT31002C10046134)From authorized Queenstown Rank, along N6, join R56 to Molteno, along R397 to authorized Burgersdorp Rank and return.
- 7.1.1.1 Queenstown (Origin), Port Elizabeth (Destination) ecbrcchd124(3100HT3100NP10046135)From authorized Queenstown Rank, along N6 to R61, along R61 to R67, along R67 via Whittlesea, join N2 via Grahamstown to authorized Port Elizabeth Rank and return.
- 7.1.1.1 Queenstown (Origin), George (Destination) ecbrcchd125(3100HT41006410046136)From authorized Queenstown Rank, along N6 to R61, along R61 to R67, along R67 via Whittlesea, join N2 via Grahamstown, Port Elizabeth and Knysna to authorized George Rank and return.
- 7.1.1.1 Queenstown (Origin), George (Destination) ecbrcchd126(3100HT41006410046137)From authorized Queenstown Rank, along N6, along R61 via Cradock, join N9, along N9 via Graaff Reinet and Uniondale, join N12, along N12 to authorized

George Rank and return.

- 7.1.1.2 Queenstown (Origin), Mosselbay (Destination) ecbrcchd127(3100HT4100EE10046139)From authorized Queenstown Rank, along N6 to R61, along R61 to R67, along R67 via Whittlesea, join N2 via Grahamstown, Port Elizabeth and George to authorized Mosselbay Rank and return.
- 7.1.1.2 Queenstown (Origin), Mosselbay (Destination) ecbrcchd128(3100HT4100EE10046140)From authorized Queenstown Rank, along N6, along R61 via Cradock, join N9, along N9 via Graaff Reinet and Uniondale, join N12, along N12 to George, along N2 to authorized Mosselbay Rank and return.
- 7.1.1.2 Queenstown (Origin), Cape Town CBD (City of Cape Town) (Destination) ecbrcchd129(3100HT4209SS10046141)From authorized Queenstown Rank, along N6, join R61, join R67 via Whittlesea, join N2 via Grahamstown and Somerset West to authorized Cape Town Rank and return.
- 7.1.1.2 Queenstown (Origin), Cape Town CBD (City of Cape Town) (Destination) ecbrcchd130(3100HT4209SS10046142)From authorized Queenstown Rank, along N6, join R61 via Cradock, join N9 via Graaff-Reinet and Uniondale, join N12 to Geoge, along N2 via Mossel Bay and Somerset West to authorized Cape Town Rank and return.
- 7.1.1.2 Queenstown (Origin), Cape Town CBD (City of Cape Town) (Destination) ecbrcchd131(3100HT4209SS10046143)From authorized Queenstown Rank, along N6, join R61 via Cradock, join N9 to Aberdeen, along R61 to Beaufort West, along N1 via Laingsburg and Paarl to authorized Cape Town Rank and return.
- 7.1.1.2 Queenstown (Origin), Sterkspruit (Destination) ecbrcchd132(3100HT3100K110046144)From authorized Queenstown Rank, along N6 via Jamestown to Aliwal North, along R58, along R392 via Herschel to authorized Sterkspruit Rank and return.
- 7.1.1.2 Queenstown (Origin), Welkom (Destination) ecbrcchd133(3100HT7100MF10046145)From authorized Queenstown Rank, along N6 via Aliwal North to Bloemfontein, along R30 via Theunissen to authorized Welkom Rank and return.
- 7.1.1.2 Queenstown (Origin), Johannesburg Other (Johannesburg South) (Destination) ecbrcchd134(3100HT12059J10046147)From authorized Queenstown Rank, along N6 via Aliwal North and Smithfield, join the N1 and bypass Bloemfontein, along N1 via Kroonstad and the Kroonval Toll Gate to authorized Johannesburg Rank and return.
- 7.1.1.2 Queenstown (Origin), Johannesburg Other (Johannesburg South) (Destination) ecbrcchd135(3100HT12059J10046148)From authorized Queenstown Rank, along N6 via Aliwal North to Bloemfontein, along R30 via Theunissen and Orkney to Klerksdorp, along N12 via Potchefstroom to authorized Johannesburg Rank and return.
- 7.1.1.2 Queenstown (Origin), Umtata (Destination) ecbrcchd136(3100HT3100LI10046149)From authorized Queenstown Rank, along N6, along R61, join Tsomo Raod via Nqamakwe to Ndabakazi junction, join N2, join Tsomo Raod via Nqamakwe to Ndabakazi junction, join N2 via Butterworth to authorized Umtata Rank and return.
- 7.1.1.3 Queenstown (Origin), Umtata (Destination) ecbrcchd137(3100HT3100LI10046150)From authorized Queenstown Rank, along N6, along R61 via Cofimvaba and Engcobo to authorized Umtata Rank and return.
- 7.1.1.3 Queenstown (Origin), Durban CBD (Durban Metro) (Destination) ecbrcchd138(3100HT2206LS10046151)From authorized Queenstown Rank, along N6, along R61 via Cofimvaba to Umtata, along N2 via Qumbu and Mount Frere, bypassing Kokstad, along R56 via Umzimkulu and Pietermaritzburg, along N3 to authorized Durban Rank and return.
- 7.1.1.3 Queenstown Taxi Rank (Origin), Cala (Destination) ecbrcchd1390(30012K31002G10219225)From authorised Queenstown taxi rank along N6 join R396 via Lady Frere to Cala taxi rank Mtata road drop and pickup and return on the same route
- 7.1.1.3 Queenstown Taxi Rank (Origin), Cape Town Taxi Rank(Cape Town) (Destination) ecbrcchd1391(30012K4000WB10219226)From authorised Queenstown taxi rank join R61 via Tarkastad,Cradock,join N9 via Graaf-Reinet,Aberdeen,turn right and join R61 via Beaufort West,join N1 via Laingsburg,Worcester, Wellington,Paarl,Durbanville,Milnerton,Kraaifontein,Kuilsriver,Stellenbosch,or via Fort Beaufort,Grahamstown,on N2,via Port Elizaneth,Humansdorp,Plettenbergbay,Swellendam,join,R318 via Montagu,Robertson,Aston, Villiersdorp,Caledon,join N2 via Cansbaai, Hermanus, Grabouw,Somerset West,Strand,Ceres,Wellington,Bolalnd areas, Khayelitsha taxi rank drop and pickup,Nyanga taxi rank drop Phillip taxi rank drop,Langa taxi rank drop or join R367 via Molteno,Burgersdorp,Bethuli,join N1 via Richmond,Middleburg join N10 via Hannover,De Aar,Beaufort West to Cape Town Down Station drop and pickup and return on the same route or from ?Queenstown taxi rand alongN6 via Stutterhem join R346 to King Williamstown, along N2 via Port Elizabeth,Mosselbay and Mosselbay and Somerset West to Cape Town Down Station taxi rank drop and pickup and return on the same route
- 7.1.1.3 Queenstown Taxi Rank (Origin), Durban Taxi Rank (Destination) ecbrcchd1392(30012K20018410219227)From Queenstown taxi rank along N6 join R396 via Lsdy Frere,Cala, join R56 via Elliot,Ugie, Maclear, Mt.Fletcher Matatiele,

Cederville,Kokstad,join R56 via UMzimkhulu,Harding,Port Shepstone,Richmond and Durban,Brook street taxi rank drop and pickup and return on the same route

- 7.1.1.3 Queenstown Taxi Rank (Origin), Upington Taxi Rank (Destination) ecbrcchd1393(30012K9001BT10219229)From Queenstown taxi rank along N6 join R56 via Sterkstroom, Molteno,Steynsburg, middleburg, Colesburg,turn to Hannover, De-Aar, Brixtown, Prieska,Grobelaar Shoop to Uppington taxi rank or along N6 join R61 via Tarkastad,Cradock Middleburg,Colesburg to Uppington taxi rank and return on the same route
- 7.1.1.3 Queenstown Taxi Rank (Origin), Umtata Main Rank (Destination) ecbrcchd1394(30012K30014B10219230)From Queenstown taxi rank along N6 join R61 via Cofimvaba, join Tsomo Road, via Ngqamakwe to Ndabakazi junction join N2 via Butterworth, Idutywa to Umtata taxi rank and back on the same route
- 7.1.1.3 Queenstown Taxi Rank (Origin), Bloemfontein (Destination) ecbrcchd1395(30012K71001G10219231)From Queenstown taxi rank along N6 via Jamestown, Aliwal Noth Rouxville ,Smithfield ,Reddersburg to Bloemfontein Bastioin Square taxi rank drop and pickup and return on the same route

7.1.1.3 Queenstown Taxi Rank (Origin), Witbank (Destination) - ecbrcchd1396(30012K8100MX10219233)From Queenstown taxi rank,along N6 via Jamestown,Aliwal North,Rouxvile,join Smithfield,Reddersburg,Bloemfontein,drop and pickup at Baston Square taxi or join N8 via Kimberly,join N1 via Ventersburg,Kroonstad,or join R26 via Zastron,Wepener,join N1 via Ventersburg,Kroonstad,or join R26 via Zastron,Wepener,join R30 via Virginia,Welkom,Odendaalsrus,Bothaville,Orkney,Stillfontein,Klerksdorp,Ventersdorp,Rustenburg,or via Potchefstroom,Sasolburg,Sebokeng,Vanderbylpark,Litchenburg,Swartruggen,or take R26 via Hobhouse,LadyBrand,Ficksburg,Bethlehem,Harrismith,Vrede,Standerton,Ermelo,take N17,via Batplas,Barberton,Bethal,Secunda drop and pickup at Secunda taxi rank,join R35 via Middleburg,Nelsprui,or join R26 via,Hobhouse,Tweespruit, join R705 via Senekal,Petrustein,Helbron,Vereeniging,Meyerton,Alberton,Germiston,Boksburg,Benoni, Brakpan,Springs,Kempton Park,Tembisa,Sandton,Randburg,Krugersdorp,Roodepoort,Randfontein,Johannesburg,drop and pickup, at Park Station,Soweto,Bekkersdaal,Carltonvile,Rustenburg,Marikana, Brits,Garankuwa,Mabopane,Temba,Warmbath,Modimolle, Polokwane,Musina,or join N4 via Komatipoort to Witbank Ulda Road taxi rank drop and pickup and return on the same route

1) AOECCHLB13414 2) SIPHOKAZI XOLISWA MZALISA 5 7103150982085	3) 2414 ZONE D, EZIBELENI, 5326		
4) not available New OL6)	5) 1 x 15 (Seating) Gazette Number: CHRIS HANI16 (16 May 2017)		
7.1.) Proposed List of Routes			

7.1.1.) Charter service

7.1.1.1. Queenstown (Origin), Queenstown (Destination) - ecbrcchdchar003(3100HT3100HT00132880)The conveyence of persons and their personal effects on pre-arranged trips from Lukhanji municipality to points within RSA and return back

1) AOECCHLB13414 2) XHAMTI MTATA 6906085924084	 P.O. BOX 310, ENGCOBO, ENGCOBO, 5050 United
6	Engcobo Taxi Association
4) not available New OL6)	5) 1 x 15 (Seating) Gazette Number: CHRIS HANI16 (16 May 2017)

7.1.) Proposed List of Routes

7.1.1.) Minibus taxi-type service

- 7.1.1.1. Engcobo (Origin), JOHANNESBURG PARK CITY MAIN TAXI RANK (Destination) -
- ecbrcchd2442(31005D1001S010200559)From Engcobo via Elliot, Barkly East, Lady Grey, Sterkspruit, Zastron, Wepener, Hobhouse, Tweespruit, Verkeerdevlei, join N1 via Lady Brand, Clocolan, Wellington, Senekal, Heilbron, Sasolburg, Vereeniging, Natalspruit, Germiston, Voslorus, Daveyton, Witbank or via Indwe, Dordrecht, Jamestown, Aliwal North, Rouxville, Smithfield, Redersburg, Bloemfontein, join N1 via Wynburg, Ventersburg, Kroonstad, Pretoria, Polokwane, or via Brandfort, Theunissen, Welkom, Virginia, Orkney, Klerksdorp, Ventersdorp, Rustenburg, Northern, Thabazimbi, Liphalele, or via Parys, Fochville Carletonville to Johannesburg and return either way
- 7.1.1.2. Engcobo (Origin), Durban Taxi Rank (Destination) ecbrcchd2440(31005D20018410200557)From Engcobo Taxi Rang towards Mqanduli via Idutywa, Port St Johns, Lusikisiki, Flagstaff, Bizana, Port Edward or via Bulwa, Underberg, Bethlehem, Villiers, Standerton or towards Umtata via Tsolo Qumbu, Mount Frere, Mount Ayliff, Kokstad, Umzimkulu, Ixopo, Pietermaritzburg or via Portshepston to Durban and return either way.
- 7.1.1.3. Engcobo (Origin), Cape Town Taxi Rank(Cape Town) (Destination) ecbrcchd2441(31005D4000WB10200558)From Engcobo Taxi Rank via Tsomo, Cofimvaba, Queenstown, take R61 via Tarkastad, Cradock join Graaff-Reinet, Aberdeen, Bloemfontein, Leeu-Gamka, Laingsburg, Toiseriver, Worcester, Paarl take N6 via Cathcart, Stutterheim, King William's

Town, East London, Port Alfred, Alexandria, or join R67 via Whittlesea, Fort Beaufort, Grahamstown, join N2 via Port Elizabeth, Humansdorp, Plettenberg bay, Knysna, Wilderness, George, Mosselbay, Riversdale, Heideberg, Swellendam via Montagu or join R72 via Durbanville, Bellville, Milnerton, Kraaifontein, Kuilsriver, Stellenbosch join N2 via Caledon, Campsbay, Grabouw, Somerset west, Strand or join R397 via Molteno, Burgersdorp, Bethuli, Steynsberg, Middleburg or join N9 via Willowmore, Uniondale join N12 via Oudtshoorn, join R62 via Ladysmith, via Ceres, Wellington, Boland area, Khayelitsha, Nyanga, Phillipi, Langa to Cape Town and return either way.

- 7.1.1.4. Engcobo (Origin), Kokstad (Destination) ecbrcchd238(31005D21009Z10047010)Passengers and their personal effects from Ngcobo join R61 to Umthatha join N2 to Tsolo, Qumbu, Mt'Frere, Mt' Ayliff, Kokstad, Mgababa and return
- 7.1.1.5. Engcobo (Origin), Paarl (Destination) ecbrcchd239(31005D4100GH10047011)From Ngcobo taxi rank join R61 to Tsomo, Cofimvaba, Queenstown, Tarkatad, Cradock, Graafreinet, Arbedeen, Beaufort West, Lynsburg, Toiseriver, Wocester, Paarl and return
- 7.1.1.6. Engcobo (Origin), Cape Town CBD (City of Cape Town) (Destination) ecbrcchd240(31005D4209SS10047012)From Ngcobo taxi rank join R61 to Umthatha via Mqanduli, join N2 to Idutywa, Butterworth, East London, King Williams'town, Grahamstown, Port Elizabeth, Cape Town and return.
- 7.1.1.7. Engcobo (Origin), Bizana (Destination) ecbrcchd241(31005D31001F10047013)From Ngcobo taxi rank join R61 to Umthatha Lebode, Ngqeleni, Port St Johns, Flagstaff, Bizana and return
- 7.1.1.8. Engcobo (Origin), Pretoria (Destination) ecbrcchd242(31005D1100HM10047014)From Ngcobo taxi rank join N1 to Bloemfontein, Germiston, Johannesburg, Pretoria and return.
- 7.1.1.9. Engcobo (Origin), Pietermaritzburg (PMB/Msunduzi) (Destination) ecbrcchd243(31005D22068T10047015)From Ngcobo taxi rank join R61 to Umthatha join N2 to Umzimkhulu join R56 to Matatiele, Mt'Fletcher, Ixhopo, Richmond, Pietermaritzburg and return
- 7.1.1.1 Engcobo (Origin), Welkom (Via Point 1), Rustenburg (Via Point 2), Klerksdorp (Destination) ecbrcchd244(31005D61009S10047016)From Ngcobo taxi rank join R30 to Welkom, Rusternburg, Klerksdorp and return on the same route

1) AOECCHLB134142) W P Busakwe 5706255735083 7	3) 1724 JABULANI, JABULANE, SOWETO, 1800
4) not available New OL6)	5) 1 x 15 (Seating) Gazette Number: CHRIS HANI16 (16 May 2017)
7.1.) Proposed List of Routes	

7.1.1.) Charter service

7.1.1.1. Engcobo (Origin), Engcobo (Destination) - ecbrcchdchar019(31005D31005D00136379)The conveyence of persons and their personal effects on pre-arranged trips from from Engcobo to points within RSA and return back.

1) AOECCHLB134142) Mfowethu Magadla 7008195790080	 Pillay Buildings, Queenstown, Queenstown, 5320
8	QUEENSTOWN UNCEDO TAXI ASSOCIATION
4) not available New OL6)	5) 1 x 6 (Seating) Gazette Number: CHRIS HANI16 (16 May 2017)

7.1.) Proposed List of Routes

7.1.1.) Minibus taxi-type service

7.1.1.1. Queenstown Taxi Rank (Origin), Witbank (Destination) - ecbrcchd1396(30012K8100MX10219233)From Queenstown taxi rank,along N6 via Jamestown,Aliwal North,Rouxvile,join Smithfield,Reddersburg,Bloemfontein,drop and pickup at Baston Square taxi or join N8 via Kimberly,join N1 via Ventersburg,Kroonstad,or join R26 via Zastron,Wepener,join N1 via Ventersburg,Kroonstad,or join R26 via Zastron,Wepener,join R30 via Virginia,Welkom,Odendaalsrus,Bothaville,Orkney,Stillfontein,Klerksdorp,Ventersdorp,Rustenburg,or via Potchefstroom,Sasolburg,Sebokeng,Vanderbylpark,Litchenburg,Swartruggen,or take R26 via Hobhouse,LadyBrand,Ficksburg,Bethlehem,Harrismith,Vrede,Standerton,Ermelo,take N17,via Batplas,Barberton,Bethal,Secunda drop and pickup at Secunda taxi rank,join R35 via Middleburg,Nelsprui,or join R26 via,Hobhouse,Tweespruit, join R705 via Senekal,Petrustein,Helbron,Vereeniging,Meyerton,Alberton,Germiston,Boksburg,Benoni, Brakpan,Springs,Kempton Park,Tembisa,Sandton,Randburg,Krugersdorp,Rodepoort,Randfontein,Johannesburg,drop and pickup,at Park Station,Soweto,Bekkersdaal,Carltonvile,Rustenburg,Marikana, Brits,Garankuwa,Mabopane,Temba,Warmbath,Modimolle,

Polokwane,Musina,or join N4 via Komatipoort to Witbank Ulda Road taxi rank drop and pickup and return on the same route

- 7.1.1.2. Queenstown (Origin), Queenstown (Destination) ecbrcchd108(3100HT3100HT00046119)From authorized Queenstown Rank, along Victoria Road to Mlungisi and return.
- 7.1.1.3. Queenstown (Origin), Ilinge (Queenstown) (Destination) ecbrcchd109(3100HT320AGM00046120)From authorized Queenstown rank, along N6 to Lessyton, Ezibeleni and Ilinge and return.
- 7.1.1.4. Queenstown (Origin), Thornhill (Tsolwana Rural) (Destination) ecbrcchd110(3100HT3200IJ10046121)From authorized Queenstown Rank, along R61 to Thornhill Rank and return.
- 7.1.1.5. Queenstown (Origin), Whittlesea/Sada (Destination) ecbrcchd111(3100HT3100MO00046122)From authorized Queenstown Rank, along N6, join R67 to authorized Whittlesea Rank and return.
- 7.1.1.6. Queenstown (Origin), Cofimvaba (Destination) ecbrcchd112(3100HT31003910046123)From authorized Queenstown Rank, along N6, join R61 to Cofimvaba Rank and return.
- 7.1.1.7. Queenstown (Origin), Butterworth (Destination) ecbrcchd113(3100HT31002F10046124)From authorized Queenstown Rank, along N6, along R61, join Tsomo Raod via Nqamakwe to Ndabakazi junction, join N2 to authorized Butterworth Rank and return.
- 7.1.1.8. Queenstown (Origin), Tarkastad (Destination) ecbrcchd114(3100HT3100KJ10046125)From authorized Queenstown Rank, along R61 to Tarkastad and return.
- 7.1.1.9. Queenstown (Origin), Cradock (Destination) ecbrcchd115(3100HT31003H10046126)From authorized Queenstown Rank, along R61 via Tarkastad to Cradock and return.
- 7.1.1.1 Queenstown (Origin), King Williams Town (Destination) ecbrcchd116(3100HT31009P10046127)From authorized Queenstown Rank, along N6 to Stutterheim, join R346 to authorized King Williams Town Rank and return.
- 7.1.1.1 Queenstown (Origin), Mdantsane (East London) (Destination) ecbrcchd117(3100HT3204IW10046128)From authorized Queenstown Rank, along N6 to Stutterheim, join R346 to King Williams Town, along N2 to authorized Mdantsane Rank and return.
- 7.1.1.1 Queenstown (Origin), East London (Destination) ecbrcchd118(3100HT31004U10046129)From authorized Queenstown Rank, along N6 via Stutterheim, join Northeast Expressway, along Fitzpatrick Road to authorized East London Rank and return.
- 7.1.1.1 Queenstown (Origin), Lady Frere (Destination) ecbrcchd119(3100HT3100BC10046130)From authorized Queenstown Rank, along N6, join R396 to authorized Lady Frere Rank and return.
- 7.1.1.1 Queenstown (Origin), Dordrecht (Destination) ecbrcchd120(3100HT31004H10046131)From authorized Queenstown Rank, along R392 to authorized Dordrecht Rank and return.
- 7.1.1.1 Queenstown (Origin), Sterkstroom (Destination) ecbrcchd121(3100HT3100K210046132)From authorized Queenstown Rank, along N6, join R56 to authorized Sterkstroom Rank and return.
- 7.1.1.1 Queenstown (Origin), Steynsburg (Destination) ecbrcchd122(3100HT3100K310046133)From authorized Queenstown Rank, along N6, join R56 via Molteno to authorized Steynsburg Rank and return.
- 7.1.1.1 Queenstown (Origin), Burgersdorp (Destination) ecbrcchd123(3100HT31002C10046134)From authorized Queenstown Rank, along N6, join R56 to Molteno, along R397 to authorized Burgersdorp Rank and return.
- 7.1.1.1 Queenstown (Origin), Port Elizabeth (Destination) ecbrcchd124(3100HT3100NP10046135)From authorized Queenstown Rank, along N6 to R61, along R61 to R67, along R67 via Whittlesea, join N2 via Grahamstown to authorized Port Elizabeth Rank and return.
- 7.1.1.1 Queenstown (Origin), George (Destination) ecbrcchd125(3100HT41006410046136)From authorized Queenstown Rank, along N6 to R61, along R61 to R67, along R67 via Whittlesea, join N2 via Grahamstown, Port Elizabeth and Knysna to authorized George Rank and return.
- 7.1.1.2 Queenstown (Origin), George (Destination) ecbrcchd126(3100HT41006410046137)From authorized Queenstown Rank, along N6, along R61 via Cradock, join N9, along N9 via Graaff Reinet and Uniondale, join N12, along N12 to authorized George Rank and return.
- 7.1.1.2 Queenstown (Origin), Mosselbay (Destination) ecbrcchd127(3100HT4100EE10046139)From authorized Queenstown Rank, along N6 to R61, along R61 to R67, along R67 via Whittlesea, join N2 via Grahamstown, Port Elizabeth and George to authorized Mosselbay Rank and return.
- 7.1.1.2 Queenstown (Origin), Mosselbay (Destination) ecbrcchd128(3100HT4100EE10046140)From authorized Queenstown Rank, along N6, along R61 via Cradock, join N9, along N9 via Graaff Reinet and Uniondale, join N12, along N12 to

George, along N2 to authorized Mosselbay Rank and return.

- 7.1.1.2 Queenstown (Origin), Cape Town CBD (City of Cape Town) (Destination) ecbrcchd129(3100HT4209SS10046141)From authorized Queenstown Rank, along N6, join R61, join R67 via Whittlesea, join N2 via Grahamstown and Somerset West to authorized Cape Town Rank and return.
- 7.1.1.2 Queenstown (Origin), Cape Town CBD (City of Cape Town) (Destination) ecbrcchd130(3100HT4209SS10046142)From authorized Queenstown Rank, along N6, join R61 via Cradock, join N9 via Graaff-Reinet and Uniondale, join N12 to Geoge, along N2 via Mossel Bay and Somerset West to authorized Cape Town Rank and return.
- 7.1.1.2 Queenstown (Origin), Cape Town CBD (City of Cape Town) (Destination) ecbrcchd131(3100HT4209SS10046143)From authorized Queenstown Rank, along N6, join R61 via Cradock, join N9 to Aberdeen, along R61 to Beaufort West, along N1 via Laingsburg and Paarl to authorized Cape Town Rank and return.
- 7.1.1.2 Queenstown (Origin), Sterkspruit (Destination) ecbrcchd132(3100HT3100K110046144)From authorized Queenstown Rank, along N6 via Jamestown to Aliwal North, along R58, along R392 via Herschel to authorized Sterkspruit Rank and return.
- 7.1.1.2 Queenstown (Origin), Welkom (Destination) ecbrcchd133(3100HT7100MF10046145)From authorized Queenstown Rank, along N6 via Aliwal North to Bloemfontein, along R30 via Theunissen to authorized Welkom Rank and return.
- 7.1.1.2 Queenstown (Origin), Johannesburg Other (Johannesburg South) (Destination) ecbrcchd134(3100HT12059J10046147)From authorized Queenstown Rank, along N6 via Aliwal North and Smithfield, join the N1 and bypass Bloemfontein, along N1 via Kroonstad and the Kroonval Toll Gate to authorized Johannesburg Rank and return.
- 7.1.1.2 Queenstown (Origin), Johannesburg Other (Johannesburg South) (Destination) ecbrcchd135(3100HT12059J10046148)From authorized Queenstown Rank, along N6 via Aliwal North to Bloemfontein, along R30 via Theunissen and Orkney to Klerksdorp, along N12 via Potchefstroom to authorized Johannesburg Rank and return.
- 7.1.1.3 Queenstown (Origin), Umtata (Destination) ecbrcchd136(3100HT3100LI10046149)From authorized Queenstown Rank, along N6, along R61, join Tsomo Raod via Nqamakwe to Ndabakazi junction, join N2, join Tsomo Raod via Nqamakwe to Ndabakazi junction, join N2 via Butterworth to authorized Umtata Rank and return.
- 7.1.1.3 Queenstown (Origin), Umtata (Destination) ecbrcchd137(3100HT3100LI10046150)From authorized Queenstown Rank, along N6, along R61 via Cofimvaba and Engcobo to authorized Umtata Rank and return.
- 7.1.1.3 Queenstown (Origin), Durban CBD (Durban Metro) (Destination) ecbrcchd138(3100HT2206LS10046151)From authorized Queenstown Rank, along N6, along R61 via Cofimvaba to Umtata, along N2 via Qumbu and Mount Frere, bypassing Kokstad, along R56 via Umzimkulu and Pietermaritzburg, along N3 to authorized Durban Rank and return.
- 7.1.1.3 Queenstown Taxi Rank (Origin), Cala (Destination) ecbrcchd1390(30012K31002G10219225)From authorised Queenstown taxi rank along N6 join R396 via Lady Frere to Cala taxi rank Mtata road drop and pickup and return on the same route
- 7.1.1.3 Queenstown Taxi Rank (Origin), Cape Town Taxi Rank(Cape Town) (Destination) ecbrcchd1391(30012K4000WB10219226)From authorised Queenstown taxi rank join R61 via Tarkastad,Cradock,join N9 via Graaf-Reinet,Aberdeen,turn right and join R61 via Beaufort West,join N1 via Laingsburg,Worcester, Wellington,Paarl,Durbanville,Milnerton,Kraaifontein,Kuilsriver,Stellenbosch,or via Fort Beaufort,Grahamstown,on N2,via Port Elizaneth,Humansdorp,Plettenbergbay,Swellendam,join Wilderness,Geoge,Mosselbay,riverdale,Heidelberg,Swellendam,join,R318 via Montagu,Robertson,Aston, Villiersdorp,Caledon,join N2 via Cansbaai, Hermanus, Grabouw,Somerset West,Strand,Ceres,Wellington,Bolalnd areas, Khayelitsha taxi rank drop and pickup,Nyanga taxi rank drop Phillip taxi rank drop,Langa taxi rank drop or join R367 via Molteno,Burgersdorp,Bethuli,join N1 via Richmond,Middleburg join N10 via Hannover,De Aar,Beaufort West to Cape Town Down Station drop and pickup and return on the same route or from ?Queenstown taxi rand alongN6 via Stutterhem join R346 to King Williamstown, along N2 via Port Elizabeth,Mosselbay and Mosselbay and Somerset West to Cape Town Down Station taxi rank drop and pickup and return on the same route
- 7.1.1.3 Queenstown Taxi Rank (Origin), Umtata Main Rank (Destination) ecbrcchd1394(30012K30014B10219230)From Queenstown taxi rank along N6 join R61 via Cofimvaba, join Tsomo Road, via Ngqamakwe to Ndabakazi junction join N2 via Butterworth, Idutywa to Umtata taxi rank and back on the same route
- 7.1.1.3 Queenstown Taxi Rank (Origin), Bloemfontein (Destination) ecbrcchd1395(30012K71001G10219231)From Queenstown taxi rank along N6 via Jamestown, Aliwal Noth Rouxville ,Smithfield ,Reddersburg to Bloemfontein Bastioin Square taxi rank drop and pickup and return on the same route
- 7.1.1.3 Queenstown Taxi Rank (Origin), Durban Taxi Rank (Destination) ecbrcchd1392(30012K20018410219227)From Queenstown taxi rank along N6 join R396 via Lsdy Frere,Cala, join R56 via Elliot,Ugie, Maclear, Mt.Fletcher Matatiele,

Cederville,Kokstad,join R56 via UMzimkhulu,Harding,Port Shepstone,Richmond and Durban,Brook street taxi rank drop and pickup and return on the same route

7.1.1.3 Queenstown Taxi Rank (Origin), Upington Taxi Rank (Destination) - ecbrcchd1393(30012K9001BT10219229)From Queenstown taxi rank along N6 join R56 via Sterkstroom, Molteno,Steynsburg, middleburg, Colesburg,turn to Hannover, De-Aar, Brixtown, Prieska,Grobelaar Shoop to Uppington taxi rank or along N6 join R61 via Tarkastad,Cradock Middleburg,Colesburg to Uppington taxi rank and return on the same route

1) AOECCHLB13414 2) K Bobelo 7108095358085 9	 Box 11298, Lingelihle, Cradock, 5881 Cradock Uncedo Service Taxi Association
4) not available New OL6)	5) 1 x 15 (Seating) Gazette Number: CHRIS HANI16 (16 May 2017)
7.1.) Proposed List of Routes	

7.1.1.) Minibus taxi-type service

- 7.1.1.1. Cradock (Origin), Cradock (Destination) ecbrcwd063(31003H31003H00045367)From Sikulu and Eluxolweni junction into Sikulu Str, into Ntenetyana Str into Ernest Tali Str into Eluxolweni Str into Bantom Str, Michausdal; turn into Main Str onto R61 road; turn into Hospital Str into Voortrekker rd into Adderley Str into Victoria Str into Beeren Str taxi rank and return via the same route.
- 7.1.1.2. Cradock (Origin), Cradock (Destination) ecbrcwd064(31003H31003H00045368)From Beeren Str taxi rank into Church Str into Stockenstroom Str into Hospital Str (N1, Port Elizabeth Rd) onto R61 (Qeenstown Rd) into Main Str, Michausdal into Kudu Str into Steenbok Str into Sharon Str into Bantom Str over to Eluxolweni Str into Ernest Tali Rd and U-turn straight up Ernest Tali Str into Ntenetyana Str into Sikulu Str, U-turn at the junction of Sikulu Str straight back to Sikulu Str into Ntenetyana Str into Siyabulela Str into Sikula Str into Stockenstroom Str into Market Str into Adderley Str into Victoria Str up to Beeren Str taxi rank.
- 7.1.1.3. Cradock (Origin), Queenstown (Destination) ecbrcwd065(31003H3100HT10045369)From Eluxolweni Str taxi rank into Eluxolweni str onto N1 turn onto R61 via Main Str, Tarka Garage, Tarkastad (pick up & drop off) proceed to Komani Str taxi rank, Queenstown (pick up & drop off) and return via the same route.
- 7.1.1.4. Cradock (Origin), East London Taxi Rank (Destination) ecbrcwd066(31003H30012M10045423)From Eluxolweni Str taxi rank into Eluxolweni str onto N10 then onto R63 via Bedford, Adelaide, Fort Beaufort, Alice, Middledrift proceed to Dimbaza Shopping Centre (pick Up & drop off) proceed to Uncedo taxi rank in Buffalo Str, King William's Town (pick up & drop off) and proceed to Uncedo taxi rank in Buffalo Str , East London (pick up & drop off) and return via the same route.
- 7.1.1.5. Cradock (Origin), Siwalala Taxi Rank (Destination) ecbrcwd067(31003H30014I10045424)From Eluxolweni Str taxi rank, into Eluxolweni Str onto N10 then onto R61 via Tarkastad, Queenstown, Cofimvaba, Tsomo, Ngqamakwe onto N2 via Idutywa to Madeira taxi rank, Umtata (pick up & drop off) and return via the same route.
- 7.1.1.6. Cradock (Origin), Port Elizabeth (Destination) ecbrcwd068(31003H3100NP10045425)From Eluxolweni Str taxi rank, into Eluxolweni Str onto N10, pass Cookhouse, Middleton,Paterson then join N2 pass Motherwell to Njoli Square taxi rank, Kwazakhele, Port Elizabeth (pick up & drop off) and return via the same route.

Or From Eluxolweni Str taxi rank, into Eluxolweni Str onto N10, pass Cookhouse, Middleton, Paterson then join N2 onto M4 into Strand Str to Norwich taxi rank, Port Elizabeth (pick up & drop off) and return via the same route.

- 7.1.1.7. Cradock (Origin), Graaff-Reinet (Destination) ecbrcwd069(31003H31006B10045426)From Eluxolweni Str taxi rank, into Eluxolweni Str onto N10 and join R32 pass Baroda and Fish River to Middelburg, opposite Post Office (pick up & drop off) U-turn and onto the R32 to Goedhals Square taxi rank, Graaff-Reinet (pick up & drop off) and return via the same route.
- 7.1.1.8. Cradock (Origin), Steynsburg (Destination) ecbrcwd070(31003H3100K310045427)From Eluxolweni Str taxi rank join the R390 to Hofmeyr, opposite the Post Office, Main Str (pick up & drop off) proceed to Niel Str taxi rank, Steynsburg (pick up & drop off) and ruturn via the same route.
- 7.1.1.9. Cradock (Origin), Somerset East (Destination) ecbrcwd071(31003H3100JI10045428)From Eluxolweni Str taxi rank onto N10 to Cookhouse taxi rank (pick up & drop off) onto R63 to Charles Str taxi rank, Somerset East (pick up & drop off) and return via the same route.
- 7.1.1.1 Cradock (Origin), George (Destination) ecbrcwd072(31003H41006410045429)From Eluxolweni Str taxi rank into Eluxolweni Str onto N10 join R61 to Goedhals Square taxi rank, Graaff-Reinet (pick up & drop off), join N9 pass Aberdeen, Willowmore, Uniondale to Uncedo taxi rank at Cradock Str, George (pick up & drop off) and return via the same route.

7.1.1.1 Cradock (Origin), Khayelitsha (Khayelitsha) (Destination) - ecbrcwd073(31003H4200P910045430)From Eluxolweni Str taxi rank into Eluxolweni Str onto N10 join R61 to Goedhals Square taxi rank, Graaff-Reinet (pick up & drop off), join N9 pass Aberdeen, proceed via Beaufort West, join the N1 via Laingsburg, Worcester, to Trek taxi rank, Khayelitsha, Cape Town (pick up & drop off) and return via the same route.

1) AOECCHLB134152 0	2) X MPOKELA 5001055304086	, ,	ZIBELENI, QUEENSTOWN, 5320 I UNCEDO TAXI ASSOCIATION
 not available 6) 	New OL	5) 1 x 14 (Seating) Gazette Number:	CHRIS HANI16 (16 May 2017)

7.1.) Proposed List of Routes

- 7.1.1.1. Queenstown Taxi Rank (Origin), Upington Taxi Rank (Destination) ecbrcchd1393(30012K9001BT10219229)From Queenstown taxi rank along N6 join R56 via Sterkstroom, Molteno,Steynsburg, middleburg, Colesburg,turn to Hannover, De-Aar, Brixtown, Prieska,Grobelaar Shoop to Uppington taxi rank or along N6 join R61 via Tarkastad,Cradock Middleburg,Colesburg to Uppington taxi rank and return on the same route
- 7.1.1.2. Queenstown Taxi Rank (Origin), Umtata Main Rank (Destination) ecbrcchd1394(30012K30014B10219230)From Queenstown taxi rank along N6 join R61 via Cofimvaba, join Tsomo Road, via Ngqamakwe to Ndabakazi junction join N2 via Butterworth, Idutywa to Umtata taxi rank and back on the same route
- 7.1.1.3. Queenstown Taxi Rank (Origin), Bloemfontein (Destination) ecbrcchd1395(30012K71001G10219231)From Queenstown taxi rank along N6 via Jamestown, Aliwal Noth Rouxville ,Smithfield ,Reddersburg to Bloemfontein Bastioin Square taxi rank drop and pickup and return on the same route
- 7.1.1.4. Queenstown Taxi Rank (Origin), Witbank (Destination) ecbrcchd1396(30012K8100MX10219233)From Queenstown taxi rank, along N6 via Jamestown, Aliwal North, Rouxvile, join Smithfield, Reddersburg, Bloemfontein, drop and pickup at Baston Square taxi or join N8 via Kimberly, join N1 via Ventersburg, Kroonstad, or join R26 via Zastron, Wepener, join R10 via Ventersburg, Kroonstad, or join R26 via Zastron, Wepener, join R702 via Dewersdorp, or via Brandford, Theunissen, join R30 via Virginia, Welkom, Odendaalsrus, Bothaville, Orkney, Stillfontein, Klerksdorp, Ventersdorp, Rustenburg, or via Potchefstroom, Sasolburg, Sebokeng, Vanderbylpark, Litchenburg, Swartruggen, or take R26 via Hobhouse, LadyBrand, Ficksburg, Bethlehem, Harrismith, Vrede, Standerton, Ermelo, take N17, via Batplas, Barberton, Bethal, Secunda drop and pickup at Secunda taxi rank, join R35 via Middleburg, Nelsprui, or join R26 via Senekal, Petrustein, Helbron, Vereeniging, Meyerton, Alberton, Germiston, Boksburg, Benoni, Brakpan, Springs, Kempton Park, Tembisa, Sandton, Randburg, Krugersdorp, Roodepoort, Randfontein, Johannesburg, drop and pickup at Park Station, Soweto, Bekkersdaal, Carltonvile, Rustenburg, Marikana, Brits, Garankuwa, Mabopane, Temba, Warmbath, Modimolle, Polokwane, Musina, or join N4 via Komatipoort to Witbank Ulda Road taxi rank drop and pickup and return on the same route
- 7.1.1.5. Queenstown Taxi Rank (Origin), Cala (Destination) ecbrcchd1390(30012K31002G10219225)From authorised Queenstown taxi rank along N6 join R396 via Lady Frere to Cala taxi rank Mtata road drop and pickup and return on the same route
- 7.1.1.6. Queenstown Taxi Rank (Origin), Cape Town Taxi Rank(Cape Town) (Destination) ecbrcchd1391(30012K4000WB10219226)From authorised Queenstown taxi rank join R61 via Tarkastad,Cradock,join N9 via Graaf-Reinet,Aberdeen,turn right and join R61 via Beaufort West,join N1 via Laingsburg,Worcester, Wellington,Paarl,Durbanville,Milnerton,Kraaifontein,Kuilsriver,Stellenbosch,or via Fort Beaufort,Grahamstown,on N2,via Port Elizaneth,Humansdorp,Plettenbergbay,Swellendam,join Wilderness,Geoge,Mosselbay,riverdale,Heidelberg,Swellendam,join,R318 via Montagu,Robertson,Aston, Villiersdorp,Caledon,join N2 via Cansbaai, Hermanus, Grabouw,Somerset West,Strand,Ceres,Wellington,Bolalnd areas, Khayelitsha taxi rank drop and pickup,Nyanga taxi rank drop Phillip taxi rank drop,Langa taxi rank drop or join R367 via Molteno,Burgersdorp,Bethuli,join N1 via Richmond,Middleburg join N10 via Hannover,De Aar,Beaufort West to Cape Town Down Station drop and pickup and return on the same route or from ?Queenstown taxi rand alongN6 via Stutterhem join R346 to King Williamstown, along N2 via Port Elizabeth,Mosselbay and Mosselbay and Somerset West to Cape Town Down Station taxi rank drop and pickup and return on the same route
- 7.1.1.7. Queenstown Taxi Rank (Origin), Durban Taxi Rank (Destination) ecbrcchd1392(30012K20018410219227)From Queenstown taxi rank along N6 join R396 via Lsdy Frere,Cala, join R56 via Elliot,Ugie, Maclear, Mt.Fletcher Matatiele, Cederville,Kokstad,join R56 via UMzimkhulu,Harding,Port Shepstone,Richmond and Durban,Brook street taxi rank drop and pickup and return on the same route
- 7.1.1.8. Queenstown (Origin), Queenstown (Destination) ecbrcchd108(3100HT3100HT00046119)From authorized Queenstown Rank, along Victoria Road to Mlungisi and return.
- 7.1.1.9. Queenstown (Origin), Ilinge (Queenstown) (Destination) ecbrcchd109(3100HT320AGM00046120)From authorized Queenstown rank, along N6 to Lessyton, Ezibeleni and Ilinge and return.

^{7.1.1.)} Minibus taxi-type service

- 7.1.1.1 Queenstown (Origin), Thornhill (Tsolwana Rural) (Destination) ecbrcchd110(3100HT3200IJ10046121)From authorized Queenstown Rank, along R61 to Thornhill Rank and return.
- 7.1.1.1 Queenstown (Origin), Whittlesea/Sada (Destination) ecbrcchd111(3100HT3100MO00046122)From authorized Queenstown Rank, along N6, join R67 to authorized Whittlesea Rank and return.
- 7.1.1.1 Queenstown (Origin), Cofimvaba (Destination) ecbrcchd112(3100HT31003910046123)From authorized Queenstown Rank, along N6, join R61 to Cofimvaba Rank and return.
- 7.1.1.1 Queenstown (Origin), Butterworth (Destination) ecbrcchd113(3100HT31002F10046124)From authorized Queenstown Rank, along N6, along R61, join Tsomo Raod via Nqamakwe to Ndabakazi junction, join N2 to authorized Butterworth Rank and return.
- 7.1.1.1 Queenstown (Origin), Tarkastad (Destination) ecbrcchd114(3100HT3100KJ10046125)From authorized Queenstown Rank, along R61 to Tarkastad and return.
- 7.1.1.1 Queenstown (Origin), Cradock (Destination) ecbrcchd115(3100HT31003H10046126)From authorized Queenstown Rank, along R61 via Tarkastad to Cradock and return.
- 7.1.1.1 Queenstown (Origin), King Williams Town (Destination) ecbrcchd116(3100HT31009P10046127)From authorized Queenstown Rank, along N6 to Stutterheim, join R346 to authorized King Williams Town Rank and return.
- 7.1.1.1 Queenstown (Origin), Mdantsane (East London) (Destination) ecbrcchd117(3100HT3204IW10046128)From authorized Queenstown Rank, along N6 to Stutterheim, join R346 to King Williams Town, along N2 to authorized Mdantsane Rank and return.
- 7.1.1.1 Queenstown (Origin), East London (Destination) ecbrcchd118(3100HT31004U10046129)From authorized Queenstown Rank, along N6 via Stutterheim, join Northeast Expressway, along Fitzpatrick Road to authorized East London Rank and return.
- 7.1.1.1 Queenstown (Origin), Lady Frere (Destination) ecbrcchd119(3100HT3100BC10046130)From authorized Queenstown Rank, along N6, join R396 to authorized Lady Frere Rank and return.
- 7.1.1.2 Queenstown (Origin), Dordrecht (Destination) ecbrcchd120(3100HT31004H10046131)From authorized Queenstown Rank, along R392 to authorized Dordrecht Rank and return.
- 7.1.1.2 Queenstown (Origin), Sterkstroom (Destination) ecbrcchd121(3100HT3100K210046132)From authorized Queenstown Rank, along N6, join R56 to authorized Sterkstroom Rank and return.
- 7.1.1.2 Queenstown (Origin), Steynsburg (Destination) ecbrcchd122(3100HT3100K310046133)From authorized Queenstown Rank, along N6, join R56 via Molteno to authorized Steynsburg Rank and return.
- 7.1.1.2 Queenstown (Origin), Burgersdorp (Destination) ecbrcchd123(3100HT31002C10046134)From authorized Queenstown Rank, along N6, join R56 to Molteno, along R397 to authorized Burgersdorp Rank and return.
- 7.1.1.2 Queenstown (Origin), Port Elizabeth (Destination) ecbrcchd124(3100HT3100NP10046135)From authorized Queenstown Rank, along N6 to R61, along R61 to R67, along R67 via Whittlesea, join N2 via Grahamstown to authorized Port Elizabeth Rank and return.
- 7.1.1.2 Queenstown (Origin), George (Destination) ecbrcchd125(3100HT41006410046136)From authorized Queenstown Rank, along N6 to R61, along R61 to R67, along R67 via Whittlesea, join N2 via Grahamstown, Port Elizabeth and Knysna to authorized George Rank and return.
- 7.1.1.2 Queenstown (Origin), George (Destination) ecbrcchd126(3100HT41006410046137)From authorized Queenstown Rank, along N6, along R61 via Cradock, join N9, along N9 via Graaff Reinet and Uniondale, join N12, along N12 to authorized George Rank and return.
- 7.1.1.2 Queenstown (Origin), Mosselbay (Destination) ecbrcchd127(3100HT4100EE10046139)From authorized Queenstown Rank, along N6 to R61, along R61 to R67, along R67 via Whittlesea, join N2 via Grahamstown, Port Elizabeth and George to authorized Mosselbay Rank and return.
- 7.1.1.2 Queenstown (Origin), Mosselbay (Destination) ecbrcchd128(3100HT4100EE10046140)From authorized Queenstown Rank, along N6, along R61 via Cradock, join N9, along N9 via Graaff Reinet and Uniondale, join N12, along N12 to George, along N2 to authorized Mosselbay Rank and return.
- 7.1.1.2 Queenstown (Origin), Cape Town CBD (City of Cape Town) (Destination) ecbrcchd129(3100HT4209SS10046141)From authorized Queenstown Rank, along N6, join R61, join R67 via Whittlesea, join N2 via Grahamstown and Somerset West to authorized Cape Town Rank and return.

- 7.1.1.3 Queenstown (Origin), Cape Town CBD (City of Cape Town) (Destination) ecbrcchd130(3100HT4209SS10046142)From authorized Queenstown Rank, along N6, join R61 via Cradock, join N9 via Graaff-Reinet and Uniondale, join N12 to Geoge, along N2 via Mossel Bay and Somerset West to authorized Cape Town Rank and return.
- 7.1.1.3 Queenstown (Origin), Cape Town CBD (City of Cape Town) (Destination) ecbrcchd131(3100HT4209SS10046143)From authorized Queenstown Rank, along N6, join R61 via Cradock, join N9 to Aberdeen, along R61 to Beaufort West, along N1 via Laingsburg and Paarl to authorized Cape Town Rank and return.
- 7.1.1.3 Queenstown (Origin), Sterkspruit (Destination) ecbrcchd132(3100HT3100K110046144)From authorized Queenstown Rank, along N6 via Jamestown to Aliwal North, along R58, along R392 via Herschel to authorized Sterkspruit Rank and return.
- 7.1.1.3 Queenstown (Origin), Welkom (Destination) ecbrcchd133(3100HT7100MF10046145)From authorized Queenstown Rank, along N6 via Aliwal North to Bloemfontein, along R30 via Theunissen to authorized Welkom Rank and return.
- 7.1.1.3 Queenstown (Origin), Johannesburg Other (Johannesburg South) (Destination) ecbrcchd134(3100HT12059J10046147)From authorized Queenstown Rank, along N6 via Aliwal North and Smithfield, join the N1 and bypass Bloemfontein, along N1 via Kroonstad and the Kroonval Toll Gate to authorized Johannesburg Rank and return.
- 7.1.1.3 Queenstown (Origin), Johannesburg Other (Johannesburg South) (Destination) ecbrcchd135(3100HT12059J10046148)From authorized Queenstown Rank, along N6 via Aliwal North to Bloemfontein, along R30 via Theunissen and Orkney to Klerksdorp, along N12 via Potchefstroom to authorized Johannesburg Rank and return.
- 7.1.1.3 Queenstown (Origin), Umtata (Destination) ecbrcchd136(3100HT3100LI10046149)From authorized Queenstown Rank, along N6, along R61, join Tsomo Raod via Nqamakwe to Ndabakazi junction, join N2, join Tsomo Raod via Nqamakwe to Ndabakazi junction, join N2 via Butterworth to authorized Umtata Rank and return.
- 7.1.1.3 Queenstown (Origin), Umtata (Destination) ecbrcchd137(3100HT3100LI10046150)From authorized Queenstown Rank, along N6, along R61 via Cofimvaba and Engcobo to authorized Umtata Rank and return.
- 7.1.1.3 Queenstown (Origin), Durban CBD (Durban Metro) (Destination) ecbrcchd138(3100HT2206LS10046151)From authorized Queenstown Rank, along N6, along R61 via Cofimvaba to Umtata, along N2 via Qumbu and Mount Frere, bypassing Kokstad, along R56 via Umzimkulu and Pietermaritzburg, along N3 to authorized Durban Rank and return.

1) AOECCHLB13415 2) T Faleni 6412126540088	 P O BOX 4, ENGCOBO, ENGCOBO, 5050 United
1	Engcobo Taxi Association
4) not available New OL	5) 1 x 15 (Seating)
6)	Gazette Number: CHRIS HANI16 (16 May 2017)
0)	Gazelle Number. CHING HANITO (TO May 2017)

7.1.) Proposed List of Routes

- 7.1.1.) Minibus taxi-type service
- 7.1.1.1. Engcobo (Origin), Kokstad (Destination) ecbrcchd238(31005D21009Z10047010)Passengers and their personal effects from Ngcobo join R61 to Umthatha join N2 to Tsolo, Qumbu, Mt'Frere, Mt' Ayliff, Kokstad, Mgababa and return
- 7.1.1.2. Engcobo (Origin), Pietermaritzburg (PMB/Msunduzi) (Destination) ecbrcchd243(31005D22068T10047015)From Ngcobo taxi rank join R61 to Umthatha join N2 to Umzimkhulu join R56 to Matatiele, Mt'Fletcher, Ixhopo, Richmond, Pietermaritzburg and return
- 7.1.1.3. Engcobo (Origin), Welkom (Via Point 1), Rustenburg (Via Point 2), Klerksdorp (Destination) ecbrcchd244(31005D61009S10047016)From Ngcobo taxi rank join R30 to Welkom, Rusternburg, Klerksdorp and return on the same route
- 7.1.1.4. Engcobo (Origin), Durban Taxi Rank (Destination) ecbrcchd2440(31005D20018410200557)From Engcobo Taxi Rang towards Mqanduli via Idutywa, Port St Johns, Lusikisiki, Flagstaff, Bizana, Port Edward or via Bulwa, Underberg, Bethlehem, Villiers, Standerton or towards Umtata via Tsolo Qumbu, Mount Frere, Mount Ayliff, Kokstad, Umzimkulu, Ixopo, Pietermaritzburg or via Portshepston to Durban and return either way.
- 7.1.1.5. Engcobo (Origin), Cape Town Taxi Rank(Cape Town) (Destination) ecbrcchd2441(31005D4000WB10200558)From Engcobo Taxi Rank via Tsomo, Cofimvaba, Queenstown, take R61 via Tarkastad, Cradock join Graaff-Reinet, Aberdeen, Bloemfontein, Leeu-Gamka, Laingsburg, Toiseriver, Worcester, Paarl take N6 via Cathcart, Stutterheim, King William's Town, East London, Port Alfred, Alexandria, or join R67 via Whittlesea, Fort Beaufort, Grahamstown, join N2 via Port Elizabeth, Humansdorp, Plettenberg bay, Knysna, Wilderness, George, Mosselbay, Riversdale, Heideberg, Swellendam via Montagu or join R72 via Durbanville, Bellville, Milnerton, Kraaifontein, Kuilsriver, Stellenbosch join N2 via Caledon, Campsbay, Grabouw, Somerset west, Strand or join R397 via Molteno, Burgersdorp, Bethuli, Steynsberg, Middleburg or

join N9 via Willowmore, Uniondale join N12 via Oudtshoorn, join R62 via Ladysmith, via Ceres, Wellington, Boland area, Khayelitsha, Nyanga, Phillipi, Langa to Cape Town and return either way.

- 7.1.1.6. Engcobo (Origin), JOHANNESBURG PARK CITY MAIN TAXI RANK (Destination) ecbrcchd2442(31005D1001S010200559)From Engcobo via Elliot, Barkly East, Lady Grey, Sterkspruit, Zastron, Wepener, Hobhouse, Tweespruit, Verkeerdevlei, join N1 via Lady Brand, Clocolan, Wellington, Senekal, Heilbron, Sasolburg, Vereeniging, Natalspruit, Germiston, Voslorus, Daveyton, Witbank or via Indwe, Dordrecht, Jamestown, Aliwal North, Rouxville, Smithfield, Redersburg, Bloemfontein, join N1 via Wynburg, Ventersburg, Kroonstad, Pretoria, Polokwane, or via Brandfort, Theunissen, Welkom, Virginia, Orkney, Klerksdorp, Ventersdorp, Rustenburg, Northern, Thabazimbi, Liphalele, or via Parys, Fochville Carletonville to Johannesburg and return either way
- 7.1.1.7. Engcobo (Origin), Paarl (Destination) ecbrcchd239(31005D4100GH10047011)From Ngcobo taxi rank join R61 to Tsomo, Cofimvaba, Queenstown, Tarkatad, Cradock, Graafreinet, Arbedeen, Beaufort West, Lynsburg, Toiseriver, Wocester, Paarl and return
- 7.1.1.8. Engcobo (Origin), Cape Town CBD (City of Cape Town) (Destination) ecbrcchd240(31005D4209SS10047012)From Ngcobo taxi rank join R61 to Umthatha via Mqanduli, join N2 to Idutywa, Butterworth, East London, King Williams'town, Grahamstown, Port Elizabeth, Cape Town and return.
- 7.1.1.9. Engcobo (Origin), Bizana (Destination) ecbrcchd241(31005D31001F10047013)From Ngcobo taxi rank join R61 to Umthatha Lebode, Ngqeleni, Port St Johns, Flagstaff, Bizana and return
- 7.1.1.1 Engcobo (Origin), Pretoria (Destination) ecbrcchd242(31005D1100HM10047014)From Ngcobo taxi rank join N1 to Bloemfontein, Germiston, Johannesburg, Pretoria and return.

1) AOECCHLB134172) M 3	/fowethu Magadla 7008195790080	, , , , , , , , , , , , , , , , , , , ,	Queenstown, Queenstown, 5320 UNCEDO TAXI ASSOCIATION
4) not availableNew6)		5) 1 x 6 (Seating) Gazette Number:	CHRIS HANI16 (16 May 2017)

7.1.) Proposed List of Routes

7.1.1.) Minibus taxi-type service

- 7.1.1.1. Queenstown (Origin), Queenstown (Destination) ecbrcchd108(3100HT3100HT00046119)From authorized Queenstown Rank, along Victoria Road to Mlungisi and return.
- 7.1.1.2. Queenstown (Origin), Ilinge (Queenstown) (Destination) ecbrcchd109(3100HT320AGM00046120)From authorized Queenstown rank, along N6 to Lessyton, Ezibeleni and Ilinge and return.
- 7.1.1.3. Queenstown (Origin), Port Elizabeth (Destination) ecbrcchd124(3100HT3100NP10046135)From authorized Queenstown Rank, along N6 to R61, along R61 to R67, along R67 via Whittlesea, join N2 via Grahamstown to authorized Port Elizabeth Rank and return.
- 7.1.1.4. Queenstown (Origin), George (Destination) ecbrcchd125(3100HT41006410046136)From authorized Queenstown Rank, along N6 to R61, along R61 to R67, along R67 via Whittlesea, join N2 via Grahamstown, Port Elizabeth and Knysna to authorized George Rank and return.
- 7.1.1.5. Queenstown (Origin), Steynsburg (Destination) ecbrcchd122(3100HT3100K310046133)From authorized Queenstown Rank, along N6, join R56 via Molteno to authorized Steynsburg Rank and return.
- 7.1.1.6. Queenstown (Origin), Burgersdorp (Destination) ecbrcchd123(3100HT31002C10046134)From authorized Queenstown Rank, along N6, join R56 to Molteno, along R397 to authorized Burgersdorp Rank and return.
- 7.1.1.7. Queenstown (Origin), Dordrecht (Destination) ecbrcchd120(3100HT31004H10046131)From authorized Queenstown Rank, along R392 to authorized Dordrecht Rank and return.
- 7.1.1.8. Queenstown (Origin), Sterkstroom (Destination) ecbrcchd121(3100HT3100K210046132)From authorized Queenstown Rank, along N6, join R56 to authorized Sterkstroom Rank and return.
- 7.1.1.9. Queenstown (Origin), East London (Destination) ecbrcchd118(3100HT31004U10046129)From authorized Queenstown Rank, along N6 via Stutterheim, join Northeast Expressway, along Fitzpatrick Road to authorized East London Rank and return.
- 7.1.1.1 Queenstown (Origin), Lady Frere (Destination) ecbrcchd119(3100HT3100BC10046130)From authorized Queenstown Rank, along N6, join R396 to authorized Lady Frere Rank and return.
- 7.1.1.1 Queenstown (Origin), King Williams Town (Destination) ecbrcchd116(3100HT31009P10046127)From authorized

Queenstown Rank, along N6 to Stutterheim, join R346 to authorized King Williams Town Rank and return.

- 7.1.1.1 Queenstown (Origin), Mdantsane (East London) (Destination) ecbrcchd117(3100HT3204IW10046128)From authorized Queenstown Rank, along N6 to Stutterheim, join R346 to King Williams Town, along N2 to authorized Mdantsane Rank and return.
- 7.1.1.1 Queenstown (Origin), Tarkastad (Destination) ecbrcchd114(3100HT3100KJ10046125)From authorized Queenstown Rank, along R61 to Tarkastad and return.
- 7.1.1.1 Queenstown (Origin), Cradock (Destination) ecbrcchd115(3100HT31003H10046126)From authorized Queenstown Rank, along R61 via Tarkastad to Cradock and return.
- 7.1.1.1 Queenstown (Origin), Cofimvaba (Destination) ecbrcchd112(3100HT31003910046123)From authorized Queenstown Rank, along N6, join R61 to Cofimvaba Rank and return.
- 7.1.1.1 Queenstown (Origin), Butterworth (Destination) ecbrcchd113(3100HT31002F10046124)From authorized Queenstown Rank, along N6, along R61, join Tsomo Raod via Nqamakwe to Ndabakazi junction, join N2 to authorized Butterworth Rank and return.
- 7.1.1.1 Queenstown (Origin), Thornhill (Tsolwana Rural) (Destination) ecbrcchd110(3100HT3200IJ10046121)From authorized Queenstown Rank, along R61 to Thornhill Rank and return.
- 7.1.1.1 Queenstown (Origin), Whittlesea/Sada (Destination) ecbrcchd111(3100HT3100MO00046122)From authorized Queenstown Rank, along N6, join R67 to authorized Whittlesea Rank and return.
- 7.1.1.1 Queenstown Taxi Rank (Origin), Bloemfontein (Destination) ecbrcchd1395(30012K71001G10219231)From Queenstown taxi rank along N6 via Jamestown, Aliwal Noth Rouxville ,Smithfield ,Reddersburg to Bloemfontein Bastioin Square taxi rank drop and pickup and return on the same route
- 7.1.1.2 Queenstown Taxi Rank (Origin), Witbank (Destination) ecbrcchd1396(30012K8100MX10219233)From Queenstown taxi rank, along N6 via Jamestown, Aliwal North, Rouxvile, join Smithfield, Reddersburg, Bloemfontein, drop and pickup at Baston Square taxi or join N8 via Kimberly, join N1 via Ventersburg, Kroonstad, or join R26 via Zastron, Wepener, join R10 via Ventersburg, Kroonstad, or join R26 via Zastron, Wepener, join R702 via Dewersdorp, or via Brandford, Theunissen, join R30 via Virginia, Welkom, Odendaalsrus, Bothaville, Orkney, Stillfontein, Klerksdorp, Ventersdorp, Rustenburg, or via Potchefstroom, Sasolburg, Sebokeng, Vanderbylpark, Litchenburg, Swartruggen, or take R26 via Hobhouse, LadyBrand, Ficksburg, Bethlehem, Harrismith, Vrede, Standerton, Ermelo, take N17, via Batplas, Barberton, Bethal, Secunda drop and pickup at Secunda taxi rank, join R35 via Middleburg, Nelsprui, or join R26 via, Hobhouse, Tweespruit, join R705 via Senekal, Petrustein, Helbron, Vereeniging, Meyerton, Alberton, Germiston, Boksburg, Benoni, Brakpan, Springs, Kempton Park, Tembisa, Sandton, Randburg, Krugersdorp, Roodepoort, Randfontein, Johannesburg, drop and pickup, at Park Station, Soweto, Bekkersdaal, Carltonvile, Rustenburg, Marikana, Brits, Garankuwa, Mabopane, Temba, Warmbath, Modimolle, Polokwane, Musina, or join N4 via Komatipoort to Witbank Ulda Road taxi rank drop and pickup and return on the same route
- 7.1.1.2 Queenstown Taxi Rank (Origin), Cala (Destination) ecbrcchd1390(30012K31002G10219225)From authorised Queenstown taxi rank along N6 join R396 via Lady Frere to Cala taxi rank Mtata road drop and pickup and return on the same route
- 7.1.1.2 Queenstown (Origin), Durban CBD (Durban Metro) (Destination) ecbrcchd138(3100HT2206LS10046151)From authorized Queenstown Rank, along N6, along R61 via Cofimvaba to Umtata, along N2 via Qumbu and Mount Frere, bypassing Kokstad, along R56 via Umzimkulu and Pietermaritzburg, along N3 to authorized Durban Rank and return.
- 7.1.1.2 Queenstown Taxi Rank (Origin), Upington Taxi Rank (Destination) ecbrcchd1393(30012K9001BT10219229)From Queenstown taxi rank along N6 join R56 via Sterkstroom, Molteno, Steynsburg, middleburg, Colesburg, turn to Hannover, De-Aar, Brixtown, Prieska, Grobelaar Shoop to Uppington taxi rank or along N6 join R61 via Tarkastad, Cradock Middleburg, Colesburg to Uppington taxi rank and return on the same route
- 7.1.1.2 Queenstown Taxi Rank (Origin), Umtata Main Rank (Destination) ecbrcchd1394(30012K30014B10219230)From Queenstown taxi rank along N6 join R61 via Cofimvaba, join Tsomo Road, via Ngqamakwe to Ndabakazi junction join N2 via Butterworth, Idutywa to Umtata taxi rank and back on the same route
- 7.1.1.2 Queenstown Taxi Rank (Origin), Cape Town Taxi Rank(Cape Town) (Destination) ecbrcchd1391(30012K4000WB10219226)From authorised Queenstown taxi rank join R61 via Tarkastad,Cradock,join N9 via Graaf-Reinet,Aberdeen,turn right and join R61 via Beaufort West,join N1 via Laingsburg,Worcester, Wellington,Paarl,Durbanville,Milnerton,Kraaifontein,Kuilsriver,Stellenbosch,or via Fort Beaufort,Grahamstown,on N2,via Port Elizaneth,Humansdorp,Plettenbergbay,Swellendam,join Wilderness,Geoge,Mosselbay,riverdale,Heidelberg,Swellendam,join,R318 via Montagu,Robertson,Aston, Villiersdorp,Caledon,join N2 via Cansbaai, Hermanus, Grabouw,Somerset West,Strand,Ceres,Wellington,Bolalnd areas, Khayelitsha taxi rank drop and pickup,Nyanga taxi rank drop Phillip taxi rank drop,Langa taxi rank drop or join R367 via

Molteno, Burgersdorp, Bethuli, join N1 via Richmond, Middleburg join N10 via Hannover, De Aar, Beaufort West to Cape Town Down Station drop and pickup and return on the same route or from ?Queenstown taxi rand alongN6 via Stutterhem join R346 to King Williamstown, along N2 via Port Elizabeth, Mosselbay and Mosselbay and Somerset West to Cape Town Down Station taxi rank drop and pickup and return on the same route

- 7.1.1.2 Queenstown Taxi Rank (Origin), Durban Taxi Rank (Destination) ecbrcchd1392(30012K20018410219227)From Queenstown taxi rank along N6 join R396 via Lsdy Frere, Cala, join R56 via Elliot, Ugie, Maclear, Mt. Fletcher Matatiele, Cederville,Kokstad,join R56 via UMzimkhulu,Harding,Port Shepstone,Richmond and Durban,Brook street taxi rank drop and pickup and return on the same route
- 7.1.1.2 Queenstown (Origin), Umtata (Destination) ecbrcchd136(3100HT3100LI10046149) From authorized Queenstown Rank, along N6, along R61, join Tsomo Raod via Ngamakwe to Ndabakazi junction, join N2, join Tsomo Raod via Ngamakwe to Ndabakazi junction, join N2 via Butterworth to authorized Umtata Rank and return.
- 7.1.1.2 Queenstown (Origin), Umtata (Destination) ecbrcchd137(3100HT3100LI10046150)From authorized Queenstown Rank, along N6, along R61 via Cofimvaba and Engcobo to authorized Umtata Rank and return.
- 7.1.1.2 Queenstown (Origin), Johannesburg Other (Johannesburg South) (Destination) ecbrcchd134(3100HT12059J10046147)From authorized Queenstown Rank, along N6 via Aliwal North and Smithfield, join the N1 and bypass Bloemfontein, along N1 via Kroonstad and the Kroonval Toll Gate to authorized Johannesburg Rank and return.
- 7.1.1.3 Queenstown (Origin), Johannesburg Other (Johannesburg South) (Destination) ecbrcchd135(3100HT12059J10046148)From authorized Queenstown Rank, along N6 via Aliwal North to Bloemfontein, along R30 via Theunissen and Orkney to Klerksdorp, along N12 via Potchefstroom to authorized Johannesburg Rank and return.
- 7.1.1.3 Queenstown (Origin), Sterkspruit (Destination) ecbrcchd132(3100HT3100K110046144)From authorized Queenstown Rank, along N6 via Jamestown to Aliwal North, along R58, along R392 via Herschel to authorized Sterkspruit Rank and return.
- 7.1.1.3 Queenstown (Origin), Welkom (Destination) ecbrcchd133(3100HT7100MF10046145)From authorized Queenstown Rank, along N6 via Aliwal North to Bloemfontein, along R30 via Theunissen to authorized Welkom Rank and return.
- 7.1.1.3 Queenstown (Origin), Cape Town CBD (City of Cape Town) (Destination) - ecbrcchd130(3100HT4209SS10046142)From authorized Queenstown Rank, along N6, join R61 via Cradock, join N9 via Graaff-Reinet and Uniondale, join N12 to Geoge, along N2 via Mossel Bay and Somerset West to authorized Cape Town Rank and return.
- 7.1.1.3 Queenstown (Origin), Cape Town CBD (City of Cape Town) (Destination) ecbrcchd131(3100HT4209SS10046143)From authorized Queenstown Rank, along N6, join R61 via Cradock, join N9 to Aberdeen, along R61 to Beaufort West, along N1 via Laingsburg and Paarl to authorized Cape Town Rank and return.
- 7.1.1.3 Queenstown (Origin), Mosselbay (Destination) ecbrcchd128(3100HT4100EE10046140)From authorized Queenstown Rank, along N6, along R61 via Cradock, join N9, along N9 via Graaff Reinet and Uniondale, join N12, along N12 to George, along N2 to authorized Mosselbay Rank and return.
- Queenstown (Origin), Cape Town CBD (City of Cape Town) (Destination) ecbrcchd129(3100HT4209SS10046141)From 7.1.1.3 authorized Queenstown Rank, along N6, join R61, join R67 via Whittlesea, join N2 via Grahamstown and Somerset West to authorized Cape Town Rank and return.
- 7.1.1.3 Queenstown (Origin), George (Destination) ecbrcchd126(3100HT41006410046137) From authorized Queenstown Rank, along N6, along R61 via Cradock, join N9, along N9 via Graaff Reinet and Uniondale, join N12, along N12 to authorized George Rank and return.
- Queenstown (Origin), Mosselbay (Destination) ecbrcchd127(3100HT4100EE10046139)From authorized Queenstown 7.1.1.3 Rank, along N6 to R61, along R61 to R67, along R67 via Whittlesea, join N2 via Grahamstown, Port Elizabeth and George to authorized Mosselbay Rank and return.

3) P.O. BOX 183, ENGCOBO, ENGCOBO, 5050 United

Gazette Number: CHRIS HANI16 (16 May 2017)

Engcobo Taxi Association

5) 1 x 9 (Seating)

6)

7.1.) Proposed List of Routes

7.1.1.) Minibus taxi-type service

7.1.1.1. Engcobo (Origin), Durban Taxi Rank (Destination) - ecbrcchd2440(31005D20018410200557)From Engcobo Taxi Rang

¹⁾ AOECCHLB13417 2) M XUMA 6910125010086 New OI

⁶

⁴⁾ not available

towards Mqanduli via Idutywa, Port St Johns, Lusikisiki, Flagstaff, Bizana, Port Edward or via Bulwa, Underberg, Bethlehem, Villiers, Standerton or towards Umtata via Tsolo Qumbu, Mount Frere, Mount Ayliff, Kokstad, Umzimkulu, Ixopo, Pietermaritzburg or via Portshepston to Durban and return either way.

- 7.1.1.2. Engcobo (Origin), Cape Town Taxi Rank(Cape Town) (Destination) ecbrcchd2441(31005D4000WB10200558)From Engcobo Taxi Rank via Tsomo, Cofimvaba, Queenstown, take R61 via Tarkastad, Cradock join Graaff-Reinet, Aberdeen, Bloemfontein, Leeu-Gamka, Laingsburg, Toiseriver, Worcester, Paarl take N6 via Cathcart, Stutterheim, King William's Town, East London, Port Alfred, Alexandria, or join R67 via Whittlesea, Fort Beaufort, Grahamstown, join N2 via Port Elizabeth, Humansdorp, Plettenberg bay, Knysna, Wilderness, George, Mosselbay, Riversdale, Heideberg, Swellendam via Montagu or join R72 via Durbanville, Bellville, Milnerton, Kraaifontein, Kuilsriver, Stellenbosch join N2 via Caledon, Campsbay, Grabouw, Somerset west, Strand or join R397 via Molteno, Burgersdorp, Bethuli, Steynsberg, Middleburg or join N9 via Willowmore, Uniondale join N12 via Oudtshoorn, join R62 via Ladysmith, via Ceres, Wellington, Boland area, Khayelitsha, Nyanga, Phillipi, Langa to Cape Town and return either way.
- 7.1.1.3. Engcobo (Origin), JOHANNESBURG PARK CITY MAIN TAXI RANK (Destination) ecbrcchd2442(31005D1001S010200559)From Engcobo via Elliot, Barkly East, Lady Grey, Sterkspruit, Zastron, Wepener, Hobhouse, Tweespruit, Verkeerdevlei, join N1 via Lady Brand, Clocolan, Wellington, Senekal, Heilbron, Sasolburg, Vereeniging, Natalspruit, Germiston, Voslorus, Daveyton, Witbank or via Indwe, Dordrecht, Jamestown, Aliwal North, Rouxville, Smithfield, Redersburg, Bloemfontein, join N1 via Wynburg, Ventersburg, Kroonstad, Pretoria, Polokwane, or via Brandfort, Theunissen, Welkom, Virginia, Orkney, Klerksdorp, Ventersdorp, Rustenburg, Northern, Thabazimbi, Liphalele, or via Parys, Fochville Carletonville to Johannesburg and return either way
- 7.1.1.4. Engcobo (Origin), Welkom (Via Point 1), Rustenburg (Via Point 2), Klerksdorp (Destination) ecbrcchd244(31005D61009S10047016)From Ngcobo taxi rank join R30 to Welkom, Rusternburg, Klerksdorp and return on the same route
- 7.1.1.5. Engcobo (Origin), Pretoria (Destination) ecbrcchd242(31005D1100HM10047014)From Ngcobo taxi rank join N1 to Bloemfontein, Germiston, Johannesburg, Pretoria and return.
- 7.1.1.6. Engcobo (Origin), Pietermaritzburg (PMB/Msunduzi) (Destination) ecbrcchd243(31005D22068T10047015)From Ngcobo taxi rank join R61 to Umthatha join N2 to Umzimkhulu join R56 to Matatiele, Mt'Fletcher, Ixhopo, Richmond, Pietermaritzburg and return
- 7.1.1.7. Engcobo (Origin), Cape Town CBD (City of Cape Town) (Destination) ecbrcchd240(31005D4209SS10047012)From Ngcobo taxi rank join R61 to Umthatha via Mqanduli, join N2 to Idutywa, Butterworth, East London, King Williams'town, Grahamstown, Port Elizabeth, Cape Town and return.
- 7.1.1.8. Engcobo (Origin), Bizana (Destination) ecbrcchd241(31005D31001F10047013)From Ngcobo taxi rank join R61 to Umthatha Lebode, Ngqeleni, Port St Johns, Flagstaff, Bizana and return
- 7.1.1.9. Engcobo (Origin), Kokstad (Destination) ecbrcchd238(31005D21009Z10047010)Passengers and their personal effects from Ngcobo join R61 to Umthatha join N2 to Tsolo, Qumbu, Mt'Frere, Mt' Ayliff, Kokstad, Mgababa and return
- 7.1.1.1 Engcobo (Origin), Paarl (Destination) ecbrcchd239(31005D4100GH10047011)From Ngcobo taxi rank join R61 to Tsomo, Cofimvaba, Queenstown, Tarkatad, Cradock, Graafreinet, Arbedeen, Beaufort West, Lynsburg, Toiseriver, Wocester, Paarl and return

1) AOE(CCHLB1343	7 2) LWANDO Mnyamana 8406175764	084 3) P. O. BOX 393,	LADY FRERE, LADY FRERE, 5410)
1 4) not a 6)	vailable	New OL	5) 1 x 14 (Seating)	CHRIS HANI16 (16 May 2017)	
7.1.) Pro	oposed List o		Gazelle Number.		
,	Charter servi				
7.1.1.1.		(Origin), Lady Frere (Destination) - ecbr rsonal effects on pre-arranged trips fror			persons
 3		2) MZIMASI ROOI SIGIGABA 6503045868087	3) P.O.BOX 536, L	ADY FRERE, EASTERN CAPE, 54	10
4) not a 6)	vailable	New OL	5) 1 x 32 (Seating) Gazette Number:	CHRIS HANI16 (16 May 2017)	
,	oposed List o Charter servi				
7.1.1.1 Lady Frere (Origin), Lady Frere (Destination) - ecbrcchdchar002(3100BC3100BC00132877)The conveyence of persons and their personal effects on pre-arranged trips from Lady Frere to points within RSA and return back					
 1) AOE0 5	CCHLB1344	2 2) KOKO ELVIS NOHANYAZA 5003045472080	3) PO BOX 44, QL HEWU TAXI AS	JEENSTOWN, QUEENSTOWN, 532 SOCIATION	20
4) not a 6)	vailable	New OL	5) 1 x 21 (Seating) Gazette Number:	CHRIS HANI16 (16 May 2017)	
,	oposed List o Minibus taxi-				
,		iype service Hewu) (Origin), Rustenburg Taxi Rank(Rustenburg) (Destinatior) -	
	ecbrochd0011(3001DS6000YJ10190050)From Whittlesea taxi rank to Rustenburg taking R67 towards Queenstown, via Queenstion along N6 towards Jamestown, via Jamestown, Alwal North, Rouxville, along R28 towards Wepenaar, via Wepenaar, Houbhouse, Ladybrandt, Ficksburg, Clocolan, Bethelehem, Waden, Frede, Standerton, Bethalie, Emerlo, Caroline, Nelspruit, Middleberg, Secunda, Witbank, Polokwana or along N6 via Smithfield, Reddersburg, Bloemfontein, join N1 towards Kroonstad via Brandford, Theunesson, Virginia, Welkom, Bothaville, Oddendaalsrust, Klerksdorp, Johannesburg, Pretoria, Orkney, Ventersdorp, Debby to Rustenburg and return either way on the same routes				
7.1.1.2. Whittlesea (Hewu) (Origin), Cape Town Taxi Rank(Cape Town) (Destination) - ecbrcchd0012(3001DS4000WB10190052)From Whittlesea to Cape Town along R67 via Queenstown, Sterkstroom, Molteno, Burgesdorp, Venterstad, Colesburg, Middleburg Cape, or along R61 via Tarkastad, Cradock, Graaf-Reinet, Aberdeen, Willowmore, George, Oudtshoorn, Uniondale, Mosselbay, Riversdale, Stellenbosch, Strand or Beaufort West, Wocerster, Robertson, Paarl, Belville, Khayelitsha, Phillipi, Nyanga, Langa to Cape Town and return either way on the same routes					inet, ort West,
7.1.1.3. Whittlesea (Hewu) (Origin), Durban Taxi Rank (Destination) - ecbrcchd0021(3001DS20018410201389)From Whittlesea Taxi Rank join R66 via Queenstown, join R392 via Dordrecht, Maclear, Tsolo, join R61 via Cofimvaba, Engcobo, Umtata, Tsomo, Ngqamakwe, Ndabakazi, join N2 via Butterworth, Idutywa, Tsolo, Qumbu, Mount Frere, Mount Ayliff, Kokstad, join R56 via Umzimkhulu, Harding, Port Shepstone, Umzinto, Ixopo, Amanzimtoti, Isipingo, Umlazi, via Richmnond, Pietermaritzburg to Durban and return either way on the same route.				, Umtata, kstad,	
7.1.1.4.	Whittlesea Bloemfontei Bramfort, TI Ventersdorp take R26 via via Batplas, R707 via Se Springs, Ke Westonaria	Hewu) (Origin), MESSINA TAXI RANK Faxi Rank join R67 via Queenstown, joir n, join N1 via Ventersburg, Kroonstad, o neunissen, join R30 via Virginia, Welkor o, Rustenburg, or via Potchefstroom, Sa a Hobhouse, Ladybrand, Fickburg, Forie Barberton, Bethal, Secunda, join R35 v enekal, Petrustein, Helbron, Vereeniging mpton Park, Tembisa, Sandton, Randbu , Carletonville, Rustenburg, Marikana, B to Musina and return either way on the	n N6 via Jamestown, Aliv pr join R26 via Zastron, V n, Odendaalsrus, Bothav solburg, Sebokeng, Van esburg, Bethlehem, Harri ia Middelburg, Nelspruit, I, Meyerton, Alberton, Ge urg, Krugersdorp, Roode ritz, Garankuwa, Mabopa	val North, Rouxville, Smithfield, Redo Vepener, join R702 via Dewetsdorp, ille, Orkney, Stifontein, Klerksdorp, derbylpark, Lichtenburg, Swartrugge smith, Vrede, Standerton, Ermelo, ta or join R26 via Hobhouse, Tweespr ermiston, Boksburg, Benoni, Brakpar poort, Randfontein, Johannesburg, S	dersburg, or via ns, or ake N17 uit, join n, Soweto,
7.1.1.5.	Whittlesea I	Sada (Origin), Whittlesea/Sada (Destina Rank, along R67 to Lambo, McBride, Mł Qxton, Yonda, Zweledinga, Hakney, M	kula, Kamastone, Didima	na, Gonshini, Sada, Dyamala, Engo	

- 7.1.1.6. Whittlesea/Sada (Origin), Queenstown (Destination) ecbrcchd012(3100MO3100HT00045990)From authorized Whittlesea Rank, along R67, join R61 to authorized Queenstown Rank and return.
- 7.1.1.7. Whittlesea/Sada (Origin), King Williams Town (Destination) ecbrcchd013(3100MO31009P10045991)From authorized Whittlesea Rank, along R67, join R345 to Cathcart, along N6 to Stutterheim, along R346 to authorized King Williams Town Rank and return.
- 7.1.1.8. Whittlesea/Sada (Origin), King Williams Town (Destination) ecbrcchd014(3100MO31009P10045992)From authorized Whittlesea Rank, along R67 to Fort Beaufort, along R63 via Alice to authorized King Williams Town Rank and return.
- 7.1.1.9. Whittlesea/Sada (Origin), Johannesburg Other (Johannesburg South) (Destination) ecbrcchd015(3100MO12059J10045993)From authorized Whittlesea Rank, along R67, join R61 to Queenstown, along N6 via Aliwal North and Smithfield, join the N1 and bypass Bloemfontein, along N1 via Kroonstad and the Kroonval Toll Gate to authorized Johannesburg Rank and return.
- 7.1.1.1 Whittlesea/Sada (Origin), Port Elizabeth (Destination) ecbrcchd016(3100MO3100NP10045994)From authorized Whittlesea Rank, along R67 via Fort Beaufort, join N2 via Grahamstown to authorized Port Elizabeth Rank and return.
- 7.1.1.1 Whittlesea/Sada (Origin), Mosselbay (Destination) ecbrcchd017(3100MO4100EE10045995)From authorized Whittlesea Rank, along R67 via Fort Beaufort, join N2 via Grahamstown, Port Elizabeth and George to authorized Mosselbay Rank and return.
- 7.1.1.1 Whittlesea/Sada (Origin), Cape Town CBD (City of Cape Town) (Destination) ecbrcchd018(3100MO4209SS10045996)From authorized Whittlesea Rank, along R67 via Fort Beaufort, join N2 via Grahamstown, Port Elizabeth, Mosselbay and Somerset West to authorized Cape Town Rank and return.
- 7.1.1.1 Whittlesea/Sada (Origin), Cape Town CBD (City of Cape Town) (Destination) ecbrcchd019(3100MO4209SS10045997)From authorized Whittlesea Rank, along R67, join R61, along R61 via Cradock, join N9 to Aberdeen, along R61 to Beaufort West, along N1 via Laingsburg and Paarl to authorized Cape Town Rank and return.
- 7.1.1.1 Whittlesea (Hewu) (Origin), Cape Town Taxi Rank(Cape Town) (Destination) ecbrcchd0023(3001DS4000WB10201392)From Whittlesea Taxi Rank via Queenstown join R61 via Tarkastad, Cradock, join N9 via Graaff-Reinet, Aberdeen, turn right and join R61 via Beaufort West, join N1 via Laingsburg, Worcester, Wellington, Paarl, Durbanville, Milnerton, Kraaifontein, Kuilsriver, Stellenbosch, or via Fort Beaufort, Grahamstown, join N2 via Port Elizabeth, Humansdorp, Plettenbergbay, Knysna, Wilderness, George, Mosselbay, Riversdale, Heidelberg, Swellendam, join R318 via Montagu, Robertson, Ashton, Villersdorp, Caledon, join N2 via Cansbaai, Hermanus, Grabouw, Somerset West, Strand, Ceres, Wellington, Boland Areas, Khayelitsha, Nyanga, Phillipi, Langa, or join R397 via Molteno, Burgersdorp, Bethuli, join N1 via Richmond, Middleburg, join N10 via Hannover, join N1 via Richmond, De Aar, Beaufort West to Cape Town and return either way on the same route.

1) AOECCHLB13442 2) ANDILE GEQIWE 6312295371085	3) P.O. BOX 85, WHITTLESEA, WHITTLESEA, 5360
7	HEWU TAXI ASSOCIATION
4) not available New OL	5) 1 x 15 (Seating)
6)	Gazette Number: CHRIS HANI16 (16 May 2017)

7.1.) Proposed List of Routes

7.1.1.) Minibus taxi-type service

- 7.1.1.1. Whittlesea (Hewu) (Origin), Durban Taxi Rank (Destination) ecbrcchd0021(3001DS20018410201389)From Whittlesea Taxi Rank join R66 via Queenstown, join R392 via Dordrecht, Maclear, Tsolo, join R61 via Cofimvaba, Engcobo, Umtata, Tsomo, Ngqamakwe, Ndabakazi, join N2 via Butterworth, Idutywa, Tsolo, Qumbu, Mount Frere, Mount Ayliff, Kokstad, join R56 via Umzimkhulu, Harding, Port Shepstone, Umzinto, Ixopo, Amanzimtoti, Isipingo, Umlazi, via Richmnond, Pietermaritzburg to Durban and return either way on the same route.
- 7.1.1.2. Whittlesea (Hewu) (Origin), MESSINA TAXI RANK (Destination) ecbrcchd0022(3001DS5001CQ10201391)From Whittlesea Taxi Rank join R67 via Queenstown, join N6 via Jamestown, Aliwal North, Rouxville, Smithfield, Reddersburg, Bloemfontein, join N1 via Ventersburg, Kroonstad, or join R26 via Zastron, Wepener, join R702 via Dewetsdorp, or via Bramfort, Theunissen, join R30 via Virginia, Welkom, Odendaalsrus, Bothaville, Orkney, Stifontein, Klerksdorp, Ventersdorp, Rustenburg, or via Potchefstroom, Sasolburg, Sebokeng, Vanderbylpark, Lichtenburg, Swartruggens, or take R26 via Hobhouse, Ladybrand, Fickburg, Foriesburg, Bethlehem, Harrismith, Vrede, Standerton, Ermelo, take N17 via Batplas, Barberton, Bethal, Secunda, join R35 via Middelburg, Nelspruit, or join R26 via Hobhouse, Tweespruit, join R707 via Senekal, Petrustein, Helbron, Vereenging, Meyerton, Alberton, Germiston, Boksburg, Benn, Brakpan, Springs, Kempton Park, Tembias, Sandton, Randburg, Krugersdorp, Roodepoort, Randfontein, Johannesburg, Soweto, Westonaria, Carletonville, Rustenburg, Marikana, Britz, Garankuwa, Mabopane, Themba, Wambath, Modimolle, Polokwane, to Musina and return either way on the same route.

- 7.1.1.3. Whittlesea (Hewu) (Origin), Cape Town Taxi Rank(Cape Town) (Destination) ecbrcchd0023(3001DS4000WB10201392)From Whittlesea Taxi Rank via Queenstown join R61 via Tarkastad, Cradock, join N9 via Graaff-Reinet, Aberdeen, turn right and join R61 via Beaufort West, join N1 via Laingsburg, Worcester, Wellington, Paarl, Durbanville, Milnerton, Kraaifontein, Kuilsriver, Stellenbosch, or via Fort Beaufort, Grahamstown, join N2 via Port Elizabeth, Humansdorp, Plettenbergbay, Knysna, Wilderness, George, Mosselbay, Riversdale, Heidelberg, Swellendam, join R318 via Montagu, Robertson, Ashton, Villersdorp, Caledon, join N2 via Cansbaai, Hermanus, Grabouw, Somerset West, Strand, Ceres, Wellington, Boland Areas, Khayelitsha, Nyanga, Phillipi, Langa, or join R397 via Molteno, Burgersdorp, Bethuli, join N1 via Richmond, Middleburg, join N10 via Hannover, join N1 via Richmond, De Aar, Beaufort West to Cape Town and return either way on the same route.
- 7.1.1.4. Whittlesea (Hewu) (Origin), Rustenburg Taxi Rank(Rustenburg) (Destination) ecbrcchd0011(3001DS6000YJ10190050)From Whittlesea taxi rank to Rustenburg taking R67 towards Queenstown, via Queenstion along N6 towards Jamestown, via Jamestown, Alwal North, Rouxville, along R28 towards Wepenaar, via Wepenaar, Houbhouse, Ladybrandt, Ficksburg, Clocolan, Bethelehem, Waden, Frede, Standerton, Bethalie, Emerlo, Caroline, Nelspruit, Middleberg, Secunda, Witbank, Polokwana or along N6 via Smithfield, Reddersburg, Bloemfontein, join N1 towards Kroonstad via Brandford, Theunesson, Virginia, Welkom, Bothaville, Oddendaalsrust, Klerksdorp, Johannesburg, Pretoria, Orkney, Ventersdorp, Debby to Rustenburg and return either way on the same routes
- 7.1.1.5. Whittlesea (Hewu) (Origin), Cape Town Taxi Rank(Cape Town) (Destination) ecbrcchd0012(3001DS4000WB10190052)From Whittlesea to Cape Town along R67 via Queenstown, Sterkstroom, Molteno, Burgesdorp, Venterstad, Colesburg, Middleburg Cape, or along R61 via Tarkastad, Cradock, Graaf-Reinet, Aberdeen, Willowmore, George, Oudtshoorn, Uniondale, Mosselbay, Riversdale, Stellenbosch, Strand or Beaufort West, Wocerster, Robertson, Paarl, Belville, Khayelitsha, Phillipi, Nyanga, Langa to Cape Town and return either way on the same routes
- 7.1.1.6. Whittlesea/Sada (Origin), Whittlesea/Sada (Destination) ecbrcchd011(3100MO3100MO00045989)From authorized Whittlesea Rank, along R67 to Lambo, McBride, Mkula, Kamastone, Didimana, Gonshini, Sada, Dyamala, Engojimi, Enbekweni, Qxton, Yonda, Zweledinga, Hakney, Muswa, Echibini and Eardley and return.
- 7.1.1.7. Whittlesea/Sada (Origin), Queenstown (Destination) ecbrcchd012(3100MO3100HT00045990)From authorized Whittlesea Rank, along R67, join R61 to authorized Queenstown Rank and return.
- 7.1.1.8. Whittlesea/Sada (Origin), King Williams Town (Destination) ecbrcchd013(3100MO31009P10045991)From authorized Whittlesea Rank, along R67, join R345 to Cathcart, along N6 to Stutterheim, along R346 to authorized King Williams Town Rank and return.
- 7.1.1.9. Whittlesea/Sada (Origin), King Williams Town (Destination) ecbrcchd014(3100MO31009P10045992)From authorized Whittlesea Rank, along R67 to Fort Beaufort, along R63 via Alice to authorized King Williams Town Rank and return.
- 7.1.1.1 Whittlesea/Sada (Origin), Johannesburg Other (Johannesburg South) (Destination) ecbrcchd015(3100MO12059J10045993)From authorized Whittlesea Rank, along R67, join R61 to Queenstown, along N6 via Aliwal North and Smithfield, join the N1 and bypass Bloemfontein, along N1 via Kroonstad and the Kroonval Toll Gate to authorized Johannesburg Rank and return.
- 7.1.1.1 Whittlesea/Sada (Origin), Port Elizabeth (Destination) ecbrcchd016(3100MO3100NP10045994)From authorized Whittlesea Rank, along R67 via Fort Beaufort, join N2 via Grahamstown to authorized Port Elizabeth Rank and return.
- 7.1.1.1 Whittlesea/Sada (Origin), Mosselbay (Destination) ecbrcchd017(3100MO4100EE10045995)From authorized Whittlesea Rank, along R67 via Fort Beaufort, join N2 via Grahamstown, Port Elizabeth and George to authorized Mosselbay Rank and return.
- 7.1.1.1 Whittlesea/Sada (Origin), Cape Town CBD (City of Cape Town) (Destination) ecbrcchd018(3100MO4209SS10045996)From authorized Whittlesea Rank, along R67 via Fort Beaufort, join N2 via Grahamstown, Port Elizabeth, Mosselbay and Somerset West to authorized Cape Town Rank and return.
- 7.1.1.1 Whittlesea/Sada (Origin), Cape Town CBD (City of Cape Town) (Destination) ecbrcchd019(3100MO4209SS10045997)From authorized Whittlesea Rank, along R67, join R61, along R61 via Cradock, join N9 to Aberdeen, along R61 to Beaufort West, along N1 via Laingsburg and Paarl to authorized Cape Town Rank and return.

1) AOECCHLB13442 2) Kholisile Gwayishe 6510255598080 8	3) 10 White Street, Molteno, Molteno, 5500		
4) not available New OL6)	5) 1 x 15 (Seating) Gazette Number: CHRIS HANI16 (16 May 2017)		
7.1.) Proposed List of Routes			
7.1.1.) Charter service			

7.1.1.1. Molteno (Origin), Molteno (Destination) - ecbrcchdchar031(3100E53100E500195607)The conveyence of persons and their personal effects on pre-arranged trips from Molteno to points within RSA to points within RSA and return, subject to specified conditions.

1) AOECCHLB13442 2) VUYO DERICK NTAMBO 7407185522083 QAMATA A/A, SECRETS HILL LOCATION,

9			COFINIVABA, 5.	380 COFINIVABA TAXI ASSOCIATION
4) not a	vailable	New OL	5) 1 x 9 (Seating)	
6)			Gazette Number:	CHRIS HANI16 (16 May 2017)
7.1.) Pr	oposed List o	f Routes		
7.1.1.)	Minibus taxi-t	ype service		
7.1.1.1.	passengers Graafreinet j	Origin), Cape Town CBD (City of Cape Town and their personal effects from Cofimvaba ta join N9 to Arbdeen, Beaufort West, Langeen ulethu, Nyanga, Capetown and return the sa	axi rank join R61 and , Lainsburg, Tourism	
7.1.1.2.		Origin), Durban Metro (Destination) - ecbrcu bo, Umthatha, join N2 via Tsolo to Qumbu, l		
7.1.1.3.	and N6 to Q	Origin), Pretoria (Destination) - ecbrcud118(ueenstown, Jamestown Aliwal North, Rouxv Rustenburg, join N1 to Johannesburg, Kroor	ille, Smithfield, Reed	lersburg, Bloemfontein, Welkom, Orkney,
7.1.1.4.	(Origin), East London (Destination) - ecbrcud 6 to Tsomo, Ngqamakwe, Ndabakazi, join N	`	, , ,
7.1.1.5.		Origin), Butterworth (Destination) - ecbrcud1 Somo, NNdabakazi to Butterworth and retur		0047007)From Cofimvaba taxi rank join R61
7.1.1.6.	(Origin), King Williams Town (Destination) - e I N6 to Cathcart, Stutterheim to King William	`	31009P10047008)From Cofimvaba taxi rank

- 7.1.1.7. Cofimvaba (Origin), Port Elizabeth (Destination) ecbrcud122(3100393100NP10047009)From Cofimvaba taxi rank join T61 and N6 to Cathcart, Seymour, Fort Beafort, Grahamstown join N2 to Port Elizabeth and return on the same route with passengers.
- 7.1.1.8. Cofimvaba Taxi Rank (Origin), JOHANNESBURG PARK CITY MAIN TAXI RANK (Destination) ecbrcud12210(3001E61001S010222036)From Cofimvaba Taxi Rank join R61 via Queenstown pick up and drop off then join N6 to Jamestown via Aliwal North, Rouxville, Smithfield, Redersburg, Bloemfontein, turn right to Hayer Road drop off in Bloemfontein Train Station, pick up, turn right and join Raymond Mhlaba Street, join N1 via Winburg, Ventersburg, Kroonstad, join Villiers Street to Johannesburg Park City Taxi Rank, drop off and load and return back the same route to Cofimvaba Taxi Rank or from Cofimvaba join R61 to Ngcobo turn left then proceed to Cala, Elliot, Indwe, join R58 to Barkly East via Lady Gray, turn right to R392 via Herschel, join R726 to Zastrol, Van Standers, Wepener, Hope House, Ladybrand, Clocoland, Fixburg, join R26 via Fouriesburg, Bethlehem, Twelling, Villiers, join N3 via Hidleburg,Germiston, Bosburg, Albarton to Johannesburg Park Station Taxi Rank, drop off and load and return back the same route to Cofimvaba Taxi Rank
- 7.1.1.9. Cofimvaba Taxi Rank (Origin), Cape Town Taxi Rank(Cape Town) (Destination) ecbrcud12211(3001E64000WB10222038)From Cofimvaba Taxi Rank join R61 via Queenstown pick up at BP Garage, join R67 via Sada, pick up and proceed to Seymour, Fort Beaufort, via Grahamstown, join N2 to Port Elizabeth, Humansdorp, Plettenberg Bay, Knysna, George, Moselbay, drop off and pick up via Hiddleburg, drop off via Swelendam drop off, join R60 to Robertson, drop off and pick up join N2 to Caledon, drop off, join R320 via Harimanus drop off via Hawston, join N2 to Board river via Grabouw, Somerset West, Firgrove to Cape Town allocated Taxi Rank drop off and load and return back pick up from all allocated Taxi Ranks to Cofimvaba Taxi Rank.
- 7.1.1.1 Cofimvaba Taxi Rank (Origin), Rustenburg Taxi Rank(Rustenburg) (Destination) ecbrcud12212(3001E66000YJ10222039)From Cofimvaba Taxi Rank join R61 via Queenstown pick up at Train Station, via Jamestown, Aliwal North pick at Engine Garage, Rouxville, Smithfield, pass Riederburg, turn left take N1 via Bloemfontein, turn left join R30 via Brandfort, pass Theunissen, join R73 via Virginia Taxi Rank via Thabong, join R34 via Odendaalsrus, drop off at Taxi Rank via Bothaville, Orkney, drop off at Engine Garage via Kleksdorp Mines drop off, via Ventersdorp, via Derby turn left to R52 Rustenburg Mines, join M4 Marikana, via Brits, Bob Mines, Siza, Jabula, Ntabeni No. 6, No. 8, join R510 Northam drop off and return to Rustenburg Taxi Rank drop off and pick up from all drop offs and return back to Cofimvaba pick up from all Taxi Ranks.
- 7.1.1.1 Cofimvaba Taxi Rank (Origin), Welkom (Destination) ecbrcud12213(3001E67100MF10222040)From Cofimvaba Taxi Rank join R61 via Queenstown, pick up at Rail Way Station, join N6 via Jamestown pick up at Caltex Garage, via Aliwal North, pick at Engine Garage, via Rouxville, Smithfield, Reddersburg, Church Street, drop off Majakathatha Taxi Rank

join Havery Road drop off at Rail Way Station, pick up join Raymond Mhlaba, join N1 turn left to R30 via Brandfort, drop off via Theunissen drop off at the Garage via Virginia Taxi Rank drop off, join R73 at Welkom Mines drop off, Thabong drop off, Kutlwanong drop off, Seplas drop off, Welkom Taxi Rank drop off and pick up and return back the same route to Cofimvaba pick up from all drop off points.

7.1.1.1 Cofimvaba Taxi Rank (Origin), CARLETONVILLE MAIN TAXI RANK (Destination) -

ecbrcud12214(3001E610000M10222042)From Cofimvaba Taxi Rank, join R61 via Queenstown join N6, via Jamestown, Rouxville, Smithfield, Reddersburg, Church Street via Bloemfontein, turn right to Raymond Mhlaba Street, proceed to N1 pass Verkeerdevier, via Winberg, drop off at Total Garage, proceed straight via Venterburg, via Kroonstad, join R721 via Vredefort, proceed to Parys, join R53 via Potchefstroom, join R500 via Vanderbijlpark, proceed and join R59 via Vereeniging, drop off, proceed to Sebokeng, drop off, join N12 via Lenasia, drop off and proceed to Westonaria, drop off and proceed to Fochville, drop off proceed to Carletonville Taxi Rank drop off join R500 Randfontein drop off, join N14 via Roodepoort, drop off and back to Carletonville Taxi Rank load and return to Cofimvaba (load to all pick up points and authorized taxi ranks)

7.1.1.1 Cofimvaba Taxi Rank (Origin), Middelburg - MP (Destination) - ecbrcud12215(3001E68100DN10235551)From Cofimvaba Taxi Rank join R61 via Queenstown pick at BP Garage via Jamestown, Aliwal North, Rouxville turn right R726 via Zastrom, Van Standerson, Wepener, Hobhouse, turn left to R709 via Thabanchu, join M8 Tweespruit, Lady Brand, clocoland, join R703 via Ficksburg, join R26 via Fouriesburg, Bethlehem, join M5 via Harrismith, turn left to Warden, join R34 via Vrede, join R546 via Standerton drop off at Temporary Rank, join R23 to Heidelberg, Nigel, join M17 via Springs, Delmas Taxi Rank drop off join M12 to Ogies Temporary Taxi Rank drop off join R545 to Kriel Taxi Rank drop off join R544 Emalahleni, Middelburg Taxi Rank drop off join N4 Secunda Taxi Rank drop off and pick up and return back to Cofimvaba and pick up from drop offs taxi Rank

1) AOECCHLB13443 2) VUYO DERICK NTAMBO 74071855220**83** QAMATA A/A, SECRETS HILL LOCATION, 0 COFIMVABA, 5380 4) not available New OL 5) 1 x 21 (Seating) 6) Gazette Number: CHRIS HANI16 (16 May 2017)

7.1.) Proposed List of Routes

7.1.1.) Charter service

7.1.1.1. Cofimvaba (Origin), Cofimvaba (Destination) - ecbrcchdchar013(31003931003900135998)The conveyence of persons and their personal effects on pre-arranged trips from Cofimvaba to points within RSA and return back. No passengers to be picked up on the route

1) AOECCHLB13443 2) MZWANDILE REGINALD PENXE	3) P.O. BOX 5173, QUEENSTOWN, QUEENSTOUN,
1 8111155745083	5320 QUEENSTOWN UNCEDO TAXI ASSOCIATION
4) not available New OL	5) 1 x 15 (Seating)
6)	Gazette Number: CHRIS HANI16 (16 May 2017)

7.1.) Proposed List of Routes

7.1.1.) Minibus taxi-type service

7.1.1.1. Queenstown Taxi Rank (Origin), Bloemfontein (Destination) - ecbrcchd1395(30012K71001G10219231)From Queenstown taxi rank along N6 via Jamestown, Aliwal Noth Rouxville ,Smithfield ,Reddersburg to Bloemfontein Bastioin Square taxi rank drop and pickup and return on the same route

7.1.1.2. Queenstown Taxi Rank (Origin), Witbank (Destination) - ecbrcchd1396(30012K8100MX10219233)From Queenstown taxi rank, along N6 via Jamestown, Aliwal North, Rouxvile, join Smithfield, Reddersburg, Bloemfontein, drop and pickup at Baston Square taxi or join N8 via Kimberly, join N1 via Ventersburg, Kroonstad, or join R26 via Zastron, Wepener, join R10 via Ventersburg, Kroonstad, or join R26 via Zastron, Wepener, join R702 via Dewersdorp, or via Brandford, Theunissen, join R30 via Virginia, Welkom, Odendaalsrus, Bothaville, Orkney, Stillfontein, Klerksdorp, Ventersdorp, Rustenburg, or via Potchefstroom, Sasolburg, Sebokeng, Vanderbylpark, Litchenburg, Swartruggen, or take R26 via Hobhouse, LadyBrand, Ficksburg, Bethlehem, Harrismith, Vrede, Standerton, Ermelo, take N17, via Batplas, Barberton, Bethlal, Secunda drop and pickup at Secunda taxi rank, join R35 via Middleburg, Nelsprui, or join R26 via, Hobhouse, Tweespruit, join R705 via Senekal, Petrustein, Helbron, Vereeniging, Meyerton, Alberton, Germiston, Boksburg, Benoni, Brakpan, Springs, Kempton Park, Tembisa, Sandton, Randburg, Krugersdorp, Roodepoort, Randfontein, Johannesburg, drop and pickup, at Park Station, Soweto, Bekkersdaal, Carltonvile, Rustenburg, Marikana, Brits, Garankuwa, Mabopane, Temba, Warmbath, Modimolle, Polokwane, Musina, or join N4 via Komatipoort to Witbank Ulda Road taxi rank drop and pickup and return on the same route

7.1.1.3. Queenstown Taxi Rank (Origin), Upington Taxi Rank (Destination) - ecbrcchd1393(30012K9001BT10219229)From Queenstown taxi rank along N6 join R56 via Sterkstroom, Molteno,Steynsburg, middleburg, Colesburg,turn to Hannover, De-Aar, Brixtown, Prieska,Grobelaar Shoop to Uppington taxi rank or along N6 join R61 via Tarkastad,Cradock

Middleburg, Colesburg to Uppington taxi rank and return on the same route

- 7.1.1.4. Queenstown Taxi Rank (Origin), Umtata Main Rank (Destination) ecbrcchd1394(30012K30014B10219230)From Queenstown taxi rank along N6 join R61 via Cofimvaba, join Tsomo Road, via Ngqamakwe to Ndabakazi junction join N2 via Butterworth, Idutywa to Umtata taxi rank and back on the same route
- 7.1.1.5. Queenstown Taxi Rank (Origin), Cape Town Taxi Rank(Cape Town) (Destination) ecbrcchd1391(30012K4000WB10219226)From authorised Queenstown taxi rank join R61 via Tarkastad,Cradock,join N9 via Graaf-Reinet,Aberdeen,turn right and join R61 via Beaufort West,join N1 via Laingsburg,Worcester, Wellington,Paarl,Durbanville,Milnerton,Kraaifontein,Kuilsriver,Stellenbosch,or via Fort Beaufort,Grahamstown,on N2,via Port Elizaneth,Humansdorp,Plettenbergbay,Swellendam,join Wilderness,Geoge,Mosselbay,riverdale,Heidelberg,Swellendam,join,R318 via Montagu,Robertson,Aston, Villiersdorp,Caledon,join N2 via Cansbaai, Hermanus, Grabouw,Somerset West,Strand,Ceres,Wellington,Bolalnd areas, Khayelitsha taxi rank drop and pickup,Nyanga taxi rank drop Phillip taxi rank drop,Langa taxi rank drop or join R367 via Molteno,Burgersdorp,Bethuli,join N1 via Richmond,Middleburg join N10 via Hannover,De Aar,Beaufort West to Cape Town Down Station drop and pickup and return on the same route or from ?Queenstown taxi rand alongN6 via Stutterhem join R346 to King Williamstown, along N2 via Port Elizabeth,Mosselbay and Mosselbay and Somerset West to Cape Town Down Station taxi rank drop and pickup and return on the same route
- 7.1.1.6. Queenstown Taxi Rank (Origin), Durban Taxi Rank (Destination) ecbrcchd1392(30012K20018410219227)From Queenstown taxi rank along N6 join R396 via Lsdy Frere,Cala, join R56 via Elliot,Ugie, Maclear, Mt.Fletcher Matatiele, Cederville,Kokstad,join R56 via UMzimkhulu,Harding,Port Shepstone,Richmond and Durban,Brook street taxi rank drop and pickup and return on the same route
- 7.1.1.7. Queenstown (Origin), Queenstown (Destination) ecbrcchd108(3100HT3100HT00046119)From authorized Queenstown Rank, along Victoria Road to Mlungisi and return.
- 7.1.1.8. Queenstown (Origin), Ilinge (Queenstown) (Destination) ecbrcchd109(3100HT320AGM00046120)From authorized Queenstown rank, along N6 to Lessyton, Ezibeleni and Ilinge and return.
- 7.1.1.9. Queenstown (Origin), Thornhill (Tsolwana Rural) (Destination) ecbrcchd110(3100HT3200IJ10046121)From authorized Queenstown Rank, along R61 to Thornhill Rank and return.
- 7.1.1.1 Queenstown (Origin), Whittlesea/Sada (Destination) ecbrcchd111(3100HT3100MO00046122)From authorized Queenstown Rank, along N6, join R67 to authorized Whittlesea Rank and return.
- 7.1.1.1 Queenstown (Origin), Cofimvaba (Destination) ecbrcchd112(3100HT31003910046123)From authorized Queenstown Rank, along N6, join R61 to Cofimvaba Rank and return.
- 7.1.1.1 Queenstown (Origin), Butterworth (Destination) ecbrcchd113(3100HT31002F10046124)From authorized Queenstown Rank, along N6, along R61, join Tsomo Raod via Nqamakwe to Ndabakazi junction, join N2 to authorized Butterworth Rank and return.
- 7.1.1.1 Queenstown (Origin), Tarkastad (Destination) ecbrcchd114(3100HT3100KJ10046125)From authorized Queenstown Rank, along R61 to Tarkastad and return.
- 7.1.1.1 Queenstown (Origin), Cradock (Destination) ecbrcchd115(3100HT31003H10046126)From authorized Queenstown Rank, along R61 via Tarkastad to Cradock and return.
- 7.1.1.1 Queenstown (Origin), King Williams Town (Destination) ecbrcchd116(3100HT31009P10046127)From authorized Queenstown Rank, along N6 to Stutterheim, join R346 to authorized King Williams Town Rank and return.
- 7.1.1.1 Queenstown (Origin), Mdantsane (East London) (Destination) ecbrcchd117(3100HT3204IW10046128)From authorized Queenstown Rank, along N6 to Stutterheim, join R346 to King Williams Town, along N2 to authorized Mdantsane Rank and return.
- 7.1.1.1 Queenstown (Origin), East London (Destination) ecbrcchd118(3100HT31004U10046129)From authorized Queenstown Rank, along N6 via Stutterheim, join Northeast Expressway, along Fitzpatrick Road to authorized East London Rank and return.
- 7.1.1.1 Queenstown (Origin), Lady Frere (Destination) ecbrcchd119(3100HT3100BC10046130)From authorized Queenstown Rank, along N6, join R396 to authorized Lady Frere Rank and return.
- 7.1.1.1 Queenstown (Origin), Dordrecht (Destination) ecbrcchd120(3100HT31004H10046131)From authorized Queenstown Rank, along R392 to authorized Dordrecht Rank and return.
- 7.1.1.2 Queenstown (Origin), Sterkstroom (Destination) ecbrcchd121(3100HT3100K210046132)From authorized Queenstown Rank, along N6, join R56 to authorized Sterkstroom Rank and return.

- 7.1.1.2 Queenstown (Origin), Steynsburg (Destination) ecbrcchd122(3100HT3100K310046133)From authorized Queenstown Rank, along N6, join R56 via Molteno to authorized Steynsburg Rank and return.
- 7.1.1.2 Queenstown (Origin), Burgersdorp (Destination) ecbrcchd123(3100HT31002C10046134)From authorized Queenstown Rank, along N6, join R56 to Molteno, along R397 to authorized Burgersdorp Rank and return.
- 7.1.1.2 Queenstown (Origin), Port Elizabeth (Destination) ecbrcchd124(3100HT3100NP10046135)From authorized Queenstown Rank, along N6 to R61, along R61 to R67, along R67 via Whittlesea, join N2 via Grahamstown to authorized Port Elizabeth Rank and return.
- 7.1.1.2 Queenstown (Origin), George (Destination) ecbrcchd125(3100HT41006410046136)From authorized Queenstown Rank, along N6 to R61, along R61 to R67, along R67 via Whittlesea, join N2 via Grahamstown, Port Elizabeth and Knysna to authorized George Rank and return.
- 7.1.1.2 Queenstown (Origin), George (Destination) ecbrcchd126(3100HT41006410046137)From authorized Queenstown Rank, along N6, along R61 via Cradock, join N9, along N9 via Graaff Reinet and Uniondale, join N12, along N12 to authorized George Rank and return.
- 7.1.1.2 Queenstown (Origin), Mosselbay (Destination) ecbrcchd127(3100HT4100EE10046139)From authorized Queenstown Rank, along N6 to R61, along R61 to R67, along R67 via Whittlesea, join N2 via Grahamstown, Port Elizabeth and George to authorized Mosselbay Rank and return.
- 7.1.1.2 Queenstown (Origin), Mosselbay (Destination) ecbrcchd128(3100HT4100EE10046140)From authorized Queenstown Rank, along N6, along R61 via Cradock, join N9, along N9 via Graaff Reinet and Uniondale, join N12, along N12 to George, along N2 to authorized Mosselbay Rank and return.
- 7.1.1.2 Queenstown (Origin), Cape Town CBD (City of Cape Town) (Destination) ecbrcchd129(3100HT4209SS10046141)From authorized Queenstown Rank, along N6, join R61, join R67 via Whittlesea, join N2 via Grahamstown and Somerset West to authorized Cape Town Rank and return.
- 7.1.1.2 Queenstown (Origin), Cape Town CBD (City of Cape Town) (Destination) ecbrcchd130(3100HT4209SS10046142)From authorized Queenstown Rank, along N6, join R61 via Cradock, join N9 via Graaff-Reinet and Uniondale, join N12 to Geoge, along N2 via Mossel Bay and Somerset West to authorized Cape Town Rank and return.
- 7.1.1.3 Queenstown (Origin), Cape Town CBD (City of Cape Town) (Destination) ecbrcchd131(3100HT4209SS10046143)From authorized Queenstown Rank, along N6, join R61 via Cradock, join N9 to Aberdeen, along R61 to Beaufort West, along N1 via Laingsburg and Paarl to authorized Cape Town Rank and return.
- 7.1.1.3 Queenstown (Origin), Sterkspruit (Destination) ecbrcchd132(3100HT3100K110046144)From authorized Queenstown Rank, along N6 via Jamestown to Aliwal North, along R58, along R392 via Herschel to authorized Sterkspruit Rank and return.
- 7.1.1.3 Queenstown (Origin), Welkom (Destination) ecbrcchd133(3100HT7100MF10046145)From authorized Queenstown Rank, along N6 via Aliwal North to Bloemfontein, along R30 via Theunissen to authorized Welkom Rank and return.
- 7.1.1.3 Queenstown (Origin), Johannesburg Other (Johannesburg South) (Destination) ecbrcchd134(3100HT12059J10046147)From authorized Queenstown Rank, along N6 via Aliwal North and Smithfield, join the N1 and bypass Bloemfontein, along N1 via Kroonstad and the Kroonval Toll Gate to authorized Johannesburg Rank and return.
- 7.1.1.3 Queenstown (Origin), Johannesburg Other (Johannesburg South) (Destination) ecbrcchd135(3100HT12059J10046148)From authorized Queenstown Rank, along N6 via Aliwal North to Bloemfontein, along R30 via Theunissen and Orkney to Klerksdorp, along N12 via Potchefstroom to authorized Johannesburg Rank and return.
- 7.1.1.3 Queenstown (Origin), Umtata (Destination) ecbrcchd136(3100HT3100LI10046149)From authorized Queenstown Rank, along N6, along R61, join Tsomo Raod via Nqamakwe to Ndabakazi junction, join N2, join Tsomo Raod via Nqamakwe to Ndabakazi junction, join N2 via Butterworth to authorized Umtata Rank and return.
- 7.1.1.3 Queenstown (Origin), Umtata (Destination) ecbrcchd137(3100HT3100L110046150)From authorized Queenstown Rank, along N6, along R61 via Cofimvaba and Engcobo to authorized Umtata Rank and return.
- 7.1.1.3 Queenstown (Origin), Durban CBD (Durban Metro) (Destination) ecbrcchd138(3100HT2206LS10046151)From authorized Queenstown Rank, along N6, along R61 via Cofimvaba to Umtata, along N2 via Qumbu and Mount Frere, bypassing Kokstad, along R56 via Umzimkulu and Pietermaritzburg, along N3 to authorized Durban Rank and return.
- 7.1.1.3 Queenstown Taxi Rank (Origin), Cala (Destination) ecbrcchd1390(30012K31002G10219225)From authorised Queenstown taxi rank along N6 join R396 via Lady Frere to Cala taxi rank Mtata road drop and pickup and return on the same route

2

1) AOECCHLB13443 2) Mpumelelo Michael Sirengqe

5811105251081

3) P O BOX 24, LADY FRERE, LADY FRERE, 5410 Lady

Frere Taxi Association

 4) not available 	New OL	5) 1 x 21 (Seating)					
4) Not available6)	New OL		CHRIS HANI16 (16 May 2017)				
0)							
, ,	7.1.) Proposed List of Routes						
7.1.1.) Minibus taxi	i-type service						
	e (Origin), Askeaton (Emalahleni Rural) (Dest Lady Frere Rank, along R396 to Mkapusi, D						
	e (Origin), Bolotwa (Destination) - ecbrcchd04 6, join unmarked gravel road to Bolotwa and		0046025)From authorized Lady Frere Rank,				
	e (Origin), Indwe (Destination) - ecbrcchd0486 6, join secondary road to Indwe Rank and ret		6026)From authorized Lady Frere Rank,				
	e (Origin), Cofimvaba (Destination) - ecbrccho 6, join unmarked gravel road, join R61 to Cof		10046027)From authorized Lady Frere Rank, .urn.				
	e (Origin), Queenstown (Destination) - ecbrcc g R396 to authorized Queenstown Rank and		HT10046028)From authorized Lady Frere				
	e (Origin), King Williams Town (Destination) - <, along R396 to Queenstown, along N6 to S						
	e (Origin), East London (Destination) - ecbrcc g R396 to Queenstown, along N6, join North						
	e (Origin), Cala (Destination) - ecbrcchd053(3 6 to Cala Rank and return.	100BC31002G10046	6031)From authorized Lady Frere Rank,				
	e (Origin), Umtata (Destination) - ecbrcchd05- 6, join unmarked gravel road to R61 via Cofir						
	e (Origin), Sterkspruit (Destination) - ecbrccho g R396 to Elliot, along R58 via Barkly East, j						
Rank, alon	e (Origin), Port Elizabeth (Destination) - ecbro g R396 to Queenstown, along N6 via Stutter own to authorized Port Elizabeth Rank and re	heim, join R346 to Ki					
along R396	e (Origin), George (Destination) - ecbrcchd05 6 to Queenstown, along N6 via Stutterheim, j and Knysna to authorized George Rank and r	oin R346 to King Will	046035)From authorized Lady Frere Rank, liams Town, along N2 via Grahamstown, Port				
Rank, alon	e (Origin), Mosselbay (Destination) - ecbrccho g R396 to Queenstown, along N6 via Stutter and George to authorized Mosselbay Rank a	heim, join R346 to Ki					
along R396	e (Origin), Paarl (Destination) - ecbrcchd059(6 to Queenstown, along N6, along R61 via C ngsburg to authorized Paarl Rank and return.	radock, join N9 to Ab					
authorized	e (Origin), Cape Town CBD (City of Cape Tow Lady Frere Rank, along R396 to Queenstow ia Port Elizabeth, Mosselbay and Somerset V	n, along N6 via Stutt	erheim, join R346 to King Williams Town,				
authorized	e (Origin), Cape Town CBD (City of Cape Tow Lady Frere Rank, along R396 to Queenstow aufort West, along N1 via Laingsburg and Pa	n, along N6, along R	61 via Cradock, join N9 to Aberdeen, along				

7.1.1.1 Lady Frere (Origin), Welkom (Destination) - ecbrcchd062(3100BC7100MF10046040)From authorized Lady Frere Rank, along R396 to Elliot, along R58 via Barkley East to Aliwal North, along N6 to Bloemfontein, along R30 via Theunissen to authorized Welkom Rank and return.

- 7.1.1.1 Lady Frere (Origin), Durban Metro (Destination) ecbrcchd065(3100BC21004R10046043)From authorized Lady Frere Rank, along unmarked gravel road, along R61 via Cofimvaba to Umtata, along N2 via Port Shepstone to authorized Durban Rank and return.
- 7.1.1.1 Lady Frere (Origin), Musina Rural (Destination) ecbrcchd0650(3100BC5100EP10199027)From Lady Frere Taxi Rank join R396 via Queenstown, join N6 via Jamestown, Aliwal North, Rouxville, Smithfield, Reddersburg, Bloemfontein, or join N8 via Kimberley, join N1 via Ventersburg, Kroonstad, or join R26 via Zastron, Wepener, join R702 vis Dewetsdorp, or join R26 via Hobhouse, Tweespruit, join R707 via Senekal, Petrustein, Helbron, Vereeniging, Meyerton, Alberton, Germiston, Boksburg, Benoni, Brakpan, Springs, Kempton Park, Tembisa, Sandton, Randburg, Krugersdorp, Randfontein, Johannesburg, Soweto, Westonaria, Carletonville, Rustenburg, or join R30 via Virginia, Welkom, Odendaalrus, Bothaville, Orkney, Stilfontein, Kleksdorp, Potchestroom, Sasolburg, Sebokeng, Vandebilpark, Lichtenburg, Swartruggens, Pretoria, or join R26 via Hobhouse, Lady Brand, Ficksburg, Fourisburg, Bethlehem, Harrismith, Vrede, Standerton, Ermelo, join N17 via Bethal, Secunda, Middelburg, join N4 via Komatipoort, or join R392 via Dordrecht, Indwe, Cala, join R56 via Elliot, Ugie, Maclear, Mount Fletcher, Matatiele, Kokstad, or join R61 via Cofimvaba, Engcobo, or join R409 via Tsomo, join N2 via Butterworth, Idutywa, Umtata, Tsolo, Qumbu, Kokstad, join R56 via Umzimkulu, Harding, Port Shepstone, Richmond, Durban, Richards Bay, Howick, Escourt, Ladysmith, or via Marikana, Britz, Garankuwa, Mabopane, Themba, Warmbath, Madimolle, Polokwane, Mokopane to Musina and return either way
- 7.1.1.2 Lady Frere (Origin), Johannesburg Other (Johannesburg South) (Destination) ecbrcchd063(3100BC12059J10046041)From authorized Lady Frere Rank, along R396 to Elliot, along R58 via Barkley East to Aliwal North, along N6, join N1 bypassing Bloemfontein via Kroonstad and Vanderbijlpark to authorized Johannesburg Rank and return.
- 7.1.1.2 Lady Frere (Origin), Johannesburg Other (Johannesburg South) (Destination) ecbrcchd064(3100BC12059J10046042)From authorized Lady Frere Rank, along R396 to Elliot, along R58 via Barkley East to Aliwal North, along N6 to Bloemfontein, along R30 via Theunissen and Orkney to Klerksdorp, along N12 via Potchefstroom to authorized Johannesburg Rank and return.
- 7.1.1.2 Lady Frere Taxi Rank (Origin), Cape Town Taxi Rank(Cape Town) (Destination) ecbrcchd0651(30014K4000WB10199034)From Lady Frere Taxi Rank join R396 via Queenstown, join R61 via Tarkastad, Cradock, join N9 via GraafF-Reinet, Aberdeen, or join N6 via Cartcath, Stuttereim, King William's Town, Bisho, East London, join R72 via Port Alfred, Alexandria, or join R61 via Beafort West, join N1 via Lainsburg, Worcester, Wellington, Paarl, Durbanville, Bellville, Milnerton, Kraaifontein, Kuilsriver, Stellenbosch, or join R67 via Whittlesea, Fort Beaufort, Grahamstown, join N2 via Port Elizabeth, Humansdorp, Plettenberg Bay, Knysna, Wilderness, George, Mosselbay, Riversdale, Heidelberg, Swellendam, join R60 via Montagu, or join R318 via Ashton, Villiersdorp, join N2 via Caledon, Cansbaai, Hermanus, Grabouw, Somerset West, Strand, or join R397 via Molteno, Burgersdorp, Bethulie, join R56 via Stynsburg, Middelburg, Hanover, De Aar, Britstown, Upington, Springbok, Malmersbury, Houtbay, Simonstown, or join N9 via Arbedeen, Willowmore, Uniondale, join N12 via Oudshoorn, join R62 via Ladysmith or via Ceres, Wellington, Boland Areas, Khayelitsha, Nyanga, Phillipi, Langa to Cape Town and return either way.
- 7.1.1.2 Lady Frere AA (Lady Frere) (Origin), Lady Frere Taxi Rank (Destination) ecbrcchd0652(3201IO30014K00199035)From Percy, Trust, Hala No. 1 Hala No. 2 or join Secondary Road towards Indwe or unmarked gravel road via Maqashu, Ezingqolweni, Lower Ndonga, Seplan, Lubisi, Askeaton, or from Ngcuka, Ngqoko, Bengu, Lanti, Mbinzana, Luqolo, Rwantsana, Tshatshu, Nkolonga, Sikhwanqeni, Nqiningana, Bolotwa, Mpotulo, Xonxa, Kundulu, Gqebenya, Matyantya, Macibini, Mckaysnek, Dubeni, Mtsheko, or from Cacadu, Mount Arthur, Makapusi, Jojweni, Vaalbank, Zingquthu, Swartwater, Qoqodala, Tsembeyi, Buffeldorrens, Mgqukhwebe, Bankies, Mhlanga, Macubeni, Guba, Maqubela, Greyspan, Cumakala, Ngqanda to Lady Frere and return either way.
- 1) AOECCHLB13443 2) AM Mzi 5002125719089
 3) Trust Farms, Lady Frere, Lady Frere, 5410 Lady Frere Taxi Association

 4) not available
 New OL
 5) 1 x 15 (Seating)

 6)
 Gazette Number:
 CHRIS HANI16 (16 May 2017)
- 7.1.) Proposed List of Routes
- 7.1.1.) Minibus taxi-type service
- 7.1.1.1. Lady Frere AA (Lady Frere) (Origin), Lady Frere Taxi Rank (Destination) ecbrcchd0652(3201IO30014K00199035)From Percy, Trust, Hala No. 1 Hala No. 2 or join Secondary Road towards Indwe or unmarked gravel road via Maqashu, Ezingqolweni, Lower Ndonga, Seplan, Lubisi, Askeaton, or from Ngcuka, Ngqoko, Bengu, Lanti, Mbinzana, Luqolo, Rwantsana, Tshatshu, Nkolonga, Sikhwanqeni, Nqiningana, Bolotwa, Mpotulo, Xonxa, Kundulu, Gqebenya, Matyantya, Macibini, Mckaysnek, Dubeni, Mtsheko, or from Cacadu, Mount Arthur, Makapusi, Jojweni, Vaalbank, Zingquthu, Swartwater, Qoqodala, Tsembeyi, Buffeldorrens, Mgqukhwebe, Bankies, Mhlanga, Macubeni, Guba, Maqubela, Greyspan, Cumakala, Ngqanda to Lady Frere and return either way.
- 7.1.1.2. Lady Frere (Origin), Johannesburg Other (Johannesburg South) (Destination) -

ecbrcchd064(3100BC12059J10046042)From authorized Lady Frere Rank, along R396 to Elliot, along R58 via Barkley East to Aliwal North, along N6 to Bloemfontein, along R30 via Theunissen and Orkney to Klerksdorp, along N12 via Potchefstroom to authorized Johannesburg Rank and return.

- 7.1.1.3. Lady Frere (Origin), Durban Metro (Destination) ecbrcchd065(3100BC21004R10046043)From authorized Lady Frere Rank, along unmarked gravel road, along R61 via Cofimvaba to Umtata, along N2 via Port Shepstone to authorized Durban Rank and return.
- 7.1.1.4. Lady Frere (Origin), Musina Rural (Destination) ecbrcchd0650(3100BC5100EP10199027)From Lady Frere Taxi Rank join R396 via Queenstown, join N6 via Jamestown, Aliwal North, Rouxville, Smithfield, Reddersburg, Bloemfontein, or join N8 via Kimberley, join N1 via Ventersburg, Kroonstad, or join R26 via Zastron, Wepener, join R702 vis Dewetsdorp, or join R26 via Hobhouse, Tweespruit, join R707 via Senekal, Petrustein, Helbron, Vereeniging, Meyerton, Alberton, Germiston, Boksburg, Benoni, Brakpan, Springs, Kempton Park, Tembisa, Sandton, Randburg, Krugersdorp, Randfontein, Johannesburg, Soweto, Westonaria, Carletonville, Rustenburg, or join R30 via Virginia, Welkom, Odendaalrus, Bothaville, Orkney, Stilfontein, Kleksdorp, Potchestroom, Sasolburg, Sebokeng, Vandebilpark, Lichtenburg, Swartruggens, Pretoria, or join R26 via Hobhouse, Lady Brand, Ficksburg, Fourisburg, Bethlehem, Harrismith, Vrede, Standerton, Ermelo, join N17 via Bethal, Secunda, Middelburg, join N4 via Komatipoort, or join R392 via Dordrecht, Indwe, Cala, join R56 via Elliot, Ugie, Maclear, Mount Fletcher, Matatiele, Kokstad, or join R61 via Cofimvaba, Engcobo, or join R409 via Tsomo, join N2 via Butterworth, Idutywa, Umtata, Tsolo, Qumbu, Kokstad, join R56 via Umzimkulu, Harding, Port Shepstone, Richmond, Durban, Richards Bay, Howick, Escourt, Ladysmith, or via Marikana, Britz, Garankuwa, Mabopane, Themba, Warmbath, Madimolle, Polokwane, Mokopane to Musina and return either way
- 7.1.1.5. Lady Frere Taxi Rank (Origin), Cape Town Taxi Rank(Cape Town) (Destination)
 - ecbrcchd0651(30014K4000WB10199034)From Lady Frere Taxi Rank join R396 via Queenstown, join R61 via Tarkastad, Cradock, join N9 via GraafF-Reinet, Aberdeen, or join N6 via Cartcath, Stuttereim, King William's Town, Bisho, East London, join R72 via Port Alfred, Alexandria, or join R61 via Beafort West, join N1 via Lainsburg, Worcester, Wellington, Paarl, Durbanville, Bellville, Milnerton, Kraaifontein, Kuilsriver, Stellenbosch, or join R67 via Whittlesea, Fort Beaufort, Grahamstown, join N2 via Port Elizabeth, Humansdorp, Plettenberg Bay, Knysna, Wilderness, George, Mosselbay, Riversdale, Heidelberg, Swellendam, join R60 via Montagu, or join R318 via Ashton, Villiersdorp, join N2 via Caledon, Cansbaai, Hermanus, Grabouw, Somerset West, Strand, or join R397 via Molteno, Burgersdorp, Bethulie, join R56 via Stynsburg, Middelburg, Hanover, De Aar, Britstown, Upington, Springbok, Malmersbury, Houtbay, Simonstown, or join N9 via Arbedeen, Willowmore, Uniondale, join N12 via Oudshoorn, join R62 via Ladysmith or via Ceres, Wellington, Boland Areas, Khayelitsha, Nyanga, Phillipi, Langa to Cape Town and return either way.
- 7.1.1.6. Lady Frere (Origin), Welkom (Destination) ecbrcchd062(3100BC7100MF10046040)From authorized Lady Frere Rank, along R396 to Elliot, along R58 via Barkley East to Aliwal North, along N6 to Bloemfontein, along R30 via Theunissen to authorized Welkom Rank and return.
- 7.1.1.7. Lady Frere (Origin), Johannesburg Other (Johannesburg South) (Destination) ecbrcchd063(3100BC12059J10046041)From authorized Lady Frere Rank, along R396 to Elliot, along R58 via Barkley East to Aliwal North, along N6, join N1 bypassing Bloemfontein via Kroonstad and Vanderbijlpark to authorized Johannesburg Rank and return.
- 7.1.1.8. Lady Frere (Origin), Cape Town CBD (City of Cape Town) (Destination) ecbrcchd060(3100BC4209SS10046038)From authorized Lady Frere Rank, along R396 to Queenstown, along N6 via Stutterheim, join R346 to King Williams Town, along N2 via Port Elizabeth, Mosselbay and Somerset West to authorized Cape Town Rank and return.
- 7.1.1.9. Lady Frere (Origin), Cape Town CBD (City of Cape Town) (Destination) ecbrcchd061(3100BC4209SS10046039)From authorized Lady Frere Rank, along R396 to Queenstown, along N6, along R61 via Cradock, join N9 to Aberdeen, along R61 to Beaufort West, along N1 via Laingsburg and Paarl to authorized Cape Town Rank and return.
- 7.1.1.1 Lady Frere (Origin), Mosselbay (Destination) ecbrcchd058(3100BC4100EE10046036)From authorized Lady Frere Rank, along R396 to Queenstown, along N6 via Stutterheim, join R346 to King Williams Town, along N2 via Port Elizabeth and George to authorized Mosselbay Rank and return.
- 7.1.1.1 Lady Frere (Origin), Paarl (Destination) ecbrcchd059(3100BC4100GH10046037)From authorized Lady Frere Rank, along R396 to Queenstown, along N6, along R61 via Cradock, join N9 to Aberdeen, along R61 to Beaufort West, along N1 via Laingsburg to authorized Paarl Rank and return.
- 7.1.1.1 Lady Frere (Origin), Port Elizabeth (Destination) ecbrcchd056(3100BC3100NP10046034)From authorized Lady Frere Rank, along R396 to Queenstown, along N6 via Stutterheim, join R346 to King Williams Town, along N2 via Grahamstown to authorized Port Elizabeth Rank and return.
- 7.1.1.1 Lady Frere (Origin), George (Destination) ecbrcchd057(3100BC41006410046035)From authorized Lady Frere Rank, along R396 to Queenstown, along N6 via Stutterheim, join R346 to King Williams Town, along N2 via Grahamstown, Port Elizabeth and Knysna to authorized George Rank and return.
- 7.1.1.1 Lady Frere (Origin), Umtata (Destination) ecbrcchd054(3100BC3100LI10046032)From authorized Lady Frere Rank, along R396, join unmarked gravel road to R61 via Cofimvaba to authorized Umtata Rank and return.
- 7.1.1.1 Lady Frere (Origin), Sterkspruit (Destination) ecbrcchd055(3100BC3100K110046033)From authorized Lady Frere Rank, along R396 to Elliot, along R58 via Barkly East, join R392 to authorized Sterkspruit Rank and return.

- 7.1.1.1 Lady Frere (Origin), East London (Destination) ecbrcchd052(3100BC31004U10046030)From authorized Lady Frere Rank, along R396 to Queenstown, along N6, join Northeast Expressway to authorized East London Rank and return.
- 7.1.1.1 Lady Frere (Origin), Cala (Destination) ecbrcchd053(3100BC31002G10046031)From authorized Lady Frere Rank, along R396 to Cala Rank and return.
- 7.1.1.1 Lady Frere (Origin), Queenstown (Destination) ecbrcchd050(3100BC3100HT10046028)From authorized Lady Frere Rank, along R396 to authorized Queenstown Rank and return.
- 7.1.1.1 Lady Frere (Origin), King Williams Town (Destination) ecbrcchd051(3100BC31009P10046029)From authorized Lady Frere Rank, along R396 to Queenstown, along N6 to Stutterheim, along R346 to authorized King Williams Town Rank and return.
- 7.1.1.2 Lady Frere (Origin), Indwe (Destination) ecbrcchd048(3100BC31008I00046026)From authorized Lady Frere Rank, along R396, join secondary road to Indwe Rank and return.
- 7.1.1.2 Lady Frere (Origin), Cofimvaba (Destination) ecbrcchd049(3100BC31003910046027)From authorized Lady Frere Rank, along R396, join unmarked gravel road, join R61 to Cofimvaba Rank and return.
- 7.1.1.2 Lady Frere (Origin), Askeaton (Emalahleni Rural) (Destination) ecbrcchd046(3100BC320AGP00046024)From authorized Lady Frere Rank, along R396 to Mkapusi, Driver's Drift and Askeaton and return.
- 7.1.1.2 Lady Frere (Origin), Bolotwa (Destination) ecbrcchd047(3100BC3100NY10046025)From authorized Lady Frere Rank, along R396, join unmarked gravel road to Bolotwa and return.

1) AOECCHLB13443 2) MALIXOLE WILLIAM ZENZILE		3) P.O. Box 341, CALA, CALA, 5455 Xalanga Taxi		
5	5512245851083	Association		
not available	New OL	5) 1 x 9 (Seating)		
6)		Gazette Number: CHRIS HANI16 (16 May 2017)		

7.1.) Proposed List of Routes

7.1.1.) Minibus taxi-type service

- 7.1.1.1. Cala (Origin), Elliot (Destination) ecbrcchd226(31002G31005400046249)From Cala Rank, along R396 to Elliot Rank and return.
- 7.1.1.2. Cala (Origin), Cala (Destination) ecbrcchd227(31002G31002G00046250)From Cala Rank to Askeaton, Indwana, Seplana, Zuphaphasi, Manzimahle, Langanci, Mthingwevu, Taleni, Nbenge, Nyalasa, Sifondile, Mceula, Zikhonwane, Lafuta, Tsengiwe, Ncora, Mbewula, Manzimdaka, Mnxe, Mgwalana, Rabers and Endwana.
- 7.1.1.3. Cala (Origin), Cofimvaba (Destination) ecbrcchd228(31002G31003910046251)From Cala Rank, along R396, join unmarked gravel road, along R61 to Cofimvaba Rank and return.
- 7.1.1.4. Cala (Origin), Tsomo (Destination) ecbrcchd229(31002G3100L210046252)From Cala Rank, along unmarked road, join R61 to Tsomo and return.
- 7.1.1.5. Cala (Origin), Engcobo (Destination) ecbrcchd230(31002G31005D10046259)From Cala Rank, along R396, join unmarked road via Cala Pass to Engcobo and return.
- 7.1.1.6. Cala (Origin), Lady Frere (Destination) ecbrcchd231(31002G3100BC10046260)From Cala Rank, along R396 to Lady Frere Rank and return.
- 7.1.1.7. Cala (Origin), Indwe (Destination) ecbrcchd232(31002G31008I10046261)From Cala Rank, along R396, join secondary road to Indwe Rank and return.
- 7.1.1.8. Cala (Origin), Dordrecht (Destination) ecbrcchd233(31002G31004H10046262)From Cala Rank, along R396, join secondary road to Indwe, along R56 to Dordrecht Rank and return.
- 7.1.1.9. Cala (Origin), Cape Town CBD (City of Cape Town) (Destination) ecbrcchd234(31002G4209SS10046263)From Cala Rank, along R396 to Queenstown, along N6 via Stutterheim, join R346 to King Williams Town, along N2 via Port Elizabeth, Mosselbay and Somerset West to authorized Cape Town Rank and return.
- 7.1.1.1 Cala (Origin), Cape Town CBD (City of Cape Town) (Destination) ecbrcchd235(31002G4209SS10046264)From Cala Rank, along R396 to Queenstown, along R61 via Cradock, join N9 to Aberdeen, along R61 to Beaufort West, along N1 via Laingsburg and Paarl to authorized Cape Town Rank and return.
- 7.1.1.1 Cala (Origin), Johannesburg Other (Johannesburg South) (Destination) ecbrcchd236(31002G12059J10046265)From

Cala Rank, along R396 to Elliot, along R58 via Barkley East to Aliwal North, along N6, join N1 bypassing Bloemfontein via Kroonstad and Vanderbijlpark to authorized Johannesburg Rank and return.

- 7.1.1.1 Cala (Origin), Johannesburg Other (Johannesburg South) (Destination) ecbrcchd237(31002G12059J10046266)From Cala Rank, along R396 to Elliot, along R58 via Barkley East to Aliwal North, along N6 to Bloemfontein, along R30 via Theunissen and Orkney to Klerksdorp, along N12 via Potchefstroom to authorized Johannesburg Rank and return.
- 7.1.1.1 Cala Taxi Rank (Origin), MESSINA TAXI RANK (Destination) ecbrcchd0238(3001DW5001CQ10201441)From Cala Taxi Rank along R396 via Elliot, via Barkley East, Aliwal North, or via Indwe, Dordrecht, Jamestown, Rouxville, Smithfield, Redersburg, Bloemfontein, or join N8 via Kimberley, join N1 via Ventersburg, Kroonstad, or join R392 via Herschel, Sterkspruit, or join R26 via Zastron, Wepener, join R07 via Senekal, Petrustein, Helbrow, Vereeniging, Meyerton, Alberton, Germiston, Boksburg, Benoni, Brakpan, Springs, Kemptonpark, Tembisa, Sandton, Randburg, Krugersdorp, Randfontein, Johannesburg, Soweto, Westonaria, Carletonville, Rustenburg or join R30 via Virginia, Welkom, Odendaalsrus, Bothaville, Orkney, Stilfontein, Klerksdorp, Potchefstroom, Sasolburg, Sebokeng, Vanderbeilpark, Lichtenburg, Swartruggens, Pretoria or join R26 via Lady Brand, Ficksburg, Fouriesburg, Bethlehem, Harrismith, Vrede, Standerton, Ermelo, join N17 via Bethal, Secunda, Middleburg, join N4 via Komartipoort, or join R392 via Ugie, Maclear, Mount Fletcher, Matatiele, Kokstad, or join R56 towards Umzimkulu, Harding, Portshepston, Richmod, Durban, Richardsbay, Howick, Escourt, Ladysmith, or via Marikana, Brits, Garankuwa, Mabopane, Themba, Wambath, Modimolle, Polokwane to Musina and return either way.
- 7.1.1.1 Cala Taxi Rank (Origin), Cape Town Taxi Rank(Cape Town) (Destination) ecbkrcchd0239(3001DW4000WB10201444)From Cala Taxi Rank via Lady Frere join R396 via Queenstown, take R61 via Tarkastad, Cradock, join N9 via Graaff-Reinet, Aberdeen or join N6 via Cathcart, Stutterheim, King William's Town, East London, Port Alfred, Alexandria or take R67 via Whittlesea, Fortbeaufort, Grahamstown, join N2 via Port Elizabeth, Humansdorp, Plettenberg bay, Knysna, Wilderness, George, Mosselbay, Riversdale, Heideberg, Swellendam, Montagu or join R72 via Durbanville, Bellville, Milnerton, Kraaifontein, Kuilsriver, Stellenbosch or join R318 via Molteno, Burgersdorp, Bethuli, join R56 via Steynsburg, Middleburg, De Aar, Britstown, Upington, Springbok, Malmasberry, Houtbay, Simonstown, or join N9 via Aberdeen, Willmore, Uniondale, join N12 via Oudtshoorn, join R62 via Ladysmith or via Ceres, Wellington, Boland Areas, Khayelitsha, Nyanga, Phillipi, Langa to Cape Town and return either way.
- 1) AOECCHLB13443 2) CELIWE NKANO 8607040932083
 3) PHAKAMISA VILLAGE, NTABETHEMBA, QUEENSTOWN, 5320 QUEENSTOWN UNCEDO TAXI ASSOCIATION

 4) not available
 New OL
 5) 1 x 15 (Seating)

 6)
 Gazette Number:
 CHRIS HANI16 (16 May 2017)
- 7.1.) Proposed List of Routes
- 7.1.1.) Minibus taxi-type service
- 7.1.1.1. Queenstown Taxi Rank (Origin), Durban Taxi Rank (Destination) ecbrcchd1392(30012K20018410219227)From Queenstown taxi rank along N6 join R396 via Lsdy Frere,Cala, join R56 via Elliot,Ugie, Maclear, Mt.Fletcher Matatiele, Cederville,Kokstad,join R56 via UMzimkhulu,Harding,Port Shepstone,Richmond and Durban,Brook street taxi rank drop and pickup and return on the same route
- 7.1.1.2. Queenstown Taxi Rank (Origin), Upington Taxi Rank (Destination) ecbrcchd1393(30012K9001BT10219229)From Queenstown taxi rank along N6 join R56 via Sterkstroom, Molteno,Steynsburg, middleburg, Colesburg,turn to Hannover, De-Aar, Brixtown, Prieska,Grobelaar Shoop to Uppington taxi rank or along N6 join R61 via Tarkastad,Cradock Middleburg,Colesburg to Uppington taxi rank and return on the same route
- 7.1.1.3. Queenstown Taxi Rank (Origin), Cala (Destination) ecbrcchd1390(30012K31002G10219225)From authorised Queenstown taxi rank along N6 join R396 via Lady Frere to Cala taxi rank Mtata road drop and pickup and return on the same route
- 7.1.1.4. Queenstown Taxi Rank (Origin), Cape Town Taxi Rank(Cape Town) (Destination) ecbrcchd1391(30012K4000WB10219226)From authorised Queenstown taxi rank join R61 via Tarkastad,Cradock,join N9 via Graaf-Reinet,Aberdeen,turn right and join R61 via Beaufort West,join N1 via Laingsburg,Worcester, Wellington,Paarl,Durbanville,Milnerton,Kraaifontein,Kuilsriver,Stellenbosch,or via Fort Beaufort,Grahamstown,on N2,via Port Elizaneth,Humansdorp,Plettenbergbay,Swellendam,join,R318 via Montagu,Robertson,Aston, Villiersdorp,Caledon,join N2 via Cansbaai, Hermanus, Grabouw,Somerset West,Strand,Ceres,Wellington,Bolalnd areas, Khayelitsha taxi rank drop and pickup,Nyanga taxi rank drop Phillip taxi rank drop,Langa taxi rank drop or join R367 via Molteno,Burgersdorp,Bethuli,join N1 via Richmond,Middleburg join N10 via Hannover,De Aar,Beaufort West to Cape Town Down Station drop and pickup and return on the same route or from ?Queenstown taxi rand alongN6 via Stutterhem join R346 to King Williamstown, along N2 via Port Elizabeth,Mosselbay and Mosselbay and Somerset West to Cape Town Down Station taxi rank drop and pickup and return on the same route
- 7.1.1.5. Queenstown Taxi Rank (Origin), Umtata Main Rank (Destination) ecbrcchd1394(30012K30014B10219230)From

Queenstown taxi rank along N6 join R61 via Cofimvaba, join Tsomo Road, via Ngqamakwe to Ndabakazi junction join N2 via Butterworth, Idutywa to Umtata taxi rank and back on the same route

- 7.1.1.6. Queenstown Taxi Rank (Origin), Bloemfontein (Destination) ecbrcchd1395(30012K71001G10219231)From Queenstown taxi rank along N6 via Jamestown, Aliwal Noth Rouxville ,Smithfield ,Reddersburg to Bloemfontein Bastioin Square taxi rank drop and pickup and return on the same route
- 7.1.1.7. Queenstown Taxi Rank (Origin), Witbank (Destination) ecbrcchd1396(30012K8100MX10219233)From Queenstown taxi rank, along N6 via Jamestown, Aliwal North, Rouxvile, join Smithfield, Reddersburg, Bloemfontein, drop and pickup at Baston Square taxi or join N8 via Kimberly, join N1 via Ventersburg, Kroonstad, or join R26 via Zastron, Wepener, join R702 via Dewersdorp, or via Brandford, Theunissen, join R30 via Virginia, Welkom, Odendaalsrus, Bothaville, Orkney, Stillfontein, Klerksdorp, Ventersdorp, Rustenburg, or via Potchefstroom, Sasolburg, Sebokeng, Vanderbylpark, Litchenburg, Swartruggen, or take R26 via Hobhouse, LadyBrand, Ficksburg, Bethlehem, Harrismith, Vrede, Standerton, Ermelo, take N17, via Batplas, Barberton, Bethla, Secunda drop and pickup at Secunda taxi rank, join R35 via Middleburg, Nelsprui, or join R26 via, Hobhouse, Tweespruit, join R705 via Senekal, Petrustein, Helbron, Vereeniging, Meyerton, Alberton, Germiston, Boksburg, Benoni, Brakpan, Springs, Kempton Park, Tembisa, Sandton, Randburg, Krugersdorp, Roodepoort, Randfontein, Johannesburg, drop and pickup, at Park Station, Soweto, Bekkersdaal, Carltonvile, Rustenburg, Marikana, Brits, Garankuwa, Mabopane, Temba, Warmbath, Modimolle, Polokwane, Musina, or join N4 via Komatipoort to Witbank Ulda Road taxi rank drop and pickup and return on the same route
- 7.1.1.8. Queenstown (Origin), Queenstown (Destination) ecbrcchd108(3100HT3100HT00046119)From authorized Queenstown Rank, along Victoria Road to Mlungisi and return.
- 7.1.1.9. Queenstown (Origin), Ilinge (Queenstown) (Destination) ecbrcchd109(3100HT320AGM00046120)From authorized Queenstown rank, along N6 to Lessyton, Ezibeleni and Ilinge and return.
- 7.1.1.1 Queenstown (Origin), Thornhill (Tsolwana Rural) (Destination) ecbrcchd110(3100HT3200IJ10046121)From authorized Queenstown Rank, along R61 to Thornhill Rank and return.
- 7.1.1.1 Queenstown (Origin), Whittlesea/Sada (Destination) ecbrcchd111(3100HT3100MO00046122)From authorized Queenstown Rank, along N6, join R67 to authorized Whittlesea Rank and return.
- 7.1.1.1 Queenstown (Origin), Cofimvaba (Destination) ecbrcchd112(3100HT31003910046123)From authorized Queenstown Rank, along N6, join R61 to Cofimvaba Rank and return.
- 7.1.1.1 Queenstown (Origin), Butterworth (Destination) ecbrcchd113(3100HT31002F10046124)From authorized Queenstown Rank, along N6, along R61, join Tsomo Raod via Nqamakwe to Ndabakazi junction, join N2 to authorized Butterworth Rank and return.
- 7.1.1.1 Queenstown (Origin), Tarkastad (Destination) ecbrcchd114(3100HT3100KJ10046125)From authorized Queenstown Rank, along R61 to Tarkastad and return.
- 7.1.1.1 Queenstown (Origin), Cradock (Destination) ecbrcchd115(3100HT31003H10046126)From authorized Queenstown Rank, along R61 via Tarkastad to Cradock and return.
- 7.1.1.1 Queenstown (Origin), King Williams Town (Destination) ecbrcchd116(3100HT31009P10046127)From authorized Queenstown Rank, along N6 to Stutterheim, join R346 to authorized King Williams Town Rank and return.
- 7.1.1.1 Queenstown (Origin), Mdantsane (East London) (Destination) ecbrcchd117(3100HT3204IW10046128)From authorized Queenstown Rank, along N6 to Stutterheim, join R346 to King Williams Town, along N2 to authorized Mdantsane Rank and return.
- 7.1.1.1 Queenstown (Origin), East London (Destination) ecbrcchd118(3100HT31004U10046129)From authorized Queenstown Rank, along N6 via Stutterheim, join Northeast Expressway, along Fitzpatrick Road to authorized East London Rank and return.
- 7.1.1.1 Queenstown (Origin), Lady Frere (Destination) ecbrcchd119(3100HT3100BC10046130)From authorized Queenstown Rank, along N6, join R396 to authorized Lady Frere Rank and return.
- 7.1.1.2 Queenstown (Origin), Dordrecht (Destination) ecbrcchd120(3100HT31004H10046131)From authorized Queenstown Rank, along R392 to authorized Dordrecht Rank and return.
- 7.1.1.2 Queenstown (Origin), Sterkstroom (Destination) ecbrcchd121(3100HT3100K210046132)From authorized Queenstown Rank, along N6, join R56 to authorized Sterkstroom Rank and return.
- 7.1.1.2 Queenstown (Origin), Steynsburg (Destination) ecbrcchd122(3100HT3100K310046133)From authorized Queenstown Rank, along N6, join R56 via Molteno to authorized Steynsburg Rank and return.

- 7.1.1.2 Queenstown (Origin), Burgersdorp (Destination) ecbrcchd123(3100HT31002C10046134)From authorized Queenstown Rank, along N6, join R56 to Molteno, along R397 to authorized Burgersdorp Rank and return.
- 7.1.1.2 Queenstown (Origin), Port Elizabeth (Destination) ecbrcchd124(3100HT3100NP10046135)From authorized Queenstown Rank, along N6 to R61, along R61 to R67, along R67 via Whittlesea, join N2 via Grahamstown to authorized Port Elizabeth Rank and return.
- 7.1.1.2 Queenstown (Origin), George (Destination) ecbrcchd125(3100HT41006410046136)From authorized Queenstown Rank, along N6 to R61, along R61 to R67, along R67 via Whittlesea, join N2 via Grahamstown, Port Elizabeth and Knysna to authorized George Rank and return.
- 7.1.1.2 Queenstown (Origin), George (Destination) ecbrcchd126(3100HT41006410046137)From authorized Queenstown Rank, along N6, along R61 via Cradock, join N9, along N9 via Graaff Reinet and Uniondale, join N12, along N12 to authorized George Rank and return.
- 7.1.1.2 Queenstown (Origin), Mosselbay (Destination) ecbrcchd127(3100HT4100EE10046139)From authorized Queenstown Rank, along N6 to R61, along R61 to R67, along R67 via Whittlesea, join N2 via Grahamstown, Port Elizabeth and George to authorized Mosselbay Rank and return.
- 7.1.1.2 Queenstown (Origin), Mosselbay (Destination) ecbrcchd128(3100HT4100EE10046140)From authorized Queenstown Rank, along N6, along R61 via Cradock, join N9, along N9 via Graaff Reinet and Uniondale, join N12, along N12 to George, along N2 to authorized Mosselbay Rank and return.
- 7.1.1.2 Queenstown (Origin), Cape Town CBD (City of Cape Town) (Destination) ecbrcchd129(3100HT4209SS10046141)From authorized Queenstown Rank, along N6, join R61, join R67 via Whittlesea, join N2 via Grahamstown and Somerset West to authorized Cape Town Rank and return.
- 7.1.1.3 Queenstown (Origin), Cape Town CBD (City of Cape Town) (Destination) ecbrcchd130(3100HT4209SS10046142)From authorized Queenstown Rank, along N6, join R61 via Cradock, join N9 via Graaff-Reinet and Uniondale, join N12 to Geoge, along N2 via Mossel Bay and Somerset West to authorized Cape Town Rank and return.
- 7.1.1.3 Queenstown (Origin), Cape Town CBD (City of Cape Town) (Destination) ecbrcchd131(3100HT4209SS10046143)From authorized Queenstown Rank, along N6, join R61 via Cradock, join N9 to Aberdeen, along R61 to Beaufort West, along N1 via Laingsburg and Paarl to authorized Cape Town Rank and return.
- 7.1.1.3 Queenstown (Origin), Sterkspruit (Destination) ecbrcchd132(3100HT3100K110046144)From authorized Queenstown Rank, along N6 via Jamestown to Aliwal North, along R58, along R392 via Herschel to authorized Sterkspruit Rank and return.
- 7.1.1.3 Queenstown (Origin), Welkom (Destination) ecbrcchd133(3100HT7100MF10046145)From authorized Queenstown Rank, along N6 via Aliwal North to Bloemfontein, along R30 via Theunissen to authorized Welkom Rank and return.
- 7.1.1.3 Queenstown (Origin), Johannesburg Other (Johannesburg South) (Destination) ecbrcchd134(3100HT12059J10046147)From authorized Queenstown Rank, along N6 via Aliwal North and Smithfield, join the N1 and bypass Bloemfontein, along N1 via Kroonstad and the Kroonval Toll Gate to authorized Johannesburg Rank and return.
- 7.1.1.3 Queenstown (Origin), Johannesburg Other (Johannesburg South) (Destination) ecbrcchd135(3100HT12059J10046148)From authorized Queenstown Rank, along N6 via Aliwal North to Bloemfontein, along R30 via Theunissen and Orkney to Klerksdorp, along N12 via Potchefstroom to authorized Johannesburg Rank and return.
- 7.1.1.3 Queenstown (Origin), Umtata (Destination) ecbrcchd136(3100HT3100LI10046149)From authorized Queenstown Rank, along N6, along R61, join Tsomo Raod via Nqamakwe to Ndabakazi junction, join N2, join Tsomo Raod via Nqamakwe to Ndabakazi junction, join N2 via Butterworth to authorized Umtata Rank and return.
- 7.1.1.3 Queenstown (Origin), Umtata (Destination) ecbrcchd137(3100HT3100LI10046150)From authorized Queenstown Rank, along N6, along R61 via Cofimvaba and Engcobo to authorized Umtata Rank and return.
- 7.1.1.3 Queenstown (Origin), Durban CBD (Durban Metro) (Destination) ecbrcchd138(3100HT2206LS10046151)From authorized Queenstown Rank, along N6, along R61 via Cofimvaba to Umtata, along N2 via Qumbu and Mount Frere, bypassing Kokstad, along R56 via Umzimkulu and Pietermaritzburg, along N3 to authorized Durban Rank and return.

WARNING!!!

To all suppliers and potential suppliers of goods to the Government Printing Works

The Government Printing Works would like to warn members of the public against an organised syndicate(s) scamming unsuspecting members of the public and claiming to act on behalf of the Government Printing Works.

One of the ways in which the syndicate operates is by requesting quotations for various goods and services on a quotation form with the logo of the Government Printing Works. Once the official order is placed the syndicate requesting upfront payment before delivery will take place. Once the upfront payment is done the syndicate do not deliver the goods and service provider then expect payment from Government Printing Works.

Government Printing Works condemns such illegal activities and encourages service providers to confirm the legitimacy of purchase orders with GPW SCM, prior to processing and delivery of goods.

To confirm the legitimacy of purchase orders, please contact:

Renny Chetty (012) 748-6375 (Renny.Chetty@gpw.gov.za),

Anna-Marie du Toit (012) 748-6292 (Anna-Marie.DuToit@gpw.gov.za) and

Siraj Rizvi (012) 748-6380 (Siraj.Rizvi@gpw.gov.za)

Printed by and obtainable from the Government Printer, Bosman Street, Private Bag X85, Pretoria, 0001 Contact Centre Tel: 012-748 6200. eMail: info.egazette@gpw.gov.za Publications: Tel: (012) 748 6053, 748 6061, 748 6065