

Government Gazette Staatskoerant REPUBLIC OF SOUTH AFRICA REPUBLIEK VAN SUID AFRIKA

		Vol. 645	15 March Maart	2019	No. 4230	0
		F	ART 1 OF 1	10		
Q	•	N.B. The Government not be held responsib "Hard Copies" or " submitted for publi	le for the quality of Electronic Files"		V 1682-5843	42300
1	AIC	OS HELPLINE: ()800-0123-22	9 "77 Preven	1002 304003	re

IMPORTANT NOTICE:

The Government Printing Works will not be held responsible for any errors that might occur due to the submission of incomplete / incorrect / illegible copy.

NO FUTURE QUERIES WILL BE HANDLED IN CONNECTION WITH THE ABOVE.

Contents

		Page
		No.
Transport, Departn	nent of	
Cross Border Roa	ad Transport Agency: Applications for Permits	
	Menlyn	3
Applications conc	erning Operating Licences Description (Title):	
	Johannesburg – GPGWR367	18
Applications conc	erning Operating Licences	
	Aliwal North	. 175
	Goodwood	.240
	Johannesburg – GPGWR365	.365
	Johannesburg – GPGWR366	. 415
	Johannesburg – GPGWR368	.428
	Johannesburg – GPGWR369	.675
	Johannesburg – GPGWR370	.688
	Johannesburg – NMBJHB414	.790
	Johannesburg – NMBJHB416	.893
	Johannesburg – NMBJHB418	. 974
	Johannesburg – NMBTSHW106	1093
	Port Elizabeth	1128

CROSS-BORDER ROAD TRANSPORT AGENCY

APPLICATIONS FOR PERMITS

Particulars in respect of applications for permits as submitted to the Cross-Border Road Transport Agency, indicating, firstly, the reference number, and then-

- (i) the name of the applicant and the name of the applicant's representative, if applicable;
- (ii) the country of departure, destination and, where applicable, transit;
- (iii) the applicant's postal address or, in the case of a representative applying on behalf of the applicant, the representative's postal address;
- (iv) the number and type of vehicles, including the carrying capacity of each vehicle; and
- (v) a full route description

Particulars concerning any existing authorization of the applicant must be available for scrutiny at the offices of the Agency.

In terms of the regulation 3 of the Cross-Border Road Transport Regulations, 1998, if any interested party wants to object to an application being granted, he or she has to do so by putting the reasons therefor in writing and handing over five copies thereof personally, or by posting them by registered post, to the Regulatory Committee, and so handing over or posting one copy thereof to the applicant or his or her representative, within 21 days of the publication in the Gazette.

MENLYN

Address to which representations must be submitted:

The Chief Executive Officer, PO Box 560, Menlyn, 0063 and the respective applicant.

Full particulars in respect of each applicant are open to inspection at the Regulatory Committee, Glen Manor Office Block, Building No 3, Frikkie de Beer Street, Menlyn, Pretoria, 0063.

O.P. 990655 (2) MKHWANAZI PS I.N. 7609166088089 (3) Regions: Republic of South Africa/Zimbabwe (4) C/O BOKSBURG CROSS BORDER TAXI ASSOCIATION KIMAX BUILDING 69 MARKET STREET 1ST FLOOR 2 BOKSBURG 1460 (5) **New Permit** (6) 1 x 16 passenger Micro bus (7) Taxi passengers and their personal effects from East Rand Mall Taxi Rank in Boksburg, onto the R21, onto the N1 pass Pretoria, Hammanskraal, Bela-Bela, Modimolle, Mookgophong, Mokopane and Polokwane, onto the N1 pass Makhado and Musina to the RSA/Zimbabwe Border at Beit Bridge Border Post, onto the A6, pass West Nicholson, Gwanda and Esigodini to Bulawayo Taxi Rank in Zimbabwe. Return via the same route in reverse. Subject to the condition that on the forward journey passengers will only be picked up from East Rand Mall Taxi Rank in Boksburg and set down at Bulawayo Taxi Rank in Zimbabwe and that on the return journey passengers will only be picked up from Bulawayo Taxi Rank in Zimbabwe and set down at East Rand Mall Taxi Rank in Boksburg. No intermediate passengers may be conveyed on route.

O.P. 1002960 (2) MAVAMBO COACHES I.N. 200400011407 (3) Regions: Republic of South Africa/Zimbabwe (4) PO BOX 1315 HONEYDEW 2040 (5) New Permit (Amendment of Permit) (6) 4 x 71 passenger Bus (Single Deck) (7) Existing Route Text: Passengers on a particular bus route and their personal effects from Park Station in Johannesburg, (Rotunda, Leyds Street), into Rissik Street, turn left into Wolmarans Street, M10, turn right towards on-ramp to Pretoria and load at Bosman Station to M1, which becomesN1 towards Polokwane (Pietersburg), proceed along N1 via Musina through the RSA/Zimbabwe border at Beit Bridge border post onto the A4 via Chivhu and Masvingo to Harare. A4 becomes Simon Mazordze Road, into Rotten Row Road, turn into Robert Mugabe Drive, turn left into 4th Avenue and stop at the Road Port Bus Terminal. Return Journey: Passengers on a particular bus route and their personal effects from the Road Port Bus Terminal in Harare, turn left into 4th Avenue, turn right into Kenneth Kaunda Road which becomes Charter Road which becomes Simon Mazordze Road, onto the A4 via Masvingo and Chivhu through the RSA/Zimbabwe border at Beit Bridge border post onto the N1 South via Musina and Polokwane, M1, via Pretoria to Johannesburg, onto Smith Street off-ramp, turn left into Smith Street, M10, turn right into Biccard Street, turn left into Leyds Street, into Park Station (Rotunda) in Johannesburg. Stops and routes through towns and cities, as directed by local municipal authorities. Return routes also directed by local municipal authorities. Stops and drop offs will be as per timetable. Timetable 1: Forward Journey:

Forward Journe	≠y.				
Town	Arrival	Departure			
Johannesburg		13:00			
Polokwane	17:00	17:30			
Musina	19:00	19:15			
Beit Bridge	21:15	22:00			
Masvingo	01:15	01:30			
Chivhu	04:00	04:15			
Harare	07:00				
Return Journe	y:				
Town	Arrival	Departure			
Harare		13:00			
Chivhu	16:00	16:15			
Masvingo	19:00	19:15			
Beit Bridge	22:00	23:00			
Musina	01:00	01:15			
Polokwane	03:15	03:45			
Johannesburg	07:45				
Timetable 2:					
Forward Journ	ney:				
Town	Arrival	Departure			
Johannesburg		15:00			
Polokwane	18:00	18:30			

No. 42300	5
-----------	---

20:00 22:30 02:15 05:30 08:45	20:30 23:30 02:30 05:45			
Arrival	Departure 15:00			
18:00 21:15	18:15 21:30			
23:30 02:30	01:00 02:45			
03:45	04:15			
Johannesburg 09:00 Timetable 3:				
Forward Journey:				
Arrival	Departure 19:00			
22:30	23:00			
01:00 03:15	01:15 04:15			
07:15	07:30 10:45			
13:45	10.45			
y:				
Arrival	Departure 19:00			
22:00 01:15 03:30 07:00	22:15 01:30 04:45 07:15 09:30			
13:45	00.00			
	22:30 02:15 05:30 08:45 y: Arrival 18:00 21:15 23:30 02:30 03:45 09:00 ey: Arrival 22:30 01:00 03:15 07:15 10:30 13:45 y: Arrival 22:00 01:15 03:30 07:00 09:00			

Amendment of Route: Passengers on a particular bus route and their personal effects from Park Station in Johannesburg, (Rotunda, Leyds Street), into Rissik Street, turn left into Wolmarans Street, M10, turn right towards on-ramp to Pretoria in Bosman, M1, which becomesN1 towards Polokwane (Pietersburg), proceed along N1 via Musina through the RSA/Zimbabwe border at Beit Bridge border post onto the A4 via Masvingo, Chivu to Harare and return the same route Notwithstanding the time tables set out in this permit, the holder hereof shall be afforded a two hour grace period prior to and a two hour grace period after the times stipulated in the time table due to unforeseen circumstances beyond the control of the said holder or the driver of its bus, with specific reference to delays at border posts, accidents, breakdowns and road works en route whereby the free flow of traffic is impeded. (8) Time Table Details:

Forward Time Table Details

Categ	gory Time	Dist(km)	Place	Description
D	13:00	0	Johannesburg	Park Station
А	14:00	57	Pretortia	Bosman Station
D	15:00	0	Pretoria	Bosman Station
А	23:15	489	Beit Bridge	Border Post

D A	00:00 0 09:00 582	Beit Bridge Harare	Border Post
	Time Table Deta		
-	ory Time Dist(km) Place	Description
D	13:00 0	Harare	
A	22:00 582	Beit Bridge	Border Post
D	23:00 0	Beit Bridge	Border Post
A	06:45 489	Pretoria	Bosman Station
D	07:15 0	Pretoria	Bosman Station
A	07:45 57	Johannesburg	Park Station
	d Time Table De		D
-	ry Time Dist(km		Description
D	15:00 0	Johannesburg	Park Station
A	16:00 57	Pretoria	Bosman Station
D	17:00 0	Pretoria Bosma	
A	00:30 489	Beit Bridge	Border Post
D	01:30 0	Beit Bridge	Border Post
A	10:45 582	Harare	
	Time Table Det		Description
-	ry Time Dist(km		Description
D	15:00 0	Harare	Dordor Doot
A	23:30 582	Beit Bridge	Border Post Border Post
D A	01:00 0 08:00 489	Beit Bridge Pretoria	Bosman Station
A D	08:30 0	Pretoria	Bosman Station
A	09:30 57	Johannesburg	Park Station
••	d Time Table De		Faik Station
	ory Time Dist(km		Description
D	19:00 0	Johannesburg	Park Station
A	20:00 57	Pretoria	Bosman Station
D	21:00 0	Pretoria	Bosman Station
A	05:15 489	Beit Bridge	Border Post
D	06:15 0	Beit Bridge	Border Post
A	15:45 582	Harare	Dorder i Ost
	Time Table Deta		
	ry Time Dist(km		Description
D	19:00 0	Harare	Decemption
Ā	03:30 582	Beit Bridge	Border Post
D	04:45 0	Beit Bridge	Border Post
Ā	12:45 489	Pretoria	Bosman Station
D	13:15 0	Pretoria	Bosman Station
А	14:15 57	Johannesburg	
		0	

O.P. 1009716 (2) PAARL ROCK TOURS ASSETS CC I.N. 200210548723 (3) Regions: Republic of South Africa – Tourism (4) PO BOX 573 WELLINGTON 7654 (5) **New Permit** (6) 1 x 25 passenger Bus (Single Deck) (7) **SOUTH AFRICA-SWAZILAND**: Tourists and their personal effects from points within South Africa to points within Swaziland through the RSA/Swaziland border at (see list below); and/or tourists from points within Swaziland to points within South Africa through the Swaziland/RSA border at (see border post list below): South Africa/Swaziland: Mananga Border Gate; Jeppe's Reef/Matsamo; Josefsdal/Bulembu; Oshoek/Ngwenya; Waverley/Lunatsi; Nerston/Sandlane;

Houtkop; Bothashoop/Gege; Onverwacht/Salitje; Mahamba; Emahlathini/Sicunusa; Golela/Lavumisa. SWAZILAND -**MOZAMBIQUE**: Tourists and their personal effects from points within Swaziland to points within Mozambique through the Swaziland/Mozambique border at border post (see list below); and/or tourists and their personal effects from points within Mozambique to points within Swaziland through the Mozambique/Swaziland border at (see border post list below): Swaziland/Mozambique: Lomahasha/Namaacha; Mhlumeni/Goba Fronteira. MOZAMBIQUE-MALAWI: Tourists and their personal effects from points within Mozambique to points within Malawi through the Mozambigue/Malawi border at (see border post list below); and/or tourists and their personal effects from points within Malawi to points within Mozambique through the Malawi/Mozambique border at (see border post list below): Mozambigue/Malawi: Ulongwe/Dedza; Zobue/Mwanza; Milange/Mulanje; Mandimba/Chiponde. MOZAMBIQUE-ZIMBABWE: Tourists and their personal effects from points within Mozambique to points within Zimbabwe through the Mozambique/Zimbabwe border at (see border post list below); and/or tourists and their personal effects from points within Zimbabwe to points within Mozambique through the Mozambique/Zimbabwe border at: (see border post list below): Mozambique/Zimbabwe: Chicualacuala/Sango; Espungabera/Mount Selinda; Machipanda/Forbes-Mutare; Rotanda/Cashel; Cochemane/Nyamapanda; Mukumbura/Mukumbura; Zomba/Kanyemba. SOUTH AFRICA-MOZAMBIQUE: Tourists and their personal effects from points within South Africa to points within Mozambique through the RSA/Mozambique border at (see border post list below); and/or tourists and their personal effects from points within Mozambigue to points within South Africa through the Mozambigue/RSA border at (see border post list below): South Africa/Mozambique: Lebombo/Ressano Garcia; Kosi Bay (Tourist use only); Giriyondo (Tourist use only); Pafuri (Tourist use only). SOUTH AFRICA-ZIMBABWE: Tourists and their personal effects from points within South Africa to points within Zimbabwe through the RSA/Zimbabwe border at (see border post list below); and/or tourists and their personal effects from points within Zimbabwe to points within South Africa through the Zimbabwe/RSA border at (see border post list below): South Africa/Zimbabwe: Beit Bridge/Beit Bridge. ZIMBABWE-ZAMBIA: Tourists and their personal effects from points within Zimbabwe to points within Zambia through the Zimbabwe/Zambia border at (see border post list below); and/or tourists and their personal effects from points within Zambia to points within Zimbabwe through the Zambia/Zimbabwe border at (see border post list below): Zimbabwe/Zambia: Victoria Falls/Livingstone; Kariba; Chirundu. ZAMBIA-MALAWI: Tourists and their personal effects from points within Zambia to points within Malawi through the Zambia/Malawi border at (see border post list below); and/or tourists and their personal effects from points within Malawi to points within Zambia through the Malawi/Zambia border at (see border post list below): Zambia/Malawi: Chipata/Mchinji: Chitipa/Nyika Plateau. ZIMBABWE-BOTSWANA: Tourists and their personal effects from points within Zimbabwe to points within Botswana through the Zimbabwe/Botswana border at (see border post list below); and/or tourists and their personal effects from points within Botswana to points within Zimbabwe through the Botswana/Zimbabwe border at (see border post list below): Zimbabwe/Botswana: Kazungula/Kazungula Road; Pandamatenga; Plumtree/Ramokawebana. SOUTH AFRICA-BOTSWANA: Tourists and their personal effects from points within South Africa to points within Botswana through the RSA/Botswana border at (see border post list below); and/or tourists and their personal effects from points within Botswana to points within South Africa through the Botswana/RSA border at (see border post list below): South Africa/Botswana: Boshoek; Bray; Derdepoort/Sikwane; Gemsbok; Groblersbrug/Martin's Drift: Kopfontein/Tlokweng; Makgobistad; McCarthysrust; Middelputs; Makopong; Platjan/Baine's Drift; Pontdrift/Mashatu; Ramatlabama; Skilpadshek/Pioneer Gate; Stockpoort/Parr's Halt; Swartkoppiesfontein/Ramotswa; Zanzibar. BOTSWANA-ZAMBIA: Tourists and their personal effects from points within Botswana to points within Zambia through the Botswana/Zambia border at (see border post list below); and/or tourists and their personal effects from points within Zambia to points within Botswana through the Zambia/Botswana border at (see border post list below): Botswana/ Zambia: Kazungula Ferry/Kazungula Ferry; Ferry/Kazungula Ferry. BOTSWANA-NAMIBIA: Tourists and their personal effects from points within Botswana to points within Namibia through the Botswana/Namibia border at (see border post list below); and/or tourists and their personal effects from points within Namibia to points within Botswana through the Namibia/Botswana border at (see border post list below): Botswana/Namibia: Ngoma Bridge/Ngoma; Shakawe/Muhembo; Buitepos/Mamuno. NAMIBIA-ZAMBIA: Tourists and their personal effects from points within Namibia to points within Zambia through the Namibia/Zambia border at (see border post list below); and/or tourists and their personal effects from points within Zambia to points within Namibia through the

Zambia/Namibia border at (see border post list below): Namibia/Zambia: Katima Mulilo/Sesheke. SOUTH AFRICA-NAMIBIA: Tourists and their personal effects from points within South Africa to points within Namibia through the RSA/Namibia border at: (see border post list below); and/or tourists and their personal effects from points within Namibia to points within South Africa through the Namibia/RSA border at (see border post list below): South Menasse/Rietfontein; Nakop/Ariamsvlei; Onseepkans/Velloorsdrift; Africa/Namibia: Klein Noenieput: Vioolsdrift/Noordoewer; Mata-Mata (Tourist use only); Welverdiend; Sendelingsdrif (Tourist use only). SOUTH AFRICA-LESOTHO: Tourists and their personal effects from points within South Africa to points within Lesotho through the RSA/Lesotho border at: (see border post list below); and/or tourists and their personal effects from points within Lesotho to points within South Africa through the Lesotho/RSA border at (see border post list below): South Africa/Lesotho: Caledonspoort; Ficksburg Bridge/Maputsoe; Makhaleen Bridge; Maseru Bridge; Monantsa's Pass; Ongeluksnek; Peka Bridge; Qacha's Nek; Ramatseliso's Gate; Sani Pass; Sepapu's Gate; Bushman's Nek/Nkonkoana; Tele Bridge; Van Rooyen's Gate/Mafeteng. General Condition: Any tour conducted in terms of this permit and route description must start and/or end within the Republic of South Africa.

O.P. 1009912 (2) MABUZA A I.N. 5102155423089 (3) Regions: Republic of South Africa/Mozambique (4) C/O LEBOMBO TAXI ASSOCIATION PO BOX 165 KOMATIPOORT 1340 (5) **New Permit** (6) 1 x 16 passenger Micro bus (7) Taxi passengers and their personal effects from Lourens Street Taxi Rank in Komatipoort, into Rissik Street, onto the N4 to the RSA/Mozambique Border at Lebombo/Ressano Garcia Border Post, onto the EN4 pass Moamba Tollgate and Matola Tollgate, Maputo onto EN1 pass Macia, Xai-Xai, Inharrime and Maxixe to Massinga Taxi Rank. Return via the same route in reverse. Subject to the condition that on the forward journey passengers will be picked up from Lourens Street Taxi Rank in Mozambique and that on the return journey passengers will be picked up from Massinga Taxi Rank and set down at Lourens Street Taxi Rank in Komatipoort. No intermediate passengers may be conveyed on the route.

O.P. 1009924 (2) MABUZA A I.N. 5102155423089 (3) Regions: Republic of South Africa/Mozambique (4) C/O LEBOMBO TAXI ASSOCIATION PO BOX 165 KOMATIPOORT 1340 (5) **New Permit** (6) 1 x 16 passenger Micro bus (7) Taxi passengers and their personal effects from Lourens Street Taxi Rank in Komatipoort, into Rissik Street, onto the N4 to the RSA/Mozambique Border at Lebombo/Ressano Garcia Border Post, onto the EN4 pass Moamba Tollgate and Matola Tollgate, Maputo onto EN1 pass Macia, Xai-Xai, Inharrime, and Maxixe to Massinga Taxi Rank. Return via the same route in reverse. Subject to the condition that on the forward journey passengers will be picked up from Lourens Street Taxi Rank in Mozambique and that on the return journey passengers will be picked up from Massinga Taxi Rank and set down at Lourens Street Taxi Rank in Komatipoort. No intermediate passengers may be conveyed on the route.

O.P. 1010153 (2) NGOMANE SI I.N. 8907045800081 (3) Regions: Republic of South Africa/Mozambique (4) C/O LEBOMBO TAXI ASSOCIATION PO BOX 165 KOMATIPOORT 1340 (5) **New Permit** (6) 1 x 16 passenger Micro bus (7) Taxi passengers and their personal effects from Lourens Street Taxi Rank in Komatipoort, into Rissik Street, onto the N4 to the RSA/Mozambique Border at Lebombo/Ressano Garcia Border Post, onto the EN4 pass Moamba Tollgate and Matola Tollgate, Maputo onto EN1 pass Macia, Xai-Xai, Inharrime and Maxixe to Massinga Taxi Rank. Return via the same route in reverse. Subject to the condition that on the forward journey passengers will be picked up from Lourens Street Taxi Rank in Mozambique and that on the return journey passengers will be picked up from Massinga Taxi Rank and set down at Lourens Street Taxi Rank in Komatipoort. No intermediate passengers may be conveyed on the route.

O.P. 1010176 (2) ILIOS TRAVEL I.N. 200502665707 (3) Regions: Republic of South Africa – Tourism (4) 55 LOPER STREET SPARTAN KEMPTON PARK 1619 (5) **New Permit** (6) 1 x 33 passenger M3 Midi-bus (24-34 Passengers) (7) **SOUTH AFRICA-SWAZILAND**: Tourists and their personal effects from points within South Africa to points within Swaziland through the RSA/Swaziland border at (see list below); and/or tourists from points within Swaziland to points within South Africa through the Swaziland/RSA border at (see border post list below): South Africa/Swaziland:

Mananga Border Gate; Jeppe's Reef/Matsamo; Josefsdal/Bulembu; Oshoek/Ngwenya; Waverley/Lunatsi; Nerston/Sandlane; Houtkop; Bothashoop/Gege; Onverwacht/Salitje; Mahamba; Emahlathini/Sicunusa; Golela/Lavumisa. SWAZILAND - MOZAMBIQUE: Tourists and their personal effects from points within Swaziland to points within Mozambique through the Swaziland/Mozambique border at border post (see list below); and/or tourists and their personal effects from points within Mozambique to points within Swaziland through the Mozambique/Swaziland border at (see border post list below): Swaziland/Mozambique: Lomahasha/Namaacha; Mhlumeni/Goba Fronteira. MOZAMBIQUE-MALAWI: Tourists and their personal effects from points within Mozambique to points within Malawi through the Mozambique/Malawi border at (see border post list below); and/or tourists and their personal effects from points within Malawi to points within Mozambique through the Malawi/Mozambique border at (see border post list below): Mozambique/Malawi: Ulongwe/Dedza; Zobue/Mwanza; Milange/Mulanje; Mandimba/Chiponde. MOZAMBIQUE-ZIMBABWE: Tourists and their personal effects from points within Mozambique to points within Zimbabwe through the Mozambique/Zimbabwe border at (see border post list below); and/or tourists and their personal effects from points within Zimbabwe to points within Mozambique through the Mozambique/Zimbabwe border at: (see border post list below): Mozambique/Zimbabwe: Chicualacuala/Sango; Espungabera/Mount Selinda: Machipanda/Forbes-Mutare; Rotanda/Cashel; Cochemane/Nyamapanda; Mukumbura/Mukumbura; Zomba/Kanyemba. SOUTH AFRICA-MOZAMBIQUE: Tourists and their personal effects from points within South Africa to points within Mozambique through the RSA/Mozambique border at (see border post list below); and/or tourists and their personal effects from points within Mozambique to points within South Africa through the Mozambique/RSA border at (see border post list below): South Africa/Mozambique: Lebombo/Ressano Garcia; Kosi Bay (Tourist use only); Giriyondo (Tourist use only); Pafuri (Tourist use only). SOUTH AFRICA-ZIMBABWE: Tourists and their personal effects from points within South Africa to points within Zimbabwe through the RSA/Zimbabwe border at (see border post list below); and/or tourists and their personal effects from points within Zimbabwe to points within South Africa through the Zimbabwe/RSA border at (see border post list below): South Africa/Zimbabwe: Beit Bridge/Beit Bridge. ZIMBABWE-ZAMBIA: Tourists and their personal effects from points within Zimbabwe to points within Zambia through the Zimbabwe/Zambia border at (see border post list below); and/or tourists and their personal effects from points within Zambia to points within Zimbabwe through the Zambia/Zimbabwe border at (see border post list below): Zimbabwe/Zambia: Victoria Falls/Livingstone; Kariba; Chirundu. ZAMBIA-MALAWI: Tourists and their personal effects from points within Zambia to points within Malawi through the Zambia/Malawi border at (see border post list below); and/or tourists and their personal effects from points within Malawi to points within Zambia through the Malawi/Zambia border at (see border post list below): Zambia/Malawi: Chipata/Mchinji: Chitipa/Nyika Plateau. ZIMBABWE-BOTSWANA: Tourists and their personal effects from points within Zimbabwe to points within Botswana through the Zimbabwe/Botswana border at (see border post list below); and/or tourists and their personal effects from points within Botswana to points within Zimbabwe through the Botswana/Zimbabwe border at (see border post list below): Zimbabwe/Botswana: Kazungula/Kazungula Road; Pandamatenga; Plumtree/Ramokawebana. SOUTH AFRICA-BOTSWANA: Tourists and their personal effects from points within South Africa to points within Botswana through the RSA/Botswana border at (see border post list below); and/or tourists and their personal effects from points within Botswana to points within South Africa through the Botswana/RSA border at (see border post list below): South Africa/Botswana: Boshoek; Bray; Derdepoort/Sikwane; Gemsbok; Groblersbrug/Martin's Drift; Kopfontein/Tlokweng; Makgobistad; McCarthysrust; Middelputs; Makopong; Platjan/Baine's Drift; Pontdrift/Mashatu; Ramatlabama; Skilpadshek/Pioneer Gate; Stockpoort/Parr's Halt; Swartkoppiesfontein/Ramotswa; Zanzibar. BOTSWANA-ZAMBIA: Tourists and their personal effects from points within Botswana to points within Zambia through the Botswana/Zambia border at (see border post list below); and/or tourists and their personal effects from points within Zambia to points within Botswana through the Zambia/Botswana border at (see border post list below): Botswana/ Zambia: Kazungula Ferry/Kazungula Ferry; Ferry/Kazungula Ferry. BOTSWANA-NAMIBIA: Tourists and their personal effects from points within Botswana to points within Namibia through the Botswana/Namibia border at (see border post list below); and/or tourists and their personal effects from points within Namibia to points within Botswana through the Namibia/Botswana border at (see border post list below): Botswana/Namibia: Ngoma Bridge/Ngoma; Shakawe/Muhembo; Buitepos/Mamuno. NAMIBIA-ZAMBIA: Tourists and their personal effects from points within Namibia to points within Zambia through the Namibia/Zambia border at (see

border post list below); and/or tourists and their personal effects from points within Zambia to points within Namibia through the Zambia/Namibia border at (see border post list below): Namibia/Zambia: Katima Mulilo/Sesheke. SOUTH AFRICA-NAMIBIA: Tourists and their personal effects from points within South Africa to points within Namibia through the RSA/Namibia border at: (see border post list below); and/or tourists and their personal effects from points within Namibia to points within South Africa through the Namibia/RSA border at (see border post list below): South Africa/Namibia: Klein Menasse/Rietfontein; Nakop/Ariamsvlei; Noenieput; Onseepkans/Velloorsdrift; Vioolsdrift/Noordoewer; Mata-Mata (Tourist use only); Welverdiend; Sendelingsdrif (Tourist use only). SOUTH AFRICA-LESOTHO: Tourists and their personal effects from points within South Africa to points within Lesotho through the RSA/Lesotho border at: (see border post list below); and/or tourists and their personal effects from points within Lesotho to points within South Africa through the Lesotho/RSA border at (see border post list below): South Africa/Lesotho: Caledonspoort; Ficksburg Bridge/Maputsoe; Makhaleen Bridge; Maseru Bridge; Monantsa's Pass; Ongeluksnek; Peka Bridge; Qacha's Nek; Ramatseliso's Gate; Sani Pass; Sepapu's Gate; Bushman's Nek/Nkonkoana; Tele Bridge; Van Rooyen's Gate/Mafeteng. General Condition: Any tour conducted in terms of this permit and route description must start and/or end within the Republic of South Africa.

O.P. 1010330 (2) SIBIYA S I.N. 6506205682081 (3) Regions: Republic of South Africa/Mozambique (4) C/O MBOMBELA CROSS-BORDER ASSOCIATION PO BOX 5763 NELSPRUIT 1200 (5) **New Permit** (6) 1 x 16 passenger Micro bus (7) Taxi Passengers and their personal effects from Nelspruit Taxi Rank into Henshall Street, onto the N4 Highway pass Kaapmuiden, Malelane and Komatipoort to the RSA/Mozambique Border at Lebombo/Ressano Garcia Border Post, onto the EN4 pass Moamba Tollgate and Matola Tollgate, into Olvero Street, into Juta Street to Juta Taxi Rank in Maputo. Return via the same route in reverse. Subject to the condition that passengers will only be picked up from Nelspruit Plaza Taxi Rank and set down at Maputo Taxi Rank in Mozambique and that on the forward journey passengers will be picked up at Maputo Taxi Rank in Mozambique and set down at Nelspruit Plaza Taxi Rank on the return journey. No intermediate passengers to be picked up on the route.

O.P. 1010367 (2) MAKAMA S N I.N. 40415156 (3) Regions: Republic of South Africa/Swaziland (4) C/O MBOMBELA CROSS-BORDER ASSOCIATION PO BOX 5763 NELSPRUIT 1200 (5) **New Permit** (6) 1 x 16 passenger Micro bus (7) Taxi Passengers and their personal effects from Nelspruit Plaza Taxi Rank, onto the R40 pass Barberton and Badplaas to the RSA/Swaziland Border at Oshoek/Ngwenya Border Post, onto the MR3 highway, directly to Manzini Taxi Rank in Manzini Swaziland. Return via the same route in reverse. Subject to the condition that on the forward journey passengers will be picked up from Nelspruit Plaza Taxi Rank and set down at Manzini taxi Rank in Swaziland and that on the return journey passengers may be picked up from Manzini Taxi Rank in Swaziland and set down at Nelspruit Plaza Taxi Rank. No intermediate passengers may be conveyed on the route.

O.P. 1010370 (2) MNISI JF I.N. 5105195608080 (3) Regions: Republic of South Africa/Mozambique (4) C/O MBOMBELA CROSS-BORDER ASSOCIATION PO BOX 5763 NELSPRUIT 1200 (5) **New Permit** (6) 1 x 16 passenger Micro bus (7) Taxi Passengers and their personal effects from Nelspruit Taxi Rank into Henshall Street, onto the N4 Highway pass Kaapmuiden, Malelane and Komatipoort to the RSA/Mozambique Border at Lebombo/Ressano Garcia Border Post, onto the EN4 pass Moamba Tollgate and Matola Tollgate, into Olvero Street, into Juta Street to Juta Taxi Rank in Maputo. Return via the same route in reverse. Subject to the condition that passengers will only be picked up from Nelspruit Plaza Taxi Rank and set down at Maputo Taxi Rank in Mozambique and that on the forward journey passengers will be picked up at Maputo Taxi Rank in Mozambique and set down at Nelspruit Plaza Taxi Rank on the return journey. No intermediate passengers to be picked up on the route.

O.P. 1010555 (2) SANI PASS AND LESOTHO PRIVATE TOURS PTY LTD I.N. 201903872807 (3) Regions: Republic of South Africa - Tourism (4) P O BOX 683 UNDERBERG 3257 (5) **New Permit** (6) 1 x 7 passenger Motorcar (7) **SOUTH AFRICA-LESOTHO:** Tourists and their personal effects from points within South Africa to points within Lesotho border at: (see border post list below); and/or tourists and their personal effects from points within Lesotho to points within South Africa through the Lesotho/RSA border at (see border post list

below): South Africa/Lesotho: Caledonspoort; Ficksburg Bridge/Maputsoe; Makhaleen Bridge; Maseru Bridge; Monantsa's Pass; Ongeluksnek; Peka Bridge; Qacha's Nek; Ramatseliso's Gate; Sani Pass; Sepapu's Gate; Bushman's Nek/Nkonkoana; Tele Bridge; Van Rooyen's Gate/Mafeteng. **General Condition**: Any tour conducted in terms of this permit and route description must start and/or end within the Republic of South Africa.

O.P. 1010562 (2) SANI PASS AND LESOTHO PRIVATE TOURS PTY LTD I.N. 201903872807 (3) Regions: Republic of South Africa - Tourism (4) P O BOX 683 UNDERBERG 3257 (5) **New Permit** (6) 1 x 7 passenger Micro bus (7) **SOUTH AFRICA-LESOTHO:** Tourists and their personal effects from points within South Africa to points within Lesotho border at: (see border post list below); and/or tourists and their personal effects from points within Lesotho to points within South Africa through the Lesotho/RSA border at (see border post list below): South Africa/Lesotho: Caledonspoort; Ficksburg Bridge/Maputsoe; Makhaleen Bridge; Maseru Bridge; Monantsa's Pass; Ongeluksnek; Peka Bridge; Qacha's Nek; Ramatseliso's Gate; Sani Pass; Sepapu's Gate; Bushman's Nek/Nkonkoana; Tele Bridge; Van Rooyen's Gate/Mafeteng. **General Condition**: Any tour conducted in terms of this permit and route description must start and/or end within the Republic of South Africa.

O.P. 1010593 (2) MACAMO OS I.N. 12AC43473 (3) Regions: Republic of South Africa/Mozambique (4) C/O BOKSBURG CROSS BORDER TAXI ASSOCIATION KIMAX BUILDING 69 MARKET STREET 1ST FLOOR 2 BOKSBURG 1460 (5) **New Permit** (6) 1 x 14 passenger Micro bus (7) Taxi Passengers and their personal effects from East Rand Mall Taxi Rank, Boksburg, onto the R21, onto the N12 pass Benoni, Springs, Delmas, and Ogies, onto the N4 pass Witbank, Middelburg, Belfast, Machadodorp, Waterval- Boven, Ngodwana, Nelspruit, Kaapmuiden, Malelane, Hectorspruit and Komatipoort to the RSA/Mozambique Border at Lebombo Border Post, onto the EN4 pass Moamba Tollgate and Matola Tollgate, Maputo, onto EN1 pass Macia, Xai-Xai, Inharrime, Maxixe, Massinga, Save river bridge to Muxungue Taxi Rank. Return via the same route in reverse. Subject to the condition that on the forward journey passengers will only be picked up from East Rand Mall Taxi Rank and that on the return journey passengers will only be picked up from Muxungue Taxi Rank and set down at East Rand Mall Taxi Rank in Boksburg. No intermediate passengers may be conveyed on route.

O.P. 1010836 (2) ELJOSA TRAVEL AND TOURS (PTY) LTD I.N. 201639219207 (3) Regions: Republic of South Africa - Tourism(4) PO BOX 1256 BRACKENFELL 7561 (5) New Permit (6) 1 x 62 passenger BUS LUXURY (Above 30 Passengers) (7) SOUTH AFRICA-SWAZILAND: Tourists and their personal effects from points within South Africa to points within Swaziland through the RSA/Swaziland border at (see list below); and/or tourists from points within Swaziland to points within South Africa through the Swaziland/RSA border at (see border post list below): South Africa/Swaziland: Mananga Border Gate; Jeppe's Reef/Matsamo; Josefsdal/Bulembu; Oshoek/Ngwenya; Waverley/Lunatsi; Nerston/Sandlane; Houtkop; Bothashoop/Gege; Onverwacht/Salitje; Mahamba: Emahlathini/Sicunusa; Golela/Lavumisa. SWAZILAND - MOZAMBIQUE: Tourists and their personal effects from points within Swaziland to points within Mozambique through the Swaziland/Mozambique border at border post (see list below); and/or tourists and their personal effects from points within Mozambique to points within Swaziland through the Mozambique/Swaziland border at (see border post list below): Swaziland/Mozambique: Lomahasha/Namaacha; Mhlumeni/Goba Fronteira. MOZAMBIQUE-MALAWI: Tourists and their personal effects from points within Mozambique to points within Malawi through the Mozambique/Malawi border at (see border post list below); and/or tourists and their personal effects from points within Malawi to points within Mozambique through the Malawi/Mozambigue border at (see border post list below): Mozambigue/Malawi: Ulongwe/Dedza; Zobue/Mwanza; Milange/Mulanje: Mandimba/Chiponde. MOZAMBIQUE-ZIMBABWE: Tourists and their personal effects from points within Mozambique to points within Zimbabwe through the Mozambique/Zimbabwe border at (see border post list below); and/or tourists and their personal effects from points within Zimbabwe to points within Mozambigue through the Mozambique/Zimbabwe border at: (see border post list below): Mozambique/Zimbabwe: Chicualacuala/Sango; Rotanda/Cashel; Machipanda/Forbes-Mutare; Espungabera/Mount Selinda: Cochemane/Nyamapanda; Mukumbura/Mukumbura; Zomba/Kanyemba. SOUTH AFRICA-MOZAMBIQUE: Tourists and their personal effects from points within South Africa to points within Mozambique through the RSA/Mozambique border at (see border post

list below); and/or tourists and their personal effects from points within Mozambigue to points within South Africa through the Mozambigue/RSA border at (see border post list below): South Africa/Mozambigue: Lebombo/Ressano Garcia; Kosi Bay (Tourist use only); Giriyondo (Tourist use only); Pafuri (Tourist use only). SOUTH AFRICA-**ZIMBABWE:** Tourists and their personal effects from points within South Africa to points within Zimbabwe through the RSA/Zimbabwe border at (see border post list below); and/or tourists and their personal effects from points within Zimbabwe to points within South Africa through the Zimbabwe/RSA border at (see border post list below): South Africa/Zimbabwe: Beit Bridge/Beit Bridge. ZIMBABWE-ZAMBIA: Tourists and their personal effects from points within Zimbabwe to points within Zambia through the Zimbabwe/Zambia border at (see border post list below); and/or tourists and their personal effects from points within Zambia to points within Zimbabwe through the Zambia/Zimbabwe border at (see border post list below); Zimbabwe/Zambia: Victoria Falls/Livingstone; Kariba; Chirundu. ZAMBIA-MALAWI: Tourists and their personal effects from points within Zambia to points within Malawi through the Zambia/Malawi border at (see border post list below); and/or tourists and their personal effects from points within Malawi to points within Zambia through the Malawi/Zambia border at (see border post list below): Zambia/Malawi: Chipata/Mchinji: Chitipa/Nyika Plateau. ZIMBABWE-BOTSWANA: Tourists and their personal effects from points within Zimbabwe to points within Botswana through the Zimbabwe/Botswana border at (see border post list below); and/or tourists and their personal effects from points within Botswana to points within Zimbabwe through the Botswana/Zimbabwe border at (see border post list below): Zimbabwe/Botswana: Kazungula/Kazungula Road; Pandamatenga; Plumtree/Ramokawebana. SOUTH AFRICA-BOTSWANA: Tourists and their personal effects from points within South Africa to points within Botswana through the RSA/Botswana border at (see border post list below); and/or tourists and their personal effects from points within Botswana to points within South Africa through the Botswana/RSA border at (see border post list below): South Africa/Botswana: Boshoek; Bray; Derdepoort/Sikwane; Gemsbok; Groblersbrug/Martin's Drift; Kopfontein/Tlokweng; Makgobistad; McCarthysrust; Middelputs; Makopong; Platjan/Baine's Drift; Pontdrift/Mashatu; Ramatlabama; Skilpadshek/Pioneer Gate; Stockpoort/Parr's Halt; Swartkoppiesfontein/Ramotswa; Zanzibar. BOTSWANA-ZAMBIA: Tourists and their personal effects from points within Botswana to points within Zambia through the Botswana/Zambia border at (see border post list below); and/or tourists and their personal effects from points within Zambia to points within Botswana through the Zambia/Botswana border at (see border post list below): Botswana/ Zambia: Kazungula Ferry/Kazungula Ferry; Ferry/Kazungula Ferry. BOTSWANA-NAMIBIA: Tourists and their personal effects from points within Botswana to points within Namibia through the Botswana/Namibia border at (see border post list below); and/or tourists and their personal effects from points within Namibia to points within Botswana through the Namibia/Botswana border at (see border post list below): Botswana/Namibia: Ngoma Bridge/Ngoma; Shakawe/Muhembo; Buitepos/Mamuno. NAMIBIA-ZAMBIA: Tourists and their personal effects from points within Namibia to points within Zambia through the Namibia/Zambia border at (see border post list below); and/or tourists and their personal effects from points within Zambia to points within Namibia through the Zambia/Namibia border at (see border post list below): Namibia/Zambia: Katima Mulilo/Sesheke. SOUTH AFRICA-NAMIBIA: Tourists and their personal effects from points within South Africa to points within Namibia through the RSA/Namibia border at: (see border post list below); and/or tourists and their personal effects from points within Namibia to points within South Africa through the Namibia/RSA border at (see border post list below): South Menasse/Rietfontein; Nakop/Ariamsvlei; Noenieput; Onseepkans/Velloorsdrift; Africa/Namibia Klein Vioolsdrift/Noordoewer; Mata-Mata (Tourist use only); Welverdiend; Sendelingsdrif (Tourist use only). SOUTH AFRICA-LESOTHO: Tourists and their personal effects from points within South Africa to points within Lesotho through the RSA/Lesotho border at: (see border post list below); and/or tourists and their personal effects from points within Lesotho to points within South Africa through the Lesotho/RSA border at (see border post list below): South Africa/Lesotho: Caledonspoort; Ficksburg Bridge/Maputsoe; Makhaleen Bridge; Maseru Bridge; Monantsa's Pass; Ongeluksnek; Peka Bridge; Qacha's Nek; Ramatseliso's Gate; Sani Pass; Sepapu's Gate; Bushman's Nek/Nkonkoana; Tele Bridge; Van Rooyen's Gate/Mafeteng. General Condition: Any tour conducted in terms of this permit and route description must start and/or end within the Republic of South Africa.

O.P. 1011070 (2) MAHLOMAKHULU JR I.N. 6506225916089 (3) Regions: Republic of South Africa/Mozambique (4) C/O RUNGULANI-SALANI GAZA LONG DISTANCE TAXI ASSOCIATI PO BOX 1410 MOGWASE 0314 (5) **New**

Permit (6) 1 x 16 passenger Micro bus (7) Taxi Passengers and their personal effects from Mogwase Taxi Rank in Rustenburg, onto the Station Road, onto the President Avenue, Mabelapodi, Sun Village, onto the R556, onto the N4, onto the N1, onto the N4 pass Bronkhorstspruit, Witbank, Middelburg, Waterval Boven, Ngodwana, Nelspruit, Kaapmuiden, Malelane, Hectorspruit and Komatipoort to the RSA/Mozambique border at Lebombo/Ressano Garcia border post, onto the EN4 pass Moamba Tollgate and Matola Tollgate, Maputo onto EN1 pass Macia, Xai-Xai, Inharrime and Maxixe to Massinga Taxi Rank. Return via the same route in reverse. Subject to the condition that on the forward journey passengers may only be picked up from Mogwase Taxi Rank in Rustenburg and set down at Massinga Taxi Rank and on the return journey passengers may be picked up from Massinga Taxi Rank and set down at Mogwase Taxi Rank, Rustenburg. No intermediate passengers may be conveyed on the route.

O.P. 1011195 (2) YEDWAAA TRANSPORTS I.N. 201740543007 (3) Regions: Republic of South Africa/Zimbabwe (4) C/O N BRAKPAN CROSS BORDER TAXI ASSOCIATION 144 WEDEN AVENUE BRAKPAN JOHANNESBURG 1540 (5) **New Permit** (6) 1 x 14 passenger Micro bus (7) Taxi Passengers and their personal effects from Brakpan Railway Station Taxi Rank, into Voortrekker Road, pass Dalview, into Van Der Walt Street, into Farquaharson Road, into Springs Road pass Eck Park Extension 2, into Heidelberg Road, onto the N17 pass Johannesburg, onto the R21, onto the N1 pass Pretoria, Hammanskraal, Modimolle, Mookgophong pass Polokwane, Makhado and Musina to the RSA/Zimbabwe Border at Beit Bridge border post, onto the A6 past West Nicholson, Gwanda and Esigodini and Bulawayo to Victoria Falls Town Bus Terminus. Return via the same route in reverse. Subject to the condition that on the forward journey passengers may be picked up from Brakpan Railway Station Taxi Rank and set down at Victoria Falls Town Bus Terminus, in Zimbabwe and that on the return journey passengers may be picked up from Victoria Falls Town Bus Terminus in Zimbabwe and set down at Brakpan Railway Station Taxi Rank. No intermediate passengers may be conveyed on the route.

O.P. 1011196 (2) SIZIBA M I.N. 7607126052088 (3) Regions: Republic of South Africa/Zimbabwe (4) C/O N BRAKPAN CROSS BORDER TAXI ASSOCIATION 144 WEDEN AVENUE BRAKPAN JOHANNESBURG 1540 (5) **New Permit** (6) 1 x 10 passenger Micro bus (7) Taxi Passengers and their personal effects from Brakpan Railway Station Taxi Rank, into Voortrekker Road, pass Dalview, into Van Der Walt Street, into Farquaharson Road, into Springs Road pass Eck Park Extension 2, into Heidelberg Road, onto the N17 pass Johannesburg, onto the R21, onto the N1 pass Pretoria, Hammanskraal, Modimolle, Mookgophong pass Polokwane, Makhado and Musina to the RSA/Zimbabwe Border at Beit Bridge border post, onto the A6 past West Nicholson, Gwanda and Esigodini and Bulawayo to Victoria Falls Town Bus Terminus. Return via the same route in reverse. Subject to the condition that on the forward journey passengers may be picked up from Brakpan Railway Station Taxi Rank and set down at Victoria Falls Town Bus Terminus, in Zimbabwe and that on the return journey passengers may be picked up from Victoria Falls Town Bus Terminus in Zimbabwe and set down at Brakpan Railway Station Taxi Rank. No intermediate passengers may be conveyed on the route.

O.P. 1011197 (2) MBANGI NC I.N. 8304020248082 (3) Regions: Republic of South Africa/Zimbabwe (4) C/O N BRAKPAN CROSS BORDER TAXI ASSOCIATION 144 WEDEN AVENUE BRAKPAN JOHANNESBURG 1540 (5) **New Permit** (6) 1 x 16 passenger Micro bus (7) Taxi Passengers and their personal effects from Brakpan Railway Station Taxi Rank, into Voortrekker Road, pass Dalview, into Van Der Walt Street, into Farquaharson Road, into Springs Road pass Eck Park Extension 2, into Heidelberg Road, onto the N17 pass Johannesburg, onto the R21, onto the N1 pass Pretoria, Hammanskraal, Modimolle, Mookgophong pass Polokwane, Makhado and Musina to the RSA/Zimbabwe Border at Beit Bridge border post, onto the A6 past West Nicholson, Gwanda and Esigodini and Bulawayo to Victoria Falls Town Bus Terminus. Return via the same route in reverse. Subject to the condition that on the forward journey passengers may be picked up from Brakpan Railway Station Taxi Rank and set down at Victoria Falls Town Bus Terminus, in Zimbabwe and that on the return journey passengers may be picked up from Victoria Falls Town Bus Terminus in Zimbabwe and set down at Brakpan Railway Station Taxi Rank. No intermediate passengers may be conveyed on the route.

O.P. 1011199 (2) SIBANDA N M I.N. 7408095993083 (3) Regions: Republic of South Africa/Zimbabwe (4) C/O N BRAKPAN CROSS BORDER TAXI ASSOCIATION 144 WEDEN AVENUE BRAKPAN JOHANNESBURG 1540 (5) **New Permit** (6) 1 x 16 passenger Micro bus (7) Taxi Passengers and their personal effects from Brakpan Railway Station Taxi Rank, into Voortrekker Road, pass Dalview, into Van Der Walt Street, into Farquaharson Road, into Springs Road pass Eck Park Extension 2, into Heidelberg Road, onto the N17 pass Johannesburg, onto the R21, onto the N1 pass Pretoria, Hammanskraal, Modimolle, Mookgophong pass Polokwane, Makhado and Musina to the RSA/Zimbabwe Border at Beit Bridge border post, onto the A6 past West Nicholson, Gwanda and Esigodini and Bulawayo to Victoria Falls Town Bus Terminus. Return via the same route in reverse. Subject to the condition that on the forward journey passengers may be picked up from Brakpan Railway Station Taxi Rank and set down at Victoria Falls Town Bus Terminus, in Zimbabwe and that on the return journey passengers may be picked up from Victoria Falls Town Bus Terminus in Zimbabwe and set down at Brakpan Railway Station Taxi Rank. No intermediate passengers may be conveyed on the route.

O.P. 1011200 (2) SIBANDA NC I.N. 7501013921085 (3) Regions: Republic of South Africa/Zimbabwe (4) C/O N BRAKPAN CROSS BORDER TAXI ASSOCIATION 144 WEDEN AVENUE BRAKPAN JOHANNESBURG 1540 (5) **New Permit** (6) 1 x 16 passenger Micro bus (7) Taxi Passengers and their personal effects from Brakpan Railway Station Taxi Rank, into Voortrekker Road, pass Dalview, into Van Der Walt Street, into Farquaharson Road, into Springs Road pass Eck Park Extension 2, into Heidelberg Road, onto the N17 pass Johannesburg, onto the R21, onto the N1 pass Pretoria, Hammanskraal, Modimolle, Mookgophong pass Polokwane, Makhado and Musina to the RSA/Zimbabwe Border at Beit Bridge border post, onto the A6 past West Nicholson, Gwanda and Esigodini and Bulawayo to Victoria Falls Town Bus Terminus. Return via the same route in reverse. Subject to the condition that on the forward journey passengers may be picked up from Brakpan Railway Station Taxi Rank and set down at Victoria Falls Town Bus Terminus, in Zimbabwe and that on the return journey passengers may be picked up from Victoria Falls Town Bus Terminus in Zimbabwe and set down at Brakpan Railway Station Taxi Rank. No intermediate passengers may be conveyed on the route.

O.P. 1011201 (2) COSSA EE I.N. 30MA78755 (3) Regions: Republic of South Africa/Mozambique (4) C/O GREATER KRUGERSDORP TAXI ASSOCIATION P O BOX 157 KAGISO 2 1754 (5) **New Permit** (6) 1 x 14 passenger Micro bus (7) Taxi Passengers and their personal effects from Leratong Taxi Rank in Adcock Street in Mogale City, onto the R41, onto the M2, onto the N12 pass Benoni and Boksburg, onto the N4 pass Witbank, Middelburg, Machadodorp, Nelspruit, Kaapmuiden, Malelane, Hectorspruit and Komatipoort to the RSA/Mozambique Border at Lebombo/Ressano Garcia Border Post, onto the EN4 pass Moamba Tollgate, Matola Tollgate and Maputo, onto EN1 pass Macia to Xai-Xai Taxi Rank. Return via the same route in reverse. Subject to the condition that on the forward journey passengers may only be picked up from Leratong Taxi Rank in Mogale City and set down at Xai-Xai Taxi Rank in Mozambique and that on the return journey passengers may only be picked up from Xai-Xai Taxi Rank in Mogale City. No intermediate passengers may be conveyed on the route.

O.P. 1011211 (2) CHINANANE M R I.N. 7507156123181 (3) Regions: Republic of South Africa/Mozambique (4) C/O GREATER KRUGERSDORP TAXI ASSOCIATION P O BOX 157 KAGISO 2 1754 (5) **New Permit** (6) 1 x 14 passenger Micro bus (7) Taxi Passengers and their personal effects from Leratong Taxi Rank Adcock Street in Mogale City, onto the R41, onto the M2, onto the N12 pass Benoni and Boksburg onto the N4 pass Witbank, Middelburg, Machadodorp, Nelspruit, Kaapmuiden, Malelane, Hectorspruit and Komatipoort to the RSA/Mozambique Border at Lebombo/Ressano Garcia Border Post, onto the EN4 pass Moamba Tollgate, Matola Tollgate and Maputo, onto EN1 pass Macia to Xai-Xai Taxi Rank. Return via the same route in reverse. Subject to the condition that on the forward journey passengers may only be picked up from Leratong Taxi Rank in Mogale City and set down at Xai-Xai Taxi Rank in Mozambique and that on the return journey passengers may only be picked up from Leratong Taxi Rank in Mozambique and set down at Leratong Taxi Rank in Mogale City. No intermediate passengers may be conveyed on the route.

O.P. 1011427 (2) MHLAMBI SE I.N. 3912085195082 (3) Regions: Republic of South Africa/Mozambique (4) C/O GREATER KRUGERSDORP TAXI ASSOCIATION P O BOX 157 KAGISO 2 1754 (5) **New Permit** (6) 1 x 16 passenger Micro bus (7) Taxi Passengers and their personal effects from Leratong Taxi Rank in Adcock Street in Mogale City, onto the R41, onto the M2, onto the N12 pass Benoni and Boksburg, onto the N4 pass Witbank, Middelburg, Machadodorp, Nelspruit, Kaapmuiden, Malelane, Hectorspruit and Komatipoort to the RSA/Mozambique Border at Lebombo/Ressano Garcia Border Post, onto the EN4 pass Moamba Tollgate, Matola Tollgate and Maputo, onto EN1 pass Macia, Xai-Xai, Inharrime and Maxixe to Massinga Taxi Rank in Mozambique. Return via the same route in reverse. Subject to the condition that on the forward journey passengers may only be picked up from Leratong Taxi Rank in Mogale City and set down at Massinga Taxi Rank in Mozambique and that on the return journey passengers may only be picked up from Massinga Taxi Rank in Mozambique and set down at Leratong Taxi Rank in Mogale City. No intermediate passengers may be conveyed on the route.

O.P. 1011490 (2) KHOZA F I.N. 6602021514085 (3) Regions: Republic of South Africa/Zimbabwe (4) C/O MOGALE CITY CROSS BORDER TRANSPORT P O BOX 9481 TOEKOMRUS 1739 (5) **New Permit** (6) 1 x 16 passenger Micro bus (7) Taxi Passengers and their personal effects from Krugersdorp Station Taxi Rank in Mogale City, into Market Street, into Luipaard Street, onto the R28, onto the N14 pass Muldersdrift, onto the N1 pass Pretoria, Hammanskraal, Modimolle, Mookgophong, Mokopane, Polokwane, Makhado and Musina to the RSA/Zimbabwe Border at Beit Bridge border post, onto the A4 pass Bubi, Mwenezi, Ngundu, Masvingo, Chivhu and Beatrice to Harare Taxi Rank. Return via the same route in reverse. Subject to the condition that on the forward journey passengers will be picked up from Krugersdorp Station Taxi Rank in Mogale City and set down at Harare Taxi Rank in Zimbabwe and that on the return journey passengers will be picked up from Taxi Rank in Mogale City. No intermediate passengers may be conveyed on the route.

APPLICATIONS CONCERNING OPERATING LICENCES

Particulars in respect of applications concerning operating licences and permits (as submitted to the respective Provincial Regulatory Entities/Operating Licensing Boards or the National Public Transport Regulator) indicating, firstly, the reference number, and then—

- (a) the name of the applicant;
- (b) the place where the applicant conducts his/her/its business or wishes to conduct such business, as well as his/her/its postal address;
- (c) the nature of the application, that is whether it is an application for-
 - (i) the granting of an operating licence;
 - (ii) the granting of additional authority;
 - (iii) the amendment of a route;
 - (iv) the amendment of a time-table;
 - (v) the amendment of tariffs;
 - (vi) the transfer of an operating licence or permit;
 - (vii) the change of the name of the undertaking concerned;
 - (viii) an additional vehicle with existing authorisation; or,
 - (ix) the conversion of a permit to an operating licence (conversion from radius/area based permit to route specific operating licence in case of a minibus taxi-type or scheduled service);

as well as, in the case of an application contemplated in (ii) to (ix)-

- (x) the number of the operating licence or permit concerned.
- (d) the number and type of the vehicle or vehicles, including the passenger carrying capacity of the vehicle or vehicles involved in the application;
- (e) the nature of the public transport or proposed public transport; and
- (f) the points between or the route or routes along or the area or areas within which the public transport is conducted or the proposed public transport is to be conducted,

where any of (a) to (f) above are applicable, are published below in terms of section 59 of the National Land Transport Act, 2009 (Act No. 5 of 2009).

In terms of regulation 17 (4) of the National Land Transport Regulations, 2009, written representations supporting or opposing these applications must be lodged by hand with, or sent by registered post, electronic mail (e-mail) or fax to, the Provincial Regulatory Entity/Operating Licensing Board concerned/Public Transport Regulatory Entity, in quadruplicate and lodged by hand with, or sent by registered post, e-mail or fax to, the applicant at his/her/its advertised address [see (b) above], in single copy, within 21 (twenty-one) days from the date of this publication.

AANSOEKE AANGAANDE BEDRYFSLISENSIES

Besonderhede ten opsigte van aansoeke om bedryfslisensies en permitte (soos by die onderskeie Provinsiale Reguleringsentiteite/Bedryfslisensierade of die Nasionale Openbare Vervoerreguleerder), met aanduiding van, eerstens die verwysingsnommer, en dan-

- (a) die naam van die aansoeker;
- (b) die plek waar die aansoeker sy/haar besigheid dryf of wil dryf, asook sy/haar posadres;
- (c) die aard van die aansoek, dit wil sê of dit 'n aansoek is om-
 - (i) die toestaan van 'n bedryfslisensie;
 - (ii) die toestaan van bykomende magtiging;
 - (iii) die wysiging van 'n roete;
 - (iv) die wysiging van 'n tydtafel;
 - (v) die wysiging van tariewe;
 - (vi) die oordrag van 'n bedryfslisensie of permit;
 - (vii) die verandering van die naam van die betrokke onderneming;
 - (viii) 'n bykomende voertuig met bestaande magtiging; of
 - (ix) die omskakeling van 'n permit in 'n bedryfslisensie (omskakeling van radius/gebiedgebaseerde permit na roetespesifieke bedryfslisensie in die geval van 'n minibus taxitipe of geskeduleerde diens);

asook in die geval van 'n aansoek in (ii) tot (ix) bedoel-

- (x) die nommer van die betrokke bedryfslisensie of permit;
- (d) die getal en tipe voertuig of voertuie, met inbegrip van die passasierdravermoë van die voertuig of voertuie wat by die aansoek betrokke is;
- (e) die aard van die openbare vervoer of voorgenome openbare vervoer; en,
- (f) die punte waartussen, die roete of roetes waaroor, of die gebied of geiede waarbinne die openbare vervoer of voorgestelde openbare vervoer onderneem word of staan te word,

waar enige van (a) tot (f) hierbo van toepassing is, word ingevolge artikel 59 van die Wet op Nasionale Landvervoer, 2009 (Wet No. 5 van 2009), hieronder gepubliseer.

Ingevolge regulasie 17 (4) van die Nasionale Landvervoerregulasies, 2009, moet skriftelike vertoë ter ondersteuning of bestryding van hierdie aansoeke, binne 21 (een-en-twintig) dae vanaf die datum van hierdie publikasie, in viervoud, óf per hand ingedien word by, óf per geregistreerde pos gestuur word aan, die betrokke Provinsiale Reguleringsentiteit/Bedryfslisensieraad of die Nasionale Openbare Vervoerreguleerder en in enkelvoud óf per hand ingedien word óf per geregistreerde pos gestuur word aan die aansoeker by sy gepubliseerde adres [kyk (b) hierbo].

JOHANNESBURG

Address to which representations must be submitted: The Secretary, Local Road Transportation Board, Private Bag X12, Johannesburg, 2000, and the respective applicant.

Adres waarheen vertoë gerig moet word: Die Sekretaris, Plaaslike Padvervoerraad, Privaat Sak X12, Johannesburg, 2000, en die betrokke applikant.

Full particulars in respect of each application are open to inspection at the Local Road Transportation Board's office.

Volle besonderhede ten opsigte van elke aansoek lê ter insae by die Plaaslike Padvervoerraad se kantoor.

GPGWR367

- 1) AOGPGP0123651 2) MA TSOTETSI 5402160507086
- 4) not available New OL

7.1.) Proposed List of Routes7.1.1.) Minibus taxi-type service

- 6)
 -)

- 3) 733 HERMING STREET, SWANNEVILLE, WESTRAND, 1754 Lusaka United Taxi Association
 5) 1 x 15 (Seating)
- Gazette Number: GPGWR367(MBT (21 Feb 2019)
- 7.1.1.1. SWANNEVILLE MAIN TAXI RANK (LUSAKA) (Origin), LUIPAARDSVLEI STATION MAIN TAXI RANK (Destination) -GPWRDMLUTA1205(1001HF1000CV00050486)FROM SWANNEVILLE (LUSAKA) MAIN TAXI RANK, LOAD, TURN RIGHT INTO SAN PIPER ROAD, PROCEED INTO KAGISO AVENUE, PROCEED AND PASS KAGISO EXTENSION 12, TURN RIGHT INTO GEBA STREET, PROCEED TO CHAMDOR AND TURN RIGHT INTO FRANSEN STREET, TURN RIGHT INTO MACLEAN STREET, TURN LEFT INTO ADCOCK ROAD, TURN LEFT INTO BARRAT ROAD, TURN LEFT AGAIN INTO LUIPARRDSVLEI STATION MAIN TAXI RANK, DROP OFF AND LOAD.RETURN ROUTE: SAME ROUTE BACK TO SWANNEVILLE (LUSAKA) MAIN TAXI RANK
- 7.1.1.2. SWANNEVILLE MAIN TAXI RANK (LUSAKA) (Origin), LERATONG HOSPITAL MAIN TAXI RANK (Destination) -GPWRDMLUTA1203(1001HF1001FB00050487)FROM SWANNEVILLE (LUSAKA) MAIN TAXI RANK, LOAD, TURN RIGHT INTO SAN PIPER STREET, PROCEED TO KAGISO EXT 12, DROP OFF, TURN RIGHT INTO GEBA STREET, PROCEED AND TURN RIGHT INTO MAIN REEF ROAD, TURN LEFT INTO ADCOCK ROAD AND TURN LEFT INTO LERATONG HOSPITAL MAIN TAXI RANK, DROP OFF AND LOAD AND BACK THE SAME ROUTE TO SWANNEVILLE (LUSAKA) MAIN TAXI RANK. ON RETURN TRIP THE DROP POINTS ARE PICK UP POINTS.
- 7.1.1.3. SWANNEVILLE MAIN TAXI RANK (LUSAKA) (Origin), CHAMDOR TEMPORARY ALLOCATED TAXI RANK (@ JACKOB STREET) (Destination) - GPWRDMLUTA1202(1001HF1001HG00050509)FROM SWANNEVILLE MAIN TAXI RANK, LOAD TURN RIGHT INTO SAN PIPER STREET, PROCEED TO KAGISO EXT 12, DROP OFF, TURN RIGHT INTO GEBA STREET, PROCEED TO KAGISO EXTENSION 6, DROP OFF, PROCEED TO KAGISO EAST PARK, DROP OFF, PROCEED TO KAGISO TSAKANI, DROP OFF, TURN LEFT INTO JACOB STREET, TURN RIGHT INTO CHAMDOR (TEMPORARY ALLOCATED TAXI RANK) AT JACOB STREET, DROP OFF AND LOAD.BACK THE SAME ROUTE TO SWANNEVILLE MAIN TAXI RANK
- 7.1.1.4. SWANNEVILLE MAIN TAXI RANK (LUSAKA) (Origin), KRUGERSDORP MAIN TAXI RANK (Pretoria Street) (Destination) - GPWRDMLUTA1201(1001HF1000CD00050510)FROM SWANNEVILLE(LUSAKA) MAIN TAXI RANK, LOAD, TURN RIGHT INTO SAN PIPER ROAD, PROCEED INTO KAGISO AVENUE, PROCEED AND PASS KAGISO EXT12, EXT14, AND EXT 9, TURN LEFT INTO OLD RANDFONTEIN ROAD, PASS KAGISO EXTENSION 6, TURN RIGHT INTO K13, PASS KAGISO EXTENSION 8, PROCEED TO PERDEKRAAL ROAD, TURN LEFT INTO COMMISSIONER STREET, DROP OFF AT BUS STOP OPPOSITE FIRE STATION IN KRUGERDORP, PROCEED INTO COMMISSIONER STREET, DROP OFF AT ACKERMANS STORE DROP OFF POINT, PROCEED INTO COMMISSIONER STREET, TURN RIGHT INTO FOUNTAIN STREET, DROP OFF AT DROP OFF POINT NEXT TO TRAFFIC DEPARTMENT, PROCEED INTO FOUNTAIN STREET, TURN RIGHT INTO PRETORIA STREET INTO KRUGERSDORP PRETORIA STREET MAIN TAXI RANK, DROP OFF; PROCEED INTO PRETORIA STREET, TURN LEFT INTO MARKET STREET, TURN LEFT INTO R28, TURN LEFT INTO KEYWEST SHOPPING MALL, DROP OFF.

RETURN TRIP TO THE KRUGERSDORP PRETORIA STREET MAIN TAXI RANK FROM KEY-WEST MALL TURN RIGHT INTO R28, TURN RIGHT INTO MARKET STREET, TURN RIGHT INTO PRETORIA STREET INTO KRUGERSDORP PRETORIA STREET MAIN TAXI RANK

RETURN TRIP TO SWANNEVILLE LUSAKA MAIN TAXI RANK: LOAD, TURN LEFT INTO PRETORIA STREET, PROCEED INTO FOUNTAIN STREET, TURN LEFT INTO COMMISSIONER STREET, TURN RIGHT INTO PERDEKRAAL STREET, PROCEED INTO K13, PASS KAGISO EXTENSION 8, TURN LEFT INTO OLD RANDFONTEIN ROAD, TURN RIGHT INTO KAGISO AVENUE, DROP OFF AT EXTENSION 9, 14, 12; PROCEED AND TURN LEFT INTO SAN PIPER STREET, TURN LEFT INTO SWANNEVILLE (LUSAKA) MAIN TAXI RANK.

7.1.1.5. SWANNEVILLE MAIN TAXI RANK (LUSAKA) (Origin), KAGISO MAIN TAXI RANK (SONOP GARAGE) (Destination) -GPWRDMLUTA1204(1001HF1001F900050511)FROM SWANNEVILLE(LUSAKA) MAIN TAXI RANK, LOAD, TURN RIGHT INTO SAN PIPER ROAD, PROCEED INTO KAGISO AVENUE, PROCEED AND PASS KAGISO EXTENSION 12, EXTENSION 14 AND EXTENSION 9, PROCEED INTO KAGISO AVENUE, PROCEED AND TURN AROUND AT NEW SHOP SUPERMARKET, PROCEED TO KAGISO AVENUE, TURN LEFT INTO KAGISO (SONOP GARAGE) MAIN TAXI RANK, DROP OFF AND LOAD.

RETURN ROUTE AS FOLLOWS:

TURN RIGHT INTO KAGISO AVENUE, PROCEED TO EXTENSION 9,14,12; PROCEED TO SAN PIPER STREET, TURN LEFT INTO SWANNEVILLE (LUSAKA) MAIN TAXI RANK

ON RETURN TRIPS THEY PICK UP PASSENGERS FROM KAGISO MALL AND BEYOND.

7.1.1.6. SWANNEVILLE MAIN TAXI RANK (LUSAKA) (Origin), WESTGATE COMPLEX MAIN TAXI RANK (Destination) -GPWRDMLUTA1206(1001HF1001HH00050513)FROM SWANNEVILLE (LUSAKA) MAIN TAXI RANK, LOAD, TURN 1 RIGHT INTO SAN PIPER ROAD, PROCEED INTO KAGISO AVENUE, PROCEED AND PASS KAGISO EXTENSION 12, TURN RIGHT INTO GEBA STREET, TURN RIGHT TO MAIN REEF ROAD, TURN LEFT INTO ADCOCK STREET, PROCEED TO CHAMDOR, TURN RIGHT INTO MAIN ROAD, PROCEED TO WITPOORTJIE, OFFLOAD; PROCEED INTO MAIN ROAD TO HORIZON STATION, OFFLOAD; PROCEED ON MAIN ROAD, PROCEED TO WILGESPRUIT DRIVE, DROP OFF, PROCEED TO BONNE-DOONE DRIVE, DROP OFF AND PROCEED INTO WESTGATE SHOPPING COMPLEX MAIN TAXI RANK, DROP OFF AND LOAD RETURN ROUTE: SAME ROUTE BACK TO SWANNEVILLE (LUSAKA) MAIN TAXI RANK

1) AO	GPGP0123652 2)	MA	TSOTETSI	5402160507086

1

4) not available New OL

6)

3) 733 HERMING STREET, SWANNEVILLE, WESTRAND, 1754 Lusaka United Taxi Association
5) 1 x 15 (Seating)
Gazette Number: GPGWR367(MBT (21 Feb 2019)

7.1.) Proposed List of Routes

7.1.1.) Minibus taxi-type service

- 7.1.1.1. SWANNEVILLE MAIN TAXI RANK (LUSAKA) (Origin), LUIPAARDSVLEI STATION MAIN TAXI RANK (Destination) -GPWRDMLUTA1205(1001HF1000CV00050486)FROM SWANNEVILLE (LUSAKA) MAIN TAXI RANK, LOAD, TURN RIGHT INTO SAN PIPER ROAD, PROCEED INTO KAGISO AVENUE, PROCEED AND PASS KAGISO EXTENSION 12, TURN RIGHT INTO GEBA STREET, PROCEED TO CHAMDOR AND TURN RIGHT INTO FRANSEN STREET, TURN RIGHT INTO MACLEAN STREET, TURN LEFT INTO ADCOCK ROAD, TURN LEFT INTO BARRAT ROAD, TURN LEFT AGAIN INTO LUIPARRDSVLEI STATION MAIN TAXI RANK, DROP OFF AND LOAD.RETURN ROUTE: SAME ROUTE BACK TO SWANNEVILLE (LUSAKA) MAIN TAXI RANK
- 7.1.1.2. SWANNEVILLE MAIN TAXI RANK (LUSAKA) (Origin), LERATONG HOSPITAL MAIN TAXI RANK (Destination) -GPWRDMLUTA1203(1001HF1001FB00050487)FROM SWANNEVILLE (LUSAKA) MAIN TAXI RANK, LOAD, TURN RIGHT INTO SAN PIPER STREET, PROCEED TO KAGISO EXT 12, DROP OFF, TURN RIGHT INTO GEBA STREET, PROCEED AND TURN RIGHT INTO MAIN REEF ROAD, TURN LEFT INTO ADCOCK ROAD AND TURN LEFT INTO LERATONG HOSPITAL MAIN TAXI RANK, DROP OFF AND LOAD AND BACK THE SAME ROUTE TO SWANNEVILLE (LUSAKA) MAIN TAXI RANK. ON RETURN TRIP THE DROP POINTS ARE PICK UP POINTS.
- 7.1.1.3. SWANNEVILLE MAIN TAXI RANK (LUSAKA) (Origin), CHAMDOR TEMPORARY ALLOCATED TAXI RANK (@ JACKOB STREET) (Destination) - GPWRDMLUTA1202(1001HF1001HG00050509)FROM SWANNEVILLE MAIN TAXI RANK, LOAD TURN RIGHT INTO SAN PIPER STREET, PROCEED TO KAGISO EXT 12, DROP OFF, TURN RIGHT INTO GEBA STREET, PROCEED TO KAGISO EXTENSION 6, DROP OFF, PROCEED TO KAGISO EAST PARK, DROP OFF, PROCEED TO KAGISO TSAKANI, DROP OFF, TURN LEFT INTO JACOB STREET, TURN RIGHT INTO CHAMDOR (TEMPORARY ALLOCATED TAXI RANK) AT JACOB STREET, DROP OFF AND LOAD.BACK THE SAME ROUTE TO SWANNEVILLE MAIN TAXI RANK
- 7.1.1.4. SWANNEVILLE MAIN TAXI RANK (LUSAKA) (Origin), KRUGERSDORP MAIN TAXI RANK (Pretoria Street) (Destination) - GPWRDMLUTA1201(1001HF1000CD00050510)FROM SWANNEVILLE(LUSAKA) MAIN TAXI RANK, LOAD, TURN RIGHT INTO SAN PIPER ROAD, PROCEED INTO KAGISO AVENUE, PROCEED AND PASS KAGISO EXT12, EXT14, AND EXT 9, TURN LEFT INTO OLD RANDFONTEIN ROAD, PASS KAGISO EXTENSION 6, TURN RIGHT INTO K13, PASS KAGISO EXTENSION 8, PROCEED TO PERDEKRAAL ROAD, TURN LEFT INTO COMMISSIONER STREET, DROP OFF AT BUS STOP OPPOSITE FIRE STATION IN KRUGERDORP, PROCEED INTO COMMISSIONER STREET, DROP OFF AT ACKERMANS STORE DROP OFF POINT, PROCEED INTO COMMISSIONER STREET, TURN RIGHT INTO FOUNTAIN STREET, DROP OFF AT DROP OFF POINT NEXT TO TRAFFIC DEPARTMENT, PROCEED INTO FOUNTAIN STREET, TURN RIGHT INTO PRETORIA STREET INTO KRUGERSDORP PRETORIA STREET MAIN TAXI RANK, DROP OFF; PROCEED INTO PRETORIA STREET, TURN LEFT INTO MARKET STREET, TURN LEFT INTO R28, TURN LEFT INTO KEYWEST SHOPPING MALL, DROP OFF.

RETURN TRIP TO THE KRUGERSDORP PRETORIA STREET MAIN TAXI RANK FROM KEY-WEST MALL TURN RIGHT INTO R28, TURN RIGHT INTO MARKET STREET, TURN RIGHT INTO PRETORIA STREET INTO KRUGERSDORP PRETORIA STREET MAIN TAXI RANK

RETURN TRIP TO SWANNEVILLE LUSAKA MAIN TAXI RANK: LOAD, TURN LEFT INTO PRETORIA STREET, PROCEED INTO FOUNTAIN STREET, TURN LEFT INTO COMMISSIONER STREET, TURN RIGHT INTO PERDEKRAAL STREET, PROCEED INTO K13, PASS KAGISO EXTENSION 8, TURN LEFT INTO OLD RANDFONTEIN ROAD, TURN RIGHT INTO KAGISO AVENUE, DROP OFF AT EXTENSION 9, 14, 12; PROCEED AND TURN LEFT INTO SAN PIPER STREET, TURN LEFT INTO SWANNEVILLE (LUSAKA) MAIN TAXI RANK.

7.1.1.5. SWANNEVILLE MAIN TAXI RANK (LUSAKA) (Origin), KAGISO MAIN TAXI RANK (SONOP GARAGE) (Destination) -GPWRDMLUTA1204(1001HF1001F900050511)FROM SWANNEVILLE(LUSAKA) MAIN TAXI RANK, LOAD, TURN RIGHT INTO SAN PIPER ROAD, PROCEED INTO KAGISO AVENUE, PROCEED AND PASS KAGISO EXTENSION 12, EXTENSION 14 AND EXTENSION 9, PROCEED INTO KAGISO AVENUE, PROCEED AND TURN AROUND AT NEW SHOP SUPERMARKET, PROCEED TO KAGISO AVENUE, TURN LEFT INTO KAGISO (SONOP GARAGE) MAIN TAXI RANK, DROP OFF AND LOAD. RETURN ROUTE AS FOLLOWS:

TURN RIGHT INTO KAGISO AVENUE, PROCEED TO EXTENSION 9,14,12; PROCEED TO SAN PIPER STREET, TURN LEFT INTO SWANNEVILLE (LUSAKA) MAIN TAXI RANK

ON RETURN TRIPS THEY PICK UP PASSENGERS FROM KAGISO MALL AND BEYOND.

7.1.1.6. SWANNEVILLE MAIN TAXI RANK (LUSAKA) (Origin), WESTGATE COMPLEX MAIN TAXI RANK (Destination) -GPWRDMLUTA1206(1001HF1001HH00050513)FROM SWANNEVILLE (LUSAKA) MAIN TAXI RANK, LOAD, TURN RIGHT INTO SAN PIPER ROAD, PROCEED INTO KAGISO AVENUE, PROCEED AND PASS KAGISO EXTENSION 12, TURN RIGHT INTO GEBA STREET, TURN RIGHT TO MAIN REEF ROAD, TURN LEFT INTO ADCOCK STREET, PROCEED TO CHAMDOR, TURN RIGHT INTO MAIN ROAD, PROCEED TO WITPOORTJIE, OFFLOAD; PROCEED INTO MAIN ROAD TO HORIZON STATION, OFFLOAD; PROCEED ON MAIN ROAD, PROCEED TO WILGESPRUIT DRIVE, DROP OFF, PROCEED TO BONNE-DOONE DRIVE, DROP OFF AND PROCEED INTO WESTGATE SHOPPING COMPLEX MAIN TAXI RANK, DROP OFF AND LOAD RETURN ROUTE: SAME ROUTE BACK TO SWANNEVILLE (LUSAKA) MAIN TAXI RANK

1) AOGPGP0125324 2) STOKIE AGNES MODISE 1 5409120763089	 340 TAFALETHU CRESENT, MAGALIESBURG, KRUGERSDORP, 1791 Magaliesburg Rural Taxi Association
4) not available New OL6)	5) 1 x 15 (Seating) Gazette Number: GPGWR367(MBT (21 Feb 2019)

7.1.) Proposed List of Routes

- 7.1.1.) Minibus taxi-type service
- 7.1.1.1. MAGALIES MAIN TAXI RANK (R24) (Origin), RANDFONTEIN STATION MAIN TAXI RANK (Destination) -GPWRDM(MARUTA)1303(1000C01001G110154503)FROM MAGALIESBURG MAIN TAXI RANK, LOAD, TURN LEFT INTO FIRST STREET, TURN RIGHT INTO R509, PROCEED INTO R24, TURN RIGHT INTO ORIENT RAIL ROAD, PROCEED STRAIGHT TO BRAANDVLEI, PROCEED STRAIGHT TO BOTHA STREET, TURN LEFT INTO LAZAR AVENUE, TURN RIGHT INTO STEP STREET, TURN RIGHT INTO SUTHERLAND STREET, TURN LEFT INTO STATION STREET INTO RANDFONTEIN STATION MAIN TAXI RANK, DROP OFF AND LOAD. RETURN BACK ON SAME ROUTE
- 7.1.1.2. MAGALIESBURG MAIN TAXI RANK (Origin), KRUGERSDORP MAIN TAXI RANK (LUIPAARD STREET) (Destination) -GPWRDM(MARUTA)1304(1001GK1000CF00154505)FROM MAGALIESBURG TOWNSHIP FOURWAY STOP ON SCHOEMAN AND RELEBOGILE STREETS, LOAD, PROCEED STRAIGHT INTO SCHOEMAN STREET, TURN LEFT INTO R509, PROCEED TO MAGALIESBURG MAIN TAXI RANK DROP OFF AND LOAD, PROCEED BACK INTO R509, PROCEED TO R24, PROCEED TO ORIENT HILLS DROP OFF AND LOAD, PROCEED TO TARALTON DROP OFF ONLY, PROCEED TO WATERVAL DROP OFF ONLY, PROCEED AND TURN RIGHT INTO LUIPAARD STREET AND TURN RIGHT INTO KRUGERSDORP MAIN TAXI RANK ON LUIPAARD STREET, DROP OFF AND LOAD. RETURN BACK ON SAME ROUTE TO MAGALIESBURG FOURWAY STOP ON SCHOEMAN AND RELEBOGILE STREET
- 7.1.1.3. MAGALIESBURG MAIN TAXI RANK (Origin), Swartruggens (Swartruggens) (Destination) -GPWWRDM(MARUTA)1301(1001GK62014J10163960)FROM MAGALIESBURG TAXI RANK LOAD, TURN LEFT INTO FIRST STREET, TURN LEFT INTO R24, TURN LEFT R509, PROCEED STRAIGHT INTO BOONS DROP OFF AND LOAD, ALONG THE ROUTE, PROCEED STRAIGHT INTO DERBY, DROP OF AND LOAD, PROCED STRAIGHT INTO KOSTER, DROP OFF AND LOAD, TURN RIGHT INTO GERMISON STREET IN KOSTER, TURN LEFT INTO N4, PROCEED STRAIGHT INTO SWARTRUGGENS, TURN RIGHT INTO SWARTRUGGENS TAXI RANK DROP OFF AND LOAD AND RETURN BACK SAME ROUTE TO MAGALIESBURG MAIN TAXI RANK.
- 7.1.1.4. MAGALIESBURG MAIN TAXI RANK (Origin), Rustenburg Taxi Rank(Rustenburg) (Destination) -GPWRDM(MARUTA)1302(1001GK6000YJ10163962)FROM MAGALIESBURG TAXI RANK LOAD, TURN LEFT TO FIRST STREET, TURN LEFT INTO R509, TURN RIGHT INTO R24,PROCEED STRAIGHT INTO MANHARAAND DROP OFF AND LOAD,TURN LEFT INTO VAN STADEN IN RUSTENBURG,TURN RIGHT INTO THABO MBEKI STREET,TURN RIGHT INTO RUSTENBURG TAXI RANK DROP OFF AND LOAD. RETURN ROUTE:FROM THE RANK TURN LEFT INTO R560,DOORNSRUIT,PROCEED STRAIGHT TO HEKPOORT,PROCEED AND TURN RIGHT INTO R563,TURN RIGHT INTO WATERVAL BEKKERSKOOL, TURN LEFT INTO R24,TURN LEFT INTO R509,TURN RIGHT INTO FIRST STREET,INTO MAGALIESBURG TAXI RANK.

1) AOGPGP0125668 2) MP RABURABU 6004265327086 9	 1154 WEAVERLOP STREET, RIETVLEI, KRUGERSDORP, 1754 Lusaka United Taxi Association
4) not available New OL	5) 1 x 15 (Seating)
6)	Gazette Number: GPGWR367(MBT (21 Feb 2019)
	3

Calotto Hambol. C. C. H. Collins (L. 1. 02 Lo 10)

~,

7.1.) Proposed List of Routes

7.1.1.) Minibus taxi-type service

- 7.1.1.1. SWANNEVILLE MAIN TAXI RANK (LUSAKA) (Origin), LUIPAARDSVLEI STATION MAIN TAXI RANK (Destination) -GPWRDMLUTA1205(1001HF1000CV00050486)FROM SWANNEVILLE (LUSAKA) MAIN TAXI RANK, LOAD, TURN RIGHT INTO SAN PIPER ROAD, PROCEED INTO KAGISO AVENUE, PROCEED AND PASS KAGISO EXTENSION 12, TURN RIGHT INTO GEBA STREET, PROCEED TO CHAMDOR AND TURN RIGHT INTO FRANSEN STREET, TURN RIGHT INTO MACLEAN STREET, TURN LEFT INTO ADCOCK ROAD, TURN LEFT INTO BARRAT ROAD, TURN LEFT AGAIN INTO LUIPARRDSVLEI STATION MAIN TAXI RANK, DROP OFF AND LOAD.RETURN ROUTE: SAME ROUTE BACK TO SWANNEVILLE (LUSAKA) MAIN TAXI RANK
- 7.1.1.2. SWANNEVILLE MAIN TAXI RANK (LUSAKA) (Origin), LERATONG HOSPITAL MAIN TAXI RANK (Destination) -GPWRDMLUTA1203(1001HF1001FB00050487)FROM SWANNEVILLE (LUSAKA) MAIN TAXI RANK, LOAD, TURN RIGHT INTO SAN PIPER STREET, PROCEED TO KAGISO EXT 12, DROP OFF, TURN RIGHT INTO GEBA STREET, PROCEED AND TURN RIGHT INTO MAIN REEF ROAD, TURN LEFT INTO ADCOCK ROAD AND TURN LEFT INTO LERATONG HOSPITAL MAIN TAXI RANK, DROP OFF AND LOAD AND BACK THE SAME ROUTE TO SWANNEVILLE (LUSAKA) MAIN TAXI RANK. ON RETURN TRIP THE DROP POINTS ARE PICK UP POINTS.
- 7.1.1.3. SWANNEVILLE MAIN TAXI RANK (LUSAKA) (Origin), CHAMDOR TEMPORARY ALLOCATED TAXI RANK (@ JACKOB STREET) (Destination) - GPWRDMLUTA1202(1001HF1001HG00050509)FROM SWANNEVILLE MAIN TAXI RANK, LOAD TURN RIGHT INTO SAN PIPER STREET, PROCEED TO KAGISO EXT 12, DROP OFF, TURN RIGHT INTO GEBA STREET, PROCEED TO KAGISO EXTENSION 6, DROP OFF, PROCEED TO KAGISO EAST PARK, DROP OFF, PROCEED TO KAGISO TSAKANI, DROP OFF, TURN LEFT INTO JACOB STREET, TURN RIGHT INTO CHAMDOR (TEMPORARY ALLOCATED TAXI RANK) AT JACOB STREET, DROP OFF AND LOAD.BACK THE SAME ROUTE TO SWANNEVILLE MAIN TAXI RANK
- 7.1.1.4. SWANNEVILLE MAIN TAXI RANK (LUSAKA) (Origin), KRUGERSDORP MAIN TAXI RANK (Pretoria Street) (Destination) GPWRDMLUTA1201(1001HF1000CD00050510)FROM SWANNEVILLE(LUSAKA) MAIN TAXI RANK, LOAD, TURN RIGHT INTO SAN PIPER ROAD, PROCEED INTO KAGISO AVENUE, PROCEED AND PASS KAGISO EXT12, EXT14, AND EXT 9, TURN LEFT INTO OLD RANDFONTEIN ROAD, PASS KAGISO EXTENSION 6, TURN RIGHT INTO K13, PASS KAGISO EXTENSION 8, PROCEED TO PERDEKRAAL ROAD, TURN LEFT INTO COMMISSIONER STREET, DROP OFF AT BUS STOP OPPOSITE FIRE STATION IN KRUGERDORP, PROCEED INTO COMMISSIONER STREET, DROP OFF AT ACKERMANS STORE DROP OFF POINT, PROCEED INTO COMMISSIONER STREET, TURN RIGHT INTO FOUNTAIN STREET, DROP OFF AT ACKERMANS STORE DROP OFF AT DROP OFF POINT NEXT TO TRAFFIC DEPARTMENT, PROCEED INTO FOUNTAIN STREET, TURN RIGHT INTO PRETORIA STREET INTO KRUGERSDORP PRETORIA STREET MAIN TAXI RANK, DROP OFF; PROCEED INTO PRETORIA STREET, TURN LEFT INTO R28, TURN LEFT INTO KEYWEST SHOPPING MALL, DROP OFF.

RETURN TRIP TO THE KRUGERSDORP PRETORIA STREET MAIN TAXI RANK FROM KEY-WEST MALL TURN RIGHT INTO R28, TURN RIGHT INTO MARKET STREET, TURN RIGHT INTO PRETORIA STREET INTO KRUGERSDORP PRETORIA STREET MAIN TAXI RANK

RETURN TRIP TO SWANNEVILLE LUSAKA MAIN TAXI RANK: LOAD, TURN LEFT INTO PRETORIA STREET, PROCEED INTO FOUNTAIN STREET, TURN LEFT INTO COMMISSIONER STREET, TURN RIGHT INTO PERDEKRAAL STREET, PROCEED INTO K13, PASS KAGISO EXTENSION 8, TURN LEFT INTO OLD RANDFONTEIN ROAD, TURN RIGHT INTO KAGISO AVENUE, DROP OFF AT EXTENSION 9, 14, 12; PROCEED AND TURN LEFT INTO SAN PIPER STREET, TURN LEFT INTO SWANNEVILLE (LUSAKA) MAIN TAXI RANK.

7.1.1.5. SWANNEVILLE MAIN TAXI RANK (LUSAKA) (Origin), KAGISO MAIN TAXI RANK (SONOP GARAGE) (Destination) -GPWRDMLUTA1204(1001HF1001F900050511)FROM SWANNEVILLE(LUSAKA) MAIN TAXI RANK, LOAD, TURN RIGHT INTO SAN PIPER ROAD, PROCEED INTO KAGISO AVENUE, PROCEED AND PASS KAGISO EXTENSION 12, EXTENSION 14 AND EXTENSION 9, PROCEED INTO KAGISO AVENUE, PROCEED AND TURN AROUND AT NEW SHOP SUPERMARKET, PROCEED TO KAGISO AVENUE, TURN LEFT INTO KAGISO (SONOP GARAGE) MAIN TAXI RANK, DROP OFF AND LOAD. RETURN ROUTE AS FOLLOWS:

TURN RIGHT INTO KAGISO AVENUE, PROCEED TO EXTENSION 9,14,12; PROCEED TO SAN PIPER STREET, TURN LEFT INTO SWANNEVILLE (LUSAKA) MAIN TAXI RANK

ON RETURN TRIPS THEY PICK UP PASSENGERS FROM KAGISO MALL AND BEYOND.

7.1.1.6. SWANNEVILLE MAIN TAXI RANK (LUSAKA) (Origin), WESTGATE COMPLEX MAIN TAXI RANK (Destination) -GPWRDMLUTA1206(1001HF1001HH00050513)FROM SWANNEVILLE (LUSAKA) MAIN TAXI RANK, LOAD, TURN RIGHT INTO SAN PIPER ROAD, PROCEED INTO KAGISO AVENUE, PROCEED AND PASS KAGISO EXTENSION 12, TURN RIGHT INTO GEBA STREET, TURN RIGHT TO MAIN REEF ROAD, TURN LEFT INTO ADCOCK STREET, PROCEED TO CHAMDOR, TURN RIGHT INTO MAIN ROAD, PROCEED TO WITPOORTJIE, OFFLOAD; PROCEED INTO MAIN ROAD TO HORIZON STATION, OFFLOAD; PROCEED ON MAIN ROAD, PROCEED TO WILGESPRUIT

DRIVE, DROP OFF, PROCEED TO BONNE-DOONE DRIVE, DROP OFF AND PROCEED INTO WESTGATE SHOPPING COMPLEX MAIN TAXI RANK, DROP OFF AND LOAD RETURN ROUTE: SAME ROUTE BACK TO SWANNEVILLE (LUSAKA) MAIN TAXI RANK

1) AOGPGP0125673 2) R.M. FOBANE 7605285309083 1	3) 1009 MFOLOZI STREET, WEDELA, CARLETONVILLE, 2499 WEDELA TAXI ASSOCIATION
 4) not available New OL 6) 	5) 1 x 15 (Seating) Gazette Number: GPGWR367(MBT (21 Feb 2019)

7.1.) Proposed List of Routes

7.1.1.) Minibus taxi-type service

- 7.1.1.1. ELANDSRAND GOLD MINE TAXI RANK (Origin), FOCHVILLE MAIN TAXI RANK (Destination) -GPWRDMWETA1913(1001HC1001HD00050429)FROM ELANDSRAND D MINE TAXI RANK, PROCEED AND TURN LEFT INTO BLYVOOR ROAD, PROCEED AND TURN LEFT INTO N12, TURN RIGHT INTO ELANDSFONTEIN/FOCHVILLE ROAD, PROCEED AND TURN RIGHT INTO KOKOSI TOWNSHIP, TURN LEFT INTO BEN SHIBURU STREET, PROCEED INTO KOKOSI TAXI RANK, DROP OFF AND LOAD, RETURN BACK INTO ELANDSFONTEIN/FOCHVILLE ROAD, PROCEED TO ZENEX GARAGE DROP OFF AND LOAD, TURN RIGHT INTO STEYN STREET, TURN LEFT INTO SKOOL STREET, PROCEED INTO FOCHVILLE MAIN TAXI RANK, DROP OFF AND LOAD AND BACK THE SAME ROUTE.
- 7.1.1.2. ELANDSRAND GOLD MINE TAXI RANK (Origin), KHUTSONG EXTENSION 3 MAIN TAXI RANK (NXUMALO STREET) (Destination) GPWRDMWETA1919(1001HC10000E00050430)FROM ELANDSRAND GOLD MINE MAIN TAXI RANK, LOAD, PROCEED AND TURN LEFT INTO BLYVOOR ROAD, AND TURN RIGHT INTO DEELKRAAL /WELDVERDIEND ROAD, PROCEEED AND TURN LEFT INTO DEELKRAAL MAIN ROAD, DROP OFF AT DEELKRAAL VILLAGE, PROCEED TO DEELKRAAL MAIN TAXI RANK, DROP OFF AND LOAD, AND RETURN BACK ONTO DEELKRAL/WELVERDIEND ROAD, PROCEED AND TURN LEFT INTO MELVERDIEND/CARLETONVILLE ROAD AND TURN LEFT INTO SEVENTEENTH AVENUE, TURN RIGHT INTO 15TH AVENUE, TURN LEFT INTO SOMPANNE DRIVE, TURN LEFT INTO NZWANZWA DRIVE, AND PROCEED UP TO EXT 3 TAXI RANK, DROP OFF, PROCEED TO CARLTONVILLE MAIN TAXI RANK, DROP OFF AND LOAD.

RETURN ROUTE, FROM CARLTONVILLE MAIN TAXI RANK, TURN RIGHT INTO OSMIUM STREET, TURN RIGHT INTO KAOLINE STREET, PROCEED AND TURN LEFT INTO DOLLOMITE STREET, TURN RIGHT INTO R501, TURN LEFT INTO BLYVOOR ROAD, PROCEED TO NEW VILLAGE, DROP OFF AND LOAD, PROCEED TO BLYVOOR SPAR DROP OFF AND LOAD, PROCEDD TO ELLANDSRAND MINE, DROP OFF AND LOAD AT MAIN TAXI RANK, PROCEED TO WEDELA ON WEDELA/ELANDSRAND MINE ROAD. ENTER WEDELA AT SECOND AVENUE, TURN RIGHT INTO THIRD AVENUE, TURN LEFT INTO FIRST AVENUE, ENTER THE WEDELA MAIN TAXI RANK

- 7.1.1.3. ELANDSRAND GOLD MINE TAXI RANK (Origin), CARLETONVILLE MAIN TAXI RANK (Destination) -GPWRDMWETA1903(1001HC10000M00050431)FROM ELANDSRAND TAXI RANK, LOAD, PROCEED AND TURN RIGHT INTO BLYVOOR ROAD, DROP OFF AND LOAD AT BLYVOOR SPAR, PROCEED TO NEW VILLAGE, DROP OFF AND LOAD, PROCEED AND PASS BLYVOOR LAERSKOOL AND POST OFFICE, TURN RIGHT INTO R501 TURN LEFT INTO DOLOMITE STREET, TURN RIGHT INTO KAOLIN STREET, TURN LEFT AT OLD OK STORE, TURN RIGHT INTO ONYX DRIVE, PROCEED AND TURN RIGHT INTO CARLTONVILLE MAIN TAXI RANK, DROP OFF AND LOAD AND BACK THE SAME ROUTE.
- 7.1.1.4. WEDELA MAIN TAXI RANK (Origin), CARLETONVILLE MAIN TAXI RANK (Destination) -GPWRDMWETA1902(10000B10000M00050432)FROM WEDELA MAIN TAXI RANK, LOAD PROCEED TO ELANDSRAND, TURN RIGHT INTO BLYVOOR ROAD, DROP OFF AND LOAD, PROCEED PASS BLYVOOR MINES, TURN RIGHT INTO R501 TURN LEFT INTO DOLOMITE STREET, TURN RIGHT INTO KAOLIN STREET, TURN LEFT AT OLD OK STORE, TURN RIGHT INTO ONYX DRIVE, TURN RIGHT INTO CARLTONVILLE MAIN TAXI RANK, DROP OFF AND LOAD AND BACK THE SAME ROUTE
- 7.1.1.5. WEDELA MAIN TAXI RANK (Origin), FOCHVILLE MAIN TAXI RANK (Destination) -GPWRDMWETA1912(10000B1001HD00050433)FROM WEDELA MAIN TAXI RANK, LOAD, PROCEED PASS EXT-3, PROCEED AND TURN LEFT INTO BLYVOOR ROAD, TURN LEFT INTO N12, PROCEED AND TURN RIGHT INTO ELANDSFONTEIN, FOCHVILLE ROAD, PROCEED AND TURN RIGHT INTO KOKOSI TOWNSHIP, TURN LEFT INTO BEN SHIBURU STREET AND PROCEED TO KOKOSI TAXI RANK, DROP OFF, TURN BACK INTO ELANDSFONTEIN AND FOCHVILLE ROAD, PROCEED TO ZENEX GARAGE, DROP OFF AND LOAD, TURN RIGHT INTO STEYN STREET, TURN LEFT INTO SKOOL STREET, PROCEED INTO FOCHVILLE MAIN TAXI RANK, DROP OFF AND LOAD.RETURN THE SAME ROUTE.
- 7.1.1.6. WEDELA MAIN TAXI RANK (Origin), CARLETONVILLE MAIN TAXI RANK (Destination) -GPWRDMWETA1914(10000B10000M00050434)FROM WEDELA MAIN TAXI RANK, LOAD, PROCEED TO SAVUKA MINE, PASS EKHAYELIHLE RESIDENCE, PROCEED AND TURN LEFT INTO R500, DROP OFF AT LESLEY WILLIAMS HOSPITAL, PROCEED INTO ANNAN ROAD, DROP OFF AT 007 SHOPPING COMPLEX, PROCEED TO CARLETON JONES HIGH SCHOOL, PROCEED AND TURN LEFT INTO ONYX DRIVE, TURN LEFT INTO

CARLTONVILLE MAIN TAXI RANK, DROP OFF AND LOAD AND BACK THE SAME ROUTE ALSO ALTERNATIVE TO ROUTE: GPWRDMWETA1902

7.1.1.7. WEDELA MAIN TAXI RANK (Origin), WESTERN DEEP LEVEL MINE TAXI RANK (Destination) -GPWRDMWETA1904(10000B1001HE00050435)FROM WEDELA MAIN TAXI RANK, LOAD, PROCEED TO WESTERN DEEP LEVELS; MPONENG MINE AND SAVUKA MINE, DROP OFF AND LOAD, PROCEED TO EKHAYELIHLE SETTLEMENT, DROP OFF AND LOAD, PROCEED TO TAUTONA MINE DROP OFF AND LOAD.RETURN THE SAME ROUTE.

1) AOGPGP0125702 2) ME NKOSI 8008275299084

1 4) not available New OL

6)

3) 1302 BLOCK 6, SWANEVILLE, MOGALE CITY, 1754 Lusaka United Taxi Association
5) 1 x 15 (Seating)
Gazette Number: GPGWR367(MBT (21 Feb 2019)

- 7.1.) Proposed List of Routes7.1.1.) Minibus taxi-type service
- 7.1.1.1. SWANNEVILLE MAIN TAXI RANK (LUSAKA) (Origin), LUIPAARDSVLEI STATION MAIN TAXI RANK (Destination) -GPWRDMLUTA1205(1001HF1000CV00050486)FROM SWANNEVILLE (LUSAKA) MAIN TAXI RANK, LOAD, TURN RIGHT INTO SAN PIPER ROAD, PROCEED INTO KAGISO AVENUE, PROCEED AND PASS KAGISO EXTENSION 12, TURN RIGHT INTO GEBA STREET, PROCEED TO CHAMDOR AND TURN RIGHT INTO FRANSEN STREET, TURN RIGHT INTO MACLEAN STREET, TURN LEFT INTO ADCOCK ROAD, TURN LEFT INTO BARRAT ROAD, TURN LEFT AGAIN INTO LUIPARRDSVLEI STATION MAIN TAXI RANK, DROP OFF AND LOAD.RETURN ROUTE: SAME ROUTE BACK TO SWANNEVILLE (LUSAKA) MAIN TAXI RANK
- 7.1.1.2. SWANNEVILLE MAIN TAXI RANK (LUSAKA) (Origin), LERATONG HOSPITAL MAIN TAXI RANK (Destination) -GPWRDMLUTA1203(1001HF1001FB00050487)FROM SWANNEVILLE (LUSAKA) MAIN TAXI RANK, LOAD, TURN RIGHT INTO SAN PIPER STREET, PROCEED TO KAGISO EXT 12, DROP OFF, TURN RIGHT INTO GEBA STREET, PROCEED AND TURN RIGHT INTO MAIN REEF ROAD, TURN LEFT INTO ADCOCK ROAD AND TURN LEFT INTO LERATONG HOSPITAL MAIN TAXI RANK, DROP OFF AND LOAD AND BACK THE SAME ROUTE TO SWANNEVILLE (LUSAKA) MAIN TAXI RANK. ON RETURN TRIP THE DROP POINTS ARE PICK UP POINTS.
- 7.1.1.3. SWANNEVILLE MAIN TAXI RANK (LUSAKA) (Origin), CHAMDOR TEMPORARY ALLOCATED TAXI RANK (@ JACKOB STREET) (Destination) - GPWRDMLUTA1202(1001HF1001HG00050509)FROM SWANNEVILLE MAIN TAXI RANK, LOAD TURN RIGHT INTO SAN PIPER STREET, PROCEED TO KAGISO EXT 12, DROP OFF, TURN RIGHT INTO GEBA STREET, PROCEED TO KAGISO EXTENSION 6, DROP OFF, PROCEED TO KAGISO EAST PARK, DROP OFF, PROCEED TO KAGISO TSAKANI, DROP OFF, TURN LEFT INTO JACOB STREET, TURN RIGHT INTO CHAMDOR (TEMPORARY ALLOCATED TAXI RANK) AT JACOB STREET, DROP OFF AND LOAD.BACK THE SAME ROUTE TO SWANNEVILLE MAIN TAXI RANK
- 7.1.1.4. SWANNEVILLE MAIN TAXI RANK (LUSAKA) (Origin), KRUGERSDORP MAIN TAXI RANK (Pretoria Street) (Destination) GPWRDMLUTA1201(1001HF1000CD00050510)FROM SWANNEVILLE(LUSAKA) MAIN TAXI RANK, LOAD, TURN RIGHT INTO SAN PIPER ROAD, PROCEED INTO KAGISO AVENUE, PROCEED AND PASS KAGISO EXT12, EXT14, AND EXT 9, TURN LEFT INTO OLD RANDFONTEIN ROAD, PASS KAGISO EXTENSION 6, TURN RIGHT INTO K13, PASS KAGISO EXTENSION 8, PROCEED TO PERDEKRAAL ROAD, TURN LEFT INTO COMMISSIONER STREET, DROP OFF AT BUS STOP OPPOSITE FIRE STATION IN KRUGERDORP, PROCEED INTO COMMISSIONER STREET, DROP OFF AT ACKERMANS STORE DROP OFF POINT, PROCEED INTO COMMISSIONER STREET, TURN RIGHT INTO FOUNTAIN STREET, DROP OFF AT ACKERMANS STORE DROP OFF POINT, PROCEED INTO COMMISSIONER STREET, TURN RIGHT INTO FOUNTAIN STREET, TURN POP OFF AT DROP OFF POINT NEXT TO TRAFFIC DEPARTMENT, PROCEED INTO FOUNTAIN STREET, TURN RIGHT INTO PRETORIA STREET INTO KRUGERSDORP PRETORIA STREET MAIN TAXI RANK, DROP OFF; PROCEED INTO PRETORIA STREET, TURN LEFT INTO R28, TURN LEFT INTO KEYWEST SHOPPING MALL, DROP OFF.

RETURN TRIP TO THE KRUGERSDORP PRETORIA STREET MAIN TAXI RANK FROM KEY-WEST MALL TURN RIGHT INTO R28, TURN RIGHT INTO MARKET STREET, TURN RIGHT INTO PRETORIA STREET INTO KRUGERSDORP PRETORIA STREET MAIN TAXI RANK

RETURN TRIP TO SWANNEVILLE LUSAKA MAIN TAXI RANK: LOAD, TURN LEFT INTO PRETORIA STREET, PROCEED INTO FOUNTAIN STREET, TURN LEFT INTO COMMISSIONER STREET, TURN RIGHT INTO PERDEKRAAL STREET, PROCEED INTO K13, PASS KAGISO EXTENSION 8, TURN LEFT INTO OLD RANDFONTEIN ROAD, TURN RIGHT INTO KAGISO AVENUE, DROP OFF AT EXTENSION 9, 14, 12; PROCEED AND TURN LEFT INTO SAN PIPER STREET, TURN LEFT INTO SWANNEVILLE (LUSAKA) MAIN TAXI RANK.

7.1.1.5. SWANNEVILLE MAIN TAXI RANK (LUSAKA) (Origin), KAGISO MAIN TAXI RANK (SONOP GARAGE) (Destination) - GPWRDMLUTA1204(1001HF1001F900050511)FROM SWANNEVILLE(LUSAKA) MAIN TAXI RANK, LOAD, TURN

RIGHT INTO SAN PIPER ROAD, PROCEED INTO KAGISO AVENUE, PROCEED AND PASS KAGISO EXTENSION 12, EXTENSION 14 AND EXTENSION 9, PROCEED INTO KAGISO AVENUE, PROCEED AND TURN AROUND AT NEW SHOP SUPERMARKET, PROCEED TO KAGISO AVENUE, TURN LEFT INTO KAGISO (SONOP GARAGE) MAIN TAXI RANK, DROP OFF AND LOAD.

RETURN ROUTE AS FOLLOWS:

TURN RIGHT INTO KAGISO AVENUE, PROCEED TO EXTENSION 9,14,12; PROCEED TO SAN PIPER STREET, TURN LEFT INTO SWANNEVILLE (LUSAKA) MAIN TAXI RANK

ON RETURN TRIPS THEY PICK UP PASSENGERS FROM KAGISO MALL AND BEYOND.

7.1.1.6. SWANNEVILLE MAIN TAXI RANK (LUSAKA) (Origin), WESTGATE COMPLEX MAIN TAXI RANK (Destination) -GPWRDMLUTA1206(1001HF1001HH00050513)FROM SWANNEVILLE (LUSAKA) MAIN TAXI RANK, LOAD, TURN RIGHT INTO SAN PIPER ROAD, PROCEED INTO KAGISO AVENUE, PROCEED AND PASS KAGISO EXTENSION 12, TURN RIGHT INTO GEBA STREET, TURN RIGHT TO MAIN REEF ROAD, TURN LEFT INTO ADCOCK STREET, PROCEED TO CHAMDOR, TURN RIGHT INTO MAIN ROAD, PROCEED TO WITPOORTJIE, OFFLOAD; PROCEED INTO MAIN ROAD TO HORIZON STATION, OFFLOAD; PROCEED ON MAIN ROAD, PROCEED TO WILGESPRUIT DRIVE, DROP OFF, PROCEED TO BONNE-DOONE DRIVE, DROP OFF AND PROCEED INTO WESTGATE SHOPPING COMPLEX MAIN TAXI RANK, DROP OFF AND LOAD RETURN ROUTE: SAME ROUTE BACK TO SWANNEVILLE (LUSAKA) MAIN TAXI RANK

1) AOGPGP0125732 3	2) EH TSHEHLA 6405075813084	 1568 NINETEENGIRLS STREET, SWANEVILLE, KRUDERSDORP, 1739 Lusaka United Taxi Associati 	on
 4) not available 6) 	New OL	5) 1 x 15 (Seating) Gazette Number: GPGWR367(MBT (21 Feb 2019)	

7.1.) Proposed List of Routes

- 7.1.1.1. SWANNEVILLE MAIN TAXI RANK (LUSAKA) (Origin), LUIPAARDSVLEI STATION MAIN TAXI RANK (Destination) -GPWRDMLUTA1205(1001HF1000CV00050486)FROM SWANNEVILLE (LUSAKA) MAIN TAXI RANK, LOAD, TURN RIGHT INTO SAN PIPER ROAD, PROCEED INTO KAGISO AVENUE, PROCEED AND PASS KAGISO EXTENSION 12, TURN RIGHT INTO GEBA STREET, PROCEED TO CHAMDOR AND TURN RIGHT INTO FRANSEN STREET, TURN RIGHT INTO MACLEAN STREET, TURN LEFT INTO ADCOCK ROAD, TURN LEFT INTO BARRAT ROAD, TURN LEFT AGAIN INTO LUIPARRDSVLEI STATION MAIN TAXI RANK, DROP OFF AND LOAD.RETURN ROUTE: SAME ROUTE BACK TO SWANNEVILLE (LUSAKA) MAIN TAXI RANK
- 7.1.1.2. SWANNEVILLE MAIN TAXI RANK (LUSAKA) (Origin), LERATONG HOSPITAL MAIN TAXI RANK (Destination) -GPWRDMLUTA1203(1001HF1001FB00050487)FROM SWANNEVILLE (LUSAKA) MAIN TAXI RANK, LOAD, TURN RIGHT INTO SAN PIPER STREET, PROCEED TO KAGISO EXT 12, DROP OFF, TURN RIGHT INTO GEBA STREET, PROCEED AND TURN RIGHT INTO MAIN REEF ROAD, TURN LEFT INTO ADCOCK ROAD AND TURN LEFT INTO LERATONG HOSPITAL MAIN TAXI RANK, DROP OFF AND LOAD AND BACK THE SAME ROUTE TO SWANNEVILLE (LUSAKA) MAIN TAXI RANK. ON RETURN TRIP THE DROP POINTS ARE PICK UP POINTS.
- 7.1.1.3. SWANNEVILLE MAIN TAXI RANK (LUSAKA) (Origin), CHAMDOR TEMPORARY ALLOCATED TAXI RANK (@ JACKOB STREET) (Destination) - GPWRDMLUTA1202(1001HF1001HG00050509)FROM SWANNEVILLE MAIN TAXI RANK, LOAD TURN RIGHT INTO SAN PIPER STREET, PROCEED TO KAGISO EXT 12, DROP OFF, TURN RIGHT INTO GEBA STREET, PROCEED TO KAGISO EXTENSION 6, DROP OFF, PROCEED TO KAGISO EAST PARK, DROP OFF, PROCEED TO KAGISO TSAKANI, DROP OFF, TURN LEFT INTO JACOB STREET, TURN RIGHT INTO CHAMDOR (TEMPORARY ALLOCATED TAXI RANK) AT JACOB STREET, DROP OFF AND LOAD.BACK THE SAME ROUTE TO SWANNEVILLE MAIN TAXI RANK
- 7.1.1.4. SWANNEVILLE MAIN TAXI RANK (LUSAKA) (Origin), KRUGERSDORP MAIN TAXI RANK (Pretoria Street) (Destination) - GPWRDMLUTA1201(1001HF1000CD00050510)FROM SWANNEVILLE(LUSAKA) MAIN TAXI RANK, LOAD, TURN RIGHT INTO SAN PIPER ROAD, PROCEED INTO KAGISO AVENUE, PROCEED AND PASS KAGISO EXT12, EXT14, AND EXT 9, TURN LEFT INTO OLD RANDFONTEIN ROAD, PASS KAGISO EXTENSION 6, TURN RIGHT INTO K13, PASS KAGISO EXTENSION 8, PROCEED TO PERDEKRAAL ROAD, TURN LEFT INTO COMMISSIONER STREET, DROP OFF AT BUS STOP OPPOSITE FIRE STATION IN KRUGERDORP, PROCEED INTO COMMISSIONER STREET, DROP OFF AT ACKERMANS STORE DROP OFF POINT, PROCEED INTO COMMISSIONER STREET, TURN RIGHT INTO FOUNTAIN STREET, DROP OFF POINT NEXT TO TRAFFIC DEPARTMENT, PROCEED INTO FOUNTAIN STREET, TURN RIGHT INTO PRETORIA STREET INTO KRUGERSDORP PRETORIA STREET MAIN TAXI RANK, DROP OFF; PROCEED INTO PRETORIA STREET, TURN LEFT INTO MARKET STREET, TURN LEFT INTO R28, TURN LEFT INTO KEYWEST SHOPPING MALL, DROP OFF.

RETURN TRIP TO THE KRUGERSDORP PRETORIA STREET MAIN TAXI RANK FROM KEY-WEST MALL TURN RIGHT INTO R28, TURN RIGHT INTO MARKET STREET, TURN RIGHT INTO PRETORIA STREET INTO KRUGERSDORP PRETORIA STREET MAIN TAXI RANK

^{7.1.1.)} Minibus taxi-type service

RETURN TRIP TO SWANNEVILLE LUSAKA MAIN TAXI RANK: LOAD, TURN LEFT INTO PRETORIA STREET, PROCEED INTO FOUNTAIN STREET, TURN LEFT INTO COMMISSIONER STREET, TURN RIGHT INTO PERDEKRAAL STREET, PROCEED INTO K13, PASS KAGISO EXTENSION 8, TURN LEFT INTO OLD RANDFONTEIN ROAD, TURN RIGHT INTO KAGISO AVENUE, DROP OFF AT EXTENSION 9, 14, 12; PROCEED AND TURN LEFT INTO SAN PIPER STREET, TURN LEFT INTO SWANNEVILLE (LUSAKA) MAIN TAXI RANK.

7.1.1.5. SWANNEVILLE MAIN TAXI RANK (LUSAKA) (Origin), KAGISO MAIN TAXI RANK (SONOP GARAGE) (Destination) -GPWRDMLUTA1204(1001HF1001F900050511)FROM SWANNEVILLE(LUSAKA) MAIN TAXI RANK, LOAD, TURN RIGHT INTO SAN PIPER ROAD, PROCEED INTO KAGISO AVENUE, PROCEED AND PASS KAGISO EXTENSION 12, EXTENSION 14 AND EXTENSION 9, PROCEED INTO KAGISO AVENUE, PROCEED AND TURN AROUND AT NEW SHOP SUPERMARKET, PROCEED TO KAGISO AVENUE, TURN LEFT INTO KAGISO (SONOP GARAGE) MAIN TAXI RANK, DROP OFF AND LOAD. RETURN ROUTE AS FOLLOWS:

TURN RIGHT INTO KAGISO AVENUE, PROCEED TO EXTENSION 9,14,12; PROCEED TO SAN PIPER STREET, TURN LEFT INTO SWANNEVILLE (LUSAKA) MAIN TAXI RANK

ON RETURN TRIPS THEY PICK UP PASSENGERS FROM KAGISO MALL AND BEYOND.

7.1.1.6. SWANNEVILLE MAIN TAXI RANK (LUSAKA) (Origin), WESTGATE COMPLEX MAIN TAXI RANK (Destination) -GPWRDMLUTA1206(1001HF1001HH00050513)FROM SWANNEVILLE (LUSAKA) MAIN TAXI RANK, LOAD, TURN RIGHT INTO SAN PIPER ROAD, PROCEED INTO KAGISO AVENUE, PROCEED AND PASS KAGISO EXTENSION 12, TURN RIGHT INTO GEBA STREET, TURN RIGHT TO MAIN REEF ROAD, TURN LEFT INTO ADCOCK STREET, PROCEED TO CHAMDOR, TURN RIGHT INTO MAIN ROAD, PROCEED TO WITPOORTJIE, OFFLOAD; PROCEED INTO MAIN ROAD TO HORIZON STATION, OFFLOAD; PROCEED ON MAIN ROAD, PROCEED TO WILGESPRUIT DRIVE, DROP OFF, PROCEED TO BONNE-DOONE DRIVE, DROP OFF AND PROCEED INTO WESTGATE SHOPPING COMPLEX MAIN TAXI RANK, DROP OFF AND LOAD RETURN ROUTE: SAME ROUTE BACK TO SWANNEVILLE (LUSAKA) MAIN TAXI RANK

1) AOGPGP0125762 2) CELESTINA RAMOTSHELA 4 6312300545087	3) 2099 KRSMELA STR, BEKKERDAL LOCATION, WESTONARIA, 1779 GREATER WESTONARIA
4) not available New OL	TRANSPORT SERVICES 5) 1 x 15 (Seating)
6)	Gazette Number: GPGWR367(MBT (21 Feb 2019)

- 7.1.) Proposed List of Routes
- 7.1.1.) Minibus taxi-type service
- 7.1.1.1. BEKKERSDAL MAIN TAXI RANK KHOMO-EA-HLABA (Origin), LIBANON MINE TAXI RANK (Destination) -GPWRDMGWTS0513(1001H51001GZ00050376)FROM BEKEKRSDAL MAIN RANK, LOAD, TURN LEFT INTO KHOMO-EA-HLABA STREET, PROCEED TO R28 ROAD, TURN LEFT INTO R28, TURN RIGHT INTO VANDERBIJL STREET, TURN LEFT AND PROCEED OVER THE RAIL-WAY CROSSING, THEN TURN RIGHT AND LEFT THEN PROCEED STRAIGHT AND TURN RIGHT INTO BRIDGES STREET, PROCEED STRAIGHT TO LIBANON MINE TAXI RANK, DROP OFF AND LOAD RETURN USING SAME ROUTE BACK TO BEKKERSDAL
- 7.1.1.2. BEKKERSDAL MAIN TAXI RANK KHOMO-EA-HLABA (Origin), POORTJIE MAIN TAXI RANK (Destination) -GWRDMGWTS0539(1001H51001H000050377)FROM BEKKERSDAL KHOMO-EA-HLABA TAXI RANK, LOAD, TURN LEFT INTO KHOMO-EA-HLABA STREET, PROCEED AND TURN LEFT INTO R28, PROCEED PASS FOURWAY STOP (JHB-POTCH), PROCEED ON R28 AND ENTER POORTJIE MAIN TAXI RANK, DROP OFF AND LOAD AND BACK USING SAME ROUTE TO BEKKERSDAL VIA WESTONARIA
- 7.1.1.3. BEKKERSDAL MAIN TAXI RANK KHOMO-EA-HLABA (Origin), KLOOF MINE TAXI RANK (Destination) -GPWRDMGWTS0519(1001H51001GX00050378)FROM BEKKERSDAL MAIN RANK INTO KHOMO-EA-HLABA STREET, LOAD, TURN LEFT INTO R28, PROCEED PAST SIMUNYE SETTLEMENT INTO FOURWAY STOP, THEN TURN RIGHT INTO N12, PROCEED TILL PROTEA, DROP OFF AND LOAD ALONG THE ROAD, PROCEED TILL LIBANON PRIVATE ROAD, DROP OFF AND PICK UP ALONG THE ROAD, PROCEED AND TURN LEFT INTO GLENHARVIE PRIVATE ROAD, PROCEED AND TURN LEFT INTO BARNSKLOOF DRIVE, DROP OFF AND PICK UP NEXT TO TOTAL GARAGE, PROCEED AND DROP OFF ALONG THE ROAD TILL STOP SIGN, THEN TURN LEFT INTO WATERSKLOOF STREET, PROCEED PASSING FOUR-WAY STOP, TURN RIGHT INTO BLOMSKLOOF STREET, DROP OFF AND PICK UP AT SPAR, PROCEED AND TURN RIGHT INTO DEVILLIERS KLOOF STREET, DROP OFF AND PICK UP AT SPAR, PROCEED AND TURN LEFT INTO GLENHARVIE/KLOOF PRIVATE ROAD, PROCEED PASS KLOOF MINE OFFICES, DROP OFF AND PICK UP ALONG THE ROAD, PROCEED TO THREE WAY STOP AND TURN LEFT INTO KLOOF MINE TAXI RANK, DROP OFF AND LOAD AND BACK THE SAME

ROUTE.

- 7.1.1.4. BEKKERSDAL MAIN TAXI RANK KHOMO-EA-HLABA (Origin), ELISBURG MINE TAXI RANK (Destination) -GPWRDMGWTS0518(1000141001GW00050379)FROM BEKKERSDAL MAIN RANK INTO KHOMO-EA-HLABA STREET, LOAD; PROCEED TO R28 ROAD, TURN LEFT INTO R28, THEN PROCEED STRAIGHT AND CROSS THE FOUR WAY STOP, DROP OFF AND PICK UP, THEN TURN RIGHT INTO A ROAD WHICH PASSES HILLSHAVEN, THEN TURN LEFT INTO A ROAD LEADING TOWARD THE MINE AND TURN LEFT INTO A PRIVATE MINE ROAD LEADING TO ELISBURG MINE RANK AND RETURN THE SAME ROUTE
- 7.1.1.5. BEKKERSDAL MAIN TAXI RANK KHOMO-EA-HLABA (Origin), POORTJIE MAIN TAXI RANK (Destination) -GPWRDMGWTS0516(1000141001H000050380)FROM BEKKERSDAL MAIN RANK KHOMO-EA-HLABA STREET, LOAD, TURN LEFT INTO R28, PROCEED PAST SIMUNYE SETTLEMENT, PROCEED PASS FOUR WAY STOP, PROCEED ALONG R28 TO ENGEN GARAGE, DROP OFF AND PICK UP, THEN PROCEED STRAIGHT ALONG A ROAD LEADING TO VEREENIGING THEN TURN LEFT INTO A ROAD LEADING TO POORTJIE TAXI RANK, DROP OFF AND LOAD AND RETURN THE SAME ROUTE.
- 7.1.1.6. WESTONARIA MAIN TAXI RANK (DAVIES STREET) (Origin), WESTERN AREAS MINE MAIN TAXI RANK (Destination) - GPWRDMGWTS0508(1000141001GV00050381)FROM WESTONARIA DAVIES STREET RANK, LOAD, PROCEED INTO PRESIDENT STREET, PROCEED INTO VAN RIEBECK STREET, PROCEED INTO NEPTUNUS STREET, THEN TURN RIGHT INTO R28, PROCEED AND TURN LEFT INTO N12, THEN TURN RIGHT INTO A PRIVATE ROAD LEADING STRAIGHT TO WESTERN AREAS MINE TAXI RANK, DROP OFF AND LOAD AND RETURN THE SAME ROUTE.
- 7.1.1.7. BEKKERSDAL MAIN TAXI RANK KHOMO-EA-HLABA (Origin), LEEUDOORN MINE TAXI RANK (Destination) -GPWRDMGWTS0533(1000141001GY00050382)FROM BEKKERSDAL MAIN RANK, LOAD, TURN LEFT INTO KHOMO-EA-HLABA STREET, PROCEED AND TURN LEFT INTO R28, THEN TURN RIGHT INTO N12, TURN LEFT INTO PRIVATE ROAD PASSING GLENHARVIE, THEN TURN RIGHT INTO LEEUDORN MINE TAXI RANK, DROP OFF AND LOAD. AND RETURN SAME ROUTE
- 7.1.1.8. BEKKERSDAL MAIN TAXI RANK KHOMO-EA-HLABA (Origin), LIBANON MINE TAXI RANK (Destination) -GPWRDMGWTS0534(1000141001GZ00050383)FROM BEKEKRSDAL MAIN RANK, LOAD, TURN LEFT INTO KHOMO-EA-HLABA STREET, PROCEED AND TURN LEFT INTO R28, TURN RIGHT INTO VANDERBIJL STREET, TURN LEFT AND PROCEED OVER RAILWAY LINE, TURN RIGHT INTO BRIDGES STREET, THEN PROCEED STRAIGHT TO LIBANON MINE TAXI RANK, DROP OFF AND LOAD RETURN USING SAME ROUTE BACK TO BEKKERSDAL
- 7.1.1.9. BEKKERSDAL MAIN TAXI RANK KHOMO-EA-HLABA (Origin), KLOOF MINE TAXI RANK (Destination) -GWRDMGWTS0536(1000141001GX00050384)FROM BEKKERSDAL MAIN RANK, LOAD, TURN LEFT INTO KHOMO-EA-HLABA STREET, PROCEED AND TURN LEFT INTO R28, TURN RIGHT INTO N12, THEN TURN LEFT INTO ROAD PASSING GLENHARVIE, THEN TURN LEFT INTO PRIVATE ROAD LEADING STRAIGHT TO KLOOF MINE TAXI RANK, DROP OFF AND LOAD AND RETURN BACK SAME ROUTE
- 7.1.1.1 BEKKERSDAL MAIN TAXI RANK KHOMO-EA-HLABA (Origin), CARLETONVILLE MAIN TAXI RANK (Destination) -GPWRDMGWTS0535(10001410000M10050385)FROM BEKKERSDAL MAIN RANK, LOAD, TURN LEFT INTO KHOMO-EA-HLABA STREET, PROCEED AND TURN LEFT INTO R28, PROCEED TILL FOUR-WAY STOP (JHB-POTCH), TURN RIGHT INTO N12 WEST, PROCEED AND TURN RIGHT INTO R501, PROCEED UNTIL FOUR-WAY STOP, TURN RIGHT INTO ADNEW STREET, PROCEED OVER RAILWAY LINE INTO AGATE STREET, PROCEED ACROSS ANNAN ROAD, PROCEED INTO ONXY AVENUE, THEN TURN LEFT INTO CARLETONVILLE TAXI RANK, DROP OFF AND LOAD AND BACK THE SAME ROUTE
- 7.1.1.1 BEKKERSDAL MAIN TAXI RANK KHOMO-EA-HLABA (Origin), ELISBURG MINE TAXI RANK (Destination) -GPWRDMGWTS0537(1000141001GW00050386)FROM BEKKERSDAL MAIN RANK, LOAD, TURN LEFT INTO KHOMO-EA-HLABA STREET, PROCEED AND TURN LEFT INTO R28,TURN RIGHT INTO N12, PROCEED STRAIGHT UNTIL TURNING RIGHT INTO ROAD PASSING HILLSHAVEN, TURN LEFT INTO ROAD LEADING TO ELISBURG MINE TAXI RANK, DROP OFF AND LOAD AND RETURN BACK TO BEKKERSDAL PASS WESTONARIA
- 7.1.1.1 BEKKERSDAL MAIN TAXI RANK KHOMO-EA-HLABA (Origin), VENTERSPOST AND TOWNSHIP PICK UP POINT NEXT TO POST OFFICE (Destination) - GPWRDMGWTS0532(1000141001H100050387)FROM BEKKERSDAL MAIN RANK, LOAD, TURN LEFT INTO KHOMO-EA-HLABA STREET, PROCEED STRAIGHT AND PASS THE R28, TURN

RIGHT INTO A ROAD LEADING TO VENTERSPOST, PROCEED AND DROP OFF AT STOP SIGN, TURN RIGHT INTO VENTERSPOST PRIVATE ROAD, PROCEED AND ENTER VENTERSPOST TOWNSHIP TEMPORARY TAXI RANK NEXT TO POST OFFICE, DROP OFF AND LOAD. RETURN BACK THE SAME ROUTE

- 7.1.1.1 BEKKERSDAL MAIN TAXI RANK KHOMO-EA-HLABA (Origin), LERATON HOSPITAL TAXI RANK (Destination) -GPWRDMGWTS0531(1000141001H910050388)FROM BEKKERSDAL MAIN RANK, LOAD, TURN LEFT INTO KHOMO-EA-HLABA STREET, TURN LEFT INTO PANYA-PANYA STREET, PROCEED TO THE NORTH WEST EXIT, TURN RIGHT INTO THE ROAD BETWEEN R28 & R558, THEN STRAIGHT AND TURN LEFT INTO R559. THEN STRAIGHT AND PASS A FOURWAY STOP, AND LEFT INTO LERATONG HOSPITAL MAIN TAXI RANK, DROP OFF AND LOAD. AND RETURN SAME ROUTE
- 7.1.1.1 BEKKERSDAL MAIN TAXI RANK KHOMO-EA-HLABA (Origin), COOKE 1, 2,3 & DOORNKOP MINE TAXI RANK (Destination) - GPWRDMGWTS0530(1000141001HA10050389)FROM BEKKERSDAL MAIN RANK, LOAD, TURN LEFT INTO KHOMO-EA-HLABA STREET, TURN LEFT INTO PANYA-PANYA STREET, THEN PROCEED TOWARDS THE NORTH-WEST, EXIT INTO THE ROAD BETWEEN R28 & R559, THEN TURN RIGHT INTO COOKE 2 MINE RANK, DROP OFF AND LOAD, PROCEED TO COOKE 3 MINE RANK, DROP OFF AND LOAD,PROCEED TO COOKE 1 MINE RANK, DROP OFF AND LOAD,RETURN BACK TO R559, PROCEED AND TURN LEFT INTO R558, PROCEED AND RETURN THE SAME ROUTE TO BEKKERSDAL
- 7.1.1.1 BEKKERSDAL MAIN TAXI RANK KHOMO-EA-HLABA (Origin), LENASIA & BARA MAIN TAXI RANK (STATRADE ROUTE MALL) (Destination) GPWRDMGWTS0521(1000141001H200050390)FROM BEKKERSDAL MAIN RANK, RIGHT INTO KHOMO-EA-HLABA STREET, LOAD, THEN TURN LEFT INTO R28, THEN TURN LEFT INTO N12 LEADING TO JOHANNESBURG, THEN TURN RIGHT INTO R558 LEADING TO LENASIA, THEN TURN LEFT AND PROCEED OVER THE RAILWAY CROSSING, PROCEED TO MAIN RANK TRADE ROUTE MALL, DROP OFF, THEN BACK TO N12 LEADING TO JOHANNESBURG, THEN TURN LEFT INTO OLD POTCHEFSTROOM ROAD, STRAIGHT, PASS PROTEA GARDENS MALL, DROP OFF, PROCEED TO MOROKA POLICE STATION, DROP OFF ALONG THE ROAD, PROCEED TO PIMVILLE, DROP OFF, PROCEED TO BARAGWANATH TAXI RANK, DROP OFF AND LOAD AND RETURN THE SAME ROUTE.
- 7.1.1.1 BEKKERSDAL MAIN TAXI RANK KHOMO-EA-HLABA (Origin), WESTERN AREAS MINE MAIN TAXI RANK (Destination) - GPWRDMGWTS0517(1000141001GV00050391)FROM BEKKERSDAL MAIN RANK KHOMO-EA-HLABA STREET, LOAD,TURN LEFT INTO R28 PROCEED, PROCEED PAST SIMUNYE SETTLEMENT, PROCEED TO FOUR WAY STOP, DROP OFF AND LOAD THEN TURN LEFT INTO N12, THEN TURN RIGHT INTO A PRIVATE ROAD LEADING STRAIGHT TO WESTERN AREAS MINE TAXI RANK, DROP OFF AND LOAD AND RETURN THE SAME ROUTE
- 7.1.1.1 BEKKERSDAL MAIN TAXI RANK KHOMO-EA-HLABA (Origin), WESTONARIA MAIN TAXI RANK (EDWARD STREET) (Destination) - GPWRDMGWTS0505(1000141001GU00050392)FROM BEKKERSDAL MAIN TAXI RANK, LOAD, TURN RIGHT INTO KHOMO-EA-HLABA STREET, PROCEED AND TURN LEFT INTO R28, PROCEED AND TURN RIGHT INTO VAN DER BEIJL STREET. DROP OFF AND PICK UP, PROCEED TO GRINAKER, DROP OFF AND PICK UP, THEN TURN LEFT TO RAILWAY CROSSING, THEN TURN RIGHT INTO INDUSTRIAL AREA INTO DARFCALL STREET, PROCEED AND TURN LEFT INTO EDWARD AVENUE, PROCEED AND TURN RIGHT INTO THE WESTONARIA EDWARD STREET TAXI RANK. DROP OFF AND LOAD.

RETURN THE SAM EROUTE

ALTERNATIVELY: FROM R28, DROP OFF AT REAKAGA ROAD, PROCEED AND TURN BACK INTO EDWARD STREET, PROCEED ON EDWARD AND DROP OFF ALONG THE ROAD, PROCEED UNTIL YOU EBTER THE WESTONARION EDWARD STREET TAXI RANK

RETURN: TURN RIGHT INTO FORBES STREET, TURN LEFT INTO BOTHA STREET, TURN RIGHT INTO EDWARD STREET, AND PROCEED THROUGH THE SAME ROUTE TO BEKKERSDAL MAIN TAXI RANK.

7.1.1.1 BEKKERSDAL MAIN TAXI RANK KHOMO-EA-HLABA (Origin), CARLETONVILLE MAIN TAXI RANK (Destination) -GPWRDMGWTS0529(10001410000M10050393)FROM BEKKERSDAL TAXI RANK ON KHOMO-EA-HLABA STREET, LOAD, TURN LEFT INTO R28, PROCEED PAST SIMUNYE SETTLEMENT UNTIL FOURWAY STOP (JOHANNESBURG-POTCHEFSTROOM). TURN RIGHT INTO N12 WEST, PROCEED AND TURN RIGHT INTO R501, PROCEED TO COROBRICK, DROP OFF, PROCEED TO EAST-DRIEFONTEIN ROAD, DROP OFF, PROCEED TO WEST-DRIEFONTEIN ROAD, DROP OFF, PROCEED TO FOURWAY STOP, TURN RIGHT INTO AGNEW ROAD, PROCEED OVER RAILWAY LINE INTO AGATE STREET, PROCEED PASS ANNAN ROAD, THEN TURN INTO ONXY AVENUE, AND THEN TURN LEFT INTO CARLETONVILLE TAXI RANK, DROP OFF AND LOAD AND BACK THE SAME ROUTE

- 7.1.1.1 BEKKERSDAL MAIN TAXI RANK KHOMO-EA-HLABA (Origin), JOHANNESBURG WANDERES MAIN RANK (Destination) - GPWRDMGWTS0524(1000141001H600050394)FROM BEKKERSDAL TAXI RANK, LOAD, PROCEED INTO KHOMO-EA-HLABA STREET, PROCEED PASS BEKKERSDAL WEST CLINIC UNTIL STOP SIGN, TURN RIGHT INTO R28. AT THE FOUR-WAY STOP, TURN LEFT INTO N12, PROCEED PASS ZUURBEKOM GARAGE, DROP OFF AND PICK UP, PROCEED TO LENZ N12 ROBOT, DROP OFF ALONG THE ROAD, PROCEED PASS THE SOWETO TURN-OFF, PROCEED ON N12, TURN LEFT INTO M2 EAST AND THEN TURN INTO RISSIK STREET. TURN RIGHT INTO BREE STREET AND THEN TURN LEFT INTO WANDERERS STREET, PROCEED AND ENTER WANDERES TAXI RANK. DROP OFF AND LOAD AND BACK THE SAME ROUTE.
- 7.1.1.2 BEKKERSDAL MAIN TAXI RANK KHOMO-EA-HLABA (Origin), MACHAENENG TAXI RANK (Destination) -GPWRDMGWTS0547(1000141001H800050395)FROM BEKKERSDAL TAXI RANK, LOAD, TURN LEFT INTO KHOMO-EA-HLABA STREET, PROCEED AND TURN LEFT INTO R28 TO VEREENIGING, PROCEED AND PASS THE JHB-POTCH FOUR-WAY STOP. PROCEED ON R28 AND TURN LEFT INTO GOLDEN HIGHWAY, AND TURN RIGHT INTO EVATON. COLLECT HAWKERS FROM THE FOLLOWING ADDRESS – 293 AVENDAL RD, 276 BATES ROAD, 293 WEST ROAD, 380 AVONDAL ROAD, 277 AVONDAL RD BACK THE SAME ROUTE
- 7.1.1.2 WESTONARIA MAIN TAXI RANK (FORGES STREET) (Origin), RANDFONTEIN STATION MAIN TAXI RANK (Destination) - GPWRDMGWTS0501(1001GT1001G110050397)FROM WESTONARIA FORBES STREET MAIN TAXI RANK, LOAD, PROCEED INTO FORBES STREET, PROCEED INTO BOTHA STREET, PROCEED TO EDWARD STREET, PROCEED INTO R28, DROP-OFF AND LOAD NEXT TO SEGAETSHO ROAD, PROCEED TO NGQONYELA STREET, DROP -OFF AND PICK UP, PROCEED TO FOUR WAYS STOP, DROP OFF, PROCEED TO RANDFONTEIN MAIN REEF ROAD AND THEN TURN LEFT INTO TWEEDE STREET, TURN RIGHT INTO VILLAGE STREET, DROP OFF, PROCEED TO SUTHERLAND STREET, TURN RIGHT INTO RANDFONTEIN STATION MAIN TAXI RANK, DROP OFF AND LOAD. RETURN THE SAME ROUTE
- 7.1.1.2 BEKKERSDAL MAIN TAXI RANK KHOMO-EA-HLABA (Origin), RANDFONTEIN STATION MAIN TAXI RANK (Destination) - GPWRDMGWTS0525(1000141001G110050398)FROM KHOMO-EA-HLABA STREET, LOAD, TURN RIGHT INTO R28 TO RANDFONTEIN, PROCEED TO PELZVALLEY ROAD, DROP OFF AND PICK UP ALONG THE ROAD, PROCEED TO SEGAETSHO ROAD, DROP OFF AND PICK UP, PROCEED TO NGQONYELA STREET, DROP OFF AND PICK UP, PROCEED TO FOUR WAY STOP, DROP OFF, PROCEED TO RANDFONTEIN MAIN REEF ROAD, TURN LEFT INTO TWEEDE STREET, AND TURN RIGHT INTO VILLAGE STREET, DROP OFF, PROCEED TO SUTHERLAND STREET, TURN LEFT AND ENTER RANDFONTEIN STATION MAIN TAXI RANK, DROP OFF AND LOAD AND RETURN SAME ROUTE.
- 7.1.1.2 WESTONARIA MAIN TAXI RANK (DAVIES STREET) (Origin), LEEUDOORN MINE TAXI RANK (Destination) -GPWRDMGWTS0512(1000VO1001GY00050399)FROM WESTONARIA DAVIES STREET MAIN RANK, LOAD, TURN LEFT INTO PRESIDENT STEIN STREET, PROCEED AND TURN RIGHT INTO VAN BIEBEEK STREET, TURN RIGHT INTO JAN BLIGNAUT ROAD, PROCEED AND JOIN N12 LEADING TO POTCEFSTROOM, THEN TURN LEFT INTO A PRIVATE ROAD, DROP OFF AND LOAD, PROCEED PASS GLENHARVIE, THEN TURN RIGHT INTO A PRIVATE ROAD LEADING TO LEEUDORN MINE TAXI RANK, DROP OFF AND LOAD AND RETURN THE SAME ROUTE
- 7.1.1.2 WESTONARIA MAIN TAXI RANK (DAVIES STREET) (Origin), POORTJIE MAIN TAXI RANK (Destination) -GPWRDMGWTS0515(1000VO1001H000050400)FROM WESTONARIA DAVIES STREET RANK, LOAD, PROCEED INTO PRESIDENT STREET, PROCEED INTO NEPTUNUS STREET, THEN TURN RIGHT INTO R28, PROCEED PASS FOUR WAY STOP, ALONG R28 DROP OFF, PROCEED TO ENGEN GARAGE DROP OFF AND PICK UP, PROCEED TO JACHFONTEIN, DROP OFF AND PICK UP, PROCEED AND TURN LEFT INTO A ROAD LEADING TO POORTJIE MAIN RANK, DROP OFF AND LOAD AND RETURN THE SAME ROUTE
- 7.1.1.2 BEKKERSDAL MAIN TAXI RANK KHOMO-EA-HLABA (Origin), WESTERN AREAS MINE MAIN TAXI RANK (Destination) - GPWRDMGWTS0538(1000VO1001GV00050401)FROM BEKKERSDAL MAIN TAXI RANK, LOAD, TURN LEFT INTO KHOMO-EA-HLABA STREET, TURN LEFT INTO R28, PROCEED PAST SIMUNYE SETTLEMENT, TURN LEFT INTO N12, THEN TURN RIGHT INTO PRIVATE ROAD LEADING TO WESTERN AREAS MINE TAXI RANK, DROP OFF AND LOAD. AND RETURN THE SAME ROUTE
- 7.1.1.2 WESTONARIA MAIN TAXI RANK (DAVIES STREET) (Origin), ELISBURG MINE TAXI RANK (Destination) -GPWRDMGWTS0509(1000VO1001GW00050402)FROM WESTONARIA DAVIES STREET RANK, LOAD, PROCEED INTO PRESIDENT STREET, PROCEED INTO VAN RIEBEECK STREET, PROCEED INTO NEPTUNUS STREET, THEN TURN RIGHT INTO R28, PROCEED PASS FOUR WAY STOP, DROP OFF AND PICK UP ALONG R28, PROCEED INTO R28 ROAD LEADING TO VEREENIGING, THEN TURN RIGHT INTO A PRIVATE ROAD PASSING HILLSHAVEN, DROP OFF AND PICK UP, THEN PROCEED INTO D1520 ROAD, TURN LEFT INTO A PRIVATE ROAD LEADING TO ELISBURG MINE TAXI RANK. DROP OFF AND LOAD AND RETURN THE SAME ROUTE.

7.1.1.2 WESTONARIA MAIN TAXI RANK (DAVIES STREET) (Origin), LENASIA & BARA STATION MAIN TAXI RANK (TRADE ROUTE MALL) (Destination) - GPWRDMGWTS0522(1000VO1001H300050403)FROM WESTONARIA DAVIES STREET RANK, LOAD, PROCEED INTO PRESIDENT STREET, PROCEED INTO VAN RIEBEECK STREET, PROCEED INTO NEPUTUNUS STREET, TURN RIGHT INTO R28, THEN LEFT INTO N12, PROCEED TO ZUURBEKOM GARAGE, DROP OFF AND LOAD, PROCEED INTO R558, LEADING TO LENASIA, PROCEED OVER THE RAILWAY CROSSING, PROCEED TO TRADE ROUTE MALL MAIN RANK, DROP OFF BACK, RETURN BACK TO N12 LEADING TO JOHANNESBURG, THEN TURN LEFT INTO OLD POTCHEFSTROOM ROAD, PROCEED TO PROTEA GARDEN MALL, DROP OFF, PROCEED TO MOROKA POLICE STATION, DROP OFF ALONG THE ROAD, PROCEED TO PIMVILLE, DROP OFF ALONG THE ROAD , PROCEED TO BARAGWANATH TAXI RANK, DROP OFF AND LOAD. AND RETURN THE SAME ROUTE

- 7.1.1.2 WESTONARIA MAIN TAXI RANK (DAVIES STREET) (Origin), KLOOF MINE TAXI RANK (Destination) -GPWRDMGWTS0510(1000VO1001GX00050404)FROM WESTONARIA DAVIES STREET TAXI RANK, LOAD, TURN LEFT INTO PRESIDENT STYN STREET, TURN RIGHT INTO VAN RIEBEECK STREET, TURN RIGHT INTO JAN BLIGNAUT STREET, THEN TURN RIGHT INTO N12 LEADING TO POTCHEFSTROOM, THEN TURN LEFT INTO A PRIVATE ROAD, DROP OFF AND PICK UP, TURN LEFT INTO BURNSKLOOF DRIVE, DROP OFF NEXT TO TOTAL GARAGE, PROCEED AND TURN LEFT INTO WATERKLOOF STREET, PROCEED PASS FOURWAY STOP, TURN RIGHT INTO BLOMSKLOOF DRIVE, PROCEED AND DROP OFF AND PICK UP AT SPAR, PROCEED AND TURN RIGHT INTO DE VILLIERSKLOOF STREET, DROP OFF, PROCEED AND TURN LEFT INTO PROTEA AVENUE, DROP OFF, TURN BACK AT PINE STREET AND RETURN ALONG PROTEA AVENUE, TURN LEFT INTO GLENHARVIE ROAD, PROCEED PASS KLOOF MINE MAIN OFFICES, PROCEED AND TURN LEFT INTO THE KLOOF OLD POST OFFICES, PROCEED AND TURN RIGHT INTO THE MINE MAIN GATE, PROCEED INTO THE MINE TAXI RANK, DROP OFF AND LOAD.RETURN THE SAME ROUTE
- 7.1.1.2 WESTONARIA MAIN TAXI RANK (EDWARD STREET) (Origin), COOKE 3 MINE TAXI RANK (Destination) -GPWRDMGWTS0527(1001GU1001HB10050405)FROM WESTONARIA EDWARD STREET MAIN TAXI RANK, LOAD, TURN RIGHT FORBES STREET, PROCEED AND TURN LEFT INTO VAN REEBIEK STREET, TURN LEFT INTO NEPTUNUS STREET, TURN RIGHT INTO R28, TURN LEFT INTO N12, PROCEED PASS SIMUNYE EXT 4, TURN LEFT INTO COOK SECTION PRIVATE RD, PROCEED ACROSS RAILWAY LINE, PROCEED AND ENTER COOK 3 MINE TAXI RANK, DROP OFF AND LOAD. RETURN THE SAME ROUTE
- 7.1.1.3 WESTONARIA MAIN TAXI RANK (DAVIES STREET) (Origin), VENTERSPOST AND TOWNSHIP PICK UP POINT NEXT TO POST OFFICE (Destination) - GPWRDMGWTS0520(1001GU1001H100050406)FROM WESTONARIA FORBES RANK, LOAD, TURN LEFT INTO FORBES STREET, THEN LEFT INTO CONDRINGTON STREET, THEN RIGHT OVER THE RAILWAY CROSSING, PROCEED AND TURN LEFT INTO VANDERBIJL STREET, PROCEED STRAIGHT TO VENTERPOST MINE, DROP OFF AND LOAD, THEN PROCEED TO VENTERPOST TOWNSHIP, DROP OFF AND LOAD. AND RETURN THE SAME ROUTE.
- 7.1.1.3 WESTONARIA MAIN TAXI RANK (DAVIES STREET) (Origin), RANDFONTEIN STATION MAIN TAXI RANK (Destination) - GPWRDMGWTS0526(1001GT1001G110050407)FROM FORBES STREET TAXI RANK, LOAD, PROCEED INTO FORBES STREET, PROCEED INTO BOTHA STREET, PROCEED UP TO EDWARDS STREET, TURN RIGHT INTO R28, PROCEED TO PEZVALLEY ROAD, DROP OFF, PROCEED TO SEGAETSHO ROAD DROP OFF, PROCEED TO NGQONYELA STREET, DROP OFF, PROCEED TO FOUR-WAY STOP, DROP OFF, PROCEED TO MAIN REEF ROAD IN RANDFONTEIN, TURN LEFT INTO TWEEDE STREET, TURN RIGHT INTO VILLAGE STREET, DROP OFF, PROCEED TO SUTHERLAND STREET, TURN LEFT INTO RANDFONTEIN STATION TAXI RANK, DROP OFF AND LOAD AND RETURN THE SAME ROUTE.
- 7.1.1.3 BEKKERSDAL MAIN TAXI RANK KHOMO-EA-HLABA (Origin), LEEUDOORN MINE TAXI RANK (Destination) -GPWRDMGWTS0511(1001H51001GY00051613)FROM BEKKERSDAL MAIN TAXI RANK, LOAD, TURN RIGHT INTO KHOMO-EA-HLABA STREET, PROCEED TO R28 ROAD, TURN LEFT INTO R28, THEN TURN RIGHT INTO N12, LEADING TO POTCHEFSTROOM, THEN TURN LEFT INTO A PRIVATE ROAD, DROP OFF AND LOAD, PROCEED PASS GLENHARVIE, THEN TURN RIGHT INTO A PRIVATE ROAD LEADING TO LEEUDORN MINE TAXI RANK DROP OFF AND LOAD AND RETURN THE SAME ROUTE.
- 7.1.1.3 WESTONARIA MAIN TAXI RANK (DAVIES STREET) (Origin), LIBANON MINE TAXI RANK (Destination) -GPWRDMGWTS0514(1000VO1001GZ00051614)FROM WESTONARIA DAVIES STREET TAXI RANK, LOAD, TURN LEFT INTO PRESIDENT STYN STREET, TURN RIGHT INTO BOTHA STREET WHICH JOINS BRIDGES STREET, THEN PROCEED STRAIGHT TO LIBANON MINE TAXI RANK. DROP OFF AND LOAD. AND RETURN THE SAME ROUTE
- 7.1.1.3 WESTONARIA MAIN TAXI RANK (DAVIES STREET) (Origin), CARLETONVILLE MAIN TAXI RANK (Destination) GPWRDMGWTS0528(1000VO10000M10051617)FROM DAVIES STREET TAXI RANK, LOAD, PROCEED INTO

ALLEN STREET, TURN RIGHT INTO BOTHA STREET, TURN LEFT INTO LIBANON GOLD MINE PRIVATE ROAD, THEN TURN RIGHT INTO N12 (JOHANNESBURG-POTCHEFSTROOM ROAD), THEN TURN RIGHT INTO R501, PROCEED PASS COROBRICK, DROP OFF, PROCEED TO EAST-DRIEFONTEIN ROAD, DROP OFF, PROCEED TO WEST-DRIEFONTEIN ROAD, DROP OFF, PROCEED TO FOUR WAY STOP, TURN INTO AGNEW STREET, PROCEED OVER RAILWAY LINE INTO AGATE STREET,PROCEED PASS ANNAN ROAD, THEN TURN INTO ONYX AVENUE, THEN TURN LEFT INTO CARLETONVILLE TAXI RANK, DROP OFF AND LOAD. AND BACK SAME ROUTE.

1) AOGPGP012597	76 2) K NTLOLOKOTSHANE 9109175737	(1893) 428 GALELA LANE, WEDELA, CARLETONVILLE, 2499 WEDELA TAXI ASSOCIATION	
 4) not available 	New OL	5) 1 x 15 (Seating)	
6)		Gazette Number: GPGWR367(MBT (21 Feb 2019)	

7.1.) Proposed List of Routes

7.1.1.) Minibus taxi-type service

- 7.1.1.1. ELANDSRAND GOLD MINE TAXI RANK (Origin), FOCHVILLE MAIN TAXI RANK (Destination) -GPWRDMWETA1913(1001HC1001HD00050429)FROM ELANDSRAND D MINE TAXI RANK, PROCEED AND TURN LEFT INTO BLYVOOR ROAD, PROCEED AND TURN LEFT INTO N12, TURN RIGHT INTO ELANDSFONTEIN/FOCHVILLE ROAD, PROCEED AND TURN RIGHT INTO KOKOSI TOWNSHIP, TURN LEFT INTO BEN SHIBURU STREET, PROCEED INTO KOKOSI TAXI RANK, DROP OFF AND LOAD, RETURN BACK INTO ELANDSFONTEIN/FOCHVILLE ROAD, PROCEED TO ZENEX GARAGE DROP OFF AND LOAD, TURN RIGHT INTO STEYN STREET, TURN LEFT INTO SKOOL STREET, PROCEED INTO FOCHVILLE MAIN TAXI RANK, DROP OFF AND LOAD AND BACK THE SAME ROUTE.
- 7.1.1.2. ELANDSRAND GOLD MINE TAXI RANK (Origin), KHUTSONG EXTENSION 3 MAIN TAXI RANK (NXUMALO STREET) (Destination) - GPWRDMWETA1919(1001HC10000E00050430)FROM ELANDSRAND GOLD MINE MAIN TAXI RANK, LOAD, PROCEED AND TURN LEFT INTO BLYVOOR ROAD, AND TURN RIGHT INTO DEELKRAAL /WELDVERDIEND ROAD, PROCEEED AND TURN LEFT INTO DEELKRAAL MAIN ROAD, DROP - OFF AT DEELKRAAL VILLAGE, PROCEED TO DEELKRAAL MAIN TAXI RANK, DROP OFF AND LOAD, AND RETURN BACK ONTO DEELKRAL/WELVERDIEND ROAD, PROCEED AND TURN RIGHT INTO WELVERDIEND/CARLETONVILLE ROAD AND TURN LEFT INTO SEVENTEENTH AVENUE, TURN RIGHT INTO 15TH AVENUE, TURN LEFT INTO SOMPANNE DRIVE, TURN LEFT INTO NZWANZWA DRIVE, AND PROCEED UP TO EXT 3 TAXI RANK, DROP OFF, PROCEED TO CARLTONVILLE MAIN TAXI RANK, DROP OFF AND LOAD.

RETURN ROUTE, FROM CARLTONVILLE MAIN TAXI RANK, TURN RIGHT INTO OSMIUM STREET, TURN RIGHT INTO KAOLINE STREET, PROCEED AND TURN LEFT INTO DOLLOMITE STREET, TURN RIGHT INTO R501, TURN LEFT INTO BLYVOOR ROAD, PROCEED TO NEW VILLAGE, DROP OFF AND LOAD, PROCEED TO BLYVOOR SPAR DROP OFF AND LOAD, PROCEDD TO ELLANDSRAND MINE, DROP OFF AND LOAD AT MAIN TAXI RANK, PROCEED TO WEDELA ON WEDELA/ELANDSRAND MINE ROAD. ENTER WEDELA AT SECOND AVENUE, TURN RIGHT INTO THIRD AVENUE, TURN LEFT INTO FIRST AVENUE, ENTER THE WEDELA MAIN TAXI RANK

- 7.1.1.3. ELANDSRAND GOLD MINE TAXI RANK (Origin), CARLETONVILLE MAIN TAXI RANK (Destination) -GPWRDMWETA1903(1001HC10000M00050431)FROM ELANDSRAND TAXI RANK, LOAD, PROCEED AND TURN RIGHT INTO BLYVOOR ROAD, DROP OFF AND LOAD AT BLYVOOR SPAR, PROCEED TO NEW VILLAGE, DROP OFF AND LOAD, PROCEED AND PASS BLYVOOR LAERSKOOL AND POST OFFICE, TURN RIGHT INTO R501 TURN LEFT INTO DOLOMITE STREET, TURN RIGHT INTO KAOLIN STREET, TURN LEFT AT OLD OK STORE, TURN RIGHT INTO ONYX DRIVE, PROCEED AND TURN RIGHT INTO CARLTONVILLE MAIN TAXI RANK, DROP OFF AND LOAD AND BACK THE SAME ROUTE.
- 7.1.1.4. WEDELA MAIN TAXI RANK (Origin), CARLETONVILLE MAIN TAXI RANK (Destination) -GPWRDMWETA1902(10000B10000M00050432)FROM WEDELA MAIN TAXI RANK, LOAD PROCEED TO ELANDSRAND, TURN RIGHT INTO BLYVOOR ROAD, DROP OFF AND LOAD, PROCEED PASS BLYVOOR MINES, TURN RIGHT INTO R501 TURN LEFT INTO DOLOMITE STREET, TURN RIGHT INTO KAOLIN STREET, TURN LEFT AT OLD OK STORE, TURN RIGHT INTO ONYX DRIVE, TURN RIGHT INTO CARLTONVILLE MAIN TAXI RANK, DROP OFF AND LOAD AND BACK THE SAME ROUTE
- 7.1.1.5. WEDELA MAIN TAXI RANK (Origin), FOCHVILLE MAIN TAXI RANK (Destination) -GPWRDMWETA1912(10000B1001HD00050433)FROM WEDELA MAIN TAXI RANK, LOAD, PROCEED PASS EXT-3, PROCEED AND TURN LEFT INTO BLYVOOR ROAD, TURN LEFT INTO N12, PROCEED AND TURN RIGHT INTO ELANDSFONTEIN, FOCHVILLE ROAD, PROCEED AND TURN RIGHT INTO KOKOSI TOWNSHIP, TURN LEFT INTO BEN SHIBURU STREET AND PROCEED TO KOKOSI TAXI RANK, DROP OFF, TURN BACK INTO ELANDSFONTEIN AND FOCHVILLE ROAD, PROCEED TO ZENEX GARAGE, DROP OFF AND LOAD, TURN RIGHT INTO STEYN STREET, TURN LEFT INTO SKOOL STREET, PROCEED INTO FOCHVILLE MAIN TAXI RANK, DROP OFF AND LOAD.RETURN THE SAME ROUTE.
- 7.1.1.6. WEDELA MAIN TAXI RANK (Origin), CARLETONVILLE MAIN TAXI RANK (Destination) -

GPWRDMWETA1914(10000B10000M00050434)FROM WEDELA MAIN TAXI RANK, LOAD, PROCEED TO SAVUKA MINE, PASS EKHAYELIHLE RESIDENCE, PROCEED AND TURN LEFT INTO R500, DROP OFF AT LESLEY WILLIAMS HOSPITAL, PROCEED INTO ANNAN ROAD, DROP OFF AT 007 SHOPPING COMPLEX, PROCEED TO CARLETON JONES HIGH SCHOOL, PROCEED AND TURN LEFT INTO ONYX DRIVE, TURN LEFT INTO CARLTONVILLE MAIN TAXI RANK, DROP OFF AND LOAD AND BACK THE SAME ROUTE ALSO ALTERNATIVE TO ROUTE: GPWRDMWETA1902

7.1.1.7. WEDELA MAIN TAXI RANK (Origin), WESTERN DEEP LEVEL MINE TAXI RANK (Destination) -GPWRDMWETA1904(10000B1001HE00050435)FROM WEDELA MAIN TAXI RANK, LOAD, PROCEED TO WESTERN DEEP LEVELS; MPONENG MINE AND SAVUKA MINE, DROP OFF AND LOAD, PROCEED TO EKHAYELIHLE SETTLEMENT, DROP OFF AND LOAD, PROCEED TO TAUTONA MINE DROP OFF AND LOAD.RETURN THE SAME ROUTE.

1) AOGPGP012597	772) Makonyane	Jonas Setona 7105235407087 PO BOX 716, Fochville, FOCHVILLE, 2515 GREATER
2		FOCHVILLE TRANSPORT SERVICES
not available	New OL	5) 1 x 15 (Seating)

6)

- 7.1.) Proposed List of Routes
- 7.1.1.) Minibus taxi-type service
- 7.1.1.1. FOCHVILLE MAIN TAXI RANK (Origin), Mahikeng Taxi Rank (Destination) -
 - GPWRDM(GFTS)0706(1001HD6000YX10208333)DEPARTURE FROM GREATER FOCHVILLE TAXI RANK TO DESTINATION MAHIKENG

FROM FOCHVILLE TAXI RANK INTO LOSBERG STREET PROCEED TURN LEFT INTO SKOOL STREET PROCEED TURN RIGHT INTO COIN STREET PROCEED TURN LEFT INTO CHURCH STREET PROCEED LEFT INTO N12 PROCEED TRUN RIGHT INTO BLYVOOR MINE PROCEED TURN LEFT TO WELVERDIND PROCEED WELVERDIEND STRAIGHT TO KLERKSKRAAL PROCEED LEFT TO VENTERSDORP PROCEED STRAIGHT TO COLIGNY PROCEED STRAIGHT TO LICHTENBERG PROCEED STRAIGHT TO ITSOSENG PROCEED STRAIGHT TO MAHIKENG MAIN TAXI RANK AND RETURN.

Gazette Number: GPGWR367(MBT (21 Feb 2019)

- 7.1.1.2. FOCHVILLE MAIN TAXI RANK (Origin), Potchefstroom Taxi Rank (Destination) -GPWRDM(GFTS)0708(1001HD60011A10208338)DEPARTURE FROM GREATER FOCHVILLE TAXI RANK TO DESTINATION POTCHEFSROOM FROM FOCHVILLE TAXI RANK INTO TO LOSBERG STREET PROCEED TURN LEFT INTO SKOOL STREET PROCEED TURN RIGHT INTO COIN STREET PROCEED TURN LEFT INTO CHURCH STREET PROCEED TURN LEFT INTO N12 PROCEED STRAIGHT INTO POTCHEFSTROOM TOWN TURN RIGHT INTO POTGIETER STREET PROCEED INTO GOUW STRAIGHT INTO MAIN TAXI RANK AND RETURN.
- 7.1.1.3. MPONENG MINE TAXI RANK (Western Deep levels South) (Origin), Ladybrand (Ladybrand) (Destination) -GPWRDM(GFTS)0709(1001EZ72012T10208339)DEPARTURE FROM MPONENG-MINE TO DESTINATION MASERU – BORDER

FROM MPONENG MINE TAXI RANK TURN LEFT INTO N12, PROCEED ON ROUTE TURN RIGHT INTO R500 PROCEED ENTER PARYS TOWN PROCEED ON BREE STREET THROUGH VREDEFORD PROCEED ON R72 TO KROONSTAD JOIN N1 HIGHWAY PROCEED ON R76 PROCEED ON R720 VIA STEYNSRUS PROCEED ON R70 VIA SENEGAL PROCEED ON R707 VIA MARGUAD PROCEED ON R708 VIA CLOCOLAN PROCEED ON R26 VIA PREHISTORIC ROCK PRINTINGS VIA LADYBRAND STRAIGHT TO MASERU BORDER IN THE REPUBLIC OF SOUTH AFRICA AND RETURN.

- 7.1.1.4. FOCHVILLE MAIN TAXI RANK (Origin), VEREENIGING TAXIDO JUCTION TAXI RANK (Destination) -GPWRDM(KTA)0705(1001FX1001I310187307)FROM FOCHVILLE LOSBERG TAXI RANK TO LOOPSPRUIT STREET, INTO R500 TO R54 INTO R553 AND TURN RIGHT UNTIL TO VEREENIGING TAXI RANK.OFF LOAD AND LOAD AND GO BACK THE SAME WAY.
- 7.1.1.5. Kokosi EXT 1 (Mogale Street) (Origin), FOCHVILLE MAIN TAXI RANK (Destination) -GPWRDM(KTA)0704(10000S1001FX00187308)FROM KOKOSI TAXI RANK (BEN SHIBURI STREET) INTO CHURCH STREET AND TURN RIGHT INTO DU PREEZ STREET,TURN LEFT INTO SKOOL STREET,TURN RIGHT INTO LOSBERG STREET AND TURN LEFT INTO FOCHVILLE TAXI RANK AND GO BACK THE SAME WAY AFTER OFF LOADING AND LOADING.
- 7.1.1.6. FOCHVILLE MAIN TAXI RANK (Origin), CARLETONVILLE MAIN TAXI RANK (Destination) -GPWRDM(KTA)0703(1001FX10000M10187310)FROM FOCHVILLE LOSBERG TAXI RANK TO LOSBERG STREET ,INTO R500,PROCEED UNTILL N12 FOURWAY STOP,DRIVE STRAIGHT PAST UP TO CARLTONVILLE AND TURN LEFT INTO CARLTONVILLE TAXI RANK,OFF LOAD AND LOAD AND DRIVE BACK THE SAME ROUTE.

7.1.1.7. FOCHVILLE MAIN TAXI RANK (Origin), JOHANNESBURG WANDERES MAIN RANK (Destination) -GPWRDM(KTA)0701(1001FX1001M410187311)FROM FOCHVILLE LOSBERG TAXI RANK PROCEED STRAIGHT WITH LOSBERG STREET TO R500 INTO N12 EAST AND, JOIN M1 NORTH DRIVE UNTIL M2 EAST TO RISSIK STREET OFF RAMP PROCEED STRAIGHT AND TURN RIGHT INTO BREE STR.AND THEN LEFT INTO WANDERERS TAXI RANK.OFF LOAD AND LOAD GO BACK THROUGH WOLMARANS STR. ONTO M2 WEST TILL N12 AND STREIGHT BACK TO FOCHVILLE THE SAME WAY.

1) AOGPGP0125977 2) CYNTHIA NONHLANHLA MI 3 7509260432086	LANGENI 3) 2088 THABETHE STREET, MOHLAKENG, RANDFONTEIN, 1759 RANDFONTEIN TAXI OWNERS
	ASSOCIATION
4) not available New OL	5) 1 x 15 (Seating)
6)	Gazette Number: GPGWR367(MBT (21 Feb 2019)

7.1.) Proposed List of Routes

7.1.1.) Minibus taxi-type service

- 7.1.1.1. RANDFONTEIN MAIN TAXI RANK (Origin), LENASIA MAIN TAXI RANK (JOHANNESBURG) (Destination) -GPWRDMRATOA1606(1001G51001FY10050256)FROM RANDFONTEIN STATION MAIN TAXI RANK, LOAD, TURN RIGHT INTO STATION STREET, TURN LEFT INTO SUTHERLAND STREET, PROCEED AND TURN RIGHT INTO R28, PROCEED AND TURN LEFT INTO R559, PROCEED AND TURN RIGHT INTO R558, PROCEED AND TURN LEFT INTO LENASIA ROAD, PROCEED AND CROSS RAILWAY LINE, PROCEED AND TURN RIGHT INTO LENASIA DRIVE, DROP OFF, PROCEED AND TURN LEFT INTO ROSE AVENUE, DROP OFF, TURN LEFT INTO LENASIA MAIN TAXI RANK. DROP OFF AND LOAD.RETURN SAME ROUTE
- 7.1.1.2. RANDFONTEIN STATION MAIN TAXI RANK (Origin), VEREENIGING MAIN TAXI RANK (Destination) -GPWRDMRATOA1611(1001G11001GD10050257)FROM RANDFONTEIN STATION MAIN TAXI RANK, LOAD, TURN RIGHT INTO STATION STREET, TURN LEFT INTO SUTHERLAND STREET, PROCEED AND TURN RIGHT INTO R28, PROCEED PASS MOHLAKENG TOWNSHIP, PROCEED PASS WESTONARIA, PROCEED PASS POORTJIE, PROCEED UNTIL T-JUNCTION, TURN RIGHT INTO GOLDEN HIGHWAY, TURN LEFT INTO MOSHOESHOE STREET IMMEDIATELY TURN RIGHT INTO ADAM ROAD, DROP OFF AND LOAD, PROCEED STRAIGHT TO SEBOKENG ZONE 14, DROP OFF AND LOAD, PROCEED TO VEREENIGING MAIN TAXI RANK ON BASE 24, DROP OFF AND LOAD.RETURN BACK WITH SAME ROUTE.
- 7.1.1.3. RANDFONTEIN STATION MAIN TAXI RANK (Origin), BRANDVLEI MINI TEMPORARY ALLOCATED TAXI RANK (Destination) GPWRDMRATOA1609(1001G11001G600050258)FROM RANDFONTEIN STATION MAIN TAXI RANK, LOAD, TURN RIGHT INTO STATION STREET, TURN LEFT INTO SUTHERLAND STREET, PROCEED TURN LEFT INTO POLLOCK STREET, PROCEED INTO 6TH STREET, PROCEED, TURN RIGHT INTO UNIE STREET IN RANDGATE, DROP OFF AND LOAD, PROCEED TURN LEFT INTO STEGMAN, PROCEED TURN RIGHT INTO BOTHA, PROCEED JOIN R41 PAST MASTER SHOPPING COMPLEX, DROP OFF AND LOAD, PROCEED PAST SUNGATE, DROP OFF AND LOAD, PROCEED UP TO FOURWAY STOP, PROCEED PASS BRADVLEI TEMPORARY ALLOCATED TAXI RANK AND TURN LEFT INTO N14, DROP OFF AND LOAD AT SUNRISE SUPERMARKERT, PROCEED WITH N14 PAST DENNY'S MUSHROOM, DROP OFF AND LOAD, RETURN TO BRANVLEI TEMPORARY ALLOCATED TAXI RANK, DROP OFF AND LOAD AND BACK SAME ROUTE TO RANDFONTEIN STATION MAIN TAXI RANK
- 7.1.1.4. RANDFONTEIN STATION MAIN TAXI RANK (Origin), CARLETONVILLE MAIN TAXI RANK (Destination) -GPWRDMRATOA1613(1001G110000M10050259)FROM RANDFONTEIN STATION MAIN TAXI RANK, LOAD, TURN RIGHT INTO STATION STREET, TURN LEFT INTO SUTHERLAND STREET, TURN RIGHT INTO FEDLER, PROCEED AND TURN RIGHT INTO MERCEDES ROAD, PROCEED AND TURN RIGHT INTO R559, PROCEED PASS FINSBURY, PROCEED PASS HIGHWAY SPAR, PROCEED PASS VLEIKOP, PROCEED AND TURN RIGHT INTO R501, PROCEED PASS BLYBANK, PROCEED AND JOIN RAILWAY STREET, PROCEED AND TURN LEFT INTO ANNAN ROAD, PROCEED AND TURN RIGHT AT FOURWAY STOP INTO ONYX DRIVE, TURN LEFT INTO CARLTONVILLE MAIN TAXI RANK, DROP OFF AND LOAD.RETURN USING SAME ROUTE
- 7.1.1.5. RANDFONTEIN STATION MAIN TAXI RANK (Origin), BARAGWANATH MAIN TAXI RANK (JOHANNESBURG) (Destination) - GPWRDMRATOA1620(1001G11001GE10050260)FROM RANDFONTEIN STATION MAIN TAXI RANK, LOAD, TURN RIGHT INTO STATION STREET, TURN LEFT INTO SUTHERLAND, PROCEED AND TURN RIGHT INTO R28, PROCEED AND TURN LEFT INTO R559, PROCEED AND TURN LEFT INTO ROODEPOORT ROAD, PROCEED UNTIL T-JUNCTION, TURN RIGHT INTO R558, PROCEED TO PROTEA GLEN, DROP OFF, PROCEED AND TURN LEFT INTO REDCURREN STREET, DROP OFF, PROCEED INTO NDABA ROAD, PROCEED TO T-JUNCTION, DROP

OFF, TURN LEFT INTO OLD POSCHEFSTROOM ROAD, PROCEED AND TURN LEFT INTO BARAGWANATH MAIN TAXI RANK, DROP OFF AND LOAD.

RETURN BACK USING SAME ROUTE.

- 7.1.1.6. RANDFONTEIN STATION MAIN TAXI RANK (Origin), RIETVLEI EXT 1 & 2 TAXI RANK (Destination) -GPWRDMRATOA1605(1001G11001G400050237)REITVLEI 1 FROM RANDFONTEIN STATION MAIN TAXI RANK, LOAD, TURN LEFT INTO RAILWAY STREET, TURN RIGHT INTO 9TH STREET, TURN LEFT INTO MAIN REEF ROAD, TURN RIGHT INTO R41 ROAD, PROCEED PASS REITVALLEI EXT 2&3, TURN RIGHT INTO SAN PIPER, PROCEED AND TURN LEFT INTO SWANNEVILL MAIN TAXI RANK, DROP OFF AND LOAD. RETURN USING THE SAME ROUTE. REITVLEI 2 FROM RANDFONTEIN STATION MAIN TAXI RANK, LOAD TURN LEFT INTO RAILWAY STREET, TURN RIGHT INTO 9TH STREET, TURN LEFT INTO MAIN REEF ROAD, TURN RIGHT INTO RAILWAY STREET, TURN RIGHT INTO 9TH STREET, TURN LEFT INTO MAIN REEF ROAD, TURN RIGHT INTO R41 ROAD, PROCEED AND TURN RIGHT INTO BASHAAD AVENUE, DROP OFF, TURN RIGHT INTO THIRD AVENUE, DROP OFF, PROCEED AND TURN LEFT INTO REITVALEI MAIN TAXI RANK, DROP OFF AND LOAD BACK THE SAME ROUTE.
- 7.1.1.7. RANDFONTEIN STATION MAIN TAXI RANK (Origin), PARK CITY MAIN TAXI RANK (Johannesburg) (Destination) -GPWRDMRATOA1604(1001G11000Z710050239)DEPARTURE FROM RANDFONTEIN STATION MAIN TAXI RANK, LOAD, TURN LEFT INTO RAILWAY STREET, PROCEED AND TURN RIGHT INTO NINETH STREET PROCEED AND TURN LEFT INTO R28 (MAIN REEF ROAD) UP TO THE ROBOTS, TURN RIGHT INTO R41, PROCEED AND PASS RIETVALLEI, PROCEED PASS LERATONG FOUR-WAY STOP, PROCEED PASS WITPOORTJIE, PROCEED PASS ROODEPOORT, PROCEED PASS ROBERTVILLE DROP OFF, PROCEED HIGHGATE DROP OFF, PROCEED PASS CRISIS STATION DROP OFF, PROCEED PASS LANGLAAGTE STATION, PROCEED PASS FORDSBURG, DROP OFF, PROCEED INTO MARKET STREET, PROCEED PASS WEST STREET DROP OFF, PROCEED PASS SOUR STREET, PROCEED PASS TO LOVEDAY STREET DROP OFF, PROCEED TO RISSIK STREET, DROP OFF, PROCEED TO KERK STREET DROP OFF, PROCEED AND TURN RIGHT INTO DE VILILERS, TURN LEFT INTO WANDERERS MAIN TAXI RANK, DROP OFF AND LOAD.

RETURN FROM PARK CITY TAXI RANK, TURN LEFT INTO WANDERERS STREET LEFT INTO WOLMARANS, PROCEED AND JOIN SMITH STREET, PROCEED AND JOIN M2 WEST, PROCEED TO MAIN REEF ROAD IN ROODEPOORT, PROCEED TO R41 UP TO RANDFONTEIN MAIN REEF ROAD, TURN LEFT INTO R28, TURN RIGHT INTO 8TH STREET TURN LEFT INTO RAILWAY STREET, TURN RIGHT INTO RANDFONTEIN MAIN TAXI RANK.

7.1.1.8. MOHLAKENG MAIN TAXI RANK (@ Four Square shopping complex) (Origin), RANDFONTEIN STATION MAIN TAXI RANK (and Village Street Taxi Rank) (Destination) - GPWRDMRATOA1601(1001FZ1001G000050240)FROM MOHLAKENG FOUR SQUARE MAIN TAXI RANK, LOAD, TURN LEFT INTO RALERATA STREET AND PROCEED THROUGH RALERATA STREET AND TURN LEFT INTO R559, AT 4-WAY STOP TURN RIGHT INTO R28, TURN RIGHT INTO FIRST STREET, PROCEED AND TURN LEFT INTO FEDLER STREET, TURN LEFT INTO RANDFONTEIN STATION MAIN TAXI RANK, DROP OFF AND LOAD. RETURN SAME ROUTE

ALTERNATIVELY AFTER R28, PROCEED AND TURN LEFT INTO SECOND STREET, TURN RIGHT INTO VILLAGE STREET, DROP OFF AND LOAD AT VILLAGE TAXI RANK, PROCEED AND TURN LEFT INTO SUTHERLAND STREET, PROCEED AND TURN RIGHT INTO FEDLER STREET AND TURN LEFT INTO THE RANDFONTEIN STATION MAIN TAXI RANK, DROP OFF AND LOAD.

AND RETURN BACK ON THE SAME ROUTE.

7.1.1.9. MOHLAKENG MAIN TAXI RANK (@ Four Square shopping complex) (Origin), KRUGERSDORP STATION MAIN TAXI RANK (Destination) - GPWRDMRATOA1627(1001FZ1001GA10050242)FROM MOHLAKENG FOUR SQUARE MAIN TAXI RANK, LOAD, TURN LEFT INTO RALERATA STREET, PROCEED AND TURN LEFT INTO R559, PROCEED TO FOURWAY STOP, TURN RIGHT INTO R28, PROCEED AND TURN LEFT INTO FIRST STREET, PROCEED TO T-JUNCTION, TURN RIGHT INTO FEDLER STREET, PROCEED INTO RAILWAY STREET, PROCEED TO DELMAS 3-WAY STOP, TURN LEFT INTO R28, PROCEED PASS UNCLE HARRY'S ROADHOUSE, PROCEED PASS ROBENSON STATION, PROCEED MILLSIDE STATION, DROP OFF AND LOAD, PROCEED TO WESTRAND MINE, DROP OFF AND LOAD, TURN LEFT INTO MONUMENT STREET, PROCEED AND TURN RIGHT INTO STATION STREET, DROP OFF AND LOAD, PROCEED AND TURN LEFT INTO KRUGERSDORP STATION MAIN TAXI RANK, PROCEED AND TURN LEFT INTO MARKET STREET, PROCEED AND TURN LEFT INTO COMMISSIONER STREET, PROCEED TO ACKERMANS STORE DROP OFF, PROCEED AND TURN LEFT INTO MONUMENT STREET, PROCEED TO ACKERMANS STORE DROP OFF, PROCEED AND TURN LEFT INTO MONUMENT STREET, PROCEED TO ACKERMANS STORE DROP OFF, PROCEED AND TURN LEFT INTO MONUMENT STREET, PROCEED TO KRUGERSDORP STATION MAIN TAXI RANK, DROP OFF AND LOAD.

RETURN ON SAME ROUTE

- 7.1.1.1 MOHLAKENG MAIN TAXI RANK (@ Four Square shopping complex) (Origin), GREENHILLS/ RANDGATE MAIN TAXI RANK (Destination) GPWRDMRATOA1624(1001FZ1001G900050244)FROM MOHLAKENG MAIN TAXI RANK AT FOURSQUARE SHOPPING MALL, LOAD, TURN LEFT INTO RALERATA STREET, PROCEED AND EXIT MOHLAKENG TOWNSHIP, TURN LEFT INTO R559, PROCEED AND TURN LEFT INTO R28 PROCEED AND JOIN MAIN REEF ROAD, PROCEED AND PASS RANDFONTEIN TOWN, PROCEED TO CENTRAL SHOPPING COMPLEX, DROP OFF AND LOAD, PROCEED AND TURN RIGHT INTO NOORD STREET, PROCEED OVER THE BRIDGE, PASS HOMESTEAD AVENUE, PROCEED AND TURN LEFT INTO GREENHILL AVENUE, DROP OFF AND LOAD, PROCEED AND TURN LEFT INTO GREENHILL AVENUE, DROP OFF AND LOAD, PROCEED AND TURN LEFT INTO GREENHILL AVENUE, DROP OFF AND LOAD, PROCEED TO GREENHILLS MAIN TAXI RANK, DROP OFF AND LOAD, PROCEED AND TURN RIGHT INTO STEGMAN STREET, DROP OFF AND LOAD, PROCEED AND TURN LEFT INTO LAZAR STREET, PROCEED INTO 6TH STREET, TURN RIGHT INTO TUBBS STREET, PROCEED AND TURN LEFT INTO MAIN TAXI RANK, DROP OFF AND LOAD, PROCEED AND TURN RIGHT INTO STEGMAN STREET, DROP OFF AND LOAD, TURN LEFT INTO LAZAAR STREET, PROCEED INTO 6TH STREET, TURN RIGHT INTO TUBBS STREET, PROCEED AND TURN RIGHT INTO SUTHERLAND, PROCEED AND TURN RIGHT INTO RANDFONTEIN STATION MAIN TAXI RANK. RETURN BACK USING SAME ROUTE
- 7.1.1.1 MOHLAKENG MAIN TAXI RANK (@ Four Square shopping complex) (Origin), RANDFONTEIN STATION MAIN TAXI RANK (VIA AUREUS INDUSTRIAL AREA) (Destination) - GPWRDMRATOA1623(1001FZ1001GB00050245)FROM MOHLAKENG MAIN TAXI RANK AT FOUR SQUARE SHOPPING MALL, LOAD, TURN LEFT INTO RALERATA STREET, PROCEED PAST MUNICIPALITY OFFICES, PROCEED EXITING MOHLAKENG LOCATION, TURN LEFT INTO R559, PROCEED AND CROSS R28 FOURWAY-STOP, PROCEED TURN LEFT INTO DODGE STREET, PROCEED TURN LEFT INTO STEYER STREET, PROCEED TO AUREUS, PROCEED TO PANELBEATERS, DROP OFF AND LOAD, PROCEED INTO FEDLER STREET, DROP OFF AND LOAD, PROCEED TURN LEFT INTO THE RANDFONTEIN STATION MAIN TAXI RANK, DROP OFF AND LOAD

ALTERNATIVELY: FROM R559; PROCEED WITH R559 PASS DODGE STREET AND TURN RIGHT INTO BUSSING STREET DROP OFF AND LOAD, PROCEED TO AUREUS, PROCEED AND TURN RIGHT INTO MERCEDES STREET, PROCEED TURN LEFT INTO FEDLER, PROCEED AND TURN LEFT INTO RANDFONTEIN MAIN TAXI RANK, DROP OFF AND LOAD.BACK THE SAME ROUTE

- 7.1.1.1 MOHLAKENG MAIN TAXI RANK (@ Four Square shopping complex) (Origin), COOKE 1,2 & 3 MINE MINI TAXI RANK (Destination) GPWRDMRATOA1622(1001FZ1001G800050248)FROM MOHLAKENG MAIN TAXI RANK AT FOURSQUARE SHOPPING MALL, LOAD, TURN RIGHT INTO RALERATA STREET, PROCEED PASS MUNICIPALITY OFFICES, PROCEED EXITING MOHLAKENG TOWNSHIP, TURN RIGHT INTO ZUURBEKOM ROAD, PROCEED PASS TOEKOMSRUS, PROCEED PASS MOHLAKENG EXTENSION SEVEN, PROCEED TURN RIGHT INTO COOKE 1 MINI TAXI RANK, DROP OFF AND LOAD, AND TURN BACK TO ZUURBEKOM ROAD, TURN RIGHT INTO ZUURBEKOM ROAD, PROCEED TURN RIGHT INTO ZUURBEKOM ROAD, PROCEED TURN RIGHT INTO R28 (WESTONARIA ROAD), PROCEED AND TURN LEFT INTO COOKE 2 MINI TAXI RANK, DROP OFF AND LOAD, PROCEED TO COOKE 3 MINI TAXI RANK, DROP AND LOAD, PROCEED TO COOKE 3 MINI TAXI RANK
- 7.1.1.1 MOHLAKENG MINI TAXI RANK (Origin), LERATONG HOSPITAL MAIN TAXI RANK (Destination) -GPWRDMRATOA1603(1001G31001FB10050249)FROM MOHLAKENG MINI RANK AT RALERATA STREET, LOAD, PROCEED TO RALERATA STREET, TURN LEFT INTO R559 AND AT 4-WAY STOP TURN RIGHT INTO R28, PROCEED TO MAIN REEF ROAD, TURN RIGHT INTO LISTER STREET, DROP OFF AND LOAD AT SIR ALBERT HOSPITAL, PROCEED TO BHONGWENI VILLAGE, DROP OFF AND LOAD, PROCEED AND TURN RIGHT INTO OLD MAIN REEF ROAD, PROCEED TO AZAADVILLE, DROP OFF AND LOAD, PROCEED PASS POWER STATION, DROP OFF AND LOAD AT KAGISO MALL, PROCEED, PROCEED UNTILL T-JUNCTION, TURN RIGHT INTO GEBA ROAD, PROCEED TO THE ROBOTS, DROP OFF AND LOAD, TURN LEFT INTO MAIN REEF ROAD. PROCEED AND TURN LEFT INTO ADCOCK ROAD, PROCEED AND TURN LEFT INTO LERATONG HOSPITAL MAIN TAXI RANK, DROP OFF AND LOAD.

AND BACK THE SAME ROUTE

ALTERNATIVELY FROM MAIN REEF ROAD, PROCEED PASS LISTER STREET, PROCEED AND TURN RIGHT INTO OLD MAIN REEF ROAD AT UNCLE HARRY'S, PROCEED TO AZAADVILLE, DROP OFF AND LOAD, PROCEED PASS POWER STATION, DROP OFF AND LOAD AT KAGISO MALL, PROCEED, PROCEED UNTILL T-JUNCTION, TURN RIGHT INTO GEBA ROAD, PROCEED TO THE ROBOTS, DROP OFF AND LOAD, TURN LEFT INTO MAIN REEF ROAD. PROCEED AND TURN LEFT INTO ADCOCK ROAD, PROCEED AND TURN LEFT INTO LERATONG HOSPITAL MAIN TAXI RANK, DROP OFF AND LOAD. AND BACK THE SAME ROUTE

AFTER 8:30 AM: DEPARTURE COMMENSES FROM RANDFONTEIN STATION MAIN TAXI RANK AS FOLLOWS: TURN LEFT INTO RAILWAY STREET, PROCEED AND TURN LEFT INTO MAIN REEF ROAD. PROCEED AND TURN RIGHT INTO OLD MAIN REEF, PROCEED TO AZAADVILLE, DROP OFF AND LOAD, PROCEED PASS POWER STATION, DROP OFF AND LOAD AT KAGISO MALL, PROCEED, PROCEED UNTILL T-JUNCTION, TURN RIGHT INTO GEBA ROAD, PROCEED TO THE ROBOTS, DROP OFF AND LOAD, TURN LEFT INTO MAIN REEF ROAD. PROCEED AND TURN LEFT INTO ADCOCK ROAD, PROCEED AND TURN LEFT INTO LERATONG HOSPITAL MAIN TAXI RANK, DROP OFF AND LOAD AND BACK THE SAME ROUTE

- 7.1.1.1 RANDFONTEIN STATION MAIN TAXI RANK (Origin), KRUGERSDORP STATION MAIN TAXI RANK (Destination) -GPWRDMRATOA1619(1001G11001GA10050250)FROM RANDFONTEIN STATION MAIN TAXI RANK, LOAD, TURN LEFT INTO RAILWAY STREET, PROCEED TO DELMAS 3-WAY STOP, TURN LEFT INTO R28 PASS UNCLE HARRY'S ROADHOUSE, DROP OFF AND LOAD, PROCEED TO ROBENSON STATION, DROP OFF AND LOAD, PROCEED TO MILLSIDE, DROP OFF AND LOAD, PROCEED TO WESTRAND MINE, DROP OFF AND LOAD, PROCEED AND TURN LEFT INTO MONUMENT STREET, PROCEED AND TURN RIGHT INTO STATION STREET, PROCEED TO KRUGERSDORP STATION RANK, PROCEED AND TURN LEFT INTO MARKET STREET, DROP OFF, PROCEED AND TURN LEFT INTO COMMISSIONER, PROCEED TO ACKERMANS STORE, DROP OFF, PROCEED AND TURN LEFT INTO MONUMENT STREET, PROCEED TO ACKERMANS STORE, DROP OFF, PROCEED AND TURN LEFT INTO MONUMENT STREET, PROCEED TO ACKERMANS STORE, DROP OFF, PROCEED AND TURN LEFT INTO MONUMENT STREET, PROCEED AND ENTER THE KRUGERSDORP STATION MAIN TAXI RANK, DROP OFF AND LOAD. BACK THE SAME ROUTE
- 7.1.1.1 RANDFONTEIN STATION MAIN TAXI RANK (Origin), WESTGATE SHOPPING MALL MAIN TAXI RANK (Destination) -GPWRDMRATOA1602(1001G11001GC10050251)FROM RANDFONTEIN STATION MAIN TAXI RANK, LOAD, TURN LEFT INTO RAILWAY STREET, TURN LEFT INTO MAIN REEF ROAD R28 AND PROCEED UNTIL ROBOTS, PROCEED AND JOIN WINDSOR ROAD, PROCEED AND TURN RIGHT INTO MAIN REEF ROAD TO ROODEPOORT, TURN LEFT INTO WILGESPRUIT ROAD, TURN RIGHT INTO WESTGATE SHOPPING COMPLEX AND TURN RIGHT AGAIN INTO THE WESTGATE MALL MAIN TAXI RANK, DROP OFF AND LOAD.RETURN USING SAME ROUTE
- 7.1.1.1 RANDFONTEIN STATION MAIN TAXI RANK (Origin), FINSBURY TEMPORARY ALLOCATED TAXI RANK (Destination) GPWRDMRATOA1612(1001G11001G700050253)FROM RANDFONTEIN STATION MAIN TAXI RANK, LOAD, TURN RIGHT INTO STATION STREET, PROCEED AND TURN LEFT INTO 2ND STREET, PROCEED AND TURN RIGHT INTO FEDLER STREET, PROCEED AND TURN RIGHT INTO MERCEDES ROAD, PROCEED AND TURN RIGHT INTO R559, PROCEED UNTIL FOURWAY-STOP, TURN RIGHT KOPER STREET, TURN LEFT INTO AMATOLA STREET, DROP OFF AND LOAD, PROCEED AND TURN RIGHT INTO BLOUBERG STREET, DROP OFF AND LOAD, PROCEED AND TURN RIGHT INTO BLOUBERG STREET, DROP OFF AND LOAD, PROCEED AND TURN RIGHT INTO BLOUBERG STREET, DROP OFF AND LOAD, PROCEED AND TURN RIGHT INTO BLOUBERG STREET, DROP OFF AND LOAD, PROCEED AND TURN RIGHT INTO BLOUBERG STREET, DROP OFF AND LOAD, PROCEED AND TURN RIGHT INTO BLOUBERG STREET, DROP OFF AND LOAD, PROCEED AND TURN RIGHT INTO BLOUBERG STREET, DROP OFF AND LOAD, PROCEED AND TURN RIGHT INTO BLOUBERG STREET, DROP OFF AND LOAD, PROCEED AND TURN RIGHT INTO PEACEHEAVEN TAXI RANK, DROP OFF AND LOAD, PROCEED AND TURN LEFT INTO PEACEHEAVEN TAXI RANK, DROP OFF AND LOAD, PROCEED AND TURN LEFT INTO PEACEHEAVEN TAXI RANK, DROP OFF AND LOAD, PROCEED AND TURN RIGHT INTO STATION STREET, DROP OFF AND LOAD, TURN RIGHT AND JOIN MARK STREET, PROCEED AND TURN RIGHT INTO STATION STREET, DROP OFF AND LOAD, PROCEED AND TURN LEFT INTO R559, PROCEED PASS HIGHWAY SPAR, DROP OFF AND LOAD, PROCEED TO VLEIKOP, DROP OFF AND LOAD, PROCEED UNTILL MARTINS FUNERAL PARLOUR. RETURN BACK THE SAME ROUTE, THROUGH FINSBURY TEMPORARY ALLOCATED TAXI RANK AND BACK TO RANDFONTEIN STATION MAIN TAXI RANK.
- 7.1.1.1 RANDFONTEIN STATION MAIN TAXI RANK (Origin), WESTONARIA MAIN TAXI RANK (DAVIES STREET) (Destination) - GPWRDMRATOA1618(1001G11000VO10050255)FROM RANDFONTEIN STATION MAIN TAXI RANK, LOAD, TURN RIGHT INTO STATION STREET, PROCEED AND TURN LEFT INTO SUTHERLAND STREET, PROCEED AND TURN RIGHT INTO MAIN REEF ROAD PROCEED EXITING RANDFONTEIN TOWN, PROCEED PASS MOHLAKENG, PROCEED PASS DONALDSON DAM, PROCEED PASS BEKKERSDAL ROAD, PROCEED AND TURN RIGHT INTO EDWARD STREET, DROP OFF, PROCEED TO FOURWAY STOP, DROP OFF, PROCEED PASS FOURWAY STOP, PROCEED INTO EDWARD STREET AND ENTER WESTONARIA MAIN TAXI RANK, DROP OFF AND LOAD.

TURN RIGHT INTO FORBES STREET, TURN LEFT INTO BOTHA STREET, TURN RIGHT INTO EDWARDS, AND PROCEED ON SAME ROUTE AS ON FORWARD TRIP FROM HERE ONWARDS.

1) AOGPGP0125988 2) M.T MAMPE 5306145502080 4	3) 24 SWARTBERG STREET, FINSBURY, RANDFONTEIN, 1759 RANDFONTEIN TAXI OWNERS ASSOCIATION	
4) not available New OL	5) 1 x 15 (Seating)	
6)	Gazette Number: GPGWR367(MBT (21 Feb 2019)	
7.1.) Proposed List of Routes7.1.1.) Minibus taxi-type service		
7.1.1.1. RANDFONTEIN STATION MAIN TAXI RANK (Origin), RIETVLEI EXT 1 & 2 TAXI RANK (Destination) -		

GPWRDMRATOA1605(1001G11001G400050237)RÉITVLEI 1 FROM RANDFONTEIN STATION MAIN TAXI RANK, LOAD, TURN LEFT INTO RAILWAY STREET, TURN RIGHT INTO 9TH STREET, TURN LEFT INTO MAIN REEF ROAD, TURN RIGHT INTO R41 ROAD, PROCEED PASS REITVALLEI EXT 2&3, TURN RIGHT INTO SAN PIPER, PROCEED AND TURN LEFT INTO SWANNEVILL MAIN TAXI RANK, DROP OFF AND LOAD. RETURN USING THE SAME ROUTE.

RETURN ROUTE:

REITVLEI 2

FROM RANDFONTEIN STATION MAIN TAXI RANK, LOAD TURN LEFT INTO RAILWAY STREET, TURN RIGHT INTO 9TH STREET, TURN LEFT INTO MAIN REEF ROAD, TURN RIGHT INTO R41 ROAD, PROCEED AND TURN RIGHT INTO BASHAAD AVENUE, DROP OFF, TURN RIGHT INTO THIRD AVENUE, DROP OFF, PROCEED AND TURN LEFT INTO REITVALEI MAIN TAXI RANK, DROP OFF AND LOAD BACK THE SAME ROUTE.

7.1.1.2. RANDFONTEIN STATION MAIN TAXI RANK (Origin), PARK CITY MAIN TAXI RANK (Johannesburg) (Destination) -GPWRDMRATOA1604(1001G11000Z710050239)DEPARTURE FROM RANDFONTEIN STATION MAIN TAXI RANK, LOAD, TURN LEFT INTO RAILWAY STREET, PROCEED AND TURN RIGHT INTO NINETH STREET PROCEED AND TURN LEFT INTO R28 (MAIN REEF ROAD) UP TO THE ROBOTS, TURN RIGHT INTO R41, PROCEED AND PASS RIETVALLEI, PROCEED PASS LERATONG FOUR-WAY STOP, PROCEED PASS WITPOORTJIE, PROCEED PASS ROODEPOORT, PROCEED PASS ROBERTVILLE DROP OFF, PROCEED HIGHGATE DROP OFF, PROCEED PASS CRISIS STATION DROP OFF, PROCEED PASS LANGLAAGTE STATION, PROCEED PASS FORDSBURG, DROP OFF, PROCEED INTO MARKET STREET, PROCEED PASS WEST STREET DROP OFF, PROCEED PASS SOUR STREET, PROCEED PASS TO LOVEDAY STREET DROP OFF, PROCEED TO RISSIK STREET, DROP OFF, PROCEED TO KERK STREET DROP OFF, PROCEED AND TURN RIGHT INTO DE VILILERS, TURN LEFT INTO WANDERERS MAIN TAXI RANK, DROP OFF AND LOAD.

RETURN FROM PARK CITY TAXI RANK, TURN LEFT INTO WANDERERS STREET LEFT INTO WOLMARANS, PROCEED AND JOIN SMITH STREET, PROCEED AND JOIN M2 WEST, PROCEED TO MAIN REEF ROAD IN ROODEPOORT, PROCEED TO R41 UP TO RANDFONTEIN MAIN REEF ROAD, TURN LEFT INTO R28, TURN RIGHT INTO 8TH STREET TURN LEFT INTO RAILWAY STREET, TURN RIGHT INTO RANDFONTEIN MAIN TAXI RANK.

7.1.1.3. MOHLAKENG MAIN TAXI RANK (@ Four Square shopping complex) (Origin), RANDFONTEIN STATION MAIN TAXI RANK (and Village Street Taxi Rank) (Destination) - GPWRDMRATOA1601(1001FZ1001G000050240)FROM MOHLAKENG FOUR SQUARE MAIN TAXI RANK, LOAD, TURN LEFT INTO RALERATA STREET AND PROCEED THROUGH RALERATA STREET AND TURN LEFT INTO R559, AT 4-WAY STOP TURN RIGHT INTO R28, TURN RIGHT INTO FIRST STREET, PROCEED AND TURN LEFT INTO FEDLER STREET, TURN LEFT INTO RANDFONTEIN STATION MAIN TAXI RANK, DROP OFF AND LOAD. RETURN SAME ROUTE

ALTERNATIVELY AFTER R28, PROCEED AND TURN LEFT INTO SECOND STREET, TURN RIGHT INTO VILLAGE STREET, DROP OFF AND LOAD AT VILLAGE TAXI RANK, PROCEED AND TURN LEFT INTO SUTHERLAND STREET, PROCEED AND TURN RIGHT INTO FEDLER STREET AND TURN LEFT INTO THE RANDFONTEIN STATION MAIN TAXI RANK, DROP OFF AND LOAD.

AND RETURN BACK ON THE SAME ROUTE.

7.1.1.4. MOHLAKENG MAIN TAXI RANK (@ Four Square shopping complex) (Origin), KRUGERSDORP STATION MAIN TAXI RANK (Destination) - GPWRDMRATOA1627(1001FZ1001GA10050242)FROM MOHLAKENG FOUR SQUARE MAIN TAXI RANK, LOAD, TURN LEFT INTO RALERATA STREET, PROCEED AND TURN LEFT INTO R559, PROCEED TO FOURWAY STOP, TURN RIGHT INTO R28, PROCEED AND TURN LEFT INTO FIRST STREET, PROCEED TO T-JUNCTION, TURN RIGHT INTO FEDLER STREET, PROCEED INTO RAILWAY STREET, PROCEED TO DELMAS 3-WAY STOP, TURN LEFT INTO R28, PROCEED PASS UNCLE HARRY'S ROADHOUSE, PROCEED PASS ROBENSON STATION, PROCEED MILLSIDE STATION, DROP OFF AND LOAD, PROCEED TO WESTRAND MINE, DROP OFF AND LOAD, TURN LEFT INTO MONUMENT STREET, PROCEED AND TURN RIGHT INTO STATION STREET, DROP OFF AND LOAD, PROCEED AND TURN LEFT INTO KUGERSDORP STATION MAIN TAXI RANK, PROCEED AND TURN LEFT INTO MARKET STREET, PROCEED AND TURN LEFT INTO COMMISSIONER STREET, PROCEED TO ACKERMANS STORE DROP OFF, PROCEED AND TURN LEFT INTO MONUMENT STREET, PROCEED AND TURN LEFT INTO STREET, PROCEED TO TURN STREET, PROCEED TO TURN STREET, PROCEED AND TURN LEFT INTO MAIN TAXI RANK, PROCEED AND TURN LEFT INTO MARKET STREET, PROCEED AND TURN LEFT INTO COMMISSIONER STREET, PROCEED TO ACKERMANS STORE DROP OFF, PROCEED AND TURN LEFT INTO MONUMENT STREET, PROCEED TO KRUGERSDORP STATION MAIN TAXI RANK, DROP OFF AND LOAD.

RETURN ON SAME ROUTE

7.1.1.5. MOHLAKENG MAIN TAXI RANK (@ Four Square shopping complex) (Origin), GREENHILLS/ RANDGATE MAIN TAXI RANK (Destination) - GPWRDMRATOA1624(1001FZ1001G900050244)FROM MOHLAKENG MAIN TAXI RANK AT FOURSQUARE SHOPPING MALL, LOAD, TURN LEFT INTO RALERATA STREET, PROCEED AND EXIT MOHLAKENG TOWNSHIP, TURN LEFT INTO R559, PROCEED AND TURN LEFT INTO R28 PROCEED AND JOIN MAIN REEF ROAD, PROCEED AND PASS RANDFONTEIN TOWN, PROCEED TO CENTRAL SHOPPING COMPLEX, DROP OFF AND LOAD, PROCEED TO DELMAS MILLING COMPNY, DROP OFF AND LOAD, TURN LEFT INTO CEMETARY ROAD, PROCEED AND TURN RIGHT INTO NOORD STREET, PROCEED OVER THE BRIDGE, PASS HOMESTEAD AVENUE, PROCEED AND TURN LEFT INTO GREENHILL AVENUE, DROP OFF AND LOAD, PROCEED TO GREENHILLS MAIN TAXI RANK, DROP OFF AND LOAD, PROCEED AND TURN RIGHT INTO STEGMAN STREET, DROP OFF AND LOAD, PROCEED AND TURN LEFT INTO UNIE STREET, PROCEED TO RANGRATE SPAR, DROP OFF AND LOAD, TURN LEFT INTO LAZAAR STREET, PROCEED INTO 6TH STREET, TURN RIGHT INTO TUBBS STREET, PROCEED AND TURN RIGHT INTO SUTHERLAND, PROCEED AND TURN

RIGHT FEDLER STREET, TURN LEFT INTO RANDFONTEIN STATION MAIN TAXI RANK. RETURN BACK USING SAME ROUTE

7.1.1.6. MOHLAKENG MAIN TAXI RANK (@ Four Square shopping complex) (Origin), RANDFONTEIN STATION MAIN TAXI RANK (VIA AUREUS INDUSTRIAL AREA) (Destination) - GPWRDMRATOA1623(1001FZ1001GB00050245)FROM MOHLAKENG MAIN TAXI RANK AT FOUR SQUARE SHOPPING MALL, LOAD, TURN LEFT INTO RALERATA STREET, PROCEED PAST MUNICIPALITY OFFICES, PROCEED EXITING MOHLAKENG LOCATION, TURN LEFT INTO R559, PROCEED AND CROSS R28 FOURWAY-STOP, PROCEED TURN LEFT INTO DODGE STREET, PROCEED TURN LEFT INTO STEYER STREET, PROCEED TO AUREUS, PROCEED TO PANELBEATERS, DROP OFF AND LOAD, PROCEED INTO FEDLER STREET, DROP OFF AND LOAD, PROCEED TURN LEFT INTO THE RANDFONTEIN STATION MAIN TAXI RANK, DROP OFF AND LOAD

ALTERNATIVELY: FROM R559; PROCEED WITH R559 PASS DODGE STREET AND TURN RIGHT INTO BUSSING STREET DROP OFF AND LOAD, PROCEED TO AUREUS, PROCEED AND TURN RIGHT INTO MERCEDES STREET, PROCEED TURN LEFT INTO FEDLER, PROCEED AND TURN LEFT INTO RANDFONTEIN MAIN TAXI RANK, DROP OFF AND LOAD.BACK THE SAME ROUTE

- 7.1.1.7. MOHLAKENG MAIN TAXI RANK (@ Four Square shopping complex) (Origin), COOKE 1,2 & 3 MINE MINI TAXI RANK (Destination) - GPWRDMRATOA1622(1001FZ1001G800050248)FROM MOHLAKENG MAIN TAXI RANK AT FOURSQUARE SHOPPING MALL, LOAD, TURN RIGHT INTO RALERATA STREET, PROCEED PASS MUNICIPALITY OFFICES, PROCEED EXITING MOHLAKENG TOWNSHIP, TURN RIGHT INTO ZUURBEKOM ROAD, PROCEED PASS TOEKOMSRUS, PROCEED PASS MOHLAKENG EXTENSION SEVEN, PROCEED TURN RIGHT INTO COOKE 1 MINI TAXI RANK, DROP OFF AND LOAD, AND TURN BACK TO ZUURBEKOM ROAD, TURN RIGHT INTO ZUURBEKOM ROAD, PROCEED TURN RIGHT INTO R28 (WESTONARIA ROAD), PROCEED AND TURN LEFT INTO COOKE 2 MINI TAXI RANK, DROP OFF AND LOAD, PROCEED TO COOKE 3 MINI TAXI RANK, DROP OFF AND LOAD.BACK SAME ROUTE.
- 7.1.1.8. MOHLAKENG MINI TAXI RANK (Origin), LERATONG HOSPITAL MAIN TAXI RANK (Destination) -GPWRDMRATOA1603(1001G31001FB10050249)FROM MOHLAKENG MINI RANK AT RALERATA STREET, LOAD, PROCEED TO RALERATA STREET, TURN LEFT INTO R559 AND AT 4-WAY STOP TURN RIGHT INTO R28, PROCEED TO MAIN REEF ROAD, TURN RIGHT INTO LISTER STREET, DROP OFF AND LOAD AT SIR ALBERT HOSPITAL, PROCEED TO BHONGWENI VILLAGE, DROP OFF AND LOAD, PROCEED AND TURN RIGHT INTO OLD MAIN REEF ROAD, PROCEED TO AZAADVILLE, DROP OFF AND LOAD, PROCEED PASS POWER STATION, DROP OFF AND LOAD AT KAGISO MALL, PROCEED, PROCEED UNTILL T-JUNCTION, TURN RIGHT INTO GEBA ROAD, PROCEED TO THE ROBOTS, DROP OFF AND LOAD, TURN LEFT INTO MAIN REEF ROAD. PROCEED AND TURN LEFT INTO ADCOCK ROAD, PROCEED AND TURN LEFT INTO LERATONG HOSPITAL MAIN TAXI RANK, DROP OFF AND LOAD.

AND BACK THE SAME ROUTE

ALTERNATIVELY FROM MAIN REEF ROAD, PROCEED PASS LISTER STREET, PROCEED AND TURN RIGHT INTO OLD MAIN REEF ROAD AT UNCLE HARRY'S, PROCEED TO AZAADVILLE, DROP OFF AND LOAD, PROCEED PASS POWER STATION, DROP OFF AND LOAD AT KAGISO MALL, PROCEED, PROCEED UNTILL T-JUNCTION, TURN RIGHT INTO GEBA ROAD, PROCEED TO THE ROBOTS, DROP OFF AND LOAD, TURN LEFT INTO MAIN REEF ROAD. PROCEED AND TURN LEFT INTO ADCOCK ROAD, PROCEED AND TURN LEFT INTO LERATONG HOSPITAL MAIN TAXI RANK, DROP OFF AND LOAD. AND BACK THE SAME ROUTE

AFTER 8:30 AM: DEPARTURE COMMENSES FROM RANDFONTEIN STATION MAIN TAXI RANK AS FOLLOWS: TURN LEFT INTO RAILWAY STREET, PROCEED AND TURN LEFT INTO MAIN REEF ROAD. PROCEED AND TURN RIGHT INTO OLD MAIN REEF, PROCEED TO AZAADVILLE, DROP OFF AND LOAD, PROCEED PASS POWER STATION, DROP OFF AND LOAD AT KAGISO MALL, PROCEED, PROCEED UNTILL T-JUNCTION, TURN RIGHT INTO GEBA ROAD, PROCEED TO THE ROBOTS, DROP OFF AND LOAD, TURN LEFT INTO MAIN REEF ROAD. PROCEED AND TURN LEFT INTO ADCOCK ROAD, PROCEED AND TURN LEFT INTO LERATONG HOSPITAL MAIN TAXI RANK, DROP OFF AND LOAD AND BACK THE SAME ROUTE

7.1.1.9. RANDFONTEIN STATION MAIN TAXI RANK (Origin), KRUGERSDORP STATION MAIN TAXI RANK (Destination) -GPWRDMRATOA1619(1001G11001GA10050250)FROM RANDFONTEIN STATION MAIN TAXI RANK, LOAD, TURN LEFT INTO RAILWAY STREET, PROCEED TO DELMAS 3-WAY STOP, TURN LEFT INTO R28 PASS UNCLE HARRY'S ROADHOUSE, DROP OFF AND LOAD, PROCEED TO ROBENSON STATION, DROP OFF AND LOAD, PROCEED TO MILLSIDE, DROP OFF AND LOAD, PROCEED TO WESTRAND MINE, DROP OFF AND LOAD, PROCEED AND TURN LEFT INTO MONUMENT STREET, PROCEED AND TURN RIGHT INTO STATION STREET, PROCEED TO KRUGERSDORP STATION RANK, PROCEED AND TURN LEFT INTO MARKET STREET, DROP OFF, PROCEED AND TURN LEFT INTO COMMISSIONER, PROCEED TO ACKERMANS STORE, DROP OFF, PROCEED AND TURN LEFT INTO MONUMENT STREET, PROCEED TO ACKERMANS STORE, DROP OFF, PROCEED AND TURN LEFT INTO MONUMENT STREET, PROCEED AND ENTER THE KRUGERSDORP STATION MAIN TAXI RANK, DROP OFF AND LOAD.

- 7.1.1.1 RANDFONTEIN STATION MAIN TAXI RANK (Origin), WESTGATE SHOPPING MALL MAIN TAXI RANK (Destination) -GPWRDMRATOA1602(1001G11001GC10050251)FROM RANDFONTEIN STATION MAIN TAXI RANK, LOAD, TURN LEFT INTO RAILWAY STREET, TURN LEFT INTO MAIN REEF ROAD R28 AND PROCEED UNTIL ROBOTS, PROCEED AND JOIN WINDSOR ROAD, PROCEED AND TURN RIGHT INTO MAIN REEF ROAD TO ROODEPOORT, TURN LEFT INTO WILGESPRUIT ROAD, TURN RIGHT INTO WESTGATE SHOPPING COMPLEX AND TURN RIGHT AGAIN INTO THE WESTGATE MALL MAIN TAXI RANK, DROP OFF AND LOAD.RETURN USING SAME ROUTE
- 7.1.1.1 RANDFONTEIN STATION MAIN TAXI RANK (Origin), FINSBURY TEMPORARY ALLOCATED TAXI RANK (Destination) - GPWRDMRATOA1612(1001G11001G700050253)FROM RANDFONTEIN STATION MAIN TAXI RANK, LOAD, TURN RIGHT INTO STATION STREET, PROCEED AND TURN LEFT INTO 2ND STREET, PROCEED AND TURN RIGHT INTO FEDLER STREET, PROCEED AND TURN RIGHT INTO MERCEDES ROAD, PROCEED AND TURN RIGHT INTO R559, PROCEED UNTIL FOURWAY-STOP, TURN RIGHT KOPER STREET, TURN LEFT INTO AMATOLA STREET, DROP OFF AND LOAD, PROCEED AND TURN RIGHT INTO BLOUBERG STREET, DROP OFF AND LOAD, PROCEED AND TURN LEFT INTO HEXRIVIER, DROP OFF AND LOAD, PROCEED AND TURN RIGHT INTO DRAKENSBURG STREET, DROP OFF AND LOAD, PROCEED TO MARK STREET PASS FINSBURY TAXI RANK, DROP OFF AND LOAD, PROCEED AND TURN LEFT INTO PEACEHEAVEN TAXI RANK, DROP OFF AND LOAD, TURN RIGHT AND JOIN MARK STREET, PROCEED AND TURN RIGHT INTO STATION STREET, DROP OFF AND LOAD, PROCEED AND TURN LEFT INTO R559, PROCEED PASS HIGHWAY SPAR, DROP OFF AND LOAD, PROCEED TO VLEIKOP, DROP OFF AND LOAD, PROCEED UNTILL MARTINS FUNERAL PARLOUR. RETURN BACK THE SAME ROUTE, THROUGH FINSBURY TEMPORARY ALLOCATED TAXI RANK AND BACK TO RANDFONTEIN STATION MAIN TAXI RANK.
- 7.1.1.1 RANDFONTEIN STATION MAIN TAXI RANK (Origin), WESTONARIA MAIN TAXI RANK (DAVIES STREET) (Destination) - GPWRDMRATOA1618(1001G11000VO10050255)FROM RANDFONTEIN STATION MAIN TAXI RANK, LOAD, TURN RIGHT INTO STATION STREET, PROCEED AND TURN LEFT INTO SUTHERLAND STREET, PROCEED AND TURN RIGHT INTO MAIN REEF ROAD PROCEED EXITING RANDFONTEIN TOWN, PROCEED PASS MOHLAKENG, PROCEED PASS DONALDSON DAM, PROCEED PASS BEKKERSDAL ROAD, PROCEED AND TURN RIGHT INTO EDWARD STREET, DROP OFF, PROCEED TO FOURWAY STOP, DROP OFF, PROCEED PASS FOURWAY STOP, PROCEED INTO EDWARD STREET AND ENTER WESTONARIA MAIN TAXI RANK, DROP OFF AND LOAD.

RETURN ROUTE: TURN RIGHT INTO FORBES STREET, TURN LEFT INTO BOTHA STREET, TURN RIGHT INTO EDWARDS, AND PROCEED ON SAME ROUTE AS ON FORWARD TRIP FROM HERE ONWARDS.

- 7.1.1.1 RANDFONTEIN MAIN TAXI RANK (Origin), LENASIA MAIN TAXI RANK (JOHANNESBURG) (Destination) -GPWRDMRATOA1606(1001G51001FY10050256)FROM RANDFONTEIN STATION MAIN TAXI RANK, LOAD, TURN RIGHT INTO STATION STREET, TURN LEFT INTO SUTHERLAND STREET, PROCEED AND TURN RIGHT INTO R28, PROCEED AND TURN LEFT INTO R559, PROCEED AND TURN RIGHT INTO R558, PROCEED AND TURN LEFT INTO LENASIA ROAD, PROCEED AND CROSS RAILWAY LINE, PROCEED AND TURN RIGHT INTO LENASIA DRIVE, DROP OFF, PROCEED AND TURN LEFT INTO ROSE AVENUE, DROP OFF, TURN LEFT INTO LENASIA MAIN TAXI RANK. DROP OFF AND LOAD.RETURN SAME ROUTE
- 7.1.1.1 RANDFONTEIN STATION MAIN TAXI RANK (Origin), VEREENIGING MAIN TAXI RANK (Destination) -GPWRDMRATOA1611(1001G11001GD10050257)FROM RANDFONTEIN STATION MAIN TAXI RANK, LOAD, TURN RIGHT INTO STATION STREET, TURN LEFT INTO SUTHERLAND STREET, PROCEED AND TURN RIGHT INTO R28, PROCEED PASS MOHLAKENG TOWNSHIP, PROCEED PASS WESTONARIA, PROCEED PASS POORTJIE, PROCEED UNTIL T-JUNCTION, TURN RIGHT INTO GOLDEN HIGHWAY, TURN LEFT INTO MOSHOESHOE STREET IMMEDIATELY TURN RIGHT INTO ADAM ROAD, DROP OFF AND LOAD, PROCEED STRAIGHT TO SEBOKENG ZONE 14, DROP OFF AND LOAD, PROCEED TO VEREENIGING MAIN TAXI RANK ON BASE 24, DROP OFF AND LOAD.RETURN BACK WITH SAME ROUTE.
- 7.1.1.1 RANDFONTEIN STATION MAIN TAXI RANK (Origin), BRANDVLEI MINI TEMPORARY ALLOCATED TAXI RANK (Destination) GPWRDMRATOA1609(1001G11001G600050258)FROM RANDFONTEIN STATION MAIN TAXI RANK, LOAD, TURN RIGHT INTO STATION STREET, TURN LEFT INTO SUTHERLAND STREET, PROCEED TURN LEFT INTO POLLOCK STREET, PROCEED INTO 6TH STREET, PROCEED, TURN RIGHT INTO UNIE STREET IN RANDGATE, DROP OFF AND LOAD, PROCEED TURN LEFT INTO STEGMAN, PROCEED TURN RIGHT INTO BOTHA, PROCEED JOIN R41 PAST MASTER SHOPPING COMPLEX, DROP OFF AND LOAD, PROCEED PAST SUNGATE, DROP OFF AND LOAD, PROCEED UP TO FOURWAY STOP, PROCEED PASS BRADVLEI TEMPORARY ALLOCATED TAXI RANK AND TURN LEFT INTO N14, DROP OFF AND LOAD AT SUNRISE SUPERMARKERT, PROCEED WITH N14 PAST DENNY'S MUSHROOM, DROP OFF AND LOAD, RETURN TO BRANVLEI TEMPORARY ALLOCATED TAXI RANK, DROP OFF AND LOAD AND BACK SAME ROUTE TO RANDFONTEIN STATION MAIN

TAXI RANK

- 7.1.1.1 RANDFONTEIN STATION MAIN TAXI RANK (Origin), CARLETONVILLE MAIN TAXI RANK (Destination) -GPWRDMRATOA1613(1001G110000M10050259)FROM RANDFONTEIN STATION MAIN TAXI RANK, LOAD, TURN RIGHT INTO STATION STREET, TURN LEFT INTO SUTHERLAND STREET, TURN RIGHT INTO FEDLER, PROCEED AND TURN RIGHT INTO MERCEDES ROAD, PROCEED AND TURN RIGHT INTO R559, PROCEED PASS FINSBURY, PROCEED PASS HIGHWAY SPAR, PROCEED PASS VLEIKOP, PROCEED AND TURN RIGHT INTO R501, PROCEED PASS BLYBANK, PROCEED AND JOIN RAILWAY STREET, PROCEED AND TURN LEFT INTO ANNAN ROAD, PROCEED AND TURN RIGHT AT FOURWAY STOP INTO ONYX DRIVE, TURN LEFT INTO CARLTONVILLE MAIN TAXI RANK, DROP OFF AND LOAD.RETURN USING SAME ROUTE
- 7.1.1.1 RANDFONTEIN STATION MAIN TAXI RANK (Origin), BARAGWANATH MAIN TAXI RANK (JOHANNESBURG) (Destination) - GPWRDMRATOA1620(1001G11001GE10050260)FROM RANDFONTEIN STATION MAIN TAXI RANK, LOAD, TURN RIGHT INTO STATION STREET, TURN LEFT INTO SUTHERLAND, PROCEED AND TURN RIGHT INTO R28, PROCEED AND TURN LEFT INTO R559, PROCEED AND TURN LEFT INTO ROODEPOORT ROAD, PROCEED UNTIL T-JUNCTION, TURN RIGHT INTO R558, PROCEED TO PROTEA GLEN, DROP OFF, PROCEED AND TURN LEFT INTO REDCURREN STREET, DROP OFF, PROCEED INTO NDABA ROAD, PROCEED TO T-JUNCTION, DROP OFF, TURN LEFT INTO OLD POSCHEFSTROOM ROAD, PROCEED AND TURN LEFT INTO BARAGWANATH MAIN TAXI RANK, DROP OFF AND LOAD.

RETURN BACK USING SAME ROUTE.

1) AOGPGP0126001 2) NJ MOLAOA 5009035645080 6	3) 154 JOHNSON STREET, BEKKERSDAL, WESTONARIA, 1779 GREATER WESTONARIA TRANSPORT SERVICES
4) not available New OL6)	5) 1 x 15 (Seating) Gazette Number: GPGWR367(MBT (21 Feb 2019)

7.1.) Proposed List of Routes

7.1.1.) Minibus taxi-type service

7.1.1.1. BEKKERSDAL MAIN TAXI RANK KHOMO-EA-HLABA (Origin), LIBANON MINE TAXI RANK (Destination) -GPWRDMGWTS0513(1001H51001GZ00050376)FROM BEKEKRSDAL MAIN RANK, LOAD, TURN LEFT INTO KHOMO-EA-HLABA STREET, PROCEED TO R28 ROAD,TURN LEFT INTO R28, TURN RIGHT INTO VANDERBIJL STREET, TURN LEFT AND PROCEED OVER THE RAIL-WAY CROSSING,THEN TURN RIGHT AND LEFT THEN PROCEED STRAIGHT AND TURN RIGHT INTO BRIDGES STREET, PROCEED STRAIGHT TO LIBANON MINE TAXI RANK, DROP OFF AND LOAD RETURN USING SAME ROUTE BACK TO BEKKERSDAL

RETURN USING SAME ROUTE DACK TO BERKERSDAL

- 7.1.1.2. BEKKERSDAL MAIN TAXI RANK KHOMO-EA-HLABA (Origin), POORTJIE MAIN TAXI RANK (Destination) -GWRDMGWTS0539(1001H51001H000050377)FROM BEKKERSDAL KHOMO-EA-HLABA TAXI RANK, LOAD, TURN LEFT INTO KHOMO-EA-HLABA STREET, PROCEED AND TURN LEFT INTO R28, PROCEED PASS FOURWAY STOP (JHB-POTCH), PROCEED ON R28 AND ENTER POORTJIE MAIN TAXI RANK, DROP OFF AND LOAD AND BACK USING SAME ROUTE TO BEKKERSDAL VIA WESTONARIA
- 7.1.1.3. BEKKERSDAL MAIN TAXI RANK KHOMO-EA-HLABA (Origin), KLOOF MINE TAXI RANK (Destination) -GPWRDMGWTS0519(1001H51001GX00050378)FROM BEKKERSDAL MAIN RANK INTO KHOMO-EA-HLABA STREET, LOAD, TURN LEFT INTO R28, PROCEED PAST SIMUNYE SETTLEMENT INTO FOURWAY STOP, THEN TURN RIGHT INTO N12, PROCEED TILL PROTEA, DROP OFF AND LOAD ALONG THE ROAD, PROCEED TILL LIBANON PRIVATE ROAD, DROP OFF AND PICK UP ALONG THE ROAD, PROCEED AND TURN LEFT INTO GLENHARVIE PRIVATE ROAD, PROCEED AND TURN LEFT INTO BARNSKLOOF DRIVE, DROP OFF AND PICK UP NEXT TO TOTAL GARAGE, PROCEED AND TURN LEFT INTO BARNSKLOOF DRIVE, DROP OFF AND PICK UP NEXT TO TOTAL GARAGE, PROCEED AND DROP OFF ALONG THE ROAD TILL STOP SIGN, THEN TURN LEFT INTO WATERSKLOOF STREET, PROCEED PASSING FOUR-WAY STOP, TURN RIGHT INTO BLOMSKLOOF STREET, DROP OFF AND PICK UP AT SPAR, PROCEED AND TURN RIGHT INTO DEVILLIERS KLOOF STREET, DROP OFF AND PICK UP AT SPAR, PROCEED AND TURN RIGHT INTO DEVILLIERS KLOOF STREET, DROP OFF AND PICK UP TILL T-JUNCTION, TURN LEFT INTO PROTEA STREET, PROCEED AND DROP OFF/PICK UP TILL PINE STREET AND RETURN THE SAME ROUTE, TURN LEFT INTO GLENHARVIE/KLOOF PRIVATE ROAD, PROCEED PASS KLOOF MINE OFFICES, DROP OFF AND PICK UP ALONG THE ROAD, PROCEED TO THREE WAY STOP AND TURN LEFT INTO KLOOF MINE TAXI RANK, DROP OFF AND LOAD AND BACK THE SAME ROUTE.
- 7.1.1.4. BEKKERSDAL MAIN TAXI RANK KHOMO-EA-HLABA (Origin), ELISBURG MINE TAXI RANK (Destination) GPWRDMGWTS0518(1000141001GW00050379)FROM BEKKERSDAL MAIN RANK INTO KHOMO-EA-HLABA

STREET, LOAD; PROCEED TO R28 ROAD, TURN LEFT INTO R28, THEN PROCEED STRAIGHT AND CROSS THE FOUR WAY STOP, DROP OFF AND PICK UP, THEN TURN RIGHT INTO A ROAD WHICH PASSES HILLSHAVEN, THEN TURN LEFT INTO A ROAD LEADING TOWARD THE MINE AND TURN LEFT INTO A PRIVATE MINE ROAD LEADING TO ELISBURG MINE RANK AND RETURN THE SAME ROUTE

- 7.1.1.5. BEKKERSDAL MAIN TAXI RANK KHOMO-EA-HLABA (Origin), POORTJIE MAIN TAXI RANK (Destination) -GPWRDMGWTS0516(1000141001H000050380)FROM BEKKERSDAL MAIN RANK KHOMO-EA-HLABA STREET, LOAD, TURN LEFT INTO R28, PROCEED PAST SIMUNYE SETTLEMENT, PROCEED PASS FOUR WAY STOP, PROCEED ALONG R28 TO ENGEN GARAGE, DROP OFF AND PICK UP, THEN PROCEED STRAIGHT ALONG A ROAD LEADING TO VEREENIGING THEN TURN LEFT INTO A ROAD LEADING TO POORTJIE TAXI RANK, DROP OFF AND LOAD AND RETURN THE SAME ROUTE.
- 7.1.1.6. WESTONARIA MAIN TAXI RANK (DAVIES STREET) (Origin), WESTERN AREAS MINE MAIN TAXI RANK (Destination) - GPWRDMGWTS0508(1000141001GV00050381)FROM WESTONARIA DAVIES STREET RANK, LOAD, PROCEED INTO PRESIDENT STREET, PROCEED INTO VAN RIEBECK STREET, PROCEED INTO NEPTUNUS STREET, THEN TURN RIGHT INTO R28, PROCEED AND TURN LEFT INTO N12, THEN TURN RIGHT INTO A PRIVATE ROAD LEADING STRAIGHT TO WESTERN AREAS MINE TAXI RANK, DROP OFF AND LOAD AND RETURN THE SAME ROUTE.
- 7.1.1.7. BEKKERSDAL MAIN TAXI RANK KHOMO-EA-HLABA (Origin), LEEUDOORN MINE TAXI RANK (Destination) -GPWRDMGWTS0533(1000141001GY00050382)FROM BEKKERSDAL MAIN RANK, LOAD, TURN LEFT INTO KHOMO-EA-HLABA STREET, PROCEED AND TURN LEFT INTO R28, THEN TURN RIGHT INTO N12, TURN LEFT INTO PRIVATE ROAD PASSING GLENHARVIE, THEN TURN RIGHT INTO LEEUDORN MINE TAXI RANK, DROP OFF AND LOAD. AND RETURN SAME ROUTE
- 7.1.1.8. BEKKERSDAL MAIN TAXI RANK KHOMO-EA-HLABA (Origin), LIBANON MINE TAXI RANK (Destination) -GPWRDMGWTS0534(1000141001GZ00050383)FROM BEKEKRSDAL MAIN RANK, LOAD, TURN LEFT INTO KHOMO-EA-HLABA STREET, PROCEED AND TURN LEFT INTO R28, TURN RIGHT INTO VANDERBIJL STREET, TURN LEFT AND PROCEED OVER RAILWAY LINE, TURN RIGHT INTO BRIDGES STREET, THEN PROCEED STRAIGHT TO LIBANON MINE TAXI RANK, DROP OFF AND LOAD RETURN USING SAME ROUTE BACK TO BEKKERSDAL
- 7.1.1.9. BEKKERSDAL MAIN TAXI RANK KHOMO-EA-HLABA (Origin), KLOOF MINE TAXI RANK (Destination) -GWRDMGWTS0536(1000141001GX00050384)FROM BEKKERSDAL MAIN RANK, LOAD, TURN LEFT INTO KHOMO-EA-HLABA STREET, PROCEED AND TURN LEFT INTO R28, TURN RIGHT INTO N12, THEN TURN LEFT INTO ROAD PASSING GLENHARVIE, THEN TURN LEFT INTO PRIVATE ROAD LEADING STRAIGHT TO KLOOF MINE TAXI RANK, DROP OFF AND LOAD AND RETURN BACK SAME ROUTE
- 7.1.1.1 BEKKERSDAL MAIN TAXI RANK KHOMO-EA-HLABA (Origin), CARLETONVILLE MAIN TAXI RANK (Destination) -GPWRDMGWTS0535(10001410000M10050385)FROM BEKKERSDAL MAIN RANK, LOAD, TURN LEFT INTO KHOMO-EA-HLABA STREET, PROCEED AND TURN LEFT INTO R28, PROCEED TILL FOUR-WAY STOP (JHB-POTCH), TURN RIGHT INTO N12 WEST, PROCEED AND TURN RIGHT INTO R501, PROCEED UNTIL FOUR-WAY STOP, TURN RIGHT INTO ADNEW STREET, PROCEED OVER RAILWAY LINE INTO AGATE STREET, PROCEED ACROSS ANNAN ROAD, PROCEED INTO ONXY AVENUE, THEN TURN LEFT INTO CARLETONVILLE TAXI RANK, DROP OFF AND LOAD AND BACK THE SAME ROUTE
- 7.1.1.1 BEKKERSDAL MAIN TAXI RANK KHOMO-EA-HLABA (Origin), ELISBURG MINE TAXI RANK (Destination) -GPWRDMGWTS0537(1000141001GW00050386)FROM BEKKERSDAL MAIN RANK, LOAD, TURN LEFT INTO KHOMO-EA-HLABA STREET, PROCEED AND TURN LEFT INTO R28,TURN RIGHT INTO N12, PROCEED STRAIGHT UNTIL TURNING RIGHT INTO ROAD PASSING HILLSHAVEN, TURN LEFT INTO ROAD LEADING TO ELISBURG MINE TAXI RANK, DROP OFF AND LOAD AND RETURN BACK TO BEKKERSDAL PASS WESTONARIA
- 7.1.1.1 BEKKERSDAL MAIN TAXI RANK KHOMO-EA-HLABA (Origin), VENTERSPOST AND TOWNSHIP PICK UP POINT NEXT TO POST OFFICE (Destination) - GPWRDMGWTS0532(1000141001H100050387)FROM BEKKERSDAL MAIN RANK, LOAD, TURN LEFT INTO KHOMO-EA-HLABA STREET, PROCEED STRAIGHT AND PASS THE R28, TURN RIGHT INTO A ROAD LEADING TO VENTERSPOST, PROCEED AND DROP OFF AT STOP SIGN, TURN RIGHT INTO VENTERSPOST PRIVATE ROAD, PROCEED AND ENTER VENTERSPOST TOWNSHIP TEMPORARY TAXI RANK NEXT TO POST OFFICE, DROP OFF AND LOAD. RETURN BACK THE SAME ROUTE

7.1.1.1 BEKKERSDAL MAIN TAXI RANK KHOMO-EA-HLABA (Origin), LERATON HOSPITAL TAXI RANK (Destination) -GPWRDMGWTS0531(1000141001H910050388)FROM BEKKERSDAL MAIN RANK, LOAD, TURN LEFT INTO KHOMO-EA-HLABA STREET, TURN LEFT INTO PANYA-PANYA STREET, PROCEED TO THE NORTH WEST EXIT, TURN RIGHT INTO THE ROAD BETWEEN R28 & R558, THEN STRAIGHT AND TURN LEFT INTO R559. THEN STRAIGHT AND PASS A FOURWAY STOP, AND LEFT INTO LERATONG HOSPITAL MAIN TAXI RANK, DROP OFF AND LOAD. AND RETURN SAME ROUTE

7.1.1.1 BEKKERSDAL MAIN TAXI RANK KHOMO-EA-HLABA (Origin), COOKE 1, 2,3 & DOORNKOP MINE TAXI RANK (Destination) - GPWRDMGWTS0530(1000141001HA10050389)FROM BEKKERSDAL MAIN RANK, LOAD, TURN LEFT INTO KHOMO-EA-HLABA STREET, TURN LEFT INTO PANYA-PANYA STREET, THEN PROCEED TOWARDS THE NORTH-WEST, EXIT INTO THE ROAD BETWEEN R28 & R559, THEN TURN RIGHT INTO COOKE 2 MINE RANK, DROP OFF AND LOAD, PROCEED TO COOKE 3 MINE RANK, DROP OFF AND LOAD,PROCEED TO COOKE 1 MINE RANK, DROP OFF AND LOAD,RETURN BACK TO R559, PROCEED AND TURN LEFT INTO R558, PROCEED AND RETURN THE SAME ROUTE TO BEKKERSDAL

- 7.1.1.1 BEKKERSDAL MAIN TAXI RANK KHOMO-EA-HLABA (Origin), LENASIA & BARA MAIN TAXI RANK (STATRADE ROUTE MALL) (Destination) GPWRDMGWTS0521(1000141001H200050390)FROM BEKKERSDAL MAIN RANK, RIGHT INTO KHOMO-EA-HLABA STREET, LOAD, THEN TURN LEFT INTO R28, THEN TURN LEFT INTO N12 LEADING TO JOHANNESBURG, THEN TURN RIGHT INTO R558 LEADING TO LENASIA, THEN TURN LEFT AND PROCEED OVER THE RAILWAY CROSSING, PROCEED TO MAIN RANK TRADE ROUTE MALL, DROP OFF, THEN BACK TO N12 LEADING TO JOHANNESBURG, THEN TURN LEFT INTO OLD POTCHEFSTROOM ROAD, STRAIGHT, PASS PROTEA GARDENS MALL, DROP OFF, PROCEED TO MOROKA POLICE STATION, DROP OFF ALONG THE ROAD, PROCEED TO PIMVILLE, DROP OFF, PROCEED TO BARAGWANATH TAXI RANK, DROP OFF AND LOAD AND RETURN THE SAME ROUTE.
- 7.1.1.1 BEKKERSDAL MAIN TAXI RANK KHOMO-EA-HLABA (Origin), WESTERN AREAS MINE MAIN TAXI RANK (Destination) - GPWRDMGWTS0517(1000141001GV00050391)FROM BEKKERSDAL MAIN RANK KHOMO-EA-HLABA STREET, LOAD,TURN LEFT INTO R28 PROCEED, PROCEED PAST SIMUNYE SETTLEMENT, PROCEED TO FOUR WAY STOP, DROP OFF AND LOAD THEN TURN LEFT INTO N12, THEN TURN RIGHT INTO A PRIVATE ROAD LEADING STRAIGHT TO WESTERN AREAS MINE TAXI RANK, DROP OFF AND LOAD AND RETURN THE SAME ROUTE
- 7.1.1.1 BEKKERSDAL MAIN TAXI RANK KHOMO-EA-HLABA (Origin), WESTONARIA MAIN TAXI RANK (EDWARD STREET) (Destination) - GPWRDMGWTS0505(1000141001GU00050392)FROM BEKKERSDAL MAIN TAXI RANK, LOAD, TURN RIGHT INTO KHOMO-EA-HLABA STREET, PROCEED AND TURN LEFT INTO R28, PROCEED AND TURN RIGHT INTO VAN DER BEIJL STREET. DROP OFF AND PICK UP, PROCEED TO GRINAKER, DROP OFF AND PICK UP, THEN TURN LEFT TO RAILWAY CROSSING, THEN TURN RIGHT INTO INDUSTRIAL AREA INTO DARFCALL STREET, PROCEED AND TURN LEFT INTO EDWARD AVENUE, PROCEED AND TURN RIGHT INTO THE WESTONARIA EDWARD STREET TAXI RANK. DROP OFF AND LOAD.

RETURN THE SAM EROUTE

ALTERNATIVELY: FROM R28, DROP OFF AT REAKAGA ROAD, PROCEED AND TURN BACK INTO EDWARD STREET, PROCEED ON EDWARD AND DROP OFF ALONG THE ROAD, PROCEED UNTIL YOU EBTER THE WESTONARION EDWARD STREET TAXI RANK

RETURN: TURN RIGHT INTO FORBES STREET, TURN LEFT INTO BOTHA STREET, TURN RIGHT INTO EDWARD STREET, AND PROCEED THROUGH THE SAME ROUTE TO BEKKERSDAL MAIN TAXI RANK.

- 7.1.1.1 BEKKERSDAL MAIN TAXI RANK KHOMO-EA-HLABA (Origin), CARLETONVILLE MAIN TAXI RANK (Destination) -GPWRDMGWTS0529(10001410000M10050393)FROM BEKKERSDAL TAXI RANK ON KHOMO-EA-HLABA STREET, LOAD, TURN LEFT INTO R28, PROCEED PAST SIMUNYE SETTLEMENT UNTIL FOURWAY STOP (JOHANNESBURG-POTCHEFSTROOM). TURN RIGHT INTO N12 WEST, PROCEED AND TURN RIGHT INTO R501, PROCEED TO COROBRICK, DROP OFF, PROCEED TO EAST-DRIEFONTEIN ROAD, DROP OFF, PROCEED TO WEST-DRIEFONTEIN ROAD, DROP OFF, PROCEED TO FOURWAY STOP, TURN RIGHT INTO AGNEW ROAD, PROCEED OVER RAILWAY LINE INTO AGATE STREET, PROCEED PASS ANNAN ROAD, THEN TURN INTO ONXY AVENUE, AND THEN TURN LEFT INTO CARLETONVILLE TAXI RANK, DROP OFF AND LOAD AND BACK THE SAME ROUTE
- 7.1.1.1 BEKKERSDAL MAIN TAXI RANK KHOMO-EA-HLABA (Origin), JOHANNESBURG WANDERES MAIN RANK (Destination) - GPWRDMGWTS0524(1000141001H600050394)FROM BEKKERSDAL TAXI RANK, LOAD, PROCEED INTO KHOMO-EA-HLABA STREET, PROCEED PASS BEKKERSDAL WEST CLINIC UNTIL STOP SIGN, TURN RIGHT INTO R28. AT THE FOUR-WAY STOP, TURN LEFT INTO N12, PROCEED PASS ZUURBEKOM GARAGE, DROP OFF AND PICK UP, PROCEED TO LENZ N12 ROBOT, DROP OFF ALONG THE ROAD, PROCEED PASS THE SOWETO

TURN-OFF, PROCEED ON N12, TURN LEFT INTO M2 EAST AND THEN TURN INTO RISSIK STREET. TURN RIGHT INTO BREE STREET AND THEN TURN LEFT INTO WANDERERS STREET, PROCEED AND ENTER WANDERES TAXI RANK. DROP OFF AND LOAD AND BACK THE SAME ROUTE.

- 7.1.1.2 BEKKERSDAL MAIN TAXI RANK KHOMO-EA-HLABA (Origin), MACHAENENG TAXI RANK (Destination) -GPWRDMGWTS0547(1000141001H800050395)FROM BEKKERSDAL TAXI RANK, LOAD, TURN LEFT INTO KHOMO-EA-HLABA STREET, PROCEED AND TURN LEFT INTO R28 TO VEREENIGING, PROCEED AND PASS THE JHB-POTCH FOUR-WAY STOP. PROCEED ON R28 AND TURN LEFT INTO GOLDEN HIGHWAY, AND TURN RIGHT INTO EVATON. COLLECT HAWKERS FROM THE FOLLOWING ADDRESS – 293 AVENDAL RD, 276 BATES ROAD, 293 WEST ROAD, 380 AVONDAL ROAD, 277 AVONDAL RD BACK THE SAME ROUTE
- 7.1.1.2 WESTONARIA MAIN TAXI RANK (FORGES STREET) (Origin), RANDFONTEIN STATION MAIN TAXI RANK (Destination) - GPWRDMGWTS0501(1001GT1001G110050397)FROM WESTONARIA FORBES STREET MAIN TAXI RANK, LOAD, PROCEED INTO FORBES STREET, PROCEED INTO BOTHA STREET, PROCEED TO EDWARD STREET, PROCEED INTO R28, DROP-OFF AND LOAD NEXT TO SEGAETSHO ROAD, PROCEED TO NGQONYELA STREET, DROP -OFF AND PICK UP, PROCEED TO FOUR WAYS STOP, DROP OFF, PROCEED TO RANDFONTEIN MAIN REEF ROAD AND THEN TURN LEFT INTO TWEEDE STREET, TURN RIGHT INTO VILLAGE STREET, DROP OFF, PROCEED TO SUTHERLAND STREET, TURN RIGHT INTO RANDFONTEIN STATION MAIN TAXI RANK, DROP OFF AND LOAD. RETURN THE SAME ROUTE
- 7.1.1.2 BEKKERSDAL MAIN TAXI RANK KHOMO-EA-HLABA (Origin), RANDFONTEIN STATION MAIN TAXI RANK (Destination) - GPWRDMGWTS0525(1000141001G110050398)FROM KHOMO-EA-HLABA STREET, LOAD, TURN RIGHT INTO R28 TO RANDFONTEIN, PROCEED TO PELZVALLEY ROAD, DROP OFF AND PICK UP ALONG THE ROAD, PROCEED TO SEGAETSHO ROAD, DROP OFF AND PICK UP, PROCEED TO NGQONYELA STREET, DROP OFF AND PICK UP, PROCEED TO FOUR WAY STOP, DROP OFF, PROCEED TO RANDFONTEIN MAIN REEF ROAD, TURN LEFT INTO TWEEDE STREET, AND TURN RIGHT INTO VILLAGE STREET, DROP OFF, PROCEED TO SUTHERLAND STREET, TURN LEFT AND ENTER RANDFONTEIN STATION MAIN TAXI RANK, DROP OFF AND LOAD AND RETURN SAME ROUTE.
- 7.1.1.2 WESTONARIA MAIN TAXI RANK (DAVIES STREET) (Origin), LEEUDOORN MINE TAXI RANK (Destination) -GPWRDMGWTS0512(1000VO1001GY00050399)FROM WESTONARIA DAVIES STREET MAIN RANK, LOAD, TURN LEFT INTO PRESIDENT STEIN STREET, PROCEED AND TURN RIGHT INTO VAN BIEBEEK STREET, TURN RIGHT INTO JAN BLIGNAUT ROAD, PROCEED AND JOIN N12 LEADING TO POTCEFSTROOM, THEN TURN LEFT INTO A PRIVATE ROAD, DROP OFF AND LOAD, PROCEED PASS GLENHARVIE, THEN TURN RIGHT INTO A PRIVATE ROAD LEADING TO LEEUDORN MINE TAXI RANK, DROP OFF AND LOAD AND RETURN THE SAME ROUTE
- 7.1.1.2 WESTONARIA MAIN TAXI RANK (DAVIES STREET) (Origin), POORTJIE MAIN TAXI RANK (Destination) -GPWRDMGWTS0515(1000VO1001H000050400)FROM WESTONARIA DAVIES STREET RANK, LOAD, PROCEED INTO PRESIDENT STREET, PROCEED INTO NEPTUNUS STREET, THEN TURN RIGHT INTO R28, PROCEED PASS FOUR WAY STOP, ALONG R28 DROP OFF, PROCEED TO ENGEN GARAGE DROP OFF AND PICK UP, PROCEED TO JACHFONTEIN, DROP OFF AND PICK UP, PROCEED AND TURN LEFT INTO A ROAD LEADING TO POORTJIE MAIN RANK, DROP OFF AND LOAD AND RETURN THE SAME ROUTE
- 7.1.1.2 BEKKERSDAL MAIN TAXI RANK KHOMO-EA-HLABA (Origin), WESTERN AREAS MINE MAIN TAXI RANK (Destination) - GPWRDMGWTS0538(1000VO1001GV00050401)FROM BEKKERSDAL MAIN TAXI RANK, LOAD, TURN LEFT INTO KHOMO-EA-HLABA STREET, TURN LEFT INTO R28, PROCEED PAST SIMUNYE SETTLEMENT, TURN LEFT INTO N12, THEN TURN RIGHT INTO PRIVATE ROAD LEADING TO WESTERN AREAS MINE TAXI RANK, DROP OFF AND LOAD. AND RETURN THE SAME ROUTE
- 7.1.1.2 WESTONARIA MAIN TAXI RANK (DAVIES STREET) (Origin), ELISBURG MINE TAXI RANK (Destination) -GPWRDMGWTS0509(1000VO1001GW00050402)FROM WESTONARIA DAVIES STREET RANK, LOAD, PROCEED INTO PRESIDENT STREET, PROCEED INTO VAN RIEBEECK STREET, PROCEED INTO NEPTUNUS STREET, THEN TURN RIGHT INTO R28, PROCEED PASS FOUR WAY STOP, DROP OFF AND PICK UP ALONG R28, PROCEED INTO R28 ROAD LEADING TO VEREENIGING, THEN TURN RIGHT INTO A PRIVATE ROAD PASSING HILLSHAVEN, DROP OFF AND PICK UP, THEN PROCEED INTO D1520 ROAD, TURN LEFT INTO A PRIVATE ROAD LEADING TO ELISBURG MINE TAXI RANK. DROP OFF AND LOAD AND RETURN THE SAME ROUTE.
- 7.1.1.2 WESTONARIA MAIN TAXI RANK (DAVIES STREET) (Origin), LENASIA & BARA STATION MAIN TAXI RANK (TRADE ROUTE MALL) (Destination) - GPWRDMGWTS0522(1000VO1001H300050403)FROM WESTONARIA DAVIES STREET RANK, LOAD, PROCEED INTO PRESIDENT STREET, PROCEED INTO VAN RIEBEECK STREET, PROCEED INTO NEPUTUNUS STREET, TURN RIGHT INTO R28, THEN LEFT INTO N12, PROCEED TO

ZUURBEKOM GARAGE, DROP OFF AND LOAD, PROCEED INTO R558, LEADING TO LENASIA, PROCEED OVER THE RAILWAY CROSSING, PROCEED TO TRADE ROUTE MALL MAIN RANK, DROP OFF BACK, RETURN BACK TO N12 LEADING TO JOHANNESBURG, THEN TURN LEFT INTO OLD POTCHEFSTROOM ROAD, PROCEED TO PROTEA GARDEN MALL, DROP OFF, PROCEED TO MOROKA POLICE STATION, DROP OFF ALONG THE ROAD, PROCEED TO PIMVILLE, DROP OFF ALONG THE ROAD , PROCEED TO BARAGWANATH TAXI RANK, DROP OFF AND LOAD.

AND RETURN THE SAME ROUTE

- 7.1.1.2 WESTONARIA MAIN TAXI RANK (DAVIES STREET) (Origin), KLOOF MINE TAXI RANK (Destination) -GPWRDMGWTS0510(1000VO1001GX00050404)FROM WESTONARIA DAVIES STREET TAXI RANK, LOAD, TURN LEFT INTO PRESIDENT STYN STREET, TURN RIGHT INTO VAN RIEBEECK STREET, TURN RIGHT INTO JAN BLIGNAUT STREET, THEN TURN RIGHT INTO N12 LEADING TO POTCHEFSTROOM, THEN TURN LEFT INTO A PRIVATE ROAD, DROP OFF AND PICK UP, TURN LEFT INTO BURNSKLOOF DRIVE, DROP OFF NEXT TO TOTAL GARAGE, PROCEED AND TURN LEFT INTO WATERKLOOF STREET, PROCEED PASS FOURWAY STOP, TURN RIGHT INTO BLOMSKLOOF DRIVE, PROCEED AND DROP OFF AND PICK UP AT SPAR, PROCEED AND TURN RIGHT INTO DE VILLIERSKLOOF STREET, DROP OFF, PROCEED AND TURN LEFT INTO DROP OFF, TURN BACK AT PINE STREET AND RETURN ALONG PROTEA AVENUE, TURN LEFT INTO GLENHARVIE ROAD, PROCEED PASS KLOOF MINE MAIN OFFICES, PROCEED AND TURN LEFT INTO KLOOF OLD POST OFFICES, PROCEED AND TURN RIGHT INTO THE MINE MAIN GATE, PROCEED INTO THE MINE TAXI RANK, DROP OFF AND LOAD.RETURN THE SAME ROUTE
- 7.1.1.2 WESTONARIA MAIN TAXI RANK (EDWARD STREET) (Origin), COOKE 3 MINE TAXI RANK (Destination) -GPWRDMGWTS0527(1001GU1001HB10050405)FROM WESTONARIA EDWARD STREET MAIN TAXI RANK, LOAD, TURN RIGHT FORBES STREET, PROCEED AND TURN LEFT INTO VAN REEBIEK STREET, TURN LEFT INTO NEPTUNUS STREET, TURN RIGHT INTO R28, TURN LEFT INTO N12, PROCEED PASS SIMUNYE EXT 4, TURN LEFT INTO COOK SECTION PRIVATE RD, PROCEED ACROSS RAILWAY LINE, PROCEED AND ENTER COOK 3 MINE TAXI RANK, DROP OFF AND LOAD. RETURN THE SAME ROUTE
- 7.1.1.3 WESTONARIA MAIN TAXI RANK (DAVIES STREET) (Origin), VENTERSPOST AND TOWNSHIP PICK UP POINT NEXT TO POST OFFICE (Destination) - GPWRDMGWTS0520(1001GU1001H100050406)FROM WESTONARIA FORBES RANK, LOAD, TURN LEFT INTO FORBES STREET, THEN LEFT INTO CONDRINGTON STREET, THEN RIGHT OVER THE RAILWAY CROSSING, PROCEED AND TURN LEFT INTO VANDERBIJL STREET, PROCEED STRAIGHT TO VENTERPOST MINE, DROP OFF AND LOAD, THEN PROCEED TO VENTERPOST TOWNSHIP, DROP OFF AND LOAD. AND RETURN THE SAME ROUTE.
- 7.1.1.3 WESTONARIA MAIN TAXI RANK (DAVIES STREET) (Origin), RANDFONTEIN STATION MAIN TAXI RANK (Destination) - GPWRDMGWTS0526(1001GT1001G110050407)FROM FORBES STREET TAXI RANK, LOAD, PROCEED INTO FORBES STREET, PROCEED INTO BOTHA STREET, PROCEED UP TO EDWARDS STREET, TURN RIGHT INTO R28, PROCEED TO PEZVALLEY ROAD, DROP OFF, PROCEED TO SEGAETSHO ROAD DROP OFF, PROCEED TO NGQONYELA STREET, DROP OFF, PROCEED TO FOUR-WAY STOP, DROP OFF, PROCEED TO MAIN REEF ROAD IN RANDFONTEIN, TURN LEFT INTO TWEEDE STREET, TURN RIGHT INTO VILLAGE STREET, DROP OFF, PROCEED TO SUTHERLAND STREET, TURN LEFT INTO RANDFONTEIN STATION TAXI RANK, DROP OFF AND LOAD AND RETURN THE SAME ROUTE.
- 7.1.1.3 BEKKERSDAL MAIN TAXI RANK KHOMO-EA-HLABA (Origin), LEEUDOORN MINE TAXI RANK (Destination) -GPWRDMGWTS0511(1001H51001GY00051613)FROM BEKKERSDAL MAIN TAXI RANK, LOAD, TURN RIGHT INTO KHOMO-EA-HLABA STREET, PROCEED TO R28 ROAD, TURN LEFT INTO R28, THEN TURN RIGHT INTO N12, LEADING TO POTCHEFSTROOM, THEN TURN LEFT INTO A PRIVATE ROAD, DROP OFF AND LOAD, PROCEED PASS GLENHARVIE, THEN TURN RIGHT INTO A PRIVATE ROAD LEADING TO LEEUDORN MINE TAXI RANK DROP OFF AND LOAD AND RETURN THE SAME ROUTE.
- 7.1.1.3 WESTONARIA MAIN TAXI RANK (DAVIES STREET) (Origin), LIBANON MINE TAXI RANK (Destination) -GPWRDMGWTS0514(1000VO1001GZ00051614)FROM WESTONARIA DAVIES STREET TAXI RANK, LOAD, TURN LEFT INTO PRESIDENT STYN STREET, TURN RIGHT INTO BOTHA STREET WHICH JOINS BRIDGES STREET, THEN PROCEED STRAIGHT TO LIBANON MINE TAXI RANK. DROP OFF AND LOAD. AND RETURN THE SAME ROUTE
- 7.1.1.3 WESTONARIA MAIN TAXI RANK (DAVIES STREET) (Origin), CARLETONVILLE MAIN TAXI RANK (Destination) -GPWRDMGWTS0528(1000VO10000M10051617)FROM DAVIES STREET TAXI RANK, LOAD, PROCEED INTO ALLEN STREET, TURN RIGHT INTO BOTHA STREET, TURN LEFT INTO LIBANON GOLD MINE PRIVATE ROAD, THEN TURN RIGHT INTO N12 (JOHANNESBURG-POTCHEFSTROOM ROAD), THEN TURN RIGHT INTO R501, PROCEED PASS COROBRICK, DROP OFF, PROCEED TO EAST-DRIEFONTEIN ROAD, DROP OFF, PROCEED TO WEST-DRIEFONTEIN ROAD, DROP OFF, PROCEED TO FOUR WAY STOP, TURN INTO AGNEW STREET, PROCEED OVER RAILWAY LINE INTO AGATE STREET,PROCEED PASS ANNAN ROAD, THEN TURN INTO ONYX

AVENUE, THEN TURN LEFT INTO CARLETONVILLE TAXI RANK, DROP OFF AND LOAD. AND BACK SAME ROUTE.

1) AOGPGP0126001 2) NJ MOLAOA 5009035645080 7	3) 154 JOHNSON STREET, BEKKERSDAL, WESTONARIA, 1779 GREATER WESTONARIA TRANSPORT SERVICES
4) not available New OL6)	5) 1 x 15 (Seating) Gazette Number: GPGWR367(MBT (21 Feb 2019)

7.1.) Proposed List of Routes

7.1.1.) Minibus taxi-type service

7.1.1.1. BEKKERSDAL MAIN TAXI RANK KHOMO-EA-HLABA (Origin), LIBANON MINE TAXI RANK (Destination) -GPWRDMGWTS0513(1001H51001GZ00050376)FROM BEKEKRSDAL MAIN RANK, LOAD, TURN LEFT INTO KHOMO-EA-HLABA STREET, PROCEED TO R28 ROAD,TURN LEFT INTO R28, TURN RIGHT INTO VANDERBIJL STREET, TURN LEFT AND PROCEED OVER THE RAIL-WAY CROSSING,THEN TURN RIGHT AND LEFT THEN PROCEED STRAIGHT AND TURN RIGHT INTO BRIDGES STREET, PROCEED STRAIGHT TO LIBANON MINE TAXI RANK, DROP OFF AND LOAD RETURN USING SAME ROUTE BACK TO BEKKERSDAL

- 7.1.1.2. BEKKERSDAL MAIN TAXI RANK KHOMO-EA-HLABA (Origin), POORTJIE MAIN TAXI RANK (Destination) -GWRDMGWTS0539(1001H51001H000050377)FROM BEKKERSDAL KHOMO-EA-HLABA TAXI RANK, LOAD, TURN LEFT INTO KHOMO-EA-HLABA STREET, PROCEED AND TURN LEFT INTO R28, PROCEED PASS FOURWAY STOP (JHB-POTCH), PROCEED ON R28 AND ENTER POORTJIE MAIN TAXI RANK, DROP OFF AND LOAD AND BACK USING SAME ROUTE TO BEKKERSDAL VIA WESTONARIA
- 7.1.1.3. BEKKERSDAL MAIN TAXI RANK KHOMO-EA-HLABA (Origin), KLOOF MINE TAXI RANK (Destination) -GPWRDMGWTS0519(1001H51001GX00050378)FROM BEKKERSDAL MAIN RANK INTO KHOMO-EA-HLABA STREET, LOAD, TURN LEFT INTO R28, PROCEED PAST SIMUNYE SETTLEMENT INTO FOURWAY STOP, THEN TURN RIGHT INTO N12, PROCEED TILL PROTEA, DROP OFF AND LOAD ALONG THE ROAD, PROCEED TILL LIBANON PRIVATE ROAD, DROP OFF AND PICK UP ALONG THE ROAD, PROCEED AND TURN LEFT INTO GLENHARVIE PRIVATE ROAD, PROCEED AND TURN LEFT INTO BARNSKLOOF DRIVE, DROP OFF AND PICK UP NEXT TO TOTAL GARAGE, PROCEED AND TURN LEFT INTO BARNSKLOOF DRIVE, DROP OFF AND PICK UP NEXT TO TOTAL GARAGE, PROCEED AND DROP OFF ALONG THE ROAD TILL STOP SIGN, THEN TURN LEFT INTO WATERSKLOOF STREET, PROCEED PASSING FOUR-WAY STOP, TURN RIGHT INTO BLOMSKLOOF STREET, DROP OFF AND PICK UP AT SPAR, PROCEED AND TURN RIGHT INTO DEVILLIERS KLOOF STREET, DROP OFF AND PICK UP AT SPAR, PROCEED AND TURN RIGHT INTO DEVILLIERS KLOOF STREET, DROP OFF AND PICK UP TILL T-JUNCTION, TURN LEFT INTO PROTEA STREET, PROCEED AND DROP OFF/PICK UP TILL PINE STREET AND RETURN THE SAME ROUTE, TURN LEFT INTO GLENHARVIE/KLOOF PRIVATE ROAD, PROCEED PASS KLOOF MINE OFFICES, DROP OFF AND PICK UP ALONG THE ROAD, PROCEED TO THREE WAY STOP AND TURN LEFT INTO KLOOF MINE TAXI RANK, DROP OFF AND LOAD AND BACK THE SAME ROUTE.
- 7.1.1.4. BEKKERSDAL MAIN TAXI RANK KHOMO-EA-HLABA (Origin), ELISBURG MINE TAXI RANK (Destination) -GPWRDMGWTS0518(1000141001GW00050379)FROM BEKKERSDAL MAIN RANK INTO KHOMO-EA-HLABA STREET, LOAD; PROCEED TO R28 ROAD, TURN LEFT INTO R28, THEN PROCEED STRAIGHT AND CROSS THE FOUR WAY STOP, DROP OFF AND PICK UP, THEN TURN RIGHT INTO A ROAD WHICH PASSES HILLSHAVEN, THEN TURN LEFT INTO A ROAD LEADING TOWARD THE MINE AND TURN LEFT INTO A PRIVATE MINE ROAD LEADING TO ELISBURG MINE RANK AND RETURN THE SAME ROUTE
- 7.1.1.5. BEKKERSDAL MAIN TAXI RANK KHOMO-EA-HLABA (Origin), POORTJIE MAIN TAXI RANK (Destination) -GPWRDMGWTS0516(1000141001H000050380)FROM BEKKERSDAL MAIN RANK KHOMO-EA-HLABA STREET, LOAD, TURN LEFT INTO R28, PROCEED PAST SIMUNYE SETTLEMENT, PROCEED PASS FOUR WAY STOP, PROCEED ALONG R28 TO ENGEN GARAGE, DROP OFF AND PICK UP, THEN PROCEED STRAIGHT ALONG A ROAD LEADING TO VEREENIGING THEN TURN LEFT INTO A ROAD LEADING TO POORTJIE TAXI RANK, DROP OFF AND LOAD AND RETURN THE SAME ROUTE.
- 7.1.1.6. WESTONARIA MAIN TAXI RANK (DAVIES STREET) (Origin), WESTERN AREAS MINE MAIN TAXI RANK (Destination) - GPWRDMGWTS0508(1000141001GV00050381)FROM WESTONARIA DAVIES STREET RANK, LOAD, PROCEED INTO PRESIDENT STREET, PROCEED INTO VAN RIEBECK STREET, PROCEED INTO NEPTUNUS STREET, THEN TURN RIGHT INTO R28, PROCEED AND TURN LEFT INTO N12, THEN TURN RIGHT INTO A PRIVATE ROAD LEADING STRAIGHT TO WESTERN AREAS MINE TAXI RANK, DROP OFF AND LOAD AND RETURN THE SAME ROUTE.

- 7.1.1.7. BEKKERSDAL MAIN TAXI RANK KHOMO-EA-HLABA (Origin), LEEUDOORN MINE TAXI RANK (Destination) -GPWRDMGWTS0533(1000141001GY00050382)FROM BEKKERSDAL MAIN RANK, LOAD, TURN LEFT INTO KHOMO-EA-HLABA STREET, PROCEED AND TURN LEFT INTO R28, THEN TURN RIGHT INTO N12, TURN LEFT INTO PRIVATE ROAD PASSING GLENHARVIE, THEN TURN RIGHT INTO LEEUDORN MINE TAXI RANK, DROP OFF AND LOAD. AND RETURN SAME ROUTE
- 7.1.1.8. BEKKERSDAL MAIN TAXI RANK KHOMO-EA-HLABA (Origin), LIBANON MINE TAXI RANK (Destination) -GPWRDMGWTS0534(1000141001GZ00050383)FROM BEKEKRSDAL MAIN RANK, LOAD, TURN LEFT INTO KHOMO-EA-HLABA STREET, PROCEED AND TURN LEFT INTO R28, TURN RIGHT INTO VANDERBIJL STREET, TURN LEFT AND PROCEED OVER RAILWAY LINE, TURN RIGHT INTO BRIDGES STREET, THEN PROCEED STRAIGHT TO LIBANON MINE TAXI RANK, DROP OFF AND LOAD RETURN USING SAME ROUTE BACK TO BEKKERSDAL
- 7.1.1.9. BEKKERSDAL MAIN TAXI RANK KHOMO-EA-HLABA (Origin), KLOOF MINE TAXI RANK (Destination) -GWRDMGWTS0536(1000141001GX00050384)FROM BEKKERSDAL MAIN RANK, LOAD, TURN LEFT INTO KHOMO-EA-HLABA STREET, PROCEED AND TURN LEFT INTO R28, TURN RIGHT INTO N12, THEN TURN LEFT INTO ROAD PASSING GLENHARVIE, THEN TURN LEFT INTO PRIVATE ROAD LEADING STRAIGHT TO KLOOF MINE TAXI RANK, DROP OFF AND LOAD AND RETURN BACK SAME ROUTE
- 7.1.1.1 BEKKERSDAL MAIN TAXI RANK KHOMO-EA-HLABA (Origin), CARLETONVILLE MAIN TAXI RANK (Destination) -GPWRDMGWTS0535(10001410000M10050385)FROM BEKKERSDAL MAIN RANK, LOAD, TURN LEFT INTO KHOMO-EA-HLABA STREET, PROCEED AND TURN LEFT INTO R28, PROCEED TILL FOUR-WAY STOP (JHB-POTCH), TURN RIGHT INTO N12 WEST, PROCEED AND TURN RIGHT INTO R501, PROCEED UNTIL FOUR-WAY STOP, TURN RIGHT INTO ADNEW STREET, PROCEED OVER RAILWAY LINE INTO AGATE STREET, PROCEED ACROSS ANNAN ROAD, PROCEED INTO ONXY AVENUE, THEN TURN LEFT INTO CARLETONVILLE TAXI RANK, DROP OFF AND LOAD AND BACK THE SAME ROUTE
- 7.1.1.1 BEKKERSDAL MAIN TAXI RANK KHOMO-EA-HLABA (Origin), ELISBURG MINE TAXI RANK (Destination) -GPWRDMGWTS0537(1000141001GW00050386)FROM BEKKERSDAL MAIN RANK, LOAD, TURN LEFT INTO KHOMO-EA-HLABA STREET, PROCEED AND TURN LEFT INTO R28,TURN RIGHT INTO N12, PROCEED STRAIGHT UNTIL TURNING RIGHT INTO ROAD PASSING HILLSHAVEN, TURN LEFT INTO ROAD LEADING TO ELISBURG MINE TAXI RANK, DROP OFF AND LOAD AND RETURN BACK TO BEKKERSDAL PASS WESTONARIA
- 7.1.1.1 BEKKERSDAL MAIN TAXI RANK KHOMO-EA-HLABA (Origin), VENTERSPOST AND TOWNSHIP PICK UP POINT NEXT TO POST OFFICE (Destination) - GPWRDMGWTS0532(1000141001H100050387)FROM BEKKERSDAL MAIN RANK, LOAD, TURN LEFT INTO KHOMO-EA-HLABA STREET, PROCEED STRAIGHT AND PASS THE R28, TURN RIGHT INTO A ROAD LEADING TO VENTERSPOST, PROCEED AND DROP OFF AT STOP SIGN, TURN RIGHT INTO VENTERSPOST PRIVATE ROAD, PROCEED AND ENTER VENTERSPOST TOWNSHIP TEMPORARY TAXI RANK NEXT TO POST OFFICE, DROP OFF AND LOAD. RETURN BACK THE SAME ROUTE
- 7.1.1.1 BEKKERSDAL MAIN TAXI RANK KHOMO-EA-HLABA (Origin), LERATON HOSPITAL TAXI RANK (Destination) -GPWRDMGWTS0531(1000141001H910050388)FROM BEKKERSDAL MAIN RANK, LOAD, TURN LEFT INTO KHOMO-EA-HLABA STREET, TURN LEFT INTO PANYA-PANYA STREET, PROCEED TO THE NORTH WEST EXIT, TURN RIGHT INTO THE ROAD BETWEEN R28 & R558, THEN STRAIGHT AND TURN LEFT INTO R559. THEN STRAIGHT AND PASS A FOURWAY STOP, AND LEFT INTO LERATONG HOSPITAL MAIN TAXI RANK, DROP OFF AND LOAD. AND RETURN SAME ROUTE
- 7.1.1.1 BEKKERSDAL MAIN TAXI RANK KHOMO-EA-HLABA (Origin), COOKE 1, 2,3 & DOORNKOP MINE TAXI RANK (Destination) - GPWRDMGWTS0530(1000141001HA10050389)FROM BEKKERSDAL MAIN RANK, LOAD, TURN LEFT INTO KHOMO-EA-HLABA STREET, TURN LEFT INTO PANYA-PANYA STREET, THEN PROCEED TOWARDS THE NORTH-WEST, EXIT INTO THE ROAD BETWEEN R28 & R559, THEN TURN RIGHT INTO COOKE 2 MINE RANK, DROP OFF AND LOAD, PROCEED TO COOKE 3 MINE RANK, DROP OFF AND LOAD,PROCEED TO COOKE 1 MINE RANK, DROP OFF AND LOAD,RETURN BACK TO R559, PROCEED AND TURN LEFT INTO R558, PROCEED AND RETURN THE SAME ROUTE TO BEKKERSDAL
- 7.1.1.1 BEKKERSDAL MAIN TAXI RANK KHOMO-EA-HLABA (Origin), LENASIA & BARA MAIN TAXI RANK (STATRADE ROUTE MALL) (Destination) GPWRDMGWTS0521(1000141001H200050390)FROM BEKKERSDAL MAIN RANK, RIGHT INTO KHOMO-EA-HLABA STREET, LOAD, THEN TURN LEFT INTO R28, THEN TURN LEFT INTO N12

LEADING TO JOHANNESBURG, THEN TURN RIGHT INTO R558 LEADING TO LENASIA, THEN TURN LEFT AND PROCEED OVER THE RAILWAY CROSSING, PROCEED TO MAIN RANK TRADE ROUTE MALL, DROP OFF, THEN BACK TO N12 LEADING TO JOHANNESBURG, THEN TURN LEFT INTO OLD POTCHEFSTROOM ROAD, STRAIGHT, PASS PROTEA GARDENS MALL, DROP OFF, PROCEED TO MOROKA POLICE STATION, DROP OFF ALONG THE ROAD, PROCEED TO PIMVILLE, DROP OFF, PROCEED TO BARAGWANATH TAXI RANK, DROP OFF AND LOAD AND RETURN THE SAME ROUTE.

- 7.1.1.1 BEKKERSDAL MAIN TAXI RANK KHOMO-EA-HLABA (Origin), WESTERN AREAS MINE MAIN TAXI RANK (Destination) - GPWRDMGWTS0517(1000141001GV00050391)FROM BEKKERSDAL MAIN RANK KHOMO-EA-HLABA STREET, LOAD,TURN LEFT INTO R28 PROCEED, PROCEED PAST SIMUNYE SETTLEMENT, PROCEED TO FOUR WAY STOP, DROP OFF AND LOAD THEN TURN LEFT INTO N12, THEN TURN RIGHT INTO A PRIVATE ROAD LEADING STRAIGHT TO WESTERN AREAS MINE TAXI RANK, DROP OFF AND LOAD AND RETURN THE SAME ROUTE
- 7.1.1.1 BEKKERSDAL MAIN TAXI RANK KHOMO-EA-HLABA (Origin), WESTONARIA MAIN TAXI RANK (EDWARD STREET) (Destination) - GPWRDMGWTS0505(1000141001GU00050392)FROM BEKKERSDAL MAIN TAXI RANK, LOAD, TURN RIGHT INTO KHOMO-EA-HLABA STREET, PROCEED AND TURN LEFT INTO R28, PROCEED AND TURN RIGHT INTO VAN DER BEIJL STREET. DROP OFF AND PICK UP, PROCEED TO GRINAKER, DROP OFF AND PICK UP, THEN TURN LEFT TO RAILWAY CROSSING, THEN TURN RIGHT INTO INDUSTRIAL AREA INTO DARFCALL STREET, PROCEED AND TURN LEFT INTO EDWARD AVENUE, PROCEED AND TURN RIGHT INTO THE WESTONARIA EDWARD STREET TAXI RANK. DROP OFF AND LOAD.

RETURN THE SAM EROUTE

ALTERNATIVELY: FROM R28, DROP OFF AT REAKAGA ROAD, PROCEED AND TURN BACK INTO EDWARD STREET, PROCEED ON EDWARD AND DROP OFF ALONG THE ROAD, PROCEED UNTIL YOU EBTER THE WESTONARION EDWARD STREET TAXI RANK

RETURN: TURN RIGHT INTO FORBES STREET, TURN LEFT INTO BOTHA STREET, TURN RIGHT INTO EDWARD STREET, AND PROCEED THROUGH THE SAME ROUTE TO BEKKERSDAL MAIN TAXI RANK.

- 7.1.1.1 BEKKERSDAL MAIN TAXI RANK KHOMO-EA-HLABA (Origin), CARLETONVILLE MAIN TAXI RANK (Destination) -GPWRDMGWTS0529(10001410000M10050393)FROM BEKKERSDAL TAXI RANK ON KHOMO-EA-HLABA STREET, LOAD, TURN LEFT INTO R28, PROCEED PAST SIMUNYE SETTLEMENT UNTIL FOURWAY STOP (JOHANNESBURG-POTCHEFSTROOM). TURN RIGHT INTO N12 WEST, PROCEED AND TURN RIGHT INTO R501, PROCEED TO COROBRICK, DROP OFF, PROCEED TO EAST-DRIEFONTEIN ROAD, DROP OFF, PROCEED TO WEST-DRIEFONTEIN ROAD, DROP OFF, PROCEED TO FOURWAY STOP, TURN RIGHT INTO AGNEW ROAD, PROCEED OVER RAILWAY LINE INTO AGATE STREET, PROCEED PASS ANNAN ROAD, THEN TURN INTO ONXY AVENUE, AND THEN TURN LEFT INTO CARLETONVILLE TAXI RANK, DROP OFF AND LOAD AND BACK THE SAME ROUTE
- 7.1.1.1 BEKKERSDAL MAIN TAXI RANK KHOMO-EA-HLABA (Origin), JOHANNESBURG WANDERES MAIN RANK (Destination) - GPWRDMGWTS0524(1000141001H600050394)FROM BEKKERSDAL TAXI RANK, LOAD, PROCEED INTO KHOMO-EA-HLABA STREET, PROCEED PASS BEKKERSDAL WEST CLINIC UNTIL STOP SIGN, TURN RIGHT INTO R28. AT THE FOUR-WAY STOP, TURN LEFT INTO N12, PROCEED PASS ZUURBEKOM GARAGE, DROP OFF AND PICK UP, PROCEED TO LENZ N12 ROBOT, DROP OFF ALONG THE ROAD, PROCEED PASS THE SOWETO TURN-OFF, PROCEED ON N12, TURN LEFT INTO M2 EAST AND THEN TURN INTO RISSIK STREET. TURN RIGHT INTO BREE STREET AND THEN TURN LEFT INTO WANDERERS STREET, PROCEED AND ENTER WANDERES TAXI RANK. DROP OFF AND LOAD AND BACK THE SAME ROUTE.
- 7.1.1.2 BEKKERSDAL MAIN TAXI RANK KHOMO-EA-HLABA (Origin), MACHAENENG TAXI RANK (Destination) -GPWRDMGWTS0547(1000141001H800050395)FROM BEKKERSDAL TAXI RANK, LOAD, TURN LEFT INTO KHOMO-EA-HLABA STREET, PROCEED AND TURN LEFT INTO R28 TO VEREENIGING, PROCEED AND PASS THE JHB-POTCH FOUR-WAY STOP. PROCEED ON R28 AND TURN LEFT INTO GOLDEN HIGHWAY, AND TURN RIGHT INTO EVATON. COLLECT HAWKERS FROM THE FOLLOWING ADDRESS – 293 AVENDAL RD, 276 BATES ROAD, 293 WEST ROAD, 380 AVONDAL ROAD, 277 AVONDAL RD BACK THE SAME ROUTE
- 7.1.1.2 WESTONARIA MAIN TAXI RANK (FORGES STREET) (Origin), RANDFONTEIN STATION MAIN TAXI RANK (Destination) - GPWRDMGWTS0501(1001GT1001G110050397)FROM WESTONARIA FORBES STREET MAIN TAXI RANK, LOAD, PROCEED INTO FORBES STREET, PROCEED INTO BOTHA STREET, PROCEED TO EDWARD STREET, PROCEED INTO R28, DROP-OFF AND LOAD NEXT TO SEGAETSHO ROAD, PROCEED TO NGQONYELA STREET, DROP -OFF AND PICK UP, PROCEED TO FOUR WAYS STOP, DROP OFF, PROCEED TO RANDFONTEIN MAIN REEF ROAD AND THEN TURN LEFT INTO TWEEDE STREET, TURN RIGHT INTO VILLAGE STREET, DROP OFF, PROCEED TO SUTHERLAND STREET, TURN RIGHT INTO RANDFONTEIN STATION MAIN TAXI RANK, DROP OFF AND LOAD.

RETURN THE SAME ROUTE

- 7.1.1.2 BEKKERSDAL MAIN TAXI RANK KHOMO-EA-HLABA (Origin), RANDFONTEIN STATION MAIN TAXI RANK (Destination) - GPWRDMGWTS0525(1000141001G110050398)FROM KHOMO-EA-HLABA STREET, LOAD, TURN RIGHT INTO R28 TO RANDFONTEIN, PROCEED TO PELZVALLEY ROAD, DROP OFF AND PICK UP ALONG THE ROAD, PROCEED TO SEGAETSHO ROAD, DROP OFF AND PICK UP, PROCEED TO NGQONYELA STREET, DROP OFF AND PICK UP, PROCEED TO FOUR WAY STOP, DROP OFF, PROCEED TO RANDFONTEIN MAIN REEF ROAD, TURN LEFT INTO TWEEDE STREET, AND TURN RIGHT INTO VILLAGE STREET, DROP OFF, PROCEED TO SUTHERLAND STREET, TURN LEFT AND ENTER RANDFONTEIN STATION MAIN TAXI RANK, DROP OFF AND LOAD AND RETURN SAME ROUTE.
- 7.1.1.2 WESTONARIA MAIN TAXI RANK (DAVIES STREET) (Origin), LEEUDOORN MINE TAXI RANK (Destination) -GPWRDMGWTS0512(1000VO1001GY00050399)FROM WESTONARIA DAVIES STREET MAIN RANK, LOAD, TURN LEFT INTO PRESIDENT STEIN STREET, PROCEED AND TURN RIGHT INTO VAN BIEBEEK STREET, TURN RIGHT INTO JAN BLIGNAUT ROAD, PROCEED AND JOIN N12 LEADING TO POTCEFSTROOM, THEN TURN LEFT INTO A PRIVATE ROAD, DROP OFF AND LOAD, PROCEED PASS GLENHARVIE, THEN TURN RIGHT INTO A PRIVATE ROAD LEADING TO LEEUDORN MINE TAXI RANK, DROP OFF AND LOAD AND RETURN THE SAME ROUTE
- 7.1.1.2 WESTONARIA MAIN TAXI RANK (DAVIES STREET) (Origin), POORTJIE MAIN TAXI RANK (Destination) -GPWRDMGWTS0515(1000VO1001H000050400)FROM WESTONARIA DAVIES STREET RANK, LOAD, PROCEED INTO PRESIDENT STREET, PROCEED INTO NEPTUNUS STREET, THEN TURN RIGHT INTO R28, PROCEED PASS FOUR WAY STOP, ALONG R28 DROP OFF, PROCEED TO ENGEN GARAGE DROP OFF AND PICK UP, PROCEED TO JACHFONTEIN, DROP OFF AND PICK UP, PROCEED AND TURN LEFT INTO A ROAD LEADING TO POORTJIE MAIN RANK, DROP OFF AND LOAD AND RETURN THE SAME ROUTE
- 7.1.1.2 BEKKERSDAL MAIN TAXI RANK KHOMO-EA-HLABA (Origin), WESTERN AREAS MINE MAIN TAXI RANK (Destination) - GPWRDMGWTS0538(1000VO1001GV00050401)FROM BEKKERSDAL MAIN TAXI RANK, LOAD, TURN LEFT INTO KHOMO-EA-HLABA STREET, TURN LEFT INTO R28, PROCEED PAST SIMUNYE SETTLEMENT, TURN LEFT INTO N12, THEN TURN RIGHT INTO PRIVATE ROAD LEADING TO WESTERN AREAS MINE TAXI RANK, DROP OFF AND LOAD. AND RETURN THE SAME ROUTE
- 7.1.1.2 WESTONARIA MAIN TAXI RANK (DAVIES STREET) (Origin), ELISBURG MINE TAXI RANK (Destination) -GPWRDMGWTS0509(1000VO1001GW00050402)FROM WESTONARIA DAVIES STREET RANK, LOAD, PROCEED INTO PRESIDENT STREET, PROCEED INTO VAN RIEBEECK STREET, PROCEED INTO NEPTUNUS STREET, THEN TURN RIGHT INTO R28, PROCEED PASS FOUR WAY STOP, DROP OFF AND PICK UP ALONG R28, PROCEED INTO R28 ROAD LEADING TO VEREENIGING, THEN TURN RIGHT INTO A PRIVATE ROAD PASSING HILLSHAVEN, DROP OFF AND PICK UP, THEN PROCEED INTO D1520 ROAD, TURN LEFT INTO A PRIVATE ROAD LEADING TO ELISBURG MINE TAXI RANK. DROP OFF AND LOAD AND RETURN THE SAME ROUTE.
- 7.1.1.2 WESTONARIA MAIN TAXI RANK (DAVIES STREET) (Origin), LENASIA & BARA STATION MAIN TAXI RANK (TRADE ROUTE MALL) (Destination) GPWRDMGWTS0522(1000VO1001H300050403)FROM WESTONARIA DAVIES STREET RANK, LOAD, PROCEED INTO PRESIDENT STREET, PROCEED INTO VAN RIEBEECK STREET, PROCEED INTO NEPUTUNUS STREET, TURN RIGHT INTO R28, THEN LEFT INTO N12, PROCEED TO ZUURBEKOM GARAGE, DROP OFF AND LOAD, PROCEED INTO R558, LEADING TO LENASIA, PROCEED OVER THE RAILWAY CROSSING, PROCEED TO TRADE ROUTE MALL MAIN RANK, DROP OFF BACK, RETURN BACK TO N12 LEADING TO JOHANNESBURG, THEN TURN LEFT INTO OLD POTCHEFSTROOM ROAD, PROCEED TO PROTEA GARDEN MALL, DROP OFF, PROCEED TO MOROKA POLICE STATION, DROP OFF ALONG THE ROAD, PROCEED TO PIMVILLE, DROP OFF ALONG THE ROAD , PROCEED TO BARAGWANATH TAXI RANK, DROP OFF AND LOAD.

AND RETURN THE SAME ROUTE

7.1.1.2 WESTONARIA MAIN TAXI RANK (DAVIES STREET) (Origin), KLOOF MINE TAXI RANK (Destination) -GPWRDMGWTS0510(1000VO1001GX00050404)FROM WESTONARIA DAVIES STREET TAXI RANK, LOAD, TURN LEFT INTO PRESIDENT STYN STREET, TURN RIGHT INTO VAN RIEBEECK STREET, TURN RIGHT INTO JAN BLIGNAUT STREET, THEN TURN RIGHT INTO N12 LEADING TO POTCHEFSTROOM, THEN TURN LEFT INTO A PRIVATE ROAD, DROP OFF AND PICK UP, TURN LEFT INTO BURNSKLOOF DRIVE, DROP OFF NEXT TO TOTAL GARAGE, PROCEED AND TURN LEFT INTO WATERKLOOF STREET, PROCEED PASS FOURWAY STOP, TURN RIGHT INTO BLOMSKLOOF DRIVE, PROCEED AND DROP OFF AND PICK UP AT SPAR, PROCEED AND TURN RIGHT INTO DE VILLIERSKLOOF STREET, DROP OFF, PROCEED AND TURN LEFT INTO PROTEA AVENUE, DROP OFF, TURN BACK AT PINE STREET AND RETURN ALONG PROTEA AVENUE, TURN LEFT INTO GLENHARVIE ROAD, PROCEED PASS KLOOF MINE MAIN OFFICES, PROCEED AND TURN LEFT NEXT TO THE KLOOF OLD POST OFFICES, PROCEED AND TURN RIGHT INTO THE MAIN GATE, PROCEED INTO THE MINE TAXI RANK, DROP OFF AND LOAD.RETURN THE SAME ROUTE

- 7.1.1.2 WESTONARIA MAIN TAXI RANK (EDWARD STREET) (Origin), COOKE 3 MINE TAXI RANK (Destination) -GPWRDMGWTS0527(1001GU1001HB10050405)FROM WESTONARIA EDWARD STREET MAIN TAXI RANK, LOAD, TURN RIGHT FORBES STREET, PROCEED AND TURN LEFT INTO VAN REEBIEK STREET, TURN LEFT INTO NEPTUNUS STREET, TURN RIGHT INTO R28, TURN LEFT INTO N12, PROCEED PASS SIMUNYE EXT 4, TURN LEFT INTO COOK SECTION PRIVATE RD, PROCEED ACROSS RAILWAY LINE, PROCEED AND ENTER COOK 3 MINE TAXI RANK, DROP OFF AND LOAD. RETURN THE SAME ROUTE
- 7.1.1.3 WESTONARIA MAIN TAXI RANK (DAVIES STREET) (Origin), VENTERSPOST AND TOWNSHIP PICK UP POINT NEXT TO POST OFFICE (Destination) - GPWRDMGWTS0520(1001GU1001H100050406)FROM WESTONARIA FORBES RANK, LOAD, TURN LEFT INTO FORBES STREET, THEN LEFT INTO CONDRINGTON STREET, THEN RIGHT OVER THE RAILWAY CROSSING, PROCEED AND TURN LEFT INTO VANDERBIJL STREET, PROCEED STRAIGHT TO VENTERPOST MINE, DROP OFF AND LOAD, THEN PROCEED TO VENTERPOST TOWNSHIP, DROP OFF AND LOAD. AND RETURN THE SAME ROUTE.
- 7.1.1.3 WESTONARIA MAIN TAXI RANK (DAVIES STREET) (Origin), RANDFONTEIN STATION MAIN TAXI RANK (Destination) - GPWRDMGWTS0526(1001GT1001G110050407)FROM FORBES STREET TAXI RANK, LOAD, PROCEED INTO FORBES STREET, PROCEED INTO BOTHA STREET, PROCEED UP TO EDWARDS STREET, TURN RIGHT INTO R28, PROCEED TO PEZVALLEY ROAD, DROP OFF, PROCEED TO SEGAETSHO ROAD DROP OFF, PROCEED TO NGQONYELA STREET, DROP OFF, PROCEED TO FOUR-WAY STOP, DROP OFF, PROCEED TO MAIN REEF ROAD IN RANDFONTEIN, TURN LEFT INTO TWEEDE STREET, TURN RIGHT INTO VILLAGE STREET, DROP OFF, PROCEED TO SUTHERLAND STREET, TURN LEFT INTO RANDFONTEIN STATION TAXI RANK, DROP OFF AND LOAD AND RETURN THE SAME ROUTE.
- 7.1.1.3 BEKKERSDAL MAIN TAXI RANK KHOMO-EA-HLABA (Origin), LEEUDOORN MINE TAXI RANK (Destination) -GPWRDMGWTS0511(1001H51001GY00051613)FROM BEKKERSDAL MAIN TAXI RANK, LOAD, TURN RIGHT INTO KHOMO-EA-HLABA STREET, PROCEED TO R28 ROAD, TURN LEFT INTO R28, THEN TURN RIGHT INTO N12, LEADING TO POTCHEFSTROOM, THEN TURN LEFT INTO A PRIVATE ROAD, DROP OFF AND LOAD, PROCEED PASS GLENHARVIE, THEN TURN RIGHT INTO A PRIVATE ROAD LEADING TO LEEUDORN MINE TAXI RANK DROP OFF AND LOAD AND RETURN THE SAME ROUTE.
- 7.1.1.3 WESTONARIA MAIN TAXI RANK (DAVIES STREET) (Origin), LIBANON MINE TAXI RANK (Destination) -GPWRDMGWTS0514(1000VO1001GZ00051614)FROM WESTONARIA DAVIES STREET TAXI RANK, LOAD, TURN LEFT INTO PRESIDENT STYN STREET, TURN RIGHT INTO BOTHA STREET WHICH JOINS BRIDGES STREET, THEN PROCEED STRAIGHT TO LIBANON MINE TAXI RANK. DROP OFF AND LOAD. AND RETURN THE SAME ROUTE
- 7.1.1.3 WESTONARIA MAIN TAXI RANK (DAVIES STREET) (Origin), CARLETONVILLE MAIN TAXI RANK (Destination) -GPWRDMGWTS0528(1000VO10000M10051617)FROM DAVIES STREET TAXI RANK, LOAD, PROCEED INTO ALLEN STREET, TURN RIGHT INTO BOTHA STREET, TURN LEFT INTO LIBANON GOLD MINE PRIVATE ROAD, THEN TURN RIGHT INTO N12 (JOHANNESBURG-POTCHEFSTROOM ROAD), THEN TURN RIGHT INTO R501, PROCEED PASS COROBRICK, DROP OFF, PROCEED TO EAST-DRIEFONTEIN ROAD, DROP OFF, PROCEED TO WEST-DRIEFONTEIN ROAD, DROP OFF, PROCEED TO FOUR WAY STOP, TURN INTO AGNEW STREET, PROCEED OVER RAILWAY LINE INTO AGATE STREET,PROCEED PASS ANNAN ROAD, THEN TURN INTO ONYX AVENUE, THEN TURN LEFT INTO CARLETONVILLE TAXI RANK, DROP OFF AND LOAD. AND BACK SAME ROUTE.

1) AOGPGP0126020 2) LM MDLULI 8406067852088 5	3) 3018 MORAKA STREET, KHUTSONG SOUTH EX4, CARLETONVILLE, 2499 WEDELA TAXI ASSOCIATION
4) not available New OL	5) 1 x 15 (Seating)
6)	Gazette Number: GPGWR367(MBT (21 Feb 2019)
7.1.) Proposed List of Routes	

7.1.1.) Minibus taxi-type service

7.1.1.1. ELANDSRAND GOLD MINE TAXI RANK (Origin), FOCHVILLE MAIN TAXI RANK (Destination) -GPWRDMWETA1913(1001HC1001HD00050429)FROM ELANDSRAND D MINE TAXI RANK, PROCEED AND TURN LEFT INTO BLYVOOR ROAD, PROCEED AND TURN LEFT INTO N12, TURN RIGHT INTO ELANDSFONTEIN/FOCHVILLE ROAD, PROCEED AND TURN RIGHT INTO KOKOSI TOWNSHIP, TURN LEFT INTO BEN SHIBURU STREET, PROCEED INTO KOKOSI TAXI RANK, DROP OFF AND LOAD, RETURN BACK INTO ELANDSFONTEIN/FOCHVILLE ROAD, PROCEED TO ZENEX GARAGE DROP OFF AND LOAD, TURN RIGHT INTO

STEYN STREET, TURN LEFT INTO SKOOL STREET, PROCEED INTO FOCHVILLE MAIN TAXI RANK, DROP OFF AND LOAD AND BACK THE SAME ROUTE.

7.1.1.2. ELANDSRAND GOLD MINE TAXI RANK (Origin), KHUTSONG EXTENSION 3 MAIN TAXI RANK (NXUMALO STREET) (Destination) - GPWRDMWETA1919(1001HC10000E00050430)FROM ELANDSRAND GOLD MINE MAIN TAXI RANK, LOAD, PROCEED AND TURN LEFT INTO BLYVOOR ROAD, AND TURN RIGHT INTO DEELKRAAL /WELDVERDIEND ROAD, PROCEEED AND TURN LEFT INTO DEELKRAAL MAIN ROAD, DROP - OFF AT DEELKRAAL VILLAGE, PROCEED TO DEELKRAAL MAIN TAXI RANK, DROP OFF AND LOAD, AND RETURN BACK ONTO DEELKRAL/WELVERDIEND ROAD, PROCEED AND TURN RIGHT INTO WELVERDIEND/CARLETONVILLE ROAD AND TURN LEFT INTO SEVENTEENTH AVENUE, TURN RIGHT INTO 15TH AVENUE, TURN LEFT INTO SOMPANNE DRIVE, TURN LEFT INTO NZWANZWA DRIVE, AND PROCEED UP TO EXT 3 TAXI RANK, DROP OFF, PROCEED TO CARLTONVILLE MAIN TAXI RANK, DROP OFF AND LOAD.

RETURN ROUTE, FROM CARLTONVILLE MAIN TAXI RANK, TURN RIGHT INTO OSMIUM STREET, TURN RIGHT INTO KAOLINE STREET, PROCEED AND TURN LEFT INTO DOLLOMITE STREET, TURN RIGHT INTO R501, TURN LEFT INTO BLYVOOR ROAD, PROCEED TO NEW VILLAGE, DROP OFF AND LOAD, PROCEED TO BLYVOOR SPAR DROP OFF AND LOAD, PROCEDD TO ELLANDSRAND MINE, DROP OFF AND LOAD AT MAIN TAXI RANK, PROCEED TO WEDELA ON WEDELA/ELANDSRAND MINE ROAD. ENTER WEDELA AT SECOND AVENUE, TURN RIGHT INTO THIRD AVENUE, TURN LEFT INTO FIRST AVENUE, ENTER THE WEDELA MAIN TAXI RANK

- 7.1.1.3. ELANDSRAND GOLD MINE TAXI RANK (Origin), CARLETONVILLE MAIN TAXI RANK (Destination) -GPWRDMWETA1903(1001HC10000M00050431)FROM ELANDSRAND TAXI RANK, LOAD, PROCEED AND TURN RIGHT INTO BLYVOOR ROAD, DROP OFF AND LOAD AT BLYVOOR SPAR, PROCEED TO NEW VILLAGE, DROP OFF AND LOAD, PROCEED AND PASS BLYVOOR LAERSKOOL AND POST OFFICE, TURN RIGHT INTO R501 TURN LEFT INTO DOLOMITE STREET, TURN RIGHT INTO KAOLIN STREET, TURN LEFT AT OLD OK STORE, TURN RIGHT INTO ONYX DRIVE, PROCEED AND TURN RIGHT INTO CARLTONVILLE MAIN TAXI RANK, DROP OFF AND LOAD AND BACK THE SAME ROUTE.
- 7.1.1.4. WEDELA MAIN TAXI RANK (Origin), CARLETONVILLE MAIN TAXI RANK (Destination) -GPWRDMWETA1902(10000B10000M00050432)FROM WEDELA MAIN TAXI RANK, LOAD PROCEED TO ELANDSRAND, TURN RIGHT INTO BLYVOOR ROAD, DROP OFF AND LOAD, PROCEED PASS BLYVOOR MINES, TURN RIGHT INTO R501 TURN LEFT INTO DOLOMITE STREET, TURN RIGHT INTO KAOLIN STREET, TURN LEFT AT OLD OK STORE, TURN RIGHT INTO ONYX DRIVE, TURN RIGHT INTO CARLTONVILLE MAIN TAXI RANK, DROP OFF AND LOAD AND BACK THE SAME ROUTE
- 7.1.1.5. WEDELA MAIN TAXI RANK (Origin), FOCHVILLE MAIN TAXI RANK (Destination) -GPWRDMWETA1912(10000B1001HD00050433)FROM WEDELA MAIN TAXI RANK, LOAD, PROCEED PASS EXT-3, PROCEED AND TURN LEFT INTO BLYVOOR ROAD, TURN LEFT INTO N12, PROCEED AND TURN RIGHT INTO ELANDSFONTEIN, FOCHVILLE ROAD, PROCEED AND TURN RIGHT INTO KOKOSI TOWNSHIP, TURN LEFT INTO BEN SHIBURU STREET AND PROCEED TO KOKOSI TAXI RANK, DROP OFF, TURN BACK INTO ELANDSFONTEIN AND FOCHVILLE ROAD, PROCEED TO ZENEX GARAGE, DROP OFF AND LOAD, TURN RIGHT INTO STEYN STREET, TURN LEFT INTO SKOOL STREET, PROCEED INTO FOCHVILLE MAIN TAXI RANK, DROP OFF AND LOAD.RETURN THE SAME ROUTE.
- 7.1.1.6. WEDELA MAIN TAXI RANK (Origin), CARLETONVILLE MAIN TAXI RANK (Destination) -GPWRDMWETA1914(10000B10000M00050434)FROM WEDELA MAIN TAXI RANK, LOAD, PROCEED TO SAVUKA MINE, PASS EKHAYELIHLE RESIDENCE, PROCEED AND TURN LEFT INTO R500, DROP OFF AT LESLEY WILLIAMS HOSPITAL, PROCEED INTO ANNAN ROAD, DROP OFF AT 007 SHOPPING COMPLEX, PROCEED TO CARLETON JONES HIGH SCHOOL, PROCEED AND TURN LEFT INTO ONYX DRIVE, TURN LEFT INTO CARLTONVILLE MAIN TAXI RANK, DROP OFF AND LOAD AND BACK THE SAME ROUTE ALSO ALTERNATIVE TO ROUTE: GPWRDMWETA1902
- 7.1.1.7. WEDELA MAIN TAXI RANK (Origin), WESTERN DEEP LEVEL MINE TAXI RANK (Destination) -GPWRDMWETA1904(10000B1001HE00050435)FROM WEDELA MAIN TAXI RANK, LOAD, PROCEED TO WESTERN DEEP LEVELS; MPONENG MINE AND SAVUKA MINE, DROP OFF AND LOAD, PROCEED TO EKHAYELIHLE SETTLEMENT, DROP OFF AND LOAD, PROCEED TO TAUTONA MINE DROP OFF AND LOAD.RETURN THE SAME ROUTE.

1) AOGPGP0126020 2) LM MDLULI 8406067852088 8

4) not available New OL

6)

7.1.) Proposed List of Routes

7.1.1.) Minibus taxi-type service

 3) 3018 MORAKA STREET, KHUTSONG SOUTH EX4, CARLETONVILLE, 2499 WEDELA TAXI ASSOCIATION
 5) 1 x 15 (Seating)
 Gazette Number: GPGWR367(MBT (21 Feb 2019)

- 7.1.1.1. ELANDSRAND GOLD MINE TAXI RANK (Origin), FOCHVILLE MAIN TAXI RANK (Destination) -GPWRDMWETA1913(1001HC1001HD00050429)FROM ELANDSRAND D MINE TAXI RANK, PROCEED AND TURN LEFT INTO BLYVOOR ROAD, PROCEED AND TURN LEFT INTO N12, TURN RIGHT INTO ELANDSFONTEIN/FOCHVILLE ROAD, PROCEED AND TURN RIGHT INTO KOKOSI TOWNSHIP, TURN LEFT INTO BEN SHIBURU STREET, PROCEED INTO KOKOSI TAXI RANK, DROP OFF AND LOAD, RETURN BACK INTO ELANDSFONTEIN/FOCHVILLE ROAD, PROCEED TO ZENEX GARAGE DROP OFF AND LOAD, TURN RIGHT INTO STEYN STREET, TURN LEFT INTO SKOOL STREET, PROCEED INTO FOCHVILLE MAIN TAXI RANK, DROP OFF AND LOAD AND BACK THE SAME ROUTE.
- 7.1.1.2. ELANDSRAND GOLD MINE TAXI RANK (Origin), KHUTSONG EXTENSION 3 MAIN TAXI RANK (NXUMALO STREET) (Destination) - GPWRDMWETA1919(1001HC10000E00050430)FROM ELANDSRAND GOLD MINE MAIN TAXI RANK, LOAD, PROCEED AND TURN LEFT INTO BLYVOOR ROAD, AND TURN RIGHT INTO DEELKRAAL /WELDVERDIEND ROAD, PROCEEED AND TURN LEFT INTO DEELKRAAL MAIN ROAD, DROP - OFF AT DEELKRAAL VILLAGE, PROCEED TO DEELKRAAL MAIN TAXI RANK, DROP OFF AND LOAD, AND RETURN BACK ONTO DEELKRAL/WELVERDIEND ROAD, PROCEED AND TURN RIGHT INTO WELVERDIEND/CARLETONVILLE ROAD AND TURN LEFT INTO SEVENTEENTH AVENUE, TURN RIGHT INTO 15TH AVENUE, TURN LEFT INTO SOMPANNE DRIVE, TURN LEFT INTO NZWANZWA DRIVE, AND PROCEED UP TO EXT 3 TAXI RANK, DROP OFF, PROCEED TO CARLTONVILLE MAIN TAXI RANK, DROP OFF AND LOAD.

RETURN ROUTE, FROM CARLTONVILLE MAIN TAXI RANK, TURN RIGHT INTO OSMIUM STREET, TURN RIGHT INTO KAOLINE STREET, PROCEED AND TURN LEFT INTO DOLLOMITE STREET, TURN RIGHT INTO R501, TURN LEFT INTO BLYVOOR ROAD, PROCEED TO NEW VILLAGE, DROP OFF AND LOAD, PROCEED TO BLYVOOR SPAR DROP OFF AND LOAD, PROCEDD TO ELLANDSRAND MINE, DROP OFF AND LOAD AT MAIN TAXI RANK, PROCEED TO WEDELA ON WEDELA/ELANDSRAND MINE ROAD. ENTER WEDELA AT SECOND AVENUE, TURN RIGHT INTO THIRD AVENUE, TURN LEFT INTO FIRST AVENUE, ENTER THE WEDELA MAIN TAXI RANK

- 7.1.1.3. ELANDSRAND GOLD MINE TAXI RANK (Origin), CARLETONVILLE MAIN TAXI RANK (Destination) -GPWRDMWETA1903(1001HC10000M00050431)FROM ELANDSRAND TAXI RANK, LOAD, PROCEED AND TURN RIGHT INTO BLYVOOR ROAD, DROP OFF AND LOAD AT BLYVOOR SPAR, PROCEED TO NEW VILLAGE, DROP OFF AND LOAD, PROCEED AND PASS BLYVOOR LAERSKOOL AND POST OFFICE, TURN RIGHT INTO R501 TURN LEFT INTO DOLOMITE STREET, TURN RIGHT INTO KAOLIN STREET, TURN LEFT AT OLD OK STORE, TURN RIGHT INTO ONYX DRIVE, PROCEED AND TURN RIGHT INTO CARLTONVILLE MAIN TAXI RANK, DROP OFF AND LOAD AND BACK THE SAME ROUTE.
- 7.1.1.4. WEDELA MAIN TAXI RANK (Origin), CARLETONVILLE MAIN TAXI RANK (Destination) -GPWRDMWETA1902(10000B10000M00050432)FROM WEDELA MAIN TAXI RANK, LOAD PROCEED TO ELANDSRAND, TURN RIGHT INTO BLYVOOR ROAD, DROP OFF AND LOAD, PROCEED PASS BLYVOOR MINES, TURN RIGHT INTO R501 TURN LEFT INTO DOLOMITE STREET, TURN RIGHT INTO KAOLIN STREET, TURN LEFT AT OLD OK STORE, TURN RIGHT INTO ONYX DRIVE, TURN RIGHT INTO CARLTONVILLE MAIN TAXI RANK, DROP OFF AND LOAD AND BACK THE SAME ROUTE
- 7.1.1.5. WEDELA MAIN TAXI RANK (Origin), FOCHVILLE MAIN TAXI RANK (Destination) -GPWRDMWETA1912(10000B1001HD00050433)FROM WEDELA MAIN TAXI RANK, LOAD, PROCEED PASS EXT-3, PROCEED AND TURN LEFT INTO BLYVOOR ROAD, TURN LEFT INTO N12, PROCEED AND TURN RIGHT INTO ELANDSFONTEIN, FOCHVILLE ROAD, PROCEED AND TURN RIGHT INTO KOKOSI TOWNSHIP, TURN LEFT INTO BEN SHIBURU STREET AND PROCEED TO KOKOSI TAXI RANK, DROP OFF, TURN BACK INTO ELANDSFONTEIN AND FOCHVILLE ROAD, PROCEED TO ZENEX GARAGE, DROP OFF AND LOAD, TURN RIGHT INTO STEYN STREET, TURN LEFT INTO SKOOL STREET, PROCEED INTO FOCHVILLE MAIN TAXI RANK, DROP OFF AND LOAD.RETURN THE SAME ROUTE.
- 7.1.1.6. WEDELA MAIN TAXI RANK (Origin), CARLETONVILLE MAIN TAXI RANK (Destination) -GPWRDMWETA1914(10000B10000M00050434)FROM WEDELA MAIN TAXI RANK, LOAD, PROCEED TO SAVUKA MINE, PASS EKHAYELIHLE RESIDENCE, PROCEED AND TURN LEFT INTO R500, DROP OFF AT LESLEY WILLIAMS HOSPITAL, PROCEED INTO ANNAN ROAD, DROP OFF AT 007 SHOPPING COMPLEX, PROCEED TO CARLETON JONES HIGH SCHOOL, PROCEED AND TURN LEFT INTO ONYX DRIVE, TURN LEFT INTO CARLTONVILLE MAIN TAXI RANK, DROP OFF AND LOAD AND BACK THE SAME ROUTE ALSO ALTERNATIVE TO ROUTE: GPWRDMWETA1902
- 7.1.1.7. WEDELA MAIN TAXI RANK (Origin), WESTERN DEEP LEVEL MINE TAXI RANK (Destination) -GPWRDMWETA1904(10000B1001HE00050435)FROM WEDELA MAIN TAXI RANK, LOAD, PROCEED TO WESTERN DEEP LEVELS; MPONENG MINE AND SAVUKA MINE, DROP OFF AND LOAD, PROCEED TO EKHAYELIHLE SETTLEMENT, DROP OFF AND LOAD, PROCEED TO TAUTONA MINE DROP OFF AND LOAD.RETURN THE SAME ROUTE.

1) AOGPGP0126027 2) MBALI SBONGILE NDLELA 7 8806161313087 3) 2558 EKUTHULENI STREET, KAGISO 2, KRUGERSDORP, 1754 GREATER KRUGERSDORP TAXI ASSOCIATION

4) not available New OL6)

5) 1 x 15 (Seating) Gazette Number: GPGWR367(MBT (21 Feb 2019)

7.1.) Proposed List of Routes

7.1.1.) Minibus taxi-type service

- 7.1.1.1. Kagiso Ext 12 Main Taxi Rank (Origin), Leratong Hospital Main Taxi Rank (Destination) -GPWRDMGKTA0418(1001FC1000CO00050130)FROM KAGISO EXT 12 MAIN TAXI RANK, LOAD, TURN RIGHT INTO GEBA STREET, PROCEED AND TURN RIGHT INTO MAIN REEF ROAD, PROCEED AND TURN LEFT INTO ADCOCK STREET, TURN LEFT INTO THE LERATONG HOSPITAL MAIN TAXI RANK, DROP OFF AND LOAD.RETURN BACK USING SAME ROUTE
- 7.1.1.2. Kagiso Ext 12 Main Taxi Rank (Origin), CHAMDOR PILLANS STREET DROP OFF AND PICK UP POINT (Destination) -GPWRDMGKTA0419(1001FC1001FE00050131)FROM KAGISO EXT 12 MAIN TAXI RANK, LOAD, TURN RIGHT INTO GEBA STREET, TURN LEFT INTO JACOB STREET, PROCEED AND TURN RIGHT INTO FRANSEN STREET, TURN LEFT INTO MCLEAN STREET AND TURN LEFT INTO PILLANS STREET, DROP OFF AND LOAD, PROCEED AND TURN LEFT INTO JACOB STREET, TURN RIGHT INTO GEBA AND PROCEED TO KAGISO EXT 12 MAIN TAXI RANK.
- 7.1.1.3. KAGISO EXT 12, 13, 14 MAIN TAXI RANK AT GEBA STREET (Origin), Monument Shopping Center Taxi Rank (Krugersdorp) (Destination) - GPWRDMGKTA0417(1001FF1000CW00050132)FROM KAGISO EXT 12, 13, 14 MAIN TAXI RANK AT GEBA STREET, LOAD, TURN RIGHT INTO GEBA STREET, TURN LEFT INTO JACOB STREET, AND TURN RIGHT FRASEN STREET, TURN RIGHT INTO MCLEAN, TURN LEFT INTO ADCOCK STREET, PROCEED PASS MAIN STREET, TURN RIGHT INTO BARRAT STREET, TURN LEFT INTO VOORTREKKER ROAD, PROCEED AND TURN RIGHT INTO MONUMENT SHOPPING COMPLEX MAIN TAXI RANK, DROP OFF AND LOAD, RETURN USING THE SAME ROUTE BACK TO KAGISO EXT 12, 13 AND 14 TAXI RANK AT GEBA STREET.
- 7.1.1.4. KAGISO EXT 6 TEMPORARY ALLOCATED TAXI RANK (BOMENO STREET) (Origin), LERATONG HOSPITAL MAIN TAXI RANK (Destination) - GPWRDMGKTA0421(1001FH1001FB00050133)FROM KAGISO EXT 6 TEMPORARY ALLOCATED TAXI RANK, LOAD, PROCEED INTO BOMENO STREET, TURN LEFT INTO UTHWANONG STREET, PROCEED AND TURN RIGHT INTO GEBA STREET, TURN LEFT INTO MAIN REEF ROAD, TURN LEFT INTO ADCOCK STREET, PROCEED AND TURN LEFT INTO LERATONG HOSPITAL MAIN TAXI RANK, DROP OFF AND LOAD.RETURN USING SAME ROUTE.
- 7.1.1.5. Kagiso Ext 12 Main Taxi Rank (Origin), LUIPAARDSVLEI STATION MAIN TAXI RANK (Destination) -GPWRDMGKTA0416(1001FC1000CV00050134)FROM KAGISO EXT.12 MAIN TAXI RANK, LOAD, TURN RIGHT INTO GEBA STREET, PROCEED AND TURN LEFT INTO JACOB STREET, PROCEED AND TURN RIGHT INTO FRANSEN STREET, PROCEED AND TURN RIGHT INTO MACLEAN STREET, PROCEED AND TURN LEFT INTO ADCOCK STREET, PROCEED PASS MAIN REEF ROAD, TURN LEFT INTO BARRAT ROAD, TURN LEFT INTO THE LUIPAARDSVLEI STATION MAIN TAXI RANK, DROP OFF AND LOAD. RETURN USING THE SAME ROUTE BACK TO KAGISO MAIN TAXI RANK
- 7.1.1.6. Kagiso Main Taxi Rank (Kagiso) (Origin), Leratong Hospital Main Taxi Rank (Destination) -GPWRDMGKTA0423(1000CB1000CO00050135)FROM KAGISO MAIN TAXI RANK, LOAD, TURN LEFT INTO KAGISO AVENUE, PROCEED TO KAGISO MALL, DROP OFF, TURN LEFT INTO MAIN REEF AND TURN LEFT NTO ADCOCK STREET, PROCEED AND TURN LEFT INTO LERATONG HOSPITAL MAIN TAXI RANK, DROP OFF AND LOAD. RETURN USING SAME ROUTE.
- 7.1.1.7. KAGISO MAIN TAXI RANK (SONOP GARAGE) (Origin), Johannesburg Temporary allocated Taxi Rank (C/o Plein and King George Street) (Destination) GPWRDMGKTA0404(1001F91001F710050136)FROM KAGISO MAIN TAXI RANK, LOAD, TURN RIGHT INTO KAGISO AVENUE, PROCEED AND JOIN TUDOR ROAD. TURN LEFT INTO STATION STREET AND TURN RIGHT INTO WINDSOR ROAD, PROCEED AND TURN LEFT INTO LUIPAARD STREET, TURN RIGHT INTO BARRAT ROAD, PROCEED INTO ONTDEKKERS ROAD, PROCEED INTO SMITH STREET, TURN RIGHT INTO KING GEORGE STREET, TURN RIGHT INTO KORD STREET, TURN RIGHT INTO KING GEORGE STREET, TURN RIGHT INTO NOORD STREET, DROP OFF AND LOAD.
- 7.1.1.8. Kagiso Main Taxi Rank (Kagiso) (Origin), Chamdor Industrial area (* Round route back to origin) (Destination) -GPWRDMGKTA0403(1000CB1001F600050137)FROM KAGISO MAIN TAXI RANK, LOAD, TURN RIGHT INTO KAGISO AVENUE, TURN RIGHT INTO JACOB STREET, PROCEED AND TURN LEFT INTO FRANSEN STREET, PROCEED AND TURN RIGHT INTO MACLEAN STREET, TURN RIGHT INTO ADCOCK STREET IN CHAMDOR, DROP OFF AND LOAD, TURN BACK AND RETURN BACK USING SAME ROUTE TO KAGISO MAIN TAXI RANK.
- 7.1.1.9. Leratong Hospital Main Taxi Rank (Origin), WITPOORTJIE SHOPPING CENTER MAIN TAXI RANK (Destination) -GPWRDMGKTA0420(1000CO1001FI00050138)FROM LERATONG HOSPITAL MAIN TAXI RANK, LOAD, TURN LEFT INTO ADCOCK STREET, TURN RIGHT INTO SHANNON STREET, TURN LEFT INTO BELL STREET, TURN RIGHT INTO DUBLIN STREET AND TURN RIGHT INTO OLIVER STREET, PROCEED UNTIL PICK N' PAY SHOPPING CENTRE, DROP OFF AND LOAD. RETURN BACK USING SAME ROUTE
- 7.1.1.1 Leratong Hospital Main Taxi Rank (Origin), CHAMDOR DROP OFF AND PICK UP POINT AT FRANSEN STREET (Destination) GPWRDMGKTA0412(1000CO1001FD00050139)FROM LERATONG HOSPITAL MAIN TAXI RANK,

LOAD, TURN LEFT INTO ADCOCK STREET, TURN LEFT INTO MCLEAN STREET, PROCEED AND TURN LEFT INTO FRANSEN STREET, TURN LEFT INTO JACOB STREET AND TURN RIGHT INTO ADCOCK AVENUE, PROCEED AND TURN RIGHT INTO LERATONG HOSPITAL MAIN TAXI RANK.DROP OFF AND PICK UP ALONG THE ROUTE

- 7.1.1.1 KAGISO MAIN TAXI RANK (SONOP GARAGE) (Origin), LERATONG HOSPITAL MAIN TAXI RANK (Destination) -GPWRDMGKTA0410(1001F91001FB00050140)FROM KAGISO SONOP MAIN TAXI RANK, LOAD, TURN RIGHT INTO SEBENZISA STREET, TURN LEFT INTO MOOROSI, TURN LEFT INTO THEMBA STREET, AND TURN LEFT INTO KAGISO AVENUE, AND TURN RIGHT INTO SEBENZISA STREET, AND TURN LEFT INTO GEBA STREET, AND TURN RIGHT INTO JACOB STREET, AND TURN RIGHT INTO ADCOCK STREET, AND ENTER THE LERATONG HOSPITAL MAIN TAXI RANK, DROP OFF AND LOAD AND RETURN USING SAME ROUTE.
- 7.1.1.1 KAGISO MAIN TAXI RANK (SONOP GARAGE) (Origin), PRETORIA STATION MAIN TAXI RANK (BOSMAN STREET) (Destination) - GPWRDMGKTA0407(1001F91001FJ10050141)FROM KAGISO SONOP MAIN TAXI RANK, LOAD, TURN RIGHT INTO KAGISO AVENUE, TURN LEFT INTO STATION ROAD, TURN LEFT INTO WINDSOR STREET, TURN RIGHT INTO PARDEKRAAL ROAD, TURN LEFT INTO LUIPAARD STREET, TURN RIGHT INTO MARKET, PROCEED INTO R28, PROCEED AND JOIN N14, PROCEED UNTIL YOU ENTER BEN SCHOEMAN ROAD, PROCEED AND ENTER PRETORIA AT C-MAXIMUM PRISON ON POTGIETER STREET, TURN RIGHT INTO JACOB MAREE STREET, PROCEED AND ENTER BOSMAN STREET MAIN TAXI RANK, DROP OFF AND LOAD,

ALTENATIVELY,

FROM POTGIETER STREET, TURN LEFT INTO PROES STREET, TURN LEFT INTO JERUSALEM STREET AND PROCEED TO MARABASTAD TAXI RANK, OFFLOAD ONLY AND RETURN BACK TO BOSMAN STATION MAIN TAXI RANK.RETURN BACK THE SAME ROUTE TO KAGISO SONOP MAIN TAXI RANK

7.1.1.1 KAGISO MAIN TAXI RANK (SONOP GARAGE) (Origin), KRUGERSDORP MAIN TAXI RANK (Pretoria Street) (Destination) - GPWRDMGKTA0409(1001F91000CD00050142)FROM KAGISO SONOP MAIN TAXI RANK, LOAD, TURN RIGHT INTO KAGISO AVENUE, PROCEED TO KAGISO 1, TURN RIGHT INTO DASTILE STREET, PROCEED AND TURN LEFT INTO AINSLIE AVENUE, PROCEED AND TURN LEFT INTO MACLEAN STREET, PROCEED AND TURN RIGHT INTO TUDOR ROAD, PROCEED AND TURN LEFT INTO STATION ROAD, PROCEED AND TURN LEFT INTO WINSOR ROAD, PROCEED AND TURN RIGHT INTO R28 PAARDEKRAAL ROAD, TURN LEFT INTO COMMISSIONER STREET, TURN RIGHT INTO FOUNTAIN STREET, PROCEED AND TURN RIGHT INTO PRETORIA STREET, PROCEED AND ENTER THE KRUGERSDORP PRETORIA STREET MAIN TAXI RANK, DROP OF AND LOAD.

ALTERNATIVE ROUTE:

FROM CNR SEBENZISA AND KAGISO DRIVE MINI RANK, TURN LEFT INTO SEBENZISA DRIVE, PROCEED AND PASS KAGISO AVENUE, PROCEED AND TURN LEFT INTO MOOROSI STREET, PROCEED AND TURN LEFT INTO THEMBA DRIVE, PROCEED AND TURN LEFT INTO KAGISO AVENUE, PROCEED AND TURN LEFT INTO OTLEGA DRIVE, PROCEED AND TURN RIGHT INTO K13, PROCEED INTO PAARDEKRAAL DRIVE R28, PROCEED AND TURN LEFT INTO LUIPAARD STREET, PROCEED AND TURN RIGHT INTO MARKET STREET, PROCEED AND TURN LEFT INTO COMMISSIONER STREET, PROCEED AND TURN RIGHT INTO FOUNTAIN STREET, PROCEED AND TURN RIGHT INTO FOUNTAIN STREET, PROCEED AND TURN RIGHT INTO PRETORIA STREET, PROCEED AND ENTER THE KRUGERSDORP PRETORIA STREET MAIN TAXI RANK.

RETURN USING SAME ROUTES

- 7.1.1.1 KAGISO MAIN TAXI RANK (SONOP GARAGE) (Origin), LUIPAARDSVLEI STATION MAIN TAXI RANK (Destination) -GPWRDMGKTA0408(1001F91000CV00050143)FROM KAGISO SONOP MAIN TAXI RANK, LOAD, TURN RIGHT INTO KAGISO AVENUE, PROCEED TO KAGISO 1, TURN RIGHT INTO DASTILE STREET, PROCEED AND TURN RIGHT INTO INTO AINSLIE AVENUE, PROCEED AND TURN LEFT INTO MACLEAN STREET, PROCEED AND TURN RIGHT INTO TUDOR ROAD, PROCEED AND TURN LEFT INTO STATION ROAD, PROCEED AND TURN RIGHT INTO WINSOR ROAD, PROCEED AND TURN LEFT MAIN REEF ROAD, PROCEED AND TURN RIGHT INTO BARRAT ROAD, PROCEED AND TURN RIGHT INTO THE LUIPAARDSVLEI STATION MAIN TAXI RANK, DROP OFF AND LOAD. RETURN THE SAME ROUTE DROP OFF AND PICK UP ALONG THE ROUTE.
- 7.1.1.1 KAGISO MAIN TAXI RANK (SONOP GARAGE) (Origin), Monument Shopping Center Taxi Rank (Krugersdorp) (Destination) - GPWRDMGKTA0405(1001F91000CW00050144)FROM KAGISO SONOP MAIN TAXI RANK, LOAD, TURN RIGHT INTO KAGISO AVENUE, PROCEED TO KAGISO 1, TURN RIGHT INTO DASTILE STREET, PROCEED AND TURN LEFT INTO AINSLIE AVE, PROCEED AND TURN LEFT INTO MACLEAN STREET, PROCEED AND TURN RIGHT INTO TUDOR ROAD, PROCEED AND TURN LEFT INTO STATION ROAD, PROCEED AND TURN RIGHT INTO WINSOR ROAD, PROCEED AND TURN LEFT MAIN REEF ROAD, PROCEED AND TURN RIGHT INTO BARRAT ROAD, TURN LEFT RESNICK STREET, PROCEED AND TURN LEFT INTO VOORTREKKER ROAD, PROCEED AND TURN RIGHT INTO ATHOS CENTER TEMPORARY ALLOCATED TAXI RANK DROP OFF AND LOAD AND RETURN BACK USING SAME ROUTE.
- 7.1.1.1 KAGISO MAIN TAXI RANK (SONOP GARAGE) (Origin), Westgate Main Taxi Rank (Roodepoort) (Destination) -GPWRDMGKTA0406(1001F91001F810050145)FROM KAGISO SONOP MAIN TAXI RANK, LOAD, TURN RIGHT INTO

KAGISO AVENUE, PROCEED INTO TUDOR ROAD, PROCEED AND TURN LEFT INTO STATION STREET, TURN LEFT INTO WINDSOR ROAD, AND TURN LEFT INTO LUIPAARD ROAD, PROCEED AND TURN RIGHT INTO BARRAT ROAD, TURN RIGHT INTO ONTDEKKERS ROAD, PROCEED AND TURN RIGHT INTO BOONEY-DOONE STREET, TURN RIGHT INTO WEST GATE SHOPPING CENTRE MAIN TAXI RANK. DROP OFF AND LOAD.RETURN BACK USING SAME ROUTE DROP OFF AND LOAD AT WILRO GATE AND PRINCESS CROSSING ON FORWARD AND RETURN TRIPS.

- 7.1.1.1 KAGISO MAIN TAXI RANK (SONOP GARAGE) (Origin), Kagiso Ext 12 Main Taxi Rank (Destination) -GPWRDMGKTA0411(1001F91001FC00050146)FROM KAGISO SONOP MAIN RANK, LOAD TURN RIGHT INTO SEBENZISA STREET, TURN RIGHT TO GEBA STREET, PROCEED PASS MAIN REEF ROAD UNTIL KAGISO EXT 12 MAIN TAXI RANK, DROP OFF AND PICK UP, TURN LEFT INTO SANPIPER STREET, PROCEED TO SWANNEVILLE AND DROP OFF ALONG THE ROUTE. RETURN TO KAGISO SONOP ON THE SAME ROUTE
- 7.1.1.1 Kagiso Main Taxi Rank (Kagiso) (Origin), Witpoortjie Shopping Center Temporary allocated Taxi Rank (Destination) -GPWRDMGKTA0402(1000CB1001F500050147)FROM KAGISO MAIN TAXI RANK, LOAD, TURN RIGHT INTO SEBENZISA DRIVE, TURN LEFT INTO GEBA STREET, TURN RIGHT INTO ADCOCK STREET, TURN RIGHT INTO SHANON STREET, TURN LEFT INTO BELL STREET, PROCEED AND TURN RIGHT INTO DUBLIN STREET, PROCEED AND TURN RIGHT INTO OLIVER STREET, TURN RIGHT INTO WITPOORTJIE SHOPPING CENTER TEMPORARY ALLOCATED TAXI RANK. DROP OFF AND LOAD AND RETURN BACK USING SAME ROUTE.
- 7.1.1.1 Kagiso Main Taxi Rank (Kagiso) (Origin), Vlakfontein Temporary Allocated Taxi Rank (Destination) -GPWRDMGKTA0401(1000CB1001F310050148)FROM KAGISO MAIN TAXI RANK, LOAD, TURN RIGHT INTO SEBENZISA DRIVE, TURN LEFT INTO GEBA STREET, PROCEED AND TURN RIGHT INTO JACOB STREET, TURN RIGHT INTO ADCOCK STREET, PROCEED INTO IMPALA ROAD, PROCEED TO VLAKFONTEIN TEMPORARY ALLOCATED TAXI RANK, DROP OFF AND LOAD AND RETURN USING SAME ROUTE
- 7.1.1.2 KAGISO EXT 8 TEMPORARY ALLOCATED TAXI RANK (OTLEGA STREET) (Origin), Leratong Hospital Main Taxi Rank (Destination) - GPWRDMGKTA0422(1001FG1000CO00050149)FROM KAGISO EXT 8 TEMPORARY ALLOCATED TAXI RANK, LOAD, PROCEED INTO OTLEGA STREET, TURN LEFT INTO GEBA STREET, TURN RIGHT INTO JACOB STREET, TURN RIGHT INTO ADCOCK STREET, TURN RIGHT INTO LERATONG HOSPITAL MAIN TAXI RANK, DROP OFF AND LOAD.RETURN USING THE SAME ROUTE

1) AOGPGP0126061 2) MJ MONGALO 8506	3) P.O BOX 875, LOSBERG, WESTONAREA, 2515
3	GREATER FOCHVILLE TRANSPORT SERVICES
 4) not available New OL 6) 	5) 1 x 15 (Seating) Gazette Number: GPGWR367(MBT (21 Feb 2019)

- 7.1.) Proposed List of Routes
- 7.1.1.) Minibus taxi-type service
- 7.1.1.1. FOCHVILLE MAIN TAXI RANK (Origin), JOHANNESBURG WANDERES MAIN RANK (Destination) -GPWRDM(KTA)0701(1001FX1001M410187311)FROM FOCHVILLE LOSBERG TAXI RANK PROCEED STRAIGHT WITH LOSBERG STREET TO R500 INTO N12 EAST AND, JOIN M1 NORTH DRIVE UNTIL M2 EAST TO RISSIK STREET OFF RAMP PROCEED STRAIGHT AND TURN RIGHT INTO BREE STR.AND THEN LEFT INTO WANDERERS TAXI RANK.OFF LOAD AND LOAD GO BACK THROUGH WOLMARANS STR. ONTO M2 WEST TILL N12 AND STREIGHT BACK TO FOCHVILLE THE SAME WAY.
- 7.1.1.2. Kokosi EXT 1 (Mogale Street) (Origin), FOCHVILLE MAIN TAXI RANK (Destination) -GPWRDM(KTA)0704(10000S1001FX00187308)FROM KOKOSI TAXI RANK (BEN SHIBURI STREET) INTO CHURCH STREET AND TURN RIGHT INTO DU PREEZ STREET,TURN LEFT INTO SKOOL STREET,TURN RIGHT INTO LOSBERG STREET AND TURN LEFT INTO FOCHVILLE TAXI RANK AND GO BACK THE SAME WAY AFTER OFF LOADING AND LOADING.
- 7.1.1.3. MPONENG MINE TAXI RANK (Western Deep levels South) (Origin), Ladybrand (Ladybrand) (Destination) -GPWRDM(GFTS)0709(1001EZ72012T10208339)DEPARTURE FROM MPONENG-MINE TO DESTINATION MASERU – BORDER
 FROM MPONENG MINE TAXI RANK TURN LEFT INTO N12, PROCEED ON ROUTE TURN RIGHT INTO R500
 PROCEED ENTER PARYS TOWN PROCEED ON BREE STREET THROUGH VREDEFORD PROCEED ON R72 TO KROONSTAD JOIN N1 HIGHWAY PROCEED ON R76 PROCEED ON R720 VIA STEYNSRUS PROCEED ON R70 VIA SENEGAL PROCEED ON R707 VIA MARGUAD PROCEED ON R708 VIA CLOCOLAN PROCEED ON R26 VIA PREHISTORIC ROCK PRINTINGS VIA LADYBRAND STRAIGHT TO MASERU BORDER IN THE REPUBLIC OF

SOUTH AFRICA AND RETURN.

7.1.1.4. FOCHVILLE MAIN TAXI RANK (Origin), Potchefstroom Taxi Rank (Destination) -

GPWRDM(GFTS)0708(1001HD60011A10208338)DEPARTURE FROM GREATER FOCHVILLE TAXI RANK TO DESTINATION POTCHEFSROOM FROM FOCHVILLE TAXI RANK INTO TO LOSBERG STREET PROCEED TURN LEFT INTO SKOOL STREET

PROCEED TURN RIGHT INTO COIN STREET PROCEED TURN LEFT INTO CHURCH STREET PROCEED TURN LEFT INTO N12 PROCEED STRAIGHT INTO POTCHEFSTROOM TOWN TURN RIGHT INTO POTGIETER STREET PROCEED INTO GOUW STRAIGHT INTO MAIN TAXI RANK AND RETURN.

- 7.1.1.5. FOCHVILLE MAIN TAXI RANK (Origin), Mahikeng Taxi Rank (Destination) -GPWRDM(GFTS)0706(1001HD6000YX10208333)DEPARTURE FROM GREATER FOCHVILLE TAXI RANK TO DESTINATION MAHIKENG FROM FOCHVILLE TAXI RANK INTO LOSBERG STREET PROCEED TURN LEFT INTO SKOOL STREET PROCEED TURN RIGHT INTO COIN STREET PROCEED TURN LEFT INTO CHURCH STREET PROCEED LEFT INTO N12 PROCEED TRUN RIGHT INTO BLYVOOR MINE PROCEED TURN LEFT TO WELVERDIND PROCEED WELVERDIEND STRAIGHT TO KLERKSKRAAL PROCEED LEFT TO VENTERSDORP PROCEED STRAIGHT TO COLIGNY PROCEED STRAIGHT TO LICHTENBERG PROCEED STRAIGHT TO ITSOSENG PROCEED STRAIGHT TO MAHIKENG MAIN TAXI RANK AND RETURN.
- 7.1.1.6. FOCHVILLE MAIN TAXI RANK (Origin), VEREENIGING TAXIDO JUCTION TAXI RANK (Destination) -GPWRDM(KTA)0705(1001FX1001I310187307)FROM FOCHVILLE LOSBERG TAXI RANK TO LOOPSPRUIT STREET, INTO R500 TO R54 INTO R553 AND TURN RIGHT UNTIL TO VEREENIGING TAXI RANK.OFF LOAD AND LOAD AND GO BACK THE SAME WAY.
- 7.1.1.7. FOCHVILLE MAIN TAXI RANK (Origin), CARLETONVILLE MAIN TAXI RANK (Destination) -GPWRDM(KTA)0703(1001FX10000M10187310)FROM FOCHVILLE LOSBERG TAXI RANK TO LOSBERG STREET ,INTO R500,PROCEED UNTILL N12 FOURWAY STOP,DRIVE STRAIGHT PAST UP TO CARLTONVILLE AND TURN LEFT INTO CARLTONVILLE TAXI RANK,OFF LOAD AND LOAD AND DRIVE BACK THE SAME ROUTE.

1) AOGPGP0126061 2) MJ MONGALO 8506185920087 5	3) P.O BOX 875, LOSBERG, WESTONAREA, 2515 GREATER FOCHVILLE TRANSPORT SERVICES
4) not available New OL	5) 1 x 15 (Seating)
6)	Gazette Number: GPGWR367(MBT (21 Feb 2019)

7.1.) Proposed List of Routes

- 7.1.1.) Minibus taxi-type service
- 7.1.1.1. FOCHVILLE MAIN TAXI RANK (Origin), CARLETONVILLE MAIN TAXI RANK (Destination) -GPWRDM(KTA)0703(1001FX10000M10187310)FROM FOCHVILLE LOSBERG TAXI RANK TO LOSBERG STREET ,INTO R500,PROCEED UNTILL N12 FOURWAY STOP,DRIVE STRAIGHT PAST UP TO CARLTONVILLE AND TURN LEFT INTO CARLTONVILLE TAXI RANK,OFF LOAD AND LOAD AND DRIVE BACK THE SAME ROUTE.
- 7.1.1.2. MPONENG MINE TAXI RANK (Western Deep levels South) (Origin), Ladybrand (Ladybrand) (Destination) -GPWRDM(GFTS)0709(1001EZ72012T10208339)DEPARTURE FROM MPONENG-MINE TO DESTINATION MASERU – BORDER

FROM MPONENG MINE TAXI RANK TURN LEFT INTO N12, PROCEED ON ROUTE TURN RIGHT INTO R500 PROCEED ENTER PARYS TOWN PROCEED ON BREE STREET THROUGH VREDEFORD PROCEED ON R72 TO KROONSTAD JOIN N1 HIGHWAY PROCEED ON R76 PROCEED ON R720 VIA STEYNSRUS PROCEED ON R70 VIA SENEGAL PROCEED ON R707 VIA MARGUAD PROCEED ON R708 VIA CLOCOLAN PROCEED ON R26 VIA PREHISTORIC ROCK PRINTINGS VIA LADYBRAND STRAIGHT TO MASERU BORDER IN THE REPUBLIC OF SOUTH AFRICA AND RETURN.

- 7.1.1.3. FOCHVILLE MAIN TAXI RANK (Origin), Mahikeng Taxi Rank (Destination) -GPWRDM(GFTS)0706(1001HD6000YX10208333)DEPARTURE FROM GREATER FOCHVILLE TAXI RANK TO DESTINATION MAHIKENG FROM FOCHVILLE TAXI RANK INTO LOSBERG STREET PROCEED TURN LEFT INTO SKOOL STREET PROCEED TURN RIGHT INTO COIN STREET PROCEED TURN LEFT INTO CHURCH STREET PROCEED LEFT INTO N12 PROCEED TRUN RIGHT INTO BLYVOOR MINE PROCEED TURN LEFT TO WELVERDIND PROCEED WELVERDIEND STRAIGHT TO KLERKSKRAAL PROCEED LEFT TO VENTERSDORP PROCEED STRAIGHT TO COLIGNY PROCEED STRAIGHT TO LICHTENBERG PROCEED STRAIGHT TO ITSOSENG PROCEED STRAIGHT TO MAHIKENG MAIN TAXI RANK AND RETURN.
- 7.1.1.4. FOCHVILLE MAIN TAXI RANK (Origin), Potchefstroom Taxi Rank (Destination) -GPWRDM(GFTS)0708(1001HD60011A10208338)DEPARTURE FROM GREATER FOCHVILLE TAXI RANK TO DESTINATION POTCHEFSROOM FROM FOCHVILLE TAXI RANK INTO TO LOSBERG STREET PROCEED TURN LEFT INTO SKOOL STREET PROCEED TURN RIGHT INTO COIN STREET PROCEED TURN LEFT INTO CHURCH STREET PROCEED TURN

LEFT INTO N12 PROCEED STRAIGHT INTO POTCHEFSTROOM TOWN TURN RIGHT INTO POTGIETER STREET PROCEED INTO GOUW STRAIGHT INTO MAIN TAXI RANK AND RETURN.

- 7.1.1.5. FOCHVILLE MAIN TAXI RANK (Origin), VEREENIGING TAXIDO JUCTION TAXI RANK (Destination) -GPWRDM(KTA)0705(1001FX1001I310187307)FROM FOCHVILLE LOSBERG TAXI RANK TO LOOPSPRUIT STREET, INTO R500 TO R54 INTO R553 AND TURN RIGHT UNTIL TO VEREENIGING TAXI RANK.OFF LOAD AND LOAD AND GO BACK THE SAME WAY.
- 7.1.1.6. Kokosi EXT 1 (Mogale Street) (Origin), FOCHVILLE MAIN TAXI RANK (Destination) -GPWRDM(KTA)0704(10000S1001FX00187308)FROM KOKOSI TAXI RANK (BEN SHIBURI STREET) INTO CHURCH STREET AND TURN RIGHT INTO DU PREEZ STREET,TURN LEFT INTO SKOOL STREET,TURN RIGHT INTO LOSBERG STREET AND TURN LEFT INTO FOCHVILLE TAXI RANK AND GO BACK THE SAME WAY AFTER OFF LOADING AND LOADING.
- 7.1.1.7. FOCHVILLE MAIN TAXI RANK (Origin), JOHANNESBURG WANDERES MAIN RANK (Destination) -GPWRDM(KTA)0701(1001FX1001M410187311)FROM FOCHVILLE LOSBERG TAXI RANK PROCEED STRAIGHT WITH LOSBERG STREET TO R500 INTO N12 EAST AND, JOIN M1 NORTH DRIVE UNTIL M2 EAST TO RISSIK STREET OFF RAMP PROCEED STRAIGHT AND TURN RIGHT INTO BREE STR.AND THEN LEFT INTO WANDERERS TAXI RANK.OFF LOAD AND LOAD GO BACK THROUGH WOLMARANS STR. ONTO M2 WEST TILL N12 AND STREIGHT BACK TO FOCHVILLE THE SAME WAY.

1) AOGPGP012606 8	1 2) MJ MONGALO 8506185920087	3) P.O BOX 875, LOSBERG, WESTONAREA, 2515 GREATER FOCHVILLE TRANSPORT SERVICES
4) not available	New OL	5) 1 x 22 (Seating)
6)		Gazette Number: GPGWR367(MBT (21 Feb 2019)

7.1.) Proposed List of Routes

7.1.1.) Minibus taxi-type service

- 7.1.1.1. FOCHVILLE MAIN TAXI RANK (Origin), JOHANNESBURG WANDERES MAIN RANK (Destination) -GPWRDM(KTA)0701(1001FX1001M410187311)FROM FOCHVILLE LOSBERG TAXI RANK PROCEED STRAIGHT WITH LOSBERG STREET TO R500 INTO N12 EAST AND, JOIN M1 NORTH DRIVE UNTIL M2 EAST TO RISSIK STREET OFF RAMP PROCEED STRAIGHT AND TURN RIGHT INTO BREE STR.AND THEN LEFT INTO WANDERERS TAXI RANK.OFF LOAD AND LOAD GO BACK THROUGH WOLMARANS STR. ONTO M2 WEST TILL N12 AND STREIGHT BACK TO FOCHVILLE THE SAME WAY.
- 7.1.1.2. Kokosi EXT 1 (Mogale Street) (Origin), FOCHVILLE MAIN TAXI RANK (Destination) -GPWRDM(KTA)0704(10000S1001FX00187308)FROM KOKOSI TAXI RANK (BEN SHIBURI STREET) INTO CHURCH STREET AND TURN RIGHT INTO DU PREEZ STREET,TURN LEFT INTO SKOOL STREET ,TURN RIGHT INTO LOSBERG STREET AND TURN LEFT INTO FOCHVILLE TAXI RANK AND GO BACK THE SAME WAY AFTER OFF LOADING AND LOADING.
- 7.1.1.3. FOCHVILLE MAIN TAXI RANK (Origin), CARLETONVILLE MAIN TAXI RANK (Destination) -GPWRDM(KTA)0703(1001FX10000M10187310)FROM FOCHVILLE LOSBERG TAXI RANK TO LOSBERG STREET ,INTO R500,PROCEED UNTILL N12 FOURWAY STOP,DRIVE STRAIGHT PAST UP TO CARLTONVILLE AND TURN LEFT INTO CARLTONVILLE TAXI RANK,OFF LOAD AND LOAD AND DRIVE BACK THE SAME ROUTE.
- 7.1.1.4. FOCHVILLE MAIN TAXI RANK (Origin), VEREENIGING TAXIDO JUCTION TAXI RANK (Destination) -GPWRDM(KTA)0705(1001FX1001I310187307)FROM FOCHVILLE LOSBERG TAXI RANK TO LOOPSPRUIT STREET, INTO R500 TO R54 INTO R553 AND TURN RIGHT UNTIL TO VEREENIGING TAXI RANK.OFF LOAD AND LOAD AND GO BACK THE SAME WAY.
- 7.1.1.5. FOCHVILLE MAIN TAXI RANK (Origin), Potchefstroom Taxi Rank (Destination) -GPWRDM(GFTS)0708(1001HD60011A10208338)DEPARTURE FROM GREATER FOCHVILLE TAXI RANK TO DESTINATION POTCHEFSROOM FROM FOCHVILLE TAXI RANK INTO TO LOSBERG STREET PROCEED TURN LEFT INTO SKOOL STREET PROCEED TURN RIGHT INTO COIN STREET PROCEED TURN LEFT INTO CHURCH STREET PROCEED TURN LEFT INTO N12 PROCEED STRAIGHT INTO POTCHEFSTROOM TOWN TURN RIGHT INTO POTGIETER STREET PROCEED INTO GOUW STRAIGHT INTO MAIN TAXI RANK AND RETURN.
- 7.1.1.6. MPONENG MINE TAXI RANK (Western Deep levels South) (Origin), Ladybrand (Ladybrand) (Destination) -

GPWRDM(GFTS)0709(1001EZ72012T10208339)DEPARTURE FROM MPONENG-MINE TO DESTINATION MASERU – BORDER

FROM MPONENG MINE TAXI RANK TURN LEFT INTO N12, PROCEED ON ROUTE TURN RIGHT INTO R500 PROCEED ENTER PARYS TOWN PROCEED ON BREE STREET THROUGH VREDEFORD PROCEED ON R72 TO KROONSTAD JOIN N1 HIGHWAY PROCEED ON R76 PROCEED ON R720 VIA STEYNSRUS PROCEED ON R70 VIA SENEGAL PROCEED ON R707 VIA MARGUAD PROCEED ON R708 VIA CLOCOLAN PROCEED ON R26 VIA PREHISTORIC ROCK PRINTINGS VIA LADYBRAND STRAIGHT TO MASERU BORDER IN THE REPUBLIC OF SOUTH AFRICA AND RETURN.

7.1.1.7. FOCHVILLE MAIN TAXI RANK (Origin), Mahikeng Taxi Rank (Destination) -GPWRDM(GFTS)0706(1001HD6000YX10208333)DEPARTURE FROM GREATER FOCHVILLE TAXI RANK TO DESTINATION MAHIKENG FROM FOCHVILLE TAXI RANK INTO LOSBERG STREET PROCEED TURN LEFT INTO SKOOL STREET PROCEED TURN RIGHT INTO COIN STREET PROCEED TURN LEFT INTO CHURCH STREET PROCEED LEFT INTO N12 PROCEED TRUN RIGHT INTO BLYVOOR MINE PROCEED TURN LEFT TO WELVERDIND PROCEED WELVERDIEND STRAIGHT TO KLERKSKRAAL PROCEED LEFT TO VENTERSDORP PROCEED STRAIGHT TO COLIGNY PROCEED STRAIGHT TO LICHTENBERG PROCEED STRAIGHT TO ITSOSENG PROCEED STRAIGHT TO MAHIKENG MAIN TAXI RANK AND RETURN.

1) AOGPGP0126064 2) JF TEIXEIRA DIAS 6612145085086 1	3) 710 KGOMOYAHLABA STREET, BEKKERSDAL, WESTONARIA, 1779 GREATER WESTONARIA TRANSPORT SERVICES
4) not available New OL	5) 1 x 15 (Seating)
6)	Gazette Number: GPGWR367(MBT (21 Feb 2019)

7.1.) Proposed List of Routes

- 7.1.1.) Minibus taxi-type service
- 7.1.1.1. BEKKERSDAL MAIN TAXI RANK KHOMO-EA-HLABA (Origin), LEEUDOORN MINE TAXI RANK (Destination) -GPWRDMGWTS0511(1001H51001GY00051613)FROM BEKKERSDAL MAIN TAXI RANK, LOAD, TURN RIGHT INTO KHOMO-EA-HLABA STREET, PROCEED TO R28 ROAD, TURN LEFT INTO R28, THEN TURN RIGHT INTO N12, LEADING TO POTCHEFSTROOM, THEN TURN LEFT INTO A PRIVATE ROAD, DROP OFF AND LOAD, PROCEED PASS GLENHARVIE, THEN TURN RIGHT INTO A PRIVATE ROAD LEADING TO LEEUDORN MINE TAXI RANK DROP OFF AND LOAD AND RETURN THE SAME ROUTE.
- 7.1.1.2. WESTONARIA MAIN TAXI RANK (DAVIES STREET) (Origin), LIBANON MINE TAXI RANK (Destination) -GPWRDMGWTS0514(1000VO1001GZ00051614)FROM WESTONARIA DAVIES STREET TAXI RANK, LOAD, TURN LEFT INTO PRESIDENT STYN STREET, TURN RIGHT INTO BOTHA STREET WHICH JOINS BRIDGES STREET, THEN PROCEED STRAIGHT TO LIBANON MINE TAXI RANK. DROP OFF AND LOAD. AND RETURN THE SAME ROUTE
- 7.1.1.3. WESTONARIA MAIN TAXI RANK (DAVIES STREET) (Origin), CARLETONVILLE MAIN TAXI RANK (Destination) -GPWRDMGWTS0528(1000VO10000M10051617)FROM DAVIES STREET TAXI RANK, LOAD, PROCEED INTO ALLEN STREET, TURN RIGHT INTO BOTHA STREET, TURN LEFT INTO LIBANON GOLD MINE PRIVATE ROAD, THEN TURN RIGHT INTO N12 (JOHANNESBURG-POTCHEFSTROOM ROAD), THEN TURN RIGHT INTO R501, PROCEED PASS COROBRICK, DROP OFF, PROCEED TO EAST-DRIEFONTEIN ROAD, DROP OFF, PROCEED TO WEST-DRIEFONTEIN ROAD, DROP OFF, PROCEED TO FOUR WAY STOP, TURN INTO AGNEW STREET, PROCEED OVER RAILWAY LINE INTO AGATE STREET,PROCEED PASS ANNAN ROAD, THEN TURN INTO ONYX AVENUE, THEN TURN LEFT INTO CARLETONVILLE TAXI RANK, DROP OFF AND LOAD. AND BACK SAME ROUTE.
- 7.1.1.4. BEKKERSDAL MAIN TAXI RANK KHOMO-EA-HLABA (Origin), LIBANON MINE TAXI RANK (Destination) -GPWRDMGWTS0513(1001H51001GZ00050376)FROM BEKEKRSDAL MAIN RANK, LOAD, TURN LEFT INTO KHOMO-EA-HLABA STREET, PROCEED TO R28 ROAD,TURN LEFT INTO R28, TURN RIGHT INTO VANDERBIJL STREET, TURN LEFT AND PROCEED OVER THE RAIL-WAY CROSSING,THEN TURN RIGHT AND LEFT THEN PROCEED STRAIGHT AND TURN RIGHT INTO BRIDGES STREET, PROCEED STRAIGHT TO LIBANON MINE TAXI RANK, DROP OFF AND LOAD RETURN USING SAME ROUTE BACK TO BEKKERSDAL
- 7.1.1.5. BEKKERSDAL MAIN TAXI RANK KHOMO-EA-HLABA (Origin), POORTJIE MAIN TAXI RANK (Destination) -GWRDMGWTS0539(1001H51001H000050377)FROM BEKKERSDAL KHOMO-EA-HLABA TAXI RANK, LOAD, TURN LEFT INTO KHOMO-EA-HLABA STREET, PROCEED AND TURN LEFT INTO R28, PROCEED PASS FOURWAY STOP (JHB-POTCH), PROCEED ON R28 AND ENTER POORTJIE MAIN TAXI RANK, DROP OFF AND LOAD AND BACK USING SAME ROUTE TO BEKKERSDAL VIA WESTONARIA

- 7.1.1.6. BEKKERSDAL MAIN TAXI RANK KHOMO-EA-HLABA (Origin), KLOOF MINE TAXI RANK (Destination) -GPWRDMGWTS0519(1001H51001GX00050378)FROM BEKKERSDAL MAIN RANK INTO KHOMO-EA-HLABA STREET, LOAD, TURN LEFT INTO R28, PROCEED PAST SIMUNYE SETTLEMENT INTO FOURWAY STOP, THEN TURN RIGHT INTO N12, PROCEED TILL PROTEA, DROP OFF AND LOAD ALONG THE ROAD, PROCEED TILL LIBANON PRIVATE ROAD, DROP OFF AND PICK UP ALONG THE ROAD, PROCEED AND TURN LEFT INTO GLENHARVIE PRIVATE ROAD, PROCEED AND TURN LEFT INTO BARNSKLOOF DRIVE, DROP OFF AND PICK UP NEXT TO TOTAL GARAGE, PROCEED AND DROP OFF ALONG THE ROAD TILL STOP SIGN, THEN TURN LEFT INTO WATERSKLOOF STREET, PROCEED PASSING FOUR-WAY STOP, TURN RIGHT INTO BLOMSKLOOF STREET, DROP OFF AND PICK UP AT SPAR, PROCEED AND TURN RIGHT INTO DEVILLIERS KLOOF STREET, DROP OFF AND PICK UP AT SPAR, PROCEED AND TURN LEFT INTO GLENHARVIE/KLOOF PRIVATE ROAD, PROCEED PASS KLOOF MINE OFFICES, DROP OFF AND PICK UP ALONG THE ROAD, PROCEED AND DROP OFF/PICK WAY STOP AND TURN LEFT INTO KLOOF MINE TAXI RANK, DROP OFF AND LOAD AND BACK THE SAME ROUTE.
- 7.1.1.7. BEKKERSDAL MAIN TAXI RANK KHOMO-EA-HLABA (Origin), ELISBURG MINE TAXI RANK (Destination) -GPWRDMGWTS0518(1000141001GW00050379)FROM BEKKERSDAL MAIN RANK INTO KHOMO-EA-HLABA STREET, LOAD; PROCEED TO R28 ROAD, TURN LEFT INTO R28, THEN PROCEED STRAIGHT AND CROSS THE FOUR WAY STOP, DROP OFF AND PICK UP, THEN TURN RIGHT INTO A ROAD WHICH PASSES HILLSHAVEN, THEN TURN LEFT INTO A ROAD LEADING TOWARD THE MINE AND TURN LEFT INTO A PRIVATE MINE ROAD LEADING TO ELISBURG MINE RANK AND RETURN THE SAME ROUTE
- 7.1.1.8. WESTONARIA MAIN TAXI RANK (DAVIES STREET) (Origin), RANDFONTEIN STATION MAIN TAXI RANK (Destination) - GPWRDMGWTS0526(1001GT1001G110050407)FROM FORBES STREET TAXI RANK, LOAD, PROCEED INTO FORBES STREET, PROCEED INTO BOTHA STREET, PROCEED UP TO EDWARDS STREET, TURN RIGHT INTO R28, PROCEED TO PEZVALLEY ROAD, DROP OFF, PROCEED TO SEGAETSHO ROAD DROP OFF, PROCEED TO NGQONYELA STREET, DROP OFF, PROCEED TO FOUR-WAY STOP, DROP OFF, PROCEED TO MAIN REEF ROAD IN RANDFONTEIN, TURN LEFT INTO TWEEDE STREET, TURN RIGHT INTO VILLAGE STREET, DROP OFF, PROCEED TO SUTHERLAND STREET, TURN LEFT INTO RANDFONTEIN STATION TAXI RANK, DROP OFF AND LOAD AND RETURN THE SAME ROUTE.
- 7.1.1.9. BEKKERSDAL MAIN TAXI RANK KHOMO-EA-HLABA (Origin), POORTJIE MAIN TAXI RANK (Destination) -GPWRDMGWTS0516(1000141001H000050380)FROM BEKKERSDAL MAIN RANK KHOMO-EA-HLABA STREET, LOAD, TURN LEFT INTO R28, PROCEED PAST SIMUNYE SETTLEMENT, PROCEED PASS FOUR WAY STOP, PROCEED ALONG R28 TO ENGEN GARAGE, DROP OFF AND PICK UP, THEN PROCEED STRAIGHT ALONG A ROAD LEADING TO VEREENIGING THEN TURN LEFT INTO A ROAD LEADING TO POORTJIE TAXI RANK, DROP OFF AND LOAD AND RETURN THE SAME ROUTE.
- 7.1.1.1 WESTONARIA MAIN TAXI RANK (DAVIES STREET) (Origin), WESTERN AREAS MINE MAIN TAXI RANK (Destination) - GPWRDMGWTS0508(1000141001GV00050381)FROM WESTONARIA DAVIES STREET RANK, LOAD, PROCEED INTO PRESIDENT STREET, PROCEED INTO VAN RIEBECK STREET, PROCEED INTO NEPTUNUS STREET, THEN TURN RIGHT INTO R28, PROCEED AND TURN LEFT INTO N12, THEN TURN RIGHT INTO A PRIVATE ROAD LEADING STRAIGHT TO WESTERN AREAS MINE TAXI RANK, DROP OFF AND LOAD AND RETURN THE SAME ROUTE.
- 7.1.1.1 BEKKERSDAL MAIN TAXI RANK KHOMO-EA-HLABA (Origin), LEEUDOORN MINE TAXI RANK (Destination) -GPWRDMGWTS0533(1000141001GY00050382)FROM BEKKERSDAL MAIN RANK, LOAD, TURN LEFT INTO KHOMO-EA-HLABA STREET, PROCEED AND TURN LEFT INTO R28, THEN TURN RIGHT INTO N12, TURN LEFT INTO PRIVATE ROAD PASSING GLENHARVIE, THEN TURN RIGHT INTO LEEUDORN MINE TAXI RANK, DROP OFF AND LOAD. AND RETURN SAME ROUTE
- 7.1.1.1 BEKKERSDAL MAIN TAXI RANK KHOMO-EA-HLABA (Origin), LIBANON MINE TAXI RANK (Destination) -GPWRDMGWTS0534(1000141001GZ00050383)FROM BEKEKRSDAL MAIN RANK, LOAD, TURN LEFT INTO KHOMO-EA-HLABA STREET, PROCEED AND TURN LEFT INTO R28, TURN RIGHT INTO VANDERBIJL STREET, TURN LEFT AND PROCEED OVER RAILWAY LINE, TURN RIGHT INTO BRIDGES STREET, THEN PROCEED STRAIGHT TO LIBANON MINE TAXI RANK, DROP OFF AND LOAD RETURN USING SAME ROUTE BACK TO BEKKERSDAL
- 7.1.1.1 BEKKERSDAL MAIN TAXI RANK KHOMO-EA-HLABA (Origin), KLOOF MINE TAXI RANK (Destination) -GWRDMGWTS0536(1000141001GX00050384)FROM BEKKERSDAL MAIN RANK, LOAD, TURN LEFT INTO KHOMO-EA-HLABA STREET, PROCEED AND TURN LEFT INTO R28, TURN RIGHT INTO N12, THEN TURN LEFT INTO ROAD PASSING GLENHARVIE, THEN TURN LEFT INTO PRIVATE ROAD LEADING STRAIGHT TO KLOOF MINE TAXI RANK, DROP OFF AND LOAD AND RETURN BACK SAME ROUTE

- 7.1.1.1 BEKKERSDAL MAIN TAXI RANK KHOMO-EA-HLABA (Origin), CARLETONVILLE MAIN TAXI RANK (Destination) -GPWRDMGWTS0535(10001410000M10050385)FROM BEKKERSDAL MAIN RANK, LOAD, TURN LEFT INTO KHOMO-EA-HLABA STREET, PROCEED AND TURN LEFT INTO R28, PROCEED TILL FOUR-WAY STOP (JHB-POTCH), TURN RIGHT INTO N12 WEST, PROCEED AND TURN RIGHT INTO R501, PROCEED UNTIL FOUR-WAY STOP, TURN RIGHT INTO ADNEW STREET, PROCEED OVER RAILWAY LINE INTO AGATE STREET, PROCEED ACROSS ANNAN ROAD, PROCEED INTO ONXY AVENUE, THEN TURN LEFT INTO CARLETONVILLE TAXI RANK, DROP OFF AND LOAD AND BACK THE SAME ROUTE
- 7.1.1.1 BEKKERSDAL MAIN TAXI RANK KHOMO-EA-HLABA (Origin), ELISBURG MINE TAXI RANK (Destination) -GPWRDMGWTS0537(1000141001GW00050386)FROM BEKKERSDAL MAIN RANK, LOAD, TURN LEFT INTO KHOMO-EA-HLABA STREET, PROCEED AND TURN LEFT INTO R28,TURN RIGHT INTO N12, PROCEED STRAIGHT UNTIL TURNING RIGHT INTO ROAD PASSING HILLSHAVEN, TURN LEFT INTO ROAD LEADING TO ELISBURG MINE TAXI RANK, DROP OFF AND LOAD AND RETURN BACK TO BEKKERSDAL PASS WESTONARIA
- 7.1.1.1 BEKKERSDAL MAIN TAXI RANK KHOMO-EA-HLABA (Origin), VENTERSPOST AND TOWNSHIP PICK UP POINT NEXT TO POST OFFICE (Destination) - GPWRDMGWTS0532(1000141001H100050387)FROM BEKKERSDAL MAIN RANK, LOAD, TURN LEFT INTO KHOMO-EA-HLABA STREET, PROCEED STRAIGHT AND PASS THE R28, TURN RIGHT INTO A ROAD LEADING TO VENTERSPOST, PROCEED AND DROP OFF AT STOP SIGN, TURN RIGHT INTO VENTERSPOST PRIVATE ROAD, PROCEED AND ENTER VENTERSPOST TOWNSHIP TEMPORARY TAXI RANK NEXT TO POST OFFICE, DROP OFF AND LOAD. RETURN BACK THE SAME ROUTE
- 7.1.1.1 BEKKERSDAL MAIN TAXI RANK KHOMO-EA-HLABA (Origin), LERATON HOSPITAL TAXI RANK (Destination) -GPWRDMGWTS0531(1000141001H910050388)FROM BEKKERSDAL MAIN RANK, LOAD, TURN LEFT INTO KHOMO-EA-HLABA STREET, TURN LEFT INTO PANYA-PANYA STREET, PROCEED TO THE NORTH WEST EXIT, TURN RIGHT INTO THE ROAD BETWEEN R28 & R558, THEN STRAIGHT AND TURN LEFT INTO R559. THEN STRAIGHT AND PASS A FOURWAY STOP, AND LEFT INTO LERATONG HOSPITAL MAIN TAXI RANK, DROP OFF AND LOAD. AND RETURN SAME ROUTE
- 7.1.1.1 BEKKERSDAL MAIN TAXI RANK KHOMO-EA-HLABA (Origin), COOKE 1, 2,3 & DOORNKOP MINE TAXI RANK (Destination) - GPWRDMGWTS0530(1000141001HA10050389)FROM BEKKERSDAL MAIN RANK, LOAD, TURN LEFT INTO KHOMO-EA-HLABA STREET, TURN LEFT INTO PANYA-PANYA STREET, THEN PROCEED TOWARDS THE NORTH-WEST, EXIT INTO THE ROAD BETWEEN R28 & R559, THEN TURN RIGHT INTO COOKE 2 MINE RANK, DROP OFF AND LOAD, PROCEED TO COOKE 3 MINE RANK, DROP OFF AND LOAD,PROCEED TO COOKE 1 MINE RANK, DROP OFF AND LOAD,RETURN BACK TO R559, PROCEED AND TURN LEFT INTO R558, PROCEED AND RETURN THE SAME ROUTE TO BEKKERSDAL
- 7.1.1.1 BEKKERSDAL MAIN TAXI RANK KHOMO-EA-HLABA (Origin), LENASIA & BARA MAIN TAXI RANK (STATRADE ROUTE MALL) (Destination) - GPWRDMGWTS0521(1000141001H200050390)FROM BEKKERSDAL MAIN RANK, RIGHT INTO KHOMO-EA-HLABA STREET, LOAD, THEN TURN LEFT INTO R28, THEN TURN LEFT INTO N12 LEADING TO JOHANNESBURG, THEN TURN RIGHT INTO R558 LEADING TO LENASIA, THEN TURN LEFT AND PROCEED OVER THE RAILWAY CROSSING, PROCEED TO MAIN RANK TRADE ROUTE MALL, DROP OFF, THEN BACK TO N12 LEADING TO JOHANNESBURG, THEN TURN LEFT INTO OLD POTCHEFSTROOM ROAD, STRAIGHT, PASS PROTEA GARDENS MALL, DROP OFF, PROCEED TO MOROKA POLICE STATION, DROP OFF ALONG THE ROAD, PROCEED TO PIMVILLE, DROP OFF, PROCEED TO BARAGWANATH TAXI RANK, DROP OFF AND LOAD AND RETURN THE SAME ROUTE.
- 7.1.1.2 BEKKERSDAL MAIN TAXI RANK KHOMO-EA-HLABA (Origin), WESTERN AREAS MINE MAIN TAXI RANK (Destination) - GPWRDMGWTS0517(1000141001GV00050391)FROM BEKKERSDAL MAIN RANK KHOMO-EA-HLABA STREET, LOAD, TURN LEFT INTO R28 PROCEED, PROCEED PAST SIMUNYE SETTLEMENT, PROCEED TO FOUR WAY STOP, DROP OFF AND LOAD THEN TURN LEFT INTO N12, THEN TURN RIGHT INTO A PRIVATE ROAD LEADING STRAIGHT TO WESTERN AREAS MINE TAXI RANK, DROP OFF AND LOAD AND RETURN THE SAME ROUTE
- 7.1.1.2 BEKKERSDAL MAIN TAXI RANK KHOMO-EA-HLABA (Origin), WESTONARIA MAIN TAXI RANK (EDWARD STREET) (Destination) - GPWRDMGWTS0505(1000141001GU00050392)FROM BEKKERSDAL MAIN TAXI RANK, LOAD, TURN RIGHT INTO KHOMO-EA-HLABA STREET, PROCEED AND TURN LEFT INTO R28, PROCEED AND TURN RIGHT INTO VAN DER BEIJL STREET. DROP OFF AND PICK UP, PROCEED TO GRINAKER, DROP OFF AND PICK UP, THEN TURN LEFT TO RAILWAY CROSSING, THEN TURN RIGHT INTO INDUSTRIAL AREA INTO DARFCALL STREET, PROCEED AND TURN LEFT INTO EDWARD AVENUE, PROCEED AND TURN RIGHT INTO THE

WESTONARIA EDWARD STREET TAXI RANK. DROP OFF AND LOAD.

RETURN THE SAM EROUTE

ALTERNATIVELY: FROM R28, DROP OFF AT REAKAGA ROAD, PROCEED AND TURN BACK INTO EDWARD STREET, PROCEED ON EDWARD AND DROP OFF ALONG THE ROAD, PROCEED UNTIL YOU EBTER THE WESTONARION EDWARD STREET TAXI RANK

RETURN: TURN RIGHT INTO FORBES STREET, TURN LEFT INTO BOTHA STREET, TURN RIGHT INTO EDWARD STREET, AND PROCEED THROUGH THE SAME ROUTE TO BEKKERSDAL MAIN TAXI RANK.

- 7.1.1.2 BEKKERSDAL MAIN TAXI RANK KHOMO-EA-HLABA (Origin), CARLETONVILLE MAIN TAXI RANK (Destination) -GPWRDMGWTS0529(10001410000M10050393)FROM BEKKERSDAL TAXI RANK ON KHOMO-EA-HLABA STREET, LOAD, TURN LEFT INTO R28, PROCEED PAST SIMUNYE SETTLEMENT UNTIL FOURWAY STOP (JOHANNESBURG-POTCHEFSTROOM). TURN RIGHT INTO N12 WEST, PROCEED AND TURN RIGHT INTO R501, PROCEED TO COROBRICK, DROP OFF, PROCEED TO EAST-DRIEFONTEIN ROAD, DROP OFF, PROCEED TO WEST-DRIEFONTEIN ROAD, DROP OFF, PROCEED TO FOURWAY STOP, TURN RIGHT INTO AGNEW ROAD, PROCEED OVER RAILWAY LINE INTO AGATE STREET, PROCEED PASS ANNAN ROAD, THEN TURN INTO ONXY AVENUE, AND THEN TURN LEFT INTO CARLETONVILLE TAXI RANK, DROP OFF AND LOAD AND BACK THE SAME ROUTE
- 7.1.1.2 BEKKERSDAL MAIN TAXI RANK KHOMO-EA-HLABA (Origin), JOHANNESBURG WANDERES MAIN RANK (Destination) - GPWRDMGWTS0524(1000141001H600050394)FROM BEKKERSDAL TAXI RANK, LOAD, PROCEED INTO KHOMO-EA-HLABA STREET, PROCEED PASS BEKKERSDAL WEST CLINIC UNTIL STOP SIGN, TURN RIGHT INTO R28. AT THE FOUR-WAY STOP, TURN LEFT INTO N12, PROCEED PASS ZUURBEKOM GARAGE, DROP OFF AND PICK UP, PROCEED TO LENZ N12 ROBOT, DROP OFF ALONG THE ROAD, PROCEED PASS THE SOWETO TURN-OFF, PROCEED ON N12, TURN LEFT INTO M2 EAST AND THEN TURN INTO RISSIK STREET. TURN RIGHT INTO BREE STREET AND THEN TURN LEFT INTO WANDERERS STREET, PROCEED AND ENTER WANDERES TAXI RANK. DROP OFF AND LOAD AND BACK THE SAME ROUTE.
- 7.1.1.2 BEKKERSDAL MAIN TAXI RANK KHOMO-EA-HLABA (Origin), MACHAENENG TAXI RANK (Destination) -GPWRDMGWTS0547(1000141001H800050395)FROM BEKKERSDAL TAXI RANK, LOAD, TURN LEFT INTO KHOMO-EA-HLABA STREET, PROCEED AND TURN LEFT INTO R28 TO VEREENIGING, PROCEED AND PASS THE JHB-POTCH FOUR-WAY STOP. PROCEED ON R28 AND TURN LEFT INTO GOLDEN HIGHWAY, AND TURN RIGHT INTO EVATON. COLLECT HAWKERS FROM THE FOLLOWING ADDRESS – 293 AVENDAL RD, 276 BATES ROAD, 293 WEST ROAD, 380 AVONDAL ROAD, 277 AVONDAL RD BACK THE SAME ROUTE
- 7.1.1.2 WESTONARIA MAIN TAXI RANK (FORGES STREET) (Origin), RANDFONTEIN STATION MAIN TAXI RANK (Destination) - GPWRDMGWTS0501(1001GT1001G110050397)FROM WESTONARIA FORBES STREET MAIN TAXI RANK, LOAD, PROCEED INTO FORBES STREET, PROCEED INTO BOTHA STREET, PROCEED TO EDWARD STREET, PROCEED INTO R28, DROP-OFF AND LOAD NEXT TO SEGAETSHO ROAD, PROCEED TO NGQONYELA STREET, DROP -OFF AND PICK UP, PROCEED TO FOUR WAYS STOP, DROP OFF, PROCEED TO RANDFONTEIN MAIN REEF ROAD AND THEN TURN LEFT INTO TWEEDE STREET, TURN RIGHT INTO VILLAGE STREET, DROP OFF, PROCEED TO SUTHERLAND STREET, TURN RIGHT INTO RANDFONTEIN STATION MAIN TAXI RANK, DROP OFF AND LOAD. RETURN THE SAME ROUTE
- 7.1.1.2 BEKKERSDAL MAIN TAXI RANK KHOMO-EA-HLABA (Origin), RANDFONTEIN STATION MAIN TAXI RANK (Destination) - GPWRDMGWTS0525(1000141001G110050398)FROM KHOMO-EA-HLABA STREET, LOAD, TURN RIGHT INTO R28 TO RANDFONTEIN, PROCEED TO PELZVALLEY ROAD, DROP OFF AND PICK UP ALONG THE ROAD, PROCEED TO SEGAETSHO ROAD, DROP OFF AND PICK UP, PROCEED TO NGQONYELA STREET, DROP OFF AND PICK UP, PROCEED TO FOUR WAY STOP, DROP OFF, PROCEED TO RANDFONTEIN MAIN REEF ROAD, TURN LEFT INTO TWEEDE STREET, AND TURN RIGHT INTO VILLAGE STREET, DROP OFF, PROCEED TO SUTHERLAND STREET, TURN LEFT AND ENTER RANDFONTEIN STATION MAIN TAXI RANK, DROP OFF AND LOAD AND RETURN SAME ROUTE.
- 7.1.1.2 WESTONARIA MAIN TAXI RANK (DAVIES STREET) (Origin), LEEUDOORN MINE TAXI RANK (Destination) -GPWRDMGWTS0512(1000VO1001GY00050399)FROM WESTONARIA DAVIES STREET MAIN RANK, LOAD, TURN LEFT INTO PRESIDENT STEIN STREET, PROCEED AND TURN RIGHT INTO VAN BIEBEEK STREET, TURN RIGHT INTO JAN BLIGNAUT ROAD, PROCEED AND JOIN N12 LEADING TO POTCEFSTROOM, THEN TURN LEFT INTO A PRIVATE ROAD, DROP OFF AND LOAD, PROCEED PASS GLENHARVIE, THEN TURN RIGHT INTO A PRIVATE ROAD LEADING TO LEEUDORN MINE TAXI RANK, DROP OFF AND LOAD AND RETURN THE SAME ROUTE
- 7.1.1.2 WESTONARIA MAIN TAXI RANK (DAVIES STREET) (Origin), POORTJIE MAIN TAXI RANK (Destination) -GPWRDMGWTS0515(1000VO1001H000050400)FROM WESTONARIA DAVIES STREET RANK, LOAD, PROCEED

INTO PRESIDENT STREET, PROCEED INTO NEPTUNUS STREET, THEN TURN RIGHT INTO R28, PROCEED PASS FOUR WAY STOP, ALONG R28 DROP OFF, PROCEED TO ENGEN GARAGE DROP OFF AND PICK UP, PROCEED TO JACHFONTEIN, DROP OFF AND PICK UP, PROCEED AND TURN LEFT INTO A ROAD LEADING TO POORTJIE MAIN RANK, DROP OFF AND LOAD AND RETURN THE SAME ROUTE

- 7.1.1.2 BEKKERSDAL MAIN TAXI RANK KHOMO-EA-HLABA (Origin), WESTERN AREAS MINE MAIN TAXI RANK (Destination) - GPWRDMGWTS0538(1000VO1001GV00050401)FROM BEKKERSDAL MAIN TAXI RANK, LOAD, TURN LEFT INTO KHOMO-EA-HLABA STREET, TURN LEFT INTO R28, PROCEED PAST SIMUNYE SETTLEMENT, TURN LEFT INTO N12, THEN TURN RIGHT INTO PRIVATE ROAD LEADING TO WESTERN AREAS MINE TAXI RANK, DROP OFF AND LOAD. AND RETURN THE SAME ROUTE
- 7.1.1.3 WESTONARIA MAIN TAXI RANK (DAVIES STREET) (Origin), ELISBURG MINE TAXI RANK (Destination) -GPWRDMGWTS0509(1000VO1001GW00050402)FROM WESTONARIA DAVIES STREET RANK, LOAD, PROCEED INTO PRESIDENT STREET, PROCEED INTO VAN RIEBEECK STREET, PROCEED INTO NEPTUNUS STREET, THEN TURN RIGHT INTO R28, PROCEED PASS FOUR WAY STOP, DROP OFF AND PICK UP ALONG R28, PROCEED INTO R28 ROAD LEADING TO VEREENIGING, THEN TURN RIGHT INTO A PRIVATE ROAD PASSING HILLSHAVEN, DROP OFF AND PICK UP, THEN PROCEED INTO D1520 ROAD, TURN LEFT INTO A PRIVATE ROAD LEADING TO ELISBURG MINE TAXI RANK. DROP OFF AND LOAD AND RETURN THE SAME ROUTE.
- 7.1.1.3 WESTONARIA MAIN TAXI RANK (DAVIES STREET) (Origin), LENASIA & BARA STATION MAIN TAXI RANK (TRADE ROUTE MALL) (Destination) GPWRDMGWTS0522(1000VO1001H300050403)FROM WESTONARIA DAVIES STREET RANK, LOAD, PROCEED INTO PRESIDENT STREET, PROCEED INTO VAN RIEBEECK STREET, PROCEED INTO NEPUTUNUS STREET, TURN RIGHT INTO R28, THEN LEFT INTO N12, PROCEED TO ZUURBEKOM GARAGE, DROP OFF AND LOAD, PROCEED INTO R558, LEADING TO LENASIA, PROCEED OVER THE RAILWAY CROSSING, PROCEED TO TRADE ROUTE MALL MAIN RANK, DROP OFF BACK, RETURN BACK TO N12 LEADING TO JOHANNESBURG, THEN TURN LEFT INTO OLD POTCHEFSTROOM ROAD, PROCEED TO PROTEA GARDEN MALL, DROP OFF, PROCEED TO MOROKA POLICE STATION, DROP OFF ALONG THE ROAD, PROCEED TO PIMVILLE, DROP OFF ALONG THE ROAD , PROCEED TO BARAGWANATH TAXI RANK, DROP OFF AND LOAD.

AND RETURN THE SAME ROUTE

- 7.1.1.3 WESTONARIA MAIN TAXI RANK (DAVIES STREET) (Origin), KLOOF MINE TAXI RANK (Destination) -GPWRDMGWTS0510(1000VO1001GX00050404)FROM WESTONARIA DAVIES STREET TAXI RANK, LOAD, TURN LEFT INTO PRESIDENT STYN STREET, TURN RIGHT INTO VAN RIEBEECK STREET, TURN RIGHT INTO JAN BLIGNAUT STREET, THEN TURN RIGHT INTO N12 LEADING TO POTCHEFSTROOM, THEN TURN LEFT INTO A PRIVATE ROAD, DROP OFF AND PICK UP, TURN LEFT INTO BURNSKLOOF DRIVE, DROP OFF NEXT TO TOTAL GARAGE, PROCEED AND TURN LEFT INTO WATERKLOOF STREET, PROCEED PASS FOURWAY STOP, TURN RIGHT INTO BLOMSKLOOF DRIVE, PROCEED AND DROP OFF AND PICK UP AT SPAR, PROCEED AND TURN RIGHT INTO DE VILLIERSKLOOF STREET, DROP OFF, PROCEED AND TURN LEFT INTO DROP OFF, TURN BACK AT PINE STREET AND RETURN ALONG PROTEA AVENUE, TURN LEFT INTO GLENHARVIE ROAD, PROCEED PASS KLOOF MINE MAIN OFFICES, PROCEED AND TURN LEFT INTO THE KLOOF OLD POST OFFICES, PROCEED AND TURN RIGHT INTO THE MINE MAIN GATE, PROCEED INTO THE MINE TAXI RANK, DROP OFF AND LOAD.RETURN THE SAME ROUTE
- 7.1.1.3 WESTONARIA MAIN TAXI RANK (EDWARD STREET) (Origin), COOKE 3 MINE TAXI RANK (Destination) -GPWRDMGWTS0527(1001GU1001HB10050405)FROM WESTONARIA EDWARD STREET MAIN TAXI RANK, LOAD, TURN RIGHT FORBES STREET, PROCEED AND TURN LEFT INTO VAN REEBIEK STREET, TURN LEFT INTO NEPTUNUS STREET, TURN RIGHT INTO R28, TURN LEFT INTO N12, PROCEED PASS SIMUNYE EXT 4, TURN LEFT INTO COOK SECTION PRIVATE RD, PROCEED ACROSS RAILWAY LINE, PROCEED AND ENTER COOK 3 MINE TAXI RANK, DROP OFF AND LOAD. RETURN THE SAME ROUTE
- 7.1.1.3 WESTONARIA MAIN TAXI RANK (DAVIES STREET) (Origin), VENTERSPOST AND TOWNSHIP PICK UP POINT NEXT TO POST OFFICE (Destination) - GPWRDMGWTS0520(1001GU1001H100050406)FROM WESTONARIA FORBES RANK, LOAD, TURN LEFT INTO FORBES STREET, THEN LEFT INTO CONDRINGTON STREET, THEN RIGHT OVER THE RAILWAY CROSSING, PROCEED AND TURN LEFT INTO VANDERBIJL STREET, PROCEED STRAIGHT TO VENTERPOST MINE, DROP OFF AND LOAD, THEN PROCEED TO VENTERPOST TOWNSHIP, DROP OFF AND LOAD. AND RETURN THE SAME ROUTE.

- 1) AOGPGP0126110 2) MN NDLELA 8807166170084
- 3) 2558 EKUTHULENI STREET, KAGISO II, MOGALE CITY, 1754 GREATER KRUGERSDORP TAXI ASSOCIATION

4) not available New OL

6)

5) 1 x 15 (Seating)

Gazette Number: GPGWR367(MBT (21 Feb 2019)

7.1.) Proposed List of Routes

7.1.1.) Minibus taxi-type service

- 7.1.1.1. Kagiso Ext 12 Main Taxi Rank (Origin), Leratong Hospital Main Taxi Rank (Destination) -GPWRDMGKTA0418(1001FC1000CO00050130)FROM KAGISO EXT 12 MAIN TAXI RANK, LOAD, TURN RIGHT INTO GEBA STREET, PROCEED AND TURN RIGHT INTO MAIN REEF ROAD, PROCEED AND TURN LEFT INTO ADCOCK STREET, TURN LEFT INTO THE LERATONG HOSPITAL MAIN TAXI RANK, DROP OFF AND LOAD.RETURN BACK USING SAME ROUTE
- 7.1.1.2. Kagiso Ext 12 Main Taxi Rank (Origin), CHAMDOR PILLANS STREET DROP OFF AND PICK UP POINT (Destination) -GPWRDMGKTA0419(1001FC1001FE00050131)FROM KAGISO EXT 12 MAIN TAXI RANK, LOAD, TURN RIGHT INTO GEBA STREET, TURN LEFT INTO JACOB STREET, PROCEED AND TURN RIGHT INTO FRANSEN STREET, TURN LEFT INTO MCLEAN STREET AND TURN LEFT INTO PILLANS STREET, DROP OFF AND LOAD, PROCEED AND TURN LEFT INTO JACOB STREET, TURN RIGHT INTO GEBA AND PROCEED TO KAGISO EXT 12 MAIN TAXI RANK.
- 7.1.1.3. KAGISO EXT 12, 13, 14 MAIN TAXI RANK AT GEBA STREET (Origin), Monument Shopping Center Taxi Rank (Krugersdorp) (Destination) - GPWRDMGKTA0417(1001FF1000CW00050132)FROM KAGISO EXT 12, 13, 14 MAIN TAXI RANK AT GEBA STREET, LOAD, TURN RIGHT INTO GEBA STREET, TURN LEFT INTO JACOB STREET, AND TURN RIGHT FRASEN STREET, TURN RIGHT INTO MCLEAN, TURN LEFT INTO ADCOCK STREET, PROCEED PASS MAIN STREET, TURN RIGHT INTO BARRAT STREET, TURN LEFT INTO VOORTREKKER ROAD, PROCEED AND TURN RIGHT INTO MONUMENT SHOPPING COMPLEX MAIN TAXI RANK, DROP OFF AND LOAD, RETURN USING THE SAME ROUTE BACK TO KAGISO EXT 12, 13 AND 14 TAXI RANK AT GEBA STREET.
- 7.1.1.4. KAGISO EXT 6 TEMPORARY ALLOCATED TAXI RANK (BOMENO STREET) (Origin), LERATONG HOSPITAL MAIN TAXI RANK (Destination) - GPWRDMGKTA0421(1001FH1001FB00050133)FROM KAGISO EXT 6 TEMPORARY ALLOCATED TAXI RANK, LOAD, PROCEED INTO BOMENO STREET, TURN LEFT INTO UTHWANONG STREET, PROCEED AND TURN RIGHT INTO GEBA STREET, TURN LEFT INTO MAIN REEF ROAD, TURN LEFT INTO ADCOCK STREET, PROCEED AND TURN LEFT INTO LERATONG HOSPITAL MAIN TAXI RANK, DROP OFF AND LOAD.RETURN USING SAME ROUTE.
- 7.1.1.5. Kagiso Ext 12 Main Taxi Rank (Origin), LUIPAARDSVLEI STATION MAIN TAXI RANK (Destination) -GPWRDMGKTA0416(1001FC1000CV00050134)FROM KAGISO EXT.12 MAIN TAXI RANK, LOAD, TURN RIGHT INTO GEBA STREET, PROCEED AND TURN LEFT INTO JACOB STREET, PROCEED AND TURN RIGHT INTO FRANSEN STREET, PROCEED AND TURN RIGHT INTO MACLEAN STREET, PROCEED AND TURN LEFT INTO ADCOCK STREET, PROCEED PASS MAIN REEF ROAD, TURN LEFT INTO BARRAT ROAD, TURN LEFT INTO THE LUIPAARDSVLEI STATION MAIN TAXI RANK, DROP OFF AND LOAD. RETURN USING THE SAME ROUTE BACK TO KAGISO MAIN TAXI RANK
- 7.1.1.6. Kagiso Main Taxi Rank (Kagiso) (Origin), Leratong Hospital Main Taxi Rank (Destination) -GPWRDMGKTA0423(1000CB1000CO00050135)FROM KAGISO MAIN TAXI RANK, LOAD, TURN LEFT INTO KAGISO AVENUE, PROCEED TO KAGISO MALL, DROP OFF, TURN LEFT INTO MAIN REEF AND TURN LEFT NTO ADCOCK STREET, PROCEED AND TURN LEFT INTO LERATONG HOSPITAL MAIN TAXI RANK, DROP OFF AND LOAD. RETURN USING SAME ROUTE.
- 7.1.1.7. KAGISO MAIN TAXI RANK (SONOP GARAGE) (Origin), Johannesburg Temporary allocated Taxi Rank (C/o Plein and King George Street) (Destination) - GPWRDMGKTA0404(1001F91001F710050136)FROM KAGISO MAIN TAXI RANK, LOAD, TURN RIGHT INTO KAGISO AVENUE, PROCEED AND JOIN TUDOR ROAD. TURN LEFT INTO STATION STREET AND TURN RIGHT INTO WINDSOR ROAD, PROCEED AND TURN LEFT INTO LUIPAARD STREET, TURN RIGHT INTO BARRAT ROAD, PROCEED INTO ONTDEKKERS ROAD, PROCEED INTO SMITH STREET, TURN RIGHT INTO KING GEORGE STREET, TURN RIGHT INTO NOORD STREET, DROP OFF AND LOAD.
- 7.1.1.8. Kagiso Main Taxi Rank (Kagiso) (Origin), Chamdor Industrial area (* Round route back to origin) (Destination) -GPWRDMGKTA0403(1000CB1001F600050137)FROM KAGISO MAIN TAXI RANK, LOAD, TURN RIGHT INTO KAGISO AVENUE, TURN RIGHT INTO JACOB STREET, PROCEED AND TURN LEFT INTO FRANSEN STREET, PROCEED AND TURN RIGHT INTO MACLEAN STREET, TURN RIGHT INTO ADCOCK STREET IN CHAMDOR, DROP OFF AND LOAD, TURN BACK AND RETURN BACK USING SAME ROUTE TO KAGISO MAIN TAXI RANK.
- 7.1.1.9. Leratong Hospital Main Taxi Rank (Origin), WITPOORTJIE SHOPPING CENTER MAIN TAXI RANK (Destination) -GPWRDMGKTA0420(1000CO1001FI00050138)FROM LERATONG HOSPITAL MAIN TAXI RANK, LOAD, TURN LEFT INTO ADCOCK STREET, TURN RIGHT INTO SHANNON STREET, TURN LEFT INTO BELL STREET, TURN RIGHT INTO DUBLIN STREET AND TURN RIGHT INTO OLIVER STREET, PROCEED UNTIL PICK N' PAY SHOPPING CENTRE, DROP OFF AND LOAD. RETURN BACK USING SAME ROUTE

- 7.1.1.1 Leratong Hospital Main Taxi Rank (Origin), CHAMDOR DROP OFF AND PICK UP POINT AT FRANSEN STREET (Destination) - GPWRDMGKTA0412(1000CO1001FD00050139)FROM LERATONG HOSPITAL MAIN TAXI RANK, LOAD, TURN LEFT INTO ADCOCK STREET, TURN LEFT INTO MCLEAN STREET, PROCEED AND TURN LEFT INTO FRANSEN STREET, TURN LEFT INTO JACOB STREET AND TURN RIGHT INTO ADCOCK AVENUE, PROCEED AND TURN RIGHT INTO LERATONG HOSPITAL MAIN TAXI RANK.DROP OFF AND PICK UP ALONG THE ROUTE
- 7.1.1.1 KAGISO MAIN TAXI RANK (SONOP GARAGE) (Origin), LERATONG HOSPITAL MAIN TAXI RANK (Destination) -GPWRDMGKTA0410(1001F91001FB00050140)FROM KAGISO SONOP MAIN TAXI RANK, LOAD, TURN RIGHT INTO SEBENZISA STREET, TURN LEFT INTO MOOROSI, TURN LEFT INTO THEMBA STREET, AND TURN LEFT INTO KAGISO AVENUE, AND TURN RIGHT INTO SEBENZISA STREET, AND TURN LEFT INTO GEBA STREET, AND TURN RIGHT INTO JACOB STREET, AND TURN RIGHT INTO ADCOCK STREET, AND ENTER THE LERATONG HOSPITAL MAIN TAXI RANK, DROP OFF AND LOAD AND RETURN USING SAME ROUTE.
- 7.1.1.1 KAGISO MAIN TAXI RANK (SONOP GARAGE) (Origin), PRETORIA STATION MAIN TAXI RANK (BOSMAN STREET) (Destination) - GPWRDMGKTA0407(1001F91001FJ10050141)FROM KAGISO SONOP MAIN TAXI RANK, LOAD, TURN RIGHT INTO KAGISO AVENUE, TURN LEFT INTO STATION ROAD, TURN LEFT INTO WINDSOR STREET, TURN RIGHT INTO PARDEKRAAL ROAD, TURN LEFT INTO LUIPAARD STREET, TURN RIGHT INTO MARKET, PROCEED INTO R28, PROCEED AND JOIN N14, PROCEED UNTIL YOU ENTER BEN SCHOEMAN ROAD, PROCEED AND ENTER PRETORIA AT C-MAXIMUM PRISON ON POTGIETER STREET, TURN RIGHT INTO JACOB MAREE STREET, PROCEED AND ENTER BOSMAN STREET MAIN TAXI RANK, DROP OFF AND LOAD,

ALTENATIVELY,

FROM POTGIETER STREET, TURN LEFT INTO PROES STREET, TURN LEFT INTO JERUSALEM STREET AND PROCEED TO MARABASTAD TAXI RANK, OFFLOAD ONLY AND RETURN BACK TO BOSMAN STATION MAIN TAXI RANK.RETURN BACK THE SAME ROUTE TO KAGISO SONOP MAIN TAXI RANK

7.1.1.1 KAGISO MAIN TAXI RANK (SONOP GARAGE) (Origin), KRUGERSDORP MAIN TAXI RANK (Pretoria Street) (Destination) - GPWRDMGKTA0409(1001F91000CD00050142)FROM KAGISO SONOP MAIN TAXI RANK, LOAD, TURN RIGHT INTO KAGISO AVENUE, PROCEED TO KAGISO 1, TURN RIGHT INTO DASTILE STREET, PROCEED AND TURN LEFT INTO AINSLIE AVENUE, PROCEED AND TURN LEFT INTO MACLEAN STREET, PROCEED AND TURN RIGHT INTO TUDOR ROAD, PROCEED AND TURN LEFT INTO STATION ROAD, PROCEED AND TURN LEFT INTO WINSOR ROAD, PROCEED AND TURN RIGHT INTO R28 PAARDEKRAAL ROAD, TURN LEFT INTO COMMISSIONER STREET, TURN RIGHT INTO FOUNTAIN STREET, PROCEED AND TURN RIGHT INTO PRETORIA STREET, PROCEED AND ENTER THE KRUGERSDORP PRETORIA STREET MAIN TAXI RANK, DROP OF AND LOAD.

ALTERNATIVE ROUTE:

FROM CNR SEBENZISA AND KAGISO DRIVE MINI RANK, TURN LEFT INTO SEBENZISA DRIVE, PROCEED AND PASS KAGISO AVENUE, PROCEED AND TURN LEFT INTO MOOROSI STREET, PROCEED AND TURN LEFT INTO THEMBA DRIVE, PROCEED AND TURN LEFT INTO KAGISO AVENUE, PROCEED AND TURN LEFT INTO OTLEGA DRIVE, PROCEED AND TURN RIGHT INTO K13, PROCEED INTO PAARDEKRAAL DRIVE R28, PROCEED AND TURN LEFT INTO LUIPAARD STREET, PROCEED AND TURN RIGHT INTO MARKET STREET, PROCEED AND TURN LEFT INTO COMMISSIONER STREET, PROCEED AND TURN RIGHT INTO FOUNTAIN STREET, PROCEED AND TURN RIGHT INTO FOUNTAIN STREET, PROCEED AND TURN RIGHT INTO PRETORIA STREET, PROCEED AND ENTER THE KRUGERSDORP PRETORIA STREET MAIN TAXI RANK.

RETURN USING SAME ROUTES

- 7.1.1.1 KAGISO MAIN TAXI RANK (SONOP GARAGE) (Origin), LUIPAARDSVLEI STATION MAIN TAXI RANK (Destination) -GPWRDMGKTA0408(1001F91000CV00050143)FROM KAGISO SONOP MAIN TAXI RANK, LOAD, TURN RIGHT INTO KAGISO AVENUE, PROCEED TO KAGISO 1, TURN RIGHT INTO DASTILE STREET, PROCEED AND TURN RIGHT INTO INTO AINSLIE AVENUE, PROCEED AND TURN LEFT INTO MACLEAN STREET, PROCEED AND TURN RIGHT INTO TUDOR ROAD, PROCEED AND TURN LEFT INTO STATION ROAD, PROCEED AND TURN RIGHT INTO WINSOR ROAD, PROCEED AND TURN LEFT MAIN REEF ROAD, PROCEED AND TURN RIGHT INTO BARRAT ROAD, PROCEED AND TURN RIGHT INTO THE LUIPAARDSVLEI STATION MAIN TAXI RANK, DROP OFF AND LOAD. RETURN THE SAME ROUTE DROP OFF AND PICK UP ALONG THE ROUTE.
- 7.1.1.1 KAGISO MAIN TAXI RANK (SONOP GARAGE) (Origin), Monument Shopping Center Taxi Rank (Krugersdorp) (Destination) - GPWRDMGKTA0405(1001F91000CW00050144)FROM KAGISO SONOP MAIN TAXI RANK, LOAD, TURN RIGHT INTO KAGISO AVENUE, PROCEED TO KAGISO 1, TURN RIGHT INTO DASTILE STREET, PROCEED AND TURN LEFT INTO AINSLIE AVE, PROCEED AND TURN LEFT INTO MACLEAN STREET, PROCEED AND TURN RIGHT INTO TUDOR ROAD, PROCEED AND TURN LEFT INTO STATION ROAD, PROCEED AND TURN RIGHT INTO WINSOR ROAD, PROCEED AND TURN LEFT MAIN REEF ROAD, PROCEED AND TURN RIGHT INTO WINSOR ROAD, DROCEED AND TURN LEFT MAIN REEF ROAD, PROCEED AND TURN RIGHT INTO BARRAT ROAD, TURN LEFT RESNICK STREET, PROCEED AND TURN LEFT INTO VOORTREKKER ROAD, PROCEED AND TURN RIGHT INTO ATHOS CENTER TEMPORARY ALLOCATED TAXI RANK DROP OFF AND LOAD AND RETURN BACK USING SAME ROUTE.

- 7.1.1.1 KAGISO MAIN TAXI RANK (SONOP GARAGE) (Origin), Westgate Main Taxi Rank (Roodepoort) (Destination) -GPWRDMGKTA0406(1001F91001F810050145)FROM KAGISO SONOP MAIN TAXI RANK, LOAD, TURN RIGHT INTO KAGISO AVENUE, PROCEED INTO TUDOR ROAD, PROCEED AND TURN LEFT INTO STATION STREET, TURN LEFT INTO WINDSOR ROAD, AND TURN LEFT INTO LUIPAARD ROAD, PROCEED AND TURN RIGHT INTO BARRAT ROAD, TURN RIGHT INTO ONTDEKKERS ROAD, PROCEED AND TURN RIGHT INTO BOONEY-DOONE STREET, TURN RIGHT INTO WEST GATE SHOPPING CENTRE MAIN TAXI RANK. DROP OFF AND LOAD.RETURN BACK USING SAME ROUTE DROP OFF AND LOAD AT WILRO GATE AND PRINCESS CROSSING ON FORWARD AND RETURN TRIPS.
- 7.1.1.1 KAGISO MAIN TAXI RANK (SONOP GARAGE) (Origin), Kagiso Ext 12 Main Taxi Rank (Destination) -GPWRDMGKTA0411(1001F91001FC00050146)FROM KAGISO SONOP MAIN RANK, LOAD TURN RIGHT INTO SEBENZISA STREET, TURN RIGHT TO GEBA STREET, PROCEED PASS MAIN REEF ROAD UNTIL KAGISO EXT 12 MAIN TAXI RANK, DROP OFF AND PICK UP, TURN LEFT INTO SANPIPER STREET, PROCEED TO SWANNEVILLE AND DROP OFF ALONG THE ROUTE. RETURN TO KAGISO SONOP ON THE SAME ROUTE
- 7.1.1.1 Kagiso Main Taxi Rank (Kagiso) (Origin), Witpoortjie Shopping Center Temporary allocated Taxi Rank (Destination) -GPWRDMGKTA0402(1000CB1001F500050147)FROM KAGISO MAIN TAXI RANK, LOAD, TURN RIGHT INTO SEBENZISA DRIVE, TURN LEFT INTO GEBA STREET, TURN RIGHT INTO ADCOCK STREET, TURN RIGHT INTO SHANON STREET, TURN LEFT INTO BELL STREET, PROCEED AND TURN RIGHT INTO DUBLIN STREET, PROCEED AND TURN RIGHT INTO OLIVER STREET, TURN RIGHT INTO WITPOORTJIE SHOPPING CENTER TEMPORARY ALLOCATED TAXI RANK. DROP OFF AND LOAD AND RETURN BACK USING SAME ROUTE.
- 7.1.1.1 Kagiso Main Taxi Rank (Kagiso) (Origin), Vlakfontein Temporary Allocated Taxi Rank (Destination) -GPWRDMGKTA0401(1000CB1001F310050148)FROM KAGISO MAIN TAXI RANK, LOAD, TURN RIGHT INTO SEBENZISA DRIVE, TURN LEFT INTO GEBA STREET, PROCEED AND TURN RIGHT INTO JACOB STREET, TURN RIGHT INTO ADCOCK STREET, PROCEED INTO IMPALA ROAD, PROCEED TO VLAKFONTEIN TEMPORARY ALLOCATED TAXI RANK, DROP OFF AND LOAD AND RETURN USING SAME ROUTE
- 7.1.1.2 KAGISO EXT 8 TEMPORARY ALLOCATED TAXI RANK (OTLEGA STREET) (Origin), Leratong Hospital Main Taxi Rank (Destination) - GPWRDMGKTA0422(1001FG1000CO00050149)FROM KAGISO EXT 8 TEMPORARY ALLOCATED TAXI RANK, LOAD, PROCEED INTO OTLEGA STREET, TURN LEFT INTO GEBA STREET, TURN RIGHT INTO JACOB STREET, TURN RIGHT INTO ADCOCK STREET, TURN RIGHT INTO LERATONG HOSPITAL MAIN TAXI RANK, DROP OFF AND LOAD.RETURN USING THE SAME ROUTE

1) AOGPGP0126176 2) N.S MUSI 6110245707089 4	3) 6564 MEHLOMAKHULU STREET, KAGISO, KRUGERSDORP, 1754 GREATER KRUGERSDORP TAXI ASSOCIATION
 not available New OL 6) 	5) 1 x 15 (Seating) Gazette Number: GPGWR367(MBT (21 Feb 2019)

7.1.) Proposed List of Routes

7.1.1.) Minibus taxi-type service

- 7.1.1.1. KAGISO EXT 8 TEMPORARY ALLOCATED TAXI RANK (OTLEGA STREET) (Origin), Leratong Hospital Main Taxi Rank (Destination) - GPWRDMGKTA0422(1001FG1000CO00050149)FROM KAGISO EXT 8 TEMPORARY ALLOCATED TAXI RANK, LOAD, PROCEED INTO OTLEGA STREET, TURN LEFT INTO GEBA STREET, TURN RIGHT INTO JACOB STREET, TURN RIGHT INTO ADCOCK STREET, TURN RIGHT INTO LERATONG HOSPITAL MAIN TAXI RANK, DROP OFF AND LOAD.RETURN USING THE SAME ROUTE
- 7.1.1.2. Kagiso Main Taxi Rank (Kagiso) (Origin), Witpoortjie Shopping Center Temporary allocated Taxi Rank (Destination) -GPWRDMGKTA0402(1000CB1001F500050147)FROM KAGISO MAIN TAXI RANK, LOAD, TURN RIGHT INTO SEBENZISA DRIVE, TURN LEFT INTO GEBA STREET, TURN RIGHT INTO ADCOCK STREET, TURN RIGHT INTO SHANON STREET, TURN LEFT INTO BELL STREET, PROCEED AND TURN RIGHT INTO DUBLIN STREET, PROCEED AND TURN RIGHT INTO OLIVER STREET, TURN RIGHT INTO WITPOORTJIE SHOPPING CENTER TEMPORARY ALLOCATED TAXI RANK. DROP OFF AND LOAD AND RETURN BACK USING SAME ROUTE.
- 7.1.1.3. Kagiso Main Taxi Rank (Kagiso) (Origin), Vlakfontein Temporary Allocated Taxi Rank (Destination) -GPWRDMGKTA0401(1000CB1001F310050148)FROM KAGISO MAIN TAXI RANK, LOAD, TURN RIGHT INTO SEBENZISA DRIVE, TURN LEFT INTO GEBA STREET, PROCEED AND TURN RIGHT INTO JACOB STREET, TURN RIGHT INTO ADCOCK STREET, PROCEED INTO IMPALA ROAD, PROCEED TO VLAKFONTEIN TEMPORARY ALLOCATED TAXI RANK, DROP OFF AND LOAD AND RETURN USING SAME ROUTE
- 7.1.1.4. KAGISO MAIN TAXI RANK (SONOP GARAGE) (Origin), Westgate Main Taxi Rank (Roodepoort) (Destination) -GPWRDMGKTA0406(1001F91001F810050145)FROM KAGISO SONOP MAIN TAXI RANK, LOAD, TURN RIGHT INTO

KAGISO AVENUE, PROCEED INTO TUDOR ROAD, PROCEED AND TURN LEFT INTO STATION STREET, TURN LEFT INTO WINDSOR ROAD, AND TURN LEFT INTO LUIPAARD ROAD, PROCEED AND TURN RIGHT INTO BARRAT ROAD, TURN RIGHT INTO ONTDEKKERS ROAD, PROCEED AND TURN RIGHT INTO BOONEY-DOONE STREET, TURN RIGHT INTO WEST GATE SHOPPING CENTRE MAIN TAXI RANK. DROP OFF AND LOAD.RETURN BACK USING SAME ROUTE DROP OFF AND LOAD AT WILRO GATE AND PRINCESS CROSSING ON FORWARD AND RETURN TRIPS.

- 7.1.1.5. KAGISO MAIN TAXI RANK (SONOP GARAGE) (Origin), Kagiso Ext 12 Main Taxi Rank (Destination) -GPWRDMGKTA0411(1001F91001FC00050146)FROM KAGISO SONOP MAIN RANK, LOAD TURN RIGHT INTO SEBENZISA STREET, TURN RIGHT TO GEBA STREET, PROCEED PASS MAIN REEF ROAD UNTIL KAGISO EXT 12 MAIN TAXI RANK, DROP OFF AND PICK UP, TURN LEFT INTO SANPIPER STREET, PROCEED TO SWANNEVILLE AND DROP OFF ALONG THE ROUTE. RETURN TO KAGISO SONOP ON THE SAME ROUTE
- 7.1.1.6. KAGISO MAIN TAXI RANK (SONOP GARAGE) (Origin), LUIPAARDSVLEI STATION MAIN TAXI RANK (Destination) -GPWRDMGKTA0408(1001F91000CV00050143)FROM KAGISO SONOP MAIN TAXI RANK, LOAD, TURN RIGHT INTO KAGISO AVENUE, PROCEED TO KAGISO 1, TURN RIGHT INTO DASTILE STREET, PROCEED AND TURN RIGHT INTO INTO AINSLIE AVENUE, PROCEED AND TURN LEFT INTO MACLEAN STREET, PROCEED AND TURN RIGHT INTO TUDOR ROAD, PROCEED AND TURN LEFT INTO STATION ROAD, PROCEED AND TURN RIGHT INTO WINSOR ROAD, PROCEED AND TURN LEFT MAIN REEF ROAD, PROCEED AND TURN RIGHT INTO BARRAT ROAD, PROCEED AND TURN RIGHT INTO THE LUIPAARDSVLEI STATION MAIN TAXI RANK, DROP OFF AND LOAD. RETURN THE SAME ROUTE DROP OFF AND PICK UP ALONG THE ROUTE.
- 7.1.1.7. KAGISO MAIN TAXI RANK (SONOP GARAGE) (Origin), Monument Shopping Center Taxi Rank (Krugersdorp) (Destination) - GPWRDMGKTA0405(1001F91000CW00050144)FROM KAGISO SONOP MAIN TAXI RANK, LOAD, TURN RIGHT INTO KAGISO AVENUE, PROCEED TO KAGISO 1, TURN RIGHT INTO DASTILE STREET, PROCEED AND TURN LEFT INTO AINSLIE AVE, PROCEED AND TURN LEFT INTO MACLEAN STREET, PROCEED AND TURN RIGHT INTO TUDOR ROAD, PROCEED AND TURN LEFT INTO STATION ROAD, PROCEED AND TURN RIGHT INTO WINSOR ROAD, PROCEED AND TURN LEFT MAIN REEF ROAD, PROCEED AND TURN RIGHT INTO BARRAT ROAD, TURN LEFT RESNICK STREET, PROCEED AND TURN LEFT INTO VOORTREKKER ROAD, PROCEED AND TURN RIGHT INTO ATHOS CENTER TEMPORARY ALLOCATED TAXI RANK DROP OFF AND LOAD AND RETURN BACK USING SAME ROUTE.
- 7.1.1.8. KAGISO MAIN TAXI RANK (SONOP GARAGE) (Origin), PRETORIA STATION MAIN TAXI RANK (BOSMAN STREET) (Destination) - GPWRDMGKTA0407(1001F91001FJ10050141)FROM KAGISO SONOP MAIN TAXI RANK, LOAD, TURN RIGHT INTO KAGISO AVENUE, TURN LEFT INTO STATION ROAD, TURN LEFT INTO WINDSOR STREET, TURN RIGHT INTO PARDEKRAAL ROAD, TURN LEFT INTO LUIPAARD STREET, TURN RIGHT INTO MARKET, PROCEED INTO R28, PROCEED AND JOIN N14, PROCEED UNTIL YOU ENTER BEN SCHOEMAN ROAD, PROCEED AND ENTER PRETORIA AT C-MAXIMUM PRISON ON POTGIETER STREET, TURN RIGHT INTO JACOB MAREE STREET, PROCEED AND ENTER BOSMAN STREET MAIN TAXI RANK, DROP OFF AND LOAD,

ALTENATIVELY,

FROM POTGIETER STREET, TURN LEFT INTO PROES STREET, TURN LEFT INTO JERUSALEM STREET AND PROCEED TO MARABASTAD TAXI RANK, OFFLOAD ONLY AND RETURN BACK TO BOSMAN STATION MAIN TAXI RANK.RETURN BACK THE SAME ROUTE TO KAGISO SONOP MAIN TAXI RANK

7.1.1.9. KAGISO MAIN TAXI RANK (SONOP GARAGE) (Origin), KRUGERSDORP MAIN TAXI RANK (Pretoria Street) (Destination) - GPWRDMGKTA0409(1001F91000CD00050142)FROM KAGISO SONOP MAIN TAXI RANK, LOAD, TURN RIGHT INTO KAGISO AVENUE, PROCEED TO KAGISO 1, TURN RIGHT INTO DASTILE STREET, PROCEED AND TURN LEFT INTO AINSLIE AVENUE, PROCEED AND TURN LEFT INTO MACLEAN STREET, PROCEED AND TURN RIGHT INTO TUDOR ROAD, PROCEED AND TURN LEFT INTO STATION ROAD, PROCEED AND TURN LEFT INTO WINSOR ROAD, PROCEED AND TURN RIGHT INTO R28 PAARDEKRAAL ROAD, TURN LEFT INTO COMMISSIONER STREET, TURN RIGHT INTO FOUNTAIN STREET, PROCEED AND TURN RIGHT INTO PRETORIA STREET, PROCEED AND ENTER THE KRUGERSDORP PRETORIA STREET MAIN TAXI RANK, DROP OF AND LOAD.

ALTERNATIVE ROUTE:

FROM CNR SEBENZISA AND KAGISO DRIVE MINI RANK, TURN LEFT INTO SEBENZISA DRIVE, PROCEED AND PASS KAGISO AVENUE, PROCEED AND TURN LEFT INTO MOOROSI STREET, PROCEED AND TURN LEFT INTO THEMBA DRIVE, PROCEED AND TURN LEFT INTO KAGISO AVENUE, PROCEED AND TURN LEFT INTO OTLEGA DRIVE, PROCEED AND TURN RIGHT INTO K13, PROCEED INTO PAARDEKRAAL DRIVE R28, PROCEED AND TURN LEFT INTO LUIPAARD STREET, PROCEED AND TURN RIGHT INTO MARKET STREET, PROCEED AND TURN LEFT INTO COMMISSIONER STREET, PROCEED AND TURN RIGHT INTO FOUNTAIN STREET, PROCEED AND TURN RIGHT INTO PRETORIA STREET, PROCEED AND ENTER THE KRUGERSDORP PRETORIA STREET MAIN TAXI RANK.

RETURN USING SAME ROUTES

7.1.1.1 Leratong Hospital Main Taxi Rank (Origin), CHAMDOR DROP OFF AND PICK UP POINT AT FRANSEN STREET

(Destination) - GPWRDMGKTA0412(1000CO1001FD00050139)FROM LERATONG HOSPITAL MAIN TAXI RANK, LOAD, TURN LEFT INTO ADCOCK STREET, TURN LEFT INTO MCLEAN STREET, PROCEED AND TURN LEFT INTO FRANSEN STREET, TURN LEFT INTO JACOB STREET AND TURN RIGHT INTO ADCOCK AVENUE, PROCEED AND TURN RIGHT INTO LERATONG HOSPITAL MAIN TAXI RANK.DROP OFF AND PICK UP ALONG THE ROUTE

- 7.1.1.1 KAGISO MAIN TAXI RANK (SONOP GARAGE) (Origin), LERATONG HOSPITAL MAIN TAXI RANK (Destination) -GPWRDMGKTA0410(1001F91001FB00050140)FROM KAGISO SONOP MAIN TAXI RANK, LOAD, TURN RIGHT INTO SEBENZISA STREET, TURN LEFT INTO MOOROSI, TURN LEFT INTO THEMBA STREET, AND TURN LEFT INTO KAGISO AVENUE, AND TURN RIGHT INTO SEBENZISA STREET, AND TURN LEFT INTO GEBA STREET, AND TURN RIGHT INTO JACOB STREET, AND TURN RIGHT INTO ADCOCK STREET, AND ENTER THE LERATONG HOSPITAL MAIN TAXI RANK, DROP OFF AND LOAD AND RETURN USING SAME ROUTE.
- 7.1.1.1 Kagiso Main Taxi Rank (Kagiso) (Origin), Chamdor Industrial area (* Round route back to origin) (Destination) -GPWRDMGKTA0403(1000CB1001F600050137)FROM KAGISO MAIN TAXI RANK, LOAD, TURN RIGHT INTO KAGISO AVENUE, TURN RIGHT INTO JACOB STREET, PROCEED AND TURN LEFT INTO FRANSEN STREET, PROCEED AND TURN RIGHT INTO MACLEAN STREET, TURN RIGHT INTO ADCOCK STREET IN CHAMDOR, DROP OFF AND LOAD, TURN BACK AND RETURN BACK USING SAME ROUTE TO KAGISO MAIN TAXI RANK.
- 7.1.1.1 Leratong Hospital Main Taxi Rank (Origin), WITPOORTJIE SHOPPING CENTER MAIN TAXI RANK (Destination) -GPWRDMGKTA0420(1000CO1001FI00050138)FROM LERATONG HOSPITAL MAIN TAXI RANK, LOAD, TURN LEFT INTO ADCOCK STREET, TURN RIGHT INTO SHANNON STREET, TURN LEFT INTO BELL STREET, TURN RIGHT INTO DUBLIN STREET AND TURN RIGHT INTO OLIVER STREET, PROCEED UNTIL PICK N' PAY SHOPPING CENTRE, DROP OFF AND LOAD. RETURN BACK USING SAME ROUTE
- 7.1.1.1 Kagiso Main Taxi Rank (Kagiso) (Origin), Leratong Hospital Main Taxi Rank (Destination) -GPWRDMGKTA0423(1000CB1000CO00050135)FROM KAGISO MAIN TAXI RANK, LOAD, TURN LEFT INTO KAGISO AVENUE, PROCEED TO KAGISO MALL, DROP OFF, TURN LEFT INTO MAIN REEF AND TURN LEFT NTO ADCOCK STREET, PROCEED AND TURN LEFT INTO LERATONG HOSPITAL MAIN TAXI RANK, DROP OFF AND LOAD. RETURN USING SAME ROUTE.
- 7.1.1.1 KAGISO MAIN TAXI RANK (SONOP GARAGE) (Origin), Johannesburg Temporary allocated Taxi Rank (C/o Plein and King George Street) (Destination) GPWRDMGKTA0404(1001F91001F710050136)FROM KAGISO MAIN TAXI RANK, LOAD, TURN RIGHT INTO KAGISO AVENUE, PROCEED AND JOIN TUDOR ROAD. TURN LEFT INTO STATION STREET AND TURN RIGHT INTO WINDSOR ROAD, PROCEED AND TURN LEFT INTO LUIPAARD STREET, TURN RIGHT INTO BARRAT ROAD, PROCEED INTO ONTDEKKERS ROAD, PROCEED INTO SMITH STREET, TURN RIGHT INTO KING GEORGE STREET, TURN RIGHT INTO NOORD STREET, DROP OFF AND LOAD.
- 7.1.1.1 KAGISO EXT 6 TEMPORARY ALLOCATED TAXI RANK (BOMENO STREET) (Origin), LERATONG HOSPITAL MAIN TAXI RANK (Destination) - GPWRDMGKTA0421(1001FH1001FB00050133)FROM KAGISO EXT 6 TEMPORARY ALLOCATED TAXI RANK, LOAD, PROCEED INTO BOMENO STREET, TURN LEFT INTO UTHWANONG STREET, PROCEED AND TURN RIGHT INTO GEBA STREET, TURN LEFT INTO MAIN REEF ROAD, TURN LEFT INTO ADCOCK STREET, PROCEED AND TURN LEFT INTO LERATONG HOSPITAL MAIN TAXI RANK, DROP OFF AND LOAD.RETURN USING SAME ROUTE.
- 7.1.1.1 Kagiso Ext 12 Main Taxi Rank (Origin), LUIPAARDSVLEI STATION MAIN TAXI RANK (Destination) -GPWRDMGKTA0416(1001FC1000CV00050134)FROM KAGISO EXT.12 MAIN TAXI RANK, LOAD, TURN RIGHT INTO GEBA STREET, PROCEED AND TURN LEFT INTO JACOB STREET, PROCEED AND TURN RIGHT INTO FRANSEN STREET, PROCEED AND TURN RIGHT INTO MACLEAN STREET, PROCEED AND TURN LEFT INTO ADCOCK STREET, PROCEED PASS MAIN REEF ROAD, TURN LEFT INTO BARRAT ROAD, TURN LEFT INTO THE LUIPAARDSVLEI STATION MAIN TAXI RANK, DROP OFF AND LOAD. RETURN USING THE SAME ROUTE BACK TO KAGISO MAIN TAXI RANK
- 7.1.1.1 Kagiso Ext 12 Main Taxi Rank (Origin), CHAMDOR PILLANS STREET DROP OFF AND PICK UP POINT (Destination) -GPWRDMGKTA0419(1001FC1001FE00050131)FROM KAGISO EXT 12 MAIN TAXI RANK, LOAD, TURN RIGHT INTO GEBA STREET, TURN LEFT INTO JACOB STREET, PROCEED AND TURN RIGHT INTO FRANSEN STREET, TURN LEFT INTO MCLEAN STREET AND TURN LEFT INTO PILLANS STREET, DROP OFF AND LOAD, PROCEED AND TURN LEFT INTO JACOB STREET, TURN RIGHT INTO GEBA AND PROCEED TO KAGISO EXT 12 MAIN TAXI RANK.
- 7.1.1.1 KAGISO EXT 12, 13, 14 MAIN TAXI RANK AT GEBA STREET (Origin), Monument Shopping Center Taxi Rank (Krugersdorp) (Destination) - GPWRDMGKTA0417(1001FF1000CW00050132)FROM KAGISO EXT 12, 13, 14 MAIN TAXI RANK AT GEBA STREET, LOAD, TURN RIGHT INTO GEBA STREET, TURN LEFT INTO JACOB STREET, AND TURN RIGHT FRASEN STREET, TURN RIGHT INTO MCLEAN, TURN LEFT INTO ADCOCK STREET, PROCEED PASS MAIN STREET, TURN RIGHT INTO BARRAT STREET, TURN LEFT INTO VOORTREKKER ROAD, PROCEED AND TURN RIGHT INTO MONUMENT SHOPPING COMPLEX MAIN TAXI RANK, DROP OFF AND LOAD, RETURN USING THE SAME ROUTE BACK TO KAGISO EXT 12, 13 AND 14 TAXI RANK AT GEBA STREET.
- 7.1.1.2 Kagiso Ext 12 Main Taxi Rank (Origin), Leratong Hospital Main Taxi Rank (Destination) -

GPWRDMGKTA0418(1001FC1000C000050130)FROM KAGISO EXT 12 MAIN TAXI RANK, LOAD, TURN RIGHT INTO GEBA STREET, PROCEED AND TURN RIGHT INTO MAIN REEF ROAD, PROCEED AND TURN LEFT INTO ADCOCK STREET, TURN LEFT INTO THE LERATONG HOSPITAL MAIN TAXI RANK, DROP OFF AND LOAD.RETURN BACK USING SAME ROUTE

1) AOGPGP0126215 2) L SHABANGU 8104125400087 2	3) 1978 TSWANA SECTION, KHUTSONG, CARLTONVILLE, 2499 CARLETONVILLE UNITED TAXI ASSOCIATION
4) not available New OL	5) 1 x 22 (Seating)
6)	Gazette Number: GPGWR367(MBT (21 Feb 2019)
7.1.) Proposed List of Routes	

7.1.1.) Minibus taxi-type service

- 7.1.1.1. CARLETONVILLE MAIN TAXI RANK (Origin), DEPAN FARMS AND BRANDVLEI FARMS (Destination) -GPWRDMCUTA0329(10000M1001F100049951)FROM CARLTONVILLE MAIN TAXI RANK, TURN RIGHT ONXY DRIVE, TURN RIGHT INTO ANNAN ROAD, PROCEED INTO STATION STREET, TURN LEFT INTO VAN ZYL STREET, LOAD, TURN LEFT INTO ADA ROAD, PROCEED INTO R500, PROCEED TO DEPAN FARMS, DROP OFF AND LOAD, PROCEED PASS FOURWAY STOP, TURN RIGHT INTO KRUGERSDORP ROAD, PROCEED TO BRANDTVLEI, DROP OFF AND PICK UP AT BRANDTVLEI GARAGE, MAKE A U-TURN AND RETURN BACK THE SAME ROUTE
- 7.1.1.2. CARLETONVILLE MAIN TAXI RANK (Origin), NEW INDUSTRIAL (HAWLAGE STREET TAXI RANK) (Destination) -GPWRDMCUTA0333(10000M1001EX00049952)FROM CARLTONVILLE MAIN TAXI RANK,TURN RIGHT INTO ONYX DRIVE, PROCEED INTO ARGATE STREET, TURN RIGHT INTO AGNEW ROAD, PROCEED ACROSS RAILWAY LINE, TURN LEFT INTO HAWLAGE STREET, PROCEED AND ENTER INTO INDUSTRIA AREA HAWLAGE STREET TAXI RANK,

RETURN THE SAME ROUTE

7.1.1.3. KHUTSONG EXTENSION 3 MAIN TAXI RANK (NXUMALO STREET) (Origin), WELVERDIEND MAIN TAXI RANK (on 10th Avenue) (Destination) - GPWRDMCUTA0336(10000E10000100049953)FROM KHUTSONG MAIN TAXI RANK ON NXUMALO STREET, TURN LEFT INTO NZWANZWA DRIVE, PROCEED AND TURN RIGHT INTO SOMPANE DRIVE, PROCEED AND TURN RIGHT INTO WEVERDIEND ROAD, DROP OFF AND LOAD, PROCEED AND TURN LEFT INTO SEVENTEETH AVENUE, TURN RIGHT INTO TENTH AVENUE, PROCEED AND ENTER THE WELVERDIEND MAIN TAXI RANK ON 10TH AVENUE,

RETURN BACK THE SAME ROUTE

7.1.1.4. KHUTSONG EXTENSION 3 MAIN TAXI RANK (NXUMALO STREET) (Origin), Carletonville Taxi Rank (EXT 7& 9) (Destination) - GPWRDMCUTA0334(10000E1001EW00049954)FROM KHUTSONG MAIN TAXI RANK ON NXUMALO STREET, TURN LEFT INTO NZWANZWA DRIVE, PROCEED AND TURN RIGHT INTO SOMPANE DRIVE, TURN LEFT INTO WELVERDIEND ROAD, PROCEED AND TURN RIGHT INTO R500, PROCEED AND TURN LEFT AFTER THE BRIDGE INTO STATION STREET, PROCEED AND TURN LEFT INTO PAUL KRUGER STREET, TURN RIGHT INTO ONYX DRIVE, TURN RIGHT INTO CORRONATION STREET, TURN LEFT INTO BLOUBERG STREET, DROP OFF AND PICK UP ALL THE WAY

AND RETURN ALONG THE SAME ROUTE

7.1.1.5. KHUTSONG EXTENSION 3 MAIN TAXI RANK (NXUMALO STREET) (Origin), Carletonville Taxi Rank (EXT 7& 9) (Destination) - GPWRDMCUTA0335(10000E1001EW00049955)FROM KHUTSONG MAIN TAXI RANK ON NXUMALO STREET, TURN LEFT INTO NZWANZWA DRIVE, PROCEED AND TURN RIGHT INTO SOMPANE DRIVE, TURN LEFT INTO WELVERDIEND ROAD, PROCEED AND TURN RIGHT INTO R500, PROCEED AND TURN LEFT AFTER THE BRIDGE INTO STATION STREET, PROCEED AND TURN LEFT INTO PAUL KRUGER STREET, TURN RIGHT INTO ONYX DRIVE, TURN RIGHT INTO CORRONATION STREET, TURN LEFT INTO BLOUBERG STREET, DROP OFF, PICK UP ALL THE WAY

ON RETURN DROP OFF AND PICK UP AT CHECKER'S STORE

AND RETURN ALONG THE SAME ROUTE

7.1.1.6. CARLETONVILLE MAIN TAXI RANK (Origin), HARMONY GOLD MINE TAXI RANK (Destination) -GPWRDMCUTA0337(10000M1001EY00049956)FROM THE CARLETONVILLE MAIN TAXI RANK, TURN LEFT INTO ONYX DRIVE. PROCEED TO CHECKERS, DROP OFF AND LOAD, PROCEED AND TURN RIGHT INTO N12 / R29, PROCEED AND TURN LEFT INTO HARMONEY DRIVE, PROCEED INTO HARMONY MINE NO.1 TAXI RANK, DROP OFF AND PICK UP, RETURN TO HARMONY DRIVE AND PROCEED TO HARMONY MINE NO.3 TAXI RANK DROP

AND PICK UP,

RETURN THE SAME ROUTE

7.1.1.7. CARLETONVILLE MAIN TAXI RANK (Origin), JOHANNESBURG PARK CITY MAIN TAXI RANK (Destination) -GPWRDM(CUTA)0313(10000M1001S010119737)FROM CARLETONVILLE MAIN TAXI RANK)TURN RIGHT INTO ONYX DRIVE, PROCEED INTO AGATE STR, TURN RIGHT INTO AGNEW ROAD, TURN LEFT INTO N12 TO JOHANNESBURG, TURN RIGHT INTO R558, TURN LEFT AND PROCEED ACROSS RAILWAY LINE INTO LENASIA DRIVE, ENTER LENASIA MAIN TAXI RANK DROP OFF AND PROCEED INTO NERVANE DRIVE, TURN RIGHT INTO N12, TURN LEFT INTO SOUTH GATE SHOPPING MALL MAIN TAXI RANK, DROP OFF ONLY, RETURN TO N12, PROCEED AND TURN LEFT INTO RISSIK STREET, PROCEED AND TURN RIGHT INTO DE VILLIERS STR... PROCEED AND TURN LEFT INTO WANDERES STREET, PROCEED AND TURN LEFT INTO PARK CITY MAIN TAXI RANK DROP OFF LOAD

AND BACK SAME ROUTE.

7.1.1.8. CARLETONVILLE MAIN TAXI RANK (Origin), KHUTSONG EXTENSION 3 MAIN TAXI RANK (NXUMALO STREET) (Destination) - GPWRDMCUTA0303(10000M10000E00049932)FROM CARLETONVILLE MAIN TAXI RANK)TURN RIGHT INTO ONYX DRIVE, PROCEED INTO AGATE STR, TURN RIGHT INTO AGNEW ROAD, TURN LEFT INTO N12 TO JOHANNESBURG, TURN RIGHT INTO R558, TURN LEFT AND PROCEED ACROSS RAILWAY LINE INTO LENASIA DRIVE, ENTER LENASIA MAIN TAXI RANK DROP OFF AND PROCEED INTO NERVANE DRIVE, TURN RIGHT INTO N12, TURN LEFT INTO SOUTH GATE SHOPPING MALL MAIN TAXI RANK, DROP OFF ONLY, RETURN TO N12, PROCEED AND TURN LEFT INTO RISSIK STREET, PROCEED AND TURN RIGHT INTO DE VILLIERS STR... PROCEED AND TURN LEFT INTO WANDERES STREET, PROCEED AND TURN LEFT INTO PARK CITY MAIN TAXI RANK DROP OFF LOAD

AND BACK SAME ROUTE.

7.1.1.9. CARLETONVILLE MAIN TAXI RANK (Origin), Deelkraal Mine Taxi Rank (Deelkraal) (Destination) -GPWRDMCUTA0319(10000M10000700049935)FROM CARLETONVILLE MAIN TAXI RANK, TURN LEFT INTO ONYX DRIVE. PROCEED AND TURN RIGHT INTO N12/ R29, TURN LEFT INTO WELVERDIEND / EANDSRAND DRIVE, PROCEED AND TURN RIGHT INTO DEELKRAAL DRIVE, PROCEED AND TURN LEFT INTO DEELKRAAL VILLAGE, DROP OFF AND PICK UP AND PROCEED INTO DEELKRAAL MINE MAIN TAXI RANK DROP PICKUP

AND BACK SAME ROUTE.

7.1.1.1 CARLETONVILLE MAIN TAXI RANK (Origin), Blyvoor Mine Taxi Rank (Blyvoor Rank) (Destination) -GPWRDMCUTA0305(10000M10000C00049937)FROM CARLETONVILLE MAIN TAXI RANK, TURN LEFT, INTO ONYX DRIVE, PROCEED, TURN LEFT INTO DOLOMITE DRIVE, PROCEED AND TURN RIGHT INTO N12 / R 29, TURN LEFT INTO BLYVOOR DRIVE, TURN LEFT INTO BLYVOOR VILLAGE MAIN TAXI RANK, DROP OFF AND PICKUP, PROCEED TO NEW VILLAGE SETTLEMENT, TURN RIGHT INTO VALHALLA STREET DROP OFF AND PICK UP, PROCEED INTO 40TH AVE, PROCEED AND CURVE INTO 35TH AVENUE, PROCEED INTO NO. 2 AND NO. 3 MINE TAXI RANK DROP OFF PICKUP

AND BACK SAME ROUTE.

7.1.1.1 CARLETONVILLE MAIN TAXI RANK (Origin), Tshwane Main Taxi Rank (Bloed Street) (Destination) -GPWRDMCUTA0345(10000M1001EV10049938)FROM CARLETONVILLE MAIN TAXI RANK, TURN RIGHT INTO ONYX DRIVE, TURN LEFT INTO ANNAN ROAD, TURN LEFT INTO STATION STREET, TURN LEFT INTO TARLTON, PROCEED INTO R500 PASS TRAFFIC DEPARTMENT, PASS DE PAN SETTLEMENT, TURN RIGHT INTO N14, TURN RIGHT AT THE T-JUNCTION INTO HEKPOORT/KRUGERSDORP ROAD, TURN LEFT TO REJOIN N14, TURN LEFT AT 4 WAY- STOP AT MULDERSDRIFT GARAGE, DROP OFF ONLY PROCEED AND TURN LEFT INTO CENTURION MAIN TAXI RANK, DROP OFF ONLY, PROCEED INTO R28 AND ENTER BOSMAN STREET TURN RIGHT INTO SOUTHPANSBERG STREET AND ENTER BLOED STREET MAIN TAXI RANK DROP OFF,

RETURN: TURN LEFT INTO SCHUBBAT STREET, PROCEED TO R28, PROCEED AND RETURN BACK THE SAME ROUTE

7.1.1.1 CARLETONVILLE MAIN TAXI RANK (Origin), Baragwanath Hospital Main Taxi Rank (old Potchefstroom Road) (Destination) - GPWRDMCUTA0312(10000M10008210049939)FROM CARLETONVILLE MAIN TAXI RANK, TURN RIGHT INTO ONYX DRIVE, PROCEED INTO AGATE STREET, TURN RIGHT INTO AGNEW ROAD, TURN LEFT INTO N12 TO JOHANNESBURG, TURN LEFT INTO R68, TURN RIGHT INTO OLD POTCH RD (SOWETO), PROCEED PASS MOROKA POLICE STATION INTO BARAGWANATH HOSPITAL MAIN TAXI RANK, DROP OFF AND LOAD

AND BACK SAME ROUTE.

7.1.1.1 CARLETONVILLE MAIN TAXI RANK (Origin), Leratong Hospital Main Taxi Rank (Destination) -

GPWRDMCUTA0315(10000M1000CO10049941)FROM CARLETONVILLE MAIN TAXI RANK, TURN RIGHT INTO ONYX DRIVE. PROCEED INTO AGATE STREET. TURN RIGHT INTO AGNEW ROAD, TURN LEFT INTO N12 TO JOHANNESBURG, TURN LEFT INTO R28, PROCEED PASS RANDFONTEIN INTO MAIN REEF ROAD TO KRUGERSDORP, TURN LEFT INTO MONUMENT ROAD, PROCEED INTO KRUGER STREET, TURN LEFT INTO LUIPAARD MAIN TAXI RANK DROP OFF ONLY AND PROCEED LEFT INTO PRETORIA STREET, PROCEED INTO KRUGERSDORP MAIN TAXI RANK, DROP OFF ONLY, PROCEED AND TURN RIGHT INTO R558, PROCEED INTO ADCOCK ROAD, PROCEED INTO LERATONG HOSPITAL MAIN TAXI RANK DROP AND LOAD,

BACK THE SAME ROUTE

7.1.1.1 CARLETONVILLE MAIN TAXI RANK (Origin), WESTONARIA MAIN TAXI RANK (DAVIES STREET) (Destination) -GPWRDMCUTA0338(10000M1000VO10049942)FROM CARLETONVILLE MAIN TAXI RANK, TURN RIGHT INTO ONYX DRIVE, PROCEED INTO AGATE STREET. TURN RIGHT INTO AGNEW ROAD, TURN LEFT INTO N12, PROCEED AND TURN RIGHT INTO BLIGNAUT LAAN, PROCEED INTO VAN REEBECK STREET, TURN LEFT INTO DAVIE STREET, PROCEED AND ENTER THE WESTONARIA MAIN TAXI RANK,

RETURN THE SAME ROUTE

7.1.1.1 CARLETONVILLE MAIN TAXI RANK (Origin), COROBRICKOR MAIN TAXI RANK (Destination) -GPWRDMCUTA0328(10000M1001F000049944)FROM CARLETONVILLE MAIN TAXI RANK, TURN RIGHT INTO ONYX DRIVE, PROCEED INTO AGATE STREET. TURN RIGHT INTO AGNEW ROAD, TURN LEFT INTO N12, PROCEED TO CEMENTATION, DROP OFF ONLY, PROCEED AND TURN RIGHT INTO LEEUWPOORT DRIVE, PROCEED TO LEEUWPOORT SQUATERS CAMP, PROCEED TO LEEUWPOORT MAIN TAXI RANK, DROP-PICKUP, AND REJOIN LEEUWPOORT DR. TURN RIGHT INTO N12, TURN LEFT INTO COROBRICKOR MAIN TAXI RANK

AND BACK THE SAME ROUTE

7.1.1.1 CARLETONVILLE MAIN TAXI RANK (Origin), WELVERDIEND MAIN TAXI RANK (on 10th Avenue) (Destination) -GPWRDMCUTA0304(10000M10000100049945)FROM CARLETONVILLE MAIN TAXI RANK, TURN RIGHT INTO ONYX DRIVE, TURN LEFT INTO ANNAN ROAD, AND TURN LEFT INTO STATION STREET. PROCEED INTO OBERHOLZER MAIN TAXI RANK PICKUP ONLY, AND PROCEED PASS FRIENDLY SUPERMARKET, PROCEED INTO R501, PROCEED PASS WELVERDIEND POLICE STATION, OFFLOAD AND PICK UP, MAKE A U-TURN AT POLICE STATION AND REJOIN R501, TURN LEFT AND CROSS RAIL-LINE INTO 17TH AVENUE, TURN LEFT INTO 10TH AVENUE, TURN RIGHT INTO WELVERDIEND MAIN TAXI RANK AND

RETURN USING SAME ROUTE

7.1.1.1 CARLETONVILLE MAIN TAXI RANK (Origin), EAST DRIEFONTEIN MINE TAXI RANK (Driefontein) (Destination) -GPWRDMCUTA0321(10000M10000P00049946)FROM CARLETONVILLE MAIN TAXI RANK,TURN RIGHT INTO ONYX DRIVE, PROCEED INTO AGATE STREET, TURN RIGHT INTO AGNEW ROAD, TURN LEFT INTO N12, PROCEED TO CEMENTATION, DROP OFF, PROCEED AND TURN RIGHT INTO LEEUWPOORT DRIVE, TURN RIGHT INTO EAST DRIEFONTEIN MINE TAXI RANK AND

BACK THE SAME ROUTE.

- 7.1.1.1 CARLETONVILLE MAIN TAXI RANK (Origin), WESTDRIEFONTEIN MINE TAXI RANK (Westdriefontein) (Destination) -GPWRDMCUTA0322(10000M10000Q00049947)FROM CARLETONVILLE MAIN TAXI RANK, TURN RIGHT INTO ONYX DRIVE, PROCEED INTO AGATE STREET, TURN RIGHT INTO AGNEW ROAD, TURN LEFT INTO N12, TURN RIGHT INTO PRIVATE ROAD, DROP OFF AT MARRIED COUTERS, PROCEED TO NO. 4 MINE TAXI RANK, DROP OFF AND PICK UP, RETURN THE SAME ROUTE
- 7.1.1.1 CARLETONVILLE MAIN TAXI RANK (Origin), KHUTSONG EXTENSION 3 MAIN TAXI RANK (NXUMALO STREET) (Destination) - GPWRDMCUTA0331(10000M10000E00049948)FROM CARLTONVILLE MAIN TAXI RANK, LOAD, TURN RIGHT INTO ONYX DRIVE, TURN LEFT ANNAN ROAD,TURN LEFT INTO SOUTH STREET, TURN RIGHT INTO ADA STREET, PROCEED AND TURN LEFT INTO WELVERDIEND ROAD, TURN LEFT INTO KHUTSONG SOUTH MAIN TAXI RANK. DROP AND PICK UP, TURN RIGHT INTO SOMPANO STREET, PROCEED AND TURN LEFT INTO MOFOBE STREET, TURN LEFT INTO NXUMALO DRIVE, PROCEED AND TURN RIGHT INTO NZWANZWA DRIVE, TURN LEFT INTO NXUMALO DRIVE, PROCEED INTO KHUTSONG MAIN TAXI RANK ON NXUMALO STREET, DROP OFF AND LOAD,

RETURN THE SAME ROUTE

7.1.1.2 CARLETONVILLE MAIN TAXI RANK (Origin), Khutsong South Taxi Rank (Khutsong South) (Destination) -GPWRDMCUTA0303A(10000M10000800049949)FROM CARLTONVILLE MAIN TAXI RANK, LOAD, TURN RIGHT INTO ONYX DRIVE, TURN LEFT INTO ANNAN ROAD, PROCEED AND TURN LEFT INTO SOUTH STREET, TURN RIGHT INTO ADA STREET, PROCEED AND TURN RIGHT INTO OBERHOLZER MAIN TAXI RANK, LOAD AND PROCEED PASS TRAFFIC DEPARTMENT AND JOIN R500, TURN LEFT INTO WELVERDIEND ROAD AND PROCEED TO WATERSEDGE GARAGE, DROP OFF, PROCEED TO LIVING GOLD, DROP OFF AND LOAD, PROCEED AND TURN LEFT INTO KHUTSONG SOUTH MAIN TAXI RANK,DROP OFF AND LOAD

ALTERNATE TO ROUTE GPWRDMCUTA0303

7.1.1.2 CARLETONVILLE MAIN TAXI RANK (Origin), MPONENG MINE TAXI RANK (Western Deep levels South) (Destination) -GPWRDMCUTA0324(10000M1001EZ00049950)FROM CARLTONVILLE MAIN TAXI RANK, TURN RIGHT INTO ONYX DRIVE, TURN RIGHT INTO ANNAN ROAD, PROCEED INTO R500, PROCEED TO WALMASERU SETTLEMENT, DROP OFF AND PICK UP, TURN RIGHT INTO PRIVATE ROAD AND PROCEED TO MPONENG MINE TAXI RANK AND

5) 1 x 13 (Seating)

3) 3550 Batswana Section, Khutsong, Carletonville, 2499

CARLETONVILLE UNITED TAXI ASSOCIATION

Gazette Number: GPGWR367(MBT (21 Feb 2019)

RETURN THE SAME ROUTE

1) AOGPGP0126219 2) DB Mathibe 7111060328083

4) not available New OL

6)

7.1.) Proposed List of Routes

7.1.1.) Minibus taxi-type service

- 7.1.1.1. CARLETONVILLE MAIN TAXI RANK (Origin), Khutsong South Taxi Rank (Khutsong South) (Destination) -GPWRDMCUTA0303A(10000M10000800049949)FROM CARLTONVILLE MAIN TAXI RANK, LOAD, TURN RIGHT INTO ONYX DRIVE, TURN LEFT INTO ANNAN ROAD, PROCEED AND TURN LEFT INTO SOUTH STREET, TURN RIGHT INTO ADA STREET, PROCEED AND TURN RIGHT INTO OBERHOLZER MAIN TAXI RANK, LOAD AND PROCEED PASS TRAFFIC DEPARTMENT AND JOIN R500, TURN LEFT INTO WELVERDIEND ROAD AND PROCEED TO WATERSEDGE GARAGE, DROP OFF, PROCEED TO LIVING GOLD, DROP OFF AND LOAD, PROCEED AND TURN LEFT INTO KHUTSONG SOUTH MAIN TAXI RANK,DROP OFF AND LOAD ALTERNATE TO ROUTE GPWRDMCUTA0303
- 7.1.1.2. CARLETONVILLE MAIN TAXI RANK (Origin), MPONENG MINE TAXI RANK (Western Deep levels South) (Destination) -GPWRDMCUTA0324(10000M1001EZ00049950)FROM CARLTONVILLE MAIN TAXI RANK, TURN RIGHT INTO ONYX DRIVE, TURN RIGHT INTO ANNAN ROAD, PROCEED INTO R500, PROCEED TO WALMASERU SETTLEMENT, DROP OFF AND PICK UP, TURN RIGHT INTO PRIVATE ROAD AND PROCEED TO MPONENG MINE TAXI RANK AND

RETURN THE SAME ROUTE

- 7.1.1.3. CARLETONVILLE MAIN TAXI RANK (Origin), WESTDRIEFONTEIN MINE TAXI RANK (Westdriefontein) (Destination) -GPWRDMCUTA0322(10000M10000Q00049947)FROM CARLETONVILLE MAIN TAXI RANK, TURN RIGHT INTO ONYX DRIVE, PROCEED INTO AGATE STREET, TURN RIGHT INTO AGNEW ROAD, TURN LEFT INTO N12, TURN RIGHT INTO PRIVATE ROAD, DROP OFF AT MARRIED COUTERS, PROCEED TO NO. 4 MINE TAXI RANK, DROP OFF AND PICK UP, RETURN THE SAME ROUTE
- 7.1.1.4. CARLETONVILLE MAIN TAXI RANK (Origin), KHUTSONG EXTENSION 3 MAIN TAXI RANK (NXUMALO STREET) (Destination) - GPWRDMCUTA0331(10000M10000E00049948)FROM CARLTONVILLE MAIN TAXI RANK, LOAD, TURN RIGHT INTO ONYX DRIVE, TURN LEFT ANNAN ROAD, TURN LEFT INTO SOUTH STREET, TURN RIGHT INTO ADA STREET, PROCEED AND TURN LEFT INTO WELVERDIEND ROAD, TURN LEFT INTO KHUTSONG SOUTH MAIN TAXI RANK. DROP AND PICK UP, TURN RIGHT INTO SOMPANO STREET, PROCEED AND TURN LEFT INTO MOFOBE STREET, TURN LEFT INTO NXUMALO DRIVE, PROCEED AND TURN RIGHT INTO NZWANZWA DRIVE, TURN LEFT INTO NXUMALO DRIVE, PROCEED INTO KHUTSONG MAIN TAXI RANK ON NXUMALO STREET, DROP OFF AND LOAD,

RETURN THE SAME ROUTE

7.1.1.5. CARLETONVILLE MAIN TAXI RANK (Origin), WELVERDIEND MAIN TAXI RANK (on 10th Avenue) (Destination) -GPWRDMCUTA0304(10000M10000100049945)FROM CARLETONVILLE MAIN TAXI RANK, TURN RIGHT INTO ONYX DRIVE, TURN LEFT INTO ANNAN ROAD, AND TURN LEFT INTO STATION STREET. PROCEED INTO OBERHOLZER MAIN TAXI RANK PICKUP ONLY, AND PROCEED PASS FRIENDLY SUPERMARKET, PROCEED INTO R501, PROCEED PASS WELVERDIEND POLICE STATION, OFFLOAD AND PICK UP, MAKE A U-TURN AT POLICE STATION AND REJOIN R501, TURN LEFT AND CROSS RAIL-LINE INTO 17TH AVENUE, TURN LEFT INTO 10TH AVENUE, TURN RIGHT INTO WELVERDIEND MAIN TAXI RANK AND

RETURN USING SAME ROUTE

7.1.1.6. CARLETONVILLE MAIN TAXI RANK (Origin), EAST DRIEFONTEIN MINE TAXI RANK (Driefontein) (Destination) -GPWRDMCUTA0321(10000M10000P00049946)FROM CARLETONVILLE MAIN TAXI RANK,TURN RIGHT INTO ONYX DRIVE, PROCEED INTO AGATE STREET, TURN RIGHT INTO AGNEW ROAD, TURN LEFT INTO N12, PROCEED TO CEMENTATION, DROP OFF, PROCEED AND TURN RIGHT INTO LEEUWPOORT DRIVE, TURN RIGHT INTO EAST DRIEFONTEIN MINE TAXI RANK AND BACK THE SAME ROUTE.

7.1.1.7. CARLETONVILLE MAIN TAXI RANK (Origin), WESTONARIA MAIN TAXI RANK (DAVIES STREET) (Destination) -GPWRDMCUTA0338(10000M1000VO10049942)FROM CARLETONVILLE MAIN TAXI RANK, TURN RIGHT INTO ONYX DRIVE, PROCEED INTO AGATE STREET. TURN RIGHT INTO AGNEW ROAD, TURN LEFT INTO N12, PROCEED AND TURN RIGHT INTO BLIGNAUT LAAN, PROCEED INTO VAN REEBECK STREET, TURN LEFT INTO DAVIE STREET, PROCEED AND ENTER THE WESTONARIA MAIN TAXI RANK,

RETURN THE SAME ROUTE

7.1.1.8. CARLETONVILLE MAIN TAXI RANK (Origin), COROBRICKOR MAIN TAXI RANK (Destination) -GPWRDMCUTA0328(10000M1001F000049944)FROM CARLETONVILLE MAIN TAXI RANK, TURN RIGHT INTO ONYX DRIVE, PROCEED INTO AGATE STREET. TURN RIGHT INTO AGNEW ROAD, TURN LEFT INTO N12, PROCEED TO CEMENTATION, DROP OFF ONLY, PROCEED AND TURN RIGHT INTO LEEUWPOORT DRIVE, PROCEED TO LEEUWPOORT SQUATERS CAMP, PROCEED TO LEEUWPOORT MAIN TAXI RANK, DROP-PICKUP, AND REJOIN LEEUWPOORT DR. TURN RIGHT INTO N12, TURN LEFT INTO COROBRICKOR MAIN TAXI RANK

AND BACK THE SAME ROUTE

7.1.1.9. CARLETONVILLE MAIN TAXI RANK (Origin), Baragwanath Hospital Main Taxi Rank (old Potchefstroom Road) (Destination) - GPWRDMCUTA0312(10000M10008210049939)FROM CARLETONVILLE MAIN TAXI RANK, TURN RIGHT INTO ONYX DRIVE, PROCEED INTO AGATE STREET, TURN RIGHT INTO AGNEW ROAD, TURN LEFT INTO N12 TO JOHANNESBURG, TURN LEFT INTO R68, TURN RIGHT INTO OLD POTCH RD (SOWETO), PROCEED PASS MOROKA POLICE STATION INTO BARAGWANATH HOSPITAL MAIN TAXI RANK, DROP OFF AND LOAD

AND BACK SAME ROUTE.

7.1.1.1 CARLETONVILLE MAIN TAXI RANK (Origin), Leratong Hospital Main Taxi Rank (Destination) -GPWRDMCUTA0315(10000M1000CO10049941)FROM CARLETONVILLE MAIN TAXI RANK, TURN RIGHT INTO ONYX DRIVE. PROCEED INTO AGATE STREET. TURN RIGHT INTO AGNEW ROAD, TURN LEFT INTO N12 TO JOHANNESBURG, TURN LEFT INTO R28, PROCEED PASS RANDFONTEIN INTO MAIN REEF ROAD TO KRUGERSDORP, TURN LEFT INTO MONUMENT ROAD, PROCEED INTO KRUGER STREET, TURN LEFT INTO LUIPAARD MAIN TAXI RANK DROP OFF ONLY AND PROCEED LEFT INTO PRETORIA STREET, PROCEED INTO KRUGERSDORP MAIN TAXI RANK, DROP OFF ONLY, PROCEED AND TURN RIGHT INTO R558, PROCEED INTO ADCOCK ROAD, PROCEED INTO LERATONG HOSPITAL MAIN TAXI RANK DROP AND LOAD,

BACK THE SAME ROUTE

7.1.1.1 CARLETONVILLE MAIN TAXI RANK (Origin), Blyvoor Mine Taxi Rank (Blyvoor Rank) (Destination) -GPWRDMCUTA0305(10000M10000C00049937)FROM CARLETONVILLE MAIN TAXI RANK, TURN LEFT, INTO ONYX DRIVE, PROCEED, TURN LEFT INTO DOLOMITE DRIVE, PROCEED AND TURN RIGHT INTO N12 / R 29, TURN LEFT INTO BLYVOOR DRIVE, TURN LEFT INTO BLYVOOR VILLAGE MAIN TAXI RANK, DROP OFF AND PICKUP, PROCEED TO NEW VILLAGE SETTLEMENT, TURN RIGHT INTO VALHALLA STREET DROP OFF AND PICK UP, PROCEED INTO 40TH AVE, PROCEED AND CURVE INTO 35TH AVENUE, PROCEED INTO NO. 2 AND NO. 3 MINE TAXI RANK DROP OFF PICKUP

AND BACK SAME ROUTE.

7.1.1.1 CARLETONVILLE MAIN TAXI RANK (Origin), Tshwane Main Taxi Rank (Bloed Street) (Destination) -GPWRDMCUTA0345(10000M1001EV10049938)FROM CARLETONVILLE MAIN TAXI RANK, TURN RIGHT INTO ONYX DRIVE, TURN LEFT INTO ANNAN ROAD, TURN LEFT INTO STATION STREET, TURN LEFT INTO TARLTON, PROCEED INTO R500 PASS TRAFFIC DEPARTMENT, PASS DE PAN SETTLEMENT, TURN RIGHT INTO N14, TURN RIGHT AT THE T-JUNCTION INTO HEKPOORT/KRUGERSDORP ROAD, TURN LEFT TO REJOIN N14, TURN LEFT AT 4 WAY- STOP AT MULDERSDRIFT GARAGE, DROP OFF ONLY PROCEED AND TURN LEFT INTO CENTURION MAIN TAXI RANK, DROP OFF ONLY, PROCEED INTO R28 AND ENTER BOSMAN STREET TURN RIGHT INTO SOUTHPANSBERG STREET AND ENTER BLOED STREET MAIN TAXI RANK DROP OFF,

RETURN: TURN LEFT INTO SCHUBBAT STREET, PROCEED TO R28, PROCEED AND RETURN BACK THE SAME ROUTE

7.1.1.1 CARLETONVILLE MAIN TAXI RANK (Origin), KHUTSONG EXTENSION 3 MAIN TAXI RANK (NXUMALO STREET) (Destination) - GPWRDMCUTA0303(10000M10000E00049932)FROM CARLETONVILLE MAIN TAXI RANK)TURN RIGHT INTO ONYX DRIVE, PROCEED INTO AGATE STR, TURN RIGHT INTO AGNEW ROAD, TURN LEFT INTO N12 TO JOHANNESBURG, TURN RIGHT INTO R558, TURN LEFT AND PROCEED ACROSS RAILWAY LINE INTO LENASIA DRIVE, ENTER LENASIA MAIN TAXI RANK DROP OFF AND PROCEED INTO NERVANE DRIVE, TURN RIGHT INTO N12, TURN LEFT INTO SOUTH GATE SHOPPING MALL MAIN TAXI RANK, DROP OFF ONLY, RETURN TO N12, PROCEED AND TURN LEFT INTO RISSIK STREET, PROCEED AND TURN RIGHT INTO DE VILLIERS STR... PROCEED AND TURN LEFT INTO WANDERES STREET, PROCEED AND TURN LEFT INTO PARK CITY MAIN TAXI RANK DROP OFF LOAD

AND BACK SAME ROUTE.

7.1.1.1 CARLETONVILLE MAIN TAXI RANK (Origin), Deelkraal Mine Taxi Rank (Deelkraal) (Destination) -GPWRDMCUTA0319(10000M10000700049935)FROM CARLETONVILLE MAIN TAXI RANK, TURN LEFT INTO ONYX DRIVE. PROCEED AND TURN RIGHT INTO N12/ R29, TURN LEFT INTO WELVERDIEND / EANDSRAND DRIVE, PROCEED AND TURN RIGHT INTO DEELKRAAL DRIVE, PROCEED AND TURN LEFT INTO DEELKRAAL VILLAGE, DROP OFF AND PICK UP AND PROCEED INTO DEELKRAAL MINE MAIN TAXI RANK DROP PICKUP

AND BACK SAME ROUTE.

7.1.1.1 CARLETONVILLE MAIN TAXI RANK (Origin), JOHANNESBURG PARK CITY MAIN TAXI RANK (Destination) -GPWRDM(CUTA)0313(10000M1001S010119737)FROM CARLETONVILLE MAIN TAXI RANK)TURN RIGHT INTO ONYX DRIVE, PROCEED INTO AGATE STR, TURN RIGHT INTO AGNEW ROAD, TURN LEFT INTO N12 TO JOHANNESBURG, TURN RIGHT INTO R558, TURN LEFT AND PROCEED ACROSS RAILWAY LINE INTO LENASIA DRIVE, ENTER LENASIA MAIN TAXI RANK DROP OFF AND PROCEED INTO NERVANE DRIVE, TURN RIGHT INTO N12, TURN LEFT INTO SOUTH GATE SHOPPING MALL MAIN TAXI RANK, DROP OFF ONLY, RETURN TO N12, PROCEED AND TURN LEFT INTO RISSIK STREET, PROCEED AND TURN RIGHT INTO DE VILLIERS STR.. PROCEED AND TURN LEFT INTO WANDERES STREET, PROCEED AND TURN LEFT INTO PARK CITY MAIN TAXI RANK DROP OFF LOAD

AND BACK SAME ROUTE.

7.1.1.1 KHUTSONG EXTENSION 3 MAIN TAXI RANK (NXUMALO STREET) (Origin), Carletonville Taxi Rank (EXT 7& 9) (Destination) - GPWRDMCUTA0335(10000E1001EW00049955)FROM KHUTSONG MAIN TAXI RANK ON NXUMALO STREET, TURN LEFT INTO NZWANZWA DRIVE, PROCEED AND TURN RIGHT INTO SOMPANE DRIVE, TURN LEFT INTO WELVERDIEND ROAD, PROCEED AND TURN RIGHT INTO R500, PROCEED AND TURN LEFT AFTER THE BRIDGE INTO STATION STREET, PROCEED AND TURN LEFT INTO PAUL KRUGER STREET, TURN RIGHT INTO ONYX DRIVE, TURN RIGHT INTO CORRONATION STREET, TURN LEFT INTO BLOUBERG STREET, DROP OFF, PICK UP ALL THE WAY

ON RETURN DROP OFF AND PICK UP AT CHECKER'S STORE

AND RETURN ALONG THE SAME ROUTE

7.1.1.1 CARLETONVILLE MAIN TAXI RANK (Origin), HARMONY GOLD MINE TAXI RANK (Destination) -GPWRDMCUTA0337(10000M1001EY00049956)FROM THE CARLETONVILLE MAIN TAXI RANK, TURN LEFT INTO ONYX DRIVE. PROCEED TO CHECKERS, DROP OFF AND LOAD, PROCEED AND TURN RIGHT INTO N12 / R29, PROCEED AND TURN LEFT INTO HARMONEY DRIVE, PROCEED INTO HARMONY MINE NO.1 TAXI RANK, DROP OFF AND PICK UP, RETURN TO HARMONY DRIVE AND PROCEED TO HARMONY MINE NO. 3 TAXI RANK DROP AND PICK UP,

RETURN THE SAME ROUTE

7.1.1.1 KHUTSONG EXTENSION 3 MAIN TAXI RANK (NXUMALO STREET) (Origin), WELVERDIEND MAIN TAXI RANK (on 10th Avenue) (Destination) - GPWRDMCUTA0336(10000E10000100049953)FROM KHUTSONG MAIN TAXI RANK ON NXUMALO STREET, TURN LEFT INTO NZWANZWA DRIVE, PROCEED AND TURN RIGHT INTO SOMPANE DRIVE, PROCEED AND TURN RIGHT INTO WEVERDIEND ROAD, DROP OFF AND LOAD, PROCEED AND TURN LEFT INTO SEVENTEETH AVENUE, TURN RIGHT INTO TENTH AVENUE, PROCEED AND ENTER THE WELVERDIEND MAIN TAXI RANK ON 10TH AVENUE,

RETURN BACK THE SAME ROUTE

7.1.1.1 KHUTSONG EXTENSION 3 MAIN TAXI RANK (NXUMALO STREET) (Origin), Carletonville Taxi Rank (EXT 7& 9) (Destination) - GPWRDMCUTA0334(10000E1001EW00049954)FROM KHUTSONG MAIN TAXI RANK ON NXUMALO STREET, TURN LEFT INTO NZWANZWA DRIVE, PROCEED AND TURN RIGHT INTO SOMPANE DRIVE, TURN LEFT INTO WELVERDIEND ROAD, PROCEED AND TURN RIGHT INTO R500, PROCEED AND TURN LEFT AFTER THE BRIDGE INTO STATION STREET, PROCEED AND TURN LEFT INTO PAUL KRUGER STREET, TURN RIGHT INTO ONYX DRIVE, TURN RIGHT INTO CORRONATION STREET, TURN LEFT INTO BLOUBERG STREET, DROP OFF AND PICK UP ALL THE WAY

AND RETURN ALONG THE SAME ROUTE

7.1.1.2 CARLETONVILLE MAIN TAXI RANK (Origin), DEPAN FARMS AND BRANDVLEI FARMS (Destination) -GPWRDMCUTA0329(10000M1001F100049951)FROM CARLTONVILLE MAIN TAXI RANK, TURN RIGHT ONXY DRIVE, TURN RIGHT INTO ANNAN ROAD, PROCEED INTO STATION STREET, TURN LEFT INTO VAN ZYL STREET, LOAD, TURN LEFT INTO ADA ROAD, PROCEED INTO R500, PROCEED TO DEPAN FARMS, DROP OFF

AND LOAD, PROCEED PASS FOURWAY STOP, TURN RIGHT INTO KRUGERSDORP ROAD, PROCEED TO BRANDTVLEI, DROP OFF AND PICK UP AT BRANDTVLEI GARAGE, MAKE A U-TURN AND RETURN BACK THE SAME ROUTE

7.1.1.2 CARLETONVILLE MAIN TAXI RANK (Origin), NEW INDUSTRIAL (HAWLAGE STREET TAXI RANK) (Destination) -GPWRDMCUTA0333(10000M1001EX00049952)FROM CARLTONVILLE MAIN TAXI RANK,TURN RIGHT INTO ONYX DRIVE, PROCEED INTO ARGATE STREET, TURN RIGHT INTO AGNEW ROAD, PROCEED ACROSS RAILWAY LINE, TURN LEFT INTO HAWLAGE STREET, PROCEED AND ENTER INTO INDUSTRIA AREA HAWLAGE STREET TAXI RANK,

RETURN THE SAME ROUTE

1) AOGPGP0126219 2) M.M MALATJIE 7003165770089	3) 6784 EXT 3, KHUTSONG, CARLETONVILLE, 2499
4	CARLETONVILLE UNITED TAXI ASSOCIATION
4) not available New OL6)	5) 1 x 15 (Seating) Gazette Number: GPGWR367(MBT (21 Feb 2019)

7.1.) Proposed List of Routes

7.1.1.) Minibus taxi-type service

7.1.1.1. CARLETONVILLE MAIN TAXI RANK (Origin), NEW INDUSTRIAL (HAWLAGE STREET TAXI RANK) (Destination) -GPWRDMCUTA0333(10000M1001EX00049952)FROM CARLTONVILLE MAIN TAXI RANK,TURN RIGHT INTO ONYX DRIVE, PROCEED INTO ARGATE STREET, TURN RIGHT INTO AGNEW ROAD, PROCEED ACROSS RAILWAY LINE, TURN LEFT INTO HAWLAGE STREET, PROCEED AND ENTER INTO INDUSTRIA AREA HAWLAGE STREET TAXI RANK,

RETURN THE SAME ROUTE

7.1.1.2. KHUTSONG EXTENSION 3 MAIN TAXI RANK (NXUMALO STREET) (Origin), WELVERDIEND MAIN TAXI RANK (on 10th Avenue) (Destination) - GPWRDMCUTA0336(10000E10000100049953)FROM KHUTSONG MAIN TAXI RANK ON NXUMALO STREET, TURN LEFT INTO NZWANZWA DRIVE, PROCEED AND TURN RIGHT INTO SOMPANE DRIVE, PROCEED AND TURN RIGHT INTO WEVERDIEND ROAD, DROP OFF AND LOAD, PROCEED AND TURN LEFT INTO SEVENTEETH AVENUE, TURN RIGHT INTO TENTH AVENUE, PROCEED AND ENTER THE WELVERDIEND MAIN TAXI RANK ON 10TH AVENUE,

RETURN BACK THE SAME ROUTE

7.1.1.3. KHUTSONG EXTENSION 3 MAIN TAXI RANK (NXUMALO STREET) (Origin), Carletonville Taxi Rank (EXT 7& 9) (Destination) - GPWRDMCUTA0334(10000E1001EW00049954)FROM KHUTSONG MAIN TAXI RANK ON NXUMALO STREET, TURN LEFT INTO NZWANZWA DRIVE, PROCEED AND TURN RIGHT INTO SOMPANE DRIVE, TURN LEFT INTO WELVERDIEND ROAD, PROCEED AND TURN RIGHT INTO R500, PROCEED AND TURN LEFT AFTER THE BRIDGE INTO STATION STREET, PROCEED AND TURN LEFT INTO PAUL KRUGER STREET, TURN RIGHT INTO ONYX DRIVE, TURN RIGHT INTO CORRONATION STREET, TURN LEFT INTO BLOUBERG STREET, DROP OFF AND PICK UP ALL THE WAY

AND RETURN ALONG THE SAME ROUTE

7.1.1.4. KHUTSONG EXTENSION 3 MAIN TAXI RANK (NXUMALO STREET) (Origin), Carletonville Taxi Rank (EXT 7& 9) (Destination) - GPWRDMCUTA0335(10000E1001EW00049955)FROM KHUTSONG MAIN TAXI RANK ON NXUMALO STREET, TURN LEFT INTO NZWANZWA DRIVE, PROCEED AND TURN RIGHT INTO SOMPANE DRIVE, TURN LEFT INTO WELVERDIEND ROAD, PROCEED AND TURN RIGHT INTO R500, PROCEED AND TURN LEFT AFTER THE BRIDGE INTO STATION STREET, PROCEED AND TURN LEFT INTO PAUL KRUGER STREET, TURN RIGHT INTO ONYX DRIVE, TURN RIGHT INTO CORRONATION STREET, TURN LEFT INTO BLOUBERG STREET, DROP OFF, PICK UP ALL THE WAY

ON RETURN DROP OFF AND PICK UP AT CHECKER'S STORE

AND RETURN ALONG THE SAME ROUTE

7.1.1.5. CARLETONVILLE MAIN TAXI RANK (Origin), HARMONY GOLD MINE TAXI RANK (Destination) -GPWRDMCUTA0337(10000M1001EY00049956)FROM THE CARLETONVILLE MAIN TAXI RANK, TURN LEFT INTO ONYX DRIVE. PROCEED TO CHECKERS, DROP OFF AND LOAD, PROCEED AND TURN RIGHT INTO N12 / R29, PROCEED AND TURN LEFT INTO HARMONEY DRIVE, PROCEED INTO HARMONY MINE NO.1 TAXI RANK, DROP OFF AND PICK UP, RETURN TO HARMONY DRIVE AND PROCEED TO HARMONY MINE NO. 3 TAXI RANK DROP AND PICK UP,

RETURN THE SAME ROUTE

7.1.1.6. CARLETONVILLE MAIN TAXI RANK (Origin), JOHANNESBURG PARK CITY MAIN TAXI RANK (Destination) -GPWRDM(CUTA)0313(10000M1001S010119737)FROM CARLETONVILLE MAIN TAXI RANK)TURN RIGHT INTO ONYX DRIVE, PROCEED INTO AGATE STR, TURN RIGHT INTO AGNEW ROAD, TURN LEFT INTO N12 TO JOHANNESBURG, TURN RIGHT INTO R558, TURN LEFT AND PROCEED ACROSS RAILWAY LINE INTO LENASIA DRIVE, ENTER LENASIA MAIN TAXI RANK DROP OFF AND PROCEED INTO NERVANE DRIVE, TURN RIGHT INTO N12, TURN LEFT INTO SOUTH GATE SHOPPING MALL MAIN TAXI RANK, DROP OFF ONLY, RETURN TO N12, PROCEED AND TURN LEFT INTO RISSIK STREET, PROCEED AND TURN RIGHT INTO DE VILLIERS STR.. PROCEED AND TURN LEFT INTO WANDERES STREET, PROCEED AND TURN LEFT INTO PARK CITY MAIN TAXI RANK DROP OFF LOAD

AND BACK SAME ROUTE.

7.1.1.7. CARLETONVILLE MAIN TAXI RANK (Origin), Deelkraal Mine Taxi Rank (Deelkraal) (Destination) -GPWRDMCUTA0319(10000M10000700049935)FROM CARLETONVILLE MAIN TAXI RANK, TURN LEFT INTO ONYX DRIVE. PROCEED AND TURN RIGHT INTO N12/ R29, TURN LEFT INTO WELVERDIEND / EANDSRAND DRIVE, PROCEED AND TURN RIGHT INTO DEELKRAAL DRIVE, PROCEED AND TURN LEFT INTO DEELKRAAL VILLAGE, DROP OFF AND PICK UP AND PROCEED INTO DEELKRAAL MINE MAIN TAXI RANK DROP PICKUP

AND BACK SAME ROUTE.

7.1.1.8. CARLETONVILLE MAIN TAXI RANK (Origin), Blyvoor Mine Taxi Rank (Blyvoor Rank) (Destination) -GPWRDMCUTA0305(10000M10000C00049937)FROM CARLETONVILLE MAIN TAXI RANK, TURN LEFT, INTO ONYX DRIVE, PROCEED, TURN LEFT INTO DOLOMITE DRIVE, PROCEED AND TURN RIGHT INTO N12 / R 29, TURN LEFT INTO BLYVOOR DRIVE, TURN LEFT INTO BLYVOOR VILLAGE MAIN TAXI RANK, DROP OFF AND PICKUP, PROCEED TO NEW VILLAGE SETTLEMENT, TURN RIGHT INTO VALHALLA STREET DROP OFF AND PICK UP, PROCEED INTO 40TH AVE, PROCEED AND CURVE INTO 35TH AVENUE, PROCEED INTO NO. 2 AND NO. 3 MINE TAXI RANK DROP OFF PICKUP

AND BACK SAME ROUTE.

7.1.1.9. CARLETONVILLE MAIN TAXI RANK (Origin), KHUTSONG EXTENSION 3 MAIN TAXI RANK (NXUMALO STREET) (Destination) - GPWRDMCUTA0303(10000M10000E00049932)FROM CARLETONVILLE MAIN TAXI RANK)TURN RIGHT INTO ONYX DRIVE, PROCEED INTO AGATE STR, TURN RIGHT INTO AGNEW ROAD, TURN LEFT INTO N12 TO JOHANNESBURG, TURN RIGHT INTO R558, TURN LEFT AND PROCEED ACROSS RAILWAY LINE INTO LENASIA DRIVE, ENTER LENASIA MAIN TAXI RANK DROP OFF AND PROCEED INTO NERVANE DRIVE, TURN RIGHT INTO N12, TURN LEFT INTO SOUTH GATE SHOPPING MALL MAIN TAXI RANK, DROP OFF ONLY, RETURN TO N12, PROCEED AND TURN LEFT INTO RISSIK STREET, PROCEED AND TURN RIGHT INTO DE VILLIERS STR.. PROCEED AND TURN LEFT INTO WANDERES STREET, PROCEED AND TURN LEFT INTO PARK CITY MAIN TAXI RANK DROP OFF LOAD

AND BACK SAME ROUTE.

7.1.1.1 CARLETONVILLE MAIN TAXI RANK (Origin), Tshwane Main Taxi Rank (Bloed Street) (Destination) -GPWRDMCUTA0345(10000M1001EV10049938)FROM CARLETONVILLE MAIN TAXI RANK, TURN RIGHT INTO ONYX DRIVE, TURN LEFT INTO ANNAN ROAD, TURN LEFT INTO STATION STREET, TURN LEFT INTO TARLTON, PROCEED INTO R500 PASS TRAFFIC DEPARTMENT, PASS DE PAN SETTLEMENT, TURN RIGHT INTO N14, TURN RIGHT AT THE T-JUNCTION INTO HEKPOORT/KRUGERSDORP ROAD, TURN LEFT TO REJOIN N14, TURN LEFT AT 4 WAY- STOP AT MULDERSDRIFT GARAGE, DROP OFF ONLY PROCEED AND TURN LEFT INTO CENTURION MAIN TAXI RANK, DROP OFF ONLY, PROCEED INTO R28 AND ENTER BOSMAN STREET TURN RIGHT INTO SOUTHPANSBERG STREET AND ENTER BLOED STREET MAIN TAXI RANK DROP OFF,

RETURN: TURN LEFT INTO SCHUBBAT STREET, PROCEED TO R28, PROCEED AND RETURN BACK THE SAME ROUTE

7.1.1.1 CARLETONVILLE MAIN TAXI RANK (Origin), Baragwanath Hospital Main Taxi Rank (old Potchefstroom Road) (Destination) - GPWRDMCUTA0312(10000M10008210049939)FROM CARLETONVILLE MAIN TAXI RANK, TURN RIGHT INTO ONYX DRIVE, PROCEED INTO AGATE STREET, TURN RIGHT INTO AGNEW ROAD, TURN LEFT INTO N12 TO JOHANNESBURG, TURN LEFT INTO R68, TURN RIGHT INTO OLD POTCH RD (SOWETO), PROCEED PASS MOROKA POLICE STATION INTO BARAGWANATH HOSPITAL MAIN TAXI RANK, DROP OFF AND LOAD

AND BACK SAME ROUTE.

7.1.1.1 CARLETONVILLE MAIN TAXI RANK (Origin), Leratong Hospital Main Taxi Rank (Destination) -GPWRDMCUTA0315(10000M1000CO10049941)FROM CARLETONVILLE MAIN TAXI RANK, TURN RIGHT INTO

ONYX DRIVE. PROCEED INTO AGATE STREET. TURN RIGHT INTO AGNEW ROAD, TURN LEFT INTO N12 TO JOHANNESBURG, TURN LEFT INTO R28, PROCEED PASS RANDFONTEIN INTO MAIN REEF ROAD TO KRUGERSDORP, TURN LEFT INTO MONUMENT ROAD, PROCEED INTO KRUGER STREET, TURN LEFT INTO LUIPAARD MAIN TAXI RANK DROP OFF ONLY AND PROCEED LEFT INTO PRETORIA STREET, PROCEED INTO KRUGERSDORP MAIN TAXI RANK, DROP OFF ONLY, PROCEED AND TURN RIGHT INTO R558, PROCEED INTO ADCOCK ROAD, PROCEED INTO LERATONG HOSPITAL MAIN TAXI RANK DROP AND LOAD,

BACK THE SAME ROUTE

7.1.1.1 CARLETONVILLE MAIN TAXI RANK (Origin), WESTONARIA MAIN TAXI RANK (DAVIES STREET) (Destination) -GPWRDMCUTA0338(10000M1000VO10049942)FROM CARLETONVILLE MAIN TAXI RANK, TURN RIGHT INTO ONYX DRIVE, PROCEED INTO AGATE STREET. TURN RIGHT INTO AGNEW ROAD, TURN LEFT INTO N12, PROCEED AND TURN RIGHT INTO BLIGNAUT LAAN, PROCEED INTO VAN REEBECK STREET, TURN LEFT INTO DAVIE STREET, PROCEED AND ENTER THE WESTONARIA MAIN TAXI RANK,

RETURN THE SAME ROUTE

7.1.1.1 CARLETONVILLE MAIN TAXI RANK (Origin), COROBRICKOR MAIN TAXI RANK (Destination) -GPWRDMCUTA0328(10000M1001F000049944)FROM CARLETONVILLE MAIN TAXI RANK, TURN RIGHT INTO ONYX DRIVE, PROCEED INTO AGATE STREET. TURN RIGHT INTO AGNEW ROAD, TURN LEFT INTO N12, PROCEED TO CEMENTATION, DROP OFF ONLY, PROCEED AND TURN RIGHT INTO LEEUWPOORT DRIVE, PROCEED TO LEEUWPOORT SQUATERS CAMP, PROCEED TO LEEUWPOORT MAIN TAXI RANK, DROP-PICKUP, AND REJOIN LEEUWPOORT DR. TURN RIGHT INTO N12, TURN LEFT INTO COROBRICKOR MAIN TAXI RANK

AND BACK THE SAME ROUTE

7.1.1.1 CARLETONVILLE MAIN TAXI RANK (Origin), WELVERDIEND MAIN TAXI RANK (on 10th Avenue) (Destination) -GPWRDMCUTA0304(10000M10000100049945)FROM CARLETONVILLE MAIN TAXI RANK, TURN RIGHT INTO ONYX DRIVE, TURN LEFT INTO ANNAN ROAD, AND TURN LEFT INTO STATION STREET. PROCEED INTO OBERHOLZER MAIN TAXI RANK PICKUP ONLY, AND PROCEED PASS FRIENDLY SUPERMARKET, PROCEED INTO R501, PROCEED PASS WELVERDIEND POLICE STATION, OFFLOAD AND PICK UP, MAKE A U-TURN AT POLICE STATION AND REJOIN R501, TURN LEFT AND CROSS RAIL-LINE INTO 17TH AVENUE, TURN LEFT INTO 10TH AVENUE, TURN RIGHT INTO WELVERDIEND MAIN TAXI RANK AND

RETURN USING SAME ROUTE

7.1.1.1 CARLETONVILLE MAIN TAXI RANK (Origin), EAST DRIEFONTEIN MINE TAXI RANK (Driefontein) (Destination) -GPWRDMCUTA0321(10000M10000P00049946)FROM CARLETONVILLE MAIN TAXI RANK,TURN RIGHT INTO ONYX DRIVE, PROCEED INTO AGATE STREET, TURN RIGHT INTO AGNEW ROAD, TURN LEFT INTO N12, PROCEED TO CEMENTATION, DROP OFF, PROCEED AND TURN RIGHT INTO LEEUWPOORT DRIVE, TURN RIGHT INTO EAST DRIEFONTEIN MINE TAXI RANK AND

BACK THE SAME ROUTE.

- 7.1.1.1 CARLETONVILLE MAIN TAXI RANK (Origin), WESTDRIEFONTEIN MINE TAXI RANK (Westdriefontein) (Destination) -GPWRDMCUTA0322(10000M10000Q00049947)FROM CARLETONVILLE MAIN TAXI RANK, TURN RIGHT INTO ONYX DRIVE, PROCEED INTO AGATE STREET, TURN RIGHT INTO AGNEW ROAD, TURN LEFT INTO N12, TURN RIGHT INTO PRIVATE ROAD, DROP OFF AT MARRIED COUTERS, PROCEED TO NO. 4 MINE TAXI RANK, DROP OFF AND PICK UP, RETURN THE SAME ROUTE
- 7.1.1.1 CARLETONVILLE MAIN TAXI RANK (Origin), KHUTSONG EXTENSION 3 MAIN TAXI RANK (NXUMALO STREET) (Destination) - GPWRDMCUTA0331(10000M10000E00049948)FROM CARLTONVILLE MAIN TAXI RANK, LOAD, TURN RIGHT INTO ONYX DRIVE, TURN LEFT ANNAN ROAD, TURN LEFT INTO SOUTH STREET, TURN RIGHT INTO ADA STREET, PROCEED AND TURN LEFT INTO WELVERDIEND ROAD, TURN LEFT INTO KHUTSONG SOUTH MAIN TAXI RANK. DROP AND PICK UP, TURN RIGHT INTO SOMPANO STREET, PROCEED AND TURN LEFT INTO MOFOBE STREET, TURN LEFT INTO NXUMALO DRIVE, PROCEED AND TURN RIGHT INTO NZWANZWA DRIVE, TURN LEFT INTO NXUMALO DRIVE, PROCEED INTO KHUTSONG MAIN TAXI RANK ON NXUMALO STREET, DROP OFF AND LOAD,

RETURN THE SAME ROUTE

7.1.1.1 CARLETONVILLE MAIN TAXI RANK (Origin), Khutsong South Taxi Rank (Khutsong South) (Destination) -GPWRDMCUTA0303A(10000M10000800049949)FROM CARLTONVILLE MAIN TAXI RANK, LOAD, TURN RIGHT INTO ONYX DRIVE, TURN LEFT INTO ANNAN ROAD, PROCEED AND TURN LEFT INTO SOUTH STREET, TURN RIGHT INTO ADA STREET, PROCEED AND TURN RIGHT INTO OBERHOLZER MAIN TAXI RANK, LOAD AND PROCEED PASS TRAFFIC DEPARTMENT AND JOIN R500, TURN LEFT INTO WELVERDIEND ROAD AND PROCEED TO WATERSEDGE GARAGE, DROP OFF, PROCEED TO LIVING GOLD, DROP OFF AND LOAD, PROCEED AND TURN LEFT INTO KHUTSONG SOUTH MAIN TAXI RANK,DROP OFF AND LOAD ALTERNATE TO ROUTE GPWRDMCUTA0303 7.1.1.2 CARLETONVILLE MAIN TAXI RANK (Origin), MPONENG MINE TAXI RANK (Western Deep levels South) (Destination) -GPWRDMCUTA0324(10000M1001EZ00049950)FROM CARLTONVILLE MAIN TAXI RANK, TURN RIGHT INTO ONYX DRIVE, TURN RIGHT INTO ANNAN ROAD, PROCEED INTO R500, PROCEED TO WALMASERU SETTLEMENT, DROP OFF AND PICK UP, TURN RIGHT INTO PRIVATE ROAD AND PROCEED TO MPONENG MINE TAXI RANK AND

RETURN THE SAME ROUTE

7.1.1.2 CARLETONVILLE MAIN TAXI RANK (Origin), DEPAN FARMS AND BRANDVLEI FARMS (Destination) -GPWRDMCUTA0329(10000M1001F100049951)FROM CARLTONVILLE MAIN TAXI RANK, TURN RIGHT ONXY DRIVE, TURN RIGHT INTO ANNAN ROAD, PROCEED INTO STATION STREET, TURN LEFT INTO VAN ZYL STREET, LOAD, TURN LEFT INTO ADA ROAD, PROCEED INTO R500, PROCEED TO DEPAN FARMS, DROP OFF AND LOAD, PROCEED PASS FOURWAY STOP, TURN RIGHT INTO KRUGERSDORP ROAD, PROCEED TO BRANDTVLEI, DROP OFF AND PICK UP AT BRANDTVLEI GARAGE, MAKE A U-TURN AND RETURN BACK THE SAME ROUTE

1) AOGPGP0126222 2) KS MAPHUHLA 7112056095082	3) 1 URANUS STR, WESTONARIA, WESTONARIA, 1779
9	GREATER WESTONARIA TRANSPORT SERVICES
 not available New OL 6) 	5) 1 x 15 (Seating) Gazette Number: GPGWR367(MBT (21 Feb 2019)

- 7.1.) Proposed List of Routes
- 7.1.1.) Minibus taxi-type service
- 7.1.1.1. BEKKERSDAL MAIN TAXI RANK KHOMO-EA-HLABA (Origin), KLOOF MINE TAXI RANK (Destination) -GPWRDMGWTS0519(1001H51001GX00050378)FROM BEKKERSDAL MAIN RANK INTO KHOMO-EA-HLABA STREET, LOAD, TURN LEFT INTO R28, PROCEED PAST SIMUNYE SETTLEMENT INTO FOURWAY STOP, THEN TURN RIGHT INTO N12, PROCEED TILL PROTEA, DROP OFF AND LOAD ALONG THE ROAD, PROCEED TILL LIBANON PRIVATE ROAD, DROP OFF AND PICK UP ALONG THE ROAD, PROCEED AND TURN LEFT INTO GLENHARVIE PRIVATE ROAD, PROCEED AND TURN LEFT INTO BARNSKLOOF DRIVE, DROP OFF AND PICK UP NEXT TO TOTAL GARAGE, PROCEED AND DROP OFF ALONG THE ROAD TILL STOP SIGN, THEN TURN LEFT INTO WATERSKLOOF STREET, PROCEED PASSING FOUR-WAY STOP, TURN RIGHT INTO BLOMSKLOOF STREET, DROP OFF AND PICK UP AT SPAR, PROCEED AND TURN RIGHT INTO DEVILLIERS KLOOF STREET, DROP OFF AND PICK UP AT SPAR, PROCEED AND TURN LEFT INTO GLENHARVIE/KLOOF PRIVATE ROAD, PROCEED PASS KLOOF MINE OFFICES, DROP OFF AND PICK UP ALONG THE ROAD, PROCEED AND DROP OFF/PICK WAY STOP AND TURN LEFT INTO KLOOF MINE TAXI RANK, DROP OFF AND LOAD AND BACK THE SAME ROUTE.
- 7.1.1.2. BEKKERSDAL MAIN TAXI RANK KHOMO-EA-HLABA (Origin), ELISBURG MINE TAXI RANK (Destination) -GPWRDMGWTS0518(1000141001GW00050379)FROM BEKKERSDAL MAIN RANK INTO KHOMO-EA-HLABA STREET, LOAD; PROCEED TO R28 ROAD, TURN LEFT INTO R28, THEN PROCEED STRAIGHT AND CROSS THE FOUR WAY STOP, DROP OFF AND PICK UP, THEN TURN RIGHT INTO A ROAD WHICH PASSES HILLSHAVEN, THEN TURN LEFT INTO A ROAD LEADING TOWARD THE MINE AND TURN LEFT INTO A PRIVATE MINE ROAD LEADING TO ELISBURG MINE RANK AND RETURN THE SAME ROUTE
- 7.1.1.3. BEKKERSDAL MAIN TAXI RANK KHOMO-EA-HLABA (Origin), LIBANON MINE TAXI RANK (Destination) -GPWRDMGWTS0513(1001H51001GZ00050376)FROM BEKEKRSDAL MAIN RANK, LOAD, TURN LEFT INTO KHOMO-EA-HLABA STREET, PROCEED TO R28 ROAD,TURN LEFT INTO R28, TURN RIGHT INTO VANDERBIJL STREET, TURN LEFT AND PROCEED OVER THE RAIL-WAY CROSSING,THEN TURN RIGHT AND LEFT THEN PROCEED STRAIGHT AND TURN RIGHT INTO BRIDGES STREET, PROCEED STRAIGHT TO LIBANON MINE TAXI RANK, DROP OFF AND LOAD RETURN USING SAME ROUTE BACK TO BEKKERSDAL
- 7.1.1.4. BEKKERSDAL MAIN TAXI RANK KHOMO-EA-HLABA (Origin), POORTJIE MAIN TAXI RANK (Destination) -GWRDMGWTS0539(1001H51001H000050377)FROM BEKKERSDAL KHOMO-EA-HLABA TAXI RANK, LOAD, TURN LEFT INTO KHOMO-EA-HLABA STREET, PROCEED AND TURN LEFT INTO R28, PROCEED PASS FOURWAY STOP (JHB-POTCH), PROCEED ON R28 AND ENTER POORTJIE MAIN TAXI RANK, DROP OFF AND LOAD AND BACK USING SAME ROUTE TO BEKKERSDAL VIA WESTONARIA
- 7.1.1.5. WESTONARIA MAIN TAXI RANK (DAVIES STREET) (Origin), CARLETONVILLE MAIN TAXI RANK (Destination) -

GPWRDMGWTS0528(1000VO10000M10051617)FROM DAVIES STREET TAXI RANK, LOAD, PROCEED INTO ALLEN STREET, TURN RIGHT INTO BOTHA STREET, TURN LEFT INTO LIBANON GOLD MINE PRIVATE ROAD, THEN TURN RIGHT INTO N12 (JOHANNESBURG-POTCHEFSTROOM ROAD), THEN TURN RIGHT INTO R501, PROCEED PASS COROBRICK, DROP OFF, PROCEED TO EAST-DRIEFONTEIN ROAD, DROP OFF, PROCEED TO WEST-DRIEFONTEIN ROAD, DROP OFF, PROCEED TO FOUR WAY STOP, TURN INTO AGNEW STREET, PROCEED OVER RAILWAY LINE INTO AGATE STREET,PROCEED PASS ANNAN ROAD, THEN TURN INTO ONYX AVENUE, THEN TURN LEFT INTO CARLETONVILLE TAXI RANK, DROP OFF AND LOAD. AND BACK SAME ROUTE.

- 7.1.1.6. BEKKERSDAL MAIN TAXI RANK KHOMO-EA-HLABA (Origin), LEEUDOORN MINE TAXI RANK (Destination) -GPWRDMGWTS0511(1001H51001GY00051613)FROM BEKKERSDAL MAIN TAXI RANK, LOAD, TURN RIGHT INTO KHOMO-EA-HLABA STREET, PROCEED TO R28 ROAD, TURN LEFT INTO R28, THEN TURN RIGHT INTO N12, LEADING TO POTCHEFSTROOM, THEN TURN LEFT INTO A PRIVATE ROAD, DROP OFF AND LOAD, PROCEED PASS GLENHARVIE, THEN TURN RIGHT INTO A PRIVATE ROAD LEADING TO LEEUDORN MINE TAXI RANK DROP OFF AND LOAD AND RETURN THE SAME ROUTE.
- 7.1.1.7. WESTONARIA MAIN TAXI RANK (DAVIES STREET) (Origin), LIBANON MINE TAXI RANK (Destination) -GPWRDMGWTS0514(1000VO1001GZ00051614)FROM WESTONARIA DAVIES STREET TAXI RANK, LOAD, TURN LEFT INTO PRESIDENT STYN STREET, TURN RIGHT INTO BOTHA STREET WHICH JOINS BRIDGES STREET, THEN PROCEED STRAIGHT TO LIBANON MINE TAXI RANK. DROP OFF AND LOAD. AND RETURN THE SAME ROUTE
- 7.1.1.8. WESTONARIA MAIN TAXI RANK (DAVIES STREET) (Origin), RANDFONTEIN STATION MAIN TAXI RANK (Destination) - GPWRDMGWTS0526(1001GT1001G110050407)FROM FORBES STREET TAXI RANK, LOAD, PROCEED INTO FORBES STREET, PROCEED INTO BOTHA STREET, PROCEED UP TO EDWARDS STREET, TURN RIGHT INTO R28, PROCEED TO PEZVALLEY ROAD, DROP OFF, PROCEED TO SEGAETSHO ROAD DROP OFF, PROCEED TO NGQONYELA STREET, DROP OFF, PROCEED TO FOUR-WAY STOP, DROP OFF, PROCEED TO MAIN REEF ROAD IN RANDFONTEIN, TURN LEFT INTO TWEEDE STREET, TURN RIGHT INTO VILLAGE STREET, DROP OFF, PROCEED TO SUTHERLAND STREET, TURN LEFT INTO RANDFONTEIN STATION TAXI RANK, DROP OFF AND LOAD AND RETURN THE SAME ROUTE.
- 7.1.1.9. WESTONARIA MAIN TAXI RANK (EDWARD STREET) (Origin), COOKE 3 MINE TAXI RANK (Destination) -GPWRDMGWTS0527(1001GU1001HB10050405)FROM WESTONARIA EDWARD STREET MAIN TAXI RANK, LOAD, TURN RIGHT FORBES STREET, PROCEED AND TURN LEFT INTO VAN REEBIEK STREET, TURN LEFT INTO NEPTUNUS STREET, TURN RIGHT INTO R28, TURN LEFT INTO N12, PROCEED PASS SIMUNYE EXT 4, TURN LEFT INTO COOK SECTION PRIVATE RD, PROCEED ACROSS RAILWAY LINE, PROCEED AND ENTER COOK 3 MINE TAXI RANK, DROP OFF AND LOAD. RETURN THE SAME ROUTE
- 7.1.1.1 WESTONARIA MAIN TAXI RANK (DAVIES STREET) (Origin), VENTERSPOST AND TOWNSHIP PICK UP POINT NEXT TO POST OFFICE (Destination) - GPWRDMGWTS0520(1001GU1001H100050406)FROM WESTONARIA FORBES RANK, LOAD, TURN LEFT INTO FORBES STREET, THEN LEFT INTO CONDRINGTON STREET, THEN RIGHT OVER THE RAILWAY CROSSING, PROCEED AND TURN LEFT INTO VANDERBIJL STREET, PROCEED STRAIGHT TO VENTERPOST MINE, DROP OFF AND LOAD, THEN PROCEED TO VENTERPOST TOWNSHIP, DROP OFF AND LOAD. AND RETURN THE SAME ROUTE.
- 7.1.1.1 WESTONARIA MAIN TAXI RANK (DAVIES STREET) (Origin), LENASIA & BARA STATION MAIN TAXI RANK (TRADE ROUTE MALL) (Destination) GPWRDMGWTS0522(1000VO1001H300050403)FROM WESTONARIA DAVIES STREET RANK, LOAD, PROCEED INTO PRESIDENT STREET, PROCEED INTO VAN RIEBEECK STREET, PROCEED INTO NEPUTUNUS STREET, TURN RIGHT INTO R28, THEN LEFT INTO N12, PROCEED TO ZUURBEKOM GARAGE, DROP OFF AND LOAD, PROCEED INTO R558, LEADING TO LENASIA, PROCEED OVER THE RAILWAY CROSSING, PROCEED TO TRADE ROUTE MALL MAIN RANK, DROP OFF BACK, RETURN BACK TO N12 LEADING TO JOHANNESBURG, THEN TURN LEFT INTO OLD POTCHEFSTROOM ROAD, PROCEED TO PROTEA GARDEN MALL, DROP OFF, PROCEED TO MOROKA POLICE STATION, DROP OFF ALONG THE ROAD, PROCEED TO PIMVILLE, DROP OFF ALONG THE ROAD , PROCEED TO BARAGWANATH TAXI RANK, DROP OFF AND LOAD.

AND RETURN THE SAME ROUTE

7.1.1.1 WESTONARIA MAIN TAXI RANK (DAVIES STREET) (Origin), KLOOF MINE TAXI RANK (Destination) -GPWRDMGWTS0510(1000VO1001GX00050404)FROM WESTONARIA DAVIES STREET TAXI RANK, LOAD, TURN LEFT INTO PRESIDENT STYN STREET, TURN RIGHT INTO VAN RIEBEECK STREET, TURN RIGHT INTO JAN BLIGNAUT STREET, THEN TURN RIGHT INTO N12 LEADING TO POTCHEFSTROOM, THEN TURN LEFT INTO A PRIVATE ROAD, DROP OFF AND PICK UP, TURN LEFT INTO BURNSKLOOF DRIVE, DROP OFF NEXT TO TOTAL GARAGE, PROCEED AND TURN LEFT INTO WATERKLOOF STREET, PROCEED PASS FOURWAY STOP, TURN RIGHT INTO BLOMSKLOOF DRIVE, PROCEED AND DROP OFF AND PICK UP AT SPAR, PROCEED AND TURN 59 RIGHT INTO DE VILLIERSKLOOF STREET, DROP OFF, PROCEED AND TURN LEFT INTO PROTEA AVENUE, DROP OFF, TURN BACK AT PINE STREET AND RETURN ALONG PROTEA AVENUE, TURN LEFT INTO GLENHARVIE ROAD, PROCEED PASS KLOOF MINE MAIN OFFICES, PROCEED AND TURN LEFT NEXT TO THE KLOOF OLD POST OFFICES, PROCEED AND TURN RIGHT INTO THE MINE MAIN GATE, PROCEED INTO THE MINE TAXI RANK, DROP OFF AND LOAD.RETURN THE SAME ROUTE

- 7.1.1.1 BEKKERSDAL MAIN TAXI RANK KHOMO-EA-HLABA (Origin), WESTERN AREAS MINE MAIN TAXI RANK (Destination) - GPWRDMGWTS0538(1000VO1001GV00050401)FROM BEKKERSDAL MAIN TAXI RANK, LOAD, TURN LEFT INTO KHOMO-EA-HLABA STREET, TURN LEFT INTO R28, PROCEED PAST SIMUNYE SETTLEMENT, TURN LEFT INTO N12, THEN TURN RIGHT INTO PRIVATE ROAD LEADING TO WESTERN AREAS MINE TAXI RANK, DROP OFF AND LOAD. AND RETURN THE SAME ROUTE
- 7.1.1.1 WESTONARIA MAIN TAXI RANK (DAVIES STREET) (Origin), ELISBURG MINE TAXI RANK (Destination) -GPWRDMGWTS0509(1000VO1001GW00050402)FROM WESTONARIA DAVIES STREET RANK, LOAD, PROCEED INTO PRESIDENT STREET, PROCEED INTO VAN RIEBEECK STREET, PROCEED INTO NEPTUNUS STREET, THEN TURN RIGHT INTO R28, PROCEED PASS FOUR WAY STOP, DROP OFF AND PICK UP ALONG R28, PROCEED INTO R28 ROAD LEADING TO VEREENIGING, THEN TURN RIGHT INTO A PRIVATE ROAD PASSING HILLSHAVEN, DROP OFF AND PICK UP, THEN PROCEED INTO D1520 ROAD, TURN LEFT INTO A PRIVATE ROAD LEADING TO ELISBURG MINE TAXI RANK. DROP OFF AND LOAD AND RETURN THE SAME ROUTE.
- 7.1.1.1 WESTONARIA MAIN TAXI RANK (DAVIES STREET) (Origin), LEEUDOORN MINE TAXI RANK (Destination) -GPWRDMGWTS0512(1000VO1001GY00050399)FROM WESTONARIA DAVIES STREET MAIN RANK, LOAD, TURN LEFT INTO PRESIDENT STEIN STREET, PROCEED AND TURN RIGHT INTO VAN BIEBEEK STREET, TURN RIGHT INTO JAN BLIGNAUT ROAD, PROCEED AND JOIN N12 LEADING TO POTCEFSTROOM, THEN TURN LEFT INTO A PRIVATE ROAD, DROP OFF AND LOAD, PROCEED PASS GLENHARVIE, THEN TURN RIGHT INTO A PRIVATE ROAD LEADING TO LEEUDORN MINE TAXI RANK, DROP OFF AND LOAD AND RETURN THE SAME ROUTE
- 7.1.1.1 WESTONARIA MAIN TAXI RANK (DAVIES STREET) (Origin), POORTJIE MAIN TAXI RANK (Destination) -GPWRDMGWTS0515(1000VO1001H000050400)FROM WESTONARIA DAVIES STREET RANK, LOAD, PROCEED INTO PRESIDENT STREET, PROCEED INTO NEPTUNUS STREET, THEN TURN RIGHT INTO R28, PROCEED PASS FOUR WAY STOP, ALONG R28 DROP OFF, PROCEED TO ENGEN GARAGE DROP OFF AND PICK UP, PROCEED TO JACHFONTEIN, DROP OFF AND PICK UP, PROCEED AND TURN LEFT INTO A ROAD LEADING TO POORTJIE MAIN RANK, DROP OFF AND LOAD AND RETURN THE SAME ROUTE
- 7.1.1.1 WESTONARIA MAIN TAXI RANK (FORGES STREET) (Origin), RANDFONTEIN STATION MAIN TAXI RANK (Destination) - GPWRDMGWTS0501(1001GT1001G110050397)FROM WESTONARIA FORBES STREET MAIN TAXI RANK, LOAD, PROCEED INTO FORBES STREET, PROCEED INTO BOTHA STREET, PROCEED TO EDWARD STREET, PROCEED INTO R28, DROP-OFF AND LOAD NEXT TO SEGAETSHO ROAD, PROCEED TO NGQONYELA STREET, DROP -OFF AND PICK UP, PROCEED TO FOUR WAYS STOP, DROP OFF, PROCEED TO RANDFONTEIN MAIN REEF ROAD AND THEN TURN LEFT INTO TWEEDE STREET, TURN RIGHT INTO VILLAGE STREET, DROP OFF, PROCEED TO SUTHERLAND STREET, TURN RIGHT INTO RANDFONTEIN STATION MAIN TAXI RANK, DROP OFF AND LOAD. RETURN THE SAME ROUTE
- 7.1.1.1 BEKKERSDAL MAIN TAXI RANK KHOMO-EA-HLABA (Origin), RANDFONTEIN STATION MAIN TAXI RANK (Destination) - GPWRDMGWTS0525(1000141001G110050398)FROM KHOMO-EA-HLABA STREET, LOAD, TURN RIGHT INTO R28 TO RANDFONTEIN, PROCEED TO PELZVALLEY ROAD, DROP OFF AND PICK UP ALONG THE ROAD, PROCEED TO SEGAETSHO ROAD, DROP OFF AND PICK UP, PROCEED TO NGQONYELA STREET, DROP OFF AND PICK UP, PROCEED TO FOUR WAY STOP, DROP OFF, PROCEED TO RANDFONTEIN MAIN REEF ROAD, TURN LEFT INTO TWEEDE STREET, AND TURN RIGHT INTO VILLAGE STREET, DROP OFF, PROCEED TO SUTHERLAND STREET, TURN LEFT AND ENTER RANDFONTEIN STATION MAIN TAXI RANK, DROP OFF AND LOAD AND RETURN SAME ROUTE.
- 7.1.1.1 BEKKERSDAL MAIN TAXI RANK KHOMO-EA-HLABA (Origin), JOHANNESBURG WANDERES MAIN RANK (Destination) - GPWRDMGWTS0524(1000141001H600050394)FROM BEKKERSDAL TAXI RANK, LOAD, PROCEED INTO KHOMO-EA-HLABA STREET, PROCEED PASS BEKKERSDAL WEST CLINIC UNTIL STOP SIGN, TURN RIGHT INTO R28. AT THE FOUR-WAY STOP, TURN LEFT INTO N12, PROCEED PASS ZUURBEKOM GARAGE, DROP OFF AND PICK UP, PROCEED TO LENZ N12 ROBOT, DROP OFF ALONG THE ROAD, PROCEED PASS THE SOWETO TURN-OFF, PROCEED ON N12, TURN LEFT INTO M2 EAST AND THEN TURN INTO RISSIK STREET. TURN RIGHT INTO BREE STREET AND THEN TURN LEFT INTO WANDERERS STREET, PROCEED AND ENTER WANDERES TAXI RANK. DROP OFF AND LOAD AND BACK THE SAME ROUTE.

- 7.1.1.2 BEKKERSDAL MAIN TAXI RANK KHOMO-EA-HLABA (Origin), MACHAENENG TAXI RANK (Destination) -GPWRDMGWTS0547(1000141001H800050395)FROM BEKKERSDAL TAXI RANK, LOAD, TURN LEFT INTO KHOMO-EA-HLABA STREET, PROCEED AND TURN LEFT INTO R28 TO VEREENIGING, PROCEED AND PASS THE JHB-POTCH FOUR-WAY STOP. PROCEED ON R28 AND TURN LEFT INTO GOLDEN HIGHWAY, AND TURN RIGHT INTO EVATON. COLLECT HAWKERS FROM THE FOLLOWING ADDRESS – 293 AVENDAL RD, 276 BATES ROAD, 293 WEST ROAD, 380 AVONDAL ROAD, 277 AVONDAL RD BACK THE SAME ROUTE
- 7.1.1.2 BEKKERSDAL MAIN TAXI RANK KHOMO-EA-HLABA (Origin), WESTONARIA MAIN TAXI RANK (EDWARD STREET) (Destination) - GPWRDMGWTS0505(1000141001GU00050392)FROM BEKKERSDAL MAIN TAXI RANK, LOAD, TURN RIGHT INTO KHOMO-EA-HLABA STREET, PROCEED AND TURN LEFT INTO R28, PROCEED AND TURN RIGHT INTO VAN DER BEIJL STREET. DROP OFF AND PICK UP, PROCEED TO GRINAKER, DROP OFF AND PICK UP, THEN TURN LEFT TO RAILWAY CROSSING, THEN TURN RIGHT INTO INDUSTRIAL AREA INTO DARFCALL STREET, PROCEED AND TURN LEFT INTO EDWARD AVENUE, PROCEED AND TURN RIGHT INTO THE WESTONARIA EDWARD STREET TAXI RANK. DROP OFF AND LOAD.

RETURN THE SAM EROUTE

ALTERNATIVELY: FROM R28, DROP OFF AT REAKAGA ROAD, PROCEED AND TURN BACK INTO EDWARD STREET, PROCEED ON EDWARD AND DROP OFF ALONG THE ROAD, PROCEED UNTIL YOU EBTER THE WESTONARION EDWARD STREET TAXI RANK

RETURN: TURN RIGHT INTO FORBES STREET, TURN LEFT INTO BOTHA STREET, TURN RIGHT INTO EDWARD STREET, AND PROCEED THROUGH THE SAME ROUTE TO BEKKERSDAL MAIN TAXI RANK.

- 7.1.1.2 BEKKERSDAL MAIN TAXI RANK KHOMO-EA-HLABA (Origin), CARLETONVILLE MAIN TAXI RANK (Destination) -GPWRDMGWTS0529(10001410000M10050393)FROM BEKKERSDAL TAXI RANK ON KHOMO-EA-HLABA STREET, LOAD, TURN LEFT INTO R28, PROCEED PAST SIMUNYE SETTLEMENT UNTIL FOURWAY STOP (JOHANNESBURG-POTCHEFSTROOM). TURN RIGHT INTO N12 WEST, PROCEED AND TURN RIGHT INTO R501, PROCEED TO COROBRICK, DROP OFF, PROCEED TO EAST-DRIEFONTEIN ROAD, DROP OFF, PROCEED TO WEST-DRIEFONTEIN ROAD, DROP OFF, PROCEED TO FOURWAY STOP, TURN RIGHT INTO AGNEW ROAD, PROCEED OVER RAILWAY LINE INTO AGATE STREET, PROCEED PASS ANNAN ROAD, THEN TURN INTO ONXY AVENUE, AND THEN TURN LEFT INTO CARLETONVILLE TAXI RANK, DROP OFF AND LOAD AND BACK THE SAME ROUTE
- 7.1.1.2 BEKKERSDAL MAIN TAXI RANK KHOMO-EA-HLABA (Origin), LENASIA & BARA MAIN TAXI RANK (STATRADE ROUTE MALL) (Destination) GPWRDMGWTS0521(1000141001H200050390)FROM BEKKERSDAL MAIN RANK, RIGHT INTO KHOMO-EA-HLABA STREET, LOAD, THEN TURN LEFT INTO R28, THEN TURN LEFT INTO N12 LEADING TO JOHANNESBURG, THEN TURN RIGHT INTO R558 LEADING TO LENASIA, THEN TURN LEFT AND PROCEED OVER THE RAILWAY CROSSING, PROCEED TO MAIN RANK TRADE ROUTE MALL, DROP OFF, THEN BACK TO N12 LEADING TO JOHANNESBURG, THEN TURN LEFT INTO OLD POTCHEFSTROOM ROAD, STRAIGHT, PASS PROTEA GARDENS MALL, DROP OFF, PROCEED TO MOROKA POLICE STATION, DROP OFF ALONG THE ROAD, PROCEED TO PIMVILLE, DROP OFF, PROCEED TO BARAGWANATH TAXI RANK, DROP OFF AND LOAD AND RETURN THE SAME ROUTE.
- 7.1.1.2 BEKKERSDAL MAIN TAXI RANK KHOMO-EA-HLABA (Origin), WESTERN AREAS MINE MAIN TAXI RANK (Destination) - GPWRDMGWTS0517(1000141001GV00050391)FROM BEKKERSDAL MAIN RANK KHOMO-EA-HLABA STREET, LOAD,TURN LEFT INTO R28 PROCEED, PROCEED PAST SIMUNYE SETTLEMENT, PROCEED TO FOUR WAY STOP, DROP OFF AND LOAD THEN TURN LEFT INTO N12, THEN TURN RIGHT INTO A PRIVATE ROAD LEADING STRAIGHT TO WESTERN AREAS MINE TAXI RANK, DROP OFF AND LOAD AND RETURN THE SAME ROUTE
- 7.1.1.2 BEKKERSDAL MAIN TAXI RANK KHOMO-EA-HLABA (Origin), LERATON HOSPITAL TAXI RANK (Destination) -GPWRDMGWTS0531(1000141001H910050388)FROM BEKKERSDAL MAIN RANK, LOAD, TURN LEFT INTO KHOMO-EA-HLABA STREET, TURN LEFT INTO PANYA-PANYA STREET, PROCEED TO THE NORTH WEST EXIT, TURN RIGHT INTO THE ROAD BETWEEN R28 & R558, THEN STRAIGHT AND TURN LEFT INTO R559. THEN STRAIGHT AND PASS A FOURWAY STOP, AND LEFT INTO LERATONG HOSPITAL MAIN TAXI RANK, DROP OFF AND LOAD. AND RETURN SAME ROUTE
- 7.1.1.2 BEKKERSDAL MAIN TAXI RANK KHOMO-EA-HLABA (Origin), COOKE 1, 2,3 & DOORNKOP MINE TAXI RANK (Destination) - GPWRDMGWTS0530(1000141001HA10050389)FROM BEKKERSDAL MAIN RANK, LOAD, TURN LEFT INTO KHOMO-EA-HLABA STREET, TURN LEFT INTO PANYA-PANYA STREET, THEN PROCEED TOWARDS THE NORTH-WEST, EXIT INTO THE ROAD BETWEEN R28 & R559, THEN TURN RIGHT INTO COOKE 2 MINE RANK, DROP OFF AND LOAD, PROCEED TO COOKE 3 MINE RANK, DROP OFF AND LOAD,PROCEED TO COOKE 1 MINE RANK, DROP OFF AND LOAD,RETURN BACK TO R559, PROCEED AND TURN LEFT INTO R558, PROCEED AND

RETURN THE SAME ROUTE TO BEKKERSDAL

- 7.1.1.2 BEKKERSDAL MAIN TAXI RANK KHOMO-EA-HLABA (Origin), ELISBURG MINE TAXI RANK (Destination) -GPWRDMGWTS0537(1000141001GW00050386)FROM BEKKERSDAL MAIN RANK, LOAD, TURN LEFT INTO KHOMO-EA-HLABA STREET, PROCEED AND TURN LEFT INTO R28,TURN RIGHT INTO N12, PROCEED STRAIGHT UNTIL TURNING RIGHT INTO ROAD PASSING HILLSHAVEN, TURN LEFT INTO ROAD LEADING TO ELISBURG MINE TAXI RANK, DROP OFF AND LOAD AND RETURN BACK TO BEKKERSDAL PASS WESTONARIA
- 7.1.1.2 BEKKERSDAL MAIN TAXI RANK KHOMO-EA-HLABA (Origin), VENTERSPOST AND TOWNSHIP PICK UP POINT NEXT TO POST OFFICE (Destination) - GPWRDMGWTS0532(1000141001H100050387)FROM BEKKERSDAL MAIN RANK, LOAD, TURN LEFT INTO KHOMO-EA-HLABA STREET, PROCEED STRAIGHT AND PASS THE R28, TURN RIGHT INTO A ROAD LEADING TO VENTERSPOST, PROCEED AND DROP OFF AT STOP SIGN, TURN RIGHT INTO VENTERSPOST PRIVATE ROAD, PROCEED AND ENTER VENTERSPOST TOWNSHIP TEMPORARY TAXI RANK NEXT TO POST OFFICE, DROP OFF AND LOAD. RETURN BACK THE SAME ROUTE
- 7.1.1.2 BEKKERSDAL MAIN TAXI RANK KHOMO-EA-HLABA (Origin), KLOOF MINE TAXI RANK (Destination) -GWRDMGWTS0536(1000141001GX00050384)FROM BEKKERSDAL MAIN RANK, LOAD, TURN LEFT INTO KHOMO-EA-HLABA STREET, PROCEED AND TURN LEFT INTO R28, TURN RIGHT INTO N12, THEN TURN LEFT INTO ROAD PASSING GLENHARVIE, THEN TURN LEFT INTO PRIVATE ROAD LEADING STRAIGHT TO KLOOF MINE TAXI RANK, DROP OFF AND LOAD AND RETURN BACK SAME ROUTE
- 7.1.1.3 BEKKERSDAL MAIN TAXI RANK KHOMO-EA-HLABA (Origin), CARLETONVILLE MAIN TAXI RANK (Destination) -GPWRDMGWTS0535(10001410000M10050385)FROM BEKKERSDAL MAIN RANK, LOAD, TURN LEFT INTO KHOMO-EA-HLABA STREET, PROCEED AND TURN LEFT INTO R28, PROCEED TILL FOUR-WAY STOP (JHB-POTCH), TURN RIGHT INTO N12 WEST, PROCEED AND TURN RIGHT INTO R501, PROCEED UNTIL FOUR-WAY STOP, TURN RIGHT INTO ADNEW STREET, PROCEED OVER RAILWAY LINE INTO AGATE STREET, PROCEED ACROSS ANNAN ROAD, PROCEED INTO ONXY AVENUE, THEN TURN LEFT INTO CARLETONVILLE TAXI RANK, DROP OFF AND LOAD AND BACK THE SAME ROUTE
- 7.1.1.3 BEKKERSDAL MAIN TAXI RANK KHOMO-EA-HLABA (Origin), LEEUDOORN MINE TAXI RANK (Destination) -GPWRDMGWTS0533(1000141001GY00050382)FROM BEKKERSDAL MAIN RANK, LOAD, TURN LEFT INTO KHOMO-EA-HLABA STREET, PROCEED AND TURN LEFT INTO R28, THEN TURN RIGHT INTO N12, TURN LEFT INTO PRIVATE ROAD PASSING GLENHARVIE, THEN TURN RIGHT INTO LEEUDORN MINE TAXI RANK, DROP OFF AND LOAD. AND RETURN SAME ROUTE
- 7.1.1.3 BEKKERSDAL MAIN TAXI RANK KHOMO-EA-HLABA (Origin), LIBANON MINE TAXI RANK (Destination) -GPWRDMGWTS0534(1000141001GZ00050383)FROM BEKEKRSDAL MAIN RANK, LOAD, TURN LEFT INTO KHOMO-EA-HLABA STREET, PROCEED AND TURN LEFT INTO R28, TURN RIGHT INTO VANDERBIJL STREET, TURN LEFT AND PROCEED OVER RAILWAY LINE, TURN RIGHT INTO BRIDGES STREET, THEN PROCEED STRAIGHT TO LIBANON MINE TAXI RANK, DROP OFF AND LOAD RETURN USING SAME ROUTE BACK TO BEKKERSDAL
- 7.1.1.3 BEKKERSDAL MAIN TAXI RANK KHOMO-EA-HLABA (Origin), POORTJIE MAIN TAXI RANK (Destination) -GPWRDMGWTS0516(1000141001H000050380)FROM BEKKERSDAL MAIN RANK KHOMO-EA-HLABA STREET, LOAD, TURN LEFT INTO R28, PROCEED PAST SIMUNYE SETTLEMENT, PROCEED PASS FOUR WAY STOP, PROCEED ALONG R28 TO ENGEN GARAGE, DROP OFF AND PICK UP, THEN PROCEED STRAIGHT ALONG A ROAD LEADING TO VEREENIGING THEN TURN LEFT INTO A ROAD LEADING TO POORTJIE TAXI RANK, DROP OFF AND LOAD AND RETURN THE SAME ROUTE.
- 7.1.1.3 WESTONARIA MAIN TAXI RANK (DAVIES STREET) (Origin), WESTERN AREAS MINE MAIN TAXI RANK (Destination) - GPWRDMGWTS0508(1000141001GV00050381)FROM WESTONARIA DAVIES STREET RANK, LOAD, PROCEED INTO PRESIDENT STREET, PROCEED INTO VAN RIEBECK STREET, PROCEED INTO NEPTUNUS STREET, THEN TURN RIGHT INTO R28, PROCEED AND TURN LEFT INTO N12, THEN TURN RIGHT INTO A PRIVATE ROAD LEADING STRAIGHT TO WESTERN AREAS MINE TAXI RANK, DROP OFF AND LOAD AND RETURN THE SAME ROUTE.

1) AOGPGP0126241 2) S.T MBADU 6405035266084 2

3) 264 JOHNSON STREET, BEKKERSDAL, WESTONARIA, 1779 GREATER WESTONARIA

not available	New OL
---------------------------------	--------

6)

TRANSPORT SERVICES 5) 1 x 15 (Seating) Gazette Number: GPGWR367(MBT (21 Feb 2019)

7.1.) Proposed List of Routes

7.1.1.) Minibus taxi-type service

- 7.1.1.1. WESTONARIA MAIN TAXI RANK (DAVIES STREET) (Origin), WESTERN AREAS MINE MAIN TAXI RANK (Destination) - GPWRDMGWTS0508(1000141001GV00050381)FROM WESTONARIA DAVIES STREET RANK, LOAD, PROCEED INTO PRESIDENT STREET, PROCEED INTO VAN RIEBECK STREET, PROCEED INTO NEPTUNUS STREET, THEN TURN RIGHT INTO R28, PROCEED AND TURN LEFT INTO N12, THEN TURN RIGHT INTO A PRIVATE ROAD LEADING STRAIGHT TO WESTERN AREAS MINE TAXI RANK, DROP OFF AND LOAD AND RETURN THE SAME ROUTE.
- 7.1.1.2. BEKKERSDAL MAIN TAXI RANK KHOMO-EA-HLABA (Origin), LEEUDOORN MINE TAXI RANK (Destination) -GPWRDMGWTS0533(1000141001GY00050382)FROM BEKKERSDAL MAIN RANK, LOAD, TURN LEFT INTO KHOMO-EA-HLABA STREET, PROCEED AND TURN LEFT INTO R28, THEN TURN RIGHT INTO N12, TURN LEFT INTO PRIVATE ROAD PASSING GLENHARVIE, THEN TURN RIGHT INTO LEEUDORN MINE TAXI RANK, DROP OFF AND LOAD. AND RETURN SAME ROUTE
- 7.1.1.3. BEKKERSDAL MAIN TAXI RANK KHOMO-EA-HLABA (Origin), LIBANON MINE TAXI RANK (Destination) -GPWRDMGWTS0534(1000141001GZ00050383)FROM BEKEKRSDAL MAIN RANK, LOAD, TURN LEFT INTO KHOMO-EA-HLABA STREET, PROCEED AND TURN LEFT INTO R28, TURN RIGHT INTO VANDERBIJL STREET, TURN LEFT AND PROCEED OVER RAILWAY LINE, TURN RIGHT INTO BRIDGES STREET, THEN PROCEED STRAIGHT TO LIBANON MINE TAXI RANK, DROP OFF AND LOAD RETURN USING SAME ROUTE BACK TO BEKKERSDAL
- 7.1.1.4. BEKKERSDAL MAIN TAXI RANK KHOMO-EA-HLABA (Origin), KLOOF MINE TAXI RANK (Destination) -GWRDMGWTS0536(1000141001GX00050384)FROM BEKKERSDAL MAIN RANK, LOAD, TURN LEFT INTO KHOMO-EA-HLABA STREET, PROCEED AND TURN LEFT INTO R28, TURN RIGHT INTO N12, THEN TURN LEFT INTO ROAD PASSING GLENHARVIE, THEN TURN LEFT INTO PRIVATE ROAD LEADING STRAIGHT TO KLOOF MINE TAXI RANK, DROP OFF AND LOAD AND RETURN BACK SAME ROUTE
- 7.1.1.5. BEKKERSDAL MAIN TAXI RANK KHOMO-EA-HLABA (Origin), CARLETONVILLE MAIN TAXI RANK (Destination) -GPWRDMGWTS0535(10001410000M10050385)FROM BEKKERSDAL MAIN RANK, LOAD, TURN LEFT INTO KHOMO-EA-HLABA STREET, PROCEED AND TURN LEFT INTO R28, PROCEED TILL FOUR-WAY STOP (JHB-POTCH), TURN RIGHT INTO N12 WEST, PROCEED AND TURN RIGHT INTO R501, PROCEED UNTIL FOUR-WAY STOP, TURN RIGHT INTO ADNEW STREET, PROCEED OVER RAILWAY LINE INTO AGATE STREET, PROCEED ACROSS ANNAN ROAD, PROCEED INTO ONXY AVENUE, THEN TURN LEFT INTO CARLETONVILLE TAXI RANK, DROP OFF AND LOAD AND BACK THE SAME ROUTE
- 7.1.1.6. BEKKERSDAL MAIN TAXI RANK KHOMO-EA-HLABA (Origin), ELISBURG MINE TAXI RANK (Destination) -GPWRDMGWTS0537(1000141001GW00050386)FROM BEKKERSDAL MAIN RANK, LOAD, TURN LEFT INTO KHOMO-EA-HLABA STREET, PROCEED AND TURN LEFT INTO R28,TURN RIGHT INTO N12, PROCEED STRAIGHT UNTIL TURNING RIGHT INTO ROAD PASSING HILLSHAVEN, TURN LEFT INTO ROAD LEADING TO ELISBURG MINE TAXI RANK, DROP OFF AND LOAD AND RETURN BACK TO BEKKERSDAL PASS WESTONARIA
- 7.1.1.7. BEKKERSDAL MAIN TAXI RANK KHOMO-EA-HLABA (Origin), VENTERSPOST AND TOWNSHIP PICK UP POINT NEXT TO POST OFFICE (Destination) - GPWRDMGWTS0532(1000141001H100050387)FROM BEKKERSDAL MAIN RANK, LOAD, TURN LEFT INTO KHOMO-EA-HLABA STREET, PROCEED STRAIGHT AND PASS THE R28, TURN RIGHT INTO A ROAD LEADING TO VENTERSPOST, PROCEED AND DROP OFF AT STOP SIGN, TURN RIGHT INTO VENTERSPOST PRIVATE ROAD, PROCEED AND ENTER VENTERSPOST TOWNSHIP TEMPORARY TAXI RANK NEXT TO POST OFFICE, DROP OFF AND LOAD. RETURN BACK THE SAME ROUTE
- 7.1.1.8. BEKKERSDAL MAIN TAXI RANK KHOMO-EA-HLABA (Origin), LERATON HOSPITAL TAXI RANK (Destination) -GPWRDMGWTS0531(1000141001H910050388)FROM BEKKERSDAL MAIN RANK, LOAD, TURN LEFT INTO KHOMO-EA-HLABA STREET, TURN LEFT INTO PANYA-PANYA STREET, PROCEED TO THE NORTH WEST EXIT, TURN RIGHT INTO THE ROAD BETWEEN R28 & R558, THEN STRAIGHT AND TURN LEFT INTO R559. THEN STRAIGHT AND PASS A FOURWAY STOP, AND LEFT INTO LERATONG HOSPITAL MAIN TAXI RANK, DROP OFF AND LOAD. AND RETURN SAME ROUTE

- 7.1.1.9. BEKKERSDAL MAIN TAXI RANK KHOMO-EA-HLABA (Origin), COOKE 1, 2,3 & DOORNKOP MINE TAXI RANK (Destination) - GPWRDMGWTS0530(1000141001HA10050389)FROM BEKKERSDAL MAIN RANK, LOAD, TURN LEFT INTO KHOMO-EA-HLABA STREET, TURN LEFT INTO PANYA-PANYA STREET, THEN PROCEED TOWARDS THE NORTH-WEST, EXIT INTO THE ROAD BETWEEN R28 & R559, THEN TURN RIGHT INTO COOKE 2 MINE RANK, DROP OFF AND LOAD, PROCEED TO COOKE 3 MINE RANK, DROP OFF AND LOAD,PROCEED TO COOKE 1 MINE RANK, DROP OFF AND LOAD,RETURN BACK TO R559, PROCEED AND TURN LEFT INTO R558, PROCEED AND RETURN THE SAME ROUTE TO BEKKERSDAL
- 7.1.1.1 BEKKERSDAL MAIN TAXI RANK KHOMO-EA-HLABA (Origin), LENASIA & BARA MAIN TAXI RANK (STATRADE ROUTE MALL) (Destination) GPWRDMGWTS0521(1000141001H200050390)FROM BEKKERSDAL MAIN RANK, RIGHT INTO KHOMO-EA-HLABA STREET, LOAD, THEN TURN LEFT INTO R28, THEN TURN LEFT INTO N12 LEADING TO JOHANNESBURG, THEN TURN RIGHT INTO R558 LEADING TO LENASIA, THEN TURN LEFT AND PROCEED OVER THE RAILWAY CROSSING, PROCEED TO MAIN RANK TRADE ROUTE MALL, DROP OFF, THEN BACK TO N12 LEADING TO JOHANNESBURG, THEN TURN LEFT INTO OLD POTCHEFSTROOM ROAD, STRAIGHT, PASS PROTEA GARDENS MALL, DROP OFF, PROCEED TO MOROKA POLICE STATION, DROP OFF ALONG THE ROAD, PROCEED TO PIMVILLE, DROP OFF, PROCEED TO BARAGWANATH TAXI RANK, DROP OFF AND LOAD AND RETURN THE SAME ROUTE.
- 7.1.1.1 BEKKERSDAL MAIN TAXI RANK KHOMO-EA-HLABA (Origin), WESTERN AREAS MINE MAIN TAXI RANK (Destination) - GPWRDMGWTS0517(1000141001GV00050391)FROM BEKKERSDAL MAIN RANK KHOMO-EA-HLABA STREET, LOAD,TURN LEFT INTO R28 PROCEED, PROCEED PAST SIMUNYE SETTLEMENT, PROCEED TO FOUR WAY STOP, DROP OFF AND LOAD THEN TURN LEFT INTO N12, THEN TURN RIGHT INTO A PRIVATE ROAD LEADING STRAIGHT TO WESTERN AREAS MINE TAXI RANK, DROP OFF AND LOAD AND RETURN THE SAME ROUTE
- 7.1.1.1 BEKKERSDAL MAIN TAXI RANK KHOMO-EA-HLABA (Origin), WESTONARIA MAIN TAXI RANK (EDWARD STREET) (Destination) - GPWRDMGWTS0505(1000141001GU00050392)FROM BEKKERSDAL MAIN TAXI RANK, LOAD, TURN RIGHT INTO KHOMO-EA-HLABA STREET, PROCEED AND TURN LEFT INTO R28, PROCEED AND TURN RIGHT INTO VAN DER BEIJL STREET. DROP OFF AND PICK UP, PROCEED TO GRINAKER, DROP OFF AND PICK UP, THEN TURN LEFT TO RAILWAY CROSSING, THEN TURN RIGHT INTO INDUSTRIAL AREA INTO DARFCALL STREET, PROCEED AND TURN LEFT INTO EDWARD AVENUE, PROCEED AND TURN RIGHT INTO THE WESTONARIA EDWARD STREET TAXI RANK. DROP OFF AND LOAD.

RETURN THE SAM EROUTE

ALTERNATIVELY: FROM R28, DROP OFF AT REAKAGA ROAD, PROCEED AND TURN BACK INTO EDWARD STREET, PROCEED ON EDWARD AND DROP OFF ALONG THE ROAD, PROCEED UNTIL YOU EBTER THE WESTONARION EDWARD STREET TAXI RANK

RETURN: TURN RIGHT INTO FORBES STREET, TURN LEFT INTO BOTHA STREET, TURN RIGHT INTO EDWARD STREET, AND PROCEED THROUGH THE SAME ROUTE TO BEKKERSDAL MAIN TAXI RANK.

- 7.1.1.1 BEKKERSDAL MAIN TAXI RANK KHOMO-EA-HLABA (Origin), CARLETONVILLE MAIN TAXI RANK (Destination) -GPWRDMGWTS0529(10001410000M10050393)FROM BEKKERSDAL TAXI RANK ON KHOMO-EA-HLABA STREET, LOAD, TURN LEFT INTO R28, PROCEED PAST SIMUNYE SETTLEMENT UNTIL FOURWAY STOP (JOHANNESBURG-POTCHEFSTROOM). TURN RIGHT INTO N12 WEST, PROCEED AND TURN RIGHT INTO R501, PROCEED TO COROBRICK, DROP OFF, PROCEED TO EAST-DRIEFONTEIN ROAD, DROP OFF, PROCEED TO WEST-DRIEFONTEIN ROAD, DROP OFF, PROCEED TO FOURWAY STOP, TURN RIGHT INTO AGNEW ROAD, PROCEED OVER RAILWAY LINE INTO AGATE STREET, PROCEED PASS ANNAN ROAD, THEN TURN INTO ONXY AVENUE, AND THEN TURN LEFT INTO CARLETONVILLE TAXI RANK, DROP OFF AND LOAD AND BACK THE SAME ROUTE
- 7.1.1.1 BEKKERSDAL MAIN TAXI RANK KHOMO-EA-HLABA (Origin), JOHANNESBURG WANDERES MAIN RANK (Destination) - GPWRDMGWTS0524(1000141001H600050394)FROM BEKKERSDAL TAXI RANK, LOAD, PROCEED INTO KHOMO-EA-HLABA STREET, PROCEED PASS BEKKERSDAL WEST CLINIC UNTIL STOP SIGN, TURN RIGHT INTO R28. AT THE FOUR-WAY STOP, TURN LEFT INTO N12, PROCEED PASS ZUURBEKOM GARAGE, DROP OFF AND PICK UP, PROCEED TO LENZ N12 ROBOT, DROP OFF ALONG THE ROAD, PROCEED PASS THE SOWETO TURN-OFF, PROCEED ON N12, TURN LEFT INTO M2 EAST AND THEN TURN INTO RISSIK STREET. TURN RIGHT INTO BREE STREET AND THEN TURN LEFT INTO WANDERERS STREET, PROCEED AND ENTER WANDERES TAXI RANK. DROP OFF AND LOAD AND BACK THE SAME ROUTE.
- 7.1.1.1 BEKKERSDAL MAIN TAXI RANK KHOMO-EA-HLABA (Origin), MACHAENENG TAXI RANK (Destination) -GPWRDMGWTS0547(1000141001H800050395)FROM BEKKERSDAL TAXI RANK, LOAD, TURN LEFT INTO KHOMO-EA-HLABA STREET, PROCEED AND TURN LEFT INTO R28 TO VEREENIGING, PROCEED AND PASS THE

JHB-POTCH FOUR-WAY STOP. PROCEED ON R28 AND TURN LEFT INTO GOLDEN HIGHWAY, AND TURN RIGHT INTO EVATON. COLLECT HAWKERS FROM THE FOLLOWING ADDRESS – 293 AVENDAL RD, 276 BATES ROAD, 293 WEST ROAD, 380 AVONDAL ROAD, 277 AVONDAL RD BACK THE SAME ROUTE

- 7.1.1.1 WESTONARIA MAIN TAXI RANK (FORGES STREET) (Origin), RANDFONTEIN STATION MAIN TAXI RANK (Destination) - GPWRDMGWTS0501(1001GT1001G110050397)FROM WESTONARIA FORBES STREET MAIN TAXI RANK, LOAD, PROCEED INTO FORBES STREET, PROCEED INTO BOTHA STREET, PROCEED TO EDWARD STREET, PROCEED INTO R28, DROP-OFF AND LOAD NEXT TO SEGAETSHO ROAD, PROCEED TO NGQONYELA STREET, DROP -OFF AND PICK UP, PROCEED TO FOUR WAYS STOP, DROP OFF, PROCEED TO RANDFONTEIN MAIN REEF ROAD AND THEN TURN LEFT INTO TWEEDE STREET, TURN RIGHT INTO VILLAGE STREET, DROP OFF, PROCEED TO SUTHERLAND STREET, TURN RIGHT INTO RANDFONTEIN STATION MAIN TAXI RANK, DROP OFF AND LOAD. RETURN THE SAME ROUTE
- 7.1.1.1 BEKKERSDAL MAIN TAXI RANK KHOMO-EA-HLABA (Origin), RANDFONTEIN STATION MAIN TAXI RANK (Destination) - GPWRDMGWTS0525(1000141001G110050398)FROM KHOMO-EA-HLABA STREET, LOAD, TURN RIGHT INTO R28 TO RANDFONTEIN, PROCEED TO PELZVALLEY ROAD, DROP OFF AND PICK UP ALONG THE ROAD, PROCEED TO SEGAETSHO ROAD, DROP OFF AND PICK UP, PROCEED TO NGQONYELA STREET, DROP OFF AND PICK UP, PROCEED TO FOUR WAY STOP, DROP OFF, PROCEED TO RANDFONTEIN MAIN REEF ROAD, TURN LEFT INTO TWEEDE STREET, AND TURN RIGHT INTO VILLAGE STREET, DROP OFF, PROCEED TO SUTHERLAND STREET, TURN LEFT AND ENTER RANDFONTEIN STATION MAIN TAXI RANK, DROP OFF AND LOAD AND RETURN SAME ROUTE.
- 7.1.1.1 WESTONARIA MAIN TAXI RANK (DAVIES STREET) (Origin), LEEUDOORN MINE TAXI RANK (Destination) -GPWRDMGWTS0512(1000VO1001GY00050399)FROM WESTONARIA DAVIES STREET MAIN RANK, LOAD, TURN LEFT INTO PRESIDENT STEIN STREET, PROCEED AND TURN RIGHT INTO VAN BIEBEEK STREET, TURN RIGHT INTO JAN BLIGNAUT ROAD, PROCEED AND JOIN N12 LEADING TO POTCEFSTROOM, THEN TURN LEFT INTO A PRIVATE ROAD, DROP OFF AND LOAD, PROCEED PASS GLENHARVIE, THEN TURN RIGHT INTO A PRIVATE ROAD LEADING TO LEEUDORN MINE TAXI RANK, DROP OFF AND LOAD AND RETURN THE SAME ROUTE
- 7.1.1.1 WESTONARIA MAIN TAXI RANK (DAVIES STREET) (Origin), POORTJIE MAIN TAXI RANK (Destination) -GPWRDMGWTS0515(1000VO1001H000050400)FROM WESTONARIA DAVIES STREET RANK, LOAD, PROCEED INTO PRESIDENT STREET, PROCEED INTO NEPTUNUS STREET, THEN TURN RIGHT INTO R28, PROCEED PASS FOUR WAY STOP, ALONG R28 DROP OFF, PROCEED TO ENGEN GARAGE DROP OFF AND PICK UP, PROCEED TO JACHFONTEIN, DROP OFF AND PICK UP, PROCEED AND TURN LEFT INTO A ROAD LEADING TO POORTJIE MAIN RANK, DROP OFF AND LOAD AND RETURN THE SAME ROUTE
- 7.1.1.2 BEKKERSDAL MAIN TAXI RANK KHOMO-EA-HLABA (Origin), WESTERN AREAS MINE MAIN TAXI RANK (Destination) - GPWRDMGWTS0538(1000VO1001GV00050401)FROM BEKKERSDAL MAIN TAXI RANK, LOAD, TURN LEFT INTO KHOMO-EA-HLABA STREET, TURN LEFT INTO R28, PROCEED PAST SIMUNYE SETTLEMENT, TURN LEFT INTO N12, THEN TURN RIGHT INTO PRIVATE ROAD LEADING TO WESTERN AREAS MINE TAXI RANK, DROP OFF AND LOAD. AND RETURN THE SAME ROUTE
- 7.1.1.2 WESTONARIA MAIN TAXI RANK (DAVIES STREET) (Origin), ELISBURG MINE TAXI RANK (Destination) -GPWRDMGWTS0509(1000VO1001GW00050402)FROM WESTONARIA DAVIES STREET RANK, LOAD, PROCEED INTO PRESIDENT STREET, PROCEED INTO VAN RIEBEECK STREET, PROCEED INTO NEPTUNUS STREET, THEN TURN RIGHT INTO R28, PROCEED PASS FOUR WAY STOP, DROP OFF AND PICK UP ALONG R28, PROCEED INTO R28 ROAD LEADING TO VEREENIGING, THEN TURN RIGHT INTO A PRIVATE ROAD PASSING HILLSHAVEN, DROP OFF AND PICK UP, THEN PROCEED INTO D1520 ROAD, TURN LEFT INTO A PRIVATE ROAD LEADING TO ELISBURG MINE TAXI RANK. DROP OFF AND LOAD AND RETURN THE SAME ROUTE.
- 7.1.1.2 WESTONARIA MAIN TAXI RANK (DAVIES STREET) (Origin), LENASIA & BARA STATION MAIN TAXI RANK (TRADE ROUTE MALL) (Destination) GPWRDMGWTS0522(1000VO1001H300050403)FROM WESTONARIA DAVIES STREET RANK, LOAD, PROCEED INTO PRESIDENT STREET, PROCEED INTO VAN RIEBEECK STREET, PROCEED INTO NEPUTUNUS STREET, TURN RIGHT INTO R28, THEN LEFT INTO N12, PROCEED TO ZUURBEKOM GARAGE, DROP OFF AND LOAD, PROCEED INTO R558, LEADING TO LENASIA, PROCEED OVER THE RAILWAY CROSSING, PROCEED TO TRADE ROUTE MALL MAIN RANK, DROP OFF BACK, RETURN BACK TO N12 LEADING TO JOHANNESBURG, THEN TURN LEFT INTO OLD POTCHEFSTROOM ROAD, PROCEED TO PROTEA GARDEN MALL, DROP OFF, PROCEED TO MOROKA POLICE STATION, DROP OFF ALONG THE ROAD, PROCEED TO PIMVILLE, DROP OFF ALONG THE ROAD , PROCEED TO BARAGWANATH TAXI RANK, DROP OFF AND LOAD.

AND RETURN THE SAME ROUTE

- 7.1.1.2 WESTONARIA MAIN TAXI RANK (DAVIES STREET) (Origin), KLOOF MINE TAXI RANK (Destination) -GPWRDMGWTS0510(1000VO1001GX00050404)FROM WESTONARIA DAVIES STREET TAXI RANK, LOAD, TURN LEFT INTO PRESIDENT STYN STREET, TURN RIGHT INTO VAN RIEBEECK STREET, TURN RIGHT INTO JAN BLIGNAUT STREET, THEN TURN RIGHT INTO N12 LEADING TO POTCHEFSTROOM, THEN TURN LEFT INTO A PRIVATE ROAD, DROP OFF AND PICK UP, TURN LEFT INTO BURNSKLOOF DRIVE, DROP OFF NEXT TO TOTAL GARAGE, PROCEED AND TURN LEFT INTO WATERKLOOF STREET, PROCEED PASS FOURWAY STOP, TURN RIGHT INTO BLOMSKLOOF DRIVE, PROCEED AND DROP OFF AND PICK UP AT SPAR, PROCEED AND TURN RIGHT INTO DE VILLIERSKLOOF STREET, DROP OFF, PROCEED AND TURN LEFT INTO PROTEA AVENUE, DROP OFF, TURN BACK AT PINE STREET AND RETURN ALONG PROTEA AVENUE, TURN LEFT INTO GLENHARVIE ROAD, PROCEED PASS KLOOF MINE MAIN OFFICES, PROCEED AND TURN LEFT NEXT TO THE KLOOF OLD POST OFFICES, PROCEED AND TURN RIGHT INTO THE MINE MAIN GATE, PROCEED INTO THE MINE TAXI RANK, DROP OFF AND LOAD.RETURN THE SAME ROUTE
- 7.1.1.2 WESTONARIA MAIN TAXI RANK (EDWARD STREET) (Origin), COOKE 3 MINE TAXI RANK (Destination) -GPWRDMGWTS0527(1001GU1001HB10050405)FROM WESTONARIA EDWARD STREET MAIN TAXI RANK, LOAD, TURN RIGHT FORBES STREET, PROCEED AND TURN LEFT INTO VAN REEBIEK STREET, TURN LEFT INTO NEPTUNUS STREET, TURN RIGHT INTO R28, TURN LEFT INTO N12, PROCEED PASS SIMUNYE EXT 4, TURN LEFT INTO COOK SECTION PRIVATE RD, PROCEED ACROSS RAILWAY LINE, PROCEED AND ENTER COOK 3 MINE TAXI RANK, DROP OFF AND LOAD. RETURN THE SAME ROUTE
- 7.1.1.2 WESTONARIA MAIN TAXI RANK (DAVIES STREET) (Origin), VENTERSPOST AND TOWNSHIP PICK UP POINT NEXT TO POST OFFICE (Destination) - GPWRDMGWTS0520(1001GU1001H100050406)FROM WESTONARIA FORBES RANK, LOAD, TURN LEFT INTO FORBES STREET, THEN LEFT INTO CONDRINGTON STREET, THEN RIGHT OVER THE RAILWAY CROSSING, PROCEED AND TURN LEFT INTO VANDERBIJL STREET, PROCEED STRAIGHT TO VENTERPOST MINE, DROP OFF AND LOAD, THEN PROCEED TO VENTERPOST TOWNSHIP, DROP OFF AND LOAD. AND RETURN THE SAME ROUTE.
- 7.1.1.2 WESTONARIA MAIN TAXI RANK (DAVIES STREET) (Origin), RANDFONTEIN STATION MAIN TAXI RANK (Destination) - GPWRDMGWTS0526(1001GT1001G110050407)FROM FORBES STREET TAXI RANK, LOAD, PROCEED INTO FORBES STREET, PROCEED INTO BOTHA STREET, PROCEED UP TO EDWARDS STREET, TURN RIGHT INTO R28, PROCEED TO PEZVALLEY ROAD, DROP OFF, PROCEED TO SEGAETSHO ROAD DROP OFF, PROCEED TO NGQONYELA STREET, DROP OFF, PROCEED TO FOUR-WAY STOP, DROP OFF, PROCEED TO MAIN REEF ROAD IN RANDFONTEIN, TURN LEFT INTO TWEEDE STREET, TURN RIGHT INTO VILLAGE STREET, DROP OFF, PROCEED TO SUTHERLAND STREET, TURN LEFT INTO RANDFONTEIN STATION TAXI RANK, DROP OFF AND LOAD AND RETURN THE SAME ROUTE.
- 7.1.1.2 WESTONARIA MAIN TAXI RANK (DAVIES STREET) (Origin), LIBANON MINE TAXI RANK (Destination) -GPWRDMGWTS0514(1000VO1001GZ00051614)FROM WESTONARIA DAVIES STREET TAXI RANK, LOAD, TURN LEFT INTO PRESIDENT STYN STREET, TURN RIGHT INTO BOTHA STREET WHICH JOINS BRIDGES STREET, THEN PROCEED STRAIGHT TO LIBANON MINE TAXI RANK. DROP OFF AND LOAD. AND RETURN THE SAME ROUTE
- 7.1.1.2 BEKKERSDAL MAIN TAXI RANK KHOMO-EA-HLABA (Origin), LEEUDOORN MINE TAXI RANK (Destination) -GPWRDMGWTS0511(1001H51001GY00051613)FROM BEKKERSDAL MAIN TAXI RANK, LOAD, TURN RIGHT INTO KHOMO-EA-HLABA STREET, PROCEED TO R28 ROAD, TURN LEFT INTO R28, THEN TURN RIGHT INTO N12, LEADING TO POTCHEFSTROOM, THEN TURN LEFT INTO A PRIVATE ROAD, DROP OFF AND LOAD, PROCEED PASS GLENHARVIE, THEN TURN RIGHT INTO A PRIVATE ROAD LEADING TO LEEUDORN MINE TAXI RANK DROP OFF AND LOAD AND RETURN THE SAME ROUTE.
- 7.1.1.2 BEKKERSDAL MAIN TAXI RANK KHOMO-EA-HLABA (Origin), LIBANON MINE TAXI RANK (Destination) -GPWRDMGWTS0513(1001H51001GZ00050376)FROM BEKEKRSDAL MAIN RANK, LOAD, TURN LEFT INTO KHOMO-EA-HLABA STREET, PROCEED TO R28 ROAD,TURN LEFT INTO R28, TURN RIGHT INTO VANDERBIJL STREET, TURN LEFT AND PROCEED OVER THE RAIL-WAY CROSSING,THEN TURN RIGHT AND LEFT THEN PROCEED STRAIGHT AND TURN RIGHT INTO BRIDGES STREET, PROCEED STRAIGHT TO LIBANON MINE TAXI RANK, DROP OFF AND LOAD RETURN USING SAME ROUTE BACK TO BEKKERSDAL
- 7.1.1.3 WESTONARIA MAIN TAXI RANK (DAVIES STREET) (Origin), CARLETONVILLE MAIN TAXI RANK (Destination) -GPWRDMGWTS0528(1000VO10000M10051617)FROM DAVIES STREET TAXI RANK, LOAD, PROCEED INTO ALLEN STREET, TURN RIGHT INTO BOTHA STREET, TURN LEFT INTO LIBANON GOLD MINE PRIVATE ROAD, THEN TURN RIGHT INTO N12 (JOHANNESBURG-POTCHEFSTROOM ROAD), THEN TURN RIGHT INTO R501, PROCEED PASS COROBRICK, DROP OFF, PROCEED TO EAST-DRIEFONTEIN ROAD, DROP OFF, PROCEED TO WEST-DRIEFONTEIN ROAD, DROP OFF, PROCEED TO FOUR WAY STOP, TURN INTO AGNEW STREET,

PROCEED OVER RAILWAY LINE INTO AGATE STREET, PROCEED PASS ANNAN ROAD, THEN TURN INTO ONYX AVENUE, THEN TURN LEFT INTO CARLETONVILLE TAXI RANK, DROP OFF AND LOAD. AND BACK SAME ROUTE.

- 7.1.1.3 BEKKERSDAL MAIN TAXI RANK KHOMO-EA-HLABA (Origin), POORTJIE MAIN TAXI RANK (Destination) -GWRDMGWTS0539(1001H51001H000050377)FROM BEKKERSDAL KHOMO-EA-HLABA TAXI RANK, LOAD, TURN LEFT INTO KHOMO-EA-HLABA STREET, PROCEED AND TURN LEFT INTO R28, PROCEED PASS FOURWAY STOP (JHB-POTCH), PROCEED ON R28 AND ENTER POORTJIE MAIN TAXI RANK, DROP OFF AND LOAD AND BACK USING SAME ROUTE TO BEKKERSDAL VIA WESTONARIA
- 7.1.1.3 BEKKERSDAL MAIN TAXI RANK KHOMO-EA-HLABA (Origin), KLOOF MINE TAXI RANK (Destination) -GPWRDMGWTS0519(1001H51001GX00050378)FROM BEKKERSDAL MAIN RANK INTO KHOMO-EA-HLABA STREET, LOAD, TURN LEFT INTO R28, PROCEED PAST SIMUNYE SETTLEMENT INTO FOURWAY STOP, THEN TURN RIGHT INTO N12, PROCEED TILL PROTEA, DROP OFF AND LOAD ALONG THE ROAD, PROCEED TILL LIBANON PRIVATE ROAD, DROP OFF AND PICK UP ALONG THE ROAD, PROCEED AND TURN LEFT INTO GLENHARVIE PRIVATE ROAD, PROCEED AND TURN LEFT INTO BARNSKLOOF DRIVE, DROP OFF AND PICK UP NEXT TO TOTAL GARAGE, PROCEED AND DROP OFF ALONG THE ROAD TILL STOP SIGN, THEN TURN LEFT INTO WATERSKLOOF STREET, PROCEED PASSING FOUR-WAY STOP, TURN RIGHT INTO BLOMSKLOOF STREET, DROP OFF AND PICK UP AT SPAR, PROCEED AND TURN RIGHT INTO DEVILLIERS KLOOF STREET, DROP OFF AND PICK UP AT SPAR, PROCEED AND TURN LEFT INTO GLENHARVIE/KLOOF PRIVATE ROAD, PROCEED PASS KLOOF MINE OFFICES, DROP OFF AND PICK UP ALONG THE ROAD, PROCEED AND DROP OFF/PICK UP TILL PINE STREET AND RETURN THE SAME ROUTE, TURN LEFT INTO GLENHARVIE/KLOOF PRIVATE ROAD, PROCEED PASS KLOOF MINE OFFICES, DROP OFF AND PICK UP ALONG THE ROAD, PROCEED TO THREE WAY STOP AND TURN LEFT INTO KLOOF MINE TAXI RANK, DROP OFF AND LOAD AND BACK THE SAME ROUTE.
- 7.1.1.3 BEKKERSDAL MAIN TAXI RANK KHOMO-EA-HLABA (Origin), ELISBURG MINE TAXI RANK (Destination) -GPWRDMGWTS0518(1000141001GW00050379)FROM BEKKERSDAL MAIN RANK INTO KHOMO-EA-HLABA STREET, LOAD; PROCEED TO R28 ROAD, TURN LEFT INTO R28, THEN PROCEED STRAIGHT AND CROSS THE FOUR WAY STOP, DROP OFF AND PICK UP, THEN TURN RIGHT INTO A ROAD WHICH PASSES HILLSHAVEN, THEN TURN LEFT INTO A ROAD LEADING TOWARD THE MINE AND TURN LEFT INTO A PRIVATE MINE ROAD LEADING TO ELISBURG MINE RANK AND RETURN THE SAME ROUTE
- 7.1.1.3 BEKKERSDAL MAIN TAXI RANK KHOMO-EA-HLABA (Origin), POORTJIE MAIN TAXI RANK (Destination) -GPWRDMGWTS0516(1000141001H000050380)FROM BEKKERSDAL MAIN RANK KHOMO-EA-HLABA STREET, LOAD, TURN LEFT INTO R28, PROCEED PAST SIMUNYE SETTLEMENT, PROCEED PASS FOUR WAY STOP, PROCEED ALONG R28 TO ENGEN GARAGE, DROP OFF AND PICK UP, THEN PROCEED STRAIGHT ALONG A ROAD LEADING TO VEREENIGING THEN TURN LEFT INTO A ROAD LEADING TO POORTJIE TAXI RANK, DROP OFF AND LOAD AND RETURN THE SAME ROUTE.

1) AOGPGP0126263 2) BM LESIBE 5505230702089 9	 3510 PALMSPRINGS BLOCK G, MASOKA STR MAFATSANE, EVATON, 1981 Super Cab Transport Association
 4) not available New OL 6) 	5) 1 x 15 (Seating) Gazette Number: GPGWR367(MBT (21 Feb 2019)

- 7.1.) Proposed List of Routes
- 7.1.1.) Minibus taxi-type service
- 7.1.1.1. CARLETONVILLE MAIN TAXI RANK (Origin), Maseru Bridge Taxi Rank(Ladybrand) (Destination) -GPWRDM(SCTA)1807(10000M7000VD10153177)FROM CARLTONVILLE TAXI RANK TURN RIHGT INTO ONYX DRIVE, TURN RIGHT INTO ANNAN ROAD, PROCEED INTO R500 TURN RIHGT INTO BREE STREET AT PARYS, PROCEED AND JOIN R59 TO TO VREEDEFORD AND JOIN VOORTREKER STREET, PROCEED AND JOIN R721 TO KROONSTAD, TURN LEFT INTO N1, OFF RAMP FROM N1 INTO R76 TO STEYNSRUS, PROCEED STRAIHGT AND TURN RIHGT INTO R720, PROCEED AND TURN LEFT INTO R708, PROCEED STRAIHGT AND TURN LEFT IN TO N5, JOIN VOORTREKER STREET IN SENEKAL OFF LOAD, TURN BACK TO N5, PROCEED AND TURN LEFT INTO R707, PROCEED STRAIHGT UNTIL MARQUARD DROP OFF, PROCEED AND TURN LEFT INTO R708 TO CLOCOLAN AND TURN RIHGT INTO EERSTE STRAAT SUID AND PROCEED UNTIL SHELL GARAGE DROP OFF, TURN LEFT TO EESTE STRAAT SUID, TURN RIHGT INTO R708, TURN RIHGT INTO R26, PROCEED STRAIHGT TO LADYBRAND AND TURN RIHGT TO JOUBERT STREET, TURN LEFT INTO PIET RETIEF STREET DROP OFF, PROCEED STRAIHGT INTO R26, PROCEED AND TURN LEFT INTO N8, PROCEED STRAIHGT INTO LADYBRAND RSA BORDER TAXI DROP OFF AND LOAD RETURN BACK THE SAME ROUTE TO CARLTONVILLE TAXI RANK.

- 7.1.1.2. CARLETONVILLE MAIN TAXI RANK (Origin), Maseru Bridge Taxi Rank(Ladybrand) (Destination) GPWRDM(SCTA) 1806(10000M7000VD10153239)FROM CARLTONVILLE TAXI RANK TURN RIHGT INTO ONYX DRIVE, TURN RIGHT INTO ANNAN ROAD, PROCEED INTO R500, TURN LEFT INTO N12 AND PROCEED STRAIHGT AND TURN RIHGT INTO R28 TO POORTJIE, PROCEED STRAIHGT AND OFF RAMP TO R57 TO VANDERBIJLPARK, PROCEED TO SASOLBURG, PROCEED TO HEILBRON, TURN LEFT INTO LANDMARK STREET, PROCEED AND JOIN R57 TO PIETRUS STYN, TURN RIHGT TO R5, PROCEED STRAIHGT AND JOIN VOORTREKER STREET SENEKAL DROP OFF, TURN BACK AND JOIN N5, TURN RIHGT INTO R70, PROCEED TO ROSENDAL DROP OFF, PROCEED AND JOIN N5, TURN RIHGT INTO R70, PROCEED TO ROSENDAL DROP OFF, PROCEED AND JOIN N5, TURN RIHGT INTO R70, PROCEED TO ROSENDAL DROP OFF, PROCEED AND JOIN N5, TURN RIHGT INTO R70, PROCEED TO ROSENDAL DROP OFF, PROCEED AND TURN RIHGT INTO R26, PROCEED AND TURN LEFT INTO END STREET, PROCEED STRAIHGT INTO FICKSBURG RSA BORDER TAXI RANK DROP OFF AND LOAD, RETURN BACK THE SAME ROUTE TO CARLTONVILLE TAXI RANK
- 7.1.1.3. WESTONARIA MAIN TAXI RANK (EDWARD STREET) (Origin), Maseru Bridge Taxi Rank(Ladybrand) (Destination) -GPWRDM(SCTA)1803(1001GU7000VD10153235)FROM WESTONARIA ENGEN GARAGE TEMPORARY ALLOCATED TAXI RANK LOAD, PROCEED INTO DA GAMA STREET, TURN LEFT INTO HARLEM STREET, TURN RIHGT INTO VAN RIEBEECK STREET, TURN LEFT INTO NEPTUNUS STREET, TURN RIGHT INTO R28, TURN RIHGT INTO N12, PROCEED STRAIHGT INTO R500,TURN RIHGT INTO BREE STREET AT PARYS, PROCEED AND JOIN R59 TO TO VREEDEFORD AND JOIN VOORTREKER STREET, PROCEED AND JOIN R721 TO KROONSTART, TURN LEFT INTO N1, OFF RAMP FROM N1 INTO R76 TO STEYNSRUS, PROCEED STRAIHGT AND TURN RIHGT INTO R720, PROCEED AND TURN LEFT INTO R708, PROCEED STRAIHGT AND TURN LEFT IN TO N5, JOIN VOORTREKER STREET IN SENEKAL OFF LOAD, TURN BACK TO N5, PROCEED AND TURN LEFT INTO R707, PROCEED STRAIHGT UNTIL MARQUARD DROP OFF, PROCEED AND TURN LEFT INTO R708 TO CLOCOLAN AND TURN RIHGT INTO ERSTE STRAAT SUID AND PROCEED UNTIL SHELL GARAGE DROP OFF, TURN LEFT TO EESTE STRAAT SUID, TURN RIHGT INTO R708, TURN RIHGT INTO R26, PROCEED STRAIHGT TO LADYBRAND AND TURN RIHGT TO JOUBERT STREET, TURN LEFT INTO PIET RETIEF STREET DROP OFF, PROCEED STRAIHGT INTO R26, PROCEED AND TURN LEFT INTO LADYBRAND RSA BORDER TAXI DROP OFF AND LOAD RETURN BACK THE SAME ROUTE TO WESTONAREA TAXI RANK.
- 7.1.1.4. WESTONARIA MAIN TAXI RANK (DAVIES STREET) (Origin), Ficksburg NU (Setsoto Rural) (Destination) -GPWRDM(SCTA)1801(1000V07204V610153240)FROM WESTONARIA ENGEN GARAGE TEMPORARY ALLOCATED TAXI RANK LOAD, PROCEED INTO DA GAMA STREET, TURN LEFT INTO HARLEM STREET, TURN RIHGT INTO VAN RIEBEECK STREET, TURN LEFT INTO NEPTUNUS STREET, TURN RIGHT INTO R28 TO POORTJIE, PROCEED STRAIHGT INTO R553 GOLDEN HIHGWAY TURN LEFT INTO R28, PROCEED TO VEREENING AND JOIN BOY LOUW ROAD, PROCEED AND JOIN BEACONSFIELD AVENUE, TURN RIGHT INTO UNION STREET. PROCEED AND TURN LEFT INTO R82 PROCEED STRAIGHT UNTIL AT THE FOURWAY STOP TURN LEFT INTO R57 PROCEED STRAIGHT AND TURN LEFT INTO LANGMARK STREET, PROCEED STRAIGHT ALONG R57 TO PETRUS STYEN, PROCEED STRAIGHT ON R57, TURN RIHGT AT FOURWAY STOP INTO R26, PROCEED STRAIGHT TO BETHLEHEM AND JOIN HOSPITAL ROAD, PROCEED AND JOIN EEUFEES STREET, TURN RIGHT INTO KERK STREET, TURN RIGHT INTO CAMBRIDGE STREET TEMPORARY ALLOCATED TAXI RANK IN BETHTLEM DROP OFF, PROCEED ON CAMBRIDGE AND JOIN R26 PROCEED STRAIGHT AND TURN LEFT INTO RIETZ STREET, PROCEED AND JOIN ROBERTSONS STREET PROCEED STRAIGHT INTO ROBERTONS STREET TEMPORARY ALLOCATED TAXI RANK IN FOURIESBURG DROP OFF, TURN RIGHT INTO DE-LA HAPPER STREET PROCEED STRAIGHT UNTIL FOURWAYS AND JOIN CALEDONSPOORT ROAD PROCEED INTO CALEDONSPOORT RSA BORDER TEMPORARY ALLOCATED TAXI RANK DROP OFF AND LOAD, RETURN BACK THE SAME ROUTE TO WESTONARIA TAXI RANK.
- 7.1.1.5. WESTONARIA MAIN TAXI RANK (DAVIES STREET) (Origin), Maseru Bridge Taxi Rank(Ladybrand) (Destination) -GPWRDM(SCTA)18O4(1000VO7000VD10153242)FROM WESTONARIA ENGEN GARAGE TEMPORARY ALLOCATED TAXI RANK LOAD, PROCEED INTO DA GAMA STREET TURN LEFT INTO HARLEM STREET TURN RIGHT INTO VAN RIEBEECK STREET AT THE CIRCLE TURN LEFT INTO NEPTUNUS STREET TURN RIGHT INTO R28 TO POORTJIE, , PROCEED STRAIGHT UPTO R553 GOLDEN HIGHWAY. TURN RIHGT AT THE FOURWAY STOP, PROCEED STRAIGHT ON R553 GOLDEN HIGHWAY, AT THE FOURWAYS STOP TURN LEFT INTO R28 PROCEED STRAIGHT AND TURN RIGHT INTO MAREKA STREET TURN RIGHT INTO PULA GARAGE DROP OFF AND LOAD, RETURN BACK TO R28 (BOY LOUW ROAD) PROCEED AND JOIN BEACONSFIELD AVENUE, TURN RIGHT INTO UNION STREET, TURN LEFT INTO UNION STREET PROCEED AND TURN LEFT INTO R82 PROCEED STRAIGHT UNTIL AT THE FOURWAY STOP TURN LEFT INTO R57 PROCEED STRAIGHT AND TURN LEFT INTO LANGMARK STREET DROP OFF AND LOAD AT HEILBRON TAXI RANK, RETURN BACK INTO LANGMARK STREET PROCEED AND JOIN R57 PROCEED STRAIGHT ALONG R57 AT PETRUS STYEN DROP OFF AND LOAD. PROCEED STRAIGHT ON R57, TEMPORARY ALLOCATED TAXI RANK, PROCEED AND JOIN VILJOEN STREET, TURN LEFT INTO R26, PROCEED STRAIGHT AND JOIN HOSPITAL ROAD, PROCEED AND JOIN EEUFEES STREET, TURN RIGHT INTO KERK STREET, TURN RIGHT INTO CAMBRIDGE STREET TEMPORARY ALLOCATED TAXI RANK IN BETHTLEM DROP OFF AND LOAD, PROCEED ON CAMBRIDGE AND JOIN R26 PROCEED STRAIGHT AND TURN LEFT INTO RIETZ STREET, PROCEED AND JOIN ROBERTSONS STREET PROCEED STRAIGHT INTO ROBERTONS STREET TEMPORARY ALLOCATED TAXI RANK IN FOURIESBURG DROP OFF AND LOAD. TURN RIGHT INTO DE-LA HAPPER STREET PROCEED STRAIGHT UNTIL FOURWAYS AND JOIN CALEDONSPOORT ROAD PROCEED INTO CALEDONSPOORT RSA BORDER TEMPORARY ALLOCATED TAXI

RANK DROP OFF AND LOAD. RETURN BACK THE SAME ROUTE UNTIL BETHLEM CAMBRIDGE STREET TEMPORARY ALLOCATED TAXI RANK, TURN RIGHT INTO COMMISSIONER STREET, RETURN BACK THE SAME ROUTE TO WESTONARIA TAXI RANK.

7.1.1.6. WESTONARIA MAIN TAXI RANK (DAVIES STREET) (Origin), Ficksburg Bridge Taxi Rank(Ficksburg) (Destination) -GPWRDM(SCTA)1802(1000V07000RB10153253)FROM WESTONARIA ENGEN GARAGE TEMPORARY ALLOCATED TAXI RANK LOAD, PROCEED INTO DA GAMA STREET, TURN LEFT INTO HARLEM STREET, TURN RIHGT INTO VAN RIEBEECK STREET, TURN LEFT INTO NEPTUNUS STREET, TURN RIGHT INTO R28 TO POORTJIE, PROCEED STRAIHGT INTO R553 GOLDEN HIHGWAY TURN LEFT INTO R28, PROCEED TO VEREENING AND JOIN BOY LOUW ROAD, PROCEED AND JOIN BEACONSFIELD AVENUE, TURN RIGHT INTO UNION STREET. PROCEED AND TURN LEFT INTO R82 PROCEED STRAIGHT UNTIL AT THE FOURWAY STOP TURN LEFT INTO R57 PROCEED STRAIGHT AND TURN LEFT INTO LANGMARK STREET IN HEILBRON, PROCEED STRAIGHT ALONG R57 TO PETRUS STYEN, TURN RIHGT TO R707 TO LINDLEY, PROCEED PASS ARLINGTON, PROCEED UNTIL T JUNTION AND TURN RIHGT TO N5, PROEED STRAIGHT AND JOIN VOORTREKER STREET SENEKAL DROP OFF, TURN BACK AND JOIN N5, TURN RIHGT INTO R70, PROCEED TO ROSENDAL DROP OFF, PROCEED AND TURN RIHGT INTO R26, PROCEED AND TURN LEFT INTO END STREET, PROCEED STRAIHGT INTO FICKSBURG BORDER TAXI RANK DROP OFF AND RETURN BACK THE SAME ROUTE TO WESTONARIA ENGEN GARAGE TEMPORARY ALLOCATED TAXI RANK.

1) AOGPGP0126282 2) CM NDLELA 6502045681086 4	3) 117 TSITSIKAMA STR, KAGISO EXT 6, MOGALE CITY, 1739 GREATER KRUGERSDORP TAXI ASSOCIATION
4) not available New OL6)	5) 1 x 15 (Seating) Gazette Number: GPGWR367(MBT (21 Feb 2019)

7.1.) Proposed List of Routes

7.1.1.) Minibus taxi-type service

- 7.1.1.1. Kagiso Ext 12 Main Taxi Rank (Origin), Leratong Hospital Main Taxi Rank (Destination) -GPWRDMGKTA0418(1001FC1000CO00050130)FROM KAGISO EXT 12 MAIN TAXI RANK, LOAD, TURN RIGHT INTO GEBA STREET, PROCEED AND TURN RIGHT INTO MAIN REEF ROAD, PROCEED AND TURN LEFT INTO ADCOCK STREET, TURN LEFT INTO THE LERATONG HOSPITAL MAIN TAXI RANK, DROP OFF AND LOAD.RETURN BACK USING SAME ROUTE
- 7.1.1.2. Kagiso Ext 12 Main Taxi Rank (Origin), CHAMDOR PILLANS STREET DROP OFF AND PICK UP POINT (Destination) -GPWRDMGKTA0419(1001FC1001FE00050131)FROM KAGISO EXT 12 MAIN TAXI RANK, LOAD, TURN RIGHT INTO GEBA STREET, TURN LEFT INTO JACOB STREET, PROCEED AND TURN RIGHT INTO FRANSEN STREET, TURN LEFT INTO MCLEAN STREET AND TURN LEFT INTO PILLANS STREET, DROP OFF AND LOAD, PROCEED AND TURN LEFT INTO JACOB STREET, TURN RIGHT INTO GEBA AND PROCEED TO KAGISO EXT 12 MAIN TAXI RANK.
- 7.1.1.3. KAGISO EXT 12, 13, 14 MAIN TAXI RANK AT GEBA STREET (Origin), Monument Shopping Center Taxi Rank (Krugersdorp) (Destination) - GPWRDMGKTA0417(1001FF1000CW00050132)FROM KAGISO EXT 12, 13, 14 MAIN TAXI RANK AT GEBA STREET, LOAD, TURN RIGHT INTO GEBA STREET, TURN LEFT INTO JACOB STREET, AND TURN RIGHT FRASEN STREET, TURN RIGHT INTO MCLEAN, TURN LEFT INTO ADCOCK STREET, PROCEED PASS MAIN STREET, TURN RIGHT INTO BARRAT STREET, TURN LEFT INTO VOORTREKKER ROAD, PROCEED AND TURN RIGHT INTO MONUMENT SHOPPING COMPLEX MAIN TAXI RANK, DROP OFF AND LOAD, RETURN USING THE SAME ROUTE BACK TO KAGISO EXT 12, 13 AND 14 TAXI RANK AT GEBA STREET.
- 7.1.1.4. KAGISO EXT 6 TEMPORARY ALLOCATED TAXI RANK (BOMENO STREET) (Origin), LERATONG HOSPITAL MAIN TAXI RANK (Destination) - GPWRDMGKTA0421(1001FH1001FB00050133)FROM KAGISO EXT 6 TEMPORARY ALLOCATED TAXI RANK, LOAD, PROCEED INTO BOMENO STREET, TURN LEFT INTO UTHWANONG STREET, PROCEED AND TURN RIGHT INTO GEBA STREET, TURN LEFT INTO MAIN REEF ROAD, TURN LEFT INTO ADCOCK STREET, PROCEED AND TURN LEFT INTO LERATONG HOSPITAL MAIN TAXI RANK, DROP OFF AND LOAD.RETURN USING SAME ROUTE.
- 7.1.1.5. Kagiso Ext 12 Main Taxi Rank (Origin), LUIPAARDSVLEI STATION MAIN TAXI RANK (Destination) -GPWRDMGKTA0416(1001FC1000CV00050134)FROM KAGISO EXT.12 MAIN TAXI RANK, LOAD, TURN RIGHT INTO GEBA STREET, PROCEED AND TURN LEFT INTO JACOB STREET, PROCEED AND TURN RIGHT INTO FRANSEN STREET, PROCEED AND TURN RIGHT INTO MACLEAN STREET, PROCEED AND TURN LEFT INTO ADCOCK STREET, PROCEED PASS MAIN REEF ROAD, TURN LEFT INTO BARRAT ROAD, TURN LEFT INTO THE LUIPAARDSVLEI STATION MAIN TAXI RANK, DROP OFF AND LOAD. RETURN USING THE SAME ROUTE BACK TO KAGISO MAIN TAXI RANK
- 7.1.1.6. Kagiso Main Taxi Rank (Kagiso) (Origin), Leratong Hospital Main Taxi Rank (Destination) -GPWRDMGKTA0423(1000CB1000CO00050135)FROM KAGISO MAIN TAXI RANK, LOAD, TURN LEFT INTO KAGISO AVENUE, PROCEED TO KAGISO MALL, DROP OFF, TURN LEFT INTO MAIN REEF AND TURN LEFT NTO ADCOCK

STREET, PROCEED AND TURN LEFT INTO LERATONG HOSPITAL MAIN TAXI RANK, DROP OFF AND LOAD. RETURN USING SAME ROUTE.

- 7.1.1.7. KAGISO MAIN TAXI RANK (SONOP GARAGE) (Origin), Johannesburg Temporary allocated Taxi Rank (C/o Plein and King George Street) (Destination) GPWRDMGKTA0404(1001F91001F710050136)FROM KAGISO MAIN TAXI RANK, LOAD, TURN RIGHT INTO KAGISO AVENUE, PROCEED AND JOIN TUDOR ROAD. TURN LEFT INTO STATION STREET AND TURN RIGHT INTO WINDSOR ROAD, PROCEED AND TURN LEFT INTO LUIPAARD STREET, TURN RIGHT INTO BARRAT ROAD, PROCEED INTO ONTDEKKERS ROAD, PROCEED INTO SMITH STREET, TURN RIGHT INTO KING GEORGE STREET, TURN RIGHT INTO NOORD STREET, DROP OFF AND LOAD.
- 7.1.1.8. Kagiso Main Taxi Rank (Kagiso) (Origin), Chamdor Industrial area (* Round route back to origin) (Destination) -GPWRDMGKTA0403(1000CB1001F600050137)FROM KAGISO MAIN TAXI RANK, LOAD, TURN RIGHT INTO KAGISO AVENUE, TURN RIGHT INTO JACOB STREET, PROCEED AND TURN LEFT INTO FRANSEN STREET, PROCEED AND TURN RIGHT INTO MACLEAN STREET, TURN RIGHT INTO ADCOCK STREET IN CHAMDOR, DROP OFF AND LOAD, TURN BACK AND RETURN BACK USING SAME ROUTE TO KAGISO MAIN TAXI RANK.
- 7.1.1.9. Leratong Hospital Main Taxi Rank (Origin), WITPOORTJIE SHOPPING CENTER MAIN TAXI RANK (Destination) -GPWRDMGKTA0420(1000CO1001FI00050138)FROM LERATONG HOSPITAL MAIN TAXI RANK, LOAD, TURN LEFT INTO ADCOCK STREET, TURN RIGHT INTO SHANNON STREET, TURN LEFT INTO BELL STREET, TURN RIGHT INTO DUBLIN STREET AND TURN RIGHT INTO OLIVER STREET, PROCEED UNTIL PICK N' PAY SHOPPING CENTRE, DROP OFF AND LOAD. RETURN BACK USING SAME ROUTE
- 7.1.1.1 Leratong Hospital Main Taxi Rank (Origin), CHAMDOR DROP OFF AND PICK UP POINT AT FRANSEN STREET (Destination) - GPWRDMGKTA0412(1000CO1001FD00050139)FROM LERATONG HOSPITAL MAIN TAXI RANK, LOAD, TURN LEFT INTO ADCOCK STREET, TURN LEFT INTO MCLEAN STREET, PROCEED AND TURN LEFT INTO FRANSEN STREET, TURN LEFT INTO JACOB STREET AND TURN RIGHT INTO ADCOCK AVENUE, PROCEED AND TURN RIGHT INTO LERATONG HOSPITAL MAIN TAXI RANK.DROP OFF AND PICK UP ALONG THE ROUTE
- 7.1.1.1 KAGISO MAIN TAXI RANK (SONOP GARAGE) (Origin), LERATONG HOSPITAL MAIN TAXI RANK (Destination) -GPWRDMGKTA0410(1001F91001FB00050140)FROM KAGISO SONOP MAIN TAXI RANK, LOAD, TURN RIGHT INTO SEBENZISA STREET, TURN LEFT INTO MOOROSI, TURN LEFT INTO THEMBA STREET, AND TURN LEFT INTO KAGISO AVENUE, AND TURN RIGHT INTO SEBENZISA STREET, AND TURN LEFT INTO GEBA STREET, AND TURN RIGHT INTO JACOB STREET, AND TURN RIGHT INTO ADCOCK STREET, AND ENTER THE LERATONG HOSPITAL MAIN TAXI RANK, DROP OFF AND LOAD AND RETURN USING SAME ROUTE.
- 7.1.1.1 KAGISO MAIN TAXI RANK (SONOP GARAGE) (Origin), PRETORIA STATION MAIN TAXI RANK (BOSMAN STREET) (Destination) - GPWRDMGKTA0407(1001F91001FJ10050141)FROM KAGISO SONOP MAIN TAXI RANK, LOAD, TURN RIGHT INTO KAGISO AVENUE, TURN LEFT INTO STATION ROAD, TURN LEFT INTO WINDSOR STREET, TURN RIGHT INTO PARDEKRAAL ROAD, TURN LEFT INTO LUIPAARD STREET, TURN RIGHT INTO MARKET, PROCEED INTO R28, PROCEED AND JOIN N14, PROCEED UNTIL YOU ENTER BEN SCHOEMAN ROAD, PROCEED AND ENTER PRETORIA AT C-MAXIMUM PRISON ON POTGIETER STREET, TURN RIGHT INTO JACOB MAREE STREET, PROCEED AND ENTER BOSMAN STREET MAIN TAXI RANK, DROP OFF AND LOAD,

ALTENATIVELY,

FROM POTGIETER STREET, TURN LEFT INTO PROES STREET, TURN LEFT INTO JERUSALEM STREET AND PROCEED TO MARABASTAD TAXI RANK, OFFLOAD ONLY AND RETURN BACK TO BOSMAN STATION MAIN TAXI RANK.RETURN BACK THE SAME ROUTE TO KAGISO SONOP MAIN TAXI RANK

7.1.1.1 KAGISO MAIN TAXI RANK (SONOP GARAGE) (Origin), KRUGERSDORP MAIN TAXI RANK (Pretoria Street) (Destination) - GPWRDMGKTA0409(1001F91000CD00050142)FROM KAGISO SONOP MAIN TAXI RANK, LOAD, TURN RIGHT INTO KAGISO AVENUE, PROCEED TO KAGISO 1, TURN RIGHT INTO DASTILE STREET, PROCEED AND TURN LEFT INTO AINSLIE AVENUE, PROCEED AND TURN LEFT INTO MACLEAN STREET, PROCEED AND TURN RIGHT INTO TUDOR ROAD, PROCEED AND TURN LEFT INTO STATION ROAD, PROCEED AND TURN LEFT INTO WINSOR ROAD, PROCEED AND TURN RIGHT INTO R28 PAARDEKRAAL ROAD, TURN LEFT INTO COMMISSIONER STREET, TURN RIGHT INTO FOUNTAIN STREET, PROCEED AND TURN RIGHT INTO PRETORIA STREET, PROCEED AND ENTER THE KRUGERSDORP PRETORIA STREET MAIN TAXI RANK, DROP OF AND LOAD.

ALTERNATIVE ROUTE:

FROM CNR SEBENZISA AND KAGISO DRIVE MINI RANK, TURN LEFT INTO SEBENZISA DRIVE, PROCEED AND PASS KAGISO AVENUE, PROCEED AND TURN LEFT INTO MOOROSI STREET, PROCEED AND TURN LEFT INTO THEMBA DRIVE, PROCEED AND TURN LEFT INTO KAGISO AVENUE, PROCEED AND TURN LEFT INTO OTLEGA DRIVE, PROCEED AND TURN RIGHT INTO K13, PROCEED INTO PAARDEKRAAL DRIVE R28, PROCEED AND TURN LEFT INTO LUIPAARD STREET, PROCEED AND TURN RIGHT INTO MARKET STREET, PROCEED AND TURN LEFT INTO COMMISSIONER STREET, PROCEED AND TURN RIGHT INTO FOUNTAIN STREET, PROCEED AND TURN RIGHT INTO FOUNTAIN STREET, PROCEED AND TURN RIGHT INTO PRETORIA STREET, PROCEED AND ENTER THE KRUGERSDORP PRETORIA STREET MAIN TAXI RANK.

RETURN USING SAME ROUTES

- 7.1.1.1 KAGISO MAIN TAXI RANK (SONOP GARAGE) (Origin), LUIPAARDSVLEI STATION MAIN TAXI RANK (Destination) -GPWRDMGKTA0408(1001F91000CV00050143)FROM KAGISO SONOP MAIN TAXI RANK, LOAD, TURN RIGHT INTO KAGISO AVENUE, PROCEED TO KAGISO 1, TURN RIGHT INTO DASTILE STREET, PROCEED AND TURN RIGHT INTO INTO AINSLIE AVENUE, PROCEED AND TURN LEFT INTO MACLEAN STREET, PROCEED AND TURN RIGHT INTO TUDOR ROAD, PROCEED AND TURN LEFT INTO STATION ROAD, PROCEED AND TURN RIGHT INTO WINSOR ROAD, PROCEED AND TURN LEFT MAIN REEF ROAD, PROCEED AND TURN RIGHT INTO BARRAT ROAD, PROCEED AND TURN RIGHT INTO THE LUIPAARDSVLEI STATION MAIN TAXI RANK, DROP OFF AND LOAD. RETURN THE SAME ROUTE DROP OFF AND PICK UP ALONG THE ROUTE.
- 7.1.1.1 KAGISO MAIN TAXI RANK (SONOP GARAGE) (Origin), Monument Shopping Center Taxi Rank (Krugersdorp) (Destination) - GPWRDMGKTA0405(1001F91000CW00050144)FROM KAGISO SONOP MAIN TAXI RANK, LOAD, TURN RIGHT INTO KAGISO AVENUE, PROCEED TO KAGISO 1, TURN RIGHT INTO DASTILE STREET, PROCEED AND TURN LEFT INTO AINSLIE AVE, PROCEED AND TURN LEFT INTO MACLEAN STREET, PROCEED AND TURN RIGHT INTO TUDOR ROAD, PROCEED AND TURN LEFT INTO STATION ROAD, PROCEED AND TURN RIGHT INTO WINSOR ROAD, PROCEED AND TURN LEFT MAIN REEF ROAD, PROCEED AND TURN RIGHT INTO BARRAT ROAD, TURN LEFT RESNICK STREET, PROCEED AND TURN LEFT INTO VOORTREKKER ROAD, PROCEED AND TURN RIGHT INTO ATHOS CENTER TEMPORARY ALLOCATED TAXI RANK DROP OFF AND LOAD AND RETURN BACK USING SAME ROUTE.
- 7.1.1.1 KAGISO MAIN TAXI RANK (SONOP GARAGE) (Origin), Westgate Main Taxi Rank (Roodepoort) (Destination) -GPWRDMGKTA0406(1001F91001F810050145)FROM KAGISO SONOP MAIN TAXI RANK, LOAD, TURN RIGHT INTO KAGISO AVENUE, PROCEED INTO TUDOR ROAD, PROCEED AND TURN LEFT INTO STATION STREET, TURN LEFT INTO WINDSOR ROAD, AND TURN LEFT INTO LUIPAARD ROAD, PROCEED AND TURN RIGHT INTO BARRAT ROAD, TURN RIGHT INTO ONTDEKKERS ROAD, PROCEED AND TURN RIGHT INTO BOONEY-DOONE STREET, TURN RIGHT INTO WEST GATE SHOPPING CENTRE MAIN TAXI RANK. DROP OFF AND LOAD.RETURN BACK USING SAME ROUTE DROP OFF AND LOAD AT WILRO GATE AND PRINCESS CROSSING ON FORWARD AND RETURN TRIPS.
- 7.1.1.1 KAGISO MAIN TAXI RANK (SONOP GARAGE) (Origin), Kagiso Ext 12 Main Taxi Rank (Destination) -GPWRDMGKTA0411(1001F91001FC00050146)FROM KAGISO SONOP MAIN RANK, LOAD TURN RIGHT INTO SEBENZISA STREET, TURN RIGHT TO GEBA STREET, PROCEED PASS MAIN REEF ROAD UNTIL KAGISO EXT 12 MAIN TAXI RANK, DROP OFF AND PICK UP, TURN LEFT INTO SANPIPER STREET, PROCEED TO SWANNEVILLE AND DROP OFF ALONG THE ROUTE. RETURN TO KAGISO SONOP ON THE SAME ROUTE
- 7.1.1.1 Kagiso Main Taxi Rank (Kagiso) (Origin), Witpoortjie Shopping Center Temporary allocated Taxi Rank (Destination) -GPWRDMGKTA0402(1000CB1001F500050147)FROM KAGISO MAIN TAXI RANK, LOAD, TURN RIGHT INTO SEBENZISA DRIVE, TURN LEFT INTO GEBA STREET, TURN RIGHT INTO ADCOCK STREET, TURN RIGHT INTO SHANON STREET, TURN LEFT INTO BELL STREET, PROCEED AND TURN RIGHT INTO DUBLIN STREET, PROCEED AND TURN RIGHT INTO OLIVER STREET, TURN RIGHT INTO WITPOORTJIE SHOPPING CENTER TEMPORARY ALLOCATED TAXI RANK. DROP OFF AND LOAD AND RETURN BACK USING SAME ROUTE.
- 7.1.1.1 Kagiso Main Taxi Rank (Kagiso) (Origin), Vlakfontein Temporary Allocated Taxi Rank (Destination) -GPWRDMGKTA0401(1000CB1001F310050148)FROM KAGISO MAIN TAXI RANK, LOAD, TURN RIGHT INTO SEBENZISA DRIVE, TURN LEFT INTO GEBA STREET, PROCEED AND TURN RIGHT INTO JACOB STREET, TURN RIGHT INTO ADCOCK STREET, PROCEED INTO IMPALA ROAD, PROCEED TO VLAKFONTEIN TEMPORARY ALLOCATED TAXI RANK, DROP OFF AND LOAD AND RETURN USING SAME ROUTE
- 7.1.1.2 KAGISO EXT 8 TEMPORARY ALLOCATED TAXI RANK (OTLEGA STREET) (Origin), Leratong Hospital Main Taxi Rank (Destination) - GPWRDMGKTA0422(1001FG1000CO00050149)FROM KAGISO EXT 8 TEMPORARY ALLOCATED TAXI RANK, LOAD, PROCEED INTO OTLEGA STREET, TURN LEFT INTO GEBA STREET, TURN RIGHT INTO JACOB STREET, TURN RIGHT INTO ADCOCK STREET, TURN RIGHT INTO LERATONG HOSPITAL MAIN TAXI RANK, DROP OFF AND LOAD.RETURN USING THE SAME ROUTE

 AOGPGP0126290 2) DM NTONG 5605145749082 9 not available New OL 6) 	 3) 163 EAST EXT, MOHLAKENG, RANDFONTEIN, 1759 RANDFONTEIN TAXI OWNERS ASSOCIATION 5) 1 x 15 (Seating) Gazette Number: GPGWR367(MBT (21 Feb 2019)
7.1.) Proposed List of Routes7.1.1.) Minibus taxi-type service	

7.1.1.1. RANDFONTEIN STATION MAIN TAXI RANK (Origin), RIETVLEI EXT 1 & 2 TAXI RANK (Destination) -GPWRDMRATOA1605(1001G11001G400050237)REITVLEI 1

FROM RANDFONTEIN STATION MAIN TAXI RANK, LOAD, TURN LEFT INTO RAILWAY STREET, TURN RIGHT INTO 9TH STREET, TURN LEFT INTO MAIN REEF ROAD, TURN RIGHT INTO R41 ROAD, PROCEED PASS REITVALLEI EXT 2&3, TURN RIGHT INTO SAN PIPER, PROCEED AND TURN LEFT INTO SWANNEVILL MAIN TAXI RANK, DROP OFF AND LOAD. RETURN USING THE SAME ROUTE. REITVLEI 2 FROM RANDFONTEIN STATION MAIN TAXI RANK, LOAD TURN LEFT INTO RAILWAY STREET, TURN RIGHT INTO 9TH STREET, TURN LEFT INTO MAIN REEF ROAD, TURN RIGHT INTO R41 ROAD, PROCEED AND TURN RIGHT 9TH STREET, TURN LEFT INTO MAIN REEF ROAD, TURN RIGHT INTO R41 ROAD, PROCEED AND TURN RIGHT INTO PACUAAD AVENUE, DROP OFF, TURN RIGHT INTO R41 ROAD, PROCEED AND TURN RIGHT

INTO BASHAAD AVENUE, DROP OFF, TURN RIGHT INTO THIRD AVENUE, DROP OFF, PROCEED AND TURN LEFT INTO REITVALEI MAIN TAXI RANK, DROP OFF AND LOAD BACK THE SAME ROUTE.

7.1.1.2. RANDFONTEIN STATION MAIN TAXI RANK (Origin), PARK CITY MAIN TAXI RANK (Johannesburg) (Destination) -GPWRDMRATOA1604(1001G11000Z710050239)DEPARTURE FROM RANDFONTEIN STATION MAIN TAXI RANK, LOAD, TURN LEFT INTO RAILWAY STREET, PROCEED AND TURN RIGHT INTO NINETH STREET PROCEED AND TURN LEFT INTO R28 (MAIN REEF ROAD) UP TO THE ROBOTS, TURN RIGHT INTO R41, PROCEED AND PASS RIETVALLEI, PROCEED PASS LERATONG FOUR-WAY STOP, PROCEED PASS WITPOORTJIE, PROCEED PASS ROODEPOORT, PROCEED PASS ROBERTVILLE DROP OFF, PROCEED HIGHGATE DROP OFF, PROCEED PASS CRISIS STATION DROP OFF, PROCEED PASS LANGLAAGTE STATION, PROCEED PASS FORDSBURG, DROP OFF, PROCEED INTO MARKET STREET, PROCEED PASS WEST STREET DROP OFF, PROCEED PASS SOUR STREET, PROCEED PASS TO LOVEDAY STREET DROP OFF, PROCEED TO RISSIK STREET, DROP OFF, PROCEED TO KERK STREET DROP OFF, PROCEED AND TURN RIGHT INTO DE VILILERS, TURN LEFT INTO WANDERERS MAIN TAXI RANK, DROP OFF AND LOAD.

RETURN FROM PARK CITY TAXI RANK, TURN LEFT INTO WANDERERS STREET LEFT INTO WOLMARANS, PROCEED AND JOIN SMITH STREET, PROCEED AND JOIN M2 WEST, PROCEED TO MAIN REEF ROAD IN ROODEPOORT, PROCEED TO R41 UP TO RANDFONTEIN MAIN REEF ROAD, TURN LEFT INTO R28, TURN RIGHT INTO 8TH STREET TURN LEFT INTO RAILWAY STREET, TURN RIGHT INTO RANDFONTEIN MAIN TAXI RANK.

- 7.1.1.3. RANDFONTEIN MAIN TAXI RANK (Origin), LENASIA MAIN TAXI RANK (JOHANNESBURG) (Destination) -GPWRDMRATOA1606(1001G51001FY10050256)FROM RANDFONTEIN STATION MAIN TAXI RANK, LOAD, TURN RIGHT INTO STATION STREET, TURN LEFT INTO SUTHERLAND STREET, PROCEED AND TURN RIGHT INTO R28, PROCEED AND TURN LEFT INTO R559, PROCEED AND TURN RIGHT INTO R558, PROCEED AND TURN LEFT INTO LENASIA ROAD, PROCEED AND CROSS RAILWAY LINE, PROCEED AND TURN RIGHT INTO LENASIA DRIVE, DROP OFF, PROCEED AND TURN LEFT INTO ROSE AVENUE, DROP OFF, TURN LEFT INTO LENASIA MAIN TAXI RANK. DROP OFF AND LOAD.RETURN SAME ROUTE
- 7.1.1.4. RANDFONTEIN STATION MAIN TAXI RANK (Origin), VEREENIGING MAIN TAXI RANK (Destination) -GPWRDMRATOA1611(1001G11001GD10050257)FROM RANDFONTEIN STATION MAIN TAXI RANK, LOAD, TURN RIGHT INTO STATION STREET, TURN LEFT INTO SUTHERLAND STREET, PROCEED AND TURN RIGHT INTO R28, PROCEED PASS MOHLAKENG TOWNSHIP, PROCEED PASS WESTONARIA, PROCEED PASS POORTJIE, PROCEED UNTIL T-JUNCTION, TURN RIGHT INTO GOLDEN HIGHWAY, TURN LEFT INTO MOSHOESHOE STREET IMMEDIATELY TURN RIGHT INTO ADAM ROAD, DROP OFF AND LOAD, PROCEED STRAIGHT TO SEBOKENG ZONE 14, DROP OFF AND LOAD, PROCEED TO VEREENIGING MAIN TAXI RANK ON BASE 24, DROP OFF AND LOAD.RETURN BACK WITH SAME ROUTE.
- 7.1.1.5. RANDFONTEIN STATION MAIN TAXI RANK (Origin), BARAGWANATH MAIN TAXI RANK (JOHANNESBURG) (Destination) - GPWRDMRATOA1620(1001G11001GE10050260)FROM RANDFONTEIN STATION MAIN TAXI RANK, LOAD, TURN RIGHT INTO STATION STREET, TURN LEFT INTO SUTHERLAND, PROCEED AND TURN RIGHT INTO R28, PROCEED AND TURN LEFT INTO R559, PROCEED AND TURN LEFT INTO ROODEPOORT ROAD, PROCEED UNTIL T-JUNCTION, TURN RIGHT INTO R558, PROCEED TO PROTEA GLEN, DROP OFF, PROCEED AND TURN LEFT INTO REDCURREN STREET, DROP OFF, PROCEED INTO NDABA ROAD, PROCEED TO T-JUNCTION, DROP OFF, TURN LEFT INTO OLD POSCHEFSTROOM ROAD, PROCEED AND TURN LEFT INTO BARAGWANATH MAIN TAXI RANK, DROP OFF AND LOAD.

RETURN BACK USING SAME ROUTE.

7.1.1.6. MOHLAKENG MAIN TAXI RANK (@ Four Square shopping complex) (Origin), RANDFONTEIN STATION MAIN TAXI RANK (and Village Street Taxi Rank) (Destination) - GPWRDMRATOA1601(1001FZ1001G000050240)FROM MOHLAKENG FOUR SQUARE MAIN TAXI RANK, LOAD, TURN LEFT INTO RALERATA STREET AND PROCEED THROUGH RALERATA STREET AND TURN LEFT INTO R559, AT 4-WAY STOP TURN RIGHT INTO R28, TURN RIGHT INTO FIRST STREET, PROCEED AND TURN LEFT INTO FEDLER STREET, TURN LEFT INTO RANDFONTEIN STATION MAIN TAXI RANK, DROP OFF AND LOAD.

RETURN SAME ROUTE

ALTERNATIVELY AFTER R28, PROCEED AND TURN LEFT INTO SECOND STREET, TURN RIGHT INTO VILLAGE STREET, DROP OFF AND LOAD AT VILLAGE TAXI RANK, PROCEED AND TURN LEFT INTO SUTHERLAND STREET, PROCEED AND TURN RIGHT INTO FEDLER STREET AND TURN LEFT INTO THE RANDFONTEIN STATION MAIN TAXI RANK, DROP OFF AND LOAD.

AND RETURN BACK ON THE SAME ROUTE.

7.1.1.7. MOHLAKENG MAIN TAXI RANK (@ Four Square shopping complex) (Origin), KRUGERSDORP STATION MAIN TAXI RANK (Destination) - GPWRDMRATOA1627(1001FZ1001GA10050242)FROM MOHLAKENG FOUR SQUARE MAIN TAXI RANK, LOAD, TURN LEFT INTO RALERATA STREET, PROCEED AND TURN LEFT INTO R559, PROCEED TO FOURWAY STOP, TURN RIGHT INTO R28, PROCEED AND TURN LEFT INTO FIRST STREET, PROCEED TO T-JUNCTION, TURN RIGHT INTO FEDLER STREET, PROCEED INTO RAILWAY STREET, PROCEED TO DELMAS 3-WAY STOP, TURN LEFT INTO R28, PROCEED PASS UNCLE HARRY'S ROADHOUSE, PROCEED PASS ROBENSON STATION, PROCEED MILLSIDE STATION, DROP OFF AND LOAD, PROCEED TO WESTRAND MINE, DROP OFF AND LOAD, TURN LEFT INTO MONUMENT STREET, PROCEED AND TURN RIGHT INTO STATION STREET, DROP OFF AND LOAD, PROCEED AND TURN LEFT INTO MAIN TAXI RANK, PROCEED AND TURN LEFT INTO MARKET STREET, PROCEED AND TURN LEFT INTO COMMISSIONER STREET, PROCEED TO ACKERMANS STORE DROP OFF, PROCEED AND TURN LEFT INTO MONUMENT STREET, PROCEED TO TURN STREET, PROCEED TO ACKERMANS STORE DROP OFF, PROCEED AND TURN LEFT INTO MONUMENT STREET, PROCEED TO TURN STREET, PROCEED TO ACKERMANS STORE DROP OFF, PROCEED AND TURN LEFT INTO MONUMENT STREET, PROCEED TO KRUGERSDORP STATION MAIN TAXI RANK, DROP OFF AND LOAD.

RETURN ON SAME ROUTE

- 7.1.1.8. MOHLAKENG MAIN TAXI RANK (@ Four Square shopping complex) (Origin), GREENHILLS/ RANDGATE MAIN TAXI RANK (Destination) GPWRDMRATOA1624(1001FZ1001G900050244)FROM MOHLAKENG MAIN TAXI RANK AT FOURSQUARE SHOPPING MALL, LOAD, TURN LEFT INTO RALERATA STREET, PROCEED AND EXIT MOHLAKENG TOWNSHIP, TURN LEFT INTO R559, PROCEED AND TURN LEFT INTO R28 PROCEED AND JOIN MAIN REEF ROAD, PROCEED AND PASS RANDFONTEIN TOWN, PROCEED TO CENTRAL SHOPPING COMPLEX, DROP OFF AND LOAD, PROCEED AND TURN RIGHT INTO NOORD STREET, PROCEED OVER THE BRIDGE, PASS HOMESTEAD AVENUE, PROCEED AND TURN LEFT INTO GREENHILL AVENUE, DROP OFF AND LOAD, PROCEED AND TURN LEFT INTO GREENHILL AVENUE, DROP OFF AND LOAD, PROCEED AND TURN LEFT INTO GREENHILL AVENUE, DROP OFF AND LOAD, PROCEED TO GREENHILS MAIN TAXI RANK, DROP OFF AND LOAD, PROCEED AND TURN RIGHT INTO STEGMAN STREET, DROP OFF AND LOAD, PROCEED AND TURN LEFT INTO LAZAR STREET, PROCEED INTO 6TH STREET, TURN RIGHT INTO TUBBS STREET, PROCEED AND TURN LEFT INTO LAZAR STREET, PROCEED INTO 6TH STREET, TURN RIGHT INTO TUBBS STREET, PROCEED AND TURN RIGHT INTO SUTHERLAND, PROCEED AND TURN RIGHT INTO RANDFONTEIN STATION MAIN TAXI RANK. RETURN BACK USING SAME ROUTE
- 7.1.1.9. MOHLAKENG MAIN TAXI RANK (@ Four Square shopping complex) (Origin), RANDFONTEIN STATION MAIN TAXI RANK (VIA AUREUS INDUSTRIAL AREA) (Destination) - GPWRDMRATOA1623(1001FZ1001GB00050245)FROM MOHLAKENG MAIN TAXI RANK AT FOUR SQUARE SHOPPING MALL, LOAD, TURN LEFT INTO RALERATA STREET, PROCEED PAST MUNICIPALITY OFFICES, PROCEED EXITING MOHLAKENG LOCATION, TURN LEFT INTO R559, PROCEED AND CROSS R28 FOURWAY-STOP, PROCEED TURN LEFT INTO DODGE STREET, PROCEED TURN LEFT INTO STEYER STREET, PROCEED TO AUREUS, PROCEED TO PANELBEATERS, DROP OFF AND LOAD, PROCEED INTO FEDLER STREET, DROP OFF AND LOAD, PROCEED TURN LEFT INTO THE RANDFONTEIN STATION MAIN TAXI RANK, DROP OFF AND LOAD

ALTERNATIVELY: FROM R559; PROCEED WITH R559 PASS DODGE STREET AND TURN RIGHT INTO BUSSING STREET DROP OFF AND LOAD, PROCEED TO AUREUS, PROCEED AND TURN RIGHT INTO MERCEDES STREET, PROCEED TURN LEFT INTO FEDLER, PROCEED AND TURN LEFT INTO RANDFONTEIN MAIN TAXI RANK, DROP OFF AND LOAD.BACK THE SAME ROUTE

- 7.1.1.1 MOHLAKENG MAIN TAXI RANK (@ Four Square shopping complex) (Origin), COOKE 1,2 & 3 MINE MINI TAXI RANK (Destination) - GPWRDMRATOA1622(1001FZ1001G800050248)FROM MOHLAKENG MAIN TAXI RANK AT FOURSQUARE SHOPPING MALL, LOAD, TURN RIGHT INTO RALERATA STREET, PROCEED PASS MUNICIPALITY OFFICES, PROCEED EXITING MOHLAKENG TOWNSHIP, TURN RIGHT INTO ZUURBEKOM ROAD, PROCEED PASS TOEKOMSRUS, PROCEED PASS MOHLAKENG EXTENSION SEVEN, PROCEED TURN RIGHT INTO COOKE 1 MINI TAXI RANK, DROP OFF AND LOAD, AND TURN BACK TO ZUURBEKOM ROAD, TURN RIGHT INTO ZUURBEKOM ROAD, PROCEED TURN RIGHT INTO R28 (WESTONARIA ROAD), PROCEED AND TURN LEFT INTO COOKE 2 MINI TAXI RANK, DROP OFF AND LOAD, PROCEED TO COOKE 3 MINI TAXI RANK, DROP OFF AND LOAD.BACK SAME ROUTE.
- 7.1.1.1 MOHLAKENG MINI TAXI RANK (Origin), LERATONG HOSPITAL MAIN TAXI RANK (Destination) -GPWRDMRATOA1603(1001G31001FB10050249)FROM MOHLAKENG MINI RANK AT RALERATA STREET, LOAD, PROCEED TO RALERATA STREET, TURN LEFT INTO R559 AND AT 4-WAY STOP TURN RIGHT INTO R28, PROCEED TO MAIN REEF ROAD, TURN RIGHT INTO LISTER STREET, DROP OFF AND LOAD AT SIR ALBERT

HOSPITAL, PROCEED TO BHONGWENI VILLAGE, DROP OFF AND LOAD, PROCEED AND TURN RIGHT INTO OLD MAIN REEF ROAD, PROCEED TO AZAADVILLE, DROP OFF AND LOAD, PROCEED PASS POWER STATION, DROP OFF AND LOAD AT KAGISO MALL, PROCEED, PROCEED UNTILL T-JUNCTION, TURN RIGHT INTO GEBA ROAD, PROCEED TO THE ROBOTS, DROP OFF AND LOAD, TURN LEFT INTO MAIN REEF ROAD. PROCEED AND TURN LEFT INTO ADCOCK ROAD, PROCEED AND TURN LEFT INTO LERATONG HOSPITAL MAIN TAXI RANK, DROP OFF AND LOAD.

AND BACK THE SAME ROUTE

ALTERNATIVELY FROM MAIN REEF ROAD, PROCEED PASS LISTER STREET, PROCEED AND TURN RIGHT INTO OLD MAIN REEF ROAD AT UNCLE HARRY'S, PROCEED TO AZAADVILLE, DROP OFF AND LOAD, PROCEED PASS POWER STATION, DROP OFF AND LOAD AT KAGISO MALL, PROCEED, PROCEED UNTILL T-JUNCTION, TURN RIGHT INTO GEBA ROAD, PROCEED TO THE ROBOTS, DROP OFF AND LOAD, TURN LEFT INTO MAIN REEF ROAD. PROCEED AND TURN LEFT INTO ADCOCK ROAD, PROCEED AND TURN LEFT INTO LERATONG HOSPITAL MAIN TAXI RANK, DROP OFF AND LOAD. AND BACK THE SAME ROUTE

AFTER 8:30 AM: DEPARTURE COMMENSES FROM RANDFONTEIN STATION MAIN TAXI RANK AS FOLLOWS: TURN LEFT INTO RAILWAY STREET, PROCEED AND TURN LEFT INTO MAIN REEF ROAD. PROCEED AND TURN RIGHT INTO OLD MAIN REEF, PROCEED TO AZAADVILLE, DROP OFF AND LOAD, PROCEED PASS POWER STATION, DROP OFF AND LOAD AT KAGISO MALL, PROCEED, PROCEED UNTILL T-JUNCTION, TURN RIGHT INTO GEBA ROAD, PROCEED TO THE ROBOTS, DROP OFF AND LOAD, TURN LEFT INTO MAIN REEF ROAD. PROCEED AND TURN LEFT INTO ADCOCK ROAD, PROCEED AND TURN LEFT INTO LERATONG HOSPITAL MAIN TAXI RANK, DROP OFF AND LOAD AND BACK THE SAME ROUTE

- 7.1.1.1 RANDFONTEIN STATION MAIN TAXI RANK (Origin), KRUGERSDORP STATION MAIN TAXI RANK (Destination) -GPWRDMRATOA1619(1001G11001GA10050250)FROM RANDFONTEIN STATION MAIN TAXI RANK, LOAD, TURN LEFT INTO RAILWAY STREET, PROCEED TO DELMAS 3-WAY STOP, TURN LEFT INTO R28 PASS UNCLE HARRY'S ROADHOUSE, DROP OFF AND LOAD, PROCEED TO ROBENSON STATION, DROP OFF AND LOAD, PROCEED TO MILLSIDE, DROP OFF AND LOAD, PROCEED TO WESTRAND MINE, DROP OFF AND LOAD, PROCEED AND TURN LEFT INTO MONUMENT STREET, PROCEED AND TURN RIGHT INTO STATION STREET, PROCEED TO KRUGERSDORP STATION RANK, PROCEED AND TURN LEFT INTO MARKET STREET, DROP OFF, PROCEED AND TURN LEFT INTO COMMISSIONER, PROCEED TO ACKERMANS STORE, DROP OFF, PROCEED AND TURN LEFT INTO MONUMENT STREET, PROCEED TO ACKERMANS STORE, DROP OFF, PROCEED AND TURN LEFT INTO MONUMENT STREET, PROCEED TO ACKERMANS STORE, DROP OFF, PROCEED AND TURN LEFT INTO MONUMENT STREET, PROCEED TO ACKERMANS STORE, DROP OFF, PROCEED AND TURN LEFT INTO MONUMENT STREET, PROCEED AND ENTER THE KRUGERSDORP STATION MAIN TAXI RANK, DROP OFF AND LOAD.
- 7.1.1.1 RANDFONTEIN STATION MAIN TAXI RANK (Origin), WESTGATE SHOPPING MALL MAIN TAXI RANK (Destination) -GPWRDMRATOA1602(1001G11001GC10050251)FROM RANDFONTEIN STATION MAIN TAXI RANK, LOAD, TURN LEFT INTO RAILWAY STREET, TURN LEFT INTO MAIN REEF ROAD R28 AND PROCEED UNTIL ROBOTS, PROCEED AND JOIN WINDSOR ROAD, PROCEED AND TURN RIGHT INTO MAIN REEF ROAD TO ROODEPOORT, TURN LEFT INTO WILGESPRUIT ROAD, TURN RIGHT INTO WESTGATE SHOPPING COMPLEX AND TURN RIGHT AGAIN INTO THE WESTGATE MALL MAIN TAXI RANK, DROP OFF AND LOAD.RETURN USING SAME ROUTE
- 7.1.1.1 RANDFONTEIN STATION MAIN TAXI RANK (Origin), FINSBURY TEMPORARY ALLOCATED TAXI RANK (Destination) GPWRDMRATOA1612(1001G11001G700050253)FROM RANDFONTEIN STATION MAIN TAXI RANK, LOAD, TURN RIGHT INTO STATION STREET, PROCEED AND TURN LEFT INTO 2ND STREET, PROCEED AND TURN RIGHT INTO FEDLER STREET, PROCEED AND TURN RIGHT INTO MERCEDES ROAD, PROCEED AND TURN RIGHT INTO R559, PROCEED UNTIL FOURWAY-STOP, TURN RIGHT KOPER STREET, TURN LEFT INTO AMATOLA STREET, DROP OFF AND LOAD, PROCEED AND TURN RIGHT INTO BLOUBERG STREET, DROP OFF AND LOAD, PROCEED AND TURN RIGHT INTO BLOUBERG STREET, DROP OFF AND LOAD, PROCEED AND TURN RIGHT INTO BLOUBERG STREET, DROP OFF AND LOAD, PROCEED AND TURN RIGHT INTO BLOUBERG STREET, DROP OFF AND LOAD, PROCEED TO MARK STREET PASS FINSBURY TAXI RANK, DROP OFF AND LOAD, PROCEED AND TURN LEFT INTO PEACEHEAVEN TAXI RANK, DROP OFF AND LOAD, PROCEED AND TURN RIGHT INTO STATION STREET, DROP OFF AND LOAD, TURN RIGHT AND JOIN MARK STREET, PROCEED AND TURN RIGHT INTO STATION STREET, DROP OFF AND LOAD, PROCEED AND TURN RIGHT AND JOIN MARK STREET, PROCEED AND TURN RIGHT INTO STATION STREET, DROP OFF AND LOAD, PROCEED AND TURN RIGHT AND JOIN MARK STREET, PROCEED AND TURN RIGHT INTO STATION STREET, DROP OFF AND LOAD, PROCEED AND TURN RIGHT INTO STATION STREET, DROP OFF AND LOAD, PROCEED TO VLEIKOP, DROP OFF AND LOAD, PROCEED PASS HIGHWAY SPAR, DROP OFF AND LOAD, PROCEED TO VLEIKOP, DROP OFF AND LOAD, PROCEED UNTILL MARTINS FUNERAL PARLOUR. RETURN BACK THE SAME ROUTE, THROUGH FINSBURY TEMPORARY ALLOCATED TAXI RANK AND BACK TO RANDFONTEIN STATION MAIN TAXI RANK.
- 7.1.1.1 RANDFONTEIN STATION MAIN TAXI RANK (Origin), WESTONARIA MAIN TAXI RANK (DAVIES STREET) (Destination) - GPWRDMRATOA1618(1001G11000VO10050255)FROM RANDFONTEIN STATION MAIN TAXI RANK, LOAD, TURN RIGHT INTO STATION STREET, PROCEED AND TURN LEFT INTO SUTHERLAND STREET, PROCEED AND TURN RIGHT INTO MAIN REEF ROAD PROCEED EXITING RANDFONTEIN TOWN, PROCEED PASS MOHLAKENG, PROCEED PASS DONALDSON DAM, PROCEED PASS BEKKERSDAL ROAD, PROCEED AND TURN RIGHT INTO EDWARD STREET, DROP OFF, PROCEED TO FOURWAY STOP, DROP OFF, PROCEED PASS FOURWAY STOP, PROCEED INTO EDWARD STREET AND ENTER WESTONARIA MAIN TAXI RANK, DROP OFF AND LOAD.

RETURN ROUTE:

TURN RIGHT INTO FORBES STREET, TURN LEFT INTO BOTHA STREET, TURN RIGHT INTO EDWARDS, AND PROCEED ON SAME ROUTE AS ON FORWARD TRIP FROM HERE ONWARDS.

- 7.1.1.1 RANDFONTEIN STATION MAIN TAXI RANK (Origin), BRANDVLEI MINI TEMPORARY ALLOCATED TAXI RANK (Destination) GPWRDMRATOA1609(1001G11001G600050258)FROM RANDFONTEIN STATION MAIN TAXI RANK, LOAD, TURN RIGHT INTO STATION STREET, TURN LEFT INTO SUTHERLAND STREET, PROCEED TURN LEFT INTO POLLOCK STREET, PROCEED INTO 6TH STREET, PROCEED, TURN RIGHT INTO UNIE STREET IN RANDGATE, DROP OFF AND LOAD, PROCEED TURN LEFT INTO STEGMAN, PROCEED TURN RIGHT INTO BOTHA, PROCEED JOIN R41 PAST MASTER SHOPPING COMPLEX, DROP OFF AND LOAD, PROCEED PAST SUNGATE, DROP OFF AND LOAD, PROCEED UP TO FOURWAY STOP, PROCEED PASS BRADVLEI TEMPORARY ALLOCATED TAXI RANK AND TURN LEFT INTO N14, DROP OFF AND LOAD AT SUNRISE SUPERMARKERT, PROCEED WITH N14 PAST DENNY'S MUSHROOM, DROP OFF AND LOAD, RETURN TO BRANVLEI TEMPORARY ALLOCATED TAXI RANK, DROP OFF AND LOAD AND BACK SAME ROUTE TO RANDFONTEIN STATION MAIN TAXI RANK
- 7.1.1.1 RANDFONTEIN STATION MAIN TAXI RANK (Origin), CARLETONVILLE MAIN TAXI RANK (Destination) -GPWRDMRATOA1613(1001G110000M10050259)FROM RANDFONTEIN STATION MAIN TAXI RANK, LOAD, TURN RIGHT INTO STATION STREET, TURN LEFT INTO SUTHERLAND STREET, TURN RIGHT INTO FEDLER, PROCEED AND TURN RIGHT INTO MERCEDES ROAD, PROCEED AND TURN RIGHT INTO R559, PROCEED PASS FINSBURY, PROCEED PASS HIGHWAY SPAR, PROCEED PASS VLEIKOP, PROCEED AND TURN RIGHT INTO R501, PROCEED PASS BLYBANK, PROCEED AND JOIN RAILWAY STREET, PROCEED AND TURN LEFT INTO ANNAN ROAD, PROCEED AND TURN RIGHT AT FOURWAY STOP INTO ONYX DRIVE, TURN LEFT INTO CARLTONVILLE MAIN TAXI RANK, DROP OFF AND LOAD.RETURN USING SAME ROUTE

1) AOGPGP0126331 2) MTHANDENI ALBERT SHA	ABALALA 3) 522 MAROPENG STREET, GA MOGALE, MOGALE,
3 7401245491082	1791 Magaliesburg Rural Taxi Association
4) not available New OL	5) 1 x 13 (Seating)
6)	Gazette Number: GPGWR367(MBT (21 Feb 2019)

- 7.1.) Proposed List of Routes
- 7.1.1.) Minibus taxi-type service
- 7.1.1.1. MAGALIES MAIN TAXI RANK (R24) (Origin), RANDFONTEIN STATION MAIN TAXI RANK (Destination) -GPWRDM(MARUTA)1303(1000C01001G110154503)FROM MAGALIESBURG MAIN TAXI RANK, LOAD, TURN LEFT INTO FIRST STREET, TURN RIGHT INTO R509, PROCEED INTO R24, TURN RIGHT INTO ORIENT RAIL ROAD, PROCEED STRAIGHT TO BRAANDVLEI, PROCEED STRAIGHT TO BOTHA STREET, TURN LEFT INTO LAZAR AVENUE, TURN RIGHT INTO STEP STREET, TURN RIGHT INTO SUTHERLAND STREET, TURN LEFT INTO STATION STREET INTO RANDFONTEIN STATION MAIN TAXI RANK, DROP OFF AND LOAD. RETURN BACK ON SAME ROUTE
- 7.1.1.2. MAGALIESBURG MAIN TAXI RANK (Origin), KRUGERSDORP MAIN TAXI RANK (LUIPAARD STREET) (Destination) -GPWRDM(MARUTA)1304(1001GK1000CF00154505)FROM MAGALIESBURG TOWNSHIP FOURWAY STOP ON SCHOEMAN AND RELEBOGILE STREETS, LOAD, PROCEED STRAIGHT INTO SCHOEMAN STREET, TURN LEFT INTO R509, PROCEED TO MAGALIESBURG MAIN TAXI RANK DROP OFF AND LOAD, PROCEED BACK INTO R509, PROCEED TO R24, PROCEED TO ORIENT HILLS DROP OFF AND LOAD, PROCEED TO TARALTON DROP OFF ONLY, PROCEED TO WATERVAL DROP OFF ONLY, PROCEED AND TURN RIGHT INTO LUIPAARD STREET AND TURN RIGHT INTO KRUGERSDORP MAIN TAXI RANK ON LUIPAARD STREET, DROP OFF AND LOAD. RETURN BACK ON SAME ROUTE TO MAGALIESBURG FOURWAY STOP ON SCHOEMAN AND RELEBOGILE STREET
- 7.1.1.3. MAGALIESBURG MAIN TAXI RANK (Origin), Swartruggens (Swartruggens) (Destination) -GPWWRDM(MARUTA)1301(1001GK62014J10163960)FROM MAGALIESBURG TAXI RANK LOAD,TURN LEFT INTO FIRST STREET,TURN LEFT INTO R24,TURN LEFT R509,PROCEED STRAIGHT INTO BOONS DROP OFF AND LOAD,ALONG THE ROUTE,PROCEED STRAIGHT INTO DERBY,DROP OF AND LOAD,PROCED STRAIGHT INTO KOSTER,DROP OFF AND LOAD,TURN RIGHT INTO GERMISON STREET IN KOSTER,TURN LEFT INTO N4,PROCEED STRAIGHT INTO SWARTRUGGENS,TURN RIGHT INTO SWARTRUGGENS TAXI RANK DROP OFF AND LOAD AND RETURN BACK SAME ROUTE TO MAGALIESBURG MAIN TAXI RANK.
- 7.1.1.4. MAGALIESBURG MAIN TAXI RANK (Origin), Rustenburg Taxi Rank(Rustenburg) (Destination) -GPWRDM(MARUTA)1302(1001GK6000YJ10163962)FROM MAGALIESBURG TAXI RANK LOAD, TURN LEFT TO FIRST STREET, TURN LEFT INTO R509, TURN RIGHT INTO R24,PROCEED STRAIGHT INTO MANHARAAND DROP OFF AND LOAD,TURN LEFT INTO VAN STADEN IN RUSTENBURG,TURN RIGHT INTO THABO MBEKI

STREET, TURN RIGHT INTO RUSTENBURG TAXI RANK DROP OFF AND LOAD. RETURN ROUTE:FROM THE RANK TURN LEFT INTO R560, DOORNSRUIT, PROCEED STRAIGHT TO HEKPOORT, PROCEED AND TURN RIGHT INTO R563, TURN RIGHT INTO WATERVAL BEKKERSKOOL, TURN LEFT INTO R24, TURN LEFT INTO R509, TURN RIGHT INTO FIRST STREET, INTO MAGALIESBURG TAXI RANK.

1) AOGPGP0126331 2) D.S. MLILO 7211235313083	 B33 PORTION 45 , MAGALIESBURG, MOGALE, 1791
6	Magaliesburg Rural Taxi Association
4) not available New OL6)	5) 1 x 15 (Seating) Gazette Number: GPGWR367(MBT (21 Feb 2019)

7.1.) Proposed List of Routes

7.1.1.) Minibus taxi-type service

7.1.1.1. MAGALIESBURG MAIN TAXI RANK (Origin), Rustenburg Taxi Rank(Rustenburg) (Destination) -GPWRDM(MARUTA)1302(1001GK6000YJ10163962)FROM MAGALIESBURG TAXI RANK LOAD, TURN LEFT TO FIRST STREET, TURN LEFT INTO R509, TURN RIGHT INTO R24,PROCEED STRAIGHT INTO MANHARAAND DROP OFF AND LOAD,TURN LEFT INTO VAN STADEN IN RUSTENBURG,TURN RIGHT INTO THABO MBEKI STREET,TURN RIGHT INTO RUSTENBURG TAXI RANK DROP OFF AND LOAD. RETURN ROUTE:FROM THE RANK TURN LEFT INTO R560,DOORNSRUIT,PROCEED STRAIGHT TO HEKPOORT,PROCEED AND TURN RIGHT INTO R563,TURN RIGHT INTO WATERVAL BEKKERSKOOL, TURN LEFT INTO R24,TURN LEFT INTO R509,TURN RIGHT INTO FIRST STREET,INTO MAGALIESBURG TAXI RANK.

- 7.1.1.2. MAGALIESBURG MAIN TAXI RANK (Origin), Swartruggens (Swartruggens) (Destination) -GPWWRDM(MARUTA)1301(1001GK62014J10163960)FROM MAGALIESBURG TAXI RANK LOAD,TURN LEFT INTO FIRST STREET,TURN LEFT INTO R24,TURN LEFT R509,PROCEED STRAIGHT INTO BOONS DROP OFF AND LOAD,ALONG THE ROUTE,PROCEED STRAIGHT INTO DERBY,DROP OF AND LOAD,PROCED STRAIGHT INTO KOSTER,DROP OFF AND LOAD,TURN RIGHT INTO GERMISON STREET IN KOSTER,TURN LEFT INTO N4,PROCEED STRAIGHT INTO SWARTRUGGENS,TURN RIGHT INTO SWARTRUGGENS TAXI RANK DROP OFF AND LOAD AND RETURN BACK SAME ROUTE TO MAGALIESBURG MAIN TAXI RANK.
- 7.1.1.3. MAGALIESBURG MAIN TAXI RANK (Origin), KRUGERSDORP MAIN TAXI RANK (LUIPAARD STREET) (Destination) -GPWRDM(MARUTA)1304(1001GK1000CF00154505)FROM MAGALIESBURG TOWNSHIP FOURWAY STOP ON SCHOEMAN AND RELEBOGILE STREETS, LOAD, PROCEED STRAIGHT INTO SCHOEMAN STREET, TURN LEFT INTO R509, PROCEED TO MAGALIESBURG MAIN TAXI RANK DROP OFF AND LOAD, PROCEED BACK INTO R509, PROCEED TO R24, PROCEED TO ORIENT HILLS DROP OFF AND LOAD, PROCEED TO TARALTON DROP OFF ONLY, PROCEED TO WATERVAL DROP OFF ONLY, PROCEED AND TURN RIGHT INTO LUIPAARD STREET AND TURN RIGHT INTO KRUGERSDORP MAIN TAXI RANK ON LUIPAARD STREET, DROP OFF AND LOAD. RETURN BACK ON SAME ROUTE TO MAGALIESBURG FOURWAY STOP ON SCHOEMAN AND RELEBOGILE STREET
- 7.1.1.4. MAGALIES MAIN TAXI RANK (R24) (Origin), RANDFONTEIN STATION MAIN TAXI RANK (Destination) -GPWRDM(MARUTA)1303(1000C01001G110154503)FROM MAGALIESBURG MAIN TAXI RANK, LOAD, TURN LEFT INTO FIRST STREET, TURN RIGHT INTO R509, PROCEED INTO R24, TURN RIGHT INTO ORIENT RAIL ROAD, PROCEED STRAIGHT TO BRAANDVLEI, PROCEED STRAIGHT TO BOTHA STREET, TURN LEFT INTO LAZAR AVENUE, TURN RIGHT INTO STEP STREET, TURN RIGHT INTO SUTHERLAND STREET, TURN LEFT INTO STATION STREET INTO RANDFONTEIN STATION MAIN TAXI RANK, DROP OFF AND LOAD. RETURN BACK ON SAME ROUTE

1) AOGPGP0126331 2) RS TSHEGANG 5410025683083 9	 PORTION 33, FARM STEENKOPIES, MAGALIESBURG, 1791 Magaliesburg Rural Taxi Association
4) not available New OL6)	5) 1 x 15 (Seating) Gazette Number: GPGWR367(MBT (21 Feb 2019)

7.1.) Proposed List of Routes

7.1.1.) Minibus taxi-type service

7.1.1.1. MAGALIESBURG MAIN TAXI RANK (Origin), KRUGERSDORP MAIN TAXI RANK (LUIPAARD STREET) (Destination) -GPWRDM(MARUTA)1304(1001GK1000CF00154505)FROM MAGALIESBURG TOWNSHIP FOURWAY STOP ON SCHOEMAN AND RELEBOGILE STREETS, LOAD, PROCEED STRAIGHT INTO SCHOEMAN STREET, TURN LEFT INTO R509, PROCEED TO MAGALIESBURG MAIN TAXI RANK DROP OFF AND LOAD, PROCEED BACK INTO R509, PROCEED TO R24, PROCEED TO ORIENT HILLS DROP OFF AND LOAD, PROCEED TO TARALTON DROP OFF ONLY, PROCEED TO WATERVAL DROP OFF ONLY, PROCEED AND TURN RIGHT INTO LUIPAARD STREET AND TURN RIGHT INTO KRUGERSDORP MAIN TAXI RANK ON LUIPAARD STREET, DROP OFF AND LOAD. RETURN BACK ON SAME ROUTE TO MAGALIESBURG FOURWAY STOP ON SCHOEMAN AND RELEBOGILE STREET

- 7.1.1.2. MAGALIES MAIN TAXI RANK (R24) (Origin), RANDFONTEIN STATION MAIN TAXI RANK (Destination) -GPWRDM(MARUTA)1303(1000C01001G110154503)FROM MAGALIESBURG MAIN TAXI RANK, LOAD, TURN LEFT INTO FIRST STREET, TURN RIGHT INTO R509, PROCEED INTO R24, TURN RIGHT INTO ORIENT RAIL ROAD, PROCEED STRAIGHT TO BRAANDVLEI, PROCEED STRAIGHT TO BOTHA STREET, TURN LEFT INTO LAZAR AVENUE, TURN RIGHT INTO STEP STREET, TURN RIGHT INTO SUTHERLAND STREET, TURN LEFT INTO STATION STREET INTO RANDFONTEIN STATION MAIN TAXI RANK, DROP OFF AND LOAD. RETURN BACK ON SAME ROUTE
- 7.1.1.3. MAGALIESBURG MAIN TAXI RANK (Origin), Swartruggens (Swartruggens) (Destination) -GPWWRDM(MARUTA)1301(1001GK62014J10163960)FROM MAGALIESBURG TAXI RANK LOAD,TURN LEFT INTO FIRST STREET,TURN LEFT INTO R24,TURN LEFT R509,PROCEED STRAIGHT INTO BOONS DROP OFF AND LOAD,ALONG THE ROUTE,PROCEED STRAIGHT INTO DERBY,DROP OF AND LOAD,PROCED STRAIGHT INTO KOSTER,DROP OFF AND LOAD,TURN RIGHT INTO GERMISON STREET IN KOSTER,TURN LEFT INTO N4,PROCEED STRAIGHT INTO SWARTRUGGENS,TURN RIGHT INTO SWARTRUGGENS TAXI RANK DROP OFF AND LOAD AND RETURN BACK SAME ROUTE TO MAGALIESBURG MAIN TAXI RANK.
- 7.1.1.4. MAGALIESBURG MAIN TAXI RANK (Origin), Rustenburg Taxi Rank(Rustenburg) (Destination) -GPWRDM(MARUTA)1302(1001GK6000YJ10163962)FROM MAGALIESBURG TAXI RANK LOAD, TURN LEFT TO FIRST STREET, TURN LEFT INTO R509, TURN RIGHT INTO R24,PROCEED STRAIGHT INTO MANHARAAND DROP OFF AND LOAD,TURN LEFT INTO VAN STADEN IN RUSTENBURG,TURN RIGHT INTO THABO MBEKI STREET,TURN RIGHT INTO RUSTENBURG TAXI RANK DROP OFF AND LOAD. RETURN ROUTE:FROM THE RANK TURN LEFT INTO R560,DOORNSRUIT,PROCEED STRAIGHT TO HEKPOORT,PROCEED AND TURN RIGHT INTO R563,TURN RIGHT INTO WATERVAL BEKKERSKOOL, TURN LEFT INTO R24,TURN LEFT INTO R509,TURN RIGHT INTO FIRST STREET,INTO MAGALIESBURG TAXI RANK.

1) AOGPGP0126332 2) TS KOKOTA 5701190532083 0	 456 SINGADINWA DRIVE, GAMOHALE, MAGALIESBURG, 1791 Magaliesburg Rural Taxi Association
 4) not available New OL 6) 	5) 1 x 15 (Seating) Gazette Number: GPGWR367(MBT (21 Feb 2019)

7.1.) Proposed List of Routes

7.1.1.) Minibus taxi-type service

- 7.1.1.1. MAGALIESBURG MAIN TAXI RANK (Origin), Swartruggens (Swartruggens) (Destination) -GPWWRDM(MARUTA)1301(1001GK62014J10163960)FROM MAGALIESBURG TAXI RANK LOAD, TURN LEFT INTO FIRST STREET, TURN LEFT INTO R24, TURN LEFT R509, PROCEED STRAIGHT INTO BOONS DROP OFF AND LOAD, ALONG THE ROUTE, PROCEED STRAIGHT INTO DERBY, DROP OF AND LOAD, PROCED STRAIGHT INTO KOSTER, DROP OFF AND LOAD, TURN RIGHT INTO GERMISON STREET IN KOSTER, TURN LEFT INTO N4, PROCEED STRAIGHT INTO SWARTRUGGENS, TURN RIGHT INTO SWARTRUGGENS TAXI RANK DROP OFF AND LOAD AND RETURN BACK SAME ROUTE TO MAGALIESBURG MAIN TAXI RANK.
- 7.1.1.2. MAGALIESBURG MAIN TAXI RANK (Origin), Rustenburg Taxi Rank(Rustenburg) (Destination) -GPWRDM(MARUTA)1302(1001GK6000YJ10163962)FROM MAGALIESBURG TAXI RANK LOAD, TURN LEFT TO FIRST STREET, TURN LEFT INTO R509, TURN RIGHT INTO R24,PROCEED STRAIGHT INTO MANHARAAND DROP OFF AND LOAD,TURN LEFT INTO VAN STADEN IN RUSTENBURG,TURN RIGHT INTO THABO MBEKI STREET,TURN RIGHT INTO RUSTENBURG TAXI RANK DROP OFF AND LOAD. RETURN ROUTE:FROM THE RANK TURN LEFT INTO R560,DOORNSRUIT,PROCEED STRAIGHT TO HEKPOORT,PROCEED AND TURN RIGHT INTO R563,TURN RIGHT INTO WATERVAL BEKKERSKOOL, TURN LEFT INTO R24,TURN LEFT INTO R509,TURN RIGHT INTO FIRST STREET,INTO MAGALIESBURG TAXI RANK.
- 7.1.1.3. MAGALIES MAIN TAXI RANK (R24) (Origin), RANDFONTEIN STATION MAIN TAXI RANK (Destination) -GPWRDM(MARUTA)1303(1000C01001G110154503)FROM MAGALIESBURG MAIN TAXI RANK, LOAD, TURN LEFT INTO FIRST STREET, TURN RIGHT INTO R509, PROCEED INTO R24, TURN RIGHT INTO ORIENT RAIL ROAD, PROCEED STRAIGHT TO BRAANDVLEI, PROCEED STRAIGHT TO BOTHA STREET, TURN LEFT INTO LAZAR AVENUE, TURN RIGHT INTO STEP STREET, TURN RIGHT INTO SUTHERLAND STREET, TURN LEFT INTO STATION STREET INTO RANDFONTEIN STATION MAIN TAXI RANK, DROP OFF AND LOAD. RETURN BACK ON SAME ROUTE
- 7.1.1.4. MAGALIESBURG MAIN TAXI RANK (Origin), KRUGERSDORP MAIN TAXI RANK (LUIPAARD STREET) (Destination) -GPWRDM(MARUTA)1304(1001GK1000CF00154505)FROM MAGALIESBURG TOWNSHIP FOURWAY STOP ON SCHOEMAN AND RELEBOGILE STREETS, LOAD, PROCEED STRAIGHT INTO SCHOEMAN STREET, TURN LEFT INTO R509, PROCEED TO MAGALIESBURG MAIN TAXI RANK DROP OFF AND LOAD, PROCEED BACK INTO R509, PROCEED TO R24, PROCEED TO ORIENT HILLS DROP OFF AND LOAD, PROCEED TO TARALTON DROP OFF ONLY, PROCEED TO WATERVAL DROP OFF ONLY, PROCEED AND TURN RIGHT INTO LUIPAARD STREET AND TURN RIGHT INTO KRUGERSDORP MAIN TAXI RANK ON LUIPAARD STREET, DROP OFF AND LOAD. RETURN BACK ON SAME ROUTE TO MAGALIESBURG FOURWAY STOP ON SCHOEMAN AND RELEBOGILE

STREET

1) AOGPGP012633 2	2 2) TS KOKOTA 5701190532083	 456 SINGADINWA DRIVE, GAMOHALE, MAGALIESBURG, 1791 Magaliesburg Rural Taxi Association
 4) not available 6) 	New OL	5) 1 x 13 (Seating) Gazette Number: GPGWR367(MBT (21 Feb 2019)
7.1.) Proposed List of	of Poutos	
7.1.1.) Minibus taxi-		
GPWRDM() INTO FIRS PROCEED AVENUE, T STATION S	MARUTA)1303(1000C01001G110154503)F F STREET, TURN RIGHT INTO R509, PRC STRAIGHT TO BRAANDVLEI, PROCEED	ONTEIN STATION MAIN TAXI RANK (Destination) - ROM MAGALIESBURG MAIN TAXI RANK, LOAD, TURN LEFT OCEED INTO R24, TURN RIGHT INTO ORIENT RAIL ROAD, STRAIGHT TO BOTHA STREET, TURN LEFT INTO LAZAR RIGHT INTO SUTHERLAND STREET, TURN LEFT INTO AIN TAXI RANK, DROP OFF AND LOAD.
GPWWRDM FIRST STR LOAD,ALO KOSTER,D N4,PROCE	EET,TURN LEFT INTO R24,TURN LEFT R NG THE ROUTE,PROCEED STRAIGHT IN ROP OFF AND LOAD,TURN RIGHT INTO)FROM MAGALIESBURG TAXI RANK LOAD, TURN LEFT INTO 509, PROCEED STRAIGHT INTO BOONS DROP OFF AND TO DERBY, DROP OF AND LOAD, PROCED STRAIGHT INTO GERMISON STREET IN KOSTER, TURN LEFT INTO URN RIGHT INTO SWARTRUGGENS TAXI RANK DROP OFF
GPWRDM() FIRST STR OFF AND L STREET,TU RETURN R HEKPOOR	EET, TUŔN LEFT INTO R509, TURN RIGH OAD,TURN LEFT INTO VAN STADEN IN F JRN RIGHT INTO RUSTENBURG TAXI RA OUTE:FROM THE RANK TURN LEFT INT T,PROCEED AND TURN RIGHT INTO R56	ROM MAGALIESBURG TAXI RANK LOAD, TURN LEFT TO IT INTO R24,PROCEED STRAIGHT INTO MANHARAAND DROP RUSTENBURG,TURN RIGHT INTO THABO MBEKI
GPWRDM() SCHOEMA INTO R509 PROCEED ONLY, PRO TURN RIG I	MARUTA)1304(1001GK1000CF00154505)I N AND RELEBOGILE STREETS, LOAD, PI , PROCEED TO MAGALIESBURG MAIN T/ TO R24, PROCEED TO ORIENT HILLS DF DCEED TO WATERVAL DROP OFF ONLY, IT INTO KRUGERSDORP MAIN TAXI RAM	RSDORP MAIN TAXI RANK (LUIPAARD STREET) (Destination) - FROM MAGALIESBURG TOWNSHIP FOURWAY STOP ON ROCEED STRAIGHT INTO SCHOEMAN STREET, TURN LEFT AXI RANK DROP OFF AND LOAD, PROCEED BACK INTO R509, ROP OFF AND LOAD, PROCEED TO TARALTON DROP OFF PROCEED AND TURN RIGHT INTO LUIPAARD STREET AND IK ON LUIPAARD STREET, DROP OFF AND LOAD. RG FOURWAY STOP ON SCHOEMAN AND RELEBOGILE
1) AOGPGP0126333 4	2 2) STEPHEN DHLADHLA 790701521408	23) 522 MARUPING STREET, MAGAIESBURG, MOGALE CITY, 1791 Magaliesburg Rural Taxi Association
 4) not available 6) 	New OL	5) 1 x 15 (Seating) Gazette Number: GPGWR367(MBT (21 Feb 2019)
7.1.) Proposed List (7.1.1.) Minibus taxi-		
7.1.1.1. MAGALIES GPWRDM(SCHOEMA INTO R509 PROCEED ONLY, PRO TURN RIGH	BURG MAIN TAXI RANK (Origin), KRUGEF MARUTA)1304(1001GK1000CF00154505)I N AND RELEBOGILE STREETS, LOAD, PI , PROCEED TO MAGALIESBURG MAIN TA TO R24, PROCEED TO ORIENT HILLS DF DCEED TO WATERVAL DROP OFF ONLY, IT INTO KRUGERSDORP MAIN TAXI RAM	RSDORP MAIN TAXI RANK (LUIPAARD STREET) (Destination) - FROM MAGALIESBURG TOWNSHIP FOURWAY STOP ON ROCEED STRAIGHT INTO SCHOEMAN STREET, TURN LEFT AXI RANK DROP OFF AND LOAD, PROCEED BACK INTO R509, ROP OFF AND LOAD, PROCEED TO TARALTON DROP OFF PROCEED AND TURN RIGHT INTO LUIPAARD STREET AND IK ON LUIPAARD STREET, DROP OFF AND LOAD. RG FOURWAY STOP ON SCHOEMAN AND RELEBOGILE

7.1.1.2. MAGALIESBURG MAIN TAXI RANK (Origin), Swartruggens (Swartruggens) (Destination) -GPWWRDM(MARUTA)1301(1001GK62014J10163960)FROM MAGALIESBURG TAXI RANK LOAD,TURN LEFT INTO

FIRST STREET.TURN LEFT INTO R24.TURN LEFT R509.PROCEED STRAIGHT INTO BOONS DROP OFF AND LOAD, ALONG THE ROUTE, PROCEED STRAIGHT INTO DERBY, DROP OF AND LOAD, PROCED STRAIGHT INTO KOSTER, DROP OFF AND LOAD, TURN RIGHT INTO GERMISON STREET IN KOSTER, TURN LEFT INTO N4, PROCEED STRAIGHT INTO SWARTRUGGENS, TURN RIGHT INTO SWARTRUGGENS TAXI RANK DROP OFF AND LOAD AND RETURN BACK SAME ROUTE TO MAGALIESBURG MAIN TAXI RANK.

- 7.1.1.3. MAGALIESBURG MAIN TAXI RANK (Origin), Rustenburg Taxi Rank(Rustenburg) (Destination) -GPWRDM(MARUTA)1302(1001GK6000YJ10163962)FROM MAGALIESBURG TAXI RANK LOAD, TURN LEFT TO FIRST STREET, TURN LEFT INTO R509, TURN RIGHT INTO R24, PROCEED STRAIGHT INTO MANHARAAND DROP OFF AND LOAD, TURN LEFT INTO VAN STADEN IN RUSTENBURG, TURN RIGHT INTO THABO MBEKI STREET, TURN RIGHT INTO RUSTENBURG TAXI RANK DROP OFF AND LOAD. RETURN ROUTE: FROM THE RANK TURN LEFT INTO R560, DOORNSRUIT, PROCEED STRAIGHT TO HEKPOORT, PROCEED AND TURN RIGHT INTO R563, TURN RIGHT INTO WATERVAL BEKKERSKOOL, TURN LEFT INTO R24, TURN LEFT INTO R509, TURN RIGHT INTO FIRST STREET, INTO MAGALIESBURG TAXI RANK.
- 7.1.1.4. MAGALIES MAIN TAXI RANK (R24) (Origin), RANDFONTEIN STATION MAIN TAXI RANK (Destination) -GPWRDM(MARUTA)1303(1000C01001G110154503)FROM MAGALIESBURG MAIN TAXI RANK, LOAD, TURN LEFT INTO FIRST STREET, TURN RIGHT INTO R509, PROCEED INTO R24, TURN RIGHT INTO ORIENT RAIL ROAD, PROCEED STRAIGHT TO BRAANDVLEI, PROCEED STRAIGHT TO BOTHA STREET, TURN LEFT INTO LAZAR AVENUE, TURN RIGHT INTO STEP STREET, TURN RIGHT INTO SUTHERLAND STREET, TURN LEFT INTO STATION STREET INTO RANDFONTEIN STATION MAIN TAXI RANK, DROP OFF AND LOAD. RETURN BACK ON SAME ROUTE

2	2) FL SEEMA 5901255310082	3) 1589 BLOCK 1,	SWANIEVILLE, LUSAKA, 1739
 4) not available 6) 	New OL	5) 1 x 15 (Seating) Gazette Number:	GPGWR367(MBT (21 Feb 2019)
7.1.) Proposed List o 7.1.1.) Staff service	f Routes		
Mogale City.	ration - From Holding/Parking area in stand GPBRCSTAFFSEEMAFL(GPGPBRCST ale to Krugersdorp to points within the Mog	AFFS0303113)From	
7.1.2.) Charter servio	ce		
GPBRCCHA National Rou Board route	code:	eyance : Charter typ	e service.
within the pr Origin: From	To points with a common destination within ovince of Gauteng. In points situated within the Province of Gaut Trips must be between points situated with	eng.	e Republic of South Africa and back to points
within the bo the Province	oundaries of the Republic of South Africa ar of Gauteng. Pre-arranged trips.	id transporting the sa	ane group back to the starting points within
Time Tables	. Fre-anangeu inps.		
1) AOGPGP0126344 0	2) MD SERONGWANE 6504195607085	CARLETONVIL	NG, EXT 2, CARLTONVILLE, 2499 LE LOCAL AND LONG DISTANCE TION
0 4) not available	2) MD SERONGWANE 6504195607085 New OL	CARLETONVIL TAXI ASSOCIA 5) 1 x 15 (Seating)	LE LOCAL AND LONG DISTANCE TION
0		CARLETONVIL TAXI ASSOCIA	LE LOCAL AND LONG DISTANCE TION
0 4) not available 6) 7.1.) Proposed List o	New OL	CARLETONVIL TAXI ASSOCIA 5) 1 x 15 (Seating)	LE LOCAL AND LONG DISTANCE TION
0 4) not available 6)	New OL	CARLETONVIL TAXI ASSOCIA 5) 1 x 15 (Seating)	LE LOCAL AND LONG DISTANCE TION

RETURN THE SAME ROUTE TO CARLETONVILLE MAIN TAXI RANK.

7.1.1.2. CARLETONVILLE MAIN TAXI RANK (Origin), Butterworth AA (Mnquma Rural) (Destination) -GPWRDM(CALLDTA)0205(10000M3202OR10124665)FROM WEDELA MAIN TAXI RANK LOAD, THROUGH MPONENG MINE TURN LEFT INTO N12 PROCEED TURN RIGHT INTO R500 PASS FOCHVILLE TO PARYS TURN RIGHT INTO BREE STREET INTO R721 VREDEFORD R721 KROONSTAD TURN LEFT INTO N1 PASS VENTERSBURG PASS WINBURG PROCEED TO BLOEMFONTEIN TURN LEFT INTO N6 REDERSBURG TO SMITHFIELD THROUGH ROUXVILLE THROUGH ALIWAL NORTH THROUGH JAMES TOWN THROUGH QUEENSTOWN, TURN RIGHT TO COFIMVABA, PASS TSOMO, MQANDULI, TURN LEFT TO BUTTERWORTH MAIN TAXI RANK OFF LOAD AND LOAD. RETURN BACK SAME ROUTE REVERSED ROUTES THROUGH TOWNS AND CITIES AND ROUTE PER

RETURN BACK SAME ROUTE REVERSED ROUTES THROUGH TOWNS AND CITIES AND ROUTE PER AGREEMENT.

7.1.1.3. CARLETONVILLE MAIN TAXI RANK (Origin), King Williams Town NU (Amahlati Rural) (Destination) -GPWRDM(CALLDTA)0209(10000M3204KM10124666)FROM WEDELA MAIN TAXI RANK LOAD, THROUGH MPONENG MINE TURN LEFT INTO N12 PROCEED TURN RIGHT INTO R500 PASS FOCHVILLE TO PARYS TURN RIGHT INTO BREE STREET INTO R721 VREDEFORD R721 KROONSTAD TURN LEFT INTO N1 PASS VENTERSBURG PASS WINBURG PROCEED TO BLOEMFONTEIN TURN LEFT INTO N6 REDERSBURG TO SMITHFIELD THROUGH ROUXVILLE THROUGH ALIWAL NORTH THROUGH JAMES TOWN THROUGH QUEENSTOWN DROP OFF PROCEED TO CATHCAT TO STURTERUHM AND TURN LEFT INTO R346 PROCEED TO KING WILLIAMS TOWN ENTER KING WILLIAMS TOWN MAIN TAXI RANK DROP OFF AND LOAD,

RETURN BACK THE SAME ROUTE.

7.1.1.4. CARLETONVILLE MAIN TAXI RANK (Origin), Umtata Main Rank (Destination) -GPWRDM(CALLDTA)0207(10000M30014B10124667)FROM WEDELA MAIN TAXI RANK LOAD,TURN LEFT INTO BLYVOOR ROAD TURN RIGHT INTO N12 HIGH WAY TO POTCHESTROOM TURN LEFT INTO R501 TO VILJOENSKROON TURN RIGHT INTO R59 AND PROCEED TO BOTHAVILLE,TURN RIGHT INTO R30 VIA BOTHAVILLE,ELANDSRIDGE,ODENDAAL,WELKOM,THENUISSEN,BRANDFORT INTO N1 HIGHWAY IN BLOEMFONTEIN TURN LEFT INTO CHURCH STREET, TURN RIGHT INTO N6, PASS REDDERSBURG, SMITHFIELD, ROUXVILLE DROP OFF, ALIWAL NORTH DROP OFF,JAMESTOWN,QUEENSTOWN, TURN LEFT INTO R61,PASS QAMATA,COFIMVABA DROP OFF AND LOAD, TSOMO DROP AND LOAD, NGQAMAKWE DROP AND LOAD INTO N2 HIGH WAY THROUGH BUTTERWORTH DROP AND LOAD, IDUTYWA DROP AND LOAD, QUNU TO UMTATA MAIN TAXI RANK

ALTERNATIVELY ALIWAL NORTH TURN LEFT INTO R58 PASS LADY GREY PASS AND DROP OFF AT BARKLEY EAST AND PROCEED TO ELLIOT DROP OFF TURN RIGHT INTO R56 TURN LEFT INTO CALA ROAD TURN LEFT INTO ENGCOBO DRO OFF TURN LEFT INTO R61 THROUGH ENGCOBO PROCEED TO UMTATA MAIN TAXI RANK DROP OFF AND LOAD,

RETURN BACK THE SAME ROUTE.

- 7.1.1.5. CARLETONVILLE MAIN TAXI RANK (Origin), Ventersdorp Main Rank (Destination) -GPWRDM(CALLDTA)0212(10000M60011M10124668)FROM CARLTONVILLE TAXI RANK LOAD, PROCEED STRAIGHT TO ONYX DRIVE, TURN LEFT TO ANNAN ROAD AND ENTER R501 TO POTCHEFSTROOM ROAD. TURN RIGHT AND CROSS THE RAILWAY LINE THROUGH WELVERDIEN TO R30 ROAD PROCEEDING TO KLERKSKRAAL. AT THE T-JUNCTION, TURN LEFT TO R47 TO VENTERSDORP AND TURN RIGHT TO DE LANGE STREET, PROCEED STRAIGHT INTO VENTERSDORP TAXI RANK OFF LOAD AND LOAD AND RETURN BACK THE SAME ROUTE
- 7.1.1.6. CARLETONVILLE MAIN TAXI RANK (Origin), Umzimkhulu Taxi Rank (Destination) -GPWRDM(CALLDTA)0225(10000M20012T10124674)FROM CARLETONVILLE MAIN TAXI RANK LOAD, TURN LEFT INTO BLYVOOR ROAD PROCEED TURN LEFT INTO N12 PROCEED INTO N3 PASS VILLIERS TURN LEFT PASS HARRISMITH PASS VAN REENEN PASS ESCORT PASS MOOI RIVER PASS HOWICK PROCEED TO PIETERMARITZBURG INTO R56 TO UMZIMKHULU DROP OFF AND LOAD. AND BACK WITH R56 PROCEED TO IXOPO ENTER R612 THROUGH NYBROOK ENTER R617 TO BULWER AND BACK THE SAME ROUTE.
- 7.1.1.7. CARLETONVILLE MAIN TAXI RANK (Origin), Mount Frere (Destination) -GPEMM(CALLDTA)0201(10000M3100O310124675)FROM CARLETONVILLE TAXI RANK LOAD, TURN RIGHT TO ANNAN ROAD AND PROCEED STRAIGHT INTO R500 PROCEED STRAIGHT AND PASS FOCHVILLE, TURN LEFT TO SEBOKENG ROAD UNTIL T-JUNTION, TURN RIGHT TO VANDEBIJL ROAD PROCEED TO FOUR WAY STOP AND TURN LEFT TO R54, PROCEED PASS VILIERS, TURN RIGHT TO N3, PROCEED PASS WADEN, HARRYSMITH, MOUNTROSE, ESCORT, MOOI RIVER TO HARWICK, TURN LEFT AT T-JUNTION , TURN RIGHT TO R617, PASS BULWER, UNDERBURG, SWARTBERG TO KOKSTAD, PROCEED STRAIGHT TO N2, PASS MOUNT AYLIEFF, NTABANKULU TO MOUNT FRERE TAXI RANK OFF LOAD AND LOAD. RETURN BACK THE SAME ROUTE TO CARLETONVILLE MAIN TAXI RANK.
- 7.1.1.8. CARLETONVILLE MAIN TAXI RANK (Origin), Lusikisiki Taxi Rank (Destination) -GPWRDM(CALLDTA)0206(10000M3001EN10124676)FROM CARLTONVILLE TAXI RANK LOAD,TURN RIGHT TO ANNAN ROAD AND PROCEED TO R500 PROCEED PASS FOCHVILLE, TURN LEFT TO SEBOKENG ROAD UNTIL

T-JUNTION AND TURN RIGHT TO VANDEBIJL ROAD PROCEED TO FOUR WAY STOP AND TURN LEFT TO R54, PROCEED PASS VILIERS, TURN RIGHT TO N3, PROCEED PASS WADEN, HARRYSMITH, MOUNTROSE, ESCORT,MOOI RIVER TO HARWICK, TO PETERMARITZBURG, PROCEED TO SISULU STREET, TURN RIGHT TO R56 PASS RICHMOND, IXOPO, UMZIMKHULU, KORKSTAD PROCEED TO N2 AND TURN LEFT TO MAKUSHINI PROCEED INTO R61 TO BIZANA PASS FLAGSTAFF, PROCEED TO LUSIKISIKI OFF LOAD AND LOAD RANK. RETURN BACK THE SAME ROUTE.

7.1.1.9. CARLETONVILLE MAIN TAXI RANK (Origin), Maseru Bridge Taxi Rank(Ladybrand) (Destination) -GPWRDM(CALLDTA)0208(10000M7000VD10124784)FROM CARLETONVILLE MAIN TAXI RANK LOAD, TURN RIGHT INTO OXYN DRIVE, TURN RIGHT INTO ANNAN STREET, PROCEED AND JOIN R500, PROCEED STRAIGHT AND TURN LEFT INTO R50, PROCEED STRAIGHT AND TURN RIGHT INTO R553 PROCEED AND TURN LEFT INTO R57 TO HEILBRON, TURN LEFT INTO LANGMARK STREET, PROCEED STRAIGHT AND JOIN R57, TURN RIGHT INTO R707, PROCEED AND PASS LENDELY,ARLINGTON, PROCEED AND TURN RIGHT INTO N5, PASS THROUGH SENEKAL AND DROP OFF, PROCEED AND TURN LEFT INTO R707, PROCEED TO MAQUARD, PROCEED AND TURN LEFT INTO R708 TO CLOCOLAN, TURN RIGHT INTO R26, PROCEED TO LADYBRAND, TURN LEFT INTO N8 PROCEED STRAIGHT INTO MASERU BORDER POST TAXI RANK DROP OFF AND LOAD.

RETURN BACK SAME ROUTE TO CARLETONVILLE

MAIN TAXI RANK.

- 7.1.1.1 CARLETONVILLE MAIN TAXI RANK (Origin), WESTERN DEEP MINE SHAFT 2,3,9 MINES (Destination) -GPWRDMCALLDTA0203(10000M1001IG00050843)CARLETONVILLE MAIN TAXI RANK, LOAD, TURN LEFT INTO OSMIUM STREET, TURN RIGHT INTO ANNAN ROAD, PROCEED TO CALTON JONES, OFFLOAD AND LOAD, PROCEED 007, OFFLOAD AND LOAD,PROCEED TO R500 TO LESLEY WILLIAM, OFFLOAD AND PICK UP, TURN RIGHT INTO WESTERN DEPP LEVEL BOOM GATE, PROCEED TO MINE SHAFTS 2,3,9 TAXI RANK, DROP OFF AND LOAD, RETURN THE SAME USING ROUTE
- 7.1.1.1 CARLETONVILLE MAIN TAXI RANK (Origin), ELANDSRAND MINE TEMPORARY TAXI RANK (Destination) -GPWRDMCALLDTA0222(10000M1001IH00050844)FROM CARLTONVILLE MAIN TAXI RANK, LOAD TURN RIGHT INTO OSMIUM STREET, TURN LEFT INTO RADIUM STREET, TURN RIGHT INTO KAOLIN STREET, ENTER DOLLOMITE STREET, PROCEED UNTIL T-JUNX, TURN RIGHT INTO POSCHEFSTROOM ROAD, PROCEED UNTILL BLYFOR MINE, PROCEED UNTIL ELANDRAND MINE BOOM GATE, PROCEED AND ENTER THE ELANDSRAND MINE TAXI RANK, DROP OFF AND LOAD, AND RETURN BACK THE SAME ROUTE.
- 7.1.1.1 KHUTSONG MAIN TAXI RANK (Origin), ELANDSRAND GOLD MINE TAXI RANK (Destination) -GPWRDMCALLDTA0223(1001II1001HC00050845)AFROM KHUTSONG TAXI RANK, LOAD, PROCEED STRAIGHT TO FOURWAY AND TURN LEFT INTO WONDERFONTEIN ROAD. AT THE T-JUNCTION, TURN RIGHT TO R500 ROAD, PROCEED OVER THE HIGH-WAY, PROCEED STRAIGHT TO ADA STREET, STRAIGHT TO CARBON STREET. AT THE ROBOT, TURN RIGHT TO ONYX DRIVE AND TURN LEFT INTO REDIUM STREET, AT T-JUNCTION, TURN RIGHT TO KAOLIN STREET, AT THE FOURWAY STOP TURN INTO DOLOMITE. PROCEED STRAIGHT TO T-JUNCTION, TURN RIGHT INTO POTCH & J-BURG ROAD, PROCEED AND TURN LEFT INTO BLYVOOR ROAD, PROCEED TO ELANDSRAND ROAD AND TURN LEFT TO ELANDSRAND GOLD MINE, DROP OFF AND LOAD, AND RETURN BACK SAME ROUTE TO KHUTSONG TAXI RANK.

1) AOGPGP0126360 2) L A JONATHAN 6003235436084 6	3) 963 GEORGE JAMES STREET, KRUGERSDORP, MOGALE CITY, 1739 KRUGERSDORP & DISTRICT TAXI UNION
4) not available New OL6)	5) 1 x 15 (Seating) Gazette Number: GPGWR367(MBT (21 Feb 2019)

- 7.1.) Proposed List of Routes
- 7.1.1.) Minibus taxi-type service
- 7.1.1.1. Krugersdorp CBD (Krugersdorp) (Origin), Brits (Brits) (Destination) -GPWRDM(KRUDITU)0835(1204SN1205P710269433)From Krugersdorp Pretoria Main Taxi Rank, Load and turn right into fountain street which turns into Fourth street, left into Robert Broom street, right into Sterkfontein Rd R563, procced and pass Oak Tree and Zenex Garage, proceed and turn right into R512 to Broederstroom, proceed and pass Hartebeeshoek Telkom Satellite Earth Station, pass SANSA Space agency, proceed and turn left at T-junction, off load and load along the road and pass Peaconwood Estate, proceed and turn right into R512 to Brits. Proceed and Kosmo pass Demdory shopping complex, proceed and straight on R513 until you come to T-junction, turn left into R511 to Brits,proceed and right and turn right into Brits Taxi Rank. Off load and load and return back the same route.
- 7.1.1.2. Krugersdorp CBD (Krugersdorp) (Origin), Brits (Brits) (Destination) -GPWRDM(KRUDITU)0835A(1204SN1205P710269436)From Krugersdorp Pretoria street Taxi Rank, load and proceed, turn right into Fountain street which become Fourth street left into Robert Broom street , right into Sterkfontein Rd R363,

proceed and pass Oak Tree and Zenex Garage, proceed , pass Maruping Afrika, pass Festive, proceed and turn right at the T-junction, pass Hekpoort Supply Store, off load and load along the road, proceed and pass Schumburg, off load and load, pass Skeerpoort proceed and pass Kosmo, pass Demdory shopping complex, off load and load, proceed until the T-junction, turn left , proceed and turn right into crocodile street to Brits Main Taxi Rank, off load and load, return back same route.

1) AOGPGP0126415 2) AM KAU 4904245614 5	085 3) P.O BOX 362, KAGISO 2, KRUGERSDORP, 1744 KRUGERSDORP & DISTRICT TAXI UNION
4) not available New OL	5) 1 x 13 (Seating)
6)	Gazette Number: GPGWR367(MBT (21 Feb 2019)

- 7.1.) Proposed List of Routes7.1.1.) Minibus taxi-type service
- 7.1.1.1. KAGISO EXT. 12 TEMPORARY ALLOCATED TAXI RANK (Origin), MONUMENT ATHOS CENTER TEMPORARY TAXI RANK (Destination) - GPWRDMKRUDITU0815(1001GF1001GL00050261)FROM KAGISO EXT. 12 TEMPORARY ALLOCATED TAXI RANK, TURN RIGHT INTO GEBA STREET, PROCEED AND CROSS MAIN REEF ROAD, LOAD AND PROCEED AND TURN LEFT INTO SEBENZISA DRIVE, PROCEED AND TURN RIGHT INTO KAGISO AVENUE, PROCEED TO KAGISO 1, TURN RIGHT INTO DASTILE STREET, PROCEED AND TURN LEFT INTO AINSLIE AVE, PROCEED AND TURN LEFT INTO MACLEAN STREET, PROCEED AND TURN RIGHT INTO TUDOR ROAD, PROCEED AND TURN LEFT INTO STATION ROAD, PROCEED AND TURN RIGHT INTO TUDOR ROAD, PROCEED AND TURN LEFT INTO STATION ROAD, PROCEED AND TURN RIGHT INTO WINSOR ROAD, PROCEED AND TURN LEFT MAIN REEF ROAD, PROCEED AND TURN RIGHT INTO BARRAT ROAD, TURN LEFT RESNICK STREET, PROCEED AND TURN LEFT INTO VOORTREKKER ROAD, PROCEED AND TURN RIGHT INTO ATHOS CENTER TEMPORARY ALLOCATED TAXI RANK.RETURN USING SAME ROUTE.
- 7.1.1.2. MAIN REEF (R28) (Krugersdorp) (Origin), R375 (Mareetsane) (Destination) -GPWRDM(KRUDITU)0816(135HA8632MQD10132918)FROM LUIPAARDSVLEI (MAIN REEF ROAD) TAXI RANK LOAD, TURN RIGHT MAIN REEF ROAD ONTO R28, TURN INTO DUNCAN, TURN RIGHT INTO BOTHA. PROCEED TO R47, PASS VENTERSDORP VIA COLIGNY, AND TURN RIGHT INTO R505. PROCEED AND TURN LEFT INTO R61 WHICH BECOMES R11. PROCEED AND TURN RIGHT INTO R375. TURN LEFT ONTO GRAVEL ROAD INTO KHUNWANA AND RETURN ON THE SAME ROUTE.
- 7.1.1.3. KAGISO (Kagiso Ext) (Origin), Luipaardsvlei (Krugersdorp) (Destination) -GPWRDM(KRUDITU)0802(135EVF1204SM00132916)FROM KAGISO EXT.12 TEMPORARY ALLOCATED TAXI RANK, LOAD, TURN RIGHT INTO GEBA STREET, PROCEED AND PASS MAIN REEF ROAD, LOAD AND OFFLOAD, PROCEED AND TURN LEFT INTO SEBENZISA DRIVE, PROCEED AND TURN RIGHT INTO KAGISO AVENUE, PROCEED TO KAGISO 1, TURN RIGHT INTO DASTILE STREET, PROCEED AND TURN LEFT INTO AINSLIE AVENUE, PROCEED AND TURN LEFT INTO MACLEAN STREET, PROCEE AND TURN RIGHT INTO TUDOR ROAD, PROCEED AND TURN LEFT INTO STATION ROAD, PROCEED AND TURN RIGHT INTO WINSOR ROAD, PROCEED AND TURN MAIN REEF ROAD, PROCEE AND TURN RIGHT INTO BARRAT ROAD, PROCEED AND TURN RIGHT INTO THE LUIPAARDSVLEI STATION MAIN TAXI RANK, DROP OFF AND LOAD

DROP OFF AND PICK UP ALONG THE ROUTE.

RETURN ROUTE THE SAME UNTIL SEBENZISA DRIVE:

TURN RIGHT INTO SEBENZISA DRIVE, PROCEED TO RIVERSIDE, TURN LEFT INTO MOOROSI STREET, PROCEED AND TURN LEFT INTO THEMBA DRIVE, PROCEED AND TURN RIGHT INTO KAGISO AVENUE, PROCEED PASS KAGISO MALL, PROCEED AND PASS OLD RANDFONTEIN ROAD, PROCEED AND PASS KAGISO EXT 9, PROCEED INTO SAN PIPER STREET, PROCEED AND TURN LEFT INTO GEBA STREET, PROCEED AND TURN RIGHT INTO KAGISO EXT. 12 TEMPORARY ALLOCATED TAXI RANK, DROP OFF AND LOAD.

7.1.1.4. KAGISO EXT. 12 TEMPORARY ALLOCATED TAXI RANK (Origin), KRUGERSDORP MAIN TAXI RANK (Pretoria Street) (Destination) - GPWRDMKRUDITU0802(1001GF1000CD00050262)FROM KAGISO EXT. 12 TEMPORARY ALLOCATED TAXI RANK, TURN RIGHT INTO GEBA STREET, PROCEED AND PASS MAIN REEF ROAD, LOAD AND OFFLOAD, PROCEED AND TURN LEFT INTO SEBENZISA DRIVE, PROCEED AND TURN RIGHT INTO KAGISO AVENUE, PROCEED TO KAGISO 1, TURN RIGHT INTO DASTILE STREET, PROCEED AND TURN LEFT INTO AINSLIE AVE, PROCEED AND TURN LEFT INTO MACLEAN STREET, PROCEE AND TURN RIGHT INTO TUDOR ROAD, PROCEED AND TURN LEFT INTO STATION ROAD, PROCEED AND TURN RIGHT INTO TODOR ROAD, DROCEED AND TURN RIGHT INTO R28 PAARDEKRAAL ROAD, TURN LEFT INTO COMMISSIONER STREET, TURN RIGHT INTO FOUNTAIN STREET, PROCEED AND TURN RIGHT INTO PRETORIA STREET, PROCEED AND TURN RIGHT INTO R28 PAARDEKRAAL ROAD, TURN LEFT INTO COMMISSIONER STREET, TURN RIGHT INTO FOUNTAIN STREET, PROCEED AND TURN RIGHT INTO PRETORIA STREET, PROCEED AND TURN RIGHT INTO FOUNTAIN STREET, PROCEED AND TURN RIGHT INTO PRETORIA STREET, PROCEED AND TURN RIGHT INTO FOUNTAIN STREET, PROCEED AND TURN RIGHT INTO PRETORIA STREET, PROCEED AND TURN RIGHT INTO FOUNTAIN STREET, PROCEED AND TURN RIGHT INTO PRETORIA STREET, PROCEED AND TURN RIGHT INTO FOUNTAIN STREET, PROCEED AND TURN RIGHT INTO PRETORIA STREET, PROCEED AND TURN RIGHT INTO FOUNTAIN STREET, PROCEED AND TURN RIGHT INTO PRETORIA STREET, PROCEED AND TURN RIGHT INTO PRETORIA STREET, PROCEED AND FURNER THE KRUGERSDORP PRETORIA STREET MAIN TAXI RANK.

ALTENATIVE ROUTE:

FROM CNR SEBENZISA AND KAGISO DRIVE MINI RANK, TURN LEFT INTO SEBENZISA DRIVE, PROCEED AND PASS KAGISO AVENUE, PROCEED AND TURN LEFT INTO MOOROSI STREET, PROCEED AND TURN LEFT INTO THEMBA DRIVE, PROCEED AND TURN LEFT INTO KAGISO AVENUE, PROCEED AND TURN LEFT INTO OTLEGA DRIVE, PROCEED AND TURN RIGHT INTO K13, PROCEED INTO PAARDEKRAAL DRIVE R28, PROCEED AND

TURN LEFT INTO LUIPAARD STREET, PROCEED AND TURN RIGHT INTO MARKET STREET, PROCEED AND TURN LEFT INTO COMMISSIONER STREET, PROCEED AND TURN RIGHT INTO FOUNTAIN STREET, PROCEED AND TURN RIGHT INTO PRETORIA STREET, PROCEED AND ENTER THE KRUGERSDORP PRETORIA STREET MAIN TAXI RANK.

7.1.1.5. KAGISO EXT. 12 TEMPORARY ALLOCATED TAXI RANK (Origin), KRUGERSDORP KEY-WEST SHOPPING CENTER MAIN TAXI RANK (Destination) - GPWRDMKRUDITU0809(1001GF1000CG00050263)FROM KAGISO EXT. 12 TEMPORARY ALLOCATED TAXI RANK, TURN RIGHT INTO GEBA STREET, PROCEED AND PASS MAIN REEF ROAD, LOAD AND OFFLOAD, PROCEED AND TURN LEFT INTO SEBENZISA DRIVE, PROCEED AND TURN RIGHT INTO KAGISO AVENUE, PROCEED TO KAGISO 1, TURN RIGHT INTO DASTILE STREET, PROCEED AND TURN RIGHT INTO AINSLIE AVE, PROCEED AND TURN LEFT INTO MACLEAN STREET, PROCEED AND TURN RIGHT INTO TUDOR ROAD, PROCEED AND TURN LEFT INTO STATION ROAD, PROCEED AND TURN RIGHT INTO TUDOR ROAD, PROCEED AND TURN LEFT INTO STATION ROAD, PROCEED AND TURN RIGHT INTO WINSOR ROAD, PROCEED AND TURN LEFT INTO MAIN REEF ROAD, PROCEED AND TURN RIGHT INTO BARRAT ROAD, TURN LEFT RESNICK STREET, PROCEED AND TURN LEFT INTO VOORTREKKER ROAD, PASS MONUMENT MALL, PROCEED AND PASS ATHOS CENTER, PROCEED INTO VILJOEN STREET, TURN RIGHT INTO CECIL KNIGHT STREET, PROCEED AND TURN RIGHT INTO RANT-EN-DAL SHOPPING COMPLEX AT CNR ROBERT BROOM DRIVE AND CECIL KNIGHT STREETS, DROP OFF, TURN LEFT AND RETURN TO CECIL KNIGHT STREET, PASS VILJOEN STREET, PROCEED AND TURN LEFT INTO KEY-WEST SHOPPING CENTER TAXI RANK.

PICK UP AND DROP OFF ALONG THE ROUTE.

7.1.1.6. KAGISO EXT. 12 TEMPORARY ALLOCATED TAXI RANK (Origin), BOLITONIA MILL STREET DROP OFF POINT (Destination) - GPWRDMKRUDITU0811(1001GF1001GJ00050264)FROM KAGISO EXT. 12 TEMPORARY ALLOCATED TAXI RANK, TURN RIGHT INTO GEBA STREET, PROCEED AND PASS MAIN REEF ROAD, LOAD AND OFFLOAD, PROCEED AND TURN LEFT INTO SEBENZISA DRIVE, PROCEED AND TURN RIGHT INTO KAGISO AVENUE, PROCEED TO KAGISO 1, TURN RIGHT INTO DASTILE STREET, PROCEED AND TURN LEFT INTO AINSLIE AVE, PROCEED AND TURN LEFT INTO MACLEAN STREET, PROCEED AND TURN RIGHT INTO TUDOR ROAD, PROCEED AND TURN LEFT INTO STATION ROAD, PROCEED AND TURN RIGHT INTO WINSOR ROAD, PROCEED AND TURN RIGHT R28 PAARDEKRAAL ROAD, TURN LEFT LUIPAARD STREET, PROCEED AND TURN LEFT INTO MILL STREET DROP OFF POINT,

RETURN TO PRETORIA STREET MAIN TAXI RANK: USING THE FOLLOWING ROUTE: FROM MILL STREET TURN RIGHT TURN RIGHT INTO LUIPAARD STREET, PROCEED AND TURN LEFT INTO KRUGER STREET, TURN LEFT INTO PETORIA STREET, RIGHT INTO THE PRETORIA STREET MAIN RANK.

7.1.1.7. KAGISO EXT. 12 TEMPORARY ALLOCATED TAXI RANK (Origin), LUIPAARDSVLEI STATION MAIN TAXI RANK (Destination) - GPWRDMKRUDITU0801(1001GF1000CV00050265)FROM KAGISO EXT.12 TEMPORARY ALLOCATED TAXI RANK, TURN RIGHT INTO GEBA STREET, PROCEED AND PASS MAIN REEF ROAD, LOAD AND OFFLOAD, PROCEED AND TURN LEFT INTO SEBENZISA DRIVE, PROCEED AND TURN RIGHT INTO KAGISO AVENUE, PROCEED TO KAGISO 1, TURN RIGHT INTO DASTILE STREET, PROCEED AND TURN LEFT INTO AINSLIE AVENUE, PROCEED AND TURN LEFT INTO MACLEAN STREET, PROCEE AND TURN RIGHT INTO TUDOR ROAD, PROCEED AND TURN LEFT INTO STATION ROAD, PROCEED AND TURN RIGHT INTO TUDOR ROAD, PROCEED AND TURN LEFT INTO STATION ROAD, PROCEED AND TURN RIGHT INTO WINSOR ROAD, PROCEED AND TURN MAIN REEF ROAD, PROCEE AND TURN RIGHT INTO BARRAT ROAD, PROCEED AND TURN RIGHT INTO THE LUIPAARDSVLEI STATION MAIN TAXI RANK.

DROP OFF AND PICK UP ALONG THE ROUTE.

RETURN ROUTE THE SAME UNTIL SEBENZISA DRIVE:

TURN RIGHT INTO SEBENZISA DRIVE, PROCEED TO RIVERSIDE, TURN LEFT INTO MOOROSI STREET, PROCEED AND TURN LEFT INTO THEMBA DRIVE, PROCEED AND TURN RIGHT INTO KAGISO AVENUE, PROCEED PASS KAGISO MALL, PROCEED AND PASS OLD RANDFONTEIN ROAD, PROCEED AND PASS KAGISO EXT 9, PROCEED INTO SAN PIPER STREET, PROCEED AND TURN LEFT INTO GEBA STREET, PROCEED AND TURN RIGHT INTO KAGISO EXT. 12 TEMPORARY ALLOCATED TAXI RANK

7.1.1.8. KRUGERSDORP MAIN TAXI RANK (Pretoria Street) (Origin), TSHEPISONG TEMPORARY ALLOCATED TAXI RANK (Destination) - GPWRDMKRUDITU0828(1000CD1001GN00050281)KRUGERSDORP MAIN TAXI RANK, TURN LEFT INTO PRETORIA STREET, PROCEED AND TURN RIGHT INTO PARDEKRAAL DRIVE AND LEFT INTO WINDSOR ROAD PROCEED AND TURN RIGHT INTO STATION ROAD, TURN RIGHT INTO TUDOR ROAD, LEFT INTO MCLEAN STREET PROCEED AND TURN RIGHT INTO ADCOCK (R558), PROCEED AND TURN RIGHT INTO LERATONG MAIN TAXI RANK, DROP OFF AND TURN RIGHT INTO ADCOCK (R558), PROCEED INTO IMPALA ROAD (R558) TURN RIGHT AT THE SECOND TURN OFF INTO TSHEPISONG, DROP OFF AND LOAD, PROCEED TO EBUMNANDINI, DROP OFF AND LOAD, PROCEED AND TURN RIGHT INTO SANDPIPER STREET, LOAD AND OFF-LOAD, PROCEED TO KAGISO AVENUE, LOAD AND OFF-LOAD, TURN LEFT INTO OLD RANDFONTIEN ROAD, TURN RIGHT INTO K13, TURN LEFT INTO LIUPAARD STREET, TURN RIGHT INTO MARKET STREET, DROP OFF AT KRUGERSDORP LIBRARY, PROCEED AND TURN LEFT INTO COMMISSIONER STREET, DROP OFF AT ACKERMANS, PROCEED AND TURN RIGHT INTO FOUNTAIN STREET, DROP OFF, TURN RIGHT INTO PRETORIA

STREET AND LEFT INTO KRUGERSDORP MAIN TAXI RANK.

- 7.1.1.9. KRUGERSDORP MAIN TAXI RANK (LUIPAARD STREET) (Origin), BRANDVLEI DROP OFF POINT AT RISING SUN STORE (Destination) - GPWRDMKRUDITU0831(1000CF1001GO00050282)LUIPAARD STREET MAIN TAXI RANK, TURN LEFT INTO LUIPAARDS STREET, PROCEED INTO INDUSTRIAL ROAD, PROCEED LEFT INTO R24, PROCEED TO TARLTON POST OFFICE, LOAD AND OFF LOAD, TURN LEFT INTO R41, PROCEED TO BRANDVLEI RISING SUN SUPERMARKET, DROP OFF AND LOAD, AND RETURN SAME ROUTE TO LUIPAARD STREET MAIN TAXI RANK.RETURN USING SAME ROUTE
- 7.1.1.1 KEY-WEST TEMPORARY ALLOCATRED TAXI RANK (KRUGERSDORP) (Origin), BEKKERSDAL MAIN TAXI RANK (WESTONARIA) (Destination) - GPWRDMKRUDITU0821(1001GS10001410050277)FROM KRUGERSDORP (KEY-WEST) TEMPORARY ALLOCATED TAXI RANK, TURN RIGHT PAARDEKRAAL DRIVE, TURN RIGHT INTO WINDSOR ROAD, R28, PROCEED INTO MAIN REEF ROAD, PROCEED TO RANDFONTEIN, PROCEED AND TURN LEFT INTO KGOMOYATLHABA, PROCEED TO BEKKERSDAL MAIN TAXI RANK AND BACK ON THE SAME ROUTE TO KRUGERSDORP (KEY-WEST) TEMPORARY ALLOCATED TAXI RANK. RETURN BACK THE SAME ROUTE
- 7.1.1.1 KRUGERSDORP STATION MAIN TAXI RANK (Origin), HEUNINGKLIP TEMPORARY ALLOCATED TAXI RANK (Pineheaven Loading Area) (Destination) - GPWRDMKRUDITU0833(1000CE1001GQ00050278)FROM KRUGERSDORP MAIN TAXI RANK, LOAD, TURN LEFT INTO FOUNTAIN STREET PROCEED INTO PRETORIA STREET, TURN LEFT INTO MARKET STREET, PROCEED AND TURN LEFT INTO PAARDEKRAAL ROAD, PROCEED STRAIGHT INTO R28, PROCEED TO PINEHEAVEN, TURN INTO N14, PROCEED TO HEUNINGKLIP, DROP OFF AND LOAD, PROCEED TO KROMDRAAI, MAKE A U-TURN AND RETURN BACK TO PINEHEAVEN TEMPORARY ALLOCATED TAXI RANK.

RETURN BACK USING SAME ROUTE.

- 7.1.1.1 KRUGERSDORP MAIN TAXI RANK (LUIPAARD STREET) (Origin), KROMDRAAI TEMPORARY ALLOCATED TAXI RANK (Destination) - GPWRDMKRUDITU0832(1000CF1001GP00050279)FROM KRUGERSDORP MAIN TAXI RANK, LOAD, TURN RIGHT INTO FOUNTAIN STREET, TURN RIGHT INTO FOURTH STREET, TURN LEFT INTO ROBERT BROOM STREET, AND TURN RIGHT INTO R563 TO STERKFONTEIN, DROP OFF AND LOAD, PROCEED AND TURN RIGHT INTO KROMDRAAI ROAD, PROCEED INTO KROMDRAAI TEMPORARY ALLOCATED TAXI RANK. DROP OFF AND LOAD. RETURN BACK USING SAME ROUTE.
- 7.1.1.1 KRUGERSDORP MAIN TAXI RANK (LUIPAARD STREET) (Origin), HEKPOORT TEMPORARY ALLOCATED TAXI RANK (Destination) - GPWRDMKRUDITU0834(1000CF1001GR00050280)FROM KRUGERSDORP MAIN TAXI RANK, LOAD, TURN RIGHT INTO FOUNTAIN STREET, TURN RIGHT INTO FOURTH STREET, TURN LEFT INTO ROBERT BROOM STREET, AND TURN RIGHT INTO R563 TO STERKFONTEIN, DROP OFF AND LOAD, PROCEED TO T-JUNCTION TURN RIGHT INTO R560, PROCEED TO SHAMBECK, DROP OFF AND LOAD, MAKE A U-TURN AND PROCEED WITH R560 TO HEKPOORT TEMPORARY ALLOCATED TAXI RANK. DROP OFF AND LOAD
- 7.1.1.1 KRUGERSDORP MAIN TAXI RANK (Pretoria Street) (Origin), WESTGATE SHOPPING MALL MAIN TAXI RANK (Destination) - GPWRDMKRUDITU0813(1000CD1001GC10050266)FROM KRUGERSDORP MAIN TAXI RANK, TURN LEFT INTO PRETORIA STREET, LEFT INTO MARKET STREET, LEFT INTO R28, RIGHT INTO VOORTREKKERS STREET, PROCEED AND PASS ANTHOS CENTRE, DROP OFF AND LOAD, PROCEED TO MONUMENT MALL, DROP OFF AND LOAD, PROCEED TO WITPOORTJIE STATION, DROP OFF AND LOAD, PROCEED TO WILROGATE, DROP OFF, TURN RIGHT INTO RUHAMAH DRIVE, TURN LEFT INTO BONY-DOONE STREET, TURN LEFT INTO WESTGATE TAXI RANK AND BACK SAME ROUTE.
- 7.1.1.1 KRUGERSDORP STATION MAIN TAXI RANK (Origin), RANDFONTEIN STATION MAIN TAXI RANK (Destination) -GPWRDMKRUDITU0803(1000CE1001G110050267)FROM KRUGERSDORP STATION TAXI RANK, TURN RIGHT INTO GEORGE NORTON STREET, TURN RIGHT INTO KRUGER STREET AND LEFT INTO MONUMENT STREET, TURN RIGHT INTO R28, DROP OFF AND LOAD AT LINDELANI, PROCEED TO ROAD HOUSE, DROP OFF AND LOAD PROCEED TO DELMAS MILLING COMPANY, DROP OFF AND LOAD, RIGHT INTO CEMETERY STREET,TURN LEFT INTO RAILWAY STREET PROCEED TO RANDFONTEIN STATION TAXI RANK AND

BACK THE SAME ROUTE TO KRUGERSDORP STATION TAXI RANK.

7.1.1.1 KRUGERSDORP MAIN TAXI RANK (Pretoria Street) (Origin), MULDERSDRIFT KOEDOE CAFE TEMPORARY ALLOCATED TAXI RANK (Destination) - GPWRDMKRUDITU0804(1000CD1001GG00050272)KRUGERSDORP PRETORIA STREET TAXI RANK, TURN LEFT INTO PRETORIA STREET, LEFT INTO MARKET STREET PROCEED ONTO THE R28 KADIMA COUNTRY CLUB, DROP OFF AND LOAD, PROCEED TO CHANCLIFF, DROP OFF, PROCEED TO PINEHAVEN GARAGE, DROP OFF AND LOAD, PROCEED AND OFFRAMP AND TURN RIGHT INTO OLD PRETORIA ROAD TO MULDER'S DRIFT CBD, DROP OFF AND LOAD, PROCEED AND RIGHT INTO BEYERS NAUDE, TURN LEFT INTO OLD PRETORIA ROAD, PROCEED TO LION PARK, DROP OFF AND LOAD, PROCEED TO KUDOE CAFÉ, DROP OFF AND LOAD.

RETURN ON SAME ROUTE.

7.1.1.1 KRUGERSDORP MAIN TAXI RANK (LUIPAARD STREET) (Origin), MAGALIESBURG MAIN TAXI RANK (Destination) -GPWRDMKRUDITU0806(1000CF1001GK00050268)FROM LUIPAARD STREET MAIN TAXI RANK, TURN LEFT INTO LUIPAARD STREET INTO INDUSTRIA STREET, TURN LEFT INTO R24 PROCEED TO TARLTON, DROP OFF AND LOAD, PROCEED TO ORIENT, DROP OFF AND LOAD, PROCEED TO MAGALIESBURG TAXI RANK.

RETURN SAME ON ROUTE

7.1.1.1 KRUGERSDORP STATION MAIN TAXI RANK (Origin), PARK CITY MAIN TAXI RANK (Johannesburg) (Destination) -GPWRDMKRUDITU0814(1000CE1000Z710050274)KRUGERSDORP STATION TAXI RANK, TURN RIGHT INTO MARKET STREET, PROCEED AND TURN RIGHT INTO LUIPAARD STREET, PROCEED INTO COMMISSIONER, TURN LEFT INTO BARRATT ROAD, PROCEED PASS LUIPAARDSVLEI STATION, PROCEED AND TURN RIGHT INTO VOORTREKKER ROAD, PROCEED INTO ONDEKKERS ROAD, PROCEED PASS WILROGATE, PROCEED PASS WESTGATE SHOPPING CENTRE, PROCEED AND DROP OFF AND LOAD AT HORIZON VIEW, PROCEED DROP OFF AND LOAD AT FLORIDA JUNCTION, PROCEED AND DROP OFF AND LOAD AT HORA CENTRE, PROCEED AND PASS HENDRIK POTGIETER INTERSECTION, PROCEED TO NEWLANDS, BRIXTON, OFF-LOAD. PROCEED TO BRAAMFONTEIN INTO SMITH STREET, TURN RIGHT INTO HARRISON STREET, PROCEED AND TURN LEFT INTO DEVILLIERS STREET, PROCEED AND TURN LEFT INTO WANDERERS STREET, TURN LEFT INTO PARK CITY MAIN TAXI RANK.

RETURN ROUTE

TURN RIGHT INTO WANDERERS STREET, TURN RIGHT INTO DEVILLIERS STREET, RIGHT INTO RISSIK STREET, PROCEED AND TURN LEFT INTO WOLMARANS STREET, PROCEED TO BRAAMFONTEIN, BRIXTON, NEWLANDS, DROP OFF AND LOAD, PROCEED INTO ONDEKKERS ROAD, FLORA CENTRE, DROP OFF AND LOAD, FLORIDA JUNCTION, DROP OFF AND LOAD, HORIZON VIEW, DROP OFF AND LOAD, PROCEED TO WESTGATE SHOPPING CENTRE, DROP OFF, PROCEED TO WILROGATE, DROP OFF, PROCEED TO WITPOORTJIE STATION, DROP OFF, PROCEED AND TURN LEFT INTO BARRATT ROAD, PROCEED TO LUIPAARDSVLEI STATION, DROP OFF, PROCEED AND TURN RIGHT INTO COMMISSIONER STREET, TURN LEFT INTO LUIPAARD STREET, TURN LEFT INTO MARKET STREET AND LEFT INTO KRUGERSDORP STATION MAIN TAXI RANK.

- 7.1.1.1 KRUGERSDORP MAIN TAXI RANK (LUIPAARD STREET) (Origin), MAGALIESBURG MAIN TAXI RANK (Destination) -GPWRDMKRUDITU0812(1000CF1001GK00050275)LUIPAARD STREET MAIN TAXI RANK LEFT INTO LUIPAARD STREET INTO INDUSTRIA STREET, LEFT INTO R24, PROCEED TO TARLTON, DROP OFF AND LOAD, PROCEED TO ORIENT, DROP OFF AND LOAD, PROCEED TO MAGALIESBURG MAIN TAXI RANK AND PROCEED AND TURN LEFT TO R509, RIGHT INTO THEMBALETHU STREET, PROCEED INTO BLAAUWBANK (MOGALE TOWNSHIP) DROP OFF ONLY AND LOAD ON RETURN TO THE MAGALIESBURG MAIN RANK AND RETURN THE SAME ROUTE, DROP OFF AND LOAD TO LUIPAARD STREET MAIN TAXI RANK. RETURN SAME ROUTE
- 7.1.1.2 KRUGERSDORP KEY-WEST SHOPPING CENTER MAIN TAXI RANK (Origin), CARLETONVILLE MAIN TAXI RANK (Destination) GPWRDMKRUDITU0830(1000CG10000M10050276)FROM KEY-WEST TAXI RANK, TURN INTO PAARDEKRAAL AVENUE, PROCEED AND TURN RIGHT INTO WINDSOR ROAD, PROCEED INTO MAIN REEF ROAD, PROCEED AND TURN RIGHT INTO R559, PROCEED AND PASS FINSBURY, PROCEED AND PASS THE HIGHWAY SPAR, PROCEED AND PASS VLEIKOP, PROCEED AND TURN RIGHT INTO R501, PROCEED PASS BLYBANK, PROCEED AND PASS RAILWAY STREET, PROCEED AND TURN LEFT INTO ANNAN ROAD, PROCEED AND TURN RIGHT INTO ONYX, PROCEED AND TURN LEFT INTO CARLTONVILLE MAIN TAXI RANK.

RETURN USING THE SAME ROUTE

1) AOGPGP0126426 2) A.T ZWANE 6402115248082

4) not available New OL

6)

1

7.1.) Proposed List of Routes

7.1.1.) Minibus taxi-type service

 P.O.BOX 738, KAGISO, KAGISO, 1744 Leratong Randfontein Baragwanath Taxi Association
 1 x 15 (Seating)
 Gazette Number: GPGWR367(MBT (21 Feb 2019) 7.1.1.1. RANDFONTEIN STATION MAIN TAXI RANK (Origin), BARAGWANATH MAIN TAXI RANK (JOHANNESBURG) (Destination) - GPWRDMLERABATA1103(1001G11001GE10050839)FROM RANDFONTEIN MAIN STATION RANK, LOAD, TURN LEFT INTO SUTHERLAND ROAD, PROCEED TO THE ROBOT, TURN RIGHT INTO MAIN REEF ROAD, PROCEED STRAIGHT PASS RANDFONTEIN LICENSING DEPARTMENT, TURN LEFT AT FOURWAY STOP, TURN LEFT INTO ZULBER ROAD, PROCEED PASS KOOKWAAN MINE, TURN LEFT INTO DOBSONVILLE ROAD, PROCEED UNTILL T-JUNCTIONN, TURN RIGHT INTO ADCOCK R558, PROCEED AND ENTER PROTEA GLEN, DROP OFF, PROCEED PASS THE ROBOT, TURN LEFT INTO RED CURRENT ROAD, PROCEED STRAIGHT UNTIL THREE WAY STOP, TURN RIGHT AND JOIN NDABA ROAD, PROCEED STRAIGHT UNTILL THE ROBOT, TURN LEFT INTO THE OLD POTCHEFSTROOM ROAD AT PROTEA SOUTH, DROP OFF ON DEDICATED STOPS ON THE ROAD, PROCEED TO BARAGWANATH MAIN TAXI RANK, DROP OFF AND LOAD. RETURN USING THE SAME ROUTE.

7.1.1.2. RANDFONTEIN STATION MAIN TAXI RANK (Origin), PHUMLANI MAIN TAXI RANK (Destination) -GPWRDMLERABATA1104(1001G11001IC00050840)FROM RANDFONTEIN TAXI RANK, LOAD, TURN LEFT INTO SEVENTH AVENUE, PROCEED AND TURN LEFT INTO MAIN REEF ROAD, PROCEED TO DELMAS MILLING COMPANY, DROP OFF, TURN RIGHT INTO LISTER STREET, PROCEED TO SIR ALBERT HOSPITAL, DROP OFF AND LOAD, PROCEED STRAIGHT TO BONGWENI VILLAGE, DROP OFF AND LOAD ALTERNATIVELY: FROM BONGWENI VILLAGE, ENTER PHUMLANI MAIN TAXI RANK, DROP OFF AND LOAD, TURN LEFT INTO MAIN REEF ROAD, PROCEED BACK TO THE RANDFONTEIN TAXI RANK, DROP OFF AND LOAD.

7.1.1.3. LERATONG HOSPITAL MAIN TAXI RANK (Origin), MOHLAKENG MAIN TAXI RANK (@ RALIRATA STREET) (Destination) - GPWRDMLERABATA1102(1001FB1001IB10050837)FROM LERATONG HOSPITAL MAIN TAXI RANK, LOAD, TURN RIGHT INTO ADCOCK ROAD, PROCEED STRAIGHT TO FOURWAY STOP, TURN RIGHT INTO MAIN REEF ROAD, PROCEED STRAIGHT ON MAIN REEF ROAD TO NEW MAIN REEF ROAD TO RANDFONTEIN, TURN LEFT AT THE TOTAL GARAGE INTO CECIL STREET, TURN LEFT INTO MAIN REEF ROAD, PASS LICENSING DEP, TURN RIGHT INTO PIET UYS STREET, DROP OFF, PROCEED STRAIGHT UNTILL THE ROBOTS, JOIN RALIRATA STREET, PASS MUNICEPAL OFFICES, TURN LEFT INTO INGONYELA STREET. PROCEED STRAIGHT UNTILL FOURWAY STOP, TURN RIGHT INTO MAGALIFA STREET, PROCEED ON MAGALIFA STREET UNTIL THREEWAY STOP, AND TURN RIGHT INTO SELOPE THEMA, PROCEED TO THREE WAY STOP AND TURN LEFT AND JOIN RALIRATA, PORCEED UNTILL FOURWAY STOP AND TURN RIGHT INTO LEBOSA STREET, PROCEED AND TURN RIGHT INTO TURBANAL STREET, PROCEED UNTILL FOURWAY STOP, TURN DUTILL FOURWAY STOP, TURN RIGHT INTO SELOPE THEMA, PROCEED TO THREE WAY STOP, AND TURN RIGHT INTO SELOPE THEMA, PROCEED TO THREE WAY STOP AND TURN LEFT AND JOIN RALIRATA, PORCEED UNTILL FOURWAY STOP AND TURN RIGHT INTO LEBOSA STREET, PROCEED AND TURN RIGHT INTO TURBANAL STREET, PROCEED UNTILL FOURWAY STOP, TURN LEFT INTO NHLAPO STREET, PROCEED ON NHLAPO UNTIL ROBOTS, TURN RIGHT INTO LEMBEDE STREET, PROCEED UNTILL THREE WAY STOP, TURN LEFT INTO TURBENAL STREET, PROCEED AND JOIN RALIRATA STREET, ENTER MOHLAKENG TAXI RANK ON RALIRATA. STREET, DROP OFF AND LOAD.

RETURN THROUGH RALIRATA, TURN LEFT INTO R559, TURN RIGHT INTO R28, PASS CITY CENTER UNTILL DELMAS, ALTERNATIVELY INTO LISTER ROAD OR OLD RANDFONTEIN ROAD, PROCEED ACROSS THE RAILWAY LINE, DROP AND PICK UP NEXT TO AZAADVILLE, PROCEED AND PASS KAGISO EXT 6, DROP OFF AND LOAD AT KAGISO MALL, PASS EXT14 AND 12, DROP OFF AND LOAD, TURN LEFT INTO NEW MAIN REEF ROAD, PROCEED ACROSS EXT 12 ROBOTS, DROP OFF AND LOAD, UNTILL ADCOCK ROBOTS, TURN LEFT AND PROCEED UNTIL LERATONG MAIN TAXI RANK.

- 7.1.1.4. LERATONG HOSPITAL MAIN TAXI RANK (Origin), RANDFONTEIN STATION MAIN TAXI RANK (Destination) -GPWRDMLERABATA1101(1001FB1001G110050838)FROM LERATONG HOSPITAL MAIN TAXI RANK, LOAD, TURN RIGHT INTO ADCOCK ROAD, TURN RIGHT AT ROBOT INTO MAIN REEF ROAD, PICK UP AT THE ROBOTS, PROCEED TO EXT 12, DROP OFF AND LOAD AT THE ROBOTS, PROCEED TO EXT 14, TURN RIGHT INTO OLD RANDFONTEIN ROAD, DROP OFF AND LOAD, PROCEED TO EXTENSION 9, DROP OFF AND LOAD, PROCEED TO FOURWAY STOP AT KAGISO MALL DROP OFF AND LOAD, PROCEED AND PASS NEXT TO AZAADVILLE TOWNSHIP, DROP OFF AND LOAD, PROCEED ACROSS THE RAILWAY LINE, TURN LEFT INTO BONGWENI ROAD, DROP OFF AND LOAD, PROCEED TO SIR ALBERT HOSPITAL, DROP OFF AND LOAD, PROCEED AND TURN LEFT AT THE T-JUNCTION INTO MAIN REEF ROAD, ENTER RANDFONTEIN, PROCEED AND TURN LEFT AT THE T-JUNCTION INTO MAIN REEF ROAD, ENTER RANDFONTEIN, PROCEED AND TURN RIGHT INTO SUTHERLAND STREET, PROCEED AND TURN RIGHT INTO STATION STREET AND TURN LEFT INTO RANDFONTEIN STATION MAIN TAXI RANK, DROP OFF AND LOAD. RETURN BACK USING SAME ROUTE
- 7.1.1.5. LERATON HOSPITAL TAXI RANK (Origin), RANDFONTEIN MAIN TAXI RANK (Destination) -GPWRDMLERABATA1101A(1001H91001G510050831)FROM LERATONG HOSPITAL MAIN TAXI RANK, LOAD, TURN RIGHT INTO ADCOCK RAOD, TURN RIGHT AT ROBOT INTO MAIN REEF ROAD, PICK UP AT THE ROBOTS, PROCEED TO EXT 12 AND DROP OFF AND LOAD AT THE ROBOTS, PROCEED TO EXT 14, TURN RIGHT INTO OLD RANDFONTEIN ROAD, DROP OFF AND LOAD, PROCEED TO EXTENSION 9, DROP OFF AND LOAD, PROCEED TO FOURWAY STOP AT KAGISO MALL DROP OFF AND LOAD, PROCEED AND PASS NEXT TO AZAADVILLE TOWNSHIP, DROP OFF AND LOAD, PROCEED ACROSS THE RAILWAY LINE, TURN LEFT INTO BONGWENI ROAD, PROCEED STRAIGHT TO ROADHOUSE AND TURN LEFT INTO MAIN REEF ROAD ENTER RANDFONTEIN, PROCEED AND TURN RIGHT INTO SUTHERLAND STREET, PROCEED AND TURN RIGHT INTO STATION STREET AND TURN LEFT INTO RANDFONTEIN STATION MAIN RANK, DROP OFF AND LOAD

RETURN SAME ROUTE

1) AOGPGP0126447 2) J MTSHALI 5012225648088 7	 15954 NTLENYANA STREET, KAGISO EXT12, KAGISO, 1754 Leratong Randfontein Baragwanath Taxi Association
4) not available New OL6)	5) 1 x 15 (Seating) Gazette Number: GPGWR367(MBT (21 Feb 2019)

7.1.) Proposed List of Routes

7.1.1.) Minibus taxi-type service

7.1.1.1. LERATON HOSPITAL TAXI RANK (Origin), RANDFONTEIN MAIN TAXI RANK (Destination) -GPWRDMLERABATA1101A(1001H91001G510050831)FROM LERATONG HOSPITAL MAIN TAXI RANK, LOAD, TURN RIGHT INTO ADCOCK RAOD, TURN RIGHT AT ROBOT INTO MAIN REEF ROAD, PICK UP AT THE ROBOTS, PROCEED TO EXT 12 AND DROP OFF AND LOAD AT THE ROBOTS, PROCEED TO EXT 14, TURN RIGHT INTO OLD RANDFONTEIN ROAD, DROP OFF AND LOAD, PROCEED TO EXTENSION 9, DROP OFF AND LOAD, PROCEED TO FOURWAY STOP AT KAGISO MALL DROP OFF AND LOAD, PROCEED AND PASS NEXT TO AZAADVILLE TOWNSHIP, DROP OFF AND LOAD, PROCEED ACROSS THE RAILWAY LINE, TURN LEFT INTO BONGWENI ROAD, PROCEED STRAIGHT TO ROADHOUSE AND TURN LEFT INTO MAIN REEF ROAD ENTER RANDFONTEIN, PROCEED AND TURN RIGHT INTO SUTHERLAND STREET, PROCEED AND TURN RIGHT INTO STATION STREET AND TURN LEFT INTO RANDFONTEIN STATION MAIN RANK, DROP OFF AND LOAD

RETURN SAME ROUTE

- 7.1.1.2. LERATONG HOSPITAL MAIN TAXI RANK (Origin), RANDFONTEIN STATION MAIN TAXI RANK (Destination) -GPWRDMLERABATA1101(1001FB1001G110050838)FROM LERATONG HOSPITAL MAIN TAXI RANK, LOAD, TURN RIGHT INTO ADCOCK ROAD, TURN RIGHT AT ROBOT INTO MAIN REEF ROAD, PICK UP AT THE ROBOTS, PROCEED TO EXT 12, DROP OFF AND LOAD AT THE ROBOTS, PROCEED TO EXT 14, TURN RIGHT INTO OLD RANDFONTEIN ROAD, DROP OFF AND LOAD, PROCEED TO EXTENSION 9, DROP OFF AND LOAD, PROCEED TO FOURWAY STOP AT KAGISO MALL DROP OFF AND LOAD, PROCEED AND PASS NEXT TO AZAADVILLE TOWNSHIP, DROP OFF AND LOAD, PROCEED ACROSS THE RAILWAY LINE, TURN LEFT INTO BONGWENI ROAD, DROP OFF AND LOAD, PROCEED TO SIR ALBERT HOSPITAL, DROP OFF AND LOAD, PROCEED AND TURN LEFT AT THE T-JUNCTION INTO MAIN REEF ROAD, ENTER RANDFONTEIN, PROCEED AND TURN LEFT AT THE T-JUNCTION INTO MAIN REEF ROAD, ENTER RANDFONTEIN, PROCEED AND TURN LEFT AT THE T-JUNCTION MAIN RAIK, DROP OFF AND LOAD. RETURN BACK USING SAME ROUTE
- 7.1.1.3. LERATONG HOSPITAL MAIN TAXI RANK (Origin), MOHLAKENG MAIN TAXI RANK (@ RALIRATA STREET) (Destination) - GPWRDMLERABATA1102(1001FB1001IB10050837)FROM LERATONG HOSPITAL MAIN TAXI RANK, LOAD, TURN RIGHT INTO ADCOCK ROAD, PROCEED STRAIGHT TO FOURWAY STOP, TURN RIGHT INTO MAIN REEF ROAD, PROCEED STRAIGHT ON MAIN REEF ROAD TO NEW MAIN REEF ROAD TO RANDFONTEIN, TURN LEFT AT THE TOTAL GARAGE INTO CECIL STREET, TURN LEFT INTO MAIN REEF ROAD, PASS LICENSING DEP, TURN RIGHT INTO PIET UYS STREET, DROP OFF, PROCEED STRAIGHT UNTILL THE ROBOTS, JOIN RALIRATA STREET, PASS MUNICEPAL OFFICES, TURN LEFT INTO INGONYELA STREET. PROCEED STRAIGHT UNTILL FOURWAY STOP, TURN RIGHT INTO MAGALIFA STREET, PROCEED ON MAGALIFA STREET UNTIL THREEWAY STOP, AND TURN RIGHT INTO SELOPE THEMA, PROCEED TO THREE WAY STOP AND TURN LEFT AND JOIN RALIRATA, PORCEED UNTILL FOURWAY STOP AND TURN RIGHT INTO LEBOSA STREET, PROCEED AND TURN RIGHT INTO TURBANAL STREET, PROCEED UNTILL FOURWAY STOP, TURN CEED TO THREE WAY STOP, TURN RIGHT INTO SELOPE THEMA, PROCEED TO THREE WAY STOP, AND TURN LEFT AND JOIN RALIRATA, PORCEED UNTILL FOURWAY STOP AND TURN RIGHT INTO LEBOSA STREET, PROCEED AND TURN RIGHT INTO TURBANAL STREET, PROCEED UNTILL FOURWAY STOP, TURN LEFT INTO NHLAPO STREET, PROCEED ON NHLAPO UNTIL ROBOTS, TURN RIGHT INTO LEMBEDE STREET, PROCEED UNTILL THREE WAY STOP, TURN LEFT INTO TURBENAL STREET, PROCEED AND JOIN RALIRATA STREET, ENTER MOHLAKENG TAXI RANK ON RALIRATA. STREET, DROP OFF AND LOAD.

RETURN THROUGH RALIRATA, TURN LEFT INTO R559, TURN RIGHT INTO R28, PASS CITY CENTER UNTILL DELMAS, ALTERNATIVELY INTO LISTER ROAD OR OLD RANDFONTEIN ROAD, PROCEED ACROSS THE RAILWAY LINE, DROP AND PICK UP NEXT TO AZAADVILLE, PROCEED AND PASS KAGISO EXT 6, DROP OFF AND LOAD AT KAGISO MALL, PASS EXT14 AND 12, DROP OFF AND LOAD, TURN LEFT INTO NEW MAIN REEF ROAD, PROCEED ACROSS EXT 12 ROBOTS, DROP OFF AND LOAD, UNTILL ADCOCK ROBOTS, TURN LEFT AND PROCEED UNTIL LERATONG MAIN TAXI RANK.

7.1.1.4. RANDFONTEIN STATION MAIN TAXI RANK (Origin), PHUMLANI MAIN TAXI RANK (Destination) -GPWRDMLERABATA1104(1001G11001IC00050840)FROM RANDFONTEIN TAXI RANK, LOAD, TURN LEFT INTO

SEVENTH AVENUE, PROCEED AND TURN LEFT INTO MAIN REEF ROAD, PROCEED TO DELMAS MILLING COMPANY, DROP OFF, TURN RIGHT INTO LISTER STREET, PROCEED TO SIR ALBERT HOSPITAL, DROP OFF AND LOAD, PROCEED STRAIGHT TO BONGWENI VILLAGE, DROP OFF AND LOAD ALTERNATIVELY: FROM BONGWENI VILLAGE, ENTER PHUMI ANI MAIN TAXL RANK, DROP OFF AND LOAD, TURN LEFT INTO MAI

FROM BONGWENI VILLAGE, ENTER PHUMLANI MAIN TAXI RANK, DROP OFF AND LOAD, TURN LEFT INTO MAIN REEF ROAD, PROCEED BACK TO THE RANDFONTEIN TAXI RANK, DROP OFF AND LOAD.

7.1.1.5. RANDFONTEIN STATION MAIN TAXI RANK (Origin), BARAGWANATH MAIN TAXI RANK (JOHANNESBURG) (Destination) - GPWRDMLERABATA1103(1001G11001GE10050839)FROM RANDFONTEIN MAIN STATION RANK, LOAD, TURN LEFT INTO SUTHERLAND ROAD, PROCEED TO THE ROBOT, TURN RIGHT INTO MAIN REEF ROAD, PROCEED STRAIGHT PASS RANDFONTEIN LICENSING DEPARTMENT, TURN LEFT AT FOURWAY STOP, TURN LEFT INTO ZULBER ROAD, PROCEED PASS KOOKWAAN MINE, TURN LEFT INTO DOBSONVILLE ROAD, PROCEED UNTILL T-JUNCTIONN, TURN RIGHT INTO ADCOCK R558, PROCEED AND ENTER PROTEA GLEN, DROP OFF, PROCEED PASS THE ROBOT, TURN LEFT INTO RED CURRENT ROAD, PROCEED STRAIGHT UNTIL THREE WAY STOP, TURN RIGHT AND JOIN NDABA ROAD, PROCEED STRAIGHT UNTILL THE ROBOT, TURN LEFT INTO THE OLD POTCHEFSTROOM ROAD AT PROTEA SOUTH, DROP OFF ON DEDICATED STOPS ON THE ROAD, PROCEED TO BARAGWANATH MAIN TAXI RANK, DROP OFF AND LOAD. RETURN USING THE SAME ROUTE.

1) AOGPGP0126458 2 4	2) K.A MAYABA 5608215570081	, ,	Witpoortjie, Roodepoort, 1725 ERSDORP TAXI ASSOCIATION
 4) not available 6) 	New OL	5) 1 x 15 (Seating) Gazette Number: GPGWR367(MBT (21 Feb 2019)	

7.1.) Proposed List of Routes

7.1.1.) Minibus taxi-type service

- 7.1.1.1. Kagiso Ext 12 Main Taxi Rank (Origin), Leratong Hospital Main Taxi Rank (Destination) -GPWRDMGKTA0418(1001FC1000CO00050130)FROM KAGISO EXT 12 MAIN TAXI RANK, LOAD, TURN RIGHT INTO GEBA STREET, PROCEED AND TURN RIGHT INTO MAIN REEF ROAD, PROCEED AND TURN LEFT INTO ADCOCK STREET, TURN LEFT INTO THE LERATONG HOSPITAL MAIN TAXI RANK, DROP OFF AND LOAD.RETURN BACK USING SAME ROUTE
- 7.1.1.2. Kagiso Ext 12 Main Taxi Rank (Origin), CHAMDOR PILLANS STREET DROP OFF AND PICK UP POINT (Destination) -GPWRDMGKTA0419(1001FC1001FE00050131)FROM KAGISO EXT 12 MAIN TAXI RANK, LOAD, TURN RIGHT INTO GEBA STREET, TURN LEFT INTO JACOB STREET, PROCEED AND TURN RIGHT INTO FRANSEN STREET, TURN LEFT INTO MCLEAN STREET AND TURN LEFT INTO PILLANS STREET, DROP OFF AND LOAD, PROCEED AND TURN LEFT INTO JACOB STREET, TURN RIGHT INTO GEBA AND PROCEED TO KAGISO EXT 12 MAIN TAXI RANK.
- 7.1.1.3. KAGISO EXT 12, 13, 14 MAIN TAXI RANK AT GEBA STREET (Origin), Monument Shopping Center Taxi Rank (Krugersdorp) (Destination) - GPWRDMGKTA0417(1001FF1000CW00050132)FROM KAGISO EXT 12, 13, 14 MAIN TAXI RANK AT GEBA STREET, LOAD, TURN RIGHT INTO GEBA STREET, TURN LEFT INTO JACOB STREET, AND TURN RIGHT FRASEN STREET, TURN RIGHT INTO MCLEAN, TURN LEFT INTO ADCOCK STREET, PROCEED PASS MAIN STREET, TURN RIGHT INTO BARRAT STREET, TURN LEFT INTO VOORTREKKER ROAD, PROCEED AND TURN RIGHT INTO MONUMENT SHOPPING COMPLEX MAIN TAXI RANK, DROP OFF AND LOAD, RETURN USING THE SAME ROUTE BACK TO KAGISO EXT 12, 13 AND 14 TAXI RANK AT GEBA STREET.
- 7.1.1.4. KAGISO EXT 6 TEMPORARY ALLOCATED TAXI RANK (BOMENO STREET) (Origin), LERATONG HOSPITAL MAIN TAXI RANK (Destination) - GPWRDMGKTA0421(1001FH1001FB00050133)FROM KAGISO EXT 6 TEMPORARY ALLOCATED TAXI RANK, LOAD, PROCEED INTO BOMENO STREET, TURN LEFT INTO UTHWANONG STREET, PROCEED AND TURN RIGHT INTO GEBA STREET, TURN LEFT INTO MAIN REEF ROAD, TURN LEFT INTO ADCOCK STREET, PROCEED AND TURN LEFT INTO LERATONG HOSPITAL MAIN TAXI RANK, DROP OFF AND LOAD.RETURN USING SAME ROUTE.
- 7.1.1.5. Kagiso Ext 12 Main Taxi Rank (Origin), LUIPAARDSVLEI STATION MAIN TAXI RANK (Destination) -GPWRDMGKTA0416(1001FC1000CV00050134)FROM KAGISO EXT.12 MAIN TAXI RANK, LOAD, TURN RIGHT INTO GEBA STREET, PROCEED AND TURN LEFT INTO JACOB STREET, PROCEED AND TURN RIGHT INTO FRANSEN STREET, PROCEED AND TURN RIGHT INTO MACLEAN STREET, PROCEED AND TURN LEFT INTO ADCOCK STREET, PROCEED PASS MAIN REEF ROAD, TURN LEFT INTO BARRAT ROAD, TURN LEFT INTO THE LUIPAARDSVLEI STATION MAIN TAXI RANK, DROP OFF AND LOAD. RETURN USING THE SAME ROUTE BACK TO KAGISO MAIN TAXI RANK
- 7.1.1.6. Kagiso Main Taxi Rank (Kagiso) (Origin), Leratong Hospital Main Taxi Rank (Destination) -GPWRDMGKTA0423(1000CB1000CO00050135)FROM KAGISO MAIN TAXI RANK, LOAD, TURN LEFT INTO KAGISO AVENUE, PROCEED TO KAGISO MALL, DROP OFF, TURN LEFT INTO MAIN REEF AND TURN LEFT NTO ADCOCK

STREET, PROCEED AND TURN LEFT INTO LERATONG HOSPITAL MAIN TAXI RANK, DROP OFF AND LOAD. RETURN USING SAME ROUTE.

- 7.1.1.7. KAGISO MAIN TAXI RANK (SONOP GARAGE) (Origin), Johannesburg Temporary allocated Taxi Rank (C/o Plein and King George Street) (Destination) GPWRDMGKTA0404(1001F91001F710050136)FROM KAGISO MAIN TAXI RANK, LOAD, TURN RIGHT INTO KAGISO AVENUE, PROCEED AND JOIN TUDOR ROAD. TURN LEFT INTO STATION STREET AND TURN RIGHT INTO WINDSOR ROAD, PROCEED AND TURN LEFT INTO LUIPAARD STREET, TURN RIGHT INTO BARRAT ROAD, PROCEED INTO ONTDEKKERS ROAD, PROCEED INTO SMITH STREET, TURN RIGHT INTO KING GEORGE STREET, TURN RIGHT INTO NOORD STREET, DROP OFF AND LOAD.
- 7.1.1.8. Kagiso Main Taxi Rank (Kagiso) (Origin), Chamdor Industrial area (* Round route back to origin) (Destination) -GPWRDMGKTA0403(1000CB1001F600050137)FROM KAGISO MAIN TAXI RANK, LOAD, TURN RIGHT INTO KAGISO AVENUE, TURN RIGHT INTO JACOB STREET, PROCEED AND TURN LEFT INTO FRANSEN STREET, PROCEED AND TURN RIGHT INTO MACLEAN STREET, TURN RIGHT INTO ADCOCK STREET IN CHAMDOR, DROP OFF AND LOAD, TURN BACK AND RETURN BACK USING SAME ROUTE TO KAGISO MAIN TAXI RANK.
- 7.1.1.9. Leratong Hospital Main Taxi Rank (Origin), WITPOORTJIE SHOPPING CENTER MAIN TAXI RANK (Destination) -GPWRDMGKTA0420(1000CO1001FI00050138)FROM LERATONG HOSPITAL MAIN TAXI RANK, LOAD, TURN LEFT INTO ADCOCK STREET, TURN RIGHT INTO SHANNON STREET, TURN LEFT INTO BELL STREET, TURN RIGHT INTO DUBLIN STREET AND TURN RIGHT INTO OLIVER STREET, PROCEED UNTIL PICK N' PAY SHOPPING CENTRE, DROP OFF AND LOAD. RETURN BACK USING SAME ROUTE
- 7.1.1.1 Leratong Hospital Main Taxi Rank (Origin), CHAMDOR DROP OFF AND PICK UP POINT AT FRANSEN STREET (Destination) - GPWRDMGKTA0412(1000CO1001FD00050139)FROM LERATONG HOSPITAL MAIN TAXI RANK, LOAD, TURN LEFT INTO ADCOCK STREET, TURN LEFT INTO MCLEAN STREET, PROCEED AND TURN LEFT INTO FRANSEN STREET, TURN LEFT INTO JACOB STREET AND TURN RIGHT INTO ADCOCK AVENUE, PROCEED AND TURN RIGHT INTO LERATONG HOSPITAL MAIN TAXI RANK.DROP OFF AND PICK UP ALONG THE ROUTE
- 7.1.1.1 KAGISO MAIN TAXI RANK (SONOP GARAGE) (Origin), LERATONG HOSPITAL MAIN TAXI RANK (Destination) -GPWRDMGKTA0410(1001F91001FB00050140)FROM KAGISO SONOP MAIN TAXI RANK, LOAD, TURN RIGHT INTO SEBENZISA STREET, TURN LEFT INTO MOOROSI, TURN LEFT INTO THEMBA STREET, AND TURN LEFT INTO KAGISO AVENUE, AND TURN RIGHT INTO SEBENZISA STREET, AND TURN LEFT INTO GEBA STREET, AND TURN RIGHT INTO JACOB STREET, AND TURN RIGHT INTO ADCOCK STREET, AND ENTER THE LERATONG HOSPITAL MAIN TAXI RANK, DROP OFF AND LOAD AND RETURN USING SAME ROUTE.
- 7.1.1.1 KAGISO MAIN TAXI RANK (SONOP GARAGE) (Origin), PRETORIA STATION MAIN TAXI RANK (BOSMAN STREET) (Destination) - GPWRDMGKTA0407(1001F91001FJ10050141)FROM KAGISO SONOP MAIN TAXI RANK, LOAD, TURN RIGHT INTO KAGISO AVENUE, TURN LEFT INTO STATION ROAD, TURN LEFT INTO WINDSOR STREET, TURN RIGHT INTO PARDEKRAAL ROAD, TURN LEFT INTO LUIPAARD STREET, TURN RIGHT INTO MARKET, PROCEED INTO R28, PROCEED AND JOIN N14, PROCEED UNTIL YOU ENTER BEN SCHOEMAN ROAD, PROCEED AND ENTER PRETORIA AT C-MAXIMUM PRISON ON POTGIETER STREET, TURN RIGHT INTO JACOB MAREE STREET, PROCEED AND ENTER BOSMAN STREET MAIN TAXI RANK, DROP OFF AND LOAD,

ALTENATIVELY,

FROM POTGIETER STREET, TURN LEFT INTO PROES STREET, TURN LEFT INTO JERUSALEM STREET AND PROCEED TO MARABASTAD TAXI RANK, OFFLOAD ONLY AND RETURN BACK TO BOSMAN STATION MAIN TAXI RANK.RETURN BACK THE SAME ROUTE TO KAGISO SONOP MAIN TAXI RANK

7.1.1.1 KAGISO MAIN TAXI RANK (SONOP GARAGE) (Origin), KRUGERSDORP MAIN TAXI RANK (Pretoria Street) (Destination) - GPWRDMGKTA0409(1001F91000CD00050142)FROM KAGISO SONOP MAIN TAXI RANK, LOAD, TURN RIGHT INTO KAGISO AVENUE, PROCEED TO KAGISO 1, TURN RIGHT INTO DASTILE STREET, PROCEED AND TURN LEFT INTO AINSLIE AVENUE, PROCEED AND TURN LEFT INTO MACLEAN STREET, PROCEED AND TURN RIGHT INTO TUDOR ROAD, PROCEED AND TURN LEFT INTO STATION ROAD, PROCEED AND TURN LEFT INTO WINSOR ROAD, PROCEED AND TURN RIGHT INTO R28 PAARDEKRAAL ROAD, TURN LEFT INTO COMMISSIONER STREET, TURN RIGHT INTO FOUNTAIN STREET, PROCEED AND TURN RIGHT INTO PRETORIA STREET, PROCEED AND ENTER THE KRUGERSDORP PRETORIA STREET MAIN TAXI RANK, DROP OF AND LOAD.

ALTERNATIVE ROUTE:

FROM CNR SEBENZISA AND KAGISO DRIVE MINI RANK, TURN LEFT INTO SEBENZISA DRIVE, PROCEED AND PASS KAGISO AVENUE, PROCEED AND TURN LEFT INTO MOOROSI STREET, PROCEED AND TURN LEFT INTO THEMBA DRIVE, PROCEED AND TURN LEFT INTO KAGISO AVENUE, PROCEED AND TURN LEFT INTO OTLEGA DRIVE, PROCEED AND TURN RIGHT INTO K13, PROCEED INTO PAARDEKRAAL DRIVE R28, PROCEED AND TURN LEFT INTO LUIPAARD STREET, PROCEED AND TURN RIGHT INTO MARKET STREET, PROCEED AND TURN LEFT INTO COMMISSIONER STREET,PROCEED AND TURN RIGHT INTO FOUNTAIN STREET, PROCEED AND TURN RIGHT INTO FOUNTAIN STREET, PROCEED AND TURN RIGHT INTO PRETORIA STREET, PROCEED AND ENTER THE KRUGERSDORP PRETORIA STREET MAIN TAXI RANK.

RETURN USING SAME ROUTES

- 7.1.1.1 KAGISO MAIN TAXI RANK (SONOP GARAGE) (Origin), LUIPAARDSVLEI STATION MAIN TAXI RANK (Destination) -GPWRDMGKTA0408(1001F91000CV00050143)FROM KAGISO SONOP MAIN TAXI RANK, LOAD, TURN RIGHT INTO KAGISO AVENUE, PROCEED TO KAGISO 1, TURN RIGHT INTO DASTILE STREET, PROCEED AND TURN RIGHT INTO KAGISO AVENUE, PROCEED AND TURN LEFT INTO MACLEAN STREET, PROCEED AND TURN RIGHT INTO TUDOR ROAD, PROCEED AND TURN LEFT INTO STATION ROAD, PROCEED AND TURN RIGHT INTO WINSOR ROAD, PROCEED AND TURN LEFT MAIN REEF ROAD, PROCEED AND TURN RIGHT INTO BARRAT ROAD, PROCEED AND TURN RIGHT INTO THE LUIPAARDSVLEI STATION MAIN TAXI RANK, DROP OFF AND LOAD. RETURN THE SAME ROUTE DROP OFF AND PICK UP ALONG THE ROUTE.
- 7.1.1.1 KAGISO MAIN TAXI RANK (SONOP GARAGE) (Origin), Monument Shopping Center Taxi Rank (Krugersdorp) (Destination) - GPWRDMGKTA0405(1001F91000CW00050144)FROM KAGISO SONOP MAIN TAXI RANK, LOAD, TURN RIGHT INTO KAGISO AVENUE, PROCEED TO KAGISO 1, TURN RIGHT INTO DASTILE STREET, PROCEED AND TURN LEFT INTO AINSLIE AVE, PROCEED AND TURN LEFT INTO MACLEAN STREET, PROCEED AND TURN RIGHT INTO TUDOR ROAD, PROCEED AND TURN LEFT INTO STATION ROAD, PROCEED AND TURN RIGHT INTO WINSOR ROAD, PROCEED AND TURN LEFT MAIN REEF ROAD, PROCEED AND TURN RIGHT INTO BARRAT ROAD, TURN LEFT RESNICK STREET, PROCEED AND TURN LEFT INTO VOORTREKKER ROAD, PROCEED AND TURN RIGHT INTO ATHOS CENTER TEMPORARY ALLOCATED TAXI RANK DROP OFF AND LOAD AND RETURN BACK USING SAME ROUTE.
- 7.1.1.1 KAGISO MAIN TAXI RANK (SONOP GARAGE) (Origin), Westgate Main Taxi Rank (Roodepoort) (Destination) -GPWRDMGKTA0406(1001F91001F810050145)FROM KAGISO SONOP MAIN TAXI RANK, LOAD, TURN RIGHT INTO KAGISO AVENUE, PROCEED INTO TUDOR ROAD, PROCEED AND TURN LEFT INTO STATION STREET, TURN LEFT INTO WINDSOR ROAD, AND TURN LEFT INTO LUIPAARD ROAD, PROCEED AND TURN RIGHT INTO BARRAT ROAD, TURN RIGHT INTO ONTDEKKERS ROAD, PROCEED AND TURN RIGHT INTO BOONEY-DOONE STREET, TURN RIGHT INTO WEST GATE SHOPPING CENTRE MAIN TAXI RANK. DROP OFF AND LOAD.RETURN BACK USING SAME ROUTE DROP OFF AND LOAD AT WILRO GATE AND PRINCESS CROSSING ON FORWARD AND RETURN TRIPS.
- 7.1.1.1 KAGISO MAIN TAXI RANK (SONOP GARAGE) (Origin), Kagiso Ext 12 Main Taxi Rank (Destination) -GPWRDMGKTA0411(1001F91001FC00050146)FROM KAGISO SONOP MAIN RANK, LOAD TURN RIGHT INTO SEBENZISA STREET, TURN RIGHT TO GEBA STREET, PROCEED PASS MAIN REEF ROAD UNTIL KAGISO EXT 12 MAIN TAXI RANK, DROP OFF AND PICK UP, TURN LEFT INTO SANPIPER STREET, PROCEED TO SWANNEVILLE AND DROP OFF ALONG THE ROUTE. RETURN TO KAGISO SONOP ON THE SAME ROUTE
- 7.1.1.1 Kagiso Main Taxi Rank (Kagiso) (Origin), Witpoortjie Shopping Center Temporary allocated Taxi Rank (Destination) -GPWRDMGKTA0402(1000CB1001F500050147)FROM KAGISO MAIN TAXI RANK, LOAD, TURN RIGHT INTO SEBENZISA DRIVE, TURN LEFT INTO GEBA STREET, TURN RIGHT INTO ADCOCK STREET, TURN RIGHT INTO SHANON STREET, TURN LEFT INTO BELL STREET, PROCEED AND TURN RIGHT INTO DUBLIN STREET, PROCEED AND TURN RIGHT INTO OLIVER STREET, TURN RIGHT INTO WITPOORTJIE SHOPPING CENTER TEMPORARY ALLOCATED TAXI RANK. DROP OFF AND LOAD AND RETURN BACK USING SAME ROUTE.
- 7.1.1.1 Kagiso Main Taxi Rank (Kagiso) (Origin), Vlakfontein Temporary Allocated Taxi Rank (Destination) -GPWRDMGKTA0401(1000CB1001F310050148)FROM KAGISO MAIN TAXI RANK, LOAD, TURN RIGHT INTO SEBENZISA DRIVE, TURN LEFT INTO GEBA STREET, PROCEED AND TURN RIGHT INTO JACOB STREET, TURN RIGHT INTO ADCOCK STREET, PROCEED INTO IMPALA ROAD, PROCEED TO VLAKFONTEIN TEMPORARY ALLOCATED TAXI RANK, DROP OFF AND LOAD AND RETURN USING SAME ROUTE
- 7.1.1.2 KAGISO EXT 8 TEMPORARY ALLOCATED TAXI RANK (OTLEGA STREET) (Origin), Leratong Hospital Main Taxi Rank (Destination) - GPWRDMGKTA0422(1001FG1000CO00050149)FROM KAGISO EXT 8 TEMPORARY ALLOCATED TAXI RANK, LOAD, PROCEED INTO OTLEGA STREET, TURN LEFT INTO GEBA STREET, TURN RIGHT INTO JACOB STREET, TURN RIGHT INTO ADCOCK STREET, TURN RIGHT INTO LERATONG HOSPITAL MAIN TAXI RANK, DROP OFF AND LOAD.RETURN USING THE SAME ROUTE

 AOGPGP0126459 6 4) not available 	2) D NTULI 7012150643086 New OL	 4802 SIMELANE STREET, RANDFONTEIN, CARLTONVILLE, 1760 Leratong Randfontein Baragwanath Taxi Association 1 x 15 (Seating) 		
6)		Gazette Number: GPGWR367(MBT (21 Feb 2019)		
7.1.) Proposed List of Routes7.1.1.) Minibus taxi-type service				
7.1.1.1. LERATONG HOSPITAL MAIN TAXI RANK (Origin), MOHLAKENG MAIN TAXI RANK (@ RALIRATA STREET) 90				

(Destination) - GPWRDMLERABATA1102(1001FB1001IB10050837)FROM LERATONG HOSPITAL MAIN TAXI RANK, LOAD, TURN RIGHT INTO ADCOCK ROAD, PROCEED STRAIGHT TO FOURWAY STOP, TURN RIGHT INTO MAIN REEF ROAD, PROCEED STRAIGHT ON MAIN REEF ROAD TO NEW MAIN REEF ROAD TO RANDFONTEIN, TURN LEFT AT THE TOTAL GARAGE INTO CECIL STREET, TURN LEFT INTO MAIN REEF ROAD, PASS LICENSING DEP, TURN RIGHT INTO PIET UYS STREET, DROP OFF, PROCEED STRAIGHT UNTILL THE ROBOTS, JOIN RALIRATA STREET, PASS MUNICEPAL OFFICES, TURN LEFT INTO INGONYELA STREET. PROCEED STRAIGHT UNTILL FOURWAY STOP, TURN RIGHT INTO MAGALIFA STREET, PROCEED ON MAGALIFA STREET UNTIL THREEWAY STOP, AND TURN RIGHT INTO SELOPE THEMA, PROCEED TO THREE WAY STOP AND TURN LEFT AND JOIN RALIRATA, PORCEED UNTILL FOURWAY STOP AND TURN RIGHT INTO SELOPE THEMA, PROCEED NURN RIGHT INTO LEBOSA STREET, PROCEED AND TURN RIGHT INTO TURBANAL STREET, PROCEED UNTILL FOURWAY STOP, TURN LEFT AND JOIN RALIRATA, PORCEED ON NHLAPO UNTILL ROBOTS, TURN RIGHT INTO LEMBEDE STREET, PROCEED UNTILL THREE WAY STOP, TURN LEFT INTO TURBANAL STREET, PROCEED UNTILL FOURWAY STOP, TURN LEFT INTO NHLAPO UNTIL ROBOTS, TURN RIGHT INTO LEMBEDE STREET, PROCEED UNTILL THREE WAY STOP, TURN LEFT INTO TURBENAL STREET, PROCEED AND JOIN RALIRATA STREET, PROCEED UNTILL ROBOTS, TURN RIGHT INTO LEMBEDE STREET, PROCEED UNTILL THREE WAY STOP, TURN LEFT INTO TURBENAL STREET, PROCEED AND JOIN RALIRATA STREET, ENTER MOHLAKENG TAXI RANK ON RALIRATA. STREET, DROP OFF AND LOAD.

RETURN THROUGH RALIRATA, TURN LEFT INTO R559, TURN RIGHT INTO R28, PASS CITY CENTER UNTILL DELMAS, ALTERNATIVELY INTO LISTER ROAD OR OLD RANDFONTEIN ROAD, PROCEED ACROSS THE RAILWAY LINE, DROP AND PICK UP NEXT TO AZAADVILLE, PROCEED AND PASS KAGISO EXT 6, DROP OFF AND LOAD AT KAGISO MALL, PASS EXT14 AND 12, DROP OFF AND LOAD, TURN LEFT INTO NEW MAIN REEF ROAD, PROCEED ACROSS EXT 12 ROBOTS, DROP OFF AND LOAD, UNTILL ADCOCK ROBOTS, TURN LEFT AND PROCEED UNTIL LERATONG MAIN TAXI RANK.

- 7.1.1.2. LERATONG HOSPITAL MAIN TAXI RANK (Origin), RANDFONTEIN STATION MAIN TAXI RANK (Destination) -GPWRDMLERABATA1101(1001FB1001G110050838)FROM LERATONG HOSPITAL MAIN TAXI RANK, LOAD, TURN RIGHT INTO ADCOCK ROAD, TURN RIGHT AT ROBOT INTO MAIN REEF ROAD, PICK UP AT THE ROBOTS, PROCEED TO EXT 12, DROP OFF AND LOAD AT THE ROBOTS, PROCEED TO EXT 14, TURN RIGHT INTO OLD RANDFONTEIN ROAD, DROP OFF AND LOAD, PROCEED TO EXTENSION 9, DROP OFF AND LOAD, PROCEED TO FOURWAY STOP AT KAGISO MALL DROP OFF AND LOAD, PROCEED AND PASS NEXT TO AZAADVILLE TOWNSHIP, DROP OFF AND LOAD, PROCEED ACROSS THE RAILWAY LINE, TURN LEFT INTO BONGWENI ROAD, DROP OFF AND LOAD, PROCEED TO SIR ALBERT HOSPITAL, DROP OFF AND LOAD, PROCEED AND TURN LEFT AT THE T-JUNCTION INTO MAIN REEF ROAD, ENTER RANDFONTEIN, PROCEED AND TURN LEFT AT THE T-JUNCTION INTO MAIN REEF ROAD, ENTER RANDFONTEIN, PROCEED AND TURN LEFT INTO STATION STREET, PROCEED AND TURN RIGHT INTO SUTHERLAND STREET, PROCEED AND TURN RIGHT INTO STATION STREET AND TURN LEFT INTO RANDFONTEIN STATION MAIN TAXI RANK, DROP OFF AND LOAD. RETURN BACK USING SAME ROUTE
- 7.1.1.3. RANDFONTEIN STATION MAIN TAXI RANK (Origin), BARAGWANATH MAIN TAXI RANK (JOHANNESBURG) (Destination) - GPWRDMLERABATA1103(1001G11001GE10050839)FROM RANDFONTEIN MAIN STATION RANK, LOAD, TURN LEFT INTO SUTHERLAND ROAD, PROCEED TO THE ROBOT, TURN RIGHT INTO MAIN REEF ROAD, PROCEED STRAIGHT PASS RANDFONTEIN LICENSING DEPARTMENT, TURN LEFT AT FOURWAY STOP, TURN LEFT INTO ZULBER ROAD, PROCEED PASS KOOKWAAN MINE, TURN LEFT INTO DOBSONVILLE ROAD, PROCEED UNTILL T-JUNCTIONN, TURN RIGHT INTO ADCOCK R558, PROCEED AND ENTER PROTEA GLEN, DROP OFF, PROCEED PASS THE ROBOT, TURN LEFT INTO RED CURRENT ROAD, PROCEED STRAIGHT UNTIL THREE WAY STOP, TURN RIGHT AND JOIN NDABA ROAD, PROCEED STRAIGHT UNTILL THE ROBOT, TURN LEFT INTO THE OLD POTCHEFSTROOM ROAD AT PROTEA SOUTH, DROP OFF ON DEDICATED STOPS ON THE ROAD, PROCEED TO BARAGWANATH MAIN TAXI RANK, DROP OFF AND LOAD. RETURN USING THE SAME ROUTE.
- 7.1.1.4. RANDFONTEIN STATION MAIN TAXI RANK (Origin), PHUMLANI MAIN TAXI RANK (Destination) -GPWRDMLERABATA1104(1001G11001IC00050840)FROM RANDFONTEIN TAXI RANK, LOAD, TURN LEFT INTO SEVENTH AVENUE, PROCEED AND TURN LEFT INTO MAIN REEF ROAD, PROCEED TO DELMAS MILLING COMPANY, DROP OFF, TURN RIGHT INTO LISTER STREET, PROCEED TO SIR ALBERT HOSPITAL, DROP OFF AND LOAD, PROCEED STRAIGHT TO BONGWENI VILLAGE, DROP OFF AND LOAD ALTERNATIVELY: FROM BONGWENI VILLAGE, ENTER PHUMLANI MAIN TAXI RANK, DROP OFF AND LOAD, TURN LEFT INTO MAIN REEF ROAD, PROCEED BACK TO THE RANDFONTEIN TAXI RANK, DROP OFF AND LOAD.
- 7.1.1.5. LERATON HOSPITAL TAXI RANK (Origin), RANDFONTEIN MAIN TAXI RANK (Destination) -GPWRDMLERABATA1101A(1001H91001G510050831)FROM LERATONG HOSPITAL MAIN TAXI RANK, LOAD, TURN RIGHT INTO ADCOCK RAOD, TURN RIGHT AT ROBOT INTO MAIN REEF ROAD, PICK UP AT THE ROBOTS, PROCEED TO EXT 12 AND DROP OFF AND LOAD AT THE ROBOTS, PROCEED TO EXT 14, TURN RIGHT INTO OLD RANDFONTEIN ROAD, DROP OFF AND LOAD, PROCEED TO EXTENSION 9, DROP OFF AND LOAD, PROCEED TO FOURWAY STOP AT KAGISO MALL DROP OFF AND LOAD, PROCEED AND PASS NEXT TO AZAADVILLE TOWNSHIP, DROP OFF AND LOAD, PROCEED ACROSS THE RAILWAY LINE, TURN LEFT INTO BONGWENI ROAD, PROCEED STRAIGHT TO ROADHOUSE AND TURN LEFT INTO MAIN REEF ROAD ENTER RANDFONTEIN, PROCEED AND TURN RIGHT INTO SUTHERLAND STREET, PROCEED AND TURN RIGHT INTO STATION STREET AND TURN LEFT INTO RANDFONTEIN STATION MAIN RANK, DROP OFF AND LOAD

RETURN SAME ROUTE

1) AOGPGP0126477 2) MN MOHALE 1	5908115320086		ENSBRG STR, KAGISO EXT 13, Krugersdorp Zeerust Long Distance ciation
4) not available New OL		5) 1 x 15 (Seating)	
6)		Gazette Number:	GPGWR367(MBT (21 Feb 2019)
7.1.) Proposed List of Routes7.1.1.) Minibus taxi-type service			
GPWRDMKRUZELDTA1002(PROCEED AND ENTER MAR	1000CE1000Z710050501 KET STREET, TURN RIG NTDEKKERS ROAD, PR)KRUGERSDORP S GHT INTO LUIPAAR OCEED AND PASS	AXI RANK (Johannesburg) (Destination) - TATION MAIN TAXI RANK, LOAD, D STREET, PROCEED INTO BARRAT NEWLANDS AT BRIXTON, PROCEED TO IK, DROP OFF AND LOAD.
VILLIERS STREET, TURN RIG STRAIGHT THROUGH TO ON RIGHT INT MAIN ROAD, PRC KRUGERSDORP MAIN TAXI	GHT INTO RÍSSIK STRE NDEKKERS, TURN LEFT NCEED INTO LUIPARD S RANK, DROP OFF AND	ET, TURN LEFT INT INTO VOORTREKK TREET, TURN LEFT LOAD.	S STREET, TURN RIGHT INTO DE O WOLMARANS STREET, PROCEED ER STREET, PROCEED AND TURN I INTO MARKET STREET, PROCEED INTO OFF AND PICK UP FROM BRIXTON ON
RIGHT MARKET STREET, TÙ TURN RIGHT INTO ONTDEKI	1000CE1001HI10050505 IRN RIGHT AT LUIPAAR KERS ROAD, PASS WIT TURN LEFT AT STATIO)KRUGERSDORP S D STREET, PROCE POORTJIE STATION	NN TAXI RANK (Destination) - TATION MAIN TAXI RANK, LOAD, TURN ED STRAIGHT INTO BARRAT ROAD, N. TURN RIGHT AT PROGRESS STREET, ROODEPOORT TAXI RANK , DROP OFF
GPWRDM(KRUZELDTA)0903 PROCEED INTO GEORGE N	(1000CE1001G1101218 ORTON STREET, TURN . PROCEED TO RANDF	45)KRUGERSDORP LEFT INTO MILLS S	ATION MAIN TAXI RANK (Destination) - STATION MAIN TAXI RANK, LOAD, STREET, TURN RIGHT INTO R28, TURN IAIN TAXI RANK, DROP OFF AND LOAD.
VARIOUS DROP OFFS AND I	PICK UPS ALONG THE	SAME ROUTE	

1) AOGPGP0126481 2) EPHRAIM PULE LEBEWANE	3) 255 XUMA STR, BEKKERSDAL, WESTONARIA, 1779
8 6808275576080	GREATER WESTONARIA TRANSPORT SERVICES
4) not available New OL	5) 1 x 22 (Seating)
6)	Gazette Number: GPGWR367(MBT (21 Feb 2019)

7.1.) Proposed List of Routes

- 7.1.1.) Minibus taxi-type service
- 7.1.1.1. WESTONARIA MAIN TAXI RANK (DAVIES STREET) (Origin), LIBANON MINE TAXI RANK (Destination) -GPWRDMGWTS0514(1000VO1001GZ00051614)FROM WESTONARIA DAVIES STREET TAXI RANK, LOAD, TURN LEFT INTO PRESIDENT STYN STREET, TURN RIGHT INTO BOTHA STREET WHICH JOINS BRIDGES STREET, THEN PROCEED STRAIGHT TO LIBANON MINE TAXI RANK. DROP OFF AND LOAD. AND RETURN THE SAME ROUTE
- 7.1.1.2. WESTONARIA MAIN TAXI RANK (DAVIES STREET) (Origin), CARLETONVILLE MAIN TAXI RANK (Destination) -GPWRDMGWTS0528(1000VO10000M10051617)FROM DAVIES STREET TAXI RANK, LOAD, PROCEED INTO ALLEN STREET, TURN RIGHT INTO BOTHA STREET, TURN LEFT INTO LIBANON GOLD MINE PRIVATE ROAD, THEN TURN RIGHT INTO N12 (JOHANNESBURG-POTCHEFSTROOM ROAD), THEN TURN RIGHT INTO R501, PROCEED PASS COROBRICK, DROP OFF, PROCEED TO EAST-DRIEFONTEIN ROAD, DROP OFF, PROCEED TO WEST-DRIEFONTEIN ROAD, DROP OFF, PROCEED TO FOUR WAY STOP, TURN INTO AGNEW STREET, PROCEED OVER RAILWAY LINE INTO AGATE STREET,PROCEED PASS ANNAN ROAD, THEN TURN INTO ONYX

AVENUE. THEN TURN LEFT INTO CARLETONVILLE TAXI RANK. DROP OFF AND LOAD. AND BACK SAME ROUTE.

- 7.1.1.3. WESTONARIA MAIN TAXI RANK (DAVIES STREET) (Origin), RANDFONTEIN STATION MAIN TAXI RANK (Destination) - GPWRDMGWTS0526(1001GT1001G110050407)FROM FORBES STREET TAXI RANK, LOAD PROCEED INTO FORBES STREET, PROCEED INTO BOTHA STREET, PROCEED UP TO EDWARDS STREET, TURN RIGHT INTO R28, PROCEED TO PEZVALLEY ROAD, DROP OFF, PROCEED TO SEGAETSHO ROAD DROP OFF, PROCEED TO NGQONYELA STREET, DROP OFF, PROCEED TO FOUR-WAY STOP, DROP OFF, PROCEED TO MAIN REEF ROAD IN RANDFONTEIN, TURN LEFT INTO TWEEDE STREET, TURN RIGHT INTO VILLAGE STREET, DROP OFF, PROCEED TO SUTHERLAND STREET, TURN LEFT INTO RANDFONTEIN STATION TAXI RANK, DROP OFF AND LOAD AND RETURN THE SAME ROUTE.
- 7.1.1.4. BEKKERSDAL MAIN TAXI RANK KHOMO-EA-HLABA (Origin), LEEUDOORN MINE TAXI RANK (Destination) -GPWRDMGWTS0511(1001H51001GY00051613)FROM BEKKERSDAL MAIN TAXI RANK, LOAD, TURN RIGHT INTO KHOMO-EA-HLABA STREET, PROCEED TO R28 ROAD, TURN LEFT INTO R28, THEN TURN RIGHT INTO N12, LEADING TO POTCHEFSTROOM, THEN TURN LEFT INTO A PRIVATE ROAD, DROP OFF AND LOAD, PROCEED PASS GLENHARVIE, THEN TURN RIGHT INTO A PRIVATE ROAD LEADING TO LEEUDORN MINE TAXI RANK DROP OFF AND LOAD AND RETURN THE SAME ROUTE.
- 7.1.1.5. WESTONARIA MAIN TAXI RANK (DAVIES STREET) (Origin), LEEUDOORN MINE TAXI RANK (Destination) -GPWRDMGWTS0512(1000VO1001GY00050399)FROM WESTONARIA DAVIES STREET MAIN RANK, LOAD, TURN LEFT INTO PRESIDENT STEIN STREET, PROCEED AND TURN RIGHT INTO VAN BIEBEEK STREET, TURN RIGHT INTO JAN BLIGNAUT ROAD, PROCEED AND JOIN N12 LEADING TO POTCEFSTROOM, THEN TURN LEFT INTO A PRIVATE ROAD, DROP OFF AND LOAD, PROCEED PASS GLENHARVIE, THEN TURN RIGHT INTO A PRIVATE ROAD LEADING TO LEEUDORN MINE TAXI RANK, DROP OFF AND LOAD AND RETURN THE SAME ROUTE
- 7.1.1.6. WESTONARIA MAIN TAXI RANK (DAVIES STREET) (Origin), POORTJIE MAIN TAXI RANK (Destination) -GPWRDMGWTS0515(1000VO1001H000050400)FROM WESTONARIA DAVIES STREET RANK, LOAD, PROCEED INTO PRESIDENT STREET, PROCEED INTO NEPTUNUS STREET, THEN TURN RIGHT INTO R28, PROCEED PASS FOUR WAY STOP, ALONG R28 DROP OFF, PROCEED TO ENGEN GARAGE DROP OFF AND PICK UP, PROCEED TO JACHFONTEIN, DROP OFF AND PICK UP, PROCEED AND TURN LEFT INTO A ROAD LEADING TO POORTJIE MAIN RANK. DROP OFF AND LOAD AND RETURN THE SAME ROUTE
- 7.1.1.7. BEKKERSDAL MAIN TAXI RANK KHOMO-EA-HLABA (Origin), WESTERN AREAS MINE MAIN TAXI RANK (Destination) - GPWRDMGWTS0538(1000VO1001GV00050401)FROM BEKKERSDAL MAIN TAXI RANK, LOAD, TURN LEFT INTO KHOMO-EA-HLABA STREET, TURN LEFT INTO R28, PROCEED PAST SIMUNYE SETTLEMENT, TURN LEFT INTO N12, THEN TURN RIGHT INTO PRIVATE ROAD LEADING TO WESTERN AREAS MINE TAXI RANK, DROP OFF AND LOAD. AND RETURN THE SAME ROUTE
- 7.1.1.8. WESTONARIA MAIN TAXI RANK (DAVIES STREET) (Origin), ELISBURG MINE TAXI RANK (Destination) -GPWRDMGWTS0509(1000VO1001GW00050402)FROM WESTONARIA DAVIES STREET RANK, LOAD, PROCEED INTO PRESIDENT STREET, PROCEED INTO VAN RIEBEECK STREET, PROCEED INTO NEPTUNUS STREET, THEN TURN RIGHT INTO R28, PROCEED PASS FOUR WAY STOP, DROP OFF AND PICK UP ALONG R28, PROCEED INTO R28 ROAD LEADING TO VEREENIGING, THEN TURN RIGHT INTO A PRIVATE ROAD PASSING HILLSHAVEN, DROP OFF AND PICK UP, THEN PROCEED INTO D1520 ROAD, TURN LEFT INTO A PRIVATE ROAD LEADING TO ELISBURG MINE TAXI RANK. DROP OFF AND LOAD AND RETURN THE SAME ROUTE.
- 7.1.1.9. WESTONARIA MAIN TAXI RANK (DAVIES STREET) (Origin), LENASIA & BARA STATION MAIN TAXI RANK (TRADE ROUTE MALL) (Destination) - GPWRDMGWTS0522(1000VO1001H300050403)FROM WESTONARIA DAVIES STREET RANK, LOAD, PROCEED INTO PRESIDENT STREET, PROCEED INTO VAN RIEBEECK STREET, PROCEED INTO NEPUTUNUS STREET, TURN RIGHT INTO R28, THEN LEFT INTO N12, PROCEED TO ZUURBEKOM GARAGE, DROP OFF AND LOAD, PROCEED INTO R558, LEADING TO LENASIA, PROCEED OVER THE RAILWAY CROSSING, PROCEED TO TRADE ROUTE MALL MAIN RANK, DROP OFF BACK, RETURN BACK TO N12 LEADING TO JOHANNESBURG, THEN TURN LEFT INTO OLD POTCHEFSTROOM ROAD, PROCEED TO PROTEA GARDEN MALL, DROP OFF, PROCEED TO MOROKA POLICE STATION, DROP OFF ALONG THE ROAD, PROCEED TO PIMVILLE, DROP OFF ALONG THE ROAD , PROCEED TO BARAGWANATH TAXI RANK, DROP OFF AND LOAD.
 - AND RETURN THE SAME ROUTE
- 7.1.1.1 WESTONARIA MAIN TAXI RANK (DAVIES STREET) (Origin), KLOOF MINE TAXI RANK (Destination) -GPWRDMGWTS0510(1000VO1001GX00050404)FROM WESTONARIA DAVIES STREET TAXI RANK, LOAD, TURN LEFT INTO PRESIDENT STYN STREET, TURN RIGHT INTO VAN RIEBEECK STREET, TURN RIGHT INTO JAN BLIGNAUT STREET, THEN TURN RIGHT INTO N12 LEADING TO POTCHEFSTROOM, THEN TURN LEFT INTO A

PRIVATE ROAD, DROP OFF AND PICK UP, TURN LEFT INTO BURNSKLOOF DRIVE, DROP OFF NEXT TO TOTAL GARAGE, PROCEED AND TURN LEFT INTO WATERKLOOF STREET, PROCEED PASS FOURWAY STOP, TURN RIGHT INTO BLOMSKLOOF DRIVE, PROCEED AND DROP OFF AND PICK UP AT SPAR, PROCEED AND TURN RIGHT INTO DE VILLIERSKLOOF STREET, DROP OFF, PROCEED AND TURN LEFT INTO PROTEA AVENUE, DROP OFF, TURN BACK AT PINE STREET AND RETURN ALONG PROTEA AVENUE, TURN LEFT INTO GLENHARVIE ROAD, PROCEED PASS KLOOF MINE MAIN OFFICES, PROCEED AND TURN LEFT NEXT TO THE KLOOF OLD POST OFFICES, PROCEED AND TURN RIGHT INTO THE MINE MAIN GATE, PROCEED INTO THE MINE TAXI RANK, DROP OFF AND LOAD.RETURN THE SAME ROUTE

- 7.1.1.1 WESTONARIA MAIN TAXI RANK (EDWARD STREET) (Origin), COOKE 3 MINE TAXI RANK (Destination) -GPWRDMGWTS0527(1001GU1001HB10050405)FROM WESTONARIA EDWARD STREET MAIN TAXI RANK, LOAD, TURN RIGHT FORBES STREET, PROCEED AND TURN LEFT INTO VAN REEBIEK STREET, TURN LEFT INTO NEPTUNUS STREET, TURN RIGHT INTO R28, TURN LEFT INTO N12, PROCEED PASS SIMUNYE EXT 4, TURN LEFT INTO COOK SECTION PRIVATE RD, PROCEED ACROSS RAILWAY LINE, PROCEED AND ENTER COOK 3 MINE TAXI RANK, DROP OFF AND LOAD. RETURN THE SAME ROUTE
- 7.1.1.1 WESTONARIA MAIN TAXI RANK (DAVIES STREET) (Origin), VENTERSPOST AND TOWNSHIP PICK UP POINT NEXT TO POST OFFICE (Destination) - GPWRDMGWTS0520(1001GU1001H100050406)FROM WESTONARIA FORBES RANK, LOAD, TURN LEFT INTO FORBES STREET, THEN LEFT INTO CONDRINGTON STREET, THEN RIGHT OVER THE RAILWAY CROSSING, PROCEED AND TURN LEFT INTO VANDERBIJL STREET, PROCEED STRAIGHT TO VENTERPOST MINE, DROP OFF AND LOAD, THEN PROCEED TO VENTERPOST TOWNSHIP, DROP OFF AND LOAD. AND RETURN THE SAME ROUTE.
- 7.1.1.1 BEKKERSDAL MAIN TAXI RANK KHOMO-EA-HLABA (Origin), LIBANON MINE TAXI RANK (Destination) -GPWRDMGWTS0513(1001H51001GZ00050376)FROM BEKEKRSDAL MAIN RANK, LOAD, TURN LEFT INTO KHOMO-EA-HLABA STREET, PROCEED TO R28 ROAD,TURN LEFT INTO R28, TURN RIGHT INTO VANDERBIJL STREET, TURN LEFT AND PROCEED OVER THE RAIL-WAY CROSSING,THEN TURN RIGHT AND LEFT THEN PROCEED STRAIGHT AND TURN RIGHT INTO BRIDGES STREET, PROCEED STRAIGHT TO LIBANON MINE TAXI RANK, DROP OFF AND LOAD RETURN USING SAME ROUTE BACK TO BEKKERSDAL
- 7.1.1.1 BEKKERSDAL MAIN TAXI RANK KHOMO-EA-HLABA (Origin), POORTJIE MAIN TAXI RANK (Destination) -GWRDMGWTS0539(1001H51001H000050377)FROM BEKKERSDAL KHOMO-EA-HLABA TAXI RANK, LOAD, TURN LEFT INTO KHOMO-EA-HLABA STREET, PROCEED AND TURN LEFT INTO R28, PROCEED PASS FOURWAY STOP (JHB-POTCH), PROCEED ON R28 AND ENTER POORTJIE MAIN TAXI RANK, DROP OFF AND LOAD AND BACK USING SAME ROUTE TO BEKKERSDAL VIA WESTONARIA
- 7.1.1.1 BEKKERSDAL MAIN TAXI RANK KHOMO-EA-HLABA (Origin), KLOOF MINE TAXI RANK (Destination) -GPWRDMGWTS0519(1001H51001GX00050378)FROM BEKKERSDAL MAIN RANK INTO KHOMO-EA-HLABA STREET, LOAD, TURN LEFT INTO R28, PROCEED PAST SIMUNYE SETTLEMENT INTO FOURWAY STOP, THEN TURN RIGHT INTO N12, PROCEED TILL PROTEA, DROP OFF AND LOAD ALONG THE ROAD, PROCEED TILL LIBANON PRIVATE ROAD, DROP OFF AND PICK UP ALONG THE ROAD, PROCEED AND TURN LEFT INTO GLENHARVIE PRIVATE ROAD, PROCEED AND TURN LEFT INTO BARNSKLOOF DRIVE, DROP OFF AND PICK UP NEXT TO TOTAL GARAGE, PROCEED AND TURN LEFT INTO BARNSKLOOF DRIVE, DROP OFF AND PICK UP NEXT TO TOTAL GARAGE, PROCEED AND DROP OFF ALONG THE ROAD TILL STOP SIGN, THEN TURN LEFT INTO WATERSKLOOF STREET, PROCEED PASSING FOUR-WAY STOP, TURN RIGHT INTO BLOMSKLOOF STREET, DROP OFF AND PICK UP AT SPAR, PROCEED AND TURN RIGHT INTO DEVILLIERS KLOOF STREET, DROP OFF AND PICK UP AT SPAR, PROCEED AND TURN RIGHT INTO DEVILLIERS KLOOF STREET, DROP OFF AND PICK UP TILL T-JUNCTION, TURN LEFT INTO PROTEA STREET, PROCEED AND DROP OFF/PICK UP TILL PINE STREET AND RETURN THE SAME ROUTE, TURN LEFT INTO GLENHARVIE/KLOOF PRIVATE ROAD, PROCEED PASS KLOOF MINE OFFICES, DROP OFF AND PICK UP ALONG THE ROAD, PROCEED TO THREE WAY STOP AND TURN LEFT INTO KLOOF MINE TAXI RANK, DROP OFF AND LOAD AND BACK THE SAME ROUTE.
- 7.1.1.1 BEKKERSDAL MAIN TAXI RANK KHOMO-EA-HLABA (Origin), ELISBURG MINE TAXI RANK (Destination) -GPWRDMGWTS0518(1000141001GW00050379)FROM BEKKERSDAL MAIN RANK INTO KHOMO-EA-HLABA STREET, LOAD; PROCEED TO R28 ROAD, TURN LEFT INTO R28, THEN PROCEED STRAIGHT AND CROSS THE FOUR WAY STOP, DROP OFF AND PICK UP, THEN TURN RIGHT INTO A ROAD WHICH PASSES HILLSHAVEN, THEN TURN LEFT INTO A ROAD LEADING TOWARD THE MINE AND TURN LEFT INTO A PRIVATE MINE ROAD LEADING TO ELISBURG MINE RANK AND RETURN THE SAME ROUTE
- 7.1.1.1 BEKKERSDAL MAIN TAXI RANK KHOMO-EA-HLABA (Origin), POORTJIE MAIN TAXI RANK (Destination) -

GPWRDMGWTS0516(1000141001H000050380)FROM BEKKERSDAL MAIN RANK KHOMO-EA-HLABA STREET, LOAD, TURN LEFT INTO R28, PROCEED PAST SIMUNYE SETTLEMENT, PROCEED PASS FOUR WAY STOP, PROCEED ALONG R28 TO ENGEN GARAGE, DROP OFF AND PICK UP, THEN PROCEED STRAIGHT ALONG A ROAD LEADING TO VEREENIGING THEN TURN LEFT INTO A ROAD LEADING TO POORTJIE TAXI RANK, DROP OFF AND LOAD AND RETURN THE SAME ROUTE.

- 7.1.1.1 WESTONARIA MAIN TAXI RANK (DAVIES STREET) (Origin), WESTERN AREAS MINE MAIN TAXI RANK (Destination) - GPWRDMGWTS0508(1000141001GV00050381)FROM WESTONARIA DAVIES STREET RANK, LOAD, PROCEED INTO PRESIDENT STREET, PROCEED INTO VAN RIEBECK STREET, PROCEED INTO NEPTUNUS STREET, THEN TURN RIGHT INTO R28, PROCEED AND TURN LEFT INTO N12, THEN TURN RIGHT INTO A PRIVATE ROAD LEADING STRAIGHT TO WESTERN AREAS MINE TAXI RANK, DROP OFF AND LOAD AND RETURN THE SAME ROUTE.
- 7.1.1.1 BEKKERSDAL MAIN TAXI RANK KHOMO-EA-HLABA (Origin), LEEUDOORN MINE TAXI RANK (Destination) -GPWRDMGWTS0533(1000141001GY00050382)FROM BEKKERSDAL MAIN RANK, LOAD, TURN LEFT INTO KHOMO-EA-HLABA STREET, PROCEED AND TURN LEFT INTO R28, THEN TURN RIGHT INTO N12, TURN LEFT INTO PRIVATE ROAD PASSING GLENHARVIE, THEN TURN RIGHT INTO LEEUDORN MINE TAXI RANK, DROP OFF AND LOAD. AND RETURN SAME ROUTE
- 7.1.1.2 BEKKERSDAL MAIN TAXI RANK KHOMO-EA-HLABA (Origin), LIBANON MINE TAXI RANK (Destination) -GPWRDMGWTS0534(1000141001GZ00050383)FROM BEKEKRSDAL MAIN RANK, LOAD, TURN LEFT INTO KHOMO-EA-HLABA STREET, PROCEED AND TURN LEFT INTO R28, TURN RIGHT INTO VANDERBIJL STREET, TURN LEFT AND PROCEED OVER RAILWAY LINE, TURN RIGHT INTO BRIDGES STREET, THEN PROCEED STRAIGHT TO LIBANON MINE TAXI RANK, DROP OFF AND LOAD RETURN USING SAME ROUTE BACK TO BEKKERSDAL
- 7.1.1.2 BEKKERSDAL MAIN TAXI RANK KHOMO-EA-HLABA (Origin), KLOOF MINE TAXI RANK (Destination) -GWRDMGWTS0536(1000141001GX00050384)FROM BEKKERSDAL MAIN RANK, LOAD, TURN LEFT INTO KHOMO-EA-HLABA STREET, PROCEED AND TURN LEFT INTO R28, TURN RIGHT INTO N12, THEN TURN LEFT INTO ROAD PASSING GLENHARVIE, THEN TURN LEFT INTO PRIVATE ROAD LEADING STRAIGHT TO KLOOF MINE TAXI RANK, DROP OFF AND LOAD AND RETURN BACK SAME ROUTE
- 7.1.1.2 BEKKERSDAL MAIN TAXI RANK KHOMO-EA-HLABA (Origin), CARLETONVILLE MAIN TAXI RANK (Destination) -GPWRDMGWTS0535(10001410000M10050385)FROM BEKKERSDAL MAIN RANK, LOAD, TURN LEFT INTO KHOMO-EA-HLABA STREET, PROCEED AND TURN LEFT INTO R28, PROCEED TILL FOUR-WAY STOP (JHB-POTCH), TURN RIGHT INTO N12 WEST, PROCEED AND TURN RIGHT INTO R501, PROCEED UNTIL FOUR-WAY STOP, TURN RIGHT INTO ADNEW STREET, PROCEED OVER RAILWAY LINE INTO AGATE STREET, PROCEED ACROSS ANNAN ROAD, PROCEED INTO ONXY AVENUE, THEN TURN LEFT INTO CARLETONVILLE TAXI RANK, DROP OFF AND LOAD AND BACK THE SAME ROUTE
- 7.1.1.2 BEKKERSDAL MAIN TAXI RANK KHOMO-EA-HLABA (Origin), ELISBURG MINE TAXI RANK (Destination) -GPWRDMGWTS0537(1000141001GW00050386)FROM BEKKERSDAL MAIN RANK, LOAD, TURN LEFT INTO KHOMO-EA-HLABA STREET, PROCEED AND TURN LEFT INTO R28,TURN RIGHT INTO N12, PROCEED STRAIGHT UNTIL TURNING RIGHT INTO ROAD PASSING HILLSHAVEN, TURN LEFT INTO ROAD LEADING TO ELISBURG MINE TAXI RANK, DROP OFF AND LOAD AND RETURN BACK TO BEKKERSDAL PASS WESTONARIA
- 7.1.1.2 BEKKERSDAL MAIN TAXI RANK KHOMO-EA-HLABA (Origin), VENTERSPOST AND TOWNSHIP PICK UP POINT NEXT TO POST OFFICE (Destination) - GPWRDMGWTS0532(1000141001H100050387)FROM BEKKERSDAL MAIN RANK, LOAD, TURN LEFT INTO KHOMO-EA-HLABA STREET, PROCEED STRAIGHT AND PASS THE R28, TURN RIGHT INTO A ROAD LEADING TO VENTERSPOST, PROCEED AND DROP OFF AT STOP SIGN, TURN RIGHT INTO VENTERSPOST PRIVATE ROAD, PROCEED AND ENTER VENTERSPOST TOWNSHIP TEMPORARY TAXI RANK NEXT TO POST OFFICE, DROP OFF AND LOAD. RETURN BACK THE SAME ROUTE
- 7.1.1.2 BEKKERSDAL MAIN TAXI RANK KHOMO-EA-HLABA (Origin), LERATON HOSPITAL TAXI RANK (Destination) -GPWRDMGWTS0531(1000141001H910050388)FROM BEKKERSDAL MAIN RANK, LOAD, TURN LEFT INTO KHOMO-EA-HLABA STREET, TURN LEFT INTO PANYA-PANYA STREET, PROCEED TO THE NORTH WEST EXIT, TURN RIGHT INTO THE ROAD BETWEEN R28 & R558, THEN STRAIGHT AND TURN LEFT INTO R559. THEN STRAIGHT AND PASS A FOURWAY STOP, AND LEFT INTO LERATONG HOSPITAL MAIN TAXI RANK, DROP OFF AND LOAD.

AND RETURN SAME ROUTE

- 7.1.1.2 BEKKERSDAL MAIN TAXI RANK KHOMO-EA-HLABA (Origin), COOKE 1, 2,3 & DOORNKOP MINE TAXI RANK (Destination) - GPWRDMGWTS0530(1000141001HA10050389)FROM BEKKERSDAL MAIN RANK, LOAD, TURN LEFT INTO KHOMO-EA-HLABA STREET, TURN LEFT INTO PANYA-PANYA STREET, THEN PROCEED TOWARDS THE NORTH-WEST, EXIT INTO THE ROAD BETWEEN R28 & R559, THEN TURN RIGHT INTO COOKE 2 MINE RANK, DROP OFF AND LOAD, PROCEED TO COOKE 3 MINE RANK, DROP OFF AND LOAD,PROCEED TO COOKE 1 MINE RANK, DROP OFF AND LOAD,RETURN BACK TO R559, PROCEED AND TURN LEFT INTO R558, PROCEED AND RETURN THE SAME ROUTE TO BEKKERSDAL
- 7.1.1.2 BEKKERSDAL MAIN TAXI RANK KHOMO-EA-HLABA (Origin), LENASIA & BARA MAIN TAXI RANK (STATRADE ROUTE MALL) (Destination) GPWRDMGWTS0521(1000141001H200050390)FROM BEKKERSDAL MAIN RANK, RIGHT INTO KHOMO-EA-HLABA STREET, LOAD, THEN TURN LEFT INTO R28, THEN TURN LEFT INTO N12 LEADING TO JOHANNESBURG, THEN TURN RIGHT INTO R558 LEADING TO LENASIA, THEN TURN LEFT AND PROCEED OVER THE RAILWAY CROSSING, PROCEED TO MAIN RANK TRADE ROUTE MALL, DROP OFF, THEN BACK TO N12 LEADING TO JOHANNESBURG, THEN TURN LEFT INTO OLD POTCHEFSTROOM ROAD, STRAIGHT, PASS PROTEA GARDENS MALL, DROP OFF, PROCEED TO MOROKA POLICE STATION, DROP OFF ALONG THE ROAD, PROCEED TO PIMVILLE, DROP OFF, PROCEED TO BARAGWANATH TAXI RANK, DROP OFF AND LOAD AND RETURN THE SAME ROUTE.
- 7.1.1.2 BEKKERSDAL MAIN TAXI RANK KHOMO-EA-HLABA (Origin), WESTERN AREAS MINE MAIN TAXI RANK (Destination) - GPWRDMGWTS0517(1000141001GV00050391)FROM BEKKERSDAL MAIN RANK KHOMO-EA-HLABA STREET, LOAD,TURN LEFT INTO R28 PROCEED, PROCEED PAST SIMUNYE SETTLEMENT, PROCEED TO FOUR WAY STOP, DROP OFF AND LOAD THEN TURN LEFT INTO N12, THEN TURN RIGHT INTO A PRIVATE ROAD LEADING STRAIGHT TO WESTERN AREAS MINE TAXI RANK, DROP OFF AND LOAD AND RETURN THE SAME ROUTE
- 7.1.1.2 BEKKERSDAL MAIN TAXI RANK KHOMO-EA-HLABA (Origin), WESTONARIA MAIN TAXI RANK (EDWARD STREET) (Destination) - GPWRDMGWTS0505(1000141001GU00050392)FROM BEKKERSDAL MAIN TAXI RANK, LOAD, TURN RIGHT INTO KHOMO-EA-HLABA STREET, PROCEED AND TURN LEFT INTO R28, PROCEED AND TURN RIGHT INTO VAN DER BEIJL STREET. DROP OFF AND PICK UP, PROCEED TO GRINAKER, DROP OFF AND PICK UP, THEN TURN LEFT TO RAILWAY CROSSING, THEN TURN RIGHT INTO INDUSTRIAL AREA INTO DARFCALL STREET, PROCEED AND TURN LEFT INTO EDWARD AVENUE, PROCEED AND TURN RIGHT INTO THE WESTONARIA EDWARD STREET TAXI RANK. DROP OFF AND LOAD.

RETURN THE SAM EROUTE

ALTERNATIVELY: FROM R28, DROP OFF AT REAKAGA ROAD, PROCEED AND TURN BACK INTO EDWARD STREET, PROCEED ON EDWARD AND DROP OFF ALONG THE ROAD, PROCEED UNTIL YOU EBTER THE WESTONARION EDWARD STREET TAXI RANK

RETURN: TURN RIGHT INTO FORBES STREET, TURN LEFT INTO BOTHA STREET, TURN RIGHT INTO EDWARD STREET, AND PROCEED THROUGH THE SAME ROUTE TO BEKKERSDAL MAIN TAXI RANK.

- 7.1.1.3 BEKKERSDAL MAIN TAXI RANK KHOMO-EA-HLABA (Origin), CARLETONVILLE MAIN TAXI RANK (Destination) -GPWRDMGWTS0529(10001410000M10050393)FROM BEKKERSDAL TAXI RANK ON KHOMO-EA-HLABA STREET, LOAD, TURN LEFT INTO R28, PROCEED PAST SIMUNYE SETTLEMENT UNTIL FOURWAY STOP (JOHANNESBURG-POTCHEFSTROOM). TURN RIGHT INTO N12 WEST, PROCEED AND TURN RIGHT INTO R501, PROCEED TO COROBRICK, DROP OFF, PROCEED TO EAST-DRIEFONTEIN ROAD, DROP OFF, PROCEED TO WEST-DRIEFONTEIN ROAD, DROP OFF, PROCEED TO FOURWAY STOP, TURN RIGHT INTO AGNEW ROAD, PROCEED OVER RAILWAY LINE INTO AGATE STREET, PROCEED PASS ANNAN ROAD, THEN TURN INTO ONXY AVENUE, AND THEN TURN LEFT INTO CARLETONVILLE TAXI RANK, DROP OFF AND LOAD AND BACK THE SAME ROUTE
- 7.1.1.3 BEKKERSDAL MAIN TAXI RANK KHOMO-EA-HLABA (Origin), JOHANNESBURG WANDERES MAIN RANK (Destination) - GPWRDMGWTS0524(1000141001H600050394)FROM BEKKERSDAL TAXI RANK, LOAD, PROCEED INTO KHOMO-EA-HLABA STREET, PROCEED PASS BEKKERSDAL WEST CLINIC UNTIL STOP SIGN, TURN RIGHT INTO R28. AT THE FOUR-WAY STOP, TURN LEFT INTO N12, PROCEED PASS ZUURBEKOM GARAGE, DROP OFF AND PICK UP, PROCEED TO LENZ N12 ROBOT, DROP OFF ALONG THE ROAD, PROCEED PASS THE SOWETO TURN-OFF, PROCEED ON N12, TURN LEFT INTO M2 EAST AND THEN TURN INTO RISSIK STREET. TURN RIGHT INTO BREE STREET AND THEN TURN LEFT INTO WANDERERS STREET, PROCEED AND ENTER WANDERES TAXI RANK. DROP OFF AND LOAD AND BACK THE SAME ROUTE.
- 7.1.1.3 BEKKERSDAL MAIN TAXI RANK KHOMO-EA-HLABA (Origin), MACHAENENG TAXI RANK (Destination) -GPWRDMGWTS0547(1000141001H800050395)FROM BEKKERSDAL TAXI RANK, LOAD, TURN LEFT INTO KHOMO-EA-HLABA STREET, PROCEED AND TURN LEFT INTO R28 TO VEREENIGING, PROCEED AND PASS THE

JHB-POTCH FOUR-WAY STOP. PROCEED ON R28 AND TURN LEFT INTO GOLDEN HIGHWAY, AND TURN RIGHT INTO EVATON. COLLECT HAWKERS FROM THE FOLLOWING ADDRESS – 293 AVENDAL RD, 276 BATES ROAD, 293 WEST ROAD, 380 AVONDAL ROAD, 277 AVONDAL RD BACK THE SAME ROUTE

- 7.1.1.3 WESTONARIA MAIN TAXI RANK (FORGES STREET) (Origin), RANDFONTEIN STATION MAIN TAXI RANK (Destination) - GPWRDMGWTS0501(1001GT1001G110050397)FROM WESTONARIA FORBES STREET MAIN TAXI RANK, LOAD, PROCEED INTO FORBES STREET, PROCEED INTO BOTHA STREET, PROCEED TO EDWARD STREET, PROCEED INTO R28, DROP-OFF AND LOAD NEXT TO SEGAETSHO ROAD, PROCEED TO NGQONYELA STREET, DROP -OFF AND PICK UP, PROCEED TO FOUR WAYS STOP, DROP OFF, PROCEED TO RANDFONTEIN MAIN REEF ROAD AND THEN TURN LEFT INTO TWEEDE STREET, TURN RIGHT INTO VILLAGE STREET, DROP OFF, PROCEED TO SUTHERLAND STREET, TURN RIGHT INTO RANDFONTEIN STATION MAIN TAXI RANK, DROP OFF AND LOAD. RETURN THE SAME ROUTE
- 7.1.1.3 BEKKERSDAL MAIN TAXI RANK KHOMO-EA-HLABA (Origin), RANDFONTEIN STATION MAIN TAXI RANK (Destination) - GPWRDMGWTS0525(1000141001G110050398)FROM KHOMO-EA-HLABA STREET, LOAD, TURN RIGHT INTO R28 TO RANDFONTEIN, PROCEED TO PELZVALLEY ROAD, DROP OFF AND PICK UP ALONG THE ROAD, PROCEED TO SEGAETSHO ROAD, DROP OFF AND PICK UP, PROCEED TO NGQONYELA STREET, DROP OFF AND PICK UP, PROCEED TO FOUR WAY STOP, DROP OFF, PROCEED TO RANDFONTEIN MAIN REEF ROAD, TURN LEFT INTO TWEEDE STREET, AND TURN RIGHT INTO VILLAGE STREET, DROP OFF, PROCEED TO SUTHERLAND STREET, TURN LEFT AND ENTER RANDFONTEIN STATION MAIN TAXI RANK, DROP OFF AND LOAD AND RETURN SAME ROUTE.

1) AOGPGP0126488 2) M J KALAOTE 6006015738082 1	3) 3067 MOHOLA STREET, SIMUNYE, EXTENSION 2, 1779 GREATER WESTONARIA TRANSPORT SERVICES
4) not available New OL6)	5) 1 x 13 (Seating) Gazette Number: GPGWR367(MBT (21 Feb 2019)

7.1.) Proposed List of Routes

- 7.1.1.) Minibus taxi-type service
- 7.1.1.1. BEKKERSDAL MAIN TAXI RANK KHOMO-EA-HLABA (Origin), RANDFONTEIN STATION MAIN TAXI RANK (Destination) - GPWRDMGWTS0525(1000141001G110050398)FROM KHOMO-EA-HLABA STREET, LOAD, TURN RIGHT INTO R28 TO RANDFONTEIN, PROCEED TO PELZVALLEY ROAD, DROP OFF AND PICK UP ALONG THE ROAD, PROCEED TO SEGAETSHO ROAD, DROP OFF AND PICK UP, PROCEED TO NGQONYELA STREET, DROP OFF AND PICK UP, PROCEED TO FOUR WAY STOP, DROP OFF, PROCEED TO RANDFONTEIN MAIN REEF ROAD, TURN LEFT INTO TWEEDE STREET, AND TURN RIGHT INTO VILLAGE STREET, DROP OFF, PROCEED TO SUTHERLAND STREET, TURN LEFT AND ENTER RANDFONTEIN STATION MAIN TAXI RANK, DROP OFF AND LOAD AND RETURN SAME ROUTE.
- 7.1.1.2. WESTONARIA MAIN TAXI RANK (DAVIES STREET) (Origin), LEEUDOORN MINE TAXI RANK (Destination) -GPWRDMGWTS0512(1000VO1001GY00050399)FROM WESTONARIA DAVIES STREET MAIN RANK, LOAD, TURN LEFT INTO PRESIDENT STEIN STREET, PROCEED AND TURN RIGHT INTO VAN BIEBEEK STREET, TURN RIGHT INTO JAN BLIGNAUT ROAD, PROCEED AND JOIN N12 LEADING TO POTCEFSTROOM, THEN TURN LEFT INTO A PRIVATE ROAD, DROP OFF AND LOAD, PROCEED PASS GLENHARVIE, THEN TURN RIGHT INTO A PRIVATE ROAD LEADING TO LEEUDORN MINE TAXI RANK, DROP OFF AND LOAD AND RETURN THE SAME ROUTE
- 7.1.1.3. BEKKERSDAL MAIN TAXI RANK KHOMO-EA-HLABA (Origin), MACHAENENG TAXI RANK (Destination) -GPWRDMGWTS0547(1000141001H800050395)FROM BEKKERSDAL TAXI RANK, LOAD, TURN LEFT INTO KHOMO-EA-HLABA STREET, PROCEED AND TURN LEFT INTO R28 TO VEREENIGING, PROCEED AND PASS THE JHB-POTCH FOUR-WAY STOP. PROCEED ON R28 AND TURN LEFT INTO GOLDEN HIGHWAY, AND TURN RIGHT INTO EVATON. COLLECT HAWKERS FROM THE FOLLOWING ADDRESS – 293 AVENDAL RD, 276 BATES ROAD, 293 WEST ROAD, 380 AVONDAL ROAD, 277 AVONDAL RD BACK THE SAME ROUTE
- 7.1.1.4. WESTONARIA MAIN TAXI RANK (FORGES STREET) (Origin), RANDFONTEIN STATION MAIN TAXI RANK (Destination) - GPWRDMGWTS0501(1001GT1001G110050397)FROM WESTONARIA FORBES STREET MAIN TAXI RANK, LOAD, PROCEED INTO FORBES STREET, PROCEED INTO BOTHA STREET, PROCEED TO EDWARD STREET, PROCEED INTO R28, DROP-OFF AND LOAD NEXT TO SEGAETSHO ROAD, PROCEED TO NGQONYELA STREET, DROP -OFF AND PICK UP, PROCEED TO FOUR WAYS STOP, DROP OFF, PROCEED TO RANDFONTEIN MAIN REEF ROAD AND THEN TURN LEFT INTO TWEEDE STREET, TURN RIGHT INTO VILLAGE STREET, DROP OFF, PROCEED TO SUTHERLAND STREET, TURN RIGHT INTO RANDFONTEIN STATION MAIN TAXI RANK, DROP OFF AND LOAD.

RETURN THE SAME ROUTE

- 7.1.1.5. BEKKERSDAL MAIN TAXI RANK KHOMO-EA-HLABA (Origin), CARLETONVILLE MAIN TAXI RANK (Destination) -GPWRDMGWTS0529(10001410000M10050393)FROM BEKKERSDAL TAXI RANK ON KHOMO-EA-HLABA STREET, LOAD, TURN LEFT INTO R28, PROCEED PAST SIMUNYE SETTLEMENT UNTIL FOURWAY STOP (JOHANNESBURG-POTCHEFSTROOM). TURN RIGHT INTO N12 WEST, PROCEED AND TURN RIGHT INTO R501, PROCEED TO COROBRICK, DROP OFF, PROCEED TO EAST-DRIEFONTEIN ROAD, DROP OFF, PROCEED TO WEST-DRIEFONTEIN ROAD, DROP OFF, PROCEED TO FOURWAY STOP, TURN RIGHT INTO AGNEW ROAD, PROCEED OVER RAILWAY LINE INTO AGATE STREET, PROCEED PASS ANNAN ROAD, THEN TURN INTO ONXY AVENUE, AND THEN TURN LEFT INTO CARLETONVILLE TAXI RANK, DROP OFF AND LOAD AND BACK THE SAME ROUTE
- 7.1.1.6. BEKKERSDAL MAIN TAXI RANK KHOMO-EA-HLABA (Origin), JOHANNESBURG WANDERES MAIN RANK (Destination) - GPWRDMGWTS0524(1000141001H600050394)FROM BEKKERSDAL TAXI RANK, LOAD, PROCEED INTO KHOMO-EA-HLABA STREET, PROCEED PASS BEKKERSDAL WEST CLINIC UNTIL STOP SIGN, TURN RIGHT INTO R28. AT THE FOUR-WAY STOP, TURN LEFT INTO N12, PROCEED PASS ZUURBEKOM GARAGE, DROP OFF AND PICK UP, PROCEED TO LENZ N12 ROBOT, DROP OFF ALONG THE ROAD, PROCEED PASS THE SOWETO TURN-OFF, PROCEED ON N12, TURN LEFT INTO M2 EAST AND THEN TURN INTO RISSIK STREET. TURN RIGHT INTO BREE STREET AND THEN TURN LEFT INTO WANDERERS STREET, PROCEED AND ENTER WANDERES TAXI RANK. DROP OFF AND LOAD AND BACK THE SAME ROUTE.
- 7.1.1.7. BEKKERSDAL MAIN TAXI RANK KHOMO-EA-HLABA (Origin), WESTERN AREAS MINE MAIN TAXI RANK (Destination) - GPWRDMGWTS0517(1000141001GV00050391)FROM BEKKERSDAL MAIN RANK KHOMO-EA-HLABA STREET, LOAD,TURN LEFT INTO R28 PROCEED, PROCEED PAST SIMUNYE SETTLEMENT, PROCEED TO FOUR WAY STOP, DROP OFF AND LOAD THEN TURN LEFT INTO N12, THEN TURN RIGHT INTO A PRIVATE ROAD LEADING STRAIGHT TO WESTERN AREAS MINE TAXI RANK, DROP OFF AND LOAD AND RETURN THE SAME ROUTE
- 7.1.1.8. BEKKERSDAL MAIN TAXI RANK KHOMO-EA-HLABA (Origin), WESTONARIA MAIN TAXI RANK (EDWARD STREET) (Destination) - GPWRDMGWTS0505(1000141001GU00050392)FROM BEKKERSDAL MAIN TAXI RANK, LOAD, TURN RIGHT INTO KHOMO-EA-HLABA STREET, PROCEED AND TURN LEFT INTO R28, PROCEED AND TURN RIGHT INTO VAN DER BEIJL STREET. DROP OFF AND PICK UP, PROCEED TO GRINAKER, DROP OFF AND PICK UP, THEN TURN LEFT TO RAILWAY CROSSING, THEN TURN RIGHT INTO INDUSTRIAL AREA INTO DARFCALL STREET, PROCEED AND TURN LEFT INTO EDWARD AVENUE, PROCEED AND TURN RIGHT INTO THE WESTONARIA EDWARD STREET TAXI RANK. DROP OFF AND LOAD.

RETURN THE SAM EROUTE

ALTERNATIVELY: FROM R28, DROP OFF AT REAKAGA ROAD, PROCEED AND TURN BACK INTO EDWARD STREET, PROCEED ON EDWARD AND DROP OFF ALONG THE ROAD, PROCEED UNTIL YOU EBTER THE WESTONARION EDWARD STREET TAXI RANK

RETURN: TURN RIGHT INTO FORBES STREET, TURN LEFT INTO BOTHA STREET, TURN RIGHT INTO EDWARD STREET, AND PROCEED THROUGH THE SAME ROUTE TO BEKKERSDAL MAIN TAXI RANK.

- 7.1.1.9. BEKKERSDAL MAIN TAXI RANK KHOMO-EA-HLABA (Origin), COOKE 1, 2,3 & DOORNKOP MINE TAXI RANK (Destination) - GPWRDMGWTS0530(1000141001HA10050389)FROM BEKKERSDAL MAIN RANK, LOAD, TURN LEFT INTO KHOMO-EA-HLABA STREET, TURN LEFT INTO PANYA-PANYA STREET, THEN PROCEED TOWARDS THE NORTH-WEST, EXIT INTO THE ROAD BETWEEN R28 & R559, THEN TURN RIGHT INTO COOKE 2 MINE RANK, DROP OFF AND LOAD, PROCEED TO COOKE 3 MINE RANK, DROP OFF AND LOAD,PROCEED TO COOKE 1 MINE RANK, DROP OFF AND LOAD,RETURN BACK TO R559, PROCEED AND TURN LEFT INTO R558, PROCEED AND RETURN THE SAME ROUTE TO BEKKERSDAL
- 7.1.1.1 BEKKERSDAL MAIN TAXI RANK KHOMO-EA-HLABA (Origin), LENASIA & BARA MAIN TAXI RANK (STATRADE ROUTE MALL) (Destination) GPWRDMGWTS0521(1000141001H200050390)FROM BEKKERSDAL MAIN RANK, RIGHT INTO KHOMO-EA-HLABA STREET, LOAD, THEN TURN LEFT INTO R28, THEN TURN LEFT INTO N12 LEADING TO JOHANNESBURG, THEN TURN RIGHT INTO R558 LEADING TO LENASIA, THEN TURN LEFT AND PROCEED OVER THE RAILWAY CROSSING, PROCEED TO MAIN RANK TRADE ROUTE MALL, DROP OFF, THEN BACK TO N12 LEADING TO JOHANNESBURG, THEN TURN LEFT INTO OLD POTCHEFSTROOM ROAD, STRAIGHT, PASS PROTEA GARDENS MALL, DROP OFF, PROCEED TO MOROKA POLICE STATION, DROP OFF ALONG THE ROAD, PROCEED TO PIMVILLE, DROP OFF, PROCEED TO BARAGWANATH TAXI RANK, DROP OFF AND LOAD AND RETURN THE SAME ROUTE.
- 7.1.1.1 BEKKERSDAL MAIN TAXI RANK KHOMO-EA-HLABA (Origin), VENTERSPOST AND TOWNSHIP PICK UP POINT NEXT TO POST OFFICE (Destination) - GPWRDMGWTS0532(1000141001H100050387)FROM BEKKERSDAL MAIN

RANK, LOAD, TURN LEFT INTO KHOMO-EA-HLABA STREET, PROCEED STRAIGHT AND PASS THE R28, TURN RIGHT INTO A ROAD LEADING TO VENTERSPOST, PROCEED AND DROP OFF AT STOP SIGN, TURN RIGHT INTO VENTERSPOST PRIVATE ROAD, PROCEED AND ENTER VENTERSPOST TOWNSHIP TEMPORARY TAXI RANK NEXT TO POST OFFICE, DROP OFF AND LOAD. RETURN BACK THE SAME ROUTE

- 7.1.1.1 BEKKERSDAL MAIN TAXI RANK KHOMO-EA-HLABA (Origin), LERATON HOSPITAL TAXI RANK (Destination) -GPWRDMGWTS0531(1000141001H910050388)FROM BEKKERSDAL MAIN RANK, LOAD, TURN LEFT INTO KHOMO-EA-HLABA STREET, TURN LEFT INTO PANYA-PANYA STREET, PROCEED TO THE NORTH WEST EXIT, TURN RIGHT INTO THE ROAD BETWEEN R28 & R558, THEN STRAIGHT AND TURN LEFT INTO R559. THEN STRAIGHT AND PASS A FOURWAY STOP, AND LEFT INTO LERATONG HOSPITAL MAIN TAXI RANK, DROP OFF AND LOAD. AND RETURN SAME ROUTE
- 7.1.1.1 BEKKERSDAL MAIN TAXI RANK KHOMO-EA-HLABA (Origin), CARLETONVILLE MAIN TAXI RANK (Destination) -GPWRDMGWTS0535(10001410000M10050385)FROM BEKKERSDAL MAIN RANK, LOAD, TURN LEFT INTO KHOMO-EA-HLABA STREET, PROCEED AND TURN LEFT INTO R28, PROCEED TILL FOUR-WAY STOP (JHB-POTCH), TURN RIGHT INTO N12 WEST, PROCEED AND TURN RIGHT INTO R501, PROCEED UNTIL FOUR-WAY STOP, TURN RIGHT INTO ADNEW STREET, PROCEED OVER RAILWAY LINE INTO AGATE STREET, PROCEED ACROSS ANNAN ROAD, PROCEED INTO ONXY AVENUE, THEN TURN LEFT INTO CARLETONVILLE TAXI RANK, DROP OFF AND LOAD AND BACK THE SAME ROUTE
- 7.1.1.1 BEKKERSDAL MAIN TAXI RANK KHOMO-EA-HLABA (Origin), ELISBURG MINE TAXI RANK (Destination) -GPWRDMGWTS0537(1000141001GW00050386)FROM BEKKERSDAL MAIN RANK, LOAD, TURN LEFT INTO KHOMO-EA-HLABA STREET, PROCEED AND TURN LEFT INTO R28,TURN RIGHT INTO N12, PROCEED STRAIGHT UNTIL TURNING RIGHT INTO ROAD PASSING HILLSHAVEN, TURN LEFT INTO ROAD LEADING TO ELISBURG MINE TAXI RANK, DROP OFF AND LOAD AND RETURN BACK TO BEKKERSDAL PASS WESTONARIA
- 7.1.1.1 BEKKERSDAL MAIN TAXI RANK KHOMO-EA-HLABA (Origin), LIBANON MINE TAXI RANK (Destination) -GPWRDMGWTS0534(1000141001GZ00050383)FROM BEKEKRSDAL MAIN RANK, LOAD, TURN LEFT INTO KHOMO-EA-HLABA STREET, PROCEED AND TURN LEFT INTO R28, TURN RIGHT INTO VANDERBIJL STREET, TURN LEFT AND PROCEED OVER RAILWAY LINE, TURN RIGHT INTO BRIDGES STREET, THEN PROCEED STRAIGHT TO LIBANON MINE TAXI RANK, DROP OFF AND LOAD RETURN USING SAME ROUTE BACK TO BEKKERSDAL
- 7.1.1.1 BEKKERSDAL MAIN TAXI RANK KHOMO-EA-HLABA (Origin), KLOOF MINE TAXI RANK (Destination) -GWRDMGWTS0536(1000141001GX00050384)FROM BEKKERSDAL MAIN RANK, LOAD, TURN LEFT INTO KHOMO-EA-HLABA STREET, PROCEED AND TURN LEFT INTO R28, TURN RIGHT INTO N12, THEN TURN LEFT INTO ROAD PASSING GLENHARVIE, THEN TURN LEFT INTO PRIVATE ROAD LEADING STRAIGHT TO KLOOF MINE TAXI RANK, DROP OFF AND LOAD AND RETURN BACK SAME ROUTE
- 7.1.1.1 WESTONARIA MAIN TAXI RANK (DAVIES STREET) (Origin), WESTERN AREAS MINE MAIN TAXI RANK (Destination) - GPWRDMGWTS0508(1000141001GV00050381)FROM WESTONARIA DAVIES STREET RANK, LOAD, PROCEED INTO PRESIDENT STREET, PROCEED INTO VAN RIEBECK STREET, PROCEED INTO NEPTUNUS STREET, THEN TURN RIGHT INTO R28, PROCEED AND TURN LEFT INTO N12, THEN TURN RIGHT INTO A PRIVATE ROAD LEADING STRAIGHT TO WESTERN AREAS MINE TAXI RANK, DROP OFF AND LOAD AND RETURN THE SAME ROUTE.
- 7.1.1.1 BEKKERSDAL MAIN TAXI RANK KHOMO-EA-HLABA (Origin), LEEUDOORN MINE TAXI RANK (Destination) -GPWRDMGWTS0533(1000141001GY00050382)FROM BEKKERSDAL MAIN RANK, LOAD, TURN LEFT INTO KHOMO-EA-HLABA STREET, PROCEED AND TURN LEFT INTO R28, THEN TURN RIGHT INTO N12, TURN LEFT INTO PRIVATE ROAD PASSING GLENHARVIE, THEN TURN RIGHT INTO LEEUDORN MINE TAXI RANK, DROP OFF AND LOAD. AND RETURN SAME ROUTE
- 7.1.1.1 BEKKERSDAL MAIN TAXI RANK KHOMO-EA-HLABA (Origin), ELISBURG MINE TAXI RANK (Destination) -GPWRDMGWTS0518(1000141001GW00050379)FROM BEKKERSDAL MAIN RANK INTO KHOMO-EA-HLABA STREET, LOAD; PROCEED TO R28 ROAD, TURN LEFT INTO R28, THEN PROCEED STRAIGHT AND CROSS THE FOUR WAY STOP, DROP OFF AND PICK UP, THEN TURN RIGHT INTO A ROAD WHICH PASSES HILLSHAVEN, THEN TURN LEFT INTO A ROAD LEADING TOWARD THE MINE AND TURN LEFT INTO A PRIVATE MINE ROAD LEADING TO ELISBURG MINE RANK AND RETURN THE SAME ROUTE

- 7.1.1.2 BEKKERSDAL MAIN TAXI RANK KHOMO-EA-HLABA (Origin), POORTJIE MAIN TAXI RANK (Destination) -GPWRDMGWTS0516(1000141001H000050380)FROM BEKKERSDAL MAIN RANK KHOMO-EA-HLABA STREET, LOAD, TURN LEFT INTO R28, PROCEED PAST SIMUNYE SETTLEMENT, PROCEED PASS FOUR WAY STOP, PROCEED ALONG R28 TO ENGEN GARAGE, DROP OFF AND PICK UP, THEN PROCEED STRAIGHT ALONG A ROAD LEADING TO VEREENIGING THEN TURN LEFT INTO A ROAD LEADING TO POORTJIE TAXI RANK, DROP OFF AND LOAD AND RETURN THE SAME ROUTE.
- 7.1.1.2 BEKKERSDAL MAIN TAXI RANK KHOMO-EA-HLABA (Origin), POORTJIE MAIN TAXI RANK (Destination) -GWRDMGWTS0539(1001H51001H000050377)FROM BEKKERSDAL KHOMO-EA-HLABA TAXI RANK, LOAD, TURN LEFT INTO KHOMO-EA-HLABA STREET, PROCEED AND TURN LEFT INTO R28, PROCEED PASS FOURWAY STOP (JHB-POTCH), PROCEED ON R28 AND ENTER POORTJIE MAIN TAXI RANK, DROP OFF AND LOAD AND BACK USING SAME ROUTE TO BEKKERSDAL VIA WESTONARIA
- 7.1.1.2 BEKKERSDAL MAIN TAXI RANK KHOMO-EA-HLABA (Origin), KLOOF MINE TAXI RANK (Destination) -GPWRDMGWTS0519(1001H51001GX00050378)FROM BEKKERSDAL MAIN RANK INTO KHOMO-EA-HLABA STREET, LOAD, TURN LEFT INTO R28, PROCEED PAST SIMUNYE SETTLEMENT INTO FOURWAY STOP, THEN TURN RIGHT INTO N12, PROCEED TILL PROTEA, DROP OFF AND LOAD ALONG THE ROAD, PROCEED TILL LIBANON PRIVATE ROAD, DROP OFF AND PICK UP ALONG THE ROAD, PROCEED AND TURN LEFT INTO GLENHARVIE PRIVATE ROAD, PROCEED AND TURN LEFT INTO BARNSKLOOF DRIVE, DROP OFF AND PICK UP NEXT TO TOTAL GARAGE, PROCEED AND DROP OFF ALONG THE ROAD TILL STOP SIGN, THEN TURN LEFT INTO WATERSKLOOF STREET, PROCEED PASSING FOUR-WAY STOP, TURN RIGHT INTO BLOMSKLOOF STREET, DROP OFF AND PICK UP AT SPAR, PROCEED AND TURN RIGHT INTO DEVILLIERS KLOOF STREET, DROP OFF AND PICK UP TILL T-JUNCTION, TURN LEFT INTO PROTEA STREET, PROCEED AND DROP OFF/PICK UP TILL PINE STREET AND RETURN THE SAME ROUTE, TURN LEFT INTO GLENHARVIE/KLOOF PRIVATE ROAD, PROCEED PASS KLOOF MINE OFFICES, DROP OFF AND PICK UP ALONG THE ROAD, PROCEED TO THREE WAY STOP AND TURN LEFT INTO KLOOF MINE TAXI RANK, DROP OFF AND LOAD AND BACK THE SAME ROUTE.
- 7.1.1.2 BEKKERSDAL MAIN TAXI RANK KHOMO-EA-HLABA (Origin), LIBANON MINE TAXI RANK (Destination) -GPWRDMGWTS0513(1001H51001GZ00050376)FROM BEKEKRSDAL MAIN RANK, LOAD, TURN LEFT INTO KHOMO-EA-HLABA STREET, PROCEED TO R28 ROAD,TURN LEFT INTO R28, TURN RIGHT INTO VANDERBIJL STREET, TURN LEFT AND PROCEED OVER THE RAIL-WAY CROSSING,THEN TURN RIGHT AND LEFT THEN PROCEED STRAIGHT AND TURN RIGHT INTO BRIDGES STREET, PROCEED STRAIGHT TO LIBANON MINE TAXI RANK, DROP OFF AND LOAD RETURN USING SAME ROUTE BACK TO BEKKERSDAL
- 7.1.1.2 WESTONARIA MAIN TAXI RANK (DAVIES STREET) (Origin), VENTERSPOST AND TOWNSHIP PICK UP POINT NEXT TO POST OFFICE (Destination) - GPWRDMGWTS0520(1001GU1001H100050406)FROM WESTONARIA FORBES RANK, LOAD, TURN LEFT INTO FORBES STREET, THEN LEFT INTO CONDRINGTON STREET, THEN RIGHT OVER THE RAILWAY CROSSING, PROCEED AND TURN LEFT INTO VANDERBIJL STREET, PROCEED STRAIGHT TO VENTERPOST MINE, DROP OFF AND LOAD, THEN PROCEED TO VENTERPOST TOWNSHIP, DROP OFF AND LOAD. AND RETURN THE SAME ROUTE.
- 7.1.1.2 WESTONARIA MAIN TAXI RANK (DAVIES STREET) (Origin), RANDFONTEIN STATION MAIN TAXI RANK (Destination) - GPWRDMGWTS0526(1001GT1001G110050407)FROM FORBES STREET TAXI RANK, LOAD, PROCEED INTO FORBES STREET, PROCEED INTO BOTHA STREET, PROCEED UP TO EDWARDS STREET, TURN RIGHT INTO R28, PROCEED TO PEZVALLEY ROAD, DROP OFF, PROCEED TO SEGAETSHO ROAD DROP OFF, PROCEED TO NGQONYELA STREET, DROP OFF, PROCEED TO FOUR-WAY STOP, DROP OFF, PROCEED TO MAIN REEF ROAD IN RANDFONTEIN, TURN LEFT INTO TWEEDE STREET, TURN RIGHT INTO VILLAGE STREET, DROP OFF, PROCEED TO SUTHERLAND STREET, TURN LEFT INTO RANDFONTEIN STATION TAXI RANK, DROP OFF AND LOAD AND RETURN THE SAME ROUTE.
- 7.1.1.2 WESTONARIA MAIN TAXI RANK (DAVIES STREET) (Origin), KLOOF MINE TAXI RANK (Destination) -GPWRDMGWTS0510(1000VO1001GX00050404)FROM WESTONARIA DAVIES STREET TAXI RANK, LOAD, TURN LEFT INTO PRESIDENT STYN STREET, TURN RIGHT INTO VAN RIEBEECK STREET, TURN RIGHT INTO JAN BLIGNAUT STREET, THEN TURN RIGHT INTO N12 LEADING TO POTCHEFSTROOM, THEN TURN LEFT INTO A PRIVATE ROAD, DROP OFF AND PICK UP, TURN LEFT INTO BURNSKLOOF DRIVE, DROP OFF NEXT TO TOTAL GARAGE, PROCEED AND TURN LEFT INTO WATERKLOOF STREET, PROCEED PASS FOURWAY STOP, TURN RIGHT INTO BLOMSKLOOF DRIVE, PROCEED AND DROP OFF AND PICK UP AT SPAR, PROCEED AND TURN RIGHT INTO DE VILLIERSKLOOF STREET, DROP OFF, PROCEED AND TURN LEFT INTO PROTEA AVENUE, DROP OFF, TURN BACK AT PINE STREET AND RETURN ALONG PROTEA AVENUE, TURN LEFT INTO GLENHARVIE ROAD, PROCEED PASS KLOOF MINE MAIN OFFICES, PROCEED AND TURN LEFT NEXT TO THE KLOOF OLD POST OFFICES, PROCEED AND TURN RIGHT INTO THE MINE MAIN GATE, PROCEED INTO THE

MINE TAXI RANK, DROP OFF AND LOAD.RETURN THE SAME ROUTE

- 7.1.1.2 WESTONARIA MAIN TAXI RANK (EDWARD STREET) (Origin), COOKE 3 MINE TAXI RANK (Destination) -GPWRDMGWTS0527(1001GU1001HB10050405)FROM WESTONARIA EDWARD STREET MAIN TAXI RANK, LOAD, TURN RIGHT FORBES STREET, PROCEED AND TURN LEFT INTO VAN REEBIEK STREET, TURN LEFT INTO NEPTUNUS STREET, TURN RIGHT INTO R28, TURN LEFT INTO N12, PROCEED PASS SIMUNYE EXT 4, TURN LEFT INTO COOK SECTION PRIVATE RD, PROCEED ACROSS RAILWAY LINE, PROCEED AND ENTER COOK 3 MINE TAXI RANK, DROP OFF AND LOAD. RETURN THE SAME ROUTE
- 7.1.1.2 WESTONARIA MAIN TAXI RANK (DAVIES STREET) (Origin), ELISBURG MINE TAXI RANK (Destination) -GPWRDMGWTS0509(1000VO1001GW00050402)FROM WESTONARIA DAVIES STREET RANK, LOAD, PROCEED INTO PRESIDENT STREET, PROCEED INTO VAN RIEBEECK STREET, PROCEED INTO NEPTUNUS STREET, THEN TURN RIGHT INTO R28, PROCEED PASS FOUR WAY STOP, DROP OFF AND PICK UP ALONG R28, PROCEED INTO R28 ROAD LEADING TO VEREENIGING, THEN TURN RIGHT INTO A PRIVATE ROAD PASSING HILLSHAVEN, DROP OFF AND PICK UP, THEN PROCEED INTO D1520 ROAD, TURN LEFT INTO A PRIVATE ROAD LEADING TO ELISBURG MINE TAXI RANK. DROP OFF AND LOAD AND RETURN THE SAME ROUTE.
- 7.1.1.2 WESTONARIA MAIN TAXI RANK (DAVIES STREET) (Origin), LENASIA & BARA STATION MAIN TAXI RANK (TRADE ROUTE MALL) (Destination) GPWRDMGWTS0522(1000VO1001H300050403)FROM WESTONARIA DAVIES STREET RANK, LOAD, PROCEED INTO PRESIDENT STREET, PROCEED INTO VAN RIEBEECK STREET, PROCEED INTO NEPUTUNUS STREET, TURN RIGHT INTO R28, THEN LEFT INTO N12, PROCEED TO ZUURBEKOM GARAGE, DROP OFF AND LOAD, PROCEED INTO R558, LEADING TO LENASIA, PROCEED OVER THE RAILWAY CROSSING, PROCEED TO TRADE ROUTE MALL MAIN RANK, DROP OFF BACK, RETURN BACK TO N12 LEADING TO JOHANNESBURG, THEN TURN LEFT INTO OLD POTCHEFSTROOM ROAD, PROCEED TO PROTEA GARDEN MALL, DROP OFF, PROCEED TO MOROKA POLICE STATION, DROP OFF ALONG THE ROAD, PROCEED TO PINVILLE, DROP OFF ALONG THE ROAD , PROCEED TO BARAGWANATH TAXI RANK, DROP OFF AND LOAD. AND RETURN THE SAME ROUTE
- 7.1.1.3 WESTONARIA MAIN TAXI RANK (DAVIES STREET) (Origin), POORTJIE MAIN TAXI RANK (Destination) -GPWRDMGWTS0515(1000VO1001H000050400)FROM WESTONARIA DAVIES STREET RANK, LOAD, PROCEED INTO PRESIDENT STREET, PROCEED INTO NEPTUNUS STREET, THEN TURN RIGHT INTO R28, PROCEED PASS FOUR WAY STOP, ALONG R28 DROP OFF, PROCEED TO ENGEN GARAGE DROP OFF AND PICK UP, PROCEED TO JACHFONTEIN, DROP OFF AND PICK UP, PROCEED AND TURN LEFT INTO A ROAD LEADING TO POORTJIE MAIN RANK, DROP OFF AND LOAD AND RETURN THE SAME ROUTE
- 7.1.1.3 BEKKERSDAL MAIN TAXI RANK KHOMO-EA-HLABA (Origin), WESTERN AREAS MINE MAIN TAXI RANK (Destination) - GPWRDMGWTS0538(1000VO1001GV00050401)FROM BEKKERSDAL MAIN TAXI RANK, LOAD, TURN LEFT INTO KHOMO-EA-HLABA STREET, TURN LEFT INTO R28, PROCEED PAST SIMUNYE SETTLEMENT, TURN LEFT INTO N12, THEN TURN RIGHT INTO PRIVATE ROAD LEADING TO WESTERN AREAS MINE TAXI RANK, DROP OFF AND LOAD. AND RETURN THE SAME ROUTE
- 7.1.1.3 BEKKERSDAL MAIN TAXI RANK KHOMO-EA-HLABA (Origin), LEEUDOORN MINE TAXI RANK (Destination) -GPWRDMGWTS0511(1001H51001GY00051613)FROM BEKKERSDAL MAIN TAXI RANK, LOAD, TURN RIGHT INTO KHOMO-EA-HLABA STREET, PROCEED TO R28 ROAD, TURN LEFT INTO R28, THEN TURN RIGHT INTO N12, LEADING TO POTCHEFSTROOM, THEN TURN LEFT INTO A PRIVATE ROAD, DROP OFF AND LOAD, PROCEED PASS GLENHARVIE, THEN TURN RIGHT INTO A PRIVATE ROAD LEADING TO LEEUDORN MINE TAXI RANK DROP OFF AND LOAD AND RETURN THE SAME ROUTE.
- 7.1.1.3 WESTONARIA MAIN TAXI RANK (DAVIES STREET) (Origin), LIBANON MINE TAXI RANK (Destination) -GPWRDMGWTS0514(1000VO1001GZ00051614)FROM WESTONARIA DAVIES STREET TAXI RANK, LOAD, TURN LEFT INTO PRESIDENT STYN STREET, TURN RIGHT INTO BOTHA STREET WHICH JOINS BRIDGES STREET, THEN PROCEED STRAIGHT TO LIBANON MINE TAXI RANK. DROP OFF AND LOAD. AND RETURN THE SAME ROUTE
- 7.1.1.3 WESTONARIA MAIN TAXI RANK (DAVIES STREET) (Origin), CARLETONVILLE MAIN TAXI RANK (Destination) -GPWRDMGWTS0528(1000VO10000M10051617)FROM DAVIES STREET TAXI RANK, LOAD, PROCEED INTO ALLEN STREET, TURN RIGHT INTO BOTHA STREET, TURN LEFT INTO LIBANON GOLD MINE PRIVATE ROAD, THEN TURN RIGHT INTO N12 (JOHANNESBURG-POTCHEFSTROOM ROAD), THEN TURN RIGHT INTO R501, PROCEED PASS COROBRICK, DROP OFF, PROCEED TO EAST-DRIEFONTEIN ROAD, DROP OFF, PROCEED TO WEST-DRIEFONTEIN ROAD, DROP OFF, PROCEED TO FOUR WAY STOP, TURN INTO AGNEW STREET, PROCEED OVER RAILWAY LINE INTO AGATE STREET,PROCEED PASS ANNAN ROAD, THEN TURN INTO ONYX 101

AVENUE, THEN TURN LEFT INTO CARLETONVILLE TAXI RANK, DROP OFF AND LOAD. AND BACK SAME ROUTE.

1) AOGPGP0126488 2) MJ MOKGOSI 5209245709086 6	 6576 KAGISO 2, KAGISO, KRUGERSDORP, 1739 Krugersdorp Zeerust Long Distance Transport Association
4) not available New OL	5) 1 x 15 (Seating)
6)	Gazette Number: GPGWR367(MBT (21 Feb 2019)
7.1.) Proposed List of Routes	

^{7.1.1.)} Minibus taxi-type service

7.1.1.1. KRUGERSDORP STATION MAIN TAXI RANK (Origin), RANDFONTEIN STATION MAIN TAXI RANK (Destination) -GPWRDM(KRUZELDTA)0903(1000CE1001G110121845)KRUGERSDORP STATION MAIN TAXI RANK, LOAD, PROCEED INTO GEORGE NORTON STREET, TURN LEFT INTO MILLS STREET, TURN RIGHT INTO R28, TURN RIGHT AT RAILWAY STREET. PROCEED TO RANDFONTEIN STATION MAIN TAXI RANK, DROP OFF AND LOAD. RETURN USING THE SAME ROUTE.

VARIOUS DROP OFFS AND PICK UPS ALONG THE SAME ROUTE

7.1.1.2. KRUGERSDORP STATION MAIN TAXI RANK (Origin), PARK CITY MAIN TAXI RANK (Johannesburg) (Destination) -GPWRDMKRUZELDTA1002(1000CE1000Z710050501)KRUGERSDORP STATION MAIN TAXI RANK, LOAD, PROCEED AND ENTER MARKET STREET, TURN RIGHT INTO LUIPAARD STREET, PROCEED INTO BARRAT ROAD. TURN RIGHT INTO ONTDEKKERS ROAD, PROCEED AND PASS NEWLANDS AT BRIXTON, PROCEED TO SMIT STREET AND TURN RIGHT INTO WANDERERS STREET TAXI RANK, DROP OFF AND LOAD.

RETURN TRIP FROM JHB PARK CITY MAIN TAXI RANK, TURN RIGHT INTO WANDERES STREET, TURN RIGHT INTO DE VILLIERS STREET, TURN RIGHT INTO RISSIK STREET, TURN LEFT INTO WOLMARANS STREET, PROCEED STRAIGHT THROUGH TO ONDEKKERS, TURN LEFT INTO VOORTREKKER STREET, PROCEED AND TURN RIGHT INT MAIN ROAD, PROCEED INTO LUIPARD STREET, TURN LEFT INTO MARKET STREET, PROCEED INTO KRUGERSDORP MAIN TAXI RANK, DROP OFF AND LOAD. PICK-UP POINTS UP TO DE LA REY, ON FORWARD ROUTE. AND DROP OFF AND PICK UP FROM BRIXTON ON RETURN TRIP.

7.1.1.3. KRUGERSDORP STATION MAIN TAXI RANK (Origin), ROODEPOORT MAIN TAXI RANK (Destination) -GPWRDMKRUZELDTA1001(1000CE1001HI10050505)KRUGERSDORP STATION MAIN TAXI RANK, LOAD, TURN RIGHT MARKET STREET, TURN RIGHT AT LUIPAARD STREET, PROCEED STRAIGHT INTO BARRAT ROAD, TURN RIGHT INTO ONTDEKKERS ROAD, PASS WITPOORTJIE STATION. TURN RIGHT AT PROGRESS STREET, ENTER MAIN STREET AND TURN LEFT AT STATION STREET, ENTER ROODEPOORT TAXI RANK, DROP OFF AND LOAD AND BACK THE SAME ROUTE.

1) AOGPGP0126491 2) EM NKOE 4512020216081 1	3) 18 PIET UYS STRAAT, RANDFONTEIN, RANDFONTEIN, 1759 RANDFONTEIN TAXI OWNERS ASSOCIATION
4) not available New OL6)	5) 1 x 13 (Seating) Gazette Number: GPGWR367(MBT (21 Feb 2019)

- 7.1.) Proposed List of Routes
- 7.1.1.) Minibus taxi-type service
- 7.1.1.1. RANDFONTEIN STATION MAIN TAXI RANK (Origin), BARAGWANATH MAIN TAXI RANK (JOHANNESBURG) (Destination) - GPWRDMRATOA1620(1001G11001GE10050260)FROM RANDFONTEIN STATION MAIN TAXI RANK, LOAD, TURN RIGHT INTO STATION STREET, TURN LEFT INTO SUTHERLAND, PROCEED AND TURN RIGHT INTO R28, PROCEED AND TURN LEFT INTO R559, PROCEED AND TURN LEFT INTO ROODEPOORT ROAD, PROCEED UNTIL T-JUNCTION, TURN RIGHT INTO R558, PROCEED TO PROTEA GLEN, DROP OFF, PROCEED AND TURN LEFT INTO REDCURREN STREET, DROP OFF, PROCEED INTO NDABA ROAD, PROCEED TO T-JUNCTION, DROP OFF, TURN LEFT INTO OLD POSCHEFSTROOM ROAD, PROCEED AND TURN LEFT INTO BARAGWANATH MAIN TAXI RANK, DROP OFF AND LOAD.

RETURN BACK USING SAME ROUTE.

- 7.1.1.2. RANDFONTEIN STATION MAIN TAXI RANK (Origin), CARLETONVILLE MAIN TAXI RANK (Destination) -GPWRDMRATOA1613(1001G110000M10050259)FROM RANDFONTEIN STATION MAIN TAXI RANK, LOAD, TURN RIGHT INTO STATION STREET, TURN LEFT INTO SUTHERLAND STREET, TURN RIGHT INTO FEDLER, PROCEED AND TURN RIGHT INTO MERCEDES ROAD, PROCEED AND TURN RIGHT INTO R559, PROCEED PASS FINSBURY, PROCEED PASS HIGHWAY SPAR, PROCEED PASS VLEIKOP, PROCEED AND TURN RIGHT INTO R501, PROCEED PASS BLYBANK, PROCEED AND JOIN RAILWAY STREET, PROCEED AND TURN LEFT INTO ANNAN ROAD, PROCEED AND TURN RIGHT AT FOURWAY STOP INTO ONYX DRIVE, TURN LEFT INTO CARLTONVILLE MAIN TAXI RANK, DROP OFF AND LOAD.RETURN USING SAME ROUTE
- 7.1.1.3. RANDFONTEIN STATION MAIN TAXI RANK (Origin), VEREENIGING MAIN TAXI RANK (Destination) -GPWRDMRATOA1611(1001G11001GD10050257)FROM RANDFONTEIN STATION MAIN TAXI RANK, LOAD, TURN RIGHT INTO STATION STREET, TURN LEFT INTO SUTHERLAND STREET, PROCEED AND TURN RIGHT INTO R28, PROCEED PASS MOHLAKENG TOWNSHIP, PROCEED PASS WESTONARIA, PROCEED PASS POORTJIE, PROCEED UNTIL T-JUNCTION, TURN RIGHT INTO GOLDEN HIGHWAY, TURN LEFT INTO MOSHOESHOE STREET IMMEDIATELY TURN RIGHT INTO ADAM ROAD, DROP OFF AND LOAD, PROCEED STRAIGHT TO SEBOKENG ZONE 14, DROP OFF AND LOAD, PROCEED TO VEREENIGING MAIN TAXI RANK ON BASE 24, DROP OFF AND LOAD.RETURN BACK WITH SAME ROUTE.
- 7.1.1.4. RANDFONTEIN MAIN TAXI RANK (Origin), LENASIA MAIN TAXI RANK (JOHANNESBURG) (Destination) -GPWRDMRATOA1606(1001G51001FY10050256)FROM RANDFONTEIN STATION MAIN TAXI RANK, LOAD, TURN RIGHT INTO STATION STREET, TURN LEFT INTO SUTHERLAND STREET, PROCEED AND TURN RIGHT INTO R28, PROCEED AND TURN LEFT INTO R559, PROCEED AND TURN RIGHT INTO R558, PROCEED AND TURN LEFT INTO LENASIA ROAD, PROCEED AND CROSS RAILWAY LINE, PROCEED AND TURN RIGHT INTO LENASIA DRIVE, DROP OFF, PROCEED AND TURN LEFT INTO ROSE AVENUE, DROP OFF, TURN LEFT INTO LENASIA MAIN TAXI RANK. DROP OFF AND LOAD.RETURN SAME ROUTE
- 7.1.1.5. RANDFONTEIN STATION MAIN TAXI RANK (Origin), BRANDVLEI MINI TEMPORARY ALLOCATED TAXI RANK (Destination) GPWRDMRATOA1609(1001G11001G600050258)FROM RANDFONTEIN STATION MAIN TAXI RANK, LOAD, TURN RIGHT INTO STATION STREET, TURN LEFT INTO SUTHERLAND STREET, PROCEED TURN LEFT INTO POLLOCK STREET, PROCEED INTO 6TH STREET, PROCEED, TURN RIGHT INTO UNIE STREET IN RANDGATE, DROP OFF AND LOAD, PROCEED TURN LEFT INTO STEGMAN, PROCEED TURN RIGHT INTO BOTHA, PROCEED JOIN R41 PAST MASTER SHOPPING COMPLEX, DROP OFF AND LOAD, PROCEED PAST SUNGATE, DROP OFF AND LOAD, PROCEED UP TO FOURWAY STOP, PROCEED PASS BRADVLEI TEMPORARY ALLOCATED TAXI RANK AND TURN LEFT INTO N14, DROP OFF AND LOAD, AT SUNRISE SUPERMARKERT, PROCEED WITH N14 PAST DENNY'S MUSHROOM, DROP OFF AND LOAD, RETURN TO BRANVLEI TEMPORARY ALLOCATED TAXI RANK, DROP OFF AND LOAD AND BACK SAME ROUTE TO RANDFONTEIN STATION MAIN TAXI RANK
- 7.1.1.6. RANDFONTEIN STATION MAIN TAXI RANK (Origin), WESTONARIA MAIN TAXI RANK (DAVIES STREET) (Destination) - GPWRDMRATOA1618(1001G11000VO10050255)FROM RANDFONTEIN STATION MAIN TAXI RANK, LOAD, TURN RIGHT INTO STATION STREET, PROCEED AND TURN LEFT INTO SUTHERLAND STREET, PROCEED AND TURN RIGHT INTO MAIN REEF ROAD PROCEED EXITING RANDFONTEIN TOWN, PROCEED PASS MOHLAKENG, PROCEED PASS DONALDSON DAM, PROCEED PASS BEKKERSDAL ROAD, PROCEED AND TURN RIGHT INTO EDWARD STREET, DROP OFF, PROCEED TO FOURWAY STOP, DROP OFF, PROCEED PASS FOURWAY STOP, PROCEED INTO EDWARD STREET AND ENTER WESTONARIA MAIN TAXI RANK, DROP OFF AND LOAD.

RETURN ROUTE: TURN RIGHT INTO FORBES STREET, TURN LEFT INTO BOTHA STREET, TURN RIGHT INTO EDWARDS, AND PROCEED ON SAME ROUTE AS ON FORWARD TRIP FROM HERE ONWARDS.

7.1.1.7. RANDFONTEIN STATION MAIN TAXI RANK (Origin), KRUGERSDORP STATION MAIN TAXI RANK (Destination) -GPWRDMRATOA1619(1001G11001GA10050250)FROM RANDFONTEIN STATION MAIN TAXI RANK, LOAD, TURN LEFT INTO RAILWAY STREET, PROCEED TO DELMAS 3-WAY STOP, TURN LEFT INTO R28 PASS UNCLE HARRY'S ROADHOUSE, DROP OFF AND LOAD, PROCEED TO ROBENSON STATION, DROP OFF AND LOAD, PROCEED TO MILLSIDE, DROP OFF AND LOAD, PROCEED TO WESTRAND MINE, DROP OFF AND LOAD, PROCEED AND TURN LEFT INTO MONUMENT STREET, PROCEED AND TURN RIGHT INTO STATION STREET, PROCEED AND TURN LEFT INTO COMMISSIONER, PROCEED AND TURN LEFT INTO MARKET STREET, DROP OFF, PROCEED AND TURN LEFT INTO COMMISSIONER, PROCEED TO ACKERMANS STORE, DROP OFF, PROCEED AND TURN LEFT INTO MONUMENT STREET, PROCEED TO ACKERMANS STORE, DROP OFF, PROCEED AND TURN LEFT INTO MONUMENT STREET, PROCEED TO ACKERMANS STORE, DROP OFF, PROCEED AND TURN LEFT INTO MONUMENT STREET, PROCEED AND ENTER THE KRUGERSDORP STATION MAIN TAXI RANK, DROP OFF AND LOAD. BACK THE SAME ROUTE

- 7.1.1.8. RANDFONTEIN STATION MAIN TAXI RANK (Origin), FINSBURY TEMPORARY ALLOCATED TAXI RANK (Destination) - GPWRDMRATOA1612(1001G11001G700050253)FROM RANDFONTEIN STATION MAIN TAXI RANK, LOAD, TURN RIGHT INTO STATION STREET, PROCEED AND TURN LEFT INTO 2ND STREET, PROCEED AND TURN RIGHT INTO FEDLER STREET, PROCEED AND TURN RIGHT INTO MERCEDES ROAD, PROCEED AND TURN RIGHT INTO R559, PROCEED UNTIL FOURWAY-STOP, TURN RIGHT KOPER STREET, TURN LEFT INTO AMATOLA STREET, DROP OFF AND LOAD, PROCEED AND TURN RIGHT INTO BLOUBERG STREET, DROP OFF AND LOAD, PROCEED AND TURN LEFT INTO HEXRIVIER, DROP OFF AND LOAD, PROCEED AND TURN RIGHT INTO DRAKENSBURG STREET, DROP OFF AND LOAD, PROCEED TO MARK STREET PASS FINSBURY TAXI RANK, DROP OFF AND LOAD, PROCEED AND TURN LEFT INTO PEACEHEAVEN TAXI RANK, DROP OFF AND LOAD, TURN RIGHT AND JOIN MARK STREET, PROCEED AND TURN RIGHT INTO STATION STREET, DROP OFF AND LOAD, PROCEED AND TURN LEFT INTO R559, PROCEED PASS HIGHWAY SPAR, DROP OFF AND LOAD, PROCEED TO VLEIKOP, DROP OFF AND LOAD, PROCEED UNTILL MARTINS FUNERAL PARLOUR. RETURN BACK THE SAME ROUTE, THROUGH FINSBURY TEMPORARY ALLOCATED TAXI RANK AND BACK TO RANDFONTEIN STATION MAIN TAXI RANK.
- 7.1.1.9. RANDFONTEIN STATION MAIN TAXI RANK (Origin), WESTGATE SHOPPING MALL MAIN TAXI RANK (Destination) -GPWRDMRATOA1602(1001G11001GC10050251)FROM RANDFONTEIN STATION MAIN TAXI RANK, LOAD, TURN LEFT INTO RAILWAY STREET, TURN LEFT INTO MAIN REEF ROAD R28 AND PROCEED UNTIL ROBOTS, PROCEED AND JOIN WINDSOR ROAD, PROCEED AND TURN RIGHT INTO MAIN REEF ROAD TO ROODEPOORT, TURN LEFT INTO WILGESPRUIT ROAD, TURN RIGHT INTO WESTGATE SHOPPING COMPLEX AND TURN RIGHT AGAIN INTO THE WESTGATE MALL MAIN TAXI RANK, DROP OFF AND LOAD.RETURN USING SAME ROUTE
- 7.1.1.1 MOHLAKENG MINI TAXI RANK (Origin), LERATONG HOSPITAL MAIN TAXI RANK (Destination) -GPWRDMRATOA1603(1001G31001FB10050249)FROM MOHLAKENG MINI RANK AT RALERATA STREET, LOAD, PROCEED TO RALERATA STREET, TURN LEFT INTO R559 AND AT 4-WAY STOP TURN RIGHT INTO R28, PROCEED TO MAIN REEF ROAD, TURN RIGHT INTO LISTER STREET, DROP OFF AND LOAD AT SIR ALBERT HOSPITAL, PROCEED TO BHONGWENI VILLAGE, DROP OFF AND LOAD, PROCEED AND TURN RIGHT INTO OLD MAIN REEF ROAD, PROCEED TO AZAADVILLE, DROP OFF AND LOAD, PROCEED PASS POWER STATION, DROP OFF AND LOAD AT KAGISO MALL, PROCEED, PROCEED UNTILL T-JUNCTION, TURN RIGHT INTO GEBA ROAD, PROCEED TO THE ROBOTS, DROP OFF AND LOAD, TURN LEFT INTO MAIN REEF ROAD. PROCEED AND TURN LEFT INTO ADCOCK ROAD, PROCEED AND TURN LEFT INTO LERATONG HOSPITAL MAIN TAXI RANK, DROP OFF AND LOAD.

AND BACK THE SAME ROUTE

ALTERNATIVELY FROM MAIN REEF ROAD, PROCEED PASS LISTER STREET, PROCEED AND TURN RIGHT INTO OLD MAIN REEF ROAD AT UNCLE HARRY'S, PROCEED TO AZAADVILLE, DROP OFF AND LOAD, PROCEED PASS POWER STATION, DROP OFF AND LOAD AT KAGISO MALL, PROCEED, PROCEED UNTILL T-JUNCTION, TURN RIGHT INTO GEBA ROAD, PROCEED TO THE ROBOTS, DROP OFF AND LOAD, TURN LEFT INTO MAIN REEF ROAD. PROCEED AND TURN LEFT INTO ADCOCK ROAD, PROCEED AND TURN LEFT INTO LERATONG HOSPITAL MAIN TAXI RANK, DROP OFF AND LOAD. AND BACK THE SAME ROUTE

AFTER 8:30 AM: DEPARTURE COMMENSES FROM RANDFONTEIN STATION MAIN TAXI RANK AS FOLLOWS: TURN LEFT INTO RAILWAY STREET, PROCEED AND TURN LEFT INTO MAIN REEF ROAD. PROCEED AND TURN RIGHT INTO OLD MAIN REEF, PROCEED TO AZAADVILLE, DROP OFF AND LOAD, PROCEED PASS POWER STATION, DROP OFF AND LOAD AT KAGISO MALL, PROCEED, PROCEED UNTILL T-JUNCTION, TURN RIGHT INTO GEBA ROAD, PROCEED TO THE ROBOTS, DROP OFF AND LOAD, TURN LEFT INTO MAIN REEF ROAD. PROCEED AND TURN LEFT INTO ADCOCK ROAD, PROCEED AND TURN LEFT INTO LERATONG HOSPITAL MAIN TAXI RANK, DROP OFF AND LOAD AND BACK THE SAME ROUTE

7.1.1.1 MOHLAKENG MAIN TAXI RANK (@ Four Square shopping complex) (Origin), RANDFONTEIN STATION MAIN TAXI RANK (VIA AUREUS INDUSTRIAL AREA) (Destination) - GPWRDMRATOA1623(1001FZ1001GB00050245)FROM MOHLAKENG MAIN TAXI RANK AT FOUR SQUARE SHOPPING MALL, LOAD, TURN LEFT INTO RALERATA STREET, PROCEED PAST MUNICIPALITY OFFICES, PROCEED EXITING MOHLAKENG LOCATION, TURN LEFT INTO R559, PROCEED AND CROSS R28 FOURWAY-STOP, PROCEED TURN LEFT INTO DODGE STREET, PROCEED TURN LEFT INTO STEYER STREET, PROCEED TO AUREUS, PROCEED TO PANELBEATERS, DROP OFF AND LOAD, PROCEED INTO FEDLER STREET, DROP OFF AND LOAD, PROCEED TURN LEFT INTO THE RANDFONTEIN STATION MAIN TAXI RANK, DROP OFF AND LOAD

ALTERNATIVELY: FROM R559; PROCEED WITH R559 PASS DODGE STREET AND TURN RIGHT INTO BUSSING STREET DROP OFF AND LOAD, PROCEED TO AUREUS, PROCEED AND TURN RIGHT INTO MERCEDES STREET, PROCEED TURN LEFT INTO FEDLER, PROCEED AND TURN LEFT INTO RANDFONTEIN MAIN TAXI RANK, DROP OFF AND LOAD.BACK THE SAME ROUTE

7.1.1.1 MOHLAKENG MAIN TAXI RANK (@ Four Square shopping complex) (Origin), GREENHILLS/ RANDGATE MAIN TAXI RANK (Destination) - GPWRDMRATOA1624(1001FZ1001G900050244)FROM MOHLAKENG MAIN TAXI RANK AT

FOURSQUARE SHOPPING MALL, LOAD, TURN LEFT INTO RALERATA STREET, PROCEED AND EXIT MOHLAKENG TOWNSHIP, TURN LEFT INTO R559, PROCEED AND TURN LEFT INTO R28 PROCEED AND JOIN MAIN REEF ROAD, PROCEED AND PASS RANDFONTEIN TOWN, PROCEED TO CENTRAL SHOPPING COMPLEX, DROP OFF AND LOAD, PROCEED TO DELMAS MILLING COMPNY, DROP OFF AND LOAD, TURN LEFT INTO CEMETARY ROAD, PROCEED AND TURN RIGHT INTO NOORD STREET, PROCEED OVER THE BRIDGE, PASS HOMESTEAD AVENUE, PROCEED AND TURN LEFT INTO GREENHILL AVENUE, DROP OFF AND LOAD, PROCEED TO GREENHILLS MAIN TAXI RANK, DROP OFF AND LOAD, PROCEED AND TURN RIGHT INTO STEGMAN STREET, DROP OFF AND LOAD, PROCEED AND TURN LEFT INTO UNIE STREET, PROCEED TO RANGRATE SPAR, DROP OFF AND LOAD, TURN LEFT INTO LAZAAR STREET, PROCEED INTO 6TH STREET, TURN RIGHT INTO TUBBS STREET, PROCEED AND TURN RIGHT INTO SUTHERLAND, PROCEED AND TURN RIGHT FEDLER STREET, TURN LEFT INTO RANDFONTEIN STATION MAIN TAXI RANK. RETURN BACK USING SAME ROUTE

- 7.1.1.1 MOHLAKENG MAIN TAXI RANK (@ Four Square shopping complex) (Origin), COOKE 1,2 & 3 MINE MINI TAXI RANK (Destination) - GPWRDMRATOA1622(1001FZ1001G800050248)FROM MOHLAKENG MAIN TAXI RANK AT FOURSQUARE SHOPPING MALL, LOAD, TURN RIGHT INTO RALERATA STREET, PROCEED PASS MUNICIPALITY OFFICES, PROCEED EXITING MOHLAKENG TOWNSHIP, TURN RIGHT INTO ZUURBEKOM ROAD, PROCEED PASS TOEKOMSRUS, PROCEED PASS MOHLAKENG EXTENSION SEVEN, PROCEED TURN RIGHT INTO COOKE 1 MINI TAXI RANK, DROP OFF AND LOAD, AND TURN BACK TO ZUURBEKOM ROAD, TURN RIGHT INTO ZUURBEKOM ROAD, PROCEED TURN RIGHT INTO R28 (WESTONARIA ROAD), PROCEED AND TURN LEFT INTO COOKE 2 MINI TAXI RANK, DROP OFF AND LOAD, PROCEED TO COOKE 3 MINI TAXI RANK, DROP OFF AND LOAD.BACK SAME ROUTE.
- 7.1.1.1 MOHLAKENG MAIN TAXI RANK (@ Four Square shopping complex) (Origin), KRUGERSDORP STATION MAIN TAXI RANK (Destination) GPWRDMRATOA1627(1001FZ1001GA10050242)FROM MOHLAKENG FOUR SQUARE MAIN TAXI RANK, LOAD, TURN LEFT INTO RALERATA STREET, PROCEED AND TURN LEFT INTO R559, PROCEED TO FOURWAY STOP, TURN RIGHT INTO R28, PROCEED AND TURN LEFT INTO FIRST STREET, PROCEED TO T-JUNCTION, TURN RIGHT INTO FEDLER STREET, PROCEED INTO RAILWAY STREET, PROCEED TO DELMAS 3-WAY STOP, TURN LEFT INTO R28, PROCEED PASS UNCLE HARRY'S ROADHOUSE, PROCEED TO DELMAS 3-WAY STOP, TURN LEFT INTO R28, PROCEED PASS UNCLE HARRY'S ROADHOUSE, PROCEED PASS ROBENSON STATION, PROCEED MILLSIDE STATION, DROP OFF AND LOAD, PROCEED TO WESTRAND MINE, DROP OFF AND LOAD, TURN LEFT INTO MONUMENT STREET, PROCEED AND TURN RIGHT INTO STATION STREET, DROP OFF AND LOAD, PROCEED AND TURN LEFT INTO KRUGERSDORP STATION MAIN TAXI RANK, PROCEED AND TURN LEFT INTO MARKET STREET, PROCEED AND TURN LEFT INTO COMMISSIONER STREET, PROCEED TO ACKERMANS STORE DROP OFF, PROCEED AND TURN LEFT INTO MONUMENT STREET, PROCEED TO KRUGERSDORP STATION MAIN TAXI RANK, DROP OFF AND LOAD.

RETURN ON SAME ROUTE

7.1.1.1 RANDFONTEIN STATION MAIN TAXI RANK (Origin), RIETVLEI EXT 1 & 2 TAXI RANK (Destination) -GPWRDMRATOA1605(1001G11001G400050237)REITVLEI 1 FROM RANDFONTEIN STATION MAIN TAXI RANK, LOAD, TURN LEFT INTO RAILWAY STREET, TURN RIGHT INTO 9TH STREET, TURN LEFT INTO MAIN REEF ROAD, TURN RIGHT INTO R41 ROAD, PROCEED PASS REITVALLEI EXT 2&3, TURN RIGHT INTO SAN PIPER, PROCEED AND TURN LEFT INTO SWANNEVILL MAIN TAXI RANK, DROP OFF AND LOAD. RETURN USING THE SAME ROUTE. REITVLEI 2 FROM RANDFONTEIN STATION MAIN TAXI RANK, LOAD TURN LEFT INTO RAILWAY STREET, TURN RIGHT INTO 9TH STREET, TURN LEFT INTO MAIN REEF ROAD, TURN RIGHT INTO RAILWAY STREET, TURN RIGHT INTO 9TH STREET, TURN LEFT INTO MAIN REEF ROAD, TURN RIGHT INTO R41 ROAD, PROCEED AND TURN RIGHT INTO BASHAAD AVENUE, DROP OFF, TURN RIGHT INTO THIRD AVENUE, DROP OFF, PROCEED AND TURN LEFT INTO REITVALEI MAIN TAXI RANK, DROP OFF AND LOAD BACK THE SAME ROUTE.

7.1.1.1 MOHLAKENG MAIN TAXI RANK (@ Four Square shopping complex) (Origin), RANDFONTEIN STATION MAIN TAXI RANK (and Village Street Taxi Rank) (Destination) - GPWRDMRATOA1601(1001FZ1001G000050240)FROM MOHLAKENG FOUR SQUARE MAIN TAXI RANK, LOAD, TURN LEFT INTO RALERATA STREET AND PROCEED THROUGH RALERATA STREET AND TURN LEFT INTO R559, AT 4-WAY STOP TURN RIGHT INTO R28, TURN RIGHT INTO FIRST STREET, PROCEED AND TURN LEFT INTO FEDLER STREET, TURN LEFT INTO RANDFONTEIN STATION MAIN TAXI RANK, DROP OFF AND LOAD. RETURN SAME ROUTE

ALTERNATIVELY AFTER R28, PROCEED AND TURN LEFT INTO SECOND STREET, TURN RIGHT INTO VILLAGE STREET, DROP OFF AND LOAD AT VILLAGE TAXI RANK, PROCEED AND TURN LEFT INTO SUTHERLAND STREET, PROCEED AND TURN RIGHT INTO FEDLER STREET AND TURN LEFT INTO THE RANDFONTEIN STATION MAIN TAXI RANK, DROP OFF AND LOAD.

AND RETURN BACK ON THE SAME ROUTE.

7.1.1.1 RANDFONTEIN STATION MAIN TAXI RANK (Origin), PARK CITY MAIN TAXI RANK (Johannesburg) (Destination) -GPWRDMRATOA1604(1001G11000Z710050239)DEPARTURE FROM RANDFONTEIN STATION MAIN TAXI RANK, LOAD, TURN LEFT INTO RAILWAY STREET, PROCEED AND TURN RIGHT INTO NINETH STREET PROCEED AND TURN LEFT INTO R28 (MAIN REEF ROAD) UP TO THE ROBOTS, TURN RIGHT INTO R41, PROCEED AND PASS RIETVALLEI, PROCEED PASS LERATONG FOUR-WAY STOP, PROCEED PASS WITPOORTJIE, PROCEED PASS ROODEPOORT, PROCEED PASS ROBERTVILLE DROP OFF, PROCEED HIGHGATE DROP OFF, PROCEED PASS CRISIS STATION DROP OFF, PROCEED PASS LANGLAAGTE STATION, PROCEED PASS FORDSBURG, DROP OFF, PROCEED INTO MARKET STREET, PROCEED PASS WEST STREET DROP OFF, PROCEED PASS SOUR STREET, PROCEED PASS TO LOVEDAY STREET DROP OFF, PROCEED TO RISSIK STREET, DROP OFF, PROCEED TO KERK STREET DROP OFF, PROCEED AND TURN RIGHT INTO DE VILILERS, TURN LEFT INTO WANDERERS MAIN TAXI RANK, DROP OFF AND LOAD.

RETURN FROM PARK CITY TAXI RANK, TURN LEFT INTO WANDERERS STREET LEFT INTO WOLMARANS, PROCEED AND JOIN SMITH STREET, PROCEED AND JOIN M2 WEST, PROCEED TO MAIN REEF ROAD IN ROODEPOORT, PROCEED TO R41 UP TO RANDFONTEIN MAIN REEF ROAD, TURN LEFT INTO R28, TURN RIGHT INTO 8TH STREET TURN LEFT INTO RAILWAY STREET, TURN RIGHT INTO RANDFONTEIN MAIN TAXI RANK.

1) AOGPGP0126491 2) SERAPELO WILLIAM GALANE 8 6802065378088	3) 2656 KGAMA STREET, MOHLAKENG, RANDFONTEIN, 1759 RANDFONTEIN TAXI OWNERS ASSOCIATION
4) not available New OL6)	5) 1 x 15 (Seating) Gazette Number: GPGWR367(MBT (21 Feb 2019)

^{7.1.)} Proposed List of Routes

- 7.1.1.) Minibus taxi-type service
- 7.1.1.1. RANDFONTEIN STATION MAIN TAXI RANK (Origin), PARK CITY MAIN TAXI RANK (Johannesburg) (Destination) -GPWRDMRATOA1604(1001G11000Z710050239)DEPARTURE FROM RANDFONTEIN STATION MAIN TAXI RANK, LOAD, TURN LEFT INTO RAILWAY STREET, PROCEED AND TURN RIGHT INTO NINETH STREET PROCEED AND TURN LEFT INTO R28 (MAIN REEF ROAD) UP TO THE ROBOTS, TURN RIGHT INTO R41, PROCEED AND PASS RIETVALLEI, PROCEED PASS LERATONG FOUR-WAY STOP, PROCEED PASS WITPOORTJIE, PROCEED PASS ROODEPOORT, PROCEED PASS ROBERTVILLE DROP OFF, PROCEED HIGHGATE DROP OFF, PROCEED PASS CRISIS STATION DROP OFF, PROCEED PASS LANGLAAGTE STATION, PROCEED PASS FORDSBURG, DROP OFF, PROCEED INTO MARKET STREET, PROCEED PASS WEST STREET DROP OFF, PROCEED PASS SOUR STREET, PROCEED PASS TO LOVEDAY STREET DROP OFF, PROCEED TO RISSIK STREET, DROP OFF, PROCEED TO KERK STREET DROP OFF, PROCEED AND TURN RIGHT INTO DE VILILERS, TURN LEFT INTO WANDERERS MAIN TAXI RANK, DROP OFF AND LOAD.

RETURN FROM PARK CITY TAXI RANK, TURN LEFT INTO WANDERERS STREET LEFT INTO WOLMARANS, PROCEED AND JOIN SMITH STREET, PROCEED AND JOIN M2 WEST, PROCEED TO MAIN REEF ROAD IN ROODEPOORT, PROCEED TO R41 UP TO RANDFONTEIN MAIN REEF ROAD, TURN LEFT INTO R28, TURN RIGHT INTO 8TH STREET TURN LEFT INTO RAILWAY STREET, TURN RIGHT INTO RANDFONTEIN MAIN TAXI RANK.

7.1.1.2. MOHLAKENG MAIN TAXI RANK (@ Four Square shopping complex) (Origin), RANDFONTEIN STATION MAIN TAXI RANK (and Village Street Taxi Rank) (Destination) - GPWRDMRATOA1601(1001FZ1001G000050240)FROM MOHLAKENG FOUR SQUARE MAIN TAXI RANK, LOAD, TURN LEFT INTO RALERATA STREET AND PROCEED THROUGH RALERATA STREET AND TURN LEFT INTO R559, AT 4-WAY STOP TURN RIGHT INTO R28, TURN RIGHT INTO FIRST STREET, PROCEED AND TURN LEFT INTO FEDLER STREET, TURN LEFT INTO RANDFONTEIN STATION MAIN TAXI RANK, DROP OFF AND LOAD. RETURN SAME ROUTE

ALTERNATIVELY AFTER R28, PROCEED AND TURN LEFT INTO SECOND STREET, TURN RIGHT INTO VILLAGE STREET, DROP OFF AND LOAD AT VILLAGE TAXI RANK, PROCEED AND TURN LEFT INTO SUTHERLAND STREET, PROCEED AND TURN RIGHT INTO FEDLER STREET AND TURN LEFT INTO THE RANDFONTEIN STATION MAIN TAXI RANK, DROP OFF AND LOAD.

AND RETURN BACK ON THE SAME ROUTE.

7.1.1.3. RANDFONTEIN STATION MAIN TAXI RANK (Origin), RIETVLEI EXT 1 & 2 TAXI RANK (Destination) -GPWRDMRATOA1605(1001G11001G400050237)REITVLEI 1 FROM RANDFONTEIN STATION MAIN TAXI RANK, LOAD, TURN LEFT INTO RAILWAY STREET, TURN RIGHT INTO 9TH STREET, TURN LEFT INTO MAIN REEF ROAD, TURN RIGHT INTO R41 ROAD, PROCEED PASS REITVALLEI

EXT 2&3, TURN RIGHT INTO SAN PIPER, PROCEED AND TURN LEFT INTO SWANNEVILL MAIN TAXI RANK, DROP OFF AND LOAD. RETURN USING THE SAME ROUTE. REITVLEI 2 FROM RANDFONTEIN STATION MAIN TAXI RANK, LOAD TURN LEFT INTO RAILWAY STREET, TURN RIGHT INTO 9TH STREET, TURN LEFT INTO MAIN REEF ROAD, TURN RIGHT INTO R41 ROAD, PROCEED AND TURN RIGHT INTO BASHAAD AVENUE, DROP OFF, TURN RIGHT INTO THIRD AVENUE, DROP OFF, PROCEED AND TURN LEFT INTO REITVALEI MAIN TAXI RANK, DROP OFF AND LOAD

BACK THE SAME ROUTE.

7.1.1.4. MOHLAKENG MAIN TAXI RANK (@ Four Square shopping complex) (Origin), KRUGERSDORP STATION MAIN TAXI RANK (Destination) - GPWRDMRATOA1627(1001FZ1001GA10050242)FROM MOHLAKENG FOUR SQUARE MAIN TAXI RANK, LOAD, TURN LEFT INTO RALERATA STREET, PROCEED AND TURN LEFT INTO R559, PROCEED TO FOURWAY STOP, TURN RIGHT INTO R28, PROCEED AND TURN LEFT INTO FIRST STREET, PROCEED TO T-JUNCTION, TURN RIGHT INTO FEDLER STREET, PROCEED INTO RAILWAY STREET, PROCEED TO DELMAS 3-WAY STOP, TURN LEFT INTO R28, PROCEED PASS UNCLE HARRY'S ROADHOUSE, PROCEED PASS ROBENSON STATION, PROCEED MILLSIDE STATION, DROP OFF AND LOAD, PROCEED PASS ROBENSON STATION, PROCEED MILLSIDE STATION, DROP OFF AND LOAD, PROCEED TO WESTRAND MINE, DROP OFF AND LOAD, TURN LEFT INTO MONUMENT STREET, PROCEED AND TURN LEFT INTO STATION STREET, DROP OFF AND LOAD, PROCEED AND TURN LEFT INTO KRUGERSDORP STATION MAIN TAXI RANK, PROCEED AND TURN LEFT INTO MARKET STREET, PROCEED AND TURN LEFT INTO COMMISSIONER STREET, PROCEED TO ACKERMANS STORE DROP OFF, PROCEED AND TURN LEFT INTO MONUMENT STREET, PROCEED TO KRUGERSDORP STATION MAIN TAXI RANK, DROP OFF AND LOAD.

RETURN ON SAME ROUTE

- 7.1.1.5. MOHLAKENG MAIN TAXI RANK (@ Four Square shopping complex) (Origin), COOKE 1,2 & 3 MINE MINI TAXI RANK (Destination) GPWRDMRATOA1622(1001FZ1001G800050248)FROM MOHLAKENG MAIN TAXI RANK AT FOURSQUARE SHOPPING MALL, LOAD, TURN RIGHT INTO RALERATA STREET, PROCEED PASS MUNICIPALITY OFFICES, PROCEED EXITING MOHLAKENG TOWNSHIP, TURN RIGHT INTO ZUURBEKOM ROAD, PROCEED PASS TOEKOMSRUS, PROCEED PASS MOHLAKENG EXTENSION SEVEN, PROCEED TURN RIGHT INTO COOKE 1 MINI TAXI RANK, DROP OFF AND LOAD, AND TURN BACK TO ZUURBEKOM ROAD, TURN RIGHT INTO ZUURBEKOM ROAD, PROCEED TURN RIGHT INTO R28 (WESTONARIA ROAD), PROCEED AND TURN LEFT INTO COOKE 2 MINI TAXI RANK, DROP OFF AND LOAD, PROCEED TO COOKE 3 MINI TAXI RANK, DROP OFF AND LOAD.BACK SAME ROUTE.
- 7.1.1.6. MOHLAKENG MAIN TAXI RANK (@ Four Square shopping complex) (Origin), GREENHILLS/ RANDGATE MAIN TAXI RANK (Destination) GPWRDMRATOA1624(1001FZ1001G900050244)FROM MOHLAKENG MAIN TAXI RANK AT FOURSQUARE SHOPPING MALL, LOAD, TURN LEFT INTO RALERATA STREET, PROCEED AND EXIT MOHLAKENG TOWNSHIP, TURN LEFT INTO R559, PROCEED AND TURN LEFT INTO R28 PROCEED AND JOIN MAIN REEF ROAD, PROCEED AND PASS RANDFONTEIN TOWN, PROCEED TO CENTRAL SHOPPING COMPLEX, DROP OFF AND LOAD, PROCEED AND TURN RIGHT INTO NOORD STREET, PROCEED OVER THE BRIDGE, PASS HOMESTEAD AVENUE, PROCEED AND TURN RIGHT INTO NOORD STREET, PROCEED OVER THE BRIDGE, PASS HOMESTEAD AVENUE, PROCEED AND TURN LEFT INTO GREENHILL AVENUE, DROP OFF AND LOAD, PROCEED TO GREENHILLS MAIN TAXI RANK, DROP OFF AND LOAD, PROCEED AND TURN RIGHT INTO STEGMAN STREET, DROP OFF AND LOAD, PROCEED AND TURN LEFT INTO UNIE STREET, PROCEED TO RANGRATE SPAR, DROP OFF AND LOAD, TURN LEFT INTO LAZAAR STREET, PROCEED INTO 6TH STREET, TURN RIGHT INTO TUBBS STREET, PROCEED AND TURN RIGHT INTO STREET, TURN LEFT, TURN LEFT INTO LAZAAR STREET, PROCEED AND TURN RIGHT STREET, TURN RIGHT INTO STREET, TURN LEFT INTO RANDFONTEIN STATION MAIN TAXI RANK. RETURN BACK USING SAME ROUTE
- 7.1.1.7. MOHLAKENG MAIN TAXI RANK (@ Four Square shopping complex) (Origin), RANDFONTEIN STATION MAIN TAXI RANK (VIA AUREUS INDUSTRIAL AREA) (Destination) - GPWRDMRATOA1623(1001FZ1001GB00050245)FROM MOHLAKENG MAIN TAXI RANK AT FOUR SQUARE SHOPPING MALL, LOAD, TURN LEFT INTO RALERATA STREET, PROCEED PAST MUNICIPALITY OFFICES, PROCEED EXITING MOHLAKENG LOCATION, TURN LEFT INTO R559, PROCEED AND CROSS R28 FOURWAY-STOP, PROCEED TURN LEFT INTO DODGE STREET, PROCEED TURN LEFT INTO STEYER STREET, PROCEED TO AUREUS, PROCEED TO PANELBEATERS, DROP OFF AND LOAD, PROCEED INTO FEDLER STREET, DROP OFF AND LOAD, PROCEED TURN LEFT INTO THE RANDFONTEIN STATION MAIN TAXI RANK, DROP OFF AND LOAD

ALTERNATIVELY: FROM R559; PROCEED WITH R559 PASS DODGE STREET AND TURN RIGHT INTO BUSSING STREET DROP OFF AND LOAD, PROCEED TO AUREUS, PROCEED AND TURN RIGHT INTO MERCEDES STREET, PROCEED TURN LEFT INTO FEDLER, PROCEED AND TURN LEFT INTO RANDFONTEIN MAIN TAXI RANK, DROP OFF AND LOAD.BACK THE SAME ROUTE

7.1.1.8. MOHLAKENG MINI TAXI RANK (Origin), LERATONG HOSPITAL MAIN TAXI RANK (Destination) -GPWRDMRATOA1603(1001G31001FB10050249)FROM MOHLAKENG MINI RANK AT RALERATA STREET, LOAD,

PROCEED TO RALERATA STREET, TURN LEFT INTO R559 AND AT 4-WAY STOP TURN RIGHT INTO R28, PROCEED TO MAIN REEF ROAD, TURN RIGHT INTO LISTER STREET, DROP OFF AND LOAD AT SIR ALBERT HOSPITAL, PROCEED TO BHONGWENI VILLAGE, DROP OFF AND LOAD, PROCEED AND TURN RIGHT INTO OLD MAIN REEF ROAD, PROCEED TO AZAADVILLE, DROP OFF AND LOAD, PROCEED PASS POWER STATION, DROP OFF AND LOAD AT KAGISO MALL, PROCEED, PROCEED UNTILL T-JUNCTION, TURN RIGHT INTO GEBA ROAD, PROCEED TO THE ROBOTS, DROP OFF AND LOAD, TURN LEFT INTO MAIN REEF ROAD. PROCEED AND TURN LEFT INTO ADCOCK ROAD, PROCEED AND TURN LEFT INTO LERATONG HOSPITAL MAIN TAXI RANK, DROP OFF AND LOAD.

AND BACK THE SAME ROUTE

ALTERNATIVELY FROM MAIN REEF ROAD, PROCEED PASS LISTER STREET, PROCEED AND TURN RIGHT INTO OLD MAIN REEF ROAD AT UNCLE HARRY'S, PROCEED TO AZAADVILLE, DROP OFF AND LOAD, PROCEED PASS POWER STATION, DROP OFF AND LOAD AT KAGISO MALL, PROCEED, PROCEED UNTILL T-JUNCTION, TURN RIGHT INTO GEBA ROAD, PROCEED TO THE ROBOTS, DROP OFF AND LOAD, TURN LEFT INTO MAIN REEF ROAD. PROCEED AND TURN LEFT INTO ADCOCK ROAD, PROCEED AND TURN LEFT INTO LERATONG HOSPITAL MAIN TAXI RANK, DROP OFF AND LOAD. AND BACK THE SAME ROUTE

AFTER 8:30 AM: DEPARTURE COMMENSES FROM RANDFONTEIN STATION MAIN TAXI RANK AS FOLLOWS: TURN LEFT INTO RAILWAY STREET, PROCEED AND TURN LEFT INTO MAIN REEF ROAD. PROCEED AND TURN RIGHT INTO OLD MAIN REEF, PROCEED TO AZAADVILLE, DROP OFF AND LOAD, PROCEED PASS POWER STATION, DROP OFF AND LOAD AT KAGISO MALL, PROCEED, PROCEED UNTILL T-JUNCTION, TURN RIGHT INTO GEBA ROAD, PROCEED TO THE ROBOTS, DROP OFF AND LOAD, TURN LEFT INTO MAIN REEF ROAD. PROCEED AND TURN LEFT INTO ADCOCK ROAD, PROCEED AND TURN LEFT INTO LERATONG HOSPITAL MAIN TAXI RANK, DROP OFF AND LOAD AND BACK THE SAME ROUTE

- 7.1.1.9. RANDFONTEIN STATION MAIN TAXI RANK (Origin), WESTGATE SHOPPING MALL MAIN TAXI RANK (Destination) -GPWRDMRATOA1602(1001G11001GC10050251)FROM RANDFONTEIN STATION MAIN TAXI RANK, LOAD, TURN LEFT INTO RAILWAY STREET, TURN LEFT INTO MAIN REEF ROAD R28 AND PROCEED UNTIL ROBOTS, PROCEED AND JOIN WINDSOR ROAD, PROCEED AND TURN RIGHT INTO MAIN REEF ROAD TO ROODEPOORT, TURN LEFT INTO WILGESPRUIT ROAD, TURN RIGHT INTO WESTGATE SHOPPING COMPLEX AND TURN RIGHT AGAIN INTO THE WESTGATE MALL MAIN TAXI RANK, DROP OFF AND LOAD.RETURN USING SAME ROUTE
- 7.1.1.1 RANDFONTEIN STATION MAIN TAXI RANK (Origin), FINSBURY TEMPORARY ALLOCATED TAXI RANK (Destination) GPWRDMRATOA1612(1001G11001G700050253)FROM RANDFONTEIN STATION MAIN TAXI RANK, LOAD, TURN RIGHT INTO STATION STREET, PROCEED AND TURN LEFT INTO 2ND STREET, PROCEED AND TURN RIGHT INTO FEDLER STREET, PROCEED AND TURN RIGHT INTO MERCEDES ROAD, PROCEED AND TURN RIGHT INTO R559, PROCEED UNTIL FOURWAY-STOP, TURN RIGHT KOPER STREET, TURN LEFT INTO AMATOLA STREET, DROP OFF AND LOAD, PROCEED AND TURN RIGHT INTO BLOUBERG STREET, DROP OFF AND LOAD, PROCEED AND TURN RIGHT INTO BLOUBERG STREET, DROP OFF AND LOAD, PROCEED AND TURN RIGHT INTO BLOUBERG STREET, DROP OFF AND LOAD, PROCEED AND TURN RIGHT INTO BLOUBERG STREET, DROP OFF AND LOAD, PROCEED TO MARK STREET PASS FINSBURY TAXI RANK, DROP OFF AND LOAD, PROCEED AND TURN LEFT INTO PEACEHEAVEN TAXI RANK, DROP OFF AND LOAD, PROCEED AND TURN LEFT INTO PEACEHEAVEN TAXI RANK, DROP OFF AND LOAD, PROCEED AND TURN RIGHT INTO STATION STREET, DROP OFF AND LOAD, TURN RIGHT AND JOIN MARK STREET, PROCEED AND TURN RIGHT INTO STATION STREET, DROP OFF AND LOAD, PROCEED AND TURN RIGHT INTO STATION STREET, DROP OFF AND LOAD, PROCEED AND TURN RIGHT INTO STATION STREET, DROP OFF AND LOAD, PROCEED TO VLEIKOP, DROP OFF AND LOAD, PROCEED PASS HIGHWAY SPAR, DROP OFF AND LOAD, PROCEED TO VLEIKOP, DROP OFF AND LOAD, PROCEED UNTILL MARTINS FUNERAL PARLOUR. RETURN BACK THE SAME ROUTE, THROUGH FINSBURY TEMPORARY ALLOCATED TAXI RANK AND BACK TO RANDFONTEIN STATION MAIN TAXI RANK.
- 7.1.1.1 RANDFONTEIN STATION MAIN TAXI RANK (Origin), KRUGERSDORP STATION MAIN TAXI RANK (Destination) -GPWRDMRATOA1619(1001G11001GA10050250)FROM RANDFONTEIN STATION MAIN TAXI RANK, LOAD, TURN LEFT INTO RAILWAY STREET, PROCEED TO DELMAS 3-WAY STOP, TURN LEFT INTO R28 PASS UNCLE HARRY'S ROADHOUSE, DROP OFF AND LOAD, PROCEED TO ROBENSON STATION, DROP OFF AND LOAD, PROCEED TO MILLSIDE, DROP OFF AND LOAD, PROCEED TO WESTRAND MINE, DROP OFF AND LOAD, PROCEED AND TURN LEFT INTO MONUMENT STREET, PROCEED AND TURN RIGHT INTO STATION STREET, PROCEED TO KRUGERSDORP STATION RANK, PROCEED AND TURN LEFT INTO MARKET STREET, DROP OFF, PROCEED AND TURN LEFT INTO COMMISSIONER, PROCEED TO ACKERMANS STORE, DROP OFF, PROCEED AND TURN LEFT INTO MONUMENT STREET, PROCEED TO ACKERMANS STORE, DROP OFF, PROCEED AND TURN LEFT INTO MONUMENT STREET, PROCEED TO ACKERMANS STORE, DROP OFF, PROCEED AND TURN LEFT INTO MONUMENT STREET, PROCEED TO ACKERMANS STORE, DROP OFF, PROCEED AND TURN LEFT INTO MONUMENT STREET, PROCEED AND ENTER THE KRUGERSDORP STATION MAIN TAXI RANK, DROP OFF AND LOAD.
- 7.1.1.1 RANDFONTEIN STATION MAIN TAXI RANK (Origin), WESTONARIA MAIN TAXI RANK (DAVIES STREET) (Destination) - GPWRDMRATOA1618(1001G11000VO10050255)FROM RANDFONTEIN STATION MAIN TAXI RANK, LOAD, TURN RIGHT INTO STATION STREET, PROCEED AND TURN LEFT INTO SUTHERLAND STREET, PROCEED AND TURN RIGHT INTO MAIN REEF ROAD PROCEED EXITING RANDFONTEIN TOWN, PROCEED PASS MOHLAKENG, PROCEED PASS DONALDSON DAM, PROCEED PASS BEKKERSDAL ROAD, PROCEED AND TURN RIGHT INTO EDWARD STREET, DROP OFF, PROCEED TO FOURWAY STOP, DROP OFF, PROCEED PASS

FOURWAY STOP, PROCEED INTO EDWARD STREET AND ENTER WESTONARIA MAIN TAXI RANK, DROP OFF AND LOAD.

RETURN ROUTE:

TURN RIGHT INTO FORBES STREET, TURN LEFT INTO BOTHA STREET, TURN RIGHT INTO EDWARDS, AND PROCEED ON SAME ROUTE AS ON FORWARD TRIP FROM HERE ONWARDS.

- 7.1.1.1 RANDFONTEIN STATION MAIN TAXI RANK (Origin), BRANDVLEI MINI TEMPORARY ALLOCATED TAXI RANK (Destination) GPWRDMRATOA1609(1001G11001G600050258)FROM RANDFONTEIN STATION MAIN TAXI RANK, LOAD, TURN RIGHT INTO STATION STREET, TURN LEFT INTO SUTHERLAND STREET, PROCEED TURN LEFT INTO POLLOCK STREET, PROCEED INTO 6TH STREET, PROCEED, TURN RIGHT INTO UNIE STREET IN RANDGATE, DROP OFF AND LOAD, PROCEED TURN LEFT INTO STEGMAN, PROCEED TURN RIGHT INTO BOTHA, PROCEED JOIN R41 PAST MASTER SHOPPING COMPLEX, DROP OFF AND LOAD, PROCEED PAST SUNGATE, DROP OFF AND LOAD, PROCEED PAST ELANDSVLEI DROP OFF AND LOAD, PROCEED PAST RAND RIDGE DROP OFF AND LOAD, PROCEED UP TO FOURWAY STOP, PROCEED PASS BRADVLEI TEMPORARY ALLOCATED TAXI RANK AND TURN LEFT INTO N14, DROP OFF AND LOAD, RETURN LEFT TO VOLSTRUISE R41, PROCEED PAST BOTHA FARM DROP OFF AND LOAD, RETURN TO BRANVLEI TEMPORARY ALLOCATED TAXI RANK, DROP OFF AND LOAD AND BACK SAME ROUTE TO RANDFONTEIN STATION MAIN TAXI RANK
- 7.1.1.1 RANDFONTEIN MAIN TAXI RANK (Origin), LENASIA MAIN TAXI RANK (JOHANNESBURG) (Destination) -GPWRDMRATOA1606(1001G51001FY10050256)FROM RANDFONTEIN STATION MAIN TAXI RANK, LOAD, TURN RIGHT INTO STATION STREET, TURN LEFT INTO SUTHERLAND STREET, PROCEED AND TURN RIGHT INTO R28, PROCEED AND TURN LEFT INTO R559, PROCEED AND TURN RIGHT INTO R558, PROCEED AND TURN LEFT INTO LENASIA ROAD, PROCEED AND CROSS RAILWAY LINE, PROCEED AND TURN RIGHT INTO LENASIA DRIVE, DROP OFF, PROCEED AND TURN LEFT INTO ROSE AVENUE, DROP OFF, TURN LEFT INTO LENASIA MAIN TAXI RANK. DROP OFF AND LOAD.RETURN SAME ROUTE
- 7.1.1.1 RANDFONTEIN STATION MAIN TAXI RANK (Origin), VEREENIGING MAIN TAXI RANK (Destination) -GPWRDMRATOA1611(1001G11001GD10050257)FROM RANDFONTEIN STATION MAIN TAXI RANK, LOAD, TURN RIGHT INTO STATION STREET, TURN LEFT INTO SUTHERLAND STREET, PROCEED AND TURN RIGHT INTO R28, PROCEED PASS MOHLAKENG TOWNSHIP, PROCEED PASS WESTONARIA, PROCEED PASS POORTJIE, PROCEED UNTIL T-JUNCTION, TURN RIGHT INTO GOLDEN HIGHWAY, TURN LEFT INTO MOSHOESHOE STREET IMMEDIATELY TURN RIGHT INTO ADAM ROAD, DROP OFF AND LOAD, PROCEED STRAIGHT TO SEBOKENG ZONE 14, DROP OFF AND LOAD, PROCEED TO VEREENIGING MAIN TAXI RANK ON BASE 24, DROP OFF AND LOAD.RETURN BACK WITH SAME ROUTE.
- 7.1.1.1 RANDFONTEIN STATION MAIN TAXI RANK (Origin), CARLETONVILLE MAIN TAXI RANK (Destination) -GPWRDMRATOA1613(1001G110000M10050259)FROM RANDFONTEIN STATION MAIN TAXI RANK, LOAD, TURN RIGHT INTO STATION STREET, TURN LEFT INTO SUTHERLAND STREET, TURN RIGHT INTO FEDLER, PROCEED AND TURN RIGHT INTO MERCEDES ROAD, PROCEED AND TURN RIGHT INTO R559, PROCEED PASS FINSBURY, PROCEED PASS HIGHWAY SPAR, PROCEED PASS VLEIKOP, PROCEED AND TURN RIGHT INTO R501, PROCEED PASS BLYBANK, PROCEED AND JOIN RAILWAY STREET, PROCEED AND TURN LEFT INTO ANNAN ROAD, PROCEED AND TURN RIGHT AT FOURWAY STOP INTO ONYX DRIVE, TURN LEFT INTO CARLTONVILLE MAIN TAXI RANK, DROP OFF AND LOAD.RETURN USING SAME ROUTE
- 7.1.1.1 RANDFONTEIN STATION MAIN TAXI RANK (Origin), BARAGWANATH MAIN TAXI RANK (JOHANNESBURG) (Destination) - GPWRDMRATOA1620(1001G11001GE10050260)FROM RANDFONTEIN STATION MAIN TAXI RANK, LOAD, TURN RIGHT INTO STATION STREET, TURN LEFT INTO SUTHERLAND, PROCEED AND TURN RIGHT INTO R28, PROCEED AND TURN LEFT INTO R559, PROCEED AND TURN LEFT INTO ROODEPOORT ROAD, PROCEED UNTIL T-JUNCTION, TURN RIGHT INTO R558, PROCEED TO PROTEA GLEN, DROP OFF, PROCEED AND TURN LEFT INTO REDCURREN STREET, DROP OFF, PROCEED INTO NDABA ROAD, PROCEED TO T-JUNCTION, DROP OFF, TURN LEFT INTO OLD POSCHEFSTROOM ROAD, PROCEED AND TURN LEFT INTO BARAGWANATH MAIN TAXI RANK, DROP OFF AND LOAD.

RETURN BACK USING SAME ROUTE.

 1) AOGPGP0126500	2) MW MAMPHOROGO 6003035887080	,	TREET, MUNSIEVILLE, RP. 1739 KRUGERSDORP & DISTF	RICT
7		TAXI UNION		
not available	New OL	5) 1 x 15 (Seating))	
6)		Gazette Number:	GPGWR367(MBT (21 Feb 2019)	
				109

CONTINUES ON PAGE 130 - PART 2

This gazette is also available free online at www.gpwonline.co.za



Government Gazette Staatskoerant REPUBLIC OF SOUTH AFRICA REPUBLIEK VAN SUID AFRIKA

		Vol. 645	15 March Maart ²	019	No. 42300	
		F	PART 2 OF	10		
Q	[N.B. The Government not be held responsil "Hard Copies" or submitted for publ	Printing Works will ble for the quality of Electronic Files" ication purposes	ISSN 168	32-5843	42300
	AIDS	HELPLINE: (0800-0123-22			re

Calotto Hambol. C. C. H. Collins (L. 1. 02 Lo 10)

۰,

7.1.) Proposed List of Routes

7.1.1.) Minibus taxi-type service

7.1.1.1. KAGISO (Kagiso Ext) (Origin), Luipaardsvlei (Krugersdorp) (Destination) -

GPWRDM(KRUDITÚ)0802(135EVF1204SM00132916)FROM KAGISO EXT.12 TEMPORARY ALLOCATED TAXI RANK, LOAD, TURN RIGHT INTO GEBA STREET, PROCEED AND PASS MAIN REEF ROAD, LOAD AND OFFLOAD, PROCEED AND TURN LEFT INTO SEBENZISA DRIVE, PROCEED AND TURN RIGHT INTO KAGISO AVENUE, PROCEED TO KAGISO 1, TURN RIGHT INTO DASTILE STREET, PROCEED AND TURN LEFT INTO AINSLIE AVENUE, PROCEED AND TURN LEFT INTO MACLEAN STREET, PROCEE AND TURN RIGHT INTO TUDOR ROAD, PROCEED AND TURN LEFT INTO MACLEAN STREET, PROCEE AND TURN RIGHT INTO TUDOR ROAD, PROCEED AND TURN LEFT INTO STATION ROAD, PROCEED AND TURN RIGHT INTO WINSOR ROAD, PROCEED AND TURN MAIN REEF ROAD, PROCEE AND TURN RIGHT INTO BARRAT ROAD, PROCEED AND TURN RIGHT INTO THE LUIPAARDSVLEI STATION MAIN TAXI RANK, DROP OFF AND LOAD

DROP OFF AND PICK UP ALONG THE ROUTE.

RETURN ROUTE THE SAME UNTIL SEBENZISA DRIVE:

TURN RIGHT INTO SEBENZISA DRIVE, PROCEED TO RIVERSIDE, TURN LEFT INTO MOOROSI STREET, PROCEED AND TURN LEFT INTO THEMBA DRIVE, PROCEED AND TURN RIGHT INTO KAGISO AVENUE, PROCEED PASS KAGISO MALL, PROCEED AND PASS OLD RANDFONTEIN ROAD, PROCEED AND PASS KAGISO EXT 9, PROCEED INTO SAN PIPER STREET, PROCEED AND TURN LEFT INTO GEBA STREET, PROCEED AND TURN RIGHT INTO KAGISO EXT. 12 TEMPORARY ALLOCATED TAXI RANK, DROP OFF AND LOAD.

- 7.1.1.2. MAIN REEF (R28) (Krugersdorp) (Origin), R375 (Mareetsane) (Destination) -GPWRDM(KRUDITU)0816(135HA8632MQD10132918)FROM LUIPAARDSVLEI (MAIN REEF ROAD) TAXI RANK LOAD, TURN RIGHT MAIN REEF ROAD ONTO R28, TURN INTO DUNCAN, TURN RIGHT INTO BOTHA. PROCEED TO R47, PASS VENTERSDORP VIA COLIGNY, AND TURN RIGHT INTO R505. PROCEED AND TURN LEFT INTO R61 WHICH BECOMES R11. PROCEED AND TURN RIGHT INTO R375. TURN LEFT ONTO GRAVEL ROAD INTO KHUNWANA AND RETURN ON THE SAME ROUTE.
- 7.1.1.3. KRUGERSDORP MAIN TAXI RANK (LUIPAARD STREET) (Origin), HEKPOORT TEMPORARY ALLOCATED TAXI RANK (Destination) - GPWRDMKRUDITU0834(1000CF1001GR00050280)FROM KRUGERSDORP MAIN TAXI RANK, LOAD, TURN RIGHT INTO FOUNTAIN STREET, TURN RIGHT INTO FOURTH STREET, TURN LEFT INTO ROBERT BROOM STREET, AND TURN RIGHT INTO R563 TO STERKFONTEIN, DROP OFF AND LOAD, PROCEED TO T-JUNCTION TURN RIGHT INTO R560, PROCEED TO SHAMBECK, DROP OFF AND LOAD, MAKE A U-TURN AND PROCEED WITH R560 TO HEKPOORT TEMPORARY ALLOCATED TAXI RANK. DROP OFF AND LOAD
- 7.1.1.4. KRUGERSDORP MAIN TAXI RANK (Pretoria Street) (Origin), TSHEPISONG TEMPORARY ALLOCATED TAXI RANK (Destination) GPWRDMKRUDITU0828(1000CD1001GN00050281)KRUGERSDORP MAIN TAXI RANK, TURN LEFT INTO PRETORIA STREET, PROCEED AND TURN RIGHT INTO PARDEKRAAL DRIVE AND LEFT INTO WINDSOR ROAD PROCEED AND TURN RIGHT INTO STATION ROAD, TURN RIGHT INTO TUDOR ROAD, LEFT INTO MCLEAN STREET PROCEED AND TURN RIGHT INTO ADCOCK (R558), PROCEED AND TURN RIGHT INTO LERATONG MAIN TAXI RANK, DROP OFF AND TURN RIGHT INTO ADCOCK (R558), PROCEED INTO IMPALA ROAD (R558) TURN RIGHT AT THE SECOND TURN OFF INTO TSHEPISONG, DROP OFF AND LOAD, PROCEED TO EBUMNANDINI, DROP OFF AND LOAD, PROCEED AND TURN RIGHT INTO SANDPIPER STREET, LOAD AND OFF-LOAD, PROCEED TO KAGISO AVENUE, LOAD AND OFF-LOAD, TURN LEFT INTO OLD RANDFONTIEN ROAD, TURN RIGHT INTO K13, TURN LEFT INTO LIUPAARD STREET, TURN RIGHT INTO MARKET STREET, DROP OFF AT KRUGERSDORP LIBRARY, PROCEED AND TURN LEFT INTO COMMISSIONER STREET, DROP OFF AT ACKERMANS, PROCEED AND TURN RIGHT INTO FOUNTAIN STREET, DROP OFF, AT KRUGERSDORP LIBRARY, PROCEED AND TURN LEFT INTO COMMISSIONER STREET, DROP OFF AT ACKERMANS, PROCEED AND TURN RIGHT INTO FOUNTAIN STREET, DROP OFF, TURN RIGHT INTO PRETORIA STREET AND LEFT INTO KRUGERSDORP MAIN TAXI RANK.
- 7.1.1.5. KRUGERSDORP MAIN TAXI RANK (LUIPAARD STREET) (Origin), BRANDVLEI DROP OFF POINT AT RISING SUN STORE (Destination) - GPWRDMKRUDITU0831(1000CF1001GO00050282)LUIPAARD STREET MAIN TAXI RANK, TURN LEFT INTO LUIPAARDS STREET, PROCEED INTO INDUSTRIAL ROAD, PROCEED LEFT INTO R24, PROCEED TO TARLTON POST OFFICE, LOAD AND OFF LOAD, TURN LEFT INTO R41, PROCEED TO BRANDVLEI RISING SUN SUPERMARKET, DROP OFF AND LOAD, AND RETURN SAME ROUTE TO LUIPAARD STREET MAIN TAXI RANK.RETURN USING SAME ROUTE
- 7.1.1.6. KRUGERSDORP STATION MAIN TAXI RANK (Origin), Burgersfort Taxi Rank (Destination) -GPWRDM(KRUDITU)0824(1000CE5000ZA10132917)FROM KAGISO LERATONG MAIN TAXI RANK LOAD, TURN RIGHT INTO ADCOCK STREET, TURN RIGHT INTO MAIN REEF ROAD TO RANDFONTEIN, PROCEED AND TURN RIGHT INTO M13 PROCEED STRAIGHT AND JOIN R28, PROCEED STRAIGHT AND JOIN N1, OFF RAMP INTO ZAMBEZI TURN LEFT INTO MOLOTO ROAD PROCEED AND TURN RIGHT INTO DENNILTON GROBLERSDAL ROAD PROCEED STRAIGHT AND TURN LEFT INTO R25, PROCEED STRAIGHT AND PASS GROBLERSDAL, PASS MOTETEMA, PASS TAFELKOP, PROCEED TO JANE FURSE PROCEED STRAIGHT INTO BURGERSFORT TAXI RANK, DROP OFF AND LOAD

RETURN BACK THE SAME ROUTE.

FROM KRUGERSDORP MAIN TAXI RANK LOAD, PROCEED STRAIGHT INTO FOUNTAIN STREET, TURN RIGHT INTO VON BRANDIS STREET, TURN RIGHT INTO FOURTH AVENUE, TURN LEFT INTO ROBERT BROOM STREET, TURN RIGHT INTO R563, PROCEED INTO FOURWAY STOP, PROCEED AND PASS STERKFONTEIN HOSPITAL, PROCEED STRAIGHT INTO MARUPENG, PROCEED STRAIGHT INTO FESTIVE, PROCEED AND TURN LEFT INTO R560 TO BEKKERSKOOL, PROCEED STRAIGHT INTO SCHUMBURG SCHOOL, PROCEED STRAIGHT AND PASS SKEERPOORT DROP OF AND LOAD, PROCEED AND TURN LEFT INTO R511, TURN RIGHT INTO CROCODILE ROAD, PROCEED STRAIGHT INTO BRITS MAIN TAXI RANK DROP OFF AND LOAD, AND RETURN BACK SAME ROUTE TO KRUGERSDORP MAIN TAXI RANK.

- 7.1.1.7. KAGISO EXT. 12 TEMPORARY ALLOCATED TAXI RANK (Origin), MONUMENT ATHOS CENTER TEMPORARY TAXI RANK (Destination) - GPWRDMKRUDITU0815(1001GF1001GL00050261)FROM KAGISO EXT. 12 TEMPORARY ALLOCATED TAXI RANK, TURN RIGHT INTO GEBA STREET, PROCEED AND CROSS MAIN REEF ROAD, LOAD AND PROCEED AND TURN LEFT INTO SEBENZISA DRIVE, PROCEED AND TURN RIGHT INTO KAGISO AVENUE, PROCEED TO KAGISO 1, TURN RIGHT INTO DASTILE STREET, PROCEED AND TURN LEFT INTO AINSLIE AVE, PROCEED AND TURN LEFT INTO MACLEAN STREET, PROCEED AND TURN RIGHT INTO TUDOR ROAD, PROCEED AND TURN LEFT INTO STATION ROAD, PROCEED AND TURN RIGHT INTO TUDOR ROAD, PROCEED AND TURN LEFT INTO STATION ROAD, PROCEED AND TURN RIGHT INTO WINSOR ROAD, PROCEED AND TURN LEFT MAIN REEF ROAD, PROCEED AND TURN RIGHT INTO BARRAT ROAD, TURN LEFT RESNICK STREET, PROCEED AND TURN LEFT INTO VOORTREKKER ROAD, PROCEED AND TURN RIGHT INTO ATHOS CENTER TEMPORARY ALLOCATED TAXI RANK.RETURN USING SAME ROUTE.
- 7.1.1.8. KAGISO EXT. 12 TEMPORARY ALLOCATED TAXI RANK (Origin), KRUGERSDORP MAIN TAXI RANK (Pretoria Street) (Destination) GPWRDMKRUDITU0802(1001GF1000CD00050262)FROM KAGISO EXT. 12 TEMPORARY ALLOCATED TAXI RANK, TURN RIGHT INTO GEBA STREET, PROCEED AND PASS MAIN REEF ROAD, LOAD AND OFFLOAD, PROCEED AND TURN LEFT INTO SEBENZISA DRIVE, PROCEED AND TURN RIGHT INTO KAGISO AVENUE, PROCEED TO KAGISO 1, TURN RIGHT INTO DASTILE STREET, PROCEED AND TURN LEFT INTO AINSLIE AVE, PROCEED AND TURN LEFT INTO MACLEAN STREET, PROCEED AND TURN RIGHT INTO TUDOR ROAD, PROCEED AND TURN LEFT INTO STATION ROAD, PROCEED AND TURN RIGHT INTO RET, PROCEED AND TURN RIGHT INTO ROAD, PROCEED AND TURN RIGHT INTO RET, PROCEED AND TURN RIGHT INTO ROAD, PROCEED AND TURN RIGHT INTO FOUNTAIN STREET, PROCEED AND TURN RIGHT INTO PRETORIA STREET, PROCEED AND TURN RIGHT INTO FOUNTAIN STREET, PROCEED AND TURN RIGHT INTO PRETORIA STREET, PROCEED AND TURN RIGHT INTO FOUNTAIN STREET, PROCEED AND TURN RIGHT INTO PRETORIA STREET, PROCEED AND TURN RIGHT INTO FOUNTAIN STREET, PROCEED AND TURN RIGHT INTO PRETORIA STREET, PROCEED AND TURN RIGHT INTO FOUNTAIN STREET, PROCEED AND TURN RIGHT INTO PRETORIA STREET, PROCEED AND TURN RIGHT INTO FOUNTAIN STREET, PROCEED AND TURN RIGHT INTO PRETORIA STREET, PROCEED AND ENTER THE KRUGERSDORP PRETORIA STREET MAIN TAXI RANK.

ALTENATIVE ROUTE:

FROM CNR SEBENZISA AND KAGISO DRIVE MINI RANK, TURN LEFT INTO SEBENZISA DRIVE, PROCEED AND PASS KAGISO AVENUE, PROCEED AND TURN LEFT INTO MOOROSI STREET, PROCEED AND TURN LEFT INTO THEMBA DRIVE, PROCEED AND TURN LEFT INTO KAGISO AVENUE, PROCEED AND TURN LEFT INTO OTLEGA DRIVE, PROCEED AND TURN RIGHT INTO K13, PROCEED INTO PAARDEKRAAL DRIVE R28, PROCEED AND TURN LEFT INTO LUIPAARD STREET, PROCEED AND TURN RIGHT INTO MARKET STREET, PROCEED AND TURN LEFT INTO COMMISSIONER STREET, PROCEED AND TURN RIGHT INTO FOUNTAIN STREET, PROCEED AND TURN RIGHT INTO FOUNTAIN STREET, PROCEED AND TURN RIGHT INTO PRETORIA STREET, PROCEED AND ENTER THE KRUGERSDORP PRETORIA STREET MAIN TAXI RANK.

7.1.1.9. KAGISO EXT. 12 TEMPORARY ALLOCATED TAXI RANK (Origin), KRUGERSDORP KEY-WEST SHOPPING CENTER MAIN TAXI RANK (Destination) - GPWRDMKRUDITU0809(1001GF1000CG00050263)FROM KAGISO EXT. 12 TEMPORARY ALLOCATED TAXI RANK, TURN RIGHT INTO GEBA STREET, PROCEED AND PASS MAIN REEF ROAD, LOAD AND OFFLOAD, PROCEED AND TURN LEFT INTO SEBENZISA DRIVE, PROCEED AND TURN RIGHT INTO KAGISO AVENUE, PROCEED TO KAGISO 1, TURN RIGHT INTO DASTILE STREET, PROCEED AND TURN RIGHT INTO KAGISO AVENUE, PROCEED AND TURN LEFT INTO MACLEAN STREET, PROCEED AND TURN RIGHT INTO TUDOR ROAD, PROCEED AND TURN LEFT INTO MACLEAN STREET, PROCEED AND TURN RIGHT INTO TUDOR ROAD, PROCEED AND TURN LEFT INTO STATION ROAD, PROCEED AND TURN RIGHT INTO WINSOR ROAD, PROCEED AND TURN LEFT INTO MAIN REEF ROAD, PROCEED AND TURN RIGHT INTO BARRAT ROAD, TURN LEFT RESNICK STREET, PROCEED AND TURN LEFT INTO VOORTREKKER ROAD, PASS MONUMENT MALL, PROCEED AND PASS ATHOS CENTER, PROCEED INTO VILJOEN STREET, TURN RIGHT INTO CECIL KNIGHT STREET, PROCEED AND TURN RIGHT INTO RANT-EN-DAL SHOPPING COMPLEX AT CNR ROBERT BROOM DRIVE AND CECIL KNIGHT STREETS, DROP OFF, TURN LEFT AND RETURN TO CECIL KNIGHT STREET, PASS VILJOEN STREET, PROCEED AND TURN LEFT INTO KEY-WEST SHOPPING CENTER TAXI RANK.

PICK UP AND DROP OFF ALONG THE ROUTE.

7.1.1.1 KAGISO EXT. 12 TEMPORARY ALLOCATED TAXI RANK (Origin), BOLITONIA MILL STREET DROP OFF POINT (Destination) - GPWRDMKRUDITU0811(1001GF1001GJ00050264)FROM KAGISO EXT. 12 TEMPORARY ALLOCATED TAXI RANK, TURN RIGHT INTO GEBA STREET, PROCEED AND PASS MAIN REEF ROAD, LOAD AND OFFLOAD, PROCEED AND TURN LEFT INTO SEBENZISA DRIVE, PROCEED AND TURN RIGHT INTO KAGISO AVENUE, PROCEED TO KAGISO 1, TURN RIGHT INTO DASTILE STREET, PROCEED AND TURN LEFT INTO AINSLIE AVE, PROCEED AND TURN LEFT INTO MACLEAN STREET, PROCEED AND TURN RIGHT INTO TUDOR ROAD, PROCEED AND TURN LEFT INTO STATION ROAD, PROCEED AND TURN RIGHT INTO WINSOR ROAD, PROCEED AND TURN RIGHT R28 PAARDEKRAAL ROAD, TURN LEFT LUIPAARD STREET, PROCEED AND TURN LEFT INTO MILL STREET DROP OFF POINT, RETURN TO PRETORIA STREET MAIN TAXI RANK: USING THE FOLLOWING ROUTE: FROM MILL STREET TURN RIGHT TURN RIGHT INTO LUIPAARD STREET, PROCEED AND TURN LEFT INTO KRUGER STREET, TURN LEFT INTO PETORIA STREET, RIGHT INTO THE PRETORIA STREET MAIN RANK.

7.1.1.1 KAGISO EXT. 12 TEMPORARY ALLOCATED TAXI RANK (Origin), LUIPAARDSVLEI STATION MAIN TAXI RANK (Destination) - GPWRDMKRUDITU0801(1001GF1000CV00050265)FROM KAGISO EXT.12 TEMPORARY ALLOCATED TAXI RANK, TURN RIGHT INTO GEBA STREET, PROCEED AND PASS MAIN REEF ROAD, LOAD AND OFFLOAD, PROCEED AND TURN LEFT INTO SEBENZISA DRIVE, PROCEED AND TURN RIGHT INTO KAGISO AVENUE, PROCEED TO KAGISO 1, TURN RIGHT INTO DASTILE STREET, PROCEED AND TURN LEFT INTO AINSLIE AVENUE, PROCEED AND TURN LEFT INTO MACLEAN STREET, PROCEE AND TURN RIGHT INTO AINSLIE AVENUE, PROCEED AND TURN LEFT INTO MACLEAN STREET, PROCEE AND TURN RIGHT INTO TUDOR ROAD, PROCEED AND TURN LEFT INTO STATION ROAD, PROCEED AND TURN RIGHT INTO WINSOR ROAD, PROCEED AND TURN MAIN REEF ROAD, PROCEE AND TURN RIGHT INTO BARRAT ROAD, PROCEED AND TURN RIGHT INTO THE LUIPAARDSVLEI STATION MAIN TAXI RANK.

DROP OFF AND PICK UP ALONG THE ROUTE.

RETURN ROUTE THE SAME UNTIL SEBENZISA DRIVE:

TURN RIGHT INTO SEBENZISA DRIVE, PROCEED TO RIVERSIDE, TURN LEFT INTO MOOROSI STREET, PROCEED AND TURN LEFT INTO THEMBA DRIVE, PROCEED AND TURN RIGHT INTO KAGISO AVENUE, PROCEED PASS KAGISO MALL, PROCEED AND PASS OLD RANDFONTEIN ROAD, PROCEED AND PASS KAGISO EXT 9, PROCEED INTO SAN PIPER STREET, PROCEED AND TURN LEFT INTO GEBA STREET, PROCEED AND TURN RIGHT INTO KAGISO EXT. 12 TEMPORARY ALLOCATED TAXI RANK

- 7.1.1.1 KRUGERSDORP MAIN TAXI RANK (Pretoria Street) (Origin), WESTGATE SHOPPING MALL MAIN TAXI RANK (Destination) - GPWRDMKRUDITU0813(1000CD1001GC10050266)FROM KRUGERSDORP MAIN TAXI RANK, TURN LEFT INTO PRETORIA STREET, LEFT INTO MARKET STREET, LEFT INTO R28, RIGHT INTO VOORTREKKERS STREET, PROCEED AND PASS ANTHOS CENTRE, DROP OFF AND LOAD, PROCEED TO MONUMENT MALL, DROP OFF AND LOAD, PROCEED TO WITPOORTJIE STATION, DROP OFF AND LOAD, PROCEED TO WILROGATE, DROP OFF, TURN RIGHT INTO RUHAMAH DRIVE, TURN LEFT INTO BONY-DOONE STREET, TURN LEFT INTO WESTGATE TAXI RANK AND BACK SAME ROUTE.
- 7.1.1.1 KRUGERSDORP STATION MAIN TAXI RANK (Origin), RANDFONTEIN STATION MAIN TAXI RANK (Destination) -GPWRDMKRUDITU0803(1000CE1001G110050267)FROM KRUGERSDORP STATION TAXI RANK, TURN RIGHT INTO GEORGE NORTON STREET, TURN RIGHT INTO KRUGER STREET AND LEFT INTO MONUMENT STREET, TURN RIGHT INTO R28, DROP OFF AND LOAD AT LINDELANI, PROCEED TO ROAD HOUSE, DROP OFF AND LOAD PROCEED TO DELMAS MILLING COMPANY, DROP OFF AND LOAD, RIGHT INTO CEMETERY STREET,TURN LEFT INTO RAILWAY STREET PROCEED TO RANDFONTEIN STATION TAXI RANK AND

BACK THE SAME ROUTE TO KRUGERSDORP STATION TAXI RANK.

7.1.1.1 KRUGERSDORP MAIN TAXI RANK (LUIPAARD STREET) (Origin), MAGALIESBURG MAIN TAXI RANK (Destination) -GPWRDMKRUDITU0806(1000CF1001GK00050268)FROM LUIPAARD STREET MAIN TAXI RANK, TURN LEFT INTO LUIPAARD STREET INTO INDUSTRIA STREET, TURN LEFT INTO R24 PROCEED TO TARLTON, DROP OFF AND LOAD, PROCEED TO ORIENT, DROP OFF AND LOAD, PROCEED TO MAGALIESBURG TAXI RANK.

RETURN SAME ON ROUTE

7.1.1.1 KRUGERSDORP MAIN TAXI RANK (Pretoria Street) (Origin), MULDERSDRIFT KOEDOE CAFE TEMPORARY ALLOCATED TAXI RANK (Destination) - GPWRDMKRUDITU0804(1000CD1001GG00050272)KRUGERSDORP PRETORIA STREET TAXI RANK, TURN LEFT INTO PRETORIA STREET, LEFT INTO MARKET STREET PROCEED ONTO THE R28 KADIMA COUNTRY CLUB, DROP OFF AND LOAD, PROCEED TO CHANCLIFF, DROP OFF, PROCEED TO PINEHAVEN GARAGE, DROP OFF AND LOAD, PROCEED AND OFFRAMP AND TURN RIGHT INTO OLD PRETORIA ROAD TO MULDER'S DRIFT CBD, DROP OFF AND LOAD, PROCEED AND RIGHT INTO BEYERS NAUDE, TURN LEFT INTO OLD PRETORIA ROAD, PROCEED TO LION PARK, DROP OFF AND LOAD, PROCEED TO KUDOE CAFÉ, DROP OFF AND LOAD.

RETURN ON SAME ROUTE.

7.1.1.1 KRUGERSDORP MAIN TAXI RANK (LUIPAARD STREET) (Origin), KOSTER MAIN TAXI RANK (Destination) -GPWRDMKRUDITU0808(1000CF1001GH00050273)KRUGERSDORP STATION TAXI RANK, TURN RIGHT INTO GEORGE NORTON STREET, TURN RIGHT INTO KRUGER STREET, TURN LEFT INTO LUIPAARD STREET, PROCEED INTO INDUSTRIA STREET, PROCEEDS INTO R24 TO TARLTON PASS MAGALIESBURG, TURN LEFT INTO THE R509, PROCEED PASS DERBY, PROCEED TO KOSTER, PROCEED AND TURN RIGHT INTO TAXI RANK AND RETURN ON SAME ROUTE DROP OFF AND LOAD ALONG THE ROUTE.

7.1.1.1 KRUGERSDORP STATION MAIN TAXI RANK (Origin), PARK CITY MAIN TAXI RANK (Johannesburg) (Destination) -GPWRDMKRUDITU0814(1000CE1000Z710050274)KRUGERSDORP STATION TAXI RANK, TURN RIGHT INTO MARKET STREET, PROCEED AND TURN RIGHT INTO LUIPAARD STREET, PROCEED INTO COMMISSIONER, TURN LEFT INTO BARRATT ROAD, PROCEED PASS LUIPAARDSVLEI STATION, PROCEED AND TURN RIGHT INTO VOORTREKKER ROAD, PROCEED INTO ONDEKKERS ROAD, PROCEED PASS WILROGATE, PROCEED PASS WESTGATE SHOPPING CENTRE, PROCEED DROP OFF AND LOAD AT HORIZON VIEW, PROCEED DROP OFF AND LOAD AT FLORIDA JUNCTION, PROCEED AND DROP OFF AND LOAD AT FLORA CENTRE, PROCEED AND PASS HENDRIK POTGIETER INTERSECTION, PROCEED TO NEWLANDS, BRIXTON, OFF-LOAD. PROCEED TO BRAAMFONTEIN INTO SMITH STREET, TURN RIGHT INTO HARRISON STREET, PROCEED AND TURN LEFT INTO DEVILLIERS STREET, PROCEED AND TURN LEFT INTO WANDERERS STREET, TURN LEFT INTO PARK CITY MAIN TAXI RANK.

RETURN ROUTE

TURN RIGHT INTO WANDERERS STREET, TURN RIGHT INTO DEVILLIERS STREET, RIGHT INTO RISSIK STREET, PROCEED AND TURN LEFT INTO WOLMARANS STREET, PROCEED TO BRAAMFONTEIN, BRIXTON, NEWLANDS, DROP OFF AND LOAD, PROCEED INTO ONDEKKERS ROAD, FLORA CENTRE, DROP OFF AND LOAD, FLORIDA JUNCTION, DROP OFF AND LOAD, HORIZON VIEW, DROP OFF AND LOAD, PROCEED TO WESTGATE SHOPPING CENTRE, DROP OFF, PROCEED TO WILROGATE, DROP OFF, PROCEED TO WITPOORTJIE STATION, DROP OFF, PROCEED AND TURN LEFT INTO BARRATT ROAD, PROCEED TO LUIPAARDSVLEI STATION, DROP OFF, PROCEED AND TURN RIGHT INTO COMMISSIONER STREET, TURN LEFT INTO LUIPAARD STREET, TURN LEFT INTO MARKET STREET AND LEFT INTO KRUGERSDORP STATION MAIN TAXI RANK.

- 7.1.1.1 KRUGERSDORP MAIN TAXI RANK (LUIPAARD STREET) (Origin), MAGALIESBURG MAIN TAXI RANK (Destination) -GPWRDMKRUDITU0812(1000CF1001GK00050275)LUIPAARD STREET MAIN TAXI RANK LEFT INTO LUIPAARD STREET INTO INDUSTRIA STREET, LEFT INTO R24, PROCEED TO TARLTON, DROP OFF AND LOAD, PROCEED TO ORIENT, DROP OFF AND LOAD, PROCEED TO MAGALIESBURG MAIN TAXI RANK AND PROCEED AND TURN LEFT TO R509, RIGHT INTO THEMBALETHU STREET, PROCEED INTO BLAAUWBANK (MOGALE TOWNSHIP) DROP OFF ONLY AND LOAD ON RETURN TO THE MAGALIESBURG MAIN RANK AND RETURN THE SAME ROUTE, DROP OFF AND LOAD TO LUIPAARD STREET MAIN TAXI RANK. RETURN SAME ROUTE
- 7.1.1.1 KRUGERSDORP KEY-WEST SHOPPING CENTER MAIN TAXI RANK (Origin), CARLETONVILLE MAIN TAXI RANK (Destination) GPWRDMKRUDITU0830(1000CG10000M10050276)FROM KEY-WEST TAXI RANK, TURN INTO PAARDEKRAAL AVENUE, PROCEED AND TURN RIGHT INTO WINDSOR ROAD, PROCEED INTO MAIN REEF ROAD, PROCEED AND TURN RIGHT INTO R559, PROCEED AND PASS FINSBURY, PROCEED AND PASS THE HIGHWAY SPAR, PROCEED AND PASS VLEIKOP, PROCEED AND TURN RIGHT INTO R501, PROCEED PASS BLYBANK, PROCEED AND PASS RAILWAY STREET, PROCEED AND TURN LEFT INTO ANNAN ROAD, PROCEED AND TURN RIGHT INTO ONYX, PROCEED AND TURN LEFT INTO CARLTONVILLE MAIN TAXI RANK.

RETURN USING THE SAME ROUTE

- 7.1.1.2 KEY-WEST TEMPORARY ALLOCATRED TAXI RANK (KRUGERSDORP) (Origin), BEKKERSDAL MAIN TAXI RANK (WESTONARIA) (Destination) - GPWRDMKRUDITU0821(1001GS10001410050277)FROM KRUGERSDORP (KEY-WEST) TEMPORARY ALLOCATED TAXI RANK, TURN RIGHT PAARDEKRAAL DRIVE, TURN RIGHT INTO WINDSOR ROAD, R28, PROCEED INTO MAIN REEF ROAD, PROCEED TO RANDFONTEIN, PROCEED AND TURN LEFT INTO KGOMOYATLHABA, PROCEED TO BEKKERSDAL MAIN TAXI RANK AND BACK ON THE SAME ROUTE TO KRUGERSDORP (KEY-WEST) TEMPORARY ALLOCATED TAXI RANK. RETURN BACK THE SAME ROUTE
- 7.1.1.2 KRUGERSDORP STATION MAIN TAXI RANK (Origin), HEUNINGKLIP TEMPORARY ALLOCATED TAXI RANK (Pineheaven Loading Area) (Destination) - GPWRDMKRUDITU0833(1000CE1001GQ00050278)FROM KRUGERSDORP MAIN TAXI RANK, LOAD, TURN LEFT INTO FOUNTAIN STREET PROCEED INTO PRETORIA STREET, TURN LEFT INTO MARKET STREET, PROCEED AND TURN LEFT INTO PAARDEKRAAL ROAD, PROCEED STRAIGHT INTO R28, PROCEED TO PINEHEAVEN, TURN INTO N14, PROCEED TO HEUNINGKLIP, DROP OFF AND LOAD, PROCEED TO KROMDRAAI, MAKE A U-TURN AND RETURN BACK TO PINEHEAVEN TEMPORARY ALLOCATED TAXI RANK.

RETURN BACK USING SAME ROUTE.

7.1.1.2 KRUGERSDORP MAIN TAXI RANK (LUIPAARD STREET) (Origin), KROMDRAAI TEMPORARY ALLOCATED TAXI 113 RANK (Destination) - GPWRDMKRUDITU0832(1000CF1001GP00050279)FROM KRUGERSDORP MAIN TAXI RANK, LOAD, TURN RIGHT INTO FOUNTAIN STREET, TURN RIGHT INTO FOURTH STREET, TURN LEFT INTO ROBERT BROOM STREET, AND TURN RIGHT INTO R563 TO STERKFONTEIN, DROP OFF AND LOAD, PROCEED AND TURN RIGHT INTO KROMDRAAI ROAD, PROCEED INTO KROMDRAAI TEMPORARY ALLOCATED TAXI RANK. DROP OFF AND LOAD. RETURN BACK USING SAME ROUTE.

1) AOGPGP0126505 2) SB PHANDLE 8312240332081	3) 4430 EXT 3, WEDELA, CARLETONVILLE, 2499
5	WEDELA TAXI ASSOCIATION
4) not available New OL6)	5) 1 x 15 (Seating) Gazette Number: GPGWR367(MBT (21 Feb 2019)

7.1.) Proposed List of Routes

7.1.1.) Minibus taxi-type service

- 7.1.1.1. ELANDSRAND GOLD MINE TAXI RANK (Origin), FOCHVILLE MAIN TAXI RANK (Destination) -GPWRDMWETA1913(1001HC1001HD00050429)FROM ELANDSRAND D MINE TAXI RANK, PROCEED AND TURN LEFT INTO BLYVOOR ROAD, PROCEED AND TURN LEFT INTO N12, TURN RIGHT INTO ELANDSFONTEIN/FOCHVILLE ROAD, PROCEED AND TURN RIGHT INTO KOKOSI TOWNSHIP, TURN LEFT INTO BEN SHIBURU STREET, PROCEED INTO KOKOSI TAXI RANK, DROP OFF AND LOAD, RETURN BACK INTO ELANDSFONTEIN/FOCHVILLE ROAD, PROCEED TO ZENEX GARAGE DROP OFF AND LOAD, TURN RIGHT INTO STEYN STREET, TURN LEFT INTO SKOOL STREET, PROCEED INTO FOCHVILLE MAIN TAXI RANK, DROP OFF AND LOAD AND BACK THE SAME ROUTE.
- 7.1.1.2. ELANDSRAND GOLD MINE TAXI RANK (Origin), KHUTSONG EXTENSION 3 MAIN TAXI RANK (NXUMALO STREET) (Destination) - GPWRDMWETA1919(1001HC10000E00050430)FROM ELANDSRAND GOLD MINE MAIN TAXI RANK, LOAD, PROCEED AND TURN LEFT INTO BLYVOOR ROAD, AND TURN RIGHT INTO DEELKRAAL (WELDVERDIEND ROAD, PROCEEED AND TURN LEFT INTO DEELKRAAL MAIN ROAD, DROP - OFF AT DEELKRAAL VILLAGE, PROCEED TO DEELKRAAL MAIN TAXI RANK, DROP OFF AND LOAD, AND RETURN BACK ONTO DEELKRAL/WELVERDIEND ROAD, PROCEED AND TURN RIGHT INTO WELVERDIEND/CARLETONVILLE ROAD AND TURN LEFT INTO SEVENTEENTH AVENUE, TURN RIGHT INTO 15TH AVENUE, TURN LEFT INTO SOMPANNE DRIVE, TURN LEFT INTO NZWANZWA DRIVE, AND PROCEED UP TO EXT 3 TAXI RANK, DROP OFF, PROCEED TO CARLTONVILLE MAIN TAXI RANK, DROP OFF AND LOAD.

RETURN ROUTE, FROM CARLTONVILLE MAIN TAXI RANK, TURN RIGHT INTO OSMIUM STREET, TURN RIGHT INTO KAOLINE STREET, PROCEED AND TURN LEFT INTO DOLLOMITE STREET, TURN RIGHT INTO R501, TURN LEFT INTO BLYVOOR ROAD, PROCEED TO NEW VILLAGE, DROP OFF AND LOAD, PROCEED TO BLYVOOR SPAR DROP OFF AND LOAD, PROCEDD TO ELLANDSRAND MINE, DROP OFF AND LOAD AT MAIN TAXI RANK, PROCEED TO WEDELA ON WEDELA/ELANDSRAND MINE ROAD. ENTER WEDELA AT SECOND AVENUE, TURN RIGHT INTO THIRD AVENUE, TURN LEFT INTO FIRST AVENUE, ENTER THE WEDELA MAIN TAXI RANK

- 7.1.1.3. ELANDSRAND GOLD MINE TAXI RANK (Origin), CARLETONVILLE MAIN TAXI RANK (Destination) -GPWRDMWETA1903(1001HC10000M00050431)FROM ELANDSRAND TAXI RANK, LOAD, PROCEED AND TURN RIGHT INTO BLYVOOR ROAD, DROP OFF AND LOAD AT BLYVOOR SPAR, PROCEED TO NEW VILLAGE, DROP OFF AND LOAD, PROCEED AND PASS BLYVOOR LAERSKOOL AND POST OFFICE, TURN RIGHT INTO R501 TURN LEFT INTO DOLOMITE STREET, TURN RIGHT INTO KAOLIN STREET, TURN LEFT AT OLD OK STORE, TURN RIGHT INTO ONYX DRIVE, PROCEED AND TURN RIGHT INTO CARLTONVILLE MAIN TAXI RANK, DROP OFF AND LOAD AND BACK THE SAME ROUTE.
- 7.1.1.4. WEDELA MAIN TAXI RANK (Origin), CARLETONVILLE MAIN TAXI RANK (Destination) -GPWRDMWETA1902(10000B10000M00050432)FROM WEDELA MAIN TAXI RANK, LOAD PROCEED TO ELANDSRAND, TURN RIGHT INTO BLYVOOR ROAD, DROP OFF AND LOAD, PROCEED PASS BLYVOOR MINES, TURN RIGHT INTO R501 TURN LEFT INTO DOLOMITE STREET, TURN RIGHT INTO KAOLIN STREET, TURN LEFT AT OLD OK STORE, TURN RIGHT INTO ONYX DRIVE, TURN RIGHT INTO CARLTONVILLE MAIN TAXI RANK, DROP OFF AND LOAD AND BACK THE SAME ROUTE
- 7.1.1.5. WEDELA MAIN TAXI RANK (Origin), FOCHVILLE MAIN TAXI RANK (Destination) -GPWRDMWETA1912(10000B1001HD00050433)FROM WEDELA MAIN TAXI RANK, LOAD, PROCEED PASS EXT-3, PROCEED AND TURN LEFT INTO BLYVOOR ROAD, TURN LEFT INTO N12, PROCEED AND TURN RIGHT INTO ELANDSFONTEIN, FOCHVILLE ROAD, PROCEED AND TURN RIGHT INTO KOKOSI TOWNSHIP, TURN LEFT INTO BEN SHIBURU STREET AND PROCEED TO KOKOSI TAXI RANK, DROP OFF, TURN BACK INTO ELANDSFONTEIN AND FOCHVILLE ROAD, PROCEED TO ZENEX GARAGE, DROP OFF AND LOAD, TURN RIGHT INTO STEYN STREET, TURN LEFT INTO SKOOL STREET, PROCEED INTO FOCHVILLE MAIN TAXI RANK, DROP OFF AND LOAD.RETURN THE SAME ROUTE.
- 7.1.1.6. WEDELA MAIN TAXI RANK (Origin), CARLETONVILLE MAIN TAXI RANK (Destination) -GPWRDMWETA1914(10000B10000M00050434)FROM WEDELA MAIN TAXI RANK, LOAD, PROCEED TO SAVUKA MINE, PASS EKHAYELIHLE RESIDENCE, PROCEED AND TURN LEFT INTO R500, DROP OFF AT LESLEY

WILLIAMS HOSPITAL, PROCEED INTO ANNAN ROAD, DROP OFF AT 007 SHOPPING COMPLEX, PROCEED TO CARLETON JONES HIGH SCHOOL, PROCEED AND TURN LEFT INTO ONYX DRIVE, TURN LEFT INTO CARLTONVILLE MAIN TAXI RANK, DROP OFF AND LOAD AND BACK THE SAME ROUTE ALSO ALTERNATIVE TO ROUTE: GPWRDMWETA1902

7.1.1.7. WEDELA MAIN TAXI RANK (Origin), WESTERN DEEP LEVEL MINE TAXI RANK (Destination) -GPWRDMWETA1904(10000B1001HE00050435)FROM WEDELA MAIN TAXI RANK, LOAD, PROCEED TO WESTERN DEEP LEVELS; MPONENG MINE AND SAVUKA MINE, DROP OFF AND LOAD, PROCEED TO EKHAYELIHLE SETTLEMENT, DROP OFF AND LOAD, PROCEED TO TAUTONA MINE DROP OFF AND LOAD.RETURN THE SAME ROUTE.

1) AOGPGP0126524 2) PM NKOSI 6404205561085	3) 30 LEBOMBO STR, FINSBURY, RANDFONTEIN, 1760
6	RANDFONTEIN TAXI OWNERS ASSOCIATION
4) not available New OL6)	5) 1 x 22 (Seating) Gazette Number: GPGWR367(MBT (21 Feb 2019)

7.1.) Proposed List of Routes

7.1.1.) Minibus taxi-type service

BACK THE SAME ROUTE.

7.1.1.1. RANDFONTEIN STATION MAIN TAXI RANK (Origin), RIETVLEI EXT 1 & 2 TAXI RANK (Destination) -GPWRDMRATOA1605(1001G11001G400050237)REITVLEI 1 FROM RANDFONTEIN STATION MAIN TAXI RANK, LOAD, TURN LEFT INTO RAILWAY STREET, TURN RIGHT INTO 9TH STREET, TURN LEFT INTO MAIN REEF ROAD, TURN RIGHT INTO RAILWAY STREET, TURN RIGHT INTO 9TH STREET, TURN LEFT INTO MAIN REEF ROAD, TURN RIGHT INTO RAILWAY STREET, TURN RIGHT INTO 9TH STREET, TURN LEFT INTO MAIN REEF ROAD, TURN RIGHT INTO SWANNEVUL MAIN TAXI RANK

EXT 2&3, TURN RIGHT INTO SAN PIPER, PROCEED AND TURN LEFT INTO SWANNEVILL MAIN TAXI RANK, DROP OFF AND LOAD. RETURN USING THE SAME ROUTE. REITVLEI 2 FROM RANDFONTEIN STATION MAIN TAXI RANK, LOAD TURN LEFT INTO RAILWAY STREET, TURN RIGHT INTO 9TH STREET, TURN LEFT INTO MAIN REEF ROAD, TURN RIGHT INTO R41 ROAD, PROCEED AND TURN RIGHT INTO BASHAAD AVENUE, DROP OFF, TURN RIGHT INTO THIRD AVENUE, DROP OFF, PROCEED AND TURN LEFT INTO REITVALEI MAIN TAXI RANK, DROP OFF AND LOAD

7.1.1.2. RANDFONTEIN STATION MAIN TAXI RANK (Origin), PARK CITY MAIN TAXI RANK (Johannesburg) (Destination) -GPWRDMRATOA1604(1001G11000Z710050239)DEPARTURE FROM RANDFONTEIN STATION MAIN TAXI RANK, LOAD, TURN LEFT INTO RAILWAY STREET, PROCEED AND TURN RIGHT INTO NINETH STREET PROCEED AND TURN LEFT INTO R28 (MAIN REEF ROAD) UP TO THE ROBOTS, TURN RIGHT INTO R41, PROCEED AND PASS RIETVALLEI, PROCEED PASS LERATONG FOUR-WAY STOP, PROCEED PASS WITPOORTJIE, PROCEED PASS ROODEPOORT, PROCEED PASS ROBERTVILLE DROP OFF, PROCEED HIGHGATE DROP OFF, PROCEED PASS CRISIS STATION DROP OFF, PROCEED PASS LANGLAAGTE STATION, PROCEED PASS FORDSBURG, DROP OFF, PROCEED INTO MARKET STREET, PROCEED PASS WEST STREET DROP OFF, PROCEED PASS SOUR STREET, PROCEED PASS TO LOVEDAY STREET DROP OFF, PROCEED TO RISSIK STREET, DROP OFF, PROCEED TO KERK STREET DROP OFF, PROCEED AND TURN RIGHT INTO DE VILILERS, TURN LEFT INTO WANDERERS MAIN TAXI RANK, DROP OFF AND LOAD.

RETURN FROM PARK CITY TAXI RANK, TURN LEFT INTO WANDERERS STREET LEFT INTO WOLMARANS, PROCEED AND JOIN SMITH STREET, PROCEED AND JOIN M2 WEST, PROCEED TO MAIN REEF ROAD IN ROODEPOORT, PROCEED TO R41 UP TO RANDFONTEIN MAIN REEF ROAD, TURN LEFT INTO R28, TURN RIGHT INTO 8TH STREET TURN LEFT INTO RAILWAY STREET, TURN RIGHT INTO RANDFONTEIN MAIN TAXI RANK.

7.1.1.3. MOHLAKENG MAIN TAXI RANK (@ Four Square shopping complex) (Origin), RANDFONTEIN STATION MAIN TAXI RANK (and Village Street Taxi Rank) (Destination) - GPWRDMRATOA1601(1001FZ1001G000050240)FROM MOHLAKENG FOUR SQUARE MAIN TAXI RANK, LOAD, TURN LEFT INTO RALERATA STREET AND PROCEED THROUGH RALERATA STREET AND TURN LEFT INTO R559, AT 4-WAY STOP TURN RIGHT INTO R28, TURN RIGHT INTO FIRST STREET, PROCEED AND TURN LEFT INTO FEDLER STREET, TURN LEFT INTO RANDFONTEIN STATION MAIN TAXI RANK, DROP OFF AND LOAD. RETURN SAME ROUTE

ALTERNATIVELY AFTER R28, PROCEED AND TURN LEFT INTO SECOND STREET, TURN RIGHT INTO VILLAGE STREET, DROP OFF AND LOAD AT VILLAGE TAXI RANK, PROCEED AND TURN LEFT INTO SUTHERLAND STREET, PROCEED AND TURN RIGHT INTO FEDLER STREET AND TURN LEFT INTO THE RANDFONTEIN STATION MAIN TAXI RANK, DROP OFF AND LOAD.

AND RETURN BACK ON THE SAME ROUTE.

7.1.1.4. MOHLAKENG MAIN TAXI RANK (@ Four Square shopping complex) (Origin), KRUGERSDORP STATION MAIN TAXI RANK (Destination) - GPWRDMRATOA1627(1001FZ1001GA10050242)FROM MOHLAKENG FOUR SQUARE MAIN TAXI RANK, LOAD, TURN LEFT INTO RALERATA STREET, PROCEED AND TURN LEFT INTO R559, PROCEED TO FOURWAY STOP, TURN RIGHT INTO R28, PROCEED AND TURN LEFT INTO FIRST STREET, PROCEED TO T-JUNCTION, TURN RIGHT INTO FEDLER STREET, PROCEED INTO RAILWAY STREET, PROCEED TO DELMAS 3-WAY STOP, TURN LEFT INTO R28, PROCEED PASS UNCLE HARRY'S ROADHOUSE, PROCEED PASS ROBENSON STATION, PROCEED MILLSIDE STATION, DROP OFF AND LOAD, PROCEED TO WESTRAND MINE, DROP OFF AND LOAD, TURN LEFT INTO MONUMENT STREET, PROCEED AND TURN RIGHT INTO STATION STREET, DROP OFF AND LOAD, PROCEED AND TURN LEFT INTO KRUGERSDORP STATION MAIN TAXI RANK, PROCEED AND TURN LEFT INTO MARKET STREET, PROCEED AND TURN LEFT INTO COMMISSIONER STREET, PROCEED TO ACKERMANS STORE DROP OFF, PROCEED AND TURN LEFT INTO MONUMENT STREET, PROCEED TO ACKERMANS STORE DROP OFF, PROCEED AND TURN LEFT INTO MONUMENT STREET, PROCEED TO ACKERMANS STORE DROP OFF, PROCEED AND TURN LEFT INTO MONUMENT STREET, PROCEED TO KRUGERSDORP STATION MAIN TAXI RANK, DROP OFF AND LOAD.

RETURN ON SAME ROUTE

- 7.1.1.5. MOHLAKENG MAIN TAXI RANK (@ Four Square shopping complex) (Origin), GREENHILLS/ RANDGATE MAIN TAXI RANK (Destination) GPWRDMRATOA1624(1001FZ1001G900050244)FROM MOHLAKENG MAIN TAXI RANK AT FOURSQUARE SHOPPING MALL, LOAD, TURN LEFT INTO RALERATA STREET, PROCEED AND EXIT MOHLAKENG TOWNSHIP, TURN LEFT INTO R559, PROCEED AND TURN LEFT INTO R28 PROCEED AND JOIN MAIN REEF ROAD, PROCEED AND PASS RANDFONTEIN TOWN, PROCEED TO CENTRAL SHOPPING COMPLEX, DROP OFF AND LOAD, PROCEED AND TURN RIGHT INTO NOORD STREET, PROCEED OVER THE BRIDGE, PASS HOMESTEAD AVENUE, PROCEED AND TURN RIGHT INTO NOORD STREET, PROCEED OVER THE BRIDGE, PASS HOMESTEAD AVENUE, PROCEED AND TURN LEFT INTO GREENHILL AVENUE, DROP OFF AND LOAD, PROCEED TO GREENHILLS MAIN TAXI RANK, DROP OFF AND LOAD, PROCEED AND TURN RIGHT INTO STEGMAN STREET, DROP OFF AND LOAD, PROCEED AND TURN LEFT INTO LAZAAR STREET, PROCEED INTO 6TH STREET, TURN RIGHT INTO TUBBS STREET, PROCEED AND TURN RIGHT INTO STEGMAN STREET, TURN LEFT, NROCEED AND TURN LEFT, TURN LEFT INTO LAZAAR STREET, PROCEED INTO 6TH STREET, TURN RIGHT INTO TUBBS STREET, PROCEED AND TURN RIGHT INTO SUTHERLAND, PROCEED AND TURN RIGHT INTO RANDFONTEIN STATION MAIN TAXI RANK. RETURN BACK USING SAME ROUTE
- 7.1.1.6. MOHLAKENG MAIN TAXI RANK (@ Four Square shopping complex) (Origin), RANDFONTEIN STATION MAIN TAXI RANK (VIA AUREUS INDUSTRIAL AREA) (Destination) - GPWRDMRATOA1623(1001FZ1001GB00050245)FROM MOHLAKENG MAIN TAXI RANK AT FOUR SQUARE SHOPPING MALL, LOAD, TURN LEFT INTO RALERATA STREET, PROCEED PAST MUNICIPALITY OFFICES, PROCEED EXITING MOHLAKENG LOCATION, TURN LEFT INTO R559, PROCEED AND CROSS R28 FOURWAY-STOP, PROCEED TURN LEFT INTO DODGE STREET, PROCEED TURN LEFT INTO STEYER STREET, PROCEED TO AUREUS, PROCEED TO PANELBEATERS, DROP OFF AND LOAD, PROCEED INTO FEDLER STREET, DROP OFF AND LOAD, PROCEED TURN LEFT INTO THE RANDFONTEIN STATION MAIN TAXI RANK, DROP OFF AND LOAD

ALTERNATIVELY: FROM R559; PROCEED WITH R559 PASS DODGE STREET AND TURN RIGHT INTO BUSSING STREET DROP OFF AND LOAD, PROCEED TO AUREUS, PROCEED AND TURN RIGHT INTO MERCEDES STREET, PROCEED TURN LEFT INTO FEDLER, PROCEED AND TURN LEFT INTO RANDFONTEIN MAIN TAXI RANK, DROP OFF AND LOAD.BACK THE SAME ROUTE

- 7.1.1.7. MOHLAKENG MAIN TAXI RANK (@ Four Square shopping complex) (Origin), COOKE 1,2 & 3 MINE MINI TAXI RANK (Destination) GPWRDMRATOA1622(1001FZ1001G800050248)FROM MOHLAKENG MAIN TAXI RANK AT FOURSQUARE SHOPPING MALL, LOAD, TURN RIGHT INTO RALERATA STREET, PROCEED PASS MUNICIPALITY OFFICES, PROCEED EXITING MOHLAKENG TOWNSHIP, TURN RIGHT INTO ZUURBEKOM ROAD, PROCEED PASS TOEKOMSRUS, PROCEED PASS MOHLAKENG EXTENSION SEVEN, PROCEED TURN RIGHT INTO COOKE 1 MINI TAXI RANK, DROP OFF AND LOAD, AND TURN BACK TO ZUURBEKOM ROAD, TURN RIGHT INTO ZUURBEKOM ROAD, PROCEED TURN RIGHT INTO ZUURBEKOM ROAD, PROCEED TURN RIGHT INTO R28 (WESTONARIA ROAD), PROCEED AND TURN LEFT INTO COOKE 2 MINI TAXI RANK, DROP OFF AND LOAD, PROCEED TO COOKE 3 MINI TAXI RANK AT AND LOAD, PROCEED TO COOKE 3 MINI TAXI RANK AT AND LOAD, PROCEED TO COOKE 3 MINI TAXI RANK AND LOAD, PROCED AND TURN LEFT AND LOAD, PROCEED TO COOKE 3 MI
- 7.1.1.8. MOHLAKENG MINI TAXI RANK (Origin), LERATONG HOSPITAL MAIN TAXI RANK (Destination) -GPWRDMRATOA1603(1001G31001FB10050249)FROM MOHLAKENG MINI RANK AT RALERATA STREET, LOAD, PROCEED TO RALERATA STREET, TURN LEFT INTO R559 AND AT 4-WAY STOP TURN RIGHT INTO R28, PROCEED TO MAIN REEF ROAD, TURN RIGHT INTO LISTER STREET, DROP OFF AND LOAD AT SIR ALBERT HOSPITAL, PROCEED TO BHONGWENI VILLAGE, DROP OFF AND LOAD, PROCEED AND TURN RIGHT INTO OLD MAIN REEF ROAD, PROCEED TO AZAADVILLE, DROP OFF AND LOAD, PROCEED PASS POWER STATION, DROP OFF AND LOAD AT KAGISO MALL, PROCEED, PROCEED UNTILL T-JUNCTION, TURN RIGHT INTO GEBA ROAD, PROCEED TO THE ROBOTS, DROP OFF AND LOAD, TURN LEFT INTO MAIN REEF ROAD. PROCEED AND TURN LEFT INTO ADCOCK ROAD, PROCEED AND TURN LEFT INTO LERATONG HOSPITAL MAIN TAXI RANK, DROP OFF AND LOAD. AND BACK THE SAME ROUTE

ALTERNATIVELY FROM MAIN REEF ROAD, PROCEED PASS LISTER STREET, PROCEED AND TURN RIGHT INTO OLD MAIN REEF ROAD AT UNCLE HARRY'S, PROCEED TO AZAADVILLE, DROP OFF AND LOAD, PROCEED PASS POWER STATION, DROP OFF AND LOAD AT KAGISO MALL, PROCEED, PROCEED UNTILL T-JUNCTION, TURN RIGHT INTO GEBA ROAD, PROCEED TO THE ROBOTS, DROP OFF AND LOAD, TURN LEFT INTO MAIN REEF ROAD. PROCEED AND TURN LEFT INTO ADCOCK ROAD, PROCEED AND TURN LEFT INTO LERATONG HOSPITAL MAIN TAXI RANK, DROP OFF AND LOAD. AND BACK THE SAME ROUTE

AFTER 8:30 AM: DEPARTURE COMMENSES FROM RANDFONTEIN STATION MAIN TAXI RANK AS FOLLOWS: TURN LEFT INTO RAILWAY STREET, PROCEED AND TURN LEFT INTO MAIN REEF ROAD. PROCEED AND TURN RIGHT INTO OLD MAIN REEF, PROCEED TO AZAADVILLE, DROP OFF AND LOAD, PROCEED PASS POWER STATION, DROP OFF AND LOAD AT KAGISO MALL, PROCEED, PROCEED UNTILL T-JUNCTION, TURN RIGHT INTO GEBA ROAD, PROCEED TO THE ROBOTS, DROP OFF AND LOAD, TURN LEFT INTO MAIN REEF ROAD. PROCEED AND TURN LEFT INTO ADCOCK ROAD, PROCEED AND TURN LEFT INTO LERATONG HOSPITAL MAIN TAXI RANK, DROP OFF AND LOAD AND BACK THE SAME ROUTE

- 7.1.1.9. RANDFONTEIN STATION MAIN TAXI RANK (Origin), KRUGERSDORP STATION MAIN TAXI RANK (Destination) -GPWRDMRATOA1619(1001G11001GA10050250)FROM RANDFONTEIN STATION MAIN TAXI RANK, LOAD, TURN LEFT INTO RAILWAY STREET, PROCEED TO DELMAS 3-WAY STOP, TURN LEFT INTO R28 PASS UNCLE HARRY'S ROADHOUSE, DROP OFF AND LOAD, PROCEED TO ROBENSON STATION, DROP OFF AND LOAD, PROCEED TO MILLSIDE, DROP OFF AND LOAD, PROCEED TO WESTRAND MINE, DROP OFF AND LOAD, PROCEED AND TURN LEFT INTO MONUMENT STREET, PROCEED AND TURN RIGHT INTO STATION STREET, PROCEED TO KRUGERSDORP STATION RANK, PROCEED AND TURN LEFT INTO MARKET STREET, DROP OFF, PROCEED AND TURN LEFT INTO COMMISSIONER, PROCEED TO ACKERMANS STORE, DROP OFF, PROCEED AND TURN LEFT INTO MONUMENT STREET, PROCEED TO ACKERMANS STORE, DROP OFF, PROCEED AND TURN LEFT INTO MONUMENT STREET, PROCEED TO ACKERMANS STORE, DROP OFF, PROCEED AND TURN LEFT INTO MONUMENT STREET, PROCEED AND ENTER THE KRUGERSDORP STATION MAIN TAXI RANK, DROP OFF AND LOAD. BACK THE SAME ROUTE
- 7.1.1.1 RANDFONTEIN STATION MAIN TAXI RANK (Origin), WESTGATE SHOPPING MALL MAIN TAXI RANK (Destination) -GPWRDMRATOA1602(1001G11001GC10050251)FROM RANDFONTEIN STATION MAIN TAXI RANK, LOAD, TURN LEFT INTO RAILWAY STREET, TURN LEFT INTO MAIN REEF ROAD R28 AND PROCEED UNTIL ROBOTS, PROCEED AND JOIN WINDSOR ROAD, PROCEED AND TURN RIGHT INTO MAIN REEF ROAD TO ROODEPOORT, TURN LEFT INTO WILGESPRUIT ROAD, TURN RIGHT INTO WESTGATE SHOPPING COMPLEX AND TURN RIGHT AGAIN INTO THE WESTGATE MALL MAIN TAXI RANK, DROP OFF AND LOAD.RETURN USING SAME ROUTE
- 7.1.1.1 RANDFONTEIN STATION MAIN TAXI RANK (Origin), FINSBURY TEMPORARY ALLOCATED TAXI RANK (Destination) - GPWRDMRATOA1612(1001G11001G700050253)FROM RANDFONTEIN STATION MAIN TAXI RANK, LOAD, TURN RIGHT INTO STATION STREET, PROCEED AND TURN LEFT INTO 2ND STREET, PROCEED AND TURN RIGHT INTO FEDLER STREET, PROCEED AND TURN RIGHT INTO MERCEDES ROAD, PROCEED AND TURN RIGHT INTO R559, PROCEED UNTIL FOURWAY-STOP, TURN RIGHT KOPER STREET, TURN LEFT INTO AMATOLA STREET, DROP OFF AND LOAD, PROCEED AND TURN RIGHT INTO BLOUBERG STREET, DROP OFF AND LOAD, PROCEED AND TURN LEFT INTO HEXRIVIER, DROP OFF AND LOAD, PROCEED AND TURN RIGHT INTO DRAKENSBURG STREET, DROP OFF AND LOAD, PROCEED TO MARK STREET PASS FINSBURY TAXI RANK, DROP OFF AND LOAD, PROCEED AND TURN LEFT INTO PEACEHEAVEN TAXI RANK, DROP OFF AND LOAD, TURN RIGHT AND JOIN MARK STREET, PROCEED AND TURN RIGHT INTO STATION STREET, DROP OFF AND LOAD, PROCEED AND TURN LEFT INTO R559, PROCEED PASS HIGHWAY SPAR, DROP OFF AND LOAD, PROCEED TO VLEIKOP, DROP OFF AND LOAD, PROCEED UNTILL MARTINS FUNERAL PARLOUR. RETURN BACK THE SAME ROUTE, THROUGH FINSBURY TEMPORARY ALLOCATED TAXI RANK AND BACK TO RANDFONTEIN STATION MAIN TAXI RANK.
- 7.1.1.1 RANDFONTEIN STATION MAIN TAXI RANK (Origin), WESTONARIA MAIN TAXI RANK (DAVIES STREET) (Destination) - GPWRDMRATOA1618(1001G11000VO10050255)FROM RANDFONTEIN STATION MAIN TAXI RANK, LOAD, TURN RIGHT INTO STATION STREET, PROCEED AND TURN LEFT INTO SUTHERLAND STREET, PROCEED AND TURN RIGHT INTO MAIN REEF ROAD PROCEED EXITING RANDFONTEIN TOWN, PROCEED PASS MOHLAKENG, PROCEED PASS DONALDSON DAM, PROCEED PASS BEKKERSDAL ROAD, PROCEED AND TURN RIGHT INTO EDWARD STREET, DROP OFF, PROCEED TO FOURWAY STOP, DROP OFF, PROCEED PASS FOURWAY STOP, PROCEED INTO EDWARD STREET AND ENTER WESTONARIA MAIN TAXI RANK, DROP OFF AND LOAD.

RETURN ROUTE:

TURN RIGHT INTO FORBES STREET, TURN LEFT INTO BOTHA STREET, TURN RIGHT INTO EDWARDS, AND PROCEED ON SAME ROUTE AS ON FORWARD TRIP FROM HERE ONWARDS.

7.1.1.1 RANDFONTEIN MAIN TAXI RANK (Origin), LENASIA MAIN TAXI RANK (JOHANNESBURG) (Destination) -GPWRDMRATOA1606(1001G51001FY10050256)FROM RANDFONTEIN STATION MAIN TAXI RANK, LOAD, TURN

RIGHT INTO STATION STREET, TURN LEFT INTO SUTHERLAND STREET, PROCEED AND TURN RIGHT INTO R28, PROCEED AND TURN LEFT INTO R559, PROCEED AND TURN RIGHT INTO R558, PROCEED AND TURN LEFT INTO LENASIA ROAD, PROCEED AND CROSS RAILWAY LINE, PROCEED AND TURN RIGHT INTO LENASIA DRIVE, DROP OFF, PROCEED AND TURN LEFT INTO ROSE AVENUE, DROP OFF, TURN LEFT INTO LENASIA MAIN TAXI RANK. DROP OFF AND LOAD.RETURN SAME ROUTE

- 7.1.1.1 RANDFONTEIN STATION MAIN TAXI RANK (Origin), VEREENIGING MAIN TAXI RANK (Destination) -GPWRDMRATOA1611(1001G11001GD10050257)FROM RANDFONTEIN STATION MAIN TAXI RANK, LOAD, TURN RIGHT INTO STATION STREET, TURN LEFT INTO SUTHERLAND STREET, PROCEED AND TURN RIGHT INTO R28, PROCEED PASS MOHLAKENG TOWNSHIP, PROCEED PASS WESTONARIA, PROCEED PASS POORTJIE, PROCEED UNTIL T-JUNCTION, TURN RIGHT INTO GOLDEN HIGHWAY, TURN LEFT INTO MOSHOESHOE STREET IMMEDIATELY TURN RIGHT INTO ADAM ROAD, DROP OFF AND LOAD, PROCEED STRAIGHT TO SEBOKENG ZONE 14, DROP OFF AND LOAD, PROCEED TO VEREENIGING MAIN TAXI RANK ON BASE 24, DROP OFF AND LOAD.RETURN BACK WITH SAME ROUTE.
- 7.1.1.1 RANDFONTEIN STATION MAIN TAXI RANK (Origin), BRANDVLEI MINI TEMPORARY ALLOCATED TAXI RANK (Destination) GPWRDMRATOA1609(1001G11001G600050258)FROM RANDFONTEIN STATION MAIN TAXI RANK, LOAD, TURN RIGHT INTO STATION STREET, TURN LEFT INTO SUTHERLAND STREET, PROCEED TURN LEFT INTO POLLOCK STREET, PROCEED INTO 6TH STREET, PROCEED, TURN RIGHT INTO UNIE STREET IN RANDGATE, DROP OFF AND LOAD, PROCEED TURN LEFT INTO STEGMAN, PROCEED TURN RIGHT INTO BOTHA, PROCEED JOIN R41 PAST MASTER SHOPPING COMPLEX, DROP OFF AND LOAD, PROCEED PAST SUNGATE, DROP OFF AND LOAD, PROCEED PAST ELANDSVLEI DROP OFF AND LOAD, PROCEED PAST RAND RIDGE DROP OFF AND LOAD, PROCEED UP TO FOURWAY STOP, PROCEED PASS BRADVLEI TEMPORARY ALLOCATED TAXI RANK AND TURN LEFT INTO N14, DROP OFF AND LOAD, PROCEED TURN LEFT TO VOLSTRUISE R41, PROCEED PAST BOTHA FARM DROP OFF AND LOAD, RETURN TO BRANVLEI TEMPORARY ALLOCATED TAXI RANK, DROP OFF AND LOAD AND BACK SAME ROUTE TO RANDFONTEIN STATION MAIN TAXI RANK
- 7.1.1.1 RANDFONTEIN STATION MAIN TAXI RANK (Origin), CARLETONVILLE MAIN TAXI RANK (Destination) -GPWRDMRATOA1613(1001G110000M10050259)FROM RANDFONTEIN STATION MAIN TAXI RANK, LOAD, TURN RIGHT INTO STATION STREET, TURN LEFT INTO SUTHERLAND STREET, TURN RIGHT INTO FEDLER, PROCEED AND TURN RIGHT INTO MERCEDES ROAD, PROCEED AND TURN RIGHT INTO R559, PROCEED PASS FINSBURY, PROCEED PASS HIGHWAY SPAR, PROCEED PASS VLEIKOP, PROCEED AND TURN RIGHT INTO R501, PROCEED PASS BLYBANK, PROCEED AND JOIN RAILWAY STREET, PROCEED AND TURN LEFT INTO ANNAN ROAD, PROCEED AND TURN RIGHT AT FOURWAY STOP INTO ONYX DRIVE, TURN LEFT INTO CARLTONVILLE MAIN TAXI RANK, DROP OFF AND LOAD.RETURN USING SAME ROUTE
- 7.1.1.1 RANDFONTEIN STATION MAIN TAXI RANK (Origin), BARAGWANATH MAIN TAXI RANK (JOHANNESBURG) (Destination) - GPWRDMRATOA1620(1001G11001GE10050260)FROM RANDFONTEIN STATION MAIN TAXI RANK, LOAD, TURN RIGHT INTO STATION STREET, TURN LEFT INTO SUTHERLAND, PROCEED AND TURN RIGHT INTO R28, PROCEED AND TURN LEFT INTO R559, PROCEED AND TURN LEFT INTO ROODEPOORT ROAD, PROCEED UNTIL T-JUNCTION, TURN RIGHT INTO R558, PROCEED TO PROTEA GLEN, DROP OFF, PROCEED AND TURN LEFT INTO REDCURREN STREET, DROP OFF, PROCEED INTO NDABA ROAD, PROCEED TO T-JUNCTION, DROP OFF, TURN LEFT INTO OLD POSCHEFSTROOM ROAD, PROCEED AND TURN LEFT INTO BARAGWANATH MAIN TAXI RANK, DROP OFF AND LOAD.

RETURN BACK USING SAME ROUTE.

1) AOGPGP0126535 2) TD MOLAPO 5808135857085 2	 4561 MONAMALADI STREET, KAGISO 2, KRUGERSDORP, 1754 Leratong Randfontein Baragwanath Taxi Association
 not available New OL 6) 	5) 1 x 15 (Seating) Gazette Number: GPGWR367(MBT (21 Feb 2019)

7.1.) Proposed List of Routes

7.1.1.) Minibus taxi-type service

7.1.1.1. LERATONG HOSPITAL MAIN TAXI RANK (Origin), MOHLAKENG MAIN TAXI RANK (@ RALIRATA STREET) (Destination) - GPWRDMLERABATA1102(1001FB1001IB10050837)FROM LERATONG HOSPITAL MAIN TAXI RANK, LOAD, TURN RIGHT INTO ADCOCK ROAD, PROCEED STRAIGHT TO FOURWAY STOP, TURN RIGHT INTO MAIN REEF ROAD, PROCEED STRAIGHT ON MAIN REEF ROAD TO NEW MAIN REEF ROAD TO RANDFONTEIN, TURN LEFT AT THE TOTAL GARAGE INTO CECIL STREET, TURN LEFT INTO MAIN REEF ROAD, PASS LICENSING DEP,

TURN RIGHT INTO PIET UYS STREET, DROP OFF, PROCEED STRAIGHT UNTILL THE ROBOTS, JOIN RALIRATA STREET, PASS MUNICEPAL OFFICES, TURN LEFT INTO INGONYELA STREET. PROCEED STRAIGHT UNTILL FOURWAY STOP, TURN RIGHT INTO MAGALIFA STREET, PROCEED ON MAGALIFA STREET UNTIL THREEWAY STOP, AND TURN RIGHT INTO SELOPE THEMA, PROCEED TO THREE WAY STOP AND TURN LEFT AND JOIN RALIRATA, PORCEED UNTILL FOURWAY STOP AND TURN RIGHT INTO LEBOSA STREET, PROCEED AND TURN RIGHT INTO TURBANAL STREET, PROCEED UNTILL FOURWAY STOP, TURN LEFT INTO NHLAPO STREET, PROCEED ON NHLAPO UNTIL ROBOTS, TURN RIGHT INTO LEMBEDE STREET, PROCEED UNTILL THREE WAY STOP, TURN LEFT INTO TURBENAL STREET, PROCEED AND JOIN RALIRATA STREET, ENTER MOHLAKENG TAXI RANK ON RALIRATA. STREET, DROP OFF AND LOAD.

RETURN THROUGH RALIRATA, TURN LEFT INTO R559, TURN RIGHT INTO R28, PASS CITY CENTER UNTILL DELMAS, ALTERNATIVELY INTO LISTER ROAD OR OLD RANDFONTEIN ROAD, PROCEED ACROSS THE RAILWAY LINE, DROP AND PICK UP NEXT TO AZAADVILLE, PROCEED AND PASS KAGISO EXT 6, DROP OFF AND LOAD AT KAGISO MALL, PASS EXT14 AND 12, DROP OFF AND LOAD, TURN LEFT INTO NEW MAIN REEF ROAD, PROCEED ACROSS EXT 12 ROBOTS, DROP OFF AND LOAD, UNTILL ADCOCK ROBOTS, TURN LEFT AND PROCEED UNTIL LERATONG MAIN TAXI RANK.

- 7.1.1.2. LERATONG HOSPITAL MAIN TAXI RANK (Origin), RANDFONTEIN STATION MAIN TAXI RANK (Destination) -GPWRDMLERABATA1101(1001FB1001G110050838)FROM LERATONG HOSPITAL MAIN TAXI RANK, LOAD, TURN RIGHT INTO ADCOCK ROAD, TURN RIGHT AT ROBOT INTO MAIN REEF ROAD, PICK UP AT THE ROBOTS, PROCEED TO EXT 12, DROP OFF AND LOAD AT THE ROBOTS, PROCEED TO EXT 14, TURN RIGHT INTO OLD RANDFONTEIN ROAD, DROP OFF AND LOAD, PROCEED TO EXTENSION 9, DROP OFF AND LOAD, PROCEED TO FOURWAY STOP AT KAGISO MALL DROP OFF AND LOAD, PROCEED AND PASS NEXT TO AZAADVILLE TOWNSHIP, DROP OFF AND LOAD, PROCEED ACROSS THE RAILWAY LINE, TURN LEFT INTO BONGWENI ROAD, DROP OFF AND LOAD, PROCEED TO SIR ALBERT HOSPITAL, DROP OFF AND LOAD, PROCEED AND TURN LEFT AT THE T-JUNCTION INTO MAIN REEF ROAD, ENTER RANDFONTEIN, PROCEED AND TURN RIGHT INTO SUTHERLAND STREET, PROCEED AND TURN RIGHT INTO STATION STREET AND TURN LEFT INTO RANDFONTEIN STATION MAIN TAXI RANK, DROP OFF AND LOAD. RETURN BACK USING SAME ROUTE
- 7.1.1.3. RANDFONTEIN STATION MAIN TAXI RANK (Origin), BARAGWANATH MAIN TAXI RANK (JOHANNESBURG) (Destination) - GPWRDMLERABATA1103(1001G11001GE10050839)FROM RANDFONTEIN MAIN STATION RANK, LOAD, TURN LEFT INTO SUTHERLAND ROAD, PROCEED TO THE ROBOT, TURN RIGHT INTO MAIN REEF ROAD, PROCEED STRAIGHT PASS RANDFONTEIN LICENSING DEPARTMENT, TURN LEFT AT FOURWAY STOP, TURN LEFT INTO ZULBER ROAD, PROCEED PASS KOOKWAAN MINE, TURN LEFT INTO DOBSONVILLE ROAD, PROCEED UNTILL T-JUNCTIONN, TURN RIGHT INTO ADCOCK R558, PROCEED AND ENTER PROTEA GLEN, DROP OFF, PROCEED PASS THE ROBOT, TURN LEFT INTO RED CURRENT ROAD, PROCEED STRAIGHT UNTIL THREE WAY STOP, TURN RIGHT AND JOIN NDABA ROAD, PROCEED STRAIGHT UNTILL THE ROBOT, TURN LEFT INTO THE OLD POTCHEFSTROOM ROAD AT PROTEA SOUTH, DROP OFF ON DEDICATED STOPS ON THE ROAD, PROCEED TO BARAGWANATH MAIN TAXI RANK, DROP OFF AND LOAD. RETURN USING THE SAME ROUTE.

 7.1.1.4. RANDFONTEIN STATION MAIN TAXI RANK (Origin), PHUMLANI MAIN TAXI RANK (Destination) -GPWRDMLERABATA1104(1001G11001IC00050840)FROM RANDFONTEIN TAXI RANK, LOAD, TURN LEFT INTO SEVENTH AVENUE, PROCEED AND TURN LEFT INTO MAIN REEF ROAD, PROCEED TO DELMAS MILLING COMPANY, DROP OFF, TURN RIGHT INTO LISTER STREET, PROCEED TO SIR ALBERT HOSPITAL, DROP OFF AND LOAD, PROCEED STRAIGHT TO BONGWENI VILLAGE, DROP OFF AND LOAD ALTERNATIVELY: FROM BONGWENI VILLAGE, ENTER PHUMLANI MAIN TAXI RANK, DROP OFF AND LOAD, TURN LEFT INTO MAIN REEF ROAD, PROCEED BACK TO THE RANDFONTEIN TAXI RANK, DROP OFF AND LOAD.

7.1.1.5. LERATON HOSPITAL TAXI RANK (Origin), RANDFONTEIN MAIN TAXI RANK (Destination) -GPWRDMLERABATA1101A(1001H91001G510050831)FROM LERATONG HOSPITAL MAIN TAXI RANK, LOAD, TURN RIGHT INTO ADCOCK RAOD, TURN RIGHT AT ROBOT INTO MAIN REEF ROAD, PICK UP AT THE ROBOTS, PROCEED TO EXT 12 AND DROP OFF AND LOAD AT THE ROBOTS, PROCEED TO EXT 14, TURN RIGHT INTO OLD RANDFONTEIN ROAD, DROP OFF AND LOAD, PROCEED TO EXTENSION 9, DROP OFF AND LOAD, PROCEED TO FOURWAY STOP AT KAGISO MALL DROP OFF AND LOAD, PROCEED AND PASS NEXT TO AZAADVILLE TOWNSHIP, DROP OFF AND LOAD, PROCEED ACROSS THE RAILWAY LINE, TURN LEFT INTO BONGWENI ROAD, PROCEED STRAIGHT TO ROADHOUSE AND TURN LEFT INTO MAIN REEF ROAD ENTER RANDFONTEIN, PROCEED AND TURN RIGHT INTO SUTHERLAND STREET, PROCEED AND TURN RIGHT INTO STATION STREET AND TURN LEFT INTO RANDFONTEIN STATION MAIN RANK, DROP OFF AND LOAD

RETURN SAME ROUTE

1) AOGPGP0126542 2) ZP MAHLANGU 5704105300083	3) PLOT 54, BEUERS NAUDE, SWARTKOP, 1754
5	KRUGERSDORP & DISTRICT TAXI UNION
4) not available New OL6)	5) 1 x 15 (Seating) Gazette Number: GPGWR367(MBT (21 Feb 2019)

7.1.) Proposed List of Routes

7.1.1.) Minibus taxi-type service

7.1.1.1. KRUGERSDORP STATION MAIN TAXI RANK (Origin), Burgersfort Taxi Rank (Destination) -

GPWRDM(KRUDITU)0824(1000CE5000ZA10132917)FROM KAGISO LERATONG MAIN TAXI RANK LOAD, TURN RIGHT INTO ADCOCK STREET, TURN RIGHT INTO MAIN REEF ROAD TO RANDFONTEIN, PROCEED AND TURN RIGHT INTO M13 PROCEED STRAIGHT AND JOIN R28, PROCEED STRAIGHT AND JOIN N1, OFF RAMP INTO ZAMBEZI TURN LEFT INTO MOLOTO ROAD PROCEED AND TURN RIGHT INTO DENNILTON GROBLERSDAL ROAD PROCEED STRAIGHT AND TURN LEFT INTO R25, PROCEED STRAIGHT AND PASS GROBLERSDAL, PASS MOTETEMA, PASS TAFELKOP, PROCEED TO JANE FURSE PROCEED STRAIGHT INTO BURGERSFORT TAXI RANK, DROP OFF AND LOAD

RETURN BACK THE SAME ROUTE.

FROM KRUGERSDORP MAIN TAXI RANK LOAD, PROCEED STRAIGHT INTO FOUNTAIN STREET, TURN RIGHT INTO VON BRANDIS STREET, TURN RIGHT INTO FOURTH AVENUE, TURN LEFT INTO ROBERT BROOM STREET, TURN RIGHT INTO R563, PROCEED INTO FOURWAY STOP, PROCEED AND PASS STERKFONTEIN HOSPITAL, PROCEED STRAIGHT INTO MARUPENG, PROCEED STRAIGHT INTO FESTIVE, PROCEED AND TURN LEFT INTO R560 TO BEKKERSKOOL, PROCEED STRAIGHT INTO SCHUMBURG SCHOOL, PROCEED STRAIGHT AND PASS SKEERPOORT DROP OF AND LOAD, PROCEED AND TURN LEFT INTO R511, TURN RIGHT INTO CROCODILE ROAD, PROCEED STRAIGHT INTO BRITS MAIN TAXI RANK DROP OFF AND LOAD, AND RETURN BACK SAME ROUTE TO KRUGERSDORP MAIN TAXI RANK.

7.1.1.2. KAGISO EXT. 12 TEMPORARY ALLOCATED TAXI RANK (Origin), LUIPAARDSVLEI STATION MAIN TAXI RANK (Destination) - GPWRDMKRUDITU0801(1001GF1000CV00050265)FROM KAGISO EXT.12 TEMPORARY ALLOCATED TAXI RANK, TURN RIGHT INTO GEBA STREET, PROCEED AND PASS MAIN REEF ROAD, LOAD AND OFFLOAD, PROCEED AND TURN LEFT INTO SEBENZISA DRIVE, PROCEED AND TURN RIGHT INTO KAGISO AVENUE, PROCEED TO KAGISO 1, TURN RIGHT INTO DASTILE STREET, PROCEED AND TURN LEFT INTO AINSLIE AVENUE, PROCEED AND TURN LEFT INTO MACLEAN STREET, PROCEE AND TURN RIGHT INTO TUDOR ROAD, PROCEED AND TURN LEFT INTO STATION ROAD, PROCEED AND TURN RIGHT INTO TUDOR ROAD, PROCEED AND TURN LEFT INTO STATION ROAD, PROCEED AND TURN RIGHT INTO WINSOR ROAD, PROCEED AND TURN RIGHT INTO WINSOR ROAD, PROCEED AND TURN MAIN REFF ROAD, PROCEED AND TURN RIGHT INTO BARRAT ROAD, PROCEED AND TURN RIGHT INTO THE LUIPAARDSVLEI STATION MAIN TAXI RANK.

DROP OFF AND PICK UP ALONG THE ROUTE.

RETURN ROUTE THE SAME UNTIL SEBENZISA DRIVE:

TURN RIGHT INTO SEBENZISA DRIVE, PROCEED TO RIVERSIDE, TURN LEFT INTO MOOROSI STREET, PROCEED AND TURN LEFT INTO THEMBA DRIVE, PROCEED AND TURN RIGHT INTO KAGISO AVENUE, PROCEED PASS KAGISO MALL, PROCEED AND PASS OLD RANDFONTEIN ROAD, PROCEED AND PASS KAGISO EXT 9, PROCEED INTO SAN PIPER STREET, PROCEED AND TURN LEFT INTO GEBA STREET, PROCEED AND TURN RIGHT INTO KAGISO EXT. 12 TEMPORARY ALLOCATED TAXI RANK

- 7.1.1.3. KRUGERSDORP MAIN TAXI RANK (Pretoria Street) (Origin), WESTGATE SHOPPING MALL MAIN TAXI RANK (Destination) - GPWRDMKRUDITU0813(1000CD1001GC10050266)FROM KRUGERSDORP MAIN TAXI RANK, TURN LEFT INTO PRETORIA STREET, LEFT INTO MARKET STREET, LEFT INTO R28, RIGHT INTO VOORTREKKERS STREET, PROCEED AND PASS ANTHOS CENTRE, DROP OFF AND LOAD, PROCEED TO MONUMENT MALL, DROP OFF AND LOAD, PROCEED TO WITPOORTJIE STATION, DROP OFF AND LOAD, PROCEED TO WILROGATE, DROP OFF, TURN RIGHT INTO RUHAMAH DRIVE, TURN LEFT INTO BONY-DOONE STREET, TURN LEFT INTO WESTGATE TAXI RANK AND BACK SAME ROUTE.
- 7.1.1.4. KAGISO EXT. 12 TEMPORARY ALLOCATED TAXI RANK (Origin), KRUGERSDORP KEY-WEST SHOPPING CENTER MAIN TAXI RANK (Destination) - GPWRDMKRUDITU0809(1001GF1000CG00050263)FROM KAGISO EXT. 12 TEMPORARY ALLOCATED TAXI RANK, TURN RIGHT INTO GEBA STREET, PROCEED AND PASS MAIN REEF ROAD, LOAD AND OFFLOAD, PROCEED AND TURN LEFT INTO SEBENZISA DRIVE, PROCEED AND TURN RIGHT INTO KAGISO AVENUE, PROCEED TO KAGISO 1, TURN RIGHT INTO DASTILE STREET, PROCEED AND TURN RIGHT INTO AINSLIE AVE, PROCEED AND TURN LEFT INTO MACLEAN STREET, PROCEED AND TURN RIGHT INTO TUDOR ROAD, PROCEED AND TURN LEFT INTO MACLEAN STREET, PROCEED AND TURN RIGHT INTO TUDOR ROAD, PROCEED AND TURN LEFT INTO STATION ROAD, PROCEED AND TURN RIGHT INTO WINSOR ROAD, PROCEED AND TURN LEFT INTO MAIN REEF ROAD, PROCEED AND TURN RIGHT INTO BARRAT ROAD, TURN LEFT RESNICK STREET, PROCEED AND TURN LEFT INTO VOORTREKKER ROAD, PASS MONUMENT MALL, PROCEED AND PASS ATHOS CENTER, PROCEED INTO VILJOEN STREET, TURN RIGHT INTO CECIL KNIGHT STREET, PROCEED AND TURN RIGHT INTO RANT-EN-DAL SHOPPING COMPLEX AT CNR ROBERT BROOM DRIVE AND CECIL KNIGHT STREETS, DROP OFF, TURN LEFT AND RETURN TO CECIL KNIGHT

STREET, PASS VILJOEN STREET, PROCEED AND TURN LEFT INTO KEY-WEST SHOPPING CENTER TAXI RANK.

PICK UP AND DROP OFF ALONG THE ROUTE.

7.1.1.5. KAGISO EXT. 12 TEMPORARY ALLOCATED TAXI RANK (Origin), BOLITONIA MILL STREET DROP OFF POINT (Destination) - GPWRDMKRUDITU0811(1001GF1001GJ00050264)FROM KAGISO EXT. 12 TEMPORARY ALLOCATED TAXI RANK, TURN RIGHT INTO GEBA STREET, PROCEED AND PASS MAIN REEF ROAD, LOAD AND OFFLOAD, PROCEED AND TURN LEFT INTO SEBENZISA DRIVE, PROCEED AND TURN RIGHT INTO KAGISO AVENUE, PROCEED TO KAGISO 1, TURN RIGHT INTO DASTILE STREET, PROCEED AND TURN LEFT INTO AINSLIE AVE, PROCEED AND TURN LEFT INTO MACLEAN STREET, PROCEED AND TURN RIGHT INTO TUDOR ROAD, PROCEED AND TURN LEFT INTO STATION ROAD, PROCEED AND TURN RIGHT INTO WINSOR ROAD, PROCEED AND TURN RIGHT R28 PAARDEKRAAL ROAD, TURN LEFT LUIPAARD STREET, PROCEED AND TURN LEFT INTO MILL STREET DROP OFF POINT,

RETURN TO PRETORIA STREET MAIN TAXI RANK: USING THE FOLLOWING ROUTE: FROM MILL STREET TURN RIGHT TURN RIGHT INTO LUIPAARD STREET, PROCEED AND TURN LEFT INTO KRUGER STREET, TURN LEFT INTO PETORIA STREET, RIGHT INTO THE PRETORIA STREET MAIN RANK.

7.1.1.6. KAGISO (Kagiso Ext) (Origin), Luipaardsvlei (Krugersdorp) (Destination) -

GPWRDM(KRUDITU)0802(135EVF1204SM00132916)FROM KAGISO EXT.12 TEMPORARY ALLOCATED TAXI RANK, LOAD, TURN RIGHT INTO GEBA STREET, PROCEED AND PASS MAIN REEF ROAD, LOAD AND OFFLOAD, PROCEED AND TURN LEFT INTO SEBENZISA DRIVE, PROCEED AND TURN RIGHT INTO KAGISO AVENUE, PROCEED TO KAGISO 1, TURN RIGHT INTO DASTILE STREET, PROCEED AND TURN LEFT INTO AINSLIE AVENUE, PROCEED AND TURN LEFT INTO MACLEAN STREET, PROCEE AND TURN RIGHT INTO TUDOR ROAD, PROCEED AND TURN LEFT INTO STATION ROAD, PROCEED AND TURN RIGHT INTO WINSOR ROAD, PROCEED AND TURN MAIN REEF ROAD, PROCEE AND TURN RIGHT INTO BARRAT ROAD, PROCEED AND TURN RIGHT INTO THE LUIPAARDSVLEI STATION MAIN TAXI RANK, DROP OFF AND LOAD

DROP OFF AND PICK UP ALONG THE ROUTE.

RETURN ROUTE THE SAME UNTIL SEBENZISA DRIVE:

TURN RIGHT INTO SEBENZISA DRIVE, PROCEED TO RIVERSIDE, TURN LEFT INTO MOOROSI STREET, PROCEED AND TURN LEFT INTO THEMBA DRIVE, PROCEED AND TURN RIGHT INTO KAGISO AVENUE, PROCEED PASS KAGISO MALL, PROCEED AND PASS OLD RANDFONTEIN ROAD, PROCEED AND PASS KAGISO EXT 9, PROCEED INTO SAN PIPER STREET, PROCEED AND TURN LEFT INTO GEBA STREET, PROCEED AND TURN RIGHT INTO KAGISO EXT. 12 TEMPORARY ALLOCATED TAXI RANK, DROP OFF AND LOAD.

- 7.1.1.7. KAGISO EXT. 12 TEMPORARY ALLOCATED TAXI RANK (Origin), MONUMENT ATHOS CENTER TEMPORARY TAXI RANK (Destination) - GPWRDMKRUDITU0815(1001GF1001GL00050261)FROM KAGISO EXT. 12 TEMPORARY ALLOCATED TAXI RANK, TURN RIGHT INTO GEBA STREET, PROCEED AND CROSS MAIN REEF ROAD, LOAD AND PROCEED AND TURN LEFT INTO SEBENZISA DRIVE, PROCEED AND TURN RIGHT INTO KAGISO AVENUE, PROCEED TO KAGISO 1, TURN RIGHT INTO DASTILE STREET, PROCEED AND TURN LEFT INTO AINSLIE AVE, PROCEED AND TURN LEFT INTO MACLEAN STREET, PROCEED AND TURN RIGHT INTO TUDOR ROAD, PROCEED AND TURN LEFT INTO STATION ROAD, PROCEED AND TURN RIGHT INTO TUDOR ROAD, PROCEED AND TURN LEFT INTO STATION ROAD, PROCEED AND TURN RIGHT INTO WINSOR ROAD, PROCEED AND TURN LEFT MAIN REEF ROAD, PROCEED AND TURN RIGHT INTO BARRAT ROAD, TURN LEFT RESNICK STREET, PROCEED AND TURN LEFT INTO VOORTREKKER ROAD, PROCEED AND TURN RIGHT INTO ATHOS CENTER TEMPORARY ALLOCATED TAXI RANK.RETURN USING SAME ROUTE.
- 7.1.1.8. KAGISO EXT. 12 TEMPORARY ALLOCATED TAXI RANK (Origin), KRUGERSDORP MAIN TAXI RANK (Pretoria Street) (Destination) GPWRDMKRUDITU0802(1001GF1000CD00050262)FROM KAGISO EXT. 12 TEMPORARY ALLOCATED TAXI RANK, TURN RIGHT INTO GEBA STREET, PROCEED AND PASS MAIN REEF ROAD, LOAD AND OFFLOAD, PROCEED AND TURN LEFT INTO SEBENZISA DRIVE, PROCEED AND TURN RIGHT INTO KAGISO AVENUE, PROCEED TO KAGISO 1, TURN RIGHT INTO DASTILE STREET, PROCEED AND TURN LEFT INTO AINSLIE AVE, PROCEED AND TURN LEFT INTO MACLEAN STREET, PROCEE AND TURN RIGHT INTO TUDOR ROAD, PROCEED AND TURN LEFT INTO STATION ROAD, PROCEED AND TURN RIGHT INTO TUDOR ROAD, DROCEED AND TURN RIGHT INTO R28 PAARDEKRAAL ROAD, TURN LEFT INTO COMMISSIONER STREET, TURN RIGHT INTO FOUNTAIN STREET, PROCEED AND TURN RIGHT INTO PRETORIA STREET, PROCEED AND TURN RIGHT INTO R28 PAARDEKRAAL ROAD, TURN LEFT INTO COMMISSIONER STREET, TURN RIGHT INTO FOUNTAIN STREET, PROCEED AND TURN RIGHT INTO PRETORIA STREET, PROCEED AND TURN RIGHT INTO FOUNTAIN STREET, PROCEED AND TURN RIGHT INTO PRETORIA STREET, PROCEED AND TURN RIGHT INTO FOUNTAIN STREET, PROCEED AND TURN RIGHT INTO PRETORIA STREET, PROCEED AND TURN RIGHT INTO FOUNTAIN STREET, PROCEED AND TURN RIGHT INTO PRETORIA STREET, PROCEED AND TURN RIGHT INTO FOUNTAIN STREET, PROCEED AND TURN RIGHT INTO PRETORIA STREET, PROCEED AND TURN RIGHT INTO FOUNTAIN STREET, PROCEED AND TURN RIGHT INTO PRETORIA STREET, PROCEED AND PROCEED AND TURN RIGHT INTO PRETORIA STREET, PROCEED AND PROCEED AND PROCED

ALTENATIVE ROUTE:

FROM CNR SEBENZISA AND KAGISO DRIVE MINI RANK, TURN LEFT INTO SEBENZISA DRIVE, PROCEED AND PASS KAGISO AVENUE, PROCEED AND TURN LEFT INTO MOOROSI STREET, PROCEED AND TURN LEFT INTO THEMBA DRIVE, PROCEED AND TURN LEFT INTO KAGISO AVENUE, PROCEED AND TURN LEFT INTO OTLEGA DRIVE, PROCEED AND TURN RIGHT INTO K13, PROCEED INTO PAARDEKRAAL DRIVE R28, PROCEED AND TURN LEFT INTO LUIPAARD STREET, PROCEED AND TURN RIGHT INTO MARKET STREET, PROCEED AND TURN LEFT INTO COMMISSIONER STREET, PROCEED AND TURN RIGHT INTO FOUNTAIN STREET, PROCEED AND ENTER THE KRUGERSDORP PRETORIA STREET MAIN TAXI RANK.

- 7.1.1.9. MAIN REEF (R28) (Krugersdorp) (Origin), R375 (Mareetsane) (Destination) -GPWRDM(KRUDITU)0816(135HA8632MQD10132918)FROM LUIPAARDSVLEI (MAIN REEF ROAD) TAXI RANK LOAD, TURN RIGHT MAIN REEF ROAD ONTO R28, TURN INTO DUNCAN, TURN RIGHT INTO BOTHA. PROCEED TO R47, PASS VENTERSDORP VIA COLIGNY, AND TURN RIGHT INTO R505. PROCEED AND TURN LEFT INTO R61 WHICH BECOMES R11. PROCEED AND TURN RIGHT INTO R375. TURN LEFT ONTO GRAVEL ROAD INTO KHUNWANA AND RETURN ON THE SAME ROUTE.
- 7.1.1.1 KRUGERSDORP MAIN TAXI RANK (LUIPAARD STREET) (Origin), BRANDVLEI DROP OFF POINT AT RISING SUN STORE (Destination) - GPWRDMKRUDITU0831(1000CF1001GO00050282)LUIPAARD STREET MAIN TAXI RANK, TURN LEFT INTO LUIPAARDS STREET, PROCEED INTO INDUSTRIAL ROAD, PROCEED LEFT INTO R24, PROCEED TO TARLTON POST OFFICE, LOAD AND OFF LOAD, TURN LEFT INTO R41, PROCEED TO BRANDVLEI RISING SUN SUPERMARKET, DROP OFF AND LOAD, AND RETURN SAME ROUTE TO LUIPAARD STREET MAIN TAXI RANK.RETURN USING SAME ROUTE
- 7.1.1.1 KRUGERSDORP MAIN TAXI RANK (LUIPAARD STREET) (Origin), HEKPOORT TEMPORARY ALLOCATED TAXI RANK (Destination) - GPWRDMKRUDITU0834(1000CF1001GR00050280)FROM KRUGERSDORP MAIN TAXI RANK, LOAD, TURN RIGHT INTO FOUNTAIN STREET, TURN RIGHT INTO FOURTH STREET, TURN LEFT INTO ROBERT BROOM STREET, AND TURN RIGHT INTO R563 TO STERKFONTEIN, DROP OFF AND LOAD, PROCEED TO T-JUNCTION TURN RIGHT INTO R560, PROCEED TO SHAMBECK, DROP OFF AND LOAD, MAKE A U-TURN AND PROCEED WITH R560 TO HEKPOORT TEMPORARY ALLOCATED TAXI RANK. DROP OFF AND LOAD
- 7.1.1.1 KRUGERSDORP MAIN TAXI RANK (Pretoria Street) (Origin), TSHEPISONG TEMPORARY ALLOCATED TAXI RANK (Destination) GPWRDMKRUDITU0828(1000CD1001GN00050281)KRUGERSDORP MAIN TAXI RANK, TURN LEFT INTO PRETORIA STREET, PROCEED AND TURN RIGHT INTO PARDEKRAAL DRIVE AND LEFT INTO WINDSOR ROAD PROCEED AND TURN RIGHT INTO STATION ROAD, TURN RIGHT INTO TUDOR ROAD, LEFT INTO MCLEAN STREET PROCEED AND TURN RIGHT INTO ADCOCK (R558), PROCEED AND TURN RIGHT INTO LERATONG MAIN TAXI RANK, DROP OFF AND TURN RIGHT INTO ADCOCK (R558), PROCEED INTO IMPALA ROAD (R558) TURN RIGHT AT THE SECOND TURN OFF INTO TSHEPISONG, DROP OFF AND LOAD, PROCEED TO EBUMNANDINI, DROP OFF AND LOAD, PROCEED AND TURN RIGHT INTO SANDPIPER STREET, LOAD AND OFF-LOAD, PROCEED TO KAGISO AVENUE, LOAD AND OFF-LOAD, TURN LEFT INTO MARKET STREET, DROP OFF AT KRUGERSDORP LIBRARY, PROCEED AND TURN LEFT INTO COMMISSIONER STREET, DROP OFF AT ACKERMANS, PROCEED AND TURN RIGHT INTO FOUNTAIN STREET, DROP OFF AT ACKERMANS, PROCEED AND TURN RIGHT INTO FOUNTAIN STREET, DROP OFF, TURN RIGHT INTO PRETORIA STREET AND LEFT INTO KRUGERSDORP MAIN TAXI RANK.
- 7.1.1.1 KRUGERSDORP STATION MAIN TAXI RANK (Origin), HEUNINGKLIP TEMPORARY ALLOCATED TAXI RANK (Pineheaven Loading Area) (Destination) - GPWRDMKRUDITU0833(1000CE1001GQ00050278)FROM KRUGERSDORP MAIN TAXI RANK, LOAD, TURN LEFT INTO FOUNTAIN STREET PROCEED INTO PRETORIA STREET, TURN LEFT INTO MARKET STREET, PROCEED AND TURN LEFT INTO PAARDEKRAAL ROAD, PROCEED STRAIGHT INTO R28, PROCEED TO PINEHEAVEN, TURN INTO N14, PROCEED TO HEUNINGKLIP, DROP OFF AND LOAD, PROCEED TO KROMDRAAI, MAKE A U-TURN AND RETURN BACK TO PINEHEAVEN TEMPORARY ALLOCATED TAXI RANK.

RETURN BACK USING SAME ROUTE.

- 7.1.1.1 KRUGERSDORP MAIN TAXI RANK (LUIPAARD STREET) (Origin), KROMDRAAI TEMPORARY ALLOCATED TAXI RANK (Destination) - GPWRDMKRUDITU0832(1000CF1001GP00050279)FROM KRUGERSDORP MAIN TAXI RANK, LOAD, TURN RIGHT INTO FOUNTAIN STREET, TURN RIGHT INTO FOURTH STREET, TURN LEFT INTO ROBERT BROOM STREET, AND TURN RIGHT INTO R563 TO STERKFONTEIN, DROP OFF AND LOAD, PROCEED AND TURN RIGHT INTO KROMDRAAI ROAD, PROCEED INTO KROMDRAAI TEMPORARY ALLOCATED TAXI RANK. DROP OFF AND LOAD. RETURN BACK USING SAME ROUTE.
- 7.1.1.1 KRUGERSDORP KEY-WEST SHOPPING CENTER MAIN TAXI RANK (Origin), CARLETONVILLE MAIN TAXI RANK (Destination) GPWRDMKRUDITU0830(1000CG10000M10050276)FROM KEY-WEST TAXI RANK, TURN INTO PAARDEKRAAL AVENUE, PROCEED AND TURN RIGHT INTO WINDSOR ROAD, PROCEED INTO MAIN REEF ROAD, PROCEED AND TURN RIGHT INTO R559, PROCEED AND PASS FINSBURY, PROCEED AND PASS THE HIGHWAY SPAR, PROCEED AND PASS VLEIKOP, PROCEED AND TURN RIGHT INTO R501, PROCEED PASS BLYBANK, PROCEED AND PASS RAILWAY STREET, PROCEED AND TURN LEFT INTO ANNAN ROAD, PROCEED AND TURN RIGHT INTO ONYX, PROCEED AND TURN LEFT INTO CARLTONVILLE MAIN TAXI RANK.

RETURN USING THE SAME ROUTE

- 7.1.1.1 KEY-WEST TEMPORARY ALLOCATRED TAXI RANK (KRUGERSDORP) (Origin), BEKKERSDAL MAIN TAXI RANK (WESTONARIA) (Destination) - GPWRDMKRUDITU0821(1001GS10001410050277)FROM KRUGERSDORP (KEY-WEST) TEMPORARY ALLOCATED TAXI RANK, TURN RIGHT PAARDEKRAAL DRIVE, TURN RIGHT INTO WINDSOR ROAD, R28, PROCEED INTO MAIN REEF ROAD, PROCEED TO RANDFONTEIN, PROCEED AND TURN LEFT INTO KGOMOYATLHABA, PROCEED TO BEKKERSDAL MAIN TAXI RANK AND BACK ON THE SAME ROUTE TO KRUGERSDORP (KEY-WEST) TEMPORARY ALLOCATED TAXI RANK. RETURN BACK THE SAME ROUTE
- 7.1.1.1 KRUGERSDORP STATION MAIN TAXI RANK (Origin), PARK CITY MAIN TAXI RANK (Johannesburg) (Destination) -GPWRDMKRUDITU0814(1000CE1000Z710050274)KRUGERSDORP STATION TAXI RANK, TURN RIGHT INTO MARKET STREET, PROCEED AND TURN RIGHT INTO LUIPAARD STREET, PROCEED INTO COMMISSIONER, TURN LEFT INTO BARRATT ROAD, PROCEED PASS LUIPAARDSVLEI STATION, PROCEED AND TURN RIGHT INTO VOORTREKKER ROAD, PROCEED INTO ONDEKKERS ROAD, PROCEED PASS WILROGATE, PROCEED PASS WESTGATE SHOPPING CENTRE, PROCEED AND DROP OFF AND LOAD AT HORIZON VIEW, PROCEED DROP OFF AND LOAD AT FLORIDA JUNCTION, PROCEED AND DROP OFF AND LOAD AT HORIZON VIEW, PROCEED AND PASS HENDRIK POTGIETER INTERSECTION, PROCEED TO NEWLANDS, BRIXTON, OFF-LOAD. PROCEED TO BRAAMFONTEIN INTO SMITH STREET, TURN RIGHT INTO HARRISON STREET, PROCEED AND TURN LEFT INTO DEVILLIERS STREET, PROCEED AND TURN LEFT INTO WANDERERS STREET, TURN LEFT INTO PARK CITY MAIN TAXI RANK.

RETURN ROUTE

TURN RIGHT INTO WANDERERS STREET, TURN RIGHT INTO DEVILLIERS STREET, RIGHT INTO RISSIK STREET, PROCEED AND TURN LEFT INTO WOLMARANS STREET, PROCEED TO BRAAMFONTEIN, BRIXTON, NEWLANDS, DROP OFF AND LOAD, PROCEED INTO ONDEKKERS ROAD, FLORA CENTRE, DROP OFF AND LOAD, FLORIDA JUNCTION, DROP OFF AND LOAD, HORIZON VIEW, DROP OFF AND LOAD, PROCEED TO WESTGATE SHOPPING CENTRE, DROP OFF, PROCEED TO WILROGATE, DROP OFF, PROCEED TO WITPOORTJIE STATION, DROP OFF, PROCEED AND TURN LEFT INTO BARRATT ROAD, PROCEED TO LUIPAARDSVLEI STATION, DROP OFF, PROCEED AND TURN RIGHT INTO COMMISSIONER STREET, TURN LEFT INTO LUIPAARD STREET, TURN LEFT INTO MARKET STREET AND LEFT INTO KRUGERSDORP STATION MAIN TAXI RANK.

- 7.1.1.1 KRUGERSDORP MAIN TAXI RANK (LUIPAARD STREET) (Origin), MAGALIESBURG MAIN TAXI RANK (Destination) -GPWRDMKRUDITU0812(1000CF1001GK00050275)LUIPAARD STREET MAIN TAXI RANK LEFT INTO LUIPAARD STREET INTO INDUSTRIA STREET, LEFT INTO R24, PROCEED TO TARLTON, DROP OFF AND LOAD, PROCEED TO ORIENT, DROP OFF AND LOAD, PROCEED TO MAGALIESBURG MAIN TAXI RANK AND PROCEED AND TURN LEFT TO R509, RIGHT INTO THEMBALETHU STREET, PROCEED INTO BLAAUWBANK (MOGALE TOWNSHIP) DROP OFF ONLY AND LOAD ON RETURN TO THE MAGALIESBURG MAIN RANK AND RETURN THE SAME ROUTE, DROP OFF AND LOAD TO LUIPAARD STREET MAIN TAXI RANK. RETURN SAME ROUTE
- 7.1.1.1 KRUGERSDORP MAIN TAXI RANK (Pretoria Street) (Origin), MULDERSDRIFT KOEDOE CAFE TEMPORARY ALLOCATED TAXI RANK (Destination) - GPWRDMKRUDITU0804(1000CD1001GG00050272)KRUGERSDORP PRETORIA STREET TAXI RANK, TURN LEFT INTO PRETORIA STREET, LEFT INTO MARKET STREET PROCEED ONTO THE R28 KADIMA COUNTRY CLUB, DROP OFF AND LOAD, PROCEED TO CHANCLIFF, DROP OFF, PROCEED TO PINEHAVEN GARAGE, DROP OFF AND LOAD, PROCEED AND OFFRAMP AND TURN RIGHT INTO OLD PRETORIA ROAD TO MULDER'S DRIFT CBD, DROP OFF AND LOAD, PROCEED AND RIGHT INTO BEYERS NAUDE, TURN LEFT INTO OLD PRETORIA ROAD, PROCEED TO LION PARK, DROP OFF AND LOAD, PROCEED TO KUDOE CAFÉ, DROP OFF AND LOAD.

RETURN ON SAME ROUTE.

7.1.1.2 KRUGERSDORP MAIN TAXI RANK (LUIPAARD STREET) (Origin), KOSTER MAIN TAXI RANK (Destination) -GPWRDMKRUDITU0808(1000CF1001GH00050273)KRUGERSDORP STATION TAXI RANK, TURN RIGHT INTO GEORGE NORTON STREET, TURN RIGHT INTO KRUGER STREET, TURN LEFT INTO LUIPAARD STREET, PROCEED INTO INDUSTRIA STREET, PROCEEDS INTO R24 TO TARLTON PASS MAGALIESBURG, TURN LEFT INTO THE R509, PROCEED PASS DERBY, PROCEED TO KOSTER, PROCEED AND TURN RIGHT INTO TAXI RANK AND

RETURN ON SAME ROUTE DROP OFF AND LOAD ALONG THE ROUTE.

7.1.1.2 KRUGERSDORP STATION MAIN TAXI RANK (Origin), RANDFONTEIN STATION MAIN TAXI RANK (Destination) -GPWRDMKRUDITU0803(1000CE1001G110050267)FROM KRUGERSDORP STATION TAXI RANK, TURN RIGHT INTO GEORGE NORTON STREET, TURN RIGHT INTO KRUGER STREET AND LEFT INTO MONUMENT STREET, TURN RIGHT INTO R28, DROP OFF AND LOAD AT LINDELANI, PROCEED TO ROAD HOUSE, DROP OFF AND

LOAD PROCEED TO DELMAS MILLING COMPANY, DROP OFF AND LOAD, RIGHT INTO CEMETERY STREET, TURN LEFT INTO RAILWAY STREET PROCEED TO RANDFONTEIN STATION TAXI RANK AND

BACK THE SAME ROUTE TO KRUGERSDORP STATION TAXI RANK.

7.1.1.2 KRUGERSDORP MAIN TAXI RANK (LUIPAARD STREET) (Origin), MAGALIESBURG MAIN TAXI RANK (Destination) -GPWRDMKRUDITU0806(1000CF1001GK00050268)FROM LUIPAARD STREET MAIN TAXI RANK, TURN LEFT INTO LUIPAARD STREET INTO INDUSTRIA STREET, TURN LEFT INTO R24 PROCEED TO TARLTON, DROP OFF AND LOAD, PROCEED TO ORIENT, DROP OFF AND LOAD, PROCEED TO MAGALIESBURG TAXI RANK.

RETURN SAME ON ROUTE

1) AOGPGP0126549 2) PRUDENCE NICOLE MNGUNI	 04 BOUKENHOUT VILLAS, EIKEPERK,
9 8510190652081	RANDFONTEIN, 1759
4) not available New OL	5) 1 x 15 (Seating)
6)	Gazette Number: GPGWR367(MBT (21 Feb 2019)

7.1.) Proposed List of Routes

7.1.1.) Scholar Transport

- 7.1.1.1. Area of Operation From Holding/Parking area in no. 04 Boekenhout Villas, Ranfontein to Randfontein Primary School and to F.J.L Wellis School to points within the Rand West Local Municipality. GPBRCEDUMNGUNIPN(GPGPBRCEDUMNG0307486)From Holding/Parking area in no. 04 Boekenhout Villas, Ranfontein to Randfontein Primary School and to F.J.L Wellis School to points within the Rand West Local Municipality.
- 7.1.2.) Charter service

7.1.2.1. Johannesburg Other (Johannesburg South) (Origin), Johannesburg Other (Johannesburg South) (Destination) -GPBRCCHARTER(12059J12059J00204008)The conveyance : Charter type service. National Route code:

Board route code:

Destination: To points with a common destination within the boundaries of the Republic of South Africa and back to points within the province of Gauteng.

Origin: From points situated within the Province of Gauteng.

Description: Trips must be between points situated within the Province of Gauteng to points with a common destination within the boundaries of the Republic of South Africa and transporting the same group back to the starting points within the Province of Gauteng.

Time Tables: Pre-arranged trips.

1) AOGPGP0126550 2) ZP MAHLANGU 5704105300083	3) PLOT 54, BEUERS NAUDE, SWARTKOP, 1754
2	KRUGERSDORP & DISTRICT TAXI UNION
4) not available New OL6)	5) 1 x 15 (Seating) Gazette Number: GPGWR367(MBT (21 Feb 2019)

7.1.) Proposed List of Routes

7.1.1.) Minibus taxi-type service

- 7.1.1.1. KRUGERSDORP MAIN TAXI RANK (LUIPAARD STREET) (Origin), KROMDRAAI TEMPORARY ALLOCATED TAXI RANK (Destination) - GPWRDMKRUDITU0832(1000CF1001GP00050279)FROM KRUGERSDORP MAIN TAXI RANK, LOAD, TURN RIGHT INTO FOUNTAIN STREET, TURN RIGHT INTO FOURTH STREET, TURN LEFT INTO ROBERT BROOM STREET, AND TURN RIGHT INTO R563 TO STERKFONTEIN, DROP OFF AND LOAD, PROCEED AND TURN RIGHT INTO KROMDRAAI ROAD, PROCEED INTO KROMDRAAI TEMPORARY ALLOCATED TAXI RANK. DROP OFF AND LOAD. RETURN BACK USING SAME ROUTE.
- 7.1.1.2. KRUGERSDORP MAIN TAXI RANK (LUIPAARD STREET) (Origin), HEKPOORT TEMPORARY ALLOCATED TAXI RANK (Destination) - GPWRDMKRUDITU0834(1000CF1001GR00050280)FROM KRUGERSDORP MAIN TAXI RANK, LOAD, TURN RIGHT INTO FOUNTAIN STREET, TURN RIGHT INTO FOURTH STREET, TURN LEFT INTO ROBERT BROOM STREET, AND TURN RIGHT INTO R563 TO STERKFONTEIN, DROP OFF AND LOAD, PROCEED TO T-JUNCTION TURN RIGHT INTO R560, PROCEED TO SHAMBECK, DROP OFF AND LOAD, MAKE A U-TURN AND PROCEED WITH R560 TO HEKPOORT TEMPORARY ALLOCATED TAXI RANK. DROP OFF AND LOAD
- 7.1.1.3. KEY-WEST TEMPORARY ALLOCATRED TAXI RANK (KRUGERSDORP) (Origin), BEKKERSDAL MAIN TAXI RANK (WESTONARIA) (Destination) GPWRDMKRUDITU0821(1001GS10001410050277)FROM KRUGERSDORP

(KEY-WEST) TEMPORARY ALLOCATED TAXI RANK, TURN RIGHT PAARDEKRAAL DRIVE, TURN RIGHT INTO WINDSOR ROAD, R28, PROCEED INTO MAIN REEF ROAD, PROCEED TO RANDFONTEIN, PROCEED AND TURN LEFT INTO KGOMOYATLHABA, PROCEED TO BEKKERSDAL MAIN TAXI RANK AND BACK ON THE SAME ROUTE TO KRUGERSDORP (KEY-WEST) TEMPORARY ALLOCATED TAXI RANK. RETURN BACK THE SAME ROUTE

7.1.1.4. KRUGERSDORP STATION MAIN TAXI RANK (Origin), HEUNINGKLIP TEMPORARY ALLOCATED TAXI RANK (Pineheaven Loading Area) (Destination) - GPWRDMKRUDITU0833(1000CE1001GQ00050278)FROM KRUGERSDORP MAIN TAXI RANK, LOAD, TURN LEFT INTO FOUNTAIN STREET PROCEED INTO PRETORIA STREET, TURN LEFT INTO MARKET STREET, PROCEED AND TURN LEFT INTO PAARDEKRAAL ROAD, PROCEED STRAIGHT INTO R28, PROCEED TO PINEHEAVEN, TURN INTO N14, PROCEED TO HEUNINGKLIP, DROP OFF AND LOAD, PROCEED TO KROMDRAAI, MAKE A U-TURN AND RETURN BACK TO PINEHEAVEN TEMPORARY ALLOCATED TAXI RANK.

RETURN BACK USING SAME ROUTE.

- 7.1.1.5. KRUGERSDORP MAIN TAXI RANK (LUIPAARD STREET) (Origin), MAGALIESBURG MAIN TAXI RANK (Destination) -GPWRDMKRUDITU0812(1000CF1001GK00050275)LUIPAARD STREET MAIN TAXI RANK LEFT INTO LUIPAARD STREET INTO INDUSTRIA STREET, LEFT INTO R24, PROCEED TO TARLTON, DROP OFF AND LOAD, PROCEED TO ORIENT, DROP OFF AND LOAD, PROCEED TO MAGALIESBURG MAIN TAXI RANK AND PROCEED AND TURN LEFT TO R509, RIGHT INTO THEMBALETHU STREET, PROCEED INTO BLAAUWBANK (MOGALE TOWNSHIP) DROP OFF ONLY AND LOAD ON RETURN TO THE MAGALIESBURG MAIN RANK AND RETURN THE SAME ROUTE, DROP OFF AND LOAD TO LUIPAARD STREET MAIN TAXI RANK. RETURN SAME ROUTE
- 7.1.1.6. KRUGERSDORP KEY-WEST SHOPPING CENTER MAIN TAXI RANK (Origin), CARLETONVILLE MAIN TAXI RANK (Destination) GPWRDMKRUDITU0830(1000CG10000M10050276)FROM KEY-WEST TAXI RANK, TURN INTO PAARDEKRAAL AVENUE, PROCEED AND TURN RIGHT INTO WINDSOR ROAD, PROCEED INTO MAIN REEF ROAD, PROCEED AND TURN RIGHT INTO R559, PROCEED AND PASS FINSBURY, PROCEED AND PASS THE HIGHWAY SPAR, PROCEED AND PASS VLEIKOP, PROCEED AND TURN RIGHT INTO R501, PROCEED PASS BLYBANK, PROCEED AND PASS RAILWAY STREET, PROCEED AND TURN LEFT INTO ANNAN ROAD, PROCEED AND TURN RIGHT INTO ONYX, PROCEED AND TURN LEFT INTO CARLTONVILLE MAIN TAXI RANK.

RETURN USING THE SAME ROUTE

7.1.1.7. KRUGERSDORP MAIN TAXI RANK (LUIPAARD STREET) (Origin), KOSTER MAIN TAXI RANK (Destination) -GPWRDMKRUDITU0808(1000CF1001GH00050273)KRUGERSDORP STATION TAXI RANK, TURN RIGHT INTO GEORGE NORTON STREET, TURN RIGHT INTO KRUGER STREET, TURN LEFT INTO LUIPAARD STREET, PROCEED INTO INDUSTRIA STREET, PROCEEDS INTO R24 TO TARLTON PASS MAGALIESBURG, TURN LEFT INTO THE R509, PROCEED PASS DERBY, PROCEED TO KOSTER, PROCEED AND TURN RIGHT INTO TAXI RANK AND

RETURN ON SAME ROUTE DROP OFF AND LOAD ALONG THE ROUTE.

7.1.1.8. KRUGERSDORP STATION MAIN TAXI RANK (Origin), PARK CITY MAIN TAXI RANK (Johannesburg) (Destination) -GPWRDMKRUDITU0814(1000CE1000Z710050274)KRUGERSDORP STATION TAXI RANK, TURN RIGHT INTO MARKET STREET, PROCEED AND TURN RIGHT INTO LUIPAARD STREET, PROCEED INTO COMMISSIONER, TURN LEFT INTO BARRATT ROAD, PROCEED PASS LUIPAARDSVLEI STATION, PROCEED AND TURN RIGHT INTO VOORTREKKER ROAD, PROCEED INTO ONDEKKERS ROAD, PROCEED PASS WILROGATE, PROCEED PASS WESTGATE SHOPPING CENTRE, PROCEED DROP OFF AND LOAD AT HORIZON VIEW, PROCEED DROP OFF AND LOAD AT FLORIDA JUNCTION, PROCEED AND DROP OFF AND LOAD AT HORIZON VIEW, PROCEED AND PASS HENDRIK POTGIETER INTERSECTION, PROCEED TO NEWLANDS, BRIXTON, OFF-LOAD. PROCEED TO BRAAMFONTEIN INTO SMITH STREET, TURN RIGHT INTO HARRISON STREET, PROCEED AND TURN LEFT INTO DEVILLIERS STREET, PROCEED AND TURN LEFT INTO WANDERERS STREET, TURN LEFT INTO PARK CITY MAIN TAXI RANK.

RETURN ROUTE

TURN RIGHT INTO WANDERERS STREET, TURN RIGHT INTO DEVILLIERS STREET, RIGHT INTO RISSIK STREET, PROCEED AND TURN LEFT INTO WOLMARANS STREET, PROCEED TO BRAAMFONTEIN, BRIXTON, NEWLANDS, DROP OFF AND LOAD, PROCEED INTO ONDEKKERS ROAD, FLORA CENTRE, DROP OFF AND LOAD, FLORIDA JUNCTION, DROP OFF AND LOAD, HORIZON VIEW, DROP OFF AND LOAD, PROCEED TO WESTGATE SHOPPING CENTRE, DROP OFF, PROCEED TO WILROGATE, DROP OFF, PROCEED TO WITPOORTJIE STATION, DROP OFF, PROCEED AND TURN LEFT INTO BARRATT ROAD, PROCEED TO

LUIPAARDSVLEI STATION, DROP OFF, PROCEED AND TURN RIGHT INTO COMMISSIONER STREET, TURN LEFT INTO LUIPAARD STREET, TURN LEFT INTO MARKET STREET AND LEFT INTO KRUGERSDORP STATION MAIN TAXI RANK.

7.1.1.9. KRUGERSDORP MAIN TAXI RANK (LUIPAARD STREET) (Origin), MAGALIESBURG MAIN TAXI RANK (Destination) -GPWRDMKRUDITU0806(1000CF1001GK00050268)FROM LUIPAARD STREET MAIN TAXI RANK, TURN LEFT INTO LUIPAARD STREET INTO INDUSTRIA STREET, TURN LEFT INTO R24 PROCEED TO TARLTON, DROP OFF AND LOAD, PROCEED TO ORIENT, DROP OFF AND LOAD, PROCEED TO MAGALIESBURG TAXI RANK.

RETURN SAME ON ROUTE

7.1.1.1 KRUGERSDORP MAIN TAXI RANK (Pretoria Street) (Origin), MULDERSDRIFT KOEDOE CAFE TEMPORARY ALLOCATED TAXI RANK (Destination) - GPWRDMKRUDITU0804(1000CD1001GG00050272)KRUGERSDORP PRETORIA STREET TAXI RANK, TURN LEFT INTO PRETORIA STREET, LEFT INTO MARKET STREET PROCEED ONTO THE R28 KADIMA COUNTRY CLUB, DROP OFF AND LOAD, PROCEED TO CHANCLIFF, DROP OFF, PROCEED TO PINEHAVEN GARAGE, DROP OFF AND LOAD, PROCEED AND OFFRAMP AND TURN RIGHT INTO OLD PRETORIA ROAD TO MULDER'S DRIFT CBD, DROP OFF AND LOAD, PROCEED AND RIGHT INTO BEYERS NAUDE, TURN LEFT INTO OLD PRETORIA ROAD, PROCEED TO LION PARK, DROP OFF AND LOAD, PROCEED TO KUDOE CAFÉ, DROP OFF AND LOAD.

RETURN ON SAME ROUTE.

- 7.1.1.1 KRUGERSDORP MAIN TAXI RANK (Pretoria Street) (Origin), WESTGATE SHOPPING MALL MAIN TAXI RANK (Destination) - GPWRDMKRUDITU0813(1000CD1001GC10050266)FROM KRUGERSDORP MAIN TAXI RANK, TURN LEFT INTO PRETORIA STREET, LEFT INTO MARKET STREET, LEFT INTO R28, RIGHT INTO VOORTREKKERS STREET, PROCEED AND PASS ANTHOS CENTRE, DROP OFF AND LOAD, PROCEED TO MONUMENT MALL, DROP OFF AND LOAD, PROCEED TO WITPOORTJIE STATION, DROP OFF AND LOAD, PROCEED TO WILROGATE, DROP OFF, TURN RIGHT INTO RUHAMAH DRIVE, TURN LEFT INTO BONY-DOONE STREET, TURN LEFT INTO WESTGATE TAXI RANK AND BACK SAME ROUTE.
- 7.1.1.1 KRUGERSDORP STATION MAIN TAXI RANK (Origin), RANDFONTEIN STATION MAIN TAXI RANK (Destination) -GPWRDMKRUDITU0803(1000CE1001G110050267)FROM KRUGERSDORP STATION TAXI RANK, TURN RIGHT INTO GEORGE NORTON STREET, TURN RIGHT INTO KRUGER STREET AND LEFT INTO MONUMENT STREET, TURN RIGHT INTO R28, DROP OFF AND LOAD AT LINDELANI, PROCEED TO ROAD HOUSE, DROP OFF AND LOAD PROCEED TO DELMAS MILLING COMPANY, DROP OFF AND LOAD, RIGHT INTO CEMETERY STREET,TURN LEFT INTO RAILWAY STREET PROCEED TO RANDFONTEIN STATION TAXI RANK AND

BACK THE SAME ROUTE TO KRUGERSDORP STATION TAXI RANK.

7.1.1.1 KAGISO EXT. 12 TEMPORARY ALLOCATED TAXI RANK (Origin), BOLITONIA MILL STREET DROP OFF POINT (Destination) - GPWRDMKRUDITU0811(1001GF1001GJ00050264)FROM KAGISO EXT. 12 TEMPORARY ALLOCATED TAXI RANK, TURN RIGHT INTO GEBA STREET, PROCEED AND PASS MAIN REEF ROAD, LOAD AND OFFLOAD, PROCEED AND TURN LEFT INTO SEBENZISA DRIVE, PROCEED AND TURN RIGHT INTO KAGISO AVENUE, PROCEED TO KAGISO 1, TURN RIGHT INTO DASTILE STREET, PROCEED AND TURN LEFT INTO AINSLIE AVE, PROCEED AND TURN LEFT INTO MACLEAN STREET, PROCEED AND TURN RIGHT INTO TUDOR ROAD, PROCEED AND TURN LEFT INTO STATION ROAD, PROCEED AND TURN LEFT INTO WINSOR ROAD, PROCEED AND TURN RIGHT R28 PAARDEKRAAL ROAD, TURN LEFT LUIPAARD STREET, PROCEED AND TURN LEFT INTO MILL STREET DROP OFF POINT,

RETURN TO PRETORIA STREET MAIN TAXI RANK: USING THE FOLLOWING ROUTE: FROM MILL STREET TURN RIGHT TURN RIGHT INTO LUIPAARD STREET, PROCEED AND TURN LEFT INTO KRUGER STREET, TURN LEFT INTO PETORIA STREET, RIGHT INTO THE PRETORIA STREET MAIN RANK.

7.1.1.1 KAGISO EXT. 12 TEMPORARY ALLOCATED TAXI RANK (Origin), LUIPAARDSVLEI STATION MAIN TAXI RANK (Destination) - GPWRDMKRUDITU0801(1001GF1000CV00050265)FROM KAGISO EXT.12 TEMPORARY ALLOCATED TAXI RANK, TURN RIGHT INTO GEBA STREET, PROCEED AND PASS MAIN REEF ROAD, LOAD AND OFFLOAD, PROCEED AND TURN LEFT INTO SEBENZISA DRIVE, PROCEED AND TURN RIGHT INTO KAGISO AVENUE, PROCEED TO KAGISO 1, TURN RIGHT INTO DASTILE STREET, PROCEED AND TURN LEFT INTO AINSLIE AVENUE, PROCEED AND TURN LEFT INTO MACLEAN STREET, PROCEE AND TURN RIGHT INTO TUDOR ROAD, PROCEED AND TURN LEFT INTO STATION ROAD, PROCEED AND TURN RIGHT INTO TUDOR ROAD, PROCEED AND TURN LEFT INTO STATION ROAD, PROCEED AND TURN RIGHT INTO WINSOR ROAD, PROCEED AND TURN MAIN REEF ROAD, PROCEE AND TURN RIGHT INTO BARRAT ROAD, PROCEED AND TURN RIGHT INTO THE LUIPAARDSVLEI STATION MAIN TAXI RANK.

DROP OFF AND PICK UP ALONG THE ROUTE.

RETURN ROUTE THE SAME UNTIL SEBENZISA DRIVE:

TURN RIGHT INTO SEBENZISA DRIVE, PROCEED TO RIVERSIDE, TURN LEFT INTO MOOROSI STREET, PROCEED AND TURN LEFT INTO THEMBA DRIVE, PROCEED AND TURN RIGHT INTO KAGISO AVENUE, PROCEED PASS KAGISO MALL, PROCEED AND PASS OLD RANDFONTEIN ROAD, PROCEED AND PASS KAGISO EXT 9, PROCEED INTO SAN PIPER STREET, PROCEED AND TURN LEFT INTO GEBA STREET, PROCEED AND TURN RIGHT INTO KAGISO EXT. 12 TEMPORARY ALLOCATED TAXI RANK

7.1.1.1 KAGISO EXT. 12 TEMPORARY ALLOCATED TAXI RANK (Origin), KRUGERSDORP MAIN TAXI RANK (Pretoria Street) (Destination) - GPWRDMKRUDITU0802(1001GF1000CD00050262)FROM KAGISO EXT. 12 TEMPORARY ALLOCATED TAXI RANK, TURN RIGHT INTO GEBA STREET, PROCEED AND PASS MAIN REEF ROAD, LOAD AND OFFLOAD, PROCEED AND TURN LEFT INTO SEBENZISA DRIVE, PROCEED AND TURN RIGHT INTO KAGISO AVENUE, PROCEED TO KAGISO 1, TURN RIGHT INTO DASTILE STREET, PROCEED AND TURN LEFT INTO AINSLIE AVE, PROCEED AND TURN LEFT INTO MACLEAN STREET, PROCEE AND TURN RIGHT INTO TUDOR ROAD, PROCEED AND TURN LEFT INTO STATION ROAD, PROCEED AND TURN RIGHT INTO TUDOR ROAD, DROCEED AND TURN RIGHT INTO R28 PAARDEKRAAL ROAD, TURN LEFT INTO COMMISSIONER STREET, TURN RIGHT INTO FOUNTAIN STREET, PROCEED AND TURN RIGHT INTO PRETORIA STREET, TURN RIGHT INTO FOUNTAIN STREET, PROCEED AND TURN RIGHT INTO PRETORIA STREET, PROCEED AND TURN RIGHT INTO R28 PAARDEKRAAL ROAD, TURN LEFT INTO COMMISSIONER STREET, TURN RIGHT INTO FOUNTAIN STREET, PROCEED AND TURN RIGHT INTO PRETORIA STREET, PROCEED AND TURN RIGHT INTO FOUNTAIN STREET, PROCEED AND TURN RIGHT INTO PRETORIA STREET, PROCEED AND TURN RIGHT INTO FOUNTAIN STREET, PROCEED AND TURN RIGHT INTO PRETORIA STREET, PROCEED AND TURN RIGHT INTO FOUNTAIN STREET, PROCEED AND TURN RIGHT INTO PRETORIA STREET, PROCEED AND TURN RIGHT INTO FOUNTAIN STREET, PROCEED AND TURN RIGHT INTO PRETORIA STREET, PROCEED AND TURN RIGHT INTO FOUNTAIN STREET, PROCEED AND TURN RIGHT INTO PRETORIA STREET, PROCEED AND TURN RIGHT INTO FOUNTAIN STREET, PROCEED AND TURN RIGHT INTO PRETORIA STREET, PROCEED AND TURN RIGHT INTO PRETORIA STREET, PROCEED AND FOUNTAIN FOUNTAIN STREET, PROCEED AND TURN RIGHT INTO PRETORIA STREET, PROCEED AND FOUNTAIN FOUNTAIN STREET, PROCEED AND TURN RIGHT INTO PRETORIA STREET, PROCEED AND FOUNTAIN FOUNTAIN STREET, PROCEED AND FOUNTAIN FOUNTAIN FOUNTAIN STREET, PROCEED AND FOUNTAIN FOUNTAIN

ALTENATIVE ROUTE:

FROM CNR SEBENZISA AND KAGISO DRIVE MINI RANK, TURN LEFT INTO SEBENZISA DRIVE, PROCEED AND PASS KAGISO AVENUE, PROCEED AND TURN LEFT INTO MOOROSI STREET, PROCEED AND TURN LEFT INTO THEMBA DRIVE, PROCEED AND TURN LEFT INTO KAGISO AVENUE, PROCEED AND TURN LEFT INTO OTLEGA DRIVE, PROCEED AND TURN RIGHT INTO K13, PROCEED INTO PAARDEKRAAL DRIVE R28, PROCEED AND TURN LEFT INTO LUIPAARD STREET, PROCEED AND TURN RIGHT INTO MARKET STREET, PROCEED AND TURN LEFT INTO COMMISSIONER STREET, PROCEED AND TURN RIGHT INTO FOUNTAIN STREET, PROCEED AND TURN RIGHT INTO FOUNTAIN STREET, PROCEED AND TURN RIGHT INTO PRETORIA STREET, PROCEED AND ENTER THE KRUGERSDORP PRETORIA STREET MAIN TAXI RANK.

7.1.1.1 KAGISO EXT. 12 TEMPORARY ALLOCATED TAXI RANK (Origin), KRUGERSDORP KEY-WEST SHOPPING CENTER MAIN TAXI RANK (Destination) - GPWRDMKRUDITU0809(1001GF1000CG00050263)FROM KAGISO EXT. 12 TEMPORARY ALLOCATED TAXI RANK, TURN RIGHT INTO GEBA STREET, PROCEED AND PASS MAIN REEF ROAD, LOAD AND OFFLOAD, PROCEED AND TURN LEFT INTO SEBENZISA DRIVE, PROCEED AND TURN RIGHT INTO KAGISO AVENUE, PROCEED AND TURN LEFT INTO SEBENZISA DRIVE, PROCEED AND TURN RIGHT INTO KAGISO AVENUE, PROCEED AND TURN LEFT INTO MACLEAN STREET, PROCEED AND TURN RIGHT INTO AINSLIE AVE, PROCEED AND TURN LEFT INTO MACLEAN STREET, PROCEED AND TURN RIGHT INTO TUDOR ROAD, PROCEED AND TURN LEFT INTO STATION ROAD, PROCEED AND TURN RIGHT INTO WINSOR ROAD, PROCEED AND TURN LEFT INTO MAIN REEF ROAD, PROCEED AND TURN RIGHT INTO BARRAT ROAD, TURN LEFT RESNICK STREET, PROCEED AND TURN LEFT INTO VILJOEN STREET, TURN RIGHT INTO CECIL KNIGHT STREET, PROCEED AND TURN RIGHT INTO RANT-EN-DAL SHOPPING COMPLEX AT CNR ROBERT BROOM DRIVE AND CECIL KNIGHT STREETS, DROP OFF, TURN LEFT AND RETURN TO CECIL KNIGHT STREET, PASS VILJOEN STREET, PROCEED AND TURN LEFT INTO KEY-WEST SHOPPING CENTER TAXI RANK.

PICK UP AND DROP OFF ALONG THE ROUTE.

7.1.1.1 KAGISO EXT. 12 TEMPORARY ALLOCATED TAXI RANK (Origin), MONUMENT ATHOS CENTER TEMPORARY TAXI RANK (Destination) - GPWRDMKRUDITU0815(1001GF1001GL00050261)FROM KAGISO EXT. 12 TEMPORARY ALLOCATED TAXI RANK, TURN RIGHT INTO GEBA STREET, PROCEED AND CROSS MAIN REEF ROAD, LOAD AND PROCEED AND TURN LEFT INTO SEBENZISA DRIVE, PROCEED AND TURN RIGHT INTO KAGISO AVENUE, PROCEED TO KAGISO 1, TURN RIGHT INTO DASTILE STREET, PROCEED AND TURN LEFT INTO AINSLIE AVE, PROCEED AND TURN LEFT INTO MACLEAN STREET, PROCEED AND TURN RIGHT INTO TUDOR ROAD, PROCEED AND TURN LEFT INTO STATION ROAD, PROCEED AND TURN RIGHT INTO WINSOR ROAD, PROCEED AND TURN LEFT MAIN REEF ROAD, PROCEED AND TURN RIGHT INTO WINSOR ROAD, PROCEED AND TURN LEFT MAIN REEF ROAD, PROCEED AND TURN RIGHT INTO WINSOR ROAD, PROCEED AND TURN LEFT MAIN REEF ROAD, PROCEED AND TURN RIGHT INTO BARRAT ROAD, TURN LEFT RESNICK STREET, PROCEED AND TURN LEFT INTO VOORTREKKER ROAD, PROCEED AND TURN RIGHT INTO ATHOS CENTER TEMPORARY ALLOCATED TAXI RANK.RETURN USING SAME ROUTE.

7.1.1.1 KRUGERSDORP STATION MAIN TAXI RANK (Origin), Burgersfort Taxi Rank (Destination) -GPWRDM(KRUDITU)0824(1000CE5000ZA10132917)FROM KAGISO LERATONG MAIN TAXI RANK LOAD, TURN RIGHT INTO ADCOCK STREET, TURN RIGHT INTO MAIN REEF ROAD TO RANDFONTEIN, PROCEED AND TURN RIGHT INTO M13 PROCEED STRAIGHT AND JOIN R28, PROCEED STRAIGHT AND JOIN N1, OFF RAMP INTO ZAMBEZI TURN LEFT INTO MOLOTO ROAD PROCEED AND TURN RIGHT INTO DENNILTON GROBLERSDAL ROAD PROCEED STRAIGHT AND TURN LEFT INTO R25, PROCEED STRAIGHT AND PASS GROBLERSDAL, PASS MOTETEMA, PASS TAFELKOP, PROCEED TO JANE FURSE PROCEED STRAIGHT INTO BURGERSFORT TAXI RANK, DROP OFF AND LOAD

RETURN BACK THE SAME ROUTE.

FROM KRUGERSDORP MAIN TAXI RANK LOAD, PROCEED STRAIGHT INTO FOUNTAIN STREET, TURN RIGHT INTO VON BRANDIS STREET, TURN RIGHT INTO FOURTH AVENUE, TURN LEFT INTO ROBERT BROOM STREET, TURN RIGHT INTO R563, PROCEED INTO FOURWAY STOP, PROCEED AND PASS STERKFONTEIN HOSPITAL, PROCEED STRAIGHT INTO MARUPENG, PROCEED STRAIGHT INTO FESTIVE, PROCEED AND TURN

LEFT INTO R560 TO BEKKERSKOOL, PROCEED STRAIGHT INTO SCHUMBURG SCHOOL, PROCEED STRAIGHT AND PASS SKEERPOORT DROP OF AND LOAD, PROCEED AND TURN LEFT INTO R511, TURN RIGHT INTO CROCODILE ROAD, PROCEED STRAIGHT INTO BRITS MAIN TAXI RANK DROP OFF AND LOAD, AND RETURN BACK SAME ROUTE TO KRUGERSDORP MAIN TAXI RANK.

- 7.1.1.1 KRUGERSDORP MAIN TAXI RANK (Pretoria Street) (Origin), TSHEPISONG TEMPORARY ALLOCATED TAXI RANK (Destination) GPWRDMKRUDITU0828(1000CD1001GN00050281)KRUGERSDORP MAIN TAXI RANK, TURN LEFT INTO PRETORIA STREET, PROCEED AND TURN RIGHT INTO PARDEKRAAL DRIVE AND LEFT INTO WINDSOR ROAD PROCEED AND TURN RIGHT INTO STATION ROAD, TURN RIGHT INTO TUDOR ROAD, LEFT INTO MCLEAN STREET PROCEED AND TURN RIGHT INTO ADCOCK (R558), PROCEED AND TURN RIGHT INTO LERATONG MAIN TAXI RANK, DROP OFF AND TURN RIGHT INTO ADCOCK (R558), PROCEED INTO IMPALA ROAD (R558) TURN RIGHT AT THE SECOND TURN RIGHT INTO ADCOCK (R558), PROCEED INTO IMPALA ROAD (R558) TURN RIGHT AT THE SECOND TURN OFF INTO TSHEPISONG, DROP OFF AND LOAD, PROCEED TO EBUMNANDINI, DROP OFF AND LOAD, PROCEED AND TURN RIGHT INTO SANDPIPER STREET, LOAD AND OFF-LOAD, PROCEED TO KAGISO AVENUE, LOAD AND OFF-LOAD, TURN LEFT INTO OLD RANDFONTIEN ROAD, TURN RIGHT INTO K13, TURN LEFT INTO LIUPAARD STREET, TURN RIGHT INTO MARKET STREET, DROP OFF AT KRUGERSDORP LIBRARY, PROCEED AND TURN LEFT INTO COMMISSIONER STREET, DROP OFF AT ACKERMANS, PROCEED AND TURN RIGHT INTO FOUNTAIN STREET, DROP OFF, TURN RIGHT INTO PRETORIA STREET AND LEFT INTO KRUGERSDORP MAIN TAXI RANK.
- 7.1.1.2 KRUGERSDORP MAIN TAXI RANK (LUIPAARD STREET) (Origin), BRANDVLEI DROP OFF POINT AT RISING SUN STORE (Destination) - GPWRDMKRUDITU0831(1000CF1001GO0050282)LUIPAARD STREET MAIN TAXI RANK, TURN LEFT INTO LUIPAARDS STREET, PROCEED INTO INDUSTRIAL ROAD, PROCEED LEFT INTO R24, PROCEED TO TARLTON POST OFFICE, LOAD AND OFF LOAD, TURN LEFT INTO R41, PROCEED TO BRANDVLEI RISING SUN SUPERMARKET, DROP OFF AND LOAD, AND RETURN SAME ROUTE TO LUIPAARD STREET MAIN TAXI RANK.RETURN USING SAME ROUTE
- 7.1.1.2 MAIN REEF (R28) (Krugersdorp) (Origin), R375 (Mareetsane) (Destination) -GPWRDM(KRUDITU)0816(135HA8632MQD10132918)FROM LUIPAARDSVLEI (MAIN REEF ROAD) TAXI RANK LOAD, TURN RIGHT MAIN REEF ROAD ONTO R28, TURN INTO DUNCAN, TURN RIGHT INTO BOTHA. PROCEED TO R47, PASS VENTERSDORP VIA COLIGNY, AND TURN RIGHT INTO R505. PROCEED AND TURN LEFT INTO R61 WHICH BECOMES R11. PROCEED AND TURN RIGHT INTO R375. TURN LEFT ONTO GRAVEL ROAD INTO KHUNWANA AND RETURN ON THE SAME ROUTE.
- 7.1.1.2 KAGISO (Kagiso Ext) (Origin), Luipaardsvlei (Krugersdorp) (Destination) -GPWRDM(KRUDITU)0802(135EVF1204SM00132916)FROM KAGISO EXT.12 TEMPORARY ALLOCATED TAXI RANK, LOAD, TURN RIGHT INTO GEBA STREET, PROCEED AND PASS MAIN REEF ROAD, LOAD AND OFFLOAD, PROCEED AND TURN LEFT INTO SEBENZISA DRIVE, PROCEED AND TURN RIGHT INTO KAGISO AVENUE, PROCEED TO KAGISO 1, TURN RIGHT INTO DASTILE STREET, PROCEED AND TURN LEFT INTO AINSLIE AVENUE, PROCEED AND TURN LEFT INTO MACLEAN STREET, PROCEE AND TURN RIGHT INTO TUDOR ROAD, PROCEED AND TURN LEFT INTO STATION ROAD, PROCEED AND TURN RIGHT INTO WINSOR ROAD, PROCEED AND TURN MAIN REEF ROAD, PROCEE AND TURN RIGHT INTO BARRAT ROAD, PROCEED AND TURN RIGHT INTO THE LUIPAARDSVLEI STATION MAIN TAXI RANK, DROP OFF AND LOAD

DROP OFF AND PICK UP ALONG THE ROUTE.

RETURN ROUTE THE SAME UNTIL SEBENZISA DRIVE:

TURN RIGHT INTO SEBENZISA DRIVE, PROCEED TO RIVERSIDE, TURN LEFT INTO MOOROSI STREET, PROCEED AND TURN LEFT INTO THEMBA DRIVE, PROCEED AND TURN RIGHT INTO KAGISO AVENUE, PROCEED PASS KAGISO MALL, PROCEED AND PASS OLD RANDFONTEIN ROAD, PROCEED AND PASS KAGISO EXT 9, PROCEED INTO SAN PIPER STREET, PROCEED AND TURN LEFT INTO GEBA STREET, PROCEED AND TURN RIGHT INTO KAGISO EXT. 12 TEMPORARY ALLOCATED TAXI RANK, DROP OFF AND LOAD.

1) AOGPGP0126550 2) LR CHAKA 8901295398086 6	3) 4057 MALEKE STREET, MOHLAKENG, RANDFONTEIN, 1760 RANDFONTEIN TAXI OWNERS ASSOCIATION	
4) LGPGP01132675 Transfer of OL	5) 1 x 15 (Seating)	
6)	Gazette Number: GPGWR367(MBT (21 Feb 2019)	
7.1.) Proposed List of Routes7.1.1.) Minibus taxi-type service		
7.1.1.1. RANDFONTEIN STATION MAIN TAXI RANK (Origin), RIETVLEI EXT 1 & 2 TAXI RANK (Destination) - GPWRDMRATOA1605(1001G11001G400050237)REITVLEI 1		

FROM RANDFONTEIN STATION MAIN TAXI RANK, LOAD, TURN LEFT INTO RAILWAY STREET, TURN RIGHT INTO 9TH STREET, TURN LEFT INTO MAIN REEF ROAD, TURN RIGHT INTO R41 ROAD, PROCEED PASS REITVALLEI

EXT 2&3, TURN RIGHT INTO SAN PIPER, PROCEED AND TURN LEFT INTO SWANNEVILL MAIN TAXI RANK, DROP OFF AND LOAD. RETURN USING THE SAME ROUTE. REITVLEI 2 FROM RANDFONTEIN STATION MAIN TAXI RANK, LOAD TURN LEFT INTO RAILWAY STREET, TURN RIGHT INTO 9TH STREET, TURN LEFT INTO MAIN REEF ROAD, TURN RIGHT INTO R41 ROAD, PROCEED AND TURN RIGHT INTO BASHAAD AVENUE, DROP OFF, TURN RIGHT INTO THIRD AVENUE, DROP OFF, PROCEED AND TURN LEFT INTO REITVALEI MAIN TAXI RANK, DROP OFF AND LOAD

BACK THE SAME ROUTE.

7.1.1.2. RANDFONTEIN STATION MAIN TAXI RANK (Origin), PARK CITY MAIN TAXI RANK (Johannesburg) (Destination) -GPWRDMRATOA1604(1001G11000Z710050239)DEPARTURE FROM RANDFONTEIN STATION MAIN TAXI RANK, LOAD, TURN LEFT INTO RAILWAY STREET, PROCEED AND TURN RIGHT INTO NINETH STREET PROCEED AND TURN LEFT INTO R28 (MAIN REEF ROAD) UP TO THE ROBOTS, TURN RIGHT INTO R41, PROCEED AND PASS RIETVALLEI, PROCEED PASS LERATONG FOUR-WAY STOP, PROCEED PASS WITPOORTJIE, PROCEED PASS ROODEPOORT, PROCEED PASS ROBERTVILLE DROP OFF, PROCEED HIGHGATE DROP OFF, PROCEED PASS CRISIS STATION DROP OFF, PROCEED PASS LANGLAAGTE STATION, PROCEED PASS FORDSBURG, DROP OFF, PROCEED INTO MARKET STREET, PROCEED PASS WEST STREET DROP OFF, PROCEED PASS SOUR STREET, PROCEED PASS TO LOVEDAY STREET DROP OFF, PROCEED TO RISSIK STREET, DROP OFF, PROCEED TO KERK STREET DROP OFF, PROCEED AND TURN RIGHT INTO DE VILILERS, TURN LEFT INTO WANDERERS MAIN TAXI RANK, DROP OFF AND LOAD.

RETURN FROM PARK CITY TAXI RANK, TURN LEFT INTO WANDERERS STREET LEFT INTO WOLMARANS, PROCEED AND JOIN SMITH STREET, PROCEED AND JOIN M2 WEST, PROCEED TO MAIN REEF ROAD IN ROODEPOORT, PROCEED TO R41 UP TO RANDFONTEIN MAIN REEF ROAD, TURN LEFT INTO R28, TURN RIGHT INTO 8TH STREET TURN LEFT INTO RAILWAY STREET, TURN RIGHT INTO RANDFONTEIN MAIN TAXI RANK.

7.1.1.3. MOHLAKENG MAIN TAXI RANK (@ Four Square shopping complex) (Origin), RANDFONTEIN STATION MAIN TAXI RANK (and Village Street Taxi Rank) (Destination) - GPWRDMRATOA1601(1001FZ1001G000050240)FROM MOHLAKENG FOUR SQUARE MAIN TAXI RANK, LOAD, TURN LEFT INTO RALERATA STREET AND PROCEED THROUGH RALERATA STREET AND TURN LEFT INTO R559, AT 4-WAY STOP TURN RIGHT INTO R28, TURN RIGHT INTO FIRST STREET, PROCEED AND TURN LEFT INTO FEDLER STREET, TURN LEFT INTO RANDFONTEIN STATION MAIN TAXI RANK, DROP OFF AND LOAD. RETURN SAME ROUTE

ALTERNATIVELY AFTER R28, PROCEED AND TURN LEFT INTO SECOND STREET, TURN RIGHT INTO VILLAGE STREET, DROP OFF AND LOAD AT VILLAGE TAXI RANK, PROCEED AND TURN LEFT INTO SUTHERLAND STREET, PROCEED AND TURN RIGHT INTO FEDLER STREET AND TURN LEFT INTO THE RANDFONTEIN STATION MAIN TAXI RANK, DROP OFF AND LOAD.

AND RETURN BACK ON THE SAME ROUTE.

- 7.1.1.4. RANDFONTEIN STATION MAIN TAXI RANK (Origin), VEREENIGING MAIN TAXI RANK (Destination) -GPWRDMRATOA1611(1001G11001GD10050257)FROM RANDFONTEIN STATION MAIN TAXI RANK, LOAD, TURN RIGHT INTO STATION STREET, TURN LEFT INTO SUTHERLAND STREET, PROCEED AND TURN RIGHT INTO R28, PROCEED PASS MOHLAKENG TOWNSHIP, PROCEED PASS WESTONARIA, PROCEED PASS POORTJIE, PROCEED UNTIL T-JUNCTION, TURN RIGHT INTO GOLDEN HIGHWAY, TURN LEFT INTO MOSHOESHOE STREET IMMEDIATELY TURN RIGHT INTO ADAM ROAD, DROP OFF AND LOAD, PROCEED STRAIGHT TO SEBOKENG ZONE 14, DROP OFF AND LOAD, PROCEED TO VEREENIGING MAIN TAXI RANK ON BASE 24, DROP OFF AND LOAD.RETURN BACK WITH SAME ROUTE.
- 7.1.1.5. RANDFONTEIN STATION MAIN TAXI RANK (Origin), BRANDVLEI MINI TEMPORARY ALLOCATED TAXI RANK (Destination) GPWRDMRATOA1609(1001G11001G600050258)FROM RANDFONTEIN STATION MAIN TAXI RANK, LOAD, TURN RIGHT INTO STATION STREET, TURN LEFT INTO SUTHERLAND STREET, PROCEED TURN LEFT INTO POLLOCK STREET, PROCEED INTO 6TH STREET, PROCEED, TURN RIGHT INTO UNIE STREET IN RANDGATE, DROP OFF AND LOAD, PROCEED TURN LEFT INTO STEGMAN, PROCEED TURN RIGHT INTO BOTHA, PROCEED JOIN R41 PAST MASTER SHOPPING COMPLEX, DROP OFF AND LOAD, PROCEED PAST SUNGATE, DROP OFF AND LOAD, PROCEED UP TO FOURWAY STOP, PROCEED PASS BRADVLEI TEMPORARY ALLOCATED TAXI RANK AND TURN LEFT INTO N14, DROP OFF AND LOAD, AT SUNRISE SUPERMARKERT, PROCEED WITH N14 PAST DENNY'S MUSHROOM, DROP OFF AND LOAD, RETURN TO BRANVLEI TEMPORARY ALLOCATED TAXI RANK, DROP OFF AND LOAD AND BACK SAME ROUTE TO RANDFONTEIN STATION MAIN TAXI RANK

7.1.1.6. RANDFONTEIN STATION MAIN TAXI RANK (Origin), WESTONARIA MAIN TAXI RANK (DAVIES STREET) (Destination) - GPWRDMRATOA1618(1001G11000VO10050255)FROM RANDFONTEIN STATION MAIN TAXI RANK, LOAD, TURN RIGHT INTO STATION STREET, PROCEED AND TURN LEFT INTO SUTHERLAND STREET, PROCEED AND TURN RIGHT INTO MAIN REEF ROAD PROCEED EXITING RANDFONTEIN TOWN, PROCEED PASS MOHLAKENG, PROCEED PASS DONALDSON DAM, PROCEED PASS BEKKERSDAL ROAD, PROCEED AND TURN RIGHT INTO EDWARD STREET, DROP OFF, PROCEED TO FOURWAY STOP, DROP OFF, PROCEED PASS FOURWAY STOP, PROCEED INTO EDWARD STREET AND ENTER WESTONARIA MAIN TAXI RANK, DROP OFF AND LOAD.

RETURN ROUTE: TURN RIGHT INTO FORBES STREET, TURN LEFT INTO BOTHA STREET, TURN RIGHT INTO EDWARDS, AND PROCEED ON SAME ROUTE AS ON FORWARD TRIP FROM HERE ONWARDS.

- 7.1.1.7. RANDFONTEIN MAIN TAXI RANK (Origin), LENASIA MAIN TAXI RANK (JOHANNESBURG) (Destination) -GPWRDMRATOA1606(1001G51001FY10050256)FROM RANDFONTEIN STATION MAIN TAXI RANK, LOAD, TURN RIGHT INTO STATION STREET, TURN LEFT INTO SUTHERLAND STREET, PROCEED AND TURN RIGHT INTO R28, PROCEED AND TURN LEFT INTO R559, PROCEED AND TURN RIGHT INTO R558, PROCEED AND TURN LEFT INTO LENASIA ROAD, PROCEED AND CROSS RAILWAY LINE, PROCEED AND TURN RIGHT INTO LENASIA DRIVE, DROP OFF, PROCEED AND TURN LEFT INTO ROSE AVENUE, DROP OFF, TURN LEFT INTO LENASIA MAIN TAXI RANK. DROP OFF AND LOAD.RETURN SAME ROUTE
- 7.1.1.8. RANDFONTEIN STATION MAIN TAXI RANK (Origin), WESTGATE SHOPPING MALL MAIN TAXI RANK (Destination) -GPWRDMRATOA1602(1001G11001GC10050251)FROM RANDFONTEIN STATION MAIN TAXI RANK, LOAD, TURN LEFT INTO RAILWAY STREET, TURN LEFT INTO MAIN REEF ROAD R28 AND PROCEED UNTIL ROBOTS, PROCEED AND JOIN WINDSOR ROAD, PROCEED AND TURN RIGHT INTO MAIN REEF ROAD TO ROODEPOORT, TURN LEFT INTO WILGESPRUIT ROAD, TURN RIGHT INTO WESTGATE SHOPPING COMPLEX AND TURN RIGHT AGAIN INTO THE WESTGATE MALL MAIN TAXI RANK, DROP OFF AND LOAD.RETURN USING SAME ROUTE
- 7.1.1.9. RANDFONTEIN STATION MAIN TAXI RANK (Origin), FINSBURY TEMPORARY ALLOCATED TAXI RANK (Destination) - GPWRDMRATOA1612(1001G11001G700050253)FROM RANDFONTEIN STATION MAIN TAXI RANK, LOAD, TURN RIGHT INTO STATION STREET, PROCEED AND TURN LEFT INTO 2ND STREET, PROCEED AND TURN RIGHT INTO FEDLER STREET, PROCEED AND TURN RIGHT INTO MERCEDES ROAD, PROCEED AND TURN RIGHT INTO R559, PROCEED UNTIL FOURWAY-STOP, TURN RIGHT KOPER STREET, TURN LEFT INTO AMATOLA STREET, DROP OFF AND LOAD, PROCEED AND TURN RIGHT INTO BLOUBERG STREET, DROP OFF AND LOAD, PROCEED AND TURN LEFT INTO HEXRIVIER, DROP OFF AND LOAD, PROCEED AND TURN RIGHT INTO DRAKENSBURG STREET, DROP OFF AND LOAD, PROCEED TO MARK STREET PASS FINSBURY TAXI RANK, DROP OFF AND LOAD, PROCEED AND TURN LEFT INTO PEACEHEAVEN TAXI RANK, DROP OFF AND LOAD, TURN RIGHT AND JOIN MARK STREET, PROCEED AND TURN RIGHT INTO STATION STREET, DROP OFF AND LOAD, PROCEED AND TURN LEFT INTO R559, PROCEED PASS HIGHWAY SPAR, DROP OFF AND LOAD, PROCEED TO VLEIKOP, DROP OFF AND LOAD, PROCEED UNTILL MARTINS FUNERAL PARLOUR. RETURN BACK THE SAME ROUTE, THROUGH FINSBURY TEMPORARY ALLOCATED TAXI RANK AND BACK TO RANDFONTEIN STATION MAIN TAXI RANK.
- 7.1.1.1 MOHLAKENG MINI TAXI RANK (Origin), LERATONG HOSPITAL MAIN TAXI RANK (Destination) -GPWRDMRATOA1603(1001G31001FB10050249)FROM MOHLAKENG MINI RANK AT RALERATA STREET, LOAD, PROCEED TO RALERATA STREET, TURN LEFT INTO R559 AND AT 4-WAY STOP TURN RIGHT INTO R28, PROCEED TO MAIN REEF ROAD, TURN RIGHT INTO LISTER STREET, DROP OFF AND LOAD AT SIR ALBERT HOSPITAL, PROCEED TO BHONGWENI VILLAGE, DROP OFF AND LOAD, PROCEED AND TURN RIGHT INTO OLD MAIN REEF ROAD, PROCEED TO AZAADVILLE, DROP OFF AND LOAD, PROCEED PASS POWER STATION, DROP OFF AND LOAD AT KAGISO MALL, PROCEED, PROCEED UNTILL T-JUNCTION, TURN RIGHT INTO GEBA ROAD, PROCEED TO THE ROBOTS, DROP OFF AND LOAD, TURN LEFT INTO MAIN REEF ROAD. PROCEED AND TURN LEFT INTO ADCOCK ROAD, PROCEED AND TURN LEFT INTO LERATONG HOSPITAL MAIN TAXI RANK, DROP OFF AND LOAD.

AND BACK THE SAME ROUTE

ALTERNATIVELY FROM MAIN REEF ROAD, PROCEED PASS LISTER STREET, PROCEED AND TURN RIGHT INTO OLD MAIN REEF ROAD AT UNCLE HARRY'S, PROCEED TO AZAADVILLE, DROP OFF AND LOAD, PROCEED PASS POWER STATION, DROP OFF AND LOAD AT KAGISO MALL, PROCEED, PROCEED UNTILL T-JUNCTION, TURN RIGHT INTO GEBA ROAD, PROCEED TO THE ROBOTS, DROP OFF AND LOAD, TURN LEFT INTO MAIN REEF ROAD. PROCEED AND TURN LEFT INTO ADCOCK ROAD, PROCEED AND TURN LEFT INTO LERATONG HOSPITAL MAIN TAXI RANK, DROP OFF AND LOAD. AND BACK THE SAME ROUTE

AFTER 8:30 AM: DEPARTURE COMMENSES FROM RANDFONTEIN STATION MAIN TAXI RANK AS FOLLOWS: TURN LEFT INTO RAILWAY STREET, PROCEED AND TURN LEFT INTO MAIN REEF ROAD. PROCEED AND TURN RIGHT INTO OLD MAIN REEF, PROCEED TO AZAADVILLE, DROP OFF AND LOAD, PROCEED PASS POWER

STATION, DROP OFF AND LOAD AT KAGISO MALL, PROCEED, PROCEED UNTILL T-JUNCTION, TURN RIGHT INTO GEBA ROAD, PROCEED TO THE ROBOTS, DROP OFF AND LOAD, TURN LEFT INTO MAIN REEF ROAD. PROCEED AND TURN LEFT INTO ADCOCK ROAD, PROCEED AND TURN LEFT INTO LERATONG HOSPITAL MAIN TAXI RANK, DROP OFF AND LOAD AND BACK THE SAME ROUTE

- 7.1.1.1 RANDFONTEIN STATION MAIN TAXI RANK (Origin), KRUGERSDORP STATION MAIN TAXI RANK (Destination) -GPWRDMRATOA1619(1001G11001GA10050250)FROM RANDFONTEIN STATION MAIN TAXI RANK, LOAD, TURN LEFT INTO RAILWAY STREET, PROCEED TO DELMAS 3-WAY STOP, TURN LEFT INTO R28 PASS UNCLE HARRY'S ROADHOUSE, DROP OFF AND LOAD, PROCEED TO ROBENSON STATION, DROP OFF AND LOAD, PROCEED TO MILLSIDE, DROP OFF AND LOAD, PROCEED TO WESTRAND MINE, DROP OFF AND LOAD, PROCEED AND TURN LEFT INTO MONUMENT STREET, PROCEED AND TURN RIGHT INTO STATION STREET, PROCEED TO KRUGERSDORP STATION RANK, PROCEED AND TURN LEFT INTO MARKET STREET, DROP OFF, PROCEED AND TURN LEFT INTO COMMISSIONER, PROCEED TO ACKERMANS STORE, DROP OFF, PROCEED AND TURN LEFT INTO MONUMENT STREET, PROCEED TO ACKERMANS STORE, DROP OFF, PROCEED AND TURN LEFT INTO MONUMENT STREET, PROCEED TO ACKERMANS STORE, DROP OFF, PROCEED AND TURN LEFT INTO MONUMENT STREET, PROCEED TO ACKERMANS STORE, DROP OFF, PROCEED AND TURN LEFT INTO MONUMENT STREET, PROCEED TO ACKERMANS STORE, DROP OFF, PROCEED AND TURN LEFT INTO MONUMENT STREET, PROCEED AND ENTER THE KRUGERSDORP STATION MAIN TAXI RANK, DROP OFF AND LOAD. BACK THE SAME ROUTE
- 7.1.1.1 MOHLAKENG MAIN TAXI RANK (@ Four Square shopping complex) (Origin), RANDFONTEIN STATION MAIN TAXI RANK (VIA AUREUS INDUSTRIAL AREA) (Destination) - GPWRDMRATOA1623(1001FZ1001GB00050245)FROM MOHLAKENG MAIN TAXI RANK AT FOUR SQUARE SHOPPING MALL, LOAD, TURN LEFT INTO RALERATA STREET, PROCEED PAST MUNICIPALITY OFFICES, PROCEED EXITING MOHLAKENG LOCATION, TURN LEFT INTO R559, PROCEED AND CROSS R28 FOURWAY-STOP, PROCEED TURN LEFT INTO DODGE STREET, PROCEED TURN LEFT INTO STEYER STREET, PROCEED TO AUREUS, PROCEED TO PANELBEATERS, DROP OFF AND LOAD, PROCEED INTO FEDLER STREET, DROP OFF AND LOAD, PROCEED TURN LEFT INTO THE RANDFONTEIN STATION MAIN TAXI RANK, DROP OFF AND LOAD

ALTERNATIVELY: FROM R559; PROCEED WITH R559 PASS DODGE STREET AND TURN RIGHT INTO BUSSING STREET DROP OFF AND LOAD, PROCEED TO AUREUS, PROCEED AND TURN RIGHT INTO MERCEDES STREET, PROCEED TURN LEFT INTO FEDLER, PROCEED AND TURN LEFT INTO RANDFONTEIN MAIN TAXI RANK, DROP OFF AND LOAD.BACK THE SAME ROUTE

- 7.1.1.1 MOHLAKENG MAIN TAXI RANK (@ Four Square shopping complex) (Origin), COOKE 1,2 & 3 MINE MINI TAXI RANK (Destination) - GPWRDMRATOA1622(1001FZ1001G800050248)FROM MOHLAKENG MAIN TAXI RANK AT FOURSQUARE SHOPPING MALL, LOAD, TURN RIGHT INTO RALERATA STREET, PROCEED PASS MUNICIPALITY OFFICES, PROCEED EXITING MOHLAKENG TOWNSHIP, TURN RIGHT INTO ZUURBEKOM ROAD, PROCEED PASS TOEKOMSRUS, PROCEED PASS MOHLAKENG EXTENSION SEVEN, PROCEED TURN RIGHT INTO COOKE 1 MINI TAXI RANK, DROP OFF AND LOAD, AND TURN BACK TO ZUURBEKOM ROAD, TURN RIGHT INTO ZUURBEKOM ROAD, PROCEED TURN RIGHT INTO R28 (WESTONARIA ROAD), PROCEED AND TURN LEFT INTO COOKE 2 MINI TAXI RANK, DROP OFF AND LOAD, PROCEED TO COOKE 3 MINI TAXI RANK, DROP OFF AND LOAD.BACK SAME ROUTE.
- 7.1.1.1 MOHLAKENG MAIN TAXI RANK (@ Four Square shopping complex) (Origin), KRUGERSDORP STATION MAIN TAXI RANK (Destination) GPWRDMRATOA1627(1001FZ1001GA10050242)FROM MOHLAKENG FOUR SQUARE MAIN TAXI RANK, LOAD, TURN LEFT INTO RALERATA STREET, PROCEED AND TURN LEFT INTO R559, PROCEED TO FOURWAY STOP, TURN RIGHT INTO R28, PROCEED AND TURN LEFT INTO FIRST STREET, PROCEED TO T-JUNCTION, TURN RIGHT INTO FEDLER STREET, PROCEED INTO RAILWAY STREET, PROCEED TO DELMAS 3-WAY STOP, TURN LEFT INTO R28, PROCEED PASS UNCLE HARRY'S ROADHOUSE, PROCEED PASS ROBENSON STATION, PROCEED MILLSIDE STATION, DROP OFF AND LOAD, PROCEED PASS ROBENSON STATION, PROCEED MILLSIDE STATION, DROP OFF AND LOAD, PROCEED TO WESTRAND MINE, DROP OFF AND LOAD, TURN LEFT INTO MONUMENT STREET, PROCEED AND TURN RIGHT INTO STATION STREET, DROP OFF AND LOAD, PROCEED AND TURN LEFT INTO MAIN TAXI RANK, PROCEED AND TURN LEFT INTO MARKET STREET, PROCEED AND TURN LEFT INTO COMMISSIONER STREET, PROCEED TO ACKERMANS STORE DROP OFF, PROCEED AND TURN LEFT INTO MONUMENT STREET, PROCEED TO MONUMENT STREET, PROCEED TO KRUGERSDORP STATION MAIN TAXI RANK, DROP OFF AND LOAD.

RETURN ON SAME ROUTE

7.1.1.1 MOHLAKENG MAIN TAXI RANK (@ Four Square shopping complex) (Origin), GREENHILLS/ RANDGATE MAIN TAXI RANK (Destination) - GPWRDMRATOA1624(1001FZ1001G900050244)FROM MOHLAKENG MAIN TAXI RANK AT FOURSQUARE SHOPPING MALL, LOAD, TURN LEFT INTO RALERATA STREET, PROCEED AND EXIT MOHLAKENG TOWNSHIP, TURN LEFT INTO R559, PROCEED AND TURN LEFT INTO R28 PROCEED AND JOIN MAIN REEF ROAD, PROCEED AND PASS RANDFONTEIN TOWN, PROCEED TO CENTRAL SHOPPING COMPLEX, DROP OFF AND LOAD, PROCEED TO DELMAS MILLING COMPNY, DROP OFF AND LOAD, TURN LEFT INTO CEMETARY ROAD, PROCEED AND TURN RIGHT INTO NOORD STREET, PROCEED OVER THE BRIDGE, PASS HOMESTEAD AVENUE, PROCEED AND TURN LEFT INTO GREENHILL AVENUE, DROP OFF AND LOAD, PROCEED TO GREENHILLS MAIN TAXI RANK, DROP OFF AND LOAD, PROCEED AND TURN RIGHT INTO STEGMAN STREET, DROP OFF AND LOAD, PROCEED AND TURN LEFT INTO UNIE STREET, PROCEED TO

RANGRATE SPAR, DROP OFF AND LOAD, TURN LEFT INTO LAZAAR STREET, PROCEED INTO 6TH STREET, TURN RIGHT INTO TUBBS STREET, PROCEED AND TURN RIGHT INTO SUTHERLAND, PROCEED AND TURN RIGHT FEDLER STREET, TURN LEFT INTO RANDFONTEIN STATION MAIN TAXI RANK. RETURN BACK USING SAME ROUTE

- 7.1.1.1 RANDFONTEIN STATION MAIN TAXI RANK (Origin), CARLETONVILLE MAIN TAXI RANK (Destination) -GPWRDMRATOA1613(1001G110000M10050259)FROM RANDFONTEIN STATION MAIN TAXI RANK, LOAD, TURN RIGHT INTO STATION STREET, TURN LEFT INTO SUTHERLAND STREET, TURN RIGHT INTO FEDLER, PROCEED AND TURN RIGHT INTO MERCEDES ROAD, PROCEED AND TURN RIGHT INTO R559, PROCEED PASS FINSBURY, PROCEED PASS HIGHWAY SPAR, PROCEED PASS VLEIKOP, PROCEED AND TURN RIGHT INTO R501, PROCEED PASS BLYBANK, PROCEED AND JOIN RAILWAY STREET, PROCEED AND TURN LEFT INTO ANNAN ROAD, PROCEED AND TURN RIGHT AT FOURWAY STOP INTO ONYX DRIVE, TURN LEFT INTO CARLTONVILLE MAIN TAXI RANK, DROP OFF AND LOAD.RETURN USING SAME ROUTE
- 7.1.1.1 RANDFONTEIN STATION MAIN TAXI RANK (Origin), BARAGWANATH MAIN TAXI RANK (JOHANNESBURG) (Destination) - GPWRDMRATOA1620(1001G11001GE10050260)FROM RANDFONTEIN STATION MAIN TAXI RANK, LOAD, TURN RIGHT INTO STATION STREET, TURN LEFT INTO SUTHERLAND, PROCEED AND TURN RIGHT INTO R28, PROCEED AND TURN LEFT INTO R559, PROCEED AND TURN LEFT INTO ROODEPOORT ROAD, PROCEED UNTIL T-JUNCTION, TURN RIGHT INTO R558, PROCEED TO PROTEA GLEN, DROP OFF, PROCEED AND TURN LEFT INTO REDCURREN STREET, DROP OFF, PROCEED INTO NDABA ROAD, PROCEED TO T-JUNCTION, DROP OFF, TURN LEFT INTO OLD POSCHEFSTROOM ROAD, PROCEED AND TURN LEFT INTO BARAGWANATH MAIN TAXI RANK, DROP OFF AND LOAD.

RETURN BACK USING SAME ROUTE.

1) AOGPGP0126554 2) ISHMAEL NNABI MOTSH 6 6511185619087	WANE 3) 595 GA-MOGALE, MOGALIESBURG, MOGALE CITY, 1754 KRUGERSDORP & DISTRICT TAXI UNION
4) LGPGP0110957 Amendment of Route6)	5) 1 x 14 (Seating) Gazette Number: GPGWR367(MBT (21 Feb 2019)
	Gazette Number. Grownson(MBT (211 eb 2019)
7.1.) Proposed List of Routes	

- 7.1.1.) Minibus taxi-type service
- 7.1.1.1. Krugersdorp CBD (Krugersdorp) (Origin), Brits (Brits) (Destination) -GPWRDM(KRUDITU)0835(1204SN1205P710269433)From Krugersdorp Pretoria Main Taxi Rank, Load and turn right into fountain street which turns into Fourth street, left into Robert Broom street, right into Sterkfontein Rd R563, procced and pass Oak Tree and Zenex Garage, proceed and turn right into R512 to Broederstroom, proceed and pass Hartebeeshoek Telkom Satellite Earth Station, pass SANSA Space agency, proceed and turn left at T-junction, off load and load along the road and pass Peaconwood Estate, proceed and turn right into R512 to Brits. Proceed and Kosmo pass Demdory shopping complex, proceed and straight on R513 until you come to T-junction, turn left into R511 to Brits,proceed and right and turn right into Brits Taxi Rank. Off load and load and return back the same route.
- 7.1.1.2. Krugersdorp CBD (Krugersdorp) (Origin), Brits (Brits) (Destination) -GPWRDM(KRUDITU)0835A(1204SN1205P710269436)From Krugersdorp Pretoria street Taxi Rank, load and proceed, turn right into Fountain street which become Fourth street left into Robert Broom street, right into Sterkfontein Rd R363, proceed and pass Oak Tree and Zenex Garage, proceed, pass Maruping Afrika, pass Festive, proceed and turn right at the T-junction, pass Hekpoort Supply Store, off load and load along the road, proceed and pass Schumburg, off load and load, pass Skeerpoort proceed and pass Kosmo, pass Demdory shopping complex, off load and load, proceed until the T-junction, turn left, proceed and turn right into crocodile street to Brits Main Taxi Rank, off load and load, return back same route.
- 7.1.1.3. KRUGERSDORP MAIN TAXI RANK (LUIPAARD STREET) (Origin), BRANDVLEI DROP OFF POINT AT RISING SUN STORE (Destination) - GPWRDMKRUDITU0831(1000CF1001GO00050282)LUIPAARD STREET MAIN TAXI RANK, TURN LEFT INTO LUIPAARDS STREET, PROCEED INTO INDUSTRIAL ROAD, PROCEED LEFT INTO R24, PROCEED TO TARLTON POST OFFICE, LOAD AND OFF LOAD, TURN LEFT INTO R41, PROCEED TO BRANDVLEI RISING SUN SUPERMARKET, DROP OFF AND LOAD, AND RETURN SAME ROUTE TO LUIPAARD STREET MAIN TAXI RANK.RETURN USING SAME ROUTE
- 7.1.1.4. KRUGERSDORP MAIN TAXI RANK (Pretoria Street) (Origin), TSHEPISONG TEMPORARY ALLOCATED TAXI RANK (Destination) - GPWRDMKRUDITU0828(1000CD1001GN00050281)KRUGERSDORP MAIN TAXI RANK, TURN LEFT INTO PRETORIA STREET, PROCEED AND TURN RIGHT INTO PARDEKRAAL DRIVE AND LEFT INTO WINDSOR ROAD PROCEED AND TURN RIGHT INTO STATION ROAD, TURN RIGHT INTO TUDOR ROAD, LEFT INTO MCLEAN STREET PROCEED AND TURN RIGHT INTO ADCOCK (R558), PROCEED AND TURN RIGHT INTO LERATONG MAIN TAXI RANK, DROP OFF AND TURN RIGHT INTO ADCOCK (R558), PROCEED INTO IMPALA

ROAD (R558) TURN RIGHT AT THE SECOND TURN OFF INTO TSHEPISONG, DROP OFF AND LOAD, PROCEED TO EBUMNANDINI, DROP OFF AND LOAD, PROCEED AND TURN RIGHT INTO SANDPIPER STREET, LOAD AND OFF-LOAD, PROCEED TO KAGISO AVENUE, LOAD AND OFF-LOAD, TURN LEFT INTO OLD RANDFONTIEN ROAD, TURN RIGHT INTO K13, TURN LEFT INTO LIUPAARD STREET, TURN RIGHT INTO MARKET STREET, DROP OFF AT KRUGERSDORP LIBRARY, PROCEED AND TURN LEFT INTO COMMISSIONER STREET, DROP OFF AT ACKERMANS, PROCEED AND TURN RIGHT INTO FOUNTAIN STREET, DROP OFF, TURN RIGHT INTO PRETORIA STREET AND LEFT INTO KRUGERSDORP MAIN TAXI RANK.

- 7.1.1.5. KAGISO EXT. 12 TEMPORARY ALLOCATED TAXI RANK (Origin), MONUMENT ATHOS CENTER TEMPORARY TAXI RANK (Destination) - GPWRDMKRUDITU0815(1001GF1001GL00050261)FROM KAGISO EXT. 12 TEMPORARY ALLOCATED TAXI RANK, TURN RIGHT INTO GEBA STREET, PROCEED AND CROSS MAIN REEF ROAD, LOAD AND PROCEED AND TURN LEFT INTO SEBENZISA DRIVE, PROCEED AND TURN RIGHT INTO KAGISO AVENUE, PROCEED TO KAGISO 1, TURN RIGHT INTO DASTILE STREET, PROCEED AND TURN LEFT INTO AINSLIE AVE, PROCEED AND TURN LEFT INTO MACLEAN STREET, PROCEED AND TURN RIGHT INTO TUDOR ROAD, PROCEED AND TURN LEFT INTO STATION ROAD, PROCEED AND TURN RIGHT INTO UNISOR ROAD, PROCEED AND TURN LEFT MAIN REEF ROAD, PROCEED AND TURN RIGHT INTO WINSOR ROAD, PROCEED AND TURN LEFT MAIN REEF ROAD, PROCEED AND TURN RIGHT INTO BARRAT ROAD, TURN LEFT RESNICK STREET, PROCEED AND TURN LEFT INTO VOORTREKKER ROAD, PROCEED AND TURN RIGHT INTO ATHOS CENTER TEMPORARY ALLOCATED TAXI RANK.RETURN USING SAME ROUTE.
- 7.1.1.6. KAGISO EXT. 12 TEMPORARY ALLOCATED TAXI RANK (Origin), KRUGERSDORP MAIN TAXI RANK (Pretoria Street) (Destination) GPWRDMKRUDITU0802(1001GF1000CD00050262)FROM KAGISO EXT. 12 TEMPORARY ALLOCATED TAXI RANK, TURN RIGHT INTO GEBA STREET, PROCEED AND PASS MAIN REEF ROAD, LOAD AND OFFLOAD, PROCEED AND TURN LEFT INTO SEBENZISA DRIVE, PROCEED AND TURN RIGHT INTO KAGISO AVENUE, PROCEED TO KAGISO 1, TURN RIGHT INTO DASTILE STREET, PROCEED AND TURN LEFT INTO SAUNTO AINSLIE AVE, PROCEED AND TURN LEFT INTO MACLEAN STREET, PROCEED AND TURN RIGHT INTO TUDOR ROAD, PROCEED AND TURN LEFT INTO STATION ROAD, PROCEED AND TURN RIGHT INTO TUDOR ROAD, DURN RIGHT INTO R28 PAARDEKRAAL ROAD, TURN LEFT INTO COMMISSIONER STREET, TURN RIGHT INTO FOUNTAIN STREET, PROCEED AND TURN RIGHT INTO PRETORIA STREET, TURN RIGHT INTO FOUNTAIN STREET, PROCEED AND TURN RIGHT INTO R28 PAARDEKRAAL ROAD, TURN LEFT INTO PRETORIA STREET, PROCEED AND STREET, PROCEED AND TURN RIGHT INTO FOUNTAIN STREET, PROCEED AND TURN RIGHT INTO PRETORIA STREET, PROCEED AND TURN RIGHT INTO FOUNTAIN STREET, PROCEED AND TURN RIGHT INTO PRETORIA STREET, PROCEED AND FOUNT PRETORIA STREET, PROCEED AND TURN RIGHT INTO FOUNTAIN STREET, PROCEED AND TURN RIGHT INTO PRETORIA STREET, PROCEED AND TURN RIGHT INTO FOUNTAIN STREET, PROCEED AND TURN RIGHT INTO PRETORIA STREET, PROCEED AND FOUNT FOUNTAIN STREET, PROCEED AND TURN RIGHT INTO PRETORIA STREET, PROCEED AND FOUNT FOUNTAIN STREET, PROCEED AND TURN RIGHT INTO PRETORIA STREET, PROCEED AND FOUNT FOUNTAIN STREET, PROCEED AND FOUNT FOUNTAIN FOUNTAIN STREET, PROCEED AND FOUNT FOUNTAIN FOUNTAIN STREET, PROCEED AND FOUNT FOUNTAIN

ALTENATIVE ROUTE:

FROM CNR SEBENZISA AND KAGISO DRIVE MINI RANK, TURN LEFT INTO SEBENZISA DRIVE, PROCEED AND PASS KAGISO AVENUE, PROCEED AND TURN LEFT INTO MOOROSI STREET, PROCEED AND TURN LEFT INTO THEMBA DRIVE, PROCEED AND TURN LEFT INTO KAGISO AVENUE, PROCEED AND TURN LEFT INTO OTLEGA DRIVE, PROCEED AND TURN RIGHT INTO K13, PROCEED INTO PAARDEKRAAL DRIVE R28, PROCEED AND TURN LEFT INTO LUIPAARD STREET, PROCEED AND TURN RIGHT INTO MARKET STREET, PROCEED AND TURN LEFT INTO COMMISSIONER STREET, PROCEED AND TURN RIGHT INTO FOUNTAIN STREET, PROCEED AND TURN RIGHT INTO FOUNTAIN STREET, PROCEED AND TURN RIGHT INTO PRETORIA STREET, PROCEED AND ENTER THE KRUGERSDORP PRETORIA STREET MAIN TAXI RANK.

7.1.1.7. KAGISO EXT. 12 TEMPORARY ALLOCATED TAXI RANK (Origin), KRUGERSDORP KEY-WEST SHOPPING CENTER MAIN TAXI RANK (Destination) - GPWRDMKRUDITU0809(1001GF1000CG00050263)FROM KAGISO EXT. 12 TEMPORARY ALLOCATED TAXI RANK, TURN RIGHT INTO GEBA STREET, PROCEED AND PASS MAIN REEF ROAD, LOAD AND OFFLOAD, PROCEED AND TURN LEFT INTO SEBENZISA DRIVE, PROCEED AND TURN RIGHT INTO KAGISO AVENUE, PROCEED TO KAGISO 1, TURN RIGHT INTO DASTILE STREET, PROCEED AND TURN RIGHT INTO KAGISO AVENUE, PROCEED AND TURN LEFT INTO MACLEAN STREET, PROCEED AND TURN RIGHT INTO TUDOR ROAD, PROCEED AND TURN LEFT INTO MACLEAN STREET, PROCEED AND TURN RIGHT INTO TUDOR ROAD, PROCEED AND TURN LEFT INTO STATION ROAD, PROCEED AND TURN RIGHT INTO WINSOR ROAD, PROCEED AND TURN LEFT INTO STATION ROAD, PROCEED AND TURN RIGHT INTO BARRAT ROAD, TURN LEFT RESNICK STREET, PROCEED AND TURN LEFT INTO VOORTREKKER ROAD, PASS MONUMENT MALL, PROCEED AND PASS ATHOS CENTER, PROCEED INTO VILJOEN STREET, TURN RIGHT INTO CECIL KNIGHT STREET, PROCEED AND TURN RIGHT INTO RANT-EN-DAL SHOPPING COMPLEX AT CNR ROBERT BROOM DRIVE AND CECIL KNIGHT STREETS, DROP OFF, TURN LEFT AND RETURN TO CECIL KNIGHT STREET, PASS VILJOEN STREET, PROCEED AND TURN LEFT INTO KEY-WEST SHOPPING CENTER TAXI RANK.

PICK UP AND DROP OFF ALONG THE ROUTE.

7.1.1.8. KRUGERSDORP MAIN TAXI RANK (LUIPAARD STREET) (Origin), MAGALIESBURG MAIN TAXI RANK (Destination) -GPWRDMKRUDITU0806(1000CF1001GK00050268)FROM LUIPAARD STREET MAIN TAXI RANK, TURN LEFT INTO LUIPAARD STREET INTO INDUSTRIA STREET, TURN LEFT INTO R24 PROCEED TO TARLTON, DROP OFF AND LOAD, PROCEED TO ORIENT, DROP OFF AND LOAD, PROCEED TO MAGALIESBURG TAXI RANK.

RETURN SAME ON ROUTE

7.1.1.9. KRUGERSDORP STATION MAIN TAXI RANK (Origin), PARK CITY MAIN TAXI RANK (Johannesburg) (Destination) -GPWRDMKRUDITU0814(1000CE1000Z710050274)KRUGERSDORP STATION TAXI RANK, TURN RIGHT INTO MARKET STREET, PROCEED AND TURN RIGHT INTO LUIPAARD STREET, PROCEED INTO COMMISSIONER,

TURN LEFT INTO BARRATT ROAD, PROCEED PASS LUIPAARDSVLEI STATION, PROCEED AND TURN RIGHT INTO VOORTREKKER ROAD, PROCEED INTO ONDEKKERS ROAD, PROCEED PASS WILROGATE, PROCEED PASS WESTGATE SHOPPING CENTRE, PROCEED DROP OFF AND LOAD AT HORIZON VIEW, PROCEED DROP OFF AND LOAD AT FLORIDA JUNCTION, PROCEED AND DROP OFF AND LOAD AT FLORA CENTRE, PROCEED AND PASS HENDRIK POTGIETER INTERSECTION, PROCEED TO NEWLANDS, BRIXTON, OFF-LOAD. PROCEED TO BRAAMFONTEIN INTO SMITH STREET, TURN RIGHT INTO HARRISON STREET, PROCEED AND TURN LEFT INTO DEVILLIERS STREET, PROCEED AND TURN LEFT INTO WANDERERS STREET, TURN LEFT INTO PARK CITY MAIN TAXI RANK.

RETURN ROUTE

TURN RIGHT INTO WANDERERS STREET, TURN RIGHT INTO DEVILLIERS STREET, RIGHT INTO RISSIK STREET, PROCEED AND TURN LEFT INTO WOLMARANS STREET, PROCEED TO BRAAMFONTEIN, BRIXTON, NEWLANDS, DROP OFF AND LOAD, PROCEED INTO ONDEKKERS ROAD, FLORA CENTRE, DROP OFF AND LOAD, FLORIDA JUNCTION, DROP OFF AND LOAD, HORIZON VIEW, DROP OFF AND LOAD, PROCEED TO WESTGATE SHOPPING CENTRE, DROP OFF, PROCEED TO WILROGATE, DROP OFF, PROCEED TO WITPOORTJIE STATION, DROP OFF, PROCEED AND TURN LEFT INTO BARRATT ROAD, PROCEED TO LUIPAARDSVLEI STATION, DROP OFF, PROCEED AND TURN RIGHT INTO COMMISSIONER STREET, TURN LEFT INTO LUIPAARD STREET, TURN LEFT INTO MARKET STREET AND LEFT INTO KRUGERSDORP STATION MAIN TAXI RANK.

7.1.1.1 KRUGERSDORP MAIN TAXI RANK (LUIPAARD STREET) (Origin), KOSTER MAIN TAXI RANK (Destination) -GPWRDMKRUDITU0808(1000CF1001GH00050273)KRUGERSDORP STATION TAXI RANK, TURN RIGHT INTO GEORGE NORTON STREET, TURN RIGHT INTO KRUGER STREET, TURN LEFT INTO LUIPAARD STREET, PROCEED INTO INDUSTRIA STREET, PROCEEDS INTO R24 TO TARLTON PASS MAGALIESBURG, TURN LEFT INTO THE R509, PROCEED PASS DERBY, PROCEED TO KOSTER, PROCEED AND TURN RIGHT INTO TAXI RANK AND

RETURN ON SAME ROUTE DROP OFF AND LOAD ALONG THE ROUTE.

- 7.1.1.1 KEY-WEST TEMPORARY ALLOCATRED TAXI RANK (KRUGERSDORP) (Origin), BEKKERSDAL MAIN TAXI RANK (WESTONARIA) (Destination) - GPWRDMKRUDITU0821(1001GS10001410050277)FROM KRUGERSDORP (KEY-WEST) TEMPORARY ALLOCATED TAXI RANK, TURN RIGHT PAARDEKRAAL DRIVE, TURN RIGHT INTO WINDSOR ROAD, R28, PROCEED INTO MAIN REEF ROAD, PROCEED TO RANDFONTEIN, PROCEED AND TURN LEFT INTO KGOMOYATLHABA, PROCEED TO BEKKERSDAL MAIN TAXI RANK AND BACK ON THE SAME ROUTE TO KRUGERSDORP (KEY-WEST) TEMPORARY ALLOCATED TAXI RANK. RETURN BACK THE SAME ROUTE
- 7.2.) Current List of Routes
- 7.2.1.) Minibus taxi-type service
- 7.2.1.1. KAGISO EXT. 12 TEMPORARY ALLOCATED TAXI RANK (Origin), MONUMENT ATHOS CENTER TEMPORARY TAXI RANK (Destination) - GPWRDMKRUDITU0815(1001GF1001GL00050261)FROM KAGISO EXT. 12 TEMPORARY ALLOCATED TAXI RANK, TURN RIGHT INTO GEBA STREET, PROCEED AND CROSS MAIN REEF ROAD, LOAD AND PROCEED AND TURN LEFT INTO SEBENZISA DRIVE, PROCEED AND TURN RIGHT INTO KAGISO AVENUE, PROCEED TO KAGISO 1, TURN RIGHT INTO DASTILE STREET, PROCEED AND TURN LEFT INTO AINSLIE AVE, PROCEED AND TURN LEFT INTO MACLEAN STREET, PROCEED AND TURN RIGHT INTO TUDOR ROAD, PROCEED AND TURN LEFT INTO STATION ROAD, PROCEED AND TURN RIGHT INTO TUDOR ROAD, PROCEED AND TURN LEFT INTO STATION ROAD, PROCEED AND TURN RIGHT INTO WINSOR ROAD, PROCEED AND TURN LEFT MAIN REEF ROAD, PROCEED AND TURN RIGHT INTO BARRAT ROAD, TURN LEFT RESNICK STREET, PROCEED AND TURN LEFT INTO VOORTREKKER ROAD, PROCEED AND TURN RIGHT INTO ATHOS CENTER TEMPORARY ALLOCATED TAXI RANK.RETURN USING SAME ROUTE.
- 7.2.1.2. KAGISO EXT. 12 TEMPORARY ALLOCATED TAXI RANK (Origin), KRUGERSDORP MAIN TAXI RANK (Pretoria Street) (Destination) GPWRDMKRUDITU0802(1001GF1000CD00050262)FROM KAGISO EXT. 12 TEMPORARY ALLOCATED TAXI RANK, TURN RIGHT INTO GEBA STREET, PROCEED AND PASS MAIN REEF ROAD, LOAD AND OFFLOAD, PROCEED AND TURN LEFT INTO SEBENZISA DRIVE, PROCEED AND TURN RIGHT INTO KAGISO AVENUE, PROCEED TO KAGISO 1, TURN RIGHT INTO DASTILE STREET, PROCEED AND TURN LEFT INTO AINSLIE AVE, PROCEED AND TURN LEFT INTO MACLEAN STREET, PROCEE AND TURN RIGHT INTO TUDOR ROAD, PROCEED AND TURN LEFT INTO STATION ROAD, PROCEED AND TURN RIGHT INTO TUDOR ROAD, PROCEED AND TURN LEFT INTO STATION ROAD, PROCEED AND TURN RIGHT INTO R28 PAARDEKRAAL ROAD, TURN LEFT INTO COMMISSIONER STREET, TURN RIGHT INTO FOUNTAIN STREET, PROCEED AND TURN RIGHT INTO PRETORIA STREET, PROCEED AND STREET, PROCEED AND TURN RIGHT INTO R28 PAARDEKRAAL ROAD, TURN LEFT INTO COMMISSIONER STREET, TURN RIGHT INTO FOUNTAIN STREET, PROCEED AND TURN RIGHT INTO PRETORIA STREET, PROCEED AND TURN RIGHT INTO FOUNTAIN STREET, PROCEED AND TURN RIGHT INTO PRETORIA STREET, PROCEED AND TURN RIGHT INTO FOUNTAIN STREET, PROCEED AND TURN RIGHT INTO PRETORIA STREET, PROCEED AND TURN RIGHT INTO FOUNTAIN STREET, PROCEED AND TURN RIGHT INTO PRETORIA STREET, PROCEED AND TURN RIGHT INTO FOUNTAIN STREET, PROCEED AND TURN RIGHT INTO PRETORIA STREET, PROCEED AND TURN RIGHT INTO PRETORIA STREET, PROCEED AND TURN RIGHT INTO PRETORIA STREET, PROCEED AND FOUNTAIN STREET, PROCEED AND TURN RIGHT INTO PRETORIA STREET, PROCEED AND FOUNTAIN STREET, PROCEED AND TURN RIGHT INTO PRETORIA STREET, PROCEED AND TURN RIGHT INTO PRETORIA STREET, PROCEED AND FOUNTAIN STREET, PROCEED AND TURN RIGHT INTO PRETORIA STREET, PROCEED AND ENTER THE KRUGERSDORP PRETORIA STREET MAIN TAXI RANK.

ALTENATIVE ROUTE:

FROM CNR SEBENZISA AND KAGISO DRIVE MINI RANK, TURN LEFT INTO SEBENZISA DRIVE, PROCEED AND PASS KAGISO AVENUE, PROCEED AND TURN LEFT INTO MOOROSI STREET, PROCEED AND TURN LEFT INTO THEMBA DRIVE, PROCEED AND TURN LEFT INTO KAGISO AVENUE, PROCEED AND TURN LEFT INTO OTLEGA

DRIVE, PROCEED AND TURN RIGHT INTO K13, PROCEED INTO PAARDEKRAAL DRIVE R28, PROCEED AND TURN LEFT INTO LUIPAARD STREET, PROCEED AND TURN RIGHT INTO MARKET STREET, PROCEED AND TURN LEFT INTO COMMISSIONER STREET, PROCEED AND TURN RIGHT INTO FOUNTAIN STREET, PROCEED AND TURN RIGHT INTO PRETORIA STREET, PROCEED AND ENTER THE KRUGERSDORP PRETORIA STREET MAIN TAXI RANK.

7.2.1.3. KAGISO EXT. 12 TEMPORARY ALLOCATED TAXI RANK (Origin), KRUGERSDORP KEY-WEST SHOPPING CENTER MAIN TAXI RANK (Destination) - GPWRDMKRUDITU0809(1001GF1000CG00050263)FROM KAGISO EXT. 12 TEMPORARY ALLOCATED TAXI RANK, TURN RIGHT INTO GEBA STREET, PROCEED AND PASS MAIN REEF ROAD, LOAD AND OFFLOAD, PROCEED AND TURN LEFT INTO SEBENZISA DRIVE, PROCEED AND TURN RIGHT INTO KAGISO AVENUE, PROCEED TO KAGISO 1, TURN RIGHT INTO DASTILE STREET, PROCEED AND TURN RIGHT INTO KAGISO AVENUE, PROCEED AND TURN LEFT INTO MACLEAN STREET, PROCEED AND TURN RIGHT INTO TUDOR ROAD, PROCEED AND TURN LEFT INTO MACLEAN STREET, PROCEED AND TURN RIGHT INTO TUDOR ROAD, PROCEED AND TURN LEFT INTO STATION ROAD, PROCEED AND TURN RIGHT INTO WINSOR ROAD, PROCEED AND TURN LEFT INTO MAIN REEF ROAD, PROCEED AND TURN RIGHT INTO BARRAT ROAD, TURN LEFT RESNICK STREET, PROCEED AND TURN LEFT INTO VOORTREKKER ROAD, PASS MONUMENT MALL, PROCEED AND PASS ATHOS CENTER, PROCEED INTO VILJOEN STREET, TURN RIGHT INTO CECIL KNIGHT STREET, PROCEED AND TURN RIGHT INTO RANT-EN-DAL SHOPPING COMPLEX AT CNR ROBERT BROOM DRIVE AND CECIL KNIGHT STREETS, DROP OFF, TURN LEFT AND RETURN TO CECIL KNIGHT STREET, PASS VILJOEN STREET, PROCEED AND TURN LEFT INTO KEY-WEST SHOPPING CENTER TAXI RANK.

PICK UP AND DROP OFF ALONG THE ROUTE.

- 7.2.1.4. KRUGERSDORP MAIN TAXI RANK (Pretoria Street) (Origin), TSHEPISONG TEMPORARY ALLOCATED TAXI RANK (Destination) GPWRDMKRUDITU0828(1000CD1001GN00050281)KRUGERSDORP MAIN TAXI RANK, TURN LEFT INTO PRETORIA STREET, PROCEED AND TURN RIGHT INTO PARDEKRAAL DRIVE AND LEFT INTO WINDSOR ROAD PROCEED AND TURN RIGHT INTO STATION ROAD, TURN RIGHT INTO TUDOR ROAD, LEFT INTO MCLEAN STREET PROCEED AND TURN RIGHT INTO ADCOCK (R558), PROCEED AND TURN RIGHT INTO LERATONG MAIN TAXI RANK, DROP OFF AND TURN RIGHT INTO ADCOCK (R558), PROCEED INTO IMPALA ROAD (R558) TURN RIGHT AT THE SECOND TURN RIGHT INTO ADCOCK (R558), DROP OFF AND LOAD, PROCEED TO EBUMNANDINI, DROP OFF AND LOAD, PROCEED AND TURN RIGHT INTO SANDPIPER STREET, LOAD AND OFF-LOAD, PROCEED TO KAGISO AVENUE, LOAD AND OFF-LOAD, TURN LEFT INTO OLD RANDFONTIEN ROAD, TURN RIGHT INTO K13, TURN LEFT INTO LIUPAARD STREET, TURN RIGHT INTO MARKET STREET, DROP OFF AT ACKERMANS, PROCEED AND TURN RIGHT INTO FOUNTAIN STREET, DROP OFF, AT KRUGERSDORP LIBRARY, PROCEED AND TURN LEFT INTO COMMISSIONER STREET, DROP OFF AT ACKERMANS, PROCEED AND TURN RIGHT INTO FOUNTAIN STREET, DROP OFF, TURN RIGHT INTO PRETORIA STREET AND LEFT INTO KRUGERSDORP MAIN TAXI RANK.
- 7.2.1.5. KRUGERSDORP MAIN TAXI RANK (LUIPAARD STREET) (Origin), BRANDVLEI DROP OFF POINT AT RISING SUN STORE (Destination) - GPWRDMKRUDITU0831(1000CF1001GO00050282)LUIPAARD STREET MAIN TAXI RANK, TURN LEFT INTO LUIPAARDS STREET, PROCEED INTO INDUSTRIAL ROAD, PROCEED LEFT INTO R24, PROCEED TO TARLTON POST OFFICE, LOAD AND OFF LOAD, TURN LEFT INTO R41, PROCEED TO BRANDVLEI RISING SUN SUPERMARKET, DROP OFF AND LOAD, AND RETURN SAME ROUTE TO LUIPAARD STREET MAIN TAXI RANK.RETURN USING SAME ROUTE
- 7.2.1.6. KEY-WEST TEMPORARY ALLOCATRED TAXI RANK (KRUGERSDORP) (Origin), BEKKERSDAL MAIN TAXI RANK (WESTONARIA) (Destination) - GPWRDMKRUDITU0821(1001GS10001410050277)FROM KRUGERSDORP (KEY-WEST) TEMPORARY ALLOCATED TAXI RANK, TURN RIGHT PAARDEKRAAL DRIVE, TURN RIGHT INTO WINDSOR ROAD, R28, PROCEED INTO MAIN REEF ROAD, PROCEED TO RANDFONTEIN, PROCEED AND TURN LEFT INTO KGOMOYATLHABA, PROCEED TO BEKKERSDAL MAIN TAXI RANK AND BACK ON THE SAME ROUTE TO KRUGERSDORP (KEY-WEST) TEMPORARY ALLOCATED TAXI RANK. RETURN BACK THE SAME ROUTE
- 7.2.1.7. KRUGERSDORP MAIN TAXI RANK (LUIPAARD STREET) (Origin), KOSTER MAIN TAXI RANK (Destination) -GPWRDMKRUDITU0808(1000CF1001GH00050273)KRUGERSDORP STATION TAXI RANK, TURN RIGHT INTO GEORGE NORTON STREET, TURN RIGHT INTO KRUGER STREET, TURN LEFT INTO LUIPAARD STREET, PROCEED INTO INDUSTRIA STREET, PROCEEDS INTO R24 TO TARLTON PASS MAGALIESBURG, TURN LEFT INTO THE R509, PROCEED PASS DERBY, PROCEED TO KOSTER, PROCEED AND TURN RIGHT INTO TAXI RANK AND

RETURN ON SAME ROUTE DROP OFF AND LOAD ALONG THE ROUTE.

7.2.1.8. KRUGERSDORP STATION MAIN TAXI RANK (Origin), PARK CITY MAIN TAXI RANK (Johannesburg) (Destination) -GPWRDMKRUDITU0814(1000CE1000Z710050274)KRUGERSDORP STATION TAXI RANK, TURN RIGHT INTO MARKET STREET, PROCEED AND TURN RIGHT INTO LUIPAARD STREET, PROCEED INTO COMMISSIONER, TURN LEFT INTO BARRATT ROAD, PROCEED PASS LUIPAARDSVLEI STATION, PROCEED AND TURN RIGHT 135 INTO VOORTREKKER ROAD, PROCEED INTO ONDEKKERS ROAD, PROCEED PASS WILROGATE, PROCEED PASS WESTGATE SHOPPING CENTRE, PROCEED DROP OFF AND LOAD AT HORIZON VIEW, PROCEED DROP OFF AND LOAD AT FLORIDA JUNCTION, PROCEED AND DROP OFF AND LOAD AT FLORA CENTRE, PROCEED AND PASS HENDRIK POTGIETER INTERSECTION, PROCEED TO NEWLANDS, BRIXTON, OFF-LOAD. PROCEED TO BRAAMFONTEIN INTO SMITH STREET, TURN RIGHT INTO HARRISON STREET, PROCEED AND TURN LEFT INTO DEVILLIERS STREET, PROCEED AND TURN LEFT INTO WANDERERS STREET, TURN LEFT INTO PARK CITY MAIN TAXI RANK.

RETURN ROUTE

TURN RIGHT INTO WANDERERS STREET, TURN RIGHT INTO DEVILLIERS STREET, RIGHT INTO RISSIK STREET, PROCEED AND TURN LEFT INTO WOLMARANS STREET, PROCEED TO BRAAMFONTEIN, BRIXTON, NEWLANDS, DROP OFF AND LOAD, PROCEED INTO ONDEKKERS ROAD, FLORA CENTRE, DROP OFF AND LOAD, FLORIDA JUNCTION, DROP OFF AND LOAD, HORIZON VIEW, DROP OFF AND LOAD, PROCEED TO WESTGATE SHOPPING CENTRE, DROP OFF, PROCEED TO WILROGATE, DROP OFF, PROCEED TO WITPOORTJIE STATION, DROP OFF, PROCEED AND TURN LEFT INTO BARRATT ROAD, PROCEED TO LUIPAARDSVLEI STATION, DROP OFF, PROCEED AND TURN RIGHT INTO COMMISSIONER STREET, TURN LEFT INTO LUIPAARD STREET, TURN LEFT INTO MARKET STREET AND LEFT INTO KRUGERSDORP STATION MAIN TAXI RANK.

7.2.1.9. KRUGERSDORP MAIN TAXI RANK (LUIPAARD STREET) (Origin), MAGALIESBURG MAIN TAXI RANK (Destination) -GPWRDMKRUDITU0806(1000CF1001GK00050268)FROM LUIPAARD STREET MAIN TAXI RANK, TURN LEFT INTO LUIPAARD STREET INTO INDUSTRIA STREET, TURN LEFT INTO R24 PROCEED TO TARLTON, DROP OFF AND LOAD, PROCEED TO ORIENT, DROP OFF AND LOAD, PROCEED TO MAGALIESBURG TAXI RANK.

RETURN SAME ON ROUTE

1) AOGPGP0126564	2) MOGOROSI RAOEFAKO WATLALA
7	5808066053084
4) LGPGP0164489	Change of Particulars

ATLALA 3) 4511 EXTENSION 3, WEDELA, CARLTONVILLE, 2499 WEDELA TAXI ASSOCIATION
5) 4 x 13 (Seating) Gazette Number: GPGWR367(MBT (21 Feb 2019)

6)

7.1.) Proposed List of Routes

7.1.1.) Minibus taxi-type service

- 7.1.1.1. ELANDSRAND GOLD MINE TAXI RANK (Origin), FOCHVILLE MAIN TAXI RANK (Destination) -GPWRDMWETA1913(1001HC1001HD00050429)FROM ELANDSRAND D MINE TAXI RANK, PROCEED AND TURN LEFT INTO BLYVOOR ROAD, PROCEED AND TURN LEFT INTO N12, TURN RIGHT INTO ELANDSFONTEIN/FOCHVILLE ROAD, PROCEED AND TURN RIGHT INTO KOKOSI TOWNSHIP, TURN LEFT INTO BEN SHIBURU STREET, PROCEED INTO KOKOSI TAXI RANK, DROP OFF AND LOAD, RETURN BACK INTO ELANDSFONTEIN/FOCHVILLE ROAD, PROCEED TO ZENEX GARAGE DROP OFF AND LOAD, TURN RIGHT INTO STEYN STREET, TURN LEFT INTO SKOOL STREET, PROCEED INTO FOCHVILLE MAIN TAXI RANK, DROP OFF AND LOAD AND BACK THE SAME ROUTE.
- 7.1.1.2. ELANDSRAND GOLD MINE TAXI RANK (Origin), FOCHVILLE MAIN TAXI RANK (Destination) -GPWRDMWETA1913(1001HC1001HD00050429)FROM ELANDSRAND D MINE TAXI RANK, PROCEED AND TURN LEFT INTO BLYVOOR ROAD, PROCEED AND TURN LEFT INTO N12, TURN RIGHT INTO ELANDSFONTEIN/FOCHVILLE ROAD, PROCEED AND TURN RIGHT INTO KOKOSI TOWNSHIP, TURN LEFT INTO BEN SHIBURU STREET, PROCEED INTO KOKOSI TAXI RANK, DROP OFF AND LOAD, RETURN BACK INTO ELANDSFONTEIN/FOCHVILLE ROAD, PROCEED TO ZENEX GARAGE DROP OFF AND LOAD, TURN RIGHT INTO STEYN STREET, TURN LEFT INTO SKOOL STREET, PROCEED INTO FOCHVILLE MAIN TAXI RANK, DROP OFF AND LOAD AND BACK THE SAME ROUTE.
- 7.1.1.3. ELANDSRAND GOLD MINE TAXI RANK (Origin), FOCHVILLE MAIN TAXI RANK (Destination) -GPWRDMWETA1913(1001HC1001HD00050429)FROM ELANDSRAND D MINE TAXI RANK, PROCEED AND TURN LEFT INTO BLYVOOR ROAD, PROCEED AND TURN LEFT INTO N12, TURN RIGHT INTO ELANDSFONTEIN/FOCHVILLE ROAD, PROCEED AND TURN RIGHT INTO KOKOSI TOWNSHIP, TURN LEFT INTO BEN SHIBURU STREET, PROCEED INTO KOKOSI TAXI RANK, DROP OFF AND LOAD, RETURN BACK INTO ELANDSFONTEIN/FOCHVILLE ROAD, PROCEED TO ZENEX GARAGE DROP OFF AND LOAD, TURN RIGHT INTO STEYN STREET, TURN LEFT INTO SKOOL STREET, PROCEED INTO FOCHVILLE MAIN TAXI RANK, DROP OFF AND LOAD AND BACK THE SAME ROUTE.
- 7.1.1.4. ELANDSRAND GOLD MINE TAXI RANK (Origin), FOCHVILLE MAIN TAXI RANK (Destination) -GPWRDMWETA1913(1001HC1001HD00050429)FROM ELANDSRAND D MINE TAXI RANK, PROCEED AND TURN LEFT INTO BLYVOOR ROAD, PROCEED AND TURN LEFT INTO N12, TURN RIGHT INTO ELANDSFONTEIN/FOCHVILLE ROAD, PROCEED AND TURN RIGHT INTO KOKOSI TOWNSHIP, TURN LEFT INTO BEN SHIBURU STREET, PROCEED INTO KOKOSI TAXI RANK, DROP OFF AND LOAD, RETURN BACK INTO ELANDSFONTEIN/FOCHVILLE ROAD, PROCEED TO ZENEX GARAGE DROP OFF AND LOAD, TURN RIGHT INTO

STEYN STREET, TURN LEFT INTO SKOOL STREET, PROCEED INTO FOCHVILLE MAIN TAXI RANK, DROP OFF AND LOAD AND BACK THE SAME ROUTE.

7.1.1.5. ELANDSRAND GOLD MINE TAXI RANK (Origin), KHUTSONG EXTENSION 3 MAIN TAXI RANK (NXUMALO STREET) (Destination) - GPWRDMWETA1919(1001HC10000E00050430)FROM ELANDSRAND GOLD MINE MAIN TAXI RANK, LOAD, PROCEED AND TURN LEFT INTO BLYVOOR ROAD, AND TURN RIGHT INTO DEELKRAAL /WELDVERDIEND ROAD, PROCEEED AND TURN LEFT INTO DEELKRAAL MAIN ROAD, DROP - OFF AT DEELKRAAL VILLAGE, PROCEED TO DEELKRAAL MAIN TAXI RANK, DROP OFF AND LOAD, AND RETURN BACK ONTO DEELKRAL/WELVERDIEND ROAD, PROCEED AND TURN RIGHT INTO WELVERDIEND/CARLETONVILLE ROAD AND TURN LEFT INTO SEVENTEENTH AVENUE, TURN RIGHT INTO 15TH AVENUE, TURN LEFT INTO SOMPANNE DRIVE, TURN LEFT INTO NZWANZWA DRIVE, AND PROCEED UP TO EXT 3 TAXI RANK, DROP OFF, PROCEED TO CARLTONVILLE MAIN TAXI RANK, DROP OFF AND LOAD.

RETURN ROUTE, FROM CARLTONVILLE MAIN TAXI RANK, TURN RIGHT INTO OSMIUM STREET, TURN RIGHT INTO KAOLINE STREET, PROCEED AND TURN LEFT INTO DOLLOMITE STREET, TURN RIGHT INTO R501, TURN LEFT INTO BLYVOOR ROAD, PROCEED TO NEW VILLAGE, DROP OFF AND LOAD, PROCEED TO BLYVOOR SPAR DROP OFF AND LOAD, PROCEDD TO ELLANDSRAND MINE, DROP OFF AND LOAD AT MAIN TAXI RANK, PROCEED TO WEDELA ON WEDELA/ELANDSRAND MINE ROAD. ENTER WEDELA AT SECOND AVENUE, TURN RIGHT INTO THIRD AVENUE, TURN LEFT INTO FIRST AVENUE, ENTER THE WEDELA MAIN TAXI RANK

7.1.1.6. ELANDSRAND GOLD MINE TAXI RANK (Origin), KHUTSONG EXTENSION 3 MAIN TAXI RANK (NXUMALO STREET) (Destination) - GPWRDMWETA1919(1001HC10000E00050430)FROM ELANDSRAND GOLD MINE MAIN TAXI RANK, LOAD, PROCEED AND TURN LEFT INTO BLYVOOR ROAD, AND TURN RIGHT INTO DEELKRAAL //WELDVERDIEND ROAD, PROCEEED AND TURN LEFT INTO DEELKRAAL MAIN ROAD, DROP - OFF AT DEELKRAAL VILLAGE, PROCEED TO DEELKRAAL MAIN TAXI RANK, DROP OFF AND LOAD, AND RETURN BACK ONTO DEELKRAL/WELVERDIEND ROAD, PROCEED AND TURN LEFT INTO MELVERDIEND/CARLETONVILLE ROAD AND TURN LEFT INTO SEVENTEENTH AVENUE, TURN RIGHT INTO 15TH AVENUE, TURN LEFT INTO SOMPANNE DRIVE, TURN LEFT INTO NZWANZWA DRIVE, AND PROCEED UP TO EXT 3 TAXI RANK, DROP OFF, PROCEED TO CARLTONVILLE MAIN TAXI RANK, DROP OFF AND LOAD.

RETURN ROUTE, FROM CARLTONVILLE MAIN TAXI RANK, TURN RIGHT INTO OSMIUM STREET, TURN RIGHT INTO KAOLINE STREET, PROCEED AND TURN LEFT INTO DOLLOMITE STREET, TURN RIGHT INTO R501, TURN LEFT INTO BLYVOOR ROAD, PROCEED TO NEW VILLAGE, DROP OFF AND LOAD, PROCEED TO BLYVOOR SPAR DROP OFF AND LOAD, PROCEDD TO ELLANDSRAND MINE, DROP OFF AND LOAD AT MAIN TAXI RANK, PROCEED TO WEDELA ON WEDELA/ELANDSRAND MINE ROAD. ENTER WEDELA AT SECOND AVENUE, TURN RIGHT INTO THIRD AVENUE, TURN LEFT INTO FIRST AVENUE, ENTER THE WEDELA MAIN TAXI RANK

7.1.1.7. ELANDSRAND GOLD MINE TAXI RANK (Origin), KHUTSONG EXTENSION 3 MAIN TAXI RANK (NXUMALO STREET) (Destination) - GPWRDMWETA1919(1001HC10000E00050430)FROM ELANDSRAND GOLD MINE MAIN TAXI RANK, LOAD, PROCEED AND TURN LEFT INTO BLYVOOR ROAD, AND TURN RIGHT INTO DEELKRAAL /WELDVERDIEND ROAD, PROCEEED AND TURN LEFT INTO DEELKRAAL MAIN ROAD, DROP - OFF AT DEELKRAAL VILLAGE, PROCEED TO DEELKRAAL MAIN TAXI RANK, DROP OFF AND LOAD, AND RETURN BACK ONTO DEELKRAL/WELVERDIEND ROAD, PROCEED AND TURN RIGHT INTO WELVERDIEND/CARLETONVILLE ROAD AND TURN LEFT INTO SEVENTEENTH AVENUE, TURN RIGHT INTO 15TH AVENUE, TURN LEFT INTO SOMPANNE DRIVE, TURN LEFT INTO NZWANZWA DRIVE, AND PROCEED UP TO EXT 3 TAXI RANK, DROP OFF, PROCEED TO CARLTONVILLE MAIN TAXI RANK, DROP OFF AND LOAD.

RETURN ROUTE, FROM CARLTONVILLE MAIN TAXI RANK, TURN RIGHT INTO OSMIUM STREET, TURN RIGHT INTO KAOLINE STREET, PROCEED AND TURN LEFT INTO DOLLOMITE STREET, TURN RIGHT INTO R501, TURN LEFT INTO BLYVOOR ROAD, PROCEED TO NEW VILLAGE, DROP OFF AND LOAD, PROCEED TO BLYVOOR SPAR DROP OFF AND LOAD, PROCEDD TO ELLANDSRAND MINE, DROP OFF AND LOAD AT MAIN TAXI RANK, PROCEED TO WEDELA ON WEDELA/ELANDSRAND MINE ROAD. ENTER WEDELA AT SECOND AVENUE, TURN RIGHT INTO THIRD AVENUE, TURN LEFT INTO FIRST AVENUE, ENTER THE WEDELA MAIN TAXI RANK

- 7.1.1.8. ELANDSRAND GOLD MINE TAXI RANK (Origin), CARLETONVILLE MAIN TAXI RANK (Destination) -GPWRDMWETA1903(1001HC10000M00050431)FROM ELANDSRAND TAXI RANK, LOAD, PROCEED AND TURN RIGHT INTO BLYVOOR ROAD, DROP OFF AND LOAD AT BLYVOOR SPAR, PROCEED TO NEW VILLAGE, DROP OFF AND LOAD, PROCEED AND PASS BLYVOOR LAERSKOOL AND POST OFFICE, TURN RIGHT INTO R501 TURN LEFT INTO DOLOMITE STREET, TURN RIGHT INTO KAOLIN STREET, TURN LEFT AT OLD OK STORE, TURN RIGHT INTO ONYX DRIVE, PROCEED AND TURN RIGHT INTO CARLTONVILLE MAIN TAXI RANK, DROP OFF AND LOAD AND BACK THE SAME ROUTE.
- 7.1.1.9. ELANDSRAND GOLD MINE TAXI RANK (Origin), CARLETONVILLE MAIN TAXI RANK (Destination) -GPWRDMWETA1903(1001HC10000M00050431)FROM ELANDSRAND TAXI RANK, LOAD, PROCEED AND TURN RIGHT INTO BLYVOOR ROAD, DROP OFF AND LOAD AT BLYVOOR SPAR, PROCEED TO NEW VILLAGE, DROP OFF AND LOAD, PROCEED AND PASS BLYVOOR LAERSKOOL AND POST OFFICE, TURN RIGHT INTO R501 TURN LEFT INTO DOLOMITE STREET, TURN RIGHT INTO KAOLIN STREET, TURN LEFT AT OLD OK STORE, TURN RIGHT INTO ONYX DRIVE, PROCEED AND TURN RIGHT INTO CARLTONVILLE MAIN TAXI RANK, DROP OFF AND LOAD AND BACK THE SAME ROUTE.

- 7.1.1.1 ELANDSRAND GOLD MINE TAXI RANK (Origin), CARLETONVILLE MAIN TAXI RANK (Destination) -GPWRDMWETA1903(1001HC10000M00050431)FROM ELANDSRAND TAXI RANK, LOAD, PROCEED AND TURN RIGHT INTO BLYVOOR ROAD, DROP OFF AND LOAD AT BLYVOOR SPAR, PROCEED TO NEW VILLAGE, DROP OFF AND LOAD, PROCEED AND PASS BLYVOOR LAERSKOOL AND POST OFFICE, TURN RIGHT INTO R501 TURN LEFT INTO DOLOMITE STREET, TURN RIGHT INTO KAOLIN STREET, TURN LEFT AT OLD OK STORE, TURN RIGHT INTO ONYX DRIVE, PROCEED AND TURN RIGHT INTO CARLTONVILLE MAIN TAXI RANK, DROP OFF AND LOAD AND BACK THE SAME ROUTE.
- 7.1.1.1 ELANDSRAND GOLD MINE TAXI RANK (Origin), CARLETONVILLE MAIN TAXI RANK (Destination) -GPWRDMWETA1903(1001HC10000M00050431)FROM ELANDSRAND TAXI RANK, LOAD, PROCEED AND TURN RIGHT INTO BLYVOOR ROAD, DROP OFF AND LOAD AT BLYVOOR SPAR, PROCEED TO NEW VILLAGE, DROP OFF AND LOAD, PROCEED AND PASS BLYVOOR LAERSKOOL AND POST OFFICE, TURN RIGHT INTO R501 TURN LEFT INTO DOLOMITE STREET, TURN RIGHT INTO KAOLIN STREET, TURN LEFT AT OLD OK STORE, TURN RIGHT INTO ONYX DRIVE, PROCEED AND TURN RIGHT INTO CARLTONVILLE MAIN TAXI RANK, DROP OFF AND LOAD AND BACK THE SAME ROUTE.
- 7.1.1.1 WEDELA MAIN TAXI RANK (Origin), CARLETONVILLE MAIN TAXI RANK (Destination) -GPWRDMWETA1902(10000B10000M00050432)FROM WEDELA MAIN TAXI RANK, LOAD PROCEED TO ELANDSRAND, TURN RIGHT INTO BLYVOOR ROAD, DROP OFF AND LOAD, PROCEED PASS BLYVOOR MINES, TURN RIGHT INTO R501 TURN LEFT INTO DOLOMITE STREET, TURN RIGHT INTO KAOLIN STREET, TURN LEFT AT OLD OK STORE, TURN RIGHT INTO ONYX DRIVE, TURN RIGHT INTO CARLTONVILLE MAIN TAXI RANK, DROP OFF AND LOAD AND BACK THE SAME ROUTE
- 7.1.1.1 WEDELA MAIN TAXI RANK (Origin), CARLETONVILLE MAIN TAXI RANK (Destination) -GPWRDMWETA1902(10000B10000M00050432)FROM WEDELA MAIN TAXI RANK, LOAD PROCEED TO ELANDSRAND, TURN RIGHT INTO BLYVOOR ROAD, DROP OFF AND LOAD, PROCEED PASS BLYVOOR MINES, TURN RIGHT INTO R501 TURN LEFT INTO DOLOMITE STREET, TURN RIGHT INTO KAOLIN STREET, TURN LEFT AT OLD OK STORE, TURN RIGHT INTO ONYX DRIVE, TURN RIGHT INTO CARLTONVILLE MAIN TAXI RANK, DROP OFF AND LOAD AND BACK THE SAME ROUTE
- 7.1.1.1 WEDELA MAIN TAXI RANK (Origin), CARLETONVILLE MAIN TAXI RANK (Destination) -GPWRDMWETA1902(10000B10000M00050432)FROM WEDELA MAIN TAXI RANK, LOAD PROCEED TO ELANDSRAND, TURN RIGHT INTO BLYVOOR ROAD, DROP OFF AND LOAD, PROCEED PASS BLYVOOR MINES, TURN RIGHT INTO R501 TURN LEFT INTO DOLOMITE STREET, TURN RIGHT INTO KAOLIN STREET, TURN LEFT AT OLD OK STORE, TURN RIGHT INTO ONYX DRIVE, TURN RIGHT INTO CARLTONVILLE MAIN TAXI RANK, DROP OFF AND LOAD AND BACK THE SAME ROUTE
- 7.1.1.1 WEDELA MAIN TAXI RANK (Origin), CARLETONVILLE MAIN TAXI RANK (Destination) -GPWRDMWETA1902(10000B10000M00050432)FROM WEDELA MAIN TAXI RANK, LOAD PROCEED TO ELANDSRAND, TURN RIGHT INTO BLYVOOR ROAD, DROP OFF AND LOAD, PROCEED PASS BLYVOOR MINES, TURN RIGHT INTO R501 TURN LEFT INTO DOLOMITE STREET, TURN RIGHT INTO KAOLIN STREET, TURN LEFT AT OLD OK STORE, TURN RIGHT INTO ONYX DRIVE, TURN RIGHT INTO CARLTONVILLE MAIN TAXI RANK, DROP OFF AND LOAD AND BACK THE SAME ROUTE
- 7.1.1.1 WEDELA MAIN TAXI RANK (Origin), FOCHVILLE MAIN TAXI RANK (Destination) -GPWRDMWETA1912(10000B1001HD00050433)FROM WEDELA MAIN TAXI RANK, LOAD, PROCEED PASS EXT-3, PROCEED AND TURN LEFT INTO BLYVOOR ROAD, TURN LEFT INTO N12, PROCEED AND TURN RIGHT INTO ELANDSFONTEIN, FOCHVILLE ROAD, PROCEED AND TURN RIGHT INTO KOKOSI TOWNSHIP, TURN LEFT INTO BEN SHIBURU STREET AND PROCEED TO KOKOSI TAXI RANK, DROP OFF, TURN BACK INTO ELANDSFONTEIN AND FOCHVILLE ROAD, PROCEED TO ZENEX GARAGE, DROP OFF AND LOAD, TURN RIGHT INTO STEYN STREET, TURN LEFT INTO SKOOL STREET, PROCEED INTO FOCHVILLE MAIN TAXI RANK, DROP OFF AND LOAD.RETURN THE SAME ROUTE.
- 7.1.1.1 WEDELA MAIN TAXI RANK (Origin), FOCHVILLE MAIN TAXI RANK (Destination) -GPWRDMWETA1912(10000B1001HD00050433)FROM WEDELA MAIN TAXI RANK, LOAD, PROCEED PASS EXT-3, PROCEED AND TURN LEFT INTO BLYVOOR ROAD, TURN LEFT INTO N12, PROCEED AND TURN RIGHT INTO ELANDSFONTEIN, FOCHVILLE ROAD, PROCEED AND TURN RIGHT INTO KOKOSI TOWNSHIP, TURN LEFT INTO BEN SHIBURU STREET AND PROCEED TO KOKOSI TAXI RANK, DROP OFF, TURN BACK INTO ELANDSFONTEIN AND FOCHVILLE ROAD, PROCEED TO ZENEX GARAGE, DROP OFF AND LOAD, TURN RIGHT INTO STEYN STREET, TURN LEFT INTO SKOOL STREET, PROCEED INTO FOCHVILLE MAIN TAXI RANK, DROP OFF AND LOAD.RETURN THE SAME ROUTE.
- 7.1.1.1 WEDELA MAIN TAXI RANK (Origin), FOCHVILLE MAIN TAXI RANK (Destination) -GPWRDMWETA1912(10000B1001HD00050433)FROM WEDELA MAIN TAXI RANK, LOAD, PROCEED PASS EXT-3, PROCEED AND TURN LEFT INTO BLYVOOR ROAD, TURN LEFT INTO N12, PROCEED AND TURN RIGHT INTO ELANDSFONTEIN, FOCHVILLE ROAD, PROCEED AND TURN RIGHT INTO KOKOSI TOWNSHIP, TURN LEFT INTO BEN SHIBURU STREET AND PROCEED TO KOKOSI TAXI RANK, DROP OFF, TURN BACK INTO ELANDSFONTEIN AND FOCHVILLE ROAD, PROCEED TO ZENEX GARAGE, DROP OFF AND LOAD, TURN RIGHT INTO STEYN STREET, TURN LEFT INTO SKOOL STREET, PROCEED INTO FOCHVILLE MAIN TAXI RANK, DROP OFF AND LOAD.RETURN THE SAME ROUTE.

- 7.1.1.1 WEDELA MAIN TAXI RANK (Origin), FOCHVILLE MAIN TAXI RANK (Destination) -GPWRDMWETA1912(10000B1001HD00050433)FROM WEDELA MAIN TAXI RANK, LOAD, PROCEED PASS EXT-3, PROCEED AND TURN LEFT INTO BLYVOOR ROAD, TURN LEFT INTO N12, PROCEED AND TURN RIGHT INTO ELANDSFONTEIN, FOCHVILLE ROAD, PROCEED AND TURN RIGHT INTO KOKOSI TOWNSHIP, TURN LEFT INTO BEN SHIBURU STREET AND PROCEED TO KOKOSI TAXI RANK, DROP OFF, TURN BACK INTO ELANDSFONTEIN AND FOCHVILLE ROAD, PROCEED TO ZENEX GARAGE, DROP OFF AND LOAD, TURN RIGHT INTO STEYN STREET, TURN LEFT INTO SKOOL STREET, PROCEED INTO FOCHVILLE MAIN TAXI RANK, DROP OFF AND LOAD.RETURN THE SAME ROUTE.
- 7.1.1.2 WEDELA MAIN TAXI RANK (Origin), CARLETONVILLE MAIN TAXI RANK (Destination) -GPWRDMWETA1914(10000B10000M00050434)FROM WEDELA MAIN TAXI RANK, LOAD, PROCEED TO SAVUKA MINE, PASS EKHAYELIHLE RESIDENCE, PROCEED AND TURN LEFT INTO R500, DROP OFF AT LESLEY WILLIAMS HOSPITAL, PROCEED INTO ANNAN ROAD, DROP OFF AT 007 SHOPPING COMPLEX, PROCEED TO CARLETON JONES HIGH SCHOOL, PROCEED AND TURN LEFT INTO ONYX DRIVE, TURN LEFT INTO CARLTONVILLE MAIN TAXI RANK, DROP OFF AND LOAD AND BACK THE SAME ROUTE ALSO ALTERNATIVE TO ROUTE: GPWRDMWETA1902
- 7.1.1.2 WEDELA MAIN TAXI RANK (Origin), CARLETONVILLE MAIN TAXI RANK (Destination) -GPWRDMWETA1914(10000B10000M00050434)FROM WEDELA MAIN TAXI RANK, LOAD, PROCEED TO SAVUKA MINE, PASS EKHAYELIHLE RESIDENCE, PROCEED AND TURN LEFT INTO R500, DROP OFF AT LESLEY WILLIAMS HOSPITAL, PROCEED INTO ANNAN ROAD, DROP OFF AT 007 SHOPPING COMPLEX, PROCEED TO CARLETON JONES HIGH SCHOOL, PROCEED AND TURN LEFT INTO ONYX DRIVE, TURN LEFT INTO CARLTONVILLE MAIN TAXI RANK, DROP OFF AND LOAD AND BACK THE SAME ROUTE ALSO ALTERNATIVE TO ROUTE: GPWRDMWETA1902
- 7.1.1.2 WEDELA MAIN TAXI RANK (Origin), CARLETONVILLE MAIN TAXI RANK (Destination) -GPWRDMWETA1914(10000B10000M00050434)FROM WEDELA MAIN TAXI RANK, LOAD, PROCEED TO SAVUKA MINE, PASS EKHAYELIHLE RESIDENCE, PROCEED AND TURN LEFT INTO R500, DROP OFF AT LESLEY WILLIAMS HOSPITAL, PROCEED INTO ANNAN ROAD, DROP OFF AT 007 SHOPPING COMPLEX, PROCEED TO CARLETON JONES HIGH SCHOOL, PROCEED AND TURN LEFT INTO ONYX DRIVE, TURN LEFT INTO CARLTONVILLE MAIN TAXI RANK, DROP OFF AND LOAD AND BACK THE SAME ROUTE ALSO ALTERNATIVE TO ROUTE: GPWRDMWETA1902
- 7.1.1.2 WEDELA MAIN TAXI RANK (Origin), WESTERN DEEP LEVEL MINE TAXI RANK (Destination) -GPWRDMWETA1904(10000B1001HE00050435)FROM WEDELA MAIN TAXI RANK, LOAD, PROCEED TO WESTERN DEEP LEVELS; MPONENG MINE AND SAVUKA MINE, DROP OFF AND LOAD, PROCEED TO EKHAYELIHLE SETTLEMENT, DROP OFF AND LOAD, PROCEED TO TAUTONA MINE DROP OFF AND LOAD.RETURN THE SAME ROUTE.
- 7.1.1.2 WEDELA MAIN TAXI RANK (Origin), WESTERN DEEP LEVEL MINE TAXI RANK (Destination) -GPWRDMWETA1904(10000B1001HE00050435)FROM WEDELA MAIN TAXI RANK, LOAD, PROCEED TO WESTERN DEEP LEVELS; MPONENG MINE AND SAVUKA MINE, DROP OFF AND LOAD, PROCEED TO EKHAYELIHLE SETTLEMENT, DROP OFF AND LOAD, PROCEED TO TAUTONA MINE DROP OFF AND LOAD.RETURN THE SAME ROUTE.
- 7.1.1.2 WEDELA MAIN TAXI RANK (Origin), WESTERN DEEP LEVEL MINE TAXI RANK (Destination) -GPWRDMWETA1904(10000B1001HE00050435)FROM WEDELA MAIN TAXI RANK, LOAD, PROCEED TO WESTERN DEEP LEVELS; MPONENG MINE AND SAVUKA MINE, DROP OFF AND LOAD, PROCEED TO EKHAYELIHLE SETTLEMENT, DROP OFF AND LOAD, PROCEED TO TAUTONA MINE DROP OFF AND LOAD.RETURN THE SAME ROUTE.
- 7.1.1.2 WEDELA MAIN TAXI RANK (Origin), WESTERN DEEP LEVEL MINE TAXI RANK (Destination) -GPWRDMWETA1904(10000B1001HE00050435)FROM WEDELA MAIN TAXI RANK, LOAD, PROCEED TO WESTERN DEEP LEVELS; MPONENG MINE AND SAVUKA MINE, DROP OFF AND LOAD, PROCEED TO EKHAYELIHLE SETTLEMENT, DROP OFF AND LOAD, PROCEED TO TAUTONA MINE DROP OFF AND LOAD.RETURN THE SAME ROUTE.
- 1) AOGPGP0126572 2) LJ SHEZI 6804225559086
- 2
- 4) not available New OL

6)

3) 4057A ZONE 3, DIEPKLOOF, SOWETO, 1864 KAGISO JHB BARA TRANSPORT SERVICES
5) 1 x 15 (Seating)
Gazette Number: GPGWR367(MBT (21 Feb 2019)

- 7.1.) Proposed List of Routes
- 7.1.1.) Minibus taxi-type service
- 7.1.1.1. TSEPISONG LOCATION EXT 1 MAIN TAXI RANK (Origin), BARAGWANATH MAIN TAXI RANK (JOHANNESBURG) (Destination) - GPWRDMKJBTS0615(1001HI1001GE00053962)FROM TSEPISONG LOCATION EXT 1 MAIN TAXI RANK, PROCEED TO EXT 2 MAIN RANK PICK UP POINT, PROCEED INTO IMPALA ROAD RIGHT THROUGH UP TO PROTEA GLEN, TURN LEFT INTO BOULEVARD ROAD, PROCEED TO MDLALOSE ROAD, TURN RIGHT INTO NDABA STREET, TURN LEFT INTO M68, PROCEED RIGHT THROUGH UP TO BARAGWANATH HOSPTAL MAIN TAXI RANK. RETURN USING SAME ROUTE DURING THE TRIPS TO BARAGWANATH HOSPITAL MAIN TAXI RANK THERE IS ONLY OFFLOADING AND PICK-UPS ON RETURN TRIPS ONLY.
- 7.1.1.2. TSEPISONG LOCATION EXT 1 MAIN TAXI RANK (Origin), JOHANNESBURG (FRAZER STREET) TEMPORARY ALLOCATED STREET (Destination) - GPWRDMKJBTS0616(1001HI1001RY00053963)FROM TSIPISONG LOCATION EXT 1 MAIN TAXI RANK, PROCEED TO EXT 2 MAIN RANK PICK UP POINT, PROCEED AND TURN LEFT INTO TO IMPALA RD, TURN RIGHT INTO MAIN REEF RD, PROCEED PASS ROODEPOORT, PASS ROBERTSVILLE, PASS STORMHILL, PASS HIGH GATE SHOPPING CENTER, PROCEED WITH R41 PASS CRISIS, PAS FORDSBURG, PROCEDD PASS JHB CENTRAL POLICE STATION INTO MARKET STREET, TURN LEFT INTO SOUR STREET, PROCEED AND TURN RIGHT INTO BREE STREET, TURN RIGHT INTO FRAZER STREET, ENTER TEMPORARY ALLOCATED TAXI RANK.

RETURN TRIP, TURN RIGHT INTO JEPPE, TURN RIGHT INTO SAUER STREET, STRAIGHT ALONG QUEEN ELIZABERTH BRIDGE, PROCEED AND TURN LEFT INTO WOLMARANS STREET, PROCEED AND TURN RIGHT INTO MI SOUTH, TURN RIGHT INTO M2 WEST ROODEPORT, PROCEED INTO MAIN REEF ROAD. TURN LEFT INTO IMPALA AND RIGHT INTO TSEPISONG LOCATION EXT 2 PICK UP POINT AND PROCEED TO EXT 1 MAIN TAXI RANK.

ON BACKWARD TRIP PICK UP FROM HIGHGATE, FORWARD TRIP ONLY OFFLOAD FROM HIGHGATE TO JHB

7.1.1.3. TSEPISONG LOCATION EXT 1 MAIN TAXI RANK (Origin), LENASIA MAIN TAXI RANK (Destination) -GPWRDMKJBTS0617(1001HI1001HJ00053964)FROM TSEPISONG LOCATION EXT 1 MAIN TAXI RANK, PROCEED TO EXT 2 MAIN RANK PICK UP POINT, ENTER INTO IMPALA ROAD,PROCEED INTO R558, PASS GREEN VILLAGE AND PROTEA GLEN T-JUCTION, TURN LEFT INTO R559, CROSS POTCH ROAD. TURN LEFT INTO R558 TO LENZ/SYFERFONTEIN. PROCEED ON R558 LENS ROAD, CROSS OVER RAIL LINE AND TURN RIGHT INTO LENASIA DRIVE - INTO THE LENASIA STATION MAIN RANK ON THE LEFT. RETURN BACK THE SAME ROUTE

VARIOUS PICK-UPS AND DROP-OFFS ALONG THE ROAD TO AND FROM

7.1.1.4. LERATONG HOSPITAL MAIN TAXI RANK (Origin), JOHANNESBURG PARK CITY MAIN TAXI RANK (Destination) -GPWRDMKJBTS0601(1001H91001KS10053947)DEPART FROM LERATONG HOSPITAL MAIN TAXI RANK, TURN RIGHT INTO ADCOCK STREET, PROCEED TO THE INTERCECTION AND TURN LEFT INTO MAIN REEF ROAD, PROCEED PASS ROODEPOORT, PASS ROBERTSVILLE, PASS STORMHILL, PASS HIGH GATE SHOPPING CENTER, PROCEED WITH R41 PASS CRISIS, PAS FORDSBURG, PROCEDD PASS JHB CENTRAL POLICE STATION INTO MARKET STREET, TURN LEFT INTO SOUR STREET, PROCEED AND TURN RIGHT INTO BREE STREE, PROCEED AND TURN LEFT INTO RISSIK STREET, TURN RIGHT INTO DE VILLIERS STREET, TURN LEFT INTO WANDERES STREET, PROCEED INTO JHB PARK CITY MAIN TAXI RANK.

RETURN TRIP: TURN RIGHT INTO WONDERES STREET, TURN RIGHT INTO DE VILLIERS, TURN RIGHT INTO RISSKIK, PROCEED AND TURN LEFT INTO WOLMARANS STREET, PROCEED AND TURN RIGHT INTO MI SOUTH, TURN RIGHT INTO M2 WEST ROODEPORT, PROCEED INTO MAIN REEF ROAD AND TURN RIGHT INTO ADCOCK STREET AND TURN LEFT INTO LERATONG HOSPITAL MAIN TAXI RANK DURING THE TRIPS, BOTH TO AND FROM THERE ARE DROP OFFS AND LOADS.

7.1.1.5. KRUGERSDORP STATION MAIN TAXI RANK (Origin), JOHANNESBURG PARK CENTRAL TAXI RANK/JACK MINCER (Destination) - GPWRDMKJBTS0602(1000CE1001KS10053948)DEPART FROM KRUGERSDORP STATION MAIN TAXI RANK,TURN RIGHT INTO MARKET STREET, PROCEED AND TURN RIGHT INTO LUIPARD STREET, PROCEED INTO MAIN ROAD, PROCEED AND PASS LUIPARDSVLEI STATION, PROCEED AND TURN RIGHT INTO ONDERKKERS ROAD, PROCEED RIGHT UP TO BRAAMFONTEIN, PROCEED INTO SMITH STREET, TURN RIGHT INTO HARRISON, TURN LEFT INTO DEVILLIERS, TURN LEFT INTO WONDERES AND LEFT INTO JHB PARK CITY MAIN TAXI RANK. BACK THE SAME ROUTE

DURING THE TRIPS, BOTH TO AND FROM THERE ARE DROP OFFS AND PICK-UPS, UP-TO AND AFTER HENDRIEK POTGIETER.

7.1.1.6. SWANNEVILLE (LUSAKA) EXT 2&3 MAIN TAXI RANK (Origin), JOHANNESBURG PARK CITY MAIN TAXI RANK (Destination) - GPWRDMKJBTS0603(1001HF1001KS10053949)DEPART FROM SWANNEVILLE (LUSAKA) EXT 2 AND 3, TURN RIGHT INTO THIRD AVENUE, PROCEED AND TURN LEFT INTO FIRST AVENUE, PROCEED AND TURN RIGHT INTO MAIN REEF ROAD RIGHT THROUGH TO JHB, PROCEED INTO MARKET STREET AND TURN LEFT INTO SOUR STREET, TURN RIGHT INTO BREE STREET AND TURN LEFT INTO RISSIK AND LEFT INTO WANDERES, TURN LEFT INTO THE PARK CITY MAIN TAXI RANK

RETURN TRIP :

FROM JHB PARK CITY MAIN TAXI RANK, TURN RIGHT INTO WANDERERS STREET, TURN RIGHT INTO DE VILIERS, TURN RIGHT INTO RISSIK STREET, PROCEED AND TURN LEFT INTO WOLMARANS STREET, PROCEED AND TURN RIGHT INTO M1 SOUTH, PROCEED AND TURN RIGHT INTO M2 WEST, PROCEED AND TURN LEFT INTO MAIN REEF ROAD STRAIGHT RIGHT THROUGH UNTILL YOU TURN LEFT INTO FIRST AVENUE, TURN RIGHT INTO THIRD AVENUE, TURN LEFT INTO THE SWANNEVILLE (LUSAKA) MAIN TAXI RANK EXT 2 AND 3

DURING THE TRIPS, BOTH TO AND FROM THERE ARE DROP OFFS AND PICK-UPS, UP-TO AND AFTER HIGH GATE SHOPPNG CENTER.

7.1.1.7. SWANEVILLE (LUSAKA) TEMPORARY ALLOCATED TAXI RANK AT THE BEGINNING OF SAN PIPER STREET (Origin), JOHANNESBURG PARK CITY MAIN TAXI RANK (Destination) -GPWRDMKJBTS0604(1001HF1001KS10053950)DEPART FROM SWANEVILLE(LUSAKA) TEMPORARY ALLOCATED TAXI RANK AT THE BEGINNING OF SAN PIPER STREET,PROCEED AND TURN RIGHT INTO GEBA STREET, PROCEED AND TURN RIGHT INTO MAIN REEF ROAD RIGHT THROUGH TO JHB, PROCEED INTO MARKET STREET AND TURN LEFT INTO SAUER STREET, TURN RIGHT INTO BREE STREET AND TURN LEFT INTO RISSIK, TURN RIGHT INTO DE VILLIERS AND LEFT INTO WANDERES, TURN LEFT INTO THE PARK CITY MAIN TAXI RANK

RETURN TRIP :

FROM JHB PARK CITY MAIN TAXI RANK, TURN RIGHT INTO WANDERERS STREET, TURN RIGHT INTO DE VILIERS, TURN RIGHT INTO RISSIK STREET, PROCEED AND TURN LEFT INTO WOLMARANS STREET, PROCEED AND TURN RIGHT INTO M1 SOUTH, PROCEED AND TURN RIGHT INTO M2 WEST, PROCEED AND TURN LEFT INTO MAIN REEF ROAD STRAIGHT RIGHT THROUGH UNTILL YOU TURN LEFT INTO GEBA STREET, TURN LEFT INTO SAN PIPER STREET, PROCEED TO SWANEVILLE (LUSAKA) TEMPORARY ALLOCATED TAXI RANK AT THE BEGINNING OF SAN PIPER STREET.

DURING THE TRIPS, BOTH TO AND FROM THERE ARE DROP OFFS AND PICK-UPS, UP-TO HIGHGATE AND AFTER HIGHGATE ON RETURN TRIPS.

- 7.1.1.8. LERATONG HOSPITAL MAIN TAXI RANK (Origin), BARAGWANATH MAIN TAXI RANK (JOHANNESBURG) (Destination) - GPWRDMKJBTS0605(1001FB1001GE10053951)DEPART FROM LERATONG HOSPITAL MAIN TAXI RANK, TURN RIGHT INTO ADCOCK ROAD, PROCEED INTO IMPALA ROAD RIGHT THROUGH UP TO PROTEA GLEN, TURN LEFT BOULEVARD ROAD, PROCEED TO MDLALOSE ROAD, TURN RIGHT INTO NDABA STREET, TURN LEFT INTO M68, PROCEED RIGHT THROUGH UP TO BARAGWANATH HOSPTAL MAIN TAXI RANK. RETURN USING SAME ROUTE DURING THE TRIPS TO BARAGWANATH HOSPITAL MAIN TAXI RANK THERE IS ONLY OFFLOADING AND PICK-UPS ON RETURN TRIPS ONLY.
- 7.1.1.9. SWANEVILLE (LUSAKA) TEMPORARY ALLOCATED TAXI RANK AT THE BEGINNING OF SAN PIPER STREET (Origin), BARAGWANATH MAIN TAXI RANK (JOHANNESBURG) (Destination) -GPWRDMKJBTS0606(1001HF1001GE10053952)DEPART FROM SWANNEVILLE (LUSAKA) TEMPORARY ALLOCATED TAXI RANK AT THE BEGINNING OF SAN PIPER STREET, PROCEED AND TURN RIGHT INTO MAIN REEF ROAD, PRCEED AND TURN LEFT INTO IMPALA ROAD RIGHT THROUGH UP TO PROTEA GLEN, TURN LEFT INTO BOULEVARD ROAD, PROCEED TO MDLALOSE ROAD, TURN RIGHT INTO INDABA DRIVE, TURN LEFT INTO M68, PROCEED RIGHT THROUGH UP TO BARAGWANATH HOSPTAL MAIN TAXI RANK. RETURN USING SAME ROUTE DURING THE TRIPS TO BARAGWANATH HOSPITAL MAIN TAXI RANK THERE IS ONLY OFFLOADING AND PICK-UPS ON RETURN TRIPS ONLY.
- 7.1.1.1 LERATONG HOSPITAL MAIN TAXI RANK (Origin), LENASIA STATION MAIN TAXI RANK (Destination) -GPWRDMKJBTS0607(1001FB1001HJ10053953)DEPART FROM LERATONG MAIN TAXI RANK, TURN RIGHT INTO ADCOCK ROAD, ENTER INTO IMPALA ROAD,PROCEED INTO R558, PASS GREEN VILLAGE AND PROTEA GLEN T-JUCTION, TURN LEFT INTO R559, CROSS POTCH ROAD. TURN LEFT INTO R558 TO LENZ/SYFERFONTEIN.

PROCEED ON R558 LENS ROAD, CROSS OVER RAIL LINE AND TURN RIGHT INTO LENASIA DRIVE - INTO THE LENASIA STATION MAIN RANK ON THE LEFT. VARIOUS PICK-UPS AND DROP-OFFS ALONG THE ROAD TO AND FROM

7.1.1.1 SWANEVILLE (LUSAKA) TEMPORARY ALLOCATED TAXI RANK AT THE BEGINNING OF SAN PIPER STREET (Origin), RANDFONTEIN MAIN TAXI RANK (Destination) - GPWRDMKJBTS0608(1001HF1001G510053954)FROM SWANEVILLE MAIN TAXI RANK ROAD PASS EXT 12, ENTER GEBA STREET INTO KAGISO AVENUE, TURN LEFT INTO MAIN REEF ROAD, R41, PROCEED AND TURN RIGHT INTO M13, ALTERNATIVELY STRAIGHT THROUGHT R41 UNTIL YOU ENTER OLD MAIN REEF ROAD, ENTER AZAADVILLE, TURN LEFT INTO TAJ MAHAL, TURN RIGHT INTO AZAADVILE AVE, TURN RIGHT INTO OLD MAIN REEF ROAD, PASS PONGWENI, TURN LEFT INTO MAIN REEF R28, TURN INTO CEMETRY RD, LEFT INTO RAILWAY STREET, TURN RIGHT INTO SUTHERLAND, TURN RIGHT INTO THE STATION MAIN TAXI RANK. RETURN BACK THE SAME ROUTE

DROP OFF IN AZAADVILLE ON FORWARD TRIP AND PICK UP ON RETURN TRIP.

7.1.1.1 SWANNEVILLE (LUSAKA) EXT 2&3 MAIN TAXI RANK (Origin), RANDFONTEIN STATION MAIN TAXI RANK (Destination) - GPWRDMKJBTS0609(1001HF1001G110053955)FORM SWANNEVILLE (LUSAKA) EXT2 & 3 MAIN TAXI RANK, TURN RIGHT INTO THIRD AVE, TURN LEFT INTO FIRST AVE, TURN LEFT INTO MAIN FEEF RD R41, PROCEED AND TURN LEFT INTO MALGHUM RD, PASS RANDFONTEIN POLICE STATION INTO SUTHERLAND AVE, TURN RIGHT INTO STATION RD INTO MAIN RANK

RETURN ROUTE: FROM THE STATION MAIN RANK TURN LEFT INTPO STATION MAIN RD, ENTER RAILWAY STREET, TURN RIGHT INTO 9TH STREET TURN LEFT INTO MAIN REEF RD R28, TURN RIGHT INTO MAIN REEF RD R41, TURN RIGHT INTO FIRST AVE, TURN RIGHT INTO THIRD AVE AND ENTER THE MAIN RANK

FROM MALGHUM RD DROP OFF ONLY ALONG THE RD ON THE FOWARD TRI, BACK TRIPS PICK-UPS ONLY AS FROM R41

7.1.1.1 SWANNEVILLE (LUSAKA) EXT 2&3 MAIN TAXI RANK (Origin), KRUGERSDORP PRETORIA STREET MAIN TAXI RANK (Destination) - GPWRDMKJBTS0610(1001HF1001GA00053956)FROM SWANNEVILLE (LUSAKA) MAIN TAXI RANK EXT 2 & 3, TURN RIGHT INTO FIRST AVENUE, PROCEED TO THE T-JUNCTION AND TURN RIGHT INTO R41, TURN LEFT INTO M13, PROCEED TO R28 AND TURN LEFT, TURN RIGHT INTO MONUMENT STREET, TURN RIGHT INTO KRUGER STREET, TURN LEFT INTO COMMISSIONER STREET, TURN RIGHT INTO FOUNTAIN STREET AND ENTER THE KRUGERSDORP PRETORIA STREET MAIN TAXI RANK.

RETURN TRIP

FROM KRUGERSDORP PRETORIA STREET MAIN TAXI RANK, TURN LEFT INTO PRETOIA STREET, TURN RIGHT INTO PARDEKRAAL AVENUE, PROCEED TO M13, TURN RIGHT INTO MAIN REEF RD R41, TURN LEFT INTO FIRST AVE, TURN RIGHT INTO THIRD AVE LEADING TO THE SWANNEVILLE (LUSAKA) MAIN TAXI RANK EXT 2 AND 3

FORWAD PICK UP ALONG THE ROUTE TO KRUGERSDORP, ON RETURN TRIP START PICK UP FROM M13.

7.1.1.1 SWANEVILLE (LUSAKA) TEMPORARY ALLOCATED TAXI RANK AT THE BEGINNING OF SAN PIPER STREET (Origin), LERATONG HOSPITAL MAIN TAXI RANK (Destination) -GPWRDMKJBTS0611(1001HF1001FB00053957)FROM SWANEVILLE (LUSAKA) TEMPORARY ALLOCATED TAXI RANKB AT THE BEGINNING OF SAN PIPER STREET , ENTER SAN PIPER, PASS EXT 12, TURN RIGHT GEBA STREET, TURN RIGHT INTO MAIN REEF RD R41, TURN LEFT INTO ADCOCK, TURN LEFT INTO THE LERATONG HOSPITAL MAIN TAXI RANK

FROM, TURN RIGHT INTO ADCOCK, TURN RIGHT INTO MAIN REEF RD R41, TURN LEFT INTO GEBA TREET, TURN LEFT INTO SAN PIPER AND ENTER THE SWANNEVILLVE (LUSAKA) TEMPORARY ALLOCATED MAIN TAXI RANK AT THE BEGINING

LEFT ONTO SWANEVILLE ROAD VIA EXTENSION 12, TURN RIGHT INTO MAIN REEF ROAD R41,TURN LEFT INTO IMPALA ROAD RANK ON THE LEFT SIDE SAME IN RETURN.

PICK UP ON FORWARD TRIP AND RETURN TRIP ALONG THE ROUTE

 7.1.1.1 SWANNEVILLE (LUSAKA) EXT 2&3 MAIN TAXI RANK (Origin), LERATONG HOSPITAL MAIN TAXI RANK (Destination)

 GPWRDMKJBTS0612(1001HF1001FB00053958)FROM SWANNEVILLE (LUSAKA) MAIN TAXI RANK EXT 2 & 3 , TURN RIGHT INTO 3RD, TURN LEFT INTO 1ST AVE, TURN RIGHT INTO R41 MAIN REEF RD, PASS EXT12, PROCEED TO LERATONG HOSPITAL, TURN LEFT INTO ADCOCK, TURN LEFT INTO LERATONG HOSPITAL MAIN TAXI RANK

RETURN ROUTE,

FROM THE LERATON HOSPITAL MAIN TAXI RANK, TURN RIGHT INTO ADCOCK, TURN RIGHT INTO MAIN REEF R41, PROCEED ALONG R41, TURN LEFT INTO 1ST, TURN RIGHT INTO 3RD AVE AND ENTER ENTER SWANNEVILLE (LUSAKA) MAIN TAXI RANK EXT 2 & 3

FORWARD AND RETURN TRIPS DROP OFFS AND PICK UPS ALONG THE ROUTE

7.1.1.1 SWANEVILLE (LUSAKA) TEMPORARY ALLOCATED TAXI RANK AT THE BEGINNING OF SAN PIPER STREET (Origin), ROODEPOORT AT LAPIES TEMPORARY TAXI RANK IN VAN WYK STREET (Destination) -GPWRDMKJBTS0613(1001HF1001HI10053959)FROM SWANNEVILLE TEMPORARY ALLOCATED TAXI RANK AT THE BEGINNING OF SAN PIPER STREET, PROCEED AND TURN RIGHT INTO GEBA STREET, PASS EXT 12 TURN RIGHT INTO MAIN REEF RD R41, PASS WITPOORTJIE INTO ROODEPOORT, TURN LEFT INTO DURBAN DEEP CROSSING INTO GUSTAV RD, TURN LEFT INTO GOUD, JOIN HADEL STREET, TURN RIGHT INTO PRESIDENT SQUARE STREET, JOIN VAN WYK, ENTER TEMPORARY RANK AT CONER VAN WYK AND GOVERNMENT STREETS,

RETURN.

FROM ROODEPOORT AT LAPIES TEMPORARY TAXI RAXI RANK IN VAN WYK STREET TURN RIGHT INTO GOV STREET, TURN RIGHT INTO MARE STREET, TURN LEFT INTO GUSTAV, TURN RIGHT INTO MAIN REEF RD R41, PROCEED ALONG R41, TURN LEFT INTO GEBA STREET, TURN LEFT INTO SAN PIPER AND ENTER SWANNEVILLE TEMPORARY ALLOCATED TAXI RANK AT THE BEGINNING OF SAN PIPER STREET

PICK UPS AND DROP OFFS ON BOTH FORWARD AND RETURN TRIPS ALONG THE ROUTE

7.1.1.1 SWANNEVILLE (LUSAKA) EXT 2&3 MAIN TAXI RANK (Origin), KRUGERSDORP (PRETORIUS STREET) TAXI RANK (Destination) - GPWRDMKJBTS0614(1001HF1000CE00053960)FROM RIETVLEI EXT 1 VIA EXT 2 & 3, TURN RIGHT INTO MAIN REEF ROAD, LEFT INTO K13 TO KRUGERSDORP, PRETORIUS STREET TAXI RANK. SAME IN RETURN

CANCELLED REFER TO ROUTE WRDM0152

- 1) AOGPGP0126641 2) MD TLADI 6210085649084
- 6 4) LCDCD0162422 Transfer of OL
- 4) LGPGP0162432 Transfer of OL6)

 3) 30A SCHILLER STREET, CW6, VANDERBIJLPARK, 1911 EVATON WEST TAXI ASSOCIATION
 5) 1 x 15 (Seating)
 Gazette Number: GPGWR367(MBT (21 Feb 2019)

- 7.1.) Proposed List of Routes
- 7.1.1.) Minibus taxi-type service
- 7.1.1.1. EVATON TEMPORARY ALLOCATED TAXI RANK (Origin), PARKTOWN NUMBER 1 CEMENTRY (Destination) -GPSDMEWTA0201(1001ID134AN900050849)FROM EVATON TERMINUS TEMPORARY ALLOCATED TAXI RANK LOAD TURN LEFT INTO WEST ROAD TURN RIGHT INTO EASTERN ROAD AND TURN LEFT INTO AVONDALE ROAD ALONG THE ROUTE DROP OFF AND LOAD PROCEED STRAIGHT UNTIL PARKTOWN NUMBER 1 CEMETERY DROP OFF AND LOAD RETURN BACK THE SAME ROUTE TO EVATON TERMINUS TEMPORARY ALLOCATED TAXI RANK.
- 7.1.1.2. EVATON TEMPORARY ALLOCATED TAXI RANK (Origin), CARLETONVILLE MAIN TAXI RANK (Destination) -GPSDMEWTA0202(1001ID10000M10050851)FROM EVATON TERMINUS TEMPORARY ALLOCATED TAXI RANK LOAD TURN RIGHT INTO ADAMS ROAD TURN LEFT INTO MOSHOESHOE ROAD AT ZENNEX GARAGE TURN RIGHT AND LEFT INTO GOLDEN HIGHWAY R553 PROCEED STRAIGHT TO FOURWAY STOP, TURN RIGHT INTO FOCHVILLE ROAD PROCEED STRAIGHT UNTIL FOCHVILLE TOWN AND TURN LEFT AND RIGHT INTO FOCHVILLE TAXI RANK DROP OFF AND LOAD FROM THE TAXI RANK TURN LEFT INTO R559 PROCEED STRAIGHT AND TURN LEFT AND RIGHT INTO CARLTONVILLE TAXI RANK DROP OFF AND LOAD RETURN BACK THE SAME ROUTE TO EVATON TERMINUS TEMPORARY ALLOCATED TAXI RANK.
- 7.1.1.3. EVATON TEMPORARY ALLOCATED TAXI RANK (Origin), DRIEZIEK (Destination) -GPSDMEWTA0203(1001ID1205SE00050853)FROM EVATON TERMINUS TEMPORARY ALLOCATED TAXI RANK LOAD TURN RIGHT INTO ADAMS ROAD DROP OFF AND LOAD BOUNDARY STORES TURN RIGHT INTO OLD GOLDEN HIGHWAY TURN LEFT INTO EASTERN ROAD TURN RIGHT INTO R553 GOLDEN HIGHWAY DROP OFF AND LOAD PROCEED ON R553 DROP OFF AND LOAD AT EVATON EXT 11 AT GRACELAND EXT 2,3 AND 4 DROP OFF AND LOAD PROCEED STRAIGHT UNTIL DRIEZIEK FOURWAY STOP NEXT TO ENGEN GARAGE DROP OFF AND LOAD RETURN BACK THE SAME ROUTE TO EVATON TERMINUS TEMPORARY ALLOCATED TAXI RANK.

- 7.1.1.4. EVATON WEST EXT 15 (TEMPORARY ALLOCATED TAXI RANK) (Origin), RESIDENSIA TEMPORARY ALLOCATED TAXI RANK (Destination) - GPSDMEWTA0204(1001ID1001HT00050854)FROM EVATON WEST EXTENSION 15 TEMPORARY ALLOCATED TAXI RANK LOAD TURN RIGHT INTO EASTERN ROAD DROP OFF AND LOAD CORNER EASTERN ROAD AND R553 PROCEED STRAIGHT ALONG EASTERN ROAD JOIN UNION STREET TURN RIGHT INTO SEBE STREET TURN LEFT INTO NYEMBEZI STREET UP TO RESIDESIA STATION DROP OFF AND LOAD RETURN BACK TO RESIDENSIA TEMPORARY ALLOCATED TAXI RANK DROP OFF AND LOAD RETURN BACK THE SAME ROUTE TO EVATON WEST EXTENSION 15 TEMPORARY ALLOCATED TAXI RANK.
- 7.1.1.5. EVATON WEST EXTENSION 11 (TEMPORARY ALLOCATED TAXI RANK) (Origin), RESIDENSIA TEMPORARY ALLOCATED TAXI RANK (Destination) - GPSDMEWTA0204A(1001ID1001HT00050856)FROM EVATON WEST EXTENSION 11 TEMPORARY ALLOCATED TAXI RANK LOAD TURN LEFT INTO MOSHOESHOE ROAD TURN RIGHT INTO GOLDEN HIGHWAY R553 TURN LEFT INTO EASTERN DROP OFF AND LOAD CORNER EASTERN ROAD AND R553 PROCEED STRAIGHT ALONG EASTERN ROAD JOIN UNION STREET TURN RIGHT INTO SEBE STREET TURN LEFT INTO NYEMBEZI STREET UP TO RESIDESIA STATION DROP OFF AND LOAD RETURN BACK TO RESIDENSIA TEMPORARY ALLOCATED TAXI RANK DROP OFF AND LOAD RETURN BACK THE SAME ROUTE TO EVATON WEST EXTENSION 11 TEMPORARY ALLOCATED TAXI RANK.
- 7.1.1.6. EVATON TERMINUS TEMPORARY ALLOCATED TAXI RANK (Origin), EVATON WEST EXT 11 (TEMPORARY ALLOCATED TAXI RANK) (Destination) - GPSDMEWTA0205(1001LR1001IM00051522)FROM EVATON TERMINUS TEMPORARY ALLOCATED TAXI RANK LOAD TURN RIGHT INTO ADAMS ROAD DROP OFF AND LOAD AT BOUNDARY STORES TURN RIGHT INTO OLD GOLDEN HIGHWAY TURN LEFT INTO EASTERN ROAD TURN RIGHT INTO R553 GOLDEN HIGHWAY DROP OFF AND LOAD PROCEED ON R553 TURN LEFT INTO MOSHOESHOE ROAD AND TURN RIGHT INTO EVATON WEST EXT 11 TEMPORARY ALLOCATED TAXI RANK DROP OFF AND LOAD RETURN BACK THE SAME ROUTE TO EVATON TERMINUS TEMPORARY ALLOCATED TAXI RANK.
- 7.1.1.7. EVATON TERMINUS TEMPORARY ALLOCATED TAXI RANK (Origin), EVATON WEST EXT 15 (TEMPORARY ALLOCATED TAXI RANK) (Destination) - GPSDMEWTA0206(1001LR1001IL00051525)FROM EVATON TERMINUS TEMPORARY ALLOCATED TAXI RANK LOAD TURN RIGHT INTO ADAMS ROAD DROP OFF AND LOAD AT BOUNDARY STORES TURN RIGHT INTO OLD GOLDEN HIGHWAY TURN LEFT INTO EASTERN ROAD PROCEED STRAIGHT TO EVATON WEST EXT 15 TEMPORARY ALLOCATED TAXI RANK DROP OFF AND LOAD AND RETURN BACK THE SAME ROUTE TO EVATON TERMINUS TEMPORARY ALLOCATED TAXI RANK.
- 7.1.1.8. EVATON WEST EXT 11 (TEMPORARY ALLOCATED TAXI RANK) (Origin), MOTLALEPULA TAXI RANK (Destination) -GPSDMEWTA0207(1001IM1001LF00051526)FROM EVATON WEST EXT 11 TEMPORARY ALLOCATED TAXI RANK LOAD TURN RIGHT INTO MOSHOESHOE ROAD TURN LEFT INTO R553 GOLDEN HIGHWAY PROCEED STRAIGHT TURN LEFT TO ZENNEX GARAGE AND TURN RIGHT INTO MOSHOESHOE ROAD DROP OFF AT THIS POINTS: ZONE 12, 11, 10, MASOHENG POST OFFICE, SEBOKENG HOSTEL AND TURN LEFT INTO MOTLALEPULA TAXI RANK DROP OFF PROCEED TO MOSHOESHOE ROAD DROP OFF AT SEBOKENG HOSPITAL JOIN FRIKKIE MEYER EXTENSION DROP OFF AT HOUTKOPHEUWEL SOCIAL WELFARE AND TURN RIGHT TO VAAL UNIVERSITY OF TECHNOLOGY DROP OFF AND LOAD VIA THE SAME ROUTE TO MOTLALEPULA TAXI RANK LOAD AND RETURN BACK THE SAME ROUTE TO EVATON WEST EXT 11 TEMPORARY ALLOCATED TAXI RANK.
- 7.1.1.9. EVATON TERMINUS TEMPORARY ALLOCATED TAXI RANK (Origin), BOITUMELO TEMPORARY ALLOCATED TAX RANK (Destination) - GPSDMEWTA0208(1001IM1001J900051527)FROM EVATON TERMINUS TEMPORARY ALLOCATED TAXI RANK LOAD TURN RIGHT INTO ADAMS ROAD DROP OFF AND LOAD TURN LEFT INTO MOSHOESHOE ROAD DROP OFF AND LOAD TURN RIGHT TO ZENNEX GARAGE TURN LEFT INTO GOLDEN HIGHWAY R553 AT THE FOURWAY STOP TURN RIGHT INTO MANDELA DRIVE PROCEED TO BOITUMELO TEMPORARY ALLOCATED TAXI RANK DROP OFF AND LOAD RETURN BACK THE SAME ROUTE TO EVATON TERMINUS TEMPORARY ALLOCATED TAXI RANK.
- 7.1.1.1 EVATON TERMINUS TEMPORARY ALLOCATED TAXI RANK (Origin), Johandeo (Johandeo / Polokong) (Destination) -GPSDMEWTA0209(1001LR10001Q00051528)FROM EVATON TERMINUS TEMPORARY ALLOCATED TAXI RANK LOAD TURN RIGHT INTO ADAMS ROAD DROP OFF AND LOAD TURN LEFT INTO MOSHOESHOE ROAD DROP OFF AND LOAD TURN RIGHT TO ZENNEX GARAGE TURN LEFT INTO GOLDEN HIGHWAY R553 PROCEED STRAIGHT AND TURN RIGHT INTO DE WALL STREET TURN LEFT INTO JOHANDEO POLOKONG TEMPORARY ALLOCATED TAXI RANK DROP OFF AND LOAD RETURN BACK THE SAME ROUTE TO EVATON TERMINUS TEMPORARY ALLOCATED TAXI RANK.

1)	AOGPGP0126641	2)	L.K.B	MOETI	6010	10631	1080
	•						

- 8
- 4) LGPGP0162913 Transfer of OL
- 6)

 8033/24 FLORIDA STR, BEVERLY HILLS, EVATON, 1984 EVATON WEST TAXI ASSOCIATION
 1 x 15 (Seating)
 Gazette Number: GPGWR367(MBT (21 Feb 2019)

- 7.1.) Proposed List of Routes
- 7.1.1.) Minibus taxi-type service
- 7.1.1.1. EVATON TERMINUS TEMPORARY ALLOCATED TAXI RANK (Origin), BOITUMELO TEMPORARY ALLOCATED TAX RANK (Destination) - GPSDMEWTA0208(1001IM1001J900051527)FROM EVATON TERMINUS TEMPORARY ALLOCATED TAXI RANK LOAD TURN RIGHT INTO ADAMS ROAD DROP OFF AND LOAD TURN LEFT INTO MOSHOESHOE ROAD DROP OFF AND LOAD TURN RIGHT TO ZENNEX GARAGE TURN LEFT INTO GOLDEN HIGHWAY R553 AT THE FOURWAY STOP TURN RIGHT INTO MANDELA DRIVE PROCEED TO BOITUMELO TEMPORARY ALLOCATED TAXI RANK DROP OFF AND LOAD RETURN BACK THE SAME ROUTE TO EVATON TERMINUS TEMPORARY ALLOCATED TAXI RANK.
- 7.1.1.2. EVATON TERMINUS TEMPORARY ALLOCATED TAXI RANK (Origin), Johandeo (Johandeo / Polokong) (Destination) -GPSDMEWTA0209(1001LR10001Q00051528)FROM EVATON TERMINUS TEMPORARY ALLOCATED TAXI RANK LOAD TURN RIGHT INTO ADAMS ROAD DROP OFF AND LOAD TURN LEFT INTO MOSHOESHOE ROAD DROP OFF AND LOAD TURN RIGHT TO ZENNEX GARAGE TURN LEFT INTO GOLDEN HIGHWAY R553 PROCEED STRAIGHT AND TURN RIGHT INTO DE WALL STREET TURN LEFT INTO JOHANDEO POLOKONG TEMPORARY ALLOCATED TAXI RANK DROP OFF AND LOAD RETURN BACK THE SAME ROUTE TO EVATON TERMINUS TEMPORARY ALLOCATED TAXI RANK.
- 7.1.1.3. EVATON TERMINUS TEMPORARY ALLOCATED TAXI RANK (Origin), EVATON WEST EXT 15 (TEMPORARY ALLOCATED TAXI RANK) (Destination) - GPSDMEWTA0206(1001LR1001IL00051525)FROM EVATON TERMINUS TEMPORARY ALLOCATED TAXI RANK LOAD TURN RIGHT INTO ADAMS ROAD DROP OFF AND LOAD AT BOUNDARY STORES TURN RIGHT INTO OLD GOLDEN HIGHWAY TURN LEFT INTO EASTERN ROAD PROCEED STRAIGHT TO EVATON WEST EXT 15 TEMPORARY ALLOCATED TAXI RANK DROP OFF AND LOAD AND RETURN BACK THE SAME ROUTE TO EVATON TERMINUS TEMPORARY ALLOCATED TAXI RANK.
- 7.1.1.4. EVATON WEST EXT 11 (TEMPORARY ALLOCATED TAXI RANK) (Origin), MOTLALEPULA TAXI RANK (Destination) -GPSDMEWTA0207(1001IM1001LF00051526)FROM EVATON WEST EXT 11 TEMPORARY ALLOCATED TAXI RANK LOAD TURN RIGHT INTO MOSHOESHOE ROAD TURN LEFT INTO R553 GOLDEN HIGHWAY PROCEED STRAIGHT TURN LEFT TO ZENNEX GARAGE AND TURN RIGHT INTO MOSHOESHOE ROAD DROP OFF AT THIS POINTS: ZONE 12, 11, 10, MASOHENG POST OFFICE, SEBOKENG HOSTEL AND TURN LEFT INTO MOTLALEPULA TAXI RANK DROP OFF PROCEED TO MOSHOESHOE ROAD DROP OFF AT SEBOKENG HOSPITAL JOIN FRIKKIE MEYER EXTENSION DROP OFF AT HOUTKOPHEUWEL SOCIAL WELFARE AND TURN RIGHT TO VAAL UNIVERSITY OF TECHNOLOGY DROP OFF AND LOAD VIA THE SAME ROUTE TO MOTLALEPULA TAXI RANK LOAD AND RETURN BACK THE SAME ROUTE TO EVATON WEST EXT 11 TEMPORARY ALLOCATED TAXI RANK.
- 7.1.1.5. EVATON WEST EXTENSION 11 (TEMPORARY ALLOCATED TAXI RANK) (Origin), RESIDENSIA TEMPORARY ALLOCATED TAXI RANK (Destination) - GPSDMEWTA0204A(1001ID1001HT00050856)FROM EVATON WEST EXTENSION 11 TEMPORARY ALLOCATED TAXI RANK LOAD TURN LEFT INTO MOSHOESHOE ROAD TURN RIGHT INTO GOLDEN HIGHWAY R553 TURN LEFT INTO EASTERN DROP OFF AND LOAD CORNER EASTERN ROAD AND R553 PROCEED STRAIGHT ALONG EASTERN ROAD JOIN UNION STREET TURN RIGHT INTO SEBE STREET TURN LEFT INTO NYEMBEZI STREET UP TO RESIDESIA STATION DROP OFF AND LOAD RETURN BACK TO RESIDENSIA TEMPORARY ALLOCATED TAXI RANK DROP OFF AND LOAD RETURN BACK THE SAME ROUTE TO EVATON WEST EXTENSION 11 TEMPORARY ALLOCATED TAXI RANK.
- 7.1.1.6. EVATON TERMINUS TEMPORARY ALLOCATED TAXI RANK (Origin), EVATON WEST EXT 11 (TEMPORARY ALLOCATED TAXI RANK) (Destination) - GPSDMEWTA0205(1001LR1001IM00051522)FROM EVATON TERMINUS TEMPORARY ALLOCATED TAXI RANK LOAD TURN RIGHT INTO ADAMS ROAD DROP OFF AND LOAD AT BOUNDARY STORES TURN RIGHT INTO OLD GOLDEN HIGHWAY TURN LEFT INTO EASTERN ROAD TURN RIGHT INTO R553 GOLDEN HIGHWAY DROP OFF AND LOAD PROCEED ON R553 TURN LEFT INTO MOSHOESHOE ROAD AND TURN RIGHT INTO EVATON WEST EXT 11 TEMPORARY ALLOCATED TAXI RANK DROP OFF AND LOAD RETURN BACK THE SAME ROUTE TO EVATON TERMINUS TEMPORARY ALLOCATED TAXI RANK.
- 7.1.1.7. EVATON TEMPORARY ALLOCATED TAXI RANK (Origin), DRIEZIEK (Destination) -GPSDMEWTA0203(1001ID1205SE00050853)FROM EVATON TERMINUS TEMPORARY ALLOCATED TAXI RANK LOAD TURN RIGHT INTO ADAMS ROAD DROP OFF AND LOAD BOUNDARY STORES TURN RIGHT INTO OLD GOLDEN HIGHWAY TURN LEFT INTO EASTERN ROAD TURN RIGHT INTO R553 GOLDEN HIGHWAY DROP OFF AND LOAD PROCEED ON R553 DROP OFF AND LOAD AT EVATON EXT 11 AT GRACELAND EXT 2,3 AND 4 DROP OFF AND LOAD PROCEED STRAIGHT UNTIL DRIEZIEK FOURWAY STOP NEXT TO ENGEN GARAGE DROP OFF AND LOAD RETURN BACK THE SAME ROUTE TO EVATON TERMINUS TEMPORARY ALLOCATED TAXI RANK.
- 7.1.1.8. EVATON WEST EXT 15 (TEMPORARY ALLOCATED TAXI RANK) (Origin), RESIDENSIA TEMPORARY ALLOCATED TAXI RANK (Destination) GPSDMEWTA0204(1001ID1001HT00050854)FROM EVATON WEST EXTENSION 15 TEMPORARY ALLOCATED TAXI RANK LOAD TURN RIGHT INTO EASTERN ROAD DROP OFF AND LOAD CORNER EASTERN ROAD AND R553 PROCEED STRAIGHT ALONG EASTERN ROAD JOIN UNION STREET TURN RIGHT INTO SEBE STREET TURN LEFT INTO NYEMBEZI STREET UP TO RESIDESIA STATION DROP OFF AND

LOAD RETURN BACK TO RESIDENSIA TEMPORARY ALLOCATED TAXI RANK DROP OFF AND LOAD RETURN BACK THE SAME ROUTE TO EVATON WEST EXTENSION 15 TEMPORARY ALLOCATED TAXI RANK.

- 7.1.1.9. EVATON TEMPORARY ALLOCATED TAXI RANK (Origin), PARKTOWN NUMBER 1 CEMENTRY (Destination) -GPSDMEWTA0201(1001ID134AN900050849)FROM EVATON TERMINUS TEMPORARY ALLOCATED TAXI RANK LOAD TURN LEFT INTO WEST ROAD TURN RIGHT INTO EASTERN ROAD AND TURN LEFT INTO AVONDALE ROAD ALONG THE ROUTE DROP OFF AND LOAD PROCEED STRAIGHT UNTIL PARKTOWN NUMBER 1 CEMETERY DROP OFF AND LOAD RETURN BACK THE SAME ROUTE TO EVATON TERMINUS TEMPORARY ALLOCATED TAXI RANK.
- 7.1.1.1 EVATON TEMPORARY ALLOCATED TAXI RANK (Origin), CARLETONVILLE MAIN TAXI RANK (Destination) -GPSDMEWTA0202(1001ID10000M10050851)FROM EVATON TERMINUS TEMPORARY ALLOCATED TAXI RANK LOAD TURN RIGHT INTO ADAMS ROAD TURN LEFT INTO MOSHOESHOE ROAD AT ZENNEX GARAGE TURN RIGHT AND LEFT INTO GOLDEN HIGHWAY R553 PROCEED STRAIGHT TO FOURWAY STOP, TURN RIGHT INTO FOCHVILLE ROAD PROCEED STRAIGHT UNTIL FOCHVILLE TOWN AND TURN LEFT AND RIGHT INTO FOCHVILLE TAXI RANK DROP OFF AND LOAD FROM THE TAXI RANK TURN LEFT INTO R559 PROCEED STRAIGHT AND TURN LEFT AND RIGHT INTO CARLTONVILLE TAXI RANK DROP OFF AND LOAD RETURN BACK THE SAME ROUTE TO EVATON TERMINUS TEMPORARY ALLOCATED TAXI RANK.

1) AOGPGP0126645 2) N ROUX 8208200139088 2	3) 1833 BRONS STREET, ELDORADO PARK, JHB, 1813 JOHANNESBURG SOUTHERN SUBURBS TRANSPORT SERVICES
4) LGPGP01138216 Transfer of OL6)	5) 1 x 13 (Seating) Gazette Number: GPGWR367(MBT (21 Feb 2019)

7.1.) Proposed List of Routes

7.1.1.) Minibus taxi-type service

7.1.1.1. ELDORADO PARK EXT 9 TAXI RANK / KLIPTOWN TAXI RANK (Origin), JOHANNESBURG DOORNFONTEIN TAXI RANK (Destination) - GPCOJ(JSSTA)4001(10021E10021F00056752)FROM ELDORADO PARK EXTENSION 9 TAXI RANK, LOAD, PROCEED INTO ST.VINCENT STREET, TURN LET INTO EAST ROAD, PROCEED INTO BOUNDARY ROAD, TURN RIGHT INTO UNION AVENUE, TURN RIGHT INTO BUCKINGHAM AVENUE, TURN LEFT INTO ANYESBURY AVENUE, TURN RIGHT INTO SYD MOLENA STREET, TURN LEFT INTO GEORGE ELLIOT AVENUE, PROCEED AND TURN LEFT INTO CAVENDISH STREET, TURN RIGHT INTO UNION AVENUE, TURN RIGHT INTO MILNERTON STREET, TURN LEFT INTO MAPELABERG ROAD, TUN LEFT INTO WITTEBERG AVENUE, TURN RIGHT INTO UNION AVENUE, TURN LEFT INTO GOLDEN HIGHWAY, TURN RIGHT INTO MAIN ROAD, TURN RIGHT INTO COLUMBINE AVENUE, TURN LEFT INTO MNORTH, PROCEED AND RETURN LEFT INTO CROWNWOOD ROAD, TURN RIGHT INTO NORTHERN PARKWAY ROAD, PROCEED INTO ALEMEIN ROAD, TURN LEFT INTO LANDBROUGH STREET, TURN RIGHT INTO BOOYSENS ROAD, PROCEED INTO SAUER STREET, TURN RIGHT INTO BREE STREET, TURN RIGHT INTO END STREET, TURN RIGHT INTO SAUER STREET, TURN RIGHT INTO BREE STREET, TURN RIGHT INTO END STREET, TURN RIGHT INTO ROCKY STREET, PROCEED INTO ERROR STREET, TURN RIGHT INTO STAIB STREET, PROCEED AND ENTER DOORNFONTEIN TAXI RANK, (CNR. STAIB AND ANGLE STREET)

RETURN ROUTE:

FROM DOORNFONTEIN TAXI RANK, LOAD PROCEED INTO ANGLE STREET, TURN RIGHT INTO VAN BEEK STREET, TURN LEFT INTO ERROR STREET, TURN LEFT INTO HEIDELBERG STREET, PROCEED AND JOIN M2 WEST, PROCEED AND JOIN GOLDEN HIHGWAY, TURN RIGHT INTO UNION AVENUE, TURN LEFT INTO WITTEBERG AVENUE, TURN RIGHT INTO MAPELBERG ROAD, TURN RIGHT INTO MILNERTON STREET, TURN LEFT INTO UNION AVENUE, TURN LEFT INTO BOUNDARY ROAD, PROCEED INTO EAST ROAD, TURN RIGHT INTO ST. VINCENT STREET, PROCEED AND ENTER ELDORADO PARK EXT 9 TAXI RANK, DROP OFF AND LOAD.

7.1.1.2. KLIPTOWN (WALTER SISULU SQUARE TAXI RANK) / ELDORADO PARK (Origin), ORANGE FARM BLUE TAXI RANK (Destination) - GPCOJ(JSSTA)4002(10021G10021H00056753)FROM KLPTOWN WALTER SISULU SQUARE TAXI RANK, LOAD, PROCEED INTO MAIN ROAD, TURN RIGHT INTO BRIDGE ROAD, TURN LEFT INTO FUSCHIA ROAD, TURN RIGHT INTO KLIPSPRUIT VALLEY ROAD, PROCEED INTO R558, TURN LEFT INTO R557, TURN RIGHT INTO GOLDEN HIGHWAY, TURN LEFT INTO UNKNOWN STREET, PROCEED AND ENTER ORANGE FARM BLUE TAXI RANK, DROP OFF AND LOAD.

RETURNING USING SAME ROUTE:

7.1.1.3. KLIPTOWN (WALTER SISULU SQUARE TAXI RANK) / ELDORADO PARK (Origin), LENASIA TAXI RANK (Destination) - GPCOJ(JSSTA)4003(10021G10021P00056754)FROM KLIPTON WALTER SISULU SQUARE TAXI RANK, LOAD, PROCEED INTO MAIN ROAD, TURN RIGHT INTO BRIDGE ROAD, TURN LEFT INTO FUSCIA ROAD, TURN RIGHT INTO KLIPSPRUIT VALLEY ROAD, TURN RIGHT INTO NIRVANA DRIVE, TURN LEFT INTO LENASIA DRIVE, TURN LEFT INTO ROSE AVENUE, TURN RIGHT INTO ELAND STREET, TURN RIGHT INTO ANEMONE AVENUE,

PROCEED AND ENTER LENASIA TAXI RANK, (CNR ANEMONE AVENUE AND GEMSBOK STREET), DROP OFF AND LOAD.

RETURN USING SAME ROUTE

7.1.1.4. SOUTHGATE MALL TAXI RANK (Origin), ELDORADO PARK EXTENSION 5 TAXI RANK / KLIPTOWN TAXI RANK / NATURENA (Destination) - GPCOJ(JSSTA)4004(1001YK10021I00056756)FROM SOUTHGATE MALL TAXI RANK, LOAD, PROCEED AND TURN RIGHT INTO COLUMBINE AVENUE, TURN LEFT INTO MAIN ROAD, TURN LEFT INTO FLORA STREET, TURN RIGHT INTO JAN DE NECKER AVENUE, TURN LEFT INTO MALTA ROAD, TURN RIGHT INTO HEFER STREET, TURN LEFT INTO NICOL AVENUE, TURN RIGHT INTO HEFER STREET, PROCEED AND TURN LEFT INTO NICOL AVENUE, TURN RIGHT INTO HEFER STREET, PROCEED AND TURN LEFT INTO ROAD FROM VEREENIGING, TURN LEFT INTO JAN DE NECKER AVENUE, PROCEED INTO HOOF ROAD, PROCEED AND ENTER ELDORADO PARK EXT. 5 TAXI RANK, DROP OFF AND LOAD.

RETURN USING SAME ROUTE

7.1.1.5. SOUTHGATE MALL TAXI RANK (Origin), ELDORADO PARK EXTENSION 5 TAXI RANK / KLIPTOWN TAXI RANK / NATURENA (Destination) - GPOCJ(JSSTA)4004.A1(1001YK10021I00056757)FROM SOUTHGATE MALL TAXI RANK, LOAD, PROCEED AND TURN RIGHT INTO COLUMBINE AVENUE, PROCEED AND LEFT INTO GOLDEN HIGHWAY, TURN RIGHT INTO HOOF ROAD, PROCEED AND ENTER ELDORADO PARK EXT. 5 TAXI RANK, DROP OFF AND LOAD.

RETURN BACK USING SAME ROUTE

7.1.1.6. SOUTHGATE MALL TAXI RANK (Origin), ENNERDALE 1ST AGAAT TAXI RANK (Destination) -GPOCJ(JSSTA)4005(1001YK10021J00056760)FROM SOUTHGATE MALL TAXI RANK, LOAD, TURN LEFT INTO RIFLE RANGE ROAD, PROCEED AND TURN RIGHT INTO COLUMBINE AVENUE, TURN LEFT INTO GOLDEN HIGHWAY, TURN RIGHT INTO R557, TURN RIGHT INTO JAMES STREET, TURN LEFT INTO CARINA ROAD, TURN LEFT INTO POSEIDON STREET, PROCEED AND TURN LEFT INTO PERCY STREET, TURN RIGHT INTO SEVENTH AVENUE, TURN LEFT INTO UNKNOWN STREET, PROCEED INTO OLIVEN STREET, PROCEED INTO GEORGE STREET, TURN LEFT INTO MIMETIET STREET, PROCEED AND ENTER AGAAT ROAD ENNERDALE TAXI RANK, DROP OFF AND LOAD.

RETURN USING SAME ROUTE

7.1.1.7. KLIPTOWN STATION TAXI RANK (Origin), KLIPTOWN INDUSTRY TAXI RANK (Destination) -GPOCJ(JSSTA)4006(10021K10021L00056762)FROM KLIPTOWN STATION TAXI RANK, LOAD, PROCEED INTO STOCKWELL AVENUE, TURN LEFT INTO EAST ROAD, TURN LEFT INTO KIMBERLEY AVENUE, TURN LEFT INTO CAVENDISH ROAD, TURN RIGHT INTO STOCKWELL AVENUE, DROP OFF AND LOAD,

RETURN BACK USING SAME ROUTE

7.1.1.8. KLIPSPRUIT WEST SHOPPING CENTER TAXI RANK (Origin), JOHANNESBURG/ NATURENA / DOORNFONTEIN/ SOUTHGATE (Destination) - GPOCJ(JSSTA)4007(10021M10021N00056763)FROM KLIPSPRUIT WEST SHOPPING CENTER TAXI RANK, LOAD, PROCEED INTO ST. ETIENNE STREET, TURN LEFT INTO KLIPSPRUIT VALLEY ROAD, PROCEED INTO MAIN ROAD, PROCEED INTO HOOF ROAD, PROCEED INTO JAN DE NECKER DRIVE, TURN RIGHT INTO ROAD FROM VEREENIGING, TURN RIGHT INTO UNKNOWN STREET, PROCEED INTO HEFER STREET, TURN LEFT INTO NICOL AVENUE, TURN RIGHT INTO HEFER STREET, TURN LEFT INTO MALTER STREET, TURN RIGHT INTO JAN DE NECKER AVENUE, TURN LEFT INTO FLORA STREET, TURN RIGHT INTO MAIN ROAD, PROCEED INTO RIFLE RANGE ROAD, TURN LEFT INTO SHAKESPEARE AVENUE, TURN RIGHT INTO ALWEN WEST ROAD, PROCEED INTO DORADO ROAD, TURN RIGHT INTO NORTHERN PARKWAY ROAD, PROCEED INTO ALAMEIN ROAD, TURN LEFT INTO LANDSBOROUGH STREET, TURN RIGHT INTO BOOYSENS ROAD, PROCEED INTO SUAER STREET, PROCEED AND ENTER JOHANNESBURG METRO MALL TAXI RANK, DROP OFF AND LOAD.

RETURN USING SAME ROUTE

7.1.1.9. KLIPSPRUIT WEST SHOPPING CENTER TAXI RANK (Origin), JOHANNESBURG METRO MALL TAXI RANK (Destination) - GPOCJ(JSSTA)4007.A1(10021M1001RW00056764)FROM KLIPSPRUIT WEST SHOPPING CENTER TAXI RANK, LOAD, PROCEED INTO ST. ETIENNE STREET, TURN LEFT INTO KLIPSPRUIT VALLEY ROAD, TURN LEFT INTO FUSCIA ROAD, TURN RIGHT INTO BRIDGE ROAD, TURN LEFT INTO MAIN ROAD, TURN RIGHT INTO UNION AVENUE, PROCEED AND TURN LEFT INTO GOLDEN HIGHWAY, PROCEED AND JOIN N1 NORTH, PROCEED AND JOIN N12 EAST, PROCEED AND JOIN M1 NORTH, PROCEED AND TURN LEFT INTO SAUER STREET, PROCEED AND ENTER JOHANNESBURG METRO MALL TAXI RANK, DROP OFF AND LOAD.

RETURN USING SAME ROUTE

7.1.1.1 FREEDOM PARK (SHOPRITE) TAXI RANK (Origin), LENASIA TAXI RANK (Destination) -GPOCJ(JSSTA)4008(10021O10021P00056765)FREEDOM PARK SHOPRITE TAXI RANK, LOAD, PROCEED INTO JAN DE NECKER DRIVE, PROCEED INTO HOOF ROAD, TURN LEFT INTO CONCORDE ROAD, PROCEED INTO CAVENDISH ROAD, TURN RIGHT INTO KIMBERLEY AVENUE, TURN RIGHT INTO EAST ROAD, TURN LEFT INTO MAIN ROAD, PROCEED INTO KLIPSPRUIT VALLEY ROAD, TIRN RIGHT INTO NIRVANA DRIVE, TURN LEFT INTO LENASIA DRIVE, TURN LEFT INTO ROSE AVENUE, TURN RIGHT INTO ELAND STREET, TURN LEFT INTO ANEMONE AVENUE, PROCEED AND ENTER LENASIA TAXI RANK. (CNR ANEMONE AVENUE AND GEMSBOK STREET)

RETURN USING SAME ROUTE

7.1.1.1 SOUTHGATE MALL TAXI RANK (Origin), JOHANNESBURG DOORNFONTEIN TAXI RANK/ BRAAMFONTEIN/ COMMISSIONER STREET TAXI RANK (Destination) - GPOCJ(JSSTA)4009(1001YK10021T00056766)FROM SOUTHGATE MALL TAXI RANK, LOAD, TURN RIGHT INTO RIFLE RANGE ROAD, TURN LEFT INTO SHAKESPEARE AV EVENUE, TURN RIGHT INTO ALWEN WEST ROAD, PROCEED INTO DORADO AVENUE, TURN RIGHT INTO NORTHERN PARK WAY, PROCEED INTO ALAMEIN ROAD, TURN LEFT INTO LANDSBOROUGH STREET, TURN RIGHT INTO BOOYSENS ROAD, PROCEED INTO SAUER STREET, TURN RIGHT INTO BOOYSENS ROAD, PROCEED INTO SAUER STREET, TURN RIGHT INTO BOOYSENS ROAD, PROCEED INTO ROCKY STREET, PROCEED INTO BREE STREET, TURN LEFT INTO END STREET, TURN RIGHT INTO ROCKY STREET, PROCEED INTO ERROR STREET, TURN RIGHT INTO STAIB STREET, PROCEED AND ENTER DOORNFONTEIN TAXI RANK, (CNR STAIB STREET AND ANGLE STREET), DROP OFF AND LOAD.

RETURN USING SAME ROUTE

7.1.1.1 ZAKARIA PARK TAXI RANK (Origin), JOHANNESBURG METRO MALL TAXI RANK (Destination) -GPOCJ(JSSTA)4010(10021U1001RW00056767)FROM ZAKARIA PARK TAXI RANK, LOAD, PROCEED INTO TUMERIC AVENUE, PROCEED INTO CHILLE STREET, TURN RIGHT INTO GOLDEN HIGHWAY, TURN RIGHT INTO JAN DE NECKER DRIVE, PROCEED INTO OLD VEREENIGING ROAD, TURN RIGHT INTO GOLDEN HIGHWAY, TURN RIGHT INTO COLUMBINE AVENUE, TURN LEFT INTO M1 NORTH, PROCEED AND TURN LEFT INTO BOOYSENS ROAD, PROCEED INTO SAUER STREET, PROCEED AND ENTER JOHANNESBURG METRO MALL TAXI RANK, DROP OFF AND LOAD

RETURN USING SAME ROUTE

7.1.1.1 FREEDOM PARK TAXI RANK (Origin), ORANGE FARM BLUE TAXI RANK (Destination) -GPOCJ(JSSTA)4011(10021V10021H00056768)FREEDOM PARK SHOPRITE TAXI RANK, LOAD, PROCEED INTO JAN DE NECKER DRIVE, PROCEED INTO HOOF ROAD, TURN LEFT INTO CONCORDE ROAD, PROCEED INTO CAVENDISH ROAD, PROCEED AND TURN RIGHT INTO GOLDEN HIGHWAY, TURN LEFT INTO UNKNOWN STREET, PROCEED AND ENTER ORANGE FARM BLUE TAXI RANK. DROP OFF AND LOAD

RETURN ROUTE

FROM ORANGE FARM BLUE TAXI RANK, LOAD, TURN RIGHT INTO UNKNOWN STREET, TURN RIGHT INTO GOLDEN HIGHWAY, TURN LEFT INTO UNKNOWN ROAD, PROCEED INTO CAVENDISH ROAD, PROCEED AND TURN RIGHT INTO HOOF ROAD, PROCEED INTO JAN DE NECKER DRIVE, PROCEED AND ENTER FREEDOM PARK TAXI RANK, DROP OFF AND LOAD.

7.1.1.1 KLIPTOWN POST OFFICE WALTER SISULU SQUARE TAXI RANK / ELDORADO PARK (Origin), FREEDOM PARK KLIPTOWN TAXI RANK / NATURENA (Destination) - GPOCJ(JSSTA)4012(10021W10021X00056769)FROM KLIPTOWN WALTER SISULU SQUARE TAXI RANK, LOAD, PROCEED INTO UNION AVENUE, TURN RIGHT INTO MILNERTON STREET, TURN LEFT INTO MAPELABERG ROAD, TURN LEFT INTO WITTERBERG AVENUE, TURN RIGHT INTO UNION AVENUE, TURN LEFT INTO GOLDEN HIGHWAY, TURN LEFT INTO JAN DE NECKER DRIVE, TURN LEFT INTO PARKWAY DRIVE, PROCEED INTO CONVENYOR ROAD, TURN RIGHT INTO FURNACE STREET, TURN RIGHT INTO FOUNDRY STREET, TURN RIGHT INTO FURNACE STREET, TURN RIGHT INTO FOUNDRY STREET, TURN RIGHT INTO FURNACE INTO FORECED INTO CONVERYOR ROAD, PROCEED INTO CONVERYOR ROAD, PROCEED INTO CONVERYOR ROAD, PROCEED INTO CONVENYOR ROAD, PROCEED INTO CONCORDE ROAD, PROCEED INTO CONVEND ROAD, PROCEED AND ENTER FREEDOM PARK KLIPTOWN TAXI RANK, DROP OFF AND LOAD.

RETURN USING SAME ROUTE

7.1.1.1 SLOVO PARK TAXI RANK / ELDORADO PARK (Origin), JOHANNESBURG METRO MALL TAXI RANK / BRAAMFONTEIN (Destination) - GPCOJ(JSSTA)4013(10021Y10021Z00056770)FROM SLOVO PARK TAXI RANK, LOAD, PROCEED INTO STOCKWELL AVENUE, TURN LEFT INTO CONCORDE TURN RIGHT INTO HOOF ROAD,

GOLDEN HIGHWAY, PROCEED AND JOIN M1 NORTH, PROCEED AND TURN LEFT INTO BOOYSENS ROAD, PROCEED STRAIGHT INTO SAUER STREET, PROCEED AND ENTER JOHANNESBURG METRO MALL TAXI RANK, DROP OFF AND LOAD

RETURN ROUTE

FROM JOHANNESBURG METRO MALL TAXI RANK, LOAD, PROCEED AND TURN RIGHT INTO PIM STREET, TURN RIGHT INTO SIMMONDS STREET, TURN RIGHT INTO ANDERSON STREET, TURN LEFT INTO SAUER STREET, PROCEED INTO BOOYSENS ROAD, PROCEED INTO KIMBERLEY ROAD, PROCEED INTO M1 NORTH, PROCEED INTO GOLDEN HIGHWAY, TURN RIGHT INTO HOOF ROAD, TURN LEFT INTO CONCORDE ROAD, TURN RIGHT INTO STOCKWELL AVENUE, PROCEED AND ENTER SLOVO PARK TAXI RANK, DROP OFF AND LOAD.

7.1.1.1 KLIPTOWN TAXI RANK / ELDORADO PARK (Origin), TO NASREC FNB SOCCER STADIUM/ ORMONDE VIEW / AEROTON (Destination) - GPCOJ(JSSTA)4014(10022010022100056771)FROM KLIPTOWN/ ELDORADO PARK TAXI RANK, LOAD, PROCEED ON TO UNION ROAD. TURN LEFT INTO THE GOLDEN HIGHWAY AND PROCEED ON THE R553 JOINING ADCOCK INGHAM AND TURN RIGHT JOINING NASREC ROAD. PROCEED LEFT DOWN NASREC ROAD PASSING THE EXIBITION CENTRE AND TURN LEFT INTO NASREC.

RETURN ON SAME ROUTE

7.1.1.1 KLIPTOWN TAXI RANK / ELDORADO PARK (Origin), TO EDGARDALE TAXI RANK (Destination) -GPCOJ(JSSTA)4015(10022010022200056772)PROCEED ON THE N1 NORTH TAKE ROODEPOORT TURN OFF LEFT AND JOINS IN TO MAIN REEF ROAD TURN INTO PRESS STREET JOIN UP WITH LOKOMOTIVE STREET TURN LEFT FROM LOKOMOTIVE STREET TURN LEFT INTO HOOP STREET LEADING UP TO EDGARDALE.

RETURN ON SAME ROUTE.

7.1.1.1 KLIPTOWN TAXI RANK / ELDORADO PARK (Origin), TO VLAKFONTEIN TAXI RANK (Destination) -GPCOJ(JSSTA)4016(10022010022300056773)FROM KLIPTOWN TAXI RANK PROCEED TO UNION ROAD AT KLIPTOWN POST OFFICE. AT POST OFFICE TURN RIGHT INTO BOUNDRY ROAD PROCEED DOWN TO NANCEFIELD INDUSTRIAL AREA JOINING THE GOLDEN HIGHWAY. AT GOLDEN HIGHWAY TURN RIGHT AND PROCEED TO EIKENHOF FOURWAY STOP. AT FOURWAY STOP AT EIKENHOF PROCEED ON THE GOLDEN HIGHWAY UP TO ZACHARIA PARK. AT ZACHARIA PARK FILLING STATION (CALTEX) TURN LEFT OFF THE GOLDEN HIGHWAY ONTO TUMARIC DRIVE. DRIVE STRAIGHT AND TURN RIGHT ONTO CLOVE DRIVE PROCEED STRAIGHT AND TURN RIGHT IN BORAGE STREET. DRIVES ALONG THE ROAD UNTIL BY THE T-JUNCTION TURN LEFT INTO VLAKFONTEIN. NEXT TO JUNCTION TURN LEFT INTO THE NEXT INTERSECTION AT THE TERMINAL.

RETURN TRIP THE SAME

- 7.1.1.1 KLIPSPRUIT WEST TAXI RANK (Origin), BRAAMFONTEIN INFORMAL TAXI RANK (Destination) -GPCOJ(JSSTA)4017(10022410022500056774)FROM KLIPSPRUIT WEST SHOPPING CENTER TAXI RANK, LOAD, PROCEED INTO ST.ETTIENNE STREET, TURN LEFT INTO KLIPSPRUIT VALLEY ROAD, PROCEED INTO MAIN ROAD, PROCEED INTO HOOF ROAD, PROCEED INTO JAN DE NECKER DRIVE, TURN RIGHT INTO ROAD FROM VEREENIGING, TURN RIGHT INTO UNKNOWN STREET, PROCEED INTO HEFER STREET, TURN LEFT INTO NICOL AVENUE, TURN RIGHT INTO HEFER STREET, TURN LEFT INOT MALTA STREET, TURN RIGHT INTO JAN DER NECKER AVENUE, TURN LEFT INTO FLORA STREET, TURN RIGHT INTO ALWEN WEST STREET, PROCEED INTO DORADO, TURN LEFT INTO SHAKESPEARE AVENUE, TURN RIGHT INTO ALWEN WEST STREET, PROCEED INTO DORADO ROAD, TURN RIGHT INTO NORTHERN PARKWAY ROAD, PROCEED INTO ALEMIEN ROAD, TURN RIGHT INTO LANDSBROUGH STREET, TURN RIGHT INTO BOOYSENS ROAD, PROCEED INTO SAUER STREET RIGHT INTO BREE STREET—IN BREE STREET TURN RIGHT INTO BE RISSIK STREET, LEFT TO BRAAMFONTEIN AND LEFT INTO DE KORTE UNTIL STATION ROAD, TURNING LEFT AT STATION ROAD AND RIGHT INTO WOLMARANS AND RIGHT ONTO THE M1 SOUTH ON RAMP RETURN TRIP.
- 7.1.1.2 FREEDOM PARK TAXI RANK (Origin), DOORNFONTEIN INFORMAL TAXI RANK (Destination) -GPCOJ(JSSTA)4018(10021V10022600056775)FROM FREEDOM PARK OLD VEREENIN\GING ROAD INTO GOLDEN HIGHWAY PASS (SUNCITY) DIEPLKOOF PRISON VIA MEREDALE MAIN ROAD INTO SOUTHGATE VIA RIFLE RANGE, LEFT INTO SHAKESPEARE, INTO ALWEN WEST PASS WITPOS AND GOLD REEF CITY, SOUTHDALE SHOPPING CENTRE, BOOYSENS ROAD VIA SELBY INTO SAUER STREET, RIGHT INTO BREE STREET, PROCEED TO DOORNFONTEIN.

ALTERNATIVELY FROM BREE STREET, TURN LEFT INTO RISSIK STREET, TURN LEFT INTO DE KORTE STREET, PROCEED TO BRAAMFONTEIN, DROP OFF AND LOAD.

- 7.1.1.2 SOUTHGATE SHOPPING CENTER TAXI RANK (Origin), ELDORADO PARK/ KLIPTOWN TAXI RANK (Destination) -GPCOJ(JSSTA)4019(10022710022800056776)FROM SOUTHGATE VIA NATURENA ONTO MAIN ROAD TO 2 ALTERNATIVE TURNS. STRAIGHT WITH MAIN ROAD OR RIGHT INTO COLUMBINE, LEFT ONTO GOLDEN HIGHWAY, DOWN MAIN ROAD, LEFT AT FLORA STREET, INTO NATURENA, THROUGH TO OLD VEREENIGING ROAD, TO FREEDOM PARK ACROSS GOLDEN HIGHWAY, INTO MAIN ROAD, INTO EXTENSION AND KLIPSPRUIT WEST, GOLDEN HIGHWAY, PAS DEVLAND, TURN RIGHT AT UNION ROAD TO ELDORADO EXTENSION 2, 6, 7, PROCEED TO KLIPTOWN AND KLIPSPRUIT WEST, DROP OFF AND LOAD.
- 7.1.1.2 KLIPSPRUIT WEST TAXI RANK (Origin), SOUTHGATE SHOPPING CENTER TAXI RANK (Destination) -GPCOJ(JSSTA)4020(10022410022700056778)FROM KLIPSPRUIT WEST SHOPPING CENTRE VIA UNION ROAD, ST. ETTIENE STREET VIA FUSCHIA ROAD, INTO BRIDGE STREET VIA KLIPTOWN POST OFFICE, UNION ROAD ONTO GOLDEN HIGHWAY TURN LEFT INTO GOLDEN HIGHWAY, PASS DEVELAND, DIEPKLOOF PRISON, PROCEED TO SOUTHGATE MALL, DROP OFF AND LOAD.
- 7.1.1.2 ELDORADO PARK/ KLIPTOWN TAXI RANK (Origin), JOHANNESBURG / DOORNFONTEIN/ BRAAMFONTEIN (Destination) - GPCOJ(JSSTA)4021(10022810022900056779)FROM EXTENSION 9 KLIPSPRUIT WEST, EXECTRA INTO MAIN ROAD, CROSSING GOLDEN HIGHWAY INTO FREEDOM PARK ALONG OLD VEREENIGING ROAD. RIGHT INTO NATURENA EXTENSION VIA FLORA STREET, STRIAGHT INTO SUNCITY DIEPKLOOF PRISON, INTO MAIN ROAD TO SOUTHGATE SHOPPING CENTRE, INTO RIFLE RANGE ROAD, LEFT INTO SHAKSPEARE VIA WITSPOS, GOLD REEF CITY INTO SOUTHDALE SHOPPING CENTRE, LEFT INTO LANDSBOROUGH STREET, INTO BOOYSENS ROAD, TO SELBY INTO SAUER STREET, RIGHT INTO BREE STREET, PROCEED TO DOORNFONTEIN.

ALTERNATIVELY FROM BREE STREET, TURN LEFT INTO RISSIK STREET, TURN LEFT INTO DE KORTE STREET, PROCEED TO BRAAMFONTEIN, DROP OFF AND LOAD.

7.1.1.2 SOUTHGATE SHOPPING CENTER TAXI RANK (Origin), CORRONATIONVILLE TAXI RANK (Destination) -GPCOJ(JSSTA)4022(10022710022A00056780)EXIT SOUTHGATE ONTO RIFLE RANGE ROAD TURNING RIGHT, PROCEED TURNING LEFT ONTO NASREC ROAD, PROCEED PAST FNB STADIUM, PROCEED STRIGHT UP TO MAIN REEF ROAD, TURN LEFT ON MAIN REEF ROAD, TURN RIGHT AT LINK ROAD, PROCEED TO NEWCLARE ROAD, PROCEEDING ON PRICE STREET, TURN RIGHT INTO FUEL ROAD, TURN RIGHT INTO OUDSHORING STREET AT THE TAXI RANK.

RETURN TRIP THE SAME.

- 7.1.1.2 BUSHKOPPIES ELDORADO PARK (Origin), JOHANNESBURG BRAAMFONTEIN (Destination) -GPCOJ(JSSTA)4023(10022B10022C00056782)FROM BUSHKOPPIES TAXI RANK ON THE CORNER OF STOCKWELL AND PALMERSTON STREET, PROCEED ON STEVE WEG, THROUGH BUSHKOPPIES ESTATES, TURNING LEFT INTO MALBOROUGH STREET, JOINING CONCORDE ROAD, TURNING RIGHT ONTO CONCORDE ROAD, JOINING MAIN ROAD, TURN RIGHT, PROCEED UP TO GOLDEN HIGHWAY PROCEED AND JOIN N1 NORTH, PROCEED AND JOIN N12 EAST, PROCEED AND JOIN M1 NORTH, PROCEED AND TURN LEFT INTO BOOYSENS ROAD, PROCEED INTO SAUER STREET, PROCEED AND ENTER JOHANNESBURG METRO MALL TAXI RANK, DROP OFF AND LOAD.
- 7.1.1.2 NATURENA TAXI RANK/ SUNCITY (Origin), DOORNFONTEIN INFORMAL TAXI RANK (Destination) -GPCOJ(JSSTA)4024(10022D10022600056784)FROM NATURENA TAXI RANK, LOAD, TURN RIGHT INTO JAN DE NECKER STREET, RIGHT INTO MAIN RAOD, PROCEED ONTO RIFLE RANGE ROAD, TURN LEFT ONTO SHAKEPEARE ROAD, PROCEED ONTO NORTHERN PARKWAY ROAD PROCEED PASS GOLD REEF CITY , PROCEED ONTO ALEMEIN STREET, TURN LEFT ONTO LANDSBROUGH ROAD, TURN RIGHT ONTO BOOYSENS ROAD, PROCEED ONTO SAUER STREET, TURN RIGHT ONTO BREE STREET UNTIL DOORNFONTEIN TAXI RANK

RETURN TRIP THE SAME

7.1.1.2 VLAKFONTEIN TAXI RANK (Origin), SOUTHGATE MALL TAXI RANK (Destination) -GPCOJ(JSSTA)4025(10020R1001YK00058553)FROM VLAKFONTEIN TAXI RANK, LOAD, TURN RIGHT INTO GOLDEN HIGHWAY, PROCEED AND PASS ELDORADO PARK, DEVLAND, VIKING AND TURN RIGHT INTO COLUMBINE AVENUE, TURN LEFT INTO SOUTHGATE MALL TAXI RANK, DROP OFF AND LOAD.

RETURN USING SAME ROUTE

FROM VLAKFONTEIN TURN RIGHT INTO GOLDEN HIGHWAY, PROCEED INTO JAN DE NECKER, TURN RIGHT INTO HEFER ROAD, PROCEED INTO NATURENA, TURN LEFT INTO MALTA ROAD,TURN RIGHT INTO JAN DE NECKER ROAD, TURN LEFT INTO FLORA STREET, TURN RIGHT INTO MAIN ROAD, TURN RIGHT INTO COLUMBINE ROAD, TURN LEFT INTO SOUTHGATE.

5) 1 x 15 (Seating)

3) 7314 AVENUE, WELVERDIENS, CARLETONVILLE,

Gazette Number: GPGWR367(MBT (21 Feb 2019)

2499 CARLETONVILLE UNITED TAXI ASSOCIATION

- 1) AOGPGP0126656 2) D QWABE 7707025299085
- 5 4) LGPGP01131290 Transfer of OL

6)

- 7.1.) Proposed List of Routes
- 7.1.1.) Minibus taxi-type service
- 7.1.1.1. CARLETONVILLE MAIN TAXI RANK (Origin), KHUTSONG EXTENSION 3 MAIN TAXI RANK (NXUMALO STREET) (Destination) - GPWRDMCUTA0303(10000M10000E00049932)FROM CARLETONVILLE MAIN TAXI RANK)TURN RIGHT INTO ONYX DRIVE, PROCEED INTO AGATE STR, TURN RIGHT INTO AGNEW ROAD, TURN LEFT INTO N12 TO JOHANNESBURG, TURN RIGHT INTO R558, TURN LEFT AND PROCEED ACROSS RAILWAY LINE INTO LENASIA DRIVE, ENTER LENASIA MAIN TAXI RANK DROP OFF AND PROCEED INTO NERVANE DRIVE, TURN RIGHT INTO N12, TURN LEFT INTO SOUTH GATE SHOPPING MALL MAIN TAXI RANK, DROP OFF ONLY, RETURN TO N12, PROCEED AND TURN LEFT INTO RISSIK STREET, PROCEED AND TURN RIGHT INTO DE VILLIERS STR.. PROCEED AND TURN LEFT INTO WANDERES STREET, PROCEED AND TURN LEFT INTO PARK CITY MAIN TAXI RANK DROP OFF LOAD

AND BACK SAME ROUTE.

7.1.1.2. CARLETONVILLE MAIN TAXI RANK (Origin), Deelkraal Mine Taxi Rank (Deelkraal) (Destination) -GPWRDMCUTA0319(10000M10000700049935)FROM CARLETONVILLE MAIN TAXI RANK, TURN LEFT INTO ONYX DRIVE. PROCEED AND TURN RIGHT INTO N12/ R29, TURN LEFT INTO WELVERDIEND / EANDSRAND DRIVE, PROCEED AND TURN RIGHT INTO DEELKRAAL DRIVE, PROCEED AND TURN LEFT INTO DEELKRAAL VILLAGE, DROP OFF AND PICK UP AND PROCEED INTO DEELKRAAL MINE MAIN TAXI RANK DROP PICKUP

AND BACK SAME ROUTE.

7.1.1.3. CARLETONVILLE MAIN TAXI RANK (Origin), Blyvoor Mine Taxi Rank (Blyvoor Rank) (Destination) -GPWRDMCUTA0305(10000M10000C00049937)FROM CARLETONVILLE MAIN TAXI RANK, TURN LEFT, INTO ONYX DRIVE, PROCEED, TURN LEFT INTO DOLOMITE DRIVE, PROCEED AND TURN RIGHT INTO N12 / R 29, TURN LEFT INTO BLYVOOR DRIVE, TURN LEFT INTO BLYVOOR VILLAGE MAIN TAXI RANK, DROP OFF AND PICKUP, PROCEED TO NEW VILLAGE SETTLEMENT, TURN RIGHT INTO VALHALLA STREET DROP OFF AND PICK UP, PROCEED INTO 40TH AVE, PROCEED AND CURVE INTO 35TH AVENUE, PROCEED INTO NO. 2 AND NO. 3 MINE TAXI RANK DROP OFF PICKUP

AND BACK SAME ROUTE.

7.1.1.4. CARLETONVILLE MAIN TAXI RANK (Origin), Tshwane Main Taxi Rank (Bloed Street) (Destination) -GPWRDMCUTA0345(10000M1001EV10049938)FROM CARLETONVILLE MAIN TAXI RANK, TURN RIGHT INTO ONYX DRIVE, TURN LEFT INTO ANNAN ROAD, TURN LEFT INTO STATION STREET, TURN LEFT INTO TARLTON, PROCEED INTO R500 PASS TRAFFIC DEPARTMENT, PASS DE PAN SETTLEMENT, TURN RIGHT INTO N14, TURN RIGHT AT THE T-JUNCTION INTO HEKPOORT/KRUGERSDORP ROAD, TURN LEFT TO REJOIN N14, TURN LEFT AT 4 WAY- STOP AT MULDERSDRIFT GARAGE, DROP OFF ONLY PROCEED AND TURN LEFT INTO CENTURION MAIN TAXI RANK, DROP OFF ONLY, PROCEED INTO R28 AND ENTER BOSMAN STREET TURN RIGHT INTO SOUTHPANSBERG STREET AND ENTER BLOED STREET MAIN TAXI RANK DROP OFF,

RETURN: TURN LEFT INTO SCHUBBAT STREET, PROCEED TO R28, PROCEED AND RETURN BACK THE SAME ROUTE

7.1.1.5. CARLETONVILLE MAIN TAXI RANK (Origin), Baragwanath Hospital Main Taxi Rank (old Potchefstroom Road) (Destination) - GPWRDMCUTA0312(10000M10008210049939)FROM CARLETONVILLE MAIN TAXI RANK, TURN RIGHT INTO ONYX DRIVE, PROCEED INTO AGATE STREET, TURN RIGHT INTO AGNEW ROAD, TURN LEFT INTO N12 TO JOHANNESBURG, TURN LEFT INTO R68, TURN RIGHT INTO OLD POTCH RD (SOWETO), PROCEED PASS MOROKA POLICE STATION INTO BARAGWANATH HOSPITAL MAIN TAXI RANK, DROP OFF AND LOAD

AND BACK SAME ROUTE.

7.1.1.6. CARLETONVILLE MAIN TAXI RANK (Origin), Leratong Hospital Main Taxi Rank (Destination) -GPWRDMCUTA0315(10000M1000CO10049941)FROM CARLETONVILLE MAIN TAXI RANK, TURN RIGHT INTO ONYX DRIVE. PROCEED INTO AGATE STREET. TURN RIGHT INTO AGNEW ROAD, TURN LEFT INTO N12 TO JOHANNESBURG, TURN LEFT INTO R28, PROCEED PASS RANDFONTEIN INTO MAIN REEF ROAD TO KRUGERSDORP, TURN LEFT INTO MONUMENT ROAD, PROCEED INTO KRUGER STREET, TURN LEFT INTO LUIPAARD MAIN TAXI RANK DROP OFF ONLY AND PROCEED LEFT INTO PRETORIA STREET, PROCEED INTO KRUGERSDORP MAIN TAXI RANK, DROP OFF ONLY, PROCEED AND TURN RIGHT INTO R558, PROCEED INTO ADCOCK ROAD, PROCEED INTO LERATONG HOSPITAL MAIN TAXI RANK DROP AND LOAD,

BACK THE SAME ROUTE

7.1.1.7. CARLETONVILLE MAIN TAXI RANK (Origin), WESTONARIA MAIN TAXI RANK (DAVIES STREET) (Destination) -GPWRDMCUTA0338(10000M1000VO10049942)FROM CARLETONVILLE MAIN TAXI RANK, TURN RIGHT INTO ONYX DRIVE, PROCEED INTO AGATE STREET. TURN RIGHT INTO AGNEW ROAD, TURN LEFT INTO N12, PROCEED AND TURN RIGHT INTO BLIGNAUT LAAN, PROCEED INTO VAN REEBECK STREET, TURN LEFT INTO DAVIE STREET, PROCEED AND ENTER THE WESTONARIA MAIN TAXI RANK,

RETURN THE SAME ROUTE

7.1.1.8. CARLETONVILLE MAIN TAXI RANK (Origin), COROBRICKOR MAIN TAXI RANK (Destination) -GPWRDMCUTA0328(10000M1001F000049944)FROM CARLETONVILLE MAIN TAXI RANK, TURN RIGHT INTO ONYX DRIVE, PROCEED INTO AGATE STREET. TURN RIGHT INTO AGNEW ROAD, TURN LEFT INTO N12, PROCEED TO CEMENTATION, DROP OFF ONLY, PROCEED AND TURN RIGHT INTO LEEUWPOORT DRIVE, PROCEED TO LEEUWPOORT SQUATERS CAMP, PROCEED TO LEEUWPOORT MAIN TAXI RANK, DROP-PICKUP, AND REJOIN LEEUWPOORT DR. TURN RIGHT INTO N12, TURN LEFT INTO COROBRICKOR MAIN TAXI RANK

AND BACK THE SAME ROUTE

7.1.1.9. CARLETONVILLE MAIN TAXI RANK (Origin), WELVERDIEND MAIN TAXI RANK (on 10th Avenue) (Destination) -GPWRDMCUTA0304(10000M10000100049945)FROM CARLETONVILLE MAIN TAXI RANK, TURN RIGHT INTO ONYX DRIVE, TURN LEFT INTO ANNAN ROAD, AND TURN LEFT INTO STATION STREET. PROCEED INTO OBERHOLZER MAIN TAXI RANK PICKUP ONLY, AND PROCEED PASS FRIENDLY SUPERMARKET, PROCEED INTO R501, PROCEED PASS WELVERDIEND POLICE STATION, OFFLOAD AND PICK UP, MAKE A U-TURN AT POLICE STATION AND REJOIN R501, TURN LEFT AND CROSS RAIL-LINE INTO 17TH AVENUE, TURN LEFT INTO 10TH AVENUE, TURN RIGHT INTO WELVERDIEND MAIN TAXI RANK AND

RETURN USING SAME ROUTE

7.1.1.1 CARLETONVILLE MAIN TAXI RANK (Origin), EAST DRIEFONTEIN MINE TAXI RANK (Driefontein) (Destination) -GPWRDMCUTA0321(10000M10000P00049946)FROM CARLETONVILLE MAIN TAXI RANK,TURN RIGHT INTO ONYX DRIVE, PROCEED INTO AGATE STREET, TURN RIGHT INTO AGNEW ROAD, TURN LEFT INTO N12, PROCEED TO CEMENTATION, DROP OFF, PROCEED AND TURN RIGHT INTO LEEUWPOORT DRIVE, TURN RIGHT INTO EAST DRIEFONTEIN MINE TAXI RANK AND

BACK THE SAME ROUTE.

- 7.1.1.1 CARLETONVILLE MAIN TAXI RANK (Origin), WESTDRIEFONTEIN MINE TAXI RANK (Westdriefontein) (Destination) -GPWRDMCUTA0322(10000M10000Q00049947)FROM CARLETONVILLE MAIN TAXI RANK, TURN RIGHT INTO ONYX DRIVE, PROCEED INTO AGATE STREET, TURN RIGHT INTO AGNEW ROAD, TURN LEFT INTO N12, TURN RIGHT INTO PRIVATE ROAD, DROP OFF AT MARRIED COUTERS, PROCEED TO NO. 4 MINE TAXI RANK, DROP OFF AND PICK UP, RETURN THE SAME ROUTE
- 7.1.1.1 CARLETONVILLE MAIN TAXI RANK (Origin), KHUTSONG EXTENSION 3 MAIN TAXI RANK (NXUMALO STREET) (Destination) - GPWRDMCUTA0331(10000M10000E00049948)FROM CARLTONVILLE MAIN TAXI RANK, LOAD, TURN RIGHT INTO ONYX DRIVE, TURN LEFT ANNAN ROAD, TURN LEFT INTO SOUTH STREET, TURN RIGHT INTO ADA STREET, PROCEED AND TURN LEFT INTO WELVERDIEND ROAD, TURN LEFT INTO KHUTSONG SOUTH MAIN TAXI RANK. DROP AND PICK UP, TURN RIGHT INTO SOMPANO STREET, PROCEED AND TURN LEFT INTO MOFOBE STREET, TURN LEFT INTO NXUMALO DRIVE, PROCEED AND TURN RIGHT INTO NZWANZWA DRIVE, TURN LEFT INTO NXUMALO DRIVE, PROCEED INTO KHUTSONG MAIN TAXI RANK ON NXUMALO STREET, DROP OFF AND LOAD,

RETURN THE SAME ROUTE

- 7.1.1.1 CARLETONVILLE MAIN TAXI RANK (Origin), Khutsong South Taxi Rank (Khutsong South) (Destination) -GPWRDMCUTA0303A(10000M10000800049949)FROM CARLTONVILLE MAIN TAXI RANK, LOAD, TURN RIGHT INTO ONYX DRIVE, TURN LEFT INTO ANNAN ROAD, PROCEED AND TURN LEFT INTO SOUTH STREET, TURN RIGHT INTO ADA STREET, PROCEED AND TURN RIGHT INTO OBERHOLZER MAIN TAXI RANK, LOAD AND PROCEED PASS TRAFFIC DEPARTMENT AND JOIN R500, TURN LEFT INTO WELVERDIEND ROAD AND PROCEED TO WATERSEDGE GARAGE, DROP OFF, PROCEED TO LIVING GOLD, DROP OFF AND LOAD, PROCEED AND TURN LEFT INTO KHUTSONG SOUTH MAIN TAXI RANK,DROP OFF AND LOAD ALTERNATE TO ROUTE GPWRDMCUTA0303
- 7.1.1.1 CARLETONVILLE MAIN TAXI RANK (Origin), MPONENG MINE TAXI RANK (Western Deep levels South) (Destination) -GPWRDMCUTA0324(10000M1001EZ00049950)FROM CARLTONVILLE MAIN TAXI RANK, TURN RIGHT INTO ONYX DRIVE, TURN RIGHT INTO ANNAN ROAD, PROCEED INTO R500, PROCEED TO WALMASERU SETTLEMENT, DROP OFF AND PICK UP, TURN RIGHT INTO PRIVATE ROAD AND PROCEED TO MPONENG MINE TAXI RANK AND

RETURN THE SAME ROUTE

- 7.1.1.1 CARLETONVILLE MAIN TAXI RANK (Origin), DEPAN FARMS AND BRANDVLEI FARMS (Destination) -GPWRDMCUTA0329(10000M1001F100049951)FROM CARLTONVILLE MAIN TAXI RANK, TURN RIGHT ONXY DRIVE, TURN RIGHT INTO ANNAN ROAD, PROCEED INTO STATION STREET, TURN LEFT INTO VAN ZYL STREET, LOAD, TURN LEFT INTO ADA ROAD, PROCEED INTO R500, PROCEED TO DEPAN FARMS, DROP OFF AND LOAD, PROCEED PASS FOURWAY STOP, TURN RIGHT INTO KRUGERSDORP ROAD, PROCEED TO BRANDTVLEI, DROP OFF AND PICK UP AT BRANDTVLEI GARAGE, MAKE A U-TURN AND RETURN BACK THE SAME ROUTE
- 7.1.1.1 CARLETONVILLE MAIN TAXI RANK (Origin), NEW INDUSTRIAL (HAWLAGE STREET TAXI RANK) (Destination) -GPWRDMCUTA0333(10000M1001EX00049952)FROM CARLTONVILLE MAIN TAXI RANK,TURN RIGHT INTO ONYX DRIVE, PROCEED INTO ARGATE STREET, TURN RIGHT INTO AGNEW ROAD, PROCEED ACROSS RAILWAY LINE, TURN LEFT INTO HAWLAGE STREET, PROCEED AND ENTER INTO INDUSTRIA AREA HAWLAGE STREET TAXI RANK,

RETURN THE SAME ROUTE

7.1.1.1 KHUTSONG EXTENSION 3 MAIN TAXI RANK (NXUMALO STREET) (Origin), WELVERDIEND MAIN TAXI RANK (on 10th Avenue) (Destination) - GPWRDMCUTA0336(10000E10000100049953)FROM KHUTSONG MAIN TAXI RANK ON NXUMALO STREET, TURN LEFT INTO NZWANZWA DRIVE, PROCEED AND TURN RIGHT INTO SOMPANE DRIVE, PROCEED AND TURN RIGHT INTO WEVERDIEND ROAD, DROP OFF AND LOAD, PROCEED AND TURN LEFT INTO SEVENTEETH AVENUE, TURN RIGHT INTO TENTH AVENUE, PROCEED AND ENTER THE WELVERDIEND MAIN TAXI RANK ON 10TH AVENUE,

RETURN BACK THE SAME ROUTE

7.1.1.1 KHUTSONG EXTENSION 3 MAIN TAXI RANK (NXUMALO STREET) (Origin), Carletonville Taxi Rank (EXT 7& 9) (Destination) - GPWRDMCUTA0334(10000E1001EW00049954)FROM KHUTSONG MAIN TAXI RANK ON NXUMALO STREET, TURN LEFT INTO NZWANZWA DRIVE, PROCEED AND TURN RIGHT INTO SOMPANE DRIVE, TURN LEFT INTO WELVERDIEND ROAD, PROCEED AND TURN RIGHT INTO R500, PROCEED AND TURN LEFT AFTER THE BRIDGE INTO STATION STREET, PROCEED AND TURN LEFT INTO PAUL KRUGER STREET, TURN RIGHT INTO ONYX DRIVE, TURN RIGHT INTO CORRONATION STREET, TURN LEFT INTO BLOUBERG STREET, DROP OFF AND PICK UP ALL THE WAY

AND RETURN ALONG THE SAME ROUTE

7.1.1.1 KHUTSONG EXTENSION 3 MAIN TAXI RANK (NXUMALO STREET) (Origin), Carletonville Taxi Rank (EXT 7& 9) (Destination) - GPWRDMCUTA0335(10000E1001EW00049955)FROM KHUTSONG MAIN TAXI RANK ON NXUMALO STREET, TURN LEFT INTO NZWANZWA DRIVE, PROCEED AND TURN RIGHT INTO SOMPANE DRIVE, TURN LEFT INTO WELVERDIEND ROAD, PROCEED AND TURN RIGHT INTO R500, PROCEED AND TURN LEFT AFTER THE BRIDGE INTO STATION STREET, PROCEED AND TURN LEFT INTO PAUL KRUGER STREET, TURN RIGHT INTO ONYX DRIVE, TURN RIGHT INTO CORRONATION STREET, TURN LEFT INTO BLOUBERG STREET, DROP OFF, PICK UP ALL THE WAY

ON RETURN DROP OFF AND PICK UP AT CHECKER'S STORE

AND RETURN ALONG THE SAME ROUTE

7.1.1.2 CARLETONVILLE MAIN TAXI RANK (Origin), HARMONY GOLD MINE TAXI RANK (Destination) -GPWRDMCUTA0337(10000M1001EY00049956)FROM THE CARLETONVILLE MAIN TAXI RANK, TURN LEFT INTO ONYX DRIVE. PROCEED TO CHECKERS, DROP OFF AND LOAD, PROCEED AND TURN RIGHT INTO N12 / R29, PROCEED AND TURN LEFT INTO HARMONEY DRIVE, PROCEED INTO HARMONY MINE NO.1 TAXI RANK, DROP OFF AND PICK UP, RETURN TO HARMONY DRIVE AND PROCEED TO HARMONY MINE NO. 3 TAXI RANK DROP AND PICK UP,

RETURN THE SAME ROUTE

7.1.1.2 CARLETONVILLE MAIN TAXI RANK (Origin), JOHANNESBURG PARK CITY MAIN TAXI RANK (Destination) -GPWRDM(CUTA)0313(10000M1001S010119737)FROM CARLETONVILLE MAIN TAXI RANK)TURN RIGHT INTO ONYX DRIVE, PROCEED INTO AGATE STR, TURN RIGHT INTO AGNEW ROAD, TURN LEFT INTO N12 TO JOHANNESBURG, TURN RIGHT INTO R558, TURN LEFT AND PROCEED ACROSS RAILWAY LINE INTO LENASIA DRIVE, ENTER LENASIA MAIN TAXI RANK DROP OFF AND PROCEED INTO NERVANE DRIVE, TURN RIGHT INTO N12, TURN LEFT INTO SOUTH GATE SHOPPING MALL MAIN TAXI RANK, DROP OFF ONLY, RETURN TO N12, PROCEED AND TURN LEFT INTO RISSIK STREET, PROCEED AND TURN RIGHT INTO DE VILLIERS STR... PROCEED AND TURN LEFT INTO WANDERES STREET, PROCEED AND TURN LEFT INTO PARK CITY MAIN TAXI RANK DROP OFF LOAD

AND BACK SAME ROUTE.

ALIWAL NORTH

Address to which representations must be submitted: The Secretary, Local Road Transportation Board, Private Bag X1001, Aliwal North, 9750; Mill Building, Ground Floor, No. 14 Queens Terrace Street, Aliwal North, 9750.

3) P O BOX 40, MAHED JS SCHOOL.

ASSOCIATION

5) 1 x 12 (Seating)

PALMIETFONTEIN, 9767 HERSCHEL UNITED TAXI

Gazette Number: ukgn 3 of 2018 (08 Mar 2019)

1) AOECULB152381 2) Buhlungu Wilson Ncaphayi 5707185533085

4) not available New OL

6)

7.1.) Proposed List of Routes

7.1.1.) Minibus taxi-type service

- 7.1.1.1. Sterkspruit (Origin), Rustenburg (Destination) ecbrcud01122(3100K16100IN10201487)From Sterkspruit Taxi Rank join R726 via Zastron, Wepener, Hobhouse, Ladybrand, turn left via Marquard, Senekal, Arlington, Petrus Styn, Heilbron, Sasolburg, Vereeniging, Germiston, or turn left and join R709 via Tweespruit, Excelsior, Verkeerdevlei, turn right and join N1 via Winburg, Ventersburg, Kroonstad, Koppies, Vredefort, Parys, Vanderbeilpark, Foschville, Carletonville, Evaton, Nigel, Springs, Johannesburg, Krugersdorp, or join R726 via Dewetsdorp, join N8 via Bloemfontein, (off loading), via Kimberly, (off loading), or join N1 and off-ramp and via Brandfort, Theunissen, Virginia, Welkom, (off-loading), Odendaalsrus, Bothaville, Wolmaranstad, Orkney, Klerksdorp, Stilfontein, Potchefstroom, Ventersdorp, Koster, Derby to Rustenburg mines, Ziniaville, Northem and return back either way
- 7.1.1.2. Sterkspruit (Origin), Johannesburg Taxi Rank (Destination) ecbrcud0121(3100K11000Z310201486)From Sterkspruit Taxi Rank join R726 towards Zastron, Wepener, Hobhouse, Ladybrand, turn left towards Marquard, Senekal, Arlington, Petrus Styn, Heilbron, Sasolburg, Vereeniging, via Germiston, or turn left and join R709 towards Tweespruit, Excelsior, Verkeerdevlei, turn right and join N1 towards Winburg, Ventersburg, Kroonstad, Johannesburg, or join R726 towards Ficksburg, Fouriesburg, Bethlehem, Warden, Standerton, Secunda, join N17 via Springs or join R392 via Lady Grey, join R58 via Elliot, turn left and join R56 via Maclear, Tsolo, join N2 via Qumbu, Mount Frere, Mount Ayliff or join R726 via Kerstell, Qwaqwa, Harrismith, join N3 via Escourt, Pietermaritzburg, Pinetown, or join R56 via Mount Fletcher, Matatiele, Kokstad join N2 via Durban and join N3 to Johannesburg and return either way.
- 7.1.1.3. Sterkspruit (Origin), Cape Town Taxi Rank(Cape Town) (Destination) ecbrcud0120(3100K14000WB10201485)From Sterkspruit join R392 via Aliwal North, Burgersdorp, Venterstad, Colesberg, join N1 via Hanover, Richmond, Beaufort West, or join R726 via Rouxville, Smithfield, Bethuli, or join N6 via Queenstown, Cathcart, Stutterheim, East London, or join R61 via Tarkastad, Steynsburg, Cradock, Cookhouse, Peterson, or join R58 via Barkly East, Elliot, Engcobo, join R61 via Mthatha, join N2 via Idutywa, Butterworth, join R63 via Komga, join N2 via King William's Town, Peddie, Grahamstown, Port Elizabeth, Humansdorp, Plettenbergbay, Knysna, George, or join R67 via Fort Beaufort, Adelaide, Somerset East, Graaff-Reinet, Aberdeen, Wilmore, Jourbetina, Mosselbay, Riversdale, Swellendam, Somerset West, or via Laingsburg, Worcester, Wellington, Ceres, Boland Areas, Kraaifontein, Robertson, Paarl, Stellenbosch, Bellville, Khayelitsha, Nyanga, Phillipi or join R31 via Barkly West, Danieskuil, Postmasburg, join N14 towards Upington, (off-loading), or join N12 towards Hopetown, Britstown, De Aar, join N10 towards Kakamas, Pofadder, Springbok, join N7 towards Garies, Klawer, Vredendal, Clanwilliam, Citrusdal, Calvinia, Southland, Williston, Carnavon to Cape Town and return either way.
- 7.1.1.4. Sterkspruit (Origin), Sterkspruit (Destination) ECBRCUD0116(3100K13100K100192458)From Musong, Qhoboshiyane, Tele Bridge, Hohobeng, Palmitfotein, Qhimirha, Rooiwal, St Terressa, Mbohili, Thabalisuba, turn left towards Makhethang OR from Nomlengana towards Dangershoed, Mabele, Makumsha, Bebeza, Boemplaas, turn left towards Pelandaba, Blinkana, turn back towards Majuba, Tyinindini, turn left towards Mfici, Mlamli, Kroomspruit, OR from Jozana towards Bensovale, Tienbank OR from Mdlokovana, Nkopane, Tabakoloi, Zava, Naledi, Mbonisweni, turn left towards Coville, Hercshel, turn right towards Lady Grey, Herschel Smith, Bluegums, May, Bamboespruit OR towards Ntsimekweni, Manxeba, Silindeni, OR from Reitfontein Majuba, Mlamli, Kroomspruit via Voyizana, Ngquba, Lepotsa to Sterkspruit and return either way.
- 7.1.1.5. Herschel AA (Senqu Rural) (Origin), Sterkspruit (Destination) ecbrcud113(32045C3100K100047945)From Herschel to Ntsimekweni, Manxeba, Silindeni, Sterkspruit and return
- 7.1.1.6. Mdlokovana (Senqu Rural) (Origin), Bamboespruit (Senqu Rural) (Destination) ecbrcud112(320AKT320AKU00047943)From Mdlokovana, Nkopane, Tabakoloi, Zava, Naledi, Mbonisweni, turn left to Coville, Hercshel, turn right to Lady Grey, back to Herschel Smith, Bluegums, May, Bamboespruit abd return.
- 7.1.1.7. Jozana (Senqu Rural) (Origin), Sterkspruit (Destination) ecbrcud111(320AKS3100K100047942)From Jozana to Bensovale, Tienbank, Sterkspruit and return
- 7.1.1.8. Nomlengana (Senqu Rural) (Origin), Sterkspruit (Destination) ecbrcud110(320AKR3100K100047941)From Nomlengana to Dangershoek, Mabele, Makumsha, Bebeza Boemplaas, turn left to Pelandaba, Blinkana, then back to Majuba Tyinindini, turn left to Mfici back to Majuba, Mlamli, Kroomspruit, Sterkspruit and return.

1) AOECULB152384	2) SIMPHIWE OPINION ALFRED NTLO	KO3) GWIGWI-MRWEBI STREET, BRICKFIELD,
	7409145895088	NEWTOWN, 2001
not available	New OL	5) 1 x 35 (Seating)
6)		Gazette Number: ukgn 3 of 2018 (08 Mar 2019)

7.1.) Proposed List of Routes

7.1.1.) Charter service

7.1.1.1. Maclear (Origin), Maclear (Maclear) (Destination) - ecbrcudchar0052(3100CE3203WC00165393)The conveyance of persons and their personal effects on pre-arranged trips from Maclear to points in the Republic of South Africa and return, subject to specified conditions.

 AOECULB152497 2) Mope Petros Mokharanyana	 P.O. Box 120, Sterkspruit, Sterkspruit, 9762
8203155704085 not available New OL 6)	HERSCHEL UNITED TAXI ASSOCIATION 1 x 15 (Seating) Gazette Number: ukgn 3 of 2018 (08 Mar 2019)
7.1.) Proposed List of Routes7.1.1.) Minibus taxi-type service	

- 7.1.1.1. Herschel AA (Senqu Rural) (Origin), Sterkspruit (Destination) ecbrcud113(32045C3100K100047945)From Herschel to Ntsimekweni, Manxeba, Silindeni, Sterkspruit and return
- 7.1.1.2. Mdlokovana (Senqu Rural) (Origin), Bamboespruit (Senqu Rural) (Destination) ecbrcud112(320AKT320AKU00047943)From Mdlokovana, Nkopane, Tabakoloi, Zava, Naledi, Mbonisweni, turn left to Coville, Hercshel, turn right to Lady Grey, back to Herschel Smith, Bluegums, May, Bamboespruit abd return.
- 7.1.1.3. Jozana (Senqu Rural) (Origin), Sterkspruit (Destination) ecbrcud111(320AKS3100K100047942)From Jozana to Bensovale, Tienbank, Sterkspruit and return
- 7.1.1.4. Nomlengana (Senqu Rural) (Origin), Sterkspruit (Destination) ecbrcud110(320AKR3100K100047941)From Nomlengana to Dangershoek, Mabele, Makumsha, Bebeza Boemplaas, turn left to Pelandaba, Blinkana, then back to Majuba Tyinindini, turn left to Mfici back to Majuba, Mlamli, Kroomspruit, Sterkspruit and return.
- 7.1.1.5. Sterkspruit (Origin), Rustenburg (Destination) ecbrcud01122(3100K16100IN10201487)From Sterkspruit Taxi Rank join R726 via Zastron, Wepener, Hobhouse, Ladybrand, turn left via Marquard, Senekal, Arlington, Petrus Styn, Heilbron, Sasolburg, Vereeniging, Germiston, or turn left and join R709 via Tweespruit, Excelsior, Verkeerdevlei, turn right and join N1 via Winburg, Ventersburg, Kroonstad, Koppies, Vredefort, Parys, Vanderbeilpark, Foschville, Carletonville, Evaton, Nigel, Springs, Johannesburg, Krugersdorp, or join R726 via Dewetsdorp, join N8 via Bloemfontein, (off loading), via Kimberly, (off loading), or join N1 and off-ramp and via Brandfort, Theunissen, Virginia, Welkom, (off-loading), Odendaalsrus, Bothaville, Wolmaranstad, Orkney, Klerksdorp, Stilfontein, Potchefstroom, Ventersdorp, Koster, Derby to Rustenburg mines, Ziniaville, Northem and return back either way
- 7.1.1.6. Sterkspruit (Origin), Johannesburg Taxi Rank (Destination) ecbrcud0121(3100K11000Z310201486)From Sterkspruit Taxi Rank join R726 towards Zastron, Wepener, Hobhouse, Ladybrand, turn left towards Marquard, Senekal, Arlington, Petrus Styn, Heilbron, Sasolburg, Vereeniging, via Germiston, or turn left and join R709 towards Tweespruit, Excelsior, Verkeerdevlei, turn right and join N1 towards Winburg, Ventersburg, Kroonstad, Johannesburg, or join R726 towards Ficksburg, Fouriesburg, Bethlehem, Warden, Standerton, Secunda, join N17 via Springs or join R392 via Lady Grey, join R58 via Elliot, turn left and join R56 via Maclear, Tsolo, join N2 via Qumbu, Mount Frere, Mount Ayliff or join R726 via Kerstell, Qwaqwa, Harrismith, join N3 via Escourt, Pietermaritzburg, Pinetown, or join R56 via Mount Fletcher, Matatiele, Kokstad join N2 via Durban and join N3 to Johannesburg and return either way.
- 7.1.1.7. Sterkspruit (Origin), Cape Town Taxi Rank(Cape Town) (Destination) ecbrcud0120(3100K14000WB10201485)From Sterkspruit join R392 via Aliwal North, Burgersdorp, Venterstad, Colesberg, join N1 via Hanover, Richmond, Beaufort West, or join R726 via Rouxville, Smithfield, Bethuli, or join N6 via Queenstown, Cathcart, Stutterheim, East London, or join R61 via Tarkastad, Steynsburg, Cradock, Cookhouse, Peterson, or join R58 via Barkly East, Elliot, Engcobo, join R61 via Mthatha, join N2 via Idutywa, Butterworth, join R63 via Komga, join N2 via King William's Town, Peddie, Grahamstown, Port Elizabeth, Humansdorp, Plettenbergbay, Knysna, George, or join R67 via Fort Beaufort, Adelaide, Somerset East, Graaff-Reinet, Aberdeen, Wilmore, Jourbetina, Mosselbay, Riversdale, Swellendam, Somerset West, or via Laingsburg, Worcester, Wellington, Ceres, Boland Areas, Kraaifontein, Robertson, Paarl, Stellenbosch, Bellville, Khayelitsha, Nyanga, Phillipi or join R31 via Barkly West, Danieskuil, Postmasburg, join N14 towards Upington, (off-loading), or join N12 towards Hopetown, Britstown, De Aar, join N10 towards Kakamas, Pofadder, Springbok, join N7 towards Garies, Klawer, Vredendal, Clanwilliam, Citrusdal, Calvinia, Southland, Williston, Carnavon to Cape Town and return either way.
- 7.1.1.8. Sterkspruit (Origin), Sterkspruit (Destination) ECBRCUD0116(3100K13100K100192458)From Musong, Qhoboshiyane, Tele Bridge, Hohobeng, Palmitfotein, Qhimirha, Rooiwal, St Terressa, Mbohili, Thabalisuba, turn left towards Makhethang OR from Nomlengana towards Dangershoed, Mabele, Makumsha, Bebeza, Boemplaas, turn left towards Pelandaba, Blinkana, turn back towards Majuba, Tyinindini, turn left towards Mfici, Mlamli, Kroomspruit, OR from Jozana towards Bensovale, Tienbank OR from Mdlokovana, Nkopane, Tabakoloi, Zava, Naledi, Mbonisweni, turn left towards Coville, Hercshel, turn right towards Lady Grey, Herschel Smith, Bluegums, May, Bamboespruit OR towards Ntsimekweni, Manxeba, Silindeni, OR from Reitfontein Majuba, Mlamli, Kroomspruit via Voyizana, Ngquba, Lepotsa to Sterkspruit and return either way.

1) AOECULB152499 2) MJ PHEZOLA 5506255742083	3) 20 BOSHEANE ADM, PALMIETFONTEIN, STERKSPRUIT, 9762 HERSCHEL UNITED TAXI ASSOCIATION
 4) not available New OL 6) 	5) 1 x 14 (Seating) Gazette Number: ukgn 3 of 2018 (08 Mar 2019)
7.1.) Proposed List of Routes7.1.1.) Minibus taxi-type service	

- 7.1.1.1. Mdlokovana (Sengu Rural) (Origin), Bamboespruit (Sengu Rural) (Destination) ecbrcud112(320AKT320AKU00047943)From Mdlokovana, Nkopane, Tabakoloj, Zava, Naledi, Mbonisweni, turn left to Coville, Hercshel, turn right to Lady Grey, back to Herschel Smith, Bluegums, May, Bamboespruit abd return.
- 7.1.1.2. Herschel AA (Senqu Rural) (Origin), Sterkspruit (Destination) ecbrcud113(32045C3100K100047945)From Herschel to Ntsimekweni, Manxeba, Silindeni, Sterkspruit and return
- 7.1.1.3. Sterkspruit (Origin), Sterkspruit (Destination) ECBRCUD0116(3100K13100K100192458)From Musong, Qhoboshiyane, Tele Bridge, Hohobeng, Palmitfotein, Qhimirha, Rooiwal, St Terressa, Mbohili, Thabalisuba, turn left towards Makhethang OR from Nomlengana towards Dangershoed, Mabele, Makumsha, Bebeza, Boemplaas, turn left towards Pelandaba, Blinkana, turn back towards Majuba, Tyinindini, turn left towards Mfici, Mlamli, Kroomspruit, OR from Jozana towards Bensovale, Tienbank OR from Mdlokovana, Nkopane, Tabakoloi, Zava, Naledi, Mbonisweni, turn left towards Coville, Hercshel, turn right towards Lady Grey, Herschel Smith, Bluegums, May, Bamboespruit OR towards Ntsimekweni, Manxeba, Silindeni, OR from Reitfontein Majuba, Mlamli, Kroomspruit via Voyizana, Ngquba, Lepotsa to Sterkspruit and return either way.
- 7.1.1.4. Sterkspruit (Origin), Cape Town Taxi Rank(Cape Town) (Destination) ecbrcud0120(3100K14000WB10201485)From Sterkspruit join R392 via Aliwal North, Burgersdorp, Venterstad, Colesberg, join N1 via Hanover, Richmond, Beaufort West, or join R726 via Rouxville, Smithfield, Bethuli, or join N6 via Queenstown, Cathcart, Stutterheim, East London, or join R61 via Tarkastad, Steynsburg, Cradock, Cookhouse, Peterson, or join R58 via Barkly East, Elliot, Engcobo, join R61 via Mthatha, join N2 via Idutywa, Butterworth, join R63 via Komga, join N2 via King William's Town, Peddie, Grahamstown, Port Elizabeth, Humansdorp, Plettenbergbay, Knysna, George, or join R67 via Fort Beaufort, Adelaide, Somerset East, Graaff-Reinet, Aberdeen, Wilmore, Jourbetina, Mosselbay, Riversdale, Swellendam, Somerset West, or via Laingsburg, Worcester, Wellington, Ceres, Boland Areas, Kraaifontein, Robertson, Paarl, Stellenbosch, Bellville, Khayelitsha, Nyanga, Phillipi or join R31 via Barkly West, Danieskuil, Postmasburg, join N14 towards Upington, (off-loading), or join N12 towards Hopetown, Britstown, De Aar, join N10 towards Kakamas, Pofadder, Springbok, join N7 towards Garies, Klawer, Vredendal, Clanwilliam, Citrusdal, Calvinia, Southland, Williston, Carnavon to Cape Town and return either way.
- 7.1.1.5. Sterkspruit (Origin), Johannesburg Taxi Rank (Destination) ecbrcud0121(3100K11000Z310201486)From Sterkspruit Taxi Rank join R726 towards Zastron, Wepener, Hobhouse, Ladybrand, turn left towards Marquard, Senekal, Arlington, Petrus Styn, Heilbron, Sasolburg, Vereeniging, via Germiston, or turn left and join R709 towards Tweespruit, Excelsior, Verkeerdevlei, turn right and join N1 towards Winburg, Ventersburg, Kroonstad, Johannesburg, or join R726 towards Ficksburg, Fouriesburg, Bethlehem, Warden, Standerton, Secunda, join N17 via Springs or join R392 via Lady Grey, join R58 via Elliot, turn left and join R56 via Maclear, Tsolo, join N2 via Qumbu, Mount Frere, Mount Ayliff or join R726 via Kerstell, Qwaqwa, Harrismith, join N3 via Escourt, Pietermaritzburg, Pinetown, or join R56 via Mount Fletcher, Matatiele, Kokstad join N2 via Durban and join N3 to Johannesburg and return either way.
- 7.1.1.6. Sterkspruit (Origin), Rustenburg (Destination) ecbrcud01122(3100K16100IN10201487)From Sterkspruit Taxi Rank join R726 via Zastron, Wepener, Hobhouse, Ladybrand, turn left via Marquard, Senekal, Arlington, Petrus Styn, Heilbron, Sasolburg, Vereeniging, Germiston, or turn left and join R709 via Tweespruit, Excelsior, Verkeerdevlei, turn right and join N1 via Winburg, Ventersburg, Kroonstad, Koppies, Vredefort, Parys, Vanderbeilpark, Foschville, Carletonville, Evaton, Nigel, Springs, Johannesburg, Krugersdorp, or join R726 via Dewetsdorp, join N8 via Bloemfontein, (off loading), via Kimberly, (off loading), or join N1 and off-ramp and via Brandfort, Theunissen, Virginia, Welkom, (off-loading). Odendaalsrus, Bothaville, Wolmaranstad, Orkney, Klerksdorp, Stilfontein, Potchefstroom, Ventersdorp, Koster, Derby to Rustenburg mines, Ziniaville, Northem and return back either way
- 7.1.1.7. Jozana (Senqu Rural) (Origin), Sterkspruit (Destination) ecbrcud111(320AKS3100K100047942) From Jozana to Bensovale, Tienbank, Sterkspruit and return
- 7.1.1.8. Nomlengana (Senqu Rural) (Origin), Sterkspruit (Destination) ecbrcud110(320AKR3100K100047941)From Nomlengana to Dangershoek, Mabele, Makumsha, Bebeza Boemplaas, turn left to Pelandaba, Blinkana, then back to Majuba Tyinindini, turn left to Mfici back to Majuba, Mlamli, Kroomspruit, Sterkspruit and return.

1) AOECULB152514 2) ZF Cekiso 6610200696086 3) P.O. Box 27, Maclear, Maclear, 5480 Maclear Taxi Association

not available	New OL
---------------------------------	--------

6)

5) 1 x 15 (Seating) Gazette Number: ukgn 3 of 2018 (08 Mar 2019)

7.1.) Proposed List of Routes

7.1.1.) Minibus taxi-type service

- 7.1.1.1. Maclear Taxi Rank (Origin), Durban Taxi Rank (Destination) ecbrcud0063(30014C20018410201475)From Maclear Taxi Rank, via Tsolo join N2 via Qumbu, Mount Frere, Mount Ayliff, Kokstad, Harding, Port-Shepstone, Umzinto, Amanzimtoti, Isipingo, or join R56 via Umzimkhulu, Ixopo, Richmond, Pietermaritzburg, Greytown, Dundee, Vryheid, join R34 via Empangeni to Durban Taxi Rank and return either way on the same route.
- 7.1.1.2. Maclear Taxi Rank (Origin), Cape Town Taxi Rank(Cape Town) (Destination) -
- ecbrcud0062(30014C4000WB10201474)From Maclear Taxi Rank join R56 via Ugie, Elliot, Dordrecht, Molteno, Steynsburg, Middleburg, Hanover, join N1 via Richmond, Three-Sisters, or via Cala, Lady-Frere, Queenstown, Tarkastad, Cradock, join N10 towards Graaff-Reinet, Aberdeen, Beaufort-West, join N1 via Prince Albert, Laingsburg, Touws-River, Ceres, Worcester, Paarl, Bellville, Strand, or via Engcobo, join R61 via Tsomo, Ngqamakwe, or via Tsolo, join N2 via Mthatha, Idutywa, Butterworth, join R63 via Komga, take N2 via King William's Town, Alice, Fort Beaufort, Adelaide, Bedford, Cookhouse, Somerset-East, Pearston, or join N2 via Ndabakazi, East London, join R72 via Port Alfred, Alexandria, join N2 via Port Elizabeth, Humansdorp, Plettenbergbay, Knysna, George, Mosselbay, Albertina, Riversdale, Heideberg, Swellendam, Riversonderend, Caledon, Boitriver, Grabouw, Somerset West, Khayelitsha, or via Hermanus along R320 along N2 join R60 via Ashton, Robertson to Cape Town Taxi Rank and return either way on the same route.
- 7.1.1.3. Maclear Taxi Rank (Origin), Johannesburg Taxi Rank (Destination) ecbrcud0061(30014C1000Z310201471)From Maclear Taxi Rank join R56 via Ugie, Elliot, Barkly East, Lady Grey, Aliwal North, join N6 via Smithfield, Redersburg, join N1 via Bloemfontein, Ventersdorp, Kroonstad, Vereeniging, or via Sterkspruit, Zastron, Wepener, join R26 via Hobhouse, Lady-Brand, Clocolan, Winburg, Senekal, Lindley, join R57 via Hilbrow, join R34 via Frankfort, join N3 via Villiers, Meyerton, or via Brandfort, join R30 via Theunissen, Virginia, Welkom, Odendaalsrus, Bothaville, Orkney, Klerksdorp, Potchefstroom, Fochville, Carletonville, Rustenburg, join R510 via Thabazimbi, Makopane, Polokwane, join N1 or via Mount Fletcher, Matatiele, Kokstad, Franklin, Underberg, Bulwer, join N3 via Howick, Mooi River, Escourt, Harrismith, Warden, Cornelia to Johannesburg Taxi Rank and return either way on the same route.
- 7.1.1.4. Maclear (Origin), Maclear (Destination) ecbrcud0064(3100CE3100CE00201477)From Maclear Taxi Rank via Mdeni, Hlankomo, Tsitsana, Koloni, Magedla, Katkop, Chavy Chase, Kete-kete, Ngxaxha, Goekge, or from Maclear via Drayini, Ramatiya, Ngqayi, Diphini, Nyango, Maladini, Hlangalane, Upper Khohlopo, or from Maclear via Ntokozweni, Ugie Location, New Rest, Robern Island, Dunuda, Bhekela, Takalane, Bholeni, Ngcembu, Gqaqhala, Mbidlane, or from Maclear via Hopedale, Ngcele, Ntywenka, Somerville, St Augustine, Mncwangele, Mbonisweni and return either way on the same route.
- 7.1.1.5. Maclear (Origin), Tsolo (Destination) ecbrcud053(3100CE3100L010046336)From Maclear Rank, along R396 to Tsolo and return.
- 7.1.1.6. Maclear (Origin), Elliot (Destination) ecbrcud052(3100CE31005410046334)From Maclear Rank, along R396, join R56 to Elliot Rank and return.
- 7.1.1.7. Maclear (Origin), Mount Fletcher (Destination) ecbrcud051(3100CE3100EH00046333)From Maclear Rank, along R396, join R56 to Mount Fletcher and return.
- 7.1.1.8. Maclear (Origin), Ugie (Destination) ecbrcud050(3100CE3100L800046332)From Maclear Rank, along R396, join R56 to Ugie Rank and return.

1) AOECULB152559	2) Khuliswa Veronica Nyobole 8305050863088	3) P. O. Box 470, Maclear, Maclear, 5480	
4) not available	New OL	5) 1 x 15 (Seating)	
6)		Gazette Number: ukgn 3 of 2018 (08 Mar 2019)	
7.1.) Proposed List of Routes7.1.1.) Charter service			
 7.1.1.1. Maclear (Origin), Maclear (Maclear) (Destination) - ecbrcudchar0052(3100CE3203WC00165393)The conveyance of persons and their personal effects on pre-arranged trips from Maclear to points in the Republic of South Africa and return, subject to specified conditions. 			
,	2) Toto Rooiman Fekisi 5812065484084	3) 1756 Magaleni, Venterstad, Venterstad, 9798	
not available	New OL	5) 1 x 9 (Seating)	
6)		Gazette Number: ukgn 3 of 2018 (08 Mar 2019)	

7.1.) Proposed List of Routes

7.1.1.) Charter service

7.1.1.1. Venterstad (Origin), Venterstad (Destination) - ecbrcudchar0061(3100AO3100AO00168021)The conveyance of persons and their personal effects on a pre-arranged trip from Venterstad to points within RSA and return with the same persons via the same route, subject to specified conditions.

1) AOECULB152561	2) N.B NYELIMANE 49052656170	080 3) P. O. Box 3, Ster	kspruit, Sterkspruit, 9762
not available	New OL	5) 1 x 13 (Seating)	
6)		Gazette Number:	ukgn 3 of 2018 (08 Mar 2019)
7.1.) Proposed List of			
7.1.1.) Charter servi			
	(Origin) Clarkenwit (Deatingtion)		

7.1.1.1. Sterkspruit (Origin), Sterkspruit (Destination) - ecbrcudchar0004(3100K13100K100131364)The conveyence of persons and their personal effects on pre-arranged trips from Sterkspruit to points within the boundaries of South Africa and return

1) AOECULB152562 2) MONDE JOHN TATUBANA	 P.O. BOX 27, MACLEAR, MACLEAR, 5480 Maclear
8007205634089	Taxi Association
 not available New OL 6) 	5) 1 x 15 (Seating) Gazette Number: ukgn 3 of 2018 (08 Mar 2019)

7.1.) Proposed List of Routes

7.1.1.) Minibus taxi-type service

- 7.1.1.1. Maclear Taxi Rank (Origin), Johannesburg Taxi Rank (Destination) ecbrcud0061(30014C1000Z310201471)From Maclear Taxi Rank join R56 via Ugie, Elliot, Barkly East, Lady Grey, Aliwal North, join N6 via Smithfield, Redersburg, join N1 via Bloemfontein, Ventersdorp, Kroonstad, Vereeniging, or via Sterkspruit, Zastron, Wepener, join R26 via Hobhouse, Lady-Brand, Clocolan, Winburg, Senekal, Lindley, join R57 via Hilbrow, join R34 via Frankfort, join N3 via Villiers, Meyerton, or via Brandfort, join R30 via Theunissen, Virginia, Welkom, Odendaalsrus, Bothaville, Orkney, Klerksdorp, Potchefstroom, Fochville, Carletonville, Rustenburg, join R510 via Thabazimbi, Makopane, Polokwane, join N1 or via Mount Fletcher, Matatiele, Kokstad, Franklin, Underberg, Bulwer, join N3 via Howick, Mooi River, Escourt, Harrismith, Warden, Cornelia to Johannesburg Taxi Rank and return either way on the same route.
- 7.1.1.2. Maclear Taxi Rank (Origin), Cape Town Taxi Rank(Cape Town) (Destination) ecbrcud0062(30014C4000WB10201474)From Maclear Taxi Rank join R56 via Ugie, Elliot, Dordrecht, Molteno, Steynsburg, Middleburg, Hanover, join N1 via Richmond, Three-Sisters, or via Cala, Lady-Frere, Queenstown, Tarkastad, Cradock, join N10 towards Graaff-Reinet, Aberdeen, Beaufort-West, join N1 via Prince Albert, Laingsburg, Touws-River, Ceres, Worcester, Paarl, Bellville, Strand, or via Engcobo, join R61 via Tsomo, Ngqamakwe, or via Tsolo, join N2 via Mthatha, Idutywa, Butterworth, join R63 via Komga, take N2 via King William's Town, Alice, Fort Beaufort, Adelaide, Bedford, Cookhouse, Somerset-East, Pearston, or join N2 via Ndabakazi, East London, join R72 via Port Alfred, Alexandria, join N2 via Port Elizabeth, Humansdorp, Plettenbergbay, Knysna, George, Mosselbay, Albertina, Riversonderend, Caledon, Boitriver, Grabouw, Somerset West, Khayelitsha, or via Hermanus along R320 along N2 join R60 via Ashton, Robertson to Cape Town Taxi Rank and return either way on the same route.
- 7.1.1.3. Maclear Taxi Rank (Origin), Durban Taxi Rank (Destination) ecbrcud0063(30014C20018410201475)From Maclear Taxi Rank, via Tsolo join N2 via Qumbu, Mount Frere, Mount Ayliff, Kokstad, Harding, Port-Shepstone, Umzinto, Amanzimtoti, Isipingo, or join R56 via Umzimkhulu, Ixopo, Richmond, Pietermaritzburg, Greytown, Dundee, Vryheid, join R34 via Empangeni to Durban Taxi Rank and return either way on the same route.
- 7.1.1.4. Maclear (Origin), Maclear (Destination) ecbrcud0064(3100CE3100CE00201477)From Maclear Taxi Rank via Mdeni, Hlankomo, Tsitsana, Koloni, Magedla, Katkop, Chavy Chase, Kete-kete, Ngxaxha, Goekge, or from Maclear via Drayini, Ramatiya, Ngqayi, Diphini, Nyango, Maladini, Hlangalane, Upper Khohlopo, or from Maclear via Ntokozweni, Ugie Location, New Rest, Robern Island, Dunuda, Bhekela, Takalane, Bholeni, Ngcembu, Gqaqhala, Mbidlane, or from Maclear via Hopedale, Ngcele, Ntywenka, Somerville, St Augustine, Mncwangele, Mbonisweni and return either way on the same route.
- 7.1.1.5. Maclear (Origin), Ugie (Destination) ecbrcud050(3100CE3100L800046332)From Maclear Rank, along R396, join R56 to Ugie Rank and return.
- 7.1.1.6. Maclear (Origin), Tsolo (Destination) ecbrcud053(3100CE3100L010046336)From Maclear Rank, along R396 to Tsolo and return.
- 7.1.1.7. Maclear (Origin), Elliot (Destination) ecbrcud052(3100CE31005410046334)From Maclear Rank, along R396, join R56

to Elliot Rank and return.

7.1.1.8. Maclear (Origin), Mount Fletcher (Destination) - ecbrcud051(3100CE3100EH00046333)From Maclear Rank, along R396, join R56 to Mount Fletcher and return.

1) AOECULB152563 2) ZAMUXOLO MBEDLASHE 6210265808088	 P.O. BOX 27, MACLEAR, MACLEAR, 5480 Maclear Taxi Association
4) not available New OL	5) 1 x 15 (Seating)
6)	Gazette Number: ukgn 3 of 2018 (08 Mar 2019)

7.1.) Proposed List of Routes

7.1.1.) Minibus taxi-type service

- 7.1.1.1. Maclear (Origin), Tsolo (Destination) ecbrcud053(3100CE3100L010046336)From Maclear Rank, along R396 to Tsolo and return.
- 7.1.1.2. Maclear (Origin), Elliot (Destination) ecbrcud052(3100CE31005410046334)From Maclear Rank, along R396, join R56 to Elliot Rank and return.
- 7.1.1.3. Maclear (Origin), Mount Fletcher (Destination) ecbrcud051(3100CE3100EH00046333)From Maclear Rank, along R396, join R56 to Mount Fletcher and return.
- 7.1.1.4. Maclear (Origin), Ugie (Destination) ecbrcud050(3100CE3100L800046332)From Maclear Rank, along R396, join R56 to Ugie Rank and return.
- 7.1.1.5. Maclear (Origin), Maclear (Destination) ecbrcud0064(3100CE3100CE00201477)From Maclear Taxi Rank via Mdeni. Hlankomo, Tsitsana, Koloni, Magedla, Katkop, Chavy Chase, Kete-kete, Ngxaxha, Goekge, or from Maclear via Drayini, Ramatiya, Ngqayi, Diphini, Nyango, Maladini, Hlangalane, Upper Khohlopo, or from Maclear via Ntokozweni, Ugie Location, New Rest, Robern Island, Dunuda, Bhekela, Takalane, Bholeni, Ngcembu, Gqaqhala, Mbidlane, or from Maclear via Hopedale, Ngcele, Ntywenka, Somerville, St Augustine, Mncwangele, Mbonisweni and return either way on the same route.
- 7.1.1.6. Maclear Taxi Rank (Origin), Johannesburg Taxi Rank (Destination) ecbrcud0061(30014C1000Z310201471)From Maclear Taxi Rank join R56 via Ugie, Elliot, Barkly East, Lady Grey, Aliwal North, join N6 via Smithfield, Redersburg, join N1 via Bloemfontein, Ventersdorp, Kroonstad, Vereeniging, or via Sterkspruit, Zastron, Wepener, join R26 via Hobhouse, Lady-Brand, Clocolan, Winburg, Senekal, Lindley, join R57 via Hilbrow, join R34 via Frankfort, join N3 via Villiers, Meyerton, or via Brandfort, join R30 via Theunissen, Virginia, Welkom, Odendaalsrus, Bothaville, Orkney, Klerksdorp, Potchefstroom, Fochville, Carletonville, Rustenburg, join R510 via Thabazimbi, Makopane, Polokwane, join N1 or via Mount Fletcher, Matatiele, Kokstad, Franklin, Underberg, Bulwer, join N3 via Howick, Mooi River, Escourt, Harrismith, Warden, Cornelia to Johannesburg Taxi Rank and return either way on the same route.
- 7.1.1.7. Maclear Taxi Rank (Origin), Cape Town Taxi Rank(Cape Town) (Destination) ecbrcud0062(30014C4000WB10201474)From Maclear Taxi Rank join R56 via Ugie, Elliot, Dordrecht, Molteno, Steynsburg, Middleburg, Hanover, join N1 via Richmond, Three-Sisters, or via Cala, Lady-Frere, Queenstown, Tarkastad, Cradock, join N10 towards Graaff-Reinet, Aberdeen, Beaufort-West, join N1 via Prince Albert, Laingsburg, Touws-River, Ceres, Worcester, Paarl, Bellville, Strand, or via Engcobo, join R61 via Tsomo, Ngqamakwe, or via Tsolo, join N2 via Mthatha, Idutywa, Butterworth, join R63 via Komga, take N2 via King William's Town, Alice, Fort Beaufort, Adelaide, Bedford, Cookhouse, Somerset-East, Pearston, or join N2 via Ndabakazi, East London, join R72 via Port Alfred, Alexandria, join N2 via Port Elizabeth, Humansdorp, Plettenbergbay, Knysna, George, Mosselbay, Albertina, Riversdale, Heideberg, Swellendam, Riversonderend, Caledon, Boitriver, Grabouw, Somerset West, Khayelitsha, or via Hermanus along R320 along N2 join R60 via Ashton, Robertson to Cape Town Taxi Rank and return either way on the same route.
- 7.1.1.8. Maclear Taxi Rank (Origin), Durban Taxi Rank (Destination) ecbrcud0063(30014C20018410201475)From Maclear Taxi Rank, via Tsolo join N2 via Qumbu, Mount Frere, Mount Ayliff, Kokstad, Harding, Port-Shepstone, Umzinto, Amanzimtoti, Isipingo, or join R56 via Umzimkhulu, Ixopo, Richmond, Pietermaritzburg, Greytown, Dundee, Vryheid, join R34 via Empangeni to Durban Taxi Rank and return either way on the same route.

1) AOECULB152564 2) Linda Cekiso 8905026110082	3) P. O. Box 3523, Maclear, Maclear, 5480
4) not available New OL	5) 1 x 15 (Seating)
6)	Gazette Number: ukgn 3 of 2018 (08 Mar 2019)

6)

7.1.) Proposed List of Routes

7.1.1.) Charter service

7.1.1.1. Maclear (Origin), Maclear (Maclear) (Destination) - ecbrcudchar0052(3100CE3203WC00165393)The conveyance of persons and their personal effects on pre-arranged trips from Maclear to points in the Republic of South Africa and return,

subject to specified conditions.

1) AOE 4) not a		2) Thabang Magwagwa 8502175962080 New OL	3) P. O. Box 27, M5) 1 x 15 (Seating)	aclear, Maclear, 5480
6)			Gazette Number:	ukgn 3 of 2018 (08 Mar 2019)
	oposed List o Charter servio			
7.1.1.1.	persons and	gin), Maclear (Maclear) (Destination) - ecbr their personal effects on pre-arranged trips ecified conditions.		E3203WC00165393)The conveyance of nts in the Republic of South Africa and return,
 1) AOE	CULB152568	2) MICHAEL TSIRELETSO NKALITSHAN 7407245799085	A3) P.O. BOX 27, M Taxi Associatior	
4) not a 6)	vailable	New OL	5) 1 x 15 (Seating) Gazette Number:	
,	oposed List o			
	Minibus taxi-t Maclear (Ori Ugie Rank a	gin), Ugie (Destination) - ecbrcud050(3100	CE3100L800046332)From Maclear Rank, along R396, join R56 to
7.1.1.2.		gin), Mount Fletcher (Destination) - ecbrcuc lount Fletcher and return.	1051(3100CE3100EF	100046333)From Maclear Rank, along R396,
7.1.1.3.	Maclear (Ori to Elliot Ranl		CE31005410046334)From Maclear Rank, along R396, join R56
7.1.1.4.	Maclear (Ori and return.	gin), Tsolo (Destination) - ecbrcud053(3100	0CE3100L010046336	6)From Maclear Rank, along R396 to Tsolo
7.1.1.5.	Hlankomo, T Ramatiya, N Location, Ne	gqayi, Diphini, Nyango, Maladini, Hlangalar w Rest, Robern Island, Dunuda, Bhekela, T Hopedale, Ngcele, Ntywenka, Somerville, S	hase, Kete-kete, Ng; ne, Upper Khohlopo, ⁻ akalane, Bholeni, Ng	kaxha, Goekge, or from Maclear via Drayini, or from Maclear via Ntokozweni, Ugie
7.1.1.6.	Maclear Tax N1 via Bloen Lady-Brand, Meyerton, or Potchefstroo Mount Fletch		, Lady Grey, Aliwal N ing, or via Sterksprui R57 via Hilbrow, join ginia, Welkom, Oder n R510 via Thabazim g, Bulwer, join N3 via	lorth, join N6 via Smithfield, Redersburg, join it, Zastron, Wepener, join R26 via Hobhouse, R34 via Frankfort, join N3 via Villiers, idaalsrus, Bothaville, Orkney, Klerksdorp, ibi, Makopane, Polokwane, join N1 or via Howick, Mooi River, Escourt, Harrismith,
7.1.1.7.	ecbrcud0062 Steynsburg, Cradock, joir Ceres, Worc Mthatha, Idu Bedford, Coo Alexandria, j	n N10 towards Graaff-Ŕeinet, Aberdeen, Be ester, Paarl, Bellville, Strand, or via Engcob tywa, Butterworth, join R63 via Komga, take okhouse, Somerset-East, Pearston, or join I	Taxi Rank join R56 v d, Three-Sisters, or v aufort-West, join N1 bo, join R61 via Tsom e N2 via King William N2 via Ndabakazi, Ea uttenbergbay, Knysna	via Ugie, Elliot, Dordrecht, Molteno, ia Cala, Lady-Frere, Queenstown, Tarkastad, via Prince Albert, Laingsburg, Touws-River, no, Ngqamakwe, or via Tsolo, join N2 via I's Town, Alice, Fort Beaufort, Adelaide, ast London, join R72 via Port Alfred, a, George, Mosselbay, Albertina, Riversdale,

7.1.1.8. Maclear Taxi Rank (Origin), Durban Taxi Rank (Destination) - ecbrcud0063(30014C20018410201475)From Maclear Taxi Rank, via Tsolo join N2 via Qumbu, Mount Frere, Mount Ayliff, Kokstad, Harding, Port-Shepstone, Umzinto, Amanzimtoti, Isipingo, or join R56 via Umzimkhulu, Ixopo, Richmond, Pietermaritzburg, Greytown, Dundee, Vryheid, join R34 via Empangeni to Durban Taxi Rank and return either way on the same route.

Heideberg, Swellendam, Riversonderend, Caledon, Boitriver, Grabouw, Somerset West, Khayelitsha, or via Hermanus along R320 along N2 join R60 via Ashton, Robertson to Cape Town Taxi Rank and return either way on the same route.

1) AOECULB152572 2) NH SOBUDULA 4807015177086

4) not available New OL

 P.O. BOX 180, LADY GREY, STERKSPRUIT, 9757 HERSCHEL UNITED TAXI ASSOCIATION
 1 x 14 (Seating)
 Gazette Number: ukgn 3 of 2018 (08 Mar 2019)

6)

7.1.) Proposed List of Routes

- 7.1.1.) Minibus taxi-type service
- 7.1.1.1. Nomlengana (Senqu Rural) (Origin), Sterkspruit (Destination) ecbrcud110(320AKR3100K100047941)From Nomlengana to Dangershoek, Mabele, Makumsha, Bebeza Boemplaas, turn left to Pelandaba, Blinkana, then back to Majuba Tyinindini, turn left to Mfici back to Majuba, Mlamli, Kroomspruit, Sterkspruit and return.
- 7.1.1.2. Jozana (Senqu Rural) (Origin), Sterkspruit (Destination) ecbrcud111(320AKS3100K100047942)From Jozana to Bensovale, Tienbank, Sterkspruit and return
- 7.1.1.3. Mdlokovana (Senqu Rural) (Origin), Bamboespruit (Senqu Rural) (Destination) ecbrcud112(320AKT320AKU00047943)From Mdlokovana, Nkopane, Tabakoloi, Zava, Naledi, Mbonisweni, turn left to Coville, Hercshel, turn right to Lady Grey, back to Herschel Smith, Bluegums, May, Bamboespruit abd return.
- 7.1.1.4. Herschel AA (Senqu Rural) (Origin), Sterkspruit (Destination) ecbrcud113(32045C3100K100047945)From Herschel to Ntsimekweni, Manxeba, Silindeni, Sterkspruit and return
- 7.1.1.5. Sterkspruit (Origin), Sterkspruit (Destination) ECBRCUD0116(3100K13100K100192458)From Musong, Qhoboshiyane, Tele Bridge, Hohobeng, Palmitfotein, Qhimirha, Rooiwal, St Terressa, Mbohili, Thabalisuba, turn left towards Makhethang OR from Nomlengana towards Dangershoed, Mabele, Makumsha, Bebeza, Boemplaas, turn left towards Pelandaba, Blinkana, turn back towards Majuba, Tyinindini, turn left towards Mfici, Mlamli, Kroomspruit, OR from Jozana towards Bensovale, Tienbank OR from Mdlokovana, Nkopane, Tabakoloi, Zava, Naledi, Mbonisweni, turn left towards Coville, Hercshel, turn right towards Lady Grey, Herschel Smith, Bluegums, May, Bamboespruit OR towards Ntsimekweni, Manxeba, Silindeni, OR from Reitfontein Majuba, Mlamli, Kroomspruit via Voyizana, Ngquba, Lepotsa to Sterkspruit and return either way.
- 7.1.1.6. Sterkspruit (Origin), Cape Town Taxi Rank(Cape Town) (Destination) ecbrcud0120(3100K14000WB10201485)From Sterkspruit join R392 via Aliwal North, Burgersdorp, Venterstad, Colesberg, join N1 via Hanover, Richmond, Beaufort West, or join R726 via Rouxville, Smithfield, Bethuli, or join N6 via Queenstown, Cathcart, Stutterheim, East London, or join R61 via Tarkastad, Steynsburg, Cradock, Cookhouse, Peterson, or join R58 via Barkly East, Elliot, Engcobo, join R61 via Mthatha, join N2 via Idutywa, Butterworth, join R63 via Komga, join N2 via King William's Town, Peddie, Grahamstown, Port Elizabeth, Humansdorp, Plettenbergbay, Knysna, George, or join R67 via Fort Beaufort, Adelaide, Somerset East, Graaff-Reinet, Aberdeen, Wilmore, Jourbetina, Mosselbay, Riversdale, Swellendam, Somerset West, or via Laingsburg, Worcester, Wellington, Ceres, Boland Areas, Kraaifontein, Robertson, Paarl, Stellenbosch, Bellville, Khayelitsha, Nyanga, Phillipi or join R31 via Barkly West, Danieskuil, Postmasburg, join N14 towards Upington, (off-loading), or join N12 towards Hopetown, Britstown, De Aar, join N10 towards Kakamas, Pofadder, Springbok, join N7 towards Garies, Klawer, Vredendal, Clanwilliam, Citrusdal, Calvinia, Southland, Williston, Carnavon to Cape Town and return either way.
- 7.1.1.7. Sterkspruit (Origin), Johannesburg Taxi Rank (Destination) ecbrcud0121(3100K11000Z310201486)From Sterkspruit Taxi Rank join R726 towards Zastron, Wepener, Hobhouse, Ladybrand, turn left towards Marquard, Senekal, Arlington, Petrus Styn, Heilbron, Sasolburg, Vereeniging, via Germiston, or turn left and join R709 towards Tweespruit, Excelsior, Verkeerdevlei, turn right and join N1 towards Winburg, Ventersburg, Kroonstad, Johannesburg, or join R726 towards Ficksburg, Fouriesburg, Bethlehem, Warden, Standerton, Secunda, join N17 via Springs or join R392 via Lady Grey, join R58 via Elliot, turn left and join R56 via Maclear, Tsolo, join N2 via Qumbu, Mount Frere, Mount Ayliff or join R726 via Kerstell, Qwaqwa, Harrismith, join N3 via Escourt, Pietermaritzburg, Pinetown, or join R56 via Mount Fletcher, Matatiele, Kokstad join N2 via Durban and join N3 to Johannesburg and return either way.
- 7.1.1.8. Sterkspruit (Origin), Rustenburg (Destination) ecbrcud01122(3100K16100IN10201487)From Sterkspruit Taxi Rank join R726 via Zastron, Wepener, Hobhouse, Ladybrand, turn left via Marquard, Senekal, Arlington, Petrus Styn, Heilbron, Sasolburg, Vereeniging, Germiston, or turn left and join R709 via Tweespruit, Excelsior, Verkeerdevlei, turn right and join N1 via Winburg, Ventersburg, Kroonstad, Koppies, Vredefort, Parys, Vanderbeilpark, Foschville, Carletonville, Evaton, Nigel, Springs, Johannesburg, Krugersdorp, or join R726 via Dewetsdorp, join N8 via Bloemfontein, (off loading), via Kimberly, (off loading), or join N1 and off-ramp and via Brandfort, Theunissen, Virginia, Welkom, (off-loading), Odendaalsrus, Bothaville, Wolmaranstad, Orkney, Klerksdorp, Stilfontein, Potchefstroom, Ventersdorp, Koster, Derby to Rustenburg mines, Ziniaville, Northem and return back either way

1) AOECULB152573 2) LUMKO CHAPMAN NONGOGO		3) PRIVATE BAG X01, MANXEBA, STERKSPRUIT, 9760		
	5612195409088	HERSCHEL UNITED TAXI ASSOCIATION		
4) not available	New OL	5) 1 x 13 (Seating)		
6)		Gazette Number: ukgn 3 of 2018 (08 Mar 2019)		

- 7.1.) Proposed List of Routes
- 7.1.1.) Minibus taxi-type service
- 7.1.1.1. Sterkspruit (Origin), Johannesburg Taxi Rank (Destination) ecbrcud0121(3100K11000Z310201486)From Sterkspruit Taxi Rank join R726 towards Zastron, Wepener, Hobhouse, Ladybrand, turn left towards Marquard, Senekal, Arlington, Petrus Styn, Heilbron, Sasolburg, Vereeniging, via Germiston, or turn left and join R709 towards Tweespruit, Excelsior, Verkeerdevlei, turn right and join N1 towards Winburg, Ventersburg, Kroonstad, Johannesburg, or join R726 towards Ficksburg, Fouriesburg, Bethlehem, Warden, Standerton, Secunda, join N17 via Springs or join R392 via Lady Grey, join R58 via Elliot, turn left and join R56 via Maclear, Tsolo, join N2 via Qumbu, Mount Frere, Mount Ayliff or join R726 via Kerstell, Qwaqwa, Harrismith, join N3 via Escourt, Pietermaritzburg, Pinetown, or join R56 via Mount Fletcher, Matatiele, Kokstad join N2 via Durban and join N3 to Johannesburg and return either way.
- 7.1.1.2. Nomlengana (Senqu Rural) (Origin), Sterkspruit (Destination) ecbrcud110(320AKR3100K100047941)From Nomlengana to Dangershoek, Mabele, Makumsha, Bebeza Boemplaas, turn left to Pelandaba, Blinkana, then back to Majuba Tyinindini, turn left to Mfici back to Majuba, Mlamli, Kroomspruit, Sterkspruit and return.
- 7.1.1.3. Sterkspruit (Origin), Rustenburg (Destination) ecbrcud01122(3100K16100IN10201487)From Sterkspruit Taxi Rank join R726 via Zastron, Wepener, Hobhouse, Ladybrand, turn left via Marquard, Senekal, Arlington, Petrus Styn, Heilbron, Sasolburg, Vereeniging, Germiston, or turn left and join R709 via Tweespruit, Excelsior, Verkeerdevlei, turn right and join N1 via Winburg, Ventersburg, Kroonstad, Koppies, Vredefort, Parys, Vanderbeilpark, Foschville, Carletonville, Evaton, Nigel, Springs, Johannesburg, Krugersdorp, or join R726 via Dewetsdorp, join N8 via Bloemfontein, (off loading), via Kimberly, (off loading), or join N1 and off-ramp and via Brandfort, Theunissen, Virginia, Welkom, (off-loading), Odendaalsrus, Bothaville, Wolmaranstad, Orkney, Klerksdorp, Stilfontein, Potchefstroom, Ventersdorp, Koster, Derby to Rustenburg mines, Ziniaville, Northem and return back either way
- 7.1.1.4. Mdlokovana (Senqu Rural) (Origin), Bamboespruit (Senqu Rural) (Destination) ecbrcud112(320AKT320AKU00047943)From Mdlokovana, Nkopane, Tabakoloi, Zava, Naledi, Mbonisweni, turn left to Coville, Hercshel, turn right to Lady Grey, back to Herschel Smith, Bluegums, May, Bamboespruit abd return.
- 7.1.1.5. Jozana (Senqu Rural) (Origin), Sterkspruit (Destination) ecbrcud111(320AKS3100K100047942)From Jozana to Bensovale, Tienbank, Sterkspruit and return
- 7.1.1.6. Herschel AA (Senqu Rural) (Origin), Sterkspruit (Destination) ecbrcud113(32045C3100K100047945)From Herschel to Ntsimekweni, Manxeba, Silindeni, Sterkspruit and return
- 7.1.1.7. Sterkspruit (Origin), Cape Town Taxi Rank(Cape Town) (Destination) ecbrcud0120(3100K14000WB10201485)From Sterkspruit join R392 via Aliwal North, Burgersdorp, Venterstad, Colesberg, join N1 via Hanover, Richmond, Beaufort West, or join R726 via Rouxville, Smithfield, Bethuli, or join N6 via Queenstown, Cathcart, Stutterheim, East London, or join R61 via Tarkastad, Steynsburg, Cradock, Cookhouse, Peterson, or join R58 via Barkly East, Elliot, Engcobo, join R61 via Mthatha, join N2 via Idutywa, Butterworth, join R63 via Komga, join N2 via King William's Town, Peddie, Grahamstown, Port Elizabeth, Humansdorp, Plettenbergbay, Knysna, George, or join R67 via Fort Beaufort, Adelaide, Somerset East, Graaff-Reinet, Aberdeen, Wilmore, Jourbetina, Mosselbay, Riversdale, Swellendam, Somerset West, or via Laingsburg, Worcester, Wellington, Ceres, Boland Areas, Kraaifontein, Robertson, Paarl, Stellenbosch, Bellville, Khayelitsha, Nyanga, Phillipi or join R31 via Barkly West, Danieskuil, Postmasburg, join N14 towards Upington, (off-loading), or join N12 towards Hopetown, Britstown, De Aar, join N10 towards Kakamas, Pofadder, Springbok, join N7 towards Garies, Klawer, Vredendal, Clanwilliam, Citrusdal, Calvinia, Southland, Williston, Carnavon to Cape Town and return either way.
- 7.1.1.8. Sterkspruit (Origin), Sterkspruit (Destination) ECBRCUD0116(3100K13100K100192458)From Musong, Qhoboshiyane, Tele Bridge, Hohobeng, Palmitfotein, Qhimirha, Rooiwal, St Terressa, Mbohili, Thabalisuba, turn left towards Makhethang OR from Nomlengana towards Dangershoed, Mabele, Makumsha, Bebeza, Boemplaas, turn left towards Pelandaba, Blinkana, turn back towards Majuba, Tyinindini, turn left towards Mfici, Mlamli, Kroomspruit, OR from Jozana towards Bensovale, Tienbank OR from Mdlokovana, Nkopane, Tabakoloi, Zava, Naledi, Mbonisweni, turn left towards Coville, Hercshel, turn right towards Lady Grey, Herschel Smith, Bluegums, May, Bamboespruit OR towards Ntsimekweni, Manxeba, Silindeni, OR from Reitfontein Majuba, Mlamli, Kroomspruit via Voyizana, Ngquba, Lepotsa to Sterkspruit and return either way.

1) AOECULB152576 2) S RASMENI 6312126073082

4) not available New OL

6)

3) P O BOX 261, STERKSPRUIT, STERKSPRUIT, 9762 HERSCHEL UNITED TAXI ASSOCIATION
5) 1 x 22 (Seating)
Gazette Number: ukgn 3 of 2018 (08 Mar 2019)

7.1.) Proposed List of Routes

7.1.1.) Minibus taxi-type service

7.1.1.1. Sterkspruit (Origin), Sterkspruit (Destination) - ECBRCUD0116(3100K13100K100192458)From Musong, Qhoboshiyane, Tele Bridge, Hohobeng, Palmitfotein, Qhimirha, Rooiwal, St Terressa, Mbohili, Thabalisuba, turn left towards Makhethang OR from Nomlengana towards Dangershoed, Mabele, Makumsha, Bebeza, Boemplaas, turn left towards Pelandaba,

Blinkana, turn back towards Majuba, Tyinindini, turn left towards Mfici, Mlamli, Kroomspruit, OR from Jozana towards Bensovale, Tienbank OR from Mdlokovana, Nkopane, Tabakoloi, Zava, Naledi, Mbonisweni, turn left towards Coville, Hercshel, turn right towards Lady Grey, Herschel Smith, Bluegums, May, Bamboespruit OR towards Ntsimekweni, Manxeba, Silindeni, OR from Reitfontein Majuba, Mlamli, Kroomspruit via Voyizana, Ngquba, Lepotsa to Sterkspruit and return either way.

- 7.1.1.2. Herschel AA (Senqu Rural) (Origin), Sterkspruit (Destination) ecbrcud113(32045C3100K100047945)From Herschel to Ntsimekweni, Manxeba, Silindeni, Sterkspruit and return
- 7.1.1.3. Jozana (Senqu Rural) (Origin), Sterkspruit (Destination) ecbrcud111(320AKS3100K100047942)From Jozana to Bensovale, Tienbank, Sterkspruit and return
- 7.1.1.4. Mdlokovana (Senqu Rural) (Origin), Bamboespruit (Senqu Rural) (Destination) ecbrcud112(320AKT320AKU00047943)From Mdlokovana, Nkopane, Tabakoloi, Zava, Naledi, Mbonisweni, turn left to Coville, Hercshel, turn right to Lady Grey, back to Herschel Smith, Bluegums, May, Bamboespruit abd return.
- 7.1.1.5. Sterkspruit (Origin), Rustenburg (Destination) ecbrcud01122(3100K16100IN10201487)From Sterkspruit Taxi Rank join R726 via Zastron, Wepener, Hobhouse, Ladybrand, turn left via Marquard, Senekal, Arlington, Petrus Styn, Heilbron, Sasolburg, Vereeniging, Germiston, or turn left and join R709 via Tweespruit, Excelsior, Verkeerdevlei, turn right and join N1 via Winburg, Ventersburg, Kroonstad, Koppies, Vredefort, Parys, Vanderbeilpark, Foschville, Carletonville, Evaton, Nigel, Springs, Johannesburg, Krugersdorp, or join R726 via Dewetsdorp, join N8 via Bloemfontein, (off loading), via Kimberly, (off loading), or join N1 and off-ramp and via Brandfort, Theunissen, Virginia, Welkom, (off-loading), Odendaalsrus, Bothaville, Wolmaranstad, Orkney, Klerksdorp, Stilfontein, Potchefstroom, Ventersdorp, Koster, Derby to Rustenburg mines, Ziniaville, Northem and return back either way
- 7.1.1.6. Nomlengana (Senqu Rural) (Origin), Sterkspruit (Destination) ecbrcud110(320AKR3100K100047941)From Nomlengana to Dangershoek, Mabele, Makumsha, Bebeza Boemplaas, turn left to Pelandaba, Blinkana, then back to Majuba Tyinindini, turn left to Mfici back to Majuba, Mlamli, Kroomspruit, Sterkspruit and return.
- 7.1.1.7. Sterkspruit (Origin), Johannesburg Taxi Rank (Destination) ecbrcud0121(3100K11000Z310201486)From Sterkspruit Taxi Rank join R726 towards Zastron, Wepener, Hobhouse, Ladybrand, turn left towards Marquard, Senekal, Arlington, Petrus Styn, Heilbron, Sasolburg, Vereeniging, via Germiston, or turn left and join R709 towards Tweespruit, Excelsior, Verkeerdevlei, turn right and join N1 towards Winburg, Ventersburg, Kroonstad, Johannesburg, or join R726 towards Ficksburg, Fouriesburg, Bethlehem, Warden, Standerton, Secunda, join N17 via Springs or join R392 via Lady Grey, join R58 via Elliot, turn left and join R56 via Maclear, Tsolo, join N2 via Qumbu, Mount Frere, Mount Ayliff or join R726 via Kerstell, Qwaqwa, Harrismith, join N3 via Escourt, Pietermaritzburg, Pinetown, or join R56 via Mount Fletcher, Matatiele, Kokstad join N2 via Durban and join N3 to Johannesburg and return either way.
- 7.1.1.8. Sterkspruit (Origin), Cape Town Taxi Rank(Cape Town) (Destination) ecbrcud0120(3100K14000WB10201485)From Sterkspruit join R392 via Aliwal North, Burgersdorp, Venterstad, Colesberg, join N1 via Hanover, Richmond, Beaufort West, or join R726 via Rouxville, Smithfield, Bethuli, or join N6 via Queenstown, Cathcart, Stutterheim, East London, or join R61 via Tarkastad, Steynsburg, Cradock, Cookhouse, Peterson, or join R58 via Barkly East, Elliot, Engcobo, join R61 via Mthatha, join N2 via Idutywa, Butterworth, join R63 via Komga, join N2 via King William's Town, Peddie, Grahamstown, Port Elizabeth, Humansdorp, Plettenbergbay, Knysna, George, or join R67 via Fort Beaufort, Adelaide, Somerset East, Graaff-Reinet, Aberdeen, Wilmore, Jourbetina, Mosselbay, Riversdale, Swellendam, Somerset West, or via Laingsburg, Worcester, Wellington, Ceres, Boland Areas, Kraaifontein, Robertson, Paarl, Stellenbosch, Bellville, Khayelitsha, Nyanga, Phillipi or join R31 via Barkly West, Danieskuil, Postmasburg, join N14 towards Upington, (off-loading), or join N12 towards Hopetown, Britstown, De Aar, join N10 towards Kakamas, Pofadder, Springbok, join N7 towards Garies, Klawer, Vredendal, Clanwilliam, Citrusdal, Calvinia, Southland, Williston, Carnavon to Cape Town and return either way.

1) AOECULB152577 2) LUMKO CHAPMAN NONGOGO	3) PRIVATE BAG X01, MANXEBA, STERKSPRUIT, 9760
5612195409088	HERSCHEL UNITED TAXI ASSOCIATION
 not available New OL 6) 	5) 1 x 15 (Seating) Gazette Number: ukgn 3 of 2018 (08 Mar 2019)

- 7.1.) Proposed List of Routes
- 7.1.1.) Minibus taxi-type service
- 7.1.1.1. Sterkspruit (Origin), Johannesburg Taxi Rank (Destination) ecbrcud0121(3100K11000Z310201486)From Sterkspruit Taxi Rank join R726 towards Zastron, Wepener, Hobhouse, Ladybrand, turn left towards Marquard, Senekal, Arlington, Petrus Styn, Heilbron, Sasolburg, Vereeniging, via Germiston, or turn left and join R709 towards Tweespruit, Excelsior, Verkeerdevlei, turn right and join N1 towards Winburg, Ventersburg, Kroonstad, Johannesburg, or join R726 towards Ficksburg, Fouriesburg, Bethlehem, Warden, Standerton, Secunda, join N17 via Springs or join R392 via Lady Grey, join R58 via Elliot, turn left and join R56 via Maclear, Tsolo, join N2 via Qumbu, Mount Frere, Mount Ayliff or join R726 via Kerstell, Qwaqwa, Harrismith, join N3 via Escourt, Pietermaritzburg, Pinetown, or join R56 via Mount Fletcher, Matatiele, Kokstad join N2 via Durban and join N3 to Johannesburg and return either way.

- 7.1.1.2. Sterkspruit (Origin), Rustenburg (Destination) ecbrcud01122(3100K16100IN10201487)From Sterkspruit Taxi Rank ioin R726 via Zastron, Wepener, Hobhouse, Ladybrand, turn left via Marquard, Senekal, Arlington, Petrus Styn, Heilbron, Sasolburg, Vereeniging, Germiston, or turn left and join R709 via Tweespruit, Excelsior, Verkeerdevlei, turn right and join N1 via Winburg, Ventersburg, Kroonstad, Koppies, Vredefort, Parys, Vanderbeilpark, Foschville, Carletonville, Evaton, Nigel, Springs, Johannesburg, Krugersdorp, or join R726 via Dewetsdorp, join N8 via Bloemfontein, (off loading), via Kimberly, (off loading), or join N1 and off-ramp and via Brandfort, Theunissen, Virginia, Welkom, (off-loading), Odendaalsrus, Bothaville, Wolmaranstad, Orkney, Klerksdorp, Stilfontein, Potchefstroom, Ventersdorp, Koster, Derby to Rustenburg mines, Ziniaville, Northem and return back either way
- 7.1.1.3. Nomlengana (Senqu Rural) (Origin), Sterkspruit (Destination) ecbrcud110(320AKR3100K100047941)From Nomlengana to Dangershoek, Mabele, Makumsha, Bebeza Boemplaas, turn left to Pelandaba, Blinkana, then back to Majuba Tyinindini, turn left to Mfici back to Majuba, Mlamli, Kroomspruit, Sterkspruit and return.
- 7.1.1.4. Jozana (Senqu Rural) (Origin), Sterkspruit (Destination) ecbrcud111(320AKS3100K100047942)From Jozana to Bensovale, Tienbank, Sterkspruit and return
- 7.1.1.5. Mdlokovana (Senqu Rural) (Origin), Bamboespruit (Senqu Rural) (Destination) ecbrcud112(320AKT320AKU00047943)From Mdlokovana, Nkopane, Tabakoloi, Zava, Naledi, Mbonisweni, turn left to Coville, Hercshel, turn right to Lady Grey, back to Herschel Smith, Bluegums, May, Bamboespruit abd return.
- 7.1.1.6. Herschel AA (Sengu Rural) (Origin), Sterkspruit (Destination) ecbrcud113(32045C3100K100047945)From Herschel to Ntsimekweni, Manxeba, Silindeni, Sterkspruit and return
- 7.1.1.7. Sterkspruit (Origin), Cape Town Taxi Rank(Cape Town) (Destination) ecbrcud0120(3100K14000WB10201485)From Sterkspruit join R392 via Aliwal North, Burgersdorp, Venterstad, Colesberg, join N1 via Hanover, Richmond, Beaufort West, or join R726 via Rouxville, Smithfield, Bethuli, or join N6 via Queenstown, Cathcart, Stutterheim, East London, or join R61 via Tarkastad, Steynsburg, Cradock, Cookhouse, Peterson, or join R58 via Barkly East, Elliot, Engcobo, join R61 via Mthatha, join N2 via Idutywa, Butterworth, join R63 via Komga, join N2 via King William's Town, Peddie, Grahamstown, Port Elizabeth, Humansdorp, Plettenbergbay, Knysna, George, or join R67 via Fort Beaufort, Adelaide, Somerset East, Graaff-Reinet, Aberdeen, Wilmore, Jourbetina, Mosselbay, Riversdale, Swellendam, Somerset West, or via Laingsburg, Worcester, Wellington, Ceres, Boland Areas, Kraaifontein, Robertson, Paarl, Stellenbosch, Bellville, Khayelitsha, Nyanga, Phillipi or join R31 via Barkly West, Danieskuil, Postmasburg, join N14 towards Upington, (off-loading), or join N12 towards Hopetown, Britstown, De Aar, join N10 towards Kakamas, Pofadder, Springbok, join N7 towards Garies, Klawer, Vredendal, Clanwilliam, Citrusdal, Calvinia, Southland, Williston, Carnavon to Cape Town and return either way.
- 7.1.1.8. Sterkspruit (Origin), Sterkspruit (Destination) ECBRCUD0116(3100K13100K100192458)From Musong, Qhoboshivane, Tele Bridge, Hohobeng, Palmitfotein, Qhimirha, Rooiwal, St Terressa, Mbohili, Thabalisuba, turn left towards Makhethang OR from Nomlengana towards Dangershoed, Mabele, Makumsha, Bebeza, Boemplaas, turn left towards Pelandaba, Blinkana, turn back towards Majuba, Tyinindini, turn left towards Mfici, Mlamli, Kroomspruit, OR from Jozana towards Bensovale, Tienbank OR from Mdlokovana, Nkopane, Tabakoloi, Zava, Naledi, Mbonisweni, turn left towards Coville, Hercshel, turn right towards Lady Grey, Herschel Smith, Bluegums, May, Bamboespruit OR towards Ntsimekweni, Manxeba, Silindeni, OR from Reitfontein Majuba, Mlamli, Kroomspruit via Voyizana, Ngquba, Lepotsa to Sterkspruit and return either way.

1) AOECULB152580 2) MNCIMBI CHIEF CATA 53061252590813) 227 PHAKA SREET, ZWIDE LOCATION, STEYNSBURG, 5920 STEYNSBURG TAXI ASSOCIATION 4) not available New OL

6)

5) 1 x 15 (Seating) Gazette Number: ukgn 3 of 2018 (08 Mar 2019)

- 7.1.) Proposed List of Routes
- 7.1.1.) Minibus taxi-type service
- 7.1.1.1. Steynsburg (Origin), Queenstown (Destination) ecbrcud065(3100K33100HT10046357)From authorized Steynsburg Rank, along R56, along R397 via Sterkstroom, join N6 to authorized Queenstown Rank and return.
- 7.1.1.2. Steynsburg (Origin), Barkly East (Destination) ecbrcud072(3100K331000U10046365)From authorized Steynsburg Rank, along R56 to Dordrecht, along R392 to authorized Barkly East Rank and return.
- 7.1.1.3. Steynsburg (Origin), Grahamstown (Destination) ecbrcud078(3100K331006E10046372)From authorized Steynsburg Rank, along R56, along R390 to Cradock, along N10 to Addo, along N2 to authorized Grahamstown Rank and return.
- 7.1.1.4. Steynsburg (Origin), Port Elizabeth (Destination) ecbrcud079(3100K33100NP10046373)From authorized Steynsburg Rank, along R56, along R390 to Cradock, along N10 to Addo, along N2 to authorized Port Elizabeth Rank and return.
- 7.1.1.5. Steynsburg (Origin), Umtata (Destination) ecbrcud089(3100K33100L110046383)From authorized Steynsburg Rank, along R56, join N6 via Queenstown, join R61, along Tsomo and Ngamakwe Road to N2, along N2 to authorized Umtata

Rank and return.

- 7.1.1.6. Steynsburg Manyano Taxi Rank (Origin), Mdantsane Taxi Rank (Destination) ecbrcud0902(3001M730014X10246977)From authorized Steynsburg Taxi Rank along R56 via Molteno and Sterkstroom, join N6 via Queenstown to North East Expressway, Beacon Bay, along Fitzpatrick Road to authorized East London Taxi Rank, off load and pick and return, or from Steynsburg Taxi Rank along R56, join N6 to Stutterheim, aong authorized King William's Town Taxi Rank, off load and pick up and return, or along N2 to Fort Jackson, turn off along Mdantsane assess road to Mdantsane Taxi Rank, off load and pick up and return the same route.
- 7.1.1.7. Steynsburg Manyano Taxi Rank (Origin), Cape Town Taxi Rank(Cape Town) (Destination) ecbrcud0903(3001M74000WB10246978)From authorized Steynsburg Taxi Rank via Middleburg Cape, join N9 to Graaffreinet, via Arbedeen along R61 to Beaufortwest or other way to Willowmore Taxi Rank, offload, pick up, to Oudtshoorn, take N2, off ramp to George, Swelledam, Hermanus to Gugulethu Taxi Rank, drop off and pick up, or from Steynsburg along Hofmeyer, Cradock, Cookhouse, Peterson to Port Elizabeth in Njoli, drop off and pick up, join N2 to Humansdorp, Tsitsikamma, Plettenbergbay, Knysna, George, Swellendam, Hermanus, Somerset West, Strand, Ceres, Wellington, Bolland Areas, join Durban Street, off-rump, take R300 to Bellville Taxi Rank, drop off and pick up, or join off ramp take R300 via N2 to Khayelitsha Taxi Rank of off framp R300 via Bucheffsquary to Gugulethu and Nyanga Taxi Rank, or off ramp via N2 to Vanguard Drive to Langa Taxi Rank, drop off and pick up and return or Steynsburg Taxi Rank along R58 via Venterstad to Colesburg, join N1 to Hanover, Richmond, Three Siters, Beaufort West, (refreshments) proceed to Paarl via Platenkloof, join R300 to Cape Town Station Taxi Rank, drop off and pick up and return on the same routes.
- 7.1.1.8. Steynsburg Manyano Taxi Rank (Origin), Johannesburg Taxi Rank (Destination) ecbrcud0907(3001M71000Z310246992)From authorized Steynsburg Taxi Rank, along R56, join R58 to Burgersdorp or join R58 to Venterstad, bypass Gariepdam, join N1 to Sprinfontein, Edenburg to Bloemfontein, take Church Street to Bastin Square Taxi Rank, drop off and pick up, take Deisville, Boschoff to Kimberley Taxi Rank (main street) drop off pick up, join N12 to Johannesburg, join M1 North, take off ramp to Smith Street towards Wanderers Park Station Taxi Rank, drop off and pick up and return, or from Steynsburg Taxi Rank along R56, join R58 to Burgersdorp, Aliwal North, join N6 to Rousville, Smithfield, Reddersburg to Bloemfontein, take Church Street towards Bastin Square Taxi Rank, drop off and pick up, join N1 to Winburg, Ventersburg, Kroonstad to Johannesburg, take M1 North off-ramp to Smith Street to Wanderers Parkstation Taxi Rank drop off and pick up and return the same route.
- 1) AOECULB152582 2) C.MZAMO QIQIMANA 5909125800083 3) P O BOX 426, PALMIETFONTEIN, STERKSPRUIT,
9762 HERSCHEL UNITED TAXI ASSOCIATION4) not availableNew OL6)5) 1 x 15 (Seating)6)Gazette Number:
ukgn 3 of 2018 (08 Mar 2019)
- 7.1.) Proposed List of Routes
- 7.1.1.) Minibus taxi-type service
- 7.1.1.1. Sterkspruit (Origin), Sterkspruit (Destination) ECBRCUD0116(3100K13100K100192458)From Musong, Qhoboshiyane, Tele Bridge, Hohobeng, Palmitfotein, Qhimirha, Rooiwal, St Terressa, Mbohili, Thabalisuba, turn left towards Makhethang OR from Nomlengana towards Dangershoed, Mabele, Makumsha, Bebeza, Boemplaas, turn left towards Pelandaba, Blinkana, turn back towards Majuba, Tyinindini, turn left towards Mfici, Mlamli, Kroomspruit, OR from Jozana towards Bensovale, Tienbank OR from Mdlokovana, Nkopane, Tabakoloi, Zava, Naledi, Mbonisweni, turn left towards Coville, Hercshel, turn right towards Lady Grey, Herschel Smith, Bluegums, May, Bamboespruit OR towards Ntsimekweni, Manxeba, Silindeni, OR from Reitfontein Majuba, Mlamli, Kroomspruit via Voyizana, Ngquba, Lepotsa to Sterkspruit and return either way.
- 7.1.1.2. Sterkspruit (Origin), Cape Town Taxi Rank(Cape Town) (Destination) ecbrcud0120(3100K14000WB10201485)From Sterkspruit join R392 via Aliwal North, Burgersdorp, Venterstad, Colesberg, join N1 via Hanover, Richmond, Beaufort West, or join R726 via Rouxville, Smithfield, Bethuli, or join N6 via Queenstown, Cathcart, Stutterheim, East London, or join R61 via Tarkastad, Steynsburg, Cradock, Cookhouse, Peterson, or join R58 via Barkly East, Elliot, Engcobo, join R61 via Mthatha, join N2 via Idutywa, Butterworth, join R63 via Komga, join N2 via King William's Town, Peddie, Grahamstown, Port Elizabeth, Humansdorp, Plettenbergbay, Knysna, George, or join R67 via Fort Beaufort, Adelaide, Somerset East, Graaff-Reinet, Aberdeen, Wilmore, Jourbetina, Mosselbay, Riversdale, Swellendam, Somerset West, or via Laingsburg, Worcester, Wellington, Ceres, Boland Areas, Kraaifontein, Robertson, Paarl, Stellenbosch, Bellville, Khayelitsha, Nyanga, Phillipi or join R31 via Barkly West, Danieskuil, Postmasburg, join N14 towards Upington, (off-loading), or join N12 towards Hopetown, Britstown, De Aar, join N10 towards Kakamas, Pofadder, Springbok, join N7 towards Garies, Klawer, Vredendal, Clanwilliam, Citrusdal, Calvinia, Southland, Williston, Carnavon to Cape Town and return either way.
- 7.1.1.3. Herschel AA (Senqu Rural) (Origin), Sterkspruit (Destination) ecbrcud113(32045C3100K100047945)From Herschel to Ntsimekweni, Manxeba, Silindeni, Sterkspruit and return
- 7.1.1.4. Jozana (Senqu Rural) (Origin), Sterkspruit (Destination) ecbrcud111(320AKS3100K100047942)From Jozana to Bensovale, Tienbank, Sterkspruit and return

- 7.1.1.5. Mdlokovana (Senqu Rural) (Origin), Bamboespruit (Senqu Rural) (Destination) ecbrcud112(320AKT320AKU00047943)From Mdlokovana, Nkopane, Tabakoloi, Zava, Naledi, Mbonisweni, turn left to Coville, Hercshel, turn right to Lady Grey, back to Herschel Smith, Bluegums, May, Bamboespruit abd return.
- 7.1.1.6. Sterkspruit (Origin), Rustenburg (Destination) ecbrcud01122(3100K16100IN10201487)From Sterkspruit Taxi Rank join R726 via Zastron, Wepener, Hobhouse, Ladybrand, turn left via Marquard, Senekal, Arlington, Petrus Styn, Heilbron, Sasolburg, Vereeniging, Germiston, or turn left and join R709 via Tweespruit, Excelsior, Verkeerdevlei, turn right and join N1 via Winburg, Ventersburg, Kroonstad, Koppies, Vredefort, Parys, Vanderbeilpark, Foschville, Carletonville, Evaton, Nigel, Springs, Johannesburg, Krugersdorp, or join R726 via Dewetsdorp, join N8 via Bloemfontein, (off loading), via Kimberly, (off loading), or join N1 and off-ramp and via Brandfort, Theunissen, Virginia, Welkom, (off-loading), Odendaalsrus, Bothaville, Wolmaranstad, Orkney, Klerksdorp, Stilfontein, Potchefstroom, Ventersdorp, Koster, Derby to Rustenburg mines, Ziniaville, Northem and return back either way
- 7.1.1.7. Nomlengana (Senqu Rural) (Origin), Sterkspruit (Destination) ecbrcud110(320AKR3100K100047941)From Nomlengana to Dangershoek, Mabele, Makumsha, Bebeza Boemplaas, turn left to Pelandaba, Blinkana, then back to Majuba Tyinindini, turn left to Mfici back to Majuba, Mlamli, Kroomspruit, Sterkspruit and return.
- 7.1.1.8. Sterkspruit (Origin), Johannesburg Taxi Rank (Destination) ecbrcud0121(3100K11000Z310201486)From Sterkspruit Taxi Rank join R726 towards Zastron, Wepener, Hobhouse, Ladybrand, turn left towards Marquard, Senekal, Arlington, Petrus Styn, Heilbron, Sasolburg, Vereeniging, via Germiston, or turn left and join R709 towards Tweespruit, Excelsior, Verkeerdevlei, turn right and join N1 towards Winburg, Ventersburg, Kroonstad, Johannesburg, or join R726 towards Ficksburg, Fouriesburg, Bethlehem, Warden, Standerton, Secunda, join N17 via Springs or join R392 via Lady Grey, join R58 via Elliot, turn left and join R56 via Maclear, Tsolo, join N2 via Qumbu, Mount Frere, Mount Ayliff or join R726 via Kerstell, Qwaqwa, Harrismith, join N3 via Escourt, Pietermaritzburg, Pinetown, or join R56 via Mount Fletcher, Matatiele, Kokstad join N2 via Durban and join N3 to Johannesburg and return either way.

1) AOECULB152583 2) Lawrence Zamuxolo Mokhoatatsane	3) P.O. BOX 120, STERKSPRUIT, STERKSPRUIT, 9762		
6105015721088	HERSCHEL UNITED TAXI ASSOCIATION		
4) not available New OL6)	5) 1 x 22 (Seating) Gazette Number: ukgn 3 of 2018 (08 Mar 2019)		

7.1.) Proposed List of Routes

- 7.1.1.) Minibus taxi-type service
- 7.1.1.1. Sterkspruit (Origin), Johannesburg Taxi Rank (Destination) ecbrcud0121(3100K11000Z310201486)From Sterkspruit Taxi Rank join R726 towards Zastron, Wepener, Hobhouse, Ladybrand, turn left towards Marquard, Senekal, Arlington, Petrus Styn, Heilbron, Sasolburg, Vereeniging, via Germiston, or turn left and join R709 towards Tweespruit, Excelsior, Verkeerdevlei, turn right and join N1 towards Winburg, Ventersburg, Kroonstad, Johannesburg, or join R726 towards Ficksburg, Fouriesburg, Bethlehem, Warden, Standerton, Secunda, join N17 via Springs or join R392 via Lady Grey, join R58 via Elliot, turn left and join R56 via Maclear, Tsolo, join N2 via Qumbu, Mount Frere, Mount Ayliff or join R726 via Kerstell, Qwaqwa, Harrismith, join N3 via Escourt, Pietermaritzburg, Pinetown, or join R56 via Mount Fletcher, Matatiele, Kokstad join N2 via Durban and join N3 to Johannesburg and return either way.
- 7.1.1.2. Sterkspruit (Origin), Rustenburg (Destination) ecbrcud01122(3100K16100IN10201487)From Sterkspruit Taxi Rank join R726 via Zastron, Wepener, Hobhouse, Ladybrand, turn left via Marquard, Senekal, Arlington, Petrus Styn, Heilbron, Sasolburg, Vereeniging, Germiston, or turn left and join R709 via Tweespruit, Excelsior, Verkeerdevlei, turn right and join N1 via Winburg, Ventersburg, Kroonstad, Koppies, Vredefort, Parys, Vanderbeilpark, Foschville, Carletonville, Evaton, Nigel, Springs, Johannesburg, Krugersdorp, or join R726 via Dewetsdorp, join N8 via Bloemfontein, (off loading), via Kimberly, (off loading), or join N1 and off-ramp and via Brandfort, Theunissen, Virginia, Welkom, (off-loading), Odendaalsrus, Bothaville, Wolmaranstad, Orkney, Klerksdorp, Stilfontein, Potchefstroom, Ventersdorp, Koster, Derby to Rustenburg mines, Ziniaville, Northem and return back either way
- 7.1.1.3. Nomlengana (Senqu Rural) (Origin), Sterkspruit (Destination) ecbrcud110(320AKR3100K100047941)From Nomlengana to Dangershoek, Mabele, Makumsha, Bebeza Boemplaas, turn left to Pelandaba, Blinkana, then back to Majuba Tyinindini, turn left to Mfici back to Majuba, Mlamli, Kroomspruit, Sterkspruit and return.
- 7.1.1.4. Mdlokovana (Senqu Rural) (Origin), Bamboespruit (Senqu Rural) (Destination) ecbrcud112(320AKT320AKU00047943)From Mdlokovana, Nkopane, Tabakoloi, Zava, Naledi, Mbonisweni, turn left to Coville, Hercshel, turn right to Lady Grey, back to Herschel Smith, Bluegums, May, Bamboespruit abd return.
- 7.1.1.5. Jozana (Senqu Rural) (Origin), Sterkspruit (Destination) ecbrcud111(320AKS3100K100047942)From Jozana to Bensovale, Tienbank, Sterkspruit and return
- 7.1.1.6. Herschel AA (Senqu Rural) (Origin), Sterkspruit (Destination) ecbrcud113(32045C3100K100047945)From Herschel to Ntsimekweni, Manxeba, Silindeni, Sterkspruit and return
- 7.1.1.7. Sterkspruit (Origin), Cape Town Taxi Rank(Cape Town) (Destination) ecbrcud0120(3100K14000WB10201485)From Sterkspruit join R392 via Aliwal North, Burgersdorp, Venterstad, Colesberg, join N1 via Hanover, Richmond, Beaufort

West, or join R726 via Rouxville, Smithfield, Bethuli, or join N6 via Queenstown, Cathcart, Stutterheim, East London, or join R61 via Tarkastad, Steynsburg, Cradock, Cookhouse, Peterson, or join R58 via Barkly East, Elliot, Engcobo, join R61 via Mthatha, join N2 via Idutywa, Butterworth, join R63 via Komga, join N2 via King William's Town, Peddie, Grahamstown, Port Elizabeth, Humansdorp, Plettenbergbay, Knysna, George, or join R67 via Fort Beaufort, Adelaide, Somerset East, Graaff-Reinet, Aberdeen, Wilmore, Jourbetina, Mosselbay, Riversdale, Swellendam, Somerset West, or via Laingsburg, Worcester, Wellington, Ceres, Boland Areas, Kraaifontein, Robertson, Paarl, Stellenbosch, Bellville, Khayelitsha, Nyanga, Phillipi or join R31 via Barkly West, Danieskuil, Postmasburg, join N14 towards Upington, (off-loading), or join N12 towards Hopetown, Britstown, De Aar, join N10 towards Kakamas, Pofadder, Springbok, join N7 towards Garies, Klawer, Vredendal, Clanwilliam, Citrusdal, Calvinia, Southland, Williston, Carnavon to Cape Town and return either way.

7.1.1.8. Sterkspruit (Origin), Sterkspruit (Destination) - ECBRCUD0116(3100K13100K100192458)From Musong, Qhoboshiyane, Tele Bridge, Hohobeng, Palmitfotein, Qhimirha, Rooiwal, St Terressa, Mbohili, Thabalisuba, turn left towards Makhethang OR from Nomlengana towards Dangershoed, Mabele, Makumsha, Bebeza, Boemplaas, turn left towards Pelandaba, Blinkana, turn back towards Majuba, Tyinindini, turn left towards Mfici, Mlamli, Kroomspruit, OR from Jozana towards Bensovale, Tienbank OR from Mdlokovana, Nkopane, Tabakoloi, Zava, Naledi, Mbonisweni, turn left towards Coville, Hercshel, turn right towards Lady Grey, Herschel Smith, Bluegums, May, Bamboespruit OR towards Ntsimekweni, Manxeba, Silindeni, OR from Reitfontein Majuba, Mlamli, Kroomspruit via Voyizana, Ngquba, Lepotsa to Sterkspruit and return either way.

1) AOECULB152587 2) NTOMBESINE BUSAKWE 8606062003088	3) 60518 HINANA VILLAGE, STERKSPRUIT, STERKSPRUIT, 9762 HERSCHEL UNITED TAXI ASSOCIATION
4) not available New OL6)	5) 1 x 15 (Seating) Gazette Number: ukgn 3 of 2018 (08 Mar 2019)

^{7.1.)} Proposed List of Routes

- 7.1.1.) Minibus taxi-type service
- 7.1.1.1. Sterkspruit (Origin), Sterkspruit (Destination) ECBRCUD0116(3100K13100K100192458)From Musong, Qhoboshiyane, Tele Bridge, Hohobeng, Palmitfotein, Qhimirha, Rooiwal, St Terressa, Mbohili, Thabalisuba, turn left towards Makhethang OR from Nomlengana towards Dangershoed, Mabele, Makumsha, Bebeza, Boemplaas, turn left towards Pelandaba, Blinkana, turn back towards Majuba, Tyinindini, turn left towards Mfici, Mlamli, Kroomspruit, OR from Jozana towards Bensovale, Tienbank OR from Mdlokovana, Nkopane, Tabakoloi, Zava, Naledi, Mbonisweni, turn left towards Coville, Hercshel, turn right towards Lady Grey, Herschel Smith, Bluegums, May, Bamboespruit OR towards Ntsimekweni, Manxeba, Silindeni, OR from Reitfontein Majuba, Mlamli, Kroomspruit via Voyizana, Ngquba, Lepotsa to Sterkspruit and return either way.
- 7.1.1.2. Sterkspruit (Origin), Cape Town Taxi Rank(Cape Town) (Destination) ecbrcud0120(3100K14000WB10201485)From Sterkspruit join R392 via Aliwal North, Burgersdorp, Venterstad, Colesberg, join N1 via Hanover, Richmond, Beaufort West, or join R726 via Rouxville, Smithfield, Bethuli, or join N6 via Queenstown, Cathcart, Stutterheim, East London, or join R61 via Tarkastad, Steynsburg, Cradock, Cookhouse, Peterson, or join R58 via Barkly East, Elliot, Engcobo, join R61 via Mthatha, join N2 via Idutywa, Butterworth, join R63 via Komga, join N2 via King William's Town, Peddie, Grahamstown, Port Elizabeth, Humansdorp, Plettenbergbay, Knysna, George, or join R67 via Fort Beaufort, Adelaide, Somerset East, Graaff-Reinet, Aberdeen, Wilmore, Jourbetina, Mosselbay, Riversdale, Swellendam, Somerset West, or via Laingsburg, Worcester, Wellington, Ceres, Boland Areas, Kraaifontein, Robertson, Paarl, Stellenbosch, Bellville, Khayelitsha, Nyanga, Phillipi or join R31 via Barkly West, Danieskuil, Postmasburg, join N14 towards Upington, (off-loading), or join N12 towards Hopetown, Britstown, De Aar, join N10 towards Kakamas, Pofadder, Springbok, join N7 towards Garies, Klawer, Vredendal, Clanwilliam, Citrusdal, Calvinia, Southland, Williston, Carnavon to Cape Town and return either way.
- 7.1.1.3. Herschel AA (Senqu Rural) (Origin), Sterkspruit (Destination) ecbrcud113(32045C3100K100047945)From Herschel to Ntsimekweni, Manxeba, Silindeni, Sterkspruit and return
- 7.1.1.4. Mdlokovana (Senqu Rural) (Origin), Bamboespruit (Senqu Rural) (Destination) ecbrcud112(320AKT320AKU00047943)From Mdlokovana, Nkopane, Tabakoloi, Zava, Naledi, Mbonisweni, turn left to Coville, Hercshel, turn right to Lady Grey, back to Herschel Smith, Bluegums, May, Bamboespruit abd return.
- 7.1.1.5. Nomlengana (Senqu Rural) (Origin), Sterkspruit (Destination) ecbrcud110(320AKR3100K100047941)From Nomlengana to Dangershoek, Mabele, Makumsha, Bebeza Boemplaas, turn left to Pelandaba, Blinkana, then back to Majuba Tyinindini, turn left to Mfici back to Majuba, Mlamli, Kroomspruit, Sterkspruit and return.
- 7.1.1.6. Jozana (Senqu Rural) (Origin), Sterkspruit (Destination) ecbrcud111(320AKS3100K100047942)From Jozana to Bensovale, Tienbank, Sterkspruit and return
- 7.1.1.7. Sterkspruit (Origin), Rustenburg (Destination) ecbrcud01122(3100K16100IN10201487)From Sterkspruit Taxi Rank join R726 via Zastron, Wepener, Hobhouse, Ladybrand, turn left via Marquard, Senekal, Arlington, Petrus Styn, Heilbron, Sasolburg, Vereeniging, Germiston, or turn left and join R709 via Tweespruit, Excelsior, Verkeerdevlei, turn right and join

N1 via Winburg, Ventersburg, Kroonstad, Koppies, Vredefort, Parys, Vanderbeilpark, Foschville, Carletonville, Evaton, Nigel, Springs, Johannesburg, Krugersdorp, or join R726 via Dewetsdorp, join N8 via Bloemfontein, (off loading), via Kimberly, (off loading), or join N1 and off-ramp and via Brandfort, Theunissen, Virginia, Welkom, (off-loading), Odendaalsrus, Bothaville, Wolmaranstad, Orkney, Klerksdorp, Stilfontein, Potchefstroom, Ventersdorp, Koster, Derby to Rustenburg mines, Ziniaville, Northem and return back either way

7.1.1.8. Sterkspruit (Origin), Johannesburg Taxi Rank (Destination) - ecbrcud0121(3100K11000Z310201486)From Sterkspruit Taxi Rank join R726 towards Zastron, Wepener, Hobhouse, Ladybrand, turn left towards Marquard, Senekal, Arlington, Petrus Styn, Heilbron, Sasolburg, Vereeniging, via Germiston, or turn left and join R709 towards Tweespruit, Excelsior, Verkeerdevlei, turn right and join N1 towards Winburg, Ventersburg, Kroonstad, Johannesburg, or join R726 towards Ficksburg, Fouriesburg, Bethlehem, Warden, Standerton, Secunda, join N17 via Springs or join R392 via Lady Grey, join R58 via Elliot, turn left and join R56 via Maclear, Tsolo, join N2 via Qumbu, Mount Frere, Mount Ayliff or join R726 via Kerstell, Qwaqwa, Harrismith, join N3 via Escourt, Pietermaritzburg, Pinetown, or join R56 via Mount Fletcher, Matatiele, Kokstad join N2 via Durban and join N3 to Johannesburg and return either way.

1) AOECULB15258	9 2) STUVA MBUTYU 5702245864083	3) PO BOX 589, STREKSPRUIT, STREKSPRUIT, 970 HERSCHEL UNITED TAXI ASSOCIATION	62
 4) not available 6) 	New OL	5) 1 x 35 (Seating) Gazette Number: ukgn 3 of 2018 (08 Mar 2019)	

7.1.) Proposed List of Routes

- 7.1.1.) Minibus taxi-type service
- 7.1.1.1. Sterkspruit (Origin), Johannesburg Taxi Rank (Destination) ecbrcud0121(3100K11000Z310201486)From Sterkspruit Taxi Rank join R726 towards Zastron, Wepener, Hobhouse, Ladybrand, turn left towards Marquard, Senekal, Arlington, Petrus Styn, Heilbron, Sasolburg, Vereeniging, via Germiston, or turn left and join R709 towards Tweespruit, Excelsior, Verkeerdevlei, turn right and join N1 towards Winburg, Ventersburg, Kroonstad, Johannesburg, or join R726 towards Ficksburg, Fouriesburg, Bethlehem, Warden, Standerton, Secunda, join N17 via Springs or join R392 via Lady Grey, join R58 via Elliot, turn left and join R56 via Maclear, Tsolo, join N2 via Qumbu, Mount Frere, Mount Ayliff or join R726 via Kerstell, Qwaqwa, Harrismith, join N3 via Escourt, Pietermaritzburg, Pinetown, or join R56 via Mount Fletcher, Matatiele, Kokstad join N2 via Durban and join N3 to Johannesburg and return either way.
- 7.1.1.2. Sterkspruit (Origin), Rustenburg (Destination) ecbrcud01122(3100K16100IN10201487)From Sterkspruit Taxi Rank join R726 via Zastron, Wepener, Hobhouse, Ladybrand, turn left via Marquard, Senekal, Arlington, Petrus Styn, Heilbron, Sasolburg, Vereeniging, Germiston, or turn left and join R709 via Tweespruit, Excelsior, Verkeerdevlei, turn right and join N1 via Winburg, Ventersburg, Kroonstad, Koppies, Vredefort, Parys, Vanderbeilpark, Foschville, Carletonville, Evaton, Nigel, Springs, Johannesburg, Krugersdorp, or join R726 via Dewetsdorp, join N8 via Bloemfontein, (off loading), via Kimberly, (off loading), or join N1 and off-ramp and via Brandfort, Theunissen, Virginia, Welkom, (off-loading), Odendaalsrus, Bothaville, Wolmaranstad, Orkney, Klerksdorp, Stilfontein, Potchefstroom, Ventersdorp, Koster, Derby to Rustenburg mines, Ziniaville, Northem and return back either way
- 7.1.1.3. Jozana (Senqu Rural) (Origin), Sterkspruit (Destination) ecbrcud111(320AKS3100K100047942)From Jozana to Bensovale, Tienbank, Sterkspruit and return
- 7.1.1.4. Nomlengana (Senqu Rural) (Origin), Sterkspruit (Destination) ecbrcud110(320AKR3100K100047941)From Nomlengana to Dangershoek, Mabele, Makumsha, Bebeza Boemplaas, turn left to Pelandaba, Blinkana, then back to Majuba Tyinindini, turn left to Mfici back to Majuba, Mlamli, Kroomspruit, Sterkspruit and return.
- 7.1.1.5. Mdlokovana (Senqu Rural) (Origin), Bamboespruit (Senqu Rural) (Destination) ecbrcud112(320AKT320AKU00047943)From Mdlokovana, Nkopane, Tabakoloi, Zava, Naledi, Mbonisweni, turn left to Coville, Hercshel, turn right to Lady Grey, back to Herschel Smith, Bluegums, May, Bamboespruit abd return.
- 7.1.1.6. Herschel AA (Senqu Rural) (Origin), Sterkspruit (Destination) ecbrcud113(32045C3100K100047945)From Herschel to Ntsimekweni, Manxeba, Silindeni, Sterkspruit and return
- 7.1.1.7. Sterkspruit (Origin), Cape Town Taxi Rank(Cape Town) (Destination) ecbrcud0120(3100K14000WB10201485)From Sterkspruit join R392 via Aliwal North, Burgersdorp, Venterstad, Colesberg, join N1 via Hanover, Richmond, Beaufort West, or join R726 via Rouxville, Smithfield, Bethuli, or join N6 via Queenstown, Cathcart, Stutterheim, East London, or join R61 via Tarkastad, Steynsburg, Cradock, Cookhouse, Peterson, or join R58 via Barkly East, Elliot, Engcobo, join R61 via Mthatha, join N2 via Idutywa, Butterworth, join R63 via Komga, join N2 via King William's Town, Peddie, Grahamstown, Port Elizabeth, Humansdorp, Plettenbergbay, Knysna, George, or join R67 via Fort Beaufort, Adelaide, Somerset East, Graaff-Reinet, Aberdeen, Wilmore, Jourbetina, Mosselbay, Riversdale, Swellendam, Somerset West, or via Laingsburg, Worcester, Wellington, Ceres, Boland Areas, Kraaifontein, Robertson, Paarl, Stellenbosch, Bellville, Khayelitsha, Nyanga, Phillipi or join R31 via Barkly West, Danieskuil, Postmasburg, join N14 towards Upington, (off-loading), or join N12 towards Hopetown, Britstown, De Aar, join N10 towards Kakamas, Pofadder, Springbok, join N7 towards Garies, Klawer, Vredendal, Clanwilliam, Citrusdal, Calvinia, Southland, Williston, Carnavon to Cape Town and return either way.

7.1.1.8. Sterkspruit (Origin), Sterkspruit (Destination) - ECBRCUD0116(3100K13100K100192458)From Musong, Qhoboshiyane, Tele Bridge, Hohobeng, Palmitfotein, Qhimirha, Rooiwal, St Terressa, Mbohili, Thabalisuba, turn left towards Makhethang OR from Nomlengana towards Dangershoed, Mabele, Makumsha, Bebeza, Boemplaas, turn left towards Pelandaba, Blinkana, turn back towards Majuba, Tyinindini, turn left towards Mfici, Mlamli, Kroomspruit, OR from Jozana towards Bensovale, Tienbank OR from Mdlokovana, Nkopane, Tabakoloi, Zava, Naledi, Mbonisweni, turn left towards Coville, Hercshel, turn right towards Lady Grey, Herschel Smith, Bluegums, May, Bamboespruit OR towards Ntsimekweni, Manxeba, Silindeni, OR from Reitfontein Majuba, Mlamli, Kroomspruit via Voyizana, Ngquba, Lepotsa to Sterkspruit and return either way.

1) AOECULB152590 2) Melusi Langa 7802175470089 4) not available New OL 6)	3) 4005 Area B, Aliwal North, Aliwal North, 9750 5) 1 x 15 (Seating) Gazette Number: ukgn 3 of 2018 (08 Mar 2019)
7.1.) Proposed List of Routes7.1.1.) Charter service	
7.1.1.1. Aliwal North (Origin), Aliwal North (Destination) - ecbro persons and their personal effect on pre-arranged trips Africa and return with the same persons, subject to spe	s from Aliwal North to points situated within the Republic of South
 AOECULB152592 2) Vukile Mgemane 6212275636087 4) not available New OL 6) 	 3) P. O. Box 99, Sterkspruit, Sterkspruit, 9762 5) 1 x 15 (Seating) Gazette Number: ukgn 3 of 2018 (08 Mar 2019)

7.1.) Proposed List of Routes

7.1.1.) Charter service

7.1.1.1. Sterkspruit (Origin), Sterkspruit (Destination) - ecbrcudchar0004(3100K13100K100131364)The conveyence of persons and their personal effects on pre-arranged trips from Sterkspruit to points within the boundaries of South Africa and return

1) AOECULB152597 2) SM MBATYAZWA 600307607808	6 3) PHELAMDABA 555, P O SPAMBO BASIM, STERKSPRUIT, 9762 HERSCHEL UNITED TAXI ASSOCIATION
4) not available New OL6)	5) 1 x 9 (Seating) Gazette Number: ukgn 3 of 2018 (08 Mar 2019)

7.1.) Proposed List of Routes

7.1.1.) Minibus taxi-type service

- 7.1.1.1. Sterkspruit (Origin), Sterkspruit (Destination) ECBRCUD0116(3100K13100K100192458)From Musong, Qhoboshiyane, Tele Bridge, Hohobeng, Palmitfotein, Qhimirha, Rooiwal, St Terressa, Mbohili, Thabalisuba, turn left towards Makhethang OR from Nomlengana towards Dangershoed, Mabele, Makumsha, Bebeza, Boemplaas, turn left towards Pelandaba, Blinkana, turn back towards Majuba, Tyinindini, turn left towards Mfici, Mlamli, Kroomspruit, OR from Jozana towards Bensovale, Tienbank OR from Mdlokovana, Nkopane, Tabakoloi, Zava, Naledi, Mbonisweni, turn left towards Coville, Hercshel, turn right towards Lady Grey, Herschel Smith, Bluegums, May, Bamboespruit OR towards Ntsimekweni, Manxeba, Silindeni, OR from Reitfontein Majuba, Mlamli, Kroomspruit via Voyizana, Ngquba, Lepotsa to Sterkspruit and return either way.
- 7.1.1.2. Sterkspruit (Origin), Cape Town Taxi Rank(Cape Town) (Destination) ecbrcud0120(3100K14000WB10201485)From Sterkspruit join R392 via Aliwal North, Burgersdorp, Venterstad, Colesberg, join N1 via Hanover, Richmond, Beaufort West, or join R726 via Rouxville, Smithfield, Bethuli, or join N6 via Queenstown, Cathcart, Stutterheim, East London, or join R61 via Tarkastad, Steynsburg, Cradock, Cookhouse, Peterson, or join R58 via Barkly East, Elliot, Engcobo, join R61 via Mthatha, join N2 via Idutywa, Butterworth, join R63 via Komga, join N2 via King William's Town, Peddie, Grahamstown, Port Elizabeth, Humansdorp, Plettenbergbay, Knysna, George, or join R67 via Fort Beaufort, Adelaide, Somerset East, Graaff-Reinet, Aberdeen, Wilmore, Jourbetina, Mosselbay, Riversdale, Swellendam, Somerset West, or via Laingsburg, Worcester, Wellington, Ceres, Boland Areas, Kraaifontein, Robertson, Paarl, Stellenbosch, Bellville, Khayelitsha, Nyanga, Phillipi or join R31 via Barkly West, Danieskuil, Postmasburg, join N14 towards Upington, (off-loading), or join N12 towards Hopetown, Britstown, De Aar, join N10 towards Kakamas, Pofadder, Springbok, join N7 towards Garies, Klawer, Vredendal, Clanwilliam, Citrusdal, Calvinia, Southland, Williston, Carnavon to Cape Town and return either way.

7.1.1.3. Herschel AA (Senqu Rural) (Origin), Sterkspruit (Destination) - ecbrcud113(32045C3100K100047945)From Herschel to

Ntsimekweni, Manxeba, Silindeni, Sterkspruit and return

- 7.1.1.4. Mdlokovana (Senqu Rural) (Origin), Bamboespruit (Senqu Rural) (Destination) ecbrcud112(320AKT320AKU00047943)From Mdlokovana, Nkopane, Tabakoloi, Zava, Naledi, Mbonisweni, turn left to Coville, Hercshel, turn right to Lady Grey, back to Herschel Smith, Bluegums, May, Bamboespruit abd return.
- 7.1.1.5. Nomlengana (Senqu Rural) (Origin), Sterkspruit (Destination) ecbrcud110(320AKR3100K100047941)From Nomlengana to Dangershoek, Mabele, Makumsha, Bebeza Boemplaas, turn left to Pelandaba, Blinkana, then back to Majuba Tyinindini, turn left to Mfici back to Majuba, Mlamli, Kroomspruit, Sterkspruit and return.
- 7.1.1.6. Jozana (Senqu Rural) (Origin), Sterkspruit (Destination) ecbrcud111(320AKS3100K100047942)From Jozana to Bensovale, Tienbank, Sterkspruit and return
- 7.1.1.7. Sterkspruit (Origin), Rustenburg (Destination) ecbrcud01122(3100K16100IN10201487)From Sterkspruit Taxi Rank join R726 via Zastron, Wepener, Hobhouse, Ladybrand, turn left via Marquard, Senekal, Arlington, Petrus Styn, Heilbron, Sasolburg, Vereeniging, Germiston, or turn left and join R709 via Tweespruit, Excelsior, Verkeerdevlei, turn right and join N1 via Winburg, Ventersburg, Kroonstad, Koppies, Vredefort, Parys, Vanderbeilpark, Foschville, Carletonville, Evaton, Nigel, Springs, Johannesburg, Krugersdorp, or join R726 via Dewetsdorp, join N8 via Bloemfontein, (off loading), via Kimberly, (off loading), or join N1 and off-ramp and via Brandfort, Theunissen, Virginia, Welkom, (off-loading), Odendaalsrus, Bothaville, Wolmaranstad, Orkney, Klerksdorp, Stilfontein, Potchefstroom, Ventersdorp, Koster, Derby to Rustenburg mines, Ziniaville, Northem and return back either way
- 7.1.1.8. Sterkspruit (Origin), Johannesburg Taxi Rank (Destination) ecbrcud0121(3100K11000Z310201486)From Sterkspruit Taxi Rank join R726 towards Zastron, Wepener, Hobhouse, Ladybrand, turn left towards Marquard, Senekal, Arlington, Petrus Styn, Heilbron, Sasolburg, Vereeniging, via Germiston, or turn left and join R709 towards Tweespruit, Excelsior, Verkeerdevlei, turn right and join N1 towards Winburg, Ventersburg, Kroonstad, Johannesburg, or join R726 towards Ficksburg, Fouriesburg, Bethlehem, Warden, Standerton, Secunda, join N17 via Springs or join R392 via Lady Grey, join R58 via Elliot, turn left and join R56 via Maclear, Tsolo, join N2 via Qumbu, Mount Frere, Mount Ayliff or join R726 via Kerstell, Qwaqwa, Harrismith, join N3 via Escourt, Pietermaritzburg, Pinetown, or join R56 via Mount Fletcher, Matatiele, Kokstad join N2 via Durban and join N3 to Johannesburg and return either way.

1) AOECULB152611	2) BRENDA THAYANDA MNOTHOZA 8503281070081	 P. O. Box 176, Maclear, Maclear, 5480 Maclear Taxi Association
 4) not available 6) 	New OL	5) 1 x 15 (Seating) Gazette Number: ukgn 3 of 2018 (08 Mar 2019)

- 7.1.) Proposed List of Routes
- 7.1.1.) Minibus taxi-type service
- 7.1.1.1. Maclear (Origin), Maclear (Destination) ecbrcud0064(3100CE3100CE00201477)From Maclear Taxi Rank via Mdeni, Hlankomo, Tsitsana, Koloni, Magedla, Katkop, Chavy Chase, Kete-kete, Ngxaxha, Goekge, or from Maclear via Drayini, Ramatiya, Ngqayi, Diphini, Nyango, Maladini, Hlangalane, Upper Khohlopo, or from Maclear via Ntokozweni, Ugie Location, New Rest, Robern Island, Dunuda, Bhekela, Takalane, Bholeni, Ngcembu, Gqaqhala, Mbidlane, or from Maclear via Hopedale, Ngcele, Ntywenka, Somerville, St Augustine, Mncwangele, Mbonisweni and return either way on the same route.
- 7.1.1.2. Maclear Taxi Rank (Origin), Durban Taxi Rank (Destination) ecbrcud0063(30014C20018410201475)From Maclear Taxi Rank, via Tsolo join N2 via Qumbu, Mount Frere, Mount Ayliff, Kokstad, Harding, Port-Shepstone, Umzinto, Amanzimtoti, Isipingo, or join R56 via Umzimkhulu, Ixopo, Richmond, Pietermaritzburg, Greytown, Dundee, Vryheid, join R34 via Empangeni to Durban Taxi Rank and return either way on the same route.
- 7.1.1.3. Maclear Taxi Rank (Origin), Johannesburg Taxi Rank (Destination) ecbrcud0061(30014C1000Z310201471)From Maclear Taxi Rank join R56 via Ugie, Elliot, Barkly East, Lady Grey, Aliwal North, join N6 via Smithfield, Redersburg, join N1 via Bloemfontein, Ventersdorp, Kroonstad, Vereeniging, or via Sterkspruit, Zastron, Wepener, join R26 via Hobhouse, Lady-Brand, Clocolan, Winburg, Senekal, Lindley, join R57 via Hilbrow, join R34 via Frankfort, join N3 via Villiers, Meyerton, or via Brandfort, join R30 via Theunissen, Virginia, Welkom, Odendaalsrus, Bothaville, Orkney, Klerksdorp, Potchefstroom, Fochville, Carletonville, Rustenburg, join R510 via Thabazimbi, Makopane, Polokwane, join N1 or via Mount Fletcher, Matatiele, Kokstad, Franklin, Underberg, Bulwer, join N3 via Howick, Mooi River, Escourt, Harrismith, Warden, Cornelia to Johannesburg Taxi Rank and return either way on the same route.
- 7.1.1.4. Maclear Taxi Rank (Origin), Cape Town Taxi Rank(Cape Town) (Destination) ecbrcud0062(30014C4000WB10201474)From Maclear Taxi Rank join R56 via Ugie, Elliot, Dordrecht, Molteno, Steynsburg, Middleburg, Hanover, join N1 via Richmond, Three-Sisters, or via Cala, Lady-Frere, Queenstown, Tarkastad, Cradock, join N10 towards Graaff-Reinet, Aberdeen, Beaufort-West, join N1 via Prince Albert, Laingsburg, Touws-River, Ceres, Worcester, Paarl, Bellville, Strand, or via Engcobo, join R61 via Tsomo, Ngqamakwe, or via Tsolo, join N2 via Mthatha, Idutywa, Butterworth, join R63 via Komga, take N2 via King William's Town, Alice, Fort Beaufort, Adelaide, Bedford, Cookhouse, Somerset-East, Pearston, or join N2 via Ndabakazi, East London, join R72 via Port Alfred, Alexandria, join N2 via Port Elizabeth, Humansdorp, Plettenbergbay, Knysna, George, Mosselbay, Albertina, Riversdale,

Heideberg, Swellendam, Riversonderend, Caledon, Boitriver, Grabouw, Somerset West, Khayelitsha, or via Hermanus along R320 along N2 join R60 via Ashton, Robertson to Cape Town Taxi Rank and return either way on the same route.

- 7.1.1.5. Maclear (Origin), Ugie (Destination) ecbrcud050(3100CE3100L800046332)From Maclear Rank, along R396, join R56 to Ugie Rank and return.
- 7.1.1.6. Maclear (Origin), Mount Fletcher (Destination) ecbrcud051(3100CE3100EH00046333)From Maclear Rank, along R396, join R56 to Mount Fletcher and return.
- 7.1.1.7. Maclear (Origin), Elliot (Destination) ecbrcud052(3100CE31005410046334)From Maclear Rank, along R396, join R56 to Elliot Rank and return.
- 7.1.1.8. Maclear (Origin), Tsolo (Destination) ecbrcud053(3100CE3100L010046336)From Maclear Rank, along R396 to Tsolo and return.

, , ,		,	,	/laclear, Maclear, 5480 Maclear Taxi
8	503281070081	Associ	ation	
4) not available New	OL	5) 1 x 35	(Seating)	
6)		Gazette N	lumber:	ukgn 3 of 2018 (08 Mar 2019)

7.1.) Proposed List of Routes

7.1.1.) Minibus taxi-type service

- 7.1.1.1. Maclear (Origin), Tsolo (Destination) ecbrcud053(3100CE3100L010046336)From Maclear Rank, along R396 to Tsolo and return.
- 7.1.1.2. Maclear (Origin), Elliot (Destination) ecbrcud052(3100CE31005410046334)From Maclear Rank, along R396, join R56 to Elliot Rank and return.
- 7.1.1.3. Maclear (Origin), Ugie (Destination) ecbrcud050(3100CE3100L800046332)From Maclear Rank, along R396, join R56 to Ugie Rank and return.
- 7.1.1.4. Maclear (Origin), Mount Fletcher (Destination) ecbrcud051(3100CE3100EH00046333)From Maclear Rank, along R396, join R56 to Mount Fletcher and return.
- 7.1.1.5. Maclear Taxi Rank (Origin), Cape Town Taxi Rank(Cape Town) (Destination) ecbrcud0062(30014C4000WB10201474)From Maclear Taxi Rank join R56 via Ugie, Elliot, Dordrecht, Molteno, Steynsburg, Middleburg, Hanover, join N1 via Richmond, Three-Sisters, or via Cala, Lady-Frere, Queenstown, Tarkastad, Cradock, join N10 towards Graaff-Reinet, Aberdeen, Beaufort-West, join N1 via Prince Albert, Laingsburg, Touws-River, Ceres, Worcester, Paarl, Bellville, Strand, or via Engcobo, join R61 via Tsomo, Ngqamakwe, or via Tsolo, join N2 via Mthatha, Idutywa, Butterworth, join R63 via Komga, take N2 via King William's Town, Alice, Fort Beaufort, Adelaide, Bedford, Cookhouse, Somerset-East, Pearston, or join N2 via Ndabakazi, East London, join R72 via Port Alfred, Alexandria, join N2 via Port Elizabeth, Humansdorp, Plettenbergbay, Knysna, George, Mosselbay, Albertina, Riversdale, Heideberg, Swellendam, Riversonderend, Caledon, Boitriver, Grabouw, Somerset West, Khayelitsha, or via Hermanus
- 7.1.1.6. Maclear Taxi Rank (Origin), Durban Taxi Rank (Destination) ecbrcud0063(30014C20018410201475)From Maclear Taxi Rank, via Tsolo join N2 via Qumbu, Mount Frere, Mount Ayliff, Kokstad, Harding, Port-Shepstone, Umzinto, Amanzimtoti, Isipingo, or join R56 via Umzimkhulu, Ixopo, Richmond, Pietermaritzburg, Greytown, Dundee, Vryheid, join R34 via Empangeni to Durban Taxi Rank and return either way on the same route.

along R320 along N2 join R60 via Ashton, Robertson to Cape Town Taxi Rank and return either way on the same route.

- 7.1.1.7. Maclear Taxi Rank (Origin), Johannesburg Taxi Rank (Destination) ecbrcud0061(30014C1000Z310201471)From Maclear Taxi Rank join R56 via Ugie, Elliot, Barkly East, Lady Grey, Aliwal North, join N6 via Smithfield, Redersburg, join N1 via Bloemfontein, Ventersdorp, Kroonstad, Vereeniging, or via Sterkspruit, Zastron, Wepener, join R26 via Hobhouse, Lady-Brand, Clocolan, Winburg, Senekal, Lindley, join R57 via Hilbrow, join R34 via Frankfort, join N3 via Villiers, Meyerton, or via Brandfort, join R30 via Theunissen, Virginia, Welkom, Odendaalsrus, Bothaville, Orkney, Klerksdorp, Potchefstroom, Fochville, Carletonville, Rustenburg, join R510 via Thabazimbi, Makopane, Polokwane, join N1 or via Mount Fletcher, Matatiele, Kokstad, Franklin, Underberg, Bulwer, join N3 via Howick, Mooi River, Escourt, Harrismith, Warden, Cornelia to Johannesburg Taxi Rank and return either way on the same route.
- 7.1.1.8. Maclear (Origin), Maclear (Destination) ecbrcud0064(3100CE3100CE00201477)From Maclear Taxi Rank via Mdeni, Hlankomo, Tsitsana, Koloni, Magedla, Katkop, Chavy Chase, Kete-kete, Ngxaxha, Goekge, or from Maclear via Drayini, Ramatiya, Ngqayi, Diphini, Nyango, Maladini, Hlangalane, Upper Khohlopo, or from Maclear via Ntokozweni, Ugie Location, New Rest, Robern Island, Dunuda, Bhekela, Takalane, Bholeni, Ngcembu, Ggaghala, Mbidlane, or from Maclear via Hopedale, Ngcele, Ntywenka, Somerville, St Augustine, Mncwangele, Mbonisweni and return either way on the same route.

	7409145895088	NEWTOWN, 2001			
) not available	New OL	5) 1 x 35 (Seating)			
5)		Gazette Number: ukgn 3 of 2018 (08 Mar 2019)			
7.1.) Proposed Lis 7.1.1.) Charter se					
,		ation) - ecbrcudchar0052(3100CE3203WC00165393)The conveyance of			
persons a		ranged trips from Maclear to points in the Republic of South Africa and return,			
,	23 2) SANDILE DANIEL GCINISA 7111085300083	9750 Aliwal North Taxi Association			
) LECULB78685	Amendment of Route	5) 1 x 15 (Seating) Gazette Number: ukgn 3 of 2018 (08 Mar 2019)			
,					
'.1.) Proposed Lis '.1.1.) Minibus ta:					
,	51	al North (Destination) - ecbrcud00011(3100RU31000D00207557)From Joe			
	ea 13, Hilton,Hot Springs, Uberview				
	rth (Origin), Aliwal North (Destination lilton, Dukathole, Radio Hot Spring	on) - ecbrcud001(31000D31000D00046267)From authorized Aliwal North s and Abaview and return.			
	 Aliwal North (Origin), Sterkspruit (Destination) - ecbrcud002(31000D3100K110046268)From authorized Aliwal North Rank, along R58, join R392 to authorized Sterkspruit Rank and return. 				
.1.1.4. Aliwal No Rank, alo	 Aliwal North (Origin), Queenstown (Destination) - ecbrcud004(31000D3100HT10046271)From authorized Aliwal North Rank, along N6 to authorized Queenstown Rank and return. 				
	. Aliwal North (Origin), Burgersdorp (Destination) - ecbrcud005(31000D31002C10046272)From authorized Aliwal North Rank, along R58 to authorized Burgersdorp Rank and return.				
North taxi		Rural) (Destination) - ecbrcud00095(31000D3202M910207251)From Aliwal n, drop and pickup,proceed to Sterkspruit taxi rank,drop and pickup and			
		on) - ecbrcud00096(31000D32030210207252)From Aliwal North taxi rank to ot taxi rank drop and pickup and return on the same route.			
rank, join Clocolan, Escort,Hc Maclear,N N6,Rouxy	N6 to Rouxville, join R26 Zastron, Ficksburg,Fourisburg,Bethelehem, wick, Pietermaritzburg,Pinetown, c /tFletcher, Matatiele, join N2, Koks ille,Bethulie,Burgersdorp,Molteno,	stination) - ecbrcud00098(31000D20018410207548)From Aliwal North taxi Wepenaar, Hobhouse, Lady-Brand, drop and pick up, drop and pick up,join N5,to Harrismith, drop and pick up,join N3, drop and pick up,to Durban,taxi rank, drop and pick up, or join R56, tad, Harding, Weber,Port Shepstone, drop and pick up,or join Dordreght, Indwe, Elliot, Ugie, Tsolo, drop and pick up,or join N2,Qumbu, oan taxi rank, drop and pick up and return on the same route			
		ion) - ecbrcud00097(31000D71001G10207253)From Aliwal North taxi rank nd pickup, to Bloemfontein taxi rank, drop and pickup and return on the same			
Aliwal No N10,De-A N18 Gabo Rouxville, pick up,or R58,via B Butterwor up,Port E Beafort, d	rth TaxiRank join R392via Burghers ar, Brits-town, Priska, Mardale, Up prone,drop and pick up, or join N1 v Smithfield,Bethulie, drop and pick join R61,via Tarkastad, Steynsbur arkly East, Elliot, drop and pick up, th, or join R63, via Komga join N2 izabeth,drop and pick up,Humanso rop and pick up,Adelaide,Somerse	(Cape Town) (Destination) - ecbrcud00010(31000D4000WB10207554)From sdorp, Venterstad, Colesburg, join N9 Middleburg,drop and pick up or join ington,drop and pickup, or join N14 to Kuruman,Fryburg,join R726 or join via Hanover,Richmond, Beaufortwest, drop and pick up, or join R726, up,or join N6,via Queenstown, Cathcarth,Stutterheim,Esat London,drop and g,Middleburg,Cradock,drop and pick up,Cookhouse, Petersen, or join , Engcobo, join R61 via Umtata,drop and pick up, join N2 via Idutywa, via KingWilliamstown,drop and pick up, Peddie, Grahamstown,drop and pick dorp, Plettenburg Bay, Knysna, George, drop and pick up,or join R67, via Forl t East, or join Graafreinet, Aberdeen,Willmore, Joubetina, n,Grabou,Strant,Somerseet East,drop and pick up,Somerset West,or			

Mfuleni,Gugulethu,drop and pick up,Langa, Millerton,Joe Slovo, Dunoon, Atlantis, drop and pick up,Malberry, Hermanus, Gangsbaai,to Cape Town,drop and pick up, amd return with the same route

- 7.1.1.1 Aliwal North (Origin), Rustenburg Taxi Rank(Rustenburg) (Destination) ecbrcud00099(31000D6000YJ10207553)From Aliwal North taxi rank, join R726 via Zastron, Wepenaar, Hobhouse, Lady Brand, Clocolan, Ficksburg, Bethelhem drop and pickup, join N4 Warden, Frankford, Villiers, Harmanus, to Johannesburg drop and pickup, or Standerton Secunda drop and pickup, or turn left via Marquard, Senekal, Pietersrus, Heilbron, Sasolburg, Verneeging drop and pickup, Germiston drop and pickp, or turn right and join R709, via Tweedespruit Excelsior, Verkeedevlei, turn left, and join N1 via Winburg, Ventesburg drop and pickup, Kroonstad drop and pickup, Koppies, Vredefort, Parys, Vanderbylpark, Foscherville, Carltonville drop and pickup, via Evaton, Nigel, Springs, Johannesburg, proceed to Pretoria drop and pickup, via Polokwane, Seshego, Messina, Join R71 to Tzaneen, drop and pickup, via Krugersdorp or join R726 via Dewensdorp join N8 to Bloemfoentein drop and pickup, Vortesdorp, Korster, Derby, to Rustenburg mines drop and pickup, kerksdorp drop and pickup, Stilfontein, Potcherstrom, Ventersdorp, Korster, Derby, to Rustenburg mines drop and pickup, join N8, Thaba-Nchu, join NR702 or join N1 Ventersburg, Kroonstad, drop and pickup, proceed to Rustenburg Park-station rank drop and pickup, proceed to Rustenburg taxi rank drop and pickup, and return on the same route
- 7.1.1.1 Aliwal-North (Aliwal North) (Origin), Aliwal North (Destination) ecbrcud00094(32044T31000D00198607)From Area 13, Dukathole, Hilton, Hongerbelt, Hot Sprins, Upper View, Joe Gqabi to Aliwal North Taxi Rank and return back
- 7.2.) Current List of Routes
- 7.2.1.) Minibus taxi-type service
- 7.2.1.1. Aliwal North (Origin), Rustenburg Taxi Rank(Rustenburg) (Destination) ecbrcud00099(31000D6000YJ10207553)From Aliwal North taxi rank, join R726 via Zastron, Wepenaar,Hobhouse, Lady Brand, Clocolan,Ficksburg, Bethelhem drop and pickup, join N4 Warden, Frankford, Villiers,Harmanus, to Johannesburg drop and pickup, or Standerton Secunda drop and pickup,or turn left via Marquard, Senekal, Pietersrus, Heilbron,Sasolburg, Verneeging drop and pickup, Germiston drop and pickp,or turn right and join R709,via Tweedespruit Excelsior, Verkeedevlei, turn left, and join N1 via Winburg,Ventesburg drop and pickup,Kroonstad drop and pickup,Koppies, Vredefort, Parys, Vanderbylpark,Foscherville, Carltonville drop and pickup,via Evaton, Nigel, Springs, Johannesburg,proceed to Pretoria drop and pickup,via Polokwane,Seshego,Messina,Join R71 to Tzaneen, drop and pickup,via Krugersdorp or join R726 via Dewensdorp join N8 to Bloemfonetein drop and pickup, Vortersdorp, Korster, Derby,to Rustenburg mines drop and pickup,back either way,or From Aliwal North via Rouxville, Smithfield,Reddersburg, Bloemfontein drop and pickup,back either way,or From Aliwal North via Rouxville, Smithfield,Reddersburg, Bloemfontein drop and pickup, join N8, Thaba-Nchu, join NR702 or join N1 Ventersburg,Kroonstad,drop and pickup,proceed to Johannesburg Park-station rank drop and pickup,proceed to Rustenburg taxi rank drop and pickup and return on the same route
- 7.2.1.2. Aliwal-North (Aliwal North) (Origin), Aliwal North (Destination) ecbrcud00094(32044T31000D00198607)From Area 13, Dukathole, Hilton, Hongerbelt, Hot Sprins, Upper View, Joe Gqabi to Aliwal North Taxi Rank and return back
- 7.2.1.3. Aliwal North (Origin), Bloemfontein (Destination) ecbrcud00097(31000D71001G10207253)From Aliwal North taxi rank to Rouxville, Smithfield, Reddersburg drop and pickup, to Bloemfontein taxi rank, drop and pickup and return on the same route.
- 7.2.1.4. Aliwal North (Origin), Burgersdorp (Destination) ecbrcud005(31000D31002C10046272)From authorized Aliwal North Rank, along R58 to authorized Burgersdorp Rank and return.
- 7.2.1.5. Aliwal North (Origin), Sterkspruit (Destination) ecbrcud002(31000D3100K110046268)From authorized Aliwal North Rank, along R58, join R392 to authorized Sterkspruit Rank and return.
- 7.2.1.6. Aliwal North (Origin), Queenstown (Destination) ecbrcud004(31000D3100HT10046271)From authorized Aliwal North Rank, along N6 to authorized Queenstown Rank and return.

1) AOECULB152624 2) SANDILE DANIEL GCINISA	3) 4057 JOE GQABI, ALIWAL NORTH, ALIWAL NORTH,
7111085300083	9750 Aliwal North Taxi Association
4) LECULB72113 Amendment of Route	5) 1 x 15 (Seating)
6)	Gazette Number: ukgn 3 of 2018 (08 Mar 2019)

7.1.) Proposed List of Routes

7.1.1.) Minibus taxi-type service

7.1.1.1. Aliwal North (Origin), Queenstown (Destination) - ecbrcud004(31000D3100HT10046271)From authorized Aliwal North

Rank, along N6 to authorized Queenstown Rank and return.

- 7.1.1.2. Aliwal North (Origin), Aliwal North (Destination) ecbrcud001(31000D31000D00046267)From authorized Aliwal North Rank to Hilton, Dukathole, Radio Hot Springs and Abaview and return.
- 7.1.1.3. Aliwal North (Origin), Sterkspruit (Destination) ecbrcud002(31000D3100K110046268)From authorized Aliwal North Rank, along R58, join R392 to authorized Sterkspruit Rank and return.
- 7.1.1.4. Joe Gqabi District Municipality (Origin), Aliwal North (Destination) ecbrcud00011(3100RU31000D00207557)From Joe Gqabi,Area 13, Hilton,Hot Springs, Uberview to Aliwal North taxi rank.
- 7.1.1.5. Aliwal North (Origin), Sterkspruit AA (Senqu Rural) (Destination) ecbrcud00095(31000D3202M910207251)From Aliwal North taxi rank proceed to Rouxville, Zastron, drop and pickup,proceed to Sterkspruit taxi rank,drop and pickup and return on the same route.
- 7.1.1.6. Aliwal North (Origin), Elliot (Elliot) (Destination) ecbrcud00096(31000D32030210207252)From Aliwal North taxi rank to Molteno, proceed to Burghesdorp, Indwe, Elliot taxi rank drop and pickup and return on the same route.
- 7.1.1.7. Aliwal North (Origin), Bloemfontein (Destination) ecbrcud007(31000D71001G10046274)From authorized Aliwal North Rank via Jamestown to authorized Bloemfontein Rank and return.
- 7.1.1.8. Aliwal North (Origin), Johannesburg Other (Johannesburg South) (Destination) ecbrcud008(31000D12059J10046275)From authorized Aliwal North Rank, along N6 via Smithfield, join the N1 and bypass Bloemfontein, along N1 via Kroonstad and the Kroonval Toll Gate to authorized Johannesburg Rank and return.
- 7.1.1.9. Aliwal North (Origin), Durban Taxi Rank (Destination) ecbrcud00098(31000D20018410207548)From Aliwal North taxi rank, join N6 to Rouxville, join R26 Zastron, Wepenaar, Hobhouse, Lady-Brand, drop and pick up, Clocolan, Ficksburg, Fourisburg, Bethelehem, drop and pick up, join N5, to Harrismith, drop and pick up, join N3, Escort, Howick, Pietermaritzburg, Pinetown, drop and pick up, to Durban, taxi rank, drop and pick up, or join R56, Maclear, MtFletcher, Matatiele, join N2, Kokstad, Harding, Weber, Port Shepstone, drop and pick up, or join N6, Rouxville, Bethulie, Burgersdorp, Molteno, Dordreght, Indwe, Elliot, Ugie, Tsolo, drop and pick up, or join N2, Qumbu, MT.Frere, Mt.Ayliff, Xopo, Richmond, to Durban taxi rank, drop and pick up and return on the same route
- 7.1.1.1 Aliwal North (Origin), Cape Town Taxi Rank(Cape Town) (Destination) ecbrcud00010(31000D4000WB10207554)From Aliwal North TaxiRank join R392via Burghersdorp, Venterstad, Colesburg, join N9 Middleburg,drop and pick up or join N10,De-Aar, Brits-town, Priska, Mardale, Upington,drop and pickup, or join N14 to Kuruman,Fryburg,join R726 or join N18 Gaborone,drop and pick up, or join N1 via Hanover,Richmond, Beaufortwest, drop and pick up, or join R726, Rouxville, Smithfield,Bethulie, drop and pick up,or join N6,via Queenstown, Cathcarth,Stutterheim,Esat London,drop and pick up,or join R61,via Tarkastad, Steynsburg,Middleburg,Cradock,drop and pick up,Cookhouse, Petersen, or join R58,via Barkly East, Elliot, drop and pick up, Engcobo, join R61 via Umtata,drop and pick up, join N2 via Idutywa, Butterworth, or join R63, via Komga join N2 via KingWilliamstown,drop and pick up, Peddie, Grahamstown,drop and pick up,Port Elizabeth,drop and pick up,Humansdorp, Plettenburg Bay, Knysna, George, drop and pick up,or join R67, via Fort Beafort, drop and pick up,Adelaide,Somerset East, or join Graafreinet, Aberdeen,Willmore, Joubetina, Mosselbay,Riversdale, Swellendam,Caledon,Grabou,Strant,Somerset East,drop and pick up,Somerset West,or Lainsburg,Worcester, Paarl, Wellington,Stellenbosch, Ceres,drop and pick up,Boland Areas, Kreei Fontein, drop and pick up,Bellville, Khayelitsha, Nyanga drop and pick up, Wynburg,Houtbay,Fishoek,Phillip,drop and pick up,Stockroad, Delft, Mfuleni,Gugulethu,drop and pick up,Langa, Millerton,Joe Slovo, Dunoon, Atlantis, drop and pick up,Malberry, Hermanus, Gangsbaai,to Cape Town,drop and pick up, amd return with the same route
- 7.1.1.1 Aliwal North (Origin), Rustenburg Taxi Rank(Rustenburg) (Destination) ecbrcud00099(31000D6000YJ10207553)From Aliwal North taxi rank, join R726 via Zastron, Wepenaar, Hobhouse, Lady Brand, Clocolan, Ficksburg, Bethelhem drop and pickup, join N4 Warden, Frankford, Villiers, Harmanus, to Johannesburg drop and pickup, or Standerton Secunda drop and pickup, or turn left via Marquard, Senekal, Pietersrus, Heilbron, Sasolburg, Verneeging drop and pickup, Germiston drop and pickp, or turn right and join R709, via Tweedespruit Excelsior, Verkeedevlei, turn left, and join N1 via Winburg, Ventesburg drop and pickup, Kroonstad drop and pickup, Koppies, Vredefort, Parys, Vanderbylpark, Foscherville, Carltonville drop and pickup, via Evaton, Nigel, Springs, Johannesburg, proceed to Pretoria drop and pickup, via Polokwane, Seshego, Messina, Join R71 to Tzaneen, drop and pickup via Krugersdorp or join R726 via Dewensdorp join N8 to Bloemfoentein drop and pickup, Ventesdorp, Korster, Derby, to Rustenburg mines drop and pickup, back either way, or From Aliwal North via Rouxville, Smithfield, Reddersburg, Bloemfontein drop and pickup, join N8, Thaba-Nchu, join NR702 or join N1 Ventersburg, Kroonstad, drop and pickup, proceed to Dertor, and pickup, join N8, Thaba-Nchu, join NR702 or join N1 Ventersburg, Kroonstad, drop and pickup, proceed to Rustenburg Park-station rank drop and pickup, pickup, proceed to Rustenburg taxi rank drop and pickup and return on the same route
- 7.1.1.1 Aliwal-North (Aliwal North) (Origin), Aliwal North (Destination) ecbrcud00094(32044T31000D00198607)From Area 13, Dukathole, Hilton, Hongerbelt, Hot Sprins, Upper View, Joe Gqabi to Aliwal North Taxi Rank and return back

- 7.1.1.1 Aliwal North (Origin), Rustenburg (Destination) ecbrcud00091(31000D6100IN10198597)From Aliwal North Taxi Rank join R726 via Zastron, Wepener, Hobhouse, Lady-Brand, turn left via Marquad, Senekal, Pietrust Styn, Heilbron, Sasolburg, Vereniging, Germiston or turn left and join R709 via Tweedspruit, Excelsior, Verkeedevlei, turn right and join N1 via Winburg, Ventersburg, Kroonstad, Koppies, Vredefort, Parys, Vanderbylpark, Foschville, Carlletonville via Evaton, Nigel, Springs, Johannesburg, Krugersdorp or join R726 via Dewetsdorp join N8 via Bloemfontein, via Kimberly or join N1 and take off-ramp via Brandfort, Theunissen, Virginia, Welkom, Odendaalsrus, Bothalville, Wolmaranstad, Orkney, Klerksdorp, Stilfontein, Potchefstroon, Ventersdorp, Korster, Derby, to Rustenburg Mines and return back either way.
- 7.1.1.1 Aliwal North (Origin), Cape Town Taxi Rank(Cape Town) (Destination) ecbrcud00092(31000D4000WB10198600)From Aliwal North taxi rank join R392 via Burgersdorp, Venterstad, Colesburg join N1 via Hanover, Richmont, Beautfortwest or join R726 via Rouxville, Smithfield, Bethulie or join N6 via Queenstown, Cathcart, Stutterheim, East London or join R6 via Tarkastad, Steynsburg, Cradock, Cookhouse, Peterston or join R58 via Barkley East, Elliot, Engcobo join R61 via, Mthatha join N2 via Idutywa, Butterworth, join R63 via Komga join N2 via King William's Town, Peddie, Somer, Grahamstown, Port Elizabeth, Humansdorp, Plettenbergbay, Knysna, George or join R67 via Fort Beautfort, Adelaide, Somerset East, Graaff-Reinet, Aberdeen, Willmore, Jourbetina, Mosselbay, Riversdale, Swellendam, Somerset West or via Lainsburg, Worcester, Wellington, Ceres, Boland Areas, Kraaaifontein, Robertson, Paarl, Stellenbosch, Bellville, Khayelitsha, Nyanga, Phillipi to Cape Town and return back either way.
- 7.2.) Current List of Routes
- 7.2.1.) Minibus taxi-type service
- 7.2.1.1. Aliwal North (Origin), Cape Town Taxi Rank(Cape Town) (Destination) ecbrcud00092(31000D4000WB10198600)From Aliwal North taxi rank join R392 via Burgersdorp, Venterstad, Colesburg join N1 via Hanover, Richmont, Beautfortwest or join R726 via Rouxville, Smithfield, Bethulie or join N6 via Queenstown, Cathcart, Stutterheim, East London or join R6 via Tarkastad, Steynsburg, Cradock, Cookhouse, Peterston or join R58 via Barkley East, Elliot, Engcobo join R61 via, Mthatha join N2 via Idutywa, Butterworth, join R63 via Komga join N2 via King William's Town, Peddie, Somer, Grahamstown, Port Elizabeth, Humansdorp, Plettenbergbay, Knysna, George or join R67 via Fort Beautfort, Adelaide, Somerset East, Graaff-Reinet, Aberdeen, Willmore, Jourbetina, Mosselbay, Riversdale, Swellendam, Somerset West or via Lainsburg, Worcester, Wellington, Ceres, Boland Areas, Kraaaifontein, Robertson, Paarl, Stellenbosch, Bellville, Khayelitsha, Nyanga, Phillipi to Cape Town and return back either way.
- 7.2.1.2. Aliwal-North (Aliwal North) (Origin), Aliwal North (Destination) ecbrcud00094(32044T31000D00198607)From Area 13, Dukathole, Hilton, Hongerbelt, Hot Sprins, Upper View, Joe Gqabi to Aliwal North Taxi Rank and return back
- 7.2.1.3. Aliwal North (Origin), Rustenburg (Destination) ecbrcud00091(31000D6100IN10198597)From Aliwal North Taxi Rank join R726 via Zastron, Wepener, Hobhouse, Lady-Brand, turn left via Marquad, Senekal, Pietrust Styn, Heilbron, Sasolburg, Vereniging, Germiston or turn left and join R709 via Tweedspruit, Excelsior, Verkeedevlei, turn right and join N1 via Winburg, Ventersburg, Kroonstad, Koppies, Vredefort, Parys, Vanderbylpark, Foschville, Carlletonville via Evaton, Nigel, Springs, Johannesburg, Krugersdorp or join R726 via Dewetsdorp join N8 via Bloemfontein, via Kimberly or join N1 and take off-ramp via Brandfort, Theunissen, Virginia, Welkom, Odendaalsrus, Bothalville, Wolmaranstad, Orkney, Klerksdorp, Stilfontein, Potchefstroon, Ventersdorp, Korster, Derby, to Rustenburg Mines and return back either way.
- 7.2.1.4. Aliwal North (Origin), Johannesburg Other (Johannesburg South) (Destination) ecbrcud008(31000D12059J10046275)From authorized Aliwal North Rank, along N6 via Smithfield, join the N1 and bypass Bloemfontein, along N1 via Kroonstad and the Kroonval Toll Gate to authorized Johannesburg Rank and return.
- 7.2.1.5. Aliwal North (Origin), Aliwal North (Destination) ecbrcud001(31000D31000D00046267)From authorized Aliwal North Rank to Hilton, Dukathole, Radio Hot Springs and Abaview and return.
- 7.2.1.6. Aliwal North (Origin), Bloemfontein (Destination) ecbrcud007(31000D71001G10046274)From authorized Aliwal North Rank via Jamestown to authorized Bloemfontein Rank and return.
- 7.2.1.7. Aliwal North (Origin), Sterkspruit (Destination) ecbrcud002(31000D3100K110046268)From authorized Aliwal North Rank, along R58, join R392 to authorized Sterkspruit Rank and return.
- 7.2.1.8. Aliwal North (Origin), Queenstown (Destination) ecbrcud004(31000D3100HT10046271)From authorized Aliwal North Rank, along N6 to authorized Queenstown Rank and return.

4) not available New OL6)

7.1.) Proposed List of Routes

7.1.1.) Minibus taxi-type service

3) P O BOX 58, HERSCHEL, HERSCHEL, 9762 HERSCHEL UNITED TAXI ASSOCIATION
5) 1 x 15 (Seating)
Gazette Number: ukgn 3 of 2018 (08 Mar 2019)

- **198** No. 42300
- 7.1.1.1. Sterkspruit (Origin), Sterkspruit (Destination) ECBRCUD0116(3100K13100K100192458)From Musong, Qhoboshiyane, Tele Bridge, Hohobeng, Palmitfotein, Qhimirha, Rooiwal, St Terressa, Mbohili, Thabalisuba, turn left towards Makhethang OR from Nomlengana towards Dangershoed, Mabele, Makumsha, Bebeza, Boemplaas, turn left towards Pelandaba, Blinkana, turn back towards Majuba, Tyinindini, turn left towards Mfici, Mlamli, Kroomspruit, OR from Jozana towards Bensovale, Tienbank OR from Mdlokovana, Nkopane, Tabakoloi, Zava, Naledi, Mbonisweni, turn left towards Coville, Hercshel, turn right towards Lady Grey, Herschel Smith, Bluegums, May, Bamboespruit OR towards Ntsimekweni, Manxeba, Silindeni, OR from Reitfontein Majuba, Mlamli, Kroomspruit via Voyizana, Ngquba, Lepotsa to Sterkspruit and return either way.
- 7.1.1.2. Sterkspruit (Origin), Johannesburg Taxi Rank (Destination) ecbrcud0121(3100K11000Z310201486)From Sterkspruit Taxi Rank join R726 towards Zastron, Wepener, Hobhouse, Ladybrand, turn left towards Marquard, Senekal, Arlington, Petrus Styn, Heilbron, Sasolburg, Vereeniging, via Germiston, or turn left and join R709 towards Tweespruit, Excelsior, Verkeerdevlei, turn right and join N1 towards Winburg, Ventersburg, Kroonstad, Johannesburg, or join R726 towards Ficksburg, Fouriesburg, Bethlehem, Warden, Standerton, Secunda, join N17 via Springs or join R392 via Lady Grey, join R58 via Elliot, turn left and join R56 via Maclear, Tsolo, join N2 via Qumbu, Mount Frere, Mount Ayliff or join R726 via Kerstell, Qwaqwa, Harrismith, join N3 via Escourt, Pietermaritzburg, Pinetown, or join R56 via Mount Fletcher, Matatiele, Kokstad join N2 via Durban and join N3 to Johannesburg and return either way.
- 7.1.1.3. Sterkspruit (Origin), Rustenburg (Destination) ecbrcud01122(3100K16100IN10201487)From Sterkspruit Taxi Rank join R726 via Zastron, Wepener, Hobhouse, Ladybrand, turn left via Marquard, Senekal, Arlington, Petrus Styn, Heilbron, Sasolburg, Vereeniging, Germiston, or turn left and join R709 via Tweespruit, Excelsior, Verkeerdevlei, turn right and join N1 via Winburg, Ventersburg, Kroonstad, Koppies, Vredefort, Parys, Vanderbeilpark, Foschville, Carletonville, Evaton, Nigel, Springs, Johannesburg, Krugersdorp, or join R726 via Dewetsdorp, join N8 via Bloemfontein, (off loading), via Kimberly, (off loading), or join N1 and off-ramp and via Brandfort, Theunissen, Virginia, Welkom, (off-loading), Odendaalsrus, Bothaville, Wolmaranstad, Orkney, Klerksdorp, Stilfontein, Potchefstroom, Ventersdorp, Koster, Derby to Rustenburg mines, Ziniaville, Northem and return back either way
- 7.1.1.4. Jozana (Senqu Rural) (Origin), Sterkspruit (Destination) ecbrcud111(320AKS3100K100047942)From Jozana to Bensovale, Tienbank, Sterkspruit and return
- 7.1.1.5. Nomlengana (Senqu Rural) (Origin), Sterkspruit (Destination) ecbrcud110(320AKR3100K100047941)From Nomlengana to Dangershoek, Mabele, Makumsha, Bebeza Boemplaas, turn left to Pelandaba, Blinkana, then back to Majuba Tyinindini, turn left to Mfici back to Majuba, Mlamli, Kroomspruit, Sterkspruit and return.
- 7.1.1.6. Mdlokovana (Senqu Rural) (Origin), Bamboespruit (Senqu Rural) (Destination) ecbrcud112(320AKT320AKU00047943)From Mdlokovana, Nkopane, Tabakoloi, Zava, Naledi, Mbonisweni, turn left to Coville, Hercshel, turn right to Lady Grey, back to Herschel Smith, Bluegums, May, Bamboespruit abd return.
- 7.1.1.7. Herschel AA (Senqu Rural) (Origin), Sterkspruit (Destination) ecbrcud113(32045C3100K100047945)From Herschel to Ntsimekweni, Manxeba, Silindeni, Sterkspruit and return
- 7.1.1.8. Sterkspruit (Origin), Cape Town Taxi Rank(Cape Town) (Destination) ecbrcud0120(3100K14000WB10201485)From Sterkspruit join R392 via Aliwal North, Burgersdorp, Venterstad, Colesberg, join N1 via Hanover, Richmond, Beaufort West, or join R726 via Rouxville, Smithfield, Bethuli, or join N6 via Queenstown, Cathcart, Stutterheim, East London, or join R61 via Tarkastad, Steynsburg, Cradock, Cookhouse, Peterson, or join R58 via Barkly East, Elliot, Engcobo, join R61 via Mthatha, join N2 via Idutywa, Butterworth, join R63 via Komga, join N2 via King William's Town, Peddie, Grahamstown, Port Elizabeth, Humansdorp, Plettenbergbay, Knysna, George, or join R67 via Fort Beaufort, Adelaide, Somerset East, Graaff-Reinet, Aberdeen, Wilmore, Jourbetina, Mosselbay, Riversdale, Swellendam, Somerset West, or via Laingsburg, Worcester, Wellington, Ceres, Boland Areas, Kraaifontein, Robertson, Paarl, Stellenbosch, Bellville, Khayelitsha, Nyanga, Phillipi or join R31 via Barkly West, Danieskuil, Postmasburg, join N14 towards Upington, (off-loading), or join N12 towards Hopetown, Britstown, De Aar, join N10 towards Kakamas, Pofadder, Springbok, join N7 towards Garies, Klawer, Vredendal, Clanwilliam, Citrusdal, Calvinia, Southland, Williston, Carnavon to Cape Town and return either way.

1) AOECULB153732	2) Lulamile Sidzamba 8112285659087	3) Palmietfontein vi	llage, Sterkspruit, Sterkspruit, 9762
4) not available	New OL	5) 1 x 15 (Seating)	
6)		Gazette Number:	ukgn 3 of 2018 (08 Mar 2019)

7.1.) Proposed List of Routes

7.1.1.) Charter service

7.1.1.1. Sterkspruit (Origin), Sterkspruit (Destination) - ecbrcudchar0004(3100K13100K100131364)The conveyence of persons and their personal effects on pre-arranged trips from Sterkspruit to points within the boundaries of South Africa and return

,	2) Zukiswa Mahlangu 6903180347089 New OL	3) 1726 New sites,5) 1 x 15 (Seating)Gazette Number:	Jamestown, Jamestown, 9742 ukgn 3 of 2018 (08 Mar 2019)	
7.1.) Proposed List of I 7.1.1.) Charter service				
			008V00247984)The conveyance of persons ithin the RSA, subject to specified conditions	
 ,	2) Mzamo Mangali 7305025317088 New OL	3) 76 Jukes knight5) 1 x 6 (Seating)	veg, Burgersdorp, Burgersdorp, 9744	
6)		Gazette Number:	ukgn 3 of 2018 (08 Mar 2019)	
7.1.) Proposed List of I 7.1.1.) Scholar Transp				
7.1.1.1. Gariep Rural (Origin), Aliwal North (Destination) - ecbrcudedu160(11006011000D10306996)Conveyance of learners and their personal effects from Thembisa location(Walter Sisulu municipality) via Mzamomhle location, Eureka location, Burgersdorp town, join R58 to Aliwal North (Egqili secondary school, Bishop demond secondary school, Holy cross, Flamingo lower primary school, Antos primary school) and return via the same route.				
7.1.2.) Charter service	3			
persons and t	Origin), Burgersdorp (Destination) - ecbrcu heir personal effect on pre-arranged trips f ect to specified conditions.		31002C00136635)The conveyence of points within RSA and return with the same	
 1) AOECULB153921 2	2) M.E. Mbombo 5306065961084	3) P.O. Box 27, Ma Association	clear, Maclear, 5480 Maclear Taxi	
4) not available M 6)	New OL	5) 1 x 15 (Seating) Gazette Number:	ukgn 3 of 2018 (08 Mar 2019)	
7.1.) Proposed List of I 7.1.1.) Minibus taxi-typ				
	Rank (Origin), Cape Town Taxi Rank(Cape 30014C4000WB10201474)From Maclear			

ecbrcud0062(30014C4000WB10201474)From Maclear Taxi Rank join R56 via Ugie, Elliot, Dordrecht, Molteno, Steynsburg, Middleburg, Hanover, join N1 via Richmond, Three-Sisters, or via Cala, Lady-Frere, Queenstown, Tarkastad, Cradock, join N10 towards Graaff-Reinet, Aberdeen, Beaufort-West, join N1 via Prince Albert, Laingsburg, Touws-River, Ceres, Worcester, Paarl, Bellville, Strand, or via Engcobo, join R61 via Tsomo, Ngqamakwe, or via Tsolo, join N2 via Mthatha, Idutywa, Butterworth, join R63 via Komga, take N2 via King William's Town, Alice, Fort Beaufort, Adelaide, Bedford, Cookhouse, Somerset-East, Pearston, or join N2 via Ndabakazi, East London, join R72 via Port Alfred, Alexandria, join N2 via Port Elizabeth, Humansdorp, Plettenbergbay, Knysna, George, Mosselbay, Albertina, Riversdale, Heideberg, Swellendam, Riversonderend, Caledon, Boitriver, Grabouw, Somerset West, Khayelitsha, or via Hermanus along R320 along N2 join R60 via Ashton, Robertson to Cape Town Taxi Rank and return either way on the same route.

- 7.1.1.2. Maclear Taxi Rank (Origin), Johannesburg Taxi Rank (Destination) ecbrcud0061(30014C1000Z310201471)From Maclear Taxi Rank join R56 via Ugie, Elliot, Barkly East, Lady Grey, Aliwal North, join N6 via Smithfield, Redersburg, join N1 via Bloemfontein, Ventersdorp, Kroonstad, Vereeniging, or via Sterkspruit, Zastron, Wepener, join R26 via Hobhouse, Lady-Brand, Clocolan, Winburg, Senekal, Lindley, join R57 via Hilbrow, join R34 via Frankfort, join N3 via Villiers, Meyerton, or via Brandfort, join R30 via Theunissen, Virginia, Welkom, Odendaalsrus, Bothaville, Orkney, Klerksdorp, Potchefstroom, Fochville, Carletonville, Rustenburg, join R510 via Thabazimbi, Makopane, Polokwane, join N1 or via Mount Fletcher, Matatiele, Kokstad, Franklin, Underberg, Bulwer, join N3 via Howick, Mooi River, Escourt, Harrismith, Warden, Cornelia to Johannesburg Taxi Rank and return either way on the same route.
- 7.1.1.3. Maclear Taxi Rank (Origin), Durban Taxi Rank (Destination) ecbrcud0063(30014C20018410201475)From Maclear Taxi Rank, via Tsolo join N2 via Qumbu, Mount Frere, Mount Ayliff, Kokstad, Harding, Port-Shepstone, Umzinto, Amanzimtoti, Isipingo, or join R56 via Umzimkhulu, Ixopo, Richmond, Pietermaritzburg, Greytown, Dundee, Vryheid, join R34 via Empangeni to Durban Taxi Rank and return either way on the same route.
- 7.1.1.4. Maclear (Origin), Mount Fletcher (Destination) ecbrcud051(3100CE3100EH00046333)From Maclear Rank, along R396, join R56 to Mount Fletcher and return.
- 7.1.1.5. Maclear (Origin), Maclear (Destination) ecbrcud0064(3100CE3100CE00201477) From Maclear Taxi Rank via Mdeni,

Hlankomo, Tsitsana, Koloni, Magedla, Katkop, Chavy Chase, Kete-kete, Ngxaxha, Goekge, or from Maclear via Drayini, Ramatiya, Ngqayi, Diphini, Nyango, Maladini, Hlangalane, Upper Khohlopo, or from Maclear via Ntokozweni, Ugie Location, New Rest, Robern Island, Dunuda, Bhekela, Takalane, Bholeni, Ngcembu, Gqaqhala, Mbidlane, or from Maclear via Hopedale, Ngcele, Ntywenka, Somerville, St Augustine, Mncwangele, Mbonisweni and return either way on the same route.

- 7.1.1.6. Maclear (Origin), Ugie (Destination) ecbrcud050(3100CE3100L800046332)From Maclear Rank, along R396, join R56 to Ugie Rank and return.
- 7.1.1.7. Maclear (Origin), Elliot (Destination) ecbrcud052(3100CE31005410046334)From Maclear Rank, along R396, join R56 to Elliot Rank and return.
- 7.1.1.8. Maclear (Origin), Tsolo (Destination) ecbrcud053(3100CE3100L010046336)From Maclear Rank, along R396 to Tsolo and return.

1) AOECULB153922 2) BONGINKOSI THESHWA 7409026008082 P.O BOX 24, MACLEAR, MACLEAR, 5480 Maclear

4) not available	New OL	5) 1 x 15 (Seating)	
6)		Gazette Number:	ukgn 3 of 2018 (08 Mar 2019)

7.1.) Proposed List of Routes

7.1.1.) Minibus taxi-type service

- 7.1.1.1. Maclear (Origin), Tsolo (Destination) ecbrcud053(3100CE3100L010046336)From Maclear Rank, along R396 to Tsolo and return.
- 7.1.1.2. Maclear (Origin), Elliot (Destination) ecbrcud052(3100CE31005410046334)From Maclear Rank, along R396, join R56 to Elliot Rank and return.
- 7.1.1.3. Maclear (Origin), Ugie (Destination) ecbrcud050(3100CE3100L800046332)From Maclear Rank, along R396, join R56 to Ugie Rank and return.
- 7.1.1.4. Maclear (Origin), Mount Fletcher (Destination) ecbrcud051(3100CE3100EH00046333)From Maclear Rank, along R396, join R56 to Mount Fletcher and return.
- 7.1.1.5. Maclear Taxi Rank (Origin), Durban Taxi Rank (Destination) ecbrcud0063(30014C20018410201475)From Maclear Taxi Rank, via Tsolo join N2 via Qumbu, Mount Frere, Mount Ayliff, Kokstad, Harding, Port-Shepstone, Umzinto, Amanzimtoti, Isipingo, or join R56 via Umzimkhulu, Ixopo, Richmond, Pietermaritzburg, Greytown, Dundee, Vryheid, join R34 via Empangeni to Durban Taxi Rank and return either way on the same route.
- 7.1.1.6. Maclear Taxi Rank (Origin), Johannesburg Taxi Rank (Destination) ecbrcud0061(30014C1000Z310201471)From Maclear Taxi Rank join R56 via Ugie, Elliot, Barkly East, Lady Grey, Aliwal North, join N6 via Smithfield, Redersburg, join N1 via Bloemfontein, Ventersdorp, Kroonstad, Vereeniging, or via Sterkspruit, Zastron, Wepener, join R26 via Hobhouse, Lady-Brand, Clocolan, Winburg, Senekal, Lindley, join R57 via Hilbrow, join R34 via Frankfort, join N3 via Villiers, Meyerton, or via Brandfort, join R30 via Theunissen, Virginia, Welkom, Odendaalsrus, Bothaville, Orkney, Klerksdorp, Potchefstroom, Fochville, Carletonville, Rustenburg, join R510 via Thabazimbi, Makopane, Polokwane, join N1 or via Mount Fletcher, Matatiele, Kokstad, Franklin, Underberg, Bulwer, join N3 via Howick, Mooi River, Escourt, Harrismith, Warden, Cornelia to Johannesburg Taxi Rank and return either way on the same route.
- 7.1.1.7. Maclear Taxi Rank (Origin), Cape Town Taxi Rank(Cape Town) (Destination) ecbrcud0062(30014C4000WB10201474)From Maclear Taxi Rank join R56 via Ugie, Elliot, Dordrecht, Molteno, Steynsburg, Middleburg, Hanover, join N1 via Richmond, Three-Sisters, or via Cala, Lady-Frere, Queenstown, Tarkastad, Cradock, join N10 towards Graaff-Reinet, Aberdeen, Beaufort-West, join N1 via Prince Albert, Laingsburg, Touws-River, Ceres, Worcester, Paarl, Bellville, Strand, or via Engcobo, join R61 via Tsomo, Ngqamakwe, or via Tsolo, join N2 via Mthatha, Idutywa, Butterworth, join R63 via Komga, take N2 via King William's Town, Alice, Fort Beaufort, Adelaide, Bedford, Cookhouse, Somerset-East, Pearston, or join N2 via Ndabakazi, East London, join R72 via Port Alfred, Alexandria, join N2 via Port Elizabeth, Humansdorp, Plettenbergbay, Knysna, George, Mosselbay, Albertina, Riversdale, Heideberg, Swellendam, Riversonderend, Caledon, Boitriver, Grabouw, Somerset West, Khayelitsha, or via Hermanus along R320 along N2 join R60 via Ashton, Robertson to Cape Town Taxi Rank and return either way on the same route.
- 7.1.1.8. Maclear (Origin), Maclear (Destination) ecbrcud0064(3100CE3100CE00201477)From Maclear Taxi Rank via Mdeni, Hlankomo, Tsitsana, Koloni, Magedla, Katkop, Chavy Chase, Kete-kete, Ngxaxha, Goekge, or from Maclear via Drayini, Ramatiya, Ngqayi, Diphini, Nyango, Maladini, Hlangalane, Upper Khohlopo, or from Maclear via Ntokozweni, Ugie Location, New Rest, Robern Island, Dunuda, Bhekela, Takalane, Bholeni, Ngcembu, Gqaqhala, Mbidlane, or from Maclear via Hopedale, Ngcele, Ntywenka, Somerville, St Augustine, Mncwangele, Mbonisweni and return either way on the same route.

Gazette Number: ukgn 3 of 2018 (08 Mar 2019)

- 1) AOECULB153923 2) GEORGE SAKENI 6606165985084
 3) P.O. BOX 27, MACLEAR, MACLEAR, 5480 Maclear Taxi Association

 4) not available
 New OL
 5) 1 x 15 (Seating)
- 6)

7.1.) Proposed List of Routes

7.1.1.) Minibus taxi-type service

- 7.1.1.1. Maclear (Origin), Maclear (Destination) ecbrcud0064(3100CE3100CE00201477)From Maclear Taxi Rank via Mdeni, Hlankomo, Tsitsana, Koloni, Magedla, Katkop, Chavy Chase, Kete-kete, Ngxaxha, Goekge, or from Maclear via Drayini, Ramatiya, Ngqayi, Diphini, Nyango, Maladini, Hlangalane, Upper Khohlopo, or from Maclear via Ntokozweni, Ugie Location, New Rest, Robern Island, Dunuda, Bhekela, Takalane, Bholeni, Ngcembu, Gqaqhala, Mbidlane, or from Maclear via Hopedale, Ngcele, Ntywenka, Somerville, St Augustine, Mncwangele, Mbonisweni and return either way on the same route.
- 7.1.1.2. Maclear Taxi Rank (Origin), Johannesburg Taxi Rank (Destination) ecbrcud0061(30014C1000Z310201471)From Maclear Taxi Rank join R56 via Ugie, Elliot, Barkly East, Lady Grey, Aliwal North, join N6 via Smithfield, Redersburg, join N1 via Bloemfontein, Ventersdorp, Kroonstad, Vereeniging, or via Sterkspruit, Zastron, Wepener, join R26 via Hobhouse, Lady-Brand, Clocolan, Winburg, Senekal, Lindley, join R57 via Hilbrow, join R34 via Frankfort, join N3 via Villiers, Meyerton, or via Brandfort, join R30 via Theunissen, Virginia, Welkom, Odendaalsrus, Bothaville, Orkney, Klerksdorp, Potchefstroom, Fochville, Carletonville, Rustenburg, join R510 via Thabazimbi, Makopane, Polokwane, join N1 or via Mount Fletcher, Matatiele, Kokstad, Franklin, Underberg, Bulwer, join N3 via Howick, Mooi River, Escourt, Harrismith, Warden, Cornelia to Johannesburg Taxi Rank and return either way on the same route.
- 7.1.1.3. Maclear Taxi Rank (Origin), Cape Town Taxi Rank(Cape Town) (Destination) ecbrcud0062(30014C4000WB10201474)From Maclear Taxi Rank join R56 via Ugie, Elliot, Dordrecht, Molteno, Steynsburg, Middleburg, Hanover, join N1 via Richmond, Three-Sisters, or via Cala, Lady-Frere, Queenstown, Tarkastad, Cradock, join N10 towards Graaff-Reinet, Aberdeen, Beaufort-West, join N1 via Prince Albert, Laingsburg, Touws-River, Ceres, Worcester, Paarl, Bellville, Strand, or via Engcobo, join R61 via Tsomo, Ngqamakwe, or via Tsolo, join N2 via Mthatha, Idutywa, Butterworth, join R63 via Komga, take N2 via King William's Town, Alice, Fort Beaufort, Adelaide, Bedford, Cookhouse, Somerset-East, Pearston, or join N2 via Ndabakazi, East London, join R72 via Port Alfred, Alexandria, join N2 via Port Elizabeth, Humansdorp, Plettenbergbay, Knysna, George, Mosselbay, Albertina, Riversonderend, Caledon, Boitriver, Grabouw, Somerset West, Khayelitsha, or via Hermanus along R320 along N2 join R60 via Ashton, Robertson to Cape Town Taxi Rank and return either way on the same route.
- 7.1.1.4. Maclear Taxi Rank (Origin), Durban Taxi Rank (Destination) ecbrcud0063(30014C20018410201475)From Maclear Taxi Rank, via Tsolo join N2 via Qumbu, Mount Frere, Mount Ayliff, Kokstad, Harding, Port-Shepstone, Umzinto, Amanzimtoti, Isipingo, or join R56 via Umzimkhulu, Ixopo, Richmond, Pietermaritzburg, Greytown, Dundee, Vryheid, join R34 via Empangeni to Durban Taxi Rank and return either way on the same route.
- 7.1.1.5. Maclear (Origin), Ugie (Destination) ecbrcud050(3100CE3100L800046332)From Maclear Rank, along R396, join R56 to Ugie Rank and return.
- 7.1.1.6. Maclear (Origin), Mount Fletcher (Destination) ecbrcud051(3100CE3100EH00046333)From Maclear Rank, along R396, join R56 to Mount Fletcher and return.
- 7.1.1.7. Maclear (Origin), Elliot (Destination) ecbrcud052(3100CE31005410046334)From Maclear Rank, along R396, join R56 to Elliot Rank and return.
- 7.1.1.8. Maclear (Origin), Tsolo (Destination) ecbrcud053(3100CE3100L010046336)From Maclear Rank, along R396 to Tsolo and return.

1) AOECULB153964 2) JACKSON FUSI LEFASA	3) P.O. BOX 39, LIPOTA VILLAGE, STERKSPRUIT, 9756
7001106671085	HERSCHEL UNITED TAXI ASSOCIATION
4) not available New OL6)	5) 1 x 15 (Seating) Gazette Number: ukgn 3 of 2018 (08 Mar 2019)

7.1.) Proposed List of Routes

7.1.1.) Minibus taxi-type service

7.1.1.1. Sterkspruit (Origin), Sterkspruit (Destination) - ECBRCUD0116(3100K13100K100192458)From Musong, Qhoboshiyane, Tele Bridge, Hohobeng, Palmitfotein, Qhimirha, Rooiwal, St Terressa, Mbohili, Thabalisuba, turn left towards Makhethang OR from Nomlengana towards Dangershoed, Mabele, Makumsha, Bebeza, Boemplaas, turn left towards Pelandaba, Blinkana, turn back towards Majuba, Tyinindini, turn left towards Mfici, Mlamli, Kroomspruit, OR from Jozana towards Bensovale, Tienbank OR from Mdlokovana, Nkopane, Tabakoloi, Zava, Naledi, Mbonisweni, turn left towards Coville, Hercshel, turn right towards Lady Grey, Herschel Smith, Bluegums, May, Bamboespruit OR towards Ntsimekweni, Manxeba, Silindeni, OR from Reitfontein Majuba, Mlamli, Kroomspruit via Voyizana, Ngquba, Lepotsa to Sterkspruit and

return either way.

- 7.1.1.2. Sterkspruit (Origin), Rustenburg (Destination) ecbrcud01122(3100K16100IN10201487)From Sterkspruit Taxi Rank join R726 via Zastron, Wepener, Hobhouse, Ladybrand, turn left via Marquard, Senekal, Arlington, Petrus Styn, Heilbron, Sasolburg, Vereeniging, Germiston, or turn left and join R709 via Tweespruit, Excelsior, Verkeerdevlei, turn right and join N1 via Winburg, Ventersburg, Kroonstad, Koppies, Vredefort, Parys, Vanderbeilpark, Foschville, Carletonville, Evaton, Nigel, Springs, Johannesburg, Krugersdorp, or join R726 via Dewetsdorp, join N8 via Bloemfontein, (off loading), via Kimberly, (off loading), or join N1 and off-ramp and via Brandfort, Theunissen, Virginia, Welkom, (off-loading), Odendaalsrus, Bothaville, Wolmaranstad, Orkney, Klerksdorp, Stilfontein, Potchefstroom, Ventersdorp, Koster, Derby to Rustenburg mines, Ziniaville, Northem and return back either way
- 7.1.1.3. Sterkspruit (Origin), Cape Town Taxi Rank(Cape Town) (Destination) ecbrcud0120(3100K14000WB10201485)From Sterkspruit join R392 via Aliwal North, Burgersdorp, Venterstad, Colesberg, join N1 via Hanover, Richmond, Beaufort West, or join R726 via Rouxville, Smithfield, Bethuli, or join N6 via Queenstown, Cathcart, Stutterheim, East London, or join R61 via Tarkastad, Steynsburg, Cradock, Cookhouse, Peterson, or join R58 via Barkly East, Elliot, Engcobo, join R61 via Mthatha, join N2 via Idutywa, Butterworth, join R63 via Komga, join N2 via King William's Town, Peddie, Grahamstown, Port Elizabeth, Humansdorp, Plettenbergbay, Knysna, George, or join R67 via Fort Beaufort, Adelaide, Somerset East, Graaff-Reinet, Aberdeen, Wilmore, Jourbetina, Mosselbay, Riversdale, Swellendam, Somerset West, or via Laingsburg, Worcester, Wellington, Ceres, Boland Areas, Kraaifontein, Robertson, Paarl, Stellenbosch, Bellville, Khayelitsha, Nyanga, Phillipi or join R31 via Barkly West, Danieskuil, Postmasburg, join N14 towards Upington, (off-loading), or join N12 towards Hopetown, Britstown, De Aar, join N10 towards Kakamas, Pofadder, Springbok, join N7 towards Garies, Klawer, Vredendal, Clanwilliam, Citrusdal, Calvinia, Southland, Williston, Carnavon to Cape Town and return either way.
- 7.1.1.4. Sterkspruit (Origin), Johannesburg Taxi Rank (Destination) ecbrcud0121(3100K11000Z310201486)From Sterkspruit Taxi Rank join R726 towards Zastron, Wepener, Hobhouse, Ladybrand, turn left towards Marquard, Senekal, Arlington, Petrus Styn, Heilbron, Sasolburg, Vereeniging, via Germiston, or turn left and join R709 towards Tweespruit, Excelsior, Verkeerdevlei, turn right and join N1 towards Winburg, Ventersburg, Kroonstad, Johannesburg, or join R726 towards Ficksburg, Fouriesburg, Bethlehem, Warden, Standerton, Secunda, join N17 via Springs or join R392 via Lady Grey, join R58 via Elliot, turn left and join R56 via Maclear, Tsolo, join N2 via Qumbu, Mount Frere, Mount Ayliff or join R726 via Kerstell, Qwaqwa, Harrismith, join N3 via Escourt, Pietermaritzburg, Pinetown, or join R56 via Mount Fletcher, Matatiele, Kokstad join N2 via Durban and join N3 to Johannesburg and return either way.
- 7.1.1.5. Mdlokovana (Senqu Rural) (Origin), Bamboespruit (Senqu Rural) (Destination) ecbrcud112(320AKT320AKU00047943)From Mdlokovana, Nkopane, Tabakoloi, Zava, Naledi, Mbonisweni, turn left to Coville, Hercshel, turn right to Lady Grey, back to Herschel Smith, Bluegums, May, Bamboespruit abd return.
- 7.1.1.6. Herschel AA (Senqu Rural) (Origin), Sterkspruit (Destination) ecbrcud113(32045C3100K100047945)From Herschel to Ntsimekweni, Manxeba, Silindeni, Sterkspruit and return
- 7.1.1.7. Nomlengana (Senqu Rural) (Origin), Sterkspruit (Destination) ecbrcud110(320AKR3100K100047941)From Nomlengana to Dangershoek, Mabele, Makumsha, Bebeza Boemplaas, turn left to Pelandaba, Blinkana, then back to Majuba Tyinindini, turn left to Mfici back to Majuba, Mlamli, Kroomspruit, Sterkspruit and return.
- 7.1.1.8. Jozana (Senqu Rural) (Origin), Sterkspruit (Destination) ecbrcud111(320AKS3100K100047942)From Jozana to Bensovale, Tienbank, Sterkspruit and return

1) AOECULB153966 2) RICHARD GCOBANI NOMBEWU	3) BOX 27, MACLEAR, MACLEAR, 5480 Maclear Taxi
7406095341089	Association
4) not available New OL	5) 1 x 15 (Seating)
6)	Gazette Number: ukgn 3 of 2018 (08 Mar 2019)
	,

7.1.) Proposed List of Routes

- 7.1.1.) Minibus taxi-type service
- 7.1.1.1. Maclear Taxi Rank (Origin), Johannesburg Taxi Rank (Destination) ecbrcud0061(30014C1000Z310201471)From Maclear Taxi Rank join R56 via Ugie, Elliot, Barkly East, Lady Grey, Aliwal North, join N6 via Smithfield, Redersburg, join N1 via Bloemfontein, Ventersdorp, Kroonstad, Vereeniging, or via Sterkspruit, Zastron, Wepener, join R26 via Hobhouse, Lady-Brand, Clocolan, Winburg, Senekal, Lindley, join R57 via Hilbrow, join R34 via Frankfort, join N3 via Villiers, Meyerton, or via Brandfort, join R30 via Theunissen, Virginia, Welkom, Odendaalsrus, Bothaville, Orkney, Klerksdorp, Potchefstroom, Fochville, Carletonville, Rustenburg, join R510 via Thabazimbi, Makopane, Polokwane, join N1 or via Mount Fletcher, Matatiele, Kokstad, Franklin, Underberg, Bulwer, join N3 via Howick, Mooi River, Escourt, Harrismith, Warden, Cornelia to Johannesburg Taxi Rank and return either way on the same route.
- 7.1.1.2. Maclear Taxi Rank (Origin), Cape Town Taxi Rank(Cape Town) (Destination) ecbrcud0062(30014C4000WB10201474)From Maclear Taxi Rank join R56 via Ugie, Elliot, Dordrecht, Molteno, Steynsburg, Middleburg, Hanover, join N1 via Richmond, Three-Sisters, or via Cala, Lady-Frere, Queenstown, Tarkastad, Cradock, join N10 towards Graaff-Reinet, Aberdeen, Beaufort-West, join N1 via Prince Albert, Laingsburg, Touws-River,

Ceres, Worcester, Paarl, Bellville, Strand, or via Engcobo, join R61 via Tsomo, Ngqamakwe, or via Tsolo, join N2 via Mthatha, Idutywa, Butterworth, join R63 via Komga, take N2 via King William's Town, Alice, Fort Beaufort, Adelaide, Bedford, Cookhouse, Somerset-East, Pearston, or join N2 via Ndabakazi, East London, join R72 via Port Alfred, Alexandria, join N2 via Port Elizabeth, Humansdorp, Plettenbergbay, Knysna, George, Mosselbay, Albertina, Riversdale, Heideberg, Swellendam, Riversonderend, Caledon, Boitriver, Grabouw, Somerset West, Khayelitsha, or via Hermanus along R320 along N2 join R60 via Ashton, Robertson to Cape Town Taxi Rank and return either way on the same route.

- 7.1.1.3. Maclear Taxi Rank (Origin), Durban Taxi Rank (Destination) ecbrcud0063(30014C20018410201475)From Maclear Taxi Rank, via Tsolo join N2 via Qumbu, Mount Frere, Mount Ayliff, Kokstad, Harding, Port-Shepstone, Umzinto, Amanzimtoti, Isipingo, or join R56 via Umzimkhulu, Ixopo, Richmond, Pietermaritzburg, Greytown, Dundee, Vryheid, join R34 via Empangeni to Durban Taxi Rank and return either way on the same route.
- 7.1.1.4. Maclear (Origin), Maclear (Destination) ecbrcud0064(3100CE3100CE00201477)From Maclear Taxi Rank via Mdeni, Hlankomo, Tsitsana, Koloni, Magedla, Katkop, Chavy Chase, Kete-kete, Ngxaxha, Goekge, or from Maclear via Drayini, Ramatiya, Ngqayi, Diphini, Nyango, Maladini, Hlangalane, Upper Khohlopo, or from Maclear via Ntokozweni, Ugie Location, New Rest, Robern Island, Dunuda, Bhekela, Takalane, Bholeni, Ngcembu, Gqaqhala, Mbidlane, or from Maclear via Hopedale, Ngcele, Ntywenka, Somerville, St Augustine, Mncwangele, Mbonisweni and return either way on the same route.
- 7.1.1.5. Maclear (Origin), Tsolo (Destination) ecbrcud053(3100CE3100L010046336)From Maclear Rank, along R396 to Tsolo and return.
- 7.1.1.6. Maclear (Origin), Ugie (Destination) ecbrcud050(3100CE3100L800046332)From Maclear Rank, along R396, join R56 to Ugie Rank and return.
- 7.1.1.7. Maclear (Origin), Mount Fletcher (Destination) ecbrcud051(3100CE3100EH00046333)From Maclear Rank, along R396, join R56 to Mount Fletcher and return.
- 7.1.1.8. Maclear (Origin), Elliot (Destination) ecbrcud052(3100CE31005410046334)From Maclear Rank, along R396, join R56 to Elliot Rank and return.

1) AOECULB153967	2) GIBSON TOFILE 5605055881081	 EKHUPHUMLENI CAFE, BOX 169, UGIE, 5470 Aliwal North Taxi Association
 not available 6) 	New OL	5) 1 x 15 (Seating) Gazette Number: ukgn 3 of 2018 (08 Mar 2019)

7.1.) Proposed List of Routes

- 7.1.1.) Minibus taxi-type service
- 7.1.1.1. Joe Gqabi District Municipality (Origin), Aliwal North (Destination) ecbrcud00011(3100RU31000D00207557)From Joe Gqabi,Area 13, Hilton,Hot Springs, Uberview to Aliwal North taxi rank.
- 7.1.1.2. Aliwal North (Origin), Aliwal North (Destination) ecbrcud001(31000D31000D00046267)From authorized Aliwal North Rank to Hilton, Dukathole, Radio Hot Springs and Abaview and return.
- 7.1.1.3. Aliwal North (Origin), Queenstown (Destination) ecbrcud004(31000D3100HT10046271)From authorized Aliwal North Rank, along N6 to authorized Queenstown Rank and return.
- 7.1.1.4. Aliwal North (Origin), Elliot (Elliot) (Destination) ecbrcud00096(31000D32030210207252)From Aliwal North taxi rank to Molteno, proceed to Burghesdorp, Indwe, Elliot taxi rank drop and pickup and return on the same route.
- 7.1.1.5. Aliwal North (Origin), Sterkspruit AA (Senqu Rural) (Destination) ecbrcud00095(31000D3202M910207251)From Aliwal North taxi rank proceed to Rouxville, Zastron, drop and pickup,proceed to Sterkspruit taxi rank,drop and pickup and return on the same route.
- 7.1.1.6. Aliwal North (Origin), Durban Taxi Rank (Destination) ecbrcud00098(31000D20018410207548)From Aliwal North taxi rank, join N6 to Rouxville, join R26 Zastron, Wepenaar, Hobhouse, Lady-Brand, drop and pick up, Clocolan, Ficksburg, Fourisburg, Bethelehem, drop and pick up, join N5, to Harrismith, drop and pick up, join N3, Escort, Howick, Pietermaritzburg, Pinetown, drop and pick up, to Durban, taxi rank, drop and pick up, or join R56, Maclear, MtFletcher, Matatiele, join N2, Kokstad, Harding, Weber, Port Shepstone, drop and pick up, or join N6, Rouxville, Bethulie, Burgersdorp, Molteno, Dordreght, Indwe, Elliot, Ugie, Tsolo, drop and pick up, or join N2, Qumbu, MT.Frere, Mt.Ayliff, Xopo, Richmond, to Durban taxi rank, drop and pick up and return on the same route
- 7.1.1.7. Aliwal North (Origin), Rustenburg Taxi Rank(Rustenburg) (Destination) ecbrcud00099(31000D6000YJ10207553)From Aliwal North taxi rank, join R726 via Zastron, Wepenaar, Hobhouse, Lady Brand, Clocolan, Ficksburg, Bethelhem drop and pickup, join N4 Warden, Frankford, Villiers, Harmanus, to Johannesburg drop and pickup, or Standerton Secunda drop and pickup, or turn left via Marquard, Senekal, Pietersrus, Heilbron, Sasolburg, Verneeging drop and pickup, Germiston

drop and pickp,or turn right and join R709,via Tweedespruit Excelsior, Verkeedevlei, turn left, and join N1 via Winburg,Ventesburg drop and pickup,Kroonstad drop and pickup,Koppies, Vredefort, Parys, Vanderbylpark,Foscherville, Carltonville drop and pickup,via Evaton, Nigel, Springs, Johannesburg,proceed to Pretoria drop and pickup,via Polokwane,Seshego,Messina,Join R71 to Tzaneen, drop and pickup,via Krugersdorp or join R726 via Dewensdorp join N8 to Bloemfoentein drop and pickup via Kimberly drop and pickup, or Join N1,take off ramp via Brandfort, Theunesseun, via Virginia,proceed to Welkom drop and pickup,Odendaalsrus,Bothaville, Wolmansrrastad,Orkeney, Klerksdorp drop and pickup,Stilfontein,Potcherstrom, Ventersdorp, Korster, Derby,to Rustenburg mines drop and pickup,back either way,or From Aliwal North via Rouxville, Smithfield,Reddersburg, Bloemfontein drop and pickup, join N8, Thaba-Nchu, join NR702 or join N1 Ventersburg,Kroonstad,drop and pickup,proceed to Johannesburg Park-station rank drop and pickup,proceed to Rustenburg taxi rank drop and pickup and return on the same route

7.1.1.8. Aliwal North (Origin), Cape Town Taxi Rank(Cape Town) (Destination) - ecbrcud00010(31000D4000WB10207554)From Aliwal North TaxiRank join R392via Burghersdorp, Venterstad, Colesburg, join N9 Middleburg,drop and pick up or join N10,De-Aar, Brits-town, Priska, Mardale, Upington,drop and pickup, or join N14 to Kuruman,Fryburg,join R726 or join N18 Gaborone,drop and pick up, or join N1 via Hanover,Richmond, Beaufortwest, drop and pick up, or join R726, Rouxville, Smithfield,Bethulie, drop and pick up,or join N6,via Queenstown, Cathcarth,Stutterheim,Esat London,drop and pick up,or join R61,via Tarkastad, Steynsburg,Middleburg,Cradock,drop and pick up,Cookhouse, Petersen, or join R58,via Barkly East, Elliot, drop and pick up, Engcobo, join R61 via Umtata,drop and pick up, Peddie, Grahamstown,drop and pick up,Port Elizabeth,drop and pick up,Humansdorp, Plettenburg Bay, Knysna, George, drop and pick up,or join R67, via Fort Beafort, drop and pick up,Adelaide,Somerset East, or join Graafreinet, Aberdeen,Willmore, Joubetina, Mosselbay,Riversdale, Swellendam,Caledon,Grabou,Strant,Somerseet East,drop and pick up,Stockroad, Delft, Mfuleni,Gugulethu,drop and pick up,Langa, Millerton,Joe Slovo, Dunoon, Atlantis, drop and pick up,Malberry, Hermanus, Gangsbaai,to Cape Town,drop and pick up, amd return with the same route

1)	AOECULB153968	2) Archibold Lulamile Juleka 76030457870	3 86)		ore, PO BOX 5036, Sterkspruit, 9762
	not available	New OL		1 x 13 (Seating)	
6)			G	azette Number:	ukgn 3 of 2018 (08 Mar 2019)
7	7.4.) Drennend List of Deutes				

- 7.1.) Proposed List of Routes
- 7.1.1.) Minibus taxi-type service
- 7.1.1.1. Sterkspruit (Origin), Rustenburg (Destination) ecbrcud01122(3100K16100IN10201487)From Sterkspruit Taxi Rank join R726 via Zastron, Wepener, Hobhouse, Ladybrand, turn left via Marquard, Senekal, Arlington, Petrus Styn, Heilbron, Sasolburg, Vereeniging, Germiston, or turn left and join R709 via Tweespruit, Excelsior, Verkeerdevlei, turn right and join N1 via Winburg, Ventersburg, Kroonstad, Koppies, Vredefort, Parys, Vanderbeilpark, Foschville, Carletonville, Evaton, Nigel, Springs, Johannesburg, Krugersdorp, or join R726 via Dewetsdorp, join N8 via Bloemfontein, (off loading), via Kimberly, (off loading), or join N1 and off-ramp and via Brandfort, Theunissen, Virginia, Welkom, (off-loading), Odendaalsrus, Bothaville, Wolmaranstad, Orkney, Klerksdorp, Stilfontein, Potchefstroom, Ventersdorp, Koster, Derby to Rustenburg mines, Ziniaville, Northem and return back either way
- 7.1.1.2. Sterkspruit (Origin), Johannesburg Taxi Rank (Destination) ecbrcud0121(3100K11000Z310201486)From Sterkspruit Taxi Rank join R726 towards Zastron, Wepener, Hobhouse, Ladybrand, turn left towards Marquard, Senekal, Arlington, Petrus Styn, Heilbron, Sasolburg, Vereeniging, via Germiston, or turn left and join R709 towards Tweespruit, Excelsior, Verkeerdevlei, turn right and join N1 towards Winburg, Ventersburg, Kroonstad, Johannesburg, or join R726 towards Ficksburg, Fouriesburg, Bethlehem, Warden, Standerton, Secunda, join N17 via Springs or join R392 via Lady Grey, join R58 via Elliot, turn left and join R56 via Maclear, Tsolo, join N2 via Qumbu, Mount Frere, Mount Ayliff or join R726 via Kerstell, Qwaqwa, Harrismith, join N3 via Escourt, Pietermaritzburg, Pinetown, or join R56 via Mount Fletcher, Matatiele, Kokstad join N2 via Durban and join N3 to Johannesburg and return either way.
- 7.1.1.3. Sterkspruit (Origin), Cape Town Taxi Rank(Cape Town) (Destination) ecbrcud0120(3100K14000WB10201485)From Sterkspruit join R392 via Aliwal North, Burgersdorp, Venterstad, Colesberg, join N1 via Hanover, Richmond, Beaufort West, or join R726 via Rouxville, Smithfield, Bethuli, or join N6 via Queenstown, Cathcart, Stutterheim, East London, or join R61 via Tarkastad, Steynsburg, Cradock, Cookhouse, Peterson, or join R58 via Barkly East, Elliot, Engcobo, join R61 via Mthatha, join N2 via Idutywa, Butterworth, join R63 via Komga, join N2 via King William's Town, Peddie, Grahamstown, Port Elizabeth, Humansdorp, Plettenbergbay, Knysna, George, or join R67 via Fort Beaufort, Adelaide, Somerset East, Graaff-Reinet, Aberdeen, Wilmore, Jourbetina, Mosselbay, Riversdale, Swellendam, Somerset West, or via Laingsburg, Worcester, Wellington, Ceres, Boland Areas, Kraaifontein, Robertson, Paarl, Stellenbosch, Bellville, Khayelitsha, Nyanga, Phillipi or join R31 via Barkly West, Danieskuil, Postmasburg, join N14 towards Upington, (off-loading), or join N12 towards Hopetown, Britstown, De Aar, join N10 towards Kakamas, Pofadder, Springbok, join N7 towards Garies, Klawer, Vredendal, Clanwilliam, Citrusdal, Calvinia, Southland, Williston, Carnavon to Cape Town and return either way.

- 7.1.1.4. Nomlengana (Senqu Rural) (Origin), Sterkspruit (Destination) ecbrcud110(320AKR3100K100047941)From Nomlengana to Dangershoek, Mabele, Makumsha, Bebeza Boemplaas, turn left to Pelandaba, Blinkana, then back to Majuba Tyinindini, turn left to Mfici back to Majuba, Mlamli, Kroomspruit, Sterkspruit and return.
- 7.1.1.5. Jozana (Senqu Rural) (Origin), Sterkspruit (Destination) ecbrcud111(320AKS3100K100047942)From Jozana to Bensovale, Tienbank, Sterkspruit and return
- 7.1.1.6. Mdlokovana (Senqu Rural) (Origin), Bamboespruit (Senqu Rural) (Destination) ecbrcud112(320AKT320AKU00047943)From Mdlokovana, Nkopane, Tabakoloi, Zava, Naledi, Mbonisweni, turn left to Coville, Hercshel, turn right to Lady Grey, back to Herschel Smith, Bluegums, May, Bamboespruit abd return.
- 7.1.1.7. Herschel AA (Senqu Rural) (Origin), Sterkspruit (Destination) ecbrcud113(32045C3100K100047945)From Herschel to Ntsimekweni, Manxeba, Silindeni, Sterkspruit and return
- 7.1.1.8. Sterkspruit (Origin), Sterkspruit (Destination) ECBRCUD0116(3100K13100K100192458)From Musong, Qhoboshiyane, Tele Bridge, Hohobeng, Palmitfotein, Qhimirha, Rooiwal, St Terressa, Mbohili, Thabalisuba, turn left towards Makhethang OR from Nomlengana towards Dangershoed, Mabele, Makumsha, Bebeza, Boemplaas, turn left towards Pelandaba, Blinkana, turn back towards Majuba, Tyinindini, turn left towards Mfici, Mlamli, Kroomspruit, OR from Jozana towards Bensovale, Tienbank OR from Mdlokovana, Nkopane, Tabakoloi, Zava, Naledi, Mbonisweni, turn left towards Coville, Hercshel, turn right towards Lady Grey, Herschel Smith, Bluegums, May, Bamboespruit OR towards Ntsimekweni, Manxeba, Silindeni, OR from Reitfontein Majuba, Mlamli, Kroomspruit via Voyizana, Ngquba, Lepotsa to Sterkspruit and return either way.

1) AOECULB153969 2) Z BOOI 4610105598082

6)

)

3) P O BOX 625, STERKSPRUIT, STERKSPRUIT, 9762 HERSCHEL UNITED TAXI ASSOCIATION
5) 1 x 15 (Seating)
Gazette Number: ukgn 3 of 2018 (08 Mar 2019)

- 7.1.) Proposed List of Routes
- 7.1.1.) Minibus taxi-type service
- 7.1.1.1. Sterkspruit (Origin), Sterkspruit (Destination) ECBRCUD0116(3100K13100K100192458)From Musong, Qhoboshiyane, Tele Bridge, Hohobeng, Palmitfotein, Qhimirha, Rooiwal, St Terressa, Mbohili, Thabalisuba, turn left towards Makhethang OR from Nomlengana towards Dangershoed, Mabele, Makumsha, Bebeza, Boemplaas, turn left towards Pelandaba, Blinkana, turn back towards Majuba, Tyinindini, turn left towards Mfici, Mlamli, Kroomspruit, OR from Jozana towards Bensovale, Tienbank OR from Mdlokovana, Nkopane, Tabakoloi, Zava, Naledi, Mbonisweni, turn left towards Coville, Hercshel, turn right towards Lady Grey, Herschel Smith, Bluegums, May, Bamboespruit OR towards Ntsimekweni, Manxeba, Silindeni, OR from Reitfontein Majuba, Mlamli, Kroomspruit via Voyizana, Ngquba, Lepotsa to Sterkspruit and return either way.
- 7.1.1.2. Mdlokovana (Senqu Rural) (Origin), Bamboespruit (Senqu Rural) (Destination) ecbrcud112(320AKT320AKU00047943)From Mdlokovana, Nkopane, Tabakoloi, Zava, Naledi, Mbonisweni, turn left to Coville, Hercshel, turn right to Lady Grey, back to Herschel Smith, Bluegums, May, Bamboespruit abd return.
- 7.1.1.3. Jozana (Senqu Rural) (Origin), Sterkspruit (Destination) ecbrcud111(320AKS3100K100047942)From Jozana to Bensovale, Tienbank, Sterkspruit and return
- 7.1.1.4. Herschel AA (Senqu Rural) (Origin), Sterkspruit (Destination) ecbrcud113(32045C3100K100047945)From Herschel to Ntsimekweni, Manxeba, Silindeni, Sterkspruit and return
- 7.1.1.5. Nomlengana (Senqu Rural) (Origin), Sterkspruit (Destination) ecbrcud110(320AKR3100K100047941)From Nomlengana to Dangershoek, Mabele, Makumsha, Bebeza Boemplaas, turn left to Pelandaba, Blinkana, then back to Majuba Tyinindini, turn left to Mfici back to Majuba, Mlamli, Kroomspruit, Sterkspruit and return.
- 7.1.1.6. Sterkspruit (Origin), Johannesburg Taxi Rank (Destination) ecbrcud0121(3100K11000Z310201486)From Sterkspruit Taxi Rank join R726 towards Zastron, Wepener, Hobhouse, Ladybrand, turn left towards Marquard, Senekal, Arlington, Petrus Styn, Heilbron, Sasolburg, Vereeniging, via Germiston, or turn left and join R709 towards Tweespruit, Excelsior, Verkeerdevlei, turn right and join N1 towards Winburg, Ventersburg, Kroonstad, Johannesburg, or join R726 towards Ficksburg, Fouriesburg, Bethlehem, Warden, Standerton, Secunda, join N17 via Springs or join R392 via Lady Grey, join R58 via Elliot, turn left and join R56 via Maclear, Tsolo, join N2 via Qumbu, Mount Frere, Mount Ayliff or join R726 via Kerstell, Qwaqwa, Harrismith, join N3 via Escourt, Pietermaritzburg, Pinetown, or join R56 via Mount Fletcher, Matatiele, Kokstad join N2 via Durban and join N3 to Johannesburg and return either way.
- 7.1.1.7. Sterkspruit (Origin), Rustenburg (Destination) ecbrcud01122(3100K16100IN10201487)From Sterkspruit Taxi Rank join R726 via Zastron, Wepener, Hobhouse, Ladybrand, turn left via Marquard, Senekal, Arlington, Petrus Styn, Heilbron, Sasolburg, Vereeniging, Germiston, or turn left and join R709 via Tweespruit, Excelsior, Verkeerdevlei, turn right and join N1 via Winburg, Ventersburg, Kroonstad, Koppies, Vredefort, Parys, Vanderbeilpark, Foschville, Carletonville, Evaton, Nigel, Springs, Johannesburg, Krugersdorp, or join R726 via Dewetsdorp, join N8 via Bloemfontein, (off loading), via

⁴⁾ not available New OL

Kimberly, (off loading), or join N1 and off-ramp and via Brandfort, Theunissen, Virginia, Welkom, (off-loading), Odendaalsrus, Bothaville, Wolmaranstad, Orkney, Klerksdorp, Stilfontein, Potchefstroom, Ventersdorp, Koster, Derby to Rustenburg mines, Ziniaville, Northem and return back either way

7.1.1.8. Sterkspruit (Origin), Cape Town Taxi Rank(Cape Town) (Destination) - ecbrcud0120(3100K14000WB10201485)From Sterkspruit join R392 via Aliwal North, Burgersdorp, Venterstad, Colesberg, join N1 via Hanover, Richmond, Beaufort West, or join R726 via Rouxville, Smithfield, Bethuli, or join N6 via Queenstown, Cathcart, Stutterheim, East London, or join R61 via Tarkastad, Steynsburg, Cradock, Cookhouse, Peterson, or join R58 via Barkly East, Elliot, Engcobo, join R61 via Mthatha, join N2 via Idutywa, Butterworth, join R63 via Komga, join N2 via King William's Town, Peddie, Grahamstown, Port Elizabeth, Humansdorp, Plettenbergbay, Knysna, George, or join R67 via Fort Beaufort, Adelaide, Somerset East, Graaff-Reinet, Aberdeen, Wilmore, Jourbetina, Mosselbay, Riversdale, Swellendam, Somerset West, or via Laingsburg, Worcester, Wellington, Ceres, Boland Areas, Kraaifontein, Robertson, Paarl, Stellenbosch, Bellville, Khayelitsha, Nyanga, Phillipi or join R31 via Barkly West, Danieskuil, Postmasburg, join N14 towards Upington, (off-loading), or join N12 towards Hopetown, Britstown, De Aar, join N10 towards Kakamas, Pofadder, Springbok, join N7 towards Garies, Klawer, Vredendal, Clanwilliam, Citrusdal, Calvinia, Southland, Williston, Carnavon to Cape Town and return either way.

1) AOECULB153970 2) NONCEBA NXANGASHE 8206301048083 P.O. BOX 27, MACLEAR, MACLEAR, 5480 Maclear Taxi Association

4) not available New OL

6)

5) 1 x 15 (Seating) Gazette Number: ukgn 3 of 2018 (08 Mar 2019)

7.1.) Proposed List of Routes

- 7.1.1.) Minibus taxi-type service
- 7.1.1.1. Maclear (Origin), Elliot (Destination) ecbrcud052(3100CE31005410046334)From Maclear Rank, along R396, join R56 to Elliot Rank and return.
- 7.1.1.2. Maclear (Origin), Mount Fletcher (Destination) ecbrcud051(3100CE3100EH00046333)From Maclear Rank, along R396, join R56 to Mount Fletcher and return.
- 7.1.1.3. Maclear (Origin), Ugie (Destination) ecbrcud050(3100CE3100L800046332)From Maclear Rank, along R396, join R56 to Ugie Rank and return.
- 7.1.1.4. Maclear (Origin), Tsolo (Destination) ecbrcud053(3100CE3100L010046336)From Maclear Rank, along R396 to Tsolo and return.
- 7.1.1.5. Maclear (Origin), Maclear (Destination) ecbrcud0064(3100CE3100CE00201477)From Maclear Taxi Rank via Mdeni, Hlankomo, Tsitsana, Koloni, Magedla, Katkop, Chavy Chase, Kete-kete, Ngxaxha, Goekge, or from Maclear via Drayini, Ramatiya, Ngqayi, Diphini, Nyango, Maladini, Hlangalane, Upper Khohlopo, or from Maclear via Ntokozweni, Ugie Location, New Rest, Robern Island, Dunuda, Bhekela, Takalane, Bholeni, Ngcembu, Gqaqhala, Mbidlane, or from Maclear via Hopedale, Ngcele, Ntywenka, Somerville, St Augustine, Mncwangele, Mbonisweni and return either way on the same route.
- 7.1.1.6. Maclear Taxi Rank (Origin), Cape Town Taxi Rank(Cape Town) (Destination) ecbrcud0062(30014C4000WB10201474)From Maclear Taxi Rank join R56 via Ugie, Elliot, Dordrecht, Molteno, Steynsburg, Middleburg, Hanover, join N1 via Richmond, Three-Sisters, or via Cala, Lady-Frere, Queenstown, Tarkastad, Cradock, join N10 towards Graaff-Reinet, Aberdeen, Beaufort-West, join N1 via Prince Albert, Laingsburg, Touws-River, Ceres, Worcester, Paarl, Bellville, Strand, or via Engcobo, join R61 via Tsomo, Ngqamakwe, or via Tsolo, join N2 via Mthatha, Idutywa, Butterworth, join R63 via Komga, take N2 via King William's Town, Alice, Fort Beaufort, Adelaide, Bedford, Cookhouse, Somerset-East, Pearston, or join N2 via Ndabakazi, East London, join R72 via Port Alfred, Alexandria, join N2 via Port Elizabeth, Humansdorp, Plettenbergbay, Knysna, George, Mosselbay, Albertina, Riversdale, Heideberg, Swellendam, Riversonderend, Caledon, Boitriver, Grabouw, Somerset West, Khayelitsha, or via Hermanus along R320 along N2 join R60 via Ashton, Robertson to Cape Town Taxi Rank and return either way on the same route.
- 7.1.1.7. Maclear Taxi Rank (Origin), Durban Taxi Rank (Destination) ecbrcud0063(30014C20018410201475)From Maclear Taxi Rank, via Tsolo join N2 via Qumbu, Mount Frere, Mount Ayliff, Kokstad, Harding, Port-Shepstone, Umzinto, Amanzimtoti, Isipingo, or join R56 via Umzimkhulu, Ixopo, Richmond, Pietermaritzburg, Greytown, Dundee, Vryheid, join R34 via Empangeni to Durban Taxi Rank and return either way on the same route.
- 7.1.1.8. Maclear Taxi Rank (Origin), Johannesburg Taxi Rank (Destination) ecbrcud0061(30014C1000Z310201471)From Maclear Taxi Rank join R56 via Ugie, Elliot, Barkly East, Lady Grey, Aliwal North, join N6 via Smithfield, Redersburg, join N1 via Bloemfontein, Ventersdorp, Kroonstad, Vereeniging, or via Sterkspruit, Zastron, Wepener, join R26 via Hobhouse, Lady-Brand, Clocolan, Winburg, Senekal, Lindley, join R57 via Hilbrow, join R34 via Frankfort, join N3 via Villiers, Meyerton, or via Brandfort, join R30 via Theunissen, Virginia, Welkom, Odendaalsrus, Bothaville, Orkney, Klerksdorp, Potchefstroom, Fochville, Carletonville, Rustenburg, join R510 via Thabazimbi, Makopane, Polokwane, join N1 or via Mount Fletcher, Matatiele, Kokstad, Franklin, Underberg, Bulwer, join N3 via Howick, Mooi River, Escourt, Harrismith, Warden, Cornelia to Johannesburg Taxi Rank and return either way on the same route.

5) 1 x 15 (Seating)

Gazette Number: ukgn 3 of 2018 (08 Mar 2019)

1) AOECULB153971 2) Arthur Bokang Mosiuoa 67080757450853) P.O. Box 163, Maclear, Maclear, 5480 Maclear Taxi Association

4) not available New OL

6)

7.1.) Proposed List of Routes

7.1.1.) Minibus taxi-type service

- 7.1.1.1. Maclear Taxi Rank (Origin), Johannesburg Taxi Rank (Destination) ecbrcud0061(30014C1000Z310201471)From Maclear Taxi Rank join R56 via Ugie, Elliot, Barkly East, Lady Grey, Aliwal North, join N6 via Smithfield, Redersburg, join N1 via Bloemfontein, Ventersdorp, Kroonstad, Vereeniging, or via Sterkspruit, Zastron, Wepener, join R26 via Hobhouse, Lady-Brand, Clocolan, Winburg, Senekal, Lindley, join R57 via Hilbrow, join R34 via Frankfort, join N3 via Villiers, Meyerton, or via Brandfort, join R30 via Theunissen, Virginia, Welkom, Odendaalsrus, Bothaville, Orkney, Klerksdorp, Potchefstroom, Fochville, Carletonville, Rustenburg, join R510 via Thabazimbi, Makopane, Polokwane, join N1 or via Mount Fletcher, Matatiele, Kokstad, Franklin, Underberg, Bulwer, join N3 via Howick, Mooi River, Escourt, Harrismith, Warden, Cornelia to Johannesburg Taxi Rank and return either way on the same route.
- 7.1.1.2. Maclear Taxi Rank (Origin), Durban Taxi Rank (Destination) ecbrcud0063(30014C20018410201475)From Maclear Taxi Rank, via Tsolo join N2 via Qumbu, Mount Frere, Mount Ayliff, Kokstad, Harding, Port-Shepstone, Umzinto, Amanzimtoti, Isipingo, or join R56 via Umzimkhulu, Ixopo, Richmond, Pietermaritzburg, Greytown, Dundee, Vryheid, join R34 via Empangeni to Durban Taxi Rank and return either way on the same route.
- 7.1.1.3. Maclear Taxi Rank (Origin), Cape Town Taxi Rank(Cape Town) (Destination) ecbrcud0062(30014C4000WB10201474)From Maclear Taxi Rank join R56 via Ugie, Elliot, Dordrecht, Molteno, Steynsburg, Middleburg, Hanover, join N1 via Richmond, Three-Sisters, or via Cala, Lady-Frere, Queenstown, Tarkastad, Cradock, join N10 towards Graaff-Reinet, Aberdeen, Beaufort-West, join N1 via Prince Albert, Laingsburg, Touws-River, Ceres, Worcester, Paarl, Bellville, Strand, or via Engcobo, join R61 via Tsomo, Ngqamakwe, or via Tsolo, join N2 via Mthatha, Idutywa, Butterworth, join R63 via Komga, take N2 via King William's Town, Alice, Fort Beaufort, Adelaide, Bedford, Cookhouse, Somerset-East, Pearston, or join N2 via Ndabakazi, East London, join R72 via Port Alfred, Alexandria, join N2 via Port Elizabeth, Humansdorp, Plettenbergbay, Knysna, George, Mosselbay, Albertina, Riversonderend, Caledon, Boitriver, Grabouw, Somerset West, Khayelitsha, or via Hermanus along R320 along N2 join R60 via Ashton, Robertson to Cape Town Taxi Rank and return either way on the same route.
- 7.1.1.4. Maclear (Origin), Maclear (Destination) ecbrcud0064(3100CE3100CE00201477)From Maclear Taxi Rank via Mdeni, Hlankomo, Tsitsana, Koloni, Magedla, Katkop, Chavy Chase, Kete-kete, Ngxaxha, Goekge, or from Maclear via Drayini, Ramatiya, Ngqayi, Diphini, Nyango, Maladini, Hlangalane, Upper Khohlopo, or from Maclear via Ntokozweni, Ugie Location, New Rest, Robern Island, Dunuda, Bhekela, Takalane, Bholeni, Ngcembu, Gqaqhala, Mbidlane, or from Maclear via Hopedale, Ngcele, Ntywenka, Somerville, St Augustine, Mncwangele, Mbonisweni and return either way on the same route.
- 7.1.1.5. Maclear (Origin), Tsolo (Destination) ecbrcud053(3100CE3100L010046336)From Maclear Rank, along R396 to Tsolo and return.
- 7.1.1.6. Maclear (Origin), Ugie (Destination) ecbrcud050(3100CE3100L800046332)From Maclear Rank, along R396, join R56 to Ugie Rank and return.
- 7.1.1.7. Maclear (Origin), Mount Fletcher (Destination) ecbrcud051(3100CE3100EH00046333)From Maclear Rank, along R396, join R56 to Mount Fletcher and return.
- 7.1.1.8. Maclear (Origin), Elliot (Destination) ecbrcud052(3100CE31005410046334)From Maclear Rank, along R396, join R56 to Elliot Rank and return.

1) AOECULB153972 2) JAFTA MNTABANA 7107045858087	3) P.O. BOX 120, STERKSPRUIT, STERKSPRUIT, 9762 HERSCHEL UNITED TAXI ASSOCIATION
4) not available New OL6)	5) 1 x 15 (Seating) Gazette Number: ukgn 3 of 2018 (08 Mar 2019)

7.1.) Proposed List of Routes

7.1.1.) Minibus taxi-type service

- 7.1.1.1. Nomlengana (Senqu Rural) (Origin), Sterkspruit (Destination) ecbrcud110(320AKR3100K100047941)From Nomlengana to Dangershoek, Mabele, Makumsha, Bebeza Boemplaas, turn left to Pelandaba, Blinkana, then back to Majuba Tyinindini, turn left to Mfici back to Majuba, Mlamli, Kroomspruit, Sterkspruit and return.
- 7.1.1.2. Herschel AA (Senqu Rural) (Origin), Sterkspruit (Destination) ecbrcud113(32045C3100K100047945)From Herschel to

Ntsimekweni, Manxeba, Silindeni, Sterkspruit and return

- 7.1.1.3. Mdlokovana (Senqu Rural) (Origin), Bamboespruit (Senqu Rural) (Destination) ecbrcud112(320AKT320AKU00047943)From Mdlokovana, Nkopane, Tabakoloi, Zava, Naledi, Mbonisweni, turn left to Coville, Hercshel, turn right to Lady Grey, back to Herschel Smith, Bluegums, May, Bamboespruit abd return.
- 7.1.1.4. Jozana (Senqu Rural) (Origin), Sterkspruit (Destination) ecbrcud111(320AKS3100K100047942)From Jozana to Bensovale, Tienbank, Sterkspruit and return
- 7.1.1.5. Sterkspruit (Origin), Sterkspruit (Destination) ECBRCUD0116(3100K13100K100192458)From Musong, Qhoboshiyane, Tele Bridge, Hohobeng, Palmitfotein, Qhimirha, Rooiwal, St Terressa, Mbohili, Thabalisuba, turn left towards Makhethang OR from Nomlengana towards Dangershoed, Mabele, Makumsha, Bebeza, Boemplaas, turn left towards Pelandaba, Blinkana, turn back towards Majuba, Tyinindini, turn left towards Mfici, Mlamli, Kroomspruit, OR from Jozana towards Bensovale, Tienbank OR from Mdlokovana, Nkopane, Tabakoloi, Zava, Naledi, Mbonisweni, turn left towards Coville, Hercshel, turn right towards Lady Grey, Herschel Smith, Bluegums, May, Bamboespruit OR towards Ntsimekweni, Manxeba, Silindeni, OR from Reitfontein Majuba, Mlamli, Kroomspruit via Voyizana, Ngquba, Lepotsa to Sterkspruit and return either way.
- 7.1.1.6. Sterkspruit (Origin), Cape Town Taxi Rank(Cape Town) (Destination) ecbrcud0120(3100K14000WB10201485)From Sterkspruit join R392 via Aliwal North, Burgersdorp, Venterstad, Colesberg, join N1 via Hanover, Richmond, Beaufort West, or join R726 via Rouxville, Smithfield, Bethuli, or join N6 via Queenstown, Cathcart, Stutterheim, East London, or join R61 via Tarkastad, Steynsburg, Cradock, Cookhouse, Peterson, or join R58 via Barkly East, Elliot, Engcobo, join R61 via Mthatha, join N2 via Idutywa, Butterworth, join R63 via Komga, join N2 via King William's Town, Peddie, Grahamstown, Port Elizabeth, Humansdorp, Plettenbergbay, Knysna, George, or join R67 via Fort Beaufort, Adelaide, Somerset East, Graaff-Reinet, Aberdeen, Wilmore, Jourbetina, Mosselbay, Riversdale, Swellendam, Somerset West, or via Laingsburg, Worcester, Wellington, Ceres, Boland Areas, Kraaifontein, Robertson, Paarl, Stellenbosch, Bellville, Khayelitsha, Nyanga, Phillipi or join R31 via Barkly West, Danieskuil, Postmasburg, join N14 towards Upington, (off-loading), or join N12 towards Hopetown, Britstown, De Aar, join N10 towards Kakamas, Pofadder, Springbok, join N7 towards Garies, Klawer, Vredendal, Clanwilliam, Citrusdal, Calvinia, Southland, Williston, Carnavon to Cape Town and return either way.
- 7.1.1.7. Sterkspruit (Origin), Johannesburg Taxi Rank (Destination) ecbrcud0121(3100K11000Z310201486)From Sterkspruit Taxi Rank join R726 towards Zastron, Wepener, Hobhouse, Ladybrand, turn left towards Marquard, Senekal, Arlington, Petrus Styn, Heilbron, Sasolburg, Vereeniging, via Germiston, or turn left and join R709 towards Tweespruit, Excelsior, Verkeerdevlei, turn right and join N1 towards Winburg, Ventersburg, Kroonstad, Johannesburg, or join R726 towards Ficksburg, Fouriesburg, Bethlehem, Warden, Standerton, Secunda, join N17 via Springs or join R392 via Lady Grey, join R58 via Elliot, turn left and join R56 via Maclear, Tsolo, join N2 via Qumbu, Mount Frere, Mount Ayliff or join R726 via Kerstell, Qwaqwa, Harrismith, join N3 via Escourt, Pietermaritzburg, Pinetown, or join R56 via Mount Fletcher, Matatiele, Kokstad join N2 via Durban and join N3 to Johannesburg and return either way.
- 7.1.1.8. Sterkspruit (Origin), Rustenburg (Destination) ecbrcud01122(3100K16100IN10201487)From Sterkspruit Taxi Rank join R726 via Zastron, Wepener, Hobhouse, Ladybrand, turn left via Marquard, Senekal, Arlington, Petrus Styn, Heilbron, Sasolburg, Vereeniging, Germiston, or turn left and join R709 via Tweespruit, Excelsior, Verkeerdevlei, turn right and join N1 via Winburg, Ventersburg, Kroonstad, Koppies, Vredefort, Parys, Vanderbeilpark, Foschville, Carletonville, Evaton, Nigel, Springs, Johannesburg, Krugersdorp, or join R726 via Dewetsdorp, join N8 via Bloemfontein, (off loading), via Kimberly, (off loading), or join N1 and off-ramp and via Brandfort, Theunissen, Virginia, Welkom, (off-loading), Odendaalsrus, Bothaville, Wolmaranstad, Orkney, Klerksdorp, Stilfontein, Potchefstroom, Ventersdorp, Koster, Derby to Rustenburg mines, Ziniaville, Northem and return back either way

1) AOECULB153973 2) Mzwandile David Sawule 5712125849088) P.O. BOX 228, STERKSPRUIT, STERKSPRUIT, 9762 HERSCHEL UNITED TAXI ASSOCIATION

not available	New OL
---------------------------------	--------

6)

5) 1 x 15 (Seating) Gazette Number: ukgn 3 of 2018 (08 Mar 2019)

- 7.1.) Proposed List of Routes
- 7.1.1.) Minibus taxi-type service
- 7.1.1.1. Sterkspruit (Origin), Rustenburg (Destination) ecbrcud01122(3100K16100IN10201487)From Sterkspruit Taxi Rank join R726 via Zastron, Wepener, Hobhouse, Ladybrand, turn left via Marquard, Senekal, Arlington, Petrus Styn, Heilbron, Sasolburg, Vereeniging, Germiston, or turn left and join R709 via Tweespruit, Excelsior, Verkeerdevlei, turn right and join N1 via Winburg, Ventersburg, Kroonstad, Koppies, Vredefort, Parys, Vanderbeilpark, Foschville, Carletonville, Evaton, Nigel, Springs, Johannesburg, Krugersdorp, or join R726 via Dewetsdorp, join N8 via Bloemfontein, (off loading), via Kimberly, (off loading), or join N1 and off-ramp and via Brandfort, Theunissen, Virginia, Welkom, (off-loading), Odendaalsrus, Bothaville, Wolmaranstad, Orkney, Klerksdorp, Stilfontein, Potchefstroom, Ventersdorp, Koster, Derby to Rustenburg mines, Ziniaville, Northem and return back either way
- 7.1.1.2. Sterkspruit (Origin), Johannesburg Taxi Rank (Destination) ecbrcud0121(3100K11000Z310201486)From Sterkspruit Taxi Rank join R726 towards Zastron, Wepener, Hobhouse, Ladybrand, turn left towards Marquard, Senekal, Arlington,

Petrus Styn, Heilbron, Sasolburg, Vereeniging, via Germiston, or turn left and join R709 towards Tweespruit, Excelsior, Verkeerdevlei, turn right and join N1 towards Winburg, Ventersburg, Kroonstad, Johannesburg, or join R726 towards Ficksburg, Fouriesburg, Bethlehem, Warden, Standerton, Secunda, join N17 via Springs or join R392 via Lady Grey, join R58 via Elliot, turn left and join R56 via Maclear, Tsolo, join N2 via Qumbu, Mount Frere, Mount Ayliff or join R726 via Kerstell, Qwaqwa, Harrismith, join N3 via Escourt, Pietermaritzburg, Pinetown, or join R56 via Mount Fletcher, Matatiele, Kokstad join N2 via Durban and join N3 to Johannesburg and return either way.

- 7.1.1.3. Sterkspruit (Origin), Cape Town Taxi Rank(Cape Town) (Destination) ecbrcud0120(3100K14000WB10201485)From Sterkspruit join R392 via Aliwal North, Burgersdorp, Venterstad, Colesberg, join N1 via Hanover, Richmond, Beaufort West, or join R726 via Rouxville, Smithfield, Bethuli, or join N6 via Queenstown, Cathcart, Stutterheim, East London, or join R61 via Tarkastad, Steynsburg, Cradock, Cookhouse, Peterson, or join R58 via Barkly East, Elliot, Engcobo, join R61 via Mthatha, join N2 via Idutywa, Butterworth, join R63 via Komga, join N2 via King William's Town, Peddie, Grahamstown, Port Elizabeth, Humansdorp, Plettenbergbay, Knysna, George, or join R67 via Fort Beaufort, Adelaide, Somerset East, Graaff-Reinet, Aberdeen, Wilmore, Jourbetina, Mosselbay, Riversdale, Swellendam, Somerset West, or via Laingsburg, Worcester, Wellington, Ceres, Boland Areas, Kraaifontein, Robertson, Paarl, Stellenbosch, Bellville, Khayelitsha, Nyanga, Phillipi or join R31 via Barkly West, Danieskuil, Postmasburg, join N14 towards Upington, (off-loading), or join N12 towards Hopetown, Britstown, De Aar, join N10 towards Kakamas, Pofadder, Springbok, join N7 towards Garies, Klawer, Vredendal, Clanwilliam, Citrusdal, Calvinia, Southland, Williston, Carnavon to Cape Town and return either way.
- 7.1.1.4. Sterkspruit (Origin), Sterkspruit (Destination) ECBRCUD0116(3100K13100K100192458)From Musong, Qhoboshiyane, Tele Bridge, Hohobeng, Palmitfotein, Qhimirha, Rooiwal, St Terressa, Mbohili, Thabalisuba, turn left towards Makhethang OR from Nomlengana towards Dangershoed, Mabele, Makumsha, Bebeza, Boemplaas, turn left towards Pelandaba, Blinkana, turn back towards Majuba, Tyinindini, turn left towards Mfici, Mlamli, Kroomspruit, OR from Jozana towards Bensovale, Tienbank OR from Mdlokovana, Nkopane, Tabakoloi, Zava, Naledi, Mbonisweni, turn left towards Coville, Hercshel, turn right towards Lady Grey, Herschel Smith, Bluegums, May, Bamboespruit OR towards Ntsimekweni, Manxeba, Silindeni, OR from Reitfontein Majuba, Mlamli, Kroomspruit via Voyizana, Ngquba, Lepotsa to Sterkspruit and return either way.
- 7.1.1.5. Jozana (Senqu Rural) (Origin), Sterkspruit (Destination) ecbrcud111(320AKS3100K100047942)From Jozana to Bensovale, Tienbank, Sterkspruit and return
- 7.1.1.6. Mdlokovana (Senqu Rural) (Origin), Bamboespruit (Senqu Rural) (Destination) ecbrcud112(320AKT320AKU00047943)From Mdlokovana, Nkopane, Tabakoloi, Zava, Naledi, Mbonisweni, turn left to Coville, Hercshel, turn right to Lady Grey, back to Herschel Smith, Bluegums, May, Bamboespruit abd return.
- 7.1.1.7. Herschel AA (Senqu Rural) (Origin), Sterkspruit (Destination) ecbrcud113(32045C3100K100047945)From Herschel to Ntsimekweni, Manxeba, Silindeni, Sterkspruit and return
- 7.1.1.8. Nomlengana (Senqu Rural) (Origin), Sterkspruit (Destination) ecbrcud110(320AKR3100K100047941)From Nomlengana to Dangershoek, Mabele, Makumsha, Bebeza Boemplaas, turn left to Pelandaba, Blinkana, then back to Majuba Tyinindini, turn left to Mfici back to Majuba, Mlamli, Kroomspruit, Sterkspruit and return.

1) AOECULB153974	2) SS SOLWANDLE 5904165236082	, , ,	TERKSPRUIT, STERKSPRUIT, 9762 ITED TAXI ASSOCIATION
 4) not available 6) 	New OL	5) 1 x 15 (Seating) Gazette Number:	ukgn 3 of 2018 (08 Mar 2019)

7.1.) Proposed List of Routes

7.1.1.) Minibus taxi-type service

- 7.1.1.1. Nomlengana (Senqu Rural) (Origin), Sterkspruit (Destination) ecbrcud110(320AKR3100K100047941)From Nomlengana to Dangershoek, Mabele, Makumsha, Bebeza Boemplaas, turn left to Pelandaba, Blinkana, then back to Majuba Tyinindini, turn left to Mfici back to Majuba, Mlamli, Kroomspruit, Sterkspruit and return.
- 7.1.1.2. Herschel AA (Senqu Rural) (Origin), Sterkspruit (Destination) ecbrcud113(32045C3100K100047945)From Herschel to Ntsimekweni, Manxeba, Silindeni, Sterkspruit and return
- 7.1.1.3. Jozana (Senqu Rural) (Origin), Sterkspruit (Destination) ecbrcud111(320AKS3100K100047942)From Jozana to Bensovale, Tienbank, Sterkspruit and return
- 7.1.1.4. Mdlokovana (Senqu Rural) (Origin), Bamboespruit (Senqu Rural) (Destination) ecbrcud112(320AKT320AKU00047943)From Mdlokovana, Nkopane, Tabakoloi, Zava, Naledi, Mbonisweni, turn left to Coville, Hercshel, turn right to Lady Grey, back to Herschel Smith, Bluegums, May, Bamboespruit abd return.
- 7.1.1.5. Sterkspruit (Origin), Cape Town Taxi Rank(Cape Town) (Destination) ecbrcud0120(3100K14000WB10201485)From Sterkspruit join R392 via Aliwal North, Burgersdorp, Venterstad, Colesberg, join N1 via Hanover, Richmond, Beaufort West, or join R726 via Rouxville, Smithfield, Bethuli, or join N6 via Queenstown, Cathcart, Stutterheim, East London, or

join R61 via Tarkastad, Steynsburg, Cradock, Cookhouse, Peterson, or join R58 via Barkly East, Elliot, Engcobo, join R61 via Mthatha, join N2 via Idutywa, Butterworth, join R63 via Komga, join N2 via King William's Town, Peddie, Grahamstown, Port Elizabeth, Humansdorp, Plettenbergbay, Knysna, George, or join R67 via Fort Beaufort, Adelaide, Somerset East, Graaff-Reinet, Aberdeen, Wilmore, Jourbetina, Mosselbay, Riversdale, Swellendam, Somerset West, or via Laingsburg, Worcester, Wellington, Ceres, Boland Areas, Kraaifontein, Robertson, Paarl, Stellenbosch, Bellville, Khayelitsha, Nyanga, Phillipi or join R31 via Barkly West, Danieskuil, Postmasburg, join N14 towards Upington, (off-loading), or join N12 towards Hopetown, Britstown, De Aar, join N10 towards Kakamas, Pofadder, Springbok, join N7 towards Garies, Klawer, Vredendal, Clanwilliam, Citrusdal, Calvinia, Southland, Williston, Carnavon to Cape Town and return either way.

- 7.1.1.6. Sterkspruit (Origin), Johannesburg Taxi Rank (Destination) ecbrcud0121(3100K11000Z310201486)From Sterkspruit Taxi Rank join R726 towards Zastron, Wepener, Hobhouse, Ladybrand, turn left towards Marquard, Senekal, Arlington, Petrus Styn, Heilbron, Sasolburg, Vereeniging, via Germiston, or turn left and join R709 towards Tweespruit, Excelsior, Verkeerdevlei, turn right and join N1 towards Winburg, Ventersburg, Kroonstad, Johannesburg, or join R726 towards Ficksburg, Fouriesburg, Bethlehem, Warden, Standerton, Secunda, join N17 via Springs or join R392 via Lady Grey, join R58 via Elliot, turn left and join R56 via Maclear, Tsolo, join N2 via Qumbu, Mount Frere, Mount Ayliff or join R726 via Kerstell, Qwaqwa, Harrismith, join N3 via Escourt, Pietermaritzburg, Pinetown, or join R56 via Mount Fletcher, Matatiele, Kokstad join N2 via Durban and join N3 to Johannesburg and return either way.
- 7.1.1.7. Sterkspruit (Origin), Sterkspruit (Destination) ECBRCUD0116(3100K13100K100192458)From Musong, Qhoboshiyane, Tele Bridge, Hohobeng, Palmitfotein, Qhimirha, Rooiwal, St Terressa, Mbohili, Thabalisuba, turn left towards Makhethang OR from Nomlengana towards Dangershoed, Mabele, Makumsha, Bebeza, Boemplaas, turn left towards Pelandaba, Blinkana, turn back towards Majuba, Tyinindini, turn left towards Mfici, Mlamli, Kroomspruit, OR from Jozana towards Bensovale, Tienbank OR from Mdlokovana, Nkopane, Tabakoloi, Zava, Naledi, Mbonisweni, turn left towards Coville, Hercshel, turn right towards Lady Grey, Herschel Smith, Bluegums, May, Bamboespruit OR towards Ntsimekweni, Manxeba, Silindeni, OR from Reitfontein Majuba, Mlamli, Kroomspruit via Voyizana, Ngquba, Lepotsa to Sterkspruit and return either way.
- 7.1.1.8. Sterkspruit (Origin), Rustenburg (Destination) ecbrcud01122(3100K16100IN10201487)From Sterkspruit Taxi Rank join R726 via Zastron, Wepener, Hobhouse, Ladybrand, turn left via Marquard, Senekal, Arlington, Petrus Styn, Heilbron, Sasolburg, Vereeniging, Germiston, or turn left and join R709 via Tweespruit, Excelsior, Verkeerdevlei, turn right and join N1 via Winburg, Ventersburg, Kroonstad, Koppies, Vredefort, Parys, Vanderbeilpark, Foschville, Carletonville, Evaton, Nigel, Springs, Johannesburg, Krugersdorp, or join R726 via Dewetsdorp, join N8 via Bloemfontein, (off loading), via Kimberly, (off loading), or join N1 and off-ramp and via Brandfort, Theunissen, Virginia, Welkom, (off-loading), Odendaalsrus, Bothaville, Wolmaranstad, Orkney, Klerksdorp, Stilfontein, Potchefstroom, Ventersdorp, Koster, Derby to Rustenburg mines, Ziniaville, Northem and return back either way

1) AOECULB153977	7 2) Mzwandile David Sawule 57121258490	088) P.O. BOX 228, STERKSPRUIT, STERKSPRUIT, 9762
		HERSCHEL UNITED TAXI ASSOCIATION
not available	New OL	5) 1 x 14 (Seating)
6)		Gazette Number: ukgn 3 of 2018 (08 Mar 2019)

7.1.) Proposed List of Routes

7.1.1.) Minibus taxi-type service

- 7.1.1.1. Sterkspruit (Origin), Rustenburg (Destination) ecbrcud01122(3100K16100IN10201487)From Sterkspruit Taxi Rank join R726 via Zastron, Wepener, Hobhouse, Ladybrand, turn left via Marquard, Senekal, Arlington, Petrus Styn, Heilbron, Sasolburg, Vereeniging, Germiston, or turn left and join R709 via Tweespruit, Excelsior, Verkeerdevlei, turn right and join N1 via Winburg, Ventersburg, Kroonstad, Koppies, Vredefort, Parys, Vanderbeilpark, Foschville, Carletonville, Evaton, Nigel, Springs, Johannesburg, Krugersdorp, or join R726 via Dewetsdorp, join N8 via Bloemfontein, (off loading), via Kimberly, (off loading), or join N1 and off-ramp and via Brandfort, Theunissen, Virginia, Welkom, (off-loading), Odendaalsrus, Bothaville, Wolmaranstad, Orkney, Klerksdorp, Stilfontein, Potchefstroom, Ventersdorp, Koster, Derby to Rustenburg mines, Ziniaville, Northem and return back either way
- 7.1.1.2. Sterkspruit (Origin), Cape Town Taxi Rank(Cape Town) (Destination) ecbrcud0120(3100K14000WB10201485)From Sterkspruit join R392 via Aliwal North, Burgersdorp, Venterstad, Colesberg, join N1 via Hanover, Richmond, Beaufort West, or join R726 via Rouxville, Smithfield, Bethuli, or join N6 via Queenstown, Cathcart, Stutterheim, East London, or join R61 via Tarkastad, Steynsburg, Cradock, Cookhouse, Peterson, or join R58 via Barkly East, Elliot, Engcobo, join R61 via Mthatha, join N2 via Idutywa, Butterworth, join R63 via Komga, join N2 via King William's Town, Peddie, Grahamstown, Port Elizabeth, Humansdorp, Plettenbergbay, Knysna, George, or join R67 via Fort Beaufort, Adelaide, Somerset East, Graaff-Reinet, Aberdeen, Wilmore, Jourbetina, Mosselbay, Riversdale, Swellendam, Somerset West, or via Laingsburg, Worcester, Wellington, Ceres, Boland Areas, Kraaifontein, Robertson, Paarl, Stellenbosch, Bellville, Khayelitsha, Nyanga, Phillipi or join R31 via Barkly West, Danieskuil, Postmasburg, join N14 towards Upington, (off-loading), or join N12 towards Hopetown, Britstown, De Aar, join N10 towards Kakamas, Pofadder, Springbok, join N7 towards Garies, Klawer, Vredendal, Clanwilliam, Citrusdal, Calvinia, Southland, Williston, Carnavon to Cape Town and return either way.

7.1.1.3. Sterkspruit (Origin), Sterkspruit (Destination) - ECBRCUD0116(3100K13100K100192458)From Musong, Qhoboshiyane,

Tele Bridge, Hohobeng, Palmitfotein, Qhimirha, Rooiwal, St Terressa, Mbohili, Thabalisuba, turn left towards Makhethang OR from Nomlengana towards Dangershoed, Mabele, Makumsha, Bebeza, Boemplaas, turn left towards Pelandaba, Blinkana, turn back towards Majuba, Tyinindini, turn left towards Mfici, Mlamli, Kroomspruit, OR from Jozana towards Bensovale, Tienbank OR from Mdlokovana, Nkopane, Tabakoloi, Zava, Naledi, Mbonisweni, turn left towards Coville, Hercshel, turn right towards Lady Grey, Herschel Smith, Bluegums, May, Bamboespruit OR towards Ntsimekweni, Manxeba, Silindeni, OR from Reitfontein Majuba, Mlamli, Kroomspruit via Voyizana, Ngquba, Lepotsa to Sterkspruit and return either way.

- 7.1.1.4. Sterkspruit (Origin), Johannesburg Taxi Rank (Destination) ecbrcud0121(3100K11000Z310201486)From Sterkspruit Taxi Rank join R726 towards Zastron, Wepener, Hobhouse, Ladybrand, turn left towards Marquard, Senekal, Arlington, Petrus Styn, Heilbron, Sasolburg, Vereeniging, via Germiston, or turn left and join R709 towards Tweespruit, Excelsior, Verkeerdevlei, turn right and join N1 towards Winburg, Ventersburg, Kroonstad, Johannesburg, or join R726 towards Ficksburg, Fouriesburg, Bethlehem, Warden, Standerton, Secunda, join N17 via Springs or join R392 via Lady Grey, join R58 via Elliot, turn left and join R56 via Maclear, Tsolo, join N2 via Qumbu, Mount Frere, Mount Ayliff or join R726 via Kerstell, Qwaqwa, Harrismith, join N3 via Escourt, Pietermaritzburg, Pinetown, or join R56 via Mount Fletcher, Matatiele, Kokstad join N2 via Durban and join N3 to Johannesburg and return either way.
- 7.1.1.5. Mdlokovana (Senqu Rural) (Origin), Bamboespruit (Senqu Rural) (Destination) ecbrcud112(320AKT320AKU00047943)From Mdlokovana, Nkopane, Tabakoloi, Zava, Naledi, Mbonisweni, turn left to Coville, Hercshel, turn right to Lady Grey, back to Herschel Smith, Bluegums, May, Bamboespruit abd return.
- 7.1.1.6. Jozana (Senqu Rural) (Origin), Sterkspruit (Destination) ecbrcud111(320AKS3100K100047942)From Jozana to Bensovale, Tienbank, Sterkspruit and return
- 7.1.1.7. Herschel AA (Senqu Rural) (Origin), Sterkspruit (Destination) ecbrcud113(32045C3100K100047945)From Herschel to Ntsimekweni, Manxeba, Silindeni, Sterkspruit and return
- 7.1.1.8. Nomlengana (Senqu Rural) (Origin), Sterkspruit (Destination) ecbrcud110(320AKR3100K100047941)From Nomlengana to Dangershoek, Mabele, Makumsha, Bebeza Boemplaas, turn left to Pelandaba, Blinkana, then back to Majuba Tyinindini, turn left to Mfici back to Majuba, Mlamli, Kroomspruit, Sterkspruit and return.

1) AOECULB15397	8 2) MOTLOKOA JOSEPH LEBAKA 5805135791082	 1223 BLOCK G, ALIWAL NORTH, ALIWAL NORTH, 9750 Aliwal North Taxi Association
 4) not available 6) 	New OL	5) 1 x 15 (Seating) Gazette Number: ukgn 3 of 2018 (08 Mar 2019)

- 7.1.) Proposed List of Routes
- 7.1.1.) Minibus taxi-type service
- 7.1.1.1. Aliwal North (Origin), Aliwal North (Destination) ecbrcud001(31000D31000D00046267)From authorized Aliwal North Rank to Hilton, Dukathole, Radio Hot Springs and Abaview and return.
- 7.1.1.2. Joe Gqabi District Municipality (Origin), Aliwal North (Destination) ecbrcud00011(3100RU31000D00207557)From Joe Gqabi,Area 13, Hilton,Hot Springs, Uberview to Aliwal North taxi rank.
- 7.1.1.3. Aliwal North (Origin), Durban Taxi Rank (Destination) ecbrcud00098(31000D20018410207548)From Aliwal North taxi rank, join N6 to Rouxville, join R26 Zastron, Wepenaar, Hobhouse, Lady-Brand, drop and pick up, Clocolan, Ficksburg, Fourisburg, Bethelehem, drop and pick up, join N5, to Harrismith, drop and pick up, join N3, Escort, Howick, Pietermaritzburg, Pinetown, drop and pick up, to Durban, taxi rank, drop and pick up, or join R56, Maclear, MtFletcher, Matatiele, join N2, Kokstad, Harding, Weber, Port Shepstone, drop and pick up, or join N6, Rouxville, Bethulie, Burgersdorp, Molteno, Dordreght, Indwe, Elliot, Ugie, Tsolo, drop and pick up, or join N2, Qumbu, MT.Frere, Mt.Ayliff, Xopo, Richmond, to Durban taxi rank, drop and pick up and return on the same route
- 7.1.1.4. Aliwal North (Origin), Rustenburg Taxi Rank(Rustenburg) (Destination) ecbrcud00099(31000D6000YJ10207553)From Aliwal North taxi rank, join R726 via Zastron, Wepenaar,Hobhouse, Lady Brand, Clocolan,Ficksburg, Bethelhem drop and pickup, join N4 Warden, Frankford, Villiers,Harmanus, to Johannesburg drop and pickup, or Standerton Secunda drop and pickup,or turn left via Marquard, Senekal, Pietersrus, Heilbron,Sasolburg, Verneeging drop and pickup, Germiston drop and pickp,or turn right and join R709,via Tweedespruit Excelsior, Verkeedevlei, turn left, and join N1 via Winburg,Ventesburg drop and pickup,Kroonstad drop and pickup,Koppies, Vredefort, Parys, Vanderbylpark,Foscherville, Carltonville drop and pickup,via Evaton, Nigel, Springs, Johannesburg,proceed to Pretoria drop and pickup,via Polokwane,Seshego,Messina,Join R71 to Tzaneen, drop and pickup,via Krugersdorp or join R726 via Dewensdorp join N8 to Bloemfoentein drop and pickup, Ventersdorp, Korster, Derby,to Rustenburg mines drop and pickup,kack either way,or From Aliwal North via Rouxville, Smithfield,Reddersburg, Bloemfontein drop and pickup, join N8, Thaba-Nchu, join NR702 or join N1 Ventersburg,Kroonstad,drop and pickup,proceed to Johannesburg Park-station rank drop and pickup,proceed to Rustenburg taxi rank drop and pickup, and return on the same route

- 7.1.1.5. Aliwal North (Origin), Elliot (Elliot) (Destination) ecbrcud00096(31000D32030210207252)From Aliwal North taxi rank to Molteno, proceed to Burghesdorp, Indwe, Elliot taxi rank drop and pickup and return on the same route.
- 7.1.1.6. Aliwal North (Origin), Cape Town Taxi Rank(Cape Town) (Destination) ecbrcud00010(31000D4000WB10207554)From Aliwal North TaxiRank join R392via Burghersdorp, Venterstad, Colesburg, join N9 Middleburg,drop and pick up or join N10,De-Aar, Brits-town, Priska, Mardale, Upington,drop and pickup, or join N14 to Kuruman,Fryburg,join R726 or join N18 Gaborone,drop and pick up, or join N1 via Hanover,Richmond, Beaufortwest, drop and pick up, or join R726, Rouxville, Smithfield,Bethulie, drop and pick up,or join N6,via Queenstown, Cathcarth,Stutterheim,Esat London,drop and pick up,or join R61,via Tarkastad, Steynsburg,Middleburg,Cradock,drop and pick up,Cookhouse, Petersen, or join R58,via Barkly East, Elliot, drop and pick up, Engcobo, join R61 via Umtata,drop and pick up, Grahamstown,drop and pick up,Port Elizabeth,drop and pick up,Humansdorp, Plettenburg Bay, Knysna, George, drop and pick up,or join R67, via Fort Beafort, drop and pick up,Adelaide,Somerset East, or join Graafreinet, Aberdeen,Willmore, Joubetina, Mosselbay,Riversdale, Swellendam,Caledon,Grabou,Strant,Somerset East,drop and pick up,Somerset West,or Lainsburg,Worcester, Paarl, Wellington,Stellenbosch, Ceres,drop and pick up,Boland Areas, Kreei Fontein, drop and pick up,Bellville, Khayelitsha, Nyanga drop and pick up, Wynburg,Houtbay,Fishoek,Phillip,drop and pick up,Malberry, Hermanus, Gangsbaai,to Cape Town,drop and pick up, amd return with the same route
- 7.1.1.7. Aliwal North (Origin), Queenstown (Destination) ecbrcud004(31000D3100HT10046271)From authorized Aliwal North Rank, along N6 to authorized Queenstown Rank and return.
- 7.1.1.8. Aliwal North (Origin), Sterkspruit AA (Senqu Rural) (Destination) ecbrcud00095(31000D3202M910207251)From Aliwal North taxi rank proceed to Rouxville, Zastron, drop and pickup,proceed to Sterkspruit taxi rank,drop and pickup and return on the same route.

1) AOECULB15398	80 2) MNCIMBI CHIEF CATA 5306125259	0813) 227 PHAKA SREET, ZWIDE LOCATION, STEYNSBURG, 5920 STEYNSBURG TAXI	
		ASSOCIATION	
4) not available	New OL	5) 1 x 6 (Seating)	
6)		Gazette Number: ukgn 3 of 2018 (08 Mar 2019))

7.1.) Proposed List of Routes

- 7.1.1.) Minibus taxi-type service
- 7.1.1.1. Steynsburg (Origin), Queenstown (Destination) ecbrcud065(3100K33100HT10046357)From authorized Steynsburg Rank, along R56, along R397 via Sterkstroom, join N6 to authorized Queenstown Rank and return.
- 7.1.1.2. Steynsburg (Origin), Barkly East (Destination) ecbrcud072(3100K331000U10046365)From authorized Steynsburg Rank, along R56 to Dordrecht, along R392 to authorized Barkly East Rank and return.
- 7.1.1.3. Steynsburg (Origin), Grahamstown (Destination) ecbrcud078(3100K331006E10046372)From authorized Steynsburg Rank, along R56, along R390 to Cradock, along N10 to Addo, along N2 to authorized Grahamstown Rank and return.
- 7.1.1.4. Steynsburg (Origin), Port Elizabeth (Destination) ecbrcud079(3100K33100NP10046373)From authorized Steynsburg Rank, along R56, along R390 to Cradock, along N10 to Addo, along N2 to authorized Port Elizabeth Rank and return.
- 7.1.1.5. Steynsburg (Origin), Umtata (Destination) ecbrcud089(3100K33100L110046383)From authorized Steynsburg Rank, along R56, join N6 via Queenstown, join R61, along Tsomo and Nqamakwe Road to N2, along N2 to authorized Umtata Rank and return.
- 7.1.1.6. Steynsburg Manyano Taxi Rank (Origin), Mdantsane Taxi Rank (Destination) ecbrcud0902(3001M730014X10246977)From authorized Steynsburg Taxi Rank along R56 via Molteno and Sterkstroom, join N6 via Queenstown to North East Expressway, Beacon Bay, along Fitzpatrick Road to authorized East London Taxi Rank, off Ioad and pick and return, or from Steynsburg Taxi Rank along R56, join N6 to Stutterheim, aong authorized King William's Town Taxi Rank, off Ioad and pick up and return, or along N2 to Fort Jackson, turn off along Mdantsane assess road to Mdantsane Taxi Rank, off Ioad and pick up and return the same route.
- 7.1.1.7. Steynsburg Manyano Taxi Rank (Origin), Cape Town Taxi Rank(Cape Town) (Destination) ecbrcud0903(3001M74000WB10246978)From authorized Steynsburg Taxi Rank via Middleburg Cape, join N9 to Graaffreinet, via Arbedeen along R61 to Beaufortwest or other way to Willowmore Taxi Rank, offload, pick up, to Oudtshoorn, take N2, off ramp to George, Swelledam, Hermanus to Gugulethu Taxi Rank, drop off and pick up, or from Steynsburg along Hofmeyer, Cradock, Cookhouse, Peterson to Port Elizabeth in Njoli, drop off and pick up, join N2 to Humansdorp, Tsitsikamma, Plettenbergbay, Knysna, George, Swellendam, Hermanus, Somerset West, Strand, Ceres, Wellington, Bolland Areas, join Durban Street, off-rump, take R300 to Bellville Taxi Rank, drop off and pick up, or join off ramp take R300 via N2 to Khayelitsha Taxi Rank of off ramp R300 via Bucheffsquary to Gugulethu and Nyanga Taxi

Rank, or off ramp via N2 to Vanguard Drive to Langa Taxi Rank, drop off and pick up and return or Steynsburg Taxi Rank along R58 via Venterstad to Colesburg, join N1 to Hanover, Richmond, Three Siters, Beaufort West, (refreshments) proceed to Paarl via Platenkloof, join R300 to Cape Town Station Taxi Rank, drop off and pick up and return on the same routes.

7.1.1.8. Steynsburg Manyano Taxi Rank (Origin), Johannesburg Taxi Rank (Destination) -

ecbrcud0907(3001M71000Z310246992)From authorized Steynsburg Taxi Rank, along R56, join R58 to Burgersdorp or join R58 to Venterstad, bypass Gariepdam, join N1 to Sprinfontein, Edenburg to Bloemfontein, take Church Street to Bastin Square Taxi Rank, drop off and pick up, take Deisville, Boschoff to Kimberley Taxi Rank (main street) drop off pick up, join N12 to Johannesburg, join M1 North, take off ramp to Smith Street towards Wanderers Park Station Taxi Rank, drop off and pick up and return, or from Steynsburg Taxi Rank along R56, join R58 to Burgersdorp, Aliwal North, join N6 to Rousville, Smithfield, Reddersburg to Bloemfontein, take Church Street towards Bastin Square Taxi Rank, drop off and pick up, join N1 to Winburg, Ventersburg, Kroonstad to Johannesburg, take M1 North off-ramp to Smith Street to Wanderers Parkstation Taxi Rank drop off and pick up and return the same route.

5) 1 x 15 (Seating)

Gazette Number: ukgn 3 of 2018 (08 Mar 2019)

- 1) AOECULB153982 2) BONGINKOSI THESHWA 7409026008082 P.O BOX 24, MACLEAR, MACLEAR, 5480 Maclear Taxi Association
- 4) LECULB85855 Amendment of Route

6)

7.1.) Proposed List of Routes

7.1.1.) Minibus taxi-type service

- 7.1.1.1. Maclear (Origin), Ugie (Destination) ecbrcud050(3100CE3100L800046332)From Maclear Rank, along R396, join R56 to Ugie Rank and return.
- 7.1.1.2. Maclear (Origin), Mount Fletcher (Destination) ecbrcud051(3100CE3100EH00046333)From Maclear Rank, along R396, join R56 to Mount Fletcher and return.
- 7.1.1.3. Maclear (Origin), Elliot (Destination) ecbrcud052(3100CE31005410046334)From Maclear Rank, along R396, join R56 to Elliot Rank and return.
- 7.1.1.4. Maclear (Origin), Tsolo (Destination) ecbrcud053(3100CE3100L010046336)From Maclear Rank, along R396 to Tsolo and return.
- 7.1.1.5. Maclear (Origin), Maclear (Destination) ecbrcud0064(3100CE3100CE00201477)From Maclear Taxi Rank via Mdeni, Hlankomo, Tsitsana, Koloni, Magedla, Katkop, Chavy Chase, Kete-kete, Ngxaxha, Goekge, or from Maclear via Drayini, Ramatiya, Ngqayi, Diphini, Nyango, Maladini, Hlangalane, Upper Khohlopo, or from Maclear via Ntokozweni, Ugie Location, New Rest, Robern Island, Dunuda, Bhekela, Takalane, Bholeni, Ngcembu, Gqaqhala, Mbidlane, or from Maclear via Hopedale, Ngcele, Ntywenka, Somerville, St Augustine, Mncwangele, Mbonisweni and return either way on the same route.
- 7.1.1.6. Maclear Taxi Rank (Origin), Cape Town Taxi Rank(Cape Town) (Destination) ecbrcud0062(30014C4000WB10201474)From Maclear Taxi Rank join R56 via Ugie, Elliot, Dordrecht, Molteno, Steynsburg, Middleburg, Hanover, join N1 via Richmond, Three-Sisters, or via Cala, Lady-Frere, Queenstown, Tarkastad, Cradock, join N10 towards Graaff-Reinet, Aberdeen, Beaufort-West, join N1 via Prince Albert, Laingsburg, Touws-River, Ceres, Worcester, Paarl, Bellville, Strand, or via Engcobo, join R61 via Tsomo, Ngqamakwe, or via Tsolo, join N2 via Mthatha, Idutywa, Butterworth, join R63 via Komga, take N2 via King William's Town, Alice, Fort Beaufort, Adelaide, Bedford, Cookhouse, Somerset-East, Pearston, or join N2 via Ndabakazi, East London, join R72 via Port Alfred, Alexandria, join N2 via Port Elizabeth, Humansdorp, Plettenbergbay, Knysna, George, Mosselbay, Albertina, Riversonderend, Caledon, Boitriver, Grabouw, Somerset West, Khayelitsha, or via Hermanus along R320 along N2 join R60 via Ashton, Robertson to Cape Town Taxi Rank and return either way on the same route.
- 7.1.1.7. Maclear Taxi Rank (Origin), Durban Taxi Rank (Destination) ecbrcud0063(30014C20018410201475)From Maclear Taxi Rank, via Tsolo join N2 via Qumbu, Mount Frere, Mount Ayliff, Kokstad, Harding, Port-Shepstone, Umzinto, Amanzimtoti, Isipingo, or join R56 via Umzimkhulu, Ixopo, Richmond, Pietermaritzburg, Greytown, Dundee, Vryheid, join R34 via Empangeni to Durban Taxi Rank and return either way on the same route.
- 7.1.1.8. Maclear Taxi Rank (Origin), Johannesburg Taxi Rank (Destination) ecbrcud0061(30014C1000Z310201471)From Maclear Taxi Rank join R56 via Ugie, Elliot, Barkly East, Lady Grey, Aliwal North, join N6 via Smithfield, Redersburg, join N1 via Bloemfontein, Ventersdorp, Kroonstad, Vereeniging, or via Sterkspruit, Zastron, Wepener, join R26 via Hobhouse, Lady-Brand, Clocolan, Winburg, Senekal, Lindley, join R57 via Hilbrow, join R34 via Frankfort, join N3 via Villiers, Meyerton, or via Brandfort, join R30 via Theunissen, Virginia, Welkom, Odendaalsrus, Bothaville, Orkney, Klerksdorp, Potchefstroom, Fochville, Carletonville, Rustenburg, join R510 via Thabazimbi, Makopane, Polokwane, join N1 or via Mount Fletcher, Matatiele, Kokstad, Franklin, Underberg, Bulwer, join N3 via Howick, Mooi River, Escourt, Harrismith, Warden, Cornelia to Johannesburg Taxi Rank and return either way on the same route.

- 7.2.) Current List of Routes
- 7.2.1.) Minibus taxi-type service
- 7.2.1.1. Maclear Taxi Rank (Origin), Johannesburg Taxi Rank (Destination) ecbrcud0061(30014C1000Z310201471)From Maclear Taxi Rank join R56 via Ugie, Elliot, Barkly East, Lady Grey, Aliwal North, join N6 via Smithfield, Redersburg, join N1 via Bloemfontein, Ventersdorp, Kroonstad, Vereeniging, or via Sterkspruit, Zastron, Wepener, join R26 via Hobhouse, Lady-Brand, Clocolan, Winburg, Senekal, Lindley, join R57 via Hilbrow, join R34 via Frankfort, join N3 via Villiers, Meyerton, or via Brandfort, join R30 via Theunissen, Virginia, Welkom, Odendaalsrus, Bothaville, Orkney, Klerksdorp, Potchefstroom, Fochville, Carletonville, Rustenburg, join R510 via Thabazimbi, Makopane, Polokwane, join N1 or via Mount Fletcher, Matatiele, Kokstad, Franklin, Underberg, Bulwer, join N3 via Howick, Mooi River, Escourt, Harrismith, Warden, Cornelia to Johannesburg Taxi Rank and return either way on the same route.
- 7.2.1.2. Maclear Taxi Rank (Origin), Durban Taxi Rank (Destination) ecbrcud0063(30014C20018410201475)From Maclear Taxi Rank, via Tsolo join N2 via Qumbu, Mount Frere, Mount Ayliff, Kokstad, Harding, Port-Shepstone, Umzinto, Amanzimtoti, Isipingo, or join R56 via Umzimkhulu, Ixopo, Richmond, Pietermaritzburg, Greytown, Dundee, Vryheid, join R34 via Empangeni to Durban Taxi Rank and return either way on the same route.
- 7.2.1.3. Maclear (Origin), Maclear (Destination) ecbrcud0064(3100CE3100CE00201477)From Maclear Taxi Rank via Mdeni, Hlankomo, Tsitsana, Koloni, Magedla, Katkop, Chavy Chase, Kete-kete, Ngxaxha, Goekge, or from Maclear via Drayini, Ramatiya, Ngqayi, Diphini, Nyango, Maladini, Hlangalane, Upper Khohlopo, or from Maclear via Ntokozweni, Ugie Location, New Rest, Robern Island, Dunuda, Bhekela, Takalane, Bholeni, Ngcembu, Gqaqhala, Mbidlane, or from Maclear via Hopedale, Ngcele, Ntywenka, Somerville, St Augustine, Mncwangele, Mbonisweni and return either way on the same route.

1) AOECULB153983 2) Lolwethu construction & projects 2007/058227/23	3) P. O. Box 419, Sterkspruit, Sterkspruit, 9762
 4) not available New OL 6) 	5) 1 x 22 (Seating) Gazette Number: ukgn 3 of 2018 (08 Mar 2019)
7.1.) Proposed List of Routes	

7.1.1.) Scheduled service

- 7.1.1.1. Sterkspruit (Origin), Cape Town CBD (City of Cape Town) (Destination) ecbrcudbusr0047(3100K14209SS10150595)Persons and their personal effects on a particular bus route from Sterkspruit bus rank to Herschel R392, Aliwal North, Burgersdorp, Venterstad, Nevalsport, join N1 to Colesburg, Richmond, Threesisters, Beaufort west, Leeugamka, Prince Albart, Laingsburg, Touwsriver, De Doorns, Worcester, Paarl join R300 bus rank to Joe Gqabi (Cape Town) and return via the same route.
- 7.1.2.) Charter service
- 7.1.2.1. Sterkspruit (Origin), Sterkspruit (Destination) ecbrcudchar0004(3100K13100K100131364)The conveyence of persons and their personal effects on pre-arranged trips from Sterkspruit to points within the boundaries of South Africa and return

1) AOECULB153986 2) Lungisile Bodla 7105075451088	 3336 Thembisa Location, Burgersdorp, Burgersdorp, 9744
4) not available New OL	5) 1 x 6 (Seating)
6)	Gazette Number: ukgn 3 of 2018 (08 Mar 2019)

7.1.) Proposed List of Routes

7.1.1.) Staff service

7.1.1.1. Mzamomhle (Burgersdorp) (Origin), Burgersdorp (Destination) - ECBRCUDUS003(32044O31002C00165389)The conveyance of Persons and their Personal effects from Mzamomhle location to Burgersdorp Hospital and return.

7.1.2.1. Burgersdorp (Origin), Burgersdorp (Destination) - ecbrcudle088(31002C31002C00154227)Conveyance of learners and educators and their personal effects from Thembisa location (BURGERSDORP), via Mzamomhle location to Eureka location Mzimkhulu primary school, Burgersdorp primary school and Yoluntu Educare and back as per attached contract/s.

7.1.3.) Charter service

^{7.1.2.)} Scholar Transport

- 7.1.3.1. Burgersdorp (Origin), Burgersdorp (Destination) ecbrcudchar0073(31002C31002C00196475)The conveyence of persons and their personal effects on pre-arranged trips from Burgersdorp to points within RSA and return, subject to specified conditions.
- 1) AOECULB154025 2) AI MBOBO 6401085898082

4) not available New OL

6)

 P O BOX 261, STERKSPRUIT, STERKSPRUIT, 9762 HERSCHEL UNITED TAXI ASSOCIATION
 1 x 15 (Seating)
 Gazette Number: ukgn 3 of 2018 (08 Mar 2019)

7.1.) Proposed List of Routes

- 7.1.1.) Minibus taxi-type service
- 7.1.1.1. Sterkspruit (Origin), Rustenburg (Destination) ecbrcud01122(3100K16100IN10201487)From Sterkspruit Taxi Rank join R726 via Zastron, Wepener, Hobhouse, Ladybrand, turn left via Marquard, Senekal, Arlington, Petrus Styn, Heilbron, Sasolburg, Vereeniging, Germiston, or turn left and join R709 via Tweespruit, Excelsior, Verkeerdevlei, turn right and join N1 via Winburg, Ventersburg, Kroonstad, Koppies, Vredefort, Parys, Vanderbeilpark, Foschville, Carletonville, Evaton, Nigel, Springs, Johannesburg, Krugersdorp, or join R726 via Dewetsdorp, join N8 via Bloemfontein, (off loading), via Kimberly, (off loading), or join N1 and off-ramp and via Brandfort, Theunissen, Virginia, Welkom, (off-loading), Odendaalsrus, Bothaville, Wolmaranstad, Orkney, Klerksdorp, Stilfontein, Potchefstroom, Ventersdorp, Koster, Derby to Rustenburg mines, Ziniaville, Northem and return back either way
- 7.1.1.2. Sterkspruit (Origin), Johannesburg Taxi Rank (Destination) ecbrcud0121(3100K11000Z310201486)From Sterkspruit Taxi Rank join R726 towards Zastron, Wepener, Hobhouse, Ladybrand, turn left towards Marquard, Senekal, Arlington, Petrus Styn, Heilbron, Sasolburg, Vereeniging, via Germiston, or turn left and join R709 towards Tweespruit, Excelsior, Verkeerdevlei, turn right and join N1 towards Winburg, Ventersburg, Kroonstad, Johannesburg, or join R726 towards Ficksburg, Fouriesburg, Bethlehem, Warden, Standerton, Secunda, join N17 via Springs or join R392 via Lady Grey, join R58 via Elliot, turn left and join R56 via Maclear, Tsolo, join N2 via Qumbu, Mount Frere, Mount Ayliff or join R726 via Kerstell, Qwaqwa, Harrismith, join N3 via Escourt, Pietermaritzburg, Pinetown, or join R56 via Mount Fletcher, Matatiele, Kokstad join N2 via Durban and join N3 to Johannesburg and return either way.
- 7.1.1.3. Sterkspruit (Origin), Cape Town Taxi Rank(Cape Town) (Destination) ecbrcud0120(3100K14000WB10201485)From Sterkspruit join R392 via Aliwal North, Burgersdorp, Venterstad, Colesberg, join N1 via Hanover, Richmond, Beaufort West, or join R726 via Rouxville, Smithfield, Bethuli, or join N6 via Queenstown, Cathcart, Stutterheim, East London, or join R61 via Tarkastad, Steynsburg, Cradock, Cookhouse, Peterson, or join R58 via Barkly East, Elliot, Engcobo, join R61 via Mthatha, join N2 via Idutywa, Butterworth, join R63 via Komga, join N2 via King William's Town, Peddie, Grahamstown, Port Elizabeth, Humansdorp, Plettenbergbay, Knysna, George, or join R67 via Fort Beaufort, Adelaide, Somerset East, Graaff-Reinet, Aberdeen, Wilmore, Jourbetina, Mosselbay, Riversdale, Swellendam, Somerset West, or via Laingsburg, Worcester, Wellington, Ceres, Boland Areas, Kraaifontein, Robertson, Paarl, Stellenbosch, Bellville, Khayelitsha, Nyanga, Phillipi or join R31 via Barkly West, Danieskuil, Postmasburg, join N14 towards Upington, (off-loading), or join N12 towards Hopetown, Britstown, De Aar, join N10 towards Kakamas, Pofadder, Springbok, join N7 towards Garies, Klawer, Vredendal, Clanwilliam, Citrusdal, Calvinia, Southland, Williston, Carnavon to Cape Town and return either way.
- 7.1.1.4. Mdlokovana (Senqu Rural) (Origin), Bamboespruit (Senqu Rural) (Destination) ecbrcud112(320AKT320AKU00047943)From Mdlokovana, Nkopane, Tabakoloi, Zava, Naledi, Mbonisweni, turn left to Coville, Hercshel, turn right to Lady Grey, back to Herschel Smith, Bluegums, May, Bamboespruit abd return.
- 7.1.1.5. Herschel AA (Senqu Rural) (Origin), Sterkspruit (Destination) ecbrcud113(32045C3100K100047945)From Herschel to Ntsimekweni, Manxeba, Silindeni, Sterkspruit and return
- 7.1.1.6. Sterkspruit (Origin), Sterkspruit (Destination) ECBRCUD0116(3100K13100K100192458)From Musong, Qhoboshiyane, Tele Bridge, Hohobeng, Palmitfotein, Qhimirha, Rooiwal, St Terressa, Mbohili, Thabalisuba, turn left towards Makhethang OR from Nomlengana towards Dangershoed, Mabele, Makumsha, Bebeza, Boemplaas, turn left towards Pelandaba, Blinkana, turn back towards Majuba, Tyinindini, turn left towards Mfici, Mlamli, Kroomspruit, OR from Jozana towards Bensovale, Tienbank OR from Mdlokovana, Nkopane, Tabakoloi, Zava, Naledi, Mbonisweni, turn left towards Coville, Hercshel, turn right towards Lady Grey, Herschel Smith, Bluegums, May, Bamboespruit OR towards Ntsimekweni, Manxeba, Silindeni, OR from Reitfontein Majuba, Mlamli, Kroomspruit via Voyizana, Ngquba, Lepotsa to Sterkspruit and return either way.
- 7.1.1.7. Nomlengana (Senqu Rural) (Origin), Sterkspruit (Destination) ecbrcud110(320AKR3100K100047941)From Nomlengana to Dangershoek, Mabele, Makumsha, Bebeza Boemplaas, turn left to Pelandaba, Blinkana, then back to Majuba Tyinindini, turn left to Mfici back to Majuba, Mlamli, Kroomspruit, Sterkspruit and return.
- 7.1.1.8. Jozana (Senqu Rural) (Origin), Sterkspruit (Destination) ecbrcud111(320AKS3100K100047942)From Jozana to Bensovale, Tienbank, Sterkspruit and return

5) 1 x 15 (Seating)

- 1) AOECULB154026 2) Nobelungu Nonkunzi 6201220717084 3) 545 Kroomspruit, Sterkspruit, Sterkspruit, 9762
- 4) not available New OL

6)

6)

- 7.1.) Proposed List of Routes
- 7.1.1.) Scholar Transport
- 7.1.1.1. Senqu Rural (Origin), Sterkspruit (Destination) ecbrcudle026(3100JA3100K100136599)Conveyance of learners and educators and their personal effects from Kwa Ngquba and Kroomspruit(Sterkspruit area) to Sterkspruit (Kwa Nomzamo school) and coloured school Tapuleng and Tienbank
- 7.1.2.) Charter service
- 7.1.2.1. Sterkspruit (Origin), Sterkspruit (Destination) ecbrcudchar0004(3100K13100K100131364)The conveyence of persons and their personal effects on pre-arranged trips from Sterkspruit to points within the boundaries of South Africa and return
- 1) AOECULB1540272) Tholamanene Mkontwana 8608265972085P. O. Box 72, Sterkspruit, Sterkspruit, 97624) not availableNew OL5) 1 x 13 (Seating)
 - Gazette Number: ukgn 3 of 2018 (08 Mar 2019)

Gazette Number: ukgn 3 of 2018 (08 Mar 2019)

- 7.1.) Proposed List of Routes
- 7.1.1.) Scholar Transport
- 7.1.1.1. Sterkspruit (Origin), Lady Grey (Destination) ecbrcudle077(3100K13100BD00152851)Conveyance of learners and educators and their personal effects from Sterkspruit (Senqu Local Municipality) via Ebenezer Nyathi Senior Secondary School to Lady Grey Arts Academy School and back as per attached contract/s.
- 7.1.2.) Charter service
- 7.1.2.1. Sterkspruit (Origin), Sterkspruit (Destination) ecbrcudchar0004(3100K13100K100131364)The conveyence of persons and their personal effects on pre-arranged trips from Sterkspruit to points within the boundaries of South Africa and return

1) AOECULB154416	3 2) FLORENCE BULELWA MAJANGAZA 5809190193085	 P.O. BOX 27, MACLEAR, MACLEAR, 5480 Maclea Taxi Association 	r
 4) not available 6) 	New OL	5) 1 x 15 (Seating) Gazette Number: ukgn 3 of 2018 (08 Mar 2019)	

- 7.1.) Proposed List of Routes
- 7.1.1.) Minibus taxi-type service
- 7.1.1.1. Maclear (Origin), Elliot (Destination) ecbrcud052(3100CE31005410046334)From Maclear Rank, along R396, join R56 to Elliot Rank and return.
- 7.1.1.2. Maclear (Origin), Ugie (Destination) ecbrcud050(3100CE3100L800046332)From Maclear Rank, along R396, join R56 to Ugie Rank and return.
- 7.1.1.3. Maclear (Origin), Mount Fletcher (Destination) ecbrcud051(3100CE3100EH00046333)From Maclear Rank, along R396, join R56 to Mount Fletcher and return.
- 7.1.1.4. Maclear (Origin), Tsolo (Destination) ecbrcud053(3100CE3100L010046336)From Maclear Rank, along R396 to Tsolo and return.
- 7.1.1.5. Maclear (Origin), Maclear (Destination) ecbrcud0064(3100CE3100CE00201477)From Maclear Taxi Rank via Mdeni, Hlankomo, Tsitsana, Koloni, Magedla, Katkop, Chavy Chase, Kete-kete, Ngxaxha, Goekge, or from Maclear via Drayini, Ramatiya, Ngqayi, Diphini, Nyango, Maladini, Hlangalane, Upper Khohlopo, or from Maclear via Ntokozweni, Ugie Location, New Rest, Robern Island, Dunuda, Bhekela, Takalane, Bholeni, Ngcembu, Gqaqhala, Mbidlane, or from Maclear via Hopedale, Ngcele, Ntywenka, Somerville, St Augustine, Mncwangele, Mbonisweni and return either way on the same route.
- 7.1.1.6. Maclear Taxi Rank (Origin), Johannesburg Taxi Rank (Destination) ecbrcud0061(30014C1000Z310201471)From Maclear Taxi Rank join R56 via Ugie, Elliot, Barkly East, Lady Grey, Aliwal North, join N6 via Smithfield, Redersburg, join

N1 via Bloemfontein, Ventersdorp, Kroonstad, Vereeniging, or via Sterkspruit, Zastron, Wepener, join R26 via Hobhouse, Lady-Brand, Clocolan, Winburg, Senekal, Lindley, join R57 via Hilbrow, join R34 via Frankfort, join N3 via Villiers, Meyerton, or via Brandfort, join R30 via Theunissen, Virginia, Welkom, Odendaalsrus, Bothaville, Orkney, Klerksdorp, Potchefstroom, Fochville, Carletonville, Rustenburg, join R510 via Thabazimbi, Makopane, Polokwane, join N1 or via Mount Fletcher, Matatiele, Kokstad, Franklin, Underberg, Bulwer, join N3 via Howick, Mooi River, Escourt, Harrismith, Warden, Cornelia to Johannesburg Taxi Rank and return either way on the same route.

7.1.1.7. Maclear Taxi Rank (Origin), Cape Town Taxi Rank(Cape Town) (Destination) -

ecbrcud0062(30014C4000WB10201474)From Maclear Taxi Rank join R56 via Ugie, Elliot, Dordrecht, Molteno, Steynsburg, Middleburg, Hanover, join N1 via Richmond, Three-Sisters, or via Cala, Lady-Frere, Queenstown, Tarkastad, Cradock, join N10 towards Graaff-Reinet, Aberdeen, Beaufort-West, join N1 via Prince Albert, Laingsburg, Touws-River, Ceres, Worcester, Paarl, Bellville, Strand, or via Engcobo, join R61 via Tsomo, Ngqamakwe, or via Tsolo, join N2 via Mthatha, Idutywa, Butterworth, join R63 via Komga, take N2 via King William's Town, Alice, Fort Beaufort, Adelaide, Bedford, Cookhouse, Somerset-East, Pearston, or join N2 via Ndabakazi, East London, join R72 via Port Alfred, Alexandria, join N2 via Port Elizabeth, Humansdorp, Plettenbergbay, Knysna, George, Mosselbay, Albertina, Riversdale, Heideberg, Swellendam, Riversonderend, Caledon, Boitriver, Grabouw, Somerset West, Khayelitsha, or via Hermanus along R320 along N2 join R60 via Ashton, Robertson to Cape Town Taxi Rank and return either way on the same route.

7.1.1.8. Maclear Taxi Rank (Origin), Durban Taxi Rank (Destination) - ecbrcud0063(30014C20018410201475)From Maclear Taxi Rank, via Tsolo join N2 via Qumbu, Mount Frere, Mount Ayliff, Kokstad, Harding, Port-Shepstone, Umzinto, Amanzimtoti, Isipingo, or join R56 via Umzimkhulu, Ixopo, Richmond, Pietermaritzburg, Greytown, Dundee, Vryheid, join R34 via Empangeni to Durban Taxi Rank and return either way on the same route.

1) AOECULB154417 2) Benzani Samson Sikhunana	3) PO Box 4, Palmietfontein, Sterkspruit, 9762
5903045944089	HERSCHEL UNITED TAXI ASSOCIATION
4) not available New OL6)	5) 1 x 15 (Seating) Gazette Number: ukgn 3 of 2018 (08 Mar 2019)

- 7.1.) Proposed List of Routes
- 7.1.1.) Minibus taxi-type service
- 7.1.1.1. Sterkspruit (Origin), Cape Town Taxi Rank(Cape Town) (Destination) ecbrcud0120(3100K14000WB10201485)From Sterkspruit join R392 via Aliwal North, Burgersdorp, Venterstad, Colesberg, join N1 via Hanover, Richmond, Beaufort West, or join R726 via Rouxville, Smithfield, Bethuli, or join N6 via Queenstown, Cathcart, Stutterheim, East London, or join R61 via Tarkastad, Steynsburg, Cradock, Cookhouse, Peterson, or join R58 via Barkly East, Elliot, Engcobo, join R61 via Mthatha, join N2 via Idutywa, Butterworth, join R63 via Komga, join N2 via King William's Town, Peddie, Grahamstown, Port Elizabeth, Humansdorp, Plettenbergbay, Knysna, George, or join R67 via Fort Beaufort, Adelaide, Somerset East, Graaff-Reinet, Aberdeen, Wilmore, Jourbetina, Mosselbay, Riversdale, Swellendam, Somerset West, or via Laingsburg, Worcester, Wellington, Ceres, Boland Areas, Kraaifontein, Robertson, Paarl, Stellenbosch, Bellville, Khayelitsha, Nyanga, Phillipi or join R31 via Barkly West, Danieskuil, Postmasburg, join N14 towards Upington, (off-loading), or join N12 towards Hopetown, Britstown, De Aar, join N10 towards Kakamas, Pofadder, Springbok, join N7 towards Garies, Klawer, Vredendal, Clanwilliam, Citrusdal, Calvinia, Southland, Williston, Carnavon to Cape Town and return either way.
- 7.1.1.2. Sterkspruit (Origin), Johannesburg Taxi Rank (Destination) ecbrcud0121(3100K11000Z310201486)From Sterkspruit Taxi Rank join R726 towards Zastron, Wepener, Hobhouse, Ladybrand, turn left towards Marquard, Senekal, Arlington, Petrus Styn, Heilbron, Sasolburg, Vereeniging, via Germiston, or turn left and join R709 towards Tweespruit, Excelsior, Verkeerdevlei, turn right and join N1 towards Winburg, Ventersburg, Kroonstad, Johannesburg, or join R726 towards Ficksburg, Fouriesburg, Bethlehem, Warden, Standerton, Secunda, join N17 via Springs or join R392 via Lady Grey, join R58 via Elliot, turn left and join R56 via Maclear, Tsolo, join N2 via Qumbu, Mount Frere, Mount Ayliff or join R726 via Kerstell, Qwaqwa, Harrismith, join N3 via Escourt, Pietermaritzburg, Pinetown, or join R56 via Mount Fletcher, Matatiele, Kokstad join N2 via Durban and join N3 to Johannesburg and return either way.
- 7.1.1.3. Sterkspruit (Origin), Rustenburg (Destination) ecbrcud01122(3100K16100IN10201487)From Sterkspruit Taxi Rank join R726 via Zastron, Wepener, Hobhouse, Ladybrand, turn left via Marquard, Senekal, Arlington, Petrus Styn, Heilbron, Sasolburg, Vereeniging, Germiston, or turn left and join R709 via Tweespruit, Excelsior, Verkeerdevlei, turn right and join N1 via Winburg, Ventersburg, Kroonstad, Koppies, Vredefort, Parys, Vanderbeilpark, Foschville, Carletonville, Evaton, Nigel, Springs, Johannesburg, Krugersdorp, or join R726 via Dewetsdorp, join N8 via Bloemfontein, (off loading), via Kimberly, (off loading), or join N1 and off-ramp and via Brandfort, Theunissen, Virginia, Welkom, (off-loading), Odendaalsrus, Bothaville, Wolmaranstad, Orkney, Klerksdorp, Stilfontein, Potchefstroom, Ventersdorp, Koster, Derby to Rustenburg mines, Ziniaville, Northem and return back either way
- 7.1.1.4. Jozana (Senqu Rural) (Origin), Sterkspruit (Destination) ecbrcud111(320AKS3100K100047942)From Jozana to Bensovale, Tienbank, Sterkspruit and return
- 7.1.1.5. Nomlengana (Senqu Rural) (Origin), Sterkspruit (Destination) ecbrcud110(320AKR3100K100047941)From Nomlengana to Dangershoek, Mabele, Makumsha, Bebeza Boemplaas, turn left to Pelandaba, Blinkana, then back to Majuba Tyinindini, turn left to Mfici back to Majuba, Mlamli, Kroomspruit, Sterkspruit and return.

- 7.1.1.6. Mdlokovana (Senqu Rural) (Origin), Bamboespruit (Senqu Rural) (Destination) ecbrcud112(320AKT320AKU00047943)From Mdlokovana, Nkopane, Tabakoloi, Zava, Naledi, Mbonisweni, turn left to Coville, Hercshel, turn right to Lady Grey, back to Herschel Smith, Bluegums, May, Bamboespruit abd return.
- 7.1.1.7. Herschel AA (Senqu Rural) (Origin), Sterkspruit (Destination) ecbrcud113(32045C3100K100047945)From Herschel to Ntsimekweni, Manxeba, Silindeni, Sterkspruit and return
- 7.1.1.8. Sterkspruit (Origin), Sterkspruit (Destination) ECBRCUD0116(3100K13100K100192458)From Musong, Qhoboshiyane, Tele Bridge, Hohobeng, Palmitfotein, Qhimirha, Rooiwal, St Terressa, Mbohili, Thabalisuba, turn left towards Makhethang OR from Nomlengana towards Dangershoed, Mabele, Makumsha, Bebeza, Boemplaas, turn left towards Pelandaba, Blinkana, turn back towards Majuba, Tyinindini, turn left towards Mfici, Mlamli, Kroomspruit, OR from Jozana towards Bensovale, Tienbank OR from Mdlokovana, Nkopane, Tabakoloi, Zava, Naledi, Mbonisweni, turn left towards Coville, Hercshel, turn right towards Lady Grey, Herschel Smith, Bluegums, May, Bamboespruit OR towards Ntsimekweni, Manxeba, Silindeni, OR from Reitfontein Majuba, Mlamli, Kroomspruit via Voyizana, Ngquba, Lepotsa to Sterkspruit and return either way.

1) AOECULB154420	2) Nkosinathi Mnyameni 8408126014080	3) 365 Nquba villa	ge, Sterkspruit, Sterkspruit, 9762
not available	New OL	5) 1 x 13 (Seating)	
6)		Gazette Number:	ukgn 3 of 2018 (08 Mar 2019)

7.1.) Proposed List of Routes

7.1.1.) Charter service

7.1.1.1. Sterkspruit (Origin), Sterkspruit (Destination) - ecbrcudchar0004(3100K13100K100131364)The conveyence of persons and their personal effects on pre-arranged trips from Sterkspruit to points within the boundaries of South Africa and return

1) AOECULB154423 2) L. SONTI 8811175577081

4) LECULB78717 Amendment of Route

3) P.O. BOX 27, MACLEAR, MACLEAR, 5480 Maclear Taxi Association
5) 1 x 15 (Seating)
Gazette Number: ukgn 3 of 2018 (08 Mar 2019)

6)

7.1.) Proposed List of Routes

7.1.1.) Minibus taxi-type service

- 7.1.1.1. Maclear (Origin), Maclear (Destination) ecbrcud049(3100CE3100CE00046331)From Maclear Rank, along unmarked gravel roads to Tsitsana, Ramatiya, Goji, Mdeni, Ngqayi and Mdakana Villages and return.
- 7.1.1.2. Maclear (Origin), Ugie (Destination) ecbrcud050(3100CE3100L800046332)From Maclear Rank, along R396, join R56 to Ugie Rank and return.
- 7.1.1.3. Maclear (Origin), Tsolo (Destination) ecbrcud053(3100CE3100L010046336)From Maclear Rank, along R396 to Tsolo and return.
- 7.1.1.4. Maclear (Origin), Cape Town CBD (City of Cape Town) (Destination) ecbrcud054(3100CE4209SS10046337)From Maclear Rank, along R396, along R56 via Molteno, join N9 to Aberdeen, along R61 to Beaufort West, along N1 via Laingsburg to authorized Cape Town Rank and return.
- 7.1.1.5. Maclear (Origin), Cape Town CBD (City of Cape Town) (Destination) ecbrcud055(3100CE4209SS10046338)From Maclear Rank, along R396, along R56 via Molteno, join via Aberdeen and Willowmore, join N12 to George, along N2 via Mossel Bay and Somerset West to authorized Cape Town Rank and return.
- 7.1.1.6. Maclear (Origin), Cape Town CBD (City of Cape Town) (Destination) ecbrcud056(3100CE4209SS10046339)From Maclear Rank, along R396 via Tsolo, join N2 via Butterworth to East London, along R72 via Port Alfred, join N2 via Port Elizabeth and Somerset West to authorized Cape Town Rank and return.
- 7.1.1.7. Maclear (Origin), Welkom (Destination) ecbrcud057(3100CE7100MF10046340)From Maclear Rank, along R396, along R56 to Elliot, along R58 via Lady Grey to Aliwal North, along N6, join N1 bypassing Bloemfontein, join R73 to Virginia, along R30 to authorized Welkom Rank and return.
- 7.1.1.8. Maclear (Origin), Johannesburg Other (Johannesburg South) (Destination) ecbrcud058(3100CE12059J10046342)From Maclear Rank, along R396, along R56 to Elliot, along R58 via Lady Grey to Aliwal North, along N6, join N1 bypassing Bloemfontein, join R73 to Virginia, along R30 via Welkom to Klerksdorp, along N12 via Potchefstroom to authorized Johannesburg Rank and return.

- 7.1.1.9. Maclear (Origin), Johannesburg Other (Johannesburg South) (Destination) ecbrcud059(3100CE12059J10046343)From Maclear Rank, along R396, along R56 to Elliot, along R58 via Lady Grey to Aliwal North, along N6, join N1 bypassing Bloemfontein, join R73 to Virginia, along R30 to Welkom, along R34 to Kroonstad, along N1 to authorized Johannesburg Rank and return.
- 7.1.1.1 Maclear (Origin), Durban Metro (Destination) ecbrcud060(3100CE21004R10046344)From Maclear Rank, along R396 via Tsolo, join N2 via Umtata and Port Shepstone to authorized Durban Rank and return.
- 7.1.1.1 Maclear (Origin), Mount Fletcher (Destination) ecbrcud051(3100CE3100EH00046333)From Maclear Rank, along R396, join R56 to Mount Fletcher and return.
- 7.1.1.1 Maclear (Origin), Elliot (Destination) ecbrcud052(3100CE31005410046334)From Maclear Rank, along R396, join R56 to Elliot Rank and return.
- 7.1.1.1 Maclear (Origin), Maclear (Destination) ecbrcud0064(3100CE3100CE00201477)From Maclear Taxi Rank via Mdeni, Hlankomo, Tsitsana, Koloni, Magedla, Katkop, Chavy Chase, Kete-kete, Ngxaxha, Goekge, or from Maclear via Drayini, Ramatiya, Ngqayi, Diphini, Nyango, Maladini, Hlangalane, Upper Khohlopo, or from Maclear via Ntokozweni, Ugie Location, New Rest, Robern Island, Dunuda, Bhekela, Takalane, Bholeni, Ngcembu, Gqaqhala, Mbidlane, or from Maclear via Hopedale, Ngcele, Ntywenka, Somerville, St Augustine, Mncwangele, Mbonisweni and return either way on the same route.
- 7.1.1.1 Maclear Taxi Rank (Origin), Durban Taxi Rank (Destination) ecbrcud0063(30014C20018410201475)From Maclear Taxi Rank, via Tsolo join N2 via Qumbu, Mount Frere, Mount Ayliff, Kokstad, Harding, Port-Shepstone, Umzinto, Amanzimtoti, Isipingo, or join R56 via Umzimkhulu, Ixopo, Richmond, Pietermaritzburg, Greytown, Dundee, Vryheid, join R34 via Empangeni to Durban Taxi Rank and return either way on the same route.
- 7.1.1.1 Maclear Taxi Rank (Origin), Johannesburg Taxi Rank (Destination) ecbrcud0065(30014C1000Z310209114)From Maclear Taxi Rank join R56 via Ugie, Elliot, Barkly East, Lady Grey, Aliwal North, join N6 from Queenstown via Smithfield, Redesburg, join N1 via Bloemfontein, drop off, Ventersdorp, Kroonstad, Vereeniging, or via Sterkspruit, Zastron, Wepener, join R26 via Hobhouse, Lady Brand, Clocolan, Windburg, Senekal, Lindley, join R57 via Hillbrow, join R34 via Frankfort, join N3 via Villiers, Meyerton, or via Brandfort, join R30 via Theunissen, Virginia, Welkom, Odendaalsrus, Bothaville, Orkney, Klerksdorp, Potchefstroom, Foschiville, Carletonville, Rustenburg, join R510 via Thabazimbi, Makopane, Polokwane, jon N1 or via Mount Fletcher, Matatiele, Kokstad, Franlin, Underberg, Bulwer, join N3 via Howick, Mooi River, Escourt, Harrismith, Warden, Cornelia to Johannesburg Taxi Rank, drop off and pick up and return on either way on the sam route.
- 7.1.1.1 Maclear Taxi Rank (Origin), Durban Taxi Rank (Destination) ecbrcud0066(30014C20018410209115)From Maclear Taxi Rank via Tsolo join N2 via Qumbu, Mount Frere, Mount Ayliff, Kokstad, Harding, Port Shepstone, Umzinto, Amanzimtoti, Isipingo, or join R56 Umzimkhulu, Ixopo, Richmond, Pietermaritzburg, Greytown, Dundee, Vryheid, join R34 via Empangeni to Durban Taxi Rank drop off and pick up and return either way on the same route.
- 7.1.1.1 Maclear Taxi Rank (Origin), Johannesburg Taxi Rank (Destination) ecbrcud0061(30014C1000Z310201471)From Maclear Taxi Rank join R56 via Ugie, Elliot, Barkly East, Lady Grey, Aliwal North, join N6 via Smithfield, Redersburg, join N1 via Bloemfontein, Ventersdorp, Kroonstad, Vereeniging, or via Sterkspruit, Zastron, Wepener, join R26 via Hobhouse, Lady-Brand, Clocolan, Winburg, Senekal, Lindley, join R57 via Hilbrow, join R34 via Frankfort, join N3 via Villiers, Meyerton, or via Brandfort, join R30 via Theunissen, Virginia, Welkom, Odendaalsrus, Bothaville, Orkney, Klerksdorp, Potchefstroom, Fochville, Carletonville, Rustenburg, join R510 via Thabazimbi, Makopane, Polokwane, join N1 or via Mount Fletcher, Matatiele, Kokstad, Franklin, Underberg, Bulwer, join N3 via Howick, Mooi River, Escourt, Harrismith, Warden, Cornelia to Johannesburg Taxi Rank and return either way on the same route.
- 7.1.1.1 Maclear Taxi Rank (Origin), Cape Town Taxi Rank(Cape Town) (Destination)
 - ecbrcud0062(30014C4000WB10201474)From Maclear Taxi Rank join R56 via Ugie, Elliot, Dordrecht, Molteno, Steynsburg, Middleburg, Hanover, join N1 via Richmond, Three-Sisters, or via Cala, Lady-Frere, Queenstown, Tarkastad, Cradock, join N10 towards Graaff-Reinet, Aberdeen, Beaufort-West, join N1 via Prince Albert, Laingsburg, Touws-River, Ceres, Worcester, Paarl, Bellville, Strand, or via Engcobo, join R61 via Tsomo, Ngqamakwe, or via Tsolo, join N2 via Mthatha, Idutywa, Butterworth, join R63 via Komga, take N2 via King William's Town, Alice, Fort Beaufort, Adelaide, Bedford, Cookhouse, Somerset-East, Pearston, or join N2 via Ndabakazi, East London, join R72 via Port Alfred, Alexandria, join N2 via Port Elizabeth, Humansdorp, Plettenbergbay, Knysna, George, Mosselbay, Albertina, Riversdale, Heideberg, Swellendam, Riversonderend, Caledon, Boitriver, Grabouw, Somerset West, Khayelitsha, or via Hermanus along R320 along N2 join R60 via Ashton, Robertson to Cape Town Taxi Rank and return either way on the same route.
- 7.2.) Current List of Routes
- 7.2.1.) Minibus taxi-type service
- 7.2.1.1. Maclear Taxi Rank (Origin), Johannesburg Taxi Rank (Destination) ecbrcud0061(30014C1000Z310201471)From Maclear Taxi Rank join R56 via Ugie, Elliot, Barkly East, Lady Grey, Aliwal North, join N6 via Smithfield, Redersburg, join N1 via Bloemfontein, Ventersdorp, Kroonstad, Vereeniging, or via Sterkspruit, Zastron, Wepener, join R26 via Hobhouse,

Lady-Brand, Clocolan, Winburg, Senekal, Lindley, join R57 via Hilbrow, join R34 via Frankfort, join N3 via Villiers, Meyerton, or via Brandfort, join R30 via Theunissen, Virginia, Welkom, Odendaalsrus, Bothaville, Orkney, Klerksdorp, Potchefstroom, Fochville, Carletonville, Rustenburg, join R510 via Thabazimbi, Makopane, Polokwane, join N1 or via Mount Fletcher, Matatiele, Kokstad, Franklin, Underberg, Bulwer, join N3 via Howick, Mooi River, Escourt, Harrismith, Warden, Cornelia to Johannesburg Taxi Rank and return either way on the same route.

- 7.2.1.2. Maclear Taxi Rank (Origin), Durban Taxi Rank (Destination) ecbrcud0063(30014C20018410201475)From Maclear Taxi Rank, via Tsolo join N2 via Qumbu, Mount Frere, Mount Ayliff, Kokstad, Harding, Port-Shepstone, Umzinto, Amanzimtoti, Isipingo, or join R56 via Umzimkhulu, Ixopo, Richmond, Pietermaritzburg, Greytown, Dundee, Vryheid, join R34 via Empangeni to Durban Taxi Rank and return either way on the same route.
- 7.2.1.3. Maclear (Origin), Maclear (Destination) ecbrcud0064(3100CE3100CE00201477)From Maclear Taxi Rank via Mdeni, Hlankomo, Tsitsana, Koloni, Magedla, Katkop, Chavy Chase, Kete-kete, Ngxaxha, Goekge, or from Maclear via Drayini, Ramatiya, Ngqayi, Diphini, Nyango, Maladini, Hlangalane, Upper Khohlopo, or from Maclear via Ntokozweni, Ugie Location, New Rest, Robern Island, Dunuda, Bhekela, Takalane, Bholeni, Ngcembu, Gqaqhala, Mbidlane, or from Maclear via Hopedale, Ngcele, Ntywenka, Somerville, St Augustine, Mncwangele, Mbonisweni and return either way on the same route.
- 7.2.1.4. Maclear (Origin), Tsolo (Destination) ecbrcud053(3100CE3100L010046336)From Maclear Rank, along R396 to Tsolo and return.
- 7.2.1.5. Maclear (Origin), Cape Town CBD (City of Cape Town) (Destination) ecbrcud054(3100CE4209SS10046337)From Maclear Rank, along R396, along R56 via Molteno, join N9 to Aberdeen, along R61 to Beaufort West, along N1 via Laingsburg to authorized Cape Town Rank and return.
- 7.2.1.6. Maclear (Origin), Cape Town CBD (City of Cape Town) (Destination) ecbrcud055(3100CE4209SS10046338)From Maclear Rank, along R396, along R56 via Molteno, join via Aberdeen and Willowmore, join N12 to George, along N2 via Mossel Bay and Somerset West to authorized Cape Town Rank and return.
- 7.2.1.7. Maclear (Origin), Cape Town CBD (City of Cape Town) (Destination) ecbrcud056(3100CE4209SS10046339)From Maclear Rank, along R396 via Tsolo, join N2 via Butterworth to East London, along R72 via Port Alfred, join N2 via Port Elizabeth and Somerset West to authorized Cape Town Rank and return.
- 7.2.1.8. Maclear (Origin), Welkom (Destination) ecbrcud057(3100CE7100MF10046340)From Maclear Rank, along R396, along R56 to Elliot, along R58 via Lady Grey to Aliwal North, along N6, join N1 bypassing Bloemfontein, join R73 to Virginia, along R30 to authorized Welkom Rank and return.
- 7.2.1.9. Maclear (Origin), Johannesburg Other (Johannesburg South) (Destination) ecbrcud058(3100CE12059J10046342)From Maclear Rank, along R396, along R56 to Elliot, along R58 via Lady Grey to Aliwal North, along N6, join N1 bypassing Bloemfontein, join R73 to Virginia, along R30 via Welkom to Klerksdorp, along N12 via Potchefstroom to authorized Johannesburg Rank and return.
- 7.2.1.1 Maclear (Origin), Johannesburg Other (Johannesburg South) (Destination) ecbrcud059(3100CE12059J10046343)From Maclear Rank, along R396, along R56 to Elliot, along R58 via Lady Grey to Aliwal North, along N6, join N1 bypassing Bloemfontein, join R73 to Virginia, along R30 to Welkom, along R34 to Kroonstad, along N1 to authorized Johannesburg Rank and return.
- 7.2.1.1 Maclear (Origin), Durban Metro (Destination) ecbrcud060(3100CE21004R10046344)From Maclear Rank, along R396 via Tsolo, join N2 via Umtata and Port Shepstone to authorized Durban Rank and return.
- 7.2.1.1 Maclear (Origin), Mount Fletcher (Destination) ecbrcud051(3100CE3100EH00046333)From Maclear Rank, along R396, join R56 to Mount Fletcher and return.
- 7.2.1.1 Maclear (Origin), Elliot (Destination) ecbrcud052(3100CE31005410046334)From Maclear Rank, along R396, join R56 to Elliot Rank and return.
- 7.2.1.1 Maclear Taxi Rank (Origin), Johannesburg Taxi Rank (Destination) ecbrcud0065(30014C1000Z310209114)From Maclear Taxi Rank join R56 via Ugie, Elliot, Barkly East, Lady Grey, Aliwal North, join N6 from Queenstown via Smithfield, Redesburg, join N1 via Bloemfontein, drop off, Ventersdorp, Kroonstad, Vereeniging, or via Sterkspruit, Zastron, Wepener, join R26 via Hobhouse, Lady Brand, Clocolan, Windburg, Senekal, Lindley, join R57 via Hillbrow, join R34 via Frankfort, join N3 via Villiers, Meyerton, or via Brandfort, join R30 via Theunissen, Virginia, Welkom, Odendaalsrus, Bothaville, Orkney, Klerksdorp, Potchefstroom, Foschiville, Carletonville, Rustenburg, join R510 via Thabazimbi, Makopane, Polokwane, jon N1 or via Mount Fletcher, Matatiele, Kokstad, Franlin, Underberg, Bulwer, join N3 via Howick, Mooi River, Escourt, Harrismith, Warden, Cornelia to Johannesburg Taxi Rank, drop off and pick up and return on either way on the sam route.
- 7.2.1.1 Maclear Taxi Rank (Origin), Durban Taxi Rank (Destination) ecbrcud0066(30014C20018410209115)From Maclear Taxi Rank via Tsolo join N2 via Qumbu, Mount Frere, Mount Ayliff, Kokstad, Harding, Port Shepstone, Umzinto, Amanzimtoti, Isipingo, or join R56 Umzimkhulu, Ixopo, Richmond, Pietermaritzburg, Greytown, Dundee, Vryheid, join R34 via

Empangeni to Durban Taxi Rank drop off and pick up and return either way on the same route.

- 7.2.1.1 Maclear (Origin), Maclear (Destination) ecbrcud049(3100CE3100CE00046331)From Maclear Rank, along unmarked gravel roads to Tsitsana, Ramatiya, Goji, Mdeni, Ngqayi and Mdakana Villages and return.
- 7.2.1.1 Maclear (Origin), Ugie (Destination) ecbrcud050(3100CE3100L800046332)From Maclear Rank, along R396, join R56 to Ugie Rank and return.

1) AOECULB154472	2 2) RICHARD GCOBANI NOMBEWU 7406095341089	 BOX 27, MACLEAR, MACLEAR, 5480 Maclear Taxi Association
 4) not available 6) 	New OL	5) 1 x 15 (Seating) Gazette Number: ukgn 3 of 2018 (08 Mar 2019)

- 7.1.) Proposed List of Routes
- 7.1.1.) Minibus taxi-type service
- 7.1.1.1. Maclear Taxi Rank (Origin), Johannesburg Taxi Rank (Destination) ecbrcud0061(30014C1000Z310201471)From Maclear Taxi Rank join R56 via Ugie, Elliot, Barkly East, Lady Grey, Aliwal North, join N6 via Smithfield, Redersburg, join N1 via Bloemfontein, Ventersdorp, Kroonstad, Vereeniging, or via Sterkspruit, Zastron, Wepener, join R26 via Hobhouse, Lady-Brand, Clocolan, Winburg, Senekal, Lindley, join R57 via Hilbrow, join R34 via Frankfort, join N3 via Villiers, Meyerton, or via Brandfort, join R30 via Theunissen, Virginia, Welkom, Odendaalsrus, Bothaville, Orkney, Klerksdorp, Potchefstroom, Fochville, Carletonville, Rustenburg, join R510 via Thabazimbi, Makopane, Polokwane, join N1 or via Mount Fletcher, Matatiele, Kokstad, Franklin, Underberg, Bulwer, join N3 via Howick, Mooi River, Escourt, Harrismith, Warden, Cornelia to Johannesburg Taxi Rank and return either way on the same route.
- 7.1.1.2. Maclear Taxi Rank (Origin), Cape Town Taxi Rank(Cape Town) (Destination) ecbrcud0062(30014C4000WB10201474)From Maclear Taxi Rank join R56 via Ugie, Elliot, Dordrecht, Molteno, Steynsburg, Middleburg, Hanover, join N1 via Richmond, Three-Sisters, or via Cala, Lady-Frere, Queenstown, Tarkastad, Cradock, join N10 towards Graaff-Reinet, Aberdeen, Beaufort-West, join N1 via Prince Albert, Laingsburg, Touws-River, Ceres, Worcester, Paarl, Bellville, Strand, or via Engcobo, join R61 via Tsomo, Ngqamakwe, or via Tsolo, join N2 via Mthatha, Idutywa, Butterworth, join R63 via Komga, take N2 via King William's Town, Alice, Fort Beaufort, Adelaide, Bedford, Cookhouse, Somerset-East, Pearston, or join N2 via Ndabakazi, East London, join R72 via Port Alfred, Alexandria, join N2 via Port Elizabeth, Humansdorp, Plettenbergbay, Knysna, George, Mosselbay, Albertina, Riversdale, Heideberg, Swellendam, Riversonderend, Caledon, Boitriver, Grabouw, Somerset West, Khayelitsha, or via Hermanus along R320 along N2 join R60 via Ashton, Robertson to Cape Town Taxi Rank and return either way on the same route.
- 7.1.1.3. Maclear Taxi Rank (Origin), Durban Taxi Rank (Destination) ecbrcud0063(30014C20018410201475)From Maclear Taxi Rank, via Tsolo join N2 via Qumbu, Mount Frere, Mount Ayliff, Kokstad, Harding, Port-Shepstone, Umzinto, Amanzimtoti, Isipingo, or join R56 via Umzimkhulu, Ixopo, Richmond, Pietermaritzburg, Greytown, Dundee, Vryheid, join R34 via Empangeni to Durban Taxi Rank and return either way on the same route.
- 7.1.1.4. Maclear (Origin), Ugie (Destination) ecbrcud050(3100CE3100L800046332)From Maclear Rank, along R396, join R56 to Ugie Rank and return.
- 7.1.1.5. Maclear (Origin), Elliot (Destination) ecbrcud052(3100CE31005410046334)From Maclear Rank, along R396, join R56 to Elliot Rank and return.
- 7.1.1.6. Maclear (Origin), Mount Fletcher (Destination) ecbrcud051(3100CE3100EH00046333)From Maclear Rank, along R396, join R56 to Mount Fletcher and return.
- 7.1.1.7. Maclear (Origin), Maclear (Destination) ecbrcud0064(3100CE3100CE00201477)From Maclear Taxi Rank via Mdeni, Hlankomo, Tsitsana, Koloni, Magedla, Katkop, Chavy Chase, Kete-kete, Ngxaxha, Goekge, or from Maclear via Drayini, Ramatiya, Ngqayi, Diphini, Nyango, Maladini, Hlangalane, Upper Khohlopo, or from Maclear via Ntokozweni, Ugie Location, New Rest, Robern Island, Dunuda, Bhekela, Takalane, Bholeni, Ngcembu, Gqaqhala, Mbidlane, or from Maclear via Hopedale, Ngcele, Ntywenka, Somerville, St Augustine, Mncwangele, Mbonisweni and return either way on the same route.
- 7.1.1.8. Maclear (Origin), Tsolo (Destination) ecbrcud053(3100CE3100L010046336)From Maclear Rank, along R396 to Tsolo and return.

1) AOECULB154623 2) THOBEKA THUSANI 60092	250578080 3) P.O. BOX 27, MACLEAR, MACLEAR, 5480 Maclear
	Taxi Association
4) LECULB76204 Transfer of OL	5) 1 x 14 (Seating)
6)	Gazette Number: ukgn 3 of 2018 (08 Mar 2019)

7.1.) Proposed List of Routes

7.1.1.) Minibus taxi-type service

- 7.1.1.1. Maclear (Origin), Tsolo (Destination) ecbrcud053(3100CE3100L010046336)From Maclear Rank, along R396 to Tsolo and return.
- 7.1.1.2. Maclear (Origin), Elliot (Destination) ecbrcud052(3100CE31005410046334)From Maclear Rank, along R396, join R56 to Elliot Rank and return.
- 7.1.1.3. Maclear (Origin), Ugie (Destination) ecbrcud050(3100CE3100L800046332)From Maclear Rank, along R396, join R56 to Ugie Rank and return.
- 7.1.1.4. Maclear (Origin), Mount Fletcher (Destination) ecbrcud051(3100CE3100EH00046333)From Maclear Rank, along R396, join R56 to Mount Fletcher and return.
- 7.1.1.5. Maclear Taxi Rank (Origin), Johannesburg Taxi Rank (Destination) ecbrcud0061(30014C1000Z310201471)From Maclear Taxi Rank join R56 via Ugie, Elliot, Barkly East, Lady Grey, Aliwal North, join N6 via Smithfield, Redersburg, join N1 via Bloemfontein, Ventersdorp, Kroonstad, Vereeniging, or via Sterkspruit, Zastron, Wepener, join R26 via Hobhouse, Lady-Brand, Clocolan, Winburg, Senekal, Lindley, join R57 via Hilbrow, join R34 via Frankfort, join N3 via Villiers, Meyerton, or via Brandfort, join R30 via Theunissen, Virginia, Welkom, Odendaalsrus, Bothaville, Orkney, Klerksdorp, Potchefstroom, Fochville, Carletonville, Rustenburg, join R510 via Thabazimbi, Makopane, Polokwane, join N1 or via Mount Fletcher, Matatiele, Kokstad, Franklin, Underberg, Bulwer, join N3 via Howick, Mooi River, Escourt, Harrismith, Warden, Cornelia to Johannesburg Taxi Rank and return either way on the same route.

1) AOECULB154731	2) AKHONA NTHAKO 8601175475083	3) S 971 KHWEZI 9755	NALEDI, LADY GREY, LADY GREY,
 4) not available 6) 	New OL	5) 1 x 15 (Seating) Gazette Number:	ukgn 3 of 2018 (08 Mar 2019)
7.1.) Proposed List o 7.1.1.) Scheduled se			

- 7.1.1.1. Lady Grey (Origin), Bloemfontein (Destination) ecbrcudbusr0065(1100BD71001G10309433)Conveyance of passenger and their personal effects from Lady grey, join R56 to Aliwal north drop off and pick up,Rouxville drop off and pick up,Smithfield drop off and pick up, Smithfield drop off and pick up,Reddersburg drop off and pick up to Bloemfontein join church street,drop off and pick up at Hoffman Square proceed to Bloemfontein Station drop and pick up and return same route.
- 7.1.2.) Charter service
- 7.1.2.1. Lady Grey (Origin), Lady Grey (Destination) ecbrcudchar0042(3100BD3100BD00149895)The conveyance of persons and their personal effects on a pre-arranged trip from Lady Grey (Senqu Local Municipality) on pre-arranged trips to points within the boundries of RSA and return with the same persons via same route, subject to specified conditions.

1) AOECULB154760 2) JOLISA-KOTA CONSTRUCTION & TRADING PTY LTD 2014/020808/07 4) not available New OL 6)	 3) 421052 Gauta street, Makhetheng village, STERKSPRUIT, 9762 5) 1 x 15 (Seating) Gazette Number: ukgn 3 of 2018 (08 Mar 2019)
7.1.) Proposed List of Routes7.1.1.) Charter service	

7.1.1.1. Sterkspruit (Origin), Sterkspruit (Destination) - ecbrcudchar0004(3100K13100K100131364)The conveyence of persons and their personal effects on pre-arranged trips from Sterkspruit to points within the boundaries of South Africa and return

1) AOECULB154774	2) KHULILE NOMBEWU 7206115639086	 3) NKALWENI A/A Taxi Association 	
4) not available	New OL	5) 1 x 14 (Seating)	
6)		, (0,	ukgn 3 of 2018 (08 Mar 2019)
7.1.) Proposed List of	of Routes		

7.1.1.) Minibus taxi-type service

- 7.1.1.1. Joe Gqabi District Municipality (Origin), Aliwal North (Destination) ecbrcud00011(3100RU31000D00207557)From Joe Ggabi, Area 13, Hilton, Hot Springs, Uberview to Aliwal North taxi rank.
- 7.1.1.2. Aliwal North (Origin), Sterkspruit AA (Sengu Rural) (Destination) ecbrcud00095(31000D3202M910207251)From Aliwal North taxi rank proceed to Rouxville, Zastron, drop and pickup, proceed to Sterkspruit taxi rank, drop and pickup and return on the same route.
- 7.1.1.3. Aliwal North (Origin), Elliot (Elliot) (Destination) ecbrcud00096(31000D32030210207252) From Aliwal North taxi rank to Molteno, proceed to Burghesdorp, Indwe, Elliot taxi rank drop and pickup and return on the same route.
- 7.1.1.4. Aliwal North (Origin), Durban Taxi Rank (Destination) ecbrcud00098(31000D20018410207548)From Aliwal North taxi rank, join N6 to Rouxville, join R26 Zastron, Wepenaar, Hobhouse, Lady-Brand, drop and pick up, Clocolan, Ficksburg, Fourisburg, Bethelehem, drop and pick up, join N5, to Harrismith, drop and pick up, join N3, Escort, Howick, Pietermaritzburg, Pinetown, drop and pick up, to Durban, taxi rank, drop and pick up, or join R56, Maclear, MtFletcher, Matatiele, join N2, Kokstad, Harding, Weber, Port Shepstone, drop and pick up or join N6,Rouxville,Bethulie,Burgersdorp,Molteno,Dordreght, Indwe, Elliot, Ugie, Tsolo, drop and pick up,or join N2,Qumbu, MT.Frere, Mt.Ayliff,Xopo, Richmond, to Durban taxi rank, drop and pick up and return on the same route
- 7.1.1.5. Aliwal North (Origin), Rustenburg Taxi Rank(Rustenburg) (Destination) ecbrcud00099(31000D6000YJ10207553)From Aliwal North taxi rank, join R726 via Zastron, Wepenaar, Hobhouse, Lady Brand, Clocolan, Ficksburg, Bethelhem drop and pickup, join N4 Warden, Frankford, Villiers, Harmanus, to Johannesburg drop and pickup, or Standerton Secunda drop and pickup,or turn left via Marquard, Senekal, Pietersrus, Heilbron, Sasolburg, Verneeging drop and pickup, Germiston drop and pickp,or turn right and join R709,via Tweedespruit Excelsior, Verkeedevlei, turn left, and join N1 via Winburg, Ventesburg drop and pickup, Kroonstad drop and pickup, Koppies, Vredefort, Parys, Vanderbylpark, Foscherville, Carltonville drop and pickup,via Evaton, Nigel, Springs, Johannesburg,proceed to Pretoria drop and pickup,via Polokwane, Seshego, Messina, Join R71 to Tzaneen, drop and pickup, via Krugersdorp or join R726 via Dewensdorp join N8 to Bloemfoentein drop and pickup via Kimberly drop and pickup or Join N1, take off ramp via Brandfort, Theunesseun, via Virginia, proceed to Welkom drop and pickup, Odendaalsrus, Bothaville, Wolmansrrastad, Orkeney, Klerksdorp drop and pickup, Stilfontein, Potcherstrom, Ventersdorp, Korster, Derby, to Rustenburg mines drop and pickup, back either way, or From Aliwal North via Rouxville, Smithfield, Reddersburg, Bloemfontein drop and pickup, join N8, Thaba-Nchu, join NR702 or join N1 Ventersburg, Kroonstad, drop and pickup, proceed to Johannesburg Park-station rank drop and pickup,proceed to Rustenburg taxi rank drop and pickup and return on the same route
- 7.1.1.6. Aliwal North (Origin), Cape Town Taxi Rank(Cape Town) (Destination) ecbrcud00010(31000D4000WB10207554)From Aliwal North TaxiRank join R392via Burghersdorp, Venterstad, Colesburg, join N9 Middleburg,drop and pick up or join N10, De-Aar, Brits-town, Priska, Mardale, Upington, drop and pickup, or join N14 to Kuruman, Fryburg, join R726 or join N18 Gaborone,drop and pick up, or join N1 via Hanover,Richmond, Beaufortwest, drop and pick up, or join R726, Rouxville, Smithfield, Bethulie, drop and pick up, or join N6, via Queenstown, Cathcarth, Stutterheim, Esat London, drop and pick up or join R61, via Tarkastad, Steynsburg, Middleburg, Cradock, drop and pick up, Cookhouse, Petersen, or join R58, via Barkly East, Elliot, drop and pick up, Engcobo, join R61 via Umtata, drop and pick up, join N2 via Idutywa, Butterworth, or join R63, via Komga join N2 via KingWilliamstown,drop and pick up, Peddie, Grahamstown,drop and pick up,Port Elizabeth,drop and pick up,Humansdorp, Plettenburg Bay, Knysna, George, drop and pick up,or join R67, via Fort Beafort, drop and pick up, Adelaide, Somerset East, or join Graafreinet, Aberdeen, Willmore, Joubetina, Mosselbay, Riversdale, Swellendam, Caledon, Grabou, Strant, Somerseet East, drop and pick up, Somerset West, or Lainsburg Worcester, Paarl, Wellington Stellenbosch, Ceres drop and pick up Boland Areas, Kreei Fontein, drop and pick up,Bellville, Khayelitsha, Nyanga drop and pick up, Wynburg,Houtbay,Fishoek,Phillip,drop and pick up,Stockroad, Delft, Mfuleni, Gugulethu, drop and pick up, Langa, Millerton, Joe Slovo, Dunoon, Atlantis, drop and pick up, Malberry, Hermanus, Gangsbaai, to Cape Town, drop and pick up, amd return with the same route
- 7.1.1.7. Aliwal North (Origin), Aliwal North (Destination) ecbrcud001(31000D31000D00046267)From authorized Aliwal North Rank to Hilton, Dukathole, Radio Hot Springs and Abaview and return.
- 7.1.1.8. Aliwal North (Origin), Queenstown (Destination) ecbrcud004(31000D3100HT10046271)From authorized Aliwal North Rank, along N6 to authorized Queenstown Rank and return.

1) AOECULB155046 2) SM Ntsasa 8106075640083 New OL

3) P.O. Box 65, Sterkspruit, Sterkspruit, 9762 HERSCHEL UNITED TAXI ASSOCIATION 5) 1 x 15 (Seating) Gazette Number: ukgn 3 of 2018 (08 Mar 2019)

7.1.) Proposed List of Routes

4) not available

6)

7.1.1.) Minibus taxi-type service

7.1.1.1. Herschel AA (Senqu Rural) (Origin), Sterkspruit (Destination) - ecbrcud113(32045C3100K100047945)From Herschel to

Ntsimekweni, Manxeba, Silindeni, Sterkspruit and return

- 7.1.1.2. Jozana (Senqu Rural) (Origin), Sterkspruit (Destination) ecbrcud111(320AKS3100K100047942)From Jozana to Bensovale, Tienbank, Sterkspruit and return
- 7.1.1.3. Sterkspruit (Origin), Sterkspruit (Destination) ECBRCUD0116(3100K13100K100192458)From Musong, Qhoboshiyane, Tele Bridge, Hohobeng, Palmitfotein, Qhimirha, Rooiwal, St Terressa, Mbohili, Thabalisuba, turn left towards Makhethang OR from Nomlengana towards Dangershoed, Mabele, Makumsha, Bebeza, Boemplaas, turn left towards Pelandaba, Blinkana, turn back towards Majuba, Tyinindini, turn left towards Mfici, Mlamli, Kroomspruit, OR from Jozana towards Bensovale, Tienbank OR from Mdlokovana, Nkopane, Tabakoloi, Zava, Naledi, Mbonisweni, turn left towards Coville, Hercshel, turn right towards Lady Grey, Herschel Smith, Bluegums, May, Bamboespruit OR towards Ntsimekweni, Manxeba, Silindeni, OR from Reitfontein Majuba, Mlamli, Kroomspruit via Voyizana, Ngquba, Lepotsa to Sterkspruit and return either way.
- 7.1.1.4. Mdlokovana (Senqu Rural) (Origin), Bamboespruit (Senqu Rural) (Destination) ecbrcud112(320AKT320AKU00047943)From Mdlokovana, Nkopane, Tabakoloi, Zava, Naledi, Mbonisweni, turn left to Coville, Hercshel, turn right to Lady Grey, back to Herschel Smith, Bluegums, May, Bamboespruit abd return.
- 7.1.1.5. Nomlengana (Senqu Rural) (Origin), Sterkspruit (Destination) ecbrcud110(320AKR3100K100047941)From Nomlengana to Dangershoek, Mabele, Makumsha, Bebeza Boemplaas, turn left to Pelandaba, Blinkana, then back to Majuba Tyinindini, turn left to Mfici back to Majuba, Mlamli, Kroomspruit, Sterkspruit and return.
- 7.1.1.6. Sterkspruit (Origin), Cape Town Taxi Rank(Cape Town) (Destination) ecbrcud0120(3100K14000WB10201485)From Sterkspruit join R392 via Aliwal North, Burgersdorp, Venterstad, Colesberg, join N1 via Hanover, Richmond, Beaufort West, or join R726 via Rouxville, Smithfield, Bethuli, or join N6 via Queenstown, Cathcart, Stutterheim, East London, or join R61 via Tarkastad, Steynsburg, Cradock, Cookhouse, Peterson, or join R58 via Barkly East, Elliot, Engcobo, join R61 via Mthatha, join N2 via Idutywa, Butterworth, join R63 via Komga, join N2 via King William's Town, Peddie, Grahamstown, Port Elizabeth, Humansdorp, Plettenbergbay, Knysna, George, or join R67 via Fort Beaufort, Adelaide, Somerset East, Graaff-Reinet, Aberdeen, Wilmore, Jourbetina, Mosselbay, Riversdale, Swellendam, Somerset West, or via Laingsburg, Worcester, Wellington, Ceres, Boland Areas, Kraaifontein, Robertson, Paarl, Stellenbosch, Bellville, Khayelitsha, Nyanga, Phillipi or join R31 via Barkly West, Danieskuil, Postmasburg, join N14 towards Upington, (off-loading), or join N12 towards Hopetown, Britstown, De Aar, join N10 towards Kakamas, Pofadder, Springbok, join N7 towards Garies, Klawer, Vredendal, Clanwilliam, Citrusdal, Calvinia, Southland, Williston, Carnavon to Cape Town and return either way.
- 7.1.1.7. Sterkspruit (Origin), Rustenburg (Destination) ecbrcud01122(3100K16100IN10201487)From Sterkspruit Taxi Rank join R726 via Zastron, Wepener, Hobhouse, Ladybrand, turn left via Marquard, Senekal, Arlington, Petrus Styn, Heilbron, Sasolburg, Vereeniging, Germiston, or turn left and join R709 via Tweespruit, Excelsior, Verkeerdevlei, turn right and join N1 via Winburg, Ventersburg, Kroonstad, Koppies, Vredefort, Parys, Vanderbeilpark, Foschville, Carletonville, Evaton, Nigel, Springs, Johannesburg, Krugersdorp, or join R726 via Dewetsdorp, join N8 via Bloemfontein, (off loading), via Kimberly, (off loading), or join N1 and off-ramp and via Brandfort, Theunissen, Virginia, Welkom, (off-loading), Odendaalsrus, Bothaville, Wolmaranstad, Orkney, Klerksdorp, Stilfontein, Potchefstroom, Ventersdorp, Koster, Derby to Rustenburg mines, Ziniaville, Northem and return back either way
- 7.1.1.8. Sterkspruit (Origin), Johannesburg Taxi Rank (Destination) ecbrcud0121(3100K11000Z310201486)From Sterkspruit Taxi Rank join R726 towards Zastron, Wepener, Hobhouse, Ladybrand, turn left towards Marquard, Senekal, Arlington, Petrus Styn, Heilbron, Sasolburg, Vereeniging, via Germiston, or turn left and join R709 towards Tweespruit, Excelsior, Verkeerdevlei, turn right and join N1 towards Winburg, Ventersburg, Kroonstad, Johannesburg, or join R726 towards Ficksburg, Fouriesburg, Bethlehem, Warden, Standerton, Secunda, join N17 via Springs or join R392 via Lady Grey, join R58 via Elliot, turn left and join R56 via Maclear, Tsolo, join N2 via Qumbu, Mount Frere, Mount Ayliff or join R726 via Kerstell, Qwaqwa, Harrismith, join N3 via Escourt, Pietermaritzburg, Pinetown, or join R56 via Mount Fletcher, Matatiele, Kokstad join N2 via Durban and join N3 to Johannesburg and return either way.

1) AOECULB155050	2) SS SOLWANDLE 5904165236082	3) P O BOX 261, STERKSPRUIT, STERKSPRUIT, 9762 HERSCHEL UNITED TAXI ASSOCIATION
 4) not available 6) 	New OL	5) 1 x 14 (Seating) Gazette Number: ukgn 3 of 2018 (08 Mar 2019)

7.1.) Proposed List of Routes

7.1.1.) Minibus taxi-type service

7.1.1.1. Sterkspruit (Origin), Johannesburg Taxi Rank (Destination) - ecbrcud0121(3100K11000Z310201486)From Sterkspruit Taxi Rank join R726 towards Zastron, Wepener, Hobhouse, Ladybrand, turn left towards Marquard, Senekal, Arlington, Petrus Styn, Heilbron, Sasolburg, Vereeniging, via Germiston, or turn left and join R709 towards Tweespruit, Excelsior, Verkeerdevlei, turn right and join N1 towards Winburg, Ventersburg, Kroonstad, Johannesburg, or join R726 towards Ficksburg, Fouriesburg, Bethlehem, Warden, Standerton, Secunda, join N17 via Springs or join R392 via Lady Grey, join R58 via Elliot, turn left and join R56 via Maclear, Tsolo, join N2 via Qumbu, Mount Frere, Mount Ayliff or join R726 via Kerstell, Qwaqwa, Harrismith, join N3 via Escourt, Pietermaritzburg, Pinetown, or join R56 via Mount Fletcher, Matatiele,

Kokstad join N2 via Durban and join N3 to Johannesburg and return either way.

- 7.1.1.2. Sterkspruit (Origin), Rustenburg (Destination) ecbrcud01122(3100K16100IN10201487)From Sterkspruit Taxi Rank join R726 via Zastron, Wepener, Hobhouse, Ladybrand, turn left via Marquard, Senekal, Arlington, Petrus Styn, Heilbron, Sasolburg, Vereeniging, Germiston, or turn left and join R709 via Tweespruit, Excelsior, Verkeerdevlei, turn right and join N1 via Winburg, Ventersburg, Kroonstad, Koppies, Vredefort, Parys, Vanderbeilpark, Foschville, Carletonville, Evaton, Nigel, Springs, Johannesburg, Krugersdorp, or join R726 via Dewetsdorp, join N8 via Bloemfontein, (off loading), via Kimberly, (off loading), or join N1 and off-ramp and via Brandfort, Theunissen, Virginia, Welkom, (off-loading), Odendaalsrus, Bothaville, Wolmaranstad, Orkney, Klerksdorp, Stilfontein, Potchefstroom, Ventersdorp, Koster, Derby to Rustenburg mines, Ziniaville, Northem and return back either way
- 7.1.1.3. Sterkspruit (Origin), Cape Town Taxi Rank(Cape Town) (Destination) ecbrcud0120(3100K14000WB10201485)From Sterkspruit join R392 via Aliwal North, Burgersdorp, Venterstad, Colesberg, join N1 via Hanover, Richmond, Beaufort West, or join R726 via Rouxville, Smithfield, Bethuli, or join N6 via Queenstown, Cathcart, Stutterheim, East London, or join R61 via Tarkastad, Steynsburg, Cradock, Cookhouse, Peterson, or join R58 via Barkly East, Elliot, Engcobo, join R61 via Mthatha, join N2 via Idutywa, Butterworth, join R63 via Komga, join N2 via King William's Town, Peddie, Grahamstown, Port Elizabeth, Humansdorp, Plettenbergbay, Knysna, George, or join R67 via Fort Beaufort, Adelaide, Somerset East, Graaff-Reinet, Aberdeen, Wilmore, Jourbetina, Mosselbay, Riversdale, Swellendam, Somerset West, or via Laingsburg, Worcester, Wellington, Ceres, Boland Areas, Kraaifontein, Robertson, Paarl, Stellenbosch, Bellville, Khayelitsha, Nyanga, Phillipi or join R31 via Barkly West, Danieskuil, Postmasburg, join N14 towards Upington, (off-loading), or join N12 towards Hopetown, Britstown, De Aar, join N10 towards Kakamas, Pofadder, Springbok, join N7 towards Garies, Klawer, Vredendal, Clanwilliam, Citrusdal, Calvinia, Southland, Williston, Carnavon to Cape Town and return either way.
- 7.1.1.4. Nomlengana (Sengu Rural) (Origin), Sterkspruit (Destination) ecbrcud110(320AKR3100K100047941)From Nomlengana to Dangershoek, Mabele, Makumsha, Bebeza Boemplaas, turn left to Pelandaba, Blinkana, then back to Majuba Tyinindini, turn left to Mfici back to Majuba, Mlamli, Kroomspruit, Sterkspruit and return.
- 7.1.1.5. Jozana (Senqu Rural) (Origin), Sterkspruit (Destination) ecbrcud111(320AKS3100K100047942)From Jozana to Bensovale, Tienbank, Sterkspruit and return
- 7.1.1.6. Mdlokovana (Senqu Rural) (Origin), Bamboespruit (Senqu Rural) (Destination) ecbrcud112(320AKT320AKU00047943)From Mdlokovana, Nkopane, Tabakoloi, Zava, Naledi, Mbonisweni, turn left to Coville, Hercshel, turn right to Lady Grey, back to Herschel Smith, Bluegums, May, Bamboespruit abd return.
- 7.1.1.7. Herschel AA (Sengu Rural) (Origin), Sterkspruit (Destination) ecbrcud113(32045C3100K100047945)From Herschel to Ntsimekweni, Manxeba, Silindeni, Sterkspruit and return
- 7.1.1.8. Sterkspruit (Origin), Sterkspruit (Destination) ECBRCUD0116(3100K13100K100192458)From Musong, Qhoboshiyane, Tele Bridge, Hohobeng, Palmitfotein, Qhimirha, Rooiwal, St Terressa, Mbohili, Thabalisuba, turn left towards Makhethang OR from Nomlengana towards Dangershoed, Mabele, Makumsha, Bebeza, Boemplaas, turn left towards Pelandaba, Blinkana, turn back towards Majuba, Tyinindini, turn left towards Mfici, Mlamli, Kroomspruit, OR from Jozana towards Bensovale, Tienbank OR from Mdlokovana, Nkopane, Tabakoloi, Zava, Naledi, Mbonisweni, turn left towards Coville, Hercshel, turn right towards Lady Grey, Herschel Smith, Bluegums, May, Bamboespruit OR towards Ntsimekweni, Manxeba, Silindeni, OR from Reitfontein Majuba, Mlamli, Kroomspruit via Voyizana, Ngguba, Lepotsa to Sterkspruit and return either way.
- 1) AOECULB155060 2) JW MOTSOENENG 5401085589088 3) P O BOX 30, PALMIETFONTEIN, STERKSPRUIT, 9762 HERSCHEL UNITED TAXI ASSOCIATION 4) LECULB118280 Amendment of Route 5) 1 x 21 (Seating) 6) Gazette Number: ukgn 3 of 2018 (08 Mar 2019)

7.1.) Proposed List of Routes

- 7.1.1.) Minibus taxi-type service
- 7.1.1.1. Sterkspruit (Origin), Sterkspruit (Destination) ECBRCUD0116(3100K13100K100192458)From Musong, Qhoboshiyane, Tele Bridge, Hohobeng, Palmitfotein, Qhimirha, Rooiwal, St Terressa, Mbohili, Thabalisuba, turn left towards Makhethang OR from Nomlengana towards Dangershoed, Mabele, Makumsha, Bebeza, Boemplaas, turn left towards Pelandaba, Blinkana, turn back towards Majuba, Tyinindini, turn left towards Mfici, Mlamli, Kroomspruit, OR from Jozana towards Bensovale, Tienbank OR from Mdlokovana, Nkopane, Tabakoloi, Zava, Naledi, Mbonisweni, turn left towards Coville, Hercshel, turn right towards Lady Grey, Herschel Smith, Bluegums, May, Bamboespruit OR towards Ntsimekweni, Manxeba, Silindeni, OR from Reitfontein Majuba, Mlamli, Kroomspruit via Voyizana, Ngquba, Lepotsa to Sterkspruit and return either way.
- 7.1.1.2. Herschel AA (Sengu Rural) (Origin), Sterkspruit (Destination) ecbrcud113(32045C3100K100047945)From Herschel to Ntsimekweni, Manxeba, Silindeni, Sterkspruit and return
- 7.1.1.3. Jozana (Sengu Rural) (Origin), Sterkspruit (Destination) ecbrcud111(320AKS3100K100047942)From Jozana to

Bensovale, Tienbank, Sterkspruit and return

- 7.1.1.4. Mdlokovana (Senqu Rural) (Origin), Bamboespruit (Senqu Rural) (Destination) ecbrcud112(320AKT320AKU00047943)From Mdlokovana, Nkopane, Tabakoloi, Zava, Naledi, Mbonisweni, turn left to Coville, Hercshel, turn right to Lady Grey, back to Herschel Smith, Bluegums, May, Bamboespruit abd return.
- 7.1.1.5. Sterkspruit (Origin), Cape Town Taxi Rank(Cape Town) (Destination) ecbrcud0120(3100K14000WB10201485)From Sterkspruit join R392 via Aliwal North, Burgersdorp, Venterstad, Colesberg, join N1 via Hanover, Richmond, Beaufort West, or join R726 via Rouxville, Smithfield, Bethuli, or join N6 via Queenstown, Cathcart, Stutterheim, East London, or join R61 via Tarkastad, Steynsburg, Cradock, Cookhouse, Peterson, or join R58 via Barkly East, Elliot, Engcobo, join R61 via Mthatha, join N2 via Idutywa, Butterworth, join R63 via Komga, join N2 via King William's Town, Peddie, Grahamstown, Port Elizabeth, Humansdorp, Plettenbergbay, Knysna, George, or join R67 via Fort Beaufort, Adelaide, Somerset East, Graaff-Reinet, Aberdeen, Wilmore, Jourbettina, Mosselbay, Riversdale, Swellendam, Somerset West, or via Laingsburg, Worcester, Wellington, Ceres, Boland Areas, Kraaifontein, Robertson, Paarl, Stellenbosch, Bellville, Khayelitsha, Nyanga, Phillipi or join R31 via Barkly West, Danieskuil, Postmasburg, join N14 towards Upington, (off-loading), or join N12 towards Hopetown, Britstown, De Aar, join N10 towards Kakamas, Pofadder, Springbok, join N7 towards Garies, Klawer, Vredendal, Clanwilliam, Citrusdal, Calvinia, Southland, Williston, Carnavon to Cape Town and return either way.
- 7.1.1.6. Sterkspruit (Origin), Johannesburg Taxi Rank (Destination) ecbrcud0121(3100K11000Z310201486)From Sterkspruit Taxi Rank join R726 towards Zastron, Wepener, Hobhouse, Ladybrand, turn left towards Marquard, Senekal, Arlington, Petrus Styn, Heilbron, Sasolburg, Vereeniging, via Germiston, or turn left and join R709 towards Tweespruit, Excelsior, Verkeerdevlei, turn right and join N1 towards Winburg, Ventersburg, Kroonstad, Johannesburg, or join R726 towards Ficksburg, Fouriesburg, Bethlehem, Warden, Standerton, Secunda, join N17 via Springs or join R392 via Lady Grey, join R58 via Elliot, turn left and join R56 via Maclear, Tsolo, join N2 via Qumbu, Mount Frere, Mount Ayliff or join R726 via Kerstell, Qwaqwa, Harrismith, join N3 via Escourt, Pietermaritzburg, Pinetown, or join R56 via Mount Fletcher, Matatiele, Kokstad join N2 via Durban and join N3 to Johannesburg and return either way.
- 7.1.1.7. Sterkspruit (Origin), Rustenburg (Destination) ecbrcud01122(3100K16100IN10201487)From Sterkspruit Taxi Rank join R726 via Zastron, Wepener, Hobhouse, Ladybrand, turn left via Marquard, Senekal, Arlington, Petrus Styn, Heilbron, Sasolburg, Vereeniging, Germiston, or turn left and join R709 via Tweespruit, Excelsior, Verkeerdevlei, turn right and join N1 via Winburg, Ventersburg, Kroonstad, Koppies, Vredefort, Parys, Vanderbeilpark, Foschville, Carletonville, Evaton, Nigel, Springs, Johannesburg, Krugersdorp, or join R726 via Dewetsdorp, join N8 via Bloemfontein, (off loading), via Kimberly, (off loading), or join N1 and off-ramp and via Brandfort, Theunissen, Virginia, Welkom, (off-loading), Odendaalsrus, Bothaville, Wolmaranstad, Orkney, Klerksdorp, Stilfontein, Potchefstroom, Ventersdorp, Koster, Derby to Rustenburg mines, Ziniaville, Northem and return back either way
- 7.1.1.8. Nomlengana (Senqu Rural) (Origin), Sterkspruit (Destination) ecbrcud110(320AKR3100K100047941)From Nomlengana to Dangershoek, Mabele, Makumsha, Bebeza Boemplaas, turn left to Pelandaba, Blinkana, then back to Majuba Tyinindini, turn left to Mfici back to Majuba, Mlamli, Kroomspruit, Sterkspruit and return.
- 7.2.) Current List of Routes
- 7.2.1.) Minibus taxi-type service
- 7.2.1.1. Sterkspruit (Origin), Sterkspruit (Destination) ECBRCUD0116(3100K13100K100192458)From Musong, Qhoboshiyane, Tele Bridge, Hohobeng, Palmitfotein, Qhimirha, Rooiwal, St Terressa, Mbohili, Thabalisuba, turn left towards Makhethang OR from Nomlengana towards Dangershoed, Mabele, Makumsha, Bebeza, Boemplaas, turn left towards Pelandaba, Blinkana, turn back towards Majuba, Tyinindini, turn left towards Mfici, Mlamli, Kroomspruit, OR from Jozana towards Bensovale, Tienbank OR from Mdlokovana, Nkopane, Tabakoloi, Zava, Naledi, Mbonisweni, turn left towards Coville, Hercshel, turn right towards Lady Grey, Herschel Smith, Bluegums, May, Bamboespruit OR towards Ntsimekweni, Manxeba, Silindeni, OR from Reitfontein Majuba, Mlamli, Kroomspruit via Voyizana, Ngquba, Lepotsa to Sterkspruit and return either way.
- 7.2.1.2. Nomlengana (Senqu Rural) (Origin), Sterkspruit (Destination) ecbrcud110(320AKR3100K100047941)From Nomlengana to Dangershoek, Mabele, Makumsha, Bebeza Boemplaas, turn left to Pelandaba, Blinkana, then back to Majuba Tyinindini, turn left to Mfici back to Majuba, Mlamli, Kroomspruit, Sterkspruit and return.
- 7.2.1.3. Herschel AA (Senqu Rural) (Origin), Sterkspruit (Destination) ecbrcud113(32045C3100K100047945)From Herschel to Ntsimekweni, Manxeba, Silindeni, Sterkspruit and return
- 7.2.1.4. Mdlokovana (Senqu Rural) (Origin), Bamboespruit (Senqu Rural) (Destination) ecbrcud112(320AKT320AKU00047943)From Mdlokovana, Nkopane, Tabakoloi, Zava, Naledi, Mbonisweni, turn left to Coville, Hercshel, turn right to Lady Grey, back to Herschel Smith, Bluegums, May, Bamboespruit abd return.
- 7.2.1.5. Jozana (Senqu Rural) (Origin), Sterkspruit (Destination) ecbrcud111(320AKS3100K100047942)From Jozana to Bensovale, Tienbank, Sterkspruit and return
- 7.2.1.6. Sterkspruit (Origin), Johannesburg Taxi Rank (Destination) ecbrcud0121(3100K11000Z310201486)From Sterkspruit

Taxi Rank join R726 towards Zastron, Wepener, Hobhouse, Ladybrand, turn left towards Marquard, Senekal, Arlington, Petrus Styn, Heilbron, Sasolburg, Vereeniging, via Germiston, or turn left and join R709 towards Tweespruit, Excelsior, Verkeerdevlei, turn right and join N1 towards Winburg, Ventersburg, Kroonstad, Johannesburg, or join R726 towards Ficksburg, Fouriesburg, Bethlehem, Warden, Standerton, Secunda, join N17 via Springs or join R392 via Lady Grey, join R58 via Elliot, turn left and join R56 via Maclear, Tsolo, join N2 via Qumbu, Mount Frere, Mount Ayliff or join R726 via Kerstell, Qwaqwa, Harrismith, join N3 via Escourt, Pietermaritzburg, Pinetown, or join R56 via Mount Fletcher, Matatiele, Kokstad join N2 via Durban and join N3 to Johannesburg and return either way.

7.2.1.7. Sterkspruit (Origin), Rustenburg (Destination) - ecbrcud01122(3100K16100IN10201487)From Sterkspruit Taxi Rank join R726 via Zastron, Wepener, Hobhouse, Ladybrand, turn left via Marquard, Senekal, Arlington, Petrus Styn, Heilbron, Sasolburg, Vereeniging, Germiston, or turn left and join R709 via Tweespruit, Excelsior, Verkeerdevlei, turn right and join N1 via Winburg, Ventersburg, Kroonstad, Koppies, Vredefort, Parys, Vanderbeilpark, Foschville, Carletonville, Evaton, Nigel, Springs, Johannesburg, Krugersdorp, or join R726 via Dewetsdorp, join N8 via Bloemfontein, (off loading), via Kimberly, (off loading), or join N1 and off-ramp and via Brandfort, Theunissen, Virginia, Welkom, (off-loading), Odendaalsrus, Bothaville, Wolmaranstad, Orkney, Klerksdorp, Stilfontein, Potchefstroom, Ventersdorp, Koster, Derby to Rustenburg mines, Ziniaville, Northem and return back either way

1) AOECULB15506	1 2) KAMPO LEKHULA 6703255720081	 Majuba Nek Village, P.O. Box Mavelebhayi, Sterks 9162 HERSCHEL UNITED TAXI ASSOCIATION 	spruit,
 4) not available 6) 	New OL	5) 1 x 14 (Seating) Gazette Number: ukgn 3 of 2018 (08 Mar 2019)	

7.1.) Proposed List of Routes

- 7.1.1.) Minibus taxi-type service
- 7.1.1.1. Sterkspruit (Origin), Cape Town Taxi Rank(Cape Town) (Destination) ecbrcud0120(3100K14000WB10201485)From Sterkspruit join R392 via Aliwal North, Burgersdorp, Venterstad, Colesberg, join N1 via Hanover, Richmond, Beaufort West, or join R726 via Rouxville, Smithfield, Bethuli, or join N6 via Queenstown, Cathcart, Stutterheim, East London, or join R61 via Tarkastad, Steynsburg, Cradock, Cookhouse, Peterson, or join R58 via Barkly East, Elliot, Engcobo, join R61 via Mthatha, join N2 via Idutywa, Butterworth, join R63 via Komga, join N2 via King William's Town, Peddie, Grahamstown, Port Elizabeth, Humansdorp, Plettenbergbay, Knysna, George, or join R67 via Fort Beaufort, Adelaide, Somerset East, Graaff-Reinet, Aberdeen, Wilmore, Jourbetina, Mosselbay, Riversdale, Swellendam, Somerset West, or via Laingsburg, Worcester, Wellington, Ceres, Boland Areas, Kraaifontein, Robertson, Paarl, Stellenbosch, Bellville, Khayelitsha, Nyanga, Phillipi or join R31 via Barkly West, Danieskuil, Postmasburg, join N14 towards Upington, (off-loading), or join N12 towards Hopetown, Britstown, De Aar, join N10 towards Kakamas, Pofadder, Springbok, join N7 towards Garies, Klawer, Vredendal, Clanwilliam, Citrusdal, Calvinia, Southland, Williston, Carnavon to Cape Town and return either way.
- 7.1.1.2. Sterkspruit (Origin), Rustenburg (Destination) ecbrcud01122(3100K16100IN10201487)From Sterkspruit Taxi Rank join R726 via Zastron, Wepener, Hobhouse, Ladybrand, turn left via Marquard, Senekal, Arlington, Petrus Styn, Heilbron, Sasolburg, Vereeniging, Germiston, or turn left and join R709 via Tweespruit, Excelsior, Verkeerdevlei, turn right and join N1 via Winburg, Ventersburg, Kroonstad, Koppies, Vredefort, Parys, Vanderbeilpark, Foschville, Carletonville, Evaton, Nigel, Springs, Johannesburg, Krugersdorp, or join R726 via Dewetsdorp, join N8 via Bloemfontein, (off loading), via Kimberly, (off loading), or join N1 and off-ramp and via Brandfort, Theunissen, Virginia, Welkom, (off-loading), Odendaalsrus, Bothaville, Wolmaranstad, Orkney, Klerksdorp, Stilfontein, Potchefstroom, Ventersdorp, Koster, Derby to Rustenburg mines, Ziniaville, Northem and return back either way
- 7.1.1.3. Sterkspruit (Origin), Sterkspruit (Destination) ECBRCUD0116(3100K13100K100192458)From Musong, Qhoboshiyane, Tele Bridge, Hohobeng, Palmitfotein, Qhimirha, Rooiwal, St Terressa, Mbohili, Thabalisuba, turn left towards Makhethang OR from Nomlengana towards Dangershoed, Mabele, Makumsha, Bebeza, Boemplaas, turn left towards Pelandaba, Blinkana, turn back towards Majuba, Tyinindini, turn left towards Mfici, Mlamli, Kroomspruit, OR from Jozana towards Bensovale, Tienbank OR from Mdlokovana, Nkopane, Tabakoloi, Zava, Naledi, Mbonisweni, turn left towards Coville, Hercshel, turn right towards Lady Grey, Herschel Smith, Bluegums, May, Bamboespruit OR towards Ntsimekweni, Manxeba, Silindeni, OR from Reitfontein Majuba, Mlamli, Kroomspruit via Voyizana, Ngquba, Lepotsa to Sterkspruit and return either way.
- 7.1.1.4. Sterkspruit (Origin), Johannesburg Taxi Rank (Destination) ecbrcud0121(3100K11000Z310201486)From Sterkspruit Taxi Rank join R726 towards Zastron, Wepener, Hobhouse, Ladybrand, turn left towards Marquard, Senekal, Arlington, Petrus Styn, Heilbron, Sasolburg, Vereeniging, via Germiston, or turn left and join R709 towards Tweespruit, Excelsior, Verkeerdevlei, turn right and join N1 towards Winburg, Ventersburg, Kroonstad, Johannesburg, or join R726 towards Ficksburg, Fouriesburg, Bethlehem, Warden, Standerton, Secunda, join N17 via Springs or join R392 via Lady Grey, join R58 via Elliot, turn left and join R56 via Maclear, Tsolo, join N2 via Qumbu, Mount Frere, Mount Ayliff or join R726 via Kerstell, Qwaqwa, Harrismith, join N3 via Escourt, Pietermaritzburg, Pinetown, or join R56 via Mount Fletcher, Matatiele, Kokstad join N2 via Durban and join N3 to Johannesburg and return either way.
- 7.1.1.5. Nomlengana (Senqu Rural) (Origin), Sterkspruit (Destination) ecbrcud110(320AKR3100K100047941)From Nomlengana to Dangershoek, Mabele, Makumsha, Bebeza Boemplaas, turn left to Pelandaba, Blinkana, then back to Majuba Tyinindini, turn left to Mfici back to Majuba, Mlamli, Kroomspruit, Sterkspruit and return.

- 7.1.1.6. Jozana (Senqu Rural) (Origin), Sterkspruit (Destination) ecbrcud111(320AKS3100K100047942)From Jozana to Bensovale, Tienbank, Sterkspruit and return
- 7.1.1.7. Mdlokovana (Senqu Rural) (Origin), Bamboespruit (Senqu Rural) (Destination) ecbrcud112(320AKT320AKU00047943)From Mdlokovana, Nkopane, Tabakoloi, Zava, Naledi, Mbonisweni, turn left to Coville, Hercshel, turn right to Lady Grey, back to Herschel Smith, Bluegums, May, Bamboespruit abd return.
- 7.1.1.8. Herschel AA (Senqu Rural) (Origin), Sterkspruit (Destination) ecbrcud113(32045C3100K100047945)From Herschel to Ntsimekweni, Manxeba, Silindeni, Sterkspruit and return

1) AOECULB15506	4 2) SWEBE TOURS AND TRANSPORT	3) P.O. BOX 84, UGIE, UGIE, 5470 Aliwal North Taxi	
	SERVICES (PTY) LTD 2015/221430/0	7 Association	
not available	New OL	5) 1 x 15 (Seating)	
6)		Gazette Number: ukgn 3 of 2018 (08 Mar 2019)	

7.1.) Proposed List of Routes

7.1.1.) Minibus taxi-type service

- 7.1.1.1. Joe Gqabi District Municipality (Origin), Aliwal North (Destination) ecbrcud00011(3100RU31000D00207557)From Joe Gqabi,Area 13, Hilton,Hot Springs, Uberview to Aliwal North taxi rank.
- 7.1.1.2. Aliwal North (Origin), Aliwal North (Destination) ecbrcud001(31000D31000D00046267)From authorized Aliwal North Rank to Hilton, Dukathole, Radio Hot Springs and Abaview and return.
- 7.1.1.3. Aliwal North (Origin), Sterkspruit AA (Senqu Rural) (Destination) ecbrcud00095(31000D3202M910207251)From Aliwal North taxi rank proceed to Rouxville, Zastron, drop and pickup,proceed to Sterkspruit taxi rank,drop and pickup and return on the same route.
- 7.1.1.4. Aliwal North (Origin), Queenstown (Destination) ecbrcud004(31000D3100HT10046271)From authorized Aliwal North Rank, along N6 to authorized Queenstown Rank and return.
- 7.1.1.5. Aliwal North (Origin), Elliot (Elliot) (Destination) ecbrcud00096(31000D32030210207252)From Aliwal North taxi rank to Molteno, proceed to Burghesdorp, Indwe, Elliot taxi rank drop and pickup and return on the same route.
- 7.1.1.6. Aliwal North (Origin), Cape Town Taxi Rank(Cape Town) (Destination) ecbrcud00010(31000D4000WB10207554)From Aliwal North TaxiRank join R392via Burghersdorp, Venterstad, Colesburg, join N9 Middleburg,drop and pick up or join N10,De-Aar, Brits-town, Priska, Mardale, Upington,drop and pickup, or join N14 to Kuruman,Fryburg,join R726 or join N18 Gaborone,drop and pick up, or join N1 via Hanover,Richmond, Beaufortwest, drop and pick up, or join R726, Rouxville, Smithfield,Bethulie, drop and pick up,or join N6,via Queenstown, Cathcarth,Stutterheim,Esat London,drop and pick up,or join R61,via Tarkastad, Steynsburg,Middleburg,Cradock,drop and pick up,Cookhouse, Petersen, or join R58,via Barkly East, Elliot, drop and pick up, Engcobo, join R61 via Umtata,drop and pick up, Join N2 via Idutywa, Butterworth, or join R63, via Komga join N2 via KingWilliamstown,drop and pick up, Peddie, Grahamstown,drop and pick up,Port Elizabeth,drop and pick up,Humansdorp, Plettenburg Bay, Knysna, George, drop and pick up,or join R67, via Fort Beafort, drop and pick up,Adelaide,Somerset East, or join Graafreinet, Aberdeen,Willmore, Joubetina, Mosselbay,Riversdale, Swellendam,Caledon,Grabou,Strant,Somerset East,drop and pick up,Somerset West,or Lainsburg,Worcester, Paarl, Wellington,Stellenbosch, Ceres,drop and pick up,Boland Areas, Kreei Fontein, drop and pick up,Bellville, Khayelitsha, Nyanga drop and pick up, Wynburg,Houtbay,Fishoek,Phillip,drop and pick up,Malberry, Hermanus, Gangsbaai,to Cape Town,drop and pick up, amd return with the same route
- 7.1.1.7. Aliwal North (Origin), Rustenburg Taxi Rank(Rustenburg) (Destination) ecbrcud00099(31000D6000YJ10207553)From Aliwal North taxi rank, join R726 via Zastron, Wepenaar, Hobhouse, Lady Brand, Clocolan, Ficksburg, Bethelhem drop and pickup, join N4 Warden, Frankford, Villiers, Harmanus, to Johannesburg drop and pickup, or Standerton Secunda drop and pickup, or turn left via Marquard, Senekal, Pietersrus, Heilbron, Sasolburg, Verneeging drop and pickup, Germiston drop and pickp, or turn right and join R709, via Tweedespruit Excelsior, Verkeedevlei, turn left, and join N1 via Winburg, Ventesburg drop and pickup, Kroonstad drop and pickup, Koppies, Vredefort, Parys, Vanderbylpark, Foscherville, Carltonville drop and pickup, via Evaton, Nigel, Springs, Johannesburg, proceed to Pretoria drop and pickup, via Polokwane, Seshego, Messina, Join R71 to Tzaneen, drop and pickup or Join N1, take off ramp via Brandfort, Theunesseun, via Virginia, proceed to Welkom drop and pickup, Odendaalsrus, Bothaville, Wolmansrrastad, Orkeney, Klerksdorp drop and pickup, Stilfontein, Potcherstrom, Ventersdorp, Korster, Derby, to Rustenburg mines drop and pickup, join N8, Thaba-Nchu, join NR702 or join N1 ventersburg, Kroonstad, drop and pickup, proceed to Johannesburg Park-station rank drop and pickup, and pickup, proceed to Rustenburg and pickup, taxi rank drop and pickup, and return on the same route

7.1.1.8. Aliwal North (Origin), Durban Taxi Rank (Destination) - ecbrcud00098(31000D20018410207548)From Aliwal North taxi rank, join N6 to Rouxville, join R26 Zastron, Wepenaar, Hobhouse, Lady-Brand, drop and pick up, Clocolan,Ficksburg,Fourisburg,Bethelehem,drop and pick up,join N5,to Harrismith, drop and pick up,join N3, Escort,Howick, Pietermaritzburg,Pinetown, drop and pick up,to Durban,taxi rank, drop and pick up, or join R56, Maclear,MtFletcher, Matatiele, join N2, Kokstad, Harding, Weber,Port Shepstone, drop and pick up,or join N6,Rouxville,Bethulie,Burgersdorp,Molteno,Dordreght, Indwe, Elliot, Ugie, Tsolo, drop and pick up,or join N2,Qumbu, MT.Frere, Mt.Ayliff,Xopo, Richmond, to Durban taxi rank, drop and pick up and return on the same route

1) AOECULB155075 2) ERIC MZIKAYISE SONDLO 3	 NKELWENI A/A, BOX 169, UGIE, 5470 Aliwal North
6007035158087	Taxi Association
,	i) 1 x 15 (Seating) Gazette Number: ukan 3 of 2018 (08 Mar 2019)

- 7.1.) Proposed List of Routes
- 7.1.1.) Minibus taxi-type service
- 7.1.1.1. Aliwal North (Origin), Durban Taxi Rank (Destination) ecbrcud00098(31000D20018410207548)From Aliwal North taxi rank, join N6 to Rouxville, join R26 Zastron, Wepenaar, Hobhouse, Lady-Brand, drop and pick up, Clocolan,Ficksburg,Fourisburg,Bethelehem,drop and pick up,join N5,to Harrismith, drop and pick up,join N3, Escort,Howick, Pietermaritzburg,Pinetown, drop and pick up,to Durban,taxi rank, drop and pick up, or join R56, Maclear,MtFletcher, Matatiele, join N2, Kokstad, Harding, Weber,Port Shepstone, drop and pick up,or join N6,Rouxville,Bethulie,Burgersdorp,Molteno,Dordreght, Indwe, Elliot, Ugie, Tsolo, drop and pick up,or join N2,Qumbu, MT.Frere, Mt.Ayliff,Xopo, Richmond, to Durban taxi rank, drop and pick up and return on the same route
- 7.1.1.2. Aliwal North (Origin), Rustenburg Taxi Rank(Rustenburg) (Destination) ecbrcud00099(31000D6000YJ10207553)From Aliwal North taxi rank, join R726 via Zastron, Wepenaar,Hobhouse, Lady Brand, Clocolan,Ficksburg, Bethelhem drop and pickup, join N4 Warden, Frankford, Villiers,Harmanus, to Johannesburg drop and pickup, or Standerton Secunda drop and pickup,or turn left via Marquard, Senekal, Pietersrus, Heilbron,Sasolburg, Verneeging drop and pickup, Germiston drop and pickp,or turn right and join R709,via Tweedespruit Excelsior, Verkeedevlei, turn left, and join N1 via Winburg,Ventesburg drop and pickup,Kroonstad drop and pickup,Koppies, Vredefort, Parys, Vanderbylpark,Foscherville, Carltonville drop and pickup,via Evaton, Nigel, Springs, Johannesburg,proceed to Pretoria drop and pickup,via Polokwane,Seshego,Messina,Join R71 to Tzaneen, drop and pickup,via Krugersdorp or join R726 via Dewensdorp join N8 to Bloemfoentein drop and pickup, Korster, Derby,to Rustenburg mines drop and pickup, Klerksdorp drop and pickup, Stilfontein,Potcherstrom, Ventersdorp, Korster, Derby,to Rustenburg mines drop and pickup, join N8, Thaba-Nchu, join NR702 or join N1 via Rouxville, Smithfield,Reddersburg, Bloemfontein drop and pickup, join N8, Thaba-Nchu, join NR702 or join N1 ventersburg,Kroonstad,drop and pickup,proceed to Rustenburg Park-station rank drop and pickup,proceed to Rustenburg taxi rank drop and pickup, and return on the same route
- 7.1.1.3. Aliwal North (Origin), Cape Town Taxi Rank(Cape Town) (Destination) ecbrcud00010(31000D4000WB10207554)From Aliwal North TaxiRank join R392via Burghersdorp, Venterstad, Colesburg, join N9 Middleburg,drop and pick up or join N10,De-Aar, Brits-town, Priska, Mardale, Upington,drop and pickup, or join N14 to Kuruman,Fryburg,join R726 or join N18 Gaborone,drop and pick up, or join N1 via Hanover,Richmond, Beaufortwest, drop and pick up, or join R726, Rouxville, Smithfield,Bethulie, drop and pick up,or join N6,via Queenstown, Cathcarth,Stutterheim,Esat London,drop and pick up,or join R61,via Tarkastad, Steynsburg,Middleburg,Cradock,drop and pick up, Cookhouse, Petersen, or join R58,via Barkly East, Elliot, drop and pick up, Engcobo, join R61 via Umtata,drop and pick up, join N2 via Idutywa, Butterworth, or join R63, via Komga join N2 via KingWilliamstown,drop and pick up, Peddie, Grahamstown,drop and pick up,Port Elizabeth,drop and pick up,Humansdorp, Plettenburg Bay, Knysna, George, drop and pick up,or join R67, via Fort Beafort, drop and pick up,Adelaide,Somerset East, or join Graafreinet, Aberdeen,Willmore, Joubetina, Mosselbay,Riversdale, Swellendam,Caledon,Grabou,Strant,Somerset East,drop and pick up,Somerset West,or Lainsburg,Worcester, Paarl, Wellington,Stellenbosch, Ceres,drop and pick up,Boland Areas, Kreei Fontein, drop and pick up,Bellville, Khayelitsha, Nyanga drop and pick up, Wynburg,Houtbay,Fishoek,Phillip,drop and pick up,Malberry, Hermanus, Gangsbaai,to Cape Town,drop and pick up, amd return with the same route
- 7.1.1.4. Aliwal North (Origin), Elliot (Elliot) (Destination) ecbrcud00096(31000D32030210207252)From Aliwal North taxi rank to Molteno, proceed to Burghesdorp, Indwe, Elliot taxi rank drop and pickup and return on the same route.
- 7.1.1.5. Aliwal North (Origin), Sterkspruit AA (Senqu Rural) (Destination) ecbrcud00095(31000D3202M910207251)From Aliwal North taxi rank proceed to Rouxville, Zastron, drop and pickup,proceed to Sterkspruit taxi rank,drop and pickup and return on the same route.
- 7.1.1.6. Aliwal North (Origin), Aliwal North (Destination) ecbrcud001(31000D31000D00046267)From authorized Aliwal North Rank to Hilton, Dukathole, Radio Hot Springs and Abaview and return.
- 7.1.1.7. Aliwal North (Origin), Queenstown (Destination) ecbrcud004(31000D3100HT10046271)From authorized Aliwal North

Rank, along N6 to authorized Queenstown Rank and return.

7.1.1.8. Joe Gqabi District Municipality (Origin), Aliwal North (Destination) - ecbrcud00011(3100RU31000D00207557)From Joe Gqabi,Area 13, Hilton,Hot Springs, Uberview to Aliwal North taxi rank.

1) AOECULB1550	76 2) MORAMANG, MICHEAL RAMOKEPA 6707235254087	3) 1085 HIPPO ST BURGERSDOR	REET, MZAMOMHLE TOWNSHIP, P, 9744
4) not available	New OL	5) 1 x 6 (Seating)	
6)		Gazette Number:	ukgn 3 of 2018 (08 Mar 2019)
7.1.) Proposed Lis			
7.1.1.) Staff servio	ce		
	hle (Burgersdorp) (Origin), Burgersdorp (Desti ce of Persons and their Personal effects from		
7.1.2.) Scholar Tr	ansport		
educators	orp (Origin), Burgersdorp (Destination) - ecbrc s and their personal effects from Thembisa loc Izimkhulu primary school, Burgersdorp primar s.	ation (BURGERSDO	RP), via Mzamomhle location to Eureka
7.1.3.) Charter se	rvice		
persons a	orp (Origin), Burgersdorp (Destination) - ecbro Ind their personal effects on pre-arranged trips conditions.		

1) AOECULB155178 2) V. NOZOMBILE 6412256096083	 P.O. BOX 27, MACLEAR, MACLEAR, 5480 Maclear Taxi Association
 4) not available New OL 6) 	5) 1 x 15 (Seating) Gazette Number: ukgn 3 of 2018 (08 Mar 2019)

7.1.) Proposed List of Routes

- 7.1.1.1. Maclear Taxi Rank (Origin), Durban Taxi Rank (Destination) ecbrcud0063(30014C20018410201475)From Maclear Taxi Rank, via Tsolo join N2 via Qumbu, Mount Frere, Mount Ayliff, Kokstad, Harding, Port-Shepstone, Umzinto, Amanzimtoti, Isipingo, or join R56 via Umzimkhulu, Ixopo, Richmond, Pietermaritzburg, Greytown, Dundee, Vryheid, join R34 via Empangeni to Durban Taxi Rank and return either way on the same route.
- 7.1.1.2. Maclear Taxi Rank (Origin), Johannesburg Taxi Rank (Destination) ecbrcud0061(30014C1000Z310201471)From Maclear Taxi Rank join R56 via Ugie, Elliot, Barkly East, Lady Grey, Aliwal North, join N6 via Smithfield, Redersburg, join N1 via Bloemfontein, Ventersdorp, Kroonstad, Vereeniging, or via Sterkspruit, Zastron, Wepener, join R26 via Hobhouse, Lady-Brand, Clocolan, Winburg, Senekal, Lindley, join R57 via Hilbrow, join R34 via Frankfort, join N3 via Villiers, Meyerton, or via Brandfort, join R30 via Theunissen, Virginia, Welkom, Odendaalsrus, Bothaville, Orkney, Klerksdorp, Potchefstroom, Fochville, Carletonville, Rustenburg, join R510 via Thabazimbi, Makopane, Polokwane, join N1 or via Mount Fletcher, Matatiele, Kokstad, Franklin, Underberg, Bulwer, join N3 via Howick, Mooi River, Escourt, Harrismith, Warden, Cornelia to Johannesburg Taxi Rank and return either way on the same route.
- 7.1.1.3. Maclear Taxi Rank (Origin), Cape Town Taxi Rank(Cape Town) (Destination) ecbrcud0062(30014C4000WB10201474)From Maclear Taxi Rank join R56 via Ugie, Elliot, Dordrecht, Molteno, Steynsburg, Middleburg, Hanover, join N1 via Richmond, Three-Sisters, or via Cala, Lady-Frere, Queenstown, Tarkastad, Cradock, join N10 towards Graaff-Reinet, Aberdeen, Beaufort-West, join N1 via Prince Albert, Laingsburg, Touws-River, Ceres, Worcester, Paarl, Bellville, Strand, or via Engcobo, join R61 via Tsomo, Ngqamakwe, or via Tsolo, join N2 via Mthatha, Idutywa, Butterworth, join R63 via Komga, take N2 via King William's Town, Alice, Fort Beaufort, Adelaide, Bedford, Cookhouse, Somerset-East, Pearston, or join N2 via Ndabakazi, East London, join R72 via Port Alfred, Alexandria, join N2 via Port Elizabeth, Humansdorp, Plettenbergbay, Knysna, George, Mosselbay, Albertina, Riversdale, Heideberg, Swellendam, Riversonderend, Caledon, Boitriver, Grabouw, Somerset West, Khayelitsha, or via Hermanus along R320 along N2 join R60 via Ashton, Robertson to Cape Town Taxi Rank and return either way on the same route.
- 7.1.1.4. Maclear (Origin), Ugie (Destination) ecbrcud050(3100CE3100L800046332)From Maclear Rank, along R396, join R56 to Ugie Rank and return.

^{7.1.1.)} Minibus taxi-type service

- 7.1.1.5. Maclear (Origin), Mount Fletcher (Destination) ecbrcud051(3100CE3100EH00046333)From Maclear Rank, along R396, join R56 to Mount Fletcher and return.
- 7.1.1.6. Maclear (Origin), Elliot (Destination) ecbrcud052(3100CE31005410046334)From Maclear Rank, along R396, join R56 to Elliot Rank and return.
- 7.1.1.7. Maclear (Origin), Tsolo (Destination) ecbrcud053(3100CE3100L010046336)From Maclear Rank, along R396 to Tsolo and return.
- 7.1.1.8. Maclear (Origin), Maclear (Destination) ecbrcud0064(3100CE3100CE00201477)From Maclear Taxi Rank via Mdeni, Hlankomo, Tsitsana, Koloni, Magedla, Katkop, Chavy Chase, Kete-kete, Ngxaxha, Goekge, or from Maclear via Drayini, Ramatiya, Ngqayi, Diphini, Nyango, Maladini, Hlangalane, Upper Khohlopo, or from Maclear via Ntokozweni, Ugie Location, New Rest, Robern Island, Dunuda, Bhekela, Takalane, Bholeni, Ngcembu, Gqaqhala, Mbidlane, or from Maclear via Hopedale, Ngcele, Ntywenka, Somerville, St Augustine, Mncwangele, Mbonisweni and return either way on the same route.

Taxi Association

5) 1 x 22 (Seating)

3) P O BOX 27, MACLEAR, MACLEAR, 5480 Maclear

Gazette Number: ukgn 3 of 2018 (08 Mar 2019)

1) AOECULB155180 2) A A MIozana 7004075507082

4) not available New OL

6)

7.1.) Proposed List of Routes

- 7.1.1.) Minibus taxi-type service
- 7.1.1.1. Maclear (Origin), Tsolo (Destination) ecbrcud053(3100CE3100L010046336)From Maclear Rank, along R396 to Tsolo and return.
- 7.1.1.2. Maclear (Origin), Mount Fletcher (Destination) ecbrcud051(3100CE3100EH00046333)From Maclear Rank, along R396, join R56 to Mount Fletcher and return.
- 7.1.1.3. Maclear (Origin), Maclear (Destination) ecbrcud0064(3100CE3100CE00201477)From Maclear Taxi Rank via Mdeni, Hlankomo, Tsitsana, Koloni, Magedla, Katkop, Chavy Chase, Kete-kete, Ngxaxha, Goekge, or from Maclear via Drayini, Ramatiya, Ngqayi, Diphini, Nyango, Maladini, Hlangalane, Upper Khohlopo, or from Maclear via Ntokozweni, Ugie Location, New Rest, Robern Island, Dunuda, Bhekela, Takalane, Bholeni, Ngcembu, Gqaqhala, Mbidlane, or from Maclear via Hopedale, Ngcele, Ntywenka, Somerville, St Augustine, Mncwangele, Mbonisweni and return either way on the same route.
- 7.1.1.4. Maclear (Origin), Elliot (Destination) ecbrcud052(3100CE31005410046334)From Maclear Rank, along R396, join R56 to Elliot Rank and return.
- 7.1.1.5. Maclear (Origin), Ugie (Destination) ecbrcud050(3100CE3100L800046332)From Maclear Rank, along R396, join R56 to Ugie Rank and return.
- 7.1.1.6. Maclear Taxi Rank (Origin), Johannesburg Taxi Rank (Destination) ecbrcud0061(30014C1000Z310201471)From Maclear Taxi Rank join R56 via Ugie, Elliot, Barkly East, Lady Grey, Aliwal North, join N6 via Smithfield, Redersburg, join N1 via Bloemfontein, Ventersdorp, Kroonstad, Vereeniging, or via Sterkspruit, Zastron, Wepener, join R26 via Hobhouse, Lady-Brand, Clocolan, Winburg, Senekal, Lindley, join R57 via Hilbrow, join R34 via Frankfort, join N3 via Villiers, Meyerton, or via Brandfort, join R30 via Theunissen, Virginia, Welkom, Odendaalsrus, Bothaville, Orkney, Klerksdorp, Potchefstroom, Fochville, Carletonville, Rustenburg, join R510 via Thabazimbi, Makopane, Polokwane, join N1 or via Mount Fletcher, Matatiele, Kokstad, Franklin, Underberg, Bulwer, join N3 via Howick, Mooi River, Escourt, Harrismith, Warden, Cornelia to Johannesburg Taxi Rank and return either way on the same route.
- 7.1.1.7. Maclear Taxi Rank (Origin), Cape Town Taxi Rank(Cape Town) (Destination) ecbrcud0062(30014C4000WB10201474)From Maclear Taxi Rank join R56 via Ugie, Elliot, Dordrecht, Molteno, Steynsburg, Middleburg, Hanover, join N1 via Richmond, Three-Sisters, or via Cala, Lady-Frere, Queenstown, Tarkastad, Cradock, join N10 towards Graaff-Reinet, Aberdeen, Beaufort-West, join N1 via Prince Albert, Laingsburg, Touws-River, Ceres, Worcester, Paarl, Bellville, Strand, or via Engcobo, join R61 via Tsomo, Ngqamakwe, or via Tsolo, join N2 via Mthatha, Idutywa, Butterworth, join R63 via Komga, take N2 via King William's Town, Alice, Fort Beaufort, Adelaide, Bedford, Cookhouse, Somerset-East, Pearston, or join N2 via Ndabakazi, East London, join R72 via Port Alfred, Alexandria, join N2 via Port Elizabeth, Humansdorp, Plettenbergbay, Knysna, George, Mosselbay, Albertina, Riversdale, Heideberg, Swellendam, Riversonderend, Caledon, Boitriver, Grabouw, Somerset West, Khayelitsha, or via Hermanus along R320 along N2 join R60 via Ashton, Robertson to Cape Town Taxi Rank and return either way on the same route.
- 7.1.1.8. Maclear Taxi Rank (Origin), Durban Taxi Rank (Destination) ecbrcud0063(30014C20018410201475)From Maclear Taxi Rank, via Tsolo join N2 via Qumbu, Mount Frere, Mount Ayliff, Kokstad, Harding, Port-Shepstone, Umzinto, Amanzimtoti, Isipingo, or join R56 via Umzimkhulu, Ixopo, Richmond, Pietermaritzburg, Greytown, Dundee, Vryheid, join R34 via Empangeni to Durban Taxi Rank and return either way on the same route.

1) AOECULB155203 2) DAVID THABISO THAMAHANE	3) P.O. BOX 27, MACLEAR, MACLEAR, 5480 Maclear
6608255609087	Taxi Association
4) not available New OL	5) 1 x 22 (Seating)
6)	Gazette Number: ukgn 3 of 2018 (08 Mar 2019)

7.1.) Proposed List of Routes

7.1.1.) Minibus taxi-type service

- 7.1.1.1. Maclear Taxi Rank (Origin), Durban Taxi Rank (Destination) ecbrcud0063(30014C20018410201475)From Maclear Taxi Rank, via Tsolo join N2 via Qumbu, Mount Frere, Mount Ayliff, Kokstad, Harding, Port-Shepstone, Umzinto, Amanzimtoti, Isipingo, or join R56 via Umzimkhulu, Ixopo, Richmond, Pietermaritzburg, Greytown, Dundee, Vryheid, join R34 via Empangeni to Durban Taxi Rank and return either way on the same route.
- 7.1.1.2. Maclear Taxi Rank (Origin), Cape Town Taxi Rank(Cape Town) (Destination) ecbrcud0062(30014C4000WB10201474)From Maclear Taxi Rank join R56 via Ugie, Elliot, Dordrecht, Molteno, Steynsburg, Middleburg, Hanover, join N1 via Richmond, Three-Sisters, or via Cala, Lady-Frere, Queenstown, Tarkastad, Cradock, join N10 towards Graaff-Reinet, Aberdeen, Beaufort-West, join N1 via Prince Albert, Laingsburg, Touws-River, Ceres, Worcester, Paarl, Bellville, Strand, or via Engcobo, join R61 via Tsomo, Ngqamakwe, or via Tsolo, join N2 via Mthatha, Idutywa, Butterworth, join R63 via Komga, take N2 via King William's Town, Alice, Fort Beaufort, Adelaide, Bedford, Cookhouse, Somerset-East, Pearston, or join N2 via Ndabakazi, East London, join R72 via Port Alfred, Alexandria, join N2 via Port Elizabeth, Humansdorp, Plettenbergbay, Knysna, George, Mosselbay, Albertina, Riversdale, Heideberg, Swellendam, Riversonderend, Caledon, Boitriver, Grabouw, Somerset West, Khayelitsha, or via Hermanus along R320 along N2 join R60 via Ashton, Robertson to Cape Town Taxi Rank and return either way on the same route.
- 7.1.1.3. Maclear Taxi Rank (Origin), Johannesburg Taxi Rank (Destination) ecbrcud0061(30014C1000Z310201471)From Maclear Taxi Rank join R56 via Ugie, Elliot, Barkly East, Lady Grey, Aliwal North, join N6 via Smithfield, Redersburg, join N1 via Bloemfontein, Ventersdorp, Kroonstad, Vereeniging, or via Sterkspruit, Zastron, Wepener, join R26 via Hobhouse, Lady-Brand, Clocolan, Winburg, Senekal, Lindley, join R57 via Hilbrow, join R34 via Frankfort, join N3 via Villiers, Meyerton, or via Brandfort, join R30 via Theunissen, Virginia, Welkom, Odendaalsrus, Bothaville, Orkney, Klerksdorp, Potchefstroom, Fochville, Carletonville, Rustenburg, join R510 via Thabazimbi, Makopane, Polokwane, join N1 or via Mount Fletcher, Matatiele, Kokstad, Franklin, Underberg, Bulwer, join N3 via Howick, Mooi River, Escourt, Harrismith, Warden, Cornelia to Johannesburg Taxi Rank and return either way on the same route.
- 7.1.1.4. Maclear (Origin), Ugie (Destination) ecbrcud050(3100CE3100L800046332)From Maclear Rank, along R396, join R56 to Ugie Rank and return.
- 7.1.1.5. Maclear (Origin), Elliot (Destination) ecbrcud052(3100CE31005410046334)From Maclear Rank, along R396, join R56 to Elliot Rank and return.
- 7.1.1.6. Maclear (Origin), Mount Fletcher (Destination) ecbrcud051(3100CE3100EH00046333)From Maclear Rank, along R396, join R56 to Mount Fletcher and return.
- 7.1.1.7. Maclear (Origin), Maclear (Destination) ecbrcud0064(3100CE3100CE00201477)From Maclear Taxi Rank via Mdeni, Hlankomo, Tsitsana, Koloni, Magedla, Katkop, Chavy Chase, Kete-kete, Ngxaxha, Goekge, or from Maclear via Drayini, Ramatiya, Ngqayi, Diphini, Nyango, Maladini, Hlangalane, Upper Khohlopo, or from Maclear via Ntokozweni, Ugie Location, New Rest, Robern Island, Dunuda, Bhekela, Takalane, Bholeni, Ngcembu, Gqaqhala, Mbidlane, or from Maclear via Hopedale, Ngcele, Ntywenka, Somerville, St Augustine, Mncwangele, Mbonisweni and return either way on the same route.
- 7.1.1.8. Maclear (Origin), Tsolo (Destination) ecbrcud053(3100CE3100L010046336)From Maclear Rank, along R396 to Tsolo and return.

1) AOECULB155207	2) BABALO SIHLOBO 8109225918086	3) P.O. BOX 27, MACLEAR, MACLEAR, 5480 Maclear
		Taxi Association
not available	New OL	5) 1 x 15 (Seating)
6)		Gazette Number: ukgn 3 of 2018 (08 Mar 2019)

7.1.) Proposed List of Routes

7.1.1.) Minibus taxi-type service

- 7.1.1.1. Maclear (Origin), Tsolo (Destination) ecbrcud053(3100CE3100L010046336)From Maclear Rank, along R396 to Tsolo and return.
- 7.1.1.2. Maclear (Origin), Maclear (Destination) ecbrcud0064(3100CE3100CE00201477)From Maclear Taxi Rank via Mdeni, Hlankomo, Tsitsana, Koloni, Magedla, Katkop, Chavy Chase, Kete-kete, Ngxaxha, Goekge, or from Maclear via Drayini, Ramatiya, Ngqayi, Diphini, Nyango, Maladini, Hlangalane, Upper Khohlopo, or from Maclear via Ntokozweni, Ugie

Location, New Rest, Robern Island, Dunuda, Bhekela, Takalane, Bholeni, Ngcembu, Gqaqhala, Mbidlane, or from Maclear via Hopedale, Ngcele, Ntywenka, Somerville, St Augustine, Mncwangele, Mbonisweni and return either way on the same route.

- 7.1.1.3. Maclear (Origin), Mount Fletcher (Destination) ecbrcud051(3100CE3100EH00046333)From Maclear Rank, along R396, join R56 to Mount Fletcher and return.
- 7.1.1.4. Maclear (Origin), Elliot (Destination) ecbrcud052(3100CE31005410046334)From Maclear Rank, along R396, join R56 to Elliot Rank and return.
- 7.1.1.5. Maclear (Origin), Ugie (Destination) ecbrcud050(3100CE3100L800046332)From Maclear Rank, along R396, join R56 to Ugie Rank and return.
- 7.1.1.6. Maclear Taxi Rank (Origin), Johannesburg Taxi Rank (Destination) ecbrcud0061(30014C1000Z310201471)From Maclear Taxi Rank join R56 via Ugie, Elliot, Barkly East, Lady Grey, Aliwal North, join N6 via Smithfield, Redersburg, join N1 via Bloemfontein, Ventersdorp, Kroonstad, Vereeniging, or via Sterkspruit, Zastron, Wepener, join R26 via Hobhouse, Lady-Brand, Clocolan, Winburg, Senekal, Lindley, join R57 via Hilbrow, join R34 via Frankfort, join N3 via Villiers, Meyerton, or via Brandfort, join R30 via Theunissen, Virginia, Welkom, Odendaalsrus, Bothaville, Orkney, Klerksdorp, Potchefstroom, Fochville, Carletonville, Rustenburg, join R510 via Thabazimbi, Makopane, Polokwane, join N1 or via Mount Fletcher, Matatiele, Kokstad, Franklin, Underberg, Bulwer, join N3 via Howick, Mooi River, Escourt, Harrismith, Warden, Cornelia to Johannesburg Taxi Rank and return either way on the same route.
- 7.1.1.7. Maclear Taxi Rank (Origin), Durban Taxi Rank (Destination) ecbrcud0063(30014C20018410201475)From Maclear Taxi Rank, via Tsolo join N2 via Qumbu, Mount Frere, Mount Ayliff, Kokstad, Harding, Port-Shepstone, Umzinto, Amanzimtoti, Isipingo, or join R56 via Umzimkhulu, Ixopo, Richmond, Pietermaritzburg, Greytown, Dundee, Vryheid, join R34 via Empangeni to Durban Taxi Rank and return either way on the same route.
- 7.1.1.8. Maclear Taxi Rank (Origin), Cape Town Taxi Rank(Cape Town) (Destination) ecbrcud0062(30014C4000WB10201474)From Maclear Taxi Rank join R56 via Ugie, Elliot, Dordrecht, Molteno, Steynsburg, Middleburg, Hanover, join N1 via Richmond, Three-Sisters, or via Cala, Lady-Frere, Queenstown, Tarkastad, Cradock, join N10 towards Graaff-Reinet, Aberdeen, Beaufort-West, join N1 via Prince Albert, Laingsburg, Touws-River, Ceres, Worcester, Paarl, Bellville, Strand, or via Engcobo, join R61 via Tsomo, Ngqamakwe, or via Tsolo, join N2 via Mthatha, Idutywa, Butterworth, join R63 via Komga, take N2 via King William's Town, Alice, Fort Beaufort, Adelaide, Bedford, Cookhouse, Somerset-East, Pearston, or join N2 via Ndabakazi, East London, join R72 via Port Alfred, Alexandria, join N2 via Port Elizabeth, Humansdorp, Plettenbergbay, Knysna, George, Mosselbay, Albertina, Riversdale, Heideberg, Swellendam, Riversonderend, Caledon, Boitriver, Grabouw, Somerset West, Khayelitsha, or via Hermanus along R320 along N2 join R60 via Ashton, Robertson to Cape Town Taxi Rank and return either way on the same route.

1) AOECULB15521	2 2) NF CIVATHA 7405052031089	3) P.O. BOX 120, STERKSPRUIT, STERKSPRUIT, 9762 HERSCHEL UNITED TAXI ASSOCIATION
 4) not available 6) 	New OL	5) 1 x 15 (Seating) Gazette Number: ukgn 3 of 2018 (08 Mar 2019)

^{7.1.)} Proposed List of Routes

- 7.1.1.1. Sterkspruit (Origin), Sterkspruit (Destination) ECBRCUD0116(3100K13100K100192458)From Musong, Qhoboshiyane, Tele Bridge, Hohobeng, Palmitfotein, Qhimirha, Rooiwal, St Terressa, Mbohili, Thabalisuba, turn left towards Makhethang OR from Nomlengana towards Dangershoed, Mabele, Makumsha, Bebeza, Boemplaas, turn left towards Pelandaba, Blinkana, turn back towards Majuba, Tyinindini, turn left towards Mfici, Mlamli, Kroomspruit, OR from Jozana towards Bensovale, Tienbank OR from Mdlokovana, Nkopane, Tabakoloi, Zava, Naledi, Mbonisweni, turn left towards Coville, Hercshel, turn right towards Lady Grey, Herschel Smith, Bluegums, May, Bamboespruit OR towards Ntsimekweni, Manxeba, Silindeni, OR from Reitfontein Majuba, Mlamli, Kroomspruit via Voyizana, Ngquba, Lepotsa to Sterkspruit and return either way.
- 7.1.1.2. Nomlengana (Senqu Rural) (Origin), Sterkspruit (Destination) ecbrcud110(320AKR3100K100047941)From Nomlengana to Dangershoek, Mabele, Makumsha, Bebeza Boemplaas, turn left to Pelandaba, Blinkana, then back to Majuba Tyinindini, turn left to Mfici back to Majuba, Mlamli, Kroomspruit, Sterkspruit and return.
- 7.1.1.3. Mdlokovana (Senqu Rural) (Origin), Bamboespruit (Senqu Rural) (Destination) ecbrcud112(320AKT320AKU00047943)From Mdlokovana, Nkopane, Tabakoloi, Zava, Naledi, Mbonisweni, turn left to Coville, Hercshel, turn right to Lady Grey, back to Herschel Smith, Bluegums, May, Bamboespruit abd return.
- 7.1.1.4. Herschel AA (Senqu Rural) (Origin), Sterkspruit (Destination) ecbrcud113(32045C3100K100047945)From Herschel to Ntsimekweni, Manxeba, Silindeni, Sterkspruit and return
- 7.1.1.5. Jozana (Senqu Rural) (Origin), Sterkspruit (Destination) ecbrcud111(320AKS3100K100047942)From Jozana to Bensovale, Tienbank, Sterkspruit and return

^{7.1.1.)} Minibus taxi-type service

- 7.1.1.6. Sterkspruit (Origin), Johannesburg Taxi Rank (Destination) ecbrcud0121(3100K11000Z310201486)From Sterkspruit Taxi Rank join R726 towards Zastron, Wepener, Hobhouse, Ladybrand, turn left towards Marquard, Senekal, Arlington, Petrus Styn, Heilbron, Sasolburg, Vereeniging, via Germiston, or turn left and join R709 towards Tweespruit, Excelsior, Verkeerdevlei, turn right and join N1 towards Winburg, Ventersburg, Kroonstad, Johannesburg, or join R726 towards Ficksburg, Fouriesburg, Bethlehem, Warden, Standerton, Secunda, join N17 via Springs or join R392 via Lady Grey, join R58 via Elliot, turn left and join R56 via Maclear, Tsolo, join N2 via Qumbu, Mount Frere, Mount Ayliff or join R726 via Kerstell, Qwaqwa, Harrismith, join N3 via Escourt, Pietermaritzburg, Pinetown, or join R56 via Mount Fletcher, Matatiele, Kokstad join N2 via Durban and join N3 to Johannesburg and return either way.
- 7.1.1.7. Sterkspruit (Origin), Rustenburg (Destination) ecbrcud01122(3100K16100IN10201487)From Sterkspruit Taxi Rank join R726 via Zastron, Wepener, Hobhouse, Ladybrand, turn left via Marquard, Senekal, Arlington, Petrus Styn, Heilbron, Sasolburg, Vereeniging, Germiston, or turn left and join R709 via Tweespruit, Excelsior, Verkeerdevlei, turn right and join N1 via Winburg, Ventersburg, Kroonstad, Koppies, Vredefort, Parys, Vanderbeilpark, Foschville, Carletonville, Evaton, Nigel, Springs, Johannesburg, Krugersdorp, or join R726 via Dewetsdorp, join N8 via Bloemfontein, (off loading), via Kimberly, (off loading), or join N1 and off-ramp and via Brandfort, Theunissen, Virginia, Welkom, (off-loading), Odendaalsrus, Bothaville, Wolmaranstad, Orkney, Klerksdorp, Stilfontein, Potchefstroom, Ventersdorp, Koster, Derby to Rustenburg mines, Ziniaville, Northem and return back either way
- 7.1.1.8. Sterkspruit (Origin), Cape Town Taxi Rank(Cape Town) (Destination) ecbrcud0120(3100K14000WB10201485)From Sterkspruit join R392 via Aliwal North, Burgersdorp, Venterstad, Colesberg, join N1 via Hanover, Richmond, Beaufort West, or join R726 via Rouxville, Smithfield, Bethuli, or join N6 via Queenstown, Cathcart, Stutterheim, East London, or join R61 via Tarkastad, Steynsburg, Cradock, Cookhouse, Peterson, or join R58 via Barkly East, Elliot, Engcobo, join R61 via Mthatha, join N2 via Idutywa, Butterworth, join R63 via Komga, join N2 via King William's Town, Peddie, Grahamstown, Port Elizabeth, Humansdorp, Plettenbergbay, Knysna, George, or join R67 via Fort Beaufort, Adelaide, Somerset East, Graaff-Reinet, Aberdeen, Wilmore, Jourbetina, Mosselbay, Riversdale, Swellendam, Somerset West, or via Laingsburg, Worcester, Wellington, Ceres, Boland Areas, Kraaifontein, Robertson, Paarl, Stellenbosch, Bellville, Khayelitsha, Nyanga, Phillipi or join R31 via Barkly West, Danieskuil, Postmasburg, join N14 towards Upington, (off-loading), or join N12 towards Hopetown, Britstown, De Aar, join N10 towards Kakamas, Pofadder, Springbok, join N7 towards Garies, Klawer, Vredendal, Clanwilliam, Citrusdal, Calvinia, Southland, Williston, Carnavon to Cape Town and return either way.

1) AOECULB155220 2) L	N KHWATSHA 4901110146086	,	VILLAGE, STERKSPRUIT, , 9762 HERSCHEL UNITED TAXI
		ASSOCIATION	
4) not available New	v OL	5) 1 x 15 (Seating)	
6)		Gazette Number:	ukgn 3 of 2018 (08 Mar 2019)

- 7.1.) Proposed List of Routes
- 7.1.1.) Minibus taxi-type service
- 7.1.1.1. Sterkspruit (Origin), Cape Town Taxi Rank(Cape Town) (Destination) ecbrcud0120(3100K14000WB10201485)From Sterkspruit join R392 via Aliwal North, Burgersdorp, Venterstad, Colesberg, join N1 via Hanover, Richmond, Beaufort West, or join R726 via Rouxville, Smithfield, Bethuli, or join N6 via Queenstown, Cathcart, Stutterheim, East London, or join R61 via Tarkastad, Steynsburg, Cradock, Cookhouse, Peterson, or join R58 via Barkly East, Elliot, Engcobo, join R61 via Mthatha, join N2 via Idutywa, Butterworth, join R63 via Komga, join N2 via King William's Town, Peddie, Grahamstown, Port Elizabeth, Humansdorp, Plettenbergbay, Knysna, George, or join R67 via Fort Beaufort, Adelaide, Somerset East, Graaff-Reinet, Aberdeen, Wilmore, Jourbetina, Mosselbay, Riversdale, Swellendam, Somerset West, or via Laingsburg, Worcester, Wellington, Ceres, Boland Areas, Kraaifontein, Robertson, Paarl, Stellenbosch, Bellville, Khayelitsha, Nyanga, Phillipi or join R31 via Barkly West, Danieskuil, Postmasburg, join N14 towards Upington, (off-loading), or join N12 towards Hopetown, Britstown, De Aar, join N10 towards Kakamas, Pofadder, Springbok, join N7 towards Garies, Klawer, Vredendal, Clanwilliam, Citrusdal, Calvinia, Southland, Williston, Carnavon to Cape Town and return either way.
- 7.1.1.2. Sterkspruit (Origin), Rustenburg (Destination) ecbrcud01122(3100K16100IN10201487)From Sterkspruit Taxi Rank join R726 via Zastron, Wepener, Hobhouse, Ladybrand, turn left via Marquard, Senekal, Arlington, Petrus Styn, Heilbron, Sasolburg, Vereeniging, Germiston, or turn left and join R709 via Tweespruit, Excelsior, Verkeerdevlei, turn right and join N1 via Winburg, Ventersburg, Kroonstad, Koppies, Vredefort, Parys, Vanderbeilpark, Foschville, Carletonville, Evaton, Nigel, Springs, Johannesburg, Krugersdorp, or join R726 via Dewetsdorp, join N8 via Bloemfontein, (off loading), via Kimberly, (off loading), or join N1 and off-ramp and via Brandfort, Theunissen, Virginia, Welkom, (off-loading), Odendaalsrus, Bothaville, Wolmaranstad, Orkney, Klerksdorp, Stilfontein, Potchefstroom, Ventersdorp, Koster, Derby to Rustenburg mines, Ziniaville, Northem and return back either way
- 7.1.1.3. Sterkspruit (Origin), Johannesburg Taxi Rank (Destination) ecbrcud0121(3100K11000Z310201486)From Sterkspruit Taxi Rank join R726 towards Zastron, Wepener, Hobhouse, Ladybrand, turn left towards Marquard, Senekal, Arlington, Petrus Styn, Heilbron, Sasolburg, Vereeniging, via Germiston, or turn left and join R709 towards Tweespruit, Excelsior, Verkeerdevlei, turn right and join N1 towards Winburg, Ventersburg, Kroonstad, Johannesburg, or join R726 towards Ficksburg, Fouriesburg, Bethlehem, Warden, Standerton, Secunda, join N17 via Springs or join R392 via Lady Grey, join

R58 via Elliot, turn left and join R56 via Maclear, Tsolo, join N2 via Qumbu, Mount Frere, Mount Ayliff or join R726 via Kerstell, Qwaqwa, Harrismith, join N3 via Escourt, Pietermaritzburg, Pinetown, or join R56 via Mount Fletcher, Matatiele, Kokstad join N2 via Durban and join N3 to Johannesburg and return either way.

- 7.1.1.4. Nomlengana (Senqu Rural) (Origin), Sterkspruit (Destination) ecbrcud110(320AKR3100K100047941)From Nomlengana to Dangershoek, Mabele, Makumsha, Bebeza Boemplaas, turn left to Pelandaba, Blinkana, then back to Majuba Tyinindini, turn left to Mfici back to Majuba, Mlamli, Kroomspruit, Sterkspruit and return.
- 7.1.1.5. Herschel AA (Senqu Rural) (Origin), Sterkspruit (Destination) ecbrcud113(32045C3100K100047945)From Herschel to Ntsimekweni, Manxeba, Silindeni, Sterkspruit and return
- 7.1.1.6. Jozana (Senqu Rural) (Origin), Sterkspruit (Destination) ecbrcud111(320AKS3100K100047942)From Jozana to Bensovale, Tienbank, Sterkspruit and return
- 7.1.1.7. Mdlokovana (Senqu Rural) (Origin), Bamboespruit (Senqu Rural) (Destination) ecbrcud112(320AKT320AKU00047943)From Mdlokovana, Nkopane, Tabakoloi, Zava, Naledi, Mbonisweni, turn left to Coville, Hercshel, turn right to Lady Grey, back to Herschel Smith, Bluegums, May, Bamboespruit abd return.

7.1.1.8. Sterkspruit (Origin), Sterkspruit (Destination) - ECBRCUD0116(3100K13100K100192458)From Musong, Qhoboshiyane, Tele Bridge, Hohobeng, Palmitfotein, Qhimirha, Rooiwal, St Terressa, Mbohili, Thabalisuba, turn left towards Makhethang OR from Nomlengana towards Dangershoed, Mabele, Makumsha, Bebeza, Boemplaas, turn left towards Pelandaba, Blinkana, turn back towards Majuba, Tyinindini, turn left towards Mfici, Mlamli, Kroomspruit, OR from Jozana towards Bensovale, Tienbank OR from Mdlokovana, Nkopane, Tabakoloi, Zava, Naledi, Mbonisweni, turn left towards Coville, Hercshel, turn right towards Lady Grey, Herschel Smith, Bluegums, May, Bamboespruit OR towards Ntsimekweni, Manxeba, Silindeni, OR from Reitfontein Majuba, Mlamli, Kroomspruit via Voyizana, Ngquba, Lepotsa to Sterkspruit and return either way.

3) P O BOX 261, STERKSPRUIT, STERKSPRUIT, 9762

HERSCHEL UNITED TAXI ASSOCIATION

Gazette Number: ukgn 3 of 2018 (08 Mar 2019)

```
1) AOECULB155221 2) JT RAMPHENG 6204136001080
```

- 4) not available New OL
- 6)

7.1.) Proposed List of Routes

- 7.1.1.) Minibus taxi-type service
- 7.1.1.1. Sterkspruit (Origin), Sterkspruit (Destination) ECBRCUD0116(3100K13100K100192458)From Musong, Qhoboshiyane, Tele Bridge, Hohobeng, Palmitfotein, Qhimirha, Rooiwal, St Terressa, Mbohili, Thabalisuba, turn left towards Makhethang OR from Nomlengana towards Dangershoed, Mabele, Makumsha, Bebeza, Boemplaas, turn left towards Pelandaba, Blinkana, turn back towards Majuba, Tyinindini, turn left towards Mfici, Mlamli, Kroomspruit, OR from Jozana towards Bensovale, Tienbank OR from Mdlokovana, Nkopane, Tabakoloi, Zava, Naledi, Mbonisweni, turn left towards Coville, Hercshel, turn right towards Lady Grey, Herschel Smith, Bluegums, May, Bamboespruit OR towards Ntsimekweni, Manxeba, Silindeni, OR from Reitfontein Majuba, Mlamli, Kroomspruit via Voyizana, Ngquba, Lepotsa to Sterkspruit and return either way.

5) 1 x 15 (Seating)

- 7.1.1.2. Mdlokovana (Senqu Rural) (Origin), Bamboespruit (Senqu Rural) (Destination) ecbrcud112(320AKT320AKU00047943)From Mdlokovana, Nkopane, Tabakoloi, Zava, Naledi, Mbonisweni, turn left to Coville, Hercshel, turn right to Lady Grey, back to Herschel Smith, Bluegums, May, Bamboespruit abd return.
- 7.1.1.3. Herschel AA (Senqu Rural) (Origin), Sterkspruit (Destination) ecbrcud113(32045C3100K100047945)From Herschel to Ntsimekweni, Manxeba, Silindeni, Sterkspruit and return
- 7.1.1.4. Nomlengana (Senqu Rural) (Origin), Sterkspruit (Destination) ecbrcud110(320AKR3100K100047941)From Nomlengana to Dangershoek, Mabele, Makumsha, Bebeza Boemplaas, turn left to Pelandaba, Blinkana, then back to Majuba Tyinindini, turn left to Mfici back to Majuba, Mlamli, Kroomspruit, Sterkspruit and return.
- 7.1.1.5. Jozana (Senqu Rural) (Origin), Sterkspruit (Destination) ecbrcud111(320AKS3100K100047942)From Jozana to Bensovale, Tienbank, Sterkspruit and return
- 7.1.1.6. Sterkspruit (Origin), Johannesburg Taxi Rank (Destination) ecbrcud0121(3100K11000Z310201486)From Sterkspruit Taxi Rank join R726 towards Zastron, Wepener, Hobhouse, Ladybrand, turn left towards Marquard, Senekal, Arlington, Petrus Styn, Heilbron, Sasolburg, Vereeniging, via Germiston, or turn left and join R709 towards Tweespruit, Excelsior, Verkeerdevlei, turn right and join N1 towards Winburg, Ventersburg, Kroonstad, Johannesburg, or join R726 towards Ficksburg, Fouriesburg, Bethlehem, Warden, Standerton, Secunda, join N17 via Springs or join R392 via Lady Grey, join R58 via Elliot, turn left and join R56 via Maclear, Tsolo, join N2 via Qumbu, Mount Frere, Mount Ayliff or join R726 via Kerstell, Qwaqwa, Harrismith, join N3 via Escourt, Pietermaritzburg, Pinetown, or join R56 via Mount Fletcher, Matatiele, Kokstad join N2 via Durban and join N3 to Johannesburg and return either way.
- 7.1.1.7. Sterkspruit (Origin), Rustenburg (Destination) ecbrcud01122(3100K16100IN10201487)From Sterkspruit Taxi Rank join

236 No. 42300

R726 via Zastron, Wepener, Hobhouse, Ladybrand, turn left via Marquard, Senekal, Arlington, Petrus Styn, Heilbron, Sasolburg, Vereeniging, Germiston, or turn left and join R709 via Tweespruit, Excelsior, Verkeerdevlei, turn right and join N1 via Winburg, Ventersburg, Kroonstad, Koppies, Vredefort, Parys, Vanderbeilpark, Foschville, Carletonville, Evaton, Nigel, Springs, Johannesburg, Krugersdorp, or join R726 via Dewetsdorp, join N8 via Bloemfontein, (off loading), via Kimberly, (off loading), or join N1 and off-ramp and via Brandfort, Theunissen, Virginia, Welkom, (off-loading), Odendaalsrus, Bothaville, Wolmaranstad, Orkney, Klerksdorp, Stilfontein, Potchefstroom, Ventersdorp, Koster, Derby to Rustenburg mines, Ziniaville, Northem and return back either way

7.1.1.8. Sterkspruit (Origin), Cape Town Taxi Rank(Cape Town) (Destination) - ecbrcud0120(3100K14000WB10201485)From Sterkspruit join R392 via Aliwal North, Burgersdorp, Venterstad, Colesberg, join N1 via Hanover, Richmond, Beaufort West, or join R726 via Rouxville, Smithfield, Bethuli, or join N6 via Queenstown, Cathcart, Stutterheim, East London, or join R61 via Tarkastad, Steynsburg, Cradock, Cookhouse, Peterson, or join R58 via Barkly East, Elliot, Engcobo, join R61 via Mthatha, join N2 via Idutywa, Butterworth, join R63 via Komga, join N2 via King William's Town, Peddie, Grahamstown, Port Elizabeth, Humansdorp, Plettenbergbay, Knysna, George, or join R67 via Fort Beaufort, Adelaide, Somerset East, Graaff-Reinet, Aberdeen, Wilmore, Jourbetina, Mosselbay, Riversdale, Swellendam, Somerset West, or via Laingsburg, Worcester, Wellington, Ceres, Boland Areas, Kraaifontein, Robertson, Paarl, Stellenbosch, Bellville, Khayelitsha, Nyanga, Phillipi or join R31 via Barkly West, Danieskuil, Postmasburg, join N14 towards Upington, (off-loading), or join N12 towards Hopetown, Britstown, De Aar, join N10 towards Kakamas, Pofadder, Springbok, join N7 towards Garies, Klawer, Vredendal, Clanwilliam, Citrusdal, Calvinia, Southland, Williston, Carnavon to Cape Town and return either way.

1) AOECULB155222 2) ERNEST NKOSI 6611305658088 3) 230 GREENFIELD LOCATION, STE STEYNSBURG, 5920 STEYNSBUR ASSOCIATION	,
4) not available New OL 5) 1 x 21 (Seating)	
6) Gazette Number: ukgn 3 of 2018 (08	8 Mar 2019)

7.1.) Proposed List of Routes

7.1.1.) Minibus taxi-type service

- 7.1.1.1. Steynsburg (Origin), Queenstown (Destination) ecbrcud065(3100K33100HT10046357)From authorized Steynsburg Rank, along R56, along R397 via Sterkstroom, join N6 to authorized Queenstown Rank and return.
- 7.1.1.2. Steynsburg (Origin), Barkly East (Destination) ecbrcud072(3100K331000U10046365)From authorized Steynsburg Rank, along R56 to Dordrecht, along R392 to authorized Barkly East Rank and return.
- 7.1.1.3. Steynsburg (Origin), Grahamstown (Destination) ecbrcud078(3100K331006E10046372)From authorized Steynsburg Rank, along R56, along R390 to Cradock, along N10 to Addo, along N2 to authorized Grahamstown Rank and return.
- 7.1.1.4. Steynsburg (Origin), Port Elizabeth (Destination) ecbrcud079(3100K33100NP10046373)From authorized Steynsburg Rank, along R56, along R390 to Cradock, along N10 to Addo, along N2 to authorized Port Elizabeth Rank and return.
- 7.1.1.5. Steynsburg (Origin), Umtata (Destination) ecbrcud089(3100K33100L110046383)From authorized Steynsburg Rank, along R56, join N6 via Queenstown, join R61, along Tsomo and Nqamakwe Road to N2, along N2 to authorized Umtata Rank and return.
- 7.1.1.6. Steynsburg Manyano Taxi Rank (Origin), Mdantsane Taxi Rank (Destination) ecbrcud0902(3001M730014X10246977)From authorized Steynsburg Taxi Rank along R56 via Molteno and Sterkstroom, join N6 via Queenstown to North East Expressway, Beacon Bay, along Fitzpatrick Road to authorized East London Taxi Rank, off load and pick and return, or from Steynsburg Taxi Rank along R56, join N6 to Stutterheim, aong authorized King William's Town Taxi Rank, off load and pick up and return, or along N2 to Fort Jackson, turn off along Mdantsane assess road to Mdantsane Taxi Rank, off load and pick up and return the same route.
- 7.1.1.7. Steynsburg Manyano Taxi Rank (Origin), Cape Town Taxi Rank(Cape Town) (Destination) ecbrcud0903(3001M74000WB10246978)From authorized Steynsburg Taxi Rank via Middleburg Cape, join N9 to Graaffreinet, via Arbedeen along R61 to Beaufortwest or other way to Willowmore Taxi Rank, offload, pick up, to Oudtshoorn, take N2, off ramp to George, Swelledam, Hermanus to Gugulethu Taxi Rank, drop off and pick up, or from Steynsburg along Hofmeyer, Cradock, Cookhouse, Peterson to Port Elizabeth in Njoli, drop off and pick up, join N2 to Humansdorp, Tsitsikamma, Plettenbergbay, Knysna, George, Swellendam, Hermanus, Somerset West, Strand, Ceres, Wellington, Bolland Areas, join Durban Street, off-rump, take R300 to Bellville Taxi Rank, drop off and pick up, or join off ramp take R300 via N2 to Khayelitsha Taxi Rank of off ramp R300 via Bucheffsquary to Gugulethu and Nyanga Taxi Rank, or off ramp via N2 to Vanguard Drive to Langa Taxi Rank, drop off and pick up and return or Steynsburg Taxi Rank along R58 via Venterstad to Colesburg, join N1 to Hanover, Richmond, Three Siters, Beaufort West, (refreshments) proceed to Paarl via Platenkloof, join R300 to Cape Town Station Taxi Rank, drop off and pick up and return on the same routes.
- 7.1.1.8. Steynsburg Manyano Taxi Rank (Origin), Johannesburg Taxi Rank (Destination) ecbrcud0907(3001M71000Z310246992)From authorized Steynsburg Taxi Rank, along R56, join R58 to Burgersdorp or

join R58 to Venterstad, bypass Gariepdam, join N1 to Sprinfontein, Edenburg to Bloemfontein, take Church Street to Bastin Square Taxi Rank, drop off and pick up, take Deisville, Boschoff to Kimberley Taxi Rank (main street) drop off pick up, join N12 to Johannesburg, join M1 North, take off ramp to Smith Street towards Wanderers Park Station Taxi Rank, drop off and pick up and return, or from Steynsburg Taxi Rank along R56, join R58 to Burgersdorp, Aliwal North, join N6 to Rousville, Smithfield, Reddersburg to Bloemfontein, take Church Street towards Bastin Square Taxi Rank, drop off and pick up, join N1 to Winburg, Ventersburg, Kroonstad to Johannesburg, take M1 North off-ramp to Smith Street to Wanderers Parkstation Taxi Rank drop off and pick up and return the same route.

1) AOECULB155223 2) N Z MGOGODLANA 8708165840083

4) not available New OI

6)

3) P.O. BOX 120, STERKSPRUIT, STERKSPRUIT, 9762 HERSCHEL UNITED TAXI ASSOCIATION 5) 1 x 14 (Seating) Gazette Number: ukgn 3 of 2018 (08 Mar 2019)

- 7.1.) Proposed List of Routes
- 7.1.1.) Minibus taxi-type service
- 7.1.1.1. Sterkspruit (Origin), Cape Town Taxi Rank(Cape Town) (Destination) ecbrcud0120(3100K14000WB10201485)From Sterkspruit join R392 via Aliwal North, Burgersdorp, Venterstad, Colesberg, join N1 via Hanover, Richmond, Beaufort West, or join R726 via Rouxville, Smithfield, Bethuli, or join N6 via Queenstown, Cathcart, Stutterheim, East London, or join R61 via Tarkastad, Steynsburg, Cradock, Cookhouse, Peterson, or join R58 via Barkly East, Elliot, Engcobo, join R61 via Mthatha, join N2 via Idutywa, Butterworth, join R63 via Komga, join N2 via King William's Town, Peddie, Grahamstown, Port Elizabeth, Humansdorp, Plettenbergbay, Knysna, George, or join R67 via Fort Beaufort, Adelaide, Somerset East, Graaff-Reinet, Aberdeen, Wilmore, Jourbetina, Mosselbay, Riversdale, Swellendam, Somerset West, or via Laingsburg, Worcester, Wellington, Ceres, Boland Areas, Kraaifontein, Robertson, Paarl, Stellenbosch, Bellville, Khayelitsha, Nyanga, Phillipi or join R31 via Barkly West, Danieskuil, Postmasburg, join N14 towards Upington, (off-loading), or join N12 towards Hopetown, Britstown, De Aar, join N10 towards Kakamas, Pofadder, Springbok, join N7 towards Garies, Klawer, Vredendal, Clanwilliam, Citrusdal, Calvinia, Southland, Williston, Carnavon to Cape Town and return either way.
- 7.1.1.2. Sterkspruit (Origin), Rustenburg (Destination) ecbrcud01122(3100K16100IN10201487)From Sterkspruit Taxi Rank join R726 via Zastron, Wepener, Hobhouse, Ladybrand, turn left via Marquard, Senekal, Arlington, Petrus Styn, Heilbron, Sasolburg, Vereeniging, Germiston, or turn left and join R709 via Tweespruit, Excelsior, Verkeerdevlei, turn right and join N1 via Winburg, Ventersburg, Kroonstad, Koppies, Vredefort, Parys, Vanderbeilpark, Foschville, Carletonville, Evaton, Nigel, Springs, Johannesburg, Krugersdorp, or join R726 via Dewetsdorp, join N8 via Bloemfontein, (off loading), via Kimberly, (off loading), or join N1 and off-ramp and via Brandfort, Theunissen, Virginia, Welkom, (off-loading), Odendaalsrus, Bothaville, Wolmaranstad, Orkney, Klerksdorp, Stilfontein, Potchefstroom, Ventersdorp, Koster, Derby to Rustenburg mines, Ziniaville, Northem and return back either way
- 7.1.1.3. Nomlengana (Sengu Rural) (Origin), Sterkspruit (Destination) ecbrcud110(320AKR3100K100047941)From Nomlengana to Dangershoek, Mabele, Makumsha, Bebeza Boemplaas, turn left to Pelandaba, Blinkana, then back to Majuba Tyinindini, turn left to Mfici back to Majuba, Mlamli, Kroomspruit, Sterkspruit and return.
- 7.1.1.4. Sterkspruit (Origin), Johannesburg Taxi Rank (Destination) ecbrcud0121(3100K11000Z310201486)From Sterkspruit Taxi Rank join R726 towards Zastron, Wepener, Hobhouse, Ladybrand, turn left towards Marquard, Senekal, Arlington, Petrus Styn, Heilbron, Sasolburg, Vereeniging, via Germiston, or turn left and join R709 towards Tweespruit, Excelsior, Verkeerdevlei, turn right and join N1 towards Winburg, Ventersburg, Kroonstad, Johannesburg, or join R726 towards Ficksburg, Fouriesburg, Bethlehem, Warden, Standerton, Secunda, join N17 via Springs or join R392 via Lady Grey, join R58 via Elliot, turn left and join R56 via Maclear, Tsolo, join N2 via Qumbu, Mount Frere, Mount Ayliff or join R726 via Kerstell, Qwaqwa, Harrismith, join N3 via Escourt, Pietermaritzburg, Pinetown, or join R56 via Mount Fletcher, Matatiele, Kokstad join N2 via Durban and join N3 to Johannesburg and return either way.
- 7.1.1.5. Mdlokovana (Senqu Rural) (Origin), Bamboespruit (Senqu Rural) (Destination) ecbrcud112(320AKT320AKU00047943)From Mdlokovana, Nkopane, Tabakoloi, Zava, Naledi, Mbonisweni, turn left to Coville, Hercshel, turn right to Lady Grey, back to Herschel Smith, Bluegums, May, Bamboespruit abd return.
- 7.1.1.6. Herschel AA (Senqu Rural) (Origin), Sterkspruit (Destination) ecbrcud113(32045C3100K100047945)From Herschel to Ntsimekweni, Manxeba, Silindeni, Sterkspruit and return
- 7.1.1.7. Jozana (Senqu Rural) (Origin), Sterkspruit (Destination) ecbrcud111(320AKS3100K100047942)From Jozana to Bensovale, Tienbank, Sterkspruit and return
- 7.1.1.8. Sterkspruit (Origin), Sterkspruit (Destination) ECBRCUD0116(3100K13100K100192458)From Musong, Qhoboshiyane, Tele Bridge, Hohobeng, Palmitfotein, Qhimirha, Rooiwal, St Terressa, Mbohili, Thabalisuba, turn left towards Makhethang OR from Nomlengana towards Dangershoed, Mabele, Makumsha, Bebeza, Boemplaas, turn left towards Pelandaba, Blinkana, turn back towards Majuba, Tyinindini, turn left towards Mfici, Mlamli, Kroomspruit, OR from Jozana towards Bensovale. Tienbank OR from Mdlokovana, Nkopane, Tabakoloi, Zava, Naledi, Mbonisweni, turn left towards Coville, Hercshel, turn right towards Lady Grey, Herschel Smith, Bluegums, May, Bamboespruit OR towards Ntsimekweni, Manxeba, Silindeni, OR from Reitfontein Majuba, Mlamli, Kroomspruit via Voyizana, Ngguba, Lepotsa to Sterkspruit and

5) 1 x 14 (Seating)

Gazette Number: ukgn 3 of 2018 (08 Mar 2019)

return either way.

- 1) AOECULB155225 2) Xola Methews Xhaka 6208205735080 3) P.O.Box 01, Venterstad, Venterstad, 9798
- 4) not available New OL

6)

7.1.) Proposed List of Routes

7.1.1.) Charter service

7.1.1.1. Venterstad (Origin), Venterstad (Destination) - ecbrcudchar0061(3100AO3100AO00168021)The conveyance of persons and their personal effects on a pre-arranged trip from Venterstad to points within RSA and return with the same persons via the same route, subject to specified conditions.

1) AOECULB155249 2) TEMBELANI WILLIAM MHLABA	3) no 15 van Riebek street, Ugie, Ugie, 5470 Maclear Taxi
6701026277084	Association
4) not available New OL	5) 1 x 15 (Seating)
6)	Gazette Number: ukgn 3 of 2018 (08 Mar 2019)

6)

7.1.) Proposed List of Routes

7.1.1.) Minibus taxi-type service

- 7.1.1.1. Maclear (Origin), Elliot (Destination) ecbrcud052(3100CE31005410046334)From Maclear Rank, along R396, join R56 to Elliot Rank and return.
- 7.1.1.2. Maclear (Origin), Tsolo (Destination) ecbrcud053(3100CE3100L010046336)From Maclear Rank, along R396 to Tsolo and return.
- 7.1.1.3. Maclear (Origin), Ugie (Destination) ecbrcud050(3100CE3100L800046332)From Maclear Rank, along R396, join R56 to Ugie Rank and return.
- 7.1.1.4. Maclear (Origin), Mount Fletcher (Destination) ecbrcud051(3100CE3100EH00046333)From Maclear Rank, along R396, join R56 to Mount Fletcher and return.
- 7.1.1.5. Maclear (Origin), Maclear (Destination) ecbrcud0064(3100CE3100CE00201477)From Maclear Taxi Rank via Mdeni, Hlankomo, Tsitsana, Koloni, Magedla, Katkop, Chavy Chase, Kete-kete, Ngxaxha, Goekge, or from Maclear via Drayini, Ramatiya, Ngqayi, Diphini, Nyango, Maladini, Hlangalane, Upper Khohlopo, or from Maclear via Ntokozweni, Ugie Location, New Rest, Robern Island, Dunuda, Bhekela, Takalane, Bholeni, Ngcembu, Ggaghala, Mbidlane, or from Maclear via Hopedale, Ngcele, Ntywenka, Somerville, St Augustine, Mncwangele, Mbonisweni and return either way on the same route.
- 7.1.1.6. Maclear Taxi Rank (Origin), Durban Taxi Rank (Destination) ecbrcud0063(30014C20018410201475)From Maclear Taxi Rank, via Tsolo join N2 via Qumbu, Mount Frere, Mount Ayliff, Kokstad, Harding, Port-Shepstone, Umzinto, Amanzimtoti, Isipingo, or join R56 via Umzimkhulu, Ixopo, Richmond, Pietermaritzburg, Greytown, Dundee, Vryheid, join R34 via Empangeni to Durban Taxi Rank and return either way on the same route.
- 7.1.1.7. Maclear Taxi Rank (Origin), Johannesburg Taxi Rank (Destination) ecbrcud0061(30014C1000Z310201471)From Maclear Taxi Rank join R56 via Ugie, Elliot, Barkly East, Lady Grey, Aliwal North, join N6 via Smithfield, Redersburg, join N1 via Bloemfontein, Ventersdorp, Kroonstad, Vereeniging, or via Sterkspruit, Zastron, Wepener, join R26 via Hobhouse, Lady-Brand, Clocolan, Winburg, Senekal, Lindley, join R57 via Hilbrow, join R34 via Frankfort, join N3 via Villiers, Meyerton, or via Brandfort, join R30 via Theunissen, Virginia, Welkom, Odendaalsrus, Bothaville, Orkney, Klerksdorp, Potchefstroom, Fochville, Carletonville, Rustenburg, join R510 via Thabazimbi, Makopane, Polokwane, join N1 or via Mount Fletcher, Matatiele, Kokstad, Franklin, Underberg, Bulwer, join N3 via Howick, Mooi River, Escourt, Harrismith, Warden, Cornelia to Johannesburg Taxi Rank and return either way on the same route.
- 7.1.1.8. Maclear Taxi Rank (Origin), Cape Town Taxi Rank(Cape Town) (Destination) -ecbrcud0062(30014C4000WB10201474)From Maclear Taxi Rank join R56 via Ugie, Elliot, Dordrecht, Molteno, Steynsburg, Middleburg, Hanover, join N1 via Richmond, Three-Sisters, or via Cala, Lady-Frere, Queenstown, Tarkastad, Cradock, join N10 towards Graaff-Reinet, Aberdeen, Beaufort-West, join N1 via Prince Albert, Laingsburg, Touws-River, Ceres, Worcester, Paarl, Bellville, Strand, or via Engcobo, join R61 via Tsomo, Ngqamakwe, or via Tsolo, join N2 via Mthatha, Idutywa, Butterworth, join R63 via Komga, take N2 via King William's Town, Alice, Fort Beaufort, Adelaide, Bedford, Cookhouse, Somerset-East, Pearston, or join N2 via Ndabakazi, East London, join R72 via Port Alfred, Alexandria, join N2 via Port Elizabeth, Humansdorp, Plettenbergbay, Knysna, George, Mosselbay, Albertina, Riversdale, Heideberg, Swellendam, Riversonderend, Caledon, Boitriver, Grabouw, Somerset West, Khayelitsha, or via Hermanus along R320 along N2 join R60 via Ashton, Robertson to Cape Town Taxi Rank and return either way on the same route.

1) AOECULB155362 2) R.W. MOKUSHANE 7802286246089	3) THABA LESOBA VILLAGE, STERKSPRUIT, STERKSPRUIT, 9762 HERSCHEL UNITED TAXI ASSOCIATION
4) not available New OL6)	5) 1 x 15 (Seating) Gazette Number: ukgn 3 of 2018 (08 Mar 2019)

7.1.) Proposed List of Routes

7.1.1.) Minibus taxi-type service

- 7.1.1.1. Sterkspruit (Origin), Johannesburg Taxi Rank (Destination) ecbrcud0121(3100K11000Z310201486)From Sterkspruit Taxi Rank join R726 towards Zastron, Wepener, Hobhouse, Ladybrand, turn left towards Marquard, Senekal, Arlington, Petrus Styn, Heilbron, Sasolburg, Vereeniging, via Germiston, or turn left and join R709 towards Tweespruit, Excelsior, Verkeerdevlei, turn right and join N1 towards Winburg, Ventersburg, Kroonstad, Johannesburg, or join R726 towards Ficksburg, Fouriesburg, Bethlehem, Warden, Standerton, Secunda, join N17 via Springs or join R392 via Lady Grey, join R58 via Elliot, turn left and join R56 via Maclear, Tsolo, join N2 via Qumbu, Mount Frere, Mount Ayliff or join R726 via Kerstell, Qwaqwa, Harrismith, join N3 via Escourt, Pietermaritzburg, Pinetown, or join R56 via Mount Fletcher, Matatiele, Kokstad join N2 via Durban and join N3 to Johannesburg and return either way.
- 7.1.1.2. Sterkspruit (Origin), Cape Town Taxi Rank(Cape Town) (Destination) ecbrcud0120(3100K14000WB10201485)From Sterkspruit join R392 via Aliwal North, Burgersdorp, Venterstad, Colesberg, join N1 via Hanover, Richmond, Beaufort West, or join R726 via Rouxville, Smithfield, Bethuli, or join N6 via Queenstown, Cathcart, Stutterheim, East London, or join R61 via Tarkastad, Steynsburg, Cradock, Cookhouse, Peterson, or join R58 via Barkly East, Elliot, Engcobo, join R61 via Mthatha, join N2 via Idutywa, Butterworth, join R63 via Komga, join N2 via King William's Town, Peddie, Grahamstown, Port Elizabeth, Humansdorp, Plettenbergbay, Knysna, George, or join R67 via Fort Beaufort, Adelaide, Somerset East, Graaff-Reinet, Aberdeen, Wilmore, Jourbetina, Mosselbay, Riversdale, Swellendam, Somerset West, or via Laingsburg, Worcester, Wellington, Ceres, Boland Areas, Kraaifontein, Robertson, Paarl, Stellenbosch, Bellville, Khayelitsha, Nyanga, Phillipi or join R31 via Barkly West, Danieskuil, Postmasburg, join N14 towards Upington, (off-loading), or join N12 towards Hopetown, Britstown, De Aar, join N10 towards Kakamas, Pofadder, Springbok, join N7 towards Garies, Klawer, Vredendal, Clanwilliam, Citrusdal, Calvinia, Southland, Williston, Carnavon to Cape Town and return either way.
- 7.1.1.3. Nomlengana (Senqu Rural) (Origin), Sterkspruit (Destination) ecbrcud110(320AKR3100K100047941)From Nomlengana to Dangershoek, Mabele, Makumsha, Bebeza Boemplaas, turn left to Pelandaba, Blinkana, then back to Majuba Tyinindini, turn left to Mfici back to Majuba, Mlamli, Kroomspruit, Sterkspruit and return.
- 7.1.1.4. Sterkspruit (Origin), Rustenburg (Destination) ecbrcud01122(3100K16100IN10201487)From Sterkspruit Taxi Rank join R726 via Zastron, Wepener, Hobhouse, Ladybrand, turn left via Marquard, Senekal, Arlington, Petrus Styn, Heilbron, Sasolburg, Vereeniging, Germiston, or turn left and join R709 via Tweespruit, Excelsior, Verkeerdevlei, turn right and join N1 via Winburg, Ventersburg, Kroonstad, Koppies, Vredefort, Parys, Vanderbeilpark, Foschville, Carletonville, Evaton, Nigel, Springs, Johannesburg, Krugersdorp, or join R726 via Dewetsdorp, join N8 via Bloemfontein, (off loading), via Kimberly, (off loading), or join N1 and off-ramp and via Brandfort, Theunissen, Virginia, Welkom, (off-loading), Odendaalsrus, Bothaville, Wolmaranstad, Orkney, Klerksdorp, Stilfontein, Potchefstroom, Ventersdorp, Koster, Derby to Rustenburg mines, Ziniaville, Northem and return back either way
- 7.1.1.5. Sterkspruit (Origin), Sterkspruit (Destination) ECBRCUD0116(3100K13100K100192458)From Musong, Qhoboshiyane, Tele Bridge, Hohobeng, Palmitfotein, Qhimirha, Rooiwal, St Terressa, Mbohili, Thabalisuba, turn left towards Makhethang OR from Nomlengana towards Dangershoed, Mabele, Makumsha, Bebeza, Boemplaas, turn left towards Pelandaba, Blinkana, turn back towards Majuba, Tyinindini, turn left towards Mfici, Mlamli, Kroomspruit, OR from Jozana towards Bensovale, Tienbank OR from Mdlokovana, Nkopane, Tabakoloi, Zava, Naledi, Mbonisweni, turn left towards Coville, Hercshel, turn right towards Lady Grey, Herschel Smith, Bluegums, May, Bamboespruit OR towards Ntsimekweni, Manxeba, Silindeni, OR from Reitfontein Majuba, Mlamli, Kroomspruit via Voyizana, Ngquba, Lepotsa to Sterkspruit and return either way.
- 7.1.1.6. Herschel AA (Senqu Rural) (Origin), Sterkspruit (Destination) ecbrcud113(32045C3100K100047945)From Herschel to Ntsimekweni, Manxeba, Silindeni, Sterkspruit and return
- 7.1.1.7. Mdlokovana (Senqu Rural) (Origin), Bamboespruit (Senqu Rural) (Destination) ecbrcud112(320AKT320AKU00047943)From Mdlokovana, Nkopane, Tabakoloi, Zava, Naledi, Mbonisweni, turn left to Coville, Hercshel, turn right to Lady Grey, back to Herschel Smith, Bluegums, May, Bamboespruit abd return.
- 7.1.1.8. Jozana (Senqu Rural) (Origin), Sterkspruit (Destination) ecbrcud111(320AKS3100K100047942)From Jozana to Bensovale, Tienbank, Sterkspruit and return

GOODWOOD

Address to which representations must be submitted: The Secretary, Local Road Transportation Board, Private Bag X8, Goodwood, 7460, and the respective applicant.

Adres waarheen vertoë gerig moet word: Die Sekretaris, Plaaslike Padvervoerraad, Privaat Sak X8, Goodwood, 7460, en die betrokke applikant.

Full particulars in respect of each application are open to inspection at the Local Road Transportation Board's Office, 5 Magnolia, Valencia Park, 1201.

Volle besonderhede ten opsigte van elke aansoek lê ter insae by die Plaaslike Padvervoerraad se Kantoor, Magnolia 5, Valencia Park, 1201.

FROM/VAN: 2019/03/15 FROM/VAN: 2019/03/15 TO/TOT: 2019/03/15 TO/TOT: 2019/03/15 OP.8420264. (2) AMAKWA CONSULTING PTY LTD ID NO 201417482007. (3) DISTRICT: CLANWILLIAM. POSTAL ADDRESS: 48 PARK STREET, CLAINWILLIAM, CLAINWILLIAM, 8135. (4) NEW APPLICATION. (5) 1 X

14 PASSENGERS. (6) THE CONVEYANCE OF OTHER. (7) AUTHORITY:

CHARTER SERVICE FROM A PLACE OF BUSINESS SITUATED AT 48 PARK STREET, CLANWILLIAM TO POINTS WITHIN THE SOUTH AFRICA AND RETURN. OP.8421725. (2) ELWIERDA (STELLENBOSCH) PTY LTD ID NO 790605407. (3) DISTRICT: REPUBLIC OF SA. POSTAL ADDRESS: POSBUS 8338, ROGGEBAAI, KAAPSTAD, 8000. (4) ADDITIONAL AUTHORITY, PERMIT NO. 512712/2 FROM ELWIERDA (STELLENBOSCH) PTY LTD (65 X PASSENGERS, DISTRICT: REPUBLIC OF SA). (5) 1 X 65 PASSENGERS. (6) THE CONVEYANCE OF PERSONS ON A PARTICULAR BUS ROUTE. (7) AUTHORITY: Permit No. 512712/2 PASSASIERS EN HUL PERSOONLIKE BESITTINGS -ROETE 1 VANAF KAAPSTAD NA UPINGTON VANAF KAAPSTAD VIA DIE N7 NASIONALE PAD NA MALMESBURY, MOORREESBURG, PIKETBERG, CITRUSDAL, CLANWILLIAM, KLAWER EN VANRHYNSDORP. VANAF VANRHYNSDORP VIA DIE R27 NA CALVINIA, BRANDVLEI, KENHARDT EN KEIMOES. VANAF KEIMOES VIA DIE R64 NA UPINGTON. OP DIE TERUGRIT VOLG DIESELFDE ROETE IN DIE TEENOORGESTELDE RIGTING. DIE ROETE DEUR ASOOK OP- EN AFLAAI PLEKKE IN DIE STEDE EN DORPE SOOS BEPAAL DEUR DIE PLAASLIKE OWERHEDE IN BEHEER VAN VERKEER IN DIE STEDE EN DORPE. ROETE 2 VANAF KAAPSTAD NA OUDTSHOORN VANAF KAAPSTAD VIA DIE N1 TOT IN WORCESTER. VANAF WORCESTER VIA DIE R60 TOT BY ASHTON. VANAF ASHTON VIA DIE R62 NA MONTAGU, BARRYDALE, LADISMITH, CALITZDORP EN OUDTSHOORN. OP DIE TERUGRIT VOLG DIESELFDE ROETE IN DIE TEENOORGESTELDE RIGTING. DIE ROETE DEUR ASOOK DIE OP- EN AFLAAI PLEKKE IN DIE DORPE EN STEDE SOOS BEPAAL DEUR DIE PLAASLIKE OWERHEDE IN BEHEER VAN VERKEER IN DIE DORPE EN STEDE. 8. PASSASIERS EN HUL PERSOONLIKE BESITTINGS -VANAF KAAPSTAD NA UPINGTON ******** VANAF KAAPSTAD VIA DIE N7 NASIONALE PAD NA MALMESBURY MOORREESBURG, PIKETBERG, CITRUSDAL, CLANWILLIAM, KLAWER EN VANRHYNSDORP. VANAF VANRHYNSDORP VIA DIE R27 NA CALVINIA, BRANDVLEI, KENHARDT EN KEIMOES. VANAF KEIMOES VIA DIE R64 NA UPINGTON. OP DIE TERUGRIT VOLG DIESELFDE ROETE IN TEENOORGESTELDE RIGTING. DIE ROETES DEUR ASOOK OP- EN AFLAAI PLEKKE IN DIE STEDE EN DORPE SOOS BEPAAL DEUR DIE PLAASLIKE OWERHEDE IN BEHEER VAN VERKEER IN DIE STEDE EN DORPE. OP VOORWAARDE DAT GEEN RITTE ONDERNEEM SAL WORD VANAF UPINGTON OP VRYDAE NIE EN DAT GEEN RITTE VANAF KAAPSTAD ONDERNEEM SAL WORD OP SONDAE NIE. VOORTS ONDERWORPE AAN DIE VOORWAARDE DAT GEEN PASSASIERS OP DIE RIT VANAF KAAPSTAD AFGELAAI SAL WORD VOORDAT CALVINIA BEREIK WORD NIE EN DAT OP DIE RIT VANAF UPINGTON GEEN PASSASIERS OPGELAAI SAL WORD NADAT VANAF CALVINIA VERTREK IS NIE. ROETE: KAAPSTAD NA UPINGTON - DAAGLIKS ***** AANKOMS AANKOMS PLEK VERTREK VERTREK 2 2 1 1 KAAPSTAD 07H00 18H00 MALMESBURY 08H10 08H00 19H00 19H10 09H00 20H00 PIKETBERG 09H00 20H10

21H00 CITRUSDAL 10H10 10H00 21H10 CLANWILLIAM 11H00 10H50 21H50 22H00 VANRHYNSDORP 12H45 12H15 23H15 23H45 01H00 CALVINIA 14H10 01H10 03H15 BRANDVLEI 16H30 03H30 14H00 16H15 05H00 KENHARDT 18H05 05H05 18H00 06H10 KEIMOES 19H15 06H15 07H00 UPINGTON 19H10 20H00 UPINGTON 07H00 18H00 18H40 KEIMOES 07H45 18H45 19H50 KENHARDT 08H55 19H55 07H40 08H50 21H15 BRANDVLEI 10H30 21H30 10H15 23H40 CALVINIA 12H50 23H50 23H45 VANRHYNSDORP 14H15 01H15 12H40 13H45 15H50 02H50 CLANWILLIAM 16H00 03H00 04H00 CITRUSDAL 17H10 04H10 05H00 PIKETBERG 18H10 05H10 17H00 05H00 PIKETBERG 18H10 05H10 06H00 MALMESBURY 19H10 06H10 18H00 19H00 07H00 KAAPSTAD 20H00 APPLIKANT SAL GEREGTIG WEES OM 3 (DRIE) URE VROE‰R OF LATER VANAF ENIGE PUNT TE VERTREK OF BY ENIGE PUNT TE ARRIVEER. VOORTS SAL APPLIKANT GEREGTIG WEES OM ADDISIONELE RITTE TE ONDERNEEM SOOS EN WANNEER BENODIG. WEEKSDAE MAANDAG DINSDAG WOENSDAG DONDERDAG OPLAAI PUNTE VM NM VM NM VM NM VM NM **** LANGEBAAN-06H40 19H10 06H40 19H10 06H40 19H10 06H40 19H10 WEG HOPEFIELD MISSION 07H05 18H50 07H05 18H50 07H05 18H50 07H05 18H50 CHURCH HOPEFIELD HOREB CAFE 07H10 18H45 07H10 18H45 07H10 18H45 07H10 18H45 KOPERFONTEIN - SYLYN 07H15 18H30 07H15 18H30 07H15 18H30 07H15 18H30 SKOOLBULT SKOOL 07H20 18H20 07H20 18H20 07H20 18H20 07H20 18H20 WEEKSDAE MAANDAG DINSDAG WOENSDAG DONDERDAG OPLAAI PUNTE VM NM VM NM VM NM VM NM KAAPSTAD STASIE 09H00 17H00 09H00 17H00 09H00 17H00 09H00 17H00 WEEKSDAE OPLAAI VRYDAG VM VM NM PUNTE NM ****** ******* ***** ****** SALDANHA - WILLEM DU TOIT MOTORS 06H00 12H05 13H00 19H40 **VREDENBURG - NORTH WESTERN** 06H20 11H50 13H20 19H25 HOTEL LANGEENHEID - LANGS DIE PAD 06H30 11H45 13H25 19H15 06H40 11H35 13H35 19H10 LANGEBAANWEG
 HOPEFIELD MISSION CHURCH
 07H05
 11H25
 13H55
 18H50

 HOPEFIELD - HOREB CAFE
 07H10
 11H20
 14H00
 18H45

 KOPERFONTEIN - SYLYN
 07H15
 11H10
 14H05
 18H30

 HOPEFIELD - HOILE S.
 07H15 11H10 14H10 18H20

 KOPERFONTEIN - SYLYN
 07H20 11H00 14H10 18H20

 07H20 11H00 14H10 18H20
 07H20 11H00 14H10 18H20

 KOPERFONTEIN
 07H20
 11H00
 14110
 14110
 14110
 14110
 14110
 14110
 14110
 14110
 14110
 14110
 14110
 14110
 14110
 14110
 14110
 14110
 14110
 14110
 14110
 14110
 14110
 14110
 14110
 14110
 14110
 14110
 14110
 14110
 14110
 14110
 14110
 14110
 14110
 14110
 14110
 14110
 14110
 14110
 14110
 14110
 141100
 14110
 14110
 14110
 14110
 14110
 14110
 14110
 14110
 14110
 14110
 14110
 14110
 14110
 14110
 14110
 14110
 14110
 14110
 141100
 141100
 141100
 141100
 141100
 141100
 141100
 141100
 141100
 141100
 141100
 141100
 141100
 141100
 141100
 141100
 141100
 141100
 141100
 141100
 141100
 141100
 1411000
 141100
 141100 NAWEEK SATERDAG SONDAG OPLAAI PUNTE VM NM VM NM VM VM NM ***** SALDANHA - WILLEM DU TOIT MOTORS 06H00 15H40 11H40 12H30 12H30 19H40 **VREDENBURG - NORTH**

WESTERN HOTEL 06H20 15H25 11H25 12H45 12H45 19H25 LANGEENHEID -LANGS DIE PAD 06H30 15H15 11H15 12H50 12H50 19H15 LANGEBAANWEG 06H40 15H10 11H10 13H00 13H00 19H10 HOPEFIELD MISSION CHURCH 07H05 14H50 10H50 13H20 13H20 18H50 NAWEEK OPLAAI SATERDAG SONDAG VM NM VM NM VM NM PUNTE ***** **** **HOPEFIELD - HOREB** 07H10 14H45 10H45 13H45 13H45 18H45 CAFE **KOPERFONTEIN -**SYLYN 07H15 14H30 10H30 13H50 13H50 18H30 SKOOLBULT - SKOOL 07H20 14H20 10H20 13H55 13H55 18H20 KAAPSTAD STASIE 09H00 13H00 09H00 15H30 15H30 17H00 OPENBARE VAKANSIEDAE - SOOS EN WANNEER BENODIG. ENKELREISGELD ******** KAAPSTAD 20 SKOOLBULT 6 KOPERFONTEIN 20 21 8 5 HOPEFIELD 21 10 8 6 LANGEBAANWEG 22 12 10 8 5 LANGEENHEID 23 14 12 9 7 5 VREDENBURG 15 14 10 8 8 5 SALDANHA 24 9. DIE VERVOER VAN PERSONE OOR 'N BEPAALDE BUSROETE VANAF SALDANHA HOOFSTRAAT LINKS IN KAMPSTRAAT REGS IN SALDANHAWEG TOT OP VREDENBURG REGS IN HOOFSTRAAT VERANDER NA R45, DRAAI REGS IN ANNEMONESTRAAT, REGS IN SUIKERBOSSIEWEG, REGS IN AANDBLOMSTRAAT, REGS IN LOTUSSTRAAT, WEER LINKS IN ANNEMONESTRAAT, REGS OP DIE R45, DRAAI LINKS NA LANGEBAANWEG +/- 1 KILOMETER EN KEER TERUG NA R45, DRAAI REGS IN OAKSTRAAT EN LINKS IN VOORTREKKERSTRAAT, DRAAI REGS OP DIE R45, DRAAI REGS BY AANSLUITING MET N7, DRAAI LINKS DEUR MALMESBURY NA DIE N7, DRAAI LINKS AF OP N1 NA KAAPSTAD STASIE EN TERUG OOR DIESELFE ROETE. OP DIE RIT VANAF SALDANHA NA KAAPSTAD SAL GEEN PASSASIERS TE MALMESBURY OF ENIGE PUNT DAARNA OPGELAAI WORD NIE. OP DIE TERUGRIT VANAF KAAPSTAD STASIE SAL GEEN PASSASIERS AFGELAAI WORD TE MALMESBURY OF ENIGE ANDER PUNT TUSSEN KAAPSTAD EN MALMESBURY NIE. NIE MEER AS EEN VOERTUIG SAL HIERDIE RIT PER DAG BEDIEN NIE. SALDANHA - KAAPSTAD TYDTAFEL ***** WEEKSDAE MAANDAG DINSDAG WOENSDAG DONDERDAG OPLAAI PUNTE VM NM VM NM VM NM VM NM ****** SALDANHA -WILLEN DU TOIT MOTORS 06H00 19H40 06H00 19H40 06H00 19H40 06H00 19H40 VREDENBURG NORTH WESTERN HOTEL 06H20 19H25 06H20 19H25 06H20 19H25 06H20 19H25 LANGEENHEID LANGS DIE PAD06H30 19H15 06H30 19H15 06H30 19H15 06H30 19H15 RETOER REISGELD KAAPSTAD 30 SKOOLBULT 30 10 KOPERFONTEIN 32 14 10 HOPEFIELD 34 20 16 10 LANGEBAANWEG

34 24 20 16 10 LANGEENHEID 36 26 24 18 14 10 VREDENBURG 40 28 26 24 16 14 10 SALDANHA CHARTER SERVICES WITH PICK UP RADIUS OF 100 KILOMETERS FROM PLACE OF BUSINESS SITUATED AT ATLAS GARDENS, MILNERTON TO POINTS WITHIN THE REPUBLIC OF SOUTH AFRICA AND RETURN TOURIST SERVICES WITH PICK UP RADIUS OF 100 KILOMETERS FROM PLACE OF BUSINESS SITUATED AT ATLAS GARDENS, MILNERTON TO PIONTS WITHIN THE REPUBLIC OF SOUTH AFRICA AND RETURN. OP.8422150. (2) OCTOBER IVAN I ID NO 6408125255082. (3) DISTRICT: MOSSELBAAI. POSTAL ADDRESS: 46 KONINGKLIPSTRAAT, UITBREIDING 26, MOSSELBAAI, 6500. (4) NEW APPLICATION. (5) 1 X 23 PASSENGERS. (6) THE CONVEYANCE OF OTHER. (7) AUTHORITY: CHARTER SERVICE FROM HOLDER'S PLACE OF BUSINESS SITUATED AT MOSSEL BAY TO POINTS WITHIN THE REPUBLIC OF SOUTH AFRICA AND RETURN ALONG THE SAME ROUTE. OP.8422275. (2) BOTHA JACOLINE J ID NO 8710080016088. (3) DISTRICT: OUDTSHOORN. POSTAL ADDRESS: 53 AALWYN STREET, KLAARSTROOM, PRINCE ALBERT, 6932. (4) ADDITIONAL AUTHORITY, PERMIT NO. 1903636/0 FROM BOTHA JACOLINE J (15 X PASSENGERS, DISTRICT: OUDTSHOORN). (5) 1 X 15 PASSENGERS. (6) THE CONVEYANCE OF TAXI PASSENGERS. (7) AUTHORITY: Permit No. 1903636/0 Z81 KLAARSTROOM - OUDSTHOORN FROM TAXI RANK AT COMMUNITY CENTRE, KLAARSTROOM RIGHT ONTO N12 THROUGH MEIRINGSPOORT VIA DE RUST CROSS INTO VOORTREKKER ROAD, RIGHT INTO ADDERLEY STREET, LEFT INTO UNISE STREET TO UNIE PLAIN TAXI RANK, OUDTSHOORN AND RETURN ALONG THE SAME ROUTE. Z82 KLAARSTROOM - DYSSELSDORP FROM TAXI RANK AT COMMUNITY CENTRE, KLAARSTROOM RIGHT ONTO N12 THROUGH MEIRINGSPOORT VIA DE RUST LEFT ONTO KAMMANASIE ROAD LEFT INTO ADONIS ROAD RIGHT INTO DYSSELSDORP, TO DYSSELSDORP TAXI RANK AND RETURN ALONG THE SAME ROUTE Z83 KLAARSTROOM - DE RUST FROM TAXI RANK AT COMMUNITY CENTRE, KLAARSTROOM RIGHT ONTO N12 THROUGH MEIRINGSPOORT TO HERRIE SE PLEK, MAIN ROAD, DE RUST LEFT INTO BLOMNEK STREET TO BLOMNEK TAXI RANK AND RETURN ALONG THE SAME ROUTE. **Z84 KLAARSTROOM - GEORGE** FROM TAXI RANK AT COMMUNITY CENTRE, KLAARSTROOM RIGHT ONTO N12 THROUGH MEIRINGSPOORT, DE RUST ON THE N12 TO VOORTREKKER ROAD, OUDTSHOORN LEFT INOT LANGENHOVEN ROAD. GEORGE INTO HIBERNIA STREET RIGHT INTO CRADOCK STREET TO GEORGE TAXI RANK AND RETURN ALONG THE SAME ROUTE. **Z85 KLAARSTROOM - PRINCE ALBERT** FROM TAXI RANK AT COMMUNITY CENTRE, KLAARSTROOM LEFT CROSS THE N12 LEFTY ONTO N404 CROSS THE KAREEDOUW PASS PROCEED INTO MAIN STREET PRINCE ALBERT PROCEED TO PRINCE ALBERT ATXI RANK AND RETURN ALONG THE SAME ROUTE. Z86 KLAARSTROOM - BEAUFORT WEST FROM TAXI RANK AT COMMUNITY CENTRE, KLAARSTROOM LEFT ONTO N12 WITH PICK UP AND DROP OFF VIA FARMS NAMELY SEEKOEGAT, RIETBRON AND DRIE RIVIERE RIGHT ONTO MIDDEL ROAD CROSS INTO DONKIN ROAD, BEAUFORT WEST LEFT TO SHOPRITE, VOORTREKKER STREET TO TAXI RANK AND RETURN ALONG THE SAME ROUTE CHARTER SERVICES FROM HOLDERS PLACE OF BUSINESS 53 ALWYN STREET, KLAARSTROOM, PRINCE ALBERT TO POINTS WITHIN THE REPUBLIC OF SOUTH AFRICA AND RETURN. ADDITIONAL AUTHORITY SCHOLAR SERVICE

THE CONVEYANCE OF LEARNERS FROM THEIR PLACE OF RESIDENCES SITUATED IN WITPLAAS, KLUEPLAAS, AVONDRUS AND KLEINVLEI TO THEIR RESPECTIVE SCHOOLS NAMELY DE RUST SECONDARY SCHOOL AND RETURN ALONG THE SAME ROUTE. TIME TABLE

MORNINGS: 06H00-08H00 AFTERNOONS: 12H00-16H00

OP.8422358. (2) CURTHWILL BARTON BOTHA CB ID NO 9204205266082. (3) DISTRICT: OUDTSHOORN. POSTAL ADDRESS: 53 ALWYN STREET, KLAARSTROOM, PRINCE ALBERT, 6932. (4) ADDITIONAL AUTHORITY, PERMIT NO. 1900033/0 FROM CURTHWILL BARTON BOTHA CB (15 X PASSENGERS, DISTRICT: OUDTSHOORN). (5) 1 X 15 PASSENGERS. (6) THE CONVEYANCE OF TAXI PASSENGERS. (7) AUTHORITY:

Permit No. 1900033/0 Z81 KLAARSTROOM - OUDSTHOORN

FROM TAXI RANK AT COMMUNITY CENTRE, KLAARSTROOM RIGHT ONTO N12 THROUGH MEIRINGSPOORT VIA DE RUST CROSS INTO VOORTREKKER ROAD, RIGHT INTO ADDERLEY STREET, LEFT INTO UNISE STREET TO UNIE PLAIN TAXI RANK, OUDTSHOORN AND RETURN ALONG THE SAME ROUTE. Z82 KLAARSTROOM - DYSSELSDORP

FROM TAXI RANK AT COMMUNITY CENTRE, KLAARSTROOM RIGHT ONTO N12 THROUGH MEIRINGSPOORT VIA DE RUST LEFT ONTO KAMMANASIE ROAD LEFT INTO ADONIS ROAD RIGHT INTO DYSSELSDORP, TO DYSSELSDORP TAXI RANK AND RETURN ALONG THE SAME ROUTE.

Z83 KLAARSTROOM - DE RUST

FROM TAXI RANK AT COMMUNITY CENTRE, KLAARSTROOM RIGHT ONTO N12 THROUGH MEIRINGSPOORT TO HERRIE SE PLEK, MAIN ROAD, DE RUST LEFT INTO BLOMNEK STREET TO BLOMNEK TAXI RANK AND RETURN ALONG THE SAME ROUTE. Z84 KLAARSTROOM - GEORGE

FROM TAXI RANK AT COMMUNITY CENTRE, KLAARSTROOM RIGHT ONTO N12 THROUGH MEIRINGSPOORT, DE RUST ON THE N12 TO VOORTREKKER ROAD, OUDTSHOORN LEFT INOT LANGENHOVEN ROAD, GEORGE INTO HIBERNIA STREET RIGHT INTO CRADOCK STREET TO GEORGE TAXI RANK AND RETURN ALONG THE SAME ROUTE. Z85 KLAARSTROOM - PRINCE ALBERT

FROM TAXI RANK AT COMMUNITY CENTRE, KLAARSTROOM LEFT CROSS THE N12 LEFTY ONTO N404 CROSS THE KAREEDOUW PASS PROCEED INTO MAIN STREET PRINCE ALBERT

ONTO N404 CROSS THE KAREEDOUW PASS PROCEED INTO MAIN STREET PRINCE ALBEP PROCEED TO PRINCE ALBERT ATXI RANK AND RETURN ALONG THE SAME ROUTE. Z86 KLAARSTROOM - BEAUFORT WEST

FROM TAXI RANK AT COMMUNITY CENTRE, KLAARSTROOM LEFT ONTO N12 WITH PICK UP AND DROP OFF VIA FARMS NAMELY SEEKOEGAT, RIETBRON AND DRIE RIVIERE RIGHT ONTO MIDDEL ROAD CROSS INTO DONKIN ROAD, BEAUFORT WEST LEFT TO SHOPRITE, VOORTREKKER STREET TO TAXI RANK AND RETURN ALONG THE SAME ROUTE CHARTER SERVICES

FROM HOLDERS PLACE OF BUSINESS 53 ALWYN STREET, KLAARSTROOM, PRINCE ALBERT TO POINTS WITHIN THE REPUBLIC OF SOUTH AFRICA AND RETURN. ADDITIONAL AUTHORITY

SCHOLAR SERVICE

LEERDERVERVOERSKEMA: ROETE 333

VERVOER VAN 58 LEERDERS OOR N RETOERAFSTAND VAN 35.2 KM VANAF VERGELEGEN EN HAZENJACHT NA SEKONDERE SKOOL DYSSELSDORP, PRIMERE SKOOL DYSSELSDORP EN PRIMERE SKOOL PJ BADENHORST. TIMETABLE

OP.8422637. (2) MPHIKELELI LINGANI M ID NO 8107165554085. (3) DISTRICT: MOSSELBAAI. POSTAL ADDRESS: A4 NZONZA STREET, JOE SLOVO, MOSSEL BAY, 6506. (4) ADDITIONAL AUTHORITY, PERMIT NO. 1875428/2 FROM MPHIKELELI LINGANI M (15 X PASSENGERS, DISTRICT: MOSSELBAAI). (5) 1 X 15 PASSENGERS. (6) THE CONVEYANCE OF TAXI PASSENGERS. (7) AUTHORITY:

Permit No. 1875428/2

EXISTING AUTHORITY

MINIBUS TAXI SERVICE

858 MOSSEL BAY - MOSSEL BAY

FROM THE TAXI RANK IN MOSSEL BAY TO POINTS WITHIN THE MUNICIPAL AREA OF MOSSEL BAY AND RETURN. ADDITIONAL AUTHORITY

075 MOSSEL BAY - LUSIKISIKI

FROM MOSSEL BAY TAXI RANK VIA N2 VIA GEORGE VIA KNYSNA VIA PLETTENBERG BAY VIA HUMANSDORP VIA PORT ELIZABETH VIA KING WILLIAMS TOWN VIA UMTATA TO LUSIKISIKI LONG DISTANCE RANK AND RETURN ALONG THE SAME ROUTE. U52 MOSSEL BAY - LUSIKISIKI

FROM MOSSEL BAY LONG DISTANCE RANK VIA BLANCO, UNIONDALE, ABERDEEN, GRAAFF-REINET, CRADOCK, QUEENSTOWN, COMFIMVABA, ENGOBO, UMTATA TO LUSIKISIKI AND RETURN.

J9 MOSSEL BAY - OUDTSHOORN

FROM MOSSEL BAY TAXI RANK TURN RIGHT INTO MARSH STREET TURN RIGHT LOUIS FOURIE ROAD CROSS ROBINSON PASS TURN RIGHT INTO VOORTREKKER STREET LEFT INTO ADDERLEY STREET LEFT INTO BOND STREET PROCEED UNTIL UNION SQUARE TAXI RANK OUDTSHOORN AND RETURN ALONG THE SAME ROUTE. U10 MOSSEL BAY - UMTATA

FROM MOSSEL BAY LONG DISTANCE TAXI RANK VIA GEORGE VIA KNYSNA VIA PLETTENBERG BAY VIA HUMANSDORP VIA JEFFREY'S BAY VIA PORT ELIZABETH VIA GRAHAMS TOWN VIA PEDDIE VIA KING WILLIAMSTOWN VIA KOMGA VIA BUTTERWORTH TO UMTATA TAXI RANK AND RETURN ALONG THE SAME ROUTE. X48 MOSSEL BAY - ENGCOBO

FROM MOSSEL BAY TAXI RANK MAYIXHALE STREET, LEFT IN LOUIS FOURIE ROAD, LEFT INTO LINK ROAD ONTO N2 OFF-RAMP, VIA GEORGE AIRPORT (MR347), JOIN TR101 TO BLANCO AND PROCEED WITH N9, UNIONDALE, WILLOWMORE, ABERDEEN, GRAAF-REINETTE, TURN RIGHT TO CRADOCK, TARKASTAD, QUEENSTOWN, COFIMVABA TO ENGCOBO AND RETURN WITH THE SAME ROUTE. X43 MOSSEL BAY - THEMBALETHU

X43 MOSSEL BAY - THEMBALETH

FROM MOSSEL BAY LONG DISTANCE TAXI RANK RIGHT IN POWRIE STREET, RIGHT IN MONTAQUE STREET, RIGHT IN CHURCH STREET, LEFT IN GEORGE ROAD RIGHT IN LOUIS FOURIE ROAD, LEFT IN LINK ROAD, RIGHT ONTO THE N2 TO THEMBALETHU AND RETURN ON THE SAME ROUTE.

N1 MOSSEL BAY - STERKSPRUIT

FROM MOSSEL BAY TAXI RANK MAYIXHALE STREET, KWANONQABA RANK, LEFT IN LOUIS FOURIE ROAD, LEFT INTO LINK ROAD ONTO N2 OFF-RAMP, GEORGE AIRPORT (MR347), JOIN TR101 TO BLANCO AND PROCEED WITH N9, UNIONDALE, WILLOWMORE, ABERDEEN, GRAAFF-REINETTE, MIDDELBURG, TURN LEFT JOIN R61, TO STEYNBURG, PROCEED STRAIGHT AND TURN LEFT, BURGERSDORP, ALIWAL NORTH, TURN LEFT, LADY GREY, TURN LEFT TO STERKSPRUIT LONG DISTANCE RANK AND RETURN, SUBJECT TO THE CONDITION THAT NO PASSENGERS ARE TO BE PICKED UP AFTER LEAVING MOSSEL BAY AND ON THE RETURN JOURNEY THAT NO PASSENGERS ARE TO BE SET DOWN BEFORE REACHING MOSSEL BAY.

V28 MOSSEL BAY - MITCHELL'S PLAIN

FROM MOSSEL BAY LONG DISTANCE TAXI RANK VIA N2 VIA RIVERSDALE VIA SWELLENDAM, VIA HEIDELBERG VIA CALEDON VIA GRABOUW VIA SOMERSET WEST TO MITCHELL'S PLAIN AND RETURN BACK WITH THE SAME ROUTE. W84 MOSSEL BAY - PORT ELIZABETH (NORWICH RANK) FROM MOSSEL BAY TAXI RANK JOIN N2 VIA GEORGE SMALL TOWNS AND VILLAGE / FARMS VIA WILDERNESS VIA SEDGEFIELD VIA KNYSNA VIA PLETTENBERG BAY VIA TSITSIKAMA VIA HUMANSDORP TO PORT ELIZABETH (NORWICH RANK) AND RETURN. N10 MOSSEL BAY - PLETTENBERG BAY

FROM TAXI RANK AT ERNEST ROBERTSON STREET RIGHT INTO MONTAGU STREET RIGHT INTO KERK STREET LEFT INTO GEORGE ROAD RIGHT INTO FOURIE ROAD LEFT INTO LINK ROAD RIGHT ONTO N2 PROCEED TO PLETTENBERG BAY RIGHT INTO MARINE DRIVE LEFT INTO SEAWICH STREET RIGHT AND PROCEED TO TAXI RANK AT PLETTENBERG BAY SUBJECT TO THE CONDITION THAT NO PASSENGERS MAY BE PICKED UP AFTER DEPARTING FROM MOSSEL BAY AND ON THE RETURN JOURNEY THAT NO PASSENGERS MAY BE DROPPED OFF AFTER DEPARTING MOSSEL BAY. MOSSELBAY - UMTATA

FROM MOSSELBAY, BLANCO, UNIONDALE, ABERDEAN, GRAAFREINET, CRADOCK, QUEENSTOWN, COFIMVABA, ENGCOBO TO UMTATA RETURN ALONG THE SAME ROUTE

OP.8422707. (2) NKOSAZANA PRINCESS MAKALIMA NPM ID NO 6004010275085. (3) DISTRICT: STRAND. POSTAL ADDRESS: 28 FLAT B, LWANDLE, CAPE TOWN, 7140 C/O KHUTAZWA MDABUKA P O BOX 3767, SOMERSET WEST, 7129. (4) NEW APPLICATION. (5) 1 X 16 PASSENGERS. (6) THE CONVEYANCE OF OTHER. (7) AUTHORITY: SCHOLAR SERVICE

THE CONVEYANCE OF LEARNERS FROM THEIR PLACE OF RESIDENCES SITUATED IN LWANDLE, STRAND, ASANDA VILLAGE AND NOMZAMO TO THEIR RESPECTIVE SCHOOLS NAMELY GOOD HOPE HIGH SCHOOL AND YOUNG EAGLES CHRISTIAN ACADEMY AND RETURN ALONG THE SAME ROUTE. TIME TABLE

MORNINGS: 06H00-08H00 AFTERNOONS: 12H00-16H00 CHARTER SERVICE

FROM HOLDER'S PLACE OF BUSINESS SITUATED AT 28 FLAT B LWANDLE, STRAND TO POINTS WITHIN THE REPUBLIC OF SOUTH AFRICA AND RETURN ALONG THE SAME ROUTE.

OP.8422708. (2) MASHICOLO MZWABANTU M ID NO 7910105337086. (3) DISTRICT: CALEDON. POSTAL ADDRESS: BOX 291, GRABOUW, 7160 C/O KHUTAZWA MDABUKA P O BOX 3767, SOMERSET WEST, 7129. (4) NEW APPLICATION. (5) 1 X 15 PASSENGERS. (6) THE CONVEYANCE OF TAXI PASSENGERS. (7) AUTHORITY:

F66 ROOIDAKKE GRABOUW - GRABOUW

FROM GRAVEL ROAD ROOIDAKKE SQUATTER CAMP GRABOUW, INTO STEENBRAS ROAD, RIGHT INTO OLD CAPE ROAD, INTO HILLSIDE MAIN ROAD, INTO MELROSE PLACE, RIGHT INTO BOS STREET, LEFT INTO GAFFLEY STREET, RIGHT INTO OLD CAPE ROAD, LEFT INTO WORCESTER STREET TO TAXU RANK AT THE PLAIN GRABOUW AND RETURN ALONG THE SAME ROUTE. 964 GRABOUW - KHAYELITSHA

FROM TAXI RANK AT THE PLAIN GRABOUW, INTO MAIN ROAD GRABOUW, ALONG MAIN ROAD UNTIL THE N2, RIGHT INTO THE N2 TO THE KHAYELITSHA OFF-RAMP, LEFT AT THE KHAYELITSHA OFF-RAMP TO TAXI RANK AT KHAYELITSHA AND RETURN ALONG THE SAME ROUTE

698 GRABOUW - HERMANUS

FROM TAXI RANK AT SHOPRITE GRABOUW LEFT INTO MAIN ROAD RIGHT ONTO N2 RIGHT TO HELDERFONTEIN RIGHT TO GLEM FRUIN FARM LEFT TO KROMCO FACTORY AND DE RUST FARM RETURN TO N2 LEFT INTO LEBANON RETURN TO N2 LEFT TO HOUWHOEK RETRUN TO N2 LEFT TO BOTRIVER RETURN TO N2 LEFT TO HERMANUS ROAD ALONG HERMANUS ROAD TILL HERMANUS AND RETURN ALONG THE SAME ROUTE. 700 GRABOUW - VILJOENSHOOP ROAD

FROM TAXI RANK AT SHOPRITE GRABOUW LEFT INTO MAIN STREET RIGHT INTO PALMIETRIVIER FARM LEFT INTO N2 RIGHT INTO VILJOENSHOOP ROAD RIGHT INTO LORRAINE FARM LEFT INTO SHERWOOD FARM RIGHT INTO MARDALE FARM LEFT INTO WENKEM FARM LEFT INTO FRUIT DESPATCH LEFT INTO NORHAM FARM LEFT INTO VALLEY GREEN FARM RIGHT INTO MORESON FARM LEFT INTO MERRYELS FARM LEFT INTO ERICA FARM RIGHT INTO SONOP FARM LEFT INTO HELPMEKAAR FARM LEFT INTO FINE FARM LEFT INTO REST-ON-WOLD FARM RIGHT INTO BEA BURN FARM AUKDEARN FARM LEFT INTO WATERBLOM FARM LEFT INTO ROSENHOF FARM, CULEMBORG AND BERG EN DAL FARMS RETURN TO ROSENHOF LEFT INTO SPIOENKOP FARM LEFT INTO CANNINGCROFT FARM LEFT INTO SUNRIDGE FARM LEFT INTO WITERSET FARM RIGHT INTO BREEVLEI FARM RIGHT INTO TEXEL FARM RETURN TO BREEVLEI FARM RIGHT INTO BOERANG FARM RETURN TO SPIOENKOP FARM LEFT INTO LORRAINE FARM AND WAPADSKLOOF FARM RETURN TO SPIOENKOP FARM LEFT TO NIEMANSDRIVIER FARM AND PROTEA FARM RETURN TO SPIOENKOP FARM LEFT TO MATSI MAJURI FARM LEFT TO KRABBEFONTEIN FARM LEFT TO MONTEITH FARM RIGHT TO GEELBEKSVLEI FARM AND RETURN TO MORESON FARM LEFT TO PENTLANDS AND ARIESKRAAL FARMS RIGHT TO JUTLAND FARM LEFT TO ARUMDALE FARM LEFT TO KENTUCKY FARM RETURN TO LORRAINE FARM (HUXTER) LEFT TO DENNEGEUR FARM LEFT TO FLIGHT FARM LEFT TO DENNEGEURSKOOL RIGHT TO APPLEHWAITE FARM LEFT TO REMHOOGTE FARM LEFT TO EBENNAESER FARM RIGHT TO ELDORADO FARM RIGHT TO ONDER MISPAH FARM LEFT TO MON DESIR FARM LEFT TO OCEANIC FARM AND PANORAMA LEFT TO BO-MISPAH FARM LEFT TO GELUKSWAARTS FARM VILJOENSHOOP ROAD AND RETURN ALONG THE SAME ROUTE. 697 GRABOUW - PINEVIEW

FROM TAXI RANK AT SHOPRITE GRABOUW RIGHT INTO MAIN ROAD LEFT INTO OU KAAPSE ROAD LEFT INTO GAFFLEY STREET RIGHT INTO BOS STREET LEFT INTO OU KAAPSE ROAD RIGHT INTO STEENBRAS ROAD RIGHT INTO GRANNY SMITH STREET RIGHT INTO PARK STREET LEFT INTO OU KAAPSE ROAD PINEVIEW AND RETURN ALONG THE SAME ROUTE.

699 GRABOUW - VILLIERSDORP

FROM TAXI RANK AT SHOPRITE GRABOUW LEFT INTO MAIN ROAD LEFT TO ELGIN STATION AND OAK VALLEY FARM RETURN TO VILLIERSDORP ROAD RIGHT INTO GLEN ELGIN FARM RIGHT TO MARA FARM LEFT TO EIKENHOF FARM RETURN TO VILLIERSDORP ROAD TO VILLIERSDORP AND RETURN ALONG THE SAME ROUTE. D92 GRABOUW - CALEDON

FROM TAXI RANK ON THE PLAIN GRABOUW, LEFT INTO WORCESTER STREET, LEFT INTO MAIN ROAD, ALONG MAIN ROAD, LEFT ONTO N2, ALONG N2 TO CALEDON, RIGHT INTO HOOP STREET TURN-OFF, ALONG HOOP STREET TO POST OFFICE IN HOOP STREET CALEDON AND RETURN ALONG THE SAME ROUTE. 800 GRABOUW - HOUW HOEK

FROM TAXI RANK ON THE LEFT SIDE OF MAIN STREET GRABOUW, ALONG MAIN ROAD, LEFT AT THE ROBOT TO THE N2, LEFT ONTO N2, ALONG N2 TO THE TURN-OFF TO GLEN FRUIN, RIGHT TO GLEN FRUIN, TURN AROUND AT GLEN FRUIN AND RETURN TO N2, RIGHT ONTO N2, ALONG N2 TO PATRYSLAAGTE TURN-OFF, LEFT AT PATRYSLAAGTE, TO PATRYSLAAGTE AND RETURN TO N2, LEFT ONTO N2, ALONG N2 TO TURN-OFF TO THE VALLEY, RIGHT TO THE VALLEY AND RETURN TO N2, RIGHT INTO N2 TO HOUW HOEK FARM STALL HOUW HOEK AND RETURN ALONG THE SAME ROUTE. CHARTER SERVICE

FROM PICK UP POINTS SITUATED WITHIN A RADIUS OF 30KM FROM PLACE OF BUSINESS SITUATED AT GRABOUW TO POINTS WITHIN THE RSA AND RETURN.

OP.8422709. (2) VUMILE NXEVE VN ID NO 8603206204086. (3) DISTRICT: EERSTE RIVER. POSTAL ADDRESS: 68 VHUKANI STREET, HAPPY VALLEY, CAPE TOWN, 7580 C/O KHUTAZWA MDABUKA P O BOX 3767, SOMERSET WEST, 7129. (4) NEW APPLICATION. (5) 1 X 15 PASSENGERS. (6) THE CONVEYANCE OF OTHER. (7) AUTHORITY:

CHARTER SERVICE

FROM PLACE OF BUSINESS SITUATED AT NO.8 VUKANI STREET, HAPPY VALLEY TO POINTS WITHIN THE REPUBLIC OF SOUTH AFRICA AND RETURN.

OP.8422712. (2) MALANGA DATHINI D ID NO 4608115305084. (3) DISTRICT: PAARL. POSTAL ADDRESS: 4024 SIVIVANA STREET, PROJECT 2, MBEKWENI,PAARL, 7655. (4) NEW APPLICATION. (5) 1 X 22 PASSENGERS. (6) THE CONVEYANCE OF OTHER. (7) AUTHORITY: CHARTER SERVICE

FROM PICK UP POINTS SITUATED WITHIN A RADIUS OF 35 KILOMETRES FROM PLACE OF BUSINESS SITUATED AT 4024 SIVIVANA STREET, PROJECT 2, MBEKWENI, PAARL TO

POINTS WITHIN THE REPUBLIC OF SOUTH AFRICA AND RETURN. STAFF SERVICE THE CONVEYANCE OF STAFF FROM THEIR PLACES OF RESIDENCES SITUATED IN DAL JOSAFAT, MBEKWENI, WELLINGTON, KLAPMUTS, KRAAIFONTEIN, PAARL STATION, WELLINGTON STATION, HUGENOTE STATION AND SHOPRITE TO THEIR PLACE OF EMPLOYMENT NAMELY FAIRVIEW AND RETURN. TIMETABLE MORNING : 05H00 - 08H00 EVENING : 18H15 - 19H00 OP.8422725. (2) BAM MFO M M ID NO 5409115712083. (3) DISTRICT: WYNBERG. POSTAL ADDRESS: 59 A, NY 3A, GUGULETHU, 7750. (4) NEW APPLICATION. (5) 1 X 5 PASSENGERS. (6) THE CONVEYANCE OF OTHER. (7) AUTHORITY: METERED TAXI SERVICE FROM THE HOLDER'S PLACE OF BUSINESS SITUATED AT 59A NY3A GUGULETHU TO PLACES WITHIN A RADIUS OF 35 KILOMETRES AND RETURN ALONG THE SAME ROUTE. TARIFFS START (FLAG FALL): R15.00 RATE - PER KILOMETRE: R13.00 WAITING RATE - PER HOUR: R60.00 OP.8422737. (2) MTWANA THEMBINKOSI PETROS TP ID NO 5901245629088. (3) DISTRICT: WYNBERG. POSTAL ADDRESS: NY 47 NO 18, GUGULETU, 7750 C/O CATA EYONA CORNER NY1 AND NY 135, GUGULETHU, 7785. (4) ADDITIONAL AUTHORITY, PERMIT NO. 1782948/7 FROM MTWANA THEMBINKOSI PETROS TP (15 X PASSENGERS, DISTRICT: WYNBERG). (5) 1 X 15 PASSENGERS. (6) THE CONVEYANCE OF TAXI PASSENGERS. (7) AUTHORITY: Permit No. 1782948/7 C16 GUGULETU - CAPE TOWN FROM EYONA TAXI RANK AT GUGULETU, RIGHT INTO NY1, LEFT INTO KLIPFONTEIN ROAD, RIGHT INTO DUINEFONTEIN ROAD, LEFT INTO N2 WHICH BECOMES SETTLERS WAY, ALONG EASTERN BOULEVARD, LEFT INTO OSWALD PIROW ROAD, RIGHT TO TOP DECK CAPE TOWN RAILWAY STATION AND RETURN ALONG THE SAME ROUTE. D16 GUGULETU - CAPE TOWN FROM TAXI RANK AT EYONA GUGULETU, RIGHT INTO NY1, LEFT INTO KLIPFONTEIN ROAD, INTO DURBAN ROAD, INTO ST PETERS ROAD, RIGHT INTO MAIN ROAD MOWBRAY, ALONG MAIN ROAD WHICH BECOMES VICTORIA ROAD, WHICH BECOMES SIR LOWRY ROAD, RIGHT INTO OSWALD PIROW STREET, LEFT INTO TOP DECK CAPE TOWN RAILWAY STATION CAPE TOWN AND RETURN ALONG THE SAME ROUTE. P65 GUGULETU - ATHLONE FROM GUGULETU EYONA TAXI RANK, RIGHT INTO NY1, LEFT INTO NY108, WHICH BECOMES KLIPFONTEIN ROAD, TURN RIGHT INTO DOBSON STREET, INTO ATHLONE AND RETURN THE SAME ROUTE. OP.8422738. (2) SAGELA ISAAC I ID NO 8211125579081. (3) DISTRICT: WYNBERG. POSTAL ADDRESS: 2489 NUKANUKA STREET, BROWN FARM, PHILLIPI, 7850 C/O CATA EYONA CORNER NY1 AND NY 135, GUGULETHU, 7785. (4) ADDITIONAL AUTHORITY, PERMIT NO. 1888270/1 FROM SAGELA ISAAC I (15 X PASSENGERS, DISTRICT: WYNBERG). (5) 1 X 15 PASSENGERS. (6) THE CONVEYANCE OF TAXI PASSENGERS. (7) AUTHORITY: Permit No. 1888270/1 E43 SAMORA MACHEL - CAPE TOWN FROM SAMORA MACHEL, INTO CHRIS HANI CRESCENT, RIGHT INTO OLIVER THAMBO DRIVE, RIGHT INTO VANGUARD DRIVE, LEFT ONTO N2, ALONG N2 WHICH BECOMES SETTLERS WAY, WHICH BECOMES EASTERN BOULEVARD, LEFT INTO OSWALD PIROW STREET, RIGHT ONTO TOP DECK CAPE TOWN RAILWAY STATION CAPE TOWN AND RETURN ALONG THE SAME ROUTE SUBJECT TO THE CONDITION THAT ON THE FORWARD JOURNEY NO PASSENGERS ARE PICKED -UP AFTER LEAVING SAMORA MACHEL AND ON THE RETURN JOURNEY NO PASSENGERS ARE DROPPED OFF BEFORE REACHING SAMORA MACHEL. N77 SAMORA MACHEL - CAPE TOWN

FROM SAMORA MACHEL, INTO CHRIS HANI CRESCENT, RIGHT INTO OLIVER TAMBO DRIVE RIGHT INTO VANGUARD DRIVE, LEFT ONTO KLIPFONTEIN ROAD, INTO DURBAN ROAD, INTO ST PETERS ROAD, RIGHT INTO MAIN ROAD MOWBRAY, ALONG MAIN ROAD WHICH BECOMES VICTORIA ROAD, WHICH BECOMES SIR LOWRY ROAD, RIGHT INTO OSWALD PIROW STREET, LEFT INTO TOP DCKK, CAPE TOWN RAILWAY STATION CAPE TOWN AND RETURN ALONG THE SAME ROUTE. J25 NYANGA - MOUNT FLETCHER

VANAF HOOFSTRAAT, LAINGSVILLE, LINKS IN ST. HELENAWEG, REGS BY VELDDRIF KRUISING, OP VELDDRIFWEG OP PAD NA VREDENBURG, REGS IN HILLSTRAAT, LINKS IN MARKSTRAAT NA TAXI STAANPLEK IN VREDENBURG, VANAF TAXI STAANPLEK IN VREDENBURG, REGS IN MARKSTRAAT, REGS IN HOOFSTRAAT VREDENBURG TOT BY DIE R27 KRUSING NA LANGEBAANWEG, HOPEFIELD, MOORREESBURG, RIEBEECK-WES,WOLSELEY, OP N1 NA TOUWSRIVIER, LAINGSBURG, LEEU-GAMKA NA BEAUFORT WEST NA ABERDEEN, GRAAFF-REINET, CRADOCK, TARKASTAD NA QUEENSTOWN, REGS NA COFIMVABA NA ENGCOBO TAXI STAANPLEK EN TERUG OOR DIESELFDE ROETE. U74 GUGULETHU - UMTATA

FROM GUGULETHU EYONA PUBLIC INTERCHANGE, RIGHT INTO STEVE BIKO STREET, LEFT INTO KLIPFONTEIN ROAD, RIGHT INTO DUINEFONTEIN ROAD, RIGHT INTO N2 ALONG N2 TO TAXI RANK UMTATA AND RETURN ALONG THE SAME ROUTE. U75 GUGULETHU - QUEENSTOWN

FROM GUGULETHU EYONA PUBLIC INTERCHANGE, RIGHT INTO STEVE BIKO STREET, LEFT INTO KLIPFONTEIN ROAD, RIGHT INTO DUINEFONTEIN ROAD, RIGHT INTO N2 ALONG N2, LEFT ONTO R300 PROCEED STRAIGHT ALONG THE R300, RIGHT INTO N1, ALONG N1 TO BEAUFORT WEST, RIGHT INTO R61 ALONG R61 TO ABERDEEN, LEFT ONTO R57 TO GRAAFF - REINET RIGHT TO QUEENSTOWN, RIGHT ONTO R61 TO QUEENSTOWN RIGHT INTO ROBINSON STREET, RIGHT INTO CALDEWOOD STREET TO TAXI RANK IN CALDERWOOD STREET, QUEENSTOWN AND RETURN ALONG THE SAME ROUTE. U76 GUGULETHU - TSOLO

FROM GUGULETHU EYONA PUBLIC INTERCHANGE, RIGHT INTO STEVE BIKO STREET, LEFT INTO KLIPFONTEIN ROAD, RIGHT INTO DUINEFONTEIN ROAD, RIGHT INTO N2 ALONG N2 LEFT ONTO R300 PROCEED STRAIGHT ALONG THE R300 RIGHT INTO N1 ALONG N1 TO BEAUFORT WEST RIGHT INTO R61, LEFT ONTO N9 TO GRAAFF - REINET ALONG N9 TO MIDDELBURG RIGHT AT R56 TO STEYNSBURG ALONG R56 TO INDWE VIA MACLEAR ALONG R56 TO TSOLO AND RETURN ALONG THE SAME ROUTE. U77 GUGULETHU - TSOLO

FROM GUGULETHU EYONA PUBLIC INTERCHANGE, RIGHT INTO STEVE BIKO STREET, LEFT INTO KLIPFONTEIN ROAD, RIGHT INTO DUINEFONTEIN ROAD, RIGHT INTO N2 ALONG N2 LEFT ONTO R300 PROCEED STRAIGHT ALONG THE R300 RIGHT INTO N1 ALONG N1 TO BEAUFORT WEST RIGHT INTO R61, LEFT ONTO N9 TO GRAAFF - REINET ALONG N9 TO MIDDELBURG LEFT INTO R56 TO STEYNBURG INTO MOLTENO, INTO DODRECHT INTO INDWE INTO UGIE INTO MACLEAR TO TSOLO AND RETURN ALONG THE SAME ROUTE. U78 GUGULETHU - MOUNT FLETCHER

FROM GUGULETHU EYONA PUBLIC INTERCHANGE, RIGHT INTO STEVE BIKO STREET, LEFT INTO KLIPFONTEIN ROAD, RIGHT INTO DUINEFONTEIN ROAD, RIGHT INTO N2 ALONG N2 LEFT ONTO R300 PROCEED STRAIGHT ALONG THE R300 RIGHT INTO N1 ALONG N1 TO BEAUFORT WEST RIGHT INTO R61, LEFT ONTO N9 TO GRAAFF - REINET, RIGHT INTO N10 TO CRADOCK, LEFT INTO R61 TO TARKASTAD, RIGHT INTO N6 TO QUEENSTOWN, RIGHT INTO ROBINSON STREET, RIGHT INTO CALDERWOOD STREET, INTO LADY FRERE INTO CALA RIGHT INTO R56 TO ELLIOT INTO MACLEAR, LEFT TO MOUNT FLETCHER AND RETURN ALONG THE SAME ROUTE.

U79 GUGULETHU - KING WILLIAMS TOWN

FROM GUGULETHU EYONA PUBLIC INTERCHANGE, RIGHT INTO STEVE BIKO STREET, LEFT INTO KLIPFONTEIN ROAD, RIGHT INTO DUINEFONTEIN ROAD, RIGHT INTO N2 ALONG N2 TO KING WILLIAMS TOWN AND RETURN ALONG THE SAME ROUTE. U80 GUGULETHU - LUSIKISIKI

FROM GUGULETHU EYONA PUBLIC INTERCHANGE, RIGHT INTO STEVE BIKO STREET, LEFT INTO KLIPFONTEIN ROAD, RIGHT INTO DUINEFONTEIN ROAD, RIGHT INTO N2 ALONG N2 LEFT ONTO R300 PROCEED STRAIGHT ALONG THE R300 RIGHT INTO N1 ALONG N1 TO BEAUFORT WEST, RIGHT INTO R61, LEFT ONTO N9 TO GRAAF-REINET, RIGHT INTO N10 TO CRADOCK, LEFT INTO R61 TO TARKASTAD, RIGHT INTO N6 TO QUEENSTWON INTO CATHCART RIGHT INTO COFIMVABA INTO ENGCOBO INTO UMTATA LEFT INTO N2 TO QUMBU INTO MOUNT AYLIFF, MOUNT FLETCHER INTO FLAGSTAFF TO LUSIKISIKI AND RETURN ALONG THE SAME ROUTE. U81 GUGULETHU - PORT ST JOHNS

FROM GUGULETHU EYONA PUBLIC INTERCHANGE, RIGHT INTO STEVE BIKO STREET, LEFT INTO KLIPFONTEIN ROAD, RIGHT INTO DUINEFONTEIN ROAD, RIGHT INTO N2 ALONG N2 LEFT ONTO R300 PROCEED STRAIGHT ALONG THE R300 RIGHT INTO N1 ALONG N1 TO BEAUFORT WEST RIGHT INTO R61, LEFT ONTO N9 TO GRAAFF - REINET RIGHT INTO N10 TO CRADOCK FROM N10 RIGHT INTO R61 TO TARKASTAD RIGHT INTO N6 TO QUEENSTOWN INTO CATHCART RIGHT INTO COFIMVABA INTO ENGCOBO INTO UMTATA RIGHT INTO BANDINGVILLE INTO LIBODE VIA NTLAZA TO PORT ST.JOHN AND RETURN ALONG THE SAME ROUTE.

U82 GUGULETHU - COFFI BAY

FROM GUGULETHU EYONA PUBLIC INTERCHANGE, RIGHT INTO STEVE BIKO STREET, LEFT INTO KLIPFONTEIN ROAD, RIGHT INTO DUINEFONTEIN ROAD, RIGHT INTO N2 ALONG N2 LEFT ONTO R300 PROCEED STRAIGHT ALONG THE R300 RIGHT INTO N1 ALONG N1 TO BEAUFORT WEST RIGHT INTO R61, LEFT ONTO N9 TO GRAAFF - REINET, RIGHT INTO N10 TO CRADOCK FROM N10 RIGHT INTO R61 TO TARKASTAD, RIGHT INTO N6 TO QUEENSTOWN INTO CATHCART RIGHT INTO COFIMVABA INTO ENGCOBO INTO UMTATA RIGHT INTO N2 LEFT INTO VIEDGERSVILLE ROAD TO COFFI BAY AND RETURN ALONG THE SAME ROUTE.

U83 GUGULETHU - LADY FRERE

FROM GUGULETHU EYONA PUBLIC INTERCHANGE, RIGHT INTO STEVE BIKO STREET, LEFT INTO KLIPFONTEIN ROAD, RIGHT INTO DUINEFONTEIN ROAD, RIGHT INTO N2 ALONG N2 LEFT ONTO R300 PROCEED STRAIGHT ALONG THE R300 RIGHT INTO N1 ALONG N1 TO BEAUFORT WEST RIGHT INTO R61 TO ABERDEEN, LEFT ONTO R57 TO GRAAF REINET RIGHT ONTO R61 TO QUEENSTOWN INTO CALDERWOOD STREET TO TAXI RANK IN CALDERWOOD STREET, QUEENSTOWN RIGHT INTO CATHCART STREET ALONG R61 TO TAXI RANK IN LADY FRERE AND RETURN ALONG THE SAME ROUTE. U84 GUGULETHU - BHIZANA

FROM GUGULETHU EYONA PUBLIC INTERCHANGE, RIGHT INTO STEVE BIKO STREET, LEFT INTO KLIPFONTEIN ROAD, RIGHT INTO DUINEFONTEIN ROAD, RIGHT INTO N2 ALONG N2 LEFT ONTO R300 PROCEED STRAIGHT ALONG THE R300 RIGHT INTO N1 ALONG N1 TO BEAUFORT WEST RIGHT INTO R61, LEFT ONTO N9 TO GRAAFF - REINET RIGHT INTO N10 TO CRADOCK FROM N10 RIGHT INTO R61 TO TARKASTAD RIGHT INTO N6 TO QUEENSTOWN INTO CATHCART RIGHT INTO COFIMVABA INTO ENGCOBO INTO UMTATA LEFT INTO N2 TO MOUNT AYLIFF RIGHT INTO R61 TO BHIZANA AND RETURN ALONG THE SAME ROUTE.

U85 GUGULETHU - ELLIOTDALE (XHORHA)

FROM GUGULETHU EYONA PUBLIC INTERCHANGE, RIGHT INTO STEVE BIKO STREET, LEFT INTO KLIPFONTEIN ROAD, RIGHT INTO DUINEFONTEIN ROAD, RIGHT INTO N2 ALONG N2 LEFT ONTO R300 PROCEED STRAIGHT ALONG THE R300 RIGHT INTO N1 ALONG N1 TO BEAUFORT WEST RIGHT INTO R61, LEFT ONTO N9 TO GRAAFF - REINET RIGHT INTO N10 TO CRADOCK FROM N10 RIGHT INTO R61 TO TARKASTAD RIGHT INTO N6 TO QUEENSTOWN INTO CATHCART RIGHT INTO R61 TO COFIMVABA RIGHT TO TSOMO INTO NGQAMAKHWE TO NDABAKAZI LEFT INTO N2 TO BUTTERWORTH INTO IDUTYWA ALONG N2 RIGHT INTO VIEDGERSVILLE INTO MQANDULI TO ELLIOTDALE AND RETURN ALONG THE SAME ROUTE.

U86 GUGULETHU - MDANTSANE

FROM GUGULETHU EYONA PUBLIC INTERCHANGE, RIGHT INTO STEVE BIKO STREET, LEFT INTO KLIPFONTEIN ROAD, RIGHT INTO DUINEFONTEIN ROAD, RIGHT INTO N2 ALONG N2 LTO MDANTSANE AND RETURN ALONG THE SAME ROUTE. U87 GUGULETHU - MDANTSANE

FROM GUGULETHU EYONA PUBLIC INTERCHANGE, RIGHT INTO STEVE BIKO STREET, LEFT INTO KLIPFONTEIN ROAD, RIGHT INTO DUINEFONTEIN ROAD, RIGHT INTO N2 ALONG N2 LEFT ONTO R300 PROCEED STRAIGHT ALONG THE R300 RIGHT INTO N1 ALONG N1 TO BEAUFORT WEST RIGHT INTO R61, RIGHT INTO R61 TO ABERDEEN RIGHT ONTO R63 TO KEISKAMMAHOEK PROCEED ALONG R352 TO TANDALA LEFT INTO N2 TO KING WILLIAMS TOWN, MDANTSANE AND RETURN ALONG THE SAME ROUTE.

U88 GUGULETHU - MATATIELE

FROM GUGULETHU EYONA PUBLIC INTERCHANGE, RIGHT INTO STEVE BIKO STREET, LEFT INTO KLIPFONTEIN ROAD, RIGHT INTO DUINEFONTEIN ROAD, RIGHT INTO N2 ALONG N2 LEFT ONTO R300 PROCEED STRAIGHT ALONG THE R300 RIGHT INTO N1 ALONG N1 TO BEAUFORT WEST RIGHT INTO R61, LEFT ONTO N9 TO GRAAFF - REINET ALONG N9 TO MIDDELBURG LEFT INTO R56 TO STEYNBURG INTO MOLTENO INTO DODRECHT INTO INDWE INTO UGIE INTO MACLEAR LEFT INTO R410 TO MOUNT FLETCHER TO MATATIELE AND RETURN ALONG THE SAME ROUTE. U89 GUGULETHU - TELLE BRIDGE

FROM GUGULETHU EYONA PUBLIC INTERCHANGE, RIGHT INTO STEVE BIKO STREET, LEFT INTO KLIPFONTEIN ROAD, RIGHT INTO DUINEFONTEIN ROAD, RIGHT INTO N2 ALONG N2 LEFT ONTO R300 PROCEED STRAIGHT ALONG THE R300 RIGHT INTO N1 ALONG N1 TO BEAUFORT WEST, THREE SISTERS, RICHMOND, COLESBERG, VENTERSTAD, BURGERSDORP, ALIWAL NORTH, LADY GREY RIGHT ONTO R393 TO STERKSPRUIT, PALMIET TO TELLE BRIDGE AND RETURN ALONG THE SAME ROUTE. ADDITIONAL AUTHORITY

125 SAMORA MACHEL - MELKBOSSTRAND - KILLARNEY

FROM SAMORA MACHEL TAXI RANK INITO CHRIS HANI CRESCENT, RIGHT INTO OLIVER DRIVE, RIGHT INTO VANGUARD DRIVE, LEFT ONTO N2, RIGHT INTO VANGUARD DRIVE, LEFT AT OFF-RAMP TO BOSMANSDAM ROAD, PROCEED ALONG BOSMANSDAM ROAD, RIGHT INTO MONTAGU DRIVE, RIGHT AT KOEBERG ROAD, LEFT INTO BLAAUWBERG ROAD, RIGHT INTO MARINE DRIVE TO BLUE PETER HOTEL, PROCEED ALONG OTTO DU PLESSIS DRIVE TO MELKBOSSTRAND AND PROCEED OVER THE R27, WEST COAST ROAD TO N7, RIGHT INTO N7 ALONG N7 TO POTSDAM ROAD, RIGHT INTO POTSDAM ROAD ALONG POTSDAM ROAD TO TAXI RANK AT KILLARNEY AND RETURN ALONG THE SAME ROUTE SUBJECT TO THE CONDITION ONCE THE VEHICLE LEAVENUES SAMORA MACHEL NO PASSENGERS ARE PICUP AND ON RETURN JOURNEY NO PASSENGERS SET DOWN BEFORE SAMORA MACHEL IS REACHED.

OP.8422740. (2) LIFIJO MHLANA M ID NO 5203045583080. (3) DISTRICT: WYNBERG. POSTAL ADDRESS: J1740, BUSH ROAD, NYANGA, 7750 C/O CATA EYONA CORNER NY1 AND NY 135, GUGULETHU, 7785. (4) ADDITIONAL AUTHORITY, PERMIT NO. 1777629/2 FROM LIFIJO MHLANA M (15 X PASSENGERS, DISTRICT: WYNBERG). (5) 1 X 15 PASSENGERS. (6) THE CONVEYANCE OF TAXI PASSENGERS. (7) AUTHORITY: Permit No. 1777629/2

D16 GUGULETU - CAPE TOWN

FROM TAXI RANK AT EYONA GUGULETU, RIGHT INTO NY1, LEFT INTO KLIPFONTEIN ROAD, INTO DURBAN ROAD, INTO ST PETERS ROAD, RIGHT INTO MAIN ROAD MOWBRAY, ALONG MAIN ROAD WHICH BECOMES VICTORIA ROAD, WHICH BECOMES SIR LOWRY ROAD, RIGHT INTO OSWALD PIROW STREET, LEFT INTO TOP DECK CAPE TOWN RAILWAY STATION CAPE TOWN AND RETURN ALONG THE SAME ROUTE. C16 GUGULETU - CAPE TOWN

FROM EYONA TAXI RANK AT GUGULETU, RIGHT INTO NY1, LEFT INTO KLIPFONTEIN ROAD, RIGHT INTO DUINEFONTEIN ROAD, LEFT INTO N2 WHICH BECOMES SETTLERS WAY, ALONG EASTERN BOULEVARD, LEFT INTO OSWALD PIROW ROAD, RIGHT TO TOP DECK CAPE TOWN RAILWAY STATION AND RETURN ALONG THE SAME ROUTE. M74 GUGULETU - MOWBRAY

FROM TAXI RANK AT EYONA, RIGHT INTO NY1, LEFT INTO KLIPFONTEIN ROAD, ALONG KLIPFONTEIN ROAD WHICH BECOMES DURBAN ROAD INTO PETERS ROAD AT THE EASTERN SIDE OF MOWBRAY AND RETURN. J80 GUGULETU - KILLARNEY VIA MELKBOSSTRAND

FROM EYONA RANK GUGULETU, RIGHT INTO NY1, LEFT INTO NY108, RIGHT INTO DUINEFONTEIN, LEFT INTO N2, RIGHT INTO VANGUARD DRIVE, LEFT INTO BOSMANSDAM ROAD, RIGHT INTO MONTAGUE DRIVE, RIGHT INTO KOEBERG ROAD, LEFT INTO BLAAUWBERG ROAD, RIGHT INTO MARINE DRIVE TO BLUE PETER HOTEL, BLAAUWBERG PROCEED ALONG MARINE DRIVE WHICH BECOMES OTTO DU PLESSIS DRIVE TO MELKBOSSTRAND, PROCEED OVER THE R27 WEST COAST ROAD TO N7, TURN RIGHT AT N7 ALONG N7 TO POTSDAM ROAD, RIGHT INTO POTSDAM ROAD TO TAXI RANK AT KILLARNEY AND RETURN ALONG THE SAME ROUTE. ADDITIONAL AUTHORITY MINIBUS TAXI SERVICE

U74 GUGULETHU - UMTATA

FROM GUGULETHU EYONA PUBLIC INTERCHANGE, RIGHT INTO STEVE BIKO STREET, LEFT INTO KLIPFONTEIN ROAD, RIGHT INTO DUINEFONTEIN ROAD, RIGHT ONTO N2 ALONG N2 TO TAXI RANK UMTATA AND RETURN ALONG THE SAME ROUTE. U75 GUGULETHU - QUEENSTOWN

FROM GUGULETHU EYONA PUBLIC INTERCHANGE, RIGHT INTO STEVE BIKO STREET, LEFT INTO KLIPFONTEIN ROAD, RIGHT INTO DUINEFONTEIN ROAD, RIGHT ONTO N2 ALONG N2, LEFT ONTO R300 PROCEED STRAIGHT ALONG THE R300, RIGHT ONTO N1, ALONG N1 TO BEAUFORT WEST, RIGHT ONTO R61 ALONG R61 TO ABERDEEN, LEFT ONTO R57 TO GRAAFF - REINET RIGHT TO QUEENSTOWN, RIGHT ONTO R61 TO QUEENSTOWN RIGHT INTO ROBINSON STREET, RIGHT INTO CALDEWOOD STREET TO TAXI RANK IN CALDERWOOD STREET, QUEENSTOWN AND RETURN ALONG THE SAME ROUTE. U76 GUGULETHU - TSOLO

FROM GUGULETHU EYONA PUBLIC INTERCHANGE, RIGHT INTO STEVE BIKO STREET, LEFT INTO KLIPFONTEIN ROAD, RIGHT INTO DUINEFONTEIN ROAD, RIGHT ONTO N2 ALONG N2 LEFT ONTO R300 PROCEED STRAIGHT ALONG THE R300 RIGHT ONTO N1 ALONG N1 TO BEAUFORT WEST RIGHT ONTO R61, LEFT ONTO N9 TO GRAAFF - REINET ALONG N9 TO MIDDELBURG RIGHT AT R56 TO STEYNSBURG ALONG R56 TO INDWE VIA MACLEAR ALONG R56 TO TSOLO AND RETURN ALONG THE SAME ROUTE. U77 GUGULETHU - TSOLO

FROM GUGULETHU EYONA PUBLIC INTERCHANGE, RIGHT INTO STEVE BIKO STREET, LEFT INTO KLIPFONTEIN ROAD, RIGHT INTO DUINEFONTEIN ROAD, RIGHT ONTO N2 ALONG N2 LEFT ONTO R300 PROCEED STRAIGHT ALONG THE R300 RIGHT ONTO N1 ALONG N1 TO BEAUFORT WEST RIGHT ONTO R61, LEFT ONTO N9 TO GRAAFF - REINET ALONG N9 TO MIDDELBURG LEFT ONTO R56 TO STEYNBURG INTO MOLTENO, INTO DODRECHT INTO INDWE INTO UGIE INTO MACLEAR TO TSOLO AND RETURN ALONG THE SAME ROUTE. U78 GUGULETHU - MOUNT FLETCHER

FROM GUGULETHU EYONA PUBLIC INTERCHANGE, RIGHT INTO STEVE BIKO STREET, LEFT INTO KLIPFONTEIN ROAD, RIGHT INTO DUINEFONTEIN ROAD, RIGHT ONTO N2 ALONG N2 LEFT ONTO R300 PROCEED STRAIGHT ALONG THE R300 RIGHT ONTO N1 ALONG N1 TO BEAUFORT WEST RIGHT ONTO R61, LEFT ONTO N9 TO GRAAFF - REINET, RIGHT INTO N10 TO CRADOCK, LEFT ONTO R61 TO TARKASTAD, RIGHT ONTO N6 TO QUEENSTOWN, RIGHT INTO ROBINSON STREET, RIGHT INTO CALDERWOOD STREET, INTO LADY FRERE INTO CALA RIGHT INTO R56 TO ELLIOT INTO MACLEAR, LEFT TO MOUNT FLETCHER AND RETURN ALONG THE SAME ROUTE. U79 GUGULETHU - KING WILLIAMS TOWN

FROM GUGULETHU EYONA PUBLIC INTERCHANGE, RIGHT INTO STEVE BIKO STREET, LEFT INTO KLIPFONTEIN ROAD, RIGHT INTO DUINEFONTEIN ROAD, RIGHT ONTO N2 ALONG N2 TO KING WILLIAMS TOWN AND RETURN ALONG THE SAME ROUTE. U80 GUGULETHU - LUSIKISIKI

FROM GUGULETHU EYONA PUBLIC INTERCHANGE, RIGHT INTO STEVE BIKO STREET, LEFT INTO KLIPFONTEIN ROAD, RIGHT INTO DUINEFONTEIN ROAD, RIGHT ONTO N2 ALONG N2 LEFT ONTO R300 PROCEED STRAIGHT ALONG THE R300 RIGHT ONTO N1 ALONG N1 TO BEAUFORT WEST, RIGHT ONTO R61, LEFT ONTO N9 TO GRAAF-REINET, RIGHT ONTO N10 TO CRADOCK, LEFT ONTO R61 TO TARKASTAD, RIGHT ONTO N6 TO QUEENSTOWN INTO CATHCART RIGHT INTO COFIMVABA INTO ENGCOBO INTO UMTATA LEFT ONTO N2 TO QUMBU INTO MOUNT AYLIFF, MOUNT FLETCHER INTO FLAGSTAFF TO LUSIKISIKI AND RETURN ALONG THE SAME ROUTE. U81 GUGULETHU - PORT ST. JOHNS

FROM GUGULETHU EYONA PUBLIC INTERCHANGE, RIGHT INTO STEVE BIKO STREET, LEFT INTO KLIPFONTEIN ROAD, RIGHT INTO DUINEFONTEIN ROAD, RIGHT ONTO N2 ALONG N2 LEFT ONTO R300 PROCEED STRAIGHT ALONG THE R300 RIGHT ONTO N1 ALONG N1 TO BEAUFORT WEST RIGHT ONTO R61, LEFT ONTO N9 TO GRAAFF - REINET RIGHT ONTO N10 TO CRADOCK FROM N10 RIGHT ONTO R61 TO TARKASTAD RIGHT ONTO N6 TO QUEENSTOWN INTO CATHCART RIGHT INTO COFIMVABA INTO ENGCOBO INTO UMTATA RIGHT INTO BANDINGVILLE INTO LIBODE VIA NTLAZA TO PORT ST. JOHNS AND RETURN ALONG THE SAME ROUTE. U82 GUGULETHU - COFFI BAY

FROM GUGULETHU EYONA PUBLIC INTERCHANGE, RIGHT INTO STEVE BIKO STREET, LEFT INTO KLIPFONTEIN ROAD, RIGHT INTO DUINEFONTEIN ROAD, RIGHT ONTO N2 ALONG N2 LEFT ONTO R300 PROCEED STRAIGHT ALONG THE R300 RIGHT ONTO N1 ALONG N1 TO BEAUFORT WEST RIGHT ONTO R61, LEFT ONTO N9 TO GRAAFF - REINET, RIGHT ONTO N10 TO CRADOCK FROM N10 RIGHT ONTO R61 TO TARKASTAD, RIGHT ONTO N6 TO QUEENSTOWN INTO CATHCART RIGHT INTO COFIMVABA INTO ENGCOBO INTO UMTATA RIGHT INTO N2 LEFT INTO VIEDGERSVILLE ROAD TO COFFI BAY AND RETURN ALONG THE SAME ROUTE.

U83 GUGULETHU - LADY FRERE

FROM GUGULETHU EYONA PUBLIC INTERCHANGE, RIGHT INTO STEVE BIKO STREET, LEFT INTO KLIPFONTEIN ROAD, RIGHT INTO DUINEFONTEIN ROAD, RIGHT ONTO N2 ALONG N2 LEFT ONTO R300 PROCEED STRAIGHT ALONG THE R300 RIGHT ONTO N1 ALONG N1 TO BEAUFORT WEST RIGHT ONTO R61 TO ABERDEEN, LEFT ONTO R57 TO GRAAF REINET RIGHT ONTO R61 TO QUEENSTOWN INTO CALDERWOOD STREET TO TAXI RANK IN CALDERWOOD STREET, QUEENSTOWN RIGHT INTO CATHCART STREET ALONG R61 TO TAXI RANK IN LADY FRERE AND RETURN ALONG THE SAME ROUTE. U84 GUGULETHU - BHIZANA

FROM GUGULETHU EYONA PUBLIC INTERCHANGE, RIGHT INTO STEVE BIKO STREET, LEFT INTO KLIPFONTEIN ROAD, RIGHT INTO DUINEFONTEIN ROAD, RIGHT ONTO N2 ALONG N2 LEFT ONTO R300 PROCEED STRAIGHT ALONG THE R300 RIGHT INTO N1 ALONG N1 TO BEAUFORT WEST RIGHT ONTO R61, LEFT ONTO N9 TO GRAAFF - REINET RIGHT ONTO N10 TO CRADOCK FROM N10 RIGHT ONTO R61 TO TARKASTAD RIGHT ONTO N6 TO QUEENSTOWN INTO CATHCART RIGHT INTO COFIMVABA INTO ENGCOBO INTO UMTATA LEFT ONTO N2 TO MOUNT AYLIFF RIGHT ONTO R61 TO BHIZANA AND RETURN ALONG THE SAME ROUTE.

U85 GUGULETHU - ELLIOTDALE (XHORHA)

FROM GUGULETHU EYONA PUBLIC INTERCHANGE, RIGHT INTO STEVE BIKO STREET, LEFT INTO KLIPFONTEIN ROAD, RIGHT INTO DUINEFONTEIN ROAD, RIGHT ONTO N2 ALONG N2 LEFT ONTO R300 PROCEED STRAIGHT ALONG THE R300 RIGHT ONTO N1 ALONG N1 TO BEAUFORT WEST RIGHT ONTO R61, LEFT ONTO N9 TO GRAAFF - REINET RIGHT ONTO N10 TO CRADOCK FROM N10 RIGHT ONTO R61 TO TARKASTAD RIGHT ONTO N6 TO QUEENSTOWN INTO CATHCART RIGHT ONTO R61 TO COFIMVABA RIGHT TO TSOMO INTO NGQAMAKHWE TO NDABAKAZI LEFT ONTO N2 TO BUTTERWORTH INTO IDUTYWA ALONG N2 RIGHT INTO VIEDGERSVILLE INTO MQANDULI TO ELLIOTDALE AND RETURN ALONG THE SAME ROUTE.

U86 GUGULETHU - MDANTSANE

FROM GUGULETHU EYONA PUBLIC INTERCHANGE, RIGHT INTO STEVE BIKO STREET, LEFT INTO KLIPFONTEIN ROAD, RIGHT INTO DUINEFONTEIN ROAD, RIGHT ONTO N2 ALONG N2 TO MDANTSANE AND RETURN ALONG THE SAME ROUTE. U87 GUGULETHU - MDANTSANE

FROM GUGULETHU EYONA PUBLIC INTERCHANGE, RIGHT INTO STEVE BIKO STREET, LEFT INTO KLIPFONTEIN ROAD, RIGHT INTO DUINEFONTEIN ROAD, RIGHT ONTO N2 ALONG N2 LEFT ONTO R300 PROCEED STRAIGHT ALONG THE R300 RIGHT ONTO N1 ALONG N1 TO BEAUFORT WEST RIGHT ONTO R61, RIGHT ONTO R61 TO ABERDEEN RIGHT ONTO R63 TO KEISKAMMAHOEK PROCEED ALONG R352 TO TANDALA LEFT INTO N2 TO KING WILLIAMS TOWN, MDANTSANE AND RETURN ALONG THE SAME ROUTE. U88 GUGULETHU - MATATIELE

FROM GUGULETHU EYONA PUBLIC INTERCHANGE, RIGHT INTO STEVE BIKO STREET, LEFT INTO KLIPFONTEIN ROAD, RIGHT INTO DUINEFONTEIN ROAD, RIGHT ONTO N2 ALONG N2 LEFT ONTO R300 PROCEED STRAIGHT ALONG THE R300 RIGHT ONTO N1 ALONG N1 TO BEAUFORT WEST RIGHT ONTO R61, LEFT ONTO N9 TO GRAAFF - REINET ALONG N9 TO MIDDELBURG LEFT ONTO R56 TO STEYNBURG INTO MOLTENO INTO DODRECHT INTO INDWE INTO UGIE INTO MACLEAR LEFT ONTO R410 TO MOUNT FLETCHER TO MATATIELE AND RETURN ALONG THE SAME ROUTE.

U89 GUGULETHU - TELLE BRIDGE

FROM GUGULETHU EYONA PUBLIC INTERCHANGE, RIGHT INTO STEVE BIKO STREET, LEFT INTO KLIPFONTEIN ROAD, RIGHT INTO DUINEFONTEIN ROAD, RIGHT ONTO N2 ALONG N2

LEFT ONTO R300 PROCEED STRAIGHT ALONG THE R300 RIGHT ONTO N1 ALONG N1 TO BEAUFORT WEST, THREE SISTERS, RICHMOND, COLESBERG, VENTERSTAD, BURGERSDORP, ALIWAL NORTH, LADY GREY RIGHT ONTO R393 TO STERKSPRUIT, PALMIET TO TELLE BRIDGE AND RETURN ALONG THE SAME ROUTE. **U90 GUGULETHU - JOHANNESBURG**

FROM GUGULETHU EYONA PUBLIC INTERCHANGE, RIGHT INTO STEVE BIKO STREET, LEFT INTO KLIPFONTEIN ROAD, RIGHT INTO DUINEFONTEIN ROAD, RIGHT ONTO N2 ALONG N2 LEFT ONTO R300 PROCEED STRAIGHT ALONG THE R300 RIGHT ONTO N1 ALONG N1 TO BEAUFORT WEST, THREE SISTERS LEFT ONTO N12 VICTORIA WEST, BRITSTOWN, HOPE TOWN, KIMBERLEY, WARENTON, BLOEMHOF, VENTERSDORP, POTCHEFSTROOM, JOHANNESBURG STRAIGHT TO PRETORIA AND RETURN ALONG THE SAME ROUTE. **U91 GUGULETHU - DURBAN**

FROM GUGULETHU EYONA PUBLIC INTERCHANGE, RIGHT INTO STEVE BIKO STREET, LEFT INTO KLIPFONTEIN ROAD, RIGHT INTO DUINEFONTEIN ROAD, RIGHT ONTO N2 ALONG N2 LEFT ONTO R300 PROCEED STRAIGHT ALONG THE R300 RIGHT ONTO N1 ALONG N1 TO BEAUFORT WEST INTO COLESBURG TO BLOEMFONTEIN INTO KOPIES INTO PARYS INTO VILLIERS INTO SPRINGS ONTO N3 INTO HARRISMITH ALONG N3 TO PIETERMARITZBURG INTO N3 VIA ETHEKWINI TO DURBAN AND RETURN ALONG THE SAME ROUTE. **U92 GUGULETHU - DURBAN**

FROM GUGULETHU EYONA PUBLIC INTERCHANGE, RIGHT INTO STEVE BIKO STREET, LEFT INTO KLIPFONTEIN ROAD, RIGHT INTO DUINEFONTEIN ROAD, RIGHT ONTO N2 ALONG N2 LEFT ONTO R300 PROCEED STRAIGHT ALONG THE R300 RIGHT ONTO N1 ALONG N1 TO BEAUFORT WEST RIGHT ONTO R61 ALONG R61 TO UMTATA LEFT ONTO N2 TO KOKSTAD INTO PORT SHEPSTONE ALONG N2 VIA XOPO INTO PIETERMARITZBURG TO DURBAN AND RETURN ALONG THE SAME ROUTE.

OP.8422742. (2) MARLIE REZAAN R ID NO 7603105169084. (3) DISTRICT: CAPE TOWN. POSTAL ADDRESS: 31 DRYDEN STREET, SALT RIVER, 7925. (4) NEW APPLICATION. (5) 1 X 5 PASSENGERS. (6) THE CONVEYANCE OF OTHER. (7) AUTHORITY: METERED TAXI SERVICE

FROM THE HOLDER'S PLACE OF BUSINESS SITUATED AT 18 MASLAMONEY ROAD. ATHLONE INDUSTRIA, ATHLONE TO PLACES WITHIN ARADIUS OF 35 KILOMETRES AND RETURN ALONG THE SAME ROUTE. TARIFFS

START (FLAG FALL): R15.00 RATE - PER KILOMÉTRE: R13.00 WAITING RATE - PER HOUR: R60.00

OP.8422743. (2) MARLIE REZAAN R ID NO 7603105169084. (3) DISTRICT: CAPE TOWN. POSTAL ADDRESS: 31 DRYDEN STREET, SALT RIVER, 7925. (4) NEW APPLICATION. (5) 1 X 5 PASSENGERS. (6) THE CONVEYANCE OF OTHER. (7) AUTHORITY: METERED TAXI SERVICE

FROM THE HOLDER'S PLACE OF BUSINESS SITUATED AT 18 MASLAMONEY ROAD, ATHLONE INDUSTRIA, ATHLONE TO PLACES WITHIN ARADIUS OF 35 KILOMETRES AND RETURN ALONG THE SAME ROUTE. TARIFFS

START (FLAG FALL): R15.00 RATE- PER KILOMETRE: R13.00 WAITING RATE - PER HOUR: R60.00

OP.8422744. (2) LUNATHI WELCOME NJOTINI LWN ID NO 8607065752085. (3) DISTRICT: WYNBERG. POSTAL ADDRESS: 8 NTENGU STRAAT, PHAKAMISA LOKASIE, KHAYELITSHA, 7784. (4) NEW APPLICATION. (5) 1 X 7 PASSENGERS. (6) THE CONVEYANCE OF OTHER. (7) AUTHORITY: CHARTER SERVICE

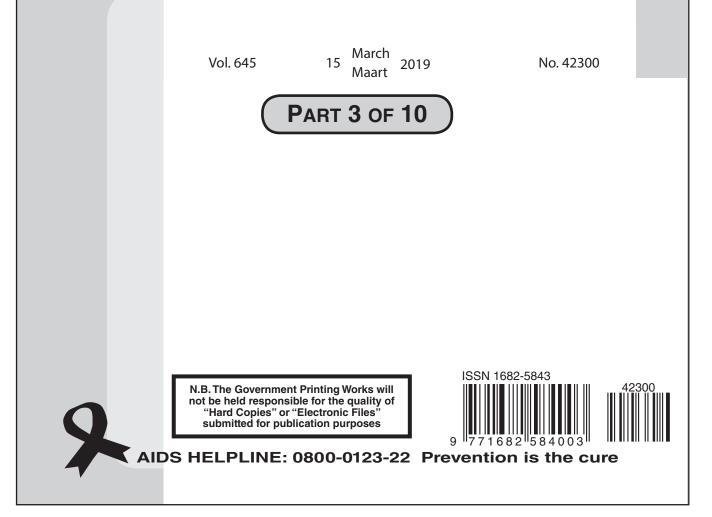
FROM THE HOLDER'S PLACE OF BUSINESS SITUATED AT 8 NTENGU STREET, PHAKAMISA, KHAYELITSHA TO PLACES WITHIN ARADIUS OF 35 KILOMETRES AND RETURN ALONG THE SAME ROUTE. TARIFFS

CONTINUES ON PAGE 258 - PART 3

This gazette is also available free online at www.gpwonline.co.za



Gazette over nmen F R \mathbf{O} E T. P 0 Λ



START (FLAG FALL): R15.00 RATE - PER KILOMETRE: R13.00 WAITING RATE - PER HOUR: R60.00

TO POINTS WITHIN THE REPUBLIC OF SOUTH AFRICA AND RETURN ALONG THE SAME ROUTE.

SCHOLAR SERVICE

THE CONVEYANCE OF LEARNERS FROM THEIR PLACE OF RESIDENCES SITUATED IN KHAYELITSHA TO THEIR RESPECTIVE SCHOOLS NAMELY: ST. MARY'S PRIMARY SCHOOL, HOLY CROSS RC SCHOOL CAPE TOWN AND RETURN ALONG THE SAME ROUTE. TIME TABLE

 MORNINGS:
 05H00 - 08H00

 AFTERNOONS:
 15H30 - 16H30

OP.8422751. (2) PAWANDIWA NICHOLAS N N ID NO CN041173. (3) DISTRICT: CAPE TOWN. POSTAL ADDRESS: 20 KING FISHER GLEN, GIE ROAD, TABLEVIEW, 7441. (4) NEW APPLICATION. (5) 1 X 7 PASSENGERS. (6) THE CONVEYANCE OF OTHER. (7) AUTHORITY: CHARTER SERVICE

FROM HOLDER'S PLACE OF BUSINESS SITUATED AT 20 KING FISHER GLEN, GIE ROAD TABLE VIEW TO POINTS WITHIN THE REPUBLIC OF SOUTH AFRICA AND RETURN ALONG THE SAME ROUTE.

OP.8422754. (2) MAYEDWA HELMAN PERHE MHP ID NO 7908015810085. (3) DISTRICT: WYNBERG. POSTAL ADDRESS: C 1299A HOUSE, SITE C, KHAYELITSHA, 7784. (4) NEW APPLICATION. (5) 1 X 16 PASSENGERS. (6) THE CONVEYANCE OF OTHER. (7) AUTHORITY: CHARTER SERVICE

FROM HOLDER'S PLACE OF BUSINESS SITUATED AT C1299A HOUSE, SITE C, KHAYELITSHA TO POINTS WITHIN THE REPUBLIC OF SOUTH AFRICA AND RETURN ALONG THE SAME ROUTE.

OP.8422755. (2) RUSTHOF SCHOOL ID NO 0110324159. (3) DISTRICT: STRAND. POSTAL ADDRESS: CNR CHURCH & SERGEANT STREET, SOMERSET WEST, 7130. (4) NEW APPLICATION. (5) 1 X 35 PASSENGERS. (6) THE CONVEYANCE OF OTHER. (7) AUTHORITY: CHARTER SERVICE

FROM HOLDER'S PLACE OF BUSINESS SITUATED AT C/O BROADWAY, ONVENVACHT STREET, STRAND TO POINTS WITHIN THE REPUBLIC OF SOUTH AFRICA AND RETURN ALONG THE SAME ROUTE. SCHOLAR SERVICE

THE CONVEYANCE OF LEARNERS FROM THEIR PLACE OF RESIDENCES SITUATED IN SOMERSET WEST, NOMZAMO, LWANDLE, GORDONS BAY, SIR LAWRYS PASS, FIRGROVE, MACASSAR, MFULENI, EERSTER RIVER TO THEIR RESPECTIVE SCHOOLS NAMELY: RUSTHOF SCHOOL AND RETURN ALONG THE SAME ROUTE. TIME TABLE

MORNINGS: 05H30 - 08H00 AFTERNOONS: 12H30 - 16H30

OP.8422759. (2) MENTIEY'S TRANSPORT (PTY) LTD ID NO 201205269807. (3) DISTRICT: WYNBERG. POSTAL ADDRESS: 70 9TH AVENUE, SCHAAPKRAAL, SCHAAPKRAAL, 7941 C/O MR G J SPEELMAN P O BOX 328, ELSIES RIVER, 7490. (4) NEW APPLICATION. (5) 1 X 60 PASSENGERS. (6) THE CONVEYANCE OF OTHER. (7) AUTHORITY: CHARTER SERVICE

FROM HOLDER'S PLACE OF BUSINESS SITUATED AT 709 AVENUE, SCHAAPKRAAL TO POINTS WITHIN THE REPUBLIC OF SOUTH AFRICA AND RETURN ALONG THE SAME ROUTE.

OP.8422765. (2) GOCINA MILTON M ID NO 6501255528086. (3) DISTRICT: PAARL. POSTAL ADDRESS: IBALI STREET 33, 2747 V BLOCK, MBEKWENI PAARL, 7626. (4) ADDITIONAL AUTHORITY, PERMIT NO. 1868610/1 FROM GOCINA MILTON M (15 X PASSENGERS, DISTRICT: PAARL). (5) 1 X 15 PASSENGERS. (6) THE CONVEYANCE OF TAXI PASSENGERS. (7) AUTHORITY:

Permit No. 1868610/1 B98 MBEKWENI - SHOPRITE PAARL

FROM TAXI RANK AT MBEKWENI, LEFT INTO MPHAKALASI STREET, LEFT INTO NTSHAMBA STREET, LEFT INTO DROMMEDARIS STREET, RIGHT INTO OOSBOSCH STREET, LEFT INTO BERGRIVER BOULEVARD, RIGHT INTO LADY GREY STREET, LEFT INTO WATERKANT STREET TO PICK-UP POINT AT SHOPRITE PAARL AND RETURN ALONG THE SAME ROUTE. B99 MBEKWENI - SHOPRITE PAARL

FROM TAXI RANK AT MBEKWENI, LEFT INTO MOHAJANE STREET, LEFT INTO MADIKANE STREET, RIGHT INTO SAND STREET, RIGHT INTO JAN VAN RIEBEECK ROAD, RIGHT INTO OOSBOSCH STREET, LEFT INTO BERGRIVER BOULEVARD, RIGHT INTO LADY GREY STREET, LEFT INTO WATERKANT STREET TO PICK-UP POINT AT SHOPRITE PAARL AND RETURN ALONG THE SAME ROUTE. CHARTER SERVICE

FROM PICK UP POINTS WITHIN A RADIUS OF 35 KILOMETRES FROM PLACE OF BUSINESS SITUATED AT 2747 IBALI STREET BLOK V, PAARL TO POINTS WITHIN THE REPUBLIC OF SOUTH AFRICA AND RETURN. SCHOLAR SERVICE

THE CONVEYANCE OF LEARNERS FROM THEIR PLACE OF RESIDENCE IN PAARL TO THEIR RESPECTIVE SCHOOLS NAMELY CHARLESTON HILL PRIMARY AND MARY HELP OF CHRISTIANS PRIMARY SCHOOL AND RETURN ALONG THE SAME ROUTE. TIMETABLE

MORNINGS: 06H00 - 08H00 AFTERNOONS: 12H00 - 16H00 ADDITIONAL AUTHORITY

STAFF SERVICE

THE CONVEYANCE OF EMPLOYEES/STAFF FROM THEIR PLACES OF RESIDENCE SITUATED IN PAARL TO THEIR PLACES OF EMPLOYMENT AT DE HOOP BRICKFIELD AND JACKSON AND BLACK AND RETURN ALONG THE SAME ROUTE. TIMETABLE

MORNING: 06H00-07H00 AFTERNOON: 16H00-17H00 EVENING: 22H00-00H00 SCHOLAR SERVICES

THE CONVEYANCE OF LEARNERS FROM THEIR PLACE OF RESIDENCES SITUATED IN PAARL TO THEIR RESPECTIVE SCHOOLS NAMELY NOORDER-PAARL HIGH SCHOOL AND RETURN ALONG THE SAME ROUTE. TIME TABLE

MORNINGS: 06H00-08H00 AFTERNOONS: 12H00-16H00

OP.8422772. (2) QP & ZEE LOGISTICS & TRADING ID NO 201012684623. (3) DISTRICT: BELLVILLE. POSTAL ADDRESS: 26 DISA CRESCENT, BLOMTUIN, BELLVILLE, 7530. (4) NEW APPLICATION. (5) 1 X 15 PASSENGERS. (6) THE CONVEYANCE OF OTHER. (7) AUTHORITY: STAFF SERVICE

THE CONVEYANCE OF EMPLOYEES/STAFF FROM THEIR PLACES OF RESIDENCE SITUATED IN BELLVILLE, KUILSRIVER, MFULENI, MALIBU, KHAYELITSHA, MITCHELL'S PLAIN, PHILLIPI, DELFT, EERSTE RIVER, BISHOP LAVIS, LANGA, GUGULETHU, ELSIESRIVER, HEIDEVELD, BELHAR, RAVENSMEAD, KRAAIFONTEIN AND PAROW TO THEIR PLACES OF EMPLOYMENT TUFFY MANUFACTURING AND RETURN ALONG THE SAME ROUTE. TIME TABLE

SHIFT 1

MONDAY - SUNDAY

 PICK UP:
 17H00 - 20H00

 DROP OFF:
 20H00 - 22H00

 SHIFT 2
 20H00 - 22H00

MONDAY - SUNDAY

PICK UP: 21H00 - 23H00 DROP OFF: 23H00 - 01H00 SHIFT 3

SATURDAY - SUNDAY

 PICK UP:
 06H00 - 08H00

 DROP OFF:
 08H00 - 09H00

 CHARTER SERVICE

FROM HOLDER'S PLACE OF BUSINESS SITUATED AT 26 DISA CRESCENT BLOMTUIN, BELLVILLE TO POINTS WITHIN THE REPUBLIC OF SOUTH AFRICA AND RETURN ALONG THE SAME ROUTE.

OP.8422777. (2) THETHAYEDWA MZWEBANGO M ID NO 8604216048083. (3) DISTRICT: KUILSRIVIER. POSTAL ADDRESS: 34776 FELICITY CRESCENT, BLUEDOWNS CAPE TOWN, BLUEDOWNS CAPE TOWN, 7100. (4) NEW APPLICATION. (5) 1 X 16 PASSENGERS. (6) THE CONVEYANCE OF OTHER. (7) AUTHORITY: CHARTER SERVICE

FROM HOLDER'S PLACE OF BUSINESS SITUATED AT 34776 FELICITY CRESENT NEW BEGINNINGS, BLUE DOWNS TO POINTS WITHIN THE REPUBLIC OF SOUTH AFRICA AND RETURN ALONG THE SAME ROUTE.

OP.8422781. (2) NJARA MSEKELI M M ID NO 8006035947083. (3) DISTRICT: WYNBERG. POSTAL ADDRESS: 55634 VUNDLA STREET, KUYASA, KHAYELITSHA, 7785. (4) NEW APPLICATION. (5) 1 X 5 PASSENGERS. (6) THE CONVEYANCE OF OTHER. (7) AUTHORITY: METERED TAXI SERVICE

FROM THE HOLDER'S PLACE OF BUSINESS SITUATED AT 55634 MVUNDLA STREET, KUYASA KHAYELITSHA TO PLACES WITHIN ARADIUS OF 35 KILOMETRES AND RETURN ALONG THE SAME ROUTE. TARIFFS

START (FLAG FALL):R15.00RATE - PER KILOMETRE:R13.00WAITING RATE - PER HOUR:R60.00

OP.8422799. (2) ELWIERDA (STELLENBOSCH) PTY LTD ID NO 790605407. (3) DISTRICT: REPUBLIC OF SA. POSTAL ADDRESS: POSBUS 8338, ROGGEBAAI, KAAPSTAD, 8000. (4) ADDITIONAL AUTHORITY, PERMIT

NO. 1805278/3 FROM ELWIERDA (STELLENBOSCH) PTY LTD (64 X PASSENGERS, DISTRICT: REPUBLIC OF SA). (5) 1 X 64 PASSENGERS. (6) THE CONVEYANCE OF OTHER. (7) AUTHORITY: Permit No. 1805278/3

THE CONVEYANCE OF PERSONS ON A PARTICULAR BUS ROUTE

ROUTE 1

CAPE TOWN - UPINGTON

LADISMITH, CALITZDORP AND OUDTSHOORN. RETURN ALONG THE SAME ROUTE IN THE OPPOSITE DIRECTION. THE ROUTES WILL INCLUDE PICK-UP AND DROP OFF IN TOWNS AND CITIES AS DETERMINED BY THE LOCAL PLANNING AUTHORITIES. CAPE TOWN - UPINGTON

FROM CAPE TOWN VIA THE N7 NATIONAL ROAD PROCEED TO MALMESBURY, MOORRESSBURG, PIKETBERG, CITRUSDAL, CLANWILLIAM, KLAWER AND VANRHYNSDORP. FROM VANRHYNSDORP VIA THE R27 PROCEED TO CALVIANIA, BRANDVLEI, KENHARDT AND KEIMOES. FROM KEIMOES VIA THE R64 PROCEED TO UPINGTON. RETURN ALONG THE SAME ROUTE IN THE OPPOSITE DIRECTION.

THE ROUTES WILL INCLUDE PICK-UP AND DROP OFF IN TOWNS AND CITIES AS DETERMINED BY THE LOCAL PLANNING AUTHORITIES.

1) NO TRIPS MAY BE UNDERTAKEN FROM UPINGTON ON A FRIDAY AND;

2) NO TRIPS MAY BE UNDERTAKEN FROM CAPE TOWN ON A SUNDAY.

3) EN ROUTE FROM CAPE TOWN NO PASSENGERS ARE DROP OFF UNTIL CALVINIA AND;

4) EN ROUTE FROM UPINGTON NO PASSENGERS ARE PICK-UP UNTIL CALVINIA.

ROUTE: CAPE TOWN - UPINGTON - DAILY

ARRIVE	ARRIVE	PLACE DEPART DEPART
1	2	1 2
	CAPE	TOWN 07H00 18H00
08H00	19H00	MALMESBURY 08H10 19H10
09H00	20H00	PIKETBERG 09H00 20H10
10H00	21H00	CITRUSDAL 10H10 21H10
10H50	21H50	CLANWILLIAM 11H00 22H00
12H15	23H15	VANRHYNSDORP 12H45 23H45
14H00	01H00	CALVINIA 14H10 01H10
16H15	03H15	BRANDVLEI 16H30 03H30
18H00	05H00	KENHARDT 18H05 05H05
19H10	06H10	KEIMOES 19H15 06H15
20H00	07H00	UPINGTON

	UPIN	GTON 07HC	0 18H	00
07H40	18H40	KEIMOES	07H45	18H45
08H50	19H50	KENHARDT	08H55	19H55
10H15	21H15	BRANDVLEI	10H30	21H30
12H40	23H40	CALVINIA	12H50	23H50
13H45	23H45	VANRHYNSI	DORP 14H	115 01H15
15H50	02H50	CLANWILLIA	M 16H00	03H00
17H00	04H00	CITRUSDAL	17H10	04H10
18H00	05H00	PIKETBERG	18H10	05H10

		MALMESBURY KAAPSTAD	′ 19H10	06H10	
AND TO A APPLICAN WEEKDA PICK UP I	ARRIVE AT NT HAS TH AYS MO POINTS AM	ANY POINT.	DITIONAL ⁻ DAY WEI M AM F	TRIPS TO DNESDA PM AM	
HOPEFIE MISSION CHURCH HOPEFIE HOREB C KOPERFO - SYLYN SKOOLBU SCHOOL	06H40 19 LD 07H05 LD AFE 07H ONTEIN 07H15 1 JLT 07H20	9H10 06H40 19H 18H50 07H05 1 10 18H45 07H10 8H30 07H15 18H 18H20 07H20 18	8H50 07H0 18H45 07 130 07H15 H20 07H20	05 18H50 H10 18H 5 18H30 0	07H05 18H50 45 07H10 18H45 7H15 18H30
PICK-UP I	POINTS AN	NDAY TUESDA 1 PM AM PM			
	09H00	17H00 09H00 17) 17H00 (9H00 17H00
WEEKDA'	YS	FRIDAY AM PI		PM	
VREDENE HOTEL LANGEEN LANGEBA	BURG - NO NHEID - ALO NAN DRIVE	M DU TOIT MOTO RTH WESTERN 06H20 11H5 ONG THE ROAD 06H40 N CHURCH B CAFE 07 YLYN 07H OOL 07H ON 09H0	0 13H20 1 06H30 0 11H35 1	9H25 11H45 1 3H35 19I	3H25 19H15 H10
WEEKENI PICK-UP I	D S POINTS	ATURDAY AM PM AM	SUND	AY	
SALDANH DU TOIT I VREDENE WESTERI LANGEEN ALONG T LANGEBA HOPEFIE CHURCH	HA - WILLEI MOTORS BURG - NO N HOTEL NHEID - HE ROAD AAN DRIVE LD MISSIO 07H	M 06H00 15H40 11 RTH 06H20 15H25 1 06H30 15H15 1 06H40 15H10 1 N 05 14H50 10H50	1H25 12H4 1H15 12H5 1H10 13H	15 12H4 50 12H5 00 13H	5 19H25 50 19H15 50 19H10
WEEKENI PICK-UP I	POINTS	SATERUDAY AM PM AM	PM PN	DAY I PM	
HOPEFIE CAFE KOPERFO SYLYN SKOOLBU CAPE TO	LD - HORE 07H10 ONTEIN - 07H1 JLT - SCHO WN STATIO	B 0 14H45 10H45 5 14H30 10H30 OOL 07H20 14H20 ON 09H00 13H00	13H45 13I 13H50 13 0 10H20 1 0 09H00 1	8H50 18H 13H55 13	30 8H55 18H20
PUBLIC H	IOLIDAYS -	AS AND WHEN			
SINGLE T	RIP TARRI	FF			

SINGLE TRIP TARRIFF

CAPE TOWN 20 SKOOLBULT 20 6 KOPERFONTEIN 21 5 HOPEFIELD 8 21 10 8 6 LANGEBAAN DRIVE 22 12 10 8 5 LANGEENHEID 14 12 9 7 5 VREDENBURG 23 15 14 10 8 8 5 SALDANHA 24 THE TRANSPORT OF PASSENGERS OVER A SCHEDULED BUS ROUTE SALDANHA - CAPE TOWN STATION FROM SALDANHA MAIN STREET LEFT INTO KAMP STREET RIGHT INTO SALDANHA ROAD PROCEED TO VREDENBURG RIGHT INTO MAIN STREET WHICH BECOMES R45 TURN RIGHT INTO ANNEMONE STREET RIGHT INTO SUIKERBOSSIE ROAD RIGHT INTO AANDBLOM STREET RIGHT INTO LOTUS STREET THEN LEFT INTO ANNEMONE STREET RIGHT ONTO THE R45 TURN LEFT PROCEED TO LANGEBAAN DRIVE FOR APPROXIMATELY 1 KILOMETRE AND RETURN BACK TO TO THE R45 TURN RIGHT INTO OAK STREET AND LEFT INTO VOORTREKKER STREET TURN RIGHT ONTO THE R45 TURN RIGHT AT THE INTERSECTION OF THE N7 TURN LEFT PASS THROUGH MALMESBURY TO THE N7 TURN LEFT ONTO THE N1 PROCEED TO CAPE TOWN STATION AND RETURN ALONG THE SAME ROUTE. ON THE TRIP FROM SALDANHA TO CAPE TOWN NO PASSENGERS BE PICKED UP IN MALMESBURY OR ANY OTHER POINT THERE AFTER. ON THE RETURN TRIP FROM CAPE TOWN STATION NO PASSENGERS WILL BE DROPPED OFF IN MALMESBURY OR AT ANT POINTS BETWEEN CAPE TOWN AND MALMESBURY. NOT MORE THEN ONE VEHICLE IS ALLOWED TO THIS TRIP PER DAY. SALDANHA - CAPE TOWN TIME TABLE WEEKDAYS MONDAY TUESDAY WEDNESDAY THURSDAY PICK-UP POINTS AM PM AM PM AM PM AM PM SALDANHA -WILLEN DU TOIT MOTORS 06H00 19H40 06H00 19H40 06H00 19H40 06H00 19H40 VREDENBURG NORTH WESTERN HOTEL 06H20 19H25 06H20 19H25 06H20 19H25 06H20 19H25 LANGEENHEID ALONG THE ROAD6H30 19H15 06H30 19H15 06H30 19H15 06H30 19H15 **RETURN TARIFF** CAPE TOWN 30 SKOOLBULT 30 10 KOPERFONTEIN 32 14 10 HOPEFIELD 34 20 16 10 LANGEBAAN DRIVE 20 16 10 LANGEENHEID 34 24 26 24 18 14 10 VREDENBURG 36 40 28 26 24 16 14 10 SALDANHA CHARTER SERVICE WITH PICK-UP RADIUS OF 100 KILOMETRES FROM PLACE OF BUSINESS SITUATED AT ATLAS GARDENS, MILNERTON TO POINTS WITHIN THE REPUBLIC OF SOUTH AFRICA AND RETURN. SCHOLAR SERVICE FROM HERITAGE MANOR HERITAGE PARK HAZELDENE ROAD LEFT INTO SIR LOWRY'S PASS ROAD MAIN ROAD RIGHT INTO GORDON ROAD LEFT INTO HILLCREST LEFT INTO LOURENSFORD LEFT INTO MAIN ROAD, R44 TO BLOEMHOF GIRLS HIGH SCHOOL RHENISH GIRLS SCHOOL PAUL ROOS GYMNASIUM SCHOOL AND JAN VAN RIEBEECK HIGH SCHOOL AND RETURN. TIMETABLE MORNINGS : 06H30 - 08H00 AFTERNOONS: 14H20 - 16H00

ADDITIONAL AUTHORITY

BUS SERVICE

ROUTE 1: DELFT, MFULENI, WESBANK, BELHAR

(MORNING) - FROM PLACE OF BUSINESS AT ELWIERDA BUS DEPOT SITUATED 109 KRUIS ROAD, BRACKENFELL TO HOCROFT PROCESSING PLANT ON KLIPHEUWEL, WESTERN CAPE, VIA N1, R300, WESBANK, MFULENI, BELHAR, DELFT ARRIVING IN DELFT AND RETURN TO ELWIERDA BUS DEPOT 109 KRUIS ROAD, BRACKENFELL

(MORNING) - FROM PLACE OF BUSINESS AT ELWIERDA BUS DEPOT SITUATED 109 KRUIS ROAD, BRACKENFELL TO DELFT, BELHAR, MFULENI, WESBANK, R300 VIA N1 ARRIVING HOCROFT PROCESSING PLANT KLIPHEUWEL, WESTERN CAPE,. AND RETURN TO ELWIERDA BUS DEPOT 109 KRUIS ROAD, BRACKENFELL

(AFTERNOON) - FROM PLACE OF BUSINESS AT ELWIERDA BUS DEPOT SITUATED 109 KRUIS ROAD, BRACKENFELL TO HOCROFT PROCESSING PLANT KLIPHEUWEL, WESTERN CAPE, VIA N1, R300, WESBANK, MFULENI, BELHAR, DELFT ARRIVING IN DELFT AND RETURN TO ELWIERDA BUS DEPOT 109 KRUIS ROAD BRACKENFELL.

(AFTERNOON) -FROM PLACE OF BUSINESS AT ELWIERDA BUS DEPOT SITUATED 109 KRUIS ROAD, BRACKENFELL TO DELFT VIA DELFT, BELHAR, MFULENI, WESBANK, R300, N1 ARRIVING HOCROFT PROCESSING PLANT KLIPHEUWEL, WESTERN CAPE, AND RETURN TOTO ELWIERDA BUS DEPOT 109 KRUIS ROAD, BRACKENFELL

ROUTE 2: DELFT, MFULENI, WESBANK, BELHAR

(MORNING) FROM PLACE OF BUSINESS AT ELWIERDA DEPOT SITUATED 109 KRUIS ROAD, BRACKENFELL - HOCROFT PROCESSING PLANT KLIPHEUWEL, WESTERN CAPE, VIA N1, R300, WESBANK, MFULENI, BELHAR, DELFT ARRIVING IN DELFT AND RETURN BACK TO ELWIERDA BUS DEPOT 109 KRUIS ROAD, BRACKENFELL

(MORNING) - FROM PLACE OF BUSINESS AT ELWIERDA BUS DEPOT SITUATED 109 KRUIS ROAD, BRACKENFELL TO DELFT VIA DELFT, BELHAR, MFULENI, WESBANK, R300, N1 ARRIVING HOCROFT PROCESSING PLANT KLIPHEUWEL, WESTERN CAPE, AND RETURN TO ELWIERDA BUS DEPOT 109 KRUIS ROAD, BRACKENFELL

(AFTERNOON) FROM PLACE OF BUSINESS AT ELWIERDA BU DEPOT SITUATED 109 KRUIS ROAD, BRACKENFELL TO HOCROFT PROCESSING PLANT KLIPHEUWEL, WESTERN CAPE, VIA N1, R300, WESBANK, MFULENI, BELHAR, DELFT ARRIVING IN DELFT AND RETURN TO ELWIERDA BUS DEPOT 109 KRUIS ROAD, BRACKENFELL

(AFTERNOON) -FROM PLACE OF BUSINESS AT ELWIERDA BUS DEPOT SITUATED 109 KRUIS ROAD, BRACKENFELL TO DELFT VIA DELFT, BELHAR, MFULENI, WESBANK, R300, N1 ARRIVING HOCROFT PROCESSING PLANT KLIPHEUWEL, WESTERN CAPE, AND RETURN BACK TO THE ELWIERDA BUS DEPOT 109 KRUIS ROAD, BRACKENFELL ROUTE 3: DELFT, MFULENI, WESBANK, BELHAR

(MORNING) -FROM PLACE OF BUSINESS ELWIERDA BUS DEPOT SITUATED 109 KRUIS ROAD, BRACKENFELL TO HOCROFT PROCESSING PLANT KLIPHEUWEL, WESTERN CAPE, VIA N1, R300, WESBANK, MFULENI, BELHAR, DELFT ARRIVING IN DELFT AND RETURN TO ELWIERDA BUS DEPOT 109 KRUIS ROAD, BRACKENFELL

(MORNING) -FROM PLACE OF BUSINESS ELWIERDA BUS DEPOT SITUATED 109 KRUIS ROAD, BRACKENFELL TO DELFT VIA DELFT, BELHAR, MFULENI, WESBANK, R300, N1 ARRIVING HOCROFT PROCESSING PLANT KLIPHEUWEL, WESTERN CAPE, AND RETURN TO ELWIERDA BUS DEPOT 109 KRUIS ROAD, BRACKENFELL

(AFTERNOON) -FROM PLACE OF BUSINESS ELWIERDA BUS DEPOT SITUATED 109 KRUIS ROAD, BRACKENFELL TO HOCROFT PROCESSING PLANT KLIPHEUWEL, WESTERN CAPE, VIA N1, R300, WESBANK, MFULENI, BELHAR, DELFT ARRIVING IN DELFT AND RETURN TO ELWIERDA BUS DEPOT 109 KRUIS ROAD, BRACKENFELL

(AFTERNOON) - FROM PLACE OF BUSINESS ELWIERDA BUS DEPOT SITUATED 109 KRUIS ROAD, BRACKENFELL TODELFT VIA DELFT, BELHAR, MFULENI, WESBANK, R300, N1 ARRIVING HOCROFT PROCESSING PLANT KLIPHEUWEL, WESTERN CAPE, AND RETURN TO ELWIERDA BUS DEPOT 109 KRUIS ROAD, BRACKENFELL ROUTE 4: DELFT, MFULENI, WESBANK, BELHAR

(MORNING) -FROM PLACE OF BUSINESS ELWIERDA BUS DEPOT SITUATED 109 KRUIS ROAD, BRACKENFELL TO HOCROFT PROCESSING PLANT KLIPHEUWEL, WESTERN CAPE, VIA N1, R300, WESBANK, MFULENI, BELHAR, DELFT ARRIVING IN DELFT AND RETURN BACK TO ELWIERDA BUS DEPOT 109 KRUIS ROAD, BRACKENFELL.

(MORNING) -FROM THE PLACE OF BUSINESS ELWIERDA BUS DEPOT SITUATED 109 KRUIS ROAD, BRACKENFELL TO DELFT VIA DELFT, BELHAR, MFULENI, WESBANK, R300, N1 ARRIVING HOCROFT PROCESSING PLANT KLIPHEUWEL, WESTERN CAPE, AND RETURN TO ELWIERDA BUS DEPOT 109 KRUIS ROAD, BRACKENFELL

(AFTERNOON) -FROM PLACE OF BUSINESS ELWIERDA BUS DEPOT SITUATED 109 KRUIS ROAD, BRACKENFELL TO HOCROFT PROCESSING PLANT KLIPHEUWEL, WESTERN CAPE, VIA N1, R300, WESBANK, MFULENI, BELHAR, DELFT ARRIVING IN DELFT AND RETURN TO ELWIERDA BUS DEPOT 109 KRUIS ROAD, BRACKENFELL

(AFTERNOON) - FROM PLACE OF BUSINESS ELWIERDA BUS DEPOT SITUATED 109 KRUIS ROAD, BRACKENFELL TO DELFT VIA DELFT, BELHAR, MFULENI, WESBANK, R300, N1 ARRIVING HOCROFT PROCESSING PLANT KLIPHEUWEL, WESTERN CAPE, AND RETURN TO ELWIERDA BUS DEPOT 109 KRUIS ROAD, BRACKENFELL ROUTE 5: DELFT, MFULENI, WESBANK,

(MORNING) - FROM PLACE OF BUSINESS ELWIERDA BUS DEPOT SITUATED 109 KRUIS ROAD, BRACKENFELL TO HOCROFT PROCESSING PLANT KLIPHEUWEL, WESTERN CAPE, VIA N1, R300, WESBANK, MFULENI, DELFT ARRIVING IN DELFT AND RETURN TO ELWIERDA BUS DEPOT 109 KRUIS ROAD, BRACKENFELL.

(MORNING) - FROM PLACE OF BUSINESS ELWIERDA BUS DEPOT SITUATED 109 KRUIS ROAD, BRACKENFELL TO DELFT VIA DELFT, MFULENI, WESBANK, R300, N1 ARRIVING HOCROFT PROCESSING PLANT KLIPHEUWEL, WESTERN CAPE, AND RETURN TO ELWIERDA BUS DEPOT 109 KRUIS ROAD, BRACKENFELL.

(AFTERNOON) - FROM PLACE OF BUSINESS ELWIERDA BUS DEPOT SITUATED 109 KRUIS ROAD, BRACKENFELL TO HOCROFT PROCESSING PLANT KLIPHEUWEL, WESTERN CAPE, VIA N1, R300, WESBANK, MFULENI, DELFT ARRIVING IN DELFT AND RETURN TO ELWIERDA BUS DEPOT 109 KRUIS ROAD, BRACKENFELL.

(AFTERNOON) -FROM PLACE OF BUSINESS ELWIERDA BUS DEPOT SITUATED 109 KRUIS ROAD, BRACKENFELL TO DELFT VIA DELFT, MFULENI, WESBANK, R300, N1 ARRIVING HOCROFT PROCESSING PLANT KLIPHEUWEL, WESTERN CAPE, AND RETURN TO ELWIERDA BUS DEPOT 109 KRUIS ROAD, BRACKENFELL.

ROUTE 6: DELFT, MFULENI, WESBANK

(MORNING) -FROM PLACE OF BUSINESS ELWIERDA BUS DEPOT SITUATED 109 KRUIS ROAD, BRACKENFELL TO HOCROFT PROCESSING PLANT KLIPHEUWEL, WESTERN CAPE, VIA N1, R300, WESBANK, MFULENI, DELFT ARRIVING IN DELFT AND RETURN TO ELWIERDABUS DEPOT 109 KRUIS ROAD ,BRACKENFELL

(MORNING) - FROM PLACE OF BUSINESS ELWIERDA BUS DEPOT SITUATED 109 KRUIS ROAD, BRACKENFELL TO DELFT VIA DELFT, MFULENI, WESBANK, R300, N1 ARRIVING HOCROFT PROCESSING PLANT KLIPHEUWEL, WESTERN CAPE, AND RETURN TO ELWIERDA BUS DEPOT 109 KRUIS ROAD, BRACKENFELL

(AFTERNOON) - FROM PLACE OF BUSINESS ELWIERDA BUS DEPOT SITUATED 109 KRUIS ROAD, BRACKENFELL TO HOCROFT PROCESSING PLANT KLIPHEUWEL, WESTERN CAPE, VIA N1, R300, WESBANK, MFULENI, DELFT ARRIVING IN DELFT AND RETURN TO ELWIERDA BUS DEPOT 109 KRUIS ROAD, BRACKENFELL

(AFTERNOON) -FROM PLACE OF BUSINESS ELWIERDA BUS DEPOT SITUATED 109 KRUIS ROAD,BRACKENFELL TO DELFT VIA DELFT, MFULENI, WESBANK, R300, N1 ARRIVING HOCROFT PROCESSING PLANT KLIPHEUWEL, WESTERN CAPE, AND RETURN TO ELWIERDA BUS DEPOT 109 KRUIS ROAD, BRACKENFELL

ROUTE 7: DELFT, MFULENI, WESBANK

(MORNING) -FROM THE PLACE OF BUSINESS ELWIERDA BUS DEPOT SITUATED 109 KRUIS ROAD, BRACKENFELL TO HOCROFT PROCESSING PLANT KLIPHEUWEL, WESTERN CAPE, VIA N1, R300, WESBANK, MFULENI, DELFT ARRIVING IN DELFT AND RETURN TO ELWIERDA BUS DEPOT 109KRUIS ROAD, BRACKENFELL

(MORNING) -FROM THE PLACE OF BUSINESS ELWIERDA BUS DEPOT SITUATED 109 KRUIS ROAD ,BRACKENFELL TO DELFT VIA DELFT, MFULENI, WESBANK, R300, N1 ARRIVING HOCROFT PROCESSING PLANT KLIPHEUWEL, WESTERN CAPE, AND RETURN TO ELWIERDA BUS DEPOT 109 KRUIS ROAD, BRACKENFELL

(AFTERNOON) -FROM THE PLACE OF BUSINESS ELWIERDA BUS DEPOT SITUATED 109 KRUIS ROAD,BRACKENFELL TO HOCROFT PROCESSING PLANT KLIPHEUWEL, WESTERN CAPE, VIA N1, R300, WESBANK, MFULENI, DELFT ARRIVING IN DELFT AND RETURN TO ELWIERDA BUS DEPOT 109 KRUIS ROAD, BRACKENFELL

(AFTERNOON) -FROM THE PLACE OF BUSINESS ELWIERDA SITUATED 109 KRUIS ROAD, BRACKENFELL TO DELFT VIA DELFT, MFULENI, WESBANK, R300, N1 ARRIVING HOCROFT PROCESSING PLANT KLIPHEUWEL, WESTERN CAPE, AND RETURN TO ELWIERDA BUS DEPOT 109 KRUIS ROAD,BRACKENFELL

ROUTE 8: DELFT, MFULENI, WESBANK

(MORNING) - FROM PLACE OF BUSINESS ELWIERDA BUS DEPOT SITUATED 109 KRUIS ROAD, BRACKENFELL TO HOCROFT PROCESSING PLANT KLIPHEUWEL, WESTERN CAPE, VIA N1, R300, WESBANK, MFULENI, DELFT ARRIVING IN DELFT AND RETURN TO ELWIERDA BUS DEPOT 109 KRUIS ROAD, BRACKENFELL

(MORNING) -FROM PLACE OF BUSINESS ELWIERDA BUS DEPOT SITUATED 109 KRUIS ROAD, BRACKENFELL TO DELFT VIA DELFT, MFULENI, WESBANK, R300, N1 ARRIVING HOCROFT PROCESSING PLANT KLIPHEUWEL, WESTERN CAPE, AND RETURN TO ELWIERDA BUS DEPOT 109 KRUIS ROAD, BRACKENFELL (AFTERNOON) - FROM PLACE OF BUSINESS ELWIERDA BUS DEPOT SITUATED 109 KRUIS ROAD, BRACKENFELL TO HOCROFT PROCESSING PLANT KLIPHEUWEL, WESTERN CAPE, VIA N1, R300, WESBANK, MFULENI, DELFT ARRIVING IN DELFT AND RETURN TO ELWIERDA BUS DEPOT 109 KRUIS ROAD, BRACKENFELL (AFTERNOON) - FROM PLACE OF BUSINESS ELWIERDA BUS DEPOT SITUATED 109 KRUIS ROAD, BRACKENFELL TO DELFT VIA DELFT, MFULENI, WESBANK, R300, N1 ARRIVING HOCROFT PROCESSING PLANT KLIPHEUWEL, WESTERN CAPE, AND RETURN TO ELWIERDA BUS DEPOT 109 KRUIS ROAD, BRACKENFELL ROUTE 9: MALMESBURY (MORNING) - FROM PLACE OF BUSINESS ELWIERDA BUS DEPOT SITUATED 109 KRUIS ROAD, BRACKENFELL TO MALMESBURY VIA R302, R304 ARRIVING AT HOCROFT PROCESSING PLANT KLIPHEUWEL, WESTERN CAPE, AND RETURN TO ELWIERDA BUS DEPOT 109 KRUIS ROAD, BRACKENFELL (AFTERNOON) - FROM THE PLACE OF BUSINESS ELWIERDA BUS DEPOT SITUATED 109 KRUIS ROAD, BRACKENFELL TO HOCROFT PROCESSING PLANT KLIPHEUWEL, WESTERN CAPE, VIA R302 ARRIVING AT MALMESBURY AND RETURN TO ELWIERDA BUS DEPOT 109 KRUIS ROAD, BRACKENFELL. ROUTE 10: FISANTEKRAAL (MORNING) - FROM THE PLACE OF BUSINESS ELWIERDA BUS DEPOT SITUATED 109 KRUIS ROAD, BRACKENFELL TO FISANTEKRAAL VIA R302, R312, R304 ARRIVING AT HOCROFT PROCESSING PLANT KLIPHEUWEL, WESTERN CAPE, AND RETURN TO ELWIERDA BUS DEPOT 109 KRUIS ROAD, BRACKENFELL (AFTERNOON) - FROM PLACE OF BUSINESS ELWIERDA BUS DEPOT SITUATED 109 KRUIS ROAD, BRACKENFELL TO HOCROFT PROCESSING PLANT KLIPHEUWEL, WESTERN CAPE, VIA R304, R312, R302 ARRIVING AT FISANTEKRAAL AND RETURN TO ELWIERDA BUS DEPOT 109 KRUIS ROAD, BRACKENFELL **ROUTE 11: KRAAIFONTEIN** (MORNING) - FROM PLACE OF BUSINESS ELWIERDA BUS DEPOT SITUATED 109 KRUIS ROAD, BRACKENFELL TO HOCROFT PROCESSING PLANT KLIPHEUWEL, WESTERN CAPE, VIA R304, R101, BLOEKOMBOS, WALLACEDENE, SCOTTSDENE AND SCOTTSVILLE ARRIVING AT KRAAIFONTEIN AND RETURN TO ELWIERDA BUS DEPOT 109 KRUIS ROAD, BRACKENFELL (MORNING) - FROM PLACE OF BUSINESS ELWIERDA BUS DEPOT SITUATED 109 KRUIS ROAD, BRACKENFELL TO KRAAIFONTEIN VIA SCOTTSVILLE, SCOTTSDENE, WALLACEDENE, BLOEKOMBOS, R101 AND R304 ARRIVING AT HOCROFT AND RETURN TO ELWIERDA BUS DEPOT 109 KRUIS ROAD, BRACKENFELL (AFTERNOON) - FROM PLACE OF BUSINESS ELWIERDA BUS DEPOT SITUATED 109 KRUIS ROAD, BRACKENFELL TO KRAAIFONTEIN VIA SCOTTSVILLE, SCOTTSDENE, WALLACEDENE, BLOEKOMBOS, R101 AND R304 ARRIVING AT HOCROFT PROCESSING PLANT KLIPHEUWEL, WESTERN CAPE, AND RETURN TO ELWIERDA BUS DEPOT 109 KRUIS ROAD, BRACKENFELL (AFTERNOON) - FROM PLACE OF BUSINESS ELWIERDA BUS DEPOT SITUATED 109 KRUIS ROAD, BRACKENFELL TO HOCROFT PROCESSING PLANT KLIPHEUWEL, WESTERN CAPE, VIA R304, R101, BLOEKOMBOS, WALLACEDENE, SCOTTSDENE AND SCOTTSVILLE ARRIVING AT KRAAIFONTEIN AND RETURN TO ELWIERDA BUS DEPOT 109 KRUIS ROAD, BRACKENFELL **ROUTE 12: KRAAIFONTEIN** MORNING) - FROM PLACE OF BUSINESS ELWIERDA BUS DEPOT SITUATED 109 KRUIS ROAD, BRACKENFELL TO HOCROFT PROCESSING PLANT KLIPHEUWEL, WESTERN CAPE, VIA R304, R101, BLOEKOMBOS, WALLACEDENE, SCOTTSDENE AND SCOTTSVILLE ARRIVING AT KRAAIFONTEIN AND RETURN TO ELWIERDA BUS DEPOT 109 KRUIS ROAD, BRACKENFELL (MORNING) - FROM PLACE OF BUSINESS ELWIERDA BUS DEPOT SITUATED 109 KRUIS ROAD, BRACKENFELL TO KRAAIFONTEIN VIA SCOTTSVILLE, SCOTTSDENE, WALLACEDENE, BLOEKOMBOS, R101 AND R304 ARRIVING AT HOCROFT PROCESSING PLANT KLIPHEUWEL, WESTERN CAPE, AND RETURN TO ELWIERDA BUS DEPOT 109 KRUIS ROAD, BRACKENFELL (AFTERNOON) - FROM PLACE OF BUSINESS ELWIERDA BUS DEPOT SITUATED 109 KRUIS ROAD, BRACKENFELL TO KRAAIFONTEIN VIA SCOTTSVILLE, SCOTTSDENE, WALLACEDENE, BLOEKOMBOS, R101 AND R304 ARRIVING AT HOCROFT PROCESSING PLANT KLIPHEUWEL, WESTERN CAPE, AND RETURN TO ELWIERDA BUS DEPOT 109 KRUIS ROAD, BRACKENFELL (AFTERNOON) - FROM PLACE OF BUSINESS ELWIERDA BUS DEPOT SITUATED 109 KRUIS

ROAD, BRACKENFELL TO HOCROFT PROCESSING PLANT KLIPHEUWEL, WESTERN CAPE, VIA R304, R101, BLOEKOMBOS, WALLACEDENE, SCOTTSDENE AND SCOTTSVILLE ARRIVING AT KRAAIFONTEIN AND RETURN TO ELWIERDA BUS DEPOT 109 KRUIS ROAD, BRACKENFELL ROUTE 13: KRAAIFONTEIN

ROUTE 13. KRAAIFO

(MORNING) - FROM PLACE OF BUSINESS ELWIERDA BUS DEPOT SITUATED 109 KRUIS ROAD, BRACKENFELL TO HOCROFT PROCESSING PLANT KLIPHEUWEL, WESTERN CAPE, VIA R304, R101, BLOEKOMBOS, WALLACEDENE, SCOTTSDENE AND SCOTTSVILLE ARRIVING AT KRAAIFONTEIN AND RETURN TO ELWIERDA BUS DEPOT 109 KRUIS ROAD, BRACKENFELL (MORNING) - FROM PLACE OF BUSINESS ELWIERDA BUS DEPOT SITUATED 109 KRUIS ROAD, BRACKENFELL TO KRAAIFONTEIN VIA SCOTTSVILLE, SCOTTSDENE, WALLACEDENE, BLOEKOMBOS, R101 AND R304 ARRIVING AT HOCROFT PROCESSING PLANT KLIPHEUWEL. WESTERN CAPE, AND RETURN TO ELWIERDA BUS DEPOT 109 KRUIS ROAD, BRACKENFELL (AFTERNOON) - FROM PLACE OF BUSINESS ELWIERDA BUS DEPOT SITUATED 109 KRUIS ROAD, BRACKENFELL TO KRAAIFONTEIN VIA SCOTTSVILLE, SCOTTSDENE, WALLACEDENE, BLOEKOMBOS, R101 AND R304 ARRIVING AT HOCROFT PROCESSING PLANT KLIPHEUWEL, WESTERN CAPE, AND RETURN TO ELWIERDA BUS DEPOT 109 KRUIS ROAD, BRACKENFELL (AFTERNOON) - FROM PLACE OF BUSINESS ELWIERDA BUS DEPOT SITUATED 109 KRUIS ROAD, BRACKENFELL TO HOCROFT PROCESSING PLANT KLIPHEUWEL, WESTERN CAPE, VIA R304, R101, BLOEKOMBOS, WALLACEDENE, SCOTTSDENE AND SCOTTSVILLE ARRIVING AT KRAAIFONTEIN AND RETURN TO ELWIERDA BUS DEPOT 109 KRUIS ROAD, BRACKENFELL **ROUTE 14: KRAAIFONTEIN**

MORNING) - FROM PLACE OF BUSINESS ELWIERDA BUS DEPOT SITUATED 109 KRUIS ROAD, BRACKENFELL TO HOCROFT PROCESSING PLANT KLIPHEUWEL, WESTERN CAPE, VIA R304, R101, BLOEKOMBOS, WALLACEDENE, SCOTTSDENE AND SCOTTSVILLE ARRIVING AT KRAAIFONTEIN AND RETURN TO ELWIERDA BUS DEPOT 109 KRUIS ROAD, BRACKENFELL (MORNING) - FROM PLACE OF BUSINESS ELWIERDA BUS DEPOT SITUATED 109 KRUIS ROAD, BRACKENFELL TO KRAAIFONTEIN VIA SCOTTSVILLE, SCOTTSDENE, WALLACEDENE, BLOEKOMBOS, R101 AND R304 ARRIVING AT HOCROFT PROCESSING PLANT KLIPHEUWEL, WESTERN CAPE, AND RETURN TO ELWIERDA BUS DEPOT 109 KRUIS ROAD, BRACKENFEL (AFTERNOON) - FROM PLACE OF BUSINESS ELWIERDA BUS DEPOT SITUATED 109 KRUIS ROAD, BRACKENFELL TO KRAAIFONTEIN VIA SCOTTSVILLE, SCOTTSDENE, WALLACEDENE, BLOEKOMBOS, R101 AND R304 ARRIVING AT HOCROFT PROCESSING PLANT KLIPHEUWEL, WESTERN CAPE, AND RETURN TO ELWIERDA BUS DEPOT 109 KRUIS ROAD, BRACKENFELL (AFTERNOON) - FROM PLACE OF BUSINESS ELWIERDA BUS DEPOT SITUATED 109 KRUIS ROAD, BRACKENFELL TO HOCROFT PROCESSING PLANT KLIPHEUWEL, WESTERN CAPE, VIA R304, R101, BLOEKOMBOS, WALLACEDENE, SCOTTSDENE AND SCOTTSVILLE ARRIVING AT KRAAIFONTEIN AND RETURN TO ELWIERDA BUS DEPOT 109 KRUIS ROAD, BRACKENFELL

ROUTE 15: STELLENBOSCH, KRAAIFONTEIN

(MORNING) - FROM PLACE OF BUSINESS ELWIERDA BUS DEPOT SITUATED 109 KRUIS ROAD, BRACKENFELL TO HOCROFT PROCESSING PLANT KLIPHEUWEL, WESTERN CAPE, VIA R304, R101, BLOEKOMBOS, WALLACEDENE, SCOTTSDENE, M15, M23, R304 ARRIVING AT STELLENBOSCH AND RETURN TO ELWIERDA BUS DEPOT 109 KRUIS ROAD, BRACKENFELL (MORNING) - FROM PLACE OF BUSINESS ELWIERDA BUS DEPOT SITUATED 109 KRUIS ROAD, BRACKENFELL TO STELLENBOSCH VIA R304, M23, M15, SCOTTSDENE, WALLACEDENE, BLOEKOMBOS, R101 AND R304 ARRIVING AT HOCROFT PROCESSING PLANT KLIPHEUWEL, WESTERN CAPE, AND RETURN TO ELWIERDA BUS DEPOT 109 KRUIS ROAD, BRACKENFEL

(AFTERNOON) - FROM PLACE OF BUSINESS ELWIERDA BUS DEPOT SITUATED 109 KRUIS ROAD, BRACKENFELL TO STELLENBOSCH VIA R304, M23, M15, SCOTTSDENE, WALLACEDENE, BLOEKOMBOS, R101 AND R304 ARRIVING AT HOCROFT PROCESSING PLANT KLIPHEUWEL, WESTERN CAPE, AND RETURN TO ELWIERDA BUS DEPOT SITUATED 109 KRUIS ROAD, BRACKENFELL.

(AFTERNOON) - FROM PLACE OF BUSINESS ELWIERDA BUS DEPOT SITUATED 109 KRUIS ROAD, BRACKENFELL TO HOCROFT PROCESSING PLANT KLIPHEUWEL, WESTERN CAPE, PLANT VIA R304, R101, BLOEKOMBOS, WALLACEDENE, SCOTTSDENE, M15, M23, R304 ARRIVING AT STELLENBOSCH AND RETURN TO ELWIERDA BUS DEPOT 109 KRUIS ROAD, BRACKENFELL.

OP.8422800. (2) ELWIERDA (STELLENBOSCH) PTY LTD ID NO 790605407. (3) DISTRICT: STELLENBOSCH. POSTAL ADDRESS: POSBUS 8338, ROGGEBAAI, KAAPSTAD, 8000. (4) ADDITIONAL AUTHORITY, PERMIT NO. 509507/3 FROM ELWIERDA (STELLENBOSCH) PTY LTD (65 X PASSENGERS, DISTRICT:

STELLENBOSCH). (5) 1 X 65 PASSENGERS. (6) THE CONVEYANCE OF PERSONS ON A PARTICULAR BUS ROUTE. (7) AUTHORITY:

Permit No. 509507/3

THE CONVEYANCE OF PERSONS ON A PARTICULAR BUS ROUTE

ROETE 1

VANAF KAAPSTAD NA UPINGTON

VANAF KAAPSTAD VIA DIE N7 NASIONALE PAD NA MALMESBURY, MOORREESBURG, PIKETBERG, CITRUSDAL, CLANWILLIAM, KLAWER EN VANRHYNSDORP. VANAF VAN RHYNSDORP VIA DIE R27 NA CALVINIA, BRANDVLEI, KENHARDT EN KEIMOES. VANAF KEIMOES VIA DIE R64 NA UPINGTON. OP DIE TERUGRIT VOLG DIESELFDE ROETE IN DIE TEENOORGESTELDE RIGTING.

DIE ROETE DEUR ASOOK OP- EN AFLAAI PLEKKE IN DIE STEDE EN DORPE SOOS BEPAAL DEUR DIE PLAASLIKE OWERHEDE IN BEHEER VAN VERKEER IN DIE STEDE EN DORPE. ROETE 2

VANAF KAAPSTAD NA OUDTSHOORN

VANAF KAAPSTAD VIA DIE N1 TOT IN WORCESTER. VANAF WORCESTER VIA DIE R60 TOT BY ASHTON. VANAF ASHTON VIA DIE R62 NA MONTAGU, BARRYDALE, LADISMITH, CALITZDORP EN OUDTSHOORN. OP DIE TERUGRIT VOLG DIESELFDE ROETE IN DIE TEENOORGESTELDE RIGTING.

DIE ROETE DEUR ASOOK DIE OP- EN AFLAAI PLEKKE IN DIE DORPE EN STEDE SOOS BEPAAL DEUR DIE PLAASLIKE OWERHEDE IN BEHEER VAN VERKEER IN DIE DORPE EN STEDE.

VANAF KAAPSTAD NA UPINGTON

VANAF KAAPSTAD VIA DIE N7 NASIONALE PAD NA MALMESBURY, MOORREESBURG, PIKETBERG, CITRUSDAL, CLANWILLIAM, KLAWER EN VANRHYNSDORP. VANAF VAN RHYNSDORP VIA DIE R27 NA CALVINIA, BRANDVLEI, KENHARDT EN KEIMOES. VANAF KEIMOES VIA DIE R64 NA UPINGTON. OP DIE TERUGRIT VOLG DIESELFDE ROETE IN TEENOORGESTELDE RIGTING.

DIE ROETES DEUR ASOOK OP - EN AFLAAI PLEKKE IN DIE STEDE EN DORPE SOOS BEPAAL DEUR DIE PLAASLIKE OWERHEDE IN BEHEER VAN VERKEER IN DIE STEDE EN DORPE. OP VOORWAARDE DAT GEEN RITTE ONDERNEEM SAL WORD VANAF UPINGTON OP VRYDAE NIE EN DAT GEEN RITTE VANAF KAAPSTAD ONDERNEEM SAL WORD OP SONDAE NIE. VOORTS ONDERWORPE AAN DIE VOORWAARDE DAT GEEN PASSASIERS OP DIE RIT VANAF KAAPSTAD AFGELAAI SAL WORD VOORDAT CALVINIA BEREIK WORD NIE EN DAT OP DIE RIT VANAF UPINGTON GEEN PASSASIERS OPGELAAI SAL WORD NADAT VANAF CALVINIA VERTREK IS NIE.

ROETE: KAAPSTAD NA UPINGTON - DAAGLIKS

	MS AANF 2				REK	VERTREK
	_					
	KAAF	PSTAD	07H0	0 18H	100	
08H00	19H00	MALN	IESBUF	RY 08H10) 1	9H10
	20H00					
10H00	21H00	CITR	JSDAL	10H10	21⊦	110
	21H50					
	23H15					
14H00	01H00	CALV	INIA	14H10	01H1	0
	03H15					
18H00	05H00	KEN	HARDT	18H05	05H	05
19H10	06H10	KEIM	IOES	19H15	06H1	5
	07H00					
	UPIN	IGTON	07H0	00 18H	00	
07H40	18H40	KEIN	IOES	07H45	18H4	5
08H50	19H50	KEN	HARDT	08H55	19H	55
10H15	21H15	BRA	NDVLEI	10H30	21H	30
12H40	23H40	CAL	/INIA	12H50	23H50)
13H45	23H45	VAN	RHYNSI	DORP 14H	115	01H15

15H50 02H50 CLANWILLIAM 16H00 03H00

04H00 17H00 CITRUSDAL 17H10 04H10 05H00 18H00 PIKETBERG 18H10 05H10 06H00 MALMESBURY 19H10 19H00 06H10 20H00 07H00 KAAPSTAD APPLIKANT SAL GEREGTIG WEES OM 3 (DRIE) URE VROE‰R OF LATER VANAF ENIGE PUNT TE VERTREK OF BY ENIGE PUNT TE ARRIVEER. VOORTS SAL APPLIKANT GEREGTIG WEES OM ADDISIONELE RITTE TE ONDERNEEM SOOS EN WANNEER BENODIG. WEEKSDAE MAANDAG DINSDAG WOENSDAG DONDERDAG OPLAAI PUNTE VM NM VM NM VM NM VM NM LANGEBAAN-WFG 06H40 19H10 06H40 19H10 06H40 19H10 06H40 19H10 HOPEFIELD MISSION 07H05 18H50 07H05 18H50 07H05 18H50 07H05 18H50 CHURCH HOPFFIFI D HOREB CAFE 07H10 18H45 07H10 18H45 07H10 18H45 07H10 18H45 **KOPERFONTEIN** - SYLYN 07H15 18H30 07H15 18H30 07H15 18H30 07H15 18H30 SKOOLBULT SKOOL 07H20 18H20 07H20 18H20 07H20 18H20 07H20 18H20 WEEKSDAE MAANDAG DINSDAG WOENSDAG DONDERDAG OPLAAI PUNTE VM NM VM NM VM NM VM NM KAAPSTAD STASIE 09H00 17H00 09H00 17H00 09H00 17H00 09H00 17H00 -----WEEKSDAE OPLAAI VRYDAG PUNTE VM VM NM NM SALDANHA - WILLEM DU TOIT MOTORS 06H00 12H05 13H00 19H40 **VREDENBURG - NORTH WESTERN** HOTEL 06H20 11H50 13H20 19H25 LANGEENHEID - LANGS DIE PAD 06H30 11H45 13H25 19H15 LANGEBAANWEG 06H40 11H35 13H35 19H10 HOPEFIELD MISSION CHURCH 07H05 11H25 13H55 18H50
 HOPEFIELD MISSION CLEAR
 07H10
 11H20
 14H00
 16H00

 HOPEFIELD - HOREB CAFE
 07H10
 11H20
 14H00
 18H30

 07H15
 11H10
 14H05
 18H30

 1100
 14H10
 18H20

 HOPEFIELD - NOILE S.
 07H15 11H10 14H10 18H20

 KOPERFONTEIN - SYLYN
 07H20 11H00 14H10 18H20

 07H20 11H00 14H10 18H20
 07H20 11H00 14H10 18H20
 07H10 11H20 14H00 18H45
 KOPERFUNCTION
 Control
 07H20
 11H00
 France
 F NAWEEK SATERDAG SONDAG OPLAAI PUNTE VM NM VM NM VM NM SALDANHA - WILLEM DU TOIT MOTORS 06H00 15H40 11H40 12H30 12H30 19H40 VREDENBURG - NORTH WESTERN HOTEL 06H20 15H25 11H25 12H45 12H45 19H25 LANGEENHEID -LANGS DIE PAD 06H30 15H15 11H15 12H50 12H50 19H15 LANGEBAANWEG 06H40 15H10 11H10 13H00 13H00 19H10 HOPEFIELD MISSION CHURCH 07H05 14H50 10H50 13H20 13H20 18H50 _____ NAWEEK OPLAAI SATERDAG SONDAG PUNTE VM NM VM NM VM NM HOPEFIELD - HOREB 07H10 14H45 10H45 13H45 13H45 18H45 CAFE **KOPERFONTEIN -**07H15 14H30 10H30 13H50 13H50 18H30 SYLYN SKOOLBULT - SKOOL 07H20 14H20 10H20 13H55 13H55 18H20 KAAPSTAD STASIE 09H00 13H00 09H00 15H30 15H30 17H00 OPENBARE VAKANSIEDAE - SOOS EN WANNEER BENODIG.

ENKELREISGELD KAAPSTAD 20 SKOOLBULT 20 6 KOPERFONTEIN 21 8 5 HOPEFIELD 8 6 LANGEBAANWEG 21 10 22 12 10 8 5 LANGEENHEID 23 14 12 9 7 5 VREDENBURG 24 15 14 10 8 8 5 SALDANHA DIE VERVOER VAN PERSONE OOR 'N BEPAALDE BUSROETE VANAF SALDANHA HOOFSTRAAT LINKS IN KAMPSTRAAT REGS IN SALDANHAWEG TOT OP VREDENBURG REGS IN HOOFSTRAAT VERANDER NA R45, DRAAI REGS IN ANNEMONESTRAAT, REGS IN SUIKERBOSSIEWEG, REGS IN AANDBLOMSTRAAT, REGS IN LOTUSSTRAAT, WEER LINKS IN ANNEMONESTRAAT, REGS OP DIE R45, DRAAI LINKS NA LANGEBAANWEG +/- 1 KILOMETER EN KEER TERUG NA R45, DRAAI REGS IN OAKSTRAAT EN LINKS IN VOORTREKKERSTRAAT, DRAAI REGS OP DIE R45, DRAAI REGS BY AANSLUITING MET N7, DRAAI LINKS DEUR MALMESBURY NA DIE N7, DRAAI LINKS AF OP N1 NA KAAPSTAD STASIE EN TERUG OOR DIESELFE ROETE. OP DIE RIT VANAF SALDANHA NA KAAPSTAD SAL GEEN PASSASIERS TE MALMESBURY OF ENIGE PUNT DAARNA OPGELAAI WORD NIE. OP DIE TERUGRIT VANAF KAAPSTAD STASIE SAL GEEN PASSASIERS AFGELAAI WORD TE MALMESBURY OF ENIGE ANDER PUNT TUSSEN KAAPSTAD EN MALMESBURY NIE. NIE MEER AS EEN VOERTUIG SAL HIERDIE RIT PER DAG BEDIEN NIE. SALDANHA - KAAPSTAD TYDTAFEL MAANDAG DINSDAG WOENSDAG DONDERDAG WEEKSDAE OPLAAI PUNTE VM NM VM NM VM NM VM NM SALDANHA -WILLEN DU TOIT MOTORS 06H00 19H40 06H00 19H40 06H00 19H40 06H00 19H40 VREDENBURG NORTH WESTERN HOTEL 06H20 19H25 06H20 19H25 06H20 19H25 06H20 19H25 LANGEENHEID LANGS DIE PAD 06H30 19H15 06H30 19H15 06H30 19H15 06H30 19H15 RETOER REISGELD KAAPSTAD 30 SKOOLBULT 10 KOPERFONTEIN 30 14 10 HOPEFIELD 32 34 20 16 10 LANGEBAANWEG 34 24 20 16 10 LANGEENHEID 18 14 10 VREDENBURG 36 26 24 28 26 24 16 14 10 SALDANHA 40 CHARTER SERVICE: WITH PICK UP RADIUS OF 100KM FROM PLACE OF BUSINESS SITUATED AT ATLAS GARDENS, MILNERTON TO POINTS WITHIN THE REPUBLIC OF SOUTH AFRICA AND RETURN. ADDITIONAL AUTHORITY **BUS SERVICE** ROUTE 1 DELFT, MFULENI, WESBANK, BELHAR (MORNING) - FROM PLACE OF BUSINESS AT ELWIERDA BUS DEPOT SITUATED 109 KRUIS ROAD, BRACKENFELL TO HOCROFT PROCESSING PLANT ON KLIPHEUWEL, WESTERN CAPE, VIA N1, R300, WESBANK, MFULENI, BELHAR, DELFT ARRIVING IN DELFT AND RETURN TO ELWIERDA BUS DEPOT 109 KRUIS ROAD, BRACKENFELL (MORNING) - FROM PLACE OF BUSINESS AT ELWIERDA BUS DEPOT SITUATED 109 KRUIS ROAD, BRACKENFELL TO DELFT, BELHAR, MFULENI, WESBANK, R300 VIA N1 ARRIVING

HOCROFT PROCESSING PLANT KLIPHEUWEL, WESTERN CAPE,. AND RETURN TO ELWIERDA

BUS DEPOT 109 KRUIS ROAD, BRACKENFELL KRUIS ROAD BRACKENFELL. (AFTERNOON) - FROM PLACE OF BUSINESS AT ELWIERDA BUS DEPOT SITUATED 109 KRUIS ROAD, BRACKENFELL TO HOCROFT PROCESSING PLANT KLIPHEUWEL, WESTERN CAPE, VIA N1, R300, WESBANK, MFULENI, BELHAR, DELFT ARRIVING IN DELFT AND RETURN TO ELWIERDA BUS DEPOT 109 KRUIS ROAD BRACKENFELL. (AFTERNOON) -FROM PLACE OF BUSINESS AT ELWIERDA BUS DEPOT SITUATED 109 KRUIS ROAD, BRACKENFELL TO DELFT VIA DELFT, BELHAR, MFULENI, WESBANK, R300, N1 ARRIVING HOCROFT PROCESSING PLANT KLIPHEUWEL, WESTERN CAPE, AND RETURN TOTO ELWIERDA BUS DEPOT 109 KRUIS ROAD, BRACKENFELL ROUTE 2: DELFT, MFULENI, WESBANK, BELHAR

(MORNING) FROM PLACE OF BUSINESS AT ELWIERDA DEPOT SITUATED 109 KRUIS ROAD, BRACKENFELL - HOCROFT PROCESSING PLANT KLIPHEUWEL, WESTERN CAPE, VIA N1, R300, WESBANK, MFULENI, BELHAR, DELFT ARRIVING IN DELFT AND RETURN BACK TO ELWIERDA BUS DEPOT 109 KRUIS ROAD, BRACKENFELL

(MORNING) - FROM PLACE OF BUSINESS AT ELWIERDA BUS DEPOT SITUATED 109 KRUIS ROAD, BRACKENFELL TO DELFT VIA DELFT, BELHAR, MFULENI, WESBANK, R300, N1 ARRIVING HOCROFT PROCESSING PLANT KLIPHEUWEL, WESTERN CAPE, AND RETURN TO ELWIERDA BUS DEPOT 109 KRUIS ROAD, BRACKENFELL

(AFTERNOON) -FROM PLACE OF BUSINESS AT ELWIERDA BU DEPOT SITUATED 109 KRUIS ROAD, BRACKENFELL TO HOCROFT PROCESSING PLANT KLIPHEUWEL, WESTERN CAPE, VIA N1, R300, WESBANK, MFULENI, BELHAR, DELFT ARRIVING IN DELFT AND RETURN TO ELWIERDA BUS DEPOT 109 KRUIS ROAD, BRACKENFELL

(AFTERNOON) -FROM PLACE OF BUSINESS AT ELWIERDA BUS DEPOT SITUATED 109 KRUIS ROAD, BRACKENFELL TO DELFT VIA DELFT, BELHAR, MFULENI, WESBANK, R300, N1 ARRIVING HOCROFT PROCESSING PLANT KLIPHEUWEL, WESTERN CAPE, AND RETURN BACK TO THE ELWIERDA BUS DEPOT 109 KRUIS ROAD, BRACKENFELL ROUTE 3:DELFT, MFULENI, WESBANK, BELHAR

(MORNING) -FROM PLACE OF BUSINESS ELWIERDA BUS DEPOT SITUATED 109 KRUIS ROAD, BRACKENFELL TO HOCROFT PROCESSING PLANT KLIPHEUWEL, WESTERN CAPE, VIA N1, R300, WESBANK, MFULENI, BELHAR, DELFT ARRIVING IN DELFT AND RETURN TO ELWIERDA BUS DEPOT 109 KRUIS ROAD, BRACKENFELL

(MORNING) -FROM PLACE OF BUSINESS ELWIERDA BUS DEPOT SITUATED 109 KRUIS ROAD,BRACKENFELL TO DELFT VIA DELFT, BELHAR, MFULENI, WESBANK, R300, N1 ARRIVING HOCROFT PROCESSING PLANT KLIPHEUWEL, WESTERN CAPE, AND RETURN TO ELWIERDA BUS DEPOT 109 KRUIS ROAD, BRACKENFELL

(AFTERNOON) -FROM PLACE OF BUSINESS ELWIERDA BUS DEPOT SITUATED 109 KRUIS ROAD, BRACKENFELL TO HOCROFT PROCESSING PLANT KLIPHEUWEL, WESTERN CAPE, VIA N1, R300, WESBANK, MFULENI, BELHAR, DELFT ARRIVING IN DELFT AND RETURN TO ELWIERDA BUS DEPOT 109 KRUIS ROAD, BRACKENFELL

(AFTERNOON) - FROM PLACE OF BUSINESS ELWIERDA BUS DEPOT SITUATED 109 KRUIS ROAD, BRACKENFELL TODELFT VIA DELFT, BELHAR, MFULENI, WESBANK, R300, N1 ARRIVING HOCROFT PROCESSING PLANT KLIPHEUWEL, WESTERN CAPE, AND RETURN TO ELWIERDA BUS DEPOT 109 KRUIS ROAD, BRACKENFELL ROUTE 4:DELFT, MFULENI, WESBANK, BELHAR

(MORNING) -FROM PLACE OF BUSINESS ELWIERDA BUS DEPOT SITUATED 109 KRUIS ROAD, BRACKENFELL TO HOCROFT PROCESSING PLANT KLIPHEUWEL, WESTERN CAPE, VIA N1, R300, WESBANK, MFULENI, BELHAR, DELFT ARRIVING IN DELFT AND RETURN BACK TO ELWIERDA BUS DEPOT 109 KRUIS ROAD, BRACKENFELL.

(MORNING) -FROM THE PLACE OF BUSINESS ELWIERDA BUS DEPOT SITUATED 109 KRUIS ROAD, BRACKENFELL TO DELFT VIA DELFT, BELHAR, MFULENI, WESBANK, R300, N1 ARRIVING HOCROFT PROCESSING PLANT KLIPHEUWEL, WESTERN CAPE, AND RETURN TO ELWIERDA BUS DEPOT 109 KRUIS ROAD, BRACKENFELL

(AFTERNOON) -FROM PLACE OF BUSINESS ELWIERDA BUS DEPOT SITUATED 109 KRUIS ROAD, BRACKENFELL TO HOCROFT PROCESSING PLANT KLIPHEUWEL, WESTERN CAPE, VIA N1, R300, WESBANK, MFULENI, BELHAR, DELFT ARRIVING IN DELFT AND RETURN TO ELWIERDA BUS DEPOT 109 KRUIS ROAD, BRACKENFELL

(AFTERNOON) - FROM PLACE OF BUSINESS ELWIERDA BUS DEPOT SITUATED 109 KRUIS ROAD, BRACKENFELL TO DELFT VIA DELFT, BELHAR, MFULENI, WESBANK, R300, N1 ARRIVING HOCROFT PROCESSING PLANT KLIPHEUWEL, WESTERN CAPE, AND RETURN TO ELWIERDA BUS DEPOT 109 KRUIS ROAD, BRACKENFELL ROUTE 5: DELFT, MFULENI, WESBANK

ICOULE OF DEEL 1, MIL DEEL

(MORNING) - FROM PLACE OF BUSINESS ELWIERDA BUS DEPOT SITUATED 109 KRUIS ROAD, BRACKENFELL TO HOCROFT PROCESSING PLANT KLIPHEUWEL, WESTERN CAPE, VIA N1, R300, WESBANK, MFULENI, DELFT ARRIVING IN DELFT AND RETURN TO ELWIERDA BUS DEPOT 109 KRUIS ROAD , BRACKENFELL.

(MORNING) - FROM PLACE OF BUSINESS ELWIERDA BUS DEPOT SITUATED 109 KRUIS ROAD, BRACKENFELL TO DELFT VIA DELFT, MFULENI, WESBANK, R300, N1 ARRIVING HOCROFT PROCESSING PLANT KLIPHEUWEL, WESTERN CAPE, AND RETURN TO ELWIERDA BUS DEPOT 109 KRUIS ROAD, BRACKENFELL.

(AFTERNOON) - FROM PLACE OF BUSINESS ELWIERDA BUS DEPOT SITUATED 109 KRUIS ROAD, BRACKENFELL TO HOCROFT PROCESSING PLANT KLIPHEUWEL, WESTERN CAPE, VIA N1, R300, WESBANK, MFULENI, DELFT ARRIVING IN DELFT AND RETURN TO ELWIERDA BUS DEPOT 109 KRUIS ROAD, BRACKENFELL.

(AFTERNOON) -FROM PLACE OF BUSINESS ELWIERDA BUS DEPOT SITUATED 109 KRUIS ROAD, BRACKENFELL TO DELFT VIA DELFT, MFULENI, WESBANK, R300, N1 ARRIVING HOCROFT PROCESSING PLANT KLIPHEUWEL, WESTERN CAPE, AND RETURN TO ELWIERDA BUS DEPOT 109 KRUIS ROAD, BRACKENFELL.

ROUTE 6: DELFT, MFULENI, WESBANK

(MORNING) -FROM PLACE OF BUSINESS ELWIERDA BUS DEPOT SITUATED 109 KRUIS ROAD, BRACKENFELL TO HOCROFT PROCESSING PLANT KLIPHEUWEL, WESTERN CAPE, VIA N1, R300, WESBANK, MFULENI, DELFT ARRIVING IN DELFT AND RETURN TO ELWIERDABUS DEPOT 109 KRUIS ROAD ,BRACKENFELL

(MORNING) - FROM PLACE OF BUSINESS ELWIERDA BUS DEPOT SITUATED 109 KRUIS ROAD, BRACKENFELL TO DELFT VIA DELFT, MFULENI, WESBANK, R300, N1 ARRIVING HOCROFT PROCESSING PLANT KLIPHEUWEL, WESTERN CAPE, AND RETURN TO ELWIERDA BUS DEPOT 109 KRUIS ROAD, BRACKENFELL

(AFTERNOON) - FROM PLACE OF BUSINESS ELWIERDA BUS DEPOT SITUATED 109 KRUIS ROAD, BRACKENFELL TO HOCROFT PROCESSING PLANT KLIPHEUWEL, WESTERN CAPE, VIA N1, R300, WESBANK, MFULENI, DELFT ARRIVING IN DELFT AND RETURN TO ELWIERDA BUS DEPOT 109 KRUIS ROAD, BRACKENFELL

(AFTERNOON) -FROM PLACE OF BUSINESS ELWIERDA BUS DEPOT SITUATED 109 KRUIS ROAD, BRACKENFELL TO DELFT VIA DELFT, MFULENI, WESBANK, R300, N1 ARRIVING HOCROFT PROCESSING PLANT KLIPHEUWEL, WESTERN CAPE, AND RETURN TO ELWIERDA BUS DEPOT 109 KRUIS ROAD, BRACKENFELL

ROUTE 7: DELFT, MFULENI, WESBANK

(MORNING) -FROM THE PLACE OF BUSINESS ELWIERDA BUS DEPOT SITUATED 109 KRUIS ROAD, BRACKENFELL TO HOCROFT PROCESSING PLANT KLIPHEUWEL, WESTERN CAPE, VIA N1, R300, WESBANK, MFULENI, DELFT ARRIVING IN DELFT AND RETURN TO ELWIERDA BUS DEPOT 109KRUIS ROAD, BRACKENFELL

(MORNING) -FROM THE PLACE OF BUSINESS ELWIERDA BUS DEPOT SITUATED 109 KRUIS ROAD ,BRACKENFELL TO DELFT VIA DELFT, MFULENI, WESBANK, R300, N1 ARRIVING HOCROFT PROCESSING PLANT KLIPHEUWEL, WESTERN CAPE, AND RETURN TO ELWIERDA BUS DEPOT 109 KRUIS ROAD, BRACKENFELL

(AFTERNOON) -FROM THE PLACE OF BUSINESS ELWIERDA BUS DEPOT SITUATED 109 KRUIS ROAD, BRACKENFELL TO HOCROFT PROCESSING PLANT KLIPHEUWEL, WESTERN CAPE, VIA N1, R300, WESBANK, MFULENI, DELFT ARRIVING IN DELFT AND RETURN TO ELWIERDA BUS DEPOT 109 KRUIS ROAD, BRACKENFELL

(AFTERNOON) -FROM THE PLACE OF BUSINESS ELWIERDA SITUATED 109 KRUIS ROAD , BRACKENFELL TO DELFT VIA DELFT, MFULENI, WESBANK, R300, N1 ARRIVING HOCROFT PROCESSING PLANT KLIPHEUWEL, WESTERN CAPE, AND RETURN TO ELWIERDA BUS DEPOT 109 KRUIS ROAD,BRACKENFELL

ROUTE 8: DELFT, MFULENI, WESBANK

(MORNING) - FROM PLACE OF BUSINESS ELWIERDA BUS DEPOT SITUATED 109 KRUIS ROAD, BRACKENFELL TO HOCROFT PROCESSING PLANT KLIPHEUWEL, WESTERN CAPE, VIA N1, R300, WESBANK, MFULENI, DELFT ARRIVING IN DELFT AND RETURN TO ELWIERDA BUS DEPOT 109 KRUIS ROAD, BRACKENFELL

(MORNING) -FROM PLACE OF BUSINESS ELWIERDA BUS DEPOT SITUATED 109 KRUIS ROAD, BRACKENFELL TO DELFT VIA DELFT, MFULENI, WESBANK, R300, N1 ARRIVING HOCROFT PROCESSING PLANT KLIPHEUWEL, WESTERN CAPE, AND RETURN TO ELWIERDA BUS DEPOT 109 KRUIS ROAD, BRACKENFELL

(AFTERNOON) - FROM PLACE OF BUSINESS ELWIERDA BUS DEPOT SITUATED 109 KRUIS ROAD, BRACKENFELL TO HOCROFT PROCESSING PLANT KLIPHEUWEL, WESTERN CAPE, VIA N1, R300, WESBANK, MFULENI, DELFT ARRIVING IN DELFT AND RETURN TO ELWIERDA BUS DEPOT 109 KRUIS ROAD, BRACKENFELL

(AFTERNOON) - FROM PLACE OF BUSINESS ELWIERDA BUS DEPOT SITUATED 109 KRUIS ROAD, BRACKENFELL TO DELFT VIA DELFT, MFULENI, WESBANK, R300, N1 ARRIVING HOCROFT PROCESSING PLANT KLIPHEUWEL, WESTERN CAPE, AND RETURN TO ELWIERDA BUS DEPOT 109 KRUIS ROAD, BRACKENFELL ROUTE 9: MALMESBURRY

(MORNING) - FROM PLACE OF BUSINESS ELWIERDA BUS DEPOT SITUATED 109 KRUIS ROAD, BRACKENFELL TO MALMESBURY VIA R302, R304 ARRIVING AT HOCROFT PROCESSING PLANT KLIPHEUWEL, WESTERN CAPE, AND RETURN TO ELWIERDA BUS DEPOT 109 KRUIS ROAD, BRACKENFELL

(AFTERNOON) - FROM THE PLACE OF BUSINESS ELWIERDA BUS DEPOT SITUATED 109 KRUIS ROAD, BRACKENFELL TO HOCROFT PROCESSING PLANT KLIPHEUWEL, WESTERN CAPE, VIA R302 ARRIVING AT MALMESBURY AND RETURN TO ELWIERDA BUS DEPOT 109 KRUIS ROAD, BRACKENFELL ROUTE 10: FISANTEKRAAL

(MORNING) - FROM THE PLACE OF BUSINESS ELWIERDA BUS DEPOT SITUATED 109 KRUIS ROAD, BRACKENFELL TO FISANTEKRAAL VIA R302, R312, R304 ARRIVING AT HOCROFT PROCESSING PLANT KLIPHEUWEL, WESTERN CAPE, AND RETURN TO ELWIERDA BUS DEPOT 109 KRUIS ROAD, BRACKENFELL

(AFTERNOON) - FROM PLACE OF BUSINESS ELWIERDA BUS DEPOT SITUATED 109 KRUIS ROAD, BRACKENFELL TO HOCROFT PROCESSING PLANT KLIPHEUWEL, WESTERN CAPE, VIA R304, R312, R302 ARRIVING AT FISANTEKRAAL AND RETURN TO ELWIERDA BUS DEPOT 109 KRUIS ROAD, BRACKENFELL

ROUTE 11: KRAAIFONTEIN

(MORNING) - FROM PLACE OF BUSINESS ELWIERDA BUS DEPOT SITUATED 109 KRUIS ROAD, BRACKENFELL TO HOCROFT PROCESSING PLANT KLIPHEUWEL, WESTERN CAPE, VIA R304, R101, BLOEKOMBOS, WALLACEDENE, SCOTTSDENE AND SCOTTSVILLE ARRIVING AT KRAAIFONTEIN AND RETURN TO ELWIERDA BUS DEPOT 109 KRUIS ROAD, BRACKENFELL (MORNING) - FROM PLACE OF BUSINESS ELWIERDA BUS DEPOT SITUATED 109 KRUIS ROAD, BRACKENFELL TO KRAAIFONTEIN VIA SCOTTSVILLE, SCOTTSDENE, WALLACEDENE, BLOEKOMBOS, R101 AND R304 ARRIVING AT HOCROFT AND RETURN TO ELWIERDA BUS DEPOT 109 KRUIS ROAD, BRACKENFELL

(AFTERNOON) - FROM PLACE OF BUSINESS ELWIERDA BUS DEPOT SITUATED 109 KRUIS ROAD, BRACKENFELL TO KRAAIFONTEIN VIA SCOTTSVILLE, SCOTTSDENE, WALLACEDENE, BLOEKOMBOS, R101 AND R304 ARRIVING AT HOCROFT PROCESSING PLANT KLIPHEUWEL, WESTERN CAPE, AND RETURN TO ELWIERDA BUS DEPOT 109 KRUIS ROAD, BRACKENFELL (AFTERNOON) - FROM PLACE OF BUSINESS ELWIERDA BUS DEPOT SITUATED 109 KRUIS ROAD, BRACKENFELL TO HOCROFT PROCESSING PLANT KLIPHEUWEL, WESTERN CAPE, VIA R304, R101, BLOEKOMBOS, WALLACEDENE, SCOTTSDENE AND SCOTTSVILLE ARRIVING AT KRAAIFONTEIN AND RETURN TO ELWIERDA BUS DEPOT 109 KRUIS ROAD, BRACKENFELL

ROUTE 12: KRAAIFONTEIN

(MORNING) - FROM PLACE OF BUSINESS ELWIERDA BUS DEPOT SITUATED 109 KRUIS ROAD, BRACKENFELL TO HOCROFT PROCESSING PLANT KLIPHEUWEL, WESTERN CAPE, VIA R304, R101, BLOEKOMBOS, WALLACEDENE, SCOTTSDENE AND SCOTTSVILLE ARRIVING AT KRAAIFONTEIN AND RETURN TO ELWIERDA BUS DEPOT 109 KRUIS ROAD, BRACKENFELL (MORNING) - FROM PLACE OF BUSINESS ELWIERDA BUS DEPOT SITUATED 109 KRUIS ROAD, BRACKENFELL TO KRAAIFONTEIN VIA SCOTTSVILLE, SCOTTSDENE, WALLACEDENE, BLOEKOMBOS, R101 AND R304 ARRIVING AT HOCROFT PROCESSING PLANT KLIPHEUWEL, WESTERN CAPE, AND RETURN TO ELWIERDA BUS DEPOT 109 KRUIS ROAD, BRACKENFELL (AFTERNOON) - FROM PLACE OF BUSINESS ELWIERDA BUS DEPOT SITUATED 109 KRUIS ROAD, BRACKENFELL TO KRAAIFONTEIN VIA SCOTTSVILLE, SCOTTSDENE, WALLACEDENE, BLOEKOMBOS, R101 AND R304 ARRIVING AT HOCROFT PROCESSING PLANT KLIPHEUWEL, WESTERN CAPE, AND RETURN TO ELWIERDA BUS DEPOT 109 KRUIS ROAD, BRACKENFELL AFTERNOON) - FROM PLACE OF BUSINESS ELWIERDA BUS DEPOT SITUATED 109 KRUIS ROAD, BRACKENFELL TO HOCROFT PROCESSING PLANT KLIPHEUWEL, WESTERN CAPE, VIA R304, R101, BLOEKOMBOS, WALLACEDENE, SCOTTSDENE AND SCOTTSVILLE ARRIVING AT KRAAIFONTEIN AND RETURN TO ELWIERDA BUS DEPOT 109 KRUIS ROAD, BRACKENFELL

ROUTE 13: KRAAIFONTEIN

(MORNING) - FROM PLACE OF BUSINESS ELWIERDA BUS DEPOT SITUATED 109 KRUIS ROAD, BRACKENFELL TO HOCROFT PROCESSING PLANT KLIPHEUWEL, WESTERN CAPE, VIA R304, R101, BLOEKOMBOS, WALLACEDENE, SCOTTSDENE AND SCOTTSVILLE ARRIVING AT KRAAIFONTEIN AND RETURN TO ELWIERDA BUS DEPOT 109 KRUIS ROAD, BRACKENFELL (MORNING) - FROM PLACE OF BUSINESS ELWIERDA BUS DEPOT SITUATED 109 KRUIS ROAD, BRACKENFELL TO KRAAIFONTEIN VIA SCOTTSVILLE, SCOTTSDENE, WALLACEDENE, BLOEKOMBOS, R101 AND R304 ARRIVING AT HOCROFT PROCESSING PLANT KLIPHEUWEL, WESTERN CAPE, AND RETURN TO ELWIERDA BUS DEPOT 109 KRUIS ROAD, BRACKENFELL (AFTERNOON) - FROM PLACE OF BUSINESS ELWIERDA BUS DEPOT SITUATED 109 KRUIS ROAD, BRACKENFELL TO KRAAIFONTEIN VIA SCOTTSVILLE, SCOTTSDENE, WALLACEDENE, BLOEKOMBOS, R101 AND R304 ARRIVING AT HOCROFT PROCESSING PLANT KLIPHEUWEL, WESTERN CAPE, AND RETURN TO ELWIERDA BUS DEPOT 109 KRUIS ROAD, BRACKENFELL (AFTERNOON) - FROM PLACE OF BUSINESS ELWIERDA BUS DEPOT SITUATED 109 KRUIS ROAD, BRACKENFELL TO HOCROFT PROCESSING PLANT KLIPHEUWEL, WESTERN CAPE, VIA R304, R101, BLOEKOMBOS, WALLACEDENE, SCOTTSDENE AND SCOTTSVILLE ARRIVING AT KRAAIFONTEIN AND RETURN TO ELWIERDA BUS DEPOT 109 KRUIS ROAD, BRACKENFELL ROUTE 14: KRAAIFONTEIN

(MORNING) - FROM PLACE OF BUSINESS ELWIERDA BUS DEPOT SITUATED 109 KRUIS ROAD, BRACKENFELL TO HOCROFT PROCESSING PLANT KLIPHEUWEL, WESTERN CAPE, VIA R304, R101, BLOEKOMBOS, WALLACEDENE, SCOTTSDENE AND SCOTTSVILLE ARRIVING AT KRAAIFONTEIN AND RETURN TO ELWIERDA BUS DEPOT 109 KRUIS ROAD, BRACKENFELL (MORNING) - FROM PLACE OF BUSINESS ELWIERDA BUS DEPOT SITUATED 109 KRUIS ROAD, BRACKENFELL TO KRAAIFONTEIN VIA SCOTTSVILLE, SCOTTSDENE, WALLACEDENE, BLOEKOMBOS, R101 AND R304 ARRIVING AT HOCROFT PROCESSING PLANT KLIPHEUWEL. WESTERN CAPE, AND RETURN TO ELWIERDA BUS DEPOT 109 KRUIS ROAD, BRACKENFELL (AFTERNOON) - FROM PLACE OF BUSINESS ELWIERDA BUS DEPOT SITUATED 109 KRUIS ROAD, BRACKENFELL TO KRAAIFONTEIN VIA SCOTTSVILLE, SCOTTSDENE, WALLACEDENE, BLOEKOMBOS, R101 AND R304 ARRIVING AT HOCROFT PROCESSING PLANT KLIPHEUWEL, WESTERN CAPE, AND RETURN TO ELWIERDA BUS DEPOT 109 KRUIS ROAD, BRACKENFELL (AFTERNOON) - FROM PLACE OF BUSINESS ELWIERDA BUS DEPOT SITUATED 109 KRUIS ROAD, BRACKENFELL TO HOCROFT PROCESSING PLANT KLIPHEUWEL, WESTERN CAPE, VIA R304, R101, BLOEKOMBOS, WALLACEDENE, SCOTTSDENE AND SCOTTSVILLE ARRIVING AT KRAAIFONTEIN AND RETURN TO ELWIERDA BUS DEPOT 109 KRUIS ROAD, BRACKENFELL

ROUTE 15: STELLENBOSCH, KRAAIFONTEIN

(MORNING) - FROM PLACE OF BUSINESS ELWIERDA BUS DEPOT SITUATED 109 KRUIS ROAD, BRACKENFELL TO HOCROFT PROCESSING PLANT KLIPHEUWEL, WESTERN CAPE, VIA R304, R101, BLOEKOMBOS, WALLACEDENE, SCOTTSDENE, M15, M23, R304 ARRIVING AT STELLENBOSCH AND RETURN TO ELWIERDA BUS DEPOT 109 KRUIS ROAD, BRACKENFELL. (MORNING) - FROM PLACE OF BUSINESS ELWIERDA BUS DEPOT SITUATED 109 KRUIS ROAD, BRACKENFELL TO STELLENBOSCH VIA R304, M23, M15, SCOTTSDENE, WALLACEDENE, BLOEKOMBOS, R101 AND R304 ARRIVING AT HOCROFT PROCESSING PLANT KLIPHEUWEL, WESTERN CAPE, AND RETURN TO ELWIERDA BUS DEPOT 109 KRUIS ROAD, BRACKENFELL.

(AFTERNOON) - FROM PLACE OF BUSINESS ELWIERDA BUS DEPOT SITUATED 109 KRUIS ROAD, BRACKENFELL TO STELLENBOSCH VIA R304, M23, M15, SCOTTSDENE, WALLACEDENE, BLOEKOMBOS, R101 AND R304 ARRIVING AT HOCROFT PROCESSING PLANT KLIPHEUWEL, WESTERN CAPE, AND RETURN TO ELWIERDA BUS DEPOT SITUATED 109 KRUIS ROAD, BRACKENFELL.

(AFTERNOON) - FROM PLACE OF BUSINESS ELWIERDA BUS DEPOT SITUATED 109 KRUIS ROAD, BRACKENFELL TO HOCROFT PROCESSING PLANT KLIPHEUWEL, WESTERN CAPE, PLANT VIA R304, R101, BLOEKOMBOS, WALLACEDENE, SCOTTSDENE, M15, M23, R304 ARRIVING AT STELLENBOSCH AND RETURN TO ELWIERDA BUS DEPOT 109 KRUIS ROAD, BRACKENFELL.

OP.8422801. (2) ELWIERDA (STELLENBOSCH) PTY LTD ID NO 790605407. (3) DISTRICT: STELLENBOSCH. POSTAL ADDRESS: POSBUS 8338, ROGGEBAAI, KAAPSTAD, 8000. (4) ADDITIONAL AUTHORITY, PERMIT NO. 508917/4 FROM ELWIERDA (STELLENBOSCH) PTY LTD (65 X PASSENGERS, DISTRICT: STELLENBOSCH). (5) 1 X 65 PASSENGERS. (6) THE CONVEYANCE OF PERSONS ON A PARTICULAR BUS ROUTE. (7) AUTHORITY:

Permit No. 508917/4

THE CONVEYANCE OF PERSONS ON A PARTICULAR BUS ROUTE

ROETE 1

RUETET

VANAF KAAPSTAD NA UPINGTON

VANAF KAAPSTAD VIA DIE N7 NASIONALE PAD NA MALMESBURY, MOORREESBURG, PIKETBERG, CITRUSDAL, CLANWILLIAM, KLAWER EN VANRHYNSDORP. VANAF VANRHYNSDORP VIA DIE R27 NA CALVINIA, BRANDVLEI, KENHARDT EN KEIMOES. VANAF KEIMOES VIA DIE R64 NA UPINGTON. OP DIE TERUGRIT VOLG DIESELFDE ROETE IN DIE TEENOORGESTELDE RIGTING. DIE ROETE DEUR ASOOK OP- EN AFLAAI PLEKKE IN DIE STEDE EN DORPE SOOS BEPAAL DEUR DIE PLAASLIKE OWERHEDE IN BEHEER VAN VERKEER IN DIE STEDE EN DORPE. ROETE 2

VANAF KAAPSTAD NA OUDTSHOORN

VANAF KAAPSTAD VIA DIE N1 TOT IN WORCESTER. VANAF WORCESTER VIA DIE R60 TOT BY ASHTON. VANAF ASHTON VIA DIE R62 NA MONTAGU, BARRYDALE, LADISMITH, CALITZDORP EN OUDTSHOORN. OP DIE TERUGRIT VOLG DIESELFDE ROETE IN DIE TEENOORGESTELDE RIGTING. DIE ROETE DEUR ASOOK DIE OP- EN AFLAAI PLEKKE IN DIE DORPE EN STEDE SOOS BEPAAL DEUR DIE PLAASLIKE OWERHEDE IN BEHEER VAN VERKEER IN DIE DORPE EN STEDE. 8. PASSASIERS EN HUL PERSOONLIKE BESITTINGS -VANAF KAAPSTAD NA UPINGTON

VANAF KAAPSTAD VIA DIE N7 NASIONALE PAD NA MALMESBURY, MOORREESBURG, PIKETBERG, CITRUSDAL, CLANWILLIAM, KLAWER EN VANRHYNSDORP. VANAF VANRHYNSDORP VIA DIE R27 NA CALVINIA, BRANDVLEI, KENHARDT EN KEIMOES. VANAF KEIMOES VIA DIE R64 NA UPINGTON. OP DIE TERUGRIT VOLG DIESELFDE ROETE IN TEENOORGESTELDE RIGTING. DIE ROETES DEUR ASOOK OP- EN AFLAAI PLEKKE IN DIE STEDE EN DORPE SOOS BEPAAL DEUR DIE PLAASLIKE OWERHEDE IN BEHEER VAN VERKEER IN DIE STEDE EN DORPE. OP VOORWAARDE DAT GEEN RITTE ONDERNEEM SAL WORD VANAF UPINGTON OP VRYDAE NIE EN DAT GEEN RITTE VANAF KAAPSTAD ONDERNEEM SAL WORD OP SONDAE NIE. VOORTS ONDERWORPE AAN DIE VOORWAARDE DAT GEEN PASSASIERS OP DIE RIT VANAF KAAPSTAD AFGELAAI SAL WORD VOORDAT CALVINIA BEREIK WORD NIE EN DAT OP DIE RIT VANAF UPINGTON GEEN PASSASIERS OPGELAAI SAL WORD NADAT VANAF CALVINIA VERTREK IS NIE. ROETE: KAAPSTAD NA UPINGTON - DAAGLIKS

	S AANK 2		PLEK 2	VERT	REK	VERTREK
09H00 10H00 10H50 12H15 14H00 16H15 18H00 19H10	KAAF 19H00 20H00 21H00 21H50 23H15 01H00 03H15 05H00 06H10 07H00	MALM PIKET CITRU CLAN VANR CALV BRAN KENI KEIM	IESBUR BERG JSDAL WILLIAN HYNSD INIA IDVLEI HARDT OES	09H00 10H10 M 11H00 ORP 12H4 4H10 16H30 18H05	1 20H 21H 22 45 01H10 03H 05H	110 110 23H45 0 130 05
08H50 10H15 12H40 13H45 15H50 17H00 18H00 19H00	18H40 19H50 21H15 23H40 23H45 02H50 04H00 05H00	KEIM KENH BRAN CALV VANH CLAN CLAN CITR PIKE MALM	OES HARDT NDVLEI (INIA RHYNSE IWILLIA USDAL TBERG MESBUF	08H55 10H30 12H50 0ORP 14H M 16H00 17H10	18H4 19H 21H 23H50 15 03H 04H 05H	55 30 01H15 400 10

APPLIKANT SAL GEREGTIG WEES OM 3 (DRIE) URE VROE‰R OF LATER

VANAF ENIGE PUNT TE VERTREK OF BY ENIGE PUNT TE ARRIVEER. VOORTS SAL APPLIKANT GEREGTIG WEES OM ADDISIONELE RITTE TE ONDERNEEM SOOS EN WANNEER BENODIG. WEEKSDAE MAANDAG DINSDAG WOENSDAG DONDERDAG OPLAAI PUNTE VM NM VM NM VM NM VM NM LANGEBAAN-06H40 19H10 06H40 19H10 06H40 19H10 06H40 19H10 WEG HOPEFIELD MISSION CHURCH 07H05 18H50 07H05 18H50 07H05 18H50 07H05 18H50 HOPEFIELD HOREB CAFE 07H10 18H45 07H10 18H45 07H10 18H45 07H10 18H45 KOPERFONTEIN - SYLYN 07H15 18H30 07H15 18H30 07H15 18H30 07H15 18H30 SKOOLBULT SKOOL 07H20 18H20 07H20 18H20 07H20 18H20 07H20 18H20 WEEKSDAE MAANDAG DINSDAG WOENSDAG DONDERDAG OPLAAI PUNTE VM NM VM NM VM NM VM NM **KAAPSTAD** STASIE 09H00 17H00 09H00 17H00 09H00 17H00 09H00 17H00 _____ WEEKSDAE OPLAAI VRYDAG VM VM NM PUNTE NM SALDANHA - WILLEM DU TOIT MOTORS 06H00 12H05 13H00 19H40 **VREDENBURG - NORTH WESTERN** HOTEL 06H20 11H50 13H20 19H25 LANGEENHEID - LANGS DIE PAD 06H30 11H45 13H25 19H15 LANGEBAANWEG 06H40 11H35 13H35 19H10
 HOPEFIELD MISSION CHURCH
 07H05
 11H25
 13H55
 18H50

 HOPEFIELD - HOREB CAFE
 07H10
 11H20
 14H00
 18H45

 KOPERFONTEIN - SYLYN
 07H15
 11H10
 14H05
 18H30

 HOPEFIELD - HORED C....
 07H15 11H10 14H00 ...

 KOPERFONTEIN - SYLYN
 07H20 11H00 14H10 18H20

 07H20 11H00 14H10 18H20
 07H20 11H00 14H10 18H20

 KOPERFUNTEIN
 OTH20
 11HUU
 HITTO
 OTH20
 INH100
 NAWEEK SATERDAG SONDAG OPLAAI PUNTE VM NM VM NM VM VM NM SALDANHA - WILLEM DU TOIT MOTORS 06H00 15H40 11H40 12H30 12H30 19H40 VREDENBURG - NORTH WESTERN HOTEL 06H20 15H25 11H25 12H45 12H45 19H25 LANGEENHEID -LANGS DIE PAD 06H30 15H15 11H15 12H50 12H50 19H15 LANGEBAANWEG 06H40 15H10 11H10 13H00 13H00 19H10 HOPEFIELD MISSION CHURCH 07H05 14H50 10H50 13H20 13H20 18H50 -----NAWEEK OPLAAI SATERDAG SONDAG PUNTE VM NM VM NM VM NM HOPEFIELD - HOREB 07H10 14H45 10H45 13H45 13H45 18H45 CAFE **KOPERFONTEIN -**SYLYN 07H15 14H30 10H30 13H50 13H50 18H30 SKOOLBULT - SKOOL 07H20 14H20 10H20 13H55 13H55 18H20 KAAPSTAD STASIE 09H00 13H00 09H00 15H30 15H30 17H00 OPENBARE VAKANSIEDAE - SOOS EN WANNEER BENODIG. ENKELREISGELD

KAAPSTAD 20 SKOOLBULT

20 6 KOPERFONTEIN 21 8 5 HOPEFIELD 21 10 8 6 LANGEBAANWEG 22 12 10 8 5 LANGEENHEID 23 14 12 9 7 5 VREDENBURG 24 15 14 10 8 8 5 SALDANHA 9. DIE VERVOER VAN PERSONE OOR 'N BEPAALDE BUSROETE
VANAF SALDANHA HOOFSTRAAT LINKS IN KAMPSTRAAT REGS IN SALDANHAWEG TOT OP VREDENBURG REGS IN HOOFSTRAAT VERANDER NA R45, DRAAI REGS IN ANNEMONESTRAAT, REGS IN SUIKERBOSSIEWEG, REGS IN AANDBLOMSTRAAT, REGS IN LOTUSSTRAAT, WEER LINKS IN ANNEMONESTRAAT, REGS OP DIE R45, DRAAI LINKS NA LANGEBAANWEG +/- 1 KILOMETER EN KEER TERUG NA R45, DRAAI REGS IN OAKSTRAAT EN LINKS IN VOORTREKKERSTRAAT, DRAAI REGS OP DIE R45, DRAAI REGS BY AANSLUITING MET N7, DRAAI LINKS DEUR MALMESBURY NA DIE N7, DRAAI LINKS AF OP N1 NA KAAPSTAD STASIE EN TERUG OOR DIESELFE ROETE. OP DIE RIT VANAF SALDANHA NA KAAPSTAD SAL GEEN PASSASIERS TE MALMESBURY OF ENIGE PUNT DAARNA OPGELAAI WORD NIE. OP DIE TERUGRIT VANAF KAAPSTAD STASIE SAL GEEN PASSASIERS AFGELAAI WORD TE MALMESBURY OF ENIGE ANDER PUNT TUSSEN KAAPSTAD EN MALMESBURY NIE. NIE MEER AS EEN VOERTUIG SAL HIERDIE RIT PER DAG BEDIEN NIE. SALDANHA - KAAPSTAD TYDTAFEL
WEEKSDAE MAANDAG DINSDAG WOENSDAG DONDERDAG OPLAAI PUNTE VM NM VM NM VM NM VM NM
SALDANHA - WILLEN DU TOIT MOTORS 06H00 19H40 06H00 19H40 06H00 19H40 06H00 19H40 VREDENBURG NORTH WESTERN HOTEL 06H20 19H25 06H20 19H25 06H20 19H25 06H20 19H25 LANGEENHEID LANGS DIE PAD06H30 19H15 06H30 19H15 06H30 19H15 06H30 19H15
RETOER REISGELD KAAPSTAD
30 SKOOLBULT 30 10 KOPERFONTEIN 32 14 10 HOPEFIELD 34 20 16 10 LANGEBAANWEG 34 24 20 16 10 LANGEENHEID 36 26 24 18 14 10 VREDENBURG 40 28 26 24 16 14 10 SALDANHA CHARTER SERVICES
WITH A PICK UP RADIUS OF 100 KILOMETERS FROM PLACE OF BUSINESS SITUATED AT ATLAS GARDENS, MILNERTON TO POINTS WITHIN THE REPUBLIC OF SOUTH AFRICA AND RETURN. ADDITIONAL AUTHORITY
ROUTE 1: DELFT, MFULENI, WESBANK, BELHAR

(MORNING) - FROM PLACE OF BUSINESS AT ELWIERDA BUS DEPOT SITUATED 109 KRUIS ROAD, BRACKENFELL TO HOCROFT PROCESSING PLANT ON KLIPHEUWEL, WESTERN CAPE, VIA N1, R300, WESBANK, MFULENI, BELHAR, DELFT ARRIVING IN DELFT AND RETURN TO ELWIERDA BUS DEPOT 109 KRUIS ROAD, BRACKENFELL

(MORNING) - FROM PLACE OF BUSINESS AT ELWIERDA BUS DEPOT SITUATED 109 KRUIS ROAD, BRACKENFELL TO DELFT, BELHAR, MFULENI, WESBANK, R300 VIA N1 ARRIVING HOCROFT PROCESSING PLANT KLIPHEUWEL, WESTERN CAPE,. AND RETURN TO ELWIERDA BUS DEPOT 109 KRUIS ROAD, BRACKENFELL

(AFTERNOON) - FROM PLACE OF BUSINESS AT ELWIERDA BUS DEPOT SITUATED 109 KRUIS ROAD, BRACKENFELL TO HOCROFT PROCESSING PLANT KLIPHEUWEL, WESTERN CAPE, VIA N1, R300, WESBANK, MFULENI, BELHAR, DELFT ARRIVING IN DELFT AND RETURN TO ELWIERDA BUS DEPOT 109 KRUIS ROAD BRACKENFELL. (AFTERNOON) -FROM PLACE OF BUSINESS AT ELWIERDA BUS DEPOT SITUATED 109 KRUIS ROAD, BRACKENFELL TO DELFT VIA DELFT, BELHAR, MFULENI, WESBANK, R300, N1 ARRIVING HOCROFT PROCESSING PLANT KLIPHEUWEL, WESTERN CAPE AND RETURN TO ELWIERDA BUS DEPOT 109 KRUIS ROAD, BRACKENFELL. ROUTE 2: DELFT, MFULENI, WESBANK, BELHAR

(MORNING) FROM PLACE OF BUSINESS AT ELWIERDA DEPOT SITUATED 109 KRUIS ROAD, BRACKENFELL - HOCROFT PROCESSING PLANT KLIPHEUWEL, WESTERN CAPE, VIA N1, R300, WESBANK, MFULENI, BELHAR, DELFT ARRIVING IN DELFT AND RETURN BACK TO ELWIERDA BUS DEPOT 109 KRUIS ROAD, BRACKENFELL.

(MORNING) - FROM PLACE OF BUSINESS AT ELWIERDA BUS DEPOT SITUATED 109 KRUIS ROAD, BRACKENFELL TO DELFT VIA DELFT, BELHAR, MFULENI, WESBANK, R300, N1 ARRIVING HOCROFT PROCESSING PLANT KLIPHEUWEL, WESTERN CAPE AND RETURN TO ELWIERDA BUS DEPOT 109 KRUIS ROAD, BRACKENFELL.

(AFTERNOON) FROM PLACE OF BUSINESS AT ELWIERDA BU DEPOT SITUATED 109 KRUIS ROAD, BRACKENFELL TO HOCROFT PROCESSING PLANT KLIPHEUWEL, WESTERN CAPE, VIA N1, R300, WESBANK, MFULENI, BELHAR, DELFT ARRIVING IN DELFT AND RETURN TO ELWIERDA BUS DEPOT 109 KRUIS ROAD, BRACKENFELL. ROUTE 3: DELFT, MFULENI, WESBANK, BELHAR

(MORNING) -FROM PLACE OF BUSINESS ELWIERDA BUS DEPOT SITUATED 109 KRUIS ROAD, BRACKENFELL TO HOCROFT PROCESSING PLANT KLIPHEUWEL, WESTERN CAPE, VIA N1, R300, WESBANK, MFULENI, BELHAR, DELFT ARRIVING IN DELFT AND RETURN TO ELWIERDA BUS DEPOT 109 KRUIS ROAD, BRACKENFELL.

(MORNING) -FROM PLACE OF BUSINESS ELWIERDA BUS DEPOT SITUATED 109 KRUIS ROAD,BRACKENFELL TO DELFT VIA DELFT, BELHAR, MFULENI, WESBANK, R300, N1 ARRIVING HOCROFT PROCESSING PLANT KLIPHEUWEL, WESTERN CAPE, AND RETURN TO ELWIERDA BUS DEPOT 109 KRUIS ROAD, BRACKENFELL.

(AFTERNOON) -FROM PLACE OF BUSINESS ELWIERDA BUS DEPOT SITUATED 109 KRUIS ROAD, BRACKENFELL TO HOCROFT PROCESSING PLANT KLIPHEUWEL, WESTERN CAPE, VIA N1, R300, WESBANK, MFULENI, BELHAR, DELFT ARRIVING IN DELFT AND RETURN TO ELWIERDA BUS DEPOT 109 KRUIS ROAD, BRACKENFELL.

(AFTERNOON) - FROM PLACE OF BUSINESS ELWIERDA BUS DEPOT SITUATED 109 KRUIS ROAD, BRACKENFELL TO DELFT VIA DELFT, BELHAR, MFULENI, WESBANK, R300, N1 ARRIVING HOCROFT PROCESSING PLANT KLIPHEUWEL, WESTERN CAPE, AND RETURN TO ELWIERDA BUS DEPOT 109 KRUIS ROAD, BRACKENFELL. ROUTE 4: DELFT, MFULENI, WESBANK, BELHAR

(MORNING) -FROM PLACE OF BUSINESS ELWIERDA BUS DEPOT SITUATED 109 KRUIS ROAD, BRACKENFELL TO HOCROFT PROCESSING PLANT KLIPHEUWEL, WESTERN CAPE, VIA N1, R300, WESBANK, MFULENI, BELHAR, DELFT ARRIVING IN DELFT AND RETURN BACK TO ELWIERDA BUS DEPOT 109 KRUIS ROAD, BRACKENFELL.

(MORNING) -FROM THE PLACE OF BUSINESS ELWIERDA BUS DEPOT SITUATED 109 KRUIS ROAD BRACKENFELL TO DELFT VIA DELFT, BELHAR, MFULENI, WESBANK, R300, N1 ARRIVING HOCROFT PROCESSING PLANT KLIPHEUWEL, WESTERN CAPE AND RETURN TO ELWIERDA BUS DEPOT 109 KRUIS ROAD, BRACKENFELL.

(MORNING) -FROM THE PLACE OF BUSINESS ELWIERDA BUS DEPOT SITUATED 109 KRUIS ROAD, BRACKENFELL TO DELFT VIA DELFT, BELHAR, MFULENI, WESBANK, R300, N1 ARRIVING HOCROFT PROCESSING PLANT KLIPHEUWEL, WESTERN CAPE AND RETURN TO ELWIERDA BUS DEPOT 109 KRUIS ROAD BRACKENFELL.

(AFTERNOON) -FROM PLACE OF BUSINESS ELWIERDA BUS DEPOT SITUATED 109 KRUIS ROAD, BRACKENFELL TO HOCROFT PROCESSING PLANT KLIPHEUWEL, WESTERN CAPE, VIA N1, R300, WESBANK, MFULENI, BELHAR, DELFT ARRIVING IN DELFT AND RETURN TO ELWIERDA BUS DEPOT 109 KRUIS BRACKENFELL.

(AFTERNOON) - FROM PLACE OF BUSINESS ELWIERDA BUS DEPOT SITUATED 109 KRUIS ROAD, BRACKENFELL TO DELFT VIA DELFT, BELHAR, MFULENI, WESBANK, R300, N1 ARRIVING HOCROFT PROCESSING PLANT KLIPHEUWEL, WESTERN CAPE AND RETURN TO ELWIERDA BUS DEPOT 109 KRUIS ROAD, BRACKENFELL.

ROUTE 5: DELFT, MFULENI, WESBANK

(MORNING) - FROM PLACE OF BUSINESS ELWIERDA BUS DEPOT SITUATED 109 KRUIS ROAD, BRACKENFELL TO HOCROFT PROCESSING PLANT KLIPHEUWEL, WESTERN CAPE, VIA N1, R300, WESBANK, MFULENI, DELFT ARRIVING IN DELFT AND RETURN TO ELWIERDA BUS DEPOT 109 KRUIS ROAD, BRACKENFELL. (MORNING) - FROM PLACE OF BUSINESS ELWIERDA BUS DEPOT SITUATED 109 KRUIS ROAD, BRACKENFELL TO DELFT VIA DELFT, MFULENI, WESBANK, R300, N1 ARRIVING HOCROFT PROCESSING PLANT KLIPHEUWEL, WESTERN CAPE AND RETURN TO ELWIERDA BUS DEPOT 109 KRUIS ROAD, BRACKENFELL.

(AFTERNOON) - FROM PLACE OF BUSINESS ELWIERDA BUS DEPOT SITUATED 109 KRUIS ROAD, BRACKENFELL TO HOCROFT PROCESSING PLANT KLIPHEUWEL, WESTERN CAPE, VIA N1, R300, WESBANK, MFULENI, DELFT ARRIVING IN DELFT AND RETURN TO ELWIERDA BUS DEPOT 109 KRUIS ROAD, BRACKENFELL.

(AFTERNOON) -FROM PLACE OF BUSINESS ELWIERDA BUS DEPOT SITUATED 109 KRUIS ROAD, BRACKENFELL TO DELFT VIA DELFT, MFULENI, WESBANK, R300, N1 ARRIVING HOCROFT PROCESSING PLANT KLIPHEUWEL, WESTERN CAPE, AND RETURN TO ELWIERDA BUS DEPOT 109 KRUIS ROAD, BRACKENFELL. ROUTE 6: DELFT, MFULENI, WESBANK

(MORNING) -FROM PLACE OF BUSINESS ELWIERDA BUS DEPOT SITUATED 109 KRUIS ROAD, BRACKENFELL TO HOCROFT PROCESSING PLANT KLIPHEUWEL, WESTERN CAPE, VIA N1, R300, WESBANK, MFULENI, DELFT ARRIVING IN DELFT AND RETURN TO ELWIERDABUS DEPOT 109 KRUIS ROAD BRACKENFELL.

(MORNING) - FROM PLACE OF BUSINESS ELWIERDA BUS DEPOT SITUATED 109 KRUIS ROAD, BRACKENFELL TO DELFT VIA DELFT, MFULENI, WESBANK, R300, N1 ARRIVING HOCROFT PROCESSING PLANT KLIPHEUWEL, WESTERN CAPE, AND RETURN TO ELWIERDA BUS DEPOT 109 KRUIS ROAD, BRACKENFELL

(AFTERNOON) - FROM PLACE OF BUSINESS ELWIERDA BUS DEPOT SITUATED 109 KRUIS ROAD, BRACKENFELL TO HOCROFT PROCESSING PLANT KLIPHEUWEL, WESTERN CAPE, VIA N1, R300, WESBANK, MFULENI, DELFT ARRIVING IN DELFT AND RETURN TO ELWIERDA BUS DEPOT 109 KRUIS ROAD, BRACKENFELL.

(AFTERNOON) -FROM PLACE OF BUSINESS ELWIERDA BUS DEPOT SITUATED 109 KRUIS ROAD,BRACKENFELL TO DELFT VIA DELFT, MFULENI, WESBANK, R300, N1 ARRIVING HOCROFT PROCESSING PLANT KLIPHEUWEL, WESTERN CAPE, AND RETURN TO ELWIERDA BUS DEPOT 109 KRUIS ROAD, BRACKENFELL. ROUTE 7: DELFT, MFULENI, WESBANK

(MORNING) -FROM THE PLACE OF BUSINESS ELWIERDA BUS DEPOT SITUATED 109 KRUIS ROAD, BRACKENFELL TO HOCROFT PROCESSING PLANT KLIPHEUWEL, WESTERN CAPE, VIA N1, R300, WESBANK, MFULENI, DELFT ARRIVING IN DELFT AND RETURN TO ELWIERDA BUS DEPOT 109KRUIS ROAD, BRACKENFELL.

(MORNING) -FROM THE PLACE OF BUSINESS ELWIERDA BUS DEPOT SITUATED 109 KRUIS ROAD ,BRACKENFELL TO DELFT VIA DELFT, MFULENI, WESBANK, R300, N1 ARRIVING HOCROFT PROCESSING PLANT KLIPHEUWEL, WESTERN CAPE AND RETURN TO ELWIERDA BUS DEPOT 109 KRUIS ROAD, BRACKENFELL.

(AFTERNOON) -FROM THE PLACE OF BUSINESS ELWIERDA BUS DEPOT SITUATED 109 KRUIS ROAD,BRACKENFELL TO HOCROFT PROCESSING PLANT KLIPHEUWEL, WESTERN CAPE, VIA N1, R300, WESBANK, MFULENI, DELFT ARRIVING IN DELFT AND RETURN TO ELWIERDA BUS DEPOT 109 KRUIS ROAD, BRACKENFELL.

(AFTERNOON) -FROM THE PLACE OF BUSINESS ELWIERDA SITUATED 109 KRUIS ROAD, BRACKENFELL TO DELFT VIA DELFT, MFULENI, WESBANK, R300, N1 ARRIVING HOCROFT PROCESSING PLANT KLIPHEUWEL, WESTERN CAPE, AND RETURN TO ELWIERDA BUS DEPOT 109 KRUIS ROAD,BRACKENFELL

ROUTE 8: DELFT, MFULENI, WESBANK

(MORNING) - FROM PLACE OF BUSINESS ELWIERDA BUS DEPOT SITUATED 109 KRUIS ROAD, BRACKENFELL TO HOCROFT PROCESSING PLANT KLIPHEUWEL, WESTERN CAPE, VIA N1, R300, WESBANK, MFULENI, DELFT ARRIVING IN DELFT AND RETURN TO ELWIERDA BUS DEPOT 109 KRUIS ROAD, BRACKENFELL.

(MORNING) -FROM PLACE OF BUSINESS ELWIERDA BUS DEPOT SITUATED 109 KRUIS ROAD,BRACKENFELL TO DELFT VIA DELFT, MFULENI, WESBANK, R300, N1 ARRIVING HOCROFT PROCESSING PLANT KLIPHEUWEL, WESTERN CAPE AND RETURN TO ELWIERDA BUS DEPOT 109 KRUIS ROAD, BRACKENFELL.

(AFTERNOON) - FROM PLACE OF BUSINESS ELWIERDA BUS DEPOT SITUATED 109 KRUIS ROAD, BRACKENFELL TO HOCROFT PROCESSING PLANT KLIPHEUWEL, WESTERN CAPE, VIA N1, R300, WESBANK, MFULENI, DELFT ARRIVING IN DELFT AND RETURN TO ELWIERDA BUS DEPOT 109 KRUIS ROAD, BRACKENFELL.

(AFTERNOON) - FROM PLACE OF BUSINESS ELWIERDA BUS DEPOT SITUATED 109 KRUIS ROAD, BRACKENFELL TO DELFT VIA DELFT, MFULENI, WESBANK, R300, N1 ARRIVING HOCROFT PROCESSING PLANT KLIPHEUWEL WESTERN CAPE AND RETURN TO ELWIERDA BUS DEPOT 109 KRUIS ROAD, BRACKENFELL.

ROUTE 9: MALMESBURY

(MORNING) -FROM PLACE OF BUSINESS ELWIERDA BUS DEPOT SITUATED 109 KRUIS ROAD, BRACKENFELL TO MALMESBURY VIA R302, R304 ARRIVING AT HOCROFT PROCESSING PLANT KLIPHEUWEL, WESTERN CAPE, AND RETURN TO ELWIERDA BUS DEPOT 109 KRUIS ROAD, BRACKENFELL

(AFTERNOON) - FROM THE PLACE OF BUSINESS ELWIERDA BUS DEPOT SITUATED 109 KRUIS ROAD, BRACKENFELL TO HOCROFT PROCESSING PLANT KLIPHEUWEL, WESTERN CAPE, VIA R302 ARRIVING AT MALMESBURY AND RETURN TO ELWIERDA BUS DEPOT 109 KRUIS ROAD, BRACKENFELL. ROUTE 10: FISANTEKRAAL

(MORNING) - FROM THE PLACE OF BUSINESS ELWIERDA BUS DEPOT SITUATED 109 KRUIS ROAD, BRACKENFELL TO FISANTEKRAAL VIA R302, R312, R304 ARRIVING AT HOCROFT PROCESSING PLANT KLIPHEUWEL, WESTERN CAPE, AND RETURN TO ELWIERDA BUS DEPOT 109 KRUIS ROAD, BRACKENFELL

(AFTERNOON) - FROM PLACE OF BUSINESS ELWIERDA BUS DEPOT SITUATED 109 KRUIS ROAD, BRACKENFELL TO HOCROFT PROCESSING PLANT KLIPHEUWEL, WESTERN CAPE, VIA R304, R312, R302 ARRIVING AT FISANTEKRAAL AND RETURN TO ELWIERDA BUS DEPOT 109 KRUIS ROAD, BRACKENFELL.

ROUTE 11: KRAAIFONTEIN

(MORNING) - FROM PLACE OF BUSINESS ELWIERDA BUS DEPOT SITUATED 109 KRUIS ROAD, BRACKENFELL TO HOCROFT PROCESSING PLANT KLIPHEUWEL, WESTERN CAPE, VIA R304, R101, BLOEKOMBOS, WALLACEDENE, SCOTTSDENE AND SCOTTSVILLE ARRIVING AT KRAAIFONTEIN AND RETURN TO ELWIERDA BUS DEPOT 109 KRUIS ROAD, BRACKENFELL. (MORNING) - FROM PLACE OF BUSINESS ELWIERDA BUS DEPOT SITUATED 109 KRUIS ROAD, BRACKENFELL TO KRAAIFONTEIN VIA SCOTTSVILLE, SCOTTSDENE, WALLACEDENE, BLOEKOMBOS, R101 AND R304 ARRIVING AT HOCROFT AND RETURN TO ELWIERDA BUS DEPOT 109 KRUIS ROAD, BRACKENFELL.

(AFTERNOON) - FROM PLACE OF BUSINESS ELWIERDA BUS DEPOT SITUATED 109 KRUIS ROAD, BRACKENFELL TO KRAAIFONTEIN VIA SCOTTSVILLE, SCOTTSDENE, WALLACEDENE, BLOEKOMBOS, R101 AND R304 ARRIVING AT HOCROFT PROCESSING PLANT KLIPHEUWEL, WESTERN CAPE AND RETURN TO ELWIERDA BUS DEPOT 109 KRUIS ROAD, BRACKENFELL. (AFTERNOON) - FROM PLACE OF BUSINESS ELWIERDA BUS DEPOT SITUATED 109 KRUIS ROAD, BRACKENFELL TO HOCROFT PROCESSING PLANT KLIPHEUWEL, WESTERN CAPE, VIA R304, R101, BLOEKOMBOS, WALLACEDENE, SCOTTSDENE AND SCOTTSVILLE ARRIVING AT KRAAIFONTEIN AND RETURN TO ELWIERDA BUS DEPOT 109 KRUIS ROAD, BRACKENFELL.

ROUTE 12: KRAAIFONTEIN

(MORNING) - FROM PLACE OF BUSINESS ELWIERDA BUS DEPOT SITUATED 109 KRUIS ROAD, BRACKENFELL TO HOCROFT PROCESSING PLANT KLIPHEUWEL, WESTERN CAPE, VIA R304, R101, BLOEKOMBOS, WALLACEDENE, SCOTTSDENE AND SCOTTSVILLE ARRIVING AT KRAAIFONTEIN AND RETURN TO ELWIERDA BUS DEPOT 109 KRUIS ROAD, BRACKENFELL. (MORNING) - FROM PLACE OF BUSINESS ELWIERDA BUS DEPOT SITUATED 109 KRUIS ROAD, BRACKENFELL TO KRAAIFONTEIN VIA SCOTTSVILLE, SCOTTSDENE, WALLACEDENE, BLOEKOMBOS, R101 AND R304 ARRIVING AT HOCROFT PROCESSING PLANT KLIPHEUWEL, WESTERN CAPE AND RETURN TO ELWIERDA BUS DEPOT 109 KRUIS ROAD. BRACKENFELL. (AFTERNOON) - FROM PLACE OF BUSINESS ELWIERDA BUS DEPOT SITUATED 109 KRUIS ROAD, BRACKENFELL TO KRAAIFONTEIN VIA SCOTTSVILLE, SCOTTSDENE, WALLACEDENE, BLOEKOMBOS, R101 AND R304 ARRIVING AT HOCROFT PROCESSING PLANT KLIPHEUWEL, WESTERN CAPE AND RETURN TO ELWIERDA BUS DEPOT 109 KRUIS ROAD, BRACKENFELL. (AFTERNOON) - FROM PLACE OF BUSINESS ELWIERDA BUS DEPOT SITUATED 109 KRUIS ROAD, BRACKENFELL TO HOCROFT PROCESSING PLANT KLIPHEUWEL, WESTERN CAPE, VIA R304, R101, BLOEKOMBOS, WALLACEDENE, SCOTTSDENE AND SCOTTSVILLE ARRIVING AT KRAAIFONTEIN AND RETURN TO ELWIERDA BUS DEPOT 109 KRUIS ROAD, BRACKENFELL.

ROUTE 13: KRAAIFONTEIN

(MORNING) - FROM PLACE OF BUSINESS ELWIERDA BUS DEPOT SITUATED 109 KRUIS ROAD, BRACKENFELL TO HOCROFT PROCESSING PLANT KLIPHEUWEL, WESTERN CAPE, VIA R304, R101, BLOEKOMBOS, WALLACEDENE, SCOTTSDENE AND SCOTTSVILLE ARRIVING AT KRAAIFONTEIN AND RETURN TO ELWIERDA BUS DEPOT 109 KRUIS ROAD, BRACKENFELL.

(MORNING) - FROM PLACE OF BUSINESS ELWIERDA BUS DEPOT SITUATED 109 KRUIS ROAD, BRACKENFELL TO KRAAIFONTEIN VIA SCOTTSVILLE, SCOTTSDENE, WALLACEDENE, BLOEKOMBOS, R101 AND R304 ARRIVING AT HOCROFT PROCESSING PLANT KLIPHEUWEL, WESTERN CAPE AND RETURN TO ELWIERDA BUS DEPOT 109 KRUIS ROAD, BRACKENFELL.

No. 42300 281

(AFTERNOON) - FROM PLACE OF BUSINESS ELWIERDA BUS DEPOT SITUATED 109 KRUIS ROAD, BRACKENFELL TO KRAAIFONTEIN VIA SCOTTSVILLE, SCOTTSDENE, WALLACEDENE, BLOEKOMBOS, R101 AND R304 ARRIVING AT HOCROFT PROCESSING PLANT KLIPHEUWEL, WESTERN CAPE AND RETURN TO ELWIERDA BUS DEPOT 109 KRUIS ROAD, BRACKENFELL. (AFTERNOON) - FROM PLACE OF BUSINESS ELWIERDA BUS DEPOT SITUATED 109 KRUIS ROAD, BRACKENFELL TO HOCROFT PROCESSING PLANT KLIPHEUWEL, WESTERN CAPE, VIA R304, R101, BLOEKOMBOS, WALLACEDENE, SCOTTSDENE AND SCOTTSVILLE ARRIVING AT KRAAIFONTEIN AND RETURN TO ELWIERDA BUS DEPOT 109 KRUIS ROAD, BRACKENFELL. ROUTE 14: KRAAIFONTEIN

(MORNING) - FROM PLACE OF BUSINESS ELWIERDA BUS DEPOT SITUATED 109 KRUIS ROAD, BRACKENFELL TO HOCROFT PROCESSING PLANT KLIPHEUWEL, WESTERN CAPE, VIA R304, R101, BLOEKOMBOS, WALLACEDENE, SCOTTSDENE AND SCOTTSVILLE ARRIVING AT KRAAIFONTEIN AND RETURN TO ELWIERDA BUS DEPOT 109 KRUIS ROAD, BRACKENFELL.

(MORNING) - FROM PLACE OF BUSINESS ELWIERDA BUS DEPOT SITUATED 109 KRUIS ROAD, BRACKENFELL TO KRAAIFONTEIN VIA SCOTTSVILLE, SCOTTSDENE, WALLACEDENE, BLOEKOMBOS, R101 AND R304 ARRIVING AT HOCROFT PROCESSING PLANT KLIPHEUWEL, WESTERN CAPE AND RETURN TO ELWIERDA BUS DEPOT 109 KRUIS ROAD, BRACKENFELL. (AFTERNOON) - FROM PLACE OF BUSINESS ELWIERDA BUS DEPOT SITUATED 109 KRUIS ROAD, BRACKENFELL TO KRAAIFONTEIN VIA SCOTTSVILLE, SCOTTSDENE, WALLACEDENE, BLOEKOMBOS, R101 AND R304 ARRIVING AT HOCROFT PROCESSING PLANT KLIPHEUWEL, WESTERN CAPE AND RETURN TO ELWIERDA BUS DEPOT 109 KRUIS ROAD, BRACKENFELL. (AFTERNOON) - FROM PLACE OF BUSINESS ELWIERDA BUS DEPOT SITUATED 109 KRUIS ROAD, BRACKENFELL TO HOCROFT PROCESSING PLANT KLIPHEUWEL, WESTERN CAPE AND RETURN TO ELWIERDA BUS DEPOT SITUATED 109 KRUIS ROAD, BRACKENFELL TO HOCROFT PROCESSING PLANT KLIPHEUWEL, VIA R304, R101, BLOEKOMBOS, WALLACEDENE, SCOTTSDENE AND SCOTTSVILLE ARRIVING AT KRAAIFONTEIN AND RETURN TO ELWIERDA BUS DEPOT 109 KRUIS ROAD, BRACKENFELL

ROUTE 15: STELLENBOSCH, KRAAIFONTEIN

(MORNING) - FROM PLACE OF BUSINESS ELWIERDA BUS DEPOT SITUATED 109 KRUIS ROAD, BRACKENFELL TO HOCROFT PROCESSING PLANT KLIPHEUWEL, WESTERN CAPE, VIA R304, R101, BLOEKOMBOS, WALLACEDENE, SCOTTSDENE, M15, M23, R304 ARRIVING AT STELLENBOSCH AND RETURN TO ELWIERDA BUS DEPOT 109 KRUIS ROAD, BRACKENFELL.

(MORNING) - FROM PLACE OF BUSINESS ELWIERDA BUS DEPOT SITUATED 109 KRUIS ROAD, BRACKENFELL TO STELLENBOSCH VIA R304, M23, M15, SCOTTSDENE, WALLACEDENE, BLOEKOMBOS, R101 AND R304 ARRIVING AT HOCROFT PROCESSING PLANT KLIPHEUWEL, WESTERN CAPE AND RETURN TO ELWIERDA BUS DEPOT 109 KRUIS ROAD, BRACKENFELL.

(AFTERNOON) - FROM PLACE OF BUSINESS ELWIERDA BUS DEPOT SITUATED 109 KRUIS ROAD, BRACKENFELL TO STELLENBOSCH VIA R304, M23, M15, SCOTTSDENE, WALLACEDENE, BLOEKOMBOS, R101 AND R304 ARRIVING AT HOCROFT PROCESSING PLANT KLIPHEUWEL, WESTERN CAPE AND RETURN TO ELWIERDA BUS DEPOT SITUATED 109 KRUIS ROAD, BRACKENFELL.

(AFTERNOON) - FROM PLACE OF BUSINESS ELWIERDA BUS DEPOT SITUATED 109 KRUIS ROAD, BRACKENFELL TO HOCROFT PROCESSING PLANT KLIPHEUWEL, WESTERN CAPE, PLANT VIA R304, R101, BLOEKOMBOS, WALLACEDENE, SCOTTSDENE, M15, M23, R304 ARRIVING AT STELLENBOSCH AND RETURN TO ELWIERDA BUS DEPOT 109 KRUIS ROAD, BRACKENFELL.

OP.8422819. (2) MAKWAKWA KGAHLAMETSO TEENAGE KT KT ID NO 8608126084088. (3) DISTRICT: EERSTE RIVER. POSTAL ADDRESS: 140 TAMARISK STREET, DELFT, 7100. (4) NEW APPLICATION. (5) 1 X 7 PASSENGERS. (6) THE CONVEYANCE OF OTHER. (7) AUTHORITY: STAFF SERVICE

THE CONVEYANCE OF EMPLOYEES/STAFF FROM THEIR PLACES OF RESIDENCE SITUATED IN MFULENI, BELLVILLE, TYGERVALLEY AND SOMERSET TO THEIR PLACES OF EMPLOYMENT AT AAD LOGISTICS (PTY) LTD AND RETURN ALONG THE SAME ROUTE. TIMETABLE

MORNING: 06H30-08H00 AFTERNOON: 17H00-19H00

OP.8422820. (2) MAGANTSELA VELISWA CONSTANCE VC ID NO 6806161388081. (3) DISTRICT: WYNBERG. POSTAL ADDRESS: 35857 FANA CRESCENT, HARARE, KHAYELITSHA, 7784. (4) NEW APPLICATION. (5) 1 X 15 PASSENGERS. (6) THE CONVEYANCE OF OTHER. (7) AUTHORITY:

MINIBUS TAXI SERVICE

E9 KHAYELITSHA - EAST LONDON

FROM TAXI RANK AT THE TREK GARAGE IN KHAYELITSHA, INTO LANSDOWNE ROAD, LEFT INTO MEW WAY, RIGHT ONTO N2, ALONG N2 TO KING WILLIAMS TOWN, ALONG N2 TO THE AMALINDA OFF-RAMP IN EAST LONDON, PROCEED ALONG THE OFF-RAMP TO THE STOP STREET, TURN RIGHT INTO VOORTREKKER ROAD AND PROCEED ALONG VOORTREKKER ROAD WHICH BECOMES AMALINDA MAIN ROAD TO THE FRERE HOSPITAL, TURN RIGHT INTO LENNOX ROAD AND PROCEED TO THE 4 WAY STOP AT THE ORIENTAL PLAZA, PROCEED ALONG MILNER ROAD TO THE STOP STREET, TURN RIGHT INTO ST. JOHN'S ROAD TO THE ROBOT, THEN TURN LEFT INTO NORTH WEST EXPRESS WAY, PROCEED ALONG NORTH WEST EXPRESS WAY WHICH BECOMES BUFFALO STREET, TURN INTO EAST LON TAXI CITY RANK AND RETURN.

E8 KHAYELITSHA - EAST LONDON

FROM TAXI RANK AT THE TREK GARAGE IN KHAYELITSHA, INTO LANSDOWNE ROAD, LEFT INTO MEW WAY, RIGHT ONTO N2, ALONG N2 TO PORT ELIZABETH, INTO R72, ALONG R72 TO TAXI RANK IN EAST LONDON AND RETURN ALONG THE SAME ROUTE. M39 KHAYELITSHA - EAST LONDON

FROM KHAYELITSHA VIA SOMERSET WEST, SWELLENDAM, RIVERSDALE, GEORGE, KNYSNA, HUMANSDORP, PORT ELIZABETH, GRAHAMSTOWN, PEDDIE, KING WILLIAM'S TOWN TO EAST LONDON AND RETURN SUBJECT TO THE CONDITION THAT NO PERSONS MAY BE PICKED UP ON THE FORWARD JOURNEY AFTER LEAVING KHAYELITSHA AND ON THE RETURN JOURNEY NO PERSONS TO BE PICKED UP AFTER LEAVING EAST LONDON AND NOT SET DOWN BEFORE REACHING KHAYELITSHA. 064 KHAYELITSHA - EAST LONDON

FROM KHAYELITSHA, LEFT INTO MEW WAY, RIGHT ONTO N2, PAST SOMERSET WEST, GRABOUW, CALEDON, SWELLENDAM, RIVERSDALE, GEORGE, KNYSNA, HUMANSDORP, PORT ELIZABETH, GRAHAMSTOWN, FORT BEAUFORT, ALICE, KING WILLIAMS TOWN, MDANTSANE TO EAST LONDON AND RETURN THE SAME ROUTE. M41 KHAYELITSHA - EAST LONDON

FROM KHAYELITSHA VIA PAARL, WORCESTER, TOUWSRIVER, LAINGSBURG, LEEU GAMKA, BEAUFORT WEST, ABERDEEN, PEARSTON, SOMERSET EAST, COOKHOUSE, ADELAIDE, FORT BEAUFORT TO MDALA AND FROM TANDALA TO EAST LONDON VIA KING WILLIAM'S TOWN AND RETURN SUBJECT TO THE CONDITION THAT NO PERSONS MAY BE PICKED UP ON THE FORWARD JOURNEY AFTER LEAVING KHAYELITSHA AND ON THE RETURN JOURNEY NO PERSONS MAY BE SET DOWN BEFORE REACHING KHAYELITSHA. 536 KHAYELITSHA - UMTATA

FROM THE TREK GARAGE IN LANSDOWNE ROAD KHAYELITSHA, LEFT INTO MEW WAY, LEFT ONTO N2, LEFT ONTO R300, ONTO N1, ALONG N1 UNTIL BEAUFORT WEST, RIGHT INTO R61, ALONG R61 UNTIL UMTATA, R61 BECOMES MAIN ROAD UMTATA TO TAXI RANK IN MAIN ROAD UMTATA AND RETURN ALONG THE SAME ROUTE. 537 KHAYELITSHA - EAST LONDON

FROM THE TREK GARAGE IN LANSDOWNE ROAD KHAYELITSHA, LEFT INTO MEW WAY, LEFT ONTO N2, LEFT ONTO R300, ONTO N1, ALONG N1 UNTIL BEAUFORT WEST, RIGHT INTO R61, ALONG R61 TOWARDS GRAAFF REINETTE, TURN RIGHT TO PORT ELIZABETH, THROUGH JANSENVILLE, SOMERSET EAST, ADELAIDE, FORT BEAUFORT, MADALA, ALICE, KING WILLIAMS TOWN TO EAST LONDON AND RETURN ALONG THE SAME ROUTE. F55 KHAYELITSHA - KING WILLIAMS TOWN

FROM TAXI RANK AT THE TREK GARAGE IN KHAYELITSHA, INTO LANSDOWNE ROAD, LEFT INTO MEW WAY, RIGHT ONTO N2, ALONG N2 TO KING WILLIAMSTOWN AND RETURN ALONG THE SAME ROUTE.

L79 KHAYELITSHA - LADY FRERE

FROM TAXI RANK AT THE TREK GARAGE IN LANSDOWNE ROAD KHAYELITSHA, LEFT INTO MEW WAY, LEFT ONTO R300, ONTO N1 ALONG N1 TO BEAUFORT WEST INTO DONKIN STREET, RIGHT INTO VOORTREKKER STREET, INTO R61, ALONG R61 TO ABERDEEN, LEFT ONTO R57 TO GRAAF REINET, THEN ALONG THE R61 TO QUEENSTOWN, STRAIGHT TO LADY FRERE AND RETURN THE SAME ROUTE. L80 KHAYELITSHA - WILLOWVALE FROM TAXI RANK AT THE TREK GARAGE IN LANSDOWNE ROAD KHAYELITSHA, LEFT INTO MEW WAY, LEFT ONTO R300, ONTO N1 ALONG N1 TO BEAUFORT WEST, INTO DONKIN STREET, RIGHT INTO VOORTREKKER STREET, INTO R61, ALONG R61 TO ABERDEEN, LEFT ONTO R57 TO GRAAFF REINET, THEN ALONG THE R61 TO QUEENSTOWN, COFIMVABA, TSOMO, NGQAMAKHWE, BUTTERWORTH, IDUTYWA STRAIGHT TO WILLOWVALE AND RETURN.

M51 KHAYELITSHA - MATATIELE

FROM TAXI RANK AT THE TREK GARAGE IN LANSDOWNE ROAD KHAYELITSHA, LEFT INTO MEW-WAY, LEFT ONTO R300, ONTO N1 ALONG N1 TO BEAUFORT WEST, INTO DONKIN STREET, RIGHT INTO VOORTREKKER STREET, INTO R61 TO ABERDEEN, LEFT ONTO R57 TO GRAAFF REINET, LEFT ONTO N10 TO MIDDELBURG, LEFT ONTO R58 TO STEYNSBURG, MOLTENO, DORDRECHT, ELLIOT, INDWE, MACLAER, MOUNT FLETCHER STRAIGHT TO MATATIELE AND RETURN THE SAME ROUTE. M44 KHAYELITSHA - MATATIELE

M44 KIAI LLII SIA - M

FROM THE TAXI RANK AT THE TREK GARAGE IN LANSDOWNE ROAD KHAYELITSHA, LEFT INTO MEW WAY, LEFT ONTO R300, ONTO N1 ALONG N1 TO BEAUFORT WEST, INTO DONKIN STREET, RIGHT INTO VOORTREKKER STREET, ONTO R61 TO ABERDEEN, LEFT ONTO R57 TO GRAAF REINETT, LEFT ONTO N10 TO MIDDELBURG, LEFT ONTO R58 TO STEYNSBURG, MOLTENO, DORDRECHT, ELLIOT, INDWE, MACLEAR, MOUNT FLETCHER STRAIGHT TO MATATIELE AND RETURN THE SAME ROUTE. E98 KHAYELITSHA - UMTATA

FROM THE TAXI RANK AT THE TREK GARAGE IN LANSDOWNE ROAD KHAYELITSHA, LEFT INTO MEW WAY, LEFT ONTO R300, ONTO N1, ALONG N1 TO BEAUFORT WEST, INTO DONKIN STREET, RIGHT INTO VOORTREKKER STREET, INTO R61, ALONG R61 TO ABERDEEN, LEFT ONTO R57 TO GRAAFF REINET, THEN ALONG THE R61 TO QUEENSTOWN, RIGHT INTO ROBERTSON ROAD, RIGHT INTO CALDERWOOD STREET TO TAXI RANK IN CALDERWOOD STREET QUEENSTOWN, INTO R61 TO TAXI RANK IN UMTATA AND RETURN ALONG THE SAME ROUTE.

E99 KHAYELITSHA - MDANTSANE

FROM THE TREK GARAGE IN LANSDOWNE ROAD KHAYELITSHA, LEFT INTO MEW WAY, LEFT ONTO N2, LEFT ONTO R300, ONTO N1, ALONG N1 TO BEAUFORT WEST, RIGHT INTO R61, ALONG R61 TOWARDS GRAAFF REINETTE, TURN RIGHT TO PORT ELIZABETH, THROUGH JANSENVILLE, SOMERSET EAST, ADELAIDE, FORT BEAUFORT, MADALA, ALICE, KING WILLIAMS TOWN TO MDANTSANE AND RETURN ALONG THE SAME ROUTE SUBJECT TO THE CONDITION THAT ON THE FORWARD JOURNEY NO PASSENGERS ARE PICKED -UP AFTER LEAVING KHAYELITSHA AND ON THE RETURN JOURNEY NO PASSENGERS ARE DROPPED-OFF BEFORE REACHING KHAYELITSHA. O60 KHAYELITSHA - MDANTSANE

FROM KHAYELITSHA LEFT INTO MEW WAY, LEFT ONTO R300, RIGHT ONTO N1 ALONG N1 TO BEAUFORT WEST RIGHT ONTO R61 TO ABERDEEN, RIGHT ONTO R63 TO KEISKAMMAHOEK, PROCEED ALONG R352 TO TANDALA, LEFT ONTO N2 TO KING WILLIAMS TOWN, RIGHT INTO WELLINGTON STREET TO TAXI RANK IN KING WILLIAMS TOWN, MDANTSANE AND RETURN THE SAME ROUTE. O61 KHAYELITSHA - MDANTSANE

FROM KHAYELITSHA LEFT INTO MEW WAY, RIGHT ONTO N2, PAST SOMERSET WEST, GRABOUW, CALEDON, SWELLENDAM, RIVERSDALE, GEORGE, KNYSNA, HUMANSDORP, PORT ELIZABETH, GRAHAMSTOWN TO FISH RIVER NEAR PEDDIE AND RAY TO KING WILLIAMS TOWN MDANTSANE AND RETURN THE SAME ROUTE. 062 KHAYELITSHA - UMTATA

FROM KHAYELITSHA, LEFT ONTO R300, ONTO N1 ALONG N1 TO BEAUFORT WEST, RIGHT ONTO R61 TOWARDS GRAAF REINET, PEARSTON, THROUGH JANSENVILLE, SOMERSET EAST, ADELAIDE, FORT BEAUFORT, MADALA, ALICE, KING WILLIAMS TOWN, BISHO, KOMGA, BUTTERWORTH, IDUTYWA, UMTATA AND RETURN THE SAME ROUTE. 063 KHAYELITSHA - QUEENSTOWN

FROM KHAYELITSHA, LEFT ONTO R300 ONTO N1, ALONG N1 TO BEAUFORT WEST, RIGHT INTO R61 TOWARDS GRAAF REINET, PEARSTON THROUGH JANSENVILLE, SOMERSET EAST, ADELAIDE, FORT BEAUFORT, TURN LEFT SEYMOUR, SADA, WHITTLESEA, CATHCART, QUEENSTOWN AND RETURN THE SAME ROUTE.

C38 KHAYELITSHA - QUEENSTOWN

FROM THE TAXI RANK AT THE TREK GARAGE IN LANSDOWNE ROAD KHAYELITSHA, LEFT INTO MEW WAY, LEFT ONTO R300, ONTO N1, ALONG N1 TO BEAUFORT WEST, INTO DONKIN STREET, RIGHT INTO VOORTREKKER STREET, INTO R61, ALONG R61 TO ABERDEEN, LEFT ONTO R57 TO GRAAFF REINET, THEN ALONG THE R61 TO QUEENSTOWN, RIGHT INTO ROBERTSON ROAD, RIGHT INTO CALDERWOOD STREET TO TAXI RANK IN CALDERWOOD STREET QUEENSTOWN AND RETURN ALONG THE SAME ROUTE. F44 KHAYELITSHA - IDUTYWA

FROM TAXI RANK AT TREK GARAGE IN LANSDOWNE ROAD KHAYELITSHA, LEFT INTO MEW WAY, LEFT ONTO N2, ALONG N2 TO R300, ONTO R300 TO N1, ONTO N1 TO WORCESTER, RIGHT ONTO R60 THROUGH ROBERTSON AND ASHTON, RIGHT TO SWELLENDAM, LEFT ONTO N2, ALONG N2 TO COLCHESTER, RIGHT INTO R72 TO EAST LONDON, LEFT ONTO N2 TO IDUTYWA AND RETURN ALONG THE SAME ROUTE. E97 KHAYELITSHA - MDANTSANE

FROM TAXI RANK AT THE TREK GARAGE IN KHAYELITSHA, INTO LANSDOWNE ROAD, LEFT INTO MEW WAY, RIGHT ONTO N2, ALONG N2 TO PORT ELIZABETH, INTO R72, ALONG R72 TO TAXI RANK IN MDANTSANE AND RETURN ALONG THE SAME ROUTE SUBJECT TO THE CONDITION THAT ON THE FORWARD JOURNEY NO PASSENGERS ARE PICKED -UP AFTER LEAVING KHAYELITSHA AND ON THE RETURN JOURNEY NO PASSENGERS ARE DROPPED-OFF BEFORE REACHING KHAYELITSHA. F61 KHAYELITSHA - TELLE BRIDGE

FROM TAXI RANK AT TREK GARAGE IN LANSDOWNE ROAD KHAYELITSHA, LEFT INTO MEW WAY, LEFT ONTO N2, ALONG N2 TO R300, ONTO R300 TO N1, ONTO N1 TO COLESBERG, RIGHT ONTO R58 TO LADY GREY, RIGHT ONTO R393 TO STERKSPRUIT ONTO PALMIET AT TELLE BRIDGE AND RETURN ALONG THE SAME ROUTE. E20 KHAYELITSHA - TSOLO

FROM TAXI RANK AT THE TREK GARAGE KHAYELITSHA, INTO LANSDOWNE ROAD, LEFT INTO MEW WAY, LEFT ONTO N2, ALONG N2, LEFT ONTO R300 TOWARDS N1, ONTO N1, ALONG N1 TO RICHMOND, RIGHT ONTO R398, ALONG R398 TO MIDDELBURG, ONTO R56, ALONG R56 TO INDWE, RIGHT ONTO R396, ALONG R396 TO TAXI RANK AT TSOLO AND RETURN ALONG THE SAME ROUTE. S52 KHAYELITSHA - EAST LONDON

FROM KHAYELITSHA, LEFT INTO LANSDOWNE ROAD, LEFT INTO MEW WAY, LEFT ONTO N2 OFF-RAMP TO THE R300, ONTO THE N1 PROCERED ALONG THE N1 TO BEAYFORT WEST, RIGHT INTO R61 TOWARDS GRAAF REINET, PEARSTON THROUGH JANSENVILLE, SOMERSET EAST, ADELAIDE, ALICE, FORT BEAUFORT, MADALA, KING WILLIAMS TOWN, BISHO, MDANTSANE, EAST LONDON AND RETURN ALONG THE SAME ROUTE. S37 KHAYELITSHA - EAST LONDON

FROM KHAYELITSHA, LEFT INTO LANSDOWNE ROAD, LEFT INTO MEW WAY, LEFT ONTO N2 OFF-RAMP TO THE R300, ONTO THE N1 PROCEED ALONG THE N1 TO BEAUFORT WEST, RIGHT INTO R61 TOWARDS GRAAF REINET, PEARSON THROUGH JANSENVILLE, SOMERSET EAST, ADELAIDE, ALICE, FORT BEAUFORT, MADALA, KING WILLIAMS TOWN, BISHO, MDANTSANE, EAST LONDON AND RETURN ALONG THE SAME ROUTE. S74 KHAYELITSHA - TELLE BRIDGE

FROM KHAYELITSHA, LEFT INTO LANSDOWNE ROAD, LEFT INTO MEW WAY, LEFT ONTO N2 OFF-RAMP TO THE R300, ONTO THE N1 PROCEED ALONG THE N1 TO BEAUFORT WEST, THREE SISTERS, RICHMOND, HANOVER, COLESBURG, VENTERSTAD, BURGERSDORP, ALIWAL NORTH, LADY GREY, RIGHT ONTO R393 TO STERKSPRUIT, PALMIET AT TELLE BRIDGE AND RETURN. W25 KHAYELITSHA - UMTATA

FROM KHAYELITSHA SITE C LONG DISTANCE MINIBUS TAXI RANK, SITUATED OFF SOLOMON TSHUKU AVENUE, LEFT INTO SOLOMON TSHUKU, LEFT INTO JEPHTA K MASEMOLA ROAD, LEFT ONTO MEW WAY, LEFT ONTO N2 OFF-RAMP ONTO THE N2, PROCEED STRAIGHT ALONG THE N2, RIGHT ONTO R300 OFF-RAMP STRAIGHT ONTO THE R300, RIGHT ONTO N1 OFFRAMP, PROCEED STRAIGHT ONTO THE N1 TOWARDS BEAUFORT WEST, ABERDEEN, GRAAFF-REINET, CRADOCK, SADA, QUEENSTOWN, COFIMVABA, TSOMO, BUTTERWORTH, IDUTYWA, CENTANE, WILLOWVALE TO UMTATA AND RETURN ALONG THE SAME ROUTE.

W24 KHAYELITSHA - UMTATA

FROM KHAYELITSHA SITE C LONG DISTANCE MINIBUS TAXI RANK, SITUATED OFF SOLOMON TSHUKU AVENUE, LEFT INTO SOLOMON TSHUKU, LEFT INTO JEPHTA K MOSEMELA ROAD, LEFT ONTO MEW WAY, LEFT ONTO N2 OFF-RAMP ONTO THE N2, PROCEED STRAIGHT ALONG THE N2, RIGHT ONTO R300 OFF-RAMP STRAIGHT ONTO THE R300, RIGHT ONTO N1 OFFRAMP, PROCEED STRAIGHT ONTO THE N1 0FF-RAMP, PROCEED STRAIGHT ONTO THE N1 TOWARDS BEAUFORT WEST, ABERDEEN, GRAAFF-REINET, CRADOCK, SADA, QUEENSTOWN, COFIMVABA, ENGCOBO TO UMTATA AND RETURN ALONG THE SAME ROUTE. **R30 KHAYELITSHA - UMTATA** FROM KHAYELITHSA LEFT INTO LANSDOWNE ROAD LEFT INTO MEW WAY LEFT ONTO N2 OFF RAMP TO THE R300 ONTO N1 TO BEAUFORT WEST RIGHT ONTO R61 TOWARDS GRAAF REINET, PEARSTON THROUGH JANSENVILLE, SOMERSET EAST, ADELAIDE, ALICE, FORT BEAUFORT, MADALA, KING WILLIAMS TOWN, BISHO, MDANTSANE, EAST LONDON AND RETURN ALONG THE SAME ROUTE. **R28 KHAYELITSHA - TSOLO** FROM KHAYELITSHA LEFT INTO LANSDOWNE ROAD LEFT INTO MEW WAY LEFT ONTO N2 OFF RAMP TO THE R300 ONTO N1 TO BEAUFORT WEST INTO DONKIN STREET RIGHT INTO VOORTREKKER ROAD INTO R61 TO ABERDEEN LEFT ONTO R57 TO GRAAF REINET LEFT ONTO N10 TO MIDDELBURG LEFT ONTO R58 TO STEYNBURG, MOLTENO, DORDRECHT, ELLIOT, MACLEAR, TSOLO AND RETURN ALONG THE SAME ROUTE. S75 KHAYELITSHA - UMTATA FROM KHAYELITSHA, LEFT INTO LANSDOWNE ROAD, LEFT INTO MEW WAY, LEFT ONTO N2 OFF-RAMP TO THE R300, ONTO N1 TO BEAUFORT WEST INTO DONKIN STREET, RIGHT INTO VOORTREKKER ROAD INTO R61 ALONG R61 TO ABERDEEN, LEFT ONTO R57 TO GRAAFF REINET THEN ALONG THE R61 TO QUEENSTOWN, COFIMVABA, ENGCOBO STRAIGHT TO UMTATA AND RETURN. S37 KHAYELITSHA - EAST LONDON FROM KHAYELITSHA , LEFT INTO LANSDOWNE ROAD, LEFT INTO MEW WAY, LEFT ONTO N2 OFF-RAMP TO THE R300, ONTO THE N1 PROCEED ALONG THE N1 TO BEAUFORT WEST. RIGHT INTO R61 TOWARDS GRAAF REINET, PEARSON THROUGH JANSENVILLE, SOMERSET EAST, ADELAIDE, ALICE, FORT BEAUFORT, MADALA, KING WILLIAMS TOWN, BISHO, MDANTSANE, EAST LONDON AND RETURN ALONG THE SAME ROUTE. S39 KHAYELITSHA - UMTATA FROM KHAYELITSHA, LEFT INTO LANSDOWNE ROAD, LEFT INTO MEW WAY, LEFT ONTO N2 OFFRAMP TO THE R300, ONTO N1 TO BEAUFORT WEST INTO DONKIN STREET, RIGHT INTO VOORTREKKER ROAD INTO R61 ALONG R61 TO ABERDEEN, LEFT ONTO R57 TO GRAAF REINET THEN ALONG THE R61 TO QUEENSTOWN, COFIMVABA, ENGCOBO STRAIGHT TO UMTATA AND RETURN. OP.8422825. (2) SITHOLE NYASHA N ID NO BN839268. (3) DISTRICT: CAPE TOWN. POSTAL ADDRESS: 85 VICTORIA AVENUE, HOUT BAY, WYNBERG, 8001. (4) NEW APPLICATION. (5) 1 X 5 PASSENGERS. (6) THE CONVEYANCE OF OTHER. (7) AUTHORITY: THE PROVISION OF METERED TAXI SERVICES USING A PROPRIETARY SOFTWARE APPLICATION THAT ENABLES ELECTRONIC HAILING (E-HAILING): FROM HOLDER'S PLACE OF BUSINESS SITUATED AT 85 VICTORIA AVENUE, HOUT BAY, CAPE TOWN TO POINTS WITHIN A RADIUS OF 35 KILOMETRES AND RETURN. NOTE THAT PASSENGERS MAY BE PICKED UP OR SET DOWN ANYWHERE IN THE SPECIFIED RADIUS. TARIFF INFORMATION: FLAG FALL : R15.00 RATE PER KILOMETRE : R13.00 WAITING TIME PER HOUR : R60.00 OP.8422826. (2) SANDERS ANDRE JONATHAN AJ ID NO 6606245014087. (3) DISTRICT: PAARL. POSTAL

ADDRESS: 7 MILLREE COURT, LADY GREY STREET, PAARL, 7646. (4) NEW APPLICATION. (5) 1 X 5 PASSENGERS. (6) THE CONVEYANCE OF OTHER. (7) AUTHORITY: CHARTER SERVICE

FROM HOLDER'S PLACE OF BUSINESS SITUATED AT 7 MILLREE COURT LADY GREY STREET PAARL TO POINTS WITHIN THE REPUBLIC OF SOUTH AFRICA AND RETURN ALONG THE SAME ROUTE.

OP.8422828. (2) MUTSI LEBOANG L ID NO 7904105801084. (3) DISTRICT: CERES. POSTAL ADDRESS: B69 MNANDI, NDULI, CERES, 6835. (4) NEW APPLICATION. (5) 1 X 15 PASSENGERS. (6) THE CONVEYANCE OF OTHER. (7) AUTHORITY: SCHOLAR SERVICE

THE CONVEYANCE OF LEARNERS FROM THEIR PLACE OF RESIDENCES SITUATED IN NDULI AND CERES TO THEIR RESPECTIVE SCHOOLS NAMELY MORRISDALE PRIMARY AND CERES PRIMARY SCHOOLS AND RETURN ALONG THE SAME ROUTE. TIME TABLE

MORNINGS: 06H00-08H00 AFTERNOONS: 12H00-16H00 CHARTER SERVICE

FROM HOLDER'S PLACE OF BUSINESS SITUATED AT B69 MNANDI STREET NDULI, CERES TO POINTS WITHIN THE REPUBLIC OF SOUTH AFRICA AND RETURN ALONG THE SAME ROUTE.

OP.8422830. (2) UMPHUKU (PTY) LTD ID NO 201838567607. (3) DISTRICT: MALMESBURY. POSTAL ADDRESS: 181 AREND STREET, ILINGELETHU, MALMESBURY, 7300. (4) NEW APPLICATION. (5) 1 X 15 PASSENGERS. (6) THE CONVEYANCE OF OTHER. (7) AUTHORITY: SCHOLAR SERVICE

THE CONVEYANCE OF LEARNERS FROM THEIR PLACE OF RESIDENCES SITUATED IN SAAMSTAAN, WESBANK AND NEW PRISON TO THEIR RESPECTIVE SCHOOLS NAMELY WESTBANK SECONDARY HIGH, ST. THOMAS PRIMARY, LIEBENBERG PRIMARY AND SCHOONSPRUIT SENIOR SECONDARY SCHOOLS AND RETURN ALONG THE SAME ROUTE. TIME TABLE

MORNINGS: 06H00-08H00 AFTERNOONS: 12H00-16H00 CHARTER SERVICE

FROM HOLDER'S PLACE OF BUSINESS SITUATED AT 181 AREND STREET ILINGELETHU, MALMESBURY TO POINTS WITHIN THE REPUBLIC OF SOUTH AFRICA AND RETURN ALONG THE SAME ROUTE. STAFF SERVICE

THE CONVEYANCE OF EMPLOYEES STAFF FROM THEIR PLACES OF RESIDENCE SITUATED IN SAANSTAAN AND WESBANK MALMESBURY TOWN TO THEIR PLACES OF EMPLOYMENT AT WINGERDLOOTJIES AND RETURN ALONG THE SAME ROUTE. TIME TABLE

AFTERNOON: 16H30 - 17H30

OP.8422831. (2) ODWA MAZWI OM ID NO 8310055609080. (3) DISTRICT: KUILSRIVIER. POSTAL ADDRESS: 66 KING ARTHUR AVENUE, CAMELOT, CAPE TOWN, 7580. (4) NEW APPLICATION. (5) 1 X 5 PASSENGERS. (6) THE CONVEYANCE OF OTHER. (7) AUTHORITY: METERED TAXI SERVICE

FROM THE HOLDER'S PLACE OF BUSINESS SITUATED AT 66 KING ARTHUR AVENUE KUILSRIVIER TO PLACES WITHIN A RADIUS OF 35 KILOMETRES AND RETURN ALONG THE SAME ROUTE. TARIFFS

START (FLAG FALL): R15.00 RATE - PER KILOMETRE: R13.00 WAITING RATE - PER HOUR: R60.00

OP.8422834. (2) MBADULI NTOMBIZANELE N ID NO 7709110284089. (3) DISTRICT: CAPE TOWN. POSTAL ADDRESS: 22 NDANDA STREET, JOE-SLOVO, MOSSELBAY, 6500. (4) ADDITIONAL AUTHORITY, PERMIT NO. 1818751/4 FROM MBADULI NTOMBIZANELE N (13 X PASSENGERS, DISTRICT: CAPE TOWN). (5) 1 X 13 PASSENGERS. (6) THE CONVEYANCE OF TAXI PASSENGERS. (7) AUTHORITY:

Permit No. 1818751/4 858 MOSSEL BAY - MOSSEL BAY

FROM THE TAXI RANK IN MOSSEL BAY TO POINTS WITHIN THE MUNICIPAL AREA OF MOSSEL BAY AND RETURN. J9 MOSSEL BAY - OUDTSHOORN

FROM MOSSEL BAY TAXI RANK TURN RIGHT INTO MARSH STREET TURN RIGHT LOUIS FOURIE ROAD CROSS ROBINSEN PASS TURN RIGHT INTO VOORTREKKER STREET LEFT INTO ADDERLEY STREET LEFT INTO BOND STREET PROCEED UNTIL UNIE PLEIN TAXI RANK OUDTSHOORN AND RETURN ALONG THE SAME ROUTE. LONG DISTANCE SERVICES

N1 MOSSEL BAY - STERKSPRUIT

FROM MOSSEL BAY TAXI RANK MAYIXHALE STREET, KWANONQABA RANK, LEFT IN LOUIS FOURIE ROAD, LEFT INTO LINK ROAD ONTO N2 OFF-RAMP, GEORGE AIRPORT (MR347), JOIN TR101 TO BLANCO AND PROCEED WITH N9, UNIONDALE, WILLOWMORE, ABERDEEN, GRAAFF-REINETTE, MIDDELBURG, TURN LEFT JOIN R61, TO STEYNBURG, PROCEED STRAIGHT AND TURN LEFT, BURGERSDORP, ALIWAL NORTH, TURN LEFT, LADY GREY, TURN LEFT TO STERKSPRUIT AND RETURN, SUBJECT TO THE CONDITION THAT NO PASSENGERS ARE TO BE PICKED UP AFTER LEAVING MOSSEL BAY AND ON THE RETURN JOURNEY THAT NO PASSENGERS ARE TO BE SET DOWN BEFORE REACHING MOSSEL BAY. N2 MOSSEL BAY - UMTATA

FROM MOSSEL BAY TAXI RANK MAYIXHALE STREET, KWANONQABA RANK, LEFT IN LOUIS FOURIE ROAD, LEFT INTO LINK ROAD ONTO N2 OFF-RAMP, VIA GEORGE AIRPORT (MR347), JOIN TR101 TO BLANCO AND PROCEED WITH N9, UNIONDALE, WILLOWMORE, ABERDEEN, GRAAFF-REINETTE, TURN RIGHT TO CRADOCK, TARKASTAD, QUEENSTOWN, COFIMVABA, ENGCOBO, UMTATA AND RETURN SUBJECT TO THE CONDITION THAT NO PASSENGERS ARE TO BE PICKED UP AFTER LEAVING MOSSEL BAY AND ON THE RETURN JOURNEY THAT NO PASSENGERS TO BE SET DOWN BEFORE REACHING MOSSEL BAY. 075 MOSSEL BAY - LUSIKISIKI

FROM MOSSEL BAY TAXI RANK VIA N2 VIA GEORGE VIA KNYSNA VIA PLETTENBERG BAY VIA HUMANSDORP VIA PORT ELIZABETH VIA KING WILLIAMS TOWN VIA UMTATA TO LUSIKISIKI LONG DISTANCE RANK AND RETURN ALONG THE SAME ROUTE. V28 MOSSEL BAY - MITCHELL'S PLAIN

FROM MOSSEL BAY LONG DISTANCE TAXI RANK VIA N2 VIA RIVERSDALE VIA SWELLENDAM, VIA HEIDELBERG VIA CALEDON VIA GRABOUW VIA SOMERSET WEST TO MITCHELL'S PLAIN AND RETURN BACK WITH THE SAME ROUTE. W84 MOSSEL BAY - PORT ELIZABETH (NORWICH RANK)

FROM MOSSEL BAY TAXI RANK JOIN N2 VIA GEORGE SMALL TOWNS AND VILLAGE / FARMS VIA WILDERNESS VIA SEDGEFIELD VIA KNYSNA VIA PLETTENBERG BAY VIA TSITSIKAMA VIA HUMANSDORP TO PORT ELIZABETH (NORWICH RANK) AND RETURN. ADDITIONAL AUTHORITY

SCHOLAR SERVICE

THE CONVEYANCE OF LEARNERS FROM THEIR PLACE OF RESIDENCES SITUATED IN MOSSEL BAY TO THEIR RESPECTIVE SCHOOLS NAMELY: ST BLAIZE PRIMARY SCHOOL, SPOINT HIGH SCHOOL, MILK WOOD PRIMARY SCHOOL, INDWE HIGH SCHOOL, CURRO MOSSEL BAY INDEPENDENT SCHOOL, ISALATHISO PRIMARY SCHOOL AND IMEKHAYA PRIMARY SCHOOL AND RETURN ALONG THE SAME ROUTE. TIME TABLE

 MORNING:
 06H00
 08H00

 AFTERNOON:
 12H00
 17H00

 MINIBUS TAXI SERVICE

X48 MOSSEL BAY - ENGCOBO

FROM KWANONQABA TAXI RANK, MAYIXHALE STREET, LEFT IN LOUIS FOURIE ROAD, LEFT INTO LINK ROAD ONTO THE N2 OFF-RAMP, VIA GEORGE AIRPORT (MR347), JOIN TR101 TO BLANCO AND PROCEED WITH N9 VIA UNIONALE, VIA ABERDEEN VIA GRAAF -REINETTE TURN RIGHT TO CRADOCK VIA TARKASTAD VIA QUEENSTOWN, COFIMVABA TO ENGCOBO AND RETURN WITH THE SAME ROUTE. U4 MOSSEL BAY - LADY FRERE

FROM MOSSEL BAY LONG DISTANCE TAXI RANK VIA N2, VIA GEORGE VIA UNIONDALE VIA WILLOWMORE VIA ABERDEEN VIA GRAAF REINETTE VIA CRADOCK VIA TARKASTAD VIA QUEENSTOWN TO LADY FRERE TAXI RANK AND RETURN ALONG THE SAME ROUTE. U9 MOSSEL BAY - NOUPOORT

FROM MOSSEL BAY LONG DISTANCE TAXI RANK VIA N2, GEORGE VIA UNIONDALE VIA WILLOWMORE VIA GRAAFF - REINET VIA MIDDELBURG TO NOUPOORT TAXI RANK AND RETURN ALONG THE SAME ROUTE.

T62 MOSSEL BAY - KHAYELITSHA SITE C LONG DISTANCE

FROM MOSSEL BAY TAXI RANK VIA N2 VIA RIVERSDALE VIA SWELLENDAM VIA HEIDELBERG VIA RIVIERSONDEREND VIA CALEDON VIA GRABOUW VIA SOMERSET WEST TO KHAYELITSHA LONG DISTANCE TAXI RANK (KUWAIT) AND RETURN. W86 MOSSEL BAY - KAHYELITSHA

FROM MOSSEL BAY VIA RIVERSDALE VIA HEIDELBERG, VIA SWELLENDAM TURN RIGHT TO ROBERTSON, VIA WORCESTER TURN LEFT TO N1 PAARL, VIA KRAAIFONTEIN, TURN LEFT TO R300 AND TURN LEFT TO N2, TO KHAYELITSHA AND RETURN. U11 MOSSEL BAY - KNYSNA

FROM MOSSEL BAY LONG DISTANCE TAXI RANK VIA GROOT BRAKRIVIER VIA GEORGE VIA WILDERNESS VIA SEDGEFIELD TO KNYSNA TAXI RANK AND RETURN ALONG THE SAME ROUTE.

X43 MOSSEL BAY - THEMBALETHU

FROM MOSSEL BAY LONG DISTANCE TAXI RANK, RIGHT IN POWRIE STREET, RIGHT IN MONTAQUE STREET, RIGHT IN CHURCH STREET, LEFT IN GEORGE ROAD, RIGHT IN LOUIS FOURIE ROAD, LEFT IN LINK ROAD, RIGHT ONTO THE N2 TO THEMBALETHU TAXI RANK AND RETURN ON THE SAME ROUTE. X55 MOSSEL BAY - BEAUFORT WEST

X00 MOODEL DAT - DEAD

FROM MOSSEL BAY TAXI RANK TURN RIGHT IN LOUIS FOURIE ROAD, JOIN THE R328 VIA BRANDWACHT VIA RUITER BOS VIA OUDTSHOORN, VIA DYSSEL DORP VIA DE RUST TO BEAUFORT WEST AND RETURN BACK ALONG THE SAME ROUTE. W84 MOSSEL BAY - PORT ELIZABETH (NORWICH RANK)

FROM MOSSEL BAY TAXI RANK JOIN N2 VIA GEORGE SMALL TOWNS AND VILLAGE / FARMS VIA WILDERNESS VIA SEDGEFIELD VIA KNYSNA VIA PLETTENBERG BAY VIA TSITSIKAMA VIA HUMANSDORP TO PORT ELIZABETH (NORWICH RANK) AND RETURN.

OP.8422844. (2) BOSO MZUKISI M ID NO 7311155331089. (3) DISTRICT: WYNBERG. POSTAL ADDRESS: 31883 CHASTETREE COURT, DELFT SOUTH, 7100. (4) ADDITIONAL AUTHORITY, PERMIT NO. 1812983/3 FROM BOSO MZUKISI M (15 X PASSENGERS, DISTRICT: WYNBERG). (5) 1 X 15 PASSENGERS. (6) THE CONVEYANCE OF TAXI PASSENGERS. (7) AUTHORITY:

Permit No. 1812983/3 420 LANGA - KHAYELITSHA

FROM TAXI RANK IN LANGA, RIGHT INTO WASHINGTON ROAD, RIGHT INTO VANGUARD DRIVE, LEFT INTO SETTLERS WAY FREE WAY, LEFT INTO BORCHARDS QUARRY ROAD, LEFT INTO NY108, LEFT INTO LANSDOWNE ROAD TO TAXI RANK AT KHAYELITSHA AND RETURN ALONG THE SAME ROUTE. ADDITIONAL AUTHORITY

MINIBUS TAXI SERVICE

H4 LANGA - KING WILLIAMSTOWN

FROM TAXI RANK LANGA, ALONG WASHINGTON STREET, TURN LEFT ONTO VANGAURD DRIVE, GOODWOOD, N7, TURN LEFT ONTO N1, ALONG N1 TO BEAUFORT WEST, RIGHT ONTO R61, ALONG R61 TO ABERDEEN, LEFT ONTO R57 TO GRAAFF-REINET, RIGHT ONTO R63 TO KEISKAMMAHOEK, PROCEED ALONG R352 TO TANDALA, LEFT ONTO N2 TO KING WILLIAMSTOWN, RIGHT INTO WELLINGTON STREET TO TAXI RANK IN KING WILLIAMSTOWN AND RETURN ALONG THE SAME ROUTE. A94 LANGA - NYANGA

FROM TAXI RANK IN LANGA, INTO WASHINGTON ROAD, RIGHT INTO VANGUARD DRIVE, LEFT ONTO N2, LEFT ONTO MODDERDAM ROAD, RIGHT INTO NY1, LEFT INTO NY3A, NY3A BECOMES KOORNHOF ROAD, LEFT INTO EMMS DRIVE TO TAXI RANK AT NYANGA AND RETURN ALONG THE SAME ROUTE. J14 LANGA - NYANGA

FROM TAXI RANK IN WASHINGTON STREET, LANGA, TURN LEFT TO WASHINGTON ROAD, JOIN THE CIRCLE GO STRAIGHT TO THE TRAFFIC LIGHTS AND TURN RIGHT TO VANGUARD DRIVE, CROSS THE TRAFFIC LIGHTS AND TURN LEFT TO JOINT N2, TURN LEFT TO MODDERDAM ROAD REACH THE TRAFFIC LIGHTS, TURN RIGHT TO VALHALLA DRIVE, DRIVE OVER THE BRIDGE AND JOIN NY1. GO ALONG NY1 AND REACH THE FIRST ROBOTS, FROM THE ROBOTS TURN LEFT TO NY108 AND TURN RIGHT TO NY6 AND TURN LEFT TO NY5 AND TURN RIGHT TO NY78, TURN LEFT TO THE ROBOTS THEN TO TERMINUS ROAD, TURN RIGHT TO EMMS DRIVE TURN TURN LEFT TO THE NYANGA TAXI RANK AND RETURN. D90 LANGA - NYANGA

D30 LANGA - NI

FROM TAXI RANK AT WASHINGTON STREET LANGA, INTO WASHINGTON STREET, RIGHT INTO VANGUARD DRIVE, LEFT ONTO N2, ALONG N2, LEFT INTO MODDERDAM ROAD, RIGHT INTO VALHALLA DRIVE, INTO NY1, ALONG NY1, LEFT INTO NY3A, INTO KORNHOFF ROAD, LEFT INTO EMMS DRIVE, RIGHT INTO NYANGA TAXI RANK. F19 LANGA - GUGULETU

FROM TAXI RANK IN WASHINGTON STREET LANGA, LEFT INTO WASHINGTON STREET, RIGHT INTO VANGUARD DRIVE, LEFT ONTO N2, ALONG N2, LEFT INTO MODDERDAM ROAD, RIGHT INTO VALHALLA DRIVE, INTO NY1, LEFT INTO NY3A, INTO KOORNHOF ROAD, LEFT INTO EMMS DRIVE TO TAXI RANK IN NYANGA AND RETURN ALONG THE SAME ROUTE.

E4 LANGA - HARARE

FROM TAXI RANK IN WASHINGTON STREET LANGA, INTO WASHINGTON STREET, RIGHT INTO VANGUARD DRIVE, LEFT ONTO N2, ALONG N2, RIGHT INTO BORCHARDS QUARRY ROAD, LEFT INTO KLIPFONTEIN ROAD, INTO MAHOVE DRIVE, LEFT INTO LANSDOWNE ROAD, RIGHT INTO SWARTKLIP ROAD, LEFT INTO PAMA ROAD, RIGHT INTO MAKABENI ROAD, RIGHT INTO NCWADI CRESENT, LEFT INTO SPINE ROAD, LEFT INTO LWANDLE ROAD, RIGHT INTO MONDISI ROAD, TURN AROUND IN MONDISI ROAD, INTO LWANDLE ROAD, RIGHT INTO HLONELA STREET, RIGHT INTO FUNZA STREET, LEFT INTO NCUMO ROAD, LEFT INTO BUKWAYO ROAD HARARI AND RETURN ALONG THE SAME ROUTE. E5 LANGA - MAKHASA

FROM TAXI RANK IN WASHINGTON STREET LANGA, INTO WASHINGTON STREET, RIGHT INTO VANGUARD DRIVE, LEFT ONTO N2, ALONG N2, LEFT INTO OFF-RAMP TO MEW WAY, ALONG MEW WAY, INTO SWARTKLIP ROAD, LEFT INTO PAMA ROAD, LEFT INTO LANSDOWNE ROAD, ALONG LANSDOWNE ROAD, RIGHT INTO HLIKA ROAD, LEFT INTO SISULU ROAD MAKHASA AND RETURN ALONG THE SAME ROUTE. J64 LANGA - DELFT

FROM LANGA TO WASHINGTON, TURN RIGHT TO VANGUARD DRIVE, OVER THE TRAFFIC LIGHT AND TURN LEFT TO JOIN SETTLERS WAY, TURN LEFT TO BORCHARDS QUARRY, TURN RIGHT ALONG BORCHARDS QUARRY DRIVE AND TURN LEFT TO KLIPFONTEIN ROAD TO LANSDOWNE ROAD AND TURN LEFT TO SYMPHONY WAY DRIVE OVER THE BRIDGE JOIN DELFT MAIN ROAD TO THE RANK AND RETURN THE SAME ROUTE. 129 LANGA - JOHANNESBURG

FROM LANGA TAXI RANK, LEFT INTO VANGUARD DRIVE, LEFT ONTO N1, LAINGSBURG, LEEU-GAMKA, BEAUFORT WEST, THREE SISTERS, TURN LEFT ONTO N12, VICTORIA WEST, BRITSTOWN, HOPETOWN, KIMBERLEY, WARRENTON, BLOEMHOF, WOLMARANSSTAD, KLERKSDORP, POTCHEFSTROOM, PROCEED STRAIGHT ONTO THE R29, LEFT INTO SMITH STREET, JOHANNESBURG, TURN RIGHT INTO WANDERERS STREET, JOHANNESBURG TO PARK CITY TAXI RANK AND RETURN.

L64 LANGA - UMTATA

FROM TAXI RANK IN LANGA ALONG WASHINGTON STREET, LEFT INTO VANGUARD DRIVE, LEFT ONTO OFF - RAMP ONTO N1 TOWARDS PAARL, ALONG N1 TO BEAUFORT WEST IN DONKIN STREET, RIGHT INTO VOORTEKKER ROAD ONTO R61 ALONG R61 TO ABERDEEN, LEFT ONTO R57 TO GRAAFF REINET, THEN ALONG R61 TO CRADOCK ALONG R61 TO QUEENSTOWN ALONG R61 THROUGH ST MARKS LEFT INTO MAHALA ROAD INTO COFIMVABA STREET, RIGHT TURN TO TSOMO, NQAMAKWE RIGHT ONTO N2, BUTTERWORTH THROUGH ITDUTYWA TO UMTATA TAXI RANK AND RETURN. C49 LANGA - UMTATA

FROM TAXI RANK IN LANGA, RIGHT INTO WASHINGTON STREET, LEFT INTO VANGUARD DRIVE, LEFT ONTO OFF-RAMP ONTO N1 TOWARD PAARL, ALONG N1 TO BEAUFORT WEST, IN DONKIN STREET, RIGHT INTO VOORTEKKER STREET, INTO R61, ALONG R61 TO ABERDEEN, LEFT ONTO R57 TO GRAAFF REINET, THEN ALONG THE R61 TO CRADOCK, ALONG R61 TO QUEENSTOWN, ALONG R61 THROUGH ST MARKS, LEFT INTO MAHALA ROAD, INTO COFIMVABA STREET, INTO R61 TO UMTATA, LEFT INTO MADELA STREET TO TAXI RANK IN UMTATA AND RETURN ALONG THE SAME ROUTE. C50 LANGA - EAST LONDON

FROM TAXI RANK IN LANGA, RIGHT INTO WASHINGTON STREET, RIGHT INTO VANGUARD DRIVE, LEFT ONTO N2, ALONG N2 TO PORT ELIZABETH, LEFT INTO COMMERCIAL STREET, INTO MATI STREET, RIGHT INTO NTSHENGISA STREET, LEFT INTO NJOLI STREET, INTO TAXI RANK IN NJOLI STREET, BACK INTO N2, ALONG N2 UNTIL M4 TURN-OFF PAST BERLIN, LEFT ONTO M4, INTO MDANTSANE ACCESS, LEFT INTO WOOLWASH STREET, RIGHT ONTO M4 MAIN ROAD WHICH BECOMES AMALINDA STREET, RIGHT INTO M1 WHICH BECOMES OXFORD STREET, ALONG OXFORD STREET TO TAXI RANK IN EAST LONDON AND RETURN ALONG THE SAME ROUTE. D19 LANGA - QUEENSTOWN

FROM TAXI RANK IN LANGA, RIGHT INTO WASHINGTON STREET, LEFT INTO VANGUARD DRIVE, LEFT ONTO OFF-RAMP ONTO N1 TOWARDS PAARL, ALONG N1 TO BEAUFORT WEST, IN DONKIN STREET, RIGHT INTO VOORTEKKER STREET, INTO R61, ALONG R61 TO ABERDEEN, LEFT ONTO R57 TO GRAAFF REINET, THEN ALONG THE R61 TO CRADOCK, ALONG R61 TO QUEENSTOWN, RIGHT INTO ROBERTSON ROAD, RIGHT INTO CALDER STREET TO TAXI RANK IN QUEENSTOWN AND RETURN ALONG THE SAME ROUTE. V1 SOMERSET - STELLENBOSCH

FROM SOMERSET WEST PUBLIC TRANSPORT INTERCHANGE SITUATED OFF CHURCH STREET, RIGHT CHURCH STREET, RIGHT ANDRIES PRETRIUS STREET PROCEED STRAIGHT ALONG ANDRIES PRETORIUS STREET WHICH BECOMES UPPER ORANGE STREET, LEFT INTO OCEAN VIEW ROAD WHICH BECOMES MAIN ROAD, LEFT INTO BROADWAY BOULEVARD (R44) PROCEED STRAIGHT ALONG R44 LEFT INTO ADAM TAS ROAD, LEFT INTO PARKING AREA (EAST) AT STELLENBOSCH RAILWAY STATION AND RETURN ALONG THE SAME ROUTE. SUBJECT TO THE FOLLOWING CONDITIONS: PASSENGERS CAN ONLY DISEMBARK WITH THE FORWARD JOURNEY UNTIL STELLENBOSCH RAILWAY STATION. NO PASSENGERS TO EMBARK OR DISEMBARK ON THE R44 WITH THE RETURN JOURNEY UNTIL SOMERSET WEST PUBLIC TRANSPORT INTERCHANGE.

V2 WALLACEDENE - STELLENBOSCH

FROM WALLACEDENE TRANSPORT INTERCHANGE SITUATED IN BHUNGA STREET, LEFT INTO BHUNGA STREET, LEFT INTO LA BOHEME STREET, LEFT INTO BOTFONTEIN ROAD, PROCEED STRAIGHT ALONG BOTFONTEIN ROAD, RIGHT INTO BOTTELARY ROAD, RIGHT ONTO THE R304, STRAIGHT ON UNTIL BIRD STREET, RIGHT INTO BELL STREET TO DU TOIT RAILWAY STATION AND RETURN ALONG THE SAME ROUTE. SUBJECT TO THE FOLLOWING CONDITIONS: PASSENGERS CAN ONLY DISEMBARK WITH THE FORWARD JOURNEY UNTIL DU TOIT RAILWAY STATION. NO PASSENGERS TO EMBARK OR DISEMBARK WITH THE RETURN JOURNEY UNTIL WALLACEDENE TRANSPORT INTERCHANGE, IS REACHED. I58 MOSSELBAY - GEORGE

FROM MARLIN STREET LEFT INTO BILL JEFFREY AVENUE RIGHT LOUIS FOURIE ROAD RIGHT ONTO N2 PROCEED TO KLEIN BRAKRIVER PROCEED TO GROOT BRAKRIVER PROCEED TO BLANCO TO GEORGE TO PACALTSDORP AND ALONG THE SAME ROUTE TO MOSSEL BAY.

OP.8422845. (2) FULLARD ELRICH DIVINERIO ED ID NO 9208225146083. (3) DISTRICT: WORCESTER. POSTAL ADDRESS: 15 PARK STREET, TOUWSRIVER, TOUWSRIVER, 6875. (4) NEW APPLICATION. (5) 1 X 13 PASSENGERS. (6) THE CONVEYANCE OF OTHER. (7) AUTHORITY: STAFF SERVICE

THE CONVEYANCE OF EMPLOYEES/STAFF FROM THEIR PLACES OF RESIDENCE SITUATED IN TOUWS RIVER TO THEIR PLACES OF EMPLOYMENT AT WOCESTER AND RETURN ALONG

THE SAME ROUTE. TIMETABLE MORNINGS: 06H00-08H00 AFTERNOONS; 12H00-16H00 CHARTER SERVICE FROM HOLDER'S PLACE OF BUSINESS SITUATED AT 15 PARK STREET TOUWS RIVER TO POINTS WITHIN THE REPUBLIC OF SOUTH AFRICA AND RETURN ALONG THE SAME ROUTE. OP.8422859. (2) NGQISHA NASIPHI N ID NO 8711140566088. (3) DISTRICT: WYNBERG. POSTAL ADDRESS: C 1124B VALA STREET, SITE C, KHAYELITSHA, 7784. (4) NEW APPLICATION. (5) 1 X 15 PASSENGERS. (6) THE CONVEYANCE OF OTHER. (7) AUTHORITY: SCHOLAR SERVICE THE CONVEYANCE OF LEARNERS FROM THEIR PLACE OF RESIDENCES SITUATED IN KHAYELITSHA TO THEIR RESPECTIVE SCHOOLS NAMELY NORMA ROAD PRIMARY SCHOOL. CHAMELEON JUNIOR SCHOOL AND HAZENDAL PRIMARY SCHOOL AND RETURN ALONG THE SAME ROUTE. TIME TABLE MORNINGS: 06H00-08H00 AFTERNOONS: 12H00-16H00 CHARTER SERVICE FROM HOLDER'S PLACE OF BUSINESS SITUATED AT C 1124B VALA STREET, SITE C KHAYELITSHA TO POINTS WITHIN THE REPUBLIC OF SOUTH AFRICA AND RETURN ALONG THE SAME ROUTE. OP.8422861. (2) MTSOLONGO NOMAWABO N ID NO 7204041828089. (3) DISTRICT: WYNBERG. POSTAL ADDRESS: 15610 MABELENI CLOSE, BROWNS FARM, PHILLIPI, 7785. (4) NEW APPLICATION. (5) 1 X 15 PASSENGERS. (6) THE CONVEYANCE OF OTHER. (7) AUTHORITY: SCHOLAR SERVICE THE CONVEYANCE OF LEARNERS FROM THEIR PLACE OF RESIDENCES SITUATED IN PHILIPPI TO THEIR RESPECTIVE SCHOOLS NAMELY ATHWOOD PRIMARY SCHOOL AND RETURN ALONG THE SAME ROUTE. TIME TABLE MORNINGS: 06H00-08H00 AFTERNOONS: 12H00-16H00 CHARTER SERVICE FROM HOLDER'S PLACE OF BUSINESS SITUATED AT 15610 MABELENI CLOSE BROWN'S FARM, PHILIPPI TO POINTS WITHIN THE REPUBLIC OF SOUTH AFRICA AND RETURN ALONG THE SAME ROUTE. OP.8422878. (2) FEZILE GQOTSHA ID NO 7812205687081. (3) DISTRICT: MOSSELBAAI. POSTAL ADDRESS: 6 MYEZO STREET, KWANOQABA, MOSSEL ABY, 6501. (4) NEW APPLICATION. (5) 1 X 15 PASSENGERS. (6) THE CONVEYANCE OF TAXI PASSENGERS. (7) AUTHORITY: LONG DISTANCE SERVICES **075 MOSSEL BAY - LUSIKISIKI** FROM MOSSEL BAY TAXI RANK VIA N2 VIA GEORGE VIA KNYSNA VIA PLETTENBERG BAY VIA HUMANSDORP VIA PORT ELIZABETH VIA KING WILLIAMS TOWN VIA UMTATA TO LUSIKISIKI LONG DISTANCE RANK AND RETURN ALONG THE SAME ROUTE. OP.8422892. (2) ISHEMUNYORO FRANCIS F F ID NO FN291786. (3) DISTRICT: CAPE TOWN. POSTAL ADDRESS: 82 KLOOF ROAD, BAKOVEN, SEA POINT, 8005. (4) NEW APPLICATION. (5) 1 X 6 PASSENGERS. (6) THE CONVEYANCE OF OTHER. (7) AUTHORITY: CHARTER SERVICE FROM HOLDER'S PLACE OF BUSINESS SITUATED AT 82 KLOOF ROAD, SEA POINT BAKOVEN TO POINTS WITHIN THE REPUBLIC OF SOUTH AFRICA AND RETURN ALONG THE

SAME ROUTE.

OP.8422893. (2) RAWE THEMBANI CHRISTOPHER CT ID NO 6011185850089. (3) DISTRICT: KUILSRIVIER. POSTAL ADDRESS: 161 CAMDEBOO STREET, LEIDEN, DELFT, 7100. (4) NEW APPLICATION. (5) 1 X 16 PASSENGERS. (6) THE CONVEYANCE OF OTHER. (7) AUTHORITY: SCHOLAR SERVICE THE CONVEYANCE OF LEARNERS FROM THEIR PLACE OF RESIDENCES SITUATED IN MFULENI, DELFT AND ATHLONE TO THEIR RESPECTIVE SCHOOLS NAMELY HAZENDAL PRIMARY, THORNTON ROAD PRIMARY, KEWTOWN PRIMARY SCHOOLS AND RETURN ALONG THE SAME ROUTE. TIME TABLE MORNINGS: 06H30-08H00 AFTERNOONS: 14H30-17H00 CHARTER SERVICE FROM HOLDER'S PLACE OF BUSINESS SITUATED AT 161 CAMDEBOO ROAD LEIDEN, DELFT TO POINTS WITHIN THE REPUBLIC OF SOUTH AFRICA AND RETURN ALONG THE SAME ROUTE. OP.8422895. (2) BRANDT SHIREEN S S ID NO 7211280646080. (3) DISTRICT: BELLVILLE. POSTAL ADDRESS: 4 ROSA STREET, ZONNEDAL, KRAAIFONTEIN, 7560 C/O DENVER/LUCY APOLLIS BLUEGUM STREET 10, KUILSRIVIER, 7580. (4) NEW APPLICATION. (5) 1 X 22 PASSENGERS. (6) THE CONVEYANCE OF OTHER. (7) AUTHORITY: CHARTER SERVICE FROM HOLDER'S PLACE OF BUSINESS SITUATED AT 4 ROSE STREET ZONNEDAL KRAAIFONTEIN TO POINTS WITHIN THE REPUBLIC OF SOUTH AFRICA AND RETURN ALONG THE SAME ROUTE. OP.8422898. (2) JACKSON NEIL ADIN ID NO 7509105094083. (3) DISTRICT: CAPE TOWN. POSTAL ADDRESS: PO BOX 51067, WEST BEACH, WEST BEACH, 7449. (4) NEW APPLICATION. (5) 1 X 13 PASSENGERS. (6) THE CONVEYANCE OF OTHER. (7) AUTHORITY: SCHOLAR SERVICE THE CONVEYANCE OF LEARNERS FROM THEIR PLACE OF RESIDENCES SITUATED IN PARKLANDS, SUNNINGDALE AND WEST BEACH TO THEIR RESPECTIVE SCHOOLS NAMELY ELKANAH HOUSE BLOUBERG PREPARATORY AND RETURN ALONG THE SAME ROUTE. TIME TABLE MORNINGS: 06H15-08H00 AFTERNOONS: 12H00-17H00 OP.8422903. (2) MATTHY'S AUDEY RANDALL AR ID NO 7802075090086. (3) DISTRICT: STRAND. POSTAL ADDRESS: 107 ANNIKE CLOSE, SERCO PARK, STRAND, 7140. (4) NEW APPLICATION. (5) 1 X 15 PASSENGERS. (6) THE CONVEYANCE OF OTHER. (7) AUTHORITY: SCHOLAR SERVICE THE CONVEYANCE OF LEARNERS FROM THEIR PLACE OF RESIDENCES SITUATED IN SERCO PARK STRAND, BROADLANDS PARK, SIR LOWRY'S PASS, SOMERSET WEST AND LWANDLE TO THEIR RESPECTIVE SCHOOLS NAMELY DANIE ACKERMANN PRIMARY AND TEMPERANCE TOWN PRIMARY SCHOOLS AND RETURN ALONG THE SAME ROUTE. TIME TABLE MORNINGS: 06H00-08H00 AFTERNOONS: 12H00-16H00 CHARTER SERVICE FROM HOLDER'S PLACE OF BUSINESS SITUATED AT 107FROM HOLDER'S PLACE OF BUSINESS SITUATED AT D 3111 LWENI STREET, KHAYELITSHA TO POINTS WITHIN THE REPUBLIC OF SOUTH AFRICA AND RETURN ALONG THE SAME ROUTE. ANNIKE CLOSE SERCO PARK, STRAND TO POINTS WITHIN THE REPUBLIC OF SOUTH AFRICA AND RETURN ALONG THE SAME ROUTE. OP.8422914. (2) CLAIM VICTORY TOURS ID NO 199903718923. (3) DISTRICT: BELLVILLE. POSTAL

ADDRESS: 50 ZINNIA ROAD, RIDGEWORTH, BELLVILLE, 7530. (4) NEW APPLICATION. (5) 1 X 4 PASSENGERS. (6) THE CONVEYANCE OF OTHER. (7) AUTHORITY: CHARTER SERVICE FROM HOLDER'S PLACE OF BUSINESS SITUATED AT 50 ZINNIA STREET RIDGEWORTH, BELLVILLE TO POINTS WITHIN THE REPUBLIC OF SOUTH AFRICA AND RETURN ALONG THE SAME ROUTE. OP.8422915. (2) CLAIM VICTORY TOURS ID NO 199903718923. (3) DISTRICT: BELLVILLE. POSTAL ADDRESS: 50 ZINNIA ROAD, RIDGEWORTH, BELLVILLE, 7530. (4) NEW APPLICATION. (5) 1 X 5 PASSENGERS. (6) THE CONVEYANCE OF OTHER. (7) AUTHORITY: CHARTER SERVICE FROM HOLDER'S PLACE OF BUSINESS SITUATED AT 50 ZINNIA STREET RIDGEWORTH, BELLVILLE TO POINTS WITHIN THE REPUBLIC OF SOUTH AFRICA AND RETURN ALONG THE SAME ROUTE. OP.8422916. (2) PHINDIWE GANA PG ID NO 7502281353084. (3) DISTRICT: WYNBERG. POSTAL ADDRESS: R612, SITE B, KHAYELITSHA, 7784. (4) NEW APPLICATION. (5) 1 X 16 PASSENGERS. (6) THE CONVEYANCE OF OTHER. (7) AUTHORITY: CHARTER SERVICE FROM HOLDER'S PLACE OF BUSINESS SITUATED AT R 612 SITE B, KHAYELITSHA TO POINTS WITHIN THE REPUBLIC OF SOUTH AFRICA AND RETURN ALONG THE SAME ROUTE. OP.8422919. (2) MADODA GOODMAN GWENCE MGG ID NO 8801175883084. (3) DISTRICT: CAPE TOWN. POSTAL ADDRESS: 114 INGWE STREET, DUNOON, MILNERTON, 7441. (4) NEW APPLICATION. (5) 1 X 8 PASSENGERS. (6) THE CONVEYANCE OF OTHER. (7) AUTHORITY: CHARTER SERVICE FROM HOLDER'S PLACE OF BUSINESS SITUATED AT INGWE STREET, DUNOON, MILNERTON TO POINTS WITHIN THE REPUBLIC OF SOUTH AFRICA AND RETURN ALONG THE SAME ROUTE. OP.8422920. (2) HABE SIYABULELA S S ID NO 8309165649085. (3) DISTRICT: KUILSRIVIER. POSTAL ADDRESS: K1257 MGXEKENI STREET, NYANGA, NYANGA, 7750. (4) NEW APPLICATION. (5) 1 X 15 PASSENGERS. (6) THE CONVEYANCE OF OTHER. (7) AUTHORITY: CHARTER SERVICE FROM HOLDER'S PLACE OF BUSINESS SITUATED AT 4297 STEMELA STREET, EXT 5, MFULENI TO POINTS WITHIN THE REPUBLIC OF SOUTH AFRICA AND RETURN ALONG THE SAME ROUTE. OP.8422922. (2) KUTU LABO L ID NO 9005275889087. (3) DISTRICT: KUILSRIVIER. POSTAL ADDRESS: 30007 SUMAC STREET, SURBURBAN, DELFT, 7100. (4) NEW APPLICATION. (5) 1 X 8 PASSENGERS. (6) THE CONVEYANCE OF OTHER. (7) AUTHORITY: CHARTER SERVICE FROM HOLDER'S PLACE OF BUSINESS SITUATED AT 16 HAWTHON STREET, DELFT SOUTH, 7100 TO POINTS WITHIN THE REPUBLIC OF SOUTH AFRICA AND RETURN ALONG THE SAME ROUTE. OP.8422925. (2) MASHIQA VUYOKAZI V V ID NO 8110190879089. (3) DISTRICT: CAPE TOWN. POSTAL ADDRESS: UNIT C4 CARLTON MEWS, DARTFORD ROAD, PARKLANDS, 7441. (4) NEW APPLICATION. (5) 1 X 16 PASSENGERS. (6) THE CONVEYANCE OF OTHER. (7) AUTHORITY: CHARTER SERVICE FROM HOLDER'S PLACE OF BUSINESS SITUATED AT 6 RHEMUS STREET. PHOENIX. MILNERTON TO POINTS WITHIN THE REPUBLIC OF SOUTH AFRICA AND RETURN ALONG THE SAME ROUTE. SCHOLAR SERVICE THE CONVEYANCE OF LEARNERS FROM THEIR PLACE OF RESIDENCES SITUATED IN PARKLANDS, DUNOON, MILNERTON, BROOKLYN AND SUMMERGREENS TO THEIR RESPECTIVE SCHOOLS NAMELY WOODBRIDGE PRIMARY SCHOOL, TYGERHOF PRIMARY SCHOOL AND BOSMAN HIGH SHOOL AND RETURN ALONG THE SAME ROUTE. TIME TABLE

 MORNINGS:
 06H00 - 08H00

 AFTERNOONS:
 12H00 - 16H00

OP.8422930. (2) SINTO MZUPHELA M ID NO 8306036160086. (3) DISTRICT: PIKETBERG. POSTAL ADDRESS: 09 PACKHAM STREET, PIKETBERG, PIKETBERG, 7320. (4) NEW APPLICATION. (5) 1 X 16 PASSENGERS.

(6) THE CONVEYANCE OF OTHER. (7) AUTHORITY: CHARTER SERVICE FROM PLACE OF BUSSINESS SITUATED AT PIKETBERG TO POINTS WITHIN THE WESTERN CAPE AND RETURN. SCHOLAR SERVICE TRANSPORTATION OF LEARNERS FROM THEIR RESIDENCE IN PIKETBERG, AND DURBANVILLE/FISANTEKRAAL TO THEIR SCHOOL WAUMBE-YOUTH DEVELOPEMENT CENTRE AND RETURN . TIMETABLE: MORNING: 07:00 - 08:00 AFTERNOON: 14:00 - 15:30 OP.8422936. (2) ARON MOSES M M ID NO 6604215443261. (3) DISTRICT: CAPE TOWN. POSTAL ADDRESS: ROOM 4, 3 NELSON STREET, OBSERVATORY, 8000 C/O MENZI MHLATI 3 CARLIE CRESCENT, HUNTERS RETEAT, KUILSRIVER, 7580. (4) NEW APPLICATION. (5) 1 X 15 PASSENGERS. (6) THE CONVEYANCE OF OTHER. (7) AUTHORITY: CHARTER SERVICE FROM HOLDER'S PLACE OF BUSINESS SITUATED AT ROOM 4, 3 NELSON STREET, OBSEVATORY TO POINTS WITHIN THE REPUBLIC OF SOUTH AFRICA AND RETURN ALONG THE SAME ROUTE. OP.8422939. (2) MARWANQANA KHOLISWA K ID NO 7003031177089. (3) DISTRICT: WYNBERG. POSTAL ADDRESS: P 486 NGCACU STREET, SITE B, KHAYELITSHA, 7754 C/O MENZI MHLATI 3 CARLIE CRESCENT, HUNTERS RETEAT, KUILSRIVER, 7580. (4) NEW APPLICATION. (5) 1 X 15 PASSENGERS. (6) THE CONVEYANCE OF OTHER. (7) AUTHORITY: CHARTER SERVICE FROM HOLDER'S PLACE OF BUSINESS SITUATED AT P488 NGCACU STREET, SITE B TO POINTS WITHIN THE REPUBLIC OF SOUTH AFRICA AND RETURN ALONG THE SAME ROUTE. OP.8422943. (2) SAULE THOBILE T ID NO 7506025973081. (3) DISTRICT: MOSSELBAAI. POSTAL ADDRESS: 06 MANTINGANE STREET, JOE SLOVO, MOSSEL BAY, 6501. (4) NEW APPLICATION. (5) 1 X 8 PASSENGERS. (6) THE CONVEYANCE OF TAXI PASSENGERS. (7) AUTHORITY: N2.MOSSELBAY - UMTATA FROM MOSSELBAY TAXI RANK MAYIXHALE STREET, KWANONQABA RANK, LEFT IN LOUIS FOURIE ROAD, LEFT IN LINK ROAD ON N2 OFFRAMP, VIA GEORGE AIRPORT (MR347), JOIN TR101 TO BLANCO AND PROCEED WITH N9, UNIONDALE, WILLOWMORE, ABERDEEN, GRAAF-REINETTE, TURN RIGHT TO CRADOCK, TARKASTAD, QUEENSTOWN, COFIMVABA, ENGCOBO. UMTATA AND RETURN SUBJECT TO THE CONDITION THAT NO PASSENGERS ARE TO BE PICKED UP AFTER LEAVING MOSSELBAY AND ON THE RETURN JOURNEY THAT NO PASSENGERS TO BE SET DOWN BEFORE REACHING MOSSELBAY. N1.MOSSELBAY - STERKSPRUIT FROM MOSSELBAY TAXI RANK MAYIXHALE STREET, KWANONQABA RANK, LEFT IN LOUIS FOURIE ROAD, LEFT IN LINK ROAD ON N2 OFFRAMP, GEORGE AIRPORT (MR347), JOIN TR101 TO BLANCO AND PROCEED WITH N9, UNIONDALE, WILLOWMORE, ABERDEEN, GRAAF-REINETTE, MIDDELBURG, TURN LEFT JOIN R61, TO STEYNBURG, PROCEED STRAIGHT AND TURN LEFT, BURGERSDORP, ALIWAL NORTH, TURN LEFT, LADY GREY, TURN LEFT TO STERKSPRUIT AND RETURN, SUBJECT TO THE CONDITION THAT NO PASSENGERS ARE TO BE PICKED UP AFTER LEAVING MOSSELBAY AND ON THE RETURN JOURNEY THAT NO PASSENGERS ARE TO BE SET DOWN BEFORE REACHING MOSSELBAY. OP.8422955. (2) MINI REGIONALD DELIMDABA RD ID NO 6607145646085. (3) DISTRICT: WORCESTER. POSTAL ADDRESS: 70 KHEDAMA STREET, ZWELETHEMBA, WORCESTER, 6852. (4) NEW APPLICATION.

972 WORCESTER - WORCESTER

MINIBUS TAXI SERVICE

(5) 1 X 16 PASSENGERS. (6) THE CONVEYANCE OF OTHER. (7) AUTHORITY:

FROM TAXI RANK AT MUNNIKENJIN CENTRE WORCESTER TO BLOCHS INTO DURBAN STREET TO OK BAZAARS INTO MAIN STREET INTO GREY STREET LEFT INTO ALLISTER ROAD STRAIGHT INTO WEST MINISTER STREET LEFT INTO EXCELSIOR ROAD RIGHT INTO FISCHER STREET RIGHT INTO MARK STREET RIGHT INTO DANIEL STREET LEFT INTO SPRINGVELD STREET LEFT NEETLING STREET LEFT INTO HUYSTEEN STREET RIGHT INTO VILJOEN STREET LEFT INTO HOOG STREET AND RETURN TO MUNNIKSENJIN CENTRE RETURN INTO DURBAN STREET DOWN INTO LE SEUER STREET RIGHT INTO SAMPSON STREET INTO VILLIERSDORP ROAD RIGHT INTO ALBATROS STREET LEFT INTO FISANT STREET RIGHT INTO ALBATROS STREET LEFT INTO VILLIERSDORP ROAD RIGHT INTO DURBAN STREET AND RETURN TO MUNNIKSENJIN CENTRE. 992 ZWELENTEMBA - WORCESTER

FROM TAXI RANK AT ZWELENTEMBA, INTO POLLET DRIVE, LEFT INTO HIGH STREET, LEFT INTO GREY STREET, RIGHT INTO RUSSELL STREET, LEFT INTO PORTER STREET, LEFT INTO DURBAN STREET, RIGHT INTO GREY STREET TO TAXI RANK AT MUNNIKS ENGINE CENTRE WORCESTER AND RETURN VIA DURBAN STREET, LEFT INTO VAN RIEBEECK STREET, RIGHT INTO HIGH STREET, RIGHT INTO POLLET DRIVE, LEFT INTO MAYINJANA AVENUE, RIGHT INTO NDZITSHE ROAD, RIGHT INTO FULANG STREET, RIGHT INTO MAKOALA ROAD, RIGHT INTO THEOHA AVENUE TO RANK AT ZWELENTEMBA. C39 WORCESTER - QUEENSTOWN

FROM TAXI RANK IN TULBAGH STREET WORCESTER, RIGHT INTO TULBAGH STREET, LEFT INTO BARING STREET, LEFT INTO KERK STREET, LEFT INTO RIEBEECK STREET, RIGHT ONTO N1, ALONG N1 TO BEAUFORT WEST, IN DONKIN STREET, RIGHT INTO VOORTEKKER STREET, INTO R61, ALONG R61 TO ABERDEEN, LEFT ONTO R57 TO GRAAFF REINET, INTO KOLLEGE STREET TO CHURCH STREET GRAAFF REINET, RIGHT TO CALEDON STREET, ALONG R57, THEN ALONG THE R61 TO CRADOCK, INTO MORTIMER STREET CRADOCK, ALONG R32 TO COOKHOUSE, BACK ALONG R32 TO CRADOCK, THEN ALONG R61 TO QUEENSTOWN, RIGHT INTO ROBERTSON ROAD, RIGHT INTO CALDERWOOD STREET TO TAXI RANK IN CALDERWOOD STREET QUEENSTOWN AND RETURN ALONG THE SAME ROUTE. C40 WORCESTER - COFFEE BAY

FROM TAXI RANK IN TULBAGH STREET WORCESTER, RIGHT INTO TULBAGH STREET, LEFT INTO BARING STREET, LEFT INTO KERK STREET, LEFT INTO RIEBEECK STREET, RIGHT ONTO N1, ALONG N1 TO BEAUFORT WEST, IN DONKIN STREET, RIGHT INTO VOORTEKKER STREET, INTO R61, ALONG R61 TO ABERDEEN, LEFT ONTO R57 TO GRAAFF REINET, INTO KOLLEGE STREET TO CHURCH STREET GRAAFF REINET, RIGHT TO CALEDON STREET, ALONG R57, THEN ALONG THE R61 TO CRADOCK, INTO MORTIMER STREET CRADOCK, ALONG R32 TO COOKHOUSE, BACK ALONG R32 TO CRADOCK, THEN ALONG R61 TO QUEENSTOWN, RIGHT INTO ROBERTSON ROAD, RIGHT INTO CALDERWOOD STREET TO TAXI RANK IN CALDERWOOD STREET QUEENSTOWN, RIGHT INTO CATHCART ROAD, ALONG R61 THROUGH COFIMVABA, ENCOBO, UMTATA TO COFFEE BAY AND RETURN ALONG THE SAME ROUTE.

C41 WORCESTER - CALA

FROM TAXI RANK IN TULBAGH STREET WORCESTER, RIGHT INTO TULBAGH STREET, LEFT INTO BARING STREET, LEFT INTO KERK STREET, LEFT INTO RIEBEECK STREET, RIGHT ONTO N1, ALONG N1 TO BEAUFORT WEST, IN DONKIN STREET, RIGHT INTO VOORTEKKER STREET, INTO R61, ALONG R61 TO GRAAFF REINETT, ALONG R63 TO DIMBAZA, ONTO N2 TO KING WILLIAM'S TOWN, ALONG R30 TO QUEENSTOWN, ALONG R393 TO CALA AND RETURN ALONG THE SAME ROUTE.

C42 WORCESTER - MOUNT FLETCHER

FROM TAXI RANK IN TULBAGH STREET WORCESTER, RIGHT INTO TULBAGH STREET, LEFT INTO BARING STREET, LEFT INTO KERK STREET, LEFT INTO RIEBEECK STREET, RIGHT ONTO N1, ALONG N1 TO HANOVER, RIGHT INTO R32 TO MIDDLEBURG, ALONG THE R56 TO MACLEAR, RIGHT ON R396 TO TSOLO, LEFT ONTO N2 TO HARDING, RETURN ONTO N2 TO KOKSTAD, ONTO R56 TO MOUNT FLETCHER AND RETURN ALONG THE SAME ROUTE. C43 WORCESTER - IDUTYWA

FROM TAXI RANK IN TULBAGH STREET WORCESTER, RIGHT INTO TULBAGH STREET, LEFT INTO BARING STREET, OVER KERK STREET, LEFT INTO HIGH STREET, RIGHT ONTO R60 THROUGH ROBERTSON AND ASHTON, RIGHT TO SWELLENDAM, LEFT ONTO N2, ALONG N2 TO COLCHESTER, RIGHT INTO R72 TO EAST LONDON, LEFT ONTO N2 TO IDUTYWA AND RETURN ALONG THE SAME ROUTE. C44 WORCESTER - DORDRECHT

FROM TAXI RANK IN TULBAGH STREET WORCESTER, RIGHT INTO TULBAGH STREET, LEFT INTO BARING STREET, LEFT INTO KERK STREET, LEFT INTO RIEBEECK STREET, RIGHT ONTO N1, ALONG N1 TO BEAUFORT WEST, IN DONKIN STREET, RIGHT INTO VOORTEKKER STREET, INTO R61, ALONG R61 TO ABERDEEN, LEFT ONTO R57 TO GRAAFF REINET, INTO KOLLEGE STREET TO CHURCH STREET GRAAFF REINET, RIGHT TO CALEDON STREET, ALONG R57, THEN ALONG THE R61 TO CRADOCK, INTO MORTIMER STREET CRADOCK, ALONG R32 TO COOKHOUSE, LEFT ONTO R61 THROUGH TARKASTAD, LEFT INTO CATHCART ROAD, LEFT TO DORDRECHT TO TAXI RANK AT DORDRECHT AND RETURN ALONG THE SAME ROUTE.

C45 WORCESTER - INDWE

FROM TAXI RANK IN TULBAGH STREET WORCESTER, RIGHT INTO TULBAGH STREET, LEFT INTO BARING STREET, LEFT INTO KERK STREET, LEFT INTO RIBBEECK STREET, RIGHT ONTO N1, ALONG N1 TO HANOVER, RIGHT INTO R32 TO MIDDELBURG, INTO R56 TO LADY FRERE, INTO R396 TO TAXI RANK IN INDWE AND RETURN ALONG THE SAME ROUTE.

C46 WORCESTER - KING WILLIAMSTOWN

FROM TAXI RANK IN TULBAGH STREET WORCESTER, RIGHT INTO TULBAGH STREET, LEFT INTO BARING STREET, OVER KERK STREET, LEFT INTO HIGH STREET, RIGHT ONTO R60 THROUGH ROBERTSON AND ASHTON, RIGHT TO SWELLENDAM, LEFT ONTO N2, ALONG N2 TO TAXI RANK IN KING WILLIAMSTOWN AND RETURN ALONG THE SAME ROUTE. C47 WORCESTER - BUTTERWORTH

FROM TAXI RANK IN TULBAGH STREET WORCESTER, RIGHT INTO TULBAGH STREET, LEFT INTO BARING STREET, LEFT INTO KERK STREET, LEFT INTO RIEBEECK STREET, RIGHT ONTO N1, ALONG N1 TO BEAUFORT WEST, IN DONKIN STREET, RIGHT INTO VOORTEKKER STREET, INTO R61, ALONG R61 TO ABERDEEN, LEFT ONTO R57 TO GRAAFF-REINET, ALONG R57 TO TAXI RANK IN WELLOW VALLEY STREET BUTTERWORTH AND RETURN ALONG THE SAME ROUTE.

C48 WORCESTER - STERKSPRUIT

FROM TAXI RANK IN TULBAGH STREET WORCESTER, RIGHT INTO TULBAGH STREET, LEFT INTO BARING STREET, LEFT INTO KERK STREET, LEFT INTO RIEBEECK STREET, RIGHT ONTO N1, ALONG N1 TO COLESBERG, RIGHT ONTO R58, ALONG R58 TO LADY GREY, INTO R605 TO TAXI RANK IN STERKSPRUIT AND RETURN ALONG THE SAME ROUTE. H65 RAWSONVILLE - SLANGHOEK

FROM RAWSONVILLE POST OFFICE INTO RIEBEECK STREET LEFT ONTO THE DR1398 ROUTE CROSS THE OLD N1 TO SLANGHOEK AND RETURN. H66 RAWSONVILLE - VOORSORG - LOUWSHOEK

FROM RAWSONVILLE POST OFFICE CROSS INTO RIEBEECK STREET ONTO THE R43 WORCESTER ROAD, RIGHT WITH DR1389 TO VOORSORG AND LOUWSHOEK AND RETURN. H67 RAWSONVILLE - GOUDINI

FROM RAWSONVILLE POST OFFICE CROSS INTO RIEBEECK STREET CROSS INTO OLD N1 TILL MAIN ROAD 298 GOUDINI AND RETURN. H68 RAWSONVILLE - WORCESTER

FROM RAWSONVILLE POST OFFICE INTO RIEBEECK STREET TO WORCESTER WITH R43 WHICH BECOMES DURBAN STREET RIGHT INTO GREY STREET TO TAXI RANK AT MUNNIKS ENGIN CENTRE, WORCESTER AND RETURN. R86 WORCESTER - BRANDWACHT

FROM TAXI RANK AT MUNNIK ENGIN CENTRE AT GREY STREET LEFT INTO HOOG STREET RIGHT INTO TRAPPER STREET TILL N1 INTERSECTION CROSS N1 TO BRANDWACHT TILL BRANDWACHT AND RETURN. R87 WORCESTER - BREERIVIER

FROM TAXI RANK AT MUNNIK ENGIN CENTRE AT GREY STREET LEFT INTO RUSSEL STREET RIGHT INTO NAPIER STREET LEFT INTO HOOG STREET RIGHT INTO TRAPPER STREET TILL N1 INTERSECTION LEFT ONTO N1 RIGHT ONTO R43 TO OLIFANTSBERG GOUDINI BOTHASHAL BREERIVER AND RETURN. R88 WORCESTER - DE WET

FROM TAXI RANK AT MUNNIK ENGIN CENTRE AT GREY STREET WORCESTER INTO

ADDERLEY STREET RIGHT INTO HOOG STREET LEFT INTO N1 TILL DE WET AND RETURN LEFT CROSS N1 TURN LEFT CROSS THE BRIDGE AND SERVICE THE SURROUNDED FARMS OVERHEK FARMS AND RETURN ALONG THE SAME ROUTE TO MUNNIK ENGIN CENTRE AT GREY STREET WORCESTER. R89 WORCESTER - NUY

FROM TAXI RANK AT MUNNIK ENGIN CENTRE AT GREY STREET WORCESTER, RIGHT INTO DURBAN STREET, RIGHT ONTO R60 TO NUY, LEFT TO NUY FARMS AND RETURN TO OVERHEK, LEFT TO AANDEDOORNS FARMS, RIGHT ONTO R43, RIGHT INTO AANDEDOORNS ROAD, GREY STREET, LEFT INTO DURBAN STREET TO BLOCK IN DURBAN STREET AND RETURN.

R90 WORCESTER - BOSSIESVELD

FROM TAXI RANK AT MUNNIK ENGIN CENTRE AT GREY STREET WORCESTER LEFT INTO DURBAN STREET LEFT ONTO R43 VILLIERSDORP PAN AANDEDOONS, KWAGGASKLOOF, MODDERGATE STETEIN TILL BOSSIESVELD FARMS AND RETURN WITH SAME ROUTE. R91 WORCESTER - HAMANSHOF SHOP

FROM TAXI RANK AT MUNNIK ENGIN CENTRE AT GREY STREET WORCESTER LEFT INTO GREY STREET INTO AANDEDOORNS ROAD LEFT ONTO R43 TO VILLIERSDORP LEFT ONTO THE P1349 ROAD TILL HAMANSHOF SHOP AND RETURN ALONG THE SAME ROUTE RIGHT ONTO THE 01357 ROAD TO ALFALFA FARMS, HOUMOET FARMS AND RETURN ALONG THE SAME ROUTE.

S10 WORCESTER - RAWSONVILLE

FROM WORCESTER MUNNIKS ENGIN CENTRE TAXI RANK RIGHT INTO GREY STREET RIGHT INTO DURBAN STREET ONTO R43 TO TAXI RANK IN RIEBEECK STREET, RAWSONVILLE POST OFFICE AND RETURN ALONG THE SAME ROUTE. X32 WORCESTER - RAWSONVILLE

FROM WORCESTER MUNNIKS ENGIN CENTRE TAXI RANK RIGHT INTO GREY STREET RIGHT INTO DURBAN STREET ONTO R43 TO TAXI RANK IN RIEBEECK STREET, RAWSONVILLE POST OFFICE AND RETURN ALONG THE SAME ROUTE.

OP.8422966. (2) MANDILAKHE WISEMAN NOTUKU MW ID NO 8507116085081. (3) DISTRICT: KNYSNA. POSTAL ADDRESS: KNYSNA, 6570. (4) NEW APPLICATION. (5) 1 X 1 PASSENGERS. (6) THE CONVEYANCE OF TAXI PASSENGERS. (7) AUTHORITY: MINIBUS TAXI SERVICES:

996 KNYSNA - HORNLEE

FROM TAXI RANK AT NELSON STREET KNYSNA RIGHT INTO ST GEORGE STREET LEFT INTO MARKET STREET RIGHT INTO MAIN STREET TO INTERSECTION WITH N2 RIGHT WITH TURN OFF TO HORNLEE LEFT INTO SUNRIDGE STREET LEFT INTO DAVIDSON STREET HORNLEE AND RETURN ALONG THE SAME ROUTE. 997 KNYSNA - NEKKIES

FROM TAXI RANK AT NELSON STREET KNYSNA RIGHT INTO ST GEORGE STREET LEFT INTO MARKET STREET RIGHT INTO MAIN STREET TO INTERSECTION WITH N2 ALONG THE N2 LEFT WITH TURN OFF TO NEKKIES LEFT INTO UNION ROAD TILL DROP OFF POINT INTO NEKKIES AND RETURN ALONG THE SAME ROUTE. 998 KNYSNA - CONCORDIA (KNYSNA)

FROM TAXI RANK AT NELSON STREET KNYSNA RIGHT INTO ST GEORGE STREET RIGHT INTO GREY STREET STRAIGHT PASS WHITE INFORMAL SETTLEMENT TO CONCARDIA (KNYSNA) AND RETURN ALONG THE SAME ROUTE. 999 KNYSNA - KEURHOEK

FROM TAXI RANK AT NELSON STREET KNYSNA RIGHT INTO ST GEORGE STREET RIGHT INTO GREY STREET LEFT INTO INTERSECTION WITH N2 ALONG N2 FOR 8KM TILL TURN OFF TO KEURHOEK SUBURB AND RETURN ALONG THE SAME ROUTE.

OP.8422968. (2) ZEDRO S PASSENGER SERVICES CC ID NO 200703575023. (3) DISTRICT: BELLVILLE. POSTAL ADDRESS: 26 WASHINGTON STREET, BOSTON, BELLVILLE, 7530 C/O S AKOOJEE 15 BEVAN ROAD, GREENHAVEN, ATHLONE, 7764. (4) NEW APPLICATION. (5) 1 X 57 PASSENGERS. (6) THE CONVEYANCE OF OTHER. (7) AUTHORITY: CHARTER SERVICE FROM HOLDER'S PLACE OF BUSINESS SITUATED AT 26 WASHINGTON STREET, BELLVILLE TO POINTS WITHIN THE REPUBLIC OF SOUTH AFRICA AND RETURN ALONG THE SAME ROUTE SCHOLAR SERVICE

THE CONVEYANCE OF LEARNERS FROM THEIR PLACE OF RESIDENCES SITUATED IN KHAYELITSHA, MFULENI AND HAPPY VALLEY AND SORROUNDING AREAS TO THEIR RESPECTIVE SCHOOLS NAMELY JOE SLOVO ENGINEERING HIGH SCHOOL, LENTEGEUR SECONDARY SCHOOL, WEST END PRIMARY SCHOOL, MASIYILE SECONDARY SCHOOL AND RETURN ALONG THE SAME ROUTE. TIME TABLE

MORNINGS: 06H00 - 08H00 AFTERNOONS: 12H00 - 16H00

OP.8422969. (2) JACOBS ABIEDAH A ID NO 5808270221089. POSTAL ADDRESS: 26 HEERLIK WEG, OFF - 9TH AVENUE, KENSINGTON, 7405 (4) RENWAL OF APPLICATION, PERMIT NO. 1825810/0 FROM JACOBS ABIEDAH A (13 X PASSENGERS, DISTRICT: GOODWOOD). (7) AUTHORITY AS IN LAST MENTIONED PERMIT(S).

OP.8422973. (2) SKAP NCAMILE N ID NO 6506066228081. (3) DISTRICT: WYNBERG. POSTAL ADDRESS: D323 LWENI CRESCENT, KHAYELITSHA, 7784. (4) NEW APPLICATION. (5) 1 X 15 PASSENGERS. (6) THE CONVEYANCE OF OTHER. (7) AUTHORITY: MINIBUS TAXI SERVICE

28 KHAYELITSHA - MELKBOSSTRAND - KILLARNEY

FROM TAXI RANK AT SITE C KHAYELITSHA, LEFT INTO LANSDOWNE ROAD TOWARDS MEW WAY, LEFT AT TRAFFIC SIGNALS AT MEW WAY, LEFT ONTO N2, PROCEED ALONG N2, TURNING INTO VANGUARD DRIVE, LEFT INTO BOSMANSDAM ROAD, RIGHT INTO KOEBERG ROAD, ALONG KOEBERG ROAD, LEFT INTO BLAAUWBERG ROAD, RIGHT INTO OTTO DU PLESSIS DRIVE, INTO BLAAUWBERG, BACK INTO OTTO DU PLESSIS DRIVE, ALONG OTTO DU PLESSIS THROUGH MELKBOSSTRAND, INTO WEST COAST ROAD, LEFT INTO PHILLADELPHIA TURN OFF, ALONG PHILLADELPHIA ROAD, RIGHT ONTO N7, ALONG N7, RIGHT INTO POTSDAM ROAD TO KILLARNEY AND RETURN ALONG THE SAME ROUTE. M73 KHAYELITSHA - KILLARNEY

FROM TAXI RANK AT SITE C KHAYELITSHA, LEFT INTO LANDSOWNE ROAD TOWARDS MEW WAY, LEFT AT TRAFFIC SIGNALS AT MEW WAY, LEFT ONTO N2 PROCEED ALONG N2, TURNING INTO VANGUARD ALONG N7 AND TURN LEFT PLATTEKLOOF ROAD AND TURN RIGHT INTO KOEBERG ROAD TO KILLARNEY TAXI RANK AND RETURN ALONG THE SAME ROUTE. E79 KUWAIT - HARARE

FROM TAXI RANK IN SITE C KUWAIT, LEFT INTO SOLOMON TSHUKU STREET, LEFT INTO MAPHONGWANA AVENUE, RIGHT INTO LANSDOWNE ROAD, INTO LUZUKO AND DRIFTSAND, INTO OLD FAURE ROAD, BACK INTO LANSDOWNE ROAD, RIGHT INTO MEW WAY, LEFT INTO PAMA ROAD, RIGHT INTO KUSANA ROAD, RIGHT INTO MAKABENI ROAD, LEFT INTO SPINE ROAD, LEFT INTO NTLAZANE ROAD, RIGHT INTO STEVE BIKO ROAD, LEFT INTO BUKWAYO ROAD, RIGHT INTO NCUMO ROAD, RIGHT INTO FUNZA STREET, INTO KUYASA, INTO WALTER SISULU ROAD, INTO MAKAYA OSCAR MPETHA, INTO TAMBO ROAD, INTO BATANDWA NDONDO ROAD TO HARARE AND RETURN ALONG THE SAME ROUTE. E80 KUWAIT - MAKAZA

FROM TAXI RANK IN SITE C KUWAIT, LEFT INTO SOLOMON TSHUKU STREET, LEFT INTO MAPHONGWANA AVENUE, RIGHT INTO LANSDOWNE ROAD, INTO LUZUKO AND DRIFTSAND, INTO OLD FAURE ROAD, BACK INTO LANSDOWNE ROAD, RIGHT INTO MEW WAY, LEFT INTO PAMA ROAD, RIGHT INTO KUSANA ROAD, RIGHT INTO MAKABENI ROAD, LEFT INTO SPINE ROAD, INTO LWANDLE DRIVE, INTO ALBERTINA SISULU, INTO MONGEZI ROAD, INTO LAWULO, RIGHT INTO LANSDOWNE ROAD, INTO TUTU AVENUE, RIGHT INTO LINDELA ROAD TO MAKAZA AND RETURN ALONG THE SAME ROUTE. E81 KUWAIT - MACASSAR

FROM TAXI RANK IN SITE C KUWAIT, RIGHT INTO SOLOMON TSHUKU STREET, LEFT INTO LANSDOWNE ROAD, RIGHT INTO MEW WAY, LEFT INTO PAMA ROAD, LEFT INTO BONGA DRIVE (M45), INTO SULANI DRIVE, INTO NYATHI AVENUE, INTO LANSDOWNE ROAD, RIGHT INTO FUKUTHA ROAD, INTO CEKECHA ROAD TO MACASSAR AND RETURN ALONG THE SAME ROUTE. M66 KHAYELITSHA - BLAAUWBERG

FROM TAXI RANK AT SITE C KHAYELITSHA, LEFT INTO LANSDOWNE ROAD TOWARDS MEW WAY, LEFT AT TRAFFIC SIGNALS AT MEW WAY, LEFT ONTO N2, PROCEED ALONG N2, TURNING INTO VANGUARD DRIVE, LEFT INTO BOSMANSDAM ROAD, RIGHT INTO MONTAGUE DRIVE AND TURN LEFT INTO RACE COURSE ROAD AND TURN RIGHT OTTO DU PLESSIS DRIVE AND TURN LEFT INTO OCEAN DRIVE AND LEFT INTO BAY BEACH AVENUE AND LEFT TO MARINE DRIVE AND RETURN SAME ROUTE LEFT INTO SIR DAVID BIRD AND TURN LEFT OTTO DU PLESIS PROCEED STRAIGHT INTO MELKBOS AND RETURN SAME ROUTE INTO BLAAUWBERG ROAD TO TAXI RANK IN TABLE VIEW RETURN ALONG THE SAME ROUTE.

E74 KHAYELITSHA-TABLE VIEW

FROM TAXI RANK AT SITE C KHAYELITSHA, LEFT INTO LANSDOWNE ROAD TOWARDS MEW WAY, LEFT AT TRAFFIC SIGNALS AT MEW WAY, LEFT ONTO N2, PROCEED ALONG N2, TURNING INTO VANGUARD DRIVE, LEFT INTO BOSMANSDAM ROAD, RIGHT INTO KOEBERG ROAD, ALONG KOEBERG ROAD, LEFT INTO BLAAUWBERG ROAD TO TAXI RANK IN TABLE VIEW RETURN ALONG THE SAME ROUTE M36 KHAYELITSHA - MELKBOS

FROM TAXI RANK AT SITE C KHAYELITSHA, LEFT INTO LANSDOWNE ROAD TOWARDS MEW WAY, LEFT AT TRAFFIC SIGNALS AT MEW WAY LEFT ONTO N2 PROCEED ALONG N2 TURNNING INTO VANGUARD DRIVE LEFT INTO BOSMANSDAM ROAD RIGHT INTO MONTAGUE DRIVE AND TURN LEFT INTO RACE COURSE ROAD AND TURN RIGHT INTO OTTO DU PLESSIS ROAD RYLAAN AND TURN LEFT INTO OCEAN DRIVE AND LEFT INTO BEACH ROAD AVENUE AND LEFT INTO MARINE DRIVE AND RETURN SAME ROUTE LEFT TO OTTO DU PLESSIS PROCEED STRAIGHT TO MELKBOS AND RETURN SAME ROUTE INTO BLAAUWBERG ROAD TO TAXI RANK IN TABLE VIEW RETURN ALONG THE SAME ROUTE. S16 KHAYELITSHA - CENTURY CITY (VIA BOSMANSDAM ROAD)

FROM KHAYELITSHA MINIBUS TAXI RANK (SITE C) SITUATED OFF SOLOMON TSHUKU AVENUE LEFT INTO LANSDOWNE ROAD, LEFT INTO MEW WAY THEN LEFT ONTO THE MEW WAY OFF - RAMP ONTO N2 PROCEED ALONG THE N2 LEFT AT OFF - RAMP ONTO VANGUARD DRIVE RIGHT INTO VANGUARD DRIVE PROCEED ALONG VANGUARD DRIVE LEFT AT OFF - RAMP INTO BOSMANSDAM ROAD, PROCEED ALONG BOSMANSDAM ROAD, LEFT INTO RATANGA ROAD, LEFT INTO CENTURY CITY PUBLIC TRANSPORT INTERCHANGE AND RETURN ALONG THE SAME ROUTE. M51 KHAYELITSHA - MATATIELE

MOT RHATEEN SHA- MATATIEE

FROM TAXI RANK AT THE TREK GARAGE IN LANSDOWNE ROAD KHAYELITSHA, LEFT INTO MEW-WAY, LEFT ONTO R300, ONTO N1 ALONG N1 TO BEAUFORT WEST, INTO DONKIN STREET, RIGHT INTO VOORTREKKER STREET, INTO R61 TO ABERDEEN, LEFT ONTO R57 TO GRAAFF REINET, LEFT ONTO N10 TO MIDDELBURG, LEFT ONTO R58 TO STEYNSBURG, MOLTENO, DORDRECHT, ELLIOT, INDWE, MACLAER, MOUNT FLETCHER STRAIGHT TO MATATIELE AND RETURN THE SAME ROUTE. 537 KHAYELITSHA - EAST LONDON

FROM THE TREK GARAGE IN LANSDOWNE ROAD KHAYELITSHA, LEFT INTO MEW WAY, LEFT ONTO N2, LEFT ONTO R300, ONTO N1, ALONG N1 UNTIL BEAUFORT WEST, RIGHT INTO R61, ALONG R61 TOWARDS GRAAFF REINETTE, TURN RIGHT TO PORT ELIZABETH, THROUGH JANSENVILLE, SOMERSET EAST, ADELAIDE, FORT BEAUFORT, MADALA, ALICE, KING WILLIAMS TOWN TO EAST LONDON AND RETURN ALONG THE SAME ROUTE. E20 KHAYELITSHA - TSOLO

FROM TAXI RANK AT THE TREK GARAGE KHAYELITSHA, INTO LANSDOWNE ROAD, LEFT INTO MEW WAY, LEFT ONTO N2, ALONG N2, LEFT ONTO R300 TOWARDS N1, ONTO N1, ALONG N1 TO RICHMOND, RIGHT ONTO R398, ALONG R398 TO MIDDELBURG, ONTO R56, ALONG R56 TO INDWE, RIGHT ONTO R396, ALONG R396 TO TAXI RANK AT TSOLO AND RETURN ALONG THE SAME ROUTE. E98 KHAYELITSHA - UMTATA

FROM THE TAXI RANK AT THE TREK GARAGE IN LANSDOWNE ROAD KHAYELITSHA, LEFT INTO MEW WAY, LEFT ONTO R300, ONTO N1, ALONG N1 TO BEAUFORT WEST, INTO DONKIN STREET, RIGHT INTO VOORTREKKER STREET, INTO R61, ALONG R61 TO ABERDEEN, LEFT ONTO R57 TO GRAAFF REINET, THEN ALONG THE R61 TO QUEENSTOWN, RIGHT INTO ROBERTSON ROAD, RIGHT INTO CALDERWOOD STREET TO TAXI RANK IN CALDERWOOD STREET QUEENSTOWN, INTO R61 TO TAXI RANK IN UMTATA AND RETURN ALONG THE SAME ROUTE.

L79 KHAYELITSHA - LADY FRERE

FROM TAXI RANK AT THE TREK GARAGE IN LANSDOWNE ROAD KHAYELITSHA, LEFT INTO MEW WAY, LEFT ONTO R300, ONTO N1 ALONG N1 TO BEAUFORT WEST INTO DONKIN STREET, RIGHT INTO VOORTREKKER STREET, INTO R61, ALONG R61 TO ABERDEEN, LEFT ONTO R57 TO GRAAF REINET, THEN ALONG THE R61 TO QUEENSTOWN, STRAIGHT TO LADY FRERE AND RETURN THE SAME ROUTE. F55 KHAYELITSHA - KING WILLIAMS TOWN

FROM TAXI RANK AT THE TREK GARAGE IN KHAYELITSHA, INTO LANSDOWNE ROAD, LEFT INTO MEW WAY, RIGHT ONTO N2, ALONG N2 TO KING WILLIAMSTOWN AND RETURN ALONG THE SAME ROUTE. F61 KHAYELITSHA - TELLE BRIDGE

FROM TAXI RANK AT TREK GARAGE IN LANSDOWNE ROAD KHAYELITSHA, LEFT INTO MEW WAY, LEFT ONTO N2, ALONG N2 TO R300, ONTO R300 TO N1, ONTO N1 TO COLESBERG, RIGHT ONTO R58 TO LADY GREY, RIGHT ONTO R393 TO STERKSPRUIT ONTO PALMIET AT TELLE BRIDGE AND RETURN ALONG THE SAME ROUTE. L80 KHAYELITSHA - WILLOWVALE

FROM TAXI RANK AT THE TREK GARAGE IN LANSDOWNE ROAD KHAYELITSHA, LEFT INTO MEW WAY, LEFT ONTO R300, ONTO N1 ALONG N1 TO BEAUFORT WEST, INTO DONKIN STREET, RIGHT INTO VOORTREKKER STREET, INTO R61, ALONG R61 TO ABERDEEN, LEFT ONTO R57 TO GRAAFF REINET, THEN ALONG THE R61 TO QUEENSTOWN, COFIMVABA, TSOMO, NGQAMAKHWE, BUTTERWORTH, IDUTYWA STRAIGHT TO WILLOWVALE AND RETURN.

C38 KHAYELITSHA - QUEENSTOWN

FROM THE TAXI RANK AT THE TREK GARAGE IN LANSDOWNE ROAD KHAYELITSHA, LEFT INTO MEW WAY, LEFT ONTO R300, ONTO N1, ALONG N1 TO BEAUFORT WEST, INTO DONKIN STREET, RIGHT INTO VOORTREKKER STREET, INTO R61, ALONG R61 TO ABERDEEN, LEFT ONTO R57 TO GRAAFF REINET, THEN ALONG THE R61 TO QUEENSTOWN, RIGHT INTO ROBERTSON ROAD, RIGHT INTO CALDERWOOD STREET TO TAXI RANK IN CALDERWOOD STREET QUEENSTOWN AND RETURN ALONG THE SAME ROUTE. E09 KHAYELITSHA - EAST LONDON

FROM TAXI RANK AT THE TREK GARAGE IN KHAYELITSHA, INTO LANSDOWNE ROAD, LEFT INTO MEW WAY, RIGHT ONTO N2, ALONG N2 TO KING WILLIAMS TOWN, ALONG N2 TO THE AMALINDA OFF-RAMP IN EAST LONDON, PROCEED ALONG THE OFF-RAMP TO THE STOP STREET, TURN RIGHT INTO VOORTREKKER ROAD AND PROCEED ALONG VOORTREKKER ROAD WHICH BECOMES AMALINDA MAIN ROAD TO THE FRERE HOSPITAL, TURN RIGHT INTO LENNOX ROAD AND PROCEED TO THE 4 WAY STOP AT THE ORIENTAL PLAZA. PROCEED ALONG MILNER ROAD TO THE STOP STREET, TURN RIGHT INTO ST. JOHN'S ROAD TO THE ROBOT, THEN TURN LEFT INTO NORTH WEST EXPRESS WAY, PROCEED ALONG NORTH WEST EXPRESS WAY WHICH BECOMES BUFFALO STREET, TURN INTO EAST LONDON TAXI CITY RANK AND RETURN. **O60 KHAYELITSHA - MDANTSANE**

FROM KHAYELITSHA LEFT INTO MEW WAY, LEFT ONTO R300, RIGHT ONTO N1 ALONG N1 TO BEAUFORT WEST RIGHT ONTO R61 TO ABERDEEN, RIGHT ONTO R63 TO KEISKAMMAHOEK, PROCEED ALONG R352 TO TANDALA, LEFT ONTO N2 TO KING WILLIAMS TOWN, RIGHT INTO WELLINGTON STREET TO TAXI RANK IN KING WILLIAMS TOWN, MDANTSANE AND RETURN THE SAME ROUTE. **O61 KHAYELITSHA - MDANTSANE**

FROM KHAYELITSHA LEFT INTO MEW WAY, RIGHT ONTO N2, PAST SOMERSET WEST, GRABOUW, CALEDON, SWELLENDAM, RIVERSDALE, GEORGE, KNYSNA, HUMANSDORP, PORT ELIZABETH, GRAHAMSTOWN TO FISH RIVER NEAR PEDDIE AND RAY TO KING WILLIAMS TOWN MDANTSANE AND RETURN THE SAME ROUTE. **E97 KHAYELITSHA - MDANTSANE**

FROM TAXI RANK AT THE TREK GARAGE IN KHAYELITSHA. INTO LANSDOWNE ROAD, LEFT INTO MEW WAY, RIGHT ONTO N2, ALONG N2 TO PORT ELIZABETH, INTO R72, ALONG R72 TO TAXI RANK IN MDANTSANE AND RETURN ALONG THE SAME ROUTE SUBJECT TO

THE CONDITION THAT ON THE FORWARD JOURNEY NO PASSENGERS ARE PICKED -UP AFTER LEAVING KHAYELITSHA AND ON THE RETURN JOURNEY NO PASSENGERS ARE DROPPED-OFF BEFORE REACHING KHAYELITSHA.

OP.8422983. (2) LETSOOA MOTSAMAI M ID NO 7808275629086. (3) DISTRICT: SOMERSET WEST. POSTAL ADDRESS: KALENI STREET, ASANDA VILLAGE, STRAND, 7140 C/O KHUTAZWA MDABUKA P O BOX 3767, SOMERSET WEST, 7129. (4) NEW APPLICATION. (5) 1 X 15 PASSENGERS. (6) THE CONVEYANCE OF OTHER. (7) AUTHORITY: CHARTER SERVICE

FROM HOLDER'S PLACE OF BUSINESS SITUATED AT 14 ZULU DRIVE, ASANDA VILLAGE, STRAND TO POINTS WITHIN THE REPUBLIC OF SOUTH AFRICA AND RETURN ALONG THE SAME ROUTE.

OP.8423001. (2) SIFUBA ZUKILE Z ID NO 7907185763082. (3) DISTRICT: KUILSRIVIER. POSTAL ADDRESS: 28642, THUBELITSHA, DELFT, 7100. (4) NEW APPLICATION. (5) 1 X 15 PASSENGERS. (6) THE CONVEYANCE OF OTHER. (7) AUTHORITY: CHARTER SERVICE

FROM HOLDER'S PLACE OF BUSINESS SITUATED AT 15 DAHRA STREET, LEIDEN DELFT TO POINTS WITHIN THE REPUBLIC OF SOUTH AFRICA AND RETURN ALONG THE SAME ROUTE.

OP.8423002. (2) GENADENDAL VERVOER ID NO 199605514023. (3) DISTRICT: CALEDON. POSTAL ADDRESS: PO BOX 103, GENADENDAL, 7234. (4) ADDITIONAL AUTHORITY, PERMIT NO. 502860/1 FROM GENADENDAL VERVOER (15 X PASSENGERS, DISTRICT: CALEDON). (5) 1 X 15 PASSENGERS. (6) THE CONVEYANCE OF TAXI PASSENGERS. (7) AUTHORITY:

Permit No. 502860/1 CHARTER SERVICE

FROM PICK UP POINTS FROM MARSVELD STREET, GENADENDAL TO POINTS WITHIN 160KM FROM GENADENDAL AND RETURN. ADDITIONAL AUTHORITY

BUS SERVICE

BUS ROUTE 1

WITH CHURCH STREET, BEREA, RIGHT LANG STREET, THEN WITH THE R406 VIA VOORSTEKRAAL, LEFT BERG STREET, GENADENDAL, THEN WITH STRYDOM AVENUE, RIGHT JANSEN WAY, LEFT VOLKS WAY, RIGHT STRYDOM AVENUE, RIGHT IN MADIBA LANE THEN LEFT R407 VIA BOSMANSKLOOF TO HEWELKROON RETURN WITH THE R407, LEFT N2, RIGHT HOOP STREET, CALEDON, TO CALEDON ON THE OPEN PUBLIC PARKING AREA, THEN TO VLEIVIEW, BERGSIG AND MYDDLETON. THEN CONTINUE TO BOTRIVIER -OK MINIGRABOUW, LEFT MAIN ROAD, GRABOUW, RIGHT OU KAAPSE WAY, RIGHT N2, LET MACASSAR EXIT, LEFT M9, RIGHT R310, LEFT R102 TO EERSTE RIVER, LEFT HINDLE WAY (M54) RIGHT DELFT MAIN ROAD, THEN WITH BELHAR DRIVE, LEFT ERICA DRIVE, RIGHT SYMPHONY WAY, THEN WITH MODDERDAM WAY, LEFT BELRAIL WAY RIGHT TO THE BUS TERMINUS ON THE OPEN PUBLIC PARKING.

FROM THE OPEN PUBLIC PARKING, LEFT WITH BELRAIL WAY, LEFT MODDERDAM WAY, RIGHT VOORTREKKER WAY, RIGHT R300, LEFT A Z BERMAN DRIVE, RIGHT EIGHT AVENUE, LEFT FIRST AVENUE, RIGHT MITCHELLS PLAIN BUS TERMINUS BEHIND O K BAZAAR TO FOURTH AVENUE. RETURN IN THE OPPOSITE DIRECTION TO THE A Z BERMAN DRIVE, LEFT A Z BERMAN, LEFT R300, RIGHT M7 (VANGUARD DRIVE) LEFT KLIPFONTEIN WAY, RIGHT JAN SMUTS DRIVE, LEFT N2, LEFT STRAND STREET EXIT, CAPE TOWN, THEN WITH STRAND STREET, LEFT EXIT, CAPE TOWN, THEN WITH STRAND STREET, LEFT BUITEKANT STREET TO THE BUS TERMINUS BY THE CASTLE.RETURN OVER THE SAME ROUTE IN THE OPPOSITE DIRECTION. TIME TABLE

TUESDAY - SATURDAY

DEPART GENADENDAL 07H30 ARRIVE CAPE TOWN 13H00 DEPART CAPE TOWN 14H00 ARRIVE GENADENDAL 20H00 SUNDAY DEPART GENADENDAL 13H30 ARRIVE CAPE TOWN 04H30 DEPART CAPE TOWN 05H00 ARRIVE GENADENDAL 21H00 MONDAY

DEPART GENADENDAL	03H30
ARRIVE CAPE TOWN	08H00
DEPART CAPE TOWN	10H00
ARRIVE GENADENDAL	13H00
ROUTE T69	

FROM NURSERY SCHOOL IN BEREA, CHURCH STREET, LEFT IN POTBERG LANE, RIGHT INTO SCHOOL STREET, RIGHT INTO LONG STREET, LEFT INTO FILLIES STREET,UNTIL WENTZEL LANE, TO RE LONG LONG STREET, LEFT INTO VOORSTEKRAAL, RIGHT SEWEJAARJIES STREET, LEFT INTO GLADIOLUS AVENUE, RIGHT IN ALWYN STREET, LEFT INTO DISA STREET, RIGHT IN ANDRE STREET, THEN RIGHT IN EDSON AVENUE, UNTIL GENADENDAL,RIGHT INTO BERG STREET, CHURCH SQUARE, TO MARSVELD STREET, RIGHT INTO BERGZICHGT LANE, THEN GEORGE GREY STREET, RIGHT INTO STRYDOM LANE,LEFT INTO MARSVELD STREET,THEN VOLKSWEG ROAD, THEN INTO DAANWESSEL LANE, LEFT IN MADIBA LANE, THEN ONTO R406 TO BOSMAN ROAD, AND HEUWELCROWN, THEN LEFT IN ST LUCIA ROAD, RIGHT HILLCREST, ONTO PROTEA STREET, DENNEGEUR AAGAIN TO R406 INTO GREYTON HIGHWAY THEN CONTINUE WITH R406 TO CALEDON OPEN PARKING SPACE. TIME TABLE

MONDAY - SATURDAY

 DEPART BETWEEN
 07H00 - 08H30

 RETURN BETWEEN
 11H30 - 14H00

OP.8423018. (2) FASIEGA ADAMS F ID NO 7910300218081. (3) DISTRICT: WYNBERG. POSTAL ADDRESS: 20 TENNANT STREET, CRAWFORD, CRAWFORD, 7780. (4) NEW APPLICATION. (5) 1 X 5 PASSENGERS. (6) THE CONVEYANCE OF OTHER. (7) AUTHORITY: METERED TAXI SERVICE

FROM THE HOLDER'S PLACE OF BUSINESS SITUATED AT C/O MELLVILLE & HARRIS DRIVE, SUNSET INDUSTRIAL PARK, OTTERY TO PLACES WITHIN A RADIUS OF 35 KILOMETRES AND RETURN ALONG THE SAME ROUTE. TARIFFS

START (FLAG FALL): R15.00 RATE - PER KILOMETRE: R13.00 WAITING RATE - PER HOUR: R60.00

OP.8423019. (2) FASIEGA ADAMS F ID NO 7910300218081. (3) DISTRICT: WYNBERG. POSTAL ADDRESS: 20 TENNANT STREET, CRAWFORD, CRAWFORD, 7780. (4) NEW APPLICATION. (5) 1 X 5 PASSENGERS. (6) THE CONVEYANCE OF OTHER. (7) AUTHORITY: METERED TAXI SERVICE

FROM THE HOLDER'S PLACE OF BUSINESS SITUATED AT C/O MELLVILLE & HARRIS DRIVE, SUNSET INDUSTRIAL PARK, OTTERY TO PLACES WITHIN A RADIUS OF 35 KILOMETRES AND RETURN ALONG THE SAME ROUTE. TARIFFS

START (FLAG FALL): R15.00 RATE - PER KILOMETRE: R13.00 WAITING RATE - PER HOUR: R60.00

OP.8423020. (2) FASIEGA ADAMS F ID NO 7910300218081. (3) DISTRICT: WYNBERG. POSTAL ADDRESS: 20 TENNANT STREET, CRAWFORD, CRAWFORD, 7780. (4) NEW APPLICATION. (5) 1 X 5 PASSENGERS. (6) THE CONVEYANCE OF OTHER. (7) AUTHORITY: METERED TAXI SERVICE

FROM THE HOLDER'S PLACE OF BUSINESS SITUATED AT C/O MELLVILLE & HARRIS DRIVE, SUNSET INDUSTRIAL PARK, OTTERY TO PLACES WITHIN A RADIUS OF 35

KILOMETRES AND RETURN ALONG THE SAME ROUTE. TARIFFS R15.00 START (FLAG FALL): RATE - PER KILOMETRE: R13.00 WAITING RATE - PER HOUR: R60.00 OP.8423021. (2) FASIEGA ADAMS F ID NO 7910300218081. (3) DISTRICT: WYNBERG. POSTAL ADDRESS: 20 TENNANT STREET, CRAWFORD, CRAWFORD, 7780. (4) NEW APPLICATION. (5) 1 X 5 PASSENGERS. (6) THE CONVEYANCE OF OTHER. (7) AUTHORITY: METERED TAXI SERVICE FROM THE HOLDER'S PLACE OF BUSINESS SITUATED AT C/O MELLVILLE & HARRIS DRIVE, SUNSET INDUSTRIAL PARK, OTTERY TO PLACES WITHIN A RADIUS OF 35 KILOMETRES AND RETURN ALONG THE SAME ROUTE. TARIFFS RATE - PER KILOMETRE: R13 R13.00 WAITING RATE - PER HOUR: R60.00 OP.8423022. (2) LAKAY MOEGAMAT YUSUF MY ID NO 7010245185089. (3) DISTRICT: GANYESA. POSTAL ADDRESS: 3 JAN VAN RIEBEECK STREET, RUYTERWACHT, GOODWOOD, 7460. (4) NEW APPLICATION. (5) 1 X 21 PASSENGERS. (6) THE CONVEYANCE OF OTHER. (7) AUTHORITY: SCHOLAR SERVICE THE CONVEYANCE OF LEARNERS FROM THEIR PLACE OF RESIDENCES SITUATED IN RUYTERWACH AND BOUNTEHEUWEL TO THEIR RESPECTIVE SCHOOLS NAMELY DARUL ISLAM ISLAMIC HIGH SCHOOL AND RETURN ALONG THE SAME ROUTE. TIME TABLE MORNINGS: 06H00 - 08H00 AFTERNOONS: 12H00 - 16H00 OP.8423028. (2) EKSTEEN ETTIENNE E ID NO 7712225135089. (3) DISTRICT: KUILSRIVIER. POSTAL ADDRESS: 4 SALIE STREET, HEATHER PARK, EERSTE RIVIER, 7100. (4) ADDITIONAL AUTHORITY, PERMIT NO. 1862024/2 FROM EKSTEEN ETTIENNE E (14 X PASSENGERS, DISTRICT: KUILSRIVIER). (5) 1 X 14 PASSENGERS. (6) THE CONVEYANCE OF TAXI PASSENGERS. (7) AUTHORITY: Permit No. 1862024/2 ADDITIONAL AUTHORITY CHARTER SERVICE FROM PLACE OF BUSINESS SITUATED AT NO. 4 SALIE STREET, HEATHER PARK, EERSTE RIVER TO POINTS WITHIN THE RSA AND RETURN. OP.8423029. (2) EKSTEEN ETTIENNE E ID NO 7712225135089. (3) DISTRICT: KUILSRIVIER. POSTAL ADDRESS: 4 SALIE STREET, HEATHER PARK, EERSTE RIVIER, 7100. (4) ADDITIONAL AUTHORITY, PERMIT NO. 1834247/4 FROM EKSTEEN ETTIENNE E (15 X PASSENGERS, DISTRICT: KUILSRIVIER). (5) 1 X 15 PASSENGERS. (6) THE CONVEYANCE OF TAXI PASSENGERS. (7) AUTHORITY: Permit No. 1834247/4 ADDITIONAL AUTHORITY CHARTER SERVICE FROM HOLDER'S PLACE OF BUSINESS SITUATED AT 14 SALIE HEATHER PARK, EERSTERIVIER TO POINTS WITHIN THE REPUBLIC OF SOUTH AFRICA AND RETURN ALONG THE SAME ROUTE. OP.8423031. (2) MATHANDABUZO SIMLINDILE HEADMAN SH ID NO 7603185569088. (3) DISTRICT: MOSSELBAAI. POSTAL ADDRESS: 20436 ALBERT LUTHULIPARK, KWANONQABA, MOSSELBAY, 6506. (4) NEW APPLICATION. (5) 1 X 15 PASSENGERS. (6) THE CONVEYANCE OF TAXI PASSENGERS. (7) AUTHORITY: MINIBUS TAXI SERVICE

858 MOSSEL BAY - MOSSEL BAY

FROM THE TAXI RANK IN MOSSEL BAY TO POINTS WITHIN THE MUNICIPAL AREA OF MOSSEL BAY AND RETURN. **075 MOSSEL BAY - LUSIKISIKI** FROM MOSSEL BAY TAXI RANK VIA N2 VIA GEORGE VIA KNYSNA VIA PLETTENBERG BAY VIA HUMANSDORP VIA PORT ELIZABETH VIA KING WILLIAMS TOWN VIA UMTATA TO LUSIKISIKI LONG DISTANCE RANK AND RETURN ALONG THE SAME ROUTE. **U52 MOSSEL BAY - LUSIKISIKI** FROM MOSSEL BAY LONG DISTANCE RANK VIA BLANCO, UNIONDALE, ABERDEEN, GRAAFF-REINET, CRADOCK, QUEENSTOWN, COMFIMVABA, ENGOBO, UMTATA TO LUSIKISIKI AND RETURN. J9 MOSSEL BAY - OUDTSHOORN FROM MOSSEL BAY TAXI RANK TURN RIGHT INTO MARSH STREET TURN RIGHT LOUIS FOURIE ROAD CROSS ROBINSON PASS TURN RIGHT INTO VOORTREKKER STREET LEFT INTO ADDERLEY STREET LEFT INTO BOND STREET PROCEED UNTIL UNION SQUARE TAXI RANK OUDTSHOORN AND RETURN ALONG THE SAME ROUTE. U10 MOSSEL BAY - UMTATA FROM MOSSEL BAY LONG DISTANCE TAXI RANK VIA GEORGE VIA KNYSNA VIA PLETTENBERG BAY VIA HUMANSDORP VIA JEFFREY'S BAY VIA PORT ELIZABETH VIA GRAHAMS TOWN VIA PEDDIE VIA KING WILLIAMSTOWN VIA KOMGA VIA BUTTERWORTH TO UMTATA TAXI RANK AND RETURN ALONG THE SAME ROUTE. X48 MOSSEL BAY - ENGCOBO FROM MOSSEL BAY TAXI RANK MAYIXHALE STREET, LEFT IN LOUIS FOURIE ROAD, LEFT INTO LINK ROAD ONTO N2 OFF-RAMP, VIA GEORGE AIRPORT (MR347), JOIN TR101 TO BLANCO AND PROCEED WITH N9, UNIONDALE, WILLOWMORE, ABERDEEN, GRAAF-REINETTE, TURN RIGHT TO CRADOCK, TARKASTAD, QUEENSTOWN, COFIMVABA TO ENGCOBO AND RETURN WITH THE SAME ROUTE. V28 MOSSEL BAY - MITCHELL'S PLAIN FROM MOSSEL BAY LONG DISTANCE TAXI RANK VIA N2 VIA RIVERSDALE VIA SWELLENDAM, VIA HEIDELBERG VIA CALEDON VIA GRABOUW VIA SOMERSET WEST TO MITCHELL'S PLAIN AND RETURN BACK WITH THE SAME ROUTE. N10 MOSSEL BAY - PLETTENBERG BAY FROM TAXI RANK AT ERNEST ROBERTSON STREET RIGHT INTO MONTAGU STREET RIGHT INTO KERK STREET LEFT INTO GEORGE ROAD RIGHT INTO FOURIE ROAD LEFT INTO LINK ROAD RIGHT ONTO N2 PROCEED TO PLETTENBERG BAY RIGHT INTO MARINE DRIVE LEFT INTO SEAWICH STREET RIGHT AND PROCEED TO TAXI RANK AT PLETTENBERG BAY SUBJECT TO THE CONDITION THAT NO PASSENGERS MAY BE PICKED UP AFTER DEPARTING FROM MOSSEL BAY AND ON THE RETURN JOURNEY THAT NO PASSENGERS MAY BE DROPPED OFF AFTER DEPARTING MOSSEL BAY. MOSSEL BAY - UMTATA FROM MOSSEL BAY, BLANCO, UNIONDALE, ABERDEEN, GRAAF-REINETTE, CRADOCK, QUEENSTOWN, COFIMVABA, ENGCOBO TO UMTATA AND RETURN ALONG THE SAME ROUTE. OP.8423032. (2) SITHOLE IYENI SHIKITA IS ID NO CN620244. (3) DISTRICT: CAPE TOWN. POSTAL ADDRESS: 3 EMERALD WAY, SUMMER GREENS, MILNERTON, 7441. (4) NEW APPLICATION. (5) 1 X 4 PASSENGERS. (6) THE CONVEYANCE OF OTHER. (7) AUTHORITY: CHARTER SERVICE FROM HOLDER'S PLACE OF BUSINESS SITUATED AT 3 EMERALD WAY, SUMMER GREENS, MILNERTON TO POINTS WITHIN THE REPUBLIC OF SOUTH AFRICA AND RETURN ALONG THE SAME ROUTE. OP.8423035. (2) BUQA STANFORD S ID NO 7201095561087. (3) DISTRICT: WYNBERG. POSTAL ADDRESS: 32 HEWU STREET, NYANGA, 7750. (4) NEW APPLICATION. (5) 1 X 6 PASSENGERS. (6) THE CONVEYANCE OF OTHER. (7) AUTHORITY: CHARTER SERVICE FROM HOLDERS PLACE OF BUSINESS SITUATED AT 32 HEWU STREET. NYANGA TO POINTS WITHIN THE RSA AND RETURN.

STAFF SERVICE

No. 42300 305

CONVEYANCE OF STAFF IN THE EMPLOYMENT OF OWEN SERVICE STATION, OWEN ROAD, MATROOSFONTEIN FROM THEIR PLACE OF EMPLOYMENT AT OWEN SERVICE STATION TO THEIR RESIDENCES OPERATION AREAS KHAYELITSHA, MACASSAR, NYANGA AND PHILLIPI AND RETURN. TIMETABLE 22H10 (PICK UP) 23H15 (DROPP OFF) OP.8423037. (2) NYASINDE YASIN Y Y ID NO 7403186081187. (3) DISTRICT: CAPE TOWN. POSTAL ADDRESS: 11 QUEENS ROAD, MOWBRAY, CAPE TOWN, 7700. (4) NEW APPLICATION. (5) 1 X 5 PASSENGERS. (6) THE CONVEYANCE OF OTHER. (7) AUTHORITY: CHARTER SERVICE FROM HOLDER'S PLACE OF BUSINESS SITUATED AT 11 QUEENS ROAD, MOWBRAY TO POINTS WITHIN THE REPUBLIC OF SOUTH AFRICA AND RETURN ALONG THE SAME ROUTE. OP.8423042. (2) SUPERBUS SERVICES CC ID NO 199102897823. (3) DISTRICT: WYNBERG. POSTAL ADDRESS: 57 CASTLE TOWN ROAD, WYNBERG, 7824. (4) NEW APPLICATION. (5) 1 X 35 PASSENGERS. (6) THE CONVEYANCE OF OTHER. (7) AUTHORITY: CHARTER SERVICE FROM PLACE OF BUSINESS SITUATED AT 57 CASTLE TOWN ROAD, WYNBERG, CAPE TOWN TO POINTS WITHIN THE RSA AND RETURN. OP.8423043. (2) SUPERBUS SERVICES CC ID NO 199102897823. (3) DISTRICT: WYNBERG. POSTAL ADDRESS: 57 CASTLE TOWN ROAD, WYNBERG, 7824. (4) NEW APPLICATION. (5) 1 X 32 PASSENGERS. (6) THE CONVEYANCE OF OTHER. (7) AUTHORITY: CHARTER SERVICE FROM HOLDER'S PLACE OF BUSINESS SITUATED AT 57 CASTLE TOWN ROAD, WYNBERG TO POINTS WITHIN THE REPUBLIC OF SOUTH AFRICA AND RETURN ALONG THE SAME ROUTE. OP.8423044. (2) JOHN MOSEHLE BULANE JMB ID NO 8903165626083. (3) DISTRICT: BELLVILLE. POSTAL ADDRESS: 19147 LESIBANE STREET, KRAAIFONTEIN, CAPE TOWN, 7570. (4) NEW APPLICATION. (5) 1 X 16 PASSENGERS. (6) THE CONVEYANCE OF OTHER. (7) AUTHORITY: CHARTER SERVICE FROM HOLDER'S PLACE OF BUSINESS SITUATED AT 19147 LESIBANE STREET, KRAAIFONTEIN TO POINTS WITHIN THE REPUBLIC OF SOUTH AFRICA AND RETURN ALONG THE SAME ROUTE. OP.8423045. (2) RUTIKANGA RHASHID R ID NO CTRRWA2540408. (3) DISTRICT: CAPE TOWN. POSTAL ADDRESS: 40 GARLAND STREET, KRAAIFONTEIN, 7570. (4) NEW APPLICATION. (5) 1 X 4 PASSENGERS. (6) THE CONVEYANCE OF OTHER. (7) AUTHORITY: THE PROVISION OF METERED TAXI SERVICES USING A PROPRIETARY SOFTWARE APPLICATION THAT ENABLES ELECTRONIC HAILING (E-HAILING): FROM HOLDER'S PLACE OF BUSINESS SITUATED AT 52 STRAND STREET, CAPE TOWN TO POINTS WITHIN A RADIUS OF 35 KILOMETRES AND RETURN. NOTE THAT PASSENGERS MAY BE PICKED UP OR SET DOWN ANYWHERE IN THE SPECIFIED RADIUS. TARIFF INFORMATION: FLAG FALL : R15.00 RATE PER KILOMETRE : R13.00 WAITING TIME PER HOUR : R60.00 OP.8423046. (2) RUTIKANGA RHASHID R ID NO CTRRWA2540408. (3) DISTRICT: CAPE TOWN. POSTAL ADDRESS: 40 GARLAND STREET, KRAAIFONTEIN, 7570. (4) NEW APPLICATION. (5) 1 X 4 PASSENGERS. (6) THE CONVEYANCE OF OTHER. (7) AUTHORITY: THE PROVISION OF METERED TAXI SERVICES USING A PROPRIETARY SOFTWARE APPLICATION THAT ENABLES ELECTRONIC HAILING (E-HAILING): FROM HOLDER'S PLACE OF BUSINESS SITUATED AT 52 STRAND STREET, CAPE TOWN TO POINTS WITHIN A RADIUS OF 35 KILOMETRES AND RETURN. NOTE THAT PASSENGERS MAY BE PICKED UP OR SET DOWN ANYWHERE IN THE SPECIFIED

RADIUS. TARIFF INFORMATION:

FLAG FALL : R15.00 RATE PER KILOMETRE : R13.00 WAITING TIME PER HOUR : R60.00

OP.8423047. (2) RUTIKANGA RHASHID R ID NO CTRRWA2540408. (3) DISTRICT: CAPE TOWN. POSTAL ADDRESS: 40 GARLAND STREET, KRAAIFONTEIN, 7570. (4) NEW APPLICATION. (5) 1 X 4 PASSENGERS. (6) THE CONVEYANCE OF OTHER. (7) AUTHORITY: THE PROVISION OF METERED TAXI SERVICES USING A PROPRIETARY SOFTWARE APPLICATION THAT ENABLES ELECTRONIC HAILING (E-HAILING):

FROM HOLDER'S PLACE OF BUSINESS SITUATED AT 52 STRAND STREET, CAPE TOWN TO POINTS WITHIN A RADIUS OF 35 KILOMETRES AND RETURN. NOTE THAT PASSENGERS MAY BE PICKED UP OR SET DOWN ANYWHERE IN THE SPECIFIED RADIUS. TARIFF INFORMATION:

FLAG FALL : R15.00 RATE PER KILOMETRE : R13.00 WAITING TIME PER HOUR : R60.00

OP.8423048. (2) RUTIKANGA RHASHID R ID NO CTRRWA2540408. (3) DISTRICT: CAPE TOWN. POSTAL ADDRESS: 40 GARLAND STREET, KRAAIFONTEIN, 7570. (4) NEW APPLICATION. (5) 1 X 4 PASSENGERS. (6) THE CONVEYANCE OF OTHER. (7) AUTHORITY: THE PROVISION OF METERED TAXI SERVICES USING A PROPRIETARY SOFTWARE APPLICATION THAT ENABLES ELECTRONIC HAILING (E-HAILING):

FROM HOLDER'S PLACE OF BUSINESS SITUATED AT 52 STRAND STREET, CAPE TOWN TO POINTS WITHIN A RADIUS OF 35 KILOMETRES AND RETURN. NOTE THAT PASSENGERS MAY BE PICKED UP OR SET DOWN ANYWHERE IN THE SPECIFIED RADIUS. TARIFF INFORMATION:

FLAG FALL : R15.00 RATE PER KILOMETRE : R13.00 WAITING TIME PER HOUR : R60.00

OP.8423051. (2) XOKO YANDISA Y ID NO 8306076115081. (3) DISTRICT: WYNBERG. POSTAL ADDRESS: NO 3 ZOKOLO CLOSE, KTC, NYANGA, 7755. (4) NEW APPLICATION. (5) 1 X 16 PASSENGERS. (6) THE CONVEYANCE OF OTHER. (7) AUTHORITY: MINIBUS TAXI SERVICE

G4 KALKFONTEIN - BELLVILLE

FROM THE TAXI RANK AT MOUNT FLETCHER STREET, KALKFONTEIN, LEFT INTO REUTERS STREET, RIGHT INTO BELHAR DRIVE, LEFT INTO NOOIENSFONTEIN ROAD, LEFT INTO STRAND ROAD/VOORTREKKER ROAD, LEFT INTO CHARL MALAN STREET TO THE TAXI RANK AT BELLRAIL, BELLVILLE AND RETURN TO KALKFONTEIN ALONG THE SAME ROUTE WITH THE RESTRICTION THAT NO PERSONS ARE PICKED UP AFTER THE BOUNDARY OF KALKFONTEIN IS LEFT ON THE FORWARD JOURNEY AND NO PERSONS ARE SET DOWN BEFORE THE BOUNDARY OF KALKFONTEIN IS REACHED ON THE RETURN JOURNEY. L66 KALKFONTEIN - KUILSRIVER

FROM TAXI RANK AT MOUNT FLETCHER STREET, KALKFONTEIN, LEFT INTO REUTERS STREET, RIGHT INTO BELHAR DRIVE, LEFT INTO NOOIENSFONTEIN ROAD, RIGHT ALONG STATION ROAD INTO TAXI RANK AT KUILSRIVER RAILWAY STATION. RETURN ALONG STATION ROAD IN THE REVERSE DIRECTION, RIGHT INTO NOOIENSFONTEIN ROAD, RIGHT INTO CARINUS STREET, LEFT INTO TAXI RANK AT SHOPRITE, KUILSRIVER. RETURN ALONG THE SAME ROUTE IN THE REVERSE DIRECTION 577 SAREPTA - KUILSRIVER

FROM TAXI RANK AT MIMOSA STREET SAREPTA, RIGHT INTO IRIS STREET, RIGHT INTO MISSION ROAD, LEFT INTO RIETVLEI ROAD, LEFT INTO GROVE STREET, LEFT INTO NOOIENSFONTEIN ROAD, RIGHT INTO CARINUS LEFT TO THE TAXI RANK AT SHOPRITE KUILSRIVER AND RETURN ALONG THE SAME ROUTE.

578 SAREPTA - BELLVILLE

FROM TAXI RANK AT MIMOSA ROAD SAREPTA, RIGHT INTO IRIS ROAD, LEFT INTO MISSION ROAD, LEFT INTO SAREPTA ROAD, LEFT INTO STRAND ROAD, INTO VOORTREKKER ROAD LEFT INTO MODDERDAM ROAD, RIGHT INTO BELLRAIL ROAD TO THE LOADING / OFF LOADING FACILITY BELLVILLE AND RETURN ALONG THE SAME ROUTE 579 KUILSRIVER - INDUSTRIAL AREA KUILSRIVER

FROM TAXI RANK AT SHOPRITE, KUILSRIVER, RIGHT INTO LANG STREET, RIGHT INTO STATION ROAD, RIGHT INTO MURRAY STREET, CROSS STATION ROAD, INTO FABRIEK STREET INDUSTRIAL AREA KUILSRIVER AND RETURN AS FOLLOWS: LEFT INTO COMPANGE STREET, LEFT INTO STRAND STREET, LEFT INTO NOOIENSFONTEIN ROAD, LEFT INTO CARINUS STREET LEFT TO THE TAXI RANK AT SHOPRITE KUILSRIVER. 580 KUILSRIVER - KALKFONTEIN

FROM TAXI RANK AT SHOPRITE KUILSRIVER, RIGHT INTO CARINUS, LEFT INTO NOOIENSFONTEIN, LEFT INTO HIGHBURY ROAD, RIGHT INTO EXCELSIOR ROAD, LEFT INTO MAISEL ROAD, RIGHT INTO NOOIENSFONTEIN ROAD, LEFT INTO BELHAR DRIVE, LEFT INTO ISABEL ROAD, RIGHT INTO VERENIGDE STREET, INTO MOUNT FLETCHER STREET, INTO SIKELELA CIRCLE INTO MOUNT FLETCHER STREET, KALKFONTEIN AND RETURN ALONG THE SAME ROUTE.

OP.8423056. (2) NELL GANIEF G G ID NO 7211215231081. (3) DISTRICT: WYNBERG. POSTAL ADDRESS: 3 WIGAN CLOSE, RONDEVLEI PARK, MITCHELLS PLAIN, 7785. (4) NEW APPLICATION. (5) 1 X 16 PASSENGERS. (6) THE CONVEYANCE OF OTHER. (7) AUTHORITY: SCHOLAR SERVICE

THE CONVEYANCE OF LEARNERS FROM THEIR PLACE OF RESIDENCES SITUATED AT MITCHELL'S PLAIN AND STRANDFONTEIN TO THEIR RESPECTIVE SCHOOLS NAMELY CLAREMONT HIGH SCHOOL AND RETURN ALONG THE SAME ROUTE. TIME TABLE

MORNING: 06H00 - 08H00 AFTERNOON: 13H00 - 17H00 CHARTER SERVICE

FROM HOLDER'S PLACE OF BUSINESS SITUATED AT 3 WIGAN CLOSE, RONDEVLEI PARK, MITCHELL'S PLAIN TO POINTS WITHIN THE REPUBLIC OF SOUTH AFRICA AND RETURN ALONG THE SAME ROUTE.

OP.8423065. (2) DYUBENI HOWARD TATI HT ID NO 5311115769081. (3) DISTRICT: WYNBERG. POSTAL ADDRESS: C 165, NKANINI, MAKHAZA, KHYAYELITSHA, 7784. (4) NEW APPLICATION. (5) 1 X 16 PASSENGERS. (6) THE CONVEYANCE OF OTHER. (7) AUTHORITY: MINIBUS TAXI SERVICE

7 KHAYELITSHA - WYNBERG

FROM SITE C KHAYELITSHA VIA LANSDOWNE ROAD, INTO WETTON ROAD, LEFT INTO MORON ROAD TO TAXI RANK AT WYNBERG RAILWAY STATION AND RETURN AS FOLLOWS: INTO CHURCH STREET, RIGHT INTO EGHAM ROAD, RIGHT INTO WETTON ROAD, INTO LANSDOWNE ROAD TO SITE C KHAYELITSHA.

131 KHAYELITSHA - CLAREMONT

FROM TAXI RANK AT KHAYELITSHA, LEFT INTO LANSDOWNE ROAD, ALONG LANSDOWNE ROAD, RIGHT INTO JAN SMUTS DRIVE, LEFT INTO TURFHALL ROAD, RIGHT INTO PRINCE ARTHUR ROAD, LEFT INTO LANSDOWNE ROAD WHICH BECOMES STANHOPE ROAD, RIGHT INTO STATION ROAD TO TAXI RANK AT CLAREMONT RAILWAY STATION AND RETURN ALONG THE SAME ROUTE. J6 KHAYELITSHA - FISH HOEK

FROM SITE C TAXI RANK, TURN LEFT INTO LANSDOWNE ROAD, RIGHT INTO STEVE BIKO ROAD, LEFT TO SWARTKLIP ROAD, RIGHT TO BADEN POWELL DRIVE AROUND TRAFFIC CIRCLE AT PRINCE GEORGE DRIVE, INTO ROYAL ROAD, INTO BEACH ROAD INTO ATLANTIC ROAD MUIZENBERG, LEFT INTO MAIN ROAD TO FISH HOEK MAIN ROAD, LEFT INTO SURRAY, INTO BEACH ROAD, LEFT INTO TAXI RANK AT FISH HOEK STATION AND RETURN FROM TAXI RANK FISH HOEK STATION, RIGHT INTO STATION ROAD AND RIGHT INTO MAIN ROAD TO KHAYELITSHA TRANS VERSING THE SAME ROUTE ON THE RETURN JOURNEY SUBJECT TO THE FOLLOWING CONDITION: NO PICKING UP OF PASSENGERS AFTER LEAVING THE TAXI RANK ON THE FORWARD AND RETURN JOURNEY AND NO RANKING.

E79 KUWAIT - HARARE

FROM TAXI RANK IN SITE C KUWAIT, LEFT INTO SOLOMON TSHUKU STREET, LEFT INTO MAPHONGWANA AVENUE, RIGHT INTO LANSDOWNE ROAD, INTO LUZUKO AND DRIFTSAND, INTO OLD FAURE ROAD, BACK INTO LANSDOWNE ROAD, RIGHT INTO MEW WAY, LEFT INTO PAMA ROAD, RIGHT INTO KUSANA ROAD, RIGHT INTO MAKABENI ROAD, LEFT INTO SPINE ROAD, LEFT INTO NTLAZANE ROAD, RIGHT INTO STEVE BIKO ROAD, LEFT INTO BUKWAYO ROAD, RIGHT INTO NCUMO ROAD, RIGHT INTO FUNZA STREET, INTO KUYASA, INTO WALTER SISULU ROAD, INTO MAKAYA OSCAR MPETHA, INTO TAMBO ROAD, INTO BATANDWA NDONDO ROAD TO HARARE AND RETURN ALONG THE SAME ROUTE. E80 KUWAIT - MAKAZA

FROM TAXI RANK IN SITE C KUWAIT, LEFT INTO SOLOMON TSHUKU STREET, LEFT INTO MAPHONGWANA AVENUE, RIGHT INTO LANSDOWNE ROAD, INTO LUZUKO AND DRIFTSAND, INTO OLD FAURE ROAD, BACK INTO LANSDOWNE ROAD, RIGHT INTO MEW WAY, LEFT INTO PAMA ROAD, RIGHT INTO KUSANA ROAD, RIGHT INTO MAKABENI ROAD, LEFT INTO SPINE ROAD, INTO LWANDLE DRIVE, INTO ALBERTINA SISULU, INTO MONGEZI ROAD, INTO LAWULO, RIGHT INTO LANSDOWNE ROAD, INTO TUTU AVENUE, RIGHT INTO LINDELA ROAD TO MAKAZA AND RETURN ALONG THE SAME ROUTE. E81 KUWAIT - MACASSAR

FROM TAXI RANK IN SITE C KUWAIT, RIGHT INTO SOLOMON TSHUKU STREET, LEFT INTO LANSDOWNE ROAD, RIGHT INTO MEW WAY, LEFT INTO PAMA ROAD, LEFT INTO BONGA DRIVE (M45), INTO SULANI DRIVE, INTO NYATHI AVENUE, INTO LANSDOWNE ROAD, RIGHT INTO FUKUTHA ROAD, INTO CEKECHA ROAD TO MACASSAR AND RETURN ALONG THE SAME ROUTE. E8 KHAYELITSHA - EAST LONDON

FROM TAXI RANK AT THE TREK GARAGE IN KHAYELITSHA, INTO LANSDOWNE ROAD, LEFT INTO MEW WAY, RIGHT ONTO N2, ALONG N2 TO PORT ELIZABETH, INTO R72, ALONG R72 TO TAXI RANK IN EAST LONDON AND RETURN ALONG THE SAME ROUTE. E9 KHAYELITSHA - EAST LONDON

FROM TAXI RANK AT THE TREK GARAGE IN KHAYELITSHA, INTO LANSDOWNE ROAD, LEFT INTO MEW WAY, RIGHT ONTO N2, ALONG N2 TO KING WILLIAMS TOWN, ALONG N2 TO THE AMALINDA OFF-RAMP IN EAST LONDON, PROCEED ALONG THE OFF-RAMP TO THE STOP STREET, TURN RIGHT INTO VOORTREKKER ROAD AND PROCEED ALONG VOORTREKKER ROAD WHICH BECOMES AMALINDA MAIN ROAD TO THE FRERE HOSPITAL, TURN RIGHT INTO LENNOX ROAD AND PROCEED TO THE 4 WAY STOP AT THE ORIENTAL PLAZA, PROCEED ALONG MILNER ROAD TO THE STOP STREET, TURN RIGHT INTO ST. JOHN'S ROAD TO THE ROBOT, THEN TURN LEFT INTO NORTH WEST EXPRESS WAY, PROCEED ALONG NORTH WEST EXPRESS WAY WHICH BECOMES BUFFALO STREET, TURN INTO EAST LONDON TAXI CITY RANK AND RETURN. M39 KHAYELITSHA - EAST LONDON

FROM KHAYELITSHA VIA SOMERSET WEST, SWELLENDAM, RIVERSDALE, GEORGE, KNYSNA, HUMANSDORP, PORT ELIZABETH, GRAHAMSTOWN, PEDDIE, KING WILLIAM'S TOWN TO EAST LONDON AND RETURN SUBJECT TO THE CONDITION THAT NO PERSONS MAY BE PICKED UP ON THE FORWARD JOURNEY AFTER LEAVING KHAYELITSHA AND ON THE RETURN JOURNEY NO PERSONS TO BE PICKED UP AFTER LEAVING EAST LONDON AND NOT SET DOWN BEFORE REACHING KHAYELITSHA. **O64 KHAYELITSHA - EAST LONDON**

FROM KHAYELITSHA, LEFT INTO MEW WAY, RIGHT ONTO N2, PAST SOMERSET WEST, GRABOUW, CALEDON, SWELLENDAM, RIVERSDALE, GEORGE, KNYSNA, HUMANSDORP, PORT ELIZABETH, GRAHAMSTOWN, FORT BEAUFORT, ALICE, KING WILLIAMS TOWN, MDANTSANE TO EAST LONDON AND RETURN THE SAME ROUTE. M41 KHAYELITSHA - EAST LONDON

FROM KHAYELITSHA VIA PAARL, WORCESTER, TOUWSRIVER, LAINGSBURG, LEEU GAMKA, BEAUFORT WEST, ABERDEEN, PEARSTON, SOMERSET EAST, COOKHOUSE, ADELAIDE, FORT BEAUFORT TO MDALA AND FROM TANDALA TO EAST LONDON VIA KING WILLIAM'S TOWN AND RETURN SUBJECT TO THE CONDITION THAT NO PERSONS MAY BE PICKED UP ON THE FORWARD JOURNEY AFTER LEAVING KHAYELITSHA AND ON

THE RETURN JOURNEY NO PERSONS MAY BE SET DOWN BEFORE REACHING KHAYELITSHA. 536 KHAYELITSHA - UMTATA

FROM THE TREK GARAGE IN LANSDOWNE ROAD KHAYELITSHA, LEFT INTO MEW WAY, LEFT ONTO N2, LEFT ONTO R300, ONTO N1, ALONG N1 UNTIL BEAUFORT WEST, RIGHT INTO R61, ALONG R61 UNTIL UMTATA, R61 BECOMES MAIN ROAD UMTATA TO TAXI RANK IN MAIN ROAD UMTATA AND RETURN ALONG THE SAME ROUTE. 537 KHAYELITSHA - EAST LONDON

KHAYELITSHA - EAST LONDON FROM THE TREK GARAGE IN LANSDOWNE ROAD KHAYELITSHA, LEFT INTO MEW WAY, LEFT ONTO N2, LEFT ONTO R300, ONTO N1, ALONG N1 UNTIL BEAUFORT WEST, RIGHT INTO R61, ALONG R61 TOWARDS GRAAFF REINETTE, TURN RIGHT TO PORT ELIZABETH, THROUGH JANSENVILLE, SOMERSET EAST, ADELAIDE, FORT BEAUFORT, MADALA, ALICE, KING WILLIAMS TOWN TO EAST LONDON AND RETURN ALONG THE SAME ROUTE. L79 KHAYELITSHA - LADY FRERE

Ero RhATEEHOHA-L

FROM TAXI RANK AT THE TREK GARAGE IN LANSDOWNE ROAD KHAYELITSHA, LEFT INTO MEW WAY, LEFT ONTO R300, ONTO N1 ALONG N1 TO BEAUFORT WEST INTO DONKIN STREET, RIGHT INTO VOORTREKKER STREET, INTO R61, ALONG R61 TO ABERDEEN, LEFT ONTO R57 TO GRAAF REINET, THEN ALONG THE R61 TO QUEENSTOWN, STRAIGHT TO LADY FRERE AND RETURN THE SAME ROUTE. L80 KHAYELITSHA - WILLOWVALE

FROM TAXI RANK AT THE TREK GARAGE IN LANSDOWNE ROAD KHAYELITSHA, LEFT INTO MEW WAY, LEFT ONTO R300, ONTO N1 ALONG N1 TO BEAUFORT WEST, INTO DONKIN STREET, RIGHT INTO VOORTREKKER STREET, INTO R61, ALONG R61 TO ABERDEEN, LEFT ONTO R57 TO GRAAFF REINET, THEN ALONG THE R61 TO QUEENSTOWN, COFIMVABA, TSOMO, NGQAMAKHWE, BUTTERWORTH, IDUTYWA STRAIGHT TO WILLOWVALE AND RETURN.

M51 KHAYELITSHA - MATATIELE

FROM TAXI RANK AT THE TREK GARAGE IN LANSDOWNE ROAD KHAYELITSHA, LEFT INTO MEW-WAY, LEFT ONTO R300, ONTO N1 ALONG N1 TO BEAUFORT WEST, INTO DONKIN STREET, RIGHT INTO VOORTREKKER STREET, INTO R61 TO ABERDEEN, LEFT ONTO R57 TO GRAAFF REINET, LEFT ONTO N10 TO MIDDELBURG, LEFT ONTO R58 TO STEYNSBURG, MOLTENO, DORDRECHT, ELLIOT, INDWE, MACLAER, MOUNT FLETCHER STRAIGHT TO MATATIELE AND RETURN THE SAME ROUTE. M44 KHAYELITSHA - MATATIELE

FROM THE TAXI RANK AT THE TREK GARAGE IN LANSDOWNE ROAD KHAYELITSHA, LEFT INTO MEW WAY, LEFT ONTO R300, ONTO N1 ALONG N1 TO BEAUFORT WEST, INTO DONKIN STREET, RIGHT INTO VOORTREKKER STREET, ONTO R61 TO ABERDEEN, LEFT ONTO R57 TO GRAAF REINETT, LEFT ONTO N10 TO MIDDELBURG, LEFT ONTO R58 TO STEYNSBURG, MOLTENO, DORDRECHT, ELLIOT, INDWE, MACLEAR, MOUNT FLETCHER STRAIGHT TO MATATIELE AND RETURN THE SAME ROUTE. E98 KHAYELITSHA - UMTATA

FROM THE TAXI RANK AT THE TREK GARAGE IN LANSDOWNE ROAD KHAYELITSHA, LEFT INTO MEW WAY, LEFT ONTO R300, ONTO N1, ALONG N1 TO BEAUFORT WEST, INTO DONKIN STREET, RIGHT INTO VOORTREKKER STREET, INTO R61, ALONG R61 TO ABERDEEN, LEFT ONTO R57 TO GRAAFF REINET, THEN ALONG THE R61 TO QUEENSTOWN, RIGHT INTO ROBERTSON ROAD, RIGHT INTO CALDERWOOD STREET TO TAXI RANK IN CALDERWOOD STREET QUEENSTOWN, INTO R61 TO TAXI RANK IN UMTATA AND RETURN ALONG THE SAME ROUTE.

E99 KHAYELITSHA - MDANTSANE

FROM THE TREK GARAGE IN LANSDOWNE ROAD KHAYELITSHA, LEFT INTO MEW WAY, LEFT ONTO N2, LEFT ONTO R300, ONTO N1, ALONG N1 TO BEAUFORT WEST, RIGHT INTO R61, ALONG R61 TOWARDS GRAAFF REINETTE, TURN RIGHT TO PORT ELIZABETH, THROUGH JANSENVILLE, SOMERSET EAST, ADELAIDE, FORT BEAUFORT, MADALA, ALICE, KING WILLIAMS TOWN TO MDANTSANE AND RETURN ALONG THE SAME ROUTE SUBJECT TO THE CONDITION THAT ON THE FORWARD JOURNEY NO PASSENGERS ARE PICKED -UP AFTER LEAVING KHAYELITSHA AND ON THE RETURN JOURNEY NO PASSENGERS ARE DROPPED-OFF BEFORE REACHING KHAYELITSHA. 060 KHAYELITSHA - MDANTSANE

FROM KHAYELITSHA LEFT INTO MEW WAY, LEFT ONTO R300, RIGHT ONTO N1 ALONG N1 TO BEAUFORT WEST RIGHT ONTO R61 TO ABERDEEN, RIGHT ONTO R63 TO KEISKAMMAHOEK, PROCEED ALONG R352 TO TANDALA, LEFT ONTO N2 TO KING WILLIAMS TOWN, RIGHT INTO WELLINGTON STREET TO TAXI RANK IN KING WILLIAMS TOWN, MDANTSANE AND RETURN THE SAME ROUTE.

OP.8423068. (2) ESBACH GEORGE G ID NO 3708045084089. (3) DISTRICT: KUILSRIVIER. POSTAL ADDRESS: 31A REUTER STREET, SAREPTA, KUILSRIVIER, 7580. (4) NEW APPLICATION. (5) 1 X 45 PASSENGERS. (6) THE CONVEYANCE OF OTHER. (7) AUTHORITY: CHARTER SERVICE

FROM PLACE OF BUSINESS SITUATED AT 31A REUTER STREET, SAREPTA, KUILSRIVER TO POINTS WITHIN THE REPUBLIC OF SOUTH AFRICA AND RETURN.

OP.8423074. (2) MGWEBI BUSISIWE NOLUSAPHO BN ID NO 5907271049083. (3) DISTRICT: WYNBERG. POSTAL ADDRESS: P.O BOX 846, WILLOWVALLE, WILLOWVALLE, 5040 C/O JOE GQABI LONG DISTANCE BUS ASS TERMINUS ROAD, PHILLIPI, 7785. (4) NEW APPLICATION. (5) 1 X 22 PASSENGERS. (6) THE CONVEYANCE OF OTHER. (7) AUTHORITY: **BUS PASSENGERS**

ROUTE 1

FROM STOCK ROAD JOE GQABI BUS RANK, PHILIPPI EAST VIA STOCK ROAD AND TURN LEFT ONTO R300, TURN RIGHT ONTO N1, PAARL, WORCESTER, LAINGSBURG, LEEU GAMKA, BEAUFORT WEST, ABERDEEN, GRAAFF REINET, PEARSTON, COOKHOUSE, SOMERSET EAST, BEDFORD, ADELAIDE, FORT BEAUFORT, ALICE, KING WILLIAMS TOWN, MARKET SQUARE, TO EAST LONDON AND RETURN ALONG THE SAME ROUTE. ROUTE 2 SOUTH ROUTE

FROM STOCK ROAD JOE GQABI BUS RANK, PHILIPPI EAST VIA STOCK ROAD AND TURN LEFT ONTO R300, TURN RIGHT ONTO N1, PAARL, WORCESTER, LAINGSBURG, BEAUFORT WEST, ABERDEEN, GRAAFF REINET, CRADOCK , TARKASTAD, QUEENSTOWN, COFIMVABA, TSOMO, NGQAMAKWE, BUTTERWORTH, IDUTYWA TO WILLOWVALE AND RETURN ALONG THE SAME ROUTE.

ROUTE 3 MAIN ROUTE

FROM STOCK ROAD JOE GQABI BUS RANK, PHILIPPI EAST, VIA STOCK ROAD, AND TURN LEFT ONTO R300, TURN RIGHT ONTO N1, PAARL, WORCESTER, LAINGSBURG, LEEU GAMKA, BEAUFORT WEST, ABERDEEN, GRAAFF REINET, CRADOCK, TARKASTAD, QUEENSTOWN, COFIMVABA, ENGCOBO, UMTATA, TSOLO, QUMBU, MOUNT FRERE AND RETURN ALONG THE SAME ROUTE. **ROUTE 4**

TOP ROUTE 1

FROM STOCK ROAD JOE GQABI BUS RANK, PHILIPPI EAST, VIA STOCK ROAD, AND TURN LEFT ONTO R300, TURN RIGHT ONTO N1, PAARL, WORCESTER, LAINGSBURG, LEEU GAMKA, BEAUFORT WEST, ABERDEEN, GRAAFF REINET, MIDDELBURG, STEYNSBURG, MOLTENO, DORDRECHT, INDWE, ELLIOT, UGIE, MACLEAR, MOUNT FLETCHER TO MATATIELE AND RETURN ALONG THE SAME ROUTE. **ROUTE 5 TOP ROUTE 2**

FROM STOCK ROAD JOE GQABI BUS RANK, PHILIPPI EAST VIA STOCK ROAD, AND TURN LEFT ONTO R300, TURN RIGHT ONTO N1, PAARL, WORCESTER, LAINGSBURG, LEEU GAMKA, BEAUFORT WEST, ABERDEEN, GRAAFF REINET, MIDDELBURG, STEYNSBURG, MOLTENO, DORDRECHT, INDWE, ELLIOT, UGIE, MACLEAR, TSOLO, QUMBU, MOUNT FRERE, LIBODE, LUSIKISIKI AND RETURN ALONG THE SAME ROUTE. **ROUTE 6** NORTH ROUTE

FROM STOCK ROAD JOE GQABI BUS RANK, PHILIPPI EAST VIA STOCK ROAD, TURN LEFT ONTO R300, TURN RIGHT ONTO N1, PAARL, WORCESTER, LAINGSBURG, LEEU GAMKA, BEAUFORT WEST, THREE SISTERS, RICHMOND, HANOVER, COLESBERG, VENTERSTAD, BURGERSDORP, ALIWAL NORTH, HERSCHELL TO STERKSPRUIT AND RETURN ALONG THE SAME ROUTE.

ROUTE 7 CALA ROUTE

FROM STOCK ROAD JOE GQABI BUS RANK, PHILIPPI EAST VIA STOCK ROAD, AND TURN LEFT ONTO R300, TURN RIGHT ONTO N1, PAARL, WORCESTER, LAINGSBURG, LEEU GAMKA, BEAUFORT WEST, ABERDEEN, GRAAFF REINET, CRADOCK, TARKASTAD, QUEENSTOWN, LADY FRERE TO CALA, ENGCOBO, ELLIOT, UGGIE, MACLEAR, MOUNT FLETCHER, MATATIELE AND RETURN ALONG THE SAME ROUTE. TIMETABLE

FORWARD JOURNEY

JOE GQABI SUNDAY DEPART 11H00 MONDAY DEPART 19H00 TUESDAY DEPART 19H00 WEDNESDAY DEPART 19H00 THURSDAY DEPART 19H00 FRIDAY DEPART 19H00 SATURDAY DEPART 19H00 EASTERN CAPE

SUNDAY ARRIVAL 06H00 MONDAY ARRIVAL 10H00 TUESDAY ARRIVAL 10H00 WEDNESDAY ARRIVAL 10H00 THURSDAY ARRIVAL 10H00 FRIDAY ARRIVAL 10H00 SATURDAY ARRIVAL 10H00 RETURN JOURNEY

EASTERN CAPE

SUNDAY DEPART 14H00 MONDAY DEPART 14H00 TUESDAY DEPART 14H00 WEDNESDAY DEPART 14H00 THURSDAY DEPART 14H00 FRIDAY DEPART 14H00 SATURDAY DEPART 14H00 JOE GQABI

SUNDAY ARRIVAL 06H00 MONDAY ARRIVAL 06H00 TUESDAY ARRIVAL 06H00 WEDNESDAY ARRIVAL 06H00 THURSDAY ARRIVAL 06H00 FRIDAY ARRIVAL 06H00 SATURDAY ARRIVAL 06H00

OP.8423075. (2) MPHITHI DERICK XOLANI DX ID NO 8106035801080. (3) DISTRICT: BELLVILLE. POSTAL ADDRESS: 20331 RHIGALA STREET, BLOEKOMBOS, KRAAIFONTEIN, 7570 C/O JOE GQABI LONG DISTANCE BUS ASS TERMINUS ROAD, PHILLIPI, 7785. (4) NEW APPLICATION. (5) 1 X 22 PASSENGERS. (6) THE CONVEYANCE OF OTHER. (7) AUTHORITY: BUS SERVICE

ROUTE 1

......

FROM STOCK ROAD JOE GQABI BUS RANK, PHILIPPI EAST VIA STOCK ROAD AND TURN LEFT ONTO R300, TURN RIGHT ONTO N1, PAARL, WORCESTER, LAINGSBURG, LEEU GAMKA, BEAUFORT WEST, ABERDEEN, GRAAFF REINET, PEARSTON, COOKHOUSE, SOMERSET EAST, BEDFORD, ADELAIDE, FORT BEAUFORT, ALICE, KING WILLIAMS TOWN, MARKET SQUARE, TO EAST LONDON AND RETURN ALONG THE SAME ROUTE. ROUTE 2

SOUTH ROUTE

FROM STOCK ROAD JOE GQABI BUS RANK, PHILIPPI EAST VIA STOCK ROAD AND TURN LEFT ONTO R300, TURN RIGHT ONTO N1, PAARL, WORCESTER, LAINGSBURG, BEAUFORT WEST, ABERDEEN, GRAAFF REINET, CRADOCK ,TARKASTAD, QUEENSTOWN, COFIMVABA, TSOMO, NGQAMAKWE,BUTTERWORTH, IDUTYWA TO WILLOWVALE AND RETURN ALONG THE SAME ROUTE.

ROUTE 3

MAIN ROUTE

FROM STOCK ROAD JOE GQABI BUS RANK, PHILIPPI EAST, VIA STOCK ROAD, AND TURN LEFT ONTO R300, TURN RIGHT ONTO N1, PAARL, WORCESTER, LAINGSBURG, LEEU GAMKA, BEAUFORT WEST, ABERDEEN, GRAAFF REINET, CRADOCK, TARKASTAD, QUEENSTOWN, COFIMVABA, ENGCOBO, UMTATA, TSOLO, QUMBU, MOUNT FRERE AND RETURN ALONG THE SAME ROUTE. ROUTE 4

TOP ROUTE 1

FROM STOCK ROAD JOE GQABI BUS RANK, PHILIPPI EAST, VIA STOCK ROAD, AND TURN LEFT ONTO R300, TURN RIGHT ONTO N1, PAARL, WORCESTER, LAINGSBURG, LEEU GAMKA, BEAUFORT WEST, ABERDEEN, GRAAFF REINET, MIDDELBURG, STEYNSBURG, MOLTENO, DORDRECHT, INDWE, ELLIOT, UGIE, MACLEAR, MOUNT FLETCHER TO MATATIELE AND RETURN ALONG THE SAME ROUTE. ROUTE 5

TOP ROUTE 2

FROM STOCK ROAD JOE GQABI BUS RANK, PHILIPPI EAST VIA STOCK ROAD, AND TURN LEFT ONTO R300, TURN RIGHT ONTO N1, PAARL, WORCESTER, LAINGSBURG, LEEU GAMKA, BEAUFORT WEST, ABERDEEN, GRAAFF REINET, MIDDELBURG, STEYNSBURG, MOLTENO, DORDRECHT, INDWE, ELLIOT, UGIE, MACLEAR, TSOLO, QUMBU, MOUNT FRERE, LIBODE, LUSIKISIKI AND RETURN ALONG THE SAME ROUTE. ROUTE 6

NORTH ROUTE

FROM STOCK ROAD JOE GQABI BUS RANK, PHILIPPI EAST VIA STOCK ROAD, TURN LEFT ONTO R300, TURN RIGHT ONTO N1, PAARL, WORCESTER, LAINGSBURG, LEEU GAMKA, BEAUFORT WEST, THREE SISTERS, RICHMOND, HANOVER, COLESBERG, VENTERSTAD, BURGERSDORP, ALIWAL NORTH, HERSCHELL TO STERKSPRUIT AND RETURN ALONG THE SAME ROUTE. ROUTE 7

110011

CALA ROUTE

FROM STOCK ROAD JOE GQABI BUS RANK, PHILIPPI EAST VIA STOCK ROAD, AND TURN LEFT ONTO R300, TURN RIGHT ONTO N1, PAARL, WORCESTER, LAINGSBURG, LEEU GAMKA, BEAUFORT WEST, ABERDEEN, GRAAFF REINET, CRADOCK, TARKASTAD, QUEENSTOWN, LADY FRERE TO CALA, ENGCOBO, ELLIOT, UGGIE, MACLEAR, MOUNT FLETCHER, MATATIELE AND RETURN ALONG THE SAME ROUTE. TIME TABLE

FORWARD JOURNEY

JOE GQABI

SUNDAY DEPART 11H00 MONDAY DEPART 19H00 TUESDAY DEPART 19H00 WEDNESDAY DEPART 19H00 THURSDAY DEPART 19H00 FRIDAY DEPART 19H00 SATURDAY DEPART 19H00 EASTERN CAPE SUNDAY ARRIVAL 06H00 MONDAY ARRIVAL 10H00

TUESDAY ARRIVAL10H00WEDNESDAY ARRIVAL10H00THURSDAY ARRIVAL10H00FRIDAY ARRIVAL10H00SATURDAY ARRIVAL10H00RETURN JOURNEY

EASTERN CAPE

SUNDAY DEPART 14H00 MONDAY DEPART 14H00 TUESDAY DEPART 14H00 WEDNESDAY DEPART 14H00 THURSDAY DEPART 14H00 FRIDAY DEPART 14H00 SATURDAY DEPART 14H00 JOE GQABI SUNDAY ARRIVAL 06H00 MONDAY ARRIVAL 06H00 TUESDAY ARRIVAL 06H00

WEDNESDAY ARRIVAL06H00THURSDAY ARRIVAL06H00FRIDAY ARRIVAL06H00SATURDAY ARRIVAL06H00

OP.8423076. (2) KWESABA XOLANI KENNETH XK ID NO 7312215390081. (3) DISTRICT: WYNBERG. POSTAL ADDRESS: NY 57 NO 45, GUGULETU, 7750 C/O JOE GQABI LONG DISTANCE BUS ASS TERMINUS ROAD, PHILLIPI, 7785. (4) NEW APPLICATION. (5) 1 X 21 PASSENGERS. (6) THE CONVEYANCE OF OTHER. (7) AUTHORITY:

BUS PASSENGERS

ROUTE 1

FROM STOCK ROAD JOE GQABI BUS RANK, PHILIPPI EAST VIA STOCK ROAD AND TURN LEFT ONTO R300, TURN RIGHT ONTO N1, PAARL, WORCESTER, LAINGSBURG, LEEU GAMKA, BEAUFORT WEST, ABERDEEN, GRAAFF REINET, PEARSTON, COOKHOUSE, SOMERSET EAST, BEDFORD, ADELAIDE, FORT BEAUFORT, ALICE, KING WILLIAMS TOWN, MARKET SQUARE, TO EAST LONDON AND RETURN ALONG THE SAME ROUTE. ROUTE 2 SOUTH ROUTE

0001111001

FROM STOCK ROAD JOE GQABI BUS RANK, PHILIPPI EAST VIA STOCK ROAD AND TURN LEFT ONTO R300, TURN RIGHT ONTO N1, PAARL, WORCESTER, LAINGSBURG, BEAUFORT WEST, ABERDEEN, GRAAFF REINET, CRADOCK ,TARKASTAD, QUEENSTOWN, COFIMVABA, TSOMO, NGQAMAKWE,BUTTERWORTH, IDUTYWA TO WILLOWVALE AND RETURN ALONG THE SAME ROUTE.

ROUTE 3 MAIN ROUTE

FROM STOCK ROAD JOE GQABI BUS RANK, PHILIPPI EAST, VIA STOCK ROAD, AND TURN LEFT ONTO R300, TURN RIGHT ONTO N1, PAARL, WORCESTER, LAINGSBURG, LEEU GAMKA, BEAUFORT WEST, ABERDEEN, GRAAFF REINET, CRADOCK, TARKASTAD, QUEENSTOWN, COFIMVABA, ENGCOBO, UMTATA, TSOLO, QUMBU, MOUNT FRERE AND RETURN ALONG THE SAME ROUTE. ROUTE 4

TOP ROUTE 1

FROM STOCK ROAD JOE GQABI BUS RANK, PHILIPPI EAST, VIA STOCK ROAD, AND TURN LEFT ONTO R300, TURN RIGHT ONTO N1, PAARL, WORCESTER, LAINGSBURG, LEEU GAMKA, BEAUFORT WEST, ABERDEEN, GRAAFF REINET, MIDDELBURG, STEYNSBURG, MOLTENO, DORDRECHT, INDWE, ELLIOT, UGIE, MACLEAR, MOUNT FLETCHER TO MATATIELE AND RETURN ALONG THE SAME ROUTE. ROUTE 5 TOP ROUTE 2

FROM STOCK ROAD JOE GQABI BUS RANK, PHILIPPI EAST VIA STOCK ROAD, AND TURN

LEFT ONTO R300, TURN RIGHT ONTO N1, PAARL, WORCESTER, LAINGSBURG, LEEU GAMKA, BEAUFORT WEST, ABERDEEN, GRAAFF REINET, MIDDELBURG, STEYNSBURG, MOLTENO, DORDRECHT, INDWE, ELLIOT, UGIE, MACLEAR, TSOLO, QUMBU, MOUNT FRERE, LIBODE, LUSIKISIKI AND RETURN ALONG THE SAME ROUTE. ROUTE 6

NORTH ROUTE

FROM STOCK ROAD JOE GQABI BUS RANK, PHILIPPI EAST VIA STOCK ROAD, TURN LEFT ONTO R300, TURN RIGHT ONTO N1, PAARL, WORCESTER, LAINGSBURG, LEEU GAMKA, BEAUFORT WEST, THREE SISTERS, RICHMOND, HANOVER, COLESBERG, VENTERSTAD, BURGERSDORP, ALIWAL NORTH, HERSCHELL TO STERKSPRUIT AND RETURN ALONG THE SAME ROUTE. ROUTE 7

CALA ROUTE

FROM STOCK ROAD JOE GQABI BUS RANK, PHILIPPI EAST VIA STOCK ROAD, AND TURN LEFT ONTO R300, TURN RIGHT ONTO N1, PAARL, WORCESTER, LAINGSBURG, LEEU GAMKA, BEAUFORT WEST, ABERDEEN, GRAAFF REINET, CRADOCK, TARKASTAD, QUEENSTOWN, LADY FRERE TO CALA, ENGCOBO, ELLIOT, UGGIE, MACLEAR, MOUNT FLETCHER, MATATIELE AND RETURN ALONG THE SAME ROUTE. TIMETABLE

FORWARD JOURNEY

JOE GQABI

SUNDAY DEPART 11H00 MONDAY DEPART 19H00 TUESDAY DEPART 19H00 WEDNESDAY DEPART 19H00 THURSDAY DEPART 19H00 FRIDAY DEPART 19H00 SATURDAY DEPART 19H00 EASTERN CAPE

SUNDAY ARRIVAL 06H00 MONDAY ARRIVAL 10H00 TUESDAY ARRIVAL 10H00 WEDNESDAY ARRIVAL 10H00 THURSDAY ARRIVAL 10H00 FRIDAY ARRIVAL 10H00 SATURDAY ARRIVAL 10H00 RETURN JOURNEY

EASTERN CAPE

SUNDAY DEPART 14H00 MONDAY DEPART 14H00 TUESDAY DEPART 14H00 WEDNESDAY DEPART 14H00 THURSDAY DEPART 14H00 FRIDAY DEPART 14H00 SATURDAY DEPART 14H00 JOE GQABI

SUNDAY ARRIVAL 06H00 MONDAY ARRIVAL 06H00 TUESDAY ARRIVAL 06H00 WEDNESDAY ARRIVAL 06H00 THURSDAY ARRIVAL 06H00 FRIDAY ARRIVAL 06H00 SATURDAY ARRIVAL 06H00

OP.8423078. (2) MILI SIYABULELA S ID NO 8008256172086. (3) DISTRICT: SOMERSET WEST. POSTAL ADDRESS: 15327 MASAKAWE STREET, LWANDLE, STRAND, 7140. (4) NEW APPLICATION. (5) 1 X 15 PASSENGERS. (6) THE CONVEYANCE OF OTHER. (7) AUTHORITY: CHARTER SERVICE

FROM HOLDER'S PLACE OF BUSINESS SITUATED AT 31184 HELA STREET, LWANDLE STRAND TO POINTS WITHIN THE REPUBLIC OF SOUTH AFRICA AND RETURN ALONG THE SAME ROUTE.

OP.8423079. (2) MILI SIYABULELA S ID NO 8008256172086. (3) DISTRICT: STRAND. POSTAL ADDRESS: 15327 MASAKAWE STREET, LWANDLE, STRAND, 7140. (4) ADDITIONAL AUTHORITY, PERMIT NO. 502656/6 FROM MILI SIYABULELA S (15 X PASSENGERS, DISTRICT: STRAND). (5) 1 X 15 PASSENGERS. (6) THE CONVEYANCE OF TAXI PASSENGERS. (7) AUTHORITY: Permit No. 502656/6

ADDITIONAL AUTHORITY

N20 - LWANDLE - ALICE

FROM LWANDLE VIA R44 TO N1 PASSED WORCESTER, LAINGSBURG, BEAUFORT WEST, GRAAF REINET, PEARSTON, SOMERSET EAST, COOKHOUSE, ADELAIDE, FORT BEAUFORT TO ALICE AND RETURN ALONG THE SAME ROUTE. N25 - LWANDLE - MOUNT FLETCHER

FROM LWANDLE TAXI RANK VIA N1 DIRECTION WORCESTER, LAINGSBURG, BEAUFORT WEST TURN RIGHT INTO R61 CARRY ON TO GRAAF REINETT UP TO MIDDELBURG THEN TO STEYNSBURG THROUGH TO MOLTENO TO DORDRECHT CARRY ON TO INDWE THROUGH TO ELLIOTT UP TO MACLAIR AND UP TO MOUNT FLETCHER AND RETURN ALONG THE SAME ROUTE.

V27 LWANDLE - MATATIELE

FROM LWANDLE MINIBUS TAXI TERMINUS RIGHT INTO VULINDLELA ROAD,LEFT ONTO N2 VIA BROADWAY ROAD (R44) STELLENBOSCH, PAARL, N1 PASS WORCESTER, LAINGSBURG, BEAUFORT WEST, R61 ALONG R57 GRAAFF- REINET, CRADOCK, QUEENSTOWN LEFT INTO R56 RIGHT ALONG R410 LADY FRERE, CALA, ELLIOT, UGIE, MACLEAR, MOUNT FLETCHER TO MATATIEL AND RETURN ALONG THE SAME ROUTE. G31 - LWANDLE - UMTATA

VANAF HUURMOTOR STAANPLEK TE LWANDLE, LINKS OP DIE N2, REGS IN R44 DEUR STELLENBOSCH, REGS OP DIE N1 VERBY PAARL, WORCESTER, TOUWSRIVIER, LAINGSBURG TOT BY BEAUFORT WES, IN BEAUFORT-WES REGS IN R61, LANGS R61 TOT BY ABERDEEN, LINKS OP R57, LANGS R57 TOT BY GRAAFF-RIENET, REGS IN DIE R61 TOT BY CRADOCK, LANGS R61 TOT BY TARKASTAD, QUEENSTOWN TOT BY UMTATA, IN HOOFSTRAAT NA TAXI STAANPLEK TE UMTATA EN TERUG OP DIESELFDE ROETE. M58 - LWANDLE - IDUTYWA

FROM LWANDLE VIA N2-GRABOUW, BOTRIVIER, CALEDON, RIVIERSONDEREND, SWELLENDAM, HEIDELBERG ABERTINIA, MOSSELBAAI, GEORGE, KNYSNA, PLETTENBERGBAAI, PORT ELIZABETH, GRAHAMSTAD, KING WILLIAMSTOWN, EAST LONDON, BUTTERWORTH TO IDITYWA. DROP OFF ONLY. Q10 LWANDLE - ALICE

FROM LWANDLE TAXI RANK RIGHT INTO N2 GRABOUW, CALEDON, MOSSEL BAY, SWELLENDAM, TSITSI, KAMA, KNYSNA, PORT ELIZABETH, GRAHAMSTOWN, PEDDIE, BEDFORD, KING WILLIAMS TOWN, STUTTERHEIM, CATOCART TO ALICE AND RETURN VIA THE SAME ROUTE N38 - LWANDLE - EAST LONDON

FROM LWANDLE VIA N1, PASSED WORCESTER, LAINGSBURG, BEAUFORT WEST, GRAAFF REINET, PEARSTON, COOKHOUSE, SOMERSET EAST, ADELAIDE, FORT BEAUFORT, ALICE, KING WILLIAMS TOWN, TO EAST LONDON AND RETURN ALONG THE SAME ROUTE. N75 - LWANDLE - TSOMO

FROM LWANDLE TAXI RANK, RIGHT INTO VULINDLELA ROAD, LEFT INTO N2, ALONG IN R44, PASSED TO STELLENBOSCH, VIA N1 TO PAARL, WORCESTER, TOUWSRIVER, LAINGSBURG, BEAUFORT WEST, R61, ABERDEEN, ALONG R57, GRAAF REINET, CRADOCK, TARKASTAD, QUEENSTOWN, COFIMVABA TO TSOMO TAXI RANK AND RETURN ALONG THE SAME ROUTE

N76 - LWANDLE - TSOMO

FROM LWANDLE TAXI RANK, RIGHT INTO VULINDLELA ROAD, RIGHT INTO N2, PASSED GRABOUW, BOTRIVIER, CALEDON, RIVIERSONDEREND, SWELLENDAM, HEIDELBERG, ALBERTINIA, MOSSELBAY, GEORGE, KNYSNA, PLETTENBERGBAY, PORT ELIZABETH, GRAHAMSTOWN, KING WILLIAMSTOWN, EAST LONDON, BUTTERWORTH, NGQAMAKWE TO TSOMO TAXI RANK AND RETURN ALONG THE SAME ROUTE.

OP.8423082. (2) DIDISHE BULELANI IVEN BI ID NO 8111045699086. (3) DISTRICT: WYNBERG. POSTAL ADDRESS: 22 SIXAYABESHA STREET, ILITHA PARK, KHAYELITSHA, 7754. (4) NEW APPLICATION. (5) 1 X 23 PASSENGERS. (6) THE CONVEYANCE OF OTHER. (7) AUTHORITY: SCHOLAR SERVICE

THE CONVEYANCE OF LEARNERS FROM THEIR PLACE OF RESIDENCES SITUATED AT ILITHA PARK KHAYELITSHA TO THEIR RESPECTIVE SCHOOLS NAMELY BLACKHEATH HIGH SCHOOL AND RETURN ALONG THE SAME ROUTE. TIME TABLE

MORNING: 06H00 - 08H00 AFTERNOON: 12H00 - 16H00 CHARTER SERVICE

FROM HOLDER'S PLACE OF BUSINESS SITUATED AT 22 SIXAXABESHA STREET, ILITHA PARK KHAYELITSHA TO POINTS WITHIN THE REPUBLIC OF SOUTH AFRICA AND RETURN ALONG THE SAME ROUTE.

OP.8423083. (2) DALIWE SIYABONGA DIGGS SD ID NO 8607075892087. (3) DISTRICT: WORCESTER. POSTAL ADDRESS: 14 MADIBA STREET, ZWELETEMBA, WORCESTER, 6858. (4) NEW APPLICATION. (5) 1 X 16 PASSENGERS. (6) THE CONVEYANCE OF OTHER. (7) AUTHORITY: CHARTER SERVICE

FROM PLACE OF BUSINESS SITUATED AT 14 MADIBA STREET, WORCESTER TO POINTS WITHIN THE RSA AND RETURN.

OP.8423089. (2) TSEKISO LENTSA T ID NO 8102075681086. (3) DISTRICT: MOORREESBURG. POSTAL ADDRESS: PARTYSSIREEL 7310, MOOREESBURG, MOOREESBURG, 7310. (4) NEW APPLICATION. (5) 1 X 16 PASSENGERS. (6) THE CONVEYANCE OF OTHER. (7) AUTHORITY: A80 MOORREESBURG - MOORREESBURG

VANAF TAXI STAANPLEK TE SENTRAALSTRAAT MOORREESBURG NA PUNTE GELEE BINNE DIE MUNISIPALE GEBIED VAN MOORREESBURG EN TERUG OOR DIESELFDE ROETE. C51 MOORREESBURG - LANGKUIL DIST MOORREESBURG

VANAF TAXI STAANPLEK TE SENTRAALSTRAAT MOORREESBURG, REGS IN SENTRAALSTRAAT REGS IN LANGSTRAAT, LINKS IN DONKERKLOOF, LINKS IN R311,REGS OP DRINKVLEI PAD NA DIE VOLGENDE PLASE NAAMLIK DE GUNS, ANNYSKOP,DRINKVLEI,KLIPGAT, NUWERUS, LANGKUIL GELEE BINNE DIE DIST VAN MOORREESBURG EN TERUG OOR DIESELFDE ROETE.

C52 MOORREESBURG - KRUISPAD DIST MOORREESBURG

VANAF TAXI STAANPLEK TE SENTRAALSTRAAT MOORREESBURG, REGS IN SENTRAALSTRAAT, REGS IN LANGSTRAAT, LINKS IN HOOFSTRAAT, IN AFDELINGSPAD 1165 NA VOLGENDE PLASE NAAMLIK BOTTELFONTEIN, LANGRUG, GRASVLEI,ERGBERGVLEI,GRAANHOF, SKILPADVLEI, DE PANNE, NUWERUS, UITKYK, WOLFGAT EN KRUISPAD GELEE BINNE DIE DIST VAN MOORREESBURG EN TERUG OOR DIESELFDE ROETE. C53 MOORREESBURG - HARDEBEESFONTEIN DIST MOORREESBURG

VANAF TAXI STAANPLEK TE SENTRAALSTRAAT MOORREESBURG, REGS IN SENTRAALSTRAAT ,LINKS IN LANGSTRAAT, OOR N7, IN AFDELINGSPAD 1149 NA VOLGENDE PLASE NAAMLIK GROOT SWARTFONTEIN, KLEI SWARTFONTEIN, UITSIEN,BESSIESVLEI, KRAPRIVIER, DE TONG EN HARDEBEESFONTEIN GELEË BINNE DIE DIST VAN MOORREESBURG EN TERUG OOR DIESELFDE ROETE. C54 MOORREESBURG - WELGELEGEN DIST MOORREESBURG

VANAF TAXI STAANPLEK TE SENTRAALSTRAAT MOORREESBURG, REGS IN SENTRAALSTRAAT ,LINKS IN LANGSTRAAT, REGS IN N7, LINKS OP R311 NA VOLGENDE PLASE NAAMLIK SEPTEMBERSVLEI, WELGEGIN, KORANGSRUG, DAGBREEK,SKOONSPRUIT,LEEUKUIL, KANONBERG, TWEEFONTEIN EN WELGELEGEN GELEË BINNE DIE DIST VAN MOORREESBURG EN TERUG OOR DIESELFDE ROETE.

C55 MOORREESBURG - LANGGEWENS DIST MOORREESBURG

VANAF TAXI STAANPLEK TE SENTRAALSTRAAT MOORREESBURG, REGS IN SENTRAALSTRAAT

No. 42300 317

,LINKS IN LANGSTRAAT, REGS OP N7 NA VOLGENDE PLASE NAAMLIK HANEKOMSHOOP, NEELFONTEIN, BOVLEI, KORINGPLAAS, REGS OP AFDELINGSPAD 1160 NA RUSTSTASIE, LINKS OP AFDELINGSPAD 1160 NA VOLGENDE PLASE NAAMLIK OU POS, PADDAVLEI, VAALPLAAS, REGS OP AFDELINGSPAD 1160, REGS OP N7, LINKS NA PLAAS LANGGEWENS GELEË BINNE DIE DIST VAN MOORREESBURG EN TERUG OOR DIESELFDE ROETE C56 MOORREESBURG - GROOTVLEI DIST MOORREESBURG

VANAF TAXI STAANPLEK TE SENTRAALSTRAAT MOORREESBURG,LINKS IN SENTRAALSTRAAT REGS IN HOOFSTRAAT, LINKS OP AFDELINGSPAD 1171 NA VOLGENDE PLASE NAAMLIK CONSTANTIA, KRUISFONTEIN, BIESIESFONTEIN, WELBEDAAG, BITTERFONTEIN, ,WINTERSVELD, VISSERSKRAAL, KLIPVLEI, SPRINGERSEKRAAL, MIDDELPOS, LANGKLOOF, , IN AFDELINGSPAD 1173 IN RIGTING VAN KOPERFONTEIN NA VOLGENDE PLASE NAAMLIK PAMPOENKRAAL EN GROOTVLEI GELEË BINNE DIE DIST VAN MOORREESBURG EN TERUG OOR DIESELFDE ROETE.

C57 MOORREESBURG - SOMERSVERDRIET DIST MOORREESBURG

VANAF TAXI STAANPLEK TE SENTRAALSTRAAT MOORREESBURG, LINKS IN SENTRAALSTRAAT, LINKS IN STASIESTRAAT, REGS IN HOOFSTRAAT, LINKS OP N7 NA VOLGENDE PLASE NAAMLIK GOEDGEVONDEN, BRAKFONTEIN, LINKS OP ONDERGESKIKTE PAD 448 NA VOLGENDE PLASE NAAMLIK SWARTBERG, WITHOOGTE, MIGGIEVLAK, SOUTFONTEIN, LINKS OP N7, TERUG OP OP448, LINKS OP HP236 NA VOLGENDE PLASE NAAMLIK HOOGGELEË, VLEIDAM, KORINGBERG, BAKOOND, DE GUNS, REGS OP AFDELINGSPAD 1175 NA VOLGENDE PLASE NAAMLIK SOUTKLOOF, GEELDAM, MISVERSTAND, DE BRUG, TAAIBOSVLEI EN SOMERSVERDRIET GELEË BINNE DIE DIST VAN MOORREESBURG EN TERUG.

C58 MOORREESBURG - UITVLUG DIST MOORREESBURG

VANAF TAXI STAANPLEK TE SENTRAALSTRAAT MOORREESBURG, LINKS IN SENTRAALSTRAAT, REGS IN STASIESTRAAT, REGS IN HOOFSTRAAT, OOR N7, IN AFDELINGSPAD 1161 NA VOLGENDE PLASE NAAMLIK GOUDMYN, KRAALBASVLEI, DE HOOP, GROOT KARNMELKVLEI, MELKBOOM, ALEXANDERSHOEK, LINKS OP AFDELINGSRAADPAD 1170 NA VOLGENDE PLASE NAAMLIK WATERVLEI, VOLSTRUISDRIF, BRIDGETOWN, KLEIN KARNMELKVLEI, SWARTRUG, DRIE HEUWEL, GROOT SANDFONTEIN, KLEIN SANDFONTEIN, DASDRIFT, SLYSWYK EN UITVLUG GELEE BINNE DIE DIST VAN MOORREESBURG EN TERUG OOR DIESELFDE ROETE. C59 MOORREESBURG - BELLVILLE

VANAF TAXI STAANPLEK TE SENTRUM KAFEE IN SENTRUMWEG MOORREESBURG, LINKS IN SENTRUMWEG, LINKS IN PIKETBERGWEG, REGS, IN N7, LINKS, IN R46 TOT BY BOKOMOSTRAAT AANSLUITING TE MALMESBURY, LINKS IN BOKOMOWEG, REGS IN KLIPHEUWEL PAD, IN WELLINGTONWEG, LINKS IN DE VILLIERS RYLAAN, REGS IN VAN DER BYLSTRAAT, LINKS IN DURBANVILLEWEG, IN DURBANWEG, LINKS IN SUIDSTRAAT TOT BY TAXI STAANPLEK TE BELLVILLE EN TERUG OOR DIESELFDE ROETE. H50 MOORREESBURG - WITHOOGTE DIST MOORREESBURG

VANAF TAXI RANK IN SENTRAALSTRAAT, MOORREESBURG BY STOP LINKS IN STASIESTRAAT, LINKS IN RIVIERSTRAAT, REGS BY STOP IN HOOFSTRAAT TOT BY N7, EN LINKS OP N7 IN DIE RIGTING NA PIKETBERG, LINKS BY WITHOOGTE AFRIT TOT BY WITHOOGTE DISTRIK MOORREESBURG EN TERUG NA TAXI RANK. H51 MOORREESBURG - KORINGSBERG DIST MOORREESBURG

VANAF TAXI RANK IN SENTRAALSTRAAT, MOORREESBURG, BY STOP LINKS IN STASIESTRAAT, LINKS IN RIVIERSTRAAT, REGS BY STOP IN HOOFSTRAAT TOT BY N7-KRUISING, DRAAI LINKS OP N7 IN RIGTING NA PIKETBERG, DRAAI LINKS BY KORINGBERG AFRIT TOT BY KORINGBERG DISTRIK MOORREESBURG EN TERUG NA TAXI RANK.

H52 MOORREESBURG - MISVERSTAND DIST MOORREESBURG

VANAF TAXI RANK IN SENTRAALSTRAAT, MOORREESBURG, BY STOP LINKS IN STASIESTRAAT, LINKS IN RIVIERSTRAAT, REGS BY STOP IN HOOFSTRAAT TOT BY N7-KRUISING, DRAAI LINKS OP N7 IN RIGTING VAN PIKETBERG, DRAAI REGS TOT BY SOUTFONTEIN, GEELDAM EN MISVERSTAND DISTRIK MOORREESBURG EN TERUG NA TAXI RANK.

H53 MOORREESBURG - MALMESBURY

VANAF TAXI RANK IN SENTRAALSTRAAT, MOORREESBURG BY STOP LINKS IN LANGSTRAAT TOT BY N7-KRUISING. REGS OP N7 TOT BY MALMESBURY EN TERUG NA TAXI RANK.

R34 MOORREESBURG - PIKETBERG

VANAF TAXI STAANPLEK TE SENTRUM KAFEE IN SENTRUMWEG, LINKS IN PIKETBERGWEG LINKS IN N7 IN RIGTING PIKETBERG, LINKS OP ONDERGESKIKTE PAD 488 NA WITHOOGTE EN TERUG NA N7 OP ONDERGESKIKTE PAD 448,IN N7,LINKS OP ROETE HOOF PAD 236 NA KORINGBERG EN TERUG OP DIESELFDE ROETE HOOF PAD 236 NA N7 LINKS IN N7 IN RIGTING PIKETBERG, LINKS VANAF N7 IN LANGSTRAAT,R365 LINKS IN KERKSTRAAT TOT BY TAXI STAANPLEK IN KERKSTRAAT OP PIKETBERG EN OP DIESELFDE ROETE TERUG. R33 MOORREESBURG - MALMESBURY

VANAF TAXI STAANPLEK TE SENTRUM KAFEE IN SENTRUMWEG, LINKS IN PIKETBERGWEG, REGS IN N7 IN RIGTING MALMESBURY, REGS OP AFDELINGSPAD 1160 NA RUSTASIE EN TERUG NA N7 OP AFDELINGSPAD 1160 IN N7,IN RIGTING MALMESBURY LINKS NA PLAAS LANGEWENS EN TERUG OP DIESELFDE ROETE NA N7, LINKS IN N7 IN DIE RIGTING NA MALMESBURY, LINKS VANAF N7 IN MALMESBURY IN VOORTREKKERWEG BY ROBOT LINKS IN VREDESTRAAT TOT BY TAXI STAANPLEK IN VREDESTRAAT,EN OP DIESELFDE ROETE TERUG.

Z96 MOORREESBURG - PIKETBERG VIA WITHOOGTE, KORINGBERG, BROODKRAAL

VANAF TAXI STAANPLEK TE SENTRUM KAFEE IN SENTRUMWEG, LINKS IN PIKETBERGWEG, LINKS NA N7 RIGTING PIKETBERG,LINKS OP ONDERGESKIKTE PAD 488 NA WITHOOGTE EN TERUG NA N7 OP ONDERGESKIKTE PAD 488, LINKS IN N7, LINKS OP ROETE HOOFPAD 236, NA KORINGBERG EN TERUG OP DIESELFDE ROETE, REGS OP ROETE 236, REGS OP ONDERGESKIKTE PAD NA BROODKRAAL, REGS IN HOOFPAD 399, LINKS IN LANGSTRAAT, LINKS IN KERKSTRAAT TOT BY PIKETBERG TAXI STAANPLEK EN TERUG OP DIESELFDE ROETE. CHARTER SERVICE

VANAF PATRYSSIRKEL, MOORREESBURG NA PUNTE IN R.S.A EN TERUG. SCHOLAR SERVICE

VANAF LAURIE HUGO PRIMER EN DIRKIE UYS SKOLIERE VANAF HUL HUISE IN MOORREESBURG NA SKOLE EN TERUG. TIMETABLE:

MORNING: 06:00 - 08:00 AFTERNOON:12:00 - 16:00

OP.8423091. (2) LULAMILE MAPETE ID NO 7206015574086. (3) DISTRICT: CAPE TOWN. POSTAL ADDRESS: 1 MAPETE STREET, KWANONQABA, MOSSEL BAY, 6506. (4) NEW APPLICATION. (5) 1 X 15 PASSENGERS. (6) THE CONVEYANCE OF TAXI PASSENGERS. (7) AUTHORITY: 858 MOSSEL BAY - MOSSEL BAY

FROM THE TAXI RANK IN MOSSEL BAY TO POINTS WITHIN THE MUNICIPAL AREA OF MOSSEL BAY AND RETURN.

OP.8423092. (2) DAMBILE KULA ID NO 7606036493085. (3) DISTRICT: KNYSNA. POSTAL ADDRESS: 1140 LANG STRAAT, KRANSHOEK, PLETTENBERG BAY, 6600. (4) NEW APPLICATION. (5) 1 X 7 PASSENGERS. (6) THE CONVEYANCE OF TAXI PASSENGERS. (7) AUTHORITY: 826 PLETTENBERG BAY - KNYSNA

FROM TAXI RANK AT PLETTENBERG BAY INTO HOOG STREET RIGHT INTO MARINE ROAD LEFT INTO N2 LINK TO MAIN STREET KNYSNA LEFT INTO GREY STREET LEFT INTO NELSON STREET TO TAXI RANK AT KNYSNA AND RETURN ALONG THE SAME ROUTE. 901 KRANSHOEK - PLETTENBERG BAY

FROM TAXI RANK AT VOORTREKKER ROAD KRANSHOEK RIGHT INTO ROBBERG ROAD RIGHT INTO PIESANGVALLEI ROAD LEFT INTO STRAND STREET INTER LINK TO MARINE DRIVE RIGHT INTO HOOG STREET TILL TAXI RANK AT PLETTENEBRG BAY AND RETURN ALONG THE SAME ROUTE.

Q89 PLETTENBERG BAY - MARKET SQUARE

FROM PLETTENBERG BAY TAXI RANK LEFT INTO HOOG STREET LEFT INTO BEACON WAY LEFT INTO MARKET SQUARE TAXI RANK AND RETURN. Y28 NEW HORIZON(PINE TREES) - PLETTENBERG BAY

FROM CIRCLE IN KERSHOUT STREET INTO NEW HORIZON, PINE TREES LEFT INTO GREEN OAK STREET, LEFT ONTO N2 RIGHT INTO MARINE DRIVE LEFT INTO HOOG STREET PROCEED TO TAXI RANK PLETTENBERG BAY AND RETURN ALONG THE SAME ROUTE. S93 BOSSIESGIF - PLETTENBERG BAY

FROM BOSSIESGIF IN THERON STREET RIGHT INTO HUTCHIN STREET LEFT INTO FARRIS STREET LEFT INTO TRUTER STREET CROSS THE N2 INTO MARINE DRIVE LEFT INTO HOOG STREET PROCEED TO TAXI RANK AT PLETTENBERG BAY AND RETURN.

OP.8423095. (2) FOSTER ROBERTA CARMEN MENDES RCM ID NO 8903070070088. (3) DISTRICT: CAPE TOWN. POSTAL ADDRESS: 7 TUSCAN WATERS, GIE ROAD, TABLE VIEW/PARKLANDS, 7441. (4) NEW APPLICATION. (5) 1 X 6 PASSENGERS. (6) THE CONVEYANCE OF OTHER. (7) AUTHORITY: SCHOLAR SERVICE

THE CONVEYANCE OF LEARNERS FROM THEIR PLACE OF RESIDENCES SITUATED IN FLAMIGO VLEI, WEST BEACH, SUNNINGDALE AND PARKLANDS TO THEIR RESPECTIVE SCHOOLS NAMELY: CURRO ACADEMY SANDOWN, PARKLANDS NORTH, SUNNINGDALE PRIMARY SCHOOL, BLOUBERGRANT PRE PRIMARY SCHOOL AND RETURN ALONG THE SAME ROUTE. TIME TABLE

MORNING:06H00 - 08H00AFTERNOON:12H30 - 16H00

OP.8423100. (2) TOURS & SHUTTLE SERVICE HELDERBERG PTY ID NO 201112324907. (3) DISTRICT: SOMERSET WEST. POSTAL ADDRESS: 33 TOPAZ STREET, SOMERSET WEST, 7180. (4) NEW APPLICATION. (5) 1 X 17 PASSENGERS. (6) THE CONVEYANCE OF OTHER. (7) AUTHORITY: CHARTER SERVICE

FROM HOLDER'S PLACE OF BUSINESS SITUATED AT C 33 TOPAZ STREET, SOMERSET WEST TO POINTS WITHIN THE REPUBLIC OF SOUTH AFRICA AND RETURN ALONG THE SAME ROUTE.

OP.8423101. (2) VAN STADEN KEVIN K K ID NO 7507035231080. (3) DISTRICT: PAARL. POSTAL ADDRESS: 8 DUIKER STREET, SAREPTA, KUILSRIVER, 7580. (4) NEW APPLICATION. (5) 1 X 15 PASSENGERS. (6) THE CONVEYANCE OF OTHER. (7) AUTHORITY: CHARTER SERVICE

FROM HOLDERS PLACE OF BUSINESS SITUATED AT NO. 6 BACHER STREET, PAARL TO POINTS WITHIN THE RSA AND RETURN. SCHOLAR SERVICE

CONVEYANCE OF LEARNERS OF PAARLZICHT PRIMARY SCHOOL AND EBENEZER PRIMARY SCHOOL, FROM THEIR PLACES OF RESIDENCE NOORDER PAARL, KLEIN NEDERBURG, SMARTIE TOWN AND GROEN HEUWEL TO THEIR RESPECTIVE SCHOOLS AND RETURN. TIME TABLE

06H15 - 07H45 12H30 - 15H00 STAFF SERVICE

CONVEYANCE OF STAFF IN THE EMPLOYMENT OF CELLARS ON MAIN SITUATED AT 155 LADY GREY STREET, PAARL, FROM THEIR RESIDENCE KLEIN NEDERBURG, GROENHEUWEL, MAGNOLIA, BOLAND PARK AND PAARL TO THEIR PLACE OF EMPLOYMENT AT CELLARS ON MAIN IN PAARL AND RETURN. TIME TABLE

04H30 - 06H00 MORNING 20H00 - 20H30 EVENING STAFF SERVICE

THE CONVEYANCE OF STAFF FROM THEIR RESIDENCES IN KLEIN NEDERBURG, NOORDER PAARL AND PAARL TO THEIR PLACE OF EMPLOYMENT AT LJ HAIR AND BEAUTY DESIGN SALON IN PAARL AND RETURN. TIME TABLE

06H30 - 07H55 MORNING 18H00 - 18H45 EVENING

OP.8423102. (2) QHUZA MBONISI M ID NO 5403055752084. (3) DISTRICT: KUILSRIVIER. POSTAL ADDRESS: 40026 BANINZI STREET, MACASSAR, KHAYELITSHA, 7784 C/O N S DAYIMANI 6967 MGANTO STREET, LOWER CROSS ROADS, PHILLIPI EAST, 7750. (4) ADDITIONAL AUTHORITY, PERMIT NO. 1607529/7 FROM QHUZA MBONISI M (14 X PASSENGERS, DISTRICT: KUILSRIVIER). (5) 1 X 14 PASSENGERS. (6) THE CONVEYANCE OF TAXI PASSENGERS. (7) AUTHORITY:

Permit No. 1607529/7 ADDITIONAL AUTHORITY

E9 KHAYELITSHA - EAST LONDON

FROM TAXI RANK AT THE TREK GARAGE IN KHAYELITSHA, INTO LANSDOWNE ROAD, LEFT INTO MEW WAY, RIGHT ONTO N2, ALONG N2 TO KING WILLIAMS TOWN, ALONG N2 TO THE AMALINDA OFF-RAMP IN EAST LONDON, PROCEED ALONG THE OFF-RAMP TO THE STOP STREET, TURN RIGHT INTO VOORTREKKER ROAD AND PROCEED ALONG VOORTREKKER ROAD WHICH BECOMES AMALINDA MAIN ROAD TO THE FRERE HOSPITAL, TURN RIGHT INTO LENNOX ROAD AND PROCEED TO THE 4 WAY STOP AT THE ORIENTAL PLAZA. PROCEED ALONG MILNER ROAD TO THE STOP STREET, TURN RIGHT INTO ST. JOHN'S ROAD TO THE ROBOT, THEN TURN LEFT INTO NORTH WEST EXPRESS WAY, PROCEED ALONG NORTH WEST EXPRESS WAY WHICH BECOMES BUFFALO STREET, TURN INTO EAST LON TAXI CITY RANK AND RETURN. E8 KHAYELITSHA - EAST LONDON

FROM TAXI RANK AT THE TREK GARAGE IN KHAYELITSHA, INTO LANSDOWNE ROAD, LEFT INTO MEW WAY, RIGHT ONTO N2, ALONG N2 TO PORT ELIZABETH, INTO R72, ALONG R72 TO TAXI RANK IN EAST LONDON AND RETURN ALONG THE SAME ROUTE. M39 KHAYELITSHA - EAST LONDON

FROM KHAYELITSHA VIA SOMERSET WEST, SWELLENDAM, RIVERSDALE, GEORGE, KNYSNA, HUMANSDORP, PORT ELIZABETH, GRAHAMSTOWN, PEDDIE, KING WILLIAM'S TOWN TO EAST LONDON AND RETURN SUBJECT TO THE CONDITION THAT NO PERSONS MAY BE PICKED UP ON THE FORWARD JOURNEY AFTER LEAVING KHAYELITSHA AND ON THE RETURN JOURNEY NO PERSONS TO BE PICKED UP AFTER LEAVING EAST LONDON AND NOT SET DOWN BEFORE REACHING KHAYELITSHA. **O64 KHAYELITSHA - EAST LONDON**

FROM KHAYELITSHA, LEFT INTO MEW WAY, RIGHT ONTO N2, PAST SOMERSET WEST. GRABOUW, CALEDON, SWELLENDAM, RIVERSDALE, GEORGE, KNYSNA, HUMANSDORP, PORT ELIZABETH, GRAHAMSTOWN, FORT BEAUFORT, ALICE, KING WILLIAMS TOWN, MDANTSANE TO EAST LONDON AND RETURN THE SAME ROUTE. ROUTE NAME M41 KHAYELITSHA - EAST LONDON

FROM KHAYELITSHA VIA PAARL, WORCESTER, TOUWSRIVER, LAINGSBURG, LEEU GAMKA, BEAUFORT WEST, ABERDEEN, PEARSTON, SOMERSET EAST, COOKHOUSE, ADELAIDE, FORT BEAUFORT TO MDALA AND FROM TANDALA TO EAST LONDON VIA KING WILLIAM'S TOWN AND RETURN SUBJECT TO THE CONDITION THAT NO PERSONS MAY BE PICKED UP ON THE FORWARD JOURNEY AFTER LEAVING KHAYELITSHA AND ON THE RETURN JOURNEY NO PERSONS MAY BE SET DOWN BEFORE REACHING KHAYELITSHA. 536 KHAYELITSHA - UMTATA

FROM THE TREK GARAGE IN LANSDOWNE ROAD KHAYELITSHA, LEFT INTO MEW WAY, LEFT ONTO N2, LEFT ONTO R300, ONTO N1, ALONG N1 UNTIL BEAUFORT WEST, RIGHT INTO R61, ALONG R61 UNTIL UMTATA, R61 BECOMES MAIN ROAD UMTATA TO TAXI RANK IN MAIN ROAD UMTATA AND RETURN ALONG THE SAME ROUTE. 537 KHAYELITSHA - EAST LONDON

FROM THE TREK GARAGE IN LANSDOWNE ROAD KHAYELITSHA, LEFT INTO MEW WAY, LEFT ONTO N2, LEFT ONTO R300, ONTO N1, ALONG N1 UNTIL BEAUFORT WEST, RIGHT INTO R61, ALONG R61 TOWARDS GRAAFF REINETTE, TURN RIGHT TO PORT ELIZABETH, THROUGH JANSENVILLE, SOMERSET EAST, ADELAIDE, FORT BEAUFORT, MADALA, ALICE, KING WILLIAMS TOWN TO EAST LONDON AND RETURN ALONG THE SAME ROUTE. F55 KHAYELITSHA - KING WILLIAMS TOWN

FROM TAXI RANK AT THE TREK GARAGE IN KHAYELITSHA, INTO LANSDOWNE ROAD, LEFT INTO MEW WAY, RIGHT ONTO N2, ALONG N2 TO KING WILLIAMSTOWN AND RETURN ALONG THE SAME ROUTE. L79 KHAYELITSHA - LADY FRERE

FROM TAXI RANK AT THE TREK GARAGE IN LANSDOWNE ROAD KHAYELITSHA, LEFT INTO MEW WAY, LEFT ONTO R300, ONTO N1 ALONG N1 TO BEAUFORT WEST INTO DONKIN STREET, RIGHT INTO VOORTREKKER STREET, INTO R61, ALONG R61 TO ABERDEEN, LEFT ONTO R57 TO GRAAF REINET, THEN ALONG THE R61 TO QUEENSTOWN, STRAIGHT TO LADY FRERE AND RETURN THE SAME ROUTE. L80 KHAYELITSHA - WILLOWVALE

FROM TAXI RANK AT THE TREK GARAGE IN LANSDOWNE ROAD KHAYELITSHA, LEFT INTO MEW WAY, LEFT ONTO R300, ONTO N1 ALONG N1 TO BEAUFORT WEST, INTO DONKIN STREET, RIGHT INTO VOORTREKKER STREET, INTO R61, ALONG R61 TO ABERDEEN, LEFT ONTO R57 TO GRAAFF REINET, THEN ALONG THE R61 TO QUEENSTOWN, COFIMVABA, TSOMO, NGQAMAKHWE, BUTTERWORTH, IDUTYWA STRAIGHT TO WILLOWVALE AND RETURN.

M51 KHAYELITSHA - MATATIELE

FROM TAXI RANK AT THE TREK GARAGE IN LANSDOWNE ROAD KHAYELITSHA, LEFT INTO MEW-WAY, LEFT ONTO R300, ONTO N1 ALONG N1 TO BEAUFORT WEST, INTO DONKIN STREET, RIGHT INTO VOORTREKKER STREET, INTO R61 TO ABERDEEN, LEFT ONTO R57 TO GRAAFF REINET, LEFT ONTO N10 TO MIDDELBURG, LEFT ONTO R58 TO STEYNSBURG, MOLTENO, DORDRECHT, ELLIOT, INDWE, MACLAER, MOUNT FLETCHER STRAIGHT TO MATATIELE AND RETURN THE SAME ROUTE. M44 KHAYELITSHA - MATATIELE

FROM THE TAXI RANK AT THE TREK GARAGE IN LANSDOWNE ROAD KHAYELITSHA, LEFT INTO MEW WAY, LEFT ONTO R300, ONTO N1 ALONG N1 TO BEAUFORT WEST, INTO DONKIN STREET, RIGHT INTO VOORTREKKER STREET, ONTO R61 TO ABERDEEN, LEFT ONTO R57 TO GRAAF REINETT, LEFT ONTO N10 TO MIDDELBURG, LEFT ONTO R58 TO STEYNSBURG, MOLTENO, DORDRECHT, ELLIOT, INDWE, MACLEAR, MOUNT FLETCHER STRAIGHT TO MATATIELE AND RETURN THE SAME ROUTE. E98 KHAYELITSHA - UMTATA

FROM THE TAXI RANK AT THE TREK GARAGE IN LANSDOWNE ROAD KHAYELITSHA, LEFT INTO MEW WAY, LEFT ONTO R300, ONTO N1, ALONG N1 TO BEAUFORT WEST, INTO DONKIN STREET, RIGHT INTO VOORTREKKER STREET, INTO R61, ALONG R61 TO ABERDEEN, LEFT ONTO R57 TO GRAAFF REINET, THEN ALONG THE R61 TO QUEENSTOWN, RIGHT INTO ROBERTSON ROAD, RIGHT INTO CALDERWOOD STREET TO TAXI RANK IN CALDERWOOD STREET QUEENSTOWN, INTO R61 TO TAXI RANK IN UMTATA AND RETURN ALONG THE SAME ROUTE.

E99 KHAYELITSHA - MDANTSANE

FROM THE TREK GARAGE IN LANSDOWNE ROAD KHAYELITSHA, LEFT INTO MEW WAY, LEFT ONTO N2, LEFT ONTO R300, ONTO N1, ALONG N1 TO BEAUFORT WEST, RIGHT INTO R61, ALONG R61 TOWARDS GRAAFF REINETTE, TURN RIGHT TO PORT ELIZABETH, THROUGH JANSENVILLE, SOMERSET EAST, ADELAIDE, FORT BEAUFORT, MADALA, ALICE, KING WILLIAMS TOWN TO MDANTSANE AND RETURN ALONG THE SAME ROUTE SUBJECT TO THE CONDITION THAT ON THE FORWARD JOURNEY NO PASSENGERS ARE PICKED -UP AFTER LEAVING KHAYELITSHA AND ON THE RETURN JOURNEY NO PASSENGERS ARE DROPPED-OFF BEFORE REACHING KHAYELITSHA. 060 KHAYELITSHA - MDANTSANE

FROM KHAYELITSHA LEFT INTO MEW WAY, LEFT ONTO R300, RIGHT ONTO N1 ALONG N1 TO BEAUFORT WEST RIGHT ONTO R61 TO ABERDEEN, RIGHT ONTO R63 TO KEISKAMMAHOEK, PROCEED ALONG R352 TO TANDALA, LEFT ONTO N2 TO KING WILLIAMS TOWN, RIGHT INTO WELLINGTON STREET TO TAXI RANK IN KING WILLIAMS TOWN, MDANTSANE AND RETURN THE SAME ROUTE. O60 KHAYELITSHA - MDANTSANE

FROM KHAYELITSHA LEFT INTO MEW WAY, RIGHT ONTO N2, PAST SOMERSET WEST, GRABOUW, CALEDON, SWELLENDAM, RIVERSDALE, GEORGE, KNYSNA, HUMANSDORP, PORT ELIZABETH, GRAHAMSTOWN TO FISH RIVER NEAR PEDDIE AND RAY TO KING WILLIAMS TOWN MDANTSANE AND RETURN THE SAME ROUTE. 062 KHAYELITSHA - UMTATA

FROM KHAYELITSHA , LEFT ONTO R300 ,ONTO N1 ALONG N1 TO BEAUFORT WEST ,RIGHT ONTO R61 TOWARDS GRAAF REINET ,PEARSTON ,THROUGH JANSENVILLE, SOMERSET EAST, ADELAIDE, FORT BEAUFORT, MADALA, ALICE, KING WILLIAMS TOWN, BISHO, KOMGA, BUTTERWORTH, IDUTYWA, UMTATA AND RETURN THE SAME ROUTE. **O63 KHAYELITSHA - QUEENSTOWN**

FROM KHAYELITSHA, LEFT ONTO R300 ONTO N1, ALONG N1 TO BEAUFORT WEST, RIGHT INTO R61 TOWARDS GRAAF REINET, PEARSTON THROUGH JANSENVILLE, SOMERSET EAST, ADELAIDE, FORT BEAUFORT, TURN LEFT SEYMOUR, SADA, WHITTLESEA, CATHCART, QUEENSTOWN AND RETURN THE SAME ROUTE. C38 KHAYELITSHA - QUEENSTOWN

FROM THE TAXI RANK AT THE TREK GARAGE IN LANSDOWNE ROAD KHAYELITSHA, LEFT INTO MEW WAY, LEFT ONTO R300, ONTO N1, ALONG N1 TO BEAUFORT WEST, INTO DONKIN STREET, RIGHT INTO VOORTREKKER STREET, INTO R61, ALONG R61 TO ABERDEEN, LEFT ONTO R57 TO GRAAFF REINET, THEN ALONG THE R61 TO QUEENSTOWN, RIGHT INTO ROBERTSON ROAD, RIGHT INTO CALDERWOOD STREET TO TAXI RANK IN CALDERWOOD STREET QUEENSTOWN AND RETURN ALONG THE SAME ROUTE. F44 KHAYELITSHA - IDUTYWA

FROM TAXI RANK AT TREK GARAGE IN LANSDOWNE ROAD KHAYELITSHA, LEFT INTO MEW WAY, LEFT ONTO N2, ALONG N2 TO R300, ONTO R300 TO N1, ONTO N1 TO WORCESTER, RIGHT ONTO R60 THROUGH ROBERTSON AND ASHTON, RIGHT TO SWELLENDAM, LEFT ONTO N2, ALONG N2 TO COLCHESTER, RIGHT INTO R72 TO EAST LONDON, LEFT ONTO N2 TO IDUTYWA AND RETURN ALONG THE SAME ROUTE. L80 KHAYELITSHA - WILLOWVALE

FROM TAXI RANK AT THE TREK GARAGE IN LANSDOWNE ROAD KHAYELITSHA, LEFT INTO MEW WAY, LEFT ONTO R300, ONTO N1 ALONG N1 TO BEAUFORT WEST, INTO DONKIN STREET, RIGHT INTO VOORTREKKER STREET, INTO R61, ALONG R61 TO ABERDEEN, LEFT ONTO R57 TO GRAAFF REINET, THEN ALONG THE R61 TO QUEENSTOWN, COFIMVABA, TSOMO, NGQAMAKHWE, BUTTERWORTH, IDUTYWA STRAIGHT TO WILLOWVALE AND RETURN.

E97 KHAYELITSHA - MDANTSANE

FROM TAXI RANK AT THE TREK GARAGE IN KHAYELITSHA, INTO LANSDOWNE ROAD, LEFT INTO MEW WAY, RIGHT ONTO N2, ALONG N2 TO PORT ELIZABETH, INTO R72, ALONG R72 TO TAXI RANK IN MDANTSANE AND RETURN ALONG THE SAME ROUTE SUBJECT TO THE CONDITION THAT ON THE FORWARD JOURNEY NO PASSENGERS ARE PICKED -UP AFTER LEAVING KHAYELITSHA AND ON THE RETURN JOURNEY NO PASSENGERS ARE DROPPED-OFF BEFORE REACHING KHAYELITSHA. F61 KHAYELITSHA - TELLE BRIDGE

FROM TAXI RANK AT TREK GARAGE IN LANSDOWNE ROAD KHAYELITSHA, LEFT INTO MEW WAY, LEFT ONTO N2, ALONG N2 TO R300, ONTO R300 TO N1, ONTO N1 TO COLESBERG, RIGHT ONTO R58 TO LADY GREY, RIGHT ONTO R393 TO STERKSPRUIT ONTO PALMIET AT TELLE BRIDGE AND RETURN ALONG THE SAME ROUTE. E20 KHAYELITSHA - TSOLO

FROM TAXI RANK AT THE TREK GARAGE KHAYELITSHA. INTO LANSDOWNE ROAD. LEFT INTO MEW WAY, LEFT ONTO N2, ALONG N2, LEFT ONTO R300 TOWARDS N1, ONTO N1, ALONG N1 TO RICHMOND, RIGHT ONTO R398, ALONG R398 TO MIDDELBURG, ONTO R56, ALONG R56 TO INDWE, RIGHT ONTO R396, ALONG R396 TO TAXI RANK AT TSOLO AND RETURN ALONG THE SAME ROUTE. S52 KHAYELITSHA - EAST LONDON

FROM KHAYELITSHA , LEFT INTO LANSDOWNE ROAD, LEFT INTO MEW WAY, LEFT ONTO N2 OFF-RAMP TO THE R300, ONTO THE N1 PROCERED ALONG THE N1 TO BEAYFORT WEST, RIGHT INTO R61 TOWARDS GRAAF REINET, PEARSTON THROUGH JANSENVILLE, SOMERSET EAST. ADELAIDE, ALICE, FORT BEAUFORT, MADALA, KING WILLIAMS TOWN. BISHO, MDANTSANE, EAST LONDON AND RETURN ALONG THE SAME ROUTE. S37 KHAYELITSHA - EAST LONDON

FROM KHAYELITSHA, LEFT INTO LANSDOWNE ROAD, LEFT INTO MEW WAY, LEFT ONTO N2 OFF-RAMP TO THE R300, ONTO THE N1 PROCEED ALONG THE N1 TO BEAUFORT WEST, RIGHT INTO R61 TOWARDS GRAAF REINET, PEARSON THROUGH JANSENVILLE, SOMERSET EAST, ADELAIDE, ALICE, FORT BEAUFORT, MADALA, KING WILLIAMS TOWN, BISHO, MDANTSANE, EAST LONDON AND RETURN ALONG THE SAME ROUTE. S74 KHAYELITSHA - TELLE BRIDGE

This gazette is also available free online at www.gpwonline.co.za

FROM KHAYELITSHA, LEFT INTO LANSDOWNE ROAD, LEFT INTO MEW WAY, LEFT ONTO N2 OFF-RAMP TO THE R300, ONTO THE N1 PROCEED ALONG THE N1 TO BEAUFORT WEST, THREE SISTERS, RICHMOND, HANOVER, COLESBURG, VENTERSTAD, BURGERSDORP, ALIWAL NORTH, LADY GREY, RIGHT ONTO R393 TO STERKSPRUIT, PALMIET AT TELLE BRIDGE AND RETURN.

W25 KHAYELITSHA - UMTATA

FROM KHAYELITSHA SITE C LONG DISTANCE MINIBUS TAXI RANK, SITUATED OFF SOLOMON TSHUKU AVENUE, LEFT INTO SOLOMON TSHUKU, LEFT INTO JEPHTA K MASEMOLA ROAD, LEFT ONTO MEW WAY, LEFT ONTO N2 OFF-RAMP ONTO THE N2, PROCEED STRAIGHT ALONG THE N2, RIGHT ONTO R300 OFF-RAMP STRAIGHT ONTO THE R300, RIGHT ONTO N1 OFFRAMP, PROCEED STRAIGHT ONTO THE N1 TOWARDS BEAUFORT WEST, ABERDEEN, GRAAFF-REINET, CRADOCK, SADA, QUEENSTOWN, COFIMVABA, TSOMO, BUTTERWORTH, IDUTYWA, CENTANE, WILLOWVALE TO UMTATA AND RETURN ALONG THE SAME ROUTE.

W24 KHAYELITSHA - UMTATA

FROM KHAYELITSHA SITE C LONG DISTANCE MINIBUS TAXI RANK, SITUATED OFF SOLOMON TSHUKU AVENUE, LEFT INTO SOLOMON TSHUKU, LEFT INTO JEPHTA K MOSEMELA ROAD, LEFT ONTO MEW WAY, LEFT ONTO N2 OFF-RAMP ONTO THE N2, PROCEED STRAIGHT ALONG THE N2, RIGHT ONTO R300 OFF-RAMP STRAIGHT ONTO THE R300, RIGHT ONTO N1 OFFRAMP, PROCEED STRAIGHT ONTO THE N1 0FF-RAMP, PROCEED STRAIGHT ONTO THE N1 TOWARDS BEAUFORT WEST, ABERDEEN, GRAAFF-REINET, CRADOCK, SADA, QUEENSTOWN, COFIMVABA, ENGCOBO TO UMTATA AND RETURN ALONG THE SAME ROUTE.

R30 KHAYELITSHA - UMTATA

FROM KHAYELITHSA LEFT INTO LANSDOWNE ROAD LEFT INTO MEW WAY LEFT ONTO N2 OFF RAMP TO THE R300 ONTO N1 TO BEAUFORT WEST RIGHT ONTO R61 TOWARDS GRAAF REINET, PEARSTON THROUGH JANSENVILLE, SOMERSET EAST, ADELAIDE, ALICE, FORT BEAUFORT, MADALA, KING WILLIAMS TOWN, BISHO, MDANTSANE, EAST LONDON AND RETURN ALONG THE SAME ROUTE. R28 KHAYELITSHA - TSOLO

FROM KHAYELITSHA LEFT INTO LANSDOWNE ROAD LEFT INTO MEW WAY LEFT ONTO N2 OFF RAMP TO THE R300 ONTO N1 TO BEAUFORT WEST INTO DONKIN STREET RIGHT INTO VOORTREKKER ROAD INTO R61 TO ABERDEEN LEFT ONTO R57 TO GRAAF REINET LEFT ONTO N10 TO MIDDELBURG LEFT ONTO R58 TO STEYNBURG, MOLTENO, DORDRECHT, ELLIOT, MACLEAR, TSOLO AND RETURN ALONG THE SAME ROUTE. S75 KHAYELITSHA - UMTATA

FROM KHAYELITSHA, LEFT INTO LANSDOWNE ROAD, LEFT INTO MEW WAY, LEFT ONTO N2 OFF-RAMP TO THE R300, ONTO N1 TO BEAUFORT WEST INTO DONKIN STREET, RIGHT INTO VOORTREKKER ROAD INTO R61 ALONG R61 TO ABERDEEN, LEFT ONTO R57 TO GRAAFF REINET THEN ALONG THE R61 TO QUEENSTOWN, COFIMVABA, ENGCOBO STRAIGHT TO UMTATA AND RETURN.

S37 KHAYELITSHA - EAST LONDON

FROM KHAYELITSHA, LEFT INTO LANSDOWNE ROAD, LEFT INTO MEW WAY, LEFT ONTO N2 OFF-RAMP TO THE R300, ONTO THE N1 PROCEED ALONG THE N1 TO BEAUFORT WEST, RIGHT INTO R61 TOWARDS GRAAF REINET, PEARSON THROUGH JANSENVILLE, SOMERSET EAST, ADELAIDE, ALICE, FORT BEAUFORT, MADALA, KING WILLIAMS TOWN, BISHO, MDANTSANE, EAST LONDON AND RETURN ALONG THE SAME ROUTE. S39 KHAYELITSHA - UMTATA

FROM KHAYELITSHA, LEFT INTO LANSDOWNE ROAD, LEFT INTO MEW WAY, LEFT ONTO N2 OFFRAMP TO THE R300, ONTO N1 TO BEAUFORT WEST INTO DONKIN STREET, RIGHT INTO VOORTREKKER ROAD INTO R61 ALONG R61 TO ABERDEEN, LEFT ONTO R57 TO GRAAF REINET THEN ALONG THE R61 TO QUEENSTOWN, COFIMVABA, ENGCOBO STRAIGHT TO UMTATA AND RETURN.

OP.8423104. (2) JOHN JOHANNES MATHEUS ARENDSE JJM ID NO 7208056088083. (3) DISTRICT: STRAND. POSTAL ADDRESS: 4 ABSOLOM STREET, ERIJAVILLE, RUSTHOF, 7140. (4) NEW APPLICATION. (5) 1 X 15 PASSENGERS. (6) THE CONVEYANCE OF OTHER. (7) AUTHORITY: CHARTER SERVICE

FROM PLACE OF BUSINESS SITUATED AT NO4. ABSOLOM STREET, ERIJAVILLE,

RUSTHOF, STRAND TO POINTS WITHIN THE RSA AND RETURN. SCHOLAR TRANSPORT

FROM THEIR PLACES OF RESIDENCE IN STRAND, GORDONS BAY, SIR LOWRAY PASS SOMERSET WEST TO THEIR TO THEIR RESPECTIVE SCHOOLS NAMELY TEMPERANCE TOWN PRIMARY SCHOOL, DR. G.J. JOUBERT PRIMARY, HENDRIK LOUW PRIMARY, DANIE ACKERMANN PRIMARY SCHOOL AND RETURN. TIME TABLE

MORNING 06H00 - 09H00 AFTERNOON 12H00 - 16H00

OP.8423105. (2) MGQOLAZANA BONGILE B ID NO 7604275839084. (3) DISTRICT: PAARL. POSTAL ADDRESS: C133 JANTJIES STREET, MBEKWENI, PAARL, 7626. (4) NEW APPLICATION. (5) 1 X 16 PASSENGERS. (6) THE CONVEYANCE OF OTHER. (7) AUTHORITY: CHARTER SERVICE

FROM HOLDER'S PLACE OF BUSINESS SITUATED AT 484 FAIRYLAND STREET, PAARL TO POINTS WITHIN THE REPUBLIC OF SOUTH AFRICA AND RETURN ALONG THE SAME ROUTE. SCHOLAR SERVICE

THE CONVEYANCE OF LEARNERS FROM THEIR PLACE OF RESIDENCES SITUATED IN MBEKWENI, PAARL TO THEIR RESPECTIVE SCHOOLS NAMELY: WEST COAST COLLEGE AND RETURN ALONG THE SAME ROUTE. TIME TABLE

 MORNINGS
 06H00 - 08H00

 AFTERNOONS:
 12H00 - 16H00

OP.8423110. (2) GIGABA XOLILE ERIC XE ID NO 6805056416080. (3) DISTRICT: WYNBERG. POSTAL ADDRESS: Y642, SITE B, KHAYELITSHA, 7784. (4) NEW APPLICATION. (5) 1 X 16 PASSENGERS. (6) THE CONVEYANCE OF OTHER. (7) AUTHORITY: MINIBUS TAXI SERVICE

S67 KHAYELITSHA MALL TAXI RANK - ILITHA PARK

FROM KHAYELITSHA MALL TAXI RANK TURN RIGHT IN WALTER SISULU ROAD RIGHT INTO STEVE BIKO ROAD TURN RIGHT TO MSOBOMVU STREET TURN LEFT TO VUKUTHU STREET TURN LEFT SINQOLAMTHI STREET AND TURN LEFT INTO BADEN POWELL DRIVE (M44) AND RETURN.

S68 KHAYLITSHA MALL TAXI RANK - NDLOVINI VIA KHAYELITSHA CEMETERY - TEMBANI

FROM KHAYELITSHA MALL TAXI RANK TURN RIGHT IN WALTER SISULU ROAD RIGHT INTO STEVE BIKO ROAD TURN RIGHT INTO MSOBOMVU STREET TURN LEFT INTO SINQOLAMTHI STREET TURN LEFT NEXT TO FALSE BAY COLLEGE TURN LEFT BADEN POWELL DRIVE (M44) TURN RIGHT INTO STEVE BIKO ROAD TO KHAYELITSHA CEMETERY RETURN TO BADEN POWELL DRIVE (M44) TURN LEFT TO M9 AT KUYASA TURN RIGHT TO ZOLA MTSONI STREET TURN LEFT IN NTENETYA STREET AND RETURN. S69 KHAYELITSHA MALL TAXI RANK VIA KUYASA FEDERATION - NKANINI

FROM KHAYELITSHA MALL TAXI RANK TURN RIGHT INTO WALTER SISULU ROAD LEFT INTO BATHANDWA NDONDO ROAD TURN RIGHT INTO TAMBO ROAD IN MAKHAYA RIGHT INTO OSCAR MPHETA ROAD TURN LEFT INTO NTLAZANE ROAD TURN RIGHT INTO MQHA ROAD TURN LEFT INTO MPOFU ROAD IN KUYASA FEDERATION TURN LEFT INTO HASHE STREET STRAIGHT TO MFENE STREET TURN LEFT INTO PHIMPI STREET TURN RIGHT INTO DIMA ROAD TURN RIGHT INTO LIDELANI STREET TURN LEFT INTO BADEN POWELL DRIVE (M44) TURN LEFT R310 TURN LEFT TO M45 TURN LEFT NTLAZANE ROAD IN NKANINI AND RETURN.

S70 KHAYELITSHA MALL TAXI RANK - MAKHAZA

----- FROM KHAYELITSHA MALL TAXI RANK TO

WALTER SISULU ROAD LEFT INTO BATHANDWA NDOBO STREET RIGHT INTO TAMBO ROAD TURN RIGHT INTO STEVE TSHWETE ROAD TURN LEFT INTO WALTER SISULU ROAD TURN LEFT INTO FUKUTHA ROAD IN MAKHAZA CROSS

LANSDOWNE ROAD INTO DESMOND TUTU ROAD TURN RIGHT TO LANSDOWNE ROAD IN MAKHAZA AND RETURN.

S71 KHAYELITSHA MALL TAXI RANK VIA SITE C - LUZUKO

FROM KHAYELITSHA MALL TAXI RANK LEFT INTO WALTER SISULU ROAD LEFT INTO SPINE ROAD RIGHT INTO MAKHABENI STREET IN KHAYELITSHA NEXT TO BONJOUR TOTAL GARAGE FUEL STATION TURN LEFT IN KUSASA ROAD LEFT INTO VICTORIA MXENGE ROAD TURN RIGHT INTO MEW WAY TURN LEFT TO LANSDOWNE ROAD IN SITE C TURN RIGHT IN SOLOMON TSHUKU AVENUE TURN RIGHT INTO IDADA AVENUE TURN LEFT INTO MAPHONGWANA AVENUE TURN RIGHT INTO LANSDOWNE ROAD INTO LUZUKO AND RETURN. S72 KHAYELITSHA MALL TAXI RANK - SITE B TO SITE C - LUZUKO

FROM KHAYELITSHA MALL TAXI RANK LEFT INTO WALTER SISULU ROAD CROSS SPINE ROAD STRAIGHT TO LWANDLE ROAD CROSS PAMA ROAD TO BONGA DRIVE TURN LEFT INTO LANSDOWNE ROAD IN SITE CTURN RIGHT IN SOLOMON TSHUKU AVENUE TURN RIGHT INTO IDADA AVENUE TURN LEFT INTO MAPHONGWANA AVENUE TURN RIGHT INTO LANSDOWNE ROAD INTO LUZUKO AND RETURN. S75 KHAYELITSHA - UMTATA

FROM KHAYELITSHA, LEFT INTO LANSDOWNE ROAD, LEFT INTO MEW WAY, LEFT ONTO N2 OFF-RAMP TO THE R300, ONTO N1 TO BEAUFORT WEST INTO DONKIN STREET, RIGHT INTO VOORTREKKER ROAD INTO R61 ALONG R61 TO ABERDEEN, LEFT ONTO R57 TO GRAAFF REINET THEN ALONG THE R61 TO QUEENSTOWN, COFIMVABA, ENGCOBO STRAIGHT TO UMTATA AND RETURN. O60 KHAYELITSHA - MDANTSANE

FROM KHAYELITSHA LEFT INTO MEW WAY, LEFT ONTO R300, RIGHT ONTO N1 ALONG N1 TO BEAUFORT WEST RIGHT ONTO R61 TO ABERDEEN, RIGHT ONTO R63 TO KEISKAMMAHOEK, PROCEED ALONG R352 TO TANDALA, LEFT ONTO N2 TO KING WILLIAMS TOWN, RIGHT INTO WELLINGTON STREET TO TAXI RANK IN KING WILLIAMS TOWN, MDANTSANE AND RETURN THE SAME ROUTE. O61 KHAYELITSHA - MDANTSANE

FROM KHAYELITSHA LEFT INTO MEW WAY, RIGHT ONTO N2, PAST SOMERSET WEST, GRABOUW, CALEDON, SWELLENDAM, RIVERSDALE, GEORGE, KNYSNA, HUMANSDORP, PORT ELIZABETH, GRAHAMSTOWN TO FISH RIVER NEAR PEDDIE AND RAY TO KING WILLIAMS TOWN MDANTSANE AND RETURN THE SAME ROUTE. E99 KHAYELITSHA - MDANTSANE

FROM THE TREK GARAGE IN LANSDOWNE ROAD KHAYELITSHA, LEFT INTO MEW WAY, LEFT ONTO N2, LEFT ONTO R300, ONTO N1, ALONG N1 TO BEAUFORT WEST, RIGHT INTO R61, ALONG R61 TOWARDS GRAAFF REINETTE, TURN RIGHT TO PORT ELIZABETH, THROUGH JANSENVILLE, SOMERSET EAST, ADELAIDE, FORT BEAUFORT, MADALA, ALICE, KING WILLIAMS TOWN TO MDANTSANE AND RETURN ALONG THE SAME ROUTE SUBJECT TO THE CONDITION THAT ON THE FORWARD JOURNEY NO PASSENGERS ARE PICKED -UP AFTER LEAVING KHAYELITSHA AND ON THE RETURN JOURNEY NO PASSENGERS ARE DROPPED-OFF BEFORE REACHING KHAYELITSHA. M51 KHAYELITSHA - MATATIELE

FROM TAXI RANK AT THE TREK GARAGE IN LANSDOWNE ROAD KHAYELITSHA, LEFT INTO MEW-WAY, LEFT ONTO R300, ONTO N1 ALONG N1 TO BEAUFORT WEST, INTO DONKIN STREET, RIGHT INTO VOORTREKKER STREET, INTO R61 TO ABERDEEN, LEFT ONTO R57 TO GRAAFF REINET, LEFT ONTO N10 TO MIDDELBURG, LEFT ONTO R58 TO STEYNSBURG, MOLTENO, DORDRECHT, ELLIOT, INDWE, MACLAER, MOUNT FLETCHER STRAIGHT TO MATATIELE AND RETURN THE SAME ROUTE. S61 KHAYELITSHA - TSOLO

FROM KHAYELITSHA, LEFT INTO LANSDOWNE ROAD, LEFT INTO MEW WAY, LEFT ONTO N2 OFF-RAMP TO THE R300, ONTO N1 TO BEAUFORT WEST INTO DONKIN STREET, RIGHT INTO VOORTREKKER ROAD INTO R61 TO ABERDEEN, LEFT ONTO R57 TO GRAAFF REINET LEFT ONTO N10 TO MIDDELBURG, LEFT ONOT R58 TO STEYNBURG, MOLTENO, DORDRECHT, ELLIOT, INDWE, MACLEAR, TSOLO AND RETURN ALONG THE SAME ROUTE. S74 KHAYELITSHA - TELLE BRIDGE

FROM KHAYELITSHA, LEFT INTO LANSDOWNE ROAD, LEFT INTO MEW WAY, LEFT ONTO N2 OFF-RAMP TO THE R300, ONTO THE N1 PROCEED ALONG THE N1 TO BEAUFORT WEST, THREE SISTERS, RICHMOND, HANOVER, COLESBURG, VENTERSTAD, BURGERSDORP, ALIWAL NORTH, LADY GREY, RIGHT ONTO R393 TO STERKSPRUIT, PALMIET AT TELLE BRIDGE AND RETURN. L80 KHAYELITSHA - WILLOWVALE

This gazette is also available free online at www.gpwonline.co.za

FROM TAXI RANK AT THE TREK GARAGE IN LANSDOWNE ROAD KHAYELITSHA, LEFT INTO MEW WAY, LEFT ONTO R300, ONTO N1 ALONG N1 TO BEAUFORT WEST, INTO DONKIN STREET, RIGHT INTO VOORTREKKER STREET, INTO R61, ALONG R61 TO ABERDEEN, LEFT ONTO R57 TO GRAAFF REINET, THEN ALONG THE R61 TO QUEENSTOWN, COFIMVABA, TSOMO, NGQAMAKHWE, BUTTERWORTH, IDUTYWA STRAIGHT TO WILLOWVALE AND RETURN.

S37 KHAYELITSHA - EAST LONDON

FROM KHAYELITSHA, LEFT INTO LANSDOWNE ROAD, LEFT INTO MEW WAY, LEFT ONTO N2 OFF-RAMP TO THE R300, ONTO THE N1 PROCEED ALONG THE N1 TO BEAUFORT WEST, RIGHT INTO R61 TOWARDS GRAAF REINET, PEARSON THROUGH JANSENVILLE, SOMERSET EAST, ADELAIDE, ALICE, FORT BEAUFORT, MADALA, KING WILLIAMS TOWN, BISHO, MDANTSANE, EAST LONDON AND RETURN ALONG THE SAME ROUTE. C38 KHAYELITSHA - QUEENSTOWN

FROM THE TAXI RANK AT THE TREK GARAGE IN LANSDOWNE ROAD KHAYELITSHA, LEFT INTO MEW WAY, LEFT ONTO R300, ONTO N1, ALONG N1 TO BEAUFORT WEST, INTO DONKIN STREET, RIGHT INTO VOORTREKKER STREET, INTO R61, ALONG R61 TO ABERDEEN, LEFT ONTO R57 TO GRAAFF REINET, THEN ALONG THE R61 TO QUEENSTOWN, RIGHT INTO ROBERTSON ROAD, RIGHT INTO CALDERWOOD STREET TO TAXI RANK IN CALDERWOOD STREET QUEENSTOWN AND RETURN ALONG THE SAME ROUTE. 064 KHAYELITSHA - EAST LONDON

FROM KHAYELITSHA, LEFT INTO MEW WAY, RIGHT ONTO N2, PAST SOMERSET WEST, GRABOUW, CALEDON, SWELLENDAM, RIVERSDALE, GEORGE, KNYSNA, HUMANSDORP, PORT ELIZABETH, GRAHAMSTOWN, FORT BEAUFORT, ALICE, KING WILLIAMS TOWN, MDANTSANE TO EAST LONDON AND RETURN THE SAME ROUTE. ROUTE NAME F55 KHAYELITSHA - KING WILLIAMS TOWN

FROM TAXI RANK AT THE TREK GARAGE IN KHAYELITSHA, INTO LANSDOWNE ROAD, LEFT INTO MEW WAY, RIGHT ONTO N2, ALONG N2 TO KING WILLIAMSTOWN AND RETURN ALONG THE SAME ROUTE.

L79 KHAYELITSHA - LADY FRERE

FROM TAXI RANK AT THE TREK GARAGE IN LANSDOWNE ROAD KHAYELITSHA, LEFT INTO MEW WAY, LEFT ONTO R300, ONTO N1 ALONG N1 TO BEAUFORT WEST INTO DONKIN STREET, RIGHT INTO VOORTREKKER STREET, INTO R61, ALONG R61 TO ABERDEEN, LEFT ONTO R57 TO GRAAF REINET, THEN ALONG THE R61 TO QUEENSTOWN, STRAIGHT TO LADY FRERE AND RETURN THE SAME ROUTE. E9 KHAYELITSHA - EAST LONDON

FROM TAXI RANK AT THE TREK GARAGE IN KHAYELITSHA, INTO LANSDOWNE ROAD, LEFT INTO MEW WAY, RIGHT ONTO N2, ALONG N2 TO KING WILLIAMS TOWN, ALONG N2 TO THE AMALINDA OFF-RAMP IN EAST LONDON, PROCEED ALONG THE OFF-RAMP TO THE STOP STREET, TURN RIGHT INTO VOORTREKKER ROAD AND PROCEED ALONG VOORTREKKER ROAD WHICH BECOMES AMALINDA MAIN ROAD TO THE FRERE HOSPITAL, TURN RIGHT INTO LENNOX ROAD AND PROCEED TO THE 4 WAY STOP AT THE ORIENTAL PLAZA, PROCEED ALONG MILNER ROAD TO THE STOP STREET, TURN RIGHT INTO ST. JOHN'S ROAD TO THE ROBOT, THEN TURN LEFT INTO NORTH WEST EXPRESS WAY, PROCEED ALONG NORTH WEST EXPRESS WAY WHICH BECOMES BUFFALO STREET, TURN INTO EAST LONDON TAXI CITY RANK AND RETURN.

OP.8423111. (2) TRANSNET SOC LTD ID NO 199000090030. (3) DISTRIK: VREDENBURG. POSADRES: BAYVUE CENTRE, MARINE DRIVE, SALDANHA, 7395. (4) NUWE AANSOEK. (5) 1 X 16 PASSASIERS. (6) DIE VERVOER VAN ANDER. (7) MAGTIGING: STAFF SERVICE

PICK UP STAFF FROM VREDENBURG RESIDENCE, SALDANHA, LANGEBAAN TO PORT OF SALDANHA, TRANSPORT, DROP -OFF STAFF TO CAPE TOWN AIRPORT, PORT OF CAPE TOWN FOR BUSINESS PURPOSE AND RETURN.

OP.8423116. (2) JANTJIES DAVID D ID NO 5210275167088. (3) DISTRICT: KUILSRIVIER. POSTAL ADDRESS: 17 BOTWAY, LEIDEN, DELFT, 7100. (4) NEW APPLICATION. (5) 1 X 15 PASSENGERS. (6) THE CONVEYANCE OF OTHER. (7) AUTHORITY: CHARTER SERVICE

FROM HOLDER'S PLACE OF BUSINESS SITUATED AT 17 BOTWAY, LEIDEN DELFT TO

POINTS WITHIN THE REPUBLIC OF SOUTH AFRICA AND RETURN ALONG THE SAME ROUTE.

OP.8423121. (2) FIXANI MZIKAYISE M ID NO 7311255482089. (3) DISTRICT: WYNBERG. POSTAL ADDRESS: 4018 BLOCK 9, NEW REST, PHILIPPI EAST, 7784. (4) NEW APPLICATION. (5) 1 X 22 PASSENGERS. (6) THE CONVEYANCE OF OTHER. (7) AUTHORITY: BUS SERVICE

ROUTE 1

FROM STOCK ROAD JOE GQABI BUS RANK, PHILIPPI EAST VIA STOCK ROAD AND TURN LEFT ONTO R300, TURN RIGHT ONTO N1, PAARL, WORCESTER, LAINGSBURG, LEEU GAMKA, BEAUFORT WEST, ABERDEEN, GRAAFF REINET, PEARSTON, COOKHOUSE, SOMERSET EAST, BEDFORD, ADELAIDE, FORT BEAUFORT, ALICE, KING WILLIAMS TOWN, MARKET SQUARE, TO EAST LONDON BUS RANK AND RETURN ALONG THE SAME ROUTE. ROUTE 2

SOUTH ROUTE

FROM STOCK ROAD JOE GQABI BUS RANK, PHILIPPI EAST VIA STOCK ROAD AND TURN LEFT ONTO R300, TURN RIGHT ONTO N1, PAARL, WORCESTER, LAINGSBURG, BEAUFORT WEST, ABERDEEN, GRAAFF REINET, CRADOCK ,TARKASTAD, QUEENSTOWN, COFIMVABA, TSOMO, NGQAMAKWE,BUTTERWORTH, IDUTYWA TO WILLOWVALE BUS RANK AND RETURN ALONG THE SAME ROUTE. ROUTE 3

MAIN ROUTE

FROM STOCK ROAD JOE GQABI BUS RANK, PHILIPPI EAST, VIA STOCK ROAD, AND TURN LEFT ONTO R300, TURN RIGHT ONTO N1, PAARL, WORCESTER, LAINGSBURG, LEEU GAMKA, BEAUFORT WEST, ABERDEEN, GRAAFF REINET, CRADOCK, TARKASTAD, QUEENSTOWN, COFIMVABA, ENGCOBO, UMTATA, TSOLO, QUMBU, MOUNT FRERE BUS RANK AND RETURN ALONG THE SAME ROUTE. ROUTE 4

TOP ROUTE 1

FROM STOCK ROAD JOE GQABI BUS RANK, PHILIPPI EAST, VIA STOCK ROAD, AND TURN LEFT ONTO R300, TURN RIGHT ONTO N1, PAARL, WORCESTER, LAINGSBURG, LEEU GAMKA, BEAUFORT WEST, ABERDEEN, GRAAFF REINET, MIDDELBURG, STEYNSBURG, MOLTENO, DORDRECHT, INDWE, ELLIOT, UGIE, MACLEAR, MOUNT FLETCHER TO MATATIELE BUS RANK AND RETURN ALONG THE SAME ROUTE. ROUTE 5

TOP ROUTE 2

FROM STOCK ROAD JOE GQABI BUS RANK, PHILIPPI EAST VIA STOCK ROAD, AND TURN LEFT ONTO R300, TURN RIGHT ONTO N1, PAARL, WORCESTER, LAINGSBURG, LEEU GAMKA, BEAUFORT WEST, ABERDEEN, GRAAFF REINET, MIDDELBURG, STEYNSBURG, MOLTENO, DORDRECHT, INDWE, ELLIOT, UGIE, MACLEAR, TSOLO, QUMBU, MOUNT FRERE, LIBODE, LUSIKISIKI BUS RANK AND RETURN ALONG THE SAME ROUTE. ROUTE 6

NORTH ROUTE

FROM STOCK ROAD JOE GQABI BUS RANK, PHILIPPI EAST VIA STOCK ROAD, TURN LEFT ONTO R300, TURN RIGHT ONTO N1, PAARL, WORCESTER, LAINGSBURG, LEEU GAMKA, BEAUFORT WEST, THREE SISTERS, RICHMOND, HANOVER, COLESBERG, VENTERSTAD, BURGERSDORP, ALIWAL NORTH, HERSCHELL TO STERKSPRUIT BUS RANK AND RETURN ALONG THE SAME ROUTE. ROUTE 7

CALA ROUTE

FROM STOCK ROAD JOE GQABI BUS RANK, PHILIPPI EAST VIA STOCK ROAD, AND TURN LEFT ONTO R300, TURN RIGHT ONTO N1, PAARL, WORCESTER, LAINGSBURG, LEEU GAMKA, BEAUFORT WEST, ABERDEEN, GRAAFF REINET, CRADOCK, TARKASTAD, QUEENSTOWN, LADY FRERE TO CALA, ENGCOBO, ELLIOT, UGGIE, MACLEAR, MOUNT

FLETCHER, MATATIELE BUS RANK AND RETURN ALONG THE SAME ROUTE.
TIME TABLE

FORWARD JOURNEY

JOE GQABI SUNDAY DEPART 11H00 MONDAY DEPART 19H00 TUESDAY DEPART 19H00 WEDNESDAY DEPART 19H00 THURSDAY DEPART 19H00 FRIDAY DEPART 19H00 SATURDAY DEPART 19H00 EARSTERN CAPE SUNDAY ARRIVAL 06H00 MONDAY ARRIVAL 10H00 TUESDAY ARRIVAL 10H00 WEDNESDAY ARRIVAL 10H00 THURSDAY ARRIVAL 10H00 FRIDAY ARRIVAL 10H00 SATURDAY ARRIVAL 10H00 **RETURN JOURNEY** EASTERN CAPE SUNDAY DEPART 14H00 MONDAY DEPART 14H00 TUESDAY DEPART 14H00 14H00 WEDNESDAY DEPART THURSDAY DEPART 14H00 FRIDAY DEPART 14H00 SATURDAY DEPART 14H00

SUNDAY ARRIVAL	06H00
MONDAY ARRIVAL	06H00
TUESDAY ARRIVAL	06H00
WEDNESDAY ARRIVA	L 06H00
THURSDAY ARRIVAL	06H00
FRIDAY ARRIVAL	06H00
SATURDAY ARRIVAL	06H00

OP.8423126. (2) MPAYIPHELI LENNOX FEZEKILE LF ID NO 6811065776084. (3) DISTRICT: CAPE TOWN. POSTAL ADDRESS: 3388 WITBOOI STREET, SIZAMILE TOWNSHIP, SEDGEFIELD, 6573. (4) NEW APPLICATION. (5) 1 X 7 PASSENGERS. (6) THE CONVEYANCE OF TAXI PASSENGERS. (7) AUTHORITY: O68 SMUTZVILLE - SEDGEFIELD

JOE GQABI

FROM OESTERVANGER ROAD IN SIZAMILE TO QWALI STREET AND TURN RIGHT TO KING FISHER STREET TURN LEFT AT THE CIRCLE TO TARENTAL STREET PROCEED TO THE TAXI RANK AND RETURN ALONG THE SAME ROUTE.

OP.8423128. (2) PASIYA INSPECTOR I ID NO 7305155814086. (3) DISTRICT: WYNBERG. POSTAL ADDRESS: 15095 MTAMBANANI STREET, LUSAKA, NYANGA EAST, 7750 C/O J J D TAXI ASSOCIATION 3A WALTON ROAD, RETREAT, 7945. (4) NEW APPLICATION. (5) 1 X 15 PASSENGERS. (6) THE CONVEYANCE OF OTHER. (7) AUTHORITY: SCHOLAR SERVICE

THE CONVEYANCE OF LEARNERS FROM THEIR PLACE OF RESIDENCES SITUATED IN NYANGA AND ATHLONE AREAS TO THEIR RESPECTIVE SCHOOLS NAMELY ST.THERESA'S PRIMARY SCHOOL, SURREY PRIMARY SCHOOL AND HAZENDAL PRIMARY SCHOOL AND RETURN ALONG THE SAME ROUTE. TIME TABLE

MORNINGS: 06H00-08H00 AFTERNOONS: 12H00-16H00 CHARTER SERVICE FROM HOLDER'S PLACE OF BUSINESS SITUATED AT 15095 NTOMBANANE STREET MILLERSCAMP, NYANGA TO POINTS WITHIN THE REPUBLIC OF SOUTH AFRICA AND RETURN ALONG THE SAME ROUTE. OP.8423134. (2) SEBASTIAN JOHN JAFTHA SJ ID NO 7805275090087. (3) DISTRICT: WYNBERG. POSTAL ADDRESS: 20 GWELO GOODMAN, NEW WOODLANDS, MITCHELLS PLAIN, 7785 C/O J J D TAXI ASSOCIATION 3A WALTON ROAD, RETREAT, 7945. (4) NEW APPLICATION. (5) 1 X 15 PASSENGERS. (6) THE CONVEYANCE OF OTHER. (7) AUTHORITY: CHARTER SERVICE FROM HOLDER'S PLACE OF BUSINESS SITUATED AT 20 GWELO, GOODMAN, NEW WOODLANDS TO POINTS WITHIN THE REPUBLIC OF SOUTH AFRICA AND RETURN ALONG THE SAME ROUTE. SCHOLAR SERVICE THE CONVEYANCE OF LEARNERS FROM THEIR PLACE OF RESIDENCES SITUATED IN GRASSY PARK, LOTUS RIVER, PARKWOOD TO THEIR RESPECTIVE SCHOOLS NAMELY: HYDE PARK PRIMARY SCHOOL AND RETURN ALONG THE SAME ROUTE. MORNING: 06H00 - 08H00 12H30 - 17H30 AFTERNOON: OP.8423135. (2) KAYA-GONDO CLAISE-DIDIER CD ID NO 7212185947185. (3) DISTRICT: GOODWOOD. POSTAL ADDRESS: 74 RAILWAY AVENUE, MAITLAND, 7405 C/O J J D TAXI ASSOCIATION 3A WALTON ROAD, RETREAT, 7945. (4) NEW APPLICATION. (5) 1 X 14 PASSENGERS. (6) THE CONVEYANCE OF OTHER. (7) AUTHORITY: SCHOLAR SERVICE THE CONVEYANCE OF LEARNERS FROM THEIR PLACE OF RESIDENCES SITUATED IN MAITLAND AND ATHLONE TO THEIR RESPECTIVE SCHOOLS NAMELY HYDE PARK PRIMARY SCHOOL AND RETURN ALONG THE SAME ROUTE. TIME TABLE MORNINGS: 06H00-08H00 AFTERNOONS: 12H30-17H30 CHARTER SERVICE FROM HOLDER'S PLACE OF BUSINESS SITUATED AT 12 CAMDEN STREET MAITLAND, CAPE TOWN TO POINTS WITHIN THE REPUBLIC OF SOUTH AFRICA AND RETURN ALONG THE SAME ROUTE. OP.8423136. (2) KAYA-GONDO CLAISE-DIDIER CD ID NO 7212185947185. (3) DISTRICT: GOODWOOD. POSTAL ADDRESS: 74 RAILWAY AVENUE, MAITLAND, 7405 C/O J J D TAXI ASSOCIATION 3A WALTON ROAD, RETREAT, 7945. (4) NEW APPLICATION. (5) 1 X 14 PASSENGERS. (6) THE CONVEYANCE OF OTHER. (7) AUTHORITY: SCHOLAR SERVICE THE CONVEYANCE OF LEARNERS FROM THEIR PLACE OF RESIDENCES SITUATED IN MAITLAND AND ATHLONE TO THEIR RESPECTIVE SCHOOLS NAMELY HYDE PARK PRIMARY SCHOOL AND RETURN ALONG THE SAME ROUTE. TIME TABLE MORNINGS: 06H00-08H00 AFTERNOONS: 12H30-17H30 CHARTER SERVICE FROM HOLDER'S PLACE OF BUSINESS SITUATED AT 12 CAMDEN STREET MAITLAND, CAPE TOWN TO POINTS WITHIN THE REPUBLIC OF SOUTH AFRICA AND RETURN ALONG THE SAME ROUTE. OP.8423147. (2) POKWANA MAKUTULULU M ID NO 7402026274085. (3) DISTRICT: WYNBERG. POSTAL ADDRESS: 55956 NAMUZANE STREET, PHILLIPI, 7785. (4) NEW APPLICATION. (5) 1 X 16 PASSENGERS. (6) THE CONVEYANCE OF OTHER. (7) AUTHORITY: CHARTER SERVICE FROM HOLDER'S PLACE OF BUSINESS SITUATED AT 55956 NAMBUZANE STREET, KUYASA.

FROM HOLDER'S PLACE OF BUSINESS SITUATED AT 55956 NAMBUZANE STREET, KUYASA, KHAYELITSHA TO POINTS WITHIN THE REPUBLIC OF SOUTH AFRICA AND RETURN ALONG THE SAME ROUTE.

OP.8423149. (2) POKWANA MAKUTULULU M ID NO 7402026274085. (3) DISTRICT: WYNBERG. POSTAL ADDRESS: 55956 NAMUZANE STREET, PHILLIPI, 7785. (4) NEW APPLICATION. (5) 1 X 16 PASSENGERS. (6) THE CONVEYANCE OF OTHER. (7) AUTHORITY: CHARTER SERVICE FROM HOLDER'S PLACE OF BUSINESS SITUATED AT 55956 NAMBUZANE STREET, KUYASA, KHAYELITSHA TO POINTS WITHIN THE REPUBLIC OF SOUTH AFRICA AND RETURN ALONG THE SAME ROUTE. OP.8423150. (2) KERDE'S TRANSPORT ID NO 201504416107. (3) DISTRICT: WYNBERG. POSTAL ADDRESS: 103 LIBRA ROAD, SURREY ESTATE, ATHLONE, 7764. (4) NEW APPLICATION. (5) 1 X 4 PASSENGERS. (6) THE CONVEYANCE OF OTHER. (7) AUTHORITY: CHARTER SERVICE FROM HOLDER'S PLACE OF BUSINESS SITUATED AT 103 LIBRA ROAD, SURREY ESTATE, ATHOLNE TO POINTS WITHIN THE REPUBLIC OF SOUTH AFRICA AND RETURN ALONG THE SAME ROUTE. OP.8423151. (2) EKSTEEN TRUTER T ID NO 6201205098088. (3) DISTRICT: MALMESBURY. POSTAL ADDRESS: P O BOX 1602, DASSENBERG, ATLANTIS, 7350. (4) NEW APPLICATION. (5) 1 X 22 PASSENGERS. (6) THE CONVEYANCE OF OTHER. (7) AUTHORITY: STAFF SERVICE THE CONVEYANCE OF EMPLOYEES/STAFF FROM THEIR PLACES OF RESIDENCE SITUATED IN MAMRE AND ATLANTIS TO THEIR PLACES OF EMPLOYMENT AT RHI STRETCH TENTS IN MAITLAND AND RETURN ALONG THE SAME ROUTE. TIMETABLE MORNING: 06H00-08H00 AFTERNOON: 14H00-18H00 SCHOLAR SERVICE (1) THE CONVEYANCE OF LEARNERS FROM THEIR PLACE OF RESIDENCES SITUATED IN ATLANTIS, DARLING AND MALMESBURY TO THEIR RESPECTIVE SCHOOLS NAMELY MALMESBURY CAMPUS IN MALMESBURY AND RETURN ALONG THE SAME ROUTE. TIME TABLE MORNINGS: 06H00-08H00 AFTERNOONS: 12H00-16H00 SCHOLAR SERVICE (2) THE CONVEYANCE OF LEARNERS FROM THEIR PLACE OF RESIDENCES SITUATED IN MAMRE, ATLANTIS, PELLA AND WITSAND TO THEIR RESPECTIVE SCHOOLS NAMELY BELHAR COLLEGE AND RETURN ALONG THE SAME ROUTE. TIME TABLE MORNINGS: 06H00-07H00 AFTERNOONS: 15H00-18H00 SCHOLAR SERVICE (3) THE CONVEYANCE OF LEARNERS FROM THEIR PLACE OF RESIDENCES SITUATED IN MAMRE, ATLANTIS, PELLA, WITSAND AND MALMESBURY TO THEIR RESPECTIVE SCHOOLS NAMELY MILNERTON HIGH SCHOOL AND RETURN ALONG THE SAME ROUTE. TIME TABLE MORNINGS: 06H00-08H00 AFTERNOONS: 12H00-16H00 SCHOLAR SERVICE (4) THE CONVEYANCE OF LEARNERS FROM THEIR PLACE OF RESIDENCES SITUATED IN MAMRE, ATLANTIS, PELLA, WITSAND TO THEIR RESPECTIVE SCHOOLS NAMELY UNIVERSITY OF CAPE TOWN AND RETURN ALONG THE SAME ROUTE. TIME TABLE MORNINGS: 06H00-07H00 AFTERNOONS: 15H00-18H00

CHARTER SERVICE

FROM HOLDER'S PLACE OF BUSINESS SITUATED AT 2 GOUDA STREET AVONDALE, ATLANTIS TO POINTS WITHIN THE REPUBLIC OF SOUTH AFRICA AND RETURN ALONG THE SAME ROUTE. OP.8423152. (2) MBANGENI SAKIWO ALEX SA ID NO 8212246362084. (3) DISTRICT: CERES. POSTAL ADDRESS: G17 ZIBONELE STR, NDULI, CERES, 6835 C/O XOLISWA LAMANI NO 53 GREAT DUTCH STR, NYANGA, 7755. (4) NEW APPLICATION. (5) 1 X 15 PASSENGERS. (6) THE CONVEYANCE OF OTHER. (7) AUTHORITY: CHARTER SERVICE FROM HOLDER'S PLACE OF BUSINESS SITUATED AT G 17 ZIBONELE STREET, NDULI, CERES TO POINTS WITHIN THE REPUBLIC OF SOUTH AFRICA AND RETURN ALONG THE SAME ROUTE. SCHOLAR SERVICE THE CONVEYANCE OF LEARNERS FROM THEIR PLACE OF RESIDENCES SITUATED IN CERES TO THEIR RESPECTIVE SCHOOLS NAMELY: CERES PRIMARY SCHOOL AND RETURN ALONG THE SAME ROUTE. TIME TABLE MORNING: 06H00 - 08H00 13H00 - 15H30 AFTERNOON: OP.8423158. (2) CATA BANGWENI JOHN BJ ID NO 5910255405081. (3) DISTRICT: WYNBERG. POSTAL ADDRESS: 36408 GAWULA STREET, MAKHAZA, KHAYELITSHA, 7784. (4) NEW APPLICATION. (5) 1 X 16 PASSENGERS. (6) THE CONVEYANCE OF OTHER. (7) AUTHORITY: SCHOLAR SERVICE THE CONVEYANCE OF LEARNERS FROM THEIR PLACE OF RESIDENCES SITUATED IN MAKHAZA KHAYELITSHA TO THEIR RESPECTIVE SCHOOLS NAMELY NOSISEKO AFTERSCHOOL CARE AND RETURN ALONG THE SAME ROUTE. TIME TABLE MORNING: 06H00 - 08H00 AFTERNOON: 12H00 - 16H00 CHARTER SERVICE FROM HOLDER'S PLACE OF BUSINESS SITUATED AT 36408 GAWULA STREET, MAKHAZA KHAYELITSHA TO POINTS WITHIN THE REPUBLIC OF SOUTH AFRICA AND RETURN ALONG THE SAME ROUTE. OP.8423164. (2) CAKASAYO NKOSITHANDILE N ID NO 8605105750085. (3) DISTRICT: WYNBERG. POSTAL ADDRESS: NY 119 ROOM E18 DAIRY BELLE, GUGULETU, 7750 C/O CATA SEAWATER 3 LWANDLE ROD, THEMBANI, MANDALAY, 7785. (4) ADDITIONAL AUTHORITY, PERMIT NO. 1869596/1 FROM CAKASAYO NKOSITHANDILE N (15 X PASSENGERS, DISTRICT: WYNBERG). (5) 1 X 15 PASSENGERS. (6) THE CONVEYANCE OF TAXI PASSENGERS. (7) AUTHORITY: Permit No. 1869596/1 ADDITIONAL AUTHORITY MINIBUS TAXI SERVICE T28 NYANGA - LUSIKISIKI FROM THE TAXI RANK IN NYANGA, INTO SITHANDATHU AVENUE, LEFT INTO NTLANGANO CRESCENT, INTO BORCHERDS QUARRY ROAD, RIGHT INTO SETTLERS WAY, LEFT ONTO N2, LEFT ONTO R300, RIGHT ONTO N1 ALONG N1 TO BEAUFORT WEST, RIGHT ONTO R61, LEFT ONTO N9 TO GRAAFF - REINET, RIGHT ONTO N10 TO CRADOCK, FROM N10 RIGHT ONTO R61 TO TARKASTAD RIGHT ONTO N6 TO QUEENSTOWN INTO CATHCART RIGHT INTO COFIMVABE INTO ENGCOBO INTO UMTATA, LEFT INTO N2 TO QUMBU, INTO MOUNT FLETCHER, INTO FLAGSTAFF TO LUSISKISIKI AND RETURN ALONG THE SAME ROUTE. T29 NYANGA - PORT ST. JOHNS

129 NTANGA - FORT ST. JOHNS

FROM THE TAXI RANK IN NYANGA, INTO SITHANDATHU AVENUE, LEFT INTO NTLANGANO CRESCENT, INTO BORCHERDS QUARRY ROAD, RIGHT INTO SETTLERS WAY, LEFT INTO R300, RIGHT ONTO N1 ALONG N1 TO BEAUFORT WEST, RIGHT INTO R61, LEFT ONTO N9

TO GRAAF - REINET, RIGHT INTO N10 TO CRADOCK, FROM N10 RIGHT INTO R61 TO TARKASTAD RIGHT ONTO N6 TO QUEENSTOWN INTO CATHCART ROAD, RIGHT INTO R61 TO COFIMVABA INTO ENGCOBO INTO UMTATA INTO BANDINGVILLE INTO LIBODE VIA NTLAZA TO PORT ST.JOHNS AND RETURN ALONG THE SAME ROUTE. T30 NYANGA - COFFI BAY

FROM THE TAXI RANK IN NYANGA, INTO SITHANDU AVENUE, LEFT INTO NTLANGANO CRESCENT, INTO BORCHERDS QUARRY ROAD, RIGHT INTO SETTLERS WAY, LEFT ONTO N2, LEFT ONTO R300, RIGHT ONTO N1 ALONG N1 TO BEAUFORT WEST, RIGHT INTO R61 LEFT ONTO N9 TO GRAAFF - REINET, RIGHT ONTO N10 TO CRADOCK, FROM N10 RIGHT INTO R61 TO TARKASTAD RIGHT ONTO N6 TO QUEENSTOWN INTO CATHCART ROAD, RIGHT INTO COFIMVABA, INTO ENGCOBO INTO UMTATA LEFT INTO N2 LEFT INTO VIEDGERSVILLE ROAD TO MQUANDULI TO COFFI BAY AND RETURN ALONG THE SAME ROUTE.

T31 NYANGA - BHIZANA

FROM THE TAXI RANK IN NYANGA, INTO SITHANDATHU AVENUE, LEFT INTO NTLANGANO CRESCENT, INTO BORCHERDS QUARRY ROAD, RIGHT INTO SETTLERS WAY, LEFT ONTO N2, LEFT ONTO R300, RIGHT ONTO N1 ALONG N1 TO BEAUFORT WEST, RIGHT ONTO R61, LEFT ONTO N9 GRAAFF - REINET, RIGHT ONTO N10 TO CRADOCK, FROM N10 RIGHT ONTO R61 TO UMTATA, LEFT ONTO N2 TO MOUNT AYLIFF RIGHT ONTO R61 TO BHIZANA AND RETURN ALONG THE SAME ROUTE. T32 NYANGA - ELLIOTDALE (XHORHA

FROM THE TAXI RANK IN NYANGA, INTO SITHANDATHU AVENUE, LEFT INTO NTLANGANO CRESCENT, INTO BORCHERDS QUARRY ROAD, RIGHT INTO SETTLERS WAY, LEFT ONTO N2, LEFT ONTO R300, RIGHT ONTO N1 ALONG N1 TO BEAUFORT WEST, RIGHT ONTO R61, LEFT ONTO N9 TO GRAAFF - REINET, RIGHT ONTO N10 TO CRADOCK, FROM N10 RIGHT ONTO R61 TO TARKASTAD RIGHT ONTO N6 TO QUEENSTOWN INTO CATHCART ROAD, RIGHT INTO R61 TO COFIMVABA RIGHT TO TSOMO INTO NGQAMAKHWE TO NDABAKAZI LEFT ONTO N2 TO B UTTERWORTH INTO IDUTYWA ALONG N2 RIGHT INTO VIEDGESVILLE INTO MQUANDULI TO ELLIOTDALE AND RETURN ALONG THE SAME ROUTE. V51 NYANGA - PORT ELIZABETH

FROM NYANGA CENTRAL MINIBUS TAXI TERMINUS SITUATED AT THE CORNER OF EMMS DRIVE, RIGHT INTO EMMS DRIVE, LEFT INTO TERMINUS ROAD, LEFT INTO GREAT DUTCH STREET, WHICH BECOMES NTLANGANO CRESCENT STRAIGHT INTO BORCHERDS QUARRY ROAD, RIGHT ONTO THE N2 PROCEED STRAIGHT ALONG THE N2 TO RIVIERSONDEREND, SWELLENDAM, HEIDELBERG, RIVERSDALE, GEORGE, KNYSNA, PLETTENBERG BAY TO PORT ELIZABETH AND RETURN ALONG THE SAME ROUTE. V52 NYANGA - HERMANUS

FROM NYANGA CENTRAL MINIBUS TAXI TERMINUS SITUATED AT THE CORNER OF EMMS DRIVE, RIGHT INTO EMMS DRIVE, LEFT INTO TERMINUS ROAD, LEFT INTO GREAT DUTCH STREET, WHICH BECOMES NTLANGANO CRESCENT STRAIGHT INTO BORCHERDS QUARRY ROAD, RIGHT ONTO THE N2 PROCEED STRAIGHT ALONG THE N2 TO HERMANUS AND RETURN ALONG THE SAME ROUTE. V53 NYANGA - DURBAN

FROM NYANGA CENTRAL MINIBUS TAXI TERMINUS SITUATED AT THE CORNER OF EMMS DRIVE, RIGHT INTO EMMS DRIVE, LEFT INTO TERMINUS ROAD, LEFT INTO GREAT DUTCH STREET, WHICH BECOMES NTLANGANO CRESCENT STRAIGHT INTO BORCHERDS QUARRY ROAD, RIGHT ONTO THE N2 PROCEED STRAIGHT ALONG THE N2 LEFT ONTO R300 OFF-RAMP ONTO R300 RIGHT ONTO N1 PROCEED STRAIGHT ALONG THE N1 TO PAARL, WORCESTER, LAINGSBURG, BEAUFORT WEST, ABERDEEN, GRAAFF-REINET, CRADOCK,TARKASTAD, QUEENSTOWN, COFIMVABA, ENGCOBO, UMTATA, QUMBU, MOUNT FRERE, MOUNT AYLIFF, BROOKS NEK, HARDING, PORT SHEPSTONE TO DURBAN AND RETURN ALONG THE SAME ROUTE. V54 NYANGA - BUTTERWORTH

FROM THE TAXI RANK IN NYANGA INTO SITHANDATHU AVENUE, LEFT INTO NTLANGANO CRESCENT INTO BORCHERDS QUARRY ROAD, RIGHT INTO SETTLERS WAY LEFT ONTO N2, LEFT ONTO R300 RIGHT ONTO N1 ALONG N1 TO PAARL, WORCESTER, LAINGSBURG, PRINCE ALBERT, LEEU GAMKA, BEAUFORT WEST, ABERDEEN, GRAAFF-REINET, SOMERSET EAST, FORT BEAUFORT, ALICE, KING WILLIAMS TOWN, BISHO TO BUTTERWORTH AND RETURN ALONG THE SAME ROUTE. V78 NYANGA - EAST LONDON FROM NYANGA CENTRAL MINIBUS TAXI TERMINUS SITUATED AT THE CORNER OF EMMS DRIVE, RIGHT INTO EMMS DRIVE, LEFT INTO TERMINUS ROAD, LEFT INTO GREAT DUTCH STREET, WHICH BECOMES NTLANGANO CRESCENT STRAIGHT INTO BORCHERDS QUARRY ROAD, RIGHT ONTO THE N2 PROCEED STRAIGHT ALONG THE N2 TO GRABOUW, CALEDON, SWELLENDAM, RIVIERSONDEREND, MOSSEL BAY, GEORGE, KNYSNA, PORT ELIZABETH, PORT ALFRED, GRAHAMSTOWN, PEDDIE TO EAST LONDON AND RETURN ALONG THE SAME ROUTE.

V79 NYANGA - EAST LONDON

FROM NYANGA CENTRAL MINIBUS TAXI TERMINUS SITUATED AT THE CORNER OF EMMS DRIVE, RIGHT INTO EMMS DRIVE, LEFT INTO TERMINUS ROAD, LEFT INTO GREAT DUTCH STREET, WHICH BECOMES NTLANGANO CRESCENT STRAIGHT INTO BORCHERDS QUARRY ROAD, RIGHT ONTO THE N2 TURN LEFT INTO R300 PROCEED STRAIGHT ALONG THE R300, RIGHT ONTO N1 OFF-RAMP ONTO THE N1 TOWARDS PAARL, WORCESTER, ASHTON, SWELLENDAM, HEIDELBERG, GEORGE, KNYSNA, PLETTENBERG BAY,PORT ELIZABETH, PORT ALFRED TO EAST LONDON AND RETURN ALONG THE SAME ROUTE. V80 NYANGA - MATATIELE

FROM NYANGA CENTRAL MINIBUS TAXI TERMINUS SITUATED AT THE CORNER OF EMMS DRIVE, RIGHT INTO EMMS DRIVE, LEFT INTO TERMINUS ROAD, LEFT INTO GREAT DUTCH STREET, WHICH BECOMES NTLANGANO CRESCENT STRAIGHT INTO BORCHERDS QUARRY ROAD, RIGHT ONTO THE N2 TURN LEFT INTO R300 PROCEED STRAIGHT ALONG THE R300, RIGHT ONTO N1 OFF-RAMP ONTO THE N1 TOWARDS PAARL, WORCESTER, LAINGSBURG, BEAUFORT WEST, ABERDEEN, GRAAFF-REINET, MIDDLEBURG, STEYNSBERG, MOLTENO, DORDRECHT, INDWE, ELLIOT, UGIE, MACLEAR, MOUNT FLETCHER TO MATATIELE AND RETURN ALONG THE SAME ROUTE. V81 NYANGA - MATATIELE

FROM NYANGA CENTRAL MINIBUS TAXI TERMINUS SITUATED AT THE CORNER OF EMMS DRIVE, RIGHT INTO EMMS DRIVE, LEFT INTO TERMINUS ROAD, LEFT INTO GREAT DUTCH STREET, WHICH BECOMES NTLANGANO CRESCENT STRAIGHT INTO BORCHERDS QUARRY ROAD, RIGHT ONTO THE N2 TURN LEFT INTO R300 PROCEED STRAIGHT ALONG THE R300, RIGHT ONTO N1 OFF-RAMP ONTO THE N1 TOWARDS PAARL, WORCESTER, LAINGSBURG, BEAUFORT WEST, ABERDEEN, GRAAFF-REINET, CRADOCK, TARKASTAD, QUEENSTOWN, LADY FRERE, CALLA, ELLIOT, UGIE, MACLEAR, MOUNT FLETCHER TO MATATIELE AND RETURN ALONG THE SAME ROUTE. V82 NYANGA - KEISKAMMAHOEK

FROM NYANGA CENTRAL MINIBUS TAXI TERMINUS SITUATED AT THE CORNER OF EMMS DRIVE, RIGHT INTO EMMS DRIVE, LEFT INTO TERMINUS ROAD, LEFT INTO GREAT DUTCH STREET, WHICH BECOMES NTLANGANO CRESCENT STRAIGHT INTO BORCHERDS QUARRY ROAD, RIGHT ONTO THE N2 TURN LEFT INTO R300 PROCEED STRAIGHT ALONG THE R300, RIGHT ONTO N1 OFF-RAMP ONTO THE N1 TOWARDS PAARL, WORCESTER, LAINGSBURG, BEAUFORT WEST, ABERDEEN, GRAAFF-REINET, PEARSTON, COOKHOUSE, FORT BEAUFORT, ALICE, PEDDIE TO KEISKAMMAHOEK AND RETURN ALONG THE SAME ROUTE.

V87 NYANGA - TELLE BRIDGE

FROM NYANGA CENTRAL MINIBUS TAXI TERMINUS SITUATED AT THE CORNER OF EMMS DRIVE, RIGHT INTO EMMS DRIVE, LEFT INTO TERMINUS ROAD, LEFT INTO GREAT DUTCH STREET, WHICH BECOMES NTLANGANO CRESCENT STRAIGHT INTO BORCHERDS QUARRY ROAD, RIGHT ONTO THE N2 TURN LEFT INTO R300 PROCEED STRAIGHT ALONG THE R300, RIGHT ONTO N1 OFF-RAMP ONTO THE N1 TOWARDS PAARL, WORCESTER, LAINGSBURG, BEAUFORT WEST, THREE SISTERS, RICHMOND, HANOVER, COLESBURG, VENTERSTAD, BURGERSDORP, ALIWAL NORTH, STERKSPRUIT TO TELLE BRIDGE AND RETURN ALONG THE SAME ROUTE. V88 NYANGA - BHIZANA

FROM NYANGA CENTRAL MINIBUS TAXI TERMINUS SITUATED AT THE CORNER OF EMMS DRIVE, RIGHT INTO EMMS DRIVE, LEFT INTO TERMINUS ROAD, LEFT INTO GREAT DUTCH STREET, WHICH BECOMES NTLANGANO CRESCENT STRAIGHT INTO BORCHERDS QUARRY ROAD, RIGHT ONTO THE N2 TURN LEFT INTO R300 PROCEED STRAIGHT ALONG THE R300, RIGHT ONTO N1 OFF-RAMP ONTO THE N1 TOWARDS PAARL, WORCESTER, LAINGSBURG, BEAUFORT WEST, ABERDEEN, GRAAFF-REINET, CRADOCK, TARKASTAD, QUEENSTOWN, COFIMVABA, ENGCOBO, UMTATA, QUMBU, MOUNT FRERE, MOUNT FLETCHER, MOUNT AYLIFF TO BHIZANA AND RETURN ALONG THE SAME ROUTE.

T33 NYANGA - PORT ELIZABETH

FROM THE TAXI RANK IN NYANGA, INTO SITHANDATHU AVENUE, LEFT INTO NTLANGANO CRESCENT, INTO BORCHERDS QUARRY ROAD, RIGHT INTO SETTLERS WAY (N2) VIA GRABOUW VIA CALEDON ALONG N2 INTO RIVIERSENDEREND INTO SWELLENDAM INTO RIVERSDALE VIA MOSSEL BAY BACK TO N2 VIA GEORGE BACK TO N2 INTO UITENHAGE TO PORT ELIZABETH AND RETURN ALONG THE SAME ROUTE. T34 NYANGA - EAST LONDON

FROM THE TAXI RANK IN NYANGA, INTO SITHANDATHU AVENUE, LEFT INTO NLANGANO CRESCENT, INTO BORCHERDS QUARRY ROAD, RIGHT INTO SETTLERS WAY (N2) ALONG N2 TO PORT ELIZABETH INTO GRAHAMSTOWN, SETTLERS WAY, BACK TO N2 ALONG N2 INTO PEDDIE IN KING WILLIAMS TOWN INTO MDANTSANE INTO EAST LONDON AND RETURN ALONG THE SAME ROUTE. T27 NYANGA - TSOLO

FROM THE TAXI RANK NYANGA, INTO SITHANDATHU AVENUE, LEFT INTO NTLANGANO CRESCENT, INTO BORCHERDS QUARRY ROAD, RIGHT INTO SETTLERS WAY, LEFT ONTO N2, LEFT ONTO R300, RIGHT ONTO N1 ALONG N1 TO BEAUFORT WEST, RIGHT INTO R61, LEFT ONTO N9 TO GRAAFF - REINET ALONG N9 ONTO R56 TO STEYNSBURG INTO MOLTENO, INTO DODRECHT, INTO INDWE, INTO UGIE INTO MCLEAR TO TSOLO AND RETURN ALONG THE SAME ROUTE. V50 NYANGA - GEORGE

FROM NYANGA CENTRAL MINIBUS TAXI TERMINUS SITUATED AT THE CORNER OF EMMS DRIVE, RIGHT INTO EMMS DRIVE, LEFT INTO TERMINUS ROAD, LEFT INTO GREAT DUTCH STREET, WHICH BECOMES NTLANGANO CRESCENT STRAIGHT INTO BORCHERDS QUARRY ROAD, RIGHT ONTO THE N2 PROCEED STRAIGHT ALONG THE N2 TO SWELLENDAM, HEIDELBERG, RIVERSDALE AND MOSSEL BAY TOWARDS GEORGE AND RETURN ALONG THE SAME ROUTE.

OP.8423167. (2) JULIUS EDMUND CHARLES EC ID NO 6806175273089. (3) DISTRICT: WYNBERG. POSTAL ADDRESS: 26 DUNBAR STREET, ATHLONE, ATHLONE, 7764. (4) NEW APPLICATION. (5) 1 X 10 PASSENGERS. (6) THE CONVEYANCE OF OTHER. (7) AUTHORITY: SCHOLAR SERVICE

THE CONVEYANCE OF LEARNERS FROM THEIR PLACE OF RESIDENCES SITUATED IN ATHLONE AREA TO THEIR RESPECTIVE SCHOOLS NAMELY CMES EMPOWER TO GROW SCHOOL AND RETURN ALONG THE SAME ROUTE. TIME TABLE

MORNINGS: 06H00-08H00 AFTERNOONS: 12H00-16H00 CHARTER SERVICE

FROM HOLDER'S PLACE OF BUSINESS SITUATED AT 26 DUNBAR STREET ATHLONE TO POINTS WITHIN THE REPUBLIC OF SOUTH AFRICA AND RETURN ALONG THE SAME ROUTE.

OP.8423172. (2) KALALU EMPIRE KE ID NO 201600865207. (3) DISTRICT: WYNBERG. POSTAL ADDRESS: 30 RITA STREET, TAFELSIG, MITCHELS PLAIN, 7785. (4) NEW APPLICATION. (5) 1 X 5 PASSENGERS. (6) THE CONVEYANCE OF OTHER. (7) AUTHORITY: METERED TAXI SERVICE

FROM THE HOLDER'S PLACE OF BUSINESS SITUATED AT 30 RITA STREET, TAFELSIG TO PLACES WITHIN A RADIUS OF 35 KILOMETRES AND RETURN ALONG THE SAME ROUTE. TARIFFS

START (FLAG FALL):R15.00RATE - PER KILOMETRE:R13.00WAITING RATE - PER HOUR:R60.00

OP.8423177. (2) NCANYWA THOMOKAZ CYNTHIA TC ID NO 6505250813088. (3) DISTRICT: WYNBERG. POSTAL ADDRESS: M172 SIGENU STREET, SITE B, KHAYELITSHA, 7784. (4) NEW APPLICATION. (5) 1 X 16 PASSENGERS. (6) THE CONVEYANCE OF OTHER. (7) AUTHORITY: MINIBUS TAXI SERVICE

LEIDEN DELFT - CAPE TOWN

FROM TAXI RANK IN LEIDEN TO DELFT MAIN ROAD, INTO VOORBRUG AVENUE AND LEFT AT DELFT MAIN ROAD LEFT INTO HINDLE ROAD, RIGHT ONTO THE R300 ONTO THE N2 TOWARDS CAPE TOWN, LEFT AT MOWBRAY OFF RAMP, RIGHT INTO MAIN ROAD, MOWBRAY, ALONG MAIN ROAD WHICH BECOMES VICTORIA ROAD, WHICH BECOMES SIR LOWRY'S ROAD, RIGHT INTO OSWALD PIROW STREET, LEFT ONTO TOP DECK, CAPE TOWN RAILWAY STATION, CAPE TOWN AND RETURN THE SAME ROUTE.

OP.8423180. (2) STEPHEN MALETE SM ID NO CTR00119306. (3) DISTRICT: CAPE TOWN. POSTAL ADDRESS: 127 HARRINGTON STREET, GARDENS, CAPE TOWN, 8001. (4) NEW APPLICATION. (5) 1 X 4 PASSENGERS. (6) THE CONVEYANCE OF OTHER. (7) AUTHORITY: METERED TAXI SERVICE

FROM THE HOLDER'S PLACE OF BUSINESS SITUATED AT 127 HARRINGTON STREET, GARDENS TO PLACES WITHIN A RADIUS OF 35 KILOMETRES AND RETURN ALONG THE SAME ROUTE. TARIFFS

START (FLAG FALL):R15.00RATE - PER KILOMETRE:R13.00WAITING RATE - PER HOUR:R60.0

OP.8423181. (2) DAVID SEBASTIAN ZONDI DS ID NO 7210096040082. (3) DISTRICT: CAPE TOWN. POSTAL ADDRESS: 9 MZONDI STREET, DU NOON, MILNERTON, 7441 C/O YTA CAPE TOWN LOCAL & LONG DISTANCE P.O. BOX 1076, MILNERTON, 7441. (4) NEW APPLICATION. (5) 1 X 8 PASSENGERS. (6) THE CONVEYANCE OF OTHER. (7) AUTHORITY: CHARTER SERVICE

FROM HOLDER'S PLACE OF BUSINESS SITUATED AT 9 MZONELI STREET DU NOON, MILNERTON TO POINTS WITHIN THE REPUBLIC OF SOUTH AFRICA AND RETURN ALONG THE SAME ROUTE.

OP.8423186. (2) GOODMAN JILL JOELIN JJ ID NO 8402160117081. (3) DISTRICT: KUILSRIVIER. POSTAL ADDRESS: 52 LONGMEAD STREET, VOORBRUG, DELFT, 7100. (4) NEW APPLICATION. (5) 1 X 16 PASSENGERS. (6) THE CONVEYANCE OF OTHER. (7) AUTHORITY: CHARTER SERVICE

FROM HOLDER'S PLACE OF BUSINESS SITUATED AT 52 LONGMEAD STREET, VOORBRUG, DELFT TO POINTS WITHIN THE REPUBLIC OF SOUTH AFRICA AND RETURN ALONG THE SAME ROUTE.

OP.8423187. (2) GOODMAN JILL JOELIN JJ ID NO 8402160117081. (3) DISTRICT: KUILSRIVIER. POSTAL ADDRESS: 52 LONGMEAD STREET, VOORBRUG, DELFT, 7100. (4) NEW APPLICATION. (5) 1 X 16 PASSENGERS. (6) THE CONVEYANCE OF OTHER. (7) AUTHORITY: CHARTER SERVICE

FROM HOLDER'S PLACE OF BUSINESS SITUATED AT 52 LONGMEAD STREET, VOORBRUG, DELFT TO POINTS WITHIN THE REPUBLIC OF SOUTH AFRICA AND RETURN ALONG THE SAME ROUTE.

OP.8423190. (2) KONA NKULULEKO SIMON NS ID NO 4904035723088. (3) DISTRICT: GANYESA. POSTAL ADDRESS: 18 RUSSEL STREET, MONTANA, CAPE TOWN, 7490. (4) NEW APPLICATION. (5) 1 X 14 PASSENGERS. (6) THE CONVEYANCE OF OTHER. (7) AUTHORITY: CHARTER SERVICE

FROM HOLDER'S PLACE OF BUSINESS SITUATED AT 18 RUSSELL STREET, MONTANA TO POINTS WITHIN THE REPUBLIC OF SOUTH AFRICA AND RETURN ALONG THE SAME ROUTE.

OP.8423192. (2) CHILWANS EXPRESS C ID NO 201747330207. (3) DISTRICT: GOODWOOD. POSTAL ADDRESS: 169 FOREST DRIVE, PINELANDS, PINELANDS, 7405. (4) NEW APPLICATION. (5) 1 X 66 PASSENGERS. (6) THE CONVEYANCE OF OTHER. (7) AUTHORITY: SCHEDULED BUS SERVICE

ROUTE 1: CAPE TOWN VIA PORT ALFRED TO EAST LONDON

PASSENGERS AND THEIR PERSONAL EFFECTS AND LUGGAGE: PROCEED FROM PLACE OF BUSINESS TO CHILWANS EXPRESS (PTY) LTD OFFICE AT OLD MARINE DRIVE AT CAPE

TOWN STATION, PICK UP PASSENGERS AND PROCEED ON CHRISTIAAN BARNARD STREET TO N1 DIRECTION OF BELLVILLE. TAKE DURBAN ROAD TURN OFF AND PROCEED TO THE BELLVILLE STOP AT MISPEL ROAD PARC DU CAP DROP OFF AND PICK UP PASSENGERS AT COMMUNAL BUS STOP. PROCEED TO MABEL ROAD BUS FACILITY, DROP OFF AND PICK UP PASSENGERS. RETURN TO N1, TAKE R300 TURN OFF TOWARDS N2 IN THE DIRECTION OF SOMERSET WEST. STOP AT SHELL FIRLANDS SERVICE STATION GORDONS BAY ON THE N2. RETURN TO N2 TOWARDS GRABOUW, TURN INTO OUDEBRUG ROAD AND STOP AT BP GRABOUW, DROP OFF AND PICK UP PASSENGERS AND CONTINUE TOWARDS THE N2 HEADING TOWARDS CALEDON. STOP AT ROLA FORD CALTEX, DROP OFF AND PICK UP PASSENGERS. PROCEED TO N2 TOWARDS RIVIERSONDEREND SHELL ULTRA CITY, DROP OFF AND PICK UP PASSENGERS. N2 TO SWELLENDAM OPPOSITE GROENTE MARK DROP OFF AND PICK UP PASSENGERS. N2 TO HEIDELBERG AND STOP AT ENGEN GARAGE, DROP OFF AND PICK UP PASSENGERS. FOLLOW N2 TO RIVERSDALE SHELL SERVICE STATION N2, DROP OFF AND PICK UP PASSENGERS. N2 TO ALBERTINIA AND STOP AT ENGEN GARAGE, DROP OFF AND PICK UP PASSENGERS. CONTINUE TO MOSSEL BAY SHELL VOORBAAI LOUIS FOURIE ROAD, DROP OFF AND PICK UP PASSENGERS. CONTINUE ON N2 TO BP N2 OASIS GEORGE, DROP OFF AND PICK UP PASSENGERS.N2 TO SEDGEFIELD GARAGE, DROP OFF AND PICK UP PASSENGERS. N2 TO KNYSNA TOYOTA, DROP OFF AND PICK UP PASSENGERS. N2 TO PLETTENBERG BAY AND STOP AT SHELL ULTRA CITY, DROP OFF AND PICK UP PASSENGERS. N2 TO STORMS RIVER BRIDGE AND STOP AT TOTAL PETROPORT TSITSIKAMA GARAGE, DROP OFF AND PICK UP PASSENGERS. N2 TO HUMANSDORP AND STOP AT ENGEN SHERWOODS, CORNER OF MAIN STREET AND VOORTREKKER ROAD, DROP OFF AND PICK UP PASSENGERS. N2 TO JEFFERY'S BAY AND STOP AT CALTEX MENTORS PLAZA GARAGE, DROP OFF AND PICK UP PASSENGERS. FOLLOW N2 AND TAKE CAPE ROAD OFF RAMP TO BP GREENACRES, DROP OFF AND PICK UP PASSENGERS. TAKE C J LANGENHOVEN/ KEMPSTON ROAD TO N2. TAKE R72 TO ALEXANDRIA AND STOP AT CALTEX GARAGE, DROP OFF AND PICK UP PASSENGERS. CONTINUE ON R72 TO PORT ALFRED AND STOP AT BP HIGHWAY MOTORS, DROP OFF AND PICK UP PASSENGERS. TAKE R67 TO N2 GRAHAMSTOWN TO ENGEN BEAUFORT, DROP OFF AND PICK UP PASSENGERS. ALTERNATIVE , TAKE N2 FROM PORT ELIZABETH TO GRAHAMSTOWN. FOLLOW N2 TO PEDDIE AND STOP AT ENGEN 1 STOP ON MAIN STREET N2, DROP OFF AND PICK UP PASSENGERS. N2 TO KING WILLIAMS TOWN AND STOP AT ENGEN GARAGE BUFFALO RIVER, DROP OFF AND PICK UP PASSENGERS. RETURN ONTO N2 TO EAST LONDON, STOP AT STATION STREET DROP OFF AND PICK UP PASSENGERS. PROCEED AND TURN LEFT INTO FLEET STREET, TURN LEFT INTO FITZPATRICK ROAD AND RIGHT INTO MOORE STREET. STOP AT WINDMILL MALL CHILWANS EXPRESS OFFICE, DROP OFF AND PICK UP PASSENGERS AND PROCEED TO PLACE OF BUSINESS. RETURN TO CAPE TOWN VIA THE SAME ROUTE. CAPE TOWN - PORT ALFRED - EAST LONDON DEPARTURE TOWN PHYSICAL ADDRESS ARRIVAL DEPARTURE LONG DISTANCE BUS FACILITY, 18:40 CAPE TOWN 19:00 OLD MARINE DRIVE BELLVILLE PARC DU CAP/ MABEL ROAD 19:20 19:30 **BUS FACILITY** GORDONS BAY FIRLANDS SERVICE STATION 19:55 20:00 GRABOUW **BP GRABOUW** 20:15 20:20 ROLA FORD CALTEX 20:55 CALEDON 21:00 RIVIERSONDEREND SHELL ULTRA CITY 21:30 21:45 22:20 SWELLENDAM GROENTE MARK 22:25 HEIDELBERG ENGEN 1 STOP 23:10 23:15 ALBERTINIA ENGEN ALOE MOTORS 23:55 00:00 MOSSEL BAY SHELL VOORBAAI TRUCKPORT 00:30 00:45 GEORGE **BP N2 OASIS** 01:15 01:20 SHELL SEDGEFIELD 01:55 02:00 SEDGEFIELD KNYSNA TOYOTA **KNYSNA** 02:20 02:25 PLETTENBERG BAY SHELL ULTRA CITY 02:45 02:50 TOTAL PETROPORT TSITSIKAMA03:25 STORMS RIVER 03:30 HUMANSDORP ENGEN SHERWOODS 04:20 04:40 JEFFREYS BAY CALTEX MENTORS PLAZA 04:35 04:40 PORT ELIZABETH BP GREENACRES 06:35 06:40 ALEXANDRIA CALTEX 06:35 06:40 PORT ALFRED **BP HIGHWAY MOTORS** 07:10 07:15 GRAHAMSTOWN ENGEN BEAUFORT 07:55 08:00 PEDDIE ENGEN PEDDIE MOTORS 08:25 08:30

KING WILLIAMS TOWN ENGEN GARAGE BUFFALO RIVER 08:55 09H00 EAST LONDON STATION STREET 09:50 09:55 10:00 EAST LONDON WINDMILL MALL 10:10 RETURN JOURNEY EAST LONDON - PORT ALFRED - CAPE TOWN DEPARTURE TOWN ARRIVAL DEPARTURE PHYSICAL ADDRESS 17:25 STATION STREET EAST LONDON 17:40 EAST LONDON WINDMILL MALL 17:45 18:00 KING WILLIAMS TOWN ENGEN GARAGE BUFFALO RIVER 19:00 19:05 PEDDIE ENGEN PEDDIE MOTORS 19:35 19:40 20:25 GRAHAMSTOWN ENGEN BEAUFORT 20:30 PORT ALFRED **BP HIGHWAY MOTORS** 21:05 21:10 21:40 21:45 ALEXANDRIA CALTEX **BP GREENACRES** PORT ELIZABETH 22:50 23:10 JEFFREYS BAY CALTEX MENTORS PLAZA 23:55 00:00 HUMANSDORP ENGEN SHERWOODS 00:10 00:15 TOTAL PETROPORT TSITSIKAMA 01:00 01:05 STORMS RIVER PLETTENBERG BAY SHELL ULTRA CITY 01:45 01:50 **KNYSNA** KNYSNA TOYOTA 02:10 02:15 SEDGEFIELD SHELL SEDGEFIELD 02:30 02:35 **BP N2 OASIS** 03:10 03:15 GEORGE MOSSEL BAY SHELL VOORBAAI TRUCKPORT 03:45 04:00 ALBERTINIA ENGEN 04:25 04:30 HEIDELBERG ENGEN1 STOP 05:10 05:15 GROENTE MARK 05:55 06:00 SWELLENDAM RIVIERSONDEREND SHELL ULTRA CITY 06:30 06:45 CALEDON ROLA FORD CALTEX 07:10 07:15 GRABOUW **BP GRABOUW** 07:35 07:40 GORDONS BAY FIRLANDS SERVICE STATION 07:55 08:00 BELLVILLE PARC DU CAP/ MABEL ROAD 08:55 09:00 BUS FACILITY CAPE TOWN LONG DISTANCE BUS FACILITY, 10:00 OLD MARINE DRIVE

ROUTE 2 CAPE TOWN VIA QUEENSTOWN TO EAST LONDON ROUTE

PASSENGERS AND THEIR PERSONAL EFFECTS AND LUGGAGE: PROCEED FROM PLACE OF BUSINESS TO CHILWANS EXPRESS (PTY) LTD OFFICE AT OLD MARINE DRIVE AT CAPE TOWN STATION, PICK UP PASSENGERS AND PROCEED ON CHRISTIAAN BARNARD STREET TO N1 DIRECTION OF BELLVILLE. TAKE DURBAN ROAD TURN OFF AND PROCEED TO THE BELLVILLE STOP AT MISPEL ROAD PARC DU CAP DROP OFF AND PICK UP PASSENGERS. PROCEED TO MABEL ROAD BUS FACILITY, DROP OFF AND PICK UP PASSENGERS. RETURN TO N1 FOLLOW IN THE DIRECTION OF PAARL, TAKE THE MAIN ROAD TURNOFF AND STOP AT MONUMENT MOTORS DROP OFF AND PICK UP PASSENGERS. RETURN TO N1 TO WORCESTER, STOP AT SHELL ULTRA CITY BREEDE VALLEY, DROP OFF AND PICK UP PASSENGERS. PROCEED TO ENGEN GRAPE VALLEY CONVENIENCE CENTRE GARAGE DE DOORNS DROP OFF AND PICK UP PASSENGERS. RETURN ON N1 TO TOUWSRIVIER STOP AT BP SERVICE STATION KOM KYK MOTORS DROP OFF AND PICK UP PASSENGERS. FOLLOW THE N1 TO LAINSBURG SHELL ULTRA CITY DROP OFF AND PICK UP PASSENGERS. PROCEED ON N1 TO BEAUFORT WEST. STOP AT BEAUFORT WEST TOTAL GARAGE DROP OFF AND PICK UP PASSENGERS. TAKE THE R61 TO ABERDEEN, STOP AT VOLKS DELTA CALTEX , DROP OFF AND PICK UP PASSENGERS. TAKE N9 TURN OFF TO GRAAFF REINET STOP AT GEM ENGEN GARAGE DROP OFF AND PICK UP PASSENGERS, PROCEED ON N9 TAKE R61 TURNOFF TO CRADOCK STOP AT STRUWIG MOTORS DROP OFF AND PICK UP PASSENGERS, TAKE R61 TO TARKASTAD, STOP AT CALTEX DROP OFF AND PICK UP PASSENGERS.FOLLOW R61 AND JOIN N6 TO PROCEED TO QUEENSTOWN SHELL ULTRA CITY DROP OFF AND PICK UP PASSENGERS. PROCEED ON N6 TO CATHCART STOP AT SHELL EXPRESS S & J ENTERPRISES DROP OFF AND PICK UP PASSENGERS. FOLLOW N6 TO STUTTERHEIM ENGEN DROP OFF AND PICK UP PASSENGERS. TAKE R346 TO KING WILLIAMS TOWN TURN RIGHT INTO CATHCART STREET PROCEED ONTO N2 STOP AT BP HIGHTEC MOTORS DROP OFF AND PICK UP PASSENGERS. RETURN ONTO N2 TO EAST LONDON STOP AT STATION STREET DROP OFF AND PICK UP PASSENGERS. PROCEED AND TURN LEFT INTO FLEET STREET, TURN LEFT INTO FITZPATRICK ROAD AND RIGHT INTO MOORE STREET. STOP AT WINDMILL MALL CHILWANS EXPRESS OFFICE, DROP OFF AND PICK UP PASSENGERS AND PROCEED TO PLACE OF BUSINESS. RETURN TO CAPE TOWN VIA THE SAME ROUTE. CAPE TOWN – QUEENSTOWN – EAST LONDON

DEPARTURE TOWN	PHYSICAL ADDRESS		ARRIVA	<u>\L</u>	
<u>DEPARTURE</u> CAPE TOWN	LONG DISTANCE BUS FACILITY, OLD MARINE DRIVE	18:20		18:45	
BELLVILLE	PARC DU CAP/ MABEL ROAD BUS FACILITY	19:00		19:10	
PAARL	SHELL MONUMENT (CNR. MAIN	19:30		19:40	
WORCESTER	AND SOUTH STREET) SHELL ULTRA CITY BREEDE VALLEY		20:30		20:40
DE DOORNS CONVENIENCE CENTR	ENGEN GRAPE VALLEY		20:55		21:00
TOUWSRIVIER	BP KOMKYK MOTORS		21:30		21:35
LAINGSBURG	SHELL ULTRA CITY		22:25		
					22:45
BEAUFORT WEST	TOTAL GARAGE (CNR. OF N1 & F	(61)	01:00		01:25
ABERDEEN	CALTEX VOLKS DELTA		02:45		02:50
GRAAFF RENIET	ENGEN GEM GARAGE		03:30		03:45
CRADOCK	TOTAL CRADOCK		05:25		05:30
TARKASTAD	CALTEX		06:25		06:30
QUEENSTOWN	SHELL ULTRA CITY		07:35		07:40
CATHCART	SHELL EXPRESS		08:15		08:20
	S & J ENTERPRISES				
STUTTERHEIM	ENGEN		08:55		09:00
KING WILLIAMS TOWN	BP HIGHTEC MOTORS		09:30		09:35
EAST LONDON	STATION STREET		10:45		10:55
EAST LONDON	WINDMILL MALL		11:00		
RETURN JOURNEY					
EAST LONDON - QUEENSTOWI	N – CAPE TOWN				
EAST LONDON – QUEENSTOWI DEPARTURE TOWN	<u>N – CAPE TOWN</u> PHYSICAL ADDRESS		ARRIVA	<u>NL</u>	
EAST LONDON - QUEENSTOW			<u>ARRIVA</u> 17:15	<u>\L</u>	17:30
EAST LONDON – QUEENSTOWI DEPARTURE TOWN DEPARTURE	PHYSICAL ADDRESS STATION STREET		17:15	<u>\L</u>	
EAST LONDON - QUEENSTOWI DEPARTURE TOWN DEPARTURE EAST LONDON EAST LONDON	PHYSICAL ADDRESS STATION STREET WINDMILL MALL		17:15 17:35	<u>\L</u>	17:45
EAST LONDON - QUEENSTOWI DEPARTURE TOWN DEPARTURE EAST LONDON EAST LONDON KING WILLIAMS TOWN	PHYSICAL ADDRESS STATION STREET WINDMILL MALL BP HIGHTEC MOTORS		17:15 17:35 18:35	<u>NL</u>	17:45 18:40
EAST LONDON - QUEENSTOWI DEPARTURE TOWN DEPARTURE EAST LONDON EAST LONDON	PHYSICAL ADDRESS STATION STREET WINDMILL MALL BP HIGHTEC MOTORS ENGEN		17:15 17:35	<u>\L</u>	17:45
EAST LONDON - QUEENSTOWI DEPARTURE TOWN DEPARTURE EAST LONDON EAST LONDON KING WILLIAMS TOWN STUTTERHEIM	PHYSICAL ADDRESS STATION STREET WINDMILL MALL BP HIGHTEC MOTORS ENGEN SHELL EXPRESS		17:15 17:35 18:35 19:10	<u>\L</u>	17:45 18:40 19:15
EAST LONDON - QUEENSTOWI DEPARTURE TOWN DEPARTURE EAST LONDON EAST LONDON KING WILLIAMS TOWN STUTTERHEIM CATHCART	PHYSICAL ADDRESS STATION STREET WINDMILL MALL BP HIGHTEC MOTORS ENGEN SHELL EXPRESS S & J ENTERPRISES		17:15 17:35 18:35 19:10 19:45	<u>\L</u>	17:45 18:40 19:15 19:50
EAST LONDON - QUEENSTOWI DEPARTURE TOWN DEPARTURE EAST LONDON EAST LONDON KING WILLIAMS TOWN STUTTERHEIM CATHCART QUEENSTOWN	PHYSICAL ADDRESS STATION STREET WINDMILL MALL BP HIGHTEC MOTORS ENGEN SHELL EXPRESS S & J ENTERPRISES SHELL ULTRA CITY		17:15 17:35 18:35 19:10 19:45 20:30	<u>\L</u>	17:45 18:40 19:15 19:50 21:00
EAST LONDON - QUEENSTOWI DEPARTURE TOWN DEPARTURE EAST LONDON EAST LONDON KING WILLIAMS TOWN STUTTERHEIM CATHCART QUEENSTOWN TARKASTAD	PHYSICAL ADDRESS STATION STREET WINDMILL MALL BP HIGHTEC MOTORS ENGEN SHELL EXPRESS S & J ENTERPRISES SHELL ULTRA CITY CALTEX		17:15 17:35 18:35 19:10 19:45 20:30 22:00	<u>\L</u>	17:45 18:40 19:15 19:50 21:00 22:05
EAST LONDON - QUEENSTOWI DEPARTURE TOWN DEPARTURE EAST LONDON EAST LONDON KING WILLIAMS TOWN STUTTERHEIM CATHCART QUEENSTOWN TARKASTAD CRADOCK	PHYSICAL ADDRESS STATION STREET WINDMILL MALL BP HIGHTEC MOTORS ENGEN SHELL EXPRESS S & J ENTERPRISES SHELL ULTRA CITY CALTEX TOTAL CRADOCK		17:15 17:35 18:35 19:10 19:45 20:30 22:00 22:55	<u>NL</u>	17:45 18:40 19:15 19:50 21:00 22:05 23:00
EAST LONDON - QUEENSTOWI DEPARTURE TOWN DEPARTURE EAST LONDON EAST LONDON KING WILLIAMS TOWN STUTTERHEIM CATHCART QUEENSTOWN TARKASTAD CRADOCK GRAAFF RENIET	PHYSICAL ADDRESS STATION STREET WINDMILL MALL BP HIGHTEC MOTORS ENGEN SHELL EXPRESS S & J ENTERPRISES SHELL ULTRA CITY CALTEX TOTAL CRADOCK ENGEN GEM GARAGE		17:15 17:35 18:35 19:10 19:45 20:30 22:00 22:55 00:25	<u>\</u>	17:45 18:40 19:15 19:50 21:00 22:05 23:00 00:30
EAST LONDON - QUEENSTOWI DEPARTURE TOWN DEPARTURE EAST LONDON EAST LONDON KING WILLIAMS TOWN STUTTERHEIM CATHCART QUEENSTOWN TARKASTAD CRADOCK GRAAFF RENIET ABERDEEN	PHYSICAL ADDRESS STATION STREET WINDMILL MALL BP HIGHTEC MOTORS ENGEN SHELL EXPRESS S & J ENTERPRISES SHELL ULTRA CITY CALTEX TOTAL CRADOCK ENGEN GEM GARAGE CALTEX VOLKS DELTA		17:15 17:35 18:35 19:10 19:45 20:30 22:00 22:55 00:25 01:10	<u>\L</u>	17:45 18:40 19:15 19:50 21:00 22:05 23:00 00:30 01:15
EAST LONDON - QUEENSTOWI DEPARTURE TOWN DEPARTURE EAST LONDON EAST LONDON KING WILLIAMS TOWN STUTTERHEIM CATHCART QUEENSTOWN TARKASTAD CRADOCK GRAAFF RENIET ABERDEEN BEAUFORT WEST	PHYSICAL ADDRESS STATION STREET WINDMILL MALL BP HIGHTEC MOTORS ENGEN SHELL EXPRESS S & J ENTERPRISES SHELL ULTRA CITY CALTEX TOTAL CRADOCK ENGEN GEM GARAGE CALTEX VOLKS DELTA TOTAL GARAGE		17:15 17:35 18:35 19:10 19:45 20:30 22:00 22:55 00:25 01:10 02:45	<u>NL</u>	17:45 18:40 19:15 19:50 21:00 22:05 23:00 00:30 01:15 03:15
EAST LONDON - QUEENSTOWI DEPARTURE TOWN DEPARTURE EAST LONDON EAST LONDON KING WILLIAMS TOWN STUTTERHEIM CATHCART QUEENSTOWN TARKASTAD CRADOCK GRAAFF RENIET ABERDEEN BEAUFORT WEST LAINGSBURG	PHYSICAL ADDRESS STATION STREET WINDMILL MALL BP HIGHTEC MOTORS ENGEN SHELL EXPRESS S & J ENTERPRISES SHELL ULTRA CITY CALTEX TOTAL CRADOCK ENGEN GEM GARAGE CALTEX VOLKS DELTA TOTAL GARAGE SHELL ULTRA CITY		17:15 17:35 18:35 19:10 19:45 20:30 22:00 22:55 00:25 01:10 02:45 05:15	<u>\L</u>	17:45 18:40 19:15 19:50 21:00 22:05 23:00 00:30 01:15 03:15 05:30
EAST LONDON - QUEENSTOWI DEPARTURE TOWN DEPARTURE EAST LONDON EAST LONDON KING WILLIAMS TOWN STUTTERHEIM CATHCART QUEENSTOWN TARKASTAD CRADOCK GRAAFF RENIET ABERDEEN BEAUFORT WEST LAINGSBURG TOUWSRIVIER	PHYSICAL ADDRESS STATION STREET WINDMILL MALL BP HIGHTEC MOTORS ENGEN SHELL EXPRESS S & J ENTERPRISES SHELL ULTRA CITY CALTEX TOTAL CRADOCK ENGEN GEM GARAGE CALTEX VOLKS DELTA TOTAL GARAGE SHELL ULTRA CITY BPKOMKYK MOTORS	07:00	17:15 17:35 18:35 19:10 19:45 20:30 22:00 22:55 00:25 01:10 02:45		17:45 18:40 19:15 19:50 21:00 22:05 23:00 00:30 01:15 03:15
EAST LONDON - QUEENSTOWI DEPARTURE TOWN DEPARTURE EAST LONDON EAST LONDON KING WILLIAMS TOWN STUTTERHEIM CATHCART QUEENSTOWN TARKASTAD CRADOCK GRAAFF RENIET ABERDEEN BEAUFORT WEST LAINGSBURG TOUWSRIVIER DE DOORNS	PHYSICAL ADDRESS STATION STREET WINDMILL MALL BP HIGHTEC MOTORS ENGEN SHELL EXPRESS S & J ENTERPRISES SHELL ULTRA CITY CALTEX TOTAL CRADOCK ENGEN GEM GARAGE CALTEX VOLKS DELTA TOTAL GARAGE SHELL ULTRA CITY BPKOMKYK MOTORS ENGEN GRAPE VALLEY	07:00	17:15 17:35 18:35 19:10 19:45 20:30 22:00 22:55 00:25 01:10 02:45 05:15	<u>NL</u> 07:05	17:45 18:40 19:15 19:50 21:00 22:05 23:00 00:30 01:15 03:15 05:30
EAST LONDON - QUEENSTOWI DEPARTURE TOWN DEPARTURE EAST LONDON EAST LONDON EAST LONDON KING WILLIAMS TOWN STUTTERHEIM CATHCART QUEENSTOWN TARKASTAD CRADOCK GRAAFF RENIET ABERDEEN BEAUFORT WEST LAINGSBURG TOUWSRIVIER DE DOORNS CONVENIENCE CENTR	PHYSICAL ADDRESS STATION STREET WINDMILL MALL BP HIGHTEC MOTORS ENGEN SHELL EXPRESS S & J ENTERPRISES SHELL ULTRA CITY CALTEX TOTAL CRADOCK ENGEN GEM GARAGE CALTEX VOLKS DELTA TOTAL GARAGE SHELL ULTRA CITY BPKOMKYK MOTORS ENGEN GRAPE VALLEY	07:00	17:15 17:35 18:35 19:10 19:45 20:30 22:00 22:55 00:25 01:10 02:45 05:15 06:25		17:45 18:40 19:15 19:50 21:00 22:05 23:00 00:30 01:15 03:15 05:30 06:30
EAST LONDON - QUEENSTOWI DEPARTURE TOWN DEPARTURE EAST LONDON EAST LONDON KING WILLIAMS TOWN STUTTERHEIM CATHCART QUEENSTOWN TARKASTAD CRADOCK GRAAFF RENIET ABERDEEN BEAUFORT WEST LAINGSBURG TOUWSRIVIER DE DOORNS	PHYSICAL ADDRESS STATION STREET WINDMILL MALL BP HIGHTEC MOTORS ENGEN SHELL EXPRESS S & J ENTERPRISES SHELL ULTRA CITY CALTEX TOTAL CRADOCK ENGEN GEM GARAGE CALTEX VOLKS DELTA TOTAL GARAGE SHELL ULTRA CITY BPKOMKYK MOTORS ENGEN GRAPE VALLEY E SHELL ULTRA CITY	07:00	17:15 17:35 18:35 19:10 19:45 20:30 22:00 22:55 00:25 01:10 02:45 05:15		17:45 18:40 19:15 19:50 21:00 22:05 23:00 00:30 01:15 03:15 05:30
EAST LONDON - QUEENSTOWI DEPARTURE TOWN DEPARTURE EAST LONDON EAST LONDON KING WILLIAMS TOWN STUTTERHEIM CATHCART QUEENSTOWN TARKASTAD CRADOCK GRAAFF RENIET ABERDEEN BEAUFORT WEST LAINGSBURG TOUWSRIVIER DE DOORNS CONVENIENCE CENTR WORCESTER	PHYSICAL ADDRESS STATION STREET WINDMILL MALL BP HIGHTEC MOTORS ENGEN SHELL EXPRESS S & J ENTERPRISES SHELL ULTRA CITY CALTEX TOTAL CRADOCK ENGEN GEM GARAGE CALTEX VOLKS DELTA TOTAL GARAGE SHELL ULTRA CITY BPKOMKYK MOTORS ENGEN GRAPE VALLEY E SHELL ULTRA CITY BREEDE VALLEY		17:15 17:35 18:35 19:10 19:45 20:30 22:00 22:55 00:25 01:10 02:45 05:15 06:25	07:05	17:45 18:40 19:15 19:50 21:00 22:05 23:00 00:30 01:15 03:15 05:30 06:30
EAST LONDON - QUEENSTOWI DEPARTURE TOWN DEPARTURE EAST LONDON EAST LONDON EAST LONDON KING WILLIAMS TOWN STUTTERHEIM CATHCART QUEENSTOWN TARKASTAD CRADOCK GRAAFF RENIET ABERDEEN BEAUFORT WEST LAINGSBURG TOUWSRIVIER DE DOORNS CONVENIENCE CENTR	PHYSICAL ADDRESS STATION STREET WINDMILL MALL BP HIGHTEC MOTORS ENGEN SHELL EXPRESS S & J ENTERPRISES SHELL ULTRA CITY CALTEX TOTAL CRADOCK ENGEN GEM GARAGE CALTEX VOLKS DELTA TOTAL GARAGE SHELL ULTRA CITY BPKOMKYK MOTORS ENGEN GRAPE VALLEY E SHELL ULTRA CITY BREEDE VALLEY SHELL MONUMENT (CNR. MAIN		17:15 17:35 18:35 19:10 19:45 20:30 22:00 22:55 00:25 01:10 02:45 05:15 06:25		17:45 18:40 19:15 19:50 21:00 22:05 23:00 00:30 01:15 03:15 05:30 06:30
EAST LONDON - QUEENSTOWI DEPARTURE TOWN DEPARTURE EAST LONDON EAST LONDON KING WILLIAMS TOWN STUTTERHEIM CATHCART QUEENSTOWN TARKASTAD CRADOCK GRAAFF RENIET ABERDEEN BEAUFORT WEST LAINGSBURG TOUWSRIVIER DE DOORNS CONVENIENCE CENTR WORCESTER PAARL	PHYSICAL ADDRESS STATION STREET WINDMILL MALL BP HIGHTEC MOTORS ENGEN SHELL EXPRESS S & J ENTERPRISES SHELL ULTRA CITY CALTEX TOTAL CRADOCK ENGEN GEM GARAGE CALTEX VOLKS DELTA TOTAL GARAGE SHELL ULTRA CITY BPKOMKYK MOTORS ENGEN GRAPE VALLEY E SHELL ULTRA CITY BREEDE VALLEY SHELL MONUMENT (CNR. MAIN AND SOUTH STREET)	08:25	17:15 17:35 18:35 19:10 19:45 20:30 22:00 22:55 00:25 01:10 02:45 05:15 06:25	07:05 08:30	17:45 18:40 19:15 19:50 21:00 22:05 23:00 00:30 01:15 03:15 05:30 06:30
EAST LONDON - QUEENSTOWI DEPARTURE TOWN DEPARTURE EAST LONDON EAST LONDON KING WILLIAMS TOWN STUTTERHEIM CATHCART QUEENSTOWN TARKASTAD CRADOCK GRAAFF RENIET ABERDEEN BEAUFORT WEST LAINGSBURG TOUWSRIVIER DE DOORNS CONVENIENCE CENTR WORCESTER	PHYSICAL ADDRESS STATION STREET WINDMILL MALL BP HIGHTEC MOTORS ENGEN SHELL EXPRESS S & J ENTERPRISES SHELL ULTRA CITY CALTEX TOTAL CRADOCK ENGEN GEM GARAGE CALTEX VOLKS DELTA TOTAL GARAGE SHELL ULTRA CITY BPKOMKYK MOTORS ENGEN GRAPE VALLEY E SHELL ULTRA CITY BREEDE VALLEY SHELL ULTRA CITY BREEDE VALLEY SHELL MONUMENT (CNR. MAIN AND SOUTH STREET) PARC DU CAP/		17:15 17:35 18:35 19:10 19:45 20:30 22:00 22:55 00:25 01:10 02:45 05:15 06:25	07:05	17:45 18:40 19:15 19:50 21:00 22:05 23:00 00:30 01:15 03:15 05:30 06:30
EAST LONDON - QUEENSTOWI DEPARTURE TOWN DEPARTURE EAST LONDON EAST LONDON KING WILLIAMS TOWN STUTTERHEIM CATHCART QUEENSTOWN TARKASTAD CRADOCK GRAAFF RENIET ABERDEEN BEAUFORT WEST LAINGSBURG TOUWSRIVIER DE DOORNS CONVENIENCE CENTR WORCESTER PAARL BELLVILLE	PHYSICAL ADDRESS STATION STREET WINDMILL MALL BP HIGHTEC MOTORS ENGEN SHELL EXPRESS S & J ENTERPRISES SHELL ULTRA CITY CALTEX TOTAL CRADOCK ENGEN GEM GARAGE CALTEX VOLKS DELTA TOTAL GARAGE SHELL ULTRA CITY BPKOMKYK MOTORS ENGEN GRAPE VALLEY E SHELL ULTRA CITY BREEDE VALLEY SHELL ULTRA CITY BREEDE VALLEY SHELL MONUMENT (CNR. MAIN AND SOUTH STREET) PARC DU CAP/ MABEL ROAD BUS FACILITY	08:25 08:55	17:15 17:35 18:35 19:10 19:45 20:30 22:00 22:55 00:25 01:10 02:45 05:15 06:25	07:05 08:30 09:00	17:45 18:40 19:15 19:50 21:00 22:05 23:00 00:30 01:15 03:15 05:30 06:30
EAST LONDON - QUEENSTOWI DEPARTURE TOWN DEPARTURE EAST LONDON EAST LONDON KING WILLIAMS TOWN STUTTERHEIM CATHCART QUEENSTOWN TARKASTAD CRADOCK GRAAFF RENIET ABERDEEN BEAUFORT WEST LAINGSBURG TOUWSRIVIER DE DOORNS CONVENIENCE CENTR WORCESTER PAARL	PHYSICAL ADDRESS STATION STREET WINDMILL MALL BP HIGHTEC MOTORS ENGEN SHELL EXPRESS S & J ENTERPRISES SHELL ULTRA CITY CALTEX TOTAL CRADOCK ENGEN GEM GARAGE CALTEX VOLKS DELTA TOTAL GARAGE SHELL ULTRA CITY BPKOMKYK MOTORS ENGEN GRAPE VALLEY E SHELL ULTRA CITY BREEDE VALLEY SHELL ULTRA CITY BREEDE VALLEY SHELL MONUMENT (CNR. MAIN AND SOUTH STREET) PARC DU CAP/	08:25 08:55	17:15 17:35 18:35 19:10 19:45 20:30 22:00 22:55 00:25 01:10 02:45 05:15 06:25	07:05 08:30	17:45 18:40 19:15 19:50 21:00 22:05 23:00 00:30 01:15 03:15 05:30 06:30

OP.8423193. (2) CHILWANS EXPRESS C ID NO 201747330207. (3) DISTRICT: GOODWOOD. POSTAL ADDRESS: 169 FOREST DRIVE, PINELANDS, PINELANDS, 7405. (4) NEW APPLICATION. (5) 1 X 66 PASSENGERS. (6) THE CONVEYANCE OF OTHER. (7) AUTHORITY: SCHEDULED BUS SERVICE

ROUTE 1: CAPE TOWN VIA PORT ALFRED TO EAST LONDON

PASSENGERS AND THEIR PERSONAL EFFECTS AND LUGGAGE: PROCEED FROM PLACE OF BUSINESS TO CHILWANS EXPRESS (PTY) LTD OFFICE AT OLD MARINE DRIVE AT CAPE TOWN STATION, PICK UP PASSENGERS AND PROCEED ON CHRISTIAAN BARNARD STREET TO N1 DIRECTION OF BELLVILLE. TAKE DURBAN ROAD TURN OFF AND PROCEED TO THE BELLVILLE STOP AT MISPEL ROAD PARC DU CAP DROP OFF AND PICK UP PASSENGERS AT COMMUNAL BUS STOP. PROCEED TO MABEL ROAD BUS FACILITY, DROP OFF AND PICK UP PASSENGERS. RETURN TO N1, TAKE R300 TURN OFF TOWARDS N2 IN THE DIRECTION OF SOMERSET WEST. STOP AT SHELL FIRLANDS SERVICE STATION GORDONS BAY ON THE N2. RETURN TO N2 TOWARDS GRABOUW, TURN INTO OUDEBRUG ROAD AND STOP AT BP GRABOUW, DROP OFF AND PICK UP PASSENGERS AND CONTINUE TOWARDS THE N2 HEADING TOWARDS CALEDON. STOP AT ROLA FORD CALTEX, DROP OFF AND PICK UP PASSENGERS. PROCEED TO N2 TOWARDS RIVIERSONDEREND SHELL ULTRA CITY, DROP OFF AND PICK UP PASSENGERS. N2 TO SWELLENDAM OPPOSITE GROENTE MARK DROP OFF AND PICK UP PASSENGERS. N2 TO HEIDELBERG AND STOP AT ENGEN GARAGE, DROP OFF AND PICK UP PASSENGERS. FOLLOW N2 TO RIVERSDALE SHELL SERVICE STATION N2, DROP OFF AND PICK UP PASSENGERS. N2 TO ALBERTINIA AND STOP AT ENGEN GARAGE, DROP OFF AND PICK UP PASSENGERS. CONTINUE TO MOSSEL BAY SHELL VOORBAAI LOUIS FOURIE ROAD, DROP OFF AND PICK UP PASSENGERS. CONTINUE ON N2 TO BP N2 OASIS GEORGE, DROP OFF AND PICK UP PASSENGERS.N2 TO SEDGEFIELD GARAGE, DROP OFF AND PICK UP PASSENGERS. N2 TO KNYSNA TOYOTA, DROP OFF AND PICK UP PASSENGERS. N2 TO PLETTENBERG BAY AND STOP AT SHELL ULTRA CITY, DROP OFF AND PICK UP PASSENGERS. N2 TO STORMS RIVER BRIDGE AND STOP AT TOTAL PETROPORT TSITSIKAMA GARAGE. DROP OFF AND PICK UP PASSENGERS. N2 TO HUMANSDORP AND STOP AT ENGEN SHERWOODS, CORNER OF MAIN STREET AND VOORTREKKER ROAD, DROP OFF AND PICK UP PASSENGERS. N2 TO JEFFERY'S BAY AND STOP AT CALTEX MENTORS PLAZA GARAGE, DROP OFF AND PICK UP PASSENGERS. FOLLOW N2 AND TAKE CAPE ROAD OFF RAMP TO BP GREENACRES, DROP OFF AND PICK UP PASSENGERS. TAKE C J LANGENHOVEN/ KEMPSTON ROAD TO N2. TAKE R72 TO ALEXANDRIA AND STOP AT CALTEX GARAGE, DROP OFF AND PICK UP PASSENGERS. CONTINUE ON R72 TO PORT ALFRED AND STOP AT BP HIGHWAY MOTORS, DROP OFF AND PICK UP PASSENGERS. TAKE R67 TO N2 GRAHAMSTOWN TO ENGEN BEAUFORT, DROP OFF AND PICK UP PASSENGERS. ALTERNATIVE , TAKE N2 FROM PORT ELIZABETH TO GRAHAMSTOWN. FOLLOW N2 TO PEDDIE AND STOP AT ENGEN 1 STOP ON MAIN STREET N2, DROP OFF AND PICK UP PASSENGERS. N2 TO KING WILLIAMS TOWN AND STOP AT ENGEN GARAGE BUFFALO RIVER, DROP OFF AND PICK UP PASSENGERS. RETURN ONTO N2 TO EAST LONDON, STOP AT STATION STREET DROP OFF AND PICK UP PASSENGERS. PROCEED AND TURN LEFT INTO FLEET STREET, TURN LEFT INTO FITZPATRICK ROAD AND RIGHT INTO MOORE STREET. STOP AT WINDMILL MALL CHILWANS EXPRESS OFFICE, DROP OFF AND PICK UP PASSENGERS AND PROCEED TO PLACE OF BUSINESS. RETURN TO CAPE TOWN VIA THE SAME ROUTE. CAPE TOWN - PORT ALFRED - EAST LONDON ARRIVAL DEPARTURE DEPARTURE TOWN PHYSICAL ADDRESS CAPE TOWN LONG DISTANCE BUS FACILITY, 18:40 19:00 OLD MARINE DRIVE BELLVILLE PARC DU CAP/ MABEL ROAD 19:20 19:30 BUS FACILITY FIRLANDS SERVICE STATION GORDONS BAY 19:55 20:00 GRABOUW **BP GRABOUW** 20:15 20:20 CALEDON ROLA FORD CALTEX 20:55 21:00 RIVIERSONDEREND SHELL ULTRA CITY 21:30 21:45 22:20 SWELLENDAM GROENTE MARK 22:25 HEIDELBERG ENGEN 1 STOP 23:10 23:15 ALBERTINIA ENGEN ALOE MOTORS 23:55 00:00 MOSSEL BAY SHELL VOORBAAI TRUCKPORT 00:30 00:45 GEORGE **BP N2 OASIS** 01:15 01:20 01:55 SHELL SEDGEFIELD 02:00 SEDGEFIELD **KNYSNA** KNYSNA TOYOTA 02:20 02:25 PLETTENBERG BAY SHELL ULTRA CITY 02:45 02:50 TOTAL PETROPORT TSITSIKAMA03:25 STORMS RIVER 03:30 HUMANSDORP ENGEN SHERWOODS 04:20 04:40 JEFFREYS BAY CALTEX MENTORS PLAZA 04:35 04:40 PORT ELIZABETH BP GREENACRES 06:35 06:40 ALEXANDRIA CALTEX 06:35 06:40 PORT ALFRED **BP HIGHWAY MOTORS** 07:10 07:15 GRAHAMSTOWN ENGEN BEAUFORT 07:55 08:00 ENGEN PEDDIE MOTORS 08:25 08:30 PFDDIF KING WILLIAMS TOWN ENGEN GARAGE BUFFALO RIVER 08:55 09H00 EAST LONDON STATION STREET 09:50 09:55

340 No. 42300

EAST LONDON WINDMILL MALL 10:00 10:10 RETURN JOURNEY EAST LONDON - PORT ALFRED - CAPE TOWN ARRIVAL DEPARTURE DEPARTURE TOWN PHYSICAL ADDRESS STATION STREET 17:25 EAST LONDON 17.40EAST LONDON WINDMILL MALL 17:45 18:00 KING WILLIAMS TOWN ENGEN GARAGE BUFFALO RIVER 19:00 19:05 PEDDIE ENGEN PEDDIE MOTORS 19:35 19:40 GRAHAMSTOWN ENGEN BEAUFORT 20:25 20:30 PORT ALFRED **BP HIGHWAY MOTORS** 21:05 21:10 21:40 21:45 ALEXANDRIA CALTEX PORT ELIZABETH **BP GREENACRES** 22:50 23:10 CALTEX MENTORS PLAZA JEFFREYS BAY 23:55 00:00 HUMANSDORP ENGEN SHERWOODS 00:10 00:15 TOTAL PETROPORT TSITSIKAMA 01:00 01:05 STORMS RIVER PLETTENBERG BAY SHELL ULTRA CITY 01:45 01:50 KNYSNA TOYOTA 02:10 02:15 **KNYSNA** SHELL SEDGEFIELD SEDGEFIELD 02:30 02:35 GEORGE **BP N2 OASIS** 03:10 03:15 MOSSEL BAY SHELL VOORBAAI TRUCKPORT 03:45 04:00 04:25 04:30 ALBERTINIA FNGFN HEIDELBERG ENGEN1 STOP 05:10 05:15 SWELLENDAM GROENTE MARK 05:55 06:00 RIVIERSONDEREND SHELL ULTRA CITY 06:30 06:45 ROLA FORD CALTEX 07:10 07:15 CALEDON GRABOUW **BP GRABOUW** 07:35 07:40 GORDONS BAY FIRLANDS SERVICE STATION 07:55 08:00 BELLVILLE PARC DU CAP/ MABEL ROAD 08:55 09:00 **BUS FACILITY** CAPE TOWN LONG DISTANCE BUS FACILITY, 10:00 OLD MARINE DRIVE

ROUTE 2 CAPE TOWN VIA QUEENSTOWN TO EAST LONDON ROUTE

PASSENGERS AND THEIR PERSONAL EFFECTS AND LUGGAGE: PROCEED FROM PLACE OF BUSINESS TO CHILWANS EXPRESS (PTY) LTD OFFICE AT OLD MARINE DRIVE AT CAPE TOWN STATION, PICK UP PASSENGERS AND PROCEED ON CHRISTIAAN BARNARD STREET TO N1 DIRECTION OF BELLVILLE. TAKE DURBAN ROAD TURN OFF AND PROCEED TO THE BELLVILLE STOP AT MISPEL ROAD PARC DU CAP DROP OFF AND PICK UP PASSENGERS. PROCEED TO MABEL ROAD BUS FACILITY, DROP OFF AND PICK UP PASSENGERS. RETURN TO N1 FOLLOW IN THE DIRECTION OF PAARL, TAKE THE MAIN ROAD TURNOFF AND STOP AT MONUMENT MOTORS DROP OFF AND PICK UP PASSENGERS. RETURN TO N1 TO WORCESTER, STOP AT SHELL ULTRA CITY BREEDE VALLEY , DROP OFF AND PICK UP PASSENGERS. PROCEED TO ENGEN GRAPE VALLEY CONVENIENCE CENTRE GARAGE DE DOORNS DROP OFF AND PICK UP PASSENGERS, RETURN ON N1 TO TOUWSRIVIER STOP AT BP SERVICE STATION KOM KYK MOTORS DROP OFF AND PICK UP PASSENGERS. FOLLOW THE N1 TO LAINSBURG SHELL ULTRA CITY DROP OFF AND PICK UP PASSENGERS. PROCEED ON N1 TO BEAUFORT WEST. STOP AT BEAUFORT WEST TOTAL GARAGE DROP OFF AND PICK UP PASSENGERS. TAKE THE R61 TO ABERDEEN, STOP AT VOLKS DELTA CALTEX , DROP OFF AND PICK UP PASSENGERS. TAKE N9 TURN OFF TO GRAAFF REINET STOP AT GEM ENGEN GARAGE DROP OFF AND PICK UP PASSENGERS, PROCEED ON N9 TAKE R61 TURNOFF TO CRADOCK STOP AT STRUWIG MOTORS DROP OFF AND PICK UP PASSENGERS. TAKE R61 TO TARKASTAD, STOP AT CALTEX DROP OFF AND PICK UP PASSENGERS.FOLLOW R61 AND JOIN N6 TO PROCEED TO QUEENSTOWN SHELL ULTRA CITY DROP OFF AND PICK UP PASSENGERS. PROCEED ON N6 TO CATHCART STOP AT SHELL EXPRESS S & J ENTERPRISES DROP OFF AND PICK UP PASSENGERS. FOLLOW N6 TO STUTTERHEIM ENGEN DROP OFF AND PICK UP PASSENGERS. TAKE R346 TO KING WILLIAMS TOWN TURN RIGHT INTO CATHCART STREET PROCEED ONTO N2 STOP AT BP HIGHTEC MOTORS DROP OFF AND PICK UP PASSENGERS. RETURN ONTO N2 TO EAST LONDON STOP AT STATION STREET DROP OFF AND PICK UP PASSENGERS. PROCEED AND TURN LEFT INTO FLEET STREET, TURN LEFT INTO FITZPATRICK ROAD AND RIGHT INTO MOORE STREET. STOP AT WINDMILL MALL CHILWANS EXPRESS OFFICE, DROP OFF AND PICK UP PASSENGERS AND PROCEED TO PLACE OF BUSINESS. RETURN TO CAPE TOWN VIA THE SAME ROUTE. CAPE TOWN – QUEENSTOWN – EAST LONDON

DEPARTURE TOWN	PHYSICAL ADDRESS	ARRIVAL
DEPARTURE		
CAPE TOWN	LONG DISTANCE BUS FACILITY, 18:20	18:45

BELLVILLE	OLD MARINE DRIVE PARC DU CAP/ 19	9:00		19:10	
DELEVIELE	MABEL ROAD BUS FACILITY	9.00		19.10	
PAARL	SHELL MONUMENT (CNR. MAIN 19 AND SOUTH STREET)	9:30		19:40	
WORCESTER	SHELL ULTRA CITY BREEDE VALLEY		20:30		20:40
DE DOORNS CONVENIENCE CENTR	ENGEN GRAPE VALLEY		20:55		21:00
TOUWSRIVIER			21:30		21:35
LAINGSBURG	SHELL ULTRA CITY		22:25		22:45
BEAUFORT WEST	TOTAL GARAGE (CNR. OF N1 & R6 ⁷	51)	01:00		01:25
ABERDEEN	CALTEX VOLKS DELTA		02:45		02:50
GRAAFF RENIET	ENGEN GEM GARAGE		03:30		03:45
CRADOCK	TOTAL CRADOCK		05:25		05:30
TARKASTAD	CALTEX		06:25		06:30
QUEENSTOWN	SHELL ULTRA CITY		07:35		07:40
CATHCART	SHELL EXPRESS		08:15		08:20
	S & J ENTERPRISES				
STUTTERHEIM	ENGEN		08:55		09:00
KING WILLIAMS TOWN	BP HIGHTEC MOTORS		09:30		09:35
EAST LONDON	STATION STREET		10:45		10:55
EAST LONDON	WINDMILL MALL		11:00		
<u>RETURN JOURNEY EAST LONDON – QUEENSTOWI</u>					
DEPARTURE TOWN DEPARTURE	PHYSICAL ADDRESS		<u>ARRIVA</u>	<u>L</u>	
DEPARTURE EAST LONDON	STATION STREET		17:15	. <u>L</u>	17:30
DEPARTURE EAST LONDON EAST LONDON	STATION STREET WINDMILL MALL		17:15 17:35	Ŀ	17:45
DEPARTURE EAST LONDON EAST LONDON KING WILLIAMS TOWN	STATION STREET WINDMILL MALL BP HIGHTEC MOTORS		17:15 17:35 18:35	Ŀ	17:45 18:40
DEPARTURE EAST LONDON EAST LONDON KING WILLIAMS TOWN STUTTERHEIM	STATION STREET WINDMILL MALL BP HIGHTEC MOTORS ENGEN		17:15 17:35 18:35 19:10	Ŀ	17:45 18:40 19:15
DEPARTURE EAST LONDON EAST LONDON KING WILLIAMS TOWN	STATION STREET WINDMILL MALL BP HIGHTEC MOTORS ENGEN SHELL EXPRESS		17:15 17:35 18:35	Ŀ	17:45 18:40
DEPARTURE EAST LONDON EAST LONDON KING WILLIAMS TOWN STUTTERHEIM CATHCART	STATION STREET WINDMILL MALL BP HIGHTEC MOTORS ENGEN SHELL EXPRESS S & J ENTERPRISES		17:15 17:35 18:35 19:10 19:45	<u>L</u>	17:45 18:40 19:15 19:50
DEPARTURE EAST LONDON EAST LONDON KING WILLIAMS TOWN STUTTERHEIM CATHCART QUEENSTOWN	STATION STREET WINDMILL MALL BP HIGHTEC MOTORS ENGEN SHELL EXPRESS S & J ENTERPRISES SHELL ULTRA CITY		17:15 17:35 18:35 19:10 19:45 20:30	Ē	17:45 18:40 19:15 19:50 21:00
DEPARTURE EAST LONDON EAST LONDON KING WILLIAMS TOWN STUTTERHEIM CATHCART QUEENSTOWN TARKASTAD	STATION STREET WINDMILL MALL BP HIGHTEC MOTORS ENGEN SHELL EXPRESS S & J ENTERPRISES SHELL ULTRA CITY CALTEX		17:15 17:35 18:35 19:10 19:45 20:30 22:00	Ē	17:45 18:40 19:15 19:50 21:00 22:05
DEPARTURE EAST LONDON EAST LONDON KING WILLIAMS TOWN STUTTERHEIM CATHCART QUEENSTOWN TARKASTAD CRADOCK	STATION STREET WINDMILL MALL BP HIGHTEC MOTORS ENGEN SHELL EXPRESS S & J ENTERPRISES SHELL ULTRA CITY CALTEX TOTAL CRADOCK		17:15 17:35 18:35 19:10 19:45 20:30 22:00 22:55	Ē	17:45 18:40 19:15 19:50 21:00 22:05 23:00
DEPARTURE EAST LONDON EAST LONDON KING WILLIAMS TOWN STUTTERHEIM CATHCART QUEENSTOWN TARKASTAD CRADOCK GRAAFF RENIET	STATION STREET WINDMILL MALL BP HIGHTEC MOTORS ENGEN SHELL EXPRESS S & J ENTERPRISES SHELL ULTRA CITY CALTEX TOTAL CRADOCK ENGEN GEM GARAGE		17:15 17:35 18:35 19:10 19:45 20:30 22:00 22:55 00:25	Ŀ	17:45 18:40 19:15 19:50 21:00 22:05 23:00 00:30
DEPARTURE EAST LONDON EAST LONDON KING WILLIAMS TOWN STUTTERHEIM CATHCART QUEENSTOWN TARKASTAD CRADOCK GRAAFF RENIET ABERDEEN	STATION STREET WINDMILL MALL BP HIGHTEC MOTORS ENGEN SHELL EXPRESS S & J ENTERPRISES SHELL ULTRA CITY CALTEX TOTAL CRADOCK ENGEN GEM GARAGE CALTEX VOLKS DELTA		17:15 17:35 18:35 19:10 19:45 20:30 22:00 22:55 00:25 01:10	Ĺ	17:45 18:40 19:15 19:50 21:00 22:05 23:00 00:30 01:15
DEPARTURE EAST LONDON EAST LONDON KING WILLIAMS TOWN STUTTERHEIM CATHCART QUEENSTOWN TARKASTAD CRADOCK GRAAFF RENIET ABERDEEN BEAUFORT WEST	STATION STREET WINDMILL MALL BP HIGHTEC MOTORS ENGEN SHELL EXPRESS S & J ENTERPRISES SHELL ULTRA CITY CALTEX TOTAL CRADOCK ENGEN GEM GARAGE CALTEX VOLKS DELTA TOTAL GARAGE		17:15 17:35 18:35 19:10 19:45 20:30 22:00 22:55 00:25 01:10 02:45	Ĺ	17:45 18:40 19:15 19:50 21:00 22:05 23:00 00:30 01:15 03:15
DEPARTURE EAST LONDON EAST LONDON KING WILLIAMS TOWN STUTTERHEIM CATHCART QUEENSTOWN TARKASTAD CRADOCK GRAAFF RENIET ABERDEEN BEAUFORT WEST LAINGSBURG	STATION STREET WINDMILL MALL BP HIGHTEC MOTORS ENGEN SHELL EXPRESS S & J ENTERPRISES SHELL ULTRA CITY CALTEX TOTAL CRADOCK ENGEN GEM GARAGE CALTEX VOLKS DELTA TOTAL GARAGE SHELL ULTRA CITY		17:15 17:35 18:35 19:10 19:45 20:30 22:00 22:55 00:25 01:10 02:45 05:15	Ĺ	17:45 18:40 19:15 19:50 21:00 22:05 23:00 00:30 01:15 03:15 05:30
DEPARTURE EAST LONDON EAST LONDON KING WILLIAMS TOWN STUTTERHEIM CATHCART QUEENSTOWN TARKASTAD CRADOCK GRAAFF RENIET ABERDEEN BEAUFORT WEST LAINGSBURG TOUWSRIVIER	STATION STREET WINDMILL MALL BP HIGHTEC MOTORS ENGEN SHELL EXPRESS S & J ENTERPRISES SHELL ULTRA CITY CALTEX TOTAL CRADOCK ENGEN GEM GARAGE CALTEX VOLKS DELTA TOTAL GARAGE SHELL ULTRA CITY BPKOMKYK MOTORS	17.00	17:15 17:35 18:35 19:10 19:45 20:30 22:00 22:55 00:25 01:10 02:45		17:45 18:40 19:15 19:50 21:00 22:05 23:00 00:30 01:15 03:15
DEPARTURE EAST LONDON EAST LONDON KING WILLIAMS TOWN STUTTERHEIM CATHCART QUEENSTOWN TARKASTAD CRADOCK GRAAFF RENIET ABERDEEN BEAUFORT WEST LAINGSBURG TOUWSRIVIER DE DOORNS	STATION STREET WINDMILL MALL BP HIGHTEC MOTORS ENGEN SHELL EXPRESS S & J ENTERPRISES SHELL ULTRA CITY CALTEX TOTAL CRADOCK ENGEN GEM GARAGE CALTEX VOLKS DELTA TOTAL GARAGE SHELL ULTRA CITY BPKOMKYK MOTORS ENGEN GRAPE VALLEY	07:00	17:15 17:35 18:35 19:10 19:45 20:30 22:00 22:55 00:25 01:10 02:45 05:15	Ū7:05	17:45 18:40 19:15 19:50 21:00 22:05 23:00 00:30 01:15 03:15 05:30
DEPARTURE EAST LONDON EAST LONDON KING WILLIAMS TOWN STUTTERHEIM CATHCART QUEENSTOWN TARKASTAD CRADOCK GRAAFF RENIET ABERDEEN BEAUFORT WEST LAINGSBURG TOUWSRIVIER DE DOORNS CONVENIENCE CENTR	STATION STREET WINDMILL MALL BP HIGHTEC MOTORS ENGEN SHELL EXPRESS S & J ENTERPRISES SHELL ULTRA CITY CALTEX TOTAL CRADOCK ENGEN GEM GARAGE CALTEX VOLKS DELTA TOTAL GARAGE SHELL ULTRA CITY BPKOMKYK MOTORS ENGEN GRAPE VALLEY	07:00	17:15 17:35 18:35 19:10 19:45 20:30 22:00 22:55 00:25 01:10 02:45 05:15 06:25		17:45 18:40 19:15 19:50 21:00 22:05 23:00 00:30 01:15 03:15 05:30 06:30
DEPARTURE EAST LONDON EAST LONDON KING WILLIAMS TOWN STUTTERHEIM CATHCART QUEENSTOWN TARKASTAD CRADOCK GRAAFF RENIET ABERDEEN BEAUFORT WEST LAINGSBURG TOUWSRIVIER DE DOORNS	STATION STREET WINDMILL MALL BP HIGHTEC MOTORS ENGEN SHELL EXPRESS S & J ENTERPRISES SHELL ULTRA CITY CALTEX TOTAL CRADOCK ENGEN GEM GARAGE CALTEX VOLKS DELTA TOTAL GARAGE SHELL ULTRA CITY BPKOMKYK MOTORS ENGEN GRAPE VALLEY 01 E SHELL ULTRA CITY	07:00	17:15 17:35 18:35 19:10 19:45 20:30 22:00 22:55 00:25 01:10 02:45 05:15		17:45 18:40 19:15 19:50 21:00 22:05 23:00 00:30 01:15 03:15 05:30
DEPARTURE EAST LONDON EAST LONDON KING WILLIAMS TOWN STUTTERHEIM CATHCART QUEENSTOWN TARKASTAD CRADOCK GRAAFF RENIET ABERDEEN BEAUFORT WEST LAINGSBURG TOUWSRIVIER DE DOORNS CONVENIENCE CENTR WORCESTER	STATION STREET WINDMILL MALL BP HIGHTEC MOTORS ENGEN SHELL EXPRESS S & J ENTERPRISES SHELL ULTRA CITY CALTEX TOTAL CRADOCK ENGEN GEM GARAGE CALTEX VOLKS DELTA TOTAL GARAGE SHELL ULTRA CITY BPKOMKYK MOTORS ENGEN GRAPE VALLEY OTE SHELL ULTRA CITY BREEDE VALLEY		17:15 17:35 18:35 19:10 19:45 20:30 22:00 22:55 00:25 01:10 02:45 05:15 06:25	07:05	17:45 18:40 19:15 19:50 21:00 22:05 23:00 00:30 01:15 03:15 05:30 06:30
DEPARTURE EAST LONDON EAST LONDON KING WILLIAMS TOWN STUTTERHEIM CATHCART QUEENSTOWN TARKASTAD CRADOCK GRAAFF RENIET ABERDEEN BEAUFORT WEST LAINGSBURG TOUWSRIVIER DE DOORNS CONVENIENCE CENTR	STATION STREET WINDMILL MALL BP HIGHTEC MOTORS ENGEN SHELL EXPRESS S & J ENTERPRISES SHELL ULTRA CITY CALTEX TOTAL CRADOCK ENGEN GEM GARAGE CALTEX VOLKS DELTA TOTAL GARAGE SHELL ULTRA CITY BPKOMKYK MOTORS ENGEN GRAPE VALLEY SHELL ULTRA CITY BREEDE VALLEY SHELL MONUMENT (CNR. MAIN 03		17:15 17:35 18:35 19:10 19:45 20:30 22:00 22:55 00:25 01:10 02:45 05:15 06:25		17:45 18:40 19:15 19:50 21:00 22:05 23:00 00:30 01:15 03:15 05:30 06:30
DEPARTURE EAST LONDON EAST LONDON KING WILLIAMS TOWN STUTTERHEIM CATHCART QUEENSTOWN TARKASTAD CRADOCK GRAAFF RENIET ABERDEEN BEAUFORT WEST LAINGSBURG TOUWSRIVIER DE DOORNS CONVENIENCE CENTR WORCESTER PAARL	STATION STREET WINDMILL MALL BP HIGHTEC MOTORS ENGEN SHELL EXPRESS S & J ENTERPRISES SHELL ULTRA CITY CALTEX TOTAL CRADOCK ENGEN GEM GARAGE CALTEX VOLKS DELTA TOTAL GARAGE SHELL ULTRA CITY BPKOMKYK MOTORS ENGEN GRAPE VALLEY SHELL ULTRA CITY BREEDE VALLEY SHELL ULTRA CITY BREEDE VALLEY SHELL MONUMENT (CNR. MAIN 03 AND SOUTH STREET)	08:25	17:15 17:35 18:35 19:10 19:45 20:30 22:00 22:55 00:25 01:10 02:45 05:15 06:25	07:05 08:30	17:45 18:40 19:15 19:50 21:00 22:05 23:00 00:30 01:15 03:15 05:30 06:30
DEPARTURE EAST LONDON EAST LONDON KING WILLIAMS TOWN STUTTERHEIM CATHCART QUEENSTOWN TARKASTAD CRADOCK GRAAFF RENIET ABERDEEN BEAUFORT WEST LAINGSBURG TOUWSRIVIER DE DOORNS CONVENIENCE CENTR WORCESTER	STATION STREET WINDMILL MALL BP HIGHTEC MOTORS ENGEN SHELL EXPRESS S & J ENTERPRISES SHELL ULTRA CITY CALTEX TOTAL CRADOCK ENGEN GEM GARAGE CALTEX VOLKS DELTA TOTAL GARAGE SHELL ULTRA CITY BPKOMKYK MOTORS ENGEN GRAPE VALLEY SHELL ULTRA CITY BREEDE VALLEY SHELL ULTRA CITY BREEDE VALLEY SHELL MONUMENT (CNR. MAIN 03 AND SOUTH STREET) PARC DU CAP/ 03		17:15 17:35 18:35 19:10 19:45 20:30 22:00 22:55 00:25 01:10 02:45 05:15 06:25	07:05	17:45 18:40 19:15 19:50 21:00 22:05 23:00 00:30 01:15 03:15 05:30 06:30
DEPARTURE EAST LONDON EAST LONDON KING WILLIAMS TOWN STUTTERHEIM CATHCART QUEENSTOWN TARKASTAD CRADOCK GRAAFF RENIET ABERDEEN BEAUFORT WEST LAINGSBURG TOUWSRIVIER DE DOORNS CONVENIENCE CENTR WORCESTER PAARL	STATION STREET WINDMILL MALL BP HIGHTEC MOTORS ENGEN SHELL EXPRESS S & J ENTERPRISES SHELL ULTRA CITY CALTEX TOTAL CRADOCK ENGEN GEM GARAGE CALTEX VOLKS DELTA TOTAL GARAGE SHELL ULTRA CITY BPKOMKYK MOTORS ENGEN GRAPE VALLEY SHELL ULTRA CITY BREEDE VALLEY SHELL ULTRA CITY BREEDE VALLEY SHELL MONUMENT (CNR. MAIN 03 AND SOUTH STREET))8:25)8:55	17:15 17:35 18:35 19:10 19:45 20:30 22:00 22:55 00:25 01:10 02:45 05:15 06:25	07:05 08:30	17:45 18:40 19:15 19:50 21:00 22:05 23:00 00:30 01:15 03:15 05:30 06:30

OP.8423203. (2) D J SHUTTLE(PTY)LTD ID NO 201851156507. (3) DISTRICT: BELLVILLE. POSTAL ADDRESS: 60 JAKARRINDA STREET, RAVENSMEAD, 7493. (4) NEW APPLICATION. (5) 1 X 14 PASSENGERS. (6) THE CONVEYANCE OF OTHER. (7) AUTHORITY: SCHOLAR SERVICE

THE CONVEYANCE OF LEARNERS FROM THEIR PLACE OF RESIDENCES SITUATED IN DELFT TO THEIR RESPECTIVE SCHOOLS NAMELY PINEDENE PRIMARY SCHOOL AND VERGENOEGD PRIMARY SCHOOL AND RETURN ALONG THE SAME ROUTE. TIME TABLE

MORNING: 06H00 -08H00 AFTERNOON: 12H30 -17H30 CHARTER SERVICE FROM HOLDER'S PLACE OF BUSINESS SITUATED AT 60 JAKARANDA AVENUE, UITSIG, RAVENSMEAD TO POINTS WITHIN THE REPUBLIC OF SOUTH AFRICA AND RETURN ALONG THE SAME ROUTE.

OP.8423217. (2) YILIWE JONGANI J ID NO 6201056222084. (3) DISTRICT: CERES. POSTAL ADDRESS: 26 ZIBONELE AVENUE, NDULI, CERES, 6835. (4) NEW APPLICATION. (5) 1 X 15 PASSENGERS. (6) THE CONVEYANCE OF OTHER. (7) AUTHORITY: MINIBUS TAXI SERVICE

H16 NDULI - NIEWEDORP (CERES)

FROM TAXI RANK IN CHRIS HANI ROAD NDULI, LEFT VOORTREKKER, RIGHT VOS STREET INTO NIEUWEDORP TAXI RANK, CERES AND RETURN ALONG THE SAME ROUTE. K1 NDULI - STERKSPRUIT

FROM NDULI TAXI RANK NDULI, TURN RIGHT INTO CHRIS HANI DRIVE, TURN LEFT ONTO R46 THEN INTO VOORTREKKER ROAD, CERES, THEN ONTO R46, TURN LEFT ONTO R301, TURN LEFT ONTO R43, TURN LEFT ONTO N1 (NEAR WORCESTER), PROCEED WITH N1 THROUGH DE DOORNS, TOUWSRIVER, LAINGSBURG, PRINCE ALBERT, LEEU-GAMKA, VIA BEAUFORT WEST, TURN RIGHT ONTO R61, TURN LEFT ONTO N9 (NEAR ABERDEEN), PROCEED ONTO N9 VIA GRAAFF-REINET, PROCEED ONTO N9 VIA BETHESDA ROAD, TURN RIGHT ONTO R61 VIA CRADOCK, PROCEED ONTO R61 THROUGH TARKASTAD, PROCEED ONTO R61 VIA QUEENSTOWN, TURN LEFT ONTO N6 VIA JAMESTOWN, ALIWAL NORTH, TURN RIGHT ONTO R58 VIA LADY GREY, TURN LEFT ONTO R392 TO STERKSPRUIT, RETURN WITH R392, RIGHT ONTO R58 VIA ALIWAL NOORD, PROCEED ONTO R58 VIA BURGERSDORP, TURN RIGHT AND PROCEED ONTO R58 VIA VENTERSTAD, PROCEED ONTO R58 VIA COLESBERG, TURN LEFT ONTO N1 (NEAR COLESBERG), PROCEED ON THE N1 VIA HANOVER, RICHMOND, THREE SISTERS, BEAUFORT WEST, LEEU GAMKA, PRINCE ALBERT, LAINGSBURG, TOUWSRIVER, DE DOORNS, TURN RIGHT ONTO R43 (NEAR WORCESTER), RIGHT ONTO R301, RIGHT ONTO R46 THROUGH VOORTREKKER ROAD, CERES, PROCEED ON THE R46, TURN RIGHT INTO CHRIS HANI DRIVE, NDULI TO THE NDULI TAXI RANK.

OP.8423220. (2) VAKELE MANDLENYANISO M ID NO 6704085844083. (3) DISTRICT: CAPE TOWN. POSTAL ADDRESS: 10 SIYABONGA STREET, DU NOON, MILNERTON, 7441. (4) NEW APPLICATION. (5) 1 X 14 PASSENGERS. (6) THE CONVEYANCE OF OTHER. (7) AUTHORITY: SCHOLAR SERVICE

THE CONVEYANCE OF LEARNERS FROM THEIR PLACE OF RESIDENCES SITUATED IN GRASSY PARK AND OTTERY TO THEIR RESPECTIVE SCHOOLS NAMELY HYDE PARK PRIMARY SCHOOL AND RETURN ALONG THE SAME ROUTE. TIME TABLE

MORNINGS: 06H00 - 08H00 AFTERNOONS: 12H30 - 17H30 CHARTER SERVICE

FROM HOLDER'S PLACE OF BUSINESS SITUATED AT 10 SIYABONGA STREET, DU NOON TO POINTS WITHIN THE REPUBLIC OF SOUTH AFRICA AND RETURN ALONG THE SAME ROUTE.

OP.8423223. (2) ANTHONY ASHLEY A ID NO 6603255058088. (3) DISTRICT: PAARL. POSTAL ADDRESS: 7 VYGIESTRAAT, LANQUEDOC, GROOT DRAKENSTEIN, 7680. (4) NEW APPLICATION. (5) 1 X 15 PASSENGERS. (6) THE CONVEYANCE OF OTHER. (7) AUTHORITY: CHARTER SERVICE

FROM HOLDER'S PLACE OF BUSINESS SITUATED AT 7 VYGIE STREET, LANQUEDOC, GROOT DRANKENSTEIN TO POINTS WITHIN THE REPUBLIC OF SOUTH AFRICA AND RETURN ALONG THE SAME ROUTE.

OP.8423226. (2) LIEZEL RONEL ERASMUS LRE ID NO 8405070183085. (3) DISTRICT: PAARL. POSTAL ADDRESS: DESMORESTRAAT 12, PAARL, CAPE TOWN, 7646. (4) NEW APPLICATION. (5) 1 X 7 PASSENGERS. (6) THE CONVEYANCE OF OTHER. (7) AUTHORITY: CHARTER SERVICE

FROM HOLDER'S PLACE OF BUSINESS SITUATED AT 12 DESMORE STREET, PAARL TO POINTS WITHIN THE REPUBLIC OF SOUTH AFRICA AND RETURN ALONG THE SAME ROUTE. SCHOLAR SERVICE

THE CONVEYANCE OF LEARNERS FROM THEIR PLACE OF RESIDENCES SITUATED IN PAARL TO THEIR RESPECTIVE SCHOOLS NAMELY: EBENEZER PRIMARY SCHOOL, LK ZEEMAN PRIMARY SCHOOL, AMSTELHOF PRIMARY SCHOOL, PAULUS JOUBERT PRIMARY SCHOOL, KLEIN NEDEBURG SECONDARY SCHOOL NEW ORLEANS SECONDARY SCHOOL AND OUR LITTLE PEOPLE PRE PRIMARY SCHOOL AND RETURN ALONG THE SAME ROUTE. TIME TABLE

 MORNING:
 06H00 - 08H30

 AFTERNOON:
 12H00 -16H00

 STAFF SERVICE
 12H00 -16H00

THE CONVEYANCE OF EMPLOYEES/STAFF FROM THEIR PLACES OF RESIDENCE SITUATED IN WELLINGTON AND PAARL TO THEIR PLACES OF EMPLOYMENT AT PAARL LABELS (PTY) LTD AND RETURN ALONG THE SAME ROUTE. TIME TABLE MORNING: 05H00 - 06H00 AFTERNOON: 18H00 - 19H00

OP.8423227. (2) NEKU THEMBELA HAZEL TH ID NO 7006160826087. (3) DISTRICT: WYNBERG. POSTAL ADDRESS: 46 MICHAEL HENDRICK STREET, CHARLESVILLE, 7460. (4) ADDITIONAL AUTHORITY, PERMIT NO. 1854104/2 FROM NEKU THEMBELA HAZEL TH (15 X PASSENGERS, DISTRICT: WYNBERG). (5) 1 X 15 PASSENGERS. (6) THE CONVEYANCE OF TAXI PASSENGERS. (7) AUTHORITY:

Permit No. 1854104/2 ADDITIONAL AUTHORITY

V78 NYANGA - EAST LONDON

FROM NYANGA CENTRAL MINIBUS TAXI TERMINUS SITUATED AT THE CORNER OF EMMS DRIVE, RIGHT INTO EMMS DRIVE, LEFT INTO TERMINUS ROAD, LEFT INTO GREAT DUTCH STREET, WHICH BECOMES NTLANGANO CRESCENT STRAIGHT INTO BORCHERDS QUARRY ROAD, RIGHT ONTO THE N2 PROCEED STRAIGHT ALONG THE N2 TO GRABOUW, CALEDON, SWELLENDAM, RIVIERSONDEREND, MOSSEL BAY, GEORGE, KNYSNA, PORT ELIZABETH, PORT ALFRED, GRAHAMSTOWN, PEDDIE TO EAST LONDON AND RETURN ALONG THE SAME ROUTE.

V79 - NYANGA - EAST LONDON

FROM NYANGA CENTRAL MINIBUS TAXI TERMINUS SITUATED AT THE CORNER OF EMMS DRIVE, RIGHT INTO EMMS DRIVE, LEFT INTO TERMINUS ROAD, LEFT INTO GREAT DUTCH STREET, WHICH BECOMES NTLANGANO CRESCENT STRAIGHT INTO BORCHERDS QUARRY ROAD, RIGHT ONTO THE N2 TURN LEFT INTO R300 PROCEED STRAIGHT ALONG THE R300, RIGHT ONTO N1 OFF-RAMP ONTO THE N1 TOWARDS PAARL, WORCESTER, ASHTON, SWELLENDAM, HEIDELBERG, GEORGE, KNYSNA, PLETTENBERG BAY, PORT ELIZABETH, PORT ALFRED TO EAST LONDON AND RETURN ALONG THE SAME ROUTE. V80 NYANGA - MATATIELE

FROM NYANGA CENTRAL MINIBUS TAXI TERMINUS SITUATED AT THE CORNER OF EMMS DRIVE, RIGHT INTO EMMS DRIVE, LEFT INTO TERMINUS ROAD, LEFT INTO GREAT DUTCH STREET, WHICH BECOMES NTLANGANO CRESCENT STRAIGHT INTO BORCHERDS QUARRY ROAD, RIGHT ONTO THE N2 TURN LEFT INTO R300 PROCEED STRAIGHT ALONG THE R300, RIGHT ONTO N1 OFF-RAMP ONTO THE N1 TOWARDS PAARL, WORCESTER, LAINGSBURG, BEAUFORT WEST, ABERDEEN, GRAAFF-REINET, MIDDLEBURG, STEYNSBERG, MOLTENO, DORDRECHT, INDWE, ELLIOT, UGIE, MACLEAR, MOUNT FLETCHER TO MATATIELE AND RETURN ALONG THE SAME ROUTE. V81 NYANGA - MATATIELE

FROM NYANGA CENTRAL MINIBUS TAXI TERMINUS SITUATED AT THE CORNER OF EMMS DRIVE, RIGHT INTO EMMS DRIVE, LEFT INTO TERMINUS ROAD, LEFT INTO GREAT DUTCH STREET, WHICH BECOMES NTLANGANO CRESCENT STRAIGHT INTO BORCHERDS QUARRY ROAD, RIGHT ONTO THE N2 TURN LEFT INTO R300 PROCEED STRAIGHT ALONG THE R300, RIGHT ONTO N1 OFF-RAMP ONTO THE N1 TOWARDS PAARL, WORCESTER, LAINGSBURG, BEAUFORT WEST, ABERDEEN, GRAAFF-REINET, CRADOCK, TARKASTAD, QUEENSTOWN, LADY FRERE, CALLA, ELLIOT, UGIE, MACLEAR, MOUNT FLETCHER TO MATATIELE AND RETURN ALONG THE SAME ROUTE. V82 NYANGA - KEISKAMMAHOEK

FROM NYANGA CENTRAL MINIBUS TAXI TERMINUS SITUATED AT THE CORNER OF EMMS

DRIVE, RIGHT INTO EMMS DRIVE, LEFT INTO TERMINUS ROAD, LEFT INTO GREAT DUTCH STREET, WHICH BECOMES NTLANGANO CRESCENT STRAIGHT INTO BORCHERDS QUARRY ROAD, RIGHT ONTO THE N2 TURN LEFT INTO R300 PROCEED STRAIGHT ALONG THE R300, RIGHT ONTO N1 OFF-RAMP ONTO THE N1 TOWARDS PAARL, WORCESTER, LAINGSBURG, BEAUFORT WEST, ABERDEEN, GRAAFF-REINET, PEARSTON, COOKHOUSE, FORT BEAUFORT, ALICE, PEDDIE TO KEISKAMMAHOEK AND RETURN ALONG THE SAME ROUTE.

V83 NYANGA - CALA

FROM NYANGA CENTRAL MINIBUS TAXI TERMINUS SITUATED AT THE CORNER OF EMMS DRIVE, RIGHT INTO EMMS DRIVE, LEFT INTO TERMINUS ROAD, LEFT INTO GREAT DUTCH STREET, WHICH BECOMES NTLANGANO CRESCENT STRAIGHT INTO BORCHERDS QUARRY ROAD, RIGHT ONTO THE N2 TURN LEFT INTO R300 PROCEED STRAIGHT ALONG THE R300, RIGHT ONTO N1 OFF-RAMP ONTO THE N1 TOWARDS PAARL, WORCESTER, LAINGSBURG, BEAUFORT WEST, ABERDEEN, GRAAFF-REINET, CRADOCK, TARKASTAD, QUEENSTOWN, LADY FRERE TO CALA AND RETURN ALONG THE SAME ROUTE. V84 NYANGA - UMTATA

FROM NYANGA CENTRAL MINIBUS TAXI TERMINUS SITUATED AT THE CORNER OF EMMS DRIVE, RIGHT INTO EMMS DRIVE, LEFT INTO TERMINUS ROAD, LEFT INTO GREAT DUTCH STREET, WHICH BECOMES NTLANGANO CRESCENT STRAIGHT INTO BORCHERDS QUARRY ROAD, RIGHT ONTO THE N2 TURN LEFT INTO R300 PROCEED STRAIGHT ALONG THE R300, RIGHT ONTO N1 OFF-RAMP ONTO THE N1 TOWARDS PAARL, WORCESTER, LAINGSBURG, BEAUFORT WEST, ABERDEEN, GRAAFF- REINET, CRADOCK, TARKASTAD, QUEENSTOWN, COFIMVABA, TSOMO, NGQAMAKWE, BUTTERWORTH, CENTANE, IDUTYWA, ELLIOTSDALE, MQANDULI TO UMTATA AND RETURN ALONG THE SAME ROUTE. T30 NYANGA - COFFI BAY

FROM THE TAXI RANK IN NYANGA, INTO SITHANDATHU AVENUE, LEFT INTO NTLANGANO CRESCENT, INTO BORCHERDS QUARRY ROAD, RIGHT INTO SETTLERS WAY, LEFT INTO N2, LEFT INTO R300, RIGHT INTO N1 ALONG N1 TO BEAUFORT WEST, RIGHT INTO R61, LEFT INTO N9 TO GRAAFF - REINET, RIGHT INTO N10 TO CRADOCK, FROM N10 RIGHT INTO R61 TO TARKASTAD RIGHT INTO N6 TO QUEENSTOWN INTO CATHCART ROAD, RIGHT INTO COFIMVABA, INTO ENGCOBO INTO UMTATA LEFT INTO N2 LEFT INTO VIEDGERSVILLE ROAD TO MQUANDULI TO COFFI BAY AND RETURN ALONG THE SAME ROUTE

A56 NYANGA - EAST LONDON

FROM THE TAXI RANK IN NYANGA, INTO SITHANDDATU DRIVE, LEFT INTO ZWELITSHA DRIVE, LEFT INTO MILLER ROAD, RIGHT INTO OWEN ROAD, RIGHT INTO KLIPFONTEIN ROAD, LEFT INTO QUARRY ROAD, RIGHT INTO SETTLERS WAY (N2), ALONG N2 TO EAST LONDON AND RETURN ALONG THE SAME ROUTE. A55 NYANGA - KING WILLIAMSTOWN

FROM THE TAXI RANK IN NYANGA, INTO SITHANDDATU DRIVE, LEFT INTO ZWELITSHA DRIVE, LEFT INTO MILLER ROAD, RIGHT INTO OWEN ROAD, RIGHT INTO KLIPFONTEIN ROAD, LEFT INTO QUARRY ROAD, RIGHT INTO SETTLERS WAY (N2), LEFT ONTO R300, RIGHT ONTO N1, ALONG N1 TO BEAUFORT WEST, RIGHT ONTO R61, ALONG R61 TO ABERDEEN, LEFT ONTO R57 TO GRAAF-REINET, RIGHT ONTO R63 TO KEISKAMMAHOEK, PROCEED ALONG R352 TO TANDALA, LEFT ONTO N2 TO KING WILLIAMSTOWN, RIGHT INTO WELLINGTON STREET TO TAXI RANK IN KING WILLIAMSTOWN AND RETURN ALONG THE SAME ROUTE. A53 NYANGA - UMTATA

FROM THE TAXI RANK IN NYANGA, INTO SITHANDDATU DRIVE, LEFT INTO ZWELITSHA DRIVE, LEFT INTO MILLER ROAD, RIGHT INTO OWEN ROAD, RIGHT INTO KLIPFONTEIN ROAD, LEFT INTO QUARRY ROAD, RIGHT INTO SETTLERS WAY (N2), LEFT ONTO R300, RIGHT ONTO N1, ALONG N1 TO BEAUFORT WEST, RIGHT ONTO R61, ALONG R61 TO ABERDEEN, LEFT ONTO R57 TO GRAAF-REINET, RIGHT ONTO R61 TO TAXI RANK IN UMTATA AND RETURN ALONG THE SAME ROUTE. A54 NYANGA - TELLE BRIDGE

FROM THE TAXI RANK IN NYANGA, INTO SITHANDDATU DRIVE, LEFT INTO ZWELITSHA DRIVE, LEFT INTO MILLER ROAD, RIGHT INTO OWEN ROAD, RIGHT INTO KLIPFONTEIN ROAD, LEFT INTO QUARRY ROAD, RIGHT INTO SETTLERS WAY (N2), LEFT ONTO R300, RIGHT ONTO N1, ALONG N1 TO BEAUFORT WEST, RIGHT ONTO R61, ALONG R61 TO ABERDEEN, LEFT ONTO R57 TO GRAAF-REINET, RIGHT ONTO R61 TO TAXI RANK IN UMTATA AND RETURN ALONG THE SAME ROUTE T34 NYANGA - EAST LONDON

FROM THE TAXI RANK IN NYANGA, INTO SITHANDATHU AVENUE, LEFT INTO NTLANGANO CRESCENT, INTO BORCHERDS QUARRY ROAD, RIGHT INTO SETTLERS WAY (N2) ALONG N2 TO PORT ELIZABETH INTO GRAHAMSTOWN SETTLERS WAY, BACK TO N2 ALONG N2 INTO PEDDIE INTO KING WILLIAMS TOWN INTO MDANTSANE INTO EAST LONDON AND RETURN ALONG THE SAME ROUTE.

T33 - NYANGA - PORT ELIZABETH

FROM THE TAXI RANK IN NYANGA, INTO SITHANDATHU AVENUE, LEFT INTO NTLANGANO CRESCENT, INTO BORCHERDS QUARRY ROAD, RIGHT INTO SETTLERS WAY (N2) VIA GRABOUW VIA CALEDON ALONG N2 INTO RIVIERSONDEREND INTO SWELLENDAM INTO RIVERSDALE VIA MOSSEL BAY BACK TO N2 VIA GEORGE BACK TO N2 INTO UITENHAGE TO PORT ELIZABETH AND RETURN ALONG THE SAME ROUTE. T32 NYANGA - ELLIOTDALE (XHORHA)

FROM THE TAXI RANK IN NYANGA, INTO SITHANDATHU AVENUE, LEFT INTO NTLANGANO CRESCENT, INTO BORCHERDS QUARRY ROAD, RIGHT INTO SETTLERS WAY (N2) VIA GRABOUW VIA CALEDON ALONG N2 INTO RIVIERSONDEREND INTO SWELLENDAM INTO RIVERSDALE VIA MOSSEL BAY BACK TO N2 VIA GEORGE BACK TO N2 INTO UITENHAGE TO PORT ELIZABETH AND RETURN ALONG THE SAME ROUTE. T31 NYANGA - BHIZANA

FROM THE TAXI RANK IN NYANGA, INTO SITHANDATHU AVENUE, LEFT INTO NTLANGANO CRESCENT, INTO BORCHERDS QUARRY ROAD, RIGHT INTO SETTLERS WAY, LEFT INTO N2, LEFT INTO R300, RIGHT INTO N1 ALONG N1 TO BEAUFORT WEST, RIGHT INTO R61, LEFT INTO N9 TO GRAAFF - REINET, RIGHT INTO N10 TO CRADOCK, FROM N10 RIGHT INTO R61 TO TARKASTAD RIGHT INTO N6 TO QUEENSTOWN INTO CATHCART ROAD, RIGHT INTO R61, ALONG R61 TO UMTATA, LEFT INTO N2 TO MOUNT AYLIFF RIGHT INTO R61 TO BHIZANA AND RETURN ALONG THE SAME ROUTE. T27 NYANGA - TSOLO

FROM THE TAXI RANK IN NYANGA, INTO SITHANDATHU AVENUE, LEFT INTO NTLANGANO CRESCENT, INTO BORCHERDS QUARRY ROAD, RIGHT INTO SETTLERS WAY, LEFT INTO N2, LEFT INTO R300, RIGHT INTO N1 ALONG N1 TO BEAUFORT WEST, RIGHT INTO R61, LEFT INTO N9 TO GRAAFF - REINET ALONG N9 TO MIDDLEBURG, LEFT INTO R56 TO STEYNSBURG INTO MOLTENO, INTO DODRECHT, INTO INDWE INTO UGIE INTO MCLEAR TO TSOLO AND RETURN ALONG THE SAME ROUTE. T28 NYANGA - LUSIKISIKI

FROM THE TAXI RANK IN NYANGA, INTO SITHANDATHU AVENUE, LEFT INTO NTLANGANO CRESCENT, INTO BORCHERDS QUARRY ROAD, RIGHT INTO SETTLERS WAY, LEFT INTO N2, LEFT INTO R300, RIGHT INTO N1 ALONG N1 TO BEAUFORT WEST, RIGHT INTO R61, LEFT INTO N9 TO GRAAFF - REINET, RIGHT INTO N10 TO CRADOCK, FROM N10 RIGHT INTO R61 TO TARKASTAD RIGHT INTO N6 TO QUEENSTOWN INTO CATHCART RIGHT INTO COFIMVABA INTO ENGCOBO INTO UMTATA, LEFT INTO N2 TO QUMBU, INTO MOUNT AYLIFF, MOUNT FLETCHER INTO FLAGSTAFF TO LUSIKISIKI AND RETURN ALONG THE SAME ROUTE.

T29 NYANGA - PORT ST. JOHNS

FROM THE TAXI RANK IN NYANGA, INTO SITHANDATHU AVENUE, LEFT INTO NTLANGANO CRESCENT, INTO BORCHERDS QUARRY ROAD, RIGHT INTO SETTLERS WAY, LEFT INTO N2, LEFT INTO R300, RIGHT INTO N1 ALONG N1 TO BEAUFORT WEST, RIGHT INTO R61, LEFT INTO N9 TO GRAAFF - REINET, RIGHT INTO N10 TO CRADOCK, FROM N10 RIGHT INTO R61 TO TARKASTAD RIGHT INTO N6 TO QUEENSTOWN INTO CATHCART ROAD, RIGHT INTO R61 TO COFIMVABA INTO ENGCOBO INTO UMTATA INTO BANDINGVILLE INTO LIBODE VIA NTLAZA TO PORT ST. JOHNS AND RETURN ALONG THE SAME ROUTE.

V85 NYANGA - WILLOWVALE

FROM NYANGA CENTRAL MINIBUS TAXI TERMINUS SITUATED AT THE CORNER OF EMMS DRIVE, RIGHT INTO EMMS DRIVE, LEFT INTO TERMINUS ROAD, LEFT INTO GREAT DUTCH STREET, WHICH BECOMES NTLANGANO CRESCENT STRAIGHT INTO BORCHERDS QUARRY ROAD, RIGHT ONTO THE N2 TURN LEFT INTO R300 PROCEED STRAIGHT ALONG THE R300, RIGHT ONTO N1 OFF-RAMP ONTO THE N1 TOWARDS PAARL, WORCESTER, LAINGSBURG, BEAUFORT WEST, ABERDEEN, GRAAFF-REINET, CRADOCK, TARKASTAD, QUEENSTOWN, COFIMVABA, TSOMO, NGQAMAKWE, BUTTERWORTH, CENTANE TO WILLOWVALE AND RETURN ALONG THE SAME ROUTE V86 NYANGA - UMTATA

FROM NYANGA CENTRAL MINIBUS TAXI TERMINUS SITUATED AT THE CORNER OF EMMS DRIVE, RIGHT INTO EMMS DRIVE, LEFT INTO TERMINUS ROAD, LEFT INTO GREAT DUTCH STREET, WHICH BECOMES NTLANGANO CRESCENT STRAIGHT INTO BORCHERDS QUARRY ROAD, RIGHT ONTO THE N2 TURN LEFT INTO R300 PROCEED STRAIGHT ALONG THE R300, RIGHT ONTO N1 OFF-RAMP ONTO THE N1 TOWARDS PAARL, WORCESTER, LAINGSBURG, BEAUFORT WEST, ABERDEEN, GRAAFF- REINET, MIDDLEBURG, STEYNSBURG, THREE SISTERS, HANOVER, COLESBURG, BURGERSDORP, ALIWAL NORTH, STERKSPRUIT, CRADOCK, SADA, QUEENSTOWN, LADY FRERE, COFIMVABA, TSOMO, ENGCOBO, DORDRECHT, INDWE, UMACLEAR, TSOLO, QUMBU, MOUNT FRERE, MOUNT MATATIELE, KOKSTAD, PEARSTON, ADELAIDE, FORT BEAUFORT, ALICE, PEDDIE, KING WILLIAMS TOWN, EAST LONDON, BUTTERWORTH, CENTANE, IDUTYWA, WILLOWALE, TO UMTATA AND RETURN ALONG THE SAME ROUTE V87 NYANGA - TELLE BRIDGE

FROM NYANGA CENTRAL MINIBUS TAXI TERMINUS SITUATED AT THE CORNER OF EMMS DRIVE, RIGHT INTO EMMS DRIVE, LEFT INTO TERMINUS ROAD, LEFT INTO GREAT DUTCH STREET, WHICH BECOMES NTLANGANO CRESCENT STRAIGHT INTO BORCHERDS QUARRY ROAD, RIGHT ONTO THE N2 TURN LEFT INTO R300 PROCEED STRAIGHT ALONG THE R300, RIGHT ONTO N1 OFF-RAMP ONTO THE N1 TOWARDS PAARL, WORCESTER, LAINGSBURG, BEAUFORT WEST, THREE SISTERS, RICHMOND, HANOVER, COLESBURG, VENTERSTAD, BURGERSDORP, ALIWAL NORTH, STERKSPRUIT TO TELLE BRIDGE AND RETURN ALONG THE SAME ROUTE. V88 NYANGA - BHIZANA

FROM NYANGA CENTRAL MINIBUS TAXI TERMINUS SITUATED AT THE CORNER OF EMMS DRIVE, RIGHT INTO EMMS DRIVE, LEFT INTO TERMINUS ROAD, LEFT INTO GREAT DUTCH STREET, WHICH BECOMES NTLANGANO CRESCENT STRAIGHT INTO BORCHERDS QUARRY ROAD, RIGHT ONTO THE N2 TURN LEFT INTO R300 PROCEED STRAIGHT ALONG THE R300, RIGHT ONTO N1 OFF-RAMP ONTO THE N1 TOWARDS PAARL, WORCESTER, LAINGSBURG, BEAUFORT WEST, ABERDEEN, GRAAFF- REINET, CRADOCK, TARKASTA, QUEENSTOWN, COFIMVABA, ENGCOBO, UMTATA, QUMBU, MOUNT FRERE, MOUNT FLETCHER, MOUNT AYLIFF TO BHIZANA AND RETURN ALONG THE SAME ROUTE. V51 NYANGA - PORT ELIZABETH

FROM NYANGA CENTRAL MINIBUS TAXI TERMINUS SITUATED AT THE CORNER OF EMMS DRIVE, RIGHT INTO EMMS DRIVE, LEFT INTO TERMINUS ROAD, LEFT INTO GREAT DUTCH STREET, WHICH BECOMES NTLANGANO CRESCENT STRAIGHT INTO BORCHERDS QUARRY ROAD, RIGHT ONTO THE N2 PROCEED STRAIGHT ALONG THE N2 TO RIVIERSONDEREND, SWELLENDAM, HEIDELBERG, RIVERSDALE, GEORGE, KNYSNA, PLETTENBERG BAY TO PORT ELIZABETH AND RETURN ALONG THE SAME ROUTE. C60 NYANGA - MATATIELE

FROM THE TAXI RANK IN NYANGA, INTO SITHANDDATU DRIVE, LEFT INTO ZWELITSHA DRIVE, LEFT INTO MILLER ROAD, RIGHT INTO OWEN ROAD, RIGHT INTO KLIPFONTEIN ROAD, LEFT INTO QUARRY ROAD, RIGHT INTO SETTLERS WAY (N2), LEFT ONTO R300, RIGHT ONTO N1, ALONG N1 TO HANOVER, LEFT ONTO N10 TO MIDDELBURG, LEFT ONTO R58 TO MATATIELE AND RETURN ALONG THE SAME ROUTE 591 RIVER - MATROOSFONTEIN

FROM TAXI RANK AT ELSIES RIVER TAXI TERMINUS ELSIES RIVER, RIGHT INTO CONSANI ROAD, LEFT INTO HALT ROAD, LEFT INTO OWEN ROAD, RIGHT INTO 35TH STREET, LEFT INTO MODDERDAM ROAD, RIGHT INTO AKKERBOOM ROAD, INTO CHESTNUT DRIVE, RIGHT INTO BELHAR DRIVE, RIGHT INTO HUGUENOT STREET, RIGHT INTO ALABAMA ROAD, LEFT INTO BLOOMENDAL ROAD, RIGHT INTO BELHAR DRIVE INTO DELFT, LEFT VOORBRUG TO EINDHOVEN TAXI RANK DELFT FROM TAXI RANK AT ELSIES RIVER TAXI TERMINUS ELSIES RIVER, RIGHT INTO CONSANI ROAD, LEFT INTO HALT ROAD, LEFT INTO OWEN ROAD, RIGHT INTO 35TH STREET, LEFT INTO MODDERDAM ROAD, RIGHT INTO AKKERBOOM ROAD, INTO CHESTNUT DRIVE, RIGHT INTO BELHAR DRIVE, RIGHT INTO HUGUENOT STREET, RIGHT INTO ALABAMA ROAD, LEFT INTO BLOOMENDAL ROAD, RIGHT INTO BELHAR DRIVE INTO DELFT, LEFT VOORBRUG TO EINDHOVEN TAXI RANK DELFT AND RETURN ALONG THE SAME ROUTE. OP.8423228. (2) SEPTEMBER PHADIEL P P ID NO 6403215791088. (3) DISTRICT: KUILSRIVIER. POSTAL ADDRESS: 16 VIOLET STREET, BROADLANDS, STRAND, 7140 C/O DENVER/LUCY APOLLIS BLUEGUM STREET 10, KUILSRIVIER, 7580. (4) ADDITIONAL AUTHORITY, PERMIT NO. 1891326/1 FROM SEPTEMBER PHADIEL P P (13 X PASSENGERS, DISTRICT: KUILSRIVIER). (5) 1 X 13 PASSENGERS. (6) THE CONVEYANCE OF OTHER. (7) AUTHORITY: Permit No. 1891326/1 ADDITIONAL AUTHORITY CHARTER SERVICE FROM A PLACE OF BUSINESS SITUATED AT 16 VIOLET STREET, BROADLANDS, STRAND TO POINTS WITHIN THE SOUTH AFRICA AND RETURN. OP.8423230. (2) ZWENI VUYANE MICHAEL VM ID NO 7202155649085. (3) DISTRICT: WYNBERG. POSTAL ADDRESS: Y547 SITE B, KHAYELITSHA, 7784. (4) NEW APPLICATION. (5) 1 X 16 PASSENGERS. (6) THE CONVEYANCE OF OTHER. (7) AUTHORITY: CHARTER SERVICE FROM PLACE OF BUSINESS SITUATED AT EE88 BEKELENTLOKO STREET, TOWN TWO, KHAYELITSHA TO POINTS WITHIN THE RSA AND RETURN. SCHOOL SERVICE CONVEYANCE OF LEARNERS TO THEIR PLACES OF RESIDENCE IN KHAYELITSHA TO THEIR RESPECTIVE SCHOOL NAMELY MKHANYISELI PUBLIC PRIMARY SCHOOL AND RETURN. OP.8423239. (2) BARENDS SUZETH DALENE SD ID NO 6904140281087. (3) DISTRICT: PAARL. POSTAL ADDRESS: 58 MAASDORP STREET, PAARL, PAARL, 7646. (4) ADDITIONAL AUTHORITY, PERMIT NO. 1903513/0 FROM BARENDS SUZETH DALENE SD (13 X PASSENGERS, DISTRICT: PAARL). (5) 1 X 13 PASSENGERS. (6) THE CONVEYANCE OF OTHER. (7) AUTHORITY: Permit No. 1903513/0 ADDITIONAL AUTHORITY STAFF SERVICE THE CONVEYANCE OF STAFF FROM THEIR RESIDENCES IN PAARL TO THEIR PLACE OF WORK ZOMERLUST, KWIKSPAR IN PAARL AND RETURN. TIME TABLE 05H00 - 08H00 20H00 - 21H30 OP.8423244. (2) SNELL NADIA N ID NO 7807270159081. (3) DISTRICT: WELLINGTON. POSTAL ADDRESS: 10 LEEUBEKKIE STREET, WELLINGTON, 7655. (4) NEW APPLICATION. (5) 1 X 14 PASSENGERS. (6) THE CONVEYANCE OF OTHER. (7) AUTHORITY: STAFF SERVICE THE CONVEYANCE OF EMPLOYEES/STAFF FROM THEIR PLACES OF RESIDENCE SITUATED IN WELLINGTON AND PAARL TO THEIR PLACES OF EMPLOYMENT AT RHODES FOOD GROUP (PTY) LTD AND RETURN ALONG THE SAME ROUTE. TIMETABLE MORNING: 05H00-07H00 AFTERNOON: 13H00-15H00 21H00-23H00 EVENING: SCHOLAR SERVICE THE CONVEYANCE OF LEARNERS FROM THEIR PLACE OF RESIDENCES SITUATED IN WELLINGTON AND PAARL TO THEIR RESPECTIVE SCHOOLS NAMELY NEWTON PRIMARY SCHOOL AND RETURN ALONG THE SAME ROUTE. TIME TABLE MORNINGS: 06H30-08H00 AFTERNOONS: 13H00-15H00 CHARTER SERVICE FROM HOLDER'S PLACE OF BUSINESS SITUATED AT 10 LEEUBEKKIE STREET WELTEVREDE. WELLINGTON TO POINTS WITHIN THE REPUBLIC OF SOUTH AFRICA AND

RETURN ALONG THE SAME ROUTE.

OP.8423245. (2) TREVOR MARK PAULSEN TM ID NO 7109165316086. (3) DISTRICT: WELLINGTON. POSTAL ADDRESS: 18 VYGIE STREET, WELLINGTON, CAPE TOWN, 7655. (4) NEW APPLICATION. (5) 1 X 14 PASSENGERS. (6) THE CONVEYANCE OF OTHER. (7) AUTHORITY: CHARTER SERVICE FROM HOLDER'S PLACE OF BUSINESS SITUATED IN VYGIE STREET, WLLINGTON TO POINTS WITHIN THE REPUBLIC OF SOUTH AFRICA AND RETURN ALONG THE SAME ROUTE. STAFF SERVICE THE CONVEYANCE OF EMPLOYEES/STAFF FROM THEIR PLACES OF RESIDENCE SITUATED IN PAARL, WELLINGTON TO THEIR PLACES OF EMPLOYMENT AT BUCCANEER IN MAITLAND AND RETURN ALONG THE SAME ROUTE. TIME TABLE 05H00 - 08H00 MORNING: AFTERNOON: 17H00 - 19H00 OP.8423246. (2) HARDNICK FREDDIE JAKOBUS FJ ID NO 7101265062082. (3) DISTRICT: CAPE TOWN. POSTAL ADDRESS: POSBUS 539, SEDGEFIELD, 6573. (4) NEW APPLICATION. (5) 1 X 15 PASSENGERS. (6) THE CONVEYANCE OF OTHER. (7) AUTHORITY: CHARTER SERVICE FROM PLACE OF BUSINESS SITUATED AT 2657 ROOIKRANSLAAN, SMUTZVILLE TO POINTS WITHIN THE RSA AND RETURN. STAFF CONVEYANCE OF STAFF FROM THEIR PLACE OF RESIDENCE AT SMUTZVILLE AND KARATARA TO PLACE OF EMPLOYMENT NAMELY PINELAKE MARINA AND RETURN. TIME TABLE MORNINGS : 07H00 - 08H00 AFTERNOONS: 16H00 - 23H00 SCHOLARS CONVEYANCE OF LEARNERS FROM THEIR RESIDENCE SITUATED SMUTZVILLE TO THEIR RESPECTIVE SHCOOL NAMELY SEDGEFIELD PRIMARY SCHOOL AND RETURN. TIME TABLE MORNINGS : 07H00 - 08H00 AFTERNOONS: 12H30 - 14H30 OP.8423247. (2) AUBEN NOMDOE A ID NO 8407055119084. (3) DISTRICT: PAARL. POSTAL ADDRESS: 15F BOSBOKSTRAAT, PAARL, PAARL, 7646. (4) NEW APPLICATION. (5) 1 X 14 PASSENGERS. (6) THE CONVEYANCE OF OTHER. (7) AUTHORITY: SCHOLAR SERVICE THE CONVEYANCE OF LEARNERS FROM THEIR PLACE OF RESIDENCES SITUATED IN PAARL TO THEIR RESPECTIVE SCHOOLS NAMELY CHARLESTON HILL PRIMARY SCHOOL, LAERSKOOL DRAKENSTEIN, MARY HELP OF CHRISTIANS PRIMARY SCHOOL, EBENEZER PRIMARY SCHOOL AND NEW ORLEANS SECONDARY SCHOOL AND RETURN ALONG THE SAME ROUTE. TIME TABLE MORNING: 06H00 - 08H00 AFTERNOON: 12H00 - 16H00 CHARTER SERVICE FROM HOLDER'S PLACE OF BUSINESS SITUATED AT 15 BOSBOKSTRAAT, NEW ORLEANS, PAARL TO POINTS WITHIN THE REPUBLIC OF SOUTH AFRICA AND RETURN ALONG THE SAME ROUTE. OP.8423250. (2) JEFTHA VANESSA V ID NO 6809270041088. (3) DISTRICT: WYNBERG. POSTAL ADDRESS: 13 1ST AVENUE, RETREAT, 7945. (4) NEW APPLICATION. (5) 1 X 11 PASSENGERS. (6) THE CONVEYANCE OF OTHER. (7) AUTHORITY: SCHOLAR SERVICE

THE CONVEYANCE OF LEARNERS FROM THEIR PLACE OF RESIDENCES SITUATED IN RETREAT, STEENBERG, TOKIA, LAKESIDE, LAKEVIEW, MARINA DA GAMA, MUIZENBERG, LAVENDER HILL, STRANDFONTEIN, CAPRICORN AND BAYVIEW TO THEIR RESPECTIVE SCHOOLS NAMELY STAR OF THE SEA CONVENT IN ST JAMES AND RETURN ALONG THE SAME ROUTE. TIME TABLE

MORNINGS: 05H30-09H00 AFTERNOONS: 11H00-16H30 CHARTER SERVICE

FROM HOLDER'S PLACE OF BUSINESS SITUATED AT 13 FIRST AVENUE RETREAT TO POINTS WITHIN THE REPUBLIC OF SOUTH AFRICA AND RETURN ALONG THE SAME ROUTE.

OP.8423256. (2) GWEBILE PHINDILE PATRICK PP ID NO 7312195346087. (3) DISTRICT: BELLVILLE. POSTAL ADDRESS: 29125 SOBUKHWE STREET, WALLACEDENE, KRAAIFONTEIN, 7570 C/O MR P MLOTYWA P O BOX 12, MAIN ROAD, MFULENI, 7100. (4) NEW APPLICATION. (5) 1 X 15 PASSENGERS. (6) THE CONVEYANCE OF OTHER. (7) AUTHORITY: SCHOLAR SERVICE

THE CONVEYANCE OF LEARNERS FROM THEIR PLACE OF RESIDENCES SITUATED IN WALLACEDENE, NORTHPINE, SCOSTDENE, KRAAIFONTEIN, BLOEKOMBOS AND BRAKENFELL TO THEIR RESPECTIVE SCHOOLS NAMELY: REYGERSDAL PRIMARY SCHOOL, PROTEA PARK PRIMARY SCHOOL AND RETURN ALONG THE SAME ROUTE. TIME TABLE

 MORING:
 06H00 - 08H30

 AFTERNOON:
 12H30 - 16H30

OP.8423258. (2) DLALUHLAZA LUNCEDO L ID NO 8409145872086. (3) DISTRICT: BELLVILLE. POSTAL ADDRESS: HOUSE 14723 MALIFA STREET, BLOEKOMBOS, KRAAIFONTEIN, 7570 C/O MR P MLOTYWA P O BOX 12, MAIN ROAD, MFULENI, 7100. (4) NEW APPLICATION. (5) 1 X 22 PASSENGERS. (6) THE CONVEYANCE OF OTHER. (7) AUTHORITY: CHARTER SERVICE

FROM PLACE OF BUSINESS SITUATED AT 14723 MALIFA STREET, BLOEKOMBOS TO POINTS WITHIN THE REPUBLIC OF SOUTH AFRICA AND RETURN.

OP.8423266. (2) WEBB BAZIL WILLIAM BW ID NO 8205125169083. (3) DISTRICT: WYNBERG. POSTAL ADDRESS: UNIT E01 CLAREVIEW BUSINESS, CLAREVIEW BUSINESS PARK 236, CLAREMONT, 8000. (4) NEW APPLICATION. (5) 1 X 5 PASSENGERS. (6) THE CONVEYANCE OF OTHER. (7) AUTHORITY: METERED TAXI SERVICE

FROM THE HOLDER'S PLACE OF BUSINESS SITUATED AT 22 SUNFLOWER STREET LENTEGEUR TO PLACES WITHIN ARADIUS OF 35 KILOMETRES AND RETURN ALONG THE SAME ROUTE. TARIFFS

START (FLAG FALL): R15.00 RATE - PER KILOMETRE: R13.00 WAITING RATE - PER HOUR: R60.00

OP.8423267. (2) MGULI ERIC MABONGWANDILE EM ID NO 5210155722085. (3) DISTRICT: WYNBERG. POSTAL ADDRESS: 44778 NGQUSHA CRESCENT, MAKHAZA, KHAYELITSHA, 7784. (4) ADDITIONAL AUTHORITY, PERMIT NO. 1854493/3 FROM MGULI ERIC MABONGWANDILE EM (15 X PASSENGERS, DISTRICT: WYNBERG). (5) 1 X 15 PASSENGERS. (6) THE CONVEYANCE OF TAXI PASSENGERS. (7) AUTHORITY:

Permit No. 1854493/3 ADDITIONAL AUTHORITY

X73 KHAYELITSHA - PHILIPPI EAST

FROM TAXI RANK IN KHAYELITSHA SITE C OFF SOLOMON TSHULU, RIGHT INTO LANSDOWNE ROAD, LEFT INTO LUZUKO DR INTO NGQWANGI DR, ACROSS MARKET STREET, RIGHT INTO ACACIA, LEFT INTO SHEFFIELD ROAD, LEFT INTO NGULUBE DR TO PHILIPPI STATION RANK, DROP OFF ONLY AND RETURN ALONG THE SAME ROUTE.

X74 KHAYELITSHA - SAMORA MARCHEL

FROM TAXI RANK IN KHAYELITSHA SITE C - OFF SOLOMON TSHUKU, RIGHT INTO LANSDOWN ROAD, LEFT INTO SHEFFIELD ROAD, LEFT INTO NEW EISLEBEEN, RIGHT INTO WHITE HART LANE, ACROSS OLIVER TAMBO TO RANK IN SAMORA MARCHEL DROP OFF ONLY AND RETURN ALONG THE SAME ROUTE. E9 KHAYELITSHA - EAST LONDON

FROM TAXI RANK AT THE TREK GARAGE IN KHAYELITSHA, INTO LANSDOWNE ROAD, LEFT INTO MEW WAY, RIGHT ONTO N2, ALONG N2 TO KING WILLIAMS TOWN, ALONG N2 TO THE AMALINDA OFF-RAMP IN EAST LONDON, PROCEED ALONG THE OFF-RAMP TO THE STOP STREET, TURN RIGHT INTO VOORTREKKER ROAD AND PROCEED ALONG VOORTREKKER ROAD WHICH BECOMES AMALINDA MAIN ROAD TO THE FRERE HOSPITAL, TURN RIGHT INTO LENNOX ROAD AND PROCEED TO THE 4 WAY STOP AT THE ORIENTAL PLAZA, PROCEED ALONG MILNER ROAD TO THE STOP STREET, TURN RIGHT INTO ST. JOHN'S ROAD TO THE ROBOT, THEN TURN LEFT INTO NORTH WEST EXPRESS WAY, PROCEED ALONG NORTH WEST EXPRESS WAY WHICH BECOMES BUFFALO STREET, TURN INTO EAST LONDON TAXI CITY RANK AND RETURN. E8 KHAYELITSHA - EAST LONDON

FROM TAXI RANK AT THE TREK GARAGE IN KHAYELITSHA, INTO LANSDOWNE ROAD, LEFT INTO MEW WAY, RIGHT ONTO N2, ALONG N2 TO PORT ELIZABETH, INTO R72, ALONG R72 TO TAXI RANK IN EAST LONDON AND RETURN ALONG THE SAME ROUTE. M39 KHAYELITSHA - EAST LONDON

FROM KHAYELITSHA VIA SOMERSET WEST, SWELLENDAM, RIVERSDALE, GEORGE, KNYSNA, HUMANSDORP, PORT ELIZABETH, GRAHAMSTOWN, PEDDIE, KING WILLIAM'S TOWN TO EAST LONDON AND RETURN SUBJECT TO THE CONDITION THAT NO PERSONS MAY BE PICKED UP ON THE FORWARD JOURNEY AFTER LEAVING KHAYELITSHA AND ON THE RETURN JOURNEY NO PERSONS TO BE PICKED UP AFTER LEAVING EAST LONDON AND NOT SET DOWN BEFORE REACHING KHAYELITSHA. **O64 KHAYELITSHA - EAST LONDON**

FROM KHAYELITSHA, LEFT INTO MEW WAY, RIGHT ONTO N2, PAST SOMERSET WEST, GRABOUW, CALEDON, SWELLENDAM, RIVERSDALE, GEORGE, KNYSNA, HUMANSDORP, PORT ELIZABETH, GRAHAMSTOWN, FORT BEAUFORT, ALICE, KING WILLIAMS TOWN, MDANTSANE TO EAST LONDON AND RETURN THE SAME ROUTE. M41 KHAYELITSHA - EAST LONDON

FROM KHAYELITSHA VIA PAARL, WORCESTER, TOUWSRIVER, LAINGSBURG, LEEU GAMKA, BEAUFORT WEST, ABERDEEN, PEARSTON, SOMERSET EAST, COOKHOUSE, ADELAIDE, FORT BEAUFORT TO MDALA AND FROM TANDALA TO EAST LONDON VIA KING WILLIAM'S TOWN AND RETURN SUBJECT TO THE CONDITION THAT NO PERSONS MAY BE PICKED UP ON THE FORWARD JOURNEY AFTER LEAVING KHAYELITSHA AND ON THE RETURN JOURNEY NO PERSONS MAY BE SET DOWN BEFORE REACHING KHAYELITSHA. 536 KHAYELITSHA - UMTATA

FROM THE TREK GARAGE IN LANSDOWNE ROAD KHAYELITSHA, LEFT INTO MEW WAY, LEFT ONTO N2, LEFT ONTO R300, ONTO N1, ALONG N1 UNTIL BEAUFORT WEST, RIGHT INTO R61, ALONG R61 UNTIL UMTATA, R61 BECOMES MAIN ROAD UMTATA TO TAXI RANK IN MAIN ROAD UMTATA AND RETURN ALONG THE SAME ROUTE. 537 KHAYELITSHA - EAST LONDON

FROM THE TREK GARAGE IN LANSDOWNE ROAD KHAYELITSHA, LEFT INTO MEW WAY, LEFT ONTO N2, LEFT ONTO R300, ONTO N1, ALONG N1 UNTIL BEAUFORT WEST, RIGHT INTO R61, ALONG R61 TOWARDS GRAAFF REINETTE, TURN RIGHT TO PORT ELIZABETH, THROUGH JANSENVILLE, SOMERSET EAST, ADELAIDE, FORT BEAUFORT, MADALA, ALICE, KING WILLIAMS TOWN TO EAST LONDON AND RETURN ALONG THE SAME ROUTE. F55 KHAYELITSHA - KING WILLIAMS TOWN

FROM TAXI RANK AT THE TREK GARAGE IN KHAYELITSHA, INTO LANSDOWNE ROAD, LEFT INTO MEW WAY, RIGHT ONTO N2, ALONG N2 TO KING WILLIAMSTOWN AND RETURN ALONG THE SAME ROUTE.

L79 KHAYELITSHA - LADY FRERE

FROM TAXI RANK AT THE TREK GARAGE IN LANSDOWNE ROAD KHAYELITSHA, LEFT INTO MEW WAY, LEFT ONTO R300, ONTO N1 ALONG N1 TO BEAUFORT WEST INTO DONKIN

STREET, RIGHT INTO VOORTREKKER STREET, INTO R61, ALONG R61 TO ABERDEEN, LEFT ONTO R57 TO GRAAF REINET, THEN ALONG THE R61 TO QUEENSTOWN, STRAIGHT TO LADY FRERE AND RETURN THE SAME ROUTE. L80 KHAYELITSHA - WILLOWVALE

FROM TAXI RANK AT THE TREK GARAGE IN LANSDOWNE ROAD KHAYELITSHA, LEFT INTO MEW WAY, LEFT ONTO R300, ONTO N1 ALONG N1 TO BEAUFORT WEST, INTO DONKIN STREET, RIGHT INTO VOORTREKKER STREET, INTO R61, ALONG R61 TO ABERDEEN, LEFT ONTO R57 TO GRAAFF REINET, THEN ALONG THE R61 TO QUEENSTOWN, COFIMVABA, TSOMO, NGQAMAKHWE, BUTTERWORTH, IDUTYWA STRAIGHT TO WILLOWVALE AND RETURN.

M51 KHAYELITSHA - MATATIELE

FROM TAXI RANK AT THE TREK GARAGE IN LANSDOWNE ROAD KHAYELITSHA, LEFT INTO MEW-WAY, LEFT ONTO R300, ONTO N1 ALONG N1 TO BEAUFORT WEST, INTO DONKIN STREET, RIGHT INTO VOORTREKKER STREET, INTO R61 TO ABERDEEN, LEFT ONTO R57 TO GRAAF REINET, LEFT ONTO N10 TO MIDDELBURG, LEFT ONTO R58 TO STEYNSBURG, MOLTENO, DORDRECHT, ELLIOT, INDWE, MACLEAR, MOUNT FLETCHER STRAIGHT TO MATATIELE AND RETURN THE SAME ROUTE. M44 KHAYELITSHA - MATATIELE

FROM THE TAXI RANK AT THE TREK GARAGE IN LANSDOWNE ROAD KHAYELITSHA, LEFT INTO MEW WAY, LEFT ONTO R300, ONTO N1 ALONG N1 TO BEAUFORT WEST, INTO DONKIN STREET, RIGHT INTO VOORTREKKER STREET, ONTO R61 TO ABERDEEN, LEFT ONTO R57 TO GRAAF REINETT, LEFT ONTO N10 TO MIDDELBURG, LEFT ONTO R58 TO STEYNSBURG, MOLTENO, DORDRECHT, ELLIOT, INDWE, MACLEAR, MOUNT FLETCHER STRAIGHT TO MATATIELE AND RETURN THE SAME ROUTE. E98 KHAYELITSHA - UMTATA

FROM THE TAXI RANK AT THE TREK GARAGE IN LANSDOWNE ROAD KHAYELITSHA, LEFT INTO MEW WAY, LEFT ONTO R300, ONTO N1, ALONG N1 TO BEAUFORT WEST, INTO DONKIN STREET, RIGHT INTO VOORTREKKER STREET, INTO R61, ALONG R61 TO ABERDEEN, LEFT ONTO R57 TO GRAAFF REINET, THEN ALONG THE R61 TO QUEENSTOWN, RIGHT INTO ROBERTSON ROAD, RIGHT INTO CALDERWOOD STREET TO TAXI RANK IN CALDERWOOD STREET QUEENSTOWN, INTO R61 TO TAXI RANK IN UMTATA AND RETURN ALONG THE SAME ROUTE. E99 KHAYELITSHA - MDANTSANE

FROM THE TREK GARAGE IN LANSDOWNE ROAD KHAYELITSHA, LEFT INTO MEW WAY, LEFT ONTO N2, LEFT ONTO R300, ONTO N1, ALONG N1 TO BEAUFORT WEST, RIGHT INTO R61, ALONG R61 TOWARDS GRAAFF REINETTE, TURN RIGHT TO PORT ELIZABETH, THROUGH JANSENVILLE, SOMERSET EAST, ADELAIDE, FORT BEAUFORT, MADALA, ALICE, KING WILLIAMS TOWN TO MDANTSANE AND RETURN ALONG THE SAME ROUTE SUBJECT TO THE CONDITION THAT ON THE FORWARD JOURNEY NO PASSENGERS ARE PICKED -UP AFTER LEAVING KHAYELITSHA AND ON THE RETURN JOURNEY NO PASSENGERS ARE DROPPED-OFF BEFORE REACHING KHAYELITSHA. 060 KHAYELITSHA - MDANTSANE

FROM KHAYELITSHA LEFT INTO MEW WAY, LEFT ONTO R300, RIGHT ONTO N1 ALONG N1 TO BEAUFORT WEST RIGHT ONTO R61 TO ABERDEEN, RIGHT ONTO R63 TO KEISKAMMAHOEK, PROCEED ALONG R352 TO TANDALA, LEFT ONTO N2 TO KING WILLIAMS TOWN, RIGHT INTO WELLINGTON STREET TO TAXI RANK IN KING WILLIAMS TOWN, MDANTSANE AND RETURN THE SAME ROUTE. O61 KHAYELITSHA - MDANTSANE

OUT RELATE LET SEA - MEAN

FROM KHAYELITSHA LEFT INTO MEW WAY, RIGHT ONTO N2, PAST SOMERSET WEST, GRABOUW, CALEDON, SWELLENDAM, RIVERSDALE, GEORGE, KNYSNA, HUMANSDORP, PORT ELIZABETH, GRAHAMSTOWN TO FISH RIVER NEAR PEDDIE AND RAY TO KING WILLIAMS TOWN MDANTSANE AND RETURN THE SAME ROUTE. 062 KHAYELITSHA - UMTATA

FROM KHAYELITSHA, LEFT ONTO R300, ONTO N1 ALONG N1 TO BEAUFORT WEST, RIGHT ONTO R61 TOWARDS GRAAF REINET ,PEARSTON ,THROUGH JANSENVILLE, SOMERSET EAST, ADELAIDE, FORT BEAUFORT, MADALA, ALICE, KING WILLIAMS TOWN, BISHO, KOMGA , BUTTERWORTH, IDUTYWA, UMTATA AND RETURN THE SAME ROUTE. O63 KHAYELITSHA - QUEENSTOWN

FROM KHAYELITSHA, LEFT ONTO R300 ONTO N1, ALONG N1 TO BEAUFORT WEST, RIGHT INTO R61 TOWARDS GRAAF REINET, PEARSTON THROUGH JANSENVILLE, SOMERSET EAST, ADELAIDE, FORT BEAUFORT, TURN LEFT SEYMOUR, SADA, WHITTLESEA, CATHCART, QUEENSTOWN AND RETURN THE SAME ROUTE. C38 KHAYELITSHA - QUEENSTOWN

FROM THE TAXI RANK AT THE TREK GARAGE IN LANSDOWNE ROAD KHAYELITSHA, LEFT INTO MEW WAY, LEFT ONTO R300, ONTO N1, ALONG N1 TO BEAUFORT WEST, INTO DONKIN STREET, RIGHT INTO VOORTREKKER STREET, INTO R61, ALONG R61 TO ABERDEEN, LEFT ONTO R57 TO GRAAFF REINET, THEN ALONG THE R61 TO QUEENSTOWN, RIGHT INTO ROBERTSON ROAD, RIGHT INTO CALDERWOOD STREET TO TAXI RANK IN CALDERWOOD STREET QUEENSTOWN AND RETURN ALONG THE SAME ROUTE. F44 KHAYELITSHA - IDUTYWA

FROM TAXI RANK AT TREK GARAGE IN LANSDOWNE ROAD KHAYELITSHA, LEFT INTO MEW WAY, LEFT ONTO N2, ALONG N2 TO R300, ONTO R300 TO N1, ONTO N1 TO WORCESTER, RIGHT ONTO R60 THROUGH ROBERTSON AND ASHTON, RIGHT TO SWELLENDAM, LEFT ONTO N2, ALONG N2 TO COLCHESTER, RIGHT INTO R72 TO EAST LONDON, LEFT ONTO N2 TO IDUTYWA AND RETURN ALONG THE SAME ROUTE. L80 KHAYELITSHA - WILLOWVALE

FROM TAXI RANK AT THE TREK GARAGE IN LANSDOWNE ROAD KHAYELITSHA, LEFT INTO MEW WAY, LEFT ONTO R300, ONTO N1 ALONG N1 TO BEAUFORT WEST, INTO DONKIN STREET, RIGHT INTO VOORTREKKER STREET, INTO R61, ALONG R61 TO ABERDEEN, LEFT ONTO R57 TO GRAAFF REINET, THEN ALONG THE R61 TO QUEENSTOWN, COFIMVABA, TSOMO, NGQAMAKHWE, BUTTERWORTH, IDUTYWA STRAIGHT TO WILLOWVALE AND

E97 KHAYELITSHA - MDANTSANE

FROM TAXI RANK AT THE TREK GARAGE IN KHAYELITSHA, INTO LANSDOWNE ROAD, LEFT INTO MEW WAY, RIGHT ONTO N2, ALONG N2 TO PORT ELIZABETH, INTO R72, ALONG R72 TO TAXI RANK IN MDANTSANE AND RETURN ALONG THE SAME ROUTE SUBJECT TO THE CONDITION THAT ON THE FORWARD JOURNEY NO PASSENGERS ARE PICKED -UP AFTER LEAVING KHAYELITSHA AND ON THE RETURN JOURNEY NO PASSENGERS ARE DROPPED-OFF BEFORE REACHING KHAYELITSHA. F61 KHAYELITSHA - TELLE BRIDGE

FROM TAXI RANK AT TREK GARAGE IN LANSDOWNE ROAD KHAYELITSHA, LEFT INTO MEW WAY, LEFT ONTO N2, ALONG N2 TO R300, ONTO R300 TO N1, ONTO N1 TO COLESBERG, RIGHT ONTO R58 TO LADY GREY, RIGHT ONTO R393 TO STERKSPRUIT ONTO PALMIET AT TELLE BRIDGE AND RETURN ALONG THE SAME ROUTE. E20 KHAYELITSHA - TSOLO

FROM TAXI RANK AT THE TREK GARAGE KHAYELITSHA, INTO LANSDOWNE ROAD, LEFT INTO MEW WAY, LEFT ONTO N2, ALONG N2, LEFT ONTO R300 TOWARDS N1, ONTO N1, ALONG N1 TO RICHMOND, RIGHT ONTO R398, ALONG R398 TO MIDDELBURG, ONTO R56, ALONG R56 TO INDWE, RIGHT ONTO R396, ALONG R396 TO TAXI RANK AT TSOLO AND RETURN ALONG THE SAME ROUTE. S52 KHAYELITSHA - EAST LONDON

FROM KHAYELITSHA, LEFT INTO LANSDOWNE ROAD, LEFT INTO MEW WAY, LEFT ONTO N2 OFF-RAMP TO THE R300, ONTO THE N1 PROCERED ALONG THE N1 TO BEAYFORT WEST, RIGHT INTO R61 TOWARDS GRAAF REINET, PEARSTON THROUGH JANSENVILLE, SOMERSET EAST, ADELAIDE, ALICE, FORT BEAUFORT, MADALA, KING WILLIAMS TOWN, BISHO,MDANTSANE, EAST LONDON AND RETURN ALONG THE SAME ROUTE. S37 KHAYELITSHA - EAST LONDON

FROM KHAYELITSHA, LEFT INTO LANSDOWNE ROAD, LEFT INTO MEW WAY, LEFT ONTO N2 OFF-RAMP TO THE R300, ONTO THE N1 PROCEED ALONG THE N1 TO BEAUFORT WEST, RIGHT INTO R61 TOWARDS GRAAF REINET, PEARSON THROUGH JANSENVILLE, SOMERSET EAST, ADELAIDE, ALICE, FORT BEAUFORT, MADALA, KING WILLIAMS TOWN, BISHO, MDANTSANE, EAST LONDON AND RETURN ALONG THE SAME ROUTE. S74 KHAYELITSHA - TELLE BRIDGE

FROM KHAYELITSHA, LEFT INTO LANSDOWNE ROAD, LEFT INTO MEW WAY, LEFT ONTO N2 OFF-RAMP TO THE R300, ONTO THE N1 PROCEED ALONG THE N1 TO BEAUFORT WEST, THREE SISTERS, RICHMOND, HANOVER, COLESBURG, VENTERSTAD, BURGERSDORP, ALIWAL NORTH, LADY GREY, RIGHT ONTO R393 TO STERKSPRUIT, PALMIET AT TELLE BRIDGE AND RETURN. W25 KHAYELITSHA - UMTATA

FROM KHAYELITSHA SITE C LONG DISTANCE MINIBUS TAXI RANK, SITUATED OFF SOLOMON TSHUKU AVENUE, LEFT INTO SOLOMON TSHUKU, LEFT INTO JEPHTA K MASEMOLA ROAD, LEFT ONTO MEW WAY, LEFT ONTO N2 OFF-RAMP ONTO THE N2, PROCEED STRAIGHT ALONG THE N2, RIGHT ONTO R300 OFF-RAMP STRAIGHT ONTO THE R300, RIGHT ONTO N1 OFFRAMP, PROCEED STRAIGHT ONTO THE N1 TOWARDS BEAUFORT WEST, ABERDEEN, GRAAFF-REINET, CRADOCK, SADA, QUEENSTOWN, COFIMVABA, TSOMO, BUTTERWORTH, IDUTYWA, CENTANE, WILLOWVALE TO UMTATA AND RETURN ALONG THE SAME ROUTE.

W24 KHAYELITSHA - UMTATA

FROM KHAYELITSHA SITE C LONG DISTANCE MINIBUS TAXI RANK, SITUATED OFF SOLOMON TSHUKU AVENUE, LEFT INTO SOLOMON TSHUKU, LEFT INTO JEPHTA K MOSEMELA ROAD, LEFT ONTO MEW WAY, LEFT ONTO N2 OFF-RAMP ONTO THE N2, PROCEED STRAIGHT ALONG THE N2, RIGHT ONTO R300 OFF-RAMP STRAIGHT ONTO THE R300, RIGHT ONTO N1 OFFRAMP, PROCEED STRAIGHT ONTO THE N1 0FF-RAMP, PROCEED STRAIGHT ONTO THE N1 TOWARDS BEAUFORT WEST, ABERDEEN, GRAAFF-REINET, CRADOCK, SADA, QUEENSTOWN, COFIMVABA, ENGCOBO TO UMTATA AND RETURN ALONG THE SAME ROUTE.

R30 KHAYELITSHA - UMTATA

FROM KHAYELITSHA LEFT INTO LANSDOWNE ROAD, LEFT INTO MEW WAY, LEFT ONTO N2 OFF - RAMP TO THE R300 ONTO N1 TO BEAUFORT WEST RIGHT ONTO R61 TOWARDS GRAAF REINET, PEARSTON THROUGH JANSENSVILLE, SOMERSET EAST, ADELAIDE, ALICE, FORT BEAUFORT, MADALA, KING WILLIAMS TOWN, BISHO, MDANTSANE, EAST LONDON AND RETURN ALONG THE SAME ROUTE. **R28 KHAYELITSHA - TSOLO**

FROM KHAYELITSHA, LEFT INTO LANSDOWNE ROAD, LEFT INTO MEW WAY, LEFT ONTO N2 OFF - RAMP TO THE R300, ONTO N1 TO BEAUFORT WEST INTO DONKIN STREET, RIGHT INTO VOORTREKKER INTO R61 TO ABERDEEN, LEFT ONTO R57 TO GRAAF REINET LEFT ONTO N10 TO MIDDELBURG, LEFT ONTO R58 TO STEYNBURG, MOLTENO, DORDRECHT, ELLIOT, MACLEAR, TSOLO AND RETURN ALONG THE SAME ROUTE. S75 KHAYELITSHA - UMTATA

FROM KHAYELITSHA, LEFT INTO LANSDOWNE ROAD, LEFT INTO MEW WAY, LEFT ONTO N2 OFF-RAMP TO THE R300, ONTO N1 TO BEAUFORT WEST INTO DONKIN STREET, RIGHT INTO VOORTREKKER ROAD INTO R61 ALONG R61 TO ABERDEEN, LEFT ONTO R57 TO GRAAFF REINET THEN ALONG THE R61 TO QUEENSTOWN, COFIMVABA, ENGCOBO STRAIGHT TO UMTATA AND RETURN.

S39 KHAYELITSHA - UMTATA

FROM KHAYELITSHA, LEFT INTO LANSDOWNE ROAD, LEFT INTO MEW WAY, LEFT ONTO N2 OFFRAMP TO THE R300. ONTO N1 TO BEAUFORT WEST INTO DONKIN STREET. RIGHT INTO VOORTREKKER ROAD INTO R61 ALONG R61 TO ABERDEEN, LEFT ONTO R57 TO GRAAF REINET THEN ALONG THE R61 TO QUEENSTOWN, COFIMVABA, ENGCOBO STRAIGHT TO UMTATA AND RETURN.

OP.8423268. (2) DUMSE AND SONS TRANSPORT (PTY) LTD ID NO 201309064907. (3) DISTRICT: HERMANUS. POSTAL ADDRESS: 25 SEEBERG STREET, WESTCLIFF, HERMANUS, 7200. (4) ADDITIONAL AUTHORITY, PERMIT NO. 1883367/0 FROM DUMSE AND SONS TRANSPORT (PTY) LTD (65 X PASSENGERS, DISTRICT: HERMANUS). (5) 1 X 65 PASSENGERS. (6) THE CONVEYANCE OF OTHER. (7) AUTHORITY:

Permit No. 1883367/0 ADDITIONAL AUTHORITY

STAFF SERVICE

THE CONVEYANCE OF EMPLOYEES/STAFF FROM THEIR PLACES OF MASAKHANE, AND BLOMPARK TO THEIR PLACES OF EMPLOYMENT AT I&J IN GANSBAAI AND RETURN ALONG THE SAME ROUTE. TIME TABLE MORNING: 07H30 - 08H00

AFTERNOON: 17H00 - 18H00

OP.8423269. (2) DUMSE AND SONS TRANSPORT (PTY) LTD ID NO 201309064907. (3) DISTRICT: HERMANUS. POSTAL ADDRESS: 25 SEEBERG STREET, WESTCLIFF, HERMANUS, 7200. (4) ADDITIONAL AUTHORITY, PERMIT NO. 1883278/0 FROM DUMSE AND SONS TRANSPORT (PTY) LTD (65 X PASSENGERS, DISTRICT: HERMANUS). (5) 1 X 65 PASSENGERS. (6) THE CONVEYANCE OF OTHER. (7) AUTHORITY:

Permit No. 1883278/0 ADDITIONAL AUTHORITY

CONVEYANCE OF STAFF

STAFF FROM THEIR PLACES OF RESIDENCE SITUATED AT MASAKHAYE, BLOMPARK, DANGER POINT IN GAANSBAAI TO THEIR PLACE OF EMPLOYMENT I&J AQUACULTURE LTD IN WOODSTOCK, CAPE TOWN. TIME TABLE

07H30 - 08H00 17H00 - 18H00

OP.8423274. (2) MAQWAZIMA NV NV ID NO 7712180403084. (3) DISTRICT: WORCESTER. POSTAL ADDRESS: 198 MBUTHO STREET, ZWELITEMBA, WORCESTER, 6850. (4) NEW APPLICATION. (5) 1 X 16 PASSENGERS. (6) THE CONVEYANCE OF OTHER. (7) AUTHORITY: MINIBUS TAXI SERVICE

WORCESTER - VILLIERSDORP

VANAF TAXI STAANPLEK RANK IN GREYSTRAAT REGOP IN DIE RIGTIG VAN VILLIERSDORP TOT IN BUITERKANTSTRAAT BY DIE TAXI STAANPLEK IN VILLIERSDORP EN TERUG OP DIESELFDE ROETE. C39 WORCESTER - QUEENSTOWN

FROM TAXI RANK IN TULBAGH STREET WORCESTER, RIGHT INTO TULBAGH STREET, LEFT INTO BARING STREET, LEFT INTO KERK STREET, LEFT INTO RIEBEECK STREET, RIGHT ONTO N1, ALONG N1 TO BEAUFORT WEST, IN DONKIN STREET, RIGHT INTO VOORTEKKER STREET, INTO R61, ALONG R61 TO ABERDEEN, LEFT ONTO R57 TO GRAAFF REINET, INTO KOLLEGE STREET TO CHURCH STREET GRAAFF REINET, RIGHT TO CALEDON STREET, ALONG R57, THEN ALONG THE R61 TO CRADOCK, INTO MORTIMER STREET CRADOCK, ALONG R32 TO COOKHOUSE, BACK ALONG R32 TO CRADOCK, THEN ALONG R61 TO QUEENSTOWN, RIGHT INTO ROBERTSON ROAD, RIGHT INTO CALDERWOOD STREET TO TAXI RANK IN CALDERWOOD STREET QUEENSTOWN AND RETURN ALONG THE SAME ROUTE F05 WORCESTER - MDANTSANE

FROM TAXI RANK IN TULBAGH STREET WORCESTER, LEFT INTO TULBAGH STREET, RIGHT INTO BARING STREET, LEFT INTO KERK STREET, LEFT INTO RIEBEECK STREET, RIGHT ONTO N1, ALONG N1 TO BEAUFORT WEST, RIGHT INTO R61, ALONG R61 TOWARDS GRAAFF REINETTE, TURN RIGHT TO PPORT ELIZABETH, THROUGH JANSENVILLE, SOMERSET EAST, ADELAIDE, FORT BEAUFORT, MADALA, ALICE, KING WILLIAMS TOWN TO MDANTSANE AND RETURN ALONG THE SAME ROUTE. C40 WORCESTER - COFFEE BAY

FROM TAXI RANK IN TULBAGH STREET WORCESTER, RIGHT INTO TULBAGH STREET, LEFT INTO BARING STREET, LEFT INTO KERK STREET, LEFT INTO RIEBEECK STREET, RIGHT ONTO N1, ALONG N1 TO BEAUFORT WEST, IN DONKIN STREET, RIGHT INTO VOORTEKKER STREET, INTO R61, ALONG R61 TO ABERDEEN, LEFT ONTO R57 TO GRAAFF REINET, INTO KOLLEGE STREET TO CHURCH STREET GRAAFF REINET, RIGHT TO CALEDON STREET, ALONG R57, THEN ALONG THE R61 TO CRADOCK, INTO MORTIMER STREET CRADOCK, ALONG R32 TO COOKHOUSE, BACK ALONG R32 TO CRADOCK, THEN ALONG R61 TO QUEENSTOWN, RIGHT INTO ROBERTSON ROAD, RIGHT INTO CALDERWOOD STREET TO TAXI RANK IN CALDERWOOD STREET QUEENSTOWN, RIGHT INTO CATHCART ROAD, ALONG R61 THROUGH COFIMVABA, ENCOBO, UMTATA TO COFFEE BAY AND RETURN ALONG THE SAME ROUTE.

E82 WORCESTER - UMTATA

FROM TAXI RANK IN TULBAGH STREET WORCESTER, LEFT INTO TULBAGH STREET, RIGHT INTO BARING STREET, LEFT INTO KERK STREET, LEFT INTO RIEBEECK STREET, RIGHT ONTO N1, ALONG N1 TO BEAUFORT WEST, IN DONKIN STREET, RIGHT INTO VOORTEKKER STREET, INTO R61, ALONG R61 TO ABERDEEN, LEFT ONTO R57 TO GRAAFF REINET, INTO KOLLEGE STREET TO CHURCH STREET GRAAFF REINET, RIGHT TO CALEDON STREET, ALONG R57, THEN ALONG THE R61 TO CRADOCK, INTO MORTIMER STREET CRADOCK, ALONG R32 TO COOKHOUSE, BACK ALONG R32 TO CRADOCK, THEN ALONG R61 TO QUEENSTOWN, RIGHT INTO ROBERTSON ROAD, RIGHT INTO CALDERWOOD STREET TO TAXI RANK IN CALDERWOOD STREET QUEENSTOWN, RIGHT INTO CATHCART ROAD, ALONG R61 TO TAXI RANK IN UMTATA AND RETURN ALONG THE SAME ROUTE. WORCESTER NA LADY FRERE

VANAF MUNNIK HOU AREA WORCESTER REGS IN DURBASTRAAT, LINKS IN RIEBEECKSTRAAT, REGS IN HOOGSTRAAT TOT BY IN VERBY DE-DOORS, TOUWSRIVIER, LAINGSBURG, BEAUFORT WEST, MET N1VIA COLESBERG, MIDDLEBURG KAAP, STEYNSBURG, DODREG, INDWE TOT BY LADY FRERE. OPDIESELFDE ROETE WEER TERUG. C41 WORCESTER - CALA

FROM TAXI RANK IN TULBAGH STREET WORCESTER, RIGHT INTO TULBAGH STREET, LEFT INTO BARING STREET, LEFT INTO KERK STREET, LEFT INTO RIEBEECK STREET, RIGHT ONTO N1, ALONG N1 TO BEAUFORT WEST, IN DONKIN STREET, RIGHT INTO VOORTEKKER STREET, INTO R61, ALONG R61 TO GRAAFF REINETT, ALONG R63 TO DIMBAZA, ONTO N2 TO KING WILLIAM'S TOWN, ALONG R30 TO QUEENSTOWN, ALONG R393 TO CALA AND RETURN ALONG THE SAME ROUTE.

C42 WORCESTER - MOUNT FLETCHER

FROM TAXI RANK IN TULBAGH STREET WORCESTER, RIGHT INTO TULBAGH STREET, LEFT INTO BARING STREET, LEFT INTO KERK STREET, LEFT INTO RIEBEECK STREET, RIGHT ONTO N1, ALONG N1 TO HANOVER, RIGHT INTO R32 TO MIDDLEBURG, ALONG THE R56 TO MACLEAR, RIGHT ON R396 TO TSOLO, LEFT ONTO N2 TO HARDING, RETURN ONTO N2 TO KOKSTAD, ONTO R56 TO MOUNT FLETCHER AND RETURN ALONG THE SAME ROUTE. C43 WORCESTER - IDUTYWA

FROM TAXI RANK IN TULBAGH STREET WORCESTER, RIGHT INTO TULBAGH STREET, LEFT INTO BARING STREET, OVER KERK STREET, LEFT INTO HIGH STREET, RIGHT ONTO R60 THROUGH ROBERTSON AND ASHTON, RIGHT TO SWELLENDAM, LEFT ONTO N2, ALONG N2 TO COLCHESTER, RIGHT INTO R72 TO EAST LONDON, LEFT ONTO N2 TO IDUTYWA AND RETURN ALONG THE SAME ROUTE. C44 WORCESTER - DORDRECHT

FROM TAXI RANK IN TULBAGH STREET WORCESTER, RIGHT INTO TULBAGH STREET, LEFT INTO BARING STREET, LEFT INTO KERK STREET, LEFT INTO RIEBEECK STREET, RIGHT ONTO N1, ALONG N1 TO BEAUFORT WEST, IN DONKIN STREET, RIGHT INTO VOORTEKKER STREET, INTO R61, ALONG R61 TO ABERDEEN, LEFT ONTO R57 TO GRAAFF REINET, INTO KOLLEGE STREET TO CHURCH STREET GRAAFF REINET, RIGHT TO CALEDON STREET, ALONG R57, THEN ALONG THE R61 TO CRADOCK, INTO MORTIMER STREET CRADOCK, ALONG R32 TO COOKHOUSE, LEFT ONTO R61 THROUGH TARKASTAD, LEFT INTO CATHCART ROAD, LEFT TO DORDRECHT TO TAXI RANK AT DORDRECHT AND RETURN ALONG THE SAME ROUTE.

C45 WORCESTER - INDWE

FROM TAXI RANK IN TULBAGH STREET WORCESTER, RIGHT INTO TULBAGH STREET, LEFT INTO BARING STREET, LEFT INTO KERK STREET, LEFT INTO RIEBEECK STREET, RIGHT ONTO N1, ALONG N1 TO HANOVER, RIGHT INTO R32 TO MIDDELBURG, INTO R56 TO LADY FRERE, INTO R396 TO TAXI RANK IN INDWE AND RETURN ALONG THE SAME ROUTE.

C46 WORCESTER - KING WILLIAMSTOWN

FROM TAXI RANK IN TULBAGH STREET WORCESTER, RIGHT INTO TULBAGH STREET, LEFT INTO BARING STREET, OVER KERK STREET, LEFT INTO HIGH STREET, RIGHT ONTO R60 THROUGH ROBERTSON AND ASHTON, RIGHT TO SWELLENDAM, LEFT ONTO N2, ALONG N2 TO TAXI RANK IN KING WILLIAMSTOWN AND RETURN ALONG THE SAME ROUTE C47 WORCESTER - BUTTERWORTH

FROM TAXI RANK IN TULBAGH STREET WORCESTER, RIGHT INTO TULBAGH STREET, LEFT INTO BARING STREET, LEFT INTO KERK STREET, LEFT INTO RIEBEECK STREET, RIGHT ONTO N1, ALONG N1 TO BEAUFORT WEST, IN DONKIN STREET, RIGHT INTO VOORTEKKER STREET, INTO R61, ALONG R61 TO ABERDEEN, LEFT ONTO R57 TO GRAAFF-REINET, ALONG R57 TO TAXI RANK IN WELLOW VALLEY STREET BUTTERWORTH AND RETURN ALONG THE SAME ROUTE.

C48 WORCESTER - STERKSPRUIT

FROM TAXI RANK IN TULBAGH STREET WORCESTER, RIGHT INTO TULBAGH STREET, LEFT INTO BARING STREET, LEFT INTO KERK STREET, LEFT INTO RIEBEECK STREET, RIGHT ONTO N1, ALONG N1 TO COLESBERG, RIGHT ONTO R58, ALONG R58 TO LADY GREY, INTO R605 TO TAXI RANK IN STERKSPRUIT AND RETURN ALONG THE SAME ROUTE.

OP.8423287. (2) MTWECU FLORENCE ZOLISWA FZ ID NO 5704090803083. (3) DISTRICT: WYNBERG. POSTAL ADDRESS: L312, SITE B, KHAYELITSHA, 7784. (4) ADDITIONAL AUTHORITY, PERMIT NO. 1874680/1 FROM MTWECU FLORENCE ZOLISWA FZ (15 X PASSENGERS, DISTRICT: WYNBERG). (5) 1 X 15 PASSENGERS. (6) THE CONVEYANCE OF OTHER. (7) AUTHORITY: Permit No. 1874680/1

ADDITIONAL AUTHORITY

SCHOLAR SERVICE

THE CONVEYANCE OF LEARNERS FROM THEIR PLACE OF RESIDENCES SITUATED IN KHAYELITSHA, SITE B TO THEIR RESPECTIVE SCHOOLS NAMELY CARAVELLE PRIMARY SCHOOL AND RETURN ALONG THE SAME ROUTE. TIME TABLE

MORNINGS: 06H00-08H00 AFTERNOONS: 12H00-16H00

OP.8423290. (2) MRIBA FIKILE WILTON F ID NO 4801155695080. (3) DISTRICT: WYNBERG. POSTAL ADDRESS: J184 SHAWBANE STREET, KHAYELITSHA, 7784. (4) NEW APPLICATION. (5) 1 X 16 PASSENGERS. (6) THE CONVEYANCE OF OTHER. (7) AUTHORITY: MINIBUS TAXI SERVICE

7 KHAYELITSHA - WYNBERG

FROM SITE C KHAYELITSHA VIA LANSDOWNE ROAD, INTO WETTON ROAD, LEFT INTO MORON ROAD TO TAXI RANK AT WYNBERG RAILWAY STATION AND RETURN AS FOLLOWS: INTO CHURCH STREET, RIGHT INTO EGHAM ROAD, RIGHT INTO WETTON ROAD, INTO LANSDOWNE ROAD TO SITE C KHAYELITSHA. 131 KHAYELITSHA - CLAREMONT

FROM TAXI RANK AT KHAYELITSHA, LEFT INTO LANSDOWNE ROAD, ALONG LANSDOWNE ROAD, RIGHT INTO JAN SMUTS DRIVE, LEFT INTO TURFHALL ROAD, RIGHT INTO PRINCE ARTHUR ROAD, LEFT INTO LANSDOWNE ROAD WHICH BECOMES STANHOPE ROAD, RIGHT INTO STATION ROAD TO TAXI RANK AT CLAREMONT RAILWAY STATION AND RETURN ALONG THE SAME ROUTE. J06 KHAYELITSHA - FISH HOEK

FROM SITE C TAXI RANK, TURN LEFT INTO LANSDOWNE ROAD, RIGHT INTO STEVE BIKO ROAD, LEFT TO SWARTKLIP ROAD, RIGHT TO BADEN POWELL DRIVE AROUND TRAFFIC CIRCLE AT PRINCE GEORGE DRIVE, INTO ROYAL ROAD, INTO BEACH ROAD INTO ATLANTIC ROAD MUIZENBERG, LEFT INTO MAIN ROAD TO FISH HOEK MAIN ROAD, LEFT INTO SURRAY, INTO BEACH ROAD, LEFT INTO TAXI RANK AT FISH HOEK STATION AND RETURN FROM TAXI RANK FISH HOEK STATION, RIGHT INTO STATION ROAD AND RIGHT INTO MAIN ROAD TO KHAYELITSHA TRANS VERSING THE SAME ROUTE ON THE RETURN JOURNEY SUBJECT TO THE FOLLOWING CONDITION: NO PICKING UP OF PASSENGERS AFTER LEAVING THE TAXI RANK ON THE FORWARD AND RETURN JOURNEY AND NO RANKING.

E79 KUWAIT - HARARE

FROM TAXI RANK IN SITE C KUWAIT, LEFT INTO SOLOMON TSHUKU STREET, LEFT INTO MAPHONGWANA AVENUE, RIGHT INTO LANSDOWNE ROAD, INTO LUZUKO AND DRIFTSAND, INTO OLD FAURE ROAD, BACK INTO LANSDOWNE ROAD, RIGHT INTO MEW WAY, LEFT INTO PAMA ROAD, RIGHT INTO KUSANA ROAD, RIGHT INTO MAKABENI ROAD, LEFT INTO SPINE ROAD, LEFT INTO NTLAZANE ROAD, RIGHT INTO STEVE BIKO ROAD, LEFT INTO BUKWAYO ROAD, RIGHT INTO NCUMO ROAD, RIGHT INTO FUNZA STREET, INTO KUYASA, INTO WALTER SISULU ROAD, INTO MAKAYA OSCAR MPETHA, INTO TAMBO ROAD, INTO BATANDWA NDONDO ROAD TO HARARE AND RETURN ALONG THE SAME ROUTE. E80 KUWAIT - MAKAZA

FROM TAXI RANK IN SITE C KUWAIT, LEFT INTO SOLOMON TSHUKU STREET, LEFT INTO

MAPHONGWANA AVENUE, RIGHT INTO LANSDOWNE ROAD, INTO LUZUKO AND DRIFTSAND, INTO OLD FAURE ROAD, BACK INTO LANSDOWNE ROAD, RIGHT INTO MEW WAY, LEFT INTO PAMA ROAD, RIGHT INTO KUSANA ROAD, RIGHT INTO MAKABENI ROAD, LEFT INTO SPINE ROAD, INTO LWANDLE DRIVE, INTO ALBERTINA SISULU, INTO MONGEZI ROAD, INTO LAWULO, RIGHT INTO LANSDOWNE ROAD, INTO TUTU AVENUE, RIGHT INTO LINDELA ROAD TO MAKAZA AND RETURN ALONG THE SAME ROUTE. E81 KUWAIT - MACASSAR

FROM TAXI RANK IN SITE C KUWAIT, RIGHT INTO SOLOMON TSHUKU STREET, LEFT INTO LANSDOWNE ROAD, RIGHT INTO MEW WAY, LEFT INTO PAMA ROAD, LEFT INTO BONGA DRIVE (M45), INTO SULANI DRIVE, INTO NYATHI AVENUE, INTO LANSDOWNE ROAD, RIGHT INTO FUKUTHA ROAD, INTO CEKECHA ROAD TO MACASSAR AND RETURN ALONG THE SAME ROUTE. E98 KHAYELITSHA - UMTATA

FROM THE TAXI RANK AT THE TREK GARAGE IN LANSDOWNE ROAD KHAYELITSHA, LEFT INTO MEW WAY, LEFT ONTO R300, ONTO N1, ALONG N1 TO BEAUFORT WEST, INTO DONKIN STREET, RIGHT INTO VOORTREKKER STREET, INTO R61, ALONG R61 TO ABERDEEN, LEFT ONTO R57 TO GRAAFF REINET, THEN ALONG THE R61 TO QUEENSTOWN, RIGHT INTO ROBERTSON ROAD, RIGHT INTO CALDERWOOD STREET TO TAXI RANK IN CALDERWOOD STREET QUEENSTOWN, INTO R61 TO TAXI RANK IN UMTATA AND RETURN ALONG THE SAME ROUTE.

O60 KHAYELITSHA - MDANTSANE

FROM KHAYELITSHA LEFT INTO MEW WAY, LEFT ONTO R300, RIGHT ONTO N1 ALONG N1 TO BEAUFORT WEST RIGHT ONTO R61 TO ABERDEEN, RIGHT ONTO R63 TO KEISKAMMAHOEK, PROCEED ALONG R352 TO TANDALA, LEFT ONTO N2 TO KING WILLIAMS TOWN, RIGHT INTO WELLINGTON STREET TO TAXI RANK IN KING WILLIAMS TOWN, MDANTSANE AND RETURN THE SAME ROUTE. E97 KHAYELITSHA - MDANTSANE

FROM TAXI RANK AT THE TREK GARAGE IN KHAYELITSHA, INTO LANSDOWNE ROAD, LEFT INTO MEW WAY, RIGHT ONTO N2, ALONG N2 TO PORT ELIZABETH, INTO R72, ALONG R72 TO TAXI RANK IN MDANTSANE AND RETURN ALONG THE SAME ROUTE SUBJECT TO THE CONDITION THAT ON THE FORWARD JOURNEY NO PASSENGERS ARE PICKED -UP AFTER LEAVING KHAYELITSHA AND ON THE RETURN JOURNEY NO PASSENGERS ARE DROPPED-OFF BEFORE REACHING KHAYELITSHA. E99 KHAYELITSHA - MDANTSANE

FROM THE TREK GARAGE IN LANSDOWNE ROAD KHAYELITSHA, LEFT INTO MEW WAY, LEFT ONTO N2, LEFT ONTO R300, ONTO N1, ALONG N1 TO BEAUFORT WEST, RIGHT INTO R61, ALONG R61 TOWARDS GRAAFF REINETTE, TURN RIGHT TO PORT ELIZABETH, THROUGH JANSENVILLE, SOMERSET EAST, ADELAIDE, FORT BEAUFORT, MADALA, ALICE, KING WILLIAMS TOWN TO MDANTSANE AND RETURN ALONG THE SAME ROUTE SUBJECT TO THE CONDITION THAT ON THE FORWARD JOURNEY NO PASSENGERS ARE PICKED -UP AFTER LEAVING KHAYELITSHA AND ON THE RETURN JOURNEY NO PASSENGERS ARE DROPPED-OFF BEFORE REACHING KHAYELITSHA. M51 KHAYELITSHA - MATATIELE

FROM TAXI RANK AT THE TREK GARAGE IN LANSDOWNE ROAD KHAYELITSHA, LEFT INTO MEW-WAY, LEFT ONTO R300, ONTO N1 ALONG N1 TO BEAUFORT WEST, INTO DONKIN STREET, RIGHT INTO VOORTREKKER STREET, INTO R61 TO ABERDEEN, LEFT ONTO R57 TO GRAAFF REINET, LEFT ONTO N10 TO MIDDELBURG, LEFT ONTO R58 TO STEYNSBURG, MOLTENO, DORDRECHT, ELLIOT, INDWE, MACLAER, MOUNT FLETCHER STRAIGHT TO MATATIELE AND RETURN THE SAME ROUTE. E20 KHAYELITSHA - TSOLO

FROM TAXI RANK AT THE TREK GARAGE KHAYELITSHA, INTO LANSDOWNE ROAD, LEFT INTO MEW WAY, LEFT ONTO N2, ALONG N2, LEFT ONTO R300 TOWARDS N1, ONTO N1, ALONG N1 TO RICHMOND, RIGHT ONTO R398, ALONG R398 TO MIDDELBURG, ONTO R56, ALONG R56 TO INDWE, RIGHT ONTO R396, ALONG R396 TO TAXI RANK AT TSOLO AND RETURN ALONG THE SAME ROUTE F61 KHAYELITSHA - TELLE BRIDGE

FROM TAXI RANK AT TREK GARAGE IN LANSDOWNE ROAD KHAYELITSHA. LEFT INTO MEW WAY, LEFT ONTO N2, ALONG N2 TO R300, ONTO R300 TO N1, ONTO N1 TO COLESBERG, RIGHT ONTO R58 TO LADY GREY, RIGHT ONTO R393 TO STERKSPRUIT ONTO PALMIET AT

TELLE BRIDGE AND RETURN ALONG THE SAME ROUTE. L80 KHAYELITSHA - WILLOWVALE

FROM TAXI RANK AT THE TREK GARAGE IN LANSDOWNE ROAD KHAYELITSHA, LEFT INTO MEW WAY, LEFT ONTO R300, ONTO N1 ALONG N1 TO BEAUFORT WEST, INTO DONKIN STREET, RIGHT INTO VOORTREKKER STREET, INTO R61, ALONG R61 TO ABERDEEN, LEFT ONTO R57 TO GRAAFF REINET, THEN ALONG THE R61 TO QUEENSTOWN, COFIMVABA, TSOMO, NGQAMAKHWE, BUTTERWORTH, IDUTYWA STRAIGHT TO WILLOWVALE AND RETURN.

C38 KHAYELITSHA - QUEENSTOWN

FROM THE TAXI RANK AT THE TREK GARAGE IN LANSDOWNE ROAD KHAYELITSHA, LEFT INTO MEW WAY, LEFT ONTO R300, ONTO N1, ALONG N1 TO BEAUFORT WEST, INTO DONKIN STREET, RIGHT INTO VOORTREKKER STREET, INTO R61, ALONG R61 TO ABERDEEN, LEFT ONTO R57 TO GRAAFF REINET, THEN ALONG THE R61 TO QUEENSTOWN, RIGHT INTO ROBERTSON ROAD, RIGHT INTO CALDERWOOD STREET TO TAXI RANK IN CALDERWOOD STREET QUEENSTOWN AND RETURN ALONG THE SAME ROUTE. F55 KHAYELITSHA - KING WILLIAMS TOWN

FROM TAXI RANK AT THE TREK GARAGE IN KHAYELITSHA, INTO LANSDOWNE ROAD, LEFT INTO MEW WAY, RIGHT ONTO N2, ALONG N2 TO KING WILLIAMSTOWN AND RETURN ALONG THE SAME ROUTE.

L79 KHAYELITSHA - LADY FRERE

FROM TAXI RANK AT THE TREK GARAGE IN LANSDOWNE ROAD KHAYELITSHA, LEFT INTO MEW WAY, LEFT ONTO R300, ONTO N1 ALONG N1 TO BEAUFORT WEST INTO DONKIN STREET, RIGHT INTO VOORTREKKER STREET, INTO R61, ALONG R61 TO ABERDEEN, LEFT ONTO R57 TO GRAAF REINET, THEN ALONG THE R61 TO QUEENSTOWN, STRAIGHT TO LADY FRERE AND RETURN THE SAME ROUTE. E9 KHAYELITSHA - EAST LONDON

FROM TAXI RANK AT THE TREK GARAGE IN KHAYELITSHA, INTO LANSDOWNE ROAD, LEFT INTO MEW WAY, RIGHT ONTO N2, ALONG N2 TO KING WILLIAMS TOWN, ALONG N2 TO THE AMALINDA OFF-RAMP IN EAST LONDON, PROCEED ALONG THE OFF-RAMP TO THE STOP STREET, TURN RIGHT INTO VOORTREKKER ROAD AND PROCEED ALONG VOORTREKKER ROAD WHICH BECOMES AMALINDA MAIN ROAD TO THE FRERE HOSPITAL, TURN RIGHT INTO LENNOX ROAD AND PROCEED TO THE 4 WAY STOP AT THE ORIENTAL PLAZA, PROCEED ALONG MILNER ROAD TO THE STOP STREET, TURN RIGHT INTO ST. JOHN'S ROAD TO THE ROBOT, THEN TURN LEFT INTO NORTH WEST EXPRESS WAY, PROCEED ALONG NORTH WEST EXPRESS WAY WHICH BECOMES BUFFALO STREET, TURN INTO EAST LONDON TAXI CITY RANK AND RETURN. 537 KHAYELITSHA - EAST LONDON

337 KHATELITSHA-LAST LONE

FROM THE TREK GARAGE IN LANSDOWNE ROAD KHAYELITSHA, LEFT INTO MEW WAY, LEFT ONTO N2, LEFT ONTO R300, ONTO N1, ALONG N1 UNTIL BEAUFORT WEST, RIGHT INTO R61, ALONG R61 TOWARDS GRAAFF REINETTE, TURN RIGHT TO PORT ELIZABETH, THROUGH JANSENVILLE, SOMERSET EAST, ADELAIDE, FORT BEAUFORT, MADALA, ALICE, KING WILLIAMS TOWN TO EAST LONDON AND RETURN ALONG THE SAME ROUTE.

OP.8423292. (2) 4 SHORE BUSINESS VENTURES ID NO 200508064823. (3) DISTRICT: PAARL. POSTAL ADDRESS: MAGGENIS 30, KLEIN DRAKENSTEIN, PAARL, 7646. (4) ADDITIONAL AUTHORITY, PERMIT NO. 1899498/0 FROM 4 SHORE BUSINESS VENTURES (22 X PASSENGERS, DISTRICT: PAARL). (5) 1 X 22 PASSENGERS. (6) THE CONVEYANCE OF OWN EMPLOYEES. (7) AUTHORITY:

Permit No. 1899498/0 ADDITIONAL AUTHORITY

STAFF SERVICE

THE CONVEYANCE OF EMPLOYEES/STAFF FROM THEIR PLACES OF RESIDENCE SITUATED IN WELLINGTON, MBEKWENI, VAN WYKS VLEI, NEWTON, GROENHEUWEL, PAARL EAST AND GROENDAL TO THEIR PLACES OF EMPLOYMENT AT PAARL EMERGENCY CENTRE, FAIRVIEW WINES ESTATE AND VAL DE VIE IN PAARL AND RETURN ALONG THE SAME ROUTE. TIMETABLE

MORNING: 06H00-08H00 AFTERNOON: 12H00-16H00 EVENING: 18H00-22H00

CHARTER SERVICE

FROM HOLDER'S PLACE OF BUSINESS SITUATED AT 30 MAGENNUS STREET PAARL TO POINTS WITHIN THE REPUBLIC OF SOUTH AFRICA AND RETURN ALONG THE SAME ROUTE.

OP.8423293. (2) 4 SHORE BUSINESS VENTURES ID NO 200508064823. (3) DISTRICT: PAARL. POSTAL ADDRESS: MAGGENIS 30, KLEIN DRAKENSTEIN, PAARL, 7646. (4) ADDITIONAL AUTHORITY, PERMIT NO. 1889616/1 FROM 4 SHORE BUSINESS VENTURES (13 X PASSENGERS, DISTRICT: PAARL). (5) 1 X 13 PASSENGERS. (6) THE CONVEYANCE OF OTHER. (7) AUTHORITY: Permit No. 1889616/1

ADDITIONAL AUTHORITY

STAFF SERVICE

THE CONVEYANCE OF EMPLOYEES/STAFF FROM THEIR PLACES OF RESIDENCE SITUATED IN WELLINGTON, MBEKWENI, VAN WYKS VLEI, NEWTON, GROENHEUWEL, PAARL EAST AND GROENDAL TO THEIR PLACES OF EMPLOYMENT AT PAARL EMERGENCY CENTRE, FAIRVIEW WINES ESTATE AND VAL DE VIE IN PAARL AND RETURN ALONG THE SAME ROUTE. TIMETABLE

MORNING: 06H00-08H00 AFTERNOON: 12H00-16H00 EVENING: 18H00-22H00 CHARTER SERVICE

FROM HOLDER'S PLACE OF BUSINESS SITUATED AT 30 MAGENNUS STREET PAARL TO POINTS WITHIN THE REPUBLIC OF SOUTH AFRICA AND RETURN ALONG THE SAME ROUTE.

OP.8423294. (2) 4 SHORE BUSINESS VENTURES ID NO 200508064823. (3) DISTRICT: PAARL. POSTAL ADDRESS: MAGGENIS 30, KLEIN DRAKENSTEIN, PAARL, 7646. (4) ADDITIONAL AUTHORITY, PERMIT NO. 1899495/0 FROM 4 SHORE BUSINESS VENTURES (13 X PASSENGERS, DISTRICT: PAARL). (5) 1 X 13 PASSENGERS. (6) THE CONVEYANCE OF OTHER. (7) AUTHORITY:

Permit No. 1899495/0 ADDITIONAL AUTHORITY

STAFF SERVICE

CONVEYANCE OF STAFF FROM THEIR RESIDENCES SITUATED AT WELLINGTON, MBEKWENI, VAN WYKSVLEI, GROENHEMEL, PAARL, FRANSCHOEK, TO THEIR PLACE OF EMPLOYMENT VAL DE VIE, PEARL VALLEY AND RETURN. STAFF SERVICE

CONVEYANCE OF STAFF FROM THEIR RESIDENCES SITUATED AT WELLINGTON, MBEKWENI, VAN WYKSVLEI, GROENHEMEL, PAARL, MBEKWENI, FRANSCHOEK, PEARL VALLEY TO THEIR PLACE OF EMPLOYMENT FAIRVIEW ESTATE, SUIDER PAARL AND RETURN. TIME TABLE

06H00 - 18H00 18H00 - 23H00

OP.8423302. (2) MGWELE NKOSINATHI N ID NO 8203215556087. (3) DISTRICT: BELLVILLE. POSTAL ADDRESS: 26899 KHUMALO STREET, WALLACEDENE, KRAAIFONTEIN, 7570. (4) NEW APPLICATION. (5) 1 X 16 PASSENGERS. (6) THE CONVEYANCE OF OTHER. (7) AUTHORITY: CHARTER SERVICE

FROM HOLDER'S PLACE OF BUSINESS SITUATED IN WALLACEDENE, KRAAIFONTEIN TO POINTS WITHIN THE REPUBLIC OF SOUTH AFRICA AND RETURN ALONG THE SAME ROUTE.

OP.8423304. (2) MHLAHLO SAZI SIBULELE SS ID NO 8211015981082. (3) DISTRICT: WYNBERG. POSTAL ADDRESS: 448 DYWILI STREET, NEW CROSS ROADS, NYANGA, 7750. (4) NEW APPLICATION. (5) 1 X 22 PASSENGERS. (6) THE CONVEYANCE OF OTHER. (7) AUTHORITY: CHARTER SERVICE

FROM HOLDERS PLACE OF BUSINESS SITUATED AT 448 DYWILI, NEW CROSS ROAD, NYANGA TO POINTS WITHIN THE RSA AND RETURN. SCHOLAR SERVICE

FROM THEIR PLACES OF RESIDENCE SITUATED IN DELFT, NEW CROSS ROADS, NYANGA, GUGULETHU TO THEIR RESPECTIVE SCHOOL SINETHEMBA HIGH SCHOOL AND RETURN. TIME TABLE

MORNING 06H00 - 08H00 AFTERNOON 12H00 - 15H00

OP.8423313. (2) FERGUS DEUKE PETERS FD ID NO 8105125147081. (3) DISTRIK: MALMESBURY. POSADRES: CHURCH STREET 18, ABBOTSDALE, ABBOTSDALE, 7301. (4) NUWE AANSOEK. (5) 1 X 7 PASSASIERS. (6) DIE VERVOER VAN ANDER. (7) MAGTIGING: STAFF SERVICE

CONVEYANCE OF STAFF OR EMPLOYEES FROM THEIR PLACE OF RESIDENCE SITUATED IN ABBOTSDALE TO THE PLACE OF EMPLOYMENT NAMELY, PICK A PAY CLOTHING AND SUPER SPAR MALMESBURY, AND RETURN ALONG THE SAME ROUTE. TIMETABLE:

MORNING: 06:00 - 09:00 AFTERNOON: 14:00 - 23:00 SCHOLAR SERVICE

FROM THEIR PLACE OF RESIDENCE IN ABBOTSDALE TO THEIR SCHOOLS NAMELY,ST MICHAELS PRIMARY SCHOOL. TIMETABLE:

MORNING: 07:00 - 08:00 AFTERNOON: 12:00 _- 15:00 CHARTER SERVICE

FROM PLACE OF BUSINESS SITUATED AT CHURCH STREET 18,ABBOTSDALE,7307 TO POINTS WITHIN THE R.S.A AND RETURN.

OP.8423314. (2) MTWEBANA SIMPHIWE OSWELL SO SO ID NO 7010145716082. (3) DISTRICT: PAARL. POSTAL ADDRESS: 2513 MACEBO STREET, PHOLA PARK, PAARL, 7620. (4) ADDITIONAL AUTHORITY, PERMIT NO. 1886160/0 FROM MTWEBANA SIMPHIWE OSWELL SO SO (15 X PASSENGERS, DISTRICT: PAARL). (5) 1 X 15 PASSENGERS. (6) THE CONVEYANCE OF OTHER. (7) AUTHORITY: Permit No. 1886160/0

ADDITIONAL AUTHORITY

STAFF SERVICE

THE CONVEYANCE OF EMPLOYEES/STAFF FROM THEIR PLACES OF RESIDENCE SITUATED IN MBEKWENI, NEW REST, WELLINGTON, DAL JOSAFAT, GROENHEUWEL CHICAGO, AMSTELHOF AND PAARL TO THEIR PLACES OF EMPLOYMENT AT WINELANDS ESTATE PAARL, CORDISPOT CC T/A APALACHEE SPUR AND WELLINGTON AND RETURN ALONG THE SAME ROUTE.

TIME TABLE

WINELANDS ESTATE

MORNING: 06H30 - 09H30 AFTERNOON: 16H00 - 18H00 SPUR

 MORNING:
 08H00 - 10H00

 AFTERNOON:
 16H00 - 18H00

 EVENNING:
 22H00 - 00H00

 SCHOLAR SERVICE

THE CONVEYANCE OF LEARNERS FROM THEIR PLACE OF RESIDENCES SITUATED AT MBEKWENI, DALJOSAFAT, WELLINGTON, PAARL TO THEIR RESPECTIVE SCHOOLS NAMELY NOORDER-PAARL HIGH SCHOOL AND RETURN ALONG THE SAME ROUTE. TIME TABLE

MORNINGS: 06H00 - 08H00 AFTERNOONS: 15H00 - 16H30

No. 42300 361

OP.8423315. (2) MTWEBANA SIMPHIWE OSWELL SO SO ID NO 7010145716082. (3) DISTRICT: PAARL. POSTAL ADDRESS: 2513 MACEBO STREET, PHOLA PARK, PAARL, 7620. (4) ADDITIONAL AUTHORITY, PERMIT NO. 1905772/1 FROM MTWEBANA SIMPHIWE OSWELL SO SO (15 X PASSENGERS, DISTRICT: PAARL). (5) 1 X 15 PASSENGERS. (6) THE CONVEYANCE OF TAXI PASSENGERS. (7) AUTHORITY: Permit No. 1905772/1 ADDITIONAL AUTHORITY STAFF SERVICE THE CONVEYANCE OF EMPLOYEES/STAFF FROM THEIR PLACES OF RESIDENCE SITUATED IN MBEKWENI, NEWREST, WELLINGTON, DAL JASAFAT, GROENHEUWEL, CHICAGO, AMSTELHOF AND PAARL TO THEIR PLACES OF EMPLOYMENT AT APALACHEE SPUR IN WELLINGTON AND WINELANDS ESTATE IN PAARL AND RETURN ALONG THE SAME ROUTE. TIMETABLE WINELANDS ESTATE:- MORNINGS: 06H30-09H30 AFTERNOONS; 16H00-18H00 APALACHEE SPUR:- MORNINGS; 08H00-10H00 AFTERNOONS: 16H00-18H00 EVENINGS; 22H00-24H00 SCHOLAR SERVICE THE CONVEYANCE OF LEARNERS FROM THEIR PLACE OF RESIDENCES SITUATED IN MBEKWENI, DAL JASAFAT, WELLINGTON AND PAARL TO THEIR RESPECTIVE SCHOOLS NAMELY NOORDER-PAARL HIGH SCHOOL, CHARLESTON HILL PRIMARY SCHOOLS IN PAARL AND RETURN ALONG THE SAME ROUTE. TIME TABLE MORNINGS: 06H00-08H00 AFTERNOONS: 12H00-16H30 CHARTER SERVICE FROM HOLDER'S PLACE OF BUSINESS SITUATED AT POLAR PARK 2513, MACEBO STREET MBEKWENI TO POINTS WITHIN THE REPUBLIC OF SOUTH AFRICA AND RETURN ALONG THE SAME ROUTE. OP.8423318. (2) SIKOTI AYANDA SYDWELL AS ID NO 8005036149087. (3) DISTRICT: KUILSRIVIER. POSTAL ADDRESS: 54 KUNENE STREET, DELFT, EERSTE RIVER, 7100. (4) NEW APPLICATION. (5) 1 X 15 PASSENGERS. (6) THE CONVEYANCE OF OTHER. (7) AUTHORITY: CHARTER SERVICE FROM HOLDER'S PLACE OF BUSINESS SITUATED AT 54 KUNENE STREET, LEIDEN TO POINTS WITHIN THE REPUBLIC OF SOUTH AFRICA AND RETURN ALONG THE SAME ROUTE. OP.8423321. (2) RUMANO DOUGLAS MORGAN DM ID NO EN873482. (3) DISTRICT: BELLVILLE. POSTAL ADDRESS: 48 MANHATTAN STREET, BOQUINAR INDUSTRIAL AREA, CAPE TOWN, 8001. (4) NEW APPLICATION. (5) 1 X 4 PASSENGERS. (6) THE CONVEYANCE OF OTHER. (7) AUTHORITY: METERED TAXI SERVICE FROM THE HOLDER'S PLACE OF BUSINESS SITUATED AT 48 MANHATTON STREET, TO PLACES WITHIN A RADIUS OF 35 KILOMETRES AND RETURN ALONG THE SAME ROUTE. TARIFFS START (FLAG FALL): R15.00 RATE - PER KILOMETRE: R13.00 WAITING RATE - PER HOUR: R60.00 OP.8423322. (2) RUMANO DOUGLAS MORGAN DM ID NO EN873482. (3) DISTRICT: CAPE TOWN. POSTAL ADDRESS: 48 MANHATTAN STREET, BOQUINAR INDUSTRIAL AREA, CAPE TOWN, 8001. (4) NEW APPLICATION. (5) 1 X 4 PASSENGERS. (6) THE CONVEYANCE OF OTHER. (7) AUTHORITY: THE PROVISION OF METERED TAXI SERVICES USING A PROPRIETARY SOFTWARE APPLICATION THAT ENABLES ELECTRONIC HAILING (E-HAILING): FROM HOLDER'S PLACE OF BUSINESS SITUATED AT NO. 48 MANHATTAM ROAD, BONIQUINAR INDUSTRIAL, CAPE TOWN TO POINTS WITHIN A RADIUS OF 35 KILOMETRES AND RETURN.

NOTE THAT PASSENGERS MAY BE PICKED UP OR SET DOWN ANYWHERE IN THE SPECIFIED

RADIUS. TARIFF INFORMATION:

FLAG FALL : R15.00 RATE PER KILOMETRE : R13.00 WAITING TIME PER HOUR : R60.00

OP.8423323. (2) RUMANO DOUGLAS MORGAN DM ID NO EN873482. (3) DISTRICT: BELLVILLE. POSTAL ADDRESS: 48 MANHATTAN STREET, BOQUINAR INDUSTRIAL AREA, CAPE TOWN, 8001. (4) NEW APPLICATION. (5) 1 X 4 PASSENGERS. (6) THE CONVEYANCE OF OTHER. (7) AUTHORITY: METERED TAXI SERVICE

FROM THE HOLDER'S PLACE OF BUSINESS SITUATED AT 48 MANHATTON STREET BOQUINAR INDUSTRIAL AREA, CAPE TOWN TO PLACES WITHIN A RADIUS OF 35 KILOMETRES AND RETURN ALONG THE SAME ROUTE. TARIFFS

START (FLAG FALL): R15.00 RATE - PER KILOMETRE: R13.00 WAITING RATE - PER HOUR: R60.00

OP.8423324. (2) RUMANO DOUGLAS MORGAN DM ID NO EN873482. (3) DISTRICT: BELLVILLE. POSTAL ADDRESS: 48 MANHATTAN STREET, BOQUINAR INDUSTRIAL AREA, CAPE TOWN, 8001. (4) NEW APPLICATION. (5) 1 X 4 PASSENGERS. (6) THE CONVEYANCE OF OTHER. (7) AUTHORITY: METERED TAXI SERVICE

FROM THE HOLDER'S PLACE OF BUSINESS SITUATED AT 48 MANHATTAN STREET, BOQUINAR INDUSTRIAL AREA, CAPE TOWN TO PLACES WITHIN ARADIUS OF 35 KILOMETRES AND RETURN ALONG THE SAME ROUTE.

OP.8423325. (2) PATIENCE MUDARE PM ID NO DN889417. (3) DISTRICT: CAPE TOWN. POSTAL ADDRESS: 48 MANHATTAN ROAD, BONQUINAR INDUSTRIAL, CAPE TOWN, 8001. (4) NEW APPLICATION. (5) 1 X 5 PASSENGERS. (6) THE CONVEYANCE OF OTHER. (7) AUTHORITY: THE PROVISION OF METERED TAXI SERVICES USING A PROPRIETARY SOFTWARE APPLICATION THAT ENABLES ELECTRONIC HAILING (E-HAILING):

FROM HOLDER'S PLACE OF BUSINESS SITUATED AT NO. 48 MANHATTAM ROAD, BONIQUINAR INDUSTRIAL, CAPE TOWN TO POINTS WITHIN A RADIUS OF 35 KILOMETRES AND RETURN. NOTE THAT PASSENGERS MAY BE PICKED UP OR SET DOWN ANYWHERE IN THE SPECIFIED RADIUS.

TARIFF INFORMATION:

FLAG FALL : R15.00 RATE PER KILOMETRE : R13.00 WAITING TIME PER HOUR : R60.00

OP.8423326. (2) PATIENCE MUDARE PM ID NO DN889417. (3) DISTRICT: CAPE TOWN. POSTAL ADDRESS: 48 MANHATTAN ROAD, BONQUINAR INDUSTRIAL, CAPE TOWN, 8001. (4) NEW APPLICATION. (5) 1 X 5 PASSENGERS. (6) THE CONVEYANCE OF OTHER. (7) AUTHORITY: METERED TAXI SERVICE

FROM THE HOLDER'S PLACE OF BUSINESS SITUATED AT 48 MANHATTON ROAD, BONQUINAH INDUSTRIA, CAPE TOWN TO PLACES WITHIN A RADIUS OF 35 KILOMETRES AND RETURN ALONG THE SAME ROUTE. TARIFFS

START (FLAG FALL):R15.00RATE - PER KILOMETRE:R13.00WAITING RATE - PER HOUR:R60.00

OP.8423330. (2) YANELA NOGCINISA YN ID NO 8304270537085. (3) DISTRICT: WYNBERG. POSTAL ADDRESS: 123 MTHAWELANGA STREET, ILITHA PARK, KHAYELITSHA, 7784. (4) NEW APPLICATION. (5) 1 X 15 PASSENGERS. (6) THE CONVEYANCE OF OTHER. (7) AUTHORITY: CHARTER SERVICE

FROM HOLDER'S PLACE OF BUSINESS SITUATED AT 132 MTHAWELANGA STREET,

KHAYELITSHA TO POINTS WITHIN THE REPUBLIC OF SOUTH AFRICA AND RETURN ALONG THE SAME ROUTE. OP.8423343. (2) CHIDUKU OSLEAN O ID NO 631216750M32. (3) DISTRICT: WYNBERG. POSTAL ADDRESS: 16 WILSON ROAD, WYNBERG, 7800. (4) NEW APPLICATION. (5) 1 X 5 PASSENGERS. (6) THE CONVEYANCE OF OTHER. (7) AUTHORITY: METERED TAXI SERVICE FROM THE HOLDER'S PLACE OF BUSINESS SITUATED AT 5 WINCHESTER, 16 WILSON ROAD WYNBERG TO PLACES WITHIN A RADIUS OF 35 KILOMETRES AND RETURN ALONG THE SAME ROUTE. TARIFFS START (FLAG FALL): R15.00 RATE - PER KILOMETRE: R13.00 WAITING RATE - PER HOUR: R60.00 OP.8423344. (2) MATHOMANE MAYEKI M ID NO 7201019189080. (3) DISTRICT: WYNBERG. POSTAL ADDRESS: F3135 HLATHI STREET, NYANGA EAST, 7755. (4) NEW APPLICATION. (5) 1 X 16 PASSENGERS. (6) THE CONVEYANCE OF OTHER. (7) AUTHORITY: CHARTER SERVICE FROM HOLDER'S PLACE OF BUSINESS SITUATED AT UNIT 5, BLOCK N220, NYANGA TO POINTS WITHIN THE REPUBLIC OF SOUTH AFRICA AND RETURN ALONG THE SAME ROUTE. SCHOLAR SERVICE THE CONVEYANCE OF LEARNERS FROM THEIR PLACE OF RESIDENCES SITUATED IN NYANGA, DELFT, PHILIPI, LOWER CROSS ROADS, SAMORA AND GUGULETHU TO THEIR RESPECTIVE SCHOOLS NAMELY: HLENGISA JUNIOR SECONDARY SCHOOL AND RETURN ALONG THE SAME ROUTE. TIME TABLE MORNING: 06H00 - 08H00 AFTERNOON: 12H00 - 16H00 OP.8423345. (2) SW GARDINER TOURS AND TRANSFERS PTY LTD ID NO 201904057707. (3) DISTRICT: HERMANUS. POSTAL ADDRESS: 23 GLADIOLIUS STREET, MOUNT PLEASANT, HERMANUS, 7220. (4) NEW APPLICATION. (5) 1 X 22 PASSENGERS. (6) THE CONVEYANCE OF OTHER. (7) AUTHORITY: STAFF SERVICE CONVEYANCE OF EMPLOYEES FROM THEIR RESIDENCES SITUATED IN MOUNT PLEASANT TO THEIR PLACE OF EMPLOYMENT SITUATED AT ABAGOLD, HERMANUS AND RETURN AS PER TIMETABLE. TIMETABLE MORNINGS : 00H00 - ABAGOLD AFTERNOONS: 03H00 - ABAGOLD STAFF SERVICE CONVEYANCE OF EMPLOYEES FROM THEIR RESIDENCES SITUATED IN MOUNT PLEASANT TO THEIR PLACE OF EMPLOYMENT SITUATED AT EASTCLIFF KWIKSPAR, HERMANUS AND RETURN AS PER TIMETABLE. TIMETABLE MORNINGS : 06H30 - 06H45 AFTERNOONS: 19H15 - 19H30 CHARTER SERVICE FROM PICK UP POINTS WITHIN A RADIUS OF 30 KILOMETRES FROM PLACE OF BUSINESS SITUATED AT NO.23 GLADIOLIUS STREET, MOUNT PLEASANT, HERMANUS TO POINTS WITHIN THE REPUBLIC OF SOUTH AFRICA AND RETURN. OP.8423349. (2) SOBEKWA TAXI JDS ID NO 8201045353089. (3) DISTRIK: PIKETBERG. POSADRES: PO BOX 54, ELANDSBAY, ELANDSBAY, 8110. (4) NUWE AANSOEK. (5) 1 X 15 PASSASIERS. (6) DIE VERVOER VAN ANDER. (7) MAGTIGING: CHARTER SERVICE

FROM PICK -UP POINTS WITHIN A RADUIS OF 35 KILOMETRES FROM PLACE OF BUSINESS SITUATED AT 13 STRANDSTREET ELANDSBAY TO POINTS WITHIN THE REPUBLIC OF SOUTH AFRICA AND RETURN.

OP.8423350. (2) SOBEKWA TAXI JDS ID NO 8201045353089. (3) DISTRIK: PIKETBERG. POSADRES: PO BOX 54, ELANDSBAY, ELANDSBAY, 8110. (4) NUWE AANSOEK. (5) 1 X 26 PASSASIERS. (6) DIE VERVOER VAN ANDER. (7) MAGTIGING: CHARTER SERVICE

FROM PICK -UP POINTS WITHIN A RADUIS OF 35 KILOMETRES FROM PLACE OF BUSINESS SITUATED AT 13 STRANDSTREET ELANDSBAY TO POINTS WITHIN THE REPUBLIC OF SOUTH AFRICA AND RETURN.

JOHANNESBURG

Address to which representations must be submitted: The Secretary, Local Road Transportation Board, Private Bag X12, Johannesburg, 2000, and the respective applicant.

Adres waarheen vertoë gerig moet word: Die Sekretaris, Plaaslike Padvervoerraad, Privaat Sak X12, Johannesburg, 2000, en die betrokke applikant.

Full particulars in respect of each application are open to inspection at the Local Road Transportation Board's office.

Volle besonderhede ten opsigte van elke aansoek lê ter insae by die Plaaslike Padvervoerraad se kantoor.

GPGWR365

- 1) AOGPGP0125783 2) SOLOMON MONARE MATHULOE 5 5401185711087
- 4) LGPGP015871 Transfer of OL

3) 9003 NYAKALLO CRESCENT, KAGISO, MOGALE CITY, 1754 GREATER KRUGERSDORP TAXI ASSOCIATION 5) 1 x 14 (Seating)

Gazette Number: GPGWR365 (12 Feb 2019)

6)

7.1.) Proposed List of Routes

- 7.1.1.) Minibus taxi-type service
- 7.1.1.1. Kagiso Ext 12 Main Taxi Rank (Origin), Leratong Hospital Main Taxi Rank (Destination) -GPWRDMGKTA0418(1001FC1000CO00050130)FROM KAGISO EXT 12 MAIN TAXI RANK, LOAD, TURN RIGHT INTO GEBA STREET, PROCEED AND TURN RIGHT INTO MAIN REEF ROAD, PROCEED AND TURN LEFT INTO ADCOCK STREET, TURN LEFT INTO THE LERATONG HOSPITAL MAIN TAXI RANK, DROP OFF AND LOAD.RETURN BACK USING SAME ROUTE
- 7.1.1.2. Kagiso Ext 12 Main Taxi Rank (Origin), LUIPAARDSVLEI STATION MAIN TAXI RANK (Destination) -GPWRDMGKTA0416(1001FC1000CV00050134)FROM KAGISO EXT.12 MAIN TAXI RANK, LOAD, TURN RIGHT INTO GEBA STREET, PROCEED AND TURN LEFT INTO JACOB STREET, PROCEED AND TURN RIGHT INTO FRANSEN STREET, PROCEED AND TURN RIGHT INTO MACLEAN STREET, PROCEED AND TURN LEFT INTO ADCOCK STREET, PROCEED PASS MAIN REEF ROAD, TURN LEFT INTO BARRAT ROAD, TURN LEFT INTO THE LUIPAARDSVLEI STATION MAIN TAXI RANK, DROP OFF AND LOAD. RETURN USING THE SAME ROUTE BACK TO KAGISO MAIN TAXI RANK
- 7.1.1.3. KAGISO MAIN TAXI RANK (SONOP GARAGE) (Origin), Johannesburg Temporary allocated Taxi Rank (C/o Plein and King George Street) (Destination) - GPWRDMGKTA0404(1001F91001F710050136)FROM KAGISO MAIN TAXI RANK, LOĂD, TURN RIGHT INTO KAGÍSO AVENUE, PROCEED AND JOIN TUDOR ROÁD. TURN LEFT INTO STATION STREET AND TURN RIGHT INTO WINDSOR ROAD, PROCEED AND TURN LEFT INTO LUIPAARD STREET, TURN RIGHT INTO BARRAT ROAD, PROCEED INTO ONTDEKKERS ROAD, PROCEED INTO SMITH STREET, TURN RIGHT INTO KING GEORGE STREET. TURN RIGHT INTO NOORD STREET. DROP OFF AND LOAD.
- 7.1.1.4. KAGISO MAIN TAXI RANK (SONOP GARAGE) (Origin), KRUGERSDORP MAIN TAXI RANK (Pretoria Street) (Destination) - GPWRDMGKTA0409(1001F91000CD00050142)FROM KAGISO SONOP MAIN TAXI RANK, LOAD, TURN RIGHT INTO KAGISO AVENUE, PROCEED TO KAGISO 1, TURN RIGHT INTO DASTILE STREET, PROCEED AND TURN LEFT INTO AINSLIE AVENUE, PROCEED AND TURN LEFT INTO MACLEAN STREET, PROCEED AND TURN RIGHT INTO TUDOR ROAD. PROCEED AND TURN LEFT INTO STATION ROAD. PROCEED AND TURN LEFT INTO WINSOR ROAD, PROCEED AND TURN RIGHT INTO R28 PAARDEKRAAL ROAD, TURN LEFT INTO COMMISSIONER STREET, TURN RIGHT INTO FOUNTAIN STREET, PROCEED AND TURN RIGHT INTO PRETORIA STREET, PROCEED AND ENTER THE KRUGERSDORP PRETORIA STREET MAIN TAXI RANK, DROP OF AND LOAD.
 - ALTERNATIVE ROUTE:

FROM CNR SEBENZISA AND KAGISO DRIVE MINI RANK, TURN LEFT INTO SEBENZISA DRIVE, PROCEED AND PASS KAGISO AVENUE, PROCEED AND TURN LEFT INTO MOOROSI STREET, PROCEED AND TURN LEFT INTO THEMBA DRIVE, PROCEED AND TURN LEFT INTO KAGISO AVENUE, PROCEED AND TURN LEFT INTO OTLEGA DRIVE, PROCEED AND TURN RIGHT INTO K13, PROCEED INTO PAARDEKRAAL DRIVE R28, PROCEED AND TURN LEFT INTO LUIPAARD STREET, PROCEED AND TURN RIGHT INTO MARKET STREET, PROCEED AND TURN LEFT INTO COMMISSIONER STREET, PROCEED AND TURN RIGHT INTO FOUNTAIN STREET, PROCEED AND TURN RIGHT INTO PRETORIA STREET, PROCEED AND ENTER THE KRUGERSDORP PRETORIA STREET MAIN TAXI RANK. RETURN USING SAME ROUTES

- 7.1.1.5. KAGISO MAIN TAXI RANK (SONOP GARAGE) (Origin), LUIPAARDSVLEI STATION MAIN TAXI RANK (Destination) GPWRDMGKTA0408(1001F91000CV00050143)FROM KAGISO SONOP MAIN TAXI RANK, LOAD, TURN RIGHT INTO KAGISO AVENUE, PROCEED TO KAGISO 1, TURN RIGHT INTO DASTILE STREET, PROCEED AND TURN LEFT INTO AINSLIE AVENUE, PROCEED AND TURN LEFT INTO MACLEAN STREET, PROCEED AND TURN RIGHT INTO TUDOR ROAD, PROCEED AND TURN LEFT INTO STATION ROAD, PROCEED AND TURN RIGHT INTO WINSOR ROAD, PROCEED AND TURN LEFT MAIN REEF ROAD, PROCEED AND TURN RIGHT INTO BARRAT ROAD, PROCEED AND TURN RIGHT INTO THE LUIPAARDSVLEI STATION MAIN TAXI RANK, DROP OFF AND LOAD. RETURN THE SAME ROUTE DROP OFF AND PICK UP ALONG THE ROUTE.
- 7.1.1.6. KAGISO MAIN TAXI RANK (SONOP GARAGE) (Origin), Monument Shopping Center Taxi Rank (Krugersdorp) (Destination) - GPWRDMGKTA0405(1001F91000CW00050144)FROM KAGISO SONOP MAIN TAXI RANK, LOAD TURN RIGHT INTO KAGISO AVENUE, PROCEED TO KAGISO 1, TURN RIGHT INTO DASTILE STREET, PROCEED AND TURN LEFT INTO AINSLIE AVE, PROCEED AND TURN LEFT INTO MACLEAN STREET, PROCEED AND TURN RIGHT INTO TUDOR ROAD, PROCEED AND TURN LEFT INTO STATION ROAD, PROCEED AND TURN RIGHT INTO WINSOR ROAD, PROCEED AND TURN LEFT MAIN REEF ROAD, PROCEED AND TURN RIGHT INTO BARRAT ROAD, TURN LEFT RESNICK STREET, PROCEED AND TURN LEFT INTO VOORTREKKER ROAD, PROCEED AND TURN RIGHT INTO ATHOS CENTER TEMPORARY ALLOCATED TAXI RANK DROP OFF AND LOAD AND RETURN BACK USING SAME ROUTE.

- 7.1.1.7. KAGISO MAIN TAXI RANK (SONOP GARAGE) (Origin), Westgate Main Taxi Rank (Roodepoort) (Destination) -GPWRDMGKTA0406(1001F91001F810050145)FROM KAGISO SONOP MAIN TAXI RANK, LOAD, TURN RIGHT INTO KAGISO AVENUE, PROCEED INTO TUDOR ROAD, PROCEED AND TURN LEFT INTO STATION STREET, TURN LEFT INTO WINDSOR ROAD, AND TURN LEFT INTO LUIPAARD ROAD, PROCEED AND TURN RIGHT INTO BARRAT ROAD, TURN RIGHT INTO ONTDEKKERS ROAD, PROCEED AND TURN RIGHT INTO BOONEY-DOONE STREET, TURN RIGHT INTO WEST GATE SHOPPING CENTRE MAIN TAXI RANK. DROP OFF AND LOAD.RETURN BACK USING SAME ROUTE DROP OFF AND LOAD AT WILRO GATE AND PRINCESS CROSSING ON FORWARD AND RETURN TRIPS.
- 7.1.1.8. Kagiso Main Taxi Rank (Kagiso) (Origin), Witpoortjie Shopping Center Temporary allocated Taxi Rank (Destination) -GPWRDMGKTA0402(1000CB1001F500050147)FROM KAGISO MAIN TAXI RANK, LOAD, TURN RIGHT INTO SEBENZISA DRIVE, TURN LEFT INTO GEBA STREET, TURN RIGHT INTO ADCOCK STREET, TURN RIGHT INTO SHANON STREET, TURN LEFT INTO BELL STREET, PROCEED AND TURN RIGHT INTO DUBLIN STREET, PROCEED AND TURN RIGHT INTO OLIVER STREET, TURN RIGHT INTO WITPOORTJIE SHOPPING CENTER TEMPORARY ALLOCATED TAXI RANK. DROP OFF AND LOAD AND RETURN BACK USING SAME ROUTE.

1) AOGPGP012603 3	8 2) SIPHO DOCTOR MOTSHEDI 8606225579081	3) 4386 KHAYALETHU SECTION, KHUTSONG, CARLETONVILLE, 2499 CARLETONVILLE UNITED TAXI ASSOCIATION
4) LGPGP016221 6)	Transfer of OL	5) 1 x 13 (Seating) Gazette Number: GPGWR365 (12 Feb 2019)

- 7.1.) Proposed List of Routes
- 7.1.1.) Minibus taxi-type service
- 7.1.1.1. CARLETONVILLE MAIN TAXI RANK (Origin), KHUTSONG EXTENSION 3 MAIN TAXI RANK (NXUMALO STREET) (Destination) - GPWRDMCUTA0303(10000M10000E00049932)FROM CARLETONVILLE MAIN TAXI RANK)TURN RIGHT INTO ONYX DRIVE, PROCEED INTO AGATE STR, TURN RIGHT INTO AGNEW ROAD, TURN LEFT INTO N12 TO JOHANNESBURG, TURN RIGHT INTO R558, TURN LEFT AND PROCEED ACROSS RAILWAY LINE INTO LENASIA DRIVE, ENTER LENASIA MAIN TAXI RANK DROP OFF AND PROCEED INTO NERVANE DRIVE, TURN RIGHT INTO N12, TURN LEFT INTO SOUTH GATE SHOPPING MALL MAIN TAXI RANK, DROP OFF ONLY, RETURN TO N12, PROCEED AND TURN LEFT INTO RISSIK STREET, PROCEED AND TURN RIGHT INTO DE VILLIERS STR... PROCEED AND TURN LEFT INTO WANDERES STREET, PROCEED AND TURN LEFT INTO PARK CITY MAIN TAXI RANK DROP OFF LOAD

AND BACK SAME ROUTE.

7.1.1.2. CARLETONVILLE MAIN TAXI RANK (Origin), WELVERDIEND MAIN TAXI RANK (on 10th Avenue) (Destination) -GPWRDMCUTA0304(10000M10000100049945)FROM CARLETONVILLE MAIN TAXI RANK, TURN RIGHT INTO ONYX DRIVE, TURN LEFT INTO ANNAN ROAD, AND TURN LEFT INTO STATION STREET. PROCEED INTO OBERHOLZER MAIN TAXI RANK PICKUP ONLY, AND PROCEED PASS FRIENDLY SUPERMARKET, PROCEED INTO R501, PROCEED PASS WELVERDIEND POLICE STATION, OFFLOAD AND PICK UP, MAKE A U-TURN AT POLICE STATION AND REJOIN R501, TURN LEFT AND CROSS RAIL-LINE INTO 17TH AVENUE, TURN LEFT INTO 10TH AVENUE, TURN RIGHT INTO WELVERDIEND MAIN TAXI RANK AND

RETURN USING SAME ROUTE

7.1.1.3. CARLETONVILLE MAIN TAXI RANK (Origin), EAST DRIEFONTEIN MINE TAXI RANK (Driefontein) (Destination) -GPWRDMCUTA0321(10000M10000P00049946)FROM CARLETONVILLE MAIN TAXI RANK,TURN RIGHT INTO ONYX DRIVE, PROCEED INTO AGATE STREET, TURN RIGHT INTO AGNEW ROAD, TURN LEFT INTO N12, PROCEED TO CEMENTATION, DROP OFF, PROCEED AND TURN RIGHT INTO LEEUWPOORT DRIVE, TURN RIGHT INTO EAST DRIEFONTEIN MINE TAXI RANK AND

BACK THE SAME ROUTE.

7.1.1.4. CARLETONVILLE MAIN TAXI RANK (Origin), KHUTSONG EXTENSION 3 MAIN TAXI RANK (NXUMALO STREET) (Destination) - GPWRDMCUTA0331(10000M1000E00049948)FROM CARLTONVILLE MAIN TAXI RANK, LOAD, TURN RIGHT INTO ONYX DRIVE, TURN LEFT ANNAN ROAD,TURN LEFT INTO SOUTH STREET, TURN RIGHT INTO ADA STREET, PROCEED AND TURN LEFT INTO WELVERDIEND ROAD, TURN LEFT INTO KHUTSONG SOUTH MAIN TAXI RANK. DROP AND PICK UP, TURN RIGHT INTO SOMPANO STREET, PROCEED AND TURN LEFT INTO MOFOBE STREET, TURN LEFT INTO NXUMALO DRIVE, PROCEED AND TURN RIGHT INTO NZWANZWA DRIVE, TURN LEFT INTO NXUMALO DRIVE, PROCEED AND TURN RIGHT INTO NXUMALO STREET, DROP OFF AND LOAD,

RETURN THE SAME ROUTE

- 7.1.1.5. CARLETONVILLE MAIN TAXI RANK (Origin), Khutsong South Taxi Rank (Khutsong South) (Destination) -GPWRDMCUTA0303A(10000M10000800049949)FROM CARLTONVILLE MAIN TAXI RANK, LOAD, TURN RIGHT INTO ONYX DRIVE, TURN LEFT INTO ANNAN ROAD, PROCEED AND TURN LEFT INTO SOUTH STREET, TURN RIGHT INTO ADA STREET, PROCEED AND TURN RIGHT INTO OBERHOLZER MAIN TAXI RANK, LOAD AND PROCEED PASS TRAFFIC DEPARTMENT AND JOIN R500, TURN LEFT INTO WELVERDIEND ROAD AND PROCEED TO WATERSEDGE GARAGE, DROP OFF, PROCEED TO LIVING GOLD, DROP OFF AND LOAD, PROCEED AND TURN LEFT INTO KHUTSONG SOUTH MAIN TAXI RANK,DROP OFF AND LOAD ALTERNATE TO ROUTE GPWRDMCUTA0303
- 7.1.1.6. KHUTSONG EXTENSION 3 MAIN TAXI RANK (NXUMALO STREET) (Origin), WELVERDIEND MAIN TAXI RANK (on 10th Avenue) (Destination) - GPWRDMCUTA0336(10000E10000100049953)FROM KHUTSONG MAIN TAXI RANK ON NXUMALO STREET, TURN LEFT INTO NZWANZWA DRIVE, PROCEED AND TURN RIGHT INTO SOMPANE DRIVE, PROCEED AND TURN RIGHT INTO WEVERDIEND ROAD, DROP OFF AND LOAD, PROCEED AND TURN LEFT INTO SEVENTEETH AVENUE, TURN RIGHT INTO TENTH AVENUE, PROCEED AND ENTER THE WELVERDIEND MAIN TAXI RANK ON 10TH AVENUE,

RETURN BACK THE SAME ROUTE

7.1.1.7. KHUTSONG EXTENSION 3 MAIN TAXI RANK (NXUMALO STREET) (Origin), Carletonville Taxi Rank (EXT 7& 9) (Destination) - GPWRDMCUTA0334(10000E1001EW00049954)FROM KHUTSONG MAIN TAXI RANK ON NXUMALO STREET, TURN LEFT INTO NZWANZWA DRIVE, PROCEED AND TURN RIGHT INTO SOMPANE DRIVE, TURN LEFT INTO WELVERDIEND ROAD, PROCEED AND TURN RIGHT INTO R500, PROCEED AND TURN LEFT AFTER THE BRIDGE INTO STATION STREET, PROCEED AND TURN LEFT INTO PAUL KRUGER STREET, TURN RIGHT INTO ONYX DRIVE, TURN RIGHT INTO CORRONATION STREET, TURN LEFT INTO BLOUBERG STREET, DROP OFF AND PICK UP ALL THE WAY

AND RETURN ALONG THE SAME ROUTE

7.1.1.8. KHUTSONG EXTENSION 3 MAIN TAXI RANK (NXUMALO STREET) (Origin), Carletonville Taxi Rank (EXT 7& 9) (Destination) - GPWRDMCUTA0335(10000E1001EW00049955)FROM KHUTSONG MAIN TAXI RANK ON NXUMALO STREET, TURN LEFT INTO NZWANZWA DRIVE, PROCEED AND TURN RIGHT INTO SOMPANE DRIVE, TURN LEFT INTO WELVERDIEND ROAD, PROCEED AND TURN RIGHT INTO R500, PROCEED AND TURN LEFT AFTER THE BRIDGE INTO STATION STREET, PROCEED AND TURN LEFT INTO PAUL KRUGER STREET, TURN RIGHT INTO ONYX DRIVE, TURN RIGHT INTO CORRONATION STREET, TURN LEFT INTO BLOUBERG STREET, DROP OFF, PICK UP ALL THE WAY

ON RETURN DROP OFF AND PICK UP AT CHECKER'S STORE

AND RETURN ALONG THE SAME ROUTE

1) AOGPGP0126131 2) YVONNE MENDE SEFATSA	3) 3922 RIETVLEI EXT2, KAGISO, MOGALE CITY, 1754
0 8204290588086	KAGISO JHB BARA TRANSPORT SERVICES
4) LGPGP01150880 Transfer of OL	5) 1 x 15 (Seating)
6)	Gazette Number: GPGWR365 (12 Feb 2019)

7.1.) Proposed List of Routes

7.1.1.) Minibus taxi-type service

7.1.1.1. LERATONG HOSPITAL MAIN TAXI RANK (Origin), JOHANNESBURG PARK CITY MAIN TAXI RANK (Destination) -GPWRDMKJBTS0601(1001H91001KS10053947)DEPART FROM LERATONG HOSPITAL MAIN TAXI RANK, TURN RIGHT INTO ADCOCK STREET, PROCEED TO THE INTERCECTION AND TURN LEFT INTO MAIN REEF ROAD, PROCEED PASS ROODEPOORT, PASS ROBERTSVILLE, PASS STORMHILL, PASS HIGH GATE SHOPPING CENTER, PROCEED WITH R41 PASS CRISIS, PAS FORDSBURG, PROCEDD PASS JHB CENTRAL POLICE STATION INTO MARKET STREET, TURN LEFT INTO SOUR STREET, PROCEED AND TURN RIGHT INTO BREE STREE, PROCEED AND TURN LEFT INTO RISSIK STREET, TURN RIGHT INTO DE VILLIERS STREET, TURN LEFT INTO WANDERES STREET, PROCEED INTO JHB PARK CITY MAIN TAXI RANK.

RETURN TRIP: TURN RIGHT INTO WONDERES STREET, TURN RIGHT INTO DE VILLIERS, TURN RIGHT INTO RISSKIK, PROCEED AND TURN LEFT INTO WOLMARANS STREET, PROCEED AND TURN RIGHT INTO MI SOUTH, TURN RIGHT INTO M2 WEST ROODEPORT, PROCEED INTO MAIN REEF ROAD AND TURN RIGHT INTO ADCOCK STREET AND TURN LEFT INTO LERATONG HOSPITAL MAIN TAXI RANK DURING THE TRIPS, BOTH TO AND FROM THERE ARE DROP OFFS AND LOADS.

7.1.1.2. KRUGERSDORP STATION MAIN TAXI RANK (Origin), JOHANNESBURG PARK CENTRAL TAXI RANK/JACK MINCER (Destination) - GPWRDMKJBTS0602(1000CE1001KS10053948)DEPART FROM KRUGERSDORP STATION MAIN TAXI RANK,TURN RIGHT INTO MARKET STREET, PROCEED AND TURN RIGHT INTO LUIPARD STREET,

PROCEED INTO MAIN ROAD, PROCEED AND PASS LUIPARDSVLEI STATION, PROCEED AND TURN RIGHT INTO ONDERKKERS ROAD, PROCEED RIGHT UP TO BRAAMFONTEIN, PROCEED INTO SMITH STREET, TURN RIGHT INTO HARRISON, TURN LEFT INTO DEVILLIERS, TURN LEFT INTO WONDERES AND LEFT INTO JHB PARK CITY MAIN TAXI RANK. BACK THE SAME ROUTE

DURING THE TRIPS, BOTH TO AND FROM THERE ARE DROP OFFS AND PICK-UPS, UP-TO AND AFTER HENDRIEK POTGIETER.

7.1.1.3. SWANNEVILLE (LUSAKA) EXT 2&3 MAIN TAXI RANK (Origin), JOHANNESBURG PARK CITY MAIN TAXI RANK (Destination) - GPWRDMKJBTS0603(1001HF1001KS10053949)DEPART FROM SWANNEVILLE (LUSAKA) EXT 2 AND 3, TURN RIGHT INTO THIRD AVENUE, PROCEED AND TURN LEFT INTO FIRST AVENUE, PROCEED AND TURN RIGHT INTO MAIN REEF ROAD RIGHT THROUGH TO JHB, PROCEED INTO MARKET STREET AND TURN LEFT INTO SOUR STREET, TURN RIGHT INTO BREE STREET AND TURN LEFT INTO RISSIK AND LEFT INTO WANDERES, TURN LEFT INTO THE PARK CITY MAIN TAXI RANK

RETURN TRIP :

FROM JHB PARK CITY MAIN TAXI RANK, TURN RIGHT INTO WANDERERS STREET, TURN RIGHT INTO DE VILIERS, TURN RIGHT INTO RISSIK STREET, PROCEED AND TURN LEFT INTO WOLMARANS STREET, PROCEED AND TURN RIGHT INTO M1 SOUTH, PROCEED AND TURN RIGHT INTO M2 WEST, PROCEED AND TURN LEFT INTO MAIN REEF ROAD STRAIGHT RIGHT THROUGH UNTILL YOU TURN LEFT INTO FIRST AVENUE, TURN RIGHT INTO THIRD AVENUE, TURN LEFT INTO THE SWANNEVILLE (LUSAKA) MAIN TAXI RANK EXT 2 AND 3

DURING THE TRIPS, BOTH TO AND FROM THERE ARE DROP OFFS AND PICK-UPS, UP-TO AND AFTER HIGH GATE SHOPPNG CENTER.

7.1.1.4. SWANEVILLE (LUSAKA) TEMPORARY ALLOCATED TAXI RANK AT THE BEGINNING OF SAN PIPER STREET (Origin), JOHANNESBURG PARK CITY MAIN TAXI RANK (Destination) -GPWRDMKJBTS0604(1001HF1001KS10053950)DEPART FROM SWANEVILLE(LUSAKA) TEMPORARY ALLOCATED TAXI RANK AT THE BEGINNING OF SAN PIPER STREET,PROCEED AND TURN RIGHT INTO GEBA STREET, PROCEED AND TURN RIGHT INTO MAIN REEF ROAD RIGHT THROUGH TO JHB, PROCEED INTO MARKET STREET AND TURN LEFT INTO SAUER STREET, TURN RIGHT INTO BREE STREET AND TURN LEFT INTO RISSIK, TURN RIGHT INTO DE VILLIERS AND LEFT INTO WANDERES, TURN LEFT INTO THE PARK CITY MAIN TAXI RANK

RETURN TRIP :

PICK-UPS ON RETURN TRIPS ONLY.

FROM JHB PARK CITY MAIN TAXI RANK, TURN RIGHT INTO WANDERERS STREET, TURN RIGHT INTO DE VILIERS, TURN RIGHT INTO RISSIK STREET, PROCEED AND TURN LEFT INTO WOLMARANS STREET, PROCEED AND TURN RIGHT INTO M1 SOUTH, PROCEED AND TURN RIGHT INTO M2 WEST, PROCEED AND TURN LEFT INTO MAIN REEF ROAD STRAIGHT RIGHT THROUGH UNTILL YOU TURN LEFT INTO GEBA STREET, TURN LEFT INTO SAN PIPER STREET,PROCEED TO SWANEVILLE (LUSAKA) TEMPORARY ALLOCATED TAXI RANK AT THE BEGINNING OF SAN PIPER STREET.

DURING THE TRIPS, BOTH TO AND FROM THERE ARE DROP OFFS AND PICK-UPS, UP-TO HIGHGATE AND AFTER HIGHGATE ON RETURN TRIPS.

7.1.1.5. LERATONG HOSPITAL MAIN TAXI RANK (Origin), BARAGWANATH MAIN TAXI RANK (JOHANNESBURG) (Destination) - GPWRDMKJBTS0605(1001FB1001GE10053951)DEPART FROM LERATONG HOSPITAL MAIN TAXI RANK, TURN RIGHT INTO ADCOCK ROAD, PROCEED INTO IMPALA ROAD RIGHT THROUGH UP TO PROTEA GLEN, TURN LEFT BOULEVARD ROAD, PROCEED TO MDLALOSE ROAD, TURN RIGHT INTO NDABA STREET, TURN LEFT INTO M68, PROCEED RIGHT THROUGH UP TO BARAGWANATH HOSPTAL MAIN TAXI RANK. RETURN USING SAME ROUTE DURING THE TRIPS TO BARAGWANATH HOSPITAL MAIN TAXI RANK THERE IS ONLY OFFLOADING AND

7.1.1.6. SWANEVILLE (LUSAKA) TEMPORARY ALLOCATED TAXI RANK AT THE BEGINNING OF SAN PIPER STREET (Origin), BARAGWANATH MAIN TAXI RANK (JOHANNESBURG) (Destination) -GPWRDMKJBTS0606(1001HF1001GE10053952)DEPART FROM SWANNEVILLE (LUSAKA) TEMPORARY ALLOCATED TAXI RANK AT THE BEGINNING OF SAN PIPER STREET, PROCEED AND TURN RIGHT INTO MAIN REEF ROAD, PRCEED AND TURN LEFT INTO IMPALA ROAD RIGHT THROUGH UP TO PROTEA GLEN, TURN LEFT INTO BOULEVARD ROAD, PROCEED TO MDLALOSE ROAD, TURN RIGHT INTO INDABA DRIVE, TURN LEFT INTO M68, PROCEED RIGHT THROUGH UP TO BARAGWANATH HOSPTAL MAIN TAXI RANK. RETURN USING SAME ROUTE

DURING THE TRIPS TO BARAGWANATH HOSPITAL MAIN TAXI RANK THERE IS ONLY OFFLOADING AND PICK-UPS ON RETURN TRIPS ONLY.

- 7.1.1.7. LERATONG HOSPITAL MAIN TAXI RANK (Origin), LENASIA STATION MAIN TAXI RANK (Destination) -GPWRDMKJBTS0607(1001FB1001HJ10053953)DEPART FROM LERATONG MAIN TAXI RANK, TURN RIGHT INTO ADCOCK ROAD, ENTER INTO IMPALA ROAD,PROCEED INTO R558, PASS GREEN VILLAGE AND PROTEA GLEN T-JUCTION, TURN LEFT INTO R559, CROSS POTCH ROAD. TURN LEFT INTO R558 TO LENZ/SYFERFONTEIN. PROCEED ON R558 LENS ROAD, CROSS OVER RAIL LINE AND TURN RIGHT INTO LENASIA DRIVE - INTO THE LENASIA STATION MAIN RANK ON THE LEFT. VARIOUS PICK-UPS AND DROP-OFFS ALONG THE ROAD TO AND FROM
- 7.1.1.8. SWANEVILLE (LUSAKA) TEMPORARY ALLOCATED TAXI RANK AT THE BEGINNING OF SAN PIPER STREET (Origin), RANDFONTEIN MAIN TAXI RANK (Destination) - GPWRDMKJBTS0608(1001HF1001G510053954)FROM SWANEVILLE MAIN TAXI RANK ROAD PASS EXT 12, ENTER GEBA STREET INTO KAGISO AVENUE, TURN LEFT INTO MAIN REEF ROAD, R41, PROCEED AND TURN RIGHT INTO M13, ALTERNATIVELY STRAIGHT THROUGHT R41 UNTIL YOU ENTER OLD MAIN REEF ROAD, ENTER AZAADVILLE, TURN LEFT INTO TAJ MAHAL, TURN RIGHT INTO AZAADVILE AVE, TURN RIGHT INTO OLD MAIN REEF ROAD, PASS PONGWENI, TURN LEFT INTO MAIN REEF R28, TURN INTO CEMETRY RD, LEFT INTO RAILWAY STREET, TURN RIGHT INTO SUTHERLAND, TURN RIGHT INTO THE STATION MAIN TAXI RANK. RETURN BACK THE SAME ROUTE.

DROP OFF IN AZAADVILLE ON FORWARD TRIP AND PICK UP ON RETURN TRIP.

7.1.1.9. SWANNEVILLE (LUSAKA) EXT 2&3 MAIN TAXI RANK (Origin), RANDFONTEIN STATION MAIN TAXI RANK (Destination) - GPWRDMKJBTS0609(1001HF1001G110053955)FORM SWANNEVILLE (LUSAKA) EXT2 & 3 MAIN TAXI RANK, TURN RIGHT INTO THIRD AVE, TURN LEFT INTO FIRST AVE, TURN LEFT INTO MAIN FEEF RD R41, PROCEED AND TURN LEFT INTO MALGHUM RD, PASS RANDFONTEIN POLICE STATION INTO SUTHERLAND AVE, TURN RIGHT INTO STATION RD INTO MAIN RANK

RETURN ROUTE: FROM THE STATION MAIN RANK TURN LEFT INTPO STATION MAIN RD, ENTER RAILWAY STREET, TURN RIGHT INTO 9TH STREET TURN LEFT INTO MAIN REEF RD R28, TURN RIGHT INTO MAIN REEF RD R41, TURN RIGHT INTO FIRST AVE, TURN RIGHT INTO THIRD AVE AND ENTER THE MAIN RANK

FROM MALGHUM RD DROP OFF ONLY ALONG THE RD ON THE FOWARD TRI, BACK TRIPS PICK-UPS ONLY AS FROM R41

7.1.1.1 SWANNEVILLE (LUSAKA) EXT 2&3 MAIN TAXI RANK (Origin), KRUGERSDORP PRETORIA STREET MAIN TAXI RANK (Destination) - GPWRDMKJBTS0610(1001HF1001GA00053956)FROM SWANNEVILLE (LUSAKA) MAIN TAXI RANK EXT 2 & 3, TURN RIGHT INTO FIRST AVENUE, PROCEED TO THE T-JUNCTION AND TURN RIGHT INTO R41, TURN LEFT INTO M13, PROCEED TO R28 AND TURN LEFT, TURN RIGHT INTO MONUMENT STREET, TURN RIGHT INTO KRUGER STREET, TURN LEFT INTO COMMISSIONER STREET, TURN RIGHT INTO FOUNTAIN STREET AND ENTER THE KRUGERSDORP PRETORIA STREET MAIN TAXI RANK.

RETURN TRIP

FROM KRUGERSDORP PRETORIA STREET MAIN TAXI RANK, TURN LEFT INTO PRETOIA STREET, TURN RIGHT INTO PARDEKRAAL AVENUE, PROCEED TO M13, TURN RIGHT INTO MAIN REEF RD R41, TURN LEFT INTO FIRST AVE, TURN RIGHT INTO THIRD AVE LEADING TO THE SWANNEVILLE (LUSAKA) MAIN TAXI RANK EXT 2 AND 3

FORWAD PICK UP ALONG THE ROUTE TO KRUGERSDORP, ON RETURN TRIP START PICK UP FROM M13.

7.1.1.1 SWANEVILLE (LUSAKA) TEMPORARY ALLOCATED TAXI RANK AT THE BEGINNING OF SAN PIPER STREET (Origin), LERATONG HOSPITAL MAIN TAXI RANK (Destination) -GPWRDMKJBTS0611(1001HF1001FB00053957)FROM SWANEVILLE (LUSAKA) TEMPORARY ALLOCATED TAXI RANKB AT THE BEGINNING OF SAN PIPER STREET, ENTER SAN PIPER, PASS EXT 12, TURN RIGHT GEBA STREET, TURN RIGHT INTO MAIN REEF RD R41, TURN LEFT INTO ADCOCK, TURN LEFT INTO THE LERATONG HOSPITAL MAIN TAXI RANK

FROM, TURN RIGHT INTO ADCOCK, TURN RIGHT INTO MAIN REEF RD R41, TURN LEFT INTO GEBA TREET, TURN LEFT INTO SAN PIPER AND ENTER THE SWANNEVILLVE (LUSAKA) TEMPORARY ALLOCATED MAIN TAXI RANK AT THE BEGINING

LEFT ONTO SWANEVILLE ROAD VIA EXTENSION 12, TURN RIGHT INTO MAIN REEF ROAD R41, TURN LEFT INTO IMPALA ROAD RANK ON THE LEFT SIDE SAME IN RETURN.

PICK UP ON FORWARD TRIP AND RETURN TRIP ALONG THE ROUTE

7.1.1.1 SWANNEVILLE (LUSAKA) EXT 2&3 MAIN TAXI RANK (Origin), LERATONG HOSPITAL MAIN TAXI RANK (Destination) - GPWRDMKJBTS0612(1001HF1001FB00053958)FROM SWANNEVILLE (LUSAKA) MAIN TAXI RANK EXT 2 & 3 , TURN RIGHT INTO 3RD, TURN LEFT INTO 1ST AVE, TURN RIGHT INTO R41 MAIN REEF RD, PASS EXT12, PROCEED TO LERATONG HOSPITAL, TURN LEFT INTO ADCOCK, TURN LEFT INTO LERATONG HOSPITAL MAIN TAXI RANK

RETURN ROUTE,

FROM THE LERATON HOSPITAL MAIN TAXI RANK, TURN RIGHT INTO ADCOCK, TURN RIGHT INTO MAIN REEF R41, PROCEED ALONG R41, TURN LEFT INTO 1ST, TURN RIGHT INTO 3RD AVE AND ENTER ENTER SWANNEVILLE (LUSAKA) MAIN TAXI RANK EXT 2 & 3

FORWARD AND RETURN TRIPS DROP OFFS AND PICK UPS ALONG THE ROUTE

7.1.1.1 SWANEVILLE (LUSAKA) TEMPORARY ALLOCATED TAXI RANK AT THE BEGINNING OF SAN PIPER STREET (Origin), ROODEPOORT AT LAPIES TEMPORARY TAXI RANK IN VAN WYK STREET (Destination) -GPWRDMKJBTS0613(1001HF1001HI10053959)FROM SWANNEVILLE TEMPORARY ALLOCATED TAXI RANK AT THE BEGINNING OF SAN PIPER STREET, PROCEED AND TURN RIGHT INTO GEBA STREET, PASS EXT 12 TURN RIGHT INTO MAIN REEF RD R41, PASS WITPOORTJIE INTO ROODEPOORT, TURN LEFT INTO DURBAN DEEP CROSSING INTO GUSTAV RD, TURN LEFT INTO GOUD, JOIN HADEL STREET, TURN RIGHT INTO PRESIDENT SQUARE STREET, JOIN VAN WYK, ENTER TEMPORARY RANK AT CONER VAN WYK AND GOVERNMENT STREETS,

RETURN,

FROM ROODEPOORT AT LAPIES TEMPORARY TAXI RAXI RANK IN VAN WYK STREET TURN RIGHT INTO GOV STREET, TURN RIGHT INTO MARE STREET, TURN LEFT INTO GUSTAV, TURN RIGHT INTO MAIN REEF RD R41, PROCEED ALONG R41, TURN LEFT INTO GEBA STREET, TURN LEFT INTO SAN PIPER AND ENTER SWANNEVILLE TEMPORARY ALLOCATED TAXI RANK AT THE BEGINNING OF SAN PIPER STREET

PICK UPS AND DROP OFFS ON BOTH FORWARD AND RETURN TRIPS ALONG THE ROUTE

7.1.1.1 SWANNEVILLE (LUSAKA) EXT 2&3 MAIN TAXI RANK (Origin), KRUGERSDORP (PRETORIUS STREET) TAXI RANK (Destination) - GPWRDMKJBTS0614(1001HF1000CE00053960)FROM RIETVLEI EXT 1 VIA EXT 2 & 3, TURN RIGHT INTO MAIN REEF ROAD, LEFT INTO K13 TO KRUGERSDORP, PRETORIUS STREET TAXI RANK. SAME IN RETURN

CANCELLED REFER TO ROUTE WRDM0152

- 7.1.1.1 TSEPISONG LOCATION EXT 1 MAIN TAXI RANK (Origin), BARAGWANATH MAIN TAXI RANK (JOHANNESBURG) (Destination) - GPWRDMKJBTS0615(1001HI1001GE00053962)FROM TSEPISONG LOCATION EXT 1 MAIN TAXI RANK, PROCEED TO EXT 2 MAIN RANK PICK UP POINT, PROCEED INTO IMPALA ROAD RIGHT THROUGH UP TO PROTEA GLEN, TURN LEFT INTO BOULEVARD ROAD, PROCEED TO MDLALOSE ROAD, TURN RIGHT INTO NDABA STREET, TURN LEFT INTO M68, PROCEED RIGHT THROUGH UP TO BARAGWANATH HOSPTAL MAIN TAXI RANK. RETURN USING SAME ROUTE DURING THE TRIPS TO BARAGWANATH HOSPITAL MAIN TAXI RANK THERE IS ONLY OFFLOADING AND PICK-UPS ON RETURN TRIPS ONLY.
- 7.1.1.1 TSEPISONG LOCATION EXT 1 MAIN TAXI RANK (Origin), JOHANNESBURG (FRAZER STREET) TEMPORARY ALLOCATED STREET (Destination) - GPWRDMKJBTS0616(1001HI1001RY00053963)FROM TSIPISONG LOCATION EXT 1 MAIN TAXI RANK, PROCEED TO EXT 2 MAIN RANK PICK UP POINT, PROCEED AND TURN LEFT INTO TO IMPALA RD, TURN RIGHT INTO MAIN REEF RD, PROCEED PASS ROODEPOORT, PASS ROBERTSVILLE, PASS STORMHILL, PASS HIGH GATE SHOPPING CENTER, PROCEED WITH R41 PASS CRISIS, PAS FORDSBURG, PROCEDD PASS JHB CENTRAL POLICE STATION INTO MARKET STREET, TURN LEFT INTO SOUR STREET, PROCEED AND TURN RIGHT INTO BREE STREET, TURN RIGHT INTO FRAZER STREET, ENTER TEMPORARY ALLOCATED TAXI RANK.

RETURN TRIP, TURN RIGHT INTO JEPPE, TURN RIGHT INTO SAUER STREET, STRAIGHT ALONG QUEEN ELIZABERTH BRIDGE, PROCEED AND TURN LEFT INTO WOLMARANS STREET, PROCEED AND TURN RIGHT INTO MI SOUTH, TURN RIGHT INTO M2 WEST ROODEPORT, PROCEED INTO MAIN REEF ROAD. TURN LEFT INTO IMPALA AND RIGHT INTO TSEPISONG LOCATION EXT 2 PICK UP POINT AND PROCEED TO EXT 1 MAIN TAXI RANK.

ON BACKWARD TRIP PICK UP FROM HIGHGATE, FORWARD TRIP ONLY OFFLOAD FROM HIGHGATE TO JHB

7.1.1.1 TSEPISONG LOCATION EXT 1 MAIN TAXI RANK (Origin), LENASIA MAIN TAXI RANK (Destination) -GPWRDMKJBTS0617(1001HI1001HJ00053964)FROM TSEPISONG LOCATION EXT 1 MAIN TAXI RANK, PROCEED TO EXT 2 MAIN RANK PICK UP POINT, ENTER INTO IMPALA ROAD,PROCEED INTO R558, PASS GREEN VILLAGE AND PROTEA GLEN T-JUCTION, TURN LEFT INTO R559, CROSS POTCH ROAD. TURN LEFT INTO R558 TO LENZ/SYFERFONTEIN. PROCEED ON R558 LENS ROAD, CROSS OVER RAIL LINE AND TURN RIGHT INTO LENASIA DRIVE - INTO THE LENASIA STATION MAIN RANK ON THE LEFT. RETURN BACK THE SAME ROUTE

VARIOUS PICK-UPS AND DROP-OFFS ALONG THE ROAD TO AND FROM

1) AOGPGP0126414 2) SB GUMEDE 7608065307087 1	3) P.O BOX, KAGISO II, KAGISO, 1754 GREATER KRUGERSDORP TAXI ASSOCIATION
4) LGPGP0193186 Transfer of OL	5) 1 x 13 (Seating)
6)	Gazette Number: GPGWR365 (12 Feb 2019)

7.1.) Proposed List of Routes

7.1.1.) Minibus taxi-type service

- 7.1.1.1. Kagiso Ext 12 Main Taxi Rank (Origin), Leratong Hospital Main Taxi Rank (Destination) -GPWRDMGKTA0418(1001FC1000CO00050130)FROM KAGISO EXT 12 MAIN TAXI RANK, LOAD, TURN RIGHT INTO GEBA STREET, PROCEED AND TURN RIGHT INTO MAIN REEF ROAD, PROCEED AND TURN LEFT INTO ADCOCK STREET, TURN LEFT INTO THE LERATONG HOSPITAL MAIN TAXI RANK, DROP OFF AND LOAD.RETURN BACK USING SAME ROUTE
- 7.1.1.2. Kagiso Ext 12 Main Taxi Rank (Origin), CHAMDOR PILLANS STREET DROP OFF AND PICK UP POINT (Destination) -GPWRDMGKTA0419(1001FC1001FE00050131)FROM KAGISO EXT 12 MAIN TAXI RANK, LOAD, TURN RIGHT INTO GEBA STREET, TURN LEFT INTO JACOB STREET, PROCEED AND TURN RIGHT INTO FRANSEN STREET, TURN LEFT INTO MCLEAN STREET AND TURN LEFT INTO PILLANS STREET, DROP OFF AND LOAD, PROCEED AND TURN LEFT INTO JACOB STREET, TURN RIGHT INTO GEBA AND PROCEED TO KAGISO EXT 12 MAIN TAXI RANK.
- 7.1.1.3. KAGISO EXT 12, 13, 14 MAIN TAXI RANK AT GEBA STREET (Origin), Monument Shopping Center Taxi Rank (Krugersdorp) (Destination) - GPWRDMGKTA0417(1001FF1000CW00050132)FROM KAGISO EXT 12, 13, 14 MAIN TAXI RANK AT GEBA STREET, LOAD, TURN RIGHT INTO GEBA STREET, TURN LEFT INTO JACOB STREET, AND TURN RIGHT FRASEN STREET, TURN RIGHT INTO MCLEAN, TURN LEFT INTO ADCOCK STREET, PROCEED PASS MAIN STREET, TURN RIGHT INTO BARRAT STREET, TURN LEFT INTO VOORTREKKER ROAD, PROCEED AND TURN RIGHT INTO MONUMENT SHOPPING COMPLEX MAIN TAXI RANK, DROP OFF AND LOAD, RETURN USING THE SAME ROUTE BACK TO KAGISO EXT 12, 13 AND 14 TAXI RANK AT GEBA STREET.
- 7.1.1.4. KAGISO EXT 6 TEMPORARY ALLOCATED TAXI RANK (BOMENO STREET) (Origin), LERATONG HOSPITAL MAIN TAXI RANK (Destination) - GPWRDMGKTA0421(1001FH1001FB00050133)FROM KAGISO EXT 6 TEMPORARY ALLOCATED TAXI RANK, LOAD, PROCEED INTO BOMENO STREET, TURN LEFT INTO UTHWANONG STREET, PROCEED AND TURN RIGHT INTO GEBA STREET, TURN LEFT INTO MAIN REEF ROAD, TURN LEFT INTO ADCOCK STREET, PROCEED AND TURN LEFT INTO LERATONG HOSPITAL MAIN TAXI RANK, DROP OFF AND LOAD.RETURN USING SAME ROUTE.
- 7.1.1.5. Kagiso Ext 12 Main Taxi Rank (Origin), LUIPAARDSVLEI STATION MAIN TAXI RANK (Destination) -GPWRDMGKTA0416(1001FC1000CV00050134)FROM KAGISO EXT.12 MAIN TAXI RANK, LOAD, TURN RIGHT INTO GEBA STREET, PROCEED AND TURN LEFT INTO JACOB STREET, PROCEED AND TURN RIGHT INTO FRANSEN STREET, PROCEED AND TURN RIGHT INTO MACLEAN STREET, PROCEED AND TURN LEFT INTO ADCOCK STREET, PROCEED PASS MAIN REEF ROAD, TURN LEFT INTO BARRAT ROAD, TURN LEFT INTO THE LUIPAARDSVLEI STATION MAIN TAXI RANK, DROP OFF AND LOAD. RETURN USING THE SAME ROUTE BACK TO KAGISO MAIN TAXI RANK
- 7.1.1.6. Kagiso Main Taxi Rank (Kagiso) (Origin), Leratong Hospital Main Taxi Rank (Destination) -GPWRDMGKTA0423(1000CB1000CO00050135)FROM KAGISO MAIN TAXI RANK, LOAD, TURN LEFT INTO KAGISO AVENUE, PROCEED TO KAGISO MALL, DROP OFF, TURN LEFT INTO MAIN REEF AND TURN LEFT NTO ADCOCK STREET, PROCEED AND TURN LEFT INTO LERATONG HOSPITAL MAIN TAXI RANK, DROP OFF AND LOAD. RETURN USING SAME ROUTE.
- 7.1.1.7. KAGISO MAIN TAXI RANK (SONOP GARAGE) (Origin), Johannesburg Temporary allocated Taxi Rank (C/o Plein and King George Street) (Destination) - GPWRDMGKTA0404(1001F91001F710050136)FROM KAGISO MAIN TAXI RANK, LOAD, TURN RIGHT INTO KAGISO AVENUE, PROCEED AND JOIN TUDOR ROAD. TURN LEFT INTO STATION STREET AND TURN RIGHT INTO WINDSOR ROAD, PROCEED AND TURN LEFT INTO LUIPAARD STREET, TURN RIGHT INTO BARRAT ROAD, PROCEED INTO ONTDEKKERS ROAD, PROCEED INTO SMITH STREET, TURN RIGHT INTO KING GEORGE STREET, TURN RIGHT INTO NOORD STREET, DROP OFF AND LOAD.

- 7.1.1.8. Kagiso Main Taxi Rank (Kagiso) (Origin), Chamdor Industrial area (* Round route back to origin) (Destination) -GPWRDMGKTA0403(1000CB1001F600050137)FROM KAGISO MAIN TAXI RANK, LOAD, TURN RIGHT INTO KAGISO AVENUE, TURN RIGHT INTO JACOB STREET, PROCEED AND TURN LEFT INTO FRANSEN STREET, PROCEED AND TURN RIGHT INTO MACLEAN STREET, TURN RIGHT INTO ADCOCK STREET IN CHAMDOR, DROP OFF AND LOAD, TURN BACK AND RETURN BACK USING SAME ROUTE TO KAGISO MAIN TAXI RANK.
- 7.1.1.9. Leratong Hospital Main Taxi Rank (Origin), WITPOORTJIE SHOPPING CENTER MAIN TAXI RANK (Destination) -GPWRDMGKTA0420(1000CO1001FI00050138)FROM LERATONG HOSPITAL MAIN TAXI RANK, LOAD, TURN LEFT INTO ADCOCK STREET, TURN RIGHT INTO SHANNON STREET, TURN LEFT INTO BELL STREET, TURN RIGHT INTO DUBLIN STREET AND TURN RIGHT INTO OLIVER STREET, PROCEED UNTIL PICK N' PAY SHOPPING CENTRE, DROP OFF AND LOAD. RETURN BACK USING SAME ROUTE
- 7.1.1.1 Leratong Hospital Main Taxi Rank (Origin), CHAMDOR DROP OFF AND PICK UP POINT AT FRANSEN STREET (Destination) - GPWRDMGKTA0412(1000CO1001FD00050139)FROM LERATONG HOSPITAL MAIN TAXI RANK, LOAD, TURN LEFT INTO ADCOCK STREET, TURN LEFT INTO MCLEAN STREET, PROCEED AND TURN LEFT INTO FRANSEN STREET, TURN LEFT INTO JACOB STREET AND TURN RIGHT INTO ADCOCK AVENUE, PROCEED AND TURN RIGHT INTO LERATONG HOSPITAL MAIN TAXI RANK.DROP OFF AND PICK UP ALONG THE ROUTE
- 7.1.1.1 KAGISO MAIN TAXI RANK (SONOP GARAGE) (Origin), LERATONG HOSPITAL MAIN TAXI RANK (Destination) -GPWRDMGKTA0410(1001F91001FB00050140)FROM KAGISO SONOP MAIN TAXI RANK, LOAD, TURN RIGHT INTO SEBENZISA STREET, TURN LEFT INTO MOOROSI, TURN LEFT INTO THEMBA STREET, AND TURN LEFT INTO KAGISO AVENUE, AND TURN RIGHT INTO SEBENZISA STREET, AND TURN LEFT INTO GEBA STREET, AND TURN RIGHT INTO JACOB STREET, AND TURN RIGHT INTO ADCOCK STREET, AND ENTER THE LERATONG HOSPITAL MAIN TAXI RANK, DROP OFF AND LOAD AND RETURN USING SAME ROUTE.
- 7.1.1.1 KAGISO MAIN TAXI RANK (SONOP GARAGE) (Origin), PRETORIA STATION MAIN TAXI RANK (BOSMAN STREET) (Destination) - GPWRDMGKTA0407(1001F91001FJ10050141)FROM KAGISO SONOP MAIN TAXI RANK, LOAD, TURN RIGHT INTO KAGISO AVENUE, TURN LEFT INTO STATION ROAD, TURN LEFT INTO WINDSOR STREET, TURN RIGHT INTO PARDEKRAAL ROAD, TURN LEFT INTO LUIPAARD STREET, TURN RIGHT INTO MARKET, PROCEED INTO R28, PROCEED AND JOIN N14, PROCEED UNTIL YOU ENTER BEN SCHOEMAN ROAD, PROCEED AND ENTER PRETORIA AT C-MAXIMUM PRISON ON POTGIETER STREET, TURN RIGHT INTO JACOB MAREE STREET, PROCEED AND ENTER BOSMAN STREET MAIN TAXI RANK, DROP OFF AND LOAD,

ALTENATIVELY,

FROM POTGIETER STREET, TURN LEFT INTO PROES STREET, TURN LEFT INTO JERUSALEM STREET AND PROCEED TO MARABASTAD TAXI RANK, OFFLOAD ONLY AND RETURN BACK TO BOSMAN STATION MAIN TAXI RANK.RETURN BACK THE SAME ROUTE TO KAGISO SONOP MAIN TAXI RANK

7.1.1.1 KAGISO MAIN TAXI RANK (SONOP GARAGE) (Origin), KRUGERSDORP MAIN TAXI RANK (Pretoria Street) (Destination) - GPWRDMGKTA0409(1001F91000CD00050142)FROM KAGISO SONOP MAIN TAXI RANK, LOAD, TURN RIGHT INTO KAGISO AVENUE, PROCEED TO KAGISO 1, TURN RIGHT INTO DASTILE STREET, PROCEED AND TURN LEFT INTO AINSLIE AVENUE, PROCEED AND TURN LEFT INTO MACLEAN STREET, PROCEED AND TURN RIGHT INTO TUDOR ROAD, PROCEED AND TURN LEFT INTO STATION ROAD, PROCEED AND TURN LEFT INTO WINSOR ROAD, PROCEED AND TURN RIGHT INTO R28 PAARDEKRAAL ROAD, TURN LEFT INTO COMMISSIONER STREET, TURN RIGHT INTO FOUNTAIN STREET, PROCEED AND TURN RIGHT INTO PRETORIA STREET, PROCEED AND ENTER THE KRUGERSDORP PRETORIA STREET MAIN TAXI RANK, DROP OF AND LOAD.

ALTERNATIVE ROUTE:

FROM CNR SEBENZISA AND KAGISO DRIVE MINI RANK, TURN LEFT INTO SEBENZISA DRIVE, PROCEED AND PASS KAGISO AVENUE, PROCEED AND TURN LEFT INTO MOOROSI STREET, PROCEED AND TURN LEFT INTO THEMBA DRIVE, PROCEED AND TURN LEFT INTO KAGISO AVENUE, PROCEED AND TURN LEFT INTO OTLEGA DRIVE, PROCEED AND TURN RIGHT INTO K13, PROCEED INTO PAARDEKRAAL DRIVE R28, PROCEED AND TURN LEFT INTO LUIPAARD STREET, PROCEED AND TURN RIGHT INTO MARKET STREET, PROCEED AND TURN LEFT INTO COMMISSIONER STREET, PROCEED AND TURN RIGHT INTO FOUNTAIN STREET, PROCEED AND TURN RIGHT INTO PRETORIA STREET, PROCEED AND ENTER THE KRUGERSDORP PRETORIA STREET MAIN TAXI RANK.

RETURN USING SAME ROUTES

7.1.1.1 KAGISO MAIN TAXI RANK (SONOP GARAGE) (Origin), LUIPAARDSVLEI STATION MAIN TAXI RANK (Destination) -GPWRDMGKTA0408(1001F91000CV00050143)FROM KAGISO SONOP MAIN TAXI RANK, LOAD, TURN RIGHT INTO KAGISO AVENUE, PROCEED TO KAGISO 1, TURN RIGHT INTO DASTILE STREET, PROCEED AND TURN RIGHT INTO INTO AINSLIE AVENUE, PROCEED AND TURN LEFT INTO MACLEAN STREET, PROCEED AND TURN RIGHT INTO TUDOR ROAD, PROCEED AND TURN LEFT INTO STATION ROAD, PROCEED AND TURN RIGHT INTO WINSOR ROAD, PROCEED AND TURN LEFT MAIN REEF ROAD, PROCEED AND TURN RIGHT INTO BARRAT ROAD, PROCEED AND TURN RIGHT INTO THE LUIPAARDSVLEI STATION MAIN TAXI RANK, DROP OFF AND LOAD. RETURN THE SAME ROUTE DROP OFF AND PICK UP ALONG THE ROUTE.

- 7.1.1.1 KAGISO MAIN TAXI RANK (SONOP GARAGE) (Origin), Monument Shopping Center Taxi Rank (Krugersdorp) (Destination) - GPWRDMGKTA0405(1001F91000CW00050144)FROM KAGISO SONOP MAIN TAXI RANK, LOAD, TURN RIGHT INTO KAGISO AVENUE, PROCEED TO KAGISO 1, TURN RIGHT INTO DASTILE STREET, PROCEED AND TURN LEFT INTO AINSLIE AVE, PROCEED AND TURN LEFT INTO MACLEAN STREET, PROCEED AND TURN RIGHT INTO TUDOR ROAD, PROCEED AND TURN LEFT INTO STATION ROAD, PROCEED AND TURN RIGHT INTO WINSOR ROAD, PROCEED AND TURN LEFT MAIN REEF ROAD, PROCEED AND TURN RIGHT INTO BARRAT ROAD, TURN LEFT RESNICK STREET, PROCEED AND TURN LEFT INTO VOORTREKKER ROAD, PROCEED AND TURN RIGHT INTO ATHOS CENTER TEMPORARY ALLOCATED TAXI RANK DROP OFF AND LOAD AND RETURN BACK USING SAME ROUTE.
- 7.1.1.1 KAGISO MAIN TAXI RANK (SONOP GARAGE) (Origin), Westgate Main Taxi Rank (Roodepoort) (Destination) -GPWRDMGKTA0406(1001F91001F810050145)FROM KAGISO SONOP MAIN TAXI RANK, LOAD, TURN RIGHT INTO KAGISO AVENUE, PROCEED INTO TUDOR ROAD, PROCEED AND TURN LEFT INTO STATION STREET, TURN LEFT INTO WINDSOR ROAD, AND TURN LEFT INTO LUIPAARD ROAD, PROCEED AND TURN RIGHT INTO BARRAT ROAD, TURN RIGHT INTO ONTDEKKERS ROAD, PROCEED AND TURN RIGHT INTO BOONEY-DOONE STREET, TURN RIGHT INTO WEST GATE SHOPPING CENTRE MAIN TAXI RANK. DROP OFF AND LOAD.RETURN BACK USING SAME ROUTE DROP OFF AND LOAD AT WILRO GATE AND PRINCESS CROSSING ON FORWARD AND RETURN TRIPS.
- 7.1.1.1 KAGISO MAIN TAXI RANK (SONOP GARAGE) (Origin), Kagiso Ext 12 Main Taxi Rank (Destination) -GPWRDMGKTA0411(1001F91001FC00050146)FROM KAGISO SONOP MAIN RANK, LOAD TURN RIGHT INTO SEBENZISA STREET, TURN RIGHT TO GEBA STREET, PROCEED PASS MAIN REEF ROAD UNTIL KAGISO EXT 12 MAIN TAXI RANK, DROP OFF AND PICK UP, TURN LEFT INTO SANPIPER STREET, PROCEED TO SWANNEVILLE AND DROP OFF ALONG THE ROUTE. RETURN TO KAGISO SONOP ON THE SAME ROUTE
- 7.1.1.1 Kagiso Main Taxi Rank (Kagiso) (Origin), Witpoortjie Shopping Center Temporary allocated Taxi Rank (Destination) -GPWRDMGKTA0402(1000CB1001F500050147)FROM KAGISO MAIN TAXI RANK, LOAD, TURN RIGHT INTO SEBENZISA DRIVE, TURN LEFT INTO GEBA STREET, TURN RIGHT INTO ADCOCK STREET, TURN RIGHT INTO SHANON STREET, TURN LEFT INTO BELL STREET, PROCEED AND TURN RIGHT INTO DUBLIN STREET, PROCEED AND TURN RIGHT INTO OLIVER STREET, TURN RIGHT INTO WITPOORTJIE SHOPPING CENTER TEMPORARY ALLOCATED TAXI RANK. DROP OFF AND LOAD AND RETURN BACK USING SAME ROUTE.
- 7.1.1.1 Kagiso Main Taxi Rank (Kagiso) (Origin), Vlakfontein Temporary Allocated Taxi Rank (Destination) -GPWRDMGKTA0401(1000CB1001F310050148)FROM KAGISO MAIN TAXI RANK, LOAD, TURN RIGHT INTO SEBENZISA DRIVE, TURN LEFT INTO GEBA STREET, PROCEED AND TURN RIGHT INTO JACOB STREET, TURN RIGHT INTO ADCOCK STREET, PROCEED INTO IMPALA ROAD, PROCEED TO VLAKFONTEIN TEMPORARY ALLOCATED TAXI RANK, DROP OFF AND LOAD AND RETURN USING SAME ROUTE
- 7.1.1.2 KAGISO EXT 8 TEMPORARY ALLOCATED TAXI RANK (OTLEGA STREET) (Origin), Leratong Hospital Main Taxi Rank (Destination) - GPWRDMGKTA0422(1001FG1000CO00050149)FROM KAGISO EXT 8 TEMPORARY ALLOCATED TAXI RANK, LOAD, PROCEED INTO OTLEGA STREET, TURN LEFT INTO GEBA STREET, TURN RIGHT INTO JACOB STREET, TURN RIGHT INTO ADCOCK STREET, TURN RIGHT INTO LERATONG HOSPITAL MAIN TAXI RANK, DROP OFF AND LOAD.RETURN USING THE SAME ROUTE

 1) AOGPGP0126495 2) R SIGAUGUE 9204196043086 3	3) HH50 MANDELA SECTION, BEKKERSDAAL, WESTRAND, 1779 GREATER WESTONARIA TRANSPORT SERVICES
4) LGPGP0199990 Transfer of OL6)	5) 1 x 13 (Seating) Gazette Number: GPGWR365 (12 Feb 2019)
7.4.) Descend List of Devites	

- 7.1.) Proposed List of Routes
- 7.1.1.) Minibus taxi-type service
- 7.1.1.1. BEKKERSDAL MAIN TAXI RANK KHOMO-EA-HLABA (Origin), LIBANON MINE TAXI RANK (Destination) -GPWRDMGWTS0513(1001H51001GZ00050376)FROM BEKEKRSDAL MAIN RANK, LOAD, TURN LEFT INTO KHOMO-EA-HLABA STREET, PROCEED TO R28 ROAD,TURN LEFT INTO R28, TURN RIGHT INTO VANDERBIJL STREET, TURN LEFT AND PROCEED OVER THE RAIL-WAY CROSSING,THEN TURN RIGHT AND LEFT THEN PROCEED STRAIGHT AND TURN RIGHT INTO BRIDGES STREET, PROCEED STRAIGHT TO LIBANON MINE TAXI RANK, DROP OFF AND LOAD RETURN USING SAME ROUTE BACK TO BEKKERSDAL
- 7.1.1.2. BEKKERSDAL MAIN TAXI RANK KHOMO-EA-HLABA (Origin), POORTJIE MAIN TAXI RANK (Destination) -GWRDMGWTS0539(1001H51001H000050377)FROM BEKKERSDAL KHOMO-EA-HLABA TAXI RANK, LOAD, TURN

LEFT INTO KHOMO-EA-HLABA STREET, PROCEED AND TURN LEFT INTO R28, PROCEED PASS FOURWAY STOP (JHB-POTCH), PROCEED ON R28 AND ENTER POORTJIE MAIN TAXI RANK, DROP OFF AND LOAD AND BACK USING SAME ROUTE TO BEKKERSDAL VIA WESTONARIA

- 7.1.1.3. BEKKERSDAL MAIN TAXI RANK KHOMO-EA-HLABA (Origin), KLOOF MINE TAXI RANK (Destination) -GPWRDMGWTS0519(1001H51001GX00050378)FROM BEKKERSDAL MAIN RANK INTO KHOMO-EA-HLABA STREET, LOAD, TURN LEFT INTO R28, PROCEED PAST SIMUNYE SETTLEMENT INTO FOURWAY STOP, THEN TURN RIGHT INTO N12, PROCEED TILL PROTEA, DROP OFF AND LOAD ALONG THE ROAD, PROCEED TILL LIBANON PRIVATE ROAD, DROP OFF AND PICK UP ALONG THE ROAD, PROCEED AND TURN LEFT INTO GLENHARVIE PRIVATE ROAD, PROCEED AND TURN LEFT INTO BARNSKLOOF DRIVE, DROP OFF AND PICK UP NEXT TO TOTAL GARAGE, PROCEED AND TURN LEFT INTO BARNSKLOOF DRIVE, DROP OFF AND PICK UP NEXT TO TOTAL GARAGE, PROCEED AND DROP OFF ALONG THE ROAD TILL STOP SIGN, THEN TURN LEFT INTO WATERSKLOOF STREET, PROCEED PASSING FOUR-WAY STOP, TURN RIGHT INTO BLOMSKLOOF STREET, DROP OFF AND PICK UP AT SPAR, PROCEED AND TURN RIGHT INTO DEVILLIERS KLOOF STREET, DROP OFF AND PICK UP AT SPAR, PROCEED AND TURN RIGHT INTO DEVILLIERS KLOOF STREET, DROP OFF AND PICK UP TILL T-JUNCTION, TURN LEFT INTO PROTEA STREET, PROCEED AND DROP OFF/PICK UP TILL PINE STREET AND RETURN THE SAME ROUTE, TURN LEFT INTO GLENHARVIE/KLOOF PRIVATE ROAD, PROCEED PASS KLOOF MINE OFFICES, DROP OFF AND PICK UP ALONG THE ROAD, PROCEED TO THREE WAY STOP AND TURN LEFT INTO KLOOF MINE TAXI RANK, DROP OFF AND LOAD AND BACK THE SAME ROUTE.
- 7.1.1.4. BEKKERSDAL MAIN TAXI RANK KHOMO-EA-HLABA (Origin), ELISBURG MINE TAXI RANK (Destination) -GPWRDMGWTS0518(1000141001GW00050379)FROM BEKKERSDAL MAIN RANK INTO KHOMO-EA-HLABA STREET, LOAD; PROCEED TO R28 ROAD, TURN LEFT INTO R28, THEN PROCEED STRAIGHT AND CROSS THE FOUR WAY STOP, DROP OFF AND PICK UP, THEN TURN RIGHT INTO A ROAD WHICH PASSES HILLSHAVEN, THEN TURN LEFT INTO A ROAD LEADING TOWARD THE MINE AND TURN LEFT INTO A PRIVATE MINE ROAD LEADING TO ELISBURG MINE RANK AND RETURN THE SAME ROUTE
- 7.1.1.5. BEKKERSDAL MAIN TAXI RANK KHOMO-EA-HLABA (Origin), POORTJIE MAIN TAXI RANK (Destination) -GPWRDMGWTS0516(1000141001H000050380)FROM BEKKERSDAL MAIN RANK KHOMO-EA-HLABA STREET, LOAD, TURN LEFT INTO R28, PROCEED PAST SIMUNYE SETTLEMENT, PROCEED PASS FOUR WAY STOP, PROCEED ALONG R28 TO ENGEN GARAGE, DROP OFF AND PICK UP, THEN PROCEED STRAIGHT ALONG A ROAD LEADING TO VEREENIGING THEN TURN LEFT INTO A ROAD LEADING TO POORTJIE TAXI RANK, DROP OFF AND LOAD AND RETURN THE SAME ROUTE.
- 7.1.1.6. WESTONARIA MAIN TAXI RANK (DAVIES STREET) (Origin), WESTERN AREAS MINE MAIN TAXI RANK (Destination) - GPWRDMGWTS0508(1000141001GV00050381)FROM WESTONARIA DAVIES STREET RANK, LOAD, PROCEED INTO PRESIDENT STREET, PROCEED INTO VAN RIEBECK STREET, PROCEED INTO NEPTUNUS STREET, THEN TURN RIGHT INTO R28, PROCEED AND TURN LEFT INTO N12, THEN TURN RIGHT INTO A PRIVATE ROAD LEADING STRAIGHT TO WESTERN AREAS MINE TAXI RANK, DROP OFF AND LOAD AND RETURN THE SAME ROUTE.
- 7.1.1.7. BEKKERSDAL MAIN TAXI RANK KHOMO-EA-HLABA (Origin), LEEUDOORN MINE TAXI RANK (Destination) -GPWRDMGWTS0533(1000141001GY00050382)FROM BEKKERSDAL MAIN RANK, LOAD, TURN LEFT INTO KHOMO-EA-HLABA STREET, PROCEED AND TURN LEFT INTO R28, THEN TURN RIGHT INTO N12, TURN LEFT INTO PRIVATE ROAD PASSING GLENHARVIE, THEN TURN RIGHT INTO LEEUDORN MINE TAXI RANK, DROP OFF AND LOAD. AND RETURN SAME ROUTE
- 7.1.1.8. BEKKERSDAL MAIN TAXI RANK KHOMO-EA-HLABA (Origin), LIBANON MINE TAXI RANK (Destination) -GPWRDMGWTS0534(1000141001GZ00050383)FROM BEKEKRSDAL MAIN RANK, LOAD, TURN LEFT INTO KHOMO-EA-HLABA STREET, PROCEED AND TURN LEFT INTO R28, TURN RIGHT INTO VANDERBIJL STREET, TURN LEFT AND PROCEED OVER RAILWAY LINE, TURN RIGHT INTO BRIDGES STREET, THEN PROCEED STRAIGHT TO LIBANON MINE TAXI RANK, DROP OFF AND LOAD RETURN USING SAME ROUTE BACK TO BEKKERSDAL
- 7.1.1.9. BEKKERSDAL MAIN TAXI RANK KHOMO-EA-HLABA (Origin), KLOOF MINE TAXI RANK (Destination) -GWRDMGWTS0536(1000141001GX00050384)FROM BEKKERSDAL MAIN RANK, LOAD, TURN LEFT INTO KHOMO-EA-HLABA STREET, PROCEED AND TURN LEFT INTO R28, TURN RIGHT INTO N12, THEN TURN LEFT INTO ROAD PASSING GLENHARVIE, THEN TURN LEFT INTO PRIVATE ROAD LEADING STRAIGHT TO KLOOF MINE TAXI RANK, DROP OFF AND LOAD AND RETURN BACK SAME ROUTE
- 7.1.1.1 BEKKERSDAL MAIN TAXI RANK KHOMO-EA-HLABA (Origin), CARLETONVILLE MAIN TAXI RANK (Destination) GPWRDMGWTS0535(10001410000M10050385)FROM BEKKERSDAL MAIN RANK, LOAD, TURN LEFT INTO

KHOMO-EA-HLABA STREET, PROCEED AND TURN LEFT INTO R28, PROCEED TILL FOUR-WAY STOP (JHB-POTCH), TURN RIGHT INTO N12 WEST, PROCEED AND TURN RIGHT INTO R501, PROCEED UNTIL FOUR-WAY STOP, TURN RIGHT INTO ADNEW STREET, PROCEED OVER RAILWAY LINE INTO AGATE STREET, PROCEED ACROSS ANNAN ROAD, PROCEED INTO ONXY AVENUE, THEN TURN LEFT INTO CARLETONVILLE TAXI RANK, DROP OFF AND LOAD AND BACK THE SAME ROUTE

- 7.1.1.1 BEKKERSDAL MAIN TAXI RANK KHOMO-EA-HLABA (Origin), ELISBURG MINE TAXI RANK (Destination) -GPWRDMGWTS0537(1000141001GW00050386)FROM BEKKERSDAL MAIN RANK, LOAD, TURN LEFT INTO KHOMO-EA-HLABA STREET, PROCEED AND TURN LEFT INTO R28,TURN RIGHT INTO N12, PROCEED STRAIGHT UNTIL TURNING RIGHT INTO ROAD PASSING HILLSHAVEN, TURN LEFT INTO ROAD LEADING TO ELISBURG MINE TAXI RANK, DROP OFF AND LOAD AND RETURN BACK TO BEKKERSDAL PASS WESTONARIA
- 7.1.1.1 BEKKERSDAL MAIN TAXI RANK KHOMO-EA-HLABA (Origin), VENTERSPOST AND TOWNSHIP PICK UP POINT NEXT TO POST OFFICE (Destination) - GPWRDMGWTS0532(1000141001H100050387)FROM BEKKERSDAL MAIN RANK, LOAD, TURN LEFT INTO KHOMO-EA-HLABA STREET, PROCEED STRAIGHT AND PASS THE R28, TURN RIGHT INTO A ROAD LEADING TO VENTERSPOST, PROCEED AND DROP OFF AT STOP SIGN, TURN RIGHT INTO VENTERSPOST PRIVATE ROAD, PROCEED AND ENTER VENTERSPOST TOWNSHIP TEMPORARY TAXI RANK NEXT TO POST OFFICE, DROP OFF AND LOAD. RETURN BACK THE SAME ROUTE
- 7.1.1.1 BEKKERSDAL MAIN TAXI RANK KHOMO-EA-HLABA (Origin), LERATON HOSPITAL TAXI RANK (Destination) -GPWRDMGWTS0531(1000141001H910050388)FROM BEKKERSDAL MAIN RANK, LOAD, TURN LEFT INTO KHOMO-EA-HLABA STREET, TURN LEFT INTO PANYA-PANYA STREET, PROCEED TO THE NORTH WEST EXIT, TURN RIGHT INTO THE ROAD BETWEEN R28 & R558, THEN STRAIGHT AND TURN LEFT INTO R559. THEN STRAIGHT AND PASS A FOURWAY STOP, AND LEFT INTO LERATONG HOSPITAL MAIN TAXI RANK, DROP OFF AND LOAD. AND RETURN SAME ROUTE
- 7.1.1.1 BEKKERSDAL MAIN TAXI RANK KHOMO-EA-HLABA (Origin), COOKE 1, 2,3 & DOORNKOP MINE TAXI RANK (Destination) - GPWRDMGWTS0530(1000141001HA10050389)FROM BEKKERSDAL MAIN RANK, LOAD, TURN LEFT INTO KHOMO-EA-HLABA STREET, TURN LEFT INTO PANYA-PANYA STREET, THEN PROCEED TOWARDS THE NORTH-WEST, EXIT INTO THE ROAD BETWEEN R28 & R559, THEN TURN RIGHT INTO COOKE 2 MINE RANK, DROP OFF AND LOAD, PROCEED TO COOKE 3 MINE RANK, DROP OFF AND LOAD,PROCEED TO COOKE 1 MINE RANK, DROP OFF AND LOAD,RETURN BACK TO R559, PROCEED AND TURN LEFT INTO R558, PROCEED AND RETURN THE SAME ROUTE TO BEKKERSDAL
- 7.1.1.1 BEKKERSDAL MAIN TAXI RANK KHOMO-EA-HLABA (Origin), LENASIA & BARA MAIN TAXI RANK (STATRADE ROUTE MALL) (Destination) - GPWRDMGWTS0521(1000141001H200050390)FROM BEKKERSDAL MAIN RANK, RIGHT INTO KHOMO-EA-HLABA STREET, LOAD, THEN TURN LEFT INTO R28, THEN TURN LEFT INTO N12 LEADING TO JOHANNESBURG, THEN TURN RIGHT INTO R558 LEADING TO LENASIA, THEN TURN LEFT AND PROCEED OVER THE RAILWAY CROSSING, PROCEED TO MAIN RANK TRADE ROUTE MALL, DROP OFF, THEN BACK TO N12 LEADING TO JOHANNESBURG, THEN TURN LEFT INTO OLD POTCHEFSTROOM ROAD, STRAIGHT, PASS PROTEA GARDENS MALL, DROP OFF, PROCEED TO MOROKA POLICE STATION, DROP OFF ALONG THE ROAD, PROCEED TO PIMVILLE, DROP OFF, PROCEED TO BARAGWANATH TAXI RANK, DROP OFF AND LOAD AND RETURN THE SAME ROUTE.
- 7.1.1.1 BEKKERSDAL MAIN TAXI RANK KHOMO-EA-HLABA (Origin), WESTERN AREAS MINE MAIN TAXI RANK (Destination) - GPWRDMGWTS0517(1000141001GV00050391)FROM BEKKERSDAL MAIN RANK KHOMO-EA-HLABA STREET, LOAD,TURN LEFT INTO R28 PROCEED, PROCEED PAST SIMUNYE SETTLEMENT, PROCEED TO FOUR WAY STOP, DROP OFF AND LOAD THEN TURN LEFT INTO N12, THEN TURN RIGHT INTO A PRIVATE ROAD LEADING STRAIGHT TO WESTERN AREAS MINE TAXI RANK, DROP OFF AND LOAD AND RETURN THE SAME ROUTE
- 7.1.1.1 BEKKERSDAL MAIN TAXI RANK KHOMO-EA-HLABA (Origin), WESTONARIA MAIN TAXI RANK (EDWARD STREET) (Destination) - GPWRDMGWTS0505(1000141001GU00050392)FROM BEKKERSDAL MAIN TAXI RANK, LOAD, TURN RIGHT INTO KHOMO-EA-HLABA STREET, PROCEED AND TURN LEFT INTO R28, PROCEED AND TURN RIGHT INTO VAN DER BEIJL STREET. DROP OFF AND PICK UP, PROCEED TO GRINAKER, DROP OFF AND PICK UP, THEN TURN LEFT TO RAILWAY CROSSING, THEN TURN RIGHT INTO INDUSTRIAL AREA INTO DARFCALL STREET, PROCEED AND TURN LEFT INTO EDWARD AVENUE, PROCEED AND TURN RIGHT INTO THE WESTONARIA EDWARD STREET TAXI RANK. DROP OFF AND LOAD.

RETURN THE SAM EROUTE

ALTERNATIVELY: FROM R28, DROP OFF AT REAKAGA ROAD, PROCEED AND TURN BACK INTO EDWARD STREET, PROCEED ON EDWARD AND DROP OFF ALONG THE ROAD, PROCEED UNTIL YOU EBTER THE WESTONARION EDWARD STREET TAXI RANK

RETURN: TURN RIGHT INTO FORBES STREET, TURN LEFT INTO BOTHA STREET, TURN RIGHT INTO EDWARD STREET, AND PROCEED THROUGH THE SAME ROUTE TO BEKKERSDAL MAIN TAXI RANK.

- 7.1.1.1 BEKKERSDAL MAIN TAXI RANK KHOMO-EA-HLABA (Origin), CARLETONVILLE MAIN TAXI RANK (Destination) -GPWRDMGWTS0529(10001410000M10050393)FROM BEKKERSDAL TAXI RANK ON KHOMO-EA-HLABA STREET, LOAD, TURN LEFT INTO R28, PROCEED PAST SIMUNYE SETTLEMENT UNTIL FOURWAY STOP (JOHANNESBURG-POTCHEFSTROOM). TURN RIGHT INTO N12 WEST, PROCEED AND TURN RIGHT INTO R501, PROCEED TO COROBRICK, DROP OFF, PROCEED TO EAST-DRIEFONTEIN ROAD, DROP OFF, PROCEED TO WEST-DRIEFONTEIN ROAD, DROP OFF, PROCEED TO FOURWAY STOP, TURN RIGHT INTO AGNEW ROAD, PROCEED OVER RAILWAY LINE INTO AGATE STREET, PROCEED PASS ANNAN ROAD, THEN TURN INTO ONXY AVENUE, AND THEN TURN LEFT INTO CARLETONVILLE TAXI RANK, DROP OFF AND LOAD AND BACK THE SAME ROUTE
- 7.1.1.1 BEKKERSDAL MAIN TAXI RANK KHOMO-EA-HLABA (Origin), JOHANNESBURG WANDERES MAIN RANK (Destination) - GPWRDMGWTS0524(1000141001H600050394)FROM BEKKERSDAL TAXI RANK, LOAD, PROCEED INTO KHOMO-EA-HLABA STREET, PROCEED PASS BEKKERSDAL WEST CLINIC UNTIL STOP SIGN, TURN RIGHT INTO R28. AT THE FOUR-WAY STOP, TURN LEFT INTO N12, PROCEED PASS ZUURBEKOM GARAGE, DROP OFF AND PICK UP, PROCEED TO LENZ N12 ROBOT, DROP OFF ALONG THE ROAD, PROCEED PASS THE SOWETO TURN-OFF, PROCEED ON N12, TURN LEFT INTO M2 EAST AND THEN TURN INTO RISSIK STREET. TURN RIGHT INTO BREE STREET AND THEN TURN LEFT INTO WANDERERS STREET, PROCEED AND ENTER WANDERES TAXI RANK. DROP OFF AND LOAD AND BACK THE SAME ROUTE.
- 7.1.1.2 BEKKERSDAL MAIN TAXI RANK KHOMO-EA-HLABA (Origin), MACHAENENG TAXI RANK (Destination) -GPWRDMGWTS0547(1000141001H800050395)FROM BEKKERSDAL TAXI RANK, LOAD, TURN LEFT INTO KHOMO-EA-HLABA STREET, PROCEED AND TURN LEFT INTO R28 TO VEREENIGING, PROCEED AND PASS THE JHB-POTCH FOUR-WAY STOP. PROCEED ON R28 AND TURN LEFT INTO GOLDEN HIGHWAY, AND TURN RIGHT INTO EVATON. COLLECT HAWKERS FROM THE FOLLOWING ADDRESS – 293 AVENDAL RD, 276 BATES ROAD, 293 WEST ROAD, 380 AVONDAL ROAD, 277 AVONDAL RD BACK THE SAME ROUTE
- 7.1.1.2 WESTONARIA MAIN TAXI RANK (FORGES STREET) (Origin), RANDFONTEIN STATION MAIN TAXI RANK (Destination) - GPWRDMGWTS0501(1001GT1001G110050397)FROM WESTONARIA FORBES STREET MAIN TAXI RANK, LOAD, PROCEED INTO FORBES STREET, PROCEED INTO BOTHA STREET, PROCEED TO EDWARD STREET, PROCEED INTO R28, DROP-OFF AND LOAD NEXT TO SEGAETSHO ROAD, PROCEED TO NGQONYELA STREET, DROP -OFF AND PICK UP, PROCEED TO FOUR WAYS STOP, DROP OFF, PROCEED TO RANDFONTEIN MAIN REEF ROAD AND THEN TURN LEFT INTO TWEEDE STREET, TURN RIGHT INTO VILLAGE STREET, DROP OFF, PROCEED TO SUTHERLAND STREET, TURN RIGHT INTO RANDFONTEIN STATION MAIN TAXI RANK, DROP OFF AND LOAD. RETURN THE SAME ROUTE
- 7.1.1.2 BEKKERSDAL MAIN TAXI RANK KHOMO-EA-HLABA (Origin), RANDFONTEIN STATION MAIN TAXI RANK (Destination) - GPWRDMGWTS0525(1000141001G110050398)FROM KHOMO-EA-HLABA STREET, LOAD, TURN RIGHT INTO R28 TO RANDFONTEIN, PROCEED TO PELZVALLEY ROAD, DROP OFF AND PICK UP ALONG THE ROAD, PROCEED TO SEGAETSHO ROAD, DROP OFF AND PICK UP, PROCEED TO NGQONYELA STREET, DROP OFF AND PICK UP, PROCEED TO FOUR WAY STOP, DROP OFF, PROCEED TO RANDFONTEIN MAIN REEF ROAD, TURN LEFT INTO TWEEDE STREET, AND TURN RIGHT INTO VILLAGE STREET, DROP OFF, PROCEED TO SUTHERLAND STREET, TURN LEFT AND ENTER RANDFONTEIN STATION MAIN TAXI RANK, DROP OFF AND LOAD AND RETURN SAME ROUTE.
- 7.1.1.2 WESTONARIA MAIN TAXI RANK (DAVIES STREET) (Origin), LEEUDOORN MINE TAXI RANK (Destination) -GPWRDMGWTS0512(1000VO1001GY00050399)FROM WESTONARIA DAVIES STREET MAIN RANK, LOAD, TURN LEFT INTO PRESIDENT STEIN STREET, PROCEED AND TURN RIGHT INTO VAN BIEBEEK STREET, TURN RIGHT INTO JAN BLIGNAUT ROAD, PROCEED AND JOIN N12 LEADING TO POTCEFSTROOM, THEN TURN LEFT INTO A PRIVATE ROAD, DROP OFF AND LOAD, PROCEED PASS GLENHARVIE, THEN TURN RIGHT INTO A PRIVATE ROAD LEADING TO LEEUDORN MINE TAXI RANK, DROP OFF AND LOAD AND RETURN THE SAME ROUTE
- 7.1.1.2 WESTONARIA MAIN TAXI RANK (DAVIES STREET) (Origin), POORTJIE MAIN TAXI RANK (Destination) -GPWRDMGWTS0515(1000VO1001H000050400)FROM WESTONARIA DAVIES STREET RANK, LOAD, PROCEED INTO PRESIDENT STREET, PROCEED INTO NEPTUNUS STREET, THEN TURN RIGHT INTO R28, PROCEED PASS FOUR WAY STOP, ALONG R28 DROP OFF, PROCEED TO ENGEN GARAGE DROP OFF AND PICK UP, PROCEED TO JACHFONTEIN, DROP OFF AND PICK UP, PROCEED AND TURN LEFT INTO A ROAD LEADING TO POORTJIE MAIN RANK, DROP OFF AND LOAD AND RETURN THE SAME ROUTE

- 7.1.1.2 BEKKERSDAL MAIN TAXI RANK KHOMO-EA-HLABA (Origin), WESTERN AREAS MINE MAIN TAXI RANK (Destination) - GPWRDMGWTS0538(1000VO1001GV00050401)FROM BEKKERSDAL MAIN TAXI RANK, LOAD, TURN LEFT INTO KHOMO-EA-HLABA STREET, TURN LEFT INTO R28, PROCEED PAST SIMUNYE SETTLEMENT, TURN LEFT INTO N12, THEN TURN RIGHT INTO PRIVATE ROAD LEADING TO WESTERN AREAS MINE TAXI RANK, DROP OFF AND LOAD. AND RETURN THE SAME ROUTE
- 7.1.1.2 WESTONARIA MAIN TAXI RANK (DAVIES STREET) (Origin), ELISBURG MINE TAXI RANK (Destination) -GPWRDMGWTS0509(1000VO1001GW00050402)FROM WESTONARIA DAVIES STREET RANK, LOAD, PROCEED INTO PRESIDENT STREET, PROCEED INTO VAN RIEBEECK STREET, PROCEED INTO NEPTUNUS STREET, THEN TURN RIGHT INTO R28, PROCEED PASS FOUR WAY STOP, DROP OFF AND PICK UP ALONG R28, PROCEED INTO R28 ROAD LEADING TO VEREENIGING, THEN TURN RIGHT INTO A PRIVATE ROAD PASSING HILLSHAVEN, DROP OFF AND PICK UP, THEN PROCEED INTO D1520 ROAD, TURN LEFT INTO A PRIVATE ROAD LEADING TO ELISBURG MINE TAXI RANK. DROP OFF AND LOAD AND RETURN THE SAME ROUTE.
- 7.1.1.2 WESTONARIA MAIN TAXI RANK (DAVIES STREET) (Origin), LENASIA & BARA STATION MAIN TAXI RANK (TRADE ROUTE MALL) (Destination) GPWRDMGWTS0522(1000VO1001H300050403)FROM WESTONARIA DAVIES STREET RANK, LOAD, PROCEED INTO PRESIDENT STREET, PROCEED INTO VAN RIEBEECK STREET, PROCEED INTO NEPUTUNUS STREET, TURN RIGHT INTO R28, THEN LEFT INTO N12, PROCEED TO ZUURBEKOM GARAGE, DROP OFF AND LOAD, PROCEED INTO R558, LEADING TO LENASIA, PROCEED OVER THE RAILWAY CROSSING, PROCEED TO TRADE ROUTE MALL MAIN RANK, DROP OFF BACK, RETURN BACK TO N12 LEADING TO JOHANNESBURG, THEN TURN LEFT INTO OLD POTCHEFSTROOM ROAD, PROCEED TO PROTEA GARDEN MALL, DROP OFF, PROCEED TO MOROKA POLICE STATION, DROP OFF ALONG THE ROAD, PROCEED TO PIMVILLE, DROP OFF ALONG THE ROAD , PROCEED TO BARAGWANATH TAXI RANK, DROP OFF AND LOAD.

AND RETURN THE SAME ROUTE

- 7.1.1.2 WESTONARIA MAIN TAXI RANK (DAVIES STREET) (Origin), KLOOF MINE TAXI RANK (Destination) -GPWRDMGWTS0510(1000VO1001GX00050404)FROM WESTONARIA DAVIES STREET TAXI RANK, LOAD, TURN LEFT INTO PRESIDENT STYN STREET, TURN RIGHT INTO VAN RIEBEECK STREET, TURN RIGHT INTO JAN BLIGNAUT STREET, THEN TURN RIGHT INTO N12 LEADING TO POTCHEFSTROOM, THEN TURN LEFT INTO A PRIVATE ROAD, DROP OFF AND PICK UP, TURN LEFT INTO BURNSKLOOF DRIVE, DROP OFF NEXT TO TOTAL GARAGE, PROCEED AND TURN LEFT INTO WATERKLOOF STREET, PROCEED PASS FOURWAY STOP, TURN RIGHT INTO BLOMSKLOOF DRIVE, PROCEED AND DROP OFF AND PICK UP AT SPAR, PROCEED AND TURN RIGHT INTO DE VILLIERSKLOOF STREET, DROP OFF, PROCEED AND TURN LEFT INTO PROTEA AVENUE, DROP OFF, TURN BACK AT PINE STREET AND RETURN ALONG PROTEA AVENUE, TURN LEFT INTO GLENHARVIE ROAD, PROCEED PASS KLOOF MINE MAIN OFFICES, PROCEED AND TURN LEFT NEXT TO THE KLOOF OLD POST OFFICES, PROCEED AND TURN RIGHT INTO THE MAIN GATE, PROCEED INTO THE MINE TAXI RANK, DROP OFF AND LOAD.RETURN THE SAME ROUTE
- 7.1.1.2 WESTONARIA MAIN TAXI RANK (EDWARD STREET) (Origin), COOKE 3 MINE TAXI RANK (Destination) -GPWRDMGWTS0527(1001GU1001HB10050405)FROM WESTONARIA EDWARD STREET MAIN TAXI RANK, LOAD, TURN RIGHT FORBES STREET, PROCEED AND TURN LEFT INTO VAN REEBIEK STREET, TURN LEFT INTO NEPTUNUS STREET, TURN RIGHT INTO R28, TURN LEFT INTO N12, PROCEED PASS SIMUNYE EXT 4, TURN LEFT INTO COOK SECTION PRIVATE RD, PROCEED ACROSS RAILWAY LINE, PROCEED AND ENTER COOK 3 MINE TAXI RANK, DROP OFF AND LOAD. RETURN THE SAME ROUTE
- 7.1.1.3 WESTONARIA MAIN TAXI RANK (DAVIES STREET) (Origin), VENTERSPOST AND TOWNSHIP PICK UP POINT NEXT TO POST OFFICE (Destination) - GPWRDMGWTS0520(1001GU1001H100050406)FROM WESTONARIA FORBES RANK, LOAD, TURN LEFT INTO FORBES STREET, THEN LEFT INTO CONDRINGTON STREET, THEN RIGHT OVER THE RAILWAY CROSSING, PROCEED AND TURN LEFT INTO VANDERBIJL STREET, PROCEED STRAIGHT TO VENTERPOST MINE, DROP OFF AND LOAD, THEN PROCEED TO VENTERPOST TOWNSHIP, DROP OFF AND LOAD. AND RETURN THE SAME ROUTE.
- 7.1.1.3 WESTONARIA MAIN TAXI RANK (DAVIES STREET) (Origin), RANDFONTEIN STATION MAIN TAXI RANK (Destination) - GPWRDMGWTS0526(1001GT1001G110050407)FROM FORBES STREET TAXI RANK, LOAD, PROCEED INTO FORBES STREET, PROCEED INTO BOTHA STREET, PROCEED UP TO EDWARDS STREET, TURN RIGHT INTO R28, PROCEED TO PEZVALLEY ROAD, DROP OFF, PROCEED TO SEGAETSHO ROAD DROP OFF, PROCEED TO NGQONYELA STREET, DROP OFF, PROCEED TO FOUR-WAY STOP, DROP OFF, PROCEED TO MAIN REEF ROAD IN RANDFONTEIN, TURN LEFT INTO TWEEDE STREET, TURN RIGHT INTO VILLAGE

STREET, DROP OFF, PROCEED TO SUTHERLAND STREET, TURN LEFT INTO RANDFONTEIN STATION TAXI RANK, DROP OFF AND LOAD AND RETURN THE SAME ROUTE.

- 7.1.1.3 BEKKERSDAL MAIN TAXI RANK KHOMO-EA-HLABA (Origin), LEEUDOORN MINE TAXI RANK (Destination) -GPWRDMGWTS0511(1001H51001GY00051613)FROM BEKKERSDAL MAIN TAXI RANK, LOAD, TURN RIGHT INTO KHOMO-EA-HLABA STREET, PROCEED TO R28 ROAD, TURN LEFT INTO R28, THEN TURN RIGHT INTO N12, LEADING TO POTCHEFSTROOM, THEN TURN LEFT INTO A PRIVATE ROAD, DROP OFF AND LOAD, PROCEED PASS GLENHARVIE, THEN TURN RIGHT INTO A PRIVATE ROAD LEADING TO LEEUDORN MINE TAXI RANK DROP OFF AND LOAD AND RETURN THE SAME ROUTE.
- 7.1.1.3 WESTONARIA MAIN TAXI RANK (DAVIES STREET) (Origin), LIBANON MINE TAXI RANK (Destination) -GPWRDMGWTS0514(1000VO1001GZ00051614)FROM WESTONARIA DAVIES STREET TAXI RANK, LOAD, TURN LEFT INTO PRESIDENT STYN STREET, TURN RIGHT INTO BOTHA STREET WHICH JOINS BRIDGES STREET, THEN PROCEED STRAIGHT TO LIBANON MINE TAXI RANK. DROP OFF AND LOAD. AND RETURN THE SAME ROUTE
- 7.1.1.3 WESTONARIA MAIN TAXI RANK (DAVIES STREET) (Origin), CARLETONVILLE MAIN TAXI RANK (Destination) -GPWRDMGWTS0528(1000VO10000M10051617)FROM DAVIES STREET TAXI RANK, LOAD, PROCEED INTO ALLEN STREET, TURN RIGHT INTO BOTHA STREET, TURN LEFT INTO LIBANON GOLD MINE PRIVATE ROAD, THEN TURN RIGHT INTO N12 (JOHANNESBURG-POTCHEFSTROOM ROAD), THEN TURN RIGHT INTO R501, PROCEED PASS COROBRICK, DROP OFF, PROCEED TO EAST-DRIEFONTEIN ROAD, DROP OFF, PROCEED TO WEST-DRIEFONTEIN ROAD, DROP OFF, PROCEED TO FOUR WAY STOP, TURN INTO AGNEW STREET, PROCEED OVER RAILWAY LINE INTO AGATE STREET,PROCEED PASS ANNAN ROAD, THEN TURN INTO ONYX AVENUE, THEN TURN LEFT INTO CARLETONVILLE TAXI RANK, DROP OFF AND LOAD. AND BACK SAME ROUTE.

1) AOGPGP0126500 2) PP MATHEBULA 5601065445082 8	3) 834 RALERATA STREET, MOHLAKENG EXT 2, RANDFONTEIN, 1760 RANDFONTEIN TAXI OWNERS ASSOCIATION
4) LGPGP0120816 Transfer of OL6)	5) 1 x 13 (Seating) Gazette Number: GPGWR365 (12 Feb 2019)

7.1.) Proposed List of Routes

- 7.1.1.) Minibus taxi-type service
- 7.1.1.1. MOHLAKENG MAIN TAXI RANK (@ Four Square shopping complex) (Origin), RANDFONTEIN STATION MAIN TAXI RANK (and Village Street Taxi Rank) (Destination) - GPWRDMRATOA1601(1001FZ1001G000050240)FROM MOHLAKENG FOUR SQUARE MAIN TAXI RANK, LOAD, TURN LEFT INTO RALERATA STREET AND PROCEED THROUGH RALERATA STREET AND TURN LEFT INTO R559, AT 4-WAY STOP TURN RIGHT INTO R28, TURN RIGHT INTO FIRST STREET, PROCEED AND TURN LEFT INTO FEDLER STREET, TURN LEFT INTO RANDFONTEIN STATION MAIN TAXI RANK, DROP OFF AND LOAD. RETURN SAME ROUTE

ALTERNATIVELY AFTER R28, PROCEED AND TURN LEFT INTO SECOND STREET, TURN RIGHT INTO VILLAGE STREET, DROP OFF AND LOAD AT VILLAGE TAXI RANK, PROCEED AND TURN LEFT INTO SUTHERLAND STREET, PROCEED AND TURN RIGHT INTO FEDLER STREET AND TURN LEFT INTO THE RANDFONTEIN STATION MAIN TAXI RANK, DROP OFF AND LOAD.

AND RETURN BACK ON THE SAME ROUTE.

7.1.1.2. MOHLAKENG MAIN TAXI RANK (@ Four Square shopping complex) (Origin), GREENHILLS/ RANDGATE MAIN TAXI RANK (Destination) - GPWRDMRATOA1624(1001FZ1001G900050244)FROM MOHLAKENG MAIN TAXI RANK AT FOURSQUARE SHOPPING MALL, LOAD, TURN LEFT INTO RALERATA STREET, PROCEED AND EXIT MOHLAKENG TOWNSHIP, TURN LEFT INTO R559, PROCEED AND TURN LEFT INTO R28 PROCEED AND JOIN MAIN REEF ROAD, PROCEED AND PASS RANDFONTEIN TOWN, PROCEED TO CENTRAL SHOPPING COMPLEX, DROP OFF AND LOAD, PROCEED AND TURN RIGHT INTO NOORD STREET, PROCEED OVER THE BRIDGE, PASS HOMESTEAD AVENUE, PROCEED AND TURN LEFT INTO GREENHILL AVENUE, DROP OFF AND LOAD, PROCEED AND TURN LEFT INTO GREENHILL AVENUE, DROP OFF AND LOAD, PROCEED AND TURN LEFT INTO GREENHILL AVENUE, DROP OFF AND LOAD, PROCEED TO GREENHILLS MAIN TAXI RANK, DROP OFF AND LOAD, PROCEED AND TURN RIGHT INTO STEGMAN STREET, DROP OFF AND LOAD, PROCEED AND TURN LEFT INTO LAZAR STREET, PROCEED INTO 6TH STREET, TURN RIGHT INTO TUBBS STREET, PROCEED AND TURN RIGHT INTO STIGHT INTO TUBBS STREET, PROCEED AND TURN RIGHT INTO MAIN TAXI RANK. RETURN BACK USING SAME ROUTE

7.1.1.3. MOHLAKENG MAIN TAXI RANK (@ Four Square shopping complex) (Origin), RANDFONTEIN STATION MAIN TAXI

RANK (VIA AUREUS INDUSTRIAL AREA) (Destination) - GPWRDMRATOA1623(1001FZ1001GB00050245)FROM MOHLAKENG MAIN TAXI RANK AT FOUR SQUARE SHOPPING MALL, LOAD, TURN LEFT INTO RALERATA STREET, PROCEED PAST MUNICIPALITY OFFICES, PROCEED EXITING MOHLAKENG LOCATION, TURN LEFT INTO R559, PROCEED AND CROSS R28 FOURWAY-STOP, PROCEED TURN LEFT INTO DODGE STREET, PROCEED TURN LEFT INTO STEYER STREET, PROCEED TO AUREUS, PROCEED TO PANELBEATERS, DROP OFF AND LOAD, PROCEED INTO FEDLER STREET, DROP OFF AND LOAD, PROCEED TURN LEFT INTO THE RANDFONTEIN STATION MAIN TAXI RANK, DROP OFF AND LOAD

ALTERNATIVELY: FROM R559; PROCEED WITH R559 PASS DODGE STREET AND TURN RIGHT INTO BUSSING STREET DROP OFF AND LOAD, PROCEED TO AUREUS, PROCEED AND TURN RIGHT INTO MERCEDES STREET, PROCEED TURN LEFT INTO FEDLER, PROCEED AND TURN LEFT INTO RANDFONTEIN MAIN TAXI RANK, DROP OFF AND LOAD.BACK THE SAME ROUTE

1) AOGPGP0126503 2) R ALVES 7107035276084 6	3) 428 SPITFIRE AVENUE, EXTENSION 1, ELDORADO PARK, 1813 JOHANNESBURG SOUTHERN SUBURBS TRANSPORT SERVICES
4) LGPGP0159351 Transfer of OL6)	5) 1 x 15 (Seating) Gazette Number: GPGWR365 (12 Feb 2019)

- 7.1.) Proposed List of Routes
- 7.1.1.) Minibus taxi-type service
- 7.1.1.1. ELDORADO PARK EXT 9 TAXI RANK / KLIPTOWN TAXI RANK (Origin), JOHANNESBURG DOORNFONTEIN TAXI RANK (Destination) - GPCOJ(JSSTA)4001(10021E10021F00056752)FROM ELDORADO PARK EXTENSION 9 TAXI RANK, LOAD, PROCEED INTO ST.VINCENT STREET, TURN LET INTO EAST ROAD, PROCEED INTO BOUNDARY ROAD, TURN RIGHT INTO UNION AVENUE, TURN RIGHT INTO BUCKINGHAM AVENUE, TURN LEFT INTO ANYESBURY AVENUE, TURN RIGHT INTO SYD MOLENA STREET, TURN LEFT INTO GEORGE ELLIOT AVENUE, PROCEED AND TURN LEFT INTO CAVENDISH STREET, TURN RIGHT INTO UNION AVENUE, TURN RIGHT INTO MILNERTON STREET, TURN LEFT INTO MAPELABERG ROAD, TUN LEFT INTO WITTEBERG AVENUE, TURN RIGHT INTO UNION AVENUE, TURN LEFT INTO GOLDEN HIGHWAY, TURN RIGHT INTO MAIN ROAD, TURN RIGHT INTO COLUMBINE AVENUE, TURN LEFT INTO MNORTH, PROCEED AND RETURN LEFT INTO CROWNWOOD ROAD, TURN RIGHT INTO NORTHERN PARKWAY ROAD, PROCEED INTO ALEMEIN ROAD, TURN LEFT INTO LANDBROUGH STREET, TURN RIGHT INTO BOOYSENS ROAD, PROCEED INTO SAUER STREET, TURN RIGHT INTO BREE STREET, TURN RIGHT INTO END STREET, TURN RIGHT INTO SAUER STREET, TURN RIGHT INTO BREE STREET, TURN RIGHT INTO END STREET, TURN RIGHT INTO ROCKY STREET, PROCEED INTO ERROR STREET, TURN RIGHT INTO STAIB STREET, PROCEED AND ENTER DOORNFONTEIN TAXI RANK, (CNR. STAIB AND ANGLE STREET)

RETURN ROUTE:

FROM DOORNFONTEIN TAXI RANK, LOAD PROCEED INTO ANGLE STREET, TURN RIGHT INTO VAN BEEK STREET, TURN LEFT INTO ERROR STREET, TURN LEFT INTO HEIDELBERG STREET, PROCEED AND JOIN M2 WEST, PROCEED AND JOIN GOLDEN HIHGWAY, TURN RIGHT INTO UNION AVENUE, TURN LEFT INTO WITTEBERG AVENUE, TURN RIGHT INTO MAPELBERG ROAD, TURN RIGHT INTO MILNERTON STREET, TURN LEFT INTO UNION AVENUE, TURN LEFT INTO BOUNDARY ROAD, PROCEED INTO EAST ROAD, TURN RIGHT INTO ST. VINCENT STREET, PROCEED AND ENTER ELDORADO PARK EXT 9 TAXI RANK, DROP OFF AND LOAD.

7.1.1.2. KLIPTOWN (WALTER SISULU SQUARE TAXI RANK) / ELDORADO PARK (Origin), ORANGE FARM BLUE TAXI RANK (Destination) - GPCOJ(JSSTA)4002(10021G10021H00056753)FROM KLPTOWN WALTER SISULU SQUARE TAXI RANK, LOAD, PROCEED INTO MAIN ROAD, TURN RIGHT INTO BRIDGE ROAD, TURN LEFT INTO FUSCHIA ROAD, TURN RIGHT INTO KLIPSPRUIT VALLEY ROAD, PROCEED INTO R558, TURN LEFT INTO R557, TURN RIGHT INTO GOLDEN HIGHWAY, TURN LEFT INTO UNKNOWN STREET, PROCEED AND ENTER ORANGE FARM BLUE TAXI RANK, DROP OFF AND LOAD.

RETURNING USING SAME ROUTE:

7.1.1.3. KLIPTOWN (WALTER SISULU SQUARE TAXI RANK) / ELDORADO PARK (Origin), LENASIA TAXI RANK (Destination) - GPCOJ(JSSTA)4003(10021G10021P00056754)FROM KLIPTON WALTER SISULU SQUARE TAXI RANK, LOAD, PROCEED INTO MAIN ROAD, TURN RIGHT INTO BRIDGE ROAD, TURN LEFT INTO FUSCIA ROAD, TURN RIGHT INTO KLIPSPRUIT VALLEY ROAD, TURN RIGHT INTO NIRVANA DRIVE, TURN LEFT INTO LENASIA DRIVE, TURN LEFT INTO ROSE AVENUE, TURN RIGHT INTO ELAND STREET, TURN RIGHT INTO ANEMONE AVENUE, PROCEED AND ENTER LENASIA TAXI RANK, (CNR ANEMONE AVENUE AND GEMSBOK STREET), DROP OFF AND LOAD.

RETURN USING SAME ROUTE

7.1.1.4. SOUTHGATE MALL TAXI RANK (Origin), ELDORADO PARK EXTENSION 5 TAXI RANK / KLIPTOWN TAXI RANK / NATURENA (Destination) - GPCOJ(JSSTA)4004(1001YK10021I00056756)FROM SOUTHGATE MALL TAXI RANK,

LOAD, PROCEED AND TURN RIGHT INTO COLUMBINE AVENUE, TURN LEFT INTO MAIN ROAD, TURN LEFT INTO FLORA STREET, TURN RIGHT INTO JAN DE NECKER AVENUE, TURN LEFT INTO MALTA ROAD, TURN RIGHT INTO HEFER STREET, TURN LEFT INTO NICOL AVENUE, TURN RIGHT INTO HEFER STREET, PROCEED AND TURN LEFT INTO ROAD FROM VEREENIGING, TURN LEFT INTO JAN DE NECKER AVENUE, PROCEED INTO HOOF ROAD, PROCEED AND ENTER ELDORADO PARK EXT. 5 TAXI RANK, DROP OFF AND LOAD.

RETURN USING SAME ROUTE

7.1.1.5. SOUTHGATE MALL TAXI RANK (Origin), ELDORADO PARK EXTENSION 5 TAXI RANK / KLIPTOWN TAXI RANK / NATURENA (Destination) - GPOCJ(JSSTA)4004.A1(1001YK10021I00056757)FROM SOUTHGATE MALL TAXI RANK, LOAD, PROCEED AND TURN RIGHT INTO COLUMBINE AVENUE, PROCEED AND LEFT INTO GOLDEN HIGHWAY, TURN RIGHT INTO HOOF ROAD, PROCEED AND ENTER ELDORADO PARK EXT. 5 TAXI RANK, DROP OFF AND LOAD.

RETURN BACK USING SAME ROUTE

7.1.1.6. SOUTHGATE MALL TAXI RANK (Origin), ENNERDALE 1ST AGAAT TAXI RANK (Destination) -GPOCJ(JSSTA)4005(1001YK10021J00056760)FROM SOUTHGATE MALL TAXI RANK, LOAD, TURN LEFT INTO RIFLE RANGE ROAD, PROCEED AND TURN RIGHT INTO COLUMBINE AVENUE, TURN LEFT INTO GOLDEN HIGHWAY, TURN RIGHT INTO R557, TURN RIGHT INTO JAMES STREET, TURN LEFT INTO CARINA ROAD, TURN LEFT INTO POSEIDON STREET, PROCEED AND TURN LEFT INTO PERCY STREET, TURN RIGHT INTO SEVENTH AVENUE, TURN LEFT INTO UNKNOWN STREET, PROCEED INTO OLIVEN STREET, PROCEED INTO GEORGE STREET, TURN LEFT INTO MIMETIET STREET, PROCEED AND ENTER AGAAT ROAD ENNERDALE TAXI RANK, DROP OFF AND LOAD.

RETURN USING SAME ROUTE

7.1.1.7. KLIPTOWN STATION TAXI RANK (Origin), KLIPTOWN INDUSTRY TAXI RANK (Destination) -GPOCJ(JSSTA)4006(10021K10021L00056762)FROM KLIPTOWN STATION TAXI RANK, LOAD, PROCEED INTO STOCKWELL AVENUE, TURN LEFT INTO EAST ROAD, TURN LEFT INTO KIMBERLEY AVENUE, TURN LEFT INTO CAVENDISH ROAD, TURN RIGHT INTO STOCKWELL AVENUE, DROP OFF AND LOAD,

RETURN BACK USING SAME ROUTE

7.1.1.8. KLIPSPRUIT WEST SHOPPING CENTER TAXI RANK (Origin), JOHANNESBURG/ NATURENA / DOORNFONTEIN/ SOUTHGATE (Destination) - GPOCJ(JSSTA)4007(10021M10021N00056763)FROM KLIPSPRUIT WEST SHOPPING CENTER TAXI RANK, LOAD, PROCEED INTO ST. ETIENNE STREET, TURN LEFT INTO KLIPSPRUIT VALLEY ROAD, PROCEED INTO MAIN ROAD, PROCEED INTO HOOF ROAD, PROCEED INTO JAN DE NECKER DRIVE, TURN RIGHT INTO ROAD FROM VEREENIGING, TURN RIGHT INTO UNKNOWN STREET, PROCEED INTO HEFER STREET, TURN LEFT INTO NICOL AVENUE, TURN RIGHT INTO HEFER STREET, TURN LEFT INTO MALTER STREET, TURN RIGHT INTO JAN DE NECKER AVENUE, TURN LEFT INTO FLORA STREET, TURN RIGHT INTO MAIN ROAD, PROCEED INTO RIFLE RANGE ROAD, TURN LEFT INTO SHAKESPEARE AVENUE, TURN RIGHT INTO ALWEN WEST ROAD, PROCEED INTO DORADO ROAD, TURN RIGHT INTO NORTHERN PARKWAY ROAD, PROCEED INTO ALAMEIN ROAD, TURN LEFT INTO LANDSBOROUGH STREET, TURN RIGHT INTO BOOYSENS ROAD, PROCEED INTO SUAER STREET, PROCEED AND ENTER JOHANNESBURG METRO MALL TAXI RANK, DROP OFF AND LOAD.

RETURN USING SAME ROUTE

7.1.1.9. KLIPSPRUIT WEST SHOPPING CENTER TAXI RANK (Origin), JOHANNESBURG METRO MALL TAXI RANK (Destination) - GPOCJ(JSSTA)4007.A1(10021M1001RW00056764)FROM KLIPSPRUIT WEST SHOPPING CENTER TAXI RANK, LOAD, PROCEED INTO ST. ETIENNE STREET, TURN LEFT INTO KLIPSPRUIT VALLEY ROAD, TURN LEFT INTO FUSCIA ROAD, TURN RIGHT INTO BRIDGE ROAD, TURN LEFT INTO MAIN ROAD, TURN RIGHT INTO UNION AVENUE, PROCEED AND TURN LEFT INTO GOLDEN HIGHWAY, PROCEED AND JOIN N1 NORTH, PROCEED AND JOIN N12 EAST, PROCEED AND JOIN M1 NORTH, PROCEED AND TURN LEFT INTO BOOYSENS ROAD, PROCEED INTO SAUER STREET, PROCEED AND ENTER JOHANNESBURG METRO MALL TAXI RANK, DROP OFF AND LOAD.

RETURN USING SAME ROUTE

7.1.1.1 FREEDOM PARK (SHOPRITE) TAXI RANK (Origin), LENASIA TAXI RANK (Destination) -GPOCJ(JSSTA)4008(10021O10021P00056765)FREEDOM PARK SHOPRITE TAXI RANK, LOAD, PROCEED INTO JAN DE NECKER DRIVE, PROCEED INTO HOOF ROAD, TURN LEFT INTO CONCORDE ROAD, PROCEED INTO CAVENDISH ROAD, TURN RIGHT INTO KIMBERLEY AVENUE, TURN RIGHT INTO EAST ROAD, TURN LEFT INTO MAIN ROAD, PROCEED INTO KLIPSPRUIT VALLEY ROAD, TIRN RIGHT INTO NIRVANA DRIVE, TURN LEFT INTO

LENASIA DRIVE, TURN LEFT INTO ROSE AVENUE, TURN RIGHT INTO ELAND STREET, TURN LEFT INTO ANEMONE AVENUE, PROCEED AND ENTER LENASIA TAXI RANK. (CNR ANEMONE AVENUE AND GEMSBOK STREET)

RETURN USING SAME ROUTE

7.1.1.1 SOUTHGATE MALL TAXI RANK (Origin), JOHANNESBURG DOORNFONTEIN TAXI RANK/ BRAAMFONTEIN/ COMMISSIONER STREET TAXI RANK (Destination) - GPOCJ(JSSTA)4009(1001YK10021T00056766)FROM SOUTHGATE MALL TAXI RANK, LOAD, TURN RIGHT INTO RIFLE RANGE ROAD, TURN LEFT INTO SHAKESPEARE AV EVENUE, TURN RIGHT INTO ALWEN WEST ROAD, PROCEED INTO DORADO AVENUE, TURN RIGHT INTO NORTHERN PARK WAY, PROCEED INTO ALAMEIN ROAD, TURN LEFT INTO LANDSBOROUGH STREET, TURN RIGHT INTO BOOYSENS ROAD, PROCEED INTO SAUER STREET, TURN RIGHT INTO BOOYSENS ROAD, PROCEED INTO SAUER STREET, TURN RIGHT INTO BOOYSENS ROAD, PROCEED INTO ROCKY STREET, PROCEED INTO BREE STREET, TURN LEFT INTO END STREET, TURN RIGHT INTO ROCKY STREET, PROCEED INTO ERROR STREET, TURN RIGHT INTO STAIB STREET, PROCEED AND ENTER DOORNFONTEIN TAXI RANK, (CNR STAIB STREET AND ANGLE STREET), DROP OFF AND LOAD.

RETURN USING SAME ROUTE

7.1.1.1 ZAKARIA PARK TAXI RANK (Origin), JOHANNESBURG METRO MALL TAXI RANK (Destination) -GPOCJ(JSSTA)4010(10021U1001RW00056767)FROM ZAKARIA PARK TAXI RANK, LOAD, PROCEED INTO TUMERIC AVENUE, PROCEED INTO CHILLE STREET, TURN RIGHT INTO GOLDEN HIGHWAY, TURN RIGHT INTO JAN DE NECKER DRIVE, PROCEED INTO OLD VEREENIGING ROAD, TURN RIGHT INTO GOLDEN HIGHWAY, TURN RIGHT INTO COLUMBINE AVENUE, TURN LEFT INTO M1 NORTH, PROCEED AND TURN LEFT INTO BOOYSENS ROAD, PROCEED INTO SAUER STREET, PROCEED AND ENTER JOHANNESBURG METRO MALL TAXI RANK, DROP OFF AND LOAD

RETURN USING SAME ROUTE

7.1.1.1 FREEDOM PARK TAXI RANK (Origin), ORANGE FARM BLUE TAXI RANK (Destination) -GPOCJ(JSSTA)4011(10021V10021H00056768)FREEDOM PARK SHOPRITE TAXI RANK, LOAD, PROCEED INTO JAN DE NECKER DRIVE, PROCEED INTO HOOF ROAD, TURN LEFT INTO CONCORDE ROAD, PROCEED INTO CAVENDISH ROAD, PROCEED AND TURN RIGHT INTO GOLDEN HIGHWAY, TURN LEFT INTO UNKNOWN STREET, PROCEED AND ENTER ORANGE FARM BLUE TAXI RANK. DROP OFF AND LOAD

RETURN ROUTE

FROM ORANGE FARM BLUE TAXI RANK, LOAD, TURN RIGHT INTO UNKNOWN STREET, TURN RIGHT INTO GOLDEN HIGHWAY, TURN LEFT INTO UNKNOWN ROAD, PROCEED INTO CAVENDISH ROAD, PROCEED AND TURN RIGHT INTO HOOF ROAD, PROCEED INTO JAN DE NECKER DRIVE, PROCEED AND ENTER FREEDOM PARK TAXI RANK, DROP OFF AND LOAD.

7.1.1.1 KLIPTOWN POST OFFICE WALTER SISULU SQUARE TAXI RANK / ELDORADO PARK (Origin), FREEDOM PARK KLIPTOWN TAXI RANK / NATURENA (Destination) - GPOCJ(JSSTA)4012(10021W10021X00056769)FROM KLIPTOWN WALTER SISULU SQUARE TAXI RANK, LOAD, PROCEED INTO UNION AVENUE, TURN RIGHT INTO MILNERTON STREET, TURN LEFT INTO MAPELABERG ROAD, TURN LEFT INTO WITTERBERG AVENUE, TURN RIGHT INTO UNION AVENUE, TURN LEFT INTO GOLDEN HIGHWAY, TURN LEFT INTO JAN DE NECKER DRIVE, TURN LEFT INTO PARKWAY DRIVE, PROCEED INTO CONVENYOR ROAD, TURN RIGHT INTO FUNRACE STREET, TURN RIGHT INTO FOUNDRY STREET, TURN RIGHT INTO FOUND AND PROCEED INTO CONVERYOR ROAD, PROCEED INTO FOUND FOUND AVENUE, TURN RIGHT INTO FOUND FOOD, PROCEED INTO CONCORDE ROAD, PROCEED INTO GOLDEN HIGHWAY ROAD, PROCEED INTO CONCORDE ROAD, PROCEED INTO GOUNDARY ROAD, PROCEED INTO KIMBERLEY AVENUE, TURN RIGHT INTO EAST ROAD, PROCEED INTO GOUNDARY ROAD, PROCEED INTO KIMBERLEY AVENUE, TURN RIGHT INTO EAST ROAD, PROCEED INTO BOUNDARY ROAD, PROCEED AND ENTER FREEDOM PARK KLIPTOWN TAXI RANK, DROP OFF AND LOAD.

RETURN USING SAME ROUTE

7.1.1.1 SLOVO PARK TAXI RANK / ELDORADO PARK (Origin), JOHANNESBURG METRO MALL TAXI RANK / BRAAMFONTEIN (Destination) - GPCOJ(JSSTA)4013(10021Y10021Z00056770)FROM SLOVO PARK TAXI RANK, LOAD, PROCEED INTO STOCKWELL AVENUE, TURN LEFT INTO CONCORDE TURN RIGHT INTO HOOF ROAD, GOLDEN HIGHWAY, PROCEED AND JOIN M1 NORTH, PROCEED AND TURN LEFT INTO BOOYSENS ROAD, PROCEED STRAIGHT INTO SAUER STREET, PROCEED AND ENTER JOHANNESBURG METRO MALL TAXI RANK, DROP OFF AND LOAD

RETURN ROUTE

FROM JOHANNESBURG METRO MALL TAXI RANK, LOAD, PROCEED AND TURN RIGHT INTO PIM STREET, TURN RIGHT INTO SIMMONDS STREET, TURN RIGHT INTO ANDERSON STREET, TURN LEFT INTO SAUER STREET, PROCEED INTO BOOYSENS ROAD, PROCEED INTO KIMBERLEY ROAD, PROCEED INTO M1 NORTH, PROCEED

INTO GOLDEN HIGHWAY, TURN RIGHT INTO HOOF ROAD, TURN LEFT INTO CONCORDE ROAD, TURN RIGHT INTO STOCKWELL AVENUE, PROCEED AND ENTER SLOVO PARK TAXI RANK, DROP OFF AND LOAD.

7.1.1.1 KLIPTOWN TAXI RANK / ELDORADO PARK (Origin), TO NASREC FNB SOCCER STADIUM/ ORMONDE VIEW / AEROTON (Destination) - GPCOJ(JSSTA)4014(10022010022100056771)FROM KLIPTOWN/ ELDORADO PARK TAXI RANK, LOAD, PROCEED ON TO UNION ROAD. TURN LEFT INTO THE GOLDEN HIGHWAY AND PROCEED ON THE R553 JOINING ADCOCK INGHAM AND TURN RIGHT JOINING NASREC ROAD. PROCEED LEFT DOWN NASREC ROAD PASSING THE EXIBITION CENTRE AND TURN LEFT INTO NASREC.

RETURN ON SAME ROUTE

7.1.1.1 KLIPTOWN TAXI RANK / ELDORADO PARK (Origin), TO EDGARDALE TAXI RANK (Destination) -GPCOJ(JSSTA)4015(10022010022200056772)PROCEED ON THE N1 NORTH TAKE ROODEPOORT TURN OFF LEFT AND JOINS IN TO MAIN REEF ROAD TURN INTO PRESS STREET JOIN UP WITH LOKOMOTIVE STREET TURN LEFT FROM LOKOMOTIVE STREET TURN LEFT INTO HOOP STREET LEADING UP TO EDGARDALE.

RETURN ON SAME ROUTE.

7.1.1.1 KLIPTOWN TAXI RANK / ELDORADO PARK (Origin), TO VLAKFONTEIN TAXI RANK (Destination) -GPCOJ(JSSTA)4016(10022010022300056773)FROM KLIPTOWN TAXI RANK PROCEED TO UNION ROAD AT KLIPTOWN POST OFFICE. AT POST OFFICE TURN RIGHT INTO BOUNDRY ROAD PROCEED DOWN TO NANCEFIELD INDUSTRIAL AREA JOINING THE GOLDEN HIGHWAY. AT GOLDEN HIGHWAY TURN RIGHT AND PROCEED TO EIKENHOF FOURWAY STOP. AT FOURWAY STOP AT EIKENHOF PROCEED ON THE GOLDEN HIGHWAY UP TO ZACHARIA PARK. AT ZACHARIA PARK FILLING STATION (CALTEX) TURN LEFT OFF THE GOLDEN HIGHWAY ONTO TUMARIC DRIVE. DRIVE STRAIGHT AND TURN RIGHT ONTO CLOVE DRIVE PROCEED STRAIGHT AND TURN RIGHT IN BORAGE STREET. DRIVES ALONG THE ROAD UNTIL BY THE T-JUNCTION TURN LEFT INTO VLAKFONTEIN. NEXT TO JUNCTION TURN LEFT INTO THE NEXT INTERSECTION AT THE TERMINAL.

RETURN TRIP THE SAME

- 7.1.1.1 KLIPSPRUIT WEST TAXI RANK (Origin), BRAAMFONTEIN INFORMAL TAXI RANK (Destination) -GPCOJ(JSSTA)4017(10022410022500056774)FROM KLIPSPRUIT WEST SHOPPING CENTER TAXI RANK, LOAD, PROCEED INTO ST.ETTIENNE STREET, TURN LEFT INTO KLIPSPRUIT VALLEY ROAD, PROCEED INTO MAIN ROAD, PROCEED INTO HOOF ROAD, PROCEED INTO JAN DE NECKER DRIVE, TURN RIGHT INTO ROAD FROM VEREENIGING, TURN RIGHT INTO UNKNOWN STREET, PROCEED INTO HEFER STREET, TURN LEFT INTO NICOL AVENUE, TURN RIGHT INTO HEFER STREET, TURN LEFT INOT MALTA STREET, TURN RIGHT INTO JAN DER NECKER AVENUE, TURN LEFT INTO FLORA STREET, TURN RIGHT INTO ALWEN WEST STREET, PROCEED INTO DORADO, TURN LEFT INTO SHAKESPEARE AVENUE, TURN RIGHT INTO ALWEN WEST STREET, PROCEED INTO DORADO ROAD, TURN RIGHT INTO NORTHERN PARKWAY ROAD, PROCEED INTO ALEMIEN ROAD, TURN RIGHT INTO LANDSBROUGH STREET, TURN RIGHT INTO BOOYSENS ROAD, PROCEED INTO SAUER STREET RIGHT INTO DREE STREET – IN BREE STREET TURN RIGHT INTO BE RISSIK STREET, LEFT TO BRAAMFONTEIN AND LEFT INTO DE KORTE UNTIL STATION ROAD, TURNING LEFT AT STATION ROAD AND RIGHT INTO WOLMARANS AND RIGHT ONTO THE M1 SOUTH ON RAMP RETURN TRIP.
- 7.1.1.2 FREEDOM PARK TAXI RANK (Origin), DOORNFONTEIN INFORMAL TAXI RANK (Destination) -GPCOJ(JSSTA)4018(10021V10022600056775)FROM FREEDOM PARK OLD VEREENIN\GING ROAD INTO GOLDEN HIGHWAY PASS (SUNCITY) DIEPLKOOF PRISON VIA MEREDALE MAIN ROAD INTO SOUTHGATE VIA RIFLE RANGE, LEFT INTO SHAKESPEARE, INTO ALWEN WEST PASS WITPOS AND GOLD REEF CITY, SOUTHDALE SHOPPING CENTRE, BOOYSENS ROAD VIA SELBY INTO SAUER STREET, RIGHT INTO BREE STREET, PROCEED TO DOORNFONTEIN.

ALTERNATIVELY FROM BREE STREET, TURN LEFT INTO RISSIK STREET, TURN LEFT INTO DE KORTE STREET, PROCEED TO BRAAMFONTEIN, DROP OFF AND LOAD.

7.1.1.2 SOUTHGATE SHOPPING CENTER TAXI RANK (Origin), ELDORADO PARK/ KLIPTOWN TAXI RANK (Destination) -GPCOJ(JSSTA)4019(10022710022800056776)FROM SOUTHGATE VIA NATURENA ONTO MAIN ROAD TO 2 ALTERNATIVE TURNS. STRAIGHT WITH MAIN ROAD OR RIGHT INTO COLUMBINE, LEFT ONTO GOLDEN HIGHWAY, DOWN MAIN ROAD, LEFT AT FLORA STREET, INTO NATURENA, THROUGH TO OLD VEREENIGING ROAD, TO FREEDOM PARK ACROSS GOLDEN HIGHWAY, INTO MAIN ROAD, INTO EXTENSION AND KLIPSPRUIT WEST, GOLDEN HIGHWAY, PAS DEVLAND, TURN RIGHT AT UNION ROAD TO ELDORADO EXTENSION 2, 6, 7, PROCEED TO KLIPTOWN AND KLIPSPRUIT WEST, DROP OFF AND LOAD.

CONTINUES ON PAGE 386 - PART 4

This gazette is also available free online at www.gpwonline.co.za



Government Gazette Staatskoerant REPUBLIC OF SOUTH AFRICA REPUBLIEK VAN SUID AFRIKA

	Vol. 645	15 March Maart 20	119	No. 42300	
	F	Part 4 of 1	0		
Q	N.B. The Governmen not be held responsil "Hard Copies" or ' submitted for publ	t Printing Works will ble for the quality of 'Electronic Files" ication purposes	ISSN 1682-{		42300
AII	DS HELPLINE:	0800-0123-22			

- 7.1.1.2 KLIPSPRUIT WEST TAXI RANK (Origin), SOUTHGATE SHOPPING CENTER TAXI RANK (Destination) -GPCOJ(JSSTA)4020(10022410022700056778)FROM KLIPSPRUIT WEST SHOPPING CENTRE VIA UNION ROAD, ST. ETTIENE STREET VIA FUSCHIA ROAD, INTO BRIDGE STREET VIA KLIPTOWN POST OFFICE, UNION ROAD ONTO GOLDEN HIGHWAY TURN LEFT INTO GOLDEN HIGHWAY, PASS DEVELAND, DIEPKLOOF PRISON, PROCEED TO SOUTHGATE MALL, DROP OFF AND LOAD.
- 7.1.1.2 ELDORADO PARK/ KLIPTOWN TAXI RANK (Origin), JOHANNESBURG / DOORNFONTEIN/ BRAAMFONTEIN (Destination) - GPCOJ(JSSTA)4021(10022810022900056779)FROM EXTENSION 9 KLIPSPRUIT WEST, EXECTRA INTO MAIN ROAD, CROSSING GOLDEN HIGHWAY INTO FREEDOM PARK ALONG OLD VEREENIGING ROAD. RIGHT INTO NATURENA EXTENSION VIA FLORA STREET, STRIAGHT INTO SUNCITY DIEPKLOOF PRISON, INTO MAIN ROAD TO SOUTHGATE SHOPPING CENTRE, INTO RIFLE RANGE ROAD, LEFT INTO SHAKSPEARE VIA WITSPOS, GOLD REEF CITY INTO SOUTHDALE SHOPPING CENTRE, LEFT INTO LANDSBOROUGH STREET, INTO BOOYSENS ROAD, TO SELBY INTO SAUER STREET, RIGHT INTO BREE STREET, PROCEED TO DOORNFONTEIN.

ALTERNATIVELY FROM BREE STREET, TURN LEFT INTO RISSIK STREET, TURN LEFT INTO DE KORTE STREET, PROCEED TO BRAAMFONTEIN, DROP OFF AND LOAD.

7.1.1.2 SOUTHGATE SHOPPING CENTER TAXI RANK (Origin), CORRONATIONVILLE TAXI RANK (Destination) -GPCOJ(JSSTA)4022(10022710022A00056780)EXIT SOUTHGATE ONTO RIFLE RANGE ROAD TURNING RIGHT, PROCEED TURNING LEFT ONTO NASREC ROAD, PROCEED PAST FNB STADIUM, PROCEED STRIGHT UP TO MAIN REEF ROAD, TURN LEFT ON MAIN REEF ROAD, TURN RIGHT AT LINK ROAD, PROCEED TO NEWCLARE ROAD, PROCEEDING ON PRICE STREET, TURN RIGHT INTO FUEL ROAD, TURN RIGHT INTO OUDSHORING STREET AT THE TAXI RANK.

RETURN TRIP THE SAME.

- 7.1.1.2 BUSHKOPPIES ELDORADO PARK (Origin), JOHANNESBURG BRAAMFONTEIN (Destination) -GPCOJ(JSSTA)4023(10022B10022C00056782)FROM BUSHKOPPIES TAXI RANK ON THE CORNER OF STOCKWELL AND PALMERSTON STREET, PROCEED ON STEVE WEG, THROUGH BUSHKOPPIES ESTATES, TURNING LEFT INTO MALBOROUGH STREET, JOINING CONCORDE ROAD, TURNING RIGHT ONTO CONCORDE ROAD, JOINING MAIN ROAD, TURN RIGHT, PROCEED UP TO GOLDEN HIGHWAY PROCEED AND JOIN N1 NORTH, PROCEED AND JOIN N12 EAST, PROCEED AND JOIN M1 NORTH, PROCEED AND TURN LEFT INTO BOOYSENS ROAD, PROCEED INTO SAUER STREET, PROCEED AND ENTER JOHANNESBURG METRO MALL TAXI RANK, DROP OFF AND LOAD.
- 7.1.1.2 NATURENA TAXI RANK/ SUNCITY (Origin), DOORNFONTEIN INFORMAL TAXI RANK (Destination) -GPCOJ(JSSTA)4024(10022D10022600056784)FROM NATURENA TAXI RANK, LOAD, TURN RIGHT INTO JAN DE NECKER STREET, RIGHT INTO MAIN RAOD, PROCEED ONTO RIFLE RANGE ROAD, TURN LEFT ONTO SHAKEPEARE ROAD, PROCEED ONTO NORTHERN PARKWAY ROAD PROCEED PASS GOLD REEF CITY , PROCEED ONTO ALEMEIN STREET, TURN LEFT ONTO LANDSBROUGH ROAD, TURN RIGHT ONTO BOOYSENS ROAD, PROCEED ONTO SAUER STREET, TURN RIGHT ONTO BREE STREET UNTIL DOORNFONTEIN TAXI RANK

RETURN TRIP THE SAME

7.1.1.2 VLAKFONTEIN TAXI RANK (Origin), SOUTHGATE MALL TAXI RANK (Destination) -GPCOJ(JSSTA)4025(10020R1001YK00058553)FROM VLAKFONTEIN TAXI RANK, LOAD, TURN RIGHT INTO GOLDEN HIGHWAY, PROCEED AND PASS ELDORADO PARK, DEVLAND, VIKING AND TURN RIGHT INTO COLUMBINE AVENUE, TURN LEFT INTO SOUTHGATE MALL TAXI RANK, DROP OFF AND LOAD.

RETURN USING SAME ROUTE FROM VLAKFONTEIN TURN RIGHT INTO GOLDEN HIGHWAY, PROCEED INTO JAN DE NECKER, TURN RIGHT INTO HEFER ROAD, PROCEED INTO NATURENA, TURN LEFT INTO MALTA ROAD,TURN RIGHT INTO JAN DE NECKER ROAD, TURN LEFT INTO FLORA STREET, TURN RIGHT INTO MAIN ROAD, TURN RIGHT INTO COLUMBINE ROAD, TURN LEFT INTO SOUTHGATE.

 			-
1) AOGPGP0126509	2) AVHURENGWI VICTOR TSHIYEMBE	3) 1808 MAMABOLO STREET, KRUGESDORP,	
6	7603026442081	MOGALE CITY, 1739 KRUGERSDORP & DISTRICT	
		TAXI UNION	
4) LGPGP015663	Transfer of OL	5) 1 x 13 (Seating)	
6)		Gazette Number: GPGWR365 (12 Feb 2019)	
		19	

~,

Calono Hambol. C. C. H. Coo (12 1 00 2010)

7.1.) Proposed List of Routes

7.1.1.) Minibus taxi-type service

7.1.1.1. KRUGERSDORP STATION MAIN TAXI RANK (Origin), PARK CITY MAIN TAXI RANK (Johannesburg) (Destination) -GPWRDMKRUDITU0814(1000CE1000Z710050274)KRUGERSDORP STATION TAXI RANK, TURN RIGHT INTO MARKET STREET, PROCEED AND TURN RIGHT INTO LUIPAARD STREET, PROCEED INTO COMMISSIONER, TURN LEFT INTO BARRATT ROAD, PROCEED PASS LUIPAARDSVLEI STATION, PROCEED AND TURN RIGHT INTO VOORTREKKER ROAD, PROCEED INTO ONDEKKERS ROAD, PROCEED PASS WILROGATE, PROCEED PASS WESTGATE SHOPPING CENTRE, PROCEED DROP OFF AND LOAD AT HORIZON VIEW, PROCEED DROP OFF AND LOAD AT FLORIDA JUNCTION, PROCEED AND DROP OFF AND LOAD AT FLORA CENTRE, PROCEED AND PASS HENDRIK POTGIETER INTERSECTION, PROCEED TO NEWLANDS, BRIXTON, OFF-LOAD. PROCEED TO BRAAMFONTEIN INTO SMITH STREET, TURN RIGHT INTO HARRISON STREET, PROCEED AND TURN LEFT INTO DEVILLIERS STREET, PROCEED AND TURN LEFT INTO WANDERERS STREET, TURN LEFT INTO PARK CITY MAIN TAXI RANK.

RETURN ROUTE

TURN RIGHT INTO WANDERERS STREET, TURN RIGHT INTO DEVILLIERS STREET, RIGHT INTO RISSIK STREET, PROCEED AND TURN LEFT INTO WOLMARANS STREET, PROCEED TO BRAAMFONTEIN, BRIXTON, NEWLANDS, DROP OFF AND LOAD, PROCEED INTO ONDEKKERS ROAD, FLORA CENTRE, DROP OFF AND LOAD, FLORIDA JUNCTION, DROP OFF AND LOAD, HORIZON VIEW, DROP OFF AND LOAD, PROCEED TO WESTGATE SHOPPING CENTRE, DROP OFF, PROCEED TO WILROGATE, DROP OFF, PROCEED TO WITPOORTJIE STATION, DROP OFF, PROCEED AND TURN LEFT INTO BARRATT ROAD, PROCEED TO LUIPAARDSVLEI STATION, DROP OFF, PROCEED AND TURN RIGHT INTO COMMISSIONER STREET, TURN LEFT INTO LUIPAARD STREET, TURN LEFT INTO MARKET STREET AND LEFT INTO KRUGERSDORP STATION MAIN TAXI RANK.

- 7.1.1.2. KRUGERSDORP MAIN TAXI RANK (Pretoria Street) (Origin), WESTGATE SHOPPING MALL MAIN TAXI RANK (Destination) - GPWRDMKRUDITU0813(1000CD1001GC10050266)FROM KRUGERSDORP MAIN TAXI RANK, TURN LEFT INTO PRETORIA STREET, LEFT INTO MARKET STREET, LEFT INTO R28, RIGHT INTO VOORTREKKERS STREET, PROCEED AND PASS ANTHOS CENTRE, DROP OFF AND LOAD, PROCEED TO MONUMENT MALL, DROP OFF AND LOAD, PROCEED TO WITPOORTJIE STATION, DROP OFF AND LOAD, PROCEED TO WILROGATE, DROP OFF, TURN RIGHT INTO RUHAMAH DRIVE, TURN LEFT INTO BONY-DOONE STREET, TURN LEFT INTO WESTGATE TAXI RANK AND BACK SAME ROUTE.
- 7.1.1.3. KAGISO EXT. 12 TEMPORARY ALLOCATED TAXI RANK (Origin), BOLITONIA MILL STREET DROP OFF POINT (Destination) - GPWRDMKRUDITU0811(1001GF1001GJ00050264)FROM KAGISO EXT. 12 TEMPORARY ALLOCATED TAXI RANK, TURN RIGHT INTO GEBA STREET, PROCEED AND PASS MAIN REEF ROAD, LOAD AND OFFLOAD, PROCEED AND TURN LEFT INTO SEBENZISA DRIVE, PROCEED AND TURN RIGHT INTO KAGISO AVENUE, PROCEED TO KAGISO 1, TURN RIGHT INTO DASTILE STREET, PROCEED AND TURN LEFT INTO AINSLIE AVE, PROCEED AND TURN LEFT INTO MACLEAN STREET, PROCEED AND TURN RIGHT INTO TUDOR ROAD, PROCEED AND TURN LEFT INTO STATION ROAD, PROCEED AND TURN RIGHT INTO WINSOR ROAD, PROCEED AND TURN RIGHT R28 PAARDEKRAAL ROAD, TURN LEFT LUIPAARD STREET, PROCEED AND TURN LEFT INTO MILL STREET DROP OFF POINT,

RETURN TO PRETORIA STREET MAIN TAXI RANK: USING THE FOLLOWING ROUTE: FROM MILL STREET TURN RIGHT TURN RIGHT INTO LUIPAARD STREET, PROCEED AND TURN LEFT INTO KRUGER STREET, TURN LEFT INTO PETORIA STREET, RIGHT INTO THE PRETORIA STREET MAIN RANK.

7.1.1.4. KAGISO EXT. 12 TEMPORARY ALLOCATED TAXI RANK (Origin), KRUGERSDORP KEY-WEST SHOPPING CENTER MAIN TAXI RANK (Destination) - GPWRDMKRUDITU0809(1001GF1000CG00050263)FROM KAGISO EXT. 12 TEMPORARY ALLOCATED TAXI RANK, TURN RIGHT INTO GEBA STREET, PROCEED AND PASS MAIN REEF ROAD, LOAD AND OFFLOAD, PROCEED AND TURN LEFT INTO SEBENZISA DRIVE, PROCEED AND TURN RIGHT INTO KAGISO AVENUE, PROCEED TO KAGISO 1, TURN RIGHT INTO DASTILE STREET, PROCEED AND TURN RIGHT INTO KAGISO AVENUE, PROCEED AND TURN LEFT INTO MACLEAN STREET, PROCEED AND TURN RIGHT INTO TUDOR ROAD, PROCEED AND TURN LEFT INTO MACLEAN STREET, PROCEED AND TURN RIGHT INTO TUDOR ROAD, PROCEED AND TURN LEFT INTO STATION ROAD, PROCEED AND TURN RIGHT INTO WINSOR ROAD, PROCEED AND TURN LEFT INTO MAIN REEF ROAD, PROCEED AND TURN RIGHT INTO BARRAT ROAD, TURN LEFT RESNICK STREET, PROCEED AND TURN LEFT INTO VOORTREKKER ROAD, PASS MONUMENT MALL, PROCEED AND PASS ATHOS CENTER, PROCEED INTO VILJOEN STREET, TURN RIGHT INTO CECIL KNIGHT STREET, PROCEED AND TURN RIGHT INTO RANT-EN-DAL SHOPPING COMPLEX AT CNR ROBERT BROOM DRIVE AND CECIL KNIGHT STREETS, DROP OFF, TURN LEFT AND RETURN TO CECIL KNIGHT STREET, PASS VILJOEN STREET, PROCEED AND TURN LEFT INTO KEY-WEST SHOPPING CENTER TAXI RANK.

PICK UP AND DROP OFF ALONG THE ROUTE.

7.1.1.5. KAGISO EXT. 12 TEMPORARY ALLOCATED TAXI RANK (Origin), KRUGERSDORP MAIN TAXI RANK (Pretoria Street) (Destination) - GPWRDMKRUDITU0802(1001GF1000CD00050262)FROM KAGISO EXT. 12 TEMPORARY ALLOCATED TAXI RANK, TURN RIGHT INTO GEBA STREET, PROCEED AND PASS MAIN REEF ROAD, LOAD AND

OFFLOAD, PROCEED AND TURN LEFT INTO SEBENZISA DRIVE, PROCEED AND TURN RIGHT INTO KAGISO AVENUE, PROCEED TO KAGISO 1, TURN RIGHT INTO DASTILE STREET, PROCEED AND TURN LEFT INTO AINSLIE AVE, PROCEED AND TURN LEFT INTO MACLEAN STREET, PROCEE AND TURN RIGHT INTO TUDOR ROAD, PROCEED AND TURN LEFT INTO STATION ROAD, PROCEED AND TURN LEFT INTO WINSOR ROAD, PROCEED AND TURN RIGHT INTO R28 PAARDEKRAAL ROAD, TURN LEFT INTO COMMISSIONER STREET, TURN RIGHT INTO FOUNTAIN STREET, PROCEED AND TURN RIGHT INTO PRETORIA STREET, PROCEED AND ENTER THE KRUGERSDORP PRETORIA STREET MAIN TAXI RANK.

ALTENATIVE ROUTE:

FROM CNR SEBENZISA AND KAGISO DRIVE MINI RANK, TURN LEFT INTO SEBENZISA DRIVE, PROCEED AND PASS KAGISO AVENUE, PROCEED AND TURN LEFT INTO MOOROSI STREET, PROCEED AND TURN LEFT INTO THEMBA DRIVE, PROCEED AND TURN LEFT INTO KAGISO AVENUE, PROCEED AND TURN LEFT INTO OTLEGA DRIVE, PROCEED AND TURN RIGHT INTO K13, PROCEED INTO PAARDEKRAAL DRIVE R28, PROCEED AND TURN LEFT INTO LUIPAARD STREET, PROCEED AND TURN RIGHT INTO MARKET STREET, PROCEED AND TURN LEFT INTO COMMISSIONER STREET, PROCEED AND TURN RIGHT INTO FOUNTAIN STREET, PROCEED AND TURN RIGHT INTO FOUNTAIN STREET, PROCEED AND TURN RIGHT INTO PRETORIA STREET, PROCEED AND ENTER THE KRUGERSDORP PRETORIA STREET MAIN TAXI RANK.

- 7.1.1.6. KAGISO EXT. 12 TEMPORARY ALLOCATED TAXI RANK (Origin), MONUMENT ATHOS CENTER TEMPORARY TAXI RANK (Destination) - GPWRDMKRUDITU0815(1001GF1001GL00050261)FROM KAGISO EXT. 12 TEMPORARY ALLOCATED TAXI RANK, TURN RIGHT INTO GEBA STREET, PROCEED AND CROSS MAIN REEF ROAD, LOAD AND PROCEED AND TURN LEFT INTO SEBENZISA DRIVE, PROCEED AND TURN RIGHT INTO KAGISO AVENUE, PROCEED TO KAGISO 1, TURN RIGHT INTO DASTILE STREET, PROCEED AND TURN LEFT INTO AINSLIE AVE, PROCEED AND TURN LEFT INTO MACLEAN STREET, PROCEED AND TURN RIGHT INTO TUDOR ROAD, PROCEED AND TURN LEFT INTO MACLEAN STREET, PROCEED AND TURN RIGHT INTO TUDOR ROAD, PROCEED AND TURN LEFT INTO STATION ROAD, PROCEED AND TURN RIGHT INTO WINSOR ROAD, PROCEED AND TURN LEFT MAIN REEF ROAD, PROCEED AND TURN RIGHT INTO WINSOR ROAD, PROCEED AND TURN LEFT MAIN REEF ROAD, PROCEED AND TURN RIGHT INTO WINSOR ROAD, PROCEED STREET, PROCEED AND TURN LEFT INTO VOORTREKKER ROAD, PROCEED AND TURN RIGHT INTO ATHOS CENTER TEMPORARY ALLOCATED TAXI RANK.RETURN USING SAME ROUTE.
- 1) AOGPGP0126532 2) D RADEBE 5611105305089
73) 16 SODIUM ROAD, STEELPARK, VEREENIGING,
1939 MORNING STAR TAXI ASSOCIATION4) LGPGP0132791Amendment of Route5) 1 x 21 (Seating)
Gazette Number:6)GPGWR365 (12 Feb 2019)
- 7.1.) Proposed List of Routes
- 7.1.1.) Minibus taxi-type service
- 7.1.1.1. CARLETONVILLE MAIN TAXI RANK (Origin), Ficksburg Bridge Taxi Rank(Ficksburg) (Destination) -GPSDMMSTA1013(10000M7000RB10153251)FROM CARLETONVILLE TAXI RANK LOAD, TURN RIGHT INTO ONYX DRIVE, TURN RIGHT INTO ANNAN ROAD, PROCEED INTO R500 TURN RIGHT INTO BREE STREET AT PARYS, PROCEED AND JOIN R59 TO VREEDEFORD AND JOIN VOORTREKER STREET, PROCEED AND JOIN R721 TO KROONSTAD, TURN LEFT INTO N1, OFF RAMP FROM N1 INTO R76 TO STEYNSRUS, PROCEED STRAIGHT AND TURN RIGHT INTO R720, PROCEED AND TURN LEFT INTO R708, PROCEED STRAIGHT AND TURN RIGHT INTO R720, PROCEED STRAIGHT INTO R708, PROCEED STRAIGHT AND TURN RIGHT INTO R70, PROCEED STRAIGHT INTO ROSENDAL DROP OFF, PROCEED STRAIGHT AND TURN RIGHT INTO R26, TURN LEFT INTO BLOEM STREET, PROCEED STRAIGHT INTO FICKSBURG RSA BORDER POST, DROP OFF AND LOAD AND RETURN BACK SAME ROUTE TO VEREENIGING TAXIDO JUNCTION TAXI RANK.
- 7.1.1.2. VEREENIGING MAIN TAXI RANK (Origin), Maseru Bridge Taxi Rank(Ladybrand) (Destination) -GPSDMMSTA1010(1001GD7000VD10153252)FROM CARLETONVILLE TAXI RANK LOAD, TURN RIGHT INTO ONYX DRIVE, TURN RIGHT INTO ANNAN ROAD, PROCEED INTO R500 TURN RIHGT INTO BREE STREET AT PARYS, PROCEED AND JOIN R59 TO VREEDEFORD AND JOIN VOORTREKER STREET, PROCEED AND JOIN R721 TO KROONSTAD, TURN LEFT INTO N1, OFF RAMP FROM N1 INTO R76 TO STEYNSRUS, PROCEED STRAIHGT AND TURN RIGHT INTO R720, PROCEED AND TURN LEFT INTO R708, PROCEED STRAIHGT AND TURN LEFT IN TO N5, JOIN VOORTREKER STREET IN SENEKAL OFF LOAD, TURN BACK TO N5, PROCEED AND TURN LEFT INTO R707, PROCEED STRAIGHT UNTIL MARQUARD DROP OFF, PROCEED AND TURN LEFT INTO R708 TO CLOCOLAN AND TURN RIGHT INTO EERSTE STRAAT SUID AND PROCEED UNTIL SHELL GARAGE DROP OFF, TURN LEFT TO EESTE STRAAT SUID, TURN RIGHT INTO R708, TURN RIHGT INTO R26, PROCEED STRAIGHT TO MASERU RSA BORDER AND TURN RIGHT TO JOUBERT STREET, TURN LEFT INTO PIET RETIEF STREET DROP OFF, PROCEED STRAIHGT INTO R26, PROCEED AND TURN LEFT INTO N8, PROCEED STRAIHGT INTO MASERU RSA BORDER TAXI DROP OFF AND LOAD RETURN BACK THE SAME ROUTE TO CARLTONVILLE TAXI RANK.
- 7.1.1.3. CARLETONVILLE MAIN TAXI RANK (Origin), Maseru Bridge Taxi Rank(Ladybrand) (Destination) -GPSDMMSTA1011(10000M7000VD10153401)FROM CARLTONVILLE TAXI RANK TURN RIHGT INTO ONYX DRIVE ,

TURN RIGHT INTO ANNAN ROAD, PROCEED INTO R500, TURN LEFT INTO N12 AND PROCEED STRAIHGT AND TURN RIHGT INTO R28 TO POORTJIE, PROCEED STRAIGHT

AND TURN RIHGT TO N1, PROCEED STRAIHGT AND OFF RAMP TO R57 TO VANDERBIJLPARK, PROCEED TO SASOLBURG, PROCEED TO HEILBRON, TURN LEFT INTO LANDMARK STREET, PROCEED AND JOIN R57 TO PIETRUS STYN, TURN RIHGT TO R707 TO LINDLEY, PROCEED PASS ARLINGTON, PRCOCEED UNTIL T JUNTION AND TURN RIHGT TO N5, PRCOEED STRAIHGT AND JOIN VOORTREKER STREET SENEKAL DROP OFF, TURN BACK AND JOIN N5, TURN RIHGT INTO R70, PROCEED TO ROSENDAL DROP OFF, PROCEED AND TURN RIHGT INTO R26, PROCEED AND TURN LEFT INTO END STREET, PROCEED STRAIHGT INTO FICKSBURG RSA BORDER TAXI RANK DROP OFF AND LOAD, RETURN BACK THE SAME ROUTE TO CARLTONVILLE TAXI RANK.

- 7.1.1.4. WESTONARIA MAIN TAXI RANK (DAVIES STREET) (Origin), Maseru Bridge Taxi Rank(Ladybrand) (Destination) -GPSDMMSTA1014(1000VO7000VD10153402)FROM WESTONARIA ENGEN GARAGE TEMPORARY ALLOCATED TAXI RANK LOAD, PROCEED INTO DA GAMA STREET, TURN LEFT INTO HARLEM STREET, TURN RIHGT INTO VAN RIEBEECK STREET, TURN LEFT INTO NEPTUNUS STREET, TURN RIGHT INTO R28, TURN RIHGT INTO N12, PROCEED STRAIHGT INTO R500,TURN RIHGT INTO BREE STREET AT PARYS, PROCEED AND JOIN R59 TO TO VREEDEFORD AND JOIN VOORTREKER STREET, PROCEED AND JOIN R721 TO KROONSTART, TURN LEFT INTO N1, OFF RAMP FROM N1 INTO R76 TO STEYNSRUS, PROCEED STRAIHGT AND TURN RIHGT INTO R720, PROCEED AND TURN LEFT INTO R708, PROCEED STRAIHGT AND TURN LEFT IN TO N5, JOIN VOORTREKER STREET IN SENEKAL OFF LOAD, TURN BACK TO N5, PROCEED AND TURN LEFT INTO R707, PROCEED STRAIHGT UNTIL MARQUARD DROP OFF, PROCEED AND TURN LEFT INTO R708 TO CLOCOLAN AND TURN RIHGT INTO EERSTE STRAAT SUID AND PROCEED UNTIL SHELL GARAGE DROP OFF, TURN LEFT TO EESTE STRAAT SUID, TURN RIHGT INTO R708, TURN RIHGT INTO R26, PROCEED STRAIHGT TO LADYBRAND AND TURN RIHGT TO JOUBERT STREET, TURN LEFT INTO PIET RETIEF STREET DROP OFF, PROCEED STRAIHGT INTO R26, PROCEED AND TURN LEFT INTO N8, PROCEED STRAIHGT INTO LADYBRAND RSA BORDER TAXI DROP OFF AND LOAD RETURN BACK THE SAME ROUTE TO WESTONAREA TAXI RANK.
- 7.1.1.5. VEREENIGING TAXIDO JUNCTION TAXI RANK (Origin), Deneysville (Metsimaholo Rural) (Destination) -GPSDM(MSTA)1015(1001IW72057310121813)FROM VEREENIGING TAXIDO JUNCTION TAXI RANK LOAD, PROCEED STRAIGHT INTO STANLEY STREET, TURN LEFT INTO UNION STREET, TURN LEFT INTO VICTORIA STREET, PROCEED STRAIGHT AND JOIN R82, PROCEED STRAIGHT TO RICHMOND DROP OFF AND LOAD,PROCEED STRAIGHT TO VILJOENSDRIFT POLICE STATION DROP OFF AND LOAD, PROCEED STRAIGHT TO COUNTRY BUTCHERY DROP OFF LOAD,TURN RIGHT INTO VAAL RACE COURSE DROP OFF AND LOAD, RETURN BACK TO R82, TURN RIGHT INTO R82, TURN LEFT INTO R716, TURN LEFT INTO LETHABO POWER STATION DROP OFF AND LOAD, PROCEED STRAIGHT INTO NEW VAAL VILLAGE DROP OFF AND LOAD, PROCEED STRAIGHT INTO BERTHA VILLAGE DROP OFF AND LOAD, RETURN BACK TO R716, TURN LEFT INTO R716, TURN LEFT INTO HUNTERS FIELD VILLAGE DROP OFF AND LOAD. RETURN ROUTE: FROM HUNTERSVILLE TURN RIGHT AND PROCEED STRAIGHT AND TURN RIGHT INTO R82 AND BACK SAME ROUTE TO VEREENIGING TAXIDO JUNCTION TAXI RANK.
- 7.1.1.6. VEREENIGING TAXIDO JUCTION TAXI RANK (Origin), Maseru Bridge Taxi Rank(Ladybrand) (Destination) -GPSDMMSTA1012(1001137000VD10051530)FROM VEREENIGING TAXIDO JUNTION TAXI RANK LOAD, PROCEED STRAIGHT INTO STANLEY STREET, TURN LEFT INTO UNION STREET, LEFT INTO VICTORIA STREET,PROCEED STRAIGHT AND JOIN R82,PROCEED STRAIGHT INTO FOURWAY STOP,TURN LEFT INTO R57,PROCEED STRAIGHT AND TURN LEFT INTO LANGMAK STREET,PROCEED STRAIGHT AND JOIN R57,TURN RIGHT INTO R707,TURN RIGHT INTO LERATSOANA TAXI RANK DROP OFF AND LOAD,PROCEED STRAIGHT AND TURN RIGHT INTO R707,TURN RIGHT INTO N5,PROCEED STRAIGHT INTO VOORTREKKER STREET,TURN LEFT INTO R707,PROCEED STRAIGHT AND TURN LEFT INTO R708,TURN RIGHT INTO EERSTE STRAAT SUID,PROCEED STRAIGHT AND TURN RIGHT INTO SHELL GARAGE DROP OFF,TURN LEFT INTO EERSTE STREET SUID,TURN RIGHT INTO R708,TURN RIGHT INTO R26, TURN LEFT INTO N8,PROCEED STRAIGHT INTO MASERU RSA BORDER POST DROP OFF AND LOAD AND

RETURN BACK SAME ROUTE TO VEREENIGING TAXIDO JUNCTION TAXI RANK.

- 7.1.1.7. VEREENIGING TAXIDO JUCTION TAXI RANK (Origin), Ficksburg Bridge Taxi Rank(Ficksburg) (Destination) -GPSDMMSTA1011A(1001I37000RB10051531)FROM VEREENIGING TAXIDO JUNTION TAXI RANK LOAD, PROCEED STRAIGHT INTO STANLEY STREET, TURN LEFT INTO UNION STREET, LEFT INTO VICTORIA STREET,PROCEED STRAIGHT AND JOIN R82,PROCEED STRAIGHT INTO FOURWAY STOP,TURN LEFT INTO R57,PROCEED STRAIGHT AND TURN LEFT INTO LANGMAK STREET,PROCEED STRAIGHT AND JOIN R57,TURN RIGHT INTO R26,PROCEED STRAIGHT AND TURN LEFT INTO KERK STREET,TURN RIGHT INTO COMMISIONER STREET,PROCEED STRAIGHT AND JOIN CAMBRIDGE STREET,PROCEED STRAIGHT INTO R26,TURN LEFT AND RIGHT INTO CARLEDONSPOORT BORDER POST DROP OFF,RETURN BACK AND TURN LEFT INTO R26,TURN LEFT INTO BLOEM STREET,PROCEED STRAIGHT INTO FICKSBURG RSA BORDER POST TAXI RANK DROP OFF AND LOAD AND RETURN ACK SAME ROUTE TO VEREENIGING TAXIDO JUCTION TAXI RANK.
- 7.1.1.8. VEREENIGING TAXIDO JUCTION TAXI RANK (Origin), Bethlehem (Bethlehem) (Destination) -GPSDMMSTA1002(1001I37203BZ10051532)FROM VEREENIGING TAXIDO JUNTION TAXI RANK LOAD, PROCEED STRAIGHT INTO STANLEY STREET, TURN LEFT INTO UNION STREET, LEFT INTO VICTORIA STREET,PROCEED STRAIGHT AND JOIN R82,PROCEED STRAIGHT INTO FOURWAY STOP,TURN LEFT INTO R57,PROCEED

STRAIGHT AND TURN LEFT INTO LANGMAK STREET, PROCEED STRAIGHT AND JOIN R57, TURN RIGHT INTO R26, PROCEED STRAIGHT AND TURN RIGHT INTO KERK STREET, TURN RIGHT INTO COMMISIONER STREET, PROCEED STRAIGHT INTO BETHLEHEM TAXI RANK DROP OFF AND LOAD, RETURN ROUTE: FROM BETHLEHEM TAXI RANK PROCEED STRAIGHT INTO COMMISIONER STREET, PROCEED STRAIGHT INTO N5, OFF RAMP INTO KESTEL AND LEFT JOIN R57, TURN RIGHT INTO B.P.GARAGE DROP OFF, PROCEED STRAIGHT AND TURN RIGHT INTO MAMPOI STREET DROP OFF AND LOAD, TURN LEFT INTO SETSING TAXI RANK DROP AND LOAD.

ALTERNATIVE RETURN ROUTE:

FROM BETHLEHEM TAXI RANK PROCEED STRAIGHT INTO COMMISIONER STREET, PROCEED STRAIGHT INTO N5, OFF RAMP INTO KESTEL AND LEFT JOIN R57, PROCEED STRAIGHTAN TURN LEFT INTO BURGURS STREET, TURN LEFT INTO NEWTON STREET, TURN LEFT INTO ZAMDELA TAXI RANK DROP OFF, RETURN BACK UNTIL 57, TURN LEFT INTO R57, PROCEED STRAIGHT AND TURN LEFT INTO R82, PROCEED STRAIGHT AND JOIN VICTORIA STREET, TURN RIGHT INTO UNION STREET, TURN RIGHT INTO STANLEY STREET. INTO TURN RIGHT INTO B.P.GARAGE DROP OFF, PROCEED STRAIGHT AND TURN RIGHT INTO MAMPOI STREET DROP OFF AND LOAD, TURN LEFT INTO SETSING TAXI RANK DROP AND LOAD.

SECOND ALTERNATIVE RETURN ROUTE: FROM BETHLEHEM TAXI RANK PROCEED STRAIGHT INTO COMMISIONER STREET, PROCEED STRAIGHT INTO N5, OFF RAMP INTO KESTEL AND LEFT JOIN R57, PROCEED STRAIGHTAN TURN LEFT INTO BURGURS STREET, TURN LEFT INTO NEWTON STREET, TURN LEFT INTO ZAMDELA TAXI RANK DROP OFF, RETURN BACK UNTIL 57, TURN LEFT INTO R57, TURN LEFT INTO VEREEINIGING OFF RAMP, PROCEED STRAIGHT AND TURN RIGHT INTO R59, PROCEED STRAIGHT AND OFF RAMP INTO VOORTREKKER STREET, TURN RIGHT INTO LEWIS STREET, PROCEED STRAIGHT INTO UNION STREET, TURN RIGHT INTO STANLEY STREET.

- 7.1.1.9. VEREENIGING TAXIDO JUCTION TAXI RANK (Origin), Setsing Taxi Rank cnr. Mampoi and Motebang Streets(Phuthaditjhaba) (Destination) - GPSDMMSTA1001A(1001I37000X010051533)FROM VEREENIGING TAXIDO JUNTION TAXI RANK LOAD, PROCEED STRAIGHT INTO STANLEY STREET, TURN LEFT INTO UNION STREET, LEFT INTO VICTORIA STREET,PROCEED STRAIGHT AND JOIN R82,PROCEED STRAIGHT INTO FOURWAY STOP,TURN LEFT INTO R57,PROCEED STRAIGHT AND TURN LEFT INTO LANGMAK STREET,PROCEED STRAIGHT AND JOIN R57,TURN RIGHT INTO R26,PROCEED STRAIGHT AND TURN RIGHT INTO KERK STREET,TURN RIGHT INTO COMMISIONER STREET,PROCEED STRAIGHT INTO BETHLEHEM TAXI RANK DROP OFF,TURN LEFT INTO COMMISIONER STREET,PROCEED STRAIGHT INTO R26,PROCEED STRAIGHT INTO R26,PROCEED STRAIGHT INTO R26,PROCEED STRAIGHT INTO R57, URN RIGHT INTO N5,OFF RAMP INTO COMMISIONER STREET,PROCEED STRAIGHT INTO R26,PROCEED STRAIGHT INTO N5,OFF RAMP INTO KESTEL STREET,TURN RIGHT INTO R57, PROCEED STRAIGHT AND TURN RGHT INTO MAMPOI STREET,PROCEED STRAIGHT AND TURN LEFT INTO SETSING TAXI RANK AND RETURN BACK SAME ROUTE LOADING AT BETHLEHEM TAXI RANK,AND BACK TO VEREEINGING TAXIDO JUNCTION TAXI RANK.
- 7.1.1.1 VEREENIGING TAXIDO JUCTION TAXI RANK (Origin), Setsing Taxi Rank cnr. Mampoi and Motebang Streets(Phuthaditjhaba) (Destination) - GPSDMMSTA1001(1001I37000X010051534)FROM VEREENIGING TAXIDO JUNTION TAXI RANK LOAD, PROCEED STRAIGHT INTO STANLEY STREET, TURN LEFT INTO UNION STREET, LEFT INTO VICTORIA STREET,PROCEED STRAIGHT AND JOIN R82,PROCEED STRAIGHT INTO FOURWAY STOP,TURN LEFT INTO R57,PROCEED STRAIGHT AND TURN LEFT INTO LANGMAK STREET,PROCEED STRAIGHT AND JOIN R57,TURN RIGHT INTO MAMAFUBEDU TAXI RANK IN PETRUS STEYN DROP OFF AND LOAD, RETURN BACK TO R57, PROCEED TO REITS DROP OFF,PROCEED STRAIGHT INTO VOORTREKKER STREET,PROCEED STRAIGHT INTO R57, PROCEED STRAIGHT AND PASS AFRICAN SKOP, PROCEED STRAIGHT AND TURN RIGHT INTO KERSTEL B.P. GARAGE DROP OFF, RETURN BACK TO R57, PROCEED STRAIGHT TURN RIGHT INTO MAMPOI STREET,PROCEED STRAIGHT AND TURN LEFT INTO SETSING TAXI RANK DROP OFF AND LOAD AND RETURN BACK THE SAME ROUTE.
- 7.1.1.1 VEREENIGING TAXIDO JUCTION TAXI RANK (Origin), Senekal Taxi Rank(Senekal) (Destination) -GPSDM(MSTA)1003(1001I37000RO10120468)1003 FROM VEREENIGING TAXIDO JUNCTION TAXI RANK LOAD, PROCEED STRAIGHT INTO STANLEY STREET, TURN LEFT INTO UNION STREET, LEFT INTO VICTORIA STREET, PROCEED STRAIGHT AND JOIN R82, PROCEED STRAIGHT INTO FOURWAY STOP, TURN LEFT INTO R57,PROCEED STRAIGHT AND TURN LEFT INTO LANGMAK STREET, PROCEED STRAIGHT AND JOIN R57, TURN RIGHT INTO R707, TURN RIGHT INTO LERATSOANA TAXI RANK DROP OFF, PROCEED STRAIGHT AND TURN RIGHT INTO R707, TURN RIGHT INTO N5,PROCEED STRAIGHT INTO VOORTREKKER STREET, TURN LEFT INTO WARDEN STREET, TURN LEFT INTO SENEKAL TAXI RANK DROP OFF AND LOAD AND RETURN BACK SAME ROUTE TO VEREENIGING TAXIDO JUNCTION TAXI RANK.
- 7.1.1.1 VEREENIGING TAXIDO JUCTION TAXI RANK (Origin), Lindley (Lindley) (Destination) -GPSDM(MSTA)1004(1001I37204VN10120470)1004 FROM VEREENIGING TAXIDO JUNCTION TAXI RANK LOAD, PROCEED STRAIGHT INTO STANLEY STREET, TURN LEFT INTO UNION STREET, TURN LEFT INTO VICTORIA STREET, PROCEED STRAIGHT AND JOIN R82, PROCEED STRAIGHT INTO FOURWAY STOP, TURN LEFT INTO R57, PROCEED STRAIGHT AND TURN LEFT INTO LANGMAK STREET, PROCEED STRAIGHT AND JOIN R57,

TURN RIGHT INTO R707, TURN RIGHT INTO NTHA STREET, PROCEED STRAIGHT AND TURN LEFT INTO NTHA TAXI RANK DROP OFF AND LOAD AND RETURN BACK SAME ROUTE TO VEREENIGING TAXI RANK.

7.1.1.1 VEREENIGING TAXIDO JUCTION TAXI RANK (Origin), Thabong (Welkom) (Destination) -GPSDM(MSTA)1005(1001I37204X010120473)1005 FROM VEREENIGING TAXIDO JUNCTION TAXI RANK LOAD, PROCEED STRAIGHT INTO STANLEY STREET, TURN LEFT INTO UNION STREET, TURN LEFT INTO VICTORIA STREET, PROCEED STRAIGHT AND JOIN R82,PROCEED STRAIGHT AND PASS KOPIES, PROCEED STRAIGHT AND TURN INTO EDENVILLE ROAD, TURN RIGHT AND PASS ROOIVAAL STATION, JORDAN STATION,LESLEY STATION,AMERICA STATION, TURN RIGHT INTO R59, ON RAMP INTO N1 SOUTH, OFF RAMP AND TURN RIGHT INTO R34, PROCEED STRAIGHT AND TURN LEFT INTO R30, PROCEED STRAIGHT AND TURN LEFT INTO MENNIES TAXI RANK DROP OFF, TURN RIGHT INTO R30, TURN LEFT INTO MTHUSI ROAD, PROCEED STRAIGHT AND TURN RIGHT INTO TABONG TAXI RANK DROP OFF AND LOAD AND RETURN BACK SAME ROUTE TO VEREENIGING TAXI RANK.

ALTERNATIVE RETURN ROUTE: FROM VEREENIGING TAXIDO JUNTION TAXI RANK LOAD, PROCEED STRAIGHT INTO STANLEY STREET, TURN LEFT INTO UNION STREET, TURN LEFT INTO VICTORIA STREET, PROCEED STRAIGHT AND JOIN R82, PROCEED STRAIGHT AND PASS KOPIES, PROCEED STRAIGHT AND TURN INTO EDENVILLE ROAD, TURN RIGHT AND PASS ROOIVAAL STATION, JORDAN STATION, LESLEY STATION, AMERICA STATION, TURN RIGHT INTO R59, ON RAMP INTO N1 SOUTH, OFF RAMP AND TURN RIGHT INTO R34, PROCEED STRAIGHT AND TURN LEFT INTO R30, PROCEED STRAIGHT AND TURN RIGHT INTO R30,

- 7.1.1.1 VEREENIGING TAXIDO JUCTION TAXI RANK (Origin), Kroonstad Central (Kroonstad) (Destination) -GPSDM(MSTA)1006(1001137204XF10120474)1006 FROM VEREENIGING TAXIDO JUNCTION TAXI RANK LOAD, PROCEED STRAIGHT INTO STANLEY STREET, TURN LEFT INTO UNION STREET, TURN LEFT INTO VICTORIA STREET, PROCEED STRAIGHT AND JOIN R82, PROCEED STRAIGHT AND PASS KOPIES, PROCEED STRAIGHT AND TURN INTO EDENVILLE ROAD, TURN RIGHT AND PASS ROOIVAAL STATION, JORDAN STATION, LESLEY STATION, AMERICA STATION, TURN RIGHT INTO R59, ON RAMP INTO N1 SOUTH, OFF RAMP AND TURN RIGHT INTO RIETS STREET, TURN RIGHT INTO RAILWAY STATION STREET, PROCEED STRAIGHT AND TURN LEFT INTO KROONSTAD RAILWAY STATION TAXI RANK DROP OFF AND LOAD AND RETURN BACK SAME ROUTE TO VEREENIGING TAXIDO JUNCTION TAXI RANK.
- 7.1.1.1 VEREENIGING TAXIDO JUCTION TAXI RANK (Origin), Tumahole (Parys) (Destination) -GPSDM(MSTA)1007(1001I37203CP10120476)1007 FROM VEREENIGING TAXIDO JUNCTION TAXI RANK LOAD, PROCEED STRAIGHT INTO STANLEY STREET, TURN LEFT INTO UNION STREET, PROCEED STRAIGHT AND TURN RIGHT INTO LEWIS STREET, TURN LEFT INTO VOORTREKKER STREET, PROCEED STRAIGHT AND TURN LEFT INTO R59, PROCEED STRAIGHT AND PASS VAAL PARK, PROCEED STRAIGHT INTO PARYS, PROCEED STRAIGHT INTO LOOP STREET, TURN LEFT INTO WESSELS STREET, TURN RIGHT INTO VAN DER MERWE,TURN LEFT INTO SHOCHET STREET, TURN LEFT INTO GIBON STREET, PROCEED STRAIGHT INTO RAMPAST STREET, TURN LEFT INTO TUMAHOLE TAXI RANK DROP OFF AND LOAD AND RETURN BACK SAME ROUTE TO VEREENIGING TAXIDO JUNCTION TAXI RANK.
- 7.1.1.1 VEREENIGING TAXIDO JUCTION TAXI RANK (Origin), Tumahole (Parys) (Destination) -GPSDM(MSTA)1007.A1(1001I37203CP10120477)1007.A1 FROM VEREENIGING TAXIDO JUNCTION TAXI RANK LOAD, PROCEED STRAIGHT INTO STANLEY STREET, TURN LEFT INTO UNION STREET, PROCEED STRAIGHT AND TURN RIGHT INTO LEWIS STREET, TURN LEFT INTO VOORTREKKER STREET, PROCEED STRAIGHT INTO R42, OFF RAMP INTO R42, PROCEED STRAIGHT AND TURN RIGHT INTO R59,PR50CEEFD STRAIGHT INTO LOOP STREET, TURN LEFT INTO WESSELS STREET,TURN RIGHT INTO VAN DER MERWE,TURN LEFT INTO SHOCHET STREET,TURN LEFT INTO GIBON STREET,PROCEED STRAIGHT INTO R42, DFF RAMP INTO R42, PROCEED STRAIGHT AND TURN RIGHT INTO RAMPAST STREET,TURN LEFT INTO TUMAHOLE TAXI RANK DROP OFF AND LOAD AND RETURN BACK SAME ROUTE TO VEREENIGING TAXIDO JUNCTION TAXI RANK.
- 7.1.1.1 VEREENIGING TAXIDO JUCTION TAXI RANK (Origin), Koppies (Ngwathe Rural) (Destination) -GPSDM(MSTA)1008(1001I37203CQ10120480)1008 FROM VEREENIGING TAXIDO JUNCTION TAXI RANK LOAD, PROCEED STRAIGHT INTO STANLEY STREET, TURN LEFT INTO UNION STREET, TURN LEFT INTO VICTORIA STREET, PROCEED STRAIGHT AND JOIN R82, PROCEED STRAIGHT AND TURN LEFT INTO STATION STREET, TURN LEFT INTO KOPPIES RAILWAY STATION TAXI RANK DROP OFF AND LOAD AND RETRUN BACK SAME ROUTE TO VEREENIGING TAXIDO JUCTION TAXI RANK.
- 7.1.1.1 VEREENIGING TAXIDO JUCTION TAXI RANK (Origin), Heilbron (Heilbron) (Destination) -GPSDM(MSTA)1009(1001I37204VU10120482)1009 FROM VEREENIGING TAXIDO JUNCTION TAXI RANK LOAD, PROCEED STRAIGHT INTO STANLEY STREET, TURN LEFT INTO UNION STREET, LEFT INTO VICTORIA STREET, PROCEED STRAIGHT AND JOIN R82, PROCEED STRAIGHT INTO FOURWAY STOP, TURN LEFT INTO R57, PROCEED STRAIGHT AND TURN LEFT INTO LANGMAK STREET, TURN LEFT INTO HEIBRON TAXI RANK DROP

OFF AND LOAD AND RETRUN BACK SAME ROUTE TO VEREENIGING TAXIDO JUNCTION TAXI RANK.

7.2.) Current List of Routes

- 7.2.1.) Minibus taxi-type service
- 7.2.1.1. VEREENIGING TAXIDO JUCTION TAXI RANK (Origin), Thabong (Welkom) (Destination) -

GPSDM(MSTA)1005(1001137204X010120473)1005 FROM VEREENIGING TAXIDO JUNCTION TAXI RANK LOAD, PROCEED STRAIGHT INTO STANLEY STREET, TURN LEFT INTO UNION STREET, TURN LEFT INTO VICTORIA STREET, PROCEED STRAIGHT AND JOIN R82,PROCEED STRAIGHT AND PASS KOPIES, PROCEED STRAIGHT AND TURN INTO EDENVILLE ROAD, TURN RIGHT AND PASS ROOIVAAL STATION, JORDAN STATION,LESLEY STATION,AMERICA STATION, TURN RIGHT INTO R59, ON RAMP INTO N1 SOUTH, OFF RAMP AND TURN RIGHT INTO R34, PROCEED STRAIGHT AND TURN LEFT INTO R30, PROCEED STRAIGHT AND TURN LEFT INTO MENNIES TAXI RANK DROP OFF, TURN RIGHT INTO R30, TURN LEFT INTO MTHUSI ROAD, PROCEED STRAIGHT AND TURN RIGHT INTO R30, TURN LEFT INTO MTHUSI ROAD, PROCEED STRAIGHT AND TURN RIGHT INTO THABONG TAXI RANK DROP OFF AND LOAD AND RETURN BACK SAME ROUTE TO VEREENIGING TAXI RANK.

ALTERNATIVE RETURN ROUTE: FROM VEREENIGING TAXIDO JUNTION TAXI RANK LOAD, PROCEED STRAIGHT INTO STANLEY STREET, TURN LEFT INTO UNION STREET, TURN LEFT INTO VICTORIA STREET, PROCEED STRAIGHT AND PASS KOPIES, PROCEED STRAIGHT AND TURN INTO EDENVILLE ROAD, TURN RIGHT AND PASS ROOIVAAL STATION, JORDAN STATION, LESLEY STATION, AMERICA STATION, TURN RIGHT INTO R59, ON RAMP INTO N1 SOUTH, OFF RAMP AND TURN RIGHT INTO R34, PROCEED STRAIGHT AND TURN LEFT INTO R30, PROCEED STRAIGHT AND TURN RIGHT INTO R30,

- 7.2.1.2. VEREENIGING TAXIDO JUCTION TAXI RANK (Origin), Kroonstad Central (Kroonstad) (Destination) -GPSDM(MSTA)1006(1001I37204XF10120474)1006 FROM VEREENIGING TAXIDO JUNCTION TAXI RANK LOAD, PROCEED STRAIGHT INTO STANLEY STREET, TURN LEFT INTO UNION STREET, TURN LEFT INTO VICTORIA STREET, PROCEED STRAIGHT AND JOIN R82, PROCEED STRAIGHT AND PASS KOPIES, PROCEED STRAIGHT AND TURN INTO EDENVILLE ROAD, TURN RIGHT AND PASS ROOIVAAL STATION, JORDAN STATION, LESLEY STATION, AMERICA STATION, TURN RIGHT INTO R59, ON RAMP INTO N1 SOUTH, OFF RAMP AND TURN RIGHT INTO RIETS STREET, TURN RIGHT INTO RAILWAY STATION STREET, PROCEED STRAIGHT AND TURN LEFT INTO KROONSTAD RAILWAY STATION TAXI RANK DROP OFF AND LOAD AND RETURN BACK SAME ROUTE TO VEREENIGING TAXIDO JUNCTION TAXI RANK.
- 7.2.1.3. VEREENIGING TAXIDO JUCTION TAXI RANK (Origin), Bethlehem (Bethlehem) (Destination) -GPSDMMSTA1002(1001I37203BZ10051532)FROM VEREENIGING TAXIDO JUNTION TAXI RANK LOAD, PROCEED STRAIGHT INTO STANLEY STREET, TURN LEFT INTO UNION STREET, LEFT INTO VICTORIA STREET,PROCEED STRAIGHT AND JOIN R82,PROCEED STRAIGHT INTO FOURWAY STOP,TURN LEFT INTO R57,PROCEED STRAIGHT AND TURN LEFT INTO LANGMAK STREET,PROCEED STRAIGHT AND JOIN R57,TURN RIGHT INTO R26,PROCEED STRAIGHT AND TURN RIGHT INTO KERK STREET,TURN RIGHT INTO COMMISIONER STREET,PROCEED STRAIGHT INTO BETHLEHEM TAXI RANK DROP OFF AND LOAD, RETURN ROUTE:FROM BETHLEHEM TAXI RANK PROCEED STRAIGHT INTO COMMISIONER STREET, PROCEED STRAIGHT INTO N5,OFF RAMP INTO KESTEL AND LEFT JOIN R57, TURN RIGHT INTO B.P.GARAGE DROP OFF, PROCEED STRAIGHT AND TURN RIGHT INTO MAMPOI STREET DROP OFF AND LOAD, TURN LEFT INTO SETSING TAXI RANK DROP AND LOAD.

ALTERNATIVE RETURN ROUTE:

FROM BETHLEHEM TAXI RANK PROCEED STRAIGHT INTO COMMISIONER STREET, PROCEED STRAIGHT INTO N5, OFF RAMP INTO KESTEL AND LEFT JOIN R57, PROCEED STRAIGHTAN TURN LEFT INTO BURGURS STREET, TURN LEFT INTO NEWTON STREET, TURN LEFT INTO ZAMDELA TAXI RANK DROP OFF, RETURN BACK UNTIL 57, TURN LEFT INTO R57, PROCEED STRAIGHT AND TURN LEFT INTO R82, PROCEED STRAIGHT AND JOIN VICTORIA STREET, TURN RIGHT INTO UNION STREET, TURN RIGHT INTO STANLEY STREET. INTO TURN RIGHT INTO B.P.GARAGE DROP OFF, PROCEED STRAIGHT AND TURN RIGHT INTO MAMPOI STREET DROP OFF AND LOAD, TURN LEFT INTO SETSING TAXI RANK DROP AND LOAD.

SECOND ALTERNATIVE RETURN ROUTE:

FROM BETHLEHEM TAXI RANK PROCEED STRAIGHT INTO COMMISIONER STREET, PROCEED STRAIGHT INTO N5, OFF RAMP INTO KESTEL AND LEFT JOIN R57, PROCEED STRAIGHTAN TURN LEFT INTO BURGURS STREET, TURN LEFT INTO NEWTON STREET, TURN LEFT INTO ZAMDELA TAXI RANK DROP OFF, RETURN BACK UNTIL 57, TURN LEFT INTO R57, TURN LEFT INTO VEREEINIGING OFF RAMP, PROCEED STRAIGHT AND TURN RIGHT INTO R59, PROCEED STRAIGHT AND OFF RAMP INTO VOORTREKKER STREET, TURN RIGHT INTO LEWIS STREET, PROCEED STRAIGHT INTO UNION STREET, TURN RIGHT INTO STANLEY STREET.

- 1) AOGPGP0126535 2) NE HAUSIKU 9302160419082 1
- 3) 3094 LERATO STREET , SIMUNYE, WESTONARIA, 1779 GREATER WESTONARIA TRANSPORT SERVICES

4) LGPGP0119869 Transfer of OL6)

5) 1 x 15 (Seating)

Gazette Number: GPGWR365 (12 Feb 2019)

- 7.1.) Proposed List of Routes
- 7.1.1.) Minibus taxi-type service
- 7.1.1.1. BEKKERSDAL MAIN TAXI RANK KHOMO-EA-HLABA (Origin), POORTJIE MAIN TAXI RANK (Destination) -GWRDMGWTS0539(1001H51001H000050377)FROM BEKKERSDAL KHOMO-EA-HLABA TAXI RANK, LOAD, TURN LEFT INTO KHOMO-EA-HLABA STREET, PROCEED AND TURN LEFT INTO R28, PROCEED PASS FOURWAY STOP (JHB-POTCH), PROCEED ON R28 AND ENTER POORTJIE MAIN TAXI RANK, DROP OFF AND LOAD AND BACK USING SAME ROUTE TO BEKKERSDAL VIA WESTONARIA
- 7.1.1.2. BEKKERSDAL MAIN TAXI RANK KHOMO-EA-HLABA (Origin), KLOOF MINE TAXI RANK (Destination) -GPWRDMGWTS0519(1001H51001GX00050378)FROM BEKKERSDAL MAIN RANK INTO KHOMO-EA-HLABA STREET, LOAD, TURN LEFT INTO R28, PROCEED PAST SIMUNYE SETTLEMENT INTO FOURWAY STOP, THEN TURN RIGHT INTO N12, PROCEED TILL PROTEA, DROP OFF AND LOAD ALONG THE ROAD, PROCEED TILL LIBANON PRIVATE ROAD, DROP OFF AND PICK UP ALONG THE ROAD, PROCEED AND TURN LEFT INTO GLENHARVIE PRIVATE ROAD, PROCEED AND TURN LEFT INTO BARNSKLOOF DRIVE, DROP OFF AND PICK UP NEXT TO TOTAL GARAGE, PROCEED AND TURN LEFT INTO BARNSKLOOF DRIVE, DROP OFF AND PICK UP NEXT TO TOTAL GARAGE, PROCEED AND DROP OFF ALONG THE ROAD TILL STOP SIGN, THEN TURN LEFT INTO WATERSKLOOF STREET, PROCEED PASSING FOUR-WAY STOP, TURN RIGHT INTO BLOMSKLOOF STREET, DROP OFF AND PICK UP AT SPAR, PROCEED AND TURN RIGHT INTO DEVILLIERS KLOOF STREET, DROP OFF AND PICK UP AT SPAR, PROCEED AND TURN RIGHT INTO DEVILLIERS KLOOF STREET, DROP OFF AND PICK UP TILL T-JUNCTION, TURN LEFT INTO PROTEA STREET, PROCEED AND DROP OFF/PICK UP TILL PINE STREET AND RETURN THE SAME ROUTE, TURN LEFT INTO GLENHARVIE/KLOOF PRIVATE ROAD, PROCEED PASS KLOOF MINE OFFICES, DROP OFF AND PICK UP ALONG THE ROAD, PROCEED TO THREE WAY STOP AND TURN LEFT INTO KLOOF MINE TAXI RANK, DROP OFF AND LOAD AND BACK THE SAME ROUTE.
- 7.1.1.3. BEKKERSDAL MAIN TAXI RANK KHOMO-EA-HLABA (Origin), ELISBURG MINE TAXI RANK (Destination) -GPWRDMGWTS0518(1000141001GW00050379)FROM BEKKERSDAL MAIN RANK INTO KHOMO-EA-HLABA STREET, LOAD; PROCEED TO R28 ROAD, TURN LEFT INTO R28, THEN PROCEED STRAIGHT AND CROSS THE FOUR WAY STOP, DROP OFF AND PICK UP, THEN TURN RIGHT INTO A ROAD WHICH PASSES HILLSHAVEN, THEN TURN LEFT INTO A ROAD LEADING TOWARD THE MINE AND TURN LEFT INTO A PRIVATE MINE ROAD LEADING TO ELISBURG MINE RANK AND RETURN THE SAME ROUTE
- 7.1.1.4. WESTONARIA MAIN TAXI RANK (DAVIES STREET) (Origin), WESTERN AREAS MINE MAIN TAXI RANK (Destination) - GPWRDMGWTS0508(1000141001GV00050381)FROM WESTONARIA DAVIES STREET RANK, LOAD, PROCEED INTO PRESIDENT STREET, PROCEED INTO VAN RIEBECK STREET, PROCEED INTO NEPTUNUS STREET, THEN TURN RIGHT INTO R28, PROCEED AND TURN LEFT INTO N12, THEN TURN RIGHT INTO A PRIVATE ROAD LEADING STRAIGHT TO WESTERN AREAS MINE TAXI RANK, DROP OFF AND LOAD AND RETURN THE SAME ROUTE.
- 7.1.1.5. BEKKERSDAL MAIN TAXI RANK KHOMO-EA-HLABA (Origin), LEEUDOORN MINE TAXI RANK (Destination) -GPWRDMGWTS0533(1000141001GY00050382)FROM BEKKERSDAL MAIN RANK, LOAD, TURN LEFT INTO KHOMO-EA-HLABA STREET, PROCEED AND TURN LEFT INTO R28, THEN TURN RIGHT INTO N12, TURN LEFT INTO PRIVATE ROAD PASSING GLENHARVIE, THEN TURN RIGHT INTO LEEUDORN MINE TAXI RANK, DROP OFF AND LOAD. AND RETURN SAME ROUTE
- 7.1.1.6. BEKKERSDAL MAIN TAXI RANK KHOMO-EA-HLABA (Origin), LIBANON MINE TAXI RANK (Destination) -GPWRDMGWTS0534(1000141001GZ00050383)FROM BEKEKRSDAL MAIN RANK, LOAD, TURN LEFT INTO KHOMO-EA-HLABA STREET, PROCEED AND TURN LEFT INTO R28, TURN RIGHT INTO VANDERBIJL STREET, TURN LEFT AND PROCEED OVER RAILWAY LINE, TURN RIGHT INTO BRIDGES STREET, THEN PROCEED STRAIGHT TO LIBANON MINE TAXI RANK, DROP OFF AND LOAD RETURN USING SAME ROUTE BACK TO BEKKERSDAL
- 7.1.1.7. BEKKERSDAL MAIN TAXI RANK KHOMO-EA-HLABA (Origin), KLOOF MINE TAXI RANK (Destination) -GWRDMGWTS0536(1000141001GX00050384)FROM BEKKERSDAL MAIN RANK, LOAD, TURN LEFT INTO KHOMO-EA-HLABA STREET, PROCEED AND TURN LEFT INTO R28, TURN RIGHT INTO N12, THEN TURN LEFT INTO ROAD PASSING GLENHARVIE, THEN TURN LEFT INTO PRIVATE ROAD LEADING STRAIGHT TO KLOOF MINE TAXI RANK, DROP OFF AND LOAD AND RETURN BACK SAME ROUTE

- 7.1.1.8. BEKKERSDAL MAIN TAXI RANK KHOMO-EA-HLABA (Origin), CARLETONVILLE MAIN TAXI RANK (Destination) -GPWRDMGWTS0535(10001410000M10050385)FROM BEKKERSDAL MAIN RANK, LOAD, TURN LEFT INTO KHOMO-EA-HLABA STREET, PROCEED AND TURN LEFT INTO R28, PROCEED TILL FOUR-WAY STOP (JHB-POTCH), TURN RIGHT INTO N12 WEST, PROCEED AND TURN RIGHT INTO R501, PROCEED UNTIL FOUR-WAY STOP, TURN RIGHT INTO ADNEW STREET, PROCEED OVER RAILWAY LINE INTO AGATE STREET, PROCEED ACROSS ANNAN ROAD, PROCEED INTO ONXY AVENUE, THEN TURN LEFT INTO CARLETONVILLE TAXI RANK, DROP OFF AND LOAD AND BACK THE SAME ROUTE
- 7.1.1.9. BEKKERSDAL MAIN TAXI RANK KHOMO-EA-HLABA (Origin), ELISBURG MINE TAXI RANK (Destination) -GPWRDMGWTS0537(1000141001GW00050386)FROM BEKKERSDAL MAIN RANK, LOAD, TURN LEFT INTO KHOMO-EA-HLABA STREET, PROCEED AND TURN LEFT INTO R28,TURN RIGHT INTO N12, PROCEED STRAIGHT UNTIL TURNING RIGHT INTO ROAD PASSING HILLSHAVEN, TURN LEFT INTO ROAD LEADING TO ELISBURG MINE TAXI RANK, DROP OFF AND LOAD AND RETURN BACK TO BEKKERSDAL PASS WESTONARIA
- 7.1.1.1 BEKKERSDAL MAIN TAXI RANK KHOMO-EA-HLABA (Origin), VENTERSPOST AND TOWNSHIP PICK UP POINT NEXT TO POST OFFICE (Destination) - GPWRDMGWTS0532(1000141001H100050387)FROM BEKKERSDAL MAIN RANK, LOAD, TURN LEFT INTO KHOMO-EA-HLABA STREET, PROCEED STRAIGHT AND PASS THE R28, TURN RIGHT INTO A ROAD LEADING TO VENTERSPOST, PROCEED AND DROP OFF AT STOP SIGN, TURN RIGHT INTO VENTERSPOST PRIVATE ROAD, PROCEED AND ENTER VENTERSPOST TOWNSHIP TEMPORARY TAXI RANK NEXT TO POST OFFICE, DROP OFF AND LOAD. RETURN BACK THE SAME ROUTE
- 7.1.1.1 BEKKERSDAL MAIN TAXI RANK KHOMO-EA-HLABA (Origin), LERATON HOSPITAL TAXI RANK (Destination) -GPWRDMGWTS0531(1000141001H910050388)FROM BEKKERSDAL MAIN RANK, LOAD, TURN LEFT INTO KHOMO-EA-HLABA STREET, TURN LEFT INTO PANYA-PANYA STREET, PROCEED TO THE NORTH WEST EXIT, TURN RIGHT INTO THE ROAD BETWEEN R28 & R558, THEN STRAIGHT AND TURN LEFT INTO R559. THEN STRAIGHT AND PASS A FOURWAY STOP, AND LEFT INTO LERATONG HOSPITAL MAIN TAXI RANK, DROP OFF AND LOAD.

AND RETURN SAME ROUTE

- 7.1.1.1 BEKKERSDAL MAIN TAXI RANK KHOMO-EA-HLABA (Origin), COOKE 1, 2,3 & DOORNKOP MINE TAXI RANK (Destination) - GPWRDMGWTS0530(1000141001HA10050389)FROM BEKKERSDAL MAIN RANK, LOAD, TURN LEFT INTO KHOMO-EA-HLABA STREET, TURN LEFT INTO PANYA-PANYA STREET, THEN PROCEED TOWARDS THE NORTH-WEST, EXIT INTO THE ROAD BETWEEN R28 & R559, THEN TURN RIGHT INTO COOKE 2 MINE RANK, DROP OFF AND LOAD, PROCEED TO COOKE 3 MINE RANK, DROP OFF AND LOAD,PROCEED TO COOKE 1 MINE RANK, DROP OFF AND LOAD,RETURN BACK TO R559, PROCEED AND TURN LEFT INTO R558, PROCEED AND RETURN THE SAME ROUTE TO BEKKERSDAL
- 7.1.1.1 BEKKERSDAL MAIN TAXI RANK KHOMO-EA-HLABA (Origin), LENASIA & BARA MAIN TAXI RANK (STATRADE ROUTE MALL) (Destination) - GPWRDMGWTS0521(1000141001H200050390)FROM BEKKERSDAL MAIN RANK, RIGHT INTO KHOMO-EA-HLABA STREET, LOAD, THEN TURN LEFT INTO R28, THEN TURN LEFT INTO N12 LEADING TO JOHANNESBURG, THEN TURN RIGHT INTO R558 LEADING TO LENASIA, THEN TURN LEFT AND PROCEED OVER THE RAILWAY CROSSING, PROCEED TO MAIN RANK TRADE ROUTE MALL, DROP OFF, THEN BACK TO N12 LEADING TO JOHANNESBURG, THEN TURN LEFT INTO OLD POTCHEFSTROOM ROAD, STRAIGHT, PASS PROTEA GARDENS MALL, DROP OFF, PROCEED TO MOROKA POLICE STATION, DROP OFF ALONG THE ROAD, PROCEED TO PIMVILLE, DROP OFF, PROCEED TO BARAGWANATH TAXI RANK, DROP OFF AND LOAD AND RETURN THE SAME ROUTE.
- 7.1.1.1 BEKKERSDAL MAIN TAXI RANK KHOMO-EA-HLABA (Origin), WESTERN AREAS MINE MAIN TAXI RANK (Destination) - GPWRDMGWTS0517(1000141001GV00050391)FROM BEKKERSDAL MAIN RANK KHOMO-EA-HLABA STREET, LOAD,TURN LEFT INTO R28 PROCEED, PROCEED PAST SIMUNYE SETTLEMENT, PROCEED TO FOUR WAY STOP, DROP OFF AND LOAD THEN TURN LEFT INTO N12, THEN TURN RIGHT INTO A PRIVATE ROAD LEADING STRAIGHT TO WESTERN AREAS MINE TAXI RANK, DROP OFF AND LOAD AND RETURN THE SAME ROUTE
- 7.1.1.1 BEKKERSDAL MAIN TAXI RANK KHOMO-EA-HLABA (Origin), WESTONARIA MAIN TAXI RANK (EDWARD STREET) (Destination) - GPWRDMGWTS0505(1000141001GU00050392)FROM BEKKERSDAL MAIN TAXI RANK, LOAD, TURN RIGHT INTO KHOMO-EA-HLABA STREET, PROCEED AND TURN LEFT INTO R28, PROCEED AND TURN RIGHT INTO VAN DER BEIJL STREET. DROP OFF AND PICK UP, PROCEED TO GRINAKER, DROP OFF AND PICK UP, THEN TURN LEFT TO RAILWAY CROSSING, THEN TURN RIGHT INTO INDUSTRIAL AREA INTO DARFCALL STREET, PROCEED AND TURN LEFT INTO EDWARD AVENUE, PROCEED AND TURN RIGHT INTO THE WESTONARIA EDWARD STREET TAXI RANK. DROP OFF AND LOAD.

RETURN THE SAM EROUTE

ALTERNATIVELY: FROM R28, DROP OFF AT REAKAGA ROAD, PROCEED AND TURN BACK INTO EDWARD STREET, PROCEED ON EDWARD AND DROP OFF ALONG THE ROAD, PROCEED UNTIL YOU EBTER THE WESTONARION EDWARD STREET TAXI RANK

RETURN: TURN RIGHT INTO FORBES STREET, TURN LEFT INTO BOTHA STREET, TURN RIGHT INTO EDWARD STREET, AND PROCEED THROUGH THE SAME ROUTE TO BEKKERSDAL MAIN TAXI RANK.

- 7.1.1.1 BEKKERSDAL MAIN TAXI RANK KHOMO-EA-HLABA (Origin), CARLETONVILLE MAIN TAXI RANK (Destination) -GPWRDMGWTS0529(10001410000M10050393)FROM BEKKERSDAL TAXI RANK ON KHOMO-EA-HLABA STREET, LOAD, TURN LEFT INTO R28, PROCEED PAST SIMUNYE SETTLEMENT UNTIL FOURWAY STOP (JOHANNESBURG-POTCHEFSTROOM). TURN RIGHT INTO N12 WEST, PROCEED AND TURN RIGHT INTO R501, PROCEED TO COROBRICK, DROP OFF, PROCEED TO EAST-DRIEFONTEIN ROAD, DROP OFF, PROCEED TO WEST-DRIEFONTEIN ROAD, DROP OFF, PROCEED TO FOURWAY STOP, TURN RIGHT INTO AGNEW ROAD, PROCEED OVER RAILWAY LINE INTO AGATE STREET, PROCEED PASS ANNAN ROAD, THEN TURN INTO ONXY AVENUE, AND THEN TURN LEFT INTO CARLETONVILLE TAXI RANK, DROP OFF AND LOAD AND BACK THE SAME ROUTE
- 7.1.1.1 BEKKERSDAL MAIN TAXI RANK KHOMO-EA-HLABA (Origin), JOHANNESBURG WANDERES MAIN RANK (Destination) - GPWRDMGWTS0524(1000141001H600050394)FROM BEKKERSDAL TAXI RANK, LOAD, PROCEED INTO KHOMO-EA-HLABA STREET, PROCEED PASS BEKKERSDAL WEST CLINIC UNTIL STOP SIGN, TURN RIGHT INTO R28. AT THE FOUR-WAY STOP, TURN LEFT INTO N12, PROCEED PASS ZUURBEKOM GARAGE, DROP OFF AND PICK UP, PROCEED TO LENZ N12 ROBOT, DROP OFF ALONG THE ROAD, PROCEED PASS THE SOWETO TURN-OFF, PROCEED ON N12, TURN LEFT INTO M2 EAST AND THEN TURN INTO RISSIK STREET. TURN RIGHT INTO BREE STREET AND THEN TURN LEFT INTO WANDERERS STREET, PROCEED AND ENTER WANDERES TAXI RANK. DROP OFF AND LOAD AND BACK THE SAME ROUTE.
- 7.1.1.1 BEKKERSDAL MAIN TAXI RANK KHOMO-EA-HLABA (Origin), MACHAENENG TAXI RANK (Destination) -GPWRDMGWTS0547(1000141001H800050395)FROM BEKKERSDAL TAXI RANK, LOAD, TURN LEFT INTO KHOMO-EA-HLABA STREET, PROCEED AND TURN LEFT INTO R28 TO VEREENIGING, PROCEED AND PASS THE JHB-POTCH FOUR-WAY STOP. PROCEED ON R28 AND TURN LEFT INTO GOLDEN HIGHWAY, AND TURN RIGHT INTO EVATON. COLLECT HAWKERS FROM THE FOLLOWING ADDRESS – 293 AVENDAL RD, 276 BATES ROAD, 293 WEST ROAD, 380 AVONDAL ROAD, 277 AVONDAL RD BACK THE SAME ROUTE
- 7.1.1.1 WESTONARIA MAIN TAXI RANK (FORGES STREET) (Origin), RANDFONTEIN STATION MAIN TAXI RANK (Destination) - GPWRDMGWTS0501(1001GT1001G110050397)FROM WESTONARIA FORBES STREET MAIN TAXI RANK, LOAD, PROCEED INTO FORBES STREET, PROCEED INTO BOTHA STREET, PROCEED TO EDWARD STREET, PROCEED INTO R28, DROP-OFF AND LOAD NEXT TO SEGAETSHO ROAD, PROCEED TO NGQONYELA STREET, DROP -OFF AND PICK UP, PROCEED TO FOUR WAYS STOP, DROP OFF, PROCEED TO RANDFONTEIN MAIN REEF ROAD AND THEN TURN LEFT INTO TWEEDE STREET, TURN RIGHT INTO VILLAGE STREET, DROP OFF, PROCEED TO SUTHERLAND STREET, TURN RIGHT INTO RANDFONTEIN STATION MAIN TAXI RANK, DROP OFF AND LOAD. RETURN THE SAME ROUTE
- 7.1.1.2 BEKKERSDAL MAIN TAXI RANK KHOMO-EA-HLABA (Origin), RANDFONTEIN STATION MAIN TAXI RANK (Destination) - GPWRDMGWTS0525(1000141001G110050398)FROM KHOMO-EA-HLABA STREET, LOAD, TURN RIGHT INTO R28 TO RANDFONTEIN, PROCEED TO PELZVALLEY ROAD, DROP OFF AND PICK UP ALONG THE ROAD, PROCEED TO SEGAETSHO ROAD, DROP OFF AND PICK UP, PROCEED TO NGQONYELA STREET, DROP OFF AND PICK UP, PROCEED TO FOUR WAY STOP, DROP OFF, PROCEED TO RANDFONTEIN MAIN REEF ROAD, TURN LEFT INTO TWEEDE STREET, AND TURN RIGHT INTO VILLAGE STREET, DROP OFF, PROCEED TO SUTHERLAND STREET, TURN LEFT AND ENTER RANDFONTEIN STATION MAIN TAXI RANK, DROP OFF AND LOAD AND RETURN SAME ROUTE.
- 7.1.1.2 WESTONARIA MAIN TAXI RANK (DAVIES STREET) (Origin), LEEUDOORN MINE TAXI RANK (Destination) -GPWRDMGWTS0512(1000VO1001GY00050399)FROM WESTONARIA DAVIES STREET MAIN RANK, LOAD, TURN LEFT INTO PRESIDENT STEIN STREET, PROCEED AND TURN RIGHT INTO VAN BIEBEEK STREET, TURN RIGHT INTO JAN BLIGNAUT ROAD, PROCEED AND JOIN N12 LEADING TO POTCEFSTROOM, THEN TURN LEFT INTO A PRIVATE ROAD, DROP OFF AND LOAD, PROCEED PASS GLENHARVIE, THEN TURN RIGHT INTO A PRIVATE ROAD LEADING TO LEEUDORN MINE TAXI RANK, DROP OFF AND LOAD AND RETURN THE SAME ROUTE
- 7.1.1.2 WESTONARIA MAIN TAXI RANK (DAVIES STREET) (Origin), POORTJIE MAIN TAXI RANK (Destination) -GPWRDMGWTS0515(1000VO1001H000050400)FROM WESTONARIA DAVIES STREET RANK, LOAD, PROCEED INTO PRESIDENT STREET, PROCEED INTO NEPTUNUS STREET, THEN TURN RIGHT INTO R28, PROCEED PASS

FOUR WAY STOP, ALONG R28 DROP OFF, PROCEED TO ENGEN GARAGE DROP OFF AND PICK UP, PROCEED TO JACHFONTEIN, DROP OFF AND PICK UP, PROCEED AND TURN LEFT INTO A ROAD LEADING TO POORTJIE MAIN RANK, DROP OFF AND LOAD AND RETURN THE SAME ROUTE

- 7.1.1.2 BEKKERSDAL MAIN TAXI RANK KHOMO-EA-HLABA (Origin), WESTERN AREAS MINE MAIN TAXI RANK (Destination) - GPWRDMGWTS0538(1000VO1001GV00050401)FROM BEKKERSDAL MAIN TAXI RANK, LOAD, TURN LEFT INTO KHOMO-EA-HLABA STREET, TURN LEFT INTO R28, PROCEED PAST SIMUNYE SETTLEMENT, TURN LEFT INTO N12, THEN TURN RIGHT INTO PRIVATE ROAD LEADING TO WESTERN AREAS MINE TAXI RANK, DROP OFF AND LOAD. AND RETURN THE SAME ROUTE
- 7.1.1.2 WESTONARIA MAIN TAXI RANK (DAVIES STREET) (Origin), ELISBURG MINE TAXI RANK (Destination) -GPWRDMGWTS0509(1000VO1001GW00050402)FROM WESTONARIA DAVIES STREET RANK, LOAD, PROCEED INTO PRESIDENT STREET, PROCEED INTO VAN RIEBEECK STREET, PROCEED INTO NEPTUNUS STREET, THEN TURN RIGHT INTO R28, PROCEED PASS FOUR WAY STOP, DROP OFF AND PICK UP ALONG R28, PROCEED INTO R28 ROAD LEADING TO VEREENIGING, THEN TURN RIGHT INTO A PRIVATE ROAD PASSING HILLSHAVEN, DROP OFF AND PICK UP, THEN PROCEED INTO D1520 ROAD, TURN LEFT INTO A PRIVATE ROAD LEADING TO ELISBURG MINE TAXI RANK. DROP OFF AND LOAD AND RETURN THE SAME ROUTE.
- 7.1.1.2 WESTONARIA MAIN TAXI RANK (DAVIES STREET) (Origin), LENASIA & BARA STATION MAIN TAXI RANK (TRADE ROUTE MALL) (Destination) GPWRDMGWTS0522(1000VO1001H300050403)FROM WESTONARIA DAVIES STREET RANK, LOAD, PROCEED INTO PRESIDENT STREET, PROCEED INTO VAN RIEBEECK STREET, PROCEED INTO NEPUTUNUS STREET, TURN RIGHT INTO R28, THEN LEFT INTO N12, PROCEED TO ZUURBEKOM GARAGE, DROP OFF AND LOAD, PROCEED INTO R558, LEADING TO LENASIA, PROCEED OVER THE RAILWAY CROSSING, PROCEED TO TRADE ROUTE MALL MAIN RANK, DROP OFF BACK, RETURN BACK TO N12 LEADING TO JOHANNESBURG, THEN TURN LEFT INTO OLD POTCHEFSTROOM ROAD, PROCEED TO PROTEA GARDEN MALL, DROP OFF, PROCEED TO MOROKA POLICE STATION, DROP OFF ALONG THE ROAD, PROCEED TO PIMVILLE, DROP OFF ALONG THE ROAD , PROCEED TO BARAGWANATH TAXI RANK, DROP OFF AND LOAD.
 - AND RETURN THE SAME ROUTE
- 7.1.1.2 WESTONARIA MAIN TAXI RANK (DAVIES STREET) (Origin), KLOOF MINE TAXI RANK (Destination) -GPWRDMGWTS0510(1000VO1001GX00050404)FROM WESTONARIA DAVIES STREET TAXI RANK, LOAD, TURN LEFT INTO PRESIDENT STYN STREET, TURN RIGHT INTO VAN RIEBEECK STREET, TURN RIGHT INTO JAN BLIGNAUT STREET, THEN TURN RIGHT INTO N12 LEADING TO POTCHEFSTROOM, THEN TURN LEFT INTO A PRIVATE ROAD, DROP OFF AND PICK UP, TURN LEFT INTO BURNSKLOOF DRIVE, DROP OFF NEXT TO TOTAL GARAGE, PROCEED AND TURN LEFT INTO WATERKLOOF STREET, PROCEED PASS FOURWAY STOP, TURN RIGHT INTO BLOMSKLOOF DRIVE, PROCEED AND DROP OFF AND PICK UP AT SPAR, PROCEED AND TURN RIGHT INTO DE VILLIERSKLOOF STREET, DROP OFF, PROCEED AND TURN LEFT INTO PROTEA AVENUE, DROP OFF, TURN BACK AT PINE STREET AND RETURN ALONG PROTEA AVENUE, TURN LEFT INTO GLENHARVIE ROAD, PROCEED PASS KLOOF MINE MAIN OFFICES, PROCEED AND TURN LEFT INTO KLOOF OLD POST OFFICES, PROCEED AND TURN RIGHT INTO THE MINE MAIN GATE, PROCEED INTO THE MINE TAXI RANK, DROP OFF AND LOAD.RETURN THE SAME ROUTE
- 7.1.1.2 WESTONARIA MAIN TAXI RANK (EDWARD STREET) (Origin), COOKE 3 MINE TAXI RANK (Destination) -GPWRDMGWTS0527(1001GU1001HB10050405)FROM WESTONARIA EDWARD STREET MAIN TAXI RANK, LOAD, TURN RIGHT FORBES STREET, PROCEED AND TURN LEFT INTO VAN REEBIEK STREET, TURN LEFT INTO NEPTUNUS STREET, TURN RIGHT INTO R28, TURN LEFT INTO N12, PROCEED PASS SIMUNYE EXT 4, TURN LEFT INTO COOK SECTION PRIVATE RD, PROCEED ACROSS RAILWAY LINE, PROCEED AND ENTER COOK 3 MINE TAXI RANK, DROP OFF AND LOAD. RETURN THE SAME ROUTE
- 7.1.1.2 WESTONARIA MAIN TAXI RANK (DAVIES STREET) (Origin), VENTERSPOST AND TOWNSHIP PICK UP POINT NEXT TO POST OFFICE (Destination) - GPWRDMGWTS0520(1001GU1001H100050406)FROM WESTONARIA FORBES RANK, LOAD, TURN LEFT INTO FORBES STREET, THEN LEFT INTO CONDRINGTON STREET, THEN RIGHT OVER THE RAILWAY CROSSING, PROCEED AND TURN LEFT INTO VANDERBIJL STREET, PROCEED STRAIGHT TO VENTERPOST MINE, DROP OFF AND LOAD, THEN PROCEED TO VENTERPOST TOWNSHIP, DROP OFF AND LOAD. AND RETURN THE SAME ROUTE.
- 7.1.1.2 WESTONARIA MAIN TAXI RANK (DAVIES STREET) (Origin), RANDFONTEIN STATION MAIN TAXI RANK (Destination) - GPWRDMGWTS0526(1001GT1001G110050407)FROM FORBES STREET TAXI RANK, LOAD, PROCEED INTO FORBES STREET, PROCEED INTO BOTHA STREET, PROCEED UP TO EDWARDS STREET,

TURN RIGHT INTO R28, PROCEED TO PEZVALLEY ROAD, DROP OFF, PROCEED TO SEGAETSHO ROAD DROP OFF, PROCEED TO NGQONYELA STREET, DROP OFF, PROCEED TO FOUR-WAY STOP, DROP OFF, PROCEED TO MAIN REEF ROAD IN RANDFONTEIN, TURN LEFT INTO TWEEDE STREET, TURN RIGHT INTO VILLAGE STREET, DROP OFF, PROCEED TO SUTHERLAND STREET, TURN LEFT INTO RANDFONTEIN STATION TAXI RANK, DROP OFF AND LOAD AND RETURN THE SAME ROUTE.

- 7.1.1.3 WESTONARIA MAIN TAXI RANK (DAVIES STREET) (Origin), CARLETONVILLE MAIN TAXI RANK (Destination) -GPWRDMGWTS0528(1000VO10000M10051617)FROM DAVIES STREET TAXI RANK, LOAD, PROCEED INTO ALLEN STREET, TURN RIGHT INTO BOTHA STREET, TURN LEFT INTO LIBANON GOLD MINE PRIVATE ROAD, THEN TURN RIGHT INTO N12 (JOHANNESBURG-POTCHEFSTROOM ROAD), THEN TURN RIGHT INTO R501, PROCEED PASS COROBRICK, DROP OFF, PROCEED TO EAST-DRIEFONTEIN ROAD, DROP OFF, PROCEED TO WEST-DRIEFONTEIN ROAD, DROP OFF, PROCEED TO FOUR WAY STOP, TURN INTO AGNEW STREET, PROCEED OVER RAILWAY LINE INTO AGATE STREET,PROCEED PASS ANNAN ROAD, THEN TURN INTO ONYX AVENUE, THEN TURN LEFT INTO CARLETONVILLE TAXI RANK, DROP OFF AND LOAD. AND BACK SAME ROUTE.
- 7.1.1.3 BEKKERSDAL MAIN TAXI RANK KHOMO-EA-HLABA (Origin), LIBANON MINE TAXI RANK (Destination) -GPWRDMGWTS0513(1001H51001GZ00050376)FROM BEKEKRSDAL MAIN RANK, LOAD, TURN LEFT INTO KHOMO-EA-HLABA STREET, PROCEED TO R28 ROAD,TURN LEFT INTO R28, TURN RIGHT INTO VANDERBIJL STREET, TURN LEFT AND PROCEED OVER THE RAIL-WAY CROSSING,THEN TURN RIGHT AND LEFT THEN PROCEED STRAIGHT AND TURN RIGHT INTO BRIDGES STREET, PROCEED STRAIGHT TO LIBANON MINE TAXI RANK, DROP OFF AND LOAD RETURN USING SAME ROUTE BACK TO BEKKERSDAL
- 7.1.1.3 BEKKERSDAL MAIN TAXI RANK KHOMO-EA-HLABA (Origin), LEEUDOORN MINE TAXI RANK (Destination) -GPWRDMGWTS0511(1001H51001GY00051613)FROM BEKKERSDAL MAIN TAXI RANK, LOAD, TURN RIGHT INTO KHOMO-EA-HLABA STREET, PROCEED TO R28 ROAD, TURN LEFT INTO R28, THEN TURN RIGHT INTO N12, LEADING TO POTCHEFSTROOM, THEN TURN LEFT INTO A PRIVATE ROAD, DROP OFF AND LOAD, PROCEED PASS GLENHARVIE, THEN TURN RIGHT INTO A PRIVATE ROAD LEADING TO LEEUDORN MINE TAXI RANK DROP OFF AND LOAD AND RETURN THE SAME ROUTE.
- 7.1.1.3 WESTONARIA MAIN TAXI RANK (DAVIES STREET) (Origin), LIBANON MINE TAXI RANK (Destination) -GPWRDMGWTS0514(1000VO1001GZ00051614)FROM WESTONARIA DAVIES STREET TAXI RANK, LOAD, TURN LEFT INTO PRESIDENT STYN STREET, TURN RIGHT INTO BOTHA STREET WHICH JOINS BRIDGES STREET, THEN PROCEED STRAIGHT TO LIBANON MINE TAXI RANK. DROP OFF AND LOAD. AND RETURN THE SAME ROUTE

1) AOGPGP0126545 2) P SHABALALA 5512125821081	 69 EMDENI EXT 2, SOWETO, JOHANNESBURG, 1864 SOWETO TAXI SERVICES
4) LGPGP0136482 Transfer of OL	5) 1 x 13 (Seating)
6)	Gazette Number: GPGWR365 (12 Feb 2019)

7.1.) Proposed List of Routes

7.1.1.) Minibus taxi-type service

7.1.1.1. Naledi Ext 2 (Naledi Ext 2) (Origin), JOHANNESBURG METRO MALL TAXI RANK (Destination) -GPCOJ(STS)7407(10003V1001RW00119520)FROM NALEDI EXT 2 INTO LETSATSI STREET RADEBE DR TURN RIGHT INTO MDLALOSE STREET TURN LEFT INTO NDABA STREET TURN LEFT INTO KUNENE STREET PROCEED TO TSHITHUTHUNE AVE JOIN TSHIANDA STREET TURN LEFT INTO OLD POTCH RD PROCEED TO CHRIS HANI BARA HOSPITAL INTO N12 HIGHWAY TO M1 NORTH HIGHWAY PASS SELBY INTO VILLAGE MAIN TO SAUER STREET .ALTERNATIVELY OFF RAMP INTO BOOYSEN RD AND JOIN SAUER STREET TURN RIGHT INTO PRESIDENT STREET TO END STREET.

RETURN ROUTE

FROM SAUER STREET TURN RIGHT INTO BREE STREET TO END STREET TURN RIGHT INTO ROCKEY STREET CROSS SEIMENT ROAD TO ERROR STREET TURN RIGHT INTO STAIB STREET TURN RIGHT INTO VAN BEECK STREET PROCEED TO ERROR STREET TURN LEFT INTO RIVERWRIGHT AVE INTO MOSELEY STREET TURN RIGHT INTO JEPPE STREET PROCEED TO SAURER STREET AND TURN RIGHT THEN TURN LEFT INTO GWIGWI MRWEBI STREET, TURN LEFT INTO GWIGWI MRWEBI STREET TURN RIGHT INTO NTEMI PILISO STREET TURN LEFT INTO CARR STREET TURN RIGHT INTO M1 SOUTH ON RAMP STRAIGHT TO M2 SOUTH JOIN N12 WEST OFF RAMP TO OLD POTCH RD TURN RIGHT AND PROCEED TO NALEDI EXT 2 TAXI RANK.

7.1.1.2. BARAGWANATH HOSPITAL MAIN TAXI RANK (Origin), Protea Glen (Doornkop / Soweto) (Destination) -GPCOJ(STS)7408(1001S312057R00119521)Start LENASIA DRIVE (c/o LENASIA St and GEMSBOK St), Turn Left R558 ROAD, Continue ADCOCK (R558) STREET, Continue ADCOCK STREET, End (c/o ADCOCK St and R41 MAIN Rd) **RETURN ROUTE**

Start ADCOCK STREET (c/o ADCOCK St and R41 MAIN Rd), Continue ADCOCK (R558) STREET, Continue R558 ROAD, Turn Right LENASIA DRIVE, End (c/o LENASIA St and GEMSBOK St)

7.1.1.3. Merafe Station (Next to Mapetla Bottle Store) (Origin), JOHANNESBURG METRO MALL TAXI RANK (Destination) -GPCOJ(STS)7404(10004D1001RW00119505)FROM MERAFE STATION SOUTH INTO MABALANE STREET TURN LEFT INTO OLD POTCH RD TO CHRISHANI BARANGWANATH TO N12 EAST HIGHWAY TO M1 NORTH HIGHWAY PASS SELBY INTO VILLAGE MAIN INTO SAURER. ALTERNATIVELY BOOYSEN OFF RAMP INTO BOOYSEN RD AND JOIN SAUER STREET TURN RIGHT INTO PRESIDENT STREET INTO END STREET. DROP OFF AND LOAD.

RETURN ROUTE

FROM SAUER STREET TURN RIGHT BREE STREET AND PROCEED TO END STREET CROSS SIEMENT RD TO ERROR STREET TURN INTO STIAB STREET TURN RIGHT INTO VAN BEECK STREET PROCEED TO ERROR STREET TURN LEFT TO SIVERWRIGHT AVE INTO MOSELEY STREET TURN RIGHT INTO JEPPE STREET AND TURN SAUER AND TURN LEFT INTO GWIGWI MRWEBI STREET ,TURN LEFT INTO BREE STREET TAXI MALL RETURN BACK:TURN LEFT INTO GWIGWI MRWEBI STREET TURN RIGHT INTO NTEMI PILISO STREET TURN LEFT INTO CARR STREET TURN RIGHT INTO M1 SOUTH AND INTO N12 OFF RAMP INTO OLD POTCH RD STRAIGHT MERAFI STATION TAXI RANK.

7.1.1.4. JOHANNESBURG (JEPPE & POLLY TAXI RANK) (Origin), Merafe Station (Next to Mapetla Bottle Store) (Destination) -GPCOJ(STS)7405(1001ZL10004D00119508)FROM JOHANNESBURG POLLY STREET TAXI RANK, LOAD TURN LEFT INTO ANDERSON STREET TURN LEFT INTO VON WELIGH STREETTURN RIGHT INTO WEMMER JUBILEE STREET TO ELLOFF STREET EXT TURN RIGHT INTO STOTT STREET TO M1 WEST ON RAMP TO M2 SOUTH TO N12 HIGHWAY OFF RAMP INTO OLD POTCH TURN RIGHT AND PROCEED TO MERAFI STATION TAXI RANK. DROP OFF AND LOAD

RETURN USING SAME ROUTE

- 7.1.1.5. JOHANNESBURG VON BRANDIS TEMPORARY ALLOCATED TAXI RANK (Origin), Merafe Station (Next to Mapetla Bottle Store) (Destination) - GPCOJ(STS)7406(1001LH10004D00119519)TURN RIGHT INTO ANDERSON STREET.TURN LEFT INTO ELLOF STREET PROCEED TO ELOFF EXT TURN RIGHT INTO STOTT STREET TURN RIGHT INTO M1 WEST ON RAMP TO M2 SOUTH TO N12 HIGHWAY OFF RAMP INTO OLD POTCH RD TURN RIGHT AND PROCEED TO MERAFI STATION TAXI RANK.
- 7.1.1.6. Emdeni (Doornkop / Soweto) (Origin), JOHANNESBURG METRO MALL TAXI RANK (Destination) -GPCOJ(STS)7401(12057U1001RW00119494)FROM EMDENI BUS TERMINUS INTO LEGWALE STREET PASS NALEDI DRIE HOEK PASS NALEDI SAPS ZENEX GARAGE TO TLADI LOCATION PASS TLADI CLINIC TO MOLETSANE PASS ENTOKOZWENI TO JABULANI FLATS TURN RIGHT INTO KOMA ROAD PASS BP GARAGE AND RAILWAY BRIDGE PASS MOLAPO AND MAPETLA LOCATION PASS ROCKVILLE AND CALTEX GARAGE PASS MOROKA SAPS TURN LEFT INTO POTCH ROAD PROCEED STRAIGHT TO CHIRIS HANI BARAGWANATH HOSPITAL TO N12 EAST HIGHWAY TO M1 NORTH HIGHWAY PASS SELBY INTO VILLAGE MAIN INTO SAURER STREET. ALTERNATIVELY BOOYSEN OFF RAMP INTO BOOYSEN ROAD AND JOIN SAURER STREET.TURN RIGHT INTO PRESIDENT STREET TO END STREET.

RETURN ROUTE

FROM SAUER STREET TURN RIGHT INTO BREE STREET AND PROCEED TO END STREET TURN RIGHT TO ROKECY STREET CROSS SIEMENT ROAD TO ERROR STREET TURN RIGHT TO STAIB STREET TURN RIGHT INTO VAN BEEK STREET PROCEED TO ERROR STREET TURN LEFT TO SIVERWRIGHT AVE INTO MOSELEY STREET TURN RIGHT INTO JEEPE STREET PROCEED TO SAURER STREET TURN LEFT INTO BREE STREET TAXI MALL. RETURN JOURNEY TURN LEFT INTO GWIGWI MRWEBI STREET TURN RIGHT INTO NTEMI PILISO STREET TURN LEFT INTO CARR STREET TURN RIGHT INTO M1 SOUTH ON RAMP STRAIGHT TO M2 SOUTH AND BACK TO NALEDI BUS TURMINUS.

7.1.1.7. JOHANNESBURG (JEPPE & POLLY TAXI RANK) (Origin), Emdeni (Doornkop / Soweto) (Destination) -GPCOJ(STS)7402(1001ZL12057U00119503)FROM POLLY STREET TURN LEFT INTO ANDERSON STREET TURN LEFT INTO VON WEILLIGH STREET RIGHT INTO TURN WEMMER JUBILES RD TO ELOF EXT TURN RIGHT INTO STOTT STREET TO M2 SOUTH TO N12 HIGHWAY OFF RAMP INTO OLD POTCH RD AND PROCEED TO EMDENI BUS TERMINUS

RETURN USING SAME ROUTE

7.1.1.8. JOHANNESBURG VON BRANDIS TEMPORARY ALLOCATED TAXI RANK (Origin), Emdeni (Doornkop / Soweto) (Destination) - GPCOJ(STS)7403(1001LH12057U00119504)FROM JOHANNESBURG VON BRANDIS TEMPORARY ALLOCATED TAXI RANK, LOAD, TURN RIGHT INTO ANDERSON STREET TURN LEFT INTO ELOFF STREET PROCEED TO ELOFF EXT TURN RIGHT INTO STOTT STREET TURN RIGHT INTO M1 WEST ON RAMP TO M2 SOUTH TO N12 HIGHWAY OFF RAMP INTO OLD POTCH TURN RIGHT AND PROCEED TO NALEDI BUS

TERMINUS. DROP OFF AND LOAD.

RETURN USING SAME ROUTE

- 7.1.1.9. KLIPTOWN TAXI RANK (Origin), Merafe Station (Next to Mapetla Bottle Store) (Destination) -GPCOJ(STS)7409(10020S10004D00119522)FROM KLIPTOWN TAXI RANK TURN RIGHT INTO KLIPVALLEY RD TURN LEFT AND CROSS RAILWAY LINE THEN CROSS KLIPRIVER INTO MTAMBO STREET TURN RIGHT NGOASE STREET TURN RIGHT INTO MBOLEKWA STREET TO POTCH RD TURN RIGHT INTO MABALANE STREET PROCEED UP TO MERAFE STATION. DROP OFF AND LOAD.
- 7.1.1.1 KLIPTOWN TAXI RANK (Origin), Zola Office (Bendile) (Destination) -GPCOJ(STS)7410(10020S10004P00119523)FROM KLIPTOWN TAXI RANK TURN RIGHT INTO KLIPVALLEY RD TURN LEFT AND CROSS RAILWAY LINE THEN CROSS KLIPRIVER INTO MTAMBO STREET TURN RIGHT NGOASE STREET TURN RIGHT INTO MBOLEKWA STREET TO POTCH RD TURN RIGHT INTO MABALANE STREET PROCEED UP TO MERAFE STATION. PROCEED INTO KHAMA STREET TURN LEFT INTO KOMA STREET PROCEED AND TURN LEFT INTO BOLANI RD TURN RIGHT INTO NTSUNYAMA STREET INTO JABAVU RD UP TO MAHOLWANE RD AT ZOLA OFFICE TAXI RANK. DROP OFF AND LOAD.
- 7.1.1.1 KLIPTOWN TAXI RANK (Origin), LENASIA TAXI RANK (Destination) -GPCOJ(STS)7411(10020S10021P00119525)FROM KLIPTOWN TAXI RANK TURN RIGHT INTO KLIPVALLEY RD TURN LEFT AND CROSS RAILWAY BRIDGE CROSS KLIPRIVER TURN LEFT INTO MNTAMBO STREET .PROCEED TO MHLABA TURN LEFT INTO MBOLEKWA TURN LEFT INTO NEMATSWERAME INTO TSHARITSE STREET, TURN LEFT MAVISAUKELA STREET INTO VIKE STREET TURN RIGHT MHLABA TURN LEFT INTO WISANI STREET PROCEED TO KALINDE STREET AND TURN LEFT INTO OLD POTCH RD PROCEED AND TURN LEFT INTO LENASIA LINK TURN RIGHT INTO NIVARNA DR TURN LEFT INTO GEMSBOK STREET TURN RIGHT STATION PLAZA INTO THE TAXI RANK. ALTERNATIVELY FROM NIVARNA INTERSESSION INTO FLAMINGO RD TURN RIGHT INTO ROSE AVE CROSS GEMSBOK TURN RIGHT INTO STATION PLAZA STREET INTO LENASIA TAXI RANK. DROP OFF AND LOAD
- 7.1.1.1 Zola Office (Bendile) (Origin), LENASIA TAXI RANK (Destination) GPCOJ(STS)7412(10004P10021P00119526)FROM ZOLA OFFICE TAXI RANK, LOAD, TURN RIGHT INTO JABAVU RD JOIN MAPHANGO STREET TURN LEFT INTO BOLANI RD TURN RIGHT INTO KOMA RD .TURN RIGHT INTO KHAMA STREET TURN LEFT INTO MABALANE STREET TURN RIGHT INTO KOMATI STREET TURN RIGHT INTO OLD POTCH RD PROCEED TO LENASIA LINK CROSS N12 HIGH WAY TURN RIGHT INTO NIVARNA RD TURN LEFT INTO ROSE AVE TURN RIGHT INTO STATION PLAZA INTO THE TAXI RANK. DROP OFF AND LOAD
- 7.1.1.1 Naledi Ext 2 (Naledi Ext 2) (Origin), LENASIA TAXI RANK (Destination) -GPCOJ(STS)7413(10003V10021P00119527)FROM NALEDI EXTENSION 2 TAXI RANK, PROCEED INTO LETSATSI STREET, PROCEED INTO RADEBE DRIVE, TURN RIGHT INTO MDLALOSE TURN LEFT INTO NDABA DR INTO ALKHINE STREET .TURN RIGHT INTO OLD POTCH RD TURN LEFT INTO LENASIA LINK TURN RIGHT INTO NIVARNA STREET TURN LEFT INTO ROSE AVE TURN RIGHT STATION PLAZA STREET INTO THE TAXI RANK .ALTERNATIVELY ROUTE FROM NIVARNA DR TO FLAMINGO STREET TURN RIGHT INTO ROSE AVE TURN RIGHT INTO STATION PLAZA STREET INTO THE TAXI RANK. DROP OFF AND LOAD
- 7.1.1.1 BARAGWANATH HOSPITAL MAIN TAXI RANK (Origin), CARLETONVILLE MAIN TAXI RANK (Destination) -GPCOJ(STS)7414(1001S310000M10119528)FROM BARAGWANATH HOSPITAL TAXI RANK, LOAD, TURN RIGHT INTO POTCH AND PROCEED STRAIGHT INTO LENASIA LINK TURN LEFT INTO N12 WEST PROCEED STRAIGHT TOWARDS CARLTONVILLE DIRECTION TURN RIGHT INTO CARLTONVILLE RD PROCEED STRAIGHT INTO CARTONVILLE TAXI RANK. DROP OFF AND LOAD

RETURN USING SAME ROUTE

- 7.1.1.1 BARAGWANATH HOSPITAL MAIN TAXI RANK (Origin), Zuurbekom (Westonaria) (Destination) -GPCOJ(STS)7415(1001S310001410121843)TURN RIGHT INTO POTCH RD AND PROCEED STRAIGHT INTO LENASIA LINK TURN LEFT INTO N12 WEST TURN RIGHT ON N12 WEST PROCEED STRAIGHT TURN RIGHT INTO CALTEX GARAGE AT ZUURBERKOM AT 2ND AVE TO MODISE CHURCH, FROM MODISE CHURCH CROSS N12 INTO 5TH STREET TO SHEMBHE CHURCH.
- 7.1.1.1 BARAGWANATH HOSPITAL MAIN TAXI RANK (Origin), BEKKERSDAL MAIN TAXI RANK (WESTONARIA) (Destination) - GPCOJ(STS)7516(1001S310001410121844)TURN RIGHT INTO POTCH RD AND PROCEED STRAIGHT INTO LENASIA LINK TURN RIGHT INTO N12 WEST PROCEED STRAIGHT PASS CALTEX GARAGE MOROKA BY PASS TURN RIGHT INTO BEKKERSDAL ONR28 WEST RAND A.H. INTO BEKKERSDAL TAXI RANK.
- 7.1.1.1 BARAGWANATH HOSPITAL MAIN TAXI RANK (Origin), RANDFONTEIN MAIN TAXI RANK (Destination) -GPCOJ(STS)7417(1001S312057Q00121847)FROM BARA TAXI RANK TURN RIGHT INTO POTCH RD PROCEED STRAIGHT INTO LENASIA LINK TURN RIGHT INTO N12 WEST TURN RIGHT INTO R558 AND LEFT ONTO R559 PROCEED STRAIGHT INTO TOEKOMSRUS AND MOHLAKENG INTO MAIN REEF RD TOWARDS RANDFONTEIN TAXI RANK.

- 7.1.1.1 BARAGWANATH HOSPITAL MAIN TAXI RANK (Origin), Protea South (Doornkop / Soweto) (Destination) -GPCOJ(STS)7418(1001S312057Q00121849)TURN RIGHT INTO OLD POTCH RD PROCEED STRAIGHT PASS MIDWAY GARAGE AND PROTEA GARDEN MALL INTO PROTEA SOUTH TURN RIGHT INTO EMPIRE ROAD.
- 7.1.1.1 LENASIA TAXI RANK (Origin), Zuurbekom (Westonaria) (Destination) -GPCOJ(STS)7419(10021P12056V10121850)FROM STATION PLAZA STREET TURN RIGHT INTO GEMSBOK STREET TURN RIGHT INTO NIRVANA RD TURN LEFT INTO LENASIA LINK TURN LEFT INTO N12 ON RAMP PROCEED STRAIGHT AT 2ND AVE AND TURN 2ND AVE .TO MODISE CHURCH FROM MODISE CHURCH CROSS N12 TO5TH AVE SHEMBHE CHURCH
- 7.1.1.2 LENASIA MAIN TAXI RANK (Origin), Westonaria Mines taxi rank(Westonaria) (Destination) -GPCOJ(STS)7420(1001SA1000WN10121851)FROM STATION PLAZA STREET TURN RIGHT INTO GERMSBOK STREET .TURN RIGHT INTO NIRVANA RD TURN LEFT INTO LENASIA LINK AND TURN LEFT INTO N12 WEST ON RAMP PROCEED STRAIGHT TURN RIGHT INTO 17 SHAFT PROCEED STRAIGHT WESTONARIA / BEKKERSDAL
- 7.1.1.2 LENASIA MAIN TAXI RANK (Origin), RANDFONTEIN STATION MAIN TAXI RANK (Destination) -GPCOJ(STS)7421(1001SA1001G110121852)FROM STATION PLAZA STREET TURN LEFT INTO GERMSBOK STREET TURN RIGHT INTO NIRVANA PROCEED TO LENASIA LINK TURN LEFT TO N12 ON RAMP PROCEED STRAIGHT TURN RIGHT ON R558 AND TURN LEFT INTO R559 PROCEED STRAIGHT TOWARDS TOEKOMRUS AND MOHLAKENG AND RANDFONTEIN STATION TAXI RANK.
- 7.1.1.2 LENASIA MAIN TAXI RANK (Origin), Protea Glen (Doornkop / Soweto) (Destination) -GPCOJ(STS)7422(1001SA12057R00121853)FROM STATION PLAZA STREET TURN LEFT INTO GERMSBOK STREET TURN RIGHT INTO NIRVANA DR AND TURN LEFT INTO LANASIA LINK TURN LEFT INTO N12 WEST ON RAMP PROCEED STRAIGHT TURN RIGHT INTO R558 PROCEED STRAIGHT AND TURN RIGHT INTO EXT 8 PROTEA GLEN THROUGH ALL EXT 7,6,5,4,3,2 AND 1.CROSS IMPALA RD R558 TO EXT 11,12,13,14,16, PROTEA GLEN. RETURN BACK.
- 7.1.1.2 FANANI temporary allocated Taxi Rank @ c/o/ Potchefstroom Main Rd. and Sibasa Street in Chiawelo) (O, UNCLE TOMS HALL TAXI RANK (Destination) - GPCOJ(STS)7423(1001YA10022M00121956)FROM FANANANI GREEN CHURCH TAXI RANK TURN LEFT INTO POTCH RD TURN LEFT INTO NTULI STREET TURN RIGHT INTO VUNDLA DR TURN RIGHT INTO PHERA STREET PROCEED TO CROSS RD TURN LEFT INTO ROODPOORT RD TURN LEFT INTO MACHABA STREET TURN RIGHT INTO MAHALEFELA RD PROCEED TO PELA STREET PASS HECTOR PERTERSON MUSEUM PARK TO HOME AFFAIRS DEPARTMENT. RETURN
- 7.1.1.2 KLIPTOWN TAXI RANK (Origin), JOHANNESBURG METRO MALL TAXI RANK (Destination) -GPCOJ(STS)7424(10020S1001RW00121958)FROM KLIPTOWN TAXI MALL INTO KLIPVALLEY RD TO TRAFFIC CIRCLE INTO MODJADJI RD AND JOIN MOOKA RD TO OLD POCTH .ALTERNATIVELY TURN RIGHT INTO MAROBADIPELE STREET PASS DR KHOZA PASS ST PETERS CHURCH INTO MODJADJI STREET TO OLD POTCH RD TO CHIRS HANI BARAGWANATH TO N12 HIGHWAY JOIN NALEDI, MERAFE, PROTEA NORTH AND SOUTH AND PROTEA GLEN ALL EXT TO VON BRANDIS POLLY STREET AND BREE STREET TAXI MALL AND RETURN BACK JOURNEY.
- 7.1.1.2 Chiawelo (Doornkop / Soweto) (Origin), BARAGWANATH HOSPITAL MAIN TAXI RANK (Destination) -GPCOJ(STS)7425(1205871001S300121968)FROM ALKHINE STREET TO CHIAWELO EXT 4/5 VIA CHIAWELO POST OFFICE INTO MBOLEKWA STREET TURN RIGHT INTO MASHONGOLORO STREET TO KLIPTOWN STATION WEST VIA PIMVILLE CIRCLE TO MODJADJI STREET PIMVILLE AND JOIN MOROLA STREET TO OLD POTCH RD INTO BARA TAXI RANK.
- 7.1.1.2 BARAGWANATH HOSPITAL MAIN TAXI RANK (Origin), Emdeni (Doornkop / Soweto) (Destination) -GPCOJ(STS)7426(1001S312057U00121970)BARA TAXI RANK TURN RIGHT INTO OLD POTCH PROCEED AND TURN RIGHT INTO ROODEPOORT RD AND TURN LEFT INTO PHERA STREET JOIN SIBIS STREET .MALIZA DR TURN LEFT INTO MOFOKENG STREET TURN RIGHT MPHAHLELE STREET TURN LEFT INTO MAISANE STREET TURN RIGHT INTO KOMA RD TURN LEFT INTO LEGWALE STREET PROCEED STRAIGHT INTO EMDENI BUS TERMINUS .ALTERNATIVELY FROM OLD POTCH TURN INTO SAFA SIMBA STADIUM PROCEED MOROKA NANCEFIELD RD JOIN PHERA STREET AT CROSS RD TO EMDENI TERMINUS.
- 7.1.1.2 BARAGWANATH HOSPITAL MAIN TAXI RANK (Origin), Merafe Station (Next to Mapetla Bottle Store) (Destination) -GPCOJ(STS)7427(1001S310004D00121971)FROM BARA TURN RIGHT INTO OLD POTCH RD PROCEED STRAIGHT TO ZENEX (ESSO) GARAGE TURN RIGHT INTO MABALANE STREET TO MERAFE STATION.RETURN BACK.
- 7.1.1.2 BARAGWANATH HOSPITAL MAIN TAXI RANK (Origin), KLIPTOWN TAXI RANK (Destination) -GPCOJ(STS)7428(1001S310020S00121972)TURN RIGHT INTO OLD POTCH RD TURN LEFT INTO MOROLA STREET PROCEED INTO MODJADJI STREET INTO KLIPTOWN RD INTO KLIPTOWN TAXI MALL .ALTERNATIVELY

TURN LEFT INTO MAROSADILEPE STREET PASS ROMA CHURCH PASS DR KHOA AND BACK TO MDJADJI STREET TO KLIPTOWN TAXI MALL.

- 7.1.1.2 BARAGWANATH HOSPITAL MAIN TAXI RANK (Origin), LENASIA MAIN TAXI RANK (Destination) -GPCOJ(STS)7429(1001S31001SA00121973)7429 FROM BARA TURN RIGHT INTO OLD POTCH PRCEED STRAIGHT INTO PROTEA GARDENS MALL TURN LEFT INTO LENASIA LINK TURN RIGHT NIVARNA DR PROCEED GERMSBOK STREET TURN RIGHT INTO STATION PLAZA STREET .ALTERNATIVELY FROM LENASIA LINK PROCEED INTO ROSE AVE TURN RIGHT INTO STATION PLAZA STREET TO THE TAXI RANK.RETURN BACK
- 7.1.1.3 BARAGWANATH HOSPITAL MAIN TAXI RANK (Origin), Chiawelo (Doornkop / Soweto) (Destination) -GPCOJ(STS)7430(1001S312058700121994)FROM BARA TURN RIGHT INTO OLD POTCH RD PROCEED STRAIGHT TO CHIAWELO TURN RIGHT INTO TSIANDA STREET TSITHUTHUNI STREET INTO KUNENE TO TURN RIGHT INTO NDABA DR TURN INTO MDLALOSE DR TURN LEFT INTO RADEBE DR PROCEED STRAIGHT INTO LETSATSI STREET PROCEED STRAIGHT TO NALEDI EXT 2.
- 7.1.1.3 Baragwanath Hospital Main Taxi Rank (old Potchefstroom Road) (Origin), Green Village (Shenza St) (Destination) -GPCOJ(STS)7431(10008210003Z00122075)FROM BARA TURN RIGHT INTO OLD POTCH STRAIGHT TO CHIAWELO AND TURN INTO TSIAND STREET TO TSITHUTHUNE STREET INTO KUNENE STREET AND TURN RIGHT NDABA DRIVE TURN RIGHT INTO MDLALOSE DR TURN LEFT INTO RADEBE DR PROCEED STRAIGHT INTO LETSATSI STREET PROCEED STRAIGHT INTO PROTEA STRAIGHT TO NALEDI EXT 2 CROSS THE BRIGE INTO PROTEA GLEN AND TURN RIGHT AT TOKOLOGO DAY CARE CENTER.
- 7.1.1.3 LENASIA TAXI RANK (Origin), Mofolo-Central (Diepkloof / Meadowlands) (Destination) -GPCOJ(STS)7432(10021P12058000122078)STATION PLAA TURN LEFT GERMSBOK TURN RIGHT INTO NIRVANA TURN LEFT INTO LENASIA LINK CROSS N12 INTO OLD POTCH RD TURN RIGHT POTCH RD PROCEED STRAIGHT INTO ROODEPOORT RD TURN LEFT AND PROCEED STRAIGHT TO PHERA ROADD AT CROSS ROAD C.W.J.
- 7.1.1.3 KLIPTOWN TAXI RANK (Origin), Emdeni (Doornkop / Soweto) (Destination) -GPCOJ(STS)7433(10020S12057U00122081)FROM KLIPTOWN TAXI RANK TURN RIGHT TO KLIPVALLEY RD TURN RIGHT INTO MODJADJI STREET PROCEED TO PIMVILLE CLINIK AND TURN LEFT CONTINUE TO KENNY"S BRICKS (BLUE FLAME) TURN LEFT INTO OLD POTCH RD PROCEED TO ROODEPORT RD AND TURN RIGHT PROCEED TO CROSS RD AND TURN LEFT INTO PHELA STREET JOIN BARAGWANATH TO EMDENI TERMINUS.ALTINATIVE ROUTE FROM KLIPTOWN TAXI RANK TURN RIGHT INTO KLIPVALLEY RD PROCEED STRAIGHT TO OLD POTCH RD AND TURN LEFT JOIN THE MAIN ROUTE.
- 7.1.1.3 Mofolo-Central (Diepkloof / Meadowlands) (Origin), Merafe Station (Next to Mapetla Bottle Store) (Destination) -GPCOJ(STS)7434(12058O10004D00122082)FROM CROSS RD TURN RIGHT INTO RODEPOORT RD TURN RIGHT INTO OLD POTCH RD PROCEED TO ZENEX GARAGE AND TURN RIGHT INTO MABALANE STREET AND CONTINUE TO MERAFE STATION TAXI RANK.
- 7.1.1.3 HIGHGATE SHOPPING CENTRE TAXI RANK (Origin), Emdeni (Doornkop / Soweto) (Destination) -GPCOJ(STS)7435(1001XC12057U00122083)FROM HIGHGATE TURN RIGHT INTO COMANDO RD CROSS MAIN REEF RD INTO NEW CANANDA RD TURN RIGHT INTO SOWETO HIGHWAY TURN LEFT INTO KLIPVALLEY RD PASS NANCEFIELD HOSTEL TURN RIGHT INTO OLD POTCH RD TURN RIGHT RODEPOORT RD TURN LEFT INTOPHELA STREET JOIN THE BARA –NALEDI –EMDENI TERMINUS ROUTE. ALTERNATIVE ROUTE TURN RIGHT AT NANCEFIELD HOSTEL INTO MOROKA NANCEFIELD RD JOIN THE MAIN ROUTE IN PHELA STREET AND PROCEED TO EMDENI TERMINUS.
- 7.1.1.3 HIGHGATE SHOPPING CENTRE TAXI RANK (Origin), Merafe Station (Next to Mapetla Bottle Store) (Destination) -GPCOJ(STS)7436(1001XC10004D00122084)FROM HIGHGATE TURN RIGHT INTO COMMANDO DR CROSS MAIN REEF RD INTO NEW CANANDA RD PROCEED TO SOWETO HIGHWAY AND TURN RIGHT TURN LEFT INTO KLIPSPRUIT VALLEY RD PROCEED AND TURN RIGHT INTO OLD POTCH RD PASS MOROKA SAPS TURN RIGHT INTO MABALANE STREET AND PROCEED TO MERAFE STATION TAXI RANK.
- 7.1.1.3 HIGHGATE SHOPPING CENTRE TAXI RANK (Origin), KLIPTOWN TAXI RANK (Destination) -GPCOJ(STS)7437(1001XC10020S00122085)FROM HIGHGATE TURN RIGHT INTO COMMANDORD CROSS MAIN REEF RD INTO NEW CANANDA RD TURN RIGHT INTO SOWETO HIGHWAY TURN LEFT INTO KLIPSPRUIT VALLEY RD PROCEED AND TURN LEFT INTO MOROKA NANCEFIELD TURN LEFT INTO OLD POTCH RD TURN RIGHT INTOMOROLA STREET PROCEED TO MODJADJI STREET, TURN LEFT INTO KLIPSPRUIT VALLEY RD TURN AT SISULU SQUARE TURN LEFT INTO KLIPTOWN TAXI RANK.

- 7.1.1.3 HIGHGATE SHOPPING CENTRE TAXI RANK (Origin), Protea Glen (Doornkop / Soweto) (Destination) -GPCOJ(STS)7438(1001XC12057R00122087)FROM HIGHGATE TURN RIGHT INTO COMMANDO RD CROSS MAIN REEF RD ,PROCEED TO NEW CANANDA RD AND TURN RIGHT INTO SOWETO HIGHWAY TURN LEFT INTO KLIPSPRUIT VALLEY RD TURN RIGHT INTO OLD POTCH RD PROCEED TO MOROKA (SAPS) AND CHIAWELO AND BP MANGALANI GARAGE TURN RIGHT INTO TSHIANDA STREET PROCEED TO TSHITHUTHUNI STREET JOIN KUNENE STREET TURN RIGHT INTO NDABA STREET TURN RIGHT INTO MDLALOSE STREET TURN LEFT INTO RADEBE DR PROCEED TO LETSATSI STREET TURN LEFT AND PROCEED TO TOKOLOGO CENTER AND TURN RIGHT EXT 11,12,13AND PROCEED TO PROTEA GLEN EXT 1,2,3.4,5,6,7 AND 8.
- 7.1.1.3 BARAGWANATH HOSPITAL MAIN TAXI RANK (Origin), Protea Glen (Doornkop / Soweto) (Destination) -GPCOJ(STS)7439(1001S312057R00122129)FROM BARA TURN RIGHT INTO OLD POTCH RD PROCEED TO CHIAWELO AND PROTEA NORTH PASS PROTEA GLEN INTO IMPALA RD TURN RIGHT INTO R 559 PASS WATER WORKS INTO GLEN RIGDE AND EXT 9.RETURN BACK
- 7.1.1.4 BARAGWANATH HOSPITAL MAIN TAXI RANK (Origin), Klipspruit Ext 2 (Francis & Adams Ave) (Destination) -GPCOJ(STS)7440(1001S310005000122133)FROM BREE STREET MALL TURN LEFT INTO GWIGWI MRWEBI STREET TURN RIGHT NTEMI PILISO STREET TURN LEFT INTO CARR STREET PROCEED TO M1 WEST ON RAMP TURN INTO M2 SOUTH PROCEED TO N12 HIGHWAY OFF RAMP AT OLD POTCH RD ANG TURN RIGHT AND PROCEED TO BARA TAXI RANK PAS ORLAND GARAGE TO KLIPSPRUIT TURN RIGHT INTO MOKOENA STRJOIN MOROKA NANCEFIELD RD PASS NANCEFIELD HOSTEL TURN LEFT INTO KLIPSPRUIT VALLEY RD AND TURN LEFT INTO KLIPSPRUIT EXT 2 (FRED CLARK).
- 7.1.1.4 LENASIA TAXI RANK (Origin), LERATONG TAXI RANK (Destination) -GPCOJ(STS)7441(10021P1001ZN00122134)FROM LENASIA TAXI RANK INTO STATION PLAZA STREET TURN LEFT INTO GEMSOBOK STREET TURN RIGHT INTO NIVANA RD PROCEED TO BP GARAGE AND TURN LEFT INTO LENASIA LINK TURN LEFT AND N12 HIGHWAY TURN RIGHT AT WATER WORK AND JOIN IMPALA RD R558 PASS PROTEA GLEN EXT 11 PASS GREEN VILLAGE PROCEED AND CROSSMAIN REEF RD TURN LEFT INTO LERATONG TAXI RANK RETURN JOURNEY SAME ROUTE.
- 7.1.1.4 Mofolo-Central (Diepkloof / Meadowlands) (Origin), ORANGE FARM TAXI RANK (Destination) -GPCOJ(STS)74442(12058O1001YY00122135)FROM CROSS RD INTO RODEPOORT RD TURN RIGHT INTO OLD POTCH PROCEED TO MOROKA SAPS PASS BP MANGALANI GARAGE TO PROTEA GARDENS MALL TURN LEFT INTO LENASIA LINK TURN LEFT INTO NIVANA RD PROCEED TO FRUIT EN VAGE TURN RIGHT INTO KLIPSPRUIT VALLEY PASS LENMED CLINIC TO LENASIA SOUTH TURN ITO R553 GOLDEN HIGHWAY TURN RIGHT AND PROCEED STRAIGHT TO ORANGE FARM TAXI RANK. RETURN BACK
- 7.1.1.4 Protea (Doornkop / Soweto) (Origin), Protea (Doornkop / Soweto) (Destination) -GPCOJ(STS)7443(12057X12057X00122136)FROM THE TAXI RANK INTO OLD POTCH RD TURN LEFT INTO ALKHINE STREET INTO NDABA DR TURN RIGHT INTO MDLALOSE STREET TURN LEFT INTO RADEBE DR JOIN LETSATSI STREET PROCEED TO NALEDI EXT 2RETURN JOURNEY SAME ROUTE .ALTERNATIVELY ROUTE FROM MDLALOSE STREET TURN LEFT AND PROCEED TO CASBAN TURN LEFT INTO PROTEA GLEN EXT 1-8 OR TURN RIGHT TO WILD CHESTNUT CROSS IMPALA RD TO PRETEA GLEN EXT 11, 12, 13 AND GREEN VILLAGE VIA IMPALA RD.RETURN BACK.
- 7.1.1.4 Naledi Station (Nkadimeng st) (Origin), Protea Glen (Doornkop / Soweto) (Destination) -GPCOJ(STS)7444(10004612057R00122137)FROM NALEDI STATION TURN RIGHT INTO LETSATSI STREET TURN LEFT TO PROTE GLEN AT TOKOLOGO TURN RIGHT TO GREEN VILLAGE .ALTERNATIVELY TURN LEFT TO PROTEA GLEN EXT 1-2, 3, 4
- 7.1.1.4 KLIPTOWN TAXI RANK (Origin), Protea Glen (Doornkop / Soweto) (Destination) -GPCOJ(STS)7445(10020S12057R00122143)TURN RIGHT AT KLIPTOWN AND TURN LEFT TO MDJADJI STREET TO MNITAMBO STREET TURN LEFT INTO MBOLEKWA STREET TURN LEFT INTO MAVISAUKELA INTO VIKE STREET TURN LEFT INTO MHLABA STREET TURN RIGHT INTO WISANI PROCEED TO KALINDE CROSS POTCH RD INTO ALKHINE PROCEED STRAIGHT PASSSAPS PROTEA MDLALOSE STREET TURN RIGHT AND TURN LEFT RADEBE STREET PROCEED INTO LETSATSI STREET STRAIGHT INTO NALEDI EXT PASS NALEDI STATION SOUTH CROSS THE BRIDGE INTO PROTEA GLEN EXT 1 TURN RIGHT INTO TOKTLOGO DAY CARE PASS THUBELISHA INTO MINI CLINIC AT GREEN VILLEGE AND RETURN BACK THE SAME ROUTE TO KLIPTOWN.

- 7.1.1.4 KLIPTOWN TAXI RANK (Origin), Nancefield (Ennerdale / Orange Farm) (Destination) -GPCOJ(STS)7446(10020S12058C00122146)FROM KLIPTOWN TURN RIGHT INTO KLIPTOWN RD AND TURN RIGHT INTO MDJADJI STREET PROCEED STRAIGHT INTO SOWETO COLLEGE CROSS OLD POTCH RD INTO MBAMRISA RD INTO LOEMBE STREET TURN RIGHT INTO TSOLO STREET PROCEED STRAIGHT AND CROSS RIVER INTO RAILWAY CROSS AND RETURN BACK TO KLIPTOWN
- 7.1.1.4 BARAGWANATH HOSPITAL MAIN TAXI RANK (Origin), LERATONG TAXI RANK (Destination) -GPCOJ(STS)7447(1001S31001ZN00122150)FROM BARA TURN RIGHT INTO OLD POTCH RD PROCEED STRAIGHT TO INTO PROTEA GARDENS AND TURN RIGHT INTO ALKHINE STREET PROCEED STRAIGHT INTO MDLALOSE STREET AND TURN LEFT INTO PROTEA GLEN EXT 2 ON PROTEA BLVD STREET INTO R558 KRUGERSDORP PROCEED STRAIGHT CROSS MAIN REEF RD INTO LERATONG HOSPITAL TAXI RANK AND RETURN BACK
- 7.1.1.4 LENASIA TAXI RANK (Origin), Protea Glen (Doornkop / Soweto) (Destination) -GPCOJ(STS)7448(10021P12057R00122226)FROM STATION PLAZA STREET TURN LEFT INTO GERMSBOK STREET TURN RIGHT INTO NIRVANA DR TURN LEFT INTO LENASIA LINK AND TURN LEFT INTO N12 WEST PROCEED STRAIGHT AND TURN RIGHT INTO R558 KRUGERSDORP RD TURN RIGHT INTO UBAMBO GLEN EXT 1-8TURN LEFT INTO WILD CHESTNUT STREET INTO PROTEA BLVD STREET CROSS R558 INTO PROTEA GLEN EXT 11, 12, 13 AND 16.RETURN BACK.
- 7.1.1.4 Klipspruit Ext 2 (Francis & Adams Ave) (Origin), JOHANNESBURG METRO MALL TAXI RANK (Destination) -GPCOJ(STS)7449(1000501001RW00122228)FROM KLIPSRUIT TURN RIGHT INTO KLIP VALLELY RD TURN LEFT INTO MOROKA NANCEFIELD RD CROO THE RAILWAY LINE INTO PIMVOLLE TURN LEFT INTO MBABISA DR PROCEED STRAIGHT INTO OLD POTCH RD TURN LEFT INTO POTCH RD PASS BARAGWANATH HOSPITAL INTO N12 EAST PASS BOOYSEN OFF RAMP PROCEED STRAIGHT INTO SELBY OFF RAMP INTO VILLAGE MAIN STREET TURN LEFT INTO SAURE STREET AND TURN RIGHT PRESIDENT STREET UP TO END STREET AND TURN LEFT INTO JEPPE STREET PROCEED STRAIGHT INTO SAUER STREET TURN RIGHT INTO SAUER TURN LEFT INTO GWIGWI MRWEBI STREET INTO METRO MALL TAXI RANK AND RETURN BACK TO (FRED CLARK) KLIPSRUIT EXT 2.
- 7.1.1.5 Protea Glen (Doomkop / Soweto) (Origin), ORANGE FARM TAXI RANK (Destination) -GPCOJ(STS)7450(12057R1001YY00122229)FROM THUBELISHA TO MINI CLINIC INTO R558 KRUGERSDORP TURN LEFT PROCEED STRAIGHT INTO N12 EAST OFF RAMP ON KLIPSPRUIT VALLEY CROSS NIRVANA DR EAST R554 PASS LENMED CLINIC INTO GRASMERE INTERSECTION FINE TOWN TURN LEFT AND TURN RIGHT INTO GOLDEN HIGHWAY R553 PASS MAGSON MANOR PASS MNTANI MINI MARKET TURN LEFT INTO ORANGE FARM EXT2 PASS SKHUMBUZO HIGH SCHOOL AND TURN LEFT INTO THE TAXI RANK.
- 7.1.1.5 BARAGWANATH HOSPITAL MAIN TAXI RANK (Origin), FOCHVILLE MAIN TAXI RANK (Destination) -GPCOJ(STS)7451(1001S36001HD10122237)FROM BARA TURN RIGHT INTO OLD POTCH ROAD PROCEED STRAIGHT INTO LENASIA LINK TURN LEFT INTO N12 WEST PASS ZUURBEKOM PASS LEBANON MINES TURN LEFT INTO CROSS ROAD FOCHVILLE AND CARLTONVILLE ROAD TURN RIGHT TO PRESIDENT STREET INTO CIRCLE OPPOSITE ZENNEX GARAGE AND SHELL GARAGE INTO KOKOSI TAXI RANK. RETURN BACK
- 7.1.1.5 LENASIA TAXI RANK (Origin), FOCHVILLE MAIN TAXI RANK (Destination) -GPCOJ(STS)7452(10021P1001FX10122256)FROM LENZ TO STATION PLAZA STREET INTO GERMSBOK STREET TURN RIGHT TO NIRVANA DRIVE TO LENASIA LINK TURN LEFT INTO N12 WEST PROCEED STRAIGHT INTO FOCHVILLE CROSS TURN LEFT PROCEED TO PRESIDENT STREET INTO CIRCLE OPPOSITE ZENEX GARAGE AND SHELL GARAGE INTO KOKOSI TAXI RANK AND RETURN BACK TO LENASIA STATION
- 7.1.1.5 LENASIA TAXI RANK (Origin), Protea (Doornkop / Soweto) (Destination) -GPCOJ(STS)7454(10021P12057X00122258)FROM LENASIA TAXI RANK TURN LEFT INTO STATION PLAZA STREET TURN LEFT INTO GERMSBOK TURN RIGHT INTO NIRVANA DR PROCEED STRAIGHT TURN LEFT INTO LENASIA LINK N12 WEST INTO TURN RIGHT INTO R558 KRUGERSDORP TURN LEFT INTO R558 RANDFONTEIN PROCEED STRAIGHT PASS PROTEA GLEN EXT GLEN 12 &13 TURN RIGHT INTO MAIN ENTRANCE .
- 7.1.1.5 Bree A (Bree Street) (Origin), Chiawelo (Doornkop / Soweto) (Destination) -GPCOJ(STS)7455(1000F112058700122259)FROM BREE STREET TAXI RANK TURN LEFT INTO GWIGWI MRWEBI STREET TURN RIGHT INTO NTEMI PILISO STREET TURN LEFT INTO CARR STREET TURN RIGHT INTO MIRRAM MAKEBA STREET JOIN M2 SOUTH FREEWAY JOIN N12 WEST OFF RAMP INTO DOORNKOP MILITARY CAMP TURN RIGHT INTO OLD POTCH RD PROCEED STRAIGHT TURN LEFT INTO KLIPSPRUIT VALLEY TURN RIGHT INTO MOROLA STREET JOIN MNTAMBO STREET TURN LEFT PROCEED TO MHLABA TURN LEFT INTO MBOLEKWE TURN LEFT INTO NEMATSWERANE INTO TSHARITSE STREET LEFT MAVISAUKELA STREET INTO 36

VIKE STREET TURN RIGHT WISANI JOIN KALINDE STREET INTO OLD POTCH RD RETURN BACK TO JOHANNESBURG C.B.D AREA.

- 7.1.1.5 POLLY (Johannesburg CBD) (Origin), Chiawelo (Doornkop / Soweto) (Destination) -GPCOJ(STS)7456(135KE512058700122260)FROM POLLY STREET TAXI RANK –FARADAY TURN LEFT INTO ANDERSON STREET TURN LEFT INTO VON WELLIGHT STREET TURN RIGHT INTO WEMMER JUBILEE RD TO ELOFF STREET TURN RIGHT INTO STOTT STREET TO M2 WEST HIGHWAY OFF RAMP INTO OLD POTCH RD PROCEED STRAIGHT TURN RIGHT INTO KLIPSPRUIT VALLY TURN LEFT INTO MOROLA STREET JOIN MNTAMBO STREET PROCEED TO MHLABA TURN LEFT INTO MBOLEKWA TURN LEFT INTO NEMATSWERANE INTO TSHARITSE STREET TURN LEFT INTO MAVISAUKELA STREET INTO VIKE STREET TURN RIGHT INTO WISANI JOIN KALINDE STREET INTO OLD POTCH RD RETURN BACK TO J.H.B. C.BA.D AREA
- 7.1.1.5 LENASIA TAXI RANK (Origin), CARLETONVILLE MAIN TAXI RANK (Destination) -GPCOJ(STS)7453(10021P60000M10122261)FROM LENASIA TAXI RANK TURN RIGHT INTO STATION PLAZA STREET TURN LEFT INTO GERMBOK STREET TURN RIGHT INTO NIRVANA DR PROCEED STRAIGHT TURN LEFT LENASIA LINK INTO N12WEST PASS ZUURBEKOM PASS LEBANON TURN RIGHT TURN RIGHT INTO CARLTONVILLE TURN RIGHT INTO WEST DREIFONTEIN MINES CROSS RAILWAY LINE CROSS MAIN STREET TURN LEFT INTO TAXI RANK.
- 7.1.1.5 VON BRANDIS STREET TEMPORARY ALLOCATED TAXI RANK (JOHANNESBURG) (Origin), CHIAWELO FANANANI (ESO RANK) (Destination) GPCOJ(STS)7457(1001FU10022I00122262)FROM VON BRANDIS STREET TURN RIGHT ITO ANDRERSON STREET TURN LEFT INTO ELOFF STREET PROCEEDSTRAIGHT TO ELOFF EXT TURN RIGHT INTO STOTT STREET TURN RIGHT INTO M1 WEST ON RAMP TO M2 SOUTH TO N12 HIGHWAY OFF RAMP INTO OLD POTCH PROCEED STRAIGHT TURN RIGHT INTO KLIPSPRUIT VALLEY TURN LEFT INTO MOROLA STREET JOIN MNTAMBO STREET PROCEED TO MHLABA TURN LEFT INTO MBOLEKWA TURN LEFT INTO VIKE STREET TURN RIGHT INTO MVISAUKELA STREET INTO VIKE STREET TURN RIGHT INTO WISANI JOIN KALINDE STREET INTO OLD POTCH RD RETURN BACK TO JOHANNESBURG CBD.
- AOGPGP0126592 2) K.E. MABUNDA 7404195502080
 5
 3) 64C BOUNDARY ROAD, ELDORADO PARK, JOHANNESBURG, 1811 JOHANNESBURG SOUTHERN SUBURBS TRANSPORT SERVICES
 4) LGPGP0121117 Transfer of OL
 5) 1 x 15 (Seating)
 Gazette Number: GPGWR365 (12 Feb 2019)
- 7.1.) Proposed List of Routes
- 7.1.1.) Minibus taxi-type service
- 7.1.1.1. ELDORADO PARK EXT 9 TAXI RANK / KLIPTOWN TAXI RANK (Origin), JOHANNESBURG DOORNFONTEIN TAXI RANK (Destination) - GPCOJ(JSSTA)4001(10021E10021F00056752)FROM ELDORADO PARK EXTENSION 9 TAXI RANK, LOAD, PROCEED INTO ST.VINCENT STREET, TURN LET INTO EAST ROAD, PROCEED INTO BOUNDARY ROAD, TURN RIGHT INTO UNION AVENUE, TURN RIGHT INTO BUCKINGHAM AVENUE, TURN LEFT INTO ANYESBURY AVENUE, TURN RIGHT INTO SYD MOLENA STREET, TURN LEFT INTO GEORGE ELLIOT AVENUE, PROCEED AND TURN LEFT INTO CAVENDISH STREET, TURN RIGHT INTO UNION AVENUE, TURN RIGHT INTO MILNERTON STREET, TURN LEFT INTO MAPELABERG ROAD, TUN LEFT INTO WITTEBERG AVENUE, TURN RIGHT INTO UNION AVENUE, TURN LEFT INTO GOLDEN HIGHWAY, TURN RIGHT INTO MAIN ROAD, TURN RIGHT INTO COLUMBINE AVENUE, TURN LEFT INTO MORTH, PROCEED AND RETURN LEFT INTO CROWNWOOD ROAD, TURN RIGHT INTO NORTHERN PARKWAY ROAD, PROCEED INTO ALEMEIN ROAD, TURN LEFT INTO LANDBROUGH STREET, TURN RIGHT INTO BOOYSENS ROAD, PROCEED INTO SAUER STREET, TURN RIGHT INTO BREE STREET, TURN RIGHT INTO BOOYSENS ROAD, PROCEED INTO SAUER STREET, TURN RIGHT INTO BREE STREET, TURN RIGHT INTO END STREET, TURN RIGHT INTO ROCKY STREET, PROCEED INTO ERROR STREET, TURN RIGHT INTO STAIB STREET, PROCEED AND ENTER DOORNFONTEIN TAXI RANK, (CNR. STAIB AND ANGLE STREET)

RETURN ROUTE:

FROM DOORNFONTEIN TAXI RANK, LOAD PROCEED INTO ANGLE STREET, TURN RIGHT INTO VAN BEEK STREET, TURN LEFT INTO ERROR STREET, TURN LEFT INTO HEIDELBERG STREET, PROCEED AND JOIN M2 WEST, PROCEED AND JOIN GOLDEN HIHGWAY, TURN RIGHT INTO UNION AVENUE, TURN LEFT INTO WITTEBERG AVENUE, TURN RIGHT INTO MAPELBERG ROAD, TURN RIGHT INTO MILNERTON STREET, TURN LEFT INTO UNION AVENUE, TURN LEFT INTO BOUNDARY ROAD, PROCEED INTO EAST ROAD, TURN RIGHT INTO ST. VINCENT STREET, PROCEED AND ENTER ELDORADO PARK EXT 9 TAXI RANK, DROP OFF AND LOAD.

7.1.1.2. KLIPTOWN (WALTER SISULU SQUARE TAXI RANK) / ELDORADO PARK (Origin), ORANGE FARM BLUE TAXI RANK (Destination) - GPCOJ(JSSTA)4002(10021G10021H00056753)FROM KLPTOWN WALTER SISULU SQUARE TAXI RANK, LOAD, PROCEED INTO MAIN ROAD, TURN RIGHT INTO BRIDGE ROAD, TURN LEFT INTO FUSCHIA ROAD, TURN RIGHT INTO KLIPSPRUIT VALLEY ROAD, PROCEED INTO R558, TURN LEFT INTO R557, TURN RIGHT INTO

GOLDEN HIGHWAY, TURN LEFT INTO UNKNOWN STREET, PROCEED AND ENTER ORANGE FARM BLUE TAXI RANK, DROP OFF AND LOAD.

RETURNING USING SAME ROUTE:

7.1.1.3. KLIPTOWN (WALTER SISULU SQUARE TAXI RANK) / ELDORADO PARK (Origin), LENASIA TAXI RANK (Destination) - GPCOJ(JSSTA)4003(10021G10021P00056754)FROM KLIPTON WALTER SISULU SQUARE TAXI RANK, LOAD, PROCEED INTO MAIN ROAD, TURN RIGHT INTO BRIDGE ROAD, TURN LEFT INTO FUSCIA ROAD, TURN RIGHT INTO KLIPSPRUIT VALLEY ROAD, TURN RIGHT INTO NIRVANA DRIVE, TURN LEFT INTO LENASIA DRIVE, TURN LEFT INTO ROSE AVENUE, TURN RIGHT INTO ELAND STREET, TURN RIGHT INTO ANEMONE AVENUE, PROCEED AND ENTER LENASIA TAXI RANK, (CNR ANEMONE AVENUE AND GEMSBOK STREET), DROP OFF AND LOAD.

RETURN USING SAME ROUTE

7.1.1.4. SOUTHGATE MALL TAXI RANK (Origin), ELDORADO PARK EXTENSION 5 TAXI RANK / KLIPTOWN TAXI RANK / NATURENA (Destination) - GPCOJ(JSSTA)4004(1001YK10021I00056756)FROM SOUTHGATE MALL TAXI RANK, LOAD, PROCEED AND TURN RIGHT INTO COLUMBINE AVENUE, TURN LEFT INTO MAIN ROAD, TURN LEFT INTO FLORA STREET, TURN RIGHT INTO JAN DE NECKER AVENUE, TURN LEFT INTO MALTA ROAD, TURN RIGHT INTO HEFER STREET, TURN LEFT INTO NICOL AVENUE, TURN RIGHT INTO HEFER STREET, PROCEED AND TURN LEFT INTO NICOL AVENUE, TURN RIGHT INTO HEFER STREET, PROCEED AND TURN LEFT INTO ROAD FROM VEREENIGING, TURN LEFT INTO JAN DE NECKER AVENUE, PROCEED INTO HOOF ROAD, PROCEED AND ENTER ELDORADO PARK EXT. 5 TAXI RANK, DROP OFF AND LOAD.

RETURN USING SAME ROUTE

7.1.1.5. SOUTHGATE MALL TAXI RANK (Origin), JOHANNESBURG DOORNFONTEIN TAXI RANK/ BRAAMFONTEIN/ COMMISSIONER STREET TAXI RANK (Destination) - GPOCJ(JSSTA)4009(1001YK10021T00056766)FROM SOUTHGATE MALL TAXI RANK, LOAD, TURN RIGHT INTO RIFLE RANGE ROAD, TURN LEFT INTO SHAKESPEARE AV EVENUE, TURN RIGHT INTO ALWEN WEST ROAD, PROCEED INTO DORADO AVENUE, TURN RIGHT INTO NORTHERN PARK WAY, PROCEED INTO ALAMEIN ROAD, TURN LEFT INTO LANDSBOROUGH STREET, TURN RIGHT INTO BOOYSENS ROAD, PROCEED INTO SAUER STREET, TURN RIGHT INTO BOOYSENS ROAD, PROCEED INTO SAUER STREET, TURN RIGHT INTO BOOYSENS ROAD, PROCEED INTO ROCKY STREET, PROCEED INTO BREE STREET, TURN LEFT INTO END STREET, TURN RIGHT INTO ROCKY STREET, PROCEED INTO ERROR STREET, TURN RIGHT INTO STAIB STREET, PROCEED AND ENTER DOORNFONTEIN TAXI RANK, (CNR STAIB STREET AND ANGLE STREET), DROP OFF AND LOAD.

RETURN USING SAME ROUTE

7.1.1.6. ZAKARIA PARK TAXI RANK (Origin), JOHANNESBURG METRO MALL TAXI RANK (Destination) -GPOCJ(JSSTA)4010(10021U1001RW00056767)FROM ZAKARIA PARK TAXI RANK, LOAD, PROCEED INTO TUMERIC AVENUE, PROCEED INTO CHILLE STREET, TURN RIGHT INTO GOLDEN HIGHWAY, TURN RIGHT INTO JAN DE NECKER DRIVE, PROCEED INTO OLD VEREENIGING ROAD, TURN RIGHT INTO GOLDEN HIGHWAY, TURN RIGHT INTO COLUMBINE AVENUE, TURN LEFT INTO M1 NORTH, PROCEED AND TURN LEFT INTO BOOYSENS ROAD, PROCEED INTO SAUER STREET, PROCEED AND ENTER JOHANNESBURG METRO MALL TAXI RANK, DROP OFF AND LOAD

RETURN USING SAME ROUTE

7.1.1.7. KLIPSPRUIT WEST SHOPPING CENTER TAXI RANK (Origin), JOHANNESBURG METRO MALL TAXI RANK (Destination) - GPOCJ(JSSTA)4007.A1(10021M1001RW00056764)FROM KLIPSPRUIT WEST SHOPPING CENTER TAXI RANK, LOAD, PROCEED INTO ST. ETIENNE STREET, TURN LEFT INTO KLIPSPRUIT VALLEY ROAD, TURN LEFT INTO FUSCIA ROAD, TURN RIGHT INTO BRIDGE ROAD, TURN LEFT INTO MAIN ROAD, TURN RIGHT INTO UNION AVENUE, PROCEED AND TURN LEFT INTO GOLDEN HIGHWAY, PROCEED AND JOIN N1 NORTH, PROCEED AND JOIN N12 EAST, PROCEED AND JOIN M1 NORTH, PROCEED AND TURN LEFT INTO SAUER STREET, PROCEED AND ENTER JOHANNESBURG METRO MALL TAXI RANK, DROP OFF AND LOAD.

RETURN USING SAME ROUTE

7.1.1.8. FREEDOM PARK (SHOPRITE) TAXI RANK (Origin), LENASIA TAXI RANK (Destination) -GPOCJ(JSSTA)4008(10021O10021P00056765)FREEDOM PARK SHOPRITE TAXI RANK, LOAD, PROCEED INTO JAN DE NECKER DRIVE, PROCEED INTO HOOF ROAD, TURN LEFT INTO CONCORDE ROAD, PROCEED INTO CAVENDISH ROAD, TURN RIGHT INTO KIMBERLEY AVENUE, TURN RIGHT INTO EAST ROAD, TURN LEFT INTO MAIN ROAD, PROCEED INTO KLIPSPRUIT VALLEY ROAD, TIRN RIGHT INTO NIRVANA DRIVE, TURN LEFT INTO LENASIA DRIVE, TURN LEFT INTO ROSE AVENUE, TURN RIGHT INTO ELAND STREET, TURN LEFT INTO ANEMONE AVENUE, PROCEED AND ENTER LENASIA TAXI RANK. (CNR ANEMONE AVENUE AND GEMSBOK

STREET)

RETURN USING SAME ROUTE

7.1.1.9. KLIPTOWN STATION TAXI RANK (Origin), KLIPTOWN INDUSTRY TAXI RANK (Destination) -GPOCJ(JSSTA)4006(10021K10021L00056762)FROM KLIPTOWN STATION TAXI RANK, LOAD, PROCEED INTO STOCKWELL AVENUE, TURN LEFT INTO EAST ROAD, TURN LEFT INTO KIMBERLEY AVENUE, TURN LEFT INTO CAVENDISH ROAD, TURN RIGHT INTO STOCKWELL AVENUE, DROP OFF AND LOAD,

RETURN BACK USING SAME ROUTE

7.1.1.1 KLIPSPRUIT WEST SHOPPING CENTER TAXI RANK (Origin), JOHANNESBURG/ NATURENA / DOORNFONTEIN/ SOUTHGATE (Destination) - GPOCJ(JSSTA)4007(10021M10021N00056763)FROM KLIPSPRUIT WEST SHOPPING CENTER TAXI RANK, LOAD, PROCEED INTO ST. ETIENNE STREET, TURN LEFT INTO KLIPSPRUIT VALLEY ROAD, PROCEED INTO MAIN ROAD, PROCEED INTO HOOF ROAD, PROCEED INTO JAN DE NECKER DRIVE, TURN RIGHT INTO ROAD FROM VEREENIGING, TURN RIGHT INTO UNKNOWN STREET, PROCEED INTO HEFER STREET, TURN LEFT INTO NICOL AVENUE, TURN RIGHT INTO HEFER STREET, TURN LEFT INTO MALTER STREET, TURN RIGHT INTO JAN DE NECKER AVENUE, TURN LEFT INTO FLORA STREET, TURN RIGHT INTO MAIN ROAD, PROCEED INTO RIFLE RANGE ROAD, TURN LEFT INTO SHAKESPEARE AVENUE, TURN RIGHT INTO ALWEN WEST ROAD, PROCEED INTO DORADO ROAD, TURN RIGHT INTO NORTHERN PARKWAY ROAD, PROCEED INTO ALAMEIN ROAD, TURN LEFT INTO LANDSBOROUGH STREET, TURN RIGHT INTO BOOYSENS ROAD, PROCEED INTO SUAER STREET, PROCEED AND ENTER JOHANNESBURG METRO MALL TAXI RANK, DROP OFF AND LOAD.

RETURN USING SAME ROUTE

7.1.1.1 SOUTHGATE MALL TAXI RANK (Origin), ELDORADO PARK EXTENSION 5 TAXI RANK / KLIPTOWN TAXI RANK / NATURENA (Destination) - GPOCJ(JSSTA)4004.A1(1001YK10021I00056757)FROM SOUTHGATE MALL TAXI RANK, LOAD, PROCEED AND TURN RIGHT INTO COLUMBINE AVENUE, PROCEED AND LEFT INTO GOLDEN HIGHWAY, TURN RIGHT INTO HOOF ROAD, PROCEED AND ENTER ELDORADO PARK EXT. 5 TAXI RANK, DROP OFF AND LOAD.

RETURN BACK USING SAME ROUTE

7.1.1.1 SOUTHGATE MALL TAXI RANK (Origin), ENNERDALE 1ST AGAAT TAXI RANK (Destination) -GPOCJ(JSSTA)4005(1001YK10021J00056760)FROM SOUTHGATE MALL TAXI RANK, LOAD, TURN LEFT INTO RIFLE RANGE ROAD, PROCEED AND TURN RIGHT INTO COLUMBINE AVENUE, TURN LEFT INTO GOLDEN HIGHWAY, TURN RIGHT INTO R557, TURN RIGHT INTO JAMES STREET, TURN LEFT INTO CARINA ROAD, TURN LEFT INTO POSEIDON STREET, PROCEED AND TURN LEFT INTO PERCY STREET, TURN RIGHT INTO SEVENTH AVENUE, TURN LEFT INTO UNKNOWN STREET, PROCEED INTO OLIVEN STREET, PROCEED INTO GEORGE STREET, TURN LEFT INTO MIMETIET STREET, PROCEED AND ENTER AGAAT ROAD ENNERDALE TAXI RANK, DROP OFF AND LOAD.

RETURN USING SAME ROUTE

7.1.1.1 VLAKFONTEIN TAXI RANK (Origin), SOUTHGATE MALL TAXI RANK (Destination) -GPCOJ(JSSTA)4025(10020R1001YK00058553)FROM VLAKFONTEIN TAXI RANK, LOAD, TURN RIGHT INTO GOLDEN HIGHWAY, PROCEED AND PASS ELDORADO PARK, DEVLAND, VIKING AND TURN RIGHT INTO COLUMBINE AVENUE, TURN LEFT INTO SOUTHGATE MALL TAXI RANK, DROP OFF AND LOAD.

RETURN USING SAME ROUTE

FROM VLAKFONTEIN TURN RIGHT INTO GOLDEN HIGHWAY, PROCEED INTO JAN DE NECKER, TURN RIGHT INTO HEFER ROAD, PROCEED INTO NATURENA, TURN LEFT INTO MALTA ROAD, TURN RIGHT INTO JAN DE NECKER ROAD, TURN LEFT INTO FLORA STREET, TURN RIGHT INTO MAIN ROAD, TURN RIGHT INTO COLUMBINE ROAD, TURN LEFT INTO SOUTHGATE.

7.1.1.1 BUSHKOPPIES ELDORADO PARK (Origin), JOHANNESBURG BRAAMFONTEIN (Destination) -GPCOJ(JSSTA)4023(10022B10022C00056782)FROM BUSHKOPPIES TAXI RANK ON THE CORNER OF STOCKWELL AND PALMERSTON STREET, PROCEED ON STEVE WEG, THROUGH BUSHKOPPIES ESTATES, TURNING LEFT INTO MALBOROUGH STREET, JOINING CONCORDE ROAD, TURNING RIGHT ONTO CONCORDE ROAD, JOINING MAIN ROAD, TURN RIGHT, PROCEED UP TO GOLDEN HIGHWAY PROCEED AND JOIN N1 NORTH, PROCEED AND JOIN N12 EAST, PROCEED AND JOIN M1 NORTH, PROCEED AND TURN LEFT INTO BOOYSENS ROAD, PROCEED INTO SAUER STREET, PROCEED AND ENTER JOHANNESBURG METRO MALL TAXI RANK, DROP OFF AND LOAD.

7.1.1.1 NATURENA TAXI RANK/ SUNCITY (Origin), DOORNFONTEIN INFORMAL TAXI RANK (Destination) -GPCOJ(JSSTA)4024(10022D10022600056784)FROM NATURENA TAXI RANK, LOAD, TURN RIGHT INTO JAN DE NECKER STREET, RIGHT INTO MAIN RAOD, PROCEED ONTO RIFLE RANGE ROAD, TURN LEFT ONTO SHAKEPEARE ROAD, PROCEED ONTO NORTHERN PARKWAY ROAD PROCEED PASS GOLD REEF CITY , PROCEED ONTO ALEMEIN STREET, TURN LEFT ONTO LANDSBROUGH ROAD, TURN RIGHT ONTO BOOYSENS ROAD, PROCEED ONTO SAUER STREET, TURN RIGHT ONTO BREE STREET UNTIL DOORNFONTEIN TAXI RANK

RETURN TRIP THE SAME

7.1.1.1 ELDORADO PARK/ KLIPTOWN TAXI RANK (Origin), JOHANNESBURG / DOORNFONTEIN/ BRAAMFONTEIN (Destination) - GPCOJ(JSSTA)4021(10022810022900056779)FROM EXTENSION 9 KLIPSPRUIT WEST, EXECTRA INTO MAIN ROAD, CROSSING GOLDEN HIGHWAY INTO FREEDOM PARK ALONG OLD VEREENIGING ROAD. RIGHT INTO NATURENA EXTENSION VIA FLORA STREET, STRIAGHT INTO SUNCITY DIEPKLOOF PRISON, INTO MAIN ROAD TO SOUTHGATE SHOPPING CENTRE, INTO RIFLE RANGE ROAD, LEFT INTO SHAKSPEARE VIA WITSPOS, GOLD REEF CITY INTO SOUTHDALE SHOPPING CENTRE, LEFT INTO LANDSBOROUGH STREET, INTO BOOYSENS ROAD, TO SELBY INTO SAUER STREET, RIGHT INTO BREE STREET, PROCEED TO DOORNFONTEIN.

ALTERNATIVELY FROM BREE STREET, TURN LEFT INTO RISSIK STREET, TURN LEFT INTO DE KORTE STREET, PROCEED TO BRAAMFONTEIN, DROP OFF AND LOAD.

7.1.1.1 SOUTHGATE SHOPPING CENTER TAXI RANK (Origin), CORRONATIONVILLE TAXI RANK (Destination) -GPCOJ(JSSTA)4022(10022710022A00056780)EXIT SOUTHGATE ONTO RIFLE RANGE ROAD TURNING RIGHT, PROCEED TURNING LEFT ONTO NASREC ROAD, PROCEED PAST FNB STADIUM, PROCEED STRIGHT UP TO MAIN REEF ROAD, TURN LEFT ON MAIN REEF ROAD, TURN RIGHT AT LINK ROAD, PROCEED TO NEWCLARE ROAD, PROCEEDING ON PRICE STREET, TURN RIGHT INTO FUEL ROAD, TURN RIGHT INTO OUDSHORING STREET AT THE TAXI RANK.

RETURN TRIP THE SAME.

- 7.1.1.1 SOUTHGATE SHOPPING CENTER TAXI RANK (Origin), ELDORADO PARK/ KLIPTOWN TAXI RANK (Destination) -GPCOJ(JSSTA)4019(10022710022800056776)FROM SOUTHGATE VIA NATURENA ONTO MAIN ROAD TO 2 ALTERNATIVE TURNS. STRAIGHT WITH MAIN ROAD OR RIGHT INTO COLUMBINE, LEFT ONTO GOLDEN HIGHWAY, DOWN MAIN ROAD, LEFT AT FLORA STREET, INTO NATURENA, THROUGH TO OLD VEREENIGING ROAD, TO FREEDOM PARK ACROSS GOLDEN HIGHWAY, INTO MAIN ROAD, INTO EXTENSION AND KLIPSPRUIT WEST, GOLDEN HIGHWAY, PAS DEVLAND, TURN RIGHT AT UNION ROAD TO ELDORADO EXTENSION 2, 6, 7, PROCEED TO KLIPTOWN AND KLIPSPRUIT WEST, DROP OFF AND LOAD.
- 7.1.1.1 KLIPSPRUIT WEST TAXI RANK (Origin), SOUTHGATE SHOPPING CENTER TAXI RANK (Destination) -GPCOJ(JSSTA)4020(10022410022700056778)FROM KLIPSPRUIT WEST SHOPPING CENTRE VIA UNION ROAD, ST. ETTIENE STREET VIA FUSCHIA ROAD, INTO BRIDGE STREET VIA KLIPTOWN POST OFFICE, UNION ROAD ONTO GOLDEN HIGHWAY TURN LEFT INTO GOLDEN HIGHWAY, PASS DEVELAND, DIEPKLOOF PRISON, PROCEED TO SOUTHGATE MALL, DROP OFF AND LOAD.
- 7.1.1.2 KLIPSPRUIT WEST TAXI RANK (Origin), BRAAMFONTEIN INFORMAL TAXI RANK (Destination) -GPCOJ(JSSTA)4017(10022410022500056774)FROM KLIPSPRUIT WEST SHOPPING CENTER TAXI RANK, LOAD, PROCEED INTO ST.ETTIENNE STREET, TURN LEFT INTO KLIPSPRUIT VALLEY ROAD, PROCEED INTO MAIN ROAD, PROCEED INTO HOOF ROAD, PROCEED INTO JAN DE NECKER DRIVE, TURN RIGHT INTO ROAD FROM VEREENIGING, TURN RIGHT INTO UNKNOWN STREET, PROCEED INTO HEFER STREET, TURN LEFT INTO NICOL AVENUE, TURN RIGHT INTO HEFER STREET, TURN LEFT INOT MALTA STREET, TURN LEFT INTO PROCEED INTO ALEFT INTO HEFER STREET, TURN LEFT INOT MALTA STREET, TURN RIGHT INTO JAN DER NECKER AVENUE, TURN LEFT INTO FLORA STREET, TURN RIGHT INTO ALWEN WEST STREET, PROCEED INTO DORADO, TURN LEFT INTO SHAKESPEARE AVENUE, TURN RIGHT INTO ALWEN WEST STREET, PROCEED INTO DORADO ROAD, TURN RIGHT INTO NORTHERN PARKWAY ROAD, PROCEED INTO ALEMIEN ROAD, TURN RIGHT INTO LANDSBROUGH STREET, TURN RIGHT INTO BOOYSENS ROAD, PROCEED INTO SAUER STREET RIGHT INTO BREE STREET – IN BREE STREET TURN RIGHT INTO BE RISSIK STREET, LEFT TO BRAAMFONTEIN AND LEFT INTO DE KORTE UNTIL STATION ROAD, TURNING LEFT AT STATION ROAD AND RIGHT INTO WOLMARANS AND RIGHT ONTO THE M1 SOUTH ON RAMP RETURN TRIP.
- 7.1.1.2 FREEDOM PARK TAXI RANK (Origin), DOORNFONTEIN INFORMAL TAXI RANK (Destination) -GPCOJ(JSSTA)4018(10021V10022600056775)FROM FREEDOM PARK OLD VEREENIN\GING ROAD INTO GOLDEN HIGHWAY PASS (SUNCITY) DIEPLKOOF PRISON VIA MEREDALE MAIN ROAD INTO SOUTHGATE VIA RIFLE RANGE, LEFT INTO SHAKESPEARE, INTO ALWEN WEST PASS WITPOS AND GOLD REEF CITY, SOUTHDALE SHOPPING CENTRE, BOOYSENS ROAD VIA SELBY INTO SAUER STREET, RIGHT INTO BREE STREET,

PROCEED TO DOORNFONTEIN.

ALTERNATIVELY FROM BREE STREET, TURN LEFT INTO RISSIK STREET, TURN LEFT INTO DE KORTE STREET, PROCEED TO BRAAMFONTEIN, DROP OFF AND LOAD.

7.1.1.2 KLIPTOWN TAXI RANK / ELDORADO PARK (Origin), TO EDGARDALE TAXI RANK (Destination) -GPCOJ(JSSTA)4015(10022010022200056772)PROCEED ON THE N1 NORTH TAKE ROODEPOORT TURN OFF LEFT AND JOINS IN TO MAIN REEF ROAD TURN INTO PRESS STREET JOIN UP WITH LOKOMOTIVE STREET TURN LEFT FROM LOKOMOTIVE STREET TURN LEFT INTO HOOP STREET LEADING UP TO EDGARDALE.

RETURN ON SAME ROUTE.

7.1.1.2 KLIPTOWN TAXI RANK / ELDORADO PARK (Origin), TO VLAKFONTEIN TAXI RANK (Destination) -GPCOJ(JSSTA)4016(10022010022300056773)FROM KLIPTOWN TAXI RANK PROCEED TO UNION ROAD AT KLIPTOWN POST OFFICE. AT POST OFFICE TURN RIGHT INTO BOUNDRY ROAD PROCEED DOWN TO NANCEFIELD INDUSTRIAL AREA JOINING THE GOLDEN HIGHWAY. AT GOLDEN HIGHWAY TURN RIGHT AND PROCEED TO EIKENHOF FOURWAY STOP. AT FOURWAY STOP AT EIKENHOF PROCEED ON THE GOLDEN HIGHWAY UP TO ZACHARIA PARK. AT ZACHARIA PARK FILLING STATION (CALTEX) TURN LEFT OFF THE GOLDEN HIGHWAY ONTO TUMARIC DRIVE. DRIVE STRAIGHT AND TURN RIGHT ONTO CLOVE DRIVE PROCEED STRAIGHT AND TURN RIGHT IN BORAGE STREET. DRIVES ALONG THE ROAD UNTIL BY THE T-JUNCTION TURN LEFT INTO VLAKFONTEIN. NEXT TO JUNCTION TURN LEFT INTO THE NEXT INTERSECTION AT THE TERMINAL.

RETURN TRIP THE SAME

7.1.1.2 SLOVO PARK TAXI RANK / ELDORADO PARK (Origin), JOHANNESBURG METRO MALL TAXI RANK / BRAAMFONTEIN (Destination) - GPCOJ(JSSTA)4013(10021Y10021Z00056770)FROM SLOVO PARK TAXI RANK, LOAD, PROCEED INTO STOCKWELL AVENUE, TURN LEFT INTO CONCORDE TURN RIGHT INTO HOOF ROAD, GOLDEN HIGHWAY, PROCEED AND JOIN M1 NORTH, PROCEED AND TURN LEFT INTO BOOYSENS ROAD, PROCEED STRAIGHT INTO SAUER STREET, PROCEED AND ENTER JOHANNESBURG METRO MALL TAXI RANK, DROP OFF AND LOAD

RETURN ROUTE

FROM JOHANNESBURG METRO MALL TAXI RANK, LOAD, PROCEED AND TURN RIGHT INTO PIM STREET, TURN RIGHT INTO SIMMONDS STREET, TURN RIGHT INTO ANDERSON STREET, TURN LEFT INTO SAUER STREET, PROCEED INTO BOOYSENS ROAD, PROCEED INTO KIMBERLEY ROAD, PROCEED INTO M1 NORTH, PROCEED INTO GOLDEN HIGHWAY, TURN RIGHT INTO HOOF ROAD, TURN LEFT INTO CONCORDE ROAD, TURN RIGHT INTO STOCKWELL AVENUE, PROCEED AND ENTER SLOVO PARK TAXI RANK, DROP OFF AND LOAD.

7.1.1.2 KLIPTOWN TAXI RANK / ELDORADO PARK (Origin), TO NASREC FNB SOCCER STADIUM/ ORMONDE VIEW / AEROTON (Destination) - GPCOJ(JSSTA)4014(10022010022100056771)FROM KLIPTOWN/ ELDORADO PARK TAXI RANK, LOAD, PROCEED ON TO UNION ROAD. TURN LEFT INTO THE GOLDEN HIGHWAY AND PROCEED ON THE R553 JOINING ADCOCK INGHAM AND TURN RIGHT JOINING NASREC ROAD. PROCEED LEFT DOWN NASREC ROAD PASSING THE EXIBITION CENTRE AND TURN LEFT INTO NASREC.

RETURN ON SAME ROUTE

7.1.1.2 FREEDOM PARK TAXI RANK (Origin), ORANGE FARM BLUE TAXI RANK (Destination) -GPOCJ(JSSTA)4011(10021V10021H00056768)FREEDOM PARK SHOPRITE TAXI RANK, LOAD, PROCEED INTO JAN DE NECKER DRIVE, PROCEED INTO HOOF ROAD, TURN LEFT INTO CONCORDE ROAD, PROCEED INTO CAVENDISH ROAD, PROCEED AND TURN RIGHT INTO GOLDEN HIGHWAY, TURN LEFT INTO UNKNOWN STREET, PROCEED AND ENTER ORANGE FARM BLUE TAXI RANK. DROP OFF AND LOAD

RETURN ROUTE

FROM ORANGE FARM BLUE TAXI RANK, LOAD, TURN RIGHT INTO UNKNOWN STREET, TURN RIGHT INTO GOLDEN HIGHWAY, TURN LEFT INTO UNKNOWN ROAD, PROCEED INTO CAVENDISH ROAD, PROCEED AND TURN RIGHT INTO HOOF ROAD, PROCEED INTO JAN DE NECKER DRIVE, PROCEED AND ENTER FREEDOM PARK TAXI RANK, DROP OFF AND LOAD.

7.1.1.2 KLIPTOWN POST OFFICE WALTER SISULU SQUARE TAXI RANK / ELDORADO PARK (Origin), FREEDOM PARK KLIPTOWN TAXI RANK / NATURENA (Destination) - GPOCJ(JSSTA)4012(10021W10021X00056769)FROM KLIPTOWN WALTER SISULU SQUARE TAXI RANK, LOAD, PROCEED INTO UNION AVENUE, TURN RIGHT INTO MILNERTON STREET, TURN LEFT INTO MAPELABERG ROAD, TURN LEFT INTO WITTERBERG AVENUE, TURN

RIGHT INTO UNION AVENUE, TURN LEFT INTO GOLDEN HIGHWAY, TURN LEFT INTO JAN DE NECKER DRIVE, TURN LEFT INTO PARKWAY DRIVE, PROCEED INTO CONVENYOR ROAD, TURN RIGHT INTO FURNACE STREET, TURN RIGHT INTO FOUNDRY STREET, TURN RIGHT INTO AAMBEELD STREET, TURN RIGHT INTO FUSIE STREET, TURN RIGHT INTO CONVERYOR ROAD, PROCEED INTO PARKWAY DRIVE, TURN RIGHT INTO JAN DE NECKER DRIVE, PROCEED INTO HOOF ROAD, TURN LEFT INTO CONCORDE ROAD, PROCEED INTO CAVENDISH ROAD, TURN RIGHT INTO KIMBERLEY AVENUE, TURN RIGHT INTO EAST ROAD, PROCEED INTO BOUNDARY ROAD, PROCEED AND ENTER FREEDOM PARK KLIPTOWN TAXI RANK, DROP OFF AND LOAD.

RETURN USING SAME ROUTE

1) AOGPGP0126602 2) AF ABDULLA 6304165150087 4	3) 24 JOE HALIM STREET EXT6, ELDORADO PARK, JHB, 1812 JOHANNESBURG SOUTHERN SUBURBS TRANSPORT SERVICES
4) LGPGP0173685 Transfer of OL6)	5) 1 x 15 (Seating) Gazette Number: GPGWR365 (12 Feb 2019)

7.1.) Proposed List of Routes

7.1.1.) Minibus taxi-type service

7.1.1.1. KLIPTOWN POST OFFICE WALTER SISULU SQUARE TAXI RANK / ELDORADO PARK (Origin), FREEDOM PARK KLIPTOWN TAXI RANK / NATURENA (Destination) - GPOCJ(JSSTA)4012(10021W10021X00056769)FROM KLIPTOWN WALTER SISULU SQUARE TAXI RANK, LOAD, PROCEED INTO UNION AVENUE, TURN RIGHT INTO MILNERTON STREET, TURN LEFT INTO MAPELABERG ROAD, TURN LEFT INTO WITTERBERG AVENUE, TURN RIGHT INTO UNION AVENUE, TURN LEFT INTO GOLDEN HIGHWAY, TURN LEFT INTO JAN DE NECKER DRIVE, TURN LEFT INTO PARKWAY DRIVE, PROCEED INTO CONVENYOR ROAD, TURN RIGHT INTO FURNACE STREET, TURN RIGHT INTO FOUNDRY STREET, TURN RIGHT INTO FURNACE STREET, TURN RIGHT INTO FOUNDRY STREET, TURN RIGHT INTO PARKWAY DRIVE, TURN RIGHT INTO FOUNDRY STREET, TURN RIGHT INTO PARKWAY DRIVE, TURN RIGHT INTO FOUNDRY STREET, TURN RIGHT INTO PARKWAY DRIVE, TURN RIGHT INTO FOUNDRY STREET, TURN RIGHT INTO PARKWAY DRIVE, TURN RIGHT INTO FOUNDRY STREET, TURN RIGHT INTO PARKWAY DRIVE, TURN RIGHT INTO FOUNDRY STREET, TURN RIGHT INTO PARKWAY DRIVE, TURN RIGHT INTO FOUNDRY STREET, TURN RIGHT INTO PARKWAY DRIVE, TURN RIGHT INTO FOUNDRY STREET, TURN RIGHT INTO PARKWAY DRIVE, TURN RIGHT INTO FOUNDER OAD, PROCEED INTO PARKWAY DRIVE, TURN RIGHT INTO FOUNDER DAD, PROCEED INTO CONVERVOR ROAD, PROCEED INTO PARKWAY DRIVE, TURN RIGHT INTO SUDNDARY ROAD, PROCEED INTO HOOF ROAD, TURN LEFT INTO CONCORDE ROAD, PROCEED INTO CAVENDISH ROAD, TURN RIGHT INTO KIMBERLEY AVENUE, TURN RIGHT INTO EAST ROAD, PROCEED INTO BOUNDARY ROAD, PROCEED AND ENTER FREEDOM PARK KLIPTOWN TAXI RANK, DROP OFF AND LOAD.

RETURN USING SAME ROUTE

7.1.1.2. SLOVO PARK TAXI RANK / ELDORADO PARK (Origin), JOHANNESBURG METRO MALL TAXI RANK / BRAAMFONTEIN (Destination) - GPCOJ(JSSTA)4013(10021Y10021Z00056770)FROM SLOVO PARK TAXI RANK, LOAD, PROCEED INTO STOCKWELL AVENUE, TURN LEFT INTO CONCORDE TURN RIGHT INTO HOOF ROAD, GOLDEN HIGHWAY, PROCEED AND JOIN M1 NORTH, PROCEED AND TURN LEFT INTO BOOYSENS ROAD, PROCEED STRAIGHT INTO SAUER STREET, PROCEED AND ENTER JOHANNESBURG METRO MALL TAXI RANK, DROP OFF AND LOAD

RETURN ROUTE

FROM JOHANNESBURG METRO MALL TAXI RANK, LOAD, PROCEED AND TURN RIGHT INTO PIM STREET, TURN RIGHT INTO SIMMONDS STREET, TURN RIGHT INTO ANDERSON STREET, TURN LEFT INTO SAUER STREET, PROCEED INTO BOOYSENS ROAD, PROCEED INTO KIMBERLEY ROAD, PROCEED INTO M1 NORTH, PROCEED INTO GOLDEN HIGHWAY, TURN RIGHT INTO HOOF ROAD, TURN LEFT INTO CONCORDE ROAD, TURN RIGHT INTO STOCKWELL AVENUE, PROCEED AND ENTER SLOVO PARK TAXI RANK, DROP OFF AND LOAD.

7.1.1.3. KLIPTOWN TAXI RANK / ELDORADO PARK (Origin), TO NASREC FNB SOCCER STADIUM/ ORMONDE VIEW / AEROTON (Destination) - GPCOJ(JSSTA)4014(10022010022100056771)FROM KLIPTOWN/ ELDORADO PARK TAXI RANK, LOAD, PROCEED ON TO UNION ROAD. TURN LEFT INTO THE GOLDEN HIGHWAY AND PROCEED ON THE R553 JOINING ADCOCK INGHAM AND TURN RIGHT JOINING NASREC ROAD. PROCEED LEFT DOWN NASREC ROAD PASSING THE EXIBITION CENTRE AND TURN LEFT INTO NASREC.

RETURN ON SAME ROUTE

7.1.1.4. KLIPTOWN TAXI RANK / ELDORADO PARK (Origin), TO EDGARDALE TAXI RANK (Destination) -GPCOJ(JSSTA)4015(10022010022200056772)PROCEED ON THE N1 NORTH TAKE ROODEPOORT TURN OFF LEFT AND JOINS IN TO MAIN REEF ROAD TURN INTO PRESS STREET JOIN UP WITH LOKOMOTIVE STREET TURN LEFT FROM LOKOMOTIVE STREET TURN LEFT INTO HOOP STREET LEADING UP TO EDGARDALE.

RETURN ON SAME ROUTE.

410 No. 42300

7.1.1.5. KLIPTOWN TAXI RANK / ELDORADO PARK (Origin), TO VLAKFONTEIN TAXI RANK (Destination) -GPCOJ(JSSTA)4016(10022010022300056773)FROM KLIPTOWN TAXI RANK PROCEED TO UNION ROAD AT KLIPTOWN POST OFFICE. AT POST OFFICE TURN RIGHT INTO BOUNDRY ROAD PROCEED DOWN TO NANCEFIELD INDUSTRIAL AREA JOINING THE GOLDEN HIGHWAY. AT GOLDEN HIGHWAY TURN RIGHT AND PROCEED TO EIKENHOF FOURWAY STOP. AT FOURWAY STOP AT EIKENHOF PROCEED ON THE GOLDEN HIGHWAY UP TO ZACHARIA PARK. AT ZACHARIA PARK FILLING STATION (CALTEX) TURN LEFT OFF THE GOLDEN HIGHWAY ONTO TUMARIC DRIVE. DRIVE STRAIGHT AND TURN RIGHT ONTO CLOVE DRIVE PROCEED STRAIGHT AND TURN RIGHT IN BORAGE STREET. DRIVES ALONG THE ROAD UNTIL BY THE T-JUNCTION TURN LEFT INTO VLAKFONTEIN. NEXT TO JUNCTION TURN LEFT INTO THE NEXT INTERSECTION AT THE TERMINAL.

RETURN TRIP THE SAME

- 7.1.1.6. KLIPSPRUIT WEST TAXI RANK (Origin), BRAAMFONTEIN INFORMAL TAXI RANK (Destination) -GPCOJ(JSSTA)4017(10022410022500056774)FROM KLIPSPRUIT WEST SHOPPING CENTER TAXI RANK, LOAD, PROCEED INTO ST.ETTIENNE STREET, TURN LEFT INTO KLIPSPRUIT VALLEY ROAD, PROCEED INTO MAIN ROAD, PROCEED INTO HOOF ROAD, PROCEED INTO JAN DE NECKER DRIVE, TURN RIGHT INTO ROAD FROM VEREENIGING, TURN RIGHT INTO UNKNOWN STREET, PROCEED INTO HEFER STREET, TURN LEFT INTO NICOL AVENUE, TURN RIGHT INTO HEFER STREET, TURN LEFT INOT MALTA STREET, TURN RIGHT INTO JAN DER NECKER AVENUE, TURN LEFT INTO FLORA STREET, TURN RIGHT INTO MAIN ROAD, PROCEED INTO RIFLE RANGE ROAD, TURN LEFT INTO SHAKESPEARE AVENUE, TURN RIGHT INTO ALWEN WEST STREET, PROCEED INTO DORADO ROAD, TURN RIGHT INTO NORTHERN PARKWAY ROAD, PROCEED INTO ALEMIEN ROAD, TURN RIGHT INTO LANDSBROUGH STREET, TURN RIGHT INTO BE RISSIK STREET, LEFT TO BRAAMFONTEIN AND LEFT INTO DE KORTE UNTIL STATION ROAD, TURNING LEFT AT STATION ROAD AND RIGHT INTO WOLMARANS AND RIGHT ONTO THE M1 SOUTH ON RAMP RETURN TRIP.
- 7.1.1.7. FREEDOM PARK TAXI RANK (Origin), DOORNFONTEIN INFORMAL TAXI RANK (Destination) -GPCOJ(JSSTA)4018(10021V10022600056775)FROM FREEDOM PARK OLD VEREENIN\GING ROAD INTO GOLDEN HIGHWAY PASS (SUNCITY) DIEPLKOOF PRISON VIA MEREDALE MAIN ROAD INTO SOUTHGATE VIA RIFLE RANGE, LEFT INTO SHAKESPEARE, INTO ALWEN WEST PASS WITPOS AND GOLD REEF CITY, SOUTHDALE SHOPPING CENTRE, BOOYSENS ROAD VIA SELBY INTO SAUER STREET, RIGHT INTO BREE STREET, PROCEED TO DOORNFONTEIN.

ALTERNATIVELY FROM BREE STREET, TURN LEFT INTO RISSIK STREET, TURN LEFT INTO DE KORTE STREET, PROCEED TO BRAAMFONTEIN, DROP OFF AND LOAD.

- 7.1.1.8. SOUTHGATE SHOPPING CENTER TAXI RANK (Origin), ELDORADO PARK/ KLIPTOWN TAXI RANK (Destination) -GPCOJ(JSSTA)4019(10022710022800056776)FROM SOUTHGATE VIA NATURENA ONTO MAIN ROAD TO 2 ALTERNATIVE TURNS. STRAIGHT WITH MAIN ROAD OR RIGHT INTO COLUMBINE, LEFT ONTO GOLDEN HIGHWAY, DOWN MAIN ROAD, LEFT AT FLORA STREET, INTO NATURENA, THROUGH TO OLD VEREENIGING ROAD, TO FREEDOM PARK ACROSS GOLDEN HIGHWAY, INTO MAIN ROAD, INTO EXTENSION AND KLIPSPRUIT WEST, GOLDEN HIGHWAY, PAS DEVLAND, TURN RIGHT AT UNION ROAD TO ELDORADO EXTENSION 2, 6, 7, PROCEED TO KLIPTOWN AND KLIPSPRUIT WEST, DROP OFF AND LOAD.
- 7.1.1.9. KLIPSPRUIT WEST TAXI RANK (Origin), SOUTHGATE SHOPPING CENTER TAXI RANK (Destination) -GPCOJ(JSSTA)4020(10022410022700056778)FROM KLIPSPRUIT WEST SHOPPING CENTRE VIA UNION ROAD, ST. ETTIENE STREET VIA FUSCHIA ROAD, INTO BRIDGE STREET VIA KLIPTOWN POST OFFICE, UNION ROAD ONTO GOLDEN HIGHWAY TURN LEFT INTO GOLDEN HIGHWAY, PASS DEVELAND, DIEPKLOOF PRISON, PROCEED TO SOUTHGATE MALL, DROP OFF AND LOAD.
- 7.1.1.1 ELDORADO PARK/ KLIPTOWN TAXI RANK (Origin), JOHANNESBURG / DOORNFONTEIN/ BRAAMFONTEIN (Destination) - GPCOJ(JSSTA)4021(10022810022900056779)FROM EXTENSION 9 KLIPSPRUIT WEST, EXECTRA INTO MAIN ROAD, CROSSING GOLDEN HIGHWAY INTO FREEDOM PARK ALONG OLD VEREENIGING ROAD. RIGHT INTO NATURENA EXTENSION VIA FLORA STREET, STRIAGHT INTO SUNCITY DIEPKLOOF PRISON, INTO MAIN ROAD TO SOUTHGATE SHOPPING CENTRE, INTO RIFLE RANGE ROAD, LEFT INTO SHAKSPEARE VIA WITSPOS, GOLD REEF CITY INTO SOUTHDALE SHOPPING CENTRE, LEFT INTO LANDSBOROUGH STREET, INTO BOOYSENS ROAD, TO SELBY INTO SAUER STREET, RIGHT INTO BREE STREET, PROCEED TO DOORNFONTEIN.

ALTERNATIVELY FROM BREE STREET, TURN LEFT INTO RISSIK STREET, TURN LEFT INTO DE KORTE STREET, PROCEED TO BRAAMFONTEIN, DROP OFF AND LOAD.

7.1.1.1 SOUTHGATE SHOPPING CENTER TAXI RANK (Origin), CORRONATIONVILLE TAXI RANK (Destination) -

GPCOJ(JSSTA)4022(10022710022A00056780)EXIT SOUTHGATE ONTO RIFLE RANGE ROAD TURNING RIGHT, PROCEED TURNING LEFT ONTO NASREC ROAD, PROCEED PAST FNB STADIUM, PROCEED STRIGHT UP TO MAIN REEF ROAD, TURN LEFT ON MAIN REEF ROAD, TURN RIGHT AT LINK ROAD, PROCEED TO NEWCLARE ROAD, PROCEEDING ON PRICE STREET, TURN RIGHT INTO FUEL ROAD, TURN RIGHT INTO OUDSHORING STREET AT THE TAXI RANK.

RETURN TRIP THE SAME.

- 7.1.1.1 BUSHKOPPIES ELDORADO PARK (Origin), JOHANNESBURG BRAAMFONTEIN (Destination) -GPCOJ(JSSTA)4023(10022B10022C00056782)FROM BUSHKOPPIES TAXI RANK ON THE CORNER OF STOCKWELL AND PALMERSTON STREET, PROCEED ON STEVE WEG, THROUGH BUSHKOPPIES ESTATES, TURNING LEFT INTO MALBOROUGH STREET, JOINING CONCORDE ROAD, TURNING RIGHT ONTO CONCORDE ROAD, JOINING MAIN ROAD, TURN RIGHT, PROCEED UP TO GOLDEN HIGHWAY PROCEED AND JOIN N1 NORTH, PROCEED AND JOIN N12 EAST, PROCEED AND JOIN M1 NORTH, PROCEED AND TURN LEFT INTO BOOYSENS ROAD, PROCEED INTO SAUER STREET, PROCEED AND ENTER JOHANNESBURG METRO MALL TAXI RANK, DROP OFF AND LOAD.
- 7.1.1.1 NATURENA TAXI RANK/ SUNCITY (Origin), DOORNFONTEIN INFORMAL TAXI RANK (Destination) -GPCOJ(JSSTA)4024(10022D10022600056784)FROM NATURENA TAXI RANK, LOAD, TURN RIGHT INTO JAN DE NECKER STREET, RIGHT INTO MAIN RAOD, PROCEED ONTO RIFLE RANGE ROAD, TURN LEFT ONTO SHAKEPEARE ROAD, PROCEED ONTO NORTHERN PARKWAY ROAD PROCEED PASS GOLD REEF CITY , PROCEED ONTO ALEMEIN STREET, TURN LEFT ONTO LANDSBROUGH ROAD, TURN RIGHT ONTO BOOYSENS ROAD, PROCEED ONTO SAUER STREET, TURN RIGHT ONTO BREE STREET UNTIL DOORNFONTEIN TAXI RANK

RETURN TRIP THE SAME

7.1.1.1 VLAKFONTEIN TAXI RANK (Origin), SOUTHGATE MALL TAXI RANK (Destination) -GPCOJ(JSSTA)4025(10020R1001YK00058553)FROM VLAKFONTEIN TAXI RANK, LOAD, TURN RIGHT INTO GOLDEN HIGHWAY, PROCEED AND PASS ELDORADO PARK, DEVLAND, VIKING AND TURN RIGHT INTO COLUMBINE AVENUE, TURN LEFT INTO SOUTHGATE MALL TAXI RANK, DROP OFF AND LOAD.

RETURN USING SAME ROUTE

FROM VLAKFONTEIN TURN RIGHT INTO GOLDEN HIGHWAY, PROCEED INTO JAN DE NECKER, TURN RIGHT INTO HEFER ROAD, PROCEED INTO NATURENA, TURN LEFT INTO MALTA ROAD,TURN RIGHT INTO JAN DE NECKER ROAD, TURN LEFT INTO FLORA STREET, TURN RIGHT INTO MAIN ROAD, TURN RIGHT INTO COLUMBINE ROAD, TURN LEFT INTO SOUTHGATE.

7.1.1.1 SOUTHGATE MALL TAXI RANK (Origin), ENNERDALE 1ST AGAAT TAXI RANK (Destination) -GPOCJ(JSSTA)4005(1001YK10021J00056760)FROM SOUTHGATE MALL TAXI RANK, LOAD,TURN LEFT INTO RIFLE RANGE ROAD, PROCEED AND TURN RIGHT INTO COLUMBINE AVENUE, TURN LEFT INTO GOLDEN HIGHWAY, TURN RIGHT INTO R557, TURN RIGHT INTO JAMES STREET, TURN LEFT INTO CARINA ROAD, TURN LEFT INTO POSEIDON STREET, PROCEED AND TURN LEFT INTO PERCY STREET, TURN RIGHT INTO SEVENTH AVENUE, TURN LEFT INTO UNKNOWN STREET, PROCEED INTO OLIVEN STREET, PROCEED INTO GEORGE STREET, TURN LEFT INTO MIMETIET STREET, PROCEED AND ENTER AGAAT ROAD ENNERDALE TAXI RANK, DROP OFF AND LOAD.

RETURN USING SAME ROUTE

7.1.1.1 KLIPTOWN STATION TAXI RANK (Origin), KLIPTOWN INDUSTRY TAXI RANK (Destination) -GPOCJ(JSSTA)4006(10021K10021L00056762)FROM KLIPTOWN STATION TAXI RANK, LOAD, PROCEED INTO STOCKWELL AVENUE, TURN LEFT INTO EAST ROAD, TURN LEFT INTO KIMBERLEY AVENUE, TURN LEFT INTO CAVENDISH ROAD, TURN RIGHT INTO STOCKWELL AVENUE, DROP OFF AND LOAD,

RETURN BACK USING SAME ROUTE

7.1.1.1 KLIPSPRUIT WEST SHOPPING CENTER TAXI RANK (Origin), JOHANNESBURG/ NATURENA / DOORNFONTEIN/ SOUTHGATE (Destination) - GPOCJ(JSSTA)4007(10021M10021N00056763)FROM KLIPSPRUIT WEST SHOPPING CENTER TAXI RANK, LOAD, PROCEED INTO ST. ETIENNE STREET, TURN LEFT INTO KLIPSPRUIT VALLEY ROAD, PROCEED INTO MAIN ROAD, PROCEED INTO HOOF ROAD, PROCEED INTO JAN DE NECKER DRIVE, TURN RIGHT INTO ROAD FROM VEREENIGING, TURN RIGHT INTO UNKNOWN STREET, PROCEED INTO HEFER STREET, TURN LEFT INTO NICOL AVENUE, TURN RIGHT INTO HEFER STREET, TURN LEFT INTO MALTER STREET, TURN RIGHT INTO JAN DE NECKER AVENUE, TURN LEFT INTO FLORA STREET, TURN RIGHT INTO MAIN ROAD, PROCEED INTO RIFLE RANGE ROAD, TURN LEFT INTO SHAKESPEARE AVENUE, TURN RIGHT INTO ALWEN WEST ROAD, PROCEED INTO DORADO ROAD, TURN RIGHT INTO NORTHERN PARKWAY ROAD,

PROCEED INTO ALAMEIN ROAD, TURN LEFT INTO LANDSBOROUGH STREET, TURN RIGHT INTO BOOYSENS ROAD, PROCEED INTO SUAER STREET, PROCEED AND ENTER JOHANNESBURG METRO MALL TAXI RANK, DROP OFF AND LOAD.

RETURN USING SAME ROUTE

7.1.1.1 KLIPSPRUIT WEST SHOPPING CENTER TAXI RANK (Origin), JOHANNESBURG METRO MALL TAXI RANK (Destination) - GPOCJ(JSSTA)4007.A1(10021M1001RW00056764)FROM KLIPSPRUIT WEST SHOPPING CENTER TAXI RANK, LOAD, PROCEED INTO ST. ETIENNE STREET, TURN LEFT INTO KLIPSPRUIT VALLEY ROAD, TURN LEFT INTO FUSCIA ROAD, TURN RIGHT INTO BRIDGE ROAD, TURN LEFT INTO MAIN ROAD, TURN RIGHT INTO UNION AVENUE, PROCEED AND TURN LEFT INTO GOLDEN HIGHWAY, PROCEED AND JOIN N1 NORTH, PROCEED AND JOIN N12 EAST, PROCEED AND JOIN M1 NORTH, PROCEED AND TURN LEFT INTO BOOYSENS ROAD, PROCEED INTO SAUER STREET, PROCEED AND ENTER JOHANNESBURG METRO MALL TAXI RANK, DROP OFF AND LOAD.

RETURN USING SAME ROUTE

7.1.1.1 FREEDOM PARK (SHOPRITE) TAXI RANK (Origin), LENASIA TAXI RANK (Destination) -GPOCJ(JSSTA)4008(10021O10021P00056765)FREEDOM PARK SHOPRITE TAXI RANK, LOAD, PROCEED INTO JAN DE NECKER DRIVE, PROCEED INTO HOOF ROAD, TURN LEFT INTO CONCORDE ROAD, PROCEED INTO CAVENDISH ROAD, TURN RIGHT INTO KIMBERLEY AVENUE, TURN RIGHT INTO EAST ROAD, TURN LEFT INTO MAIN ROAD, PROCEED INTO KLIPSPRUIT VALLEY ROAD, TIRN RIGHT INTO NIRVANA DRIVE, TURN LEFT INTO LENASIA DRIVE, TURN LEFT INTO ROSE AVENUE, TURN RIGHT INTO ELAND STREET, TURN LEFT INTO ANEMONE AVENUE, PROCEED AND ENTER LENASIA TAXI RANK. (CNR ANEMONE AVENUE AND GEMSBOK STREET)

RETURN USING SAME ROUTE

7.1.1.2 SOUTHGATE MALL TAXI RANK (Origin), JOHANNESBURG DOORNFONTEIN TAXI RANK/ BRAAMFONTEIN/ COMMISSIONER STREET TAXI RANK (Destination) - GPOCJ(JSSTA)4009(1001YK10021T00056766)FROM SOUTHGATE MALL TAXI RANK, LOAD, TURN RIGHT INTO RIFLE RANGE ROAD, TURN LEFT INTO SHAKESPEARE AV EVENUE, TURN RIGHT INTO ALWEN WEST ROAD, PROCEED INTO DORADO AVENUE, TURN RIGHT INTO NORTHERN PARK WAY, PROCEED INTO ALAMEIN ROAD, TURN LEFT INTO LANDSBOROUGH STREET, TURN RIGHT INTO BOOYSENS ROAD, PROCEED INTO SAUER STREET, TURN RIGHT INTO BOM STREET, TURN RIGHT INTO BOT STREET, TURN RIGHT INTO BOOYSENS ROAD, PROCEED INTO ROCKY STREET, PROCEED INTO BREE STREET, TURN LEFT INTO END STREET, TURN RIGHT INTO ROCKY STREET, PROCEED INTO ERROR STREET, TURN RIGHT INTO STAB STREET, PROCEED AND ENTER DOORNFONTEIN TAXI RANK, (CNR STAIB STREET AND ANGLE STREET), DROP OFF AND LOAD.

RETURN USING SAME ROUTE

7.1.1.2 ZAKARIA PARK TAXI RANK (Origin), JOHANNESBURG METRO MALL TAXI RANK (Destination) -GPOCJ(JSSTA)4010(10021U1001RW00056767)FROM ZAKARIA PARK TAXI RANK, LOAD, PROCEED INTO TUMERIC AVENUE, PROCEED INTO CHILLE STREET, TURN RIGHT INTO GOLDEN HIGHWAY, TURN RIGHT INTO JAN DE NECKER DRIVE, PROCEED INTO OLD VEREENIGING ROAD, TURN RIGHT INTO GOLDEN HIGHWAY, TURN RIGHT INTO COLUMBINE AVENUE, TURN LEFT INTO M1 NORTH, PROCEED AND TURN LEFT INTO BOOYSENS ROAD, PROCEED INTO SAUER STREET, PROCEED AND ENTER JOHANNESBURG METRO MALL TAXI RANK, DROP OFF AND LOAD

RETURN USING SAME ROUTE

7.1.1.2 FREEDOM PARK TAXI RANK (Origin), ORANGE FARM BLUE TAXI RANK (Destination) -GPOCJ(JSSTA)4011(10021V10021H00056768)FREEDOM PARK SHOPRITE TAXI RANK, LOAD, PROCEED INTO JAN DE NECKER DRIVE, PROCEED INTO HOOF ROAD, TURN LEFT INTO CONCORDE ROAD, PROCEED INTO CAVENDISH ROAD, PROCEED AND TURN RIGHT INTO GOLDEN HIGHWAY, TURN LEFT INTO UNKNOWN STREET, PROCEED AND ENTER ORANGE FARM BLUE TAXI RANK. DROP OFF AND LOAD

RETURN ROUTE

FROM ORANGE FARM BLUE TAXI RANK, LOAD, TURN RIGHT INTO UNKNOWN STREET, TURN RIGHT INTO GOLDEN HIGHWAY, TURN LEFT INTO UNKNOWN ROAD, PROCEED INTO CAVENDISH ROAD, PROCEED AND TURN RIGHT INTO HOOF ROAD, PROCEED INTO JAN DE NECKER DRIVE, PROCEED AND ENTER FREEDOM PARK TAXI RANK, DROP OFF AND LOAD.

7.1.1.2 SOUTHGATE MALL TAXI RANK (Origin), ELDORADO PARK EXTENSION 5 TAXI RANK / KLIPTOWN TAXI RANK / NATURENA (Destination) - GPCOJ(JSSTA)4004(1001YK10021I00056756)FROM SOUTHGATE MALL TAXI RANK, LOAD, PROCEED AND TURN RIGHT INTO COLUMBINE AVENUE, TURN LEFT INTO MAIN ROAD, TURN LEFT INTO

FLORA STREET, TURN RIGHT INTO JAN DE NECKER AVENUE, TURN LEFT INTO MALTA ROAD, TURN RIGHT INTO HEFER STREET, TURN LEFT INTO NICOL AVENUE, TURN RIGHT INTO HEFER STREET, PROCEED AND TURN LEFT INTO ROAD FROM VEREENIGING, TURN LEFT INTO JAN DE NECKER AVENUE, PROCEED INTO HOOF ROAD, PROCEED AND ENTER ELDORADO PARK EXT. 5 TAXI RANK, DROP OFF AND LOAD.

RETURN USING SAME ROUTE

7.1.1.2 SOUTHGATE MALL TAXI RANK (Origin), ELDORADO PARK EXTENSION 5 TAXI RANK / KLIPTOWN TAXI RANK / NATURENA (Destination) - GPOCJ(JSSTA)4004.A1(1001YK10021I00056757)FROM SOUTHGATE MALL TAXI RANK, LOAD, PROCEED AND TURN RIGHT INTO COLUMBINE AVENUE, PROCEED AND LEFT INTO GOLDEN HIGHWAY, TURN RIGHT INTO HOOF ROAD, PROCEED AND ENTER ELDORADO PARK EXT. 5 TAXI RANK, DROP OFF AND LOAD.

RETURN BACK USING SAME ROUTE

7.1.1.2 KLIPTOWN (WALTER SISULU SQUARE TAXI RANK) / ELDORADO PARK (Origin), ORANGE FARM BLUE TAXI RANK (Destination) - GPCOJ(JSSTA)4002(10021G10021H00056753)FROM KLPTOWN WALTER SISULU SQUARE TAXI RANK, LOAD, PROCEED INTO MAIN ROAD, TURN RIGHT INTO BRIDGE ROAD, TURN LEFT INTO FUSCHIA ROAD, TURN RIGHT INTO KLIPSPRUIT VALLEY ROAD, PROCEED INTO R558, TURN LEFT INTO R557, TURN RIGHT INTO GOLDEN HIGHWAY, TURN LEFT INTO UNKNOWN STREET, PROCEED AND ENTER ORANGE FARM BLUE TAXI RANK, DROP OFF AND LOAD.

RETURNING USING SAME ROUTE:

7.1.1.2 KLIPTOWN (WALTER SISULU SQUARE TAXI RANK) / ELDORADO PARK (Origin), LENASIA TAXI RANK (Destination) - GPCOJ(JSSTA)4003(10021G10021P00056754)FROM KLIPTON WALTER SISULU SQUARE TAXI RANK, LOAD, PROCEED INTO MAIN ROAD, TURN RIGHT INTO BRIDGE ROAD, TURN LEFT INTO FUSCIA ROAD, TURN RIGHT INTO KLIPSPRUIT VALLEY ROAD, TURN RIGHT INTO NIRVANA DRIVE, TURN LEFT INTO LENASIA DRIVE, TURN LEFT INTO ROSE AVENUE, TURN RIGHT INTO ELAND STREET, TURN RIGHT INTO ANEMONE AVENUE, PROCEED AND ENTER LENASIA TAXI RANK, (CNR ANEMONE AVENUE AND GEMSBOK STREET), DROP OFF AND LOAD.

RETURN USING SAME ROUTE

7.1.1.2 ELDORADO PARK EXT 9 TAXI RANK / KLIPTOWN TAXI RANK (Origin), JOHANNESBURG DOORNFONTEIN TAXI RANK (Destination) - GPCOJ(JSSTA)4001(10021E10021F00056752)FROM ELDORADO PARK EXTENSION 9 TAXI RANK, LOAD, PROCEED INTO ST.VINCENT STREET, TURN LET INTO EAST ROAD, PROCEED INTO BOUNDARY ROAD, TURN RIGHT INTO UNION AVENUE, TURN RIGHT INTO BUCKINGHAM AVENUE, TURN LEFT INTO ANYESBURY AVENUE, TURN RIGHT INTO SYD MOLENA STREET, TURN LEFT INTO GEORGE ELLIOT AVENUE, PROCEED AND TURN LEFT INTO CAVENDISH STREET, TURN RIGHT INTO UNION AVENUE, TURN RIGHT INTO MILNERTON STREET, TURN LEFT INTO MAPELABERG ROAD, TUN LEFT INTO WITTEBERG AVENUE, TURN RIGHT INTO UNION AVENUE, TURN LEFT INTO GOLDEN HIGHWAY, TURN RIGHT INTO MAIN ROAD, TURN RIGHT INTO COLUMBINE AVENUE, TURN LEFT INTO MN NORTH, PROCEED AND RETURN LEFT INTO CROWNWOOD ROAD, TURN RIGHT INTO NORTHERN PARKWAY ROAD, PROCEED INTO ALEMEIN ROAD, TURN LEFT INTO LANDBROUGH STREET, TURN RIGHT INTO BOOYSENS ROAD, PROCEED INTO SAUER STREET, TURN RIGHT INTO BREE STREET, TURN LEFT INTO END STREET, TURN RIGHT INTO ROCKY STREET, PROCEED INTO BRORG STREET, TURN RIGHT INTO STAIB STREET, PROCEED AND ENTER DOORNFONTEIN TAXI RANK, (CNR. STAIB AND ANGLE STREET)

RETURN ROUTE:

FROM DOORNFONTEIN TAXI RANK, LOAD PROCEED INTO ANGLE STREET, TURN RIGHT INTO VAN BEEK STREET, TURN LEFT INTO ERROR STREET, TURN LEFT INTO HEIDELBERG STREET, PROCEED AND JOIN M2 WEST, PROCEED AND JOIN GOLDEN HIHGWAY, TURN RIGHT INTO UNION AVENUE, TURN LEFT INTO WITTEBERG AVENUE, TURN RIGHT INTO MAPELBERG ROAD, TURN RIGHT INTO MILNERTON STREET, TURN LEFT INTO UNION AVENUE, TURN LEFT INTO BOUNDARY ROAD, PROCEED INTO EAST ROAD, TURN RIGHT INTO ST. VINCENT STREET, PROCEED AND ENTER ELDORADO PARK EXT 9 TAXI RANK, DROP OFF AND LOAD.

1) AOGPGP0126614 2) JM MAGANO 4407085350083 0

4) LGPGP015627 Transfer of OL

6)

7.1.) Proposed List of Routes

7.1.1.) Minibus taxi-type service

3) 477 BAFOKENG STR, MOHLAKENG, RANDFONTEIN, 1759 RANDFONTEIN TAXI OWNERS ASSOCIATION
5) 1 x 13 (Seating)
Gazette Number: GPGWR365 (12 Feb 2019) 7.1.1.1. MOHLAKENG MAIN TAXI RANK (@ Four Square shopping complex) (Origin), RANDFONTEIN STATION MAIN TAXI RANK (and Village Street Taxi Rank) (Destination) - GPWRDMRATOA1601(1001FZ1001G000050240)FROM MOHLAKENG FOUR SQUARE MAIN TAXI RANK, LOAD, TURN LEFT INTO RALERATA STREET AND PROCEED THROUGH RALERATA STREET AND TURN LEFT INTO R559, AT 4-WAY STOP TURN RIGHT INTO R28, TURN RIGHT INTO FIRST STREET, PROCEED AND TURN LEFT INTO FEDLER STREET, TURN LEFT INTO RANDFONTEIN STATION MAIN TAXI RANK, DROP OFF AND LOAD. RETURN SAME ROUTE

ALTERNATIVELY AFTER R28, PROCEED AND TURN LEFT INTO SECOND STREET, TURN RIGHT INTO VILLAGE STREET, DROP OFF AND LOAD AT VILLAGE TAXI RANK, PROCEED AND TURN LEFT INTO SUTHERLAND STREET, PROCEED AND TURN RIGHT INTO FEDLER STREET AND TURN LEFT INTO THE RANDFONTEIN STATION MAIN TAXI RANK, DROP OFF AND LOAD.

AND RETURN BACK ON THE SAME ROUTE.

JOHANNESBURG

Address to which representations must be submitted: The Secretary, Local Road Transportation Board, Private Bag X12, Johannesburg, 2000, and the respective applicant.

Adres waarheen vertoë gerig moet word: Die Sekretaris, Plaaslike Padvervoerraad, Privaat Sak X12, Johannesburg, 2000, en die betrokke applikant.

Full particulars in respect of each application are open to inspection at the Local Road Transportation Board's office.

Volle besonderhede ten opsigte van elke aansoek lê ter insae by die Plaaslike Padvervoerraad se kantoor.

GPGWR366

- 1) AOGPGP0125674 2) MOSALASHUPING MESHACK 2 MOLAAKGOSI 9208085431088
- 4) not available New OL
- 6)
- not available New OL

3) 84 STEGMAN STREET, RANDGATE, RANDFONTEIN, 1759

5) 1 x 4 (Seating)

Gazette Number: GPGWR366(NMBT (20 Feb 2019)

7.1.) Proposed List of Routes

7.1.1.) Metered taxi

7.1.1.1. Area of Operation - The conveyance: Metered taxi service.

National Route code:

Board route code:

Destination: To any where in the Republic of South Africa. (This must be in accordance with the application made before the Gauteng Provincial Regulatory Entity.).

Origin: The operator is allowed to start the journey from CORNER THIRD & SEVENTH AVENUE (PARKTOWN NORTH) IN JHB METRO

Description:

Time Tables: Not applicable

Service conditions imposed by the Gauteng Provincial Regulatory Entity:

1. This operating license is subject to all relevant provisions of the National Land Transport Act 05 of 2009, the National Land Transport Regulations of 2009, the Regulations of Gauteng Public Transport Regulatory Entity of 2011, National Road Traffic Act 93 of 1996, Regulations in terms of the National Road Traffic Act, 1996 and all the by-laws relevant to the local authorities where the operator operates.

2. A valid certificate of fitness (COF) must be submitted to the Gauteng Provincial Regulatory Entity., on an annual basis, that is, one year from the date of issue.

3. The distinguishing mark issued with the operating licence must be displayed on the vehicle at all times in the manner prescribed.

⁴. The operator is allowed to operate a public transport service by means of a motor vehicle which is designed, or lawfully adapted, in compliance with the National Road Traffic Act, (Act No. 93 of 1996), to carry fewer than 7 seated persons, including the driver, where that vehicle:

(a) is available for hire by hailing, by telephone or otherwise;

(b) may stand for hire at a rank as defined above; and

(c) is equipped with a sealed meter calibrated to the specific vehicle in use, in good working order, for the purpose of determining the fare payable.

5. Metered taxis may leave their defined areas of operation if:

They carry the same passengers to and from their destinations or if

the taxi returns empty.

6. The vehicle must be marked in the prescribed manner.

7. The vehicle that was approved for the operations shall not be altered without the Gauteng Provincial Regulatory Entity's approval.

8. A metered taxi may be operated at a fare not determined by the meter if the fare for the particular journey is agreed before the journey begins.

9. The authority and conditions contained herein may be reviewed at any time.

NOTE: THESÉ CONDITIONS MUST BE DISPLAYED WITHIN THE VEHICLE AT ALL TIMES.

- GPBRCMETTSA(1205H91205H900208674)The conveyance: Metered taxi service.

National Route code:

Board route code:

Destination: To any where in the Republic of South Africa. (This must be in accordance with the application made before the Gauteng Provincial Regulatory Entity.).

Origin: The operator is allowed to start the journey from CORNER THIRD & SEVENTH AVENUE (PARKTOWN NORTH) IN JHB METRO

Description:

Time Tables: Not applicable

Service conditions imposed by the Gauteng Provincial Regulatory Entity:

1. This operating license is subject to all relevant provisions of the National Land Transport Act 05 of 2009, the National Land Transport Regulations of 2009, the Regulations of Gauteng Public Transport Regulatory Entity of 2011, National Road Traffic Act 93 of 1996, Regulations in terms of the National Road Traffic Act, 1996 and all the by-laws relevant to the local authorities where the operator operates.

2. A valid certificate of fitness (COF) must be submitted to the Gauteng Provincial Regulatory Entity., on an annual basis, that is, one year from the date of issue.

3. The distinguishing mark issued with the operating licence must be displayed on the vehicle at all times in the manner prescribed.

⁴. The operator is allowed to operate a public transport service by means of a motor vehicle which is designed, or lawfully adapted, in compliance with the National Road Traffic Act, (Act No. 93 of 1996), to carry fewer than 7 seated persons, including the driver, where that vehicle:

(a) is available for hire by hailing, by telephone or otherwise;

(b) may stand for hire at a rank as defined above; and

(c) is equipped with a sealed meter calibrated to the specific vehicle in use, in good working order, for the purpose of determining the fare payable.

5. Metered taxis may leave their defined areas of operation if:

They carry the same passengers to and from their destinations or if the taxi returns empty. 6. The vehicle must be marked in the prescribed manner. 7. The vehicle that was approved for the operations shall not be altered without the Gauteng Provincial Regulatory Entity's approval. 8. A metered taxi may be operated at a fare not determined by the meter if the fare for the particular journey is agreed before the journey begins. 9. The authority and conditions contained herein may be reviewed at any time. NOTE: THESE CONDITIONS MUST BE DISPLAYED WITHIN THE VEHICLE AT ALL TIMES. 1) AOGPGP0125864 2) PHINDISWA FALTENI 8209161394084 3) STAND 1412, POORTJIE, WESTONARIA, 1780 9 4) not available 5) 1 x 13 (Seating) New OL 6) Gazette Number: GPGWR366(NMBT (20 Feb 2019) 7.1.) Proposed List of Routes 7.1.1.) Scholar Transport 7.1.1.1. Area of Operation - From Holding/Parking area in no.1539 Lithae Street in Poortjie to Jiswa School, Libra Primary School and Johannesburg Council for the Disabled in Lenasia to points within the Randwest Local Municipality and Johannesburg Metro. - GPBRCEDUFALTENIP(GPGPBRCEDUFAL0297087)From Holding/Parking area in no.1539 Lithae Street in Poortjie to Jiswa School, Libra Primary School and Johannesburg Council for the Disabled in Lenasia to points within the Randwest Local Municipality and Johannesburg Metro. 7.1.2.) Charter service 7.1.2.1. Johannesburg Other (Johannesburg South) (Origin), Johannesburg Other (Johannesburg South) (Destination) -GPBRCCHARTER(12059J12059J00204008)The conveyance : Charter type service. National Route code: Board route code: Destination: To points with a common destination within the boundaries of the Republic of South Africa and back to points within the province of Gauteng. Origin: From points situated within the Province of Gauteng. Description: Trips must be between points situated within the Province of Gauteng to points with a common destination within the boundaries of the Republic of South Africa and transporting the same group back to the starting points within the Province of Gauteng. Time Tables: Pre-arranged trips. 1) AOGPGP0126004 2) SIPHO ROSH MADONDO 3) 35 PATICK LUBUMBA PLACE, KAGISO CRN 0 6504015824084 OTLEGA, KAGISO, 1754 4) not available New OL 5) 1 x 4 (Seating) Gazette Number: GPGWR366(NMBT (20 Feb 2019) 6) 7.1.) Proposed List of Routes 7.1.1.) Metered taxi 7.1.1.1. Area of Operation - From Holding/Parking area in house no. 35 Patrick Lubumba Place Cnr Otlega, Kagiso (Mogale City) to points within the boundaries of RSA. - GPBRCMETMADONDOSR(GPGPBRCMETMAD0298804)From Holding/Parking area in house no. 35 Patrick Lubumba Place Cnr Otlega,Kagiso(Mogale City) to points within the boundaries of RSA. 1) AOGPGP0126039 2) NTSHENGEDZENI JOYCE RAMUDZULB) 2158 STABILITY STREET, DIESLOOT EXT 4, JHB, 7309031122086 6 2090 4) not available New OL 5) 1 x 13 (Seating) Gazette Number: GPGWR366(NMBT (20 Feb 2019) 6) 7.1.) Proposed List of Routes 7.1.1.) Charter service 7.1.1.1. Johannesburg Other (Johannesburg South) (Origin), Johannesburg Other (Johannesburg South) (Destination) -GPBRCCHARTER(12059J12059J00204008)The conveyance : Charter type service. National Route code: Board route code: 2

Destination: To points with a common destination within the boundaries of the Republic of South Africa and back to points within the province of Gauteng. Origin: From points situated within the Province of Gauteng. Description: Trips must be between points situated within the Province of Gauteng to points with a common destination within the boundaries of the Republic of South Africa and transporting the same group back to the starting points within the Province of Gauteng. Time Tables: Pre-arranged trips.			
1) AOGPGP012603 9	39 2) NTSHENGEDZENI JOYCE RAMUDZU 7309031122086	L8) 2158 STABILITY STREET 2090	, DIESLOOT EXT 4, JHB,
 4) not available 6) 	New OL	5) 1 x 14 (Seating) Gazette Number: GPGWR	366(NMBT (20 Feb 2019)
7.1.) Proposed List 7.1.1.) Charter serv			
 7.1.1.1. Johannesburg Other (Johannesburg South) (Origin), Johannesburg Other (Johannesburg South) (Destination) - GPBRCCHARTER(12059J12059J00204008)The conveyance : Charter type service. National Route code: Board route code: Destination: To points with a common destination within the boundaries of the Republic of South Africa and back to points within the province of Gauteng. Origin: From points situated within the Province of Gauteng. Description: Trips must be between points situated within the Province of Gauteng to points with a common destination within the Province of Gauteng to points with a common destination within the Province of Gauteng to points with a common destination within the Province of Gauteng. Description: Trips must be between points situated within the Province of Gauteng to points with a common destination within the Province of Gauteng. Trips must be between points situated and transporting the same group back to the starting points within the Province of Gauteng. Time Tables: Pre-arranged trips. 			
1) AOGPGP012604	0 2) NTSHENGEDZENI JOYCE RAMUDZU 7309031122086		, DIESLOOT EXT 4, JHB,
4) not available	New OL	2090 5) 1 x 13 (Seating)	
6)		Gazette Number: GPGWR	366(NMBT (20 Feb 2019)
7.1.) Proposed List 7.1.1.) Charter serv			
 7.1.1.1. Johannesburg Other (Johannesburg South) (Origin), Johannesburg Other (Johannesburg South) (Destination) - GPBRCCHARTER(12059J12059J00204008)The conveyance : Charter type service. National Route code: Board route code: Destination: To points with a common destination within the boundaries of the Republic of South Africa and back to points within the province of Gauteng. Origin: From points situated within the Province of Gauteng. Description: Trips must be between points situated within the Province of Gauteng to points with a common destination within the Province of Gauteng. Description: Trips must be between points situated within the Province of Gauteng to points with a common destination within the Province of Gauteng. Discription: Trips must be between points situated within the Province of Gauteng to points with a common destination within the Province of Gauteng. Discription: Trips must be between points situated within the Province of Gauteng to points with a common destination within the Province of Gauteng. Discription: Trips must be between points situated within the Province of Gauteng to points with a common destination within the Province of Gauteng. Discription: Trips must be between points situated within the Province of Gauteng to points with a common destination within the Province of Gauteng. Discription: Trips must be between points situated within the Province of Gauteng. Discription: Trips must be between points and transporting the same group back to the starting points within the Province of Gauteng. Time Tables: Pre-arranged trips. 			
1) AOGPGP012608 8	88 2) RICARDO MASHAWE 781031562708	3) 5047 EXT 2, KHUTSONG	, CARLETONVILLE, 2499
 4) not available 6) 	New OL	5) 1 x 4 (Seating) Gazette Number: GPGWR	366(NMBT (20 Feb 2019)
7.1.) Proposed List 7.1.1.) Metered tax			
7.1.1.1. Area of Operation - FROM 5047 EXT 2 KHUTSONG LOCATION CARLTONVILLE IN JOHANNESBURG TO POINTS WITHIN THE BOUNDRIES OF SOUTH AFRICA - GPBRCMETMASHAWER(GPGPBRCMETMAS0299918)FROM 5047 EXT 2 KHUTSONG LOCATION CARLTONVILLE IN JOHANNESBURG TO POINTS WITHIN THE BOUNDRIES OF SOUTH AFRICA			
1) AOGPGP012622	21 2) TOKELO EDWARD MOSOEUNYANA	3) 961 REAGANE STREET,	EXT 5, SIMUNYE, 1779

0 4) not available 6)	6409245700080 New OL	5) 1 x 13 (Seating) Gazette Number: GPGWR366(NMBT (20 Feb 2019)		
7.1.) Proposed List c 7.1.1.) Scholar Tran				
 7.1.1) Scholar Transport 7.1.1.1 Area of Operation - From 961 Reagane street extension 5 Simunye street (Mogale city Metro)to EXT 1,EXT 2 Kamogelo primary school in mogale city GPBRCEDUMOSOEUNYANATE(GPGPBRCEDUMOS0301425)From 961 Reagane street extension 5 Simunye street (Mogale city Metro)to EXT 1,EXT 2 Kamogelo primary school in mogale city. 				
7.1.2.) Charter servi	се			
 7.1.2.1. Johannesburg Other (Johannesburg South) (Origin), Johannesburg Other (Johannesburg South) (Destination) - GPBRCCHARTER(12059J12059J00204008)The conveyance : Charter type service. National Route code: Board route code: Destination: To points with a common destination within the boundaries of the Republic of South Africa and back to points within the province of Gauteng. Origin: From points situated within the Province of Gauteng. Description: Trips must be between points situated within the Province of Gauteng to points with a common destination within the Province of Gauteng to points with a common destination within the Province of Gauteng to points with a common destination within the Province of Gauteng. Trips must be between points situated within the Province of Gauteng to points with a common destination within the Province of Gauteng. Trips must be between points situated within the Province of Gauteng to points with a common destination within the Province of Gauteng. Trips must be between points situated within the Province of Gauteng to points with a common destination within the Province of Gauteng. Trips must be between points situated within the Province of Gauteng to points with a common destination within the Province of Gauteng. Trips must be between points situated within the same group back to the starting points within the Province of Gauteng. Time Tables: Pre-arranged trips. 				
1) AOGPGP0126343 8	3 2) SYDNEY MUJUDA NGWATLE 8912265449080	3) 4114 EXT2/3, RIETVLEI, MOGALE CITY, 1739		
 4) not available 6) 	New OL	5) 1 x 4 (Seating) Gazette Number: GPGWR366(NMBT (20 Feb 2019)		
7.1.) Proposed List c 7.1.1.) Metered taxi	of Routes			
 1.1.1. Area of Operation - The conveyance: Metered taxi service. National Route code: Destination: To any where in the Republic of South Africa. (This must be in accordance with the application made before the Gauteng Provincial Regulatory Entity.). Origin: The operator is allowed to start the journey from CORNER THIRD & SEVENTH AVENUE (PARKTOWN NORTH) IN JHB METRO Destinations imposed by the Gauteng Provincial Regulatory Entity. 1. This operating license is subject to all relevant provisions of the National Land Transport Act 05 of 2009, the National Land Transport Regulations of 2009, the Regulations of Gauteng Provincial Regulatory Entity of 2011, National Road Traffic Act 30 of 1996, Regulations in terms of the National Road Traffic Act, 1996 and all the by-laws relevant to the local authorities where the operator operates. 3. Avalid certificate of fitness (COF) must be submitted to the Gauteng Provincial Regulatory Entity of 2011, National Road Traffic Act 30 of 1996, Regulations in terms of the National Road Traffic Act, 1996 and all the by-laws relevant to the local authorities where the operator operates. 4. Avalid certificate of fitness (COF) must be submitted to the Gauteng Provincial Regulatory Entity or an annual basis, that is, one year from the date of issue. 3. The distinguishing mark issued with the operating licence must be displayed on the vehicle at all times in the manner procerbied. 4. The operator is allowed to operate a public transport service by means of a motor vehicle which is designed, or lawfully adpetd, in compliance with the National Road Traffic Act, (Act No. 33 of 1996), to carry fewer that 7 seated persons, including the driver, where that vehicle. 4. Metered taxis may leave their defined areas of operation if. The yearry the same passengers to and from their destinations of the yearry the same passengers to and from their destinations of the yearry the atmaxed in the prescribed manner. 4.				

- GPBRCMETTSA(1205H91205H900208674)The conveyance: Metered taxi service. National Route code: Board route code: Destination: To any where in the Republic of South Africa. (This must be in accordance with the application made before the Gauteng Provincial Regulatory Entity.). Origin: The operator is allowed to start the journey from CORNER THIRD & SEVENTH AVENUE (PARKTOWN NORTH) IN JHB METRO Description: Time Tables: Not applicable Service conditions imposed by the Gauteng Provincial Regulatory Entity: 1. This operating license is subject to all relevant provisions of the National Land Transport Act 05 of 2009, the National Land Transport Regulations of 2009, the Regulations of Gauteng Public Transport Regulatory Entity of 2011, National Road Traffic Act 93 of 1996, Regulations in terms of the National Road Traffic Act, 1996 and all the by-laws relevant to the local authorities where the operator operates. 2. A valid certificate of fitness (COF) must be submitted to the Gauteng Provincial Regulatory Entity., on an annual basis, that is, one year from the date of issue. 3. The distinguishing mark issued with the operating licence must be displayed on the vehicle at all times in the manner prescribed. 4. The operator is allowed to operate a public transport service by means of a motor vehicle which is designed, or lawfully adapted, in compliance with the National Road Traffic Act, (Act No. 93 of 1996), to carry fewer than 7 seated persons, including the driver, where that vehicle: (a) is available for hire by hailing, by telephone or otherwise; (b) may stand for hire at a rank as defined above; and (c) is equipped with a sealed meter calibrated to the specific vehicle in use, in good working order, for the purpose of determining the fare payable. 5. Metered taxis may leave their defined areas of operation if: They carry the same passengers to and from their destinations or if the taxi returns empty. 6. The vehicle must be marked in the prescribed manner. 7. The vehicle that was approved for the operations shall not be altered without the Gauteng Provincial Regulatory Entity's approval. 8. A metered taxi may be operated at a fare not determined by the meter if the fare for the particular journey is agreed before the journey begins. 9. The authority and conditions contained herein may be reviewed at any time. NOTE: THESE CONDITIONS MUST BE DISPLAYED WITHIN THE VEHICLE AT ALL TIMES. 1) AOGPGP0126425 2) VC GUMEDE 7102015327080 3) PO BOX 7852, WEST GATE, ROODEPORT, 1734 4) not available New OL 5) 1 x 15 (Seating) Gazette Number: GPGWR366(NMBT (20 Feb 2019) 6) 7.1.) Proposed List of Routes 7.1.1.) Charter service 7.1.1.1. Johannesburg Other (Johannesburg South) (Origin), Johannesburg Other (Johannesburg South) (Destination) -GPBRCCHARTER(12059J12059J00204008)The conveyance : Charter type service. National Route code: Board route code: Destination: To points with a common destination within the boundaries of the Republic of South Africa and back to points within the province of Gauteng. Origin: From points situated within the Province of Gauteng. Description: Trips must be between points situated within the Province of Gauteng to points with a common destination within the boundaries of the Republic of South Africa and transporting the same group back to the starting points within the Province of Gauteng. Time Tables: Pre-arranged trips.

 1) AOGPGP0126443 2) SAM THOMAS LEFA 7007225566080
 3) 05 OUDERBERG STR, FINSBURY, RANDFONTEIN, 1759

 4) not available
 New OL
 5) 1 x 13 (Seating)

 6)
 Gazette Number:
 GPGWR366(NMBT (20 Feb 2019)

7.1.) Proposed List of Routes

7.1.1.) Scholar Transport

- 7.1.1.1. Area of Operation From Holding/Parking area in no.5 Gudeberg Street, Finsbury in Randfontein Hoerskool Riebeckrand Laerskool Avante Primary and Randfontein Primary to points within the Rand West City Local Municilaity. GPBRCEDULEFAST(GPGPBRCEDULEF0306509)From Holding/Parking area in no.5 Gudeberg Street, Finsbury in Randfontein Hoerskool Riebeckrand ,Laerskool Avante Primary and Randfontein Primary to points within the Rand West City Local Municilaity.
- 7.1.2.) Charter service

7.1.2.1. Johannesburg Other (Johannesburg South) (Origin), Johannesburg Other (Johannesburg South) (Destination) -GPBRCCHARTER(12059J12059J00204008)The conveyance : Charter type service. National Route code: Board route code: Destination: To points with a common destination within the boundaries of the Republic of South Africa and back to points within the province of Gauteng. Origin: From points situated within the Province of Gauteng. Description: Trips must be between points situated within the Province of Gauteng to points with a common destination within the boundaries of the Republic of South Africa and transporting the same group back to the starting points within the Province of Gauteng. Time Tables: Pre-arranged trips.

1) AOGPGP0126466 2) WILSON MARAKALLA 8306075476088 3) PLOT 4, RIETFONTEIN VILLAGE, MULDERSDRIEFT, 1739 1 4) not available New OL 5) 1 x 4 (Seating) 6) Gazette Number: GPGWR366(NMBT (20 Feb 2019) 7.1.) Proposed List of Routes 7.1.1.) Metered taxi 7.1.1.1. Area of Operation - FROM 144 CRADLE OF HUMANKIND STREET MULDERSDRIFT MOGALE CITY IN WESTRAND MUNICIPALITY TO POINTS WITHIN THE BORDERS OF SOUTH AFRICA. GPBRCMETMARAKALLAW(GPGPBRCMETMAR0306594)FROM 144 CRADLE OF HUMANKIND STREET MULDERSDRIFT MOGALE CITY IN WESTRAND MUNICIPALITY TO POINTS WITHIN THE BORDERS OF SOUTH AFRICA.

1) AOGPGP0126466 2) AVHAKHOLWI COLBERT NETSHISHIVE) PLOT 4, RIETFONTEIN VELLAGE, MULDERSDRIFT, 8212095690080 1739 New OL 5) 1 x 4 (Seating)

- 4) not available
- 6)

7.1.) Proposed List of Routes

7.1.1.) Metered taxi

7.1.1.1. Area of Operation - FROM 4 RIETFONTEIN VILLAGE MULDERSDRIFT MOGALE CITY IN WESTAND MUNICIPALITY TO POINTS WITHIN THE BORDERS OF SOUTH AFRICA. -GPBRCMETNETSHISHIVHEAC(GPGPBRCMETNET0306593)FROM 4 RIETFONTEIN VILLAGE MULDERSDRIFT MOGALE CITY IN WESTAND MUNICIPALITY TO POINTS WITHIN THE BORDERS OF SOUTH AFRICA.

Gazette Number:

1) AOGPGP0126479 2) NSELE OPTOMETRISTS 3) 67 HENDRIK BOOM STREET, EXT 4, WITPOORTJIE, 7 2016/191459/07 1724 4) not available New OL 5) 1 x 8 (Seating) Gazette Number: GPGWR366(NMBT (20 Feb 2019) 6)

7.1.) Proposed List of Routes

7.1.1.) Charter service

7.1.1.1. Johannesburg Other (Johannesburg South) (Origin), Johannesburg Other (Johannesburg South) (Destination) -GPBRCCHARTER(12059J12059J00204008)The conveyance : Charter type service. National Route code:

Board route code:

Destination: To points with a common destination within the boundaries of the Republic of South Africa and back to points within the province of Gauteng.

Origin: From points situated within the Province of Gauteng.

Description: Trips must be between points situated within the Province of Gauteng to points with a common destination within the boundaries of the Republic of South Africa and transporting the same group back to the starting points within

6

GPGWR366(NMBT (20 Feb 2019)

Time Tables: Pre-arranged trips.

1) AOGPGP0126520 2) MOIPONE ZELDA TSAGANE 3) 970 LEGODI STREET, MOHLAKENG, 7 7305280494085 RANDFONTEIN, 1759 New OL 5) 1 x 4 (Seating) 4) not available Gazette Number: GPGWR366(NMBT (20 Feb 2019) 6) 7.1.) Proposed List of Routes 7.1.1.) Metered taxi 7.1.1.1. Area of Operation - From Holding/Parking area in no. 970 Legodi Street, Mohlakeng in Randfontein to points within the boundaries of RSA. - GPBRCMETTSAGANEMZ(GPGPBRCMETTSA0307184)From Holding/Parking area in no. 970 Legodi Street, Mohlakeng in Randfontein to points within the boundaries of RSA. 1) AOGPGP0126539 2) GOLDEN COMPASS GOLDEN 3) 4 KRUIN COMPASS, KLOPPER PARK, KEMPTON COMPASS CC 2007/238425/23 PARK, 1619 3 4) not available New OL 5) 1 x 36 (Seating) 6) Gazette Number: GPGWR366(NMBT (20 Feb 2019) 7.1.) Proposed List of Routes 7.1.1.) Charter service 7.1.1.1. Johannesburg Other (Johannesburg South) (Origin), Johannesburg Other (Johannesburg South) (Destination) -GPBRCCHARTER(12059J12059J00204008)The conveyance : Charter type service. National Route code: Board route code: Destination: To points with a common destination within the boundaries of the Republic of South Africa and back to points within the province of Gauteng. Origin: From points situated within the Province of Gauteng. Description: Trips must be between points situated within the Province of Gauteng to points with a common destination within the boundaries of the Republic of South Africa and transporting the same group back to the starting points within the Province of Gautena. Time Tables: Pre-arranged trips. 3) 4 KRUIN COMPASS, KLOPPER PARK, KEMPTON 1) AOGPGP0126539 2) GOLDEN COMPASS GOLDEN 5 COMPASS CC 2007/238425/23 PARK, 1619 4) not available New OL 5) 1 x 18 (Seating) 6) Gazette Number: GPGWR366(NMBT (20 Feb 2019) 7.1.) Proposed List of Routes 7.1.1.) Charter service 7.1.1.1. Johannesburg Other (Johannesburg South) (Origin), Johannesburg Other (Johannesburg South) (Destination) -GPBRCCHARTER(12059J12059J00204008)The conveyance : Charter type service. National Route code: Board route code: Destination: To points with a common destination within the boundaries of the Republic of South Africa and back to points within the province of Gauteng. Origin: From points situated within the Province of Gauteng. Description: Trips must be between points situated within the Province of Gauteng to points with a common destination within the boundaries of the Republic of South Africa and transporting the same group back to the starting points within the Province of Gautena Time Tables: Pre-arranged trips. 1) AOGPGP0126540 2) GOLDEN COMPASS GOLDEN 3) 4 KRUIN COMPASS, KLOPPER PARK, KEMPTON 4 COMPASS CC 2007/238425/23 PARK, 1619 New OL 5) 1 x 18 (Seating) not available Gazette Number: 6) GPGWR366(NMBT (20 Feb 2019) 7.1.) Proposed List of Routes

7.1.1.) Charter service

.....

 7.1.1.1. Johannesburg Other (Johannesburg South) (Origin), Johannesburg Other (Johannesburg South) (Destination) - GPBRCCHARTER(12059J12059J00204008)The conveyance : Charter type service. National Route code: Board route code: Destination: To points with a common destination within the boundaries of the Republic of South Africa and back to points within the province of Gauteng. Origin: From points situated within the Province of Gauteng. Description: Trips must be between points situated within the Province of Gauteng to points with a common destination within the Province of Gauteng to points with a common destination within the Province of Gauteng to points with a common destination within the Province of Gauteng to points with a common destination within the Province of Gauteng to points with a common destination within the Province of Gauteng to points with a common destination within the Province of Gauteng to points with a common destination within the Province of Gauteng to points with a common destination within the Province of Gauteng. Time Tables: Pre-arranged trips. 		
1) AOGPGP0126540 2) GOLDEN COMPASS GOLDEN	3) 4 KRUIN COMPASS, KLOPPER PARK, KEMPTON	
7 COMPASS CC 2007/238425/23 4) not available New OL 6)	PARK, 1619 5) 1 x 24 (Seating) Gazette Number: GPGWR366(NMBT (20 Feb 2019)	
7.1.) Proposed List of Routes		
within the province of Gauteng. Origin: From points situated within the Province of Gau Description: Trips must be between points situated with	eyance : Charter type service.	
1) AOGPGP0126542 2) KURHULA DORRIES MASSINGUE 3 7104100489080	 501 BOITEKONG STREET, WESTONARIA, SIMUNYE, 1779 	
4) not available New OL 6)	5) 1 x 13 (Seating) Gazette Number: GPGWR366(NMBT (20 Feb 2019)	
7.1.) Proposed List of Routes7.1.1.) Scholar Transport		
7.1.1.1. Area of Operation - From Holding/Parking area in no. 501 Boiketlong Str,Simunye Ext in Westonaria to Hillshaven to points within the Randwest City local Municipality GPBRCEDUMASSINGUEKD(GPGPBRCEDUMAS0307103)From Holding/Parking area in no. 501 Boiketlong Str,Simunye Ext in Westonaria to Hillshaven to points within the Randwest City local Municipality.		
7.1.2.) Charter service		
7.1.2.1. Johannesburg Other (Johannesburg South) (Origin), Johannesburg Other (Johannesburg South) (Destination) - GPBRCCHARTER(12059J12059J00204008)The conveyance : Charter type service. National Route code: Board route code:		
Destination: To points with a common destination within the boundaries of the Republic of South Africa and back to points within the province of Gauteng. Origin: From points situated within the Province of Gauteng. Description: Trips must be between points situated within the Province of Gauteng to points with a common destination within the boundaries of the Republic of South Africa and transporting the same group back to the starting points within the Province of Gauteng. Time Tables: Pre-arranged trips.		
1) AOGPGP0126571 2) T CEKISO 8002225598083 5	 3071 DLAMINI STREET, BEKKESDAAL, WESTRAND, 1179 	
4) not available New OL	5) 1 x 15 (Seating) Gazette Number	

۰,

7.1.) Proposed List of Routes

7.1.1.) Charter service

7.1.1.1. Johannesburg Other (Johannesburg South) (Origin), Johannesburg Other (Johannesburg South) (Destination) -GPBRCCHARTER(12059J12059J00204008)The conveyance : Charter type service. National Route code: Board route code: Destination: To points with a common destination within the boundaries of the Republic of South Africa and back to points within the province of Gauteng. Origin: From points situated within the Province of Gauteng. Description: Trips must be between points situated within the Province of Gauteng to points with a common destination within the boundaries of the Republic of South Africa and transporting the same group back to the starting points within the Province of Gauteng. Time Tables: Pre-arranged trips. 1) AOGPGP0126572 2) Matlaba Harry Tshwale 7606065408087 3) 3165/17 Imbane Street, Mahube Valley, Mamelodi East, 9 0122 5) 1 x 15 (Seating) 4) not available New OL Gazette Number: GPGWR366(NMBT (20 Feb 2019) 6) 7.1.) Proposed List of Routes 7.1.1.) Charter service 7.1.1.1. Johannesburg Other (Johannesburg South) (Origin), Johannesburg Other (Johannesburg South) (Destination) -GPBRCCHARTER(12059J12059J00204008)The conveyance : Charter type service. National Route code: Board route code: Destination: To points with a common destination within the boundaries of the Republic of South Africa and back to points within the province of Gauteng. Origin: From points situated within the Province of Gauteng. Description: Trips must be between points situated within the Province of Gauteng to points with a common destination within the boundaries of the Republic of South Africa and transporting the same group back to the starting points within the Province of Gauteng. Time Tables: Pre-arranged trips. 1) AOGPGP0126626 2) JACOB SELLO TSATSINYANA 3) PLOT 161, NED PLANT NURSERY, HEKPOORT, 1790 8406205434088 4 4) not available New OL 5) 1 x 4 (Seating) 6) Gazette Number: GPGWR366(NMBT (20 Feb 2019) 7.1.) Proposed List of Routes 7.1.1.) Metered taxi 7.1.1.1. Area of Operation - The conveyance: Metered taxi service. National Route code: Board route code: Destination: To any where in the Republic of South Africa. (This must be in accordance with the application made before the Gauteng Provincial Regulatory Entity.). Origin: The operator is allowed to start the journey from CORNER KRUGERSDOPRP ROAD & HEKPOORT ROAD R560 in Mogale city Metro Description: Time Tables: Not applicable Service conditions imposed by the Gauteng Provincial Regulatory Entity: 1. This operating license is subject to all relevant provisions of the National Land Transport Act 05 of 2009, the National Land Transport Regulations of 2009, the Regulations of Gauteng Public Transport Regulatory Entity of 2011, National Road Traffic Act 93 of 1996, Regulations in terms of the National Road Traffic Act, 1996 and all the by-laws relevant to the local authorities where the operator operates. 2. A valid certificate of fitness (COF) must be submitted to the Gauteng Provincial Regulatory Entity., on an annual basis, that is, one year from the date of issue. 3. The distinguishing mark issued with the operating licence must be displayed on the vehicle at all times in the manner prescribed. 4. The operator is allowed to operate a public transport service by means of a motor vehicle which is designed, or lawfully adapted, in compliance with the National Road Traffic Act, (Act No. 93 of 1996), to carry fewer than 7 seated persons, including the driver, where that vehicle: (a) is available for hire by hailing, by telephone or otherwise; 9

(b) may stand for hire at a rank as defined above; and

(c) is equipped with a sealed meter calibrated to the specific vehicle in use, in good working order, for the purpose of determining the fare payable.

5. Metered taxis may leave their defined areas of operation if:

They carry the same passengers to and from their destinations or if

the taxi returns empty.

6. The vehicle must be marked in the prescribed manner.

7. The vehicle that was approved for the operations shall not be altered without the Gauteng Provincial Regulatory Entity's approval.

8. A metered taxi may be operated at a fare not determined by the meter if the fare for the particular journey is agreed before the journey begins.

9. The authority and conditions contained herein may be reviewed at any time.

NOTE: THESE CONDITIONS MUST BE DISPLAYED WI - GPBRCMETKHR560(135FF6135FF600206492)The conveyance: Metered taxi service.

National Route code:

Board route code:

Destination: To any where in the Republic of South Africa. (This must be in accordance with the application made before the Gauteng Provincial Regulatory Entity.).

Origin: The operator is allowed to start the journey from CORNER KRUGERSDOPRP ROAD & HEKPOORT ROAD R560 in Mogale city Metro

Description:

Time Tables: Not applicable

Service conditions imposed by the Gauteng Provincial Regulatory Entity:

1. This operating license is subject to all relevant provisions of the National Land Transport Act 05 of 2009, the National Land Transport Regulations of 2009, the Regulations of Gauteng Public Transport Regulatory Entity of 2011, National Road Traffic Act 93 of 1996, Regulations in terms of the National Road Traffic Act, 1996 and all the by-laws relevant to the local authorities where the operator operates.

2. A valid certificate of fitness (COF) must be submitted to the Gauteng Provincial Regulatory Entity., on an annual basis, that is, one year from the date of issue.

3. The distinguishing mark issued with the operating licence must be displayed on the vehicle at all times in the manner prescribed.

4. The operator is allowed to operate a public transport service by means of a motor vehicle which is designed, or lawfully adapted, in compliance with the National Road Traffic Act, (Act No. 93 of 1996), to carry fewer than 7 seated persons, including the driver, where that vehicle:

(a) is available for hire by hailing, by telephone or otherwise;

(b) may stand for hire at a rank as defined above; and

(c) is equipped with a sealed meter calibrated to the specific vehicle in use, in good working order, for the purpose of determining the fare payable.

5. Metered taxis may leave their defined areas of operation if:

They carry the same passengers to and from their destinations or if

the taxi returns empty.

6. The vehicle must be marked in the prescribed manner.

7. The vehicle that was approved for the operations shall not be altered without the Gauteng Provincial Regulatory Entity's approval.

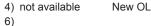
8. A metered taxi may be operated at a fare not determined by the meter if the fare for the particular journey is agreed before the journey begins.

9. The authority and conditions contained herein may be reviewed at any time.

NOTE: THESE CONDITIONS MUST BE DISPLAYED WI

1) AOGPGP0126656 2) NTSHENGEDZENI LETTIE MUSEKWA 3) 6377 TSHEPISONG WEST, EBUMNANDINI,

8704021027080



6

ROODEPOORT, 1724 5) 1 x 4 (Seating)

Gazette Number: GPGWR366(NMBT (20 Feb 2019)

7.1.) Proposed List of Routes

7.1.1.) Metered taxi

7.1.1.1. Area of Operation - The conveyance: Metered taxi service.

National Route code:

Board route code:

Destination: To any where in the Republic of South Africa. (This must be in accordance with the application made before the Gauteng Provincial Regulatory Entity.).

Origin: The operator is allowed to start the journey from CORNER THIRD & SEVENTH AVENUE (PARKTOWN NORTH) IN JHB METRO

Description:

Time Tables: Not applicable

Service conditions imposed by the Gauteng Provincial Regulatory Entity:

1. This operating license is subject to all relevant provisions of the National Land Transport Act 05 of 2009, the National

Land Transport Regulations of 2009, the Regulations of Gauteng Public Transport Regulatory Entity of 2011, National Road Traffic Act 93 of 1996, Regulations in terms of the National Road Traffic Act, 1996 and all the by-laws relevant to the local authorities where the operator operates.

2. A valid certificate of fitness (COF) must be submitted to the Gauteng Provincial Regulatory Entity., on an annual basis, that is, one year from the date of issue.

3. The distinguishing mark issued with the operating licence must be displayed on the vehicle at all times in the manner prescribed.

4. The operator is allowed to operate a public transport service by means of a motor vehicle which is designed, or lawfully adapted, in compliance with the National Road Traffic Act, (Act No. 93 of 1996), to carry fewer than 7 seated persons, including the driver, where that vehicle:

(a) is available for hire by hailing, by telephone or otherwise;

(b) may stand for hire at a rank as defined above; and

(c) is equipped with a sealed meter calibrated to the specific vehicle in use, in good working order, for the purpose of determining the fare payable.

5. Metered taxis may leave their defined areas of operation if:

They carry the same passengers to and from their destinations or if

the taxi returns empty.

6. The vehicle must be marked in the prescribed manner.

7. The vehicle that was approved for the operations shall not be altered without the Gauteng Provincial Regulatory Entity's approval.

8. A metered taxi may be operated at a fare not determined by the meter if the fare for the particular journey is agreed before the journey begins.

9. The authority and conditions contained herein may be reviewed at any time.

NOTE: THESE CONDITIONS MUST BE DISPLAYED WITHIN THE VEHICLE AT ALL TIMES.

- GPBRCMETTSA(1205H91205H900208674)The conveyance: Metered taxi service.

National Route code:

Board route code:

Destination: To any where in the Republic of South Africa. (This must be in accordance with the application made before the Gauteng Provincial Regulatory Entity.).

Origin: The operator is allowed to start the journey from CORNER THIRD & SEVENTH AVENUE (PARKTOWN NORTH) IN JHB METRO

Description:

Time Tables: Not applicable

Service conditions imposed by the Gauteng Provincial Regulatory Entity:

1. This operating license is subject to all relevant provisions of the National Land Transport Act 05 of 2009, the National Land Transport Regulations of 2009, the Regulations of Gauteng Public Transport Regulatory Entity of 2011, National Road Traffic Act 93 of 1996, Regulations in terms of the National Road Traffic Act, 1996 and all the by-laws relevant to the local authorities where the operator operates.

2. A valid certificate of fitness (COF) must be submitted to the Gauteng Provincial Regulatory Entity., on an annual basis, that is, one year from the date of issue.

3. The distinguishing mark issued with the operating licence must be displayed on the vehicle at all times in the manner prescribed.

4. The operator is allowed to operate a public transport service by means of a motor vehicle which is designed, or lawfully adapted, in compliance with the National Road Traffic Act, (Act No. 93 of 1996), to carry fewer than 7 seated persons, including the driver, where that vehicle:

(a) is available for hire by hailing, by telephone or otherwise;

(b) may stand for hire at a rank as defined above; and

(c) is equipped with a sealed meter calibrated to the specific vehicle in use, in good working order, for the purpose of determining the fare payable.

5. Metered taxis may leave their defined areas of operation if:

They carry the same passengers to and from their destinations or if

the taxi returns empty.

6. The vehicle must be marked in the prescribed manner.

7. The vehicle that was approved for the operations shall not be altered without the Gauteng Provincial Regulatory Entity's approval.

8. A metered taxi may be operated at a fare not determined by the meter if the fare for the particular journey is agreed before the journey begins.

9. The authority and conditions contained herein may be reviewed at any time.

NOTE: THESÉ CONDITIONS MUST BE DISPLAYED WITHIN THE VEHICLE AT ALL TIMES.

1) AOGPGP0126656 2) VINCENT MAHLANGU 84030153910873) 68 RUSTENBUR, TARLTON, KRUGERSDORP, 1739

4) not available New OL

6)

5) 1 x 4 (Seating) Gazette Number: GPGWR366(NMBT (20 Feb 2019)

7.1.) Proposed List of Routes

7.1.1.) Metered taxi

7.1.1.1. Area of Operation - From Holding/Parking area in no. Plot 68 Cnr Rustenburg and Kalk Street in Krugersdorp to points within the boundaries of RSA. - GPBRCMETMAHLANGUV(GPGPBRCMETMAH0308659)From Holding/Parking area in no. Plot 68 Cnr Rustenburg and Kalk Street in Krugersdorp to points within the boundaries of RSA.

JOHANNESBURG

Address to which representations must be submitted: The Secretary, Local Road Transportation Board, Private Bag X12, Johannesburg, 2000, and the respective applicant.

Adres waarheen vertoë gerig moet word: Die Sekretaris, Plaaslike Padvervoerraad, Privaat Sak X12, Johannesburg, 2000, en die betrokke applikant.

Full particulars in respect of each application are open to inspection at the Local Road Transportation Board's office.

Volle besonderhede ten opsigte van elke aansoek lê ter insae by die Plaaslike Padvervoerraad se kantoor.

ASSOCIATION 5) 1 x 14 (Seating)

3) 10895 VERDITE STREET, LENASIA EXT 13.

Gazette Number: GPGWR368 MBT (27 Feb 2019)

JOHANNESBURG, 2125 BARA CITY TAXI OWNERS

GPGWR368

- 1) AOGPGP0110305 2) MN NTOMBELA 6406025436083
- 4) not available New OL
- 6)
- 7.1.) Proposed List of Routes
- 7.1.1.) Minibus taxi-type service
- 7.1.1.1. Soweto Other (Diepkloof / Meadowlands) (Origin), Johannesburg Other (Johannesburg South) (Destination) -GPCOJ(BCTOA)0615A1(12058V12059J00204401)CHAKANE TAXI RANK, CROSS OVER NICHOLAS STR TO JOIN TEMA STR WHICH CHANGES TO MANDLALA STR, PICK-UP AND OFF-LOAD ALONG THE ROAD, PROCEED STRAIGHT TO TURN LEFT INTO TSOLO STR, THEN LEFT INTO KINGSLEY SITHOLE STR, PICK-UP AND OFF-LOAD ALONG THE ROAD, PROCEED STRAIGHT TO CROSS OVER BASIL ZUMA STR, PROCEED STRAIGHT WITH KINGSLEY SITHOLE, TURN RIGHT INTO NICHOLAS STR, LEFT INTO CHRIS HANI ROAD, PROCEED AND TURN LEFT TO JOIN N1/N12, PROCEED TO JOIN M1 NORTH, OFF-RAMP AT BOOYSENS ROAD, PROCEED TO JOIN SAUER STR, TURN RIGHT INTO PRITCHARD STR, THEN LEFT INTO END STR, LEFT INTO JEEPE STR, THEN RIGHT INTO TROYE STR, PROCEED INTO TWIST STR, AND ENTER THE JACK-MINCER TAXI RANK. LOAD AND RETURN BACK THE SAME.
- 7.1.1.2. Orlando East (Diepkloof / Meadowlands) (Origin), JOHANNESBURG JACK MINCER TAXI RANK (Destination) -GPCOJ(BCTOA)0615(1001GE1001YI00056470)FROM ORLANDO EAST WHITE CHURCH TAXI RANK, LOAD, PROCEED INTO SOFASONKE STREET, PROCEED INTO MASUPHA STREET, TURN LEFT INTO MASAKA STREET, PROCEED AND TURN RIGHT INTO SOFASONKE STREET, TURN RIGHT INTO SENAOANE STREET, PROCEED INTO NKOM'IYAHLABA STREET, TURN LEFT INTO SENAOANE STREET, TURN LEFT INTO MOSHOESHOE STREET, TURN RIGHT INTO SOWETO HIGHWAY, PROCEED INTO OPHIR- BOOYSENS STREET, PROCEED INTO KIMBERLEY-BOOYSENS, PROCEED INTO EARP STREET, PROCEED INTO WEBBER STREET, PROCEED INTO WESTEX STREET, TURN RIGHT INTO TRUMP STREET, PROCEED INTO WEST STREET, TURN RIGHT INTO BREE STREET, TURN LEFT INTO TWIST STREET, PROCEED INTO JACK MINCER TAXI RANK, DROP OFF AND LOAD.

RETURN:

FROM JOHANNESBURG JACK MINCER TAXI RANK, LOAD, PROCEED INTO TWIST STREET, TURN RIGHT INTO DE VILLIERS STREET, TURN RIGHT INTO CLAIM STREET, PROCEED INTO MOOI STREET, TURN RIGHT INTO JEPPE STREET, TURN LEFT INTO WEST STREET, PROCEED INTO USSHER STREET, TURN RIGHT INTO TRUMP STREET, TURN LEFT INTO WESTEX STREET, PROCEED INTO WEBBER STREET, PROCEED INTO EARP STREET, TURN RIGHT INTO OPHIR BOOYSES STREET, PROCEED INTO SOWETO HIGHWAY, TURN LEFT INTO MOSHOESHOE STREET, TURN RIGHT INTO SENAOANE STREET, TURN RIGHT INTO NKOM'IYAHLABA STREET, PROCEED INTO SENAOANE STREET, TURN LEFT INTO SOFASONKE STREET, TURN LEFT INTO MOSAKA STREET, TURN RIGHT INTO MASUPHA STREET, TURN LEFT INTO SOFASONKE STREET, PROCEED INTO ORLANDO TAXI RANK, DROP OFF AND LOAD.

7.1.1.3. Orlando East (Diepkloof / Meadowlands) (Origin), JOHANNESBURG JACK MINCER TAXI RANK (Destination) -GPCOJ(BCTOA)0615.A2(1001GE1001YI00056472)FROM ORLANDO TAXI RANK, LOAD, PROCEED INTO MASUPHA STREET, PROCEED INTO BEN NAUDE STREET, PROCEED INTO RAND SHOW ROAD, TURN RIGHT INTO AERODROME ROAD, TURN LEFT INTO ADCOCK INGRAM ROAD, PROCEED INTO M1 NORTH, PROCEED ON M1 AND TURN LEFT INTO CROWNWOOD ROAD, TURN RIGHT INTO NORTHEN PARKWAY STREET, PROCEED INTO ALAMEIN ROAD, TURN LEFT INTO LANDSBOROUGH STREET, TURN RIGHT INTO BOOYSENS ROAD, PROCEED INTO SAUER STREET, TURN RIGHT INTO BREE STREET, TURN LEFT INTO TWIST STREET, PROCEED AND ENTER JACK MINCER TAXI RANK. DROP OFF AND LOAD

RETURN:

FROM JACK MINCER TAXI RANK, LOAD, PROCEED INTO TWIST STREET, TURN LEFT INTO WOLMARANS STREET, PROCEED INTO VILJOEN STREET, PROCEED INTO SMIT STREET, TURN RIGHT INTO M1 SOUTH FREEWAY, PROCEED AND TURN RIGHT INTO NASREC ROAD, TURN LEFT INTO RAND SHOW ROAD, PROCEED INTO BEN NAUDE STREET, PROCEED INTO MASUPHA STREET, PROCEED AND ENTER ORLANDO EAST WHITE CHURCH TAXI RANK.

7.1.1.4. Orlando East (Diepkloof / Meadowlands) (Origin), SOUTHGATE SHOPPING CENTER TAXI RANK (Destination) -GPCOJ(BCTOA)0631(12059710022700119287)FROM ORLANDO TAXI RANK, LOAD, PROCEED INTO MASUPHA STREET, PROCEED INTO BEN NAUDE STREET, PROCEED INTO RAND SHOW ROAD, TURN RIGHT INTO AERODROME ROAD, PROCEED AND TURN LEFT INTO SOUTH GATE STREET, TURN RIGHT INTO SOUTHGATE STREET, PROCEED AND ENTER SOUTHGATE SHOPPING MALL TAXI RANK, OFFLOAD AND LOAD.

RETURN ROUTE: FROM SOUTHGATE SHOPPING MALL TAXI RANK, LOAD, TURN LEFT SOUTHGATE STREET, TURN RIGHT INTO

AERODROME ROAD, TURN LEFT INTO RAND SHOW, PROCEED STRAIGHT INTO BEN NAUDE, TURN RIGHT INTO MARTHINUS SMUTS STREET, TURN LEFT INTO BEN CUYLER STREET, LEFT INTO IMMINK DRIVE, TURN RIGHT INTO BEN NAUDE STREET, TURN LEFT INTO JAN KLEPEN STREET, TURN RIGHT INTO MOSHOESHOE STREET, TURN LEFT NTO SENAOANE STREET, TURN RIGHT INTO NKOM'IYAHLABA STREET, PROCEED INTO SENAOANE STREET, TURN LEFT INTO SOFASONKE STREET, TURN LEFT INTO MOSAKA STREET, TURN RIGHT INTO MASUPHA STREET, TURN LEFT INTO SOFASONKE STREET, PROCEED INTO ORLANDO TAXI RANK, DROP OFF AND LOAD.

7.1.1.5. BARAGWANATH MAIN TAXI RANK (JOHANNESBURG) (Origin), THOKOZA HOSPITAL TAXI RANK (Destination) -GPCOJ(BCTOA)0601(1001GE1001YN10056443) FROM BARAGWANATH TAXI RANK, LOAD, TURN LEFT INTO OLD POTCHEFSTROOM ROAD, TURN LEFT INTO N1 PROCEED AND JOIN N12, PROCEED ON N12 AND TURN LEFT INTO SOUTHERN BYPASS ONRAMP, TURN LEFT INTO SYBRAND VAN NIEKERK ON RAMP ONTO R59, PROCEED ON R59 AND TURN LEFT INTO SWARTKOPPIES ROAD (554), TURN RIGHT INTO POTGIETER STREET, PROCEDE INTO BOSWORTH STREET, PROCEED INTO KUMALO STREET, TURN LEFT INTO FEREMA STREET, PROCEED INTO THOKOZA HOSPITAL TAXI RANK.

RETURN USING SAME ROUTE

7.1.1.6. BARAGWANATH MAIN TAXI RANK (JOHANNESBURG) (Origin), THOKOZA HOSPITAL TAXI RANK (Destination) -GPCOJ(BCTOA)0601.A1(1001GE1001YN10056444)FROM BARAGWANATH TAXI RANK, LOAD, TURN LEFT INTO OLD POTCHEFSTROOM ROAD, TURN LEFT INTO AERODROME ROAD, TURN RIGHT INTO ADCOCK INGRAM ROAD, TURN RIGHT INTO NAZREC ROAD, TURN LEFT INTO RIFLE RANGE ROAD, TURN RIGHT INTO XAVIER STREET, TURN LEFT INTO N12 FREEWAY, PROCEED ON N12 AND TURN LEFT INTO SOUTHERN BYPASS ONRAMP, TURN LEFT INTO SYBRAND VAN NIEKERK ON RAMP ONTO R59, PROCEED ON R59 AND TURN LEFT INTO SWARTKOPPIES ROAD (554), TURN RIGHT INTO POTGIETER STREET, PROCEDE INTO BOSWORTH STREET, PROCEED INTO KUMALO STREET, TURN LEFT INTO FEREMA STREET, END FEREMA STREET (THOKOZA HOSPITAL TAXI RANK.

RETURN USING SAME ROUTE

7.1.1.7. BARAGWANATH MAIN TAXI RANK (JOHANNESBURG) (Origin), ENNERDALE MAIN TAXI RANK (Main Road & James str) (Destination) - GPCOJ(BCTOA)0602(1001GE10002T00056445)FROM BARAGWANATH TAXI RANK, LOAD, TURN RIGHT INTO OLD POTCHEFSTROON ROAD, TURN LEFT INTO DYNAMO STREET, PROCEED STRAIGHT INTO EAST STREET, TURN RIGHT INTO GOLDEN HIGHWAY (R553), PROCEED STRAIGHT AND TURN RIGHT INTO R557 ROAD, PROCEED ENTER ENNERDALE TAXI RANK (CNR R557 AND JAMES ROAD)

RETURN USING SAME ROUTE

7.1.1.8. BARAGWANATH MAIN TAXI RANK (JOHANNESBURG) (Origin), STEELDALE TAXI RANK (Destination) -GPCOJ(BCTOA)0603(1001GE1001YJ00056446)FROM BARAGWANATH TAXI RANK, LOAD, TURN LEFT INTO POTCHEFSTROOM ROAD, TUNR LEFT INTO N1 ONRAMP AND PROCEED AND JOIN N12, PROCEED ON N12 AND TURN LEFT INTO R59 SOUTH, TURN LEFT INTO SOUTH RAND ROAD, TURN RIGHT INTO ELANDSFONTEIN ROAD, TURN RIGHT INTO SOUTH RAND ROAD, TURN LEFT INTO LANDOR STREET, PROCEED STRAIGHT INTO LINROY STREET, TURN RIGHT INTO SOUTHERN KLIPRIVER STREET, PROCEED AND ENTER STEELDALE TAXI RANK, DROP OFF AND LOAD,

RETURN USING SAME ROUTE

7.1.1.9. BARAGWANATH MAIN TAXI RANK (JOHANNESBURG) (Origin), JOHANNESBURG NOORD STREET TEMPORARY ALLOCATED TAXI RANK (Destination) - GPCOJ(BCTOA)0604(1001GE1001ND00056447)FROM BARAGWANATH TAXI RANK, LOAD, TURN LEFT INTO OLD POTCHEFSTROOM ROAD, TURN LEFT INTO N1 NORTH, PROCEED AND JOIN N12 EAST, PROCEED AND TURN LEFT INTO XAVIER STREET, PROCEED STRAIGHT INTO CROWNWOOD ROAD, TURN RIGHT INTO NORTHAN PARK HIGHWAY ROAD, PROCEED STRAIGHT INTO ALAMEIN ROAD, TURN LEFT INTO LANDSBOROUGH STREET, TURN RIGHT INTO BOOYSENS ROAD, PROCEED STRAIGHT INTO SAUER STREET, TURN RIGHT INTO BREE STREET, TURN LEFT INTO TWIST STREET, TURN LEFT INTO PLEIN STREET, TURN RIGHT INTO WANDERERS STREET, PROCEED AND ENTER RANK AT CNR WANDERERS AND NOORD STREETS.

RETURN ROUTE:

FROM NOORD STREET TAXI RANK, LOAD, TURN RIGHT INTO TWIST STREET, TURN LEFT INTO WOLMARANS STREET, PROCEED STRAIGHT INTO VILJOEN STREET, PROCEED STRAIGHT INTO SMIT STREET, TURN RIGHT INTO M1 SOUTH, PROCEED AND OFFRAMP RIGHT INTO CROWNWOOD ROAD, TURN LEFT INTO ALWEN ROAD, PROCEED ON ALWEN ROAD AND TURN LEFT INTOSHAKESPEAR AVENUE, PROCEED STRAIGHT INTO SWARTGOUD STREET, TURN RIGHT INTO FAAN STREET, TURN LEFT INTOBERRYMEAD AVENUE, TURN RIGHT INTO CALANBRIA DRIVE, TURN RIGHT INTO BEAUVAL AVENUE, TURN RIGHT INTO RIVERSIDE DRIVE, TURN RIGHT INTO ORMONDE DRIVE, TURN RIGHT INTO COLOMBINE AVENUE, PROCEED STRAIGHT INTO POTCHEFSTROOM ROAD, PROCEED AND TURN LEFT INTO BARAGWANATH TAXI RANK. DRO OFF AND LOAD.

7.1.1.1 BARAGWANATH MAIN TAXI RANK (JOHANNESBURG) (Origin), PALM SPRINGS TAXI RANK (Destination) -GPCOJ(BCTOA)0605(1001GE1001YO10056448)FROM BARAGWANATH TAXI RANK, LOAD, TURN RIGHT INTO POTCHEFSTROOM ROAD, TURN LEFT INTO DYNAMO STREET, PROCEED STRAIGHT INTO EAST STREET, TURN RIGHT INTO GOLDEN HIGHWAY (R553), TURN LEFT INTO CHESTNUT ROAD, TURN LEFT INTO PALM ROAD, TURN RIGHT INTO FALCON ROAD, TURN LEFT INTO EAGLE ROAD, TURN RIGHT INTO R551, TURN LEFT INTO TWAYI STREET, PROCEED STRAIGHT INTO ANGOMA STREET, TURN RIGHT INTO SECOND STREET, TURN LEFT INTO THIRD STREET, PROCEED STRAIGHT INTO FORTH STREET, TURN LEFT INTO FIRST STREET, TURN LEFT INTO ST. PATRIC STREET, PROCEED STRAIGHT INTO R551, TURN LEFT INTO FALCON ROAD, PROCEED AND ENTER PALM SPRINGS TAXI RANK (CNR FALCON AND R551)

RETURN ROUTE:

FROM PALM SPRINGS TAXI RANK, TURN RIGHT INTO GOLDEN HIGHWAY, PROCEED AND TURN LEFT INTO EAST STREET, PROCEED STRAIGHT INTO DYNAMO STREET, TURN RIGHT INTO POTCHEFSTROOM MAIN ROAD, PROCEED AND TURN LEFT INTO BARAGWANATH TAXI RANK. DROP OFF AND LOAD.

7.1.1.1 BARAGWANATH MAIN TAXI RANK (JOHANNESBURG) (Origin), SOUTHGATE MALL TAXI RANK (Destination) -GPCOJ(BCTOA)0606(1001GE1001YK00056449)FROM BARAGWANATH TAXI RANK, LOAD TURN LEFT INTO POTCHEFSTROOM ROAD, TURN LEFT INTO AERODROME ROAD, TURN RIGHT INTO SOUTHGATE ROAD, TURN RIGHT INTO SECOND AVENUE, TURN LEFT INTO SOUTHGATE ROAD, PROCEED STRAIGHT INTO SOUTHGATE MALL TAXI RANK. DROP OFF AND LOAD.

RETURN ROUTE:

FROM SOUTHGATE MALL TAXI RANK, LOAD, TURN LEFT INTO RIFLE RANGE ROAD, TURN RIGHT INTO COLUMBINE AVENUE, PROCEED STRAIGHT INTO POTCHEFSTROOM ROAD, PROCEED AND TURN RIGHT INTO BARAGWANATH TAXI RANK. DROP OFF AND LOAD.

7.1.1.1 BARAGWANATH MAIN TAXI RANK (JOHANNESBURG) (Origin), SOUTHGATE MALL TAXI RANK (Destination) -GPCOJ(BCTOA)0606.A1(1001GE1001YK00056450)FROM BARAGWANATH TAXI RANK, LOAD, TURN LEFT INTO POTCHEFSTROOM ROAD, TURN RIGHT INTO DOORNKOP CAMP, PROCEED AND TURN LEFT INTO GOLDEN HIGHWAY, TURN RIGHT INTO COLUMBINE AVENUE, TURGHT RIGHT INTO RIFLE RANGE ROAD, TURN RIGHT INTO SOUTHGATE ROAD, PROCEED AND ENTER SOUTHGATE MALL TAXI RANK, OFFLOAD AND LOAD.

RETURN USING SAME ROUTE

7.1.1.1 BARAGWANATH MAIN TAXI RANK (JOHANNESBURG) (Origin), GERMISTON RACE COURSE (Destination) -GPCOJ(BCTOA)0607(1001GE1001YP10056451)FROM BARAGWANATH TAXI RANK, LOAD, TURN LEFT INTO OLD POTCHEFSTROOM ROAD, TURN LEFT AND ONRAMP ONTO N1 NORTH PROCEED INTO N12, PROCEED STRAIGHT WITH N12 AND TURN LEFT INTO R59 OFFRAMP, TURN RIGHT INTO SOUTHRAND ROAD, PROCEED STRAIGHT INTO RAND AIRPORT ROAD, PROCEED AND ENTER GERMISTON TAXI RANK (CNR RAND AIRPORT ROAD AND RUSSEL ROAD). DROP OFF AND LOAD

RETURN USING SAME ROUTE UNTIL N12,

FROM N12 PROCEED AND JOIN N1 SOUTH, PROCEED AND JOIN SOWETO HIGHWAY, PROCEED AND TURN LEFT INTO IMMINK DRIVE, TURN LEFT INTO OLD POTCHEFSTROOM ROAD, PROCEED AND TURN RIGHT INTO BARAGWANATH TAXI RANK. DROP OFF AND LOAD.

7.1.1.1 BARAGWANATH MAIN TAXI RANK (JOHANNESBURG) (Origin), MARABASTAD MAIN TAXI RANK (Destination) -GPCOJ(BCTOA)0608(1001GE1001IF10056452)FROM BARAGWANATH TAXI RANK, LOAD, TURN LEFT INTO OLD POTCHEFSTROOM ROAD, TURN LEFT INTO ZIWAYO STREET, TURN RIGHT INTO SMAEL STREET, PROCEED AND TURN LEFT INTO MARTHINUS SMUTS DRIVE, TURN RIGHT INTO BEN NAUDE STREET, TURN LEFT INTO N1 NORTH, PROCEED INTO BEN SCHOEMAN FREEWAY, PROCEED INTO POTGIETER STREET, TURN LEFT INTO VISAGIE STREET, TURN LEFT INTO DF MALAN DRIVE, PROCEED AND TURN RIGHT INTO BOOM STREET, PROCEED AND ENTER MARABASTAD TAXI RANK (CNR BOOM AND JERUSALEM STREET), DROP OFF AND LOAD.

RETURN:

FROM MARABASTAD TAXI RANK, LOAD TURN RIGHT INTO BLOED STREET, TURN LEFT INTO DF MALAN DRIVE, PROCEED WITH DF MALAN DRIVE AND TURN LEFT INTO SKINNER STREET, TURN RIGHT INTO SCHUBAART STREET, TURN LEFT INTO POTGIETER STREET, PROCEED INTO BEN SCHOEMAN FREEWAY, PROCEED INTO N1 SOUTH, PROCEED AND TURN RIGHT INTO N1 WESTERN BYPASS ON RAMP, PROCEED INTO N1 SOUTH, PROCEED INTO FOURTEENTH AVENUE OFFRAMP, PROCEED INTO N1 SOUTH, PROCEED INTO N12 FREEWAY, PROCEED INTO RAND SHOW ROAD, TURN RIGHT INTO BEN NAUDE STREET, TURN LEFT INTO MARTHINUS, TURN RIGHT INTO ZIWAYO STREET, PROCEED INTO SMAEL STREET, TURN LEFT INTO ZIWAYO STREET, TURN RIGHT INTO OLD POTCHEFSTROOM ROAD, PROCEED AND TURN RIGHT INTO BARAGWANATH TAXI RANK, OFFLOAD AND LOAD.

7.1.1.1 BARAGWANATH MAIN TAXI RANK (JOHANNESBURG) (Origin), AEROTON TEMPORARY ALLOCATED TAXI RANK (Destination) - GPCOJ(BCTOA)0609(1001GE1001YQ00056454)FROM BARAGWANATH TAXI RANK, LOAD, TURN LEFT INTO OLD POTCHEFSTROOM ROAD, TURN LEFT INTO AERODROME ROAD, TURN RIGHT INTO ADCOCK INGRAM ROAD, TURN RIGHT INTO SABAX ROAD, TURN LEFT INTO AERODROME ROAD, TURN RIGHT INTO OLD POTCHESTROOM ROAD, PROCEED INTO TEMPORARY RANK. (CNR OLD POTCHEFSTROOM AND SABAX STREET)

RETURN USING SAME ROUTE

7.1.1.1 BARAGWANATH MAIN TAXI RANK (JOHANNESBURG) (Origin), JOHANNESBURG METRO MALL TAXI RANK (Destination) - GPCOJ(BCTOA)0610(1001GE1001RW00056456)FORM BARAGWANATH TAXI RANK, LOAD, TURN LEFT INTO OLD POTCHEFSTROOM ROAD, PROCEED AND TURN LEFT INTO N1 ONRAMP, PROCEED INTO N12, PROCEED INTO M1 NORTH, PROCEED LEFT INTO XAVIER ROAD, TURN RIGHT INTO CROWNWOOD ROAD, TURN LEFT INTO BENTLEY STREET, TURN LEFT INTO BENJAMIN STREET, TURN RIGHT INTO KIMBERLEY MANOR, PROCEED INTO KIMBERLY STREET, TURN RIGHT INTO ALAMEIN STREET. TURN LEFT INTO LANDSBOROUGH ROAD, TURN RIGHT INTO BOOYSENS ROAD, PROCEED INTO SAUER STREET, PROCEED AND ENTER JOHANNESBURG METRO MALL TAXI RANK (CNR SAUER AND PIM STREET), OFFLOAD AND LOAD.

RETURN ROUTE:

FROM JHB METRO MALL TAXI RANK, LOAD, TURN RIGHT INTO PIM STREET, PROCEED AND TURN RIGHT INTO SIMMONDS STREET, TURN RIGHT INTO WEBBER STREET, TURN LEFT INTO BOOYSENS STREET, TURN LEFT INTO BEAUMONT STREET, TURN RIGHT INTO WEBB STREET, PROCEED INTO ALAMEIN STREET, PROCEED INTO NORTHERN PARKWAY ROAD, TURN LEFT INTO CROWNWOOD ROAD, TURN RIGHT INTO RING ROAD, TURN RIGHT INTO BANGOR ROAD, TURN LEFT INTO KIMBERLEY ROAD, PROCEED INTO LONGFELLOW STREET, PROCEED INTO KIMBERLEY, PROCEED INTO KIMBERLEY ROAD, TURN RIGHT INTO SECOND AVENUE, TURN LEFT INTO SOUTHGATE ROAD, TURN LEFT INTO AERODROME ROAD, TURN RIGHT INTO OLD POTCHEFSTROOM ROAD, PROCEED AND TURN RIGHT INTO BARAGWANATH TAXI RANK, DROP OFF AND LOAD.

ALTERNATIVE RETURN ROUTE:

FROM JHB METRO MALL TAXI RANK, LOAD, TURN LEFT INTO PIM STREET, PROCEED AND TURN LEFT INTO WEST STREET, PROCEED INTO USSHER STREET, TURN RIGHT INTO TRUMP STREET, TURN LEFT INTO WESTEX STREET, PROCEED INTO EBBER STREET, PROCEED INTO EARP STREET, TURN RIGHT INTO OPHIR-BOOYSEN ROAD, TURN LEFT INTO MENTZ STREET, TURN RIGHT INTO BOOYSENS ROAD, PROCEED INTO KIMBERLEY ROAD, PROCEED AND TURN LEFT INTO M1 SOUTH ONRAMP, PROCEED INTO N12 SOUTH (WEST), PROCEED INTO N1, PROCEED AND TURN LEFT INTO SOWETO HIGHWAY, TURN LEFT INTO IMMINK DRIVE, PROCEED INTO BARAGWANATH TAXI RANK.

7.1.1.1 BARAGWANATH MAIN TAXI RANK (JOHANNESBURG) (Origin), BRAAMFONTEIN INFORMAL TAXI RANK (Destination) - GPCOJ(BCTOA)0611(1001GE1001YL00056457)FROM BARAGWANANTH TAXI RANK, LOAD, TURN LEFT INTO OLD POTCHEFSTROOM ROAD, TURN LEFT INTO GOLDEN HIGHWAY, PROCEED INTO M1 NORTH, PROCEED AND TURN LEFT INTO SMIT STREET, TURN LEFT INTO EENDRACHT STREET, TURN RIGHT INTO JORISSEN STREET, TURN LEFT INTO SIMMONDS STEET, TURN LEFT INTO STIEMENS STREET, PROCEED TO TAXI RANK (CNR DE BEERS AND STIMENS STREET)

RETURN USING SAME ROUTE

7.1.1.1 BARAGWANATH MAIN TAXI RANK (JOHANNESBURG) (Origin), BRAAMFONTEIN INFORMAL TAXI RANK (Destination) - GPCOJ(BCTOA)0611.A1(1001GE1001YL00056459)FROM BARAGWANANTH TAXI RANK, LOAD, TURN LEFT INTO OLD POTCHEFSTROOM ROAD, TURN LEFT INTO GOLDEN HIGHWAY, PROCEED INTO M1, TURN LEFT INTO XAVIER ROAD, TURN RIGHT INTO MAIN REEF ROAD, PROCEED AND TURN LEFT INTO M2 FREEWAY EAST, PROCEED INTO M1 NORTH PROCEED AND TURN LEFT INTO SMIT STREET, TURN LEFT INTO EENDRACHT STREET, TURN RIGHT INTO JORISSEN STREET, TURN LEFT INTO SIMMONDS STEET, TURN LEFT INTO STIEMENS STREET, PROCEED TO TAXI RANK (CNR DE BEERS AND STIMENS STREET)

RETURN:

FROM BRAAMFONTEIN TAXI RANK, LOAD, TURN RIGHT INTO DE KORTE STREET, TURN LEFT INTO HENRI STREET, TURN RIGHT INTO SMIT STREET, TURN RIGHT INTO M1 SOUTH ONRAMP, PROCEED WITH M1 AND TURN LEFT INTO CROWNWOOD ROAD, TURN RIGHT INTO M1 FREEWAY, PROCEED INTO N12 SOUTH, PROCEED AND TURN LEFT INTO OLD POTCHEFSTROOM ROAD, PROCEED AND ENTER BARAGWANANTH TAXI RANK. DROP OFF AND LOAD.

ALTERNATIVE RETURN:

FROM CNR STIEMENS AND DE BEER STREET, LOAD, TURN LEFT INTO AMERSHOF STREET, TURN RIGHT INTO JAN SMUTS, PROCEED AND TURN LEFT INTO EMPIRE ROAD, ONRAMP INTO M1 SOUTH, PROCEED AND OFFRAMP INTO GOLDEN HIGHWAY, TURN LEFT INTO NASREC ROAD, TURN RIGHT INTO RIFLE RANGE ROAD, PROCEED AND TURN RIGHT INTO COLUMBINE ROAD, PROCEED INTO OLD POTCHESTOOM ROAD, TURN RIGHT INTO BARA TAXI RANK, OFFLOAD AND LOAD.

7.1.1.1 SOUTHGATE SHOPPING CENTER TAXI RANK (Origin), DIEPKLOOF TAXI RANK (Destination) -GPCOJ(BCTOA)0612(1001GE1001YM00056460)FROM SOUTHGATE MALL TAXI RANK, LOAD, TURN RIGHT INTO RIFLE RANGE ROAD, TURN LEFT INTO NASREC ROAD, TURN LEFT INTO RAND SHOW ROAD, PROCEED INTO BEN NAUDE STREET, TURN RIGHT INTO MARTHINUS SMUTS DRIVE, TURN LEFT INTO EBEN CUYLER DRIVE, IMMINK DRIVE, TURN LEFT INTO BEN NAUDE STREET, PROCEED DIEPKLOOF TAXI RANK (CNR BEN NAUDE AND MERTHINUS SMUTS DRIVE), DROP OFF AND LOAD.

RETURN USING SAME ROUTE

 7.1.1.2 SOUTHGATE SHOPPING CENTER TAXI RANK (Origin), DIEPKLOOF TAXI RANK (Destination) -GPCOJ(BCTOA)0612.A1 (1001GE1001YM00056462)
 FROM SOUTHGATE MALL TAXI RANK, LOAD, TURN LEFT INTO SOUTHGATE ROAD, TURN RIGHT INTO AERODROME ROAD, TURN LEFT INTO RAND SHOW ROAD, PROCEED INTO BEN NAUDE STREET, TURN RIGHT INTO MARTHINUS SMUTS DRIVE, TURN LEFT INTO EBEN CUYLER DRIVE, TURN LEFT INTO IMMINK DRIVE, TURN LEFT INTO BEN NAUDE STREET, PROCEED DIEPKLOOF TAXI RANK (CNR BEN NAUDE AND MERTHINUS SMUTS DRIVE), DROP OFF AND LOAD

RETURN USING SAME ROUTE

7.1.1.2 DIEPKLOOF TAXI RANK (Origin), JOHANNESBURG JACK MINCER TAXI RANK (Destination) -GPCOJ(BCTOA)0613(1001GE1000FH00056464)FROM DIEPKLOOF EXTENSION TAXI RANK, LOAD, PROCEED INTO BEN NAUDE STREET, PROCEED INTO RAND SHOW ROAD, TURN LEFT INTO NASREC ROAD, TURN LEFT INTO BOOYSENS RESERVE ROAD, PROCEED INTO FIFTH STREET, PROCEED AND TURN LEFT INTO MENTZ STREET, TURN RIGHT INTO OPHIR-BOOYSENS ROAD, TURN LEFT INTO OPHIR ROAD, PROCEED INTO KIMBERLEY-BOOYSEN ROAD, PROCEED INTO EARP STREET, PROCEED INTO WEBBER STREET, PROCEED INTO WESTEX STREET, TURN RIGHT INTO TRUMP STREET, TURN LEFT INTO NTEMI PILISO STREET, TURN RIGHT INTO BREE STREET, TURN LEFT INTO TWIST STREET, PROCEED AND ENTER JHB NOORD STREET TAXI RANK

(JACK MINCER TAXI RANK), DROP OFF AND LOAD.

RETURN:

FROM JOHANNESBURG JACK MINCER TAXI RANK, LOAD, TURN LEFT INTO WOLMARANS STREET, PROCEED INTO VILJOEN STREET, PROCEED INTO SMIT STREET, TURN RIGHT INTO M1 SOUTH, PROCCED INTO N12 FREEWAY, PROCEED AND TURN RIGHT INTO GOLDEN HIGHWAY, TURN RIGHT INTO ADCOCK INGRAM ROAD, TURN LEFT INTO NASREC ROAD, TURN LEFT INTO RAND SHOW ROAD, PROCEED INTO BEN NAUDE STREET, PROCCED AND ENTER DIEPKLOOF EXTENSION TAXI RANK (CNR BEN NAUDE AND MARTHUNUS SMUTS DRIVE), DROP OFF AND LOAD.

7.1.1.2 DIEPKLOOF TAXI RANK (Origin), JOHANNESBURG JACK MINCER TAXI RANK (Destination) -

GPCOJ(BCTOA)0613.A1(1001GE1000FH00056466)FROM DIEPKLOOF EXTENSION TAXI RANK, LOAD, PROCEED INTO MARTHINUS SMUTS DRIVE, TURN RIGHT INTO SMAEL STREET, TURN LEFT INTO ZIWAYO STREET, TURN LEFT INTO OLD POTCHEFSTROOM ROAD, TURN LEFT INTO N1 ONRAMP, PROCEED INTO N12, PROCEED INTO M1 NORTH, PROCEED INTO BOOYSENS OFFRAMP, PROCEED INTO BOOYSENS ROAD, PROCEED INTO SAUER STREET, TURN RIGHT INTO BREE STREET, TURN LEFT INTO TWIST STREET, PROCEED AND ENTER JHB NOORD STREET TAXI RANK

(JACK MINCER TAXI RANK), DROP OFF AND LOAD.

RETURN:

FROM JOHANNESBURG JACK MINCER TAXI RANK, LOAD, TURN RIGHT INTO DE VILLIERS STREET, TURN RIGHT INTO CLAIM STREET, PROCEED INTO MOOI STREET, TURN RIGHT INTO JEPPE STREET, TURN LEFT INTO SIMMONDS STREET, TURN RIGHT INTO WEBBER STREET, TURN LEFT INTO BOOYSENS ROAD, TURN LEFT INTO KLIRIVIER ROAD, TURN LEFT INTO WEBB STREET, PROCEED INTO ALAMEIN STREET, PROCEED INTO NORTHWAY PARK ROAD, TURN LEFT INTO DORADO AVENUE, PROCEED INTO ALAMEIN STREET, PROCEET, TURN LEFT INTO SHAKESPEARE AVENUE, TURN RIGHT INTO RIFLE RANGE ROAD, TURN RIGHT INTO NASREC ROAD, TURN LEFT INTO RAND SHOW ROAD, PROCEED INTO BEN NAUDE STREET, PROCEED ANTER DIEPKLOOF EXTENSION TAXI RANK (CNR BEN NAUDE AND MARTHUNUS SMUTS DRIVE), DROP OFF AND LOAD.

7.1.1.2 BARAGWANATH MAIN TAXI RANK (JOHANNESBURG) (Origin), ALBERTON PICK 'N PAY SHOPPING CENTRE (Destination) - GPCOJ(BCTOA)0614(1001GE1001YR10056468)FROM BARAGWANANTH TAXI RANK, LOAD, TURN LEFT INTO OLD POTCHEFSTROOM ROAD, TURN LEFT INTO N1 ONRAMP, PROCEED INTO N12, PROCEED AND TURN LEFT INTO VOORTREKKER ROAD, TURN LEFT INTO SAINT AUSTELL STREET, PROCEED INTO RING EAST ROAD, TURN LEFT INTO VOORTREKKER ROAD, PROCEED INTO HEIDELBERG ROAD, TURN RIGHT INTO ASCOT ROAD, PROCEED TO ALBERTON PICK N' PAY, DROP OFF AND LOAD.

RETURN USING SAME ROUTE

7.1.1.2 BARAGWANATH MAIN TAXI RANK (JOHANNESBURG) (Origin), ALBERTON PICK 'N PAY SHOPPING CENTRE (Destination) - GPCOJ(BCTOA)0614.A1(1000851001YR10056469) FROM BARAGWANANTH TAXI RANK, LOAD, TURN LEFT INTO OLD POTCHEFSTROOM ROAD, TURN LEFT INTO N1 ONRAMP, PROCEED INTO N12, PROCEED AND TURN LEFT INTO R59, PROCEED AND TURN RIGHT INTO SOUTH RAND ROAD, TURN RIGHT INTO HEIDELBERG ROAD, PROCEED AND TURN LEFT INTO VOORTREKKER ROAD, TURN LEFT INTO SAINT AUSTELL STREET, PROCEE INTO RING EAST ROAD, TURN LEFT INTO VOORTREKKER ROAD, PROCEED INTO HEIDELBERG ROAD, TURN RIGHT INTO ASCOT ROAD, PROCEED TO ALBERTON PICK N' PAY, DROP OFF AND LOAD

RETURN USING SAME ROUTE

7.1.1.2 BARAGWANATH MAIN TAXI RANK (JOHANNESBURG) (Origin), NATURENA TAXI RANK (Destination) -GPCOJ(BCTOA)0616(1001GE1001YS00056473)FROM BARAGWANATH TAXI RANK, LOAD, TURN LEFT INTO OLD POTCHEFSTROOM ROAD, TURN RIGHT INTO GOLDEN HIGHWAY, TURN LEFT INTO MAIN ROAD, TURN RIGHT INTO FLORA STREET, TURN RIGHT INTO JAN DE NECKER AVENUE, TURN LEFT INTO MALTA ROAD, TURN RIGHT INTO HEFER STREET, TURN LEFT INTO NICOL AVENUE, TURN RIGHT INTO HEFER STREET, PROCEED AND ENTER NATURENA JOHANNEBSURG PRISON TAXI RANK, DROP OFF AND LOAD.

RETURN USING SAME ROUTE:

7.1.1.2 BARAGWANATH MAIN TAXI RANK (JOHANNESBURG) (Origin), NATURENA TAXI RANK (Destination) -GPCOJ(BCTOA)0616.A1(1001GE1001YS00056474)FROM BARAGWANATH TAXI RANK, LOAD, TURN LEFT INTO OLD POTCHEFSTROOM ROAD, TURN RIGHT INTO GOLDEN HIGHWAY, TURN LEFT INTO MAIN ROAD, TURN RIGHT INTO FLORA STREET, TURN RIGHT INTOJ AN DE NECKER AVENUE, TURN LEFT INTO MALTA ROAD, TURN LEFT INTO NATUUR AVENUE, TURN RIGHT INTO VESTING LINK, PROCEED INTO NATURENA TAXI RANK. DROP OFF AND LOAD.

RETURN USING SAME ROUTE:

7.1.1.2 DIEPKLOOF TAXI RANK (Origin), BRAAMFONTEIN TAXI RANK (Destination) -

GPCOJ(BCTOA)0617(1001GĚ1001YL00056475)FROM DIEPKLOOF EXTENSION TAXI RANK, LOAD, PROCEED INTO BEN NAUDE STREET, PROCEED INTO RAND SHOW ROAD, TURN RIGHT INTO AERODROME ROAD, TURN LEFT INTO ADCOCK INGRAM ROAD, TURNLEFT INTO M1 NORTH FREEWAY, PROCEED INTO M2 FREEWAY, PROCEED INTO M1 NORTH PROCEED AND TURN LEFT INTO SMIT STREET, TURN LEFT INTO EENDRACHT STREET, TURN RIGHT INTO JORISSEN STREET, PROCEED TO BRAAMFONTEIN TAXI RANK, (CNR JORISSEN AND DE BEER STREET.)

RETURN:

FROM BRAAMFONTEIN TAXI RANK, LOAD, PROCEED INTO DE BEER STREET, TURN RIGHT INTO DE KORTE STREET, TURN LEFT INTO HENRI STREET, TURN RIGHT INTO SMIT STREET, TURN RIGHT INTO M1 SOUTH ONRAMP, PROCEED WITH M1 AND TURN RIGHT INTO NASREC ROAD, TURN LEFT INTO ADCOCK INGRAM ROAD, TURN RIGHT INTO AERODROME ROAD, TURN LEFT INTO RAND SHOW ROAD, PROCEED INTO BEN NAUDE STREET, PROCEED AND ENTER DIEPKLOOF EXT. TAXI RANK (CNR BEN NAUDE AND MARTHINUS SMUTS STREET), DROP OFF AND LOAD.

7.1.1.2 DIEPKLOOF TAXI RANK (Origin), BRAAMFONTEIN TAXI RANK (Destination) -

GPCOJ(BCTOA)0617.A1(1001YM1001YL00056476)FROM DIEPKLOOF EXTENSION TAXI RANK, LOAD, PROCEED INTO BEN NAUDE STREET, PROCEED INTO RAND SHOW ROAD, TURN RIGHT INTO NASREC ROAD, TURN LEFT INTO M1 NORTH FREEWAY, PROCEED INTO M2 FREEWAY, PROCEED INTO M1 NORTH PROCEED AND TURN LEFT INTO SMIT STREET, TURN LEFT INTO STATION STREET, TURN RIGHT INTO SMIT SERVICE ROAD, TURN LEFT INTO BERTHA ROAD, TURN RIGHT INTO JUTA STREET, TURN LEFT INTO DE BEER STREET, PROCEED TO BRAAMFONTEIN TAXI RANK, (CNR JORISSEN AND DE BEER STREET), DROP OFF AND LOAD.

RETURN:

FROM BRAAMFONTEIN TAXI RANK, LOAD, PROCEED INTO DE BEER STREET, TURN RIGHT INTO DE KORTE STREET, TURN LEFT INTO HENRI STREET, TURN RIGHT INTO SMIT STREET, TURN RIGHT INTO M1 SOUTH

ONRAMP, PROCEED WITH M1 AND TURN RIGHT INTO NASREC ROAD, TURN LEFT INTO ADCOCK INGRAM ROAD, TURN RIGHT INTO AERODROME ROAD, TURN LEFT INTO RAND SHOW ROAD, PROCEED INTO BEN NAUDE STREET, PROCEED AND ENTER DIEPKLOOF EXT. TAXI RANK (CNR BEN NAUDE AND MARTHINUS SMUTS STREET), DROP OFF AND LOAD.

7.1.1.2 BARAGWANATH MAIN TAXI RANK (JOHANNESBURG) (Origin), THE GLEN MALL TAXI RANK (Destination) -GPCOJ(BCTOA)0618(1001GE1001YT00056477)FROM BARAGWANATH TAXI RANK, LOAD, TURN LEFT INTO OLD POTCHEFSTROOM ROAD, PROCEED INTO COLUMBINE AVENUE, TURN LEFT INTO RIFLE RANGE ROAD, PROCEED AND TURN RIGHT INTO XAVIER STREET, TURN LEFT INTO N12 EAST, PROCEED AND TURN LEFT INTO COMARO STREET, TURN LEFT INTO BOUNDARY LANE, PROCEED INTO ORPEN ROAD, PROCEED TO THE GLEN MALL TAXI RANK, DROP OFF AND LOAD.

RETURN ROUTE:

FROM THE GLEN MALL TAXI RANK, LOAD, PROCEED INTO BOUNDARY ROAD, PROCEED INTO ORPEN ROAD, PROCEED INTO AMANDA STREET, TURN LEFT INTO RIFLE RANGE ROAD, TURN RIGHT INTO COLUMBINE ROAD, PROCEED INTO OLD POTCHEFSTROOM ROAD, PROCEED AND TURN RIGHT INTO BARAGWANATH TAXI RANK. DROP OFF AND LOAD.

7.1.1.3 BARAGWANATH MAIN TAXI RANK (JOHANNESBURG) (Origin), THE GLEN MALL TAXI RANK (Destination) -GPCOJ(BCTOA)0618.A1(1001GE1001YT00056478)FROM BARAGWANATH TAXI RANK, LOAD, TURN LEFT INTO OLD POTCHEFSTROOM ROAD, TURN LEFT INTO N12 EAST, PROCEED AND TURN LEFT INTO COMARO STREET, TURN LEFT INTO BOUNDARY LANE, PROCEED INTO ORPEN ROAD, PROCEED TO THE GLEN MALL TAXI RANK. DROP OFF AND LOAD.

RETURN USING SAME ROUTE

7.1.1.3 BARAGWANATH MAIN TAXI RANK (JOHANNESBURG) (Origin), EVATON MASENKENG TAXI RANK (Destination) -GPCOJ(BCTOA)0619(1001GE1001YU10056479)FROM BARAGWANATH TAXI RANK , LOAD, TURN RIGHT INTO OLD POTCHEFSTROOM ROAD, TURN LEFT INTO DYNAMO STREET, PROCEED INTO MATHEWS STREET,PROCEED INTO SHERFIELD ROAD, PROCEED AND TURN LEFT INTO UNION AVENUE, TURN RIGHT INTO GOLDEN HIGHWAY, PROCEED AND TURN LEFT INTO EASTON ROAD, TURN RIGHT INTO LOMBARD MBATHA STREET, TURN LEFT INTO ADAMS ROAD, TURN RIGHT INTO TOGO, PROCEED INTO BHENGU STREET, TURN RIGHT INTO SEBE STREET, PROCEED TO EVATON MASENKENG TAXI RANK, (CNR SEBE AND VILAKAZI STREET)

RETURN ROUTE

FROM EVATON MASENKENG TAXI RANK, LOAD, PROCEED INTO VILAKAZI STREET, TURN RIGHT INTO SELBOURNE STREE, PROCEED INTO HEATH STREET, TURN LEFT INTO OLD GOLDEN HIGHWAY, TURN LEFT INTO UNION, TURN RIGHT INTO MAKAY ROAD, TURN LEFT INTO DONA ROAD, TURN RIGHT INTO STIRLING ROAD, TURN LEFT INTO EASTON ROAD, TURN RIGHT INTO GOLDEN HIGHWAY (R553), PROCEED AND TURN LEFT INTO EASTON STREET, TURN RIGHT INTO DYNAMO STREET, TURN RIGHT INTO OLD POTCHEFSTROOM ROAD, PROCEED AND TURN LEFT INTO BARAGWANATH TAXI RANK, DROP OFF AND LOAD.

- 7.1.1.3 JOHANNESBURG JACK MINCER TAXI RANK (Origin), MOTSWALEDI BARAGWANATH TAXI RANK (Destination) -GPCOJ(BCTOA)0620(1001KS1001YV00056480)FROM JOHANNESBURG JACK MINCER TAXI RANK, LOAD, PROCEED INTO EDITH CARVELL STREET, TURN LEFT INTO BREE STREET, TURN LEFT INTO TWIST STREET, TURN LEFT INTO WOLMARANS STREET, PROCEED INTO VILJOEN STREET, PROCEED INTO SMIT STREET, TURN RIGHT INTO M1 SOUTH, PROCEED INTO N12 WEST, PROCEED INTO GOLDEN HIGHWAY, TURN RIGHT INTO EAST STREET, PROCEED INTO DYNAMO STREET, PROCEED INTO MOTSWALEDI TAXI RANK, (CNR DYNAMO STREET AND POTCHEFSTROOM ROAD), DROP OFF AND LOAD.
- 7.1.1.3 JOHANNESBURG JACK MINCER TAXI RANK (Origin), MOTSWALEDI BARAGWANATH TAXI RANK (Destination) -GPCOJ(BCTOA)0620.A1(1001KS1001YV00056481)FROM JOHANNESBURG JACK MINCER TAXI RANK, LOAD, PROCEED INTO EDITH CARVELL STREET, TURN LEFT INTO BREE STREET, TURN RIGHT INTO MOOI STREET, TURN RIGHT INTO M2 WEST, PROCEED AND JOIN M1 SOUTH PROCEED AND JOIN N12 WEST, PROCEED AND JOIN GOLDEN HIGHWAY (R553), TURN RIGHT INTO OLD POTCHEFSTROOM ROAD, PROCEED INTO MOTSWALEDI TAXI RANK, (CNR DYNAMO STREET AND POTCHEFSTROOM ROAD), DROP OFF AND LOAD.

RETURN USING SAME ROUTE

7.1.1.3 BARAGWANATH MAIN TAXI RANK (JOHANNESBURG) (Origin), TURFONTEIN RACE COURSE (Destination) -GPCOJ(BCTOA)0621(1001GE1001YW00056482)FROM BARAGWANATH TAXI RANK, LOAD, TURN LEFT INTO OLD POTCHEFSTROOM ROAD, PROCEED INTO COLUMBINE AVENUE, TURN LEFT INTO M1 NORTH, PROCEED AND

TURN LEFT INTO BOOYSENS ROAD, TURN RIGHT INTO KLIP RIVIER ROAD, TURN LEFT INTO WEBB STREET, PROCEED INTO TURF CLUB STREET, PROCEED AND ENTER TRUFONTEIN RACE COURSE TAXI RANK, (CNR TURF CLUB STREET AND MAIN STREET)

RETURN USING SAME ROUTE.

7.1.1.3 BARAGWANATH MAIN TAXI RANK (JOHANNESBURG) (Origin), DEVLAND (Destination) -GPCOJ(BCTOA)0622(1001GE1001YX00056483)FROM BARAGWANATH TAXI RANK, LOAD, TURN RIGHT INTO OLD POTCHEFSTROOM ROAD, PROCEED AND TURN LEFT INTO DYNAMO STREET, PROCEED INTO EAST STREET, TURN LEFT INTO AXLE ROAD, TURN RIGHT INTO PROTEA ROAD, TURN RIGHT INTO GIBBS ROAD, PROCEED AND ENTER DEVLAND TAXI RANK, (CNR GIBBS AND EAST ROAD)

RETURN USING THE SAME ROUTE.

7.1.1.3 MOTSWALEDI BARAGWANATH TAXI RANK (Origin), JOHANNESBURG JACK MINCER TAXI RANK (Destination) -GPCOJ(BCTOA)0623(1001YV1001KS00056484)FROM MOTSWALEDI TAXI RANK, LOAD, PROCEED INTO OLD POTCHEFSTROOM ROAD, TURN LEFT INTO DYNAMO STREET, PROCEED INTO EAST STREET, TURN LEFT INTO GOLDEN HIGHWAY, PROCEED AND JOIN M1 NORTH, PROCEED AND TURN LEFT INTO BOOYSENS ROAD OFFRAMP, PROCEED INTO SAUER STREET, TURN RIGHT INTO BREE STREET, TURN LEFT INTO TWIST STREET, PROCEED AND ENTER JOHANNESBURG JACK MINCER TAXI RANK, DROP OFF AND LOAD.

RETURN USING SAME ROUTE

7.1.1.3 BARAGWANATH MAIN TAXI RANK (JOHANNESBURG) (Origin), ORANGE FARM TAXI RANK (Destination) -GPCOJ(BCTOA)0624(1001GE1001YY00056485)FROM BARAGWANATH TAXI RANK, LOAD, TURN RIGHT INTO OLD POTCHEFSTROOM ROAD, TURN LEFT INTO DYNAMO STREET, PROCEED INTO EAST STREET, TURN RIGHT INTO GOLDEN HIGHWAY, TURN LEFT INTO LINK ROAD, LEFT INTO ORANGE FARM TAXI RANK, LOAD AND OFFLOAD.

RETURN USING SAME ROUTE

7.1.1.3 BARAGWANATH MAIN TAXI RANK (JOHANNESBURG) (Origin), ENNERDALE MAIN TAXI RANK (Main Road & James str) (Destination) - GPCOJ(BCTOA)0602.A1(1001GE10002T00119249)FROM BARAGWANATH TAXI RANK, LOAD, TURN LEFT INTO OLD POTCHEFSTROON ROAD, TURN RIGHT INTO RIGHT INTO GOLDEN HIGHWAY (R553), PROCEED STRAIGHT AND ONRAMP ONTO N1 SOUTH, PROCEED AND PASS TOLL GATE, PROCEED AND TURN LEFT INTO GRASMERE PLAZA OFFRAMP, TURN RIGHT INTO JAMES, PROCEED AND TURN LEFT INTO ENNERDALE TAXI RANK, DROP OFF AND LOAD.

RETURN USING SAME ROUTE

7.1.1.3 BARAGWANATH MAIN TAXI RANK (JOHANNESBURG) (Origin), STEELDALE TAXI RANK (Destination) -GPCOJ(BCTOA)0603.A1(1001GE1001YJ00119250)FROM BARAGWANATH TAXI RANK, LOAD, TURN LEFT INTO POTCHEFSTROOM ROAD, TURN LEFT INTO N1, ONRAMP AND PROCEED AND JOIN N12 EAST, PROCEED ON N12 AND TURN LEFT INTO XAVIER ROAD, TURN RIGHT INTO RIFLE RANGE ROAD, PROCEED STRAIGHT INTO VERONA STREET, TURN LEFT INTO SOUTHERN ROAD, TURN LEFT INTO LINROY STREET, TURN RIGHT KLIPRIVIER STREET, PROCEED AND ENTER STEELDALE TAXI RANK. OFFLOAD AND LOAD.

RETURN USING SAME ROUTE

7.1.1.4 BARAGWANATH MAIN TAXI RANK (JOHANNESBURG) (Origin), JOHANNESBURG NOORD STREET TEMPORARY ALLOCATED TAXI RANK (Destination) - GPCOJ(BCTOA)0604.A1(1001GE1001ND00119251)FROM BARAGWANATH TAXI RANK, LOAD, TURN LEFT INTO OLD POTCHEFSTROOM ROAD, TURN LEFT INTO N1 NORTH, PROCEED AND JOIN N12 EAST, PROCEED AND TURN LEFT INTO XAVIER STREET, PROCEED STRAIGHT INTO CROWNWOOD ROAD, TURN RIGHT INTO NORTHAN PARK HIGHWAY ROAD, PROCEED STRAIGHT INTO ALAMEIN ROAD, TURN LEFT INTO LANDSBOROUGH STREET, PROCEED STRAIGHT, TURN LEFT INTO WEBB STREET, TURN LEFT INTO BEUMONT STREET, ALTERNATIVELY KLIPRIVIER STREET, TURN RIGHT INTO BOOYSENS ROAD, PROCEED STRAIGHT INTO SAUER STREET, TURN RIGHT INTO BREE STREET, TURN LEFT INTO TWIST STREET, TURN LEFT INTO PLEIN STREET, TURN RIGHT INTO WANDERERS STREET, PROCEED AND ENTER RANK AT CNR WANDERERS AND NOORD STREETS.

RETURN ROUTE:

FROM NOORD STREET TAXI RANK, LOAD, TURN RIGHT INTO TWIST STREET, TURN RIGHT INTO MOOI STREET, TURN RIGHT INTO JEPPE STREET, PROCEED TURN RIGHT INTO SIMMONS STREET, TURN RIGHT INTO WEBBER STREET, TURN LEFT INTO BOOYSEN ROAD, PROCEED STRAIGHT, TURN LEFT INTO WEBB STREET, TURN RIGHT INTO CROWNWOOD ROAD, PROCEED INTO SHAKESPEARE STREET, PROCEED INTO NORTHAN PARKWAY, TURN RIGHT INTO RIFLE RANGE ROAD, TURN RIGHT INTO COLOMBINE AVENUE, PROCEED STRAIGHT INTO POTCHEFSTROOM ROAD, PROCEED AND TURN RIGHT INTO BARAGWANATH TAXI RANK. DROP OFF AND LOAD. 7.1.1.4 BARAGWANATH MAIN TAXI RANK (JOHANNESBURG) (Origin), ORANGE FARM TAXI RANK (Destination) -GPCOJ(BCTOA)0624.A1(1001GE1001YY00119252)FROM BARAGWANATH TAXI RANK, LOAD, TURN RIGHT INTO OLD POTCHESTROOM ROAD, TURN LEFT INTO DYNAMO STREET, PROCEED INTO EAST STREET, TURN LEFT INTO GOLDEN HIGHWAY, TURN RIGHT ONRAMP INTO N12 FREEWAY, PROCEED AND TURN LEFT OFFRAMP INTO GRASMERE TOLL PLAZA, TURN LEFT INTO R551, TURN RIGHT INTO GRASMERE ROAD, TURN LEFT INTO GOLDEN HIGHWAY, PROCEED AND TURN LEFT INTO LINK ROAD, TURN LEFT INTO ORANGE FARM TAXI RANK, OFFLOAD AND LOAD.

RETURN USING THE SAME ROUTE

7.1.1.4 BARAGWANATH MAIN TAXI RANK (JOHANNESBURG) (Origin), NEW MARKET RACE COURSE TAXI RANK (Destination) - GPCOJ(BCTOA)0625.A1(1001GE1001YZ00119253)FROM BARAGWANATH TAXI, LOAD, TURN LEFT INTO OLD POTCHEFSTROOM ROAD, PROCEED AND TURN LEFT INTO N1 NORTH, PROCEED INTO N12 EAST,TURN LEFT OFFRAMP INTO VOORTREKKER ROAD, RIGHT INTO RING ROAD, PROCEED INTO WEST HEIDELBURG ROAD, TURN LEFT AND ENTER NEW MARKET RACE COURSE TAXI RANK

RETURN USING THE SAME ROUTE.

- 7.1.1.4 BARAGWANATH HOSPITAL MAIN TAXI RANK (Origin), VAAL RACE COURSE TAXI RANK (Destination) -GPCOJ(BCTOA)0626(1001S31001Z010119281)FROM BARAGWANATH TAXI RANK, LOAD, TURN LEFT INTO OLD POTCHEFSTROOM ROAD, PROCEED INTO COLUMBINE AVENUE, TURN RIGHT INTO M1 SOUTH, PROCEED INTO R82, PROCEED INTO R26, PROCEED INTO OLD JOHANNESBURG ROAD, TURN LEFT INTO DE VILLIERS ROAD, TURN LEFT INTO HETZOG STREET, TURN RIGHT INTO MARIO MILAN ROAD, TURN LEFT INTO VICTORIA ROAD, TURN RIGHT INTO ASCOT STREET, PROCEED STRAIGHT INTO VAAL RACE COURSE TAXI RANK, OFFLOAD AND LOAD. RETURN USING THE SAME ROUTE
- 7.1.1.4 BARAGWANATH MAIN TAXI RANK (JOHANNESBURG) (Origin), VAAL RACE COURSE TAXI RANK (Destination) -GPCOJ(BCTOA)0626.A1(1001GE1001Z010119282)FROM BARAGWANATH TAXI RANK, LOAD, TURN LEFT INTO OLD POTCHEFSTROOM ROAD, PROCEED INTO COLUMBINE AVENUE, TURN RIGHT INTO M1 SOUTH, PROCEED INTO R82, PROCEED INTO R26, PROCEED INTO OLD JOHANNESBURG ROAD, PROCEED INTO UNION ROAD, PROCEED AND TURN LEFT INTO VOORTREKKER ROAD, TURN LEFT INTO R59, TURN LEFT INTO ASCOT ROAD, TURN RIGHT INTO VAAL RACE COURSE TAXI RANK, OFFLOAD AND LOAD.

RETURN USING THE SAME ROUTE

7.1.1.4 BARAGWANATH MAIN TAXI RANK (JOHANNESBURG) (Origin), HILLBROW TAXI RANK (Destination) -GPCOJ(BCTOA)0627(1001GE1001Z100119283)0627 FROM BARAGWANATH TAXI RANK, LOAD, TURN LEFT INTO OLD POTCHEFSTROOM ROAD, TURN LEFT INTO M1 NORTH, PROCEED AND TURN LEFT OFFRAMP INTO SMIT STREET, TURN RIGHT INTO JORISEN STREET, PROCEED AND TURN LEFT INTO LOVEDAY STREET, PROCEED INTO HOOFD STREET, TURN RIGHT INTO KOTZ STREET, PROCEED INTO PRETORIA STREET, TURN RIGHT INTO CLAIM STREET, TURN RIGHT INTO ESSELEN STREET, DROP OFF AND LOAD,

RETURN ROUTE:

FROM C/O ESSELEN AND TWIST STREET, LOAD, PROCEED AND TURN LEFT INTO EDITH CARVELL STREET, TURN RIGHT INTO WOLMARANS STREET, ONRAMP INTO N1 SOUTH, PROCEED INTO N12 WEST, OFFRAMP INTO OLD POTCHESTROOM ROAD, PROCEED AND TURN RIGHT INTO BARAGWANATH TAXI RANK, OFFLOAD AND LOAD.

7.1.1.4 Naturena Ext 26 (Naturena Ext 26) (Origin), JOHANNESBURG JACK MINCER TAXI RANK (Destination) -GPCOJ(BCTOA)0628(10007X1001KS00119284)0628 FROM SUGAR BUSH STREET, TURN LEFT INTO VISIT STREET, PROCEED AND TURN LEFT INTO HAMILTON STREET, PROCEED STRAIGHT AND TURN LEFT HEFFER STREET, TURN RIGHT INTO OLD GOLDEN HIGHWAY, PROCEED AND ONRAMP INTO N1 NORTH, TURN OFFRAMP LEFT INTO XAVIER ROAD, PROCEED STRAIGHT INTO CROWNWOOD ROAD, TURN RIGHT INTO NORTHAN PARK HIGHWAY ROAD, PROCEED STRAIGHT INTO ALAMEIN ROAD, TURN LEFT INTO LANDSBOROUGH STREET, TURN RIGHT INTO BOOYSENS ROAD, PROCEED STRAIGHT INTO SAUER STREET, TURN RIGHT INTO BREE STREET, TURN LEFT INTO TWIST STREET, TURN LEFT INTO PLEIN STREET, TURN RIGHT INTO WANDERERS STREET, PROCEED AND ENTER RANK AT CNR WANDERERS AND NOORD STREET. RETURN ROUTE:

FROM NOORD STREET TAXI RANK, LOAD, TURN RIGHT INTO TWIST STREET, TURN LEFT INTO WOLMARANS STREET, PROCEED STRAIGHT INTO VILJOEN STREET, PROCEED STRAIGHT INTO SMIT STREET, TURN RIGHT INTO M1 SOUTH, OFFRAMP INTO XAVIER ROAD, TURN RIGHT INTO RING ROAD, TURN RIGHT INTO BANGO ROAD, TURN LEFT INTO SHAKESPEARE AVENUE, PROCEED INTO SWARTGOUD STREET, PROCEED INTO ENDWELL STREET, TURN RIGHT INTO ENDYMION STREET, PROCEED INTO FELLON STREET, PROCEED INTO ROYAL STREET, TURN RIGHT INTO COLUMBINE AVENUE, TURN LEFT INTO MAIN STREET, TURN RIGHT INTO JAN DE NUICKER STREET, TURN RIGHT INTO MALTA ROAD, PROCEED INTO STREET, PROCEED AND LEFT INTO NATURENA STREET, PROCEED AND TURN LEFT INTO BEN STREET, PROCEED AND LEFT INTO VISIT STREET, AND ENTER SUGAR BUSH TAXI RANK, OFFLOAD AND LOAD.

7.1.1.4 BARAGWANATH MAIN TAXI RANK (JOHANNESBURG) (Origin), FREEDOM PARK TAXI RANK (Destination) -GPCOJ(BCTOA)0629(1001GE10021V00119285)0629 FROM BARAGWANATH TAXI RANK, LOAD, TURN RIGHT INTO OLD POTCHESTROOM ROAD, TURN LEFT INTO DYNAMO STREET, PROCEED INTO EAST STREET, PASS GOLDEN HIGHWAY, TURN RIGHT INTO OLD GOLDEN HIGHWAY, TURN LEFT INTO UNKNOWN STREET, PROCEED AND ENTER SIYAYA TAXI RANK, OFFLOAD AND LOAD.

RETURN ROUTE:

FROM SIYAYA TAXI RANK, LOAD, TURN LEFT INTO OLD GOLDEN HIGHWAY, TURN RIGHT INTO GOLDEN HIGHWAY, TURN LEFT INTO EAST STREET, PROCEED AND TURN RIGHT INTO DYNAMO, TURN RIGHT INTO OLD POTCHESTROOM ROAD, PROCEED AND TURN RIGHT INTO BARAGWANATH TAXI RANK, OFFLOAD AND LOAD.

7.1.1.4 FREEDOM PARK TAXI RANK (Origin), JOHANNESBURG JACK MINCER TAXI RANK (Destination) -GPCOJ(BCTOA)0630(10021V1001KS00119286)0630 FROM SIYAYA TAXI RANK, LOAD, TURN RIGHT INTO OLD GOLDEN HIGHWAY, PROCEED INTO N1 NORTH, PROCEED AND JOIN N12 EAST, PROCEED AND TURN LEFT INTO XAVIER STREET, PROCEED STRAIGHT INTO CROWNWOOD ROAD, TURN RIGHT INTO NORTHAN PARK HIGHWAY ROAD, PROCEED STRAIGHT INTO ALAMEIN ROAD, TURN LEFT INTO LANDSBOROUGH STREET, TURN RIGHT INTO BOOYSENS ROAD, PROCEED STRAIGHT INTO SAUER STREET, TURN RIGHT INTO BREE STREET, TURN LEFT INTO TWIST STREET, TURN LEFT INTO PLEIN STREET, TURN RIGHT INTO WANDERERS STREET, PROCEED AND ENTER RANK AT CNR WANDERERS AND NOORD STREETS.

RETURN ROUTE:

PARK CENTRAL TAXI RANK, LOAD, PROCEED SINTO PLEIN STREET, TURN RIGHT INTO MOOI STREET, PROCEED AND ONRAMP INTO M1 SOUTH, PROCEED AND OFFRAMP INTO GOLDEN HIGHWAY, TURN LEFT INTO CORNER EAST AND GOLDEN HIGHWAY, PROCEED AND ENTER OLD GOLDEN HIGHWAY AND PROCEED AND ENTER SIYAYA TAXI RANK.OFFLOAD AND LOAD.

7.1.1.4 BARAGWANATH MAIN TAXI RANK (JOHANNESBURG) (Origin), COMMERCE - RAND SHOW (Destination) -GPCOJ(BCTOA)0632(1001GE1A3KXE00119290)0632 FROM BARAGWANATH TAXI RANK, LOAD, TURN LEFT INTO OLD POTCHEFSTROOM ROAD, TURN LEFT INTO ZIWAYO STREET, TURN RIGHT INTO SMAEL STREET, PROCEED AND TURN LEFT INTO MARTHINUS SMUTS DRIVE, TURN RIGHT INTO BEN NAUDE STREET, PROCEED INTO RAND SHOW ROAD, TURN LEFT INTO EXHIBITION ROAD, PROCEED INTO BOOYSENS RESERVE ROAD, TURN RIGHT INTO NASREC ROAD, TURN RIGHT INTO RAND SHOW ROAD, TURN LEFT INTO COMMERCE ROAD, DROP OFF AND LOAD,

RETURN ROUTE: PROCEED INTO HURRICANE STREET, TURN RIGHT INTO GLADIATOR STREET, TURN LEFT INTO RANDSHOW ROAD, PROCEED ON SAME ROUTE BACK TO BARAGWANATH HOSPITAL TAXI RANK.

1) AOGPGP0110374 2) ME MPELE 5405240537080 0	3) 9 FERRARI ROAD, DAWNPARK, BOKSBURG, 1474 INTUTHUKO LONG DISTANCE TRANSPORT ASSOCIATION
 not available New OL 6) 	5) 1 x 14 (Seating) Gazette Number: GPGWR368 MBT (27 Feb 2019)

7.1.) Proposed List of Routes

7.1.1.) Minibus taxi-type service

- 7.1.1.1. JOHANNESBURG PARK CITY MAIN TAXI RANK (Origin), JOHANNESBURG TEMPORARY ALLOCATED TAXI RANK @ CNR ALBERT & DELVERS STREET (Destination) - GPCOJ(ILDTA)2401 A1(1001S01001L600056184)FROM JOHANNESBURG PARK CITY TAXI RANK LOAD, TURN RIGHT INTO WANDERERS STREET TURN RIGHT INTO DE VILLERS STREET,TURN RIGHT INTO RISSIK STREET , TURN LEFT INTO WOLMARANS STREET, INTO SMITH STREET, TURN RIGHT INTO M2 SOUTH,JOIN N1, PASS KROONSTAD, VENTERSBURG .PASS WINEBURG , BLOEMFONTEIN DROP OFF,PASS COLESBURG DROP OFF, HANOVER DROP OFF, RICHMONT DROP OFF, THREE SISTERS DROP OFF, BEAUFORT WEST DROP OFF, LAINSBURG DROP OFF, TOAST RIVIER DROP OFF, DE DORINGS DROP OFF, WORCESTER PAARL DROP OFF, DURBAN VILLE DROP OFF,BELLVILLE DROP OFF,PAROW DROP OFF, TURN LEFT AND RIGHT INTO STRAND STREET INTO CAPE TOWN STATION TAXI RANK DROP OFF AND LOAD AND RETURN BACK SAME ROUTE TO JOHANNESBURG PARK CITY TAXI RANK.
- 7.1.1.2. JOHANNESBURG PARK CITY MAIN TAXI RANK (Origin), CAPE TOWN STATION TAXI RANK* (Destination) -GPCOJ(ILDTA)2401(1001S01001XT00056289)FROM JOHANNESBURG PARK CITY TAXI RANK LOAD, , TURN RIGHT INTO WANDERERS STREET TURN RIGHT INTO DE VILLERS STREET, TURN RIGHT INTO RISSIK STREET , TURN LEFT INTO WOLMARANS STREET, INTO SMITH STREET, TURN RIGHT INTO M2 SOUTH, JOIN N12,PASS POTCHEFSTROOM, PASS KLERKSDORP, PASS WOLMARANSTAD, PASS BLOEMHOF, PASS CHRISTIANNA, PASS WARRENTON ,PASS KIMBERLEY, PASS HOPETOWN, PASS STRYDENBURG, PASS BRITSTOWN,PASS VICTORIA WEST, PASS THREE SISTERS, BEAUFORT WEST DROP OFF, PASS TOUWSRIVIER DROP OFF, PASS WORCESTER DROP OFF, BELLVILLE DROP OFF, PAROW DROP OFF,TURN RIGHT INTO STRAND STREET INTO

CAPE TOWN STATION TAXI RANK DROP OFF AND LOAD AND RETURN BACK SAME ROUTE TO JOHANNESBURG PARK CITY TAXI RANK.

- 7.1.1.3. JOHANNESBURG PARK CITY MAIN TAXI RANK (Origin), KIMBERLEY LONG DISTANCE TAXI RANK* (Destination) -GPCOJ (ILDTA)2402(1001S01001XU00056290)FROM JOHANNESBURG PARK CITY TAXI RANK LOAD, TURN RIGHT INTO WANDERERS STREET TURN RIGHT INTO DE VILLERS STREET, TURN RIGHT INTO RISSIK STREET, TURN LEFT INTO WOLMARANS STREET, INTO SMITH STREET, TURN RIGHT INTO JOIN M2 SOUTH PROCEES STRAIGHT AND JOIN N12 PROCEED AND PASS POTCHEFSTROOM, PASS KLERKSDORP, PASS WOLMARANSTAD, PASS BLOEMHOF DROP OFF, PASS CHRISTIANNA DROP OFF, PASS WARRENTON DROP OFF, TURN LEFT INTO KIMBERLEY LONG DISTANCE TAXI RANK DROP OFF AND LOAD AND RETURN BACK SAME ROUTE SAME ROUTE TO JOHANNESBURG PARK CITY TAXI RANK.
- 7.1.1.4. JOHANNESBURG PARK CITY MAIN TAXI RANK (Origin), CAPE TOWN STATION TAXI RANK* (Destination) -GPCOJ(ILDTA)2403(1001S01001XT00056291)FROM JOHANNESBURG PARK CITY TAXI RANK LOAD, TURN RIGHT INTO WANDERERS STREET TURN RIGHT INTO DE VILLERS STREET,TURN RIGHT INTO RISSIK STREET, TURN LEFT INTO WOLMARANS STREET, INTO SMITH STREET, TURN RIGHT AND JOIN M2 SOUTH, JOIN N1,PASS VANDERBIJL PARK, PASS SASOLBURG, PASS KROONSTAD, PASS VENTERSBURG, WINBURG, PASS BLOEMFONTEIN, PASS COLESBURG, PASS HANOVER,PASS RICHMOND THREE SISTERS, PASS BEAUFORT WEST, PASS LAINSBURG, PASS TOAST RIVIER,PASS DE DORINGS. PASS WORCERSTER,PASS PAARL,PASS DURBANVILLE,PASS BELLVILLE,PASS PAROW INTO CAPE TOWN STATION TAXI RANK DROP OFF AND LOAD, AND RETURN BACK, DROP OFF AT THE FOLLOWING TOWNS COLESBURG,BLOEMFONTEIN, KROONSTAD,SASOL BURG, VANDERBIJL PARK, PROCEED STRAIGHT ON N1 AND OFF RAMP AT SMITH STREET,TURN RIGHT INTO RISSIK STREET TURN LEFT INTO DE VILLIERS STREET TURN LEFT INTO WANDERRS STREET,TURN LEFT INTO JOHANNESBURG PARK CITY TAXI RANK.
- 7.1.1.5. JOHANNESBURG PARK CITY MAIN TAXI RANK (Origin), UPINGTON LONG DISTANCE TAXI RANK* (Destination) -GPCOJ(ILDTA)2404(1001S01001XV00056292)FROM JOHANNESBURG PARK CITY TAXI RANK LOAD, TURN RIGHT INTO WANDERERS STREET TURN RIGHT INTO DE VILLERS STREET, TURN RIGHT INTO RISSIK STREET, TURN LEFT INTO WOLMARANS STREET, INTO SMITH STREET, TURN RIGHT INTO JOIN M2 SOUTH PROCEES STRAIGHT AND JOIN N12 PROCEED AND PASS POTCHEFSTROOM, PASS KLERKSDORP TURN RIGHT R507 INTO N14, PASSHARTEBEESFONTEIN, PASS OTTOSDAL,DE LAREYVILLE,PASS VRYBURG, KURUMAN, KATHU DROP OFF, OLIFANTSHOEEK DROP OFF, INTO SCRUDER STREET TURN RIGHT INTO ROETS STREET AND TURN LEFT INTO UPINGTON LONG DISTANCE TAXI RANK AND RETURN BACK SAME ROUTE DROP OFF AT THE FOLLOWING TOWNS VRYBURG,DE LAREY, OTTOSDAL, HARTEBEES FONTEIN, KLERKDORP, PROCEED STRAIGHT AND JOIN N12, PROCEED STRAIGHT AND JOIN N1, JOIN M2, OFF RAMP AT SMITH STREET TURN RIGHT INTO HARRISON STREET, TURN LEFT INTO DE VILLIERS STREET TURN LEFT INTO WANDERERS STREET TURN LEFT INTO JOHANESBURG PARK CITY TAXI RANK.

1) AOGPGP0110490 2) MB NDOU 5802285949081 1	3) 2029 MOEDI SECTION, KEMPTONPARK, THEMBISA, 1632 ALEXANDRA RANDBURG MIDRAND SANDTON LOCAL AND LONG DISTANCE TAXI ASSOCIATION
4) not available New OL6)	5) 1 x 11 (Seating) Gazette Number: GPGWR368 MBT (27 Feb 2019)
7.1.) Proposed List of Routes	

7.1.1.) Minibus taxi-type service

- 7.1.1.1. Woodmead (Sandton / Rosebank) (Origin), DIEPSLOOT MAIN TAXI RANK (Destination) -GPCOJ(ARMSTA)2078A4(1205J61001RE00199580)FROM WOODMEAD TEMPORARY RANK PROCEEDS STRAIGHT NORTH AND TURN LEFT INTO SUMMIT ROAD. PROCEED STRAIGHT AND LEFT INTO WILLIAM NICHOL DRIVE PROCEED STRAIGHT AND TURN LEFT INTO MAIN ROAD AND RIGHT INTO DIEPSLOOT TAXI RANK
- 7.1.1.2. Diepsloot west (Roodepoort) (Origin), Johannesburg Other (Johannesburg South) (Destination) -GPCOJ(ARMSTA)0219.(120A0Z12059J00220827)FROM OLIVENHOUTSCH TEMPORARY ALLOCATED TAXI RANK LOAD, TURN RIGHT INTO R55, PROCEED STRAIGHT INTO CORNER MAIN ROAD AND KENNILWORTH STREET DROP OFF ANF LOAD AT PICK UP POINT, RETURN BACK TO R55, TURN RIGHT INTO N1, TURN LEFT INTO HOUGHTON DRIVE, RIGHT INTO WILLIE STREET, PROCEED STRAIGHT INTO CLARENDON PLACE, PROCEED STRAIGHT INTO KLEIN STREET, TURN LEFT INTO PLEIN STRET, TURN LEFT INTO TWIST STREET, TURN LEFT INTO JACK MINCER TAXI RANK DROP-OFF AND LOAD. RETURN ROUTE: FROM JACK MINCER TAXI RANK LOAD, TURN LEFT INTO TWIST STREET, TURN LEFT INTO PLEIN STREET, TURN RIGHT INTO KLEIN STREET, PROCEED STRAIGHT INTO CLARENDON PLACE, LEFT INTO WILLIE STREET, PROCEED AND JOIN N1 NORTH, LEFT INTO R55/WOODMEAD, TURN RIGHT INTO MAXWEEL DRIVE DROP OFF AND LOAD, TURN LEFT INTO ALLANDALE ROAD OFFLOAD AND LOAD, TURN RIGHT INTO WILLOWAY DRIVE , TURN RIGHT INTO MAPLE AVENUE, LEFT INTO LYNDRO DRIVE, RETURN BACK TO ALLANDALE ROAD, TURN RIGHT INTO R55 PROCEED TO KHAYALAMI TAXI RANK LOAD AND OFF-LOAD, TURN RIGHT INTO ARTHURWEG LOAND AND OFFLOAD, PROCEED TO SITEET LOAD AND OFF-LOAD, PROCEED AND JOOIN WALTON ROAD LOAD AND OFF-LOAD, PROCED TO GILFORD AND WILTON ROAD, LEFT

INT 7TH ROAD LOAD AND OFF-LOAD, PROCEED TO GARDEN ROAD LOADNAND OFF-LOAD AT MIMOSA ROAD, PROCEED TURN LEFT INTO PLANTATION ROAD, TURN RIGHT INTO SUMMIT ROAD R562, PROCEED TO SAVANAH HILL LOAD AND OFF-LOAD, RETURN TO R562, PROCEED AND TURN RIGHT INTO R55, PROCEED AND TURN LEFT INTO WATERBACK ROAD, RIGHT INTO MORODI STREET OFF-LAOD AND LOAD, PROCEED TO BOKANI STREET, PROCEED TO OLIVENHOUTBOSCH TAXI RANK, BACK THE SAME

- 7.1.1.3. Woodmead (Sandton / Rosebank) (Origin), DIEPSLOOT MAIN TAXI RANK (Destination) -GPCOJ(ARMSTA)2080(1205J61001RE00199237)From Woedmead temporary Taxi Rank on R55 proceed straight North pass Woodmead shopping centre, turn left into summit road, proceed straight and turn left into William Nichol Drive, turn right into main road, turn right into Diepsloot Taxi Rank.
- 7.1.1.4. Midrand (Diepsloot) (Origin), SANDTON TAXI RANK (Destination) GPCOJ(ARMSTA)0220 (1205HV1001NO00138631)FROM OLIVEN NORTH BOSCH TEMPORARY ALLOCATED TAXI RANK LOAD, TURN RIGHT INTO R55, TURN RIGHT INTO R564, TURN LEFT INTO BOWLING ROAD, PROCEED STRAIGHT INTO CATHERINE AVENUE, TURN RIGHT INTO WEST STREET, AT SANDTON TEMPORARY ALLOCATED TAXI RANK DROP OF AND LOAD AND RETURN BACLK SAME ROUTE TO OLIVENHOUTBOSCH TEMPORARY RANK..
- 7.1.1.5. WOODMEAD (R55) (Woodmead) (Origin), SANDTON TAXI RANK (Destination) GPCOJ(ARMSTA)0256 (136IJF1001NO00138826)WOODMEAD TEMPORARY ALLOCATED TAXI RANK(Cnr. WOODLANDS DRIVE AND
 WOODMEAD DRIVE) SANDTON TAXI RANK FROM WOODMEAD TEMPORARY ALLOCATED TAXI RANK(Cnr. WOODLANDS DRIVE WOODMEAD DRIVE),LOAD,TURN RIGHT INTO WOODLANDS DRIVE,TURN RIGHT INTO KELVIN DRIVE,TURN LEF TINTO RIVONIA ROAD,PROCEED STRAIGHT AND TURN RIGHT INTO GREYSTON DRIVE,TURN LEF TINTO WEST STREET,TURN RIGHT INTO SANDTON TAXI RANK DROP OFF AND LOAD AND RETRUN BACK SAME ROUTE.
- 7.1.1.6. WOODMEAD (R55) (Woodmead) (Origin), FOURWAYS TEMPORARY ALLOCATED TAXI RANK (Destination) -GPCOJ(ARMSTA)0255(136IJF1001NS00138828) WOODMEAD TEMPORARY ALLOCATED TAXI RANK(Cnr. WOODLANDS DRIVE AND WOODMEAD DRIVE) FOURWAYS MALL SHOPPING CENTRE TAXI RANK FROM WOODMEAD TEMPORARY ALLOCATED TAXI RANK(Cnr. WOODLANDS DRIVE WOODMEAD DRIVE),LOAD,TURN LEFT INTO R55 WOODMEAD DRIVE ,TURN LEFT INTO MAIN ROAD,PROCEED AND PASS LEEUKOP CORRECTIONAL SERVICES,TURN RIGHT INTO LONEHILL BLVD,PROCEED STRAIGHT INTO MULBARTON ROAD,TURN LEFT INTO WILLIAM NICOLE DRIVE,TURN RIGHT INTO FOURWAYS BLVD,TURN LEFT INTO FOURWAYS TEMPORARY ALLOCATED TAXI RANK DROP OFF AND LOAD AND RETRUN BACK SAME ROUTE.
- 7.1.1.7. WEST (Houghton Estate) (Origin), FOURWAYS SHOPPING CENTRE MAIN TAXI RANK (Destination) -GPCOJ(ARMSTA)0258(135LYW1001LE00140635)FROM WEST STEET TAXI RANK IN SANDTON TURN LEFT INTO RIVONIA ROAD,PROCEED STRAIGHT UP SANDOWN CNR.GREYSTONE DRIVE ,DROP OFF AND LOAD,PROCEED STRAIGHT UP TO CNR SOUTH AND RIVONIA ROAD,DROP OFF AND LOAD,PROCEED STRAIGHT UP TO CNR OUTSPAN ROAD AND RIVONIA ROAD,(MORNING SIDE SHOPPING CENTRE)DROP OFF AND LOAD,PROCEED STRAIGHT UP TO KELVIN DRIVE AND RIVONIA ROAD,DROP OFF AND LOAD,PROCEED STRAIGHT CNR 7TH AVENUE AND RIVONIA ROAD,DROP OFF ANF LOAD PROCEED STRAIGHT UP 12TH AVENUE AND RIVONIA ROAD,DROP OFF AND LOAD,PROCEED STRAIGHT UP 12TH AVENUE AND RIVONIA ROAD,DROP OFF AND LOAD,PROCEED STRAIGHT UP CNR WITKOPPEN ROAD DROP OFF AND LOAD PROCEED STTRAIGHT INTO UMHLANGA DRIVE AND WITKOPPEN ROAD, DROP OFF AND LOAD ,PROCEED STRAIGHT UP TO WITKOPPEN AND MAIN ROAD DROP OFF AND LOAD,PROCEED STRAIGHT UP TO WILLIAM-NICOL,TURN RIGHT INTO FOURWAYS MALL TAXI RANK DROP OFF AND LOADAND RETURN BACK THE SAME ROUTE
- 7.1.1.8. Olivedale (Roodepoort) (Origin), MIDRAND MAIN TAXI RANK @ HALFWAY HOUSE (Destination) -GPCOJ(ARMSTA)0216(12060N1001KN00140637)FROM OLIVENHOUT BOSCH TAXI RANK LOAD, TURN RIGHT INTO R55, TURN LEFT INTO R562, TURN RIGHT INTO OLD PRETROIA ROAD, PROCEED STRAIGHT INTO MIDRAND TAXI RANK DROP OFF AND LOAD AND RETURN BACK SAME ROUTE TO OLIVENHOUTBOSCH TAXI RANK.
- 7.1.1.9. EAST BANK (Alexandra) (Origin), Diepsloot Informal (Diepsloot) (Destination) -GPCOJ(ARMSTA)2077(136AN912051100199233)From Tsutsumani temporary allocated taxi rank turn left into Eastbank drive turn left into London road turn left into N3 proceed straight turn right into N1 proceed straight turn left into Olifansfontein road proceed straight into summit road turn left into William Nichol drive turn right into main road turn right into Diepsloot Taxi Rank.
- 7.1.1.1 R55 (Olievenhoutbosch) (Origin), RANDBURG MAIN TAXI RANK (Destination) GPCOJ(ARMSTA)0230 (136WN01001RB10138681)FROM OLIVEN NORTH BOSCH TEMPORARY ALLOCATED TAXI RANK LOAD, TURN RIGHT INTO R55, TURN RIGHT INTO SHAKESPEARE ROAD, PROCEED STRAIGHT INTO MAIN ROAD, PROCEED STRAIGHT INTO LEEUKOP ROAD, TURN RIGHT INTO NAVASHA ROAD, TURN LEFT INTO RIVONIA ROAD ,TURN RIGHT INTO WITKOPPEN ,TURN LEFT INTO CAMBRIDGE ROAD ,TURN RIGHT INTO 12

This gazette is also available free online at www.gpwonline.co.za

HAMILTON STREET, TURN LEFT INTO WILTON AVENUE, TURN RIGHT INTO BRYANSTON ROAD ,TURN LEFT INTO MAIN ROAD. PROCEED STRAIGHT INTO HENDRICK VERWOED DRIVE, INTO FERNDAL TAXI RANK DROP OFF AND LOAD,PROCEED STRAIGHT INTO RANDBURG TAXI RANK DROP OFF AND LOAD AND RETURN BACK THE SAME ROUTE TO OLIVENHOUTBOSCH TEMPORARY ALLOCATED TAXI RANK.

- 7.1.1.1 ALEXANDRA PAN AFRICA TAXI RANK (Origin), JUKSKEI (Riverclub) (Destination) -GPCOJ(ARMSTA)0282(1001NM135L9P00199468)FROM ALEXANDRA RANK TO WATERFALL CBD TAXI RANK. LOAD AND TURN LEFT INTO 3RD STREET, TURN RIGHT INTO WATT STREET, PROCEED STRAIGHT AND TURN LEFT INTO PRETORIA MAIN ROAD, PROCEED STRAIGHT AND TURN LEFT INTO MARLBORO DRIVE, PROCEED AND ONRAMP ONTO M1 NORTH, PROCEED AND TURN RIGHT INTO MAXWELL DRIVE, PROCEED STRAIGHT AND TURN RIGHT INTO JUKSKEI DRIVE, DROP OFF AND LOAD, PROCEED STRAIGHT AND TURN LEFT INTO MAGWA STREET, PROCEED STRAIGHT AND TURN LEFT INTO JUKSKEI DRIVE, DROP OFF AND LOAD AND BACK THE SAME WAY.
- 7.1.1.1 ALEXANDRA PAN AFRICA TAXI RANK (Origin), Gallo Manor (Alexandra) (Destination) -GPCOJ(ARMSTA)2083(1001NM1205XA00199483)FROM ALEXANDRA TAXI RANK, LOAD AND TURN LEFT INTO 3RD STREET, PROCEED STRAIGHT AND TURN RIGHT INTO WATT STREET, PROCEED STRAIGHT AND TURN LEFT INTO OLD PRETORIA ROAD, PROCEED STRAIGHT AND TURN LEFT INTOMARLBORO DRIVE, PROCEED STRAIGHT AND TURN RIGHT INTO BOWLING DRIVE, PROCEED STRAIGHT AND INTO GALLO-MANOR RANK, DROP OFF AND LOAD BACK THE SAME WAY.
- 7.1.1.1 JOHANNESBURG JACK MINCER TAXI RANK (Origin), JUKSKEI (Riverclub) (Destination) -GPCOJ(ARMSTA)2084(1001YI135L9P00199484)FROM JOHANNESBURG JACK MINCER TAXI RANK,LOAD AND TURN LEFT INTO TWIST STREET, PROCEED STRAIGHT AND TURN RIGHT INTO CLARENDON PLACE, PROCEED STRAIGHT AND INTO WILLIES STREET, PROCEED STRAIGHT AND TURN LEFT INTO HOUGHTO DRIVE, PROCEED STRAIGHT AND ONRAMP ONTO M1 NORTH, PROCEED STRAIGHT AND ONTO N1 NORTH, PROCEED STRAIGHT AND OFFRAMP ONTO WOODMEAD DRIVE (R55), PROCEED STRAIGHT AND TURN RIGHT INTO MAXWELL DRIVE, PROCEED STRAIGHT AND TURN RIGHT INTO JUKSKEI DRIVE, DROP OFF AND LOAD, PROCEED STRAIGHT AND TURN LEFT INTOP MAGWA STREET, PROCEED STRAIGHT AND TURN LEFT INTO JUKSKEI DRIVE, DROP OFF AND LOAD AND BACK THE SAME WAY.
- 7.1.1.1 JOHANNESBURG JACK MINCER TAXI RANK (Origin), WATERFALL CBD TAXI RANK MIDRAND (Destination) -GPCOJ(ARMSTA)2084A(1001YI10024T00199486)FROM JOHANNESBURG JACK MINCER TAXI RANK, LOAD AND TURN LEFT INTO TWIST STREET, PROCEED STRAIGHT AND TURN RIGHT INTO CLARENDON PLACE, PROCEED STRAIGHT AND INTO WILLIES STREET, PROCEED STRAIGHT AND TURN LEFT INTO HOUGHTO DRIVE, PROCEED STRAIGHT AND ONRAMP ONTO M1 NORTH, PROCEED STRAIGHT AND ONTO N1 NORTH, PROCEED AND OFFRAMP ONTO ALLANDALE ROAD, TURN LEFT INTO ALLANDALE ROAD, PROCEED AND TURN LEFT INTO LONE CREEK STREET, TURN LEFT INTO KARKLOOP STREET, PROCEED STRAIGHT AND TURN LEFT INTO JUKSKEI VIEW STREET, DROP OFF AND LOAD. BACK, PROCEED WITH JUKSKEI VIEW , TURN RIGHT INTO MAGWA STREET, PROCEED STRAIGHT AND TURN LEFT INTO LONE CREEK STREET AND CONTINUE BACK THE SAME WAY
- 7.1.1.1 MIDRAND MAIN TAXI RANK (Origin), WATERFALL CBD TAXI RANK MIDRAND (Destination) -GPCOJ(ARMSTA)2085(1001KO10024T00199487)FROM MIDRAND RANK,LOAD AND TURN LEFT INTO PRETORIA MAIN ROAD, PROCEED STRAIGHT AND TURN LEFT INTO LE ROUX STREET, PROCEED STRAIGHT AND TURN LEFT INTO BEKKER STREET, PROCEED STRAIGHT AND TURN RIGHT INTO ALLANDALE ROAD PROCEED AND TURN LEFT INTO LONE CREEK STREET, PROCEED AND TURN LEFT INTO MAGWA STREET, DROP OFF AND PROCEED STRAIGHT, TURN RIGHT INTO JUKSKEI VIEW STREET, DROP OFF AND LOAD, PROCEED STRAIGHT AND TURN RIGHT INTO MAGWA STREET, AND BACK THE SAME WAY.
- 7.1.1.1 OLIVENHOUTSBOSCH TAXI RANK (Origin), WATERFALL CBD TAXI RANK MIDRAND (Destination) -GPCOJ(ARMSTA)2087(10024U10024T00199489)FROM OLIEVENHOUTBOSCH TAXI RANK TO,LOAD AND TURN LEFT INTO (R55), PROCEED AND TURN LEFT INTO SUMMIT ROAD (R562), PROCEED STRAIGHT AND TURN RIGHT INTO PLANTATION ROAD, TURN LEFT INTO GARDEN ROAD, PROCEED STRAIGHT INTO SEVEN ROAD, TURN RIGHT INTO HARRY GALAUM DRIVE, PROCEED STRAIGHT INTO BERGER STREET, PROCEED STRAIGHT AND TURN LEFT INTO ALLANDALE ROAD, PROCEED AND TURN LEFT INTO LONE CREEK STREET, PROCEED AND TURN LEFT INTO MAGWA STREET, DROP OFF AND PROCEED STRAIGHT, TURN RIGHT INTO JUKSKEI VIEW STREET, DROP OFF AND LOAD, PROCEED STRAIGHT AND TURN RIGHT INTO MAGWA STREET, AND BACK THE SAME WAY.
- 7.1.1.1 ALEXANDRA PAN AFRICA TAXI RANK (Origin), Thohoyandou (Thohayandou) (Destination) -GPCOJ(ARMSLDTA)026INT(1001NM5209HL10199491)FROM ALEXANDRA PAN AFRICA TAXI RAN LOAD, TURN LEFT INTO 3RD STREET, TURN RIGHT INTO OLD PRETORIA MAIN ROAD PROCEED STRAIGHT AND TURN RIGHT INTO MARKET STREET AND TURN LEFT INTO MIDRAND TAXI RANK LOAD, RETURN BACK TO OLD PRETORIA ROAD, TURN LEFT INTO NEW ROAD, PROCEED AND JOIN N1 PROCEED STRIAGHT AND JOIN BEN SCHOEMAN, PROCEED AND JOIN POTGIETER STREET, TURN RIGHT BOOM STREET, TURN LEFT INTO HAMMANSKRAAL ROAD R101 PROCEED STRAIGHT AND PASS THE FOLLOWING TOWNS: HAMMANSKRAAL DROP OFF, PIENAARSRIVER, BELA-BELA, MODIMOLELLE, MOOKGOPONG DROP OFF, MOKOPANE DROP OFF, PROCEED STRAIGHT TO POLOKWANE AND TURN LEFT INTO GROBLER STREET, TURN LEFT INTO MARKET

STREET, PROCEED AND TURN LEFT INTO EXCELSIOR STREET, TURN RIGHT INTO PIETERSBURG INDIAN COMPLEX TEMPORARY ALLOCATED, PROCEED STRAIGHT AN JOIN R524 AT MAKHADO, PROCEED AND TURN LEFT INTO MAN ROAD, PROCEED TO SIBASA, PASS SIBASA TO MUTALE BAND TAXI RANK AND BACK THE SAME ROUTE

- 7.1.1.1 Woodmead Shopping Centre (R55 and van Reenen St) (Origin), Randburg Taxi Rank (Destination) -GPCOJ(ARMSTA)2088(1000I71000ZB00199492)FROM WOODMEAD LOAD AND PROCEED STRAIGHT, TURN RIGHT INTO WOODLAND DRIVE, PROCEED STRAIGHT AND TURN RIGHT INTO KELVIN ROAD, PROCEED STRAIGHT AND TURN LEFT INTO BOWLING AVENUE, PROCEED STAIGHT AND TURN RIGHT INTO BLACKFORD ROAD, LEFT STRAIGHT AND TURN RIGHT INTO RIDGEWAY STREET, PROCEED STRAIGHT AND TURN LEFT INTO EAST STREET, PROCEED STRAIGHT AND TURN RIGHT INTO ALON ROAD, PROCEED STRAIGHT AND TURN LEFT INTO RIVONIA ROAD, PROCEED STRAIGHT AND TURN LEFT INTO OUTSPAN ROAD, PROCEED STRAIGHT AND TURN RUGHT INTO BALLYCLARE DRIVE, PROCEED STRAIGHT AND TURN LEFT INTO MAIN ROAD, ROAD, STRAIGHT AND TURN RIGHT INTO PETERPLACE DRIVE, STRAIGHT AND TURN LEFT INTO MAIN ROAD, PROCEED STRAIGHT AND TURN RIGHT INTO JAN SMUTS AVENUE, STRAIGHT AND TURN RIGHT INTO RANDBURG RANK, OFFLOAD AND LOAD BACK THE SAME WAY.
- 7.1.1.1 MIDRAND MAIN TAXI RANK (Origin), Thohoyandou (Thohayandou) (Destination) -
 - GPCOJ(ARMSLDTA)0264A1(1001K05209HL10199493)FRÓM MIDRAND TAXI RANK CORNER SOUTH STREET AND MARKET STREET LOAD, TURN RIGHT INTO OLD PRETORIA ROAD, PROCEED STRAIGHT AND TURN LEFT INTO NEW ROAD, TURN RIGHT INTO NI NORTH, N1 PROCEED STRIAGHT AND JOIN BEN SCHOEMAN, PROCEED AND JOIN POTGIETER STREET, TURN RIGHT BOOM STREET, TURN LEFT INTO HAMMANSKRAAL ROAD R101 PROCEED STRAIGHT AND PASS THE FOLLOWING TOWNS: HAMMANSKRAAL DROP OFF, PIENAARSRIVER, BELA-BELA, MODIMOLELLE, MOOKGOPONG DROP OFF, MOKOPANE DROP OFF, PROCEED STRAIGHT TO POLOKWANE AND TURN LEFT INTO GROBLER STREET, TURN LEFT INTO MARKET STREET, PROCEED AND TURN LEFT INTO EXCELSIOR STREET, TURN RIGHT INTO PIETERSBURG INDIAN COMPLEX TEMPORARY ALLOCATED, PROCEED AND JOIN R523 TO SELOMU HOSPITAL TAXI RANK, PROCEED TO SIBASA TAXI RANK, PROCEED TO MUTALE BAND TAXI RANK AND BACK THE SAME ROUTE
- 7.1.1.2 MIDRAND MAIN TAXI RANK (Origin), Thohoyandou (Thohayandou) (Destination) GPCOJ(ARMSLDTA) 0265A2 INT(1001KO5209HL10199494)FROM MIDRAND TAXI RANK CORNER SOUTH STREET AND MARKET STREET LOAD,TURN RIGHT INTO OLD PRETORIA ROAD,PROCEED STRAIGHT AND TURN LEFT INTO NEW ROAD,TURN RIGHT INTO NI NORTH, N1 PROCEED STRIAGHT AND JOIN BEN SCHOEMAN, PROCEED AND JOIN POTGIETER STREET, TURN RIGHT BOOM STREET, TURN LEFT INTO HAMMANSKRAAL ROAD R101 PROCEED STRAIGHT AND PASS THE FOLLOWING TOWNS: HAMMANSKRAAL DROP OFF, PIENAARSRIVER, BELA-BELA, MODIMOLELLE, MOOKGOPONG DROP OFF, MOKOPANE DROP OFF, PROCEED STRAIGHT TO POLOKWANE AND TURN LEFT INTO GROBLER STREET, TURN LEFT INTO MARKET STREET, PROCEED AND TURN LEFT INTO EXCELSIOR STREET, TURN RIGHT INTO PIETERSBURG INDIAN COMPLEX TEMPORARY ALLOCATED, PROCEED STRAIGHT AN JOIN R524 AT MAKHADU, TURN LEFT INTO MAN ROAD, PROCEED TO SIBASA, PASS SIBASA TO MUTALE BAND TAXI RANK AND BACK THE SAME ROUTE
- 7.1.1.2 ALEXANDRA PAN AFRICA TAXI RANK (Origin), DIEPSLOOT MAIN TAXI RANK (Destination) GPCOJ(ARMSTA) 2078(1001NM1001RE00199504)From Pan Africa Tax Rank turn right into 3rd street turn into left Arckwright Avenue into Andries street turn right into M1 proceed straight into N1 turn left into Olifansfontein road proceed straight and left into Summit road turn left into William Nichol turn right into main road turn right into Diepsloot Taxi Rank.
- 7.1.1.2 ALEXANDRA PAN AFRICA TAXI RANK (Origin), DIEPSLOOT MAIN TAXI RANK (Destination) -GPCOJ(ARMSTA)2078A(1001NM1001RE00199558)FROM PAN AFRICA TAX RANK TURN RIGHT INTO 3RD STREET TURN INTO LEFT ARCKWRIGHT AVENUE INTO ANDRIES STREET TURN RIGHT INTO M1 PROCEED STRAIGHT INTO N1 TURN LEFT INTO OLIFANSFONTEIN ROAD PROCEED STRAIGHT AND LEFT INTO SUMMIT ROAD TURN LEFT INTO WILLIAM NICHOL TURN RIGHT INTO MAIN ROAD TURN RIGHT INTO DIEPSLOOT TAXI RANK.
- 7.1.1.2 ALEXANDRA MAIN TAXI RANK @ 15TH AVENUE (Origin), DIEPSLOOT MAIN TAXI RANK (Destination) -GPCOJ(ARMSLTA)2078(1001KI1001RE00199571)FROM ALEXANDRA 15TH TAXI RANK LOAD AND TURN RIGHT INTO 15TH AVENUE THEN LEFT INTO ROOSEVELT, TURN RIGHT INTO 16TH AVENUE THEN LEFT INTO LONDON ROAD AND LEFT INTO N3 INTO N1 TURN RIGHT INTO RIVONIA ROAD, LEFT INTO WITKOPPEN ROAD AND PROCEED TO WILLIAM NOCHOL DRIVE AND TURN LEFT INTO MAIN ROAD AND RIGHT INTO DIEPSLOOT TAXI RANK. ALTINATIVE: LEFT INTO 3D STREET AND TURN LEFT INTO ARCKWRIGHT AVENUE INTO ANDRIES STREET AND RIGHT INTO M1, PROCEED STRAIGHT AND JOIN N1 AND OFF RAMP INTO OLIFANTSFONTEIN ROAD, PROCEED STRAIGHT INTO SUMMIT ROAD AND RIGHT INTO WILLIAM NICHOL DRIVE AND PROCEED TO MAIN ROAD, TURN RIGHT INTO DIEPSLOOT TAXI RANK.
- 7.1.1.2 FOURWAYS SHOPPING CENTRE MAIN TAXI RANK (Origin), ENNERALE INTERNAL (LOCAL) (Destination) -GPCOJ(ARMSTA)0254(1001LE10020000199572)FROM FOURWAYS TAXI RANK LOAD,TURN RIGHT INTO FOURWAYS BLVD.TURN RIGHT INTO WILLIAM NICOLE DRIVE,TURN RIGHT INTO M1 SOUTH, PROCEED

STRAIGHT INTO GRASMERE TOLL PLAZA TURN RIGHT INTO R557, PROCEED STRAIGHT AND TURN LEFT INTO ENNERDALE TAXI RANK DROP OFF AND LOAD AND RETURN BACK SAME ROUTE TO FOURWAYS TAXI RANK.

7.1.1.2 MIDRAND MAIN TAXI RANK (Origin), Atteridgeville (Pretoria) (Destination) -GPCOJ(ARMSTA)0245(1001KO1205TT10199573)FROM MIDRAND TAXI RANK LOAD, TURN RIGHT INTO OLD PRETORIA ROAD, TURN LEFT INTO R562, TURN RIGHT INMTO R55, PROCEED STRAIGHT INTO QUAGGA ROAD, TURN LEFT INTO MAUNDE STREET, TURN LEFT INTO MPHALANE STREET, TURN RIGHT INTO ATTERIDGEVILLE TAXI RANK DROP OFF AND LOAD, AND RETURN BACK SAME ROUTE TO SANDTON TAXI RANK.

(JOINT VENTURE ASTOA),

- 7.1.1.2 RANDBURG MAIN TAXI RANK (Origin), Ennerdale & Lawley Taxi Rank (Destination) -GPCOJ(ARMSTA)0253(1001RB10017M00199574)FROM RANDBURG TAXI RANK LOAD, TURN LEFT INTO JAN SMUTS AVENUE, TURN RIGHT INTO HENDRICK VERWOERD DRIVE, TURN LEFT INTO BOND STREET, TURN RIGHT INTO MAIN AVENUE, TURN LEFT INTO OXFORD STREET, TURN RIGHT INTO STRYDOM DRIVE, TURN LEFT INTO M1 SOUTH, PROCEED STRAIGHT INTO GRASMERE TOLL PLAZA TURN RIGHT INTO R557, PROCEED STRAIGHT AND TURN LEFT INTO ENNERDALE TAXI RANK DROP OFF AND LOAD AND RETURN BACK SAME ROUTE TO RANDBURG TAXI RANK.
- 7.1.1.2 OLIVENHOUTSBOSCH TAXI RANK (Origin), ENNERDALE MAIN TAXI RANK (Main Road & James str) (Destination) -GPCOJ(ARMSTA)0252(10024U10002T00199575)FROM OLIVENHOUTBOSCH TAXI RANK LOAD, TURN LEFT INTO R55, PROCEED STRAIGHT INTO KYALAMI TAXI RANKLOAD,TURN LEFT INTO R55,PROCEED STRAIGHT AND TURN RIGHT INTO MAXWELL ROAD,TURN LEFT INTO WITKOPPEN ROAD,TURN LEFT INTO RIVONIA ROAD, TURN RIGHT INTO M1 SOUTH,PROCEED STRAIGHT INTO GRASMERE TOLL PLAZA TURN RIGHT INTO R557,PROCEED STRAIGHT AND TURN LEFT INTO ENNERDALE TAXI RANK DROP OFF AND LOAD AND RETURN BACK SAME ROUTE TO OLIVENHOUTBOSCH TAXI RANK.
- 7.1.1.2 SANDTON TAXI RANK (Origin), DIEPSLOOT MAIN TAXI RANK (Destination) -GPCOJ(ARMSTA)2078A1(1001NO1001RE00199576)FROM SANDTON TAXI RANK TURN RIGHT INTO 5TH STREET AND LEFT INTO RIVOONIA ROAD PROCEED STRAIGHT AND TURN LEFT INTO WITKOPPEN ROAD AND PROCEED TO WILLIAM NICHOL DRIVE, PROCEED STRAIGHT AND TURN LEFT INTO MAIN ROAD AND RIGHT INTO DIEPSLOOT TAXI RANK. ALTINATIVE: FORM RIVONIA ROAD PROCEED STRAIGHT AND TURN LEFT INTO WITKOPPEN ROAD AND TURN RIGHT INTO WILLIAM NICHOL DRIVE , PROCEED STRAIGHT MAIN ROAD AND RIGHT INTO DIEPSLOOT TAXI RANK.
- 7.1.1.2 MIDRAND MAIN TAXI RANK (Origin), Thohoyandou (Thohayandou) (Destination) GPCOJ(ARMSTA) 0266A3 INT(1001KO5209HL10199577)FROM MIDRAND TAXI RANK CORNER SOUTH STREET AND MARKET STREET LOAD, TURN RIGHT INTO OLD PRETORIA ROAD, PROCEED STRAIGHT AND TURN LEFT INTO NEW ROAD, TURN RIGHT INTO NI NORTH, N1 PROCEED STRIAGHT AND JOIN BEN SCHOEMAN, PROCEED AND JOIN POTGIETER STREET, TURN RIGHT BOOM STREET, TURN LEFT INTO HAMMANSKRAAL ROAD R101 PROCEED STRAIGHT AND PASS THE FOLLOWING TOWNS: HAMMANSKRAAL DROP OFF, PIENAARSRIVER, BELA-BELA, MODIMOLELLE, MOOKGOPONG DROP OFF, MOKOPANE DROP OFF, PROCEED STRAIGHT TO POLOKWANE AND TURN LEFT INTO GROBLER STREET, TURN LEFT INTO MARKET STREET, PROCEED AND TURN LEFT INTO EXCELSIOR STREET, TURN RIGHT INTO PIETERSBURG INDIAN COMPLEX TEMPORARY ALLOCATED, PROCEED AND JOIN R523 TO KHAKHU ROAD TO TSHIXWADZA AND PASS MUSWADI TO MUTALE BAND TAXI RANK AND BACK THE SAME ROUTE
- 7.1.1.3 OLIVENHOUTSBOSCH TAXI RANK (Origin), ATTERIDGEVILLE MPHALANE MAIN TAXI RANK (Destination) -GPCOJ(ARMSTA)0246(10024U1001QV10199578)FROM OLIVENHOUTBOSCH TAXI RANK LOAD, TURN LEFT INTO R55, PROCEED STRAIGHT INTO QUAGGA ROAD, TURN LEFT INTO MAUNDE STREET, TURN LEFT INTO MPHALANE STREET, TURN RIGHT INTO ATTERIDGEVILLE TAXI RANK DROP OFF AND LOAD, AND RETURN BACK SAME ROUTE TO SANDTON TAXI RANK.

(JOINT VENTURE ASTOA), (J.V.AGREEMENTS WITH ASTOA BROGHT FORWARD)

- 7.1.1.3 TSUTSUMANI TAXI RANK (Origin), DIEPSLOOT MAIN TAXI RANK (Destination) -GPCOJ(ARMSTA)2078A3(10024V1001RE00199579)FROM TSUTSUMANI TEMPORARY TAXI RANK TURN LEFT INTO EASTBANK DRIVE AND LEFT INTO LONDON ROAD, LEFT INTO N3 TURN RIGHT INTO N1 TURN RIGHT INTO RIVONIA ROAD, LEFT INTO WITKOPPEN ROAD AND PROCEED TO WILLIAM NOCHOL DRIVE AND TURN PROCEED TO MAIN ROAD AND PROCEED TO DIEPSLOOT TAXI RANK.
- 7.1.1.3 SANDTON TAXI RANK (Origin), DIEPSLOOT MAIN TAXI RANK (Destination) -GPCOJ(ARMSTA)2079(1001NO1001RE00199235)From Sandton taxi rank turn into 5th street turn left into Grayston drive turn right into Sandton drive turn right into William Nichol proceed straight pass fourways Monte Casino proceed

straight turn left into main road turn right into Diepsloot Taxi Rank.

- 7.1.1.3 SANDTON TAXI RANK (Origin), DIEPSLOOT MAIN TAXI RANK (Destination) -GPCOJ(ARMSTA)2081(1001NO1001RE00199236)From Sandton taxi rank turn left into 5th street turn left into Rivonia road proceed straight pass Sandton police station proceed straight turn left into witkoppen road proceed straight turn right into William Nichol drive pass fourways turn left into main road turn right into Diepsloot Taxi Rank.
- 7.1.1.3 ALEXANDRA MAIN TAXI RANK @ 15TH AVENUE (Origin), Sunnnghill (Midrand / Ivory Park) (Destination) -GPCOJ(ARMSTA)0201(1205IE1205J700138574)FROM 15TH AVENUE TAXI RANK IN ALEXANDRA LOAD, TURN LEFT INTO ROOSEVELDT STREET, TURN RIGHT INTO 16TH AVENUE, TURN LEFT INTO LONDON ROAD, TURN LEFT INTO N3, PROCEED STRAIGHT INTO WESTERN BYPASS, TURN RIGHT INTO RIVONIA ROAD, PROCEED STRAIGHT INTO LINKS ROAD, TURN RIGHT INTO I NAIVASHA ROAD, PROCEED STRAIGHT INTO SUNNINGHILL SHOPPING CENTRE TAXI RANK DROP OFF AND LOAD AND BACK THE SAME ROUT TO 15TH AVENUE TAXI RANK.
- 7.1.1.3 ALEXANDRA PAN AFRICA TAXI RANK (Origin), Sunnnghill (Midrand / Ivory Park) (Destination) -GPCOJ(ARMSTA)0201A1(1001NM1205J700138575) ALEXANDRA PAN AFRICAN TAXI RANK SUNNINGHILL SHOPPING CENTRE TEMPORARY ALLOCATED TAXI RANK FROM ALEXANDRA PAN AFRICAN TAXI RANK LOAD, TURN LEFT INTO 3rd STREET, TURN RIGHT INTO WATT STREET, TURN RIGHT INTO OLD PRETORIA ROAD, TURN LEFT INTO MARLBORO DRIVE, TURN RIGHT INTO BOWLING AVENUE, PROCEED STRAIGHT INTO NANYUKI ROAD, TURN LEFT INTO TANA ROAD, PROCEED INTO SUNNING HILL SHOPPING CENTRE TEMPORARY ALLOCATED TAXI RANK AND RETURN BACK THE SAME ROUTE TO ALEXANDRA PAN AFRICAN TAXI RANK.
- 7.1.1.3 Pan Africa (Third & Second) (Origin), Sunnnghill (Midrand / Ivory Park) (Destination) -GPCOJ(ARMSTA)0201A3(1000HL1205J700138583) ALEXANDRA PAN AFRICAN TAXI RANK SUNNINGHILL SHOPPING CENTRE TEMPORARY ALLOCATED TAXI RANK FROM ALEXANDRA PAN AFRICAN TAXI RANK LOAD, TURN LEFT INTO 3rd STREET, TURN RIGHT INTO WATT STREET, TURN RIGHT INTO OLD PRETORIA ROAD, TURN LEFT INTO WOODMEAD DRIVE, TURN LEFT INTO MAXWELL DRIVE, PROCEED STRAIGHT INTO SPITFIRE STREET, TURN LEFT INTO TUDOR STREET, TURN RIGHT INTO LINGERETT AVENUE, TURN LEFT INTO TANA ROAD INTO SUNNINGHILL SHOPPING CENTRE DROP OFF AND LOAD AND RETURN BACK SAME ROUTE TO PAN AFRICAN TAXI RANK.
- 7.1.1.3 ALEXANDRA MAIN TAXI RANK @ 15TH AVENUE (Origin), Sunnnghill (Midrand / Ivory Park) (Destination) -GPCOJ(ARMSTA)0201 A1(1205IE1205J700138584)FROM 15TH AVENUE TAXI RANK IN ALEXANDRA LOAD, TURN LEFT INTO ROOSEVELDT STREET,TURN RIGHT INTO 16TH AVENUE,TURN LEFT INTO LONDON ROAD,TURN LEFT INTO N3,TURN LEFT INTO DE VILLIERS GRAAF MOTORWAY,TURN RIGHT INTO WOODMEAD DRIVE,TURN LEFT INTO MAXWELL DRIVE,PROCEED STRAIGHT INTO SPITFIRE STREET,TURN LEFT INTO TUDOR STREET,TURN RIGHT INTO LINGERETT AVENUE,TURN LEFT INTO TANA ROAD,TURN LEFT INTO NAIVASHA STREET,DROP OFF AND LOAD AT PICK UP POINT AT CORNER MALINDI ROAD AND NAIVASHA ROAD,TURN RIGHT INTO SUNNINGHILL SHOPPING CENTRE DROP OFF AND LOAD AND RETURN BACK SAME ROUTE TO 15TH AVENUE TAXI RANK.
- 7.1.1.3 ALEXANDRA MAIN TAXI RANK @ 15TH AVENUE (Origin), Wynberg (Sandton / Rosebank) (Destination) -GPCOJ(ARMSTA)0202(1205IE1205IB00138586) ALEXANDRA 15th AVENUE TAXI RANK WYNBERG CORNER 6TH STREET & ROTTENBACHT TEMPORARY ALLOCATED TAXI RANK FROM 15TH AVENUE TAXI RANK IN ALEXANDRA LOAD, TURN RIGHT INTO ROOSEVELDT, TURN RIGHT INTO 13TH AVENUE, TURN RIGHT INTO LONDON ROAD,PROCEED STRAIGHT INTO ARKWRIGHT, TURN RIGHT INTO CORNER 6TH STREET AND ROTTENBACHT STREET DROP OFF AND LOAD.

RETURN ROUTE: TURN RIGHT INTO ROUTTENBACHT STREET, TURN RIGHT INTO 5TH STREET, TURN LEFT INTO AWKRIGHT AND BACK THE SAME WAY.

7.1.1.3 ALEXANDRA PAN AFRICA TAXI RANK (Origin), Wynberg (Sandton / Rosebank) (Destination) -GPCOJ(ARMSTA)0202A1(1001NM1205IB00138587) ALEXANDRA PAN AFRICAN TAXI RANK WYNBERG CORNER 6TH STREET & ROTENBACHT TEMPOORARY ALLOCATED TAXI RANLK FROM ALEXANDRA PAN AFRICAN TAXI RANK LOAD, TURN LEFT INTO 3RD STRET, TURN RIGHT INTO WATT STREET, TURN RIGHT INTO OLD PRETRORIA ROAD, TURN LEFT INTO THORA CRESCENT, TURN LEFT INTO 5TH STREET, TURN RIGHT INTO ANDRIES STREET, TURN LEFT INTO 6TH STREET, TURN LEFT INTO ROUTTENBACHT STREET DROP OFF AND LOAD.

RETURN ROUTE: TURN LEFT INTO 6TH STREET, TURN RIGHT INTO ANDRIES AND BACK THE SAME ROUTE TO ALEXANDRA PAN AFRICAN TAXI RANK.

- 7.1.1.4 ALEXANDRA MAIN TAXI RANK @ 15TH AVENUE (Origin), MIDRAND MAIN TAXI RANK @ HALFWAY HOUSE (Destination) - GPCOJ(ARMSTA)0203(1001KI1001KN00138590)FROM 15TH AVENUE TAXI RANK IN ALEXANDRA LOAD, TURN LEFT INTO ROOSEVELDT, TURN RIGHT 16TH AVENUE, TURN LEFT INTO LONDON ROAD,TURN LEFT INTO N3,TURN RIGHT INTO N1 NORTH,TURN RIGHT INTO ALLANDALE ROAD,TURN LEFT INTO OLD PRETORIA ROAD,PROCEED STRAIGHT INTO MIDRAND TAXI RANK DROP OFF AND LOAD AND RETURN BACK THE SAME ROUTE TO ALEXANDRA 15TH AVENUE TAXI RANK.
- 7.1.1.4 ALEXANDRA PAN AFRICA TAXI RANK (Origin), MIDRAND MAIN TAXI RANK @ HALFWAY HOUSE (Destination) -GPCOJ(ARMSTA)0203A1(1001NM1001KN00138596)FROM ALEXANDRA PAN AFRICAN TAXI RANK LOAD,TURN LEFT INTO 3RD STRET,TURN RIGHT INTO WATT STREET,TURN RIGHT INTO OLD PRETORIA ROAD,PROCEED STRAIGHT AND TURN LEFT INTO ALLANDALE ROAD,TURN RIGHT INTO OLD PRETORIA ROAD,INTO MIDRAND TAXI RANK DROP OFF AND LOAD AND RETRUN BACK THE SAME ROUTE TO PAN AFRICAN TAXI RANK IN ALEXANDRA.
- 7.1.1.4 ALEXANDRA MAIN TAXI RANK @ 15TH AVENUE (Origin), SOUTH (Bruma Lake) (Destination) -GPCOJ(ARMSTA)0204(1001KI136ARA00138598)ALEXANDRA 15TH AVENUE TAXI RANK EASTBANK TEMPORARY ALLOCATED TAXI RANK FROM 15TH AVENUE TAXI RANK IN ALEXANDRA LOAD, TURN LEFT INTO ROOSEVELDT, TURN RIGHT INTO LOMBARDY RAOD, TURN LEFT INTO SOUTH AFRICAN AVENUE, TURN LEFT INTO AFRICA CRESCENT ,STRAIGHT INTO SOUTH AFRICA BOULEVARD, DROP OFF AND LOAD AND RETURN BACK SAME ROUTE TO ALEXANDRA 15TH AVENUE TAXI RANK.

(JOINT VENTURE WITH ATA)

- 7.1.1.4 ALEXANDRA PAN AFRICA TAXI RANK (Origin), SOUTH (Bruma Lake) (Destination) -GPCOJ(ARMSTA)0204A1(1001NM136ARA00138602) ALEXANDRA PAN AFRICAN TAXI RANK EASTBANK TEMPORARY ALLOCATED TAXI RANK FROM ALEXANDRA PAN AFRICAN TAXI RANK LOAD, TURN LEFT INTO 3RD STREET, TURN RIGHT INTO WATT STREET, TURN RIGHT INTO 1ST STREET, TURN LEFT INTO ROOSEVELDT STREET, TURN LEFT INTO EASTBANK AVENUE, TURN RIGHT INTO ALGERIA DRIVE, STRAIGHT INTO SOUTH AFRICA BLVD, DROP OFF AND LOAD AND RETRUN BACK SAME ROUTE TO ALEXANDRA PAN AFRICAN TAXI RANK. (JOINT VENTURE WITH ATA)
- 7.1.1.4 ALEXANDRA PAN AFRICA TAXI RANK (Origin), SOUTH (Bruma Lake) (Destination) -GPCOJ(ARMSTA)0204A2(1001NM136ARA00138606) ALEXANDRA PAN AFRICANTAXI RANK EASTBANK TEMPORARY ALLOCATED TAXI RANK FROM ALEXANDRA PAN AFRICAN TAXI RANK LOAD, TURN LEFT INTO 3RD STRET, TURN LEFT INTO WATT STREET, TURN RIGHT INTO 2ND STREET, TURN LEFT INTO LONDON ROAD, TURN LEFT INTO LOMBARDY ROAD, TURN RIGHT INTO SOUTH AFRICA, TURN LEFT INTO AFRICA CRESCENT PROCEED STRAIGHT INTO SOUTH AFRICA BLVD, DROP OFF AND LOAD AND RETRUN BACK SAME ROUTE TO ALEXANDRA PAN AFRICAN TAXI RANK. (JOINT VENTURE WITH ATA)
- 7.1.1.4 ALEXANDRA MAIN TAXI RANK @ 15TH AVENUE (Origin), Fourways (Diepsloot) (Destination) -GPCOJ(ARMSTA)0206(1001KI1205HS00138610) ALEXANDRA 15TH AVENUE TAXI RANK FOURWAYS MALL TEMPORARY ALLOCATED TAXI RANK FROM 15TH AVENUE TAXI RANK IN ALEXANDRA LOAD, TURN RIGHT INTO ROOSEVELDT, TURN RIGHT 16TH AVENUE, TURN LEFT INTO LONDON ROAD, TURN LEFT INTO N3,PROCEED STRAIGHT INTO WESTERN BYPASS, TURN RIGHT INTO WILLIAM NICOLE DRIVE, TURN LEFT INTO FOURWAYS BLVD, TURN LEFT INTO FOURWAYS MALL TEMPPORARY ALLOCATED TAXI RANK DROP OF AND LOAD AND RETURN BACK THE SAME ROUTE TO 15TH AVENUE TAXI RANK .
- 7.1.1.4 ALEXANDRA PAN AFRICA TAXI RANK (Origin), Fourways Mall (Witkoppen Road) (Destination) -GPCOJ(ARMSTA)0206A1(1001NM1000GI00138612)FROM ALEXANDRA PAN AFRICAN TAXI RANK LOAD,TURN LEFT INTO 3RD STREET,TURN RIGHT INTO WATT STREET ,TURN RIGHT INTO OLD PRETORIA ROAD.,TURN LEFT INTO MARLBORO DRIVE,TURN RIGHT INTO BOWLING,TURN LEFT INTO SOUTH ROAD,TURN RIGHT INTO RIVONIA ROAD,TURN LEFT INTO WITKOPPEN ROAD,TURN LEFT INTO MONTECASSINO BLVD,TURN RIGHT INTO WILLIAM NICOLE DRIVE,TURN LEFT INTO FOURWAYS BLVD, TURN LEFT INTO FOURWAYS MALL TEMPORARY ALLOCATED TAXI RANK DROP OF AND LOAD AND RETURN BACK THE SAME ROUTE TO PAN AFRICAN TAXI RANK .
- 7.1.1.4 ALEXANDRA PAN AFRICA TAXI RANK (Origin), LOMBARDY (Fourways) (Destination) GPCOJ(ARMSTA)0204A3 (1001NM1363FY00138614)ALEXANDRA PAN AFRICANTAXI RANK EASTBANK TEMPORARY ALLOCATED TAXI RANK FROM ALEXANDRA PAN AFRICAN TAXI RANK LOAD, TURN LEFT INTO 3RD STRET, TURN LEFT INTO WATT STREET, TURN RIGHT INTO 1ST STREET, TURN RIGHT INTO SELBOURNE STREET, TURN RIGHT INTO 12TH AVENUE, TURN LEFT INTO ROOSEVELDT, TURN LEFT INTO LOMBARDY STREET, PROCEED STRAIGHT INTO CORNER ALGERIA DRIVE AND SOUTH AFRICA BLVD, DROP OFF AND

LOAD AND RETURN BACK SAME ROUTE TO ALEXANDRA PAN AFRICAN TAXI RANK. (JOINT VENTURE WITH ATA)

7.1.1.4 ALEXANDRA MAIN TAXI RANK @ 15TH AVENUE (Origin), Morningside (Sandton / Rosebank) (Destination) -GPCOJ(ARMSTA)0207(1001KI1205X700138616)FROM 15TH AVENUE TAXI RANK IN ALEXANDRA, TURN RIGHT INTO ROOSEVELDT,TURN LEFT INTO 13TH AVENUE,TURN RIGHT INTO LONDON ROAD,PROCEED STRAIGHT INTO AWRIGHT STREET,TURN TURN LEFT INTO GRAYSTON,TURN RIGHT INTO RIVONIA ROAD,TURN LEFT INTO OUTSPAN, TURN RIGHT INTO BALLYCLARE DRIVE, TURN RIGHT INTO COLLERAIN ROAD, TURN LEFT INTO CORNER BRYANSTON DRIVE AND CAMBRIDGE ROAD AT MORNINGSIDE DROP OFF AND LOAD AND RETURN BACK THE SAME WAY TO 15TH AVENUE TAXI RANK

(JOINT VENTURE -ATA).

- 7.1.1.4 ALEXANDRA MAIN TAXI RANK @ 15TH AVENUE (Origin), FOURWAYS TEMPORARY ALLOCATED TAXI RANK (Destination) - GPCOJ(ARMSTA)0206 (1001KI1001NS00138617)ALEXANDRA 15TH AVENUE TAXI RANK FOURWAYS MALL TEMPORARY ALLOCATED TAXI RANK FROM 15TH AVENUE TAXI RANK IN ALEXANDRA LOAD, TURN RIGHT INTO ROOSEVELDT, TURN RIGHT 16TH AVENUE, TURN LEFT INTO LONDON ROAD,TURN LEFT INTO N3,PROCEED STRAIGHT INTO WESTERN BYPASS,TURN RIGHT INTO WILLIAM NICOLE DRIVE,TURN LEFT INTO FOURWAYS BLVD, TURN LEFT INTO FOURWAYS MALL TEMPPORARY ALLOCATED TAXI RANK DROP OF AND LOAD AND RETURN BACK THE SAME ROUTE TO 15TH AVENUE TAXI RANK.
- 7.1.1.5 ALEXANDRA MAIN TAXI RANK @ 15TH AVENUE (Origin), Morningside (Sandton / Rosebank) (Destination) -GPCOJ(ARMSTA)0207A1(1001KI1205X700138618)FROM ALEXANDRA PAN AFRICAN TAXI RANK LOAD, TURN LEFT INTO 3RD STREET, TURN RIGHT INTO WATT STREET , TURN RIGHT INTO OLD PRETORIA ROAD., TURN LEFT INTO MARLBORO DRIVE, TURN RIGHT INTO BOWLING, TURN LEFT INTO SOUTH ROAD, TURN RIGHT INTO RIVONIA ROAD TURN LEFT INTO OUTSPAN, TURN RIGHT INTO BALLYCLARE DRIVE, TURN RIGHT INTO COLLERAIN ROAD, TURN LEFT INTO SUMMIT ROAD, TURN RIGHT INTO CORNER BRYANSTON DRIVE AND CAMBRIDGE ROAD AT MORNINGSIDE DROP OFF AND LOAD AND RETURN BACK THE SAME WAY TO PAN AFRICAN TAXI RANK

(JOINT VENTURE -ATA).

- 7.1.1.5 ALEXANDRA MAIN TAXI RANK @ 15TH AVENUE (Origin), Leeukop Prison (M71 Highway) (Destination) -GPCOJ(ARMSTA)0208 (1001KI1000GL00138619)ALEXANDRA 15TH AVENUE TAXI RANK LEEUKOP PRISON TEMPORARY ALLOCATED TAXI RANK FROM 15TH AVENUE TAXI RANK IN ALEXANDRA LOAD, TURN RIGHT INTO ROOSEVELDT, TURN LEFT INTO 13TH AVENUE, TURN RIGHT INTO LONDON ROAD, TURN RIGHT INTO OLD PRETORIA ROAD, TURN LEFT INTO MARLBORO DRIVE, TURN RIGHT INTO BOWLING ROAD, TURN LEFT INTO SOUTH STREET, TURN RIGHT INTO RIVONIA ROAD, TURN RIGHT INTO OUTSPAN, TURN RIGHT INTO BALLY CLARE DRIVE, TURN RIGHT INTO COLERAINE DRIVE, TURN LEFT INTO SUMMIT ROAD, TURN RIGHT INTO DOVENSHIRE AVENUE, TURN RIGHT INTO CAMBRIDGE ROAD, PROCED STRAIGHT INTO UMHLANGA AVENUE, TURN LEFT INTO UMKOMAAZ STREET, TURN RIGHT INTO ISIPINGO STREET, TURN RIGHT INTO DRIVE OFF AND LOAD AND RETURN BACK SAME ROUTE TO 15TH AVENUE TAXI RANK (JOINT VENTURE-ATA)
- 7.1.1.5 ALEXANDRA PAN AFRICA TAXI RANK (Origin), Leeukop Prison (M71 Highway) (Destination) -GPCOJ(ARMSTA)0208A1(1001NM1000GL00138620)FROM ALEXANDRA PAN AFRICAN TAXI RANK LOAD, TURN LEFT INTO 3RD STREET, TURN RIGHT INTO WATT STREET , TURN RIGHT INTO OLD PRETORIA ROAD., TURN LEFT INTO MARLBORO DRIVE, TURN RIGHT INTO BOWLING, TURN LEFT INTO SOUTH ROAD, TURN RIGHT INTO RIVONIA ROAD, TURN LEFT INTO WITKOPPEN STREET , TURN RIGHT INTO MAIN ROAD(R55), INTO LEEUWKOP PRISON TEMPORARY ALLOCATED TAXI RANK DROP OFF AND LOAD AND RETURN BACK SAME ROUTE TO PAN AFRICAN TAXI RANK.

(JOINT VENTURE – ATA)

- 7.1.1.5 ALEXANDRA MAIN TAXI RANK @ 15TH AVENUE (Origin), Leeukop Prison (M71 Highway) (Destination) -GPCOJ(ARMSTA)0209(1001KI1000GL00138621)FROM 15TH AVENUE TAXI RANK IN ALEXANDRA LOAD, TURN RIGHT INTO ROOSEVELDT, TURN LEFT INTO 13TH AVENUE,TURN RIGHT INTO LONDON ROAD,TURN RIGHT INTO OLD PRETORIA ROAD,TURN LEFT INTO MARLBORO DRIVE ,TURN RIGHT INTO BOWLING ROAD,TURN LEFT INTO SOUTH STREET,TURN RIGHT INTO RIVONIA ROAD,TURN LEFT INTO WITKOPPEN ROAD,TURN RIGHT INTO UMHLANGA AVENUE,TURN LEFT INTO UMKOMAAS STREET,TURN RIGHT INTO ISIPINGO ROAD,TURN RIGHT INTO LEEUKOP STAIRS DROP OFF AND LOAD AND RETURN BACK SAME ROUTE TO 15TH AVENUE TAXI RANK. (JOINT VENTURE –ATA)
- 7.1.1.5 ALEXANDRA PAN AFRICA TAXI RANK (Origin), HELEN (Buccleugh) (Destination) -GPCOJ(ARMSTA)0212A1(1001NM136IIH00138622)FROM ALEXANDRA PAN AFRICAN TAXI RANK LOAD, TURN

LEFT NTO 3RD STREET, TURN RIGHT INTO WATT STREET, TURN RIGHT INTO OLD PRETORIA ROAD, PROCEED STRAIGHT INTO CORNER NORTHWAY AND OLD PRETORIA ROAD DROP OFF AND LOAD, PROCEED STRAIGHT AND TURN RIGHT INTO GIBSON DRIVE WEST, TURN LEFT INTO BUCCLEUCH RYLAAN, TURN LEFT INTO MARGARET AVENUE, TURN LEFT INTO HELEN STREET, DROP OFF AND LOAD, INTO BUCCLEUCH TEMPORARY ALLOCATED TAXI RANK AND RETURN BACK SAME ROUTE TO ALEXANDRA PAN AFRICAN TAXI RANK.

7.1.1.5 ALEXANDRA MAIN TAXI RANK @ 15TH AVENUE (Origin), HELEN (Buccleugh) (Destination) -GPCOJ(ARMSTA)0212(1001KI136IIH00138623)FROM 15TH AVENUE TAXI RANK IN ALEXANDRA LOAD, TURN LEFT INTO ROOSEVELD STREET, TURN LEFT INTO LOMBARDY ROAD,TURN RIGHT INTO FAR EAST DRIVE,PROCEED STRAIGHT INTO CORNER NORTH WAY AND OLDENSWAY DROP OFF AND LOAD ,TURN RIGHT INTO OLD PRETORIA ROAD,TURN RIGHT INTO GIBSON DRIVE WEST ,TURN LEFT INTO BUCCLEUGH DRIVE,TURN LEFT INTO MARGARET AVENUE,TURN LEFT INTO HELEN STREET DROP OFF AND LOAD.

RETURN ROUTE :TURN LEFT INTO ALLISSON AVENUE,TURN RIGHT INTO BUCCLEUCH DRIVE, AND RETURN BACK SAME ROUTE TO 15TH AVENUE TAXI RANK.

7.1.1.5 ALEXANDRA MAIN TAXI RANK @ 15TH AVENUE (Origin), WOODMEAD (R55) (Midrand) (Destination) -GPCOJ(ARMSTA)0214(1001KI136J4200138624)FROM ALEXANDRA PAN AFRICAN TAXI RANK LOAD,TURN LEFT NTO 3RD STREET,TURN RIGHT INTO WATT STREET,TURN RIGHT INTO OLD PRETORIA ROAD, TURN LEFT INTO WOODMEAD DRIVE, PROCEED STRAIGHT INTO R55,DROP OFF AND LOAD,PROCEED STRAIGHT INTO OLIVENHOUTBOSCH TAXI RANK DROP OFF AND LOAD AND RETURN BACK SAME ROUTE TO PAN AFRICAN TAXI RANK.

ALTINATIVE: FROM 15TH AVENUE TAXI RANK IN ALEXANDRA LOAD, TURN LEFT INTO ROOSEVELDT STREET, TURN RIGHT INTO 16TH AVENUE, TURN LEFT INTO LONDON ROAD, LEFT INTO N3, RIGHT INTO N1 SOUTH, OFFRAMP AND TURN RIGHT INTO R55, LEFT INTO R55/ WOODMEAD, TURN RIGHT INTO MAXWELL DRIVE DROP OFF AND LOAD, TURN LEFT TO ALLENDALE ROAD OFFFLOAD AND LOAD, TURN RIGHT INTO WILLOWAY DRIVE, TURN RIGHT INTO MAPLE AVENUE, LEFT INTO LYNDRO DRIVE, RETURN BACK TO ALLANDALE ROAD. RIGHT INTO R55 PROCEED TO KHAYALAMI TAXI RANK LOAD AND OFFLOAD, TURN RIGHT INTO ARTHURWEG LOAD AND OFFLOAD, PROCEED TO NEPTON STREET LOAD AND OFFLOAD, PROCEED AND JOOIN WALTON ROAD LOAD AND OFFLOAD, PROCEED TO GILLFORD AND WILTON ROAD, LEFT INTO 7TH ROAD LOAD AND OFFLOAD, PROCEED TO GARDEN ROAD LOAD AND OFFLOAD, PROCEED TO MEDIAD AND OFFLOAD, PROCEED TO MEDIAD AND OFFLOAD, PROCEED TO MEDIAD AND OFFLOAD AND HILL LOAD AND OFFLOAD, PROCEED TO GARDEN ROAD LOAD AND OFFLOAD, PROCEED TO SAVANAH HILL LOAD AND OFFLOAD, RETURN TO R562, PROCEED AND TURN RIGHT INTO WATERBACK ROAD, RIGHT INTO MORODI STREET OFFLOAD AND LOAD, PROCEED TO BOKAN STREET, PROCEED TO OLIVANHOUTBOCH TAXI RANK, BACK THE SAME ROUTE

- 7.1.1.5 ALEXANDRA PAN AFRICA TAXI RANK (Origin), WOODMEAD (R55) (Midrand) (Destination) -GPCOJ(ARMSTA)0214A1(1001NM135NIL00138625)FROM ALEXANDRA PAN AFRICAN TAXI RANK LOAD, TURN LEFT NTO 3RD STREET, TURN RIGHT INTO WATT STREET, TURN RIGHT INTO OLD PRETORIA ROAD, TURN LEFT INTO WOODMEAD DRIVE, PROCEED STRAIGHT INTO R55, DROP OFF AND LOAD, PROCEED STRAIGHT INTO OLIVENHOUTBOSCH TAXI RANK DROP OFF AND LOAD AND RETURN BACK SAME ROUTE TO PAN AFRICAN TAXI RANK.
- 7.1.1.5 ALEXANDRA MAIN TAXI RANK @ 15TH AVENUE (Origin), Centurion (Destination) GPCOJ(ARMSTA)0215 (1001KI11002Z10138626)FROM 15TH AVENUE TAXI RANK IN ALEXANDRA LOAD, TURN LEFT INTO ROOSEVELDT STREET,TURN LEFT INTO LOMBARD ROAD,TURN RIGHT INTO FAR EAST BANK DRIVE,PROCEED STRAIGHT INTO NORTH WAY,TURN RIGHT INTO OLD PRETORIA ROAD,TURN LEFT INTO WOODMEAD DRIVE,TURN RIGHT INTO N1,TURN LEFT INTO ALLANDALE ROAD,TURN RIGHT INTO HARRY GALAUN STREET,PROCEED STRAIGHT INTO LEVER ROAD,TURN RIGHT INTO 6TH ROAD,TURN LEFT INTO 14TH ROAD,AT VODAWORLD DROP OFF AND LOAD,TURN LEFT INTO COURROUGH STREET,TURN RIGHT INTO RIETSPRUIT ROAD,TURN RIGHT INTO M36,SAMRAND DROP OFF AND LOAD,PROCEED STRAIGHT INTO RANTJIES TEMPORARY ALLOCATED TAXI RANK DROP OFF AND LOAD AND RETURN BACK SAME ROUTE TO 15TH AVENUE TAXI RANK.
- 7.1.1.5 ALEXANDRA PAN AFRICA TAXI RANK (Origin), Centurion (Centurion) (Destination) -GPCOJ(ARMSTA)0215A1(1001NM1205MG10138627) ALEXANDRA PAN AFRICAN TAXI RANK RANTJIES TEMPORARY ALLOCATED TAXI RANK FROM ALEXANDRA PAN AFRICAN TAXI RANK LOAD,TURN LEFT NTO 3RD STRET,TURN RIGHT INTO WATT STREET,TURN RIGHT INTO OLD PRETORIA ROAD,PROCEED STRAIGHT AND TURN LEFT INTO ALLANDALE ROAD,TURN RIGHT INTO OLD PRETORIA ROAD, TURN LEFT INTO WOODMEAD DRIVE,TURN RIGHT INTO N1,TURN LEFT INTO ALLANDALE ROAD,TURN RIGHT INTO HARRY GALAUN STREET,PROCEED STRAIGHT INTO N1,TURN LEFT INTO ALLANDALE ROAD,TURN RIGHT INTO HARRY INTO WOODMEAD DRIVE,TURN RIGHT INTO LEVER ROAD,TURN RIGHT INTO 6TH ROAD,TURN LEFT INTO 14TH ROAD,AT VODAWORLD DROP OFF AND LOAD,TURN LEFT INTO COURROUGH STREET,TURN RIGHT INTO RIETSPRUIT ROAD,TURN RIGHT INTO M36,SAMRAND DROP OFF AND LOAD,PROCEED STRAIGHT INTO RANTJIES TEMPORARY ALLOCATED TAXI RANK DROP OFF AND LOAD AND RETURN BACK SAME ROUTE TO PAN AFRICAN TAXI RANK.

- 7.1.1.6 MIDRAND MAIN TAXI RANK @ HALFWAY HOUSE (Origin), Vorna Valley (Albertyn St & Harry Gaulaun Drive) (Destination) - GPCOJ(ARMSTA)0217 (1001KN1000IA00138628)FROM MIDRAND TAXI RANK LOAD, TURN LEFT INTO OLD PRETORIA MAIN ROAD, TURN RIGHT INTO LE ROUX ROAD, TURN RIGHT INTO HARRY GALAUN ROAD, PROCEED STRAIGHT INTO VORNA VALLEY SHOPPING CENTRE TAXI RANK DROP OFF AND LOAD AND RETURN BACK THE SAME ROUTE TO MIDRAND TAXI RANK.
- 7.1.1.6 MIDRAND MAIN TAXI RANK (Origin), KYALAMI TEMPORARY ALLOCATED TAXI RANNK (Destination) -GPCOJ(ARMSTA)0218(1001KO1001NT00138629)FROM MIDRAND TAXI RANK LOAD, TURN RIGHT INTO OLD PRETORIA MAIN ROAD, TURN LEFT INTO ALEXANDRA ROAD, TURN LEFT INTO VAN HEERDEN ROAD, TURN RIGHT 7TH ROAD, TURN LEFT INTO WALTON ROAD, PROCEED STRAIGHT INTO NATURE STREET, AND TURN LEFT INTO R55,PROCEED STRAIGHT INTO KYALAMI TEMPORARY ALLOCATED TAXI RANK CORNER MAIN ROAD KENNILWORTH STREET DROP OFF AND LOAD AND RETURN BACK THE SAME ROUTE TO MIDRAND TAXI RANK.
- 7.1.1.6 MIDRAND MAIN TAXI RANK (Origin), RANDBURG MAIN TAXI RANK @ HOMESTEAD AND HENDRICK VERWOERD DRIVE (Destination) - GPCOJ(ARMSTA)0231(1001KO1001LA00138685)FROM MIDRAND TAXI RANK LOAD, TURN LEFT INTO OLD PRETORIA MAIN ROAD, TURN RIGHT INTO ALLANDALE ROAD, TURN LEFT INTO R55, TURN RIGHT INTO SHAKESPEARE ROAD. PROCEED STRAIGHT INTO MAIN ROAD, PROCEED STRAIGHT TO LEEUKOP ROAD, TURN RIGHT INTO NAVASHA ROAD, TURN LEFT INTO RIVONIA ROAD, TURN RIGHT INTO WITKOPPEN, TURN LEFT INTO CAMBRIDGE, TURN RIGHT INTO HAMILTON STREET, TURN LEFT INTO WILTON, TURN RIGHT INTO BRYANSTON ROAD, TURN LEFT INTO MAIN ROAD. PROCEED STRAIGHT INTO HENDRICK VERWOERD DRIVE INTO FERNDALE TAXI RANK DROP OFF AND LOAD, PROCEED STRAIGHT INTO RANDBURG TAXI RANK DROP OFF AND LOAD AND RETURN BACK THE SAME ROUTE TO MIDRAND TAXI RANK.
- 7.1.1.6 MIDRAND MAIN TAXI RANK (Origin), SANDTON TAXI RANK (Destination) GPCOJ(ARMSTA)0232 (1001KO1001NO00138687)FROM MIDRAND TAXI RANK LOAD,TURN LEFT INTO OLD PRETORIA MAIN ROAD, TURN RIGHT INTO ALLANDALE ROAD , TURN LEFT INTO N1 ,TURN RIGHT INTO GRAYSTON DRIVE,TURN LEFT INTO CATHERINE AVENUE,TURN LEFT INTO WEST STREET, TURN LEFT INTO SANDTON TAXI RANK DROP OFF AND LAOD AND RETURN BACK SAME ROUTE TO MIDRAND TAXI RANK.
- 7.1.1.6 KYALAMI TEMPORARY ALLOCATED TAXI RANNK (Origin), TEMBISA THITENG TAXI RANK (Destination) -GPCOJ(ARMSTA)0233 (1001NT1001MK10138729)FROM KYALAMI PARK RANK CORNER MAIN ROAD AND KENNILWORTH STREET LOAD, TURN LEFT INTO R55, TURN LEFT INTO KYALAMI ROAD, INTO ALLANDALE ROAD, PROCEED INTO M39, TURN LEFT INTO DANE ROAD ,TURN RIGHT INTO MODDERFONTEIN ROAD, LEFT INTO PHOMOLONG, TURN LEFT INTO JOHN CHAPMAN ROAD, TURN RIGHT INTO THITENG TAXI RANK (TEMBISA RANK)DROP OFF AND LOAD AND RETURN BACK SAME ROUTE TO KYALAMI TAXI RANK.
- 7.1.1.6 ALEXANDRA MAIN TAXI RANK @ 15TH AVENUE (Origin), LIMBRO PARK TEMPORARY ALLOCATED TAXI RANK (Destination) - GPCOJ(ARMSTA)0234 (1001KI1001NR00138733)FROM 15TH AVENUE, TURN LEFT INTO ROOSEVELDT, TURN RIGHT INTO LOMBARD ROAD,TURN LEFT INTO SOUTH AFRICA,TURN LEFT INTO AFRICA CRESCENT,INTO SOUTH AFRICA BLVD,TURN LEFT INTO ALGERIA DRIVE,TURN RIGHT INTO LOMBARDY ROAD,TURN RIGHT INTO FAR EAST BANK,TURN RIGHT INTO MARLBORO DRIVE,TURN LEFT INTO STAR SHEFFIELD DRIVE,TURN LEFT INTO BUSSINESS CENTRE,INTO LIMBRO PARK TEMPORARY ALLOCATED TAXI RANK DROP OFF AND LOAD AND RETURN BACK SAME ROUTE TO 15TH AVENUE TAXI RANK. (JOINT VENTURE –ATA)
- 7.1.1.6 ALEXANDRA PAN AFRICA TAXI RANK (Origin), LIMBRO PARK TEMPORARY ALLOCATED TAXI RANK (Destination) - GPCOJ(ARMSTA)0234A1 (1001NM1001NR00138736)FROM ALEXANDRA PAN AFRICAN TAXI RANK, TURN LEFT INTO 3RD STREET,TURN RIGHT INTO WATT STREET,TURN RIGHT INTO OLD PRETORIA ROAD,TURN RIGHT INTO MARLBORO DRIVE,TURN LEFT INTO STAR SHEFFIELD DRIVE,TURN LEFT INTO BUSSINESS CENTRE,INTO LIMBRO PARK TEMPORARY ALLOCATED TAXI RANK DROP OFF AND LOAD AND RETRUN BACK SAME ROUTE TO 15TH AVENUE TAXI RANK.
- 7.1.1.6 ALEXANDRA MAIN TAXI RANK @ 15TH AVENUE (Origin), MARLBORO (Marlboro Park) (Destination) -GPCOJ(ARMSTA)0236 (1001KI1367UV00138742)FROM 15TH AVENUE TAXI RANK IN ALEXANDRA LOAD, TURN LEFT INTO ROOSEVELDT STREET, TURN LEFT INTO LOMBARDY ROAD, TURN RIGHT INTO FAR EAST BANK DRIVE, TURN LEFT INTO MARLBORO DRIVE, TURN RIGHT INTO SOUTH WAT STREET, TURN LEFT INTO OLYMPIA AVENUE, DROP OFF AND LOAD. RETURN ROUTE :TURN LEFT INTO 15TH STREET, TURN RIGHT INTO 5TH AVENUE, TURN LEFT TINTO MARLBORO DRIVE AND BACK THE SAME ROUTE TO 15TH AVENUE TAXI RANK.
- 7.1.1.6 ALEXANDRA PAN AFRICA TAXI RANK (Origin), MARLBORO (Marlboro Park) (Destination) -

GPCOJ(ARMSTA)0236A1(1001NM1367UV00138743)FROM ALEXANDRA PAN AFRICAN TAXI RANK LOAD,TURN LEFT INTO 3RD STREET,TURN RIGHT INTO WATT STREET,TURN RIGHT INTO OLD PRETORIA ROAD,TURN RIGHT INTO 8TH STREET,TURN RIGHT INTO ZINNIAR DRIVE,TURN LEFT INTO LILIUM AVENUE,TURN RIGHT INTO MARLBORO DRIVE,TURN LEFT INTO SOUTH WAY,TURN LEFT INTO OLYMPIA AVENUE, DROP OFF AND LOAD.

RETURN ROUTE :TURN LEFT INTO 15TH STREET, TURN RIGHT INTO 5TH AVENUE, TURN LEFT INTO MARLBORO DRIVE AND BACK THE SAME ROUTE TO 15TH AVENUE TAXI RANK.

- 7.1.1.6 JOHANNESBURG JACK MINCER TAXI RANK (Origin), Ranjiespark (Northcliff) (Destination) GPCOJ(ARMSTA)0237 (1001YI12061000138745)FROM JACK MINCER TAXI RANK LOAD, TURN LEF TINTO TWIST STREET, TURN RIGHT INTO CLARENDON PLACE, PROCEED STRAIGHT INTO WILLIE STREET, TURN LEFT INTO HOUGHTON DRIVE, TURN RIGHT INTO N1, TURN LEFT INTO ALLANDALE ROAD, TURN RIGHT INTO HARRY GALAUN STREET, STRAIGHT INTO LEVER ROAD, TURN RIGHT INTO 6TH ROAD, TURN LEFT INTO 14TH ROAD DROP OFF AND LOAD AT VODAWORLD TEMPORARY RANK, TURN LEFT INTO COURROUGH STREET, TURN RIGHT INTO RIESTSRUIT, TURN RIGHT INTO M36 SAMRAND AVENUE, INTO RANDJIES TEMPORARY ALLCATED TAXI RANK DROP OFF AND LOAD AND RETURN BACK SAME ROUTE TO JACK MINCER TAXI RANK.
- 7.1.1.7 Sunninghill Main Rank (Edison Street) (Origin), JOHANNESBURG JACK MINCER TAXI RANK (Destination) -GPCOJ(ARMSTA)0240 (1000I61001YI00138748)FROM SUNNING HILL SHOPPING CENTRE TAXI RANK LOAD, PROCEED STRAIGHT TO TANA ROAD, TURN RIGHT INTO NANYUKI ROAD, PROCEED STRAIGHT INTO BOWLING ROAD, TURN LEFT INTO MALBORO DRIVE, TURN RIGHT INTO N1, TURN LEFT INTO HOUGHTON DRIVE, TURN RIGHT INTO WILLIE DRIVE,INTO CLARENDON PLACE,PROCEED STRAIGHT INTO KLEIN STREET, TURN RIGHT INTO SMITH STREET, TURN LEFT INTO KLEIN STREET, TURN LEFT INTO PLEIN STREET, TURN LEFT INTO TWIST STREET AND TURN LEFT INTO JACK MINCER TXI RANK DROP OFF AND LOAD.

RETURN ROUTE : TURN LEFT INTO TWIST STREET, TURN RIGHT INTO CLARENDON PLACE AND BACK THE SAME WAY.

- 7.1.1.7 ALEXANDRA MAIN TAXI RANK @ 15TH AVENUE (Origin), ATTERIDGEVILLE MPHALANE MAIN TAXI RANK (Destination) - GPCOJ(ARMSTA)0241 (1001KI1001QV10138754)FROM 15TH AVENUE TAXI RANK IN ALEXANDRA LOAD, TURN RIGHT INTO ROOSEVELDT, TURN RIGHT 16TH AVENUE, TURN LEFT INTO LONDON ROAD, TURN LEFT INTO N3,TURN RIGHT INTO N1,TURN LEFT INTO R55,PROCEED STRAIGHT INTO QUAGGA ROAD,TURN LEFT INTOMAUNDE STREET,TURN LEFT TNTO MPHALANE STREET,TURN RIGHT INTO ATTERIDGEVILLE TAXI RANK DROP OFF AND LOAD,AND RETURN BACK SAME ROUTE TOP 15TH AVENUE TAXI RANK.
- 7.1.1.7 ALEXANDRA PAN AFRICA TAXI RANK (Origin), ATTERIDGEVILLE MPHALANE MAIN TAXI RANK (Destination) -GPCOJ(ARMSTA)0241A1 (1001NM1001QV10138759)FROM ALEXANDRA PAN AFRICAN TAXI RANK LOAD, TURN LEFT INTO 3RD STREET, TURN RIGHT INTO WATT STREET , TURN RIGHT INTO OLD PRETORIA ROAD, TURN LEFT INTO MARLBORO DRIVE, TURN RIGHT INTO N1, TURN LEFT INTO R55, PROCEED STRAIGHT INTO QUAGGA ROAD, TURN LEFT INTO MAUNDE STREET, TURN LEFT INTO MPHALANE STREET, TURN RIGHT INTO ATTERIDGEVILLE TAXI RANK DROP OFF AND LOAD, AND RETURN BACK SAME ROUTE TOP 15TH AVENUE TAXI RANK. (JOINT VENTURE – ASTOA)
- 7.1.1.7 Randburg Taxi Rank (Origin), ATTERIDGEVILLE MPHALANE MAIN TAXI RANK (Destination) -GPCOJ(ARMSTA)0243(1000ZB1001QV10138784)FROM RANDBURG TAXI RANK LOAD,TURN LEFT INTO JAN SMUTS,TURN RIGHT INTO JOHN FOSTER DRIVE INTO FERNDALE TAXI RANK DROP OFF AND LOAD,PROCEED WITH JOHN FOSTER DRIVE,INTO MAIN ROAD,TURN LEFT INTO WILLIAM NICOLE DRIVE,TURN RIGHT INTO WESTERN BYPASS,TURN LEFT INTO RIVONIA ROAD,TURN RIGHT INTO NAVASHA ROAD,TURN RIGHT INTO MALINDI STREET,PROCEED AND JOIN MAIN ROAD,TURN RIGHT INTO SHAKESPEARE ROAD,TURN LEFT INTO R55 PROCEED STRAIGHT INTO QUAGGA ROAD,TURN LEFT INTO MAUNDE STREET,TURN LEFT INTO MPHALANE STREET,TURN RIGHT INTO ATTERIDGEVILLE TAXI RANK DROP OFF AND LOAD,AND RETURN BACK SAME ROUTE TO SANDTON TAXI RANK.

(JOINT VENTURE ASTOA),

7.1.1.7 KYALAMI TEMPORARY ALLOCATED TAXI RANNK (Origin), ATTERIDGEVILLE MPHALANE MAIN TAXI RANK (Destination) - GPCOJ(ARMSTA)0244 (1001NT1001QV10138785)KYALAMI TAXI RANK CNR. MAIN ROAD & KENNILWORTH STREET ATTERIDGEVILLE TAXI RANK FROM KYALAMI TAXI RANK CNR. MAIN ROAD &KENNILWORTH STREET LOAD,PROCEED STRAIGHT INTO R55, PROCEED STRAIGHT INTO QUAGGA ROAD,TURN LEFT INTO MAUNDE STREET,TURN LEFT INTO MPHALANE STREET,TURN RIGHT INTO ATTERIDGEVILLE TAXI RANK DROP OFF AND LOAD,AND RETURN BACK SAME ROUTE TO SANDTON TAXI RANK.

(JOINT VENTURE ASTOA),

7.1.1.7 ALEXANDRA PAN AFRICA TAXI RANK (Origin), Midrand (Diepsloot) (Destination) -

GPCOJARMSTA)0213A1(1001NM1205HV00138816)FROM ALEXANDRA PAN AFRICAN TAXI RANK LOAD,TURN LEFT INTO 3RD STRET,TURN RIGHT INTO WATT STREET,TURN RIGHT INTO OLD PRETORIA ROAD,PROCEED STRAIGHT AND TURN LEFT INTO ALLANDALE ROAD,TURN RIGHT INTO OLD PRETORIA ROAD,TURN LEFT TURN LEFT INTO CORPORATE PARK TEMPORARY ALLOCATED TAXI RANK OPPOSITE SHOPPING COMPLEX DROP OFF AND LOAD AND RETURN BACK SAME ROUTE TO ALEXANDR PAN AFRICAN TAXI RANK.

- 7.1.1.7 ALEXANDRA MAIN TAXI RANK @ 15TH AVENUE (Origin), Midrand (Diepsloot) (Destination) GPCOJARMSTA)0213 (1001KI1205HV00138820)FROM 15TH AVENUE TAXI RANK IN ALEXANDRA LOAD TURN RIGHT INTO ROOSEVELDT, TURN RIGHT 16TH AVENUE, TURN LEFT INTO LONDON ROAD, TURN LEFT INTO N3, TURN RIGHT INTO N1 NORTH, TURN RIGHT INTO R562, TURN LEFT INTO OLD PRETORIA ROAD, TURN LEFT INTO CORPORATE PARK TEMPORARY ALLOCATED TAXI RANK OPPOSITE SHOPPING COMPLEX DROP OFF AND LOAD AND RETURN BACK SAME ROUTE TO 15TH AVENUE TAXI RANK.
- 7.1.1.7 ALEXANDRA PAN AFRICA TAXI RANK (Origin), Sunninghill Main Rank (Edison Street) (Destination) -GPCOJ(ARMSTA)0201A2(1001NM1000I600140639)FROM ALEXANDRA PAN AFRICAN TAXI RANK LOAD, TURN LEFT INTO 3rd STREET, TURN RIGHT INTO WATT STREET,TURN RIGHT INTO OLD PRETORIA ROAD,TURN LEFT INTO MARLBORO DRIVE,TURN RIGHT INTO BOWLING AVENUE,PROCEED STRAIGHT INTO NANYUKI ROAD,TURN LEFT INTO TANA ROAD,PROCEED INTO SUNNING HILL SHOPPING CENTRE TEMPORARY ALLOCATED TAXI RANK AND RETURN BACK THE SAME ROUTE TO ALEXANDRA PAN AFRICAN TAXI RANK.
- 7.1.1.7 ALEXANDRA PAN AFRICA TAXI RANK (Origin), Rivonia (Sandton / Rosebank) (Destination) -GPCOJ(ARMSTA)0205A1(1001NM1205XB00140640)FROM ALEXANDRA PAN AFRICAN TAXI RANK LOAD,TURN LEFT INTO 3RD STREET,TURN RIGHT INTO WATT STREET ,TURN RIGHT INTO OLD PRETORIA ROAD.,TURN LEFT INTO MARLBORO DRIVE,TURN RIGHT INTO BOWLING,TURN LEFT INTO SOUTH ROAD,TURN RIGHT INTO EAST ROAD,TURN LEFT INTO ALLON ROAD,ROAD, TURN LEFT INTO CORNER WITKOPPEN ROAD AND RIVONIA ROAD DROP OFF AND LOAD AND RETURN BACK SAME ROUTE TO 15TH AVENUE TAXI RANK IN ALEXANDRA.
- 7.1.1.7 OLIVAENHOUTBOSCH TEMPORARY ALLOCATED TAXI RANK (Origin), JOHANNESBURG JACK MINCER TAXI RANK (Destination) - GPCOJ(ARMSTA)0219A(10024C1001YI00176646)FROM OLIVENHOUTBOCH TAXI RANK PROCEED STRAIGHT TO AND JOIN BOKAN STREET, TURN LEFT MORODI STREET, TURN RIGHT INTO WATERBACK STREET, LEFT INTO R55, PROCEED STAIGHT AND JOIN R562, LEFT INTO PLANTATION ROAD, PROCEED TO MIMOSA ROAD LOAD AND OFFLOAD, PROCEED AND JOIN GARDEN ROAD, PROCEED WILTON AND GILLFORD,PROCEED TO NEPTON STREET LOAD AND OFFLOAD, LEFT INTO ARTHURWEG LOAD AND OFFLOAD, PROCEED STRAIGHT TO KHAYALAMI TAXI RANK,LOAD AND OFFLOAD,RETURN BACK TO R55,TURN RIGHT INTO N1, TURN LEFT INTO HOUGHTON DRIVE, TURN RIGHT INTO WILLIE STREET,PROCEED STRAIGHT INTO CLARENDON PLACE,PROCEED STRAIGHT INTO KLEIN STREET,TURN LEFT INTO PLEIN STREET,TURN LEFT INTO TWIST STREET,TURN LEFT INTO JACK MINCER TAXI RANK DROP OFF AND LOAD AND RETURN BACK SAME ROUTE TO OLIVENHOUTBOSCH TEMPORARY ALLOCATED TAXI RANK.
- 7.1.1.8 ALEXANDRA MAIN TAXI RANK @ 15TH AVENUE (Origin), DAVEYTON SQUARE TAXI RANK (Destination) -GPCOJ(ARMTA)BTA 1201JV(1001KI1001TP10192788)FROM ALEXANDRA MAIN TAXI RANK LOAD AND TURN RIGHT INTO 3RD STREET, PROCEED STRAIGHT AND TURN LEFT INTO ARKWRIGHT STREET, PROCEED STRAIGHT AND ON RAMP INTO N3, PROCEED STRAIGHT AND TURN LEFT INTO R12, PROCEED STRAIGHT AND OFF RAMP INTO MODDERFONTEIN B/R51 ROAD, TURN RIGHT INTO KINGSWAY STREET, PROCEED STRAIGHT AND TURN LEFT INTO HEALD STREET AND LEFT INTO ESSELEN STREET, TURN LEFT INTO MMOKI STREET AND RIGHT INTO EMBUSWENI STREET, PROCEED STRAIGHT INTO DAVETON SQUARE TAXI RANK OFFLOAD AND LOAD, RETURN BACK THE ROUTE.NB: (JOINT VENTURE WITH BENONI TAXI ASSOCIATION)
- 7.1.1.8 ALEXANDRA MAIN TAXI RANK @ 15TH AVENUE (Origin), DAVEYTON SQUARE TAXI RANK (Destination) -GPCOJ(ARMTA) BTA 1205JV(1001KI1001TP10192789)FROM RANDBURG TAXI RANK PROCEED AND TURN LEFT INTO JAN SMUTS STREET, PROCEED STRAIGHT AND JOIN BRAAMFISCHER DRIVE, PROCEED AND JOIN MAI REEF ROAD, PROCEED STRAIGHT AND JOIN WILLIAM NICOLE DRIVE AND TURN RIGHT AND JOIN N1 MOTORWAY, PROCEED AND JOIN N3, PROCEED TO JOIN N12 TO KINGS WAY AND JOIN MODDERFONTEIN B/R51 ROAD, TURN RIGHT INTO KINGSWAY STREET, PROCEED STRAIGHT AND TURN LEFT INTO HEALD STREET AND LEFT INTO ESSELEN STREET, TURN LEFT INTO MOOKI STREET AND RIGHT INTO EMBUSWENI STREET, PROCEED STRAIGHT INTO DAVETON SQUARE TAXI RANK OFFLOAD AND LOAD, RETURN BACK THE ROUTE. NB: (JOINT VENTURE WITH BENONI TAXI ASSOCIATION
- 7.1.1.8 SANDTON TAXI RANK (Origin), DAVEYTON SQUARE TAXI RANK (Destination) GPCOJ(ARMTA) BTA 1202JV(1001NO1001TP10192790)FROM SANDTON TAXI RANK LOAD AND TURN RIGHT INTO WET STREET, TURN LEFT INTO KATHERINE STREET, PROCEED STRAIGHT AND TURN RIGHT INTO MARLBORO DRIVE, PROCEED AND JOIN N3, PROCEED STRAIGHT AND TRURN LEFT INTO R12 (TOTOWAY), PROCEED STRAIGHT

AND TURN LEFT INTOMODDERFONTEI B ROAD, TURN RIGHT INTO KINGSWAY STREET, PROCEED STRAIGHT AND TURN LEFT INTO HEALD STREET AND LEFT INTO ESSELEN STREET, TURN LEFT INTO MMOKI STREET AND RIGHT INTO EMBUSWENI STREET, PROCEED STRAIGHT INTO DAVETON SQUARE TAXI RANK OFFLOAD AND LOAD, RETURN BACK THE ROUTE. NB: (JOINT VENTURE WITH BENONI TAXI ASSOCIATION)

- 7.1.1.8 MIDRAND MAIN TAXI RANK (Origin), DAVEYTON SQUARE TAXI RANK (Destination) GPCOJ(ARMTA) BTA 1204JV(1001KO1001TP10192791)FROM MIDRAND TAXI RANK PROCEED STRAIGHT INTO OLD PRETORIA ROAD, PROCEED AND JOIN MOTORWAY ROAD, PROCEED AND JOIN N1, PROCEED AND JOIN N3, PROCEED AND JOIN N12, PROCEED AND JOIN MODDERFONTEIN B/R51 ROAD, TURN RIGHT INTO KINGSWAY STREET, PROCEED STRAIGHT AND TURN LEFT INTO HEALD STREET AND LEFT INTO ESSELEN STREET, TURN LEFT INTO MOOKI STREET AND RIGHT INTO EMBUSWENI STREET, PROCEED STRAIGHT INTO DAVETON SQUARE TAXI RANK OFFLOAD AND LOAD, RETURN BACK THE ROUTE. NB: (JOINT VENTURE WITH BENONI TAXI ASSOCIATION)
- 7.1.1.8 ALEXANDRA MAIN TAXI RANK @ 15TH AVENUE (Origin), Dunswart North JUNCTION (Destination) GPCOJ(ARMTA) BTA 1206JV(1001KI1000J210192792)FROM ALEXANDRA TAXI RANK TURN RIGHT INTO 3RD STREET, LEFT INTO ARKWRIGHT STREET PROCEED STRAIGHT AND JOIN LONDON ROAD, TURN LEFT AND JOIN N3 MOTORWAY, PROCEED STRAIGHT AND TURN LEFT INTO N12, OFF RAMP AND TURN RIGHT INTO ATLAS ROAD AND LEFT INTO COMMISSIONER STREET, PROCEED STRAIGHT INTODUNSWART JUNCTION TAXI RANK OFFLOAD AND LOAD. RETUN BACK THE SAME ROUTE NB: (JOINT VENTURE WITH BENONI TAXI ASSOCIATION)
- 7.1.1.8 Woodmead Shopping Centre (R55 and van Reenen St) (Origin), DAVEYTON SQUARE TAXI RANK (Destination) -GPCOJ(ARMTA) BTA 1203JV(1000I71001TP10192793)FROM WOODMEAD TAXI RANK LOAD AND TURN LEFT INTO WOODMEAD DRIVE, PROCEED STRAIGHT AND TURN RIGHT INTO OLD MAIN PRETORIA ROAD, PROCEED STRAIGHT AND TURN LEFT INTO NORTH WAY DRIVE, PROCEED AND TURN LEFT INTO MARLBORO DRIVE, PROCEED STRAIGHT AND JOIN N3, PROCEED STRAIGHT AND JOIN N12 MOTORWAY ROAD, PROCEED AND TURN LEFT INTO R51, TURN RIGHT INTO KINGSWAY STREET, PROCEED STRAIGHT AND TURN LEFT INTO N3 MOTORWAY, PROCEED AND JOIN ESSELEN STREET, TURN LEFT INTO MOOKI STREET, TURN RIGHT INTO EMBUSWENI STREET, PROCEED STRAIGHT INTO CBD SUARE TAXI RANK OFFLOD AND LOAD. RETURN BACK THE SAME ROUTE. NB: (JOINT VENTURE WITH BENONI TAXI ASSOCIATION)
- 7.1.1.8 ALEXANDRA MAIN TAXI RANK @ 15TH AVENUE (Origin), Thohoyandou (Thohayandou) (Destination) -GPCOJ(ARMSTA) 0261A1(1001KI5209HL10196580)INT ALEXANDRA 15TH AVENUE TAXI RANK VENDA (THOHOYANDOU) SIBASA TAXI RANK FROM ALEXANDRA PAN AFRICA TAXI RAN LOAD, TURN LEFT INTO 3RD STREET, TURN RIGHT INTO OLD PRETORIA MAIN ROAD PROCEED STRAIGHT AND TURN RIGHT INTO MARKET STREET AND TURN LEFT INTO MIDRAND TAXI RANK LOAD, RETURN BACK TO OLD PRETORIA ROAD, TURN LEFT INTO NEW ROAD, PROCEED AND JOIN N1 PROCEED STRAIGHT AND JOIN BEN SCHOEMAN, PROCEED AND JOIN POTGIETER STREET, TURN RIGHT BOOM STREET, TURN LEFT INTO HAMMANSKRAAL ROAD R101 PROCEED STRAIGHT AND PASS THE FOLLOWING TOWNS: HAMMANSKRAAL DROP OFF, PIENAARSRIVER, BELA-BELA, MODIMOLELLE, MOOKGOPONG DROP OFF, MOKOPANE DROP OFF, PROCEED STRAIGHT TO POLOKWANE AND TURN LEFT INTO GROBLER STREET, TURN LEFT INTO MARKET STREET, PROCEED AND TURN LEFT INTO EXCELSIOR STREET, TURN RIGHT INTO PIETERSBURG INDIAN COMPLEX TEMPORARY ALLOCATED, PROCEED TURN LEFT INTO N1, TURN RIGHT INTO R528, PROCEED AND TURN LEFT INTO VUWANI ROAD, TURN LEFT INTO D1253, TURN RIGHT INTO R524, PROCEED AND TURN LEFT INTO MAN ROAD TO SIBASA TAXI, PROCEED TO MOTALE BAND TAXI RANK AND BACK THE SAME ROUTE
- 7.1.1.8 ALEXANDRA PAN AFRICA TAXI RANK (Origin), Thohoyandou (Thohayandou) (Destination) GPCOJ(ARMSTA) 0262A2 INT(1001NM5209HL10196581)FROM ALEXANDRA PAN AFRICA TAXI RAN LOAD, TURN LEFT INTO 3RD STREET, TURN RIGHT INTO OLD PRETORIA MAIN ROAD PROCEED STRAIGHT AND TURN RIGHT INTO MARKET STREET AND TURN LEFT INTO MIDRAND TAXI RANK LOAD, RETURN BACK TO OLD PRETORIA ROAD, TURN LEFT INTO NEW ROAD, PROCEED AND JOIN N1 PROCEED STRIAGHT AND JOIN BEN SCHOEMAN, PROCEED AND JOIN POTGIETER STREET, TURN RIGHT BOOM STREET, TURN LEFT INTO HAMMANSKRAAL ROAD R101 PROCEED STRAIGHT AND PASS THE FOLLOWING TOWNS: HAMMANSKRAAL DROP OFF, PIENAARSRIVER, BELA-BELA, MODIMOLELLE, MOOKGOPONG DROP OFF, MOKOPANE DROP OFF, PROCEED STRAIGHT TO POLOKWANE AND TURN LEFT INTO GROBLER STREET, TURN RIGHT INTO MARKET STREET, PROCEED AND TURN LEFT INTO EXCELSIOR STREET, TURN RIGHT INTO PIETERSBURG INDIAN COMPLEX, PROCEED AND TURN RIGHT TO JOIN R523 TO SILOMU HOSPITAL TAXI RANK, PROCEED TO SIBASA TAXI RANK, PROCEED TO MUTALE BAND TAXI RANK AND BACK THE SAME ROUTE
- 7.1.1.8 OLIVAENHOUTBOSCH TEMPORARY ALLOCATED TAXI RANK (Origin), Thohoyandou (Thohayandou) (Destination) -GPCOJ(ARMSTA) 0271INT(10024C5209HL10196582)FROM OLIVANHOUTBOSCTH TAXI RANK TURN LEFT INTO R559, PROCEED AND TURN INTO N14, PROCEED AND JOIN N1, PROCEED STRIAGHT AND JOIN BEN SCHOEMAN, PROCEED AND JOIN POTGIETER STREET, TURN RIGHT BOOM STREET, TURN LEFT INTO HAMMANSKRAAL ROAD R101 PROCEED STRAIGHT AND PASS THE FOLLOWING TOWNS: HAMMANSKRAAL DROP OFF, PIENAARSRIVER, BELA-BELA, MODIMOLELLE, MOOKGOPONG DROP OFF, MOKOPANE DROP OFF, PROCEED STRAIGHT TO POLOKWANE AND TURN LEFT INTO GROBLER STREET, TURN LEFT INTO MARKET STREET, PROCEED AND TURN LEFT INTO EXCELSIOR STREET, TURN RIGHT INTO PIETERSBURG INDIAN COMPLEX TEMPORARY ALLOCATED, PROCEED TURN RIGHT AND JOIN R524 AT MAKHADO, PROCEED TO SIBASA TAXI RANK, PASS SIBASA TO MUTALE BAND TAXI RANK AND BACK THE SAME ROUTE

ALTINATIVE-1 INT OLIVANHOUTBOSCTH TAXI RANK VENDA (THOHOYANDOU) SIBASA TAXI RANK FROM OLIVANHOUTBOSCTH TAXI RANK TURN LEFT INTO R559, PROCEED AND TURN INTO N14, PROCEED AND JOIN N1, PROCEED STRIAGHT AND JOIN BEN SCHOEMAN, PROCEED AND JOIN POTGIETER STREET, TURN RIGHT BOOM STREET, TURN LEFT INTO HAMMANSKRAAL ROAD R101 PROCEED STRAIGHT AND PASS THE FOLLOWING TOWNS: HAMMANSKRAAL DROP OFF, PIENAARSRIVER, BELA-BELA MODIMOLELLE, MOOKGOPONG DROP OFF, MOKOPANE DROP OFF, PROCEED STRAIGHT TO POLOKWANE AND TURN LEFT INTO GROBLER STREET, TURN LEFT INTO MARKET STREET, PROCEED AND TURN LEFT INTO EXCELSIOR STREET, TURN RIGHT INTO PIETERSBURG INDIAN COMPLEX TEMPORARY ALLOCATED, PROCEED AND TURN RIGHT INTO R523 TURN LEFT INTO KHAKHU ROAD PROCEED STRAIGHT TO TSHIXWADZA AND PASS MUSWADI TO MUTALE BAND TAXI RANK AND BACK THE SAME ROUTE GPCOJ(ARMSTA) 0273A2 INT OLIVANHOUTBOSCTH TAXI RANK VENDA (THOHOYANDOU) SIBASA TAXI FROM OLIVANHOUTBOSCTH TAXI RANK TURN LEFT INTO R559, PROCEED AND TURN INTO N14, RANK PROCEED AND JOIN N1, PROCEED STRIAGHT AND JOIN BEN SCHOEMAN, PROCEED AND JOIN POTGIETER STREET, TURN RIGHT BOOM STREET, TURN LEFT INTO HAMMANSKRAAL ROAD R101 PROCEED STRAIGHT AND PASS THE FOLLOWING TOWNS: HAMMANSKRAAL DROP OFF, PIENAARSRIVER, BELA-BELA, MODIMOLELLE, MOOKGOPONG DROP OFF, MOKOPANE DROP OFF, PROCEED STRAIGHT TO POLOKWANE AND TURN LEFT INTO GROBLER STREET, TURN LEFT INTO MARKET STREET, PROCEED AND TURN LEFT INTO EXCELSIOR STREET, TURN RIGHT INTO PIETERSBURG INDIAN COMPLEX TEMPORARY ALLOCATED, COMPLEX PROCEED TURN LEFT INTO N1, TURN RIGHT INTO R528, PROCEED AND TURN LEFT INTO VUWANI ROAD, TURN LEFT INTO D1253, TURN RIGHT INTO R524, PROCEED AND TURN LEFT INTO MAN ROAD TO SIBASA TAXI, PROCEED TO MOTALE BAND TAXI RANK AND BACK THE SAME ROUTE GPCOJ(ARMSTA) 0274A3 INT OLIVANHOUTBOSCTH TAXI RANK VENDA (THOHOYANDOU) SIBASA TAXI FROM ÓLIVANHOUTBOSCTH TAXI RANK TURN LEFT INTO R559, PROCEED AND TURN INTO N14, RANK PROCEED AND JOIN N1, PROCEED STRIAGHT AND JOIN BEN SCHOEMAN, PROCEED AND JOIN POTGIETER STREET, TURN RIGHT BOOM STREET, TURN LEFT INTO HAMMANSKRAAL ROAD R101 PROCEED STRAIGHT AND PASS THE FOLLOWING TOWNS: HAMMANSKRAAL DROP OFF, PIENAARSRIVER, BELA-BELA, MODIMOLELLE, MOOKGOPONG DROP OFF, MOKOPANE DROP OFF, PROCEED STRAIGHT TO POLOKWANE AND TURN LEFT INTO GROBLER STREET, TURN LEFT INTO MARKET STREET, PROCEED AND TURN LEFT INTO EXCELSIOR STREET, TURN RIGHT INTO PIETERSBURG INDIAN COMPLEX TEMPORARY ALLOCATED, PROCEED AND TURN RIGHT TO JOIN R523 TO SILOMO HOSPITAL TAXI RANK, PROCEED TO SIBASA TAXI RANK, PROCEED TO MUTALE BAND TAXI RANK AND BACK THE SAME ROUTE

- 7.1.1.8 MIDRAND MAIN TAXI RANK @ HALFWAY HOUSE (Origin), Thohoyandou (Thohayandou) (Destination) -GPCOJ(ARMSTA) 0263INT(1001KN5209HL10196584)FROM MIDRAND TAXI RANK CORNER SOUTH STREET AND MARKET STREET LOAD, TURN RIGHT INTO OLD PRETORIA ROAD, PROCEED STRAIGHT AND TURN LEFT INTO NEW ROAD, TURN RIGHT INTO NI NORTH, N1 PROCEED STRIAGHT AND JOIN BEN SCHOEMAN, PROCEED AND JOIN POTGIETER STREET, TURN RIGHT BOOM STREET, TURN LEFT INTO HAMMANSKRAAL ROAD R101 PROCEED STRAIGHT AND PASS THE FOLLOWING TOWNS: HAMMANSKRAAL DROP OFF, PIENAARSRIVER, BELA-BELA, MODIMOLELLE, MOOKGOPONG DROP OFF, MOKOPANE DROP OFF, PROCEED STRAIGHT TO POLOKWANE AND TURN LEFT INTO GROBLER STREET, TURN LEFT INTO MARKET STREET, PROCEED AND TURN LEFT INTO EXCELSIOR STREET, TURN RIGHT INTO PIETERSBURG INDIAN COMPLEX, PROCEED TURN LEFT INTO N1, TURN RIGHT INTO R528, PROCEED AND TURN LEFT INTO VUWANI ROAD, TURN LEFT INTO D1253, TURN RIGHT INTO R524, PROCEED AND TURN LEFT INTO MAN ROAD TO SIBASA TAXI, PROCEED TO MOTALE BAND TAXI RANK AND BACK THE SAME ROUTE
- 7.1.1.9 Rabie Ridge (Next to Police Station) (Origin), Thohoyandou (Thohayandou) (Destination) GPCOJ(ARMSTA) 0267INT(1000ID5209HL10196586)FROM STRANDLOPER ROAD AND DASSIEVANGER CRES, TURN LEFT RIEDUIKER ROAD, CONTINUE RIETDUIKER ROAD, CONTINUE DANE ROAD, TURN RIGHT WEST ROAD, TURN RIGHT OLD PRETORIA MAIN (R101) ROAD, TURN LEFT DALE ROAD, CONTINUE KERK STREET, TURN LEFT MARKET STREET, FROM MIDRAND TAXI RANK CORNER SOUTH STREET AND MARKET STREET LOAD,TURN RIGHT INTO OLD PRETORIA ROAD,PROCEED STRAIGHT AND TURN LEFT INTO NEW ROAD,TURN RIGHT INTO NI NORTH, N1 PROCEED STRIAGHT AND JOIN BEN SCHOEMAN, PROCEED AND JOIN POTGIETER STREET, TURN RIGHT BOOM STREET, TURN LEFT INTO HAMMANSKRAAL ROAD R101 PROCEED STRAIGHT AND PASS THE FOLLOWING TOWNS: HAMMANSKRAAL DROP OFF, PIENAARSRIVER, BELA-BELA, MODIMOLELLE, MOOKGOPONG DROP OFF, MOKOPANE DROP OFF, PROCEED STRAIGHT TO POLOKWANE AND TURN LEFT INTO GROBLER STREET, TURN LEFT INTO MARKET STREET, PROCEED AND TURN LEFT INTO EXCELSIOR STREET, TURN RIGHT INTO PIETERSBURG INDIAN COMPLEX TEMPORARY ALLOCATED, PROCEED STRAIGHT AN JOIN R524 AT MAKHADU, TURN LEFT INTO MAN ROAD, PROCEED TO SIBASA TAXI RANK, PASS SIBASA TO MUTALE BAND TAXI RANK AND BACK THE SAME ROUTE

GPCOJ(ARMSTA) 0268A1 INT RABIE RIDGE TAXI RANK VENDA (THOHOYANDOU) SIBASA TAXI RANK FROM STRANDLOPER ROAD AND DASSIEVANGER CRES, TURN LEFT RIEDUIKER ROAD, CONTINUE RIETDUIKER ROAD, CONTINUE DANE ROAD, TURN RIGHT WEST ROAD, TURN RIGHT OLD PRETORIA MAIN (R101) ROAD, TURN LEFT DALE ROAD, CONTINUE KERK STREET, TURN LEFT MARKET STREET, FROM MIDRAND TAXI RANK CORNER SOUTH STREET AND MARKET STREET LOAD,TURN RIGHT INTO OLD PRETORIA ROAD,PROCEED STRAIGHT AND TURN LEFT INTO NEW ROAD,TURN RIGHT INTO NI NORTH, N1 PROCEED STRIAGHT AND JOIN BEN SCHOEMAN, PROCEED AND JOIN POTGIETER STREET, TURN RIGHT BOOM STREET, TURN LEFT INTO HAMMANSKRAAL ROAD R101 PROCEED STRAIGHT AND PASS THE FOLLOWING TOWNS: HAMMANSKRAAL DROP OFF, PIENAARSRIVER, BELA-BELA, MODIMOLELLE, MOOKGOPONG DROP OFF, MOKOPANE DROP OFF, PROCEED STRAIGHT TO POLOKWANE AND TURN LEFT INTO GROBLER STREET, TURN LEFT INTO MARKET STREET, PROCEED AND TURN LEFT INTO EXCELSIOR STREET, TURN RIGHT INTO PIETERSBURG INDIAN COMPLEX PROCEED TURN LEFT INTO N1, TURN RIGHT INTO R528, PROCEED AND TURN LEFT INTO VUWANI ROAD, TURN LEFT INTO D1253, TURN RIGHT INTO R524, PROCEED AND TURN LEFT INTO MAN ROAD TO SIBASA TAXI, PROCEED TO MOTALE BAND TAXI RANK AND BACK THE SAME ROUTE

GPCOJ(ARMSTA) 0269A2 INT RABIE RIDGE TAXI RANK VENDA (THOHOYANDOU) SIBASA TAXI RANK FROM STRANDLOPER ROAD AND DASSIEVANGER CRES, TURN LEFT RIEDUIKER ROAD, CONTINUE RIETDUIKER ROAD, CONTINUE DANE ROAD, TURN RIGHT WEST ROAD, TURN RIGHT OLD PRETORIA MAIN (R101) ROAD, TURN LEFT DALE ROAD, CONTINUE KERK STREET, TURN LEFT MARKET STREET, FROM MIDRAND TAXI RANK CORNER SOUTH STREET AND MARKET STREET LOAD,TURN RIGHT INTO OLD PRETORIA ROAD,PROCEED STRAIGHT AND TURN LEFT INTO NEW ROAD,TURN RIGHT INTO NI NORTH, N1 PROCEED STRIAGHT AND JOIN BEN SCHOEMAN, PROCEED AND JOIN POTGIETER STREET, TURN RIGHT BOOM STREET, TURN LEFT INTO HAMMANSKRAAL ROAD R101 PROCEED STRAIGHT AND PASS THE FOLLOWING TOWNS: HAMMANSKRAAL DROP OFF, PIENAARSRIVER, BELA-BELA, MODIMOLELLE, MOOKGOPONG DROP OFF, MOKOPANE DROP OFF, PROCEED STRAIGHT TO POLOKWANE AND TURN LEFT INTO GROBLER STREET, TURN LEFT INTO MARKET STREET, PROCEED AND TURN LEFT INTO GROBLER STREET, TURN LEFT INTO MARKET STREET, PROCEED AND TURN LEFT INTO GROBLER STREET, TURN LEFT INTO MARKET STREET, PROCEED AND TURN LEFT INTO BROBLER STREET, TURN LEFT INTO MARKET STREET, PROCEED AND TURN LEFT INTO EXCELSIOR STREET, TURN RIGHT INTO PIETERSBURG INDIAN COMPLEX TEMPORARY ALLOCATED, PROCEED AND TURN RIGHT TO JOIN R523 TO SILOMO HOSPITAL TAXI RANK, PROCEED TO SIBASA TAXI RANK, PROCEED TO MUTALE BAND TAXI RANK AND BACK THE SAME ROUTE

GPCOJ(ARMSTA) 0270A3 INT RABIE RIDGE TAXI RANK VENDA (THOHOYANDOU) SIBASA TAXI RANK FROM STRANDLOPER ROAD AND DASSIEVANGER CRES, TURN LEFT RIEDUIKER ROAD, CONTINUE RIETDUIKER ROAD, CONTINUE DANE ROAD, TURN RIGHT WEST ROAD, TURN RIGHT OLD PRETORIA MAIN (R101) ROAD, TURN LEFT DALE ROAD, CONTINUE KERK STREET, TURN LEFT MARKET STREET, FROM MIDRAND TAXI RANK CORNER SOUTH STREET AND MARKET STREET LOAD, TURN RIGHT INTO OLD PRETORIA ROAD, PROCEED STRAIG

- 7.1.1.9 JOHANNESBURG JACK MINCER TAXI RANK (Origin), Lone creek street temp. rank (Destination) -GPCOJ(ARMSTA)0271(1001YI10024R00199140)FROM JACK MINCER LOAD AND TURN LEFT INTO TWIST STREET/ PROCEED STRAIGHT AND TURN RIGHT INTO CLEARDON PLACE AND PROCEED TO WILLIES STREET, PROCEED AND TURN LEFT INTO HOUGHTON DRIVE AND OFF RAOMP INTO M1, PROCEED STRAIGHT AND JOIN N1 AND OFF RAMP INTO ALLANDALE ROAD AND LEFT INTO LONE GREEK STREET AND LEFT INTO KARKLOOP STREET AND LEFT INTO JUKSKEI VIEW STREET, OFF-LOAD AND LOAD, BACK TO JUKSKEI STREET AND RIGHT INTO MAGWA STREET AND LEFT INTO LONE CREEK STREETAND BACK THE SAME ROUTE. ALTINATIVE: FROM N1 OFF-RAMP INTO JUKSKEI VIEW STREET, OFF-LOAD AND LOAD, BACK TO JUKSKEI STREET AND RIGHT INTO MAGWA STREET AND LEFT INTO LONE CREEK STREETAND BACK TO JUKSKEI STREET AND RIGHT INTO MAGWA STREET AND LEFT INTO LONE CREEK STREETAND BACK TO JUKSKEI STREET AND RIGHT INTO MAGWA STREET AND LEFT INTO LONE CREEK STREETAND BACK TO JUKSKEI STREET AND
- 7.1.1.9 OLIVAENHOUTBOSCH TEMPORARY ALLOCATED TAXI RANK (Origin), Rosebank Killarney mall (Destination) -GPCOJ(ARMSTA)0272(10024C10024S00199141)FROM OLIVANHOUTBOTCH TAXI RANK LOAD AND LEFT INTO R55, PROCEED AND ONRAMP INTO M1 AND OFF RAMP INTO CORLETT DRIVE, TURN LEFT INTO OXFORD ROAD DROP OFF AND LOAD, BACK INTO OXFORD ROAD AND PROCEED STRAIGHT AND LEFT INTO RIVERIA ROAD TO KILLARNEY MALL DROP OFF AND LOAD AND BACK THE SAME ROUTE
- 7.1.1.9 ALEXANDRA MAIN TAXI RANK @ 15TH AVENUE (Origin), Diepsloot(1) (Diepsloot 1) (Destination) -GPCOJ(ARMSTA)0273(1001KI1000GT00199231)From Alexandra 15th taxi rank right into 15th avenue turn left into Roosevelt turn right into 16th avenue turn left into London road turn left into N3 into N1 right into Rivonia road turn left into Witkoppen road proceed straight turn right into William Nichol drive proceed straight turn left into main road turn right into Diepsloot Taxi Rank.
- 7.1.1.9 ALEXANDRA MAIN TAXI RANK @ 15TH AVENUE (Origin), Diepsloot(1) (Diepsloot 1) (Destination) -GPCOJ(ARMSTA)2076(1001KI1000GT00199232)From Alexandra 15th avenue taxi rank turn left into 15th avenue turn left into Vasco da Gam into 1st street turn right into 1st avenue into viola turn left into leed street turn right into Pretoria main road proceed straight turn left into woodmead drive (R55) proceed straight pass woodmead shopping centre proceed straight turn left into summit road proceed straight turn left into William Nichol drive turn right into main road turn right into Diepsloot Taxi Rank.
- 7.1.1.9 ALEXANDRA MAIN TAXI RANK @ 15TH AVENUE (Origin), Randburg Mall (Jan Smuts Ave) (Destination) -GPCOJ(ARMSTA)0221(1001KI1000HM00138632)FROM 15TH AVENUE TAXI RANK IN ALEXANDRA LOAD, TURN RIGHT INTO ROOSEVELDT, TURN LEFT INTO 13TH AVENUE,TURN RIGHT INTO LONDON ROAD,STRAIGHT IINTO ARKWRIGHT ,TURN LEFT INTO GRAYSTON STREET,TURN RIGHT INTO SANTON DRIVE,TURN RIGHT INTO WILLIAM NICOLE DRIVE ,TURN LEFT INTO REPUBLIC ROAD,TURN RIGHT INTO JAN SMUTS AVENUE,TURN LEFT INTO RANDBURG MALL SHOPPING CENTRE TAXI RANK DROP OFF AND LOAD AND RETURN BACK SAME ROUTE TO 15TH AVENUE TAXI RANK.
- 7.1.1.9 ALEXANDRA PAN AFRICA TAXI RANK (Origin), Randburg Mall (Jan Smuts Ave) (Destination) -GPCOJ(ARMSTA)0221A1(1001NM1000HM00138633)FROM ALEXANDRA PAN AFRICAN TAXI RANK LOAD,TURN LEFT NTO 3RD STRET,TURN RIGHT INTO WATT STREET,TURN LEFT INTO OLD PRETORIA ROAD,TURN RIGHT

INTO ARKWRIGHT ,TURN LEFT INTO GRAYSTON STREET,TURN RIGHT INTO SANTON DRIVE,TURN RIGHT INTO WILLIAM NICOLE DRIVE ,TURN LEFT INTO REPUBLIC ROAD,TURN RIGHT INTO JAN SMUTS AVENUE,TURN LEFT INTO RANDBURG MALL SHOPPING CENTRE TAXI RANK DROP OFF AND LOAD AND RETURN BACK SAME ROUTE TO PAN AFRICAN TAXI RANK.

- 7.1.1.9 ALEXANDRA MAIN TAXI RANK @ 15TH AVENUE (Origin), Parkmore (Sandton / Rosebank) (Destination) -GPCOJ(ARMSTA)0222 (1001KI12060C00138634)FROM 15TH AVENUE TAXI RANK IN ALEXANDRA LOAD, TURN RIGHT INTO ROOSEVELDT, TURN LEFT INTO 13TH AVENUE,TURN RIGHT INTO LONDON ROAD,STRAIGHT INTO ARKWRIGHT ,TURN LEFT INTO GRAYSTON STREET,TURN RIGHT INTO 11TH STREET INTO A TEMPORARY ALLOCATED TAXI RANK DROP OFF AND LOAD AND RETURN BACK SAME ROUTE TO 15TH AVENUE TAXI RANK.
- 7.1.1.9 ALEXANDRA PAN AFRICA TAXI RANK (Origin), Parkmore (Sandton / Rosebank) (Destination) -GPCOJ(ARMSTA)0222A1(1001NM12060C00138635)FROM ALEXANDRA PAN AFRICAN TAXI RANK LOAD,TURN LEFT INTO 3RD STREET,TURN LEFT INTO WATT STREET,TURN LEFT INTO OLD PRETORIA ROAD,TURN RIGHT INTO ARKRIGHT STREET,TURN LEFT INTO GRAYSTON DRIVE, ,TURN RIGHT INTO 11TH STREET INTO A TEMPORARY ALLOCATED TAXI RANK DROP OFF AND LOAD AND RETURN BACK SAME ROUTE TO PAN AFRICAN TAXI RANK.
- 7.1.1.9 ALEXANDRA MAIN TAXI RANK @ 15TH AVENUE (Origin), Sandton (West & Revonia) (Destination) -GPCOJ(ARMSTA)0223(1001KI1000HK00138636)FROM 15TH AVENUE TAXI RANK IN ALEXANDRA LOAD, TURN RIGHT INTO ROOSEVELDT, TURN LEFT INTO 13TH AVENUE,TURN RIGHT INTO LONDON ROAD,STRAIGHT IINTO ARKWRIGHT ,TURN LEFT INTO GRAYSTON STREET, TURN LEFT INTO CATHERINE STREET,TURN RIGHT INTO WEST STREET INTO A TEMPORARY ALLOCATED TAXI RANK DROP OFF AND LOAD AND RETURN BACK SAME ROUTE TO 15TH AVENUE TAXI RANK.
- 7.1.1.1 ALEXANDRA PAN AFRICA TAXI RANK (Origin), Sandton (West & Revonia) (Destination) -GPCOJ(ARMSTA)0223A1(1001NM1000HK00138637)FROM ALEXANDRA PAN AFRICAN TAXI RANK LOAD,TURN LEFT INTO 3RD STRET,TURN RIGHT INTO WATT STREET,TURN RIGHT INTO OLD PRETORIA ROAD,TURN RIGHT INTO ARKWRIGHT,TURN LEFT INTO GRAYSTON STREET, TURN LEFT INTO CATHERINE STREET,TURN RIGHT INTO WEST STREET INTO A TEMPORARY ALLOCATED TAXI RANK DROP OFF AND LOAD AND RETURN BACK SAME ROUTE TO PAN AFRICAN TAXI RANK.
- 7.1.1.1 ALEXANDRA MAIN TAXI RANK @ 15TH AVENUE (Origin), JOHANNESBURG JACK MINCER TAXI RANK (Destination) - GPCOJ(ARMSTA)0225(1001KI1001YI00138657)15TH AVENUE IN ALEXANDRA LOAD, TURN RIGHT INTO ROOSEVELDT, TURN LEFT INTO 13TH AVENUE,TURN RIGHT INTO LONDON ROAD,PROCEED STRAIGHT INTO ARKWRIGHT AVENUE,TURN LEFT INTO OLD PRETORIA ROAD,PROCEED STRAIGHT INTO LOUIS BOTHA DRIVE,STRAIGHT INTO WILLIE STREET,PROCEED INTO CLARENDON PLACE,INTO KLEIN STREET,TURN LEFT INTO PLEIN STREET,TURN LEFT INTO TWIT STREET INTO JACK MINCER TAXI RANK DROP OFF AND LOAD AND RETURN BACK SAME ROUTE TO 15TH AVENUE TAXI RANK.
- 7.1.1.1 ALEXANDRA PAN AFRICA TAXI RANK (Origin), JOHANNESBURG JACK MINCER TAXI RANK (Destination) -GPCOJ(ARMSTA)0225A1(1001NM1001YI00138661)FROM ALEXANDRA PAN AFRICAN TAXI RANK LOAD, TURN LEFT INTO 3RD STREET, TURN RIGHT INTO WATT STREET, TURN LEFT INTO OLD PRETORIA ROAD, PROCEED STRAIGHT INTO LOUIS BOTHA DRIVE, STRAIGHT INTO WILLIE STREET, PROCEED INTO CLARENDON PLACE, INTO KLEIN STREET, TURN LEFT INTO PLEIN STREET, TURN LEF INTO TWIST STREET, TURN LEFT INTO JACK MINCER TAXI RANK DROP OFF AND LOAD AND RETURN BACK SAME ROUTE TO PAN AFRICAN TAXI RANK.
- 7.1.1.1 ALEXANDRA MAIN TAXI RANK @ 15TH AVENUE (Origin), Rosebank (Oxford) (Destination) -GPCOJ(ARMSTA)0226(1001KI1000FZ00138664)FROM 15TH AVENUE TAXI RANK LOAD, TURN RIGHT INTO ROOSEVELDT, TURN LEFT INTO 13TH AVENUE,TURN RIGHT INTO LONDON ROAD,PROCEED STRAIGHT INTO AWKRIGHT AVENUE,TURN LEFT INTO OLD PRETORIA ROAD,TURN RIGHT INTO CORLETT DRIVE,TURN LEFT INTO OXFORD ROAD,INTO ROSEBANK TAXI RANK DROP OFF AND LOAD.

RETURN ROUTE: FROM TAXI RANK ,TURN RIGHT INTO OXFORD STREET,TURN LEFT INTO MELROSE STREET,TURN LEFT INTO AATHOL OAKLANDS,PROCEED INTO SCOTT ROAD,TURN RIGHT INTO CORLETT DRIVE AND RETURN BACK SAME ROUTE TO 15TH AVENUE TAXI RANK.

7.1.1.1 ALEXANDRA PAN AFRICA TAXI RANK (Origin), Rosebank (Oxford) (Destination) -GPCOJ(ARMSTA)0226A1(1001NM1000FZ00138665)FROM ALEXANDRA PAN AFRICAN TAXI RANK LOAD,TURN LEFT INTO 3RD STREET,TURN RIGHT INTO WATT STREET,TURN LEFT INTO OLD PRETORIA ROAD,TURN RIGHT INTO CORLETT DRIVE,TURN LEFT INTO OXFORD ROAD,INTO ROSEBANK TAXI RANK DROP OFF AND LOAD.

RETURN ROUTE: FROM TAXI RANK ,TURN RIGHT INTO OXFORD STREET,TURN LEFT INTO MELROSE STREET,TURN LEF TINTO ATHOL OAKLANDS,PROCEED INTO SCOTT ROAD,TURN RIGHT INTO CORLETT DRIVE AND RETURN BACK SAME ROUTE TO PAN AFRICAN TAXI RANK.

- 7.1.1.1 ALEXANDRA MAIN TAXI RANK @ 15TH AVENUE (Origin), SLOANE (Bryanston) (Destination) -GPCOJ(ARMSTA)0228(1001KI13647Z00138670)FROM 15TH AVENUE RANK LOAD, TURN RIGHT INTO ROOSEVELDT, TURN LEFT INTO 13TH AVENUE,TURN RIGHT INTO LONDON ROAD,PROCEED STRAIGHT INTO AWKRIGHT AVENUE,TURN RIGHT INTO OLD PRETORIA ROAD,TURN LEFT INTO MARLBORO DRIVE ,TURN RIGHT INTO BOWLING ROAD,TURN LEFT INTO SOUTH STREET, TURN RIGHT INTO RIVONIA ROAD,TURN LEFT INTO SUMMIT ROAD,PROCEED STRAIGHT INTO BRYANSTON,TURN RIGHT INTO EATON LANE,TURN LEFT INTO SLOANE STREET,TURN LEFT INTO WILLIAM NICOLE DRIVE,INTO SLOANE SHOPPING CENTRE DROP OFF AND LOAD AND RETURN BACK SAME ROUTE TO 15TH AVENUE TAXI RANK.
- 7.1.1.1 ALEXANDRA PAN AFRICA TAXI RANK (Origin), SLOANE (Bryanston) (Destination) -GPCOJ(ARMSTA)0228A1(1001NM13647Z00138673)FROM ALEXANDRA PAN AFRICAN TAXI RANK LOAD,TURN LEFT INTO 3RD STREET,TURN RIGHT INTO WATT STREET,TURN RIGHT INTO OLD PRETORIA ROAD, TURN LEFT INTO MARLBORO DRIVE ,TURN RIGHT INTO BOWLING ROAD,TURN LEFT INTO SOUTH STREET, TURN RIGHT INTO RIVONIA ROAD,TURN LEFT INTO SUMMIT ROAD,PROCEED STRAIGHT INTO BRYANSTON,TURN RIGHT INTO EATON LANE,TURN LEFT INTO SLOANE STREET,TURN LEFT INTO WILLIAM NICOLE DRIVE,INTO SLOANE SHOPPING CENTRE DROP OFF AND LOAD AND RETURN BACK SAME ROUTE TO 15TH AVENUE TAXI RANK.
- 7.1.1.1 MIDRAND MAIN TAXI RANK (Origin), FOURWAYS SHOPPING CENTRE MAIN TAXI RANK (Destination) -GPCOJ(ARMSTA)0229(1001KO1001LE00138676)FROM MIDRAND TAXI RANK LOAD, TURN RIGHT INTO OLD PRETORIA ROAD TURN LEFT INTO ALEXANDRA ROAD, TURN LEFT INTO VAN HEERDEN ROAD, TURN RIGHT INTO 7TH ROAD, TURN LEFT INTO WALTON ROAD, PROCEED STRAIGHT INTO NATURE STREET AND LEFT INTO R55,PROCEED STRAIGHT INTO R55 BRYANSTON, PROCEED STRAIGHT AND TURN RIGHT INTO WITKOPPEN, TURN RIGHT INTO MONTECASSINO BLVD,TURN RIGHT INTO WILLIAM NICOLE DRIVE,TURN LEFT INTO FOURWAYS BLVD, INTO FOURWAYS MALL TAXI RANK DROP OFF AND LOAD AND RETURN BACK THE SAME ROUTE TO MIDRAND.

1) AOGPGP0110491 2) MN MPHOKENG 4809105466080 5	3) PO BOX 11407, VORNA VALLEY, MIDRAND, 1685 ALEXANDRA RANDBURG MIDRAND SANDTON
	LOCAL AND LONG DISTANCE TAXI ASSOCIATION
4) not available New OL	5) 1 x 21 (Seating)
6)	Gazette Number: GPGWR368 MBT (27 Feb 2019)

7.1.) Proposed List of Routes

7.1.1.) Minibus taxi-type service

- 7.1.1.1. Midrand (Diepsloot) (Origin), SANDTON TAXI RANK (Destination) GPCOJ(ARMSTA)0220 (1205HV1001NO00138631)FROM OLIVEN NORTH BOSCH TEMPORARY ALLOCATED TAXI RANK LOAD, TURN RIGHT INTO R55, TURN RIGHT INTO R564, TURN LEFT INTO BOWLING ROAD, PROCEED STRAIGHT INTO CATHERINE AVENUE, TURN RIGHT INTO WEST STREET, AT SANDTON TEMPORARY ALLOCATED TAXI RANK DROP OF AND LOAD AND RETURN BACLK SAME ROUTE TO OLIVENHOUTBOSCH TEMPORARY RANK..
- 7.1.1.2. ALEXANDRA MAIN TAXI RANK @ 15TH AVENUE (Origin), Randburg Mall (Jan Smuts Ave) (Destination) -GPCOJ(ARMSTA)0221(1001KI1000HM00138632)FROM 15TH AVENUE TAXI RANK IN ALEXANDRA LOAD, TURN RIGHT INTO ROOSEVELDT, TURN LEFT INTO 13TH AVENUE,TURN RIGHT INTO LONDON ROAD,STRAIGHT IINTO ARKWRIGHT ,TURN LEFT INTO GRAYSTON STREET,TURN RIGHT INTO SANTON DRIVE,TURN RIGHT INTO WILLIAM NICOLE DRIVE ,TURN LEFT INTO REPUBLIC ROAD,TURN RIGHT INTO JAN SMUTS AVENUE,TURN LEFT INTO RANDBURG MALL SHOPPING CENTRE TAXI RANK DROP OFF AND LOAD AND RETURN BACK SAME ROUTE TO 15TH AVENUE TAXI RANK.
- 7.1.1.3. ALEXANDRA PAN AFRICA TAXI RANK (Origin), Randburg Mall (Jan Smuts Ave) (Destination) -GPCOJ(ARMSTA)0221A1(1001NM1000HM00138633)FROM ALEXANDRA PAN AFRICAN TAXI RANK LOAD,TURN LEFT NTO 3RD STRET,TURN RIGHT INTO WATT STREET,TURN LEFT INTO OLD PRETORIA ROAD,TURN RIGHT INTO ARKWRIGHT ,TURN LEFT INTO GRAYSTON STREET,TURN RIGHT INTO SANTON DRIVE,TURN RIGHT INTO

WILLIAM NICOLE DRIVE ,TURN LEFT INTO REPUBLIC ROAD,TURN RIGHT INTO JAN SMUTS AVENUE,TURN LEFT INTO RANDBURG MALL SHOPPING CENTRE TAXI RANK DROP OFF AND LOAD AND RETURN BACK SAME ROUTE TO PAN AFRICAN TAXI RANK.

- 7.1.1.4. ALEXANDRA MAIN TAXI RANK @ 15TH AVENUE (Origin), Parkmore (Sandton / Rosebank) (Destination) -GPCOJ(ARMSTA)0222 (1001KI12060C00138634)FROM 15TH AVENUE TAXI RANK IN ALEXANDRA LOAD, TURN RIGHT INTO ROOSEVELDT, TURN LEFT INTO 13TH AVENUE,TURN RIGHT INTO LONDON ROAD,STRAIGHT INTO ARKWRIGHT ,TURN LEFT INTO GRAYSTON STREET,TURN RIGHT INTO 11TH STREET INTO A TEMPORARY ALLOCATED TAXI RANK DROP OFF AND LOAD AND RETURN BACK SAME ROUTE TO 15TH AVENUE TAXI RANK.
- 7.1.1.5. ALEXANDRA PAN AFRICA TAXI RANK (Origin), Parkmore (Sandton / Rosebank) (Destination) -GPCOJ(ARMSTA)0222A1(1001NM12060C00138635)FROM ALEXANDRA PAN AFRICAN TAXI RANK LOAD,TURN LEFT INTO 3RD STREET,TURN LEFT INTO WATT STREET,TURN LEFT INTO OLD PRETORIA ROAD,TURN RIGHT INTO ARKRIGHT STREET,TURN LEFT INTO GRAYSTON DRIVE, ,TURN RIGHT INTO 11TH STREET INTO A TEMPORARY ALLOCATED TAXI RANK DROP OFF AND LOAD AND RETURN BACK SAME ROUTE TO PAN AFRICAN TAXI RANK.
- 7.1.1.6. ALEXANDRA MAIN TAXI RANK @ 15TH AVENUE (Origin), Sandton (West & Revonia) (Destination) -GPCOJ(ARMSTA)0223(1001KI1000HK00138636)FROM 15TH AVENUE TAXI RANK IN ALEXANDRA LOAD, TURN RIGHT INTO ROOSEVELDT, TURN LEFT INTO 13TH AVENUE,TURN RIGHT INTO LONDON ROAD,STRAIGHT IINTO ARKWRIGHT ,TURN LEFT INTO GRAYSTON STREET, TURN LEFT INTO CATHERINE STREET,TURN RIGHT INTO WEST STREET INTO A TEMPORARY ALLOCATED TAXI RANK DROP OFF AND LOAD AND RETURN BACK SAME ROUTE TO 15TH AVENUE TAXI RANK.
- 7.1.1.7. ALEXANDRA PAN AFRICA TAXI RANK (Origin), Sandton (West & Revonia) (Destination) -GPCOJ(ARMSTA)0223A1(1001NM1000HK00138637)FROM ALEXANDRA PAN AFRICAN TAXI RANK LOAD,TURN LEFT INTO 3RD STRET,TURN RIGHT INTO WATT STREET,TURN RIGHT INTO OLD PRETORIA ROAD,TURN RIGHT INTO ARKWRIGHT,TURN LEFT INTO GRAYSTON STREET, TURN LEFT INTO CATHERINE STREET,TURN RIGHT INTO WEST STREET INTO A TEMPORARY ALLOCATED TAXI RANK DROP OFF AND LOAD AND RETURN BACK SAME ROUTE TO PAN AFRICAN TAXI RANK.
- 7.1.1.8. ALEXANDRA MAIN TAXI RANK @ 15TH AVENUE (Origin), JOHANNESBURG JACK MINCER TAXI RANK (Destination) - GPCOJ(ARMSTA)0225(1001KI1001YI00138657)15TH AVENUE IN ALEXANDRA LOAD, TURN RIGHT INTO ROOSEVELDT, TURN LEFT INTO 13TH AVENUE,TURN RIGHT INTO LONDON ROAD,PROCEED STRAIGHT INTO ARKWRIGHT AVENUE,TURN LEFT INTO OLD PRETORIA ROAD,PROCEED STRAIGHT INTO LOUIS BOTHA DRIVE,STRAIGHT INTO WILLIE STREET,PROCEED INTO CLARENDON PLACE,INTO KLEIN STREET,TURN LEFT INTO PLEIN STREET,TURN LEFT INTO TWIT STREET INTO JACK MINCER TAXI RANK DROP OFF AND LOAD AND RETURN BACK SAME ROUTE TO 15TH AVENUE TAXI RANK.
- 7.1.1.9. ALEXANDRA PAN AFRICA TAXI RANK (Origin), JOHANNESBURG JACK MINCER TAXI RANK (Destination) -GPCOJ(ARMSTA)0225A1(1001NM1001YI00138661)FROM ALEXANDRA PAN AFRICAN TAXI RANK LOAD,TURN LEFT INTO 3RD STREET,TURN RIGHT INTO WATT STREET,TURN LEFT INTO OLD PRETORIA ROAD, PROCEED STRAIGHT INTO LOUIS BOTHA DRIVE,STRAIGHT INTO WILLIE STREET,PROCEED INTO CLARENDON PLACE,INTO KLEIN STREET,TURN LEFT INTO PLEIN STREET,TURN LEF INTO TWIST STREET,TURN LEFT INTO JACK MINCER TAXI RANK DROP OFF AND LOAD AND RETURN BACK SAME ROUTE TO PAN AFRICAN TAXI RANK.
- 7.1.1.1 ALEXANDRA MAIN TAXI RANK @ 15TH AVENUE (Origin), Rosebank (Oxford) (Destination) -GPCOJ(ARMSTA)0226(1001KI1000FZ00138664)FROM 15TH AVENUE TAXI RANK LOAD, TURN RIGHT INTO ROOSEVELDT, TURN LEFT INTO 13TH AVENUE,TURN RIGHT INTO LONDON ROAD,PROCEED STRAIGHT INTO AWKRIGHT AVENUE,TURN LEFT INTO OLD PRETORIA ROAD,TURN RIGHT INTO CORLETT DRIVE,TURN LEFT INTO OXFORD ROAD,INTO ROSEBANK TAXI RANK DROP OFF AND LOAD.

RETURN ROUTE: FROM TAXI RANK ,TURN RIGHT INTO OXFORD STREET,TURN LEFT INTO MELROSE STREET,TURN LEFT INTO AATHOL OAKLANDS,PROCEED INTO SCOTT ROAD,TURN RIGHT INTO CORLETT DRIVE AND RETURN BACK SAME ROUTE TO 15TH AVENUE TAXI RANK.

7.1.1.1 ALEXANDRA PAN AFRICA TAXI RANK (Origin), Rosebank (Oxford) (Destination) -

GPCOJ(ARMSTA)0226A1(1001NM1000FZ00138665)FROM ALEXANDRA PAN AFRICAN TAXI RANK LOAD,TURN LEFT INTO 3RD STREET,TURN RIGHT INTO WATT STREET,TURN LEFT INTO OLD PRETORIA ROAD,TURN RIGHT INTO CORLETT DRIVE,TURN LEFT INTO OXFORD ROAD,INTO ROSEBANK TAXI RANK DROP OFF AND LOAD.

RETURN ROUTE: FROM TAXI RANK ,TURN RIGHT INTO OXFORD STREET,TURN LEFT INTO MELROSE STREET,TURN LEF TINTO ATHOL OAKLANDS,PROCEED INTO SCOTT ROAD,TURN RIGHT INTO CORLETT DRIVE AND RETURN BACK SAME ROUTE TO PAN AFRICAN TAXI RANK.

- 7.1.1.1 ALEXANDRA MAIN TAXI RANK @ 15TH AVENUE (Origin), SLOANE (Bryanston) (Destination) -GPCOJ(ARMSTA)0228(1001KI13647Z00138670)FROM 15TH AVENUE RANK LOAD, TURN RIGHT INTO ROOSEVELDT, TURN LEFT INTO 13TH AVENUE,TURN RIGHT INTO LONDON ROAD,PROCEED STRAIGHT INTO AWKRIGHT AVENUE,TURN RIGHT INTO OLD PRETORIA ROAD,TURN LEFT INTO MARLBORO DRIVE ,TURN RIGHT INTO BOWLING ROAD,TURN LEFT INTO SOUTH STREET, TURN RIGHT INTO RIVONIA ROAD,TURN LEFT INTO SUMMIT ROAD,PROCEED STRAIGHT INTO BRYANSTON,TURN RIGHT INTO EATON LANE,TURN LEFT INTO SLOANE STREET,TURN LEFT INTO WILLIAM NICOLE DRIVE,INTO SLOANE SHOPPING CENTRE DROP OFF AND LOAD AND RETURN BACK SAME ROUTE TO 15TH AVENUE TAXI RANK.
- 7.1.1.1 ALEXANDRA PAN AFRICA TAXI RANK (Origin), SLOANE (Bryanston) (Destination) -GPCOJ(ARMSTA)0228A1(1001NM13647Z00138673)FROM ALEXANDRA PAN AFRICAN TAXI RANK LOAD,TURN LEFT INTO 3RD STREET,TURN RIGHT INTO WATT STREET,TURN RIGHT INTO OLD PRETORIA ROAD, TURN LEFT INTO MARLBORO DRIVE ,TURN RIGHT INTO BOWLING ROAD,TURN LEFT INTO SOUTH STREET, TURN RIGHT INTO RIVONIA ROAD,TURN LEFT INTO SUMMIT ROAD,PROCEED STRAIGHT INTO BRYANSTON,TURN RIGHT INTO EATON LANE,TURN LEFT INTO SLOANE STREET,TURN LEFT INTO WILLIAM NICOLE DRIVE,INTO SLOANE SHOPPING CENTRE DROP OFF AND LOAD AND RETURN BACK SAME ROUTE TO 15TH AVENUE TAXI RANK.
- 7.1.1.1 MIDRAND MAIN TAXI RANK (Origin), FOURWAYS SHOPPING CENTRE MAIN TAXI RANK (Destination) -GPCOJ(ARMSTA)0229(1001KO1001LE00138676)FROM MIDRAND TAXI RANK LOAD, TURN RIGHT INTO OLD PRETORIA ROAD TURN LEFT INTO ALEXANDRA ROAD, TURN LEFT INTO VAN HEERDEN ROAD, TURN RIGHT INTO 7TH ROAD, TURN LEFT INTO WALTON ROAD, PROCEED STRAIGHT INTO NATURE STREET AND LEFT INTO R55,PROCEED STRAIGHT INTO R55 BRYANSTON, PROCEED STRAIGHT AND TURN RIGHT INTO WITKOPPEN, TURN RIGHT INTO MONTECASSINO BLVD,TURN RIGHT INTO WILLIAM NICOLE DRIVE,TURN LEFT INTO FOURWAYS BLVD,INTO FOURWAYS MALL TAXI RANK DROP OFF AND LOAD AND RETURN BACK THE SAME ROUTE TO MIDRAND.
- 7.1.1.1 MIDRAND MAIN TAXI RANK (Origin), RANDBURG MAIN TAXI RANK @ HOMESTEAD AND HENDRICK VERWOERD DRIVE (Destination) - GPCOJ(ARMSTA)0231(1001KO1001LA00138685)FROM MIDRAND TAXI RANK LOAD,TURN LEFT INTO OLD PRETORIA MAIN ROAD,TURN RIGHT INTO ALLANDALE ROAD, TURN LEFT INTO R55, TURN RIGHT INTO SHAKESPEARE ROAD. PROCEED STRAIGHT INTO MAIN ROAD, PROCEED STRAIGHT TO LEEUKOP ROAD, TURN RIGHT INTO NAVASHA ROAD, TURN LEFT INTO RIVONIA ROAD, TURN RIGHT INTO WITKOPPEN, TURN LEFT INTO CAMBRIDGE, TURN RIGHT INTO HAMILTON STREET, TURN LEFT INTO WILTON, TURN RIGHT INTO BRYANSTON ROAD, TURN LEFT INTO MAIN ROAD. PROCEED STRAIGHT INTO HENDRICK VERWOERD DRIVE INTO FERNDALE TAXI RANK DROP OFF AND LOAD, PROCEED STRAIGHT INTO RANDBURG TAXI RANK DROP OFF AND LOAD AND RETURN BACK THE SAME ROUTE TO MIDRAND TAXI RANK.
- 7.1.1.1 MIDRAND MAIN TAXI RANK (Origin), SANDTON TAXI RANK (Destination) GPCOJ(ARMSTA)0232 (1001KO1001NO00138687)FROM MIDRAND TAXI RANK LOAD,TURN LEFT INTO OLD PRETORIA MAIN ROAD, TURN RIGHT INTO ALLANDALE ROAD, TURN LEFT INTO N1,TURN RIGHT INTO GRAYSTON DRIVE,TURN LEFT INTO CATHERINE AVENUE,TURN LEFT INTO WEST STREET, TURN LEFT INTO SANDTON TAXI RANK DROP OFF AND LAOD AND RETURN BACK SAME ROUTE TO MIDRAND TAXI RANK.
- 7.1.1.1 KYALAMI TEMPORARY ALLOCATED TAXI RANNK (Origin), TEMBISA THITENG TAXI RANK (Destination) -GPCOJ(ARMSTA)0233 (1001NT1001MK10138729)FROM KYALAMI PARK RANK CORNER MAIN ROAD AND KENNILWORTH STREET LOAD, TURN LEFT INTO R55, TURN LEFT INTO KYALAMI ROAD, INTO ALLANDALE ROAD, PROCEED INTO M39, TURN LEFT INTO DANE ROAD ,TURN RIGHT INTO MODDERFONTEIN ROAD, LEFT INTO PHOMOLONG, TURN LEFT INTO JOHN CHAPMAN ROAD, TURN RIGHT INTO THITENG TAXI RANK (TEMBISA RANK)DROP OFF AND LOAD AND RETURN BACK SAME ROUTE TO KYALAMI TAXI RANK .
- 7.1.1.1 ALEXANDRA MAIN TAXI RANK @ 15TH AVENUE (Origin), LIMBRO PARK TEMPORARY ALLOCATED TAXI RANK (Destination) - GPCOJ(ARMSTA)0234 (1001KI1001NR00138733)FROM 15TH AVENUE, TURN LEFT INTO ROOSEVELDT, TURN RIGHT INTO LOMBARD ROAD,TURN LEFT INTO SOUTH AFRICA,TURN LEFT INTO AFRICA CRESCENT,INTO SOUTH AFRICA BLVD,TURN LEFT INTO ALGERIA DRIVE,TURN RIGHT INTO LOMBARDY ROAD,TURN RIGHT INTO FAR EAST BANK,TURN RIGHT INTO MARLBORO DRIVE,TURN LEFT INTO STAR SHEFFIELD DRIVE,TURN LEFT INTO BUSSINESS CENTRE,INTO LIMBRO PARK TEMPORARY ALLOCATED TAXI

RANK DROP OFF AND LOAD AND RETURN BACK SAME ROUTE TO 15TH AVENUE TAXI RANK. (JOINT VENTURE –ATA)

- 7.1.1.1 ALEXANDRA PAN AFRICA TAXI RANK (Origin), LIMBRO PARK TEMPORARY ALLOCATED TAXI RANK (Destination) - GPCOJ(ARMSTA)0234A1 (1001NM1001NR00138736)FROM ALEXANDRA PAN AFRICAN TAXI RANK, TURN LEFT INTO 3RD STREET, TURN RIGHT INTO WATT STREET, TURN RIGHT INTO OLD PRETORIA ROAD, TURN RIGHT INTO MARLBORO DRIVE, TURN LEFT INTO STAR SHEFFIELD DRIVE, TURN LEFT INTO BUSSINESS CENTRE, INTO LIMBRO PARK TEMPORARY ALLOCATED TAXI RANK DROP OFF AND LOAD AND RETRUN BACK SAME ROUTE TO 15TH AVENUE TAXI RANK.
- 7.1.1.2 ALEXANDRA MAIN TAXI RANK @ 15TH AVENUE (Origin), MARLBORO (Marlboro Park) (Destination) -GPCOJ(ARMSTA)0236 (1001KI1367UV00138742)FROM 15TH AVENUE TAXI RANK IN ALEXANDRA LOAD, TURN LEFT INTO ROOSEVELDT STREET,TURN LEFT INTO LOMBARDY ROAD,TURN RIGHT INTO FAR EAST BANK DRIVE,TURN LEFT INTO MARLBORO DRIVE,TURN RIGHT INTO SOUTH WAT STREET,TURN LEFT INTO OLYMPIA AVENUE, DROP OFF AND LOAD. RETURN ROUTE :TURN LEFT INTO 15TH STREET,TURN RIGHT INTO 5TH AVENUE,TURN LEFT TINTO MARLBORO DRIVE AND BACK THE SAME ROUTE TO 15TH AVENUE TAXI RANK.
- 7.1.1.2 ALEXANDRA PAN AFRICA TAXI RANK (Origin), MARLBORO (Marlboro Park) (Destination) -GPCOJ(ARMSTA)0236A1(1001NM1367UV00138743)FROM ALEXANDRA PAN AFRICAN TAXI RANK LOAD,TURN LEFT INTO 3RD STREET,TURN RIGHT INTO WATT STREET,TURN RIGHT INTO OLD PRETORIA ROAD,TURN RIGHT INTO 8TH STREET,TURN RIGHT INTO ZINNIAR DRIVE,TURN LEFT INTO LILIUM AVENUE,TURN RIGHT INTO MARLBORO DRIVE,TURN LEFT INTO SOUTH WAY,TURN LEFT INTO OLYMPIA AVENUE, DROP OFF AND LOAD.

RETURN ROUTE :TURN LEFT INTO 15TH STREET,TURN RIGHT INTO 5TH AVENUE,TURN LEFT INTO MARLBORO DRIVE AND BACK THE SAME ROUTE TO 15TH AVENUE TAXI RANK.

- 7.1.1.2 JOHANNESBURG JACK MINCER TAXI RANK (Origin), Ranjiespark (Northcliff) (Destination) GPCOJ(ARMSTA)0237 (1001YI12061000138745)FROM JACK MINCER TAXI RANK LOAD, TURN LEF TINTO TWIST STREET, TURN RIGHT INTO CLARENDON PLACE, PROCEED STRAIGHT INTO WILLIE STREET, TURN LEFT INTO HOUGHTON DRIVE, TURN RIGHT INTO N1, TURN LEFT INTO ALLANDALE ROAD, TURN RIGHT INTO HARRY GALAUN STREET, STRAIGHT INTO LEVER ROAD, TURN RIGHT INTO 6TH ROAD, TURN LEFT INTO 14TH ROAD DROP OFF AND LOAD AT VODAWORLD TEMPORARY RANK, TURN LEFT INTO COURROUGH STREET, TURN RIGHT INTO RIESTSRUIT, TURN RIGHT INTO M36 SAMRAND AVENUE, INTO RANDJIES TEMPORARY ALLCATED TAXI RANK DROP OFF AND LOAD AND RETURN BACK SAME ROUTE TO JACK MINCER TAXI RANK.
- 7.1.1.2 Sunninghill Main Rank (Edison Street) (Origin), JOHANNESBURG JACK MINCER TAXI RANK (Destination) -GPCOJ(ARMSTA)0240 (1000I61001YI00138748)FROM SUNNING HILL SHOPPING CENTRE TAXI RANK LOAD, PROCEED STRAIGHT TO TANA ROAD, TURN RIGHT INTO NANYUKI ROAD, PROCEED STRAIGHT INTO BOWLING ROAD, TURN LEFT INTO MALBORO DRIVE, TURN RIGHT INTO N1, TURN LEFT INTO HOUGHTON DRIVE,TURN RIGHT INTO WILLIE DRIVE,INTO CLARENDON PLACE,PROCEED STRAIGHT INTO KLEIN STREET, TURN RIGHT INTO SMITH STREET, TURN LEFT INTO KLEIN STREET, TURN LEFT INTO PLEIN STREET, TURN LEFT INTO TWIST STREET AND TURN LEFT INTO JACK MINCER TXI RANK DROP OFF AND LOAD.

RETURN ROUTE : TURN LEFT INTO TWIST STREET, TURN RIGHT INTO CLARENDON PLACE AND BACK THE SAME WAY.

- 7.1.1.2 ALEXANDRA MAIN TAXI RANK @ 15TH AVENUE (Origin), ATTERIDGEVILLE MPHALANE MAIN TAXI RANK (Destination) - GPCOJ(ARMSTA)0241 (1001KI1001QV10138754)FROM 15TH AVENUE TAXI RANK IN ALEXANDRA LOAD, TURN RIGHT INTO ROOSEVELDT, TURN RIGHT 16TH AVENUE, TURN LEFT INTO LONDON ROAD, TURN LEFT INTO N3,TURN RIGHT INTO N1,TURN LEFT INTO R55,PROCEED STRAIGHT INTO QUAGGA ROAD,TURN LEFT INTOMAUNDE STREET,TURN LEFT TNTO MPHALANE STREET,TURN RIGHT INTO ATTERIDGEVILLE TAXI RANK DROP OFF AND LOAD,AND RETURN BACK SAME ROUTE TOP 15TH AVENUE TAXI RANK.
- 7.1.1.2 ALEXANDRA PAN AFRICA TAXI RANK (Origin), ATTERIDGEVILLE MPHALANE MAIN TAXI RANK (Destination) -GPCOJ(ARMSTA)0241A1 (1001NM1001QV10138759)FROM ALEXANDRA PAN AFRICAN TAXI RANK LOAD,TURN LEFT INTO 3RD STREET,TURN RIGHT INTO WATT STREET,TURN RIGHT INTO OLD PRETORIA ROAD,TURN LEFT INTO MARLBORO DRIVE,TURN RIGHT INTO N1,TURN LEFT INTO R55, PROCEED STRAIGHT INTO QUAGGA ROAD,TURN LEFT INTO MAUNDE STREET,TURN LEFT INTO MPHALANE STREET,TURN RIGHT INTO ATTERIDGEVILLE TAXI RANK DROP OFF AND LOAD,AND RETURN BACK SAME ROUTE TOP 15TH AVENUE TAXI RANK. (JOINT VENTURE – ASTOA)
- 7.1.1.2 Randburg Taxi Rank (Origin), ATTERIDGEVILLE MPHALANE MAIN TAXI RANK (Destination) -GPCOJ(ARMSTA)0243(1000ZB1001QV10138784)FROM RANDBURG TAXI RANK LOAD, TURN LEFT INTO JAN

SMUTS, TURN RIGHT INTO JOHN FOSTER DRIVE INTO FERNDALE TAXI RANK DROP OFF AND LOAD, PROCEED WITH JOHN FOSTER DRIVE, INTO MAIN ROAD, TURN LEFT INTO WILLIAM NICOLE DRIVE, TURN RIGHT INTO WESTERN BYPASS, TURN LEFT INTO RIVONIA ROAD, TURN RIGHT INTO NAVASHA ROAD, TURN RIGHT INTO MALINDI STREET, PROCEED AND JOIN MAIN ROAD, TURN RIGHT INTO SHAKESPEARE ROAD, TURN LEFT INTO R55 PROCEED STRAIGHT INTO QUAGGA ROAD, TURN LEFT INTO MAUNDE STREET, TURN LEFT INTO MPHALANE STREET, TURN RIGHT INTO ATTERIDGEVILLE TAXI RANK DROP OFF AND LOAD, AND RETURN BACK SAME ROUTE TO SANDTON TAXI RANK.

(JOINT VENTURE ASTOA),

7.1.1.2 KYALAMI TEMPORARY ALLOCATED TAXI RANNK (Origin), ATTERIDGEVILLE MPHALANE MAIN TAXI RANK (Destination) - GPCOJ(ARMSTA)0244 (1001NT1001QV10138785)KYALAMI TAXI RANK CNR. MAIN ROAD & KENNILWORTH STREET ATTERIDGEVILLE TAXI RANK FROM KYALAMI TAXI RANK CNR. MAIN ROAD &KENNILWORTH STREET LOAD,PROCEED STRAIGHT INTO R55, PROCEED STRAIGHT INTO QUAGGA ROAD,TURN LEFT INTO MAUNDE STREET,TURN LEFT INTO MPHALANE STREET,TURN RIGHT INTO ATTERIDGEVILLE TAXI RANK DROP OFF AND LOAD,AND RETURN BACK SAME ROUTE TO SANDTON TAXI RANK.

(JOINT VENTURE ASTOA),

- 7.1.1.2 ALEXANDRA PAN AFRICA TAXI RANK (Origin), Midrand (Diepsloot) (Destination) -GPCOJARMSTA)0213A1(1001NM1205HV00138816)FROM ALEXANDRA PAN AFRICAN TAXI RANK LOAD,TURN LEFT INTO 3RD STRET,TURN RIGHT INTO WATT STREET,TURN RIGHT INTO OLD PRETORIA ROAD,PROCEED STRAIGHT AND TURN LEFT INTO ALLANDALE ROAD,TURN RIGHT INTO OLD PRETORIA ROAD,TURN LEFT TURN LEFT INTO CORPORATE PARK TEMPORARY ALLOCATED TAXI RANK OPPOSITE SHOPPING COMPLEX DROP OFF AND LOAD AND RETURN BACK SAME ROUTE TO ALEXANDR PAN AFRICAN TAXI RANK.
- 7.1.1.2 ALEXANDRA MAIN TAXI RANK @ 15TH AVENUE (Origin), Midrand (Diepsloot) (Destination) GPCOJARMSTA)0213 (1001KI1205HV00138820)FROM 15TH AVENUE TAXI RANK IN ALEXANDRA LOAD TURN RIGHT INTO ROOSEVELDT, TURN RIGHT 16TH AVENUE, TURN LEFT INTO LONDON ROAD, TURN LEFT INTO N3, TURN RIGHT INTO N1 NORTH,TURN RIGHT INTO R562,TURN LEFT INTO OLD PRETORIA ROAD,TURN LEFT INTO CORPORATE PARK TEMPORARY ALLOCATED TAXI RANK OPPOSITE SHOPPING COMPLEX DROP OFF AND LOAD AND RETURN BACK SAME ROUTE TO 15TH AVENUE TAXI RANK.
- 7.1.1.3 ALEXANDRA PAN AFRICA TAXI RANK (Origin), Sunninghill Main Rank (Edison Street) (Destination) -GPCOJ(ARMSTA)0201A2(1001NM1000I600140639)FROM ALEXANDRA PAN AFRICAN TAXI RANK LOAD, TURN LEFT INTO 3rd STREET, TURN RIGHT INTO WATT STREET,TURN RIGHT INTO OLD PRETORIA ROAD,TURN LEFT INTO MARLBORO DRIVE,TURN RIGHT INTO BOWLING AVENUE,PROCEED STRAIGHT INTO NANYUKI ROAD,TURN LEFT INTO TANA ROAD,PROCEED INTO SUNNING HILL SHOPPING CENTRE TEMPORARY ALLOCATED TAXI RANK AND RETURN BACK THE SAME ROUTE TO ALEXANDRA PAN AFRICAN TAXI RANK.
- 7.1.1.3 ALEXANDRA PAN AFRICA TAXI RANK (Origin), Rivonia (Sandton / Rosebank) (Destination) -GPCOJ(ARMSTA)0205A1(1001NM1205XB00140640)FROM ALEXANDRA PAN AFRICAN TAXI RANK LOAD,TURN LEFT INTO 3RD STREET,TURN RIGHT INTO WATT STREET ,TURN RIGHT INTO OLD PRETORIA ROAD.,TURN LEFT INTO MARLBORO DRIVE,TURN RIGHT INTO BOWLING,TURN LEFT INTO SOUTH ROAD,TURN RIGHT INTO EAST ROAD,TURN LEFT INTO ALLON ROAD,ROAD, TURN LEFT INTO CORNER WITKOPPEN ROAD AND RIVONIA ROAD DROP OFF AND LOAD AND RETURN BACK SAME ROUTE TO 15TH AVENUE TAXI RANK IN ALEXANDRA.
- 7.1.1.3 OLIVAENHOUTBOSCH TEMPORARY ALLOCATED TAXI RANK (Origin), JOHANNESBURG JACK MINCER TAXI RANK (Destination) - GPCOJ(ARMSTA)0219A(10024C1001YI00176646)FROM OLIVENHOUTBOCH TAXI RANK PROCEED STRAIGHT TO AND JOIN BOKAN STREET, TURN LEFT MORODI STREET, TURN RIGHT INTO WATERBACK STREET, LEFT INTO R55, PROCEED STAIGHT AND JOIN R562, LEFT INTO PLANTATION ROAD, PROCEED TO MIMOSA ROAD LOAD AND OFFLOAD, PROCEED AND JOIN GARDEN ROAD, PROCEED WILTON AND GILLFORD, PROCEED TO NEPTON STREET LOAD AND OFFLOAD, LEFT INTO ARTHURWEG LOAD AND OFFLOAD, PROCEED STRAIGHT TO KHAYALAMI TAXI RANK,LOAD AND OFFLOAD,RETURN BACK TO R55,TURN RIGHT INTO N1, TURN LEFT INTO HOUGHTON DRIVE, TURN RIGHT INTO WILLIE STREET,PROCEED STRAIGHT INTO CLARENDON PLACE ,PROCEED STRAIGHT INTO KLEIN STREET,TURN LEFT INTO PLEIN STREET,TURN LEFT INTO TWIST STREET ,TURN LEFT INTO JACK MINCER TAXI RANK DROP OFF AND LOAD AND RETURN BACK SAME ROUTE TO OLIVENHOUTBOSCH TEMPORARY ALLOCATED TAXI RANK.
- 7.1.1.3 ALEXANDRA MAIN TAXI RANK @ 15TH AVENUE (Origin), DAVEYTON SQUARE TAXI RANK (Destination) -GPCOJ(ARMTA)BTA 1201JV(1001KI1001TP10192788)FROM ALEXANDRA MAIN TAXI RANK LOAD AND TURN

RIGHT INTO 3RD STREET, PROCEED STRAIGHT AND TURN LEFT INTO ARKWRIGHT STREET, PROCEED STRAIGHT AND ON RAMP INTO N3, PROCEED STRAIGHT AND TURN LEFT INTO R12, PROCEED STRAIGHT AND OFF RAMP INTO MODDERFONTEIN B/R51 ROAD, TURN RIGHT INTO KINGSWAY STREET, PROCEED STRAIGHT AND TURN LEFT INTO HEALD STREET AND LEFT INTO ESSELEN STREET, TURN LEFT INTO MMOKI STREET AND RIGHT INTO EMBUSWENI STREET, PROCEED STRAIGHT INTO DAVETON SQUARE TAXI RANK OFFLOAD AND LOAD, RETURN BACK THE ROUTE.NB: (JOINT VENTURE WITH BENONI TAXI ASSOCIATION)

- 7.1.1.3 ALEXANDRA MAIN TAXI RANK @ 15TH AVENUE (Origin), DAVEYTON SQUARE TAXI RANK (Destination) -GPCOJ(ARMTA) BTA 1205JV(1001KI1001TP10192789)FROM RANDBURG TAXI RANK PROCEED AND TURN LEFT INTO JAN SMUTS STREET, PROCEED STRAIGHT AND JOIN BRAAMFISCHER DRIVE, PROCEED AND JOIN MAI REEF ROAD, PROCEED STRAIGHT AND JOIN WILLIAM NICOLE DRIVE AND TURN RIGHT AND JOIN N1 MOTORWAY, PROCEED AND JOIN N3, PROCEED TO JOIN N12 TO KINGS WAY AND JOIN MODDERFONTEIN B/R51 ROAD, TURN RIGHT INTO KINGSWAY STREET, PROCEED STRAIGHT AND TURN LEFT INTO HEALD STREET AND LEFT INTO ESSELEN STREET, TURN LEFT INTO MOOKI STREET AND RIGHT INTO EMBUSWENI STREET, PROCEED STRAIGHT INTO DAVETON SQUARE TAXI RANK OFFLOAD AND LOAD, RETURN BACK THE ROUTE. NB: (JOINT VENTURE WITH BENONI TAXI ASSOCIATION
- 7.1.1.3 SANDTON TAXI RANK (Origin), DAVEYTON SQUARE TAXI RANK (Destination) GPCOJ(ARMTA) BTA 1202JV(1001NO1001TP10192790)FROM SANDTON TAXI RANK LOAD AND TURN RIGHT INTO WET STREET, TURN LEFT INTO KATHERINE STREET, PROCEED STRAIGHT AND TURN RIGHT INTO MARLBORO DRIVE, PROCEED AND JOIN N3, PROCEED STRAIGHT AND TRURN LEFT INTO R12 (TOTOWAY), PROCEED STRAIGHT AND TURN LEFT INTOMODDERFONTEI B ROAD, TURN RIGHT INTO KINGSWAY STREET, PROCEED STRAIGHT AND TURN LEFT INTO HEALD STREET AND LEFT INTO ESSELEN STREET, TURN LEFT INTO MMOKI STREET AND RIGHT INTO EMBUSWENI STREET, PROCEED STRAIGHT INTO DAVETON SQUARE TAXI RANK OFFLOAD AND LOAD, RETURN BACK THE ROUTE. NB: (JOINT VENTURE WITH BENONI TAXI ASSOCIATION)
- 7.1.1.3 MIDRAND MAIN TAXI RANK (Origin), DAVEYTON SQUARE TAXI RANK (Destination) GPCOJ(ARMTA) BTA 1204JV(1001KO1001TP10192791)FROM MIDRAND TAXI RANK PROCEED STRAIGHT INTO OLD PRETORIA ROAD, PROCEED AND JOIN MOTORWAY ROAD, PROCEED AND JOIN N1, PROCEED AND JOIN N3, PROCEED AND JOIN N12, PROCEED AND JOIN MODDERFONTEIN B/R51 ROAD, TURN RIGHT INTO KINGSWAY STREET, PROCEED STRAIGHT AND TURN LEFT INTO HEALD STREET AND LEFT INTO ESSELEN STREET, TURN LEFT INTO MOOKI STREET AND RIGHT INTO EMBUSWENI STREET, PROCEED STRAIGHT INTO DAVETON SQUARE TAXI RANK OFFLOAD AND LOAD, RETURN BACK THE ROUTE. NB: (JOINT VENTURE WITH BENONI TAXI ASSOCIATION)
- 7.1.1.3 ALEXANDRA MAIN TAXI RANK @ 15TH AVENUE (Origin), Dunswart North JUNCTION (Destination) GPCOJ(ARMTA) BTA 1206JV(1001KI1000J210192792)FROM ALEXANDRA TAXI RANK TURN RIGHT INTO 3RD STREET, LEFT INTO ARKWRIGHT STREET PROCEED STRAIGHT AND JOIN LONDON ROAD, TURN LEFT AND JOIN N3 MOTORWAY, PROCEED STRAIGHT AND TURN LEFT INTO N12, OFF RAMP AND TURN RIGHT INTO ATLAS ROAD AND LEFT INTO COMMISSIONER STREET, PROCEED STRAIGHT INTODUNSWART JUNCTION TAXI RANK OFFLOAD AND LOAD. RETUN BACK THE SAME ROUTE NB: (JOINT VENTURE WITH BENONI TAXI ASSOCIATION)
- 7.1.1.3 Woodmead Shopping Centre (R55 and van Reenen St) (Origin), DAVEYTON SQUARE TAXI RANK (Destination) -GPCOJ(ARMTA) BTA 1203JV(1000I71001TP10192793)FROM WOODMEAD TAXI RANK LOAD AND TURN LEFT INTO WOODMEAD DRIVE, PROCEED STRAIGHT AND TURN RIGHT INTO OLD MAIN PRETORIA ROAD, PROCEED STRAIGHT AND TURN LEFT INTO NORTH WAY DRIVE, PROCEED AND TURN LEFT INTO MARLBORO DRIVE, PROCEED STRAIGHT AND JOIN N3, PROCEED STRAIGHT AND JOIN N12 MOTORWAY ROAD, PROCEED AND TURN LEFT INTO R51, TURN RIGHT INTO KINGSWAY STREET, PROCEED STRAIGHT AND TURN LEFT INTO N3 MOTORWAY, PROCEED AND JOIN ESSELEN STREET, TURN LEFT INTO MOOKI STREET, TURN RIGHT INTO EMBUSWENI STREET, PROCEED STRAIGHT INTO CBD SUARE TAXI RANK OFFLOD AND LOAD. RETURN BACK THE SAME ROUTE. NB: (JOINT VENTURE WITH BENONI TAXI ASSOCIATION)
- 7.1.1.3 ALEXANDRA MAIN TAXI RANK @ 15TH AVENUE (Origin), Thohoyandou (Thohayandou) (Destination) -GPCOJ(ARMSTA) 0261A1(1001KI5209HL10196580)INT ALEXANDRA 15TH AVENUE TAXI RANK VENDA (THOHOYANDOU) SIBASA TAXI RANK FROM ALEXANDRA PAN AFRICA TAXI RAN LOAD, TURN LEFT INTO 3RD STREET, TURN RIGHT INTO OLD PRETORIA MAIN ROAD PROCEED STRAIGHT AND TURN RIGHT INTO MARKET STREET AND TURN LEFT INTO MIDRAND TAXI RANK LOAD, RETURN BACK TO OLD PRETORIA ROAD, TURN LEFT INTO NEW ROAD, PROCEED AND JOIN N1 PROCEED STRAIGHT AND JOIN BEN SCHOEMAN, PROCEED AND JOIN POTGIETER STREET, TURN RIGHT BOOM STREET, TURN LEFT INTO HAMMANSKRAAL ROAD R101 PROCEED STRAIGHT AND PASS THE FOLLOWING TOWNS: HAMMANSKRAAL DROP OFF, PIENAARSRIVER, BELA-BELA, MODIMOLELLE, MOOKGOPONG DROP OFF, MOKOPANE DROP OFF, PROCEED STRAIGHT TO POLOKWANE AND TURN LEFT INTO GROBLER STREET, TURN LEFT INTO MARKET STREET, PROCEED AND TURN LEFT INTO EXCELSIOR STREET, TURN RIGHT INTO PIETERSBURG INDIAN COMPLEX TEMPORARY ALLOCATED, PROCEED TURN LEFT INTO N1, TURN RIGHT INTO R528, PROCEED AND TURN LEFT INTO VUWANI ROAD, TURN LEFT INTO D1253, TURN RIGHT INTO R524, PROCEED AND TURN LEFT INTO MAN ROAD TO SIBASA TAXI, PROCEED TO MOTALE BAND TAXI RANK AND BACK THE SAME ROUTE
- 7.1.1.4 ALEXANDRA PAN AFRICA TAXI RANK (Origin), Thohoyandou (Thohayandou) (Destination) GPCOJ(ARMSTA) 0262A2 INT(1001NM5209HL10196581)FROM ALEXANDRA PAN AFRICA TAXI RAN LOAD, TURN LEFT INTO 3RD STREET, TURN RIGHT INTO OLD PRETORIA MAIN ROAD PROCEED STRAIGHT AND TURN RIGHT INTO MARKET

STREET AND TURN LEFT INTO MIDRAND TAXI RANK LOAD, RETURN BACK TO OLD PRETORIA ROAD, TURN LEFT INTO NEW ROAD, PROCEED AND JOIN N1 PROCEED STRIAGHT AND JOIN BEN SCHOEMAN, PROCEED AND JOIN POTGIETER STREET, TURN RIGHT BOOM STREET, TURN LEFT INTO HAMMANSKRAAL ROAD R101 PROCEED STRAIGHT AND PASS THE FOLLOWING TOWNS: HAMMANSKRAAL DROP OFF, PIENAARSRIVER, BELA-BELA, MODIMOLELLE, MOOKGOPONG DROP OFF, MOKOPANE DROP OFF, PROCEED STRAIGHT TO POLOKWANE AND TURN LEFT INTO GROBLER STREET, TURN LEFT INTO MARKET STREET, PROCEED AND TURN LEFT INTO EXCELSIOR STREET, TURN RIGHT INTO PIETERSBURG INDIAN COMPLEX, PROCEED AND TURN RIGHT TO JOIN R523 TO SILOMU HOSPITAL TAXI RANK, PROCEED TO SIBASA TAXI RANK, PROCEED TO MUTALE BAND TAXI RANK AND BACK THE SAME ROUTE

7.1.1.4 OLIVAENHOUTBOSCH TEMPORARY ALLOCATED TAXI RANK (Origin), Thohoyandou (Thohayandou) (Destination) -GPCOJ(ARMSTA) 0271INT(10024C5209HL10196582)FROM OLIVANHOUTBOSCTH TAXI RANK TURN LEFT INTO R559, PROCEED AND TURN INTO N14, PROCEED AND JOIN N1, PROCEED STRIAGHT AND JOIN BEN SCHOEMAN, PROCEED AND JOIN POTGIETER STREET, TURN RIGHT BOOM STREET, TURN LEFT INTO HAMMANSKRAAL ROAD R101 PROCEED STRAIGHT AND PASS THE FOLLOWING TOWNS: HAMMANSKRAAL DROP OFF, PIENAARSRIVER, BELA-BELA, MODIMOLELLE, MOOKGOPONG DROP OFF, MOKOPANE DROP OFF, PROCEED STRAIGHT TO POLOKWANE AND TURN LEFT INTO GROBLER STREET, TURN LEFT INTO MARKET STREET, PROCEED AND TURN LEFT INTO EXCELSIOR STREET, TURN RIGHT INTO PIETERSBURG INDIAN COMPLEX TEMPORARY ALLOCATED, PROCEED TURN RIGHT AND JOIN R524 AT MAKHADO, PROCEED TO SIBASA TAXI RANK, PASS SIBASA TO MUTALE BAND TAXI RANK AND BACK THE SAME ROUTE

ALTINATIVE-1 INT OLIVANHOUTBOSCTH TAXI RANK VENDA (THOHOYANDOU) SIBASA TAXI RANK FROM OLIVANHOUTBOSCTH TAXI RANK TURN LEFT INTO R559, PROCEED AND TURN INTO N14, PROCEED AND JOIN N1, PROCEED STRIAGHT AND JOIN BEN SCHOEMAN, PROCEED AND JOIN POTGIETER STREET, TURN RIGHT BOOM STREET, TURN LEFT INTO HAMMANSKRAAL ROAD R101 PROCEED STRAIGHT AND PASS THE FOLLOWING TOWNS: HAMMANSKRAAL DROP OFF, PIENAARSRIVER, BELA-BELA, MODIMOLELLE, MOOKGOPONG DROP OFF, MOKOPANE DROP OFF, PROCEED STRAIGHT TO POLOKWANE AND TURN LEFT INTO GROBLER STREET, TURN LEFT INTO MARKET STREET, PROCEED AND TURN LEFT INTO EXCELSIOR STREET, TURN RIGHT INTO PIETERSBURG INDIAN COMPLEX TEMPORARY ALLOCATED. PROCEED AND TURN RIGHT INTO R523 TURN LEFT INTO KHAKHU ROAD PROCEED STRAIGHT TO TSHIXWADZA AND PASS MUSWADI TO MUTALE BAND TAXI RANK AND BACK THE SAME ROUTE GPCOJ(ARMSTA) 0273A2 INT OLIVANHOUTBOSCTH TAXI RANK VENDA (THOHOYANDOU) SIBASA TAXI FROM ÓLIVANHOUTBOSCTH TAXI RANK TURN LEFT INTO R559, PROCEED AND TURN INTO N14, RANK PROCEED AND JOIN N1, PROCEED STRIAGHT AND JOIN BEN SCHOEMAN, PROCEED AND JOIN POTGIETER STREET. TURN RIGHT BOOM STREET. TURN LEFT INTO HAMMANSKRAAL ROAD R101 PROCEED STRAIGHT AND PASS THE FOLLOWING TOWNS: HAMMANSKRAAL DROP OFF, PIENAARSRIVER, BELA-BELA MODIMOLELLE, MOOKGOPONG DROP OFF, MOKOPANE DROP OFF, PROCEED STRAIGHT TO POLOKWANE AND TURN LEFT INTO GROBLER STREET, TURN LEFT INTO MARKET STREET, PROCEED AND TURN LEFT INTO EXCELSIOR STREET, TURN RIGHT INTO PIETERSBURG INDIAN COMPLEX TEMPORARY ALLOCATED, COMPLEX PROCEED TURN LEFT INTO N1, TURN RIGHT INTO R528, PROCEED AND TURN LEFT INTO VUWANI ROAD, TURN LEFT INTO D1253, TURN RIGHT INTO R524, PROCEED AND TURN LEFT INTO MAN ROAD TO SIBASA TAXI, PROCEED TO MOTALE BAND TAXI RANK AND BACK THE SAME ROUTE GPCOJ(ARMSTA) 0274A3 INT OLIVANHOUTBOSCTH TAXI RANK VENDA (THOHOYANDOU) SIBASA TAXI FROM ÓLIVANHOUTBOSCTH TAXI RANK TURN LEFT INTO R559, PROCEED AND TURN INTO N14, RANK PROCEED AND JOIN N1, PROCEED STRIAGHT AND JOIN BEN SCHOEMAN, PROCEED AND JOIN POTGIETER STREET, TURN RIGHT BOOM STREET, TURN LEFT INTO HAMMANSKRAAL ROAD R101 PROCEED STRAIGHT AND PASS THE FOLLOWING TOWNS: HAMMANSKRAAL DROP OFF, PIENAARSRIVER, BELA-BELA. MODIMOLELLE, MOOKGOPONG DROP OFF, MOKOPANE DROP OFF, PROCEED STRAIGHT TO POLOKWANE AND TURN LEFT INTO GROBLER STREET, TURN LEFT INTO MARKET STREET, PROCEED AND TURN LEFT INTO EXCELSIOR STREET, TURN RIGHT INTO PIETERSBURG INDIAN COMPLEX TEMPORARY ALLOCATED, PROCEED AND TURN RIGHT TO JOIN R523 TO SILOMO HOSPITAL TAXI RANK, PROCEED TO SIBASA TAXI RANK, PROCEED TO MUTALE BAND TAXI RANK AND BACK THE SAME ROUTE

- 7.1.1.4 MIDRAND MAIN TAXI RANK @ HALFWAY HOUSE (Origin), Thohoyandou (Thohayandou) (Destination) -GPCOJ(ARMSTA) 0263INT(1001KN5209HL10196584)FROM MIDRAND TAXI RANK CORNER SOUTH STREET AND MARKET STREET LOAD, TURN RIGHT INTO OLD PRETORIA ROAD, PROCEED STRAIGHT AND TURN LEFT INTO NEW ROAD, TURN RIGHT INTO NI NORTH, N1 PROCEED STRIAGHT AND JOIN BEN SCHOEMAN, PROCEED AND JOIN POTGIETER STREET, TURN RIGHT BOOM STREET, TURN LEFT INTO HAMMANSKRAAL ROAD R101 PROCEED STRAIGHT AND PASS THE FOLLOWING TOWNS: HAMMANSKRAAL DROP OFF, PIENAARSRIVER, BELA-BELA, MODIMOLELLE, MOOKGOPONG DROP OFF, MOKOPANE DROP OFF, PROCEED STRAIGHT TO POLOKWANE AND TURN LEFT INTO GROBLER STREET, TURN LEFT INTO MARKET STREET, PROCEED AND TURN LEFT INTO EXCELSIOR STREET, TURN RIGHT INTO PIETERSBURG INDIAN COMPLEX, PROCEED TURN LEFT INTO N1, TURN RIGHT INTO R528, PROCEED AND TURN LEFT INTO VUWANI ROAD, TURN LEFT INTO D1253, TURN RIGHT INTO R524, PROCEED AND TURN LEFT INTO MAN ROAD TO SIBASA TAXI, PROCEED TO MOTALE BAND TAXI RANK AND BACK THE SAME ROUTE
- 7.1.1.4 Rabie Ridge (Next to Police Station) (Origin), Thohoyandou (Thohayandou) (Destination) GPCOJ(ARMSTA) 0267INT(1000ID5209HL10196586)FROM STRANDLOPER ROAD AND DASSIEVANGER CRES, TURN LEFT RIEDUIKER ROAD, CONTINUE RIETDUIKER ROAD, CONTINUE DANE ROAD, TURN RIGHT WEST ROAD, TURN

RIGHT OLD PRETORIA MAIN (R101) ROAD, TURN LEFT DALE ROAD, CONTINUE KERK STREET, TURN LEFT MARKET STREET, FROM MIDRAND TAXI RANK CORNER SOUTH STREET AND MARKET STREET LOAD, TURN RIGHT INTO OLD PRETORIA ROAD, PROCEED STRAIGHT AND TURN LEFT INTO NEW ROAD, TURN RIGHT INTO NI NORTH, N1 PROCEED STRIAGHT AND JOIN BEN SCHOEMAN, PROCEED AND JOIN POTGIETER STREET, TURN RIGHT BOOM STREET, TURN LEFT INTO HAMMANSKRAAL ROAD R101 PROCEED STRAIGHT AND PASS THE FOLLOWING TOWNS: HAMMANSKRAAL DROP OFF, PIENAARSRIVER, BELA-BELA, MODIMOLELLE, MOOKGOPONG DROP OFF, MOKOPANE DROP OFF, PROCEED STRAIGHT TO POLOKWANE AND TURN LEFT INTO GROBLER STREET, TURN LEFT INTO MARKET STREET, PROCEED AND TURN LEFT INTO EXCELSIOR STREET, TURN RIGHT INTO PIETERSBURG INDIAN COMPLEX TEMPORARY ALLOCATED, PROCEED STRAIGHT AN JOIN R524 AT MAKHADU, TURN LEFT INTO MAN ROAD, PROCEED TO SIBASA TAXI RANK, PASS SIBASA TO MUTALE BAND TAXI RANK AND BACK THE SAME ROUTE

GPCOJ(ARMSTA) 0268A1 INT RABIE RIDGE TAXI RANK VENDA (THOHOYANDOU) SIBASA TAXI RANK FROM STRANDLOPER ROAD AND DASSIEVANGER CRES, TURN LEFT RIEDUIKER ROAD, CONTINUE RIETDUIKER ROAD, CONTINUE DANE ROAD, TURN RIGHT WEST ROAD, TURN RIGHT OLD PRETORIA MAIN (R101) ROAD, TURN LEFT DALE ROAD, CONTINUE KERK STREET, TURN LEFT MARKET STREET, FROM MIDRAND TAXI RANK CORNER SOUTH STREET AND MARKET STREET LOAD,TURN RIGHT INTO OLD PRETORIA ROAD,PROCEED STRAIGHT AND TURN LEFT INTO NEW ROAD,TURN RIGHT INTO NI NORTH, N1 PROCEED STRIAGHT AND JOIN BEN SCHOEMAN, PROCEED AND JOIN POTGIETER STREET, TURN RIGHT BOOM STREET, TURN LEFT INTO HAMMANSKRAAL ROAD R101 PROCEED STRAIGHT AND PASS THE FOLLOWING TOWNS: HAMMANSKRAAL DROP OFF, PIENAARSRIVER, BELA-BELA, MODIMOLELLE, MOOKGOPONG DROP OFF, MOKOPANE DROP OFF, PROCEED STRAIGHT TO POLOKWANE AND TURN LEFT INTO GROBLER STREET, TURN LEFT INTO MARKET STREET, PROCEED AND TURN LEFT INTO EXCELSIOR STREET, TURN RIGHT INTO PIETERSBURG INDIAN COMPLEX PROCEED TURN LEFT INTO N1, TURN RIGHT INTO R528, PROCEED AND TURN LEFT INTO VUWANI ROAD, TURN LEFT INTO D1253, TURN RIGHT INTO R524, PROCEED AND TURN LEFT INTO MAN ROAD TO SIBASA TAXI, PROCEED TO MOTALE BAND TAXI RANK AND BACK THE SAME ROUTE

GPCOJ(ARMSTA) 0269A2 INT RABIE RIDGE TAXI RANK VENDA (THOHOYANDOU) SIBASA TAXI RANK FROM STRANDLOPER ROAD AND DASSIEVANGER CRES, TURN LEFT RIEDUIKER ROAD, CONTINUE RIETDUIKER ROAD, CONTINUE DANE ROAD, TURN RIGHT WEST ROAD, TURN RIGHT OLD PRETORIA MAIN (R101) ROAD, TURN LEFT DALE ROAD, CONTINUE KERK STREET, TURN LEFT MARKET STREET, FROM MIDRAND TAXI RANK CORNER SOUTH STREET AND MARKET STREET LOAD,TURN RIGHT INTO OLD PRETORIA ROAD,PROCEED STRAIGHT AND TURN LEFT INTO NEW ROAD,TURN RIGHT INTO NI NORTH, N1 PROCEED STRIAGHT AND JOIN BEN SCHOEMAN, PROCEED AND JOIN POTGIETER STREET, TURN RIGHT BOOM STREET, TURN LEFT INTO HAMMANSKRAAL ROAD R101 PROCEED STRAIGHT AND PASS THE FOLLOWING TOWNS: HAMMANSKRAAL DROP OFF, PIENAARSRIVER, BELA-BELA, MODIMOLELLE, MOOKGOPONG DROP OFF, MOKOPANE DROP OFF, PROCEED STRAIGHT TO POLOKWANE AND TURN LEFT INTO GROBLER STREET, TURN LEFT INTO MARKET STREET, PROCEED AND TURN LEFT INTO EXCELSIOR STREET, TURN RIGHT INTO PIETERSBURG INDIAN COMPLEX TEMPORARY ALLOCATED, PROCEED AND TURN RIGHT TO JOIN R523 TO SILOMO HOSPITAL TAXI RANK, PROCEED TO SIBASA TAXI RANK, PROCEED TO MUTALE BAND TAXI RANK AND BACK THE SAME ROUTE

GPCOJ(ARMSTA) 0270A3 INT RABIE RIDGE TAXI RANK VENDA (THOHOYANDOU) SIBASA TAXI RANK FROM STRANDLOPER ROAD AND DASSIEVANGER CRES, TURN LEFT RIEDUIKER ROAD, CONTINUE RIETDUIKER ROAD, CONTINUE DANE ROAD, TURN RIGHT WEST ROAD, TURN RIGHT OLD PRETORIA MAIN (R101) ROAD, TURN LEFT DALE ROAD, CONTINUE KERK STREET, TURN LEFT MARKET STREET, FROM MIDRAND TAXI RANK CORNER SOUTH STREET AND MARKET STREET LOAD, TURN RIGHT INTO OLD PRETORIA ROAD, PROCEED STRAIG

- 7.1.1.4 JOHANNESBURG JACK MINCER TAXI RANK (Origin), Lone creek street temp. rank (Destination) -GPCOJ(ARMSTA)0271(1001YI10024R00199140)FROM JACK MINCER LOAD AND TURN LEFT INTO TWIST STREET/ PROCEED STRAIGHT AND TURN RIGHT INTO CLEARDON PLACE AND PROCEED TO WILLIES STREET, PROCEED AND TURN LEFT INTO HOUGHTON DRIVE AND OFF RAOMP INTO M1, PROCEED STRAIGHT AND JOIN N1 AND OFF RAMP INTO ALLANDALE ROAD AND LEFT INTO LONE GREEK STREET AND LEFT INTO KARKLOOP STREET AND LEFT INTO JUKSKEI VIEW STREET, OFF-LOAD AND LOAD, BACK TO JUKSKEI STREET AND RIGHT INTO MAGWA STREET AND LEFT INTO LONE CREEK STREETAND BACK THE SAME ROUTE. ALTINATIVE: FROM N1 OFF-RAMP INTO WOODMEAD DRIVE (R55), PROCEED AND TURN RIGHT INTO MAXIWELL DRIVE RIGHT INTO JUKSKEI VIEW STREET, OFF-LOAD AND LOAD, BACK TO JUKSKEI STREET AND RIGHT INTO MAGWA STREET AND LEFT INTO LONE CREEK STREETAND BACK TO JUKSKEI STREET AND RIGHT INTO MAGWA STREET AND LEFT INTO LONE CREEK STREETAND BACK TO JUKSKEI STREET AND RIGHT INTO MAGWA STREET AND LEFT INTO LONE CREEK STREETAND BACK TO JUKSKEI STREET AND
- 7.1.1.4 OLIVAENHOUTBOSCH TEMPORARY ALLOCATED TAXI RANK (Origin), Rosebank Killarney mall (Destination) -GPCOJ(ARMSTA)0272(10024C10024S00199141)FROM OLIVANHOUTBOTCH TAXI RANK LOAD AND LEFT INTO R55, PROCEED AND ONRAMP INTO M1 AND OFF RAMP INTO CORLETT DRIVE, TURN LEFT INTO OXFORD ROAD DROP OFF AND LOAD, BACK INTO OXFORD ROAD AND PROCEED STRAIGHT AND LEFT INTO RIVERIA ROAD TO KILLARNEY MALL DROP OFF AND LOAD AND BACK THE SAME ROUTE
- 7.1.1.4 ALEXANDRA MAIN TAXI RANK @ 15TH AVENUE (Origin), Diepsloot(1) (Diepsloot 1) (Destination) -GPCOJ(ARMSTA)0273(1001KI1000GT00199231)From Alexandra 15th taxi rank right into 15th avenue turn left into Roosevelt turn right into 16th avenue turn left into London road turn left into N3 into N1 right into Rivonia road turn left into

Witkoppen road proceed straight turn right into William Nichol drive proceed straight turn left into main road turn right into Diepsloot Taxi Rank.

- 7.1.1.4 ALEXANDRA MAIN TAXI RANK @ 15TH AVENUE (Origin), Diepsloot(1) (Diepsloot 1) (Destination) -GPCOJ(ARMSTA)2076(1001KI1000GT00199232)From Alexandra 15th avenue taxi rank turn left into 15th avenue turn left into Vasco da Gam into 1st street turn right into 1st avenue into viola turn left into leed street turn right into Pretoria main road proceed straight turn left into woodmead drive (R55) proceed straight pass woodmead shopping centre proceed straight turn left into summit road proceed straight turn left into William Nichol drive turn right into main road turn right into Diepsloot Taxi Rank.
- 7.1.1.4 ALEXANDRA PAN AFRICA TAXI RANK (Origin), JUKSKEI (Riverclub) (Destination) -GPCOJ(ARMSTA)0282(1001NM135L9P00199468)FROM ALEXANDRA RANK TO WATERFALL CBD TAXI RANK. LOAD AND TURN LEFT INTO 3RD STREET, TURN RIGHT INTO WATT STREET, PROCEED STRAIGHT AND TURN LEFT INTO PRETORIA MAIN ROAD, PROCEED STRAIGHT AND TURN LEFT INTO MARLBORO DRIVE, PROCEED AND ONRAMP ONTO M1 NORTH, PROCEED AND TURN RIGHT INTO MAXWELL DRIVE, PROCEED STRAIGHT AND TURN RIGHT INTO JUKSKEI DRIVE, DROP OFF AND LOAD, PROCEED STRAIGHT AND TURN LEFT INTO MAGWA STREET, PROCEED STRAIGHT AND TURN LEFT INTO JUKSKEI DRIVE, DROP OFF AND LOAD AND BACK THE SAME WAY.
- 7.1.1.4 ALEXANDRA PAN AFRICA TAXI RANK (Origin), Gallo Manor (Alexandra) (Destination) -GPCOJ(ARMSTA)2083(1001NM1205XA00199483)FROM ALEXANDRA TAXI RANK, LOAD AND TURN LEFT INTO 3RD STREET, PROCEED STRAIGHT AND TURN RIGHT INTO WATT STREET, PROCEED STRAIGHT AND TURN LEFT INTO OLD PRETORIA ROAD, PROCEED STRAIGHT AND TURN LEFT INTOMARLBORO DRIVE, PROCEED STRAIGHT AND TURN RIGHT INTO BOWLING DRIVE, PROCEED STRAIGHT AND INTO GALLO-MANOR RANK, DROP OFF AND LOAD BACK THE SAME WAY.
- 7.1.1.5 JOHANNESBURG JACK MINCER TAXI RANK (Origin), JUKSKEI (Riverclub) (Destination) -GPCOJ(ARMSTA)2084(1001YI135L9P00199484)FROM JOHANNESBURG JACK MINCER TAXI RANK,LOAD AND TURN LEFT INTO TWIST STREET, PROCEED STRAIGHT AND TURN RIGHT INTO CLARENDON PLACE, PROCEED STRAIGHT AND INTO WILLIES STREET, PROCEED STRAIGHT AND TURN LEFT INTO HOUGHTO DRIVE, PROCEED STRAIGHT AND ONRAMP ONTO M1 NORTH, PROCEED STRAIGHT AND ONTO N1 NORTH, PROCEED STRAIGHT AND OFFRAMP ONTO WOODMEAD DRIVE (R55), PROCEED STRAIGHT AND TURN RIGHT INTO MAXWELL DRIVE, PROCEED STRAIGHT AND TURN RIGHT INTO JUKSKEI DRIVE, DROP OFF AND LOAD, PROCEED STRAIGHT AND TURN LEFT INTOP MAGWA STREET, PROCEED STRAIGHT AND TURN LEFT INTO JUKSKEI DRIVE, DROP OFF AND LOAD AND BACK THE SAME WAY.
- 7.1.1.5 JOHANNESBURG JACK MINCER TAXI RANK (Origin), WATERFALL CBD TAXI RANK MIDRAND (Destination) -GPCOJ(ARMSTA)2084A(1001YI10024T00199486)FROM JOHANNESBURG JACK MINCER TAXI RANK, LOAD AND TURN LEFT INTO TWIST STREET, PROCEED STRAIGHT AND TURN RIGHT INTO CLARENDON PLACE, PROCEED STRAIGHT AND INTO WILLIES STREET, PROCEED STRAIGHT AND TURN LEFT INTO HOUGHTO DRIVE, PROCEED STRAIGHT AND ONRAMP ONTO M1 NORTH, PROCEED STRAIGHT AND ONTO N1 NORTH, PROCEED AND OFFRAMP ONTO ALLANDALE ROAD, TURN LEFT INTO ALLANDALE ROAD, PROCEED AND TURN LEFT INTO LONE CREEK STREET, TURN LEFT INTO KARKLOOP STREET, PROCEED STRAIGHT AND TURN LEFT INTO JUKSKEI VIEW STREET, DROP OFF AND LOAD. BACK, PROCEED WITH JUKSKEI VIEW, TURN RIGHT INTO MAGWA STREET, PROCEED STRAIGHT AND TURN LEFT INTO LONE CREEK STREET AND CONTINUE BACK THE SAME WAY
- 7.1.1.5 MIDRAND MAIN TAXI RANK (Origin), WATERFALL CBD TAXI RANK MIDRAND (Destination) -GPCOJ(ARMSTA)2085(1001KO10024T00199487)FROM MIDRAND RANK,LOAD AND TURN LEFT INTO PRETORIA MAIN ROAD, PROCEED STRAIGHT AND TURN LEFT INTO LE ROUX STREET, PROCEED STRAIGHT AND TURN LEFT INTO BEKKER STREET, PROCEED STRAIGHT AND TURN RIGHT INTO ALLANDALE ROAD PROCEED AND TURN LEFT INTO LONE CREEK STREET, PROCEED AND TURN LEFT INTO MAGWA STREET, DROP OFF AND PROCEED STRAIGHT, TURN RIGHT INTO JUKSKEI VIEW STREET, DROP OFF AND LOAD, PROCEED STRAIGHT AND TURN RIGHT INTO MAGWA STREET, AND BACK THE SAME WAY.
- 7.1.1.5 OLIVENHOUTSBOSCH TAXI RANK (Origin), WATERFALL CBD TAXI RANK MIDRAND (Destination) -GPCOJ(ARMSTA)2087(10024U10024T00199489)FROM OLIEVENHOUTBOSCH TAXI RANK TO,LOAD AND TURN LEFT INTO (R55), PROCEED AND TURN LEFT INTO SUMMIT ROAD (R562), PROCEED STRAIGHT AND TURN RIGHT INTO PLANTATION ROAD, TURN LEFT INTO GARDEN ROAD, PROCEED STRAIGHT INTO SEVEN ROAD, TURN RIGHT INTO HARRY GALAUM DRIVE, PROCEED STRAIGHT INTO BERGER STREET, PROCEED STRAIGHT AND TURN LEFT INTO ALLANDALE ROAD, PROCEED AND TURN LEFT INTO LONE CREEK STREET, PROCEED AND TURN LEFT INTO MAGWA STREET, DROP OFF AND PROCEED STRAIGHT, TURN RIGHT INTO JUKSKEI VIEW STREET, DROP OFF AND LOAD, PROCEED STRAIGHT AND TURN RIGHT INTO JUKSKEI VIEW STREET, DROP OFF AND LOAD, PROCEED STRAIGHT AND TURN RIGHT INTO MAGWA STREET, AND BACK THE SAME WAY.
- 7.1.1.5 ALEXANDRA PAN AFRICA TAXI RANK (Origin), Thohoyandou (Thohayandou) (Destination) -GPCOJ(ARMSLDTA)026INT(1001NM5209HL10199491)FROM ALEXANDRA PAN AFRICA TAXI RAN LOAD, TURN LEFT INTO 3RD STREET, TURN RIGHT INTO OLD PRETORIA MAIN ROAD PROCEED STRAIGHT AND TURN RIGHT INTO MARKET STREET AND TURN LEFT INTO MIDRAND TAXI RANK LOAD, RETURN BACK TO OLD PRETORIA ROAD, TURN LEFT INTO NEW ROAD, PROCEED AND JOIN N1 PROCEED STRIAGHT AND DIN BEN

SCHOEMAN, PROCEED AND JOIN POTGIETER STREET, TURN RIGHT BOOM STREET, TURN LEFT INTO HAMMANSKRAAL ROAD R101 PROCEED STRAIGHT AND PASS THE FOLLOWING TOWNS: HAMMANSKRAAL DROP OFF, PIENAARSRIVER, BELA-BELA, MODIMOLELLE, MOOKGOPONG DROP OFF, MOKOPANE DROP OFF, PROCEED STRAIGHT TO POLOKWANE AND TURN LEFT INTO GROBLER STREET, TURN LEFT INTO MARKET STREET, PROCEED AND TURN LEFT INTO EXCELSIOR STREET, TURN RIGHT INTO PIETERSBURG INDIAN COMPLEX TEMPORARY ALLOCATED, PROCEED STRAIGHT AN JOIN R524 AT MAKHADO, PROCEED AND TURN LEFT INTO MAN ROAD, PROCEED TO SIBASA, PASS SIBASA TO MUTALE BAND TAXI RANK AND BACK THE SAME ROUTE

- 7.1.1.5 Woodmead Shopping Centre (R55 and van Reenen St) (Origin), Randburg Taxi Rank (Destination) -GPCOJ(ARMSTA)2088(1000I71000ZB00199492)FROM WOODMEAD LOAD AND PROCEED STRAIGHT, TURN RIGHT INTO WOODLAND DRIVE, PROCEED STRAIGHT AND TURN RIGHT INTO KELVIN ROAD, PROCEED STRAIGHT AND TURN LEFT INTO BOWLING AVENUE, PROCEED STAIGHT AND TURN RIGHT INTO BLACKFORD ROAD, LEFT STRAIGHT AND TURN RIGHT INTO RIDGEWAY STREET, PROCEED STRAIGHT AND TURN LEFT INTO EAST STREET, PROCEED STRAIGHT AND TURN RIGHT INTO ALON ROAD, PROCEED STRAIGHT AND TURN LEFT INTO RIVONIA ROAD, PROCEED STRAIGHT AND TURN LEFT INTO OUTSPAN ROAD, PROCEED STRAIGHT AND TURN RUGHT INTO BALLYCLARE DRIVE, PROCEED STRAIGHT AND TURN LEFT INTO MAIN ROAD, ROAD, STRAIGHT AND TURN RIGHT INTO PETERPLACE DRIVE, STRAIGHT AND TURN LEFT INTO MAIN ROAD, PROCEED STRAIGHT AND TURN RIGHT INTO JAN SMUTS AVENUE, STRAIGHT AND TURN RIGHT INTO RANDBURG RANK, OFFLOAD AND LOAD BACK THE SAME WAY.
- 7.1.1.5 MIDRAND MAIN TAXI RANK (Origin), Thohoyandou (Thohayandou) (Destination) -GPCOJ(ARMSLDTA)0264A1(1001KO5209HL10199493)FROM MIDRAND TAXI RANK CORNER SOUTH STREET AND MARKET STREET LOAD, TURN RIGHT INTO OLD PRETORIA ROAD, PROCEED STRAIGHT AND TURN LEFT INTO NEW ROAD, TURN RIGHT INTO NI NORTH, N1 PROCEED STRIAGHT AND JOIN BEN SCHOEMAN, PROCEED AND JOIN POTGIETER STREET, TURN RIGHT BOOM STREET, TURN LEFT INTO HAMMANSKRAAL ROAD R101 PROCEED STRAIGHT AND PASS THE FOLLOWING TOWNS: HAMMANSKRAAL DROP OFF, PIENAARSRIVER, BELA-BELA, MODIMOLELLE, MOOKGOPONG DROP OFF, MOKOPANE DROP OFF, PROCEED STRAIGHT TO POLOKWANE AND TURN LEFT INTO GROBLER STREET, TURN LEFT INTO MARKET STREET, PROCEED AND TURN LEFT INTO EXCELSIOR STREET, TURN RIGHT INTO PIETERSBURG INDIAN COMPLEX TEMPORARY ALLOCATED, PROCEED AND JOIN R523 TO SELOMU HOSPITAL TAXI RANK, PROCEED TO SIBASA TAXI RANK, PROCEED TO MUTALE BAND TAXI RANK AND BACK THE SAME ROUTE
- 7.1.1.5 MIDRAND MAIN TAXI RANK (Origin), Thohoyandou (Thohayandou) (Destination) GPCOJ(ARMSLDTA) 0265A2 INT(1001KO5209HL10199494)FROM MIDRAND TAXI RANK CORNER SOUTH STREET AND MARKET STREET LOAD,TURN RIGHT INTO OLD PRETORIA ROAD,PROCEED STRAIGHT AND TURN LEFT INTO NEW ROAD,TURN RIGHT INTO NI NORTH, N1 PROCEED STRIAGHT AND JOIN BEN SCHOEMAN, PROCEED AND JOIN POTGIETER STREET, TURN RIGHT BOOM STREET, TURN LEFT INTO HAMMANSKRAAL ROAD R101 PROCEED STRAIGHT AND PASS THE FOLLOWING TOWNS: HAMMANSKRAAL DROP OFF, PIENAARSRIVER, BELA-BELA, MODIMOLELLE, MOOKGOPONG DROP OFF, MOKOPANE DROP OFF, PROCEED STRAIGHT TO POLOKWANE AND TURN LEFT INTO GROBLER STREET, TURN LEFT INTO MARKET STREET, PROCEED AND TURN LEFT INTO EXCELSIOR STREET, TURN RIGHT INTO PIETERSBURG INDIAN COMPLEX TEMPORARY ALLOCATED, PROCEED STRAIGHT AN JOIN R524 AT MAKHADU, TURN LEFT INTO MAN ROAD, PROCEED TO SIBASA, PASS SIBASA TO MUTALE BAND TAXI RANK AND BACK THE SAME ROUTE
- 7.1.1.5 ALEXANDRA PAN AFRICA TAXI RANK (Origin), DIEPSLOOT MAIN TAXI RANK (Destination) GPCOJ(ARMSTA) 2078(1001NM1001RE00199504)From Pan Africa Tax Rank turn right into 3rd street turn into left Arckwright Avenue into Andries street turn right into M1 proceed straight into N1 turn left into Olifansfontein road proceed straight and left into Summit road turn left into William Nichol turn right into main road turn right into Diepsloot Taxi Rank.
- 7.1.1.5 ALEXANDRA PAN AFRICA TAXI RANK (Origin), DIEPSLOOT MAIN TAXI RANK (Destination) -GPCOJ(ARMSTA)2078A(1001NM1001RE00199558)FROM PAN AFRICA TAX RANK TURN RIGHT INTO 3RD STREET TURN INTO LEFT ARCKWRIGHT AVENUE INTO ANDRIES STREET TURN RIGHT INTO M1 PROCEED STRAIGHT INTO N1 TURN LEFT INTO OLIFANSFONTEIN ROAD PROCEED STRAIGHT AND LEFT INTO SUMMIT ROAD TURN LEFT INTO WILLIAM NICHOL TURN RIGHT INTO MAIN ROAD TURN RIGHT INTO DIEPSLOOT TAXI RANK.
- 7.1.1.6 ALEXANDRA MAIN TAXI RANK @ 15TH AVENUE (Origin), DIEPSLOOT MAIN TAXI RANK (Destination) -GPCOJ(ARMSLTA)2078(1001KI1001RE00199571)FROM ALEXANDRA 15TH TAXI RANK LOAD AND TURN RIGHT INTO 15TH AVENUE THEN LEFT INTO ROOSEVELT, TURN RIGHT INTO 16TH AVENUE THEN LEFT INTO LONDON ROAD AND LEFT INTO N3 INTO N1 TURN RIGHT INTO RIVONIA ROAD, LEFT INTO WITKOPPEN ROAD AND PROCEED TO WILLIAM NOCHOL DRIVE AND TURN LEFT INTO MAIN ROAD AND RIGHT INTO DIEPSLOOT TAXI RANK. ALTINATIVE: LEFT INTO 3RD STREET AND TURN LEFT INTO ARCKWRIGHT AVENUE INTO ANDRIES STREET AND RIGHT INTO M1, PROCEED STRAIGHT AND JOIN N1 AND OFF RAMP INTO OLIFANTSFONTEIN ROAD, PROCEED STRAIGHT INTO SUMMIT ROAD AND RIGHT INTO WILLIAM NICHOL DRIVE AND PROCEED TO MAIN ROAD, TURN RIGHT INTO DIEPSLOOT TAXI RANK.

- 7.1.1.6 FOURWAYS SHOPPING CENTRE MAIN TAXI RANK (Origin), ENNERALE INTERNAL (LOCAL) (Destination) -GPCOJ(ARMSTA)0254(1001LE10020000199572)FROM FOURWAYS TAXI RANK LOAD,TURN RIGHT INTO FOURWAYS BLVD.TURN RIGHT INTO WILLIAM NICOLE DRIVE,TURN RIGHT INTO M1 SOUTH, PROCEED STRAIGHT INTO GRASMERE TOLL PLAZA TURN RIGHT INTO R557,PROCEED STRAIGHT AND TURN LEFT INTO ENNERDALE TAXI RANK DROP OFF AND LOAD AND RETURN BACK SAME ROUTE TO FOURWAYS TAXI RANK.
- 7.1.1.6 MIDRAND MAIN TAXI RANK (Origin), Atteridgeville (Pretoria) (Destination) -GPCOJ(ARMSTA)0245(1001KO1205TT10199573)FROM MIDRAND TAXI RANK LOAD, TURN RIGHT INTO OLD PRETORIA ROAD, TURN LEFT INTO R562, TURN RIGHT INMTO R55, PROCEED STRAIGHT INTO QUAGGA ROAD, TURN LEFT INTO MAUNDE STREET, TURN LEFT INTO MPHALANE STREET, TURN RIGHT INTO ATTERIDGEVILLE TAXI RANK DROP OFF AND LOAD, AND RETURN BACK SAME ROUTE TO SANDTON TAXI RANK.
 - (JOINT VENTURE ASTOA),
- 7.1.1.6 RANDBURG MAIN TAXI RANK (Origin), Ennerdale & Lawley Taxi Rank (Destination) -GPCOJ(ARMSTA)0253(1001RB10017M00199574)FROM RANDBURG TAXI RANK LOAD, TURN LEFT INTO JAN SMUTS AVENUE, TURN RIGHT INTO HENDRICK VERWOERD DRIVE, TURN LEFT INTO BOND STREET, TURN RIGHT INTO MAIN AVENUE, TURN LEFT INTO OXFORD STREET, TURN RIGHT INTO STRYDOM DRIVE, TURN LEFT INTO M1 SOUTH, PROCEED STRAIGHT INTO GRASMERE TOLL PLAZA TURN RIGHT INTO R557, PROCEED STRAIGHT AND TURN LEFT INTO ENNERDALE TAXI RANK DROP OFF AND LOAD AND RETURN BACK SAME ROUTE TO RANDBURG TAXI RANK.
- 7.1.1.6 OLIVENHOUTSBOSCH TAXI RANK (Origin), ENNERDALE MAIN TAXI RANK (Main Road & James str) (Destination) -GPCOJ(ARMSTA)0252(10024U10002T00199575)FROM OLIVENHOUTBOSCH TAXI RANK LOAD, TURN LEFT INTO R55, PROCEED STRAIGHT INTO KYALAMI TAXI RANKLOAD,TURN LEFT INTO R55,PROCEED STRAIGHT AND TURN RIGHT INTO MAXWELL ROAD,TURN LEFT INTO WITKOPPEN ROAD,TURN LEFT INTO RIVONIA ROAD, TURN RIGHT INTO M1 SOUTH,PROCEED STRAIGHT INTO GRASMERE TOLL PLAZA TURN RIGHT INTO R557,PROCEED STRAIGHT AND TURN LEFT INTO ENNERDALE TAXI RANK DROP OFF AND LOAD AND RETURN BACK SAME ROUTE TO OLIVENHOUTBOSCH TAXI RANK.
- 7.1.1.6 SANDTON TAXI RANK (Origin), DIEPSLOOT MAIN TAXI RANK (Destination) -GPCOJ(ARMSTA)2078A1(1001NO1001RE00199576)FROM SANDTON TAXI RANK TURN RIGHT INTO 5TH STREET AND LEFT INTO RIVOONIA ROAD PROCEED STRAIGHT AND TURN LEFT INTO WITKOPPEN ROAD AND PROCEED TO WILLIAM NICHOL DRIVE, PROCEED STRAIGHT AND TURN LEFT INTO MAIN ROAD AND RIGHT INTO DIEPSLOOT TAXI RANK. ALTINATIVE: FORM RIVONIA ROAD PROCEED STRAIGHT AND TURN LEFT INTO WITKOPPEN ROAD AND TURN RIGHT INTO WILLIAM NICHOL DRIVE , PROCEED STRAIGHT MAIN ROAD AND RIGHT INTO DIEPSLOOT TAXI RANK.
- 7.1.1.6 MIDRAND MAIN TAXI RANK (Origin), Thohoyandou (Thohayandou) (Destination) GPCOJ(ARMSTA) 0266A3 INT(1001KO5209HL10199577)FROM MIDRAND TAXI RANK CORNER SOUTH STREET AND MARKET STREET LOAD, TURN RIGHT INTO OLD PRETORIA ROAD, PROCEED STRAIGHT AND TURN LEFT INTO NEW ROAD, TURN RIGHT INTO NI NORTH, N1 PROCEED STRIAGHT AND JOIN BEN SCHOEMAN, PROCEED AND JOIN POTGIETER STREET, TURN RIGHT BOOM STREET, TURN LEFT INTO HAMMANSKRAAL ROAD R101 PROCEED STRAIGHT AND PASS THE FOLLOWING TOWNS: HAMMANSKRAAL DROP OFF, PIENAARSRIVER, BELA-BELA, MODIMOLELLE, MOOKGOPONG DROP OFF, MOKOPANE DROP OFF, PROCEED STRAIGHT TO POLOKWANE AND TURN LEFT INTO GROBLER STREET, TURN LEFT INTO MARKET STREET, PROCEED AND TURN LEFT INTO EXCELSIOR STREET, TURN RIGHT INTO PIETERSBURG INDIAN COMPLEX TEMPORARY ALLOCATED, PROCEED AND JOIN R523 TO KHAKHU ROAD TO TSHIXWADZA AND PASS MUSWADI TO MUTALE BAND TAXI RANK AND BACK THE SAME ROUTE
- 7.1.1.6 OLIVENHOUTSBOSCH TAXI RANK (Origin), ATTERIDGEVILLE MPHALANE MAIN TAXI RANK (Destination) -GPCOJ(ARMSTA)0246(10024U1001QV10199578)FROM OLIVENHOUTBOSCH TAXI RANK LOAD, TURN LEFT INTO R55, PROCEED STRAIGHT INTO QUAGGA ROAD, TURN LEFT INTO MAUNDE STREET, TURN LEFT INTO MPHALANE STREET, TURN RIGHT INTO ATTERIDGEVILLE TAXI RANK DROP OFF AND LOAD, AND RETURN BACK SAME ROUTE TO SANDTON TAXI RANK.

(JOINT VENTURE ASTOA), (J.V.AGREEMENTS WITH ASTOA BROGHT FORWARD)

7.1.1.6 TSUTSUMANI TAXI RANK (Origin), DIEPSLOOT MAIN TAXI RANK (Destination) -GPCOJ(ARMSTA)2078A3(10024V1001RE00199579)FROM TSUTSUMANI TEMPORARY TAXI RANK TURN LEFT INTO EASTBANK DRIVE AND LEFT INTO LONDON ROAD, LEFT INTO N3 TURN RIGHT INTO N1 TURN RIGHT INTO RIVONIA ROAD, LEFT INTO WITKOPPEN ROAD AND PROCEED TO WILLIAM NOCHOL DRIVE AND TURN PROCEED TO MAIN ROAD AND PROCEED TO DIEPSLOOT TAXI RANK.

- 7.1.1.6 EAST BANK (Alexandra) (Origin), Diepsloot Informal (Diepsloot) (Destination) -GPCOJ(ARMSTA)2077(136AN91205I100199233)From Tsutsumani temporary allocated taxi rank turn left into Eastbank drive turn left into London road turn left into N3 proceed straight turn right into N1 proceed straight turn left into Olifansfontein road proceed straight into summit road turn left into William Nichol drive turn right into main road turn right into Diepsloot Taxi Rank.
- 7.1.1.7 ALEXANDRA MAIN TAXI RANK @ 15TH AVENUE (Origin), Sunnnghill (Midrand / Ivory Park) (Destination) -GPCOJ(ARMSTA)0201(1205IE1205J700138574)FROM 15TH AVENUE TAXI RANK IN ALEXANDRA LOAD, TURN LEFT INTO ROOSEVELDT STREET,TURN RIGHT INTO 16TH AVENUE,TURN LEFT INTO LONDON ROAD,TURN LEFT INTO N3,PROCEED STRAIGHT INTO WESTERN BYPASS,TURN RIGHT INTO RIVONIA ROAD,PROCEED STRAIGHT INTO LINKS ROAD,TURN RIGHT INTOI NAIVASHA ROAD, PROCEED STRAIGHT INTO SUNNINGHILL SHOPPING CENTRE TAXI RANK DROP OFF AND LOAD AND BACK THE SAME ROUT TO 15TH AVENUE TAXI RANK.
- 7.1.1.7 ALEXANDRA PAN AFRICA TAXI RANK (Origin), Sunnnghill (Midrand / Ivory Park) (Destination) -GPCOJ(ARMSTA)0201A1(1001NM1205J700138575) ALEXANDRA PAN AFRICAN TAXI RANK SUNNINGHILL SHOPPING CENTRE TEMPORARY ALLOCATED TAXI RANK FROM ALEXANDRA PAN AFRICAN TAXI RANK LOAD, TURN LEFT INTO 3rd STREET, TURN RIGHT INTO WATT STREET,TURN RIGHT INTO OLD PRETORIA ROAD,TURN LEFT INTO MARLBORO DRIVE,TURN RIGHT INTO BOWLING AVENUE,PROCEED STRAIGHT INTO NANYUKI ROAD,TURN LEFT INTO TANA ROAD,PROCEED INTO SUNNING HILL SHOPPING CENTRE TEMPORARY ALLOCATED TAXI RANK AND RETURN BACK THE SAME ROUTE TO ALEXANDRA PAN AFRICAN TAXI RANK.
- 7.1.1.7 Pan Africa (Third & Second) (Origin), Sunnnghill (Midrand / Ivory Park) (Destination) -GPCOJ(ARMSTA)0201A3(1000HL1205J700138583) ALEXANDRA PAN AFRICAN TAXI RANK SUNNINGHILL SHOPPING CENTRE TEMPORARY ALLOCATED TAXI RANK FROM ALEXANDRA PAN AFRICAN TAXI RANK LOAD, TURN LEFT INTO 3rd STREET, TURN RIGHT INTO WATT STREET, TURN RIGHT INTO OLD PRETORIA ROAD, TURN LEFT INTO WOODMEAD DRIVE, TURN LEFT INTO MAXWELL DRIVE, PROCEED STRAIGHT INTO SPITFIRE STREET, TURN LEFT INTO TUDOR STREET, TURN RIGHT INTO LINGERETT AVENUE, TURN LEFT INTO TANA ROAD INTO SUNNINGHILL SHOPPING CENTRE DROP OFF AND LOAD AND RETURN BACK SAME ROUTE TO PAN AFRICAN TAXI RANK.
- 7.1.1.7 ALEXANDRA MAIN TAXI RANK @ 15TH AVENUE (Origin), Sunnnghill (Midrand / Ivory Park) (Destination) -GPCOJ(ARMSTA)0201 A1(1205IE1205J700138584)FROM 15TH AVENUE TAXI RANK IN ALEXANDRA LOAD, TURN LEFT INTO ROOSEVELDT STREET, TURN RIGHT INTO 16TH AVENUE, TURN LEFT INTO LONDON ROAD, TURN LEFT INTO N3, TURN LEFT INTO DE VILLIERS GRAAF MOTORWAY, TURN RIGHT INTO WOODMEAD DRIVE, TURN LEFT INTO MAXWELL DRIVE, PROCEED STRAIGHT INTO SPITFIRE STREET, TURN LEFT INTO TUDOR STREET, TURN RIGHT INTO LINGERETT AVENUE, TURN LEFT INTO TANA ROAD, TURN LEFT INTO NAIVASHA STREET, DROP OFF AND LOAD AT PICK UP POINT AT CORNER MALINDI ROAD AND NAIVASHA ROAD, TURN RIGHT INTO SUNNINGHILL SHOPPING CENTRE DROP OFF AND LOAD AND RETURN BACK SAME ROUTE TO 15TH AVENUE TAXI RANK.
- 7.1.1.7 ALEXANDRA MAIN TAXI RANK @ 15TH AVENUE (Origin), Wynberg (Sandton / Rosebank) (Destination) -GPCOJ(ARMSTA)0202(1205IE1205IB00138586) ALEXANDRA 15th AVENUE TAXI RANK WYNBERG CORNER 6TH STREET & ROTTENBACHT TEMPORARY ALLOCATED TAXI RANK FROM 15TH AVENUE TAXI RANK IN ALEXANDRA LOAD, TURN RIGHT INTO ROOSEVELDT, TURN RIGHT INTO 13TH AVENUE, TURN RIGHT INTO LONDON ROAD,PROCEED STRAIGHT INTO ARKWRIGHT, TURN RIGHT INTO CORNER 6TH STREET AND ROTTENBACHT STREET DROP OFF AND LOAD.

RETURN ROUTE: TURN RIGHT INTO ROUTTENBACHT STREET, TURN RIGHT INTO 5TH STREET, TURN LEFT INTO AWKRIGHT AND BACK THE SAME WAY.

7.1.1.7 ALEXANDRA PAN AFRICA TAXI RANK (Origin), Wynberg (Sandton / Rosebank) (Destination) -GPCOJ(ARMSTA)0202A1(1001NM1205IB00138587) ALEXANDRA PAN AFRICAN TAXI RANK WYNBERG CORNER 6TH STREET & ROTENBACHT TEMPOORARY ALLOCATED TAXI RANLK FROM ALEXANDRA PAN AFRICAN TAXI RANK LOAD, TURN LEFT INTO 3RD STRET, TURN RIGHT INTO WATT STREET, TURN RIGHT INTO OLD PRETRORIA ROAD, TURN LEFT INTO THORA CRESCENT, TURN LEFT INTO 5TH STREET, TURN RIGHT INTO ANDRIES STREET, TURN LEFT INTO 6TH STREET, TURN LEFT INTO ROUTTENBACHT STREET DROP OFF AND LOAD.

RETURN ROUTE: TURN LEFT INTO 6TH STREET, TURN RIGHT INTO ANDRIES AND BACK THE SAME ROUTE TO ALEXANDRA PAN AFRICAN TAXI RANK.

- 7.1.1.7 ALEXANDRA MAIN TAXI RANK @ 15TH AVENUE (Origin), MIDRAND MAIN TAXI RANK @ HALFWAY HOUSE (Destination) - GPCOJ(ARMSTA)0203(1001KI1001KN00138590)FROM 15TH AVENUE TAXI RANK IN ALEXANDRA LOAD, TURN LEFT INTO ROOSEVELDT, TURN RIGHT 16TH AVENUE, TURN LEFT INTO LONDON ROAD,TURN LEFT INTO N3,TURN RIGHT INTO N1 NORTH,TURN RIGHT INTO ALLANDALE ROAD,TURN LEFT INTO OLD PRETORIA ROAD,PROCEED STRAIGHT INTO MIDRAND TAXI RANK DROP OFF AND LOAD AND RETURN BACK THE SAME ROUTE TO ALEXANDRA 15TH AVENUE TAXI RANK.
- 7.1.1.7 ALEXANDRA PAN AFRICA TAXI RANK (Origin), MIDRAND MAIN TAXI RANK @ HALFWAY HOUSE (Destination) -GPCOJ(ARMSTA)0203A1(1001NM1001KN00138596)FROM ALEXANDRA PAN AFRICAN TAXI RANK LOAD,TURN LEFT INTO 3RD STRET,TURN RIGHT INTO WATT STREET,TURN RIGHT INTO OLD PRETORIA ROAD,PROCEED STRAIGHT AND TURN LEFT INTO ALLANDALE ROAD,TURN RIGHT INTO OLD PRETORIA ROAD,INTO MIDRAND TAXI RANK DROP OFF AND LOAD AND RETRUN BACK THE SAME ROUTE TO PAN AFRICAN TAXI RANK IN ALEXANDRA.
- 7.1.1.7 ALEXANDRA MAIN TAXI RANK @ 15TH AVENUE (Origin), SOUTH (Bruma Lake) (Destination) -GPCOJ(ARMSTA)0204(1001KI136ARA00138598)ALEXANDRA 15TH AVENUE TAXI RANK EASTBANK TEMPORARY ALLOCATED TAXI RANK FROM 15TH AVENUE TAXI RANK IN ALEXANDRA LOAD, TURN LEFT INTO ROOSEVELDT, TURN RIGHT

INTO LOMBARDY RAOD, TURN LEFT INTO SOUTH AFRICAN AVENUE, TURN LEFT INTO AFRICA CRESCENT STRAIGHT INTO SOUTH AFRICA BOULEVARD, DROP OFF AND LOAD AND RETURN BACK SAME ROUTE TO ALEXANDRA 15TH AVENUE TAXI RANK.

(JOINT VENTURE WITH ATA)

- 7.1.1.7 ALEXANDRA PAN AFRICA TAXI RANK (Origin), SOUTH (Bruma Lake) (Destination) -GPCOJ(ARMSTA)0204A1(1001NM136ARA00138602) ALEXANDRA PAN AFRICAN TAXI RANK EASTBANK TEMPORARY ALLOCATED TAXI RANK FROM ALEXANDRA PAN AFRICAN TAXI RANK LOAD, TURN LEFT INTO 3RD STREET, TURN RIGHT INTO WATT STREET, TURN RIGHT INTO 1ST STREET, TURN LEFT INTO ROOSEVELDT STREET, TURN LEFT INTO EASTBANK AVENUE, TURN RIGHT INTO ALGERIA DRIVE, STRAIGHT INTO SOUTH AFRICA BLVD, DROP OFF AND LOAD AND RETRUN BACK SAME ROUTE TO ALEXANDRA PAN AFRICAN TAXI RANK. (JOINT VENTURE WITH ATA)
- 7.1.1.8 ALEXANDRA PAN AFRICA TAXI RANK (Origin), SOUTH (Bruma Lake) (Destination) -GPCOJ(ARMSTA)0204A2(1001NM136ARA00138606) ALEXANDRA PAN AFRICANTAXI RANK EASTBANK TEMPORARY ALLOCATED TAXI RANK FROM ALEXANDRA PAN AFRICAN TAXI RANK LOAD, TURN LEFT INTO 3RD STRET, TURN LEFT INTO WATT STREET, TURN RIGHT INTO 2ND STREET, TURN LEFT INTO LONDON ROAD, TURN LEFT INTO LOMBARDY ROAD, TURN RIGHT INTO SOUTH AFRICA, TURN LEFT INTO AFRICA CRESCENT PROCEED STRAIGHT INTO SOUTH AFRICA BLVD, DROP OFF AND LOAD AND RETRUN BACK SAME ROUTE TO ALEXANDRA PAN AFRICAN TAXI RANK. (JOINT VENTURE WITH ATA)
- 7.1.1.8 ALEXANDRA MAIN TAXI RANK @ 15TH AVENUE (Origin), Fourways (Diepsloot) (Destination) -GPCOJ(ARMSTA)0206(1001KI1205HS00138610) ALEXANDRA 15TH AVENUE TAXI RANK FOURWAYS MALL TEMPORARY ALLOCATED TAXI RANK FROM 15TH AVENUE TAXI RANK IN ALEXANDRA LOAD, TURN RIGHT INTO ROOSEVELDT, TURN RIGHT 16TH AVENUE, TURN LEFT INTO LONDON ROAD, TURN LEFT INTO N3,PROCEED STRAIGHT INTO WESTERN BYPASS, TURN RIGHT INTO WILLIAM NICOLE DRIVE, TURN LEFT INTO FOURWAYS BLVD, TURN LEFT INTO FOURWAYS MALL TEMPPORARY ALLOCATED TAXI RANK DROP OF AND LOAD AND RETURN BACK THE SAME ROUTE TO 15TH AVENUE TAXI RANK .
- 7.1.1.8 ALEXANDRA PAN AFRICA TAXI RANK (Origin), Fourways Mall (Witkoppen Road) (Destination) -GPCOJ(ARMSTA)0206A1(1001NM1000GI00138612)FROM ALEXANDRA PAN AFRICAN TAXI RANK LOAD,TURN LEFT INTO 3RD STREET,TURN RIGHT INTO WATT STREET ,TURN RIGHT INTO OLD PRETORIA ROAD.,TURN LEFT INTO MARLBORO DRIVE,TURN RIGHT INTO BOWLING,TURN LEFT INTO SOUTH ROAD,TURN RIGHT INTO RIVONIA ROAD,TURN LEFT INTO WITKOPPEN ROAD,TURN LEFT INTO MONTECASSINO BLVD,TURN RIGHT INTO WILLIAM NICOLE DRIVE,TURN LEFT INTO FOURWAYS BLVD, TURN LEFT INTO FOURWAYS MALL TEMPORARY ALLOCATED TAXI RANK DROP OF AND LOAD AND RETURN BACK THE SAME ROUTE TO PAN AFRICAN TAXI RANK .
- 7.1.1.8 ALEXANDRA PAN AFRICA TAXI RANK (Origin), LOMBARDY (Fourways) (Destination) GPCOJ(ARMSTA)0204A3 (1001NM1363FY00138614)ALEXANDRA PAN AFRICANTAXI RANK EASTBANK TEMPORARY ALLOCATED TAXI RANK FROM ALEXANDRA PAN AFRICAN TAXI RANK LOAD,TURN LEFT INTO 3RD STRET,TURN LEFT INTO WATT STREET,TURN RIGHT INTO 1ST STREET,TURN RIGHT INTO SELBOURNE STREET,TURN RIGHT INTO 12TH AVENUE, TURN LEFT INTO ROOSEVELDT,TURN LEFT INTO LOMBARDY STREET, PROCEED STRAIGHT INTO CORNER ALGERIA DRIVE AND SOUTH AFRICA BLVD,DROP OFF AND

LOAD AND RETURN BACK SAME ROUTE TO ALEXANDRA PAN AFRICAN TAXI RANK. (JOINT VENTURE WITH ATA)

7.1.1.8 ALEXANDRA MAIN TAXI RANK @ 15TH AVENUE (Origin), Morningside (Sandton / Rosebank) (Destination) -GPCOJ(ARMSTA)0207(1001KI1205X700138616)FROM 15TH AVENUE TAXI RANK IN ALEXANDRA, TURN RIGHT INTO ROOSEVELDT,TURN LEFT INTO 13TH AVENUE,TURN RIGHT INTO LONDON ROAD,PROCEED STRAIGHT INTO AWRIGHT STREET,TURN TURN LEFT INTO GRAYSTON,TURN RIGHT INTO RIVONIA ROAD,TURN LEFT INTO OUTSPAN, TURN RIGHT INTO BALLYCLARE DRIVE, TURN RIGHT INTO COLLERAIN ROAD, TURN LEFT INTO CORNER BRYANSTON DRIVE AND CAMBRIDGE ROAD AT MORNINGSIDE DROP OFF AND LOAD AND RETURN BACK THE SAME WAY TO 15TH AVENUE TAXI RANK

(JOINT VENTURE -ATA).

- 7.1.1.8 ALEXANDRA MAIN TAXI RANK @ 15TH AVENUE (Origin), FOURWAYS TEMPORARY ALLOCATED TAXI RANK (Destination) - GPCOJ(ARMSTA)0206 (1001KI1001NS00138617)ALEXANDRA 15TH AVENUE TAXI RANK FOURWAYS MALL TEMPORARY ALLOCATED TAXI RANK FROM 15TH AVENUE TAXI RANK IN ALEXANDRA LOAD, TURN RIGHT INTO ROOSEVELDT, TURN RIGHT 16TH AVENUE, TURN LEFT INTO LONDON ROAD,TURN LEFT INTO N3,PROCEED STRAIGHT INTO WESTERN BYPASS,TURN RIGHT INTO WILLIAM NICOLE DRIVE,TURN LEFT INTO FOURWAYS BLVD, TURN LEFT INTO FOURWAYS MALL TEMPPORARY ALLOCATED TAXI RANK DROP OF AND LOAD AND RETURN BACK THE SAME ROUTE TO 15TH AVENUE TAXI RANK.
- 7.1.1.8 ALEXANDRA MAIN TAXI RANK @ 15TH AVENUE (Origin), Morningside (Sandton / Rosebank) (Destination) -GPCOJ(ARMSTA)0207A1(1001KI1205X700138618)FROM ALEXANDRA PAN AFRICAN TAXI RANK LOAD, TURN LEFT INTO 3RD STREET, TURN RIGHT INTO WATT STREET , TURN RIGHT INTO OLD PRETORIA ROAD., TURN LEFT INTO MARLBORO DRIVE, TURN RIGHT INTO BOWLING, TURN LEFT INTO SOUTH ROAD, TURN RIGHT INTO RIVONIA ROAD TURN LEFT INTO OUTSPAN, TURN RIGHT INTO BALLYCLARE DRIVE, TURN RIGHT INTO COLLERAIN ROAD, TURN LEFT INTO SUMMIT ROAD, TURN RIGHT INTO CORNER BRYANSTON DRIVE AND CAMBRIDGE ROAD AT MORNINGSIDE DROP OFF AND LOAD AND RETURN BACK THE SAME WAY TO PAN AFRICAN TAXI RANK

(JOINT VENTURE -ATA).

- 7.1.1.8 ALEXANDRA MAIN TAXI RANK @ 15TH AVENUE (Origin), Leeukop Prison (M71 Highway) (Destination) -GPCOJ(ARMSTA)0208 (1001KI1000GL00138619)ALEXANDRA 15TH AVENUE TAXI RANK LEEUKOP PRISON TEMPORARY ALLOCATED TAXI RANK FROM 15TH AVENUE TAXI RANK IN ALEXANDRA LOAD, TURN RIGHT INTO ROOSEVELDT, TURN LEFT INTO 13TH AVENUE, TURN RIGHT INTO LONDON ROAD, TURN RIGHT INTO OLD PRETORIA ROAD, TURN LEFT INTO MARLBORO DRIVE, TURN RIGHT INTO BOWLING ROAD, TURN LEFT INTO SOUTH STREET, TURN RIGHT INTO RIVONIA ROAD, TURN RIGHT INTO OUTSPAN, TURN RIGHT INTO BALLY CLARE DRIVE, TURN RIGHT INTO COLERAINE DRIVE, TURN LEFT INTO SUMMIT ROAD, TURN RIGHT INTO DOVENSHIRE AVENUE, TURN RIGHT INTO CAMBRIDGE ROAD, PROCED STRAIGHT INTO UMHLANGA AVENUE, TURN LEFT INTO UMKOMAAZ STREET, TURN RIGHT INTO ISIPINGO STREET, TURN RIGHT INTO DFF AND LOAD AND RETURN BACK SAME ROUTE TO 15TH AVENUE TAXI RANK (JOINT VENTURE-ATA)
- 7.1.1.8 ALEXANDRA PAN AFRICA TAXI RANK (Origin), Leeukop Prison (M71 Highway) (Destination) -GPCOJ(ARMSTA)0208A1(1001NM1000GL00138620)FROM ALEXANDRA PAN AFRICAN TAXI RANK LOAD, TURN LEFT INTO 3RD STREET, TURN RIGHT INTO WATT STREET , TURN RIGHT INTO OLD PRETORIA ROAD., TURN LEFT INTO MARLBORO DRIVE, TURN RIGHT INTO BOWLING, TURN LEFT INTO SOUTH ROAD, TURN RIGHT INTO RIVONIA ROAD, TURN LEFT INTO WITKOPPEN STREET , TURN RIGHT INTO MAIN ROAD(R55), INTO LEEUWKOP PRISON TEMPORARY ALLOCATED TAXI RANK DROP OFF AND LOAD AND RETURN BACK SAME ROUTE TO PAN AFRICAN TAXI RANK.

(JOINT VENTURE - ATA)

- 7.1.1.8 ALEXANDRA MAIN TAXI RANK @ 15TH AVENUE (Origin), Leeukop Prison (M71 Highway) (Destination) -GPCOJ(ARMSTA)0209(1001KI1000GL00138621)FROM 15TH AVENUE TAXI RANK IN ALEXANDRA LOAD, TURN RIGHT INTO ROOSEVELDT, TURN LEFT INTO 13TH AVENUE,TURN RIGHT INTO LONDON ROAD,TURN RIGHT INTO OLD PRETORIA ROAD,TURN LEFT INTO MARLBORO DRIVE ,TURN RIGHT INTO BOWLING ROAD,TURN LEFT INTO SOUTH STREET,TURN RIGHT INTO RIVONIA ROAD,TURN LEFT INTO WITKOPPEN ROAD,TURN RIGHT INTO UMHLANGA AVENUE,TURN LEFT INTO UMKOMAAS STREET,TURN RIGHT INTO ISIPINGO ROAD,TURN RIGHT INTO LEEUKOP STAIRS DROP OFF AND LOAD AND RETURN BACK SAME ROUTE TO 15TH AVENUE TAXI RANK. (JOINT VENTURE –ATA)
- 7.1.1.9 ALEXANDRA PAN AFRICA TAXI RANK (Origin), HELEN (Buccleugh) (Destination) -GPCOJ(ARMSTA)0212A1(1001NM136IIH00138622)FROM ALEXANDRA PAN AFRICAN TAXI RANK LOAD, TURN

LEFT NTO 3RD STREET, TURN RIGHT INTO WATT STREET, TURN RIGHT INTO OLD PRETORIA ROAD, PROCEED STRAIGHT INTO CORNER NORTHWAY AND OLD PRETORIA ROAD DROP OFF AND LOAD, PROCEED STRAIGHT AND TURN RIGHT INTO GIBSON DRIVE WEST, TURN LEFT INTO BUCCLEUCH RYLAAN, TURN LEFT INTO MARGARET AVENUE, TURN LEFT INTO HELEN STREET, DROP OFF AND LOAD, INTO BUCCLEUCH TEMPORARY ALLOCATED TAXI RANK AND RETURN BACK SAME ROUTE TO ALEXANDRA PAN AFRICAN TAXI RANK.

7.1.1.9 ALEXANDRA MAIN TAXI RANK @ 15TH AVENUE (Origin), HELEN (Buccleugh) (Destination) -GPCOJ(ARMSTA)0212(1001KI136IIH00138623)FROM 15TH AVENUE TAXI RANK IN ALEXANDRA LOAD, TURN LEFT INTO ROOSEVELD STREET, TURN LEFT INTO LOMBARDY ROAD,TURN RIGHT INTO FAR EAST DRIVE,PROCEED STRAIGHT INTO CORNER NORTH WAY AND OLDENSWAY DROP OFF AND LOAD ,TURN RIGHT INTO OLD PRETORIA ROAD,TURN RIGHT INTO GIBSON DRIVE WEST ,TURN LEFT INTO BUCCLEUGH DRIVE,TURN LEFT INTO MARGARET AVENUE,TURN LEFT INTO HELEN STREET DROP OFF AND LOAD.

RETURN ROUTE :TURN LEFT INTO ALLISSON AVENUE,TURN RIGHT INTO BUCCLEUCH DRIVE, AND RETURN BACK SAME ROUTE TO 15TH AVENUE TAXI RANK.

7.1.1.9 ALEXANDRA MAIN TAXI RANK @ 15TH AVENUE (Origin), WOODMEAD (R55) (Midrand) (Destination) -GPCOJ(ARMSTA)0214(1001KI136J4200138624)FROM ALEXANDRA PAN AFRICAN TAXI RANK LOAD,TURN LEFT NTO 3RD STREET,TURN RIGHT INTO WATT STREET,TURN RIGHT INTO OLD PRETORIA ROAD, TURN LEFT INTO WOODMEAD DRIVE, PROCEED STRAIGHT INTO R55,DROP OFF AND LOAD,PROCEED STRAIGHT INTO OLIVENHOUTBOSCH TAXI RANK DROP OFF AND LOAD AND RETURN BACK SAME ROUTE TO PAN AFRICAN TAXI RANK.

ALTINATIVE: FROM 15TH AVENUE TAXI RANK IN ALEXANDRA LOAD, TURN LEFT INTO ROOSEVELDT STREET, TURN RIGHT INTO 16TH AVENUE, TURN LEFT INTO LONDON ROAD, LEFT INTO N3, RIGHT INTO N1 SOUTH, OFFRAMP AND TURN RIGHT INTO R55, LEFT INTO R55/ WOODMEAD, TURN RIGHT INTO MAXWELL DRIVE DROP OFF AND LOAD, TURN LEFT TO ALLENDALE ROAD OFFFLOAD AND LOAD, TURN RIGHT INTO WILLOWAY DRIVE, TURN RIGHT INTO MAPLE AVENUE, LEFT INTO LYNDRO DRIVE, RETURN BACK TO ALLANDALE ROAD. RIGHT INTO R55 PROCEED TO KHAYALAMI TAXI RANK LOAD AND OFFLOAD, TURN RIGHT INTO ARTHURWEG LOAD AND OFFLOAD, PROCEED TO KHAYALAMI TAXI RANK LOAD AND OFFLOAD, PROCEED AND JOOIN WALTON ROAD LOAD AND OFFLOAD, PROCEED TO NEPTON STREET LOAD AND OFFLOAD, PROCEED AND JOOIN WALTON ROAD LOAD AND OFFLOAD, PROCEED TO GILLFORD AND OFFLOAD AND OFFLOAD, PROCEED TO MEDITO SUMMIT ROAD R562, PROCEED TO SAVANAH HILL LOAD AND OFFLOAD, RETURN TO R562, PROCEED AND TURN RIGHT INTO WATERBACK ROAD, RIGHT INTO MORODI STREET OFFLOAD AND LOAD, PROCEED TO BOKAN STREET, PROCEED TO OLIVANHOUTBOCH TAXI RANK, BACK THE SAME ROUTE

- 7.1.1.9 ALEXANDRA PAN AFRICA TAXI RANK (Origin), WOODMEAD (R55) (Midrand) (Destination) -GPCOJ(ARMSTA)0214A1(1001NM135NIL00138625)FROM ALEXANDRA PAN AFRICAN TAXI RANK LOAD, TURN LEFT NTO 3RD STREET, TURN RIGHT INTO WATT STREET, TURN RIGHT INTO OLD PRETORIA ROAD, TURN LEFT INTO WOODMEAD DRIVE, PROCEED STRAIGHT INTO R55, DROP OFF AND LOAD, PROCEED STRAIGHT INTO OLIVENHOUTBOSCH TAXI RANK DROP OFF AND LOAD AND RETURN BACK SAME ROUTE TO PAN AFRICAN TAXI RANK.
- 7.1.1.9 ALEXANDRA MAIN TAXI RANK @ 15TH AVENUE (Origin), Centurion (Destination) GPCOJ(ARMSTA)0215 (1001KI11002Z10138626)FROM 15TH AVENUE TAXI RANK IN ALEXANDRA LOAD, TURN LEFT INTO ROOSEVELDT STREET,TURN LEFT INTO LOMBARD ROAD,TURN RIGHT INTO FAR EAST BANK DRIVE,PROCEED STRAIGHT INTO NORTH WAY,TURN RIGHT INTO OLD PRETORIA ROAD,TURN LEFT INTO WOODMEAD DRIVE,TURN RIGHT INTO N1,TURN LEFT INTO ALLANDALE ROAD,TURN RIGHT INTO HARRY GALAUN STREET,PROCEED STRAIGHT INTO LEVER ROAD,TURN RIGHT INTO 6TH ROAD,TURN LEFT INTO 14TH ROAD,AT VODAWORLD DROP OFF AND LOAD,TURN LEFT INTO COURROUGH STREET,TURN RIGHT INTO RIETSPRUIT ROAD,TURN RIGHT INTO M36,SAMRAND DROP OFF AND LOAD,PROCEED STRAIGHT INTO RANTJIES TEMPORARY ALLOCATED TAXI RANK DROP OFF AND LOAD AND RETURN BACK SAME ROUTE TO 15TH AVENUE TAXI RANK.
- 7.1.1.9 ALEXANDRA PAN AFRICA TAXI RANK (Origin), Centurion (Centurion) (Destination) -GPCOJ(ARMSTA)0215A1(1001NM1205MG10138627) ALEXANDRA PAN AFRICAN TAXI RANK RANTJIES TEMPORARY ALLOCATED TAXI RANK FROM ALEXANDRA PAN AFRICAN TAXI RANK LOAD,TURN LEFT NTO 3RD STRET,TURN RIGHT INTO WATT STREET,TURN RIGHT INTO OLD PRETORIA ROAD,PROCEED STRAIGHT AND TURN LEFT INTO ALLANDALE ROAD,TURN RIGHT INTO OLD PRETORIA ROAD, TURN LEFT INTO WOODMEAD DRIVE,TURN RIGHT INTO N1,TURN LEFT INTO ALLANDALE ROAD,TURN RIGHT INTO HARRY GALAUN STREET,PROCEED STRAIGHT INTO N1,TURN LEFT INTO ALLANDALE ROAD,TURN RIGHT INTO HARRY GALAUN STREET,PROCEED STRAIGHT INTO LEVER ROAD,TURN RIGHT INTO 6TH ROAD,TURN LEFT INTO 14TH ROAD,AT VODAWORLD DROP OFF AND LOAD,TURN LEFT INTO COURROUGH STREET,TURN RIGHT INTO RIETSPRUIT ROAD,TURN RIGHT INTO M36,SAMRAND DROP OFF AND LOAD,PROCEED STRAIGHT INTO RANTJIES TEMPORARY ALLOCATED TAXI RANK DROP OFF AND LOAD AND RETURN BACK SAME ROUTE TO PAN AFRICAN TAXI RANK.

- 7.1.1.9 MIDRAND MAIN TAXI RANK @ HALFWAY HOUSE (Origin), Vorna Valley (Albertyn St & Harry Gaulaun Drive) (Destination) - GPCOJ(ARMSTA)0217 (1001KN1000IA00138628)FROM MIDRAND TAXI RANK LOAD, TURN LEFT INTO OLD PRETORIA MAIN ROAD, TURN RIGHT INTO LE ROUX ROAD, TURN RIGHT INTO HARRY GALAUN ROAD, PROCEED STRAIGHT INTO VORNA VALLEY SHOPPING CENTRE TAXI RANK DROP OFF AND LOAD AND RETURN BACK THE SAME ROUTE TO MIDRAND TAXI RANK.
- 7.1.1.9 MIDRAND MAIN TAXI RANK (Origin), KYALAMI TEMPORARY ALLOCATED TAXI RANNK (Destination) -GPCOJ(ARMSTA)0218(1001KO1001NT00138629)FROM MIDRAND TAXI RANK LOAD, TURN RIGHT INTO OLD PRETORIA MAIN ROAD, TURN LEFT INTO ALEXANDRA ROAD, TURN LEFT INTO VAN HEERDEN ROAD, TURN RIGHT 7TH ROAD, TURN LEFT INTO WALTON ROAD, PROCEED STRAIGHT INTO NATURE STREET, AND TURN LEFT INTO R55,PROCEED STRAIGHT INTO KYALAMI TEMPORARY ALLOCATED TAXI RANK CORNER MAIN ROAD KENNILWORTH STREET DROP OFF AND LOAD AND RETURN BACK THE SAME ROUTE TO MIDRAND TAXI RANK.
- 7.1.1.9 R55 (Olievenhoutbosch) (Origin), RANDBURG MAIN TAXI RANK (Destination) GPCOJ(ARMSTA)0230 (136WN01001RB10138681)FROM OLIVEN NORTH BOSCH TEMPORARY ALLOCATED TAXI RANK LOAD, TURN RIGHT INTO R55, TURN RIGHT INTO SHAKESPEARE ROAD, PROCEED STRAIGHT INTO MAIN ROAD ,PROCEED STRAIGHT INTO LEEUKOP ROAD, TURN RIGHT INTO NAVASHA ROAD, TURN LEFT INTO RIVONIA ROAD ,TURN RIGHT INTO WITKOPPEN ,TURN LEFT INTO CAMBRIDGE ROAD ,TURN RIGHT INTO HAMILTON STREET, TURN LEFT INTO WILTON AVENUE, TURN RIGHT INTO BRYANSTON ROAD ,TURN LEFT INTO MAIN ROAD. PROCEED STRAIGHT INTO HENDRICK VERWOED DRIVE, INTO FERNDAL TAXI RANK DROP OFF AND LOAD,PROCEED STRAIGHT INTO RANDBURG TAXI RANK DROP OFF AND LOAD AND RETURN BACK THE SAME ROUTE TO OLIVENHOUTBOSCH TEMPORARY ALLOCATED TAXI RANK.
- 7.1.1.9 Woodmead (Sandton / Rosebank) (Origin), DIEPSLOOT MAIN TAXI RANK (Destination) -GPCOJ(ARMSTA)2078A4(1205J61001RE00199580)FROM WOODMEAD TEMPORARY RANK PROCEEDS STRAIGHT NORTH AND TURN LEFT INTO SUMMIT ROAD. PROCEED STRAIGHT AND LEFT INTO WILLIAM NICHOL DRIVE PROCEED STRAIGHT AND TURN LEFT INTO MAIN ROAD AND RIGHT INTO DIEPSLOOT TAXI RANK
- 7.1.1.1 Diepsloot west (Roodepoort) (Origin), Johannesburg Other (Johannesburg South) (Destination) -GPCOJ(ARMSTA)0219.(120A0Z12059J00220827)FROM OLIVENHOUTSCH TEMPORARY ALLOCATED TAXI RANK LOAD, TURN RIGHT INTO R55, PROCEED STRAIGHT INTO CORNER MAIN ROAD AND KENNILWORTH STREET DROP OFF ANF LOAD AT PICK UP POINT, RETURN BACK TO R55, TURN RIGHT INTO N1, TURN LEFT INTO HOUGHTON DRIVE, RIGHT INTO WILLIE STREET, PROCEED STRAIGHT INTO CLARENDON PLACE, PROCEED STRAIGHT INTO KLEIN STREET, TURN LEFT INTO PLEIN STRET, TURN LEFT INTO TWIST STREET, TURN LEFT INTO JACK MINCER TAXI RANK DROP-OFF AND LOAD. RETURN ROUTE: FROM JACK MINCER TAXI RANK LOAD, TURN LEFT INTO TWIST STREET, TURN LEFT INTO PLEIN STREET, TURN RIGHT INTO KLEIN STREET, PROCEED STRAIGHT INTO CLARENDON PLACE, LEFT INTO WILLIE STREET, PROCEED AND JOIN N1 NORTH, LEFT INTO R55/WOODMEAD, TURN RIGHT INTO MAXWEEL DRIVE DROP OFF AND LOAD, TURN LEFT INTO ALLANDALE ROAD OFFLOAD AND LOAD, TURN RIGHT INTO WILLOWAY DRIVE, TURN RIGHT INTO MAPLE AVENUE, LEFT INTO LYNDRO DRIVE, RETURN BACK TO ALLANDALE ROAD, TURN RIGHT INTO R55 PROCEED TO KHAYALAMI TAXI RANK LOAD AND OFF-LOAD, TURN RIGHT INTO ARTHURWEG LOAND AND OFFLOAD. PROCEED TO NEPTON STREET LOAD AND OFF-LOAD. PROCEED AND JOOIN WALTON ROAD LOAD AND OFF-LOAD, PROCED TO GILFORD AND WILTON ROAD, LEFT INT 7TH ROAD LOAD AND OFF-LOAD, PROCEED TO GARDEN ROAD LOADNAND OFF-LOAD AT MIMOSA ROAD, PROCEED TURN LEFT INTO PLANTATION ROAD, TURN RIGHT INTO SUMMIT ROAD R562, PROCEED TO SAVANAH HILL LOAD AND OFF-LOAD, RETURN TO R562, PROCEED AND TURN RIGHT INTO R55, PROCEED AND TURN LEFT INTO WATERBACK ROAD, RIGHT INTO MORODI STREET OFF-LAOD AND LOAD, PROCEED TO BOKANI STREET, PROCEED TO OLIVENHOUTBOSCH TAXI RANK, BACK THE SAME
- 7.1.1.1 WOODMEAD (R55) (Woodmead) (Origin), SANDTON TAXI RANK (Destination) GPCOJ(ARMSTA)0256 (136IJF1001NO00138826)WOODMEAD TEMPORARY ALLOCATED TAXI RANK(Cnr. WOODLANDS DRIVE AND

WOODMEAD DRIVE) SANDTON TAXI RANK FROM WOODMEAD TEMPORARY ALLOCATED TAXI RANK(Cnr. WOODLANDS DRIVE WOODMEAD DRIVE),LOAD,TURN RIGHT INTO WOODLANDS DRIVE,TURN RIGHT INTO KELVIN DRIVE,TURN LEF TINTO RIVONIA ROAD,PROCEED STRAIGHT AND TURN RIGHT INTO GREYSTON DRIVE,TURN LEF TINTO WEST STREET,TURN RIGHT INTO SANDTON TAXI RANK DROP OFF AND LOAD AND RETRUN BACK SAME ROUTE.

7.1.1.1 WOODMEAD (R55) (Woodmead) (Origin), FOURWAYS TEMPORARY ALLOCATED TAXI RANK (Destination) -GPCOJ(ARMSTA)0255(136IJF1001NS00138828) WOODMEAD TEMPORARY ALLOCATED TAXI RANK(Cnr. WOODLANDS DRIVE AND WOODMEAD DRIVE) FOURWAYS MALL SHOPPING CENTRE TAXI RANK FROM WOODMEAD TEMPORARY ALLOCATED TAXI RANK(Cnr. WOODLANDS DRIVE WOODMEAD DRIVE),LOAD,TURN

LEFT INTO R55 WOODMEAD DRIVE . TURN LEFT INTO MAIN ROAD PROCEED AND PASS LEEUKOP CORRECTIONAL SERVICES, TURN RIGHT INTO LONEHILL BLVD, PROCEED STRAIGHT INTO MULBARTON ROAD, TURN LEFT INTO WILLIAM NICOLE DRIVE, TURN RIGHT INTO FOURWAYS BLVD, TURN LEFT INTO FOURWAYS TEMPORARY ALLOCATED TAXI RANK DROP OFF AND LOAD AND RETRUN BACK SAME ROUTE.

- 7.1.1.1 WEST (Houghton Estate) (Origin), FOURWAYS SHOPPING CENTRE MAIN TAXI RANK (Destination) -GPCOJ(ARMSTA)0258(135LYW1001LE00140635)FROM WEST STEET TAXI RANK IN SANDTON TURN LEFT INTO RIVONIA ROAD, PROCEED STRAIGHT UP SANDOWN CNR.GREYSTONE DRIVE , DROP OFF AND LOAD, PROCEED STRAIGHT UP TO CNR SOUTH AND RIVONIA ROAD, DROP OFF AND LOAD, PROCEED STRAIGHT UP TO CNR OUTSPAN ROAD AND RIVONIA ROAD, (MORNING SIDE SHOPPING CENTRE) DROP OFF AND LOAD, PROCEED STRAIGHT UP TO KELVIN DRIVE AND RIVONIA ROAD, DROP OFF AND LOAD, PROCEED STRAIGHT CNR 7TH AVENUE AND RIVONIA ROAD DROP OFF ANF LOAD PROCEED STRAIGHT UP 12TH AVENUE AND RIVONIA ROAD, DROP OFF AND LOAD, PROCEED STRAIGHT UP CNR WITKOPPEN ROAD DROP OFF AND LOAD PROCEED STTRAIGHT INTO UMHLANGA DRIVE AND WITKOPPPEN ROAD, DROP OFF AND LOAD ,PROCEED STRAIGHT UP TO WITKOPPEN AND MAIN ROAD DROP OFF AND LOAD PROCEED STRAIGHT UP TO WILLIAM-NICOL, TURN RIGHT INTO FOURWAYS MALL TAXI RANK DROP OFF AND LOADAND RETURN BACK THE SAME ROUTE
- 7.1.1.1 Olivedale (Roodepoort) (Origin), MIDRAND MAIN TAXI RANK @ HALFWAY HOUSE (Destination) -GPCOJ(ARMSTA)0216(12060N1001KN00140637)FROM OLIVENHOUT BOSCH TAXI RANK LOAD TURN RIGHT INTO R55, TURN LEFT INTO R562, TURN RIGHT INTO OLD PRETROIA ROAD, PROCEED STRAIGHT INTO MIDRAND TAXI RANK DROP OFF AND LOAD AND RETURN BACK SAME ROUTE TO OLIVENHOUTBOSCH TAXI RANK.
- SANDTON TAXI RANK (Origin), DIEPSLOOT MAIN TAXI RANK (Destination) -7111 GPCOJ(ARMSTA)2079(1001NO1001RE00199235)From Sandton taxi rank turn into 5th street turn left into Grayston drive turn right into Sandton drive turn right into William Nichol proceed straight pass fourways Monte Casino proceed straight turn left into main road turn right into Diepsloot Taxi Rank.
- 7.1.1.1 SANDTON TAXI RANK (Origin), DIEPSLOOT MAIN TAXI RANK (Destination) -GPCOJ(ARMSTA)2081(1001NO1001RE00199236)From Sandton taxi rank turn left into 5th street turn left into Rivonia road proceed straight pass Sandton police station proceed straight turn left into witkoppen road proceed straight turn right into William Nichol drive pass fourways turn left into main road turn right into Diepsloot Taxi Rank.
- 7.1.1.1 Woodmead (Sandton / Rosebank) (Origin), DIEPSLOOT MAIN TAXI RANK (Destination) -GPCOJ(ARMSTA)2080(1205J61001RE00199237)From Woedmead temporary Taxi Rank on R55 proceed straight North pass Woodmead shopping centre, turn left into summit road, proceed straight and turn left into William Nichol Drive, turn right into main road, turn right into Diepsloot Taxi Rank.

1) AOGPGP0110493 2) MR RATSHIVHADEL	O 62030310630883) BOX 1900, ROODEPOORT, ROODEPOORT, 1725
7	DOBSONVILLE ROODERPOORT LERATONG
	JOHANNESBURG TAXI ASSOCIATION
4) not available New OL	5) 1 x 15 (Seating)
6)	Gazette Number: GPGWR368 MBT (27 Feb 2019)

6)

7.1.) Proposed List of Routes

7.1.1.) Minibus taxi-type service

7.1.1.1. Roodekrans (Roodepoort) (Origin), JOHANNESBURG METRO MALL TAXI RANK (Destination) -GPCOJ(DRLJTA)1116(1205VQ1001RW00119207)FROM ROODEKRANS NOORDHEUWER SHOPPING CENTER, TURN RIGHT INTO ROBERT BROOM STREET PROCEED INTO WILGEROOD ROAD. TURN RIGHT INTO C.R. SWARTS, TURN LEFT INTO ONTDEKKERS ROAD, PROCEED INTO NEWCLERE STREET, PROCEED INTO DE VILLE STREET, PROCEED PAARLSHOOP ROAD, PROCEED INTO CENTRAL ROAD, PROCEED INTO MAIN ROAD, PROCEED INTO MARKET STREET, LEFT INTO NTEMI PILISO STREET, ALTERNATIVELY PROCEED AND TURN LEFT INTO SAUER STREET, PROCEED AND TURN LEFT INTO BREE STREET, TURN LEFT INTO KLEIN STREET, PROCEED INTO KING GEORGE, ALTERNATIVELY TURN LEFT INTO TWIST, TURN LEFT INTO WOLMARANS STREET, OFFLOAD AND LOAD, TURN LEFT IN HARRISON STREET, TURN RIGHT INTO JEPPE STREET, TURN RIGHT INTO SAUER, TURN LEFT INTO PIM STREET, PROCEED INTO METRO MALL TAXI RANK, OFFLOAD AND LOAD.

RFTURN[.]

FROM METRO MALL TAXI RANK, LOAD, TURN LEFT INTO PIM STREET, TURN RIGHT INTO MARGERET SINGANA, LEFT INTO CARR STREET, TURN LEFT INTO MARLHEBE STREET, RIGHT INTO BREE STREET, PRIOCEED INTO QUEEN STREET, TURN LEFT INTO BATTERY STREET, TURN RIGH INTO CORRINDOR STREET, PROCEED INTO BELONA STREET, TURN RIGHT INTO DEVILLE STREET, CONTINUE THE SAME WAY BACK.

7.1.1.2. Roodekrans (Roodepoort) (Origin), JOHANNESBURG METRO MALL TAXI RANK (Destination) -

GPCOJ(DRLJTA)1116.A1(1205VQ1001RW00119208)FROM ROODEKRANS NOORDHEUWER SHOPPING CENTER, TURN RIGHT INTO ROBERT BROOM STREET, PROCEED INTO WILGEROOD ROAD, TURN LEFT INTO C.R. SWARTS, TURN LEFT INTO DORIN ROAD, TURN RIGHT INTO HENDRIEK POTGIETER ROAD, LEFT NIC DIEDERICHS STREET, INTO PAUL KRUGER, RIGHT JOHN VORSTER STREET, RIGHT J.G STRIJOOM STREET, RIGHT COMELIUS STREET, LEFT ALBERT STREET, LEFT HENDRICK POTGIETER ROAD, LEFT ONDEKKERS ROAD, RIGHT INTO NEW CLARE STREET INTO DEVILLE STREET INTO PAARLSHOOP STREET, INTO CENTRAL STREET, INTO MAIN STREET, INTO MARKET STREET, LEFT INTO WEST STREET, OR LEFT INTO SAUER STREET, RIGHT INTO BREE STREET, LEFT INTO KING GEORGE STREET, OR LEFT INTO SAUER STREET, RIGHT INTO BREE STREET, LEFT INTO KING GEORGE STREET, OR LEFT INTO SAUER STREET, RIGHT INTO BREE STREET, LEFT INTO KING GEORGE STREET, OR LEFT INTO SAUER STREET, RIGHT INTO BREE STREET, LEFT INTO KING GEORGE STREET, OR LEFT INTO SAUER STREET, RIGHT INTO BREE STREET, LEFT INTO KING GEORGE STREET, OR LEFT INTO SAUER STREET, LEFT INTO MOLMARANS STREET, LEFT INTO KING GEORGE TAXI RANK, LEFT INTO WOLMARANS STREET, LEFT INTO HORIZON STREET, RIGHT INTO JEPPE STREET, RIGHT INTO SAUER, LEFT INTO PIM STREET, LEFT INTO METRO MALL TAXI RANK. GOING BACK FROM, LEFT INTO PIM STREET, RIGHT INTO MARGARET MCINGANA, LEFT INTO CARR STREET, LEFT INTO MARLHEBE STREET, RIGHT INTO BREE STREET, INTO QUEENS STREET, LEFT INTO BATTERY STREET, RIGHT INTO CORRIDOR STREET, INTO BELLONA, RIGHT INTO DEVILLE STREET AND GOING ALL THE WAY BACK SAME TO TOWN.

RETURN:

FROM METRO MALL TAXI RANK, LOAD, TURN LEFT INTO PIM STREET, TURN RIGHT INTO MARGERET SINGANA, LEFT INTO CARR STREET, TURN LEFT INTO MARLHEBE STREET, RIGHT INTO BREE STREET, PRIOCEED INTO QUEEN STREET, TURN LEFT INTO BATTERY STREET, TURN RIGH INTO CORRINDOR STREET, PROCEED INTO BELONA STREET, TURN RIGHT INTO DEVILLE STREET, CONTINUE THE SAME WAY BACK

WITHIN THIS RUOTE THERE ARE PICK-UP & DROP-OFF POINTS WHICH ARE ALSO USED AS STARTING POINTS DURING PICK HOURS. THOSE ARE THE FOLLOWING POINTS: PRINCESS SHOPPING CENTRE; WESTGATE SHOPPING CENTRE; HORISON VIEW SHOPPING CENTRE; WITPOORTJIE STATION; WITPOORTJIE ENGEN FILLING STATION; WITPOORTJIE PICK `N PAY; AZAADVILLE; WITPOORTJIE SHOPPING CENTRE; LERATONG TAXI RANK; VLAKFONTEIN TAXI RANK; KAGISO EXT 12; COR GEBA & SUNPIPER STREET; EBUMNANDINI

7.1.1.3. Strubensvalley (Roodepoort) (Origin), JOHANNESBURG METRO MALL TAXI RANK (Destination) -

GPCOJ(DRLJTÀ)1117(1205ÈS1001RW00119209)START (C/O HENDRIK POTGIETÈR ROAD AND PETER RD), TURN LEFT HENDRIEK POTGIETER ROAD, TURN LEFT JIM FOUCHE ROAD, TURN RIGHT J G STRIJDOM ROAD, TURN RIGHT BRAKDORING AVENUE, TURN RIGHT ROOISERING STREET, TURN LEFT ALBERT STREET, CONTINUE STAMPERBOOM STREET, TURN LEFT CONSTANTIA BOULEVARD, TURN LEFT WILLIAM NICOL ROAD, CONTINUE FOURTEENTH AVENUE, SHARP RIGHT SENTINAL AVENUE, TURN LEFT HOGSBACK ROAD, CONTINUE LANGE STREET, TURN RIGHT GORDON ROAD, TURN LEFT HENDRIK POTGIETER ROAD, TURN LEFT ONTDEKKERS ROAD, CONTINUE MAIN ROAD, CONTINUE PORTLAND AVENUE, CONTINUE HIGH STREET, CONTINUE BARTLETT ROAD, CONTINUE SEVENTEENTH STREET, CONTINUE SMIT STREET, TURN RIGHT KING GEORGE STREET, CONTINUE KLEIN STREET, CONTINUE VON WEILLIGH STREET, TURN RIGHT JEPPE STREET, TURN RIGHT SAUER STREET, END (PIM ST AND SAUER ST)

RETURN ROUTE

START (C/O PIM STREET AND SAUER ST), TURN RIGHT SIMMONDS STREET, TURN LEFT BREE STREET, TURN LEFT KING GEORGE STREET, TURN LEFT WOLMARANS STREET, CONTINUE VILJOEN STREET, CONTINUE SMIT STREET, CONTINUE SEVENTEENTH STREET, CONTINUE BARTLETT ROAD, CONTINUE HIGH STREET, CONTINUE PORTLAND AVENUE, CONTINUE MAIN ROAD, CONTINUE ONTDEKKERS ROAD, TURN RIGHT HENDRIK POTGIETER ROAD, TURN RIGHT GORDON ROAD, TURN LEFT LANGE STREET, CONTINUE WILLIAM NICOL ROAD, TURN RIGHT SENTINAL AVENUE, SHARP LEFT FOURTEENTH AVENUE, CONTINUE WILLIAM NICOL ROAD, BACKTRACK WILLIAM NICOL ROAD, TURN RIGHT STREET, TURN RIGHT STREET, CONTINUE ALBERT STREET, TURN RIGHT ROOISERING STREET, TURN LEFT BRAKDORING AVENUE, TURN LEFT JG STRIJDOM ROAD, TURN RIGHT ROOISERING STREET, TURN LEFT HENDRIK POTGIETER ROAD, END (C/O HENDRIK POTGIETER RD AND PETER RD)

7.1.1.4. Strubensvalley (Roodepoort) (Origin), JOHANNESBURG METRO MALL TAXI RANK (Destination) -GPCOJ(DRLJTA)1117.A1(1205ES1001RW00119210)START (C/O HENDRIK POTGIETER ROAD AND PETER RD), TURN LEFT INTO HENDRIEK POTGIETER ROAD, TURN LEFT INTO NICK DIEDERIK STREET, PROCEED INTO PAUL KRUGER ROAD, TURN RIGHT INTO JOHN VOSTER ROAD, TURN RIGHT INTO J.G. STRIJDOM STREET, TURN RIGHT CONELIUS ROAD, TURN LEFT ALBERT STREET, CONTINUE STAMPERBOOM STREET, TURN LEFT CONSTANTIA BOULEVARD, TURN LEFT WILLIAM NICOL ROAD, CONTINUE FOURTEENTH AVENUE, SHARP RIGHT SENTINAL AVENUE, TURN LEFT HOGSBACK ROAD, CONTINUE LANGE STREET, TURN RIGHT GORDON ROAD, TURN LEFT HENDRIK POTGIETER ROAD, TURN LEFT ONTDEKKERS ROAD, CONTINUE MAIN ROAD, CONTINUE PORTLAND AVENUE, CONTINUE HIGH STREET, CONTINUE BARTLETT ROAD, CONTINUE SEVENTEENTH STREET, CONTINUE SMIT STREET, TURN RIGHT KING GEORGE STREET, CONTINUE KLEIN STREET, CONTINUE VON WEILLIGH STREET, TURN RIGHT JEPPE STREET, TURN RIGHT SAUER STREET, END

RETURN ROUTE

(PIM ST AND SAUER ST)

START (C/O PIM STREET AND SAUER ST), TURN RIGHT SIMMONDS STREET, TURN LEFT BREE STREET, TURN LEFT KING GEORGE STREET, TURN LEFT WOLMARANS STREET, CONTINUE VILJOEN STREET, CONTINUE SMIT STREET, CONTINUE SEVENTEENTH STREET, CONTINUE ON SAME ROUTE AS USED ON FORWARD

JOURNEY BACK TO STRUBENS VALLEY

7.1.1.5. Doornkop (Doornkop / Soweto) (Origin), MARAISBURG STATION TAXI RANK (Destination) -GPCOJ(DRLJTA)1119(1205821001RZ00119214)FROM DOORNKOP EXTENSION 1, BLUE CORNER SHOPPING CENTER (DOORNKOP MINE COOKE SHAFT 3), TURN LEFT INTO R559 MAIN ROAD, TURN LEFT INTO FLOWER ROAD, TURN LEFT INTO ADCOCK ROAD, TURN LEFT INTO HOPEWELL ROAD, TURN RIGHT INTO JOE SLOVO BOULEVARD, DROP OFF AND LOAD, ALTERNATIVELY RIGHT INT CHRIS HANI AVENUE, PROCEED INTO SOUTH ROODEPOORT MINE, LEFT INTO ADCOCK ROAD, LEFT INTO TSHEPISONG WEST (EBUMNANDINI), DROP OFF AND LOAD, RIGHT INTO ALBERT LUTHULI, DROP OFF AND LOAD, RIGHT INTO HARRY GWALA, DROP OFF AND LOAD, PROCEED INTO TSHEPISONG PHASE SIX, DROP OFF AND LOAD, TURN LEFT INTO ADCOCK ROAD, TURN RIGHT INTO RANDFONTEIN ROAD, TURN LEFT INTO CORLET ROAD, TURN RIGHT INTO MAIN REEF ROAD, PROCEED INTO TSHEPISONG UNIFIED, DROP OFF AND LOAD, TURN RIGHT INTO STREET, PROCEED INTO GOLDMAN STREET, PROCEED UNIFIED, DROP OFF AND LOAD, PROCEED INTO FLORIDA, DROP OFF AND LOAD, PROCEED INTO SHAMROCK ROAD, PROCEED INTO MARAISBURG, DROP OFF AND LOAD, TURN LEFT INTO 9TH STREET, TURN LEFT INTO 8TH AVENUE, PROCEED INTO MARAISBURG STATION, DROP OFF AND LOAD.

RETURN USING SAME ROUTE

- 7.1.1.6. Doornkop (Doornkop / Soweto) (Origin), MARAISBURG STATION TAXI RANK (Destination) -
 - GPCOJ(DRLJTA)1119.A1(1205821001RZ00119215)FROM DOORNKOP EXTENSION 1, BLUE CORNER SHOPPING CENTER (DOORNKOP MINE COOKE SHAFT 3), TURN LEFT INTO R559 MAIN ROAD, TURN LEFT INTO FLOWER ROAD, TURN RIGHT INTO ADCOCK ROAD, TURN LEFT INTO MILKPLUM ROAD, PROCEED INTO DOORNKOP EXTENSION 2, DROP OFF AND LOAD, TURN LEFT INTO SUNRISE STREET, PROCEED INTO SUNRISE, DROP OFF AND LOAD, TURN LEFT INTO ELEPHANT ROAD, PROCEED INTO GREEN VILLAGE, DROP OFF AND LOAD RIGHT INTO AZALEA ROAD, LEFT INTO MAIN ROAD, RIGHT INTO IMPALA ROAD, RIGHT INTO RANDFONTEIN ROAD, PROCEED INTO VLAKFONTEIN, DROP OFF AND LOAD, PROCEED STRAIGHT INTO MAIN REEF ROAD, TURN LEFT INTO HEBBARD ROAD, TURN RIGHT INTO KATROL AVENUE, TURN RIGHT INTO SINEET, PROCEED INTO ROBERTSVILLE, PROCEED INTO ANVIL ROAD, TURN LEFT INTO NADINE STREET, TURN RIGHT INTO MAUD STREET, TURN LEFT INTO 10TH STREET, TURN LEFT INTO 8TH STREET, PROCEED STRAIGHT INTO MARAISBURG STATION TAXI RANK DROP OFF AND LOAD

RETURN USING SAME ROUTE

7.1.1.7. Doornkop (Doornkop / Soweto) (Origin), Johannesburg Taxi Rank (Destination) -

GPCOJ(DRLJTA)1120(1205821000Z300119216)FROM DOORNKOP EXTENSION 1, BLUE CORNER SHOPPING CENTER (DOORNKOP MINE COOKE SHAFT 3), TURN LEFT INTO R559 MAIN ROAD, TURN LEFT INTO FLOWER ROAD, TURN LEFT INTO ADCOCK ROAD, TURN LEFT INTO HOPEWELL ROAD, TURN RIGHT INTO JOE SLOVO BOULEVARD, DROP OFF AND LOAD, ALTERNATIVELY RIGHT INT CHRIS HANI AVENUE, PROCEED INTO SOUTH ROODEPOORT MINE, LEFT INTO ADCOCK ROAD, LEFT INTO TSHEPISONG WEST (EBUMNANDINI), DROP OFF AND LOAD, RIGHT INTO ALBERT LUTHULI, DROP OFF AND LOAD, RIGHT INTO HARRY GWALA, DROP OFF AND LOAD, PROCEED INTO TSHEPISONG PHASE SIX, DROP OFF AND LOAD, TURN LEFT INTO ADCOCK ROAD, TURN RIGHT INTO RANDFONTEIN ROAD, PROCEED INTO MAIN REEF ROAD, PROCEED INTO MARKET STREET, LEFT INTO NTEMI PILISO STREET, ALTERNATIVELY PROCEED AND TURN LEFT INTO SAUER STREET, PROCEED AND TURN LEFT INTO BREE STREET, TURN LEFT INTO KLEIN STREET, OFFLOAD AND LOAD, TURN LEFT IN HARRISON STREET, TURN RIGHT INTO JEPPE STREET, TURN RIGHT INTO SAUER, TURN LEFT INTO PIM STREET, PROCEED INTO MALL TAXI RANK, OFFLOAD AND LOAD.

RETURN ROUTE:

FROM JOHANNESBURG METRO MALL TAXI RANK, TURN LEFT INTO PIM STREET, TURN RIGHT INTO MARGARET MCINGANA STREET, TURN LEFT INTO CARR STREET, TURN LEFT INTO MARLHEBE STREET, TURN RIGHT INTO BREE STREET, PROCEED INTO QUEEN STREET, TURN LEFT INTO BATTERY STREET, CONTINUE BACK ON SAME ROUTE AS USED ON FORWARD JOURNEY

7.1.1.8. Doornkop (Doornkop / Soweto) (Origin), Johannesburg Taxi Rank (Destination) -

GPCOJ(DRLJTA)1120.A1(1205821000Z300119217)FROM DOORNKOP EXTENSION 1, BLUE CORNER SHOPPING CENTER (DOORNKOP MINE COOKE SHAFT 3), TURN LEFT INTO R559 MAIN ROAD, TURN LEFT INTO FLOWER ROAD, TURN RIGHT INTO ADCOCK ROAD, TURN LEFT INTO MILKPLUM ROAD, PROCEED INTO DOORNKOP EXTENSION 2, DROP OFF AND LOAD, TURN LEFT INTO SUNRISE STREET, PROCEED INTO SUNRISE, DROP OFF AND LOAD, TURN LEFT INTO ELEPHANT ROAD, PROCEED INTO GREEN VILLAGE, DROP OFF AND LOAD, TURN RIGHT INTO AZALEA ROAD, PROCEED INTO BAMBAYI DOORNKOP EXTENSION 4, DROP OFF AND LOAD, TURN LEFT AT MAYIBUYE SCHOOL, PROCEED INTO THULANI SETTLEMENT, TURN LEFT OR RIGHT INTO 56TH STREET, PROCEED AND TURN RIGHT INTO MOHAJANE DRIVE, ALTERNATIVELY TURN LEFT INTO 56TH STREET, TURN RIGHT INTO 72ND STREET, PROCEED AND TURN RIGHT INTO MOHAJANE DRIVE, TURN LEFT INTO SEKOBOTSANE STREET, STRAIGHT INTO DOCTOR MATSEKE DRIVE, CONTINUE INTO LEKGETHO STREET, TURN LEFT INTO MPHEPHETHO DRIVE, TURN RIGHT INTO TAU STREET, TURN LEFT INTO LUTHULI STREET, TURN LEFT INTO ROODEPOORT ROAD, RIGHT INTO MAIN REEF ROAD, PROCEED INTO MARKET STREET, LEFT INTO NTEMI PILISO STREET, ALTERNATIVELY PROCEED AND TURN LEFT INTO SAUER STREET, PROCEED AND TURN LEFT INTO BREE STREET, TURN LEFT INTO KLEIN STREET, PROCEED INTO KING GEORGE, ALTERNATIVELY TURN LEFT INTO TWIST, TURN LEFT INTO WOLMARANS STREET, OFFLOAD AND LOAD, TURN LEFT IN HARRISON STREET, TURN RIGHT INTO JEPPE STREET, TURN RIGHT INTO SAUER, TURN LEFT INTO PIM STREET, PROCEED INTO METRO MALL TAXI RANK, OFFLOAD AND LOAD.

RETURN ROUTE

FROM JOHANNESBURG METRO MALL TAXI RANK, TURN LEFT INTO PIM STREET, TURN RIGHT INTO MARGARET MCINGANA STREET, TURN LEFT INTO CARR STREET, TURN LEFT INTO MARLHEBE STREET, TURN RIGHT INTO BREE STREET, PROCEED INTO QUEEN STREET, TURN LEFT INTO BATTERY STREET, CONTINUE BACK ON SAME ROUTE AS USED ON FORWARD JOURNEY.

7.1.1.9. Dobsonville (Doomkop / Soweto) (Origin), WESTGATE SHOPPING MALL MAIN TAXI RANK (Destination) -GPCOJ(DRLJTA)1121(1205851001GC00119219)FROM SUNRISE CORNER SUNRISE STREET AND NEWLINK ROAD TEMPORARY ALLOCATED TAXI RANK, TURN LEFT INTO SUNRISE STREET, TURN LEFT INTO ELEPHANT STREET, TURN RIGHT INTO AZALEA ROAD, LEFT INTO MAIN ROAD, PROCEED INTO HOPEWELL STREET, RIGHT INTO ADCOCK ROAD, TURN RIGHT INTO JOE SLOVO BOULEVARD, DROP OFF AND LOAD, ALTERNATIVELY RIGHT INTO CHRIS HANI AVENUE, PROCEED INTO SOUTH ROODEPOORT MINE, LEFT INTO ADCOCK ROAD, LEFT INTO TSHEPISONG WEST (EBUMNANDINI), DROP OFF AND LOAD, TURN RIGHT INTO ALBERT LUTHULI, DROP OFF AND LOAD, RIGHT INTO HARRY GWALA, DROP OFF AND LOAD, PROCEED INTO TSHEPISONG PHASE SIX, DROP OFF AND LOAD, TURN LEFT INTO ADCOCK ROAD, TURN RIGHT INTO RANDFONTEIN ROAD, TURN LEFT INT CORLET DRIVE, TURN RIGHT INTO PRORESS ROAD, TURN LEFT INTO MAIN REEF ROAD, TURN RIGHT INTO WILGESPRUIT ROAD, TURN RIGHT INTO BONNY DOONE STREET, PROCEED INTO WESTGATE SHOPPING CENTER.

RETURN USING SAME ROUTE

7.1.1.1 Dobsonville (Doornkop / Soweto) (Origin), WESTGATE SHOPPING MALL MAIN TAXI RANK (Destination) -GPCOJ(DRLJTA)1121.A1(1205851001GC00119220)FROM SUNRISE CORNER SURISE STREET AND NEWLINK ROAD TEMPORARY ALLOCATED TAXI RANK, TURN LEFT INTO SUNRISE STREET, TURN LEFT INTO ELEPHANT STREET, TURN RIGHT INTO AZALEA ROAD, LEFT INTO MAIN ROAD, PROCEED INTO HOPEWELL STREET, RIGHT INTO ADCOCK ROAD, TURN RIGHT INTO JOE SLOVO BOULEVARD, DROP OFF AND LOAD, ALTERNATIVELY RIGHT INTO CHRIS HANI AVENUE, PROCEED INTO SOUTH ROODEPOORT MINE, OFFLOAD AND LOAD, LEFT INTO ADCOCK ROAD, LEFT INTO TSHEPISONG WEST (EBUMNANDINI), DROP OFF AND LOAD, RIGHT INTO ALBERT LUTHULI, DROP OFF AND LOAD, RIGHT INTO HARRY GWALA ROAD, DROP OFF AND LOAD, PROCEED INTO TSHEPISONG PHASE SIX, DROP OFF AND LOAD, TURN LEFT INTO ADCOCK ROAD, PROCEED STRAIGHT INTO CHAMDOR ROAD, TURN RIGHT INTO THORNTON STREET, TURN LEFT INTO SEEHOFF AVENUE, TURN RIGHT INTO VAN LILLE STREET, TURN LEFT INTO TREZONA AVENUE, TURN RIGHT INTO PAYNE STREET, TURN LEFT MAGRAAF AVENUE, TURN LEFT INTO TREZONA AVENUE, TURN RIGHT INTO PAYNE STREET, TURN LEFT MAGRAAF AVENUE, TURN LEFT INTO BONNY DOONE STREET, PROCEED INTO WESTGATE SHOPPING CENTER.

RETURN USING SAME ROUTE

7.1.1.1 Doornkop (Doornkop / Soweto) (Origin), Johannesburg Taxi Rank (Destination) -GPCOJ(DRLJTA)1106(1205821000Z300058588)FROM DOORNKOP EXTENSION 1,CORNER SUNRISE STREET AND NEWLINK ROAD, LEFT INTO SUNRISE STREET, TURN LEFT INTO ELEPHANT ROAD, RIGHT INTO AZALEA ROAD, RIGHT INTO MAIN ROAD, TURN RIGHT INTO MAIMANE ROAD, TURN LEFT INTO JACA ROAD, TURN LEFT INTO MOHAJANE ROAD, TURN RIGHT INTO KGAME STREET, TURN LEFT STREET, TURN RIGHT TAU STREET, TURN LEFT LUTHULI STREET, TURN LEFT ROODEPOORT ROAD, CONTINUE DOBSONVILLE ROAD, TURN RIGHT MAIN REEF ROAD, TURN RIGHT GRANVILLE AVENUE, TURN LEFT MINERVA AVENUE, TURN RIGHT WINZE DRIVE, TURN RIGHT SMELT AVENUE, BACKTRACK SMELT AVENUE, TURN RIGHT SINKLIENE AVENUE, TURN LEFT WINZE DRIVE, TURN RIGHT MALACITE AVENUE, TURN LEFT KLINKER AVENUE, TURN LEFT PROSPECT DRIVE, TURN RIGHT WINZE DRIVE, CONTINUE NADINE STREET, TURN RIGHT ANVIL ROAD, TURN LEFT DOMKRAG STREET, TURN RIGHT BEITEL ROAD, TURN RIGHT ROBERT ROAD, TURN LEFT MAIN REEF ROAD, TURN LEFT COMMANDO ROAD, TURN RIGHT MARAISBURG ROAD, TURN LEFT KELVIN STREET, TURN RIGHT NEWCLARE ROAD, CONTINUE DEVILLE STREET, CONTINUE PAARLSHOOP ROAD, CONTINUE CENTRAL AVENUE, CONTINUE MAIN ROAD, CONTINUE MARKET STREET, TURN LEFT END STREET, TURN LEFT JEPPE STREET, END (C/O JEPPE ST AND JOUBERT ST)OFFLOAD.

RETURN ROUTE

START JEPPE STREET (C/O JEPPE ST AND JOUBERT ST)LOAD, TURN LEFT SIMMONDS STREET, TURN RIGHT COMMISSIONER STREET, CONTINUE MAIN REEF ROAD, TURN LEFT DOBSONVILLE ROAD, CONTINUE ROODEPOORT ROAD, TURN RIGHT LUTHULI STREET, TURN RIGHT TAU STREET, TURN LEFT STREET, TURN RIGHT STEVE KGANE STREET, CONTINUE KGAME STREET, END (C/O KGAME ST AND MOHAJANE ST)

7.1.1.1 Doornkop (Doornkop / Soweto) (Origin), Johannesburg Taxi Rank (Destination) -GPCOJ(DRLJTA)1106.A1(1205821000Z300058589)FROM DOORNKOP EXTENSION 1,CORNER SUNRISE STREET AND NEWLINK ROAD, LEFT INTO SUNRISE STREET, TURN LEFT INTO ELEPHANT ROAD, RIGHT INTO AZALEA ROAD, PROCEED STRAIGHT INTO BAMBAYI DOORNKOP EXT 4, TURN LEFT AT MAYIBUYE SCHOOL, PROCEED INTO THULANI SETTLEMENT, TURN LEFT OR RIGHT INTO 56TH STREET, PROCEED AND TURN RIGHT INTO

MOHAJANE DRIVE, ALTERNATIVELY TURN LEFT INTO 56TH STREET, TURN RIGHT INTO 72ND STREET, PROCEED AND TURN RIGHT INTO MOHAJANE DRIVE TURN LEFT INTO KGAME STREET, TURN LEFT STREET, TURN RIGHT TAU STREET, TURN LEFT LUTHULI STREET, TURN LEFT ROODEPOORT ROAD, CONTINUE DOBSONVILLE ROAD, TURN RIGHT MAIN REEF ROAD, TURN RIGHT GRANVILLE AVENUE, TURN LEFT MINERVA AVENUE, TURN RIGHT WINZE DRIVE, TURN RIGHT SMELT AVENUE, BACKTRACK SMELT AVENUE, TURN RIGHT SINKLIENE AVENUE, TURN LEFT WINZE DRIVE, TURN RIGHT MALACITE AVENUE, TURN LEFT KLINKER AVENUE, TURN LEFT PROSPECT DRIVE, TURN RIGHT WINZE DRIVE, CONTINUE NADINE STREET, TURN RIGHT ANVIL ROAD, TURN LEFT DOMKRAG STREET, TURN RIGHT BEITEL ROAD, TURN RIGHT ROBERT ROAD, TURN LEFT MAIN REEF ROAD, TURN LEFT COMMANDO ROAD, TURN RIGHT MARAISBURG ROAD, TURN LEFT KELVIN STREET, TURN RIGHT NEWCLARE ROAD, CONTINUE DEVILLE STREET, CONTINUE PAARLSHOOP ROAD, CONTINUE CENTRAL AVENUE, CONTINUE MAIN ROAD, CONTINUE MARKET STREET, TURN LEFT END STREET, TURN LEFT JEPPE STREET, END (C/O JEPPE ST AND JOUBERT ST)OFFLOAD.

RETURN ROUTE

START JEPPE STREET (C/O JEPPE ST AND JOUBERT ST)LOAD, TURN LEFT SIMMONDS STREET, TURN RIGHT COMMISSIONER STREET, CONTINUE MAIN REEF ROAD, TURN LEFT DOBSONVILLE ROAD, CONTINUE ROODEPOORT ROAD, TURN RIGHT LUTHULI STREET, TURN RIGHT TAU STREET, TURN LEFT STREET, TURN RIGHT STEVE KGANE STREET, CONTINUE KGAME STREET, END (C/O KGAME ST AND MOHAJANE

7.1.1.1 Doornkop (Doornkop / Soweto) (Origin), Johannesburg Taxi Rank (Destination) -

GPCOJ(DRLJTA)1106.A2(12058210002300058590)FROM DOORNKOP EXTENSION 1,CORNER SUNRISE STREET AND NEWLINK ROAD, LEFT INTO SUNRISE STREET, TURN LEFT INTO ELEPHANT ROAD, RIGHT INTO AZALEA ROAD, LEFT INTO MAIN ROAD, RIGHT INTO IMPALA ROAD, RIGHT INTO RANDFONTEIN ROAD, PROCEED STRAIGHT INTO MAIN REEF ROAD, TURN RIGHT GRANVILLE AVENUE, TURN LEFT MINERVA AVENUE, TURN RIGHT WINZE DRIVE, TURN RIGHT SMELT AVENUE, BACKTRACK SMELT AVENUE, TURN RIGHT SINKLIENE AVENUE, TURN LEFT WINZE DRIVE, TURN RIGHT MALACITE AVENUE, TURN LEFT KLINKER AVENUE, TURN LEFT PROSPECT DRIVE, TURN RIGHT WINZE DRIVE, CONTINUE NADINE STREET, TURN RIGHT ANVIL ROAD, TURN LEFT DOMKRAG STREET, TURN RIGHT BEITEL ROAD, TURN RIGHT ROBERT ROAD, TURN LEFT MAIN REEF ROAD, TURN LEFT COMMANDO ROAD, TURN RIGHT MARAISBURG ROAD, TURN LEFT KELVIN STREET, TURN RIGHT NEWCLARE ROAD, CONTINUE DEVILLE STREET, CONTINUE PAARLSHOOP ROAD, CONTINUE CENTRAL AVENUE, CONTINUE MAIN ROAD, CONTINUE MARKET STREET, TURN LEFT END STREET, TURN LEFT JEPPE STREET, END (C/O JEPPE ST AND JOUBERT ST)OFFLOAD.

RETURN ROUTE

START JEPPE STREET (C/O JEPPE ST AND JOUBERT ST)LOAD, TURN LEFT SIMMONDS STREET, TURN RIGHT COMMISSIONER STREET, CONTINUE MAIN REEF ROAD, TURN LEFT DOBSONVILLE ROAD, CONTINUE ROODEPOORT ROAD, TURN RIGHT LUTHULI STREET, TURN RIGHT TAU STREET, TURN LEFT STREET, TURN RIGHT STEVE KGANE STREET, CONTINUE KGAME STREET, END (C/O KGAME ST AND MOHAJANE ST)

7.1.1.1 DOBSONVILLE (ISLAND) TAXI RANK) (Origin), ROODEKRANS (HELDERKRUIN SHOPPING CENTRE) (Destination) -GPCOJ(DRLJTA)1101(1001ZD1001ZE00058568)FROM DOBSONVILLE ISLAND TAXI RANK (C/O ZEMBE ST AND MAIN RD) LOAD, TURN LEFT MBALO STREET, TURN RIGHT MAIMANE STREET, TURN LEFT JACA STREET, TURN LEFT MOHAJANE STREET, TURN RIGHT KGAME STREET, CONTINUE STEVE KGAME STREET, CONTINUE MAIN ROAD, TURN LEFT ROODEPOORT ROAD, TURN LEFT RANDFONTEIN (R41) ROAD, CONTINUE MILES STOKER, TURN RIGHT DUMAT STREET, CONTINUE FOURTH STREET, TURN LEFT FIFTH AVENUE, CONTINUE AMSTERDAM STREET, CONTINUE SONOP STREET, TURN RIGHT CRANE AVENUE, TURN LEFT ONTDEKKERS ROAD, TURN RIGHT RUHAMAH DRIVE, TURN LEFT MIMOSA STREET, TURN RIGHT C.R. SWART ROAD, TURN LEFT AZALEA AVENUE, CONTINUE MOEPEL AVENUE, TURN RIGHT AMARYLLIS DRIVE, TURN RIGHT OUKLIP ROAD, END (C/O OUKLIP RD AND BONANZA ROAD RD)HELDEKRUIN (WESTWAY) SHOPPING COMPLEX.

RETURN USING SAME ROUTE

7.1.1.1 DOBSONVILLE (ISLAND) TAXI RANK) (Origin), ROODEKRANS (HELDERKRUIN SHOPPING CENTRE) (Destination) -GPCOJ(DRLJTA)1101.A1(1001ZD1001ZE00058569)FROM DOBSONVILLE ISLAND TAXI RANK (C/O ZEMBE STREET AND MAIN RD) LOAD. TURN LEFT MAIN ROAD. TURN RIGHT AZALEA ROAD. PROCEED STRAIGHT INTO BAMBAYI DOORNKOP EXT 4, TURN LEFT AT MAYIBUYE SCHOOL, PROCEED INTO THULANI SETTLEMENT, TURN LEFT OR RIGHT INTO 56TH STREET, PROCEED AND TURN RIGHT INTO MOHAJANE DRIVE ALTERNATIVELY TURN LEFT INTO 56TH STREET, TURN RIGHT INTO 72ND STREET, PROCEED AND TURN RIGHT INTO MOHAJANE DRIVE, TURN LEFT INTO SEKOBOTSANE STREET, STRAIGHT INTO DOCTOR MATSEKE DRIVE, CONTINUE INTO LEKGETHO STREET, TURN LEFT INTO MPHEPHETHO DRIVE, TURN RIGHT INTO TAU STREET, TURN LEFT INTO LUTHULI STREET, TURN LEFT INTO ROODEPOORT ROAD, TURN LEFT RANDFONTEIN (R41) ROAD, CONTINUE MILES STOKER, TURN RIGHT DUMAT STREET, CONTINUE FOURTH STREET, TURN LEFT FIFTH AVENUE, CONTINUE AMSTERDAM STREET, CONTINUE SONOP STREET, TURN RIGHT CRANE AVENUE, TURN LEFT ONTDEKKERS ROAD, TURN RIGHT RUHAMAH DRIVE, TURN LEFT MIMOSA STREET, TURN RIGHT C.R. SWART ROAD, TURN LEFT WILGEROOD ROAD, PROCEED INTO ROBERTBROOM ROAD, LEFT INTO NOORDHEUWEL SHOPPING CENTER, OFFLOAD AND LOAD, RETURN BACK AND TURN RIGHT INTO ROBERTBROOM ROAD, TURN LEFT INTO NORDEN ROAD, TURN RIGHT INTO BELL ROAD, TURN LEFT INTO ROBERTBROOM ROAD, PROCEED INTO WILGEROOD ROAD, LEFT INTO C.R. SWART, RIGHT INTO OUKLIP ROAD, PROCEED INTO HELDEKRUIN (WESTWAY) SHOPPING CENTER, OFFLOAD AND LOAD.

RETURN BACK USING SAME ROUTE

7.1.1.1 DOBSONVILLE (ISLAND) TAXI RANK) (Origin), ROODEKRANS (HELDERKRUIN SHOPPING CENTRE) (Destination) -GPCOJ(DRLJTA)1101.A2(1001ZD1001ZE00058570)FROM DOBSONVILLE ISLAND TAXI RANK (C/O ZEMBE ST AND MAIN RD)LOAD, TURN LEFT MBALO STREET, TURN RIGHT MAIMANE STREET, TURN LEFT JACA STREET, TURN RIGHT INTO MOHAJANE STREET, TURN LEFT INTO MKHONTLANA ROAD, PROCEED INTO SIFUBA ROAD, RIGHT INTO NENE ROAD, LEFT INTO ZIKALI ROAD, TURN LEFT INTO ROODEPOORT ROAD, RIGHT INTO MAIN ROAD, LEFT INTO MATLALA DRIVE, TURN LEFT INTO MASERU ROAD, TURN RIGHT INTO ROODEPOORT ROAD, TURN LEFT RANDFONTEIN (R41) ROAD, CONTINUE MILES STOKER, TURN RIGHT DUMAT STREET, CONTINUE FOURTH STREET, TURN LEFT FIFTH AVENUE, TURN RIGHT INTO SIXTH STREET, PROCEED INTO KONING ROAD, TURN RIGHT INTO ANDIES BRUYN AVENUE, LEFT INTO MOUTON ROAD, TURN RIGHT INTO SWIFT ROAD, TURN RIGHT INTO BARNARD ROAD, TURN LEFT INTO TOPAZ ROAD, PROCEED INTO GALENA ROAD, TURN RIGHT INTO OUKLIP, PROCEED AND TURN LEFT INTO HELDEKRUIN (WESTWAY) SHOPPING CENTER. OFFLOAD AND LOAD.

RETURN USING SAME ROUTE

7.1.1.1 DOBSONVILLE (ISLAND) TAXI RANK) (Origin), HONEYDEW (Destination) -

GPCOJ(DRLJTA)1102(1001ZD1001ZD00058579)FROM DOBSONVILLE ISLAND TAXI RANK (C/O MAIN AND ZEMBE ST) LOAD, TURN RIGHT MAIMANE STREET, TURN LEFT JACA STREET, TURN LEFT MOHAJANE STREET, TURN RIGHT KGAME STREET, TURN RIGHT MOKOKO STREET, CONTINUE MOKOKO STREET, CONTINUE SIFUBA STREET, TURN RIGHT NENE STREET, TURN LEFT SHOMAYELI STREET, TURN LEFT ROODEPOORT ROAD, CONTINUE DOBSONVILLE ROAD, TURN LEFT RANDFONTEIN (R41) ROAD, CONTINUE MILES STOKER, TURN RIGHT DUMAT STREET, CONTINUE FOURTH STREET, TURN LEFT FIFTH AVENUE, TURN RIGHT SIXTH STREET, CONTINUE KONIG AVENUE, TURN RIGHT JUDD STREET, TURN LEFT MOUTON ROAD, TURN RIGHT ONTDEKKERS ROAD, TURN LEFT CHRISTIAAN DE WET ROAD, CONTINUE CHRISTIAAN DE WET ROAD, CONTINUE CHRISTIAAN DE WET ROAD, TURN LEFT MAIN (M5) ROAD, TURN LEFT PETER ROAD, TURN LEFT HENDRIK POTGIETER ROAD, TURN LEFT NIC DIEDERICHS ROAD, CONTINUE FAUL KRUGER AVENUE, TURN LEFT CHRISTIAAN DE WET ROAD, TURN LEFT BLUEBERRY ROAD, CONTINUE BLUEBERRY ROAD, CONTINUE BLUEBERRY ROAD, TURN LEFT BRAAM STREET, TURN LEFT STREET, TURN RIGHT INTO VLAGSKIP ROAD, TURN RIGHT RIDGE ROAD, TURN LEFT BRAAM STREET, CONTINUE JUICE STREET, END (C/O JUICE ST AND BOUNDARY ST) OFFLOAD.

RETURN USING SAME ROUTE

7.1.1.1 DOBSONVILLE (ISLAND) TAXI RANK) (Origin), HONEYDEW (Destination) -

GPCOJ(DRLJTA)1102.A1(1001ZD1001ŻF00058581)FROM DOBSONVILLE ISLAND TAXI RANK, (C/O MAIN AND ZEMBE ST), TURN RIGHT R558 ROAD, CONTINUE ADCOCK (R558) STREET, CONTINUE ADCOCK STREET, CONTINUE CHAMDOR ROAD, CONTINUE FREDERICK COOPER ROAD, TURN RIGHT BARRATT ROAD, TURN RIGHT ONTDEKKERS ROAD, TURN LEFT INTO CORLET ROAD, TURN LEFT INTO PLUTO, TURN RIGHT INTO DE FRIES ROAD, TURN RIGHT INTO AFFINIS, TURN LEFT INTO NBOOM STREET, TURN RIGHT INTO STOKROOS AVENUE, PROCEED INTO SERRIESA STREET, TURN RIGHT INTO ANALIES ROAD, TURN RIGHT INTO WILGEROOD ROAD, TURN LEFT CHRISTIAAN DE WET ROAD, TURN LEFT MAIN (M5) ROAD, TURN LEFT PETER ROAD, TURN LEFT HENDRIK POTGIETER ROAD, TURN LEFT NIC DIEDERICHS ROAD, CONTINUE PAUL KRUGER AVENUE, TURN LEFT CHRISTIAAN DE WET ROAD, TURN LEFT BLUEBERRY ROAD, TURN LEFT BRAAM STREET, CONTINUE YACHT STREET, TURN RIGHT INTO VLAGSKIP ROAD, TURN RIGHT RIDGE ROAD, TURN LEFT BRAAM STREET, CONTINUE JUICE STREET, END (C/O JUICE ST AND BOUNDARY RD)OFFLOAD.

RETURN USING SAME ROUTE

7.1.1.1 DOBSONVILLE (ISLAND) TAXI RANK) (Origin), SPAR (HONEYDEW TAXI RANK) (Destination) -GPCOJ(DRLJTA)1103(1001ZD1001ZG00058582)1103 START ZEMBE STREET (C/O ZEMBE ST AND MAIN), TURN LEFT MBALO STREET, TURN RIGHT MAIMANE STREET, TURN LEFT JACA STREET, TURN LEFT MOHAJANE STREET, TURN RIGHT KGAME STREET, CONTINUE STEVE KGAME STREET, CONTINUE MAIN STREET, TURN LEFT ROODEPOORT ROAD, CONTINUE DOBSONVILLE ROAD, TURN RIGHT MAIN REEF ROAD, TURN LEFT WESTLAKE ROAD, CONTINUE GOLF CLUB TERRACE, TURN RIGHT DAVID STREET, TURN LEFT DRIVE, TURN RIGHT GOLF CLUB TERRACE, CONTINUE J G STRIJDOM ROAD, TURN RIGHT JIM FOUCHE ROAD, TURN LEFT BEYERS NAUDE DRIVE, TURN LEFT JOHN VORSTER ROAD, TURN RIGHT PAUL KRUGER AVENUE, TURN LEFT CHRISTIAAN DE WET ROAD, TURN LEFT MAIN (M5) ROAD, END (CLO BLUEBERRY RD AND MAIN RD)OFFLOAD.

RETURN USING SAME ROUTE

7.1.1.2 DOBSONVILLE (ISLAND) TAXI RANK) (Origin), SPAR (HONEYDEW TAXI RANK) (Destination) -GPCOJ(DRLJTA)1103.A1(1001ZD1001ZG00058583)FROM DOBSONVILLE ISLAND TAXI RANK, (C/O MAIN AND ZEMBE ST), TURN RIGHT R558 ROAD, CONTINUE ADCOCK (R558) STREET, CONTINUE ADCOCK STREET, CONTINUE CHAMDOR ROAD, CONTINUE FREDERICK COOPER ROAD, TURN RIGHT BARRATT ROAD, TURN RIGHT ONTDEKKERS ROAD, TURN LEFT INTO CORLET ROAD, TURN LEFT INTO PLUTO, TURN RIGHT INTO DE FRIES ROAD, TURN RIGHT INTO AFFINIS,TURN LEFT INTO NBOOM STREET, TURN RIGHT INTO STOKROOS

AVENUE, PROCEED INTO SERRIESA STREET, TURN RIGHT INTO ANALIES ROAD, TURN RIGHT INTO WILGEROOD ROAD, TURN LEFT CHRISTIAAN DE WET ROAD, TURN LEFT MAIN (M5) ROAD, TURN LEFT PETER ROAD, TURN LEFT HENDRIK POTGIETER ROAD, TURN LEFT NIC DIEDERICHS ROAD, CONTINUE PAUL KRUGER AVENUE, TURN LEFT CHRISTIAAN DE WET ROAD, END (CLO BLUEBERRY RD AND MAIN RD)OFFLOAD.

RETURN USING SAME ROUTE

7.1.1.2 DOBSONVILLE (ISLAND) TAXI RANK) (Origin), FLORIDA GLEN THE BERG CENTRE (Destination) -GPCOJ(DRLJTA)1104(1001ZD1001ZI00058584)FROM DOBSONVILLE ISLAND TAXI RANK (C/O ZEMBE ST AND MAIN RD)LOAD, TURN LEFT MBALO STREET, TURN RIGHT MAIMANE STREET, TURN LEFT JACA STREET, TURN LEFT MOHAJANE STREET, TURN RIGHT KGAME STREET, CONTINUE STEVE KGAME STREET, CONTINUE MAIN ROAD, TURN LEFT ROODEPOORT ROAD, TURN LEFT RANDFONTEIN (R41) ROAD, TURN RIGHT INTO ROODE ROAD, TURN LEFT LYONE ROAD, TURN RIGHT INTO HAMBERG ROAD, TURN LEFT INTO WESTLAKE ROAD, TURN RIGHT INTO GOLDMAN ROAD, TURN LEFT INTO NINETH AVENUE, TURN RIGHT INTO EENDRACH ROAD, PROCEED INTO BACON ROAD, PROCEED INTO GORDON ROAD, TURN LEFT INTO BERGBRON ROAD, PROCEED INTO FLORIDA GLEN SPAR SHOPPING COMPLEX TAXI RANK.

RETURN USING SAME ROUTE

7.1.1.2 DOBSONVILLE (ISLAND) TAXI RANK) (Origin), FLORIDA GLEN THE BERG CENTRE (Destination) -GPCOJ(DRLJTA)1104.A1(1001ZD1001ZI00058585)FROM DOBSONVILLE ISLAND TAXI RANK (C/O ZEMBE ST AND MAIN RD)LOAD, TURN LEFT MBALO STREET, TURN RIGHT MAIMANE STREET, TURN LEFT JACA STREET, TURN LEFT MOHAJANE STREET, TURN RIGHT KGAME STREET, CONTINUE STEVE KGAME STREET, CONTINUE MAIN ROAD, TURN LEFT ROODEPOORT ROAD,, TURN RIGHT INTO MAIN REEF ROAD, TURN LEFT INTO WESTLAKE ROAD, PROCEED INTO GOLF CLUB TERRACES ROAD, TURN RIGHT INTO ONDERKKERS ROAD, TURN LEFT INTO WILLIAM NICOL DRIVE, PROCEED STRAIGHT INTO 14TH AVENUE, TURN RIGHT INTO SENTINEL AVENUE, PROCEED INTO HOGBRUG ROAD, PROCEED INTO LANGE AVENUE, TURN LEFT INTO GORDON ROAD, BERGBRON ROAD, PROCEED INTO FLORIDA GLEN SPAR SHOPPING CENTER

RETURN USING SAME ROUTE

7.1.1.2 DOBSONVILLE (ISLAND) TAXI RANK) (Origin), FLORIDA GLEN THE BERG CENTRE (Destination) -GPCOJ(DRLJTA)1104.A2(1001ZD1001ZI00058586)START JACA STREET (C/O MOHAJANE ST AND JACA ST)LOAD, TURN RIGHT KAIMANE STREET, TURN LEFT MAIN, TURN RIGHT R558 ROAD, CONTINUE ADCOCK (R558) STREET, CONTINUE ADCOCK STREET, CONTINUE CHAMDOR ROAD, TURN RIGHT THORNTON STREET, TURN LEFT SEEHOFF AVENUE, TURN RIGHT IMPALA ROAD, TURN RIGHT VAN LILL STREET, TURN LEFT TREZONA AVENUE, TURN RIGHT MAIN REEF ROAD, CONTINUE HOOFD STREET, CONTINUE HAMBERG ROAD, CONTINUE KATHLEEN STREET, TURN LEFT NINTH AVENUE, TURN RIGHT DIE OU PAD ROAD, CONTINUE ONTDEKKERS ROAD, TURN LEFT HENDRIK POTGIETER ROAD, TURN RIGHT GORDON ROAD, TURN LEFT INTO BERGBRON ROAD, PROCEED INTO FLORIDA GLEN SPAR SHOPPING COMPLEX TAXI RANK.

RETURN USING SAME ROUTE

7.1.1.2 DOBSONVILLE (NDINGILIZI TAXI RANK) (Origin), MARAISBURG STATION TAXI RANK (Destination) -GPCOJ(DRLJTA)1105(1001ZR1001RZ00058587)START ROODEPOORT ROAD (C/O ROODEPOORT RD AND MAIN)LOAD, CONTINUE ROODEPOORT ROAD, TURN LEFT RANDFONTEIN (R41) ROAD, TURN RIGHT ROODE ROAD, TURN LEFT INTO LYON ROAD, TURN RIGHT HAMBERG ROAD, TURN LEFT GOWING STREET, TURN LEFT HAMMAN STREET, TURN RIGHT ELOFF STREET, TURN RIGHT BREE STREET, TURN RIGHT WANDEL STREET, TURN LEFT SKINNER STREET, TURN LEFT POTGIETER ROAD, TURN RIGHT EIDER ROAD, TURN LEFT EGRET STREET, TURN LEFT DUIKER STREET, TURN LEFT PACAD, TURN RIGHT EIDER ROAD, TURN LEFT RIGHT CYGNET STREET, TURN LEFT WESTLAKE ROAD, TURN RIGHT HULL STREET, TURN LEFT FIRST AVENUE, TURN RIGHT HULL STREET, CONTINUE RUTH STREET, TURN RIGHT NATALIE STREET, TURN LEFT MAUD STREET, CONTINUE NINTH STREET, TURN LEFT EIGHTH AVENUE, END (C/O EIGHTH AV AND SEVENTH ST)OFFLOAD.

RETURN USING SAME ROUTE

7.1.1.2 Doornkop (Doornkop / Soweto) (Origin), WESTGATE SHOPPING MALL MAIN TAXI RANK (Destination) -GPCOJ(DRLJTA)1108(1205821001GC00058593)FROM DOORNKOP EXTENSION 1, DOORNKOP MINE), TURN LEFT INTO R559 MAIN ROAD, TURN LEFT INTO FLOWER ROAD, TURN LEFT INTO ADCOCK ROAD, TURN RIGHT INTO MAIN ROAD, TURN LEFT MBALO STREET, TURN RIGHT MAIMANE STREET, TURN LEFT JACA STREET, TURN LEFT MOHAJANE STREET, TURN RIGHT KGAME STREET, CONTINUE STEVE KGAME STREET, CONTINUE MAIN ROAD, TURN LEFT ROODEPOORT ROAD, TURN LEFT INTO FREEDOM DRIVE, TURN LEFT INTO AMANDLA BOULEVARD PROCEED INTO JUPITER ROAD, TURN RIGHT INTO MARUPING BOULEVARD, DROP OFF AND LOAD, PROCEED AND TURN RIGHT INTO MATHEWS GONIWE ROAD, DROP OFF AND LOAD, TURN LEFT INTO DURBAN DEEP ROAD, TURN RIGHT RANDFONTEIN (R41) ROAD, TURN LEFT INTO MILES STOKER, TURN RIGHT DUMAT STREET, TURN RIGHT INTO MAIN REEF, TURN RIGHT INTO MOOI STREET, TURN LEFT INTO STATION STREET, OFFLOAD AT ROODEPOORT STATION, TURN RIGHT INTO MAIN REEF ROAD, TURN RIGHT INTO NYWERHEID, TURN LEFT INTO AMSTERDAM STREET, PROCEED INTO SONOP STREET, TURN LEFT INTO VAN

SANTEN STREETN TURN RIGHT INTO WEBBER STREET, TURN LEFT INTO WESTGATE SHOPPING CENTER.

RETURN USING SAME ROUTE

7.1.1.2 Doornkop (Doornkop / Soweto) (Origin), WESTGATE SHOPPING MALL MAIN TAXI RANK (Destination) GPCOJ(DRLJTA)1108.A1(1205821001GC00058594)FROM DOORNKOP EXTENSION 1, BLUE CORNER SHOPPING CENTER (DOORNKOP MINE COOKE SHAFT 3), TURN LEFT INTO R559 MAIN ROAD, TURN LEFT INTO FLOWER ROAD, TURN LEFT INTO ADCOCK ROAD, TURN RIGHT INTO MAIN ROAD, TURN LEFT AZALEA ROAD, PROCEED STRAIGHT INTO BAMBAYI DOORNKOP EXT 4, TURN LEFT AT MAYIBUYE SCHOOL, PROCEED INTO THULANI SETTLEMENT, TURN LEFT OR RIGHT INTO 56TH STREET, PROCEED AND TURN RIGHT INTO MOHAJANE DRIVE, ALTERNATIVELY TURN LEFT INTO 56TH STREET, TURN RIGHT INTO 72ND STREET, PROCEED AND TURN RIGHT INTO MOHAJANE DRIVE, TURN LEFT INTO STREE SEKOBOTSANE STREET, STRAIGHT INTO DOCTOR MATSEKE DRIVE, CONTINUE INTO LEKGETHO STREET, TURN LEFT INTO MPHEPHETHO DRIVE, TURN RIGHT INTO TAU STREET, TURN LEFT INTO LUTHULI STREET, TURN LEFT INTO ROODEPOORT ROAD, TURN LEFT RANDFONTEIN (R41) ROAD, CONTINUE MILES STOKER, TURN RIGHT DUMAT STREET TURN RIGHT INTO MAIN REEF, TURN RIGHT INTO MOOI STREET, TURN LEFT INTO STATION STREET, OFFLOAD AT ROODEPOORT STATION, TURN RIGHT INTO MAIN REEF ROAD, TURN RIGHT INTO NYWERHEID, TURN LEFT INTO AMSTERDAM STREET, PROCEED INTO SONOP STREET, TURN LEFT INTO ONDEKKER STREET, TURN LEFT INTO C.R. SWART, TURN LEFT INTO BONNIE DOONE STREET, TURN LEFT INTO VAN SANTEN, TURN LEFT INTO WEBBER STREET, TURN LEFT INTO DOUGLAS STREET, PROCEED INTO WESTGATE SHOPPING CENTER.

RETURN USING SAME ROUTE

7.1.1.2 Doornkop (Doornkop / Soweto) (Origin), WESTGATE SHOPPING MALL MAIN TAXI RANK (Destination) -GPCOJ(DRLJTA)1108.A2(1205821001GC00058595)FROM DOORNKOP EXTENSION 1, BLUE CORNER SHOPPING CENTER (DOORNKOP MINE), TURN LEFT INTO R559 MAIN ROAD, TURN LEFT INTO FLOWER ROAD, TURN LEFT INTO ADCOCK, TURN LEFT INTO LERATONG HOSPITAL, OFFLOAD AND LOAD, RETURN BACK AND TURN LEFT INTO ADCOCK ROAD, TURN RIGHT INTO THORNTON ROAD, TURN LEFT INTO SEEHOFF AVENUE, TURN LEFT INTO MCGRATH AVENUE, OFFLOAD AND LOAD AT PICK N PAY, PROCEED INTO GENERAL PIENAAR AVENUE, TURN RIGHT INTO MAIN REEF ROAD, TURN LEFT INTO CORLET AVENUE, TURN RIGHT INTO ONDEKKERS ROAD, TURN RIGHT INTO C.R. SWART, TURN LEFT INTO BONNIE DOONE STREET, TURN LEFT INTO VAN SANTEN, TURN LEFT INTO WEBBER STREET, TURN LEFT INTO DOUGLAS STREET, PROCEED INTO WESTGATE SHOPPING CENTER.

RETURN USING SAME ROUTE

7.1.1.2 SWANEVILLE (LUSAKA) TEMPORARY ALLOCATED TAXI RANK AT THE BEGINNING OF SAN PIPER STREET (Origin), JOHANNESBURG METRO MALL TAXI RANK (Destination) -GPCOJ(DRLJTA)1115(1001S21001RW10058615)STARTING POINT: RIETVALLIE EXT 1,2,3 (SWANEVILLE) RIGHT SAN PIPER, TURN LEFT INTO RANFONTEIN ROAD, TURN RIGHT INTO PAARDEKRAAL, RIGHT HENDRIK POTGIETER ROAD, LEFT NIC DIEDERICHS STREET, INTO PAUL KRUGER, RIGHT JOHN VORSTER STREET, RIGHT J.G STRIJOOM STREET, RIGHT COMELIUS STREET, LEFT ALBERT STREET, LEFT HENDRICK POTGIETER ROAD, LEFT ONDEKKERS ROAD, RIGHT INTO NEW CLARE STREET INTO DEVILLE STREET INTO PAARLSHOOP STREET, INTO CENTRAL STREET, INTO MAIN STREET, INTO MARKET STREET, LEFT INTO WEST STREET, OR LEFT INTO SAUER STREET, RIGHT INTO BREE STREET, LEFT INTO KING GEORGE STREET, OR LEFT INTO KLEIN STREET, OR LEFT INTO TWIST STREET, LEFT INTO WOLMARANS STREET, LEFT INTO KING GEORGE TAXI RANK, LEFT INTO WOLMARANS STREET, LEFT INTO HORIZON STREET, RIGHT INTO JEPPE STREET, RIGHT INTO SAUER, LEFT INTO PIM STREET, LEFT INTO METRO MALL TAXI RANK. GOING BACK FROM, LEFT INTO PIM STREET, RIGHT INTO MARGARET MCINGANA, LEFT INTO CARR STREET, LEFT INTO MARLHEBE STREET, RIGHT INTO BREE STREET, INTO QUEENS STREET, LEFT INTO BATTERY STREET, RIGHT INTO CORRIDOR STREET, INTO BELLONA, RIGHT INTO DEVILLE STREET AND GOING ALL THE WAY BACK SAME TO TOWN.

RETURN USING SAME ROUTE

WITHIN THIS RUOTE THE ARE PICK-UP & DROP-OFF POINTG WHICH ARE ALSO USED AS STARTING POINTS DURING PICK HOURS THAT ARE THE FOLLOWING POINTS: PRINCESS SHOPPING CENTRE; WESTGATE SHOPPING CENTRE; HORISON VIEW SHOPPING CENTRE; WITPOORTJIE STATION; WITPOORTJIE ENGEN FILLING STATION; WITPOORTJIE PICK `N PAY; AZAADVILLE; WITPOORTJIE SHOPPING CENTRE; LERATONG TAXI RANK; VLAKFONTEIN TAXI RANK; KAGISO EXT 12; COR GEBA & SUNPIPER STREET; EBUMNANDINI

7.1.1.2 SWANEVILLE (LUSAKA) TEMPORARY ALLOCATED TAXI RANK AT THE BEGINNING OF SAN PIPER STREET (Origin), JOHANNESBURG METRO MALL TAXI RANK (Destination) -GPCOJ(DRLJTA)1115.A1(1001S21001RW10058616)STARTING POINT: RIETVALLIE EXT 1,2,3 (SWANEVILLE) RIGHT SUNPIPER, LEFT RANFONTEIN ROAD, RIGHT PAARDEKRAAL, TURN RIGHT INTO VOORTREKKER ROAD, PROCEED INTO ONDEKKERS ROAD, RIGHT INTO NEW CLARE STREET INTO DEVILLE STREET INTO PAARLSHOOP STREET, INTO CENTRAL STREET, INTO MAIN STREET, INTO MARKET STREET, LEFT INTO WEST STREET, OR LEFT INTO SAUER STREET, RIGHT INTO BREE STREET, LEFT INTO KING GEORGE STREET, OR LEFT INTO KLEIN STREET, OR LEFT INTO TWIST STREET, LEFT INTO WOLMARANS STREET, LEFT INTO KING GEORGE TAXI RANK, LEFT INTO WOLMARANS STREET, LEFT INTO HORIZON STREET, RIGHT INTO JEPPE

STREET, RIGHT INTO SAUER, LEFT INTO PIM STREET, LEFT INTO METRO MALL TAXI RANK. GOING BACK FROM, LEFT INTO PIM STREET, RIGHT INTO MARGARET MCINGANA, LEFT INTO CARR STREET, LEFT INTO MARLHEBE STREET, RIGHT INTO BREE STREET, INTO QUEENS STREET, LEFT INTO BATTERY STREET, RIGHT INTO CORRIDOR STREET, INTO BELLONA, RIGHT INTO DEVILLE STREET AND GOING ALL THE WAY BACK SAME TO TOWN.

RETURN USING SAME ROUTE

WITHIN THIS RUOTE THE ARE PICK-UP & DROP-OFF POINTG WHICH ARE ALSO USED AS STARTING POINTS DURING PICK HOURS THAT ARE THE FOLLOWING POINTS: PRINCESS SHOPPING CENTRE; WESTGATE SHOPPING CENTRE; HORISON VIEW SHOPPING CENTRE; WITPOORTJIE STATION; WITPOORTJIE ENGEN FILLING STATION; WITPOORTJIE PICK `N PAY; AZAADVILLE; WITPOORTJIE SHOPPING CENTRE; LERATONG TAXI RANK; VLAKFONTEIN TAXI RANK; KAGISO EXT 12; COR GEBA & SUNPIPER STREET; EBUMNANDINI

7.1.1.3 SWANEVILLE (LUSAKA) TEMPORARY ALLOCATED TAXI RANK AT THE BEGINNING OF SAN PIPER STREET (Origin), JOHANNESBURG METRO MALL TAXI RANK (Destination) -GPCOJ(DRLJTA)1115.A2(1001S21001RW10119206)STARTING POINT: RIETVALLIE EXT 1,2,3 (SWANEVILLE) RIGHT SANDPIPER, PROCEED INTO KAGISO AVENUE, TURN RIGHT INTO GEBA STREET, TURN RIGHT INTO RANFONTEIN ROAD, TURN LEFT INTO NICK TOOMY ROAD, TURN RIGHT INTO TROY STREET, TURN RIGHT INTO MANUEL STREET, TURN LEFT INTO CAMPBELL STREET, TURN RIGHT INTO HEBEL STREET, TURN RIGHT INTO ETHEL STREET, TURN LEFT INTO STATION STREET, TURN LEFT INTO MAIN REEF ROAD, TURN RIGHT INTO DUMAT STREET, PROCEED INTO MILESTOCK ROAD, TURN LEFT INTO RANDFONTEIN ROAD, PROCEED INTO MANI REEF ROAD, CONTINUE MARKET TURN OFF, CONTINUE MARKET STREET, TURN RIGHT ALBRECHT STREET, TURN LEFT COMMISSIONER STREET, TURN RIGHT JOHN PAGE DRIVE, TURN RIGHT MAIN STREET, TURN RIGHT KRUGER STREET, TURN LEFT COMMISSIONER STREET, TURN RIGHT MAIN STREET, TURN RIGHT MAGAD, TURN RIGHT MAIN STREET, TURN RIGHT NUGGET STREET, TURN RIGHT MARKET STREET, TURN LEFT END STREET, TURN LEFT JEPPE STREET, END (C/O JEPPE ST AND POLLY ST)

RETURN USING SAME ROUTE

WITHIN THIS RUOTE THE ARE PICK-UP & DROP-OFF POINTG WHICH ARE ALSO USED AS STARTING POINTS DURING PICK HOURS THAT ARE THE FOLLOWING POINTS: PRINCESS SHOPPING CENTRE; WESTGATE SHOPPING CENTRE; HORISON VIEW SHOPPING CENTRE; WITPOORTJIE STATION; WITPOORTJIE ENGEN FILLING STATION; WITPOORTJIE PICK `N PAY; AZAADVILLE; WITPOORTJIE SHOPPING CENTRE; LERATONG TAXI RANK; VLAKFONTEIN TAXI RANK; KAGISO EXT 12; COR GEBA & SUNPIPER STREET; EBUMNANDINI

7.1.1.3 RANDFONTEIN STATION MAIN TAXI RANK (Origin), WESTGATE SHOPPING MALL MAIN TAXI RANK (Destination) -GPCOJ(DRLJTA)1114(1001G11001GC10058614)STARTING POINT: RANDFONTEIN STATIOON LEFT FEDLER STREER, RIGHT SIXTH AVE, LEFT MAIN REEF ROAD, RIGHT RANFONTEIN ROAD, LEFT INTO AZAADVILLE OR RIGHT RIETVALLIE EXT 1,2,3 (SWANEVILLE) RIGHT SAND PIPER STREET, RIGHT GEBA STREET, RIGHT RANFONTEIN ROAD, LEFT ADCOCK ROAD, LEFT LERATONT TAXI RANK, RIGHT ADCOCK ROAD, LEFT RANDFONTEIN ROAD, LEFT NICK TOOMEY, RIGHT TROY STREET, RIGHT MANNUEL STREET, LEFT CAMBELL STREET, RIGHT HEBEL STREET, RIGHT ETHEL STREET, LEFT VAN WYK STREET, STATION STREET, LEFT MAIN REEF ROAD, RIGHT & LEFT INTO SONOP STREET, LEFT INTO VAN SANLEN STREET, RIGHT INTO WEBER STREET, LEFT INTO DOUGLAS STREET, INTO WESTGATE TAXI RANK, RIGHT INTO LEWIS DRIVE, LEFT INTO WESTGATE TAXI RANK, RIGHT INTO LEWIS DRIVE, RIGHT INTO PRINCESS CROSSING TAXI RANK, RIGHT INTO LEWIS DRIVE, RIGHT INTO C.R SWART STREET, RIGHT INTO WILROGATE SHOPPING CENTRE. GOING BACK THE SAME WAY.

7.1.1.3 SWANEVILLE (LUSAKA) TEMPORARY ALLOCATED TAXI RANK AT THE BEGINNING OF SAN PIPER STREET (Origin), WESTGATE SHOPPING MALL MAIN TAXI RANK (Destination) -GPCOJ(DRLJTA)1113.A1(1001S21001GC10058613)FROM SWANNEVILLE 1, 2, 3 TEMPORARY ALLOCATED TAXI RANK, LOAD, TURN RIGHT INTO SAND PIPER ROAD, PROCEED INTO KAGISO AVENUE, PROCEED AND PASS KAGISO EXTENSION 12, TURN RIGHT INTO GEBA STREET, TURN RIGHT TO RANDFONTEIN ROAD, TURN LEFT INTO CORLET DRIVE, TURN RIGHT INTO PROGRESS ROAD, TURN LEFT INTO MAIN REEF ROAD, TURN RIGHT INTO WILGESPRUIT ROAD, TURN RIGHT INTO WESTGATE SHOPPING COMPLEX

RETURN ROUTE: SAME ROUTE BACK TO SWANNEVILLE TEMPORARY ALLOCATED TAXI RANK

7.1.1.3 SWANEVILLE (LUSAKA) TEMPORARY ALLOCATED TAXI RANK AT THE BEGINNING OF SAN PIPER STREET (Origin), WESTGATE SHOPPING MALL MAIN TAXI RANK (Destination) -GPCOJ(DRLJTA)1113(1001S21001GC10058612)FROM SWANNEVILLE 1, 2, 3 TEMPORARY ALLOCATED TAXI RANK TAXI RANK, LOAD, TURN RIGHT INTO SAND PIPER ROAD, PROCEED INTO KAGISO AVENUE, PROCEED AND PASS KAGISO EXTENSION 12, TURN RIGHT INTO GEBA STREET, TURN RIGHT TO RANDFONTEIN ROAD, TURN LEFT INTO ADCOCK STREET, TURN LEFT INTO LERATONG HOSPITAL TAXI RANK, TURN RIGHT INTO ADCOCK ROAD, TURN LEFT INTO RANDFONTEIN ROAD, TURN LEFT INTO NICK TOOMEY ROAD, TURN RIGHT INTO TROY STREET, TURN RIGHT INTO MANUEL STREET, TURN LEFT INTO CAMPBELL STREET, TURN RIGHT INTO HEBEL STREET, TURN RIGHT INTO ETHEL STREET, TURN LEFT INTO VAN WYK STREET, PROCEED INTO STATION STREET, TURN LEFT INTO MAIN REEF ROAD, TURN RIGHT INTO NYWERHEID ROAD, PROCEED INTO ADDERLEY STREET, TURN LEFT INTO SONOP ROAD, TURN LEFT INTO VAN SANTEN DRIVE, TURN RIGHT INTO WEBBER AVENUE, TURN LEFT INTO DOUGLAS STREET, PROCEED INTO WESTGATE SHOPPING COMPLEX TAXI RANK.

RETURN ROUTE: SAME ROUTE BACK TO SWANNEVILLE TEMPORARY ALLOCATED TAXI RANK

- 7.1.1.3 DOBSONVILLE (T-JUNCTION RANK) (Origin), JOHANNESBURG (JEPPE & POLLY TAXI RANK) (Destination) -GPCOJ(DRLJTA)1107(1001ZQ1001ZL00058591)START MATLALA STREET (C/O MATLALA ST AND VUZANE ST)LOAD, TURN LEFT MEKGWE STREET, TURN RIGHT VUZANE STREET, TURN LEFT LUTHULI STREET, TURN RIGHT ROODEPOORT ROAD, TURN LEFT INTO FREEDOM ROAD, PROCEED INTO UBUNYE DRIVE, TURN LEFT INTO ZAMALEK APULA AVENUE, DROP OFF AND LOAD, PROCEED INTO UBUNYE DRIVE SOUTH, PROCEED INTO UBUNYE DRIVE WEST, PROCEED INTO UBUNYE DRIVE, TURN LEFT INTO UBUNYE DRIVE ROAD, DROP OFF AND LOAD, TURN RIGHT INTO RANDFONTEIN ROAD, PROCEED INTO MAIN REEF ROAD, TURN LEFT LINK ROAD, TURN RIGHT NEWCLARE ROAD, CONTINUE DEVILLE STREET, CONTINUE PAARLSHOOP ROAD, CONTINUE PAARLSHOOP, TURN LEFT ST JEROME AVENUE, TURN RIGHT BELLONA ROAD, TURN RIGHT HIGH STREET, CONTINUE BARTLETT ROAD, CONTINUE SEVENTEENTH STREET, CONTINUE SMIT STREET, TURN LEFT STATION STREET, TURN RIGHT SMIT SERVICE ROAD, TURN LEFT BREE STREET, TURN LEFT STATION STREET, TURN RIGHT SMIT SERVICE ROAD, TURN LEFT BREES TREET, TURN LEFT END STREET, TURN RIGHT ROCKEY STREET, CONTINUE ERROR STREET, TURN LEFT BREE STREET, TURN LEFT END STREET, TURN RIGHT ROCKEY STREET, CONTINUE ERROR STREET, TURN RIGHT SIVEWRIGHT AVENUE, TURN RIGHT CHARLES STREET, CONTINUE MOSELEY STREET, TURN RIGHT END STREET, TURN LEFT JEPPE STREET, END (C/O JEPPE ST AND POLLY ST)OFFLOAD
- 7.1.1.3 DOBSONVILLE (T-JUNCTION RANK) (Origin), JOHANNESBURG (JEPPE & POLLY TAXI RANK) (Destination) -GPCOJ(DRLJTA)1107.A1(1001ZQ1001ZL00058592)START VUZANE STREET C/O MATLALA ST AND VUZANE ST)LOAD, TURN RIGHT LUTHULI STREET, TURN RIGHT ROODEPOORT ROAD, CONTINUE DOBSONVILLE ROAD, TURN RIGHT MAIN REEF ROAD, CONTINUE MARKET TURN OFF, CONTINUE MARKET STREET, TURN RIGHT ALBRECHT STREET, TURN LEFT COMMISSIONER STREET, TURN RIGHT JOHN PAGE DRIVE, TURN RIGHT MAIN STREET, TURN RIGHT KRUGER STREET, TURN LEFT COMMISSIONER STREET, TURN LEFT BEREA ROAD, TURN RIGHT MAIN STREET, TURN RIGHT NUGGET STREET, TURN RIGHT MARKET STREET, TURN LEFT END STREET, TURN LEFT JEPPE STREET, END (C/O JEPPE ST AND POLLY ST)
- 7.1.1.3 DOBSONVILLE (ISLAND) TAXI RANK) (Origin), LERATONG TAXI RANK (Destination) -GPCOJ(DRLJTA)1109(1001ZD1001ZN00058596)START ZEMBE STREET (C/O ZEMBE ST AND MAIN)LOAD, TURN LEFT MBALO STREET, TURN RIGHT MAIMANE STREET, TURN LEFT JACA STREET, TURN LEFT MOHAJANE STREET, TURN RIGHT KGAME STREET, CONTINUE STEVE KGANE STREET, CONTINUE MAIN STREET, TURN LEFT ROODEPOORT ROAD, TURN LEFT INTO FREEDOM DRIVE, TURN LEFT INTO AMANDLA BOULEVARD, PROCEED INTO JUPITER ROAD, PROCEED INTO UBUNYE WEST DRIVE, TURN LEFT INTO MARUPING BOULEVARD, TURN RIGHT AT MATJEKE HARDWARE, TURN LEFT INTO UNITY BOULEVARD, TURN LEFT INTO MATHEWS GONIWE ROAD, TURN RIGHT INTO DURBAN DEEP ROAD, TURN LEFT AT MINE HOSPITAL, PASS DURBAN DEEP PRIMARY SCHOOL, PROCEED INTO ENOCH SONTONGA, TURN RIGHT INTO MATHEWS GONIWE ROAD, LEFT RANDFONTEIN (R41) ROAD, CONTINUE MILES STOKER, CONTINUE DUMAT STREET, TURN LEFT HOOFD STREET, TURN LEFT STATION STREET, CONTINUE BERLANDINA STREET, TURN RIGHT LIEBENBERG STREET, TURN LEFT HERBERT STREET, CONTINUE MINNAAR STREET, TURN LEFT MANUEL STREET, TURN LEFT FEARICK STREET, TURN RIGHT INTO ADCOCK ROAD, TURN RIGHT INTO ADCOCK ROAD, TURN LEFT INTO LERATON HOSPITAL TAXI RANK

RETURN USING SAME ROUTE

7.1.1.3 DOBSONVILLE (ISLAND) TAXI RANK) (Origin), LERATONG TAXI RANK (Destination) -GPCOJ(DRLJTA)1109.A1(1001ZD1001ZN00058597)1109.A1 START MAIN (C/O ZEMBE ST AND MAIN)LOAD, TURN LEFT INTO MAIN ROAD, TURN RIGHT INTO ADCOCK ROAD, TURN LEFT TOWARDS TSHEPISONG PHASE 1 (EBUMNANDINI), TURN RIGHT INTO LUTHULI ROAD, TURN RIGHT INTO HENRY GWALA STREET, TURN LEFT INTO ADCOCK PROCEED AND TURN LEFT INTO LERATONG HOSPITAL TAXI RANK.

RETURN USING SAME ROUTE

7.1.1.3 DOBSONVILLE (ISLAND) TAXI RANK) (Origin), LERATONG TAXI RANK (Destination) -GPCOJ(DRLJTA)1109.A2(1001ZD1001ZN00058598)START MAIN (C/O ZEMBE ST AND MAIN)LOAD, TURN LEFT INTO MAIN ROAD, TURN RIGHT AZALEA STREET, PROCEED STRAIGHT INTO BAMBAYI DOORNKOP EXT 4, TURN LEFT AT MAYIBUYE SCHOOL, PROCEED INTO THULANI SETTLEMENT, TURN LEFT OR RIGHT INTO 56TH STREET, PROCEED AND TURN RIGHT INTO MOHAJANE DRIVE, ALTERNATIVELY TURN LEFT INTO 56TH STREET, TURN RIGHT INTO 72ND STREET, PROCEED AND TURN RIGHT INTO MOHAJANE DRIVE, TURN LEFT INTO STREE SEKOBOTSANE STREET, STRAIGHT INTO DOCTOR MATSEKE DRIVE, CONTINUE INTO LEKGETHO STREET, TURN LEFT INTO MPHEPHETHO DRIVE, TURN RIGHT INTO TAU STREET, TURN LEFT INTO STREET, TURN LEFT INTO ROODEPOORT ROAD, TURN RIGHT INTO MAIN REET, TURN LEFT INTO MOHAJ STREET, TURN RIGHT INTO MOOI STREET, TURN LEFT INTO ROODEPOORT ROAD, TURN RIGHT INTO MAIN REEF, TURN RIGHT INTO MOOI STREET, TURN LEFT INTO STREET, PROCEED INTO LEFT INTO BURGER STREET, TURN RIGHT INTO VAN

This gazette is also available free online at www.gpwonline.co.za

WYK STREET, TURN RIGHT INTO ETHEL STREET, TURN LEFT INTO HEBEL ROAD, TURN LEFT INTO MANUEL STREETTURN LEFT INTO TROY STREET TURN RIGHT INTO NICK TOOMY BOULEVARD, TURN LEFT INTO PROGRESS ROAD, TURN LEFT INTO CORLET AVENUE, TURN LEFT INTO RANDFONTEIN ROAD, TURN RIGHT INTO ADCOCK ROAD, PROCEED AND TURN RIGHT INTO LERATONG HOSPITAL TAXI RANK

RETURN USING SAME ROUTE

7.1.1.3 FLORIDA (CHECKERS TAXI RANK) (Origin), JOHANNESBURG METRO MALL TAXI RANK (Destination) -GPCOJ(DRLJTA)1110(1001ZS1001RW00058599)START WILLIAM NICOL ROAD AND JOSEPH LISTER ST)LOAD, TURN LEFT ONTDEKKERS ROAD, TURN RIGHT BARRY HERTZOG DRIVE, TURN RIGHT LOUIS BOTHA DRIVE, TURN LEFT GOLF CLUB TERRACE, TURN LEFT GOLDMAN STREET, TURN RIGHT THIRD AVENUE, TURN LEFT DAN STREET, TURN RIGHT SIXTH AVENUE, TURN LEFT RAIL STREET, CONTINUE SHAMROCK STREET, TURN RIGHT DU PLESSIS STREET, TURN LEFT NINTH STREET, TURN LEFT TENTH STREET, CONTINUE MARAISBURG ROAD, TURN RIGHT NEWCLARE ROAD, CONTINUE DEVILLE STREET, CONTINUE PAARLSHOOP ROAD, CONTINUE CENTRAL AVENUE, CONTINUE MAIN ROAD, CONTINUE MARKET STREET, TURN LEFT WEST STREET, TURN RIGHT BREE STREET, TURN LEFT KING GEORGE STREET, TURN LEFT WOLMARANS STREET, TURN RIGHT BREE STREET, TURN RIGHT JEPPE STREET, TURN RIGHT SAUER STREET, END (C/O SAUER ST AND PIM ST) JOHANNESBURG METRO MALL TAXI RANK.

RETURN ROUTE

START PIM STREET (C/O SAUER ST AND PIM ST)LOAD, TURN RIGHT BEZUIDENHOUT STREET, TURN LEFT CARR STREET, TURN LEFT MALHERBE STREET, TURN RIGHT BREE STREET, CONTINUE QUEENS ROAD, TURN LEFT BATTERY STREET, TURN RIGHT THIRD AVENUE, CONTINUE THE CORRIDOR, TURN LEFT BELLONA ROAD, TURN LEFT ST JEROME AVENUE, TURN LEFT PAARLSHOOP, SHARP RIGHT PAARLSHOOP ROAD, CONTINUE DEVILLE STREET, CONTINUE NEWCLARE ROAD, TURN LEFT MARAISBURG ROAD, CONTINUE TENTH STREET, TURN RIGHT DU PLESSIS STREET, TURN LEFT SHAMROCK STREET, CONTINUE GOLDMAN STREET, TURN LEFT FOURTH AVENUE, TURN LEFT DAN STREET, BACKTRACK DAN STREET, TURN RIGHT THIRD AVENUE, CONTINUE BARRY HERTZOG DRIVE, TURN LEFT ONTDEKKERS ROAD, TURN RIGHT WILLIAM NICOL ROAD, END (C/O WILLIAM NICOL RD AND JOSEPH LISTER ST)OFFLOAD

7.1.1.4 FLORIDA (CHECKERS TAXI RANK) (Origin), JOHANNESBURG METRO MALL TAXI RANK (Destination) -GPCOJ(DRLJTA)1110.A1(1001ZS1001RW00058600)START WILLIAM NICOL ROAD AND JOSEPH LISTER ST)LOAD, TURN LEFT ONTDEKKERS ROAD, TURN RIGHT BARRY HERTZOG DRIVE, TURN RIGHT LOUIS BOTHA DRIVE, TURN LEFT GOLF CLUB TERRACE, TURN LEFT HULL STREET WEEST, PROCEED INTO RUTH STREET, TURN RIGH INTO NATALIE STREET, TURN LEFT INTO MAUD STREET, PROCEED INTO NINTH STREET, TURN LEFT TENTH STREET, CONTINUE MARAISBURG ROAD, TURN RIGHT NEWCLARE ROAD, CONTINUE DEVILLE STREET, CONTINUE PAARLSHOOP ROAD, CONTINUE CENTRAL AVENUE, CONTINUE MAIN ROAD, CONTINUE MARKET STREET, TURN LEFT WEST STREET, TURN RIGHT BREE STREET, TURN LEFT KING GEORGE STREET, TURN LEFT WOLMARANS STREET, TURN LEFT HARRISON STREET, TURN RIGHT JEPPE STREET, TURN RIGHT SAUER STREET, END (C/O SAUER ST AND PIM ST) JOHANNESBURG METRO MALL TAXI RANK.

RETURN ROUTE

START PIM STREET (C/O SAUER ST AND PIM ST)LOAD, TURN RIGHT BEZUIDENHOUT STREET, TURN LEFT CARR STREET, TURN LEFT MALHERBE STREET, TURN RIGHT BREE STREET, CONTINUE QUEENS ROAD, PROCEED ON SAME ROUTE AS USED ON FORWARD TRIP BACK TO FLORIDA.

7.1.1.4 FLORIDA (CHECKERS TAXI RANK) (Origin), JOHANNESBURG METRO MALL TAXI RANK (Destination) -GPCOJ(DRLJTA)1110.A2(1001ZS1001RW00058601)START WILLIAM NICOL ROAD AND JOSEPH LISTER ST)LOAD, TURN LEFT ONTDEKKERS ROAD, TURN RIGHT BARRY HERTZOG DRIVE, TURN RIGHT LOUIS BOTHA DRIVE, TURN LEFT GOLF CLUB TERRACE, PROCEED INTO WESTLAKE STREET, TURN LEFT INTO HAMBURG STREET, PROCEED INTO KATHLEEN STREET, PROCEED INTO UCLA STREET, PROCEED INTO MAUD STREET, PROCEED INTO NINTH STREET, TURN LEFT TENTH STREET, CONTINUE MARAISBURG ROAD, TURN RIGHT NEWCLARE ROAD, CONTINUE DEVILLE STREET, CONTINUE PAARLSHOOP ROAD, CONTINUE CENTRAL AVENUE, CONTINUE MAIN ROAD, CONTINUE MARKET STREET, TURN LEFT WEST STREET, TURN RIGHT BREE STREET, TURN LEFT KING GEORGE STREET, TURN LEFT WOLMARANS STREET, TURN LEFT HARRISON STREET, TURN RIGHT JEPPE STREET, TURN RIGHT SAUER STREET, END (C/O SAUER ST AND PIM ST) JOHANNESBURG METRO MALL TAXI RANK.

RETURN ROUTE

START PIM STREET (C/O SAUER ST AND PIM ST)LOAD, TURN RIGHT BEZUIDENHOUT STREET, TURN LEFT CARR STREET, TURN LEFT MALHERBE STREET, TURN RIGHT BREE STREET, CONTINUE QUEENS ROAD, PROCEED ON SAME ROUTE AS USED ON FORWARD TRIP BACK TO FLORIDA.

7.1.1.4 Tshepo Themba (Braamfisher) (Origin), DOBSONVILLE LOCAL (GREENVILLAGE CLINIC TAXI RANK) (Destination) -GPCOJ(DRLJTA)1111(1000D41001ZO00058604)FROM TSHEPO TEMBA CORNER ROODEPOORT ROAD AND FREEDOM DRIVE, TURN RIGHT INTO FREEDOM DRIVE, TURN LEFT INTO AMANDLA BOULEVARD, PROCEED INTO JUPITER ROAD, PROCEED INTO UBUNYE DRIVE WEST, PROCEED INTO UBUNYE DRIVE, PROCEED BACK INTO FREEDOM DRIVE, TURN RIGHT INTO ROODEPOORT ROAD, TURN LEFT MASERU, TURN RIGHT INTO FORBES STREET, TURN RIGHT INTO VAN ONSELEN ROAD, TURN LEFT INTO ROODEPOORT ROAD, TURN LEFT

INTO KWEZI DRIVE, OFFLOAD AND LOAD AT KWEZI STATION, TURN RIGHT INTO KOMA ROAD, TURN RIGHT INTO ROODEPOORT ROAD, TURN LEFT INTO ZIKALI STREET, TURN RIGHT INTO NENE STREET, TURN LEFT INTO SIFUBA STREET, PROCEED STRAIGHT INTO MKHONTLANA STREET, TURN RIGHT INTO MOHAJANE STREET, TURN LEFT INTO JACA STREET, TURN RIGHT INTO MAIMANE STREET, TURN LEFT INTO MBALO STREET, TURN RIGHT INTO ZEMBE STREET, TURN LEFT INTO MAIN STREET, TURN RIGHT INTO ADCOCK STREET, TURN LEFT INTO TSHEPISONG PHASE 1 (EBUMNANDINI), TURN RIGHT INTO ALBERT LUTHULI STREET, TURN RIGHT INTO HERRY GWALA STREET, PROCEED TO TSHEPISONG PHASE SEVEN, OFFLOAD AND LOAD.

RETURN USING SAME ROUTE

7.1.1.4 Tshepo Themba (Braamfisher) (Origin), JOHANNESBURG METRO MALL TAXI RANK (Destination) -GPCOJ(DRLJTA)1111.A1(1000D41001RW00058605)FROM TSHEPO TEMBA CORNER ROODEPOORT ROAD AND BRAAMFISCHER EXTENSION ROAD TEMPORARY ALLOCATED TAXI RANK, TURN RIGHT INTO ROODEPOORT ROAD, RIGHT INTO MAIN ROAD, PROCEED INTO KGAME ROAD, RIGHT INTO MOHAJANE STREET, LEFT INTO 56TH STREET, ALTERNATIVELY TURN LEFT INTO 72ND STREET, LEFT INTO 56TH STREET, RIGHT AT MAYIBUYE SCHOOL, RIGHT TOWARDS (DOORNKOOP EXT 4) BAMBAYI, LEFT INTO AZALEA STREET, PROCEED INTO NICE STREET, LEFT INTO ELEPHANT STREET, PROCEED INTO RATANANG STREET, LEFT INTO SUNRISE STREET, RIGHT INTO LINK ROAD, RIGHT INTO ADCOCK ROAD,LEFT INTO HOPEWELL ROAD, TURN RIGHT INTO JOE SLOVO BOULEVARD, ALTERNATIVELY RIGHT INT CHRIS HANI AVENUE, PROCEED INTO SOUTH ROODEPOORT MINE, LEFT INTO ADCOCK ROAD, LEFT INTO TSHEPISONG WEST (EBU MNANDINI), RIGHT INTO ALBERT LUTHULI, RIGHT INTO HARRY GWALA, PROCEED INTO PHASE SIX, PROCEED INTO TSHEPISONG PHASE SEVEN.

RETURN USING THE SAME ROUTE

7.1.1.4 Tshepo Themba (Braamfisher) (Origin), DOBSONVILLE LOCAL (GREENVILLAGE CLINIC TAXI RANK) (Destination) -GPCOJ(DRLJTA)1111.A2(1000D41001ZO00058607)1111.A2 FROM TSHEPO TEMBA CORNER ROODEPOORT ROAD AND FREEDOM DRIVE TEMPORARY ALLOCATED TAXI RANK, TURN RIGHT INTO FREEDOM DRIVE, PROCEED INTO UBUNYE DRIVE, TURN RIGHT INTO MARUPING BOULEVARD, DROP OFF AND LOAD, TURN LEFT INTO EXTENSION 8, DROP OFF AND LOAD, TURN BACK INTO MARUPING BOULEVARD, TURN RIGHT INTO MARUPING BOULEVARD, TURN LEFT INTO UBUNYE DRIVE, PROCEED INTO UBUNYE DRIVE, PROCEED INTO FREEDOM DRIVE, TURN RIGHT INTO ROODEPOORT ROAD, TURN RIGHT JONAS MOABI STREET, TURN LEFT INTO MPEPHETHO STREET, TURN RIGHT INTO LEKGETHO STREET, PROCEED INTO DOCTOR MATSIKE STREET, TURN RIGHT INTO SEKOBOTSANE STREET, TURN RIGHT INTO MOHAJANE STREET, LEFT INTO 56TH STREET, ALTERNATIVELY TURN LEFT INTO 72ND STREET, LEFT INTO 56TH STREET, RIGHT AT MAYIBUYE SCHOOL, RIGHT TOWARDS (DOORNKOOP EXT 4) BAMBAYI, LEFT INTO AZALEA STREET, PROCEED INTO NICE STREET, LEFT INTO ELEPHANT STREET, PROCEED INTO RATANANG STREET, LEFT INTO SUNRISE STREET, RIGHT INTO LINK ROAD, RIGHT INTO ADCOCK ROAD, LEFT INTO HOPEWELL ROAD, TURN RIGHT INTO JOE SLOVO BOULEVARD, ALTERNATIVELY RIGHT INT CHRIS HANI AVENUE, PROCEED INTO SOUTH ROODEPOORT MINE, LEFT INTO ADCOCK ROAD, LEFT INTO TSHEPISONG WEST (EBUMNANDINI), RIGHT INTO ALBERT LUTHULI, RIGHT INTO HARRY GWALA, PROCEED INTO PHASE SIX, PROCEED INTO TSHEPISONG PHASE SEVEN.

RETURN USING THE SAME ROUTE.

7.1.1.4 Dobsonville Shopping Centre (Roodepoort Rd) (Origin), TSHEPISONG TEMPORARY ALLOCATED TAXI RANK (Destination) - GPCOJ(DRLJTA)1112(1000D21001GN10058609)FROM DOBSONVILLE SHOPPING COMPLEX TAXI RANK, LOAD, TURN RIGHT INTO ROODEPOORT ROAD, TURN LEFT INTO LUTHULI STREET, TURN RIGHT VUZANE STREET, TURN RIGHT INTO MATLALA STREET, TURN RIGHT INTO MAIN ROAD, TURN LEFT INTO KWEZI DRIVE, OFFLOAD AND LOAD AT KWEZI STATION, TURN RIGHT INTO NAIN ROAD, TURN RIGHT INTO ROODEPOORT ROAD, TURN LEFT INTO ZIKALI STREET, TURN RIGHT INTO NENE STREET, TURN RIGHT INTO SIFUBA STREET, PROCEED STRAIGHT INTO MKHONTLANA STREET, TURN RIGHT INTO MOHAJANE STREET, TURN LEFT INTO JACA STREET, TURN RIGHT INTO MAINARE STREET, TURN LEFT INTO MBALO STREET, TURN RIGHT INTO ZEMBE STREET, TURN LEFT INTO MAIN STREET, TURN RIGHT INTO ADCOCK STREET, TURN LEFT INTO TSHEPISONG PHASE 1 (EBUMNANDINI), TURN RIGHT INTO ALBERT LUTHULI STREET, TURN RIGHT INTO HERRY GWALA STREET, PROCEED TO TSHEPISONG PHASE SEVEN, OFFLOAD AND LOAD.

RETURN USING SAME ROUTE

7.1.1.4 Dobsonville Shopping Centre (Roodepoort Rd) (Origin), TSHEPISONG TEMPORARY ALLOCATED TAXI RANK (Destination) - GPCOJ(DRLJTA)1112.A1(1000D21001GN10058610)FROM DOBSONVILLE SHOPPING COMPLEX TAXI RANK, LOAD, TURN RIGHT INTO ROODEPOORT ROAD, TURN RIGHT INTO LUTHULI STREET, TURN RIGHT INTO TAU STREET, TURN LEFT INTO MOEPENG STREET, TURN RIGHT INTO MOKONYANE STREET, TURN LEFT INTO MAKHOBA STREET, TURN RIGHT INTO DOCTOR MATSIKE STREET, TURN RIGHT INTO SEKOBOTSANE STREET, TURN RIGHT INTO MOHAJANE STREET, LEFT INTO 56TH STREET, ALTERNATIVELY TURN LEFT INTO 72ND STREET, LEFT INTO 56TH STREET, RIGHT AT MAYIBUYE SCHOOL, RIGHT TOWARDS (DOORNKOOP EXT 4)BAMBAYI, LEFT INTO AZALEA STREET, PROCEED INTO NICE STREET, LEFT INTO ELEPHANT STREET, PROCEED INTO RATANANG STREET, LEFT INTO SUNRISE STREET, RIGHT INTO LINK ROAD, RIGHT INTO ADCOCK ROAD, LEFT INTO HOPEWELL ROAD, TURN RIGHT INTO JOE SLOVO BOULEVARD, ALTERNATIVELY

RIGHT INT CHRIS HANI AVENUE, PROCEED INTO SOUTH ROODEPOORT MINE, LEFT INTO ADCOCK ROAD, LEFT INTO TSHEPISONG WEST (EBU MNANDINI), RIGHT INTO ALBERT LUTHULI, RIGHT INTO HARRY GWALA, PROCEED INTO PHASE SIX, PROCEED INTO TSHEPISONG PHASE SEVEN.

RETURN USING THE SAME ROUTE.

7.1.1.4 WESTGATE SHOPPING MALL MAIN TAXI RANK (Origin), LERATONG TAXI RANK (Destination) -GPCOJ(DRLJTA)1118(1001GC1001ZN00119211)FROM WESTGATE SHOPPING CENTRE TAXI RANK, TURN LEFT INTO WILGESPRUIT ROAD, LEFT MAIN REEF ROAD, TURN RIGHT INTO PROGRESS ROAD, LEFT INTO CORLET AVENUE, TURN RIGHT INTO RANDFONTEIN ROAD, TURN RIGHT INTO ADCOCK ROAD, TURN LEFT INTO LERATONG HOSPITAL TAXI RANK.

RETURN USING SAME ROUTE.

7.1.1.4 WESTGATE SHOPPING MALL MAIN TAXI RANK (Origin), LERATONG TAXI RANK (Destination) -GPCOJ(DRLJTA)1118.A1(1001GC1001ZN00119212)FROM WESTGATE SHOPPING CENTRE TAXI RANK, TURN LEFT INTO WILGE SPRUIT ROAD, TURN RIGHT INTO MAIN REEF ROAD, LEFT GENERAL PIENAAR AVENUE, TURN RIGHT INTO MCGRATH AVENUE, PROCEED AND TURN LEFT INTO PICK N PAY, OFFLOAD AND LOAD, RETURN TO MCGRATH AVENUE AND TURN LEFT, TURN RIGHT INTO VAN LILL STREET, TURN LEFT INTO SEEDHOFF AVENUE, TURN RIGHT INTO THORNTON STREET, TURN LEFT CHAMDOR ROAD, PROCEED INTO ADCOCK ROAD, TURN LEFT INTO LERATONG HOSPITAL TAXI RANK.

RETURN USING SAME ROUTE

7.1.1.4 WESTGATE SHOPPING MALL MAIN TAXI RANK (Origin), LERATONG TAXI RANK (Destination) -GPCOJ(DRLJTA)1118.A2(1001GC1001ZN00119213)ROM WESTGATE SHOPPING CENTRE TAXI RANK, TURN RIGHT INTO BONNY DOONE STREET, PROCEED INTO PRESIDENT STREET, TURN RIGHT INTO C.R. SWART, TURN RIGHT INTO WILROPARK SHOPPING CENTER, TURN LEFT INTO C.R.SWART ROAD, TURN RIGHT INTO ONDEKKERS STREET, TURN LEFT INTO CORLET ROAD, TURN RIGHT INTO MAIN REEF ROAD, TURN LEFT INTO TREZONA STREET, TURN RIGHT INTO RANDFONTEIN ROAD, TURN RIGHT INTO ADCOCK ROAD, TURN LEFT INTO LERATONG HOSPITAL TAXI RANK.

RETURN USING SAME ROUTE

1) AOGPGP011052 1	20 2) KA MAKHUSHINI 6907155848088	 449 TLAMATLAMA SECTION, TEMBISA, KEMPTON PARK, 1632 Midrand Taxi Association 	
4) not available	New OL	5) 1 x 14 (Seating)	
6)		Gazette Number: GPGWR368 MBT (27 Feb 2019)	

7.1.) Proposed List of Routes

7.1.1.) Minibus taxi-type service

- 7.1.1.1. Midrand (South & Market) (South & Market) (Origin), OLIFANTSFONTEIN (Erand) (Destination) -GPCOJ(MIDTA)5701(1000IG136K8E00119315)FROM MIDRAND TAXI RANK CORNER SOUTH STREET AND MARKET STREET LOAD, TURN RIGHT INTO OLD PRETORIA MAIN ROAD, PROCEED STRAIGHT INTO R101, TURN RIGHT INTO OLIFANTSFONTEIN ROAD DROP OFF AND LOAD, PROCEED STRAIGHT AND TURN RIGHT INTO R562, TURN LEFT INTO ALLUMINIUM ROAD DROP OFF AND LOAD, PROCEED STRAIGHT AND TURN RIGHT INTO PORCELAIN STREET DROP OFF AND LOAD, TURN RIGHT INTO BERYLIUM ROAD, PROCEED STRAIGHT INTO ROBIN ROAD DROP OFF AND LOAD, TURN RIGHT INTO BERYLIUM ROAD, PROCEED STRAIGHT INTO ROBIN ROAD DROP OFF AND LOAD, TURN RIGHT INTO BERYLIUM ROAD, PROCEED STRAIGHT INTO ROBIN ROAD DROP OFF AND LOAD, TURN LEFT INTO LOMBAARD ROAD, TURN RIGHT INTO REGINALD STREET DROP OFF AND LOAD, TURN LEFT INTO LOMBAARD ROAD, TURN RIGHT INTO REGINALD STREET DROP OFF AND LOAD, TURN LEFT INTO VAN STREET, TURN LEFT INTO TURK STREET DROP OFF AND LOAD, TURN LEFT INTO PREMIER ROAD, TURN LEFT INTO MAIN ROAD, INTO OLIFANTSFONTEIN TAXI RANK DROP OFF AND LOAD AND RETURN BACK SAME ROUTE TO MIDRAND TAXI RANK CORNER SOUTH STREET AND MARKET STREET.
- 7.1.1.2. MIDRAND MAIN TAXI RANK (Origin), WINNIE MANDELA TAXI RANK (Destination) -GPCOJ(MIDTA)5702(1001KO1001SO10119316)FROM MIDRAND TAXI RANK LOAD, TURN RIGHT INTO CHURCH STREET, PROCEED STRAIGHT INTO DALE ROAD, TURN LEFT INTO ALLAN ROAD, TURN RIGHT INTO OLIFANTSFONTEIN ROAD ,PROCEED STRAIGHT AND TURN RIGHT INTO R562, TURN RIGHT INTO MADIBA DRIVE, INTO WINNIE MANDELA TAXI RANK DROP OFF AND LOAD.

RETURN ROUTE: FROM WINNIE MANDELA TAXI RANK, TURN LEFT INTO MADIBA DRIVE, TURN LEFT INTO NCHABELENG STREET, TURN RIGHT INTO MAROKANE DRIVE, TURN LEFT INTO R562, TURN LEFT INTO OLD JOHANNESBURG ROAD, PROCEED STRAIGHT AND JOIN OLD PRETORIA ROAD R101 DROP OFF AND LOAD, INTO MIDRAND TAXI RANK CORNER SOUTH AND MARKET STREET.

7.1.1.3. Midrand (South & Market) (South & Market) (Origin), THITENG TAXI RANK (Destination) -

GPCOJ(MIDTA)5703(1000IG1001SD10119317)FROM MIDRAND TAXI RANK CORNER SOUTH STREET AND MARKET STREET LOAD, TURN RIGHT INTO CHURCH STREET, PROCEED STRAIGHT INTO DALE ROAD, TURN RIGHT INTO MODDERFONTEIN ROAD M38, TURN LEFT INTO E.T.MDAKA AVENUE DROP OFF AND LOAD, TURN LEFT INTO MADUNA AVENUE DROP OFF AND LOAD, TURN RIGHT INTO NYATHI STREET, DROP OFF AND LOAD, TURN LEFT INTO ANDREW MAPHETHO STREET, TURN RIGHT INTO BENJAMIN STREET INTO THITENG TAXI RANK DROP OFF AND LOAD AND RETURN BACK SAME ROUTE TO MIDRAND TAXI RANK CNR. SOUTH AND MARKET STREET.

- 7.1.1.4. Midrand (South & Market) (South & Market) (Origin), THITENG TAXI RANK (Destination) -GPCOJ(MIDTA)5703.A1(1000IG1001SD10119318)FROM MIDRAND TAXI RANK CORNER SOUTH STREET AND MARKET STREET LOAD, TURN RIGHT INTO GALLAGHER AVENUE, TURN RIGHT INTO RICHARDS DRIVE, TURN LEFT INTO SUTTIE AVENUE, PROCEED STRAIGHT INTO WEST STREET, TURN LEFT INTO DANE STREET,TURN RIGHT INTO MODDERFONTEIN ROAD M38,TURN LEFT INTO E.T.MDAKA AVENUE DROP OFF AND LOAD, TURN LEFT INTO MADUNA AVENUE DROP OFF AND LOAD, TURN RIGHT INTO NYATHI STREET, TURN LEFT INTO ANDREW MAPHETHO STREET, TURN RIGHT INTO BENJAMIN STREET INTO THITENG TAXI RANK DROP OFF AND LOAD AND RETURN BACK SAME ROUTE TO MIDRAND TAXI RANK CNR. SOUTH AND MARKET STREET.
- 7.1.1.5. Midrand (South & Market) (South & Market) (Origin), THITENG TAXI RANK (Destination) -GPCOJ(MIDTA)5703.A2(1000IG1001SD10119324)FROM MIDRAND TAXI RANK CORNER SOUTH STREET AND MARKET STREET LOAD, TURN RIGHT INTO CHURCH STREET, PROCEED STRAIGHT INTO DALE STREET, TURN RIGHT INTO FOUCHE ROAD, TURN RIGHT INTO BRAND ROAD, TURN LEFT INTO SWART DRIVE DROP OFF AND LOAD, TURN RIGHT INTO KRUGER ROAD, TURN LEFT INTO REPUBLIC ROAD, TURN RIGHT INTO MODDERFONTEIN ROAD, MODDERFONTEIN ROAD M38, TURN LEFT INTO E.T.MDAKA AVENUE DROP OFF AND LOAD, TURN LEFT INTO MADUNA AVENUE DROP OFF AND LOAD, TURN RIGHT INTO NYATHI STREET,TURN LEFT INTO ANDREW MAPHETHO STREET, TURN RIGHT INTO BENJAMIN STREET INTO THITENG TAXI RANK DROP OFF AND LOAD AND RETURN BACK SAME ROUTE TO MIDRAND TAXI RANK CNR. SOUTH AND MARKET STREET.
- 7.1.1.6. Midrand (South & Market) (South & Market) (Origin), Tembisa (Midrand/Rabie Ridge/Ivory Park) (Destination) -GPCOJ(MIDTA)5704(1000IG1205LZ10119325)FROM MIDRAND TAXI RANK CORNER SOUTH STREET AND MARKET STREET LOAD, TURN LEFT INTO MARKET STREET, TURN RIGHT INTO CHURCH STREET, PROCEED STRAIGHT INTO DALE ROAD, TURN RIGHT INTO MODDERFONTEIN ROAD, TURN LEFT INTO CHURCH STREET DROP OFF AND LOAD, TURN RIGHT INTO NADIA STREET, PROCEED STRAIGHT INTO BRIAN STREET DRO OFF AND LOAD, PROCEED STRAIGHT INTO MAMA SHIANOKE STREET, TURN LEFT INTO REVEREND RTJ DRIVE, PROCEED INTO NAMANI DRIVE DROP OFF AND LOAD AT MORITING TAXI RANK AND RETURN BACK SAME ROUTE TO MIDRAND TAXI RANK CORNER SOUTH STREET AND MARKET STREET.

ALTERNATIVE RETURN ROUTE: FROM MORITING TAXI RANK, PROCEED STRAIGHT AND JOIN R.T.J. NAMANI DRIVE, PROCEED STRAIGHT AND JOIN INDUSTRY ROAD, TURN LEFT INTO NUT AVENUE, TURN LEFT INTO AXLE DRIVE, TURN RIGHT INTO OLIFANTSFONTEIN ROAD R562 DROP OFF AND LOAD, TURN LEFT INTO OLD JOHANNESBURG ROAD SOUTH, TURN RIGHT INTO PRETORIA MAIN ROAD R101, DROP OFF AND LOAD TURN LEFT INTO NORTH STREET DROPOFF AND LOAD AND RETURN BACK SAME ROUTE TO MORITING TAXI RANK.

7.1.1.7. Midrand (South & Market) (South & Market) (Origin), HOSPITAL VIEW TANK RANK (Destination) -GPCOJ(MIDTA)5705(1000IG1001SL10119329)FROM MIDRAND TAXI RANK CORNER SOUTH STREET AND MARKET STREET LOAD, TURN RIGHT INTO CHURCH STREET, PROCEED STRAIGHT INTO DALE ROAD, TURN LEFT INTO ALLAN ROAD, RIGHT INTO OLIFANSFONTEIN ROAD PROCEED AND TURN RIGHT INTO OLIFANFSONTEIN ROAD R562, TURN RIGHT INTO D.M.MAROKANE DRIVE, TURN LEFT INTO R.T.J. NAMANI DRIVE DROP OFF AND LOAD, TURN LEFT INTO FLINT MAZIBUKO DRIVE INTO HOSPITAL VIEW TAXI RANK DROP OFF AND LOAD.

RETURN ROUTE:FROM HOSPITAL VIEW TAXI RANK, PROCEED STRAIGHT AND JOIN R.T.J.NAMANI DRIVE, PROCEED STRAIGHT AND JOIN INDUSTRY ROAD, TURN LEFT INTO OLIFANTSFONTEIN ROAD, PROCEED STRAIGHT AND TURN RIGHT INTO R562 OLIFANTSFONTEIN ROAD, TURN LEFT INTO OLD JOHANNESBURG ROAD, PROCEED STRAIGHT AND JOIN OLD PRETORIA ROAD R101 DROP OFF AND LOAD, INTO MIDRAND TAXI RANK CORNER SOUTH AND MARKET STREET.

7.1.1.8. Midrand (South & Market) (South & Market) (Origin), PHOMOLONG TAXI RANK (Destination) -GPCOJ(MIDTA)5706(1000IG1001MS10119330)FROM MIDRAND TAXI RANK CORNER SOUTH STREET AND MARKET STREET LOAD, TURN RIGHT INTO CHURCH STREET, PROCEED STRAIGHT INTO DALE ROAD, TURN RIGHT INTO MODDERFONTEIN ROAD, DROP OFF AND LOAD, TURN LEFT INTO EDWART AVENUE DROP OFF AND LOAD, TURN LEFT INTO S.M.SONGO DRIVE, PROCEED STRAIGHT AND TURN LEFT INTO E.T. MDAKA STREET, INTO PHOMOLONG TAXI RANK DROP OFF AND LOAD AND RETURN BACK SAME ROUTE TO MIDRAND TAXI RANK CNR. SOUTH AND MARKET STREET.

- 7.1.1.9. Midrand (South & Market) (South & Market) (Origin), BELLE OMBRE MAIN TAXI RANK (Destination) -GPCOJ(MIDTA)5707(1000IG1001R910119331)5707 FROM MIDRAND TAXI RANK CORNER SOUTH STREET AND MARKET STREET LOAD, TURN RIGHT INTO OLD PRETORIA ROAD, PROCEED STRAIGHT AND TURN LEFT INTO NEW ROAD, TURN RIGHT INTO NI NORTH, PROCEED STRAIGHT INTO BEN SCHOEMAN N14, PROCEED STRAIGHT INTO POTGIETER ROAD R101 DROP, PROCEED SAXI TRAIGHT INTO VERMEULEN STREET, TURN LEFT INTO VAN DER WALT DROP OFF, TURN LEFT INTO BLOED STREET DROP OFFTURN RIGHT INTO POTGIETER (R101) STREET AND SCHUBART STREET DROP OFF AND LOAD AND RETURN BACK SAME ROUTE TO MIDRAND TAXI RANK.
- 7.1.1.1 Midrand (South & Market) (South & Market) (Origin), CENTURION TAXI RANK (Destination) -GPCOJ(MIDTA)5708(1000IG1001KT10119333)FROM MIDRAND TAXI RANK CORNER SOUTH, STREET AND MARKET STREET LOAD, TURN RIGHT INTO PRETORIA ROAD R101, DROP OFF, PROCEED STRAIGHT INTO OLD JOHANNESBURG ROAD DROP OFF AND LOAD, TURN RIGHT INTO OLIVENHOUTBOSCH AVENUE DROP OFF AND LOAD, TURN LEFT INTO BRAKFONTEIN ROAD, TURN RIGHT INTO OLD JOHANNESBURG ROAD DROP OFF AND LOAD, TURN RIGHT INTO HENDRIK VEWOERD DRIVE, PROCEED STRAIGHT AND TURN RIGHT INTO HEUWEL AVENUE, TURN RIGHT INTO CRAWFORD AVENUE INTO SWARTKOP TAXI RANK DROP OFF AND LOAD, AND RETURN BACK SAME ROUTE TO MIDRAND TAXI RANK CNR. SOUTH AND MARKET STREET.

ALTERNATIVE RETURN ROUTE: FROM TAXI RANK, PROCEED STRAIGHT AND TURN RIGHT INTO HEUWEL ROAD, PROCEED INTO EMBAKMENT ROAD, TURN LEFT INTO LINTON AFENUE SOUTH DROP OFF AND LOAD, TURN LEFT INTO JOHN FOSTER DRIVE, TURN RIGHT INTO NELMAPIUS DRIVE, DROP OFF AND LOAD, TURN LEFT INTO OLD JOHANNESBURG ROAD INTO MIDRAND TAXI RANK CNR. SOUTH AND MARKET STREET.

- 7.1.1.1 THITENG TAXI RANK (Origin), Midrand (South & Market) (South & Market) (Destination) -GPCOJ(MIDTA)5714(1001SD1000IG10119341)FROM THITHENG TAXI RANK CORNER ANDREW MAPHETHO AND BENJI STREET LOAD, TURN LEFT INTO NYATHI STREET, TURN LEFT INTO MADUNA AVENUE, TURN RIGHT INTO E.T. MDAKA STREET, TURN RIGHT INTO MODDERFONTEIN ROAD, TURN LEFT INTO DANE ROAD, TURN RIGHT INTO WEST ROAD DROP OFF AND LOAD, PROCEED STRAIGHT INTO SUTTIE AVENUE, TURN RIGHT INTO RICHARDS DRIVE DROP OFF AND LOAD, PROCEED STRAIGHT INTO GALLAGHER AVENUE, TURN RIGHT INTO LE ROUX DRIVE DROP OFF AND LOAD, TURN RIGHT INTO PRETORIA ROAD DROP OFF AND LOAD, TURN RIGHT INTO MIDRAND TAXI RANK DROP OFF AND LOAD AND RETURN BACK SAME ROUTE TO THITHENG TAXI RANK.
- 7.1.1.1 WINNIE MANDELA TAXI RANK (Origin), OLIFANTSFONTEIN (Erand) (Destination) -GPCOJ(MIDTA)5712(1001SO136K8E10119338)FROM WINNIE MANDELA TAXI RANK LOAD, TURN RIGHT INTO R562 OLIFANTSFONTEIN ROAD, TURN LEFT IN TO R101 OLIFANTSFONTEIN ROAD DROP OFF AND LOAD, PROCEED STRAIGHT INTO MAIN ROAD, INTO OLIFANTSFONTEIN TAXI RANK DROP OFF AND LOAD AND RETURN BACK SAME ROUTE TO WINNIE MANDELA TAXI RANK.
- 7.1.1.1 Meriting (Meriting) (Origin), OLIFANTSFONTEIN (Erand) (Destination) -GPCOJ(MIDTA)5711.A1(1000JL136K8E10119337)FROM MERITING TAXI RANK AT BRIAN MAZIBUKO DRIVE AND R.T.J. NAMANI DRIVE LOAD, TURN LEFT INTO SAMORA MACHELL DRIVE DROP OFF AND LOAD, TURN RIGHT INTO FLINT MAZIBUKO DRIVE, TURN LEFT INTO RTJ. NAMANI DRIVE, PROCEED STRAIGHT INTO INDUSTRY ROAD, TURN RIGHT INTO OLIFANTSFONTEIN ROAD,PROCEED STRAIGHT INTO MAIN ROAD INTO OLIFANTSFONTEIN TAXI RANK DROP OFF AND LOAD AND RETURN BACK SAME ROUTE TO MERITING TAXI RANK TAXI RANK.
- 7.1.1.1 Meriting (Meriting) (Origin), OLIFANTSFONTEIN (Erand) (Destination) -GPCOJ(MIDTA)5711(1000JL136K8E10119336)5711 FROM MERITING TAXI RANK AT BRIAN MAZIBUKO DRIVE AND R.T.J. NAMANI DRIVE LOAD, PROCEED STRAIGHT INTO INDUSTRY ROAD, TURN LEFT INTO NUT AVENUE DROP OFF AND LOAD, TURN LEFT INTO AXLE DRIVE DROP OFF AND LOAD, PROCEED STRAIGHT INTO R562, TURN RIGHT INTO ALUMINIUM ROAD, TURN RIGHT INTO PORCELAIN DRIVE DROP OFF AND LOAD, TURN RIGHT INTO ALUMINIUM ROAD, TURN RIGHT INTO PORCELAIN DRIVE DROP OFF AND LOAD, TURN RIGHT INTO BERYLIUM ROAD, PROCEED STRAIGHT INTO ROBIN ROAD DROP OFF AND LOAD, TURN LEFT INTO LOMBAARD ROAD, TURN RIGHT INTO REGINALD STREET DROP OFF AND LOAD,TURN LEFT INTO VAN STREET, TURN LEFT INTO TURK STREET DROP OFF AND LOAD, TURN LEFT INTO VAN STREET, TURN LEFT INTO OLIFANTSFONTEIN TAXI RANK DROP OFF AND LOAD AND RETURN BACK SAME ROUTE TO MERITING TAXI RANK .
- 7.1.1.1 THITENG TAXI RANK (Origin), KYALAMI TEMPORARY ALLOCATED TAXI RANNK (Destination) -GPCOJ(MIDTA)5709(1001SD1001NT10119334)FROM THITHENG TAXI RANK CORNER ANDREW MAPHETHO AND BENJI STREET LOAD, TURN LEFT INTO ZUURFONTEIN ROAD, TURN RIGHT INTO CHLOORKOP ROAD M39, PROCEED STRAIGHT INTO ALLANDALE ROAD, PROCEED STRAIGHT INTO KYALAMI ROAD DROP OFF AND LOAD, TURN RIGHT INTO MAIN ROAD AT KYALAMI TAXI RANK DROP OFF AND LOAD AND RETURN BACK SAME ROUTE TO THITENG TAXI RANK.

ALTERNATIVE RETURN ROUTE: FROM TAXI RANK, TURN LEFT INTOPITTS ROAD, TURN RIGHT INTO ARTHA

AVENUE, PROCEED STRAIGHT INTO NEPTUNE ROAD DROP OFF AND LOAD, TURN LEFT INTO WANTON ROAD, PROCEED STRAIGHT INTO NEW ROAD DROP OFF AND LOAD, TURN RIGHT INTO LEVER ROAD, TURN LEFT INTO FIFTH ROAD, TURN RIGHT INTO ALEXANDRA ROAD DROP OFF AND LOAD, TURN LEFT INTO OLD PRETORIA TURN LEFT INTO E.T.MDAKA AVENUE DROP OFF AND LOAD, TURN LEFT INTO MADUNA AVENUE DROP OFF AND LOAD, TURN RIGHT INTO NYATHI STREET, TURN LEFT INTO ANDREW MAPHETHO STREET, TURN RIGHT INTO BENJAMIN STREET INTO THITENG TAXI RANK DROP OFF AND LOAD ROAD, TURN RIGHT INTO CHURCH STREET INTO DALE ROAD, TURN RIGHT INTO MODDERFONTEIN ROAD.

7.1.1.1 OLIFANTSFONTEIN (Erand) (Origin), MIDRAND MAIN TAXI RANK (Destination) -GPCOJ(MIDTA)5713(136K8E1001KO00119340)FROM OLIFANTSFONTEIN TAXI RANK LOAD, TURN RIGHT INTO OLD PRETORIA ROAD, TURN RIGHT INTO OLIFANTSFONTEIN, TURN RIGHT INTO R562, PROCEED STRAIGHT AND JOIN OLD JOHANNESBURG ROAD, TURN LEFT INTO R101, TURN RIGHT INTO R562 OLIFANTSFONTEIN ROAD DROP OFF AND LOAD, PROCEED STRAIGHT INTO SUMMIT ROAD, TURN LEFT INTO R55 INTO STOP 11 TEMPORARY ALLOCATED TAXI RANK DROP OFF AND LOAD AND RETURN BACK SAME ROUTE TO OLIFANTSFONTEIN TAXI RANK.

7.1.1.1 OLIFANTSFONTEIN (R562) (Pretoria-Midrand) (Origin), Sterkfontein Rural (Destination) -GPCOJ(MTA)5710(135MCE1100K010123476)FROM OLIFANTSFONTEIN TAXI RANK LOAD, TURN LEFT INTO OLD PRETORIA ROAD, PROCEED STRAIGHT NTO GLEN AVENUE, TURN LEFT INTO GOODEHOOP, TURN RIGHT INTO STARLIGHT ROAD, PROCEED STRAIGHT INTO STERKFONTEIN ROAD INTO STERKFONTEIN TEMPORARY ALLOCATED TAXI RANK DROP OFF AND LOAD AND RETURN BACK SAME ROUTE TO OLIFANTSFONTEIN TAXI RANK.

1) AOGPGP0110524 2) JV DUBE 6004035718085 4	3) 140 KERK STREET, JACOBYS BUILDING, JOHANNESBURG, 2001 FARADAY TAXI ASSOCIATION
 4) not available New OL 6) 	5) 1 x 15 (Seating) Gazette Number: GPGWR368 MBT (27 Feb 2019)

7.1.) Proposed List of Routes

7.1.1.) Minibus taxi-type service

7.1.1.1. JOHANNESBURG METRO MALL TAXI RANK (Origin), NATALSPRUIT HOSPITAL TAXI RANK IN KATLEHONG (Destination) - GPCOJ(FTA)1812(1001RW1001L510141123)FROM BREE STREET METRO MALL TAXI RANK LOAD, TURN RIGHT INTO GWIGWI MORWEBI STREET, TURN RIGHT INTO SIMMONDS STREET, TURN LEFT INTO VILLAGE MAIN ROAD, PROCEED STRAIGHT INTO M2 EAST, OFF RAMP INTO HEIDELBURG ROAD, TURN LEFT INTO SOUTH RAND ROAD, TURN LEFT INTO R59 VEREENIGING ROAD, TURN LEFT INTO SWARTKOPPIES , TURN RIGHT INTO POT GIETER ROAD , TURN RIGHT INTO BOSWOTH STREET, TURN LEFT INTO HOSPITAL STREET INTO NATALSPRUIT HOSPITAL TAXI RANK DROP OFF AND LOAD.

RETURN ROUTE: RETURN BACK SAME ROUTE UNTIL HEIDELBURG ROAD, PROCEED STRAIGHT INTO M2 EATS, OFF RAMP INTO RISSIK STREET, TURN LE INTO JEPPE STREET, TURN RIGHT INTO SAUER STREET, INTO BREE STREET METRO MALL TAXI RANK.

7.1.1.2. JOHANNESBURG METRO MALL TAXI RANK (Origin), HONEYDEW (Destination) -GPCOJ(FTA)1849(1001RW1001ZF00141254)FROM BREE STREET TAXI RANK C/O PIM AND SAUER STR) LOAD, TURN RIGHT WEST STREET, CONTINUE QUEEN ELIZABETH, CONTINUE BERTHA STREET, TURN LEFT DE KORTE STREET, CONTINUE ENOCH SONTONGA AVENUE, TURN RIGHT ANNET ROAD, CONTINUE KINGS WAY, TURN RIGHT MAIN ROAD, CONTINUE BEYERS NAUDE DRIVE, CONTINUE BEYERS NAUDE|DRIVE, CONTINUE MAIN (M5)|ROAD, CONTINUE MULDERSDRIF (M5) ROAD,

RETURN ROUTE : START MULDERSDRIF (M5)|ROAD , CONTINUE MAIN (M5)|ROAD, CONTINUE BEYERS NAUDE|DRIVE, CONTINUE BEYERS NAUDE DRIVE, CONTINUE MAIN ROAD, TURN LEFT KINGS WAY, CONTINUE ANNET ROAD, TURN LEFT ENOCH SONTONGA AVENUE, CONTINUE JORISSEN STREET, TURN RIGHT BERTHA STREET, CONTINUE QUEEN ELIZABETH, CONTINUE WEST STREET, TURN LEFT PIM STREET (C/O PIM AND SAUER STR),

7.1.1.3. JOHANNESBURG METRO MALL TAXI RANK (Origin), BOSCHKOP TEMPORARY ALLOCATED TAXI RANK (Destination) - GPCOJ(FTA)1848(1001RW1001RJ10141260)FROM BREE STREET METRO MALL TAXI RANK LOAD, TURN RIGHT WEST STREET, CONTINUE QUEEN ELIZABETH, CONTINUE BERTHA STREET, CONTINUE JAN SMUTS AVENUE, CONTINUE EMPIRE ROAD, CONTINUE EMPIRE / BARRY HERTZOG FLYOVER, CONTINUE BARRY HERTZOG AVENUE, CONTINUE LINDEN ROAD, CONTINUE THIRD AVENUE, TURN RIGHT FIRST STREET, CONTINUE WEST STREET, CONTINUE HANS STRIJDOM DRIVE, CONTINUE RABIE STREET, CONTINUE PRES

FOUCHE STREET AND END AT BOSCHKOP TEMPORARY ALLOCATED TAXI RANK. RETURN ROUTE: START PRES FOUCHE STREET (PRES FOUCHE STREET AND SWAZI RD), CONTINUE RABIE STREET, CONTINUE HANS STRIJDOM DRIVE, CONTINUE WEST STREET, CONTINUE FIRST STREET, TURN LEFT THIRD AVENUE, CONTINUE LINDEN ROAD, CONTINUE BARRY HERTZOG AVENUE, TURN LEFT EMPIRE ROAD, CONTINUE EMPIRE ROAD, TURN RIGHT JAN SMUTS AVENUE, CONTINUE JAN SMUTS AVENUE, CONTINUE BERTHA STREET, CONTINUE QUEEN ELIZABETH, CONTINUE WEST STREET, CONTINUE WEST STREET, TURN LEFT PIM STREET, END PIM STREET (PIM AND SAUER STREET).

7.1.1.4. JOHANNESBURG METRO MALL TAXI RANK (Origin), Rosherville (Sandton / Rosebank) (Destination) -GPCOJ(FTA)1844(1001RW120A0O00141343)FROM BREE STREET METRO MALL TAXI RANK LOAD, TURN LEFT INTO WEST STREET, TURN LEFT INTO BREE STREET, TURN LEFT INTO TWIST STREET, TURN RIGHT INTO BOK STREET, TURN RIGHT INTO NUGGET STREET, TURN RIGHT INTO PLEIN STREET, TURN LEFT INTO EDITH CAVELL STREET, PROCEED INTO DELVERS STREET, TURN LEFT INTO ALBERT STREET, TURN LEFT INTO BEREA ROAD, TURN RIGHT INTO MARSHALL STREET, TURN RIGHT MARITZBURG EAST STREET, TURN LEFT WOLHUTER STREET, CONTINUE MAIN REEF ROAD, TURN RIGHT LOWER GERMISTON ROAD, TURN LEFT INTO ROSHERVILLE TAXI RANK DROP OFF AND LOAD.

RETURN ROUTE: (ROSHERVILLE TAXI RANK), TURN RIGHT LOWER GERMISTON ROAD, TURN LEFT MAIN REEF ROAD, CONTINUE WOLHUTER STREET, TURN RIGHT MARITZBURG EAST STREET, TURN LEFT PARK STREET, CONTINUE ANDERSON STREET, TURN LEFT BEREA ROAD, TURN RIGHT DURBAN STREET, CONTINUE GRAHAMSTOWN STREET, TURN RIGHT ROSETTENVILLE ROAD, CONTINUE VON WEILLIGH STREET, TURN RIGHT BREE STREET, TURN LEFT NUGGET STREET, TURN LEFT BOK STREET, TURN LEFT CLAIM STREET, CONTINUE MOOI STREET, TURN RIGHT JEPPE STREET, TURN RIGHT WEST STREET, TURN RIGHT PIM STREET, END PIM STREET (C/O PIM AND SAUER STREET) (METRO MALL TAXI RANK).

7.1.1.5. JOHANNESBURG METRO MALL TAXI RANK (Origin), Malvern (Johannesburg South) (Destination) -GPCOJ(FTA)1845(1001RW1205Y400141346)FROM BREE STREET METRO MALL TAXI RANK, TURN LEFT WEST STREET, TURN LEFT PRITCHARD STREET, TURN RIGHT HARRISON STREET, TURN LEFT MARKET STREET, TURN RIGHT ELOFF STREET, TURN LEFT MAIN STREET, TURN RIGHT JOHN PAGE DRIVE, TURN LEFT JULES STREET, END JULES STREET (C/O JULES AND HERIOT STREET).

RETURN ROUTE: START JULES STREET (C/O JULES AND HERIOT STREET), TURN RIGHT JOHN PAGE DRIVE, TURN LEFT MAIN STREET, TURN RIGHT INTO KRUIS STREET, TURN LEFT INTO COMMISSIONER STREET, TURN RIGHT SAUER STREET, TURN LEFT JEPPE STREET, TURN RIGHT INTO NTEMI MPILISO STREET, TURN RIGHT INTO BREE STREET TAXI RANK.

7.1.1.6. Ellispark (Van Beeck & Angele) (Origin), Elandsfontein (Germiston) (Destination) -GPCOJ(FTA)1843(1000H91205K610141348)FROM ELLIS PARK TAXI RANK LOAD, PROCEED STRAIGHT INTO STABE STREET, TURN LEFT BEACON ROAD, TURN RIGHT LOWER PAGE STREET, TURN LEFT MARKET STREET, CONTINUE BEZUIDENHOUT STREET, CONTINUE KITCHENER AVENUE, CONTINUE BROAD WAY, CONTINUE ALLUM, CONTINUE N12, CONTINUE N12 NATIONAL, CONTINUE N12 NATIONAL, CONTINUE N12 NATIONAL, CONTINUE N12 NATIONAL, TURN LEFT N12 (KRAFT STREET OFF RAMP), CONTINUE KRAFT, END KRAFT (C/O KRAFT AND AMBER RD).

RETURN ROUTE: START KRAFT (C/O KRAFT AND AMBER RD), CONTINUE KRAFT, TURN RIGHT N12 FREEWAY OFF RAMP, CONTINUE N12 NATIONAL FREEWAY, CONTINUE N12 FREEWAY, CONTINUE ALLUM, CONTINUE BROAD WAY, CONTINUE KITCHENER AVENUE, CONTINUE BEZUIDENHOUT STREET, CONTINUE MARKET STREET, TURN RIGHT LOWER PAGE STREET, TURN LEFT BEACON ROAD, PROCEED STRAIGHT INTO ELLIS PARK TAXI RANK

7.1.1.7. Ellispark (Van Beeck & Angele) (Origin), ISANDO TEMPORARY ALLOCATED TAXI RANK (Destination) -GPCOJ(FTA)1842(1000H91001NG10141349)START VAN BEEK STREET (C/O VAN BEEK AND ERROR STREET) LOAD, TURN LEFT ERROR STREET, TURN RIGHT STAIB STREET, TURN LEFT BEACON ROAD, TURN RIGHT LOWER PAGE STREET, TURN LEFT MARKET STREET, CONTINUE BEZUIDENHOUT STREET, CONTINUE KITCHENER AVENUE, CONTINUE BROAD WAY, CONTINUE ALLUM, CONTINUE N12 FREEWAY, CONTINUE N12 NATIONAL FREEWAY, CONTINUE R24 FREEWAY, TURN RIGHT DRIEFONTEIN ROAD, CONTINUE BARBARA ROAD, TURN LEFT FOUNDRY STREET, TURN LEFT MONTEER STREET, TURN RIGHT BREWERY STREET, TURN RIGHT ANVIL STREET, TURN LEFT INTO INDUSTRIE STREET, TURN RIGHT WRENCH STREET, TURN LEFT METER STREET, END METER STREET (ISANDO STATION).

RETURN ROUTE: START METER STREET (ISANDO STATION), TURN RIGHT WRENCH STREET, TURN LEFT INDUSTRIE STREET, TURN RIGHT ANVIL STREET, TURN LEFT BREWERY STREET, TURN LEFT MONTEER STREET, TURN RIGHT FOUNDRY STREET, TURN RIGHT BARBARA ROAD, TURN LEFT R24 FREEWAY, CONTINUE R24 OFF RAMP TO VAN RIEBEEC ROAD, CONTINUE R24 ON RAMP, CONTINUE R24 FREEWAY, CONTINUE N12 NATIONAL FREEWAY, CONTINUE N12 OFF RAMP, CONTINUE CONCORD ROAD, CONTINUE COUNTY ROAD, TURN RIGHT CUMBERLAND ROAD, TURN RIGHT KITCHENER AVENUE, CONTINUE BEZUIDENHOUT STREET, CONTINUE MARKET STREET, TURN RIGHT LOWER PAGE STREET, TURN LEFT BEACON ROAD, TURN RIGHT VAN BEEK STREET, END VAN BEEK STREET (C/O VAN BEEK AND ERROR STREET)

- 7.1.1.8. FARADAY TAXI RANK (Origin), Zonkizizwe Proper (Germiston) (Destination) -GPCOJ(FTA)1839A1(1001OY1205AV10141352)FROM FARADAY TAXI RANK LOAD, PROCEED STRAIGHT INTO STOTT STREET, TURN RIGHT INTO ELOFF STREET, OFF RAMP INTO M2 EAST, OFF RAMP INTO HEIDELBURG DROP OFF AND LOAD, TURN RIGHT INTO SOUTH RAND ROAD, TURN LEFT INTO R59, OFF RAMP INTO KLIPRIVIER ROAD, DROP OFF AND LOAD ALONG THE ROUTE, TURN RIGHT INTO M24 H (M7), PROCEED STRAIGHT INTO ZONKIZIZWE, TURN RIGHT INTO ZONKIZIZWE TAXI RANK DROP OFF AND LOAD AND RETURN BACK SAME ROUTE TO FARADAY TAXI RANK.
- 7.1.1.9. FARADAY TAXI RANK (Origin), Zonkizizwe Proper (Germiston) (Destination) -GPCOJ(FTA)1839(1001OY1205AV10141353)FROM FARADAY TAXI RANK LOAD, PROCEED STRAIGHT INTO STOTT STREET, TURN LEFT INTO BOOYSENS ROAD, TURN LEFT INTO KLIPRIVIER ROAD, PROCEED STRAIGHT WITH KLIPRIVIER ROAD, DROP OFF AND LOAD ALONG THE ROUTE, TURN RIGHT INTO M24 H (M7), PROCEED STRAIGHT INTO ZONKIZIZWE, TURN RIGHT INTO ZONKIZIZWE TAXI RANK DROP OFF AND LOAD AND RETURN BACK SAME ROUTE TO FARADAY TAXI RANK.
- 7.1.1.1 Croesus A (Edison Street) (Origin), FARROW (Rand Park Ridge) (Destination) -GPCOJ(FTA)1838(1000E0135Y2000141354) CROESUS STATION TAXI RANK(CORNER CAXTON & EDISON) TEMPORARY ALLOCATED TAXI RANK SILVER STAR CASINO TEMPORARY FROM CROESUS STATION CORNER CAXTON STREET AND EDISON STREET TEMPORARY ALLOCATED TAXI RANK LOAD, TURN LEFT INTO MARAISBURG ROAD, ON RAMP INTO N1, OFF RAMP INTO 14TH AVENUE, TURN RIGHT INTO HENDRICK POTGIETER ROAD, TURN LEFT INTO FARROW ROAD, PROCEED STRAIGHT TO FURTHERBROOK, PROCEED STRAIGHT INTO FIVE STAR CASSINO TEMPORARY ALLOCATED TAXI RANK DROP OFF AND LOAD, AND RETURN BACK THE SAME ROUTE TO CROESUS STATION TAXI RANK CORNER CAXTON STREET AND EDISON STREET.
- 7.1.1.1 Metro mall (Bree Str. & Sauer Str.) (Origin), Northgate Shopping Centre (Olievenhout RD) (Destination) -GPCOJ(FTA)1835(1000F31000G600141360)FROM BREE STREET METRO MAL;L TAXI RANK LOAD, TURN LEFT INTO QUEEN ELIZABETH DRIVE, TURN LEFT INTO DE KORTE STREET (BRAAMFONTEIN), LEFT INTO ENOCH SONTONGA, RIGHT TO ANNET ROAD, INTO KINGSWAY ROAD, TURN RIGHT INTO UNIVERSITY ROAD JOINING MAIN ROAD (MALVILLE) PROCEEDING STRAIGHT TO D.F. MALAN DRIVE, TURNING RIGHT INTO NORTHUMBERLAND ROAD, STRAIGHT TO NORTHGATE SHOPPING CENTRE DROP OFF AND LOAD AND RETURN BACK THE SAME ROUTE TO BREE STREET TAXI RANK.
- 7.1.1.1 Metro mall (Bree Str. & Sauer Str.) (Origin), Leeukop Prison (M71 Highway) (Destination) -GPCOJ(FTA)1832(1000F31000GL00141363)FROM BREE STREET METRO MALL TAXI RANK LOAD, TURN RIGHT WEST STREET, CONTINUE QUEEN ELIZABETH, CONTINUE BERTHA STREET, CONTINUE JAN SMUTS AVENUE, CONTINUE WILLIAM NICOL DRIVE, CONTINUE MAI.

RETURN ROUTE: START MAIN ROAD (C/O MAIN AND LACHLAN STR), CONTINUE WILLIAM NICOL DRIVE, CONTINUE JAN SMUTS AVENUE, CONTINUE BERTHA STREET, CONTINUE QUEEN ELIZABETH, CONTINUE WEST STREET, TURN LEFT PIM STREET, END PIM STREET (C/O PIM AND SAUER STR).

7.1.1.1 Steeldale (B) (Southern) (Origin), BARAGWANATH HOSPITAL MAIN TAXI RANK (Destination) -GPCOJ(FTA)1831(1000AA1001S300141364)START AT STEELDALE TEMPORARY ALLOCATED TAXI RANK, CORNER LINROY AND SOUTHERN KLIPRIVIER), TURN RIGHT STEELE STREET, CONTINUE TENNYSON DRIVE, TURN RIGHT SOUTH RAND ROAD, TURN LEFT R59 FREEWAY, CONTINUE SYBRAND VAN NIEKERK OFF RAMP, CONTINUE SYBRAND VAN NIEKERK ON RAMP, SHARP LEFT N12 SOUTHERN BYPASS ON RAMP, SHARP LEFT SYBRAND VAN NIEKERK ON RAMP, CONTINUE N12 SOUTHERN BYPASS FREEWAY, CONTINUE N12 SOUTHERN BYPASS OFF RAMP, CONTINUE N12 SOUTHERN BYPASS ON RAMP, CONTINUE N12 SOUTHERN BYPASS OFF RAMP, CONTINUE N12 SOUTHERN BYPASS ON RAMP, CONTINUE N12 SOUTHERN BYPASS FREEWAY, CONTINUE N12 SOUTHERN BYPASS OFF RAMP, CONTINUE N12 OFF RAMP TO OLD POTCHEF ROAD, CONTINUE OLD POTCHEFSTROOM ROAD, END OLD POTCHEFSTROOM ROAD (C/O IMMINK AND POTCHEFSTROOM RD).

RETURN ROUTE : START OLD POTCHEFSTROOM ROAD (C/O IMMINK AND POTCHEFSTROOM RD), TURN LEFT N1 OFF RAMP TO N12 OFF RAMP, CONTINUE N12 SOUTHERN BYPASS FREEWAY, CONTINUE N12 SOUTHERN BYPASS OFF RAMP, CONTINUE N12 SOUTHERN BYPASS ON RAMP, CONTINUE N12 SOUTHERN BYPASS FREEWAY, CONTINUE SYBRAND VAN NIEKERK OFF RAMP, CONTINUE SYBRAND VAN NIEKERK ON RAMP, TURN LEFT R59 FREEWAY, TURN RIGHT SOUTH RAND ROAD, TURN LEFT TENNYSON DRIVE, CONTINUE STEELE STREET, TURN LEFT SOUTHERN KLIPRIVIER, END SOUTHERN KLIPRIVIER (C/O LINROY AND SOUTHERN KLIPRIVIER).

7.1.1.1 Mountain View (Kloof & Fredericks) (Origin), Metro mall (Bree Str. & Sauer Str.) (Destination) -GPCOJ(FTA)1829(1000HG1000F300141366)START KLOOF STREET (CNR KLOOF AND FREDERICK STR), TURN RIGHT ECKSTEIN STREET, TURN LEFT INNES STREET, TURN RIGHT FRANCES STREET, TURN LEFT DE LA REY STREET, TURN RIGHT HUNTER STREET, TURN LEFT KENMERE ROAD, TURN RIGHT RALEIGH STREET, CONTINUE HONEY STREET, TURN LEFT TUDHOPE AVENUE, TURN RIGHT ABEL ROAD, TURN LEFT CATHERINE

CONTINUE HONEY STREET, TURN LEFT TUDHOPE AVENUE, TURN RIGHT ABEL ROAD, TURN LEFT CATHERINE AVENUE, TURN RIGHT KOTZE STREET, TURN LEFT KLEIN STREET, TURN RIGHT WOLMARANS STREET, TURN LEFT KING GEORGE STREET, CONTINUE KLEIN STREET, TURN RIGHT PLEIN STREET, TURN LEFT LOVEDAY STREET, TURN RIGHT JEPPE STREET, TURN RIGHT WEST STREET, END (CNR PIM AND SAUER STR).

RETURN ROUTE: START WEST STREET (CNR PIM AND SAUER STR), TURN RIGHT PIM STREET, BACKTRACK PIM STREET, TURN RIGHT WEST STREET, CONTINUE QUEEN ELIZABETH, TURN RIGHT JUTA STREET, TURN RIGHT DE BEER STREET, TURN LEFT SMIT STREET, TURN LEFT KLEIN STREET, TURN RIGHT PRETORIA STREET, TURN RIGHT CATHERINE AVENUE, TURN LEFT ABEL ROAD, TURN LEFT TUDHOPE AVENUE, TURN RIGHT HILLBROW STREET, TURN LEFT HARROW ROAD, TURN RIGHT RALEIGH STREET, CONTINUE ROCKEY STREET, CONTINUE OBSERVATORY AVENUE, TURN LEFT INNES STREET, TURN RIGHT ECKSTEIN STREET, TURN LEFT KLOOF STREET, END (CNR KLOOF AND FREDERICK STR).

7.1.1.1 FARADAY TAXI RANK (Origin), ANDREW MURRAY (Bryanston) (Destination) -GPCOJ(FTA)1827(1001OY13646000141370)FROM FARADAY TAXI RANK LOAD,INTO STEVENSON ROAD,TURN LEFT INTO VON WOLLIEGHT STREET,TURN LEFT INTO MAIN STREET,TURN RIGHT INTO TROY STREET,PROCEED TO R55,PASS JOUBERT PARK,PROCEED TO EMPIRE ROAD.TURN RIGHT INTO QUEENS STREET,TURN RIGHT INTO JUNCTION ROAD,TURN RIGHT INTO YOLK STREET,/PARKLANE,PROCEED TO ST. ANDREWS STREET,PROCEED STRAIGHT INTO JOHANNESBURG HOSPITALTEMPORARY ALLOCATED TAXI RANK DROP OFF AND LOAD.

RETURN ROUTE:RETURN BACK THE SAME ROUTE UNTIL YOLK STREET,TURN LEFT INTO RIDGE STREET,TURN RIGHT INTO BOUNDARY ROAD,PROCEED TO LOIUS BOTHA AVENUE,PROCEED AND PASS FIRE STATION ,PROCEED TO BECKER STREET,TURN RIGHT INTO JAGGER STREET ,PROCEED INTO CLAIM STREET,PROCEED STRAIGHT AND TURN RIGHT INTO MAIN STREET,TURN LEF INTO VON WILLIEGH STREET,PROCEED INTO STEVENSON ROAD INTO FARADAY TAXI RANK.

7.1.1.1 Honey dew B (Beyers Naude & Christian de wet ave) (Origin), Weltevreden Park (Roodepoort) (Destination) -GPCOJ(FTA)1824(1000G512061800141380)FROM HONEYDEW INFORMAL SETTLEMENT TEMPORARY ALLOCATED TAXI RANK LOAD, PROCEED STRAIGHT INTO PETER ROAD, TURN LEFT INTO BEYERS NAUDE, TURN RIGHT INTO CRISTIAN DE WET STREET, TURN LEFT INTO JOHN FORSTER ROAD, TURN RIGHT INTO J.G. STRYDOM DRIVE, TURN RIGHT INTO WELTEVREDEN ,INTO HILLFOX SHOPPINGB CENTRE TEMPORARY ALLOCATED TAXI RANK DROP OFF AND LOAD.

RETURN ROUTE :FROM TEMPORARY ALLOCATED TAXI RANK,TURN LEFT INTO ALBERT STRETT,TURN RIGHT INTO HENDRICK POTGIETER STREET,PROCEED AND TURN RIGHT INTO PETER ROAD,PROCEED STRAIGHT INTO HONEYDEW INFORMAL SETTLEMENT TEMPORARY ALLOCATED TAXI RANK.

7.1.1.1 Highgate Shopping Centre (Commando & Main) (Origin), HONEYDEW (Destination) -GPCOJ(FTA)1823(1000DU1001ZF00141381)START COMMANDO ROAD (C/O COMMANDO AND MAIN REEF RD), TURN LEFT MARAISBURG ROAD, TURN RIGHT N1 NATIONAL ON RAMP, CONTINUE N1 NATIONAL FREEWAY, CONTINUE N1 NATIONAL OFF RAMP, TURN LEFT GORDON ROAD, TURN RIGHT HENDRIK POTGIETER ROAD, TURN RIGHT NIC DIEDERICHS ROAD, TURN LEFT TAYLOR ROAD, TURN RIGHT JOHAN ROAD, CONTINUE JOELYNN STREET, CONTINUE DEYSEL ROAD, TURN RIGHT MAIN (M5) ROAD, END MAIN (M5) ROAD (C/O MAIN AND BLUEBERRY RD).

RETURN ROUTE: START MAIN (M5) ROAD (C/O MAIN AND BLUEBERRY RD), TURN LEFT DEYSEL ROAD, CONTINUE JOELYNN STREET, CONTINUE JOHAN ROAD, TURN LEFT TAYLOR ROAD, TURN RIGHT NIC DIEDERICHS ROAD, TURN LEFT HENDRIK POTGIETER ROAD, TURN LEFT GORDON ROAD, TURN RIGHT N1 NATIONAL ON RAMP, CONTINUE N1 NATIONAL FREEWAY, CONTINUE N1 NATIONAL OFF RAMP, CONTINUE MARAISBURG ROAD, TURN RIGHT COMMANDO ROAD, END COMMANDO ROAD (C/O COMMANDO AND MAIN REEF RD).

7.1.1.1 Metro mall (Bree Str. & Sauer Str.) (Origin), CRAIGHALL PARK TEMPORARY ALLOCATED TAXI RANK (Destination) -GPCOJ(FTA)1822(1000F31001KZ00141382)FROM BREE STREET METRO MALL TAXI RANK LOAD, TURN RIGHT GWIGWI MORWEBI STREET (C/O SAUER AND PIM STREET LOAD, TURN RIGHT NTEMI PILLISO STREET, CONTINUE NELSON MANDELA BRIDGE, CONTINUE BERTHA STREET, CONTINUE JAN SMUTS AVENUE, TURN LEFT LOWER PK DRIVE, TURN RIGHT WESTWOLD WAY, CONTINUE AVONWOLD ROAD, TURN LEFT JAN SMUTS AVENUE, TURN LEFT EASTWOOD ROAD, CONTINUE SUTHERLAND AVENUE, CONTINUE BUCKINGHAM AVENUE, CONTINUE NORFOLK AVENUE, CONTINUE CAMBRIDGE AVENUE, CONTINUE GROSVENOR AVENUE,

TURN RIGHT BUCKINGHAM AVENUE, END BUCKINGHAM AVENUE (C/O BUCKINGHAM AND JAN SMUTS AV). RETURN ROUTE: START BUCKINGHAM AVENUE (C/O BUCKINGHAM AND JAN SMUTS AV), TURN LEFT GROSVENOR AVENUE, CONTINUE CAMBRIDGE AVENUE, CONTINUE NORFOLK AVENUE, CONTINUE BUCKINGHAM AVENUE, CONTINUE SUTHERLAND AVENUE, CONTINUE EASTWOOD ROAD, TURN RIGHT JAN SMUTS AVENUE, TURN RIGHT AVONWOLD ROAD, CONTINUE WESTWOLD WAY, TURN LEFT INTO EASTWOODRD, TURN RIGHT JAN SMUTS AVENUE, CONTINUE BERTHA STREET, CONTINUE MANDELA DRIVE, CONTINUE NTEMIO MPILISO STREET, TURN LEFT PIM STREET, END GWIGWI MORWEBI STREET (C/O SAUER AND PIM STR).

7.1.1.1 Metro mall (Bree Str. & Sauer Str.) (Origin), Fairlands Road (JG Strijdom & Hoek en Steek) (Destination) -GPCOJ(FTA)1821(1000F31000ED00141383)FROM BREE STREET METRO MALL TAXI RANK LOAD, INTO GWIGWI MORWEBI STREET (C/O PIM AND SAUER STR) LOAD, TURN RIGHT INTO NTEMI MPILISO STREET, CONTINUE QUEEN ELIZABETH, CONTINUE BERTHA STREET, TURN LEFT DE KORTE STREET, TURN RIGHT YALE ROAD, TURN LEFT EMPIRE ROAD, CONTINUE STANLEY ROAD, CONTINUE STANLEY AVENUE, CONTINUE STANLEY STREET, TURN RIGHT ANNET ROAD, CONTINUE KINGS WAY, TURN RIGHT MAIN ROAD, CONTINUE BEYERS NAUDE DRIVE, TURN LEFT PENDORING ROAD, CONTINUE WELTEVREDEN ROAD, CONTINUE FOURTEENTH AVENUE, TURN RIGHT SOPHIA STREET, CONTINUE SMIT STREET, END SMIT STREET (C/O SMITH AND STILL STR).

RETURN ROUTE: START SMIT STREET (C/O SMITH AND STILL STR), CONTINUE SOPHIA STREET, TURN LEFT FOURTEENTH AVENUE, CONTINUE WELTEVREDEN ROAD, CONTINUE PENDORING ROAD, TURN RIGHT BEYERS NAUDE DRIVE, CONTINUE MAIN ROAD, TURN LEFT KINGS WAY, CONTINUE STANLEY AVENUE, CONTINUE STANLEY ROAD, CONTINUE EMPIRE ROAD, TURN RIGHT YALE ROAD, TURN LEFT JORISSEN STREET, TURN RIGHT BERTHA STREET, CONTINUE QUEEN ELIZABETH, CONTINUE WEST STREET, TURN LEFT PIM STREET, END PIM STREET (C/O PIM AND SAUER STR).

7.1.1.2 Metro mall (Bree Str. & Sauer Str.) (Origin), RANDBURG MALL TAXI RANK @ JAN SMUTS & HENDRICK VERWOERD DRIVE (Destination) - GPCOJ(FTA)1820(1000F31001L800141385)FROM BREE STREET METRO MALL TAXI RANK LOAD, TURN RIGHT INTO WEST STREET, PROCEED STRAIGHT INTO QUEEN ELIZABETH, PROCEED STRAIGHT INTO BERTHA STREET, PROCEED INTO JAN SMUTS AVENUE, INTO RANDBURG MALL TAXI RANK DROP OFF AND LOAD, END (JAN SMUTS AV AND HENDRIK VERWOERD DR).

RETURN ROUTE: START JAN SMUTS AVENUE (C/O JAN SMUTS AV AND HENDRIK VERWOERD DR), PROCEED STRAIGHT INTO BERTHA STREET, PROCEED TO QUEEN ELIZABETH, PROCEED STRAIGHT INTO WEST STREET, TURN LEFT PIM STREET, END (C/O PIM STR AND SAUER STR).

- 7.1.1.2 Metro mall (Bree Str. & Sauer Str.) (Origin), Randburg Taxi Rank (Destination) -GPCOJ(FTA)1819(1000F31000ZB00141386)FROM BREE STREET METRO MALL TAXI RANK LOAD, CONTINUE QUEEN ELIZABETH, TURN RIGHT INTO BERTHA STREET,PROCEED STRAIGHT INTO JAN SMUTS, START EMPIRE,TURN LEFT INTO EMPIRE STREET,PROCEED STRAIGHT AND TURN RIGHT BARRY HERTZOG AVENUE, TURN RIGHT RUSTENBURG ROAD, PROCEED STRAIGHT INTO BARRY HERTZOG AVENUE, TURN LEFT INTO FIRST AVENUE, TURN RIGHT INTO HENDRIK VERWOERD DRIVE, CONTINUE HENDRIK VERVOERD DRIVE,PROCEED STRAIGHT INTO BIG BEN TAXI RANK DROP OFF AND LOAD AND RETURN BACK SAME ROUTE TO METRO MALL TAXI RANK.
- 7.1.1.2 Metro mall (Bree Str. & Sauer Str.) (Origin), Strydom Park Taxi Rank (Randburg) (Destination) -GPCOJ(FTA)1816(1000F310017P00141387)FROM BREE STREET METRO MALL TAXI RANK LOAD, TURN RIGHT WEST STREET, CONTINUE QUEEN ELIZABETH, CONTINUE BERTHA STREET, CONTINUE JAN SMUTS AVENUE, CONTINUE EMPIRE ROAD, CONTINUE EMPIRE / BARRY HERTZOG FLYOVER, CONTINUE BARRY HERTZOG AVENUE, CONTINUE RUSTENBURG ROAD, TURN LEFT FIRST AVENUE, TURN RIGHT MAIN STREET, TURN LEFT CENTRAL ROAD, TURN RIGHT HANS STRIJDOM DRIVE, TURN LEFT HAMMER AVENUE, TURN LEFT GERHARDUS STREET, END GERHARDUS STREET (C/O GERHARDUS AND SUSAN STR).

RETURN ROUTE: START GERHARDUS STREET (C/O GERHARDUS AND SUSAN STR), TURN RIGHT HAMMER AVENUE, TURN RIGHT HANS STRIJDOM DRIVE, TURN LEFT CENTRAL ROAD, TURN RIGHT MAIN STREET, TURN LEFT FIRST AVENUE, TURN RIGHT RUSTENBURG ROAD, CONTINUE BARRY HERTZOG AVENUE, CONTINUE BARRY HERTZOG AVENUE, TURN LEFT EMPIRE ROAD, CONTINUE EMPIRE ROAD, TURN RIGHT JAN SMUTS AVENUE, CONTINUE JAN SMUTS AVENUE, CONTINUE BERTHA STREET, CONTINUE QUEEN ELIZABETH , CONTINUE WEST STREET, CONTINUE WEST STREET, TURN LEFT PIM STREET, END PIM STREET (C/O PIM AND SAUER STR).

7.1.1.2 Wanderers & Wolmarans (Wanderers & Wolmarans) (Origin), Boskop (Rabie Road) (Destination) -GPCOJ(FTA)1815(1000FT1000EN00141389)FROM CORNER WANDERERS STREET AND PLEIN STREET, TURN RIGHT RISSIK STREET, TURN LEFT DE KORTE STREET, CONTINUE DE KORTE STREET, TURN RIGHT BERTHA STREET, CONTINUE JAN SMUTS AVENUE, CONTINUE EMPIRE ROAD, CONTINUE EMPIRE / BARRY HERTZOG FLYOVER, CONTINUE BARRY HERTZOG AVENUE, CONTINUE LINDEN ROAD, CONTINUE THIRD AVENUE, TURN

RIGHT FIRST STREET, CONTINUE WEST STREET, CONTINUE HANS STRIJDOM DRIVE, CONTINUE RABIE STREET, CONTINUE RABIE STREET, CONTINUE PRES FOUCHE STREET, END PRES FOUCHE STREET (C/O PRES FOUCHE STR AND SWAZI RD).

RETURN ROUTE: START PRES FOUCHE STREET (C/O PRES FOUCHE STR AND SWAZI RD), CONTINUE RABIE STREET, CONTINUE RABIE STREET, CONTINUE HANS STRIJDOM DRIVE, CONTINUE WEST STREET, CONTINUE FIRST STREET, TURN LEFT THIRD AVENUE, CONTINUE LINDEN ROAD, CONTINUE BARRY HERTZOG AVENUE, TURN LEFT EMPIRE ROAD, START EMPIRE ROAD, TURN RIGHT JAN SMUTS AVENUE, CONTINUE BERTHA STREET, TURN LEFT JUTA STREET, TURN RIGHT HARRISON STREET, TURN LEFT DE VILLIERS STREET, CONTINUE DE VILLIERS STREET, CONTINUE DE VILLIERS STREET, END WANDERERS STREET (C/O PLEIN AND WANDERERS STRE).

7.1.1.2 Metro mall (Bree Str. & Sauer Str.) (Origin), Eastgate (Alexandra) (Destination) - GPCOJ(FTA)1814 A1(1000F31205J800141390)FROM METRO MALL TAXI RANK LOAD, TURN LEFT INTO RISSIK STREET, TURN RIGHT INTO PLEIN STREET, TURN RIGHT INTO EDITH STREET, TURN LEFT INTO BREE STREET, TURN LEFT INTO TWIST STREET, TURN RIGHT INTO BOK STREET DROP OFF AND LOAD, TURN LEFT INTO NUGGET STREET, TURN RIGHT INTO SARATOGA AVENUE, PROCEED STRAIGHT INTO CHARLTON TERRACE AVENUE, PROCED STRAIGHT INTO BECKER STREET, PROCEED STRAIGHT INTO NORTH AVENUE, PROCEED STRAIGHT INTO HOMESTAD STREET TURN LEFT INTO OBSERVATORY AVENUE, PROCEED STRAIGHT INTO MARCIA STREET, PROCEED STRAIGHT INTO ALLUM STREET, TURN LEFT INTO CUMBERLAND AVENUE, TURN LEFT INTO BRADFORD ROAD, TURN LEFT INTO EAST GATE SHOPPING CENTRE DROP OFF AND LOAD.

RETURN ROUTE : RETURN BACK SAME ROUTE UNTIL NORTH AVENUE, TURN RIGHT INTO CURVE STREET, PROCEED STRAIGHT INTO BEZUIDENHOUT AVENUE, PROCEED STRAIGHT INTO GORDON ROAD, TURN RIGHT INTO BETRAMS ROAD, PROCEED STRAIGHT INTO CHARLTON AVENUE, PROCEED INTO SARATOGA AVENUE, PROCEED STRAIGHT INTO WOLMARANS STREET, TURN LEFT INTO KLEIN STREET, TURN RIGHT INTO PLEIN STREET, TURN LEFT INTO LOVEDAY STREET , TURN RIGHT INTO JEPPE STREET, TURN RIGHT INTO NTEMI PILLISO STREET, TURN RIGHT INTO BREE STREET TURN LEFT INTO METRO MALL TAXI RANK.

7.1.1.2 Metro mall (Bree Str. & Sauer Str.) (Origin), Eastgate (Alexandra) (Destination) - GPCOJ(FTA)1814 (1000F31205J800141391)FROM BREE STREET METRO MALL TAXI RANK LOAD,TURN LEFT INTO RISSIK STREET,TURN RIGHT INTO PLEIN STREET,TURN RIGHT INTO EDITH STREET,TURN LEFT INTO BREE STREET,TURN LEFT INTO TWIST STREET,TURN RIGHT INTO BOK STREET DROP OFF AND LOAD,PROCEED STRAIGHT INTO BEIT STREET,TURN LEFT INTO ERIN STREET,PROCEED STRAIGHT INTO DERBY STREET,TURN LEFT INTO FIRST STREET,TURN RIGHT INTO NORTH AVENUE,PROCEED STRAIGHT INTO HOMESTEAD STREET,TURN RIGHT INTO OBSERVATORY AVENUE,PROCEED STRAIGHT INTO MARCIA STREET,PROCEED STRAIGHT INTO ALLUM STREET,TURN LEFT INTO CUMBERLAND AVENUE, TURN LEFT INTO BRADFORD ROAD, TURN LEFT INTO EAST GATE SHOPPING CENTRE DROP OFF AND LOAD.

RETURN ROUTE: RETURN BACK SAME ROUTE UNTIL OBSERVATORY AVENUE, PROCEED STRAIGHT INTO HOMESTAD STREET, TURN LEFT INTO FIRST STREET, TURN RIGHT INTO DERBY STREET, PROCEED TO ERIN STREET, PROCEED INTO BEIT STREET, PROCEED TO BOK STREET, TURN RIGHT INTO TWIST STREET, TURN LEFT INTO WOLMARANS STREET, TURN LEFT INTO KLEIN STREET, TURN RIGHT INTO PLEIN STREET, TURN LEFT INTO LOVEDAY STREET, TURN RIGHT INTO JEPPE STREET, TURN RIGHT INTO NTEMI PILLISI STREET, TURN RIGHT INTO BREE STREET, TURN LEFT INTO METRO MALL TAXI RANK.

- 7.1.1.2 FARADAY TAXI RANK (Origin), Natalspruit Hospitaal (Johannesburg South) (Destination) -GPCOJ(FTA)1801(1001OY120A1000141102)FROM FARADAY TAXI RANK LOAD, TURN RIGHT INTO ELOFF STREET, TURN RIGHT INTO FARADAY STREET, CONTINUE M2 (E)WAY ON RAMP, CONTINUE M2 FREEWAY, CONTINUE N3 EASTERN BYPASS ROAD, CONTINUE N3 EASTERN BYPASS FREEWAY, CONTINUE N3-N12 OFF RAMP, CONTINUE N12 SOUTHERN BYPASS FREEWAY, CONTINUE N12 OFF RAMP, TURN LEFT VOORTREKKER ROAD, TURN LEFT HELSTON STREET, TURN RIGHT VOORTREKKER ROAD, CONTINUE HEIDELBERG (R554 R103) ROAD, CONTINUE SWARTKOPPIES (R554) ROAD, TURN LEFT POTGIETER STREET, CONTINUE BOSWORTH STREET, CONTINUE KUMALO STREET, TURN LEFT STREET, CONTINUE HOSPITAL STREET, END (C/O HOSPITAL AND KGOTSO STR)
- 7.1.1.2 FARADAY TAXI RANK (Origin), NATALSPRUIT HOSPITAL TAXI RANK IN KATLEHONG (Destination) -GPCOJ(FTA)1801 A1(1001OY1001L510141104)FROM FARADAY TAXI RANK LOAD, TURN RIGHT INTO ELOFF STREET, TURN RIGHT FARADAY STREET, CONTINUE M2 (E) WAY ON RAMP, CONTINUE M2 FREEWAY, TURN LEFT INTO HEIDELBERG ROAD, CONTINUE VOORTREKKER ROAD, TURN LEFT INTO HELSTON STREET, TURN RIGHT VOORTREKKER ROAD, CONTINUE HEIDELBERG (R554 R103) ROAD, TURN RIGHT VEREENIGING ROAD, TURN RIGHT POTGIETER STREET, TURN LEFT INTO BOSWORTH STREET, CONTINUE INTO KUMALO STREET, TURN LEFT STREET, CONTINUE HOSPITAL STREET, END HOSPITAL STREET (C/O HOSPITAL AND KGOTSO STR).

RETURN ROUTE: START HOSPITAL STREET (C/O HOSPITAL AND KGOTSO STR), CONTINUE STREET, TURN RIGHT KUMALO STREET, CONTINUE BOSWORTH STREET, TURN RIGHT POTGIETER STREET, TURN LEFT VEREENIGING ROAD, TURN LEFT HEIDELBERG (R554 R103) ROAD, CONTINUE VOORTREKKER ROAD, CONTINUE HEIDELBERG ROAD, CONTINUE M2 (W) OFF RAMP, CONTINUE M2 (W)WAY ON RAMP, CONTINUE M2 FREEWAY, CONTINUE M2 (WEST) OFF RAMP, TURN RIGHT RISSIK STREET, TURN RIGHT ALBERT STREET, TURN RIGHT ELOFF STREET, TURN LEFT STEPHENSON STREET, END STEPHENSON STREET (C/O STOTT AND STEPHENSON RD).

- 7.1.1.2 JEPPE STATION TAXI RANK @ c/o John Page Drive and Main Street) (Origin), NATALSPRUIT HOSPITAL TAXI RANK IN KATLEHONG (Destination) - GPCOJ(FTA)1802(1001Y51001L510141105)FROM JOHN PAGE DRIVE (C/O JOHN PAGE DR AND FOX STR), CONTINUE MAIN REEF ROAD, TURN RIGHT RUVEN ROAD, CONTINUE VICKERS ROAD, CONTINUE HEIDELBERG ON RAMP, TURN LEFT HEIDELBERG ROAD, CONTINUE VOORTREKKER ROAD, TURN LEFT HELSTON STREET, TURN RIGHT VOORTREKKER ROAD, CONTINUE HEIDELBERG (R554 R103) ROAD, CONTINUE SWARTKOPPIES (R554) ROAD, TURN LEFT POTGIETER STREET, CONTINUE BOSWORTH STREET, CONTINUE KUMALO STREET, TURN LEFT STREET, CONTINUE HOSPITAL STREET, END (C/O HOSPITAL AND KGOTSO STR).
- 7.1.1.2 Johannesburg Temporary allocated Taxi Rank (C/o Plein and King George Street) (Origin), NATALSPRUIT HOSPITAL TAXI RANK IN KATLEHONG (Destination) - GPCOJ(FTA)1803(1001F71001L510141109)FROM JOHANNESBURG DELVERS STREET TEMPORARY ALLOCATED TAXI RANK LOAD, TURN RIGHT INTO MARSHALL STREET, TURN RIGHT INTO END STREET, PROCEED STRAIGT INTO HEIDELBURG ROAD, TURN LEFT INTO SOUTH RAND ROAD, TURN LEFT INTO R59 VEREENIGING ROAD, TURN LEFT INTO SWARTKOPPIES, TURN RIGHT INTO POT GIETER ROAD, TURN RIGHT INTO BOOSWOTH STREET, TURN LEFT INTO HOSPITAL STREET INTO NATALSPRUIT HOSPITAL TAXI RANK DROP OFF AND LOAD AND RETURN BACK SAME ROUTE TO JOHANNESBURG DELVERS STREET TEMPORARY ALLOCATED TAXI RANK.

RETURN ROUTE: START HOSPITAL STREET (C/O HOSPITAL AND KGOTSO STREET), CONTINUE STREET, TURN RIGHT KUMALO STREET, CONTINUE BOSWORTH STREET, CONTINUE POTGIETER STREET, TURN RIGHT SWARTKOPPIES (R554) ROAD, CONTINUE HEIDELBERG (R554 R103) ROAD, CONTINUE VOORTREKKER ROAD, CONTINUE HEIDELBERG ROAD, TURN LEFT VICKERS OFF RAMP, SHARP RIGHT VICKERS ROAD, CONTINUE RUVEN ROAD, TURN LEFT MAIN REEF ROAD, CONTINUE JOHN PAGE DRIVE, (C/O JOHN PAGE DR AND FOX STREET).

- 7.1.1.3 FARADAY TAXI RANK (Origin), Bassonia (Johannesburg South) (Destination) -GPCOJ(FTA)1804(1001OY1205B900141111)FROM FARADATY TAXI RANK LOAD, INTO ROSETTENVILLE ROAD, CONTINUE TURF ROAD, CONTINUE INTO MAIN STREET, TURN LEFT INTO VERONA STREET, TURN RIGHT INTO LANG STREET, CONTINUE OAK AVENUE, CONTINUE INTO COMARO STREET, TURN RIGHT INTO BOUNDARY STREET PROCEED STRAIGHT INTO THE GLEN SHOPPING COMPLEX DROP OFF AND LOAD,RETURN BACK TO BOUNDARY ROAD,TURN RIGHT INTO COMARO ROAD DROP OFF AND LOAD ALONG THE ROUTE,PROCEED STRAIGHT INTO WELTEVREDEN /BASSONIA TEMPORARY ALLOCATED TAXI RANK DROP OFF AND LOAD AND RETURN BACK THE SAME ROUTE TO FARADAY TAXI RANK.
- 7.1.1.3 FARADAY TAXI RANK (Origin), Mulbarton (Johannesburg South) (Destination) -GPCOJ(FTA)1805(1001OZ1205B100141114)FROM FARADY TAXI RANK (CORNER STOTT AND STEPHENSON ROAD)LOAD, TURN LEFT INTO ELOFF STREET, CONTINUE TURFFONTEIN ROAD, CONTINUE INTO HAY STREET, CONTINUE GABRIEL ROAD, TURN RIGHT INTO GANTNER STREET, TURN LEFT GERTRUDA STREET, TURN RIGHT INTO RIFLE RANGE ROAD, TURN RIGHT INTO ARMANDA STREET, PROCEED STRAIGHT INTO A TRAFFIC CIRLCE DROP OFF AND LOAD,TURN LEFT INTO VORSTER AVENUE,PROCEED STRAIGHT INTO GLEN VISTA SHOPPING CENTRE DROP OFF AND LOAD,PROCEED STRAIGHT INTO TRUE NORTH ROAD,PROCEED STRAIGHT INTO CORNER NORTH STREET AND SOUTH STREET TEMPORARY ALLOCATED TAXI RANK DROP OFF AND LOAD

RETURN ROUTE: START TRUE NORTH ROAD (C/O TRUE NORTH AND SARON RD) (MULBERTON TAXI RANK), CONTINUE SNEEUBERG STREET, TURN LEFT VORSTER AVENUE, CONTINUE COLUMBINE AVENUE, TURN RIGHT N12 NORTH BOUND ROAD, CONTINUE KLIPRIVIER ON RAMP, CONTINUE KLIP RIVIER ROAD, CONTINUE N12 ON RAMP, CONTINUE N12 NORTH BOUND ROAD, TURN RIGHT RIFLE RANGE ROAD, TURN LEFT GERTRUIDA STREET, TURN RIGHT GANTNER STREET, TURN LEFT GABRIEL ROAD, CONTINUE HAY STREET, CONTINUE TURFFONTEIN ROAD, CONTINUE ELOFF STREET, TURN LEFT INTO STEPHENSON STREET INTO FARADAY TAXI RANK.

7.1.1.3 FARADAY TAXI RANK (Origin), Southgate Mall A (Colombine Ave) (Destination) -GPCOJ(FTA)1806(1001OY10008V00141115)FROM FARADAY TAXI RANK (C/O STOTT AND STEPHENSON RD)LOAD, TURN LEFT ELOFF STREET, CONTINUE TURFFONTEIN ROAD, CONTINUE HAY STREET, CONTINUE

GABRIEL ROAD, TURN RIGHT GANTNER STREET, TURN LEFT GERTRUIDA STREET, TURN RIGHT RIFLE RANGE ROAD, TURN LEFT AND PROCEED STRAIGT INTO KLIPRIVIER ROAD, END AT KLIPRIVIER ROAD (C/O RIFLE RANGE AND KLIPRIVIER ROAD).

RETURN ROUTE: START KLIPRIVIER ROAD (C/O RIFLE RANGE AND KLIPRIVIER ROAD), TURN RIGHT RIFLE RANGE ROAD, TURN LEFT GERTRUIDA STREET, TURN RIGHT GANTNER STREET, TURN LEFT GABRIEL ROAD, CONTINUE HAY STREET, CONTINUE TURFFONTEIN ROAD, CONTINUE ELOFF STREET, TURN RIGHT STEPHENSON STREET, END STEPHENSON STREET (C/O STOTT AND STEPHENSON RD).

7.1.1.3 FARADAY TAXI RANK (Origin), SOUTHGATE SHOPPING CENTER TAXI RANK (Destination) - GPCOJ(FTA)1806 A1(1001OY10022700141118)FROM FARADAY TAXI RANK (C/O STOTT AND STEPHENSON RD) LOAD, TURN LEFT INTO ELOFF STREET, PROCEED STRAIGHT INTO TURFFONTEIN ROAD, PROCEED STRAIGHT INTO STREET,GABRIEL ROAD, TURN RIGHT GANTNER STREET, TURN LEFT GERTRUIDA STREET, TURN RIGHT RIFLE RANGE ROAD, TURN LEFT UNKNOWN ROAD, END UNKNOWN ROAD(C/O RIFLE RANGE AND UNKNOWN RD).

RETURN ROUTE: START UNKNOWN ROAD (C/O RIFLE RANGE AND UNKNOWN RD), START RIFLE RANGE ROAD, TURN LEFT GERTRUIDA STREET, TURN RIGHT GANTNER STREET, TURN LEFT GABRIEL ROAD, CONTINUE HAY STREET, CONTINUE TURFFONTEIN ROAD, CONTINUE ELOFF STREET, TURN LEFT STEPHENSON STREET, END STEPHENSON STREET (C/O STOTT AND STEPHENSON RD).

7.1.1.3 FARADAY TAXI RANK (Origin), Alberton(Red Ruth) (Red Ruth Street) (Destination) -GPCOJ(FTA)1807(1001OY1000AR10141119)FROM FARADAY TAXI RANK (C/O STOTT AND STEPHSENSON RD) LOAD, TURN RIGHT INTO ELOFF STREET, TURN RIGHT FARADAY STREET, PROCEED TO M2 (E)WAY ON RAMP, STRAIGHT TO M2 FREEWAY, TURN LEFT HEIDELBERG ROAD, CONTINUE VOORTREKKER ROAD, CONTINUE SAINT AUSTELL STREET, TURN RIGHT REDRUTH STREET, END REDRUTH STREET (C/O VOORTREKKER AND REDRUTH RD).

RETURN ROUTE: START REDRUTH STREET (C/O VOORTREKKER AND REDRUTH RD), TURN LEFT SAINT AUSTELL STREET, CONTINUE VOORTREKKER ROAD, CONTINUE HEIDELBERG ROAD, CONTINUE M2 (W) OFF RAMP, CONTINUE M2 (W)WAY ON RAMP, CONTINUE M2 FREEWAY, CONTINUE M2 (WEST) OFF RAMP, TURN RIGHT RISSIK STREET, TURN RIGHT ALBERT STREET, TURN RIGHT ELOFF STREET, TURN LEFT STEPHENSON STREET, END STEPHENSON STREET (C/O STOTT AND STEPHENSON RD).

7.1.1.3 Bassonia (Johannesburg South) (Origin), NATALSPRUIT HOSPITAL TAXI RANK IN KATLEHONG (Destination) -GPCOJ(FTA)1809(1205B91001L510141120)FROM BASSONIA TEMPORARY ALLOCATED TAXI RANK (C/O COMARO STR AND SOETDORING AV) LOAD, TURN LEFT BELLAIRS DRIVE, CONTINUE MICHELLE AVENUE, TURN RIGHT SWARTKOPPIES (R554) ROAD, TURN LEFT POTGIETER STREET, TURN RIGHT BOSWORTH STREET, CONTINUE KUMALO STREET, TURN LEFT UNKNOWN STREET, CONTINUE HOSPITAL STREET, END HOSPITAL STREET (C/O HOSPITAL AND KGOTSO STR).

RETURN ROUTE: START HOSPITAL STREET (C/O HOSPITAL AND KGOTSO STR), CONTINUE STREET, START KUMALO STREET, CONTINUE BOSWORTH STREET, START POTGIETER STREET, TURN RIGHT SWARTKOPPIES (R554) ROAD, CONTINUE SWARTKOPPIES (R554) ROAD, TURN RIGHT MICHELLE AVENUE, CONTINUE BELLAIRS DRIVE, TURN RIGHT COMARO STREET, END COMARO STREET (C/O COMARO STR AND SOETDORING AV).

7.1.1.3 Glenvista (Johannesburg South) (Origin), NATALSPRUIT HOSPITAL TAXI RANK IN KATLEHONG (Destination) -GPCOJ(FTA)1811(1205B21001L510141121)FROM GLEN MALL SHOPPING CENTRE TAXI RANK (C/O ORPEN AND LETABA ROAD)LOAD, CONTINUE BOUNDARY LANE, TURN RIGHT COMARO STREET, TURN LEFT N12 SOUTHERN BYPASS ON RAMP, CONTINUE N12 SOUTHERN BYPASS FREEWAY, TURN LEFT SYBRAND VAN NIEKERK OFF RAMP, CONTINUE N12 SOUTHERN BYPASS OFF RAMP, CONTINUE N12 SOUTHERN BYPASS ON RAMP, CONTINUE SYBRAND VAN NIEKERK ON RAMP, CONTINUE R59 FREEWAY, CONTINUE R59 FREEWAY, CONTINUE SYBRAND VAN NIEKERK OFF RAMP, CONTINUE SYBRAND VAN NIEKERK ON RAMP, CONTINUE SYBRAND VAN NIEKERK ON RAMP, TURN LEFT SWARTKOPPIES (R554) ROAD, TURN RIGHT POTGIETER STREET, CONTINUE BOSWORTH STREET, CONTINUE KUMALO STREET, TURN LEFT STREET, CONTINUE HOSPITAL STREET (C/O HOSPITAL AND KGOTSO STR).

RETURN ROUTE: START HOSPITAL STREET (C/O HOSPITAL AND KGOTSO STR), CONTINUE STREET, TURN RIGHT KUMALO STREET, CONTINUE BOSWORTH STREET, CONTINUE POTGIETER STREET, TURN LEFT SWARTKOPPIES (R554) ROAD, TURN RIGHT SYBRAND VAN NIEKERK OFF RAMP, CONTINUE R59 FREEWAY, CONTINUE R59 FREEWAY, CONTINUE R59 FREEWAY, CONTINUE SYBRAND VAN NIEKERK OFF RAMP, TURN LEFT SYBRAND VAN NIEKERK ON RAMP, CONTINUE SYBRAND VAN NIEKERK ON RAMP, CONTINUE N12 SOUTHERN BYPASS FREEWAY, CONTINUE N12 SOUTHERN BYPASS OFF RAMP, TURN RIGHT COMARO STREET, TURN LEFT BOUNDARY LANE, CONTINUE ORPEN ROAD (C/O ORPEN AND LETABA RD).

7.1.1.3 CAXTON (Johannesburg Other) (Origin), SMIT (Fairland) (Destination) -

GPCOJ(FTA)1834(133QAW135VAW00141361)FROM CROESUS STATION CORNER CAXTON AND EDISON ROAD TEMPORARY ALLOCATED TAXI RANK, TURN RIGHT INTO NOBEL ROAD, TURN LEFT INTO PRICE STREET, TURN RIGHT INTO COMMANDO ROAD, TURN LEFT INTO HAMILTON STREET, TURN RIGHT INTO GRIFFITH ROAD. PROCEED INTO ERIC ROAD, PROCEED INTO 8TH STREET, TURN RIGHT JOHANNES STREET, PROCEED INTO MAIN STREET, TURN INTO WEST STREET, TURN LEFT INTO D.F. MALAN DRIVE, TURN LEFT INTO PANDORING DRIVE. PROCEED INTO WELTEVREEDEN ROAD, PROCEED TO 14TH AVENUE, TURN RIGHT INTO SOPHIA ROAD, PROCEED INTO SMITH STREET PASSING FAIRLANDS POLICE STATION, PROCEED INTO SPAR SHOPPING CENTRE RETURN TRIP SAME AS ABOVE

 7.1.1.3 CAXTON (Johannesburg Other) (Origin), Northgate Shopping Centre (Olievenhout RD) (Destination) -GPCOJ(FTA)1837A1(133QAW1000G600141355)FROM CROESUS STATION CORNER KELVIN AND EDISON ROAD LOAD, TURN RIGHT MARAISBURG ROAD, TURN RIGHT N1 NATIONAL ON RAMP, CONTINUE N1 NATIONAL FREEWAY, CONTINUE HANS STRIJDOM OFF RAMP, SHARP RIGHT HANS STRIJDOM DRIVE, TURN RIGHT HAMMER AVENUE, TURN LEFT GERHARDUS STREET, END GERHARDUS STREET (C/O GERHARDUS AND SUSAN STR).
 RETURN ROUTE: START GERHARDUS STREET C/O GERHARDUS AND SUSAN STR), TURN RIGHT HAMMER AVENUE, TURN LEFT HANS STRIJDOM DRIVE, TURN LEFT N1 NATIONAL ON RAMP, CONTINUE N1 NATIONAL FREEWAY, CONTINUE HANS STRIJDOM DRIVE, TURN LEFT N1 NATIONAL ON RAMP, CONTINUE N1 NATIONAL

AVENUE, TURN LEFT HANS STRIJDOM DRIVE, TURN LEFT N1 NATIONAL ON RAMP, CONTINUE N1 NATIONAL FREEWAY, CONTINUE FOURTEENTH AVE OFF RAMP, CONTINUE N1 WESTERN BYPASS ON RAMP, TURN LEFT N1 NATIONAL FREEWAY, CONTINUE N1 NATIONAL OFF RAMP, CONTINUE MARAISBURG ROAD, TURN RIGHT KELVIN , END KELVIN (C/O KELVIN AND EDISON RD).

7.1.1.3 CAXTON (Johannesburg Other) (Origin), Northgate Shopping Centre (Olievenhout RD) (Destination) -GPCOJ(FTA)1837(133QAW1000G600141356)FROM CROESUS STATION CORNER KELVIN STREET AND EDISON ROAD, TURN LEFT INTO MARAISBURG ROAD, TURN RIGHT N1 NATIONAL ON RAMP, CONTINUE N1 NATIONAL FREEWAY, CONTINUE D.F. MALAN OFF RAMP, TURN LEFT BEYERS NAUDE DRIVE, TURN RIGHT NORTHUMBERLAND AVENUE, TURN RIGHT OLIEVENHOUT AVENUE, END OLIEVENHOUT AVENUE (C/O OLIEVENHOUT AV AND DOUGLAS CRES). DROP OFF AND LOAD.

RETURN ROUTE: START OLIEVENHOUT AVENUE (C/O OLIEVENHOUT AV AND DOUGLAS CRES), TURN LEFT NORTHUMBERLAND AVENUE, TURN LEFT BEYERS NAUDE DRIVE, TURN RIGHT N1 WESTERN BYPASS ON RAMP, CONTINUE N1 NATIONAL FREEWAY, CONTINUE FOURTEENTH AVE OFF RAMP, CONTINUE N1 WESTERN BYPASS ON RAMP, TURN LEFT N1 NATIONAL FREEWAY, CONTINUE N1 NATIONAL OFF RAMP, CONTINUE MARAISBURG ROAD, TURN RIGHT KELVIN STREET, END KELVIN STREET (C/O KELVIN STR AND EDISON RD).

7.1.1.4 Orange Grove (Sandton / Rosebank) (Origin), CHAUCER (Princes) (Destination) -GPCOJ(FTA)1825(1205Y9135Q2B00141379)FROM ORANGE GROOVE TENTH STREET (LOUIS BOTHA AV AND TENTH STR), TURN RIGHT NINTH AVENUE, TURN LEFT CLUB STREET, SHARP RIGHT CIVIN ROAD, CONTINUE CIVIN DRIVE, TURN RIGHT CHAUCER AVENUE, END CHAUCER AVENUE (C/O CHAUCER AND SPENSER AV).

RETURN ROUTE : START CHAUCER AVENUE (C/O CHAUCER AND SPENSER AV), TURN LEFT CIVIN DRIVE, CONTINUE CIVIN ROAD, SHARP LEFT CLUB STREET, TURN RIGHT NINTH AVENUE, TURN LEFT NINTH STREET, TURN RIGHT LOUIS BOTHA AVENUE, END LOUIS BOTHA AVENUE (LOUIS BOTHA AV AND TENTH STR).

7.1.1.4 PLEIN (Johannesburg CBD) (Origin), SMIT (Fairland) (Destination) -GPCOJ(FTA)1836(135KHJ135VAW00141357)FROM CORNER RISSIK AND PLEIN STREET TEMP[ORARY ALLOCATED TAXI RANK LOA D, TURN LEFT DE KORTE STREET, CONTINUE ENOCH SONTONGA AVENUE, TURN RIGHT ANNET ROAD, CONTINUE KINGS WAY, TURN RIGHT MAIN ROAD, CONTINUE BEYERS NAUDE DRIVE, TURN LEFT PENDORING ROAD, CONTINUE WELTEVREDEN ROAD, CONTINUE FOURTEENTH AVENUE, TURN RIGHT SOPHIA STREET, CONTINUE SMIT STREET (C/O SMIT AND FIRST AV).

RETURN ROUTE: START SMIT STREET (C/O SMIT AND FIRST AV), CONTINUE SOPHIA STREET, TURN LEFT FOURTEENTH AVENUE, CONTINUE WELTEVREDEN ROAD, CONTINUE PENDORING ROAD, TURN RIGHT BEYERS NAUDE DRIVE, CONTINUE MAIN ROAD, TURN LEFT KINGS WAY, CONTINUE ANNET ROAD, TURN LEFT ENOCH SONTONGA AVENUE, CONTINUE JORISSEN STREET, TURN RIGHT HARRISON STREET, TURN LEFT BREE STREET, TURN LEFT WANDERERS STREET, TURN LEFT PLEIN , END PLEIN (C/O RISSIK AND PLEIN STR).

7.1.1.4 KRUIS (Johannesburg CBD) (Origin), CROYDON TAXI RANK (Destination) -GPCOJ(FTA)1841(135KNB1001TQ10141350)FROM CORNER KRUIS AND MARKET STREET TEMPORARY ALLOCATED TAXI RANK LOAD, PROCEED TO BEZUIDENHOUT STREET, CONTINUE KITCHENER AVENUE, CONTINUE BROAD WAY, CONTINUE ALLUM, CONTINUE N12 FREEWAY, CONTINUE N12 NATIONAL FREEWAY, CONTINUE N12 OFF RAMP, CONTINUE BOEING WEST ROAD, CONTINUE N12 ON RAMP, CONTINUE N12 NATIONAL FREEWAY, CONTINUE N12 OFF RAMP TO VAN RIEBEEC ROAD, CONTINUE N12 ON RAMP, TURN

RIGHT VAN RIEBEECK ROAD, CONTINUE NORTH REEF ROAD, CONTINUE AG DE WIT DRIVE, TURN LEFT MAIN ROAD, CONTINUE VIOLET ROAD, TURN LEFT RIETFONTEIN ROAD, CONTINUE PRETORIA ROAD, CONTINUE STREET, TURN LEFT BARBARA ROAD, CONTINUE DRIEFONTEIN ROAD, CONTINUE LUNIK DRIVE, END LUNIK DRIVE (C/O LUNIK DR AND TERRACE RD).

RETURN ROUTE: START LUNIK DRIVE (C/O LUNIK DR AND TERRACE RD), CONTINUE DRIEFONTEIN ROAD, CONTINUE BARBARA ROAD, CONTINUE ISANDO STREET, CONTINUE BARBARA ROAD, TURN RIGHT STREET, CONTINUE PRETORIA ROAD, TURN RIGHT OAK AVENUE, TURN LEFT RIETFONTEIN ROAD, TURN RIGHT VIOLET ROAD, CONTINUE MAIN ROAD, TURN RIGHT AG DE WIT DRIVE, CONTINUE NORTH REEF ROAD, CONTINUE VAN RIEBEECK ROAD, TURN LEFT N12 ON RAMP, CONTINUE N12 NATIONAL FREEWAY, CONTINUE N12 FREEWAY, CONTINUE ALLUM, CONTINUE BROAD WAY, CONTINUE KITCHENER AVENUE, CONTINUE BEZUIDENHOUT STREET, CONTINUE MARKET STREET, CONTINUE INTERCHANGE, CONTINUE COMMISSIONER STREET, TURN RIGHT KRUIS STREET , END KRUIS STREET (C/O KRUIS AND MARKET STREET).

7.1.1.4 NOORD (Johannesburg CBD) (Origin), NATALSPRUIT HOSPITAL TAXI RANK IN KATLEHONG (Destination) -GPCOJ(FTA)1840(135KF81001L510141351)START NOORD STREET TAXI RANK LOAD, TURN RIGHT END STREET, TURN LEFT ROCKEY STREET, CONTINUE ERROR STREET, TURN RIGHT HEIDELBERG ROAD, TURN RIGHT SOUTH RAND ROAD, TURN LEFT R59 FREEWAY, CONTINUE SYBRAND VAN NIEKERK OFF RAMP, CONTINUE SYBRAND VAN NIEKERK ON RAMP, CONTINUE R59 FREEWAY, CONTINUE SYBRAND VAN NIEKERK OFF RAMP, CONTINUE SYBRAND VAN NIEKERK ON RAMP, CONTINUE R59 FREEWAY, CONTINUE SYBRAND VAN NIEKERK ON RAMP, TURN LEFT SWARTKOPPIES (R554) ROAD, TURN RIGHT POTGIETER STREET, CONTINUE BOSWORTH STREET, CONTINUE KUMALO STREET, TURN LEFT STREET, CONTINUE HOSPITAL STREET, END HOSPITAL STREET (C/O HOSPITAL AND KGOTSO STREET).

RETURN ROUTE : START HOSPITAL STREET (C/O HOSPITAL AND KGOTSO STR), CONTINUE STREET, TURN LEFT INTO MASAKHANE STREET, PROCEED TO BLACK REEF ROAD, TURN LEF TINTO HEIDELBURG ROAD, TURN RIGHT INTO N3, TURN LEFT INTO N17 SOUTH, PROCEED TO TOLL GATE, TURN RIGHT INTO WEMMERPAN ROAD, TURN LEFT INTO ROSETTENVILLE ROAD, PROCEED STRAIGHT TO VON WILLIGH STREET, TURN RIGHT INTO BREE STREET, TURN LEFT INTO BANKET STREET, INTO NOORD STREET TAXI RANK.

7.1.1.4 WANDERERS (Johannesburg CBD) (Origin), Strijdom Park (Sandton / Rosebank) (Destination) -GPCOJ(FTA)1847(135KNG120A0M00141341)FROM CORNER PLEIN STREET AND WANDERERS STREET, TEMPORARY ALLOCATED TAXI RANK LOAD, TURN RIGHT RISSIK STREET, TURN LEFT INTO DE KORTE STREET, TURN RIGHT INTO BERTHA STREET, CONTINUE JAN SMUTS AVENUE, CONTINUE EMPIRE ROAD, TURN RIGHT BARRY HERTZOG AVENUE, CONTINUE LINDEN ROAD, CONTINUE THIRD AVENUE, TURN RIGHT FIRST STREET, CONTINUE WEST STREET, CONTINUE HANS STRIJDOM DRIVE, TURN LEFT HAMMER AVENUE, TURN LEFT GERHARDUS STREET, END (C/O GERHARDUS AND SUSAN STREET).

RETURN ROUTE : START GERHARDUS STREET (C/O GERHARDUS AND SUSAN STREET), TURN RIGHT HAMMER AVENUE, TURN RIGHT HANS STRIJDOM DRIVE, CONTINUE WEST STREET, CONTINUE FIRST STREET, TURN LEFT THIRD AVENUE, CONTINUE LINDEN ROAD, CONTINUE BARRY HERTZOG AVENUE, TURN LEFT EMPIRE ROAD, TURN RIGHT JAN SMUTS, TURN LEFT JAN SMUTS AVENUE, CONTINUE BERTHA STREET, CONTINUE QUEEN ELIZABETH , CONTINUE WEST STREET, TURN LEFT BREE STREET, CONTINUE BREE STREET, TURN LEFT WANDERERS STREET, END WANDERERS STREET (C/O PLEIN AND WANDERERS STREET).

- 7.1.1.4 Ennerdale (Ennerdale / Orange Farm) (Origin), Lenasia (Doornkop / Soweto) (Destination) -GPCOJ(FTA)1846(1205TL12058600141342)FROM LEHAE TEMPORARY ALLOCATED TAXI RANK AT TULIT STREET LOAD, TURN LEFT INTO GOLEN HIGHWAY, TURN RIGHT INTO R554, OLD VEREENIGING , PROCEED STRAIGHT AND TURN LEFT INTO GEMSBOK STREET, PROCEED STRAIGHT INTO LENASIA TEMPORARY ALLOCATED TAXI RANK OPPOSITE VILLAGE BAKERY DROP OFF AND LOAD AND RETURN BACK SAME ROUTE TO LEHAE TEMPORARY ALLOCATED TAXI RANK.
- 7.1.1.4 WANDERERS (Johannesburg CBD) (Origin), Florida (Northcliff) (Destination) -GPCOJ(FTA)1833(135KNG1205F300141362)FROM CORNER PLEIN STREET AND WANDERERS STREET, TURN RIGHT INTO RISSIK STREET, TURN LEFT INTO DE KORTE STREET,PROCEED STRAIGHT INTO ENOCH SONTONGA AVENUE, TURN RIGHT INTO ANNET ROAD, CONTINUE KINGS WAY, CONTINUE PERTH ROAD, TURN RIGHT LEWES ROAD, TURN LEFT TENBY STREET, TURN RIGHT THORNTON ROAD, CONTINUE EDWARD ROAD, CONTINUE CORONATION STREET, TURN LEFT JOHANNES ROAD, CONTINUE MEYER ROAD, TURN RIGHT EIGHTH STREET, TURN LEFT LONG ROAD, TURN RIGHT GORDON ROAD, CONTINUE GORDON ROAD, CORNER GORDON ROAD AND LANGE STREET AT FLORIDA TEMPORARY ALLOCATED TAXI RANK DROP OFF AND LOAD.

RETURN ROUTE: START BERGBRON DRIVE (C/O BERGBRON AND GORDON RD), TURN LEFT VERONA DRIVE,

TURN LEFT BERGBRON DRIVE, TURN RIGHT WASHINGTON DRIVE, TURN LEFT COLUMBIA DRIVE, TURN RIGHT ROCKCLIFF DRIVE, CONTINUE FIFTH ROAD, TURN RIGHT NINTH STREET, TURN LEFT WEST ROAD, TURN RIGHT LONG ROAD, TURN LEFT EIGHTH STREET, TURN LEFT MEYER ROAD, CONTINUE JOHANNES ROAD, TURN RIGHT CORONATION STREET, CONTINUE EDWARD ROAD, CONTINUE THORNTON ROAD, TURN LEFT TENBY STREET, TURN RIGHT LEWES ROAD, TURN LEFT PERTH ROAD, CONTINUE KINGS WAY, CONTINUE ANNET ROAD, TURN LEFT ENOCH SONTONGA AVENUE, CONTINUE JORISSEN STREET, TURN RIGHT BERTHA STREET, CONTINUE QUEEN ELIZABETH, CONTINUE WEST STREET, TURN LEFT BREE STREET, TURN LEFT WANDERERS STREET, END (C/O PLEIN AND WANDERERS STR).

7.1.1.4 PLEIN (Johannesburg CBD) (Origin), RANDBURG MALL TAXI RANK @ JAN SMUTS & HENDRICK VERWOERD DRIVE (Destination) - GPCOJ(FTA)1830(135KHJ1001L800141365)FROM CORNER ELOFF STREET AND PLEIN STREET TEMPORARY ALLO9CATED TAXI RANK LOAD, TURN RIGHT RISSIK STREET, TURN LEFT DE KORTE STREET, TURN RIGHT BERTHA STREET, CONTINUE JAN SMUTS AVENUE, CONTINUE HENDRIK VERWOERD DRIVE, TURN RIGHT DOVER STREET, END DOVER STREET(C/O DOVER AND HILLTOP STR).

RETURN ROUTE: START DOVER STREET (C/O DOVER AND HILLTOP STR), TURN LEFT HENDRIK VERWOERD DRIVE, CONTINUE JAN SMUTS AVENUE, TURN LEFT JORISSEN STREET, TURN RIGHT HARRISON STREET, TURN LEFT DE VILLIERS STREET, TURN RIGHT WANDERERS STREET, TURN RIGHT PLEIN, END PLEIN (C/O PLEIN AND RISSIK STR).

- 7.1.1.4 NOORD (Johannesburg CBD) (Origin), KLOOF (Melville) (Destination) -GPCOJ(FTA)1826A1(135KF81360BH00141375)FROM NOORD STREET TAXI RANK INTO CLAIM STREET, TURN LEFT DE VILLIERS STREET, TURN LEFT NUGGET STREET, TURN RIGHT HADFIELD ROAD, TURN LEFT TUDHOPE AVENUE, TURN RIGHT LOUIS BOTHA AVENUE,TURN RIGHT INTO SANTA PETER ROAD,PROCEED STRAIGHT INTO YOUNG AVENUE,PROCED TO FREDERICK STREET,TURN LEFT INTO JUDITH STREET,TURN RIGHT INTO GRACE STREET,TURN LEFT INTO SYLVIA PASS,TURN RIGHT INTT GROVE STREET,TURN LEFT INTO KLOOF STREET,TURN RIGHT INTO CLUB STREET,PROCEED TO DOWERGLEN TEMPORARY ALLOCATED TAXI RANK DROP OFF AND LOAD AND RETURN BACK SAME ROUTE TO JOHANNESBURG NOORD STREET TAXI RANK.
- 7.1.1.4 NOORD (Johannesburg CBD) (Origin), ASPEN (Bryanston) (Destination) -GPCOJ(FTA)1826(135KF81363DF00141376)FROM NOORD STREET TAXI RANK LOAD ,INTO CLAIM STREET , TURN LEFT DE VILLIERS STREET, TURN LEFT NUGGET STREET, TURN RIGHT HADFIELD ROAD, TURN LEFT TUDHOPE AVENUE, TURN RIGHT LOUIS BOTHA AVENUE, TURN RIGHT SEVENTH STREET, TURN LEFT NINTH AVENUE, TURN RIGHT CLUB STREET, TURN RIGHT LINKSFIELD ROAD, TURN LEFT ELM STREET, END ELM STREET (ELM AND ASPEN RD).

RETURN ROUTE: START ELM STREET (ELM AND ASPEN RD), TURN RIGHT LINKSFIELD ROAD, TURN LEFT CLUB STREET, TURN LEFT NINTH AVENUE, TURN RIGHT SEVENTH STREET, TURN LEFT LOUIS BOTHA AVENUE, TURN LEFT CLAIM, END CLAIM (NOORD AND CLAIM STR).

7.1.1.5 PLEIN (Johannesburg CBD) (Origin), Yeoville (Cavendishweg & Hunter) (Destination) -GPCOJ(FTA)1828A1(135KHJ1000HF00141367)FROM ELOFF STREET AND PLEIN STREET TEMPORARY ALLOCATED TAXI RANK LOAD, TURN RIGHT INTO WANDERERS STREET, TURN LEFT INTO BREE STREET, PROCEED AND TURN LEFT INTO NUGGET STREET, PROCEED STRAIGHT INTO HADFIED ROAD, PROCEED TO TUDHOPE STREET, TURN RIGHT INTO ABEL ROAD, PROCEED STRAIGHT INTO HENDON ROAD, PROCEED STRAIGHT INTO DURBAN ROAD, TURN LEFT INTO BEZUIDENHOUT STREET, TURN RIGHT INTO NATAL STREET, PROCEED STRAIGHT INTO DE LA REY STREET, TURN LEFT INTO REGENT STREET IN YEOVILLE TEMPORARY ALLOCATED TAXI RANK DROP OFF AND LOAD.

RETURN ROUTE :FROM TEMPORARY TAXI RANK, TURN LEFT INTO BEZUIDENHOUT STREET, TURN RIGHT INTO ISIPHINGO STREET, PROCEED STRAIGHT TO WERBER STREET, PROCEED TO PADNATO STREET, PROCEED TO CAROLINE STREET, PROPCED TO EDITH CAVELL STREET, TURN RIGHT INTO WOLMARANS STREET, TURN LET INTO HARRISON STREET, TUURN LEFT INTO PLEIN STREET, PROCEED STRAIGHT INTO CORNER PLEIN AND ELOFF STREET TEMPORARY ALLOCATED TAXI RANK.

7.1.1.5 PLEIN (Johannesburg CBD) (Origin), Yeoville (Cavendishweg & Hunter) (Destination) -GPCOJ(FTA)1828(135KHJ1000HF00141368)START PLEIN STREET (PLEIN AND WANDERERS STR), TURN LEFT KLEIN STREET, CONTINUE KING GEORGE STREET, TURN RIGHT SMIT STREET, CONTINUE SARATOGA AVENUE, TURN LEFT SIEMERT ROAD, CONTINUE JOE SLOVO DRIVE, TURN RIGHT HENDON STREET, PROCEED TO PERCY STREET,TURN RIGHT HARLEY STREET, TURN LEFT BEZUIDENHOUT STREET, TURN RIGHT NATAL STREET, PROCEED TO DE LA REY STREET, TURN RIGHT OBSERVATORY AVENUE, TURN LEFT

INNES STREET, TURN RIGHT ECKSTEIN STREET, PROCEED AND TURN LEFT KLOOF STREET, PROCEED TO MOUNTAIN KLOOF . END (CNR KLOOF AND FREDERICK STR).

RETURN ROUTE : FROM TAXI RANK RETURN BACK SAME ROUTE UNTIL FRANCIS STREET, TURN LEFT INTO DE LA REY STREET, TURN RIGHT INTO HUNTERS ROAD, TURN LEFT INTO FORTOSQUE STREET, TURN RIGHT INTO RANNYH STREET, PROCEED TO HONEY STREET, TURN LEF TO TUDHOPE STREET, TURN RIGHT TO ABEL ROAD, TURN LEFT TO CATHERINE STREET, TURN RIGHT INTO KOTZE STREET, TURN LEFT INTO KLEIN STREET, TURN RIGHT INTO WOLMARANS STREET ,TURN LEFT TO KING GEORGE STREET, PROCEED TO KLEIN STREET ,TURN RIGHT T TO PLEIN STREET, END CORNER KLEIN &WANDERERS STREET.

7.1.1.5 PLEIN (Johannesburg CBD) (Origin), Johannesburg Other (Johannesburg South) (Destination) -GPCOJ(FTA)1813(135KHJ12059J00141394) CNR.ELOFF STREET AND PLEIN STREET TEMPORARY ALLOCATED TAXI RANK ????? JOHANNESBURG HOSPITAL TAXI RANK START PLEIN STREET (C/O PLEIN AND ELOFF STR), TURN RIGHT RISSIK STREET, CONTINUE LOVEDAY STREET, TURN RIGHT HOOFD STREET, CONTINUE JOUBERT STREET, CONTINUE JOUBERT AVENUE, TURN LEFT EMPIRE ROAD, TURN RIGHT HILLSIDE ROAD, TURN LEFT WELLINGTON ROAD, TURN RIGHT ST DAVIDS PLACE, TURN RIGHT ST ANDREWS ROAD, TURN LEFT VICTORIA AVENUE, TURN RIGHT JUBILEE ROAD , END (C/O QUEEN AND JUBILEE RD).

RETURN ROUTE: START JUBILEE ROAD, PROCED STRAIGHT AND, TURN RIGHT PRINCESS OF WALES TERRACE, CONTINUE CARSE O'GOWRIE ROAD, CONTINUE ST ANDREWS ROAD, TURN LEFT QUEENS ROAD, TURN LEFT SAM HANCOCK STREET, TURN RIGHT CLARENDON STREET, TURN RIGHT KLEIN STREET, TURN RIGHT WOLMARANS STREET, TURN LEFT KING GEORGE STREET, CONTINUE KLEIN STREET, TURN RIGHT PLEIN STREET, (C/O PLEIN AND ELOFF STREET).

1) AOGPGP0110532 2) MA N 5	ENE 7207065359089		EET, MALVERN, JOHANNESBURG, Y TAXI ASSOCIATION
4) not available New OL		5) 1 x 14 (Seating)
6)		Gazette Number:	GPGWR368 MBT (27 Feb 2019)

7.1.) Proposed List of Routes

7.1.1.) Minibus taxi-type service

7.1.1.1. NOORD (Johannesburg CBD) (Origin), KLOOF (Melville) (Destination) -

GPCOJ(FTA)1826A1(135KF81360BH00141375)FROM NOORD STREET TAXI RANK INTO CLAIM STREET, TURN LEFT DE VILLIERS STREET, TURN LEFT NUGGET STREET, TURN RIGHT HADFIELD ROAD, TURN LEFT TUDHOPE AVENUE, TURN RIGHT LOUIS BOTHA AVENUE, TURN RIGHT INTO SANTA PETER ROAD, PROCEED STRAIGHT INTO YOUNG AVENUE, PROCED TO FREDERICK STREET, TURN LEFT INTO JUDITH STREET, TURN RIGHT INTO GRACE STREET, TURN LEFT INTO SYLVIA PASS, TURN RIGHT INTT GROVE STREET, TURN LEFT INTO KLOOF STREET, TURN RIGHT INTO CLUB STREET, PROCEED TO DOWERGLEN TEMPORARY ALLOCATED TAXI RANK DROP OFF AND LOAD AND RETURN BACK SAME ROUTE TO JOHANNESBURG NOORD STREET TAXI RANK.

7.1.1.2. NOORD (Johannesburg CBD) (Origin), ASPEN (Bryanston) (Destination) -GPCOJ(FTA)1826(135KF81363DF00141376)FROM NOORD STREET TAXI RANK LOAD ,INTO CLAIM STREET , TURN LEFT DE VILLIERS STREET, TURN LEFT NUGGET STREET, TURN RIGHT HADFIELD ROAD, TURN LEFT TUDHOPE AVENUE, TURN RIGHT LOUIS BOTHA AVENUE, TURN RIGHT SEVENTH STREET, TURN LEFT NINTH AVENUE, TURN RIGHT CLUB STREET, TURN RIGHT LINKSFIELD ROAD, TURN LEFT ELM STREET, END ELM STREET (ELM AND ASPEN RD).

RETURN ROUTE: START ELM STREET (ELM AND ASPEN RD), TURN RIGHT LINKSFIELD ROAD, TURN LEFT CLUB STREET, TURN LEFT NINTH AVENUE, TURN RIGHT SEVENTH STREET, TURN LEFT LOUIS BOTHA AVENUE, TURN LEFT CLAIM, END CLAIM (NOORD AND CLAIM STR).

7.1.1.3. PLEIN (Johannesburg CBD) (Origin), Yeoville (Cavendishweg & Hunter) (Destination) -GPCOJ(FTA)1828A1(135KHJ1000HF00141367)FROM ELOFF STREET AND PLEIN STREET TEMPORARY ALLOCATED TAXI RANK LOAD, TURN RIGHT INTO WANDERERS STREET, TURN LEFT INTO BREE STREET, PROCEED AND TURN LEFT INTO NUGGET STREET, PROCEED STRAIGHT INTO HADFIED ROAD, PROCEED TO TUDHOPE STREET, TURN RIGHT INTO ABEL ROAD, PROCEED STRAIGHT INTO HENDON ROAD, PROCEED STRAIGHT INTO DURBAN ROAD, TURN LEFT INTO BEZUIDENHOUT STREET, TURN RIGHT INTO NATAL STREET, PROCEED STRAIGHT INTO DE LA REY STREET, TURN LEFT INTO REGENT STREET IN YEOVILLE TEMPORARY ALLOCATED TAXI RANK DROP OFF AND LOAD. RETURN ROUTE :FROM TEMPORARY TAXI RANK, TURN LEFT INTO BEZUIDENHOUT STREET, TURN RIGHT INTO ISIPHINGO STREET, PROCEED STRAIGHT TO WERBER STREET, PROCEED TO PADNATO STREET, PROCEED TO CAROLINE STREET, PROPCED TO EDITH CAVELL STREET, TURN RIGHT INTO WOLMARANS STREET, TURN LET INTO HARRISON STREET, TUURN LEFT INTO PLEIN STREET, PROCEED STRAIGHT INTO CORNER PLEIN AND ELOFF STREET TEMPORARY ALLOCATED TAXI RANK.

7.1.1.4. PLEIN (Johannesburg CBD) (Origin), Yeoville (Cavendishweg & Hunter) (Destination) -

GPCOJ(FTA)1828(135KHJ1000HF00141368)START PLEIN STREET (PLEIN AND WANDERERS STR), TURN LEFT KLEIN STREET, CONTINUE KING GEORGE STREET, TURN RIGHT SMIT STREET, CONTINUE SARATOGA AVENUE, TURN LEFT SIEMERT ROAD, CONTINUE JOE SLOVO DRIVE, TURN RIGHT HENDON STREET, PROCEED TO PERCY STREET, TURN RIGHT HARLEY STREET, TURN LEFT BEZUIDENHOUT STREET, TURN RIGHT NATAL STREET, PROCEED TO DE LA REY STREET, TURN RIGHT OBSERVATORY AVENUE, TURN LEFT INNES STREET, TURN RIGHT ECKSTEIN STREET, PROCEED AND TURN LEFT KLOOF STREET, PROCEED TO MOUNTAIN KLOOF . END (CNR KLOOF AND FREDERICK STR).

RETURN ROUTE : FROM TAXI RANK RETURN BACK SAME ROUTE UNTIL FRANCIS STREET, TURN LEFT INTO DE LA REY STREET, TURN RIGHT INTO HUNTERS ROAD, TURN LEFT INTO FORTOSQUE STREET, TURN RIGHT INTO RANNYH STREET, PROCEED TO HONEY STREET, TURN LEF TO TUDHOPE STREET, TURN RIGHT TO ABEL ROAD, TURN LEFT TO CATHERINE STREET, TURN RIGHT INTO KOTZE STREET, TURN LEFT INTO KLEIN STREET, TURN RIGHT INTO WOLMARANS STREET ,TURN LEFT TO KING GEORGE STREET, PROCEED TO KLEIN STREET ,TURN RIGHT T TO PLEIN STREET, END CORNER KLEIN &WANDERERS STREET.

7.1.1.5. PLEIN (Johannesburg CBD) (Origin), RANDBURG MALL TAXI RANK @ JAN SMUTS & HENDRICK VERWOERD DRIVE (Destination) - GPCOJ(FTA)1830(135KHJ1001L800141365)FROM CORNER ELOFF STREET AND PLEIN STREET TEMPORARY ALLO9CATED TAXI RANK LOAD , TURN RIGHT RISSIK STREET, TURN LEFT DE KORTE STREET, TURN RIGHT BERTHA STREET, CONTINUE JAN SMUTS AVENUE, CONTINUE HENDRIK VERWOERD DRIVE, TURN RIGHT DOVER STREET, END DOVER STREET(C/O DOVER AND HILLTOP STR).

RETURN ROUTE: START DOVER STREET (C/O DOVER AND HILLTOP STR), TURN LEFT HENDRIK VERWOERD DRIVE, CONTINUE JAN SMUTS AVENUE, TURN LEFT JORISSEN STREET, TURN RIGHT HARRISON STREET, TURN LEFT DE VILLIERS STREET, TURN RIGHT WANDERERS STREET, TURN RIGHT PLEIN, END PLEIN (C/O PLEIN AND RISSIK STR).

7.1.1.6. Honey dew B (Beyers Naude & Christian de wet ave) (Origin), Weltevreden Park (Roodepoort) (Destination) -GPCOJ(FTA)1824(1000G512061800141380)FROM HONEYDEW INFORMAL SETTLEMENT TEMPORARY ALLOCATED TAXI RANK LOAD, PROCEED STRAIGHT INTO PETER ROAD, TURN LEFT INTO BEYERS NAUDE, TURN RIGHT INTO CRISTIAN DE WET STREET, TURN LEFT INTO JOHN FORSTER ROAD,TURN RIGHT INTO J.G. STRYDOM DRIVE,TURN RIGHT INTO WELTEVREDEN ,INTO HILLFOX SHOPPINGB CENTRE TEMPORARY ALLOCATED TAXI RANK DROP OFF AND LOAD.

RETURN ROUTE :FROM TEMPORARY ALLOCATED TAXI RANK,TURN LEFT INTO ALBERT STRETT,TURN RIGHT INTO HENDRICK POTGIETER STREET,PROCEED AND TURN RIGHT INTO PETER ROAD,PROCEED STRAIGHT INTO HONEYDEW INFORMAL SETTLEMENT TEMPORARY ALLOCATED TAXI RANK.

7.1.1.7. Highgate Shopping Centre (Commando & Main) (Origin), HONEYDEW (Destination) -GPCOJ(FTA)1823(1000DU1001ZF00141381)START COMMANDO ROAD (C/O COMMANDO AND MAIN REEF RD), TURN LEFT MARAISBURG ROAD, TURN RIGHT N1 NATIONAL ON RAMP, CONTINUE N1 NATIONAL FREEWAY, CONTINUE N1 NATIONAL OFF RAMP, TURN LEFT GORDON ROAD, TURN RIGHT HENDRIK POTGIETER ROAD, TURN RIGHT NIC DIEDERICHS ROAD, TURN LEFT TAYLOR ROAD, TURN RIGHT JOHAN ROAD, CONTINUE JOELYNN STREET, CONTINUE DEYSEL ROAD, TURN RIGHT MAIN (M5) ROAD, END MAIN (M5) ROAD (C/O MAIN AND BLUEBERRY RD).

RETURN ROUTE: START MAIN (M5) ROAD (C/O MAIN AND BLUEBERRY RD), TURN LEFT DEYSEL ROAD, CONTINUE JOELYNN STREET, CONTINUE JOHAN ROAD, TURN LEFT TAYLOR ROAD, TURN RIGHT NIC DIEDERICHS ROAD, TURN LEFT HENDRIK POTGIETER ROAD, TURN LEFT GORDON ROAD, TURN RIGHT N1 NATIONAL ON RAMP, CONTINUE N1 NATIONAL FREEWAY, CONTINUE N1 NATIONAL OFF RAMP, CONTINUE MARAISBURG ROAD, TURN RIGHT COMMANDO ROAD, END COMMANDO ROAD (C/O COMMANDO AND MAIN REEF RD).

7.1.1.8. Metro mall (Bree Str. & Sauer Str.) (Origin), CRAIGHALL PARK TEMPORARY ALLOCATED TAXI RANK (Destination) -GPCOJ(FTA)1822(1000F31001KZ00141382)FROM BREE STREET METRO MALL TAXI RANK LOAD, TURN RIGHT GWIGWI MORWEBI STREET (C/O SAUER AND PIM STREET LOAD , TURN RIGHT NTEMI PILLISO STREET, CONTINUE NELSON MANDELA BRIDGE, CONTINUE BERTHA STREET, CONTINUE JAN SMUTS AVENUE, TURN LEFT LOWER PK DRIVE, TURN RIGHT WESTWOLD WAY, CONTINUE AVONWOLD ROAD, TURN LEFT JAN

SMUTS AVENUE, TURN LEFT EASTWOOD ROAD, CONTINUE SUTHERLAND AVENUE, CONTINUE BUCKINGHAM AVENUE, CONTINUE NORFOLK AVENUE, CONTINUE CAMBRIDGE AVENUE, CONTINUE GROSVENOR AVENUE, TURN RIGHT BUCKINGHAM AVENUE, END BUCKINGHAM AVENUE (C/O BUCKINGHAM AND JAN SMUTS AV). RETURN ROUTE: START BUCKINGHAM AVENUE (C/O BUCKINGHAM AND JAN SMUTS AV), TURN LEFT GROSVENOR AVENUE, CONTINUE CAMBRIDGE AVENUE, CONTINUE NORFOLK AVENUE, CONTINUE BUCKINGHAM AVENUE, CONTINUE SUTHERLAND AVENUE, CONTINUE BUCKINGHAM AVENUE, CONTINUE SUTHERLAND AVENUE, CONTINUE EASTWOOD ROAD, TURN RIGHT JAN SMUTS AVENUE, TURN RIGHT JAN SMUTS AVENUE, CONTINUE WESTWOLD WAY, TURN LEFT INTO EASTWOODRD, TURN RIGHT JAN SMUTS AVENUE, CONTINUE BERTHA STREET, CONTINUE MANDELA DRIVE, CONTINUE NEMIO MPILISO STREET, TURN LEFT PIM STREET, END GWIGWI MORWEBI STREET (C/O SAUER AND PIM STR).

7.1.1.9. Metro mall (Bree Str. & Sauer Str.) (Origin), Fairlands Road (JG Strijdom & Hoek en Steek) (Destination) -GPCOJ(FTA)1821(1000F31000ED00141383)FROM BREE STREET METRO MALL TAXI RANK LOAD, INTO GWIGWI MORWEBI STREET (C/O PIM AND SAUER STR) LOAD, TURN RIGHT INTO NTEMI MPILISO STREET, CONTINUE QUEEN ELIZABETH, CONTINUE BERTHA STREET, TURN LEFT DE KORTE STREET, TURN RIGHT YALE ROAD, TURN LEFT EMPIRE ROAD, CONTINUE STANLEY ROAD, CONTINUE STANLEY AVENUE, CONTINUE STANLEY STREET, TURN RIGHT ANNET ROAD, CONTINUE KINGS WAY, TURN RIGHT MAIN ROAD, CONTINUE BEYERS NAUDE DRIVE, TURN LEFT PENDORING ROAD, CONTINUE WELTEVREDEN ROAD, CONTINUE FOURTEENTH AVENUE, TURN RIGHT SOPHIA STREET, CONTINUE SMIT STREET, END SMIT STREET (C/O SMITH AND STILL STR).

RETURN ROUTE: START SMIT STREET (C/O SMITH AND STILL STR), CONTINUE SOPHIA STREET, TURN LEFT FOURTEENTH AVENUE, CONTINUE WELTEVREDEN ROAD, CONTINUE PENDORING ROAD, TURN RIGHT BEYERS NAUDE DRIVE, CONTINUE MAIN ROAD, TURN LEFT KINGS WAY, CONTINUE STANLEY AVENUE, CONTINUE STANLEY ROAD, CONTINUE EMPIRE ROAD, TURN RIGHT YALE ROAD, TURN LEFT JORISSEN STREET, TURN RIGHT BERTHA STREET, CONTINUE QUEEN ELIZABETH, CONTINUE WEST STREET, TURN LEFT PIM STREET, END PIM STREET (C/O PIM AND SAUER STR).

7.1.1.1 Metro mall (Bree Str. & Sauer Str.) (Origin), RANDBURG MALL TAXI RANK @ JAN SMUTS & HENDRICK VERWOERD DRIVE (Destination) - GPCOJ(FTA)1820(1000F31001L800141385)FROM BREE STREET METRO MALL TAXI RANK LOAD , TURN RIGHT INTO WEST STREET, PROCEED STRAIGHT INTO QUEEN ELIZABETH, PROCEED STRAIGHT INTO BERTHA STREET, PROCEED INTO JAN SMUTS AVENUE, INTO RANDBURG MALL TAXI RANK DROP OFF AND LOAD ,END (JAN SMUTS AV AND HENDRIK VERWOERD DR).

RETURN ROUTE: START JAN SMUTS AVENUE (C/O JAN SMUTS AV AND HENDRIK VERWOERD DR), PROCEED STRAIGHT INTO BERTHA STREET, PROCEED TO QUEEN ELIZABETH, PROCEED STRAIGHT INTO WEST STREET, TURN LEFT PIM STREET, END (C/O PIM STR AND SAUER STR).

- 7.1.1.1 Metro mall (Bree Str. & Sauer Str.) (Origin), Randburg Taxi Rank (Destination) -GPCOJ(FTA)1819(1000F31000ZB00141386)FROM BREE STREET METRO MALL TAXI RANK LOAD, CONTINUE QUEEN ELIZABETH, TURN RIGHT INTO BERTHA STREET,PROCEED STRAIGHT INTO JAN SMUTS, START EMPIRE,TURN LEFT INTO EMPIRE STREET,PROCEED STRAIGHT AND TURN RIGHT BARRY HERTZOG AVENUE, TURN RIGHT RUSTENBURG ROAD, PROCEED STRAIGHT INTO BARRY HERTZOG AVENUE, TURN LEFT INTO FIRST AVENUE, TURN RIGHT INTO HENDRIK VERWOERD DRIVE, CONTINUE HENDRIK VERVOERD DRIVE,PROCEED STRAIGHT INTO BIG BEN TAXI RANK DROP OFF AND LOAD AND RETURN BACK SAME ROUTE TO METRO MALL TAXI RANK.
- 7.1.1.1 Metro mall (Bree Str. & Sauer Str.) (Origin), Strydom Park Taxi Rank (Randburg) (Destination) -GPCOJ(FTA)1816(1000F310017P00141387)FROM BREE STREET METRO MALL TAXI RANK LOAD, TURN RIGHT WEST STREET, CONTINUE QUEEN ELIZABETH, CONTINUE BERTHA STREET, CONTINUE JAN SMUTS AVENUE, CONTINUE EMPIRE ROAD, CONTINUE EMPIRE / BARRY HERTZOG FLYOVER, CONTINUE BARRY HERTZOG AVENUE, CONTINUE RUSTENBURG ROAD, TURN LEFT FIRST AVENUE, TURN RIGHT MAIN STREET, TURN LEFT CENTRAL ROAD, TURN RIGHT HANS STRIJDOM DRIVE, TURN LEFT HAMMER AVENUE, TURN LEFT GERHARDUS STREET, END GERHARDUS STREET (C/O GERHARDUS AND SUSAN STR).

RETURN ROUTE: START GERHARDUS STREET (C/O GERHARDUS AND SUSAN STR), TURN RIGHT HAMMER AVENUE, TURN RIGHT HANS STRIJDOM DRIVE, TURN LEFT CENTRAL ROAD, TURN RIGHT MAIN STREET, TURN LEFT FIRST AVENUE, TURN RIGHT RUSTENBURG ROAD, CONTINUE BARRY HERTZOG AVENUE, CONTINUE BARRY HERTZOG AVENUE, TURN LEFT EMPIRE ROAD, CONTINUE EMPIRE ROAD, TURN RIGHT JAN SMUTS AVENUE, CONTINUE JAN SMUTS AVENUE, CONTINUE BERTHA STREET, CONTINUE QUEEN ELIZABETH , CONTINUE WEST STREET, CONTINUE WEST STREET, TURN LEFT PIM STREET, END PIM STREET (C/O PIM AND SAUER STR).

7.1.1.1 Wanderers & Wolmarans (Wanderers & Wolmarans) (Origin), Boskop (Rabie Road) (Destination) -GPCOJ(FTA)1815(1000FT1000EN00141389)FROM CORNER WANDERERS STREET AND PLEIN STREET , TURN RIGHT RISSIK STREET, TURN LEFT DE KORTE STREET, CONTINUE DE KORTE STREET, TURN RIGHT BERTHA

STREET, CONTINUE JAN SMUTS AVENUE, CONTINUE EMPIRE ROAD, CONTINUE EMPIRE / BARRY HERTZOG FLYOVER, CONTINUE BARRY HERTZOG AVENUE, CONTINUE LINDEN ROAD, CONTINUE THIRD AVENUE, TURN RIGHT FIRST STREET, CONTINUE WEST STREET, CONTINUE HANS STRIJDOM DRIVE, CONTINUE RABIE STREET, CONTINUE RABIE STREET, CONTINUE RABIE STREET, CONTINUE PRES FOUCHE STREET, END PRES FOUCHE STREET (C/O PRES FOUCHE STR AND SWAZI RD).

RETURN ROUTE: START PRES FOUCHE STREET (C/O PRES FOUCHE STR AND SWAZI RD), CONTINUE RABIE STREET, CONTINUE RABIE STREET, CONTINUE HANS STRIJDOM DRIVE, CONTINUE WEST STREET, CONTINUE FIRST STREET, TURN LEFT THIRD AVENUE, CONTINUE LINDEN ROAD, CONTINUE BARRY HERTZOG AVENUE, TURN LEFT EMPIRE ROAD, START EMPIRE ROAD, TURN RIGHT JAN SMUTS AVENUE, CONTINUE BERTHA STREET, TURN LEFT JUTA STREET, TURN RIGHT HARRISON STREET, TURN LEFT DE VILLIERS STREET, CONTINUE DE VILLIERS STREET, CONTINUE DE VILLIERS STREET, END WANDERERS STREET (C/O PLEIN AND WANDERERS STRE).

7.1.1.1 Metro mall (Bree Str. & Sauer Str.) (Origin), Eastgate (Alexandra) (Destination) - GPCOJ(FTA)1814 A1(1000F31205J800141390)FROM METRO MALL TAXI RANK LOAD, TURN LEFT INTO RISSIK STREET, TURN RIGHT INTO PLEIN STREET, TURN RIGHT INTO EDITH STREET, TURN LEFT INTO BREE STREET, TURN LEFT INTO TWIST STREET, TURN RIGHT INTO BOK STREET DROP OFF AND LOAD, TURN LEFT INTO NUGGET STREET, TURN RIGHT INTO SARATOGA AVENUE, PROCEED STRAIGHT INTO CHARLTON TERRACE AVENUE, PROCED STRAIGHT INTO BECKER STREET, PROCEED STRAIGHT INTO NORTH AVENUE , PROCEED STRAIGHT INTO HOMESTAD STREET TURN LEFT INTO OBSERVATORY AVENUE , PROCEED STRAIGHT INTO MARCIA STREET , PROCEED STRAIGHT INTO ALLUM STREET, TURN LEFT INTO CUMBERLAND AVENUE, TURN LEFT INTO BRADFORD ROAD, TURN LEFT INTO EAST GATE SHOPPING CENTRE DROP OFF AND LOAD.

RETURN ROUTE : RETURN BACK SAME ROUTE UNTIL NORTH AVENUE, TURN RIGHT INTO CURVE STREET, PROCEED STRAIGHT INTO BEZUIDENHOUT AVENUE, PROCEED STRAIGHT INTO GORDON ROAD, TURN RIGHT INTO BETRAMS ROAD, PROCEED STRAIGHT INTO CHARLTON AVENUE, PROCEED INTO SARATOGA AVENUE, PROCEED STRAIGHT INTO WOLMARANS STREET, TURN LEFT INTO KLEIN STREET, TURN RIGHT INTO PLEIN STREET, TURN LEFT INTO LOVEDAY STREET , TURN RIGHT INTO JEPPE STREET, TURN RIGHT INTO NTEMI PILLISO STREET, TURN RIGHT INTO BREE STREET TURN LEFT INTO METRO MALL TAXI RANK.

7.1.1.1 Metro mall (Bree Str. & Sauer Str.) (Origin), Eastgate (Alexandra) (Destination) - GPCOJ(FTA)1814 (1000F31205J800141391)FROM BREE STREET METRO MALL TAXI RANK LOAD,TURN LEFT INTO RISSIK STREET,TURN RIGHT INTO PLEIN STREET,TURN RIGHT INTO EDITH STREET,TURN LEFT INTO BREE STREET,TURN LEFT INTO TWIST STREET,TURN RIGHT INTO BOK STREET DROP OFF AND LOAD,PROCEED STRAIGHT INTO BEIT STREET,TURN LEFT INTO ERIN STREET,PROCEED STRAIGHT INTO DERBY STREET,TURN LEFT INTO FIRST STREET,TURN RIGHT INTO NORTH AVENUE,PROCEED STRAIGHT INTO HOMESTEAD STREET,TURN RIGHT INTO OBSERVATORY AVENUE,PROCEED STRAIGHT INTO MARCIA STREET,PROCEED STRAIGHT INTO ALLUM STREET,TURN LEFT INTO CUMBERLAND AVENUE, TURN LEFT INTO BRADFORD ROAD, TURN LEFT INTO EAST GATE SHOPPING CENTRE DROP OFF AND LOAD.

RETURN ROUTE: RETURN BACK SAME ROUTE UNTIL OBSERVATORY AVENUE, PROCEED STRAIGHT INTO HOMESTAD STREET, TURN LEFT INTO FIRST STREET, TURN RIGHT INTO DERBY STREET, PROCEED TO ERIN STREET, PROCEED INTO BEIT STREET, PROCEED TO BOK STREET, TURN RIGHT INTO TWIST STREET, TURN LEFT INTO WOLMARANS STREET, TURN LEFT INTO KLEIN STREET, TURN RIGHT INTO PLEIN STREET, TURN LEFT INTO LOVEDAY STREET, TURN RIGHT INTO JEPPE STREET, TURN RIGHT INTO NTEMI PILLISI STREET, TURN RIGHT INTO BREE STREET, TURN LEFT INTO METRO MALL TAXI RANK.

7.1.1.1 WANDERERS (Johannesburg CBD) (Origin), Strijdom Park (Sandton / Rosebank) (Destination) -GPCOJ(FTA)1847(135KNG120A0M00141341)FROM CORNER PLEIN STREET AND WANDERERS STREET, TEMPORARY ALLOCATED TAXI RANK LOAD, TURN RIGHT RISSIK STREET, TURN LEFT INTO DE KORTE STREET, TURN RIGHT INTO BERTHA STREET, CONTINUE JAN SMUTS AVENUE, CONTINUE EMPIRE ROAD, TURN RIGHT BARRY HERTZOG AVENUE, CONTINUE LINDEN ROAD, CONTINUE THIRD AVENUE, TURN RIGHT FIRST STREET, CONTINUE WEST STREET, CONTINUE HANS STRIJDOM DRIVE, TURN LEFT HAMMER AVENUE, TURN LEFT GERHARDUS STREET, END (C/O GERHARDUS AND SUSAN STREET).

RETURN ROUTE : START GERHARDUS STREET (C/O GERHARDUS AND SUSAN STREET), TURN RIGHT HAMMER AVENUE, TURN RIGHT HANS STRIJDOM DRIVE, CONTINUE WEST STREET, CONTINUE FIRST STREET, TURN LEFT THIRD AVENUE, CONTINUE LINDEN ROAD, CONTINUE BARRY HERTZOG AVENUE, TURN LEFT EMPIRE ROAD, TURN RIGHT JAN SMUTS, TURN LEFT JAN SMUTS AVENUE, CONTINUE BERTHA STREET, CONTINUE QUEEN ELIZABETH , CONTINUE WEST STREET, TURN LEFT BREE STREET, CONTINUE BREE STREET, TURN LEFT WANDERERS STREET, END WANDERERS STREET (C/O PLEIN AND WANDERERS STREET).

- 7.1.1.1 Ennerdale (Ennerdale / Orange Farm) (Origin), Lenasia (Doornkop / Soweto) (Destination) -GPCOJ(FTA)1846(1205TL12058600141342)FROM LEHAE TEMPORARY ALLOCATED TAXI RANK AT TULIT STREET LOAD, TURN LEFT INTO GOLEN HIGHWAY, TURN RIGHT INTO R554, OLD VEREENIGING , PROCEED STRAIGHT AND TURN LEFT INTO GEMSBOK STREET, PROCEED STRAIGHT INTO LENASIA TEMPORARY ALLOCATED TAXI RANK OPPOSITE VILLAGE BAKERY DROP OFF AND LOAD AND RETURN BACK SAME ROUTE TO LEHAE TEMPORARY ALLOCATED TAXI RANK.
- 7.1.1.1 PLEIN (Johannesburg CBD) (Origin), SMIT (Fairland) (Destination) -

GPCOJ(FTA)1836(135KHJ135VAW00141357)FROM CORNER RISSIK AND PLEIN STREET TEMP[ORARY ALLOCATED TAXI RANK LOA D, TURN LEFT DE KORTE STREET, CONTINUE ENOCH SONTONGA AVENUE, TURN RIGHT ANNET ROAD, CONTINUE KINGS WAY, TURN RIGHT MAIN ROAD, CONTINUE BEYERS NAUDE DRIVE, TURN LEFT PENDORING ROAD, CONTINUE WELTEVREDEN ROAD, CONTINUE FOURTEENTH AVENUE, TURN RIGHT SOPHIA STREET, CONTINUE SMIT STREET (C/O SMIT AND FIRST AV).

RETURN ROUTE: START SMIT STREET (C/O SMIT AND FIRST AV), CONTINUE SOPHIA STREET, TURN LEFT FOURTEENTH AVENUE, CONTINUE WELTEVREDEN ROAD, CONTINUE PENDORING ROAD, TURN RIGHT BEYERS NAUDE DRIVE, CONTINUE MAIN ROAD, TURN LEFT KINGS WAY, CONTINUE ANNET ROAD, TURN LEFT ENOCH SONTONGA AVENUE, CONTINUE JORISSEN STREET, TURN RIGHT HARRISON STREET, TURN LEFT BREE STREET, TURN LEFT WANDERERS STREET, TURN LEFT PLEIN , END PLEIN (C/O RISSIK AND PLEIN STR).

7.1.1.1 KRUIS (Johannesburg CBD) (Origin), CROYDON TAXI RANK (Destination) -GPCOJ(FTA)1841(135KNB1001TQ10141350)FROM CORNER KRUIS AND MARKET STREET TEMPORARY ALLOCATED TAXI RANK LOAD, PROCEED TO BEZUIDENHOUT STREET, CONTINUE KITCHENER AVENUE, CONTINUE BROAD WAY, CONTINUE ALLUM, CONTINUE N12 FREEWAY, CONTINUE N12 NATIONAL FREEWAY, CONTINUE N12 OFF RAMP, CONTINUE BOEING WEST ROAD, CONTINUE N12 ON RAMP, CONTINUE N12 NATIONAL FREEWAY, CONTINUE N12 OFF RAMP TO VAN RIEBEEC ROAD, CONTINUE N12 ON RAMP, TURN RIGHT VAN RIEBEECK ROAD, CONTINUE NORTH REEF ROAD, CONTINUE AG DE WIT DRIVE, TURN LEFT MAIN ROAD, CONTINUE VIOLET ROAD, TURN LEFT RIETFONTEIN ROAD, CONTINUE PRETORIA ROAD, CONTINUE STREET, TURN LEFT BARBARA ROAD, CONTINUE DRIEFONTEIN ROAD, CONTINUE LUNIK DRIVE, END LUNIK DRIVE (C/O LUNIK DR AND TERRACE RD).

RETURN ROUTE: START LUNIK DRIVE (C/O LUNIK DR AND TERRACE RD), CONTINUE DRIEFONTEIN ROAD, CONTINUE BARBARA ROAD, CONTINUE ISANDO STREET, CONTINUE BARBARA ROAD, TURN RIGHT STREET, CONTINUE PRETORIA ROAD, TURN RIGHT OAK AVENUE, TURN LEFT RIETFONTEIN ROAD, TURN RIGHT VIOLET ROAD, CONTINUE MAIN ROAD, TURN RIGHT AG DE WIT DRIVE, CONTINUE NORTH REEF ROAD, CONTINUE MAIN ROAD, TURN RIGHT N12 ON RAMP, CONTINUE N12 NATIONAL FREEWAY, CONTINUE N12 FREEWAY, CONTINUE BROAD WAY, CONTINUE KITCHENER AVENUE, CONTINUE BEZUIDENHOUT STREET, CONTINUE MARKET STREET, CONTINUE INTERCHANGE, CONTINUE COMMISSIONER STREET, TURN RIGHT KRUIS STREET, END KRUIS STREET (C/O KRUIS AND MARKET STREET).

7.1.1.2 NOORD (Johannesburg CBD) (Origin), NATALSPRUIT HOSPITAL TAXI RANK IN KATLEHONG (Destination) -GPCOJ(FTA)1840(135KF81001L510141351)START NOORD STREET TAXI RANK LOAD, TURN RIGHT END STREET, TURN LEFT ROCKEY STREET, CONTINUE ERROR STREET, TURN RIGHT HEIDELBERG ROAD, TURN RIGHT SOUTH RAND ROAD, TURN LEFT R59 FREEWAY, CONTINUE SYBRAND VAN NIEKERK OFF RAMP, CONTINUE SYBRAND VAN NIEKERK ON RAMP, CONTINUE R59 FREEWAY, CONTINUE SYBRAND VAN NIEKERK OFF RAMP, CONTINUE SYBRAND VAN NIEKERK ON RAMP, CONTINUE R59 FREEWAY, CONTINUE SYBRAND VAN NIEKERK ON RAMP, TURN LEFT SWARTKOPPIES (R554) ROAD, TURN RIGHT POTGIETER STREET, CONTINUE BOSWORTH STREET, CONTINUE KUMALO STREET, TURN LEFT STREET, CONTINUE HOSPITAL STREET, END HOSPITAL STREET (C/O HOSPITAL AND KGOTSO STREET).

RETURN ROUTE : START HOSPITAL STREET (C/O HOSPITAL AND KGOTSO STR), CONTINUE STREET, TURN LEFT INTO MASAKHANE STREET, PROCEED TO BLACK REEF ROAD, TURN LEFT INTO HEIDELBURG ROAD, TURN RIGHT INTO N3, TURN LEFT INTO N17 SOUTH, PROCEED TO TOLL GATE, TURN RIGHT INTO WEMMERPAN ROAD, TURN LEFT INTO ROSETTENVILLE ROAD, PROCEED STRAIGHT TO VON WILLIGH STREET, TURN RIGHT INTO BREE STREET, TURN LEFT INTO BANKET STREET , INTO NOORD STREET TAXI RANK.

7.1.1.2 WANDERERS (Johannesburg CBD) (Origin), Florida (Northcliff) (Destination) -GPCOJ(FTA)1833(135KNG1205F300141362)FROM CORNER PLEIN STREET AND WANDERERS STREET, TURN RIGHT INTO RISSIK STREET, TURN LEFT INTO DE KORTE STREET,PROCEED STRAIGHT INTO ENOCH SONTONGA AVENUE, TURN RIGHT INTO ANNET ROAD, CONTINUE KINGS WAY, CONTINUE PERTH ROAD, TURN RIGHT LEWES ROAD, TURN LEFT TENBY STREET, TURN RIGHT THORNTON ROAD, CONTINUE EDWARD ROAD, CONTINUE CORONATION STREET, TURN LEFT JOHANNES ROAD, CONTINUE MEYER ROAD, TURN RIGHT EIGHTH STREET, TURN LEFT LONG ROAD, TURN RIGHT GORDON ROAD, CONTINUE GORDON ROAD,

CORNER GORDON ROAD AND LANGE STREET AT FLORIDA TEMPORARY ALLOCATED TAXI RANK DROP OFF AND LOAD.

RETURN ROUTE: START BERGBRON DRIVE (C/O BERGBRON AND GORDON RD), TURN LEFT VERONA DRIVE, TURN LEFT BERGBRON DRIVE, TURN RIGHT WASHINGTON DRIVE, TURN LEFT COLUMBIA DRIVE, TURN RIGHT ROCKCLIFF DRIVE, CONTINUE FIFTH ROAD, TURN RIGHT NINTH STREET, TURN LEFT WEST ROAD, TURN RIGHT LONG ROAD, TURN LEFT EIGHTH STREET, TURN LEFT MEYER ROAD, CONTINUE JOHANNES ROAD, TURN RIGHT CORONATION STREET, CONTINUE EDWARD ROAD, CONTINUE THORNTON ROAD, TURN LEFT TENBY STREET, TURN RIGHT LEWES ROAD, TURN LEFT PERTH ROAD, CONTINUE KINGS WAY, CONTINUE ANNET ROAD, TURN LEFT ENOCH SONTONGA AVENUE, CONTINUE JORISSEN STREET, TURN RIGHT BERTHA STREET, CONTINUE WEST STREET, TURN LEFT BREE STREET, TURN LEFT WANDERERS STREET, END (C/O PLEIN AND WANDERERS STRE).

- 7.1.1.2 CAXTON (Johannesburg Other) (Origin), SMIT (Fairland) (Destination) -GPCOJ(FTA)1834(133QAW135VAW00141361)FROM CROESUS STATION CORNER CAXTON AND EDISON ROAD TEMPORARY ALLOCATED TAXI RANK, TURN RIGHT INTO NOBEL ROAD, TURN LEFT INTO PRICE STREET, TURN RIGHT INTO COMMANDO ROAD, TURN LEFT INTO HAMILTON STREET, TURN RIGHT INTO GRIFFITH ROAD. PROCEED INTO ERIC ROAD, PROCEED INTO 8TH STREET, TURN RIGHT JOHANNES STREET, PROCEED INTO MAIN STREET, TURN INTO WEST STREET, TURN LEFT INTO D.F. MALAN DRIVE, TURN LEFT INTO PANDORING DRIVE. PROCEED INTO WELTEVREEDEN ROAD, PROCEED TO 14TH AVENUE, TURN RIGHT INTO SOPHIA ROAD, PROCEED INTO SMITH STREET PASSING FAIRLANDS POLICE STATION, PROCEED INTO SPAR SHOPPING CENTRE RETURN TRIP SAME AS ABOVE
- 7.1.1.2 CAXTON (Johannesburg Other) (Origin), Northgate Shopping Centre (Olievenhout RD) (Destination) -GPCOJ(FTA)1837A1(133QAW1000G600141355)FROM CROESUS STATION CORNER KELVIN AND EDISON ROAD LOAD, TURN RIGHT MARAISBURG ROAD, TURN RIGHT N1 NATIONAL ON RAMP, CONTINUE N1 NATIONAL FREEWAY, CONTINUE HANS STRIJDOM OFF RAMP, SHARP RIGHT HANS STRIJDOM DRIVE, TURN RIGHT HAMMER AVENUE, TURN LEFT GERHARDUS STREET, END GERHARDUS STREET (C/O GERHARDUS AND SUSAN STR).
 RETURN ROUTE: START GERHARDUS STREET C/O GERHARDUS AND SUSAN STR), TURN RIGHT HAMMER AVENUE, TURN LEFT HANS STRIJDOM DRIVE, TURN LEFT N1 NATIONAL ON RAMP, CONTINUE N1 NATIONAL FREEWAY, CONTINUE HANS STRIJDOM DRIVE, TURN LEFT N1 NATIONAL ON RAMP, CONTINUE N1 NATIONAL

AVENUE, TURN LEFT HANS STRIJDOM DRIVE, TURN LEFT N1 NATIONAL ON RAMP, CONTINUE N1 NATIONAL FREEWAY, CONTINUE FOURTEENTH AVE OFF RAMP, CONTINUE N1 WESTERN BYPASS ON RAMP, TURN LEFT N1 NATIONAL FREEWAY, CONTINUE N1 NATIONAL OFF RAMP, CONTINUE MARAISBURG ROAD, TURN RIGHT KELVIN , END KELVIN (C/O KELVIN AND EDISON RD).

7.1.1.2 CAXTON (Johannesburg Other) (Origin), Northgate Shopping Centre (Olievenhout RD) (Destination) -GPCOJ(FTA)1837(133QAW1000G600141356)FROM CROESUS STATION CORNER KELVIN STREET AND EDISON ROAD, TURN LEFT INTO MARAISBURG ROAD, TURN RIGHT N1 NATIONAL ON RAMP, CONTINUE N1 NATIONAL FREEWAY, CONTINUE D.F. MALAN OFF RAMP, TURN LEFT BEYERS NAUDE DRIVE, TURN RIGHT NORTHUMBERLAND AVENUE, TURN RIGHT OLIEVENHOUT AVENUE, END OLIEVENHOUT AVENUE (C/O OLIEVENHOUT AV AND DOUGLAS CRES). DROP OFF AND LOAD.

RETURN ROUTE: START OLIEVENHOUT AVENUE (C/O OLIEVENHOUT AV AND DOUGLAS CRES), TURN LEFT NORTHUMBERLAND AVENUE, TURN LEFT BEYERS NAUDE DRIVE, TURN RIGHT N1 WESTERN BYPASS ON RAMP, CONTINUE N1 NATIONAL FREEWAY, CONTINUE FOURTEENTH AVE OFF RAMP, CONTINUE N1 WESTERN BYPASS ON RAMP, TURN LEFT N1 NATIONAL FREEWAY, CONTINUE N1 NATIONAL OFF RAMP, CONTINUE MARAISBURG ROAD, TURN RIGHT KELVIN STREET, END KELVIN STREET (C/O KELVIN STR AND EDISON RD).

7.1.1.2 Bassonia (Johannesburg South) (Origin), NATALSPRUIT HOSPITAL TAXI RANK IN KATLEHONG (Destination) -GPCOJ(FTA)1809(1205B91001L510141120)FROM BASSONIA TEMPORARY ALLOCATED TAXI RANK (C/O COMARO STR AND SOETDORING AV) LOAD, TURN LEFT BELLAIRS DRIVE, CONTINUE MICHELLE AVENUE, TURN RIGHT SWARTKOPPIES (R554) ROAD, TURN LEFT POTGIETER STREET, TURN RIGHT BOSWORTH STREET, CONTINUE KUMALO STREET, TURN LEFT UNKNOWN STREET, CONTINUE HOSPITAL STREET, END HOSPITAL STREET (C/O HOSPITAL AND KGOTSO STR).

RETURN ROUTE: START HOSPITAL STREET (C/O HOSPITAL AND KGOTSO STR), CONTINUE STREET, START KUMALO STREET, CONTINUE BOSWORTH STREET, START POTGIETER STREET, TURN RIGHT SWARTKOPPIES (R554) ROAD, CONTINUE SWARTKOPPIES (R554) ROAD, TURN RIGHT MICHELLE AVENUE, CONTINUE BELLAIRS DRIVE, TURN RIGHT COMARO STREET, END COMARO STREET (C/O COMARO STR AND SOETDORING AV).

7.1.1.2 Glenvista (Johannesburg South) (Origin), NATALSPRUIT HOSPITAL TAXI RANK IN KATLEHONG (Destination) -GPCOJ(FTA)1811(1205B21001L510141121)FROM GLEN MALL SHOPPING CENTRE TAXI RANK (C/O ORPEN AND

LETABA ROAD)LOAD, CONTINUE BOUNDARY LANE, TURN RIGHT COMARO STREET, TURN LEFT N12 SOUTHERN BYPASS ON RAMP, CONTINUE N12 SOUTHERN BYPASS FREEWAY, TURN LEFT SYBRAND VAN NIEKERK OFF RAMP, CONTINUE N12 SOUTHERN BYPASS OFF RAMP, CONTINUE N12 SOUTHERN BYPASS ON RAMP, CONTINUE SYBRAND VAN NIEKERK ON RAMP, CONTINUE R59 FREEWAY, CONTINUE R59 FREEWAY, CONTINUE SYBRAND VAN NIEKERK OFF RAMP, CONTINUE SYBRAND VAN NIEKERK ON RAMP, CONTINUE SYBRAND VAN NIEKERK OFF RAMP, CONTINUE SYBRAND VAN NIEKERK OFF RAMP, CONTINUE SYBRAND VAN RIGHT POTGIETER STREET, CONTINUE BOSWORTH STREET, CONTINUE KUMALO STREET, TURN LEFT STREET, CONTINUE HOSPITAL STREET (C/O HOSPITAL AND KGOTSO STR).

RETURN ROUTE: START HOSPITAL STREET (C/O HOSPITAL AND KGOTSO STR), CONTINUE STREET, TURN RIGHT KUMALO STREET, CONTINUE BOSWORTH STREET, CONTINUE POTGIETER STREET, TURN LEFT SWARTKOPPIES (R554) ROAD, TURN RIGHT SYBRAND VAN NIEKERK OFF RAMP, CONTINUE R59 FREEWAY, CONTINUE R59 FREEWAY, CONTINUE R59 FREEWAY, CONTINUE SYBRAND VAN NIEKERK OFF RAMP, TURN LEFT SYBRAND VAN NIEKERK ON RAMP, CONTINUE SYBRAND VAN NIEKERK ON RAMP, CONTINUE N12 SOUTHERN BYPASS FREEWAY, CONTINUE N12 SOUTHERN BYPASS OFF RAMP, TURN RIGHT COMARO STREET, TURN LEFT BOUNDARY LANE, CONTINUE ORPEN ROAD (C/O ORPEN AND LETABA RD).

7.1.1.2 FARADAY TAXI RANK (Origin), ANDREW MURRAY (Bryanston) (Destination) -

GPCOJ(FTA)1827(1001OY13646000141370)FROM FARADAY TAXI RANK LOAD,INTO STEVENSON ROAD,TURN LEFT INTO VON WOLLIEGHT STREET,TURN LEFT INTO MAIN STREET,TURN RIGHT INTO TROY STREET,PROCEED TO R55,PASS JOUBERT PARK,PROCEED TO EMPIRE ROAD.TURN RIGHT INTO QUEENS STREET,TURN RIGHT INTO JUNCTION ROAD,TURN RIGHT INTO YOLK STREET,/PARKLANE ,PROCEED TO ST. ANDREWS STREET,PROCEED STRAIGHT INTO JOHANNESBURG HOSPITALTEMPORARY ALLOCATED TAXI RANK DROP OFF AND LOAD.

RETURN ROUTE:RETURN BACK THE SAME ROUTE UNTIL YOLK STREET,TURN LEFT INTO RIDGE STREET,TURN RIGHT INTO BOUNDARY ROAD,PROCEED TO LOIUS BOTHA AVENUE,PROCEED AND PASS FIRE STATION ,PROCEED TO BECKER STREET,TURN RIGHT INTO JAGGER STREET ,PROCEED INTO CLAIM STREET,PROCEED STRAIGHT AND TURN RIGHT INTO MAIN STREET,TURN LEF INTO VON WILLIEGH STREET,PROCEED INTO STEVENSON ROAD INTO FARADAY TAXI RANK.

7.1.1.2 Orange Grove (Sandton / Rosebank) (Origin), CHAUCER (Princes) (Destination) -GPCOJ(FTA)1825(1205Y9135Q2B00141379)FROM ORANGE GROOVE TENTH STREET (LOUIS BOTHA AV AND TENTH STR), TURN RIGHT NINTH AVENUE, TURN LEFT CLUB STREET, SHARP RIGHT CIVIN ROAD, CONTINUE CIVIN DRIVE, TURN RIGHT CHAUCER AVENUE, END CHAUCER AVENUE (C/O CHAUCER AND SPENSER AV).

RETURN ROUTE : START CHAUCER AVENUE (C/O CHAUCER AND SPENSER AV), TURN LEFT CIVIN DRIVE, CONTINUE CIVIN ROAD, SHARP LEFT CLUB STREET, TURN RIGHT NINTH AVENUE, TURN LEFT NINTH STREET, TURN RIGHT LOUIS BOTHA AVENUE, END LOUIS BOTHA AVENUE (LOUIS BOTHA AV AND TENTH STR).

- 7.1.1.2 FARADAY TAXI RANK (Origin), Natalspruit Hospitaal (Johannesburg South) (Destination) -GPCOJ(FTA)1801(1001OY120A1000141102)FROM FARADAY TAXI RANK LOAD, TURN RIGHT INTO ELOFF STREET, TURN RIGHT INTO FARADAY STREET, CONTINUE M2 (E)WAY ON RAMP, CONTINUE M2 FREEWAY, CONTINUE N3 EASTERN BYPASS ROAD, CONTINUE N3 EASTERN BYPASS FREEWAY, CONTINUE N3-N12 OFF RAMP, CONTINUE N12 SOUTHERN BYPASS FREEWAY, CONTINUE N12 OFF RAMP, TURN LEFT VOORTREKKER ROAD, TURN LEFT HELSTON STREET, TURN RIGHT VOORTREKKER ROAD, CONTINUE HEIDELBERG (R554 R103) ROAD, CONTINUE SWARTKOPPIES (R554) ROAD, TURN LEFT POTGIETER STREET, CONTINUE BOSWORTH STREET, CONTINUE KUMALO STREET, TURN LEFT STREET, CONTINUE HOSPITAL STREET, END (C/O HOSPITAL AND KGOTSO STR)
- 7.1.1.3 FARADAY TAXI RANK (Origin), NATALSPRUIT HOSPITAL TAXI RANK IN KATLEHONG (Destination) -GPCOJ(FTA)1801 A1(1001OY1001L510141104)FROM FARADAY TAXI RANK LOAD, TURN RIGHT INTO ELOFF STREET, TURN RIGHT FARADAY STREET, CONTINUE M2 (E) WAY ON RAMP, CONTINUE M2 FREEWAY, TURN LEFT INTO HEIDELBERG ROAD, CONTINUE VOORTREKKER ROAD, TURN LEFT INTO HELSTON STREET, TURN RIGHT VOORTREKKER ROAD, CONTINUE HEIDELBERG (R554 R103) ROAD, TURN RIGHT VEREENIGING ROAD, TURN RIGHT POTGIETER STREET, TURN LEFT INTO BOSWORTH STREET, CONTINUE INTO KUMALO STREET, TURN LEFT STREET, CONTINUE HOSPITAL STREET, END HOSPITAL STREET (C/O HOSPITAL AND KGOTSO STR).

RETURN ROUTE: START HOSPITAL STREET (C/O HOSPITAL AND KGOTSO STR), CONTINUE STREET, TURN RIGHT KUMALO STREET, CONTINUE BOSWORTH STREET, TURN RIGHT POTGIETER STREET, TURN LEFT VEREENIGING ROAD, TURN LEFT HEIDELBERG (R554 R103) ROAD, CONTINUE VOORTREKKER ROAD, CONTINUE HEIDELBERG ROAD, CONTINUE M2 (W) OFF RAMP, CONTINUE M2 (W)WAY ON RAMP, CONTINUE M2 FREEWAY, CONTINUE M2 (WEST) OFF RAMP, TURN RIGHT RISSIK STREET, TURN RIGHT ALBERT STREET, TURN RIGHT ELOFF STREET, TURN LEFT STEPHENSON STREET, END STEPHENSON STREET (C/O STOTT AND STEPHENSON RD).

- 7.1.1.3 JEPPE STATION TAXI RANK @ c/o John Page Drive and Main Street) (Origin), NATALSPRUIT HOSPITAL TAXI RANK IN KATLEHONG (Destination) - GPCOJ(FTA)1802(1001Y51001L510141105)FROM JOHN PAGE DRIVE (C/O JOHN PAGE DR AND FOX STR), CONTINUE MAIN REEF ROAD, TURN RIGHT RUVEN ROAD, CONTINUE VICKERS ROAD, CONTINUE HEIDELBERG ON RAMP, TURN LEFT HEIDELBERG ROAD, CONTINUE VOORTREKKER ROAD, TURN LEFT HELSTON STREET, TURN RIGHT VOORTREKKER ROAD, CONTINUE HEIDELBERG (R554 R103) ROAD, CONTINUE SWARTKOPPIES (R554) ROAD, TURN LEFT POTGIETER STREET, CONTINUE BOSWORTH STREET, CONTINUE KUMALO STREET, TURN LEFT STREET, CONTINUE HOSPITAL STREET, END (C/O HOSPITAL AND KGOTSO STR).
- 7.1.1.3 Johannesburg Temporary allocated Taxi Rank (C/o Plein and King George Street) (Origin), NATALSPRUIT HOSPITAL TAXI RANK IN KATLEHONG (Destination) GPCOJ(FTA)1803(1001F71001L510141109)FROM JOHANNESBURG DELVERS STREET TEMPORARY ALLOCATED TAXI RANK LOAD,TURN RIGHT INTO MARSHALL STREET,TURN RIGHT INTO END STREET,PROCEED STRAIGT INTO HEIDELBURG ROAD,TURN LEFT INTO SOUTH RAND ROAD,TURN LEFT INTO R59 VEREENIGING ROAD,TURN LEFT INTO SWARTKOPPIES ,TURN RIGHT INTO POT GIETER ROAD ,TURN RIGHT INTO BOOSWOTH STREET,TURN LEFT INTO HOSPITAL STREET INTO NATALSPRUIT HOSPITAL TAXI RANK DROP OFF AND LOAD AND RETURN BACK SAME ROUTE TO JOHANNESBURG DELVERS STREET TEMPORARY ALLOCATED TAXI RANK.

RETURN ROUTE: START HOSPITAL STREET (C/O HOSPITAL AND KGOTSO STREET), CONTINUE STREET, TURN RIGHT KUMALO STREET, CONTINUE BOSWORTH STREET, CONTINUE POTGIETER STREET, TURN RIGHT SWARTKOPPIES (R554) ROAD, CONTINUE HEIDELBERG (R554 R103) ROAD, CONTINUE VOORTREKKER ROAD, CONTINUE HEIDELBERG ROAD, TURN LEFT VICKERS OFF RAMP, SHARP RIGHT VICKERS ROAD, CONTINUE RUVEN ROAD, TURN LEFT MAIN REEF ROAD, CONTINUE JOHN PAGE DRIVE, (C/O JOHN PAGE DR AND FOX STREET).

- 7.1.1.3 FARADAY TAXI RANK (Origin), Bassonia (Johannesburg South) (Destination) -GPCOJ(FTA)1804(1001OY1205B900141111)FROM FARADATY TAXI RANK LOAD, INTO ROSETTENVILLE ROAD, CONTINUE TURF ROAD, CONTINUE INTO MAIN STREET, TURN LEFT INTO VERONA STREET, TURN RIGHT INTO LANG STREET, CONTINUE OAK AVENUE, CONTINUE INTO COMARO STREET, TURN RIGHT INTO BOUNDARY STREET PROCEED STRAIGHT INTO THE GLEN SHOPPING COMPLEX DROP OFF AND LOAD, RETURN BACK TO BOUNDARY ROAD, TURN RIGHT INTO COMARO ROAD DROP OFF AND LOAD ALONG THE ROUTE, PROCEED STRAIGHT INTO WELTEVREDEN /BASSONIA TEMPORARY ALLOCATED TAXI RANK DROP OFF AND LOAD AND RETURN BACK THE SAME ROUTE TO FARADAY TAXI RANK.
- 7.1.1.3 FARADAY TAXI RANK (Origin), Mulbarton (Johannesburg South) (Destination) -GPCOJ(FTA)1805(1001OZ1205B100141114)FROM FARADY TAXI RANK (CORNER STOTT AND STEPHENSON ROAD)LOAD , TURN LEFT INTO ELOFF STREET, CONTINUE TURFFONTEIN ROAD, CONTINUE INTO HAY STREET, CONTINUE GABRIEL ROAD, TURN RIGHT INTO GANTNER STREET, TURN LEFT GERTRUDA STREET, TURN RIGHT INTO RIFLE RANGE ROAD, TURN RIGHT INTO ARMANDA STREET, PROCEED STRAIGHT INTO A TRAFFIC CIRLCE DROP OFF AND LOAD, TURN LEFT INTO VORSTER AVENUE,PROCEED STRAIGHT INTO GLEN VISTA SHOPPING CENTRE DROP OFF AND LOAD,PROCEED STRAIGHT INTO TRUE NORTH ROAD,PROCEED STRAIGHT INTO CORNER NORTH STREET AND SOUTH STREET TEMPORARY ALLOCATED TAXI RANK DROP OFF AND LOAD

RETURN ROUTE: START TRUE NORTH ROAD (C/O TRUE NORTH AND SARON RD) (MULBERTON TAXI RANK), CONTINUE SNEEUBERG STREET, TURN LEFT VORSTER AVENUE, CONTINUE COLUMBINE AVENUE, TURN RIGHT N12 NORTH BOUND ROAD, CONTINUE KLIPRIVIER ON RAMP, CONTINUE KLIP RIVIER ROAD, CONTINUE N12 ON RAMP, CONTINUE N12 NORTH BOUND ROAD, TURN RIGHT RIFLE RANGE ROAD, TURN LEFT GERTRUIDA STREET, TURN RIGHT GANTNER STREET, TURN LEFT GABRIEL ROAD, CONTINUE HAY STREET, CONTINUE TURFFONTEIN ROAD, CONTINUE ELOFF STREET, TURN LEFT INTO STEPHENSON STREET INTO FARADAY TAXI RANK.

7.1.1.3 FARADAY TAXI RANK (Origin), Southgate Mall A (Colombine Ave) (Destination) -GPCOJ(FTA)1806(1001OY10008V00141115)FROM FARADAY TAXI RANK (C/O STOTT AND STEPHENSON RD)LOAD, TURN LEFT ELOFF STREET, CONTINUE TURFFONTEIN ROAD, CONTINUE HAY STREET, CONTINUE GABRIEL ROAD, TURN RIGHT GANTNER STREET, TURN LEFT GERTRUIDA STREET, TURN RIGHT RIFLE RANGE ROAD, TURN LEFT AND PROCEED STRAIGT INTO KLIPRIVIER ROAD, END AT KLIPRIVIER ROAD (C/O RIFLE RANGE AND KLIPRIVIER ROAD).

RETURN ROUTE: START KLIPRIVIER ROAD (C/O RIFLE RANGE AND KLIPRIVIER ROAD), TURN RIGHT RIFLE RANGE ROAD, TURN LEFT GERTRUIDA STREET, TURN RIGHT GANTNER STREET, TURN LEFT GABRIEL ROAD, CONTINUE HAY STREET, CONTINUE TURFFONTEIN ROAD, CONTINUE ELOFF STREET, TURN RIGHT STEPHENSON STREET, END STEPHENSON STREET (C/O STOTT AND STEPHENSON RD).

7.1.1.3 FARADAY TAXI RANK (Origin), SOUTHGATE SHOPPING CENTER TAXI RANK (Destination) - GPCOJ(FTA)1806 A1(1001OY10022700141118)FROM FARADAY TAXI RANK (C/O STOTT AND STEPHENSON RD) LOAD, TURN LEFT INTO ELOFF STREET, PROCEED STRAIGHT INTO TURFFONTEIN ROAD, PROCEED STRAIGHT INTO STREET,GABRIEL ROAD, TURN RIGHT GANTNER STREET, TURN LEFT GERTRUIDA STREET, TURN RIGHT RIFLE RANGE ROAD, TURN LEFT UNKNOWN ROAD, END UNKNOWN ROAD(C/O RIFLE RANGE AND UNKNOWN RD).

RETURN ROUTE: START UNKNOWN ROAD (C/O RIFLE RANGE AND UNKNOWN RD), START RIFLE RANGE ROAD, TURN LEFT GERTRUIDA STREET, TURN RIGHT GANTNER STREET, TURN LEFT GABRIEL ROAD, CONTINUE HAY STREET, CONTINUE TURFFONTEIN ROAD, CONTINUE ELOFF STREET, TURN LEFT STEPHENSON STREET, END STEPHENSON STREET (C/O STOTT AND STEPHENSON RD).

7.1.1.3 FARADAY TAXI RANK (Origin), Alberton(Red Ruth) (Red Ruth Street) (Destination) -GPCOJ(FTA)1807(1001OY1000AR10141119)FROM FARADAY TAXI RANK (C/O STOTT AND STEPHSENSON RD) LOAD, TURN RIGHT INTO ELOFF STREET, TURN RIGHT FARADAY STREET, PROCEED TO M2 (E)WAY ON RAMP, STRAIGHT TO M2 FREEWAY, TURN LEFT HEIDELBERG ROAD, CONTINUE VOORTREKKER ROAD, CONTINUE SAINT AUSTELL STREET, TURN RIGHT REDRUTH STREET, END REDRUTH STREET (C/O VOORTREKKER AND REDRUTH RD).

RETURN ROUTE: START REDRUTH STREET (C/O VOORTREKKER AND REDRUTH RD), TURN LEFT SAINT AUSTELL STREET, CONTINUE VOORTREKKER ROAD, CONTINUE HEIDELBERG ROAD, CONTINUE M2 (W) OFF RAMP, CONTINUE M2 (W)WAY ON RAMP, CONTINUE M2 FREEWAY, CONTINUE M2 (WEST) OFF RAMP, TURN RIGHT RISSIK STREET, TURN RIGHT ALBERT STREET, TURN RIGHT ELOFF STREET, TURN LEFT STEPHENSON STREET, END STEPHENSON STREET (C/O STOTT AND STEPHENSON RD).

7.1.1.3 JOHANNESBURG METRO MALL TAXI RANK (Origin), NATALSPRUIT HOSPITAL TAXI RANK IN KATLEHONG (Destination) - GPCOJ(FTA)1812(1001RW1001L510141123)FROM BREE STREET METRO MALL TAXI RANK LOAD, TURN RIGHT INTO GWIGWI MORWEBI STREET, TURN RIGHT INTO SIMMONDS STREET, TURN LEFT INTO VILLAGE MAIN ROAD, PROCEED STRAIGHT INTO M2 EAST, OFF RAMP INTO HEIDELBURG ROAD, TURN LEFT INTO SOUTH RAND ROAD, TURN LEFT INTO R59 VEREENIGING ROAD, TURN LEFT INTO SWARTKOPPIES , TURN RIGHT INTO POT GIETER ROAD , TURN RIGHT INTO BOSWOTH STREET, TURN LEFT INTO HOSPITAL STREET INTO NATALSPRUIT HOSPITAL TAXI RANK DROP OFF AND LOAD.

RETURN ROUTE: RETURN BACK SAME ROUTE UNTIL HEIDELBURG ROAD, PROCEED STRAIGHT INTO M2 EATS, OFF RAMP INTO RISSIK STREET, TURN LE INTO JEPPE STREET, TURN RIGHT INTO SAUER STREET, INTO BREE STREET METRO MALL TAXI RANK.

7.1.1.3 JOHANNESBURG METRO MALL TAXI RANK (Origin), HONEYDEW (Destination) -GPCOJ(FTA)1849(1001RW1001ZF00141254)FROM BREE STREET TAXI RANK C/O PIM AND SAUER STR) LOAD, TURN RIGHT WEST STREET, CONTINUE QUEEN ELIZABETH, CONTINUE BERTHA STREET, TURN LEFT DE KORTE STREET, CONTINUE ENOCH SONTONGA AVENUE, TURN RIGHT ANNET ROAD, CONTINUE KINGS WAY, TURN RIGHT MAIN ROAD, CONTINUE BEYERS NAUDE DRIVE, CONTINUE BEYERS NAUDE|DRIVE, CONTINUE MAIN (M5)|ROAD, CONTINUE MULDERSDRIF (M5) ROAD,

RETURN ROUTE : START MULDERSDRIF (M5)|ROAD , CONTINUE MAIN (M5)|ROAD, CONTINUE BEYERS NAUDE|DRIVE, CONTINUE BEYERS NAUDE DRIVE, CONTINUE MAIN ROAD, TURN LEFT KINGS WAY, CONTINUE ANNET ROAD, TURN LEFT ENOCH SONTONGA AVENUE, CONTINUE JORISSEN STREET, TURN RIGHT BERTHA STREET, CONTINUE QUEEN ELIZABETH, CONTINUE WEST STREET, TURN LEFT PIM STREET (C/O PIM AND SAUER STR),

- 7.1.1.4 JOHANNESBURG METRO MALL TAXI RANK (Origin), BOSCHKOP TEMPORARY ALLOCATED TAXI RANK (Destination) GPCOJ(FTA)1848(1001RW1001RJ10141260)FROM BREE STREET METRO MALL TAXI RANK LOAD, TURN RIGHT WEST STREET, CONTINUE QUEEN ELIZABETH, CONTINUE BERTHA STREET, CONTINUE JAN SMUTS AVENUE, CONTINUE EMPIRE ROAD, CONTINUE EMPIRE / BARRY HERTZOG FLYOVER, CONTINUE BARRY HERTZOG AVENUE, CONTINUE LINDEN ROAD, CONTINUE THIRD AVENUE, TURN RIGHT FIRST STREET, CONTINUE HANS STRIJDOM DRIVE, CONTINUE RABIE STREET, CONTINUE PRES FOUCHE STREET AND END AT BOSCHKOP TEMPORARY ALLOCATED TAXI RANK. RETURN ROUTE: START PRES FOUCHE STREET (PRES FOUCHE STREET AND SWAZI RD), CONTINUE RABIE STREET, CONTINUE HANS STRIJDOM DRIVE, CONTINUE BERT, CONTINUE RABIE STREET, TURN LEFT THIRD AVENUE, CONTINUE LINDEN ROAD, CONTINUE BARRY HERTZOG AVENUE, TURN LEFT EMPIRE ROAD, CONTINUE MEST STREET, CONTINUE RABIE STREET, CONTINUE RABIE STREET, CONTINUE HANS STRIJDOM DRIVE, CONTINUE BARRY HERTZOG AVENUE, TURN LEFT PRES FOUCHE STREET (PRES FOUCHE STREET, CONTINUE RABIE STREET, CONTINUE HANS STRIJDOM DRIVE, CONTINUE WEST STREET, TURN LEFT THIRD AVENUE, CONTINUE LINDEN ROAD, CONTINUE BARRY HERTZOG AVENUE, TURN LEFT EMPIRE ROAD, TURN RIGHT JAN SMUTS AVENUE, CONTINUE JAN SMUTS AVENUE, CONTINUE BERTHA STREET, CONTINUE QUEEN ELIZABETH , CONTINUE WEST STREET, CONTINUE WEST STREET, TURN LEFT PIM STREET, END PIM STREET (PIM AND SAUER STREET).
- 7.1.1.4 JOHANNESBURG METRO MALL TAXI RANK (Origin), Rosherville (Sandton / Rosebank) (Destination) -

GPCOJ(FTA)1844(1001RW120A0000141343)FROM BREE STREET METRO MALL TAXI RANK LOAD, TURN LEFT INTO WEST STREET, TURN LEFT INTO BREE STREET, TURN LEFT INTO TWIST STREET, TURN RIGHT INTO BOK STREET, TURN RIGHT INTO NUGGET STREET, TURN RIGHT INTO PLEIN STREET, TURN LEFT INTO EDITH CAVELL STREET, PROCEED INTO DELVERS STREET, TURN LEFT INTO ALBERT STREET, TURN LEFT INTO BEREA ROAD, TURN RIGHT INTO MARSHALL STREET, TURN RIGHT MARITZBURG EAST STREET, TURN LEFT WOLHUTER STREET, CONTINUE MAIN REEF ROAD, TURN RIGHT LOWER GERMISTON ROAD, TURN LEFT INTO ROSHERVILLE TAXI RANK DROP OFF AND LOAD.

RETURN ROUTE: (ROSHERVILLE TAXI RANK), TURN RIGHT LOWER GERMISTON ROAD, TURN LEFT MAIN REEF ROAD, CONTINUE WOLHUTER STREET, TURN RIGHT MARITZBURG EAST STREET, TURN LEFT PARK STREET, CONTINUE ANDERSON STREET, TURN LEFT BEREA ROAD, TURN RIGHT DURBAN STREET, CONTINUE GRAHAMSTOWN STREET, TURN RIGHT ROSETTENVILLE ROAD, CONTINUE VON WEILLIGH STREET, TURN RIGHT BREE STREET, TURN LEFT NUGGET STREET, TURN LEFT BOK STREET, TURN LEFT CLAIM STREET, CONTINUE MOOI STREET, TURN RIGHT JEPPE STREET, TURN RIGHT WEST STREET, TURN RIGHT PIM STREET, END PIM STREET (C/O PIM AND SAUER STREET) (METRO MALL TAXI RANK).

7.1.1.4 JOHANNESBURG METRO MALL TAXI RANK (Origin), Malvern (Johannesburg South) (Destination) -GPCOJ(FTA)1845(1001RW1205Y400141346)FROM BREE STREET METRO MALL TAXI RANK, TURN LEFT WEST STREET, TURN LEFT PRITCHARD STREET, TURN RIGHT HARRISON STREET, TURN LEFT MARKET STREET, TURN RIGHT ELOFF STREET, TURN LEFT MAIN STREET, TURN RIGHT JOHN PAGE DRIVE, TURN LEFT JULES STREET, END JULES STREET (C/O JULES AND HERIOT STREET).

RETURN ROUTE: START JULES STREET (C/O JULES AND HERIOT STREET), TURN RIGHT JOHN PAGE DRIVE, TURN LEFT MAIN STREET, TURN RIGHT INTO KRUIS STREET, TURN LEFT INTO COMMISSIONER STREET, TURN RIGHT SAUER STREET, TURN LEFT JEPPE STREET, TURN RIGHT INTO NTEMI MPILISO STREET, TURN RIGHT INTO BREE STREET TAXI RANK.

7.1.1.4 Ellispark (Van Beeck & Angele) (Origin), Elandsfontein (Germiston) (Destination) -GPCOJ(FTA)1843(1000H91205K610141348)FROM ELLIS PARK TAXI RANK LOAD, PROCEED STRAIGHT INTO STABE STREET, TURN LEFT BEACON ROAD, TURN RIGHT LOWER PAGE STREET, TURN LEFT MARKET STREET, CONTINUE BEZUIDENHOUT STREET, CONTINUE KITCHENER AVENUE, CONTINUE BROAD WAY, CONTINUE ALLUM, CONTINUE N12, CONTINUE N12 NATIONAL, CONTINUE N12 NATIONAL, CONTINUE N12 NATIONAL, CONTINUE N12 NATIONAL, TURN LEFT N12 (KRAFT STREET OFF RAMP), CONTINUE KRAFT, END KRAFT (C/O KRAFT AND AMBER RD).

RETURN ROUTE: START KRAFT (C/O KRAFT AND AMBER RD), CONTINUE KRAFT, TURN RIGHT N12 FREEWAY OFF RAMP, CONTINUE N12 NATIONAL FREEWAY, CONTINUE N12 FREEWAY, CONTINUE ALLUM, CONTINUE BROAD WAY, CONTINUE KITCHENER AVENUE, CONTINUE BEZUIDENHOUT STREET, CONTINUE MARKET STREET, TURN RIGHT LOWER PAGE STREET, TURN LEFT BEACON ROAD, PROCEED STRAIGHT INTO ELLIS PARK TAXI RANK

7.1.1.4 Ellispark (Van Beeck & Angele) (Origin), ISANDO TEMPORARY ALLOCATED TAXI RANK (Destination) -GPCOJ(FTA)1842(1000H91001NG10141349)START VAN BEEK STREET (C/O VAN BEEK AND ERROR STREET) LOAD, TURN LEFT ERROR STREET, TURN RIGHT STAIB STREET, TURN LEFT BEACON ROAD, TURN RIGHT LOWER PAGE STREET, TURN LEFT MARKET STREET, CONTINUE BEZUIDENHOUT STREET, CONTINUE KITCHENER AVENUE, CONTINUE BROAD WAY, CONTINUE ALLUM, CONTINUE N12 FREEWAY, CONTINUE N12 NATIONAL FREEWAY, CONTINUE R24 FREEWAY, TURN RIGHT DRIEFONTEIN ROAD, CONTINUE BARBARA ROAD, TURN LEFT FOUNDRY STREET, TURN LEFT MONTER STREET, TURN RIGHT BREWERY STREET, TURN RIGHT ANVIL STREET, TURN LEFT INTO INDUSTRIE STREET, TURN RIGHT WRENCH STREET, TURN LEFT METER STREET, END METER STREET (ISANDO STATION).

RETURN ROUTE: START METER STREET (ISANDO STATION), TURN RIGHT WRENCH STREET, TURN LEFT INDUSTRIE STREET, TURN RIGHT ANVIL STREET, TURN LEFT BREWERY STREET, TURN LEFT MONTEER STREET, TURN RIGHT FOUNDRY STREET, TURN RIGHT BARBARA ROAD, TURN LEFT R24 FREEWAY, CONTINUE R24 OFF RAMP TO VAN RIEBEEC ROAD, CONTINUE R24 ON RAMP, CONTINUE R24 FREEWAY, CONTINUE N12 NATIONAL FREEWAY, CONTINUE N12 OFF RAMP, CONTINUE CONCORD ROAD, CONTINUE COUNTY ROAD, TURN RIGHT CUMBERLAND ROAD, TURN RIGHT KITCHENER AVENUE, CONTINUE BEZUIDENHOUT STREET, CONTINUE MARKET STREET, TURN RIGHT LOWER PAGE STREET, TURN LEFT BEACON ROAD, TURN RIGHT VAN BEEK STREET, END VAN BEEK STREET (C/O VAN BEEK AND ERROR STREET)

7.1.1.4 FARADAY TAXI RANK (Origin), Zonkizizwe Proper (Germiston) (Destination) -GPCOJ(FTA)1839A1(1001OY1205AV10141352)FROM FARADAY TAXI RANK LOAD,PROCEED STRAIGHT INTO STOTT STREET,TURN RIGHT INTO ELOFF STREET,OFF RAMP INTO M2 EAST,OFF RAMP INTO HEIDELBURG DROP OFF AND LOAD,TURN RIGHT INTO SOUTH RAND ROAD,TURN LEFT INTO R59,OFF RAMP INTO KLIPRIVIER ROAD, DROP OFF AND LOAD ALONG THE ROUTE,TURN RIGHT INTO M24 H (M7),PROCEED

STRAIGHT INTO ZONKIZIZWE,TURN RIGHT INTO ZONKIZIZWE TAXI RANK DROP OFF AND LOAD AND RETURN BACK SAME ROUTE TO FARADAY TAXI RANK.

- 7.1.1.4 FARADAY TAXI RANK (Origin), Zonkizizwe Proper (Germiston) (Destination) -GPCOJ(FTA)1839(1001OY1205AV10141353)FROM FARADAY TAXI RANK LOAD, PROCEED STRAIGHT INTO STOTT STREET, TURN LEFT INTO BOOYSENS ROAD, TURN LEFT INTO KLIPRIVIER ROAD, PROCEED STRAIGHT WITH KLIPRIVIER ROAD, DROP OFF AND LOAD ALONG THE ROUTE, TURN RIGHT INTO M24 H (M7), PROCEED STRAIGHT INTO ZONKIZIZWE, TURN RIGHT INTO ZONKIZIZWE TAXI RANK DROP OFF AND LOAD AND RETURN BACK SAME ROUTE TO FARADAY TAXI RANK.
- 7.1.1.4 Croesus A (Edison Street) (Origin), FARROW (Rand Park Ridge) (Destination) -GPCOJ(FTA)1838(1000E0135Y2000141354) CROESUS STATION TAXI RANK(CORNER CAXTON & EDISON) TEMPORARY ALLOCATED TAXI RANK SILVER STAR CASINO TEMPORARY FROM CROESUS STATION CORNER CAXTON STREET AND EDISON STREET TEMPORARY ALLOCATED TAXI RANK LOAD, TURN LEFT INTO MARAISBURG ROAD,ON RAMP INTO N1,OFF RAMP INTO 14TH AVENUE, TURN RIGHT INTO HENDRICK POTGIETER ROAD, TURN LEFT INTO FARROW ROAD, PROCEED STRAIGHT TO FURTHERBROOK, PROCEED STRAIGHT INTO FIVE STAR CASSINO TEMPORARY ALLOCATED TAXI RANK DROP OFF AND LOAD, AND RETURN BACK THE SAME ROUTE TO CROESUS STATION TAXI RANK CORNER CAXTON STREET AND EDISON STREET.
- 7.1.1.4 PLEIN (Johannesburg CBD) (Origin), Johannesburg Other (Johannesburg South) (Destination) -GPCOJ(FTA)1813(135KHJ12059J00141394) CNR.ELOFF STREET AND PLEIN STREET TEMPORARY ALLOCATED TAXI RANK ????? JOHANNESBURG HOSPITAL TAXI RANK START PLEIN STREET (C/O PLEIN AND ELOFF STR), TURN RIGHT RISSIK STREET, CONTINUE LOVEDAY STREET, TURN RIGHT HOOFD STREET, CONTINUE JOUBERT STREET, CONTINUE JOUBERT AVENUE, TURN LEFT EMPIRE ROAD, TURN RIGHT HILLSIDE ROAD, TURN LEFT WELLINGTON ROAD, TURN RIGHT ST DAVIDS PLACE, TURN RIGHT ST ANDREWS ROAD, TURN LEFT VICTORIA AVENUE, TURN RIGHT JUBILEE ROAD , END (C/O QUEEN AND JUBILEE RD).

RETURN ROUTE: START JUBILEE ROAD, PROCED STRAIGHT AND, TURN RIGHT PRINCESS OF WALES TERRACE, CONTINUE CARSE O'GOWRIE ROAD, CONTINUE ST ANDREWS ROAD, TURN LEFT QUEENS ROAD, TURN LEFT SAM HANCOCK STREET, TURN RIGHT CLARENDON STREET, TURN RIGHT KLEIN STREET, TURN RIGHT WOLMARANS STREET, TURN LEFT KING GEORGE STREET, CONTINUE KLEIN STREET, TURN RIGHT PLEIN STREET, (C/O PLEIN AND ELOFF STREET).

- 7.1.1.4 Metro mall (Bree Str. & Sauer Str.) (Origin), Northgate Shopping Centre (Olievenhout RD) (Destination) -GPCOJ(FTA)1835(1000F31000G600141360)FROM BREE STREET METRO MAL;L TAXI RANK LOAD, TURN LEFT INTO QUEEN ELIZABETH DRIVE, TURN LEFT INTO DE KORTE STREET (BRAAMFONTEIN), LEFT INTO ENOCH SONTONGA, RIGHT TO ANNET ROAD, INTO KINGSWAY ROAD, TURN RIGHT INTO UNIVERSITY ROAD JOINING MAIN ROAD (MALVILLE) PROCEEDING STRAIGHT TO D.F. MALAN DRIVE, TURNING RIGHT INTO NORTHUMBERLAND ROAD, STRAIGHT TO NORTHGATE SHOPPING CENTRE DROP OFF AND LOAD AND RETURN BACK THE SAME ROUTE TO BREE STREET TAXI RANK.
- 7.1.1.5 Metro mall (Bree Str. & Sauer Str.) (Origin), Leeukop Prison (M71 Highway) (Destination) -GPCOJ(FTA)1832(1000F31000GL00141363)FROM BREE STREET METRO MALL TAXI RANK LOAD, TURN RIGHT WEST STREET, CONTINUE QUEEN ELIZABETH, CONTINUE BERTHA STREET, CONTINUE JAN SMUTS AVENUE, CONTINUE WILLIAM NICOL DRIVE, CONTINUE MAI.

RETURN ROUTE: START MAIN ROAD (C/O MAIN AND LACHLAN STR), CONTINUE WILLIAM NICOL DRIVE, CONTINUE JAN SMUTS AVENUE, CONTINUE BERTHA STREET, CONTINUE QUEEN ELIZABETH, CONTINUE WEST STREET, TURN LEFT PIM STREET, END PIM STREET (C/O PIM AND SAUER STR).

7.1.1.5 Steeldale (B) (Southern) (Origin), BARAGWANATH HOSPITAL MAIN TAXI RANK (Destination) -GPCOJ(FTA)1831(1000AA1001S300141364)START AT STEELDALE TEMPORARY ALLOCATED TAXI RANK, CORNER LINROY AND SOUTHERN KLIPRIVIER), TURN RIGHT STEELE STREET, CONTINUE TENNYSON DRIVE, TURN RIGHT SOUTH RAND ROAD, TURN LEFT R59 FREEWAY, CONTINUE SYBRAND VAN NIEKERK OFF RAMP, CONTINUE SYBRAND VAN NIEKERK ON RAMP, SHARP LEFT N12 SOUTHERN BYPASS ON RAMP, SHARP LEFT SYBRAND VAN NIEKERK ON RAMP, CONTINUE N12 SOUTHERN BYPASS FREEWAY, CONTINUE N12 SOUTHERN BYPASS OFF RAMP, CONTINUE N12 SOUTHERN BYPASS ON RAMP, CONTINUE N12 SOUTHERN BYPASS OFF RAMP, CONTINUE N12 SOUTHERN BYPASS ON RAMP, CONTINUE N12 SOUTHERN BYPASS FREEWAY, CONTINUE N12 SOUTHERN BYPASS OFF RAMP, CONTINUE N12 OFF RAMP TO OLD POTCHEF ROAD, CONTINUE OLD POTCHEFSTROOM ROAD, END OLD POTCHEFSTROOM ROAD (C/O IMMINK AND POTCHEFSTROOM RD).

RETURN ROUTE : START OLD POTCHEFSTROOM ROAD (C/O IMMINK AND POTCHEFSTROOM RD), TURN LEFT N1 OFF RAMP TO N12 OFF RAMP, CONTINUE N12 SOUTHERN BYPASS FREEWAY, CONTINUE N12 SOUTHERN BYPASS OFF RAMP, CONTINUE N12 SOUTHERN BYPASS ON RAMP, CONTINUE N12 SOUTHERN BYPASS

FREEWAY, CONTINUE SYBRAND VAN NIEKERK OFF RAMP, CONTINUE SYBRAND VAN NIEKERK ON RAMP, TURN LEFT R59 FREEWAY, TURN RIGHT SOUTH RAND ROAD, TURN LEFT TENNYSON DRIVE, CONTINUE STEELE STREET, TURN LEFT SOUTHERN KLIPRIVIER, END SOUTHERN KLIPRIVIER (C/O LINROY AND SOUTHERN KLIPRIVIER).

7.1.1.5 Mountain View (Kloof & Fredericks) (Origin), Metro mall (Bree Str. & Sauer Str.) (Destination) -GPCOJ(FTA)1829(1000HG1000F300141366)START KLOOF STREET (CNR KLOOF AND FREDERICK STR), TURN RIGHT ECKSTEIN STREET, TURN LEFT INNES STREET, TURN RIGHT FRANCES STREET, TURN LEFT DE LA REY STREET, TURN RIGHT HUNTER STREET, TURN LEFT KENMERE ROAD, TURN RIGHT RALEIGH STREET, CONTINUE HONEY STREET, TURN LEFT TUDHOPE AVENUE, TURN RIGHT ABEL ROAD, TURN LEFT CATHERINE AVENUE, TURN RIGHT KOTZE STREET, TURN LEFT KLEIN STREET, TURN RIGHT WOLMARANS STREET, TURN LEFT KING GEORGE STREET, CONTINUE KLEIN STREET, TURN RIGHT PLEIN STREET, TURN LEFT LOVEDAY STREET, TURN RIGHT JEPPE STREET, TURN RIGHT WEST STREET, END (CNR PIM AND SAUER STR).

RETURN ROUTE: START WEST STREET (CNR PIM AND SAUER STR), TURN RIGHT PIM STREET, BACKTRACK PIM STREET, TURN RIGHT WEST STREET, CONTINUE QUEEN ELIZABETH, TURN RIGHT JUTA STREET, TURN RIGHT DE BEER STREET, TURN LEFT SMIT STREET, TURN LEFT KLEIN STREET, TURN RIGHT PRETORIA STREET, TURN RIGHT CATHERINE AVENUE, TURN LEFT ABEL ROAD, TURN LEFT TUDHOPE AVENUE, TURN RIGHT HILLBROW STREET, TURN LEFT HARROW ROAD, TURN RIGHT RALEIGH STREET, CONTINUE ROCKEY STREET, CONTINUE OBSERVATORY AVENUE, TURN LEFT INNES STREET, TURN RIGHT ECKSTEIN STREET, TURN LEFT KLOOF STREET, END (CNR KLOOF AND FREDERICK STR).

1) AOGPGP0110552 2) VT SITHOLE 7310105339085	3) 29 STREET JULES, MALVERN, JO'BURG, 2094
2	FARADAY TAXI ASSOCIATION
4) not available New OL6)	5) 1 x 14 (Seating) Gazette Number: GPGWR368 MBT (27 Feb 2019)

7.1.) Proposed List of Routes

7.1.1.) Minibus taxi-type service

- 7.1.1.1. JEPPE STATION TAXI RANK @ c/o John Page Drive and Main Street) (Origin), NATALSPRUIT HOSPITAL TAXI RANK IN KATLEHONG (Destination) - GPCOJ(FTA)1802(1001Y51001L510141105)FROM JOHN PAGE DRIVE (C/O JOHN PAGE DR AND FOX STR), CONTINUE MAIN REEF ROAD, TURN RIGHT RUVEN ROAD, CONTINUE VICKERS ROAD, CONTINUE HEIDELBERG ON RAMP, TURN LEFT HEIDELBERG ROAD, CONTINUE VOORTREKKER ROAD, TURN LEFT HELSTON STREET, TURN RIGHT VOORTREKKER ROAD, CONTINUE HEIDELBERG (R554 R103) ROAD, CONTINUE SWARTKOPPIES (R554) ROAD, TURN LEFT POTGIETER STREET, CONTINUE BOSWORTH STREET, CONTINUE KUMALO STREET, TURN LEFT STREET, CONTINUE HOSPITAL STREET, END (C/O HOSPITAL AND KGOTSO STR).
- 7.1.1.2. Johannesburg Temporary allocated Taxi Rank (C/o Plein and King George Street) (Origin), NATALSPRUIT HOSPITAL TAXI RANK IN KATLEHONG (Destination) GPCOJ(FTA)1803(1001F71001L510141109)FROM JOHANNESBURG DELVERS STREET TEMPORARY ALLOCATED TAXI RANK LOAD, TURN RIGHT INTO MARSHALL STREET, TURN RIGHT INTO END STREET, PROCEED STRAIGT INTO HEIDELBURG ROAD, TURN LEFT INTO SOUTH RAND ROAD, TURN LEFT INTO R59 VEREENIGING ROAD, TURN LEFT INTO SWARTKOPPIES , TURN RIGHT INTO POT GIETER ROAD ,TURN RIGHT INTO BOOSWOTH STREET, TURN LEFT INTO HOSPITAL STREET INTO NATALSPRUIT HOSPITAL TAXI RANK DROP OFF AND LOAD AND RETURN BACK SAME ROUTE TO JOHANNESBURG DELVERS STREET TEMPORARY ALLOCATED TAXI RANK.

RETURN ROUTE: START HOSPITAL STREET (C/O HOSPITAL AND KGOTSO STREET), CONTINUE STREET, TURN RIGHT KUMALO STREET, CONTINUE BOSWORTH STREET, CONTINUE POTGIETER STREET, TURN RIGHT SWARTKOPPIES (R554) ROAD, CONTINUE HEIDELBERG (R554 R103) ROAD, CONTINUE VOORTREKKER ROAD, CONTINUE HEIDELBERG ROAD, TURN LEFT VICKERS OFF RAMP, SHARP RIGHT VICKERS ROAD, CONTINUE RUVEN ROAD, TURN LEFT MAIN REEF ROAD, CONTINUE JOHN PAGE DRIVE, (C/O JOHN PAGE DR AND FOX STREET).

7.1.1.3. FARADAY TAXI RANK (Origin), ANDREW MURRAY (Bryanston) (Destination) -GPCOJ(FTA)1827(1001OY13646000141370)FROM FARADAY TAXI RANK LOAD,INTO STEVENSON ROAD,TURN LEFT INTO VON WOLLIEGHT STREET,TURN LEFT INTO MAIN STREET,TURN RIGHT INTO TROY STREET,PROCEED TO R55,PASS JOUBERT PARK,PROCEED TO EMPIRE ROAD.TURN RIGHT INTO QUEENS STREET,TURN RIGHT INTO JUNCTION ROAD,TURN RIGHT INTO YOLK STREET,/PARKLANE ,PROCEED TO ST. ANDREWS STREET,PROCEED STRAIGHT INTO JOHANNESBURG HOSPITALTEMPORARY ALLOCATED TAXI RANK DROP OFF AND LOAD.

RETURN ROUTE:RETURN BACK THE SAME ROUTE UNTIL YOLK STREET,TURN LEFT INTO RIDGE STREET,TURN RIGHT INTO BOUNDARY ROAD,PROCEED TO LOIUS BOTHA AVENUE,PROCEED AND PASS FIRE STATION ,PROCEED TO BECKER STREET,TURN RIGHT INTO JAGGER STREET ,PROCEED INTO CLAIM STREET,PROCEED STRAIGHT AND TURN RIGHT INTO MAIN STREET,TURN LEF INTO VON WILLIEGH STREET,PROCEED INTO STEVENSON ROAD INTO FARADAY TAXI RANK.

7.1.1.4. Metro mall (Bree Str. & Sauer Str.) (Origin), Leeukop Prison (M71 Highway) (Destination) -GPCOJ(FTA)1832(1000F31000GL00141363)FROM BREE STREET METRO MALL TAXI RANK LOAD, TURN RIGHT WEST STREET, CONTINUE QUEEN ELIZABETH, CONTINUE BERTHA STREET, CONTINUE JAN SMUTS AVENUE, CONTINUE WILLIAM NICOL DRIVE, CONTINUE MAI.

RETURN ROUTE: START MAIN ROAD (C/O MAIN AND LACHLAN STR), CONTINUE WILLIAM NICOL DRIVE, CONTINUE JAN SMUTS AVENUE, CONTINUE BERTHA STREET, CONTINUE QUEEN ELIZABETH, CONTINUE WEST STREET, TURN LEFT PIM STREET, END PIM STREET (C/O PIM AND SAUER STR).

7.1.1.5. Steeldale (B) (Southern) (Origin), BARAGWANATH HOSPITAL MAIN TAXI RANK (Destination) -GPCOJ(FTA)1831(1000AA1001S300141364)START AT STEELDALE TEMPORARY ALLOCATED TAXI RANK, CORNER LINROY AND SOUTHERN KLIPRIVIER), TURN RIGHT STEELE STREET, CONTINUE TENNYSON DRIVE, TURN RIGHT SOUTH RAND ROAD, TURN LEFT R59 FREEWAY, CONTINUE SYBRAND VAN NIEKERK OFF RAMP, CONTINUE SYBRAND VAN NIEKERK ON RAMP, SHARP LEFT N12 SOUTHERN BYPASS ON RAMP, SHARP LEFT SYBRAND VAN NIEKERK ON RAMP, CONTINUE N12 SOUTHERN BYPASS FREEWAY, CONTINUE N12 SOUTHERN BYPASS OFF RAMP, CONTINUE N12 SOUTHERN BYPASS ON RAMP, CONTINUE N12 SOUTHERN BYPASS OFF RAMP, CONTINUE N12 SOUTHERN BYPASS ON RAMP, CONTINUE N12 SOUTHERN BYPASS FREEWAY, CONTINUE N12 SOUTHERN BYPASS OFF RAMP, CONTINUE N12 OFF RAMP TO OLD POTCHEF ROAD, CONTINUE OLD POTCHEFSTROOM ROAD, END OLD POTCHEFSTROOM ROAD (C/O IMMINK AND POTCHEFSTROOM RD).

RETURN ROUTE : START OLD POTCHEFSTROOM ROAD (C/O IMMINK AND POTCHEFSTROOM RD), TURN LEFT N1 OFF RAMP TO N12 OFF RAMP, CONTINUE N12 SOUTHERN BYPASS FREEWAY, CONTINUE N12 SOUTHERN BYPASS OFF RAMP, CONTINUE N12 SOUTHERN BYPASS ON RAMP, CONTINUE N12 SOUTHERN BYPASS FREEWAY, CONTINUE SYBRAND VAN NIEKERK OFF RAMP, CONTINUE SYBRAND VAN NIEKERK ON RAMP, TURN LEFT R59 FREEWAY, TURN RIGHT SOUTH RAND ROAD, TURN LEFT TENNYSON DRIVE, CONTINUE STEELE STREET, TURN LEFT SOUTHERN KLIPRIVIER, END SOUTHERN KLIPRIVIER (C/O LINROY AND SOUTHERN KLIPRIVIER).

7.1.1.6. Mountain View (Kloof & Fredericks) (Origin), Metro mall (Bree Str. & Sauer Str.) (Destination) -GPCOJ(FTA)1829(1000HG1000F300141366)START KLOOF STREET (CNR KLOOF AND FREDERICK STR), TURN RIGHT ECKSTEIN STREET, TURN LEFT INNES STREET, TURN RIGHT FRANCES STREET, TURN LEFT DE LA REY STREET, TURN RIGHT HUNTER STREET, TURN LEFT KENMERE ROAD, TURN RIGHT RALEIGH STREET, CONTINUE HONEY STREET, TURN LEFT TUDHOPE AVENUE, TURN RIGHT ABEL ROAD, TURN LEFT CATHERINE AVENUE, TURN RIGHT KOTZE STREET, TURN LEFT KLEIN STREET, TURN RIGHT WOLMARANS STREET, TURN LEFT KING GEORGE STREET, CONTINUE KLEIN STREET, TURN RIGHT PLEIN STREET, TURN LEFT LOVEDAY STREET, TURN RIGHT JEPPE STREET, TURN RIGHT WEST STREET, END (CNR PIM AND SAUER STR).

RETURN ROUTE: START WEST STREET (CNR PIM AND SAUER STR), TURN RIGHT PIM STREET, BACKTRACK PIM STREET, TURN RIGHT WEST STREET, CONTINUE QUEEN ELIZABETH, TURN RIGHT JUTA STREET, TURN RIGHT DE BEER STREET, TURN LEFT SMIT STREET, TURN LEFT KLEIN STREET, TURN RIGHT PRETORIA STREET, TURN RIGHT CATHERINE AVENUE, TURN LEFT ABEL ROAD, TURN LEFT TUDHOPE AVENUE, TURN RIGHT HILLBROW STREET, TURN LEFT HARROW ROAD, TURN RIGHT RALEIGH STREET, CONTINUE ROCKEY STREET, CONTINUE OBSERVATORY AVENUE, TURN LEFT INNES STREET, TURN RIGHT ECKSTEIN STREET, TURN LEFT KLOOF STREET, END (CNR KLOOF AND FREDERICK STR).

7.1.1.7. Honey dew B (Beyers Naude & Christian de wet ave) (Origin), Weltevreden Park (Roodepoort) (Destination) -GPCOJ(FTA)1824(1000G512061800141380)FROM HONEYDEW INFORMAL SETTLEMENT TEMPORARY ALLOCATED TAXI RANK LOAD, PROCEED STRAIGHT INTO PETER ROAD, TURN LEFT INTO BEYERS NAUDE, TURN RIGHT INTO CRISTIAN DE WET STREET, TURN LEFT INTO JOHN FORSTER ROAD,TURN RIGHT INTO J.G. STRYDOM DRIVE,TURN RIGHT INTO WELTEVREDEN ,INTO HILLFOX SHOPPINGB CENTRE TEMPORARY ALLOCATED TAXI RANK DROP OFF AND LOAD.

RETURN ROUTE :FROM TEMPORARY ALLOCATED TAXI RANK,TURN LEFT INTO ALBERT STRETT,TURN RIGHT INTO HENDRICK POTGIETER STREET,PROCEED AND TURN RIGHT INTO PETER ROAD,PROCEED STRAIGHT INTO HONEYDEW INFORMAL SETTLEMENT TEMPORARY ALLOCATED TAXI RANK.

7.1.1.8. Highgate Shopping Centre (Commando & Main) (Origin), HONEYDEW (Destination) -GPCOJ(FTA)1823(1000DU1001ZF00141381)START COMMANDO ROAD (C/O COMMANDO AND MAIN REEF RD),

TURN LEFT MARAISBURG ROAD, TURN RIGHT N1 NATIONAL ON RAMP, CONTINUE N1 NATIONAL FREEWAY, CONTINUE N1 NATIONAL OFF RAMP, TURN LEFT GORDON ROAD, TURN RIGHT HENDRIK POTGIETER ROAD, TURN RIGHT NIC DIEDERICHS ROAD, TURN LEFT TAYLOR ROAD, TURN RIGHT JOHAN ROAD, CONTINUE JOELYNN STREET, CONTINUE DEYSEL ROAD, TURN RIGHT MAIN (M5) ROAD, END MAIN (M5) ROAD (C/O MAIN AND BLUEBERRY RD).

RETURN ROUTE: START MAIN (M5) ROAD (C/O MAIN AND BLUEBERRY RD), TURN LEFT DEYSEL ROAD, CONTINUE JOELYNN STREET, CONTINUE JOHAN ROAD, TURN LEFT TAYLOR ROAD, TURN RIGHT NIC DIEDERICHS ROAD, TURN LEFT HENDRIK POTGIETER ROAD, TURN LEFT GORDON ROAD, TURN RIGHT N1 NATIONAL ON RAMP, CONTINUE N1 NATIONAL FREEWAY, CONTINUE N1 NATIONAL OFF RAMP, CONTINUE MARAISBURG ROAD, TURN RIGHT COMMANDO ROAD, END COMMANDO ROAD (C/O COMMANDO AND MAIN REEF RD).

- 7.1.1.9. Metro mall (Bree Str. & Sauer Str.) (Origin), CRAIGHALL PARK TEMPORARY ALLOCATED TAXI RANK (Destination) -GPCOJ(FTA)1822(1000F31001KZ00141382)FROM BREE STREET METRO MALL TAXI RANK LOAD, TURN RIGHT GWIGWI MORWEBI STREET (C/O SAUER AND PIM STREET LOAD, TURN RIGHT NTEMI PILLISO STREET, CONTINUE NELSON MANDELA BRIDGE, CONTINUE BERTHA STREET, CONTINUE JAN SMUTS AVENUE, TURN LEFT LOWER PK DRIVE, TURN RIGHT WESTWOLD WAY, CONTINUE AVONWOLD ROAD, TURN LEFT JAN SMUTS AVENUE, TURN LEFT EASTWOOD ROAD, CONTINUE SUTHERLAND AVENUE, CONTINUE BUCKINGHAM AVENUE, CONTINUE NORFOLK AVENUE, CONTINUE CAMBRIDGE AVENUE, CONTINUE GROSVENOR AVENUE, TURN RIGHT BUCKINGHAM AVENUE , END BUCKINGHAM AVENUE (C/O BUCKINGHAM AND JAN SMUTS AV). RETURN ROUTE: START BUCKINGHAM AVENUE (C/O BUCKINGHAM AND JAN SMUTS AV). RETURN ROUTE: START BUCKINGHAM AVENUE (C/O BUCKINGHAM AND JAN SMUTS AV). RETURN ROUTE: START BUCKINGHAM AVENUE (C/O BUCKINGHAM AND JAN SMUTS AV). RETURN ROUTE: START BUCKINGHAM AVENUE (C/O BUCKINGHAM AND JAN SMUTS AV). RETURN ROUTE: START BUCKINGHAM AVENUE (C/O BUCKINGHAM AND JAN SMUTS AV). RETURN ROUTE: START BUCKINGHAM AVENUE (C/O BUCKINGHAM AND JAN SMUTS AV). RETURN ROUTE: START BUCKINGHAM AVENUE (C/O BUCKINGHAM AND JAN SMUTS AV). RETURN ROUTE: START BUCKINGHAM AVENUE (C/O BUCKINGHAM AND JAN SMUTS AV). RETURN ROUTE: START BUCKINGHAM AVENUE (C/O BUCKINGHAM AND JAN SMUTS AV). RETURN ROUTE: START BUCKINGHAM AVENUE (C/O BUCKINGHAM AND JAN SMUTS AV). SMUTS AVENUE, CONTINUE SUTHERLAND AVENUE, CONTINUE BASTWOOD ROAD, TURN RIGHT JAN SMUTS AVENUE, TURN RIGHT AVONWOLD ROAD, CONTINUE WESTWOLD WAY, TURN LEFT INTO EASTWOODRD , TURN RIGHT JAN SMUTS AVENUE, CONTINUE BERTHA STREET, CONTINUE MANDELA DRIVE, CONTINUE NTEMIO MPILISO STREET, TURN LEFT PIM STREET, END GWIGWI MORWEBI STREET (C/O SAUER AND PIM STR).
- 7.1.1.1 Metro mall (Bree Str. & Sauer Str.) (Origin), Fairlands Road (JG Strijdom & Hoek en Steek) (Destination) -GPCOJ(FTA)1821(1000F31000ED00141383)FROM BREE STREET METRO MALL TAXI RANK LOAD, INTO GWIGWI MORWEBI STREET (C/O PIM AND SAUER STR) LOAD, TURN RIGHT INTO NTEMI MPILISO STREET, CONTINUE QUEEN ELIZABETH, CONTINUE BERTHA STREET, TURN LEFT DE KORTE STREET, TURN RIGHT YALE ROAD, TURN LEFT EMPIRE ROAD, CONTINUE STANLEY ROAD, CONTINUE STANLEY AVENUE, CONTINUE STANLEY STREET, TURN RIGHT ANNET ROAD, CONTINUE KINGS WAY, TURN RIGHT MAIN ROAD, CONTINUE BEYERS NAUDE DRIVE, TURN LEFT PENDORING ROAD, CONTINUE WELTEVREDEN ROAD, CONTINUE FOURTEENTH AVENUE, TURN RIGHT SOPHIA STREET, CONTINUE SMIT STREET, END SMIT STREET (C/O SMITH AND STILL STR).

RETURN ROUTE: START SMIT STREET (C/O SMITH AND STILL STR), CONTINUE SOPHIA STREET, TURN LEFT FOURTEENTH AVENUE, CONTINUE WELTEVREDEN ROAD, CONTINUE PENDORING ROAD, TURN RIGHT BEYERS NAUDE DRIVE, CONTINUE MAIN ROAD, TURN LEFT KINGS WAY, CONTINUE STANLEY AVENUE, CONTINUE STANLEY ROAD, CONTINUE EMPIRE ROAD, TURN RIGHT YALE ROAD, TURN LEFT JORISSEN STREET, TURN RIGHT BERTHA STREET, CONTINUE QUEEN ELIZABETH, CONTINUE WEST STREET, TURN LEFT PIM STREET, END PIM STREET (C/O PIM AND SAUER STR).

7.1.1.1 Metro mall (Bree Str. & Sauer Str.) (Origin), RANDBURG MALL TAXI RANK @ JAN SMUTS & HENDRICK VERWOERD DRIVE (Destination) - GPCOJ(FTA)1820(1000F31001L800141385)FROM BREE STREET METRO MALL TAXI RANK LOAD, TURN RIGHT INTO WEST STREET, PROCEED STRAIGHT INTO QUEEN ELIZABETH, PROCEED STRAIGHT INTO BERTHA STREET, PROCEED INTO JAN SMUTS AVENUE, INTO RANDBURG MALL TAXI RANK DROP OFF AND LOAD, END (JAN SMUTS AV AND HENDRIK VERWOERD DR).

RETURN ROUTE: START JAN SMUTS AVENUE (C/O JAN SMUTS AV AND HENDRIK VERWOERD DR), PROCEED STRAIGHT INTO BERTHA STREET, PROCEED TO QUEEN ELIZABETH, PROCEED STRAIGHT INTO WEST STREET, TURN LEFT PIM STREET, END (C/O PIM STR AND SAUER STR).

- 7.1.1.1 Metro mall (Bree Str. & Sauer Str.) (Origin), Randburg Taxi Rank (Destination) -GPCOJ(FTA)1819(1000F31000ZB00141386)FROM BREE STREET METRO MALL TAXI RANK LOAD, CONTINUE QUEEN ELIZABETH, TURN RIGHT INTO BERTHA STREET,PROCEED STRAIGHT INTO JAN SMUTS, START EMPIRE,TURN LEFT INTO EMPIRE STREET,PROCEED STRAIGHT AND TURN RIGHT BARRY HERTZOG AVENUE, TURN RIGHT RUSTENBURG ROAD, PROCEED STRAIGHT INTO BARRY HERTZOG AVENUE, TURN LEFT INTO FIRST AVENUE, TURN RIGHT INTO HENDRIK VERWOERD DRIVE, CONTINUE HENDRIK VERVOERD DRIVE,PROCEED STRAIGHT INTO BIG BEN TAXI RANK DROP OFF AND LOAD AND RETURN BACK SAME ROUTE TO METRO MALL TAXI RANK.
- 7.1.1.1 Metro mall (Bree Str. & Sauer Str.) (Origin), Strydom Park Taxi Rank (Randburg) (Destination) -

GPCOJ(FTA)1816(1000F310017P00141387)FROM BREE STREET METRO MALL TAXI RANK LOAD, TURN RIGHT WEST STREET, CONTINUE QUEEN ELIZABETH, CONTINUE BERTHA STREET, CONTINUE JAN SMUTS AVENUE, CONTINUE EMPIRE ROAD, CONTINUE EMPIRE / BARRY HERTZOG FLYOVER, CONTINUE BARRY HERTZOG AVENUE, CONTINUE RUSTENBURG ROAD, TURN LEFT FIRST AVENUE, TURN RIGHT MAIN STREET, TURN LEFT CENTRAL ROAD, TURN RIGHT HANS STRIJDOM DRIVE, TURN LEFT HAMMER AVENUE, TURN LEFT GERHARDUS STREET, END GERHARDUS STREET (C/O GERHARDUS AND SUSAN STR).

RETURN ROUTE: START GERHARDUS STREET (C/O GERHARDUS AND SUSAN STR), TURN RIGHT HAMMER AVENUE, TURN RIGHT HANS STRIJDOM DRIVE, TURN LEFT CENTRAL ROAD, TURN RIGHT MAIN STREET, TURN LEFT FIRST AVENUE, TURN RIGHT RUSTENBURG ROAD, CONTINUE BARRY HERTZOG AVENUE, CONTINUE BARRY HERTZOG AVENUE, TURN LEFT EMPIRE ROAD, CONTINUE EMPIRE ROAD, TURN RIGHT JAN SMUTS AVENUE, CONTINUE JAN SMUTS AVENUE, CONTINUE BERTHA STREET, CONTINUE QUEEN ELIZABETH , CONTINUE WEST STREET, CONTINUE WEST STREET, TURN LEFT PIM STREET, END PIM STREET (C/O PIM AND SAUER STR).

7.1.1.1 Wanderers & Wolmarans (Wanderers & Wolmarans) (Origin), Boskop (Rabie Road) (Destination) -GPCOJ(FTA)1815(1000FT1000EN00141389)FROM CORNER WANDERERS STREET AND PLEIN STREET, TURN RIGHT RISSIK STREET, TURN LEFT DE KORTE STREET, CONTINUE DE KORTE STREET, TURN RIGHT BERTHA STREET, CONTINUE JAN SMUTS AVENUE, CONTINUE EMPIRE ROAD, CONTINUE EMPIRE / BARRY HERTZOG FLYOVER, CONTINUE BARRY HERTZOG AVENUE, CONTINUE LINDEN ROAD, CONTINUE THIRD AVENUE, TURN RIGHT FIRST STREET, CONTINUE WEST STREET, CONTINUE HANS STRIJDOM DRIVE, CONTINUE RABIE STREET, CONTINUE RABIE STREET , CONTINUE PRES FOUCHE STREET , END PRES FOUCHE STREET (C/O PRES FOUCHE STR AND SWAZI RD).

RETURN ROUTE: START PRES FOUCHE STREET (C/O PRES FOUCHE STR AND SWAZI RD), CONTINUE RABIE STREET, CONTINUE RABIE STREET, CONTINUE HANS STRIJDOM DRIVE, CONTINUE WEST STREET, CONTINUE FIRST STREET, TURN LEFT THIRD AVENUE, CONTINUE LINDEN ROAD, CONTINUE BARRY HERTZOG AVENUE, TURN LEFT EMPIRE ROAD, START EMPIRE ROAD, TURN RIGHT JAN SMUTS AVENUE, CONTINUE BERTHA STREET, TURN LEFT JUTA STREET, TURN RIGHT HARRISON STREET, TURN LEFT DE VILLIERS STREET, CONTINUE DE VILLIERS STREET, CONTINUE DE VILLIERS STREET, END WANDERERS STREET (C/O PLEIN AND WANDERERS STRE).

7.1.1.1 Metro mall (Bree Str. & Sauer Str.) (Origin), Eastgate (Alexandra) (Destination) - GPCOJ(FTA)1814 A1(1000F31205J800141390)FROM METRO MALL TAXI RANK LOAD, TURN LEFT INTO RISSIK STREET, TURN RIGHT INTO PLEIN STREET, TURN RIGHT INTO EDITH STREET, TURN LEFT INTO BREE STREET, TURN LEFT INTO TWIST STREET, TURN RIGHT INTO BOK STREET DROP OFF AND LOAD, TURN LEFT INTO NUGGET STREET, TURN RIGHT INTO SARATOGA AVENUE, PROCEED STRAIGHT INTO CHARLTON TERRACE AVENUE, PROCED STRAIGHT INTO BECKER STREET, PROCEED STRAIGHT INTO NORTH AVENUE, PROCEED STRAIGHT INTO HOMESTAD STREET TURN LEFT INTO OBSERVATORY AVENUE, PROCEED STRAIGHT INTO MARCIA STREET, PROCEED STRAIGHT INTO ALLUM STREET, TURN LEFT INTO CUMBERLAND AVENUE, TURN LEFT INTO BRADFORD ROAD, TURN LEFT INTO EAST GATE SHOPPING CENTRE DROP OFF AND LOAD.

RETURN ROUTE : RETURN BACK SAME ROUTE UNTIL NORTH AVENUE, TURN RIGHT INTO CURVE STREET, PROCEED STRAIGHT INTO BEZUIDENHOUT AVENUE, PROCEED STRAIGHT INTO GORDON ROAD, TURN RIGHT INTO BETRAMS ROAD, PROCEED STRAIGHT INTO CHARLTON AVENUE, PROCEED INTO SARATOGA AVENUE, PROCEED STRAIGHT INTO WOLMARANS STREET, TURN LEFT INTO KLEIN STREET, TURN RIGHT INTO PLEIN STREET, TURN LEFT INTO LOVEDAY STREET , TURN RIGHT INTO JEPPE STREET, TURN RIGHT INTO NTEMI PILLISO STREET, TURN RIGHT INTO BREE STREET TURN LEFT INTO METRO MALL TAXI RANK.

7.1.1.1 Metro mall (Bree Str. & Sauer Str.) (Origin), Eastgate (Alexandra) (Destination) - GPCOJ(FTA)1814 (1000F31205J800141391)FROM BREE STREET METRO MALL TAXI RANK LOAD, TURN LEFT INTO RISSIK STREET, TURN RIGHT INTO PLEIN STREET, TURN RIGHT INTO EDITH STREET, TURN LEFT INTO BREE STREET, TURN LEFT INTO TWIST STREET, TURN RIGHT INTO BOK STREET DROP OFF AND LOAD, PROCEED STRAIGHT INTO BEIT STREET, TURN LEFT INTO ERIN STREET, PROCEED STRAIGHT INTO DERBY STREET, TURN LEFT INTO FIRST STREET, TURN RIGHT INTO NORTH AVENUE, PROCEED STRAIGHT INTO HOMESTEAD STREET, TURN RIGHT INTO OBSERVATORY AVENUE, PROCEED STRAIGHT INTO MARCIA STREET, PROCEED STRAIGHT INTO ALLUM STREET, TURN LEFT INTO CUMBERLAND AVENUE, TURN LEFT INTO BRADFORD ROAD, TURN LEFT INTO EAST GATE SHOPPING CENTRE DROP OFF AND LOAD.

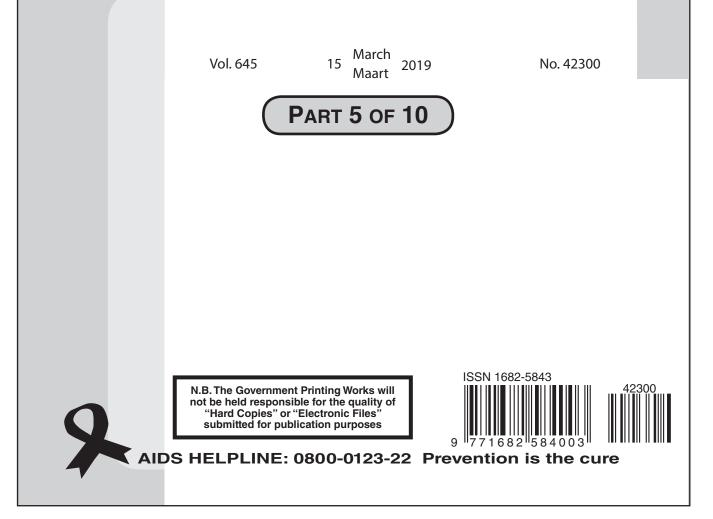
RETURN ROUTE: RETURN BACK SAME ROUTE UNTIL OBSERVATORY AVENUE, PROCEED STRAIGHT INTO HOMESTAD STREET, TURN LEFT INTO FIRST STREET, TURN RIGHT INTO DERBY STREET, PROCEED TO ERIN STREET, PROCEED INTO BEIT STREET, PROCEED TO BOK STREET, TURN RIGHT INTO TWIST STREET, TURN LEFT INTO WOLMARANS STREET, TURN LEFT INTO KLEIN STREET, TURN RIGHT INTO PLEIN STREET, TURN LEFT INTO LOVEDAY STREET, TURN RIGHT INTO JEPPE STREET, TURN RIGHT INTIO NTEMI PILLISI STREET, TURN RIGHT INTO BREE STREET, TURN LEFT INTO METRO MALL TAXI RANK.

CONTINUES ON PAGE 514 - PART 5

This gazette is also available free online at www.gpwonline.co.za



t Gazette over nmen F R \mathbf{O} E T. P 0 Λ



7.1.1.1 Orange Grove (Sandton / Rosebank) (Origin), CHAUCER (Princes) (Destination) -GPCOJ(FTA)1825(1205Y9135Q2B00141379)FROM ORANGE GROOVE TENTH STREET (LOUIS BOTHA AV AND TENTH STR), TURN RIGHT NINTH AVENUE, TURN LEFT CLUB STREET, SHARP RIGHT CIVIN ROAD, CONTINUE CIVIN DRIVE, TURN RIGHT CHAUCER AVENUE, END CHAUCER AVENUE (C/O CHAUCER AND SPENSER AV).

RETURN ROUTE : START CHAUCER AVENUE (C/O CHAUCER AND SPENSER AV), TURN LEFT CIVIN DRIVE, CONTINUE CIVIN ROAD, SHARP LEFT CLUB STREET, TURN RIGHT NINTH AVENUE, TURN LEFT NINTH STREET, TURN RIGHT LOUIS BOTHA AVENUE, END LOUIS BOTHA AVENUE (LOUIS BOTHA AV AND TENTH STR).

- 7.1.1.1 FARADAY TAXI RANK (Origin), Natalspruit Hospitaal (Johannesburg South) (Destination) -GPCOJ(FTA)1801(1001OY120A1000141102)FROM FARADAY TAXI RANK LOAD,TURN RIGHT INTO ELOFF STREET, TURN RIGHT INTO FARADAY STREET, CONTINUE M2 (E)WAY ON RAMP, CONTINUE M2 FREEWAY, CONTINUE N3 EASTERN BYPASS ROAD, CONTINUE N3 EASTERN BYPASS FREEWAY, CONTINUE N3-N12 OFF RAMP, CONTINUE N12 SOUTHERN BYPASS FREEWAY, CONTINUE N12 OFF RAMP, TURN LEFT VOORTREKKER ROAD, TURN LEFT HELSTON STREET, TURN RIGHT VOORTREKKER ROAD, CONTINUE HEIDELBERG (R554 R103) ROAD, CONTINUE SWARTKOPPIES (R554) ROAD, TURN LEFT POTGIETER STREET, CONTINUE BOSWORTH STREET, CONTINUE KUMALO STREET, TURN LEFT STREET, CONTINUE HOSPITAL STREET, END (C/O HOSPITAL AND KGOTSO STR)
- 7.1.1.1 CAXTON (Johannesburg Other) (Origin), SMIT (Fairland) (Destination) -GPCOJ(FTA)1834(133QAW135VAW00141361)FROM CROESUS STATION CORNER CAXTON AND EDISON ROAD TEMPORARY ALLOCATED TAXI RANK, TURN RIGHT INTO NOBEL ROAD, TURN LEFT INTO PRICE STREET, TURN RIGHT INTO COMMANDO ROAD, TURN LEFT INTO HAMILTON STREET, TURN RIGHT INTO GRIFFITH ROAD. PROCEED INTO ERIC ROAD, PROCEED INTO 8TH STREET, TURN RIGHT JOHANNES STREET, PROCEED INTO MAIN STREET, TURN INTO WEST STREET, TURN LEFT INTO D.F. MALAN DRIVE, TURN LEFT INTO PANDORING DRIVE. PROCEED INTO WELTEVREEDEN ROAD, PROCEED TO 14TH AVENUE, TURN RIGHT INTO SOPHIA ROAD, PROCEED INTO SMITH STREET PASSING FAIRLANDS POLICE STATION, PROCEED INTO SPAR SHOPPING CENTRE RETURN TRIP SAME AS ABOVE
- 7.1.1.2 CAXTON (Johannesburg Other) (Origin), Northgate Shopping Centre (Olievenhout RD) (Destination) -GPCOJ(FTA)1837A1(133QAW1000G600141355)FROM CROESUS STATION CORNER KELVIN AND EDISON ROAD LOAD, TURN RIGHT MARAISBURG ROAD, TURN RIGHT N1 NATIONAL ON RAMP, CONTINUE N1 NATIONAL FREEWAY, CONTINUE HANS STRIJDOM OFF RAMP, SHARP RIGHT HANS STRIJDOM DRIVE, TURN RIGHT HAMMER AVENUE, TURN LEFT GERHARDUS STREET, END GERHARDUS STREET (C/O GERHARDUS AND SUSAN STR).
 RETURN ROUTE: START GERHARDUS STREET C/O GERHARDUS AND SUSAN STR), TURN RIGHT HAMMER AVENUE, TURN LEFT HANS STRIJDOM DRIVE, TURN LEFT N1 NATIONAL ON RAMP, CONTINUE N1 NATIONAL FREEWAY, CONTINUE FOURTEENTH AVE OFF RAMP, CONTINUE N1 WESTERN BYPASS ON RAMP, TURN LEFT N1 NATIONAL FREEWAY, CONTINUE N1 NATIONAL OFF RAMP, CONTINUE MARAISBURG ROAD, TURN RIGHT KELVIN , END KELVIN (C/O KELVIN AND EDISON RD).
- 7.1.1.2 CAXTON (Johannesburg Other) (Origin), Northgate Shopping Centre (Olievenhout RD) (Destination) -GPCOJ(FTA)1837(133QAW1000G600141356)FROM CROESUS STATION CORNER KELVIN STREET AND EDISON ROAD, TURN LEFT INTO MARAISBURG ROAD, TURN RIGHT N1 NATIONAL ON RAMP, CONTINUE N1 NATIONAL FREEWAY, CONTINUE D.F. MALAN OFF RAMP, TURN LEFT BEYERS NAUDE DRIVE, TURN RIGHT NORTHUMBERLAND AVENUE, TURN RIGHT OLIEVENHOUT AVENUE, END OLIEVENHOUT AVENUE (C/O OLIEVENHOUT AV AND DOUGLAS CRES). DROP OFF AND LOAD.

RETURN ROUTE: START OLIEVENHOUT AVENUE (C/O OLIEVENHOUT AV AND DOUGLAS CRES), TURN LEFT NORTHUMBERLAND AVENUE, TURN LEFT BEYERS NAUDE DRIVE, TURN RIGHT N1 WESTERN BYPASS ON RAMP, CONTINUE N1 NATIONAL FREEWAY, CONTINUE FOURTEENTH AVE OFF RAMP, CONTINUE N1 WESTERN BYPASS ON RAMP, TURN LEFT N1 NATIONAL FREEWAY, CONTINUE N1 NATIONAL OFF RAMP, CONTINUE MARAISBURG ROAD, TURN RIGHT KELVIN STREET, END KELVIN STREET (C/O KELVIN STR AND EDISON RD).

7.1.1.2 Bassonia (Johannesburg South) (Origin), NATALSPRUIT HOSPITAL TAXI RANK IN KATLEHONG (Destination) -GPCOJ(FTA)1809(1205B91001L510141120)FROM BASSONIA TEMPORARY ALLOCATED TAXI RANK (C/O COMARO STR AND SOETDORING AV) LOAD, TURN LEFT BELLAIRS DRIVE, CONTINUE MICHELLE AVENUE, TURN RIGHT SWARTKOPPIES (R554) ROAD, TURN LEFT POTGIETER STREET, TURN RIGHT BOSWORTH STREET, CONTINUE KUMALO STREET, TURN LEFT UNKNOWN STREET, CONTINUE HOSPITAL STREET, END HOSPITAL STREET (C/O HOSPITAL AND KGOTSO STR). RETURN ROUTE: START HOSPITAL STREET (C/O HOSPITAL AND KGOTSO STR), CONTINUE STREET, START KUMALO STREET, CONTINUE BOSWORTH STREET, START POTGIETER STREET, TURN RIGHT SWARTKOPPIES (R554) ROAD, CONTINUE SWARTKOPPIES (R554) ROAD, TURN RIGHT MICHELLE AVENUE, CONTINUE BELLAIRS DRIVE, TURN RIGHT COMARO STREET, END COMARO STREET (C/O COMARO STR AND SOETDORING AV).

7.1.1.2 Glenvista (Johannesburg South) (Origin), NATALSPRUIT HOSPITAL TAXI RANK IN KATLEHONG (Destination) -GPCOJ(FTA)1811(1205B21001L510141121)FROM GLEN MALL SHOPPING CENTRE TAXI RANK (C/O ORPEN AND LETABA ROAD)LOAD, CONTINUE BOUNDARY LANE, TURN RIGHT COMARO STREET, TURN LEFT N12 SOUTHERN BYPASS ON RAMP, CONTINUE N12 SOUTHERN BYPASS FREEWAY, TURN LEFT SYBRAND VAN NIEKERK OFF RAMP, CONTINUE N12 SOUTHERN BYPASS OFF RAMP, CONTINUE N12 SOUTHERN BYPASS ON RAMP, CONTINUE SYBRAND VAN NIEKERK ON RAMP, CONTINUE R59 FREEWAY, CONTINUE R59 FREEWAY, CONTINUE SYBRAND VAN NIEKERK OFF RAMP, CONTINUE SYBRAND VAN NIEKERK ON RAMP, CONTINUE SYBRAND VAN RIGHT POTGIETER STREET, CONTINUE BOSWORTH STREET, CONTINUE KUMALO STREET, TURN LEFT STREET, CONTINUE HOSPITAL STREET (C/O HOSPITAL AND KGOTSO STR).

RETURN ROUTE: START HOSPITAL STREET (C/O HOSPITAL AND KGOTSO STR), CONTINUE STREET, TURN RIGHT KUMALO STREET, CONTINUE BOSWORTH STREET, CONTINUE POTGIETER STREET, TURN LEFT SWARTKOPPIES (R554) ROAD, TURN RIGHT SYBRAND VAN NIEKERK OFF RAMP, CONTINUE R59 FREEWAY, CONTINUE R59 FREEWAY, CONTINUE R59 FREEWAY, CONTINUE R59 FREEWAY, CONTINUE SYBRAND VAN NIEKERK OFF RAMP, TURN LEFT SYBRAND VAN NIEKERK ON RAMP, CONTINUE SYBRAND VAN NIEKERK ON RAMP, CONTINUE N12 SOUTHERN BYPASS FREEWAY, CONTINUE N12 SOUTHERN BYPASS FREEWAY, CONTINUE N12 SOUTHERN BYPASS OFF RAMP, TURN RIGHT COMARO STREET, TURN LEFT BOUNDARY LANE, CONTINUE ORPEN ROAD (C/O ORPEN AND LETABA RD).

7.1.1.2 NOORD (Johannesburg CBD) (Origin), KLOOF (Melville) (Destination) -GPCOJ(FTA)1826A1(135KF81360BH00141375)FROM NOORD STREET TAXI RANK INTO CLAIM STREET, TURN LEFT DE VILLIERS STREET, TURN LEFT NUGGET STREET, TURN RIGHT HADFIELD ROAD, TURN LEFT TUDHOPE AVENUE, TURN RIGHT LOUIS BOTHA AVENUE,TURN RIGHT INTO SANTA PETER ROAD,PROCEED STRAIGHT INTO YOUNG AVENUE,PROCED TO FREDERICK STREET,TURN LEFT INTO JUDITH STREET,TURN RIGHT INTO GRACE STREET,TURN LEFT INTO SYLVIA PASS,TURN RIGHT INTT GROVE STREET,TURN LEFT INTO KLOOF STREET,TURN RIGHT INTO CLUB STREET,PROCEED TO DOWERGLEN TEMPORARY ALLOCATED TAXI RANK DROP OFF AND LOAD AND RETURN BACK SAME ROUTE TO JOHANNESBURG NOORD STREET TAXI RANK.

7.1.1.2 NOORD (Johannesburg CBD) (Origin), ASPEN (Bryanston) (Destination) -GPCOJ(FTA)1826(135KF81363DF00141376)FROM NOORD STREET TAXI RANK LOAD ,INTO CLAIM STREET , TURN LEFT DE VILLIERS STREET, TURN LEFT NUGGET STREET, TURN RIGHT HADFIELD ROAD, TURN LEFT TUDHOPE AVENUE, TURN RIGHT LOUIS BOTHA AVENUE, TURN RIGHT SEVENTH STREET, TURN LEFT NINTH AVENUE, TURN RIGHT CLUB STREET, TURN RIGHT LINKSFIELD ROAD, TURN LEFT ELM STREET, END ELM STREET (ELM AND ASPEN RD).

RETURN ROUTE: START ELM STREET (ELM AND ASPEN RD), TURN RIGHT LINKSFIELD ROAD, TURN LEFT CLUB STREET, TURN LEFT NINTH AVENUE, TURN RIGHT SEVENTH STREET, TURN LEFT LOUIS BOTHA AVENUE, TURN LEFT CLAIM, END CLAIM (NOORD AND CLAIM STR).

7.1.1.2 PLEIN (Johannesburg CBD) (Origin), Yeoville (Cavendishweg & Hunter) (Destination) -GPCOJ(FTA)1828A1(135KHJ1000HF00141367)FROM ELOFF STREET AND PLEIN STREET TEMPORARY ALLOCATED TAXI RANK LOAD,TURN RIGHT INTO WANDERERS STREET,TURN LEFT INTO BREE STREET,PROCEED AND TURN LEFT INTO NUGGET STREET,PROCEED STRAIGHT INTO HADFIED ROAD,PROCEED TO TUDHOPE STREET,TURN RIGHT INTO ABEL ROAD,PROCEED STRAIGHT INTO HENDON ROAD,PROCEED STRAIGHT INTO DURBAN ROAD,TURN LEFT INTO BEZUIDENHOUT STREET,TURN RIGHT INTO NATAL STREET,PROCEED STRAIGHT INTO DE LA REY STREET,TURN LEFT INTO REGENT STREET IN YEOVILLE TEMPORARY ALLOCATED TAXI RANK DROP OFF AND LOAD.

RETURN ROUTE :FROM TEMPORARY TAXI RANK, TURN LEFT INTO BEZUIDENHOUT STREET, TURN RIGHT INTO ISIPHINGO STREET, PROCEED STRAIGHT TO WERBER STREET, PROCEED TO PADNATO STREET, PROCEED TO CAROLINE STREET, PROPCED TO EDITH CAVELL STREET, TURN RIGHT INTO WOLMARANS STREET, TURN LET INTO HARRISON STREET, TUURN LEFT INTO PLEIN STREET, PROCEED STRAIGHT INTO CORNER PLEIN AND ELOFF STREET TEMPORARY ALLOCATED TAXI RANK.

7.1.1.2 PLEIN (Johannesburg CBD) (Origin), Yeoville (Cavendishweg & Hunter) (Destination) -GPCOJ(FTA)1828(135KHJ1000HF00141368)START PLEIN STREET (PLEIN AND WANDERERS STR), TURN LEFT

KLEIN STREET, CONTINUE KING GEORGE STREET, TURN RIGHT SMIT STREET, CONTINUE SARATOGA AVENUE, TURN LEFT SIEMERT ROAD, CONTINUE JOE SLOVO DRIVE, TURN RIGHT HENDON STREET, PROCEED TO PERCY STREET, TURN RIGHT HARLEY STREET, TURN LEFT BEZUIDENHOUT STREET, TURN RIGHT NATAL STREET, PROCEED TO DE LA REY STREET, TURN RIGHT OBSERVATORY AVENUE, TURN LEFT INNES STREET, TURN RIGHT ECKSTEIN STREET, PROCEED AND TURN LEFT KLOOF STREET, PROCEED TO MOUNTAIN KLOOF . END (CNR KLOOF AND FREDERICK STR).

RETURN ROUTE : FROM TAXI RANK RETURN BACK SAME ROUTE UNTIL FRANCIS STREET, TURN LEFT INTO DE LA REY STREET, TURN RIGHT INTO HUNTERS ROAD, TURN LEFT INTO FORTOSQUE STREET, TURN RIGHT INTO RANNYH STREET, PROCEED TO HONEY STREET, TURN LEF TO TUDHOPE STREET, TURN RIGHT TO ABEL ROAD, TURN LEFT TO CATHERINE STREET, TURN RIGHT INTO KOTZE STREET, TURN LEFT INTO KLEIN STREET, TURN RIGHT INTO WOLMARANS STREET ,TURN LEFT TO KING GEORGE STREET, PROCEED TO KLEIN STREET ,TURN RIGHT T TO PLEIN STREET, END CORNER KLEIN &WANDERERS STREET.

7.1.1.2 PLEIN (Johannesburg CBD) (Origin), RANDBURG MALL TAXI RANK @ JAN SMUTS & HENDRICK VERWOERD DRIVE (Destination) - GPCOJ(FTA)1830(135KHJ1001L800141365)FROM CORNER ELOFF STREET AND PLEIN STREET TEMPORARY ALLO9CATED TAXI RANK LOAD, TURN RIGHT RISSIK STREET, TURN LEFT DE KORTE STREET, TURN RIGHT BERTHA STREET, CONTINUE JAN SMUTS AVENUE, CONTINUE HENDRIK VERWOERD DRIVE, TURN RIGHT DOVER STREET, END DOVER STREET(C/O DOVER AND HILLTOP STR).

RETURN ROUTE: START DOVER STREET (C/O DOVER AND HILLTOP STR), TURN LEFT HENDRIK VERWOERD DRIVE, CONTINUE JAN SMUTS AVENUE, TURN LEFT JORISSEN STREET, TURN RIGHT HARRISON STREET, TURN LEFT DE VILLIERS STREET, TURN RIGHT WANDERERS STREET, TURN RIGHT PLEIN, END PLEIN (C/O PLEIN AND RISSIK STR).

7.1.1.2 PLEIN (Johannesburg CBD) (Origin), Johannesburg Other (Johannesburg South) (Destination) -GPCOJ(FTA)1813(135KHJ12059J00141394) CNR.ELOFF STREET AND PLEIN STREET TEMPORARY ALLOCATED TAXI RANK ????? JOHANNESBURG HOSPITAL TAXI RANK START PLEIN STREET (C/O PLEIN AND ELOFF STR), TURN RIGHT RISSIK STREET, CONTINUE LOVEDAY STREET, TURN RIGHT HOOFD STREET, CONTINUE JOUBERT STREET, CONTINUE JOUBERT AVENUE, TURN LEFT EMPIRE ROAD, TURN RIGHT HILLSIDE ROAD, TURN LEFT WELLINGTON ROAD, TURN RIGHT ST DAVIDS PLACE, TURN RIGHT ST ANDREWS ROAD, TURN LEFT VICTORIA AVENUE, TURN RIGHT JUBILEE ROAD , END (C/O QUEEN AND JUBILEE RD).

RETURN ROUTE: START JUBILEE ROAD, PROCED STRAIGHT AND, TURN RIGHT PRINCESS OF WALES TERRACE, CONTINUE CARSE O'GOWRIE ROAD, CONTINUE ST ANDREWS ROAD, TURN LEFT QUEENS ROAD, TURN LEFT SAM HANCOCK STREET, TURN RIGHT CLARENDON STREET, TURN RIGHT KLEIN STREET, TURN RIGHT WOLMARANS STREET, TURN LEFT KING GEORGE STREET, CONTINUE KLEIN STREET, TURN RIGHT PLEIN STREET, (C/O PLEIN AND ELOFF STREET).

7.1.1.3 WANDERERS (Johannesburg CBD) (Origin), Florida (Northcliff) (Destination) -GPCOJ(FTA)1833(135KNG1205F300141362)FROM CORNER PLEIN STREET AND WANDERERS STREET, TURN RIGHT INTO RISSIK STREET, TURN LEFT INTO DE KORTE STREET,PROCEED STRAIGHT INTO ENOCH SONTONGA AVENUE, TURN RIGHT INTO ANNET ROAD, CONTINUE KINGS WAY, CONTINUE PERTH ROAD, TURN RIGHT LEWES ROAD, TURN LEFT TENBY STREET, TURN RIGHT THORNTON ROAD, CONTINUE EDWARD ROAD, CONTINUE CORONATION STREET, TURN LEFT JOHANNES ROAD, CONTINUE MEYER ROAD, TURN RIGHT EIGHTH STREET, TURN LEFT LONG ROAD, TURN RIGHT GORDON ROAD, CONTINUE GORDON ROAD, CORNER GORDON ROAD AND LANGE STREET AT FLORIDA TEMPORARY ALLOCATED TAXI RANK DROP OFF AND LOAD.

RETURN ROUTE: START BERGBRON DRIVE (C/O BERGBRON AND GORDON RD), TURN LEFT VERONA DRIVE, TURN LEFT BERGBRON DRIVE, TURN RIGHT WASHINGTON DRIVE, TURN LEFT COLUMBIA DRIVE, TURN RIGHT ROCKCLIFF DRIVE, CONTINUE FIFTH ROAD, TURN RIGHT NINTH STREET, TURN LEFT WEST ROAD, TURN RIGHT LONG ROAD, TURN LEFT EIGHTH STREET, TURN LEFT MEYER ROAD, CONTINUE JOHANNES ROAD, TURN RIGHT CORONATION STREET, CONTINUE EDWARD ROAD, CONTINUE THORNTON ROAD, TURN LEFT TENBY STREET, TURN RIGHT LEWES ROAD, TURN LEFT PERTH ROAD, CONTINUE KINGS WAY, CONTINUE ANNET ROAD, TURN LEFT ENOCH SONTONGA AVENUE, CONTINUE JORISSEN STREET, TURN RIGHT BERTHA STREET, CONTINUE QUEEN ELIZABETH, CONTINUE WEST STREET, TURN LEFT BREE STREET, TURN LEFT WANDERERS STREET, END (C/O PLEIN AND WANDERERS STR).

7.1.1.3 FARADAY TAXI RANK (Origin), NATALSPRUIT HOSPITAL TAXI RANK IN KATLEHONG (Destination) -GPCOJ(FTA)1801 A1(1001OY1001L510141104)FROM FARADAY TAXI RANK LOAD, TURN RIGHT INTO ELOFF STREET, TURN RIGHT FARADAY STREET, CONTINUE M2 (E) WAY ON RAMP, CONTINUE M2 FREEWAY, TURN LEFT INTO HEIDELBERG ROAD, CONTINUE VOORTREKKER ROAD, TURN LEFT INTO HELSTON STREET, TURN RIGHT VOORTREKKER ROAD, CONTINUE HEIDELBERG (R554 R103) ROAD, TURN RIGHT VEREENIGING ROAD, TURN RIGHT POTGIETER STREET, TURN LEFT INTO BOSWORTH STREET, CONTINUE INTO KUMALO STREET,

TURN LEFT STREET, CONTINUE HOSPITAL STREET, END HOSPITAL STREET (C/O HOSPITAL AND KGOTSO STR).

RETURN ROUTE: START HOSPITAL STREET (C/O HOSPITAL AND KGOTSO STR), CONTINUE STREET, TURN RIGHT KUMALO STREET, CONTINUE BOSWORTH STREET, TURN RIGHT POTGIETER STREET, TURN LEFT VEREENIGING ROAD, TURN LEFT HEIDELBERG (R554 R103) ROAD, CONTINUE VOORTREKKER ROAD, CONTINUE HEIDELBERG ROAD, CONTINUE M2 (W) OFF RAMP, CONTINUE M2 (W)WAY ON RAMP, CONTINUE M2 FREEWAY, CONTINUE M2 (WEST) OFF RAMP, TURN RIGHT RISSIK STREET, TURN RIGHT ALBERT STREET, TURN RIGHT ELOFF STREET, TURN LEFT STEPHENSON STREET, END STEPHENSON STREET (C/O STOTT AND STEPHENSON RD).

- 7.1.1.3 FARADAY TAXI RANK (Origin), Bassonia (Johannesburg South) (Destination) -GPCOJ(FTA)1804(1001OY1205B900141111)FROM FARADATY TAXI RANK LOAD, INTO ROSETTENVILLE ROAD, CONTINUE TURF ROAD, CONTINUE INTO MAIN STREET, TURN LEFT INTO VERONA STREET, TURN RIGHT INTO LANG STREET, CONTINUE OAK AVENUE, CONTINUE INTO COMARO STREET, TURN RIGHT INTO BOUNDARY STREET PROCEED STRAIGHT INTO THE GLEN SHOPPING COMPLEX DROP OFF AND LOAD,RETURN BACK TO BOUNDARY ROAD,TURN RIGHT INTO COMARO ROAD DROP OFF AND LOAD ALONG THE ROUTE,PROCEED STRAIGHT INTO WELTEVREDEN /BASSONIA TEMPORARY ALLOCATED TAXI RANK DROP OFF AND LOAD AND RETURN BACK THE SAME ROUTE TO FARADAY TAXI RANK.
- 7.1.1.3 FARADAY TAXI RANK (Origin), Mulbarton (Johannesburg South) (Destination) -GPCOJ(FTA)1805(1001OZ1205B100141114)FROM FARADY TAXI RANK (CORNER STOTT AND STEPHENSON ROAD)LOAD, TURN LEFT INTO ELOFF STREET, CONTINUE TURFFONTEIN ROAD, CONTINUE INTO HAY STREET, CONTINUE GABRIEL ROAD, TURN RIGHT INTO GANTNER STREET, TURN LEFT GERTRUDA STREET, TURN RIGHT INTO RIFLE RANGE ROAD, TURN RIGHT INTO ARMANDA STREET, PROCEED STRAIGHT INTO A TRAFFIC CIRLCE DROP OFF AND LOAD,TURN LEFT INTO VORSTER AVENUE,PROCEED STRAIGHT INTO GLEN VISTA SHOPPING CENTRE DROP OFF AND LOAD,PROCEED STRAIGHT INTO TRUE NORTH ROAD,PROCEED STRAIGHT INTO CORNER NORTH STREET AND SOUTH STREET TEMPORARY ALLOCATED TAXI RANK DROP OFF AND LOAD

RETURN ROUTE: START TRUE NORTH ROAD (C/O TRUE NORTH AND SARON RD) (MULBERTON TAXI RANK), CONTINUE SNEEUBERG STREET, TURN LEFT VORSTER AVENUE, CONTINUE COLUMBINE AVENUE, TURN RIGHT N12 NORTH BOUND ROAD, CONTINUE KLIPRIVIER ON RAMP, CONTINUE KLIP RIVIER ROAD, CONTINUE N12 ON RAMP, CONTINUE N12 NORTH BOUND ROAD, TURN RIGHT RIFLE RANGE ROAD, TURN LEFT GERTRUIDA STREET, TURN RIGHT GANTNER STREET, TURN LEFT GABRIEL ROAD, CONTINUE HAY STREET, CONTINUE TURFFONTEIN ROAD, CONTINUE ELOFF STREET, TURN LEFT INTO STEPHENSON STREET INTO FARADAY TAXI RANK.

7.1.1.3 FARADAY TAXI RANK (Origin), Southgate Mall A (Colombine Ave) (Destination) -GPCOJ(FTA)1806(1001OY10008V00141115)FROM FARADAY TAXI RANK (C/O STOTT AND STEPHENSON RD)LOAD, TURN LEFT ELOFF STREET, CONTINUE TURFFONTEIN ROAD, CONTINUE HAY STREET, CONTINUE GABRIEL ROAD, TURN RIGHT GANTNER STREET, TURN LEFT GERTRUIDA STREET, TURN RIGHT RIFLE RANGE ROAD, TURN LEFT AND PROCEED STRAIGT INTO KLIPRIVIER ROAD, END AT KLIPRIVIER ROAD (C/O RIFLE RANGE AND KLIPRIVIER ROAD).

RETURN ROUTE: START KLIPRIVIER ROAD (C/O RIFLE RANGE AND KLIPRIVIER ROAD), TURN RIGHT RIFLE RANGE ROAD, TURN LEFT GERTRUIDA STREET, TURN RIGHT GANTNER STREET, TURN LEFT GABRIEL ROAD, CONTINUE HAY STREET, CONTINUE TURFFONTEIN ROAD, CONTINUE ELOFF STREET, TURN RIGHT STEPHENSON STREET, END STEPHENSON STREET (C/O STOTT AND STEPHENSON RD).

7.1.1.3 FARADAY TAXI RANK (Origin), SOUTHGATE SHOPPING CENTER TAXI RANK (Destination) - GPCOJ(FTA)1806 A1(1001OY10022700141118)FROM FARADAY TAXI RANK (C/O STOTT AND STEPHENSON RD) LOAD, TURN LEFT INTO ELOFF STREET, PROCEED STRAIGHT INTO TURFFONTEIN ROAD, PROCEED STRAIGHT INTO STREET,GABRIEL ROAD, TURN RIGHT GANTNER STREET, TURN LEFT GERTRUIDA STREET, TURN RIGHT RIFLE RANGE ROAD, TURN LEFT UNKNOWN ROAD, END UNKNOWN ROAD(C/O RIFLE RANGE AND UNKNOWN RD).

RETURN ROUTE: START UNKNOWN ROAD (C/O RIFLE RANGE AND UNKNOWN RD), START RIFLE RANGE ROAD, TURN LEFT GERTRUIDA STREET, TURN RIGHT GANTNER STREET, TURN LEFT GABRIEL ROAD, CONTINUE HAY STREET, CONTINUE TURFFONTEIN ROAD, CONTINUE ELOFF STREET, TURN LEFT STEPHENSON STREET, END STEPHENSON STREET (C/O STOTT AND STEPHENSON RD).

7.1.1.3 FARADAY TAXI RANK (Origin), Alberton(Red Ruth) (Red Ruth Street) (Destination) -GPCOJ(FTA)1807(1001OY1000AR10141119)FROM FARADAY TAXI RANK (C/O STOTT AND STEPHSENSON RD) LOAD , TURN RIGHT INTO ELOFF STREET, TURN RIGHT FARADAY STREET, PROCEED TO M2 (E)WAY ON RAMP, STRAIGHT TO M2 FREEWAY, TURN LEFT HEIDELBERG ROAD, CONTINUE VOORTREKKER ROAD,

CONTINUE SAINT AUSTELL STREET, TURN RIGHT REDRUTH STREET, END REDRUTH STREET (C/O VOORTREKKER AND REDRUTH RD).

RETURN ROUTE: START REDRUTH STREET (C/O VOORTREKKER AND REDRUTH RD), TURN LEFT SAINT AUSTELL STREET, CONTINUE VOORTREKKER ROAD, CONTINUE HEIDELBERG ROAD, CONTINUE M2 (W) OFF RAMP, CONTINUE M2 (W)WAY ON RAMP, CONTINUE M2 FREEWAY, CONTINUE M2 (WEST) OFF RAMP, TURN RIGHT RISSIK STREET, TURN RIGHT ALBERT STREET, TURN RIGHT ELOFF STREET, TURN LEFT STEPHENSON STREET, END STEPHENSON STREET (C/O STOTT AND STEPHENSON RD).

7.1.1.3 JOHANNESBURG METRO MALL TAXI RANK (Origin), NATALSPRUIT HOSPITAL TAXI RANK IN KATLEHONG (Destination) - GPCOJ(FTA)1812(1001RW1001L510141123)FROM BREE STREET METRO MALL TAXI RANK LOAD, TURN RIGHT INTO GWIGWI MORWEBI STREET, TURN RIGHT INTO SIMMONDS STREET, TURN LEFT INTO VILLAGE MAIN ROAD, PROCEED STRAIGHT INTO M2 EAST, OFF RAMP INTO HEIDELBURG ROAD, TURN LEFT INTO SOUTH RAND ROAD, TURN LEFT INTO R59 VEREENIGING ROAD, TURN LEFT INTO SWARTKOPPIES, TURN RIGHT INTO POT GIETER ROAD, TURN RIGHT INTO BOSWOTH STREET, TURN LEFT INTO HOSPITAL STREET INTO NATALSPRUIT HOSPITAL TAXI RANK DROP OFF AND LOAD.

RETURN ROUTE: RETURN BACK SAME ROUTE UNTIL HEIDELBURG ROAD, PROCEED STRAIGHT INTO M2 EATS, OFF RAMP INTO RISSIK STREET, TURN LE INTO JEPPE STREET, TURN RIGHT INTO SAUER STREET, INTO BREE STREET METRO MALL TAXI RANK.

7.1.1.3 JOHANNESBURG METRO MALL TAXI RANK (Origin), HONEYDEW (Destination) -GPCOJ(FTA)1849(1001RW1001ZF00141254)FROM BREE STREET TAXI RANK C/O PIM AND SAUER STR) LOAD, TURN RIGHT WEST STREET, CONTINUE QUEEN ELIZABETH, CONTINUE BERTHA STREET, TURN LEFT DE KORTE STREET, CONTINUE ENOCH SONTONGA AVENUE, TURN RIGHT ANNET ROAD, CONTINUE KINGS WAY, TURN RIGHT MAIN ROAD, CONTINUE BEYERS NAUDE DRIVE, CONTINUE BEYERS NAUDE JDRIVE, CONTINUE MAIN (M5)|ROAD, CONTINUE MULDERSDRIF (M5) ROAD,

RETURN ROUTE : START MULDERSDRIF (M5)|ROAD , CONTINUE MAIN (M5)|ROAD, CONTINUE BEYERS NAUDE|DRIVE, CONTINUE BEYERS NAUDE DRIVE, CONTINUE MAIN ROAD, TURN LEFT KINGS WAY, CONTINUE ANNET ROAD, TURN LEFT ENOCH SONTONGA AVENUE, CONTINUE JORISSEN STREET, TURN RIGHT BERTHA STREET, CONTINUE QUEEN ELIZABETH, CONTINUE WEST STREET, TURN LEFT PIM STREET (C/O PIM AND SAUER STR),

- 7.1.1.3 JOHANNESBURG METRO MALL TAXI RANK (Origin), BOSCHKOP TEMPORARY ALLOCATED TAXI RANK (Destination) - GPCOJ(FTA)1848(1001RW1001RJ10141260)FROM BREE STREET METRO MALL TAXI RANK LOAD, TURN RIGHT WEST STREET, CONTINUE QUEEN ELIZABETH, CONTINUE BERTHA STREET, CONTINUE JAN SMUTS AVENUE, CONTINUE EMPIRE ROAD, CONTINUE EMPIRE / BARRY HERTZOG FLYOVER, CONTINUE BARRY HERTZOG AVENUE, CONTINUE LINDEN ROAD, CONTINUE THIRD AVENUE, TURN RIGHT FIRST STREET, CONTINUE WEST STREET, CONTINUE HANS STRIJDOM DRIVE, CONTINUE RABIE STREET, CONTINUE PRES FOUCHE STREET AND END AT BOSCHKOP TEMPORARY ALLOCATED TAXI RANK. RETURN ROUTE: START PRES FOUCHE STREET (PRES FOUCHE STREET AND SWAZI RD), CONTINUE RABIE STREET, CONTINUE HANS STRIJDOM DRIVE, CONTINUE BARRY HERTZOG AVENUE, TURN LEFT THIRD AVENUE, CONTINUE LINDEN ROAD, CONTINUE BARRY HERTZOG AVENUE, TURN LEFT EMPIRE ROAD, CONTINUE EMPIRE ROAD, TURN RIGHT JAN SMUTS AVENUE, CONTINUE JAN SMUTS AVENUE, CONTINUE BERTHA STREET, CONTINUE QUEEN ELIZABETH , CONTINUE WEST STREET, CONTINUE WEST STREET, TURN LEFT PIM STREET, END PIM STREET (PIM AND SAUER STREET).
- 7.1.1.4 JOHANNESBURG METRO MALL TAXI RANK (Origin), Rosherville (Sandton / Rosebank) (Destination) -GPCOJ(FTA)1844(1001RW120A0000141343)FROM BREE STREET METRO MALL TAXI RANK LOAD,TURN LEFT INTO WEST STREET, TURN LEFT INTO BREE STREET, TURN LEFT INTO TWIST STREET, TURN RIGHT INTO BOK STREET, TURN RIGHT INTO NUGGET STREET, TURN RIGHT INTO PLEIN STREET, TURN LEFT INTO EDITH CAVELL STREET, PROCEED INTO DELVERS STREET, TURN LEFT INTO ALBERT STREET, TURN LEFT INTO BEREA ROAD, TURN RIGHT INTO MARSHALL STREET, TURN RIGHT MARITZBURG EAST STREET, TURN LEFT WOLHUTER STREET, CONTINUE MAIN REEF ROAD, TURN RIGHT LOWER GERMISTON ROAD, TURN LEFT INTO ROSHERVILLE TAXI RANK DROP OFF AND LOAD.

RETURN ROUTE: (ROSHERVILLE TAXI RANK), TURN RIGHT LOWER GERMISTON ROAD, TURN LEFT MAIN REEF ROAD, CONTINUE WOLHUTER STREET, TURN RIGHT MARITZBURG EAST STREET, TURN LEFT PARK STREET, CONTINUE ANDERSON STREET, TURN LEFT BEREA ROAD, TURN RIGHT DURBAN STREET, CONTINUE GRAHAMSTOWN STREET, TURN RIGHT ROSETTENVILLE ROAD, CONTINUE VON WEILLIGH STREET, TURN RIGHT BREE STREET, TURN LEFT NUGGET STREET, TURN LEFT BOK STREET, TURN LEFT CLAIM STREET, CONTINUE MOOI STREET, TURN RIGHT JEPPE STREET, TURN RIGHT WEST STREET, TURN RIGHT PIM STREET, END PIM STREET (C/O PIM AND SAUER STREET) (METRO MALL TAXI RANK). 7.1.1.4 JOHANNESBURG METRO MALL TAXI RANK (Origin), Malvern (Johannesburg South) (Destination) -GPCOJ(FTA)1845(1001RW1205Y400141346)FROM BREE STREET METRO MALL TAXI RANK, TURN LEFT WEST STREET, TURN LEFT PRITCHARD STREET, TURN RIGHT HARRISON STREET, TURN LEFT MARKET STREET, TURN RIGHT ELOFF STREET, TURN LEFT MAIN STREET, TURN RIGHT JOHN PAGE DRIVE, TURN LEFT JULES STREET, END JULES STREET (C/O JULES AND HERIOT STREET).

RETURN ROUTE: START JULES STREET (C/O JULES AND HERIOT STREET), TURN RIGHT JOHN PAGE DRIVE, TURN LEFT MAIN STREET, TURN RIGHT INTO KRUIS STREET, TURN LEFT INTO COMMISSIONER STREET, TURN RIGHT SAUER STREET, TURN LEFT JEPPE STREET, TURN RIGHT INTO NTEMI MPILISO STREET, TURN RIGHT INTO BREE STREET TAXI RANK.

7.1.1.4 Ellispark (Van Beeck & Angele) (Origin), Elandsfontein (Germiston) (Destination) -GPCOJ(FTA)1843(1000H91205K610141348)FROM ELLIS PARK TAXI RANK LOAD, PROCEED STRAIGHT INTO STABE STREET, TURN LEFT BEACON ROAD, TURN RIGHT LOWER PAGE STREET, TURN LEFT MARKET STREET, CONTINUE BEZUIDENHOUT STREET, CONTINUE KITCHENER AVENUE, CONTINUE BROAD WAY, CONTINUE ALLUM, CONTINUE N12, CONTINUE N12 NATIONAL, CONTINUE N12 NATIONAL, CONTINUE N12 NATIONAL, CONTINUE N12 NATIONAL, TURN LEFT N12 (KRAFT STREET OFF RAMP), CONTINUE KRAFT, END KRAFT (C/O KRAFT AND AMBER RD).

RETURN ROUTE: START KRAFT (C/O KRAFT AND AMBER RD), CONTINUE KRAFT, TURN RIGHT N12 FREEWAY OFF RAMP, CONTINUE N12 NATIONAL FREEWAY, CONTINUE N12 FREEWAY, CONTINUE ALLUM, CONTINUE BROAD WAY, CONTINUE KITCHENER AVENUE, CONTINUE BEZUIDENHOUT STREET, CONTINUE MARKET STREET, TURN RIGHT LOWER PAGE STREET, TURN LEFT BEACON ROAD, PROCEED STRAIGHT INTO ELLIS PARK TAXI RANK

7.1.1.4 Ellispark (Van Beeck & Angele) (Origin), ISANDO TEMPORARY ALLOCATED TAXI RANK (Destination) -GPCOJ(FTA)1842(1000H91001NG10141349)START VAN BEEK STREET (C/O VAN BEEK AND ERROR STREET) LOAD, TURN LEFT ERROR STREET, TURN RIGHT STAIB STREET, TURN LEFT BEACON ROAD, TURN RIGHT LOWER PAGE STREET, TURN LEFT MARKET STREET, CONTINUE BEZUIDENHOUT STREET, CONTINUE KITCHENER AVENUE, CONTINUE BROAD WAY, CONTINUE ALLUM, CONTINUE N12 FREEWAY, CONTINUE N12 NATIONAL FREEWAY, CONTINUE R24 FREEWAY, TURN RIGHT DRIEFONTEIN ROAD, CONTINUE BARBARA ROAD, TURN LEFT FOUNDRY STREET, TURN LEFT MONTEER STREET, TURN RIGHT BREWERY STREET, TURN RIGHT ANVIL STREET, TURN LEFT INTO INDUSTRIE STREET, TURN RIGHT WRENCH STREET, TURN LEFT METER STREET, END METER STREET (ISANDO STATION).

RETURN ROUTE: START METER STREET (ISANDO STATION), TURN RIGHT WRENCH STREET, TURN LEFT INDUSTRIE STREET, TURN RIGHT ANVIL STREET, TURN LEFT BREWERY STREET, TURN LEFT MONTEER STREET, TURN RIGHT FOUNDRY STREET, TURN RIGHT BARBARA ROAD, TURN LEFT R24 FREEWAY, CONTINUE R24 OFF RAMP TO VAN RIEBEEC ROAD, CONTINUE R24 ON RAMP, CONTINUE R24 FREEWAY, CONTINUE N12 NATIONAL FREEWAY, CONTINUE N12 OFF RAMP, CONTINUE CONCORD ROAD, CONTINUE COUNTY ROAD, TURN RIGHT CUMBERLAND ROAD, TURN RIGHT KITCHENER AVENUE, CONTINUE BEZUIDENHOUT STREET, CONTINUE MARKET STREET, TURN RIGHT LOWER PAGE STREET, TURN LEFT BEACON ROAD, TURN RIGHT VAN BEEK STREET, END VAN BEEK STREET (C/O VAN BEEK AND ERROR STREET)

- 7.1.1.4 FARADAY TAXI RANK (Origin), Zonkizizwe Proper (Germiston) (Destination) -GPCOJ(FTA)1839A1(1001OY1205AV10141352)FROM FARADAY TAXI RANK LOAD,PROCEED STRAIGHT INTO STOTT STREET,TURN RIGHT INTO ELOFF STREET,OFF RAMP INTO M2 EAST,OFF RAMP INTO HEIDELBURG DROP OFF AND LOAD,TURN RIGHT INTO SOUTH RAND ROAD,TURN LEFT INTO R59,OFF RAMP INTO KLIPRIVIER ROAD, DROP OFF AND LOAD ALONG THE ROUTE,TURN RIGHT INTO M24 H (M7),PROCEED STRAIGHT INTO ZONKIZIZWE,TURN RIGHT INTO ZONKIZIZWE TAXI RANK DROP OFF AND LOAD AND RETURN BACK SAME ROUTE TO FARADAY TAXI RANK.
- 7.1.1.4 FARADAY TAXI RANK (Origin), Zonkizizwe Proper (Germiston) (Destination) -GPCOJ(FTA)1839(1001OY1205AV10141353)FROM FARADAY TAXI RANK LOAD, PROCEED STRAIGHT INTO STOTT STREET, TURN LEFT INTO BOOYSENS ROAD, TURN LEFT INTO KLIPRIVIER ROAD, PROCEED STRAIGHT WITH KLIPRIVIER ROAD, DROP OFF AND LOAD ALONG THE ROUTE, TURN RIGHT INTO M24 H (M7), PROCEED STRAIGHT INTO ZONKIZIZWE, TURN RIGHT INTO ZONKIZIZWE TAXI RANK DROP OFF AND LOAD AND RETURN BACK SAME ROUTE TO FARADAY TAXI RANK.
- 7.1.1.4 Croesus A (Edison Street) (Origin), FARROW (Rand Park Ridge) (Destination) -GPCOJ(FTA)1838(1000E0135Y2000141354) CROESUS STATION TAXI RANK(CORNER CAXTON & EDISON) TEMPORARY ALLOCATED TAXI RANK SILVER STAR CASINO TEMPORARY FROM CROESUS STATION CORNER CAXTON STREET AND EDISON STREET TEMPORARY ALLOCATED TAXI RANK LOAD,TURN LEFT INTO MARAISBURG ROAD,ON RAMP INTO N1,OFF RAMP INTO 14TH AVENUE,TURN RIGHT INTO HENDRICK POTGIETER ROAD,TURN LEFT INTO FARROW ROAD,PROCEED STRAIGHT TO FURTHERBROOK,PROCEED

STRAIGHT INTO FIVE STAR CASSINO TEMPORARY ALLOCATED TAXI RANK DROP OFF AND LOAD, AND RETURN BACK THE SAME ROUTE TO CROESUS STATION TAXI RANK CORNER CAXTON STREET AND EDISON STREET.

- 7.1.1.4 Metro mall (Bree Str. & Sauer Str.) (Origin), Northgate Shopping Centre (Olievenhout RD) (Destination) -GPCOJ(FTA)1835(1000F31000G600141360)FROM BREE STREET METRO MAL;L TAXI RANK LOAD, TURN LEFT INTO QUEEN ELIZABETH DRIVE, TURN LEFT INTO DE KORTE STREET (BRAAMFONTEIN), LEFT INTO ENOCH SONTONGA, RIGHT TO ANNET ROAD, INTO KINGSWAY ROAD, TURN RIGHT INTO UNIVERSITY ROAD JOINING MAIN ROAD (MALVILLE) PROCEEDING STRAIGHT TO D.F. MALAN DRIVE, TURNING RIGHT INTO NORTHUMBERLAND ROAD, STRAIGHT TO NORTHGATE SHOPPING CENTRE DROP OFF AND LOAD AND RETURN BACK THE SAME ROUTE TO BREE STREET TAXI RANK.
- 7.1.1.4 PLEIN (Johannesburg CBD) (Origin), SMIT (Fairland) (Destination) -GPCOJ(FTA)1836(135KHJ135VAW00141357)FROM CORNER RISSIK AND PLEIN STREET TEMP[ORARY ALLOCATED TAXI RANK LOA D, TURN LEFT DE KORTE STREET, CONTINUE ENOCH SONTONGA AVENUE, TURN RIGHT ANNET ROAD, CONTINUE KINGS WAY, TURN RIGHT MAIN ROAD, CONTINUE BEYERS NAUDE DRIVE, TURN LEFT PENDORING ROAD, CONTINUE WELTEVREDEN ROAD, CONTINUE FOURTEENTH AVENUE, TURN RIGHT SOPHIA STREET, CONTINUE SMIT STREET (C/O SMIT AND FIRST AV).

RETURN ROUTE: START SMIT STREET (C/O SMIT AND FIRST AV), CONTINUE SOPHIA STREET, TURN LEFT FOURTEENTH AVENUE, CONTINUE WELTEVREDEN ROAD, CONTINUE PENDORING ROAD, TURN RIGHT BEYERS NAUDE DRIVE, CONTINUE MAIN ROAD, TURN LEFT KINGS WAY, CONTINUE ANNET ROAD, TURN LEFT ENOCH SONTONGA AVENUE, CONTINUE JORISSEN STREET, TURN RIGHT HARRISON STREET, TURN LEFT BREE STREET, TURN LEFT WANDERERS STREET, TURN LEFT PLEIN , END PLEIN (C/O RISSIK AND PLEIN STR).

7.1.1.4 KRUIS (Johannesburg CBD) (Origin), CROYDON TAXI RANK (Destination) -GPCOJ(FTA)1841(135KNB1001TQ10141350)FROM CORNER KRUIS AND MARKET STREET TEMPORARY ALLOCATED TAXI RANK LOAD, PROCEED TO BEZUIDENHOUT STREET, CONTINUE KITCHENER AVENUE, CONTINUE BROAD WAY, CONTINUE ALLUM, CONTINUE N12 FREEWAY, CONTINUE N12 NATIONAL FREEWAY, CONTINUE N12 OFF RAMP, CONTINUE BOEING WEST ROAD, CONTINUE N12 ON RAMP, CONTINUE N12 NATIONAL FREEWAY, CONTINUE N12 OFF RAMP TO VAN RIEBEEC ROAD, CONTINUE N12 ON RAMP, TURN RIGHT VAN RIEBEECK ROAD, CONTINUE NORTH REEF ROAD, CONTINUE AG DE WIT DRIVE, TURN LEFT MAIN ROAD, CONTINUE VIOLET ROAD, TURN LEFT RIETFONTEIN ROAD, CONTINUE PRETORIA ROAD, CONTINUE STREET, TURN LEFT BARBARA ROAD, CONTINUE DRIEFONTEIN ROAD, CONTINUE LUNIK DRIVE, END LUNIK DRIVE (C/O LUNIK DR AND TERRACE RD).

RETURN ROUTE: START LUNIK DRIVE (C/O LUNIK DR AND TERRACE RD), CONTINUE DRIEFONTEIN ROAD, CONTINUE BARBARA ROAD, CONTINUE ISANDO STREET, CONTINUE BARBARA ROAD, TURN RIGHT STREET, CONTINUE PRETORIA ROAD, TURN RIGHT OAK AVENUE, TURN LEFT RIETFONTEIN ROAD, TURN RIGHT VIOLET ROAD, CONTINUE MAIN ROAD, TURN RIGHT AG DE WIT DRIVE, CONTINUE NORTH REEF ROAD, CONTINUE VAN RIEBEECK ROAD, TURN LEFT N12 ON RAMP, CONTINUE N12 NATIONAL FREEWAY, CONTINUE N12 FREEWAY, CONTINUE ALLUM, CONTINUE BROAD WAY, CONTINUE KITCHENER AVENUE, CONTINUE BEZUIDENHOUT STREET, CONTINUE MARKET STREET, CONTINUE INTERCHANGE, CONTINUE COMMISSIONER STREET, TURN RIGHT KRUIS STREET , END KRUIS STREET (C/O KRUIS AND MARKET STREET).

7.1.1.5 NOORD (Johannesburg CBD) (Origin), NATALSPRUIT HOSPITAL TAXI RANK IN KATLEHONG (Destination) -GPCOJ(FTA)1840(135KF81001L510141351)START NOORD STREET TAXI RANK LOAD, TURN RIGHT END STREET, TURN LEFT ROCKEY STREET, CONTINUE ERROR STREET, TURN RIGHT HEIDELBERG ROAD, TURN RIGHT SOUTH RAND ROAD, TURN LEFT R59 FREEWAY, CONTINUE SYBRAND VAN NIEKERK OFF RAMP, CONTINUE SYBRAND VAN NIEKERK ON RAMP, CONTINUE R59 FREEWAY, CONTINUE SYBRAND VAN NIEKERK OFF RAMP, CONTINUE SYBRAND VAN NIEKERK ON RAMP, CONTINUE R59 FREEWAY, CONTINUE SYBRAND VAN NIEKERK ON RAMP, TURN LEFT SWARTKOPPIES (R554) ROAD, TURN RIGHT POTGIETER STREET, CONTINUE BOSWORTH STREET, CONTINUE KUMALO STREET, TURN LEFT STREET, CONTINUE HOSPITAL STREET, END HOSPITAL STREET (C/O HOSPITAL AND KGOTSO STREET).

RETURN ROUTE : START HOSPITAL STREET (C/O HOSPITAL AND KGOTSO STR), CONTINUE STREET, TURN LEFT INTO MASAKHANE STREET, PROCEED TO BLACK REEF ROAD, TURN LEFT INTO HEIDELBURG ROAD, TURN RIGHT INTO N3, TURN LEFT INTO N17 SOUTH, PROCEED TO TOLL GATE, TURN RIGHT INTO WEMMERPAN ROAD, TURN LEFT INTO ROSETTENVILLE ROAD, PROCEED STRAIGHT TO VON WILLIGH STREET, TURN RIGHT INTO BREE STREET, TURN LEFT INTO BANKET STREET , INTO NOORD STREET TAXI RANK.

7.1.1.5 WANDERERS (Johannesburg CBD) (Origin), Strijdom Park (Sandton / Rosebank) (Destination) -

GPCOJ(FTA)1847(135KNG120A0M00141341)FROM CORNER PLEIN STREET AND WANDERERS STREET, TEMPORARY ALLOCATED TAXI RANK LOAD, TURN RIGHT RISSIK STREET, TURN LEFT INTO DE KORTE STREET, TURN RIGHT INTO BERTHA STREET, CONTINUE JAN SMUTS AVENUE, CONTINUE EMPIRE ROAD, TURN RIGHT BARRY HERTZOG AVENUE, CONTINUE LINDEN ROAD, CONTINUE THIRD AVENUE, TURN RIGHT FIRST STREET, CONTINUE WEST STREET, CONTINUE HANS STRIJDOM DRIVE, TURN LEFT HAMMER AVENUE, TURN LEFT GERHARDUS STREET, END (C/O GERHARDUS AND SUSAN STREET).

RETURN ROUTE : START GERHARDUS STREET (C/O GERHARDUS AND SUSAN STREET), TURN RIGHT HAMMER AVENUE, TURN RIGHT HANS STRIJDOM DRIVE, CONTINUE WEST STREET, CONTINUE FIRST STREET, TURN LEFT THIRD AVENUE, CONTINUE LINDEN ROAD, CONTINUE BARRY HERTZOG AVENUE, TURN LEFT EMPIRE ROAD, TURN RIGHT JAN SMUTS, TURN LEFT JAN SMUTS AVENUE, CONTINUE BERTHA STREET, CONTINUE QUEEN ELIZABETH , CONTINUE WEST STREET, TURN LEFT BREE STREET, CONTINUE BREE STREET, TURN LEFT WANDERERS STREET, END WANDERERS STREET (C/O PLEIN AND WANDERERS STREET).

7.1.1.5 Ennerdale (Ennerdale / Orange Farm) (Origin), Lenasia (Doornkop / Soweto) (Destination) -GPCOJ(FTA)1846(1205TL12058600141342)FROM LEHAE TEMPORARY ALLOCATED TAXI RANK AT TULIT STREET LOAD, TURN LEFT INTO GOLEN HIGHWAY, TURN RIGHT INTO R554, OLD VEREENIGING , PROCEED STRAIGHT AND TURN LEFT INTO GEMSBOK STREET, PROCEED STRAIGHT INTO LENASIA TEMPORARY ALLOCATED TAXI RANK OPPOSITE VILLAGE BAKERY DROP OFF AND LOAD AND RETURN BACK SAME ROUTE TO LEHAE TEMPORARY ALLOCATED TAXI RANK.

1) AOGPGP0110565 2) SDB KHUMALO 7008220498089	3) 5502 MARHEWS STREET, EXT 4, LENASIA, 1829
0	ENNERDALE TAXI ASSOCIATION
4) not available New OL6)	5) 1 x 14 (Seating) Gazette Number: GPGWR368 MBT (27 Feb 2019)

7.1.) Proposed List of Routes

7.1.1.) Minibus taxi-type service

7.1.1.1. Ennerdale (Ennerdale / Orange Farm) (Origin), JOHANNESBURG METRO MALL TAXI RANK (Destination) -GPCOJ(ETA)1406(1205TL1001RW00119592)FROM ENNERDALE MINERTIC AND AGAAT ROAD TAXI RANK, LOAD, PROCEED INTO AGGAT ROAD, TURN LEFT INTO WULFENITE STREET, PROCEED INTO ZIRCON ROAD, PROCEED INTO OLIVEN STREET, PROCEED AND TURN LEFT INTO SEVENTH AVENUE, TURN RIGHT INTO GEORGE STREET, TURN LEFT INTO MIMITIET STREET, TURN RIGHT INTO AGAAT ROAD, TURN RIGHT INTO R557 ROAD, TURN LEFT INTO GOLDEN HIGHWAY, TURN RIGHT INTO N12 EAST, PROCEED AND TURN LEFT INTO N1 NORTH, PROCEED AND TURN RIGHT INTO SOWETO HIGHWAY, PROCEED INTO PAT MBATHA BUS & TAXIWAY, PROCEED INTO BEZUIDENHOUT STREET, TURN RIGHT INTO PIM STREET, PROCEED AND TURN RIGHT INTO JOHANNESBURG METRO MALL TAXI RANK, DROP OFF AND LOAD.

RETURN ROUTE

FROM JOHANNESBURG METRO MALL TAXI RANK, LOAD, TURN RIGHT INTO PIM STREET, TURN RIGHT INTO SIMMONDS STREET, TURN RIGHT INTO ANDERSON STREET, TURN LEFT INTO PAT MBATHA BUSWAY, PROCEED AND INTO SOWETO HIGHWAY, TURN LEFT INTO N1 SOUTH, TURN RIGHT INTO N12 WEST, PROCEED AND JOIN GOLDEN HIGHWAY, TURN RIGHT INTO R557, TURN LEFT INTO AGAAT ROAD, TURN LEFT INTO MIMETIET STREET, TURN RIGHT INTO GEORGE STREET, TURN LEFT INTO SEVENTH AVENUE, TURN RIGHT INTO UNKNOWN STREET, PROCEED INTO OLIVEN STREET, PROCEED INTO ZIRCON ROAD, PROCEED INTO WULFENITE STREET, TURN RIGHT INTO AGAAT ROAD, PROCEED AND ENTER ENNERDALE MINERTIC & AGAAT STREET TAXI RANK, DROP OFF AND LOAD.

- 7.1.1.2. VLAKFONTEIN LEHAE (Origin), Baragwanath Hospital Main Taxi Rank (old Potchefstroom Road) (Destination) -GPCOJ(ETA)1416(10024E10008200199296)FROM VLAKFONTEIN/LEHAE EXT TWO JOIN VERBENA STREET THEN LEFT TO AZALIA AND RIGHT TO PRIMROSE, LEFT TO TULIP STREET AND RIGHT TO ARISI STREET, PROCEED AND JOIN GOLDEN HIGHWAY TURN LEFT INTO EAST STREET, TURN RIGHT INTO DYNAMO STREET, PROCEED STRAGHT TO BARAGWANATH MAIN TAXI RANK AND BACK THE SAME ROUTE
- 7.1.1.3. VLAKFONTEIN LEHAE (Origin), SOUTHGATE MALL TAXI RANK (Destination) -GPCOJ(ETA)1417(10024E1001YK00199297)FROM VLAKFONTEIN/LEHAE EXT TWO JOIN VERBENA STREET THEN LEFT TO AZALIA AND RIGHT TO PRIMROSE, LEFT TO TULIP STREET AND RIGHT TO ARISI STREET, PROCEED AND JOIN GOLDEN HIGHWAY PROCEED STRAIGHT TURN LEFT TO COLOMBIA ROAD THEN LEFT TO SOUTH GATE MALL AND BACK THE SAME ROUTE
- 7.1.1.4. VLAKFONTEIN LEHAE (Origin), NANCEFIELD STATION TAXI RANK (Destination) -GPCOJ(ETA)1418(10024E10022H00199298)FROM VLAKFONTEIN/LEHAE EXT TWO JOIN VERBENA STREET THEN LEFT TO AZALIA AND RIGHT TO PRIMROSE, LEFT TO TULIP STREET AND RIGHT TO ARISI STREET, PROCEED AND JOIN GOLDEN HIGHWAY THEN LEFT TO CONCORD STREET AND PROCEED TO NANCEFIELD TAXI RANK

AND BACK THE SAME ROUTE

- 7.1.1.5. VLAKFONTEIN LEHAE (Origin), Maponya Shoprite Centre (Mahalefele & Ndlovu) (Destination) -GPCOJ(ETA)1419(10024E10006Y00199299)FROM VLAKFONTEIN/LEHAE EXT TWO JOIN VERBENA STREET THEN LEFT TO AZALIA AND RIGHT TO PRIMROSE, LEFT TO TULIP STREET AND RIGHT TO ARISI STREET, PROCEED AND JOIN GOLDEN HIGHWAY AND LEFT INTO R554, PROCEED AND JOIN NERVANA, PROCEED STRAIGHT AND LEFT INTO ROSE AVENUE, PROCEED AND RIGHT TO ABU BAKED ASFAT DRIVE RIGHT TO CHRIS HANI AVENUE AND TURN LEFT INTO MAPONYA MALL AND RETURN BACK THE SAME ROUTE
- 7.1.1.6. Vlakfontein (Roodepoort) (Origin), LENASIA MAIN TAXI RANK (Destination) -GPCOJ(ETA)1414(1200YA1001SA00199294)FROM VLAKFONTEIN/LEHAE EXT TWO JOIN VERBENA STREET THEN LEFT TO AZALIA AND RIGHT TO PRIMROSE, LEFT TO TULIP STREET AND RIGHT TO ARISI STREET, PROCEED AND JOIN GOLDEN HIGHWAY AND LEFT INTO R554, PROCEED AND JOIN NERVANA, PROCEED STRAIGHT AND LEFT INTO ROSE AVENUE, PROCEED TO LENASIA MAIN TAXI RANK AND BACK THE SAME ROUTE
- 7.1.1.7. Vlakfontein (Roodepoort) (Origin), KLIPTOWN TAXI RANK (Destination) -GPCOJ(ETA)1415(1200YA10020S00199295)FROM VLAKFONTEIN/LEHAE EXT TWO JOIN VERBENA STREET THEN LEFT TO AZALIA AND RIGHT TO PRIMROSE, LEFT TO TULIP STREET AND RIGHT TO ARISI STREET, PROCEED AND JOIN GOLDEN HIGHWAY AND LEFT INTO R554, PROCEED TURN RIGHT TO FUSHIA ROAD AND PASS KLIPSPRUIT WEST AND LEFT INTO MAIN STREET AND PROCEED STRAGHT TO KLIPTOWN TAXI RANK AND BACK THE SAME ROUTE
- 7.1.1.8. VLAKFONTEIN LEHAE (Origin), Maponya Shoprite Centre (Mahalefele & Ndlovu) (Destination) -GPCOJ(ETA)1419(10024E10006Y00199300)FROM VLAKFONTEIN/LEHAE EXT TWO JOIN VERBENA STREET THEN LEFT TO AZALIA AND RIGHT TO PRIMROSE, LEFT TO TULIP STREET AND RIGHT TO ARISI STREET, PROCEED AND JOIN GOLDEN HIGHWAY AND LEFT INTO R554, PROCEED AND JOIN NERVANA, PROCEED STRAIGHT AND LEFT INTO ROSE AVENUE, PROCEED AND RIGHT TO ABU BAKED ASFAT DRIVE RIGHT TO CHRIS HANI AVENUE AND TURN LEFT INTO MAPONYA MALL AND RETURN BACK THE SAME ROUTE
- 7.1.1.9. VLAKFONTEIN LEHAE (Origin), JOHANNESBURG METRO MALL TAXI RANK (Destination) -GPCOJ(ETA)1412(10024E1001RW00182005)FROM POINTS WITHIN RESIDENTIAL AREA IN LEHAE VLAKFONTEIN, TURN LEFFT INTO TULIP STREET, TURN LEFT INTO AZALIA STREET, TURN LEFT INTO PRIMROSE STREET, TURN RIGHT INTO GOAT STREET, TURN LEFT INTO IRIS STREET, TURN LEFT INTO TULIP STREET, TURN LEFT INTO GOLDEN HIGHWAY, PROCEED AND PAST ELODORADO PARK, PROCEED AND TURN LEFT INTO N1 NORTH, PROCEED AND OFFRAMP INTO BOOYSENS ROAD, PROCEED AND TURN RIGHT INTO VILLAGE ROAD, TURN LEFT INTO SAUER STREET, PROCEED AND TURN RIGHT INTO BREE STREET AND OR ONTO METRO MALL JOHANNESBURG. RETURN BACK THE SAME ROUTE
- 7.1.1.1 VLAKFONTEIN LEHAE (Origin), TRADE ROUTE MALL (LENASIA EAST) TAXI RANK (Destination) -GPCOJ(ETA)1420(10024E10020Q00199301)FROM VLAKFONTEIN/LEHAE EXT TWO JOIN VERBENA STREET THEN LEFT TO AZALIA AND RIGHT TO PRIMROSE, LEFT TO TULIP STREET AND RIGHT TO ARISI STREET, PROCEED AND JOIN GOLDEN HIGHWAY AND LEFT INTO R554, PROCEED AND JOIN NERVANA, PROCEED STRAIGHT AND LEFT INTO TRADE ROUTE MALL AND BACK THE SAME ROUTE
- 7.1.1.1 VLAKFONTEIN LEHAE (Origin), VEREENIGING MAIN TAXI RANK (Destination) -GPCOJ(ETA)1421(10024E1001GD10199302)FROM VLAKFONTEIN/LEHAE EXT TWO JOIN VERBENA STREET THEN LEFT TO AZALIA AND RIGHT TO PRIMROSE, LEFT TO TULIP STREET AND RIGHT TO ARISI STREET, PROCEED AND JOIN GOLDEN HIGHWAY PROCEED STRAIGHT AND TURN LEFT INTO PORTCHIFSTROOM ROAD, PROCEED STRAIGHT AND JOIN BEACONSFIELD STREET, PROCEED STRAIGHT INTO VEREENIGING TAXI RANK AND BACK THE SAME ROUTE.
- 7.1.1.1 LAWLEY EXT 2 TAXI RANK (Origin), JOHANNESBURG METRO MALL TAXI RANK (Destination) -GPCOJ(ETA)1408(10002V1001RW00119596)FROM THE WALTER AND FIRST AVENUE, PROCEED STRAIGHT TO LOUIS ROAD, TURN LEFT INTO 9TH AVENUE, PROCEED STRAIGHT TO WALTER ROAD, TURN LEFT INTO WALTER ROAD, PROCEED AND TURN RIGHT INTO LENASIA DRIVE (RSSP), PROCEED UNTIL K43, PROCEED INTO N12 NORTH PROCEED INTO N1 NORTH, INTO M1 NORTH, PROCEED STRAIGHT INTO SELBY OFF RAMP, INTO VILLAGE STREET, TURN LEFT INTO SAUER STREET, PROCEED STRAIGHT INTO GWIGWI MRWIBI STREET, TURN RIGHT INTO BREE TAXI RANK.

RETURN ON SAME ROUTE

7.1.1.1 Lawley (Mackerel & Main Road) (Origin), JOHANNESBURG METRO MALL TAXI RANK (Destination) -GPCOJ(ETA)1407.A1(10002U1001RW00119595)START AT CORNER MACKEREL STREET AND P162/1, TURN LEFT INTO P162/1, TURN LEFT INTO BARACUDA ROAD, PROCEED STRAIGHT TO ANGIE STREET, RETURN TO MACKEREL STREET, AND TURN RIGHT INTO P162/1,PROCEED STRAIGHT TO GRASMERE TOLL PLAZA AND TO NI NORTH, OR R553, PROCEED STRAIGHT INTO K43,PROCEED STRAIGHT INTO N12 NORTH, PROCEED STRAIGHT AND TURN LEFT INTO SELBY OFF RAMP, INTO VILLAGE STREET, TURN LEFT INTO SAUER STREET, PROCEED STRAIGHT INTO GWIGWI MRWIBI STREET, TURN RIGHT INTO BREE TAX RANK. RETURN ON SAME ROUTE

7.1.1.1 Lawley (Mackerel & Main Road) (Origin), JOHANNESBURG METRO MALL TAXI RANK (Destination) -GPCOJ(ETA)1407(10002U1001RW00119594)START AT CORNER MACKEREL STREET AND P162/1, TURN LEFT INTO P162/1, TURN LEFT INTO BARACUDA ROAD, PROCEED STRAIGHT TO ANGIE STREET, RETURN TO MACKEREL STREET, AND TURN RIGHT INTO P162/1, PROCEED STRAIGHT TO GRASMERE TOLL PLAZA AND TO NI NORTH, OR R553, TURN LEFT INTO SELBY OFF RAMP, INTO VILLAGE STREET, TURN LEFT INTO SAUER STREET, PROCEED STRAIGHT INTO GWIGWI MRWIBI STREET, TURN RIGHT INTO BREE TAX RANK.

RETURN ON SAME ROUTE

- 7.1.1.1 Ennerdale Ext 14 (Percy str & Skeleton) (Origin), SOUTHGATE MALL TAXI RANK (Destination) -GPCOJ(ETA)1402.A1(10002R1001YK00119593)START PERCY STREET (C/O PERCY STR AND SKELETON STR), TURN RIGHT ALABASTER STREET, CONTINUE DOLOMITE STREET, TURN LEFT ALABASTER STREET, TURN RIGHT PERCY STREET, TURN LEFT LOAM STREET, TURN LEFT SPINEL ROAD, TURN LEFT SYLVINE STREET, TURN RIGHT SPINEL ROAD, TURN RIGHT ORMSON STREET, TURN LEFT NICKEL STREET, CONTINUE SKELTON STREET, TURN RIGHT CHARLES STREET, TURN RIGHT SEVENTH AVENUE, TURN LEFT PERCY STREET, TURN RIGHT R557 ROAD, TURN LEFT GOLDEN (R553) HIGHWAY, SHARP RIGHT N12 ON RAMP, TURN LEFT N12 MOROKA BYPASS MAIN ROUTE, TURN LEFT N1 NATIONAL FREEWAY, CONTINUE GOLDEN HIGHWAY OFF RAMP, TURN RIGHT GOLDEN (R553) HIGHWAY, TURN RIGHT MAIN ROAD, TURN RIGHT COLUMBINE AVENUE (COLUMBINE AV AND RIFLE RANGE)
- 7.1.1.1 ENNERDALE MAIN TAXI RANK (Main Road & James str) (Origin), ELDORADO PARK SHOPPING CENTER TAXI RANK (Destination) - GPCOJ(ETA)1403.A3(10002T1001ZU00119589)FROM ENNERDALE MAIN TAXI RANK, LOAD, PROCEED INTO PERCY STREET, TURN RIGHT INTO ALABASTER STREET, PROCEED INTO DOLOMITE STREET, TURN RIGHT INTO PERCY STREET, TURN LEFT INTO LOAM STREET, TURN LEFT INTO, SPINEL ROAD, TURN LEFT INTO ORMSON STREET, TURN LEFT INTO NICKEL STREET, PROCEED INTO SKELETON STREET, TURN RIGHT INTO CHARLES STREET, TURN RIGHT INTO SEVENTH AVENUE, TURN LEFT INTO PERCY STREET, TURN RIGHT INTO CHARLES STREET, TURN RIGHT INTO SEVENTH AVENUE, TURN LEFT INTO PERCY STREET, TURN RIGHT INTO R557, TURN LEFT INTO R558, PROCEED INTO KLIPSPRUIT VALLEY ROAD, PROCEED INTO MAIN ROAD, PROCEED INTO TURF AVENUE, PROCEED AND ENTER ELDORADO PARK SHOPPING CENTER TAXI RANK, DROP OFF AND LOAD.

RETURN USING SAME ROUTE

7.1.1.1 ENNERDALE MAIN TAXI RANK (Main Road & James str) (Origin), ELDORADO PARK SHOPPING CENTER TAXI RANK (Destination) - GPCOJ(ETA)1404.A2(10002T1001ZU00119588)FROM ENNERDALE MAIN TAXI RANK, LOAD, PROCEED INTO AGAAT ROAD, TURN RIGHT INTO R557, TURN LEFT INTO R558, PROCEED INTO KLIPSPRUIT VALLEY ROAD, PROCEED INTO MAIN ROAD, TURN LEFT INTO TURF ROAD, PROCEED AND ENTER ELDORADO PARK SHOPPING CENTER TAXI RANK, DROP OFF AND LOAD,

RETURN USING SAME ROUTE

7.1.1.1 ENNERDALE MAIN TAXI RANK (Main Road & James str) (Origin), ELDORADO PARK SHOPPING CENTER TAXI RANK (Destination) - GPCOJ(ETA)1404.A1(10002T1001ZU00119587)FROM ENNERDALE MAIN TAXI RANK, LOAD, PROCEED INTO R557, TURN LEFT INTO GOLDEN HIGHWAY, TURNLEFT INTO STOCKWELL AVENUE, TURN RIGHT INTO CONCORDE ROAD, TURN LEFT INTO TURF AVENUE, PROCEED AND ENTER ELDORADO PARK SHOPPING CENTER TAXI RANK, DROP OFF AND LOAD,

RETURN USING SAME ROUTE

7.1.1.1 ENNERDALE MAIN TAXI RANK (Main Road & James str) (Origin), ELDORADO PARK SHOPPING CENTER TAXI RANK (Destination) - GPCOJ(ETA)1404(10002T1001ZU00119586)FROM ENNERDALE MAIN TAXI RANK, LOAD, PROCEED INTO R557, TURN LEFT INTO R558, PROCEED INTO KLIPSPRUIT VALLEY ROAD, PROCEED INTO MAIN ROAD, PROCEED INTO TURF ROAD, PROCEED AND ENTER ELDORADO PARK SHOPPING CENTER TAXI RANK, DROP OFF AND LOAD,

RETURN USING SAME ROUTE

7.1.1.2 ENNERDALE MAIN TAXI RANK (Main Road & James str) (Origin), CORONATION (Destination) -GPCOJ(ETA)1403(10002T1001VV00119585)FROM ENNERDALE TAXI RANK, LOAD, PROCEED INTO R557, TURN LEFT INTO N1, PROCEED AND TURN RIGHT INTO MARAISBURG ROAD, TURN LEFT INTO COMMANDO ROAD, PROCEED INTO FUEL ROAD, TURN RIGHT INTO OUDTSHOORN STREET, PROCEED AND ENTER CORONATION HOSPITAL TAXI RANK, DROP OFF AND LOAD.

RETURN BACK USIN SAME ROUTE

7.1.1.2 Ennerdale Ext 14 (Percy str & Skeleton) (Origin), SOUTHGATE MALL TAXI RANK (Destination) -

GPCOJ(ETA)1402(10002R1001YK00119584)FROM ENNERDALE EXT 14 TAXI RANK, LOAD, PROCEED INTO PERCY STREET, TURN RIGHT INTO ALABASTER STREET, PROCEED INTO DOLOMITE STREET, TURN LEFT INTO ALABASTER STREET, PROCEED INTO DYKE STREET, TURN RIGHT INTO PERCY STREET, TURN LEFT INTO LOAM STREET, TURN LEFT INTO SPINEL STREET, TURN LEFT SYLVINE STREET, TURN RIGHT INTO ORMSON STREET, TURN LEFT INTO NICKEL STREET, PROCEED INTO SKELETON STREET, TURN RIGHT INTO CHARLES STREET, TURN RIGHT INTO SEVENTH STREET, TURN LEFT INTO PERCY STREET, TURN RIGHT INTO R557 ROAD, TURN LEFT INTO GOLDEN HIGHWAY, TURN RIGHT INTO N12 EAST, TURN LEFT INTO N1 NORTH, PROCEED AND TURN RIGHT INTO GOLDEN HIGHWAY, TURN RIGHT INTO COLUMBINE AVENUE, PROCEED AND TURN LEFT INTO SOUTHGATE MALL TAXI RANK, DROP OFF AND LOAD.

RETURN BACK USING SAME ROUTE

7.1.1.2 ENNERDALE MAIN TAXI RANK (Main Road & James str) (Origin), Baragwanath B (Potchefstroom Road) (Destination) -GPCOJ(ETA)1401(10002T10008100119583)FROM ENNERDALE MAIN TAXI RANK, LOAD, PROCEED INTO R557, TURN LEFT INTO GOLDEN HIGHWAY, TURN LEFT INTO EAST STREET, PROCEED INTO DYNAMO STREET, TURN RIGHT INTO OLD POTCHEFSTROOM ROAD, PROCEED AND TURN LEFT INTO BARAGWANATH TAXI RANK, DROP OFF AND LOAD,

RETURN USING THE SAME ROUTE

7.1.1.2 ENNERDALE MAIN TAXI RANK (Main Road & James str) (Origin), JOHANNESBURG METRO MALL TAXI RANK (Destination) - GPCOJ(ETA)1405.A1(10002T1001RW00119591)FROM ENNERDALE MAIN TAXI RANK, LOADPROCEED INTO PERCY STREET, TURN RIGHT INTO ALABASTER STREET, PROCEED INTO DOLOMITE STREET, TURN RIGHT INTO PERCY STREET, TURN LEFT INTO LOAM STREET, TURN LEFT INTO, SPINEL ROAD, TURN LEFT SYLVINE STREET, TURN RIGHT INTO ORMSON STREET, TURN LEFT INTO NICKEL STREET, PROCEED INTO SKELETON STREET, TURN RIGHT INTO ORMSON STREET, TURN RIGHT INTO SEVENTH STREET, TURN LEFT INTO SEVENTH STREET, TURN LEFT INTO PERCY STREET, TURN RIGHT INTO RALES STREET, TURN RIGHT INTO SEVENTH STREET, TURN RIGHT INTO PERCY STREET, TURN RIGHT INTO R557 ROAD, TURN LEFT INTO GOLDEN HIGHWAY, TURN RIGHT INTO N12 EAST, TURN LEFT INTO N1 NORTH, PROCEED AND TURN RIGHT INTO GOLDEN HIGHWAY, TURN RIGHT INTO COLUMBINE AVENUE, TURN LEFT INTO M1 NORTH, PROCEED AND TURN LEFT INTO BOOYSENS ROAD, PROCEED INTO SAUER STREET, PROCEED AND TURN LEFT INTO JOHANNESBURG METRO MALL TAXI RANK. DROP OFF AND LOAD.

RETURN BACK USING SAME ROUTE

7.1.1.2 ENNERDALE MAIN TAXI RANK (Main Road & James str) (Origin), JOHANNESBURG METRO MALL TAXI RANK (Destination) - GPCOJ(ETA)1405(10002T1001RW00119590)FROM ENNERDALE MAIN TAXI RANK, LOAD, PROCEED INTO R557, TURN LEFT INTO N1, PROCEED AND JOIN N12 EAST, PROCEED AND JOIN M1 NORTH, TURN RIGHT INTO M2 EAST, PROCEED AND TURN LEFT INTO WEST STREET, PROCEED INTO VILLAGE ROAD, TURN LEFT INTO SAUER STREET, TURN RIGHT INTO BREE STREET, TURN RIGHT INTO END STREET, TURN RIGHT INTO SHERWELL STREET, TURN RIGHT INTO MOSELEY STREET, TURN RIGHT INTO SAUER STREET, TURN LEFT INTO SAUER STREET, TURN RIGHT INTO MOSELEY STREET, TURN RIGHT INTO SAUER STREET, PROCEED AND TURN RIGHT AND ENTER JOHANNESBURG METRO MALL TAXI RANK, DROP OFF AND LOAD

RETURN ROUTE

FROM JOHANNESBURG METRO MALL TAXI RANK, LOAD, TURN RIGHT INTO PIM STREET, TURN RIGHT INTO SIMMONDS STREET, TURN RIGHT INTO TRUMP STREET, TURN LEFT INTO BOOYSENS ROAD, PROCEED AND JOIN M1 SOUTH, PROCEED AND JOIN N12 WEST, PROCEED AND JOIN N1 SOUTH, TURN RIGHT INTO R557, PROCEED AND ENTER ENNERDALE MAIN TAXI RANK, DROP OFF AND LOAD.

7.1.1.2 ENNERDALE MAIN TAXI RANK (Main Road & James str) (Origin), DOORNFONTEIN INFORMAL TAXI RANK (Destination) - GPCOJ(ETA)1409(10002T10022600119718)FROM ENNERDALE MAIN TAXI RANK, LOAD, PROCEED INTO R557, TURN LEFT INTO N1 NORTH, PROCEED AND JOIN N12 EAST, PROCEED AND TURN LEFT INTO WEST STREET, PROCEED INTO VILLAGE ROAD, TURN LEFT INTO SAUER STREET, TURN RIGHT INTO BREE STREET, TURN RIGHT INTO END STREET, PROCEED AND TURN RIGHT INTO SHERWELL STREET, PROCEED TO THE TEMPORARY ALLOCATED TAXI RANK ON SHERWELL STREET, OFFLOAD AND LOAD.

RETURN USING SAME ROUTE

7.1.1.2 ENNERDALE MAIN TAXI RANK (Main Road & James str) (Origin), BRAAMFONTEIN INFORMAL TAXI RANK (Destination) - GPCOJ(ETA)1410(10002T10022500119719)FROM ENNERDALE MAIN TAXI RANK, LOAD, PROCEED INTO R557, TURN LEFT INTO N1, PROCEED AND JOIN N12 EAST, PROCEED AND TURN LEFT INTO WEST STREET, PROCEED INTO VILLAGE STREET, TURN LEFT INTO SAUER STREET, PROCEED STRAIGHT TO BRAAMFONTEIN, TURN RIGHT INTO BICCARD STREET, OFFLOAD AND LOAD.

RETURN USING SAME ROUTE

7.1.1.2 VLAKFONTEIN TAXI RANK (Origin), Johannesburg Taxi Rank (Destination) -

GPCOJ(ETA)1411(10020R1000Z300119720)FROM VLAKFONTEIN MAIN TAXI RANK, LOAD, TURN RIGHT INTO R553, PROCEED ON GOLDEN HIGHWAY, TURN LEFT INTO N1 NORTH, PROCEED INTO M1 NORTH, PROCEED UNTIL SELBY OFFRAMP, TURN LEFT AND PROCEED STRAIGHT INTO BOOYSENS ROAD, PROCEED INTO SAUER STREET, TURN RIGHT INTO BREE STREET, PROCEED INTO END STREET, TURN RIGHT INTO SIVEWRIGHT STREET, TURN RIGHT INTO JEPPE STREET, TURN LEFT INTO JOHANNESBURG HARRISON STREET TEMPORARY ALLOCATED TAXI RANK

RETURN USING SAME ROUTE

1) AOGPGP0110568 2) GA DLAMINI 7608105669082	3) 954 ZONDI 1, SOWETO, JOHANNESBURG, 1868
4	ENNERDALE TAXI ASSOCIATION
4) not available New OL6)	5) 1 x 17 (Seating) Gazette Number: GPGWR368 MBT (27 Feb 2019)

7.1.) Proposed List of Routes

7.1.1.) Minibus taxi-type service

7.1.1.1. Ennerdale (Ennerdale / Orange Farm) (Origin), JOHANNESBURG METRO MALL TAXI RANK (Destination) -GPCOJ(ETA)1406(1205TL1001RW00119592)FROM ENNERDALE MINERTIC AND AGAAT ROAD TAXI RANK, LOAD, PROCEED INTO AGGAT ROAD, TURN LEFT INTO WULFENITE STREET, PROCEED INTO ZIRCON ROAD, PROCEED INTO OLIVEN STREET, PROCEED AND TURN LEFT INTO SEVENTH AVENUE, TURN RIGHT INTO GEORGE STREET, TURN LEFT INTO MIMITIET STREET, TURN RIGHT INTO AGAAT ROAD, TURN RIGHT INTO R557 ROAD, TURN LEFT INTO GOLDEN HIGHWAY, TURN RIGHT INTO N12 EAST, PROCEED AND TURN LEFT INTO N1 NORTH, PROCEED AND TURN RIGHT INTO SOWETO HIGHWAY, PROCEED INTO PAT MBATHA BUS & TAXIWAY, PROCEED INTO BEZUIDENHOUT STREET, TURN RIGHT INTO PIM STREET, PROCEED AND TURN RIGHT INTO JOHANNESBURG METRO MALL TAXI RANK, DROP OFF AND LOAD.

RETURN ROUTE

FROM JOHANNESBURG METRO MALL TAXI RANK, LOAD, TURN RIGHT INTO PIM STREET, TURN RIGHT INTO SIMMONDS STREET, TURN RIGHT INTO ANDERSON STREET, TURN LEFT INTO PAT MBATHA BUSWAY, PROCEED AND INTO SOWETO HIGHWAY, TURN LEFT INTO N1 SOUTH, TURN RIGHT INTO N12 WEST, PROCEED AND JOIN GOLDEN HIGHWAY, TURN RIGHT INTO R557, TURN LEFT INTO AGAAT ROAD, TURN LEFT INTO MIMETIET STREET, TURN RIGHT INTO GEORGE STREET, TURN LEFT INTO SEVENTH AVENUE, TURN RIGHT INTO UNKNOWN STREET, PROCEED INTO OLIVEN STREET, PROCEED INTO ZIRCON ROAD, PROCEED INTO WULFENITE STREET, TURN RIGHT INTO AGAAT ROAD, PROCEED AND ENTER ENNERDALE MINERTIC & AGAAT STREET TAXI RANK, DROP OFF AND LOAD.

7.1.1.2. ENNERDALE MAIN TAXI RANK (Main Road & James str) (Origin), Baragwanath B (Potchefstroom Road) (Destination) -GPCOJ(ETA)1401(10002T10008100119583)FROM ENNERDALE MAIN TAXI RANK, LOAD, PROCEED INTO R557, TURN LEFT INTO GOLDEN HIGHWAY, TURN LEFT INTO EAST STREET, PROCEED INTO DYNAMO STREET, TURN RIGHT INTO OLD POTCHEFSTROOM ROAD, PROCEED AND TURN LEFT INTO BARAGWANATH TAXI RANK, DROP OFF AND LOAD,

RETURN USING THE SAME ROUTE

7.1.1.3. Ennerdale Ext 14 (Percy str & Skeleton) (Origin), SOUTHGATE MALL TAXI RANK (Destination) -GPCOJ(ETA)1402(10002R1001YK00119584)FROM ENNERDALE EXT 14 TAXI RANK, LOAD, PROCEED INTO PERCY STREET, TURN RIGHT INTO ALABASTER STREET, PROCEED INTO DOLOMITE STREET, TURN LEFT INTO ALABASTER STREET, PROCEED INTO DYKE STREET, TURN RIGHT INTO PERCY STREET, TURN LEFT INTO LOAM STREET, TURN LEFT INTO SPINEL STREET, TURN LEFT SYLVINE STREET, TURN RIGHT INTO ORMSON STREET, TURN LEFT INTO NICKEL STREET, PROCEED INTO SKELETON STREET, TURN RIGHT INTO CHARLES STREET, TURN RIGHT INTO SEVENTH STREET, TURN LEFT INTO PERCY STREET, TURN RIGHT INTO R557 ROAD, TURN LEFT INTO GOLDEN HIGHWAY, TURN RIGHT INTO N12 EAST, TURN LEFT INTO N1 NORTH, PROCEED AND TURN RIGHT INTO GOLDEN HIGHWAY, TURN RIGHT INTO COLUMBINE AVENUE, PROCEED AND TURN LEFT INTO SOUTHGATE MALL TAXI RANK, DROP OFF AND LOAD.

RETURN BACK USING SAME ROUTE

7.1.1.4. ENNERDALE MAIN TAXI RANK (Main Road & James str) (Origin), CORONATION (Destination) -GPCOJ(ETA)1403(10002T1001VV00119585)FROM ENNERDALE TAXI RANK, LOAD, PROCEED INTO R557, TURN LEFT INTO N1, PROCEED AND TURN RIGHT INTO MARAISBURG ROAD, TURN LEFT INTO COMMANDO ROAD, PROCEED INTO FUEL ROAD, TURN RIGHT INTO OUDTSHOORN STREET, PROCEED AND ENTER CORONATION HOSPITAL TAXI RANK, DROP OFF AND LOAD.

RETURN BACK USIN SAME ROUTE

7.1.1.5. ENNERDALE MAIN TAXI RANK (Main Road & James str) (Origin), ELDORADO PARK SHOPPING CENTER TAXI

RANK (Destination) - GPCOJ(ETA)1404(10002T1001ZU00119586)FROM ENNERDALE MAIN TAXI RANK, LOAD, PROCEED INTO R557, TURN LEFT INTO R558, PROCEED INTO KLIPSPRUIT VALLEY ROAD, PROCEED INTO MAIN ROAD, PROCEED INTO TURF ROAD, PROCEED AND ENTER ELDORADO PARK SHOPPING CENTER TAXI RANK, DROP OFF AND LOAD,

RETURN USING SAME ROUTE

7.1.1.6. ENNERDALE MAIN TAXI RANK (Main Road & James str) (Origin), ELDORADO PARK SHOPPING CENTER TAXI RANK (Destination) - GPCOJ(ETA)1404.A1(10002T1001ZU00119587)FROM ENNERDALE MAIN TAXI RANK, LOAD, PROCEED INTO R557, TURN LEFT INTO GOLDEN HIGHWAY, TURNLEFT INTO STOCKWELL AVENUE, TURN RIGHT INTO CONCORDE ROAD, TURN LEFT INTO TURF AVENUE, PROCEED AND ENTER ELDORADO PARK SHOPPING CENTER TAXI RANK, DROP OFF AND LOAD,

RETURN USING SAME ROUTE

7.1.1.7. ENNERDALE MAIN TAXI RANK (Main Road & James str) (Origin), ELDORADO PARK SHOPPING CENTER TAXI RANK (Destination) - GPCOJ(ETA)1404.A2(10002T1001ZU00119588)FROM ENNERDALE MAIN TAXI RANK, LOAD, PROCEED INTO AGAAT ROAD, TURN RIGHT INTO R557, TURN LEFT INTO R558, PROCEED INTO KLIPSPRUIT VALLEY ROAD, PROCEED INTO MAIN ROAD, TURN LEFT INTO TURF ROAD, PROCEED AND ENTER ELDORADO PARK SHOPPING CENTER TAXI RANK, DROP OFF AND LOAD,

RETURN USING SAME ROUTE

7.1.1.8. ENNERDALE MAIN TAXI RANK (Main Road & James str) (Origin), ELDORADO PARK SHOPPING CENTER TAXI RANK (Destination) - GPCOJ(ETA)1403.A3(10002T1001ZU00119589)FROM ENNERDALE MAIN TAXI RANK, LOAD, PROCEED INTO PERCY STREET, TURN RIGHT INTO ALABASTER STREET, PROCEED INTO DOLOMITE STREET, TURN RIGHT INTO PERCY STREET, TURN LEFT INTO LOAM STREET, TURN LEFT INTO, SPINEL ROAD, TURN LEFT INTO ORMSON STREET, TURN LEFT INTO NICKEL STREET, PROCEED INTO SKELETON STREET, TURN RIGHT INTO CHARLES STREET, TURN RIGHT INTO SEVENTH AVENUE, TURN LEFT INTO PERCY STREET, TURN RIGHT INTO CHARLES STREET, TURN RIGHT INTO SEVENTH AVENUE, TURN LEFT INTO PERCY STREET, TURN RIGHT INTO R557, TURN LEFT INTO R558, PROCEED INTO KLIPSPRUIT VALLEY ROAD, PROCEED INTO MAIN ROAD, PROCEED INTO TURF AVENUE, PROCEED AND ENTER ELDORADO PARK SHOPPING CENTER TAXI RANK, DROP OFF AND LOAD.

RETURN USING SAME ROUTE

7.1.1.9. ENNERDALE MAIN TAXI RANK (Main Road & James str) (Origin), JOHANNESBURG METRO MALL TAXI RANK (Destination) - GPCOJ(ETA)1405(10002T1001RW00119590)FROM ENNERDALE MAIN TAXI RANK, LOAD, PROCEED INTO R557, TURN LEFT INTO N1, PROCEED AND JOIN N12 EAST, PROCEED AND JOIN M1 NORTH, TURN RIGHT INTO M2 EAST, PROCEED AND TURN LEFT INTO WEST STREET, PROCEED INTO VILLAGE ROAD, TURN LEFT INTO SAUER STREET, TURN RIGHT INTO BREE STREET, TURN RIGHT INTO END STREET, TURN RIGHT INTO ROCK STREET, TURN RIGHT INTO SHERWELL STREET, TURN RIGHT INTO MOSELEY STREET, TURN RIGHT INTO END STREET, TURN LEFT INTO SAUER STREET, PROCEED AND TURN RIGHT AND ENTER JOHANNESBURG METRO MALL TAXI RANK, DROP OFF AND LOAD

RETURN ROUTE

FROM JOHANNESBURG METRO MALL TAXI RANK, LOAD, TURN RIGHT INTO PIM STREET, TURN RIGHT INTO SIMMONDS STREET, TURN RIGHT INTO TRUMP STREET, TURN LEFT INTO BOOYSENS ROAD, PROCEED AND JOIN M1 SOUTH, PROCEED AND JOIN N12 WEST, PROCEED AND JOIN N1 SOUTH, TURN RIGHT INTO R557, PROCEED AND ENTER ENNERDALE MAIN TAXI RANK, DROP OFF AND LOAD.

7.1.1.1 ENNERDALE MAIN TAXI RANK (Main Road & James str) (Origin), JOHANNESBURG METRO MALL TAXI RANK (Destination) - GPCOJ(ETA)1405.A1(10002T1001RW00119591)FROM ENNERDALE MAIN TAXI RANK, LOADPROCEED INTO PERCY STREET, TURN RIGHT INTO ALABASTER STREET, PROCEED INTO DOLOMITE STREET, TURN RIGHT INTO PERCY STREET, TURN LEFT INTO LOAM STREET, TURN LEFT INTO, SPINEL ROAD, TURN LEFT SYLVINE STREET, TURN RIGHT INTO ORMSON STREET, TURN LEFT INTO NICKEL STREET, PROCEED INTO SKELETON STREET, TURN RIGHT INTO ORMSON STREET, TURN RIGHT INTO SEVENTH STREET, TURN LEFT INTO SEVENTH STREET, TURN LEFT INTO PERCY STREET, TURN RIGHT INTO CHARLES STREET, TURN RIGHT INTO SEVENTH STREET, TURN LEFT INTO PERCY STREET, TURN RIGHT INTO R557 ROAD, TURN LEFT INTO GOLDEN HIGHWAY, TURN RIGHT INTO N12 EAST, TURN LEFT INTO N1 NORTH, PROCEED AND TURN RIGHT INTO GOLDEN HIGHWAY, TURN RIGHT INTO COLUMBINE AVENUE, TURN LEFT INTO M1 NORTH, PROCEED AND TURN LEFT INTO BOOYSENS ROAD, PROCEED INTO SAUER STREET, PROCEED AND TURN LEFT INTO JOHANNESBURG METRO MALL TAXI RANK. DROP OFF AND LOAD.

RETURN BACK USING SAME ROUTE

7.1.1.1 VLAKFONTEIN LEHAE (Origin), Baragwanath Hospital Main Taxi Rank (old Potchefstroom Road) (Destination) -GPCOJ(ETA)1416(10024E10008200199296)FROM VLAKFONTEIN/LEHAE EXT TWO JOIN VERBENA STREET THEN

LEFT TO AZALIA AND RIGHT TO PRIMROSE, LEFT TO TULIP STREET AND RIGHT TO ARISI STREET, PROCEED AND JOIN GOLDEN HIGHWAY TURN LEFT INTO EAST STREET, TURN RIGHT INTO DYNAMO STREET, PROCEED STRAGHT TO BARAGWANATH MAIN TAXI RANK AND BACK THE SAME ROUTE

- 7.1.1.1 VLAKFONTEIN LEHAE (Origin), SOUTHGATE MALL TAXI RANK (Destination) -GPCOJ(ETA)1417(10024E1001YK00199297)FROM VLAKFONTEIN/LEHAE EXT TWO JOIN VERBENA STREET THEN LEFT TO AZALIA AND RIGHT TO PRIMROSE, LEFT TO TULIP STREET AND RIGHT TO ARISI STREET, PROCEED AND JOIN GOLDEN HIGHWAY PROCEED STRAIGHT TURN LEFT TO COLOMBIA ROAD THEN LEFT TO SOUTH GATE MALL AND BACK THE SAME ROUTE
- 7.1.1.1 VLAKFONTEIN LEHAE (Origin), NANCEFIELD STATION TAXI RANK (Destination) -GPCOJ(ETA)1418(10024E10022H00199298)FROM VLAKFONTEIN/LEHAE EXT TWO JOIN VERBENA STREET THEN LEFT TO AZALIA AND RIGHT TO PRIMROSE, LEFT TO TULIP STREET AND RIGHT TO ARISI STREET, PROCEED AND JOIN GOLDEN HIGHWAY THEN LEFT TO CONCORD STREET AND PROCEED TO NANCEFIELD TAXI RANK AND BACK THE SAME ROUTE
- 7.1.1.1 VLAKFONTEIN LEHAE (Origin), Maponya Shoprite Centre (Mahalefele & Ndlovu) (Destination) -GPCOJ(ETA)1419(10024E10006Y00199299)FROM VLAKFONTEIN/LEHAE EXT TWO JOIN VERBENA STREET THEN LEFT TO AZALIA AND RIGHT TO PRIMROSE, LEFT TO TULIP STREET AND RIGHT TO ARISI STREET, PROCEED AND JOIN GOLDEN HIGHWAY AND LEFT INTO R554, PROCEED AND JOIN NERVANA, PROCEED STRAIGHT AND LEFT INTO ROSE AVENUE, PROCEED AND RIGHT TO ABU BAKED ASFAT DRIVE RIGHT TO CHRIS HANI AVENUE AND TURN LEFT INTO MAPONYA MALL AND RETURN BACK THE SAME ROUTE
- 7.1.1.1 VLAKFONTEIN LEHAE (Origin), Maponya Shoprite Centre (Mahalefele & Ndlovu) (Destination) -GPCOJ(ETA)1419(10024E10006Y00199300)FROM VLAKFONTEIN/LEHAE EXT TWO JOIN VERBENA STREET THEN LEFT TO AZALIA AND RIGHT TO PRIMROSE, LEFT TO TULIP STREET AND RIGHT TO ARISI STREET, PROCEED AND JOIN GOLDEN HIGHWAY AND LEFT INTO R554, PROCEED AND JOIN NERVANA, PROCEED STRAIGHT AND LEFT INTO ROSE AVENUE, PROCEED AND RIGHT TO ABU BAKED ASFAT DRIVE RIGHT TO CHRIS HANI AVENUE AND TURN LEFT INTO MAPONYA MALL AND RETURN BACK THE SAME ROUTE
- 7.1.1.1 VLAKFONTEIN LEHAE (Origin), TRADE ROUTE MALL (LENASIA EAST) TAXI RANK (Destination) -GPCOJ(ETA)1420(10024E10020Q00199301)FROM VLAKFONTEIN/LEHAE EXT TWO JOIN VERBENA STREET THEN LEFT TO AZALIA AND RIGHT TO PRIMROSE, LEFT TO TULIP STREET AND RIGHT TO ARISI STREET, PROCEED AND JOIN GOLDEN HIGHWAY AND LEFT INTO R554, PROCEED AND JOIN NERVANA, PROCEED STRAIGHT AND LEFT INTO TRADE ROUTE MALL AND BACK THE SAME ROUTE
- 7.1.1.1 VLAKFONTEIN LEHAE (Origin), VEREENIGING MAIN TAXI RANK (Destination) -GPCOJ(ETA)1421(10024E1001GD10199302)FROM VLAKFONTEIN/LEHAE EXT TWO JOIN VERBENA STREET THEN LEFT TO AZALIA AND RIGHT TO PRIMROSE, LEFT TO TULIP STREET AND RIGHT TO ARISI STREET, PROCEED AND JOIN GOLDEN HIGHWAY PROCEED STRAIGHT AND TURN LEFT INTO PORTCHIFSTROOM ROAD, PROCEED STRAIGHT AND JOIN BEACONSFIELD STREET, PROCEED STRAIGHT INTO VEREENIGING TAXI RANK AND BACK THE SAME ROUTE.
- 7.1.1.1 Vlakfontein (Roodepoort) (Origin), LENASIA MAIN TAXI RANK (Destination) -GPCOJ(ETA)1414(1200YA1001SA00199294)FROM VLAKFONTEIN/LEHAE EXT TWO JOIN VERBENA STREET THEN LEFT TO AZALIA AND RIGHT TO PRIMROSE, LEFT TO TULIP STREET AND RIGHT TO ARISI STREET, PROCEED AND JOIN GOLDEN HIGHWAY AND LEFT INTO R554, PROCEED AND JOIN NERVANA, PROCEED STRAIGHT AND LEFT INTO ROSE AVENUE, PROCEED TO LENASIA MAIN TAXI RANK AND BACK THE SAME ROUTE
- 7.1.1.1 Vlakfontein (Roodepoort) (Origin), KLIPTOWN TAXI RANK (Destination) -GPCOJ(ETA)1415(1200YA10020S00199295)FROM VLAKFONTEIN/LEHAE EXT TWO JOIN VERBENA STREET THEN LEFT TO AZALIA AND RIGHT TO PRIMROSE, LEFT TO TULIP STREET AND RIGHT TO ARISI STREET, PROCEED AND JOIN GOLDEN HIGHWAY AND LEFT INTO R554, PROCEED TURN RIGHT TO FUSHIA ROAD AND PASS KLIPSPRUIT WEST AND LEFT INTO MAIN STREET AND PROCEED STRAGHT TO KLIPTOWN TAXI RANK AND BACK THE SAME ROUTE
- 7.1.1.2 Ennerdale Ext 14 (Percy str & Skeleton) (Origin), SOUTHGATE MALL TAXI RANK (Destination) -GPCOJ(ETA)1402.A1(10002R1001YK00119593)START PERCY STREET (C/O PERCY STR AND SKELETON STR), TURN RIGHT ALABASTER STREET, CONTINUE DOLOMITE STREET, TURN LEFT ALABASTER STREET, CONTINUE DYKE CLOSE, CONTINUE ALABASTER STREET, CONTINUE ALABASTER STREET, TURN RIGHT PERCY STREET, TURN LEFT LOAM STREET, TURN LEFT SPINEL ROAD, TURN LEFT SYLVINE STREET, TURN RIGHT SPINEL ROAD, TURN RIGHT ORMSON STREET, TURN LEFT NICKEL STREET, CONTINUE SKELTON STREET, TURN RIGHT CHARLES STREET, TURN RIGHT SEVENTH AVENUE, TURN LEFT PERCY STREET, TURN RIGHT R557 ROAD, TURN LEFT GOLDEN (R553) HIGHWAY, SHARP RIGHT N12 ON RAMP, TURN LEFT N12 MOROKA BYPASS MAIN ROUTE, TURN LEFT N1 NATIONAL FREEWAY, CONTINUE GOLDEN HIGHWAY OFF RAMP, TURN RIGHT GOLDEN (R553) HIGHWAY, TURN RIGHT MAIN ROAD, TURN RIGHT COLUMBINE AVENUE (COLUMBINE AV AND RIFLE RANGE)

7.1.1.2 Lawley (Mackerel & Main Road) (Origin), JOHANNESBURG METRO MALL TAXI RANK (Destination) -GPCOJ(ETA)1407(10002U1001RW00119594)START AT CORNER MACKEREL STREET AND P162/1, TURN LEFT INTO P162/1, TURN LEFT INTO BARACUDA ROAD, PROCEED STRAIGHT TO ANGIE STREET, RETURN TO MACKEREL STREET, AND TURN RIGHT INTO P162/1, PROCEED STRAIGHT TO GRASMERE TOLL PLAZA AND TO NI NORTH, OR R553, TURN LEFT INTO SELBY OFF RAMP, INTO VILLAGE STREET, TURN LEFT INTO SAUER STREET, PROCEED STRAIGHT INTO GWIGWI MRWIBI STREET, TURN RIGHT INTO BREE TAX RANK.

RETURN ON SAME ROUTE

7.1.1.2 Lawley (Mackerel & Main Road) (Origin), JOHANNESBURG METRO MALL TAXI RANK (Destination) -GPCOJ(ETA)1407.A1(10002U1001RW00119595)START AT CORNER MACKEREL STREET AND P162/1, TURN LEFT INTO P162/1, TURN LEFT INTO BARACUDA ROAD, PROCEED STRAIGHT TO ANGIE STREET, RETURN TO MACKEREL STREET, AND TURN RIGHT INTO P162/1, PROCEED STRAIGHT TO GRASMERE TOLL PLAZA AND TO NI NORTH, OR R553, PROCEED STRAIGHT INTO K43, PROCEED STRAIGHT INTO N12 NORTH, PROCEED STRAIGHT AND TURN LEFT INTO SELBY OFF RAMP, INTO VILLAGE STREET, TURN LEFT INTO SAUER STREET, PROCEED STRAIGHT INTO GWIGWI MRWIBI STREET, TURN RIGHT INTO BREE TAX RANK.

RETURN ON SAME ROUTE

7.1.1.2 LAWLEY EXT 2 TAXI RANK (Origin), JOHANNESBURG METRO MALL TAXI RANK (Destination) -GPCOJ(ETA)1408(10002V1001RW00119596)FROM THE WALTER AND FIRST AVENUE, PROCEED STRAIGHT TO LOUIS ROAD, TURN LEFT INTO 9TH AVENUE, PROCEED STRAIGHT TO WALTER ROAD, TURN LEFT INTO WALTER ROAD, PROCEED AND TURN RIGHT INTO LENASIA DRIVE (RSSP), PROCEED UNTIL K43, PROCEED INTO N12 NORTH PROCEED INTO N1 NORTH, INTO M1 NORTH, PROCEED STRAIGHT INTO SELBY OFF RAMP, INTO VILLAGE STREET, TURN LEFT INTO SAUER STREET, PROCEED STRAIGHT INTO GWIGWI MRWIBI STREET, TURN RIGHT INTO BREE TAXI RANK.

RETURN ON SAME ROUTE

7.1.1.2 ENNERDALE MAIN TAXI RANK (Main Road & James str) (Origin), DOORNFONTEIN INFORMAL TAXI RANK (Destination) - GPCOJ(ETA)1409(10002T10022600119718)FROM ENNERDALE MAIN TAXI RANK, LOAD, PROCEED INTO R557, TURN LEFT INTO N1 NORTH, PROCEED AND JOIN N12 EAST, PROCEED AND TURN LEFT INTO WEST STREET, PROCEED INTO VILLAGE ROAD, TURN LEFT INTO SAUER STREET, TURN RIGHT INTO BREE STREET, TURN RIGHT INTO END STREET, PROCEED AND TURN RIGHT INTO SHERWELL STREET, PROCEED TO THE TEMPORARY ALLOCATED TAXI RANK ON SHERWELL STREET, OFFLOAD AND LOAD.

RETURN USING SAME ROUTE

7.1.1.2 ENNERDALE MAIN TAXI RANK (Main Road & James str) (Origin), BRAAMFONTEIN INFORMAL TAXI RANK (Destination) - GPCOJ(ETA)1410(10002T10022500119719)FROM ENNERDALE MAIN TAXI RANK, LOAD, PROCEED INTO R557, TURN LEFT INTO N1, PROCEED AND JOIN N12 EAST, PROCEED AND TURN LEFT INTO WEST STREET, PROCEED INTO VILLAGE STREET, TURN LEFT INTO SAUER STREET, PROCEED STRAIGHT TO BRAAMFONTEIN, TURN RIGHT INTO BICCARD STREET, OFFLOAD AND LOAD.

RETURN USING SAME ROUTE

7.1.1.2 VLAKFONTEIN TAXI RANK (Origin), Johannesburg Taxi Rank (Destination) -GPCOJ(ETA)1411(10020R1000Z300119720)FROM VLAKFONTEIN MAIN TAXI RANK, LOAD, TURN RIGHT INTO R553, PROCEED ON GOLDEN HIGHWAY, TURN LEFT INTO N1 NORTH, PROCEED INTO M1 NORTH, PROCEED UNTIL SELBY OFFRAMP, TURN LEFT AND PROCEED STRAIGHT INTO BOOYSENS ROAD, PROCEED INTO SAUER STREET, TURN RIGHT INTO BREE STREET, PROCEED INTO END STREET, TURN RIGHT INTO SIVEWRIGHT STREET, TURN RIGHT INTO JEPPE STREET, TURN LEFT INTO JOHANNESBURG HARRISON STREET TEMPORARY ALLOCATED TAXI RANK

RETURN USING SAME ROUTE

7.1.1.2 VLAKFONTEIN LEHAE (Origin), JOHANNESBURG METRO MALL TAXI RANK (Destination) -GPCOJ(ETA)1412(10024E1001RW00182005)FROM POINTS WITHIN RESIDENTIAL AREA IN LEHAE VLAKFONTEIN, TURN LEFFT INTO TULIP STREET, TURN LEFT INTO AZALIA STREET, TURN LEFT INTO PRIMROSE STREET TURN RIGHT INTO GOAT STREET, TURN LEFT INTO IRIS STREET, TURN LEFT INTO TULIP STREET, TURN LEFT INTO GOLDEN HIGHWAY, PROCEED AND PAST ELODORADO PARK, PROCEED AND TURN LEFT INTO N1 NORTH, PROCEED AND OFFRAMP INTO BOOYSENS ROAD, PROCEED AND TURN RIGHT INTO VILLAGE ROAD, TURN LEFT INTO SAUER STREET, PROCEED AND TURN RIGHT INTO BREE STREET AND OR ONTO METRO MALL JOHANNESBURG. RETURN BACK THE SAME ROUTE

This gazette is also available free online at www.gpwonline.co.za

¹⁾ AOGPGP0110576 2) JACOB JAKOBE DUBE 57071858251843) UNIT 211 QUEENSGATE, 34 QUEENS ROAD, PACKTOWN, 2198 FARADAY TAXI ASSOCIATION 5) 1 x 14 (Seating)

⁴⁾ not available New OL

Gazette Number: GPGWR368 MBT (27 Feb 2019)

6)

7.1.) Proposed List of Routes

7.1.1.) Minibus taxi-type service

7.1.1.1. Orange Grove (Sandton / Rosebank) (Origin), CHAUCER (Princes) (Destination) -GPCOJ(FTA)1825(1205Y9135Q2B00141379)FROM ORANGE GROOVE TENTH STREET (LOUIS BOTHA AV AND TENTH STR), TURN RIGHT NINTH AVENUE, TURN LEFT CLUB STREET, SHARP RIGHT CIVIN ROAD, CONTINUE CIVIN DRIVE, TURN RIGHT CHAUCER AVENUE, END CHAUCER AVENUE (C/O CHAUCER AND SPENSER AV).

RETURN ROUTE : START CHAUCER AVENUE (C/O CHAUCER AND SPENSER AV), TURN LEFT CIVIN DRIVE, CONTINUE CIVIN ROAD, SHARP LEFT CLUB STREET, TURN RIGHT NINTH AVENUE, TURN LEFT NINTH STREET, TURN RIGHT LOUIS BOTHA AVENUE, END LOUIS BOTHA AVENUE (LOUIS BOTHA AV AND TENTH STR).

7.1.1.2. CAXTON (Johannesburg Other) (Origin), SMIT (Fairland) (Destination) -

GPCOJ(FTA)1834(133QAW135VAW00141361)FROM CROESUS STATION CORNER CAXTON AND EDISON ROAD TEMPORARY ALLOCATED TAXI RANK, TURN RIGHT INTO NOBEL ROAD, TURN LEFT INTO PRICE STREET, TURN RIGHT INTO COMMANDO ROAD, TURN LEFT INTO HAMILTON STREET, TURN RIGHT INTO GRIFFITH ROAD. PROCEED INTO ERIC ROAD, PROCEED INTO 8TH STREET, TURN RIGHT JOHANNES STREET, PROCEED INTO MAIN STREET, TURN INTO WEST STREET, TURN LEFT INTO D.F. MALAN DRIVE, TURN LEFT INTO PANDORING DRIVE. PROCEED INTO WELTEVREEDEN ROAD, PROCEED TO 14TH AVENUE, TURN RIGHT INTO SOPHIA ROAD, PROCEED INTO SMITH STREET PASSING FAIRLANDS POLICE STATION, PROCEED INTO SPAR SHOPPING CENTRE RETURN TRIP SAME AS ABOVE

7.1.1.3. CAXTON (Johannesburg Other) (Origin), Northgate Shopping Centre (Olievenhout RD) (Destination) -GPCOJ(FTA)1837A1(133QAW1000G600141355)FROM CROESUS STATION CORNER KELVIN AND EDISON ROAD LOAD, TURN RIGHT MARAISBURG ROAD, TURN RIGHT N1 NATIONAL ON RAMP, CONTINUE N1 NATIONAL FREEWAY, CONTINUE HANS STRIJDOM OFF RAMP, SHARP RIGHT HANS STRIJDOM DRIVE, TURN RIGHT HAMMER AVENUE, TURN LEFT GERHARDUS STREET, END GERHARDUS STREET (C/O GERHARDUS AND SUSAN STR).

RETURN ROUTE: START GERHARDUS STREET C/O GERHARDUS AND SUSAN STR), TURN RIGHT HAMMER AVENUE, TURN LEFT HANS STRIJDOM DRIVE, TURN LEFT N1 NATIONAL ON RAMP, CONTINUE N1 NATIONAL FREEWAY, CONTINUE FOURTEENTH AVE OFF RAMP, CONTINUE N1 WESTERN BYPASS ON RAMP, TURN LEFT N1 NATIONAL FREEWAY, CONTINUE N1 NATIONAL OFF RAMP, CONTINUE MARAISBURG ROAD, TURN RIGHT KELVIN, END KELVIN (C/O KELVIN AND EDISON RD).

7.1.1.4. CAXTON (Johannesburg Other) (Origin), Northgate Shopping Centre (Olievenhout RD) (Destination) -GPCOJ(FTA)1837(133QAW1000G600141356)FROM CROESUS STATION CORNER KELVIN STREET AND EDISON ROAD, TURN LEFT INTO MARAISBURG ROAD, TURN RIGHT N1 NATIONAL ON RAMP, CONTINUE N1 NATIONAL FREEWAY, CONTINUE D.F. MALAN OFF RAMP, TURN LEFT BEYERS NAUDE DRIVE, TURN RIGHT NORTHUMBERLAND AVENUE, TURN RIGHT OLIEVENHOUT AVENUE, END OLIEVENHOUT AVENUE (C/O OLIEVENHOUT AV AND DOUGLAS CRES). DROP OFF AND LOAD.

RETURN ROUTE: START OLIEVENHOUT AVENUE (C/O OLIEVENHOUT AV AND DOUGLAS CRES), TURN LEFT NORTHUMBERLAND AVENUE, TURN LEFT BEYERS NAUDE DRIVE, TURN RIGHT N1 WESTERN BYPASS ON RAMP, CONTINUE N1 NATIONAL FREEWAY, CONTINUE FOURTEENTH AVE OFF RAMP, CONTINUE N1 WESTERN BYPASS ON RAMP, TURN LEFT N1 NATIONAL FREEWAY, CONTINUE N1 NATIONAL OFF RAMP, CONTINUE MARAISBURG ROAD, TURN RIGHT KELVIN STREET, END KELVIN STREET (C/O KELVIN STR AND EDISON RD).

7.1.1.5. Bassonia (Johannesburg South) (Origin), NATALSPRUIT HOSPITAL TAXI RANK IN KATLEHONG (Destination) -GPCOJ(FTA)1809(1205B91001L510141120)FROM BASSONIA TEMPORARY ALLOCATED TAXI RANK (C/O COMARO STR AND SOETDORING AV) LOAD, TURN LEFT BELLAIRS DRIVE, CONTINUE MICHELLE AVENUE, TURN RIGHT SWARTKOPPIES (R554) ROAD, TURN LEFT POTGIETER STREET, TURN RIGHT BOSWORTH STREET, CONTINUE KUMALO STREET, TURN LEFT UNKNOWN STREET, CONTINUE HOSPITAL STREET, END HOSPITAL STREET (C/O HOSPITAL AND KGOTSO STR).

RETURN ROUTE: START HOSPITAL STREET (C/O HOSPITAL AND KGOTSO STR), CONTINUE STREET, START KUMALO STREET, CONTINUE BOSWORTH STREET, START POTGIETER STREET, TURN RIGHT SWARTKOPPIES (R554) ROAD, CONTINUE SWARTKOPPIES (R554) ROAD, TURN RIGHT MICHELLE AVENUE, CONTINUE BELLAIRS DRIVE, TURN RIGHT COMARO STREET, END COMARO STREET (C/O COMARO STR AND SOETDORING AV).

7.1.1.6. Glenvista (Johannesburg South) (Origin), NATALSPRUIT HOSPITAL TAXI RANK IN KATLEHONG (Destination) -

GPCOJ(FTA)1811(1205B21001L510141121)FROM GLEN MALL SHOPPING CENTRE TAXI RANK (C/O ORPEN AND LETABA ROAD)LOAD, CONTINUE BOUNDARY LANE, TURN RIGHT COMARO STREET, TURN LEFT N12 SOUTHERN BYPASS ON RAMP, CONTINUE N12 SOUTHERN BYPASS FREEWAY, TURN LEFT SYBRAND VAN NIEKERK OFF RAMP, CONTINUE N12 SOUTHERN BYPASS OFF RAMP, CONTINUE N12 SOUTHERN BYPASS ON RAMP, CONTINUE SYBRAND VAN NIEKERK ON RAMP, CONTINUE R59 FREEWAY, CONTINUE R59 FREEWAY, CONTINUE SYBRAND VAN NIEKERK OFF RAMP, CONTINUE SYBRAND VAN NIEKERK ON RAMP, CONTINUE SYBRAND VAN NIEKERK ON RAMP, CONTINUE SYBRAND VAN NIEKERK ON RAMP, TURN LEFT SWARTKOPPIES (R554) ROAD, TURN RIGHT POTGIETER STREET, CONTINUE BOSWORTH STREET, CONTINUE KUMALO STREET, TURN LEFT STREET, CONTINUE HOSPITAL STREET (C/O HOSPITAL AND KGOTSO STR).

RETURN ROUTE: START HOSPITAL STREET (C/O HOSPITAL AND KGOTSO STR), CONTINUE STREET, TURN RIGHT KUMALO STREET, CONTINUE BOSWORTH STREET, CONTINUE POTGIETER STREET, TURN LEFT SWARTKOPPIES (R554) ROAD, TURN RIGHT SYBRAND VAN NIEKERK OFF RAMP, CONTINUE R59 FREEWAY, CONTINUE R59 FREEWAY, CONTINUE R59 FREEWAY, CONTINUE SYBRAND VAN NIEKERK OFF RAMP, TURN LEFT SYBRAND VAN NIEKERK ON RAMP, CONTINUE SYBRAND VAN NIEKERK ON RAMP, CONTINUE N12 SOUTHERN BYPASS FREEWAY, CONTINUE N12 SOUTHERN BYPASS OFF RAMP, TURN RIGHT COMARO STREET, TURN LEFT BOUNDARY LANE, CONTINUE ORPEN ROAD (C/O ORPEN AND LETABA RD).

7.1.1.7. KRUIS (Johannesburg CBD) (Origin), CROYDON TAXI RANK (Destination) -

GPCOJ(FTA)1841(135KNB1001TQ10141350)FROM CORNER KRUIS AND MARKET STREET TEMPORARY ALLOCATED TAXI RANK LOAD, PROCEED TO BEZUIDENHOUT STREET, CONTINUE KITCHENER AVENUE, CONTINUE BROAD WAY, CONTINUE ALLUM, CONTINUE N12 FREEWAY, CONTINUE N12 NATIONAL FREEWAY, CONTINUE N12 OFF RAMP, CONTINUE BOEING WEST ROAD, CONTINUE N12 ON RAMP, CONTINUE N12 NATIONAL FREEWAY, CONTINUE N12 OFF RAMP TO VAN RIEBEEC ROAD, CONTINUE N12 ON RAMP, TURN RIGHT VAN RIEBEECK ROAD, CONTINUE NORTH REEF ROAD, CONTINUE AG DE WIT DRIVE, TURN LEFT MAIN ROAD, CONTINUE VIOLET ROAD, TURN LEFT RIETFONTEIN ROAD, CONTINUE PRETORIA ROAD, CONTINUE STREET, TURN LEFT BARBARA ROAD, CONTINUE DRIEFONTEIN ROAD, CONTINUE LUNIK DRIVE, END LUNIK DRIVE (C/O LUNIK DR AND TERRACE RD).

RETURN ROUTE: START LUNIK DRIVE (C/O LUNIK DR AND TERRACE RD), CONTINUE DRIEFONTEIN ROAD, CONTINUE BARBARA ROAD, CONTINUE ISANDO STREET, CONTINUE BARBARA ROAD, TURN RIGHT STREET, CONTINUE PRETORIA ROAD, TURN RIGHT OAK AVENUE, TURN LEFT RIETFONTEIN ROAD, TURN RIGHT VIOLET ROAD, CONTINUE MAIN ROAD, TURN RIGHT AG DE WIT DRIVE, CONTINUE NORTH REEF ROAD, CONTINUE VAN RIEBEECK ROAD, TURN LEFT N12 ON RAMP, CONTINUE N12 NATIONAL FREEWAY, CONTINUE N12 FREEWAY, CONTINUE ALLUM, CONTINUE BROAD WAY, CONTINUE KITCHENER AVENUE, CONTINUE BEZUIDENHOUT STREET, CONTINUE MARKET STREET, CONTINUE INTERCHANGE, CONTINUE COMMISSIONER STREET, TURN RIGHT KRUIS STREET , END KRUIS STREET (C/O KRUIS AND MARKET STREET).

7.1.1.8. NOORD (Johannesburg CBD) (Origin), NATALSPRUIT HOSPITAL TAXI RANK IN KATLEHONG (Destination) -GPCOJ(FTA)1840(135KF81001L510141351)START NOORD STREET TAXI RANK LOAD, TURN RIGHT END STREET, TURN LEFT ROCKEY STREET, CONTINUE ERROR STREET, TURN RIGHT HEIDELBERG ROAD, TURN RIGHT SOUTH RAND ROAD, TURN LEFT R59 FREEWAY, CONTINUE SYBRAND VAN NIEKERK OFF RAMP, CONTINUE SYBRAND VAN NIEKERK ON RAMP, CONTINUE R59 FREEWAY, CONTINUE SYBRAND VAN NIEKERK OFF RAMP, CONTINUE SYBRAND VAN NIEKERK ON RAMP, CONTINUE R59 FREEWAY, CONTINUE SYBRAND VAN NIEKERK ON RAMP, TURN LEFT SWARTKOPPIES (R554) ROAD, TURN RIGHT POTGIETER STREET, CONTINUE BOSWORTH STREET, CONTINUE KUMALO STREET, TURN LEFT STREET, CONTINUE HOSPITAL STREET, END HOSPITAL STREET (C/O HOSPITAL AND KGOTSO STREET).

RETURN ROUTE : START HOSPITAL STREET (C/O HOSPITAL AND KGOTSO STR), CONTINUE STREET,TURN LEFT INTO MASAKHANE STREET,PROCEED TO BLACK REEF ROAD,TURN LEF TINTO HEIDELBURG ROAD,TURN RIGHT INTO N3,TURN LEFT INTO N17 SOUTH,PROCEED TO TOLL GATE,TURN RIGHT INTO WEMMERPAN ROAD,TURN LEFT INTO ROSETTENVILLE ROAD,PROCEED STRAIGHT TO VON WILLIGH STREET,TURN RIGHT INTO BREE STREET,TURN LEFT INTO BANKET STREET ,INTO NOORD STREET TAXI RANK.

7.1.1.9. WANDERERS (Johannesburg CBD) (Origin), Strijdom Park (Sandton / Rosebank) (Destination) -GPCOJ(FTA)1847(135KNG120A0M00141341)FROM CORNER PLEIN STREET AND WANDERERS STREET, TEMPORARY ALLOCATED TAXI RANK LOAD, TURN RIGHT RISSIK STREET, TURN LEFT INTO DE KORTE STREET, TURN RIGHT INTO BERTHA STREET, CONTINUE JAN SMUTS AVENUE, CONTINUE EMPIRE ROAD, TURN RIGHT BARRY HERTZOG AVENUE, CONTINUE LINDEN ROAD, CONTINUE THIRD AVENUE, TURN RIGHT FIRST STREET, CONTINUE WEST STREET, CONTINUE HANS STRIJDOM DRIVE, TURN LEFT HAMMER AVENUE, TURN LEFT GERHARDUS STREET, END (C/O GERHARDUS AND SUSAN STREET).

RETURN ROUTE : START GERHARDUS STREET (C/O GERHARDUS AND SUSAN STREET), TURN RIGHT HAMMER AVENUE, TURN RIGHT HANS STRIJDOM DRIVE, CONTINUE WEST STREET, CONTINUE FIRST STREET, TURN LEFT THIRD AVENUE, CONTINUE LINDEN ROAD, CONTINUE BARRY HERTZOG AVENUE, TURN

LEFT EMPIRE ROAD, TURN RIGHT JAN SMUTS, TURN LEFT JAN SMUTS AVENUE, CONTINUE BERTHA STREET, CONTINUE QUEEN ELIZABETH , CONTINUE WEST STREET, TURN LEFT BREE STREET, CONTINUE BREE STREET, TURN LEFT WANDERERS STREET, END WANDERERS STREET (C/O PLEIN AND WANDERERS STREET).

- 7.1.1.1 Ennerdale (Ennerdale / Orange Farm) (Origin), Lenasia (Doornkop / Soweto) (Destination) -GPCOJ(FTA)1846(1205TL12058600141342)FROM LEHAE TEMPORARY ALLOCATED TAXI RANK AT TULIT STREET LOAD, TURN LEFT INTO GOLEN HIGHWAY, TURN RIGHT INTO R554, OLD VEREENIGING , PROCEED STRAIGHT AND TURN LEFT INTO GEMSBOK STREET, PROCEED STRAIGHT INTO LENASIA TEMPORARY ALLOCATED TAXI RANK OPPOSITE VILLAGE BAKERY DROP OFF AND LOAD AND RETURN BACK SAME ROUTE TO LEHAE TEMPORARY ALLOCATED TAXI RANK.
- 7.1.1.1 PLEIN (Johannesburg CBD) (Origin), SMIT (Fairland) (Destination) -GPCOJ(FTA)1836(135KHJ135VAW00141357)FROM CORNER RISSIK AND PLEIN STREET TEMP[ORARY ALLOCATED TAXI RANK LOA D, TURN LEFT DE KORTE STREET, CONTINUE ENOCH SONTONGA AVENUE, TURN RIGHT ANNET ROAD, CONTINUE KINGS WAY, TURN RIGHT MAIN ROAD, CONTINUE BEYERS NAUDE DRIVE, TURN LEFT PENDORING ROAD, CONTINUE WELTEVREDEN ROAD, CONTINUE FOURTEENTH AVENUE, TURN RIGHT SOPHIA STREET, CONTINUE SMIT STREET (C/O SMIT AND FIRST AV).

RETURN ROUTE: START SMIT STREET (C/O SMIT AND FIRST AV), CONTINUE SOPHIA STREET, TURN LEFT FOURTEENTH AVENUE, CONTINUE WELTEVREDEN ROAD, CONTINUE PENDORING ROAD, TURN RIGHT BEYERS NAUDE DRIVE, CONTINUE MAIN ROAD, TURN LEFT KINGS WAY, CONTINUE ANNET ROAD, TURN LEFT ENOCH SONTONGA AVENUE, CONTINUE JORISSEN STREET, TURN RIGHT HARRISON STREET, TURN LEFT BREE STREET, TURN LEFT WANDERERS STREET, TURN LEFT PLEIN , END PLEIN (C/O RISSIK AND PLEIN STR).

7.1.1.1 WANDERERS (Johannesburg CBD) (Origin), Florida (Northcliff) (Destination) -

GPCOJ(FTA)1833(135KNG1205F300141362)FROM CORNER PLEIN STREET AND WANDERERS STREET, TURN RIGHT INTO RISSIK STREET, TURN LEFT INTO DE KORTE STREET,PROCEED STRAIGHT INTO ENOCH SONTONGA AVENUE, TURN RIGHT INTO ANNET ROAD, CONTINUE KINGS WAY, CONTINUE PERTH ROAD, TURN RIGHT LEWES ROAD, TURN LEFT TENBY STREET, TURN RIGHT THORNTON ROAD, CONTINUE EDWARD ROAD, CONTINUE CORONATION STREET, TURN LEFT JOHANNES ROAD, CONTINUE MEYER ROAD, TURN RIGHT EIGHTH STREET, TURN LEFT LONG ROAD, TURN RIGHT GORDON ROAD, CONTINUE GORDON ROAD, CORNER GORDON ROAD AND LANGE STREET AT FLORIDA TEMPORARY ALLOCATED TAXI RANK DROP OFF AND LOAD.

RETURN ROUTE: START BERGBRON DRIVE (C/O BERGBRON AND GORDON RD), TURN LEFT VERONA DRIVE, TURN LEFT BERGBRON DRIVE, TURN RIGHT WASHINGTON DRIVE, TURN LEFT COLUMBIA DRIVE, TURN RIGHT ROCKCLIFF DRIVE, CONTINUE FIFTH ROAD, TURN RIGHT NINTH STREET, TURN LEFT WEST ROAD, TURN RIGHT LONG ROAD, TURN LEFT EIGHTH STREET, TURN LEFT MEYER ROAD, CONTINUE JOHANNES ROAD, TURN RIGHT CORONATION STREET, CONTINUE EDWARD ROAD, CONTINUE THORNTON ROAD, TURN LEFT TENBY STREET, TURN RIGHT LEWES ROAD, TURN LEFT PERTH ROAD, CONTINUE KINGS WAY, CONTINUE ANNET ROAD, TURN LEFT ENOCH SONTONGA AVENUE, CONTINUE JORISSEN STREET, TURN RIGHT BERTHA STREET, CONTINUE QUEEN ELIZABETH, CONTINUE WEST STREET, TURN LEFT BREE STREET, TURN LEFT WANDERERS STREET, END (C/O PLEIN AND WANDERERS STR).

7.1.1.1 PLEIN (Johannesburg CBD) (Origin), RANDBURG MALL TAXI RANK @ JAN SMUTS & HENDRICK VERWOERD DRIVE (Destination) - GPCOJ(FTA)1830(135KHJ1001L800141365)FROM CORNER ELOFF STREET AND PLEIN STREET TEMPORARY ALLO9CATED TAXI RANK LOAD, TURN RIGHT RISSIK STREET, TURN LEFT DE KORTE STREET, TURN RIGHT BERTHA STREET, CONTINUE JAN SMUTS AVENUE, CONTINUE HENDRIK VERWOERD DRIVE, TURN RIGHT DOVER STREET, END DOVER STREET(C/O DOVER AND HILLTOP STR).

RETURN ROUTE: START DOVER STREET (C/O DOVER AND HILLTOP STR), TURN LEFT HENDRIK VERWOERD DRIVE, CONTINUE JAN SMUTS AVENUE, TURN LEFT JORISSEN STREET, TURN RIGHT HARRISON STREET, TURN LEFT DE VILLIERS STREET, TURN RIGHT WANDERERS STREET, TURN RIGHT PLEIN, END PLEIN (C/O PLEIN AND RISSIK STR).

7.1.1.1 PLEIN (Johannesburg CBD) (Origin), Johannesburg Other (Johannesburg South) (Destination) -GPCOJ(FTA)1813(135KHJ12059J00141394) CNR.ELOFF STREET AND PLEIN STREET TEMPORARY ALLOCATED TAXI RANK ????? JOHANNESBURG HOSPITAL TAXI RANK START PLEIN STREET (C/O PLEIN AND ELOFF STR), TURN RIGHT RISSIK STREET, CONTINUE LOVEDAY STREET, TURN RIGHT HOOFD STREET, CONTINUE JOUBERT STREET, CONTINUE JOUBERT AVENUE, TURN LEFT EMPIRE ROAD, TURN RIGHT HILLSIDE ROAD, TURN LEFT WELLINGTON ROAD, TURN RIGHT ST DAVIDS PLACE, TURN RIGHT ST ANDREWS ROAD, TURN LEFT VICTORIA AVENUE, TURN RIGHT JUBILEE ROAD , END (C/O QUEEN AND

JUBILEE RD).

RETURN ROUTE: START JUBILEE ROAD, PROCED STRAIGHT AND, TURN RIGHT PRINCESS OF WALES TERRACE, CONTINUE CARSE O'GOWRIE ROAD, CONTINUE ST ANDREWS ROAD, TURN LEFT QUEENS ROAD, TURN LEFT SAM HANCOCK STREET, TURN RIGHT CLARENDON STREET, TURN RIGHT KLEIN STREET, TURN RIGHT WOLMARANS STREET, TURN LEFT KING GEORGE STREET, CONTINUE KLEIN STREET, TURN RIGHT PLEIN STREET, (C/O PLEIN AND ELOFF STREET).

- 7.1.1.1 NOORD (Johannesburg CBD) (Origin), KLOOF (Melville) (Destination) -GPCOJ(FTA)1826A1(135KF81360BH00141375)FROM NOORD STREET TAXI RANK INTO CLAIM STREET, TURN LEFT DE VILLIERS STREET, TURN LEFT NUGGET STREET, TURN RIGHT HADFIELD ROAD, TURN LEFT TUDHOPE AVENUE, TURN RIGHT LOUIS BOTHA AVENUE,TURN RIGHT INTO SANTA PETER ROAD,PROCEED STRAIGHT INTO YOUNG AVENUE,PROCED TO FREDERICK STREET,TURN LEFT INTO JUDITH STREET,TURN RIGHT INTO GRACE STREET,TURN LEFT INTO SYLVIA PASS,TURN RIGHT INTT GROVE STREET,TURN LEFT INTO KLOOF STREET,TURN RIGHT INTO CLUB STREET,PROCEED TO DOWERGLEN TEMPORARY ALLOCATED TAXI RANK DROP OFF AND LOAD AND RETURN BACK SAME ROUTE TO JOHANNESBURG NOORD STREET TAXI RANK.
- 7.1.1.1 NOORD (Johannesburg CBD) (Origin), ASPEN (Bryanston) (Destination) -GPCOJ(FTA)1826(135KF81363DF00141376)FROM NOORD STREET TAXI RANK LOAD ,INTO CLAIM STREET , TURN LEFT DE VILLIERS STREET, TURN LEFT NUGGET STREET, TURN RIGHT HADFIELD ROAD, TURN LEFT TUDHOPE AVENUE, TURN RIGHT LOUIS BOTHA AVENUE, TURN RIGHT SEVENTH STREET, TURN LEFT NINTH AVENUE, TURN RIGHT CLUB STREET, TURN RIGHT LINKSFIELD ROAD, TURN LEFT ELM STREET, END ELM STREET (ELM AND ASPEN RD).

RETURN ROUTE: START ELM STREET (ELM AND ASPEN RD), TURN RIGHT LINKSFIELD ROAD, TURN LEFT CLUB STREET, TURN LEFT NINTH AVENUE, TURN RIGHT SEVENTH STREET, TURN LEFT LOUIS BOTHA AVENUE, TURN LEFT CLAIM, END CLAIM (NOORD AND CLAIM STR).

7.1.1.1 PLEIN (Johannesburg CBD) (Origin), Yeoville (Cavendishweg & Hunter) (Destination) -GPCOJ(FTA)1828A1(135KHJ1000HF00141367)FROM ELOFF STREET AND PLEIN STREET TEMPORARY ALLOCATED TAXI RANK LOAD, TURN RIGHT INTO WANDERERS STREET, TURN LEFT INTO BREE STREET, PROCEED AND TURN LEFT INTO NUGGET STREET, PROCEED STRAIGHT INTO HADFIED ROAD, PROCEED TO TUDHOPE STREET, TURN RIGHT INTO ABEL ROAD, PROCEED STRAIGHT INTO HENDON ROAD, PROCEED STRAIGHT INTO DURBAN ROAD, TURN LEFT INTO BEZUIDENHOUT STREET, TURN RIGHT INTO NATAL STREET, PROCEED STRAIGHT INTO DE LA REY STREET, TURN LEFT INTO REGENT STREET IN YEOVILLE TEMPORARY ALLOCATED TAXI RANK DROP OFF AND LOAD.

RETURN ROUTE :FROM TEMPORARY TAXI RANK, TURN LEFT INTO BEZUIDENHOUT STREET, TURN RIGHT INTO ISIPHINGO STREET, PROCEED STRAIGHT TO WERBER STREET, PROCEED TO PADNATO STREET, PROCEED TO CAROLINE STREET, PROPCED TO EDITH CAVELL STREET, TURN RIGHT INTO WOLMARANS STREET, TURN LET INTO HARRISON STREET, TUURN LEFT INTO PLEIN STREET, PROCEED STRAIGHT INTO CORNER PLEIN AND ELOFF STREET TEMPORARY ALLOCATED TAXI RANK.

7.1.1.1 PLEIN (Johannesburg CBD) (Origin), Yeoville (Cavendishweg & Hunter) (Destination) -GPCOJ(FTA)1828(135KHJ1000HF00141368)START PLEIN STREET (PLEIN AND WANDERERS STR), TURN LEFT KLEIN STREET, CONTINUE KING GEORGE STREET, TURN RIGHT SMIT STREET, CONTINUE SARATOGA AVENUE, TURN LEFT SIEMERT ROAD, CONTINUE JOE SLOVO DRIVE, TURN RIGHT HENDON STREET, PROCEED TO PERCY STREET,TURN RIGHT HARLEY STREET, TURN LEFT BEZUIDENHOUT STREET, TURN RIGHT NATAL STREET, PROCEED TO DE LA REY STREET, TURN RIGHT OBSERVATORY AVENUE, TURN LEFT INNES STREET, TURN RIGHT ECKSTEIN STREET,PROCEED AND TURN LEFT KLOOF STREET, PROCEED TO MOUNTAIN KLOOF . END (CNR KLOOF AND FREDERICK STR).

RETURN ROUTE : FROM TAXI RANK RETURN BACK SAME ROUTE UNTIL FRANCIS STREET, TURN LEFT INTO DE LA REY STREET, TURN RIGHT INTO HUNTERS ROAD, TURN LEFT INTO FORTOSQUE STREET, TURN RIGHT INTO RANNYH STREET, PROCEED TO HONEY STREET, TURN LEF TO TUDHOPE STREET, TURN RIGHT TO ABEL ROAD, TURN LEFT TO CATHERINE STREET, TURN RIGHT INTO KOTZE STREET, TURN LEFT INTO KLEIN STREET, TURN RIGHT INTO WOLMARANS STREET ,TURN LEFT TO KING GEORGE STREET, PROCEED TO KLEIN STREET ,TURN RIGHT T TO PLEIN STREET, END CORNER KLEIN &WANDERERS STREET.

7.1.1.1 FARADAY TAXI RANK (Origin), Natalspruit Hospitaal (Johannesburg South) (Destination) -GPCOJ(FTA)1801(1001OY120A1000141102)FROM FARADAY TAXI RANK LOAD,TURN RIGHT INTO ELOFF STREET, TURN RIGHT INTO FARADAY STREET, CONTINUE M2 (E)WAY ON RAMP, CONTINUE M2 FREEWAY, CONTINUE N3 EASTERN BYPASS ROAD, CONTINUE N3 EASTERN BYPASS FREEWAY, CONTINUE N3-N12 OFF

RAMP, CONTINUE N12 SOUTHERN BYPASS FREEWAY, CONTINUE N12 OFF RAMP, TURN LEFT VOORTREKKER ROAD, TURN LEFT HELSTON STREET, TURN RIGHT VOORTREKKER ROAD, CONTINUE HEIDELBERG (R554 R103) ROAD, CONTINUE SWARTKOPPIES (R554) ROAD, TURN LEFT POTGIETER STREET, CONTINUE BOSWORTH STREET, CONTINUE KUMALO STREET, TURN LEFT STREET, CONTINUE HOSPITAL STREET, END (C/O HOSPITAL AND KGOTSO STR)

7.1.1.2 FARADAY TAXI RANK (Origin), NATALSPRUIT HOSPITAL TAXI RANK IN KATLEHONG (Destination) -GPCOJ(FTA)1801 A1(1001OY1001L510141104)FROM FARADAY TAXI RANK LOAD, TURN RIGHT INTO ELOFF STREET, TURN RIGHT FARADAY STREET, CONTINUE M2 (E) WAY ON RAMP, CONTINUE M2 FREEWAY, TURN LEFT INTO HEIDELBERG ROAD, CONTINUE VOORTREKKER ROAD, TURN LEFT INTO HELSTON STREET, TURN RIGHT VOORTREKKER ROAD, CONTINUE HEIDELBERG (R554 R103) ROAD, TURN RIGHT VEREENIGING ROAD, TURN RIGHT POTGIETER STREET, TURN LEFT INTO BOSWORTH STREET, CONTINUE INTO KUMALO STREET, TURN LEFT STREET, CONTINUE HOSPITAL STREET, END HOSPITAL STREET (C/O HOSPITAL AND KGOTSO STR).

RETURN ROUTE: START HOSPITAL STREET (C/O HOSPITAL AND KGOTSO STR), CONTINUE STREET, TURN RIGHT KUMALO STREET, CONTINUE BOSWORTH STREET, TURN RIGHT POTGIETER STREET, TURN LEFT VEREENIGING ROAD, TURN LEFT HEIDELBERG (R554 R103) ROAD, CONTINUE VOORTREKKER ROAD, CONTINUE HEIDELBERG ROAD, CONTINUE M2 (W) OFF RAMP, CONTINUE M2 (W)WAY ON RAMP, CONTINUE M2 FREEWAY, CONTINUE M2 (WEST) OFF RAMP, TURN RIGHT RISSIK STREET, TURN RIGHT ALBERT STREET, TURN RIGHT ELOFF STREET, TURN LEFT STEPHENSON STREET, END STEPHENSON STREET (C/O STOTT AND STEPHENSON RD).

- 7.1.1.2 JEPPE STATION TAXI RANK @ c/o John Page Drive and Main Street) (Origin), NATALSPRUIT HOSPITAL TAXI RANK IN KATLEHONG (Destination) - GPCOJ(FTA)1802(1001Y51001L510141105)FROM JOHN PAGE DRIVE (C/O JOHN PAGE DR AND FOX STR), CONTINUE MAIN REEF ROAD, TURN RIGHT RUVEN ROAD, CONTINUE VICKERS ROAD, CONTINUE HEIDELBERG ON RAMP, TURN LEFT HEIDELBERG ROAD, CONTINUE VOORTREKKER ROAD, TURN LEFT HELSTON STREET, TURN RIGHT VOORTREKKER ROAD, CONTINUE HEIDELBERG (R554 R103) ROAD, CONTINUE SWARTKOPPIES (R554) ROAD, TURN LEFT POTGIETER STREET, CONTINUE BOSWORTH STREET, CONTINUE KUMALO STREET, TURN LEFT STREET, CONTINUE HOSPITAL STREET, END (C/O HOSPITAL AND KGOTSO STR).
- 7.1.1.2 Johannesburg Temporary allocated Taxi Rank (C/o Plein and King George Street) (Origin), NATALSPRUIT HOSPITAL TAXI RANK IN KATLEHONG (Destination) - GPCOJ(FTA)1803(1001F71001L510141109)FROM JOHANNESBURG DELVERS STREET TEMPORARY ALLOCATED TAXI RANK LOAD, TURN RIGHT INTO MARSHALL STREET, TURN RIGHT INTO END STREET, PROCEED STRAIGT INTO HEIDELBURG ROAD, TURN LEFT INTO SOUTH RAND ROAD, TURN LEFT INTO R59 VEREENIGING ROAD, TURN LEFT INTO SWARTKOPPIES, TURN RIGHT INTO POT GIETER ROAD, TURN RIGHT INTO BOOSWOTH STREET, TURN LEFT INTO HOSPITAL STREET INTO NATALSPRUIT HOSPITAL TAXI RANK DROP OFF AND LOAD AND RETURN BACK SAME ROUTE TO JOHANNESBURG DELVERS STREET TEMPORARY ALLOCATED TAXI RANK.

RETURN ROUTE: START HOSPITAL STREET (C/O HOSPITAL AND KGOTSO STREET), CONTINUE STREET, TURN RIGHT KUMALO STREET, CONTINUE BOSWORTH STREET, CONTINUE POTGIETER STREET, TURN RIGHT SWARTKOPPIES (R554) ROAD, CONTINUE HEIDELBERG (R554 R103) ROAD, CONTINUE VOORTREKKER ROAD, CONTINUE HEIDELBERG ROAD, TURN LEFT VICKERS OFF RAMP, SHARP RIGHT VICKERS ROAD, CONTINUE RUVEN ROAD, TURN LEFT MAIN REEF ROAD, CONTINUE JOHN PAGE DRIVE, (C/O JOHN PAGE DR AND FOX STREET).

- 7.1.1.2 FARADAY TAXI RANK (Origin), Bassonia (Johannesburg South) (Destination) -GPCOJ(FTA)1804(1001OY1205B900141111)FROM FARADATY TAXI RANK LOAD, INTO ROSETTENVILLE ROAD, CONTINUE TURF ROAD, CONTINUE INTO MAIN STREET, TURN LEFT INTO VERONA STREET, TURN RIGHT INTO LANG STREET, CONTINUE OAK AVENUE, CONTINUE INTO COMARO STREET, TURN RIGHT INTO BOUNDARY STREET PROCEED STRAIGHT INTO THE GLEN SHOPPING COMPLEX DROP OFF AND LOAD, RETURN BACK TO BOUNDARY ROAD, TURN RIGHT INTO COMARO ROAD DROP OFF AND LOAD ALONG THE ROUTE, PROCEED STRAIGHT INTO WELTEVREDEN /BASSONIA TEMPORARY ALLOCATED TAXI RANK DROP OFF AND LOAD AND RETURN BACK THE SAME ROUTE TO FARADAY TAXI RANK.
- 7.1.1.2 FARADAY TAXI RANK (Origin), Mulbarton (Johannesburg South) (Destination) -GPCOJ(FTA)1805(1001OZ1205B100141114)FROM FARADY TAXI RANK (CORNER STOTT AND STEPHENSON ROAD)LOAD , TURN LEFT INTO ELOFF STREET, CONTINUE TURFFONTEIN ROAD, CONTINUE INTO HAY STREET, CONTINUE GABRIEL ROAD, TURN RIGHT INTO GANTNER STREET, TURN LEFT GERTRUDA STREET, TURN RIGHT INTO RIFLE RANGE ROAD, TURN RIGHT INTO ARMANDA STREET, PROCEED STRAIGHT INTO A TRAFFIC CIRLCE DROP OFF AND LOAD,TURN LEFT INTO VORSTER AVENUE,PROCEED STRAIGHT INTO GLEN VISTA SHOPPING CENTRE DROP OFF AND LOAD,PROCEED STRAIGHT INTO TRUE NORTH ROAD,PROCEED

STRAIGHT INTO CORNER NORTH STREET AND SOUTH STREET TEMPORARY ALLOCATED TAXI RANK DROP OFF AND LOAD

RETURN ROUTE: START TRUE NORTH ROAD (C/O TRUE NORTH AND SARON RD) (MULBERTON TAXI RANK), CONTINUE SNEEUBERG STREET, TURN LEFT VORSTER AVENUE, CONTINUE COLUMBINE AVENUE, TURN RIGHT N12 NORTH BOUND ROAD, CONTINUE KLIPRIVIER ON RAMP, CONTINUE KLIP RIVIER ROAD, CONTINUE N12 ON RAMP, CONTINUE N12 NORTH BOUND ROAD, TURN RIGHT RIFLE RANGE ROAD, TURN LEFT GERTRUIDA STREET, TURN RIGHT GANTNER STREET, TURN LEFT GABRIEL ROAD, CONTINUE HAY STREET, CONTINUE TURFFONTEIN ROAD, CONTINUE ELOFF STREET, TURN LEFT INTO STEPHENSON STREET INTO FARADAY TAXI RANK.

7.1.1.2 FARADAY TAXI RANK (Origin), Southgate Mall A (Colombine Ave) (Destination) -GPCOJ(FTA)1806(1001OY10008V00141115)FROM FARADAY TAXI RANK (C/O STOTT AND STEPHENSON RD)LOAD, TURN LEFT ELOFF STREET, CONTINUE TURFFONTEIN ROAD, CONTINUE HAY STREET, CONTINUE GABRIEL ROAD, TURN RIGHT GANTNER STREET, TURN LEFT GERTRUIDA STREET, TURN RIGHT RIFLE RANGE ROAD, TURN LEFT AND PROCEED STRAIGT INTO KLIPRIVIER ROAD, END AT KLIPRIVIER ROAD (C/O RIFLE RANGE AND KLIPRIVIER ROAD).

RETURN ROUTE: START KLIPRIVIER ROAD (C/O RIFLE RANGE AND KLIPRIVIER ROAD), TURN RIGHT RIFLE RANGE ROAD, TURN LEFT GERTRUIDA STREET, TURN RIGHT GANTNER STREET, TURN LEFT GABRIEL ROAD, CONTINUE HAY STREET, CONTINUE TURFFONTEIN ROAD, CONTINUE ELOFF STREET, TURN RIGHT STEPHENSON STREET, END STEPHENSON STREET (C/O STOTT AND STEPHENSON RD).

7.1.1.2 FARADAY TAXI RANK (Origin), SOUTHGATE SHOPPING CENTER TAXI RANK (Destination) - GPCOJ(FTA)1806 A1(1001OY10022700141118)FROM FARADAY TAXI RANK (C/O STOTT AND STEPHENSON RD) LOAD, TURN LEFT INTO ELOFF STREET, PROCEED STRAIGHT INTO TURFFONTEIN ROAD, PROCEED STRAIGHT INTO STREET, GABRIEL ROAD, TURN RIGHT GANTNER STREET, TURN LEFT GERTRUIDA STREET, TURN RIGHT RIFLE RANGE ROAD, TURN LEFT UNKNOWN ROAD, END UNKNOWN ROAD(C/O RIFLE RANGE AND UNKNOWN RD). DETURN POLITE: START UNKNOWN ROAD (C/O RIFLE RANGE AND UNKNOWN RD). START RIFL E RANGE

RETURN ROUTE: START UNKNOWN ROAD (C/O RIFLE RANGE AND UNKNOWN RD), START RIFLE RANGE ROAD, TURN LEFT GERTRUIDA STREET, TURN RIGHT GANTNER STREET, TURN LEFT GABRIEL ROAD, CONTINUE HAY STREET, CONTINUE TURFFONTEIN ROAD, CONTINUE ELOFF STREET, TURN LEFT STEPHENSON STREET, END STEPHENSON STREET (C/O STOTT AND STEPHENSON RD).

7.1.1.2 FARADAY TAXI RANK (Origin), Alberton(Red Ruth) (Red Ruth Street) (Destination) -GPCOJ(FTA)1807(1001OY1000AR10141119)FROM FARADAY TAXI RANK (C/O STOTT AND STEPHSENSON RD) LOAD , TURN RIGHT INTO ELOFF STREET, TURN RIGHT FARADAY STREET, PROCEED TO M2 (E)WAY ON RAMP, STRAIGHT TO M2 FREEWAY, TURN LEFT HEIDELBERG ROAD, CONTINUE VOORTREKKER ROAD, CONTINUE SAINT AUSTELL STREET, TURN RIGHT REDRUTH STREET, END REDRUTH STREET (C/O VOORTREKKER AND REDRUTH RD).

RETURN ROUTE: START REDRUTH STREET (C/O VOORTREKKER AND REDRUTH RD), TURN LEFT SAINT AUSTELL STREET, CONTINUE VOORTREKKER ROAD, CONTINUE HEIDELBERG ROAD, CONTINUE M2 (W) OFF RAMP, CONTINUE M2 (W)WAY ON RAMP, CONTINUE M2 FREEWAY, CONTINUE M2 (WEST) OFF RAMP, TURN RIGHT RISSIK STREET, TURN RIGHT ALBERT STREET, TURN RIGHT ELOFF STREET, TURN LEFT STEPHENSON STREET, END STEPHENSON STREET (C/O STOTT AND STEPHENSON RD).

7.1.1.2 JOHANNESBURG METRO MALL TAXI RANK (Origin), NATALSPRUIT HOSPITAL TAXI RANK IN KATLEHONG (Destination) - GPCOJ(FTA)1812(1001RW1001L510141123)FROM BREE STREET METRO MALL TAXI RANK LOAD, TURN RIGHT INTO GWIGWI MORWEBI STREET, TURN RIGHT INTO SIMMONDS STREET, TURN LEFT INTO VILLAGE MAIN ROAD, PROCEED STRAIGHT INTO M2 EAST, OFF RAMP INTO HEIDELBURG ROAD, TURN LEFT INTO SOUTH RAND ROAD, TURN LEFT INTO R59 VEREENIGING ROAD, TURN LEFT INTO SWARTKOPPIES, TURN RIGHT INTO POT GIETER ROAD, TURN RIGHT INTO BOSWOTH STREET, TURN LEFT INTO HOSPITAL STREET INTO NATALSPRUIT HOSPITAL TAXI RANK DROP OFF AND LOAD.

RETURN ROUTE: RETURN BACK SAME ROUTE UNTIL HEIDELBURG ROAD, PROCEED STRAIGHT INTO M2 EATS, OFF RAMP INTO RISSIK STREET, TURN LE INTO JEPPE STREET, TURN RIGHT INTO SAUER STREET, INTO BREE STREET METRO MALL TAXI RANK.

7.1.1.2 JOHANNESBURG METRO MALL TAXI RANK (Origin), HONEYDEW (Destination) -GPCOJ(FTA)1849(1001RW1001ZF00141254)FROM BREE STREET TAXI RANK C/O PIM AND SAUER STR) LOAD, TURN RIGHT WEST STREET, CONTINUE QUEEN ELIZABETH, CONTINUE BERTHA STREET, TURN LEFT DE KORTE STREET, CONTINUE ENOCH SONTONGA AVENUE, TURN RIGHT ANNET ROAD, CONTINUE KINGS WAY, TURN RIGHT MAIN ROAD, CONTINUE BEYERS NAUDE DRIVE, CONTINUE BEYERS NAUDE|DRIVE, CONTINUE MAIN (M5)|ROAD, CONTINUE MULDERSDRIF (M5) ROAD, RETURN ROUTE : START MULDERSDRIF (M5)|ROAD , CONTINUE MAIN (M5)|ROAD, CONTINUE BEYERS NAUDE|DRIVE, CONTINUE BEYERS NAUDE DRIVE, CONTINUE MAIN ROAD, TURN LEFT KINGS WAY, CONTINUE ANNET ROAD, TURN LEFT ENOCH SONTONGA AVENUE, CONTINUE JORISSEN STREET, TURN RIGHT BERTHA STREET, CONTINUE QUEEN ELIZABETH, CONTINUE WEST STREET, TURN LEFT PIM STREET (C/O PIM AND SAUER STR),

- 7.1.1.3 JOHANNESBURG METRO MALL TAXI RANK (Origin), BOSCHKOP TEMPORARY ALLOCATED TAXI RANK (Destination) GPCOJ(FTA)1848(1001RW1001RJ10141260)FROM BREE STREET METRO MALL TAXI RANK LOAD, TURN RIGHT WEST STREET, CONTINUE QUEEN ELIZABETH, CONTINUE BERTHA STREET, CONTINUE JAN SMUTS AVENUE, CONTINUE EMPIRE ROAD, CONTINUE EMPIRE / BARRY HERTZOG FLYOVER, CONTINUE BARRY HERTZOG AVENUE, CONTINUE LINDEN ROAD, CONTINUE THIRD AVENUE, TURN RIGHT FIRST STREET, CONTINUE HANS STRIJDOM DRIVE, CONTINUE RABIE STREET, CONTINUE PRES FOUCHE STREET AND END AT BOSCHKOP TEMPORARY ALLOCATED TAXI RANK. RETURN ROUTE: START PRES FOUCHE STREET (PRES FOUCHE STREET AND SWAZI RD), CONTINUE RABIE STREET, CONTINUE HANS STRIJDOM DRIVE, CONTINUE BERTHA STREET, TURN LEFT THIRD AVENUE, CONTINUE LINDEN ROAD, CONTINUE BARRY HERTZOG AVENUE, TURN LEFT EMPIRE ROAD, CONTINUE LINDEN ROAD, CONTINUE BARRY HERTZOG AVENUE, TURN LEFT EMPIRE ROAD, CONTINUE LINDEN ROAD, CONTINUE BARRY HERTZOG AVENUE, CONTINUE HANS STRIJDOM DRIVE, CONTINUE BARRY HERTZOG AVENUE, TURN LEFT EMPIRE ROAD, CONTINUE LINDEN ROAD, CONTINUE BARRY HERTZOG AVENUE, TURN LEFT EMPIRE ROAD, CONTINUE QUEEN ELIZABETH , CONTINUE JAN SMUTS AVENUE, CONTINUE BERTHA STREET, CONTINUE QUEEN ELIZABETH , CONTINUE WEST STREET, CONTINUE WEST STREET, TURN LEFT PRIME ROAD, TURN RIGHT JAN SMUTS AVENUE, CONTINUE BARRY HERTZOG AVENUE, CONTINUE BERTHA STREET, CONTINUE QUEEN ELIZABETH , CONTINUE WEST STREET, CONTINUE WEST STREET, TURN LEFT PRIME STREET, END PIM STREET (PIM AND SAUER STREET).
- 7.1.1.3 JOHANNESBURG METRO MALL TAXI RANK (Origin), Rosherville (Sandton / Rosebank) (Destination) -GPCOJ(FTA)1844(1001RW120A0O00141343)FROM BREE STREET METRO MALL TAXI RANK LOAD, TURN LEFT INTO WEST STREET, TURN LEFT INTO BREE STREET, TURN LEFT INTO TWIST STREET, TURN RIGHT INTO BOK STREET, TURN RIGHT INTO NUGGET STREET, TURN RIGHT INTO PLEIN STREET, TURN LEFT INTO EDITH CAVELL STREET, PROCEED INTO DELVERS STREET, TURN LEFT INTO ALBERT STREET, TURN LEFT INTO BEREA ROAD, TURN RIGHT INTO MARSHALL STREET, TURN RIGHT MARITZBURG EAST STREET, TURN LEFT WOLHUTER STREET, CONTINUE MAIN REEF ROAD, TURN RIGHT LOWER GERMISTON ROAD, TURN LEFT INTO ROSHERVILLE TAXI RANK DROP OFF AND LOAD.

RETURN ROUTE: (ROSHERVILLE TAXI RANK), TURN RIGHT LOWER GERMISTON ROAD, TURN LEFT MAIN REEF ROAD, CONTINUE WOLHUTER STREET, TURN RIGHT MARITZBURG EAST STREET, TURN LEFT PARK STREET, CONTINUE ANDERSON STREET, TURN LEFT BEREA ROAD, TURN RIGHT DURBAN STREET, CONTINUE GRAHAMSTOWN STREET, TURN RIGHT ROSETTENVILLE ROAD, CONTINUE VON WEILLIGH STREET, TURN RIGHT BREE STREET, TURN LEFT NUGGET STREET, TURN LEFT BOK STREET, TURN LEFT CLAIM STREET, CONTINUE MOOI STREET, TURN RIGHT JEPPE STREET, TURN RIGHT WEST STREET, TURN RIGHT PIM STREET, END PIM STREET (C/O PIM AND SAUER STREET) (METRO MALL TAXI RANK).

7.1.1.3 JOHANNESBURG METRO MALL TAXI RANK (Origin), Malvern (Johannesburg South) (Destination) -GPCOJ(FTA)1845(1001RW1205Y400141346)FROM BREE STREET METRO MALL TAXI RANK, TURN LEFT WEST STREET, TURN LEFT PRITCHARD STREET, TURN RIGHT HARRISON STREET, TURN LEFT MARKET STREET, TURN RIGHT ELOFF STREET, TURN LEFT MAIN STREET, TURN RIGHT JOHN PAGE DRIVE, TURN LEFT JULES STREET, END JULES STREET (C/O JULES AND HERIOT STREET).

RETURN ROUTE: START JULES STREET (C/O JULES AND HERIOT STREET), TURN RIGHT JOHN PAGE DRIVE, TURN LEFT MAIN STREET, TURN RIGHT INTO KRUIS STREET, TURN LEFT INTO COMMISSIONER STREET, TURN RIGHT SAUER STREET, TURN LEFT JEPPE STREET, TURN RIGHT INTO NTEMI MPILISO STREET, TURN RIGHT INTO BREE STREET TAXI RANK.

7.1.1.3 Ellispark (Van Beeck & Angele) (Origin), Elandsfontein (Germiston) (Destination) -GPCOJ(FTA)1843(1000H91205K610141348)FROM ELLIS PARK TAXI RANK LOAD, PROCEED STRAIGHT INTO STABE STREET, TURN LEFT BEACON ROAD, TURN RIGHT LOWER PAGE STREET, TURN LEFT MARKET STREET, CONTINUE BEZUIDENHOUT STREET, CONTINUE KITCHENER AVENUE, CONTINUE BROAD WAY, CONTINUE ALLUM, CONTINUE N12, CONTINUE N12 NATIONAL, CONTINUE N12 NATIONAL, CONTINUE N12 NATIONAL, CONTINUE N12 NATIONAL, TURN LEFT N12 (KRAFT STREET OFF RAMP), CONTINUE KRAFT, END KRAFT (C/O KRAFT AND AMBER RD).

RETURN ROUTE: START KRAFT (C/O KRAFT AND AMBER RD), CONTINUE KRAFT, TURN RIGHT N12 FREEWAY OFF RAMP, CONTINUE N12 NATIONAL FREEWAY, CONTINUE N12 FREEWAY, CONTINUE ALLUM, CONTINUE BROAD WAY, CONTINUE KITCHENER AVENUE, CONTINUE BEZUIDENHOUT STREET, CONTINUE MARKET STREET, TURN RIGHT LOWER PAGE STREET, TURN LEFT BEACON ROAD, PROCEED STRAIGHT INTO ELLIS PARK TAXI RANK

7.1.1.3 Ellispark (Van Beeck & Angele) (Origin), ISANDO TEMPORARY ALLOCATED TAXI RANK (Destination) -GPCOJ(FTA)1842(1000H91001NG10141349)START VAN BEEK STREET (C/O VAN BEEK AND ERROR STREET) LOAD, TURN LEFT ERROR STREET, TURN RIGHT STAIB STREET, TURN LEFT BEACON ROAD, TURN RIGHT

LOWER PAGE STREET, TURN LEFT MARKET STREET, CONTINUE BEZUIDENHOUT STREET, CONTINUE KITCHENER AVENUE, CONTINUE BROAD WAY, CONTINUE ALLUM, CONTINUE N12 FREEWAY, CONTINUE N12 NATIONAL FREEWAY, CONTINUE R24 FREEWAY, TURN RIGHT DRIEFONTEIN ROAD, CONTINUE BARBARA ROAD, TURN LEFT FOUNDRY STREET, TURN LEFT MONTEER STREET, TURN RIGHT BREWERY STREET, TURN RIGHT ANVIL STREET, TURN LEFT INTO INDUSTRIE STREET, TURN RIGHT WRENCH STREET, TURN LEFT METER STREET, END METER STREET (ISANDO STATION).

RETURN ROUTE: START METER STREET (ISANDO STATION), TURN RIGHT WRENCH STREET, TURN LEFT INDUSTRIE STREET, TURN RIGHT ANVIL STREET, TURN LEFT BREWERY STREET, TURN LEFT MONTEER STREET, TURN RIGHT FOUNDRY STREET, TURN RIGHT BARBARA ROAD, TURN LEFT R24 FREEWAY, CONTINUE R24 OFF RAMP TO VAN RIEBEEC ROAD, CONTINUE R24 ON RAMP, CONTINUE R24 FREEWAY, CONTINUE N12 NATIONAL FREEWAY, CONTINUE N12 OFF RAMP, CONTINUE CONCORD ROAD, CONTINUE COUNTY ROAD, TURN RIGHT CUMBERLAND ROAD, TURN RIGHT KITCHENER AVENUE, CONTINUE BEZUIDENHOUT STREET, CONTINUE MARKET STREET, TURN RIGHT LOWER PAGE STREET, TURN LEFT BEACON ROAD, TURN RIGHT VAN BEEK STREET, END VAN BEEK STREET (C/O VAN BEEK AND ERROR STREET)

- 7.1.1.3 FARADAY TAXI RANK (Origin), Zonkizizwe Proper (Germiston) (Destination) -GPCOJ(FTA)1839A1(1001OY1205AV10141352)FROM FARADAY TAXI RANK LOAD,PROCEED STRAIGHT INTO STOTT STREET,TURN RIGHT INTO ELOFF STREET,OFF RAMP INTO M2 EAST,OFF RAMP INTO HEIDELBURG DROP OFF AND LOAD,TURN RIGHT INTO SOUTH RAND ROAD,TURN LEFT INTO R59,OFF RAMP INTO KLIPRIVIER ROAD, DROP OFF AND LOAD ALONG THE ROUTE,TURN RIGHT INTO M24 H (M7),PROCEED STRAIGHT INTO ZONKIZIZWE,TURN RIGHT INTO ZONKIZIZWE TAXI RANK DROP OFF AND LOAD AND RETURN BACK SAME ROUTE TO FARADAY TAXI RANK.
- 7.1.1.3 FARADAY TAXI RANK (Origin), Zonkizizwe Proper (Germiston) (Destination) -GPCOJ(FTA)1839(1001OY1205AV10141353)FROM FARADAY TAXI RANK LOAD, PROCEED STRAIGHT INTO STOTT STREET, TURN LEFT INTO BOOYSENS ROAD, TURN LEFT INTO KLIPRIVIER ROAD, PROCEED STRAIGHT WITH KLIPRIVIER ROAD, DROP OFF AND LOAD ALONG THE ROUTE, TURN RIGHT INTO M24 H (M7), PROCEED STRAIGHT INTO ZONKIZIZWE, TURN RIGHT INTO ZONKIZIZWE TAXI RANK DROP OFF AND LOAD AND RETURN BACK SAME ROUTE TO FARADAY TAXI RANK.
- 7.1.1.3 Croesus A (Edison Street) (Origin), FARROW (Rand Park Ridge) (Destination) -GPCOJ(FTA)1838(1000E0135Y2000141354) CROESUS STATION TAXI RANK(CORNER CAXTON & EDISON) TEMPORARY ALLOCATED TAXI RANK SILVER STAR CASINO TEMPORARY FROM CROESUS STATION CORNER CAXTON STREET AND EDISON STREET TEMPORARY ALLOCATED TAXI RANK LOAD, TURN LEFT INTO MARAISBURG ROAD,ON RAMP INTO N1,OFF RAMP INTO 14TH AVENUE,TURN RIGHT INTO HENDRICK POTGIETER ROAD,TURN LEFT INTO FARROW ROAD,PROCEED STRAIGHT TO FURTHERBROOK,PROCEED STRAIGHT INTO FIVE STAR CASSINO TEMPORARY ALLOCATED TAXI RANK DROP OFF AND LOAD,AND RETURN BACK THE SAME ROUTE TO CROESUS STATION TAXI RANK CORNER CAXTON STREET AND EDISON STREET.
- 7.1.1.3 Metro mall (Bree Str. & Sauer Str.) (Origin), Northgate Shopping Centre (Olievenhout RD) (Destination) -GPCOJ(FTA)1835(1000F31000G600141360)FROM BREE STREET METRO MAL;L TAXI RANK LOAD, TURN LEFT INTO QUEEN ELIZABETH DRIVE, TURN LEFT INTO DE KORTE STREET (BRAAMFONTEIN), LEFT INTO ENOCH SONTONGA, RIGHT TO ANNET ROAD, INTO KINGSWAY ROAD, TURN RIGHT INTO UNIVERSITY ROAD JOINING MAIN ROAD (MALVILLE) PROCEEDING STRAIGHT TO D.F. MALAN DRIVE, TURNING RIGHT INTO NORTHUMBERLAND ROAD, STRAIGHT TO NORTHGATE SHOPPING CENTRE DROP OFF AND LOAD AND RETURN BACK THE SAME ROUTE TO BREE STREET TAXI RANK.
- 7.1.1.3 Metro mall (Bree Str. & Sauer Str.) (Origin), Leeukop Prison (M71 Highway) (Destination) -GPCOJ(FTA)1832(1000F31000GL00141363)FROM BREE STREET METRO MALL TAXI RANK LOAD, TURN RIGHT WEST STREET, CONTINUE QUEEN ELIZABETH, CONTINUE BERTHA STREET, CONTINUE JAN SMUTS AVENUE, CONTINUE WILLIAM NICOL DRIVE, CONTINUE MAI.

RETURN ROUTE: START MAIN ROAD (C/O MAIN AND LACHLAN STR), CONTINUE WILLIAM NICOL DRIVE, CONTINUE JAN SMUTS AVENUE, CONTINUE BERTHA STREET, CONTINUE QUEEN ELIZABETH, CONTINUE WEST STREET, TURN LEFT PIM STREET, END PIM STREET (C/O PIM AND SAUER STR).

7.1.1.4 Steeldale (B) (Southern) (Origin), BARAGWANATH HOSPITAL MAIN TAXI RANK (Destination) -GPCOJ(FTA)1831(1000AA1001S300141364)START AT STEELDALE TEMPORARY ALLOCATED TAXI RANK, CORNER LINROY AND SOUTHERN KLIPRIVIER), TURN RIGHT STEELE STREET, CONTINUE TENNYSON DRIVE, TURN RIGHT SOUTH RAND ROAD, TURN LEFT R59 FREEWAY, CONTINUE SYBRAND VAN NIEKERK OFF RAMP, CONTINUE SYBRAND VAN NIEKERK ON RAMP, SHARP LEFT N12 SOUTHERN BYPASS ON RAMP, SHARP LEFT SYBRAND VAN NIEKERK ON RAMP, CONTINUE N12 SOUTHERN BYPASS FREEWAY, CONTINUE N12

SOUTHERN BYPASS OFF RAMP, CONTINUE N12 SOUTHERN BYPASS ON RAMP, CONTINUE N12 SOUTHERN BYPASS FREEWAY, CONTINUE N12 SOUTHERN BYPASS OFF RAMP, CONTINUE N12 OFF RAMP TO OLD POTCHEF ROAD, CONTINUE OLD POTCHEFSTROOM ROAD, END OLD POTCHEFSTROOM ROAD (C/O IMMINK AND POTCHEFSTROOM RD).

RETURN ROUTE : START OLD POTCHEFSTROOM ROAD (C/O IMMINK AND POTCHEFSTROOM RD), TURN LEFT N1 OFF RAMP TO N12 OFF RAMP, CONTINUE N12 SOUTHERN BYPASS FREEWAY, CONTINUE N12 SOUTHERN BYPASS OFF RAMP, CONTINUE N12 SOUTHERN BYPASS ON RAMP, CONTINUE N12 SOUTHERN BYPASS FREEWAY, CONTINUE SYBRAND VAN NIEKERK OFF RAMP, CONTINUE SYBRAND VAN NIEKERK ON RAMP, TURN LEFT R59 FREEWAY, TURN RIGHT SOUTH RAND ROAD, TURN LEFT TENNYSON DRIVE, CONTINUE STEELE STREET, TURN LEFT SOUTHERN KLIPRIVIER, END SOUTHERN KLIPRIVIER (C/O LINROY AND SOUTHERN KLIPRIVIER).

7.1.1.4 Honey dew B (Beyers Naude & Christian de wet ave) (Origin), Weltevreden Park (Roodepoort) (Destination) -GPCOJ(FTA)1824(1000G512061800141380)FROM HONEYDEW INFORMAL SETTLEMENT TEMPORARY ALLOCATED TAXI RANK LOAD, PROCEED STRAIGHT INTO PETER ROAD, TURN LEFT INTO BEYERS NAUDE, TURN RIGHT INTO CRISTIAN DE WET STREET, TURN LEFT INTO JOHN FORSTER ROAD, TURN RIGHT INTO J.G. STRYDOM DRIVE, TURN RIGHT INTO WELTEVREDEN ,INTO HILLFOX SHOPPINGB CENTRE TEMPORARY ALLOCATED TAXI RANK DROP OFF AND LOAD.

RETURN ROUTE :FROM TEMPORARY ALLOCATED TAXI RANK,TURN LEFT INTO ALBERT STRETT,TURN RIGHT INTO HENDRICK POTGIETER STREET,PROCEED AND TURN RIGHT INTO PETER ROAD,PROCEED STRAIGHT INTO HONEYDEW INFORMAL SETTLEMENT TEMPORARY ALLOCATED TAXI RANK.

7.1.1.4 Highgate Shopping Centre (Commando & Main) (Origin), HONEYDEW (Destination) -GPCOJ(FTA)1823(1000DU1001ZF00141381)START COMMANDO ROAD (C/O COMMANDO AND MAIN REEF RD), TURN LEFT MARAISBURG ROAD, TURN RIGHT N1 NATIONAL ON RAMP, CONTINUE N1 NATIONAL FREEWAY, CONTINUE N1 NATIONAL OFF RAMP, TURN LEFT GORDON ROAD, TURN RIGHT HENDRIK POTGIETER ROAD, TURN RIGHT NIC DIEDERICHS ROAD, TURN LEFT TAYLOR ROAD, TURN RIGHT JOHAN ROAD, CONTINUE JOELYNN STREET, CONTINUE DEYSEL ROAD, TURN RIGHT MAIN (M5) ROAD, END MAIN (M5) ROAD (C/O MAIN AND BLUEBERRY RD).

RETURN ROUTE: START MAIN (M5) ROAD (C/O MAIN AND BLUEBERRY RD), TURN LEFT DEYSEL ROAD, CONTINUE JOELYNN STREET, CONTINUE JOHAN ROAD, TURN LEFT TAYLOR ROAD, TURN RIGHT NIC DIEDERICHS ROAD, TURN LEFT HENDRIK POTGIETER ROAD, TURN LEFT GORDON ROAD, TURN RIGHT N1 NATIONAL ON RAMP, CONTINUE N1 NATIONAL FREEWAY, CONTINUE N1 NATIONAL OFF RAMP, CONTINUE MARAISBURG ROAD, TURN RIGHT COMMANDO ROAD, END COMMANDO ROAD (C/O COMMANDO AND MAIN REEF RD).

- 7.1.1.4 Metro mall (Bree Str. & Sauer Str.) (Origin), CRAIGHALL PARK TEMPORARY ALLOCATED TAXI RANK (Destination) -GPCOJ(FTA)1822(1000F31001KZ00141382)FROM BREE STREET METRO MALL TAXI RANK LOAD, TURN RIGHT GWIGWI MORWEBI STREET (C/O SAUER AND PIM STREET LOAD, TURN RIGHT NTEMI PILLISO STREET, CONTINUE NELSON MANDELA BRIDGE, CONTINUE BERTHA STREET, CONTINUE JAN SMUTS AVENUE, TURN LEFT LOWER PK DRIVE, TURN RIGHT WESTWOLD WAY, CONTINUE AVONWOLD ROAD, TURN LEFT JAN SMUTS AVENUE, TURN LEFT EASTWOOD ROAD, CONTINUE SUTHERLAND AVENUE, CONTINUE BUCKINGHAM AVENUE, CONTINUE NORFOLK AVENUE, CONTINUE CAMBRIDGE AVENUE, CONTINUE GROSVENOR AVENUE, TURN RIGHT BUCKINGHAM AVENUE , END BUCKINGHAM AVENUE (C/O BUCKINGHAM AND JAN SMUTS AV). RETURN ROUTE: START BUCKINGHAM AVENUE (C/O BUCKINGHAM AND JAN SMUTS AV). RETURN ROUTE: START BUCKINGHAM AVENUE (C/O BUCKINGHAM AND JAN SMUTS AV). RETURN ROUTE: START BUCKINGHAM AVENUE (C/O BUCKINGHAM AND JAN SMUTS AV). RETURN ROUTE: START BUCKINGHAM AVENUE (C/O BUCKINGHAM AND JAN SMUTS AV). RETURN ROUTE: START BUCKINGHAM AVENUE (C/O BUCKINGHAM AND JAN SMUTS AV). RETURN ROUTE: START BUCKINGHAM AVENUE (C/O BUCKINGHAM AND JAN SMUTS AV). RETURN ROUTE: START BUCKINGHAM AVENUE (C/O BUCKINGHAM AND JAN SMUTS AV). RETURN ROUTE: START BUCKINGHAM AVENUE (C/O BUCKINGHAM AND JAN SMUTS AV). RETURN ROUTE: START BUCKINGHAM AVENUE (C/O BUCKINGHAM AND JAN SMUTS AV). RETURN ROUTE: START BUCKINGHAM AVENUE (C/O BUCKINGHAM AND JAN SMUTS AV). RUN ROUTE: START BUCKINGHAM AVENUE (C/O BUCKINGHAM AND JAN SMUTS AV). RUN ROUTE: START BUCKINGHAM AVENUE, CONTINUE KATWOOD ROAD, TURN RIGHT JAN SMUTS AVENUE, TURN RIGHT AVONWOLD ROAD, CONTINUE WESTWOLD WAY, TURN LEFT INTO EASTWOODRD , TURN RIGHT JAN SMUTS AVENUE, CONTINUE BERTHA STREET, CONTINUE MANDELA DRIVE, CONTINUE NTEMIO MPILISO STREET, TURN LEFT PIM STREET, END GWIGWI MORWEBI STREET (C/O SAUER AND PIM STR).
- 7.1.1.4 Metro mall (Bree Str. & Sauer Str.) (Origin), Fairlands Road (JG Strijdom & Hoek en Steek) (Destination) -GPCOJ(FTA)1821(1000F31000ED00141383)FROM BREE STREET METRO MALL TAXI RANK LOAD, INTO GWIGWI MORWEBI STREET (C/O PIM AND SAUER STR) LOAD , TURN RIGHT INTO NTEMI MPILISO STREET, CONTINUE QUEEN ELIZABETH, CONTINUE BERTHA STREET, TURN LEFT DE KORTE STREET, TURN RIGHT YALE ROAD, TURN LEFT EMPIRE ROAD, CONTINUE STANLEY ROAD, CONTINUE STANLEY AVENUE, CONTINUE STANLEY STREET, TURN RIGHT ANNET ROAD, CONTINUE KINGS WAY, TURN RIGHT MAIN ROAD, CONTINUE BEYERS NAUDE DRIVE, TURN LEFT PENDORING ROAD, CONTINUE WELTEVREDEN ROAD, CONTINUE FOURTEENTH AVENUE, TURN RIGHT SOPHIA STREET, CONTINUE SMIT STREET, END SMIT STREET (C/O SMITH AND STILL STR).

RETURN ROUTE: START SMIT STREET (C/O SMITH AND STILL STR), CONTINUE SOPHIA STREET, TURN LEFT 107

FOURTEENTH AVENUE, CONTINUE WELTEVREDEN ROAD, CONTINUE PENDORING ROAD, TURN RIGHT BEYERS NAUDE DRIVE, CONTINUE MAIN ROAD, TURN LEFT KINGS WAY, CONTINUE STANLEY AVENUE, CONTINUE STANLEY ROAD, CONTINUE EMPIRE ROAD, TURN RIGHT YALE ROAD, TURN LEFT JORISSEN STREET, TURN RIGHT BERTHA STREET, CONTINUE QUEEN ELIZABETH, CONTINUE WEST STREET, TURN LEFT PIM STREET, END PIM STREET (C/O PIM AND SAUER STR).

7.1.1.4 Metro mall (Bree Str. & Sauer Str.) (Origin), RANDBURG MALL TAXI RANK @ JAN SMUTS & HENDRICK VERWOERD DRIVE (Destination) - GPCOJ(FTA)1820(1000F31001L800141385)FROM BREE STREET METRO MALL TAXI RANK LOAD, TURN RIGHT INTO WEST STREET, PROCEED STRAIGHT INTO QUEEN ELIZABETH, PROCEED STRAIGHT INTO BERTHA STREET, PROCEED INTO JAN SMUTS AVENUE, INTO RANDBURG MALL TAXI RANK DROP OFF AND LOAD, END (JAN SMUTS AV AND HENDRIK VERWOERD DR).

RETURN ROUTE: START JAN SMUTS AVENUE (C/O JAN SMUTS AV AND HENDRIK VERWOERD DR), PROCEED STRAIGHT INTO BERTHA STREET, PROCEED TO QUEEN ELIZABETH, PROCEED STRAIGHT INTO WEST STREET, TURN LEFT PIM STREET, END (C/O PIM STR AND SAUER STR).

7.1.1.4 Metro mall (Bree Str. & Sauer Str.) (Origin), Randburg Taxi Rank (Destination) -GPCOJ(FTA)1819(1000F31000ZB00141386)FROM BREE STREET METRO MALL TAXI RANK LOAD, CONTINUE QUEEN ELIZABETH, TURN RIGHT INTO BERTHA STREET,PROCEED STRAIGHT INTO JAN SMUTS, START EMPIRE,TURN LEFT INTO EMPIRE STREET,PROCEED STRAIGHT AND TURN RIGHT BARRY HERTZOG AVENUE, TURN RIGHT RUSTENBURG ROAD, PROCEED STRAIGHT INTO BARRY HERTZOG AVENUE, TURN LEFT INTO FIRST AVENUE, TURN RIGHT INTO HENDRIK VERWOERD DRIVE, CONTINUE HENDRIK VERVOERD DRIVE,PROCEED STRAIGHT INTO BIG BEN TAXI RANK DROP OFF AND LOAD AND RETURN BACK SAME ROUTE TO METRO MALL TAXI RANK.

7.1.1.4 Metro mall (Bree Str. & Sauer Str.) (Origin), Strydom Park Taxi Rank (Randburg) (Destination) -GPCOJ(FTA)1816(1000F310017P00141387)FROM BREE STREET METRO MALL TAXI RANK LOAD, TURN RIGHT WEST STREET, CONTINUE QUEEN ELIZABETH, CONTINUE BERTHA STREET, CONTINUE JAN SMUTS AVENUE, CONTINUE EMPIRE ROAD, CONTINUE EMPIRE / BARRY HERTZOG FLYOVER, CONTINUE BARRY HERTZOG AVENUE, CONTINUE RUSTENBURG ROAD, TURN LEFT FIRST AVENUE, TURN RIGHT MAIN STREET, TURN LEFT CENTRAL ROAD, TURN RIGHT HANS STRIJDOM DRIVE, TURN LEFT HAMMER AVENUE, TURN LEFT GERHARDUS STREET, END GERHARDUS STREET (C/O GERHARDUS AND SUSAN STR).

RETURN ROUTE: START GERHARDUS STREET (C/O GERHARDUS AND SUSAN STR), TURN RIGHT HAMMER AVENUE, TURN RIGHT HANS STRIJDOM DRIVE, TURN LEFT CENTRAL ROAD, TURN RIGHT MAIN STREET, TURN LEFT FIRST AVENUE, TURN RIGHT RUSTENBURG ROAD, CONTINUE BARRY HERTZOG AVENUE, CONTINUE BARRY HERTZOG AVENUE, TURN LEFT EMPIRE ROAD, CONTINUE EMPIRE ROAD, TURN RIGHT JAN SMUTS AVENUE, CONTINUE JAN SMUTS AVENUE, CONTINUE BERTHA STREET, CONTINUE QUEEN ELIZABETH , CONTINUE WEST STREET, CONTINUE WEST STREET, TURN LEFT PIM STREET, END PIM STREET (C/O PIM AND SAUER STR).

7.1.1.4 Wanderers & Wolmarans (Wanderers & Wolmarans) (Origin), Boskop (Rabie Road) (Destination) -GPCOJ(FTA)1815(1000FT1000EN00141389)FROM CORNER WANDERERS STREET AND PLEIN STREET, TURN RIGHT RISSIK STREET, TURN LEFT DE KORTE STREET, CONTINUE DE KORTE STREET, TURN RIGHT BERTHA STREET, CONTINUE JAN SMUTS AVENUE, CONTINUE EMPIRE ROAD, CONTINUE EMPIRE / BARRY HERTZOG FLYOVER, CONTINUE BARRY HERTZOG AVENUE, CONTINUE LINDEN ROAD, CONTINUE THIRD AVENUE, TURN RIGHT FIRST STREET, CONTINUE WEST STREET, CONTINUE HANS STRIJDOM DRIVE, CONTINUE RABIE STREET, CONTINUE RABIE STREET , CONTINUE PRES FOUCHE STREET , END PRES FOUCHE STREET (C/O PRES FOUCHE STR AND SWAZI RD).

RETURN ROUTE: START PRES FOUCHE STREET (C/O PRES FOUCHE STR AND SWAZI RD), CONTINUE RABIE STREET, CONTINUE RABIE STREET, CONTINUE HANS STRIJDOM DRIVE, CONTINUE WEST STREET, CONTINUE FIRST STREET, TURN LEFT THIRD AVENUE, CONTINUE LINDEN ROAD, CONTINUE BARRY HERTZOG AVENUE, TURN LEFT EMPIRE ROAD, START EMPIRE ROAD, TURN RIGHT JAN SMUTS AVENUE, CONTINUE JAN SMUTS AVENUE, CONTINUE BERTHA STREET, TURN LEFT JUTA STREET, TURN RIGHT HARRISON STREET, TURN LEFT DE VILLIERS STREET, CONTINUE DE VILLIERS STREET, CONTINUE DE VILLIERS STREET, END WANDERERS STREET (C/O PLEIN AND WANDERERS STRE).

7.1.1.4 Metro mall (Bree Str. & Sauer Str.) (Origin), Eastgate (Alexandra) (Destination) - GPCOJ(FTA)1814 A1(1000F31205J800141390)FROM METRO MALL TAXI RANK LOAD, TURN LEFT INTO RISSIK STREET, TURN RIGHT INTO PLEIN STREET, TURN RIGHT INTO EDITH STREET, TURN LEFT INTO BREE STREET, TURN LEFT INTO TWIST STREET, TURN RIGHT INTO BOK STREET DROP OFF AND LOAD, TURN LEFT INTO NUGGET STREET, TURN RIGHT INTO SARATOGA AVENUE, PROCEED STRAIGHT INTO CHARLTON TERRACE AVENUE, PROCED STRAIGHT INTO BECKER STREET, PROCEED STRAIGHT INTO NORTH AVENUE, PROCEED STRAIGHT INTO HOMESTAD STREET TURN LEFT INTO OBSERVATORY AVENUE, PROCEED STRAIGHT INTO MARCIA STREET, PROCEED STRAIGHT INTO ALLUM STREET, TURN LEFT INTO CUMBERLAND AVENUE, TURN LEFT INTO BRADFORD ROAD, TURN LEFT INTO EAST GATE SHOPPING CENTRE DROP OFF AND LOAD .

RETURN ROUTE : RETURN BACK SAME ROUTE UNTIL NORTH AVENUE, TURN RIGHT INTO CURVE STREET, PROCEED STRAIGHT INTO BEZUIDENHOUT AVENUE, PROCEED STRAIGHT INTO GORDON ROAD, TURN RIGHT INTO BETRAMS ROAD, PROCEED STRAIGHT INTO CHARLTON AVENUE, PROCEED INTO SARATOGA AVENUE, PROCEED STRAIGHT INTO WOLMARANS STREET, TURN LEFT INTO KLEIN STREET, TURN RIGHT INTO PLEIN STREET, TURN LEFT INTO LOVEDAY STREET , TURN RIGHT INTO JEPPE STREET, TURN RIGHT INTO NTEMI PILLISO STREET, TURN RIGHT INTO BREE STREET TURN LEFT INTO METRO MALL TAXI RANK.

7.1.1.5 Metro mall (Bree Str. & Sauer Str.) (Origin), Eastgate (Alexandra) (Destination) - GPCOJ(FTA)1814 (1000F31205J800141391)FROM BREE STREET METRO MALL TAXI RANK LOAD,TURN LEFT INTO RISSIK STREET,TURN RIGHT INTO PLEIN STREET,TURN RIGHT INTO EDITH STREET,TURN LEFT INTO BREE STREET,TURN LEFT INTO TWIST STREET,TURN RIGHT INTO BOK STREET DROP OFF AND LOAD,PROCEED STRAIGHT INTO BEIT STREET,TURN LEFT INTO ERIN STREET,PROCEED STRAIGHT INTO DERBY STREET,TURN LEFT INTO FIRST STREET,TURN RIGHT INTO NORTH AVENUE,PROCEED STRAIGHT INTO HOMESTEAD STREET,TURN RIGHT INTO OBSERVATORY AVENUE,PROCEED STRAIGHT INTO MARCIA STREET,PROCEED STRAIGHT INTO ALLUM STREET,TURN LEFT INTO CUMBERLAND AVENUE, TURN LEFT INTO BRADFORD ROAD, TURN LEFT INTO EAST GATE SHOPPING CENTRE DROP OFF AND LOAD.

RETURN ROUTE: RETURN BACK SAME ROUTE UNTIL OBSERVATORY AVENUE, PROCEED STRAIGHT INTO HOMESTAD STREET, TURN LEFT INTO FIRST STREET, TURN RIGHT INTO DERBY STREET, PROCEED TO ERIN STREET, PROCEED INTO BEIT STREET, PROCEED TO BOK STREET, TURN RIGHT INTO TWIST STREET, TURN LEFT INTO WOLMARANS STREET, TURN LEFT INTO KLEIN STREET, TURN RIGHT INTO PLEIN STREET, TURN LEFT INTO LOVEDAY STREET, TURN RIGHT INTO JEPPE STREET, TURN RIGHT INTIO NTEMI PILLISI STREET, TURN RIGHT INTO BREE STREET, TURN LEFT INTO METRO MALL TAXI RANK.

7.1.1.5 Mountain View (Kloof & Fredericks) (Origin), Metro mall (Bree Str. & Sauer Str.) (Destination) -GPCOJ(FTA)1829(1000HG1000F300141366)START KLOOF STREET (CNR KLOOF AND FREDERICK STR), TURN RIGHT ECKSTEIN STREET, TURN LEFT INNES STREET, TURN RIGHT FRANCES STREET, TURN LEFT DE LA REY STREET, TURN RIGHT HUNTER STREET, TURN LEFT KENMERE ROAD, TURN RIGHT RALEIGH STREET, CONTINUE HONEY STREET, TURN LEFT TUDHOPE AVENUE, TURN RIGHT ABEL ROAD, TURN LEFT CATHERINE AVENUE, TURN RIGHT KOTZE STREET, TURN LEFT KLEIN STREET, TURN RIGHT WOLMARANS STREET, TURN LEFT KING GEORGE STREET, CONTINUE KLEIN STREET, TURN RIGHT PLEIN STREET, TURN LEFT LOVEDAY STREET, TURN RIGHT JEPPE STREET, TURN RIGHT WEST STREET, END (CNR PIM AND SAUER STR).

RETURN ROUTE: START WEST STREET (CNR PIM AND SAUER STR), TURN RIGHT PIM STREET, BACKTRACK PIM STREET, TURN RIGHT WEST STREET, CONTINUE QUEEN ELIZABETH, TURN RIGHT JUTA STREET, TURN RIGHT DE BEER STREET, TURN LEFT SMIT STREET, TURN LEFT KLEIN STREET, TURN RIGHT PRETORIA STREET, TURN RIGHT CATHERINE AVENUE, TURN LEFT ABEL ROAD, TURN LEFT TUDHOPE AVENUE, TURN RIGHT HILLBROW STREET, TURN LEFT HARROW ROAD, TURN RIGHT RALEIGH STREET, CONTINUE ROCKEY STREET, CONTINUE OBSERVATORY AVENUE, TURN LEFT INNES STREET, TURN RIGHT ECKSTEIN STREET, TURN LEFT KLOOF STREET, END (CNR KLOOF AND FREDERICK STR).

7.1.1.5 FARADAY TAXI RANK (Origin), ANDREW MURRAY (Bryanston) (Destination) -GPCOJ(FTA)1827(10010Y13646000141370)FROM FARADAY TAXI RANK LOAD,INTO STEVENSON ROAD,TURN LEFT INTO VON WOLLIEGHT STREET,TURN LEFT INTO MAIN STREET,TURN RIGHT INTO TROY STREET,PROCEED TO R55,PASS JOUBERT PARK,PROCEED TO EMPIRE ROAD.TURN RIGHT INTO QUEENS STREET,TURN RIGHT INTO JUNCTION ROAD,TURN RIGHT INTO YOLK STREET,/PARKLANE ,PROCEED TO ST. ANDREWS STREET,PROCEED STRAIGHT INTO JOHANNESBURG HOSPITALTEMPORARY ALLOCATED TAXI RANK DROP OFF AND LOAD.

RETURN ROUTE:RETURN BACK THE SAME ROUTE UNTIL YOLK STREET,TURN LEFT INTO RIDGE STREET,TURN RIGHT INTO BOUNDARY ROAD,PROCEED TO LOIUS BOTHA AVENUE,PROCEED AND PASS FIRE STATION ,PROCEED TO BECKER STREET,TURN RIGHT INTO JAGGER STREET ,PROCEED INTO CLAIM STREET,PROCEED STRAIGHT AND TURN RIGHT INTO MAIN STREET,TURN LEF INTO VON WILLIEGH STREET,PROCEED INTO STEVENSON ROAD INTO FARADAY TAXI RANK.

6)

5) 1 x 14 (Seating) Gazette Number: GPGWR368 MBT (27 Feb 2019)

¹⁾ AOGPGP0110577 2) JACOB JAKOBE DUBE 57071858251843) UNIT 211 QUEENSGATE, 34 QUEENS ROAD, 2 PACKTOWN, 2198 FARADAY TAXI ASSOCIATION

⁴⁾ not available New OL

Culotto Humbon. Cr. Chinto Comp. (Li i Ob Lo io)

ς,

7.1.) Proposed List of Routes

7.1.1.) Minibus taxi-type service

7.1.1.1. JOHANNESBURG METRO MALL TAXI RANK (Origin), NATALSPRUIT HOSPITAL TAXI RANK IN KATLEHONG (Destination) - GPCOJ(FTA)1812(1001RW1001L510141123)FROM BREE STREET METRO MALL TAXI RANK LOAD, TURN RIGHT INTO GWIGWI MORWEBI STREET, TURN RIGHT INTO SIMMONDS STREET, TURN LEFT INTO VILLAGE MAIN ROAD, PROCEED STRAIGHT INTO M2 EAST, OFF RAMP INTO HEIDELBURG ROAD, TURN LEFT INTO SOUTH RAND ROAD, TURN LEFT INTO R59 VEREENIGING ROAD, TURN LEFT INTO SWARTKOPPIES, TURN RIGHT INTO POT GIETER ROAD, TURN RIGHT INTO BOSWOTH STREET, TURN LEFT INTO HOSPITAL STREET INTO NATALSPRUIT HOSPITAL TAXI RANK DROP OFF AND LOAD.

RETURN ROUTE: RETURN BACK SAME ROUTE UNTIL HEIDELBURG ROAD, PROCEED STRAIGHT INTO M2 EATS, OFF RAMP INTO RISSIK STREET, TURN LE INTO JEPPE STREET, TURN RIGHT INTO SAUER STREET, INTO BREE STREET METRO MALL TAXI RANK.

7.1.1.2. JOHANNESBURG METRO MALL TAXI RANK (Origin), HONEYDEW (Destination) -

GPCOJ(FTA)1849(1001RW1001ZF00141254) FROM BREE STREET TAXI RANK C/O PIM AND SAUER STR) LOAD, TURN RIGHT WEST STREET, CONTINUE QUEEN ELIZABETH, CONTINUE BERTHA STREET, TURN LEFT DE KORTE STREET, CONTINUE ENOCH SONTONGA AVENUE, TURN RIGHT ANNET ROAD, CONTINUE KINGS WAY, TURN RIGHT MAIN ROAD, CONTINUE BEYERS NAUDE DRIVE, CONTINUE BEYERS NAUDE JDRIVE, CONTINUE MAIN (M5)|ROAD, CONTINUE MULDERSDRIF (M5) ROAD,

RETURN ROUTE : START MULDERSDRIF (M5)|ROAD , CONTINUE MAIN (M5)|ROAD, CONTINUE BEYERS NAUDE|DRIVE, CONTINUE BEYERS NAUDE DRIVE, CONTINUE MAIN ROAD, TURN LEFT KINGS WAY, CONTINUE ANNET ROAD, TURN LEFT ENOCH SONTONGA AVENUE, CONTINUE JORISSEN STREET, TURN RIGHT BERTHA STREET, CONTINUE QUEEN ELIZABETH, CONTINUE WEST STREET, TURN LEFT PIM STREET (C/O PIM AND SAUER STR),

- 7.1.1.3. JOHANNESBURG METRO MALL TAXI RANK (Origin), BOSCHKOP TEMPORARY ALLOCATED TAXI RANK (Destination) GPCOJ(FTA)1848(1001RW1001RJ10141260)FROM BREE STREET METRO MALL TAXI RANK LOAD, TURN RIGHT WEST STREET, CONTINUE QUEEN ELIZABETH, CONTINUE BERTHA STREET, CONTINUE JAN SMUTS AVENUE, CONTINUE EMPIRE ROAD, CONTINUE EMPIRE / BARRY HERTZOG FLYOVER, CONTINUE BARRY HERTZOG AVENUE, CONTINUE LINDEN ROAD, CONTINUE THIRD AVENUE, TURN RIGHT FIRST STREET, CONTINUE HANS STRIJDOM DRIVE, CONTINUE RABIE STREET, CONTINUE PRES FOUCHE STREET AND END AT BOSCHKOP TEMPORARY ALLOCATED TAXI RANK. RETURN ROUTE: START PRES FOUCHE STREET (PRES FOUCHE STREET, AND SMAZI RD), CONTINUE RABIE STREET, CONTINUE HANS STRIJDOM DRIVE, CONTINUE FIRST STREET, TURN LEFT THIRD AVENUE, CONTINUE LINDEN ROAD, CONTINUE BARRY HERTZOG AVENUE, TURN LEFT EMPIRE ROAD, CONTINUE BARRY HERTZOG AVENUE, TURN LEFT EMPIRE ROAD, CONTINUE BARRY HERTZOG AVENUE, CONTINUE RABIE STREET, CONTINUE LINDEN ROAD, CONTINUE BARRY HERTZOG AVENUE, TURN LEFT EMPIRE ROAD, CONTINUE LINDEN ROAD, CONTINUE BARRY HERTZOG AVENUE, TURN LEFT EMPIRE ROAD, CONTINUE BARRY HERTZOG AVENUE, TURN LEFT EMPIRE ROAD, CONTINUE BARRY HERTZOG AVENUE, TURN LEFT EMPIRE ROAD, TURN RIGHT JAN SMUTS AVENUE, CONTINUE JAN SMUTS AVENUE, CONTINUE BARRY HERTZOG AVENUE, CONTINUE BERTHA STREET, CONTINUE QUEEN ELIZABETH , CONTINUE WEST STREET, CONTINUE WEST STREET, TURN LEFT PIM STREET, END PIM STREET (PIM AND SAUER STREET).
- 7.1.1.4. JOHANNESBURG METRO MALL TAXI RANK (Origin), Rosherville (Sandton / Rosebank) (Destination) -GPCOJ(FTA)1844(1001RW120A0O00141343)FROM BREE STREET METRO MALL TAXI RANK LOAD,TURN LEFT INTO WEST STREET, TURN LEFT INTO BREE STREET, TURN LEFT INTO TWIST STREET, TURN RIGHT INTO BOK STREET, TURN RIGHT INTO NUGGET STREET, TURN RIGHT INTO PLEIN STREET, TURN LEFT INTO EDITH CAVELL STREET, PROCEED INTO DELVERS STREET, TURN LEFT INTO ALBERT STREET, TURN LEFT INTO BEREA ROAD, TURN RIGHT INTO MARSHALL STREET, TURN RIGHT MARITZBURG EAST STREET, TURN LEFT WOLHUTER STREET, CONTINUE MAIN REEF ROAD, TURN RIGHT LOWER GERMISTON ROAD, TURN LEFT INTO ROSHERVILLE TAXI RANK DROP OFF AND LOAD.

RETURN ROUTE: (ROSHERVILLE TAXI RANK), TURN RIGHT LOWER GERMISTON ROAD, TURN LEFT MAIN REEF ROAD, CONTINUE WOLHUTER STREET, TURN RIGHT MARITZBURG EAST STREET, TURN LEFT PARK STREET, CONTINUE ANDERSON STREET, TURN LEFT BEREA ROAD, TURN RIGHT DURBAN STREET, CONTINUE GRAHAMSTOWN STREET, TURN RIGHT ROSETTENVILLE ROAD, CONTINUE VON WEILLIGH STREET, TURN RIGHT BREE STREET, TURN LEFT NUGGET STREET, TURN LEFT BOK STREET, TURN LEFT CLAIM STREET, CONTINUE MOOI STREET, TURN RIGHT JEPPE STREET, TURN RIGHT WEST STREET, TURN RIGHT PIM STREET, END PIM STREET (C/O PIM AND SAUER STREET) (METRO MALL TAXI RANK).

7.1.1.5. JOHANNESBURG METRO MALL TAXI RANK (Origin), Malvern (Johannesburg South) (Destination) -GPCOJ(FTA)1845(1001RW1205Y400141346)FROM BREE STREET METRO MALL TAXI RANK, TURN LEFT WEST STREET, TURN LEFT PRITCHARD STREET, TURN RIGHT HARRISON STREET, TURN LEFT MARKET STREET, TURN RIGHT ELOFF STREET, TURN LEFT MAIN STREET, TURN RIGHT JOHN PAGE DRIVE, TURN LEFT JULES STREET, END JULES STREET (C/O JULES AND HERIOT STREET).

RETURN ROUTE: START JULES STREET (C/O JULES AND HERIOT STREET), TURN RIGHT JOHN PAGE DRIVE, TURN LEFT MAIN STREET, TURN RIGHT INTO KRUIS STREET, TURN LEFT INTO COMMISSIONER STREET, TURN RIGHT SAUER STREET, TURN LEFT JEPPE STREET, TURN RIGHT INTO NTEMI MPILISO STREET, TURN RIGHT INTO BREE STREET TAXI RANK.

7.1.1.6. Ellispark (Van Beeck & Angele) (Origin), Elandsfontein (Germiston) (Destination) -

GPCOJ(FTA)1843(1000H91205K610141348)FROM ELLIS PARK TAXI RANK LOAD, PROCEED STRAIGHT INTO STABE STREET, TURN LEFT BEACON ROAD, TURN RIGHT LOWER PAGE STREET, TURN LEFT MARKET STREET, CONTINUE BEZUIDENHOUT STREET, CONTINUE KITCHENER AVENUE, CONTINUE BROAD WAY, CONTINUE ALLUM, CONTINUE N12, CONTINUE N12 NATIONAL, CONTINUE N12 NATIONAL, CONTINUE N12 NATIONAL, CONTINUE N12 NATIONAL, TURN LEFT N12 (KRAFT STREET OFF RAMP), CONTINUE KRAFT, END KRAFT (C/O KRAFT AND AMBER RD).

RETURN ROUTE: START KRAFT (C/O KRAFT AND AMBER RD), CONTINUE KRAFT, TURN RIGHT N12 FREEWAY OFF RAMP, CONTINUE N12 NATIONAL FREEWAY, CONTINUE N12 FREEWAY, CONTINUE ALLUM, CONTINUE BROAD WAY, CONTINUE KITCHENER AVENUE, CONTINUE BEZUIDENHOUT STREET, CONTINUE MARKET STREET, TURN RIGHT LOWER PAGE STREET, TURN LEFT BEACON ROAD, PROCEED STRAIGHT INTO ELLIS PARK TAXI RANK

7.1.1.7. Ellispark (Van Beeck & Angele) (Origin), ISANDO TEMPORARY ALLOCATED TAXI RANK (Destination) -GPCOJ(FTA)1842(1000H91001NG10141349)START VAN BEEK STREET (C/O VAN BEEK AND ERROR STREET) LOAD, TURN LEFT ERROR STREET, TURN RIGHT STAIB STREET, TURN LEFT BEACON ROAD, TURN RIGHT LOWER PAGE STREET, TURN LEFT MARKET STREET, CONTINUE BEZUIDENHOUT STREET, CONTINUE KITCHENER AVENUE, CONTINUE BROAD WAY, CONTINUE ALLUM, CONTINUE N12 FREEWAY, CONTINUE N12 NATIONAL FREEWAY, CONTINUE R24 FREEWAY, TURN RIGHT DRIEFONTEIN ROAD, CONTINUE BARBARA ROAD, TURN LEFT FOUNDRY STREET, TURN LEFT MONTEER STREET, TURN RIGHT BREWERY STREET, TURN RIGHT ANVIL STREET, TURN LEFT INTO INDUSTRIE STREET, TURN RIGHT WRENCH STREET, TURN LEFT METER STREET, END METER STREET (ISANDO STATION).

RETURN ROUTE: START METER STREET (ISANDO STATION), TURN RIGHT WRENCH STREET, TURN LEFT INDUSTRIE STREET, TURN RIGHT ANVIL STREET, TURN LEFT BREWERY STREET, TURN LEFT MONTEER STREET, TURN RIGHT FOUNDRY STREET, TURN RIGHT BARBARA ROAD, TURN LEFT R24 FREEWAY, CONTINUE R24 OFF RAMP TO VAN RIEBEEC ROAD, CONTINUE R24 ON RAMP, CONTINUE R24 FREEWAY, CONTINUE N12 NATIONAL FREEWAY, CONTINUE N12 OFF RAMP, CONTINUE CONCORD ROAD, CONTINUE COUNTY ROAD, TURN RIGHT CUMBERLAND ROAD, TURN RIGHT KITCHENER AVENUE, CONTINUE BEZUIDENHOUT STREET, CONTINUE MARKET STREET, TURN RIGHT LOWER PAGE STREET, TURN LEFT BEACON ROAD, TURN RIGHT VAN BEEK STREET, END VAN BEEK STREET (C/O VAN BEEK AND ERROR STREET)

- 7.1.1.8. FARADAY TAXI RANK (Origin), Zonkizizwe Proper (Germiston) (Destination) -GPCOJ(FTA)1839A1(1001OY1205AV10141352)FROM FARADAY TAXI RANK LOAD,PROCEED STRAIGHT INTO STOTT STREET,TURN RIGHT INTO ELOFF STREET,OFF RAMP INTO M2 EAST,OFF RAMP INTO HEIDELBURG DROP OFF AND LOAD,TURN RIGHT INTO SOUTH RAND ROAD,TURN LEFT INTO R59,OFF RAMP INTO KLIPRIVIER ROAD, DROP OFF AND LOAD ALONG THE ROUTE,TURN RIGHT INTO M24 H (M7),PROCEED STRAIGHT INTO ZONKIZIZWE,TURN RIGHT INTO ZONKIZIZWE TAXI RANK DROP OFF AND LOAD AND RETURN BACK SAME ROUTE TO FARADAY TAXI RANK.
- 7.1.1.9. FARADAY TAXI RANK (Origin), Zonkizizwe Proper (Germiston) (Destination) -GPCOJ(FTA)1839(1001OY1205AV10141353)FROM FARADAY TAXI RANK LOAD, PROCEED STRAIGHT INTO STOTT STREET, TURN LEFT INTO BOOYSENS ROAD, TURN LEFT INTO KLIPRIVIER ROAD, PROCEED STRAIGHT WITH KLIPRIVIER ROAD, DROP OFF AND LOAD ALONG THE ROUTE, TURN RIGHT INTO M24 H (M7), PROCEED STRAIGHT INTO ZONKIZIZWE, TURN RIGHT INTO ZONKIZIZWE TAXI RANK DROP OFF AND LOAD AND RETURN BACK SAME ROUTE TO FARADAY TAXI RANK.
- 7.1.1.1 Croesus A (Edison Street) (Origin), FARROW (Rand Park Ridge) (Destination) -GPCOJ(FTA)1838(1000E0135Y2000141354) CROESUS STATION TAXI RANK(CORNER CAXTON & EDISON) TEMPORARY ALLOCATED TAXI RANK SILVER STAR CASINO TEMPORARY FROM CROESUS STATION CORNER CAXTON STREET AND EDISON STREET TEMPORARY ALLOCATED TAXI RANK LOAD, TURN LEFT INTO MARAISBURG ROAD,ON RAMP INTO N1,OFF RAMP INTO 14TH AVENUE,TURN RIGHT INTO HENDRICK POTGIETER ROAD,TURN LEFT INTO FARROW ROAD,PROCEED STRAIGHT TO FURTHERBROOK,PROCEED STRAIGHT INTO FIVE STAR CASSINO TEMPORARY ALLOCATED TAXI RANK DROP OFF AND LOAD,AND RETURN BACK THE SAME ROUTE TO CROESUS STATION TAXI RANK CORNER CAXTON STREET AND EDISON STREET.

- 7.1.1.1 Metro mall (Bree Str. & Sauer Str.) (Origin), Northgate Shopping Centre (Olievenhout RD) (Destination) -GPCOJ(FTA)1835(1000F31000G600141360)FROM BREE STREET METRO MAL;L TAXI RANK LOAD, TURN LEFT INTO QUEEN ELIZABETH DRIVE, TURN LEFT INTO DE KORTE STREET (BRAAMFONTEIN), LEFT INTO ENOCH SONTONGA, RIGHT TO ANNET ROAD, INTO KINGSWAY ROAD, TURN RIGHT INTO UNIVERSITY ROAD JOINING MAIN ROAD (MALVILLE) PROCEEDING STRAIGHT TO D.F. MALAN DRIVE, TURNING RIGHT INTO NORTHUMBERLAND ROAD, STRAIGHT TO NORTHGATE SHOPPING CENTRE DROP OFF AND LOAD AND RETURN BACK THE SAME ROUTE TO BREE STREET TAXI RANK.
- 7.1.1.1 Metro mall (Bree Str. & Sauer Str.) (Origin), Leeukop Prison (M71 Highway) (Destination) -GPCOJ(FTA)1832(1000F31000GL00141363)FROM BREE STREET METRO MALL TAXI RANK LOAD, TURN RIGHT WEST STREET, CONTINUE QUEEN ELIZABETH, CONTINUE BERTHA STREET, CONTINUE JAN SMUTS AVENUE, CONTINUE WILLIAM NICOL DRIVE, CONTINUE MAI.

RETURN ROUTE: START MAIN ROAD (C/O MAIN AND LACHLAN STR), CONTINUE WILLIAM NICOL DRIVE, CONTINUE JAN SMUTS AVENUE, CONTINUE BERTHA STREET, CONTINUE QUEEN ELIZABETH, CONTINUE WEST STREET, TURN LEFT PIM STREET, END PIM STREET (C/O PIM AND SAUER STR).

7.1.1.1 Steeldale (B) (Southern) (Origin), BARAGWANATH HOSPITAL MAIN TAXI RANK (Destination) -GPCOJ(FTA)1831(1000AA1001S300141364)START AT STEELDALE TEMPORARY ALLOCATED TAXI RANK, CORNER LINROY AND SOUTHERN KLIPRIVIER), TURN RIGHT STEELE STREET, CONTINUE TENNYSON DRIVE, TURN RIGHT SOUTH RAND ROAD, TURN LEFT R59 FREEWAY, CONTINUE SYBRAND VAN NIEKERK OFF RAMP, CONTINUE SYBRAND VAN NIEKERK ON RAMP, SHARP LEFT N12 SOUTHERN BYPASS ON RAMP, SHARP LEFT SYBRAND VAN NIEKERK ON RAMP, CONTINUE N12 SOUTHERN BYPASS FREEWAY, CONTINUE N12 SOUTHERN BYPASS OFF RAMP, CONTINUE N12 SOUTHERN BYPASS ON RAMP, CONTINUE N12 SOUTHERN BYPASS OFF RAMP, CONTINUE N12 SOUTHERN BYPASS ON RAMP, CONTINUE N12 SOUTHERN BYPASS FREEWAY, CONTINUE N12 SOUTHERN BYPASS OFF RAMP, CONTINUE N12 OFF RAMP TO OLD POTCHEF ROAD, CONTINUE OLD POTCHEFSTROOM ROAD, END OLD POTCHEFSTROOM ROAD (C/O IMMINK AND POTCHEFSTROOM RD).

RETURN ROUTE : START OLD POTCHEFSTROOM ROAD (C/O IMMINK AND POTCHEFSTROOM RD), TURN LEFT N1 OFF RAMP TO N12 OFF RAMP, CONTINUE N12 SOUTHERN BYPASS FREEWAY, CONTINUE N12 SOUTHERN BYPASS OFF RAMP, CONTINUE N12 SOUTHERN BYPASS ON RAMP, CONTINUE N12 SOUTHERN BYPASS FREEWAY, CONTINUE SYBRAND VAN NIEKERK OFF RAMP, CONTINUE SYBRAND VAN NIEKERK ON RAMP, TURN LEFT R59 FREEWAY, TURN RIGHT SOUTH RAND ROAD, TURN LEFT TENNYSON DRIVE, CONTINUE STEELE STREET, TURN LEFT SOUTHERN KLIPRIVIER, END SOUTHERN KLIPRIVIER (C/O LINROY AND SOUTHERN KLIPRIVIER).

7.1.1.1 Mountain View (Kloof & Fredericks) (Origin), Metro mall (Bree Str. & Sauer Str.) (Destination) -GPCOJ(FTA)1829(1000HG1000F300141366)START KLOOF STREET (CNR KLOOF AND FREDERICK STR), TURN RIGHT ECKSTEIN STREET, TURN LEFT INNES STREET, TURN RIGHT FRANCES STREET, TURN LEFT DE LA REY STREET, TURN RIGHT HUNTER STREET, TURN LEFT KENMERE ROAD, TURN RIGHT RALEIGH STREET, CONTINUE HONEY STREET, TURN LEFT TUDHOPE AVENUE, TURN RIGHT ABEL ROAD, TURN LEFT CATHERINE AVENUE, TURN RIGHT KOTZE STREET, TURN LEFT KLEIN STREET, TURN RIGHT WOLMARANS STREET, TURN LEFT KING GEORGE STREET, CONTINUE KLEIN STREET, TURN RIGHT PLEIN STREET, TURN LEFT LOVEDAY STREET, TURN RIGHT JEPPE STREET, TURN RIGHT WEST STREET, END (CNR PIM AND SAUER STR).

RETURN ROUTE: START WEST STREET (CNR PIM AND SAUER STR), TURN RIGHT PIM STREET, BACKTRACK PIM STREET, TURN RIGHT WEST STREET, CONTINUE QUEEN ELIZABETH, TURN RIGHT JUTA STREET, TURN RIGHT DE BEER STREET, TURN LEFT SMIT STREET, TURN LEFT KLEIN STREET, TURN RIGHT PRETORIA STREET, TURN RIGHT CATHERINE AVENUE, TURN LEFT ABEL ROAD, TURN LEFT TUDHOPE AVENUE, TURN RIGHT HILLBROW STREET, TURN LEFT HARROW ROAD, TURN RIGHT RALEIGH STREET, CONTINUE ROCKEY STREET, CONTINUE OBSERVATORY AVENUE, TURN LEFT INNES STREET, TURN RIGHT ECKSTEIN STREET, TURN LEFT KLOOF STREET, END (CNR KLOOF AND FREDERICK STR).

7.1.1.1 Honey dew B (Beyers Naude & Christian de wet ave) (Origin), Weltevreden Park (Roodepoort) (Destination) -GPCOJ(FTA)1824(1000G512061800141380)FROM HONEYDEW INFORMAL SETTLEMENT TEMPORARY ALLOCATED TAXI RANK LOAD, PROCEED STRAIGHT INTO PETER ROAD, TURN LEFT INTO BEYERS NAUDE, TURN RIGHT INTO CRISTIAN DE WET STREET, TURN LEFT INTO JOHN FORSTER ROAD,TURN RIGHT INTO J.G. STRYDOM DRIVE,TURN RIGHT INTO WELTEVREDEN ,INTO HILLFOX SHOPPINGB CENTRE TEMPORARY ALLOCATED TAXI RANK DROP OFF AND LOAD.

RETURN ROUTE :FROM TEMPORARY ALLOCATED TAXI RANK,TURN LEFT INTO ALBERT STRETT,TURN RIGHT INTO HENDRICK POTGIETER STREET,PROCEED AND TURN RIGHT INTO PETER ROAD,PROCEED STRAIGHT INTO HONEYDEW INFORMAL SETTLEMENT TEMPORARY ALLOCATED TAXI RANK.

7.1.1.1 Highgate Shopping Centre (Commando & Main) (Origin), HONEYDEW (Destination) -

GPCOJ(FTA)1823(1000DU1001ZF00141381)START COMMANDO ROAD (C/O COMMANDO AND MAIN REEF RD), TURN LEFT MARAISBURG ROAD, TURN RIGHT N1 NATIONAL ON RAMP, CONTINUE N1 NATIONAL FREEWAY, CONTINUE N1 NATIONAL OFF RAMP, TURN LEFT GORDON ROAD, TURN RIGHT HENDRIK POTGIETER ROAD, TURN RIGHT NIC DIEDERICHS ROAD, TURN LEFT TAYLOR ROAD, TURN RIGHT JOHAN ROAD, CONTINUE JOELYNN STREET, CONTINUE DEYSEL ROAD, TURN RIGHT MAIN (M5) ROAD, END MAIN (M5) ROAD (C/O MAIN AND BLUEBERRY RD).

RETURN ROUTE: START MAIN (M5) ROAD (C/O MAIN AND BLUEBERRY RD), TURN LEFT DEYSEL ROAD, CONTINUE JOELYNN STREET, CONTINUE JOHAN ROAD, TURN LEFT TAYLOR ROAD, TURN RIGHT NIC DIEDERICHS ROAD, TURN LEFT HENDRIK POTGIETER ROAD, TURN LEFT GORDON ROAD, TURN RIGHT N1 NATIONAL ON RAMP, CONTINUE N1 NATIONAL FREEWAY, CONTINUE N1 NATIONAL OFF RAMP, CONTINUE MARAISBURG ROAD, TURN RIGHT COMMANDO ROAD, END COMMANDO ROAD (C/O COMMANDO AND MAIN REEF RD).

- 7.1.1.1 Metro mall (Bree Str. & Sauer Str.) (Origin), CRAIGHALL PARK TEMPORARY ALLOCATED TAXI RANK (Destination) -GPCOJ(FTA)1822(1000F31001KZ00141382)FROM BREE STREET METRO MALL TAXI RANK LOAD, TURN RIGHT GWIGWI MORWEBI STREET (C/O SAUER AND PIM STREET LOAD, TURN RIGHT NTEMI PILLISO STREET, CONTINUE NELSON MANDELA BRIDGE, CONTINUE BERTHA STREET, CONTINUE JAN SMUTS AVENUE, TURN LEFT LOWER PK DRIVE, TURN RIGHT WESTWOLD WAY, CONTINUE AVONWOLD ROAD, TURN LEFT JAN SMUTS AVENUE, TURN LEFT EASTWOOD ROAD, CONTINUE SUTHERLAND AVENUE, CONTINUE BUCKINGHAM AVENUE, CONTINUE NORFOLK AVENUE, CONTINUE CAMBRIDGE AVENUE, CONTINUE GROSVENOR AVENUE, TURN RIGHT BUCKINGHAM AVENUE , END BUCKINGHAM AVENUE (C/O BUCKINGHAM AND JAN SMUTS AV). RETURN ROUTE: START BUCKINGHAM AVENUE (C/O BUCKINGHAM AND JAN SMUTS AV). RETURN ROUTE: START BUCKINGHAM AVENUE (C/O BUCKINGHAM AND JAN SMUTS AV). RETURN ROUTE: START BUCKINGHAM AVENUE (C/O BUCKINGHAM AND JAN SMUTS AV). RETURN ROUTE: START BUCKINGHAM AVENUE (C/O BUCKINGHAM AND JAN SMUTS AV). RETURN ROUTE: START BUCKINGHAM AVENUE (C/O BUCKINGHAM AND JAN SMUTS AV). RETURN ROUTE: START BUCKINGHAM AVENUE (C/O BUCKINGHAM AND JAN SMUTS AV). RETURN ROUTE: START BUCKINGHAM AVENUE, CONTINUE BASTWOOD ROAD, TURN RIGHT JAN SMUTS AVENUE, CONTINUE SUTHERLAND AVENUE, CONTINUE EASTWOOD ROAD, TURN RIGHT JAN SMUTS AVENUE, TURN RIGHT AVONWOLD ROAD, CONTINUE WESTWOLD WAY, TURN LEFT INTO EASTWOODRD , TURN RIGHT JAN SMUTS AVENUE, CONTINUE BERTHA STREET, CONTINUE MANDELA DRIVE, CONTINUE NTEMIO MPILISO STREET, TURN LEFT PIM STREET, END GWIGWI MORWEBI STREET (C/O SAUER AND PIM STR).
- 7.1.1.1 Metro mall (Bree Str. & Sauer Str.) (Origin), Fairlands Road (JG Strijdom & Hoek en Steek) (Destination) -GPCOJ(FTA)1821(1000F31000ED00141383)FROM BREE STREET METRO MALL TAXI RANK LOAD, INTO GWIGWI MORWEBI STREET (C/O PIM AND SAUER STR) LOAD, TURN RIGHT INTO NTEMI MPILISO STREET, CONTINUE QUEEN ELIZABETH, CONTINUE BERTHA STREET, TURN LEFT DE KORTE STREET, TURN RIGHT YALE ROAD, TURN LEFT EMPIRE ROAD, CONTINUE STANLEY ROAD, CONTINUE STANLEY AVENUE, CONTINUE STANLEY STREET, TURN RIGHT ANNET ROAD, CONTINUE KINGS WAY, TURN RIGHT MAIN ROAD, CONTINUE BEYERS NAUDE DRIVE, TURN LEFT PENDORING ROAD, CONTINUE WELTEVREDEN ROAD, CONTINUE FOURTEENTH AVENUE, TURN RIGHT SOPHIA STREET, CONTINUE SMIT STREET, END SMIT STREET (C/O SMITH AND STILL STR).

RETURN ROUTE: START SMIT STREET (C/O SMITH AND STILL STR), CONTINUE SOPHIA STREET, TURN LEFT FOURTEENTH AVENUE, CONTINUE WELTEVREDEN ROAD, CONTINUE PENDORING ROAD, TURN RIGHT BEYERS NAUDE DRIVE, CONTINUE MAIN ROAD, TURN LEFT KINGS WAY, CONTINUE STANLEY AVENUE, CONTINUE STANLEY ROAD, CONTINUE EMPIRE ROAD, TURN RIGHT YALE ROAD, TURN LEFT JORISSEN STREET, TURN RIGHT BERTHA STREET, CONTINUE QUEEN ELIZABETH, CONTINUE WEST STREET, TURN LEFT PIM STREET, END PIM STREET (C/O PIM AND SAUER STR).

7.1.1.1 Metro mall (Bree Str. & Sauer Str.) (Origin), RANDBURG MALL TAXI RANK @ JAN SMUTS & HENDRICK VERWOERD DRIVE (Destination) - GPCOJ(FTA)1820(1000F31001L800141385)FROM BREE STREET METRO MALL TAXI RANK LOAD , TURN RIGHT INTO WEST STREET, PROCEED STRAIGHT INTO QUEEN ELIZABETH, PROCEED STRAIGHT INTO BERTHA STREET, PROCEED INTO JAN SMUTS AVENUE, INTO RANDBURG MALL TAXI RANK DROP OFF AND LOAD ,END (JAN SMUTS AV AND HENDRIK VERWOERD DR).

RETURN ROUTE: START JAN SMUTS AVENUE (C/O JAN SMUTS AV AND HENDRIK VERWOERD DR), PROCEED STRAIGHT INTO BERTHA STREET, PROCEED TO QUEEN ELIZABETH, PROCEED STRAIGHT INTO WEST STREET, TURN LEFT PIM STREET, END (C/O PIM STR AND SAUER STR).

7.1.1.2 Metro mall (Bree Str. & Sauer Str.) (Origin), Randburg Taxi Rank (Destination) -GPCOJ(FTA)1819(1000F31000ZB00141386)FROM BREE STREET METRO MALL TAXI RANK LOAD, CONTINUE QUEEN ELIZABETH, TURN RIGHT INTO BERTHA STREET,PROCEED STRAIGHT INTO JAN SMUTS, START EMPIRE,TURN LEFT INTO EMPIRE STREET,PROCEED STRAIGHT AND TURN RIGHT BARRY HERTZOG AVENUE, TURN RIGHT RUSTENBURG ROAD, PROCEED STRAIGHT INTO BARRY HERTZOG AVENUE, TURN LEFT INTO FIRST AVENUE, TURN RIGHT INTO HENDRIK VERWOERD DRIVE, CONTINUE HENDRIK VERVOERD DRIVE,PROCEED STRAIGHT INTO BIG BEN TAXI RANK DROP OFF AND LOAD AND RETURN BACK SAME ROUTE TO METRO MALL TAXI RANK. 7.1.1.2 Metro mall (Bree Str. & Sauer Str.) (Origin), Strydom Park Taxi Rank (Randburg) (Destination) -

GPCOJ(FTÀ)1816(1000F310017PO0141387)FROM BREE STREET METRO MALL TAXI RANK LOAD, TURN RIGHT WEST STREET, CONTINUE QUEEN ELIZABETH, CONTINUE BERTHA STREET, CONTINUE JAN SMUTS AVENUE, CONTINUE EMPIRE ROAD, CONTINUE EMPIRE / BARRY HERTZOG FLYOVER, CONTINUE BARRY HERTZOG AVENUE, CONTINUE RUSTENBURG ROAD, TURN LEFT FIRST AVENUE, TURN RIGHT MAIN STREET, TURN LEFT CENTRAL ROAD, TURN RIGHT HANS STRIJDOM DRIVE, TURN LEFT HAMMER AVENUE, TURN LEFT GERHARDUS STREET, END GERHARDUS STREET (C/O GERHARDUS AND SUSAN STR).

RETURN ROUTE: START GERHARDUS STREET (C/O GERHARDUS AND SUSAN STR), TURN RIGHT HAMMER AVENUE, TURN RIGHT HANS STRIJDOM DRIVE, TURN LEFT CENTRAL ROAD, TURN RIGHT MAIN STREET, TURN LEFT FIRST AVENUE, TURN RIGHT RUSTENBURG ROAD, CONTINUE BARRY HERTZOG AVENUE, CONTINUE BARRY HERTZOG AVENUE, TURN LEFT EMPIRE ROAD, CONTINUE EMPIRE ROAD, TURN RIGHT JAN SMUTS AVENUE, CONTINUE JAN SMUTS AVENUE, CONTINUE BERTHA STREET, CONTINUE QUEEN ELIZABETH , CONTINUE WEST STREET, CONTINUE WEST STREET, TURN LEFT PIM STREET, END PIM STREET (C/O PIM AND SAUER STR).

7.1.1.2 Wanderers & Wolmarans (Wanderers & Wolmarans) (Origin), Boskop (Rabie Road) (Destination) -GPCOJ(FTA)1815(1000FT1000EN00141389)FROM CORNER WANDERERS STREET AND PLEIN STREET, TURN RIGHT RISSIK STREET, TURN LEFT DE KORTE STREET, CONTINUE DE KORTE STREET, TURN RIGHT BERTHA STREET, CONTINUE JAN SMUTS AVENUE, CONTINUE EMPIRE ROAD, CONTINUE EMPIRE / BARRY HERTZOG FLYOVER, CONTINUE BARRY HERTZOG AVENUE, CONTINUE LINDEN ROAD, CONTINUE THIRD AVENUE, TURN RIGHT FIRST STREET, CONTINUE WEST STREET, CONTINUE HANS STRIJDOM DRIVE, CONTINUE RABIE STREET, CONTINUE RABIE STREET , CONTINUE PRES FOUCHE STREET , END PRES FOUCHE STREET (C/O PRES FOUCHE STR AND SWAZI RD).

RETURN ROUTE: START PRES FOUCHE STREET (C/O PRES FOUCHE STR AND SWAZI RD), CONTINUE RABIE STREET, CONTINUE RABIE STREET, CONTINUE HANS STRIJDOM DRIVE, CONTINUE WEST STREET, CONTINUE FIRST STREET, TURN LEFT THIRD AVENUE, CONTINUE LINDEN ROAD, CONTINUE BARRY HERTZOG AVENUE, TURN LEFT EMPIRE ROAD, START EMPIRE ROAD, TURN RIGHT JAN SMUTS AVENUE, CONTINUE JAN SMUTS AVENUE, CONTINUE BERTHA STREET, TURN LEFT JUTA STREET, TURN RIGHT HARRISON STREET, TURN LEFT DE VILLIERS STREET, CONTINUE DE VILLIERS STREET, CONTINUE DE VILLIERS STREET, END WANDERERS STREET (C/O PLEIN AND WANDERERS STRE).

7.1.1.2 Metro mall (Bree Str. & Sauer Str.) (Origin), Eastgate (Alexandra) (Destination) - GPCOJ(FTA)1814 A1(1000F31205J800141390)FROM METRO MALL TAXI RANK LOAD,TURN LEFT INTO RISSIK STREET,TURN RIGHT INTO PLEIN STREET,TURN RIGHT INTO EDITH STREET,TURN LEFT INTO BREE STREET,TURN LEFT INTO TWIST STREET,TURN RIGHT INTO BOK STREET DROP OFF AND LOAD,TURN LEFT INTO NUGGET STREET,TURN RIGHT INTO SARATOGA AVENUE,PROCEED STRAIGHT INTO CHARLTON TERRACE AVENUE,PROCED STRAIGHT INTO BECKER STREET, PROCEED STRAIGHT INTO NORTH AVENUE ,PROCEED STRAIGHT INTO HOMESTAD STREET TURN LEFT INTO OBSERVATORY AVENUE ,PROCEED STRAIGHT INTO MARCIA STREET ,PROCEED STRAIGHT INTO ALLUM STREET,TURN LEFT INTO CUMBERLAND AVENUE,TURN LEFT INTO BRADFORD ROAD,TURN LEFT INTO EAST GATE SHOPPING CENTRE DROP OFF AND LOAD.

RETURN ROUTE : RETURN BACK SAME ROUTE UNTIL NORTH AVENUE, TURN RIGHT INTO CURVE STREET, PROCEED STRAIGHT INTO BEZUIDENHOUT AVENUE, PROCEED STRAIGHT INTO GORDON ROAD, TURN RIGHT INTO BETRAMS ROAD, PROCEED STRAIGHT INTO CHARLTON AVENUE, PROCEED INTO SARATOGA AVENUE, PROCEED STRAIGHT INTO WOLMARANS STREET, TURN LEFT INTO KLEIN STREET, TURN RIGHT INTO PLEIN STREET, TURN LEFT INTO LOVEDAY STREET , TURN RIGHT INTO JEPPE STREET, TURN RIGHT INTO NTEMI PILLISO STREET, TURN RIGHT INTO BREE STREET TURN LEFT INTO METRO MALL TAXI RANK.

7.1.1.2 Metro mall (Bree Str. & Sauer Str.) (Origin), Eastgate (Alexandra) (Destination) - GPCOJ(FTA)1814 (1000F31205J800141391)FROM BREE STREET METRO MALL TAXI RANK LOAD, TURN LEFT INTO RISSIK STREET, TURN RIGHT INTO PLEIN STREET, TURN RIGHT INTO EDITH STREET, TURN LEFT INTO BREE STREET, TURN LEFT INTO TWIST STREET, TURN RIGHT INTO BOK STREET DROP OFF AND LOAD, PROCEED STRAIGHT INTO BEIT STREET, TURN LEFT INTO ERIN STREET, PROCEED STRAIGHT INTO DERBY STREET, TURN LEFT INTO FIRST STREET, TURN RIGHT INTO NORTH AVENUE, PROCEED STRAIGHT INTO HOMESTEAD STREET, TURN RIGHT INTO OBSERVATORY AVENUE, PROCEED STRAIGHT INTO MARCIA STREET, PROCEED STRAIGHT INTO ALLUM STREET, TURN LEFT INTO CUMBERLAND AVENUE, TURN LEFT INTO BRADFORD ROAD, TURN LEFT INTO EAST GATE SHOPPING CENTRE DROP OFF AND LOAD.

RETURN ROUTE: RETURN BACK SAME ROUTE UNTIL OBSERVATORY AVENUE, PROCEED STRAIGHT INTO HOMESTAD STREET, TURN LEFT INTO FIRST STREET, TURN RIGHT INTO DERBY STREET, PROCEED TO ERIN STREET, PROCEED INTO BEIT STREET, PROCEED TO BOK STREET, TURN RIGHT INTO TWIST STREET, TURN LEFT INTO WOLMARANS STREET, TURN LEFT INTO KLEIN STREET, TURN RIGHT INTO PLEIN STREET, TURN LEFT INTO LOVEDAY STREET, TURN RIGHT INTO JEPPE STREET, TURN RIGHT INTIO NTEMI PILLISI

STREET, TURN RIGHT INTO BREE STREET, TURN LEFT INTO METRO MALL TAXI RANK.

- 7.1.1.2 FARADAY TAXI RANK (Origin), Natalspruit Hospitaal (Johannesburg South) (Destination) -GPCOJ(FTA)1801(1001OY120A1000141102)FROM FARADAY TAXI RANK LOAD, TURN RIGHT INTO ELOFF STREET, TURN RIGHT INTO FARADAY STREET, CONTINUE M2 (E)WAY ON RAMP, CONTINUE M2 FREEWAY, CONTINUE N3 EASTERN BYPASS ROAD, CONTINUE N3 EASTERN BYPASS FREEWAY, CONTINUE N3-N12 OFF RAMP, CONTINUE N12 SOUTHERN BYPASS FREEWAY, CONTINUE N12 OFF RAMP, TURN LEFT VOORTREKKER ROAD, TURN LEFT HELSTON STREET, TURN RIGHT VOORTREKKER ROAD, CONTINUE HEIDELBERG (R554 R103) ROAD, CONTINUE SWARTKOPPIES (R554) ROAD, TURN LEFT POTGIETER STREET, CONTINUE BOSWORTH STREET, CONTINUE KUMALO STREET, TURN LEFT STREET, CONTINUE HOSPITAL STREET, END (C/O HOSPITAL AND KGOTSO STR)
- 7.1.1.2 FARADAY TAXI RANK (Origin), NATALSPRUIT HOSPITAL TAXI RANK IN KATLEHONG (Destination) -GPCOJ(FTA)1801 A1(1001OY1001L510141104)FROM FARADAY TAXI RANK LOAD, TURN RIGHT INTO ELOFF STREET, TURN RIGHT FARADAY STREET, CONTINUE M2 (E) WAY ON RAMP, CONTINUE M2 FREEWAY, TURN LEFT INTO HEIDELBERG ROAD, CONTINUE VOORTREKKER ROAD, TURN LEFT INTO HELSTON STREET, TURN RIGHT VOORTREKKER ROAD, CONTINUE HEIDELBERG (R554 R103) ROAD, TURN RIGHT VEREENIGING ROAD, TURN RIGHT POTGIETER STREET, TURN LEFT INTO BOSWORTH STREET, CONTINUE INTO KUMALO STREET, TURN LEFT STREET, CONTINUE HOSPITAL STREET, END HOSPITAL STREET (C/O HOSPITAL AND KGOTSO STR).

RETURN ROUTE: START HOSPITAL STREET (C/O HOSPITAL AND KGOTSO STR), CONTINUE STREET, TURN RIGHT KUMALO STREET, CONTINUE BOSWORTH STREET, TURN RIGHT POTGIETER STREET, TURN LEFT VEREENIGING ROAD, TURN LEFT HEIDELBERG (R554 R103) ROAD, CONTINUE VOORTREKKER ROAD, CONTINUE HEIDELBERG ROAD, CONTINUE M2 (W) OFF RAMP, CONTINUE M2 (W)WAY ON RAMP, CONTINUE M2 FREEWAY, CONTINUE M2 (WEST) OFF RAMP, TURN RIGHT RISSIK STREET, TURN RIGHT ALBERT STREET, TURN RIGHT ELOFF STREET, TURN LEFT STEPHENSON STREET, END STEPHENSON STREET (C/O STOTT AND STEPHENSON RD).

- 7.1.1.2 JEPPE STATION TAXI RANK @ c/o John Page Drive and Main Street) (Origin), NATALSPRUIT HOSPITAL TAXI RANK IN KATLEHONG (Destination) - GPCOJ(FTA)1802(1001Y51001L510141105)FROM JOHN PAGE DRIVE (C/O JOHN PAGE DR AND FOX STR), CONTINUE MAIN REEF ROAD, TURN RIGHT RUVEN ROAD, CONTINUE VICKERS ROAD, CONTINUE HEIDELBERG ON RAMP, TURN LEFT HEIDELBERG ROAD, CONTINUE VOORTREKKER ROAD, TURN LEFT HELSTON STREET, TURN RIGHT VOORTREKKER ROAD, CONTINUE HEIDELBERG (R554 R103) ROAD, CONTINUE SWARTKOPPIES (R554) ROAD, TURN LEFT POTGIETER STREET, CONTINUE BOSWORTH STREET, CONTINUE KUMALO STREET, TURN LEFT STREET, CONTINUE HOSPITAL STREET, END (C/O HOSPITAL AND KGOTSO STR).
- 7.1.1.2 Johannesburg Temporary allocated Taxi Rank (C/o Plein and King George Street) (Origin), NATALSPRUIT HOSPITAL TAXI RANK IN KATLEHONG (Destination) - GPCOJ(FTA)1803(1001F71001L510141109)FROM JOHANNESBURG DELVERS STREET TEMPORARY ALLOCATED TAXI RANK LOAD, TURN RIGHT INTO MARSHALL STREET, TURN RIGHT INTO END STREET, PROCEED STRAIGT INTO HEIDELBURG ROAD, TURN LEFT INTO SOUTH RAND ROAD, TURN LEFT INTO R59 VEREENIGING ROAD, TURN LEFT INTO SWARTKOPPIES, TURN RIGHT INTO POT GIETER ROAD, TURN RIGHT INTO BOOSWOTH STREET, TURN LEFT INTO HOSPITAL STREET INTO NATALSPRUIT HOSPITAL TAXI RANK DROP OFF AND LOAD AND RETURN BACK SAME ROUTE TO JOHANNESBURG DELVERS STREET TEMPORARY ALLOCATED TAXI RANK.

RETURN ROUTE: START HOSPITAL STREET (C/O HOSPITAL AND KGOTSO STREET), CONTINUE STREET, TURN RIGHT KUMALO STREET, CONTINUE BOSWORTH STREET, CONTINUE POTGIETER STREET, TURN RIGHT SWARTKOPPIES (R554) ROAD, CONTINUE HEIDELBERG (R554 R103) ROAD, CONTINUE VOORTREKKER ROAD, CONTINUE HEIDELBERG ROAD, TURN LEFT VICKERS OFF RAMP, SHARP RIGHT VICKERS ROAD, CONTINUE RUVEN ROAD, TURN LEFT MAIN REEF ROAD, CONTINUE JOHN PAGE DRIVE, (C/O JOHN PAGE DR AND FOX STREET).

7.1.1.2 FARADAY TAXI RANK (Origin), Bassonia (Johannesburg South) (Destination) -GPCOJ(FTA)1804(1001OY1205B900141111)FROM FARADATY TAXI RANK LOAD, INTO ROSETTENVILLE ROAD, CONTINUE TURF ROAD, CONTINUE INTO MAIN STREET, TURN LEFT INTO VERONA STREET, TURN RIGHT INTO LANG STREET, CONTINUE OAK AVENUE, CONTINUE INTO COMARO STREET, TURN RIGHT INTO BOUNDARY STREET PROCEED STRAIGHT INTO THE GLEN SHOPPING COMPLEX DROP OFF AND LOAD,RETURN BACK TO BOUNDARY ROAD,TURN RIGHT INTO COMARO ROAD DROP OFF AND LOAD ALONG THE ROUTE,PROCEED STRAIGHT INTO WELTEVREDEN /BASSONIA TEMPORARY ALLOCATED TAXI RANK DROP OFF AND LOAD AND RETURN BACK THE SAME ROUTE TO FARADAY TAXI RANK.

7.1.1.3 FARADAY TAXI RANK (Origin), Mulbarton (Johannesburg South) (Destination) -

GPCOJ(FTA)1805(1001OZ1205B100141114)FROM FARADY TAXI RANK (CORNER_STOTT AND STEPHENSON ROAD)LOAD, TURN LEFT INTO_ELOFF STREET, CONTINUE TURFFONTEIN ROAD, CONTINUE INTO_HAY STREET, CONTINUE GABRIEL ROAD, TURN RIGHT INTO_GANTNER STREET, TURN LEFT GERTRUDA STREET, TURN RIGHT INTO_RIFLE RANGE ROAD, TURN RIGHT INTO_ARMANDA STREET, PROCEED STRAIGHT INTO A TRAFFIC CIRLCE DROP OFF AND LOAD, TURN LEFT INTO_VORSTER AVENUE, PROCEED STRAIGHT INTO GLEN VISTA SHOPPING CENTRE DROP OFF_AND LOAD, PROCEED STRAIGHT INTO TRUE NORTH ROAD, PROCEED STRAIGHT INTO CORNER NORTH STREET AND SOUTH STREET TEMPORARY ALLOCATED TAXI RANK_DROP OFF_AND LOAD

RETURN ROUTE: START TRUE NORTH ROAD (C/O TRUE NORTH AND SARON RD) (MULBERTON TAXI RANK), CONTINUE SNEEUBERG STREET, TURN LEFT VORSTER AVENUE, CONTINUE COLUMBINE AVENUE, TURN RIGHT N12 NORTH BOUND ROAD, CONTINUE KLIPRIVIER ON RAMP, CONTINUE KLIP RIVIER ROAD, CONTINUE N12 ON RAMP, CONTINUE N12 NORTH BOUND ROAD, TURN RIGHT RIFLE RANGE ROAD, TURN LEFT GERTRUIDA STREET, TURN RIGHT GANTNER STREET, TURN LEFT GABRIEL ROAD, CONTINUE HAY STREET, CONTINUE TURFFONTEIN ROAD, CONTINUE ELOFF STREET, TURN LEFT INTO STEPHENSON STREET INTO FARADAY TAXI RANK.

7.1.1.3 FARADAY TAXI RANK (Origin), Southgate Mall A (Colombine Ave) (Destination) -

GPCOJ(FTA)1806(1001OY10008V00141115)FROM FARADAY TAXI RANK (C/O STOTT AND STEPHENSON RD)LOAD, TURN LEFT ELOFF STREET, CONTINUE TURFFONTEIN ROAD, CONTINUE HAY STREET, CONTINUE GABRIEL ROAD, TURN RIGHT GANTNER STREET, TURN LEFT GERTRUIDA STREET, TURN RIGHT RIFLE RANGE ROAD, TURN LEFT AND PROCEED STRAIGT INTO KLIPRIVIER ROAD, END AT KLIPRIVIER ROAD (C/O RIFLE RANGE AND KLIPRIVIER ROAD).

RETURN ROUTE: START KLIPRIVIER ROAD (C/O RIFLE RANGE AND KLIPRIVIER ROAD), TURN RIGHT RIFLE RANGE ROAD, TURN LEFT GERTRUIDA STREET, TURN RIGHT GANTNER STREET, TURN LEFT GABRIEL ROAD, CONTINUE HAY STREET, CONTINUE TURFFONTEIN ROAD, CONTINUE ELOFF STREET, TURN RIGHT STEPHENSON STREET, END STEPHENSON STREET (C/O STOTT AND STEPHENSON RD).

7.1.1.3 FARADAY TAXI RANK (Origin), SOUTHGATE SHOPPING CENTER TAXI RANK (Destination) - GPCOJ(FTA)1806 A1(1001OY10022700141118)FROM FARADAY TAXI RANK (C/O STOTT AND STEPHENSON RD) LOAD, TURN LEFT INTO ELOFF STREET, PROCEED STRAIGHT INTO TURFFONTEIN ROAD, PROCEED STRAIGHT INTO STREET,GABRIEL ROAD, TURN RIGHT GANTNER STREET, TURN LEFT GERTRUIDA STREET, TURN RIGHT RIFLE RANGE ROAD, TURN LEFT UNKNOWN ROAD, END UNKNOWN ROAD(C/O RIFLE RANGE AND UNKNOWN RD).

RETURN ROUTE: START UNKNOWN ROAD (C/O RIFLE RANGE AND UNKNOWN RD), START RIFLE RANGE ROAD, TURN LEFT GERTRUIDA STREET, TURN RIGHT GANTNER STREET, TURN LEFT GABRIEL ROAD, CONTINUE HAY STREET, CONTINUE TURFFONTEIN ROAD, CONTINUE ELOFF STREET, TURN LEFT STEPHENSON STREET, END STEPHENSON STREET (C/O STOTT AND STEPHENSON RD).

7.1.1.3 FARADAY TAXI RANK (Origin), Alberton(Red Ruth) (Red Ruth Street) (Destination) -GPCOJ(FTA)1807(1001OY1000AR10141119)FROM FARADAY TAXI RANK (C/O STOTT AND STEPHSENSON RD) LOAD, TURN RIGHT INTO ELOFF STREET, TURN RIGHT FARADAY STREET, PROCEED TO M2 (E)WAY ON RAMP, STRAIGHT TO M2 FREEWAY, TURN LEFT HEIDELBERG ROAD, CONTINUE VOORTREKKER ROAD, CONTINUE SAINT AUSTELL STREET, TURN RIGHT REDRUTH STREET, END REDRUTH STREET (C/O VOORTREKKER AND REDRUTH RD).

RETURN ROUTE: START REDRUTH STREET (C/O VOORTREKKER AND REDRUTH RD), TURN LEFT SAINT AUSTELL STREET, CONTINUE VOORTREKKER ROAD, CONTINUE HEIDELBERG ROAD, CONTINUE M2 (W) OFF RAMP, CONTINUE M2 (W)WAY ON RAMP, CONTINUE M2 FREEWAY, CONTINUE M2 (WEST) OFF RAMP, TURN RIGHT RISSIK STREET, TURN RIGHT ALBERT STREET, TURN RIGHT ELOFF STREET, TURN LEFT STEPHENSON STREET, END STEPHENSON STREET (C/O STOTT AND STEPHENSON RD).

7.1.1.3 FARADAY TAXI RANK (Origin), ANDREW MURRAY (Bryanston) (Destination) -GPCOJ(FTA)1827(1001OY13646000141370)FROM FARADAY TAXI RANK LOAD,INTO STEVENSON ROAD,TURN LEFT INTO VON WOLLIEGHT STREET,TURN LEFT INTO MAIN STREET,TURN RIGHT INTO TROY STREET,PROCEED TO R55,PASS JOUBERT PARK,PROCEED TO EMPIRE ROAD.TURN RIGHT INTO QUEENS STREET,TURN RIGHT INTO JUNCTION ROAD,TURN RIGHT INTO YOLK STREET,/PARKLANE ,PROCEED TO ST. ANDREWS STREET,PROCEED STRAIGHT INTO JOHANNESBURG HOSPITALTEMPORARY ALLOCATED TAXI RANK DROP OFF AND LOAD.

RETURN ROUTE:RETURN BACK THE SAME ROUTE UNTIL YOLK STREET,TURN LEFT INTO RIDGE STREET,TURN RIGHT INTO BOUNDARY ROAD,PROCEED TO LOIUS BOTHA AVENUE,PROCEED AND PASS FIRE STATION ,PROCEED TO BECKER STREET,TURN RIGHT INTO JAGGER STREET ,PROCEED INTO CLAIM STREET,PROCEED STRAIGHT AND TURN RIGHT INTO MAIN STREET,TURN LEF INTO VON WILLIEGH STREET,PROCEED INTO STEVENSON ROAD INTO FARADAY TAXI

RANK.

7.1.1.3 PLEIN (Johannesburg CBD) (Origin), SMIT (Fairland) (Destination) -

GPCOJ(FTA)1836(135KHJ135VAW00141357)FROM CORNER RISSIK AND PLEIN STREET TEMP[ORARY ALLOCATED TAXI RANK LOA D, TURN LEFT DE KORTE STREET, CONTINUE ENOCH SONTONGA AVENUE, TURN RIGHT ANNET ROAD, CONTINUE KINGS WAY, TURN RIGHT MAIN ROAD, CONTINUE BEYERS NAUDE DRIVE, TURN LEFT PENDORING ROAD, CONTINUE WELTEVREDEN ROAD, CONTINUE FOURTEENTH AVENUE, TURN RIGHT SOPHIA STREET, CONTINUE SMIT STREET (C/O SMIT AND FIRST AV).

RETURN ROUTE: START SMIT STREET (C/O SMIT AND FIRST AV), CONTINUE SOPHIA STREET, TURN LEFT FOURTEENTH AVENUE, CONTINUE WELTEVREDEN ROAD, CONTINUE PENDORING ROAD, TURN RIGHT BEYERS NAUDE DRIVE, CONTINUE MAIN ROAD, TURN LEFT KINGS WAY, CONTINUE ANNET ROAD, TURN LEFT ENOCH SONTONGA AVENUE, CONTINUE JORISSEN STREET, TURN RIGHT HARRISON STREET, TURN LEFT BREE STREET, TURN LEFT WANDERERS STREET, TURN LEFT PLEIN , END PLEIN (C/O RISSIK AND PLEIN STR).

7.1.1.3 KRUIS (Johannesburg CBD) (Origin), CROYDON TAXI RANK (Destination) -

GPCOJ(FTA)1841(135KNB1001TQ10141350)FROM CORNER KRUIS AND MARKET STREET TEMPORARY ALLOCATED TAXI RANK LOAD, PROCEED TO BEZUIDENHOUT STREET, CONTINUE KITCHENER AVENUE, CONTINUE BROAD WAY, CONTINUE ALLUM, CONTINUE N12 FREEWAY, CONTINUE N12 NATIONAL FREEWAY, CONTINUE N12 OFF RAMP, CONTINUE BOEING WEST ROAD, CONTINUE N12 ON RAMP, CONTINUE N12 NATIONAL FREEWAY, CONTINUE N12 OFF RAMP TO VAN RIEBEEC ROAD, CONTINUE N12 ON RAMP, TURN RIGHT VAN RIEBEECK ROAD, CONTINUE NORTH REEF ROAD, CONTINUE AG DE WIT DRIVE, TURN LEFT MAIN ROAD, CONTINUE VIOLET ROAD, TURN LEFT RIETFONTEIN ROAD, CONTINUE PRETORIA ROAD, CONTINUE STREET, TURN LEFT BARBARA ROAD, CONTINUE DRIEFONTEIN ROAD, CONTINUE LUNIK DRIVE, END LUNIK DRIVE (C/O LUNIK DR AND TERRACE RD).

RETURN ROUTE: START LUNIK DRIVE (C/O LUNIK DR AND TERRACE RD), CONTINUE DRIEFONTEIN ROAD, CONTINUE BARBARA ROAD, CONTINUE ISANDO STREET, CONTINUE BARBARA ROAD, TURN RIGHT STREET, CONTINUE PRETORIA ROAD, TURN RIGHT OAK AVENUE, TURN LEFT RIETFONTEIN ROAD, TURN RIGHT VIOLET ROAD, CONTINUE MAIN ROAD, TURN RIGHT AG DE WIT DRIVE, CONTINUE NORTH REEF ROAD, CONTINUE VAN RIEBEECK ROAD, TURN LEFT N12 ON RAMP, CONTINUE N12 NATIONAL FREEWAY, CONTINUE N12 FREEWAY, CONTINUE ALLUM, CONTINUE BROAD WAY, CONTINUE KITCHENER AVENUE, CONTINUE BEZUIDENHOUT STREET, CONTINUE MARKET STREET, CONTINUE INTERCHANGE, CONTINUE COMMISSIONER STREET, TURN RIGHT KRUIS STREET , END KRUIS STREET (C/O KRUIS AND MARKET STREET).

7.1.1.3 NOORD (Johannesburg CBD) (Origin), NATALSPRUIT HOSPITAL TAXI RANK IN KATLEHONG (Destination) -GPCOJ(FTA)1840(135KF81001L510141351)START NOORD STREET TAXI RANK LOAD, TURN RIGHT END STREET, TURN LEFT ROCKEY STREET, CONTINUE ERROR STREET, TURN RIGHT HEIDELBERG ROAD, TURN RIGHT SOUTH RAND ROAD, TURN LEFT R59 FREEWAY, CONTINUE SYBRAND VAN NIEKERK OFF RAMP, CONTINUE SYBRAND VAN NIEKERK ON RAMP, CONTINUE R59 FREEWAY, CONTINUE SYBRAND VAN NIEKERK OFF RAMP, CONTINUE SYBRAND VAN NIEKERK ON RAMP, CONTINUE R59 FREEWAY, CONTINUE SYBRAND VAN NIEKERK ON RAMP, TURN LEFT SWARTKOPPIES (R554) ROAD, TURN RIGHT POTGIETER STREET, CONTINUE BOSWORTH STREET, CONTINUE KUMALO STREET, TURN LEFT STREET, CONTINUE HOSPITAL STREET, END HOSPITAL STREET (C/O HOSPITAL AND KGOTSO STREET).

RETURN ROUTE : START HOSPITAL STREET (C/O HOSPITAL AND KGOTSO STR), CONTINUE STREET, TURN LEFT INTO MASAKHANE STREET, PROCEED TO BLACK REEF ROAD, TURN LEFT INTO HEIDELBURG ROAD, TURN RIGHT INTO N3, TURN LEFT INTO N17 SOUTH, PROCEED TO TOLL GATE, TURN RIGHT INTO WEMMERPAN ROAD, TURN LEFT INTO ROSETTENVILLE ROAD, PROCEED STRAIGHT TO VON WILLIGH STREET, TURN RIGHT INTO BREE STREET, TURN LEFT INTO BANKET STREET , INTO NOORD STREET TAXI RANK.

7.1.1.3 WANDERERS (Johannesburg CBD) (Origin), Florida (Northcliff) (Destination) -GPCOJ(FTA)1833(135KNG1205F300141362)FROM CORNER PLEIN STREET AND WANDERERS STREET, TURN RIGHT INTO RISSIK STREET, TURN LEFT INTO DE KORTE STREET,PROCEED STRAIGHT INTO ENOCH SONTONGA AVENUE, TURN RIGHT INTO ANNET ROAD, CONTINUE KINGS WAY, CONTINUE PERTH ROAD, TURN RIGHT LEWES ROAD, TURN LEFT TENBY STREET, TURN RIGHT THORNTON ROAD, CONTINUE EDWARD ROAD, CONTINUE CORONATION STREET, TURN LEFT JOHANNES ROAD, CONTINUE MEYER ROAD, TURN RIGHT EIGHTH STREET, TURN LEFT LONG ROAD, TURN RIGHT GORDON ROAD, CONTINUE GORDON ROAD, CORNER GORDON ROAD AND LANGE STREET AT FLORIDA TEMPORARY ALLOCATED TAXI RANK DROP OFF AND LOAD.

RETURN ROUTE: START BERGBRON DRIVE (C/O BERGBRON AND GORDON RD), TURN LEFT VERONA DRIVE, TURN LEFT BERGBRON DRIVE, TURN RIGHT WASHINGTON DRIVE, TURN LEFT COLUMBIA DRIVE, TURN RIGHT ROCKCLIFF DRIVE, CONTINUE FIFTH ROAD, TURN RIGHT NINTH STREET, TURN LEFT WEST ROAD, TURN

RIGHT LONG ROAD, TURN LEFT EIGHTH STREET, TURN LEFT MEYER ROAD, CONTINUE JOHANNES ROAD, TURN RIGHT CORONATION STREET, CONTINUE EDWARD ROAD, CONTINUE THORNTON ROAD, TURN LEFT TENBY STREET, TURN RIGHT LEWES ROAD, TURN LEFT PERTH ROAD, CONTINUE KINGS WAY, CONTINUE ANNET ROAD, TURN LEFT ENOCH SONTONGA AVENUE, CONTINUE JORISSEN STREET, TURN RIGHT BERTHA STREET, CONTINUE QUEEN ELIZABETH, CONTINUE WEST STREET, TURN LEFT BREE STREET, TURN LEFT WANDERERS STREET, END (C/O PLEIN AND WANDERERS STR).

7.1.1.3 PLEIN (Johannesburg CBD) (Origin), Yeoville (Cavendishweg & Hunter) (Destination) -GPCOJ(FTA)1828A1(135KHJ1000HF00141367)FROM ELOFF STREET AND PLEIN STREET TEMPORARY ALLOCATED TAXI RANK LOAD, TURN RIGHT INTO WANDERERS STREET, TURN LEFT INTO BREE STREET, PROCEED AND TURN LEFT INTO NUGGET STREET, PROCEED STRAIGHT INTO HADFIED ROAD, PROCEED TO TUDHOPE STREET, TURN RIGHT INTO ABEL ROAD, PROCEED STRAIGHT INTO HENDON ROAD, PROCEED STRAIGHT INTO DURBAN ROAD, TURN LEFT INTO BEZUIDENHOUT STREET, TURN RIGHT INTO NATAL STREET, PROCEED STRAIGHT INTO DE LA REY STREET, TURN LEFT INTO REGENT STREET IN YEOVILLE TEMPORARY ALLOCATED TAXI RANK DROP OFF AND LOAD.

RETURN ROUTE :FROM TEMPORARY TAXI RANK, TURN LEFT INTO BEZUIDENHOUT STREET, TURN RIGHT INTO ISIPHINGO STREET, PROCEED STRAIGHT TO WERBER STREET, PROCEED TO PADNATO STREET, PROCEED TO CAROLINE STREET, PROPCED TO EDITH CAVELL STREET, TURN RIGHT INTO WOLMARANS STREET, TURN LET INTO HARRISON STREET, TUURN LEFT INTO PLEIN STREET, PROCEED STRAIGHT INTO CORNER PLEIN AND ELOFF STREET TEMPORARY ALLOCATED TAXI RANK.

7.1.1.4 PLEIN (Johannesburg CBD) (Origin), Yeoville (Cavendishweg & Hunter) (Destination) -GPCOJ(FTA)1828(135KHJ1000HF00141368)START PLEIN STREET (PLEIN AND WANDERERS STR), TURN LEFT KLEIN STREET, CONTINUE KING GEORGE STREET, TURN RIGHT SMIT STREET, CONTINUE SARATOGA AVENUE, TURN LEFT SIEMERT ROAD, CONTINUE JOE SLOVO DRIVE, TURN RIGHT HENDON STREET, PROCEED TO PERCY STREET,TURN RIGHT HARLEY STREET, TURN LEFT BEZUIDENHOUT STREET, TURN RIGHT NATAL STREET, PROCEED TO DE LA REY STREET, TURN RIGHT OBSERVATORY AVENUE, TURN LEFT INNES STREET, TURN RIGHT ECKSTEIN STREET,PROCEED AND TURN LEFT KLOOF STREET, PROCEED TO MOUNTAIN KLOOF . END (CNR KLOOF AND FREDERICK STR).

RETURN ROUTE : FROM TAXI RANK RETURN BACK SAME ROUTE UNTIL FRANCIS STREET, TURN LEFT INTO DE LA REY STREET, TURN RIGHT INTO HUNTERS ROAD, TURN LEFT INTO FORTOSQUE STREET, TURN RIGHT INTO RANNYH STREET, PROCEED TO HONEY STREET, TURN LEF TO TUDHOPE STREET, TURN RIGHT TO ABEL ROAD, TURN LEFT TO CATHERINE STREET, TURN RIGHT INTO KOTZE STREET, TURN LEFT INTO KLEIN STREET, TURN RIGHT INTO WOLMARANS STREET ,TURN LEFT TO KING GEORGE STREET, PROCEED TO KLEIN STREET ,TURN RIGHT T TO PLEIN STREET, END CORNER KLEIN &WANDERERS STREET.

7.1.1.4 PLEIN (Johannesburg CBD) (Origin), RANDBURG MALL TAXI RANK @ JAN SMUTS & HENDRICK VERWOERD DRIVE (Destination) - GPCOJ(FTA)1830(135KHJ1001L800141365)FROM CORNER ELOFF STREET AND PLEIN STREET TEMPORARY ALLO9CATED TAXI RANK LOAD, TURN RIGHT RISSIK STREET, TURN LEFT DE KORTE STREET, TURN RIGHT BERTHA STREET, CONTINUE JAN SMUTS AVENUE, CONTINUE HENDRIK VERWOERD DRIVE, TURN RIGHT DOVER STREET, END DOVER STREET(C/O DOVER AND HILLTOP STR).

RETURN ROUTE: START DOVER STREET (C/O DOVER AND HILLTOP STR), TURN LEFT HENDRIK VERWOERD DRIVE, CONTINUE JAN SMUTS AVENUE, TURN LEFT JORISSEN STREET, TURN RIGHT HARRISON STREET, TURN LEFT DE VILLIERS STREET, TURN RIGHT WANDERERS STREET, TURN RIGHT PLEIN, END PLEIN (C/O PLEIN AND RISSIK STR).

7.1.1.4 PLEIN (Johannesburg CBD) (Origin), Johannesburg Other (Johannesburg South) (Destination) -GPCOJ(FTA)1813(135KHJ12059J00141394) CNR.ELOFF STREET AND PLEIN STREET TEMPORARY ALLOCATED TAXI RANK ????? JOHANNESBURG HOSPITAL TAXI RANK START PLEIN STREET (C/O PLEIN AND ELOFF STR), TURN RIGHT RISSIK STREET, CONTINUE LOVEDAY STREET, TURN RIGHT HOOFD STREET, CONTINUE JOUBERT STREET, CONTINUE JOUBERT AVENUE, TURN LEFT EMPIRE ROAD, TURN RIGHT HILLSIDE ROAD, TURN LEFT WELLINGTON ROAD, TURN RIGHT ST DAVIDS PLACE, TURN RIGHT ST ANDREWS ROAD, TURN LEFT VICTORIA AVENUE, TURN RIGHT JUBILEE ROAD , END (C/O QUEEN AND JUBILEE RD).

RETURN ROUTE: START JUBILEE ROAD, PROCED STRAIGHT AND, TURN RIGHT PRINCESS OF WALES TERRACE, CONTINUE CARSE O'GOWRIE ROAD, CONTINUE ST ANDREWS ROAD, TURN LEFT QUEENS ROAD, TURN LEFT SAM HANCOCK STREET, TURN RIGHT CLARENDON STREET, TURN RIGHT KLEIN STREET, TURN RIGHT WOLMARANS STREET, TURN LEFT KING GEORGE STREET, CONTINUE KLEIN STREET, TURN RIGHT PLEIN STREET, (C/O PLEIN AND ELOFF STREET).

7.1.1.4 WANDERERS (Johannesburg CBD) (Origin), Strijdom Park (Sandton / Rosebank) (Destination) -

GPCOJ(FTA)1847(135KNG120A0M00141341)FROM CORNER PLEIN STREET AND WANDERERS STREET, TEMPORARY ALLOCATED TAXI RANK LOAD, TURN RIGHT RISSIK STREET, TURN LEFT INTO DE KORTE STREET, TURN RIGHT INTO BERTHA STREET, CONTINUE JAN SMUTS AVENUE, CONTINUE EMPIRE ROAD, TURN RIGHT BARRY HERTZOG AVENUE, CONTINUE LINDEN ROAD, CONTINUE THIRD AVENUE, TURN RIGHT FIRST STREET, CONTINUE WEST STREET, CONTINUE HANS STRIJDOM DRIVE, TURN LEFT HAMMER AVENUE, TURN LEFT GERHARDUS STREET, END (C/O GERHARDUS AND SUSAN STREET).

RETURN ROUTE : START GERHARDUS STREET (C/O GERHARDUS AND SUSAN STREET), TURN RIGHT HAMMER AVENUE, TURN RIGHT HANS STRIJDOM DRIVE, CONTINUE WEST STREET, CONTINUE FIRST STREET, TURN LEFT THIRD AVENUE, CONTINUE LINDEN ROAD, CONTINUE BARRY HERTZOG AVENUE, TURN LEFT EMPIRE ROAD, TURN RIGHT JAN SMUTS, TURN LEFT JAN SMUTS AVENUE, CONTINUE BERTHA STREET, CONTINUE QUEEN ELIZABETH , CONTINUE WEST STREET, TURN LEFT BREE STREET, CONTINUE BREE STREET, TURN LEFT WANDERERS STREET, END WANDERERS STREET (C/O PLEIN AND WANDERERS STREET).

- 7.1.1.4 Ennerdale (Ennerdale / Orange Farm) (Origin), Lenasia (Doornkop / Soweto) (Destination) -GPCOJ(FTA)1846(1205TL12058600141342)FROM LEHAE TEMPORARY ALLOCATED TAXI RANK AT TULIT STREET LOAD, TURN LEFT INTO GOLEN HIGHWAY, TURN RIGHT INTO R554, OLD VEREENIGING , PROCEED STRAIGHT AND TURN LEFT INTO GEMSBOK STREET, PROCEED STRAIGHT INTO LENASIA TEMPORARY ALLOCATED TAXI RANK OPPOSITE VILLAGE BAKERY DROP OFF AND LOAD AND RETURN BACK SAME ROUTE TO LEHAE TEMPORARY ALLOCATED TAXI RANK.
- 7.1.1.4 NOORD (Johannesburg CBD) (Origin), KLOOF (Melville) (Destination) -GPCOJ(FTA)1826A1(135KF81360BH00141375)FROM NOORD STREET TAXI RANK INTO CLAIM STREET, TURN LEFT DE VILLIERS STREET, TURN LEFT NUGGET STREET, TURN RIGHT HADFIELD ROAD, TURN LEFT TUDHOPE AVENUE, TURN RIGHT LOUIS BOTHA AVENUE,TURN RIGHT INTO SANTA PETER ROAD,PROCEED STRAIGHT INTO YOUNG AVENUE,PROCED TO FREDERICK STREET,TURN LEFT INTO JUDITH STREET,TURN RIGHT INTO GRACE STREET,TURN LEFT INTO SYLVIA PASS,TURN RIGHT INTT GROVE STREET,TURN LEFT INTO KLOOF STREET,TURN RIGHT INTO CLUB STREET,PROCEED TO DOWERGLEN TEMPORARY ALLOCATED TAXI RANK DROP OFF AND LOAD AND RETURN BACK SAME ROUTE TO JOHANNESBURG NOORD STREET TAXI RANK.
- 7.1.1.4 NOORD (Johannesburg CBD) (Origin), ASPEN (Bryanston) (Destination) -GPCOJ(FTA)1826(135KF81363DF00141376)FROM NOORD STREET TAXI RANK LOAD ,INTO CLAIM STREET , TURN LEFT DE VILLIERS STREET, TURN LEFT NUGGET STREET, TURN RIGHT HADFIELD ROAD, TURN LEFT TUDHOPE AVENUE, TURN RIGHT LOUIS BOTHA AVENUE, TURN RIGHT SEVENTH STREET, TURN LEFT NINTH AVENUE, TURN RIGHT CLUB STREET, TURN RIGHT LINKSFIELD ROAD, TURN LEFT ELM STREET, END ELM STREET (ELM AND ASPEN RD).

RETURN ROUTE: START ELM STREET (ELM AND ASPEN RD), TURN RIGHT LINKSFIELD ROAD, TURN LEFT CLUB STREET, TURN LEFT NINTH AVENUE, TURN RIGHT SEVENTH STREET, TURN LEFT LOUIS BOTHA AVENUE, TURN LEFT CLAIM, END CLAIM (NOORD AND CLAIM STR).

- 7.1.1.4 CAXTON (Johannesburg Other) (Origin), Northgate Shopping Centre (Olievenhout RD) (Destination) -GPCOJ(FTA)1837A1(133QAW1000G600141355)FROM CROESUS STATION CORNER KELVIN AND EDISON ROAD LOAD, TURN RIGHT MARAISBURG ROAD, TURN RIGHT N1 NATIONAL ON RAMP, CONTINUE N1 NATIONAL FREEWAY, CONTINUE HANS STRIJDOM OFF RAMP, SHARP RIGHT HANS STRIJDOM DRIVE, TURN RIGHT HAMMER AVENUE, TURN LEFT GERHARDUS STREET, END GERHARDUS STREET (C/O GERHARDUS AND SUSAN STR).
 RETURN ROUTE: START GERHARDUS STREET C/O GERHARDUS AND SUSAN STR), TURN RIGHT HAMMER AVENUE, TURN LEFT HANS STRIJDOM DRIVE, TURN LEFT N1 NATIONAL ON RAMP, CONTINUE N1 NATIONAL FREEWAY, CONTINUE FOURTEENTH AVE OFF RAMP, CONTINUE N1 WESTERN BYPASS ON RAMP, TURN LEFT N1 NATIONAL FREEWAY, CONTINUE N1 NATIONAL OFF RAMP, CONTINUE MARAISBURG ROAD, TURN RIGHT KELVIN , END KELVIN (C/O KELVIN AND EDISON RD).
- 7.1.1.4 CAXTON (Johannesburg Other) (Origin), Northgate Shopping Centre (Olievenhout RD) (Destination) -GPCOJ(FTA)1837(133QAW1000G600141356)FROM CROESUS STATION CORNER KELVIN STREET AND EDISON ROAD, TURN LEFT INTO MARAISBURG ROAD, TURN RIGHT N1 NATIONAL ON RAMP, CONTINUE N1 NATIONAL FREEWAY, CONTINUE D.F. MALAN OFF RAMP, TURN LEFT BEYERS NAUDE DRIVE, TURN RIGHT NORTHUMBERLAND AVENUE, TURN RIGHT OLIEVENHOUT AVENUE, END OLIEVENHOUT AVENUE (C/O OLIEVENHOUT AV AND DOUGLAS CRES). DROP OFF AND LOAD.

RETURN ROUTE: START OLIEVENHOUT AVENUE (C/O OLIEVENHOUT AV AND DOUGLAS CRES), TURN LEFT 119

NORTHUMBERLAND AVENUE, TURN LEFT BEYERS NAUDE DRIVE, TURN RIGHT N1 WESTERN BYPASS ON RAMP, CONTINUE N1 NATIONAL FREEWAY, CONTINUE FOURTEENTH AVE OFF RAMP, CONTINUE N1 WESTERN BYPASS ON RAMP, TURN LEFT N1 NATIONAL FREEWAY, CONTINUE N1 NATIONAL OFF RAMP, CONTINUE MARAISBURG ROAD, TURN RIGHT KELVIN STREET, END KELVIN STREET (C/O KELVIN STR AND EDISON RD).

7.1.1.4 Bassonia (Johannesburg South) (Origin), NATALSPRUIT HOSPITAL TAXI RANK IN KATLEHONG (Destination) -GPCOJ(FTA)1809(1205B91001L510141120)FROM BASSONIA TEMPORARY ALLOCATED TAXI RANK (C/O COMARO STR AND SOETDORING AV) LOAD, TURN LEFT BELLAIRS DRIVE, CONTINUE MICHELLE AVENUE, TURN RIGHT SWARTKOPPIES (R554) ROAD, TURN LEFT POTGIETER STREET, TURN RIGHT BOSWORTH STREET, CONTINUE KUMALO STREET, TURN LEFT UNKNOWN STREET, CONTINUE HOSPITAL STREET, END HOSPITAL STREET (C/O HOSPITAL AND KGOTSO STR).

RETURN ROUTE: START HOSPITAL STREET (C/O HOSPITAL AND KGOTSO STR), CONTINUE STREET, START KUMALO STREET, CONTINUE BOSWORTH STREET, START POTGIETER STREET, TURN RIGHT SWARTKOPPIES (R554) ROAD, CONTINUE SWARTKOPPIES (R554) ROAD, TURN RIGHT MICHELLE AVENUE, CONTINUE BELLAIRS DRIVE, TURN RIGHT COMARO STREET, END COMARO STREET (C/O COMARO STR AND SOETDORING AV).

7.1.1.5 Glenvista (Johannesburg South) (Origin), NATALSPRUIT HOSPITAL TAXI RANK IN KATLEHONG (Destination) -GPCOJ(FTA)1811(1205B21001L510141121)FROM GLEN MALL SHOPPING CENTRE TAXI RANK (C/O ORPEN AND LETABA ROAD)LOAD, CONTINUE BOUNDARY LANE, TURN RIGHT COMARO STREET, TURN LEFT N12 SOUTHERN BYPASS ON RAMP, CONTINUE N12 SOUTHERN BYPASS FREEWAY, TURN LEFT SYBRAND VAN NIEKERK OFF RAMP, CONTINUE N12 SOUTHERN BYPASS OFF RAMP, CONTINUE N12 SOUTHERN BYPASS ON RAMP, CONTINUE SYBRAND VAN NIEKERK ON RAMP, CONTINUE R59 FREEWAY, CONTINUE R59 FREEWAY, CONTINUE SYBRAND VAN NIEKERK OFF RAMP, CONTINUE SYBRAND VAN NIEKERK ON RAMP, CONTINUE SYBRAND VAN NIEKERK OFF RAMP, CONTINUE BOSWORTH STREET, CONTINUE SYBRAND VAN NIEKERK ON RAMP, CONTINUE SYBRAND VAN RIGHT POTGIETER STREET, CONTINUE BOSWORTH STREET, CONTINUE KUMALO STREET, TURN LEFT STREET, CONTINUE HOSPITAL STREET (C/O HOSPITAL AND KGOTSO STR).

RETURN ROUTE: START HOSPITAL STREET (C/O HOSPITAL AND KGOTSO STR), CONTINUE STREET, TURN RIGHT KUMALO STREET, CONTINUE BOSWORTH STREET, CONTINUE POTGIETER STREET, TURN LEFT SWARTKOPPIES (R554) ROAD, TURN RIGHT SYBRAND VAN NIEKERK OFF RAMP, CONTINUE R59 FREEWAY, CONTINUE R59 FREEWAY, CONTINUE R59 FREEWAY, CONTINUE SYBRAND VAN NIEKERK OFF RAMP, TURN LEFT SYBRAND VAN NIEKERK ON RAMP, CONTINUE SYBRAND VAN NIEKERK ON RAMP, CONTINUE N12 SOUTHERN BYPASS FREEWAY, CONTINUE N12 SOUTHERN BYPASS OFF RAMP, TURN RIGHT COMARO STREET, TURN LEFT BOUNDARY LANE, CONTINUE ORPEN ROAD (C/O ORPEN AND LETABA RD).

7.1.1.5 Orange Grove (Sandton / Rosebank) (Origin), CHAUCER (Princes) (Destination) -GPCOJ(FTA)1825(1205Y9135Q2B00141379)FROM ORANGE GROOVE TENTH STREET (LOUIS BOTHA AV AND TENTH STR), TURN RIGHT NINTH AVENUE, TURN LEFT CLUB STREET, SHARP RIGHT CIVIN ROAD, CONTINUE CIVIN DRIVE, TURN RIGHT CHAUCER AVENUE, END CHAUCER AVENUE (C/O CHAUCER AND SPENSER AV).

RETURN ROUTE : START CHAUCER AVENUE (C/O CHAUCER AND SPENSER AV), TURN LEFT CIVIN DRIVE, CONTINUE CIVIN ROAD, SHARP LEFT CLUB STREET, TURN RIGHT NINTH AVENUE, TURN LEFT NINTH STREET, TURN RIGHT LOUIS BOTHA AVENUE, END LOUIS BOTHA AVENUE (LOUIS BOTHA AV AND TENTH STR).

7.1.1.5 CAXTON (Johannesburg Other) (Origin), SMIT (Fairland) (Destination) -GPCOJ(FTA)1834(133QAW135VAW00141361)FROM CROESUS STATION CORNER CAXTON AND EDISON ROAD TEMPORARY ALLOCATED TAXI RANK, TURN RIGHT INTO NOBEL ROAD, TURN LEFT INTO PRICE STREET, TURN RIGHT INTO COMMANDO ROAD, TURN LEFT INTO HAMILTON STREET, TURN RIGHT INTO GRIFFITH ROAD. PROCEED INTO ERIC ROAD, PROCEED INTO 8TH STREET, TURN RIGHT JOHANNES STREET, PROCEED INTO MAIN STREET, TURN INTO WEST STREET, TURN LEFT INTO D.F. MALAN DRIVE, TURN LEFT INTO PANDORING DRIVE. PROCEED INTO WELTEVREEDEN ROAD, PROCEED TO 14TH AVENUE, TURN RIGHT INTO SOPHIA ROAD, PROCEED INTO SMITH STREET PASSING FAIRLANDS POLICE STATION, PROCEED INTO SPAR SHOPPING CENTRE RETURN TRIP SAME AS ABOVE

1) AOGPGP0110577	ENSGATE, 34 QUEENS ROAD,		
5		PACKTOWN, 2	198 FARADAY TAXI ASSOCIATION
not available	New OL	5) 1 x 14 (Seating))
6)		Gazette Number:	GPGWR368 MBT (27 Feb 2019)

- 7.1.) Proposed List of Routes
- 7.1.1.) Minibus taxi-type service
- 7.1.1.1. Orange Grove (Sandton / Rosebank) (Origin), CHAUCER (Princes) (Destination) -GPCOJ(FTA)1825(1205Y9135Q2B00141379)FROM ORANGE GROOVE TENTH STREET (LOUIS BOTHA AV AND TENTH STR), TURN RIGHT NINTH AVENUE, TURN LEFT CLUB STREET, SHARP RIGHT CIVIN ROAD, CONTINUE CIVIN DRIVE, TURN RIGHT CHAUCER AVENUE, END CHAUCER AVENUE (C/O CHAUCER AND SPENSER AV).

RETURN ROUTE : START CHAUCER AVENUE (C/O CHAUCER AND SPENSER AV), TURN LEFT CIVIN DRIVE, CONTINUE CIVIN ROAD, SHARP LEFT CLUB STREET, TURN RIGHT NINTH AVENUE, TURN LEFT NINTH STREET, TURN RIGHT LOUIS BOTHA AVENUE, END LOUIS BOTHA AVENUE (LOUIS BOTHA AV AND TENTH STR).

- 7.1.1.2. CAXTON (Johannesburg Other) (Origin), SMIT (Fairland) (Destination) -GPCOJ(FTA)1834(133QAW135VAW00141361)FROM CROESUS STATION CORNER CAXTON AND EDISON ROAD TEMPORARY ALLOCATED TAXI RANK, TURN RIGHT INTO NOBEL ROAD, TURN LEFT INTO PRICE STREET, TURN RIGHT INTO COMMANDO ROAD, TURN LEFT INTO HAMILTON STREET, TURN RIGHT INTO GRIFFITH ROAD. PROCEED INTO ERIC ROAD, PROCEED INTO 8TH STREET, TURN RIGHT JOHANNES STREET, PROCEED INTO MAIN STREET, TURN INTO WEST STREET, TURN LEFT INTO D.F. MALAN DRIVE, TURN LEFT INTO PANDORING DRIVE. PROCEED INTO WELTEVREEDEN ROAD, PROCEED TO 14TH AVENUE, TURN RIGHT INTO SOPHIA ROAD, PROCEED INTO SMITH STREET PASSING FAIRLANDS POLICE STATION, PROCEED INTO SPAR SHOPPING CENTRE RETURN TRIP SAME AS ABOVE
- 7.1.1.3. CAXTON (Johannesburg Other) (Origin), Northgate Shopping Centre (Olievenhout RD) (Destination) -GPCOJ(FTA)1837A1(133QAW1000G600141355)FROM CROESUS STATION CORNER KELVIN AND EDISON ROAD LOAD, TURN RIGHT MARAISBURG ROAD, TURN RIGHT N1 NATIONAL ON RAMP, CONTINUE N1 NATIONAL FREEWAY, CONTINUE HANS STRIJDOM OFF RAMP, SHARP RIGHT HANS STRIJDOM DRIVE, TURN RIGHT HAMMER AVENUE, TURN LEFT GERHARDUS STREET, END GERHARDUS STREET (C/O GERHARDUS AND SUSAN STR).
 RETURN ROUTE: START GERHARDUS STREET C/O GERHARDUS AND SUSAN STR), TURN RIGHT HAMMER AVENUE, TURN LEFT HANS STRIJDOM DRIVE, TURN LEFT N1 NATIONAL ON RAMP, CONTINUE N1 NATIONAL FREEWAY, CONTINUE FOURTEENTH AVE OFF RAMP, CONTINUE N1 WESTERN BYPASS ON RAMP, TURN LEFT N1 NATIONAL FREEWAY, CONTINUE N1 NATIONAL OFF RAMP, CONTINUE MARAISBURG ROAD, TURN RIGHT KELVIN, END KELVIN (C/O KELVIN AND EDISON RD).
- 7.1.1.4. CAXTON (Johannesburg Other) (Origin), Northgate Shopping Centre (Olievenhout RD) (Destination) -GPCOJ(FTA)1837(133QAW1000G600141356)FROM CROESUS STATION CORNER KELVIN STREET AND EDISON ROAD, TURN LEFT INTO MARAISBURG ROAD, TURN RIGHT N1 NATIONAL ON RAMP, CONTINUE N1 NATIONAL FREEWAY, CONTINUE D.F. MALAN OFF RAMP, TURN LEFT BEYERS NAUDE DRIVE, TURN RIGHT NORTHUMBERLAND AVENUE, TURN RIGHT OLIEVENHOUT AVENUE, END OLIEVENHOUT AVENUE (C/O OLIEVENHOUT AV AND DOUGLAS CRES). DROP OFF AND LOAD.

RETURN ROUTE: START OLIEVENHOUT AVENUE (C/O OLIEVENHOUT AV AND DOUGLAS CRES), TURN LEFT NORTHUMBERLAND AVENUE, TURN LEFT BEYERS NAUDE DRIVE, TURN RIGHT N1 WESTERN BYPASS ON RAMP, CONTINUE N1 NATIONAL FREEWAY, CONTINUE FOURTEENTH AVE OFF RAMP, CONTINUE N1 WESTERN BYPASS ON RAMP, TURN LEFT N1 NATIONAL FREEWAY, CONTINUE N1 NATIONAL OFF RAMP, CONTINUE MARAISBURG ROAD, TURN RIGHT KELVIN STREET, END KELVIN STREET (C/O KELVIN STR AND EDISON RD).

7.1.1.5. Bassonia (Johannesburg South) (Origin), NATALSPRUIT HOSPITAL TAXI RANK IN KATLEHONG (Destination) -GPCOJ(FTA)1809(1205B91001L510141120)FROM BASSONIA TEMPORARY ALLOCATED TAXI RANK (C/O COMARO STR AND SOETDORING AV) LOAD, TURN LEFT BELLAIRS DRIVE, CONTINUE MICHELLE AVENUE, TURN RIGHT SWARTKOPPIES (R554) ROAD, TURN LEFT POTGIETER STREET, TURN RIGHT BOSWORTH STREET, CONTINUE KUMALO STREET, TURN LEFT UNKNOWN STREET, CONTINUE HOSPITAL STREET, END HOSPITAL STREET (C/O HOSPITAL AND KGOTSO STR).

RETURN ROUTE: START HOSPITAL STREET (C/O HOSPITAL AND KGOTSO STR), CONTINUE STREET, START KUMALO STREET, CONTINUE BOSWORTH STREET, START POTGIETER STREET, TURN RIGHT SWARTKOPPIES (R554) ROAD, CONTINUE SWARTKOPPIES (R554) ROAD, TURN RIGHT MICHELLE AVENUE, CONTINUE BELLAIRS DRIVE, TURN RIGHT COMARO STREET, END COMARO STREET (C/O COMARO STR AND SOETDORING AV).

7.1.1.6. Glenvista (Johannesburg South) (Origin), NATALSPRUIT HOSPITAL TAXI RANK IN KATLEHONG (Destination) -GPCOJ(FTA)1811(1205B21001L510141121)FROM GLEN MALL SHOPPING CENTRE TAXI RANK (C/O ORPEN AND LETABA ROAD)LOAD, CONTINUE BOUNDARY LANE, TURN RIGHT COMARO STREET, TURN LEFT N12

SOUTHERN BYPASS ON RAMP, CONTINUE N12 SOUTHERN BYPASS FREEWAY, TURN LEFT SYBRAND VAN NIEKERK OFF RAMP, CONTINUE N12 SOUTHERN BYPASS OFF RAMP, CONTINUE N12 SOUTHERN BYPASS ON RAMP, CONTINUE SYBRAND VAN NIEKERK ON RAMP, CONTINUE R59 FREEWAY, CONTINUE SYBRAND VAN NIEKERK OFF RAMP, CONTINUE SYBRAND VAN NIEKERK OFF RAMP, CONTINUE SYBRAND VAN NIEKERK ON RAMP, CONTINUE SYBRAND VAN NIEKERK ON RAMP, TURN LEFT SWARTKOPPIES (R554) ROAD, TURN RIGHT POTGIETER STREET, CONTINUE BOSWORTH STREET, CONTINUE KUMALO STREET, TURN LEFT STREET, CONTINUE HOSPITAL STREET (C/O HOSPITAL AND KGOTSO STR).

RETURN ROUTE: START HOSPITAL STREET (C/O HOSPITAL AND KGOTSO STR), CONTINUE STREET, TURN RIGHT KUMALO STREET, CONTINUE BOSWORTH STREET, CONTINUE POTGIETER STREET, TURN LEFT SWARTKOPPIES (R554) ROAD, TURN RIGHT SYBRAND VAN NIEKERK OFF RAMP, CONTINUE R59 FREEWAY, CONTINUE R59 FREEWAY, CONTINUE R59 FREEWAY, CONTINUE SYBRAND VAN NIEKERK OFF RAMP, TURN LEFT SYBRAND VAN NIEKERK ON RAMP, CONTINUE SYBRAND VAN NIEKERK ON RAMP, CONTINUE N12 SOUTHERN BYPASS FREEWAY, CONTINUE N12 SOUTHERN BYPASS OFF RAMP, TURN RIGHT COMARO STREET, TURN LEFT BOUNDARY LANE, CONTINUE ORPEN ROAD (C/O ORPEN AND LETABA RD).

7.1.1.7. KRUIS (Johannesburg CBD) (Origin), CROYDON TAXI RANK (Destination) -

GPCOJ(FTA)1841(135KNB1001TQ10141350)FROM CORNER KRUIS AND MARKET STREET TEMPORARY ALLOCATED TAXI RANK LOAD, PROCEED TO BEZUIDENHOUT STREET, CONTINUE KITCHENER AVENUE, CONTINUE BROAD WAY, CONTINUE ALLUM, CONTINUE N12 FREEWAY, CONTINUE N12 NATIONAL FREEWAY, CONTINUE N12 OFF RAMP, CONTINUE BOEING WEST ROAD, CONTINUE N12 ON RAMP, CONTINUE N12 NATIONAL FREEWAY, CONTINUE N12 OFF RAMP TO VAN RIEBEEC ROAD, CONTINUE N12 ON RAMP, TURN RIGHT VAN RIEBEECK ROAD, CONTINUE NORTH REEF ROAD, CONTINUE AG DE WIT DRIVE, TURN LEFT MAIN ROAD, CONTINUE VIOLET ROAD, TURN LEFT RIETFONTEIN ROAD, CONTINUE PRETORIA ROAD, CONTINUE STREET, TURN LEFT BARBARA ROAD, CONTINUE DRIEFONTEIN ROAD, CONTINUE LUNIK DRIVE, END LUNIK DRIVE (C/O LUNIK DR AND TERRACE RD).

RETURN ROUTE: START LUNIK DRIVE (C/O LUNIK DR AND TERRACE RD), CONTINUE DRIEFONTEIN ROAD, CONTINUE BARBARA ROAD, CONTINUE ISANDO STREET, CONTINUE BARBARA ROAD, TURN RIGHT STREET, CONTINUE PRETORIA ROAD, TURN RIGHT OAK AVENUE, TURN LEFT RIETFONTEIN ROAD, TURN RIGHT VIOLET ROAD, CONTINUE MAIN ROAD, TURN RIGHT AG DE WIT DRIVE, CONTINUE NORTH REEF ROAD, CONTINUE MAIN ROAD, TURN RIGHT N12 ON RAMP, CONTINUE N12 NATIONAL FREEWAY, CONTINUE N12 FREEWAY, CONTINUE BROAD WAY, CONTINUE KITCHENER AVENUE, CONTINUE BEZUIDENHOUT STREET, CONTINUE MARKET STREET, CONTINUE INTERCHANGE, CONTINUE COMMISSIONER STREET, TURN RIGHT KRUIS STREET, END KRUIS STREET (C/O KRUIS AND MARKET STREET).

7.1.1.8. NOORD (Johannesburg CBD) (Origin), NATALSPRUIT HOSPITAL TAXI RANK IN KATLEHONG (Destination) -GPCOJ(FTA)1840(135KF81001L510141351)START NOORD STREET TAXI RANK LOAD, TURN RIGHT END STREET, TURN LEFT ROCKEY STREET, CONTINUE ERROR STREET, TURN RIGHT HEIDELBERG ROAD, TURN RIGHT SOUTH RAND ROAD, TURN LEFT R59 FREEWAY, CONTINUE SYBRAND VAN NIEKERK OFF RAMP, CONTINUE SYBRAND VAN NIEKERK ON RAMP, CONTINUE R59 FREEWAY, CONTINUE SYBRAND VAN NIEKERK OFF RAMP, CONTINUE SYBRAND VAN NIEKERK ON RAMP, CONTINUE R59 FREEWAY, CONTINUE SYBRAND VAN NIEKERK ON RAMP, TURN LEFT SWARTKOPPIES (R554) ROAD, TURN RIGHT POTGIETER STREET, CONTINUE BOSWORTH STREET, CONTINUE KUMALO STREET, TURN LEFT STREET, CONTINUE HOSPITAL STREET, END HOSPITAL STREET (C/O HOSPITAL AND KGOTSO STREET).

RETURN ROUTE : START HOSPITAL STREET (C/O HOSPITAL AND KGOTSO STR), CONTINUE STREET, TURN LEFT INTO MASAKHANE STREET, PROCEED TO BLACK REEF ROAD, TURN LEFT INTO HEIDELBURG ROAD, TURN RIGHT INTO N3, TURN LEFT INTO N17 SOUTH, PROCEED TO TOLL GATE, TURN RIGHT INTO WEMMERPAN ROAD, TURN LEFT INTO ROSETTENVILLE ROAD, PROCEED STRAIGHT TO VON WILLIGH STREET, TURN RIGHT INTO BREE STREET, TURN LEFT INTO BANKET STREET , INTO NOORD STREET TAXI RANK.

7.1.1.9. WANDERERS (Johannesburg CBD) (Origin), Strijdom Park (Sandton / Rosebank) (Destination) -GPCOJ(FTA)1847(135KNG120A0M00141341)FROM CORNER PLEIN STREET AND WANDERERS STREET, TEMPORARY ALLOCATED TAXI RANK LOAD, TURN RIGHT RISSIK STREET, TURN LEFT INTO DE KORTE STREET, TURN RIGHT INTO BERTHA STREET, CONTINUE JAN SMUTS AVENUE, CONTINUE EMPIRE ROAD, TURN RIGHT BARRY HERTZOG AVENUE, CONTINUE LINDEN ROAD, CONTINUE THIRD AVENUE, TURN RIGHT FIRST STREET, CONTINUE WEST STREET, CONTINUE HANS STRIJDOM DRIVE, TURN LEFT HAMMER AVENUE, TURN LEFT GERHARDUS STREET, END (C/O GERHARDUS AND SUSAN STREET).

RETURN ROUTE : START GERHARDUS STREET (C/O GERHARDUS AND SUSAN STREET), TURN RIGHT HAMMER AVENUE, TURN RIGHT HANS STRIJDOM DRIVE, CONTINUE WEST STREET, CONTINUE FIRST STREET, TURN LEFT THIRD AVENUE, CONTINUE LINDEN ROAD, CONTINUE BARRY HERTZOG AVENUE, TURN LEFT EMPIRE ROAD, TURN RIGHT JAN SMUTS, TURN LEFT JAN SMUTS AVENUE, CONTINUE BERTHA STREET, CONTINUE QUEEN ELIZABETH , CONTINUE WEST STREET, TURN LEFT BREE STREET, CONTINUE BREE

STREET, TURN LEFT WANDERERS STREET, END WANDERERS STREET (C/O PLEIN AND WANDERERS STREET).

- 7.1.1.1 Ennerdale (Ennerdale / Orange Farm) (Origin), Lenasia (Doornkop / Soweto) (Destination) -GPCOJ(FTA)1846(1205TL12058600141342)FROM LEHAE TEMPORARY ALLOCATED TAXI RANK AT TULIT STREET LOAD, TURN LEFT INTO GOLEN HIGHWAY, TURN RIGHT INTO R554, OLD VEREENIGING , PROCEED STRAIGHT AND TURN LEFT INTO GEMSBOK STREET, PROCEED STRAIGHT INTO LENASIA TEMPORARY ALLOCATED TAXI RANK OPPOSITE VILLAGE BAKERY DROP OFF AND LOAD AND RETURN BACK SAME ROUTE TO LEHAE TEMPORARY ALLOCATED TAXI RANK.
- 7.1.1.1 NOORD (Johannesburg CBD) (Origin), KLOOF (Melville) (Destination) -GPCOJ(FTA)1826A1(135KF81360BH00141375)FROM NOORD STREET TAXI RANK INTO CLAIM STREET, TURN LEFT DE VILLIERS STREET, TURN LEFT NUGGET STREET, TURN RIGHT HADFIELD ROAD, TURN LEFT TUDHOPE AVENUE, TURN RIGHT LOUIS BOTHA AVENUE,TURN RIGHT INTO SANTA PETER ROAD,PROCEED STRAIGHT INTO YOUNG AVENUE,PROCED TO FREDERICK STREET,TURN LEFT INTO JUDITH STREET,TURN RIGHT INTO GRACE STREET,TURN LEFT INTO SYLVIA PASS,TURN RIGHT INTT GROVE STREET,TURN LEFT INTO KLOOF STREET,TURN RIGHT INTO CLUB STREET,PROCEED TO DOWERGLEN TEMPORARY ALLOCATED TAXI RANK DROP OFF AND LOAD AND RETURN BACK SAME ROUTE TO JOHANNESBURG NOORD STREET TAXI RANK.
- 7.1.1.1 NOORD (Johannesburg CBD) (Origin), ASPEN (Bryanston) (Destination) -GPCOJ(FTA)1826(135KF81363DF00141376)FROM NOORD STREET TAXI RANK LOAD ,INTO CLAIM STREET , TURN LEFT DE VILLIERS STREET, TURN LEFT NUGGET STREET, TURN RIGHT HADFIELD ROAD, TURN LEFT TUDHOPE AVENUE, TURN RIGHT LOUIS BOTHA AVENUE, TURN RIGHT SEVENTH STREET, TURN LEFT NINTH AVENUE, TURN RIGHT CLUB STREET, TURN RIGHT LINKSFIELD ROAD, TURN LEFT ELM STREET, END ELM STREET (ELM AND ASPEN RD).

RETURN ROUTE: START ELM STREET (ELM AND ASPEN RD), TURN RIGHT LINKSFIELD ROAD, TURN LEFT CLUB STREET, TURN LEFT NINTH AVENUE, TURN RIGHT SEVENTH STREET, TURN LEFT LOUIS BOTHA AVENUE, TURN LEFT CLAIM, END CLAIM (NOORD AND CLAIM STR).

7.1.1.1 PLEIN (Johannesburg CBD) (Origin), Yeoville (Cavendishweg & Hunter) (Destination) -GPCOJ(FTA)1828A1(135KHJ1000HF00141367)FROM ELOFF STREET AND PLEIN STREET TEMPORARY ALLOCATED TAXI RANK LOAD, TURN RIGHT INTO WANDERERS STREET, TURN LEFT INTO BREE STREET, PROCEED AND TURN LEFT INTO NUGGET STREET, PROCEED STRAIGHT INTO HADFIED ROAD, PROCEED TO TUDHOPE STREET, TURN RIGHT INTO ABEL ROAD, PROCEED STRAIGHT INTO HENDON ROAD, PROCEED STRAIGHT INTO DURBAN ROAD, TURN LEFT INTO BEZUIDENHOUT STREET, TURN RIGHT INTO NATAL STREET, PROCEED STRAIGHT INTO DE LA REY STREET, TURN LEFT INTO REGENT STREET IN YEOVILLE TEMPORARY ALLOCATED TAXI RANK DROP OFF AND LOAD.

RETURN ROUTE :FROM TEMPORARY TAXI RANK, TURN LEFT INTO BEZUIDENHOUT STREET, TURN RIGHT INTO ISIPHINGO STREET, PROCEED STRAIGHT TO WERBER STREET, PROCEED TO PADNATO STREET, PROCEED TO CAROLINE STREET, PROPCED TO EDITH CAVELL STREET, TURN RIGHT INTO WOLMARANS STREET, TURN LET INTO HARRISON STREET, TUURN LEFT INTO PLEIN STREET, PROCEED STRAIGHT INTO CORNER PLEIN AND ELOFF STREET TEMPORARY ALLOCATED TAXI RANK.

7.1.1.1 PLEIN (Johannesburg CBD) (Origin), Yeoville (Cavendishweg & Hunter) (Destination) -GPCOJ(FTA)1828(135KHJ1000HF00141368)START PLEIN STREET (PLEIN AND WANDERERS STR), TURN LEFT KLEIN STREET, CONTINUE KING GEORGE STREET, TURN RIGHT SMIT STREET, CONTINUE SARATOGA AVENUE, TURN LEFT SIEMERT ROAD, CONTINUE JOE SLOVO DRIVE, TURN RIGHT HENDON STREET, PROCEED TO PERCY STREET,TURN RIGHT HARLEY STREET, TURN LEFT BEZUIDENHOUT STREET, TURN RIGHT NATAL STREET, PROCEED TO DE LA REY STREET, TURN RIGHT OBSERVATORY AVENUE, TURN LEFT INNES STREET, TURN RIGHT ECKSTEIN STREET,PROCEED AND TURN LEFT KLOOF STREET, PROCEED TO MOUNTAIN KLOOF . END (CNR KLOOF AND FREDERICK STR).

RETURN ROUTE : FROM TAXI RANK RETURN BACK SAME ROUTE UNTIL FRANCIS STREET, TURN LEFT INTO DE LA REY STREET, TURN RIGHT INTO HUNTERS ROAD, TURN LEFT INTO FORTOSQUE STREET, TURN RIGHT INTO RANNYH STREET, PROCEED TO HONEY STREET, TURN LEF TO TUDHOPE STREET, TURN RIGHT TO ABEL ROAD, TURN LEFT TO CATHERINE STREET, TURN RIGHT INTO KOTZE STREET, TURN LEFT INTO KLEIN STREET, TURN RIGHT INTO WOLMARANS STREET ,TURN LEFT TO KING GEORGE STREET, PROCEED TO KLEIN STREET ,TURN RIGHT T TO PLEIN STREET, END CORNER KLEIN &WANDERERS STREET. 7.1.1.1 PLEIN (Johannesburg CBD) (Origin), RANDBURG MALL TAXI RANK @ JAN SMUTS & HENDRICK VERWOERD DRIVE (Destination) - GPCOJ(FTA)1830(135KHJ1001L800141365)FROM CORNER ELOFF STREET AND PLEIN STREET TEMPORARY ALLO9CATED TAXI RANK LOAD, TURN RIGHT RISSIK STREET, TURN LEFT DE KORTE STREET, TURN RIGHT BERTHA STREET, CONTINUE JAN SMUTS AVENUE, CONTINUE HENDRIK VERWOERD DRIVE, TURN RIGHT DOVER STREET, END DOVER STREET(C/O DOVER AND HILLTOP STR).

RETURN ROUTE: START DOVER STREET (C/O DOVER AND HILLTOP STR), TURN LEFT HENDRIK VERWOERD DRIVE, CONTINUE JAN SMUTS AVENUE, TURN LEFT JORISSEN STREET, TURN RIGHT HARRISON STREET, TURN LEFT DE VILLIERS STREET, TURN RIGHT WANDERERS STREET, TURN RIGHT PLEIN, END PLEIN (C/O PLEIN AND RISSIK STR).

7.1.1.1 PLEIN (Johannesburg CBD) (Origin), Johannesburg Other (Johannesburg South) (Destination) -GPCOJ(FTA)1813(135KHJ12059J00141394) CNR.ELOFF STREET AND PLEIN STREET TEMPORARY ALLOCATED TAXI RANK ????? JOHANNESBURG HOSPITAL TAXI RANK START PLEIN STREET (C/O PLEIN AND ELOFF STR), TURN RIGHT RISSIK STREET, CONTINUE LOVEDAY STREET, TURN RIGHT HOOFD STREET, CONTINUE JOUBERT STREET, CONTINUE JOUBERT AVENUE, TURN LEFT EMPIRE ROAD, TURN RIGHT HILLSIDE ROAD, TURN LEFT WELLINGTON ROAD, TURN RIGHT ST DAVIDS PLACE, TURN RIGHT ST ANDREWS ROAD, TURN LEFT VICTORIA AVENUE, TURN RIGHT JUBILEE ROAD, END (C/O QUEEN AND JUBILEE RD).

RETURN ROUTE: START JUBILEE ROAD, PROCED STRAIGHT AND, TURN RIGHT PRINCESS OF WALES TERRACE, CONTINUE CARSE O'GOWRIE ROAD, CONTINUE ST ANDREWS ROAD, TURN LEFT QUEENS ROAD, TURN LEFT SAM HANCOCK STREET, TURN RIGHT CLARENDON STREET, TURN RIGHT KLEIN STREET, TURN RIGHT WOLMARANS STREET, TURN LEFT KING GEORGE STREET, CONTINUE KLEIN STREET, TURN RIGHT PLEIN STREET, (C/O PLEIN AND ELOFF STREET).

7.1.1.1 PLEIN (Johannesburg CBD) (Origin), SMIT (Fairland) (Destination) -GPCOJ(FTA)1836(135KHJ135VAW00141357)FROM CORNER RISSIK AND PLEIN STREET TEMP[ORARY ALLOCATED TAXI RANK LOA D, TURN LEFT DE KORTE STREET, CONTINUE ENOCH SONTONGA AVENUE, TURN RIGHT ANNET ROAD, CONTINUE KINGS WAY, TURN RIGHT MAIN ROAD, CONTINUE BEYERS NAUDE DRIVE, TURN LEFT PENDORING ROAD, CONTINUE WELTEVREDEN ROAD, CONTINUE FOURTEENTH AVENUE, TURN RIGHT SOPHIA STREET, CONTINUE SMIT STREET (C/O SMIT AND FIRST AV).

RETURN ROUTE: START SMIT STREET (C/O SMIT AND FIRST AV), CONTINUE SOPHIA STREET, TURN LEFT FOURTEENTH AVENUE, CONTINUE WELTEVREDEN ROAD, CONTINUE PENDORING ROAD, TURN RIGHT BEYERS NAUDE DRIVE, CONTINUE MAIN ROAD, TURN LEFT KINGS WAY, CONTINUE ANNET ROAD, TURN LEFT ENOCH SONTONGA AVENUE, CONTINUE JORISSEN STREET, TURN RIGHT HARRISON STREET, TURN LEFT BREE STREET, TURN LEFT WANDERERS STREET, TURN LEFT PLEIN , END PLEIN (C/O RISSIK AND PLEIN STR).

7.1.1.1 WANDERERS (Johannesburg CBD) (Origin), Florida (Northcliff) (Destination) -GPCOJ(FTA)1833(135KNG1205F300141362)FROM CORNER PLEIN STREET AND WANDERERS STREET, TURN RIGHT INTO RISSIK STREET, TURN LEFT INTO DE KORTE STREET,PROCEED STRAIGHT INTO ENOCH SONTONGA AVENUE, TURN RIGHT INTO ANNET ROAD, CONTINUE KINGS WAY, CONTINUE PERTH ROAD, TURN RIGHT LEWES ROAD, TURN LEFT TENBY STREET, TURN RIGHT THORNTON ROAD, CONTINUE EDWARD ROAD, CONTINUE CORONATION STREET, TURN LEFT JOHANNES ROAD, CONTINUE MEYER ROAD, TURN RIGHT EIGHTH STREET, TURN LEFT LONG ROAD, TURN RIGHT GORDON ROAD, CONTINUE GORDON ROAD, CORNER GORDON ROAD AND LANGE STREET AT FLORIDA TEMPORARY ALLOCATED TAXI RANK DROP OFF AND LOAD.

RETURN ROUTE: START BERGBRON DRIVE (C/O BERGBRON AND GORDON RD), TURN LEFT VERONA DRIVE, TURN LEFT BERGBRON DRIVE, TURN RIGHT WASHINGTON DRIVE, TURN LEFT COLUMBIA DRIVE, TURN RIGHT ROCKCLIFF DRIVE, CONTINUE FIFTH ROAD, TURN RIGHT NINTH STREET, TURN LEFT WEST ROAD, TURN RIGHT LONG ROAD, TURN LEFT EIGHTH STREET, TURN LEFT MEYER ROAD, CONTINUE JOHANNES ROAD, TURN RIGHT CORONATION STREET, CONTINUE EDWARD ROAD, CONTINUE THORNTON ROAD, TURN LEFT TENBY STREET, TURN RIGHT LEWES ROAD, TURN LEFT PERTH ROAD, CONTINUE KINGS WAY, CONTINUE ANNET ROAD, TURN LEFT ENOCH SONTONGA AVENUE, CONTINUE JORISSEN STREET, TURN RIGHT BERTHA STREET, CONTINUE QUEEN ELIZABETH, CONTINUE WEST STREET, TURN LEFT BREE STREET, TURN LEFT WANDERERS STREET, END (C/O PLEIN AND WANDERERS STR).

7.1.1.1 Metro mall (Bree Str. & Sauer Str.) (Origin), Northgate Shopping Centre (Olievenhout RD) (Destination) -GPCOJ(FTA)1835(1000F31000G600141360)FROM BREE STREET METRO MAL;L TAXI RANK LOAD, TURN LEFT INTO QUEEN ELIZABETH DRIVE, TURN LEFT INTO DE KORTE STREET (BRAAMFONTEIN), LEFT INTO ENOCH SONTONGA, RIGHT TO ANNET ROAD, INTO KINGSWAY ROAD, TURN RIGHT INTO UNIVERSITY ROAD JOINING MAIN ROAD (MALVILLE) PROCEEDING STRAIGHT TO D.F. MALAN DRIVE, TURNING RIGHT INTO NORTHUMBERLAND ROAD, STRAIGHT TO NORTHGATE SHOPPING CENTRE DROP OFF AND LOAD AND

RETURN BACK THE SAME ROUTE TO BREE STREET TAXI RANK.

7.1.1.2 Metro mall (Bree Str. & Sauer Str.) (Origin), Leeukop Prison (M71 Highway) (Destination) -GPCOJ(FTA)1832(1000F31000GL00141363)FROM BREE STREET METRO MALL TAXI RANK LOAD, TURN RIGHT WEST STREET, CONTINUE QUEEN ELIZABETH, CONTINUE BERTHA STREET, CONTINUE JAN SMUTS AVENUE, CONTINUE WILLIAM NICOL DRIVE, CONTINUE MAI.

RETURN ROUTE: START MAIN ROAD (C/O MAIN AND LACHLAN STR), CONTINUE WILLIAM NICOL DRIVE, CONTINUE JAN SMUTS AVENUE, CONTINUE BERTHA STREET, CONTINUE QUEEN ELIZABETH, CONTINUE WEST STREET, TURN LEFT PIM STREET, END PIM STREET (C/O PIM AND SAUER STR).

7.1.1.2 Steeldale (B) (Southern) (Origin), BARAGWANATH HOSPITAL MAIN TAXI RANK (Destination) -GPCOJ(FTA)1831(1000AA1001S300141364)START AT STEELDALE TEMPORARY ALLOCATED TAXI RANK, CORNER LINROY AND SOUTHERN KLIPRIVIER), TURN RIGHT STEELE STREET, CONTINUE TENNYSON DRIVE, TURN RIGHT SOUTH RAND ROAD, TURN LEFT R59 FREEWAY, CONTINUE SYBRAND VAN NIEKERK OFF RAMP, CONTINUE SYBRAND VAN NIEKERK ON RAMP, SHARP LEFT N12 SOUTHERN BYPASS ON RAMP, SHARP LEFT SYBRAND VAN NIEKERK ON RAMP, CONTINUE N12 SOUTHERN BYPASS FREEWAY, CONTINUE N12 SOUTHERN BYPASS OFF RAMP, CONTINUE N12 SOUTHERN BYPASS ON RAMP, CONTINUE N12 SOUTHERN BYPASS OFF RAMP, CONTINUE N12 SOUTHERN BYPASS ON RAMP, CONTINUE N12 SOUTHERN BYPASS FREEWAY, CONTINUE N12 SOUTHERN BYPASS OFF RAMP, CONTINUE N12 OFF RAMP TO OLD POTCHEF ROAD, CONTINUE OLD POTCHEFSTROOM ROAD, END OLD POTCHEFSTROOM ROAD (C/O IMMINK AND POTCHEFSTROOM RD).

RETURN ROUTE : START OLD POTCHEFSTROOM ROAD (C/O IMMINK AND POTCHEFSTROOM RD), TURN LEFT N1 OFF RAMP TO N12 OFF RAMP, CONTINUE N12 SOUTHERN BYPASS FREEWAY, CONTINUE N12 SOUTHERN BYPASS OFF RAMP, CONTINUE N12 SOUTHERN BYPASS ON RAMP, CONTINUE N12 SOUTHERN BYPASS FREEWAY, CONTINUE SYBRAND VAN NIEKERK OFF RAMP, CONTINUE SYBRAND VAN NIEKERK ON RAMP, TURN LEFT R59 FREEWAY, TURN RIGHT SOUTH RAND ROAD, TURN LEFT TENNYSON DRIVE, CONTINUE STEELE STREET, TURN LEFT SOUTHERN KLIPRIVIER, END SOUTHERN KLIPRIVIER (C/O LINROY AND SOUTHERN KLIPRIVIER).

7.1.1.2 Mountain View (Kloof & Fredericks) (Origin), Metro mall (Bree Str. & Sauer Str.) (Destination) -GPCOJ(FTA)1829(1000HG1000F300141366)START KLOOF STREET (CNR KLOOF AND FREDERICK STR), TURN RIGHT ECKSTEIN STREET, TURN LEFT INNES STREET, TURN RIGHT FRANCES STREET, TURN LEFT DE LA REY STREET, TURN RIGHT HUNTER STREET, TURN LEFT KENMERE ROAD, TURN RIGHT RALEIGH STREET, CONTINUE HONEY STREET, TURN LEFT TUDHOPE AVENUE, TURN RIGHT ABEL ROAD, TURN LEFT CATHERINE AVENUE, TURN RIGHT KOTZE STREET, TURN LEFT KLEIN STREET, TURN RIGHT WOLMARANS STREET, TURN LEFT KING GEORGE STREET, CONTINUE KLEIN STREET, TURN RIGHT PLEIN STREET, TURN LEFT LOVEDAY STREET, TURN RIGHT JEPPE STREET, TURN RIGHT WEST STREET, END (CNR PIM AND SAUER STR).

RETURN ROUTE: START WEST STREET (CNR PIM AND SAUER STR), TURN RIGHT PIM STREET, BACKTRACK PIM STREET, TURN RIGHT WEST STREET, CONTINUE QUEEN ELIZABETH, TURN RIGHT JUTA STREET, TURN RIGHT DE BEER STREET, TURN LEFT SMIT STREET, TURN LEFT KLEIN STREET, TURN RIGHT PRETORIA STREET, TURN RIGHT CATHERINE AVENUE, TURN LEFT ABEL ROAD, TURN LEFT TUDHOPE AVENUE, TURN RIGHT HILLBROW STREET, TURN LEFT HARROW ROAD, TURN RIGHT RALEIGH STREET, CONTINUE ROCKEY STREET, CONTINUE OBSERVATORY AVENUE, TURN LEFT INNES STREET, TURN RIGHT ECKSTEIN STREET, TURN LEFT KLOOF STREET, END (CNR KLOOF AND FREDERICK STR).

7.1.1.2 FARADAY TAXI RANK (Origin), ANDREW MURRAY (Bryanston) (Destination) -

GPCOJ(FTA)1827(1001OY13646000141370)FROM FARADAY TAXI RANK LOAD,INTO STEVENSON ROAD,TURN LEFT INTO VON WOLLIEGHT STREET,TURN LEFT INTO MAIN STREET,TURN RIGHT INTO TROY STREET,PROCEED TO R55,PASS JOUBERT PARK,PROCEED TO EMPIRE ROAD.TURN RIGHT INTO QUEENS STREET,TURN RIGHT INTO JUNCTION ROAD,TURN RIGHT INTO YOLK STREET,/PARKLANE ,PROCEED TO ST. ANDREWS STREET,PROCEED STRAIGHT INTO JOHANNESBURG HOSPITALTEMPORARY ALLOCATED TAXI RANK DROP OFF AND LOAD.

RETURN ROUTE:RETURN BACK THE SAME ROUTE UNTIL YOLK STREET,TURN LEFT INTO RIDGE STREET,TURN RIGHT INTO BOUNDARY ROAD,PROCEED TO LOIUS BOTHA AVENUE,PROCEED AND PASS FIRE STATION ,PROCEED TO BECKER STREET,TURN RIGHT INTO JAGGER STREET ,PROCEED INTO CLAIM STREET,PROCEED STRAIGHT AND TURN RIGHT INTO MAIN STREET,TURN LEF INTO VON WILLIEGH STREET,PROCEED INTO STEVENSON ROAD INTO FARADAY TAXI RANK.

7.1.1.2 Honey dew B (Beyers Naude & Christian de wet ave) (Origin), Weltevreden Park (Roodepoort) (Destination) -GPCOJ(FTA)1824(1000G512061800141380)FROM HONEYDEW INFORMAL SETTLEMENT TEMPORARY ALLOCATED TAXI RANK LOAD, PROCEED STRAIGHT INTO PETER ROAD, TURN LEFT INTO BEYERS NAUDE, TURN RIGHT INTO CRISTIAN DE WET STREET, TURN LEFT INTO JOHN FORSTER ROAD,TURN RIGHT INTO J.G.

STRYDOM DRIVE, TURN RIGHT INTO WELTEVREDEN ,INTO HILLFOX SHOPPINGB CENTRE TEMPORARY ALLOCATED TALLOCATED TAXI RANK DROP OFF AND LOAD.

RETURN ROUTE :FROM TEMPORARY ALLOCATED TAXI RANK,TURN LEFT INTO ALBERT STRETT,TURN RIGHT INTO HENDRICK POTGIETER STREET,PROCEED AND TURN RIGHT INTO PETER ROAD,PROCEED STRAIGHT INTO HONEYDEW INFORMAL SETTLEMENT TEMPORARY ALLOCATED TAXI RANK.

7.1.1.2 Highgate Shopping Centre (Commando & Main) (Origin), HONEYDEW (Destination) -GPCOJ(FTA)1823(1000DU1001ZF00141381)START COMMANDO ROAD (C/O COMMANDO AND MAIN REEF RD), TURN LEFT MARAISBURG ROAD, TURN RIGHT N1 NATIONAL ON RAMP, CONTINUE N1 NATIONAL FREEWAY, CONTINUE N1 NATIONAL OFF RAMP, TURN LEFT GORDON ROAD, TURN RIGHT HENDRIK POTGIETER ROAD, TURN RIGHT NIC DIEDERICHS ROAD, TURN LEFT TAYLOR ROAD, TURN RIGHT JOHAN ROAD, CONTINUE JOELYNN STREET, CONTINUE DEYSEL ROAD, TURN RIGHT MAIN (M5) ROAD, END MAIN (M5) ROAD (C/O MAIN AND BLUEBERRY RD).

RETURN ROUTE: START MAIN (M5) ROAD (C/O MAIN AND BLUEBERRY RD), TURN LEFT DEYSEL ROAD, CONTINUE JOELYNN STREET, CONTINUE JOHAN ROAD, TURN LEFT TAYLOR ROAD, TURN RIGHT NIC DIEDERICHS ROAD, TURN LEFT HENDRIK POTGIETER ROAD, TURN LEFT GORDON ROAD, TURN RIGHT N1 NATIONAL ON RAMP, CONTINUE N1 NATIONAL FREEWAY, CONTINUE N1 NATIONAL OFF RAMP, CONTINUE MARAISBURG ROAD, TURN RIGHT COMMANDO ROAD, END COMMANDO ROAD (C/O COMMANDO AND MAIN REEF RD).

- 7.1.1.2 Metro mall (Bree Str. & Sauer Str.) (Origin), CRAIGHALL PARK TEMPORARY ALLOCATED TAXI RANK (Destination) -GPCOJ(FTA)1822(1000F31001KZ00141382)FROM BREE STREET METRO MALL TAXI RANK LOAD, TURN RIGHT GWIGWI MORWEBI STREET (C/O SAUER AND PIM STREET LOAD, TURN RIGHT NTEMI PILLISO STREET, CONTINUE NELSON MANDELA BRIDGE, CONTINUE BERTHA STREET, CONTINUE JAN SMUTS AVENUE, TURN LEFT LOWER PK DRIVE, TURN RIGHT WESTWOLD WAY, CONTINUE AVONWOLD ROAD, TURN LEFT JAN SMUTS AVENUE, TURN LEFT EASTWOOD ROAD, CONTINUE SUTHERLAND AVENUE, CONTINUE BUCKINGHAM AVENUE, CONTINUE NORFOLK AVENUE, CONTINUE CAMBRIDGE AVENUE, CONTINUE GROSVENOR AVENUE, TURN RIGHT BUCKINGHAM AVENUE , END BUCKINGHAM AVENUE (C/O BUCKINGHAM AND JAN SMUTS AV). RETURN ROUTE: START BUCKINGHAM AVENUE (C/O BUCKINGHAM AND JAN SMUTS AV), TURN LEFT GROSVENOR AVENUE, CONTINUE CAMBRIDGE AVENUE, CONTINUE BACKINGHAM AND JAN SMUTS AV). BUCKINGHAM AVENUE, CONTINUE CAMBRIDGE AVENUE, CONTINUE NORFOLK AVENUE, CONTINUE BUCKINGHAM AVENUE, CONTINUE SUTHERLAND AVENUE, CONTINUE BACKINGHAM AND JAN SMUTS AV), SMUTS AVENUE, TURN RIGHT AVONWOLD ROAD, CONTINUE WESTWOLD WAY, TURN LEFT INTO EASTWOODRD, TURN RIGHT AVONWOLD ROAD, CONTINUE BERTHA STREET, CONTINUE MANDELA DRIVE, CONTINUE NTEMIO MPILISO STREET, TURN LEFT PIM STREET, END GWIGWI MORWEBI STREET (C/O SAUER AND PIM STR).
- 7.1.1.2 Metro mall (Bree Str. & Sauer Str.) (Origin), Fairlands Road (JG Strijdom & Hoek en Steek) (Destination) -GPCOJ(FTA)1821(1000F31000ED00141383)FROM BREE STREET METRO MALL TAXI RANK LOAD, INTO GWIGWI MORWEBI STREET (C/O PIM AND SAUER STR) LOAD , TURN RIGHT INTO NTEMI MPILISO STREET, CONTINUE QUEEN ELIZABETH, CONTINUE BERTHA STREET, TURN LEFT DE KORTE STREET, TURN RIGHT YALE ROAD, TURN LEFT EMPIRE ROAD, CONTINUE STANLEY ROAD, CONTINUE STANLEY AVENUE, CONTINUE STANLEY STREET, TURN RIGHT ANNET ROAD, CONTINUE KINGS WAY, TURN RIGHT MAIN ROAD, CONTINUE BEYERS NAUDE DRIVE, TURN LEFT PENDORING ROAD, CONTINUE WELTEVREDEN ROAD, CONTINUE FOURTEENTH AVENUE, TURN RIGHT SOPHIA STREET, CONTINUE SMIT STREET, END SMIT STREET (C/O SMITH AND STILL STR).

RETURN ROUTE: START SMIT STREET (C/O SMITH AND STILL STR), CONTINUE SOPHIA STREET, TURN LEFT FOURTEENTH AVENUE, CONTINUE WELTEVREDEN ROAD, CONTINUE PENDORING ROAD, TURN RIGHT BEYERS NAUDE DRIVE, CONTINUE MAIN ROAD, TURN LEFT KINGS WAY, CONTINUE STANLEY AVENUE, CONTINUE STANLEY ROAD, CONTINUE EMPIRE ROAD, TURN RIGHT YALE ROAD, TURN LEFT JORISSEN STREET, TURN RIGHT BERTHA STREET, CONTINUE QUEEN ELIZABETH, CONTINUE WEST STREET, TURN LEFT PIM STREET, END PIM STREET (C/O PIM AND SAUER STR).

7.1.1.2 Metro mall (Bree Str. & Sauer Str.) (Origin), RANDBURG MALL TAXI RANK @ JAN SMUTS & HENDRICK VERWOERD DRIVE (Destination) - GPCOJ(FTA)1820(1000F31001L800141385)FROM BREE STREET METRO MALL TAXI RANK LOAD, TURN RIGHT INTO WEST STREET, PROCEED STRAIGHT INTO QUEEN ELIZABETH, PROCEED STRAIGHT INTO BERTHA STREET, PROCEED INTO JAN SMUTS AVENUE, INTO RANDBURG MALL TAXI RANK DROP OFF AND LOAD, END (JAN SMUTS AV AND HENDRIK VERWOERD DR).

RETURN ROUTE: START JAN SMUTS AVENUE (C/O JAN SMUTS AV AND HENDRIK VERWOERD DR), PROCEED STRAIGHT INTO BERTHA STREET, PROCEED TO QUEEN ELIZABETH, PROCEED STRAIGHT INTO WEST STREET, TURN LEFT PIM STREET, END (C/O PIM STR AND SAUER STR).

7.1.1.2 Metro mall (Bree Str. & Sauer Str.) (Origin), Randburg Taxi Rank (Destination) -

GPCOJ(FTA)1819(1000F31000ZB00141386)FROM BREE STREET METRO MALL TAXI RANK LOAD, CONTINUE QUEEN ELIZABETH, TURN RIGHT INTO BERTHA STREET,PROCEED STRAIGHT INTO JAN SMUTS, START EMPIRE,TURN LEFT INTO EMPIRE STREET,PROCEED STRAIGHT AND TURN RIGHT BARRY HERTZOG AVENUE, TURN RIGHT RUSTENBURG ROAD, PROCEED STRAIGHT INTO BARRY HERTZOG AVENUE, TURN LEFT INTO FIRST AVENUE, TURN RIGHT INTO HENDRIK VERWOERD DRIVE, CONTINUE HENDRIK VERVOERD DRIVE,PROCEED STRAIGHT INTO BIG BEN TAXI RANK DROP OFF AND LOAD AND RETURN BACK SAME ROUTE TO METRO MALL TAXI RANK.

7.1.1.3 Metro mall (Bree Str. & Sauer Str.) (Origin), Strydom Park Taxi Rank (Randburg) (Destination) -GPCOJ(FTA)1816(1000F310017P00141387)FROM BREE STREET METRO MALL TAXI RANK LOAD, TURN RIGHT WEST STREET, CONTINUE QUEEN ELIZABETH, CONTINUE BERTHA STREET, CONTINUE JAN SMUTS AVENUE, CONTINUE EMPIRE ROAD, CONTINUE EMPIRE / BARRY HERTZOG FLYOVER, CONTINUE BARRY HERTZOG AVENUE, CONTINUE RUSTENBURG ROAD, TURN LEFT FIRST AVENUE, TURN RIGHT MAIN STREET, TURN LEFT CENTRAL ROAD, TURN RIGHT HANS STRIJDOM DRIVE, TURN LEFT HAMMER AVENUE, TURN LEFT GERHARDUS STREET, END GERHARDUS STREET (C/O GERHARDUS AND SUSAN STR).

RETURN ROUTE: START GERHARDUS STREET (C/O GERHARDUS AND SUSAN STR), TURN RIGHT HAMMER AVENUE, TURN RIGHT HANS STRIJDOM DRIVE, TURN LEFT CENTRAL ROAD, TURN RIGHT MAIN STREET, TURN LEFT FIRST AVENUE, TURN RIGHT RUSTENBURG ROAD, CONTINUE BARRY HERTZOG AVENUE, CONTINUE BARRY HERTZOG AVENUE, TURN LEFT EMPIRE ROAD, CONTINUE EMPIRE ROAD, TURN RIGHT JAN SMUTS AVENUE, CONTINUE JAN SMUTS AVENUE, CONTINUE BERTHA STREET, CONTINUE QUEEN ELIZABETH , CONTINUE WEST STREET, CONTINUE WEST STREET, TURN LEFT PIM STREET, END PIM STREET (C/O PIM AND SAUER STR).

7.1.1.3 Wanderers & Wolmarans (Wanderers & Wolmarans) (Origin), Boskop (Rabie Road) (Destination) -GPCOJ(FTA)1815(1000FT1000EN00141389)FROM CORNER WANDERERS STREET AND PLEIN STREET, TURN RIGHT RISSIK STREET, TURN LEFT DE KORTE STREET, CONTINUE DE KORTE STREET, TURN RIGHT BERTHA STREET, CONTINUE JAN SMUTS AVENUE, CONTINUE EMPIRE ROAD, CONTINUE EMPIRE / BARRY HERTZOG FLYOVER, CONTINUE BARRY HERTZOG AVENUE, CONTINUE LINDEN ROAD, CONTINUE THIRD AVENUE, TURN RIGHT FIRST STREET, CONTINUE WEST STREET, CONTINUE HANS STRIJDOM DRIVE, CONTINUE RABIE STREET, CONTINUE RABIE STREET , CONTINUE PRES FOUCHE STREET , END PRES FOUCHE STREET (C/O PRES FOUCHE STR AND SWAZI RD).

RETURN ROUTE: START PRES FOUCHE STREET (C/O PRES FOUCHE STR AND SWAZI RD), CONTINUE RABIE STREET, CONTINUE RABIE STREET, CONTINUE HANS STRIJDOM DRIVE, CONTINUE WEST STREET, CONTINUE FIRST STREET, TURN LEFT THIRD AVENUE, CONTINUE LINDEN ROAD, CONTINUE BARRY HERTZOG AVENUE, TURN LEFT EMPIRE ROAD, START EMPIRE ROAD, TURN RIGHT JAN SMUTS AVENUE, CONTINUE JAN SMUTS AVENUE, CONTINUE BERTHA STREET, TURN LEFT JUTA STREET, TURN RIGHT HARRISON STREET, TURN LEFT DE VILLIERS STREET, CONTINUE DE VILLIERS STREET, CONTINUE DE VILLIERS STREET, CONTINUE DE VILLIERS STREET, TURN RIGHT WANDERERS STREET, END WANDERERS STREET (C/O PLEIN AND WANDERERS STRE).

7.1.1.3 Metro mall (Bree Str. & Sauer Str.) (Origin), Eastgate (Alexandra) (Destination) - GPCOJ(FTA)1814 A1(1000F31205J800141390)FROM METRO MALL TAXI RANK LOAD, TURN LEFT INTO RISSIK STREET, TURN RIGHT INTO PLEIN STREET, TURN RIGHT INTO EDITH STREET, TURN LEFT INTO BREE STREET, TURN LEFT INTO TWIST STREET, TURN RIGHT INTO BOK STREET DROP OFF AND LOAD, TURN LEFT INTO NUGGET STREET, TURN RIGHT INTO SARATOGA AVENUE, PROCEED STRAIGHT INTO CHARLTON TERRACE AVENUE, PROCED STRAIGHT INTO BECKER STREET, PROCEED STRAIGHT INTO NORTH AVENUE, PROCEED STRAIGHT INTO HOMESTAD STREET TURN LEFT INTO OBSERVATORY AVENUE, PROCEED STRAIGHT INTO MARCIA STREET, PROCEED STRAIGHT INTO ALLUM STREET, TURN LEFT INTO CUMBERLAND AVENUE, TURN LEFT INTO BRADFORD ROAD, TURN LEFT INTO EAST GATE SHOPPING CENTRE DROP OFF AND LOAD.

RETURN ROUTE : RETURN BACK SAME ROUTE UNTIL NORTH AVENUE, TURN RIGHT INTO CURVE STREET, PROCEED STRAIGHT INTO BEZUIDENHOUT AVENUE, PROCEED STRAIGHT INTO GORDON ROAD, TURN RIGHT INTO BETRAMS ROAD, PROCEED STRAIGHT INTO CHARLTON AVENUE, PROCEED INTO SARATOGA AVENUE, PROCEED STRAIGHT INTO WOLMARANS STREET, TURN LEFT INTO KLEIN STREET, TURN RIGHT INTO PLEIN STREET, TURN LEFT INTO LOVEDAY STREET , TURN RIGHT INTO JEPPE STREET, TURN RIGHT INTO NTEMI PILLISO STREET, TURN RIGHT INTO BREE STREET TURN LEFT INTO METRO MALL TAXI RANK.

7.1.1.3 Metro mall (Bree Str. & Sauer Str.) (Origin), Eastgate (Alexandra) (Destination) - GPCOJ(FTA)1814 (1000F31205J800141391)FROM BREE STREET METRO MALL TAXI RANK LOAD,TURN LEFT INTO RISSIK STREET,TURN RIGHT INTO PLEIN STREET,TURN RIGHT INTO EDITH STREET,TURN LEFT INTO BREE STREET,TURN LEFT INTO TWIST STREET,TURN RIGHT INTO BOK STREET DROP OFF AND LOAD,PROCEED STRAIGHT INTO BEIT STREET,TURN LEFT INTO ERIN STREET,PROCEED STRAIGHT INTO DERBY STREET,TURN LEFT INTO FIRST STREET,TURN RIGHT INTO NORTH AVENUE,PROCEED STRAIGHT INTO HOMESTEAD STREET,TURN RIGHT INTO OBSERVATORY AVENUE,PROCEED STRAIGHT INTO MARCIA

STREET, PROCEED STRAIGHT INTO ALLUM STREET, TURN LEFT INTO CUMBERLAND AVENUE, TURN LEFT INTO BRADFORD ROAD, TURN LEFT INTO EAST GATE SHOPPING CENTRE DROP OFF AND LOAD.

RETURN ROUTE: RETURN BACK SAME ROUTE UNTIL OBSERVATORY AVENUE, PROCEED STRAIGHT INTO HOMESTAD STREET, TURN LEFT INTO FIRST STREET, TURN RIGHT INTO DERBY STREET, PROCEED TO ERIN STREET, PROCEED INTO BEIT STREET, PROCEED TO BOK STREET, TURN RIGHT INTO TWIST STREET, TURN LEFT INTO WOLMARANS STREET, TURN LEFT INTO KLEIN STREET, TURN RIGHT INTO PLEIN STREET, TURN LEFT INTO LOVEDAY STREET, TURN RIGHT INTO JEPPE STREET, TURN RIGHT INTO NTEMI PILLISI STREET, TURN RIGHT INTO BREE STREET, TURN LEFT INTO METRO MALL TAXI RANK.

- 7.1.1.3 FARADAY TAXI RANK (Origin), Natalspruit Hospitaal (Johannesburg South) (Destination) -GPCOJ(FTA)1801(1001OY120A1000141102)FROM FARADAY TAXI RANK LOAD, TURN RIGHT INTO ELOFF STREET, TURN RIGHT INTO FARADAY STREET, CONTINUE M2 (E)WAY ON RAMP, CONTINUE M2 FREEWAY, CONTINUE N3 EASTERN BYPASS ROAD, CONTINUE N3 EASTERN BYPASS FREEWAY, CONTINUE N3-N12 OFF RAMP, CONTINUE N12 SOUTHERN BYPASS FREEWAY, CONTINUE N12 OFF RAMP, TURN LEFT VOORTREKKER ROAD, TURN LEFT HELSTON STREET, TURN RIGHT VOORTREKKER ROAD, CONTINUE HEIDELBERG (R554 R103) ROAD, CONTINUE SWARTKOPPIES (R554) ROAD, TURN LEFT POTGIETER STREET, CONTINUE BOSWORTH STREET, CONTINUE KUMALO STREET, TURN LEFT STREET, CONTINUE HOSPITAL STREET, END (C/O HOSPITAL AND KGOTSO STR)
- 7.1.1.3 FARADAY TAXI RANK (Origin), NATALSPRUIT HOSPITAL TAXI RANK IN KATLEHONG (Destination) -GPCOJ(FTA)1801 A1(1001OY1001L510141104)FROM FARADAY TAXI RANK LOAD, TURN RIGHT INTO ELOFF STREET, TURN RIGHT FARADAY STREET, CONTINUE M2 (E) WAY ON RAMP, CONTINUE M2 FREEWAY, TURN LEFT INTO HEIDELBERG ROAD, CONTINUE VOORTREKKER ROAD, TURN LEFT INTO HELSTON STREET, TURN RIGHT VOORTREKKER ROAD, CONTINUE HEIDELBERG (R554 R103) ROAD, TURN RIGHT VEREENIGING ROAD, TURN RIGHT POTGIETER STREET, TURN LEFT INTO BOSWORTH STREET, CONTINUE INTO KUMALO STREET, TURN LEFT STREET, CONTINUE HOSPITAL STREET, END HOSPITAL STREET (C/O HOSPITAL AND KGOTSO STR).

RETURN ROUTE: START HOSPITAL STREET (C/O HOSPITAL AND KGOTSO STR), CONTINUE STREET, TURN RIGHT KUMALO STREET, CONTINUE BOSWORTH STREET, TURN RIGHT POTGIETER STREET, TURN LEFT VEREENIGING ROAD, TURN LEFT HEIDELBERG (R554 R103) ROAD, CONTINUE VOORTREKKER ROAD, CONTINUE HEIDELBERG ROAD, CONTINUE M2 (W) OFF RAMP, CONTINUE M2 (W)WAY ON RAMP, CONTINUE M2 FREEWAY, CONTINUE M2 (WEST) OFF RAMP, TURN RIGHT RISSIK STREET, TURN RIGHT ALBERT STREET, TURN RIGHT ELOFF STREET, TURN LEFT STEPHENSON STREET, END STEPHENSON STREET (C/O STOTT AND STEPHENSON RD).

- 7.1.1.3 JEPPE STATION TAXI RANK @ c/o John Page Drive and Main Street) (Origin), NATALSPRUIT HOSPITAL TAXI RANK IN KATLEHONG (Destination) - GPCOJ(FTA)1802(1001Y51001L510141105)FROM JOHN PAGE DRIVE (C/O JOHN PAGE DR AND FOX STR), CONTINUE MAIN REEF ROAD, TURN RIGHT RUVEN ROAD, CONTINUE VICKERS ROAD, CONTINUE HEIDELBERG ON RAMP, TURN LEFT HEIDELBERG ROAD, CONTINUE VOORTREKKER ROAD, TURN LEFT HELSTON STREET, TURN RIGHT VOORTREKKER ROAD, CONTINUE HEIDELBERG (R554 R103) ROAD, CONTINUE SWARTKOPPIES (R554) ROAD, TURN LEFT POTGIETER STREET, CONTINUE BOSWORTH STREET, CONTINUE KUMALO STREET, TURN LEFT STREET, CONTINUE HOSPITAL STREET, END (C/O HOSPITAL AND KGOTSO STR).
- 7.1.1.3 Johannesburg Temporary allocated Taxi Rank (C/o Plein and King George Street) (Origin), NATALSPRUIT HOSPITAL TAXI RANK IN KATLEHONG (Destination) - GPCOJ(FTA)1803(1001F71001L510141109)FROM JOHANNESBURG DELVERS STREET TEMPORARY ALLOCATED TAXI RANK LOAD, TURN RIGHT INTO MARSHALL STREET, TURN RIGHT INTO END STREET, PROCEED STRAIGT INTO HEIDELBURG ROAD, TURN LEFT INTO SOUTH RAND ROAD, TURN LEFT INTO R59 VEREENIGING ROAD, TURN LEFT INTO SWARTKOPPIES, TURN RIGHT INTO POT GIETER ROAD, TURN RIGHT INTO BOOSWOTH STREET, TURN LEFT INTO HOSPITAL STREET INTO NATALSPRUIT HOSPITAL TAXI RANK DROP OFF AND LOAD AND RETURN BACK SAME ROUTE TO JOHANNESBURG DELVERS STREET TEMPORARY ALLOCATED TAXI RANK.

RETURN ROUTE: START HOSPITAL STREET (C/O HOSPITAL AND KGOTSO STREET), CONTINUE STREET, TURN RIGHT KUMALO STREET, CONTINUE BOSWORTH STREET, CONTINUE POTGIETER STREET, TURN RIGHT SWARTKOPPIES (R554) ROAD, CONTINUE HEIDELBERG (R554 R103) ROAD, CONTINUE VOORTREKKER ROAD, CONTINUE HEIDELBERG ROAD, TURN LEFT VICKERS OFF RAMP, SHARP RIGHT VICKERS ROAD, CONTINUE RUVEN ROAD, TURN LEFT MAIN REEF ROAD, CONTINUE JOHN PAGE DRIVE, (C/O JOHN PAGE DR AND FOX STREET).

7.1.1.3 FARADAY TAXI RANK (Origin), Bassonia (Johannesburg South) (Destination) -

GPCOJ(FTA)1804(1001OY1205B900141111)FROM FARADATY TAXI RANK LOAD, INTO ROSETTENVILLE ROAD, CONTINUE TURF ROAD, CONTINUE INTO MAIN STREET, TURN LEFT INTO VERONA STREET, TURN RIGHT INTO LANG STREET, CONTINUE OAK AVENUE, CONTINUE INTO COMARO STREET, TURN RIGHT INTO BOUNDARY STREET PROCEED STRAIGHT INTO THE GLEN SHOPPING COMPLEX DROP OFF AND LOAD, RETURN BACK TO BOUNDARY ROAD, TURN RIGHT INTO COMARO ROAD DROP OFF AND LOAD ALONG THE ROUTE, PROCEED STRAIGHT INTO WELTEVREDEN /BASSONIA TEMPORARY ALLOCATED TAXI RANK DROP OFF AND LOAD AND RETURN BACK THE SAME ROUTE TO FARADAY TAXI RANK.

7.1.1.3 FARADAY TAXI RANK (Origin), Mulbarton (Johannesburg South) (Destination) -GPCOJ(FTA)1805(1001OZ1205B100141114)FROM FARADY TAXI RANK (CORNER STOTT AND STEPHENSON ROAD)LOAD, TURN LEFT INTO ELOFF STREET, CONTINUE TURFFONTEIN ROAD, CONTINUE INTO HAY STREET, CONTINUE GABRIEL ROAD, TURN RIGHT INTO GANTNER STREET, TURN LEFT GERTRUDA STREET, TURN RIGHT INTO RIFLE RANGE ROAD, TURN RIGHT INTO ARMANDA STREET, PROCEED STRAIGHT INTO A TRAFFIC CIRLCE DROP OFF AND LOAD,TURN LEFT INTO VORSTER AVENUE,PROCEED STRAIGHT INTO GLEN VISTA SHOPPING CENTRE DROP OFF AND LOAD,PROCEED STRAIGHT INTO TRUE NORTH ROAD,PROCEED STRAIGHT INTO CORNER NORTH STREET AND SOUTH STREET TEMPORARY ALLOCATED TAXI RANK DROP OFF AND LOAD

RETURN ROUTE: START TRUE NORTH ROAD (C/O TRUE NORTH AND SARON RD) (MULBERTON TAXI RANK), CONTINUE SNEEUBERG STREET, TURN LEFT VORSTER AVENUE, CONTINUE COLUMBINE AVENUE, TURN RIGHT N12 NORTH BOUND ROAD, CONTINUE KLIPRIVIER ON RAMP, CONTINUE KLIP RIVIER ROAD, CONTINUE N12 ON RAMP, CONTINUE N12 NORTH BOUND ROAD, TURN RIGHT RIFLE RANGE ROAD, TURN LEFT GERTRUIDA STREET, TURN RIGHT GANTNER STREET, TURN LEFT GABRIEL ROAD, CONTINUE HAY STREET, CONTINUE TURFFONTEIN ROAD, CONTINUE ELOFF STREET, TURN LEFT INTO STEPHENSON STREET INTO FARADAY TAXI RANK.

7.1.1.4 FARADAY TAXI RANK (Origin), Southgate Mall A (Colombine Ave) (Destination) -GPCOJ(FTA)1806(1001OY10008V00141115)FROM FARADAY TAXI RANK (C/O STOTT AND STEPHENSON RD)LOAD, TURN LEFT ELOFF STREET, CONTINUE TURFFONTEIN ROAD, CONTINUE HAY STREET, CONTINUE GABRIEL ROAD, TURN RIGHT GANTNER STREET, TURN LEFT GERTRUIDA STREET, TURN RIGHT RIFLE RANGE ROAD, TURN LEFT AND PROCEED STRAIGT INTO KLIPRIVIER ROAD, END AT KLIPRIVIER ROAD (C/O RIFLE RANGE AND KLIPRIVIER ROAD).

RETURN ROUTE: START KLIPRIVIER ROAD (C/O RIFLE RANGE AND KLIPRIVIER ROAD), TURN RIGHT RIFLE RANGE ROAD, TURN LEFT GERTRUIDA STREET, TURN RIGHT GANTNER STREET, TURN LEFT GABRIEL ROAD, CONTINUE HAY STREET, CONTINUE TURFFONTEIN ROAD, CONTINUE ELOFF STREET, TURN RIGHT STEPHENSON STREET, END STEPHENSON STREET (C/O STOTT AND STEPHENSON RD).

7.1.1.4 FARADAY TAXI RANK (Origin), SOUTHGATE SHOPPING CENTER TAXI RANK (Destination) - GPCOJ(FTA)1806 A1(1001OY10022700141118)FROM FARADAY TAXI RANK (C/O STOTT AND STEPHENSON RD) LOAD, TURN LEFT INTO ELOFF STREET, PROCEED STRAIGHT INTO TURFFONTEIN ROAD, PROCEED STRAIGHT INTO STREET,GABRIEL ROAD, TURN RIGHT GANTNER STREET, TURN LEFT GERTRUIDA STREET, TURN RIGHT RIFLE RANGE ROAD, TURN LEFT UNKNOWN ROAD, END UNKNOWN ROAD(C/O RIFLE RANGE AND UNKNOWN RD).

RETURN ROUTE: START UNKNOWN ROAD (C/O RIFLE RANGE AND UNKNOWN RD), START RIFLE RANGE ROAD, TURN LEFT GERTRUIDA STREET, TURN RIGHT GANTNER STREET, TURN LEFT GABRIEL ROAD, CONTINUE HAY STREET, CONTINUE TURFFONTEIN ROAD, CONTINUE ELOFF STREET, TURN LEFT STEPHENSON STREET, END STEPHENSON STREET (C/O STOTT AND STEPHENSON RD).

7.1.1.4 FARADAY TAXI RANK (Origin), Alberton(Red Ruth) (Red Ruth Street) (Destination) -GPCOJ(FTA)1807(1001OY1000AR10141119)FROM FARADAY TAXI RANK (C/O STOTT AND STEPHSENSON RD) LOAD, TURN RIGHT INTO ELOFF STREET, TURN RIGHT FARADAY STREET, PROCEED TO M2 (E)WAY ON RAMP, STRAIGHT TO M2 FREEWAY, TURN LEFT HEIDELBERG ROAD, CONTINUE VOORTREKKER ROAD, CONTINUE SAINT AUSTELL STREET, TURN RIGHT REDRUTH STREET, END REDRUTH STREET (C/O VOORTREKKER AND REDRUTH RD).

RETURN ROUTE: START REDRUTH STREET (C/O VOORTREKKER AND REDRUTH RD), TURN LEFT SAINT AUSTELL STREET, CONTINUE VOORTREKKER ROAD, CONTINUE HEIDELBERG ROAD, CONTINUE M2 (W) OFF RAMP, CONTINUE M2 (W)WAY ON RAMP, CONTINUE M2 FREEWAY, CONTINUE M2 (WEST) OFF RAMP, TURN RIGHT RISSIK STREET, TURN RIGHT ALBERT STREET, TURN RIGHT ELOFF STREET, TURN LEFT STEPHENSON STREET, END STEPHENSON STREET (C/O STOTT AND STEPHENSON RD).

7.1.1.4 JOHANNESBURG METRO MALL TAXI RANK (Origin), NATALSPRUIT HOSPITAL TAXI RANK IN KATLEHONG (Destination) - GPCOJ(FTA)1812(1001RW1001L510141123)FROM BREE STREET METRO MALL TAXI RANK LOAD,TURN RIGHT INTO GWIGWI MORWEBI STREET,TURN RIGHT INTO SIMMONDS STREET,TURN LEFT INTO VILLAGE MAIN ROAD,PROCEED STRAIGHT INTO M2 EAST,OFF RAMP INTO HEIDELBURG ROAD,TURN LEFT INTO SOUTH RAND ROAD, TURN LEFT INTO R59 VEREENIGING ROAD, TURN LEFT INTO SWARTKOPPIES, TURN RIGHT INTO POT GIETER ROAD, TURN RIGHT INTO BOSWOTH STREET, TURN LEFT INTO HOSPITAL STREET INTO NATALSPRUIT HOSPITAL TAXI RANK DROP OFF AND LOAD.

RETURN ROUTE: RETURN BACK SAME ROUTE UNTIL HEIDELBURG ROAD, PROCEED STRAIGHT INTO M2 EATS, OFF RAMP INTO RISSIK STREET, TURN LE INTO JEPPE STREET, TURN RIGHT INTO SAUER STREET, INTO BREE STREET METRO MALL TAXI RANK.

7.1.1.4 JOHANNESBURG METRO MALL TAXI RANK (Origin), HONEYDEW (Destination) -

GPCOJ(FTA)1849(1001RW1001ZF00141254) FROM BREE STREET TAXI RANK C/O PIM AND SAUER STR) LOAD, TURN RIGHT WEST STREET, CONTINUE QUEEN ELIZABETH, CONTINUE BERTHA STREET, TURN LEFT DE KORTE STREET, CONTINUE ENOCH SONTONGA AVENUE, TURN RIGHT ANNET ROAD, CONTINUE KINGS WAY, TURN RIGHT MAIN ROAD, CONTINUE BEYERS NAUDE DRIVE, CONTINUE BEYERS NAUDE JDRIVE, CONTINUE MAIN (M5)]ROAD, CONTINUE MULDERSDRIF (M5) ROAD,

RETURN ROUTE : START MULDERSDRIF (M5)|ROAD , CONTINUE MAIN (M5)|ROAD, CONTINUE BEYERS NAUDE|DRIVE, CONTINUE BEYERS NAUDE DRIVE, CONTINUE MAIN ROAD, TURN LEFT KINGS WAY, CONTINUE ANNET ROAD, TURN LEFT ENOCH SONTONGA AVENUE, CONTINUE JORISSEN STREET, TURN RIGHT BERTHA STREET, CONTINUE QUEEN ELIZABETH, CONTINUE WEST STREET, TURN LEFT PIM STREET (C/O PIM AND SAUER STR),

- 7.1.1.4 JOHANNESBURG METRO MALL TAXI RANK (Origin), BOSCHKOP TEMPORARY ALLOCATED TAXI RANK (Destination) GPCOJ(FTA)1848(1001RW1001RJ10141260)FROM BREE STREET METRO MALL TAXI RANK LOAD, TURN RIGHT WEST STREET, CONTINUE QUEEN ELIZABETH, CONTINUE BERTHA STREET, CONTINUE JAN SMUTS AVENUE, CONTINUE EMPIRE ROAD, CONTINUE EMPIRE / BARRY HERTZOG FLYOVER, CONTINUE BARRY HERTZOG AVENUE, CONTINUE LINDEN ROAD, CONTINUE THIRD AVENUE, TURN RIGHT FIRST STREET, CONTINUE HANS STRIJDOM DRIVE, CONTINUE RABIE STREET, CONTINUE PRES FOUCHE STREET AND END AT BOSCHKOP TEMPORARY ALLOCATED TAXI RANK. RETURN ROUTE: START PRES FOUCHE STREET (PRES FOUCHE STREET, AND SWAZI RD), CONTINUE RABIE STREET, CONTINUE HANS STRIJDOM DRIVE, CONTINUE FIRST STREET, TURN LEFT THIRD AVENUE, CONTINUE LINDEN ROAD, CONTINUE WEST STREET, CONTINUE RABIE STREET, CONTINUE HANS STRIJDOM DRIVE, CONTINUE RABIE STREET, TURN LEFT THIRD AVENUE, CONTINUE HANS STRIJDOM DRIVE, CONTINUE BARRY HERTZOG AVENUE, TURN LEFT EMPIRE ROAD, CONTINUE LINDEN ROAD, CONTINUE BARRY HERTZOG AVENUE, TURN LEFT EMPIRE ROAD, CONTINUE BARRY HERTZOG AVENUE, CONTINUE BARRY HERTER, CONTINUE WEST STREET, CONTINUE WEST STREET, TURN LEFT EMPIRE ROAD, TURN RIGHT JAN SMUTS AVENUE, CONTINUE JAN SMUTS AVENUE, CONTINUE BERTHA STREET, CONTINUE QUEEN ELIZABETH, CONTINUE WEST STREET, CONTINUE WEST STREET, TURN LEFT PIM STREET, END PIM STREET (PIM AND SAUER STREET).
- 7.1.1.4 JOHANNESBURG METRO MALL TAXI RANK (Origin), Rosherville (Sandton / Rosebank) (Destination) -GPCOJ(FTA)1844(1001RW120A0000141343)FROM BREE STREET METRO MALL TAXI RANK LOAD,TURN LEFT INTO WEST STREET, TURN LEFT INTO BREE STREET, TURN LEFT INTO TWIST STREET, TURN RIGHT INTO BOK STREET, TURN RIGHT INTO NUGGET STREET, TURN RIGHT INTO PLEIN STREET, TURN LEFT INTO EDITH CAVELL STREET, PROCEED INTO DELVERS STREET, TURN LEFT INTO ALBERT STREET, TURN LEFT INTO BEREA ROAD, TURN RIGHT INTO MARSHALL STREET, TURN RIGHT MARITZBURG EAST STREET, TURN LEFT WOLHUTER STREET, CONTINUE MAIN REEF ROAD, TURN RIGHT LOWER GERMISTON ROAD, TURN LEFT INTO ROSHERVILLE TAXI RANK DROP OFF AND LOAD.

RETURN ROUTE: (ROSHERVILLE TAXI RANK), TURN RIGHT LOWER GERMISTON ROAD, TURN LEFT MAIN REEF ROAD, CONTINUE WOLHUTER STREET, TURN RIGHT MARITZBURG EAST STREET, TURN LEFT PARK STREET, CONTINUE ANDERSON STREET, TURN LEFT BEREA ROAD, TURN RIGHT DURBAN STREET, CONTINUE GRAHAMSTOWN STREET, TURN RIGHT ROSETTENVILLE ROAD, CONTINUE VON WEILLIGH STREET, TURN RIGHT BREE STREET, TURN LEFT NUGGET STREET, TURN LEFT BOK STREET, TURN LEFT CLAIM STREET, CONTINUE MOOI STREET, TURN RIGHT JEPPE STREET, TURN RIGHT WEST STREET, TURN RIGHT PIM STREET, END PIM STREET (C/O PIM AND SAUER STREET) (METRO MALL TAXI RANK).

7.1.1.4 JOHANNESBURG METRO MALL TAXI RANK (Origin), Malvern (Johannesburg South) (Destination) -GPCOJ(FTA)1845(1001RW1205Y400141346)FROM BREE STREET METRO MALL TAXI RANK, TURN LEFT WEST STREET, TURN LEFT PRITCHARD STREET, TURN RIGHT HARRISON STREET, TURN LEFT MARKET STREET, TURN RIGHT ELOFF STREET, TURN LEFT MAIN STREET, TURN RIGHT JOHN PAGE DRIVE, TURN LEFT JULES STREET, END JULES STREET (C/O JULES AND HERIOT STREET).

RETURN ROUTE: START JULES STREET (C/O JULES AND HERIOT STREET), TURN RIGHT JOHN PAGE DRIVE, TURN LEFT MAIN STREET, TURN RIGHT INTO KRUIS STREET, TURN LEFT INTO COMMISSIONER STREET, TURN RIGHT SAUER STREET, TURN LEFT JEPPE STREET, TURN RIGHT INTO NTEMI MPILISO STREET, TURN RIGHT INTO BREE STREET TAXI RANK.

7.1.1.4 Ellispark (Van Beeck & Angele) (Origin), Elandsfontein (Germiston) (Destination) -

GPCOJ(FTA)1843(1000H91205K610141348)FROM ELLIS PARK TAXI RANK LOAD, PROCEED STRAIGHT INTO STABE STREET, TURN LEFT BEACON ROAD, TURN RIGHT LOWER PAGE STREET, TURN LEFT MARKET STREET, CONTINUE BEZUIDENHOUT STREET, CONTINUE KITCHENER AVENUE, CONTINUE BROAD WAY, CONTINUE ALLUM, CONTINUE N12, CONTINUE N12 NATIONAL, CONTINUE N12 NATIONAL, CONTINUE N12 NATIONAL, CONTINUE N12 NATIONAL, TURN LEFT N12 (KRAFT STREET OFF RAMP), CONTINUE KRAFT, END KRAFT (C/O KRAFT AND AMBER RD).

RETURN ROUTE: START KRAFT (C/O KRAFT AND AMBER RD), CONTINUE KRAFT, TURN RIGHT N12 FREEWAY OFF RAMP, CONTINUE N12 NATIONAL FREEWAY, CONTINUE N12 FREEWAY, CONTINUE ALLUM, CONTINUE BROAD WAY, CONTINUE KITCHENER AVENUE, CONTINUE BEZUIDENHOUT STREET, CONTINUE MARKET STREET, TURN RIGHT LOWER PAGE STREET, TURN LEFT BEACON ROAD, PROCEED STRAIGHT INTO ELLIS PARK TAXI RANK

7.1.1.4 Ellispark (Van Beeck & Angele) (Origin), ISANDO TEMPORARY ALLOCATED TAXI RANK (Destination) -GPCOJ(FTA)1842(1000H91001NG10141349)START VAN BEEK STREET (C/O VAN BEEK AND ERROR STREET) LOAD, TURN LEFT ERROR STREET, TURN RIGHT STAIB STREET, TURN LEFT BEACON ROAD, TURN RIGHT LOWER PAGE STREET, TURN LEFT MARKET STREET, CONTINUE BEZUIDENHOUT STREET, CONTINUE KITCHENER AVENUE, CONTINUE BROAD WAY, CONTINUE ALLUM, CONTINUE N12 FREEWAY, CONTINUE N12 NATIONAL FREEWAY, CONTINUE R24 FREEWAY, TURN RIGHT DRIEFONTEIN ROAD, CONTINUE BARBARA ROAD, TURN LEFT FOUNDRY STREET, TURN LEFT MONTEER STREET, TURN RIGHT BREWERY STREET, TURN RIGHT ANVIL STREET, TURN LEFT INTO INDUSTRIE STREET, TURN RIGHT WRENCH STREET, TURN LEFT METER STREET, END METER STREET (ISANDO STATION).

RETURN ROUTE: START METER STREET (ISANDO STATION), TURN RIGHT WRENCH STREET, TURN LEFT INDUSTRIE STREET, TURN RIGHT ANVIL STREET, TURN LEFT BREWERY STREET, TURN LEFT MONTEER STREET, TURN RIGHT FOUNDRY STREET, TURN RIGHT BARBARA ROAD, TURN LEFT R24 FREEWAY, CONTINUE R24 OFF RAMP TO VAN RIEBEEC ROAD, CONTINUE R24 ON RAMP, CONTINUE R24 FREEWAY, CONTINUE N12 NATIONAL FREEWAY, CONTINUE N12 OFF RAMP, CONTINUE CONCORD ROAD, CONTINUE COUNTY ROAD, TURN RIGHT CUMBERLAND ROAD, TURN RIGHT KITCHENER AVENUE, CONTINUE BEZUIDENHOUT STREET, CONTINUE MARKET STREET, TURN RIGHT LOWER PAGE STREET, TURN LEFT BEACON ROAD, TURN RIGHT VAN BEEK STREET, END VAN BEEK STREET (C/O VAN BEEK AND ERROR STREET)

- 7.1.1.5 FARADAY TAXI RANK (Origin), Zonkizizwe Proper (Germiston) (Destination) -GPCOJ(FTA)1839A1(1001OY1205AV10141352)FROM FARADAY TAXI RANK LOAD,PROCEED STRAIGHT INTO STOTT STREET,TURN RIGHT INTO ELOFF STREET,OFF RAMP INTO M2 EAST,OFF RAMP INTO HEIDELBURG DROP OFF AND LOAD,TURN RIGHT INTO SOUTH RAND ROAD,TURN LEFT INTO R59,OFF RAMP INTO KLIPRIVIER ROAD, DROP OFF AND LOAD ALONG THE ROUTE,TURN RIGHT INTO M24 H (M7),PROCEED STRAIGHT INTO ZONKIZIZWE,TURN RIGHT INTO ZONKIZIZWE TAXI RANK DROP OFF AND LOAD AND RETURN BACK SAME ROUTE TO FARADAY TAXI RANK.
- 7.1.1.5 FARADAY TAXI RANK (Origin), Zonkizizwe Proper (Germiston) (Destination) -GPCOJ(FTA)1839(1001OY1205AV10141353)FROM FARADAY TAXI RANK LOAD, PROCEED STRAIGHT INTO STOTT STREET, TURN LEFT INTO BOOYSENS ROAD, TURN LEFT INTO KLIPRIVIER ROAD, PROCEED STRAIGHT WITH KLIPRIVIER ROAD, DROP OFF AND LOAD ALONG THE ROUTE, TURN RIGHT INTO M24 H (M7), PROCEED STRAIGHT INTO ZONKIZIZWE, TURN RIGHT INTO ZONKIZIZWE TAXI RANK DROP OFF AND LOAD AND RETURN BACK SAME ROUTE TO FARADAY TAXI RANK.
- 7.1.1.5 Croesus A (Edison Street) (Origin), FARROW (Rand Park Ridge) (Destination) -GPCOJ(FTA)1838(1000E0135Y2000141354) CROESUS STATION TAXI RANK(CORNER CAXTON & EDISON) TEMPORARY ALLOCATED TAXI RANK SILVER STAR CASINO TEMPORARY FROM CROESUS STATION CORNER CAXTON STREET AND EDISON STREET TEMPORARY ALLOCATED TAXI RANK LOAD,TURN LEFT INTO MARAISBURG ROAD,ON RAMP INTO N1,OFF RAMP INTO 14TH AVENUE,TURN RIGHT INTO HENDRICK POTGIETER ROAD,TURN LEFT INTO FARROW ROAD,PROCEED STRAIGHT TO FURTHERBROOK,PROCEED STRAIGHT INTO FIVE STAR CASSINO TEMPORARY ALLOCATED TAXI RANK DROP OFF AND LOAD,AND RETURN BACK THE SAME ROUTE TO CROESUS STATION TAXI RANK CORNER CAXTON STREET AND EDISON STREET.

7.1.) Proposed List of Routes

 ¹⁾ AOGPGP0110577 2) JACOB JAKOBE DUBE 57071858251843) UNIT 211 QUEENSGATE, 34 QUEENS ROAD, 6

 4) not available
 New OL

 5) 1 x 14 (Seating)

 6)
 Gazette Number:

7.1.1.) Minibus taxi-type service

- 7.1.1.1. FARADAY TAXI RANK (Origin), Natalspruit Hospitaal (Johannesburg South) (Destination) -GPCOJ(FTA)1801(1001OY120A1000141102)FROM FARADAY TAXI RANK LOAD, TURN RIGHT INTO ELOFF STREET, TURN RIGHT INTO FARADAY STREET, CONTINUE M2 (E)WAY ON RAMP, CONTINUE M2 FREEWAY, CONTINUE N3 EASTERN BYPASS ROAD, CONTINUE N3 EASTERN BYPASS FREEWAY, CONTINUE N3-N12 OFF RAMP, CONTINUE N12 SOUTHERN BYPASS FREEWAY, CONTINUE N12 OFF RAMP, TURN LEFT VOORTREKKER ROAD, TURN LEFT HELSTON STREET, TURN RIGHT VOORTREKKER ROAD, CONTINUE HEIDELBERG (R554 R103) ROAD, CONTINUE SWARTKOPPIES (R554) ROAD, TURN LEFT POTGIETER STREET, CONTINUE BOSWORTH STREET, CONTINUE KUMALO STREET, TURN LEFT STREET, CONTINUE HOSPITAL STREET, END (C/O HOSPITAL AND KGOTSO STR)
- 7.1.1.2. FARADAY TAXI RANK (Origin), NATALSPRUIT HOSPITAL TAXI RANK IN KATLEHONG (Destination) -GPCOJ(FTA)1801 A1(1001OY1001L510141104)FROM FARADAY TAXI RANK LOAD, TURN RIGHT INTO ELOFF STREET, TURN RIGHT FARADAY STREET, CONTINUE M2 (E) WAY ON RAMP, CONTINUE M2 FREEWAY, TURN LEFT INTO HEIDELBERG ROAD, CONTINUE VOORTREKKER ROAD, TURN LEFT INTO HELSTON STREET, TURN RIGHT VOORTREKKER ROAD, CONTINUE HEIDELBERG (R554 R103) ROAD, TURN RIGHT VEREENIGING ROAD, TURN RIGHT POTGIETER STREET, TURN LEFT INTO BOSWORTH STREET, CONTINUE INTO KUMALO STREET, TURN LEFT STREET, CONTINUE HOSPITAL STREET, END HOSPITAL STREET (C/O HOSPITAL AND KGOTSO STR).

RETURN ROUTE: START HOSPITAL STREET (C/O HOSPITAL AND KGOTSO STR), CONTINUE STREET, TURN RIGHT KUMALO STREET, CONTINUE BOSWORTH STREET, TURN RIGHT POTGIETER STREET, TURN LEFT VEREENIGING ROAD, TURN LEFT HEIDELBERG (R554 R103) ROAD, CONTINUE VOORTREKKER ROAD, CONTINUE HEIDELBERG ROAD, CONTINUE M2 (W) OFF RAMP, CONTINUE M2 (W)WAY ON RAMP, CONTINUE M2 FREEWAY, CONTINUE M2 (WEST) OFF RAMP, TURN RIGHT RISSIK STREET, TURN RIGHT ALBERT STREET, TURN RIGHT ELOFF STREET, TURN LEFT STEPHENSON STREET, END STEPHENSON STREET (C/O STOTT AND STEPHENSON RD).

- 7.1.1.3. JEPPE STATION TAXI RANK @ c/o John Page Drive and Main Street) (Origin), NATALSPRUIT HOSPITAL TAXI RANK IN KATLEHONG (Destination) - GPCOJ(FTA)1802(1001Y51001L510141105)FROM JOHN PAGE DRIVE (C/O JOHN PAGE DR AND FOX STR), CONTINUE MAIN REEF ROAD, TURN RIGHT RUVEN ROAD, CONTINUE VICKERS ROAD, CONTINUE HEIDELBERG ON RAMP, TURN LEFT HEIDELBERG ROAD, CONTINUE VOORTREKKER ROAD, TURN LEFT HELSTON STREET, TURN RIGHT VOORTREKKER ROAD, CONTINUE HEIDELBERG (R554 R103) ROAD, CONTINUE SWARTKOPPIES (R554) ROAD, TURN LEFT POTGIETER STREET, CONTINUE BOSWORTH STREET, CONTINUE KUMALO STREET, TURN LEFT STREET, CONTINUE HOSPITAL STREET, END (C/O HOSPITAL AND KGOTSO STR).
- 7.1.1.4. Johannesburg Temporary allocated Taxi Rank (C/o Plein and King George Street) (Origin), NATALSPRUIT HOSPITAL TAXI RANK IN KATLEHONG (Destination) - GPCOJ(FTA)1803(1001F71001L510141109)FROM JOHANNESBURG DELVERS STREET TEMPORARY ALLOCATED TAXI RANK LOAD, TURN RIGHT INTO MARSHALL STREET, TURN RIGHT INTO END STREET, PROCEED STRAIGT INTO HEIDELBURG ROAD, TURN LEFT INTO SOUTH RAND ROAD, TURN LEFT INTO R59 VEREENIGING ROAD, TURN LEFT INTO SWARTKOPPIES, TURN RIGHT INTO POT GIETER ROAD, TURN RIGHT INTO BOOSWOTH STREET, TURN LEFT INTO HOSPITAL STREET INTO NATALSPRUIT HOSPITAL TAXI RANK DROP OFF AND LOAD AND RETURN BACK SAME ROUTE TO JOHANNESBURG DELVERS STREET TEMPORARY ALLOCATED TAXI RANK.

RETURN ROUTE: START HOSPITAL STREET (C/O HOSPITAL AND KGOTSO STREET), CONTINUE STREET, TURN RIGHT KUMALO STREET, CONTINUE BOSWORTH STREET, CONTINUE POTGIETER STREET, TURN RIGHT SWARTKOPPIES (R554) ROAD, CONTINUE HEIDELBERG (R554 R103) ROAD, CONTINUE VOORTREKKER ROAD, CONTINUE HEIDELBERG ROAD, TURN LEFT VICKERS OFF RAMP, SHARP RIGHT VICKERS ROAD, CONTINUE RUVEN ROAD, TURN LEFT MAIN REEF ROAD, CONTINUE JOHN PAGE DRIVE, (C/O JOHN PAGE DR AND FOX STREET).

- 7.1.1.5. FARADAY TAXI RANK (Origin), Bassonia (Johannesburg South) (Destination) -GPCOJ(FTA)1804(1001OY1205B900141111)FROM FARADATY TAXI RANK LOAD, INTO ROSETTENVILLE ROAD, CONTINUE TURF ROAD, CONTINUE INTO MAIN STREET, TURN LEFT INTO VERONA STREET, TURN RIGHT INTO LANG STREET, CONTINUE OAK AVENUE, CONTINUE INTO COMARO STREET, TURN RIGHT INTO BOUNDARY STREET PROCEED STRAIGHT INTO THE GLEN SHOPPING COMPLEX DROP OFF AND LOAD, RETURN BACK TO BOUNDARY ROAD, TURN RIGHT INTO COMARO ROAD DROP OFF AND LOAD ALONG THE ROUTE, PROCEED STRAIGHT INTO WELTEVREDEN /BASSONIA TEMPORARY ALLOCATED TAXI RANK DROP OFF AND LOAD AND RETURN BACK THE SAME ROUTE TO FARADAY TAXI RANK.
- 7.1.1.6. FARADAY TAXI RANK (Origin), Mulbarton (Johannesburg South) (Destination) -

GPCOJ(FTA)1805(10010Z1205B100141114)FROM FARADY TAXI RANK (CORNER STOTT AND STEPHENSON ROAD)LOAD, TURN LEFT INTO ELOFF STREET, CONTINUE TURFFONTEIN ROAD, CONTINUE INTO HAY STREET, CONTINUE GABRIEL ROAD, TURN RIGHT INTO GANTNER STREET, TURN LEFT GERTRUDA STREET, TURN RIGHT INTO RIFLE RANGE ROAD, TURN RIGHT INTO ARMANDA STREET, PROCEED STRAIGHT INTO A TRAFFIC CIRLCE DROP OFF AND LOAD, TURN LEFT INTO VORSTER AVENUE, PROCEED STRAIGHT INTO GLEN VISTA SHOPPING CENTRE DROP OFF AND LOAD, PROCEED STRAIGHT INTO TRUE NORTH ROAD, PROCEED STRAIGHT INTO CORNER NORTH STREET AND SOUTH STREET TEMPORARY ALLOCATED TAXI RANK DROP OFF AND LOAD

RETURN ROUTE: START TRUE NORTH ROAD (C/O TRUE NORTH AND SARON RD) (MULBERTON TAXI RANK), CONTINUE SNEEUBERG STREET, TURN LEFT VORSTER AVENUE, CONTINUE COLUMBINE AVENUE, TURN RIGHT N12 NORTH BOUND ROAD, CONTINUE KLIPRIVIER ON RAMP, CONTINUE KLIP RIVIER ROAD, CONTINUE N12 ON RAMP, CONTINUE N12 NORTH BOUND ROAD, TURN RIGHT RIFLE RANGE ROAD, TURN LEFT GERTRUIDA STREET, TURN RIGHT GANTNER STREET, TURN LEFT GABRIEL ROAD, CONTINUE HAY STREET, CONTINUE TURFFONTEIN ROAD, CONTINUE ELOFF STREET, TURN LEFT INTO STEPHENSON STREET INTO FARADAY TAXI RANK.

7.1.1.7. FARADAY TAXI RANK (Origin), Southgate Mall A (Colombine Ave) (Destination) -

GPCOJ(FTA)1806(1001OY10008V00141115)FROM FARADAY TAXI RANK (C/O STOTT AND STEPHENSON RD)LOAD, TURN LEFT ELOFF STREET, CONTINUE TURFFONTEIN ROAD, CONTINUE HAY STREET, CONTINUE GABRIEL ROAD, TURN RIGHT GANTNER STREET, TURN LEFT GERTRUIDA STREET, TURN RIGHT RIFLE RANGE ROAD, TURN LEFT AND PROCEED STRAIGT INTO KLIPRIVIER ROAD, END AT KLIPRIVIER ROAD (C/O RIFLE RANGE AND KLIPRIVIER ROAD).

RETURN ROUTE: START KLIPRIVIER ROAD (C/O RIFLE RANGE AND KLIPRIVIER ROAD), TURN RIGHT RIFLE RANGE ROAD, TURN LEFT GERTRUIDA STREET, TURN RIGHT GANTNER STREET, TURN LEFT GABRIEL ROAD, CONTINUE HAY STREET, CONTINUE TURFFONTEIN ROAD, CONTINUE ELOFF STREET, TURN RIGHT STEPHENSON STREET, END STEPHENSON STREET (C/O STOTT AND STEPHENSON RD).

7.1.1.8. FARADAY TAXI RANK (Origin), SOUTHGATE SHOPPING CENTER TAXI RANK (Destination) - GPCOJ(FTA)1806 A1(1001OY10022700141118)FROM FARADAY TAXI RANK (C/O STOTT AND STEPHENSON RD) LOAD, TURN LEFT INTO ELOFF STREET, PROCEED STRAIGHT INTO TURFFONTEIN ROAD, PROCEED STRAIGHT INTO STREET,GABRIEL ROAD, TURN RIGHT GANTNER STREET, TURN LEFT GERTRUIDA STREET, TURN RIGHT RIFLE RANGE ROAD, TURN LEFT UNKNOWN ROAD, END UNKNOWN ROAD(C/O RIFLE RANGE AND UNKNOWN RD).

ROAD, TURN ROUTE: START UNKNOWN ROAD (C/O RIFLE RANGE AND UNKNOWN RD), START RIFLE RANGE ROAD, TURN LEFT GERTRUIDA STREET, TURN RIGHT GANTNER STREET, TURN LEFT GABRIEL ROAD, CONTINUE HAY STREET, CONTINUE TURFFONTEIN ROAD, CONTINUE ELOFF STREET, TURN LEFT STEPHENSON STREET, END STEPHENSON STREET (C/O STOTT AND STEPHENSON RD).

7.1.1.9. FARADAY TAXI RANK (Origin), Alberton(Red Ruth) (Red Ruth Street) (Destination) -GPCOJ(FTA)1807(1001OY1000AR10141119)FROM FARADAY TAXI RANK (C/O STOTT AND STEPHSENSON RD) LOAD, TURN RIGHT INTO ELOFF STREET, TURN RIGHT FARADAY STREET, PROCEED TO M2 (E)WAY ON RAMP, STRAIGHT TO M2 FREEWAY, TURN LEFT HEIDELBERG ROAD, CONTINUE VOORTREKKER ROAD, CONTINUE SAINT AUSTELL STREET, TURN RIGHT REDRUTH STREET, END REDRUTH STREET (C/O VOORTREKKER AND REDRUTH RD).

RETURN ROUTE: START REDRUTH STREET (C/O VOORTREKKER AND REDRUTH RD), TURN LEFT SAINT AUSTELL STREET, CONTINUE VOORTREKKER ROAD, CONTINUE HEIDELBERG ROAD, CONTINUE M2 (W) OFF RAMP, CONTINUE M2 (W)WAY ON RAMP, CONTINUE M2 FREEWAY, CONTINUE M2 (WEST) OFF RAMP, TURN RIGHT RISSIK STREET, TURN RIGHT ALBERT STREET, TURN RIGHT ELOFF STREET, TURN LEFT STEPHENSON STREET, END STEPHENSON STREET (C/O STOTT AND STEPHENSON RD).

7.1.1.1 JOHANNESBURG METRO MALL TAXI RANK (Origin), NATALSPRUIT HOSPITAL TAXI RANK IN KATLEHONG (Destination) - GPCOJ(FTA)1812(1001RW1001L510141123)FROM BREE STREET METRO MALL TAXI RANK LOAD, TURN RIGHT INTO GWIGWI MORWEBI STREET, TURN RIGHT INTO SIMMONDS STREET, TURN LEFT INTO VILLAGE MAIN ROAD, PROCEED STRAIGHT INTO M2 EAST, OFF RAMP INTO HEIDELBURG ROAD, TURN LEFT INTO SOUTH RAND ROAD, TURN LEFT INTO R59 VEREENIGING ROAD, TURN LEFT INTO SWARTKOPPIES, TURN RIGHT INTO POT GIETER ROAD, TURN RIGHT INTO BOSWOTH STREET, TURN LEFT INTO HOSPITAL STREET INTO NATALSPRUIT HOSPITAL TAXI RANK DROP OFF AND LOAD.

RETURN ROUTE: RETURN BACK SAME ROUTE UNTIL HEIDELBURG ROAD, PROCEED STRAIGHT INTO M2 EATS, OFF RAMP INTO RISSIK STREET, TURN LE INTO JEPPE STREET, TURN RIGHT INTO SAUER STREET, INTO BREE STREET METRO MALL TAXI RANK.

7.1.1.1 JOHANNESBURG METRO MALL TAXI RANK (Origin), HONEYDEW (Destination) -

GPCOJ(FTA)1849(1001RW1001ZF00141254)FROM BREE STREET TAXI RANK C/O PIM AND SAUER STR) LOAD, TURN RIGHT WEST STREET, CONTINUE QUEEN ELIZABETH, CONTINUE BERTHA STREET, TURN LEFT DE KORTE STREET, CONTINUE ENOCH SONTONGA AVENUE, TURN RIGHT ANNET ROAD, CONTINUE KINGS WAY, TURN RIGHT MAIN ROAD, CONTINUE BEYERS NAUDE DRIVE, CONTINUE BEYERS NAUDE JDRIVE, CONTINUE MAIN (M5)|ROAD, CONTINUE MULDERSDRIF (M5) ROAD,

RETURN ROUTE : START MULDERSDRIF (M5)|ROAD , CONTINUE MAIN (M5)|ROAD, CONTINUE BEYERS NAUDE|DRIVE, CONTINUE BEYERS NAUDE DRIVE, CONTINUE MAIN ROAD, TURN LEFT KINGS WAY, CONTINUE ANNET ROAD, TURN LEFT ENOCH SONTONGA AVENUE, CONTINUE JORISSEN STREET, TURN RIGHT BERTHA STREET, CONTINUE QUEEN ELIZABETH, CONTINUE WEST STREET, TURN LEFT PIM STREET (C/O PIM AND SAUER STR),

- 7.1.1.1 JOHANNESBURG METRO MALL TAXI RANK (Origin), BOSCHKOP TEMPORARY ALLOCATED TAXI RANK (Destination) - GPCOJ(FTA)1848(1001RW1001RJ10141260)FROM BREE STREET METRO MALL TAXI RANK LOAD, TURN RIGHT WEST STREET, CONTINUE QUEEN ELIZABETH, CONTINUE BERTHA STREET, CONTINUE JAN SMUTS AVENUE, CONTINUE EMPIRE ROAD, CONTINUE EMPIRE / BARRY HERTZOG FLYOVER, CONTINUE BARRY HERTZOG AVENUE, CONTINUE LINDEN ROAD, CONTINUE THIRD AVENUE, TURN RIGHT FIRST STREET, CONTINUE WEST STREET, CONTINUE HANS STRIJDOM DRIVE, CONTINUE RABIE STREET, CONTINUE PRES FOUCHE STREET AND END AT BOSCHKOP TEMPORARY ALLOCATED TAXI RANK. RETURN ROUTE: START PRES FOUCHE STREET (PRES FOUCHE STREET AND SWAZI RD), CONTINUE RABIE STREET, CONTINUE HANS STRIJDOM DRIVE, CONTINUE WEST STREET, TURN LEFT THIRD AVENUE, CONTINUE LINDEN ROAD, CONTINUE BARRY HERTZOG AVENUE, TURN LEFT EMPIRE ROAD, CONTINUE EMPIRE ROAD, TURN RIGHT JAN SMUTS AVENUE, CONTINUE JAN SMUTS AVENUE, CONTINUE BERTHA STREET, CONTINUE QUEEN ELIZABETH , CONTINUE WEST STREET, CONTINUE WEST STREET, TURN LEFT PIM STREET, END PIM STREET (PIM AND SAUER STREET).
- 7.1.1.1 JOHANNESBURG METRO MALL TAXI RANK (Origin), Rosherville (Sandton / Rosebank) (Destination) -GPCOJ(FTA)1844(1001RW120A0O00141343)FROM BREE STREET METRO MALL TAXI RANK LOAD, TURN LEFT INTO WEST STREET, TURN LEFT INTO BREE STREET, TURN LEFT INTO TWIST STREET, TURN RIGHT INTO BOK STREET, TURN RIGHT INTO NUGGET STREET, TURN RIGHT INTO PLEIN STREET, TURN LEFT INTO EDITH CAVELL STREET, PROCEED INTO DELVERS STREET, TURN LEFT INTO ALBERT STREET, TURN LEFT INTO BEREA ROAD, TURN RIGHT INTO MARSHALL STREET, TURN RIGHT MARITZBURG EAST STREET, TURN LEFT WOLHUTER STREET, CONTINUE MAIN REEF ROAD, TURN RIGHT LOWER GERMISTON ROAD, TURN LEFT INTO ROSHERVILLE TAXI RANK DROP OFF AND LOAD.

RETURN ROUTE: (ROSHERVILLE TAXI RANK), TURN RIGHT LOWER GERMISTON ROAD, TURN LEFT MAIN REEF ROAD, CONTINUE WOLHUTER STREET, TURN RIGHT MARITZBURG EAST STREET, TURN LEFT PARK STREET, CONTINUE ANDERSON STREET, TURN LEFT BEREA ROAD, TURN RIGHT DURBAN STREET, CONTINUE GRAHAMSTOWN STREET, TURN RIGHT ROSETTENVILLE ROAD, CONTINUE VON WEILLIGH STREET, TURN RIGHT BREE STREET, TURN LEFT NUGGET STREET, TURN LEFT BOK STREET, TURN LEFT CLAIM STREET, CONTINUE MOOI STREET, TURN RIGHT JEPPE STREET, TURN RIGHT WEST STREET, TURN RIGHT PIM STREET, END PIM STREET (C/O PIM AND SAUER STREET) (METRO MALL TAXI RANK).

7.1.1.1 JOHANNESBURG METRO MALL TAXI RANK (Origin), Malvern (Johannesburg South) (Destination) -GPCOJ(FTA)1845(1001RW1205Y400141346)FROM BREE STREET METRO MALL TAXI RANK, TURN LEFT WEST STREET, TURN LEFT PRITCHARD STREET, TURN RIGHT HARRISON STREET, TURN LEFT MARKET STREET, TURN RIGHT ELOFF STREET, TURN LEFT MAIN STREET, TURN RIGHT JOHN PAGE DRIVE, TURN LEFT JULES STREET, END JULES STREET (C/O JULES AND HERIOT STREET).

RETURN ROUTE: START JULES STREET (C/O JULES AND HERIOT STREET), TURN RIGHT JOHN PAGE DRIVE, TURN LEFT MAIN STREET, TURN RIGHT INTO KRUIS STREET, TURN LEFT INTO COMMISSIONER STREET, TURN RIGHT SAUER STREET, TURN LEFT JEPPE STREET, TURN RIGHT INTO NTEMI MPILISO STREET, TURN RIGHT INTO BREE STREET TAXI RANK.

7.1.1.1 Ellispark (Van Beeck & Angele) (Origin), Elandsfontein (Germiston) (Destination) -GPCOJ(FTA)1843(1000H91205K610141348)FROM ELLIS PARK TAXI RANK LOAD, PROCEED STRAIGHT INTO STABE STREET, TURN LEFT BEACON ROAD, TURN RIGHT LOWER PAGE STREET, TURN LEFT MARKET STREET, CONTINUE BEZUIDENHOUT STREET, CONTINUE KITCHENER AVENUE, CONTINUE BROAD WAY, CONTINUE ALLUM, CONTINUE N12, CONTINUE N12 NATIONAL, CONTINUE N12 NATIONAL, CONTINUE N12 NATIONAL, CONTINUE N12 NATIONAL, TURN LEFT N12 (KRAFT STREET OFF RAMP), CONTINUE KRAFT, END KRAFT (C/O KRAFT AND AMBER RD).

RETURN ROUTE: START KRAFT (C/O KRAFT AND AMBER RD), CONTINUE KRAFT, TURN RIGHT N12 FREEWAY OFF RAMP, CONTINUE N12 NATIONAL FREEWAY, CONTINUE N12 FREEWAY, CONTINUE ALLUM, CONTINUE BROAD WAY, CONTINUE KITCHENER AVENUE, CONTINUE BEZUIDENHOUT STREET, CONTINUE MARKET

STREET, TURN RIGHT LOWER PAGE STREET, TURN LEFT BEACON ROAD, PROCEED STRAIGHT INTO ELLIS PARK TAXI RANK

7.1.1.1 Ellispark (Van Beeck & Angele) (Origin), ISANDO TEMPORARY ALLOCATED TAXI RANK (Destination) -GPCOJ(FTA)1842(1000H91001NG10141349)START VAN BEEK STREET (C/O VAN BEEK AND ERROR STREET) LOAD, TURN LEFT ERROR STREET, TURN RIGHT STAIB STREET, TURN LEFT BEACON ROAD, TURN RIGHT LOWER PAGE STREET, TURN LEFT MARKET STREET, CONTINUE BEZUIDENHOUT STREET, CONTINUE KITCHENER AVENUE, CONTINUE BROAD WAY, CONTINUE ALLUM, CONTINUE N12 FREEWAY, CONTINUE N12 NATIONAL FREEWAY, CONTINUE R24 FREEWAY, TURN RIGHT DRIEFONTEIN ROAD, CONTINUE BARBARA ROAD, TURN LEFT FOUNDRY STREET, TURN LEFT MONTEER STREET, TURN RIGHT BREWERY STREET, TURN RIGHT ANVIL STREET, TURN LEFT INTO INDUSTRIE STREET, TURN RIGHT WRENCH STREET, TURN LEFT METER STREET, END METER STREET (ISANDO STATION).

RETURN ROUTE: START METER STREET (ISANDO STATION), TURN RIGHT WRENCH STREET, TURN LEFT INDUSTRIE STREET, TURN RIGHT ANVIL STREET, TURN LEFT BREWERY STREET, TURN LEFT MONTEER STREET, TURN RIGHT FOUNDRY STREET, TURN RIGHT BARBARA ROAD, TURN LEFT R24 FREEWAY, CONTINUE R24 OFF RAMP TO VAN RIEBEEC ROAD, CONTINUE R24 ON RAMP, CONTINUE R24 FREEWAY, CONTINUE N12 NATIONAL FREEWAY, CONTINUE N12 OFF RAMP, CONTINUE CONCORD ROAD, CONTINUE COUNTY ROAD, TURN RIGHT CUMBERLAND ROAD, TURN RIGHT KITCHENER AVENUE, CONTINUE BEZUIDENHOUT STREET, CONTINUE MARKET STREET, TURN RIGHT LOWER PAGE STREET, TURN LEFT BEACON ROAD, TURN RIGHT VAN BEEK STREET, END VAN BEEK STREET (C/O VAN BEEK AND ERROR STREET)

- 7.1.1.1 FARADAY TAXI RANK (Origin), Zonkizizwe Proper (Germiston) (Destination) -GPCOJ(FTA)1839(1001OY1205AV10141353)FROM FARADAY TAXI RANK LOAD, PROCEED STRAIGHT INTO STOTT STREET, TURN LEFT INTO BOOYSENS ROAD, TURN LEFT INTO KLIPRIVIER ROAD, PROCEED STRAIGHT WITH KLIPRIVIER ROAD, DROP OFF AND LOAD ALONG THE ROUTE, TURN RIGHT INTO M24 H (M7), PROCEED STRAIGHT INTO ZONKIZIZWE, TURN RIGHT INTO ZONKIZIZWE TAXI RANK DROP OFF AND LOAD AND RETURN BACK SAME ROUTE TO FARADAY TAXI RANK.
- 7.1.1.1 Croesus A (Edison Street) (Origin), FARROW (Rand Park Ridge) (Destination) -GPCOJ(FTA)1838(1000E0135Y2000141354) CROESUS STATION TAXI RANK(CORNER CAXTON & EDISON) TEMPORARY ALLOCATED TAXI RANK SILVER STAR CASINO TEMPORARY FROM CROESUS STATION CORNER CAXTON STREET AND EDISON STREET TEMPORARY ALLOCATED TAXI RANK LOAD,TURN LEFT INTO MARAISBURG ROAD,ON RAMP INTO N1,OFF RAMP INTO 14TH AVENUE,TURN RIGHT INTO HENDRICK POTGIETER ROAD,TURN LEFT INTO FARROW ROAD,PROCEED STRAIGHT TO FURTHERBROOK,PROCEED STRAIGHT INTO FIVE STAR CASSINO TEMPORARY ALLOCATED TAXI RANK DROP OFF AND LOAD,AND RETURN BACK THE SAME ROUTE TO CROESUS STATION TAXI RANK CORNER CAXTON STREET AND EDISON STREET.
- 7.1.1.1 Metro mall (Bree Str. & Sauer Str.) (Origin), Northgate Shopping Centre (Olievenhout RD) (Destination) -GPCOJ(FTA)1835(1000F31000G600141360)FROM BREE STREET METRO MAL;L TAXI RANK LOAD, TURN LEFT INTO QUEEN ELIZABETH DRIVE, TURN LEFT INTO DE KORTE STREET (BRAAMFONTEIN), LEFT INTO ENOCH SONTONGA, RIGHT TO ANNET ROAD, INTO KINGSWAY ROAD, TURN RIGHT INTO UNIVERSITY ROAD JOINING MAIN ROAD (MALVILLE) PROCEEDING STRAIGHT TO D.F. MALAN DRIVE, TURNING RIGHT INTO NORTHUMBERLAND ROAD, STRAIGHT TO NORTHGATE SHOPPING CENTRE DROP OFF AND LOAD AND RETURN BACK THE SAME ROUTE TO BREE STREET TAXI RANK.
- 7.1.1.2 Metro mall (Bree Str. & Sauer Str.) (Origin), Leeukop Prison (M71 Highway) (Destination) -GPCOJ(FTA)1832(1000F31000GL00141363)FROM BREE STREET METRO MALL TAXI RANK LOAD, TURN RIGHT WEST STREET, CONTINUE QUEEN ELIZABETH, CONTINUE BERTHA STREET, CONTINUE JAN SMUTS AVENUE, CONTINUE WILLIAM NICOL DRIVE, CONTINUE MAI.

RETURN ROUTE: START MAIN ROAD (C/O MAIN AND LACHLAN STR), CONTINUE WILLIAM NICOL DRIVE, CONTINUE JAN SMUTS AVENUE, CONTINUE BERTHA STREET, CONTINUE QUEEN ELIZABETH, CONTINUE WEST STREET, TURN LEFT PIM STREET, END PIM STREET (C/O PIM AND SAUER STR).

7.1.1.2 Steeldale (B) (Southern) (Origin), BARAGWANATH HOSPITAL MAIN TAXI RANK (Destination) -GPCOJ(FTA)1831(1000AA1001S300141364)START AT STEELDALE TEMPORARY ALLOCATED TAXI RANK, CORNER LINROY AND SOUTHERN KLIPRIVIER), TURN RIGHT STEELE STREET, CONTINUE TENNYSON DRIVE, TURN RIGHT SOUTH RAND ROAD, TURN LEFT R59 FREEWAY, CONTINUE SYBRAND VAN NIEKERK OFF RAMP, CONTINUE SYBRAND VAN NIEKERK ON RAMP, SHARP LEFT N12 SOUTHERN BYPASS ON RAMP, SHARP LEFT SYBRAND VAN NIEKERK ON RAMP, CONTINUE N12 SOUTHERN BYPASS FREEWAY, CONTINUE N12 SOUTHERN BYPASS OFF RAMP, CONTINUE N12 SOUTHERN BYPASS ON RAMP, CONTINUE N12 SOUTHERN BYPASS OFF RAMP, CONTINUE N12 SOUTHERN BYPASS ON RAMP, CONTINUE N12 SOUTHERN BYPASS FREEWAY, CONTINUE N12 SOUTHERN BYPASS OFF RAMP, CONTINUE N12 OFF RAMP TO OLD POTCHEF ROAD, CONTINUE OLD POTCHEFSTROOM ROAD, END OLD POTCHEFSTROOM ROAD (C/O IMMINK)

AND POTCHEFSTROOM RD).

RETURN ROUTE : START OLD POTCHEFSTROOM ROAD (C/O IMMINK AND POTCHEFSTROOM RD), TURN LEFT N1 OFF RAMP TO N12 OFF RAMP, CONTINUE N12 SOUTHERN BYPASS FREEWAY, CONTINUE N12 SOUTHERN BYPASS OFF RAMP, CONTINUE N12 SOUTHERN BYPASS ON RAMP, CONTINUE N12 SOUTHERN BYPASS FREEWAY, CONTINUE SYBRAND VAN NIEKERK OFF RAMP, CONTINUE SYBRAND VAN NIEKERK ON RAMP, TURN LEFT R59 FREEWAY, TURN RIGHT SOUTH RAND ROAD, TURN LEFT TENNYSON DRIVE, CONTINUE STEELE STREET, TURN LEFT SOUTHERN KLIPRIVIER, END SOUTHERN KLIPRIVIER (C/O LINROY AND SOUTHERN KLIPRIVIER).

7.1.1.2 Honey dew B (Beyers Naude & Christian de wet ave) (Origin), Weltevreden Park (Roodepoort) (Destination) -GPCOJ(FTA)1824(1000G512061800141380)FROM HONEYDEW INFORMAL SETTLEMENT TEMPORARY ALLOCATED TAXI RANK LOAD, PROCEED STRAIGHT INTO PETER ROAD, TURN LEFT INTO BEYERS NAUDE, TURN RIGHT INTO CRISTIAN DE WET STREET, TURN LEFT INTO JOHN FORSTER ROAD,TURN RIGHT INTO J.G. STRYDOM DRIVE,TURN RIGHT INTO WELTEVREDEN ,INTO HILLFOX SHOPPINGB CENTRE TEMPORARY ALLOCATED TAXI RANK DROP OFF AND LOAD.

RETURN ROUTE :FROM TEMPORARY ALLOCATED TAXI RANK,TURN LEFT INTO ALBERT STRETT,TURN RIGHT INTO HENDRICK POTGIETER STREET,PROCEED AND TURN RIGHT INTO PETER ROAD,PROCEED STRAIGHT INTO HONEYDEW INFORMAL SETTLEMENT TEMPORARY ALLOCATED TAXI RANK.

7.1.1.2 Highgate Shopping Centre (Commando & Main) (Origin), HONEYDEW (Destination) -GPCOJ(FTA)1823(1000DU1001ZF00141381)START COMMANDO ROAD (C/O COMMANDO AND MAIN REEF RD), TURN LEFT MARAISBURG ROAD, TURN RIGHT N1 NATIONAL ON RAMP, CONTINUE N1 NATIONAL FREEWAY, CONTINUE N1 NATIONAL OFF RAMP, TURN LEFT GORDON ROAD, TURN RIGHT HENDRIK POTGIETER ROAD, TURN RIGHT NIC DIEDERICHS ROAD, TURN LEFT TAYLOR ROAD, TURN RIGHT JOHAN ROAD, CONTINUE JOELYNN STREET, CONTINUE DEYSEL ROAD, TURN RIGHT MAIN (M5) ROAD, END MAIN (M5) ROAD (C/O MAIN AND BLUEBERRY RD).

RETURN ROUTE: START MAIN (M5) ROAD (C/O MAIN AND BLUEBERRY RD), TURN LEFT DEYSEL ROAD, CONTINUE JOELYNN STREET, CONTINUE JOHAN ROAD, TURN LEFT TAYLOR ROAD, TURN RIGHT NIC DIEDERICHS ROAD, TURN LEFT HENDRIK POTGIETER ROAD, TURN LEFT GORDON ROAD, TURN RIGHT N1 NATIONAL ON RAMP, CONTINUE N1 NATIONAL FREEWAY, CONTINUE N1 NATIONAL OFF RAMP, CONTINUE MARAISBURG ROAD, TURN RIGHT COMMANDO ROAD, END COMMANDO ROAD (C/O COMMANDO AND MAIN REEF RD).

- 7.1.1.2 FARADAY TAXI RANK (Origin), Zonkizizwe Proper (Germiston) (Destination) -GPCOJ(FTA)1839A1(1001OY1205AV10141352)FROM FARADAY TAXI RANK LOAD, PROCEED STRAIGHT INTO STOTT STREET, TURN RIGHT INTO ELOFF STREET, OFF RAMP INTO M2 EAST, OFF RAMP INTO HEIDELBURG DROP OFF AND LOAD, TURN RIGHT INTO SOUTH RAND ROAD, TURN LEFT INTO R59, OFF RAMP INTO KLIPRIVIER ROAD, DROP OFF AND LOAD ALONG THE ROUTE, TURN RIGHT INTO M24 H (M7), PROCEED STRAIGHT INTO ZONKIZIZWE, TURN RIGHT INTO ZONKIZIZWE TAXI RANK DROP OFF AND LOAD AND RETURN BACK SAME ROUTE TO FARADAY TAXI RANK.
- 7.1.1.2 Metro mall (Bree Str. & Sauer Str.) (Origin), CRAIGHALL PARK TEMPORARY ALLOCATED TAXI RANK (Destination) -GPCOJ(FTA)1822(1000F31001KZ00141382)FROM BREE STREET METRO MALL TAXI RANK LOAD, TURN RIGHT GWIGWI MORWEBI STREET (C/O SAUER AND PIM STREET LOAD, TURN RIGHT NTEMI PILLISO STREET, CONTINUE NELSON MANDELA BRIDGE, CONTINUE BERTHA STREET, CONTINUE JAN SMUTS AVENUE, TURN LEFT LOWER PK DRIVE, TURN RIGHT WESTWOLD WAY, CONTINUE AVONWOLD ROAD, TURN LEFT JAN SMUTS AVENUE, TURN LEFT EASTWOOD ROAD, CONTINUE SUTHERLAND AVENUE, CONTINUE BUCKINGHAM AVENUE, CONTINUE NORFOLK AVENUE, CONTINUE CAMBRIDGE AVENUE, CONTINUE GROSVENOR AVENUE, TURN RIGHT BUCKINGHAM AVENUE , END BUCKINGHAM AVENUE (C/O BUCKINGHAM AND JAN SMUTS AV). RETURN ROUTE: START BUCKINGHAM AVENUE (C/O BUCKINGHAM AND JAN SMUTS AV). RETURN ROUTE: START BUCKINGHAM AVENUE (C/O BUCKINGHAM AND JAN SMUTS AV). RETURN ROUTE: START BUCKINGHAM AVENUE (C/O BUCKINGHAM AND JAN SMUTS AV). RETURN ROUTE: START BUCKINGHAM AVENUE (C/O BUCKINGHAM AND JAN SMUTS AV). RETURN ROUTE: START BUCKINGHAM AVENUE (C/O BUCKINGHAM AND JAN SMUTS AV). RETURN ROUTE: START BUCKINGHAM AVENUE (C/O BUCKINGHAM AND JAN SMUTS AV). RETURN ROUTE: START BUCKINGHAM AVENUE (C/O BUCKINGHAM AND JAN SMUTS AV). RETURN ROUTE: START BUCKINGHAM AVENUE (C/O BUCKINGHAM AND JAN SMUTS AV). RETURN ROUTE: START BUCKINGHAM AVENUE (C/O BUCKINGHAM AND JAN SMUTS AV). RETURN ROUTE: START BUCKINGHAM AVENUE (C/O BUCKINGHAM AND JAN SMUTS AV). SMUTS AVENUE, CONTINUE SUTHERLAND AVENUE, CONTINUE BASTWOOD ROAD, TURN RIGHT JAN SMUTS AVENUE, TURN RIGHT AVONWOLD ROAD, CONTINUE WESTWOLD WAY, TURN LEFT INTO EASTWOODRD , TURN RIGHT JAN SMUTS AVENUE, CONTINUE BERTHA STREET, CONTINUE MANDELA DRIVE, CONTINUE NTEMIO MPILISO STREET, TURN LEFT PIM STREET, END GWIGWI MORWEBI STREET (C/O SAUER AND PIM STR).
- 7.1.1.2 Metro mall (Bree Str. & Sauer Str.) (Origin), Fairlands Road (JG Strijdom & Hoek en Steek) (Destination) -GPCOJ(FTA)1821(1000F31000ED00141383)FROM BREE STREET METRO MALL TAXI RANK LOAD, INTO GWIGWI MORWEBI STREET (C/O PIM AND SAUER STR) LOAD, TURN RIGHT INTO NTEMI MPILISO STREET, CONTINUE QUEEN ELIZABETH, CONTINUE BERTHA STREET, TURN LEFT DE KORTE STREET, TURN RIGHT YALE ROAD, TURN LEFT EMPIRE ROAD, CONTINUE STANLEY ROAD, CONTINUE STANLEY AVENUE, CONTINUE STANLEY 126

STREET, TURN RIGHT ANNET ROAD, CONTINUE KINGS WAY, TURN RIGHT MAIN ROAD, CONTINUE BEYERS NAUDE DRIVE, TURN LEFT PENDORING ROAD, CONTINUE WELTEVREDEN ROAD, CONTINUE FOURTEENTH AVENUE, TURN RIGHT SOPHIA STREET, CONTINUE SMIT STREET, END SMIT STREET (C/O SMITH AND STILL STR).

RETURN ROUTE: START SMIT STREET (C/O SMITH AND STILL STR), CONTINUE SOPHIA STREET, TURN LEFT FOURTEENTH AVENUE, CONTINUE WELTEVREDEN ROAD, CONTINUE PENDORING ROAD, TURN RIGHT BEYERS NAUDE DRIVE, CONTINUE MAIN ROAD, TURN LEFT KINGS WAY, CONTINUE STANLEY AVENUE, CONTINUE STANLEY ROAD, CONTINUE EMPIRE ROAD, TURN RIGHT YALE ROAD, TURN LEFT JORISSEN STREET, TURN RIGHT BERTHA STREET, CONTINUE QUEEN ELIZABETH, CONTINUE WEST STREET, TURN LEFT PIM STREET, END PIM STREET (C/O PIM AND SAUER STR).

7.1.1.2 Metro mall (Bree Str. & Sauer Str.) (Origin), RANDBURG MALL TAXI RANK @ JAN SMUTS & HENDRICK VERWOERD DRIVE (Destination) - GPCOJ(FTA)1820(1000F31001L800141385)FROM BREE STREET METRO MALL TAXI RANK LOAD , TURN RIGHT INTO WEST STREET, PROCEED STRAIGHT INTO QUEEN ELIZABETH, PROCEED STRAIGHT INTO BERTHA STREET, PROCEED INTO JAN SMUTS AVENUE, INTO RANDBURG MALL TAXI RANK DROP OFF AND LOAD ,END (JAN SMUTS AV AND HENDRIK VERWOERD DR).

RETURN ROUTE: START JAN SMUTS AVENUE (C/O JAN SMUTS AV AND HENDRIK VERWOERD DR), PROCEED STRAIGHT INTO BERTHA STREET, PROCEED TO QUEEN ELIZABETH, PROCEED STRAIGHT INTO WEST STREET, TURN LEFT PIM STREET, END (C/O PIM STR AND SAUER STR).

- 7.1.1.2 Metro mall (Bree Str. & Sauer Str.) (Origin), Randburg Taxi Rank (Destination) -GPCOJ(FTA)1819(1000F31000ZB00141386)FROM BREE STREET METRO MALL TAXI RANK LOAD, CONTINUE QUEEN ELIZABETH, TURN RIGHT INTO BERTHA STREET,PROCEED STRAIGHT INTO JAN SMUTS, START EMPIRE,TURN LEFT INTO EMPIRE STREET,PROCEED STRAIGHT AND TURN RIGHT BARRY HERTZOG AVENUE, TURN RIGHT RUSTENBURG ROAD, PROCEED STRAIGHT INTO BARRY HERTZOG AVENUE, TURN LEFT INTO FIRST AVENUE, TURN RIGHT INTO HENDRIK VERWOERD DRIVE, CONTINUE HENDRIK VERVOERD DRIVE,PROCEED STRAIGHT INTO BIG BEN TAXI RANK DROP OFF AND LOAD AND RETURN BACK SAME ROUTE TO METRO MALL TAXI RANK.
- 7.1.1.2 Metro mall (Bree Str. & Sauer Str.) (Origin), Strydom Park Taxi Rank (Randburg) (Destination) -GPCOJ(FTA)1816(1000F310017P00141387)FROM BREE STREET METRO MALL TAXI RANK LOAD, TURN RIGHT WEST STREET, CONTINUE QUEEN ELIZABETH, CONTINUE BERTHA STREET, CONTINUE JAN SMUTS AVENUE, CONTINUE EMPIRE ROAD, CONTINUE EMPIRE / BARRY HERTZOG FLYOVER, CONTINUE BARRY HERTZOG AVENUE, CONTINUE RUSTENBURG ROAD, TURN LEFT FIRST AVENUE, TURN RIGHT MAIN STREET, TURN LEFT CENTRAL ROAD, TURN RIGHT HANS STRIJDOM DRIVE, TURN LEFT HAMMER AVENUE, TURN LEFT GERHARDUS STREET, END GERHARDUS STREET (C/O GERHARDUS AND SUSAN STR).

RETURN ROUTE: START GERHARDUS STREET (C/O GERHARDUS AND SUSAN STR), TURN RIGHT HAMMER AVENUE, TURN RIGHT HANS STRIJDOM DRIVE, TURN LEFT CENTRAL ROAD, TURN RIGHT MAIN STREET, TURN LEFT FIRST AVENUE, TURN RIGHT RUSTENBURG ROAD, CONTINUE BARRY HERTZOG AVENUE, CONTINUE BARRY HERTZOG AVENUE, TURN LEFT EMPIRE ROAD, CONTINUE EMPIRE ROAD, TURN RIGHT JAN SMUTS AVENUE, CONTINUE JAN SMUTS AVENUE, CONTINUE BERTHA STREET, CONTINUE QUEEN ELIZABETH , CONTINUE WEST STREET, CONTINUE WEST STREET, TURN LEFT PIM STREET, END PIM STREET (C/O PIM AND SAUER STR).

7.1.1.3 Wanderers & Wolmarans (Wanderers & Wolmarans) (Origin), Boskop (Rabie Road) (Destination) -GPCOJ(FTA)1815(1000FT1000EN00141389)FROM CORNER WANDERERS STREET AND PLEIN STREET, TURN RIGHT RISSIK STREET, TURN LEFT DE KORTE STREET, CONTINUE DE KORTE STREET, TURN RIGHT BERTHA STREET, CONTINUE JAN SMUTS AVENUE, CONTINUE EMPIRE ROAD, CONTINUE EMPIRE / BARRY HERTZOG FLYOVER, CONTINUE BARRY HERTZOG AVENUE, CONTINUE LINDEN ROAD, CONTINUE THIRD AVENUE, TURN RIGHT FIRST STREET, CONTINUE WEST STREET, CONTINUE HANS STRIJDOM DRIVE, CONTINUE RABIE STREET, CONTINUE RABIE STREET , CONTINUE PRES FOUCHE STREET , END PRES FOUCHE STREET (C/O PRES FOUCHE STR AND SWAZI RD).

RETURN ROUTE: START PRES FOUCHE STREET (C/O PRES FOUCHE STR AND SWAZI RD), CONTINUE RABIE STREET, CONTINUE RABIE STREET, CONTINUE HANS STRIJDOM DRIVE, CONTINUE WEST STREET, CONTINUE FIRST STREET, TURN LEFT THIRD AVENUE, CONTINUE LINDEN ROAD, CONTINUE BARRY HERTZOG AVENUE, TURN LEFT EMPIRE ROAD, START EMPIRE ROAD, TURN RIGHT JAN SMUTS AVENUE, CONTINUE JAN SMUTS AVENUE, CONTINUE BERTHA STREET, TURN LEFT JUTA STREET, TURN RIGHT HARRISON STREET, TURN LEFT DE VILLIERS STREET, CONTINUE DE VILLIERS STREET, CONTINUE DE VILLIERS STREET, TURN RIGHT WANDERERS STREET, END WANDERERS STREET (C/O PLEIN AND WANDERERS STRE).

7.1.1.3 Metro mall (Bree Str. & Sauer Str.) (Origin), Eastgate (Alexandra) (Destination) - GPCOJ(FTA)1814 A1(1000F31205J800141390)FROM METRO MALL TAXI RANK LOAD, TURN LEFT INTO RISSIK STREET, TURN

RIGHT INTO PLEIN STREET, TURN RIGHT INTO EDITH STREET, TURN LEFT INTO BREE STREET, TURN RIGHT INTO BOK STREET DROP OFF AND LOAD, TURN LEFT INTO NUGGET STREET, TURN RIGHT INTO SARATOGA AVENUE, PROCEED STRAIGHT INTO CHARLTON TERRACE AVENUE, PROCED STRAIGHT INTO BECKER STREET, PROCEED STRAIGHT INTO NORTH AVENUE, PROCEED STRAIGHT INTO HOMESTAD STREET TURN LEFT INTO OBSERVATORY AVENUE, PROCEED STRAIGHT INTO MARCIA STREET, PROCEED STRAIGHT INTO ALLUM STREET, TURN LEFT INTO CUMBERLAND AVENUE, TURN LEFT INTO BRADFORD ROAD, TURN LEFT INTO EAST GATE SHOPPING CENTRE DROP OFF AND LOAD.

RETURN ROUTE : RETURN BACK SAME ROUTE UNTIL NORTH AVENUE, TURN RIGHT INTO CURVE STREET, PROCEED STRAIGHT INTO BEZUIDENHOUT AVENUE, PROCEED STRAIGHT INTO GORDON ROAD, TURN RIGHT INTO BETRAMS ROAD, PROCEED STRAIGHT INTO CHARLTON AVENUE, PROCEED INTO SARATOGA AVENUE, PROCEED STRAIGHT INTO WOLMARANS STREET, TURN LEFT INTO KLEIN STREET, TURN RIGHT INTO PLEIN STREET, TURN LEFT INTO LOVEDAY STREET , TURN RIGHT INTO JEPPE STREET, TURN RIGHT INTO NTEMI PILLISO STREET, TURN RIGHT INTO BREE STREET TURN LEFT INTO METRO MALL TAXI RANK.

7.1.1.3 Metro mall (Bree Str. & Sauer Str.) (Origin), Eastgate (Alexandra) (Destination) - GPCOJ(FTA)1814 (1000F31205J800141391)FROM BREE STREET METRO MALL TAXI RANK LOAD, TURN LEFT INTO RISSIK STREET, TURN RIGHT INTO PLEIN STREET, TURN RIGHT INTO EDITH STREET, TURN LEFT INTO BREE STREET, TURN LEFT INTO TWIST STREET, TURN RIGHT INTO BOK STREET DROP OFF AND LOAD, PROCEED STRAIGHT INTO BEIT STREET, TURN LEFT INTO ERIN STREET, PROCEED STRAIGHT INTO DERBY STREET, TURN LEFT INTO FIRST STREET, TURN RIGHT INTO NORTH AVENUE, PROCEED STRAIGHT INTO HOMESTEAD STREET, TURN RIGHT INTO OBSERVATORY AVENUE, PROCEED STRAIGHT INTO MARCIA STREET, PROCEED STRAIGHT INTO ALLUM STREET, TURN LEFT INTO CUMBERLAND AVENUE, TURN LEFT INTO BRADFORD ROAD, TURN LEFT INTO EAST GATE SHOPPING CENTRE DROP OFF AND LOAD.

RETURN ROUTE: RETURN BACK SAME ROUTE UNTIL OBSERVATORY AVENUE, PROCEED STRAIGHT INTO HOMESTAD STREET, TURN LEFT INTO FIRST STREET, TURN RIGHT INTO DERBY STREET, PROCEED TO ERIN STREET, PROCEED INTO BEIT STREET, PROCEED TO BOK STREET, TURN RIGHT INTO TWIST STREET, TURN LEFT INTO WOLMARANS STREET, TURN LEFT INTO KLEIN STREET, TURN RIGHT INTO PLEIN STREET, TURN LEFT INTO LOVEDAY STREET, TURN RIGHT INTO JEPPE STREET, TURN RIGHT INTO NTEMI PILLISI STREET, TURN RIGHT INTO BREE STREET, TURN LEFT INTO METRO MALL TAXI RANK.

7.1.1.3 Mountain View (Kloof & Fredericks) (Origin), Metro mall (Bree Str. & Sauer Str.) (Destination) -GPCOJ(FTA)1829(1000HG1000F300141366)START KLOOF STREET (CNR KLOOF AND FREDERICK STR), TURN RIGHT ECKSTEIN STREET, TURN LEFT INNES STREET, TURN RIGHT FRANCES STREET, TURN LEFT DE LA REY STREET, TURN RIGHT HUNTER STREET, TURN LEFT KENMERE ROAD, TURN RIGHT RALEIGH STREET, CONTINUE HONEY STREET, TURN LEFT TUDHOPE AVENUE, TURN RIGHT ABEL ROAD, TURN LEFT CATHERINE

AVENUE, TURN RIGHT KOTZE STREET, TURN LEFT KLEIN STREET, TURN RIGHT WOLMARANS STREET, TURN LEFT KING GEORGE STREET, CONTINUE KLEIN STREET, TURN RIGHT PLEIN STREET, TURN LEFT LOVEDAY STREET, TURN RIGHT JEPPE STREET, TURN RIGHT WEST STREET, END (CNR PIM AND SAUER STR). RETURN ROUTE: START WEST STREET (CNR PIM AND SAUER STR), TURN RIGHT PIM STREET, BACKTRACK PIM STREET, TURN RIGHT WEST STREET, CONTINUE QUEEN ELIZABETH, TURN RIGHT JUTA STREET, TURN RIGHT DE BEER STREET, TURN LEFT SMIT STREET, TURN LEFT KLEIN STREET, TURN RIGHT PRETORIA STREET, TURN LEFT SMIT STREET, TURN LEFT KLEIN STREET, TURN RIGHT PRETORIA

PIM STREET, TURN RIGHT WEST STREET, CONTINUE QUEEN ELIZABETH, TURN RIGHT JUTA STREET, TURN RIGHT DE BEER STREET, TURN LEFT SMIT STREET, TURN LEFT KLEIN STREET, TURN RIGHT PRETORIA STREET, TURN RIGHT CATHERINE AVENUE, TURN LEFT ABEL ROAD, TURN LEFT TUDHOPE AVENUE, TURN RIGHT HILLBROW STREET, TURN LEFT HARROW ROAD, TURN RIGHT RALEIGH STREET, CONTINUE ROCKEY STREET, CONTINUE OBSERVATORY AVENUE, TURN LEFT INNES STREET, TURN RIGHT ECKSTEIN STREET, TURN LEFT KLOOF STREET, END (CNR KLOOF AND FREDERICK STR).

7.1.1.3 FARADAY TAXI RANK (Origin), ANDREW MURRAY (Bryanston) (Destination) -GPCOJ(FTA)1827(1001OY13646000141370)FROM FARADAY TAXI RANK LOAD,INTO STEVENSON ROAD,TURN LEFT INTO VON WOLLIEGHT STREET,TURN LEFT INTO MAIN STREET,TURN RIGHT INTO TROY STREET,PROCEED TO R55,PASS JOUBERT PARK,PROCEED TO EMPIRE ROAD.TURN RIGHT INTO QUEENS STREET,TURN RIGHT INTO JUNCTION ROAD,TURN RIGHT INTO YOLK STREET,/PARKLANE ,PROCEED TO ST. ANDREWS STREET,PROCEED STRAIGHT INTO JOHANNESBURG HOSPITALTEMPORARY ALLOCATED TAXI RANK DROP OFF AND LOAD.

RETURN ROUTE:RETURN BACK THE SAME ROUTE UNTIL YOLK STREET,TURN LEFT INTO RIDGE STREET,TURN RIGHT INTO BOUNDARY ROAD,PROCEED TO LOIUS BOTHA AVENUE,PROCEED AND PASS FIRE STATION ,PROCEED TO BECKER STREET,TURN RIGHT INTO JAGGER STREET ,PROCEED INTO CLAIM STREET,PROCEED STRAIGHT AND TURN RIGHT INTO MAIN STREET,TURN LEF INTO VON WILLIEGH STREET,PROCEED INTO STEVENSON ROAD INTO FARADAY TAXI RANK.

7.1.1.3 KRUIS (Johannesburg CBD) (Origin), CROYDON TAXI RANK (Destination) -

GPCOJ(FTA)1841(135KNB1001TQ10141350)FROM CORNER KRUIS AND MARKET STREET TEMPORARY ALLOCATED TAXI RANK LOAD, PROCEED TO BEZUIDENHOUT STREET, CONTINUE KITCHENER AVENUE, CONTINUE BROAD WAY, CONTINUE ALLUM, CONTINUE N12 FREEWAY, CONTINUE N12 NATIONAL FREEWAY, CONTINUE N12 OFF RAMP, CONTINUE BOEING WEST ROAD, CONTINUE N12 ON RAMP, CONTINUE N12 NATIONAL FREEWAY, CONTINUE N12 OFF RAMP TO VAN RIEBEEC ROAD, CONTINUE N12 ON RAMP, TURN RIGHT VAN RIEBEECK ROAD, CONTINUE NORTH REEF ROAD, CONTINUE AG DE WIT DRIVE, TURN LEFT MAIN ROAD, CONTINUE VIOLET ROAD, TURN LEFT RIETFONTEIN ROAD, CONTINUE PRETORIA ROAD, CONTINUE STREET, TURN LEFT BARBARA ROAD, CONTINUE DRIEFONTEIN ROAD, CONTINUE LUNIK DRIVE, END LUNIK DRIVE (C/O LUNIK DR AND TERRACE RD).

RETURN ROUTE: START LUNIK DRIVE (C/O LUNIK DR AND TERRACE RD), CONTINUE DRIEFONTEIN ROAD, CONTINUE BARBARA ROAD, CONTINUE ISANDO STREET, CONTINUE BARBARA ROAD, TURN RIGHT STREET, CONTINUE PRETORIA ROAD, TURN RIGHT OAK AVENUE, TURN LEFT RIETFONTEIN ROAD, TURN RIGHT VIOLET ROAD, CONTINUE MAIN ROAD, TURN RIGHT AG DE WIT DRIVE, CONTINUE NORTH REEF ROAD, CONTINUE VAN RIEBEECK ROAD, TURN LEFT N12 ON RAMP, CONTINUE N12 NATIONAL FREEWAY, CONTINUE N12 FREEWAY, CONTINUE ALLUM, CONTINUE BROAD WAY, CONTINUE KITCHENER AVENUE, CONTINUE BEZUIDENHOUT STREET, CONTINUE MARKET STREET, CONTINUE INTERCHANGE, CONTINUE COMMISSIONER STREET, TURN RIGHT KRUIS STREET , END KRUIS STREET (C/O KRUIS AND MARKET STREET).

7.1.1.3 NOORD (Johannesburg CBD) (Origin), NATALSPRUIT HOSPITAL TAXI RANK IN KATLEHONG (Destination) -GPCOJ(FTA)1840(135KF81001L510141351)START NOORD STREET TAXI RANK LOAD, TURN RIGHT END STREET, TURN LEFT ROCKEY STREET, CONTINUE ERROR STREET, TURN RIGHT HEIDELBERG ROAD, TURN RIGHT SOUTH RAND ROAD, TURN LEFT R59 FREEWAY, CONTINUE SYBRAND VAN NIEKERK OFF RAMP, CONTINUE SYBRAND VAN NIEKERK ON RAMP, CONTINUE R59 FREEWAY, CONTINUE SYBRAND VAN NIEKERK OFF RAMP, CONTINUE SYBRAND VAN NIEKERK ON RAMP, CONTINUE R59 FREEWAY, CONTINUE SYBRAND VAN NIEKERK ON RAMP, TURN LEFT SWARTKOPPIES (R554) ROAD, TURN RIGHT POTGIETER STREET, CONTINUE BOSWORTH STREET, CONTINUE KUMALO STREET, TURN LEFT STREET, CONTINUE HOSPITAL STREET, END HOSPITAL STREET (C/O HOSPITAL AND KGOTSO STREET).

RETURN ROUTE : START HOSPITAL STREET (C/O HOSPITAL AND KGOTSO STR), CONTINUE STREET, TURN LEFT INTO MASAKHANE STREET, PROCEED TO BLACK REEF ROAD, TURN LEFT INTO HEIDELBURG ROAD, TURN RIGHT INTO N3, TURN LEFT INTO N17 SOUTH, PROCEED TO TOLL GATE, TURN RIGHT INTO WEMMERPAN ROAD, TURN LEFT INTO ROSETTENVILLE ROAD, PROCEED STRAIGHT TO VON WILLIGH STREET, TURN RIGHT INTO BREE STREET, TURN LEFT INTO BANKET STREET , INTO NOORD STREET TAXI RANK.

7.1.1.3 WANDERERS (Johannesburg CBD) (Origin), Strijdom Park (Sandton / Rosebank) (Destination) -GPCOJ(FTA)1847(135KNG120A0M00141341)FROM CORNER PLEIN STREET AND WANDERERS STREET, TEMPORARY ALLOCATED TAXI RANK LOAD, TURN RIGHT RISSIK STREET, TURN LEFT INTO DE KORTE STREET, TURN RIGHT INTO BERTHA STREET, CONTINUE JAN SMUTS AVENUE, CONTINUE EMPIRE ROAD, TURN RIGHT BARRY HERTZOG AVENUE, CONTINUE LINDEN ROAD, CONTINUE THIRD AVENUE, TURN RIGHT FIRST STREET, CONTINUE WEST STREET, CONTINUE HANS STRIJDOM DRIVE, TURN LEFT HAMMER AVENUE, TURN LEFT GERHARDUS STREET, END (C/O GERHARDUS AND SUSAN STREET).

RETURN ROUTE : START GERHARDUS STREET (C/O GERHARDUS AND SUSAN STREET), TURN RIGHT HAMMER AVENUE, TURN RIGHT HANS STRIJDOM DRIVE, CONTINUE WEST STREET, CONTINUE FIRST STREET, TURN LEFT THIRD AVENUE, CONTINUE LINDEN ROAD, CONTINUE BARRY HERTZOG AVENUE, TURN LEFT EMPIRE ROAD, TURN RIGHT JAN SMUTS, TURN LEFT JAN SMUTS AVENUE, CONTINUE BERTHA STREET, CONTINUE QUEEN ELIZABETH , CONTINUE WEST STREET, TURN LEFT BREE STREET, CONTINUE BREE STREET, TURN LEFT WANDERERS STREET, END WANDERERS STREET (C/O PLEIN AND WANDERERS STREET).

- 7.1.1.3 Ennerdale (Ennerdale / Orange Farm) (Origin), Lenasia (Doornkop / Soweto) (Destination) -GPCOJ(FTA)1846(1205TL12058600141342)FROM LEHAE TEMPORARY ALLOCATED TAXI RANK AT TULIT STREET LOAD, TURN LEFT INTO GOLEN HIGHWAY, TURN RIGHT INTO R554, OLD VEREENIGING , PROCEED STRAIGHT AND TURN LEFT INTO GEMSBOK STREET, PROCEED STRAIGHT INTO LENASIA TEMPORARY ALLOCATED TAXI RANK OPPOSITE VILLAGE BAKERY DROP OFF AND LOAD AND RETURN BACK SAME ROUTE TO LEHAE TEMPORARY ALLOCATED TAXI RANK.
- 7.1.1.3 Bassonia (Johannesburg South) (Origin), NATALSPRUIT HOSPITAL TAXI RANK IN KATLEHONG (Destination) -GPCOJ(FTA)1809(1205B91001L510141120)FROM BASSONIA TEMPORARY ALLOCATED TAXI RANK (C/O COMARO STR AND SOETDORING AV) LOAD, TURN LEFT BELLAIRS DRIVE, CONTINUE MICHELLE AVENUE, TURN RIGHT SWARTKOPPIES (R554) ROAD, TURN LEFT POTGIETER STREET, TURN RIGHT BOSWORTH STREET, CONTINUE KUMALO STREET, TURN LEFT UNKNOWN STREET, CONTINUE HOSPITAL STREET, END

HOSPITAL STREET (C/O HOSPITAL AND KGOTSO STR).

RETURN ROUTE: START HOSPITAL STREET (C/O HOSPITAL AND KGOTSO STR), CONTINUE STREET, START KUMALO STREET, CONTINUE BOSWORTH STREET, START POTGIETER STREET, TURN RIGHT SWARTKOPPIES (R554) ROAD, CONTINUE SWARTKOPPIES (R554) ROAD, TURN RIGHT MICHELLE AVENUE, CONTINUE BELLAIRS DRIVE, TURN RIGHT COMARO STREET, END COMARO STREET (C/O COMARO STR AND SOETDORING AV).

7.1.1.4 Glenvista (Johannesburg South) (Origin), NATALSPRUIT HOSPITAL TAXI RANK IN KATLEHONG (Destination) -GPCOJ(FTA)1811(1205B21001L510141121)FROM GLEN MALL SHOPPING CENTRE TAXI RANK (C/O ORPEN AND LETABA ROAD)LOAD, CONTINUE BOUNDARY LANE, TURN RIGHT COMARO STREET, TURN LEFT N12 SOUTHERN BYPASS ON RAMP, CONTINUE N12 SOUTHERN BYPASS FREEWAY, TURN LEFT SYBRAND VAN NIEKERK OFF RAMP, CONTINUE N12 SOUTHERN BYPASS OFF RAMP, CONTINUE N12 SOUTHERN BYPASS ON RAMP, CONTINUE SYBRAND VAN NIEKERK ON RAMP, CONTINUE R59 FREEWAY, CONTINUE R59 FREEWAY, CONTINUE SYBRAND VAN NIEKERK OFF RAMP, CONTINUE SYBRAND VAN NIEKERK ON RAMP, CONTINUE SYBRAND VAN NIEKERK ON RAMP, CONTINUE SYBRAND VAN NIEKERK ON RAMP, TURN LEFT SWARTKOPPIES (R554) ROAD, TURN RIGHT POTGIETER STREET, CONTINUE BOSWORTH STREET, CONTINUE KUMALO STREET, TURN LEFT STREET, CONTINUE HOSPITAL STREET (C/O HOSPITAL AND KGOTSO STR).

RETURN ROUTE: START HOSPITAL STREET (C/O HOSPITAL AND KGOTSO STR), CONTINUE STREET, TURN RIGHT KUMALO STREET, CONTINUE BOSWORTH STREET, CONTINUE POTGIETER STREET, TURN LEFT SWARTKOPPIES (R554) ROAD, TURN RIGHT SYBRAND VAN NIEKERK OFF RAMP, CONTINUE R59 FREEWAY, CONTINUE R59 FREEWAY, CONTINUE R59 FREEWAY, CONTINUE SYBRAND VAN NIEKERK OFF RAMP, TURN LEFT SYBRAND VAN NIEKERK ON RAMP, CONTINUE SYBRAND VAN NIEKERK ON RAMP, CONTINUE N12 SOUTHERN BYPASS FREEWAY, CONTINUE N12 SOUTHERN BYPASS OFF RAMP, TURN RIGHT COMARO STREET, TURN LEFT BOUNDARY LANE, CONTINUE ORPEN ROAD (C/O ORPEN AND LETABA RD).

- 7.1.1.4 CAXTON (Johannesburg Other) (Origin), SMIT (Fairland) (Destination) -GPCOJ(FTA)1834(133QAW135VAW00141361)FROM CROESUS STATION CORNER CAXTON AND EDISON ROAD TEMPORARY ALLOCATED TAXI RANK, TURN RIGHT INTO NOBEL ROAD, TURN LEFT INTO PRICE STREET, TURN RIGHT INTO COMMANDO ROAD, TURN LEFT INTO HAMILTON STREET, TURN RIGHT INTO GRIFFITH ROAD. PROCEED INTO ERIC ROAD, PROCEED INTO 8TH STREET, TURN RIGHT JOHANNES STREET, PROCEED INTO MAIN STREET, TURN INTO WEST STREET, TURN LEFT INTO D.F. MALAN DRIVE, TURN LEFT INTO PANDORING DRIVE. PROCEED INTO WELTEVREEDEN ROAD, PROCEED TO 14TH AVENUE, TURN RIGHT INTO SOPHIA ROAD, PROCEED INTO SMITH STREET PASSING FAIRLANDS POLICE STATION, PROCEED INTO SPAR SHOPPING CENTRE RETURN TRIP SAME AS ABOVE
- 7.1.1.4 CAXTON (Johannesburg Other) (Origin), Northgate Shopping Centre (Olievenhout RD) (Destination) -GPCOJ(FTA)1837A1(133QAW1000G600141355)FROM CROESUS STATION CORNER KELVIN AND EDISON ROAD LOAD, TURN RIGHT MARAISBURG ROAD, TURN RIGHT N1 NATIONAL ON RAMP, CONTINUE N1 NATIONAL FREEWAY, CONTINUE HANS STRIJDOM OFF RAMP, SHARP RIGHT HANS STRIJDOM DRIVE, TURN RIGHT HAMMER AVENUE, TURN LEFT GERHARDUS STREET, END GERHARDUS STREET (C/O GERHARDUS AND SUSAN STR).
 RETURN ROUTE: START GERHARDUS STREET C/O GERHARDUS AND SUSAN STR), TURN RIGHT HAMMER AVENUE, TURN LEFT HANS STRIJDOM DRIVE, TURN LEFT N1 NATIONAL ON RAMP, CONTINUE N1 NATIONAL EREEWAY, CONTINUE FOURFEENTH AVE OFF RAMP, CONTINUE N1 WESTERN RYPASS ON RAMP, TURN LEFT

AVENUE, TURN LEFT HANS STRIJDOM DRIVE, TURN LEFT N1 NATIONAL ON RAMP, CONTINUE N1 NATIONAL FREEWAY, CONTINUE FOURTEENTH AVE OFF RAMP, CONTINUE N1 WESTERN BYPASS ON RAMP, TURN LEFT N1 NATIONAL FREEWAY, CONTINUE N1 NATIONAL OFF RAMP, CONTINUE MARAISBURG ROAD, TURN RIGHT KELVIN , END KELVIN (C/O KELVIN AND EDISON RD).

7.1.1.4 CAXTON (Johannesburg Other) (Origin), Northgate Shopping Centre (Olievenhout RD) (Destination) -GPCOJ(FTA)1837(133QAW1000G600141356)FROM CROESUS STATION CORNER KELVIN STREET AND EDISON ROAD, TURN LEFT INTO MARAISBURG ROAD, TURN RIGHT N1 NATIONAL ON RAMP, CONTINUE N1 NATIONAL FREEWAY, CONTINUE D.F. MALAN OFF RAMP, TURN LEFT BEYERS NAUDE DRIVE, TURN RIGHT NORTHUMBERLAND AVENUE, TURN RIGHT OLIEVENHOUT AVENUE, END OLIEVENHOUT AVENUE (C/O OLIEVENHOUT AV AND DOUGLAS CRES). DROP OFF AND LOAD.

RETURN ROUTE: START OLIEVENHOUT AVENUE (C/O OLIEVENHOUT AV AND DOUGLAS CRES), TURN LEFT NORTHUMBERLAND AVENUE, TURN LEFT BEYERS NAUDE DRIVE, TURN RIGHT N1 WESTERN BYPASS ON RAMP, CONTINUE N1 NATIONAL FREEWAY, CONTINUE FOURTEENTH AVE OFF RAMP, CONTINUE N1 WESTERN BYPASS ON RAMP, TURN LEFT N1 NATIONAL FREEWAY, CONTINUE N1 NATIONAL OFF RAMP, CONTINUE MARAISBURG ROAD, TURN RIGHT KELVIN STREET, END KELVIN STREET (C/O KELVIN STR AND EDISON RD).

7.1.1.4 Orange Grove (Sandton / Rosebank) (Origin), CHAUCER (Princes) (Destination) -

GPCOJ(FTA)1825(1205Y9135Q2B00141379)FROM ORANGE GROOVE TENTH STREET (LOUIS BOTHA AV AND TENTH STR), TURN RIGHT NINTH AVENUE, TURN LEFT CLUB STREET, SHARP RIGHT CIVIN ROAD, CONTINUE CIVIN DRIVE, TURN RIGHT CHAUCER AVENUE, END CHAUCER AVENUE (C/O CHAUCER AND SPENSER AV).

RETURN ROUTE : START CHAUCER AVENUE (C/O CHAUCER AND SPENSER AV), TURN LEFT CIVIN DRIVE, CONTINUE CIVIN ROAD, SHARP LEFT CLUB STREET, TURN RIGHT NINTH AVENUE, TURN LEFT NINTH STREET, TURN RIGHT LOUIS BOTHA AVENUE, END LOUIS BOTHA AVENUE (LOUIS BOTHA AV AND TENTH STR).

7.1.1.4 PLEIN (Johannesburg CBD) (Origin), SMIT (Fairland) (Destination) -

GPCOJ(FTA)1836(135KHJ135VAW00141357)FROM CORNER RISSIK AND PLEIN STREET TEMP[ORARY ALLOCATED TAXI RANK LOA D, TURN LEFT DE KORTE STREET, CONTINUE ENOCH SONTONGA AVENUE, TURN RIGHT ANNET ROAD, CONTINUE KINGS WAY, TURN RIGHT MAIN ROAD, CONTINUE BEYERS NAUDE DRIVE, TURN LEFT PENDORING ROAD, CONTINUE WELTEVREDEN ROAD, CONTINUE FOURTEENTH AVENUE, TURN RIGHT SOPHIA STREET, CONTINUE SMIT STREET (C/O SMIT AND FIRST AV).

RETURN ROUTE: START SMIT STREET (C/O SMIT AND FIRST AV), CONTINUE SOPHIA STREET, TURN LEFT FOURTEENTH AVENUE, CONTINUE WELTEVREDEN ROAD, CONTINUE PENDORING ROAD, TURN RIGHT BEYERS NAUDE DRIVE, CONTINUE MAIN ROAD, TURN LEFT KINGS WAY, CONTINUE ANNET ROAD, TURN LEFT ENOCH SONTONGA AVENUE, CONTINUE JORISSEN STREET, TURN RIGHT HARRISON STREET, TURN LEFT BREE STREET, TURN LEFT WANDERERS STREET, TURN LEFT PLEIN , END PLEIN (C/O RISSIK AND PLEIN STR).

7.1.1.4 WANDERERS (Johannesburg CBD) (Origin), Florida (Northcliff) (Destination) -GPCOJ(FTA)1833(135KNG1205F300141362)FROM CORNER PLEIN STREET AND WANDERERS STREET, TURN RIGHT INTO RISSIK STREET, TURN LEFT INTO DE KORTE STREET,PROCEED STRAIGHT INTO ENOCH SONTONGA AVENUE, TURN RIGHT INTO ANNET ROAD, CONTINUE KINGS WAY, CONTINUE PERTH ROAD, TURN RIGHT LEWES ROAD, TURN LEFT TENBY STREET, TURN RIGHT THORNTON ROAD, CONTINUE EDWARD ROAD, CONTINUE CORONATION STREET, TURN LEFT JOHANNES ROAD, CONTINUE MEYER ROAD, TURN RIGHT EIGHTH STREET, TURN LEFT LONG ROAD, TURN RIGHT GORDON ROAD, CONTINUE GORDON ROAD, CORNER GORDON ROAD AND LANGE STREET AT FLORIDA TEMPORARY ALLOCATED TAXI RANK DROP OFF AND LOAD.

RETURN ROUTE: START BERGBRON DRIVE (C/O BERGBRON AND GORDON RD), TURN LEFT VERONA DRIVE, TURN LEFT BERGBRON DRIVE, TURN RIGHT WASHINGTON DRIVE, TURN LEFT COLUMBIA DRIVE, TURN RIGHT ROCKCLIFF DRIVE, CONTINUE FIFTH ROAD, TURN RIGHT NINTH STREET, TURN LEFT WEST ROAD, TURN RIGHT LONG ROAD, TURN LEFT EIGHTH STREET, TURN LEFT MEYER ROAD, CONTINUE JOHANNES ROAD, TURN RIGHT CORONATION STREET, CONTINUE EDWARD ROAD, CONTINUE THORNTON ROAD, TURN LEFT TENBY STREET, TURN RIGHT LEWES ROAD, TURN LEFT PERTH ROAD, CONTINUE KINGS WAY, CONTINUE ANNET ROAD, TURN LEFT ENOCH SONTONGA AVENUE, CONTINUE JORISSEN STREET, TURN RIGHT BERTHA STREET, CONTINUE QUEEN ELIZABETH, CONTINUE WEST STREET, TURN LEFT BREE STREET, TURN LEFT WANDERERS STREET, END (C/O PLEIN AND WANDERERS STR).

7.1.1.4 PLEIN (Johannesburg CBD) (Origin), RANDBURG MALL TAXI RANK @ JAN SMUTS & HENDRICK VERWOERD DRIVE (Destination) - GPCOJ(FTA)1830(135KHJ1001L800141365)FROM CORNER ELOFF STREET AND PLEIN STREET TEMPORARY ALLO9CATED TAXI RANK LOAD, TURN RIGHT RISSIK STREET, TURN LEFT DE KORTE STREET, TURN RIGHT BERTHA STREET, CONTINUE JAN SMUTS AVENUE, CONTINUE HENDRIK VERWOERD DRIVE, TURN RIGHT DOVER STREET, END DOVER STREET(C/O DOVER AND HILLTOP STR).

RETURN ROUTE: START DOVER STREET (C/O DOVER AND HILLTOP STR), TURN LEFT HENDRIK VERWOERD DRIVE, CONTINUE JAN SMUTS AVENUE, TURN LEFT JORISSEN STREET, TURN RIGHT HARRISON STREET, TURN LEFT DE VILLIERS STREET, TURN RIGHT WANDERERS STREET, TURN RIGHT PLEIN, END PLEIN (C/O PLEIN AND RISSIK STR).

7.1.1.4 PLEIN (Johannesburg CBD) (Origin), Johannesburg Other (Johannesburg South) (Destination) -GPCOJ(FTA)1813(135KHJ12059J00141394) CNR.ELOFF STREET AND PLEIN STREET TEMPORARY ALLOCATED TAXI RANK ????? JOHANNESBURG HOSPITAL TAXI RANK START PLEIN STREET (C/O PLEIN AND ELOFF STR), TURN RIGHT RISSIK STREET, CONTINUE LOVEDAY STREET, TURN RIGHT HOOFD STREET, CONTINUE JOUBERT STREET, CONTINUE JOUBERT AVENUE, TURN LEFT EMPIRE ROAD, TURN RIGHT HILLSIDE ROAD, TURN LEFT WELLINGTON ROAD, TURN RIGHT ST DAVIDS PLACE, TURN RIGHT ST ANDREWS ROAD, TURN LEFT VICTORIA AVENUE, TURN RIGHT JUBILEE ROAD , END (C/O QUEEN AND JUBILEE RD).

RETURN ROUTE: START JUBILEE ROAD, PROCED STRAIGHT AND, TURN RIGHT PRINCESS OF WALES TERRACE, CONTINUE CARSE O'GOWRIE ROAD, CONTINUE ST ANDREWS ROAD, TURN LEFT QUEENS ROAD, TURN LEFT SAM HANCOCK STREET, TURN RIGHT CLARENDON STREET, TURN RIGHT KLEIN STREET, TURN

RIGHT WOLMARANS STREET, TURN LEFT KING GEORGE STREET, CONTINUE KLEIN STREET, TURN RIGHT PLEIN STREET, (C/O PLEIN AND ELOFF STREET).

7.1.1.4 NOORD (Johannesburg CBD) (Origin), KLOOF (Melville) (Destination) -

GPCOJ(FTA)1826A1(135KF81360BH00141375)FROM NOORD STREET TAXI RANK INTO CLAIM STREET, TURN LEFT DE VILLIERS STREET, TURN LEFT NUGGET STREET, TURN RIGHT HADFIELD ROAD, TURN LEFT TUDHOPE AVENUE, TURN RIGHT LOUIS BOTHA AVENUE,TURN RIGHT INTO SANTA PETER ROAD,PROCEED STRAIGHT INTO YOUNG AVENUE,PROCED TO FREDERICK STREET,TURN LEFT INTO JUDITH STREET,TURN RIGHT INTO GRACE STREET,TURN LEFT INTO SYLVIA PASS,TURN RIGHT INTT GROVE STREET,TURN LEFT INTO KLOOF STREET,TURN RIGHT INTO CLUB STREET,PROCEED TO DOWERGLEN TEMPORARY ALLOCATED TAXI RANK DROP OFF AND LOAD AND RETURN BACK SAME ROUTE TO JOHANNESBURG NOORD STREET TAXI RANK.

7.1.1.5 NOORD (Johannesburg CBD) (Origin), ASPEN (Bryanston) (Destination) -GPCOJ(FTA)1826(135KF81363DF00141376)FROM NOORD STREET TAXI RANK LOAD ,INTO CLAIM STREET , TURN LEFT DE VILLIERS STREET, TURN LEFT NUGGET STREET, TURN RIGHT HADFIELD ROAD, TURN LEFT TUDHOPE AVENUE, TURN RIGHT LOUIS BOTHA AVENUE, TURN RIGHT SEVENTH STREET, TURN LEFT NINTH AVENUE, TURN RIGHT CLUB STREET, TURN RIGHT LINKSFIELD ROAD, TURN LEFT ELM STREET, END ELM STREET (ELM AND ASPEN RD).

RETURN ROUTE: START ELM STREET (ELM AND ASPEN RD), TURN RIGHT LINKSFIELD ROAD, TURN LEFT CLUB STREET, TURN LEFT NINTH AVENUE, TURN RIGHT SEVENTH STREET, TURN LEFT LOUIS BOTHA AVENUE, TURN LEFT CLAIM, END CLAIM (NOORD AND CLAIM STR).

7.1.1.5 PLEIN (Johannesburg CBD) (Origin), Yeoville (Cavendishweg & Hunter) (Destination) -GPCOJ(FTA)1828A1(135KHJ1000HF00141367)FROM ELOFF STREET AND PLEIN STREET TEMPORARY ALLOCATED TAXI RANK LOAD, TURN RIGHT INTO WANDERERS STREET, TURN LEFT INTO BREE STREET, PROCEED AND TURN LEFT INTO NUGGET STREET, PROCEED STRAIGHT INTO HADFIED ROAD, PROCEED TO TUDHOPE STREET, TURN RIGHT INTO ABEL ROAD, PROCEED STRAIGHT INTO HENDON ROAD, PROCEED STRAIGHT INTO DURBAN ROAD, TURN LEFT INTO BEZUIDENHOUT STREET, TURN RIGHT INTO NATAL STREET, PROCEED STRAIGHT INTO DE LA REY STREET, TURN LEFT INTO REGENT STREET IN YEOVILLE TEMPORARY ALLOCATED TAXI RANK DROP OFF AND LOAD.

RETURN ROUTE :FROM TEMPORARY TAXI RANK, TURN LEFT INTO BEZUIDENHOUT STREET, TURN RIGHT INTO ISIPHINGO STREET, PROCEED STRAIGHT TO WERBER STREET, PROCEED TO PADNATO STREET, PROCEED TO CAROLINE STREET, PROPCED TO EDITH CAVELL STREET, TURN RIGHT INTO WOLMARANS STREET, TURN LET INTO HARRISON STREET, TUURN LEFT INTO PLEIN STREET, PROCEED STRAIGHT INTO CORNER PLEIN AND ELOFF STREET TEMPORARY ALLOCATED TAXI RANK.

7.1.1.5 PLEIN (Johannesburg CBD) (Origin), Yeoville (Cavendishweg & Hunter) (Destination) -GPCOJ(FTA)1828(135KHJ1000HF00141368)START PLEIN STREET (PLEIN AND WANDERERS STR), TURN LEFT KLEIN STREET, CONTINUE KING GEORGE STREET, TURN RIGHT SMIT STREET, CONTINUE SARATOGA AVENUE, TURN LEFT SIEMERT ROAD, CONTINUE JOE SLOVO DRIVE, TURN RIGHT HENDON STREET, PROCEED TO PERCY STREET,TURN RIGHT HARLEY STREET, TURN LEFT BEZUIDENHOUT STREET, TURN RIGHT NATAL STREET, PROCEED TO DE LA REY STREET, TURN RIGHT OBSERVATORY AVENUE, TURN LEFT INNES STREET, TURN RIGHT ECKSTEIN STREET,PROCEED AND TURN LEFT KLOOF STREET, PROCEED TO MOUNTAIN KLOOF . END (CNR KLOOF AND FREDERICK STR).

RETURN ROUTE : FROM TAXI RANK RETURN BACK SAME ROUTE UNTIL FRANCIS STREET, TURN LEFT INTO DE LA REY STREET, TURN RIGHT INTO HUNTERS ROAD, TURN LEFT INTO FORTOSQUE STREET, TURN RIGHT INTO RANNYH STREET, PROCEED TO HONEY STREET, TURN LEF TO TUDHOPE STREET, TURN RIGHT TO ABEL ROAD, TURN LEFT TO CATHERINE STREET, TURN RIGHT INTO KOTZE STREET, TURN LEFT INTO KLEIN STREET, TURN RIGHT INTO WOLMARANS STREET ,TURN LEFT TO KING GEORGE STREET, PROCEED TO KLEIN STREET ,TURN RIGHT T TO PLEIN STREET, END CORNER KLEIN &WANDERERS STREET.

New OL

0

4) not available
 6)

 3) 54 NICKEL CRESCENT, EXT 5, ELDORADO PARK, 1812 ENNERDALE TAXI ASSOCIATION
 5) 1 x 21 (Seating)
 Gazette Number: GPGWR368 MBT (27 Feb 2019)

7.1.) Proposed List of Routes

¹⁾ AOGPGP0110653 2) MM SHUNGU 7003046285083

- 7.1.1.) Minibus taxi-type service
- 7.1.1.1. Vlakfontein (Roodepoort) (Origin), LENASIA MAIN TAXI RANK (Destination) -GPCOJ(ETA)1414(1200YA1001SA00199294)FROM VLAKFONTEIN/LEHAE EXT TWO JOIN VERBENA STREET THEN LEFT TO AZALIA AND RIGHT TO PRIMROSE, LEFT TO TULIP STREET AND RIGHT TO ARISI STREET, PROCEED AND JOIN GOLDEN HIGHWAY AND LEFT INTO R554, PROCEED AND JOIN NERVANA, PROCEED STRAIGHT AND LEFT INTO ROSE AVENUE, PROCEED TO LENASIA MAIN TAXI RANK AND BACK THE SAME ROUTE
- 7.1.1.2. Vlakfontein (Roodepoort) (Origin), KLIPTOWN TAXI RANK (Destination) -GPCOJ(ETA)1415(1200YA10020S00199295)FROM VLAKFONTEIN/LEHAE EXT TWO JOIN VERBENA STREET THEN LEFT TO AZALIA AND RIGHT TO PRIMROSE, LEFT TO TULIP STREET AND RIGHT TO ARISI STREET, PROCEED AND JOIN GOLDEN HIGHWAY AND LEFT INTO R554, PROCEED TURN RIGHT TO FUSHIA ROAD AND PASS KLIPSPRUIT WEST AND LEFT INTO MAIN STREET AND PROCEED STRAGHT TO KLIPTOWN TAXI RANK AND BACK THE SAME ROUTE
- 7.1.1.3. Ennerdale Ext 14 (Percy str & Skeleton) (Origin), SOUTHGATE MALL TAXI RANK (Destination) -GPCOJ(ETA)1402.A1(10002R1001YK00119593)START PERCY STREET (C/O PERCY STR AND SKELETON STR), TURN RIGHT ALABASTER STREET, CONTINUE DOLOMITE STREET, TURN LEFT ALABASTER STREET, CONTINUE DYKE CLOSE, CONTINUE ALABASTER STREET, CONTINUE ALABASTER STREET, TURN RIGHT PERCY STREET, TURN LEFT LOAM STREET, TURN LEFT SPINEL ROAD, TURN LEFT SYLVINE STREET, TURN RIGHT SPINEL ROAD, TURN RIGHT ORMSON STREET, TURN LEFT NICKEL STREET, CONTINUE SKELTON STREET, TURN RIGHT CHARLES STREET, TURN RIGHT SEVENTH AVENUE, TURN LEFT PERCY STREET, TURN RIGHT R557 ROAD, TURN LEFT GOLDEN (R553) HIGHWAY, SHARP RIGHT N12 ON RAMP, TURN LEFT N12 MOROKA BYPASS MAIN ROUTE, TURN LEFT NI NATIONAL FREEWAY, CONTINUE GOLDEN HIGHWAY OFF RAMP, TURN RIGHT GOLDEN (R553) HIGHWAY, TURN RIGHT MAIN ROAD, TURN RIGHT COLUMBINE AVENUE (COLUMBINE AV AND RIFLE RANGE)
- 7.1.1.4. Lawley (Mackerel & Main Road) (Origin), JOHANNESBURG METRO MALL TAXI RANK (Destination) -GPCOJ(ETA)1407(10002U1001RW00119594)START AT CORNER MACKEREL STREET AND P162/1, TURN LEFT INTO P162/1, TURN LEFT INTO BARACUDA ROAD, PROCEED STRAIGHT TO ANGIE STREET, RETURN TO MACKEREL STREET, AND TURN RIGHT INTO P162/1, PROCEED STRAIGHT TO GRASMERE TOLL PLAZA AND TO NI NORTH, OR R553, TURN LEFT INTO SELBY OFF RAMP, INTO VILLAGE STREET, TURN LEFT INTO SAUER STREET, PROCEED STRAIGHT INTO GWIGWI MRWIBI STREET, TURN RIGHT INTO BREE TAX RANK.

RETURN ON SAME ROUTE

7.1.1.5. Lawley (Mackerel & Main Road) (Origin), JOHANNESBURG METRO MALL TAXI RANK (Destination) -GPCOJ(ETA)1407.A1(10002U1001RW00119595)START AT CORNER MACKEREL STREET AND P162/1, TURN LEFT INTO P162/1, TURN LEFT INTO BARACUDA ROAD, PROCEED STRAIGHT TO ANGIE STREET, RETURN TO MACKEREL STREET, AND TURN RIGHT INTO P162/1,PROCEED STRAIGHT TO GRASMERE TOLL PLAZA AND TO NI NORTH, OR R553, PROCEED STRAIGHT INTO K43,PROCEED STRAIGHT INTO N12 NORTH, PROCEED STRAIGHT AND TURN LEFT INTO SELBY OFF RAMP, INTO VILLAGE STREET, TURN LEFT INTO SAUER STREET, PROCEED STRAIGHT INTO GWIGWI MRWIBI STREET, TURN RIGHT INTO BREE TAX RANK.

RETURN ON SAME ROUTE

7.1.1.6. LAWLEY EXT 2 TAXI RANK (Origin), JOHANNESBURG METRO MALL TAXI RANK (Destination) -GPCOJ(ETA)1408(10002V1001RW00119596)FROM THE WALTER AND FIRST AVENUE, PROCEED STRAIGHT TO LOUIS ROAD, TURN LEFT INTO 9TH AVENUE, PROCEED STRAIGHT TO WALTER ROAD, TURN LEFT INTO WALTER ROAD, PROCEED AND TURN RIGHT INTO LENASIA DRIVE (RSSP), PROCEED UNTIL K43, PROCEED INTO N12 NORTH PROCEED INTO N1 NORTH, INTO M1 NORTH, PROCEED STRAIGHT INTO SELBY OFF RAMP, INTO VILLAGE STREET, TURN LEFT INTO SAUER STREET, PROCEED STRAIGHT INTO GWIGWI MRWIBI STREET, TURN RIGHT INTO BREE TAXI RANK.

RETURN ON SAME ROUTE

7.1.1.7. ENNERDALE MAIN TAXI RANK (Main Road & James str) (Origin), DOORNFONTEIN INFORMAL TAXI RANK (Destination) - GPCOJ(ETA)1409(10002T10022600119718)FROM ENNERDALE MAIN TAXI RANK, LOAD, PROCEED INTO R557, TURN LEFT INTO N1 NORTH, PROCEED AND JOIN N12 EAST, PROCEED AND TURN LEFT INTO WEST STREET, PROCEED INTO VILLAGE ROAD, TURN LEFT INTO SAUER STREET, TURN RIGHT INTO BREE STREET, TURN RIGHT INTO END STREET, PROCEED AND TURN RIGHT INTO SHERWELL STREET, PROCEED TO THE TEMPORARY ALLOCATED TAXI RANK ON SHERWELL STREET, OFFLOAD AND LOAD.

RETURN USING SAME ROUTE

7.1.1.8. ENNERDALE MAIN TAXI RANK (Main Road & James str) (Origin), BRAAMFONTEIN INFORMAL TAXI RANK (Destination) - GPCOJ(ETA)1410(10002T10022500119719)FROM ENNERDALE MAIN TAXI RANK, LOAD, PROCEED INTO R557, TURN LEFT INTO N1, PROCEED AND JOIN N12 EAST, PROCEED AND TURN LEFT INTO WEST STREET, PROCEED INTO VILLAGE STREET, TURN LEFT INTO SAUER STREET, PROCEED STRAIGHT TO

BRAAMFONTEIN, TURN RIGHT INTO BICCARD STREET, OFFLOAD AND LOAD.

RETURN USING SAME ROUTE

7.1.1.9. VLAKFONTEIN TAXI RANK (Origin), Johannesburg Taxi Rank (Destination) -

GPCOJ(ETA)1411(10020R1000Ž300119720)FROM VLAKFONTEIN MAIN TAXI RANK, LOAD, TURN RIGHT INTO R553, PROCEED ON GOLDEN HIGHWAY, TURN LEFT INTO N1 NORTH, PROCEED INTO M1 NORTH, PROCEED UNTIL SELBY OFFRAMP, TURN LEFT AND PROCEED STRAIGHT INTO BOOYSENS ROAD, PROCEED INTO SAUER STREET, TURN RIGHT INTO BREE STREET, PROCEED INTO END STREET, TURN RIGHT INTO SIVEWRIGHT STREET, TURN RIGHT INTO JEPPE STREET, TURN LEFT INTO JOHANNESBURG HARRISON STREET TEMPORARY ALLOCATED TAXI RANK

RETURN USING SAME ROUTE

- 7.1.1.1 VLAKFONTEIN LEHAE (Origin), JOHANNESBURG METRO MALL TAXI RANK (Destination) -GPCOJ(ETA)1412(10024E1001RW00182005)FROM POINTS WITHIN RESIDENTIAL AREA IN LEHAE VLAKFONTEIN, TURN LEFT INTO TULIP STREET, TURN LEFT INTO AZALIA STREET, TURN LEFT INTO PRIMROSE STREET, TURN RIGHT INTO GOAT STREET, TURN LEFT INTO IRIS STREET, TURN LEFT INTO TULIP STREET, TURN LEFT INTO GOLDEN HIGHWAY, PROCEED AND PAST ELODORADO PARK, PROCEED AND TURN LEFT INTO N1 NORTH, PROCEED AND OFFRAMP INTO BOOYSENS ROAD, PROCEED AND TURN RIGHT INTO VILLAGE ROAD, TURN LEFT INTO SAUER STREET, PROCEED AND TURN RIGHT INTO BREE STREET AND OR ONTO METRO MALL JOHANNESBURG. RETURN BACK THE SAME ROUTE
- 7.1.1.1 ENNERDALE MAIN TAXI RANK (Main Road & James str) (Origin), Baragwanath B (Potchefstroom Road) (Destination) -GPCOJ(ETA)1401(10002T10008100119583)FROM ENNERDALE MAIN TAXI RANK, LOAD, PROCEED INTO R557, TURN LEFT INTO GOLDEN HIGHWAY, TURN LEFT INTO EAST STREET, PROCEED INTO DYNAMO STREET, TURN RIGHT INTO OLD POTCHEFSTROOM ROAD, PROCEED AND TURN LEFT INTO BARAGWANATH TAXI RANK, DROP OFF AND LOAD,

RETURN USING THE SAME ROUTE

7.1.1.1 Ennerdale Ext 14 (Percy str & Skeleton) (Origin), SOUTHGATE MALL TAXI RANK (Destination) -GPCOJ(ETA)1402(10002R1001YK00119584)FROM ENNERDALE EXT 14 TAXI RANK, LOAD, PROCEED INTO PERCY STREET, TURN RIGHT INTO ALABASTER STREET, PROCEED INTO DOLOMITE STREET, TURN LEFT INTO ALABASTER STREET, PROCEED INTO DYKE STREET, TURN RIGHT INTO PERCY STREET, TURN LEFT INTO LOAM STREET, TURN LEFT INTO SPINEL STREET, TURN LEFT SYLVINE STREET, TURN RIGHT INTO ORMSON STREET, TURN LEFT INTO NICKEL STREET, PROCEED INTO SKELETON STREET, TURN RIGHT INTO CHARLES STREET, TURN RIGHT INTO SEVENTH STREET, TURN LEFT INTO PERCY STREET, TURN RIGHT INTO R557 ROAD, TURN LEFT INTO GOLDEN HIGHWAY, TURN RIGHT INTO N12 EAST, TURN LEFT INTO N1 NORTH, PROCEED AND TURN RIGHT INTO GOLDEN HIGHWAY, TURN RIGHT INTO COLUMBINE AVENUE, PROCEED AND TURN LEFT INTO SOUTHGATE MALL TAXI RANK, DROP OFF AND LOAD.

RETURN BACK USING SAME ROUTE

7.1.1.1 ENNERDALE MAIN TAXI RANK (Main Road & James str) (Origin), CORONATION (Destination) -GPCOJ(ETA)1403(10002T1001VV00119585)FROM ENNERDALE TAXI RANK, LOAD, PROCEED INTO R557, TURN LEFT INTO N1, PROCEED AND TURN RIGHT INTO MARAISBURG ROAD, TURN LEFT INTO COMMANDO ROAD, PROCEED INTO FUEL ROAD, TURN RIGHT INTO OUDTSHOORN STREET, PROCEED AND ENTER CORONATION HOSPITAL TAXI RANK, DROP OFF AND LOAD.

RETURN BACK USIN SAME ROUTE

7.1.1.1 ENNERDALE MAIN TAXI RANK (Main Road & James str) (Origin), ELDORADO PARK SHOPPING CENTER TAXI RANK (Destination) - GPCOJ(ETA)1404(10002T1001ZU00119586)FROM ENNERDALE MAIN TAXI RANK, LOAD, PROCEED INTO R557, TURN LEFT INTO R558, PROCEED INTO KLIPSPRUIT VALLEY ROAD, PROCEED INTO MAIN ROAD, PROCEED INTO TURF ROAD, PROCEED AND ENTER ELDORADO PARK SHOPPING CENTER TAXI RANK, DROP OFF AND LOAD,

RETURN USING SAME ROUTE

7.1.1.1 ENNERDALE MAIN TAXI RANK (Main Road & James str) (Origin), ELDORADO PARK SHOPPING CENTER TAXI RANK (Destination) - GPCOJ(ETA)1404.A1(10002T1001ZU00119587)FROM ENNERDALE MAIN TAXI RANK, LOAD, PROCEED INTO R557, TURN LEFT INTO GOLDEN HIGHWAY, TURNLEFT INTO STOCKWELL AVENUE, TURN RIGHT INTO CONCORDE ROAD, TURN LEFT INTO TURF AVENUE, PROCEED AND ENTER ELDORADO PARK SHOPPING CENTER TAXI RANK, DROP OFF AND LOAD,

RETURN USING SAME ROUTE

7.1.1.1 ENNERDALE MAIN TAXI RANK (Main Road & James str) (Origin), ELDORADO PARK SHOPPING CENTER TAXI

RANK (Destination) - GPCOJ(ETA)1404.A2(10002T1001ZU00119588)FROM ENNERDALE MAIN TAXI RANK, LOAD, PROCEED INTO AGAAT ROAD, TURN RIGHT INTO R557, TURN LEFT INTO R558, PROCEED INTO KLIPSPRUIT VALLEY ROAD, PROCEED INTO MAIN ROAD, TURN LEFT INTO TURF ROAD, PROCEED AND ENTER ELDORADO PARK SHOPPING CENTER TAXI RANK, DROP OFF AND LOAD,

RETURN USING SAME ROUTE

7.1.1.1 ENNERDALE MAIN TAXI RANK (Main Road & James str) (Origin), ELDORADO PARK SHOPPING CENTER TAXI RANK (Destination) - GPCOJ(ETA)1403.A3(10002T1001ZU00119589)FROM ENNERDALE MAIN TAXI RANK, LOAD, PROCEED INTO PERCY STREET, TURN RIGHT INTO ALABASTER STREET, PROCEED INTO DOLOMITE STREET, TURN RIGHT INTO PERCY STREET, TURN LEFT INTO LOAM STREET, TURN LEFT INTO, SPINEL ROAD, TURN LEFT INTO ORMSON STREET, TURN LEFT INTO NICKEL STREET, PROCEED INTO SKELETON STREET, TURN RIGHT INTO CHARLES STREET, TURN RIGHT INTO SEVENTH AVENUE, TURN LEFT INTO PERCY STREET, TURN RIGHT INTO CHARLES STREET, TURN RIGHT INTO SEVENTH AVENUE, TURN LEFT INTO PERCY STREET, TURN RIGHT INTO R557, TURN LEFT INTO R558, PROCEED INTO KLIPSPRUIT VALLEY ROAD, PROCEED INTO MAIN ROAD, PROCEED INTO TURF AVENUE, PROCEED AND ENTER ELDORADO PARK SHOPPING CENTER TAXI RANK, DROP OFF AND LOAD.

RETURN USING SAME ROUTE

7.1.1.1 ENNERDALE MAIN TAXI RANK (Main Road & James str) (Origin), JOHANNESBURG METRO MALL TAXI RANK (Destination) - GPCOJ(ETA)1405(10002T1001RW00119590)FROM ENNERDALE MAIN TAXI RANK, LOAD, PROCEED INTO R557, TURN LEFT INTO N1, PROCEED AND JOIN N12 EAST, PROCEED AND JOIN M1 NORTH, TURN RIGHT INTO M2 EAST, PROCEED AND TURN LEFT INTO WEST STREET, PROCEED INTO VILLAGE ROAD, TURN LEFT INTO SAUER STREET, TURN RIGHT INTO BREE STREET, TURN RIGHT INTO END STREET, TURN RIGHT INTO ROCK STREET, TURN RIGHT INTO SHERWELL STREET, TURN RIGHT INTO MOSELEY STREET, TURN RIGHT INTO END STREET, TURN LEFT INTO SAUER STREET, PROCEED AND TURN RIGHT AND ENTER JOHANNESBURG METRO MALL TAXI RANK, DROP OFF AND LOAD

RETURN ROUTE

FROM JOHANNESBURG METRO MALL TAXI RANK, LOAD, TURN RIGHT INTO PIM STREET, TURN RIGHT INTO SIMMONDS STREET, TURN RIGHT INTO TRUMP STREET, TURN LEFT INTO BOOYSENS ROAD, PROCEED AND JOIN M1 SOUTH, PROCEED AND JOIN N12 WEST, PROCEED AND JOIN N1 SOUTH, TURN RIGHT INTO R557, PROCEED AND ENTER ENNERDALE MAIN TAXI RANK, DROP OFF AND LOAD.

7.1.1.1 ENNERDALE MAIN TAXI RANK (Main Road & James str) (Origin), JOHANNESBURG METRO MALL TAXI RANK (Destination) - GPCOJ(ETA)1405.A1(10002T1001RW00119591)FROM ENNERDALE MAIN TAXI RANK, LOADPROCEED INTO PERCY STREET, TURN RIGHT INTO ALABASTER STREET, PROCEED INTO DOLOMITE STREET, TURN RIGHT INTO PERCY STREET, TURN LEFT INTO LOAM STREET, TURN LEFT INTO, SPINEL ROAD, TURN LEFT SYLVINE STREET, TURN RIGHT INTO ORMSON STREET, TURN LEFT INTO NICKEL STREET, PROCEED INTO SKELETON STREET, TURN RIGHT INTO CHARLES STREET, TURN RIGHT INTO SEVENTH STREET, TURN LEFT INTO N12 EAST, TURN RIGHT INTO R557 ROAD, TURN LEFT INTO GOLDEN HIGHWAY, TURN RIGHT INTO N12 EAST, TURN LEFT INTO N1 NORTH, PROCEED AND TURN RIGHT INTO COLUMBINE AVENUE, TURN LEFT INTO M1 NORTH, PROCEED AND TURN LEFT INTO BOOYSENS ROAD, PROCEED INTO SAUER STREET, PROCEED AND TURN LEFT INTO SEVENTH STREET, TURN RIGHT INTO COLUMBINE AVENUE, TURN LEFT INTO M1 NORTH, PROCEED AND TURN LEFT INTO BOOYSENS ROAD, PROCEED INTO SAUER STREET, PROCEED AND TURN LEFT INTO BOOYSENS ROAD, PROCEED INTO SAUER STREET, PROCEED AND TURN LEFT INTO BOOYSENS ROAD, PROCEED INTO SAUER STREET, PROCEED AND TURN LEFT INTO BOOYSENS ROAD, PROCEED INTO SAUER STREET, PROCEED AND TURN LEFT INTO BOOYSENS ROAD, PROCEED INTO SAUER STREET, PROCEED AND TURN LEFT INTO BOOYSENS ROAD, PROCEED INTO SAUER STREET, PROCEED AND TURN LEFT INTO BOOYSENS ROAD, PROCEED INTO SAUER STREET, PROCEED AND TURN LEFT INTO BOOYSENS ROAD, PROCEED INTO SAUER STREET, PROCEED AND TURN LEFT INTO BOOYSENS ROAD, PROCEED INTO SAUER STREET, PROCEED AND TURN LEFT INTO BOOYSENS ROAD, PROCEED INTO SAUER STREET, PROCEED AND TURN LEFT INTO BOOYSENS ROAD, PROCEED INTO SAUER STREET, PROCEED AND TURN LEFT INTO BOOYSENS ROAD, PROCEED INTO SAUER STREET, PROCEED AND TURN LEFT INTO BOOYSENS ROAD, PROCEED INTO SAUER STREET, PROCEED AND TURN LEFT INTO BOOYSENS ROAD, PROCEED INTO SAUER STREET, PROCEED AND TURN LEFT INTO BOOYSENS ROAD, PROCEED INTO SAUER STREET, PROCEED AND TURN LEFT INTO BOOYSENS ROAD, PROCEED AND FOR AND LOAD.

RETURN BACK USING SAME ROUTE

- 7.1.1.2 VLAKFONTEIN LEHAE (Origin), Baragwanath Hospital Main Taxi Rank (old Potchefstroom Road) (Destination) -GPCOJ(ETA)1416(10024E10008200199296)FROM VLAKFONTEIN/LEHAE EXT TWO JOIN VERBENA STREET THEN LEFT TO AZALIA AND RIGHT TO PRIMROSE, LEFT TO TULIP STREET AND RIGHT TO ARISI STREET, PROCEED AND JOIN GOLDEN HIGHWAY TURN LEFT INTO EAST STREET, TURN RIGHT INTO DYNAMO STREET, PROCEED STRAGHT TO BARAGWANATH MAIN TAXI RANK AND BACK THE SAME ROUTE
- 7.1.1.2 VLAKFONTEIN LEHAE (Origin), SOUTHGATE MALL TAXI RANK (Destination) -GPCOJ(ETA)1417(10024E1001YK00199297)FROM VLAKFONTEIN/LEHAE EXT TWO JOIN VERBENA STREET THEN LEFT TO AZALIA AND RIGHT TO PRIMROSE, LEFT TO TULIP STREET AND RIGHT TO ARISI STREET, PROCEED AND JOIN GOLDEN HIGHWAY PROCEED STRAIGHT TURN LEFT TO COLOMBIA ROAD THEN LEFT TO SOUTH GATE MALL AND BACK THE SAME ROUTE
- 7.1.1.2 VLAKFONTEIN LEHAE (Origin), NANCEFIELD STATION TAXI RANK (Destination) -GPCOJ(ETA)1418(10024E10022H00199298)FROM VLAKFONTEIN/LEHAE EXT TWO JOIN VERBENA STREET THEN LEFT TO AZALIA AND RIGHT TO PRIMROSE, LEFT TO TULIP STREET AND RIGHT TO ARISI STREET, PROCEED AND JOIN GOLDEN HIGHWAY THEN LEFT TO CONCORD STREET AND PROCEED TO NANCEFIELD TAXI RANK AND BACK THE SAME ROUTE

- 7.1.1.2 VLAKFONTEIN LEHAE (Origin), Maponya Shoprite Centre (Mahalefele & Ndlovu) (Destination) -GPCOJ(ETA)1419(10024E10006Y00199299)FROM VLAKFONTEIN/LEHAE EXT TWO JOIN VERBENA STREET THEN LEFT TO AZALIA AND RIGHT TO PRIMROSE, LEFT TO TULIP STREET AND RIGHT TO ARISI STREET, PROCEED AND JOIN GOLDEN HIGHWAY AND LEFT INTO R554, PROCEED AND JOIN NERVANA, PROCEED STRAIGHT AND LEFT INTO ROSE AVENUE, PROCEED AND RIGHT TO ABU BAKED ASFAT DRIVE RIGHT TO CHRIS HANI AVENUE AND TURN LEFT INTO MAPONYA MALL AND RETURN BACK THE SAME ROUTE
- 7.1.1.2 VLAKFONTEIN LEHAE (Origin), Maponya Shoprite Centre (Mahalefele & Ndlovu) (Destination) -GPCOJ(ETA)1419(10024E10006Y00199300)FROM VLAKFONTEIN/LEHAE EXT TWO JOIN VERBENA STREET THEN LEFT TO AZALIA AND RIGHT TO PRIMROSE, LEFT TO TULIP STREET AND RIGHT TO ARISI STREET, PROCEED AND JOIN GOLDEN HIGHWAY AND LEFT INTO R554, PROCEED AND JOIN NERVANA, PROCEED STRAIGHT AND LEFT INTO ROSE AVENUE, PROCEED AND RIGHT TO ABU BAKED ASFAT DRIVE RIGHT TO CHRIS HANI AVENUE AND TURN LEFT INTO MAPONYA MALL AND RETURN BACK THE SAME ROUTE
- 7.1.1.2 VLAKFONTEIN LEHAE (Origin), TRADE ROUTE MALL (LENASIA EAST) TAXI RANK (Destination) -GPCOJ(ETA)1420(10024E10020Q00199301)FROM VLAKFONTEIN/LEHAE EXT TWO JOIN VERBENA STREET THEN LEFT TO AZALIA AND RIGHT TO PRIMROSE, LEFT TO TULIP STREET AND RIGHT TO ARISI STREET, PROCEED AND JOIN GOLDEN HIGHWAY AND LEFT INTO R554, PROCEED AND JOIN NERVANA, PROCEED STRAIGHT AND LEFT INTO TRADE ROUTE MALL AND BACK THE SAME ROUTE
- 7.1.1.2 VLAKFONTEIN LEHAE (Origin), VEREENIGING MAIN TAXI RANK (Destination) -GPCOJ(ETA)1421(10024E1001GD10199302)FROM VLAKFONTEIN/LEHAE EXT TWO JOIN VERBENA STREET THEN LEFT TO AZALIA AND RIGHT TO PRIMROSE, LEFT TO TULIP STREET AND RIGHT TO ARISI STREET, PROCEED AND JOIN GOLDEN HIGHWAY PROCEED STRAIGHT AND TURN LEFT INTO PORTCHIFSTROOM ROAD, PROCEED STRAIGHT AND JOIN BEACONSFIELD STREET, PROCEED STRAIGHT INTO VEREENIGING TAXI RANK AND BACK THE SAME ROUTE.
- 7.1.1.2 Ennerdale (Ennerdale / Orange Farm) (Origin), JOHANNESBURG METRO MALL TAXI RANK (Destination) -GPCOJ(ETA)1406(1205TL1001RW00119592)FROM ENNERDALE MINERTIC AND AGAAT ROAD TAXI RANK, LOAD, PROCEED INTO AGGAT ROAD, TURN LEFT INTO WULFENITE STREET, PROCEED INTO ZIRCON ROAD, PROCEED INTO OLIVEN STREET, PROCEED AND TURN LEFT INTO SEVENTH AVENUE, TURN RIGHT INTO GEORGE STREET, TURN LEFT INTO MIMITIET STREET, TURN RIGHT INTO AGAAT ROAD, TURN RIGHT INTO R557 ROAD, TURN LEFT INTO GOLDEN HIGHWAY, TURN RIGHT INTO N12 EAST, PROCEED AND TURN LEFT INTO N1 NORTH, PROCEED AND TURN RIGHT INTO SOWETO HIGHWAY, PROCEED INTO PAT MBATHA BUS & TAXIWAY, PROCEED INTO BEZUIDENHOUT STREET, TURN RIGHT INTO PIM STREET, PROCEED AND TURN RIGHT INTO JOHANNESBURG METRO MALL TAXI RANK, DROP OFF AND LOAD.

RETURN ROUTE

FROM JOHANNESBURG METRO MALL TAXI RANK, LOAD, TURN RIGHT INTO PIM STREET, TURN RIGHT INTO SIMMONDS STREET, TURN RIGHT INTO ANDERSON STREET, TURN LEFT INTO PAT MBATHA BUSWAY, PROCEED AND INTO SOWETO HIGHWAY, TURN LEFT INTO N1 SOUTH, TURN RIGHT INTO N12 WEST, PROCEED AND JOIN GOLDEN HIGHWAY, TURN RIGHT INTO R557, TURN LEFT INTO AGAAT ROAD, TURN LEFT INTO MIMETIET STREET, TURN RIGHT INTO GEORGE STREET, TURN LEFT INTO SEVENTH AVENUE, TURN RIGHT INTO OLIVEN STREET, PROCEED INTO ZIRCON ROAD, PROCEED INTO WULFENITE STREET, TURN RIGHT INTO AGAAT ROAD, PROCEED INTO WULFENITE STREET, TURN RIGHT INTO AGAAT ROAD, PROCEED AND ENTER ENNERDALE MINERTIC & AGAAT STREET TAXI RANK, DROP OFF AND LOAD.

1) AOGPGP0110767 2) ZP SIGUBUDU 6206245645087 4	3) 30- ALEXANDRA STREET FLAT 1608, BEREA PRISTON PLACE, JOHANNESBURG, 2198 ALEXANDRA TAXI ASSOCIATION
 4) not available New OL 6) 	5) 1 x 15 (Seating) Gazette Number: GPGWR368 MBT (27 Feb 2019)

- 7.1.) Proposed List of Routes
- 7.1.1.) Minibus taxi-type service
- 7.1.1.1. ALEXANDRA MAIN TAXI RANK @ 15TH AVENUE (Origin), SANDTON MAIN TAXI RANK @ 5TH STREET (Destination) - GPCOJATA0331(1001KI1001KU00051436)FROM ALEXANDRA MAIN TAXI RANK @ 15TH AVENUE, TURN RIGHT INTO ROOSEVELDT, RIGHT INTO WATT STREET, INTO PAN AFRICA TAXI RANK, LEFT INTO 3RD STREET, TURN RIGHT INTO WATT STREET, LEFT INTO MAIN PRETORIA ROAD, TURN RIGHT ARKWRITE ROAD, PROCEED TO GRAYSTON DRIVE, TURN LEFT INTO KATHERINE STREET, TURN RIGHT INTO 5TH STREET TAXI RANK, LEFT INTO RIVONIA ROAD, TURN LEFT INTO WEST STREET, LEFT INTO GRAYSTON DRIVE, TURN RIGHT INTO 11TH AVENUE IN BENMORE, PROCEED INTO PARKMORE BUS TAXI TERMINALS, PROCEED TO PARKMORE GARDEN, TURN RIGHT INTO OLYMPIA AVENUE, PROCEED INTO CALORAIN DRIVE, TURN LEFT INTO BALLYCLARE DRIVE, RIGHT INTO RIVER CLUB SHOPPING CEBTRE, BACK INTO COLORANE DRIVE, LEFT INTO SUMMIT DRIVE, INTO BRYNSTON, TURN RIGHT INTO RIVERSIDE SHOPPING CENTRE, BACK INTO BRYNSTON DRIVE, INTO BRYNSTON SHOPPING CENTRE, BACK INTO BRYSTON DRIVE, INTO SUMMIT DIVE, INTO MORNING SIDE SHOPPING CENTRE, LEFT INTO RIVONIA ROAD VI AMORNING SIDE MANOR, INO RIVONIA 146

This gazette is also available free online at www.gpwonline.co.za

BOULEVARD, BACK TO RIVONIA ROAD, LEFT INTO 12TH AVENUE, INTO PETERVALE SHOPPING CETRE, BACK INTO RIVONIA ROAD, LEFT INTO WITKOPEN ROAD, TURN RIGHT INTO PAULSHOF, BACK INTO WITKOPEN ROAD, TURN LEFT IN WILLIAM NICOL INOT MONTECASINO BOULEVARD, BACK IN WILLIAM NICOL DRIVE, VIA SLOWNS SHOPPING CENTER, BACK INTO WILLIAM NICOL, LEFT INTO KING FISHER STREET, PROCEED INTO DOUGLAS SHOPPING CENTRE, BACK INTO WILLIAM NICOL, LEFT INTO FOURWAY SHOPPING CENTRE, BACK INTO WILLIAM NICOL, LEFT INTO FOURWAY SHOPPING CENTRE, BACK INTO WILLIAM NICOL, LEFT INTO FOURWAY SHOPPING CENTRE, BACK INTO WILLIAM NICOL, LEFT INTO FOURWAY SHOPPING CENTRE, BACK INTO WILLIAM NICOL VIA FOURWAYS GARDEN VIA LONEHILL SHOPPING CENTRE, BACK INTO MAIN ROAD, LEFT INTO WITKOPEN, LEFT INTO SUNNINGHILL BUSINESS PARK, TURN BACK WITH NANYUKA STREET INTO BOWLING STREET INTO GALOR MANOR SHOPPING CENTRE, LEFT INTO KELVIN DRIVE, INTO WOODMEAD SHOPPING CENTRE, LEFT INTO MAIN PRETORIA ROAD, INTO GINTO WOODMEAD SHOPPING CENTRE, LEFT INTO MAIN PRETORIA ROAD, INTO GINTO WOODMEAD SHOPPING CENTRE, LEFT INTO MAIN PRETORIA ROAD, INTO GINTO, INTO BARKLEY SHOPPING CENTRE, INTO KELVIN SHOPPING CENTRE, BACK INTO MAIN PRETORIA, INTO WOODLANDS DRIVE, LEFT INTO BOWLING STREET, INTO KRAMERVILLE CBD AREA, INTO CATHRINE STREET, RIGHT INTO 5TH STREET TAXI RANK

RETURN WITH THE SAME ROUTE AS ABOVE IN REVERSE

- 7.1.1.2. ALEXANDRA MAIN TAXI RANK @ 15TH AVENUE (Origin), REEDS SHOPPING CENTRE IN ROOIHUISKRAAL (Destination) - GPCOJATA0303(1001KI1001KL10051454)FROM ALEXANDRA MAIN TAXI RANK AT 15TH AVENUE, TURN RIGHT INTO ROOSEVELT, TURN LEFT INTO WATT STREET VIA PAN AFRICA TAXI RANK, BACK INTO WATT STREET, TURN RIGHT INTO MAIN PRETORIA ROAD, TURN LEFT INTO MALBORO AVENUE, TURN RIGHT INTO N1 NORTH, TURN LEFT INTO ROOI HUISKRAAL OFF RAMP (121) OLD JOHANNESBURG ROAD (R101), TURN LEFT INTO UITSIG AVENUE, TURN LEFT INTO ROOI HUISKRAAL AVENUE, THE REEDS MALL TAXI RANK AND RETURN VIA THE SAME ROUTE IN REVERSE.
- 7.1.1.3. MIDRAND MAIN TAXI RANK @ HALFWAY HOUSE (Origin), CENTURION TAXI RANK (Destination) -GPCOJATA0305(1001KN1001KT10051455)FROM HALFWAY TAXI RANK, RIGHT INTO OLD PRETORIA MAIN ROAD , RIGHT INTO BRAKFONTEIN ROAD, BACK INTO OLD JOHANNESBURG ROAD (R101), RIGHT INTO ROOIHUISKRAAL AVENUE INTO SHOPPING CENTRE , BACK INTO OLD JOHANNESBURG ROAD, RIGHT INTO SAREL BAARD STREET (M25), DROP OFF AND PICK UP AT VICKI DRIVE (CICULAR), BACK INTO SAREL STREET (M25), RIGHT INTO OLD JOHANNESBURG ROAD (R101), RIGHT INTO LENCHEN-AVENUE, PROCCED INTO LENCHEN-AVENUE NORTH, PROCEED INTO SUID STREET, LEFT INTO THE BUS AND TAXI TERMINAL IN CENTURION AND RETURN VIA THE SAME ROUTE IN REVERSE.
- 7.1.1.4. JOHANNESBURG PARK CENTRAL TAXI RANK/JACK MINCER (Origin), LIMBRO PARK BUSINESS CENTRE TEMPORARY ALLOCATED TAXI RANK (Destination) - GPCOJATA0332(1001KS1001KW00051456)FROM JCK MINCER PARK CENTRAL TAXI RANK, TURN LEFT INTO TWIST, TURN RIGHT INTO CLARANDON PLACE, PROCEED INTO LOUI BOTHA AVE, TURN RIGHT INTO HATHON STREET, TURNLEFT INTO JOSEPH STREET, TURN RIGHT INTO ATHOL, TURN LEFT INTO JHB ROAD, TURN LEFT MODDERFONTEIN ROAD, TURN LEFT WORDSWORTH STREET, TURN RIGHT INTO SHAKESPEAR STREET,
- 7.1.1.5. JOHANNESBURG PARK CENTRAL TAXI RANK/JACK MINCER (Origin), RANDBURG MAIN TAXI RANK @ HOMESTEAD ROAD (Destination) - GPCOJATA0325(1001KS1001L700051457)FROM JOHANNESBURG PARK CENTRAL TAXI RANK, LEFT INTO TWIST STREET PROCEED INTO EMPIRE ROAD, RIGHT INTO JAN SMUTS AVENUE, LEFT INTO RANDBURG TAXI RANK (OFF-LOAD), BACK INTO JAN SMUTS, RIGHT INTO HENDRICK VERWOERD DRIVE, LEFT INTO HOMESTEAD TAXI RANK (OFF-LOAD), BACK INTO HENDRICK VERWOERD INTO MAIN ROAD, TURN LEFT INTO WILLIAM NICOL, INTO SLOWNS SHOPPING CENTRE, BACK INTO WILLIAM NICOL, RIGHT INTO PETER PLACE, INTO HOMESTEAD TAXI RANK. RETURN WITH THE SAME ROUTE AS ABOVE
- 7.1.1.6. JOHANNESBURG PARK CENTRAL TAXI RANK/JACK MINCER (Origin), SANDTON MAIN TAXI RANK @ 5TH STREET (Destination) - GPCOJATA0329(1001KS1001KU00051458)FROM JOHANNESBURG PARK CENTRAL TAXI RANK, LEFT INTO TWIST STREET, RIGHT CLARENDON PLACE, PROCEED TO LOUIS BOTHA, LEFT HOUGHTON DRIVE, PROCEED TO JOE SLOVO DRIVE TURN INTO RIGHT 2ND STREET, LEFT INTO WEST STREET, PROCEED INTO CENTRAL STREET, RIGHT INTO KRUGER STREET, LEFT INTO ATHOL OAKLANDS, VIA BERNAM, LEFT INTO CORLETT DRIVE, RIGHT INTO RUDD, VIA ILLOVO, INTO RIVONIA ROAD, LEFT INTO WITKOPPEN, INTO CAMBRIDGE ROAD IN PETERVALE. BACK TO SANDTON MAIN TAXI RANK AT 5TH STREET AND BACK IN THE SAME ROUTE IN REVERSE.

7.1.1.7. JOHANNESBURG PARK CENTRAL TAXI RANK/JACK MINCER (Origin), CENTURION TAXI RANK (Destination) -147 GPCOJATA0310(1001KS1001KT10051459)FROM JOHANNESBURG PARK CENTRAL TAXI RANK, LEFT INTO TWIST STREET, TURN RIGHT CLARENDON PLACE, PROCEED INTO LOUIS BOTHA AVENUE, LEFT INTO HOUGHTON DRIVE, PROCEED TO JOE SLOVO DRIVE PROCEED INTO N1 NORTH, RIGHT INTO OLIFANTSFONTEIN OFF RAMP, LEFT INTO OLD PRETORIA ROAD, RIGHT BRAKFONTEIN ROAD, PROCEED INTO HIGHVELD CBD AREA, BACK INTO OLD PRETORIA ROAD, BACK INTO OLD JOHANESSBURG ROAD, RIGHT INTO ROOIHUIS KRAAL AVE INTO THE SHOPPING COMPLEX, BACK INTO OLD JOHANNESBURG ROAD R101, RIGHT INTO SAREL BAAND STREET, M25, PROCEED VICKI DRIVE (CICULAR), SAREL STREET (M25), RIGHT INTO OLD JOHANESSBURG ROAD, (R101), RIGHT INTO LENCHEN AVENUE, NORTH, SUID STREET, TO CENTURION EXISTING TAXI RANK AND RETURN VIA THE SAME ROUTE.

7.1.1.8. JOHANNESBURG PARK CENTRAL TAXI RANK/JACK MINCER (Origin), WATERFRONT/AVENTURA GOLF MAIN TAXI RANK (Destination) - GPCOJATA0318(1001KS1001L100051460)FROM JOHANNESBURG PARK CENTRAL TAXI RANK, LEFT INTO TWIST, PROCEED TO CLAREDON PLACE, PROCEED TO EMPIRE ROAD, RIGHT INTO JAN SMUTS, LEFT INTO REPUBLIC ROAD, LEFT INTO WATER FRONT SHOPPING CENTRE (AVENTURA GOLF MAIN TAXI RANK).

RETURN: THE SAME ROUTE IN REVERSE UP TO EMPIRE ROAD, RIGHT INTO CLAREDON PLACE, RIGHT INTO CLAIM STREET, RIGHT INTO PLEIN STREETINTO JACK MINCER TAXI RANK

7.1.1.9. JOHANNESBURG PARK CENTRAL TAXI RANK/JACK MINCER (Origin), BRYANSTON TEMPORARY ALLOCATED TAXI RANK (Destination) - GPCOJATA0317(1001KS1001L000051461)FROM JOHANNESBURG PARK CENTRAL TAXI RANK, TURN LEFT INTO TWIST STREET, INTO EMPIRE ROAD, RIGHT INTO JAN SMUTS AVENUE, RIGHT INTO WILLIAM NICOL HIGHWAY, INTO BRYANSTON SHOPPING CENTRE TEMPORARY ALLOCATED TAXI RANK AT CORNER HOBART ROAD AND WILLIAM NICOL HIGHWAY.

RETURN: INTO WILLIAM NICOL, VIA SILOWNS BACK INT WILLIAM NICOL, INTO JAN SMUTS, LEFT INTO EMPIRE, RIGHT INTO CLAIM STREET, AND RIGHT INTO PLEIN STREET INTO PARK CENTRAL.

- 7.1.1.1 JOHANNESBURG PARK CENTRAL TAXI RANK/JACK MINCER (Origin), LIMBRO PARK BUSINESS CENTRE TEMPORARY ALLOCATED TAXI RANK (Destination) - GPCOJATA0313(1001KS1001KW00051462)FROM JOHANNESBURG PARK CENTRAL TAXI RANK, TURN RIGHT INTO TWIST, CLAREDON PLACE, LOUIS BOTHA AVENUE, RIGHT INTO DUNNATOR, HATHORN, LEFT VILJOEN, JOSEPH AVENUE, ATHOL, JOHANESSBURG ROAD. LEFT INTO 2ND STREET, CORLET DRIVE, VAN DER LINDE, CANNING ROAD, MAIN ROAD, SHAKESPEARE ROAD, RIGHT VICTORIA ROAD, LEFT INTO SHERDIDAN ROAD, RIGHT INTO LONDON ROAD, LEFT INTO 1ST ROAD, LEFT INTO 2ND AVENUE, RIGHT INTO 3RD ROAD, LEFT INTO MALBORO ROAD, RIGHT INTO LIMBRO PARK BUSINESS CENTRE TEMPORARY ALLOCATED TAXI RANK AND RETURN WITH THE SAME ROUTE IN REVERSE.
- 7.1.1.1 JOHANNESBURG PARK CENTRAL TAXI RANK/JACK MINCER (Origin), MIDRAND MAIN TAXI RANK @ HALFWAY HOUSE (Destination) - GPCOJATA0339(1001KS1001KN00051463)FROM JOHANNESBURG PARK CENTRAL TAXI RANK/ JACK MINCER IN NOORD STREET INTO TWIST STREET, INTO CLARENDON PLACE, INTO LOUIS BOTHA AVENUE, INTO HOUGHTON DRIVE, INTO N1 NORTH. RIGHT MALBORO DRIVE, LEFT INTO MAIN PRETORIA ROAD VIA KELVIN, RIGHT INTO GIBSON DRIVE, INTO BUCCLEUCH SHOPPING CENTRE, BACK INTO MAIN PRETORIA ROAD, RIGHT INTO WOODMEAD DRIVE, RIGHT INTO WOODMEAD SHOPPING CENTRE (OFF-LOAD & PICK-UP PASSENGERS), BACK INTO WOODMEAD DRIVE, TURN RIGHT INTO R564, WOODMEAD NORTH, TURN LEFT INTO MAIN PRETORIA ROAD, TURN LEFT INTO ALLANDALE DRIVE, TURN RIGHT INTO BEKKER STREET, INTO WATERFALL PARK (OFF-LOAD & PICK-UP PASSENGERS), PROCEED INTO VORNA VALLEY SHOPPING CENTRE, BACK INTO LEVER ROAD, PROCEED TO HALFWAY SHOPPING CENTRE, BACK TO LEVER ROAD, INTO MIDWAY SHOPPING CENTRE, PROCEED TO SUPER SPAR SHOPPING CENTRE, PROCEED TO CARLSWALD SURBURB, BACK INTO LEVER ROAD, PROCEED TO MIDWAY SHOPPING CENTRE, PROCEED INTO VODA WORLD, THEN PROCEED TO NOORDWYK SHOPPING CENTRE, BACK INTO LEVER ROAD, INTO LE ROUX AVE, VIA CENETARY CENTRE, INTO GRAND CENTRAL (OFF-LOAD & PICK UP PASSENGERS), BACK INTO RICHARDS AVENUE, VIA GALLAGER ESTATE, TURN INTO MAIN PRETORIA ROAD, INTO HALFWAY HOUSE TAXI RANK, TURN RIGHT INTO MAIN PRETORIA ROAD VIA CROWTHRONE, BACK INTO MAIN PRETORIA ROAD, INTO COOPERATE PARK INDUSTRY, BACK TO PRETORIA ROAD INTO COOPERATES PARK NORTH, TURN RIGHT INTO SAMRAND PARK, TURN LEFT INTO OLIEVENHOUTBOSCH VIA KOSMOSDAL INDUSTRY (PICK UP & OFF-LOAD), INTO SAMRAND INDUSTRIAL AREA, BACK WITH THE SAME ROUTE TO JOHANNESBURG IN REVERSE.
- 7.1.1.1 JOHANNESBURG PARK CENTRAL TAXI RANK/JACK MINCER (Origin), NORWOOD BUS AND TAXI TERMINAL AT ATHOL AND HAMLIN STREET (Destination) - GPCOJATA0321(1001KS1001L300051464)FROM JOHANNESBURG PARK CENTRAL TAXI RANK/ JACK MINCER TAXI RANK, LEFT INTO TWIST STREET, INTO CLAREDON PLACE, LOUIS BOTHA, TURN LEFT INTO OSBORN DRIVE, TURN RIGHT INTO GRANT AVENUE, PROCEED INTO 6TH AVENUE, TURN RIGHT INTO NORWOOD SHOPPING CENTRE, BACK INTO 6TH AVENUE, TURN RIGHT INTO HAMLIN EXTENSION, TURN INTO BUS AND TAXI TERMINAL AT ATHOL ROAD, BACK INTO HAMLIN STREET, 148

TURN RIGHT INTO SCOTTS STREET (OFF-LOAD & PICK UP PASSENGERS), BACK INTO HAMLIN STREET, INTO BUS & TAXI TERMINAL AND RETURN VIA THE SAME ROUTE IN REVERSE.

7.1.1.1 JOHANNESBURG PARK CENTRAL TAXI RANK/JACK MINCER (Origin), MODDERFONTEIN BUS AND TAXI TERMINUS (Destination) - GPCOJATA0322(1001KS1001L400051465)FROM JOHANNESBURG PARK CENTRAL TAXI RANK/ JACK MINCER, TURN LEFT INTO TWIST STREET AND TURN RIGHT INTO CLARENDON PLACE JOINING LOUIS BOTHA AVENUE. PROCEEDING TO ORANGE GROVE AND RIGHT INTO DUNNATOR STREET, LEFT INTO HATHORN STREET STRAIGHT INTO GEORGE AVENUE AND RIGHT INTO CLUB STREET, RIGHT INTO 8TH AVENUE, RIGHT INTO 4TH STREET, TURN LEFT INTO VAN RIEBEECK IN EDENVALE AND PROCEED WITH VAN RIEBEECK STREET, TURN RIGHT INTO GREENSTONE SHOPPING CENTRE, BACK INTO EDENVALE ROAD THEN PROCEED LONGMEADOW BUSSINESS PARK (OFF-LOAD AND LOAD PASSENGERS AT EAST CIRCLE), TURN LEFT INTO MODDERFONTEIN ROAD, (R25), CURVE LEFT INTO JOHANNESBURG ROAD, PROCEEDING INTO CANRENARY STREET, LEFT HIGH STREET, LEFT AGAIN INTO BLOEMFONTEIN AVENUE, UP TO MODDERFONTEIN BUS AND TAXI TERMINUS.

RETURN JOURNEY: BACK INTO BLOEFONTEIN AVENUE, INTO GEORGE STREET, RIGHT INTO MODDERFONTEIN ROAD (R25) CIRCLE, INTO FOUNDERS VIEW BUSINESS INDUSTRY, BACK INTO MODDERFONTEIN ROAD (R25) INTO THE SAME ROUTE DESCRIBED ABOVE TO JOHANNESBURG.

7.1.1.1 JOHANNESBURG PARK CENTRAL TAXI RANK/JACK MINCER (Origin), FOURWAYS SHOPPING CENTRE MAIN TAXI RANK (Destination) - GPCOJATA0338(1001KS1001LE00051466)FROM JOHANNESBURG PARK CENTRAL TAXI RANK/ JACK MINCER, TURN LEFT INTO TWIST STREET, TURN RIGHT INTO CLAREDON PLACE, PROCEED TO LOUIS BOTHA AVENUE, TURN LEFT INTO HOUGHTON DRIVE, PROCEED TO JOE SLOVO DRIVE, INTO N1 NORTH , PROCEED TO BEN SCHOEMAN INTO ROODEPOORT HIGHWAY, TURN LEFT R511 WILLIAM NICOL DRIVE, TURN SLOWNS SHOPPING CENTRE, BACK INTO WILLIAM NICOL, LEFT INTO KING FISCHER STREET, INTO DOUGLASDALE SHOPPING CENTRE, BACK INTO WILLIAM NICOL, TURN RIGHT INTO MONTE CASINO BULARVARD, INTO TAXI RANK AT MONTE CASINO (OFF-LOADING & PICK UP PASSENGERS), TURN LEFT INTO WITTENKOPEN ROAD, RIGHT INTO PINELOPE STREET, INTO FOURWAYS CROSSING SHOPPING CENTRE, LEFT INTO WILLIAM NICOL, INTO GRAIGAVON STREET, INTO FOURWAY SHOPPING CENTRE (OFF-LOADING PASSENGERS), PROCEED TO ROOS STREET, TURN RIGHT INTO URANIUM STREET, RIGHT INTO LONEHILL BULAVARD INTO LONHILLE SHOPPING CENTRE, INTO TAXI LOADING BAY,

RETURN JOURNEY:

TURN RIGHT INTO LONEHILLE BOULEVARD, TURN LEFT INTO MAIN ROAD LEFT INTO ZINNIA ROAD INTO CASTLE KAYALAMI. BACK INTO MAIN ROAD. TURN RIGHT INTO WITKOPPEN ROAD, RIGHT INTO WILLIAM NICOL, AND LEFT INTO GRAIGAVON INTO FOURWAYS TAXI RANK. BACK TO JOHANNESBURG USING THE SAME ROUTE.

- 7.1.1.1 JOHANNESBURG PARK CENTRAL TAXI RANK/JACK MINCER (Origin), SANDTON MAIN TAXI RANK @ 5TH STREET (Destination) - GPCOJATA0328(1001KS1001KU00051467) FROM JOHANNESBURG PARK CENTRAL TAXI RANK/ JACK MINCER, TURN LEFT INTO TWIST, TURN RIGHT INTO CLARENDEN PLACE, PROCEED TO LOUIS BOTHA AVENUE, LEFT INTO HOUGHTON DRIVE INTO JOE SLOVO DRIVE, TURN RIGHT INTO NEWTON ROAD, TURN LEFT WEST STREET, PROCEED STRAIGHT INTO CENTRAL STREET. TURN RIGHT INTO PRETORIA STREET VIA OAKLANDS, LEFT INTO KRUGER STREET, TURN LEFT INTO ATHOL OAKLANDS ROADS VIA BERNAM, TURN LEFT INTO CENTRAL AVENUE, TURN RIGHT INTO RIVONIA ROAD. LEFT INTO SANDTON TAXI RANK, BACK INTO RIVONIA ROAD, TURN LEFT INTO GRAYSTON DRIVE, TURN RIGHT INTO 11TH STREET IN BENMORE. VIA PARKMORE BUS AND TAXI TERMINAL, PROCEED TO PARKMORE GARDERNS, TURN RIGHT INTO OLYMPIA AVENUE, PROCEED INTO COLERAINE DRIVE TURN LEFT INTO BALLYCLARE DRIVE, RIGHT INTO RIVER CLUB SHOPPING CETRE, LFET INTO COLERAINE DRIVE, TURN LEFT INTO SUMMIT DRIVE INTO RIVERSIDE SHOPING CENTRE, BACK INTO BRYNSTON DRIVE, BACK INTO SUMMIT DRIVE VIA MORNING SHOPPING CENTRE, PROCEED TO MORNING SIDE MANOR, BACK INTO RIVONIA ROAD, RIGHT INTO RIVONIA BOULERVARD, LEFT INTO 12TH STREET, PETER VALE BACK INTO RIVONIA ROAD, LEFT INTO WITKOPEN, R564, LEFT INTO CAMBRIDGE BUSINESS PARK, INTO CAMBRIDGE ROAD INTO PETER VALE, TURN RIGHT INTO PAULSHOF PROCEED TO UMHLANGA AVENUE, LEFT INTO WITKOPEN ROAD(R564), LEFT INTO RIVONIA ROAD, PROCEED TO LEEUKOP GOLF COURSE RETURN TO LEEUKOP ROAD INTO THE SHOPPING CENTER. INTO RIVONIA ROAD, LEFT INTO WITKOPEN, LEFT INTO NANYUKI ROAD INT SUNNINGHILL BUSINNES PARK, BACK INTO NANYUKI ROAD INTO BOLLING AVENUE, INTO GALOR MANOR, RIGHT INTO GALOR MANOR SHOPPING CENTER, BACK INTO BOLLING ROAD, STRAIGHT INTO KRAMER VILLE CBD AREA, PROCEED TO CATHRINE STREET, INTO 5TH STREET TAXI RANK IN SANDTON.
- 7.1.1.1 JOHANNESBURG PARK CENTRAL TAXI RANK/JACK MINCER (Origin), JABULA MAIN TAXI RANK IN EDENVALE

(Destination) - GPCOJATA0334(1001KS1001LB10051468)FROM JOHNNESBURG PARK CENTRAL TAXI RANK, TURN LEFT INTO TWIST STREET, TURN RIGHT INTO CLARENDON PLACE, PROCEED TO LOUIS BOTHA, TURN RIGHT INTO 7TH STR, LEFT INTO 9TH, RIGHT INTO 8TH AVENUE, PROCEED TO CLUB STR PROCEED INTO LINKSFIELD ROAD VIA GLENDOWER, INTO 8TH AVENUE, RIGHT INTO 4TH STREET, RIGHT INTO VAN RIEBECK AVENUE (OFF-LOAD AT EDENMALL RANK) BACK INTO VAN RIEBECK STREET (OFF-LOADING AT EASTLEIGH), BACK INTO EDENVALE ROAD, RIGHT INTO GREENSTONE SHOPPING CENTRE, BACK INTO EDENVALE ROAD INTO LONG MEADOW CIRCLE, BACK INTO EDENVALE ROAD, INTO VAN RIEBECK STREET, RIGHT INTO 7TH STREET, PROCEED INTO JABULA TAXI RANK IN EDENVALE.

RETURN: FROM 7TH STREET, TURN RIGHT INTO POTGIETER STREET, USING THE SAME ROUTE AS ABOVE IN REVERSE.

- 7.1.1.1 MIDRAND MAIN TAXI RANK @ HALFWAY HOUSE (Origin), BELLE OMBRE BUS AND TAXI TERMINUS (Destination) -GPCOJATA0307(1001KN1001KK10051469)FROM MIDRAND MAIN TAXI RANK, TURN RIGHT INTO MAIN STREET, TURN RIGHT INTO PRETORIA MAIN ROAD, TURN RIGHT INTO BRAKFONTEIN ROAD, PROCEED TO HIGHVELD CBD AREA, BACK INTO OLD JOHANNESBURG ROAD, TURN RIGHT INTO ROOIHUISKRAAL INTO THE SHOPPING COMPLEX, BACK INTO OLD JOHANNESBURG ROAD, VIA VALHALLA, PROCEED TO VOORTREKKER HOOGTE, INTO POTGIETER STREET, INTO BELLE OMBRE TAXI AND BUS TERMINALS. RETURN JOURNEY INTO SCHUBART STREET INTO THE SAME ROUTE DESCRIBED ABOVE.
- 7.1.1.1 MIDRAND MAIN TAXI RANK @ HALFWAY HOUSE (Origin), RIET-GAT TAXI RANK (MABOPANE) (Destination) -GPCOJATA0333(1001KN1001KJ10051470)FROM MIDRAND TAXI RANK, LOAD, TURN RIGHT INTO SOUTH STREET, tURN RIGHT INTO OLD PRETORIA MAIN ROAD, PROCEED STRAIGHT INTO VALLALA VOORTREKKER HOOGTER, PROCEED STRAIGHT INTO POTGIETER STREET, TURN LEFT BLOED STREET, TURN RIGHT INTO DF MALAN DRIVE WEST, TURN LEFT INTO R80 (MABOPANE HIGHWAY), PROCEED AND TURN LEFT INTO MABOPANE STATION REITGAT TAXI RANK, DROP OFF AND LOAD
- 7.1.1.1 RANDBURG MALL TAXI RANK @ JAN SMUTS & HENDRICK VERWOERD DRIVE (Origin), JOHANNESBURG PARK CENTRAL TAXI RANK/JACK MINCER (Destination) - GPCOJATA0340(1001L81001KS00051471)FROM RANDBURG MALL TAXI RANK AT JAN SMUTS AND HENDRICK VERWOERD AVENUES, TURN RIGHT INTO JAN SMUTS AVENUE, LEFT INTO WELLS AVENUE, PROCEED INTO MAIN AVENUE, RIGHT INTO 4TH AVENUE, PROCEED INTO 7TH AVENUE, LEFT INTO NEW TOWN AVENUE, VIA KILLARNEY, RIGHT INTO JOE SLOVO DRIVE, PROCEED INTO HOUGHTON DRIVE, RIGHT INTO LOUIS BOTHA AVENUE, TURN LEFT INTO CLAIM STREET, TURN RIGHT INTO PLEIN STREET INTO JACK MINCER/PARK CENTRAL TAXI RANK.

RETURN JOURNEY: LEFT INTO TWIST STREET, RIGHT INTO CLAREDON PLACE, THEN FOLLOW THE ROUTE AS ABOVE.

7.1.1.2 SANDTON MAIN TAXI RANK @ 5TH STREET (Origin), BELLE OMBRE BUS AND TAXI TERMINUS (Destination) -GPCOJATA0311(1001KU1001KK10051472)FROM SANDTON MAIN TAXI RANK AT 5TH STREET, INTO KATHRINE STREET TURN RIGHT INTO MARLBORO DRIVE, TURN LEFT INTO N1 NORTH PROCEED INTO POTGIETER STREET, INTO BELLE OMBRE TAXI AND BUS AND TERMINALS.

RETURN JOURNEY : INTO SCHUBART AND INTO N1 NO SOUTH, TURN LEFT INTO ROODEPOORT HIGHWAY, TURN LEFT INTO RIVONIA OFF-RAMP INTO RIVONIA ROAD VIA RIVONIA MORNING SIDE , TURN RIGHT INTO SANDTON TAXI RANK.

7.1.1.2 ALEXANDRA MAIN TAXI RANK @ 15TH AVENUE (Origin), EASTGATE MAIN TAXI RANK @ THE SHOPPING CENTRE (Destination) - GPCOJATA0336(1001KI1001LD10051473)STARTING FROM ALEXANDRA MAIN TAXI RANK AT 15TH AVENUE TAXI RANK, TURN RIGHT INTO ROOSEVELDT, RIGHT INTO WATT STREET, INTO PAN AFRICA TAXI RANK, LEFT INTO 3RD STREET, RIGHT INTO WATT STREET, LEFT INTO MAIN PRETORIA ROAD, PROCEED TO LOUIS BOTHA AVENUE, LEFT INTO ATHOL AVENUE, PROCEED LEFT INTO FREDERICK STREET. PROCEED INTO FRIEDLAND AVENUE, INTO QUEENS STREET, LEFT INTO CUMBERLAND ROAD, PROCEED INTO BRADFORD ROAD, LEFT INTO BEDFORDVIEW SHOPPING COMPLEX, BACK INTO CUMBERLAND ROAD, LEFT INTO BEDFORDVIEW SHOPPING COMPLEX, BACK INTO CUMBERLAND ROAD, LEFT INTO BEDFORDVIEW SHOPPING COMPLEX, BACK INTO CUMBERLAND ROAD, LEFT INTO STREET ROAD, LEFT INTO LOWER GERMISTON ROAD, BACK TO MAIN REEF ROAD, USING THE SAME ROUTES UP TO EASTGATE TAXI RANK.

RETURN JOURNEY: USING THE SAME ROUTE TO PAN AFRICA TAXI RANK, LEFT INTO 2ND STREET, PROCEED TO SELBOURNE, LEFT INTO 12TH AVENUE, RIGHT INTO SELBOURNE NORTH, RIGHT INTO 15TH AVENUE, LEFT INTO SELBOURNE, RIGHT INTO 18TH AVENUE VIA EASTBANK, VIA FAR EASTBANK, RIGHT INTO FAR EASTBANK DRIVE, LEFT INTO SA AVENUE, PROCEED TO SA CRESCENT INTO TSUTSUMANI VILLAGE, BACK

INTO TAXI RANK @ 15TH AVENUE

7.1.1.2 ALEXANDRA MAIN TAXI RANK @ 15TH AVENUE (Origin), RANDBURG MAIN TAXI RANK @ HOMESTEAD AND HENDRICK VERWOERD DRIVE (Destination) - GPCOJATA0330(1001KI1001LA00051474)FROM 15TH AVENUE TAXI RANK, TURN RIGHT INTO ROOSEVELT, TURN RIGHT WATT STREET, INTO PAN AFRICA TAXI RANK, LEFT INTO 3RD STREET, RIGHT INTO WATT, LEFT INTO MAIN PRETORIA ROAD, TURN RIGHT ARKWRIGHT ROAD, PROCEED INTO KATHRINE STREET, PROCEED TO GRAYSTON DRIVE, TURN RIGHT INTO SANDTON DRIVE, TURN RIGHT INTO WILLIAM NICO, TURN LEFT REPUBLIC ROAD, TURN RIGHT JAN SMUTS AVENUE, LEFT INTO RANDBURG MALL TAXI RANK(OFF-LOAD & PICK- UP), LEFT INTO JAN SMUTS AVENUE, RIGHT INTO HENDRICK VERWOERD DRIVE, LEFT INTO HOMESTEAD TAXI RANK

RETURN: TURN LEFT INTO HENDRIK VERWORED DRIVE, RIGHT INTO PETER PLACE, LEFT INTO THE SHOPPING CENTER, RETURN TO HENDRIK VERWOERD DRIVE, LEFT INTO JAN SMUTS, RIGHT INTO RANBURG MALL TAXI RANK, PICK-UP, TRAVEL BACK WITH THE SAME ROUTE AS ABOVE.

7.1.1.2 ALEXANDRA MAIN TAXI RANK @ 15TH AVENUE (Origin), MIDRAND MAIN TAXI RANK @ HALFWAY HOUSE (Destination) - GPCOJATA0337(1001KI1001KN00051475)FROM ALEXANDRA MAIN TAXI RANK @ 15TH AVENUE, RIGHT INTO ROOSEVELDT STREET, RIGHT INTO WATT STREET, INTO PAN AFRICA TAXI RANK, LEFT INTO 3RD STREET, RIGHT INTO WATT STREET, RIGHT INTO PRETORIA MAIN ROAD, VIA KELVIN, LEFT INTO ALLANDALE ROAD, RIGHT INTO PRETORIA MAIN ROAD, RIGHT INTO PRETORIA MAIN ROAD, VIA KELVIN, LEFT INTO ALLANDALE ROAD, RIGHT INTO PRETORIA MAIN ROAD, RIGHT INTO OLD PRETORIA ROAD, RIGHT INTO GRAND CENTRAL (OFF-LOAD), BACK TO MAIN STREET, RIGHT INTO OLD PRETORIA ROAD, RIGHT INTO GRAND CENTRAL (OFF-LOAD PASSENGERS), BACK TO PRETORIA MAIN ROAD, LEFT INTO COOPERATE PARK, BACK TO MAIN PRETORIA ROAD, INTO COOPERATE PARK NORTH, RETURN TO MAIN PRETORIA ROAD, RIGHT INTO OLIFANTS ROAD, LEFT INTO LEVER ROAD IN NOORDWYK, LEFT INTO VODA WORLD, LEFT INTO LE ROUX AVENUE, PROCEED TO CRESWALD STREET, PROCEED TO MIDWAY SHOPPING CENTRE, PROCEED VORNA VALLEY, BACK TO LEVER ROAD, INTO LE ROUX TO HALFWAY HOUSE MAIN TAXI RANK IN MIDRAND.

RETURN JOURNEY: AS DESCRIBED ABOVE IN REVERSE.

7.1.1.2 ALEXANDRA MAIN TAXI RANK @ 15TH AVENUE (Origin), JOHANNESBURG PARK CENTRAL TAXI RANK/JACK MINCER (Destination) - GPCOJATA0326(1001KI1001KS00051476)FROM ALEXANDRA MAIN TAXI RANK @ 15TH AVENUE, RIGHT INTO ROOSEVELDT, RIGHT INTO WATT STREET INTO PAN AFRICA TAXI RANK, LEFT INTO 3RD STREET, RIGHT INTO WATT STREET, LEFT INTO MAIN PRETORIA ROAD PROCEED INTO LOUIS BOTHA AVENUE VIA BALFOUR SHOPPING CENTRE VIA ORANGE GROVE VIA YEOVILLE PROCEED TO CLAREDON PLACE PROCEED TO KLEIN STREET, LEFT INTO BREE STREET, LEFT INTO TWIST STREET INTO JACK MINCER/PARK CENTRAL TAXI RANK.

RETURN JOURNEY: TURN LEFT INTO TWIST INTO CLAREDON PLACE THEN USE THE SAME ROUTE AS ABOVE.

ALTERNATIVE RETURN JOURNEY:

FROM JACK MINCER, LEFT INTO TWIST, TURN RIGHT INTO CLAREDON PLACE, PROCEED TO LOUIS BOTHA, TURN LEFT INTO HOUGHTON DRIVE, PROCEED TO JOE SLOVO DRIVE, RIGHT INTO N1 SOUTH INTO N1 NORTH, OFF-RAMP INTO GREYSTON DRIVE, TURN RIGHT INTO GREYSTON DRIVE, PROCEED TO RAUTENBACH STREET, LEFT INTO FOX STREET, RIGHT INTO THORA CRESENT, LEFT MAIN PRETORIA ROAD, RIGHT INTO 4TH STREET IN MALBORO, RIGHT INTO 1ST AVENUE, LEFT INTO VASCO DA GAMA, RIGHT INTO 16TH AVENUE, RIGHT INTO SELBOURNE STREET INTO 15 TH AVENUE MAIN TAXI RANK.

7.1.1.2 ALEXANDRA MAIN TAXI RANK @ 15TH AVENUE (Origin), DENVER BUS AND TAXI TERMINUS @ MAIN REEF ROAD (Destination) - GPCOJATA0335(1001KI1001LC10051477)FROM ALEXANDRA MAIN TAXI RANK @ 15TH AVENUE, TURN RIGHT INTO ROOSEVELDT STREET, RIGHT INTO WATT STREET, INTO PAN AFRICA TAXI RANK, LEFT INTO 3RD STREET, RIGHT INTO WATT STREET, INTO MAIN PRETORIA ROAD, PROCEED TO LOUIS BOTHA, TURN , LEFT INTO ACORN AVENUE, LEFT INTO ST PETER ROAD, PROCEED TO BEZUIDENHOUT STREET, PROCEED ECKSTEIN STREET, PROCEED INNES STREET, PROCEED INTO OBSERVATORY AVENUE, JOINING THE CURVE, 5TH STREET, INTO KITCHENER AVENUE, PROCEED TO MARATHON STREET, RIGHT INTO JULES STREET, THEN LEFT INTO 1ST STREET, PROCEED INTO MAIN REEF IN DENVER PROCEED THROUGH TO LOWER GERMISTON(OFF-LOAD AND PICK-UP)

RETURN: USE SAME ROAD UNTIL PAN AFRICA TAXI RANK, LEFT INTO 2ND STREET, PROCEED INTO SELBOURNE, LEFT TO 12TH AVENUE, RIGHT INTO SELBOURNE NORTH, RIGHT INTO 15TH AVENUE, LEFT INTO SELBOURNE, RIGHT TO 18TH AVENUE, LEFT TO ROOSEVELDT VIA EASTBANK, VIA FAR EASTBANK, RIGHT INOT FAR EASTBANK DRIVE, LEFT INTO SOUTH AFRICA CRESCENT IN TSUTSUMANI VILLAGE. BACK TO TAXI RANK IN 15TH AVENUE. 7.1.1.2 ALEXANDRA MAIN TAXI RANK @ 15TH AVENUE (Origin), NATALSPRUIT HOSPITAL TAXI RANK IN KATLEHONG (Destination) - GPCOJATA0323(1001KI1001L510051478)FROM ALEXANDRA MAIN TAXI RANK @ 15TH AVENUE, TURN RIGHT INTO ROOSEVELT, TURN RIGHT INTO WATT STREET, TURN LEFT INTO 2ND STREET, TURN INTO PAN AFRICA TAXI RANK, TURN LEFT INTO LONDON ROAD, TURN RIGHT INTO CANNING ROAD, INTO MAIN ROAD THEN PROCEED TO WORDSWORTH ROAD, TURN LEFT INTO MODDERFONTEIN ROAD, LEFT INTO N3, LEFT INTO R103, INTO REEF ROAD, INTO MASAKHANE STREET, INTO KGOTSO STREET, RIGHT INTO NATALSPRUIT TAXI RANK IN KATLEHONG.

RETURN JOURNEY: FROM KATLEHONG WITH THE SAME ROUTE UP TO PAN AFRICA TAXI RANK, LEFT INTO SECOND STREET, RIGHT INTO SELBOURNE STREET, LEFT INTO 12TH AVENUE, RIGHT INTO SELBOURNE NORTH, RIGHT INTO 15TH AVENUE, LEFT INTO SELBOURNE, RIGHT INTO 18TH AVENUE, LEFT INTO ROOSEVELDT VIA FAR EASTBANK, RIGHT INTO FAR EASTBANK DRIVE, LEFT INTO AFRICA STREET, INTO SOUTH AFIRICA CRESCENT INTO TSUTSUMANI VILLAGE AND RETURN TO 15TH AVENUE TAXI RANK.

- 7.1.1.2 ALEXANDRA MAIN TAXI RANK @ 15TH AVENUE (Origin), KEMPTON PARK STATION TAXI RANK (Destination) -GPCOJATA0309(1001KI1001K610051479)FROM ALEXANDRA MAIN TAXI RANK AT 15TH AVENUE, TURN RIGHT INTO ROOSEVELT ROAD, RIGHT INTO WATT STREET, INTO PAN AFRICA TAXI RANK, RIGHT INTO 2ND STREET, TURN LEFT INTO LONDON ROAD, RIGHT INTO CANNING ROAD, PROCEED INTO MAIN ROAD, PROCEED INTO WORDSWORTH ROAD, TURN LEFT INTO MODDERFONTEIN ROAD, CURVE RIGHT INTO JOHANNESBURG ROAD, PROCEED INTO CENTENARY ROAD, LEFT INTO HIGH STREET, LEFT INTO BLOEMFONTEIN AVENUE, INTO BUS AND TAXI TERMINALS IN MODDERFONTEIN, RETURN BACK INTO BLOEMFONTIEN AVENUE, VIA HIGH STREET, VIA FOUNDERS VIEW (DROP OFF & PICK UP) LEFT INTO (R25) KEMPTON PARK PROCEED TO (M39) KEMPTON PARK, TURN LEFT INTO C.R. SWART STREET, TURN RIGHT INTO PRETORIA ROAD, TURN RIGHT INTO KEMPTON PARK TAXI RANK AND BACK, RETURN THE SAME ROUTE IN REVERSE.
- 7.1.1.2 ALEXANDRA MAIN TAXI RANK @ 15TH AVENUE (Origin), CRADOCK MAIN TAXI RANK IN ROSEBANK (Destination) - GPCOJATA0320(1001KI1001L200051480)FROM ALEXANDRA MAIN TAXI RANK AT 15TH AVENUE, TURN RIGHT INTO ROOSEVELDT, RIGHT INTO WATT STREET, INTO PAN AFRICA TAXI RANK, LEFT INTO 3RD STREET, RIGHT INTO WATT STREET, LEFT INTO MAIN PRETORIA STREET, PROCEED IN LOUIS BOTHA AVENUE, RIGHT INTO CORLETTE DRIVE, LEFT INTO OXFORD ROAD, RIGHT INTO JELLICO STREET, LEFT INTO JAN SMUTS AVENUE, LEFT INTO BOLTON DRIVE, LEFT INTO OXFORD ROAD, TURN LEFT INTO BIERMAN ROAD, RIGHT INTO CRADOCK TAXI RANK IN ROSEBANK AND RETURN SAME ROUTE IN REVERSE.
- 7.1.1.2 ALEXANDRA MAIN TAXI RANK @ 15TH AVENUE (Origin), GATEWAY/CENTURION MAIN TAXI RANK (Destination) -GPCOJATA0304(1001KI1001KM10051481)FROM ALEXANDRA MAIN TAXI RANK AT 15TH AVENUE, TURN RIGHT INTO ROOSEVELDT, TURN LEFT INTO WATT STREET, VIA PAN AFRICA TAXI RANK, TURN RIGHT INTO MAIN PRETORIA ROAD VIA HALFWAY HOUSE TAXI RANK TURN INTO MAIN PRETORIA ROAD, TURN RIGHT INTO BRAKFONTEIN ROAD OFF-LOAD PROCEED INTO HIGHVELD CBD AREA, BACK INTO OLD JOHANESSBURG ROAD, TURN RIGHT INTO ROOIHUISKRAAL AVENUE, TURN INTO SHOPPING COMPLEX IN CENTURION, BACK TO OLD JOHANNESBURG ROAD TURN RIGHT INTO AT VICKI DRIVE CICULAR), BACK TO SAREL BAARD STREET (M25), BACK TO OLD JOHANESSBURG ROAD (101), RIGHT INTO LENCHEN-AVENUE, PROCEED INTO LENCHEN-AVENUE NORTH, INTO SUID STREET, LEFT INTO THE EXISTING TAXI RANK IN CENTURION AND RETURN VIA THE SAME ROUTE IN REVERSE.
- 7.1.1.3 ALEXANDRA MAIN TAXI RANK @ 15TH AVENUE (Origin), CRAIGHALL PARK TEMPORARY ALLOCATED TAXI RANK (Destination) - GPCOJATA0316(1001KI1001KZ00051482)FROM ALEXANDRA MAIN TAXI RANK AT 15TH AVENUE, TURN RIGHT ROOSEVELT, RIGHT INTO WATT STREET,INTO PAN AFRICA TAXI RANK, LEFT INT 3RD STREET TURN RIGHT INTO WATT STREET, LEFT INTO PRETORIA MAIN ROAD, PROCEED TO LOUIS BOTHA AVENUE, TURN RIGHT INTO CORLETT DRIVE, TURN LEFT INTO OXFORD, TURN RIGHT INTO JELLICOE, TURN RIGHT INTO JAN SMUTS AVENUE, TURN LEFT INTO CORNRAD DRIVE, TURN LEFT INTO BARKSTON, TURN BACK AT THE PINEGORIE POST OFFICE INTO CORNARD DRIVE, TURN LEFT INTO JAN SMUTS AVENUE, TURN LEFT INTO RANDBURG TAXI MALL.

RETURN JOURNEY: RIGHT INTO JAN SMUTS, LEFT INTO BOMBAS STREET, LEFT INTO OXFORD ROAD, RIGHT INTO CORLETT DRIVE, LEFT INTO LOUIS BOTHA AVENUE, INTO MAIN PRETORIA ROAD, LEFT INTO WATT STREET VIA PAN AFRICA TAXI RANK, LEFT INTO 2ND STREET INTO SELBOURNE, LEFT INTO 12TH AVENUE, RIGHT INTO SELBOURNE NORTH, RIGHT INTO 15TH AVENUE, LEFT INTO SELBOURNE RIGHT INTO 18TH AVENUE, LEFT INTO ROOSEVELDT, VIA EASTBANK, VIA FAR EASTBANK, RIGHT INTO EASTBANK DRIVE, LEFT INTO SOUTH AFRICA, INTO TSUTSUMANI VILLAGE, TRAVEL BACK USING SAME ROUTE TO 15TH AVENUE TAXI RANK

7.1.1.3 ALEXANDRA MAIN TAXI RANK @ 15TH AVENUE (Origin), ALEXANDRA LOCAL OPERATIONS (Destination) -

GPCOJATA0327(1001KI1001L900051483)FROM ALEXANDRA MAIN TAXI RANK AT 15TH AVENUE ALEXANDRA VIA THE FOLLOWING ROUTES TO PAN AFRICA: SELBOURNE STREET, INTO JOE NHLANHLA STREET, VASCO DA GAM, MALBORO, ROOSEVELT, EASTBANK, TSUTSUMANI VILLAGE AND LONDON ROAD, AND BACK INTO THE RANK AT 15TH AVENUE RANK, IN REVERSE.

7.1.1.3 ALEXANDRA MAIN TAXI RANK @ 15TH AVENUE (Origin), JOHANNESBURG TEMPORARY ALLOCATED TAXI RANK @ CNR ALBERT & DELVERS STREET (Destination) - GPCOJATA0324(1001KI1001L600051484)FROM ALEXANDRA MAIN TAXI RANK AT 15TH AVENUE, RIGHT INTO ROOSEVELDT STREET, RIGHT INTO WATT STREET INTO PAN AFRICA TAXI RANK, LEFT INTO 3RD STREET, RIGHT INTO WATT STREET, LEFT INTO MAIN PRETORIA ROAD, PROCEED TO LOUIS BOTHA AVENUE, PROCEED TO CLARENDON PLACE, PROCEED TO KLEIN STREET, PROCEED INTO VON WILLIEGH STREET, LEFT INTO JOHANNESBURG TEMPOARY ALLOCATED TAXI RANK @ CORNER OF ALBERT AND DELVERS STREET).

RETURN JOURNEY, WITH THE SAME ROUTE UP TO PAN AFRICA TAXI RANK, LEFT INTO 2ND STREET, PROCEED T0 SELBOURNE STREET, LEFT INTO 12TH AVENUE, RIGHT INTO SELBOURNE NORTH, RIGHT INTO 15TH AVENUE, LEFT INTO SELBOURNE, RIGHT INTO 18TH AVENUE, LEFT INTO ROOSEVELDT VIA EASTBANK, FAR EASTBANK, RIGHT INTO FAR EASTBANK DRIVE, LEFT INTO SOUTH AFRICA CRESCENT IN TSUTSUMANI VILLAGE, BACK USING SAME ROUTE TO 15TH AVENUE TAXI RANK.

- 7.1.1.3 ALEXANDRA MAIN TAXI RANK @ 15TH AVENUE (Origin), RIET-GAT TAXI RANK (MABOPANE) (Destination) -GPCOJATA0301(1001KI1001KJ10051486)FROM ALEXANDRA MAIN TAXI RANK AT 15TH AVENUE, RIGHT INTO ROOSEVELT, INTO WATT STREET, VIA PAN AFRICA TAXI RANK, BACK TO INTO MAIN PRETORIA ROAD VIA HALFWAY HOUSE INTO OLD JOHANNESBURG ROAD VIA VALHALLA AND VOORTREKKER HOOGTE INTO POTGIETER STREET. TURN LEFT INTO BLOED STREET, TURN RIGHT INTO D.F MALAN DRIVE WEST, LEFT INTO R80, LEFT CURVE AND PROCEED STRAIGHT INTO R80, TURN RIGHT INTO MABOPANE STATION INTO RIET-GAT TAXI RANK, RETURN VIA THE SAME ROUTE IN REVERSE.
- 7.1.1.3 ALEXANDRA MAIN TAXI RANK @ 15TH AVENUE (Origin), BELLE OMBRE BUS AND TAXI TERMINUS (Destination) -GPCOJATA0302(1001KI1001KK10051487)FROM ALEXANDRA MAIN TAXI RANK AT 15TH AVENUE, TURN RIGHT INTO ROOSEVELDT STREET, INTO WATT STREET, VIA PAN AFRICA TAXI RANK, BACK INTO WATT STREET, TURN LEFT INTO MAIN PRETORIA ROAD VIA HALFWAY HOUSE, INTO OLD JOHANESSBURG ROAD VIA VALHALLA, VIA VOORTREKKER HOOGTE INTO POTGIETER STREET, TURN RIGHT INTO SCHUBART STREET, INTO BELLE OMBRE BUS AND TAXI TERMINUS, RETURN VIA SCHUBART STREET, TURN RIGHT INTO STRUBEN STREET, TURN RIGHT INTO POTGIETER STREET AND RETURN VIA THE SAME ROUTE IN REVERSE.
- 7.1.1.3 ALEXANDRA MAIN TAXI RANK @ 15TH AVENUE (Origin), DOORNFONEIN BUS AND TAXI TERMINALS (RANK) (Destination) - GPCOJATA0314(1001KI1001KX00051488)FROM ALEXANDRA MAIN TAXI RANK AT 15TH AVENUE, TURN RIGHT INTO ROOSEVELDT, RIGHT INTO WATT STREET, PROCEED TO PAN AFRICA TAXI RANK TURN LEFT INTO 3RD STREET, TURN RIGHT INTO WATT STREET, TURN LEFT INTO MAIN PRETORIA ROAD PROCEED INTO LOUIS BOTHA AVENUE, TURN LEFT INTO JOE SLOVO DRIVE, LEFT INTO ST ANDREWS STREET, TURN RIGHT INTO BUS AND TAXI TERMINALS IN DOORFONTEIN.

RETURN JOURNEY: TURN RIGHT INTO CHARLES STREET, BACK INTO JOE SLOVO, RETURN JOUNEY AS DESCRIBED ABOVE IN REVERSE.

7.1.1.3 ALEXANDRA MAIN TAXI RANK @ 15TH AVENUE (Origin), SANDRINGHAM MAIN TAXI RANK (Destination) -GPCOJATA0312(1001KI1001KV00051489)FROM ALEXANDRA MAIN TAXI RANK AT 15TH AVENUE, TURN RIGHT INTO ROOSEVELDT, RIGHT INTO WATT STREET, TURN RIGHT INTO PAN AFRICA TAXI RANK, TURN RIGHT INTO 2ND STREET,TURN LEFT INTO JOHANNESBURG ROAD, PROCEED TO PRETORIA ROAD, LEFT INTO MODDERFONTEIN ROAD, PROCEED INTO GEORGE AVENUE, LEFT INTO ANNE STREET, INTO THE SANDRINGHAM MAIN TAXI RANK.

RETURN JOURNEY: SAME AS ROUTE VERIFIED BY KHUTHELE! (* TO BE COPIED AND PASTE)

7.1.1.3 ALEXANDRA MAIN TAXI RANK @ 15TH AVENUE (Origin), EDEN MALL MAIN TAXI RANK (EDENVALE) (Destination) - GPCOJATA0308(1001KI1001KQ00051490)FROM ALEXANDRA MAIN TAXI RANK AT 15TH AVENUE, TURN RIGHT INTO ROOSEVELDT, RIGHT INTO WATT STREET, VIA PAN AFRICA TAXI RANK. TURN RIGHT INTO 2NDSTREET, TURN LEFT INTO LONDON ROAD, RIGHT INTO CANNING AVENUE, PROCEED INTO MAIN ROAD, PROCEED INTO WORDSWORTH ROAD, LEFT INTO MODDERFONTEIN ROAD, RIGHT INTO M37 EDENVALE ROAD, LEFT INTO TERRACE ROAD, VIA SHAKA TAXI RANK, BACK INTO TERRACE ROAD, RIGHT INTO COLUMBUS STREET, PROCEED INTO FOUNTAIN ROAD, TURN LEFT INTO EDENVALE ROAD, OFF LOAD AND PICK UP AT EASTELEIGH TAXI RANK. PROCEED INTO EDENVALE ROAD, TURN LEFT INTO VOORTREKKER AVENUE, TURN LEFT INTO EDEN MALL TAXI RANK, TURN LEFT INTO THIRD STREET, RIGHT INTO VAN RIEBEECK AVENUE, IN RETURN USING THE SAME ROUTES INDICATED ABOVE.

7.1.1.3 ALEXANDRA MAIN TAXI RANK @ 15TH AVENUE (Origin), KILLARNEY TEMPORARY ALLOCATED TAXI RANK @KILLARNEY AVENUE AND 3RD STREET (Destination) - GPCOJATA0315(1001KI1001KY00051492)FROM ALEXANDRA MAIN TAXI RANK AT 15TH AVENUE, TURN RIGHT INTO ROOSEVELDT, RIGHT INTO WATT STREET, INTO PAN AFRICA TAXI RANK, LEFT INTO 3RD STREET, RIGHT INTO WATT STREET, LEFT INTO MAIN PRETORIA ROAD, PROCEED TO LOUIS BOTHA AVENUE, RIGHT INTO CORLETT DRIVE, LEFT INTO SCOTT STREET, PROCEED TO ATHOL OAKLANDS STREET, RIGHT INTO KRUGER STREEET, RIGHT INTO 17TH STREET, LEFT INTO CENTRE STREET, RIGHT INTO RIVIERA ROAD, LEFT INTO KILLARNEY AVENUE, INTO 3RD STREET AVENUE TAXI RANK.

RETURN JOURNEY: INTO 3TH STREET, INTO KILLARNEY AVENUE INTO 5TH STREET, BECOMES THE SAME AS ABOVE UP TO PAN AFRICA TAXI RANK. OFF-LOAD PASSENGERS THEN TURN LEFT IN 2ND STREET, RIGHT INTO SELBOURNE, LEFT INTO 12TH AVENUE, RIGHT INTO SELBOURNE NORTH, RIGHT INTO 15TH AVENUE, LEFT INTO SELBOURNE, RIGHT INTO 18TH AVENUE, LEFT INTO ROOSEVELDT, RIGHT INTO FAR EASTBANK DRIVE, LEFT INTO SA AVENUE, RIGHT INTO SA CRESCENT INTO TSUTSUNAMI VILLAGE AND RETURN TO 15TH AVENUE TAXI RANK.

7.1.1.3 JOHANNESBURG JACK MINCER TAXI RANK (Origin), QUEENS (Parktown Estate) (Destination) -GPCOJATA0341(1001YI135KIH00058476)FROM JOHANNESBURG PARK CENTRAL / JACK MINCER TAXI RANK, LOAD, TURN RIGHT INTO TWIST STREET, TURN LEFT INTO CLARENDON PLACE, TURN LEFT INTO BOUNDARY ROAD, TURN LEFT INTO RIDGE ROAD, TURN RIGHT INTO YORK STREET, PROCEED INTO JUBILEE STREET, TURN RIGHT INTO QUEENS STREET, PROCEED TO JOHANNESBURG HOSPITAL TAXI RANK, DROP OFF AND LOAD.

RETURN ROUTE

FROM JOHANNEBSURG HOSPITAL TAXI RANK, LOAD, TURN LEFT INTO JUBILEE STREET, PROCEED AND TURN LEFT INTO RIDGE ROAD, TURN RIGHT INTO BOUNDARY ROAD, TURN RIGHT INTO WILLIES ROAD, TURN LEFT INTO CLAIM STREET, TURN RIGHT INTO PLEIN STREET, PROCEED INTO JOHANNESBURG PARK CENTRAL TAXI RANK, DROP OFF AND LOAD.

7.1.1.4 JOHANNESBURG JACK MINCER TAXI RANK (Origin), Cresta Mall (Beyers Naude Street) (Destination) -GPCOJ(ATA)0348(1001YI1000EL00123462)FROM 15TH AVENUE TAXI RANK, LOAD, PROCEED INTO ROOSEVELT STREET, PROCEED INTO WATT STREET, PROCEED INTO PAN AFRICA TAXI RANK, PROCEED INTO OLD MAIN PRETORIA ROAD, PROCEED INTO LOUIS BOTHA AVENUE, TURN RIGHT INTO CORLETT DRIVE, TURN LEFT INTO OXFORD ROAD, TURN RIGHT INTO JILICOE DRIVE, TURN LEFT INTO JAN SMUTS AVENUE, TURN RIGHT INTO 7TH AVENUE, PROCEED PASS PARKHURST INTO TANA ROAD, TURN RIGHT INTO LINDEN ROAD, PROCEED INTO 3RD AVENUE, PROCEED AND PASS LINDEN, PROCEED INTO REPUBLIC ROAD, TURN LEFT INTO CRESTA SHOPPING CENTER PARKING AND RETURN

1) AOGPGP0110768 2) ZP SIGUBUDU 6206245645087 3		3) 30- ALEXANDRA STREET FLAT 1608, BEREA PRISTON PLACE, JOHANNESBURG, 2198 ALEXANDRA TAXI ASSOCIATION	
 4) not available 6) 	New OL	5) 1 x 15 (Seating) Gazette Number:	GPGWR368 MBT (27 Feb 2019)

- 7.1.) Proposed List of Routes
- 7.1.1.) Minibus taxi-type service
- 7.1.1.1. ALEXANDRA MAIN TAXI RANK @ 15TH AVENUE (Origin), SANDTON MAIN TAXI RANK @ 5TH STREET (Destination) - GPCOJATA0331(1001KI1001KU00051436)FROM ALEXANDRA MAIN TAXI RANK @ 15TH AVENUE, TURN RIGHT INTO ROOSEVELDT, RIGHT INTO WATT STREET, INTO PAN AFRICA TAXI RANK, LEFT INTO 3RD STREET, TURN RIGHT INTO WATT STREET, LEFT INTO MAIN PRETORIA ROAD, TURN RIGHT ARKWRITE ROAD, PROCEED TO GRAYSTON DRIVE, TURN LEFT INTO KATHERINE STREET, TURN RIGHT INTO 5TH STREET TAXI RANK, LEFT INTO RIVONIA ROAD, TURN LEFT INTO WAST STREET, LEFT INTO GRAYSTON DRIVE, TURN RIGHT INTO 11TH AVENUE IN BENMORE, PROCEED INTO PARKMORE BUS TAXI TERMINALS, PROCEED TO PARKMORE GARDEN, TURN RIGHT INTO OLYMPIA AVENUE, PROCEED INTO CALORAIN DRIVE, TURN LEFT INTO BALLYCLARE DRIVE, RIGHT INTO RIVER CLUB SHOPPING CEBTRE, BACK INTO COLORANE DRIVE, LEFT INTO SUMMIT DRIVE, INTO BRYANSTON, TURN RIGHT INTO RIVERSIDE SHOPPING CENTRE, BACK INTO BRYNSTON DRIVE, INTO BRYANSTON, TURN RIGHT INTO RIVERSIDE SHOPPING CENTRE, BACK INTO BRYNSTON DRIVE, INTO BRYNSTON SHOPPING CENTRE, BACK INTO BRYSTON DRIVE, INTO SUMMIT DIVE, INTO MORNING SIDE SHOPPING CENTRE, LEFT INTO RIVONIA ROAD VI AMORNING SIDE MANOR, INO RIVONIA BOULEVARD, BACK TO RIVONIA ROAD, LEFT INTO 12TH AVENUE, INTO PETERVALE SHOPPING CETRE, BACK INTO RIVONIA ROAD, LEFT INTO WITKOPEN ROAD, TURN RIGHT INTO PAULSHOF, BACK INTO WITKOPEN ROAD, TURN LEFT IN WILLIAM NICOL INOT MONTECASINO BOULEVARD, BACK IN WILLIAM NICOL DRIVE, VIA SLOWNS SHOPPING CENTRE, BACK INTO WILLIAM NICOL INOT MONTECASINO BOULEVARD, BACK IN WILLIAM NICOL DRIVE, VIA SLOWNS SHOPPING CENTRE, BACK INTO WILLIAM NICOL INOT MONTECASINO BOULEVARD, BACK IN WILLIAM NICOL DRIVE, VIA SLOWNS SHOPPING CENTRE, BACK INTO WILLIAM NICOL DRIVE, VIA

DOUGLAS SHOPPING CENTRE, BACK INTO WILLIAM NICOL, LEFT INTO FOURWAY SHOPPING CENTRE, BACK INTO WILLIAM NICOL VIA FOURWAYS GARDEN VIA LONEHILL SHOPPING CENTRE, BACK INTO MAIN ROAD, LEFT INTO WITKOPEN, LEFT INTO SUNNINGHILL BUSINESS PARK, TURN BACK WITH NANYUKA STREET INTO BOWLING STREET INTO GALOR MANOR, INTO GALOR MANOR SHOPPING CENTRE, LEFT INTO KELVIN DRIVE, INTO WOODMEAD SHOPPING CENTRE, LEFT INTO MAIN PRETORIA ROAD, INTO GIBSON DRIVE, INTO BARKLEY SHOPPING CENTRE, INTO KELVIN SHOPPING CENTRE, BACK INTO MAIN PRETORIA, INTO WOODLANDS DRIVE, LEFT INTO BOWLING STREET, INTO KRAMERVILLE CBD AREA, INTO CATHRINE STREET, RIGHT INTO 5TH STREET TAXI RANK

RETURN WITH THE SAME ROUTE AS ABOVE IN REVERSE

- 7.1.1.2. ALEXANDRA MAIN TAXI RANK @ 15TH AVENUE (Origin), REEDS SHOPPING CENTRE IN ROOIHUISKRAAL (Destination) - GPCOJATA0303(1001KI1001KL10051454)FROM ALEXANDRA MAIN TAXI RANK AT 15TH AVENUE, TURN RIGHT INTO ROOSEVELT, TURN LEFT INTO WATT STREET VIA PAN AFRICA TAXI RANK, BACK INTO WATT STREET, TURN RIGHT INTO MAIN PRETORIA ROAD, TURN LEFT INTO MALBORO AVENUE, TURN RIGHT INTO N1 NORTH, TURN LEFT INTO ROOI HUISKRAAL OFF RAMP (121) OLD JOHANNESBURG ROAD (R101), TURN LEFT INTO UITSIG AVENUE, TURN LEFT INTO ROOI HUISKRAAL AVENUE, THE REEDS MALL TAXI RANK AND RETURN VIA THE SAME ROUTE IN REVERSE.
- 7.1.1.3. MIDRAND MAIN TAXI RANK @ HALFWAY HOUSE (Origin), CENTURION TAXI RANK (Destination) -GPCOJATA0305(1001KN1001KT10051455)FROM HALFWAY TAXI RANK, RIGHT INTO OLD PRETORIA MAIN ROAD , RIGHT INTO BRAKFONTEIN ROAD, BACK INTO OLD JOHANNESBURG ROAD (R101), RIGHT INTO ROOIHUISKRAAL AVENUE INTO SHOPPING CENTRE , BACK INTO OLD JOHANNESBURG ROAD, RIGHT INTO SAREL BAARD STREET (M25), DROP OFF AND PICK UP AT VICKI DRIVE (CICULAR), BACK INTO SAREL STREET (M25), RIGHT INTO OLD JOHANNESBURG ROAD (R101), RIGHT INTO LENCHEN-AVENUE, PROCCED INTO LENCHEN-AVENUE NORTH, PROCEED INTO SUID STREET, LEFT INTO THE BUS AND TAXI TERMINAL IN CENTURION AND RETURN VIA THE SAME ROUTE IN REVERSE.
- 7.1.1.4. JOHANNESBURG PARK CENTRAL TAXI RANK/JACK MINCER (Origin), LIMBRO PARK BUSINESS CENTRE TEMPORARY ALLOCATED TAXI RANK (Destination) - GPCOJATA0332(1001KS1001KW00051456)FROM JCK MINCER PARK CENTRAL TAXI RANK, TURN LEFT INTO TWIST, TURN RIGHT INTO CLARANDON PLACE, PROCEED INTO LOUI BOTHA AVE, TURN RIGHT INTO HATHON STREET, TURNLEFT INTO JOSEPH STREET, TURN RIGHT INTO ATHOL, TURN LEFT INTO JHB ROAD, TURN LEFT MODDERFONTEIN ROAD, TURN LEFT WORDSWORTH STREET, TURN RIGHT INTO SHAKESPEAR STREET,
- 7.1.1.5. JOHANNESBURG PARK CENTRAL TAXI RANK/JACK MINCER (Origin), RANDBURG MAIN TAXI RANK @ HOMESTEAD ROAD (Destination) - GPCOJATA0325(1001KS1001L700051457)FROM JOHANNESBURG PARK CENTRAL TAXI RANK, LEFT INTO TWIST STREET PROCEED INTO EMPIRE ROAD, RIGHT INTO JAN SMUTS AVENUE, LEFT INTO RANDBURG TAXI RANK (OFF-LOAD), BACK INTO JAN SMUTS, RIGHT INTO HENDRICK VERWOERD DRIVE, LEFT INTO HOMESTEAD TAXI RANK (OFF-LOAD), BACK INTO HENDRICK VERWOERD INTO MAIN ROAD, TURN LEFT INTO WILLIAM NICOL, INTO SLOWNS SHOPPING CENTRE, BACK INTO WILLIAM NICOL, RIGHT INTO PETER PLACE, INTO HOMESTEAD TAXI RANK. RETURN WITH THE SAME ROUTE AS ABOVE
- 7.1.1.6. JOHANNESBURG PARK CENTRAL TAXI RANK/JACK MINCER (Origin), SANDTON MAIN TAXI RANK @ 5TH STREET (Destination) - GPCOJATA0329(1001KS1001KU00051458)FROM JOHANNESBURG PARK CENTRAL TAXI RANK, LEFT INTO TWIST STREET, RIGHT CLARENDON PLACE, PROCEED TO LOUIS BOTHA, LEFT HOUGHTON DRIVE, PROCEED TO JOE SLOVO DRIVE TURN INTO RIGHT 2ND STREET, LEFT INTO WEST STREET, PROCEED INTO CENTRAL STREET, RIGHT INTO KRUGER STREET, LEFT INTO ATHOL OAKLANDS, VIA BERNAM, LEFT INTO CORLETT DRIVE, RIGHT INTO RUDD, VIA ILLOVO, INTO RIVONIA ROAD, LEFT INTO WITKOPPEN, INTO CAMBRIDGE ROAD IN PETERVALE. BACK TO SANDTON MAIN TAXI RANK AT 5TH STREET AND BACK IN THE SAME ROUTE IN REVERSE.
- 7.1.1.7. JOHANNESBURG PARK CENTRAL TAXI RANK/JACK MINCER (Origin), CENTURION TAXI RANK (Destination) -GPCOJATA0310(1001KS1001KT10051459)FROM JOHANNESBURG PARK CENTRAL TAXI RANK, LEFT INTO TWIST STREET, TURN RIGHT CLARENDON PLACE, PROCEED INTO LOUIS BOTHA AVENUE, LEFT INTO HOUGHTON DRIVE, PROCEED TO JOE SLOVO DRIVE PROCEED INTO N1 NORTH, RIGHT INTO OLIFANTSFONTEIN OFF RAMP, LEFT INTO OLD PRETORIA ROAD, RIGHT BRAKFONTEIN ROAD, PROCEED INTO

HIGHVELD CBD AREA, BACK INTO OLD PRETORIA ROAD, BACK INTO OLD JOHANESSBURG ROAD, RIGHT INTO ROOIHUIS KRAAL AVE INTO THE SHOPPING COMPLEX, BACK INTO OLD JOHANNESBURG ROAD R101, RIGHT INTO SAREL BAAND STREET, M25, PROCEED VICKI DRIVE (CICULAR), SAREL STREET (M25), RIGHT INTO OLD JOHANESSBURG ROAD, (R101), RIGHT INTO LENCHEN AVENUE, NORTH, SUID STREET, TO CENTURION EXISTING TAXI RANK AND RETURN VIA THE SAME ROUTE.

7.1.1.8. JOHANNESBURG PARK CENTRAL TAXI RANK/JACK MINCER (Origin), WATERFRONT/AVENTURA GOLF MAIN TAXI RANK (Destination) - GPCOJATA0318(1001KS1001L100051460)FROM JOHANNESBURG PARK CENTRAL TAXI RANK, LEFT INTO TWIST, PROCEED TO CLAREDON PLACE, PROCEED TO EMPIRE ROAD, RIGHT INTO JAN SMUTS, LEFT INTO REPUBLIC ROAD, LEFT INTO WATER FRONT SHOPPING CENTRE (AVENTURA GOLF MAIN TAXI RANK).

RETURN: THE SAME ROUTE IN REVERSE UP TO EMPIRE ROAD, RIGHT INTO CLAREDON PLACE, RIGHT INTO CLAIM STREET, RIGHT INTO PLEIN STREETINTO JACK MINCER TAXI RANK

7.1.1.9. JOHANNESBURG PARK CENTRAL TAXI RANK/JACK MINCER (Origin), BRYANSTON TEMPORARY ALLOCATED TAXI RANK (Destination) - GPCOJATA0317(1001KS1001L000051461)FROM JOHANNESBURG PARK CENTRAL TAXI RANK, TURN LEFT INTO TWIST STREET, INTO EMPIRE ROAD, RIGHT INTO JAN SMUTS AVENUE, RIGHT INTO WILLIAM NICOL HIGHWAY, INTO BRYANSTON SHOPPING CENTRE TEMPORARY ALLOCATED TAXI RANK AT CORNER HOBART ROAD AND WILLIAM NICOL HIGHWAY.

RETURN: INTO WILLIAM NICOL, VIA SILOWNS BACK INT WILLIAM NICOL, INTO JAN SMUTS, LEFT INTO EMPIRE, RIGHT INTO CLAIM STREET, AND RIGHT INTO PLEIN STREET INTO PARK CENTRAL.

- 7.1.1.1 JOHANNESBURG PARK CENTRAL TAXI RANK/JACK MINCER (Origin), LIMBRO PARK BUSINESS CENTRE TEMPORARY ALLOCATED TAXI RANK (Destination) - GPCOJATA0313(1001KS1001KW00051462)FROM JOHANNESBURG PARK CENTRAL TAXI RANK, TURN RIGHT INTO TWIST, CLAREDON PLACE, LOUIS BOTHA AVENUE, RIGHT INTO DUNNATOR, HATHORN, LEFT VILJOEN, JOSEPH AVENUE, ATHOL, JOHANESSBURG ROAD. LEFT INTO 2ND STREET, CORLET DRIVE, VAN DER LINDE, CANNING ROAD, MAIN ROAD, SHAKESPEARE ROAD, RIGHT VICTORIA ROAD, LEFT INTO SHERDIDAN ROAD, RIGHT INTO LONDON ROAD, LEFT INTO 1ST ROAD, LEFT INTO 2ND AVENUE, RIGHT INTO 3RD ROAD, LEFT INTO MALBORO ROAD, RIGHT INTO LIMBRO PARK BUSINESS CENTRE TEMPORARY ALLOCATED TAXI RANK AND RETURN WITH THE SAME ROUTE IN REVERSE.
- 7.1.1.1 JOHANNESBURG PARK CENTRAL TAXI RANK/JACK MINCER (Origin), MIDRAND MAIN TAXI RANK @ HALFWAY HOUSE (Destination) - GPCOJATA0339(1001KS1001KN00051463)FROM JOHANNESBURG PARK CENTRAL TAXI RANK/ JACK MINCER IN NOORD STREET INTO TWIST STREET, INTO CLARENDON PLACE, INTO LOUIS BOTHA AVENUE, INTO HOUGHTON DRIVE, INTO N1 NORTH, RIGHT MALBORO DRIVE, LEFT INTO MAIN PRETORIA ROAD VIA KELVIN, RIGHT INTO GIBSON DRIVE, INTO BUCCLEUCH SHOPPING CENTRE, BACK INTO MAIN PRETORIA ROAD, RIGHT INTO WOODMEAD DRIVE, RIGHT INTO WOODMEAD SHOPPING CENTRE (OFF-LOAD & PICK-UP PASSENGERS), BACK INTO WOODMEAD DRIVE, TURN RIGHT INTO R564, WOODMEAD NORTH, TURN LEFT INTO MAIN PRETORIA ROAD, TURN LEFT INTO ALLANDALE DRIVE, TURN RIGHT INTO BEKKER STREET, INTO WATERFALL PARK (OFF-LOAD & PICK-UP PASSENGERS), PROCEED INTO VORNA VALLEY SHOPPING CENTRE, BACK INTO LEVER ROAD, PROCEED TO HALFWAY SHOPPING CENTRE, BACK TO LEVER ROAD, INTO MIDWAY SHOPPING CENTRE, PROCEED TO SUPER SPAR SHOPPING CENTRE, PROCEED TO CARLSWALD SURBURB, BACK INTO LEVER ROAD, PROCEED TO MIDWAY SHOPPING CENTRE, PROCEED INTO VODA WORLD, THEN PROCEED TO NOORDWYK SHOPPING CENTRE, BACK INTO LEVER ROAD, INTO LE ROUX AVE VIA CENETARY CENTRE, INTO GRAND CENTRAL (OFF-LOAD & PICK UP PASSENGERS), BACK INTO RICHARDS AVENUE, VIA GALLAGER ESTATE, TURN INTO MAIN PRETORIA ROAD, INTO HALFWAY HOUSE TAXI RANK, TURN RIGHT INTO MAIN PRETORIA ROAD VIA CROWTHRONE, BACK INTO MAIN PRETORIA ROAD, INTO COOPERATE PARK INDUSTRY, BACK TO PRETORIA ROAD INTO COOPERATES PARK NORTH, TURN RIGHT INTO SAMRAND PARK, TURN LEFT INTO OLIEVENHOUTBOSCH VIA KOSMOSDAL INDUSTRY (PICK UP & OFF-LOAD), INTO SAMRAND INDUSTRIAL AREA, BACK WITH THE SAME ROUTE TO JOHANNESBURG IN REVERSE.
- 7.1.1.1 JOHANNESBURG PARK CENTRAL TAXI RANK/JACK MINCER (Origin), NORWOOD BUS AND TAXI TERMINAL AT ATHOL AND HAMLIN STREET (Destination) - GPCOJATA0321(1001KS1001L300051464)FROM JOHANNESBURG PARK CENTRAL TAXI RANK/ JACK MINCER TAXI RANK, LEFT INTO TWIST STREET, INTO CLAREDON PLACE, LOUIS BOTHA, TURN LEFT INTO OSBORN DRIVE, TURN RIGHT INTO GRANT AVENUE, PROCEED INTO 6TH AVENUE, TURN RIGHT INTO NORWOOD SHOPPING CENTRE, BACK INTO 6TH AVENUE, TURN RIGHT INTO HAMLIN EXTENSION, TURN INTO BUS AND TAXI TERMINAL AT ATHOL ROAD, BACK INTO HAMLIN STREET, TURN RIGHT INTO SCOTTS STREET (OFF-LOAD & PICK UP PASSENGERS), BACK INTO HAMLIN STREET, INTO BUS & TAXI TERMINAL AND RETURN VIA THE SAME ROUTE IN REVERSE.

7.1.1.1 JOHANNESBURG PARK CENTRAL TAXI RANK/JACK MINCER (Origin), MODDERFONTEIN BUS AND TAXI TERMINUS (Destination) - GPCOJATA0322(1001KS1001L400051465)FROM JOHANNESBURG PARK CENTRAL TAXI RANK/ JACK MINCER, TURN LEFT INTO TWIST STREET AND TURN RIGHT INTO CLARENDON PLACE JOINING LOUIS BOTHA AVENUE. PROCEEDING TO ORANGE GROVE AND RIGHT INTO DUNNATOR STREET, LEFT INTO HATHORN STREET STRAIGHT INTO GEORGE AVENUE AND RIGHT INTO CLUB STREET, RIGHT INTO 8TH AVENUE, RIGHT INTO 4TH STREET, TURN LEFT INTO VAN RIEBEECK IN EDENVALE AND PROCEED WITH VAN RIEBEECK STREET, TURN RIGHT INTO GREENSTONE SHOPPING CENTRE, BACK INTO EDENVALE ROAD THEN PROCEED LONGMEADOW BUSSINESS PARK (OFF-LOAD AND LOAD PASSENGERS AT EAST CIRCLE), TURN LEFT INTO MODDERFONTEIN ROAD, (R25), CURVE LEFT INTO JOHANNESBURG ROAD, PROCEEDING INTO CANRENARY STREET, LEFT HIGH STREET, LEFT AGAIN INTO BLOEMFONTEIN AVENUE, UP TO MODDERFONTEIN BUS AND TAXI TERMINUS.

RETURN JOURNEY: BACK INTO BLOEFONTEIN AVENUE, INTO GEORGE STREET, RIGHT INTO MODDERFONTEIN ROAD (R25) CIRCLE, INTO FOUNDERS VIEW BUSINESS INDUSTRY, BACK INTO MODDERFONTEIN ROAD (R25) INTO THE SAME ROUTE DESCRIBED ABOVE TO JOHANNESBURG.

7.1.1.1 JOHANNESBURG PARK CENTRAL TAXI RANK/JACK MINCER (Origin), FOURWAYS SHOPPING CENTRE MAIN TAXI RANK (Destination) - GPCOJATA0338(1001KS1001LE00051466)FROM JOHANNESBURG PARK CENTRAL TAXI RANK/ JACK MINCER, TURN LEFT INTO TWIST STREET, TURN RIGHT INTO CLAREDON PLACE, PROCEED TO LOUIS BOTHA AVENUE, TURN LEFT INTO HOUGHTON DRIVE, PROCEED TO JOE SLOVO DRIVE, INTO N1 NORTH, PROCEED TO BEN SCHOEMAN INTO ROODEPOORT HIGHWAY, TURN LEFT R511 WILLIAM NICOL DRIVE, TURN SLOWNS SHOPPING CENTER, BACK INTO WILLIAM NICOL, LEFT INTO KING FISCHER STREET, INTO DOUGLASDALE SHOPPING CENTRE, BACK INTO WILLIAM NICOL, TURN RIGHT INTO MONTE CASINO BULARVARD, INTO TAXI RANK AT MONTE CASINO (OFF-LOADING & PICK UP PASSENGERS), TURN LEFT INTO WITTENKOPEN ROAD, RIGHT INTO PINELOPE STREET, INTO FOURWAYS CROSSING SHOPPING CENTRE, LEFT INTO WILLIAM NICOL, INTO GRAIGAVON STREET, INTO FOURWAY SHOPPING CENTRE (OFF-LOADING PASSENGERS), PROCEED TO ROOS STREET, TURN RIGHT INTO URANIUM STREET, RIGHT INTO LONEHILL BULAVARD INTO LONHILLE SHOPPING CENTRE, INTO TAXI LOADING BAY,

RETURN JOURNEY:

TURN RIGHT INTO LONEHILLE BOULEVARD, TURN LEFT INTO MAIN ROAD LEFT INTO ZINNIA ROAD INTO CASTLE KAYALAMI. BACK INTO MAIN ROAD. TURN RIGHT INTO WITKOPPEN ROAD, RIGHT INTO WILLIAM NICOL, AND LEFT INTO GRAIGAVON INTO FOURWAYS TAXI RANK. BACK TO JOHANNESBURG USING THE SAME ROUTE.

- 7.1.1.1 JOHANNESBURG PARK CENTRAL TAXI RANK/JACK MINCER (Origin), SANDTON MAIN TAXI RANK @ 5TH STREET (Destination) - GPCOJATA0328(1001KS1001KU00051467) FROM JOHANNESBURG PARK CENTRAL TAXI RANK/ JACK MINCER, TURN LEFT INTO TWIST, TURN RIGHT INTO CLARENDEN PLACE, PROCEED TO LOUIS BOTHA AVENUE, LEFT INTO HOUGHTON DRIVE INTO JOE SLOVO DRIVE, TURN RIGHT INTO NEWTON ROAD, TURN LEFT WEST STREET, PROCEED STRAIGHT INTO CENTRAL STREET. TURN RIGHT INTO PRETORIA STREET VIA OAKLANDS, LEFT INTO KRUGER STREET, TURN LEFT INTO ATHOL OAKLANDS ROADS VIA BERNAM, TURN LEFT INTO CENTRAL AVENUE, TURN RIGHT INTO RIVONIA ROAD. LEFT INTO SANDTON TAXI RANK, BACK INTO RIVONIA ROAD, TURN LEFT INTO GRAYSTON DRIVE, TURN RIGHT INTO 11TH STREET IN BENMORE. VIA PARKMORE BUS AND TAXI TERMINAL, PROCEED TO PARKMORE GARDERNS, TURN RIGHT INTO OLYMPIA AVENUE, PROCEED INTO COLERAINE DRIVE TURN LEFT INTO BALLYCLARE DRIVE, RIGHT INTO RIVER CLUB SHOPPING CETRE, LFET INTO COLERAINE DRIVE, TURN LEFT INTO SUMMIT DRIVE INTO RIVERSIDE SHOPING CENTRE, BACK INTO BRYNSTON DRIVE, BACK INTO SUMMIT DRIVE VIA MORNING SHOPPING CENTRE, PROCEED TO MORNING SIDE MANOR, BACK INTO RIVONIA ROAD, RIGHT INTO RIVONIA BOULERVARD, LEFT INTO 12TH STREET, PETER VALE BACK INTO RIVONIA ROAD, LEFT INTO WITKOPEN, R564, LEFT INTO CAMBRIDGE BUSINESS PARK, INTO CAMBRIDGE ROAD INTO PETER VALE, TURN RIGHT INTO PAULSHOF PROCEED TO UMHLANGA AVENUE, LEFT INTO WITKOPEN ROAD(R564), LEFT INTO RIVONIA ROAD, PROCEED TO LEEUKOP GOLF COURSE.RETURN TO LEEUKOP ROAD INTO THE SHOPPING CENTER, INTO RIVONIA ROAD, LEFT INTO WITKOPEN, LEFT INTO NANYUKI ROAD INT SUNNINGHILL BUSINNES PARK, BACK INTO NANYUKI ROAD INTO BOLLING AVENUE, INTO GALOR MANOR, RIGHT INTO GALOR MANOR SHOPPING CENTER, BACK INTO BOLLING ROAD, STRAIGHT INTO KRAMER VILLE CBD AREA, PROCEED TO CATHRINE STREET, INTO 5TH STREET TAXI RANK IN SANDTON.
- 7.1.1.1 JOHANNESBURG PARK CENTRAL TAXI RANK/JACK MINCER (Origin), JABULA MAIN TAXI RANK IN EDENVALE (Destination) - GPCOJATA0334(1001KS1001LB10051468)FROM JOHNNESBURG PARK CENTRAL TAXI RANK, TURN LEFT INTO TWIST STREET, TURN RIGHT INTO CLARENDON PLACE, PROCEED TO LOUIS BOTHA, TURN RIGHT INTO 7TH STR, LEFT INTO 9TH, RIGHT INTO 8TH AVENUE, PROCEED TO CLUB STR PROCEED INTO LINKSFIELD ROAD VIA GLENDOWER, INTO 8TH AVENUE, RIGHT INTO 4TH STREET, RIGHT INTO VAN RIEBECK

AVENUE (OFF-LOAD AT EDENMALL RANK) BACK INTO VAN RIEBECK STREET (OFF-LOADING AT EASTLEIGH), BACK INTO EDENVALE ROAD, RIGHT INTO GREENSTONE SHOPPING CENTRE, BACK INTO EDENVALE ROAD INTO LONG MEADOW CIRCLE, BACK INTO EDENVALE ROAD, INTO VAN RIEBECK STREET, RIGHT INTO 7TH STREET, PROCEED INTO JABULA TAXI RANK IN EDENVALE.

RETURN: FROM 7TH STREET, TURN RIGHT INTO POTGIETER STREET, USING THE SAME ROUTE AS ABOVE IN REVERSE.

- 7.1.1.1 MIDRAND MAIN TAXI RANK @ HALFWAY HOUSE (Origin), BELLE OMBRE BUS AND TAXI TERMINUS (Destination) -GPCOJATA0307(1001KN1001KK10051469)FROM MIDRAND MAIN TAXI RANK, TURN RIGHT INTO MAIN STREET, TURN RIGHT INTO PRETORIA MAIN ROAD, TURN RIGHT INTO BRAKFONTEIN ROAD, PROCEED TO HIGHVELD CBD AREA, BACK INTO OLD JOHANNESBURG ROAD, TURN RIGHT INTO ROOIHUISKRAAL INTO THE SHOPPING COMPLEX, BACK INTO OLD JOHANNESBURG ROAD, VIA VALHALLA, PROCEED TO VOORTREKKER HOOGTE, INTO POTGIETER STREET, INTO BELLE OMBRE TAXI AND BUS TERMINALS. RETURN JOURNEY INTO SCHUBART STREET INTO THE SAME ROUTE DESCRIBED ABOVE.
- 7.1.1.1 MIDRAND MAIN TAXI RANK @ HALFWAY HOUSE (Origin), RIET-GAT TAXI RANK (MABOPANE) (Destination) -GPCOJATA0333(1001KN1001KJ10051470)FROM MIDRAND TAXI RANK, LOAD, TURN RIGHT INTO SOUTH STREET, tURN RIGHT INTO OLD PRETORIA MAIN ROAD, PROCEED STRAIGHT INTO VALLALA VOORTREKKER HOOGTER, PROCEED STRAIGHT INTO POTGIETER STREET, TURN LEFT BLOED STREET, TURN RIGHT INTO DF MALAN DRIVE WEST, TURN LEFT INTO R80 (MABOPANE HIGHWAY), PROCEED AND TURN LEFT INTO MABOPANE STATION REITGAT TAXI RANK, DROP OFF AND LOAD
- 7.1.1.1 RANDBURG MALL TAXI RANK @ JAN SMUTS & HENDRICK VERWOERD DRIVE (Origin), JOHANNESBURG PARK CENTRAL TAXI RANK/JACK MINCER (Destination) - GPCOJATA0340(1001L81001KS00051471)FROM RANDBURG MALL TAXI RANK AT JAN SMUTS AND HENDRICK VERWOERD AVENUES, TURN RIGHT INTO JAN SMUTS AVENUE, LEFT INTO WELLS AVENUE, PROCEED INTO MAIN AVENUE, RIGHT INTO 4TH AVENUE, PROCEED INTO 7TH AVENUE, LEFT INTO NEW TOWN AVENUE, VIA KILLARNEY, RIGHT INTO JOE SLOVO DRIVE, PROCEED INTO HOUGHTON DRIVE, RIGHT INTO LOUIS BOTHA AVENUE, TURN LEFT INTO CLAIM STREET, TURN RIGHT INTO PLEIN STREET INTO JACK MINCER/PARK CENTRAL TAXI RANK.

RETURN JOURNEY: LEFT INTO TWIST STREET, RIGHT INTO CLAREDON PLACE, THEN FOLLOW THE ROUTE AS ABOVE.

7.1.1.2 SANDTON MAIN TAXI RANK @ 5TH STREET (Origin), BELLE OMBRE BUS AND TAXI TERMINUS (Destination) -GPCOJATA0311(1001KU1001KK10051472)FROM SANDTON MAIN TAXI RANK AT 5TH STREET, INTO KATHRINE STREET TURN RIGHT INTO MARLBORO DRIVE, TURN LEFT INTO N1 NORTH PROCEED INTO POTGIETER STREET, INTO BELLE OMBRE TAXI AND BUS AND TERMINALS.

RETURN JOURNEY : INTO SCHUBART AND INTO N1 NO SOUTH, TURN LEFT INTO ROODEPOORT HIGHWAY, TURN LEFT INTO RIVONIA OFF-RAMP INTO RIVONIA ROAD VIA RIVONIA MORNING SIDE , TURN RIGHT INTO SANDTON TAXI RANK.

7.1.1.2 ALEXANDRA MAIN TAXI RANK @ 15TH AVENUE (Origin), EASTGATE MAIN TAXI RANK @ THE SHOPPING CENTRE (Destination) - GPCOJATA0336(1001KI1001LD10051473)STARTING FROM ALEXANDRA MAIN TAXI RANK AT 15TH AVENUE TAXI RANK, TURN RIGHT INTO ROOSEVELDT, RIGHT INTO WATT STREET, INTO PAN AFRICA TAXI RANK, LEFT INTO 3RD STREET, RIGHT INTO WATT STREET, LEFT INTO MAIN PRETORIA ROAD, PROCEED TO LOUIS BOTHA AVENUE, LEFT INTO ATHOL AVENUE, PROCEED LEFT INTO FREDERICK STREET. PROCEED INTO FRIEDLAND AVENUE, INTO QUEENS STREET, LEFT INTO CUMBERLAND ROAD, PROCEED INTO BRADFORD ROAD, LEFT INTO BEDFORDVIEW SHOPPING COMPLEX, BACK INTO CUMBERLAND ROAD, LEFT INTO BEDFORDVIEW SHOPPING COMPLEX, BACK INTO CUMBERLAND ROAD, LEFT INTO BEDFORDVIEW SHOPPING COMPLEX, BACK TO MAIN REEF ROAD, LEFT INTO STREET FROM LEFT INTO JULES STREET, TURN LEFT INTO STREET, DOIN MAIN REEF ROAD, LEFT INTO LOWER GERMISTON ROAD, BACK TO MAIN REEF ROAD, USING THE SAME ROUTES UP TO EASTGATE TAXI RANK.

RETURN JOURNEY: USING THE SAME ROUTE TO PAN AFRICA TAXI RANK, LEFT INTO 2ND STREET, PROCEED TO SELBOURNE, LEFT INTO 12TH AVENUE, RIGHT INTO SELBOURNE NORTH, RIGHT INTO 15TH AVENUE, LEFT INTO SELBOURNE, RIGHT INTO 18TH AVENUE VIA EASTBANK, VIA FAR EASTBANK, RIGHT INTO FAR EASTBANK DRIVE, LEFT INTO SA AVENUE, PROCEED TO SA CRESCENT INTO TSUTSUMANI VILLAGE, BACK INTO TAXI RANK @ 15TH AVENUE

7.1.1.2 ALEXANDRA MAIN TAXI RANK @ 15TH AVENUE (Origin), RANDBURG MAIN TAXI RANK @ HOMESTEAD AND 158

HENDRICK VERWOERD DRIVE (Destination) - GPCOJATA0330(1001KI1001LA00051474)FROM 15TH AVENUE TAXI RANK, TURN RIGHT INTO ROOSEVELT, TURN RIGHT WATT STREET, INTO PAN AFRICA TAXI RANK, LEFT INTO 3RD STREET, RIGHT INTO WATT, LEFT INTO MAIN PRETORIA ROAD, TURN RIGHT ARKWRIGHT ROAD, PROCEED INTO KATHRINE STREET, PROCEED TO GRAYSTON DRIVE, TURN RIGHT INTO SANDTON DRIVE, TURN RIGHT INTO WILLIAM NICO, TURN LEFT REPUBLIC ROAD, TURN RIGHT JAN SMUTS AVENUE, LEFT INTO RANDBURG MALL TAXI RANK(OFF-LOAD & PICK- UP), LEFT INTO JAN SMUTS AVENUE, RIGHT INTO HENDRICK VERWOERD DRIVE, LEFT INTO HOMESTEAD TAXI RANK

RETURN: TURN LEFT INTO HENDRIK VERWORED DRIVE, RIGHT INTO PETER PLACE, LEFT INTO THE SHOPPING CENTER, RETURN TO HENDRIK VERWOERD DRIVE, LEFT INTO JAN SMUTS, RIGHT INTO RANBURG MALL TAXI RANK, PICK-UP, TRAVEL BACK WITH THE SAME ROUTE AS ABOVE.

7.1.1.2 ALEXANDRA MAIN TAXI RANK @ 15TH AVENUE (Origin), MIDRAND MAIN TAXI RANK @ HALFWAY HOUSE (Destination) - GPCOJATA0337(1001KI1001KN00051475)FROM ALEXANDRA MAIN TAXI RANK @ 15TH AVENUE, RIGHT INTO ROOSEVELDT STREET, RIGHT INTO WATT STREET, INTO PAN AFRICA TAXI RANK, LEFT INTO 3RD STREET, RIGHT INTO WATT STREET, RIGHT INTO PRETORIA MAIN ROAD, VIA KELVIN, LEFT INTO ALLANDALE ROAD, RIGHT INTO PRETORIA MAIN ROAD, RIGHT INTO PRETORIA MAIN STREET AT MIDRAND MAIN TAXI RANK (OFF-LOAD), BACK TO MAIN STREET, RIGHT INTO OLD PRETORIA ROAD, RIGHT INTO GRAND CENTRAL (OFF-LOAD PASSENGERS), BACK TO PRETORIA MAIN ROAD, LEFT INTO COOPERATE PARK, BACK TO MAIN PRETORIA ROAD, INTO COOPERATE PARK NORTH, RETURN TO MAIN PRETORIA ROAD, RIGHT INTO OLIFANTS ROAD, LEFT INTO LEVER ROAD IN NOORDWYK, LEFT INTO VODA WORLD, LEFT INTO LE ROUX AVENUE, PROCEED TO CRESWALD STREET, PROCEED TO MIDWAY SHOPPING CENTRE, PROCEED VORNA VALLEY, BACK TO LEVER ROAD, INTO LE ROUX TO HALFWAY HOUSE MAIN TAXI RANK IN MIDRAND.

RETURN JOURNEY: AS DESCRIBED ABOVE IN REVERSE.

7.1.1.2 ALEXANDRA MAIN TAXI RANK @ 15TH AVENUE (Origin), JOHANNESBURG PARK CENTRAL TAXI RANK/JACK MINCER (Destination) - GPCOJATA0326(1001KI1001KS00051476)FROM ALEXANDRA MAIN TAXI RANK @ 15TH AVENUE, RIGHT INTO ROOSEVELDT, RIGHT INTO WATT STREET INTO PAN AFRICA TAXI RANK, LEFT INTO 3RD STREET, RIGHT INTO WATT STREET, LEFT INTO MAIN PRETORIA ROAD PROCEED INTO LOUIS BOTHA AVENUE VIA BALFOUR SHOPPING CENTRE VIA ORANGE GROVE VIA YEOVILLE PROCEED TO CLAREDON PLACE PROCEED TO KLEIN STREET, LEFT INTO BREE STREET, LEFT INTO TWIST STREET INTO JACK MINCER/PARK CENTRAL TAXI RANK.

RETURN JOURNEY: TURN LEFT INTO TWIST INTO CLAREDON PLACE THEN USE THE SAME ROUTE AS ABOVE.

ALTERNATIVE RETURN JOURNEY:

FROM JACK MINCER, LEFT INTO TWIST, TURN RIGHT INTO CLAREDON PLACE, PROCEED TO LOUIS BOTHA, TURN LEFT INTO HOUGHTON DRIVE, PROCEED TO JOE SLOVO DRIVE, RIGHT INTO N1 SOUTH INTO N1 NORTH, OFF-RAMP INTO GREYSTON DRIVE, TURN RIGHT INTO GREYSTON DRIVE, PROCEED TO RAUTENBACH STREET, LEFT INTO FOX STREET, RIGHT INTO THORA CRESENT, LEFT MAIN PRETORIA ROAD, RIGHT INTO 4TH STREET IN MALBORO, RIGHT INTO 1ST AVENUE, LEFT INTO VASCO DA GAMA, RIGHT INTO 16TH AVENUE, RIGHT INTO SELBOURNE STREET INTO 15 TH AVENUE MAIN TAXI RANK.

7.1.1.2 ALEXANDRA MAIN TAXI RANK @ 15TH AVENUE (Origin), DENVER BUS AND TAXI TERMINUS @ MAIN REEF ROAD (Destination) - GPCOJATA0335(1001KI1001LC10051477)FROM ALEXANDRA MAIN TAXI RANK @ 15TH AVENUE, TURN RIGHT INTO ROOSEVELDT STREET, RIGHT INTO WATT STREET, INTO PAN AFRICA TAXI RANK, LEFT INTO 3RD STREET, RIGHT INTO WATT STREET, INTO MAIN PRETORIA ROAD, PROCEED TO LOUIS BOTHA, TURN , LEFT INTO ACORN AVENUE, LEFT INTO ST PETER ROAD, PROCEED TO BEZUIDENHOUT STREET, PROCEED ECKSTEIN STREET, PROCEED INNES STREET, PROCEED INTO OBSERVATORY AVENUE, JOINING THE CURVE, 5TH STREET, INTO KITCHENER AVENUE, PROCEED TO MARATHON STREET, RIGHT INTO JULES STREET, THEN LEFT INTO 1ST STREET, PROCEED INTO MAIN REEF IN DENVER PROCEED THROUGH TO LOWER GERMISTON(OFF-LOAD AND PICK-UP)

RETURN: USE SAME ROAD UNTIL PAN AFRICA TAXI RANK, LEFT INTO 2ND STREET, PROCEED INTO SELBOURNE, LEFT TO 12TH AVENUE, RIGHT INTO SELBOURNE NORTH, RIGHT INTO 15TH AVENUE, LEFT INTO SELBOURNE, RIGHT TO 18TH AVENUE, LEFT TO ROOSEVELDT VIA EASTBANK, VIA FAR EASTBANK, RIGHT INOT FAR EASTBANK DRIVE,LEFT INTO SOUTH AFRICA CRESCENT IN TSUTSUMANI VILLAGE. BACK TO TAXI RANK IN 15TH AVENUE.

7.1.1.2 ALEXANDRA MAIN TAXI RANK @ 15TH AVENUE (Origin), NATALSPRUIT HOSPITAL TAXI RANK IN KATLEHONG (Destination) - GPCOJATA0323(1001KI1001L510051478)FROM ALEXANDRA MAIN TAXI RANK @ 15TH AVENUE,

TURN RIGHT INTO ROOSEVELT, TURN RIGHT INTO WATT STREET, TURN LEFT INTO 2ND STREET, TURN INTO PAN AFRICA TAXI RANK, TURN LEFT INTO LONDON ROAD, TURN RIGHT INTO CANNING ROAD, INTO MAIN ROAD THEN PROCEED TO WORDSWORTH ROAD, TURN LEFT INTO MODDERFONTEIN ROAD, LEFT INTO N3, LEFT INTO R103, INTO REEF ROAD, INTO MASAKHANE STREET, INTO KGOTSO STREET, RIGHT INTO NATALSPRUIT TAXI RANK IN KATLEHONG.

RETURN JOURNEY: FROM KATLEHONG WITH THE SAME ROUTE UP TO PAN AFRICA TAXI RANK, LEFT INTO SECOND STREET, RIGHT INTO SELBOURNE STREET, LEFT INTO 12TH AVENUE, RIGHT INTO SELBOURNE NORTH, RIGHT INTO 15TH AVENUE, LEFT INTO SELBOURNE, RIGHT INTO 18TH AVENUE, LEFT INTO ROOSEVELDT VIA FAR EASTBANK, RIGHT INTO FAR EASTBANK DRIVE, LEFT INTO AFRICA STREET, INTO SOUTH AFIRICA CRESCENT INTO TSUTSUMANI VILLAGE AND RETURN TO 15TH AVENUE TAXI RANK.

- 7.1.1.2 ALEXANDRA MAIN TAXI RANK @ 15TH AVENUE (Origin), KEMPTON PARK STATION TAXI RANK (Destination) -GPCOJATA0309(1001KI1001K610051479)FROM ALEXANDRA MAIN TAXI RANK AT 15TH AVENUE, TURN RIGHT INTO ROOSEVELT ROAD, RIGHT INTO WATT STREET, INTO PAN AFRICA TAXI RANK, RIGHT INTO 2ND STREET, TURN LEFT INTO LONDON ROAD, RIGHT INTO CANNING ROAD, PROCEED INTO MAIN ROAD, PROCEED INTO WORDSWORTH ROAD, TURN LEFT INTO MODDERFONTEIN ROAD, CURVE RIGHT INTO JOHANNESBURG ROAD, PROCEED INTO CENTENARY ROAD, LEFT INTO HIGH STREET, LEFT INTO BLOEMFONTEIN AVENUE, INTO BUS AND TAXI TERMINALS IN MODDERFONTEIN, RETURN BACK INTO BLOEMFONTIEN AVENUE, VIA HIGH STREET, VIA FOUNDERS VIEW (DROP OFF & PICK UP) LEFT INTO (R25) KEMPTON PARK PROCEED TO (M39) KEMPTON PARK, TURN LEFT INTO C.R. SWART STREET, TURN RIGHT INTO PRETORIA ROAD, TURN RIGHT INTO KEMPTON PARK TAXI RANK AND BACK, RETURN THE SAME ROUTE IN REVERSE.
- 7.1.1.2 ALEXANDRA MAIN TAXI RANK @ 15TH AVENUE (Origin), CRADOCK MAIN TAXI RANK IN ROSEBANK (Destination) - GPCOJATA0320(1001KI1001L200051480)FROM ALEXANDRA MAIN TAXI RANK AT 15TH AVENUE, TURN RIGHT INTO ROOSEVELDT, RIGHT INTO WATT STREET, INTO PAN AFRICA TAXI RANK, LEFT INTO 3RD STREET, RIGHT INTO WATT STREET, LEFT INTO MAIN PRETORIA STREET, PROCEED IN LOUIS BOTHA AVENUE, RIGHT INTO CORLETTE DRIVE, LEFT INTO OXFORD ROAD, RIGHT INTO JELLICO STREET, LEFT INTO JAN SMUTS AVENUE, LEFT INTO BOLTON DRIVE, LEFT INTO OXFORD ROAD, TURN LEFT INTO BIERMAN ROAD, RIGHT INTO CRADOCK TAXI RANK IN ROSEBANK AND RETURN SAME ROUTE IN REVERSE.
- 7.1.1.2 ALEXANDRA MAIN TAXI RANK @ 15TH AVENUE (Origin), GATEWAY/CENTURION MAIN TAXI RANK (Destination) -GPCOJATA0304(1001KI1001KM10051481)FROM ALEXANDRA MAIN TAXI RANK AT 15TH AVENUE, TURN RIGHT INTO ROOSEVELDT, TURN LEFT INTO WATT STREET, VIA PAN AFRICA TAXI RANK, TURN RIGHT INTO MAIN PRETORIA ROAD VIA HALFWAY HOUSE TAXI RANK TURN INTO MAIN PRETORIA ROAD, TURN RIGHT INTO BRAKFONTEIN ROAD OFF-LOAD PROCEED INTO HIGHVELD CBD AREA, BACK INTO OLD JOHANESSBURG ROAD, TURN RIGHT INTO ROOIHUISKRAAL AVENUE, TURN INTO SHOPPING COMPLEX IN CENTURION, BACK TO OLD JOHANNESBURG ROAD TURN RIGHT INTO AT VICKI DRIVE CICULAR), BACK TO SAREL BAARD STREET (M25), (OFF LOAD AND PICK UP AT VICKI DRIVE CICULAR), BACK TO SAREL BAARD STREET (M25), BACK TO OLD JOHANESSBURG ROAD (101), RIGHT INTO LENCHEN-AVENUE, PROCEED INTO LENCHEN-AVENUE NORTH, INTO SUID STREET, LEFT INTO THE EXISTING TAXI RANK IN CENTURION AND RETURN VIA THE SAME ROUTE IN REVERSE.
- 7.1.1.3 ALEXANDRA MAIN TAXI RANK @ 15TH AVENUE (Origin), CRAIGHALL PARK TEMPORARY ALLOCATED TAXI RANK (Destination) - GPCOJATA0316(1001KI1001KZ00051482)FROM ALEXANDRA MAIN TAXI RANK AT 15TH AVENUE, TURN RIGHT ROOSEVELT, RIGHT INTO WATT STREET,INTO PAN AFRICA TAXI RANK, LEFT INT 3RD STREET TURN RIGHT INTO WATT STREET, LEFT INTO PRETORIA MAIN ROAD, PROCEED TO LOUIS BOTHA AVENUE, TURN RIGHT INTO CORLETT DRIVE, TURN LEFT INTO OXFORD, TURN RIGHT INTO JELLICOE, TURN RIGHT INTO JAN SMUTS AVENUE, TURN LEFT INTO CORNRAD DRIVE, TURN LEFT INTO BARKSTON, TURN BACK AT THE PINEGORIE POST OFFICE INTO CORNARD DRIVE, TURN LEFT INTO JAN SMUTS AVENUE, TURN LEFT INTO RANDBURG TAXI MALL.

RETURN JOURNEY: RIGHT INTO JAN SMUTS, LEFT INTO BOMBAS STREET, LEFT INTO OXFORD ROAD, RIGHT INTO CORLETT DRIVE, LEFT INTO LOUIS BOTHA AVENUE, INTO MAIN PRETORIA ROAD, LEFT INTO WATT STREET VIA PAN AFRICA TAXI RANK, LEFT INTO 2ND STREET INTO SELBOURNE, LEFT INTO 12TH AVENUE, RIGHT INTO SELBOURNE NORTH, RIGHT INTO 15TH AVENUE, LEFT INTO SELBOURNE RIGHT INTO 18TH AVENUE, LEFT INTO ROOSEVELDT, VIA EASTBANK, VIA FAR EASTBANK, RIGHT INTO EASTBANK DRIVE, LEFT INTO SOUTH AFRICA, INTO TSUTSUMANI VILLAGE, TRAVEL BACK USING SAME ROUTE TO 15TH AVENUE TAXI RANK

7.1.1.3 ALEXANDRA MAIN TAXI RANK @ 15TH AVENUE (Origin), ALEXANDRA LOCAL OPERATIONS (Destination) -GPCOJATA0327(1001KI1001L900051483)FROM ALEXANDRA MAIN TAXI RANK AT 15TH AVENUE ALEXANDRA VIA THE FOLLOWING ROUTES TO PAN AFRICA: SELBOURNE STREET, INTO JOE NHLANHLA STREET, VASCO DA GAM, MALBORO, ROOSEVELT, EASTBANK, TSUTSUMANI VILLAGE AND LONDON ROAD, AND BACK INTO THE RANK AT 15TH AVENUE RANK, IN REVERSE.

7.1.1.3 ALEXANDRA MAIN TAXI RANK @ 15TH AVENUE (Origin), JOHANNESBURG TEMPORARY ALLOCATED TAXI RANK @ CNR ALBERT & DELVERS STREET (Destination) - GPCOJATA0324(1001KI1001L600051484)FROM ALEXANDRA MAIN TAXI RANK AT 15TH AVENUE, RIGHT INTO ROOSEVELDT STREET, RIGHT INTO WATT STREET INTO PAN AFRICA TAXI RANK, LEFT INTO 3RD STREET, RIGHT INTO WATT STREET, LEFT INTO MAIN PRETORIA ROAD, PROCEED TO LOUIS BOTHA AVENUE, PROCEED TO CLARENDON PLACE, PROCEED TO KLEIN STREET, PROCEED INTO VON WILLIEGH STREET, LEFT INTO JOHANNESBURG TEMPOARY ALLOCATED TAXI RANK @ CORNER OF ALBERT AND DELVERS STREET).

RETURN JOURNEY, WITH THE SAME ROUTE UP TO PAN AFRICA TAXI RANK, LEFT INTO 2ND STREET, PROCEED TO SELBOURNE STREET, LEFT INTO 12TH AVENUE, RIGHT INTO SELBOURNE NORTH, RIGHT INTO 15TH AVENUE, LEFT INTO SELBOURNE, RIGHT INTO 18TH AVENUE, LEFT INTO ROOSEVELDT VIA EASTBANK, FAR EASTBANK, RIGHT INTO FAR EASTBANK DRIVE, LEFT INTO SOUTH AFRICA CRESCENT IN TSUTSUMANI VILLAGE, BACK USING SAME ROUTE TO 15TH AVENUE TAXI RANK.

- 7.1.1.3 ALEXANDRA MAIN TAXI RANK @ 15TH AVENUE (Origin), RIET-GAT TAXI RANK (MABOPANE) (Destination) -GPCOJATA0301(1001KI1001KJ10051486)FROM ALEXANDRA MAIN TAXI RANK AT 15TH AVENUE, RIGHT INTO ROOSEVELT, INTO WATT STREET, VIA PAN AFRICA TAXI RANK, BACK TO INTO MAIN PRETORIA ROAD VIA HALFWAY HOUSE INTO OLD JOHANNESBURG ROAD VIA VALHALLA AND VOORTREKKER HOOGTE INTO POTGIETER STREET. TURN LEFT INTO BLOED STREET, TURN RIGHT INTO D.F MALAN DRIVE WEST, LEFT INTO R80, LEFT CURVE AND PROCEED STRAIGHT INTO R80, TURN RIGHT INTO MABOPANE STATION INTO RIET-GAT TAXI RANK, RETURN VIA THE SAME ROUTE IN REVERSE.
- 7.1.1.3 ALEXANDRA MAIN TAXI RANK @ 15TH AVENUE (Origin), BELLE OMBRE BUS AND TAXI TERMINUS (Destination) -GPCOJATA0302(1001KI1001KK10051487)FROM ALEXANDRA MAIN TAXI RANK AT 15TH AVENUE, TURN RIGHT INTO ROOSEVELDT STREET, INTO WATT STREET, VIA PAN AFRICA TAXI RANK, BACK INTO WATT STREET, TURN LEFT INTO MAIN PRETORIA ROAD VIA HALFWAY HOUSE, INTO OLD JOHANESSBURG ROAD VIA VALHALLA, VIA VOORTREKKER HOOGTE INTO POTGIETER STREET, TURN RIGHT INTO SCHUBART STREET, INTO BELLE OMBRE BUS AND TAXI TERMINUS, RETURN VIA SCHUBART STREET, TURN RIGHT INTO STRUBEN STREET, TURN RIGHT INTO POTGIETER STREET AND RETURN VIA THE SAME ROUTE IN REVERSE.
- 7.1.1.3 ALEXANDRA MAIN TAXI RANK @ 15TH AVENUE (Origin), DOORNFONEIN BUS AND TAXI TERMINALS (RANK) (Destination) - GPCOJATA0314(1001KI1001KX00051488)FROM ALEXANDRA MAIN TAXI RANK AT 15TH AVENUE, TURN RIGHT INTO ROOSEVELDT, RIGHT INTO WATT STREET, PROCEED TO PAN AFRICA TAXI RANK TURN LEFT INTO 3RD STREET, TURN RIGHT INTO WATT STREET, TURN LEFT INTO MAIN PRETORIA ROAD PROCEED INTO LOUIS BOTHA AVENUE, TURN LEFT INTO JOE SLOVO DRIVE, LEFT INTO ST ANDREWS STREET, TURN RIGHT INTO BUS AND TAXI TERMINALS IN DOORFONTEIN.

RETURN JOURNEY: TURN RIGHT INTO CHARLES STREET, BACK INTO JOE SLOVO, RETURN JOUNEY AS DESCRIBED ABOVE IN REVERSE.

7.1.1.3 ALEXANDRA MAIN TAXI RANK @ 15TH AVENUE (Origin), SANDRINGHAM MAIN TAXI RANK (Destination) -GPCOJATA0312(1001KI1001KV00051489)FROM ALEXANDRA MAIN TAXI RANK AT 15TH AVENUE, TURN RIGHT INTO ROOSEVELDT, RIGHT INTO WATT STREET, TURN RIGHT INTO PAN AFRICA TAXI RANK, TURN RIGHT INTO 2ND STREET,TURN LEFT INTO JOHANNESBURG ROAD, PROCEED TO PRETORIA ROAD, LEFT INTO MODDERFONTEIN ROAD, PROCEED INTO GEORGE AVENUE, LEFT INTO ANNE STREET, INTO THE SANDRINGHAM MAIN TAXI RANK.

RETURN JOURNEY: SAME AS ROUTE VERIFIED BY KHUTHELE! (* TO BE COPIED AND PASTE)

7.1.1.3 ALEXANDRA MAIN TAXI RANK @ 15TH AVENUE (Origin), EDEN MALL MAIN TAXI RANK (EDENVALE) (Destination) - GPCOJATA0308(1001KI1001KQ00051490)FROM ALEXANDRA MAIN TAXI RANK AT 15TH AVENUE, TURN RIGHT INTO ROOSEVELDT, RIGHT INTO WATT STREET, VIA PAN AFRICA TAXI RANK. TURN RIGHT INTO 2NDSTREET, TURN LEFT INTO LONDON ROAD, RIGHT INTO CANNING AVENUE, PROCEED INTO MAIN ROAD, PROCEED INTO WORDSWORTH ROAD, LEFT INTO MODDERFONTEIN ROAD, RIGHT INTO M37 EDENVALE ROAD, LEFT INTO TERRACE ROAD, VIA SHAKA TAXI RANK, BACK INTO TERRACE ROAD, RIGHT INTO COLUMBUS STREET, PROCEED INTO FOUNTAIN ROAD, TURN LEFT INTO EDENVALE ROAD, OFF LOAD AND PICK UP AT EASTELEIGH TAXI RANK. PROCEED INTO EDENVALE ROAD, TURN LEFT INTO VOORTREKKER AVENUE, TURN LEFT INTO EDEN MALL TAXI RANK, TURN LEFT INTO THIRD STREET, RIGHT INTO VAN RIEBEECK AVENUE, IN RETURN USING THE SAME ROUTES INDICATED ABOVE. 7.1.1.3 ALEXANDRA MAIN TAXI RANK @ 15TH AVENUE (Origin), KILLARNEY TEMPORARY ALLOCATED TAXI RANK @KILLARNEY AVENUE AND 3RD STREET (Destination) - GPCOJATA0315(1001KI1001KY00051492)FROM ALEXANDRA MAIN TAXI RANK AT 15TH AVENUE, TURN RIGHT INTO ROOSEVELDT, RIGHT INTO WATT STREET, INTO PAN AFRICA TAXI RANK, LEFT INTO 3RD STREET, RIGHT INTO WATT STREET, LEFT INTO MAIN PRETORIA ROAD, PROCEED TO LOUIS BOTHA AVENUE, RIGHT INTO CORLETT DRIVE, LEFT INTO SCOTT STREET, PROCEED TO ATHOL OAKLANDS STREET, RIGHT INTO KRUGER STREET, RIGHT INTO 17TH STREET, LEFT INTO CENTRE STREET, RIGHT INTO RIVIERA ROAD, LEFT INTO KILLARNEY AVENUE, INTO 3RD STREET AVENUE TAXI RANK.

RETURN JOURNEY: INTO 3TH STREET, INTO KILLARNEY AVENUE INTO 5TH STREET, BECOMES THE SAME AS ABOVE UP TO PAN AFRICA TAXI RANK. OFF-LOAD PASSENGERS THEN TURN LEFT IN 2ND STREET, RIGHT INTO SELBOURNE, LEFT INTO 12TH AVENUE, RIGHT INTO SELBOURNE NORTH, RIGHT INTO 15TH AVENUE, LEFT INTO SELBOURNE, RIGHT INTO 18TH AVENUE, LEFT INTO ROOSEVELDT, RIGHT INTO FAR EASTBANK DRIVE, LEFT INTO SA AVENUE, RIGHT INTO SA CRESCENT INTO TSUTSUNAMI VILLAGE AND RETURN TO 15TH AVENUE TAXI RANK.

7.1.1.3 JOHANNESBURG JACK MINCER TAXI RANK (Origin), QUEENS (Parktown Estate) (Destination) -GPCOJATA0341(1001YI135KIH00058476)FROM JOHANNESBURG PARK CENTRAL / JACK MINCER TAXI RANK, LOAD, TURN RIGHT INTO TWIST STREET, TURN LEFT INTO CLARENDON PLACE, TURN LEFT INTO BOUNDARY ROAD, TURN LEFT INTO RIDGE ROAD, TURN RIGHT INTO YORK STREET, PROCEED INTO JUBILEE STREET, TURN RIGHT INTO QUEENS STREET, PROCEED TO JOHANNESBURG HOSPITAL TAXI RANK, DROP OFF AND LOAD.

RETURN ROUTE

FROM JOHANNEBSURG HOSPITAL TAXI RANK, LOAD, TURN LEFT INTO JUBILEE STREET, PROCEED AND TURN LEFT INTO RIDGE ROAD, TURN RIGHT INTO BOUNDARY ROAD, TURN RIGHT INTO WILLIES ROAD, TURN LEFT INTO CLAIM STREET, TURN RIGHT INTO PLEIN STREET, PROCEED INTO JOHANNESBURG PARK CENTRAL TAXI RANK, DROP OFF AND LOAD.

7.1.1.4 JOHANNESBURG JACK MINCER TAXI RANK (Origin), Cresta Mall (Beyers Naude Street) (Destination) -GPCOJ(ATA)0348(1001YI1000EL00123462)FROM 15TH AVENUE TAXI RANK, LOAD, PROCEED INTO ROOSEVELT STREET, PROCEED INTO WATT STREET, PROCEED INTO PAN AFRICA TAXI RANK, PROCEED INTO OLD MAIN PRETORIA ROAD, PROCEED INTO LOUIS BOTHA AVENUE, TURN RIGHT INTO CORLETT DRIVE, TURN LEFT INTO OXFORD ROAD, TURN RIGHT INTO JILICOE DRIVE, TURN LEFT INTO JAN SMUTS AVENUE, TURN RIGHT INTO 7TH AVENUE, PROCEED PASS PARKHURST INTO TANA ROAD, TURN RIGHT INTO LINDEN ROAD, PROCEED INTO 3RD AVENUE, PROCEED AND PASS LINDEN, PROCEED INTO REPUBLIC ROAD, TURN LEFT INTO CRESTA SHOPPING CENTER PARKING AND RETURN

1) AOGPGP0110780 2) MS MABASA 6310295354085	3) 2023 TOMA, ORLANDO EAST, ORLANDO EAST,	
5	1804 FARADAY TAXI ASSOCIATION	
4) not available New OL6)	5) 1 x 14 (Seating) Gazette Number: GPGWR368 MBT (27 Feb 2019)	

7.1.) Proposed List of Routes

7.1.1.) Minibus taxi-type service

- 7.1.1.1. NOORD (Johannesburg CBD) (Origin), KLOOF (Melville) (Destination) -
 - GPCOJ(FTA)1826A1(135KF81360BH00141375)FROM NOORD STREET TAXI RANK INTO CLAIM STREET, TURN LEFT DE VILLIERS STREET, TURN LEFT NUGGET STREET, TURN RIGHT HADFIELD ROAD, TURN LEFT TUDHOPE AVENUE, TURN RIGHT LOUIS BOTHA AVENUE,TURN RIGHT INTO SANTA PETER ROAD,PROCEED STRAIGHT INTO YOUNG AVENUE,PROCED TO FREDERICK STREET,TURN LEFT INTO JUDITH STREET,TURN RIGHT INTO GRACE STREET,TURN LEFT INTO SYLVIA PASS,TURN RIGHT INTT GROVE STREET,TURN LEFT INTO KLOOF STREET,TURN RIGHT INTO CLUB STREET,PROCEED TO DOWERGLEN TEMPORARY ALLOCATED TAXI RANK DROP OFF AND LOAD AND RETURN BACK SAME ROUTE TO JOHANNESBURG NOORD STREET TAXI RANK.
- 7.1.1.2. NOORD (Johannesburg CBD) (Origin), ASPEN (Bryanston) (Destination) -GPCOJ(FTA)1826(135KF81363DF00141376)FROM NOORD STREET TAXI RANK LOAD ,INTO CLAIM STREET , TURN LEFT DE VILLIERS STREET, TURN LEFT NUGGET STREET, TURN RIGHT HADFIELD ROAD, TURN LEFT TUDHOPE AVENUE, TURN RIGHT LOUIS BOTHA AVENUE, TURN RIGHT SEVENTH STREET, TURN LEFT NINTH AVENUE, TURN RIGHT CLUB STREET, TURN RIGHT LINKSFIELD ROAD, TURN LEFT ELM STREET, END ELM STREET (ELM AND ASPEN RD).

RETURN ROUTE: START ELM STREET (ELM AND ASPEN RD), TURN RIGHT LINKSFIELD ROAD, TURN LEFT 162

CLUB STREET, TURN LEFT NINTH AVENUE, TURN RIGHT SEVENTH STREET, TURN LEFT LOUIS BOTHA AVENUE, TURN LEFT CLAIM, END CLAIM (NOORD AND CLAIM STR).

7.1.1.3. PLEIN (Johannesburg CBD) (Origin), Yeoville (Cavendishweg & Hunter) (Destination) -GPCOJ(FTA)1828A1(135KHJ1000HF00141367)FROM ELOFF STREET AND PLEIN STREET TEMPORARY ALLOCATED TAXI RANK LOAD, TURN RIGHT INTO WANDERERS STREET, TURN LEFT INTO BREE STREET, PROCEED AND TURN LEFT INTO NUGGET STREET, PROCEED STRAIGHT INTO HADFIED ROAD, PROCEED TO TUDHOPE STREET, TURN RIGHT INTO ABEL ROAD, PROCEED STRAIGHT INTO HENDON ROAD, PROCEED STRAIGHT INTO DURBAN ROAD, TURN LEFT INTO BEZUIDENHOUT STREET, TURN RIGHT INTO NATAL STREET, PROCEED STRAIGHT INTO DE LA REY STREET, TURN LEFT INTO REGENT STREET IN YEOVILLE TEMPORARY ALLOCATED TAXI RANK DROP OFF AND LOAD.

RETURN ROUTE :FROM TEMPORARY TAXI RANK, TURN LEFT INTO BEZUIDENHOUT STREET, TURN RIGHT INTO ISIPHINGO STREET, PROCEED STRAIGHT TO WERBER STREET, PROCEED TO PADNATO STREET, PROCEED TO CAROLINE STREET, PROPCED TO EDITH CAVELL STREET, TURN RIGHT INTO WOLMARANS STREET, TURN LET INTO HARRISON STREET, TUURN LEFT INTO PLEIN STREET, PROCEED STRAIGHT INTO CORNER PLEIN AND ELOFF STREET TEMPORARY ALLOCATED TAXI RANK.

7.1.1.4. PLEIN (Johannesburg CBD) (Origin), Yeoville (Cavendishweg & Hunter) (Destination) -GPCOJ(FTA)1828(135KHJ1000HF00141368)START PLEIN STREET (PLEIN AND WANDERERS STR), TURN LEFT KLEIN STREET, CONTINUE KING GEORGE STREET, TURN RIGHT SMIT STREET, CONTINUE SARATOGA AVENUE, TURN LEFT SIEMERT ROAD, CONTINUE JOE SLOVO DRIVE, TURN RIGHT HENDON STREET, PROCEED TO PERCY STREET,TURN RIGHT HARLEY STREET, TURN LEFT BEZUIDENHOUT STREET, TURN RIGHT NATAL STREET, PROCEED TO DE LA REY STREET, TURN RIGHT OBSERVATORY AVENUE, TURN LEFT INNES STREET, TURN RIGHT ECKSTEIN STREET,PROCEED AND TURN LEFT KLOOF STREET, PROCEED TO MOUNTAIN KLOOF . END (CNR KLOOF AND FREDERICK STR).

RETURN ROUTE : FROM TAXI RANK RETURN BACK SAME ROUTE UNTIL FRANCIS STREET, TURN LEFT INTO DE LA REY STREET, TURN RIGHT INTO HUNTERS ROAD, TURN LEFT INTO FORTOSQUE STREET, TURN RIGHT INTO RANNYH STREET, PROCEED TO HONEY STREET, TURN LEF TO TUDHOPE STREET, TURN RIGHT TO ABEL ROAD, TURN LEFT TO CATHERINE STREET, TURN RIGHT INTO KOTZE STREET, TURN LEFT INTO KLEIN STREET, TURN RIGHT INTO WOLMARANS STREET ,TURN LEFT TO KING GEORGE STREET, PROCEED TO KLEIN STREET ,TURN RIGHT T TO PLEIN STREET, END CORNER KLEIN &WANDERERS STREET.

7.1.1.5. PLEIN (Johannesburg CBD) (Origin), SMIT (Fairland) (Destination) -

GPCOJ(FTA)1836(135KHJ135VAW00141357)FROM CORNER RÍSSIK AND PLEIN STREET TEMP[ORARY ALLOCATED TAXI RANK LOA D, TURN LEFT DE KORTE STREET, CONTINUE ENOCH SONTONGA AVENUE, TURN RIGHT ANNET ROAD, CONTINUE KINGS WAY, TURN RIGHT MAIN ROAD, CONTINUE BEYERS NAUDE DRIVE, TURN LEFT PENDORING ROAD, CONTINUE WELTEVREDEN ROAD, CONTINUE FOURTEENTH AVENUE, TURN RIGHT SOPHIA STREET, CONTINUE SMIT STREET (C/O SMIT AND FIRST AV).

RETURN ROUTE: START SMIT STREET (C/O SMIT AND FIRST AV), CONTINUE SOPHIA STREET, TURN LEFT FOURTEENTH AVENUE, CONTINUE WELTEVREDEN ROAD, CONTINUE PENDORING ROAD, TURN RIGHT BEYERS NAUDE DRIVE, CONTINUE MAIN ROAD, TURN LEFT KINGS WAY, CONTINUE ANNET ROAD, TURN LEFT ENOCH SONTONGA AVENUE, CONTINUE JORISSEN STREET, TURN RIGHT HARRISON STREET, TURN LEFT BREE STREET, TURN LEFT WANDERERS STREET, TURN LEFT PLEIN , END PLEIN (C/O RISSIK AND PLEIN STR).

7.1.1.6. WANDERERS (Johannesburg CBD) (Origin), Florida (Northcliff) (Destination) -

GPCOJ(FTA)1833(135KNG1205F300141362)FROM CORNER PLEIN STREET AND WANDERERS STREET, TURN RIGHT INTO RISSIK STREET, TURN LEFT INTO DE KORTE STREET,PROCEED STRAIGHT INTO ENOCH SONTONGA AVENUE, TURN RIGHT INTO ANNET ROAD, CONTINUE KINGS WAY, CONTINUE PERTH ROAD, TURN RIGHT LEWES ROAD, TURN LEFT TENBY STREET, TURN RIGHT THORNTON ROAD, CONTINUE EDWARD ROAD, CONTINUE CORONATION STREET, TURN LEFT JOHANNES ROAD, CONTINUE MEYER ROAD, TURN RIGHT EIGHTH STREET, TURN LEFT LONG ROAD, TURN RIGHT GORDON ROAD, CONTINUE GORDON ROAD, CORNER GORDON ROAD AND LANGE STREET AT FLORIDA TEMPORARY ALLOCATED TAXI RANK DROP OFF AND LOAD.

RETURN ROUTE: START BERGBRON DRIVE (C/O BERGBRON AND GORDON RD), TURN LEFT VERONA DRIVE, TURN LEFT BERGBRON DRIVE, TURN RIGHT WASHINGTON DRIVE, TURN LEFT COLUMBIA DRIVE, TURN RIGHT ROCKCLIFF DRIVE, CONTINUE FIFTH ROAD, TURN RIGHT NINTH STREET, TURN LEFT WEST ROAD, TURN RIGHT LONG ROAD, TURN LEFT EIGHTH STREET, TURN LEFT MEYER ROAD, CONTINUE JOHANNES ROAD, TURN RIGHT CORONATION STREET, CONTINUE EDWARD ROAD, CONTINUE THORNTON ROAD, TURN LEFT TENBY STREET, TURN RIGHT LEWES ROAD, TURN LEFT PERTH ROAD, CONTINUE KINGS WAY, CONTINUE ANNET ROAD, TURN LEFT ENOCH SONTONGA AVENUE, CONTINUE JORISSEN STREET, TURN RIGHT BERTHA STREET, CONTINUE QUEEN ELIZABETH, CONTINUE WEST STREET, TURN LEFT BREE STREET, TURN LEFT

WANDERERS STREET, END (C/O PLEIN AND WANDERERS STR).

7.1.1.7. PLEIN (Johannesburg CBD) (Origin), RANDBURG MALL TAXI RANK @ JAN SMUTS & HENDRICK VERWOERD DRIVE (Destination) - GPCOJ(FTA)1830(135KHJ1001L800141365)FROM CORNER ELOFF STREET AND PLEIN STREET TEMPORARY ALLO9CATED TAXI RANK LOAD , TURN RIGHT RISSIK STREET, TURN LEFT DE KORTE STREET, TURN RIGHT BERTHA STREET, CONTINUE JAN SMUTS AVENUE, CONTINUE HENDRIK VERWOERD DRIVE, TURN RIGHT DOVER STREET, END DOVER STREET(C/O DOVER AND HILLTOP STR).

RETURN ROUTE: START DOVER STREET (C/O DOVER AND HILLTOP STR), TURN LEFT HENDRIK VERWOERD DRIVE, CONTINUE JAN SMUTS AVENUE, TURN LEFT JORISSEN STREET, TURN RIGHT HARRISON STREET, TURN LEFT DE VILLIERS STREET, TURN RIGHT WANDERERS STREET, TURN RIGHT PLEIN, END PLEIN (C/O PLEIN AND RISSIK STR).

7.1.1.8. KRUIS (Johannesburg CBD) (Origin), CROYDON TAXI RANK (Destination) -

GPCOJ(FTA)1841(135KNB1001TQ10141350)FROM CORNER KRUIS AND MARKET STREET TEMPORARY ALLOCATED TAXI RANK LOAD, PROCEED TO BEZUIDENHOUT STREET, CONTINUE KITCHENER AVENUE, CONTINUE BROAD WAY, CONTINUE ALLUM, CONTINUE N12 FREEWAY, CONTINUE N12 NATIONAL FREEWAY, CONTINUE N12 OFF RAMP, CONTINUE BOEING WEST ROAD, CONTINUE N12 ON RAMP, CONTINUE N12 NATIONAL FREEWAY, CONTINUE N12 OFF RAMP TO VAN RIEBEEC ROAD, CONTINUE N12 ON RAMP, TURN RIGHT VAN RIEBEECK ROAD, CONTINUE NORTH REEF ROAD, CONTINUE AG DE WIT DRIVE, TURN LEFT MAIN ROAD, CONTINUE VIOLET ROAD, TURN LEFT RIETFONTEIN ROAD, CONTINUE PRETORIA ROAD, CONTINUE STREET, TURN LEFT BARBARA ROAD, CONTINUE DRIEFONTEIN ROAD, CONTINUE LUNIK DRIVE, END LUNIK DRIVE (C/O LUNIK DR AND TERRACE RD).

RETURN ROUTE: START LUNIK DRIVE (C/O LUNIK DR AND TERRACE RD), CONTINUE DRIEFONTEIN ROAD, CONTINUE BARBARA ROAD, CONTINUE ISANDO STREET, CONTINUE BARBARA ROAD, TURN RIGHT STREET, CONTINUE PRETORIA ROAD, TURN RIGHT OAK AVENUE, TURN LEFT RIETFONTEIN ROAD, TURN RIGHT VIOLET ROAD, CONTINUE MAIN ROAD, TURN RIGHT AG DE WIT DRIVE, CONTINUE NORTH REEF ROAD, CONTINUE VAN RIEBEECK ROAD, TURN LEFT N12 ON RAMP, CONTINUE N12 NATIONAL FREEWAY, CONTINUE N12 FREEWAY, CONTINUE BROAD WAY, CONTINUE KITCHENER AVENUE, CONTINUE BEZUIDENHOUT STREET, CONTINUE MARKET STREET, CONTINUE INTERCHANGE, CONTINUE COMMISSIONER STREET, TURN RIGHT KRUIS STREET, END KRUIS STREET (C/O KRUIS AND MARKET STREET).

7.1.1.9. NOORD (Johannesburg CBD) (Origin), NATALSPRUIT HOSPITAL TAXI RANK IN KATLEHONG (Destination) -GPCOJ(FTA)1840(135KF81001L510141351)START NOORD STREET TAXI RANK LOAD, TURN RIGHT END STREET, TURN LEFT ROCKEY STREET, CONTINUE ERROR STREET, TURN RIGHT HEIDELBERG ROAD, TURN RIGHT SOUTH RAND ROAD, TURN LEFT R59 FREEWAY, CONTINUE SYBRAND VAN NIEKERK OFF RAMP, CONTINUE SYBRAND VAN NIEKERK ON RAMP, CONTINUE R59 FREEWAY, CONTINUE SYBRAND VAN NIEKERK OFF RAMP, CONTINUE SYBRAND VAN NIEKERK ON RAMP, CONTINUE R59 FREEWAY, CONTINUE SYBRAND VAN NIEKERK ON RAMP, TURN LEFT SWARTKOPPIES (R554) ROAD, TURN RIGHT POTGIETER STREET, CONTINUE BOSWORTH STREET, CONTINUE KUMALO STREET, TURN LEFT STREET, CONTINUE HOSPITAL STREET, END HOSPITAL STREET (C/O HOSPITAL AND KGOTSO STREET).

RETURN ROUTE : START HOSPITAL STREET (C/O HOSPITAL AND KGOTSO STR), CONTINUE STREET, TURN LEFT INTO MASAKHANE STREET, PROCEED TO BLACK REEF ROAD, TURN LEFT INTO HEIDELBURG ROAD, TURN RIGHT INTO N3, TURN LEFT INTO N17 SOUTH, PROCEED TO TOLL GATE, TURN RIGHT INTO WEMMERPAN ROAD, TURN LEFT INTO ROSETTENVILLE ROAD, PROCEED STRAIGHT TO VON WILLIGH STREET, TURN RIGHT INTO BREE STREET, TURN LEFT INTO BANKET STREET ,INTO NOORD STREET TAXI RANK.

7.1.1.1 WANDERERS (Johannesburg CBD) (Origin), Strijdom Park (Sandton / Rosebank) (Destination) -GPCOJ(FTA)1847(135KNG120A0M00141341)FROM CORNER PLEIN STREET AND WANDERERS STREET, TEMPORARY ALLOCATED TAXI RANK LOAD, TURN RIGHT RISSIK STREET, TURN LEFT INTO DE KORTE STREET, TURN RIGHT INTO BERTHA STREET, CONTINUE JAN SMUTS AVENUE, CONTINUE EMPIRE ROAD, TURN RIGHT BARRY HERTZOG AVENUE, CONTINUE LINDEN ROAD, CONTINUE THIRD AVENUE, TURN RIGHT FIRST STREET, CONTINUE WEST STREET, CONTINUE HANS STRIJDOM DRIVE, TURN LEFT HAMMER AVENUE, TURN LEFT GERHARDUS STREET, END (C/O GERHARDUS AND SUSAN STREET).

RETURN ROUTE : START GERHARDUS STREET (C/O GERHARDUS AND SUSAN STREET), TURN RIGHT HAMMER AVENUE, TURN RIGHT HANS STRIJDOM DRIVE, CONTINUE WEST STREET, CONTINUE FIRST STREET, TURN LEFT THIRD AVENUE, CONTINUE LINDEN ROAD, CONTINUE BARRY HERTZOG AVENUE, TURN LEFT EMPIRE ROAD, TURN RIGHT JAN SMUTS, TURN LEFT JAN SMUTS AVENUE, CONTINUE BERTHA STREET, CONTINUE QUEEN ELIZABETH , CONTINUE WEST STREET, TURN LEFT BREE STREET, CONTINUE BREE STREET, TURN LEFT WANDERERS STREET, END WANDERERS STREET (C/O PLEIN AND WANDERERS

STREET).

- 7.1.1.1 Ennerdale (Ennerdale / Orange Farm) (Origin), Lenasia (Doornkop / Soweto) (Destination) -GPCOJ(FTA)1846(1205TL12058600141342)FROM LEHAE TEMPORARY ALLOCATED TAXI RANK AT TULIT STREET LOAD, TURN LEFT INTO GOLEN HIGHWAY, TURN RIGHT INTO R554, OLD VEREENIGING , PROCEED STRAIGHT AND TURN LEFT INTO GEMSBOK STREET, PROCEED STRAIGHT INTO LENASIA TEMPORARY ALLOCATED TAXI RANK OPPOSITE VILLAGE BAKERY DROP OFF AND LOAD AND RETURN BACK SAME ROUTE TO LEHAE TEMPORARY ALLOCATED TAXI RANK.
- 7.1.1.1 PLEIN (Johannesburg CBD) (Origin), Johannesburg Other (Johannesburg South) (Destination) -GPCOJ(FTA)1813(135KHJ12059J00141394) CNR.ELOFF STREET AND PLEIN STREET TEMPORARY ALLOCATED TAXI RANK ????? JOHANNESBURG HOSPITAL TAXI RANK START PLEIN STREET (C/O PLEIN AND ELOFF STR), TURN RIGHT RISSIK STREET, CONTINUE LOVEDAY STREET, TURN RIGHT HOOFD STREET, CONTINUE JOUBERT STREET, CONTINUE JOUBERT AVENUE, TURN LEFT EMPIRE ROAD, TURN RIGHT HILLSIDE ROAD, TURN LEFT WELLINGTON ROAD, TURN RIGHT ST DAVIDS PLACE, TURN RIGHT ST ANDREWS ROAD, TURN LEFT VICTORIA AVENUE, TURN RIGHT JUBILEE ROAD , END (C/O QUEEN AND JUBILEE RD).

RETURN ROUTE: START JUBILEE ROAD, PROCED STRAIGHT AND, TURN RIGHT PRINCESS OF WALES TERRACE, CONTINUE CARSE O'GOWRIE ROAD, CONTINUE ST ANDREWS ROAD, TURN LEFT QUEENS ROAD, TURN LEFT SAM HANCOCK STREET, TURN RIGHT CLARENDON STREET, TURN RIGHT KLEIN STREET, TURN RIGHT WOLMARANS STREET, TURN LEFT KING GEORGE STREET, CONTINUE KLEIN STREET, TURN RIGHT PLEIN STREET, (C/O PLEIN AND ELOFF STREET).

- 7.1.1.1 FARADAY TAXI RANK (Origin), Natalspruit Hospitaal (Johannesburg South) (Destination) -GPCOJ(FTA)1801(1001OY120A1000141102)FROM FARADAY TAXI RANK LOAD, TURN RIGHT INTO ELOFF STREET, TURN RIGHT INTO FARADAY STREET, CONTINUE M2 (E)WAY ON RAMP, CONTINUE M2 FREEWAY, CONTINUE N3 EASTERN BYPASS ROAD, CONTINUE N3 EASTERN BYPASS FREEWAY, CONTINUE N3-N12 OFF RAMP, CONTINUE N12 SOUTHERN BYPASS FREEWAY, CONTINUE N12 OFF RAMP, TURN LEFT VOORTREKKER ROAD, TURN LEFT HELSTON STREET, TURN RIGHT VOORTREKKER ROAD, CONTINUE HEIDELBERG (R554 R103) ROAD, CONTINUE SWARTKOPPIES (R554) ROAD, TURN LEFT POTGIETER STREET, CONTINUE BOSWORTH STREET, CONTINUE KUMALO STREET, TURN LEFT STREET, CONTINUE HOSPITAL STREET, END (C/O HOSPITAL AND KGOTSO STR)
- 7.1.1.1 FARADAY TAXI RANK (Origin), NATALSPRUIT HOSPITAL TAXI RANK IN KATLEHONG (Destination) -GPCOJ(FTA)1801 A1(1001OY1001L510141104)FROM FARADAY TAXI RANK LOAD, TURN RIGHT INTO ELOFF STREET, TURN RIGHT FARADAY STREET, CONTINUE M2 (E) WAY ON RAMP, CONTINUE M2 FREEWAY, TURN LEFT INTO HEIDELBERG ROAD, CONTINUE VOORTREKKER ROAD, TURN LEFT INTO HELSTON STREET, TURN RIGHT VOORTREKKER ROAD, CONTINUE HEIDELBERG (R554 R103) ROAD, TURN RIGHT VEREENIGING ROAD, TURN RIGHT POTGIETER STREET, TURN LEFT INTO BOSWORTH STREET, CONTINUE INTO KUMALO STREET, TURN LEFT STREET, CONTINUE HOSPITAL STREET, END HOSPITAL STREET (C/O HOSPITAL AND KGOTSO STR).

RETURN ROUTE: START HOSPITAL STREET (C/O HOSPITAL AND KGOTSO STR), CONTINUE STREET, TURN RIGHT KUMALO STREET, CONTINUE BOSWORTH STREET, TURN RIGHT POTGIETER STREET, TURN LEFT VEREENIGING ROAD, TURN LEFT HEIDELBERG (R554 R103) ROAD, CONTINUE VOORTREKKER ROAD, CONTINUE HEIDELBERG ROAD, CONTINUE M2 (W) OFF RAMP, CONTINUE M2 (W)WAY ON RAMP, CONTINUE M2 FREEWAY, CONTINUE M2 (WEST) OFF RAMP, TURN RIGHT RISSIK STREET, TURN RIGHT ALBERT STREET, TURN RIGHT ELOFF STREET, TURN LEFT STEPHENSON STREET, END STEPHENSON STREET (C/O STOTT AND STEPHENSON RD).

- 7.1.1.1 JEPPE STATION TAXI RANK @ c/o John Page Drive and Main Street) (Origin), NATALSPRUIT HOSPITAL TAXI RANK IN KATLEHONG (Destination) - GPCOJ(FTA)1802(1001Y51001L510141105)FROM JOHN PAGE DRIVE (C/O JOHN PAGE DR AND FOX STR), CONTINUE MAIN REEF ROAD, TURN RIGHT RUVEN ROAD, CONTINUE VICKERS ROAD, CONTINUE HEIDELBERG ON RAMP, TURN LEFT HEIDELBERG ROAD, CONTINUE VOORTREKKER ROAD, TURN LEFT HELSTON STREET, TURN RIGHT VOORTREKKER ROAD, CONTINUE HEIDELBERG (R554 R103) ROAD, CONTINUE SWARTKOPPIES (R554) ROAD, TURN LEFT POTGIETER STREET, CONTINUE BOSWORTH STREET, CONTINUE KUMALO STREET, TURN LEFT STREET, CONTINUE HOSPITAL STREET, END (C/O HOSPITAL AND KGOTSO STR).
- 7.1.1.1 Johannesburg Temporary allocated Taxi Rank (C/o Plein and King George Street) (Origin), NATALSPRUIT HOSPITAL TAXI RANK IN KATLEHONG (Destination) - GPCOJ(FTA)1803(1001F71001L510141109)FROM JOHANNESBURG DELVERS STREET TEMPORARY ALLOCATED TAXI RANK LOAD, TURN RIGHT INTO MARSHALL STREET, TURN RIGHT INTO END STREET, PROCEED STRAIGT INTO HEIDELBURG ROAD, TURN LEFT INTO SOUTH RAND

ROAD,TURN LEFT INTO R59 VEREENIGING ROAD,TURN LEFT INTO SWARTKOPPIES ,TURN RIGHT INTO POT GIETER ROAD ,TURN RIGHT INTO BOOSWOTH STREET,TURN LEFT INTO HOSPITAL STREET INTO NATALSPRUIT HOSPITAL TAXI RANK DROP OFF AND LOAD AND RETURN BACK SAME ROUTE TO JOHANNESBURG DELVERS STREET TEMPORARY ALLOCATED TAXI RANK.

RETURN ROUTE: START HOSPITAL STREET (C/O HOSPITAL AND KGOTSO STREET), CONTINUE STREET, TURN RIGHT KUMALO STREET, CONTINUE BOSWORTH STREET, CONTINUE POTGIETER STREET, TURN RIGHT SWARTKOPPIES (R554) ROAD, CONTINUE HEIDELBERG (R554 R103) ROAD, CONTINUE VOORTREKKER ROAD, CONTINUE HEIDELBERG ROAD, TURN LEFT VICKERS OFF RAMP, SHARP RIGHT VICKERS ROAD, CONTINUE RUVEN ROAD, TURN LEFT MAIN REEF ROAD, CONTINUE JOHN PAGE DRIVE, (C/O JOHN PAGE DR AND FOX STREET).

- 7.1.1.1 FARADAY TAXI RANK (Origin), Bassonia (Johannesburg South) (Destination) -GPCOJ(FTA)1804(1001OY1205B900141111)FROM FARADATY TAXI RANK LOAD, INTO ROSETTENVILLE ROAD, CONTINUE TURF ROAD, CONTINUE INTO MAIN STREET, TURN LEFT INTO VERONA STREET, TURN RIGHT INTO LANG STREET, CONTINUE OAK AVENUE, CONTINUE INTO COMARO STREET, TURN RIGHT INTO BOUNDARY STREET PROCEED STRAIGHT INTO THE GLEN SHOPPING COMPLEX DROP OFF AND LOAD,RETURN BACK TO BOUNDARY ROAD,TURN RIGHT INTO COMARO ROAD DROP OFF AND LOAD ALONG THE ROUTE,PROCEED STRAIGHT INTO WELTEVREDEN /BASSONIA TEMPORARY ALLOCATED TAXI RANK DROP OFF AND LOAD AND RETURN BACK THE SAME ROUTE TO FARADAY TAXI RANK.
- 7.1.1.1 FARADAY TAXI RANK (Origin), Mulbarton (Johannesburg South) (Destination) -GPCOJ(FTA)1805(1001OZ1205B100141114)FROM FARADY TAXI RANK (CORNER STOTT AND STEPHENSON ROAD)LOAD, TURN LEFT INTO ELOFF STREET, CONTINUE TURFFONTEIN ROAD, CONTINUE INTO HAY STREET, CONTINUE GABRIEL ROAD, TURN RIGHT INTO GANTNER STREET, TURN LEFT GERTRUDA STREET, TURN RIGHT INTO RIFLE RANGE ROAD, TURN RIGHT INTO ARMANDA STREET, PROCEED STRAIGHT INTO A TRAFFIC CIRLCE DROP OFF AND LOAD,TURN LEFT INTO VORSTER AVENUE,PROCEED STRAIGHT INTO GLEN VISTA SHOPPING CENTRE DROP OFF AND LOAD,PROCEED STRAIGHT INTO TRUE NORTH ROAD,PROCEED STRAIGHT INTO CORNER NORTH STREET AND SOUTH STREET TEMPORARY ALLOCATED TAXI RANK DROP OFF AND LOAD

RETURN ROUTE: START TRUE NORTH ROAD (C/O TRUE NORTH AND SARON RD) (MULBERTON TAXI RANK), CONTINUE SNEEUBERG STREET, TURN LEFT VORSTER AVENUE, CONTINUE COLUMBINE AVENUE, TURN RIGHT N12 NORTH BOUND ROAD, CONTINUE KLIPRIVIER ON RAMP, CONTINUE KLIP RIVIER ROAD, CONTINUE N12 ON RAMP, CONTINUE N12 NORTH BOUND ROAD, TURN RIGHT RIFLE RANGE ROAD, TURN LEFT GERTRUIDA STREET, TURN RIGHT GANTNER STREET, TURN LEFT GABRIEL ROAD, CONTINUE HAY STREET, CONTINUE TURFFONTEIN ROAD, CONTINUE ELOFF STREET, TURN LEFT INTO STEPHENSON STREET INTO FARADAY TAXI RANK.

7.1.1.1 FARADAY TAXI RANK (Origin), Southgate Mall A (Colombine Ave) (Destination) -GPCOJ(FTA)1806(1001OY10008V00141115)FROM FARADAY TAXI RANK (C/O STOTT AND STEPHENSON RD)LOAD, TURN LEFT ELOFF STREET, CONTINUE TURFFONTEIN ROAD, CONTINUE HAY STREET, CONTINUE GABRIEL ROAD, TURN RIGHT GANTNER STREET, TURN LEFT GERTRUIDA STREET, TURN RIGHT RIFLE RANGE ROAD, TURN LEFT AND PROCEED STRAIGT INTO KLIPRIVIER ROAD, END AT KLIPRIVIER ROAD (C/O RIFLE RANGE AND KLIPRIVIER ROAD).

RETURN ROUTE: START KLIPRIVIER ROAD (C/O RIFLE RANGE AND KLIPRIVIER ROAD), TURN RIGHT RIFLE RANGE ROAD, TURN LEFT GERTRUIDA STREET, TURN RIGHT GANTNER STREET, TURN LEFT GABRIEL ROAD, CONTINUE HAY STREET, CONTINUE TURFFONTEIN ROAD, CONTINUE ELOFF STREET, TURN RIGHT STEPHENSON STREET, END STEPHENSON STREET (C/O STOTT AND STEPHENSON RD).

- 7.1.1.2 FARADAY TAXI RANK (Origin), SOUTHGATE SHOPPING CENTER TAXI RANK (Destination) GPCOJ(FTA)1806 A1(1001OY10022700141118)FROM FARADAY TAXI RANK (C/O STOTT AND STEPHENSON RD) LOAD, TURN LEFT INTO ELOFF STREET, PROCEED STRAIGHT INTO TURFFONTEIN ROAD, PROCEED STRAIGHT INTO STREET,GABRIEL ROAD, TURN RIGHT GANTNER STREET, TURN LEFT GERTRUIDA STREET, TURN RIGHT RIFLE RANGE ROAD, TURN LEFT UNKNOWN ROAD, END UNKNOWN ROAD(C/O RIFLE RANGE AND UNKNOWN RD). RETURN ROUTE: START UNKNOWN ROAD (C/O RIFLE RANGE AND UNKNOWN RD), START RIFLE RANGE ROAD, TURN LEFT GERTRUIDA STREET, TURN RIGHT GANTNER STREET, TURN LEFT GABRIEL ROAD, CONTINUE HAY STREET, CONTINUE TURFFONTEIN ROAD, CONTINUE ELOFF STREET, TURN LEFT STEPHENSON STREET, END STEPHENSON STREET (C/O STOTT AND STEPHENSON RD).
- 7.1.1.2 FARADAY TAXI RANK (Origin), Alberton(Red Ruth) (Red Ruth Street) (Destination) -GPCOJ(FTA)1807(1001OY1000AR10141119)FROM FARADAY TAXI RANK (C/O STOTT AND STEPHSENSON RD) LOAD , TURN RIGHT INTO ELOFF STREET, TURN RIGHT FARADAY STREET, PROCEED TO M2 (E)WAY ON

RAMP, STRAIGHT TO M2 FREEWAY, TURN LEFT HEIDELBERG ROAD, CONTINUE VOORTREKKER ROAD, CONTINUE SAINT AUSTELL STREET, TURN RIGHT REDRUTH STREET, END REDRUTH STREET (C/O VOORTREKKER AND REDRUTH RD).

RETURN ROUTE: START REDRUTH STREET (C/O VOORTREKKER AND REDRUTH RD), TURN LEFT SAINT AUSTELL STREET, CONTINUE VOORTREKKER ROAD, CONTINUE HEIDELBERG ROAD, CONTINUE M2 (W) OFF RAMP, CONTINUE M2 (W)WAY ON RAMP, CONTINUE M2 FREEWAY, CONTINUE M2 (WEST) OFF RAMP, TURN RIGHT RISSIK STREET, TURN RIGHT ALBERT STREET, TURN RIGHT ELOFF STREET, TURN LEFT STEPHENSON STREET, END STEPHENSON STREET (C/O STOTT AND STEPHENSON RD).

7.1.1.2 Orange Grove (Sandton / Rosebank) (Origin), CHAUCER (Princes) (Destination) -GPCOJ(FTA)1825(1205Y9135Q2B00141379)FROM ORANGE GROOVE TENTH STREET (LOUIS BOTHA AV AND TENTH STR), TURN RIGHT NINTH AVENUE, TURN LEFT CLUB STREET, SHARP RIGHT CIVIN ROAD, CONTINUE CIVIN DRIVE, TURN RIGHT CHAUCER AVENUE, END CHAUCER AVENUE (C/O CHAUCER AND SPENSER AV).

RETURN ROUTE : START CHAUCER AVENUE (C/O CHAUCER AND SPENSER AV), TURN LEFT CIVIN DRIVE, CONTINUE CIVIN ROAD, SHARP LEFT CLUB STREET, TURN RIGHT NINTH AVENUE, TURN LEFT NINTH STREET, TURN RIGHT LOUIS BOTHA AVENUE, END LOUIS BOTHA AVENUE (LOUIS BOTHA AV AND TENTH STR).

- 7.1.1.2 CAXTON (Johannesburg Other) (Origin), SMIT (Fairland) (Destination) -GPCOJ(FTA)1834(133QAW135VAW00141361)FROM CROESUS STATION CORNER CAXTON AND EDISON ROAD TEMPORARY ALLOCATED TAXI RANK, TURN RIGHT INTO NOBEL ROAD, TURN LEFT INTO PRICE STREET, TURN RIGHT INTO COMMANDO ROAD, TURN LEFT INTO HAMILTON STREET, TURN RIGHT INTO GRIFFITH ROAD. PROCEED INTO ERIC ROAD, PROCEED INTO 8TH STREET, TURN RIGHT JOHANNES STREET, PROCEED INTO MAIN STREET, TURN INTO WEST STREET, TURN LEFT INTO D.F. MALAN DRIVE, TURN LEFT INTO PANDORING DRIVE. PROCEED INTO WELTEVREEDEN ROAD, PROCEED TO 14TH AVENUE, TURN RIGHT INTO SOPHIA ROAD, PROCEED INTO SMITH STREET PASSING FAIRLANDS POLICE STATION, PROCEED INTO SPAR SHOPPING CENTRE RETURN TRIP SAME AS ABOVE
- 7.1.1.2 CAXTON (Johannesburg Other) (Origin), Northgate Shopping Centre (Olievenhout RD) (Destination) -GPCOJ(FTA)1837A1(133QAW1000G600141355)FROM CROESUS STATION CORNER KELVIN AND EDISON ROAD LOAD, TURN RIGHT MARAISBURG ROAD, TURN RIGHT N1 NATIONAL ON RAMP, CONTINUE N1 NATIONAL FREEWAY, CONTINUE HANS STRIJDOM OFF RAMP, SHARP RIGHT HANS STRIJDOM DRIVE, TURN RIGHT HAMMER AVENUE, TURN LEFT GERHARDUS STREET, END GERHARDUS STREET (C/O GERHARDUS AND SUSAN STR).
 RETURN ROUTE: START GERHARDUS STREET C/O GERHARDUS AND SUSAN STR), TURN RIGHT HAMMER AVENUE, TURN LEFT HANS STRIJDOM DRIVE, TURN LEFT N1 NATIONAL ON RAMP, CONTINUE N1 NATIONAL FREEWAY, CONTINUE FOURTEENTH AVE OFF RAMP, CONTINUE N1 WESTERN BYPASS ON RAMP, TURN LEFT N1 NATIONAL FREEWAY, CONTINUE N1 NATIONAL OFF RAMP, CONTINUE MARAISBURG ROAD, TURN RIGHT KELVIN , END KELVIN (C/O KELVIN AND EDISON RD).
- 7.1.1.2 CAXTON (Johannesburg Other) (Origin), Northgate Shopping Centre (Olievenhout RD) (Destination) -GPCOJ(FTA)1837(133QAW1000G600141356)FROM CROESUS STATION CORNER KELVIN STREET AND EDISON ROAD, TURN LEFT INTO MARAISBURG ROAD, TURN RIGHT N1 NATIONAL ON RAMP, CONTINUE N1 NATIONAL FREEWAY, CONTINUE D.F. MALAN OFF RAMP, TURN LEFT BEYERS NAUDE DRIVE, TURN RIGHT NORTHUMBERLAND AVENUE, TURN RIGHT OLIEVENHOUT AVENUE, END OLIEVENHOUT AVENUE (C/O OLIEVENHOUT AV AND DOUGLAS CRES). DROP OFF AND LOAD.

RETURN ROUTE: START OLIEVENHOUT AVENUE (C/O OLIEVENHOUT AV AND DOUGLAS CRES), TURN LEFT NORTHUMBERLAND AVENUE, TURN LEFT BEYERS NAUDE DRIVE, TURN RIGHT N1 WESTERN BYPASS ON RAMP, CONTINUE N1 NATIONAL FREEWAY, CONTINUE FOURTEENTH AVE OFF RAMP, CONTINUE N1 WESTERN BYPASS ON RAMP, TURN LEFT N1 NATIONAL FREEWAY, CONTINUE N1 NATIONAL OFF RAMP, CONTINUE MARAISBURG ROAD, TURN RIGHT KELVIN STREET, END KELVIN STREET (C/O KELVIN STR AND EDISON RD).

7.1.1.2 Bassonia (Johannesburg South) (Origin), NATALSPRUIT HOSPITAL TAXI RANK IN KATLEHONG (Destination) -GPCOJ(FTA)1809(1205B91001L510141120)FROM BASSONIA TEMPORARY ALLOCATED TAXI RANK (C/O COMARO STR AND SOETDORING AV) LOAD, TURN LEFT BELLAIRS DRIVE, CONTINUE MICHELLE AVENUE, TURN RIGHT SWARTKOPPIES (R554) ROAD, TURN LEFT POTGIETER STREET, TURN RIGHT BOSWORTH STREET, CONTINUE KUMALO STREET, TURN LEFT UNKNOWN STREET, CONTINUE HOSPITAL STREET, END HOSPITAL STREET (C/O HOSPITAL AND KGOTSO STR).

RETURN ROUTE: START HOSPITAL STREET (C/O HOSPITAL AND KGOTSO STR), CONTINUE STREET, START KUMALO STREET, CONTINUE BOSWORTH STREET, START POTGIETER STREET, TURN RIGHT SWARTKOPPIES (R554) ROAD, CONTINUE SWARTKOPPIES (R554) ROAD, TURN RIGHT MICHELLE AVENUE, CONTINUE

BELLAIRS DRIVE, TURN RIGHT COMARO STREET, END COMARO STREET (C/O COMARO STR AND SOETDORING AV).

7.1.1.2 Glenvista (Johannesburg South) (Origin), NATALSPRUIT HOSPITAL TAXI RANK IN KATLEHONG (Destination) -GPCOJ(FTA)1811(1205B21001L510141121)FROM GLEN MALL SHOPPING CENTRE TAXI RANK (C/O ORPEN AND LETABA ROAD)LOAD, CONTINUE BOUNDARY LANE, TURN RIGHT COMARO STREET, TURN LEFT N12 SOUTHERN BYPASS ON RAMP, CONTINUE N12 SOUTHERN BYPASS FREEWAY, TURN LEFT SYBRAND VAN NIEKERK OFF RAMP, CONTINUE N12 SOUTHERN BYPASS OFF RAMP, CONTINUE N12 SOUTHERN BYPASS ON RAMP, CONTINUE SYBRAND VAN NIEKERK ON RAMP, CONTINUE R59 FREEWAY, CONTINUE R59 FREEWAY, CONTINUE SYBRAND VAN NIEKERK OFF RAMP, CONTINUE SYBRAND VAN NIEKERK ON RAMP, CONTINUE SYBRAND VAN NIEKERK ON RAMP, CONTINUE SYBRAND VAN NIEKERK ON RAMP, TURN LEFT SWARTKOPPIES (R554) ROAD, TURN RIGHT POTGIETER STREET, CONTINUE BOSWORTH STREET, CONTINUE KUMALO STREET, TURN LEFT STREET, CONTINUE HOSPITAL STREET (C/O HOSPITAL AND KGOTSO STR).

RETURN ROUTE: START HOSPITAL STREET (C/O HOSPITAL AND KGOTSO STR), CONTINUE STREET, TURN RIGHT KUMALO STREET, CONTINUE BOSWORTH STREET, CONTINUE POTGIETER STREET, TURN LEFT SWARTKOPPIES (R554) ROAD, TURN RIGHT SYBRAND VAN NIEKERK OFF RAMP, CONTINUE R59 FREEWAY, CONTINUE R59 FREEWAY, CONTINUE R59 FREEWAY, CONTINUE SYBRAND VAN NIEKERK OFF RAMP, TURN LEFT SYBRAND VAN NIEKERK ON RAMP, CONTINUE SYBRAND VAN NIEKERK ON RAMP, CONTINUE N12 SOUTHERN BYPASS FREEWAY, CONTINUE N12 SOUTHERN BYPASS OFF RAMP, TURN RIGHT COMARO STREET, TURN LEFT BOUNDARY LANE, CONTINUE ORPEN ROAD (C/O ORPEN AND LETABA RD).

7.1.1.2 Mountain View (Kloof & Fredericks) (Origin), Metro mall (Bree Str. & Sauer Str.) (Destination) -GPCOJ(FTA)1829(1000HG1000F300141366)START KLOOF STREET (CNR KLOOF AND FREDERICK STR), TURN RIGHT ECKSTEIN STREET, TURN LEFT INNES STREET, TURN RIGHT FRANCES STREET, TURN LEFT DE LA REY STREET, TURN RIGHT HUNTER STREET, TURN LEFT KENMERE ROAD, TURN RIGHT RALEIGH STREET, CONTINUE HONEY STREET, TURN LEFT TUDHOPE AVENUE, TURN RIGHT ABEL ROAD, TURN LEFT CATHERINE AVENUE, TURN RIGHT KOTZE STREET, TURN LEFT KLEIN STREET, TURN RIGHT WOLMARANS STREET, TURN LEFT KING GEORGE STREET, CONTINUE KLEIN STREET, TURN RIGHT PLEIN STREET, TURN LEFT LOVEDAY STREET, TURN RIGHT JEPPE STREET, TURN RIGHT WEST STREET, END (CNR PIM AND SAUER STR).

RETURN ROUTE: START WEST STREET (CNR PIM AND SAUER STR), TURN RIGHT PIM STREET, BACKTRACK PIM STREET, TURN RIGHT WEST STREET, CONTINUE QUEEN ELIZABETH, TURN RIGHT JUTA STREET, TURN RIGHT DE BEER STREET, TURN LEFT SMIT STREET, TURN LEFT KLEIN STREET, TURN RIGHT PRETORIA STREET, TURN RIGHT CATHERINE AVENUE, TURN LEFT ABEL ROAD, TURN LEFT TUDHOPE AVENUE, TURN RIGHT HILLBROW STREET, TURN LEFT HARROW ROAD, TURN RIGHT RALEIGH STREET, CONTINUE ROCKEY STREET, CONTINUE OBSERVATORY AVENUE, TURN LEFT INNES STREET, TURN RIGHT ECKSTEIN STREET, TURN LEFT KLOOF STREET, END (CNR KLOOF AND FREDERICK STR).

7.1.1.2 FARADAY TAXI RANK (Origin), ANDREW MURRAY (Bryanston) (Destination) -GPCOJ(FTA)1827(1001OY13646000141370)FROM FARADAY TAXI RANK LOAD,INTO STEVENSON ROAD,TURN LEFT INTO VON WOLLIEGHT STREET,TURN LEFT INTO MAIN STREET,TURN RIGHT INTO TROY STREET,PROCEED TO R55,PASS JOUBERT PARK,PROCEED TO EMPIRE ROAD.TURN RIGHT INTO QUEENS STREET,TURN RIGHT INTO JUNCTION ROAD,TURN RIGHT INTO YOLK STREET,/PARKLANE ,PROCEED TO ST. ANDREWS STREET,PROCEED STRAIGHT INTO JOHANNESBURG HOSPITALTEMPORARY ALLOCATED TAXI RANK DROP OFF AND LOAD.

RETURN ROUTE:RETURN BACK THE SAME ROUTE UNTIL YOLK STREET,TURN LEFT INTO RIDGE STREET,TURN RIGHT INTO BOUNDARY ROAD,PROCEED TO LOIUS BOTHA AVENUE,PROCEED AND PASS FIRE STATION ,PROCEED TO BECKER STREET,TURN RIGHT INTO JAGGER STREET ,PROCEED INTO CLAIM STREET,PROCEED STRAIGHT AND TURN RIGHT INTO MAIN STREET,TURN LEF INTO VON WILLIEGH STREET,PROCEED INTO STEVENSON ROAD INTO FARADAY TAXI RANK.

7.1.1.3 JOHANNESBURG METRO MALL TAXI RANK (Origin), NATALSPRUIT HOSPITAL TAXI RANK IN KATLEHONG (Destination) - GPCOJ(FTA)1812(1001RW1001L510141123)FROM BREE STREET METRO MALL TAXI RANK LOAD, TURN RIGHT INTO GWIGWI MORWEBI STREET, TURN RIGHT INTO SIMMONDS STREET, TURN LEFT INTO VILLAGE MAIN ROAD, PROCEED STRAIGHT INTO M2 EAST, OFF RAMP INTO HEIDELBURG ROAD, TURN LEFT INTO SOUTH RAND ROAD, TURN LEFT INTO R59 VEREENIGING ROAD, TURN LEFT INTO SWARTKOPPIES, TURN RIGHT INTO POT GIETER ROAD, TURN RIGHT INTO BOSWOTH STREET, TURN LEFT INTO HOSPITAL STREET INTO NATALSPRUIT HOSPITAL TAXI RANK DROP OFF AND LOAD.

RETURN ROUTE: RETURN BACK SAME ROUTE UNTIL HEIDELBURG ROAD, PROCEED STRAIGHT INTO M2 EATS, OFF RAMP INTO RISSIK STREET, TURN LE INTO JEPPE STREET, TURN RIGHT INTO SAUER STREET, INTO BREE STREET METRO MALL TAXI RANK. 7.1.1.3 JOHANNESBURG METRO MALL TAXI RANK (Origin), HONEYDEW (Destination) -GPCOJ(FTA)1849(1001RW1001ZF00141254)FROM BREE STREET TAXI RANK C/O PIM AND SAUER STR) LOAD, TURN RIGHT WEST STREET, CONTINUE QUEEN ELIZABETH, CONTINUE BERTHA STREET, TURN LEFT DE KORTE STREET, CONTINUE ENOCH SONTONGA AVENUE, TURN RIGHT ANNET ROAD, CONTINUE KINGS WAY, TURN RIGHT MAIN ROAD, CONTINUE BEYERS NAUDE DRIVE, CONTINUE BEYERS NAUDE|DRIVE, CONTINUE MAIN (M5)|ROAD, CONTINUE MULDERSDRIF (M5) ROAD,

RETURN ROUTE : START MULDERSDRIF (M5)|ROAD , CONTINUE MAIN (M5)|ROAD, CONTINUE BEYERS NAUDE|DRIVE, CONTINUE BEYERS NAUDE DRIVE, CONTINUE MAIN ROAD, TURN LEFT KINGS WAY, CONTINUE ANNET ROAD, TURN LEFT ENOCH SONTONGA AVENUE, CONTINUE JORISSEN STREET, TURN RIGHT BERTHA STREET, CONTINUE QUEEN ELIZABETH, CONTINUE WEST STREET, TURN LEFT PIM STREET (C/O PIM AND SAUER STR),

- 7.1.1.3 JOHANNESBURG METRO MALL TAXI RANK (Origin), BOSCHKOP TEMPORARY ALLOCATED TAXI RANK (Destination) GPCOJ(FTA)1848(1001RW1001RJ10141260)FROM BREE STREET METRO MALL TAXI RANK LOAD, TURN RIGHT WEST STREET, CONTINUE QUEEN ELIZABETH, CONTINUE BERTHA STREET, CONTINUE JAN SMUTS AVENUE, CONTINUE EMPIRE ROAD, CONTINUE EMPIRE / BARRY HERTZOG FLYOVER, CONTINUE BARRY HERTZOG AVENUE, CONTINUE LINDEN ROAD, CONTINUE THIRD AVENUE, TURN RIGHT FIRST STREET, CONTINUE WEST STREET, AND END AT BOSCHKOP TEMPORARY ALLOCATED TAXI RANK. RETURN ROUTE: START PRES FOUCHE STREET (PRES FOUCHE STREET, AND SWAZI RD), CONTINUE RABIE STREET, CONTINUE HANS STRIJDOM DRIVE, CONTINUE FIRST STREET, TURN ROUTE: START PRES FOUCHE STREET (PRES FOUCHE STREET, CONTINUE RABIE STREET, CONTINUE HANS STRIJDOM DRIVE, CONTINUE BARRY HERTZOG AVENUE, TURN LEFT THIRD AVENUE, CONTINUE LINDEN ROAD, CONTINUE BARRY HERTZOG AVENUE, TURN LEFT EMPIRE ROAD, TURN RIGHT JAN SMUTS AVENUE, CONTINUE FIRST STREET, TURN LEFT THIRD AVENUE, CONTINUE LINDEN ROAD, CONTINUE BARRY HERTZOG AVENUE, TURN LEFT EMPIRE ROAD, CONTINUE BARRY HERTZOG AVENUE, TURN LEFT EMPIRE ROAD, CONTINUE BARRY HERTZOG AVENUE, TURN LEFT EMPIRE ROAD, TURN RIGHT JAN SMUTS AVENUE, CONTINUE JAN SMUTS AVENUE, CONTINUE BERTHA STREET, CONTINUE QUEEN ELIZABETH, CONTINUE WEST STREET, CONTINUE WEST STREET, TURN LEFT PRIME ROAD, TURN RIGHT JAN SMUTS AVENUE, CONTINUE STREET, CONTINUE WEST STREET, CONTINUE WEST STREET, CONTINUE WEST STREET, TURN LEFT PRIME ROAD, TURN RIGHT JAN SMUTS AVENUE, CONTINUE WEST STREET, CONTINUE WEST STREET, TURN LEFT PRIME ROAD, TURN RIGHT JAN SMUTS AVENUE, CONTINUE WEST STREET, CONTINUE WEST STREET, CONTINUE WEST STREET, TURN LEFT PRIME ROAD, TURN RIGHT JAN SMUTS AVENUE, CONTINUE WEST STREET, CONTINUE WEST STREET, FOND PRIME STREET, TURN LEFT PRIME STREET, FOND PRIME STREET, PRIME STREET, TURN LEFT PRIME STREET, FOND PRIME STREET, PRIME STREET, FOND PRIME STREET, PRIME STREET, FOND PRIME STREET, FOND PRIME ST
- 7.1.1.3 JOHANNESBURG METRO MALL TAXI RANK (Origin), Rosherville (Sandton / Rosebank) (Destination) -GPCOJ(FTA)1844(1001RW120A0O00141343)FROM BREE STREET METRO MALL TAXI RANK LOAD, TURN LEFT INTO WEST STREET, TURN LEFT INTO BREE STREET, TURN LEFT INTO TWIST STREET, TURN RIGHT INTO BOK STREET, TURN RIGHT INTO NUGGET STREET, TURN RIGHT INTO PLEIN STREET, TURN LEFT INTO EDITH CAVELL STREET, PROCEED INTO DELVERS STREET, TURN LEFT INTO ALBERT STREET, TURN LEFT INTO BEREA ROAD, TURN RIGHT INTO MARSHALL STREET, TURN RIGHT MARITZBURG EAST STREET, TURN LEFT WOLHUTER STREET, CONTINUE MAIN REEF ROAD, TURN RIGHT LOWER GERMISTON ROAD, TURN LEFT INTO ROSHERVILLE TAXI RANK DROP OFF AND LOAD.

RETURN ROUTE: (ROSHERVILLE TAXI RANK), TURN RIGHT LOWER GERMISTON ROAD, TURN LEFT MAIN REEF ROAD, CONTINUE WOLHUTER STREET, TURN RIGHT MARITZBURG EAST STREET, TURN LEFT PARK STREET, CONTINUE ANDERSON STREET, TURN LEFT BEREA ROAD, TURN RIGHT DURBAN STREET, CONTINUE GRAHAMSTOWN STREET, TURN RIGHT ROSETTENVILLE ROAD, CONTINUE VON WEILLIGH STREET, TURN RIGHT BREE STREET, TURN LEFT NUGGET STREET, TURN LEFT BOK STREET, TURN LEFT CLAIM STREET, CONTINUE MOOI STREET, TURN RIGHT JEPPE STREET, TURN RIGHT WEST STREET, TURN RIGHT PIM STREET, END PIM STREET (C/O PIM AND SAUER STREET) (METRO MALL TAXI RANK).

7.1.1.3 JOHANNESBURG METRO MALL TAXI RANK (Origin), Malvern (Johannesburg South) (Destination) -GPCOJ(FTA)1845(1001RW1205Y400141346)FROM BREE STREET METRO MALL TAXI RANK, TURN LEFT WEST STREET, TURN LEFT PRITCHARD STREET, TURN RIGHT HARRISON STREET, TURN LEFT MARKET STREET, TURN RIGHT ELOFF STREET, TURN LEFT MAIN STREET, TURN RIGHT JOHN PAGE DRIVE, TURN LEFT JULES STREET, END JULES STREET (C/O JULES AND HERIOT STREET).

RETURN ROUTE: START JULES STREET (C/O JULES AND HERIOT STREET), TURN RIGHT JOHN PAGE DRIVE, TURN LEFT MAIN STREET, TURN RIGHT INTO KRUIS STREET, TURN LEFT INTO COMMISSIONER STREET, TURN RIGHT SAUER STREET, TURN LEFT JEPPE STREET, TURN RIGHT INTO NTEMI MPILISO STREET, TURN RIGHT INTO BREE STREET TAXI RANK.

7.1.1.3 Ellispark (Van Beeck & Angele) (Origin), Elandsfontein (Germiston) (Destination) -GPCOJ(FTA)1843(1000H91205K610141348)FROM ELLIS PARK TAXI RANK LOAD, PROCEED STRAIGHT INTO STABE STREET, TURN LEFT BEACON ROAD, TURN RIGHT LOWER PAGE STREET, TURN LEFT MARKET STREET, CONTINUE BEZUIDENHOUT STREET, CONTINUE KITCHENER AVENUE, CONTINUE BROAD WAY, CONTINUE ALLUM, CONTINUE N12, CONTINUE N12 NATIONAL, CONTINUE N12 NATIONAL, CONTINUE N12 NATIONAL, CONTINUE N12 NATIONAL, TURN LEFT N12 (KRAFT STREET OFF RAMP), CONTINUE KRAFT, END KRAFT (C/O KRAFT AND AMBER RD).

RETURN ROUTE: START KRAFT (C/O KRAFT AND AMBER RD), CONTINUE KRAFT, TURN RIGHT N12 FREEWAY

OFF RAMP, CONTINUE N12 NATIONAL FREEWAY, CONTINUE N12 FREEWAY, CONTINUE ALLUM, CONTINUE BROAD WAY, CONTINUE KITCHENER AVENUE, CONTINUE BEZUIDENHOUT STREET, CONTINUE MARKET STREET, TURN RIGHT LOWER PAGE STREET, TURN LEFT BEACON ROAD, PROCEED STRAIGHT INTO ELLIS PARK TAXI RANK

7.1.1.3 Ellispark (Van Beeck & Angele) (Origin), ISANDO TEMPORARY ALLOCATED TAXI RANK (Destination) -GPCOJ(FTA)1842(1000H91001NG10141349)START VAN BEEK STREET (C/O VAN BEEK AND ERROR STREET) LOAD, TURN LEFT ERROR STREET, TURN RIGHT STAIB STREET, TURN LEFT BEACON ROAD, TURN RIGHT LOWER PAGE STREET, TURN LEFT MARKET STREET, CONTINUE BEZUIDENHOUT STREET, CONTINUE KITCHENER AVENUE, CONTINUE BROAD WAY, CONTINUE ALLUM, CONTINUE N12 FREEWAY, CONTINUE N12 NATIONAL FREEWAY, CONTINUE R24 FREEWAY, TURN RIGHT DRIEFONTEIN ROAD, CONTINUE BARBARA ROAD, TURN LEFT FOUNDRY STREET, TURN LEFT MONTEER STREET, TURN RIGHT BREWERY STREET, TURN RIGHT ANVIL STREET, TURN LEFT INTO INDUSTRIE STREET, TURN RIGHT WRENCH STREET, TURN LEFT METER STREET, END METER STREET (ISANDO STATION).

RETURN ROUTE: START METER STREET (ISANDO STATION), TURN RIGHT WRENCH STREET, TURN LEFT INDUSTRIE STREET, TURN RIGHT ANVIL STREET, TURN LEFT BREWERY STREET, TURN LEFT MONTEER STREET, TURN RIGHT FOUNDRY STREET, TURN RIGHT BARBARA ROAD, TURN LEFT R24 FREEWAY, CONTINUE R24 OFF RAMP TO VAN RIEBEEC ROAD, CONTINUE R24 ON RAMP, CONTINUE R24 FREEWAY, CONTINUE N12 NATIONAL FREEWAY, CONTINUE N12 OFF RAMP, CONTINUE CONCORD ROAD, CONTINUE COUNTY ROAD, TURN RIGHT CUMBERLAND ROAD, TURN RIGHT KITCHENER AVENUE, CONTINUE BEZUIDENHOUT STREET, CONTINUE MARKET STREET, TURN RIGHT LOWER PAGE STREET, TURN LEFT BEACON ROAD, TURN RIGHT VAN BEEK STREET, END VAN BEEK STREET (C/O VAN BEEK AND ERROR STREET)

- 7.1.1.3 FARADAY TAXI RANK (Origin), Zonkizizwe Proper (Germiston) (Destination) -GPCOJ(FTA)1839A1(1001OY1205AV10141352)FROM FARADAY TAXI RANK LOAD,PROCEED STRAIGHT INTO STOTT STREET,TURN RIGHT INTO ELOFF STREET,OFF RAMP INTO M2 EAST,OFF RAMP INTO HEIDELBURG DROP OFF AND LOAD,TURN RIGHT INTO SOUTH RAND ROAD,TURN LEFT INTO R59,OFF RAMP INTO KLIPRIVIER ROAD, DROP OFF AND LOAD ALONG THE ROUTE,TURN RIGHT INTO M24 H (M7),PROCEED STRAIGHT INTO ZONKIZIZWE,TURN RIGHT INTO ZONKIZIZWE TAXI RANK DROP OFF AND LOAD AND RETURN BACK SAME ROUTE TO FARADAY TAXI RANK.
- 7.1.1.3 FARADAY TAXI RANK (Origin), Zonkizizwe Proper (Germiston) (Destination) -GPCOJ(FTA)1839(1001OY1205AV10141353)FROM FARADAY TAXI RANK LOAD, PROCEED STRAIGHT INTO STOTT STREET, TURN LEFT INTO BOOYSENS ROAD, TURN LEFT INTO KLIPRIVIER ROAD, PROCEED STRAIGHT WITH KLIPRIVIER ROAD, DROP OFF AND LOAD ALONG THE ROUTE, TURN RIGHT INTO M24 H (M7), PROCEED STRAIGHT INTO ZONKIZIZWE, TURN RIGHT INTO ZONKIZIZWE TAXI RANK DROP OFF AND LOAD AND RETURN BACK SAME ROUTE TO FARADAY TAXI RANK.
- 7.1.1.3 Croesus A (Edison Street) (Origin), FARROW (Rand Park Ridge) (Destination) -GPCOJ(FTA)1838(1000E0135Y2000141354) CROESUS STATION TAXI RANK(CORNER CAXTON & EDISON) TEMPORARY ALLOCATED TAXI RANK SILVER STAR CASINO TEMPORARY FROM CROESUS STATION CORNER CAXTON STREET AND EDISON STREET TEMPORARY ALLOCATED TAXI RANK LOAD, TURN LEFT INTO MARAISBURG ROAD,ON RAMP INTO N1,OFF RAMP INTO 14TH AVENUE, TURN RIGHT INTO HENDRICK POTGIETER ROAD,TURN LEFT INTO FARROW ROAD,PROCEED STRAIGHT TO FURTHERBROOK,PROCEED STRAIGHT INTO FIVE STAR CASSINO TEMPORARY ALLOCATED TAXI RANK DROP OFF AND LOAD,AND RETURN BACK THE SAME ROUTE TO CROESUS STATION TAXI RANK CORNER CAXTON STREET AND EDISON STREET.
- 7.1.1.4 Metro mall (Bree Str. & Sauer Str.) (Origin), Northgate Shopping Centre (Olievenhout RD) (Destination) -GPCOJ(FTA)1835(1000F31000G600141360)FROM BREE STREET METRO MAL;L TAXI RANK LOAD, TURN LEFT INTO QUEEN ELIZABETH DRIVE, TURN LEFT INTO DE KORTE STREET (BRAAMFONTEIN), LEFT INTO ENOCH SONTONGA, RIGHT TO ANNET ROAD, INTO KINGSWAY ROAD, TURN RIGHT INTO UNIVERSITY ROAD JOINING MAIN ROAD (MALVILLE) PROCEEDING STRAIGHT TO D.F. MALAN DRIVE, TURNING RIGHT INTO NORTHUMBERLAND ROAD, STRAIGHT TO NORTHGATE SHOPPING CENTRE DROP OFF AND LOAD AND RETURN BACK THE SAME ROUTE TO BREE STREET TAXI RANK.
- 7.1.1.4 Metro mall (Bree Str. & Sauer Str.) (Origin), Leeukop Prison (M71 Highway) (Destination) -GPCOJ(FTA)1832(1000F31000GL00141363)FROM BREE STREET METRO MALL TAXI RANK LOAD, TURN RIGHT WEST STREET, CONTINUE QUEEN ELIZABETH, CONTINUE BERTHA STREET, CONTINUE JAN SMUTS AVENUE, CONTINUE WILLIAM NICOL DRIVE, CONTINUE MAI.

RETURN ROUTE: START MAIN ROAD (C/O MAIN AND LACHLAN STR), CONTINUE WILLIAM NICOL DRIVE, CONTINUE JAN SMUTS AVENUE, CONTINUE BERTHA STREET, CONTINUE QUEEN ELIZABETH, CONTINUE

WEST STREET, TURN LEFT PIM STREET, END PIM STREET (C/O PIM AND SAUER STR).

7.1.1.4 Steeldale (B) (Southern) (Origin), BARAGWANATH HOSPITAL MAIN TAXI RANK (Destination) -GPCOJ(FTA)1831(1000AA1001S300141364)START AT STEELDALE TEMPORARY ALLOCATED TAXI RANK, CORNER LINROY AND SOUTHERN KLIPRIVIER), TURN RIGHT STEELE STREET, CONTINUE TENNYSON DRIVE, TURN RIGHT SOUTH RAND ROAD, TURN LEFT R59 FREEWAY, CONTINUE SYBRAND VAN NIEKERK OFF RAMP, CONTINUE SYBRAND VAN NIEKERK ON RAMP, SHARP LEFT N12 SOUTHERN BYPASS ON RAMP, SHARP LEFT SYBRAND VAN NIEKERK ON RAMP, CONTINUE N12 SOUTHERN BYPASS FREEWAY, CONTINUE N12 SOUTHERN BYPASS OFF RAMP, CONTINUE N12 SOUTHERN BYPASS ON RAMP, CONTINUE N12 SOUTHERN BYPASS OFF RAMP, CONTINUE N12 SOUTHERN BYPASS ON RAMP, CONTINUE N12 SOUTHERN BYPASS FREEWAY, CONTINUE N12 SOUTHERN BYPASS OFF RAMP, CONTINUE N12 OFF RAMP TO OLD POTCHEF ROAD, CONTINUE OLD POTCHEFSTROOM ROAD, END OLD POTCHEFSTROOM ROAD (C/O IMMINK AND POTCHEFSTROOM RD).

RETURN ROUTE : START OLD POTCHEFSTROOM ROAD (C/O IMMINK AND POTCHEFSTROOM RD), TURN LEFT N1 OFF RAMP TO N12 OFF RAMP, CONTINUE N12 SOUTHERN BYPASS FREEWAY, CONTINUE N12 SOUTHERN BYPASS OFF RAMP, CONTINUE N12 SOUTHERN BYPASS ON RAMP, CONTINUE N12 SOUTHERN BYPASS FREEWAY, CONTINUE SYBRAND VAN NIEKERK OFF RAMP, CONTINUE SYBRAND VAN NIEKERK ON RAMP, TURN LEFT R59 FREEWAY, TURN RIGHT SOUTH RAND ROAD, TURN LEFT TENNYSON DRIVE, CONTINUE STEELE STREET, TURN LEFT SOUTHERN KLIPRIVIER, END SOUTHERN KLIPRIVIER (C/O LINROY AND SOUTHERN KLIPRIVIER).

7.1.1.4 Honey dew B (Beyers Naude & Christian de wet ave) (Origin), Weltevreden Park (Roodepoort) (Destination) -GPCOJ(FTA)1824(1000G512061800141380)FROM HONEYDEW INFORMAL SETTLEMENT TEMPORARY ALLOCATED TAXI RANK LOAD, PROCEED STRAIGHT INTO PETER ROAD, TURN LEFT INTO BEYERS NAUDE, TURN RIGHT INTO CRISTIAN DE WET STREET, TURN LEFT INTO JOHN FORSTER ROAD,TURN RIGHT INTO J.G. STRYDOM DRIVE,TURN RIGHT INTO WELTEVREDEN ,INTO HILLFOX SHOPPINGB CENTRE TEMPORARY ALLOCATED TAXI RANK DROP OFF AND LOAD.

RETURN ROUTE :FROM TEMPORARY ALLOCATED TAXI RANK,TURN LEFT INTO ALBERT STRETT,TURN RIGHT INTO HENDRICK POTGIETER STREET,PROCEED AND TURN RIGHT INTO PETER ROAD,PROCEED STRAIGHT INTO HONEYDEW INFORMAL SETTLEMENT TEMPORARY ALLOCATED TAXI RANK.

7.1.1.4 Highgate Shopping Centre (Commando & Main) (Origin), HONEYDEW (Destination) -GPCOJ(FTA)1823(1000DU1001ZF00141381)START COMMANDO ROAD (C/O COMMANDO AND MAIN REEF RD), TURN LEFT MARAISBURG ROAD, TURN RIGHT N1 NATIONAL ON RAMP, CONTINUE N1 NATIONAL FREEWAY, CONTINUE N1 NATIONAL OFF RAMP, TURN LEFT GORDON ROAD, TURN RIGHT HENDRIK POTGIETER ROAD, TURN RIGHT NIC DIEDERICHS ROAD, TURN LEFT TAYLOR ROAD, TURN RIGHT JOHAN ROAD, CONTINUE JOELYNN STREET, CONTINUE DEYSEL ROAD, TURN RIGHT MAIN (M5) ROAD, END MAIN (M5) ROAD (C/O MAIN AND BLUEBERRY RD).

RETURN ROUTE: START MAIN (M5) ROAD (C/O MAIN AND BLUEBERRY RD), TURN LEFT DEYSEL ROAD, CONTINUE JOELYNN STREET, CONTINUE JOHAN ROAD, TURN LEFT TAYLOR ROAD, TURN RIGHT NIC DIEDERICHS ROAD, TURN LEFT HENDRIK POTGIETER ROAD, TURN LEFT GORDON ROAD, TURN RIGHT N1 NATIONAL ON RAMP, CONTINUE N1 NATIONAL FREEWAY, CONTINUE N1 NATIONAL OFF RAMP, CONTINUE MARAISBURG ROAD, TURN RIGHT COMMANDO ROAD, END COMMANDO ROAD (C/O COMMANDO AND MAIN REEF RD).

- 7.1.1.4 Metro mall (Bree Str. & Sauer Str.) (Origin), CRAIGHALL PARK TEMPORARY ALLOCATED TAXI RANK (Destination) -GPCOJ(FTA)1822(1000F31001KZ00141382)FROM BREE STREET METRO MALL TAXI RANK LOAD, TURN RIGHT GWIGWI MORWEBI STREET (C/O SAUER AND PIM STREET LOAD, TURN RIGHT NTEMI PILLISO STREET, CONTINUE NELSON MANDELA BRIDGE, CONTINUE BERTHA STREET, CONTINUE JAN SMUTS AVENUE, TURN LEFT LOWER PK DRIVE, TURN RIGHT WESTWOLD WAY, CONTINUE AVONWOLD ROAD, TURN LEFT JAN SMUTS AVENUE, TURN LEFT EASTWOOD ROAD, CONTINUE SUTHERLAND AVENUE, CONTINUE BUCKINGHAM AVENUE, CONTINUE NORFOLK AVENUE, CONTINUE CAMBRIDGE AVENUE, CONTINUE GROSVENOR AVENUE, TURN RIGHT BUCKINGHAM AVENUE , END BUCKINGHAM AVENUE (C/O BUCKINGHAM AND JAN SMUTS AV). RETURN ROUTE: START BUCKINGHAM AVENUE (C/O BUCKINGHAM AND JAN SMUTS AV). RETURN ROUTE: START BUCKINGHAM AVENUE (C/O BUCKINGHAM AND JAN SMUTS AV). RETURN ROUTE: START BUCKINGHAM AVENUE (C/O BUCKINGHAM AND JAN SMUTS AV). RETURN ROUTE: START BUCKINGHAM AVENUE (C/O BUCKINGHAM AND JAN SMUTS AV). RETURN ROUTE: START BUCKINGHAM AVENUE (C/O BUCKINGHAM AND JAN SMUTS AV). RETURN ROUTE: START BUCKINGHAM AVENUE (C/O BUCKINGHAM AND JAN SMUTS AV). RETURN ROUTE: START BUCKINGHAM AVENUE, CONTINUE BASTWOOD ROAD, TURN RIGHT JAN SMUTS AVENUE, CONTINUE SUTHERLAND AVENUE, CONTINUE EASTWOOD ROAD, TURN RIGHT JAN SMUTS AVENUE, TURN RIGHT AVONWOLD ROAD, CONTINUE WESTWOLD WAY, TURN LEFT INTO EASTWOODRD , TURN RIGHT JAN SMUTS AVENUE, CONTINUE BERTHA STREET, CONTINUE MANDELA DRIVE, CONTINUE NTEMIO MPILISO STREET, TURN LEFT PIM STREET, END GWIGWI MORWEBI STREET (C/O SAUER AND PIM STR).
- 7.1.1.4 Metro mall (Bree Str. & Sauer Str.) (Origin), Fairlands Road (JG Strijdom & Hoek en Steek) (Destination) -GPCOJ(FTA)1821(1000F31000ED00141383)FROM BREE STREET METRO MALL TAXI RANK LOAD, INTO GWIGWI MORWEBI STREET (C/O PIM AND SAUER STR) LOAD , TURN RIGHT INTO NTEMI MPILISO STREET, CONTINUE

QUEEN ELIZABETH, CONTINUE BERTHA STREET, TURN LEFT DE KORTE STREET, TURN RIGHT YALE ROAD, TURN LEFT EMPIRE ROAD, CONTINUE STANLEY ROAD, CONTINUE STANLEY AVENUE, CONTINUE STANLEY STREET, TURN RIGHT ANNET ROAD, CONTINUE KINGS WAY, TURN RIGHT MAIN ROAD, CONTINUE BEYERS NAUDE DRIVE, TURN LEFT PENDORING ROAD, CONTINUE WELTEVREDEN ROAD, CONTINUE FOURTEENTH AVENUE, TURN RIGHT SOPHIA STREET, CONTINUE SMIT STREET, END SMIT STREET (C/O SMITH AND STILL STR).

RETURN ROUTE: START SMIT STREET (C/O SMITH AND STILL STR), CONTINUE SOPHIA STREET, TURN LEFT FOURTEENTH AVENUE, CONTINUE WELTEVREDEN ROAD, CONTINUE PENDORING ROAD, TURN RIGHT BEYERS NAUDE DRIVE, CONTINUE MAIN ROAD, TURN LEFT KINGS WAY, CONTINUE STANLEY AVENUE, CONTINUE STANLEY ROAD, CONTINUE EMPIRE ROAD, TURN RIGHT YALE ROAD, TURN LEFT JORISSEN STREET, TURN RIGHT BERTHA STREET, CONTINUE QUEEN ELIZABETH, CONTINUE WEST STREET, TURN LEFT PIM STREET, END PIM STREET (C/O PIM AND SAUER STR).

7.1.1.4 Metro mall (Bree Str. & Sauer Str.) (Origin), RANDBURG MALL TAXI RANK @ JAN SMUTS & HENDRICK VERWOERD DRIVE (Destination) - GPCOJ(FTA)1820(1000F31001L800141385)FROM BREE STREET METRO MALL TAXI RANK LOAD, TURN RIGHT INTO WEST STREET, PROCEED STRAIGHT INTO QUEEN ELIZABETH, PROCEED STRAIGHT INTO BERTHA STREET, PROCEED INTO JAN SMUTS AVENUE, INTO RANDBURG MALL TAXI RANK DROP OFF AND LOAD, END (JAN SMUTS AV AND HENDRIK VERWOERD DR).

RETURN ROUTE: START JAN SMUTS AVENUE (C/O JAN SMUTS AV AND HENDRIK VERWOERD DR), PROCEED STRAIGHT INTO BERTHA STREET, PROCEED TO QUEEN ELIZABETH, PROCEED STRAIGHT INTO WEST STREET, TURN LEFT PIM STREET, END (C/O PIM STR AND SAUER STR).

- 7.1.1.4 Metro mall (Bree Str. & Sauer Str.) (Origin), Randburg Taxi Rank (Destination) -GPCOJ(FTA)1819(1000F31000ZB00141386)FROM BREE STREET METRO MALL TAXI RANK LOAD, CONTINUE QUEEN ELIZABETH, TURN RIGHT INTO BERTHA STREET,PROCEED STRAIGHT INTO JAN SMUTS, START EMPIRE,TURN LEFT INTO EMPIRE STREET,PROCEED STRAIGHT AND TURN RIGHT BARRY HERTZOG AVENUE, TURN RIGHT RUSTENBURG ROAD, PROCEED STRAIGHT INTO BARRY HERTZOG AVENUE, TURN LEFT INTO FIRST AVENUE, TURN RIGHT INTO HENDRIK VERWOERD DRIVE, CONTINUE HENDRIK VERVOERD DRIVE,PROCEED STRAIGHT INTO BIG BEN TAXI RANK DROP OFF AND LOAD AND RETURN BACK SAME ROUTE TO METRO MALL TAXI RANK.
- 7.1.1.4 Metro mall (Bree Str. & Sauer Str.) (Origin), Strydom Park Taxi Rank (Randburg) (Destination) -GPCOJ(FTA)1816(1000F310017P00141387)FROM BREE STREET METRO MALL TAXI RANK LOAD, TURN RIGHT WEST STREET, CONTINUE QUEEN ELIZABETH, CONTINUE BERTHA STREET, CONTINUE JAN SMUTS AVENUE, CONTINUE EMPIRE ROAD, CONTINUE EMPIRE / BARRY HERTZOG FLYOVER, CONTINUE BARRY HERTZOG AVENUE, CONTINUE RUSTENBURG ROAD, TURN LEFT FIRST AVENUE, TURN RIGHT MAIN STREET, TURN LEFT CENTRAL ROAD, TURN RIGHT HANS STRIJDOM DRIVE, TURN LEFT HAMMER AVENUE, TURN LEFT GERHARDUS STREET, END GERHARDUS STREET (C/O GERHARDUS AND SUSAN STR).

RETURN ROUTE: START GERHARDUS STREET (C/O GERHARDUS AND SUSAN STR), TURN RIGHT HAMMER AVENUE, TURN RIGHT HANS STRIJDOM DRIVE, TURN LEFT CENTRAL ROAD, TURN RIGHT MAIN STREET, TURN LEFT FIRST AVENUE, TURN RIGHT RUSTENBURG ROAD, CONTINUE BARRY HERTZOG AVENUE, CONTINUE BARRY HERTZOG AVENUE, TURN LEFT EMPIRE ROAD, CONTINUE EMPIRE ROAD, TURN RIGHT JAN SMUTS AVENUE, CONTINUE JAN SMUTS AVENUE, CONTINUE BERTHA STREET, CONTINUE QUEEN ELIZABETH , CONTINUE WEST STREET, CONTINUE WEST STREET, TURN LEFT PIM STREET, END PIM STREET (C/O PIM AND SAUER STR).

7.1.1.5 Wanderers & Wolmarans (Wanderers & Wolmarans) (Origin), Boskop (Rabie Road) (Destination) -GPCOJ(FTA)1815(1000FT1000EN00141389)FROM CORNER WANDERERS STREET AND PLEIN STREET, TURN RIGHT RISSIK STREET, TURN LEFT DE KORTE STREET, CONTINUE DE KORTE STREET, TURN RIGHT BERTHA STREET, CONTINUE JAN SMUTS AVENUE, CONTINUE EMPIRE ROAD, CONTINUE EMPIRE / BARRY HERTZOG FLYOVER, CONTINUE BARRY HERTZOG AVENUE, CONTINUE LINDEN ROAD, CONTINUE THIRD AVENUE, TURN RIGHT FIRST STREET, CONTINUE WEST STREET, CONTINUE HANS STRIJDOM DRIVE, CONTINUE RABIE STREET, CONTINUE RABIE STREET , CONTINUE PRES FOUCHE STREET , END PRES FOUCHE STREET (C/O PRES FOUCHE STR AND SWAZI RD).

RETURN ROUTE: START PRES FOUCHE STREET (C/O PRES FOUCHE STR AND SWAZI RD), CONTINUE RABIE STREET, CONTINUE RABIE STREET, CONTINUE HANS STRIJDOM DRIVE, CONTINUE WEST STREET, CONTINUE FIRST STREET, TURN LEFT THIRD AVENUE, CONTINUE LINDEN ROAD, CONTINUE BARRY HERTZOG AVENUE, TURN LEFT EMPIRE ROAD, START EMPIRE ROAD, TURN RIGHT JAN SMUTS AVENUE, CONTINUE JAN SMUTS AVENUE, CONTINUE BERTHA STREET, TURN LEFT JUTA STREET, TURN RIGHT HARRISON STREET, TURN LEFT DE VILLIERS STREET, CONTINUE DE VILLIERS STREET, CONTINUE DE VILLIERS STREET, END WANDERERS STREET (C/O PLEIN AND WANDERERS STRE).

7.1.1.5 Metro mall (Bree Str. & Sauer Str.) (Origin), Eastgate (Alexandra) (Destination) - GPCOJ(FTA)1814 A1(1000F31205J800141390)FROM METRO MALL TAXI RANK LOAD, TURN LEFT INTO RISSIK STREET, TURN RIGHT INTO PLEIN STREET, TURN RIGHT INTO EDITH STREET, TURN LEFT INTO BREE STREET, TURN LEFT INTO TWIST STREET, TURN RIGHT INTO BOK STREET DROP OFF AND LOAD, TURN LEFT INTO NUGGET STREET, TURN RIGHT INTO SARATOGA AVENUE, PROCEED STRAIGHT INTO CHARLTON TERRACE AVENUE, PROCED STRAIGHT INTO BECKER STREET, PROCEED STRAIGHT INTO NORTH AVENUE , PROCEED STRAIGHT INTO HOMESTAD STREET TURN LEFT INTO OBSERVATORY AVENUE , PROCEED STRAIGHT INTO MARCIA STREET , PROCEED STRAIGHT INTO ALLUM STREET, TURN LEFT INTO CUMBERLAND AVENUE, TURN LEFT INTO BRADFORD ROAD, TURN LEFT INTO EAST GATE SHOPPING CENTRE DROP OFF AND LOAD.

RETURN ROUTE : RETURN BACK SAME ROUTE UNTIL NORTH AVENUE, TURN RIGHT INTO CURVE STREET, PROCEED STRAIGHT INTO BEZUIDENHOUT AVENUE, PROCEED STRAIGHT INTO GORDON ROAD, TURN RIGHT INTO BETRAMS ROAD, PROCEED STRAIGHT INTO CHARLTON AVENUE, PROCEED INTO SARATOGA AVENUE, PROCEED STRAIGHT INTO WOLMARANS STREET, TURN LEFT INTO KLEIN STREET, TURN RIGHT INTO PLEIN STREET, TURN LEFT INTO LOVEDAY STREET , TURN RIGHT INTO JEPPE STREET, TURN RIGHT INTO NTEMI PILLISO STREET, TURN RIGHT INTO BREE STREET TURN LEFT INTO METRO MALL TAXI RANK.

7.1.1.5 Metro mall (Bree Str. & Sauer Str.) (Origin), Eastgate (Alexandra) (Destination) - GPCOJ(FTA)1814 (1000F31205J800141391)FROM BREE STREET METRO MALL TAXI RANK LOAD,TURN LEFT INTO RISSIK STREET,TURN RIGHT INTO PLEIN STREET,TURN RIGHT INTO EDITH STREET,TURN LEFT INTO BREE STREET,TURN LEFT INTO TWIST STREET,TURN RIGHT INTO BOK STREET DROP OFF AND LOAD,PROCEED STRAIGHT INTO BEIT STREET,TURN LEFT INTO ERIN STREET,PROCEED STRAIGHT INTO DERBY STREET,TURN LEFT INTO FIRST STREET,TURN RIGHT INTO NORTH AVENUE,PROCEED STRAIGHT INTO HOMESTEAD STREET,TURN RIGHT INTO OBSERVATORY AVENUE,PROCEED STRAIGHT INTO MARCIA STREET,PROCEED STRAIGHT INTO ALLUM STREET,TURN LEFT INTO CUMBERLAND AVENUE, TURN LEFT INTO BRADFORD ROAD, TURN LEFT INTO EAST GATE SHOPPING CENTRE DROP OFF AND LOAD.

RETURN ROUTE: RETURN BACK SAME ROUTE UNTIL OBSERVATORY AVENUE, PROCEED STRAIGHT INTO HOMESTAD STREET, TURN LEFT INTO FIRST STREET, TURN RIGHT INTO DERBY STREET, PROCEED TO ERIN STREET, PROCEED INTO BEIT STREET, PROCEED TO BOK STREET, TURN RIGHT INTO TWIST STREET, TURN LEFT INTO WOLMARANS STREET, TURN LEFT INTO KLEIN STREET, TURN RIGHT INTO PLEIN STREET, TURN LEFT INTO LOVEDAY STREET, TURN RIGHT INTO JEPPE STREET, TURN RIGHT INTO NTEMI PILLISI STREET, TURN RIGHT INTO BREE STREET, TURN LEFT INTO METRO MALL TAXI RANK.

1) AOGPGP0110797 2) LM ZAKWE 7312135509083 0	3) 4003 PROTEA GLEN, TSHIAWELO, JOHANNESBURG, 1818 FARADAY TAXI ASSOCIATION	
4) not available New OL6)	5) 1 x 15 (Seating) Gazette Number: GPGWR368 MBT (27 Feb 2019)	

7.1.) Proposed List of Routes

7.1.1.) Minibus taxi-type service

- 7.1.1.1. FARADAY TAXI RANK (Origin), Natalspruit Hospitaal (Johannesburg South) (Destination) -GPCOJ(FTA)1801(1001OY120A1000141102)FROM FARADAY TAXI RANK LOAD, TURN RIGHT INTO ELOFF STREET, TURN RIGHT INTO FARADAY STREET, CONTINUE M2 (E)WAY ON RAMP, CONTINUE M2 FREEWAY, CONTINUE N3 EASTERN BYPASS ROAD, CONTINUE N3 EASTERN BYPASS FREEWAY, CONTINUE N3-N12 OFF RAMP, CONTINUE N12 SOUTHERN BYPASS FREEWAY, CONTINUE N12 OFF RAMP, TURN LEFT VOORTREKKER ROAD, TURN LEFT HELSTON STREET, TURN RIGHT VOORTREKKER ROAD, CONTINUE HEIDELBERG (R554 R103) ROAD, CONTINUE SWARTKOPPIES (R554) ROAD, TURN LEFT POTGIETER STREET, CONTINUE BOSWORTH STREET, CONTINUE KUMALO STREET, TURN LEFT STREET, CONTINUE HOSPITAL STREET, END (C/O HOSPITAL AND KGOTSO STR)
- 7.1.1.2. FARADAY TAXI RANK (Origin), NATALSPRUIT HOSPITAL TAXI RANK IN KATLEHONG (Destination) -GPCOJ(FTA)1801 A1(1001OY1001L510141104)FROM FARADAY TAXI RANK LOAD, TURN RIGHT INTO ELOFF STREET, TURN RIGHT FARADAY STREET, CONTINUE M2 (E) WAY ON RAMP, CONTINUE M2 FREEWAY, TURN LEFT INTO HEIDELBERG ROAD, CONTINUE VOORTREKKER ROAD, TURN LEFT INTO HELSTON STREET, TURN RIGHT VOORTREKKER ROAD, CONTINUE HEIDELBERG (R554 R103) ROAD, TURN RIGHT VEREENIGING ROAD, TURN RIGHT POTGIETER STREET, TURN LEFT INTO BOSWORTH STREET, CONTINUE INTO KUMALO STREET, TURN LEFT STREET, CONTINUE HOSPITAL STREET, END HOSPITAL STREET (C/O HOSPITAL AND KGOTSO STR).

RETURN ROUTE: START HOSPITAL STREET (C/O HOSPITAL AND KGOTSO STR), CONTINUE STREET, TURN

RIGHT KUMALO STREET, CONTINUE BOSWORTH STREET, TURN RIGHT POTGIETER STREET, TURN LEFT VEREENIGING ROAD, TURN LEFT HEIDELBERG (R554 R103) ROAD, CONTINUE VOORTREKKER ROAD, CONTINUE HEIDELBERG ROAD, CONTINUE M2 (W) OFF RAMP, CONTINUE M2 (W)WAY ON RAMP, CONTINUE M2 FREEWAY, CONTINUE M2 (WEST) OFF RAMP, TURN RIGHT RISSIK STREET, TURN RIGHT ALBERT STREET, TURN RIGHT ELOFF STREET, TURN LEFT STEPHENSON STREET, END STEPHENSON STREET (C/O STOTT AND STEPHENSON RD).

- 7.1.1.3. JEPPE STATION TAXI RANK @ c/o John Page Drive and Main Street) (Origin), NATALSPRUIT HOSPITAL TAXI RANK IN KATLEHONG (Destination) - GPCOJ(FTA)1802(1001Y51001L510141105)FROM JOHN PAGE DRIVE (C/O JOHN PAGE DR AND FOX STR), CONTINUE MAIN REEF ROAD, TURN RIGHT RUVEN ROAD, CONTINUE VICKERS ROAD, CONTINUE HEIDELBERG ON RAMP, TURN LEFT HEIDELBERG ROAD, CONTINUE VOORTREKKER ROAD, TURN LEFT HELSTON STREET, TURN RIGHT VOORTREKKER ROAD, CONTINUE HEIDELBERG (R554 R103) ROAD, CONTINUE SWARTKOPPIES (R554) ROAD, TURN LEFT POTGIETER STREET, CONTINUE BOSWORTH STREET, CONTINUE KUMALO STREET, TURN LEFT STREET, CONTINUE HOSPITAL STREET, END (C/O HOSPITAL AND KGOTSO STR).
- 7.1.1.4. Johannesburg Temporary allocated Taxi Rank (C/o Plein and King George Street) (Origin), NATALSPRUIT HOSPITAL TAXI RANK IN KATLEHONG (Destination) GPCOJ(FTA)1803(1001F71001L510141109)FROM JOHANNESBURG DELVERS STREET TEMPORARY ALLOCATED TAXI RANK LOAD, TURN RIGHT INTO MARSHALL STREET, TURN RIGHT INTO END STREET, PROCEED STRAIGT INTO HEIDELBURG ROAD, TURN LEFT INTO SOUTH RAND ROAD, TURN LEFT INTO R59 VEREENIGING ROAD, TURN LEFT INTO SWARTKOPPIES, TURN RIGHT INTO POT GIETER ROAD ,TURN RIGHT INTO BOOSWOTH STREET, TURN LEFT INTO HOSPITAL STREET INTO NATALSPRUIT HOSPITAL TAXI RANK DROP OFF AND LOAD AND RETURN BACK SAME ROUTE TO JOHANNESBURG DELVERS STREET TEMPORARY ALLOCATED TAXI RANK.

RETURN ROUTE: START HOSPITAL STREET (C/O HOSPITAL AND KGOTSO STREET), CONTINUE STREET, TURN RIGHT KUMALO STREET, CONTINUE BOSWORTH STREET, CONTINUE POTGIETER STREET, TURN RIGHT SWARTKOPPIES (R554) ROAD, CONTINUE HEIDELBERG (R554 R103) ROAD, CONTINUE VOORTREKKER ROAD, CONTINUE HEIDELBERG ROAD, TURN LEFT VICKERS OFF RAMP, SHARP RIGHT VICKERS ROAD, CONTINUE RUVEN ROAD, TURN LEFT MAIN REEF ROAD, CONTINUE JOHN PAGE DRIVE, (C/O JOHN PAGE DR AND FOX STREET).

- 7.1.1.5. FARADAY TAXI RANK (Origin), Bassonia (Johannesburg South) (Destination) -GPCOJ(FTA)1804(1001OY1205B900141111)FROM FARADATY TAXI RANK LOAD, INTO ROSETTENVILLE ROAD, CONTINUE TURF ROAD, CONTINUE INTO MAIN STREET, TURN LEFT INTO VERONA STREET, TURN RIGHT INTO LANG STREET, CONTINUE OAK AVENUE, CONTINUE INTO COMARO STREET, TURN RIGHT INTO BOUNDARY STREET PROCEED STRAIGHT INTO THE GLEN SHOPPING COMPLEX DROP OFF AND LOAD,RETURN BACK TO BOUNDARY ROAD,TURN RIGHT INTO COMARO ROAD DROP OFF AND LOAD ALONG THE ROUTE,PROCEED STRAIGHT INTO WELTEVREDEN /BASSONIA TEMPORARY ALLOCATED TAXI RANK DROP OFF AND LOAD AND RETURN BACK THE SAME ROUTE TO FARADAY TAXI RANK.
- 7.1.1.6. FARADAY TAXI RANK (Origin), Mulbarton (Johannesburg South) (Destination) -GPCOJ(FTA)1805(1001OZ1205B100141114)FROM FARADY TAXI RANK (CORNER STOTT AND STEPHENSON ROAD)LOAD, TURN LEFT INTO ELOFF STREET, CONTINUE TURFFONTEIN ROAD, CONTINUE INTO HAY STREET, CONTINUE GABRIEL ROAD, TURN RIGHT INTO GANTNER STREET, TURN LEFT GERTRUDA STREET, TURN RIGHT INTO RIFLE RANGE ROAD, TURN RIGHT INTO ARMANDA STREET, PROCEED STRAIGHT INTO A TRAFFIC CIRLCE DROP OFF AND LOAD,TURN LEFT INTO VORSTER AVENUE,PROCEED STRAIGHT INTO GLEN VISTA SHOPPING CENTRE DROP OFF AND LOAD,PROCEED STRAIGHT INTO TRUE NORTH ROAD,PROCEED STRAIGHT INTO CORNER NORTH STREET AND SOUTH STREET TEMPORARY ALLOCATED TAXI RANK DROP OFF AND LOAD

RETURN ROUTE: START TRUE NORTH ROAD (C/O TRUE NORTH AND SARON RD) (MULBERTON TAXI RANK), CONTINUE SNEEUBERG STREET, TURN LEFT VORSTER AVENUE, CONTINUE COLUMBINE AVENUE, TURN RIGHT N12 NORTH BOUND ROAD, CONTINUE KLIPRIVIER ON RAMP, CONTINUE KLIP RIVIER ROAD, CONTINUE N12 ON RAMP, CONTINUE N12 NORTH BOUND ROAD, TURN RIGHT RIFLE RANGE ROAD, TURN LEFT GERTRUIDA STREET, TURN RIGHT GANTNER STREET, TURN LEFT GABRIEL ROAD, CONTINUE HAY STREET, CONTINUE TURFFONTEIN ROAD, CONTINUE ELOFF STREET, TURN LEFT INTO STEPHENSON STREET INTO FARADAY TAXI RANK.

7.1.1.7. FARADAY TAXI RANK (Origin), Southgate Mall A (Colombine Ave) (Destination) -GPCOJ(FTA)1806(1001OY10008V00141115)FROM FARADAY TAXI RANK (C/O STOTT AND STEPHENSON RD)LOAD, TURN LEFT ELOFF STREET, CONTINUE TURFFONTEIN ROAD, CONTINUE HAY STREET, CONTINUE GABRIEL ROAD, TURN RIGHT GANTNER STREET, TURN LEFT GERTRUIDA STREET, TURN RIGHT RIFLE RANGE ROAD, TURN LEFT AND PROCEED STRAIGT INTO KLIPRIVIER ROAD, END AT KLIPRIVIER ROAD (C/O RIFLE

RANGE AND KLIPRIVIER ROAD).

RETURN ROUTE: START KLIPRIVIER ROAD (C/O RIFLE RANGE AND KLIPRIVIER ROAD), TURN RIGHT RIFLE RANGE ROAD, TURN LEFT GERTRUIDA STREET, TURN RIGHT GANTNER STREET, TURN LEFT GABRIEL ROAD, CONTINUE HAY STREET, CONTINUE TURFFONTEIN ROAD, CONTINUE ELOFF STREET, TURN RIGHT STEPHENSON STREET, END STEPHENSON STREET (C/O STOTT AND STEPHENSON RD).

7.1.1.8. FARADAY TAXI RANK (Origin), SOUTHGATE SHOPPING CENTER TAXI RANK (Destination) - GPCOJ(FTA)1806 A1(1001OY10022700141118)FROM FARADAY TAXI RANK (C/O STOTT AND STEPHENSON RD) LOAD, TURN LEFT INTO ELOFF STREET, PROCEED STRAIGHT INTO TURFFONTEIN ROAD, PROCEED STRAIGHT INTO STREET,GABRIEL ROAD, TURN RIGHT GANTNER STREET, TURN LEFT GERTRUIDA STREET, TURN RIGHT RIFLE RANGE ROAD, TURN LEFT UNKNOWN ROAD, END UNKNOWN ROAD(C/O RIFLE RANGE AND UNKNOWN RD).

RETURN ROUTE: START UNKNOWN ROAD (C/O RIFLE RANGE AND UNKNOWN RD), START RIFLE RANGE ROAD, TURN LEFT GERTRUIDA STREET, TURN RIGHT GANTNER STREET, TURN LEFT GABRIEL ROAD, CONTINUE HAY STREET, CONTINUE TURFFONTEIN ROAD, CONTINUE ELOFF STREET, TURN LEFT STEPHENSON STREET, END STEPHENSON STREET (C/O STOTT AND STEPHENSON RD).

7.1.1.9. FARADAY TAXI RANK (Origin), Alberton(Red Ruth) (Red Ruth Street) (Destination) -GPCOJ(FTA)1807(1001OY1000AR10141119)FROM FARADAY TAXI RANK (C/O STOTT AND STEPHSENSON RD) LOAD , TURN RIGHT INTO ELOFF STREET, TURN RIGHT FARADAY STREET, PROCEED TO M2 (E)WAY ON RAMP, STRAIGHT TO M2 FREEWAY, TURN LEFT HEIDELBERG ROAD, CONTINUE VOORTREKKER ROAD, CONTINUE SAINT AUSTELL STREET, TURN RIGHT REDRUTH STREET, END REDRUTH STREET (C/O VOORTREKKER AND REDRUTH RD).

RETURN ROUTE: START REDRUTH STREET (C/O VOORTREKKER AND REDRUTH RD), TURN LEFT SAINT AUSTELL STREET, CONTINUE VOORTREKKER ROAD, CONTINUE HEIDELBERG ROAD, CONTINUE M2 (W) OFF RAMP, CONTINUE M2 (W)WAY ON RAMP, CONTINUE M2 FREEWAY, CONTINUE M2 (WEST) OFF RAMP, TURN RIGHT RISSIK STREET, TURN RIGHT ALBERT STREET, TURN RIGHT ELOFF STREET, TURN LEFT STEPHENSON STREET, END STEPHENSON STREET (C/O STOTT AND STEPHENSON RD).

7.1.1.1 JOHANNESBURG METRO MALL TAXI RANK (Origin), NATALSPRUIT HOSPITAL TAXI RANK IN KATLEHONG (Destination) - GPCOJ(FTA)1812(1001RW1001L510141123)FROM BREE STREET METRO MALL TAXI RANK LOAD, TURN RIGHT INTO GWIGWI MORWEBI STREET, TURN RIGHT INTO SIMMONDS STREET, TURN LEFT INTO VILLAGE MAIN ROAD, PROCEED STRAIGHT INTO M2 EAST, OFF RAMP INTO HEIDELBURG ROAD, TURN LEFT INTO SOUTH RAND ROAD, TURN LEFT INTO R59 VEREENIGING ROAD, TURN LEFT INTO SWARTKOPPIES, TURN RIGHT INTO POT GIETER ROAD, TURN RIGHT INTO BOSWOTH STREET, TURN LEFT INTO HOSPITAL STREET INTO NATALSPRUIT HOSPITAL TAXI RANK DROP OFF AND LOAD.

RETURN ROUTE: RETURN BACK SAME ROUTE UNTIL HEIDELBURG ROAD, PROCEED STRAIGHT INTO M2 EATS, OFF RAMP INTO RISSIK STREET, TURN LE INTO JEPPE STREET, TURN RIGHT INTO SAUER STREET, INTO BREE STREET METRO MALL TAXI RANK.

7.1.1.1 JOHANNESBURG METRO MALL TAXI RANK (Origin), HONEYDEW (Destination) -GPCOJ(FTA)1849(1001RW1001ZF00141254)FROM BREE STREET TAXI RANK C/O PIM AND SAUER STR) LOAD, TURN RIGHT WEST STREET, CONTINUE QUEEN ELIZABETH, CONTINUE BERTHA STREET, TURN LEFT DE KORTE STREET, CONTINUE ENOCH SONTONGA AVENUE, TURN RIGHT ANNET ROAD, CONTINUE KINGS WAY, TURN RIGHT MAIN ROAD, CONTINUE BEYERS NAUDE DRIVE, CONTINUE BEYERS NAUDE|DRIVE, CONTINUE MAIN (M5)|ROAD, CONTINUE MULDERSDRIF (M5) ROAD,

RETURN ROUTE : START MULDERSDRIF (M5)|ROAD , CONTINUE MAIN (M5)|ROAD, CONTINUE BEYERS NAUDE|DRIVE, CONTINUE BEYERS NAUDE DRIVE, CONTINUE MAIN ROAD, TURN LEFT KINGS WAY, CONTINUE ANNET ROAD, TURN LEFT ENOCH SONTONGA AVENUE, CONTINUE JORISSEN STREET, TURN RIGHT BERTHA STREET, CONTINUE QUEEN ELIZABETH, CONTINUE WEST STREET, TURN LEFT PIM STREET (C/O PIM AND SAUER STR),

7.1.1.1 JOHANNESBURG METRO MALL TAXI RANK (Origin), BOSCHKOP TEMPORARY ALLOCATED TAXI RANK (Destination) - GPCOJ(FTA)1848(1001RW1001RJ10141260)FROM BREE STREET METRO MALL TAXI RANK LOAD, TURN RIGHT WEST STREET, CONTINUE QUEEN ELIZABETH, CONTINUE BERTHA STREET, CONTINUE JAN SMUTS AVENUE, CONTINUE EMPIRE ROAD, CONTINUE EMPIRE / BARRY HERTZOG FLYOVER, CONTINUE BARRY HERTZOG AVENUE, CONTINUE LINDEN ROAD, CONTINUE THIRD AVENUE, TURN RIGHT FIRST STREET, CONTINUE WEST STREET, CONTINUE HANS STRIJDOM DRIVE, CONTINUE RABIE STREET, CONTINUE PRES FOUCHE STREET AND END AT BOSCHKOP TEMPORARY ALLOCATED TAXI RANK. RETURN ROUTE: START PRES FOUCHE STREET (PRES FOUCHE STREET, AND SWAZI RD), CONTINUE RABIE STREET, CONTINUE HANS STRIJDOM DRIVE, CONTINUE WEST STREET, TURN LEFT THIRD AVENUE, CONTINUE LINDEN ROAD, CONTINUE BARRY HERTZOG AVENUE, TURN LEFT EMPIRE

ROAD, CONTINUE EMPIRE ROAD, TURN RIGHT JAN SMUTS AVENUE, CONTINUE JAN SMUTS AVENUE, CONTINUE BERTHA STREET, CONTINUE QUEEN ELIZABETH , CONTINUE WEST STREET, CONTINUE WEST STREET, TURN LEFT PIM STREET, END PIM STREET (PIM AND SAUER STREET).

7.1.1.1 JOHANNESBURG METRO MALL TAXI RANK (Origin), Rosherville (Sandton / Rosebank) (Destination) -GPCOJ(FTA)1844(1001RW120A0O00141343)FROM BREE STREET METRO MALL TAXI RANK LOAD, TURN LEFT INTO WEST STREET, TURN LEFT INTO BREE STREET, TURN LEFT INTO TWIST STREET, TURN RIGHT INTO BOK STREET, TURN RIGHT INTO NUGGET STREET, TURN RIGHT INTO PLEIN STREET, TURN LEFT INTO EDITH CAVELL STREET, PROCEED INTO DELVERS STREET, TURN LEFT INTO ALBERT STREET, TURN LEFT INTO BEREA ROAD, TURN RIGHT INTO MARSHALL STREET, TURN RIGHT MARITZBURG EAST STREET, TURN LEFT WOLHUTER STREET, CONTINUE MAIN REEF ROAD, TURN RIGHT LOWER GERMISTON ROAD, TURN LEFT INTO ROSHERVILLE TAXI RANK DROP OFF AND LOAD.

RETURN ROUTE: (ROSHERVILLE TAXI RANK), TURN RIGHT LOWER GERMISTON ROAD, TURN LEFT MAIN REEF ROAD, CONTINUE WOLHUTER STREET, TURN RIGHT MARITZBURG EAST STREET, TURN LEFT PARK STREET, CONTINUE ANDERSON STREET, TURN LEFT BEREA ROAD, TURN RIGHT DURBAN STREET, CONTINUE GRAHAMSTOWN STREET, TURN RIGHT ROSETTENVILLE ROAD, CONTINUE VON WEILLIGH STREET, TURN RIGHT BREE STREET, TURN LEFT NUGGET STREET, TURN LEFT BOK STREET, TURN LEFT CLAIM STREET, CONTINUE MOOI STREET, TURN RIGHT JEPPE STREET, TURN RIGHT WEST STREET, TURN RIGHT PIM STREET, END PIM STREET (C/O PIM AND SAUER STREET) (METRO MALL TAXI RANK).

7.1.1.1 JOHANNESBURG METRO MALL TAXI RANK (Origin), Malvern (Johannesburg South) (Destination) -GPCOJ(FTA)1845(1001RW1205Y400141346)FROM BREE STREET METRO MALL TAXI RANK, TURN LEFT WEST STREET, TURN LEFT PRITCHARD STREET, TURN RIGHT HARRISON STREET, TURN LEFT MARKET STREET, TURN RIGHT ELOFF STREET, TURN LEFT MAIN STREET, TURN RIGHT JOHN PAGE DRIVE, TURN LEFT JULES STREET, END JULES STREET (C/O JULES AND HERIOT STREET).

RETURN ROUTE: START JULES STREET (C/O JULES AND HERIOT STREET), TURN RIGHT JOHN PAGE DRIVE, TURN LEFT MAIN STREET, TURN RIGHT INTO KRUIS STREET, TURN LEFT INTO COMMISSIONER STREET, TURN RIGHT SAUER STREET, TURN LEFT JEPPE STREET, TURN RIGHT INTO NTEMI MPILISO STREET, TURN RIGHT INTO BREE STREET TAXI RANK.

7.1.1.1 Ellispark (Van Beeck & Angele) (Origin), Elandsfontein (Germiston) (Destination) -GPCOJ(FTA)1843(1000H91205K610141348)FROM ELLIS PARK TAXI RANK LOAD, PROCEED STRAIGHT INTO STABE STREET, TURN LEFT BEACON ROAD, TURN RIGHT LOWER PAGE STREET, TURN LEFT MARKET STREET, CONTINUE BEZUIDENHOUT STREET, CONTINUE KITCHENER AVENUE, CONTINUE BROAD WAY, CONTINUE ALLUM, CONTINUE N12, CONTINUE N12 NATIONAL, CONTINUE N12 NATIONAL, CONTINUE N12 NATIONAL, CONTINUE N12 NATIONAL, TURN LEFT N12 (KRAFT STREET OFF RAMP), CONTINUE KRAFT, END KRAFT (C/O KRAFT AND AMBER RD).

RETURN ROUTE: START KRAFT (C/O KRAFT AND AMBER RD), CONTINUE KRAFT, TURN RIGHT N12 FREEWAY OFF RAMP, CONTINUE N12 NATIONAL FREEWAY, CONTINUE N12 FREEWAY, CONTINUE ALLUM, CONTINUE BROAD WAY, CONTINUE KITCHENER AVENUE, CONTINUE BEZUIDENHOUT STREET, CONTINUE MARKET STREET, TURN RIGHT LOWER PAGE STREET, TURN LEFT BEACON ROAD, PROCEED STRAIGHT INTO ELLIS PARK TAXI RANK

7.1.1.1 Ellispark (Van Beeck & Angele) (Origin), ISANDO TEMPORARY ALLOCATED TAXI RANK (Destination) -GPCOJ(FTA)1842(1000H91001NG10141349)START VAN BEEK STREET (C/O VAN BEEK AND ERROR STREET) LOAD, TURN LEFT ERROR STREET, TURN RIGHT STAIB STREET, TURN LEFT BEACON ROAD, TURN RIGHT LOWER PAGE STREET, TURN LEFT MARKET STREET, CONTINUE BEZUIDENHOUT STREET, CONTINUE KITCHENER AVENUE, CONTINUE BROAD WAY, CONTINUE ALLUM, CONTINUE N12 FREEWAY, CONTINUE N12 NATIONAL FREEWAY, CONTINUE R24 FREEWAY, TURN RIGHT DRIEFONTEIN ROAD, CONTINUE BARBARA ROAD, TURN LEFT FOUNDRY STREET, TURN LEFT MONTEER STREET, TURN RIGHT BREWERY STREET, TURN RIGHT ANVIL STREET, TURN LEFT INTO INDUSTRIE STREET, TURN RIGHT WRENCH STREET, TURN LEFT METER STREET, END METER STREET (ISANDO STATION).

RETURN ROUTE: START METER STREET (ISANDO STATION), TURN RIGHT WRENCH STREET, TURN LEFT INDUSTRIE STREET, TURN RIGHT ANVIL STREET, TURN LEFT BREWERY STREET, TURN LEFT MONTEER STREET, TURN RIGHT FOUNDRY STREET, TURN RIGHT BARBARA ROAD, TURN LEFT R24 FREEWAY, CONTINUE R24 OFF RAMP TO VAN RIEBEEC ROAD, CONTINUE R24 ON RAMP, CONTINUE R24 FREEWAY, CONTINUE N12 NATIONAL FREEWAY, CONTINUE N12 OFF RAMP, CONTINUE CONCORD ROAD, CONTINUE COUNTY ROAD, TURN RIGHT CUMBERLAND ROAD, TURN RIGHT KITCHENER AVENUE, CONTINUE BEZUIDENHOUT STREET, CONTINUE MARKET STREET, TURN RIGHT LOWER PAGE STREET, TURN LEFT BEACON ROAD, TURN RIGHT VAN BEEK STREET, END VAN BEEK STREET (C/O VAN BEEK AND ERROR STREET)

- 7.1.1.1 FARADAY TAXI RANK (Origin), Zonkizizwe Proper (Germiston) (Destination) -GPCOJ(FTA)1839A1(1001OY1205AV10141352)FROM FARADAY TAXI RANK LOAD, PROCEED STRAIGHT INTO STOTT STREET, TURN RIGHT INTO ELOFF STREET, OFF RAMP INTO M2 EAST, OFF RAMP INTO HEIDELBURG DROP OFF AND LOAD, TURN RIGHT INTO SOUTH RAND ROAD, TURN LEFT INTO R59, OFF RAMP INTO KLIPRIVIER ROAD, DROP OFF AND LOAD ALONG THE ROUTE, TURN RIGHT INTO M24 H (M7), PROCEED STRAIGHT INTO ZONKIZIZWE, TURN RIGHT INTO ZONKIZIZWE TAXI RANK DROP OFF AND LOAD AND RETURN BACK SAME ROUTE TO FARADAY TAXI RANK.
- 7.1.1.1 FARADAY TAXI RANK (Origin), Zonkizizwe Proper (Germiston) (Destination) -GPCOJ(FTA)1839(1001OY1205AV10141353)FROM FARADAY TAXI RANK LOAD, PROCEED STRAIGHT INTO STOTT STREET, TURN LEFT INTO BOOYSENS ROAD, TURN LEFT INTO KLIPRIVIER ROAD, PROCEED STRAIGHT WITH KLIPRIVIER ROAD, DROP OFF AND LOAD ALONG THE ROUTE, TURN RIGHT INTO M24 H (M7), PROCEED STRAIGHT INTO ZONKIZIZWE, TURN RIGHT INTO ZONKIZIZWE TAXI RANK DROP OFF AND LOAD AND RETURN BACK SAME ROUTE TO FARADAY TAXI RANK.
- 7.1.1.1 Croesus A (Edison Street) (Origin), FARROW (Rand Park Ridge) (Destination) -GPCOJ(FTA)1838(1000E0135Y2000141354) CROESUS STATION TAXI RANK(CORNER CAXTON & EDISON) TEMPORARY ALLOCATED TAXI RANK SILVER STAR CASINO TEMPORARY FROM CROESUS STATION CORNER CAXTON STREET AND EDISON STREET TEMPORARY ALLOCATED TAXI RANK LOAD, TURN LEFT INTO MARAISBURG ROAD,ON RAMP INTO N1,OFF RAMP INTO 14TH AVENUE, TURN RIGHT INTO HENDRICK POTGIETER ROAD,TURN LEFT INTO FARROW ROAD,PROCEED STRAIGHT TO FURTHERBROOK,PROCEED STRAIGHT INTO FIVE STAR CASSINO TEMPORARY ALLOCATED TAXI RANK DROP OFF AND LOAD,AND RETURN BACK THE SAME ROUTE TO CROESUS STATION TAXI RANK CORNER CAXTON STREET AND EDISON STREET.
- 7.1.1.2 Metro mall (Bree Str. & Sauer Str.) (Origin), Northgate Shopping Centre (Olievenhout RD) (Destination) -GPCOJ(FTA)1835(1000F31000G600141360)FROM BREE STREET METRO MAL;L TAXI RANK LOAD, TURN LEFT INTO QUEEN ELIZABETH DRIVE, TURN LEFT INTO DE KORTE STREET (BRAAMFONTEIN), LEFT INTO ENOCH SONTONGA, RIGHT TO ANNET ROAD, INTO KINGSWAY ROAD, TURN RIGHT INTO UNIVERSITY ROAD JOINING MAIN ROAD (MALVILLE) PROCEEDING STRAIGHT TO D.F. MALAN DRIVE, TURNING RIGHT INTO NORTHUMBERLAND ROAD, STRAIGHT TO NORTHGATE SHOPPING CENTRE DROP OFF AND LOAD AND RETURN BACK THE SAME ROUTE TO BREE STREET TAXI RANK.
- 7.1.1.2 Metro mall (Bree Str. & Sauer Str.) (Origin), Leeukop Prison (M71 Highway) (Destination) -GPCOJ(FTA)1832(1000F31000GL00141363)FROM BREE STREET METRO MALL TAXI RANK LOAD, TURN RIGHT WEST STREET, CONTINUE QUEEN ELIZABETH, CONTINUE BERTHA STREET, CONTINUE JAN SMUTS AVENUE, CONTINUE WILLIAM NICOL DRIVE, CONTINUE MAI.

RETURN ROUTE: START MAIN ROAD (C/O MAIN AND LACHLAN STR), CONTINUE WILLIAM NICOL DRIVE, CONTINUE JAN SMUTS AVENUE, CONTINUE BERTHA STREET, CONTINUE QUEEN ELIZABETH, CONTINUE WEST STREET, TURN LEFT PIM STREET, END PIM STREET (C/O PIM AND SAUER STR).

7.1.1.2 Steeldale (B) (Southern) (Origin), BARAGWANATH HOSPITAL MAIN TAXI RANK (Destination) -GPCOJ(FTA)1831(1000AA1001S300141364)START AT STEELDALE TEMPORARY ALLOCATED TAXI RANK, CORNER LINROY AND SOUTHERN KLIPRIVIER), TURN RIGHT STEELE STREET, CONTINUE TENNYSON DRIVE, TURN RIGHT SOUTH RAND ROAD, TURN LEFT R59 FREEWAY, CONTINUE SYBRAND VAN NIEKERK OFF RAMP, CONTINUE SYBRAND VAN NIEKERK ON RAMP, SHARP LEFT N12 SOUTHERN BYPASS ON RAMP, SHARP LEFT SYBRAND VAN NIEKERK ON RAMP, CONTINUE N12 SOUTHERN BYPASS FREEWAY, CONTINUE N12 SOUTHERN BYPASS OFF RAMP, CONTINUE N12 SOUTHERN BYPASS ON RAMP, CONTINUE N12 SOUTHERN BYPASS OFF RAMP, CONTINUE N12 SOUTHERN BYPASS ON RAMP, CONTINUE N12 SOUTHERN BYPASS FREEWAY, CONTINUE N12 SOUTHERN BYPASS ON RAMP, CONTINUE N12 OFF RAMP TO OLD POTCHEF ROAD, CONTINUE OLD POTCHEFSTROOM ROAD, END OLD POTCHEFSTROOM ROAD (C/O IMMINK AND POTCHEFSTROOM RD).

RETURN ROUTE : START OLD POTCHEFSTROOM ROAD (C/O IMMINK AND POTCHEFSTROOM RD), TURN LEFT N1 OFF RAMP TO N12 OFF RAMP, CONTINUE N12 SOUTHERN BYPASS FREEWAY, CONTINUE N12 SOUTHERN BYPASS OFF RAMP, CONTINUE N12 SOUTHERN BYPASS ON RAMP, CONTINUE N12 SOUTHERN BYPASS FREEWAY, CONTINUE SYBRAND VAN NIEKERK OFF RAMP, CONTINUE SYBRAND VAN NIEKERK ON RAMP, TURN LEFT R59 FREEWAY, TURN RIGHT SOUTH RAND ROAD, TURN LEFT TENNYSON DRIVE, CONTINUE STEELE STREET, TURN LEFT SOUTHERN KLIPRIVIER, END SOUTHERN KLIPRIVIER (C/O LINROY AND SOUTHERN KLIPRIVIER).

7.1.1.2 Mountain View (Kloof & Fredericks) (Origin), Metro mall (Bree Str. & Sauer Str.) (Destination) -GPCOJ(FTA)1829(1000HG1000F300141366)START KLOOF STREET (CNR KLOOF AND FREDERICK STR), TURN RIGHT ECKSTEIN STREET, TURN LEFT INNES STREET, TURN RIGHT FRANCES STREET, TURN LEFT DE LA REY

STREET, TURN RIGHT HUNTER STREET, TURN LEFT KENMERE ROAD, TURN RIGHT RALEIGH STREET, CONTINUE HONEY STREET, TURN LEFT TUDHOPE AVENUE, TURN RIGHT ABEL ROAD, TURN LEFT CATHERINE AVENUE, TURN RIGHT KOTZE STREET, TURN LEFT KLEIN STREET, TURN RIGHT WOLMARANS STREET, TURN LEFT KING GEORGE STREET, CONTINUE KLEIN STREET, TURN RIGHT PLEIN STREET, TURN LEFT LOVEDAY STREET, TURN RIGHT JEPPE STREET, TURN RIGHT WEST STREET, END (CNR PIM AND SAUER STR).

RETURN ROUTE: START WEST STREET (CNR PIM AND SAUER STR), TURN RIGHT PIM STREET, BACKTRACK PIM STREET, TURN RIGHT WEST STREET, CONTINUE QUEEN ELIZABETH, TURN RIGHT JUTA STREET, TURN RIGHT DE BEER STREET, TURN LEFT SMIT STREET, TURN LEFT KLEIN STREET, TURN RIGHT PRETORIA STREET, TURN RIGHT CATHERINE AVENUE, TURN LEFT ABEL ROAD, TURN LEFT TUDHOPE AVENUE, TURN RIGHT HILLBROW STREET, TURN LEFT HARROW ROAD, TURN RIGHT RALEIGH STREET, CONTINUE ROCKEY STREET, CONTINUE OBSERVATORY AVENUE, TURN LEFT INNES STREET, TURN RIGHT ECKSTEIN STREET, TURN LEFT KLOOF STREET, END (CNR KLOOF AND FREDERICK STR).

7.1.1.2 FARADAY TAXI RANK (Origin), ANDREW MURRAY (Bryanston) (Destination) -

GPCOJ(FTA)1827(10010Y13646000141370)FROM FARADAY TAXI RANK LOAD,INTO STEVENSON ROAD,TURN LEFT INTO VON WOLLIEGHT STREET,TURN LEFT INTO MAIN STREET,TURN RIGHT INTO TROY STREET,PROCEED TO R55,PASS JOUBERT PARK,PROCEED TO EMPIRE ROAD.TURN RIGHT INTO QUEENS STREET,TURN RIGHT INTO JUNCTION ROAD,TURN RIGHT INTO YOLK STREET,/PARKLANE ,PROCEED TO ST. ANDREWS STREET,PROCEED STRAIGHT INTO JOHANNESBURG HOSPITALTEMPORARY ALLOCATED TAXI RANK DROP OFF AND LOAD.

RETURN ROUTE:RETURN BACK THE SAME ROUTE UNTIL YOLK STREET,TURN LEFT INTO RIDGE STREET,TURN RIGHT INTO BOUNDARY ROAD,PROCEED TO LOIUS BOTHA AVENUE,PROCEED AND PASS FIRE STATION ,PROCEED TO BECKER STREET,TURN RIGHT INTO JAGGER STREET ,PROCEED INTO CLAIM STREET,PROCEED STRAIGHT AND TURN RIGHT INTO MAIN STREET,TURN LEF INTO VON WILLIEGH STREET,PROCEED INTO STEVENSON ROAD INTO FARADAY TAXI RANK.

7.1.1.2 Honey dew B (Beyers Naude & Christian de wet ave) (Origin), Weltevreden Park (Roodepoort) (Destination) -GPCOJ(FTA)1824(1000G512061800141380)FROM HONEYDEW INFORMAL SETTLEMENT TEMPORARY ALLOCATED TAXI RANK LOAD, PROCEED STRAIGHT INTO PETER ROAD, TURN LEFT INTO BEYERS NAUDE, TURN RIGHT INTO CRISTIAN DE WET STREET, TURN LEFT INTO JOHN FORSTER ROAD, TURN RIGHT INTO J.G. STRYDOM DRIVE, TURN RIGHT INTO WELTEVREDEN ,INTO HILLFOX SHOPPINGB CENTRE TEMPORARY ALLOCATED TAXI RANK DROP OFF AND LOAD.

RETURN ROUTE :FROM TEMPORARY ALLOCATED TAXI RANK,TURN LEFT INTO ALBERT STRETT,TURN RIGHT INTO HENDRICK POTGIETER STREET,PROCEED AND TURN RIGHT INTO PETER ROAD,PROCEED STRAIGHT INTO HONEYDEW INFORMAL SETTLEMENT TEMPORARY ALLOCATED TAXI RANK.

7.1.1.2 Highgate Shopping Centre (Commando & Main) (Origin), HONEYDEW (Destination) -GPCOJ(FTA)1823(1000DU1001ZF00141381)START COMMANDO ROAD (C/O COMMANDO AND MAIN REEF RD), TURN LEFT MARAISBURG ROAD, TURN RIGHT N1 NATIONAL ON RAMP, CONTINUE N1 NATIONAL FREEWAY, CONTINUE N1 NATIONAL OFF RAMP, TURN LEFT GORDON ROAD, TURN RIGHT HENDRIK POTGIETER ROAD, TURN RIGHT NIC DIEDERICHS ROAD, TURN LEFT TAYLOR ROAD, TURN RIGHT JOHAN ROAD, CONTINUE JOELYNN STREET, CONTINUE DEYSEL ROAD, TURN RIGHT MAIN (M5) ROAD, END MAIN (M5) ROAD (C/O MAIN AND BLUEBERRY RD).

RETURN ROUTE: START MAIN (M5) ROAD (C/O MAIN AND BLUEBERRY RD), TURN LEFT DEYSEL ROAD, CONTINUE JOELYNN STREET, CONTINUE JOHAN ROAD, TURN LEFT TAYLOR ROAD, TURN RIGHT NIC DIEDERICHS ROAD, TURN LEFT HENDRIK POTGIETER ROAD, TURN LEFT GORDON ROAD, TURN RIGHT N1 NATIONAL ON RAMP, CONTINUE N1 NATIONAL FREEWAY, CONTINUE N1 NATIONAL OFF RAMP, CONTINUE MARAISBURG ROAD, TURN RIGHT COMMANDO ROAD, END COMMANDO ROAD (C/O COMMANDO AND MAIN REEF RD).

7.1.1.2 Metro mall (Bree Str. & Sauer Str.) (Origin), CRAIGHALL PARK TEMPORARY ALLOCATED TAXI RANK (Destination) -GPCOJ(FTA)1822(1000F31001KZ00141382)FROM BREE STREET METRO MALL TAXI RANK LOAD, TURN RIGHT GWIGWI MORWEBI STREET (C/O SAUER AND PIM STREET LOAD, TURN RIGHT NTEMI PILLISO STREET, CONTINUE NELSON MANDELA BRIDGE, CONTINUE BERTHA STREET, CONTINUE JAN SMUTS AVENUE, TURN LEFT LOWER PK DRIVE, TURN RIGHT WESTWOLD WAY, CONTINUE AVONWOLD ROAD, TURN LEFT JAN SMUTS AVENUE, TURN LEFT EASTWOOD ROAD, CONTINUE SUTHERLAND AVENUE, CONTINUE BUCKINGHAM AVENUE, CONTINUE NORFOLK AVENUE, CONTINUE CAMBRIDGE AVENUE, CONTINUE GROSVENOR AVENUE, TURN RIGHT BUCKINGHAM AVENUE , END BUCKINGHAM AVENUE (C/O BUCKINGHAM AND JAN SMUTS AV). RETURN ROUTE: START BUCKINGHAM AVENUE (C/O BUCKINGHAM AND JAN SMUTS AV). RETURN ROUTE: START BUCKINGHAM AVENUE (C/O BUCKINGHAM AND JAN SMUTS AV).

SMUTS AVENUE, TURN RIGHT AVONWOLD ROAD, CONTINUE WESTWOLD WAY, TURN LEFT INTO EASTWOODRD, TURN RIGHT JAN SMUTS AVENUE, CONTINUE BERTHA STREET, CONTINUE MANDELA DRIVE, CONTINUE NTEMIO MPILISO STREET, TURN LEFT PIM STREET, END GWIGWI MORWEBI STREET (C/O SAUER AND PIM STR).

7.1.1.2 Metro mall (Bree Str. & Sauer Str.) (Origin), Fairlands Road (JG Strijdom & Hoek en Steek) (Destination) -GPCOJ(FTA)1821(1000F31000ED00141383)FROM BREE STREET METRO MALL TAXI RANK LOAD, INTO GWIGWI MORWEBI STREET (C/O PIM AND SAUER STR) LOAD, TURN RIGHT INTO NTEMI MPILISO STREET, CONTINUE QUEEN ELIZABETH, CONTINUE BERTHA STREET, TURN LEFT DE KORTE STREET, TURN RIGHT YALE ROAD, TURN LEFT EMPIRE ROAD, CONTINUE STANLEY ROAD, CONTINUE STANLEY AVENUE, CONTINUE STANLEY STREET, TURN RIGHT ANNET ROAD, CONTINUE KINGS WAY, TURN RIGHT MAIN ROAD, CONTINUE BEYERS NAUDE DRIVE, TURN LEFT PENDORING ROAD, CONTINUE WELTEVREDEN ROAD, CONTINUE FOURTEENTH AVENUE, TURN RIGHT SOPHIA STREET, CONTINUE SMIT STREET, END SMIT STREET (C/O SMITH AND STILL STR).

RETURN ROUTE: START SMIT STREET (C/O SMITH AND STILL STR), CONTINUE SOPHIA STREET, TURN LEFT FOURTEENTH AVENUE, CONTINUE WELTEVREDEN ROAD, CONTINUE PENDORING ROAD, TURN RIGHT BEYERS NAUDE DRIVE, CONTINUE MAIN ROAD, TURN LEFT KINGS WAY, CONTINUE STANLEY AVENUE, CONTINUE STANLEY ROAD, CONTINUE EMPIRE ROAD, TURN RIGHT YALE ROAD, TURN LEFT JORISSEN STREET, TURN RIGHT BERTHA STREET, CONTINUE QUEEN ELIZABETH, CONTINUE WEST STREET, TURN LEFT PIM STREET, END PIM STREET (C/O PIM AND SAUER STR).

7.1.1.2 Metro mall (Bree Str. & Sauer Str.) (Origin), RANDBURG MALL TAXI RANK @ JAN SMUTS & HENDRICK VERWOERD DRIVE (Destination) - GPCOJ(FTA)1820(1000F31001L800141385)FROM BREE STREET METRO MALL TAXI RANK LOAD , TURN RIGHT INTO WEST STREET, PROCEED STRAIGHT INTO QUEEN ELIZABETH, PROCEED STRAIGHT INTO BERTHA STREET, PROCEED INTO JAN SMUTS AVENUE, INTO RANDBURG MALL TAXI RANK DROP OFF AND LOAD ,END (JAN SMUTS AV AND HENDRIK VERWOERD DR).

RETURN ROUTE: START JAN SMUTS AVENUE (C/O JAN SMUTS AV AND HENDRIK VERWOERD DR), PROCEED STRAIGHT INTO BERTHA STREET, PROCEED TO QUEEN ELIZABETH, PROCEED STRAIGHT INTO WEST STREET, TURN LEFT PIM STREET, END (C/O PIM STR AND SAUER STR).

- 7.1.1.3 Metro mall (Bree Str. & Sauer Str.) (Origin), Randburg Taxi Rank (Destination) -GPCOJ(FTA)1819(1000F31000ZB00141386)FROM BREE STREET METRO MALL TAXI RANK LOAD, CONTINUE QUEEN ELIZABETH, TURN RIGHT INTO BERTHA STREET,PROCEED STRAIGHT INTO JAN SMUTS, START EMPIRE,TURN LEFT INTO EMPIRE STREET,PROCEED STRAIGHT AND TURN RIGHT BARRY HERTZOG AVENUE, TURN RIGHT RUSTENBURG ROAD, PROCEED STRAIGHT INTO BARRY HERTZOG AVENUE, TURN LEFT INTO FIRST AVENUE, TURN RIGHT INTO HENDRIK VERWOERD DRIVE, CONTINUE HENDRIK VERVOERD DRIVE,PROCEED STRAIGHT INTO BIG BEN TAXI RANK DROP OFF AND LOAD AND RETURN BACK SAME ROUTE TO METRO MALL TAXI RANK.
- 7.1.1.3 Metro mall (Bree Str. & Sauer Str.) (Origin), Strydom Park Taxi Rank (Randburg) (Destination) -GPCOJ(FTA)1816(1000F310017P00141387)FROM BREE STREET METRO MALL TAXI RANK LOAD, TURN RIGHT WEST STREET, CONTINUE QUEEN ELIZABETH, CONTINUE BERTHA STREET, CONTINUE JAN SMUTS AVENUE, CONTINUE EMPIRE ROAD, CONTINUE EMPIRE / BARRY HERTZOG FLYOVER, CONTINUE BARRY HERTZOG AVENUE, CONTINUE RUSTENBURG ROAD, TURN LEFT FIRST AVENUE, TURN RIGHT MAIN STREET, TURN LEFT CENTRAL ROAD, TURN RIGHT HANS STRIJDOM DRIVE, TURN LEFT HAMMER AVENUE, TURN LEFT GERHARDUS STREET, END GERHARDUS STREET (C/O GERHARDUS AND SUSAN STR).

RETURN ROUTE: START GERHARDUS STREET (C/O GERHARDUS AND SUSAN STR), TURN RIGHT HAMMER AVENUE, TURN RIGHT HANS STRIJDOM DRIVE, TURN LEFT CENTRAL ROAD, TURN RIGHT MAIN STREET, TURN LEFT FIRST AVENUE, TURN RIGHT RUSTENBURG ROAD, CONTINUE BARRY HERTZOG AVENUE, CONTINUE BARRY HERTZOG AVENUE, TURN LEFT EMPIRE ROAD, CONTINUE EMPIRE ROAD, TURN RIGHT JAN SMUTS AVENUE, CONTINUE JAN SMUTS AVENUE, CONTINUE BERTHA STREET, CONTINUE QUEEN ELIZABETH , CONTINUE WEST STREET, CONTINUE WEST STREET, TURN LEFT PIM STREET, END PIM STREET (C/O PIM AND SAUER STR).

7.1.1.3 Wanderers & Wolmarans (Wanderers & Wolmarans) (Origin), Boskop (Rabie Road) (Destination) -GPCOJ(FTA)1815(1000FT1000EN00141389)FROM CORNER WANDERERS STREET AND PLEIN STREET, TURN RIGHT RISSIK STREET, TURN LEFT DE KORTE STREET, CONTINUE DE KORTE STREET, TURN RIGHT BERTHA STREET, CONTINUE JAN SMUTS AVENUE, CONTINUE EMPIRE ROAD, CONTINUE EMPIRE / BARRY HERTZOG FLYOVER, CONTINUE BARRY HERTZOG AVENUE, CONTINUE LINDEN ROAD, CONTINUE THIRD AVENUE, TURN RIGHT FIRST STREET, CONTINUE WEST STREET, CONTINUE HANS STRIJDOM DRIVE, CONTINUE RABIE STREET, CONTINUE RABIE STREET , CONTINUE PRES FOUCHE STREET , END PRES FOUCHE STREET (C/O PRES FOUCHE STR AND SWAZI RD). RETURN ROUTE: START PRES FOUCHE STREET (C/O PRES FOUCHE STR AND SWAZI RD), CONTINUE RABIE STREET, CONTINUE RABIE STREET, CONTINUE HANS STRIJDOM DRIVE, CONTINUE WEST STREET, CONTINUE FIRST STREET, TURN LEFT THIRD AVENUE, CONTINUE LINDEN ROAD, CONTINUE BARRY HERTZOG AVENUE, TURN LEFT EMPIRE ROAD, START EMPIRE ROAD, TURN RIGHT JAN SMUTS AVENUE, CONTINUE JAN SMUTS AVENUE, CONTINUE BERTHA STREET, TURN LEFT JUTA STREET, TURN RIGHT HARRISON STREET, TURN LEFT DE VILLIERS STREET, CONTINUE DE VILLIERS STREET, CONTINUE DE VILLIERS STREET, CONTINUE DE VILLIERS STREET, TURN RIGHT WANDERERS STREET, END WANDERERS STREET (C/O PLEIN AND WANDERERS STRE).

7.1.1.3 Metro mall (Bree Str. & Sauer Str.) (Origin), Eastgate (Alexandra) (Destination) - GPCOJ(FTA)1814 A1(1000F31205J800141390)FROM METRO MALL TAXI RANK LOAD, TURN LEFT INTO RISSIK STREET, TURN RIGHT INTO PLEIN STREET, TURN RIGHT INTO EDITH STREET, TURN LEFT INTO BREE STREET, TURN LEFT INTO TWIST STREET, TURN RIGHT INTO BOK STREET DROP OFF AND LOAD, TURN LEFT INTO NUGGET STREET, TURN RIGHT INTO SARATOGA AVENUE, PROCEED STRAIGHT INTO CHARLTON TERRACE AVENUE, PROCED STRAIGHT INTO BECKER STREET, PROCEED STRAIGHT INTO NORTH AVENUE, PROCEED STRAIGHT INTO HOMESTAD STREET TURN LEFT INTO OBSERVATORY AVENUE, PROCEED STRAIGHT INTO MARCIA STREET, PROCEED STRAIGHT INTO ALLUM STREET, TURN LEFT INTO CUMBERLAND AVENUE, TURN LEFT INTO BRADFORD ROAD, TURN LEFT INTO EAST GATE SHOPPING CENTRE DROP OFF AND LOAD.

RETURN ROUTE : RETURN BACK SAME ROUTE UNTIL NORTH AVENUE, TURN RIGHT INTO CURVE STREET, PROCEED STRAIGHT INTO BEZUIDENHOUT AVENUE, PROCEED STRAIGHT INTO GORDON ROAD, TURN RIGHT INTO BETRAMS ROAD, PROCEED STRAIGHT INTO CHARLTON AVENUE, PROCEED INTO SARATOGA AVENUE, PROCEED STRAIGHT INTO WOLMARANS STREET, TURN LEFT INTO KLEIN STREET, TURN RIGHT INTO PLEIN STREET, TURN LEFT INTO LOVEDAY STREET , TURN RIGHT INTO JEPPE STREET, TURN RIGHT INTO NTEMI PILLISO STREET, TURN RIGHT INTO BREE STREET TURN LEFT INTO METRO MALL TAXI RANK.

7.1.1.3 Metro mall (Bree Str. & Sauer Str.) (Origin), Eastgate (Alexandra) (Destination) - GPCOJ(FTA)1814 (1000F31205J800141391)FROM BREE STREET METRO MALL TAXI RANK LOAD, TURN LEFT INTO RISSIK STREET, TURN RIGHT INTO PLEIN STREET, TURN RIGHT INTO EDITH STREET, TURN LEFT INTO BREE STREET, TURN LEFT INTO TWIST STREET, TURN RIGHT INTO BOK STREET DROP OFF AND LOAD, PROCEED STRAIGHT INTO BEIT STREET, TURN LEFT INTO ERIN STREET, PROCEED STRAIGHT INTO DERBY STREET, TURN LEFT INTO FIRST STREET, TURN RIGHT INTO NORTH AVENUE, PROCEED STRAIGHT INTO HOMESTEAD STREET, TURN RIGHT INTO OBSERVATORY AVENUE, PROCEED STRAIGHT INTO MARCIA STREET, PROCEED STRAIGHT INTO ALLUM STREET, TURN LEFT INTO CUMBERLAND AVENUE, TURN LEFT INTO BRADFORD ROAD, TURN LEFT INTO EAST GATE SHOPPING CENTRE DROP OFF AND LOAD.

RETURN ROUTE: RETURN BACK SAME ROUTE UNTIL OBSERVATORY AVENUE, PROCEED STRAIGHT INTO HOMESTAD STREET, TURN LEFT INTO FIRST STREET, TURN RIGHT INTO DERBY STREET, PROCEED TO ERIN STREET, PROCEED INTO BEIT STREET, PROCEED TO BOK STREET, TURN RIGHT INTO TWIST STREET, TURN LEFT INTO WOLMARANS STREET, TURN LEFT INTO KLEIN STREET, TURN RIGHT INTO PLEIN STREET, TURN LEFT INTO LOVEDAY STREET, TURN RIGHT INTO JEPPE STREET, TURN RIGHT INTO NTEMI PILLISI STREET, TURN RIGHT INTO BREE STREET, TURN LEFT INTO METRO MALL TAXI RANK.

7.1.1.3 Orange Grove (Sandton / Rosebank) (Origin), CHAUCER (Princes) (Destination) -GPCOJ(FTA)1825(1205Y9135Q2B00141379)FROM ORANGE GROOVE TENTH STREET (LOUIS BOTHA AV AND TENTH STR), TURN RIGHT NINTH AVENUE, TURN LEFT CLUB STREET, SHARP RIGHT CIVIN ROAD, CONTINUE CIVIN DRIVE, TURN RIGHT CHAUCER AVENUE, END CHAUCER AVENUE (C/O CHAUCER AND SPENSER AV).

RETURN ROUTE : START CHAUCER AVENUE (C/O CHAUCER AND SPENSER AV), TURN LEFT CIVIN DRIVE, CONTINUE CIVIN ROAD, SHARP LEFT CLUB STREET, TURN RIGHT NINTH AVENUE, TURN LEFT NINTH STREET, TURN RIGHT LOUIS BOTHA AVENUE, END LOUIS BOTHA AVENUE (LOUIS BOTHA AV AND TENTH STR).

- 7.1.1.3 CAXTON (Johannesburg Other) (Origin), SMIT (Fairland) (Destination) -GPCOJ(FTA)1834(133QAW135VAW00141361)FROM CROESUS STATION CORNER CAXTON AND EDISON ROAD TEMPORARY ALLOCATED TAXI RANK, TURN RIGHT INTO NOBEL ROAD, TURN LEFT INTO PRICE STREET, TURN RIGHT INTO COMMANDO ROAD, TURN LEFT INTO HAMILTON STREET, TURN RIGHT INTO GRIFFITH ROAD. PROCEED INTO ERIC ROAD, PROCEED INTO 8TH STREET, TURN RIGHT JOHANNES STREET, PROCEED INTO MAIN STREET, TURN INTO WEST STREET, TURN LEFT INTO D.F. MALAN DRIVE, TURN LEFT INTO PANDORING DRIVE. PROCEED INTO WELTEVREEDEN ROAD, PROCEED TO 14TH AVENUE, TURN RIGHT INTO SOPHIA ROAD, PROCEED INTO SMITH STREET PASSING FAIRLANDS POLICE STATION, PROCEED INTO SPAR SHOPPING CENTRE RETURN TRIP SAME AS ABOVE
- 7.1.1.3 CAXTON (Johannesburg Other) (Origin), Northgate Shopping Centre (Olievenhout RD) (Destination) -

GPCOJ(FTA)1837A1(133QAW1000G600141355)FROM CROESUS STATION CORNER KELVIN AND EDISON ROAD LOAD, TURN RIGHT MARAISBURG ROAD, TURN RIGHT N1 NATIONAL ON RAMP, CONTINUE N1 NATIONAL FREEWAY, CONTINUE HANS STRIJDOM OFF RAMP, SHARP RIGHT HANS STRIJDOM DRIVE, TURN RIGHT HAMMER AVENUE, TURN LEFT GERHARDUS STREET, END GERHARDUS STREET (C/O GERHARDUS AND SUSAN STR).

RETURN ROUTE: START GERHARDUS STREET C/O GERHARDUS AND SUSAN STR), TURN RIGHT HAMMER AVENUE, TURN LEFT HANS STRIJDOM DRIVE, TURN LEFT N1 NATIONAL ON RAMP, CONTINUE N1 NATIONAL FREEWAY, CONTINUE FOURTEENTH AVE OFF RAMP, CONTINUE N1 WESTERN BYPASS ON RAMP, TURN LEFT N1 NATIONAL FREEWAY, CONTINUE N1 NATIONAL OFF RAMP, CONTINUE MARAISBURG ROAD, TURN RIGHT KELVIN , END KELVIN (C/O KELVIN AND EDISON RD).

7.1.1.3 CAXTON (Johannesburg Other) (Origin), Northgate Shopping Centre (Olievenhout RD) (Destination) -GPCOJ(FTA)1837(133QAW1000G600141356)FROM CROESUS STATION CORNER KELVIN STREET AND EDISON ROAD, TURN LEFT INTO MARAISBURG ROAD, TURN RIGHT N1 NATIONAL ON RAMP, CONTINUE N1 NATIONAL FREEWAY, CONTINUE D.F. MALAN OFF RAMP, TURN LEFT BEYERS NAUDE DRIVE, TURN RIGHT NORTHUMBERLAND AVENUE, TURN RIGHT OLIEVENHOUT AVENUE, END OLIEVENHOUT AVENUE (C/O OLIEVENHOUT AV AND DOUGLAS CRES). DROP OFF AND LOAD.

RETURN ROUTE: START OLIEVENHOUT AVENUE (C/O OLIEVENHOUT AV AND DOUGLAS CRES), TURN LEFT NORTHUMBERLAND AVENUE, TURN LEFT BEYERS NAUDE DRIVE, TURN RIGHT N1 WESTERN BYPASS ON RAMP, CONTINUE N1 NATIONAL FREEWAY, CONTINUE FOURTEENTH AVE OFF RAMP, CONTINUE N1 WESTERN BYPASS ON RAMP, TURN LEFT N1 NATIONAL FREEWAY, CONTINUE N1 NATIONAL OFF RAMP, CONTINUE MARAISBURG ROAD, TURN RIGHT KELVIN STREET, END KELVIN STREET (C/O KELVIN STR AND EDISON RD).

7.1.1.3 Bassonia (Johannesburg South) (Origin), NATALSPRUIT HOSPITAL TAXI RANK IN KATLEHONG (Destination) -GPCOJ(FTA)1809(1205B91001L510141120)FROM BASSONIA TEMPORARY ALLOCATED TAXI RANK (C/O COMARO STR AND SOETDORING AV) LOAD, TURN LEFT BELLAIRS DRIVE, CONTINUE MICHELLE AVENUE, TURN RIGHT SWARTKOPPIES (R554) ROAD, TURN LEFT POTGIETER STREET, TURN RIGHT BOSWORTH STREET, CONTINUE KUMALO STREET, TURN LEFT UNKNOWN STREET, CONTINUE HOSPITAL STREET, END HOSPITAL STREET (C/O HOSPITAL AND KGOTSO STR).

RETURN ROUTE: START HOSPITAL STREET (C/O HOSPITAL AND KGOTSO STR), CONTINUE STREET, START KUMALO STREET, CONTINUE BOSWORTH STREET, START POTGIETER STREET, TURN RIGHT SWARTKOPPIES (R554) ROAD, CONTINUE SWARTKOPPIES (R554) ROAD, TURN RIGHT MICHELLE AVENUE, CONTINUE BELLAIRS DRIVE, TURN RIGHT COMARO STREET, END COMARO STREET (C/O COMARO STR AND SOETDORING AV).

7.1.1.4 Glenvista (Johannesburg South) (Origin), NATALSPRUIT HOSPITAL TAXI RANK IN KATLEHONG (Destination) -GPCOJ(FTA)1811(1205B21001L510141121)FROM GLEN MALL SHOPPING CENTRE TAXI RANK (C/O ORPEN AND LETABA ROAD)LOAD, CONTINUE BOUNDARY LANE, TURN RIGHT COMARO STREET, TURN LEFT N12 SOUTHERN BYPASS ON RAMP, CONTINUE N12 SOUTHERN BYPASS FREEWAY, TURN LEFT SYBRAND VAN NIEKERK OFF RAMP, CONTINUE N12 SOUTHERN BYPASS OFF RAMP, CONTINUE N12 SOUTHERN BYPASS ON RAMP, CONTINUE SYBRAND VAN NIEKERK ON RAMP, CONTINUE R59 FREEWAY, CONTINUE R59 FREEWAY, CONTINUE SYBRAND VAN NIEKERK OFF RAMP, CONTINUE SYBRAND VAN NIEKERK ON RAMP, CONTINUE SYBRAND VAN NIEKERK OFF RAMP, CONTINUE SYBRAND VAN NIEKERK ON RAMP, TURN LEFT SWARTKOPPIES (R554) ROAD, TURN RIGHT POTGIETER STREET, CONTINUE BOSWORTH STREET, CONTINUE KUMALO STREET, TURN LEFT STREET, CONTINUE HOSPITAL STREET (C/O HOSPITAL AND KGOTSO STR).

RETURN ROUTE: START HOSPITAL STREET (C/O HOSPITAL AND KGOTSO STR), CONTINUE STREET, TURN RIGHT KUMALO STREET, CONTINUE BOSWORTH STREET, CONTINUE POTGIETER STREET, TURN LEFT SWARTKOPPIES (R554) ROAD, TURN RIGHT SYBRAND VAN NIEKERK OFF RAMP, CONTINUE R59 FREEWAY, CONTINUE R59 FREEWAY, CONTINUE R59 FREEWAY, CONTINUE SYBRAND VAN NIEKERK OFF RAMP, TURN LEFT SYBRAND VAN NIEKERK ON RAMP, CONTINUE SYBRAND VAN NIEKERK ON RAMP, CONTINUE N12 SOUTHERN BYPASS FREEWAY, CONTINUE N12 SOUTHERN BYPASS OFF RAMP, TURN RIGHT COMARO STREET, TURN LEFT BOUNDARY LANE, CONTINUE ORPEN ROAD (C/O ORPEN AND LETABA RD).

7.1.1.4 PLEIN (Johannesburg CBD) (Origin), SMIT (Fairland) (Destination) -GPCOJ(FTA)1836(135KHJ135VAW00141357)FROM CORNER RISSIK AND PLEIN STREET TEMP[ORARY ALLOCATED TAXI RANK LOA D, TURN LEFT DE KORTE STREET, CONTINUE ENOCH SONTONGA AVENUE, TURN RIGHT ANNET ROAD, CONTINUE KINGS WAY, TURN RIGHT MAIN ROAD, CONTINUE BEYERS NAUDE DRIVE, TURN LEFT PENDORING ROAD, CONTINUE WELTEVREDEN ROAD, CONTINUE FOURTEENTH AVENUE, TURN RIGHT SOPHIA STREET, CONTINUE SMIT STREET (C/O SMIT AND FIRST AV).

RETURN ROUTE: START SMIT STREET (C/O SMIT AND FIRST AV), CONTINUE SOPHIA STREET, TURN LEFT FOURTEENTH AVENUE, CONTINUE WELTEVREDEN ROAD, CONTINUE PENDORING ROAD, TURN RIGHT

BEYERS NAUDE DRIVE, CONTINUE MAIN ROAD, TURN LEFT KINGS WAY, CONTINUE ANNET ROAD, TURN LEFT ENOCH SONTONGA AVENUE, CONTINUE JORISSEN STREET, TURN RIGHT HARRISON STREET, TURN LEFT BREE STREET, TURN LEFT WANDERERS STREET, TURN LEFT PLEIN , END PLEIN (C/O RISSIK AND PLEIN STR).

7.1.1.4 KRUIS (Johannesburg CBD) (Origin), CROYDON TAXI RANK (Destination) -

GPCOJ(FTA)1841(135KNB1001TQ10141350)FROM CORNER KRUIS AND MARKET STREET TEMPORARY ALLOCATED TAXI RANK LOAD, PROCEED TO BEZUIDENHOUT STREET, CONTINUE KITCHENER AVENUE, CONTINUE BROAD WAY, CONTINUE ALLUM, CONTINUE N12 FREEWAY, CONTINUE N12 NATIONAL FREEWAY, CONTINUE N12 OFF RAMP, CONTINUE BOEING WEST ROAD, CONTINUE N12 ON RAMP, CONTINUE N12 NATIONAL FREEWAY, CONTINUE N12 OFF RAMP TO VAN RIEBEEC ROAD, CONTINUE N12 ON RAMP, TURN RIGHT VAN RIEBEECK ROAD, CONTINUE NORTH REEF ROAD, CONTINUE AG DE WIT DRIVE, TURN LEFT MAIN ROAD, CONTINUE VIOLET ROAD, TURN LEFT RIETFONTEIN ROAD, CONTINUE PRETORIA ROAD, CONTINUE STREET, TURN LEFT BARBARA ROAD, CONTINUE DRIEFONTEIN ROAD, CONTINUE LUNIK DRIVE, END LUNIK DRIVE (C/O LUNIK DR AND TERRACE RD).

RETURN ROUTE: START LUNIK DRIVE (C/O LUNIK DR AND TERRACE RD), CONTINUE DRIEFONTEIN ROAD, CONTINUE BARBARA ROAD, CONTINUE ISANDO STREET, CONTINUE BARBARA ROAD, TURN RIGHT STREET, CONTINUE PRETORIA ROAD, TURN RIGHT OAK AVENUE, TURN LEFT RIETFONTEIN ROAD, TURN RIGHT VIOLET ROAD, CONTINUE MAIN ROAD, TURN RIGHT AG DE WIT DRIVE, CONTINUE NORTH REEF ROAD, CONTINUE VAN RIEBEECK ROAD, TURN LEFT N12 ON RAMP, CONTINUE N12 NATIONAL FREEWAY, CONTINUE N12 FREEWAY, CONTINUE ALLUM, CONTINUE BROAD WAY, CONTINUE KITCHENER AVENUE, CONTINUE BEZUIDENHOUT STREET, CONTINUE MARKET STREET, CONTINUE INTERCHANGE, CONTINUE COMMISSIONER STREET, TURN RIGHT KRUIS STREET , END KRUIS STREET (C/O KRUIS AND MARKET STREET).

7.1.1.4 NOORD (Johannesburg CBD) (Origin), NATALSPRUIT HOSPITAL TAXI RANK IN KATLEHONG (Destination) -GPCOJ(FTA)1840(135KF81001L510141351)START NOORD STREET TAXI RANK LOAD, TURN RIGHT END STREET, TURN LEFT ROCKEY STREET, CONTINUE ERROR STREET, TURN RIGHT HEIDELBERG ROAD, TURN RIGHT SOUTH RAND ROAD, TURN LEFT R59 FREEWAY, CONTINUE SYBRAND VAN NIEKERK OFF RAMP, CONTINUE SYBRAND VAN NIEKERK ON RAMP, CONTINUE R59 FREEWAY, CONTINUE SYBRAND VAN NIEKERK OFF RAMP, CONTINUE SYBRAND VAN NIEKERK ON RAMP, CONTINUE R59 FREEWAY, CONTINUE SYBRAND VAN NIEKERK ON RAMP, TURN LEFT SWARTKOPPIES (R554) ROAD, TURN RIGHT POTGIETER STREET, CONTINUE BOSWORTH STREET, CONTINUE KUMALO STREET, TURN LEFT STREET, CONTINUE HOSPITAL STREET, END HOSPITAL STREET (C/O HOSPITAL AND KGOTSO STREET).

RETURN ROUTE : START HOSPITAL STREET (C/O HOSPITAL AND KGOTSO STR), CONTINUE STREET, TURN LEFT INTO MASAKHANE STREET, PROCEED TO BLACK REEF ROAD, TURN LEFT INTO HEIDELBURG ROAD, TURN RIGHT INTO N3, TURN LEFT INTO N17 SOUTH, PROCEED TO TOLL GATE, TURN RIGHT INTO WEMMERPAN ROAD, TURN LEFT INTO ROSETTENVILLE ROAD, PROCEED STRAIGHT TO VON WILLIGH STREET, TURN RIGHT INTO BREE STREET, TURN LEFT INTO BANKET STREET , INTO NOORD STREET TAXI RANK.

7.1.1.4 WANDERERS (Johannesburg CBD) (Origin), Strijdom Park (Sandton / Rosebank) (Destination) -GPCOJ(FTA)1847(135KNG120A0M00141341)FROM CORNER PLEIN STREET AND WANDERERS STREET, TEMPORARY ALLOCATED TAXI RANK LOAD, TURN RIGHT RISSIK STREET, TURN LEFT INTO DE KORTE STREET, TURN RIGHT INTO BERTHA STREET, CONTINUE JAN SMUTS AVENUE, CONTINUE EMPIRE ROAD, TURN RIGHT BARRY HERTZOG AVENUE, CONTINUE LINDEN ROAD, CONTINUE THIRD AVENUE, TURN RIGHT FIRST STREET, CONTINUE WEST STREET, CONTINUE HANS STRIJDOM DRIVE, TURN LEFT HAMMER AVENUE, TURN LEFT GERHARDUS STREET, END (C/O GERHARDUS AND SUSAN STREET).

RETURN ROUTE : START GERHARDUS STREET (C/O GERHARDUS AND SUSAN STREET), TURN RIGHT HAMMER AVENUE, TURN RIGHT HANS STRIJDOM DRIVE, CONTINUE WEST STREET, CONTINUE FIRST STREET, TURN LEFT THIRD AVENUE, CONTINUE LINDEN ROAD, CONTINUE BARRY HERTZOG AVENUE, TURN LEFT EMPIRE ROAD, TURN RIGHT JAN SMUTS, TURN LEFT JAN SMUTS AVENUE, CONTINUE BERTHA STREET, CONTINUE QUEEN ELIZABETH , CONTINUE WEST STREET, TURN LEFT BREE STREET, CONTINUE BREE STREET, TURN LEFT WANDERERS STREET, END WANDERERS STREET (C/O PLEIN AND WANDERERS STREET).

7.1.1.4 Ennerdale (Ennerdale / Orange Farm) (Origin), Lenasia (Doornkop / Soweto) (Destination) -GPCOJ(FTA)1846(1205TL12058600141342)FROM LEHAE TEMPORARY ALLOCATED TAXI RANK AT TULIT STREET LOAD,TURN LEFT INTO GOLEN HIGHWAY,TURN RIGHT INTO R554, OLD VEREENIGING , PROCEED STRAIGHT AND TURN LEFT INTO GEMSBOK STREET,PROCEED STRAIGHT INTO LENASIA TEMPORARY ALLOCATED TAXI RANK OPPOSITE VILLAGE BAKERY DROP OFF AND LOAD AND RETURN BACK SAME ROUTE TO LEHAE TEMPORARY ALLOCATED TAXI RANK. 7.1.1.4 WANDERERS (Johannesburg CBD) (Origin), Florida (Northcliff) (Destination) -

GPCOJ(FTA)1833(135KNG1205F300141362)FROM CORNER PLEIN STREET AND WANDERERS STREET, TURN RIGHT INTO RISSIK STREET, TURN LEFT INTO DE KORTE STREET,PROCEED STRAIGHT INTO ENOCH SONTONGA AVENUE, TURN RIGHT INTO ANNET ROAD, CONTINUE KINGS WAY, CONTINUE PERTH ROAD, TURN RIGHT LEWES ROAD, TURN LEFT TENBY STREET, TURN RIGHT THORNTON ROAD, CONTINUE EDWARD ROAD, CONTINUE CORONATION STREET, TURN LEFT JOHANNES ROAD, CONTINUE MEYER ROAD, TURN RIGHT EIGHTH STREET, TURN LEFT LONG ROAD, TURN RIGHT GORDON ROAD, CONTINUE GORDON ROAD, CORNER GORDON ROAD AND LANGE STREET AT FLORIDA TEMPORARY ALLOCATED TAXI RANK DROP OFF AND LOAD.

RETURN ROUTE: START BERGBRON DRIVE (C/O BERGBRON AND GORDON RD), TURN LEFT VERONA DRIVE, TURN LEFT BERGBRON DRIVE, TURN RIGHT WASHINGTON DRIVE, TURN LEFT COLUMBIA DRIVE, TURN RIGHT ROCKCLIFF DRIVE, CONTINUE FIFTH ROAD, TURN RIGHT NINTH STREET, TURN LEFT WEST ROAD, TURN RIGHT LONG ROAD, TURN LEFT EIGHTH STREET, TURN LEFT MEYER ROAD, CONTINUE JOHANNES ROAD, TURN RIGHT CORONATION STREET, CONTINUE EDWARD ROAD, CONTINUE THORNTON ROAD, TURN LEFT TENBY STREET, TURN RIGHT LEWES ROAD, TURN LEFT PERTH ROAD, CONTINUE KINGS WAY, CONTINUE ANNET ROAD, TURN LEFT ENOCH SONTONGA AVENUE, CONTINUE JORISSEN STREET, TURN RIGHT BERTHA STREET, CONTINUE QUEEN ELIZABETH, CONTINUE WEST STREET, TURN LEFT BREE STREET, TURN LEFT WANDERERS STREET, END (C/O PLEIN AND WANDERERS STR).

7.1.1.4 PLEIN (Johannesburg CBD) (Origin), RANDBURG MALL TAXI RANK @ JAN SMUTS & HENDRICK VERWOERD DRIVE (Destination) - GPCOJ(FTA)1830(135KHJ1001L800141365)FROM CORNER ELOFF STREET AND PLEIN STREET TEMPORARY ALLO9CATED TAXI RANK LOAD, TURN RIGHT RISSIK STREET, TURN LEFT DE KORTE STREET, TURN RIGHT BERTHA STREET, CONTINUE JAN SMUTS AVENUE, CONTINUE HENDRIK VERWOERD DRIVE, TURN RIGHT DOVER STREET, END DOVER STREET(C/O DOVER AND HILLTOP STR).

RETURN ROUTE: START DOVER STREET (C/O DOVER AND HILLTOP STR), TURN LEFT HENDRIK VERWOERD DRIVE, CONTINUE JAN SMUTS AVENUE, TURN LEFT JORISSEN STREET, TURN RIGHT HARRISON STREET, TURN LEFT DE VILLIERS STREET, TURN RIGHT WANDERERS STREET, TURN RIGHT PLEIN, END PLEIN (C/O PLEIN AND RISSIK STR).

- 7.1.1.4 NOORD (Johannesburg CBD) (Origin), KLOOF (Melville) (Destination) -GPCOJ(FTA)1826A1(135KF81360BH00141375)FROM NOORD STREET TAXI RANK INTO CLAIM STREET, TURN LEFT DE VILLIERS STREET, TURN LEFT NUGGET STREET, TURN RIGHT HADFIELD ROAD, TURN LEFT TUDHOPE AVENUE, TURN RIGHT LOUIS BOTHA AVENUE,TURN RIGHT INTO SANTA PETER ROAD,PROCEED STRAIGHT INTO YOUNG AVENUE,PROCED TO FREDERICK STREET,TURN LEFT INTO JUDITH STREET,TURN RIGHT INTO GRACE STREET,TURN LEFT INTO SYLVIA PASS,TURN RIGHT INTT GROVE STREET,TURN LEFT INTO KLOOF STREET,TURN RIGHT INTO CLUB STREET,PROCEED TO DOWERGLEN TEMPORARY ALLOCATED TAXI RANK DROP OFF AND LOAD AND RETURN BACK SAME ROUTE TO JOHANNESBURG NOORD STREET TAXI RANK.
- 7.1.1.4 NOORD (Johannesburg CBD) (Origin), ASPEN (Bryanston) (Destination) -GPCOJ(FTA)1826(135KF81363DF00141376)FROM NOORD STREET TAXI RANK LOAD ,INTO CLAIM STREET , TURN LEFT DE VILLIERS STREET, TURN LEFT NUGGET STREET, TURN RIGHT HADFIELD ROAD, TURN LEFT TUDHOPE AVENUE, TURN RIGHT LOUIS BOTHA AVENUE, TURN RIGHT SEVENTH STREET, TURN LEFT NINTH AVENUE, TURN RIGHT CLUB STREET, TURN RIGHT LINKSFIELD ROAD, TURN LEFT ELM STREET, END ELM STREET (ELM AND ASPEN RD).

RETURN ROUTE: START ELM STREET (ELM AND ASPEN RD), TURN RIGHT LINKSFIELD ROAD, TURN LEFT CLUB STREET, TURN LEFT NINTH AVENUE, TURN RIGHT SEVENTH STREET, TURN LEFT LOUIS BOTHA AVENUE, TURN LEFT CLAIM, END CLAIM (NOORD AND CLAIM STR).

7.1.1.5 PLEIN (Johannesburg CBD) (Origin), Yeoville (Cavendishweg & Hunter) (Destination) -GPCOJ(FTA)1828A1(135KHJ1000HF00141367)FROM ELOFF STREET AND PLEIN STREET TEMPORARY ALLOCATED TAXI RANK LOAD,TURN RIGHT INTO WANDERERS STREET,TURN LEFT INTO BREE STREET,PROCEED AND TURN LEFT INTO NUGGET STREET,PROCEED STRAIGHT INTO HADFIED ROAD,PROCEED TO TUDHOPE STREET,TURN RIGHT INTO ABEL ROAD,PROCEED STRAIGHT INTO HENDON ROAD,PROCEED STRAIGHT INTO DURBAN ROAD,TURN LEFT INTO BEZUIDENHOUT STREET,TURN RIGHT INTO NATAL STREET,PROCEED STRAIGHT INTO DE LA REY STREET,TURN LEFT INTO REGENT STREET IN YEOVILLE TEMPORARY ALLOCATED TAXI RANK DROP OFF AND LOAD.

RETURN ROUTE :FROM TEMPORARY TAXI RANK, TURN LEFT INTO BEZUIDENHOUT STREET, TURN RIGHT INTO

ISIPHINGO STREET, PROCEED STRAIGHT TO WERBER STREET, PROCEED TO PADNATO STREET, PROCEED TO CAROLINE STREET, PROPCED TO EDITH CAVELL STREET, TURN RIGHT INTO WOLMARANS STREET, TURN LET INTO HARRISON STREET, TURN LEFT INTO PLEIN STREET, PROCEED STRAIGHT INTO CORNER PLEIN AND ELOFF STREET TEMPORARY ALLOCATED TAXI RANK.

7.1.1.5 PLEIN (Johannesburg CBD) (Origin), Yeoville (Cavendishweg & Hunter) (Destination) -

GPCOJ(FTA)1828(135KHJ1000HF00141368)START PLEIN STREET (PLEIN AND WANDERERS STR), TURN LEFT KLEIN STREET, CONTINUE KING GEORGE STREET, TURN RIGHT SMIT STREET, CONTINUE SARATOGA AVENUE, TURN LEFT SIEMERT ROAD, CONTINUE JOE SLOVO DRIVE, TURN RIGHT HENDON STREET, PROCEED TO PERCY STREET, TURN RIGHT HARLEY STREET, TURN LEFT BEZUIDENHOUT STREET, TURN RIGHT NATAL STREET, PROCEED TO DE LA REY STREET, TURN RIGHT OBSERVATORY AVENUE, TURN LEFT INNES STREET, TURN RIGHT ECKSTEIN STREET, PROCEED AND TURN LEFT KLOOF STREET, PROCEED TO MOUNTAIN KLOOF . END (CNR KLOOF AND FREDERICK STR).

RETURN ROUTE : FROM TAXI RANK RETURN BACK SAME ROUTE UNTIL FRANCIS STREET, TURN LEFT INTO DE LA REY STREET, TURN RIGHT INTO HUNTERS ROAD, TURN LEFT INTO FORTOSQUE STREET, TURN RIGHT INTO RANNYH STREET, PROCEED TO HONEY STREET, TURN LEF TO TUDHOPE STREET, TURN RIGHT TO ABEL ROAD, TURN LEFT TO CATHERINE STREET, TURN RIGHT INTO KOTZE STREET, TURN LEFT INTO KLEIN STREET, TURN RIGHT INTO WOLMARANS STREET ,TURN LEFT TO KING GEORGE STREET, PROCEED TO KLEIN STREET ,TURN RIGHT T TO PLEIN STREET, END CORNER KLEIN &WANDERERS STREET.

7.1.1.5 PLEIN (Johannesburg CBD) (Origin), Johannesburg Other (Johannesburg South) (Destination) -GPCOJ(FTA)1813(135KHJ12059J00141394) CNR.ELOFF STREET AND PLEIN STREET TEMPORARY ALLOCATED TAXI RANK ????? JOHANNESBURG HOSPITAL TAXI RANK START PLEIN STREET (C/O PLEIN AND ELOFF STR), TURN RIGHT RISSIK STREET, CONTINUE LOVEDAY STREET, TURN RIGHT HOOFD STREET, CONTINUE JOUBERT STREET, CONTINUE JOUBERT AVENUE, TURN LEFT EMPIRE ROAD, TURN RIGHT HILLSIDE ROAD, TURN LEFT WELLINGTON ROAD, TURN RIGHT ST DAVIDS PLACE, TURN RIGHT ST ANDREWS ROAD, TURN LEFT VICTORIA AVENUE, TURN RIGHT JUBILEE ROAD , END (C/O QUEEN AND JUBILEE RD).

RETURN ROUTE: START JUBILEE ROAD, PROCED STRAIGHT AND, TURN RIGHT PRINCESS OF WALES TERRACE, CONTINUE CARSE O'GOWRIE ROAD, CONTINUE ST ANDREWS ROAD, TURN LEFT QUEENS ROAD, TURN LEFT SAM HANCOCK STREET, TURN RIGHT CLARENDON STREET, TURN RIGHT KLEIN STREET, TURN RIGHT WOLMARANS STREET, TURN LEFT KING GEORGE STREET, CONTINUE KLEIN STREET, TURN RIGHT PLEIN STREET, (C/O PLEIN AND ELOFF STREET).

1) AOGPGP0110920 2) MATSOBANE EPHRAIM MASHIANE 7 5409125300085	3) ALLY TRANSPORT REGISTER, RULLDTA OFFICE, RANDBURG, 2125 RANDBURG UNITED LOCAL & LONG DISTANCE
4) not available New OL6)	5) 1 x 13 (Seating) Gazette Number: GPGWR368 MBT (27 Feb 2019)

7.1.) Proposed List of Routes

7.1.1.) Minibus taxi-type service

7.1.1.1. RANDBURG MALL TAXI RANK @ JAN SMUTS & HENDRICK VERWOERD DRIVE (Origin), GALLO MANOR TAXI RANK (Bowling and Letaba RD) (Destination) - GPCOJ(RTSS-RULLDTA) 6803(1001L81000I500174763)Start JAN SMUTS AVENUE (c/o JAN SMUTS Av and SELKIRK Av), Turn Right HENDRIK VERWOERD DRIVE, Continue HENDRIK VERVOERD DRIVE, Turn Left HOMESTEAD AVENUE, Turn Right BRYANSTON DRIVE, Turn Left GROSVENOR ROAD, Continue DOUGLAS ROAD, Turn Left LESLIE AVENUE, Continue MANGAAN STREET, Turn Right JUWEEL STREET, Turn Left PLATINA STREET, Turn Right BIOKSIET STREET, Continue MAUDEHURST STREET, Turn Left CHURCH STREET, Turn Right CHRISTO AVENUE, Turn Left PRES FOUCHE DRIVE, Continue PRES FOUCHE ROAD, Backtrack PRES FOUCHE ROAD, Continue PRES FOUCHE DRIVE, Turn Left WINDISOR WAY AVENUE, Turn Right BLANDFORD ROAD, Turn Left BELLAIRS DRIVE, End (c/o BELLAIRS Dr and HANS STRIJDOM Dr)

RETURN ROUTE

Start BELLAIRS DRIVE (c/o BELLAIRS Dr and HANS STRIJDOM Dr), Turn Right BLANDFORD ROAD, Turn Left WINDISOR WAY AVENUE, Turn Right PRES FOUCHE DRIVE, Continue PRES FOUCHE ROAD, Backtrack PRES FOUCHE ROAD, Continue PRES FOUCHE DRIVE, Turn Right CHRISTO AVENUE, Turn Left CHURCH STREET, Turn Right MAUDEHURST STREET, Continue BIOKSIET STREET, Turn Left PLATINA STREET, Turn Right JUWEEL STREET, Turn Left MANGAAN STREET, Continue LESLIE AVENUE, Turn Right DOUGLAS ROAD, Continue GROSVENOR ROAD, Turn Right BRYANSTON DRIVE, Continue HOMESTEAD AVENUE, Turn Right HENDRIK VERVOERD DRIVE, Turn Left JAN SMUTS AVENUE, End (c/o JAN SMUTS Av and SELKIRK Av)

- 7.1.1.2. RANDBURG MALL TAXI RANK @ JAN SMUTS & HENDRICK VERWOERD DRIVE (Origin), OLIVE DALE MOTORS TAXI RANK (Christo Street (Next to BP Garage)) (Destination) - GPCOJRTSS 6804(1001L81000GB00174765)Start ISIPINGO ROAD (c/o ISIPINGO and HLUHLUWE Rd), Backtrack ISIPINGO ROAD, Turn Right BRACKENHILL ROAD, Turn Right UMHLANGA AVENUE, Turn Right WITKOPPEN ROAD, Turn Left MAIN ROAD, Continue HENDRIK VERVOERD DRIVE, Continue HENDRIK VERWOERD DRIVE, End (c/o JAN SMUTS Av and HENDRIK VERWOERD Dr)
- 7.1.1.3. RANDBURG MALL TAXI RANK @ JAN SMUTS & HENDRICK VERWOERD DRIVE (Origin), MANOR-BAKER / FERNDALE (RANDBURG MALL TAXI RANK (Destination) -GPCOJ(RTSS-RULLDTA)6805(1001L81001TV00174766)Start ISIPINGO ROAD (c/o ISIPINGO and HLUHLUWE Rd), Backtrack ISIPINGO ROAD, Turn Right BRACKENHILL ROAD, Turn Right UMHLANGA AVENUE, Turn Right WITKOPPEN ROAD, Turn Left MAIN ROAD, Continue HENDRIK VERVOERD DRIVE, Continue HENDRIK VERWOERD DRIVE, End (c/o JAN SMUTS Av and HENDRIK VERWOERD Dr)
- 7.1.1.4. RANDBURG MALL TAXI RANK @ JAN SMUTS & HENDRICK VERWOERD DRIVE (Origin), JUSKEI PARK (Destination) - GPCOJ(RTSS-RULLDTA)6806(1001L81001TW00174767)Start JAN SMUTS AVENUE (c/o JAN SMUTS Av and SELKIRK Av), Continue HENDRIK VERWOERD DRIVE, Continue HENDRIK VERVOERD DRIVE, Turn Left HOMESTEAD AVENUE, Continue CUMBERLAND AVENUE, Turn Left GROSVENOR ROAD, Continue DOUGLAS ROAD, Turn Left LESLIE AVENUE, Continue MANGAAN STREET, Turn Right JUWEEL STREET, Turn Left PLATINA STREET, Turn Right BIOKSIET STREET, Continue MAUDEHURST STREET, Turn Left CHURCH STREET, End (c/o CHURCH St and CHRISTO Av)
- 7.1.1.5. RANDBURG MALL TAXI RANK @ JAN SMUTS & HENDRICK VERWOERD DRIVE (Origin), RIVONIA (Destination) -GPCOJRTSS 6807(1001L81001TX00174769)Start JAN SMUTS AVENUE (c/o JAN SMUTS Av and SELKIRK Av), Continue HENDRIK VERWOERD DRIVE, Continue HENDRIK VERVOERD DRIVE, Turn Right PETER PLACE, Turn Left WILLIAM NICOL DRIVE, Turn Right BALLYCLARE DRIVE, Turn Left OUTSPAN ROAD, Turn Left RIVONIA ROAD, End (c/o RIVONIA and WITKOPPEN Rd)
- 7.1.1.6. RANDBURG MALL TAXI RANK @ JAN SMUTS & HENDRICK VERWOERD DRIVE (Origin), KYALAMI (Destination) -GPCOJ(RTSS-RULLDTA)6808(1001L81001TY00174770)Start JAN SMUTS AVENUE (c/o JAN SMUTS Av and SELKIRK Av), Turn Left REPUBLIC ROAD, Turn Left WILLIAM NICOL DRIVE, Turn Right BALLYCLARE DRIVE, Turn Left COLERAINE DRIVE, Turn Right EAST PONT ROAD, Continue SEVENTH AVENUE, Turn Left RIVONIA ROAD, Turn Right NAIVASHA ROAD, Continue NAIVASHA ROAD, Turn Rght MALINDI ROAD, Turn Left KIPLING ROAD, Turn Right BOVENEY ROAD, Turn Right DYTCHLEY ROAD, End (c/o DYTCHLEY Rd and PITTS Av)

RETURN ROUTE

Start DYTCHLEY ROAD (c/o DYTCHLEY Rd and PITTS Av), Turn Left BOVENEY ROAD, Turn Left KIPLING ROAD, Turn Right MALINDI ROAD, Turn Left NAIVASHA ROAD, Continue NAIVASHA ROAD, Turn Left RIVONIA ROAD, Turn Right SEVENTH AVENUE, Turn Left COLERAINE DRIVE, Turn Right BALLYCLARE DRIVE, Turn Left WILLIAM NICOL DRIVE, Turn Right REPUBLIC ROAD, Turn Right JAN SMUTS AVENUE, End (c/o JAN SMUTS Av and SELKIRK Av)

- 7.1.1.7. Randburg (Sandton / Rosebank) (Origin), Randburg (Sandton / Rosebank) (Destination) -GPCOJ(RULLDTA)7278(1205HG1205HG00127308)FROM COSMO CITY TAXI RANK – EXTENSION 1 TO EXTENSION 10
- 7.1.1.8. DIEPSLOOT MAIN TAXI RANK (Origin), CENTURION TAXI RANK (Destination) -GPCOJ(RULLDTA)7248(1001RE1001KT10127035)FROM DIEPSLOOT TAXI RANK TURN LEFT ON MAIN RD AND TURN LEFT R511 AND TURN RIGHT ON R114 AND TURN LEFT ON GARDEN ROSS WEST STR AND PROCEED STRAIGHT AND JOINT R114 PROCEED INTO KNOPPIESLAAGTE SECTION PROCEED IN AND OUT WIERDPARK TAXI RANK. SAME WAY BACK.
- 7.1.1.9. DIEPSLOOT MAIN TAXI RANK (Origin), Sunnnghill (Midrand / Ivory Park) (Destination) -GPCOJ(RULLDTA)7249(1001RE1205J700127036)FROM DIEPSLOOT TAXI RANK TURN RIGHT ON R511 PROCEED AND TURN LEFT ON ERLING ROAD, TURN LEFT ON LYNX ROAD, TURN RIGHT ON CARACAL ROAD AND TURN LEFT ON M71, CARRY ON STRAIGHT AND TURN RIGHT ON M55, PROCEED PASS KYALAMI AND TURN RIGHT ON SHAKESPEAR ROAD, TURN LEFT ON MAIN ROAD PROCEED TO MALINDI ROAD AND PROCEED INTO LEEUWKOP ROAD TURN LEFT ON TANA ROAD PROCEED TO NAIVASHA ROAD AT SUNNINGHILL SHOPPING COMPLEX SAME WAY BACK.
- 7.1.1.1 Kya sand (Bennie & Precision) (Origin), JOHANNESBURG METRO MALL TAXI RANK (Destination) -GPCOJ(RULLDTA)7245(1000G81001RW00126937)FROM KYASAND TAXI RANK PROCEED ON RIVER RD AND TURN LEFT ON MALIBONGWE DRIVE, PROCEED STRAIGHT AND TURN LEFT ON EPSOM AVENUE AND TURN RIGHT ON MEW MARKET ROAD PROCEED TO HYPERION DRIVE CARRY ON STRAIGHT AND TURN RIGHT ON BELLAIRS DRIVE AND TURN LEFT ON BLANDFORD ROAD, CARRY ON STRAIGHT AND TURN RIGHT ON JIM FOUCHE DRIVE TURN LEFT ON MALIBONGWE DRIVE PROCEED STRAIGHT AND PASS STRYDOM PARK AND TURN LEFT ON SOUTH RD AND TURN RIGHT ON 1ST AVE AND TURN LEFT ON 1ST AVE LINDEN PROCEED TO RUSTENBURG RD PROCEED TO BARRY HERTZOG AVE AND JOINT ANNET RD AND TURN LEFT ON ENOCH 185

SONTONGA DR PROCEED TO JORISSEN STR AND TURN ON BERTHA STR OVER MANDELA BRIDGE INTO BREE STREET TAXI RANK. SAME WAY BACK.

- 7.1.1.1 Kya sand (Bennie & Precision) (Origin), JOHANNESBURG METRO MALL TAXI RANK (Destination) -GPCOJ(RULLDTA)7245.A1(1000G81001RW00127022)FROM KYASAND TAXI RANK PROCEED ON RIVER RD AND TURN LEFT ON HANS STRYDOM DR AND RIGHT ON NORTH THUMBERLAND RD PROCEED AND TURN LEFT ON BEYERS NAUDE DR PROCEED TO MAIN RD, UNIVERSITY RD AND TURN LEFT ON ANNET RD PROCEED AND TURN LEFT ON ENOCH SONTONGA DR PROCEED TO JORISSEN STR AND TURN ON BERTHA STR OVER MANDELA BRIDGE INTO BREE STREET TAXI RANK. SAME WAY BACK.
- 7.1.1.1 Olievenhoutbosch (Olievenhoutbosch) (Origin), RANDBURG MAIN TAXI RANK (Destination) -GPCOJ(RULLDTA)7223(1000JQ1001RB10058502)FROM OLIEVENHOUTBOSCH TAXI RANK TURN LEFT ON R55 PROCEED STRAIGHT AND RIGHT ON M71 PROCEED TO MAIN ROAD CARRY ON AND JOIN HENDRICK VERWOERD DR AND TURN LEFT ON JAN SMUTS AVE AND TURN RIGHT INTO RANDBURG MALL TAXI RANK. SAME WAY BACK.
- 7.1.1.1 Olievenhoutbosch (Olievenhoutbosch) (Origin), RANDBURG MALL TAXI RANK @ JAN SMUTS & HENDRICK VERWOERD DRIVE (Destination) - GPCOJ(RULLDTA)7224(1000JQ1001L810058503)FROM RANDBURG MALL TAXI RANK TURN LEFT JAN SMUTS AVE AND TURN RIGHT ON HENDRICK VERWOERD DR PROCEED TO MAIN ROAD AND TURN LEFT WILLIAM NICOL DR PROCEED TO R511 AND TURN RIGHT TO MNANDI AND TURN RIGHT ON R562 AND TURN LEFT ON R55 TO OLIEVENHOUTBOSCH TAXI RANK. SAME WAY BACK.
- 7.1.1.1 Randburg (Sandton / Rosebank) (Origin), ALEXANDRA MAIN TAXI RANK @ 15TH AVENUE (Destination) -GPCOJ(RULLDTA)7252(1205HG1001KI00127040)FROM COSMO CITY TAXI RANK, TURN LEFT ON U.S.A DRIVE AND TURN LEFT .S.A.DRIVE TURN RIGHT ON R512 MALIBONGWE DRIVE, PROCEED STRAIGHT AND TURN LEFT ON N1 NORTH, CARRY ON AND TURN LEFT ON M1 SOUTH, PROCEED AND TURN OF MARLBORO DRIVE THEN TURN RIGHT TO OLD PRETORIA ROAD, TURN LEFT ON WATT STREET TO PAN AFRICA RANK AND SAME WAY BACK
- 7.1.1.1 Randburg (Sandton / Rosebank) (Origin), MIDRAND MAIN TAXI RANK (Destination) -GPCOJ(RULLDTA)7253(1205HG1001KO00127072)FROM COSMO CITY TAXI RANK TURN LEFT ON UNITED STATES OF AMERICA DRIVE, TURN LEFT ON SOUTH AFRICA DRIVE, TURN RIGHT ON R512 HANS STRIJDOM DRIVE, PROCEED AND TURN LEFT ON R564 WITKOPPEN RD PROCEED AND TURN RIGHT ON RIVONIA RD AND TURN LEFT ON N1 NORTH PROCEED STRAIGHT AND TURN OFF ON M71 AND TURN RIGHT ON NEW RD PROCEED AND TURN RIGHT ON OLD PRETORIA MAIN RD CARRY ON STRAIGHT AND TURN LEFT ON CHURCH STR AND TURN RIGHT ON MARKET STR PROCEED TO MIDRAND TAXI RANK. SAME WAY BACK.
- 7.1.1.1 Randburg (Sandton / Rosebank) (Origin), HAMMANSKRAAL/KOPANONG SHOPPING COMPLEX MAIN TAXI RANK (Destination) - GPCOJ(RULLDTA)7255(1205HG10010410127139)FROM COSMO CITY TAXI RANK TURN LEFT ON UNITED STATES OF AMERICA DRIVE, TURN LEFT ON SOUTH AFRICA DRIVE, TURN LEFT ON R512 HANS STRIJDOM DRIVE, AND TURN AND RIGHT N14 PROCEED STRAIGHT AND PASS BENS SCHOEMAN FREEWAY CARRY ON STRAIGHT AND TURN OFF TO HAMMANSKRAAL AND PROCEED TO HAMMANSKRAAL TAXI RANK. SAME WAY BACK.
- 7.1.1.1 Randburg (Sandton / Rosebank) (Origin), CENTURION TAXI RANK (Destination) -GPCOJ(RULLDTA)7256(1205HG1001KT10127141)FROM COSMO CITY TAXI RANK TURN LEFT ON UNITED STATES OF AMERICA DRIVE, TURN LEFT ON SOUTH AFRICA DRIVE, TURN LEFT ON R512 HANS STRIJDOM DRIVE AND TURN AND RIGHT N14 PROCEED STRAIGHT AND PASS BENS SCHOEMAN FREEWAY CARRY ON STRAIGHT AND TURN LEFT ON M19 JOHN VORSTER AND TURN RIGHT HEUWEL STR AND TURN LEFT ON SOUTH STR PROCEED TO THE TAXI RANK. SAME WAY BACK.
- 7.1.1.1 Randburg (Sandton / Rosebank) (Origin), Pretoria West (Pretoria) (Destination) -GPCOJ(RULLDTA)7257(1205HG1205UD10127144)FROM COSMO CITY TAXI RANK TURN LEFT ON UNITED STATES OF AMERICA DRIVE, TURN LEFT ON SOUTH AFRICA DRIVE, TURN LEFT ON R512 HANS STRIJDOM DRIVE PROCEED STRAIGHT AND TURN RIGHT ON R104 CHURCH STR AND TURN RIGHT ON SOCISO STR AND TURN LEFT ON KHOZA STR AND TURN LEFT ON KALAFONG RD PROCEED TO KALAFONG HOSPITAL. SAME WAY BACK.
- 7.1.1.1 PETER (Rand Park Ridge) (Origin), Kya sand (Bennie & Precision) (Destination) -GPCOJ(RULLDTA)7239(1350MJ1000G800058506)FROM SANDSPRUIT TAXI RANK TURN LEFT ON BEYERS NAUDE AND TURN LEFT ON JUICE STREET AND TURN LEFT ON BOUNDARY AVE AND TURN LEFT ON HANS STRYDOM DR AND TURN RIGHT ON RIVER BAND INTO KYASAND TAXI RANK. SAME WAY BACK.

- 7.1.1.2 Randburg (Sandton / Rosebank) (Origin), PRETORIA MARABASTAD STATION MAIN TAXI RANK (Destination) -GPCOJ(RULLDTA)7247(1205HG1001QC10127033)FROM SANDSPRUIT TAXI RANK TURN RIGHT ON M67 PETER RD PROCEED AND TURN RIGHT ON R114 CARRY ON STRAIGHT PASS KOELDOE CAFÉ TURN LEFT ON R511 PROCEED STRAIGHT ON M34 PASS ERASMIA AND TURN LEFT ON R55 AND TURN RIGHT ON CHURCH STR AND TURN LEFT ON BOSMAN STR AND TURN RIGHT VERMIULEN STR AND TURN LEFT ON VANDERVALT STR AND TURN LEFT ON BLOOD STR STRAIGHT AND TURN RIGHT ON COWIE STR PROCEED TO MARABASTAD TAXI RANK. SAME WAY BACK.
- 7.1.1.2 Randburg (Sandton / Rosebank) (Origin), PRETORIA DAIRY MALL MAIN TAXI RANK (Destination) -GPCOJ(RULLDTA)7246(1205HG1001YH10127023)FROM COSMO CITY TAXI RANK TURN LEFT ON UNITED STATES OF AMERICA DRIVE, TURN LEFT ON SOUTH AFRICA DRIVE, TURN RIGHT ON R512 HANS STRIJDOM DRIVE, PROCEED STRAIGHT TURN RIGHT ON N14 CARRY ON STRAIGHT INTO N1 NORTH PROCEED STRAIGHT TURN LEFT ON BENSCHOEMAN HIGH WAY PROCEED STRAIGHT TO PORGIETER STREET CARRY ON STRAIGHT TURN RIGHT ON JACOB MARE STREET PROCEED STRAIGHT TURN RIGHT INTO DAIRY MALL TAXI RANK. SAME WAY BACK.
- 7.1.1.2 Randburg (Sandton / Rosebank) (Origin), JOHANNESBURG METRO MALL TAXI RANK (Destination) -GPCOJ(RULLDTA)7244(1205HG1001RW00126923)FROM COSMO CITY TAXI RANK TURN LEFT ON SOUTH AFRICA RD AND TURN RIGHT ON HANS STRYDOM DR AND TURN RIGHT BOUNDARY RD PROCEED STRAIGHT AND TURN RIGHT JUICE STR AND TURN LEFT ON BEYER NAUDE AND CARRY ON STRAIGHT AND TURN LEFT ON JUDITH RD AND TURN RIGHT ON BARRY HERTZOG AVE PROCEED AND TURN LEFT ON EMPIRE RD AND TURN RIGHT ON JAN SMUTS AVE PROCEED OVER MANDELA BRIDGE INTO BREE STREET TAXI RANK. SAME WAY BACK.
- 7.1.1.2 Randburg (Sandton / Rosebank) (Origin), Johannesburg CBD (Central Region) (Destination) -GPCOJ(RULLDTA)7250(1205HG1205GJ00127038)FROM COSMO CITY TAXI RANK TURN LEFT ON UNITED STATES OF AMERICA DRIVE, TURN LEFT ON SOUTH AFRICA DRIVE, TURN RIGHT ON R512 HANS STRIJDOM DRIVE, PROCEED STRAIGHT AND TURN LEFT ON N1 NORTH, CARRY ON STRAIGHT AND TURN LEFT ON M1 SOUTH, PROCEED STRAIGHT AND TURN LEFT ON JOE SLOVO DRIVE, AND TURN RIGHT ON LOUIS BOTHA AVENUE, TURN LEFT ON CLAIM STREET AND TURN RIGHT ON PLEIN STREET, STRAIGHT INTO QUARTZ STREET TAXI RANK. SAME WAY BACK VIA TWIST STREET.
- 7.1.1.2 Randburg (Sandton / Rosebank) (Origin), RANDBURG MAIN TAXI RANK (Destination) -GPCOJ(RULLDTA)7259(1205HG1001RB00127149)FROM COSMO CITY TAXI RANK TURN LEFT ON UNITED STATES OF AMERICA DRIVE, TURN LEFT ON SOUTH AFRICA DRIVE, TURN RIGHT ON R512 HANS STRIJDOM DRIVE PROCEED STRAIGHT AND TURN LEFT ON HILL STR AND TURN RIGHT ON KENT STR AND TURN LEFT ON HARLEY STR AND TURN LEFT ON HENDRICK VERWOERD DR PROCEED AND TURN LEFT ON JAN SMUTS AVE AND TURN RIGHT INTO RANDURG MALL TAXI RANK. SAME WAY BACK.
- 7.1.1.2 Randburg (Sandton / Rosebank) (Origin), Strijdompark A (Hans Strijdom Dr) (Destination) -GPCOJ(RULLDTA)7260(1205HG1000GA00127150)FROM COSMO CITY TAXI RANK TURN LEFT ON UNITED STATES OF AMERICA DRIVE, TURN LEFT ON SOUTH AFRICA DRIVE, TURN RIGHT ON R512 HANS STRIJDOM DRIVE PROCEED STRAIGHT OVER THE FREE WAY AND TURN RIGHT ON CR. SWART DR AND LEFT ON GERHARDUS STR INTO STRIJDOM PARK TAXI RANK. SAME WAY BACK.
- 7.1.1.2 Randburg (Sandton / Rosebank) (Origin), SANDTON TAXI RANK (Destination) -GPCOJ(RULLDTA)7261(1205HG1001NO00127151)FROM COSMO CITY TAXI RANK TURN LEFT ON UNITED STATES OF AMERICA DRIVE, TURN LEFT ON SOUTH AFRICA DRIVE, TURN RIGHT ON R512 HANS STRIJDOM DRIVE AND TURN LEFT ON R564 WITKOPPEN RD AND TURN RIGHT ON WILLIAM NICOL DR PROCEED STRAIGHT AND TURN LEFT ON SANDTON DR PROCEED TO SANDTON CITY SHOPPING CENTRE. SAME WAY BACK.
- 7.1.1.2 DIEPSLOOT MAIN TAXI RANK (Origin), POLOKWANE CENTRE TAXI RANK* (Destination) -GPCOJ(RULLDTA)7242(1001RE1001XX00056300)FROM DIEPSLOOT TAXI RANK LOAD, TURN LEFT INTO R511,PROCEED STRAIGHT AND TURN RIGHT INTO N14,PROCEED STRAIGHT AND JOIN N1 NORTH,PROCEED STRAIGHT AND PASS PRETORIA,PHUMLANI,CAROUSEL ,KRANSKOP TOLL GATE,OFF RAMP INTO R101,PROCEED STRAIGHT INTO NABOOMSPRUIT,PASS POTGIETERSUS DROP OFF AT THABO MBEKI DRIVE,PROCEED STRAIGHT INTO POLOKWANE ON R101,TURN LEFT INTO NELSON MANDELA DRIVE,PROCEED STRAIGHT AND JOIN R521,TURN RIGHT INTO FLUOORSPAR STREET,TURN RIGHT IN TO BLAUBERG STREET,PROCEED STRAIGHT INTO POLOKWANE CENTRE DROP OFF AND LOAD AND RETURN BACK SAME ROUTE TO DIEPSLOOT TAXI RANK.
- 7.1.1.2 DIEPSLOOT MAIN TAXI RANK (Origin), POLOKWANE CENTRE TAXI RANK* (Destination) -GPCOJ(RULLDTA)7242.A1(1001RE1001XX00056301)FROM DIEPSLOOT TAXI RANK LOAD,TURN LEFT INTO

R511,PROCEED STRAIGHT AND TURN RIGHT INTO N14,PROCEED STRAIGHT AND JOIN N1 NORTH,PROCEED STRAIGHT AND PASS PRETORIA,PHUMLANI,CAROUSEL ,KRANSKOP TOLL GATE,PROCEED STRAIGHT AND PASS ZEBEDIELA PLAZA,PROCEED STRAIGHT INTO POLOKWANE,TURN LEFT INTO NELSON MANDELA DRIVE,PROCEED STRAIGHT AND JOIN R521,TURN RIGHT INTO FLUOORSPAR STREET,TURN RIGHT INTO BLAWBERG STREET,PROCEED STRAIGHT INTO POLOKWANE CENTRE TAXI RANK DROP OFF AND LOAD AND RETURN BACK SAME ROUTE TO DIEPSLOOT TAXI RANK.

- 7.1.1.2 DIEPSLOOT MAIN TAXI RANK (Origin), INDIAN CENTRE TAXI RANK (LOUIS TRICHARD)* (Destination) -GPCOJ(RULLDTA)7243(1001RE1001XY00056302)FROM DIEPSLOOT TAXI RANK LOAD, TURN LEFT INTO R511,PROCEED STRAIGHT AND TURN RIGHT INTO N14,PROCEED STRAIGHT AND JOIN N1 NORTH,PROCEED STRAIGHT AND PASS PRETORIA,PHUMLANI,CAROUSEL ,KRANSKOP TOLL GATE,PROCEED STRAIGHT AND PASS ZEBEDIELA PLAZA,PROCEED STRAIGHT INTO POLOKWANE ANDN JOIN GROBLERS STREET,TURN LEFT INTO MARKET STREET DROP OFF,PROCEED STRAIGHT AND JOIN LANDROS MAREE,PROCEED STRAIGHT AND JOIN N1 NORTH,PASS BOTLOKWA AND CAPRICON TOLL GATE,PROCEED STRAIGHT INTO LOUIS TRICHARD,TURN RIGHT INTO SIBASA ROAD,TURN RIGHT INTO ORANGE STREET,TURN LEFT INTO INDIAN CENTRE TAXI RANK DROP OFF AND LOAD AND RETURN BACK SAME ROUTE TO DIEPSLOOT TAXI RANK.
- 7.1.1.3 DIEPSLOOT MAIN TAXI RANK (Origin), Lonehill (Midrand / Ivory Park) (Destination) -GPCOJ(RULLDTA)7217(1001RE1000GA00057258)FROM DIEPSLOOT TAXI RANK TURN LEFT ON MAIN ROAD AND TURN RIGHT ON R511 PROCEED TO WILLIAM NICOL DR TURN LEFT ON MULBURTON DR PROCEED TO LONEHILL BOULAVARD AND TURN RIGHT INTO LONEHILL SHOPPING CENTRE. SAME WAY BACK.
- 7.1.1.3 Cresta Rank(Pendoring-North) (Pendoring Road) (Origin), RANDBURG MALL TAXI RANK @ JAN SMUTS & HENDRICK VERWOERD DRIVE (Destination) GPCOJ(RULLDTA)7226(1000EK1001L800057259)Start BEYERS NAUDE DRIVE (c/o BEYERS NAUDE and PASTEUR Rd), Turn Right PENDORING ROAD, Turn Left REPUBLIC ROAD, Turn Left HENDRIK VERWOERD DRIVE, Turn Right JAN SMUTS AVENUE, End JAN SMUTS AVENUE (c/o JAN SMUTS Av and SELKIRK St)

RETURN ROUTE

Start JAN SMUTS AVENUE (c/o JAN SMUTS Av and SELKIRK Av), Turn Left HENDRIK VERWOERD DRIVE, Turn Right REPUBLIC ROAD, Continue REPUBLIC ROAD, Turn Right PENDORING ROAD, Turn Left BEYERS NAUDE DRIVE, End (c/o BEYERS NAUDE Dr and PASTEUR Rd)

7.1.1.3 Cresta Mall (Beyers Naude Street) (Origin), RANDBURG MALL TAXI RANK @ JAN SMUTS & HENDRICK VERWOERD DRIVE (Destination) - GPCOJ(RULLDTA)7226.A1(1000EL1001L800057260)Start ARBOR ROAD, Turn Right WELTEVREDEN ROAD, Turn Right BEYERS NAUDE DRIVE, Turn Right PENDORING ROAD, Turn Left REPUBLIC ROAD, Turn Left HENDRIK VERWOERD DRIVE, Turn Right SELKIRK AVENUE, Turn Left JAN SMUTS AVENUE, End (c/o JAN SMUTS Av and HENDRIK VERWOERD Dr)

RETURN ROUTE

Start JAN SMUTS AVENUE (c/o JAN SMUTS Av and HENDRIK VERWOERD Dr), Turn Right SELKIRK AVENUE, Turn Left HENDRIK VERWOERD DRIVE, Turn Right REPUBLIC ROAD, Turn Right PENDORING ROAD, Turn Left BEYERS NAUDE DRIVE, Turn Left WELTEVREDEN ROAD, Turn Left ARBOR ROAD, End (ARBOR Rd)

7.1.1.3 RANDBURG MALL TAXI RANK @ JAN SMUTS & HENDRICK VERWOERD DRIVE (Origin), SPAR (HONEYDEW TAXI RANK) (Destination) - GPCOJ(RULLDTA)7227(1001L81001ZG00057261)Start JAN SMUTS AVENUE (c/o JAN SMUTS Av and HENDRIK VERWOERD Dr), Turn Right SELKIRK AVENUE, Continue HARLEY STREET, Turn Right SURREY AVENUE, Turn Left HILL STREET, Continue HANS SCHOEMAN STREET, Turn Right PRES FOUCHE STREET, Turn Left KELLY AVENUE, Turn Right YSTERHOUT DRIVE, Turn Right BEYERS NAUDE DRIVE, Continue MAIN (M5) ROAD, End (c/o MAIN Rd and BLUEBERRY Rd)

RETURN ROUTE

Start MAIN (M5) ROAD (c/o MAIN Rd and BLUEBERRY Rd), Continue BEYERS NAUDE DRIVE, Turn Left YSTERHOUT DRIVE, Turn Left KELLY AVENUE, Turn Right PRES FOUCHE STREET, Turn Left HANS SCHOEMAN STREET, Continue HILL STREET, Turn Right SURREY AVENUE, Turn Left HARLEY STREET, Continue SELKIRK AVENUE, Turn Left JAN SMUTS AVENUE, End (c/o JAN SMUTS Av and HENDRIK VERWOERD Dr)

7.1.1.3 RANDBURG MALL TAXI RANK @ JAN SMUTS & HENDRICK VERWOERD DRIVE (Origin), Hillfox Rank (Hendrick Potgieter Road) (Destination) - GPCOJ(RULLDTA)7228(1001L81000EB00057262)Start JAN SMUTS AVENUE (c/o JAN SMUTS Av and SELKIRK St), Continue HENDRIK VERWOERD DRIVE, Turn Left DOVER STREET, Turn Right MAIN AVENUE, Turn Left OXFORD STREET, Turn Left HANS STRIJDOM DRIVE, Turn Right HANS SCHOEMAN STREET, Continue YSTERHOUT DRIVE, Turn Left BEYERS NAUDE DRIVE, Turn Right JIM FOUCHE ROAD, Turn Left HENDRIK POTGIETER ROAD, Turn Left ALBERT STREET, End (c/o ALBERT St and GANSIEBOS St)

- 7.1.1.3 RANDBURG MALL TAXI RANK @ JAN SMUTS & HENDRICK VERWOERD DRIVE (Origin), Hillfox Rank (Hendrick Potgieter Road) (Destination) GPCOJ(RULLDTA)7228.A1(1001L81000EB00057263)Start HENDRIK VERWOERD DRIVE (c/o JAN SMUTS Av and HENDRIK VERWOERD Dr), Turn Right REPUBLIC ROAD, Turn Right HANS STRIJDOM DRIVE, Turn Left HANS SCHOEMAN STREET, Continue YSTERHOUT DRIVE, Turn Left BEYERS NAUDE DRIVE, Turn Right JIM FOUCHE ROAD, Turn Left HENDRIK POTGIETER ROAD, Turn Left ALBERT STREET, Turn Right GANSIEBOS STREET, Turn Right OUPITJIE AVENUE, End (c/o OUPITJIE Av)
- 7.1.1.3 RANDBURG MALL TAXI RANK @ JAN SMUTS & HENDRICK VERWOERD DRIVE (Origin), Trade Centre (Trade Centre(Constatia Kloof)) (Destination) GPCOJ(RULLDTA)7228.A2(1001L81000EC00057264)Start JAN SMUTS AVENUE (c/o JAN SMUTS Av and HENDRIK VERWOERD Dr), Turn Right SELKIRK AVENUE, Continue HARLEY STREET, Turn Right SURREY AVENUE, Turn Left HILL STREET, Continue HANS SCHOEMAN STRE, Continue YSTERHOUT DRIVE, Turn Left MOLOPE ROAD, Turn Left BEYERS NAUDE DRIVE, Turn Right JIM FOUCHE ROAD, Turn Left J G STRIJDOM ROAD, Turn Left CORNELIUS STREET, Backtrack CORNELIUS STREET, Turn Left J G STRIJDOM ROAD, Turn Right SPRINGHAAS ROAD, Turn Left RHINOCEROS ROAD, End (c/o RHINOCEROS Rd and HENDRIK POTGIETER Rd)

RETURN ROUTE

Start RHINOCEROS ROAD (c/o RHINOCEROS Rd and HENDRIK POTGIETER Rd), Turn Right SPRINGHAAS ROAD, Turn Left J G STRIJDOM ROAD, Turn Right CORNELIUS STREET, Backtrack CORNELIUS STREET, Turn Right J G STRIJDOM ROAD, Turn Right JIM FOUCHE ROAD, Turn Left BEYERS NAUDE DRIVE, Turn Right MOLOPE ROAD, Turn Right YSTERHOUT DRIVE, Continue HANS SCHOEMAN STREET, Continue HILL STREET, Turn Right SURREY AVENUE, Turn Left HARLEY STREET, Continue SELKIRK AVENUE, Turn Left JAN SMUTS AVENUE, End (c/o JAN SMUTS Av and HENDRIK VERWOERD Dr)

- 7.1.1.3 RANDBURG MALL TAXI RANK @ JAN SMUTS & HENDRICK VERWOERD DRIVE (Origin), Boskruin (Roodepoort) (Destination) - GPCOJ(RULLDTA)7229(1001L81000F100057265)FROM RANDBURG MALL TAXI RANK TURN LEFT ON JAN SMUTS AVE AND TURN LEFT HENDRICK VERWOERD DR AND TURN RIGHT HARLEY ROAD AND TURN RIGHT ON SURREY STREET AND TURN LEFT ON HILL STREET PROCEED TO HANS SCHOEMAN, YSTERHOUT DR, AND TURN RIGHT ON KELLY STREET INTO BOSKRUIN. SAME WAY BACK.
- 7.1.1.3 RANDBURG MALL TAXI RANK @ JAN SMUTS & HENDRICK VERWOERD DRIVE (Origin), Johannesburg Other (Johannesburg South) (Destination) - GPCOJ(RULLDTA)7230(1001L81000F100057266)FROM RANDBURG MALL TAXI RANK TURN LEFT ON JAN SMUTS AVE AND TURN RIGHT ON HENDRICK VERWOERD DR AND TURN LEFT ON DOVE STREET AND TURN LEFT ON KENT STREET AND TURN RIGHT HILL STREET AND TURN RIGHT ON HANS STRYDOM DR PROCEED TO R512 CARRY ON STRAIGHT AND PASS LANSERIA AIRPORT. DROP OFF AND LOAD.

RETURN USING SAME ROUTE

- 7.1.1.3 RANDBURG MALL TAXI RANK @ JAN SMUTS & HENDRICK VERWOERD DRIVE (Origin), Johannesburg Other (Johannesburg South) (Destination) - GPCOJ(RULLDTA)7231(1001L81000F100057267)FROM RANDBURG TAXI MALL TURN LEFT ON JAN SMUTS AVENUE AND TURN RIGHT ON HENDRICK VERWOERD DRIVE PROCEED STRAIGHT TO MAIN ROAD, CARRY ON STRAIGHT TURN LEFT ON WILLIAM NICOL DRIVE PROCEED STRAIGHT TO R511 UP TO PELINDABA TURN LEFT ON CHURCH STREET PROCEED STRAIGHT TO SANGIRO CHICKEN FARM SAME WAY BACK.
- 7.1.1.4 RANDBURG MALL TAXI RANK @ JAN SMUTS & HENDRICK VERWOERD DRIVE (Origin), North Riding Shopping Centre (Hanstrijdom RLYN) (Destination) - GPCOJ(RULLDTA)7232(1001L81000G900057268)Start JAN SMUTS AVENUE (c/o JAN SMUTS Av and SELKIRK St), Continue HENDRIK VERWOERD DRIVE, Turn Left STREET, Continue BOND STREET, Turn Right MAIN AVENUE, Turn Left OXFORD STREET, Turn Right HANS STRIJDOM DRIVE, Turn Left C.R. SWART DRIVE, Continue PUTTICK AVENUE, Turn Right DENNE STREET, Turn Left HARDEKOOL STREET, Continue KEURBOOM STREET, Turn Right TAURUS ROAD, Turn Left DRYSDALE ROAD, Continue OLIEVENHOUT AVENUE, Continue NORTHGATE STREET, End (c/o NORTHGATE St and NORTHGATE St)

RETURN ROUTE

Start NORTHGATE STREET (c/o NORTHGATE St and NORTHGATE St), Continue OLIEVENHOUT AVENUE, Continue DRYSDALE ROAD, Turn Right TAURUS ROAD, Turn Left KEURBOOM STREET, Continue HARDEKOOL STREET, Turn Right DENNE STREET, Turn Left PUTTICK AVENUE, Continue C.R. SWART DRIVE, Turn Right HANS STRIJDOM DRIVE, Turn Left OXFORD STREET, Turn Right MAIN AVENUE, Turn Left BOND STREET, Continue STREET, Turn Right HENDRIK VERWOERD DRIVE, Continue JAN SMUTS AVENUE, End (c/o JAN SMUTS Av and SELKIRK St)

7.1.1.4 RANDBURG MALL TAXI RANK @ JAN SMUTS & HENDRICK VERWOERD DRIVE (Origin), North Riding Shopping Centre (Hanstrijdom RLYN) (Destination) - GPCOJ(RULLDTA)7232.A1(1001L81000G900057269)Start OLIEVENHOUT AVENUE (c/o OLIEVENHOUT Av and STREET), Turn Right HANS STRIJDOM DRIVE, Turn Left OXFORD STREET, Turn Right MAIN AVENUE, Turn Left BOND STREET, Continue STREET, Turn Right HENDRIK VERWOERD DRIVE, Continue JAN SMUTS AVENUE, End (c/o JAN SMUTS Av and SELKIRK Av)

- 7.1.1.4 RANDBURG MALL TAXI RANK @ JAN SMUTS & HENDRICK VERWOERD DRIVE (Origin), Vuras (Rock Cottage) (Hans Road) (Destination) - GPCOJ(RULLDTA)7233(1001L81000DN00057270)FROM RANDBURG MALL TAXI RANK TURN LEFT ON JAN SMUTS AND TURN LEFT ON HENDRICK VERWOERD DR AND TURN RIGHT ON HARLEY STREET AND TURN RIGHT SURREY STREET AND TURN LEFT ON HILL STREET PROCEED TO HANS SCHOEMAN DR AND JOINT YSTERHOUT DR, JOHN VORSTER ROAD, TAYLOR AVE AND TURN LEFT ON PAUL KRUGER ROAD INTO HONEYDEW RIDGE SHOPPING CENTRE. SAME WAY BACK.
- 7.1.1.4 RANDBURG MALL TAXI RANK @ JAN SMUTS & HENDRICK VERWOERD DRIVE (Origin), Lion park(Lanseria) (Next to Lanseria Airport) (Destination) GPCOJ(RULLDTA)7234(1001L81000GE00057271)Start JAN SMUTS AVENUE (c/o JAN SMUTS Av and SELKIRK Av), Continue HENDRIK VERWOERD DRIVE, Continue HENDRIK VERVOERD DRIVE, Continue MAIN ROAD, Continue WILLIAM NICOL DRIVE, Turn Left URANIUM STREET, Turn Right CEDAR AVENUE, Continue RIETVALLEI ROAD, Continue SIXTH ROAD, Turn Left M34 ROAD, Turn Right SIXTH ROAD, Turn Left MIDDEL (R512) STREET, Continue R512, Continue R512 ROAD, End (c/o R512 Rd and M34 Rd)

RETURN ROUTE

Start R512 ROAD (c/o R512 Rd and M34 Rd), Continue R512, Continue MIDDEL (R512) STREET, Turn Right SIXTH ROAD, Turn Left M34 ROAD, Turn Right SIXTH ROAD, Continue SIXTH ROAD, Continue RIETVALLEI ROAD, Continue CEDAR AVENUE, Turn Left URANIUM STREET, Continue WILLIAM NICOL DRIVE, Turn Right MAIN ROAD, Continue HENDRIK VERVOERD DRIVE, Continue HENDRIK VERWOERD DRIVE, Continue JAN SMUTS AVENUE, End (c/o JAN SMUTS Av and SELKIRK Av)

- 7.1.1.4 RANDBURG MALL TAXI RANK @ JAN SMUTS & HENDRICK VERWOERD DRIVE (Origin), BRYANSTON TEMPORARY ALLOCATED TAXI RANK (Destination) - GPCOJ(RULLDTA)7235(1001L81001L000057276)Start HENDRIK VERWOERD DRIVE (c/o HENDRIK VERWOERD Dr and JAN SMUTS Av), Turn Left REPUBLIC ROAD, Turn Left WILLIAM NICOL DRIVE, End (c/o WILLIAM NICOL Dr and GROSVENOR Rd)
- 7.1.1.4 RANDBURG MALL TAXI RANK @ JAN SMUTS & HENDRICK VERWOERD DRIVE (Origin), MARINA (Rand Park Ridge) (Destination) - GPCOJ(RULLDTA)7238(1001L81000EB00057277)Start JAN SMUTS AVENUE (c/o JAN SMUTS Av and HENDRIK VERWOERD Dr), Turn Right SELKIRK AVENUE, Continue HARLEY STREET, Turn Right SURREY AVENUE, Turn Left HILL STREET, Continue HANS SCHOEMAN STREET, Continue YSTERHOUT DRIVE, Turn Right BEYERS NAUDE DRIVE, Continue MAIN (M5) ROAD, Turn Right MARINA STREET, Backtrack MARINA STREET, End (c/o MARINA St and ROAD)

RETURN ROUTE

Start MARINA STREET (c/o MARINA St and ROAD), Turn Left MAIN (M5) ROAD, Continue BEYERS NAUDE DRIVE, Turn Left YSTERHOUT DRIVE, Continue HANS SCHOEMAN STREET, Continue HILL STREET, Turn Right SURREY AVENUE, Turn Left HARLEY STREET, Continue SELKIRK AVENUE, Turn Left JAN SMUTS AVENUE, End (c/o JAN SMUTS Av and HENDRIK VERWOERD Dr)

7.1.1.4 SANDRINGHAM MAIN TAXI RANK (Origin), Strydom Park Taxi Rank (Randburg) (Destination) -GPCOJ(RULLDTA)7240(1001KV10017P00057278)Start MAIN (M5) ROAD (MAIN Rd and PETER Rd), Continue BEYERS NAUDE DRIVE, Turn Left C.R. SWART DRIVE, Continue ROCKY STREET, End (c/o ROCKY St and HANS STRIJDOM Dr)

RETURN ROUTE

Start ROCKY STREET (c/o ROCKY St and HANS STRIJDOM Dr), Continue C.R. SWART DRIVE, Turn Right BEYERS NAUDE DRIVE, Continue MAIN (M5) ROAD, End (c/o MAIN Rd and PETER Rd)

7.1.1.4 DIEPSLOOT MAIN TAXI RANK (Origin), Bree A (Bree Street) (Destination) -GPCOJ(RULLDTA)7210.A1(1001RE1000F100057257)Start WEST STREET (c/o WEST ST and BREE St), Continue QUEEN ELIZABETH, Continue BERTHA STREET, Continue JAN SMUTS AVENUE, Continue WILLIAM NICOL DRIVE, Continue MAIN ROAD, Turn Left WITKOPPEN ROAD, Turn Left WILLIAM NICOL DRIVE (and Continue Right), End (c/o WILLIAM NICOL Dr and FOURWAYS Blvd) RETURN ROUTE Start WILLIAM NICOL DRIVE (c/o WILLIAM NICOL Dr and FOURWAYS Blvd), Turn Left WITKOPPEN ROAD, Turn Right MAIN ROAD, Continue WILLIAM NICOL DRIVE, Continue JAN SMUTS AVENUE, Continue BERTHA STREET,

Continue QUEEN ELIZABETH, Continue WEST STREET, End (c/o WEST ST and BREE St

7.1.1.4 DIEPSLOOT MAIN TAXI RANK (Origin), Bree A (Bree Street) (Destination) -GPCOJ(RULLDTA)7210(1001RE1000F100057256)Start WEST STREET (c/o WEST St and BREE St), Continue QUEEN ELIZABETH, Continue BERTHA STREET, Continue JAN SMUTS AVENUE, Turn Right WILLIAM NICOL DRIVE, Continue WILLIAM NICOL DRIVE, Continue WILLIAM NICOL DRIVE, End (c/o WILLIAM NICOL Dr and

SLOANE St)

- 7.1.1.4 HONEYDEW (Origin), FOURWAYS TEMPORARY ALLOCATED TAXI RANK (Destination) -GPCOJ(RULLDTA)7204(1001ZF1001NS00057255)Start EUREKA STREET (c/o EUREKA St and MARINA St), Turn Left ALEXANDER STREET, Turn Right CONSTANTIA STREET, Turn Right BOUNDARY ROAD, Turn Right HONEYDEW WEST ROAD, Turn Left MAIN (M5) ROAD, Turn Left NORTHUMBERLAND AVENUE, Continue WITKOPPEN ROAD, Turn Left CEDAR AVENUE, Turn Right FOURWAYS BOULEVARD, End (c/o FOURWAYS Blvd and WILLIAM NICOL Dr)
- 7.1.1.5 DIEPSLOOT MAIN TAXI RANK (Origin), Johannesburg Other (Johannesburg South) (Via Point 1), Johannesburg Other (Johannesburg South) (Stopping Point 1), Lonehill (Midrand / Ivory Park) (Destination) -GPCOJ(RULLDTA)7217.A1(1001RE12059J00058064)FROM DIEPSLOOT TAXI RANK TURN LEFT ON R511 PROCEED AND TURN LEFT ON ERLING ROAD, TURN LEFT ON LYNX ROAD, TURN RIGHT ON CARACAL ROAD AND TURN RIGHT ON M71(MAIN ROAD) CARRY ON STRAIGHT AND TURN RIGHT ON LONEHILL BOULEVARD, AND PROCEED STRAIGHT AND TURN LEFT INTO LONEHILL SHOPPING CENTRE.

RETURN USING SAME ROUTE

7.1.1.5 DIEPSLOOT MAIN TAXI RANK (Origin), Johannesburg South (Stopping Point 1), HONEYDEW (Destination) -GPCOJ(RULLDTA)7212(1001RE11008Z00058070)FROM DIEPSLOOT TAXI RANK TURN LEFT ON MAIN AND TURN RIGHT ON R511 PROCEED STRAIGHT AND TURN RIGHT ON R564 WITKOPPEN ROAD CARRY ON STRAIGHT PROCEED TO NORTHTHUMBERLAND AVE AND TURN RIGHT ON BEYERSNAUDE DR AND TURN RIGHT ON PETER ROAD INTO SANDSPRUIT TAXI RANK. SAME WAY BACK

RETURN USING SAME ROUTE

- 7.1.1.5 DIEPSLOOT MAIN TAXI RANK (Origin), Randburg Other (Diepsloot) (Via Point 1), Randburg Other (Diepsloot) (Stopping Point 1), Strijdompark B (Gerhard Street) (Destination) - GPCOJ(RULLDTA)7219(1001RE1206000058072)FROM DIEPSLOOT TAXI RANK TURN LEFT ON MAIN ROAD AND RIGHT ON R511 PROCEED AND TURN RIGHT ON WILLIAM NICOL FREEWAY CARRY ON AND TURN OFF AT HANSTRYDOM OFF RAMP AND TURN LEFT ON HANSTRYDOM DR AND TURN LEFT ON CR SWART DR PROCEED AND TURN LEFT GERHARDUS STREET INTO TAXI RANK. SAME WAY BACK. RETURN USING SAME ROUTE
- 7.1.1.5 DIEPSLOOT MAIN TAXI RANK (Origin), MIDRAND MAIN TAXI RANK @ HALFWAY HOUSE (Destination) -GPCOJ(RULLDTA)7215(1001RE1001KN00058075)FROM DIEPSLOOT TAXI RANK TURN LEFT ON MAIN ROAD AND TURN LEFT ON R511 PROCEED TURN RIGHT ON R562 CARRY ON STRAIGHT TURN RIGHT ON M55 PROCEED STRAIGHT AND TURN LEFT ON ARTHUR AVE PROCEED TO WALTON STREET TO NEW ROAD PROCEED STRAIGHT TURN RIGHT ON OLD PRETORIA MAIN ROAD CARRY ON STRAIGHT TURN LEFT ON CHURCH STREET TURN RIGHT ON MARKET STREET STRAIGHT INTO MIDRAND TAXI RANK. SAME WAY BACK.

RETURN USING SAME ROUTE

- 7.1.1.5 RANDBURG MAIN TAXI RANK (Origin), Inanda (Kya Sand Road) (Destination) -GPCOJRULLDTA7205(1001RB1000GF00058488)FROM RANDURG TAXI MALL LEFT ON JAN SMUTS AVE RIGHT ON HENDRICK VERWOERD DR TURN LEFT ON DOVER STREET RIGHT ON MAIN AVE AND LEFT ON OXFORD ROAD PROCEED STRAIGHT TO HANS STRYDOM DR AND TURN ON WITKOPPEN ROAD AND LEFT ON RIVER BAND ROAD AND LEFT ON VLOOT AND LEFT ON AQULHAS STREET TO BRIDGE TOWN GATE WESTERN SIDE AND TURN BACK AGAIN ON RIVER BAND RIGHT AGAIN TO INANDA AND KYASAND INDUSTRIAL AND SAME WAY BACK
- 7.1.1.5 RANDBURG MAIN TAXI RANK (Origin), DIEPSLOOT MAIN TAXI RANK (Destination) -GPCOJRULLDTA7206(1001RB1001RE00058489)FROM DIEPSLOOT TAXI RANK TURN LEFT ON MAIN ROAD AND TURN RIGHT R511 PROCEED STRAIGHT INTO WILLIAM NICOL DR AND TURN RIGHT ON MAIN ROAD PROCEED TO HENDRICK VERWOERD DR AND TURN LEFT ON JAN SMUTS AVE TURN RIGHT INTO RANDBURG MALL TAXI RANK SAME WAY BACK.
- 7.1.1.5 DIEPSLOOT MAIN TAXI RANK (Origin), RANDBURG MAIN TAXI RANK (Destination) -GPCOJRULLDTA)7206.A1(1001RE1001RB00058490)FROM DIEPSLOOT TAXI RANK TURN LEFT ON MAIN ROAD TURN LEFT ON R511 TURN LEFT ON R114 PASS KOELDOE CAFÉ PROCEED STRAIGHT UP TO LION PARK PRODUCE AND TURN LEFT ON CEDAR ROAD CARRY ON STRAIGHT PASS CHARTWELL AND TURN LEFT ON WITKOPPEN ROAD AND TURN RIGHT ON WILLIAM NICOL PROCEED AND TURN RIGHT ON MAIN ROAD PROCEED TO HENDRICK VERWOERD DR AND TURN LEFT ON JAN SMUTS AVE AND RIGHT INTO RANDBURG MALL TAXI RANK SAME WAY BACK.
- 7.1.1.5 DIEPSLOOT MAIN TAXI RANK (Origin), RANDBURG MAIN TAXI RANK (Destination) -GPCOJ(RULLDTA7206.A2(1001RE1001RB00058491)FROM DIEPSLOOT TAXI RANK TURN LEFT ON MAIN ROAD TURN LEFT ON R511 TURN LEFT ON R114 PASS KOELDOE CAFÉ PROCEED STRAIGHT UP TO LION PARK SUPER MARKET AND TURN LEFT ON R512 PROCEED STRAIGHT TO HANSTRYDOM DR AND TURN LEFT

OXFORD AND TURN RIGHT ON MAIN AVE AND TURN LEFT BOND STREET AND TURN RIGHT HENDRICK VERWOERD AND TURN LEFT JAN SMUTH AVE AND TURN RIGHT INTO RANDBURG MALL TAXI RANK SAME WAY BACK.

- 7.1.1.5 DIEPSLOOT MAIN TAXI RANK (Origin), Inanda (Kya Sand Road) (Destination) -GPCOJRULLDTA)7207(1001RE1000GF00058492)7207 FROM DIEPSLOOT TAXI RANK TURN LEFT ON MAIN ROAD TURN RIGHT ON R511 PROCEED TO WILLIAM NICOL DR TURN RIGHT ON R564 WITKOPPEN ROAD PROCEED AND TURN RIGHT ON R512 HANSTRYDOM DR AND TURN RIGHT ON RIVER BEND AND TURN LEFT ON HOME STEAD ROAD AND TURN LEFT SPESBONA ROAD PROCEED TO NORTH ROAD AND RIGHT ON MAIN ROAD AND RIGHT KYASAND ROAD INTO INANDA SAME WAY BACK.
- 7.1.1.5 DIEPSLOOT MAIN TAXI RANK (Origin), Inanda (Kya Sand Road) (Destination) -GPCOJ(RULLDTA)7207.A1(1001RE1000GF00058493)7207.A1 FROM DIEPSLOOT TAXI RANK TURN RIGHT ON MAIN ROAD AND TURN RIGHT AT EXT 4 AND PROCEED TO EXT 9 TURN LEFT ON R114 CARRY ON STRAIGHT AND TURN LEFT ON R512 HANS STRYDOM DR PROCEED STRAIGHT AND TURN LEFT RIVER ROAD IN AND OUT KYASAND INDUSTRIAL AND TURN LEFT ON HOME STEAD ROAD AND TURN RIGHT SPESBONA ROAD PROCEED TO NORTH ROAD AND RIGHT ON MAIN ROAD AND RIGHT KYASAND ROAD INTO INANDA SAME WAY BACK.
- 7.1.1.6 DIEPSLOOT MAIN TAXI RANK (Origin), PLEIN QUARTZ (Destination) -GPCOJ(RULLDTA)7209(1001RE1A43VI00058494)FROM DIEPSLOOT TAXI RANK TURN LEFT ON MAIN ROAD AND TURN RIGHT ON R511 WILLIAM NICOL DR TURN LEFT ON WITKOPPEN ROAD TURN RIGHT ON RIVONIA ROAD AND TURN LEFT N1 NORTH AND TURN RIGHT ON M1 SOUTH PROCEED AND TURN OFF ON JOSLOVO DR AND RIGHT INTO LOUIS BOTHA ROAD AND LEFT ON CLAIM STRAIGHT AND RIGHT ON PLEIN STREET TO QUARDTZ AND BACK VIA TWIST STREET AND TURN LEFT TO M1 NORTH PROCEED AND TURN LEFT ON CONCRETE FREE WAY TO ROODEPORT AND TURN OF ON RIVONIA OFF RAMP TURN RIGHT ON RIVONIA ROAD AND TURN LEFT ON WITKOPPEN ROAD PROCEED STRAIGHT AND TURN RIGHT ON MAIN ROAD AND TURN LEFT ON LONEHILL BOULEVARD PROCEED TO MURLBARTON DR TURN RIGHT ON R511 TO DIEPSLOOT.
- 7.1.1.6 DIEPSLOOT MAIN TAXI RANK (Origin), JUSKEI PARK (Destination) -GPCOJ(RULLDTA)7213(1001RE1001TW00058495)FROM DIEPSLOOT TAXI RANK TURN LEFT ON MAIN ROAD AND TURN RIGHT ON R511 PROCEED TO WILLIAM NICOL DR TURN RIGHT ON R564 WITKOPPEN ROAD PROCEED STRAIGHT AND TURN LEFT ON PRITCHARD STREET CARRY ON STRAIGHT AND TURN RIGHT ON HYPERON STREET AND TURN LEFT ON BELLARIS DR AND DRIVE UP TO BELL AIR SHOPPING MALL SAME WAY BACK.
- 7.1.1.6 DIEPSLOOT MAIN TAXI RANK (Origin), JUSKEI PARK (Destination) -GPCOJ(RULLDTA)7213.A1(1001RE1001TW00058496)FROM DIEPSLOOT TAXI RANK TURN RIGHT ON MAIN ROAD AND TURN RIGHT ON EXT 4 PROCEED TO EXT 9 AND TURN LEFT ON R114 PROCEED TO LION PARK PRODUCE AND TURN LEFT ON CEDAR CARRY ON STRAIGHT AND TURN RIGHT ON R564 WITKOPPEN ROAD AND TURN LEFT ON PRITCHARD STREET CARRY ON STRAIGHT AND TURN RIGHT ON HYPERON STREET AND TURN LEFT ON BELLARIS DR AND DRIVE UP TO BELL AIR SHOPPING MALL SAME WAY BACK.
- 7.1.1.6 DIEPSLOOT MAIN TAXI RANK (Origin), FOURWAYS SHOPPING CENTRE MAIN TAXI RANK (Destination) -GPCOJ(RULLDTA)7214(1001RE1001LE00058497)7214 FROM DIEPSLOOT TAXI RANK TURN LEFT ON MAIN ROAD AND TURN RIGHT ON R511 PROCEED TO WILLIAM NICOL AND TURN LEFT ON LESLIE STREET IN DESIGN QUARTER SHOPPING MALL. SAME WAY BACK.
- 7.1.1.6 Zewefontein (Zewefontein) (Origin), RANDBURG MALL TAXI RANK @ JAN SMUTS & HENDRICK VERWOERD DRIVE (Destination) - GPCOJ(RULLDTA)7216(1000GG1001L800058498)7216 FROM ZEVENFONTEIN TAXI RANK TURN LEFT ON CEDAR ROAD CARRY ON STRAIGHT AND TURN LEFT ON WILLIAM NICOL DR PROCEED AND TURN RIGHT TO MAIN ROAD PROCEED STRAIGHT INTO HENDRICK VERWOERD DR CARRY ON AND TURN LEFT ON JAN SMUTS AVE TURN RIGHT INTO RANDBURG MALL TAXI RANK SAME WAY BACK.
- 7.1.1.6 DIEPSLOOT MAIN TAXI RANK (Origin), RIVONIA (Destination) -GPCOJ(RULLDTA)7218(1001RE1001TX00058499)FROM DIEPSLOOT TAXI RANK TURN LEFT ON MAIN ROAD AND TURN RIGHT ON R511 PROCEED TO WILLIAM NICOL DR AND TURN LEFT ON WITKOPPEN ROAD TURN RIGHT ON RIVONIA ROAD TURN LEFT ON MUTUAL STREET AND TURN LEFT ON RIVONIA BOULEVARD INTO RIVONIA MEWS SAME WAY BACK.
- 7.1.1.6 Zewefontein (Zewefontein) (Origin), JOHANNESBURG METRO MALL TAXI RANK (Destination) -GPCOJ(RULLDTA)7220(1000GG1001RW00058500)FROM ZEVENFONTEIN TAXI RANK TURN LEFT ON CEDAR ROAD PROCEED STRAIGHT AND LEFT ON WITKOPPEN ROAD AND PROCEED TO RIVONIA ROAD TURN LEFT ON N1 NORTH AND TURN RIGHT ON M1 SOUTH ON BEN SCHOEMAN FREEWAY PROCEED AND TURN LEFT ON HOUGHTON DR TURN RIGHT LOUIS BOTHA AVE TURN LEFT ON CLAIM STREET TURN RIGHT PLEIN STREET AND TURN RIGHT TO QUARTZ TAXI RANK. SAME WAY BACK.
- 7.1.1.6 RANDBURG MAIN TAXI RANK (Origin), Olievenhoutbosch (Olievenhoutbosch) (Destination) -GPCOJ(RULLDTA)7222(1001RB135MO400058501)FROM RANDBURG MALL TAXI RANK TURN RIGHT ON JAN SMUTS AVE AND TURN RIGHT ON HENDRICK VERWOERD DR PROCEED TO M71 MAIN ROAD TURN LEFT ON

R55 PROCEED STRAIGHT TO OLIEVENHOUTBOSCH TAXI RANK. SAME WAY BACK

- 7.1.1.6 Post Office(Lanseria Airport) (Next to Lanseria Airport) (Origin), PLEIN QUARTZ (Destination) -GPCOJ(RULLDTA)7241(1000GQ1A43VI00058507)FROM LANSERIA TAXI RANK TURN LEFT ON R512 PROCEED TO HANS STRYDOM DR CARRY ON N1 NORTH AND TURN LEFT ON M1 SOUTH PROCEED ON BEN SCHOEMAN FREEWAY AND TURN LEFT ON JOE SLOVO DR, HOUGHTON DR TURN RIGHT LOUIS BOTHA AVE TURN LEFT ON CLAIM STREET TURN RIGHT PLEIN STREET AND TURN RIGHT TO QUARTZ TAXI RANK. SAME WAY BACK VIA TWIST STREET
- 7.1.1.6 RANDBURG MALL TAXI RANK @ JAN SMUTS & HENDRICK VERWOERD DRIVE (Origin), Lonehill (Midrand / Ivory Park) (Destination) GPCOJ(RULLDTA)7203(1001L81000GA00057254)FROM RANDURG MALL TAXI RANK TURN RIGHT ON JAN SMUTS AVE AND TURN RIGHT ON SELKIRK STREET AND TURN RIGHT ON HENDRICK VERWOERD DR PROCEED STRAIGHT AND TURN LEFT WILLIAM NICOL DR CARRY ON STRAIGHT AND TURN RIGHT WITKOPPEN ROAD TURN LEFT ON LESLIE AVE TURN RIGHT TURLEY ROAD AND TURN LEFT ON CHEYNEY ROAD PROCEED TO CONCOURSE CR AND TURN LEFT BOULEVARD UP TO LONEHILL SHOPPING COMPLEX SAME WAY BACK.
- 7.1.1.7 RANDBURG MALL TAXI RANK @ JAN SMUTS & HENDRICK VERWOERD DRIVE (Origin), FOURWAYS TEMPORARY ALLOCATED TAXI RANK (Destination) - GPCOJ(RULLDTA)7202(1001L81001NS00057253)Start JAN SMUTS AVENUE (c/o JAN SMUTS Av and SELIKIRK St), Continue HENDRIK VERVOERD DRIVE, Continue MAIN ROAD, Continue WILLIAM NICOL DRIVE, Turn Left FOURWAYS BOULEVARD, Turn Right CEDAR AVENUE, Turn Right URANIUM STREET, Turn Left BUSHWILLOW AVENUE, End (c/o BUSHWILLOW Av and RICHARD Rd)
- 7.1.1.7 RANDBURG MALL TAXI RANK @ JAN SMUTS & HENDRICK VERWOERD DRIVE (Origin), Strijdompark A (Hans Strijdom Dr) (Destination) - GPCOJ(RULLDTA)7201(1001L81000GA00057252)Start JAN SMUTS AVENUE (c/o JAN SMUTS Av and SELKIRK St), Continue HENDRIK VERWOERD DRIVE, Turn Left DOVER STREET, Turn Right YORK AVENUE, Turn Left BOND STREET, Continue ETON AVENUE, Turn Left OXFORD STREET, End (c/o C.R SWART Dr and HANS STRIJDOM Dr)
- 7.1.1.7 Zewefontein (Zewefontein) (Origin), Johannesburg South (Via Point 1), Johannesburg South (Stopping Point 1), Lonehill (Midrand / Ivory Park) (Destination) - GPCOJ(RULLDTA)7211(12060P11008Z00057984)FROM ZEVENFONTIEN TAXI RANK TURN LEFT ON CEDAR ROAD PROCEED STRAIGHT AND TURN LEFT ON URANIUM STREET PROCEED TO MURLBARTON DR PROCEED TO LONEHILL BOULEVARD TURN RIGHT INTO LONEHILL COMPLEX SAME WAY BACK. RETURN USING SAME ROUTE
- 7.1.1.7 Zewefontein (Zewefontein) (Origin), MIDRAND MAIN TAXI RANK (Via Point 1), MIDRAND MAIN TAXI RANK (Destination) GPCOJ(RULLDTA)7237(11008Z1001KO00057985)FROM ZEVENFONTEN TAXI RANK TURN LEFT ON CEDAR ROAD AND TURN LEFT ON URANIUM STREET AND PROCEED TO MULBARTON DR STRAIGHT INTO LONEHILL BOULEVARD AND TURN LEFT ON M71 PROCEED STRAIGHT AND TURN LEFT ON R55 AND AGAIN TURN RIGHT ON AUTHER AVE PROCEED INTO WALTON STREET PROCEED INTO NEW ROAD AND TURN RIGHT ON OLD PRETORIA ROAD AND TURN LEFT ON CHURCH STREET AND TURN RIGHT ON MARKET STREET INTO MIDRAND TAXI RANK. SAME WAY BACK.

RETURN USING SAME ROUTE

7.1.1.7 Zewefontein (Zewefontein) (Origin), HONEYDEW (Via Point 1), HONEYDEW (Via Point 2), HONEYDEW (Stopping Point 1), HONEYDEW (Destination) - GPCOJ(RULLDTA)7221(12060P1001ZF00057986)FROM ZEVENFONTEIN TURN LEFT ON CEDAR ROAD PROCEED AND TURN RIGHT ON WITKOPPEN ROAD CARRY ON STRAIGHT AND TURN RIGHT ON HANS STRYDOM DR TURN RIGHT ON RIVER BAND STREET INTO KYASAND AND OUT AGAIN ON RIVER BAND STREET TURN LEFT ON HANS STRYDOM DR AND TURN RIGHT ON WITKOPPEN ROAD PROCEED AND TURN RIGHT ON PETER ROAD INTO SANDSPRUIT. SAME WAY BACK.

RETURN USING SAME ROUTE

- 7.1.1.7 Post Office(Lanseria Airport) (Next to Lanseria Airport) (Origin), RANDBURG MALL TAXI RANK @ JAN SMUTS & HENDRICK VERWOERD DRIVE (Destination) GPCOJ(RULLDTA)7225(1000GQ1001L800058504)FROM LANSERIA AIRPORT TAXI RANK TURN LEFT ON R512 PROCEED TO HANS STRYDOM DR AND TURN LEFT ON HILL STREET AND TURN LEFT ON KENT STREET AND TURN RIGHT ON DOVER STREET AND TURN RIGHT ON HENDRICK VERWOERD DR AND TURN LEFT ON JANS SMUTS AND TURN RIGHT INTO RANDBURG MALL TAXI RANK. SAME WAY BACK.
- 7.1.1.7 DIEPSLOOT MAIN TAXI RANK (Origin), ALEXANDRA PAN AFRICA TAXI RANK (Destination) -GPCOJ(RULLDTA)7236(1001RE1001NM00058505)7236 FROM DIEPSLOOT TAXI RANK TURN LEFT ON MAIN ROAD AND TURN RIGHT ON R511 PROCEED TO WILLIAM NICOL DR AND TURN LEFT ON WITKOPPEN ROAD AND PROCEED AND TURN ON WOODMEAD DR AND TURN RIGHT ON M1 SOUTH AND TURN LEFT ON MALBORO DR AND TURN ON OLD PRETORIA ROAD AND TURN STRINGO STREET AND TURN RIGHT ON 1ST 193

AVE AND TURN RIGHT ON 3RD STREET INTO ALEXANDRA TAXI RANK. SAME WAY BACK

- 7.1.1.7 DIEPSLOOT MAIN TAXI RANK (Origin), ALEXANDRA PAN AFRICA TAXI RANK (Destination) -GPCOJ(RULLDTA)7251(1001RE1001NM00127039)FROM COSMO CITY TAXI RANK TURN LEFT ON UNITED STATES OF AMERICA DRIVE, TURN LEFT ON SOUTH AFRICA DRIVE, TURN RIGHT ON R512 HANS STRIJDOM DRIVE, PROCEED AND TURN LEFT ON N1 NORTH TURN RIGHT ON N3 FREEWAY AND TURN RIGHT LONDON RD
- 7.1.1.7 DIEPSLOOT MAIN TAXI RANK (Origin), Atteridgeville (Pretoria) (Destination) -GPCOJ(RULLDTA)7258(1001RE1205TT10127147)FROM DIEPSLOOT TAXI RANK TURN LEFT ON MAIN RD AND TURN LEFT ON R511 AND TURN LEFT ON HARTEBEESPORT RD, PROCEED STRAIGHT AND TURN RIGHT ON SCHURVEBERG RD CARRY ON STRAIGHT INTO INFORMAL SETTLEMENT. SAME WAY BACK
- 7.1.1.7 DIEPSLOOT MAIN TAXI RANK (Origin), Sunnnghill (Midrand / Ivory Park) (Destination) -GPCOJ(RULLDTA)7249.A1(1001RE1205J700127037)FROM DIEPSLOOT TAXI RANK TURN RIGHT ON R511, PROCEED AND TURN LEFT ON ERLING ROAD, TURN LET ON LYNX ROAD, TURN RIGHT ON CARACAL ROAD AND TURN LEFT ON M71, CARRY ON STRAIGHT AND TURN RIGHT ON M55, PASS KYALAMI PROCEED INTO WOODMEAD DRIVE, CARRY ON STRAIGHT TO WOODMEAD MALL TAXI RANK SAME WAY BACK
- 7.1.1.8 DIEPSLOOT MAIN TAXI RANK (Origin), Bromhof (Roodepoort) (Destination) -GPCOJ(RULLDTA)7276(1001RE12061N00127304)FROM DIEPSLOOT TAXI RANK TURN RIGHT ON MAIN ROAD PROCEED TO EXT 4 TURN RIGHT TO EXT 9 TURN LEFT ON R114 PROCEED AND TURN LEFT ON R512 HANS STRIJDOM DRIVE TURN RIGHT ON PRESIDENT FOUCHE DRIVE PROCEED TO BROMHOF SHOPPING COMPLEX SAME WAY BACK
- 7.1.1.8 RANDBURG MALL TAXI RANK @ JAN SMUTS & HENDRICK VERWOERD DRIVE (Origin), BRIDGETOWN TAXI RANK (Destination) - GPCOJ(RTSS--RULLDTA) 6802(1001L81000GC00174762)Start JAN SMUTS AVENUE (c/o JAN SMUTS Av and SELKIRK Av), Continue HENDRIK VERWOERD DRIVE, Continue HENDRIK VERVOERD DRIVE, Turn Right PETER PLACE, Turn Left WILLIAM NICOL DRIVE, Turn Right BALLYCLARE DRIVE, Turn Left OUTSPAN ROAD, Turn Left RIVONIA ROAD, Turn Right ALON ROAD, Turn Left EAST ROAD, Turn Right RIDGEWAY DRIVE, Turn Left BLACKFORD ROAD, Turn Left BOWLING AVENUE, Backtrack BOWLING AVENUE, Turn Left KELVIN DRIVE, Turn Left WOODLANDS DRIVE, End (c/o WOODLANDS Dr and WESTERN Rd)

RETURN ROUTE

Start WOODLANDS DRIVE (c/o WOODLANDS Dr and WESTERN Rd), Turn Right KELVIN DRIVE, Turn Right BOWLING AVENUE, Backtrack BOWLING AVENUE, Turn Right BLACKFORD ROAD, Turn Right RIDGEWAY DRIVE, Turn Left EAST ROAD, Turn Right ALON ROAD, Turn Left RIVONIA ROAD, Turn Right OUTSPAN ROAD, Turn Right BALLYCLARE DRIVE, Turn Left WILLIAM NICOL DRIVE, Turn Right PETER PLACE, Turn Left HENDRIK VERVOERD DRIVE, Continue HENDRIK VERWOERD DRIVE, Continue JAN SMUTS AVENUE, End (c/o JAN SMUTS Av and SELKIRK Av)

7.1.1.8 RANDBURG MALL TAXI RANK @ JAN SMUTS & HENDRICK VERWOERD DRIVE (Origin), BRIDGETOWN TAXI RANK (Destination) - GPCOJ(RTSS-RULLDTA)6801(1001L81000GC00174772)Start JAN SMUTS AVENUE (c/o JAN SMUTS Av and SELKIRK Av), Continue HENDRIK VERWOERD DRIVE, Continue HENDRIK VERVOERD DRIVE, Turn Left HOMESTEAD AVENUE, Turn Right BRYANSTON DRIVE, Turn Left GROSVENOR ROAD, Continue DOUGLAS ROAD, Turn Left WITKOPPEN ROAD, Turn Right MARKET STREET, Turn Left GOVERNMENT ROAD, Turn Right CONDUIT STREET, Turn Left OOSTERLAND AVENUE, Turn Left REIGER AVENUE, Continue TEUTON AVENUE, Turn Right DROMMEDARIS AVENUE, Turn Left AGULHAS ROAD, Turn Right VLOOT STREET, Backtrack VLOOT STREET, Turn Left AGULHAS ROAD, End (c/o AGULHAS Rd and SEAFARER Place)

RETURN ROUTE

Start AGULHAS ROAD (c/o AGULHAS Rd and SEAFARER Place), Turn Right DROMMEDARIS AVENUE, Turn Left TEUTON AVENUE, Continue REIGER AVENUE, Turn Right OOSTERLAND AVENUE, Turn Right CONDUIT STREET, Turn Left GOVERNMENT ROAD, Turn Right MARKET STREET, Turn Left WITKOPPEN ROAD, Turn Right DOUGLAS ROAD, Continue GROSVENOR ROAD, Turn Left BRYANSTON DRIVE, Continue HOMESTEAD AVENUE, Turn Right HENDRIK VERVOERD DRIVE, Continue JAN SMUTS AVENUE, End (c/o JAN SMUTS Av and SELKIRK Av)

- 7.1.1.8 Zewefontein (Diepsloot) (Origin), Johannesburg Industrial (Northcliff) (Via Point 1), Johannesburg Industrial (Northcliff) (Stopping Point 1), Inanda (Sandton / Rosebank) (Destination) -GPCOJ(RULLDTA)7208(12060P1205FI00057989)FROM ZEVENFONTEIN TAXI RANK TURN RIGHT ON CEDAR ROAD AND TURN LEFT ON R114 PROCEED AND TURN LEFT ON R512 AND TURN LEFT ON RIVER BEND ROAD INTO KYASAND INDUSTRIAL AREA SAME WAY BACK. RETURN USING SAME ROUTE
- 7.1.1.8 Diepsloot Informal (Diepsloot) (Origin), Diepsloot Informal (Diepsloot) (Destination) -GPCOJ(RULLDTA)7277(1205I11205I100127306)FROM DIEPSLOOT EXTENSION 1 UP TO EXTENSION 12

1) AOGPGP0110974 2) MNENGWASI EUGENIA MAINE 5 6803210535085	3) 8787 TSIKI STREET, DIEPKLOOF ZONE 3, SOWETO, 1862 ALEXANDRA RANDBURG MIDRAND SANDTON LOCAL AND LONG DISTANCE TAXI ASSOCIATION
 4) not available New OL 6) 	5) 1 x 14 (Seating) Gazette Number: GPGWR368 MBT (27 Feb 2019)
7.1.) Proposed List of Routes	

7.1.1.) Minibus taxi-type service

7.1.1.1. SANDTON TAXI RANK (Origin), DIEPSLOOT MAIN TAXI RANK (Destination) -GPCOJ(ARMSTA)2081(1001NO1001RE00199236)From Sandton taxi rank turn left into 5th street turn left into Rivonia road proceed straight pass Sandton police station proceed straight turn left into witkoppen road proceed straight turn right into William Nichol drive pass fourways turn left into main road turn right into Diepsloot Taxi Rank.

- 7.1.1.2. ALEXANDRA MAIN TAXI RANK @ 15TH AVENUE (Origin), Randburg Mall (Jan Smuts Ave) (Destination) -GPCOJ(ARMSTA)0221(1001KI1000HM00138632)FROM 15TH AVENUE TAXI RANK IN ALEXANDRA LOAD, TURN RIGHT INTO ROOSEVELDT, TURN LEFT INTO 13TH AVENUE,TURN RIGHT INTO LONDON ROAD,STRAIGHT IINTO ARKWRIGHT ,TURN LEFT INTO GRAYSTON STREET,TURN RIGHT INTO SANTON DRIVE,TURN RIGHT INTO WILLIAM NICOLE DRIVE ,TURN LEFT INTO REPUBLIC ROAD,TURN RIGHT INTO JAN SMUTS AVENUE,TURN LEFT INTO RANDBURG MALL SHOPPING CENTRE TAXI RANK DROP OFF AND LOAD AND RETURN BACK SAME ROUTE TO 15TH AVENUE TAXI RANK.
- 7.1.1.3. ALEXANDRA PAN AFRICA TAXI RANK (Origin), Randburg Mall (Jan Smuts Ave) (Destination) -GPCOJ(ARMSTA)0221A1(1001NM1000HM00138633)FROM ALEXANDRA PAN AFRICAN TAXI RANK LOAD, TURN LEFT NTO 3RD STRET, TURN RIGHT INTO WATT STREET, TURN LEFT INTO OLD PRETORIA ROAD, TURN RIGHT INTO ARKWRIGHT ,TURN LEFT INTO GRAYSTON STREET, TURN RIGHT INTO SANTON DRIVE, TURN RIGHT INTO WILLIAM NICOLE DRIVE ,TURN LEFT INTO REPUBLIC ROAD, TURN RIGHT INTO JAN SMUTS AVENUE, TURN LEFT INTO RANDBURG MALL SHOPPING CENTRE TAXI RANK DROP OFF AND LOAD AND RETURN BACK SAME ROUTE TO PAN AFRICAN TAXI RANK.
- 7.1.1.4. ALEXANDRA MAIN TAXI RANK @ 15TH AVENUE (Origin), Parkmore (Sandton / Rosebank) (Destination) -GPCOJ(ARMSTA)0222 (1001KI12060C00138634)FROM 15TH AVENUE TAXI RANK IN ALEXANDRA LOAD, TURN RIGHT INTO ROOSEVELDT, TURN LEFT INTO 13TH AVENUE,TURN RIGHT INTO LONDON ROAD,STRAIGHT INTO ARKWRIGHT ,TURN LEFT INTO GRAYSTON STREET,TURN RIGHT INTO 11TH STREET INTO A TEMPORARY ALLOCATED TAXI RANK DROP OFF AND LOAD AND RETURN BACK SAME ROUTE TO 15TH AVENUE TAXI RANK.
- 7.1.1.5. ALEXANDRA PAN AFRICA TAXI RANK (Origin), Parkmore (Sandton / Rosebank) (Destination) -GPCOJ(ARMSTA)0222A1(1001NM12060C00138635)FROM ALEXANDRA PAN AFRICAN TAXI RANK LOAD, TURN LEFT INTO 3RD STREET, TURN LEFT INTO WATT STREET, TURN LEFT INTO OLD PRETORIA ROAD, TURN RIGHT INTO ARKRIGHT STREET, TURN LEFT INTO GRAYSTON DRIVE, ,TURN RIGHT INTO 11TH STREET INTO A TEMPORARY ALLOCATED TAXI RANK DROP OFF AND LOAD AND RETURN BACK SAME ROUTE TO PAN AFRICAN TAXI RANK.
- 7.1.1.6. ALEXANDRA MAIN TAXI RANK @ 15TH AVENUE (Origin), Sandton (West & Revonia) (Destination) -GPCOJ(ARMSTA)0223(1001KI1000HK00138636)FROM 15TH AVENUE TAXI RANK IN ALEXANDRA LOAD, TURN RIGHT INTO ROOSEVELDT, TURN LEFT INTO 13TH AVENUE,TURN RIGHT INTO LONDON ROAD,STRAIGHT IINTO ARKWRIGHT ,TURN LEFT INTO GRAYSTON STREET, TURN LEFT INTO CATHERINE STREET,TURN RIGHT INTO WEST STREET INTO A TEMPORARY ALLOCATED TAXI RANK DROP OFF AND LOAD AND RETURN BACK SAME ROUTE TO 15TH AVENUE TAXI RANK.
- 7.1.1.7. ALEXANDRA PAN AFRICA TAXI RANK (Origin), Sandton (West & Revonia) (Destination) -GPCOJ(ARMSTA)0223A1(1001NM1000HK00138637)FROM ALEXANDRA PAN AFRICAN TAXI RANK LOAD,TURN LEFT INTO 3RD STRET,TURN RIGHT INTO WATT STREET,TURN RIGHT INTO OLD PRETORIA ROAD,TURN RIGHT INTO ARKWRIGHT,TURN LEFT INTO GRAYSTON STREET, TURN LEFT INTO CATHERINE STREET,TURN RIGHT INTO WEST STREET INTO A TEMPORARY ALLOCATED TAXI RANK DROP OFF AND LOAD AND RETURN BACK SAME ROUTE TO PAN AFRICAN TAXI RANK.

- 7.1.1.8. ALEXANDRA MAIN TAXI RANK @ 15TH AVENUE (Origin), Sunnnghill (Midrand / Ivory Park) (Destination) -GPCOJ(ARMSTA)0201(1205IE1205J700138574)FROM 15TH AVENUE TAXI RANK IN ALEXANDRA LOAD, TURN LEFT INTO ROOSEVELDT STREET, TURN RIGHT INTO 16TH AVENUE, TURN LEFT INTO LONDON ROAD, TURN LEFT INTO N3, PROCEED STRAIGHT INTO WESTERN BYPASS, TURN RIGHT INTO RIVONIA ROAD, PROCEED STRAIGHT INTO LINKS ROAD, TURN RIGHT INTO I NAIVASHA ROAD, PROCEED STRAIGHT INTO SUNNINGHILL SHOPPING CENTRE TAXI RANK DROP OFF AND LOAD AND BACK THE SAME ROUT TO 15TH AVENUE TAXI RANK.
- 7.1.1.9. ALEXANDRA PAN AFRICA TAXI RANK (Origin), Sunnnghill (Midrand / Ivory Park) (Destination) -GPCOJ(ARMSTA)0201A1(1001NM1205J700138575) ALEXANDRA PAN AFRICAN TAXI RANK SUNNINGHILL SHOPPING CENTRE TEMPORARY ALLOCATED TAXI RANK FROM ALEXANDRA PAN AFRICAN TAXI RANK LOAD, TURN LEFT INTO 3rd STREET, TURN RIGHT INTO WATT STREET, TURN RIGHT INTO OLD PRETORIA ROAD, TURN LEFT INTO MARLBORO DRIVE, TURN RIGHT INTO BOWLING AVENUE, PROCEED STRAIGHT INTO NANYUKI ROAD, TURN LEFT INTO TANA ROAD, PROCEED INTO SUNNING HILL SHOPPING CENTRE TEMPORARY ALLOCATED TAXI RANK AND RETURN BACK THE SAME ROUTE TO ALEXANDRA PAN AFRICAN TAXI RANK.
- 7.1.1.1 Pan Africa (Third & Second) (Origin), Sunnnghill (Midrand / Ivory Park) (Destination) -GPCOJ(ARMSTA)0201A3(1000HL1205J700138583) ALEXANDRA PAN AFRICAN TAXI RANK SUNNINGHILL SHOPPING CENTRE TEMPORARY ALLOCATED TAXI RANK FROM ALEXANDRA PAN AFRICAN TAXI RANK LOAD, TURN LEFT INTO 3rd STREET, TURN RIGHT INTO WATT STREET, TURN RIGHT INTO OLD PRETORIA ROAD, TURN LEFT INTO WOODMEAD DRIVE, TURN LEFT INTO MAXWELL DRIVE, PROCEED STRAIGHT INTO SPITFIRE STREET, TURN LEFT INTO TUDOR STREET, TURN RIGHT INTO LINGERETT AVENUE, TURN LEFT INTO TANA ROAD INTO SUNNINGHILL SHOPPING CENTRE DROP OFF AND LOAD AND RETURN BACK SAME ROUTE TO PAN AFRICAN TAXI RANK.
- 7.1.1.1 ALEXANDRA MAIN TAXI RANK @ 15TH AVENUE (Origin), Sunnnghill (Midrand / Ivory Park) (Destination) -GPCOJ(ARMSTA)0201 A1(1205IE1205J700138584)FROM 15TH AVENUE TAXI RANK IN ALEXANDRA LOAD, TURN LEFT INTO ROOSEVELDT STREET,TURN RIGHT INTO 16TH AVENUE,TURN LEFT INTO LONDON ROAD,TURN LEFT INTO N3,TURN LEFT INTO DE VILLIERS GRAAF MOTORWAY,TURN RIGHT INTO WOODMEAD DRIVE,TURN LEFT INTO MAXWELL DRIVE,PROCEED STRAIGHT INTO SPITFIRE STREET,TURN LEFT INTO TUDOR STREET,TURN RIGHT INTO LINGERETT AVENUE,TURN LEFT INTO TANA ROAD,TURN LEFT INTO NAIVASHA STREET,DROP OFF AND LOAD AT PICK UP POINT AT CORNER MALINDI ROAD AND NAIVASHA ROAD,TURN RIGHT INTO SUNNINGHILL SHOPPING CENTRE DROP OFF AND LOAD AND RETURN BACK SAME ROUTE TO 15TH AVENUE TAXI RANK.
- 7.1.1.1 ALEXANDRA MAIN TAXI RANK @ 15TH AVENUE (Origin), Wynberg (Sandton / Rosebank) (Destination) -GPCOJ(ARMSTA)0202(1205IE1205IB00138586) ALEXANDRA 15th AVENUE TAXI RANK WYNBERG CORNER 6TH STREET & ROTTENBACHT TEMPORARY ALLOCATED TAXI RANK FROM 15TH AVENUE TAXI RANK IN ALEXANDRA LOAD, TURN RIGHT INTO ROOSEVELDT, TURN RIGHT INTO 13TH AVENUE, TURN RIGHT INTO LONDON ROAD,PROCEED STRAIGHT INTO ARKWRIGHT, TURN RIGHT INTO CORNER 6TH STREET AND ROTTENBACHT STREET DROP OFF AND LOAD.

RETURN ROUTE: TURN RIGHT INTO ROUTTENBACHT STREET, TURN RIGHT INTO 5TH STREET, TURN LEFT INTO AWKRIGHT AND BACK THE SAME WAY.

7.1.1.1 ALEXANDRA PAN AFRICA TAXI RANK (Origin), Wynberg (Sandton / Rosebank) (Destination) -GPCOJ(ARMSTA)0202A1(1001NM1205IB00138587) ALEXANDRA PAN AFRICAN TAXI RANK WYNBERG CORNER 6TH STREET & ROTENBACHT TEMPOORARY ALLOCATED TAXI RANLK FROM ALEXANDRA PAN AFRICAN TAXI RANK LOAD, TURN LEFT INTO 3RD STRET, TURN RIGHT INTO WATT STREET, TURN RIGHT INTO OLD PRETRORIA ROAD, TURN LEFT INTO THORA CRESCENT, TURN LEFT INTO 5TH STREET, TURN RIGHT INTO ANDRIES STREET, TURN LEFT INTO 6TH STREET, TURN LEFT INTO ROUTTENBACHT STREET DROP OFF AND LOAD.

RETURN ROUTE: TURN LEFT INTO 6TH STREET, TURN RIGHT INTO ANDRIES AND BACK THE SAME ROUTE TO ALEXANDRA PAN AFRICAN TAXI RANK.

7.1.1.1 ALEXANDRA MAIN TAXI RANK @ 15TH AVENUE (Origin), MIDRAND MAIN TAXI RANK @ HALFWAY HOUSE (Destination) - GPCOJ(ARMSTA)0203(1001KI1001KN00138590)FROM 15TH AVENUE TAXI RANK IN ALEXANDRA LOAD, TURN LEFT INTO ROOSEVELDT, TURN RIGHT 16TH AVENUE, TURN LEFT INTO LONDON ROAD,TURN LEFT INTO N3,TURN RIGHT INTO N1 NORTH,TURN RIGHT INTO ALLANDALE ROAD,TURN LEFT INTO OLD PRETORIA ROAD,PROCEED STRAIGHT INTO MIDRAND TAXI RANK DROP OFF AND LOAD AND RETURN BACK THE SAME ROUTE TO ALEXANDRA 15TH AVENUE TAXI RANK.

- 7.1.1.1 ALEXANDRA PAN AFRICA TAXI RANK (Origin), MIDRAND MAIN TAXI RANK @ HALFWAY HOUSE (Destination) -GPCOJ(ARMSTA)0203A1(1001NM1001KN00138596)FROM ALEXANDRA PAN AFRICAN TAXI RANK LOAD,TURN LEFT INTO 3RD STRET,TURN RIGHT INTO WATT STREET,TURN RIGHT INTO OLD PRETORIA ROAD,PROCEED STRAIGHT AND TURN LEFT INTO ALLANDALE ROAD,TURN RIGHT INTO OLD PRETORIA ROAD,INTO MIDRAND TAXI RANK DROP OFF AND LOAD AND RETRUN BACK THE SAME ROUTE TO PAN AFRICAN TAXI RANK IN ALEXANDRA.
- 7.1.1.1 ALEXANDRA MAIN TAXI RANK @ 15TH AVENUE (Origin), SOUTH (Bruma Lake) (Destination) -GPCOJ(ARMSTA)0204(1001KI136ARA00138598)ALEXANDRA 15TH AVENUE TAXI RANK EASTBANK TEMPORARY ALLOCATED TAXI RANK FROM 15TH AVENUE TAXI RANK IN ALEXANDRA LOAD, TURN LEFT INTO ROOSEVELDT, TURN RIGHT INTO LOMBARDY RAOD, TURN LEFT INTO SOUTH AFRICAN AVENUE, TURN LEFT INTO AFRICA CRESCENT , STRAIGHT INTO SOUTH AFRICA BOULEVARD, DROP OFF AND LOAD AND RETURN BACK SAME ROUTE TO ALEXANDRA 15TH AVENUE TAXI RANK.

(JOINT VENTURE WITH ATA)

- 7.1.1.1 SANDTON TAXI RANK (Origin), DIEPSLOOT MAIN TAXI RANK (Destination) -GPCOJ(ARMSTA)2079(1001NO1001RE00199235)From Sandton taxi rank turn into 5th street turn left into Grayston drive turn right into Sandton drive turn right into William Nichol proceed straight pass fourways Monte Casino proceed straight turn left into main road turn right into Diepsloot Taxi Rank.
- 7.1.1.1 ALEXANDRA MAIN TAXI RANK @ 15TH AVENUE (Origin), JOHANNESBURG JACK MINCER TAXI RANK (Destination) - GPCOJ(ARMSTA)0225(1001KI1001YI00138657)15TH AVENUE IN ALEXANDRA LOAD, TURN RIGHT INTO ROOSEVELDT, TURN LEFT INTO 13TH AVENUE,TURN RIGHT INTO LONDON ROAD,PROCEED STRAIGHT INTO ARKWRIGHT AVENUE,TURN LEFT INTO OLD PRETORIA ROAD,PROCEED STRAIGHT INTO LOUIS BOTHA DRIVE,STRAIGHT INTO WILLIE STREET,PROCEED INTO CLARENDON PLACE,INTO KLEIN STREET,TURN LEFT INTO PLEIN STREET,TURN LEFT INTO TWIT STREET INTO JACK MINCER TAXI RANK DROP OFF AND LOAD AND RETURN BACK SAME ROUTE TO 15TH AVENUE TAXI RANK.
- 7.1.1.1 ALEXANDRA PAN AFRICA TAXI RANK (Origin), JOHANNESBURG JACK MINCER TAXI RANK (Destination) -GPCOJ(ARMSTA)0225A1(1001NM1001YI00138661)FROM ALEXANDRA PAN AFRICAN TAXI RANK LOAD,TURN LEFT INTO 3RD STREET,TURN RIGHT INTO WATT STREET,TURN LEFT INTO OLD PRETORIA ROAD, PROCEED STRAIGHT INTO LOUIS BOTHA DRIVE,STRAIGHT INTO WILLIE STREET,PROCEED INTO CLARENDON PLACE,INTO KLEIN STREET,TURN LEFT INTO PLEIN STREET,TURN LEF INTO TWIST STREET,TURN LEFT INTO JACK MINCER TAXI RANK DROP OFF AND LOAD AND RETURN BACK SAME ROUTE TO PAN AFRICAN TAXI RANK.
- 7.1.1.2 ALEXANDRA MAIN TAXI RANK @ 15TH AVENUE (Origin), Rosebank (Oxford) (Destination) -GPCOJ(ARMSTA)0226(1001KI1000FZ00138664)FROM 15TH AVENUE TAXI RANK LOAD, TURN RIGHT INTO ROOSEVELDT, TURN LEFT INTO 13TH AVENUE,TURN RIGHT INTO LONDON ROAD,PROCEED STRAIGHT INTO AWKRIGHT AVENUE,TURN LEFT INTO OLD PRETORIA ROAD,TURN RIGHT INTO CORLETT DRIVE,TURN LEFT INTO OXFORD ROAD,INTO ROSEBANK TAXI RANK DROP OFF AND LOAD.

RETURN ROUTE: FROM TAXI RANK ,TURN RIGHT INTO OXFORD STREET,TURN LEFT INTO MELROSE STREET,TURN LEFT INTO AATHOL OAKLANDS,PROCEED INTO SCOTT ROAD,TURN RIGHT INTO CORLETT DRIVE AND RETURN BACK SAME ROUTE TO 15TH AVENUE TAXI RANK.

7.1.1.2 ALEXANDRA PAN AFRICA TAXI RANK (Origin), Rosebank (Oxford) (Destination) -GPCOJ(ARMSTA)0226A1(1001NM1000FZ00138665)FROM ALEXANDRA PAN AFRICAN TAXI RANK LOAD,TURN LEFT INTO 3RD STREET,TURN RIGHT INTO WATT STREET,TURN LEFT INTO OLD PRETORIA ROAD,TURN RIGHT INTO CORLETT DRIVE,TURN LEFT INTO OXFORD ROAD,INTO ROSEBANK TAXI RANK DROP OFF AND LOAD.

RETURN ROUTE: FROM TAXI RANK ,TURN RIGHT INTO OXFORD STREET,TURN LEFT INTO MELROSE STREET,TURN LEFT INTO ATHOL OAKLANDS,PROCEED INTO SCOTT ROAD,TURN RIGHT INTO CORLETT DRIVE AND RETURN BACK SAME ROUTE TO PAN AFRICAN TAXI RANK.

7.1.1.2 ALEXANDRA MAIN TAXI RANK @ 15TH AVENUE (Origin), SLOANE (Bryanston) (Destination) -GPCOJ(ARMSTA)0228(1001KI13647Z00138670)FROM 15TH AVENUE RANK LOAD, TURN RIGHT INTO ROOSEVELDT, TURN LEFT INTO 13TH AVENUE,TURN RIGHT INTO LONDON ROAD,PROCEED STRAIGHT INTO AWKRIGHT AVENUE,TURN RIGHT INTO OLD PRETORIA ROAD,TURN LEFT INTO MARLBORO DRIVE ,TURN RIGHT INTO BOWLING ROAD,TURN LEFT INTO SOUTH STREET, TURN RIGHT INTO RIVONIA ROAD,TURN LEFT

INTO SUMMIT ROAD, PROCEED STRAIGHT INTO BRYANSTON, TURN RIGHT INTO EATON LANE, TURN LEFT INTO SLOANE STREET, TURN LEFT INTO WILLIAM NICOLE DRIVE, INTO SLOANE SHOPPING CENTRE DROP OFF AND LOAD AND RETURN BACK SAME ROUTE TO 15TH AVENUE TAXI RANK.

- 7.1.1.2 ALEXANDRA PAN AFRICA TAXI RANK (Origin), SLOANE (Bryanston) (Destination) -GPCOJ(ARMSTA)0228A1(1001NM13647Z00138673)FROM ALEXANDRA PAN AFRICAN TAXI RANK LOAD,TURN LEFT INTO 3RD STREET,TURN RIGHT INTO WATT STREET,TURN RIGHT INTO OLD PRETORIA ROAD, TURN LEFT INTO MARLBORO DRIVE ,TURN RIGHT INTO BOWLING ROAD,TURN LEFT INTO SOUTH STREET, TURN RIGHT INTO RIVONIA ROAD,TURN LEFT INTO SUMMIT ROAD,PROCEED STRAIGHT INTO BRYANSTON,TURN RIGHT INTO EATON LANE,TURN LEFT INTO SLOANE STREET,TURN LEFT INTO WILLIAM NICOLE DRIVE,INTO SLOANE SHOPPING CENTRE DROP OFF AND LOAD AND RETURN BACK SAME ROUTE TO 15TH AVENUE TAXI RANK.
- 7.1.1.2 MIDRAND MAIN TAXI RANK (Origin), FOURWAYS SHOPPING CENTRE MAIN TAXI RANK (Destination) -GPCOJ(ARMSTA)0229(1001KO1001LE00138676)FROM MIDRAND TAXI RANK LOAD, TURN RIGHT INTO OLD PRETORIA ROAD TURN LEFT INTO ALEXANDRA ROAD, TURN LEFT INTO VAN HEERDEN ROAD, TURN RIGHT INTO 7TH ROAD, TURN LEFT INTO WALTON ROAD, PROCEED STRAIGHT INTO NATURE STREET AND LEFT INTO R55,PROCEED STRAIGHT INTO R55 BRYANSTON, PROCEED STRAIGHT AND TURN RIGHT INTO WITKOPPEN, TURN RIGHT INTO MONTECASSINO BLVD,TURN RIGHT INTO WILLIAM NICOLE DRIVE,TURN LEFT INTO FOURWAYS BLVD,INTO FOURWAYS MALL TAXI RANK DROP OFF AND LOAD AND RETURN BACK THE SAME ROUTE TO MIDRAND.
- 7.1.1.2 ALEXANDRA PAN AFRICA TAXI RANK (Origin), SOUTH (Bruma Lake) (Destination) -GPCOJ(ARMSTA)0204A1(1001NM136ARA00138602) ALEXANDRA PAN AFRICAN TAXI RANK EASTBANK TEMPORARY ALLOCATED TAXI RANK FROM ALEXANDRA PAN AFRICAN TAXI RANK LOAD, TURN LEFT INTO 3RD STREET, TURN RIGHT INTO WATT STREET, TURN RIGHT INTO 1ST STREET, TURN LEFT INTO ROOSEVELDT STREET, TURN LEFT INTO EASTBANK AVENUE, TURN RIGHT INTO ALGERIA DRIVE, STRAIGHT INTO SOUTH AFRICA BLVD, DROP OFF AND LOAD AND RETRUN BACK SAME ROUTE TO ALEXANDRA PAN AFRICAN TAXI RANK. (JOINT VENTURE WITH ATA)
- 7.1.1.2 ALEXANDRA PAN AFRICA TAXI RANK (Origin), SOUTH (Bruma Lake) (Destination) -GPCOJ(ARMSTA)0204A2(1001NM136ARA00138606) ALEXANDRA PAN AFRICANTAXI RANK EASTBANK TEMPORARY ALLOCATED TAXI RANK FROM ALEXANDRA PAN AFRICAN TAXI RANK LOAD, TURN LEFT INTO 3RD STRET, TURN LEFT INTO WATT STREET, TURN RIGHT INTO 2ND STREET, TURN LEFT INTO LONDON ROAD, TURN LEFT INTO LOMBARDY ROAD, TURN RIGHT INTO SOUTH AFRICA, TURN LEFT INTO AFRICA CRESCENT PROCEED STRAIGHT INTO SOUTH AFRICA BLVD, DROP OFF AND LOAD AND RETRUN BACK SAME ROUTE TO ALEXANDRA PAN AFRICAN TAXI RANK. (JOINT VENTURE WITH ATA)
- 7.1.1.2 ALEXANDRA MAIN TAXI RANK @ 15TH AVENUE (Origin), Fourways (Diepsloot) (Destination) -GPCOJ(ARMSTA)0206(1001KI1205HS00138610) ALEXANDRA 15TH AVENUE TAXI RANK FOURWAYS MALL TEMPORARY ALLOCATED TAXI RANK FROM 15TH AVENUE TAXI RANK IN ALEXANDRA LOAD, TURN RIGHT INTO ROOSEVELDT, TURN RIGHT 16TH AVENUE, TURN LEFT INTO LONDON ROAD, TURN LEFT INTO N3,PROCEED STRAIGHT INTO WESTERN BYPASS, TURN RIGHT INTO WILLIAM NICOLE DRIVE, TURN LEFT INTO FOURWAYS BLVD, TURN LEFT INTO FOURWAYS MALL TEMPPORARY ALLOCATED TAXI RANK DROP OF AND LOAD AND RETURN BACK THE SAME ROUTE TO 15TH AVENUE TAXI RANK.
- 7.1.1.2 ALEXANDRA PAN AFRICA TAXI RANK (Origin), Fourways Mall (Witkoppen Road) (Destination) -GPCOJ(ARMSTA)0206A1(1001NM1000GI00138612)FROM ALEXANDRA PAN AFRICAN TAXI RANK LOAD,TURN LEFT INTO 3RD STREET,TURN RIGHT INTO WATT STREET ,TURN RIGHT INTO OLD PRETORIA ROAD.,TURN LEFT INTO MARLBORO DRIVE,TURN RIGHT INTO BOWLING,TURN LEFT INTO SOUTH ROAD,TURN RIGHT INTO RIVONIA ROAD,TURN LEFT INTO WITKOPPEN ROAD,TURN LEFT INTO MONTECASSINO BLVD,TURN RIGHT INTO WILLIAM NICOLE DRIVE,TURN LEFT INTO FOURWAYS BLVD, TURN LEFT INTO FOURWAYS MALL TEMPORARY ALLOCATED TAXI RANK DROP OF AND LOAD AND RETURN BACK THE SAME ROUTE TO PAN AFRICAN TAXI RANK .
- 7.1.1.2 ALEXANDRA PAN AFRICA TAXI RANK (Origin), LOMBARDY (Fourways) (Destination) GPCOJ(ARMSTA)0204A3 (1001NM1363FY00138614)ALEXANDRA PAN AFRICANTAXI RANK EASTBANK TEMPORARY ALLOCATED TAXI RANK FROM ALEXANDRA PAN AFRICAN TAXI RANK LOAD, TURN LEFT INTO 3RD STRET, TURN LEFT INTO WATT STREET, TURN RIGHT INTO 1ST STREET, TURN RIGHT INTO SELBOURNE STREET, TURN RIGHT INTO 12TH AVENUE, TURN LEFT INTO ROOSEVELDT, TURN LEFT INTO LOMBARDY STREET, PROCEED STRAIGHT INTO CORNER ALGERIA DRIVE AND SOUTH AFRICA BLVD, DROP OFF AND LOAD AND RETURN BACK SAME ROUTE TO ALEXANDRA PAN AFRICAN TAXI RANK. (JOINT VENTURE WITH ATA)

7.1.1.3 ALEXANDRA MAIN TAXI RANK @ 15TH AVENUE (Origin), Morningside (Sandton / Rosebank) (Destination) -GPCOJ(ARMSTA)0207(1001KI1205X700138616)FROM 15TH AVENUE TAXI RANK IN ALEXANDRA, TURN RIGHT INTO ROOSEVELDT,TURN LEFT INTO 13TH AVENUE,TURN RIGHT INTO LONDON ROAD,PROCEED STRAIGHT INTO AWRIGHT STREET,TURN TURN LEFT INTO GRAYSTON,TURN RIGHT INTO RIVONIA ROAD,TURN LEFT INTO OUTSPAN, TURN RIGHT INTO BALLYCLARE DRIVE, TURN RIGHT INTO COLLERAIN ROAD, TURN LEFT INTO CORNER BRYANSTON DRIVE AND CAMBRIDGE ROAD AT MORNINGSIDE DROP OFF AND LOAD AND RETURN BACK THE SAME WAY TO 15TH AVENUE TAXI RANK

(JOINT VENTURE -ATA).

- 7.1.1.3 ALEXANDRA MAIN TAXI RANK @ 15TH AVENUE (Origin), FOURWAYS TEMPORARY ALLOCATED TAXI RANK (Destination) - GPCOJ(ARMSTA)0206 (1001KI1001NS00138617)ALEXANDRA 15TH AVENUE TAXI RANK FOURWAYS MALL TEMPORARY ALLOCATED TAXI RANK FROM 15TH AVENUE TAXI RANK IN ALEXANDRA LOAD, TURN RIGHT INTO ROOSEVELDT, TURN RIGHT 16TH AVENUE, TURN LEFT INTO LONDON ROAD,TURN LEFT INTO N3,PROCEED STRAIGHT INTO WESTERN BYPASS,TURN RIGHT INTO WILLIAM NICOLE DRIVE,TURN LEFT INTO FOURWAYS BLVD, TURN LEFT INTO FOURWAYS MALL TEMPPORARY ALLOCATED TAXI RANK DROP OF AND LOAD AND RETURN BACK THE SAME ROUTE TO 15TH AVENUE TAXI RANK .
- 7.1.1.3 ALEXANDRA MAIN TAXI RANK @ 15TH AVENUE (Origin), Morningside (Sandton / Rosebank) (Destination) -GPCOJ(ARMSTA)0207A1(1001KI1205X700138618)FROM ALEXANDRA PAN AFRICAN TAXI RANK LOAD,TURN LEFT INTO 3RD STREET,TURN RIGHT INTO WATT STREET ,TURN RIGHT INTO OLD PRETORIA ROAD.,TURN LEFT INTO MARLBORO DRIVE,TURN RIGHT INTO BOWLING,TURN LEFT INTO SOUTH ROAD,TURN RIGHT INTO RIVONIA ROAD TURN LEFT INTO OUTSPAN, TURN RIGHT INTO BALLYCLARE DRIVE, TURN RIGHT INTO COLLERAIN ROAD, TURN LEFT INTO SUMMIT ROAD,TURN RIGHT INTO CORNER BRYANSTON DRIVE AND CAMBRIDGE ROAD AT MORNINGSIDE DROP OFF AND LOAD AND RETURN BACK THE SAME WAY TO PAN AFRICAN TAXI RANK

(JOINT VENTURE -ATA).

- 7.1.1.3 ALEXANDRA MAIN TAXI RANK @ 15TH AVENUE (Origin), Leeukop Prison (M71 Highway) (Destination) -GPCOJ(ARMSTA)0208 (1001KI1000GL00138619)ALEXANDRA 15TH AVENUE TAXI RANK LEEUKOP PRISON TEMPORARY ALLOCATED TAXI RANK FROM 15TH AVENUE TAXI RANK IN ALEXANDRA LOAD, TURN RIGHT INTO ROOSEVELDT, TURN LEFT INTO 13TH AVENUE,TURN RIGHT INTO LONDON ROAD,TURN RIGHT INTO OLD PRETORIA ROAD,TURN LEFT INTO MARLBORO DRIVE, TURN RIGHT INTO BOWLING ROAD,TURN LEFT INTO SOUTH STREET,TURN RIGHT INTO RIVONIA ROAD,TURN RIGHT INTO OUTSPAN, TURN RIGHT INTO BALLY CLARE DRIVE,TURN RIGHT INTO COLERAINE DRIVE,TURN LEFT INTO SUMMIT ROAD,TURN RIGHT INTO DOVENSHIRE AVENUE,TURN RIGHT INTO CAMBRIDGE ROAD,PROCED STRAIGHT INTO UMHLANGA AVENUE,TURN LEFT INTO UMKOMAAZ STREET,TURN RIGHT INTO ISIPINGO STREET, TURN RIGHT INTO DROP OFF AND LOAD AND RETURN BACK SAME ROUTE TO 15TH AVENUE TAXI RANK (JOINT VENTURE-ATA)
- 7.1.1.3 ALEXANDRA PAN AFRICA TAXI RANK (Origin), Leeukop Prison (M71 Highway) (Destination) -GPCOJ(ARMSTA)0208A1(1001NM1000GL00138620)FROM ALEXANDRA PAN AFRICAN TAXI RANK LOAD, TURN LEFT INTO 3RD STREET, TURN RIGHT INTO WATT STREET , TURN RIGHT INTO OLD PRETORIA ROAD., TURN LEFT INTO MARLBORO DRIVE, TURN RIGHT INTO BOWLING, TURN LEFT INTO SOUTH ROAD, TURN RIGHT INTO RIVONIA ROAD, TURN LEFT INTO WITKOPPEN STREET , TURN RIGHT INTO MAIN ROAD(R55), INTO LEEUWKOP PRISON TEMPORARY ALLOCATED TAXI RANK DROP OFF AND LOAD AND RETURN BACK SAME ROUTE TO PAN AFRICAN TAXI RANK.

(JOINT VENTURE – ATA)

- 7.1.1.3 ALEXANDRA MAIN TAXI RANK @ 15TH AVENUE (Origin), Leeukop Prison (M71 Highway) (Destination) -GPCOJ(ARMSTA)0209(1001KI1000GL00138621)FROM 15TH AVENUE TAXI RANK IN ALEXANDRA LOAD, TURN RIGHT INTO ROOSEVELDT, TURN LEFT INTO 13TH AVENUE,TURN RIGHT INTO LONDON ROAD,TURN RIGHT INTO OLD PRETORIA ROAD,TURN LEFT INTO MARLBORO DRIVE,TURN RIGHT INTO BOWLING ROAD,TURN LEFT INTO SOUTH STREET,TURN RIGHT INTO RIVONIA ROAD,TURN LEFT INTO WITKOPPEN ROAD,TURN RIGHT INTO UMHLANGA AVENUE,TURN LEFT INTO UMKOMAAS STREET,TURN RIGHT INTO ISIPINGO ROAD,TURN RIGHT INTO LEEUKOP STAIRS DROP OFF AND LOAD AND RETURN BACK SAME ROUTE TO 15TH AVENUE TAXI RANK. (JOINT VENTURE –ATA)
- 7.1.1.3 ALEXANDRA PAN AFRICA TAXI RANK (Origin), HELEN (Buccleugh) (Destination) -GPCOJ(ARMSTA)0212A1(1001NM136IIH00138622)FROM ALEXANDRA PAN AFRICAN TAXI RANK LOAD,TURN LEFT NTO 3RD STREET,TURN RIGHT INTO WATT STREET ,TURN RIGHT INTO OLD PRETORIA ROAD,PROCEED STRAIGHT INTO CORNER NORTHWAY AND OLD PRETORIA ROAD DROP OFF AND LOAD,PROCEED STRAIGHT AND TURN RIGHT INTO GIBSON DRIVE WEST,TURN LEFT INTO BUCCLEUCH RYLAAN,TURN LEFT INTO

MARGARET AVENUE, TURN LEFT INTO HELEN STREET, DROP OFF AND LOAD, INTO BUCCLEUCH TEMPORARY ALLOCATED TAXI RANK AND RETURN BACK SAME ROUTE TO ALEXANDRA PAN AFRICAN TAXI RANK.

7.1.1.3 ALEXANDRA MAIN TAXI RANK @ 15TH AVENUE (Origin), HELEN (Buccleugh) (Destination) -GPCOJ(ARMSTA)0212(1001KI136IIH00138623)FROM 15TH AVENUE TAXI RANK IN ALEXANDRA LOAD, TURN LEFT INTO ROOSEVELD STREET, TURN LEFT INTO LOMBARDY ROAD,TURN RIGHT INTO FAR EAST DRIVE,PROCEED STRAIGHT INTO CORNER NORTH WAY AND OLDENSWAY DROP OFF AND LOAD ,TURN RIGHT INTO OLD PRETORIA ROAD,TURN RIGHT INTO GIBSON DRIVE WEST ,TURN LEFT INTO BUCCLEUGH DRIVE,TURN LEFT INTO MARGARET AVENUE,TURN LEFT INTO HELEN STREET DROP OFF AND LOAD.

RETURN ROUTE :TURN LEFT INTO ALLISSON AVENUE,TURN RIGHT INTO BUCCLEUCH DRIVE, AND RETURN BACK SAME ROUTE TO 15TH AVENUE TAXI RANK.

7.1.1.3 ALEXANDRA MAIN TAXI RANK @ 15TH AVENUE (Origin), WOODMEAD (R55) (Midrand) (Destination) -GPCOJ(ARMSTA)0214(1001KI136J4200138624)FROM ALEXANDRA PAN AFRICAN TAXI RANK LOAD, TURN LEFT NTO 3RD STREET, TURN RIGHT INTO WATT STREET, TURN RIGHT INTO OLD PRETORIA ROAD, TURN LEFT INTO WOODMEAD DRIVE, PROCEED STRAIGHT INTO R55, DROP OFF AND LOAD, PROCEED STRAIGHT INTO OLIVENHOUTBOSCH TAXI RANK DROP OFF AND LOAD AND RETURN BACK SAME ROUTE TO PAN AFRICAN TAXI RANK.

ALTINATIVE: FROM 15TH AVENUE TAXI RANK IN ALEXANDRA LOAD, TURN LEFT INTO ROOSEVELDT STREET, TURN RIGHT INTO 16TH AVENUE, TURN LEFT INTO LONDON ROAD, LEFT INTO N3, RIGHT INTO N1 SOUTH, OFFRAMP AND TURN RIGHT INTO R55, LEFT INTO R55/ WOODMEAD, TURN RIGHT INTO MAXWELL DRIVE DROP OFF AND LOAD, TURN LEFT TO ALLENDALE ROAD OFFFLOAD AND LOAD, TURN RIGHT INTO WILLOWAY DRIVE, TURN RIGHT INTO MAPLE AVENUE, LEFT INTO LYNDRO DRIVE, RETURN BACK TO ALLANDALE ROAD. RIGHT INTO R55 PROCEED TO KHAYALAMI TAXI RANK LOAD AND OFFLOAD, TURN RIGHT INTO ARTHURWEG LOAD AND OFFLOAD, PROCEED TO KHAYALAMI TAXI RANK LOAD AND OFFLOAD, PROCEED AND JOOIN WALTON ROAD LOAD AND OFFLOAD, PROCEED TO GILFORD AND WILTON ROAD, LEFT INTO 7TH ROAD LOAD AND OFFLOAD, PROCEED TO GILFORD AND OFFLOAD AND OFFLOAD, PROCEED TO MAPLE NOAD AND OFFLOAD, PROCEED TO MENTON PLANTATION ROAD, TURN RIGHT INTO SUMMIT ROAD R562, PROCEED TO SAVANAH HILL LOAD AND OFFLOAD, RETURN TO R562, PROCEED AND TURN RIGHT INTO WATERBACK ROAD, RIGHT INTO MORODI STREET OFFLOAD AND LOAD, PROCEED TO BOKAN STREET, PROCEED TO OLIVANHOUTBOCH TAXI RANK, BACK THE SAME ROUTE

- 7.1.1.3 ALEXANDRA PAN AFRICA TAXI RANK (Origin), WOODMEAD (R55) (Midrand) (Destination) -GPCOJ(ARMSTA)0214A1(1001NM135NIL00138625)FROM ALEXANDRA PAN AFRICAN TAXI RANK LOAD,TURN LEFT NTO 3RD STREET,TURN RIGHT INTO WATT STREET,TURN RIGHT INTO OLD PRETORIA ROAD, TURN LEFT INTO WOODMEAD DRIVE, PROCEED STRAIGHT INTO R55,DROP OFF AND LOAD,PROCEED STRAIGHT INTO OLIVENHOUTBOSCH TAXI RANK DROP OFF AND LOAD AND RETURN BACK SAME ROUTE TO PAN AFRICAN TAXI RANK.
- 7.1.1.4 ALEXANDRA MAIN TAXI RANK @ 15TH AVENUE (Origin), Centurion (Destination) GPCOJ(ARMSTA)0215 (1001KI11002Z10138626)FROM 15TH AVENUE TAXI RANK IN ALEXANDRA LOAD, TURN LEFT INTO ROOSEVELDT STREET,TURN LEFT INTO LOMBARD ROAD,TURN RIGHT INTO FAR EAST BANK DRIVE,PROCEED STRAIGHT INTO NORTH WAY,TURN RIGHT INTO OLD PRETORIA ROAD,TURN LEFT INTO WOODMEAD DRIVE,TURN RIGHT INTO N1,TURN LEFT INTO ALLANDALE ROAD,TURN RIGHT INTO HARRY GALAUN STREET,PROCEED STRAIGHT INTO LEVER ROAD,TURN RIGHT INTO 6TH ROAD,TURN LEFT INTO 14TH ROAD,AT VODAWORLD DROP OFF AND LOAD,TURN LEFT INTO COURROUGH STREET,TURN RIGHT INTO RIETSPRUIT ROAD,TURN RIGHT INTO M36,SAMRAND DROP OFF AND LOAD,PROCEED STRAIGHT INTO RANTJIES TEMPORARY ALLOCATED TAXI RANK DROP OFF AND LOAD AND RETURN BACK SAME ROUTE TO 15TH AVENUE TAXI RANK.
- 7.1.1.4 ALEXANDRA PAN AFRICA TAXI RANK (Origin), Centurion (Centurion) (Destination) -GPCOJ(ARMSTA)0215A1(1001NM1205MG10138627) ALEXANDRA PAN AFRICAN TAXI RANK RANTJIES TEMPORARY ALLOCATED TAXI RANK FROM ALEXANDRA PAN AFRICAN TAXI RANK LOAD,TURN LEFT NTO 3RD STRET,TURN RIGHT INTO WATT STREET,TURN RIGHT INTO OLD PRETORIA ROAD,PROCEED STRAIGHT AND TURN LEFT INTO ALLANDALE ROAD,TURN RIGHT INTO OLD PRETORIA ROAD, TURN LEFT INTO WOODMEAD DRIVE,TURN RIGHT INTO N1,TURN LEFT INTO ALLANDALE ROAD,TURN RIGHT INTO HARRY GALAUN STREET,PROCEED STRAIGHT INTO LEVER ROAD,TURN RIGHT INTO 6TH ROAD,TURN LEFT INTO 14TH ROAD,AT VODAWORLD DROP OFF AND LOAD,TURN LEFT INTO COURROUGH STREET,TURN RIGHT INTO RIETSPRUIT ROAD,TURN RIGHT INTO M36,SAMRAND DROP OFF AND LOAD,PROCEED STRAIGHT INTO RANTJIES TEMPORARY ALLOCATED TAXI RANK DROP OFF AND LOAD AND RETURN BACK SAME ROUTE TO PAN AFRICAN TAXI RANK.
- 7.1.1.4 MIDRAND MAIN TAXI RANK @ HALFWAY HOUSE (Origin), Vorna Valley (Albertyn St & Harry Gaulaun Drive)

(Destination) - GPCOJ(ARMSTA)0217 (1001KN1000IA00138628)FROM MIDRAND TAXI RANK LOAD. TURN LEFT INTO OLD PRETORIA MAIN ROAD, TURN RIGHT INTO LE ROUX ROAD, TURN RIGHT INTO HARRY GALAUN ROAD, PROCEED STRAIGHT INTO VORNA VALLEY SHOPPING CENTRE TAXI RANK DROP OFF AND LOAD AND RETURN BACK THE SAME ROUTE TO MIDRAND TAXI RANK.

- 7.1.1.4 MIDRAND MAIN TAXI RANK (Origin), KYALAMI TEMPORARY ALLOCATED TAXI RANNK (Destination) -GPCOJ(ARMSTA)0218(1001KO1001NT00138629)FROM MIDRAND TAXI RANK LOAD, TURN RIGHT INTO OLD PRETORIA MAIN ROAD, TURN LEFT INTO ALEXANDRA ROAD, TURN LEFT INTO VAN HEERDEN ROAD, TURN RIGHT 7TH ROAD, TURN LEFT INTO WALTON ROAD, PROCEED STRAIGHT INTO NATURE STREET, AND TURN LEFT INTO R55, PROCEED STRAIGHT INTO KYALAMI TEMPORARY ALLOCATED TAXI RANK CORNER MAIN ROAD KENNILWORTH STREET DROP OFF AND LOAD AND RETURN BACK THE SAME ROUTE TO MIDRAND TAXI RANK.
- 7.1.1.4 MIDRAND MAIN TAXI RANK (Origin), RANDBURG MAIN TAXI RANK @ HOMESTEAD AND HENDRICK VERWOERD DRIVE (Destination) - GPCOJ(ARMSTA)0231(1001KO1001LA00138685)FROM MIDRAND TAXI RANK LOAD, TURN LEFT INTO OLD PRETORIA MAIN ROAD, TURN RIGHT INTO ALLANDALE ROAD, TURN LEFT INTO R55, TURN RIGHT INTO SHAKESPEARE ROAD. PROCEED STRAIGHT INTO MAIN ROAD, PROCEED STRAIGHT TO LEEUKOP ROAD, TURN RIGHT INTO NAVASHA ROAD, TURN LEFT INTO RIVONIA ROAD, TURN RIGHT INTO WITKOPPEN, TURN LEFT INTO CAMBRIDGE, TURN RIGHT INTO HAMILTON STREET, TURN LEFT INTO WILTON, TURN RIGHT INTO BRYANSTON ROAD. TURN LEFT INTO MAIN ROAD. PROCEED STRAIGHT INTO HENDRICK VERWOERD. DRIVE INTO FERNDALE TAXI RANK DROP OFF AND LOAD, PROCEED STRAIGHT INTO RANDBURG TAXI RANK DROP OFF AND LOAD AND RETURN BACK THE SAME ROUTE TO MIDRAND TAXI RANK.
- 7.1.1.4 MIDRAND MAIN TAXI RANK (Origin), SANDTON TAXI RANK (Destination) GPCOJ(ARMSTA)0232 (1001KO1001NO00138687) FROM MIDRAND TAXI RANK LOAD. TURN LEFT INTO OLD PRETORIA MAIN ROAD, TURN RIGHT INTO ALLANDALE ROAD, TURN LEFT INTO N1, TURN RIGHT INTO GRAYSTON DRIVE, TURN LEFT INTO CATHERINE AVENUE, TURN LEFT INTO WEST STREET, TURN LEFT INTO SANDTON TAXI RANK DROP OFF AND LAOD AND RETURN BACK SAME ROUTE TO MIDRAND TAXI RANK.
- 7.1.1.4 KYALAMI TEMPORARY ALLOCATED TAXI RANNK (Origin), TEMBISA THITENG TAXI RANK (Destination) -GPCOJ(ARMSTA)0233 (1001NT1001MK10138729)FROM KYALAMI PARK RANK CORNER MAIN ROAD AND KENNILWORTH STREET LOAD, TURN LEFT INTO R55, TURN LEFT INTO KYALAMI ROAD, INTO ALLANDALE ROAD, PROCEED INTO M39, TURN LEFT INTO DANE ROAD , TURN RIGHT INTO MODDERFONTEIN ROAD, LEFT INTO PHOMOLONG, TURN LEFT INTO JOHN CHAPMAN ROAD, TURN RIGHT INTO THITENG TAXI RANK (TEMBISA RANK)DROP OFF AND LOAD AND RETURN BACK SAME ROUTE TO KYALAMI TAXI RANK .
- 7.1.1.4 ALEXANDRA MAIN TAXI RANK @ 15TH AVENUE (Origin), LIMBRO PARK TEMPORARY ALLOCATED TAXI RANK (Destination) - GPCOJ(ARMSTA)0234 (1001KI1001NR00138733)FROM 15TH AVENUE, TURN LEFT INTO ROOSEVELDT. TURN RIGHT INTO LOMBARD ROAD TURN LEFT INTO SOUTH AFRICA TURN LEFT INTO AFRICA CRESCENT, INTO SOUTH AFRICA BLVD, TURN LEFT INTO ALGERIA DRIVE, TURN RIGHT INTO LOMBARDY ROAD, TURN RIGHT INTO FAR EAST BANK, TURN RIGHT INTO MARLBORO DRIVE, TURN LEFT INTO STAR SHEFFIELD DRIVE, TURN LEFT INTO BUSSINESS CENTRE, INTO LIMBRO PARK TEMPORARY ALLOCATED TAXI RANK DROP OFF AND LOAD AND RETURN BACK SAME ROUTE TO 15TH AVENUE TAXI RANK. (JOINT VENTURE -ATA)
- 7.1.1.4 ALEXANDRA PAN AFRICA TAXI RANK (Origin), LIMBRO PARK TEMPORARY ALLOCATED TAXI RANK (Destination) - GPCOJ(ARMSTA)0234A1 (1001NM1001NR00138736)FROM ALEXANDRA PAN AFRICAN TAXI RANK, TURN LEFT INTO 3RD STREET TURN RIGHT INTO WATT STREET TURN RIGHT INTO OLD PRETORIA ROAD TURN RIGHT INTO MARLBORO DRIVE, TURN LEFT INTO STAR SHEFFIELD DRIVE, TURN LEFT INTO BUSSINESS CENTRE, INTO LIMBRO PARK TEMPORARY ALLOCATED TAXI RANK DROP OFF AND LOAD AND RETRUN BACK SAME ROUTE TO 15TH AVENUE TAXI RANK.
- 7.1.1.4 ALEXANDRA MAIN TAXI RANK @ 15TH AVENUE (Origin), MARLBORO (Marlboro Park) (Destination) -GPCOJ(ARMSTA)0236 (1001KI1367UV00138742)FROM 15TH AVENUE TAXI RANK IN ALEXANDRA LOAD, TURN LEFT INTO ROOSEVELDT STREET, TURN LEFT INTO LOMBARDY ROAD, TURN RIGHT INTO FAR EAST BANK DRIVE TURN LEFT INTO MARLBORO DRIVE TURN RIGHT INTO SOUTH WAT STREET TURN LEFT INTO OLYMPIA AVENUE. DROP OFF AND LOAD. RETURN ROUTE : TURN LEFT INTO 15TH STREET, TURN RIGHT INTO 5TH AVENUE, TURN LEF TINTO MARLBORO DRIVE AND BACK THE SAME ROUTE TO 15TH AVENUE TAXI RANK.
- 7.1.1.5 ALEXANDRA PAN AFRICA TAXI RANK (Origin), MARLBORO (Marlboro Park) (Destination) -GPCOJ(ARMSTA)0236A1(1001NM1367UV00138743)FROM ALEXANDRA PAN AFRICAN TAXI RANK LOAD, TURN LEFT INTO 3RD STREET, TURN RIGHT INTO WATT STREET, TURN RIGHT INTO OLD PRETORIA ROAD, TURN RIGHT INTO 8TH STREET, TURN RIGHT INTO ZINNIAR DRIVE, TURN LEFT INTO LILIUM AVENUE, TURN RIGHT

INTO MARLBORO DRIVE, TURN LEFT INTO SOUTH WAY, TURN LEFT INTO OLYMPIA AVENUE, DROP OFF AND LOAD.

RETURN ROUTE :TURN LEFT INTO 15TH STREET,TURN RIGHT INTO 5TH AVENUE,TURN LEFT INTO MARLBORO DRIVE AND BACK THE SAME ROUTE TO 15TH AVENUE TAXI RANK.

- 7.1.1.5 JOHANNESBURG JACK MINCER TAXI RANK (Origin), Ranjiespark (Northcliff) (Destination) GPCOJ(ARMSTA)0237 (1001YI12061000138745)FROM JACK MINCER TAXI RANK LOAD, TURN LEF TINTO TWIST STREET, TURN RIGHT INTO CLARENDON PLACE, PROCEED STRAIGHT INTO WILLIE STREET, TURN LEFT INTO HOUGHTON DRIVE, TURN RIGHT INTO N1, TURN LEFT INTO ALLANDALE ROAD, TURN RIGHT INTO HARRY GALAUN STREET, STRAIGHT INTO LEVER ROAD, TURN RIGHT INTO 6TH ROAD, TURN LEFT INTO 14TH ROAD DROP OFF AND LOAD AT VODAWORLD TEMPORARY RANK, TURN LEFT INTO COURROUGH STREET, TURN RIGHT INTO RIESTSRUIT, TURN RIGHT INTO M36 SAMRAND AVENUE, INTO RANDJIES TEMPORARY ALLCATED TAXI RANK DROP OFF AND LOAD AND RETURN BACK SAME ROUTE TO JACK MINCER TAXI RANK.
- 7.1.1.5 Sunninghill Main Rank (Edison Street) (Origin), JOHANNESBURG JACK MINCER TAXI RANK (Destination) -GPCOJ(ARMSTA)0240 (1000I61001YI00138748)FROM SUNNING HILL SHOPPING CENTRE TAXI RANK LOAD, PROCEED STRAIGHT TO TANA ROAD, TURN RIGHT INTO NANYUKI ROAD, PROCEED STRAIGHT INTO BOWLING ROAD, TURN LEFT INTO MALBORO DRIVE, TURN RIGHT INTO N1, TURN LEFT INTO HOUGHTON DRIVE,TURN RIGHT INTO WILLIE DRIVE,INTO CLARENDON PLACE,PROCEED STRAIGHT INTO KLEIN STREET, TURN RIGHT INTO SMITH STREET, TURN LEFT INTO KLEIN STREET, TURN LEFT INTO PLEIN STREET, TURN LEFT INTO TWIST STREET AND TURN LEFT INTO JACK MINCER TXI RANK DROP OFF AND LOAD.

RETURN ROUTE : TURN LEFT INTO TWIST STREET, TURN RIGHT INTO CLARENDON PLACE AND BACK THE SAME WAY.

- 7.1.1.5 ALEXANDRA MAIN TAXI RANK @ 15TH AVENUE (Origin), ATTERIDGEVILLE MPHALANE MAIN TAXI RANK (Destination) - GPCOJ(ARMSTA)0241 (1001KI1001QV10138754)FROM 15TH AVENUE TAXI RANK IN ALEXANDRA LOAD, TURN RIGHT INTO ROOSEVELDT, TURN RIGHT 16TH AVENUE, TURN LEFT INTO LONDON ROAD, TURN LEFT INTO N3,TURN RIGHT INTO N1,TURN LEFT INTO R55,PROCEED STRAIGHT INTO QUAGGA ROAD,TURN LEFT INTOMAUNDE STREET,TURN LEFT TNTO MPHALANE STREET,TURN RIGHT INTO ATTERIDGEVILLE TAXI RANK DROP OFF AND LOAD,AND RETURN BACK SAME ROUTE TOP 15TH AVENUE TAXI RANK.
- 7.1.1.5 ALEXANDRA PAN AFRICA TAXI RANK (Origin), ATTERIDGEVILLE MPHALANE MAIN TAXI RANK (Destination) -GPCOJ(ARMSTA)0241A1 (1001NM1001QV10138759)FROM ALEXANDRA PAN AFRICAN TAXI RANK LOAD,TURN LEFT INTO 3RD STREET,TURN RIGHT INTO WATT STREET ,TURN RIGHT INTO OLD PRETORIA ROAD,TURN LEFT INTO MARLBORO DRIVE,TURN RIGHT INTO N1,TURN LEFT INTO R55, PROCEED STRAIGHT INTO QUAGGA ROAD,TURN LEFT INTO MAUNDE STREET,TURN LEFT INTO MPHALANE STREET,TURN RIGHT INTO ATTERIDGEVILLE TAXI RANK DROP OFF AND LOAD,AND RETURN BACK SAME ROUTE TOP 15TH AVENUE TAXI RANK. (JOINT VENTURE – ASTOA)
- 7.1.1.5 Randburg Taxi Rank (Origin), ATTERIDGEVILLE MPHALANE MAIN TAXI RANK (Destination) -GPCOJ(ARMSTA)0243(1000ZB1001QV10138784)FROM RANDBURG TAXI RANK LOAD,TURN LEFT INTO JAN SMUTS,TURN RIGHT INTO JOHN FOSTER DRIVE INTO FERNDALE TAXI RANK DROP OFF AND LOAD,PROCEED WITH JOHN FOSTER DRIVE,INTO MAIN ROAD,TURN LEFT INTO WILLIAM NICOLE DRIVE,TURN RIGHT INTO WESTERN BYPASS,TURN LEFT INTO RIVONIA ROAD,TURN RIGHT INTO NAVASHA ROAD,TURN RIGHT INTO MALINDI STREET,PROCEED AND JOIN MAIN ROAD,TURN RIGHT INTO SHAKESPEARE ROAD,TURN LEFT INTO R55 PROCEED STRAIGHT INTO QUAGGA ROAD,TURN LEFT INTO MAUNDE STREET,TURN LEFT INTO MPHALANE STREET,TURN RIGHT INTO ATTERIDGEVILLE TAXI RANK DROP OFF AND LOAD,AND RETURN BACK SAME ROUTE TO SANDTON TAXI RANK.

(JOINT VENTURE ASTOA),

7.1.1.5 KYALAMI TEMPORARY ALLOCATED TAXI RANNK (Origin), ATTERIDGEVILLE MPHALANE MAIN TAXI RANK (Destination) - GPCOJ(ARMSTA)0244 (1001NT1001QV10138785)KYALAMI TAXI RANK CNR. MAIN ROAD & KENNILWORTH STREET ATTERIDGEVILLE TAXI RANK FROM KYALAMI TAXI RANK CNR. MAIN ROAD &KENNILWORTH STREET LOAD,PROCEED STRAIGHT INTO R55, PROCEED STRAIGHT INTO QUAGGA ROAD,TURN LEFT INTO MAUNDE STREET,TURN LEFT INTO MPHALANE STREET,TURN RIGHT INTO ATTERIDGEVILLE TAXI RANK DROP OFF AND LOAD,AND RETURN BACK SAME ROUTE TO SANDTON TAXI RANK.

(JOINT VENTURE ASTOA),

7.1.1.5 ALEXANDRA PAN AFRICA TAXI RANK (Origin), Midrand (Diepsloot) (Destination) -GPCOJARMSTA)0213A1(1001NM1205HV00138816)FROM ALEXANDRA PAN AFRICAN TAXI RANK LOAD,TURN LEFT INTO 3RD STRET,TURN RIGHT INTO WATT STREET,TURN RIGHT INTO OLD PRETORIA ROAD,PROCEED STRAIGHT AND TURN LEFT INTO ALLANDALE ROAD,TURN RIGHT INTO OLD PRETORIA ROAD,TURN LEFT

TURN LEFT INTO CORPORATE PARK TEMPORARY ALLOCATED TAXI RANK OPPOSITE SHOPPING COMPLEX DROP OFF AND LOAD AND RETURN BACK SAME ROUTE TO ALEXANDR PAN AFRICAN TAXI RANK.

- 7.1.1.5 ALEXANDRA MAIN TAXI RANK @ 15TH AVENUE (Origin), Midrand (Diepsloot) (Destination) GPCOJARMSTA)0213 (1001KI1205HV00138820)FROM 15TH AVENUE TAXI RANK IN ALEXANDRA LOAD TURN RIGHT INTO ROOSEVELDT, TURN RIGHT 16TH AVENUE, TURN LEFT INTO LONDON ROAD, TURN LEFT INTO N3, TURN RIGHT INTO N1 NORTH, TURN RIGHT INTO R562, TURN LEFT INTO OLD PRETORIA ROAD, TURN LEFT INTO CORPORATE PARK TEMPORARY ALLOCATED TAXI RANK OPPOSITE SHOPPING COMPLEX DROP OFF AND LOAD AND RETURN BACK SAME ROUTE TO 15TH AVENUE TAXI RANK.
- 7.1.1.5 ALEXANDRA PAN AFRICA TAXI RANK (Origin), Sunninghill Main Rank (Edison Street) (Destination) -GPCOJ(ARMSTA)0201A2(1001NM1000I600140639)FROM ALEXANDRA PAN AFRICAN TAXI RANK LOAD, TURN LEFT INTO 3rd STREET, TURN RIGHT INTO WATT STREET,TURN RIGHT INTO OLD PRETORIA ROAD,TURN LEFT INTO MARLBORO DRIVE,TURN RIGHT INTO BOWLING AVENUE,PROCEED STRAIGHT INTO NANYUKI ROAD,TURN LEFT INTO TANA ROAD,PROCEED INTO SUNNING HILL SHOPPING CENTRE TEMPORARY ALLOCATED TAXI RANK AND RETURN BACK THE SAME ROUTE TO ALEXANDRA PAN AFRICAN TAXI RANK.
- 7.1.1.6 ALEXANDRA PAN AFRICA TAXI RANK (Origin), Rivonia (Sandton / Rosebank) (Destination) -GPCOJ(ARMSTA)0205A1(1001NM1205XB00140640)FROM ALEXANDRA PAN AFRICAN TAXI RANK LOAD,TURN LEFT INTO 3RD STREET,TURN RIGHT INTO WATT STREET ,TURN RIGHT INTO OLD PRETORIA ROAD.,TURN LEFT INTO MARLBORO DRIVE,TURN RIGHT INTO BOWLING,TURN LEFT INTO SOUTH ROAD,TURN RIGHT INTO EAST ROAD,TURN LEFT INTO ALLON ROAD,ROAD, TURN LEFT INTO CORNER WITKOPPEN ROAD AND RIVONIA ROAD DROP OFF AND LOAD AND RETURN BACK SAME ROUTE TO 15TH AVENUE TAXI RANK IN ALEXANDRA.
- 7.1.1.6 OLIVAENHOUTBOSCH TEMPORARY ALLOCATED TAXI RANK (Origin), JOHANNESBURG JACK MINCER TAXI RANK (Destination) - GPCOJ(ARMSTA)0219A(10024C1001YI00176646)FROM OLIVENHOUTBOCH TAXI RANK PROCEED STRAIGHT TO AND JOIN BOKAN STREET, TURN LEFT MORODI STREET, TURN RIGHT INTO WATERBACK STREET, LEFT INTO R55, PROCEED STAIGHT AND JOIN R562, LEFT INTO PLANTATION ROAD, PROCEED TO MIMOSA ROAD LOAD AND OFFLOAD, PROCEED AND JOIN GARDEN ROAD, PROCEED WILTON AND GILLFORD,PROCEED TO NEPTON STREET LOAD AND OFFLOAD, LEFT INTO ARTHURWEG LOAD AND OFFLOAD, PROCEED STRAIGHT TO KHAYALAMI TAXI RANK,LOAD AND OFFLOAD,RETURN BACK TO R55,TURN RIGHT INTO N1, TURN LEFT INTO HOUGHTON DRIVE, TURN RIGHT INTO WILLIE STREET,PROCEED STRAIGHT INTO CLARENDON PLACE,PROCEED STRAIGHT INTO KLEIN STREET,TURN LEFT INTO PLEIN STREET,TURN LEFT INTO TWIST STREET, TURN LEFT INTO JACK MINCER TAXI RANK DROP OFF AND LOAD AND RETURN BACK SAME ROUTE TO OLIVENHOUTBOSCH TEMPORARY ALLOCATED TAXI RANK.
- 7.1.1.6 ALEXANDRA MAIN TAXI RANK @ 15TH AVENUE (Origin), DAVEYTON SQUARE TAXI RANK (Destination) -GPCOJ(ARMTA)BTA 1201JV(1001KI1001TP10192788)FROM ALEXANDRA MAIN TAXI RANK LOAD AND TURN RIGHT INTO 3RD STREET, PROCEED STRAIGHT AND TURN LEFT INTO ARKWRIGHT STREET, PROCEED STRAIGHT AND ON RAMP INTO N3, PROCEED STRAIGHT AND TURN LEFT INTO R12, PROCEED STRAIGHT AND OFF RAMP INTO MODDERFONTEIN B/R51 ROAD, TURN RIGHT INTO KINGSWAY STREET, PROCEED STRAIGHT AND TURN LEFT INTO HEALD STREET AND LEFT INTO ESSELEN STREET, TURN LEFT INTO MMOKI STREET AND RIGHT INTO EMBUSWENI STREET, PROCEED STRAIGHT INTO DAVETON SQUARE TAXI RANK OFFLOAD AND LOAD, RETURN BACK THE ROUTE.NB: (JOINT VENTURE WITH BENONI TAXI ASSOCIATION)
- 7.1.1.6 ALEXANDRA MAIN TAXI RANK @ 15TH AVENUE (Origin), DAVEYTON SQUARE TAXI RANK (Destination) -GPCOJ(ARMTA) BTA 1205JV(1001KI1001TP10192789)FROM RANDBURG TAXI RANK PROCEED AND TURN LEFT INTO JAN SMUTS STREET, PROCEED STRAIGHT AND JOIN BRAAMFISCHER DRIVE, PROCEED AND JOIN MAI REEF ROAD, PROCEED STRAIGHT AND JOIN WILLIAM NICOLE DRIVE AND TURN RIGHT AND JOIN N1 MOTORWAY, PROCEED AND JOIN N3, PROCEED TO JOIN N12 TO KINGS WAY AND JOIN MODDERFONTEIN B/R51 ROAD, TURN RIGHT INTO KINGSWAY STREET, PROCEED STRAIGHT AND TURN LEFT INTO HEALD STREET AND LEFT INTO ESSELEN STREET, TURN LEFT INTO MOOKI STREET AND RIGHT INTO EMBUSWENI STREET, PROCEED STRAIGHT INTO DAVETON SQUARE TAXI RANK OFFLOAD AND LOAD, RETURN BACK THE ROUTE. NB: (JOINT VENTURE WITH BENONI TAXI ASSOCIATION
- 7.1.1.6 SANDTON TAXI RANK (Origin), DAVEYTON SQUARE TAXI RANK (Destination) GPCOJ(ARMTA) BTA 1202JV(1001NO1001TP10192790)FROM SANDTON TAXI RANK LOAD AND TURN RIGHT INTO WET STREET, TURN LEFT INTO KATHERINE STREET, PROCEED STRAIGHT AND TURN RIGHT INTO MARLBORO DRIVE, PROCEED AND JOIN N3, PROCEED STRAIGHT AND TRURN LEFT INTO R12 (TOTOWAY), PROCEED STRAIGHT AND TURN LEFT INTOMODDERFONTEI B ROAD, TURN RIGHT INTO KINGSWAY STREET, PROCEED STRAIGHT AND TURN LEFT INTO HEALD STREET AND LEFT INTO ESSELEN STREET, TURN LEFT INTO MMOKI STREET AND RIGHT INTO EMBUSWENI STREET, PROCEED STRAIGHT INTO DAVETON SQUARE TAXI RANK OFFLOAD 203

AND LOAD, RETURN BACK THE ROUTE. NB: (JOINT VENTURE WITH BENONI TAXI ASSOCIATION)

- 7.1.1.6 MIDRAND MAIN TAXI RANK (Origin), DAVEYTON SQUARE TAXI RANK (Destination) GPCOJ(ARMTA) BTA 1204JV(1001KO1001TP10192791)FROM MIDRAND TAXI RANK PROCEED STRAIGHT INTO OLD PRETORIA ROAD, PROCEED AND JOIN MOTORWAY ROAD, PROCEED AND JOIN N1, PROCEED AND JOIN N3, PROCEED AND JOIN N12, PROCEED AND JOIN MODDERFONTEIN B/R51 ROAD, TURN RIGHT INTO KINGSWAY STREET, PROCEED STRAIGHT AND TURN LEFT INTO HEALD STREET AND LEFT INTO ESSELEN STREET, TURN LEFT INTO MOOKI STREET AND RIGHT INTO EMBUSWENI STREET, PROCEED STRAIGHT INTO DAVETON SQUARE TAXI RANK OFFLOAD AND LOAD, RETURN BACK THE ROUTE. NB: (JOINT VENTURE WITH BENONI TAXI ASSOCIATION)
- 7.1.1.6 ALEXANDRA MAIN TAXI RANK @ 15TH AVENUE (Origin), Dunswart North JUNCTION (Destination) GPCOJ(ARMTA) BTA 1206JV(1001KI1000J210192792)FROM ALEXANDRA TAXI RANK TURN RIGHT INTO 3RD STREET, LEFT INTO ARKWRIGHT STREET PROCEED STRAIGHT AND JOIN LONDON ROAD, TURN LEFT AND JOIN N3 MOTORWAY, PROCEED STRAIGHT AND TURN LEFT INTO N12, OFF RAMP AND TURN RIGHT INTO ATLAS ROAD AND LEFT INTO COMMISSIONER STREET, PROCEED STRAIGHT INTODUNSWART JUNCTION TAXI RANK OFFLOAD AND LOAD. RETUN BACK THE SAME ROUTE NB: (JOINT VENTURE WITH BENONI TAXI ASSOCIATION)
- 7.1.1.6 Woodmead Shopping Centre (R55 and van Reenen St) (Origin), DAVEYTON SQUARE TAXI RANK (Destination) -GPCOJ(ARMTA) BTA 1203JV(1000I71001TP10192793)FROM WOODMEAD TAXI RANK LOAD AND TURN LEFT INTO WOODMEAD DRIVE, PROCEED STRAIGHT AND TURN RIGHT INTO OLD MAIN PRETORIA ROAD, PROCEED STRAIGHT AND TURN LEFT INTO NORTH WAY DRIVE, PROCEED AND TURN LEFT INTO MARLBORO DRIVE, PROCEED STRAIGHT AND JOIN N3, PROCEED STRAIGHT AND JOIN N12 MOTORWAY ROAD, PROCEED AND TURN LEFT INTO R51, TURN RIGHT INTO KINGSWAY STREET, PROCEED STRAIGHT AND TURN LEFT INTO N3 MOTORWAY, PROCEED AND JOIN ESSELEN STREET, TURN LEFT INTO MOOKI STREET, TURN RIGHT INTO EMBUSWENI STREET, PROCEED STRAIGHT INTO CBD SUARE TAXI RANK OFFLOD AND LOAD. RETURN BACK THE SAME ROUTE. NB: (JOINT VENTURE WITH BENONI TAXI ASSOCIATION)
- 7.1.1.6 ALEXANDRA MAIN TAXI RANK @ 15TH AVENUE (Origin), Thohoyandou (Thohayandou) (Destination) -GPCOJ(ARMSTA) 0261A1(1001KI5209HL10196580)INT ALEXANDRA 15TH AVENUE TAXI RANK VENDA (THOHOYANDOU) SIBASA TAXI RANK FROM ALEXANDRA PAN AFRICA TAXI RAN LOAD, TURN LEFT INTO 3RD STREET, TURN RIGHT INTO OLD PRETORIA MAIN ROAD PROCEED STRAIGHT AND TURN RIGHT INTO MARKET STREET AND TURN LEFT INTO MIDRAND TAXI RANK LOAD, RETURN BACK TO OLD PRETORIA ROAD, TURN LEFT INTO NEW ROAD, PROCEED AND JOIN N1 PROCEED STRAIGHT AND JOIN BEN SCHOEMAN, PROCEED AND JOIN POTGIETER STREET, TURN RIGHT BOOM STREET, TURN LEFT INTO HAMMANSKRAAL ROAD R101 PROCEED STRAIGHT AND PASS THE FOLLOWING TOWNS: HAMMANSKRAAL DROP OFF, PIENAARSRIVER, BELA-BELA, MODIMOLELLE, MOOKGOPONG DROP OFF, MOKOPANE DROP OFF, PROCEED STRAIGHT TO POLOKWANE AND TURN LEFT INTO GROBLER STREET, TURN LEFT INTO MARKET STREET, PROCEED AND TURN LEFT INTO EXCELSIOR STREET, TURN RIGHT INTO PIETERSBURG INDIAN COMPLEX TEMPORARY ALLOCATED, PROCEED TURN LEFT INTO N1, TURN RIGHT INTO R528, PROCEED AND TURN LEFT INTO VUWANI ROAD, TURN LEFT INTO D1253, TURN RIGHT INTO R524, PROCEED AND TURN LEFT INTO MAN ROAD TO SIBASA TAXI, PROCEED TO MOTALE BAND TAXI RANK AND BACK THE SAME ROUTE
- 7.1.1.6 ALEXANDRA PAN AFRICA TAXI RANK (Origin), Thohoyandou (Thohayandou) (Destination) GPCOJ(ARMSTA) 0262A2 INT(1001NM5209HL10196581)FROM ALEXANDRA PAN AFRICA TAXI RAN LOAD, TURN LEFT INTO 3RD STREET, TURN RIGHT INTO OLD PRETORIA MAIN ROAD PROCEED STRAIGHT AND TURN RIGHT INTO MARKET STREET AND TURN LEFT INTO MIDRAND TAXI RANK LOAD, RETURN BACK TO OLD PRETORIA ROAD, TURN LEFT INTO NEW ROAD, PROCEED AND JOIN N1 PROCEED STRAIGHT AND JOIN BEN SCHOEMAN, PROCEED AND JOIN POTGIETER STREET, TURN RIGHT BOOM STREET, TURN LEFT INTO HAMMANSKRAAL ROAD R101 PROCEED STRAIGHT AND PASS THE FOLLOWING TOWNS: HAMMANSKRAAL DROP OFF, PIENAARSRIVER, BELA-BELA, MODIMOLELLE, MOOKGOPONG DROP OFF, MOKOPANE DROP OFF, PROCEED STRAIGHT TO POLOKWANE AND TURN LEFT INTO GROBLER STREET, TURN RIGHT INTO MARKET STREET, PROCEED AND TURN LEFT INTO EXCELSIOR STREET, TURN RIGHT INTO PIETERSBURG INDIAN COMPLEX, PROCEED AND TURN RIGHT TO JOIN R523 TO SILOMU HOSPITAL TAXI RANK, PROCEED TO SIBASA TAXI RANK, PROCEED TO MUTALE BAND TAXI RANK AND BACK THE SAME ROUTE
- 7.1.1.7 OLIVAENHOUTBOSCH TEMPORARY ALLOCATED TAXI RANK (Origin), Thohoyandou (Thohayandou) (Destination) -GPCOJ(ARMSTA) 0271INT(10024C5209HL10196582)FROM OLIVANHOUTBOSCTH TAXI RANK TURN LEFT INTO R559, PROCEED AND TURN INTO N14, PROCEED AND JOIN N1, PROCEED STRIAGHT AND JOIN BEN SCHOEMAN, PROCEED AND JOIN POTGIETER STREET, TURN RIGHT BOOM STREET, TURN LEFT INTO HAMMANSKRAAL ROAD R101 PROCEED STRAIGHT AND PASS THE FOLLOWING TOWNS: HAMMANSKRAAL DROP OFF, PIENAARSRIVER, BELA-BELA, MODIMOLELLE, MOOKGOPONG DROP OFF, MOKOPANE DROP OFF, PROCEED STRAIGHT TO POLOKWANE AND TURN LEFT INTO GROBLER STREET, TURN LEFT INTO MARKET STREET, PROCEED AND TURN LEFT INTO EXCELSIOR STREET, TURN RIGHT INTO PIETERSBURG INDIAN COMPLEX TEMPORARY ALLOCATED, PROCEED TURN RIGHT AND JOIN R524 AT MAKHADO, PROCEED TO SIBASA TAXI RANK, PASS SIBASA TO MUTALE BAND TAXI RANK AND BACK THE SAME ROUTE

ALTINATIVE-1 INT OLIVANHOUTBOSCTH TAXI RANK VENDA (THOHOYANDOU) SIBASA TAXI RANK FROM OLIVANHOUTBOSCTH TAXI RANK TURN LEFT INTO R559, PROCEED AND TURN INTO N14, PROCEED AND JOIN N1, PROCEED STRIAGHT AND JOIN BEN SCHOEMAN, PROCEED AND JOIN POTGIETER

STREET, TURN RIGHT BOOM STREET, TURN LEFT INTO HAMMANSKRAAL ROAD R101 PROCEED STRAIGHT AND PASS THE FOLLOWING TOWNS: HAMMANSKRAAL DROP OFF, PIENAARSRIVER, BELA-BELA, MODIMOLELLE, MOOKGOPONG DROP OFF, MOKOPANE DROP OFF, PROCEED STRAIGHT TO POLOKWANE AND TURN LEFT INTO GROBLER STREET, TURN LEFT INTO MARKET STREET, PROCEED AND TURN LEFT INTO EXCELSIOR STREET, TURN RIGHT INTO PIETERSBURG INDIAN COMPLEX TEMPORARY ALLOCATED, PROCEED AND TURN RIGHT INTO R523 TURN LEFT INTO KHAKHU ROAD PROCEED STRAIGHT TO TSHIXWADZA AND PASS MUSWADI TO MUTALE BAND TAXI RANK AND BACK THE SAME ROUTE GPCOJ(ARMSTA) 0273A2 INT OLIVANHOUTBOSCTH TAXI RANK VENDA (THOHOYANDOU) SIBASA TAXI FROM ÓLIVANHOUTBOSCTH TAXI RANK TURN LEFT INTO R559, PROCEED AND TURN INTO N14, PROCEED AND JOIN N1, PROCEED STRIAGHT AND JOIN BEN SCHOEMAN, PROCEED AND JOIN POTGIETER STREET, TURN RIGHT BOOM STREET, TURN LEFT INTO HAMMANSKRAAL ROAD R101 PROCEED STRAIGHT AND PASS THE FOLLOWING TOWNS: HAMMANSKRAAL DROP OFF, PIENAARSRIVER, BELA-BELA MODIMOLELLE, MOOKGOPONG DROP OFF, MOKOPANE DROP OFF, PROCEED STRAIGHT TO POLOKWANE AND TURN LEFT INTO GROBLER STREET, TURN LEFT INTO MARKET STREET, PROCEED AND TURN LEFT INTO EXCELSIOR STREET, TURN RIGHT INTO PIETERSBURG INDIAN COMPLEX TEMPORARY ALLOCATED, COMPLEX PROCEED TURN LEFT INTO N1, TURN RIGHT INTO R528, PROCEED AND TURN LEFT INTO VUWANI ROAD, TURN LEFT INTO D1253, TURN RIGHT INTO R524, PROCEED AND TURN LEFT INTO MAN ROAD TO SIBASA TAXI, PROCEED TO MOTALE BAND TAXI RANK AND BACK THE SAME ROUTE OLIVANHOUTBOSCTH TAXI RANK GPCOJ(ARMSTA) 0274A3 INT VENDA (THOHOYANDOU) SIBASA TAXI FROM ÓLIVANHOUTBOSCTH TAXI RANK TURN LEFT INTO R559, PROCEED AND TURN INTO N14, RANK PROCEED AND JOIN N1, PROCEED STRIAGHT AND JOIN BEN SCHOEMAN, PROCEED AND JOIN POTGIETER STREET, TURN RIGHT BOOM STREET, TURN LEFT INTO HAMMANSKRAAL ROAD R101 PROCEED STRAIGHT AND PASS THE FOLLOWING TOWNS: HAMMANSKRAAL DROP OFF, PIENAARSRIVER, BELA-BELA, MODIMOLELLE, MOOKGOPONG DROP OFF, MOKOPANE DROP OFF, PROCEED STRAIGHT TO POLOKWANE AND TURN LEFT INTO GROBLER STREET, TURN LEFT INTO MARKET STREET, PROCEED AND TURN LEFT INTO EXCELSIOR STREET, TURN RIGHT INTO PIETERSBURG INDIAN COMPLEX TEMPORARY ALLOCATED, PROCEED AND TURN RIGHT TO JOIN R523 TO SILOMO HOSPITAL TAXI RANK, PROCEED TO SIBASA TAXI RANK, PROCEED TO MUTALE BAND TAXI RANK AND BACK THE SAME ROUTE

- 7.1.1.7 MIDRAND MAIN TAXI RANK @ HALFWAY HOUSE (Origin), Thohoyandou (Thohayandou) (Destination) -GPCOJ(ARMSTA) 0263INT(1001KN5209HL10196584)FROM MIDRAND TAXI RANK CORNER SOUTH STREET AND MARKET STREET LOAD, TURN RIGHT INTO OLD PRETORIA ROAD, PROCEED STRAIGHT AND TURN LEFT INTO NEW ROAD, TURN RIGHT INTO NI NORTH, N1 PROCEED STRIAGHT AND JOIN BEN SCHOEMAN, PROCEED AND JOIN POTGIETER STREET, TURN RIGHT BOOM STREET, TURN LEFT INTO HAMMANSKRAAL ROAD R101 PROCEED STRAIGHT AND PASS THE FOLLOWING TOWNS: HAMMANSKRAAL DROP OFF, PIENAARSRIVER, BELA-BELA, MODIMOLELLE, MOOKGOPONG DROP OFF, MOKOPANE DROP OFF, PROCEED STRAIGHT TO POLOKWANE AND TURN LEFT INTO GROBLER STREET, TURN LEFT INTO MARKET STREET, PROCEED AND TURN LEFT INTO EXCELSIOR STREET, TURN RIGHT INTO PIETERSBURG INDIAN COMPLEX, PROCEED TURN LEFT INTO N1, TURN RIGHT INTO R528, PROCEED AND TURN LEFT INTO VUWANI ROAD, TURN LEFT INTO D1253, TURN RIGHT INTO R524, PROCEED AND TURN LEFT INTO MAN ROAD TO SIBASA TAXI, PROCEED TO MOTALE BAND TAXI RANK AND BACK THE SAME ROUTE
- 7.1.1.7 Rabie Ridge (Next to Police Station) (Origin), Thohoyandou (Thohayandou) (Destination) GPCOJ(ARMSTA) 0267INT(1000ID5209HL10196586)FROM STRANDLOPER ROAD AND DASSIEVANGER CRES, TURN LEFT RIEDUIKER ROAD, CONTINUE RIETDUIKER ROAD, CONTINUE DANE ROAD, TURN RIGHT WEST ROAD, TURN RIGHT OLD PRETORIA MAIN (R101) ROAD, TURN LEFT DALE ROAD, CONTINUE KERK STREET, TURN LEFT MARKET STREET, FROM MIDRAND TAXI RANK CORNER SOUTH STREET AND MARKET STREET LOAD,TURN RIGHT INTO OLD PRETORIA ROAD,PROCEED STRAIGHT AND TURN LEFT INTO NEW ROAD,TURN RIGHT INTO NI NORTH, N1 PROCEED STRIAGHT AND JOIN BEN SCHOEMAN, PROCEED AND JOIN POTGIETER STREET, TURN RIGHT BOOM STREET, TURN LEFT INTO HAMMANSKRAAL ROAD R101 PROCEED STRAIGHT AND PASS THE FOLLOWING TOWNS: HAMMANSKRAAL DROP OFF, PIENAARSRIVER, BELA-BELA, MODIMOLELLE, MOOKGOPONG DROP OFF, MOKOPANE DROP OFF, PROCEED STRAIGHT TO POLOKWANE AND TURN LEFT INTO GROBLER STREET, TURN LEFT INTO MARKET STREET, PROCEED AND TURN LEFT INTO EXCELSIOR STREET, TURN RIGHT INTO PIETERSBURG INDIAN COMPLEX TEMPORARY ALLOCATED, PROCEED STRAIGHT AN JOIN R524 AT MAKHADU, TURN LEFT INTO MAN ROAD, PROCEED TO SIBASA TAXI RANK, PASS SIBASA TO MUTALE BAND TAXI RANK AND BACK THE SAME ROUTE

GPCOJ(ARMSTA) 0268A1 INT RABIE RIDGE TAXI RANK VENDA (THOHOYANDOU) SIBASA TAXI RANK FROM STRANDLOPER ROAD AND DASSIEVANGER CRES, TURN LEFT RIEDUIKER ROAD, CONTINUE RIETDUIKER ROAD, CONTINUE DANE ROAD, TURN RIGHT WEST ROAD, TURN RIGHT OLD PRETORIA MAIN (R101) ROAD, TURN LEFT DALE ROAD, CONTINUE KERK STREET, TURN LEFT MARKET STREET, FROM MIDRAND TAXI RANK CORNER SOUTH STREET AND MARKET STREET LOAD,TURN RIGHT INTO OLD PRETORIA ROAD,PROCEED STRAIGHT AND TURN LEFT INTO NEW ROAD,TURN RIGHT INTO NI NORTH, N1 PROCEED STRIAGHT AND JOIN BEN SCHOEMAN, PROCEED AND JOIN POTGIETER STREET, TURN RIGHT BOOM STREET, TURN LEFT INTO HAMMANSKRAAL ROAD R101 PROCEED STRAIGHT AND PASS THE FOLLOWING TOWNS: HAMMANSKRAAL DROP OFF, PIENAARSRIVER, BELA-BELA, MODIMOLELLE, MOOKGOPONG DROP OFF, MOKOPANE DROP OFF, PROCEED STRAIGHT TO POLOKWANE AND TURN LEFT INTO GROBLER STREET, TURN LEFT INTO MARKET STREET, PROCEED AND TURN LEFT INTO EXCELSIOR STREET, TURN RIGHT INTO PIETERSBURG INDIAN COMPLEX PROCEED TURN LEFT INTO N1, TURN RIGHT 205 INTO R528, PROCEED AND TURN LEFT INTO VUWANI ROAD, TURN LEFT INTO D1253, TURN RIGHT INTO R524, PROCEED AND TURN LEFT INTO MAN ROAD TO SIBASA TAXI, PROCEED TO MOTALE BAND TAXI RANK AND BACK THE SAME ROUTE

GPCOJ(ARMSTA) 0269A2 INT RABIE RIDGE TAXI RANK VENDA (THOHOYANDOU) SIBASA TAXI RANK FROM STRANDLOPER ROAD AND DASSIEVANGER CRES, TURN LEFT RIEDUIKER ROAD, CONTINUE RIETDUIKER ROAD, CONTINUE DANE ROAD, TURN RIGHT WEST ROAD, TURN RIGHT OLD PRETORIA MAIN (R101) ROAD, TURN LEFT DALE ROAD, CONTINUE KERK STREET, TURN LEFT MARKET STREET, FROM MIDRAND TAXI RANK CORNER SOUTH STREET AND MARKET STREET LOAD,TURN RIGHT INTO OLD PRETORIA ROAD,PROCEED STRAIGHT AND TURN LEFT INTO NEW ROAD,TURN RIGHT INTO NI NORTH, N1 PROCEED STRIAGHT AND JOIN BEN SCHOEMAN, PROCEED AND JOIN POTGIETER STREET, TURN RIGHT BOOM STREET, TURN LEFT INTO HAMMANSKRAAL ROAD R101 PROCEED STRAIGHT AND PASS THE FOLLOWING TOWNS: HAMMANSKRAAL DROP OFF, PIENAARSRIVER, BELA-BELA, MODIMOLELLE, MOOKGOPONG DROP OFF, MOKOPANE DROP OFF, PROCEED STRAIGHT TO POLOKWANE AND TURN LEFT INTO GROBLER STREET, TURN LEFT INTO MARKET STREET, PROCEED AND TURN LEFT INTO EXCELSIOR STREET, TURN RIGHT INTO PIETERSBURG INDIAN COMPLEX TEMPORARY ALLOCATED, PROCEED AND TURN RIGHT TO JOIN R523 TO SILOMO HOSPITAL TAXI RANK, PROCEED TO SIBASA TAXI RANK, PROCEED TO MUTALE BAND TAXI RANK AND BACK THE SAME ROUTE

GPCOJ(ARMSTA) 0270A3 INT RABIE RIDGE TAXI RANK VENDA (THOHOYANDOU) SIBASA TAXI RANK FROM STRANDLOPER ROAD AND DASSIEVANGER CRES, TURN LEFT RIEDUIKER ROAD, CONTINUE RIETDUIKER ROAD, CONTINUE DANE ROAD, TURN RIGHT WEST ROAD, TURN RIGHT OLD PRETORIA MAIN (R101) ROAD, TURN LEFT DALE ROAD, CONTINUE KERK STREET, TURN LEFT MARKET STREET, FROM MIDRAND TAXI RANK CORNER SOUTH STREET AND MARKET STREET LOAD, TURN RIGHT INTO OLD PRETORIA ROAD, PROCEED STRAIG

- 7.1.1.7 JOHANNESBURG JACK MINCER TAXI RANK (Origin), Lone creek street temp. rank (Destination) -GPCOJ(ARMSTA)0271(1001YI10024R00199140)FROM JACK MINCER LOAD AND TURN LEFT INTO TWIST STREET/ PROCEED STRAIGHT AND TURN RIGHT INTO CLEARDON PLACE AND PROCEED TO WILLIES STREET, PROCEED AND TURN LEFT INTO HOUGHTON DRIVE AND OFF RAOMP INTO M1, PROCEED STRAIGHT AND JOIN N1 AND OFF RAMP INTO ALLANDALE ROAD AND LEFT INTO LONE GREEK STREET AND LEFT INTO KARKLOOP STREET AND LEFT INTO JUKSKEI VIEW STREET, OFF-LOAD AND LOAD, BACK TO JUKSKEI STREET AND RIGHT INTO MAGWA STREET AND LEFT INTO LONE CREEK STREETAND BACK THE SAME ROUTE. ALTINATIVE: FROM N1 OFF-RAMP INTO WOODMEAD DRIVE (R55), PROCEED AND TURN RIGHT INTO MAXIWELL DRIVE RIGHT INTO JUKSKEI VIEW STREET, OFF-LOAD AND LOAD, BACK TO JUKSKEI STREET AND RIGHT INTO MAGWA STREET AND LEFT INTO LONE CREEK STREETAND BACK TO JUKSKEI STREET AND RIGHT INTO MAGWA STREET AND LEFT INTO LONE CREEK STREETAND BACK TO JUKSKEI STREET AND RIGHT INTO MAGWA STREET AND LEFT INTO LONE CREEK STREETAND BACK TO JUKSKEI STREET AND
- 7.1.1.7 OLIVAENHOUTBOSCH TEMPORARY ALLOCATED TAXI RANK (Origin), Rosebank Killarney mall (Destination) -GPCOJ(ARMSTA)0272(10024C10024S00199141)FROM OLIVANHOUTBOTCH TAXI RANK LOAD AND LEFT INTO R55, PROCEED AND ONRAMP INTO M1 AND OFF RAMP INTO CORLETT DRIVE, TURN LEFT INTO OXFORD ROAD DROP OFF AND LOAD, BACK INTO OXFORD ROAD AND PROCEED STRAIGHT AND LEFT INTO RIVERIA ROAD TO KILLARNEY MALL DROP OFF AND LOAD AND BACK THE SAME ROUTE
- 7.1.1.7 ALEXANDRA MAIN TAXI RANK @ 15TH AVENUE (Origin), Diepsloot(1) (Diepsloot 1) (Destination) -GPCOJ(ARMSTA)0273(1001KI1000GT00199231)From Alexandra 15th taxi rank right into 15th avenue turn left into Roosevelt turn right into 16th avenue turn left into London road turn left into N3 into N1 right into Rivonia road turn left into Witkoppen road proceed straight turn right into William Nichol drive proceed straight turn left into main road turn right into Diepsloot Taxi Rank.
- 7.1.1.7 ALEXANDRA MAIN TAXI RANK @ 15TH AVENUE (Origin), Diepsloot(1) (Diepsloot 1) (Destination) -GPCOJ(ARMSTA)2076(1001KI1000GT00199232)From Alexandra 15th avenue taxi rank turn left into 15th avenue turn left into Vasco da Gam into 1st street turn right into 1st avenue into viola turn left into leed street turn right into Pretoria main road proceed straight turn left into woodmead drive (R55) proceed straight pass woodmead shopping centre proceed straight turn left into summit road proceed straight turn left into William Nichol drive turn right into main road turn right into Diepsloot Taxi Rank.
- 7.1.1.7 ALEXANDRA PAN AFRICA TAXI RANK (Origin), JUKSKEI (Riverclub) (Destination) -GPCOJ(ARMSTA)0282(1001NM135L9P00199468)FROM ALEXANDRA RANK TO WATERFALL CBD TAXI RANK. LOAD AND TURN LEFT INTO 3RD STREET, TURN RIGHT INTO WATT STREET, PROCEED STRAIGHT AND TURN LEFT INTO PRETORIA MAIN ROAD, PROCEED STRAIGHT AND TURN LEFT INTO MARLBORO DRIVE, PROCEED AND ONRAMP ONTO M1 NORTH, PROCEED AND TURN RIGHT INTO MAXWELL DRIVE, PROCEED STRAIGHT AND TURN RIGHT INTO JUKSKEI DRIVE, DROP OFF AND LOAD, PROCEED STRAIGHT AND TURN LEFT INTO MAGWA STREET, PROCEED STRAIGHT AND TURN LEFT INTO JUKSKEI DRIVE, DROP OFF AND LOAD AND BACK THE SAME WAY.
- 7.1.1.7 ALEXANDRA PAN AFRICA TAXI RANK (Origin), Gallo Manor (Alexandra) (Destination) -GPCOJ(ARMSTA)2083(1001NM1205XA00199483)FROM ALEXANDRA TAXI RANK, LOAD AND TURN LEFT INTO 3RD STREET, PROCEED STRAIGHT AND TURN RIGHT INTO WATT STREET, PROCEED STRAIGHT AND TURN LEFT INTO OLD PRETORIA ROAD, PROCEED STRAIGHT AND TURN LEFT INTOMARLBORO DRIVE, PROCEED STRAIGHT AND TURN RIGHT INTO BOWLING DRIVE, PROCEED STRAIGHT AND INTO GALLO-MANOR RANK,

DROP OFF AND LOAD BACK THE SAME WAY.

- 7.1.1.7 JOHANNESBURG JACK MINCER TAXI RANK (Origin), JUKSKEI (Riverclub) (Destination) -GPCOJ(ARMSTA)2084(1001YI135L9P00199484)FROM JOHANNESBURG JACK MINCER TAXI RANK,LOAD AND TURN LEFT INTO TWIST STREET, PROCEED STRAIGHT AND TURN RIGHT INTO CLARENDON PLACE, PROCEED STRAIGHT AND INTO WILLIES STREET, PROCEED STRAIGHT AND TURN LEFT INTO HOUGHTO DRIVE, PROCEED STRAIGHT AND ONRAMP ONTO M1 NORTH, PROCEED STRAIGHT AND ONTO N1 NORTH, PROCEED STRAIGHT AND OFFRAMP ONTO WOODMEAD DRIVE (R55), PROCEED STRAIGHT AND TURN RIGHT INTO MAXWELL DRIVE, PROCEED STRAIGHT AND TURN RIGHT INTO JUKSKEI DRIVE, DROP OFF AND LOAD, PROCEED STRAIGHT AND TURN LEFT INTOP MAGWA STREET, PROCEED STRAIGHT AND TURN LEFT INTO JUKSKEI DRIVE, DROP OFF AND LOAD AND BACK THE SAME WAY.
- 7.1.1.8 JOHANNESBURG JACK MINCER TAXI RANK (Origin), WATERFALL CBD TAXI RANK MIDRAND (Destination) -GPCOJ(ARMSTA)2084A(1001YI10024T00199486)FROM JOHANNESBURG JACK MINCER TAXI RANK, LOAD AND TURN LEFT INTO TWIST STREET, PROCEED STRAIGHT AND TURN RIGHT INTO CLARENDON PLACE, PROCEED STRAIGHT AND INTO WILLIES STREET, PROCEED STRAIGHT AND TURN LEFT INTO HOUGHTO DRIVE, PROCEED STRAIGHT AND ONRAMP ONTO M1 NORTH, PROCEED STRAIGHT AND ONTO N1 NORTH, PROCEED AND OFFRAMP ONTO ALLANDALE ROAD, TURN LEFT INTO ALLANDALE ROAD, PROCEED AND TURN LEFT INTO LONE CREEK STREET, TURN LEFT INTO KARKLOOP STREET, PROCEED STRAIGHT AND TURN LEFT INTO JUKSKEI VIEW STREET, DROP OFF AND LOAD. BACK, PROCEED WITH JUKSKEI VIEW , TURN RIGHT INTO MAGWA STREET, PROCEED STRAIGHT AND TURN LEFT INTO LONE CREEK STREET AND CONTINUE BACK THE SAME WAY
- 7.1.1.8 MIDRAND MAIN TAXI RANK (Origin), WATERFALL CBD TAXI RANK MIDRAND (Destination) -GPCOJ(ARMSTA)2085(1001KO10024T00199487)FROM MIDRAND RANK,LOAD AND TURN LEFT INTO PRETORIA MAIN ROAD, PROCEED STRAIGHT AND TURN LEFT INTO LE ROUX STREET, PROCEED STRAIGHT AND TURN LEFT INTO BEKKER STREET, PROCEED STRAIGHT AND TURN RIGHT INTO ALLANDALE ROAD PROCEED AND TURN LEFT INTO LONE CREEK STREET, PROCEED AND TURN LEFT INTO MAGWA STREET, DROP OFF AND PROCEED STRAIGHT, TURN RIGHT INTO JUKSKEI VIEW STREET, DROP OFF AND LOAD, PROCEED STRAIGHT AND TURN RIGHT INTO MAGWA STREET, AND BACK THE SAME WAY.
- 7.1.1.8 OLIVENHOUTSBOSCH TAXI RANK (Origin), WATERFALL CBD TAXI RANK MIDRAND (Destination) -GPCOJ(ARMSTA)2087(10024U10024T00199489)FROM OLIEVENHOUTBOSCH TAXI RANK TO,LOAD AND TURN LEFT INTO (R55), PROCEED AND TURN LEFT INTO SUMMIT ROAD (R562), PROCEED STRAIGHT AND TURN RIGHT INTO PLANTATION ROAD, TURN LEFT INTO GARDEN ROAD, PROCEED STRAIGHT INTO SEVEN ROAD, TURN RIGHT INTO HARRY GALAUM DRIVE, PROCEED STRAIGHT INTO BERGER STREET, PROCEED STRAIGHT AND TURN LEFT INTO ALLANDALE ROAD, PROCEED AND TURN LEFT INTO LONE CREEK STREET, PROCEED AND TURN LEFT INTO MAGWA STREET, DROP OFF AND PROCEED STRAIGHT, TURN RIGHT INTO JUKSKEI VIEW STREET, DROP OFF AND LOAD, PROCEED STRAIGHT AND TURN RIGHT INTO JUKSKEI VIEW STREET, DROP OFF AND LOAD, PROCEED STRAIGHT AND TURN RIGHT INTO MAGWA STREET, AND BACK THE SAME WAY.
- 7.1.1.8 ALEXANDRA PAN AFRICA TAXI RANK (Origin), Thohoyandou (Thohayandou) (Destination) -GPCOJ(ARMSLDTA)026INT(1001NM5209HL10199491)FROM ALEXANDRA PAN AFRICA TAXI RAN LOAD, TURN LEFT INTO 3RD STREET, TURN RIGHT INTO OLD PRETORIA MAIN ROAD PROCEED STRAIGHT AND TURN RIGHT INTO MARKET STREET AND TURN LEFT INTO MIDRAND TAXI RANK LOAD, RETURN BACK TO OLD PRETORIA ROAD, TURN LEFT INTO NEW ROAD, PROCEED AND JOIN N1 PROCEED STRIAGHT AND JOIN BEN SCHOEMAN, PROCEED AND JOIN POTGIETER STREET, TURN RIGHT BOOM STREET, TURN LEFT INTO HAMMANSKRAAL ROAD R101 PROCEED STRAIGHT AND PASS THE FOLLOWING TOWNS: HAMMANSKRAAL DROP OFF, PIENAARSRIVER, BELA-BELA, MODIMOLELLE, MOOKGOPONG DROP OFF, MOKOPANE DROP OFF, PROCEED STRAIGHT TO POLOKWANE AND TURN LEFT INTO GROBLER STREET, TURN LEFT INTO MARKET STREET, PROCEED AND TURN LEFT INTO EXCELSIOR STREET, TURN RIGHT INTO PIETERSBURG INDIAN COMPLEX TEMPORARY ALLOCATED, PROCEED STRAIGHT AN JOIN R524 AT MAKHADO, PROCEED AND TURN LEFT INTO MAN ROAD, PROCEED TO SIBASA, PASS SIBASA TO MUTALE BAND TAXI RANK AND BACK THE SAME ROUTE
- 7.1.1.8 Woodmead Shopping Centre (R55 and van Reenen St) (Origin), Randburg Taxi Rank (Destination) -GPCOJ(ARMSTA)2088(1000I71000ZB00199492)FROM WOODMEAD LOAD AND PROCEED STRAIGHT, TURN RIGHT INTO WOODLAND DRIVE, PROCEED STRAIGHT AND TURN RIGHT INTO KELVIN ROAD, PROCEED STRAIGHT AND TURN LEFT INTO BOWLING AVENUE, PROCEED STAIGHT AND TURN RIGHT INTO BLACKFORD ROAD, LEFT STRAIGHT AND TURN RIGHT INTO RIDGEWAY STREET, PROCEED STRAIGHT AND TURN LEFT INTO EAST STREET, PROCEED STRAIGHT AND TURN RIGHT INTO ALON ROAD, PROCEED STRAIGHT AND TURN LEFT INTO RIVONIA ROAD, PROCEED STRAIGHT AND TURN LEFT INTO OUTSPAN ROAD, PROCEED STRAIGHT AND TURN RUGHT INTO BALLYCLARE DRIVE, PROCEED STRAIGHT AND TURN LEFT INTO MAIN ROAD, PROCEED STRAIGHT AND TURN RIGHT INTO PETERPLACE DRIVE, STRAIGHT AND TURN LEFT INTO MAIN ROAD, PROCEED STRAIGHT AND TURN RIGHT INTO JAN SMUTS AVENUE, STRAIGHT AND TURN RIGHT INTO RANDBURG RANK, OFFLOAD AND LOAD BACK THE SAME WAY.
- 7.1.1.8 MIDRAND MAIN TAXI RANK (Origin), Thohoyandou (Thohayandou) (Destination) -GPCOJ(ARMSLDTA)0264A1(1001KO5209HL10199493)FROM MIDRAND TAXI RANK CORNER SOUTH STREET AND MARKET STREET LOAD, TURN RIGHT INTO OLD PRETORIA ROAD, PROCEED STRAIGHT AND TURN LEFT

INTO NEW ROAD, TURN RIGHT INTO NI NORTH, N1 PROCEED STRIAGHT AND JOIN BEN SCHOEMAN, PROCEED AND JOIN POTGIETER STREET, TURN RIGHT BOOM STREET, TURN LEFT INTO HAMMANSKRAAL ROAD R101 PROCEED STRAIGHT AND PASS THE FOLLOWING TOWNS: HAMMANSKRAAL DROP OFF, PIENAARSRIVER, BELA-BELA, MODIMOLELLE, MOOKGOPONG DROP OFF, MOKOPANE DROP OFF, PROCEED STRAIGHT TO POLOKWANE AND TURN LEFT INTO GROBLER STREET, TURN LEFT INTO MARKET STREET, PROCEED AND TURN LEFT INTO EXCELSIOR STREET, TURN RIGHT INTO PIETERSBURG INDIAN COMPLEX TEMPORARY ALLOCATED, PROCEED AND JOIN R523 TO SELOMU HOSPITAL TAXI RANK, PROCEED TO SIBASA TAXI RANK, PROCEED TO MUTALE BAND TAXI RANK AND BACK THE SAME ROUTE

- 7.1.1.8 MIDRAND MAIN TAXI RANK (Origin), Thohoyandou (Thohayandou) (Destination) GPCOJ(ARMSLDTA) 0265A2 INT(1001KO5209HL10199494)FROM MIDRAND TAXI RANK CORNER SOUTH STREET AND MARKET STREET LOAD, TURN RIGHT INTO OLD PRETORIA ROAD, PROCEED STRAIGHT AND TURN LEFT INTO NEW ROAD, TURN RIGHT INTO NI NORTH, N1 PROCEED STRIAGHT AND JOIN BEN SCHOEMAN, PROCEED AND JOIN POTGIETER STREET, TURN RIGHT BOOM STREET, TURN LEFT INTO HAMMANSKRAAL ROAD R101 PROCEED STRAIGHT AND PASS THE FOLLOWING TOWNS: HAMMANSKRAAL DROP OFF, PIENAARSRIVER, BELA-BELA, MODIMOLELLE, MOOKGOPONG DROP OFF, MOKOPANE DROP OFF, PROCEED STRAIGHT TO POLOKWANE AND TURN LEFT INTO GROBLER STREET, TURN LEFT INTO MARKET STREET, PROCEED AND TURN LEFT INTO EXCELSIOR STREET, TURN RIGHT INTO PIETERSBURG INDIAN COMPLEX TEMPORARY ALLOCATED, PROCEED STRAIGHT AN JOIN R524 AT MAKHADU, TURN LEFT INTO MAN ROAD, PROCEED TO SIBASA, PASS SIBASA TO MUTALE BAND TAXI RANK AND BACK THE SAME ROUTE
- 7.1.1.8 ALEXANDRA PAN AFRICA TAXI RANK (Origin), DIEPSLOOT MAIN TAXI RANK (Destination) GPCOJ(ARMSTA) 2078(1001NM1001RE00199504)From Pan Africa Tax Rank turn right into 3rd street turn into left Arckwright Avenue into Andries street turn right into M1 proceed straight into N1 turn left into Olifansfontein road proceed straight and left into Summit road turn left into William Nichol turn right into main road turn right into Diepsloot Taxi Rank.
- 7.1.1.8 ALEXANDRA PAN AFRICA TAXI RANK (Origin), DIEPSLOOT MAIN TAXI RANK (Destination) -GPCOJ(ARMSTA)2078A(1001NM1001RE00199558)FROM PAN AFRICA TAX RANK TURN RIGHT INTO 3RD STREET TURN INTO LEFT ARCKWRIGHT AVENUE INTO ANDRIES STREET TURN RIGHT INTO M1 PROCEED STRAIGHT INTO N1 TURN LEFT INTO OLIFANSFONTEIN ROAD PROCEED STRAIGHT AND LEFT INTO SUMMIT ROAD TURN LEFT INTO WILLIAM NICHOL TURN RIGHT INTO MAIN ROAD TURN RIGHT INTO DIEPSLOOT TAXI RANK.
- 7.1.1.8 ALEXANDRA MAIN TAXI RANK @ 15TH AVENUE (Origin), DIEPSLOOT MAIN TAXI RANK (Destination) -GPCOJ(ARMSLTA)2078(1001KI1001RE00199571)FROM ALEXANDRA 15TH TAXI RANK LOAD AND TURN RIGHT INTO 15TH AVENUE THEN LEFT INTO ROOSEVELT, TURN RIGHT INTO 16TH AVENUE THEN LEFT INTO LONDON ROAD AND LEFT INTO N3 INTO N1 TURN RIGHT INTO RIVONIA ROAD, LEFT INTO WITKOPPEN ROAD AND PROCEED TO WILLIAM NOCHOL DRIVE AND TURN LEFT INTO MAIN ROAD AND RIGHT INTO DIEPSLOOT TAXI RANK. ALTINATIVE: LEFT INTO 3RD STREET AND TURN LEFT INTO ARCKWRIGHT AVENUE INTO ANDRIES STREET AND RIGHT INTO M1, PROCEED STRAIGHT AND JOIN N1 AND OFF RAMP INTO OLIFANTSFONTEIN ROAD, PROCEED STRAIGHT INTO SUMMIT ROAD AND RIGHT INTO WILLIAM NICHOL DRIVE AND PROCEED TO MAIN ROAD, TURN RIGHT INTO DIEPSLOOT TAXI RANK.
- 7.1.1.9 FOURWAYS SHOPPING CENTRE MAIN TAXI RANK (Origin), ENNERALE INTERNAL (LOCAL) (Destination) -GPCOJ(ARMSTA)0254(1001LE10020000199572)FROM FOURWAYS TAXI RANK LOAD,TURN RIGHT INTO FOURWAYS BLVD.TURN RIGHT INTO WILLIAM NICOLE DRIVE,TURN RIGHT INTO M1 SOUTH, PROCEED STRAIGHT INTO GRASMERE TOLL PLAZA TURN RIGHT INTO R557,PROCEED STRAIGHT AND TURN LEFT INTO ENNERDALE TAXI RANK DROP OFF AND LOAD AND RETURN BACK SAME ROUTE TO FOURWAYS TAXI RANK.
- 7.1.1.9 MIDRAND MAIN TAXI RANK (Origin), Atteridgeville (Pretoria) (Destination) -GPCOJ(ARMSTA)0245(1001KO1205TT10199573)FROM MIDRAND TAXI RANK LOAD, TURN RIGHT INTO OLD PRETORIA ROAD, TURN LEFT INTO R562, TURN RIGHT INMTO R55, PROCEED STRAIGHT INTO QUAGGA ROAD, TURN LEFT INTO MAUNDE STREET, TURN LEFT INTO MPHALANE STREET, TURN RIGHT INTO ATTERIDGEVILLE TAXI RANK DROP OFF AND LOAD, AND RETURN BACK SAME ROUTE TO SANDTON TAXI RANK. (JOINT VENTURE ASTOA).
- 7.1.1.9 RANDBURG MAIN TAXI RANK (Origin), Ennerdale & Lawley Taxi Rank (Destination) -GPCOJ(ARMSTA)0253(1001RB10017M00199574)FROM RANDBURG TAXI RANK LOAD, TURN LEFT INTO JAN SMUTS AVENUE, TURN RIGHT INTO HENDRICK VERWOERD DRIVE, TURN LEFT INTO BOND STREET, TURN RIGHT INTO MAIN AVENUE, TURN LEFT INTO OXFORD STREET, TURN RIGHT INTO STRYDOM DRIVE, TURN LEFT INTO M1 SOUTH, PROCEED STRAIGHT INTO GRASMERE TOLL PLAZA TURN RIGHT INTO R557, PROCEED STRAIGHT AND TURN LEFT INTO ENNERDALE TAXI RANK DROP OFF AND LOAD AND RETURN BACK SAME ROUTE TO RANDBURG TAXI RANK.

- 7.1.1.9 OLIVENHOUTSBOSCH TAXI RANK (Origin), ENNERDALE MAIN TAXI RANK (Main Road & James str) (Destination) -GPCOJ(ARMSTA)0252(10024U10002T00199575)FROM OLIVENHOUTBOSCH TAXI RANK LOAD, TURN LEFT INTO R55, PROCEED STRAIGHT INTO KYALAMI TAXI RANKLOAD,TURN LEFT INTO R55,PROCEED STRAIGHT AND TURN RIGHT INTO MAXWELL ROAD,TURN LEFT INTO WITKOPPEN ROAD,TURN LEFT INTO RIVONIA ROAD, TURN RIGHT INTO M1 SOUTH,PROCEED STRAIGHT INTO GRASMERE TOLL PLAZA TURN RIGHT INTO R557,PROCEED STRAIGHT AND TURN LEFT INTO ENNERDALE TAXI RANK DROP OFF AND LOAD AND RETURN BACK SAME ROUTE TO OLIVENHOUTBOSCH TAXI RANK.
- 7.1.1.9 SANDTON TAXI RANK (Origin), DIEPSLOOT MAIN TAXI RANK (Destination) -GPCOJ(ARMSTA)2078A1(1001NO1001RE00199576)FROM SANDTON TAXI RANK TURN RIGHT INTO 5TH STREET AND LEFT INTO RIVOONIA ROAD PROCEED STRAIGHT AND TURN LEFT INTO WITKOPPEN ROAD AND PROCEED TO WILLIAM NICHOL DRIVE, PROCEED STRAIGHT AND TURN LEFT INTO MAIN ROAD AND RIGHT INTO DIEPSLOOT TAXI RANK. ALTINATIVE: FORM RIVONIA ROAD PROCEED STRAIGHT AND TURN LEFT INTO WITKOPPEN ROAD AND TURN RIGHT INTO WILLIAM NICHOL DRIVE , PROCEED STRAIGHT MAIN ROAD AND RIGHT INTO DIEPSLOOT TAXI RANK.
- 7.1.1.9 MIDRAND MAIN TAXI RANK (Origin), Thohoyandou (Thohayandou) (Destination) GPCOJ(ARMSTA) 0266A3 INT(1001KO5209HL10199577)FROM MIDRAND TAXI RANK CORNER SOUTH STREET AND MARKET STREET LOAD, TURN RIGHT INTO OLD PRETORIA ROAD, PROCEED STRAIGHT AND TURN LEFT INTO NEW ROAD, TURN RIGHT INTO NI NORTH, N1 PROCEED STRIAGHT AND JOIN BEN SCHOEMAN, PROCEED AND JOIN POTGIETER STREET, TURN RIGHT BOOM STREET, TURN LEFT INTO HAMMANSKRAAL ROAD R101 PROCEED STRAIGHT AND PASS THE FOLLOWING TOWNS: HAMMANSKRAAL DROP OFF, PIENAARSRIVER, BELA-BELA, MODIMOLELLE, MOOKGOPONG DROP OFF, MOKOPANE DROP OFF, PROCEED STRAIGHT TO POLOKWANE AND TURN LEFT INTO GROBLER STREET, TURN LEFT INTO MARKET STREET, PROCEED AND TURN LEFT INTO EXCELSIOR STREET, TURN RIGHT INTO PIETERSBURG INDIAN COMPLEX TEMPORARY ALLOCATED, PROCEED AND JOIN R523 TO KHAKHU ROAD TO TSHIXWADZA AND PASS MUSWADI TO MUTALE BAND TAXI RANK AND BACK THE SAME ROUTE
- 7.1.1.9 OLIVENHOUTSBOSCH TAXI RANK (Origin), ATTERIDGEVILLE MPHALANE MAIN TAXI RANK (Destination) -GPCOJ(ARMSTA)0246(10024U1001QV10199578)FROM OLIVENHOUTBOSCH TAXI RANK LOAD,TURN LEFT INTO R55, PROCEED STRAIGHT INTO QUAGGA ROAD,TURN LEFT INTO MAUNDE STREET,TURN LEFT INTO MPHALANE STREET,TURN RIGHT INTO ATTERIDGEVILLE TAXI RANK DROP OFF AND LOAD,AND RETURN BACK SAME ROUTE TO SANDTON TAXI RANK.

(JOINT VENTURE ASTOA), (J.V.AGREEMENTS WITH ASTOA BROGHT FORWARD)

- 7.1.1.9 TSUTSUMANI TAXI RANK (Origin), DIEPSLOOT MAIN TAXI RANK (Destination) -GPCOJ(ARMSTA)2078A3(10024V1001RE00199579)FROM TSUTSUMANI TEMPORARY TAXI RANK TURN LEFT INTO EASTBANK DRIVE AND LEFT INTO LONDON ROAD, LEFT INTO N3 TURN RIGHT INTO N1 TURN RIGHT INTO RIVONIA ROAD, LEFT INTO WITKOPPEN ROAD AND PROCEED TO WILLIAM NOCHOL DRIVE AND TURN PROCEED TO MAIN ROAD AND PROCEED TO DIEPSLOOT TAXI RANK.
- 7.1.1.9 R55 (Olievenhoutbosch) (Origin), RANDBURG MAIN TAXI RANK (Destination) GPCOJ(ARMSTA)0230 (136WN01001RB10138681)FROM OLIVEN NORTH BOSCH TEMPORARY ALLOCATED TAXI RANK LOAD, TURN RIGHT INTO R55, TURN RIGHT INTO SHAKESPEARE ROAD, PROCEED STRAIGHT INTO MAIN ROAD, PROCEED STRAIGHT INTO LEEUKOP ROAD, TURN RIGHT INTO NAVASHA ROAD, TURN LEFT INTO RIVONIA ROAD, TURN RIGHT INTO WITKOPPEN, TURN LEFT INTO CAMBRIDGE ROAD, TURN RIGHT INTO HAMILTON STREET, TURN LEFT INTO WILTON AVENUE, TURN RIGHT INTO BRYANSTON ROAD ,TURN LEFT INTO MAIN ROAD. PROCEED STRAIGHT INTO HENDRICK VERWOED DRIVE, INTO FERNDAL TAXI RANK DROP OFF AND LOAD,PROCEED STRAIGHT INTO RANDBURG TAXI RANK DROP OFF AND LOAD AND RETURN BACK THE SAME ROUTE TO OLIVENHOUTBOSCH TEMPORARY ALLOCATED TAXI RANK.
- 7.1.1.9 Midrand (Diepsloot) (Origin), SANDTON TAXI RANK (Destination) GPCOJ(ARMSTA)0220 (1205HV1001NO00138631)FROM OLIVEN NORTH BOSCH TEMPORARY ALLOCATED TAXI RANK LOAD, TURN RIGHT INTO R55, TURN RIGHT INTO R564, TURN LEFT INTO BOWLING ROAD, PROCEED STRAIGHT INTO CATHERINE AVENUE, TURN RIGHT INTO WEST STREET, AT SANDTON TEMPORARY ALLOCATED TAXI RANK DROP OF AND LOAD AND RETURN BACLK SAME ROUTE TO OLIVENHOUTBOSCH TEMPORARY RANK..
- 7.1.1.1 EAST BANK (Alexandra) (Origin), Diepsloot Informal (Diepsloot) (Destination) -GPCOJ(ARMSTA)2077(136AN91205I100199233)From Tsutsumani temporary allocated taxi rank turn left into Eastbank drive turn left into London road turn left into N3 proceed straight turn right into N1 proceed straight turn left into Olifansfontein road proceed straight into summit road turn left into William Nichol drive turn right into main road turn right into Diepsloot Taxi Rank.

CONTINUES ON PAGE 642 - PART 6

This gazette is also available free online at www.gpwonline.co.za



Government Gazette Staatskoerant REPUBLIC OF SOUTH AFRICA REPUBLIEK VAN SUID AFRIKA

	Vol. 645	15 March Maart 20	19	No. 42300	
	F	PART 6 OF 1	0		
9	N.B. The Government not be held responsil "Hard Copies" or ' submitted for publ	ble for the quality of Electronic Files" ication purposes		4 584003	2300
	S HELPLINE: (0800-0123-22	Prevention i	s the cure	

- 7.1.1.1 Woodmead (Sandton / Rosebank) (Origin), DIEPSLOOT MAIN TAXI RANK (Destination) -GPCOJ(ARMSTA)2080(1205J61001RE00199237)From Woedmead temporary Taxi Rank on R55 proceed straight North pass Woodmead shopping centre, turn left into summit road, proceed straight and turn left into William Nichol Drive, turn right into main road, turn right into Diepsloot Taxi Rank.
- 7.1.1.1 Woodmead (Sandton / Rosebank) (Origin), DIEPSLOOT MAIN TAXI RANK (Destination) -GPCOJ(ARMSTA)2078A4(1205J61001RE00199580)FROM WOODMEAD TEMPORARY RANK PROCEEDS STRAIGHT NORTH AND TURN LEFT INTO SUMMIT ROAD. PROCEED STRAIGHT AND LEFT INTO WILLIAM NICHOL DRIVE PROCEED STRAIGHT AND TURN LEFT INTO MAIN ROAD AND RIGHT INTO DIEPSLOOT TAXI RANK

7.1.1.1 Diepsloot west (Roodepoort) (Origin), Johannesburg Other (Johannesburg South) (Destination) -GPCOJ(ARMSTA)0219.(120A0Z12059J00220827)FROM OLIVENHOUTSCH TEMPORARY ALLOCATED TAXI RANK LOAD, TURN RIGHT INTO R55, PROCEED STRAIGHT INTO CORNER MAIN ROAD AND KENNILWORTH STREET DROP OFF ANF LOAD AT PICK UP POINT, RETURN BACK TO R55, TURN RIGHT INTO N1, TURN LEFT INTO HOUGHTON DRIVE, RIGHT INTO WILLIE STREET, PROCEED STRAIGHT INTO CLARENDON PLACE, PROCEED STRAIGHT INTO KLEIN STREET, TURN LEFT INTO PLEIN STRET, TURN LEFT INTO TWIST STREET, TURN LEFT INTO JACK MINCER TAXI RANK DROP-OFF AND LOAD.

RETURN ROUTE: FROM JACK MINCER TAXI RANK LOAD, TURN LEFT INTO TWIST STREET, TURN LEFT INTO PLEIN STREET, TURN RIGHT INTO KLEIN STREET, PROCEED STRAIGHT INTO CLARENDON PLACE, LEFT INTO WILLIE STREET, PROCEED AND JOIN N1 NORTH, LEFT INTO R55/WOODMEAD, TURN RIGHT INTO MAXWEEL DRIVE DROP OFF AND LOAD, TURN LEFT INTO ALLANDALE ROAD OFFLOAD AND LOAD, TURN RIGHT INTO WILLOWAY DRIVE, TURN RIGHT INTO MAPLE AVENUE, LEFT INTO LYNDRO DRIVE, RETURN BACK TO ALLANDALE ROAD, TURN RIGHT INTO R55 PROCEED TO KHAYALAMI TAXI RANK LOAD AND OFF-LOAD, TURN RIGHT INTO ARTHURWEG LOAND AND OFFLOAD, PROCEED TO NEPTON STREET LOAD AND OFF-LOAD, TURN RIGHT INTO ARTHURWEG LOAND AND OFFLOAD, PROCEED TO NEPTON STREET LOAD AND OFF-LOAD, LEFT INT 7TH ROAD LOAD AND OFF-LOAD, PROCEED TO GALFORD AND WILTON ROAD, LEFT INT 7TH ROAD LOAD AND OFF-LOAD, PROCEED TO GALFORD AND OFF-LOAD AT MIMOSA ROAD, PROCEED TURN LEFT INTO PLANTATION ROAD, TURN RIGHT INTO SUMMIT ROAD R562, PROCEED TO SAVANAH HILL LOAD AND OFF-LOAD, RETURN TO R562, PROCEED AND TURN RIGHT INTO R55, PROCEED AND TURN LEFT INTO WATERBACK ROAD, RIGHT INTO MORODI STREET OFF-LAOD AND LOAD, PROCEED TO BOKANI STREET, PROCEED TO OLIVENHOUTBOSCH TAXI RANK, BACK THE SAME

 7.1.1.1 WOODMEAD (R55) (Woodmead) (Origin), SANDTON TAXI RANK (Destination) - GPCOJ(ARMSTA)0256 (136IJF1001NO00138826)WOODMEAD TEMPORARY ALLOCATED TAXI RANK(Cnr. WOODLANDS DRIVE AND WOODMEAD DRIVE) SANDTON TAXI RANK FROM WOODMEAD TEMPORARY ALLOCATED TAXI RANK(Cnr. WOODLANDS DRIVE WOODMEAD DRIVE),LOAD,TURN RIGHT INTO WOODLANDS DRIVE,TURN RIGHT INTO

WOODLANDS DRIVE WOODMEAD DRIVE),LOAD,TURN RIGHT INTO WOODLANDS DRIVE,TURN RIGHT INTO KELVIN DRIVE,TURN LEF TINTO RIVONIA ROAD,PROCEED STRAIGHT AND TURN RIGHT INTO GREYSTON DRIVE,TURN LEF TINTO WEST STREET,TURN RIGHT INTO SANDTON TAXI RANK DROP OFF AND LOAD AND RETRUN BACK SAME ROUTE.

- 7.1.1.1 WOODMEAD (R55) (Woodmead) (Origin), FOURWAYS TEMPORARY ALLOCATED TAXI RANK (Destination) -GPCOJ(ARMSTA)0255(136IJF1001NS00138828) WOODMEAD TEMPORARY ALLOCATED TAXI RANK(Cnr. WOODLANDS DRIVE AND WOODMEAD DRIVE) FOURWAYS MALL SHOPPING CENTRE TAXI RANK FROM WOODMEAD TEMPORARY ALLOCATED TAXI RANK(Cnr. WOODLANDS DRIVE WOODMEAD DRIVE),LOAD,TURN LEFT INTO R55 WOODMEAD DRIVE ,TURN LEFT INTO MAIN ROAD,PROCEED AND PASS LEEUKOP CORRECTIONAL SERVICES,TURN RIGHT INTO LONEHILL BLVD,PROCEED STRAIGHT INTO MULBARTON ROAD,TURN LEFT INTO WILLIAM NICOLE DRIVE,TURN RIGHT INTO FOURWAYS BLVD,TURN LEFT INTO FOURWAYS TEMPORARY ALLOCATED TAXI RANK DROP OFF AND LOAD AND RETRUN BACK SAME ROUTE.
- 7.1.1.1 WEST (Houghton Estate) (Origin), FOURWAYS SHOPPING CENTRE MAIN TAXI RANK (Destination) -GPCOJ(ARMSTA)0258(135LYW1001LE00140635)FROM WEST STEET TAXI RANK IN SANDTON TURN LEFT INTO RIVONIA ROAD,PROCEED STRAIGHT UP SANDOWN CNR.GREYSTONE DRIVE ,DROP OFF AND LOAD,PROCEED STRAIGHT UP TO CNR SOUTH AND RIVONIA ROAD,DROP OFF AND LOAD,PROCEED STRAIGHT UP TO CNR OUTSPAN ROAD AND RIVONIA ROAD,(MORNING SIDE SHOPPING CENTRE)DROP OFF AND LOAD,PROCEED STRAIGHT UP TO KELVIN DRIVE AND RIVONIA ROAD,DROP OFF AND LOAD,PROCEED STRAIGHT CNR 7TH AVENUE AND RIVONIA ROAD,DROP OFF ANF LOAD PROCEED STRAIGHT UP 12TH AVENUE AND RIVONIA ROAD,DROP OFF AND LOAD,PROCEED STRAIGHT UP 12TH AVENUE AND RIVONIA ROAD,DROP OFF AND LOAD,PROCEED STRAIGHT UP CNR WITKOPPEN ROAD DROP OFF AND LOAD PROCEED STTRAIGHT INTO UMHLANGA DRIVE AND WITKOPPEN ROAD, DROP OFF AND LOAD ,PROCEED STRAIGHT UP TO WITKOPPEN AND MAIN ROAD DROP OFF AND LOAD,PROCEED STRAIGHT UP TO WILLIAM-NICOL,TURN RIGHT INTO FOURWAYS MALL TAXI RANK DROP OFF AND LOADAND RETURN BACK THE SAME ROUTE
- 7.1.1.1 Olivedale (Roodepoort) (Origin), MIDRAND MAIN TAXI RANK @ HALFWAY HOUSE (Destination) -GPCOJ(ARMSTA)0216(12060N1001KN00140637)FROM OLIVENHOUT BOSCH TAXI RANK LOAD,TURN RIGHT INTO R55,TURN LEFT INTO R562,TURN RIGHT INTO OLD PRETROIA ROAD ,PROCEED STRAIGHT INTO

MIDRAND TAXI RANK DROP OFF AND LOAD AND RETURN BACK SAME ROUTE TO OLIVENHOUTBOSCH TAXI RANK.

1) AOGPGP0111203 2) MBONENI ELVIS LUKHELI
3 57030359180893) 3205 CHAIWELO, P.O CHIAWELO, GAUTENG, 1860
FARADAY TAXI ASSOCIATION4) not availableNew OL5) 1 x 14 (Seating)6)Gazette Number:GPGWR368 MBT (27 Feb 2019)

7.1.) Proposed List of Routes

7.1.1.) Minibus taxi-type service

7.1.1.1. WANDERERS (Johannesburg CBD) (Origin), Strijdom Park (Sandton / Rosebank) (Destination) -GPCOJ(FTA)1847(135KNG120A0M00141341)FROM CORNER PLEIN STREET AND WANDERERS STREET, TEMPORARY ALLOCATED TAXI RANK LOAD, TURN RIGHT RISSIK STREET, TURN LEFT INTO DE KORTE STREET, TURN RIGHT INTO BERTHA STREET, CONTINUE JAN SMUTS AVENUE, CONTINUE EMPIRE ROAD, TURN RIGHT BARRY HERTZOG AVENUE, CONTINUE LINDEN ROAD, CONTINUE THIRD AVENUE, TURN RIGHT FIRST STREET, CONTINUE WEST STREET, CONTINUE HANS STRIJDOM DRIVE, TURN LEFT HAMMER AVENUE, TURN LEFT GERHARDUS STREET, END (C/O GERHARDUS AND SUSAN STREET).

RETURN ROUTE : START GERHARDUS STREET (C/O GERHARDUS AND SUSAN STREET), TURN RIGHT HAMMER AVENUE, TURN RIGHT HANS STRIJDOM DRIVE, CONTINUE WEST STREET, CONTINUE FIRST STREET, TURN LEFT THIRD AVENUE, CONTINUE LINDEN ROAD, CONTINUE BARRY HERTZOG AVENUE, TURN LEFT EMPIRE ROAD, TURN RIGHT JAN SMUTS, TURN LEFT JAN SMUTS AVENUE, CONTINUE BERTHA STREET, CONTINUE QUEEN ELIZABETH , CONTINUE WEST STREET, TURN LEFT BREE STREET, CONTINUE BREE STREET, TURN LEFT WANDERERS STREET, END WANDERERS STREET (C/O PLEIN AND WANDERERS STREET).

- 7.1.1.2. Ennerdale (Ennerdale / Orange Farm) (Origin), Lenasia (Doornkop / Soweto) (Destination) -GPCOJ(FTA)1846(1205TL12058600141342)FROM LEHAE TEMPORARY ALLOCATED TAXI RANK AT TULIT STREET LOAD, TURN LEFT INTO GOLEN HIGHWAY, TURN RIGHT INTO R554, OLD VEREENIGING , PROCEED STRAIGHT AND TURN LEFT INTO GEMSBOK STREET, PROCEED STRAIGHT INTO LENASIA TEMPORARY ALLOCATED TAXI RANK OPPOSITE VILLAGE BAKERY DROP OFF AND LOAD AND RETURN BACK SAME ROUTE TO LEHAE TEMPORARY ALLOCATED TAXI RANK.
- 7.1.1.3. PLEIN (Johannesburg CBD) (Origin), SMIT (Fairland) (Destination) -GPCOJ(FTA)1836(135KHJ135VAW00141357)FROM CORNER RISSIK AND PLEIN STREET TEMP[ORARY ALLOCATED TAXI RANK LOA D, TURN LEFT DE KORTE STREET, CONTINUE ENOCH SONTONGA AVENUE, TURN RIGHT ANNET ROAD, CONTINUE KINGS WAY, TURN RIGHT MAIN ROAD, CONTINUE BEYERS NAUDE DRIVE, TURN LEFT PENDORING ROAD, CONTINUE WELTEVREDEN ROAD, CONTINUE FOURTEENTH AVENUE, TURN RIGHT SOPHIA STREET, CONTINUE SMIT STREET (C/O SMIT AND FIRST AV).

RETURN ROUTE: START SMIT STREET (C/O SMIT AND FIRST AV), CONTINUE SOPHIA STREET, TURN LEFT FOURTEENTH AVENUE, CONTINUE WELTEVREDEN ROAD, CONTINUE PENDORING ROAD, TURN RIGHT BEYERS NAUDE DRIVE, CONTINUE MAIN ROAD, TURN LEFT KINGS WAY, CONTINUE ANNET ROAD, TURN LEFT ENOCH SONTONGA AVENUE, CONTINUE JORISSEN STREET, TURN RIGHT HARRISON STREET, TURN LEFT BREE STREET, TURN LEFT WANDERERS STREET, TURN LEFT PLEIN , END PLEIN (C/O RISSIK AND PLEIN STR).

7.1.1.4. KRUIS (Johannesburg CBD) (Origin), CROYDON TAXI RANK (Destination) -GPCOJ(FTA)1841(135KNB1001TQ10141350)FROM CORNER KRUIS AND MARKET STREET TEMPORARY ALLOCATED TAXI RANK LOAD, PROCEED TO BEZUIDENHOUT STREET, CONTINUE KITCHENER AVENUE, CONTINUE BROAD WAY, CONTINUE ALLUM, CONTINUE N12 FREEWAY, CONTINUE N12 NATIONAL FREEWAY, CONTINUE N12 OFF RAMP, CONTINUE BOEING WEST ROAD, CONTINUE N12 ON RAMP, CONTINUE N12 NATIONAL FREEWAY, CONTINUE N12 OFF RAMP TO VAN RIEBEEC ROAD, CONTINUE N12 ON RAMP, TURN RIGHT VAN RIEBEECK ROAD, CONTINUE NORTH REEF ROAD, CONTINUE AG DE WIT DRIVE, TURN LEFT MAIN ROAD, CONTINUE VIOLET ROAD, TURN LEFT RIETFONTEIN ROAD, CONTINUE PRETORIA ROAD, CONTINUE STREET, TURN LEFT BARBARA ROAD, CONTINUE DRIEFONTEIN ROAD, CONTINUE LUNIK DRIVE, END LUNIK DRIVE (C/O LUNIK DR AND TERRACE RD).

RETURN ROUTE: START LUNIK DRIVE (C/O LUNIK DR AND TERRACE RD), CONTINUE DRIEFONTEIN ROAD, CONTINUE BARBARA ROAD, CONTINUE ISANDO STREET, CONTINUE BARBARA ROAD, TURN RIGHT STREET, CONTINUE PRETORIA ROAD, TURN RIGHT OAK AVENUE, TURN LEFT RIETFONTEIN ROAD, TURN RIGHT VIOLET ROAD, CONTINUE MAIN ROAD, TURN RIGHT AG DE WIT DRIVE, CONTINUE NORTH REEF ROAD, CONTINUE VAN RIEBEECK ROAD, TURN LEFT N12 ON RAMP, CONTINUE N12 NATIONAL FREEWAY, CONTINUE

N12 FREEWAY, CONTINUE ALLUM, CONTINUE BROAD WAY, CONTINUE KITCHENER AVENUE, CONTINUE BEZUIDENHOUT STREET, CONTINUE MARKET STREET, CONTINUE INTERCHANGE, CONTINUE COMMISSIONER STREET, TURN RIGHT KRUIS STREET, END KRUIS STREET (C/O KRUIS AND MARKET STREET).

7.1.1.5. NOORD (Johannesburg CBD) (Origin), NATALSPRUIT HOSPITAL TAXI RANK IN KATLEHONG (Destination) -GPCOJ(FTA)1840(135KF81001L510141351)START NOORD STREET TAXI RANK LOAD, TURN RIGHT END STREET, TURN LEFT ROCKEY STREET, CONTINUE ERROR STREET, TURN RIGHT HEIDELBERG ROAD, TURN RIGHT SOUTH RAND ROAD, TURN LEFT R59 FREEWAY, CONTINUE SYBRAND VAN NIEKERK OFF RAMP, CONTINUE SYBRAND VAN NIEKERK ON RAMP, CONTINUE R59 FREEWAY, CONTINUE SYBRAND VAN NIEKERK OFF RAMP, CONTINUE SYBRAND VAN NIEKERK ON RAMP, CONTINUE R59 FREEWAY, CONTINUE SYBRAND VAN NIEKERK ON RAMP, TURN LEFT SWARTKOPPIES (R554) ROAD, TURN RIGHT POTGIETER STREET, CONTINUE BOSWORTH STREET, CONTINUE KUMALO STREET, TURN LEFT STREET, CONTINUE HOSPITAL STREET, END HOSPITAL STREET (C/O HOSPITAL AND KGOTSO STREET).

RETURN ROUTE : START HOSPITAL STREET (C/O HOSPITAL AND KGOTSO STR), CONTINUE STREET, TURN LEFT INTO MASAKHANE STREET, PROCEED TO BLACK REEF ROAD, TURN LEFT INTO HEIDELBURG ROAD, TURN RIGHT INTO N3, TURN LEFT INTO N17 SOUTH, PROCEED TO TOLL GATE, TURN RIGHT INTO WEMMERPAN ROAD, TURN LEFT INTO ROSETTENVILLE ROAD, PROCEED STRAIGHT TO VON WILLIGH STREET, TURN RIGHT INTO BREE STREET, TURN LEFT INTO BANKET STREET , INTO NOORD STREET TAXI RANK.

7.1.1.6. Metro mall (Bree Str. & Sauer Str.) (Origin), Leeukop Prison (M71 Highway) (Destination) -GPCOJ(FTA)1832(1000F31000GL00141363)FROM BREE STREET METRO MALL TAXI RANK LOAD, TURN RIGHT WEST STREET, CONTINUE QUEEN ELIZABETH, CONTINUE BERTHA STREET, CONTINUE JAN SMUTS AVENUE, CONTINUE WILLIAM NICOL DRIVE, CONTINUE MAI.

RETURN ROUTE: START MAIN ROAD (C/O MAIN AND LACHLAN STR), CONTINUE WILLIAM NICOL DRIVE, CONTINUE JAN SMUTS AVENUE, CONTINUE BERTHA STREET, CONTINUE QUEEN ELIZABETH, CONTINUE WEST STREET, TURN LEFT PIM STREET, END PIM STREET (C/O PIM AND SAUER STR).

7.1.1.7. Steeldale (B) (Southern) (Origin), BARAGWANATH HOSPITAL MAIN TAXI RANK (Destination) -GPCOJ(FTA)1831(1000AA1001S300141364)START AT STEELDALE TEMPORARY ALLOCATED TAXI RANK, CORNER LINROY AND SOUTHERN KLIPRIVIER), TURN RIGHT STEELE STREET, CONTINUE TENNYSON DRIVE, TURN RIGHT SOUTH RAND ROAD, TURN LEFT R59 FREEWAY, CONTINUE SYBRAND VAN NIEKERK OFF RAMP, CONTINUE SYBRAND VAN NIEKERK ON RAMP, SHARP LEFT N12 SOUTHERN BYPASS ON RAMP, SHARP LEFT SYBRAND VAN NIEKERK ON RAMP, CONTINUE N12 SOUTHERN BYPASS FREEWAY, CONTINUE N12 SOUTHERN BYPASS OFF RAMP, CONTINUE N12 SOUTHERN BYPASS ON RAMP, CONTINUE N12 SOUTHERN BYPASS OFF RAMP, CONTINUE N12 SOUTHERN BYPASS ON RAMP, CONTINUE N12 SOUTHERN BYPASS FREEWAY, CONTINUE N12 SOUTHERN BYPASS ON RAMP, CONTINUE N12 SOUTHERN BYPASS FREEWAY, CONTINUE N12 SOUTHERN BYPASS ON RAMP, CONTINUE N12 OLD POTCHEF ROAD, CONTINUE OLD POTCHEFSTROOM ROAD, END OLD POTCHEFSTROOM ROAD (C/O IMMINK AND POTCHEFSTROOM RD).

RETURN ROUTE : START OLD POTCHEFSTROOM ROAD (C/O IMMINK AND POTCHEFSTROOM RD), TURN LEFT N1 OFF RAMP TO N12 OFF RAMP, CONTINUE N12 SOUTHERN BYPASS FREEWAY, CONTINUE N12 SOUTHERN BYPASS OFF RAMP, CONTINUE N12 SOUTHERN BYPASS ON RAMP, CONTINUE N12 SOUTHERN BYPASS FREEWAY, CONTINUE SYBRAND VAN NIEKERK OFF RAMP, CONTINUE SYBRAND VAN NIEKERK ON RAMP, TURN LEFT R59 FREEWAY, TURN RIGHT SOUTH RAND ROAD, TURN LEFT TENNYSON DRIVE, CONTINUE STEELE STREET, TURN LEFT SOUTHERN KLIPRIVIER, END SOUTHERN KLIPRIVIER (C/O LINROY AND SOUTHERN KLIPRIVIER).

- 7.1.1.8. Metro mall (Bree Str. & Sauer Str.) (Origin), Northgate Shopping Centre (Olievenhout RD) (Destination) -GPCOJ(FTA)1835(1000F31000G600141360)FROM BREE STREET METRO MAL;L TAXI RANK LOAD, TURN LEFT INTO QUEEN ELIZABETH DRIVE, TURN LEFT INTO DE KORTE STREET (BRAAMFONTEIN), LEFT INTO ENOCH SONTONGA, RIGHT TO ANNET ROAD, INTO KINGSWAY ROAD, TURN RIGHT INTO UNIVERSITY ROAD JOINING MAIN ROAD (MALVILLE) PROCEEDING STRAIGHT TO D.F. MALAN DRIVE, TURNING RIGHT INTO NORTHUMBERLAND ROAD, STRAIGHT TO NORTHGATE SHOPPING CENTRE DROP OFF AND LOAD AND RETURN BACK THE SAME ROUTE TO BREE STREET TAXI RANK.
- 7.1.1.9. Mountain View (Kloof & Fredericks) (Origin), Metro mall (Bree Str. & Sauer Str.) (Destination) -GPCOJ(FTA)1829(1000HG1000F300141366)START KLOOF STREET (CNR KLOOF AND FREDERICK STR), TURN RIGHT ECKSTEIN STREET, TURN LEFT INNES STREET, TURN RIGHT FRANCES STREET, TURN LEFT DE LA REY STREET, TURN RIGHT HUNTER STREET, TURN LEFT KENMERE ROAD, TURN RIGHT RALEIGH STREET, CONTINUE HONEY STREET, TURN LEFT TUDHOPE AVENUE, TURN RIGHT ABEL ROAD, TURN LEFT CATHERINE AVENUE, TURN RIGHT KOTZE STREET, TURN LEFT KLEIN STREET, TURN RIGHT WOLMARANS STREET, TURN LEFT KING GEORGE STREET, CONTINUE KLEIN STREET, TURN RIGHT PLEIN STREET, TURN LEFT LOVEDAY STREET, TURN RIGHT JEPPE STREET, TURN RIGHT WEST STREET, END (CNR PIM AND SAUER STR).

RETURN ROUTE: START WEST STREET (CNR PIM AND SAUER STR), TURN RIGHT PIM STREET, BACKTRACK PIM STREET, TURN RIGHT WEST STREET, CONTINUE QUEEN ELIZABETH, TURN RIGHT JUTA STREET, TURN RIGHT DE BEER STREET, TURN LEFT SMIT STREET, TURN LEFT KLEIN STREET, TURN RIGHT PRETORIA STREET, TURN RIGHT CATHERINE AVENUE, TURN LEFT ABEL ROAD, TURN LEFT TUDHOPE AVENUE, TURN RIGHT HILLBROW STREET, TURN LEFT HARROW ROAD, TURN RIGHT RALEIGH STREET, CONTINUE ROCKEY STREET, CONTINUE OBSERVATORY AVENUE, TURN LEFT INNES STREET, TURN RIGHT ECKSTEIN STREET, TURN LEFT KLOOF STREET, END (CNR KLOOF AND FREDERICK STR).

7.1.1.1 FARADAY TAXI RANK (Origin), ANDREW MURRAY (Bryanston) (Destination) -GPCOJ(FTA)1827(10010Y13646000141370)FROM FARADAY TAXI RANK LOAD,INTO STEVENSON ROAD,TURN LEFT INTO VON WOLLIEGHT STREET,TURN LEFT INTO MAIN STREET,TURN RIGHT INTO TROY STREET,PROCEED TO R55,PASS JOUBERT PARK,PROCEED TO EMPIRE ROAD.TURN RIGHT INTO QUEENS STREET,TURN RIGHT INTO JUNCTION ROAD,TURN RIGHT INTO YOLK STREET,/PARKLANE ,PROCEED TO ST. ANDREWS STREET,PROCEED STRAIGHT INTO JOHANNESBURG HOSPITALTEMPORARY ALLOCATED TAXI RANK DROP OFF AND LOAD.

RETURN ROUTE:RETURN BACK THE SAME ROUTE UNTIL YOLK STREET,TURN LEFT INTO RIDGE STREET,TURN RIGHT INTO BOUNDARY ROAD,PROCEED TO LOIUS BOTHA AVENUE,PROCEED AND PASS FIRE STATION ,PROCEED TO BECKER STREET,TURN RIGHT INTO JAGGER STREET ,PROCEED INTO CLAIM STREET,PROCEED STRAIGHT AND TURN RIGHT INTO MAIN STREET,TURN LEF INTO VON WILLIEGH STREET,PROCEED INTO STEVENSON ROAD INTO FARADAY TAXI RANK.

7.1.1.1 Honey dew B (Beyers Naude & Christian de wet ave) (Origin), Weltevreden Park (Roodepoort) (Destination) -GPCOJ(FTA)1824(1000G512061800141380)FROM HONEYDEW INFORMAL SETTLEMENT TEMPORARY ALLOCATED TAXI RANK LOAD, PROCEED STRAIGHT INTO PETER ROAD, TURN LEFT INTO BEYERS NAUDE, TURN RIGHT INTO CRISTIAN DE WET STREET, TURN LEFT INTO JOHN FORSTER ROAD,TURN RIGHT INTO J.G. STRYDOM DRIVE,TURN RIGHT INTO WELTEVREDEN ,INTO HILLFOX SHOPPINGB CENTRE TEMPORARY ALLOCATED TAXI RANK DROP OFF AND LOAD.

RETURN ROUTE :FROM TEMPORARY ALLOCATED TAXI RANK,TURN LEFT INTO ALBERT STRETT,TURN RIGHT INTO HENDRICK POTGIETER STREET,PROCEED AND TURN RIGHT INTO PETER ROAD,PROCEED STRAIGHT INTO HONEYDEW INFORMAL SETTLEMENT TEMPORARY ALLOCATED TAXI RANK.

7.1.1.1 Highgate Shopping Centre (Commando & Main) (Origin), HONEYDEW (Destination) -

GPCOJ(FTA)1823(1000DU1001ZF00141381)START COMMANDO ROAD (C/O COMMANDO AND MAIN REEF RD), TURN LEFT MARAISBURG ROAD, TURN RIGHT N1 NATIONAL ON RAMP, CONTINUE N1 NATIONAL FREEWAY, CONTINUE N1 NATIONAL OFF RAMP, TURN LEFT GORDON ROAD, TURN RIGHT HENDRIK POTGIETER ROAD, TURN RIGHT NIC DIEDERICHS ROAD, TURN LEFT TAYLOR ROAD, TURN RIGHT JOHAN ROAD, CONTINUE JOELYNN STREET, CONTINUE DEYSEL ROAD, TURN RIGHT MAIN (M5) ROAD, END MAIN (M5) ROAD (C/O MAIN AND BLUEBERRY RD).

RETURN ROUTE: START MAIN (M5) ROAD (C/O MAIN AND BLUEBERRY RD), TURN LEFT DEYSEL ROAD, CONTINUE JOELYNN STREET, CONTINUE JOHAN ROAD, TURN LEFT TAYLOR ROAD, TURN RIGHT NIC DIEDERICHS ROAD, TURN LEFT HENDRIK POTGIETER ROAD, TURN LEFT GORDON ROAD, TURN RIGHT N1 NATIONAL ON RAMP, CONTINUE N1 NATIONAL FREEWAY, CONTINUE N1 NATIONAL OFF RAMP, CONTINUE MARAISBURG ROAD, TURN RIGHT COMMANDO ROAD, END COMMANDO ROAD (C/O COMMANDO AND MAIN REEF RD).

7.1.1.1 Metro mall (Bree Str. & Sauer Str.) (Origin), CRAIGHALL PARK TEMPORARY ALLOCATED TAXI RANK (Destination) -GPCOJ(FTA)1822(1000F31001KZ00141382)FROM BREE STREET METRO MALL TAXI RANK LOAD, TURN RIGHT GWIGWI MORWEBI STREET (C/O SAUER AND PIM STREET LOAD, TURN RIGHT NTEMI PILLISO STREET, CONTINUE NELSON MANDELA BRIDGE, CONTINUE BERTHA STREET, CONTINUE JAN SMUTS AVENUE, TURN LEFT LOWER PK DRIVE, TURN RIGHT WESTWOLD WAY, CONTINUE AVONWOLD ROAD, TURN LEFT JAN SMUTS AVENUE, TURN LEFT EASTWOOD ROAD, CONTINUE SUTHERLAND AVENUE, CONTINUE BUCKINGHAM AVENUE, CONTINUE NORFOLK AVENUE, CONTINUE CAMBRIDGE AVENUE, CONTINUE GROSVENOR AVENUE, TURN RIGHT BUCKINGHAM AVENUE , END BUCKINGHAM AVENUE (C/O BUCKINGHAM AND JAN SMUTS AV). RETURN ROUTE: START BUCKINGHAM AVENUE (C/O BUCKINGHAM AND JAN SMUTS AV). RETURN ROUTE: START BUCKINGHAM AVENUE (C/O BUCKINGHAM AND JAN SMUTS AV). RETURN ROUTE: START BUCKINGHAM AVENUE (C/O BUCKINGHAM AND JAN SMUTS AV). RETURN ROUTE: START BUCKINGHAM AVENUE (C/O BUCKINGHAM AND JAN SMUTS AV). RETURN ROUTE: START BUCKINGHAM AVENUE (C/O BUCKINGHAM AND JAN SMUTS AV). RETURN ROUTE: START BUCKINGHAM AVENUE (C/O BUCKINGHAM AND JAN SMUTS AV). RETURN ROUTE: START BUCKINGHAM AVENUE (C/O BUCKINGHAM AND JAN SMUTS AV). RETURN ROUTE: START BUCKINGHAM AVENUE (C/O BUCKINGHAM AND JAN SMUTS AV). RETURN ROUTE: START BUCKINGHAM AVENUE (C/O BUCKINGHAM AND JAN SMUTS AV). RETURN ROUTE: START BUCKINGHAM AVENUE (C/O BUCKINGHAM AND JAN SMUTS AV). SMUTS AVENUE, CONTINUE SUTHERLAND AVENUE, CONTINUE BASTWOOD ROAD, TURN RIGHT JAN SMUTS AVENUE, TURN RIGHT AVONWOLD ROAD, CONTINUE WESTWOLD WAY, TURN LEFT INTO EASTWOODRD , TURN RIGHT JAN SMUTS AVENUE, CONTINUE BERTHA STREET, CONTINUE MANDELA DRIVE, CONTINUE NTEMIO MPILISO STREET, TURN LEFT PIM STREET, END GWIGWI MORWEBI STREET (C/O SAUER AND PIM STR). 7.1.1.1 Metro mall (Bree Str. & Sauer Str.) (Origin), Fairlands Road (JG Strijdom & Hoek en Steek) (Destination) -GPCOJ(FTA)1821(1000F31000ED00141383)FROM BREE STREET METRO MALL TAXI RANK LOAD, INTO GWIGWI MORWEBI STREET (C/O PIM AND SAUER STR) LOAD , TURN RIGHT INTO NTEMI MPILISO STREET, CONTINUE QUEEN ELIZABETH, CONTINUE BERTHA STREET, TURN LEFT DE KORTE STREET, TURN RIGHT YALE ROAD, TURN LEFT EMPIRE ROAD, CONTINUE STANLEY ROAD, CONTINUE STANLEY AVENUE, CONTINUE STANLEY STREET, TURN RIGHT ANNET ROAD, CONTINUE KINGS WAY, TURN RIGHT MAIN ROAD, CONTINUE BEYERS NAUDE DRIVE, TURN LEFT PENDORING ROAD, CONTINUE WELTEVREDEN ROAD, CONTINUE FOURTEENTH AVENUE, TURN RIGHT SOPHIA STREET, CONTINUE SMIT STREET, END SMIT STREET (C/O SMITH AND STILL STR).

RETURN ROUTE: START SMIT STREET (C/O SMITH AND STILL STR), CONTINUE SOPHIA STREET, TURN LEFT FOURTEENTH AVENUE, CONTINUE WELTEVREDEN ROAD, CONTINUE PENDORING ROAD, TURN RIGHT BEYERS NAUDE DRIVE, CONTINUE MAIN ROAD, TURN LEFT KINGS WAY, CONTINUE STANLEY AVENUE, CONTINUE STANLEY ROAD, CONTINUE EMPIRE ROAD, TURN RIGHT YALE ROAD, TURN LEFT JORISSEN STREET, TURN RIGHT BERTHA STREET, CONTINUE QUEEN ELIZABETH, CONTINUE WEST STREET, TURN LEFT PIM STREET, END PIM STREET (C/O PIM AND SAUER STR).

7.1.1.1 Metro mall (Bree Str. & Sauer Str.) (Origin), RANDBURG MALL TAXI RANK @ JAN SMUTS & HENDRICK VERWOERD DRIVE (Destination) - GPCOJ(FTA)1820(1000F31001L800141385)FROM BREE STREET METRO MALL TAXI RANK LOAD, TURN RIGHT INTO WEST STREET, PROCEED STRAIGHT INTO QUEEN ELIZABETH, PROCEED STRAIGHT INTO BERTHA STREET, PROCEED INTO JAN SMUTS AVENUE, INTO RANDBURG MALL TAXI RANK DROP OFF AND LOAD, END (JAN SMUTS AV AND HENDRIK VERWOERD DR).

RETURN ROUTE: START JAN SMUTS AVENUE (C/O JAN SMUTS AV AND HENDRIK VERWOERD DR), PROCEED STRAIGHT INTO BERTHA STREET, PROCEED TO QUEEN ELIZABETH, PROCEED STRAIGHT INTO WEST STREET, TURN LEFT PIM STREET, END (C/O PIM STR AND SAUER STR).

- 7.1.1.1 Metro mall (Bree Str. & Sauer Str.) (Origin), Randburg Taxi Rank (Destination) -GPCOJ(FTA)1819(1000F31000ZB00141386)FROM BREE STREET METRO MALL TAXI RANK LOAD, CONTINUE QUEEN ELIZABETH, TURN RIGHT INTO BERTHA STREET, PROCEED STRAIGHT INTO JAN SMUTS, START EMPIRE, TURN LEFT INTO EMPIRE STREET, PROCEED STRAIGHT AND TURN RIGHT BARRY HERTZOG AVENUE, TURN RIGHT RUSTENBURG ROAD, PROCEED STRAIGHT INTO BARRY HERTZOG AVENUE, TURN LEFT INTO FIRST AVENUE, TURN RIGHT INTO HENDRIK VERWOERD DRIVE, CONTINUE HENDRIK VERVOERD DRIVE, PROCEED STRAIGHT INTO BIG BEN TAXI RANK DROP OFF AND LOAD AND RETURN BACK SAME ROUTE TO METRO MALL TAXI RANK.
- 7.1.1.1 Metro mall (Bree Str. & Sauer Str.) (Origin), Strydom Park Taxi Rank (Randburg) (Destination) -GPCOJ(FTA)1816(1000F310017P00141387)FROM BREE STREET METRO MALL TAXI RANK LOAD, TURN RIGHT WEST STREET, CONTINUE QUEEN ELIZABETH, CONTINUE BERTHA STREET, CONTINUE JAN SMUTS AVENUE, CONTINUE EMPIRE ROAD, CONTINUE EMPIRE / BARRY HERTZOG FLYOVER, CONTINUE BARRY HERTZOG AVENUE, CONTINUE RUSTENBURG ROAD, TURN LEFT FIRST AVENUE, TURN RIGHT MAIN STREET, TURN LEFT CENTRAL ROAD, TURN RIGHT HANS STRIJDOM DRIVE, TURN LEFT HAMMER AVENUE, TURN LEFT GERHARDUS STREET, END GERHARDUS STREET (C/O GERHARDUS AND SUSAN STR).

RETURN ROUTE: START GERHARDUS STREET (C/O GERHARDUS AND SUSAN STR), TURN RIGHT HAMMER AVENUE, TURN RIGHT HANS STRIJDOM DRIVE, TURN LEFT CENTRAL ROAD, TURN RIGHT MAIN STREET, TURN LEFT FIRST AVENUE, TURN RIGHT RUSTENBURG ROAD, CONTINUE BARRY HERTZOG AVENUE, CONTINUE BARRY HERTZOG AVENUE, TURN LEFT EMPIRE ROAD, CONTINUE EMPIRE ROAD, TURN RIGHT JAN SMUTS AVENUE, CONTINUE JAN SMUTS AVENUE, CONTINUE BERTHA STREET, CONTINUE QUEEN ELIZABETH , CONTINUE WEST STREET, CONTINUE WEST STREET, TURN LEFT PIM STREET, END PIM STREET (C/O PIM AND SAUER STR).

7.1.1.1 Wanderers & Wolmarans (Wanderers & Wolmarans) (Origin), Boskop (Rabie Road) (Destination) -GPCOJ(FTA)1815(1000FT1000EN00141389)FROM CORNER WANDERERS STREET AND PLEIN STREET, TURN RIGHT RISSIK STREET, TURN LEFT DE KORTE STREET, CONTINUE DE KORTE STREET, TURN RIGHT BERTHA STREET, CONTINUE JAN SMUTS AVENUE, CONTINUE EMPIRE ROAD, CONTINUE EMPIRE / BARRY HERTZOG FLYOVER, CONTINUE BARRY HERTZOG AVENUE, CONTINUE LINDEN ROAD, CONTINUE THIRD AVENUE, TURN RIGHT FIRST STREET, CONTINUE WEST STREET, CONTINUE HANS STRIJDOM DRIVE, CONTINUE RABIE STREET, CONTINUE RABIE STREET , CONTINUE PRES FOUCHE STREET , END PRES FOUCHE STREET (C/O PRES FOUCHE STR AND SWAZI RD).

RETURN ROUTE: START PRES FOUCHE STREET (C/O PRES FOUCHE STR AND SWAZI RD), CONTINUE RABIE STREET, CONTINUE RABIE STREET, CONTINUE HANS STRIJDOM DRIVE, CONTINUE WEST STREET, CONTINUE FIRST STREET, TURN LEFT THIRD AVENUE, CONTINUE LINDEN ROAD, CONTINUE BARRY HERTZOG AVENUE, TURN LEFT EMPIRE ROAD, START EMPIRE ROAD, TURN RIGHT JAN SMUTS AVENUE, CONTINUE JAN SMUTS AVENUE, CONTINUE BERTHA STREET, TURN LEFT JUTA STREET, TURN RIGHT HARRISON STREET, TURN

LEFT DE VILLIERS STREET, CONTINUE DE VILLIERS STREET, TURN RIGHT WANDERERS STREET, END WANDERERS STREET (C/O PLEIN AND WANDERERS STR).

7.1.1.1 Metro mall (Bree Str. & Sauer Str.) (Origin), Eastgate (Alexandra) (Destination) - GPCOJ(FTA)1814 A1(1000F31205J800141390)FROM METRO MALL TAXI RANK LOAD, TURN LEFT INTO RISSIK STREET, TURN RIGHT INTO PLEIN STREET, TURN RIGHT INTO EDITH STREET, TURN LEFT INTO BREE STREET, TURN LEFT INTO TWIST STREET, TURN RIGHT INTO BOK STREET DROP OFF AND LOAD, TURN LEFT INTO NUGGET STREET, TURN RIGHT INTO SARATOGA AVENUE, PROCEED STRAIGHT INTO CHARLTON TERRACE AVENUE, PROCED STRAIGHT INTO BECKER STREET, PROCEED STRAIGHT INTO NORTH AVENUE, PROCEED STRAIGHT INTO HOMESTAD STREET TURN LEFT INTO OBSERVATORY AVENUE, PROCEED STRAIGHT INTO MARCIA STREET, PROCEED STRAIGHT INTO ALLUM STREET, TURN LEFT INTO CUMBERLAND AVENUE, TURN LEFT INTO BRADFORD ROAD, TURN LEFT INTO EAST GATE SHOPPING CENTRE DROP OFF AND LOAD.

RETURN ROUTE : RETURN BACK SAME ROUTE UNTIL NORTH AVENUE, TURN RIGHT INTO CURVE STREET, PROCEED STRAIGHT INTO BEZUIDENHOUT AVENUE, PROCEED STRAIGHT INTO GORDON ROAD, TURN RIGHT INTO BETRAMS ROAD, PROCEED STRAIGHT INTO CHARLTON AVENUE, PROCEED INTO SARATOGA AVENUE, PROCEED STRAIGHT INTO WOLMARANS STREET, TURN LEFT INTO KLEIN STREET, TURN RIGHT INTO PLEIN STREET, TURN LEFT INTO LOVEDAY STREET , TURN RIGHT INTO JEPPE STREET, TURN RIGHT INTO NTEMI PILLISO STREET, TURN RIGHT INTO BREE STREET TURN LEFT INTO METRO MALL TAXI RANK.

7.1.1.2 Metro mall (Bree Str. & Sauer Str.) (Origin), Eastgate (Alexandra) (Destination) - GPCOJ(FTA)1814 (1000F31205J800141391)FROM BREE STREET METRO MALL TAXI RANK LOAD, TURN LEFT INTO RISSIK STREET, TURN RIGHT INTO PLEIN STREET, TURN RIGHT INTO EDITH STREET, TURN LEFT INTO BREE STREET, TURN LEFT INTO TWIST STREET, TURN RIGHT INTO BOK STREET DROP OFF AND LOAD, PROCEED STRAIGHT INTO BEIT STREET, TURN LEFT INTO ERIN STREET, PROCEED STRAIGHT INTO DERBY STREET, TURN LEFT INTO FIRST STREET, TURN RIGHT INTO NORTH AVENUE, PROCEED STRAIGHT INTO HOMESTEAD STREET, TURN RIGHT INTO OBSERVATORY AVENUE, PROCEED STRAIGHT INTO MARCIA STREET, PROCEED STRAIGHT INTO ALLUM STREET, TURN LEFT INTO CUMBERLAND AVENUE, TURN LEFT INTO BRADFORD ROAD, TURN LEFT INTO EAST GATE SHOPPING CENTRE DROP OFF AND LOAD.

RETURN ROUTE: RETURN BACK SAME ROUTE UNTIL OBSERVATORY AVENUE, PROCEED STRAIGHT INTO HOMESTAD STREET, TURN LEFT INTO FIRST STREET, TURN RIGHT INTO DERBY STREET, PROCEED TO ERIN STREET, PROCEED INTO BEIT STREET, PROCEED TO BOK STREET, TURN RIGHT INTO TWIST STREET, TURN LEFT INTO WOLMARANS STREET, TURN LEFT INTO KLEIN STREET, TURN RIGHT INTO PLEIN STREET, TURN LEFT INTO LOVEDAY STREET, TURN RIGHT INTO JEPPE STREET, TURN RIGHT INTO NTEMI PILLISI STREET, TURN RIGHT INTO BREE STREET, TURN LEFT INTO METRO MALL TAXI RANK.

7.1.1.2 JOHANNESBURG METRO MALL TAXI RANK (Origin), NATALSPRUIT HOSPITAL TAXI RANK IN KATLEHONG (Destination) - GPCOJ(FTA)1812(1001RW1001L510141123)FROM BREE STREET METRO MALL TAXI RANK LOAD, TURN RIGHT INTO GWIGWI MORWEBI STREET, TURN RIGHT INTO SIMMONDS STREET, TURN LEFT INTO VILLAGE MAIN ROAD, PROCEED STRAIGHT INTO M2 EAST, OFF RAMP INTO HEIDELBURG ROAD, TURN LEFT INTO SOUTH RAND ROAD, TURN LEFT INTO R59 VEREENIGING ROAD, TURN LEFT INTO SWARTKOPPIES , TURN RIGHT INTO POT GIETER ROAD , TURN RIGHT INTO BOSWOTH STREET, TURN LEFT INTO HOSPITAL STREET INTO NATALSPRUIT HOSPITAL TAXI RANK DROP OFF AND LOAD.

RETURN ROUTE: RETURN BACK SAME ROUTE UNTIL HEIDELBURG ROAD, PROCEED STRAIGHT INTO M2 EATS, OFF RAMP INTO RISSIK STREET, TURN LE INTO JEPPE STREET, TURN RIGHT INTO SAUER STREET, INTO BREE STREET METRO MALL TAXI RANK.

7.1.1.2 JOHANNESBURG METRO MALL TAXI RANK (Origin), HONEYDEW (Destination) -GPCOJ(FTA)1849(1001RW1001ZF00141254)FROM BREE STREET TAXI RANK C/O PIM AND SAUER STR) LOAD, TURN RIGHT WEST STREET, CONTINUE QUEEN ELIZABETH, CONTINUE BERTHA STREET, TURN LEFT DE KORTE STREET, CONTINUE ENOCH SONTONGA AVENUE, TURN RIGHT ANNET ROAD, CONTINUE KINGS WAY, TURN RIGHT MAIN ROAD, CONTINUE BEYERS NAUDE DRIVE, CONTINUE BEYERS NAUDE|DRIVE, CONTINUE MAIN (M5)|ROAD, CONTINUE MULDERSDRIF (M5) ROAD,

RETURN ROUTE : START MULDERSDRIF (M5)|ROAD , CONTINUE MAIN (M5)|ROAD, CONTINUE BEYERS NAUDE|DRIVE, CONTINUE BEYERS NAUDE DRIVE, CONTINUE MAIN ROAD, TURN LEFT KINGS WAY, CONTINUE ANNET ROAD, TURN LEFT ENOCH SONTONGA AVENUE, CONTINUE JORISSEN STREET, TURN RIGHT BERTHA STREET, CONTINUE QUEEN ELIZABETH, CONTINUE WEST STREET, TURN LEFT PIM STREET (C/O PIM AND SAUER STR),

7.1.1.2 JOHANNESBURG METRO MALL TAXI RANK (Origin), BOSCHKOP TEMPORARY ALLOCATED TAXI RANK

(Destination) - GPCOJ(FTA)1848(1001RW1001RJ10141260)FROM BREE STREET METRO MALL TAXI RANK LOAD, TURN RIGHT WEST STREET, CONTINUE QUEEN ELIZABETH, CONTINUE BERTHA STREET, CONTINUE JAN SMUTS AVENUE, CONTINUE EMPIRE ROAD, CONTINUE EMPIRE / BARRY HERTZOG FLYOVER, CONTINUE BARRY HERTZOG AVENUE, CONTINUE LINDEN ROAD, CONTINUE THIRD AVENUE, TURN RIGHT FIRST STREET, CONTINUE WEST STREET, CONTINUE LINDEN ROAD, CONTINUE THIRD AVENUE, TURN RIGHT FIRST STREET, CONTINUE WEST STREET, CONTINUE HANS STRIJDOM DRIVE, CONTINUE RABIE STREET, CONTINUE PRES FOUCHE STREET AND END AT BOSCHKOP TEMPORARY ALLOCATED TAXI RANK. RETURN ROUTE: START PRES FOUCHE STREET (PRES FOUCHE STREET AND SWAZI RD), CONTINUE RABIE STREET, CONTINUE HANS STRIJDOM DRIVE, CONTINUE WEST STREET, CONTINUE FIRST STREET, TURN LEFT THIRD AVENUE, CONTINUE LINDEN ROAD, CONTINUE BARRY HERTZOG AVENUE, TURN LEFT EMPIRE ROAD, CONTINUE EMPIRE ROAD, TURN RIGHT JAN SMUTS AVENUE, CONTINUE JAN SMUTS AVENUE, CONTINUE BERTHA STREET, CONTINUE QUEEN ELIZABETH , CONTINUE WEST STREET, CONTINUE WEST STREET, TURN LEFT PIM STREET, END PIM STREET (PIM AND SAUER STREET).

7.1.1.2 JOHANNESBURG METRO MALL TAXI RANK (Origin), Rosherville (Sandton / Rosebank) (Destination) -GPCOJ(FTA)1844(1001RW120A0O00141343)FROM BREE STREET METRO MALL TAXI RANK LOAD, TURN LEFT INTO WEST STREET, TURN LEFT INTO BREE STREET, TURN LEFT INTO TWIST STREET, TURN RIGHT INTO BOK STREET, TURN RIGHT INTO NUGGET STREET, TURN RIGHT INTO PLEIN STREET, TURN LEFT INTO EDITH CAVELL STREET, PROCEED INTO DELVERS STREET, TURN LEFT INTO ALBERT STREET, TURN LEFT INTO BEREA ROAD, TURN RIGHT INTO MARSHALL STREET, TURN RIGHT MARITZBURG EAST STREET, TURN LEFT WOLHUTER STREET, CONTINUE MAIN REEF ROAD, TURN RIGHT LOWER GERMISTON ROAD, TURN LEFT INTO ROSHERVILLE TAXI RANK DROP OFF AND LOAD.

RETURN ROUTE: (ROSHERVILLE TAXI RANK), TURN RIGHT LOWER GERMISTON ROAD, TURN LEFT MAIN REEF ROAD, CONTINUE WOLHUTER STREET, TURN RIGHT MARITZBURG EAST STREET, TURN LEFT PARK STREET, CONTINUE ANDERSON STREET, TURN LEFT BEREA ROAD, TURN RIGHT DURBAN STREET, CONTINUE GRAHAMSTOWN STREET, TURN RIGHT ROSETTENVILLE ROAD, CONTINUE VON WEILLIGH STREET, TURN RIGHT BREE STREET, TURN LEFT NUGGET STREET, TURN LEFT BOK STREET, TURN LEFT CLAIM STREET, CONTINUE MOOI STREET, TURN RIGHT JEPPE STREET, TURN RIGHT WEST STREET, TURN RIGHT PIM STREET, END PIM STREET (C/O PIM AND SAUER STREET) (METRO MALL TAXI RANK).

7.1.1.2 JOHANNESBURG METRO MALL TAXI RANK (Origin), Malvern (Johannesburg South) (Destination) -GPCOJ(FTA)1845(1001RW1205Y400141346)FROM BREE STREET METRO MALL TAXI RANK, TURN LEFT WEST STREET, TURN LEFT PRITCHARD STREET, TURN RIGHT HARRISON STREET, TURN LEFT MARKET STREET, TURN RIGHT ELOFF STREET, TURN LEFT MAIN STREET, TURN RIGHT JOHN PAGE DRIVE, TURN LEFT JULES STREET, END JULES STREET (C/O JULES AND HERIOT STREET).

RETURN ROUTE: START JULES STREET (C/O JULES AND HERIOT STREET), TURN RIGHT JOHN PAGE DRIVE, TURN LEFT MAIN STREET, TURN RIGHT INTO KRUIS STREET, TURN LEFT INTO COMMISSIONER STREET, TURN RIGHT SAUER STREET, TURN LEFT JEPPE STREET, TURN RIGHT INTO NTEMI MPILISO STREET, TURN RIGHT INTO BREE STREET TAXI RANK.

7.1.1.2 Ellispark (Van Beeck & Angele) (Origin), Elandsfontein (Germiston) (Destination) -GPCOJ(FTA)1843(1000H91205K610141348)FROM ELLIS PARK TAXI RANK LOAD, PROCEED STRAIGHT INTO STABE STREET, TURN LEFT BEACON ROAD, TURN RIGHT LOWER PAGE STREET, TURN LEFT MARKET STREET, CONTINUE BEZUIDENHOUT STREET, CONTINUE KITCHENER AVENUE, CONTINUE BROAD WAY, CONTINUE ALLUM, CONTINUE N12, CONTINUE N12 NATIONAL, CONTINUE N12 NATIONAL, CONTINUE N12 NATIONAL, CONTINUE N12 NATIONAL, TURN LEFT N12 (KRAFT STREET OFF RAMP), CONTINUE KRAFT, END KRAFT (C/O KRAFT AND AMBER RD).

RETURN ROUTE: START KRAFT (C/O KRAFT AND AMBER RD), CONTINUE KRAFT, TURN RIGHT N12 FREEWAY OFF RAMP, CONTINUE N12 NATIONAL FREEWAY, CONTINUE N12 FREEWAY, CONTINUE ALLUM, CONTINUE BROAD WAY, CONTINUE KITCHENER AVENUE, CONTINUE BEZUIDENHOUT STREET, CONTINUE MARKET STREET, TURN RIGHT LOWER PAGE STREET, TURN LEFT BEACON ROAD, PROCEED STRAIGHT INTO ELLIS PARK TAXI RANK

7.1.1.2 Ellispark (Van Beeck & Angele) (Origin), ISANDO TEMPORARY ALLOCATED TAXI RANK (Destination) -GPCOJ(FTA)1842(1000H91001NG10141349)START VAN BEEK STREET (C/O VAN BEEK AND ERROR STREET) LOAD, TURN LEFT ERROR STREET, TURN RIGHT STAIB STREET, TURN LEFT BEACON ROAD, TURN RIGHT LOWER PAGE STREET, TURN LEFT MARKET STREET, CONTINUE BEZUIDENHOUT STREET, CONTINUE KITCHENER AVENUE, CONTINUE BROAD WAY, CONTINUE ALLUM, CONTINUE N12 FREEWAY, CONTINUE N12 NATIONAL FREEWAY, CONTINUE R24 FREEWAY, TURN RIGHT DRIEFONTEIN ROAD, CONTINUE BARBARA ROAD, TURN LEFT FOUNDRY STREET, TURN LEFT MONTERS STREET, TURN RIGHT BREWERY STREET, TURN RIGHT ANVIL STREET, TURN LEFT INTO INDUSTRIE STREET, TURN RIGHT WRENCH STREET, TURN LEFT METER STREET, END METER STREET (ISANDO STATION). RETURN ROUTE: START METER STREET (ISANDO STATION), TURN RIGHT WRENCH STREET, TURN LEFT INDUSTRIE STREET, TURN RIGHT ANVIL STREET, TURN LEFT BREWERY STREET, TURN LEFT MONTEER STREET, TURN RIGHT FOUNDRY STREET, TURN RIGHT BARBARA ROAD, TURN LEFT R24 FREEWAY, CONTINUE R24 OFF RAMP TO VAN RIEBEEC ROAD, CONTINUE R24 ON RAMP, CONTINUE R24 FREEWAY, CONTINUE N12 NATIONAL FREEWAY, CONTINUE N12 OFF RAMP, CONTINUE CONCORD ROAD, CONTINUE COUNTY ROAD, TURN RIGHT CUMBERLAND ROAD, TURN RIGHT KITCHENER AVENUE, CONTINUE BEZUIDENHOUT STREET, CONTINUE MARKET STREET, TURN RIGHT LOWER PAGE STREET, TURN LEFT BEACON ROAD, TURN RIGHT VAN BEEK STREET, END VAN BEEK STREET (C/O VAN BEEK AND ERROR STREET)

- 7.1.1.2 FARADAY TAXI RANK (Origin), Zonkizizwe Proper (Germiston) (Destination) -GPCOJ(FTA)1839A1(1001OY1205AV10141352)FROM FARADAY TAXI RANK LOAD, PROCEED STRAIGHT INTO STOTT STREET, TURN RIGHT INTO ELOFF STREET, OFF RAMP INTO M2 EAST, OFF RAMP INTO HEIDELBURG DROP OFF AND LOAD, TURN RIGHT INTO SOUTH RAND ROAD, TURN LEFT INTO R59, OFF RAMP INTO KLIPRIVIER ROAD, DROP OFF AND LOAD ALONG THE ROUTE, TURN RIGHT INTO M24 H (M7), PROCEED STRAIGHT INTO ZONKIZIZWE, TURN RIGHT INTO ZONKIZIZWE TAXI RANK DROP OFF AND LOAD AND RETURN BACK SAME ROUTE TO FARADAY TAXI RANK.
- 7.1.1.2 FARADAY TAXI RANK (Origin), Zonkizizwe Proper (Germiston) (Destination) -GPCOJ(FTA)1839(1001OY1205AV10141353)FROM FARADAY TAXI RANK LOAD, PROCEED STRAIGHT INTO STOTT STREET, TURN LEFT INTO BOOYSENS ROAD, TURN LEFT INTO KLIPRIVIER ROAD, PROCEED STRAIGHT WITH KLIPRIVIER ROAD, DROP OFF AND LOAD ALONG THE ROUTE, TURN RIGHT INTO M24 H (M7), PROCEED STRAIGHT INTO ZONKIZIZWE, TURN RIGHT INTO ZONKIZIZWE TAXI RANK DROP OFF AND LOAD AND RETURN BACK SAME ROUTE TO FARADAY TAXI RANK.
- 7.1.1.3 Croesus A (Edison Street) (Origin), FARROW (Rand Park Ridge) (Destination) -GPCOJ(FTA)1838(1000E0135Y2000141354) CROESUS STATION TAXI RANK(CORNER CAXTON & EDISON) TEMPORARY ALLOCATED TAXI RANK SILVER STAR CASINO TEMPORARY FROM CROESUS STATION CORNER CAXTON STREET AND EDISON STREET TEMPORARY ALLOCATED TAXI RANK LOAD, TURN LEFT INTO MARAISBURG ROAD, ON RAMP INTO N1, OFF RAMP INTO 14TH AVENUE, TURN RIGHT INTO HENDRICK POTGIETER ROAD, TURN LEFT INTO FARROW ROAD, PROCEED STRAIGHT TO FURTHERBROOK, PROCEED STRAIGHT INTO FIVE STAR CASSINO TEMPORARY ALLOCATED TAXI RANK DROP OFF AND LOAD, AND RETURN BACK THE SAME ROUTE TO CROESUS STATION TAXI RANK CORNER CAXTON STREET AND EDISON STREET.
- 7.1.1.3 Bassonia (Johannesburg South) (Origin), NATALSPRUIT HOSPITAL TAXI RANK IN KATLEHONG (Destination) -GPCOJ(FTA)1809(1205B91001L510141120)FROM BASSONIA TEMPORARY ALLOCATED TAXI RANK (C/O COMARO STR AND SOETDORING AV) LOAD, TURN LEFT BELLAIRS DRIVE, CONTINUE MICHELLE AVENUE, TURN RIGHT SWARTKOPPIES (R554) ROAD, TURN LEFT POTGIETER STREET, TURN RIGHT BOSWORTH STREET, CONTINUE KUMALO STREET, TURN LEFT UNKNOWN STREET, CONTINUE HOSPITAL STREET, END HOSPITAL STREET (C/O HOSPITAL AND KGOTSO STR).

RETURN ROUTE: START HOSPITAL STREET (C/O HOSPITAL AND KGOTSO STR), CONTINUE STREET, START KUMALO STREET, CONTINUE BOSWORTH STREET, START POTGIETER STREET, TURN RIGHT SWARTKOPPIES (R554) ROAD, CONTINUE SWARTKOPPIES (R554) ROAD, TURN RIGHT MICHELLE AVENUE, CONTINUE BELLAIRS DRIVE, TURN RIGHT COMARO STREET, END COMARO STREET (C/O COMARO STR AND SOETDORING AV).

7.1.1.3 Glenvista (Johannesburg South) (Origin), NATALSPRUIT HOSPITAL TAXI RANK IN KATLEHONG (Destination) -GPCOJ(FTA)1811(1205B21001L510141121)FROM GLEN MALL SHOPPING CENTRE TAXI RANK (C/O ORPEN AND LETABA ROAD)LOAD, CONTINUE BOUNDARY LANE, TURN RIGHT COMARO STREET, TURN LEFT N12 SOUTHERN BYPASS ON RAMP, CONTINUE N12 SOUTHERN BYPASS FREEWAY, TURN LEFT SYBRAND VAN NIEKERK OFF RAMP, CONTINUE N12 SOUTHERN BYPASS OFF RAMP, CONTINUE N12 SOUTHERN BYPASS ON RAMP, CONTINUE SYBRAND VAN NIEKERK ON RAMP, CONTINUE R59 FREEWAY, CONTINUE R59 FREEWAY, CONTINUE SYBRAND VAN NIEKERK OFF RAMP, CONTINUE SYBRAND VAN NIEKERK ON RAMP, CONTINUE SYBRAND VAN RIGHT POTGIETER STREET, CONTINUE BOSWORTH STREET, CONTINUE KUMALO STREET, TURN LEFT STREET, CONTINUE HOSPITAL STREET (C/O HOSPITAL AND KGOTSO STR).

RETURN ROUTE: START HOSPITAL STREET (C/O HOSPITAL AND KGOTSO STR), CONTINUE STREET, TURN RIGHT KUMALO STREET, CONTINUE BOSWORTH STREET, CONTINUE POTGIETER STREET, TURN LEFT SWARTKOPPIES (R554) ROAD, TURN RIGHT SYBRAND VAN NIEKERK OFF RAMP, CONTINUE R59 FREEWAY, CONTINUE R59 FREEWAY, CONTINUE R59 FREEWAY, CONTINUE SYBRAND VAN NIEKERK OFF RAMP, TURN LEFT SYBRAND VAN NIEKERK ON RAMP, CONTINUE SYBRAND VAN NIEKERK ON RAMP, CONTINUE N12 SOUTHERN BYPASS FREEWAY, CONTINUE N12 SOUTHERN BYPASS OFF RAMP, TURN RIGHT COMARO STREET, TURN LEFT BOUNDARY LANE, CONTINUE ORPEN ROAD (C/O ORPEN AND LETABA RD).

7.1.1.3 CAXTON (Johannesburg Other) (Origin), Northgate Shopping Centre (Olievenhout RD) (Destination) -GPCOJ(FTA)1837A1(133QAW1000G600141355)FROM CROESUS STATION CORNER KELVIN AND EDISON ROAD LOAD, TURN RIGHT MARAISBURG ROAD, TURN RIGHT N1 NATIONAL ON RAMP, CONTINUE N1 NATIONAL FREEWAY, CONTINUE HANS STRIJDOM OFF RAMP, SHARP RIGHT HANS STRIJDOM DRIVE, TURN RIGHT HAMMER AVENUE, TURN LEFT GERHARDUS STREET, END GERHARDUS STREET (C/O GERHARDUS AND SUSAN STR).
RETURN ROUTE: START GERHARDUS STREET C/O GERHARDUS AND SUSAN STR), TURN RIGHT HAMMER AVENUE, TURN LEFT HANS STRIJDOM DRIVE, TURN LEFT N1 NATIONAL ON RAMP, CONTINUE N1 NATIONAL FREEWAY, CONTINUE FOURTEENTH AVE OFF RAMP, CONTINUE N1 WESTERN BYPASS ON RAMP, TURN LEFT

AVENUE, TURN LEFT HANS STRIJDOM DRIVE, TURN LEFT N1 NATIONAL ON RAMP, CONTINUE N1 NATIONAL FREEWAY, CONTINUE FOURTEENTH AVE OFF RAMP, CONTINUE N1 WESTERN BYPASS ON RAMP, TURN LEFT N1 NATIONAL FREEWAY, CONTINUE N1 NATIONAL OFF RAMP, CONTINUE MARAISBURG ROAD, TURN RIGHT KELVIN , END KELVIN (C/O KELVIN AND EDISON RD).

7.1.1.3 CAXTON (Johannesburg Other) (Origin), Northgate Shopping Centre (Olievenhout RD) (Destination) -GPCOJ(FTA)1837(133QAW1000G600141356)FROM CROESUS STATION CORNER KELVIN STREET AND EDISON ROAD, TURN LEFT INTO MARAISBURG ROAD, TURN RIGHT N1 NATIONAL ON RAMP, CONTINUE N1 NATIONAL FREEWAY, CONTINUE D.F. MALAN OFF RAMP, TURN LEFT BEYERS NAUDE DRIVE, TURN RIGHT NORTHUMBERLAND AVENUE, TURN RIGHT OLIEVENHOUT AVENUE, END OLIEVENHOUT AVENUE (C/O OLIEVENHOUT AV AND DOUGLAS CRES). DROP OFF AND LOAD.

RETURN ROUTE: START OLIEVENHOUT AVENUE (C/O OLIEVENHOUT AV AND DOUGLAS CRES), TURN LEFT NORTHUMBERLAND AVENUE, TURN LEFT BEYERS NAUDE DRIVE, TURN RIGHT N1 WESTERN BYPASS ON RAMP, CONTINUE N1 NATIONAL FREEWAY, CONTINUE FOURTEENTH AVE OFF RAMP, CONTINUE N1 WESTERN BYPASS ON RAMP, TURN LEFT N1 NATIONAL FREEWAY, CONTINUE N1 NATIONAL OFF RAMP, CONTINUE MARAISBURG ROAD, TURN RIGHT KELVIN STREET, END KELVIN STREET (C/O KELVIN STR AND EDISON RD).

7.1.1.3 WANDERERS (Johannesburg CBD) (Origin), Florida (Northcliff) (Destination) -

GPCOJ(FTA)1833(135KNG1205F300141362)FROM CORNER PLEIN STREET AND WANDERERS STREET, TURN RIGHT INTO RISSIK STREET, TURN LEFT INTO DE KORTE STREET, PROCEED STRAIGHT INTO ENOCH SONTONGA AVENUE, TURN RIGHT INTO ANNET ROAD, CONTINUE KINGS WAY, CONTINUE PERTH ROAD, TURN RIGHT LEWES ROAD, TURN LEFT TENBY STREET, TURN RIGHT THORNTON ROAD, CONTINUE EDWARD ROAD, CONTINUE CORONATION STREET, TURN LEFT JOHANNES ROAD, CONTINUE MEYER ROAD, TURN RIGHT EIGHTH STREET, TURN LEFT LONG ROAD, TURN RIGHT GORDON ROAD, CONTINUE GORDON ROAD, CORNER GORDON ROAD AND LANGE STREET AT FLORIDA TEMPORARY ALLOCATED TAXI RANK DROP OFF AND LOAD.

RETURN ROUTE: START BERGBRON DRIVE (C/O BERGBRON AND GORDON RD), TURN LEFT VERONA DRIVE, TURN LEFT BERGBRON DRIVE, TURN RIGHT WASHINGTON DRIVE, TURN LEFT COLUMBIA DRIVE, TURN RIGHT ROCKCLIFF DRIVE, CONTINUE FIFTH ROAD, TURN RIGHT NINTH STREET, TURN LEFT WEST ROAD, TURN RIGHT LONG ROAD, TURN LEFT EIGHTH STREET, TURN LEFT MEYER ROAD, CONTINUE JOHANNES ROAD, TURN RIGHT CORONATION STREET, CONTINUE EDWARD ROAD, CONTINUE THORNTON ROAD, TURN LEFT TENBY STREET, TURN RIGHT LEWES ROAD, TURN LEFT PERTH ROAD, CONTINUE KINGS WAY, CONTINUE ANNET ROAD, TURN LEFT ENOCH SONTONGA AVENUE, CONTINUE JORISSEN STREET, TURN RIGHT BERTHA STREET, CONTINUE QUEEN ELIZABETH, CONTINUE WEST STREET, TURN LEFT BREE STREET, TURN LEFT WANDERERS STREET, END (C/O PLEIN AND WANDERERS STR).

7.1.1.3 PLEIN (Johannesburg CBD) (Origin), Yeoville (Cavendishweg & Hunter) (Destination) -GPCOJ(FTA)1828A1(135KHJ1000HF00141367)FROM ELOFF STREET AND PLEIN STREET TEMPORARY ALLOCATED TAXI RANK LOAD, TURN RIGHT INTO WANDERERS STREET, TURN LEFT INTO BREE STREET, PROCEED AND TURN LEFT INTO NUGGET STREET, PROCEED STRAIGHT INTO HADFIED ROAD, PROCEED TO TUDHOPE STREET, TURN RIGHT INTO ABEL ROAD, PROCEED STRAIGHT INTO HENDON ROAD, PROCEED STRAIGHT INTO DURBAN ROAD, TURN LEFT INTO BEZUIDENHOUT STREET, TURN RIGHT INTO NATAL STREET, PROCEED STRAIGHT INTO DE LA REY STREET, TURN LEFT INTO REGENT STREET IN YEOVILLE TEMPORARY ALLOCATED TAXI RANK DROP OFF AND LOAD.

RETURN ROUTE :FROM TEMPORARY TAXI RANK, TURN LEFT INTO BEZUIDENHOUT STREET, TURN RIGHT INTO ISIPHINGO STREET, PROCEED STRAIGHT TO WERBER STREET, PROCEED TO PADNATO STREET, PROCEED TO CAROLINE STREET, PROPCED TO EDITH CAVELL STREET, TURN RIGHT INTO WOLMARANS STREET, TURN LET INTO HARRISON STREET, TUURN LEFT INTO PLEIN STREET, PROCEED STRAIGHT INTO CORNER PLEIN AND ELOFF STREET TEMPORARY ALLOCATED TAXI RANK.

7.1.1.3 PLEIN (Johannesburg CBD) (Origin), Yeoville (Cavendishweg & Hunter) (Destination) -GPCOJ(FTA)1828(135KHJ1000HF00141368)START PLEIN STREET (PLEIN AND WANDERERS STR), TURN LEFT KLEIN STREET, CONTINUE KING GEORGE STREET, TURN RIGHT SMIT STREET, CONTINUE SARATOGA

AVENUE, TURN LEFT SIEMERT ROAD, CONTINUE JOE SLOVO DRIVE, TURN RIGHT HENDON STREET, PROCEED TO PERCY STREET, TURN RIGHT HARLEY STREET, TURN LEFT BEZUIDENHOUT STREET, TURN RIGHT NATAL STREET, PROCEED TO DE LA REY STREET, TURN RIGHT OBSERVATORY AVENUE, TURN LEFT INNES STREET, TURN RIGHT ECKSTEIN STREET, PROCEED AND TURN LEFT KLOOF STREET, PROCEED TO MOUNTAIN KLOOF . END (CNR KLOOF AND FREDERICK STR).

RETURN ROUTE : FROM TAXI RANK RETURN BACK SAME ROUTE UNTIL FRANCIS STREET, TURN LEFT INTO DE LA REY STREET, TURN RIGHT INTO HUNTERS ROAD, TURN LEFT INTO FORTOSQUE STREET, TURN RIGHT INTO RANNYH STREET, PROCEED TO HONEY STREET, TURN LEF TO TUDHOPE STREET, TURN RIGHT TO ABEL ROAD, TURN LEFT TO CATHERINE STREET, TURN RIGHT INTO KOTZE STREET, TURN LEFT INTO KLEIN STREET, TURN RIGHT INTO WOLMARANS STREET ,TURN LEFT TO KING GEORGE STREET, PROCEED TO KLEIN STREET ,TURN RIGHT T TO PLEIN STREET, END CORNER KLEIN &WANDERERS STREET.

- 7.1.1.3 NOORD (Johannesburg CBD) (Origin), KLOOF (Melville) (Destination) -GPCOJ(FTA)1826A1(135KF81360BH00141375)FROM NOORD STREET TAXI RANK INTO CLAIM STREET, TURN LEFT DE VILLIERS STREET, TURN LEFT NUGGET STREET, TURN RIGHT HADFIELD ROAD, TURN LEFT TUDHOPE AVENUE, TURN RIGHT LOUIS BOTHA AVENUE,TURN RIGHT INTO SANTA PETER ROAD,PROCEED STRAIGHT INTO YOUNG AVENUE,PROCED TO FREDERICK STREET,TURN LEFT INTO JUDITH STREET,TURN RIGHT INTO GRACE STREET,TURN LEFT INTO SYLVIA PASS,TURN RIGHT INTT GROVE STREET,TURN LEFT INTO KLOOF STREET,TURN RIGHT INTO CLUB STREET,PROCEED TO DOWERGLEN TEMPORARY ALLOCATED TAXI RANK DROP OFF AND LOAD AND RETURN BACK SAME ROUTE TO JOHANNESBURG NOORD STREET TAXI RANK.
- 7.1.1.3 NOORD (Johannesburg CBD) (Origin), ASPEN (Bryanston) (Destination) -GPCOJ(FTA)1826(135KF81363DF00141376)FROM NOORD STREET TAXI RANK LOAD ,INTO CLAIM STREET , TURN LEFT DE VILLIERS STREET, TURN LEFT NUGGET STREET, TURN RIGHT HADFIELD ROAD, TURN LEFT TUDHOPE AVENUE, TURN RIGHT LOUIS BOTHA AVENUE, TURN RIGHT SEVENTH STREET, TURN LEFT NINTH AVENUE, TURN RIGHT CLUB STREET, TURN RIGHT LINKSFIELD ROAD, TURN LEFT ELM STREET, END ELM STREET (ELM AND ASPEN RD).

RETURN ROUTE: START ELM STREET (ELM AND ASPEN RD), TURN RIGHT LINKSFIELD ROAD, TURN LEFT CLUB STREET, TURN LEFT NINTH AVENUE, TURN RIGHT SEVENTH STREET, TURN LEFT LOUIS BOTHA AVENUE, TURN LEFT CLAIM, END CLAIM (NOORD AND CLAIM STR).

7.1.1.4 PLEIN (Johannesburg CBD) (Origin), RANDBURG MALL TAXI RANK @ JAN SMUTS & HENDRICK VERWOERD DRIVE (Destination) - GPCOJ(FTA)1830(135KHJ1001L800141365)FROM CORNER ELOFF STREET AND PLEIN STREET TEMPORARY ALLO9CATED TAXI RANK LOAD, TURN RIGHT RISSIK STREET, TURN LEFT DE KORTE STREET, TURN RIGHT BERTHA STREET, CONTINUE JAN SMUTS AVENUE, CONTINUE HENDRIK VERWOERD DRIVE, TURN RIGHT DOVER STREET, END DOVER STREET(C/O DOVER AND HILLTOP STR).

RETURN ROUTE: START DOVER STREET (C/O DOVER AND HILLTOP STR), TURN LEFT HENDRIK VERWOERD DRIVE, CONTINUE JAN SMUTS AVENUE, TURN LEFT JORISSEN STREET, TURN RIGHT HARRISON STREET, TURN LEFT DE VILLIERS STREET, TURN RIGHT WANDERERS STREET, TURN RIGHT PLEIN, END PLEIN (C/O PLEIN AND RISSIK STR).

- 7.1.1.4 FARADAY TAXI RANK (Origin), Natalspruit Hospitaal (Johannesburg South) (Destination) -GPCOJ(FTA)1801(1001OY120A1000141102)FROM FARADAY TAXI RANK LOAD, TURN RIGHT INTO ELOFF STREET, TURN RIGHT INTO FARADAY STREET, CONTINUE M2 (E)WAY ON RAMP, CONTINUE M2 FREEWAY, CONTINUE N3 EASTERN BYPASS ROAD, CONTINUE N3 EASTERN BYPASS FREEWAY, CONTINUE N3-N12 OFF RAMP, CONTINUE N12 SOUTHERN BYPASS FREEWAY, CONTINUE N12 OFF RAMP, TURN LEFT VOORTREKKER ROAD, TURN LEFT HELSTON STREET, TURN RIGHT VOORTREKKER ROAD, CONTINUE HEIDELBERG (R554 R103) ROAD, CONTINUE SWARTKOPPIES (R554) ROAD, TURN LEFT POTGIETER STREET, CONTINUE BOSWORTH STREET, CONTINUE KUMALO STREET, TURN LEFT STREET, CONTINUE HOSPITAL STREET, END (C/O HOSPITAL AND KGOTSO STR)
- 7.1.1.4 FARADAY TAXI RANK (Origin), NATALSPRUIT HOSPITAL TAXI RANK IN KATLEHONG (Destination) -GPCOJ(FTA)1801 A1(1001OY1001L510141104)FROM FARADAY TAXI RANK LOAD, TURN RIGHT INTO ELOFF STREET, TURN RIGHT FARADAY STREET, CONTINUE M2 (E) WAY ON RAMP, CONTINUE M2 FREEWAY, TURN LEFT INTO HEIDELBERG ROAD, CONTINUE VOORTREKKER ROAD, TURN LEFT INTO HELSTON STREET, TURN RIGHT VOORTREKKER ROAD, CONTINUE HEIDELBERG (R554 R103) ROAD, TURN RIGHT VEREENIGING ROAD, TURN RIGHT POTGIETER STREET, TURN LEFT INTO BOSWORTH STREET, CONTINUE INTO KUMALO STREET, TURN LEFT STREET, CONTINUE HOSPITAL STREET, END HOSPITAL STREET (C/O HOSPITAL AND KGOTSO

STR).

RETURN ROUTE: START HOSPITAL STREET (C/O HOSPITAL AND KGOTSO STR), CONTINUE STREET, TURN RIGHT KUMALO STREET, CONTINUE BOSWORTH STREET, TURN RIGHT POTGIETER STREET, TURN LEFT VEREENIGING ROAD, TURN LEFT HEIDELBERG (R554 R103) ROAD, CONTINUE VOORTREKKER ROAD, CONTINUE HEIDELBERG ROAD, CONTINUE M2 (W) OFF RAMP, CONTINUE M2 (W)WAY ON RAMP, CONTINUE M2 FREEWAY, CONTINUE M2 (WEST) OFF RAMP, TURN RIGHT RISSIK STREET, TURN RIGHT ALBERT STREET, TURN RIGHT ELOFF STREET, TURN LEFT STEPHENSON STREET, END STEPHENSON STREET (C/O STOTT AND STEPHENSON RD).

- 7.1.1.4 JEPPE STATION TAXI RANK @ c/o John Page Drive and Main Street) (Origin), NATALSPRUIT HOSPITAL TAXI RANK IN KATLEHONG (Destination) - GPCOJ(FTA)1802(1001Y51001L510141105)FROM JOHN PAGE DRIVE (C/O JOHN PAGE DR AND FOX STR), CONTINUE MAIN REEF ROAD, TURN RIGHT RUVEN ROAD, CONTINUE VICKERS ROAD, CONTINUE HEIDELBERG ON RAMP, TURN LEFT HEIDELBERG ROAD, CONTINUE VOORTREKKER ROAD, TURN LEFT HELSTON STREET, TURN RIGHT VOORTREKKER ROAD, CONTINUE HEIDELBERG (R554 R103) ROAD, CONTINUE SWARTKOPPIES (R554) ROAD, TURN LEFT POTGIETER STREET, CONTINUE BOSWORTH STREET, CONTINUE KUMALO STREET, TURN LEFT STREET, CONTINUE HOSPITAL STREET, END (C/O HOSPITAL AND KGOTSO STR).
- 7.1.1.4 Johannesburg Temporary allocated Taxi Rank (C/o Plein and King George Street) (Origin), NATALSPRUIT HOSPITAL TAXI RANK IN KATLEHONG (Destination) GPCOJ(FTA)1803(1001F71001L510141109)FROM JOHANNESBURG DELVERS STREET TEMPORARY ALLOCATED TAXI RANK LOAD, TURN RIGHT INTO MARSHALL STREET, TURN RIGHT INTO END STREET, PROCEED STRAIGT INTO HEIDELBURG ROAD, TURN LEFT INTO SOUTH RAND ROAD, TURN LEFT INTO R59 VEREENIGING ROAD, TURN LEFT INTO SWARTKOPPIES , TURN RIGHT INTO POT GIETER ROAD , TURN RIGHT INTO BOOSWOTH STREET, TURN LEFT INTO HOSPITAL STREET INTO NATALSPRUIT HOSPITAL TAXI RANK DROP OFF AND LOAD AND RETURN BACK SAME ROUTE TO JOHANNESBURG DELVERS STREET TEMPORARY ALLOCATED TAXI RANK.

RETURN ROUTE: START HOSPITAL STREET (C/O HOSPITAL AND KGOTSO STREET), CONTINUE STREET, TURN RIGHT KUMALO STREET, CONTINUE BOSWORTH STREET, CONTINUE POTGIETER STREET, TURN RIGHT SWARTKOPPIES (R554) ROAD, CONTINUE HEIDELBERG (R554 R103) ROAD, CONTINUE VOORTREKKER ROAD, CONTINUE HEIDELBERG ROAD, TURN LEFT VICKERS OFF RAMP, SHARP RIGHT VICKERS ROAD, CONTINUE RUVEN ROAD, TURN LEFT MAIN REEF ROAD, CONTINUE JOHN PAGE DRIVE, (C/O JOHN PAGE DR AND FOX STREET).

- 7.1.1.4 FARADAY TAXI RANK (Origin), Bassonia (Johannesburg South) (Destination) -GPCOJ(FTA)1804(1001OY1205B900141111)FROM FARADATY TAXI RANK LOAD, INTO ROSETTENVILLE ROAD, CONTINUE TURF ROAD, CONTINUE INTO MAIN STREET, TURN LEFT INTO VERONA STREET, TURN RIGHT INTO LANG STREET, CONTINUE OAK AVENUE, CONTINUE INTO COMARO STREET, TURN RIGHT INTO BOUNDARY STREET PROCEED STRAIGHT INTO THE GLEN SHOPPING COMPLEX DROP OFF AND LOAD, RETURN BACK TO BOUNDARY ROAD, TURN RIGHT INTO COMARO ROAD DROP OFF AND LOAD ALONG THE ROUTE, PROCEED STRAIGHT INTO WELTEVREDEN /BASSONIA TEMPORARY ALLOCATED TAXI RANK DROP OFF AND LOAD AND RETURN BACK THE SAME ROUTE TO FARADAY TAXI RANK.
- 7.1.1.4 FARADAY TAXI RANK (Origin), Mulbarton (Johannesburg South) (Destination) -GPCOJ(FTA)1805(1001OZ1205B100141114)FROM FARADY TAXI RANK (CORNER STOTT AND STEPHENSON ROAD)LOAD, TURN LEFT INTO ELOFF STREET, CONTINUE TURFFONTEIN ROAD, CONTINUE INTO HAY STREET, CONTINUE GABRIEL ROAD, TURN RIGHT INTO GANTNER STREET, TURN LEFT GERTRUDA STREET, TURN RIGHT INTO RIFLE RANGE ROAD, TURN RIGHT INTO ARMANDA STREET, PROCEED STRAIGHT INTO A TRAFFIC CIRLCE DROP OFF AND LOAD,TURN LEFT INTO VORSTER AVENUE,PROCEED STRAIGHT INTO GLEN VISTA SHOPPING CENTRE DROP OFF AND LOAD,PROCEED STRAIGHT INTO TRUE NORTH ROAD,PROCEED STRAIGHT INTO CORNER NORTH STREET AND SOUTH STREET TEMPORARY ALLOCATED TAXI RANK DROP OFF AND LOAD

RETURN ROUTE: START TRUE NORTH ROAD (C/O TRUE NORTH AND SARON RD) (MULBERTON TAXI RANK), CONTINUE SNEEUBERG STREET, TURN LEFT VORSTER AVENUE, CONTINUE COLUMBINE AVENUE, TURN RIGHT N12 NORTH BOUND ROAD, CONTINUE KLIPRIVIER ON RAMP, CONTINUE KLIP RIVIER ROAD, CONTINUE N12 ON RAMP, CONTINUE N12 NORTH BOUND ROAD, TURN RIGHT RIFLE RANGE ROAD, TURN LEFT GERTRUIDA STREET, TURN RIGHT GANTNER STREET, TURN LEFT GABRIEL ROAD, CONTINUE HAY STREET, CONTINUE TURFFONTEIN ROAD, CONTINUE ELOFF STREET, TURN LEFT INTO STEPHENSON STREET INTO FARADAY TAXI RANK.

7.1.1.4 FARADAY TAXI RANK (Origin), Southgate Mall A (Colombine Ave) (Destination) -GPCOJ(FTA)1806(1001OY10008V00141115)FROM FARADAY TAXI RANK (C/O STOTT AND STEPHENSON

RD)LOAD , TURN LEFT ELOFF STREET, CONTINUE TURFFONTEIN ROAD, CONTINUE HAY STREET, CONTINUE GABRIEL ROAD, TURN RIGHT GANTNER STREET, TURN LEFT GERTRUIDA STREET, TURN RIGHT RIFLE RANGE ROAD, TURN LEFT AND PROCEED STRAIGT INTO KLIPRIVIER ROAD , END AT KLIPRIVIER ROAD (C/O RIFLE RANGE AND KLIPRIVIER ROAD).

RETURN ROUTE: START KLIPRIVIER ROAD (C/O RIFLE RANGE AND KLIPRIVIER ROAD), TURN RIGHT RIFLE RANGE ROAD, TURN LEFT GERTRUIDA STREET, TURN RIGHT GANTNER STREET, TURN LEFT GABRIEL ROAD, CONTINUE HAY STREET, CONTINUE TURFFONTEIN ROAD, CONTINUE ELOFF STREET, TURN RIGHT STEPHENSON STREET, END STEPHENSON STREET (C/O STOTT AND STEPHENSON RD).

7.1.1.4 FARADAY TAXI RANK (Origin), SOUTHGATE SHOPPING CENTER TAXI RANK (Destination) - GPCOJ(FTA)1806 A1(1001OY10022700141118)FROM FARADAY TAXI RANK (C/O STOTT AND STEPHENSON RD) LOAD, TURN LEFT INTO ELOFF STREET, PROCEED STRAIGHT INTO TURFFONTEIN ROAD, PROCEED STRAIGHT INTO STREET,GABRIEL ROAD, TURN RIGHT GANTNER STREET, TURN LEFT GERTRUIDA STREET, TURN RIGHT RIFLE RANGE ROAD, TURN LEFT UNKNOWN ROAD, END UNKNOWN ROAD(C/O RIFLE RANGE AND UNKNOWN RD).

RETURN ROUTE: START UNKNOWN ROAD (C/O RIFLE RANGE AND UNKNOWN RD), START RIFLE RANGE ROAD, TURN LEFT GERTRUIDA STREET, TURN RIGHT GANTNER STREET, TURN LEFT GABRIEL ROAD, CONTINUE HAY STREET, CONTINUE TURFFONTEIN ROAD, CONTINUE ELOFF STREET, TURN LEFT STEPHENSON STREET, END STEPHENSON STREET (C/O STOTT AND STEPHENSON RD).

7.1.1.4 FARADAY TAXI RANK (Origin), Alberton(Red Ruth) (Red Ruth Street) (Destination) -GPCOJ(FTA)1807(1001OY1000AR10141119)FROM FARADAY TAXI RANK (C/O STOTT AND STEPHSENSON RD) LOAD, TURN RIGHT INTO ELOFF STREET, TURN RIGHT FARADAY STREET, PROCEED TO M2 (E)WAY ON RAMP, STRAIGHT TO M2 FREEWAY, TURN LEFT HEIDELBERG ROAD, CONTINUE VOORTREKKER ROAD, CONTINUE SAINT AUSTELL STREET, TURN RIGHT REDRUTH STREET, END REDRUTH STREET (C/O VOORTREKKER AND REDRUTH RD).

RETURN ROUTE: START REDRUTH STREET (C/O VOORTREKKER AND REDRUTH RD), TURN LEFT SAINT AUSTELL STREET, CONTINUE VOORTREKKER ROAD, CONTINUE HEIDELBERG ROAD, CONTINUE M2 (W) OFF RAMP, CONTINUE M2 (W)WAY ON RAMP, CONTINUE M2 FREEWAY, CONTINUE M2 (WEST) OFF RAMP, TURN RIGHT RISSIK STREET, TURN RIGHT ALBERT STREET, TURN RIGHT ELOFF STREET, TURN LEFT STEPHENSON STREET, END STEPHENSON STREET (C/O STOTT AND STEPHENSON RD).

7.1.1.5 PLEIN (Johannesburg CBD) (Origin), Johannesburg Other (Johannesburg South) (Destination) -GPCOJ(FTA)1813(135KHJ12059J00141394) CNR.ELOFF STREET AND PLEIN STREET TEMPORARY ALLOCATED TAXI RANK ????? JOHANNESBURG HOSPITAL TAXI RANK START PLEIN STREET (C/O PLEIN AND ELOFF STR), TURN RIGHT RISSIK STREET, CONTINUE LOVEDAY STREET, TURN RIGHT HOOFD STREET, CONTINUE JOUBERT STREET, CONTINUE JOUBERT AVENUE, TURN LEFT EMPIRE ROAD, TURN RIGHT HILLSIDE ROAD, TURN LEFT WELLINGTON ROAD, TURN RIGHT ST DAVIDS PLACE, TURN RIGHT ST ANDREWS ROAD, TURN LEFT VICTORIA AVENUE, TURN RIGHT JUBILEE ROAD , END (C/O QUEEN AND JUBILEE RD).

RETURN ROUTE: START JUBILEE ROAD, PROCED STRAIGHT AND, TURN RIGHT PRINCESS OF WALES TERRACE, CONTINUE CARSE O'GOWRIE ROAD, CONTINUE ST ANDREWS ROAD, TURN LEFT QUEENS ROAD, TURN LEFT SAM HANCOCK STREET, TURN RIGHT CLARENDON STREET, TURN RIGHT KLEIN STREET, TURN RIGHT WOLMARANS STREET, TURN LEFT KING GEORGE STREET, CONTINUE KLEIN STREET, TURN RIGHT PLEIN STREET, (C/O PLEIN AND ELOFF STREET).

7.1.1.5 Orange Grove (Sandton / Rosebank) (Origin), CHAUCER (Princes) (Destination) -GPCOJ(FTA)1825(1205Y9135Q2B00141379)FROM ORANGE GROOVE TENTH STREET (LOUIS BOTHA AV AND TENTH STR), TURN RIGHT NINTH AVENUE, TURN LEFT CLUB STREET, SHARP RIGHT CIVIN ROAD, CONTINUE CIVIN DRIVE, TURN RIGHT CHAUCER AVENUE, END CHAUCER AVENUE (C/O CHAUCER AND SPENSER AV).

RETURN ROUTE : START CHAUCER AVENUE (C/O CHAUCER AND SPENSER AV), TURN LEFT CIVIN DRIVE, CONTINUE CIVIN ROAD, SHARP LEFT CLUB STREET, TURN RIGHT NINTH AVENUE, TURN LEFT NINTH STREET, TURN RIGHT LOUIS BOTHA AVENUE, END LOUIS BOTHA AVENUE (LOUIS BOTHA AV AND TENTH STR).

7.1.1.5 CAXTON (Johannesburg Other) (Origin), SMIT (Fairland) (Destination) -

GPCOJ(FTA)1834(133QAW135VAW00141361)FROM CROESUS STATION CORNER CAXTON AND EDISON ROAD TEMPORARY ALLOCATED TAXI RANK, TURN RIGHT INTO NOBEL ROAD, TURN LEFT INTO PRICE STREET, TURN RIGHT INTO COMMANDO ROAD, TURN LEFT INTO HAMILTON STREET, TURN RIGHT INTO GRIFFITH ROAD. PROCEED INTO ERIC ROAD, PROCEED INTO 8TH STREET, TURN RIGHT JOHANNES STREET, PROCEED INTO MAIN STREET, TURN INTO WEST STREET, TURN LEFT INTO D.F. MALAN DRIVE, TURN LEFT INTO PANDORING DRIVE. PROCEED INTO WELTEVREEDEN ROAD, PROCEED TO 14TH AVENUE, TURN RIGHT INTO SOPHIA ROAD, PROCEED INTO SMITH STREET PASSING FAIRLANDS POLICE STATION, PROCEED INTO SPAR SHOPPING CENTRE RETURN TRIP SAME AS ABOVE 5) 1 x 15 (Seating)

3) 1934 TSHEPISONG, PHASE 5, DOBSONVILLE, 1754

DOBSONVILLE ROODERPOORT LERATONG JOHANNESBURG TAXI ASSOCIATION

Gazette Number: GPGWR368 MBT (27 Feb 2019)

1) AOGPGP0111391 2) TJ OBISI 7508095273087 5

4) not available New OL

6)

7.1.) Proposed List of Routes

- 7.1.1.) Minibus taxi-type service
- 7.1.1.1. Roodekrans (Roodepoort) (Origin), JOHANNESBURG METRO MALL TAXI RANK (Destination) -GPCOJ(DRLJTA)1116(1205VQ1001RW00119207)FROM ROODEKRANS NOORDHEUWER SHOPPING CENTER, TURN RIGHT INTO ROBERT BROOM STREET, PROCEED INTO WILGEROOD ROAD, TURN RIGHT INTO C.R. SWARTS, TURN LEFT INTO ONTDEKKERS ROAD, PROCEED INTO NEWCLERE STREET, PROCEED INTO DE VILLE STREET, PROCEED PAARLSHOOP ROAD, PROCEED INTO CENTRAL ROAD, PROCEED INTO MAIN ROAD, PROCEED INTO MARKET STREET, LEFT INTO NTEMI PILISO STREET, ALTERNATIVELY PROCEED AND TURN LEFT INTO SAUER STREET, PROCEED AND TURN LEFT INTO BREE STREET, TURN LEFT INTO KLEIN STREET, PROCEED INTO KING GEORGE, ALTERNATIVELY TURN LEFT INTO TWIST, TURN LEFT INTO WOLMARANS STREET, OFFLOAD AND LOAD, TURN LEFT IN HARRISON STREET, TURN RIGHT INTO JEPPE STREET, TURN RIGHT INTO SAUER, TURN LEFT INTO PIM STREET, PROCEED INTO MALL TAXI RANK, OFFLOAD AND LOAD.

RETURN:

FROM METRO MALL TAXI RANK, LOAD, TURN LEFT INTO PIM STREET, TURN RIGHT INTO MARGERET SINGANA, LEFT INTO CARR STREET, TURN LEFT INTO MARLHEBE STREET, RIGHT INTO BREE STREET, PRIOCEED INTO QUEEN STREET, TURN LEFT INTO BATTERY STREET, TURN RIGH INTO CORRINDOR STREET, PROCEED INTO BELONA STREET, TURN RIGHT INTO DEVILLE STREET, CONTINUE THE SAME WAY BACK.

7.1.1.2. Roodekrans (Roodepoort) (Origin), JOHANNESBURG METRO MALL TAXI RANK (Destination) -GPCOJ(DRLJTA)1116.A1(1205VQ1001RW00119208)FROM ROODEKRANS NOORDHEUWER SHOPPING CENTER, TURN RIGHT INTO ROBERT BROOM STREET, PROCEED INTO WILGEROOD ROAD, TURN LEFT INTO C.R. SWARTS, TURN LEFT INTO DORIN ROAD, TURN RIGHT INTO HENDRIEK POTGIETER ROAD, LEFT NIC DIEDERICHS STREET, INTO PAUL KRUGER, RIGHT JOHN VORSTER STREET, RIGHT J.G STRIJOOM STREET, RIGHT COMELIUS STREET, LEFT ALBERT STREET, LEFT HENDRICK POTGIETER ROAD, LEFT ONDEKKERS ROAD, RIGHT INTO NEW CLARE STREET INTO DEVILLE STREET INTO PAARLSHOOP STREET, INTO CENTRAL STREET, INTO MAIN STREET, INTO MARKET STREET, LEFT INTO WEST STREET, OR LEFT INTO SAUER STREET, RIGHT INTO BREE STREET, LEFT INTO KING GEORGE STREET, OR LEFT INTO SAUER STREET, RIGHT INTO BREE STREET, LEFT INTO KING GEORGE STREET, OR LEFT INTO KLEIN STREET, OR LEFT INTO TWIST STREET, LEFT INTO WOLMARANS STREET, LEFT INTO KING GEORGE TAXI RANK, LEFT INTO WOLMARANS STREET, LEFT INTO HORIZON STREET, RIGHT INTO SAUER, LEFT INTO PIM STREET, LEFT INTO HORIZON STREET, RIGHT INTO JEPPE STREET, RIGHT INTO SAUER, LEFT INTO PIM STREET, LEFT INTO METRO MALL TAXI RANK. GOING BACK FROM, LEFT INTO PIM STREET, RIGHT INTO MARGARET MCINGANA, LEFT INTO CARR STREET, LEFT INTO MARLHEBE STREET, RIGHT INTO BREE STREET, INTO QUEENS STREET, LEFT INTO BATTERY STREET, RIGHT INTO CORRIDOR STREET, RIGHT INTO MARGARET MCINGANA, LEFT INTO CARR STREET, LEFT INTO MARLHEBE STREET, RIGHT INTO BREE STREET, INTO QUEENS STREET, LEFT INTO BATTERY STREET, RIGHT INTO CORRIDOR STREET, INTO BELLONA, RIGHT INTO DEVILLE STREET AND GOING ALL THE WAY BACK SAME TO TOWN.

RETURN:

FROM METRO MALL TAXI RANK, LOAD, TURN LEFT INTO PIM STREET, TURN RIGHT INTO MARGERET SINGANA, LEFT INTO CARR STREET, TURN LEFT INTO MARLHEBE STREET, RIGHT INTO BREE STREET, PRIOCEED INTO QUEEN STREET, TURN LEFT INTO BATTERY STREET, TURN RIGH INTO CORRINDOR STREET, PROCEED INTO BELONA STREET, TURN RIGHT INTO DEVILLE STREET, CONTINUE THE SAME WAY BACK

WITHIN THIS RUOTE THERE ARE PICK-UP & DROP-OFF POINTS WHICH ARE ALSO USED AS STARTING POINTS DURING PICK HOURS. THOSE ARE THE FOLLOWING POINTS: PRINCESS SHOPPING CENTRE; WESTGATE SHOPPING CENTRE; HORISON VIEW SHOPPING CENTRE; WITPOORTJIE STATION; WITPOORTJIE ENGEN FILLING STATION; WITPOORTJIE PICK `N PAY; AZAADVILLE; WITPOORTJIE SHOPPING CENTRE; LERATONG TAXI RANK; VLAKFONTEIN TAXI RANK; KAGISO EXT 12; COR GEBA & SUNPIPER STREET; EBUMNANDINI

7.1.1.3. Strubensvalley (Roodepoort) (Origin), JOHANNESBURG METRO MALL TAXI RANK (Destination) -GPCOJ(DRLJTA)1117(1205ES1001RW00119209)START (C/O HENDRIK POTGIETER ROAD AND PETER RD), TURN LEFT HENDRIEK POTGIETER ROAD, TURN LEFT JIM FOUCHE ROAD, TURN RIGHT J G STRIJDOM ROAD, TURN RIGHT BRAKDORING AVENUE, TURN RIGHT ROOISERING STREET, TURN LEFT ALBERT STREET, CONTINUE STAMPERBOOM STREET, TURN LEFT CONSTANTIA BOULEVARD, TURN LEFT WILLIAM NICOL ROAD, CONTINUE FOURTEENTH AVENUE, SHARP RIGHT SENTINAL AVENUE, TURN LEFT HOGSBACK ROAD, CONTINUE LANGE STREET, TURN RIGHT GORDON ROAD, TURN LEFT HENDRIK POTGIETER ROAD, TURN LEFT ONTDEKKERS ROAD, CONTINUE MAIN ROAD, CONTINUE PORTLAND AVENUE, CONTINUE HIGH STREET, CONTINUE BARTLETT ROAD, CONTINUE SEVENTEENTH STREET, CONTINUE SMIT STREET, TURN RIGHT KING GEORGE STREET, CONTINUE KLEIN STREET, CONTINUE VON WEILLIGH STREET, TURN RIGHT JEPPE

STREET, TURN RIGHT SAUER STREET, END (PIM ST AND SAUER ST)

RETURN ROUTE

START (C/O PIM STREET AND SAUER ST), TURN RIGHT SIMMONDS STREET, TURN LEFT BREE STREET, TURN LEFT KING GEORGE STREET, TURN LEFT WOLMARANS STREET, CONTINUE VILJOEN STREET, CONTINUE SMIT STREET, CONTINUE SVENTEENTH STREET, CONTINUE BARTLETT ROAD, CONTINUE HIGH STREET, CONTINUE PORTLAND AVENUE, CONTINUE MAIN ROAD, CONTINUE ONTDEKKERS ROAD, TURN RIGHT HENDRIK POTGIETER ROAD, TURN RIGHT GORDON ROAD, TURN LEFT LANGE STREET, CONTINUE HIGH STREET, CONTINUE HOGSBACK ROAD, TURN RIGHT SENTINAL AVENUE, SHARP LEFT FOURTEENTH AVENUE, CONTINUE WILLIAM NICOL ROAD, BACKTRACK WILLIAM NICOL ROAD, TURN LEFT CONSTANTIA BOULEVARD, TURN RIGHT STAMPERBOOM STREET, CONTINUE ALBERT STREET, TURN RIGHT ROOISERING STREET, TURN LEFT BRAKDORING AVENUE, TURN LEFT J G STRIJDOM ROAD, TURN LEFT JIM FOUCHE ROAD, TURN RIGHT HENDRIK POTGIETER ROAD, END (C/O HENDRIK POTGIETER RD AND PETER RD)

7.1.1.4. Strubensvalley (Roodepoort) (Origin), JOHANNESBURG METRO MALL TAXI RANK (Destination) -

GPCOJ(DRLJTÀ)1117.A1(1205ES1001RW00119210)START (C/O HENDRIK POTGIÈTER ROAD AND PETER RD), TURN LEFT INTO HENDRIEK POTGIETER ROAD, TURN LEFT INTO NICK DIEDERIK STREET, PROCEED INTO PAUL KRUGER ROAD, TURN RIGHT INTO JOHN VOSTER ROAD, TURN RIGHT INTO J.G. STRIJDOM STREET, TURN RIGHT CONELIUS ROAD, TURN LEFT ALBERT STREET, CONTINUE STAMPERBOOM STREET, TURN LEFT CONSTANTIA BOULEVARD, TURN LEFT WILLIAM NICOL ROAD, CONTINUE FOURTEENTH AVENUE, SHARP RIGHT SENTINAL AVENUE, TURN LEFT HOGSBACK ROAD, CONTINUE LANGE STREET, TURN RIGHT GORDON ROAD, TURN LEFT HENDRIK POTGIETER ROAD, TURN LEFT ONTDEKKERS ROAD, CONTINUE MAIN ROAD, CONTINUE PORTLAND AVENUE, CONTINUE HIGH STREET, CONTINUE BARTLETT ROAD, CONTINUE SEVENTEENTH STREET, CONTINUE SMIT STREET, TURN RIGHT KING GEORGE STREET, CONTINUE KLEIN STREET, CONTINUE VON WEILLIGH STREET, TURN RIGHT JEPPE STREET, TURN RIGHT SAUER STREET, END (PIM ST AND SAUER ST)

RETURN ROUTE

START (C/O PIM STREET AND SAUER ST), TURN RIGHT SIMMONDS STREET, TURN LEFT BREE STREET, TURN LEFT KING GEORGE STREET, TURN LEFT WOLMARANS STREET, CONTINUE VILJOEN STREET, CONTINUE SMIT STREET, CONTINUE SEVENTEENTH STREET, CONTINUE ON SAME ROUTE AS USED ON FORWARD JOURNEY BACK TO STRUBENS VALLEY

7.1.1.5. Doornkop (Doornkop / Soweto) (Origin), Johannesburg Taxi Rank (Destination) -

GPCOJ(DRLJTA)1106(1205821000Z300058588)FROM DOORNKOP EXTENSION 1,CORNER SUNRISE STREET AND NEWLINK ROAD, LEFT INTO SUNRISE STREET, TURN LEFT INTO ELEPHANT ROAD, RIGHT INTO AZALEA ROAD, RIGHT INTO MAIN ROAD, TURN RIGHT INTO MAIMANE ROAD, TURN LEFT INTO JACA ROAD, TURN LEFT INTO MOHAJANE ROAD, TURN RIGHT INTO KGAME STREET, TURN LEFT STREET, TURN RIGHT TAU STREET, TURN LEFT LUTHULI STREET, TURN LEFT ROODEPOORT ROAD, CONTINUE DOBSONVILLE ROAD, TURN RIGHT RIGHT MAIN REEF ROAD, TURN RIGHT GRANVILLE AVENUE, TURN LEFT MINERVA AVENUE, TURN RIGHT WINZE DRIVE, TURN RIGHT SMELT AVENUE, BACKTRACK SMELT AVENUE, TURN RIGHT SINKLIENE AVENUE, TURN LEFT WINZE DRIVE, TURN RIGHT MALACITE AVENUE, TURN LEFT KLINKER AVENUE, TURN LEFT PROSPECT DRIVE, TURN RIGHT WINZE DRIVE, CONTINUE NADINE STREET, TURN RIGHT MAIN REEF ROAD, TURN RIGHT BEITEL ROAD, TURN RIGHT MARAISBURG ROAD, TURN LEFT KAIN REEF ROAD, TURN LEFT COMMANDO ROAD, TURN RIGHT MARAISBURG ROAD, TURN LEFT KLINN STREET, TURN RIGHT NEWCLARE ROAD, CONTINUE DEVILLE STREET, CONTINUE PAARLSHOOP ROAD, CONTINUE CENTRAL AVENUE, CONTINUE MAIN ROAD, CONTINUE MARKET STREET, TURN LEFT END STREET, TURN LEFT JEPPE STREET, END (C/O JEPPE ST AND JOUBERT ST)OFFLOAD.

RETURN ROUTE

START JEPPE STREET (C/O JEPPE ST AND JOUBERT ST)LOAD, TURN LEFT SIMMONDS STREET, TURN RIGHT COMMISSIONER STREET, CONTINUE MAIN REEF ROAD, TURN LEFT DOBSONVILLE ROAD, CONTINUE ROODEPOORT ROAD, TURN RIGHT LUTHULI STREET, TURN RIGHT TAU STREET, TURN LEFT STREET, TURN RIGHT STEVE KGANE STREET, CONTINUE KGAME STREET, END (C/O KGAME ST AND MOHAJANE ST)

7.1.1.6. Doornkop (Doornkop / Soweto) (Origin), Johannesburg Taxi Rank (Destination) -

GPCOJ(DRLJTA)1106.A1(1205821000Z300058589)FROM DOORNKOP EXTENSION 1,CORNER SUNRISE STREET AND NEWLINK ROAD, LEFT INTO SUNRISE STREET, TURN LEFT INTO ELEPHANT ROAD, RIGHT INTO AZALEA ROAD, PROCEED STRAIGHT INTO BAMBAYI DOORNKOP EXT 4, TURN LEFT AT MAYIBUYE SCHOOL, PROCEED INTO THULANI SETTLEMENT, TURN LEFT OR RIGHT INTO 56TH STREET, PROCEED AND TURN RIGHT INTO MOHAJANE DRIVE, ALTERNATIVELY TURN LEFT INTO 56TH STREET, TURN RIGHT INTO 72ND STREET, PROCEED AND TURN RIGHT INTO MOHAJANE DRIVE TURN LEFT INTO KGAME STREET, TURN LEFT STREET, TURN RIGHT TAU STREET, TURN LEFT LUTHULI STREET, TURN LEFT ROODEPOORT ROAD, CONTINUE DOBSONVILLE ROAD, TURN RIGHT MAIN REEF ROAD, TURN RIGHT GRANVILLE AVENUE, TURN LEFT MINERVA AVENUE, TURN RIGHT WINZE DRIVE, TURN RIGHT SMELT AVENUE, BACKTRACK SMELT AVENUE, TURN RIGHT SINKLIENE AVENUE, TURN LEFT WINZE DRIVE, TURN RIGHT MALACITE AVENUE, TURN LEFT KLINKER AVENUE, TURN LEFT PROSPECT DRIVE, TURN RIGHT WINZE DRIVE, CONTINUE NADINE STREET, TURN RIGHT ANVIL ROAD, TURN LEFT DOMKRAG STREET, TURN RIGHT BEITEL ROAD, TURN RIGHT ROBERT ROAD, TURN LEFT MAIN REEF ROAD, TURN LEFT COMMANDO ROAD, TURN RIGHT MARAISBURG ROAD, TURN LEFT KELVIN STREET, TURN RIGHT NEWCLARE ROAD, CONTINUE DEVILLE STREET, CONTINUE PAARLSHOOP ROAD, CONTINUE CENTRAL AVENUE, CONTINUE MAIN ROAD, CONTINUE MARKET STREET, TURN LEFT END STREET, TURN LEFT JEPPE STREET, END (C/O JEPPE ST AND JOUBERT ST)OFFLOAD.

RETURN ROUTE

START JEPPE STREET (C/O JEPPE ST AND JOUBERT ST)LOAD, TURN LEFT SIMMONDS STREET, TURN RIGHT COMMISSIONER STREET, CONTINUE MAIN REEF ROAD, TURN LEFT DOBSONVILLE ROAD, CONTINUE ROODEPOORT ROAD, TURN RIGHT LUTHULI STREET, TURN RIGHT TAU STREET, TURN LEFT STREET, TURN RIGHT STEVE KGANE STREET, CONTINUE KGAME STREET, END (C/O KGAME ST AND MOHAJANE

7.1.1.7. Doornkop (Doornkop / Soweto) (Origin), Johannesburg Taxi Rank (Destination) -

GPCOJ(DRLJTA)1106.A2(1205821000Z300058590)FROM DOORNKOP EXTENSION 1,CORNER SUNRISE STREET AND NEWLINK ROAD, LEFT INTO SUNRISE STREET, TURN LEFT INTO ELEPHANT ROAD, RIGHT INTO AZALEA ROAD, LEFT INTO MAIN ROAD, RIGHT INTO IMPALA ROAD, RIGHT INTO RANDFONTEIN ROAD, PROCEED STRAIGHT INTO MAIN REEF ROAD, TURN RIGHT GRANVILLE AVENUE, TURN LEFT MINERVA AVENUE, TURN RIGHT WINZE DRIVE, TURN RIGHT SMELT AVENUE, BACKTRACK SMELT AVENUE, TURN RIGHT SINKLIENE AVENUE, TURN LEFT WINZE DRIVE, TURN RIGHT MALACITE AVENUE, TURN LEFT KLINKER AVENUE, TURN LEFT PROSPECT DRIVE, TURN RIGHT WINZE DRIVE, CONTINUE NADINE STREET, TURN RIGHT ANVIL ROAD, TURN LEFT DOMKRAG STREET, TURN RIGHT BEITEL ROAD, TURN RIGHT ROBERT ROAD, TURN LEFT MAIN REEF ROAD, TURN LEFT COMMANDO ROAD, TURN RIGHT MARAISBURG ROAD, TURN LEFT KELVIN STREET, TURN RIGHT NEWCLARE ROAD, CONTINUE DEVILLE STREET, CONTINUE PAARLSHOOP ROAD, CONTINUE CENTRAL AVENUE, CONTINUE MAIN ROAD, CONTINUE MARKET STREET, TURN LEFT END STREET, TURN LEFT JEPPE STREET, END (C/O JEPPE ST AND JOUBERT ST)OFFLOAD.

RETURN ROUTE

START JEPPE STREET (C/O JEPPE ST AND JOUBERT ST)LOAD, TURN LEFT SIMMONDS STREET, TURN RIGHT COMMISSIONER STREET, CONTINUE MAIN REEF ROAD, TURN LEFT DOBSONVILLE ROAD, CONTINUE ROODEPOORT ROAD, TURN RIGHT LUTHULI STREET, TURN RIGHT TAU STREET, TURN LEFT STREET, TURN RIGHT STEVE KGANE STREET, CONTINUE KGAME STREET, END (C/O KGAME ST AND MOHAJANE ST)

7.1.1.8. Doornkop (Doornkop / Soweto) (Origin), WESTGATE SHOPPING MALL MAIN TAXI RANK (Destination) -GPCOJ(DRLJTA)1108(1205821001GC00058593)FROM DOORNKOP EXTENSION 1, DOORNKOP MINE), TURN LEFT INTO R559 MAIN ROAD, TURN LEFT INTO FLOWER ROAD, TURN LEFT INTO ADCOCK ROAD, TURN RIGHT INTO MAIN ROAD, TURN LEFT MBALO STREET, TURN RIGHT MAIMANE STREET, TURN LEFT JACA STREET, TURN LEFT MOHAJANE STREET, TURN RIGHT KGAME STREET, CONTINUE STEVE KGAME STREET, CONTINUE MAIN ROAD, TURN LEFT ROODEPOORT ROAD, TURN LEFT INTO FREEDOM DRIVE, TURN LEFT INTO AMANDLA BOULEVARD PROCEED INTO JUPITER ROAD, TURN RIGHT INTO MARUPING BOULEVARD, DROP OFF AND LOAD, PROCEED AND TURN RIGHT INTO MATHEWS GONIWE ROAD, DROP OFF AND LOAD, TURN LEFT INTO DURBAN DEEP ROAD, TURN RIGHT INTO MAIN REEF, TURN RIGHT INTO MILES STOKER, TURN RIGHT DUMAT STREET, TURN RIGHT INTO MAIN REEF, TURN RIGHT INTO MOOI STREET, TURN LEFT INTO STATION STREET, OFFLOAD AT ROODEPOORT STATION, TURN RIGHT INTO MAIN REEF ROAD, TURN RIGHT INTO NYWERHEID, TURN LEFT INTO AMSTERDAM STREET, PROCEED INTO SONOP STREET, TURN LEFT INTO VAN SANTEN STREETN TURN RIGHT INTO WEBBER STREET, TURN LEFT INTO WESTGATE SHOPPING CENTER.

RETURN USING SAME ROUTE

7.1.1.9. Doornkop (Doornkop / Soweto) (Origin), WESTGATE SHOPPING MALL MAIN TAXI RANK (Destination) -GPCOJ(DRLJTA)1108.A1(1205821001GC00058594)FROM DOORNKOP EXTENSION 1, BLUE CORNER SHOPPING CENTER (DOORNKOP MINE COOKE SHAFT 3), TURN LEFT INTO R559 MAIN ROAD, TURN LEFT INTO FLOWER ROAD, TURN LEFT INTO ADCOCK ROAD, TURN RIGHT INTO MAIN ROAD, TURN LEFT AZALEA ROAD, PROCEED STRAIGHT INTO BAMBAYI DOORNKOP EXT 4, TURN LEFT AT MAYIBUYE SCHOOL, PROCEED INTO THULANI SETTLEMENT, TURN LEFT OR RIGHT INTO 56TH STREET, PROCEED AND TURN RIGHT INTO MOHAJANE DRIVE, ALTERNATIVELY TURN LEFT INTO 56TH STREET, TURN RIGHT INTO 72ND STREET, PROCEED AND TURN RIGHT INTO MOHAJANE DRIVE, TURN LEFT INTO STREE SEKOBOTSANE STREET, STRAIGHT INTO DOCTOR MATSEKE DRIVE, CONTINUE INTO LEKGETHO STREET, TURN LEFT INTO MPHEPHETHO DRIVE, TURN RIGHT INTO TAU STREET, TURN LEFT INTO LUTHULI STREET, TURN LEFT INTO ROODEPOORT ROAD, TURN LEFT RANDFONTEIN (R41) ROAD, CONTINUE MILES STOKER, TURN RIGHT DUMAT STREET TURN RIGHT INTO MAIN REEF, TURN RIGHT INTO MOOI STREET, TURN LEFT INTO STATION STREET, OFFLOAD AT ROODEPOORT STATION, TURN RIGHT INTO MAIN REEF ROAD, TURN RIGHT INTO NYWERHEID, TURN LEFT INTO AMSTERDAM STREET, PROCEED INTO SONOP STREET, TURN LEFT INTO ONDEKKER STREET, TURN LEFT INTO C.R. SWART, TURN LEFT INTO BONNIE DOONE STREET, TURN LEFT INTO VAN SANTEN, TURN LEFT INTO WEBBER STREET, TURN LEFT INTO DOUGLAS STREET, PROCEED INTO WESTGATE SHOPPING CENTER.

RETURN USING SAME ROUTE

7.1.1.1 Doornkop (Doornkop / Soweto) (Origin), WESTGATE SHOPPING MALL MAIN TAXI RANK (Destination) -GPCOJ(DRLJTA)1108.A2(1205821001GC00058595)FROM DOORNKOP EXTENSION 1, BLUE CORNER SHOPPING CENTER (DOORNKOP MINE), TURN LEFT INTO R559 MAIN ROAD, TURN LEFT INTO FLOWER ROAD, TURN LEFT INTO ADCOCK, TURN LEFT INTO LERATONG HOSPITAL, OFFLOAD AND LOAD, RETURN BACK AND TURN LEFT INTO ADCOCK ROAD, TURN RIGHT INTO THORNTON ROAD, TURN LEFT INTO SEEHOFF AVENUE, TURN LEFT INTO MCGRATH AVENUE, OFFLOAD AND LOAD AT PICK N PAY, PROCEED INTO GENERAL PIENAAR AVENUE,

TURN RIGHT INTO MAIN REEF ROAD, TURN LEFT INTO CORLET AVENUE, TURN RIGHT INTO ONDEKKERS ROAD, TURN RIGHT INTO C.R. SWART, TURN LEFT INTO BONNIE DOONE STREET, TURN LEFT INTO VAN SANTEN, TURN LEFT INTO WEBBER STREET, TURN LEFT INTO DOUGLAS STREET, PROCEED INTO WESTGATE SHOPPING CENTER.

RETURN USING SAME ROUTE

7.1.1.1 SWANEVILLE (LUSAKA) TEMPORARY ALLOCATED TAXI RANK AT THE BEGINNING OF SAN PIPER STREET (Origin), JOHANNESBURG METRO MALL TAXI RANK (Destination) -GPCOJ(DRLJTA)1115(1001S21001RW10058615)STARTING POINT: RIETVALLIE EXT 1,2,3 (SWANEVILLE) RIGHT SAN PIPER, TURN LEFT INTO RANFONTEIN ROAD, TURN RIGHT INTO PAARDEKRAAL, RIGHT HENDRIK POTGIETER ROAD, LEFT NIC DIEDERICHS STREET, INTO PAUL KRUGER, RIGHT JOHN VORSTER STREET, RIGHT J.G STRIJOOM STREET, RIGHT COMELIUS STREET, LEFT ALBERT STREET, LEFT HENDRICK POTGIETER ROAD, LEFT ONDEKKERS ROAD, RIGHT INTO NEW CLARE STREET INTO DEVILLE STREET INTO PAARLSHOOP STREET, INTO CENTRAL STREET, INTO MAIN STREET, INTO MARKET STREET, LEFT INTO WEST STREET, OR LEFT INTO SAUER STREET, RIGHT INTO BREE STREET, LEFT INTO KING GEORGE STREET, OR LEFT INTO KLEIN STREET, OR LEFT INTO TWIST STREET, LEFT INTO WOLMARANS STREET, LEFT INTO KING GEORGE TAXI RANK, LEFT INTO WOLMARANS STREET, LEFT INTO HORIZON STREET, RIGHT INTO JEPPE STREET, RIGHT INTO SAUER, LEFT INTO PIM STREET, LEFT INTO METRO MALL TAXI RANK. GOING BACK FROM, LEFT INTO PIM STREET, RIGHT INTO MARGARET MCINGANA, LEFT INTO CARR STREET, LEFT INTO MARLHEBE STREET, RIGHT INTO BREE STREET, INTO QUEENS STREET, LEFT INTO BATTERY STREET, RIGHT INTO CORRIDOR STREET, INTO BELLONA, RIGHT INTO DEVILLE STREET AND GOING ALL THE WAY BACK SAME TO TOWN

RETURN USING SAME ROUTE

WITHIN THIS RUOTE THE ARE PICK-UP & DROP-OFF POINTG WHICH ARE ALSO USED AS STARTING POINTS DURING PICK HOURS THAT ARE THE FOLLOWING POINTS: PRINCESS SHOPPING CENTRE; WESTGATE SHOPPING CENTRE; HORISON VIEW SHOPPING CENTRE; WITPOORTJIE STATION; WITPOORTJIE ENGEN FILLING STATION; WITPOORTJIE PICK 'N PAY; AZAADVILLE; WITPOORTJIE SHOPPING CENTRE; LERATONG TAXI RANK; VLAKFONTEIN TAXI RANK; KAGISO EXT 12; COR GEBA & SUNPIPER STREET; EBUMNANDINI

7.1.1.1 SWANEVILLE (LUSAKA) TEMPORARY ALLOCATED TAXI RANK AT THE BEGINNING OF SAN PIPER STREET (Origin), JOHANNESBURG METRO MALL TAXI RANK (Destination) -GPCOJ(DRLJTA)1115.A1(1001S21001RW10058616)STARTING POINT: RIETVALLIE EXT 1,2,3 (SWANEVILLE) RIGHT SUNPIPER, LEFT RANFONTEIN ROAD, RIGHT PAARDEKRAAL, TURN RIGHT INTO VOORTREKKER ROAD, PROCEED INTO ONDEKKERS ROAD, RIGHT INTO NEW CLARE STREET INTO DEVILLE STREET INTO PAARLSHOOP STREET, INTO CENTRAL STREET, INTO MAIN STREET, INTO MARKET STREET, LEFT INTO WEST STREET, OR LEFT INTO SAUER STREET, RIGHT INTO BREE STREET, LEFT INTO KING GEORGE STREET, OR LEFT INTO KLEIN STREET, OR LEFT INTO TWIST STREET, LEFT INTO WOLMARANS STREET, LEFT INTO KING GEORGE TAXI RANK, LEFT INTO WOLMARANS STREET, LEFT INTO HORIZON STREET, RIGHT INTO JEPPE STREET, RIGHT INTO SAUER, LEFT INTO PIM STREET, LEFT INTO MOLIZON STREET, RIGHT INTO JEPPE STREET, RIGHT INTO SAUER, LEFT INTO PIM STREET, LEFT INTO MARCANS STREET, LEFT INTO MARCANS FROM, LEFT INTO PIM STREET, RIGHT INTO MARGARET MCINGANA, LEFT INTO CARR STREET, LEFT INTO MARLHEBE STREET, RIGHT INTO BREE STREET, INTO QUEENS STREET, LEFT INTO BATTERY STREET, RIGHT INTO CORRIDOR STREET, RIGHT INTO BELLONA, RIGHT INTO DEVILLE STREET AND GOING ALL THE WAY BACK SAME TO TOWN.

RETURN USING SAME ROUTE

WITHIN THIS RUOTE THE ARE PICK-UP & DROP-OFF POINTG WHICH ARE ALSO USED AS STARTING POINTS DURING PICK HOURS THAT ARE THE FOLLOWING POINTS: PRINCESS SHOPPING CENTRE; WESTGATE SHOPPING CENTRE; HORISON VIEW SHOPPING CENTRE; WITPOORTJIE STATION; WITPOORTJIE ENGEN FILLING STATION; WITPOORTJIE PICK `N PAY; AZAADVILLE; WITPOORTJIE SHOPPING CENTRE; LERATONG TAXI RANK; VLAKFONTEIN TAXI RANK; KAGISO EXT 12; COR GEBA & SUNPIPER STREET; EBUMNANDINI

7.1.1.1 SWANEVILLE (LUSAKA) TEMPORARY ALLOCATED TAXI RANK AT THE BEGINNING OF SAN PIPER STREET (Origin), JOHANNESBURG METRO MALL TAXI RANK (Destination) -GPCOJ(DRLJTA)1115.A2(1001S21001RW10119206)STARTING POINT: RIETVALLIE EXT 1,2,3 (SWANEVILLE) RIGHT SANDPIPER, PROCEED INTO KAGISO AVENUE, TURN RIGHT INTO GEBA STREET, TURN RIGHT INTO RANFONTEIN ROAD, TURN LEFT INTO NICK TOOMY ROAD, TURN RIGHT INTO TROY STREET, TURN RIGHT INTO MANUEL STREET, TURN LEFT INTO CAMPBELL STREET, TURN RIGHT INTO HEBEL STREET, TURN RIGHT INTO ETHEL STREET, TURN LEFT INTO STATION STREET, TURN LEFT INTO MAIN REEF ROAD, TURN RIGHT INTO DUMAT STREET, PROCEED INTO MILESTOCK ROAD, TURN LEFT INTO RANDFONTEIN ROAD, PROCEED INTO MANI REEF ROAD, CONTINUE MARKET TURN OFF, CONTINUE MARKET STREET, TURN RIGHT ALBRECHT STREET, TURN LEFT COMMISSIONER STREET, TURN RIGHT JOHN PAGE DRIVE, TURN RIGHT MAIN STREET, TURN RIGHT KRUGER STREET, TURN LEFT COMMISSIONER STREET, TURN LEFT BEREA ROAD, TURN RIGHT MAIN STREET, TURN RIGHT NUGGET STREET, TURN RIGHT MARKET STREET, TURN LEFT END STREET, TURN LEFT JEPPE STREET, END (C/O JEPPE ST AND POLLY ST)

RETURN USING SAME ROUTE

WITHIN THIS RUOTE THE ARE PICK-UP & DROP-OFF POINTG WHICH ARE ALSO USED AS STARTING POINTS DURING PICK HOURS THAT ARE THE FOLLOWING POINTS: PRINCESS SHOPPING CENTRE; WESTGATE SHOPPING CENTRE; HORISON VIEW SHOPPING CENTRE; WITPOORTJIE STATION; WITPOORTJIE ENGEN FILLING STATION; WITPOORTJIE PICK `N PAY; AZAADVILLE; WITPOORTJIE SHOPPING CENTRE; LERATONG TAXI RANK; VLAKFONTEIN TAXI RANK; KAGISO EXT 12; COR GEBA & SUNPIPER STREET; EBUMNANDINI

7.1.1.1 SWANEVILLE (LUSAKA) TEMPORARY ALLOCATED TAXI RANK AT THE BEGINNING OF SAN PIPER STREET (Origin), WESTGATE SHOPPING MALL MAIN TAXI RANK (Destination) - GPCOJ(DRLJTA)1113(1001S21001GC10058612)FROM SWANNEVILLE 1, 2, 3 TEMPORARY ALLOCATED TAXI RANK TAXI RANK, LOAD, TURN RIGHT INTO SAND PIPER ROAD, PROCEED INTO KAGISO AVENUE, PROCEED AND PASS KAGISO EXTENSION 12, TURN RIGHT INTO GEBA STREET, TURN RIGHT TO RANDFONTEIN ROAD, TURN LEFT INTO ADCOCK STREET, TURN RIGHT INTO LERATONG HOSPITAL TAXI RANK, TURN RIGHT INTO RANDFONTEIN ROAD, TURN LEFT INTO ADCOCK ROAD, TURN LEFT INTO RANDFONTEIN ROAD, TURN LEFT INTO NICK TOOMEY ROAD, TURN RIGHT INTO RANDFONTEIN ROAD, TURN LEFT INTO CAMPBELL STREET, TURN RIGHT INTO TROY STREET, TURN RIGHT INTO MANUEL STREET, TURN LEFT INTO CAMPBELL STREET, TURN RIGHT INTO HEBEL STREET, TURN RIGHT INTO ETHEL STREET, TURN LEFT INTO VAN WYK STREET, PROCEED INTO STATION STREET, TURN LEFT INTO SONOP ROAD, TURN RIGHT INTO NYWERHEID ROAD, PROCEED INTO ADDERLEY STREET, TURN LEFT INTO DOUGLAS STREET, PROCEED INTO WEBBER AVENUE, TURN LEFT INTO DOUGLAS STREET, PROCEED INTO WESTGATE SHOPPING COMPLEX TAXI RANK.

RETURN ROUTE: SAME ROUTE BACK TO SWANNEVILLE TEMPORARY ALLOCATED TAXI RANK

7.1.1.1 SWANEVILLE (LUSAKA) TEMPORARY ALLOCATED TAXI RANK AT THE BEGINNING OF SAN PIPER STREET (Origin), WESTGATE SHOPPING MALL MAIN TAXI RANK (Destination) -GPCOJ(DRLJTA)1113.A1(1001S21001GC10058613)FROM SWANNEVILLE 1, 2, 3 TEMPORARY ALLOCATED TAXI RANK, LOAD, TURN RIGHT INTO SAND PIPER ROAD, PROCEED INTO KAGISO AVENUE, PROCEED AND PASS KAGISO EXTENSION 12, TURN RIGHT INTO GEBA STREET, TURN RIGHT TO RANDFONTEIN ROAD, TURN LEFT INTO CORLET DRIVE, TURN RIGHT INTO PROGRESS ROAD, TURN LEFT INTO MAIN REEF ROAD, TURN RIGHT INTO WILGESPRUIT ROAD, TURN RIGHT INTO WESTGATE SHOPPING COMPLEX

RETURN ROUTE: SAME ROUTE BACK TO SWANNEVILLE TEMPORARY ALLOCATED TAXI RANK

- 7.1.1.1 RANDFONTEIN STATION MAIN TAXI RANK (Origin), WESTGATE SHOPPING MALL MAIN TAXI RANK (Destination) -GPCOJ(DRLJTA)1114(1001G11001GC10058614)STARTING POINT: RANDFONTEIN STATIOON LEFT FEDLER STREER, RIGHT SIXTH AVE, LEFT MAIN REEF ROAD, RIGHT RANFONTEIN ROAD, LEFT INTO AZAADVILLE OR RIGHT RIETVALLIE EXT 1,2,3 (SWANEVILLE) RIGHT SAND PIPER STREET, RIGHT GEBA STREET, RIGHT RANFONTEIN ROAD, LEFT ADCOCK ROAD, LEFT LERATONT TAXI RANK, RIGHT ADCOCK ROAD, LEFT RANDFONTEIN ROAD, LEFT NICK TOOMEY, RIGHT TROY STREET, RIGHT MANNUEL STREET, LEFT CAMBELL STREET, RIGHT HEBEL STREET, RIGHT ETHEL STREET, LEFT VAN WYK STREET, STATION STREET, LEFT MAIN REEF ROAD, RIGHT & LEFT INTO SONOP STREET, LEFT INTO VAN SANLEN STREET, RIGHT INTO WEBER STREET, LEFT INTO DOUGLAS STREET, INTO WESTGATE TAXI RANK, RIGHT INTO LEWIS DRIVE, LEFT INTO WESTGATE TAXI RANK, RIGHT INTO LEWIS DRIVE, RIGHT INTO WILROGATE SHOPPING CENTRE. GOING BACK THE SAME WAY.
- 7.1.1.1 Doornkop (Doornkop / Soweto) (Origin), MARAISBURG STATION TAXI RANK (Destination) -GPCOJ(DRLJTA)1119(1205821001RZ00119214)FROM DOORNKOP EXTENSION 1, BLUE CORNER SHOPPING CENTER (DOORNKOP MINE COOKE SHAFT 3), TURN LEFT INTO R559 MAIN ROAD, TURN LEFT INTO FLOWER ROAD, TURN LEFT INTO ADCOCK ROAD, TURN LEFT INTO HOPEWELL ROAD, TURN RIGHT INTO JOE SLOVO BOULEVARD, DROP OFF AND LOAD, ALTERNATIVELY RIGHT INT CHRIS HANI AVENUE, PROCEED INTO SOUTH ROODEPOORT MINE, LEFT INTO ADCOCK ROAD, LEFT INTO TSHEPISONG WEST (EBUMNANDINI), DROP OFF AND LOAD, RIGHT INTO ALBERT LUTHULI, DROP OFF AND LOAD, RIGHT INTO HARRY GWALA, DROP OFF AND LOAD, PROCEED INTO TSHEPISONG PHASE SIX, DROP OFF AND LOAD, TURN LEFT INTO ADCOCK ROAD, TURN RIGHT INTO RANDFONTEIN ROAD, TURN LEFT INTO CORLET ROAD, TURN RIGHT INTO MAIN REEF ROAD, PROCEED INTO TSHEPISONG PHASE SIX, DROP OFF AND LOAD, TURN RIGHT INTO MAIN REEF ROAD, PROCEED INTO TSHEPISONG PHASE SIX, DROP OFF AND LOAD, TURN RIGHT INTO MAIN REEF ROAD, PROCEED INTO TSHEPISONG PHASE SIX, DROP OFF AND LOAD, TURN RIGHT INTO STREET, PROCEED INTO GOLDMAN STREET, PROCEED UNIFIED, DROP OFF AND LOAD, PROCEED INTO FLORIDA, DROP OFF AND LOAD, PROCEED INTO SHAMROCK ROAD, PROCEED INTO MARAISBURG, DROP OFF AND LOAD, TURN LEFT INTO 9TH STREET, TURN LEFT INTO 8TH AVENUE, PROCEED INTO MARAISBURG STATION, DROP OFF AND LOAD.

RETURN USING SAME ROUTE

7.1.1.1 Doornkop (Doornkop / Soweto) (Origin), MARAISBURG STATION TAXI RANK (Destination) -GPCOJ(DRLJTA)1119.A1(1205821001RZ00119215)FROM DOORNKOP EXTENSION 1, BLUE CORNER SHOPPING CENTER (DOORNKOP MINE COOKE SHAFT 3), TURN LEFT INTO R559 MAIN ROAD, TURN LEFT INTO FLOWER ROAD, TURN RIGHT INTO ADCOCK ROAD, TURN LEFT INTO MILKPLUM ROAD, PROCEED INTO DOORNKOP EXTENSION 2, DROP OFF AND LOAD, TURN LEFT INTO SUNRISE STREET, PROCEED INTO SUNRISE, DROP

OFF AND LOAD, TURN LEFT INTO ELEPHANT ROAD, PROCEED INTO GREEN VILLAGE, DROP OFF AND LOAD RIGHT INTO AZALEA ROAD, LEFT INTO MAIN ROAD, RIGHT INTO IMPALA ROAD, RIGHT INTO RANDFONTEIN ROAD, PROCEED INTO VLAKFONTEIN, DROP OFF AND LOAD, PROCEED STRAIGHT INTO MAIN REEF ROAD, TURN LEFT INTO HEBBARD ROAD, TURN RIGHT INTO KATROL AVENUE, TURN RIGHT INTO SIFON STREET, PROCEED INTO ROBERTSVILLE, PROCEED INTO ANVIL ROAD, TURN LEFT INTO NADINE STREET, TURN RIGHT INTO MAUD STREET, TURN LEFT INTO 10TH STREET, TURN LEFT INTO 8TH STREET, PROCEED STRAIGHT INTO MARAISBURG STATION TAXI RANK DROP OFF AND LOAD

RETURN USING SAME ROUTE

7.1.1.1 Doornkop (Doornkop / Soweto) (Origin), Johannesburg Taxi Rank (Destination) -

GPCOJ(DRLJTA)1120(1205821000Z300119216)FROM DOORNKOP EXTENSION 1, BLUE CORNER SHOPPING CENTER (DOORNKOP MINE COOKE SHAFT 3), TURN LEFT INTO R559 MAIN ROAD, TURN LEFT INTO FLOWER ROAD, TURN LEFT INTO ADCOCK ROAD, TURN LEFT INTO HOPEWELL ROAD, TURN RIGHT INTO JOE SLOVO BOULEVARD, DROP OFF AND LOAD, ALTERNATIVELY RIGHT INT CHRIS HANI AVENUE, PROCEED INTO SOUTH ROODEPOORT MINE, LEFT INTO ADCOCK ROAD, LEFT INTO TSHEPISONG WEST (EBUMNANDINI), DROP OFF AND LOAD, RIGHT INTO ALBERT LUTHULI, DROP OFF AND LOAD, RIGHT INTO HARRY GWALA, DROP OFF AND LOAD, PROCEED INTO TSHEPISONG PHASE SIX, DROP OFF AND LOAD, TURN LEFT INTO ADCOCK ROAD, TURN RIGHT INTO RANDFONTEIN ROAD, PROCEED INTO MAIN REEF ROAD, PROCEED INTO MARKET STREET, LEFT INTO NTEMI PILISO STREET, ALTERNATIVELY PROCEED AND TURN LEFT INTO SAUER STREET, PROCEED AND TURN LEFT INTO BREE STREET, TURN LEFT INTO KLEIN STREET, PROCEED INTO KING GEORGE, ALTERNATIVELY TURN LEFT INTO TWIST, TURN LEFT INTO WOLMARANS STREET, OFFLOAD AND LOAD, TURN LEFT IN HARRISON STREET, TURN RIGHT INTO JEPPE STREET, TURN RIGHT INTO SAUER, TURN LEFT INTO PIM STREET, PROCEED INTO METRO MALL TAXI RANK, OFFLOAD AND LOAD.

RETURN ROUTE:

FROM JOHANNESBURG METRO MALL TAXI RANK, TURN LEFT INTO PIM STREET, TURN RIGHT INTO MARGARET MCINGANA STREET, TURN LEFT INTO CARR STREET, TURN LEFT INTO MARLHEBE STREET, TURN RIGHT INTO BREE STREET, PROCEED INTO QUEEN STREET, TURN LEFT INTO BATTERY STREET, CONTINUE BACK ON SAME ROUTE AS USED ON FORWARD JOURNEY

7.1.1.2 Doornkop (Doornkop / Soweto) (Origin), Johannesburg Taxi Rank (Destination) -

GPCOJ(DRLJTA)1120.A1(1205821000Z300119217)FROM DOORNKOP EXTENSION 1, BLUE CORNER SHOPPING CENTER (DOORNKOP MINE COOKE SHAFT 3), TURN LEFT INTO R559 MAIN ROAD, TURN LEFT INTO FLOWER ROAD, TURN RIGHT INTO ADCOCK ROAD, TURN LEFT INTO MILKPLUM ROAD, PROCEED INTO DOORNKOP EXTENSION 2, DROP OFF AND LOAD, TURN LEFT INTO SUNRISE STREET, PROCEED INTO SUNRISE, DROP OFF AND LOAD, TURN LEFT INTO ELEPHANT ROAD, PROCEED INTO GREEN VILLAGE, DROP OFF AND LOAD, TURN RIGHT INTO AZALEA ROAD, PROCEED INTO BAMBAYI DOORNKOP EXTENSTION 4, DROP OFF AND LOAD, TURN LEFT AT MAYIBUYE SCHOOL, PROCEED INTO THULANI SETTLEMENT, TURN LEFT OR RIGHT INTO 56TH STREET, PROCEED AND TURN RIGHT INTO MOHAJANE DRIVE, ALTERNATIVELY TURN LEFT INTO 56TH STREET, TURN RIGHT INTO 72ND STREET, PROCEED AND TURN RIGHT INTO MOHAJANE DRIVE, TURN LEFT INTO SEKOBOTSANE STREET, STRAIGHT INTO DOCTOR MATSEKE DRIVE, CONTINUE INTO LEKGETHO STREET, TURN LEFT INTO MPHEPHETHO DRIVE, TURN RIGHT INTO TAU STREET, TURN LEFT INTO LUTHULI STREET, TURN LEFT INTO ROODEPOORT ROAD, RIGHT INTO MAIN REEF ROAD, PROCEED INTO MARKET STREET, LEFT INTO NTEMI PILISO STREET, ALTERNATIVELY PROCEED AND TURN LEFT INTO SAUER STREET, PROCEED AND TURN LEFT INTO BREE STREET. TURN LEFT INTO KLEIN STREET, PROCEED INTO KING GEORGE, ALTERNATIVELY TURN LEFT INTO TWIST, TURN LEFT INTO WOLMARANS STREET, OFFLOAD AND LOAD, TURN LEFT IN HARRISON STREET, TURN RIGHT INTO JEPPE STREET, TURN RIGHT INTO SAUER, TURN LEFT INTO PIM STREET, PROCEED INTO METRO MALL TAXI RANK, OFFLOAD AND LOAD.

RETURN ROUTE

FROM JOHANNESBURG METRO MALL TAXI RANK, TURN LEFT INTO PIM STREET, TURN RIGHT INTO MARGARET MCINGANA STREET, TURN LEFT INTO CARR STREET, TURN LEFT INTO MARLHEBE STREET, TURN RIGHT INTO BREE STREET, PROCEED INTO QUEEN STREET, TURN LEFT INTO BATTERY STREET, CONTINUE BACK ON SAME ROUTE AS USED ON FORWARD JOURNEY.

7.1.1.2 Dobsonville (Doornkop / Soweto) (Origin), WESTGATE SHOPPING MALL MAIN TAXI RANK (Destination) -GPCOJ(DRLJTA)1121(1205851001GC00119219)FROM SUNRISE CORNER SUNRISE STREET AND NEWLINK ROAD TEMPORARY ALLOCATED TAXI RANK, TURN LEFT INTO SUNRISE STREET, TURN LEFT INTO ELEPHANT STREET, TURN RIGHT INTO AZALEA ROAD, LEFT INTO MAIN ROAD, PROCEED INTO HOPEWELL STREET, RIGHT INTO ADCOCK ROAD, TURN RIGHT INTO JOE SLOVO BOULEVARD, DROP OFF AND LOAD, ALTERNATIVELY RIGHT INTO CHRIS HANI AVENUE, PROCEED INTO SOUTH ROODEPOORT MINE, LEFT INTO ADCOCK ROAD, LEFT INTO TSHEPISONG WEST (EBUMNANDINI), DROP OFF AND LOAD, TURN RIGHT INTO ALBERT LUTHULI, DROP OFF AND LOAD, RIGHT INTO HARRY GWALA, DROP OFF AND LOAD, PROCEED INTO TSHEPISONG PHASE SIX, DROP OFF AND LOAD, TURN LEFT INTO ADCOCK ROAD, TURN RIGHT INTO RANDFONTEIN ROAD, TURN LEFT INT CORLET DRIVE, TURN RIGHT INTO PRORESS ROAD, TURN LEFT INTO MAIN REEF ROAD, TURN RIGHT INTO WILGESPRUIT ROAD, TURN RIGHT INTO BONNY DOONE STREET, PROCEED INTO WESTGATE SHOPPING CENTER.

RETURN USING SAME ROUTE

7.1.1.2 Dobsonville (Doomkop / Soweto) (Origin), WESTGATE SHOPPING MALL MAIN TAXI RANK (Destination) -GPCOJ(DRLJTA)1121.A1(1205851001GC00119220)FROM SUNRISE CORNER SURISE STREET AND NEWLINK ROAD TEMPORARY ALLOCATED TAXI RANK, TURN LEFT INTO SUNRISE STREET, TURN LEFT INTO ELEPHANT STREET, TURN RIGHT INTO AZALEA ROAD, LEFT INTO MAIN ROAD, PROCEED INTO HOPEWELL STREET, RIGHT INTO ADCOCK ROAD, TURN RIGHT INTO JOE SLOVO BOULEVARD, DROP OFF AND LOAD, ALTERNATIVELY RIGHT INTO CHRIS HANI AVENUE, PROCEED INTO SOUTH ROODEPOORT MINE, OFFLOAD AND LOAD, LEFT INTO ADCOCK ROAD, LEFT INTO TSHEPISONG WEST (EBUMNANDINI), DROP OFF AND LOAD, RIGHT INTO ALBERT LUTHULI, DROP OFF AND LOAD, RIGHT INTO HARRY GWALA ROAD, DROP OFF AND LOAD, PROCEED INTO TSHEPISONG PHASE SIX, DROP OFF AND LOAD, TURN LEFT INTO ADCOCK ROAD, PROCEED STRAIGHT INTO CHAMDOR ROAD, TURN RIGHT INTO THORNTON STREET, TURN LEFT INTO SEEHOFF AVENUE, TURN RIGHT INTO VAN LILLE STREET, TURN LEFT INTO TREZONA AVENUE, TURN RIGHT INTO PAYNE STREET, TURN LEFT MAGRAAF AVENUE, TURN LEFT GENERAL PIENAAR AVENUE, TURN RIGHT INTO MAIN REEF ROAD, TURN LEFT INTO WELGESPRUIT ROAD, TURN RIGHT INTO BONNY DOONE STREET, PROCEED INTO WESTGATE SHOPPING CENTER.

RETURN USING SAME ROUTE

- 7.1.1.2 DOBSONVILLE (T-JUNCTION RANK) (Origin), JOHANNESBURG (JEPPE & POLLY TAXI RANK) (Destination) -GPCOJ(DRLJTA)1107(1001ZQ1001ZL00058591)START MATLALA STREET (C/O MATLALA ST AND VUZANE ST)LOAD, TURN LEFT MEKGWE STREET, TURN RIGHT VUZANE STREET, TURN LEFT LUTHULI STREET, TURN RIGHT ROODEPOORT ROAD, TURN LEFT INTO FREEDOM ROAD, PROCEED INTO UBUNYE DRIVE, TURN LEFT INTO ZAMALEK APULA AVENUE, DROP OFF AND LOAD, PROCEED INTO UBUNYE DRIVE SOUTH, PROCEED INTO UBUNYE DRIVE WEST, PROCEED INTO UBUNYE DRIVE, TURN LEFT INTO UBUNYE DRIVE ROAD, DROP OFF AND LOAD, TURN RIGHT INTO RANDFONTEIN ROAD, PROCEED INTO MAIN REEF ROAD, TURN LEFT LINK ROAD, TURN RIGHT NEWCLARE ROAD, CONTINUE DEVILLE STREET, CONTINUE PAARLSHOOP ROAD, CONTINUE PAARLSHOOP, TURN LEFT ST JEROME AVENUE, TURN RIGHT BELLONA ROAD, TURN RIGHT HIGH STREET, CONTINUE BARTLETT ROAD, CONTINUE SEVENTEENTH STREET, CONTINUE SMIT STREET, TURN LEFT STATION STREET, TURN RIGHT SMIT SERVICE ROAD, TURN LEFT BREE STREET, TURN LEFT STATION STREET, TURN RIGHT SMIT SERVICE ROAD, TURN LEFT BREES STREET, TURN LEFT STREET, TURN RIGHT QUEEN ELIZABETH, CONTINUE SIMMONDS STREET, TURN LEFT BREE STREET, TURN LEFT END STREET, TURN RIGHT ROCKEY STREET, CONTINUE ERROR STREET, TURN RIGHT SIVEWRIGHT AVENUE, TURN RIGHT CHARLES STREET, CONTINUE MOSELEY STREET, TURN RIGHT END STREET, TURN LEFT JEPPE STREET, END (C/O JEPPE ST AND POLLY ST)OFFLOAD
- 7.1.1.2 DOBSONVILLE (T-JUNCTION RANK) (Origin), JOHANNESBURG (JEPPE & POLLY TAXI RANK) (Destination) -GPCOJ(DRLJTA)1107.A1(1001ZQ1001ZL00058592)START VUZANE STREET C/O MATLALA ST AND VUZANE ST)LOAD, TURN RIGHT LUTHULI STREET, TURN RIGHT ROODEPOORT ROAD, CONTINUE DOBSONVILLE ROAD, TURN RIGHT MAIN REEF ROAD, CONTINUE MARKET TURN OFF, CONTINUE MARKET STREET, TURN RIGHT ALBRECHT STREET, TURN LEFT COMMISSIONER STREET, TURN RIGHT JOHN PAGE DRIVE, TURN RIGHT MAIN STREET, TURN RIGHT KRUGER STREET, TURN LEFT COMMISSIONER STREET, TURN LEFT BEREA ROAD, TURN RIGHT MAIN STREET, TURN RIGHT NUGGET STREET, TURN RIGHT MARKET STREET, TURN LEFT END STREET, TURN LEFT JEPPE STREET, END (C/O JEPPE ST AND POLLY ST)
- 7.1.1.2 DOBSONVILLE (ISLAND) TAXI RANK) (Origin), LERATONG TAXI RANK (Destination) -GPCOJ(DRLJTA)1109(1001ZD1001ZN00058596)START ZEMBE STREET (C/O ZEMBE ST AND MAIN)LOAD, TURN LEFT MBALO STREET, TURN RIGHT MAIMANE STREET, TURN LEFT JACA STREET, TURN LEFT MOHAJANE STREET, TURN RIGHT KGAME STREET, CONTINUE STEVE KGANE STREET, CONTINUE MAIN STREET, TURN LEFT ROODEPOORT ROAD, TURN LEFT INTO FREEDOM DRIVE, TURN LEFT INTO AMANDLA BOULEVARD, PROCEED INTO JUPITER ROAD, PROCEED INTO UBUNYE WEST DRIVE, TURN LEFT INTO MARUPING BOULEVARD, TURN RIGHT AT MATJEKE HARDWARE, TURN LEFT INTO UNITY BOULEVARD, TURN LEFT INTO MATHEWS GONIWE ROAD, TURN RIGHT INTO DURBAN DEEP ROAD, TURN LEFT AT MINE HOSPITAL, PASS DURBAN DEEP PRIMARY SCHOOL, PROCEED INTO ENOCH SONTONGA, TURN RIGHT INTO MATHEWS GONIWE ROAD, LEFT RANDFONTEIN (R41) ROAD, CONTINUE MILES STOKER, CONTINUE DUMAT STREET, TURN LEFT HOOFD STREET, TURN LEFT STATION STREET, CONTINUE BERLANDINA STREET, TURN RIGHT LIEBENBERG STREET, TURN LEFT HERBERT STREET, CONTINUE MINNAAR STREET, TURN LEFT MANUEL STREET, TURN LEFT FEARICK STREET, TURN RIGHT INTO ADCOCK ROAD, TURN RIGHT INTO ADCOCK ROAD, TURN LEFT INTO LERATON HOSPITAL TAXI RANK

RETURN USING SAME ROUTE

7.1.1.2 DOBSONVILLE (ISLAND) TAXI RANK) (Origin), LERATONG TAXI RANK (Destination) -GPCOJ(DRLJTA)1109.A1(1001ZD1001ZN00058597)1109.A1 START MAIN (C/O ZEMBE ST AND MAIN)LOAD, TURN LEFT INTO MAIN ROAD, TURN RIGHT INTO ADCOCK ROAD, TURN LEFT TOWARDS TSHEPISONG PHASE 1 (EBUMNANDINI), TURN RIGHT INTO LUTHULI ROAD, TURN RIGHT INTO HENRY GWALA STREET, TURN LEFT INTO ADCOCK PROCEED AND TURN LEFT INTO LERATONG HOSPITAL TAXI RANK.

RETURN USING SAME ROUTE

7.1.1.2 DOBSONVILLE (ISLAND) TAXI RANK) (Origin), LERATONG TAXI RANK (Destination) -

GPCOJ(DRLJTA)1109.A2(1001ZD1001ZN00058598)START MAIN (C/O ZEMBE ST AND MAIN)LOAD, TURN LEFT INTO MAIN ROAD, TURN RIGHT AZALEA STREET, PROCEED STRAIGHT INTO BAMBAYI DOORNKOP EXT 4, TURN LEFT AT MAYIBUYE SCHOOL, PROCEED INTO THULANI SETTLEMENT, TURN LEFT OR RIGHT INTO 56TH STREET, PROCEED AND TURN RIGHT INTO MOHAJANE DRIVE, ALTERNATIVELY TURN LEFT INTO 56TH STREET, TURN RIGHT INTO 72ND STREET, PROCEED AND TURN RIGHT INTO MOHAJANE DRIVE, TURN LEFT INTO STREE SEKOBOTSANE STREET, STRAIGHT INTO DOCTOR MATSEKE DRIVE, CONTINUE INTO LEKGETHO STREET, TURN LEFT INTO MPHEPHETHO DRIVE, TURN RIGHT INTO TAU STREET, TURN LEFT INTO LUTHULI STREET, TURN LEFT INTO ROODEPOORT ROAD, TURN LEFT RANDFONTEIN (R41) ROAD, CONTINUE MILES STOKER, TURN RIGHT DUMAT STREET, TURN RIGHT INTO MAIN REEF, TURN RIGHT INTO MOOI STREET, TURN LEFT INTO STATION STREET, PROCEED INTO LEFT INTO BURGER STREET, TURN RIGHT INTO VAN WYK STREET, TURN RIGHT INTO ETHEL STREET, TURN LEFT INTO BURGER STREET, TURN RIGHT INTO VAN WYK STREET, TURN RIGHT INTO ETHEL STREET, TURN LEFT INTO HEBEL ROAD, TURN LEFT INTO MANUEL STREETTURN LEFT INTO TROY STREET TURN RIGHT INTO NICK TOOMY BOULEVARD, TURN LEFT INTO PROGRESS ROAD, TURN LEFT INTO CORLET AVENUE, TURN LEFT INTO RANDFONTEIN ROAD, TURN RIGHT INTO ADCOCK ROAD, PROCEED AND TURN RIGHT INTO LERATONG HOSPITAL TAXI RANK

RETURN USING SAME ROUTE

7.1.1.2 FLORIDA (CHECKERS TAXI RANK) (Origin), JOHANNESBURG METRO MALL TAXI RANK (Destination) -GPCOJ(DRLJTA)1110(1001ZS1001RW00058599)START WILLIAM NICOL ROAD AND JOSEPH LISTER ST)LOAD, TURN LEFT ONTDEKKERS ROAD, TURN RIGHT BARRY HERTZOG DRIVE, TURN RIGHT LOUIS BOTHA DRIVE, TURN LEFT GOLF CLUB TERRACE, TURN LEFT GOLDMAN STREET, TURN RIGHT THIRD AVENUE, TURN LEFT DAN STREET, TURN RIGHT SIXTH AVENUE, TURN LEFT RAIL STREET, CONTINUE SHAMROCK STREET, TURN RIGHT DU PLESSIS STREET, TURN LEFT NINTH STREET, TURN LEFT TENTH STREET, CONTINUE MARAISBURG ROAD, TURN RIGHT NEWCLARE ROAD, CONTINUE DEVILLE STREET, CONTINUE PAARLSHOOP ROAD, CONTINUE CENTRAL AVENUE, CONTINUE MAIN ROAD, CONTINUE MARKET STREET, TURN LEFT WEST STREET, TURN RIGHT BREE STREET, TURN LEFT KING GEORGE STREET, TURN LEFT WOLMARANS STREET, TURN RIGHT BREE STREET, TURN RIGHT JEPPE STREET, TURN RIGHT SAUER STREET, END (C/O SAUER ST AND PIM ST) JOHANNESBURG METRO MALL TAXI RANK.

RETURN ROUTE

START PIM STREET (C/O SAUER ST AND PIM ST)LOAD, TURN RIGHT BEZUIDENHOUT STREET, TURN LEFT CARR STREET, TURN LEFT MALHERBE STREET, TURN RIGHT BREE STREET, CONTINUE QUEENS ROAD, TURN LEFT BATTERY STREET, TURN RIGHT THIRD AVENUE, CONTINUE THE CORRIDOR, TURN LEFT BELLONA ROAD, TURN LEFT ST JEROME AVENUE, TURN LEFT PAARLSHOOP, SHARP RIGHT PAARLSHOOP ROAD, CONTINUE DEVILLE STREET, CONTINUE NEWCLARE ROAD, TURN LEFT MARAISBURG ROAD, CONTINUE TENTH STREET, TURN RIGHT DU PLESSIS STREET, TURN LEFT SHAMROCK STREET, CONTINUE GOLDMAN STREET, TURN LEFT FOURTH AVENUE, TURN LEFT DAN STREET, BACKTRACK DAN STREET, TURN RIGHT THIRD AVENUE, CONTINUE BARRY HERTZOG DRIVE, TURN LEFT ONTDEKKERS ROAD, TURN RIGHT WILLIAM NICOL ROAD, END (C/O WILLIAM NICOL RD AND JOSEPH LISTER ST)OFFLOAD

7.1.1.2 FLORIDA (CHECKERS TAXI RANK) (Origin), JOHANNESBURG METRO MALL TAXI RANK (Destination) -GPCOJ(DRLJTA)1110.A1(1001ZS1001RW00058600)START WILLIAM NICOL ROAD AND JOSEPH LISTER ST)LOAD, TURN LEFT ONTDEKKERS ROAD, TURN RIGHT BARRY HERTZOG DRIVE, TURN RIGHT LOUIS BOTHA DRIVE, TURN LEFT GOLF CLUB TERRACE, TURN LEFT HULL STREET WEEST, PROCEED INTO RUTH STREET, TURN RIGH INTO NATALIE STREET, TURN LEFT INTO MAUD STREET, PROCEED INTO NINTH STREET, TURN LEFT TENTH STREET, CONTINUE MARAISBURG ROAD, TURN RIGHT NEWCLARE ROAD, CONTINUE DEVILLE STREET, CONTINUE PAARLSHOOP ROAD, CONTINUE CENTRAL AVENUE, CONTINUE MAIN ROAD, CONTINUE MARKET STREET, TURN LEFT WEST STREET, TURN RIGHT BREE STREET, TURN LEFT KING GEORGE STREET, TURN LEFT WOLMARANS STREET, TURN LEFT HARRISON STREET, TURN RIGHT JEPPE STREET, TURN RIGHT SAUER STREET, END (C/O SAUER ST AND PIM ST) JOHANNESBURG METRO MALL TAXI RANK.

RETURN ROUTE

START PIM STREET (C/O SAUER ST AND PIM ST)LOAD, TURN RIGHT BEZUIDENHOUT STREET, TURN LEFT CARR STREET, TURN LEFT MALHERBE STREET, TURN RIGHT BREE STREET, CONTINUE QUEENS ROAD, PROCEED ON SAME ROUTE AS USED ON FORWARD TRIP BACK TO FLORIDA.

7.1.1.3 FLORIDA (CHECKERS TAXI RANK) (Origin), JOHANNESBURG METRO MALL TAXI RANK (Destination) -GPCOJ(DRLJTA)1110.A2(1001ZS1001RW00058601)START WILLIAM NICOL ROAD AND JOSEPH LISTER ST)LOAD, TURN LEFT ONTDEKKERS ROAD, TURN RIGHT BARRY HERTZOG DRIVE, TURN RIGHT LOUIS BOTHA DRIVE, TURN LEFT GOLF CLUB TERRACE, PROCEED INTO WESTLAKE STREET, TURN LEFT INTO HAMBURG STREET, PROCEED INTO KATHLEEN STREET, PROCEED INTO LOLA STREET, PROCEED INTO MAUD STREET, PROCEED INTO NINTH STREET, TURN LEFT TENTH STREET, CONTINUE MARAISBURG ROAD, TURN RIGHT NEWCLARE ROAD, CONTINUE DEVILLE STREET, CONTINUE PAARLSHOOP ROAD, CONTINUE CENTRAL AVENUE, CONTINUE MAIN ROAD, CONTINUE MARKET STREET, TURN LEFT WEST STREET, TURN RIGHT BREE STREET, TURN LEFT KING GEORGE STREET, TURN LEFT WOLMARANS STREET, TURN LEFT HARRISON STREET, TURN RIGHT JEPPE STREET, TURN RIGHT SAUER STREET, END (C/O SAUER ST AND PIM ST) JOHANNESBURG METRO MALL TAXI RANK. **RETURN ROUTE**

START PIM STREET (C/O SAUER ST AND PIM ST)LOAD, TURN RIGHT BEZUIDENHOUT STREET, TURN LEFT CARR STREET, TURN LEFT MALHERBE STREET, TURN RIGHT BREE STREET, CONTINUE QUEENS ROAD, PROCEED ON SAME ROUTE AS USED ON FORWARD TRIP BACK TO FLORIDA.

7.1.1.3 Tshepo Themba (Braamfisher) (Origin), DOBSONVILLE LOCAL (GREENVILLAGE CLINIC TAXI RANK) (Destination) -GPCOJ(DRLJTA)1111(1000D41001ZO00058604)FROM TSHEPO TEMBA CORNER ROODEPOORT ROAD AND FREEDOM DRIVE, TURN RIGHT INTO FREEDOM DRIVE, TURN LEFT INTO AMANDLA BOULEVARD, PROCEED INTO JUPITER ROAD, PROCEED INTO UBUNYE DRIVE WEST, PROCEED INTO UBUNYE DRIVE, PROCEED BACK INTO FREEDOM DRIVE, TURN RIGHT INTO ROODEPOORT ROAD, TURN LEFT MASERU, TURN RIGHT INTO FORBES STREET, TURN RIGHT INTO VAN ONSELEN ROAD, TURN LEFT INTO ROODEPOORT ROAD, TURN RIGHT INTO KWEZI DRIVE, OFFLOAD AND LOAD AT KWEZI STATION, TURN RIGHT INTO KOMA ROAD, TURN RIGHT INTO ROODEPOORT ROAD, TURN LEFT INTO ZIKALI STREET, TURN RIGHT INTO NENE STREET, TURN LEFT INTO SIFUBA STREET, PROCEED STRAIGHT INTO MKHONTLANA STREET, TURN RIGHT INTO MOHAJANE STREET, TURN LEFT INTO JACA STREET, TURN RIGHT INTO MAIMANE STREET, TURN LEFT INTO MBALO STREET, TURN RIGHT INTO ZEMBE STREET, TURN RIGHT INTO ADCOCK STREET, TURN RIGHT INTO ZEMBE STREET, TURN LEFT INTO MAIN STREET, TURN RIGHT INTO ADCOCK STREET, TURN LEFT INTO TSHEPISONG PHASE 1 (EBUMNANDINI), TURN RIGHT INTO ADECCK STREET, TURN LEFT INTO HERRY GWALA STREET, PROCEED TO TSHEPISONG PHASE SEVEN, OFFLOAD AND LOAD.

RETURN USING SAME ROUTE

7.1.1.3 Tshepo Themba (Braamfisher) (Origin), JOHANNESBURG METRO MALL TAXI RANK (Destination) -GPCOJ(DRLJTA)1111.A1(1000D41001RW00058605)FROM TSHEPO TEMBA CORNER ROODEPOORT ROAD AND BRAAMFISCHER EXTENSION ROAD TEMPORARY ALLOCATED TAXI RANK, TURN RIGHT INTO ROODEPOORT ROAD, RIGHT INTO MAIN ROAD, PROCEED INTO KGAME ROAD, RIGHT INTO MOHAJANE STREET, LEFT INTO 56TH STREET, ALTERNATIVELY TURN LEFT INTO 72ND STREET, LEFT INTO 56TH STREET, RIGHT AT MAYIBUYE SCHOOL, RIGHT TOWARDS (DOORNKOOP EXT 4) BAMBAYI, LEFT INTO AZALEA STREET, PROCEED INTO NICE STREET, LEFT INTO ELEPHANT STREET, PROCEED INTO RATANANG STREET, LEFT INTO SUNRISE STREET, RIGHT INTO LINK ROAD, RIGHT INTO ADCOCK ROAD,LEFT INTO HOPEWELL ROAD, TURN RIGHT INTO JOE SLOVO BOULEVARD, ALTERNATIVELY RIGHT INT CHRIS HANI AVENUE, PROCEED INTO SOUTH ROODEPOORT MINE, LEFT INTO ADCOCK ROAD, LEFT INTO TSHEPISONG WEST (EBU MNANDINI), RIGHT INTO ALBERT LUTHULI, RIGHT INTO HARRY GWALA, PROCEED INTO PHASE SIX, PROCEED INTO TSHEPISONG PHASE SEVEN.

RETURN USING THE SAME ROUTE

7.1.1.3 Tshepo Themba (Braamfisher) (Origin), DOBSONVILLE LOCAL (GREENVILLAGE CLINIC TAXI RANK) (Destination) -GPCOJ(DRLJTA)1111.A2(1000D41001ZO00058607)1111.A2 FROM TSHEPO TEMBA CORNER ROODEPOORT ROAD AND FREEDOM DRIVE TEMPORARY ALLOCATED TAXI RANK, TURN RIGHT INTO FREEDOM DRIVE PROCEED INTO UBUNYE DRIVE, TURN RIGHT INTO MARUPING BOULEVARD, DROP OFF AND LOAD, TURN LEFT INTO EXTENSION 8, DROP OFF AND LOAD, TURN BACK INTO MARUPING BOULEVARD, TURN RIGHT INTO MARUPING BOULEVARD, TURN LEFT INTO UBUNYE DRIVE, PROCEED INTO UBUNYE DRIVE, PROCEED INTO FREEDOM DRIVE, TURN RIGHT INTO ROODEPOORT ROAD, TURN RIGHT JONAS MOABI STREET, TURN LEFT INTO MPEPHETHO STREET, TURN RIGHT INTO LEKGETHO STREET, PROCEED INTO DOCTOR MATSIKE STREET, TURN RIGHT INTO SEKOBOTSANE STREET, TURN RIGHT INTO MOHAJANE STREET, LEFT INTO 56TH STREET, ALTERNATIVELY TURN LEFT INTO 72ND STREET, LEFT INTO 56TH STREET, RIGHT AT MAYIBUYE SCHOOL, RIGHT TOWARDS (DOORNKOOP EXT 4) BAMBAYI, LEFT INTO AZALEA STREET, PROCEED INTO NICE STREET, LEFT INTO ELEPHANT STREET, PROCEED INTO RATANANG STREET, LEFT INTO SUNRISE STREET, RIGHT INTO LINK ROAD, RIGHT INTO ADCOCK ROAD, LEFT INTO HOPEWELL ROAD, TURN RIGHT INTO JOE SLOVO BOULEVARD, ALTERNATIVELY RIGHT INT CHRIS HANI AVENUE, PROCEED INTO SOUTH ROODEPOORT MINE, LEFT INTO ADCOCK ROAD, LEFT INTO TSHEPISONG WEST (EBUMNANDINI), RIGHT INTO ALBERT LUTHULI, RIGHT INTO HARRY GWALA, PROCEED INTO PHASE SIX, PROCEED INTO TSHEPISONG PHASE SEVEN.

RETURN USING THE SAME ROUTE.

7.1.1.3 Dobsonville Shopping Centre (Roodepoort Rd) (Origin), TSHEPISONG TEMPORARY ALLOCATED TAXI RANK (Destination) - GPCOJ(DRLJTA)1112(1000D21001GN10058609)FROM DOBSONVILLE SHOPPING COMPLEX TAXI RANK, LOAD, TURN RIGHT INTO ROODEPOORT ROAD, TURN LEFT INTO LUTHULI STREET, TURN RIGHT VUZANE STREET, TURN RIGHT INTO MATLALA STREET, TURN RIGHT INTO MAIN ROAD, TURN LEFT INTO KWEZI DRIVE, OFFLOAD AND LOAD AT KWEZI STATION, TURN RIGHT INTO KOMA ROAD, TURN RIGHT INTO ROODEPOORT ROAD, TURN LEFT INTO ZIKALI STREET, TURN RIGHT INTO NENE STREET, TURN RIGHT INTO SIFUBA STREET, PROCEED STRAIGHT INTO MKHONTLANA STREET, TURN RIGHT INTO MOHAJANE STREET, TURN LEFT INTO JACA STREET, TURN RIGHT INTO MAINAE STREET, TURN LEFT INTO MBALO STREET, TURN RIGHT INTO ZEMBE STREET, TURN LEFT INTO MAIN STREET, TURN RIGHT INTO ADCOCK STREET, TURN LEFT INTO TSHEPISONG PHASE 1 (EBUMNANDINI), TURN RIGHT INTO ALBERT LUTHULI STREET, TURN RIGHT INTO HERRY GWALA STREET, PROCEED TO TSHEPISONG PHASE SEVEN, OFFLOAD AND LOAD.

RETURN USING SAME ROUTE

7.1.1.3 Dobsonville Shopping Centre (Roodepoort Rd) (Origin), TSHEPISONG TEMPORARY ALLOCATED TAXI RANK (Destination) - GPCOJ(DRLJTA)1112.A1(1000D21001GN10058610)FROM DOBSONVILLE SHOPPING COMPLEX TAXI RANK, LOAD, TURN RIGHT INTO ROODEPOORT ROAD, TURN RIGHT INTO LUTHULI STREET, TURN RIGHT INTO MOEPENG STREET, TURN RIGHT INTO LUTHULI STREET, TURN RIGHT INTO MAKHOBA STREET, TURN RIGHT INTO DOCTOR MATSIKE STREET, TURN RIGHT INTO SEKOBOTSANE STREET, TURN RIGHT INTO MOHAJANE STREET, LEFT INTO 56TH STREET, ALTERNATIVELY TURN LEFT INTO 72ND STREET, LEFT INTO 56TH STREET, RIGHT AT MAYIBUYE SCHOOL, RIGHT TOWARDS (DOORNKOOP EXT 4)BAMBAYI, LEFT INTO AZALEA STREET, PROCEED INTO NICE STREET, LEFT INTO ELEPHANT STREET, PROCEED INTO RATANANG STREET, LEFT INTO SUNRISE STREET, RIGHT INTO LINK ROAD, RIGHT INTO ADCOCK ROAD, LEFT INTO HOPEWELL ROAD, TURN RIGHT INTO JOE SLOVO BOULEVARD, ALTERNATIVELY RIGHT INTO THEPISONG WEST (EBU MNANDINI), RIGHT INTO ALBERT LUTHULI, RIGHT INTO HARRY GWALA, PROCEED INTO PHASE SIX, PROCEED INTO TSHEPISONG PHASE SEVEN.

RETURN USING THE SAME ROUTE.

7.1.1.3 WESTGATE SHOPPING MALL MAIN TAXI RANK (Origin), LERATONG TAXI RANK (Destination) -GPCOJ(DRLJTA)1118(1001GC1001ZN00119211)FROM WESTGATE SHOPPING CENTRE TAXI RANK, TURN LEFT INTO WILGESPRUIT ROAD, LEFT MAIN REEF ROAD, TURN RIGHT INTO PROGRESS ROAD, LEFT INTO CORLET AVENUE, TURN RIGHT INTO RANDFONTEIN ROAD, TURN RIGHT INTO ADCOCK ROAD, TURN LEFT INTO LERATONG HOSPITAL TAXI RANK.

RETURN USING SAME ROUTE.

7.1.1.3 WESTGATE SHOPPING MALL MAIN TAXI RANK (Origin), LERATONG TAXI RANK (Destination) -GPCOJ(DRLJTA)1118.A1(1001GC1001ZN00119212)FROM WESTGATE SHOPPING CENTRE TAXI RANK, TURN LEFT INTO WILGE SPRUIT ROAD, TURN RIGHT INTO MAIN REEF ROAD, LEFT GENERAL PIENAAR AVENUE, TURN RIGHT INTO MCGRATH AVENUE, PROCEED AND TURN LEFT INTO PICK N PAY, OFFLOAD AND LOAD, RETURN TO MCGRATH AVENUE AND TURN LEFT, TURN RIGHT INTO VAN LILL STREET, TURN LEFT INTO SEEDHOFF AVENUE, TURN RIGHT INTO THORNTON STREET, TURN LEFT CHAMDOR ROAD, PROCEED INTO ADCOCK ROAD, TURN LEFT INTO LERATONG HOSPITAL TAXI RANK.

RETURN USING SAME ROUTE

7.1.1.3 WESTGATE SHOPPING MALL MAIN TAXI RANK (Origin), LERATONG TAXI RANK (Destination) -GPCOJ(DRLJTA)1118.A2(1001GC1001ZN00119213)ROM WESTGATE SHOPPING CENTRE TAXI RANK, TURN RIGHT INTO BONNY DOONE STREET, PROCEED INTO PRESIDENT STREET, TURN RIGHT INTO C.R. SWART, TURN RIGHT INTO WILROPARK SHOPPING CENTER, TURN LEFT INTO C.R.SWART ROAD, TURN RIGHT INTO ONDEKKERS STREET, TURN LEFT INTO CORLET ROAD, TURN RIGHT INTO MAIN REEF ROAD, TURN LEFT INTO TREZONA STREET, TURN RIGHT INTO RANDFONTEIN ROAD, TURN RIGHT INTO ADCOCK ROAD, TURN LEFT INTO LERATONG HOSPITAL TAXI RANK.

RETURN USING SAME ROUTE

7.1.1.3 DOBSONVILLE (ISLAND) TAXI RANK) (Origin), ROODEKRANS (HELDERKRUIN SHOPPING CENTRE) (Destination) -GPCOJ(DRLJTA)1101(1001ZD1001ZE00058568)FROM DOBSONVILLE ISLAND TAXI RANK (C/O ZEMBE ST AND MAIN RD) LOAD, TURN LEFT MBALO STREET, TURN RIGHT MAIMANE STREET, TURN LEFT JACA STREET, TURN LEFT MOHAJANE STREET, TURN RIGHT KGAME STREET, CONTINUE STEVE KGAME STREET, CONTINUE MAIN ROAD, TURN LEFT ROODEPOORT ROAD, TURN LEFT RANDFONTEIN (R41) ROAD, CONTINUE MILES STOKER, TURN RIGHT DUMAT STREET, CONTINUE FOURTH STREET, TURN LEFT FIFTH AVENUE, CONTINUE AMSTERDAM STREET, CONTINUE SONOP STREET, TURN RIGHT CRANE AVENUE, TURN LEFT ONTDEKKERS ROAD, TURN RIGHT RUHAMAH DRIVE, TURN LEFT MIMOSA STREET, TURN RIGHT C.R. SWART ROAD, TURN LEFT AZALEA AVENUE, CONTINUE MOEPEL AVENUE, TURN RIGHT AMARYLLIS DRIVE, TURN RIGHT OUKLIP ROAD, END (C/O OUKLIP RD AND BONANZA ROAD RD)HELDEKRUIN (WESTWAY) SHOPPING COMPLEX.

RETURN USING SAME ROUTE

7.1.1.4 DOBSONVILLE (ISLAND) TAXI RANK) (Origin), ROODEKRANS (HELDERKRUIN SHOPPING CENTRE) (Destination) -GPCOJ(DRLJTA)1101.A1(1001ZD1001ZE00058569)FROM DOBSONVILLE ISLAND TAXI RANK (C/O ZEMBE STREET AND MAIN RD) LOAD, TURN LEFT MAIN ROAD, TURN RIGHT AZALEA ROAD, PROCEED STRAIGHT INTO BAMBAYI DOORNKOP EXT 4, TURN LEFT AT MAYIBUYE SCHOOL, PROCEED INTO THULANI SETTLEMENT, TURN LEFT OR RIGHT INTO 56TH STREET, PROCEED AND TURN RIGHT INTO MOHAJANE DRIVE, ALTERNATIVELY TURN LEFT INTO 56TH STREET, TURN RIGHT INTO 72ND STREET, PROCEED AND TURN RIGHT INTO MOHAJANE DRIVE, TURN LEFT INTO SEKOBOTSANE STREET, STRAIGHT INTO DOCTOR MATSEKE DRIVE, CONTINUE INTO LEKGETHO STREET, TURN LEFT INTO MPHEPHETHO DRIVE, TURN RIGHT INTO TAU STREET, TURN LEFT INTO LUTHULI STREET, TURN LEFT INTO ROODEPOORT ROAD, TURN LEFT

RANDFONTEIN (R41) ROAD, CONTINUE MILES STOKER, TURN RIGHT DUMAT STREET, CONTINUE FOURTH STREET, TURN LEFT FIFTH AVENUE, CONTINUE AMSTERDAM STREET, CONTINUE SONOP STREET, TURN RIGHT CRANE AVENUE, TURN LEFT ONTDEKKERS ROAD, TURN RIGHT RUHAMAH DRIVE, TURN LEFT MIMOSA STREET, TURN RIGHT C.R. SWART ROAD, TURN LEFT WILGEROOD ROAD, PROCEED INTO ROBERTBROOM ROAD, LEFT INTO NOORDHEUWEL SHOPPING CENTER, OFFLOAD AND LOAD, RETURN BACK AND TURN RIGHT INTO ROBERTBROOM ROAD, TURN LEFT INTO NORDEN ROAD, TURN RIGHT INTO BELL ROAD, TURN LEFT INTO ROBERTBROOM ROAD, PROCEED INTO WILGEROOD ROAD, LEFT INTO C.R. SWART, RIGHT INTO OUKLIP ROAD, PROCEED INTO HELDEKRUIN (WESTWAY) SHOPPING CENTER, OFFLOAD AND LOAD.

RETURN BACK USING SAME ROUTE

7.1.1.4 DOBSONVILLE (ISLAND) TAXI RANK) (Origin), ROODEKRANS (HELDERKRUIN SHOPPING CENTRE) (Destination) -GPCOJ(DRLJTA)1101.A2(1001ZD1001ZE00058570)FROM DOBSONVILLE ISLAND TAXI RANK (C/O ZEMBE ST AND MAIN RD)LOAD, TURN LEFT MBALO STREET, TURN RIGHT MAIMANE STREET, TURN LEFT JACA STREET, TURN RIGHT INTO MOHAJANE STREET, TURN LEFT INTO MKHONTLANA ROAD, PROCEED INTO SIFUBA ROAD, RIGHT INTO NENE ROAD, LEFT INTO ZIKALI ROAD, TURN LEFT INTO ROODEPOORT ROAD, RIGHT INTO MAIN ROAD, LEFT INTO MATLALA DRIVE, TURN LEFT INTO MASERU ROAD, TURN RIGHT INTO ROODEPOORT ROAD, TURN LEFT RANDFONTEIN (R41) ROAD, CONTINUE MILES STOKER, TURN RIGHT DUMAT STREET, CONTINUE FOURTH STREET, TURN LEFT FIFTH AVENUE, TURN RIGHT INTO SIXTH STREET, PROCEED INTO KONING ROAD, TURN RIGHT INTO ANDIES BRUYN AVENUE, LEFT INTO MOUTON ROAD, TURN RIGHT INTO SWIFT ROAD, TURN RIGHT INTO BARNARD ROAD, TURN LEFT INTO TOPAZ ROAD, PROCEED INTO GALENA ROAD, TURN RIGHT INTO OUKLIP, PROCEED AND TURN LEFT INTO HELDEKRUIN (WESTWAY) SHOPPING CENTER. OFFLOAD AND LOAD.

RETURN USING SAME ROUTE

- 7.1.1.4 DOBSONVILLE (ISLAND) TAXI RANK) (Origin), HONEYDEW (Destination) -
- GPCOJ(DRLJTA)1102(1001ZD1001ZD00058579)FROM DOBSONVILLE ISLAND TAXI RANK (C/O MAIN AND ZEMBE ST) LOAD, TURN RIGHT MAIMANE STREET, TURN LEFT JACA STREET, TURN LEFT MOHAJANE STREET, TURN RIGHT KGAME STREET, TURN RIGHT MOKOKO STREET, CONTINUE MOKOKO STREET, CONTINUE SIFUBA STREET, TURN RIGHT NENE STREET, TURN LEFT SHOMAYELI STREET, TURN LEFT ROODEPOORT ROAD, CONTINUE DOBSONVILLE ROAD, TURN LEFT RANDFONTEIN (R41) ROAD, CONTINUE MILES STOKER, TURN RIGHT DUMAT STREET, CONTINUE FOURTH STREET, TURN LEFT FIFTH AVENUE, TURN RIGHT SIXTH STREET, CONTINUE KONIG AVENUE, TURN RIGHT JUDD STREET, TURN LEFT MOUTON ROAD, TURN RIGHT ONTDEKKERS ROAD, TURN LEFT CHRISTIAAN DE WET ROAD, CONTINUE CHRISTIAAN DE WET ROAD, CONTINUE CHRISTIAAN DE WET ROAD, TURN LEFT MAIN (M5) ROAD, TURN LEFT PETER ROAD, TURN LEFT HENDRIK POTGIETER ROAD, TURN LEFT NIC DIEDERICHS ROAD, CONTINUE PAUL KRUGER AVENUE, TURN LEFT CHRISTIAAN DE WET ROAD, TURN LEFT BLUEBERRY ROAD, CONTINUE BLUEBERRY ROAD, TURN LEFT BRAAM STREET, TURN LEFT YACHT STREET, TURN RIGHT INTO VLAGSKIP ROAD, TURN RIGHT RIDGE ROAD, TURN LEFT BRAAM STREET, CONTINUE JUICE STREET, END (C/O JUICE ST AND BOUNDARY ST) OFFLOAD.

RETURN USING SAME ROUTE

7.1.1.4 DOBSONVILLE (ISLAND) TAXI RANK) (Origin), HONEYDEW (Destination) -GPCOJ(DRLJTA)1102.A1(1001ZD1001ZF00058581)FROM DOBSONVILLE ISLAND TAXI RANK, (C/O MAIN AND ZEMBE ST), TURN RIGHT R558 ROAD, CONTINUE ADCOCK (R558) STREET, CONTINUE ADCOCK STREET, CONTINUE CHAMDOR ROAD, CONTINUE FREDERICK COOPER ROAD, TURN RIGHT BARRATT ROAD, TURN RIGHT ONTDEKKERS ROAD, TURN LEFT INTO CORLET ROAD, TURN LEFT INTO PLUTO, TURN RIGHT INTO DE FRIES ROAD, TURN RIGHT INTO AFFINIS,TURN LEFT INTO NBOOM STREET, TURN RIGHT INTO STOKROOS AVENUE, PROCEED INTO SERRIESA STREET, TURN RIGHT INTO ANALIES ROAD, TURN RIGHT INTO WILGEROOD ROAD, TURN LEFT CHRISTIAAN DE WET ROAD, TURN LEFT MAIN (M5) ROAD, TURN LEFT PETER

ROAD, TURN LEFT HENDRIK POTGIETER ROAD, TURN LEFT NIC DIEDERICHS ROAD, CONTINUE PAUL KRUGER AVENUE, TURN LEFT CHRISTIAAN DE WET ROAD, TURN LEFT BLUEBERRY ROAD, TURN LEFT BRAAM STREET, CONTINUE YACHT STREET, TURN RIGHT INTO VLAGSKIP ROAD, TURN RIGHT RIDGE ROAD, TURN LEFT BRAAM STREET, CONTINUE JUICE STREET, END (C/O JUICE ST AND BOUNDARY RD)OFFLOAD.

RETURN USING SAME ROUTE

7.1.1.4 DOBSONVILLE (ISLAND) TAXI RANK) (Origin), SPAR (HONEYDEW TAXI RANK) (Destination) -GPCOJ(DRLJTA)1103(1001ZD1001ZG00058582)1103 START ZEMBE STREET (C/O ZEMBE ST AND MAIN), TURN LEFT MBALO STREET, TURN RIGHT MAIMANE STREET, TURN LEFT JACA STREET, TURN LEFT MOHAJANE STREET, TURN RIGHT KGAME STREET, CONTINUE STEVE KGAME STREET, CONTINUE MAIN STREET, TURN LEFT ROODEPOORT ROAD, CONTINUE DOBSONVILLE ROAD, TURN RIGHT MAIN REEF ROAD, TURN LEFT WESTLAKE ROAD, CONTINUE GOLF CLUB TERRACE, TURN RIGHT DAVID STREET, TURN LEFT REINETTE DRIVE, TURN RIGHT GOLF CLUB TERRACE, CONTINUE J G STRIJDOM ROAD, TURN RIGHT JIM FOUCHE ROAD, TURN LEFT BEYERS NAUDE DRIVE, TURN LEFT JOHN VORSTER ROAD, TURN RIGHT PAUL KRUGER AVENUE, TURN LEFT CHRISTIAAN DE WET ROAD, TURN LEFT MAIN (M5) ROAD, END (CLO BLUEBERRY RD AND MAIN RD)OFFLOAD.

RETURN USING SAME ROUTE

7.1.1.4 DOBSONVILLE (ISLAND) TAXI RANK) (Origin), SPAR (HONEYDEW TAXI RANK) (Destination) -GPCOJ(DRLJTA)1103.A1(1001ZD1001ZG00058583)FROM DOBSONVILLE ISLAND TAXI RANK, (C/O MAIN AND ZEMBE ST), TURN RIGHT R558 ROAD, CONTINUE ADCOCK (R558) STREET, CONTINUE ADCOCK STREET, CONTINUE CHAMDOR ROAD, CONTINUE FREDERICK COOPER ROAD, TURN RIGHT BARRATT ROAD, TURN RIGHT ONTDEKKERS ROAD, TURN LEFT INTO CORLET ROAD, TURN LEFT INTO PLUTO, TURN RIGHT INTO DE FRIES ROAD, TURN RIGHT INTO AFFINIS,TURN LEFT INTO NBOOM STREET, TURN RIGHT INTO STOKROOS AVENUE, PROCEED INTO SERRIESA STREET, TURN RIGHT INTO ANALIES ROAD, TURN RIGHT INTO WILGEROOD ROAD, TURN LEFT CHRISTIAAN DE WET ROAD, TURN LEFT MAIN (M5) ROAD, TURN LEFT PETER ROAD, TURN LEFT HENDRIK POTGIETER ROAD, TURN LEFT NIC DIEDERICHS ROAD, CONTINUE PAUL KRUGER AVENUE, TURN LEFT CHRISTIAAN DE WET ROAD, END (CLO BLUEBERRY RD AND MAIN RD)OFFLOAD.

RETURN USING SAME ROUTE

7.1.1.4 DOBSONVILLE (ISLAND) TAXI RANK) (Origin), FLORIDA GLEN THE BERG CENTRE (Destination) -GPCOJ(DRLJTA)1104(1001ZD1001ZI00058584)FROM DOBSONVILLE ISLAND TAXI RANK (C/O ZEMBE ST AND MAIN RD)LOAD, TURN LEFT MBALO STREET, TURN RIGHT MAIMANE STREET, TURN LEFT JACA STREET, TURN LEFT MOHAJANE STREET, TURN RIGHT KGAME STREET, CONTINUE STEVE KGAME STREET, CONTINUE MAIN ROAD, TURN LEFT ROODEPOORT ROAD, TURN LEFT RANDFONTEIN (R41) ROAD, TURN RIGHT INTO ROODE ROAD, TURN LEFT LYONE ROAD, TURN RIGHT INTO HAMBERG ROAD, TURN LEFT INTO WESTLAKE ROAD, TURN RIGHT INTO GOLDMAN ROAD, TURN LEFT INTO NINETH AVENUE, TURN RIGHT INTO EENDRACH ROAD, PROCEED INTO BACON ROAD, PROCEED INTO GORDON ROAD, TURN LEFT INTO BERGBRON ROAD, PROCEED INTO FLORIDA GLEN SPAR SHOPPING COMPLEX TAXI RANK.

RETURN USING SAME ROUTE

7.1.1.4 DOBSONVILLE (ISLAND) TAXI RANK) (Origin), FLORIDA GLEN THE BERG CENTRE (Destination) -GPCOJ(DRLJTA)1104.A1(1001ZD1001ZI00058585)FROM DOBSONVILLE ISLAND TAXI RANK (C/O ZEMBE ST AND MAIN RD)LOAD, TURN LEFT MBALO STREET, TURN RIGHT MAIMANE STREET, TURN LEFT JACA STREET, TURN LEFT MOHAJANE STREET, TURN RIGHT KGAME STREET, CONTINUE STEVE KGAME STREET, CONTINUE MAIN ROAD, TURN LEFT ROODEPOORT ROAD,, TURN RIGHT INTO MAIN REEF ROAD, TURN LEFT INTO WESTLAKE ROAD, PROCEED INTO GOLF CLUB TERRACES ROAD, TURN RIGHT INTO ONDERKKERS ROAD, TURN LEFT INTO WILLIAM NICOL DRIVE, PROCEED STRAIGHT INTO 14TH AVENUE, TURN RIGHT INTO SENTINEL AVENUE, PROCEED INTO HOGBRUG ROAD, PROCEED INTO LANGE AVENUE, TURN LEFT INTO GORDON ROAD, BERGBRON ROAD, PROCEED INTO FLORIDA GLEN SPAR SHOPPING CENTER

RETURN USING SAME ROUTE

7.1.1.4 DOBSONVILLE (ISLAND) TAXI RANK) (Origin), FLORIDA GLEN THE BERG CENTRE (Destination) -GPCOJ(DRLJTA)1104.A2(1001ZD1001ZI00058586)START JACA STREET (C/O MOHAJANE ST AND JACA ST)LOAD, TURN RIGHT KAIMANE STREET, TURN LEFT MAIN, TURN RIGHT R558 ROAD, CONTINUE ADCOCK (R558) STREET, CONTINUE ADCOCK STREET, CONTINUE CHAMDOR ROAD, TURN RIGHT THORNTON STREET, TURN LEFT SEEHOFF AVENUE, TURN RIGHT IMPALA ROAD, TURN RIGHT VAN LILL STREET, TURN LEFT TREZONA AVENUE, TURN RIGHT MAIN REEF ROAD, CONTINUE HOOFD STREET, CONTINUE HAMBERG ROAD, CONTINUE KATHLEEN STREET, TURN LEFT NINTH AVENUE, TURN RIGHT DIE OU PAD ROAD, CONTINUE ONTDEKKERS ROAD, TURN LEFT HENDRIK POTGIETER ROAD, TURN RIGHT GORDON ROAD, TURN LEFT INTO BERGBRON ROAD, PROCEED INTO FLORIDA GLEN SPAR SHOPPING COMPLEX TAXI RANK.

RETURN USING SAME ROUTE

7.1.1.4 DOBSONVILLE (NDINGILIZI TAXI RANK) (Origin), MARAISBURG STATION TAXI RANK (Destination) -GPCOJ(DRLJTA)1105(1001ZR1001RZ00058587)START ROODEPOORT ROAD (C/O ROODEPOORT RD AND MAIN)LOAD, CONTINUE ROODEPOORT ROAD, TURN LEFT RANDFONTEIN (R41) ROAD, TURN RIGHT ROODE ROAD, TURN LEFT INTO LYON ROAD, TURN RIGHT HAMBERG ROAD, TURN LEFT GOWING STREET, TURN LEFT HAMMAN STREET, TURN RIGHT ELOFF STREET, TURN RIGHT BREE STREET, TURN RIGHT WANDEL STREET, TURN LEFT SKINNER STREET, TURN LEFT POTGIETER ROAD, TURN RIGHT EIDER ROAD, TURN LEFT EGRET STREET, TURN LEFT DUIKER STREET, TURN LEFT TEAL STREET, TURN RIGHT EIDER ROAD, TURN RIGHT CYGNET STREET, TURN LEFT WESTLAKE ROAD, TURN RIGHT HULL STREET, TURN LEFT FIRST AVENUE, TURN RIGHT HULL STREET, CONTINUE RUTH STREET, TURN RIGHT NATALIE STREET, TURN LEFT MAUD STREET, CONTINUE NINTH STREET, TURN LEFT EIGHTH AVENUE, END (C/O EIGHTH AV AND SEVENTH ST)OFFLOAD.

RETURN USING SAME ROUTE

1) AOGPGP0111590 2) PP MOFOKENG 6202125697082 6

		ASSOCIATION
4) not available	New OL	5) 1 x 15 (Seating)
6)		Gazette Number: GPGWR368 MBT (27 Feb 2019)

7.1.) Proposed List of Routes

7.1.1.) Minibus taxi-type service

7.1.1.1. Baragwanath Hospital Main Taxi Rank (old Potchefstroom Road) (Origin), Maseru Bridge Taxi Rank(Ladybrand) (Destination) - GPCOJ(AFULDTA) 0103(1000827000VD10184019)FROM SOWETO BARAGWANATH TAXI RANK LOAD, PROCEED INTO OLD POTCHFESTROOM ROAD (M68), TURN RIGHT INTO GOLDEN HIGHWAY R553, PROCEED AND ON RAMP INTO N1 SOUTH PROCEED AND OFF RAMP R57 AT VANDERBIJLPARK, PASS SASOL, PROCEED TO HEILBRON, TURN LEFT INTO LANGMARK STREET, PROCEED STRAIGHT AND JOIN R57, TURN RIGHT INTO R707, PROCEED AND PASS LENDELY, PASS ARLINGTON, PROCEED AND TURN RIGHT INTO N5, PASS THROUGH SENEKAL AND DROP OFF, PROCEED AND TURN LEFT INTO R707, PROCEED TO MAQUARD, PROCEED AND TURN LEFT INTO R708 TO CLOCOLAN, TURN RIGHT INTO R26, PROCEED TO LADYBRAND OFF-LOAD AND LOAD, TURN LEFT INTO N8 PROCEED STRAIGHT INTO MASERU BORDER POST TAXI RANK DROP OFF AND LOAD.

RETURN BACK THE SAME ROUTE TO SOWETO BARAGWANATH TAXI RANK.

7.1.1.2. Baragwanath Hospital Main Taxi Rank (old Potchefstroom Road) (Origin), Ficksburg Bridge Taxi Rank(Ficksburg) (Destination) - GPCOJ(AFULDTA)0105(1000827000RB10184020)FROM SOWETO BARAGWANATH TAXI RANK LOAD, PROCEED INTO OLD POTCHFESTROOM ROAD (M68), TURN RIGHT INTO GOLDEN HIGHWAY R553 PROCEED STRAIGHT AND ON RAMP ONTO N1 SOUTH PROCEED AND OFF RAMP AT VANDERBIJLPARK R57, PROCEED AND PASS SASOLBURG PROCEED ON R57 TO HEILBRON PROCEED STRAIGHT TO PETER STEYN, PROCEED AND TURN RIGHT INTO R707, PROCEED STRAIGHT AND PASS LENDELY, PASS ARLINGTON, PROCEED AT THE T-JUNCTION TURN LEFT INTO N5, PROCEED AND TURN RIGHT INTO R70, PROCEED AND PASS ROSENDAAL, PROCEED AND TURN RIGHT INTO R26, PROCEED STRAIGHT AND TURN LEFT INTO END STREET PROCEED STRAIGHT INTO FICKSBURG BORDER POST TAXI RANK DROP OFF AND LOAD. RETURN BACK THE SAME ROUTE TO SOWETO BARAGWANATH TAXI RANK.

1) AOGPGP0112410 2) MC LEDWABA 5109265254080 2	3) 130-20TH AVENUE, ALEXANDRA TOWNSHIP, JOHANNESBURG, 2090 ALEXANDRA TAXI ASSOCIATION	
4) not available New OL6)	5) 1 x 15 (Seating) Gazette Number: GPGWR368 MBT (27 Feb 2019)	

- 7.1.) Proposed List of Routes
- 7.1.1.) Minibus taxi-type service
- 7.1.1.1. ALEXANDRA MAIN TAXI RANK @ 15TH AVENUE (Origin), SANDTON MAIN TAXI RANK @ 5TH STREET (Destination) - GPCOJATA0331(1001KI1001KU00051436)FROM ALEXANDRA MAIN TAXI RANK @ 15TH AVENUE, TURN RIGHT INTO ROOSEVELDT, RIGHT INTO WATT STREET, INTO PAN AFRICA TAXI RANK, LEFT INTO 3RD STREET, TURN RIGHT INTO WATT STREET, LEFT INTO MAIN PRETORIA ROAD, TURN RIGHT ARKWRITE ROAD, PROCEED TO GRAYSTON DRIVE, TURN LEFT INTO KATHERINE STREET, TURN RIGHT INTO 5TH STREET TAXI RANK, LEFT INTO RIVONIA ROAD, TURN LEFT INTO WEST STREET, LEFT INTO GRAYSTON DRIVE, TURN RIGHT INTO 11TH AVENUE IN BENMORE, PROCEED INTO PARKMORE BUS TAXI TERMINALS, PROCEED TO PARKMORE GARDEN, TURN RIGHT INTO OLYMPIA AVENUE, PROCEED INTO CALORAIN DRIVE, TURN LEFT INTO BALLYCLARE DRIVE, RIGHT INTO RIVER CLUB SHOPPING CEBTRE, BACK INTO COLORANE DRIVE, LEFT INTO SUMMIT DRIVE, INTO BRYANSTON, TURN RIGHT INTO RIVERSIDE SHOPPING CENTRE, BACK INTO BRYNSTON DRIVE, INTO BRYNSTON SHOPPING CENTRE, BACK INTO BRYSTON DRIVE, INTO SUMMIT DIVE. INTO MORNING SIDE SHOPPING CENTRE, LEFT INTO RIVONIA ROAD VI AMORNING SIDE MANOR, INO RIVONIA BOULEVARD, BACK TO RIVONIA ROAD, LEFT INTO 12TH AVENUE, INTO PETERVALE SHOPPING CETRE, BACK INTO RIVONIA ROAD, LEFT INTO WITKOPEN ROAD, TURN RIGHT INTO PAULSHOF, BACK INTO WITKOPEN ROAD, TURN LEFT IN WILLIAM NICOL INOT MONTECASINO BOULEVARD, BACK IN WILLIAM NICOL DRIVE, VIA SLOWNS SHOPPING CENTER, BACK INTO WILLIAM NICOL, LEFT INTO KING FISHER STREET, PROCEED INTO DOUGLAS SHOPPING CENTRE, BACK INTO WILLIAM NICOL, LEFT INTO FOURWAY SHOPPING CENTRE, BACK INTO WILLIAM NICOL VIA FOURWAYS GARDEN VIA LONEHILL SHOPPING CENTRE, BACK INTO MAIN ROAD, LEFT INTO WITKOPEN, LEFT INTO SUNNINGHILL BUSINESS PARK, TURN BACK WITH NANYUKA STREET INTO BOWLING STREET INTO GALOR MANOR, INTO GALOR MANOR SHOPPING CENTRE, LEFT INTO KELVIN DRIVE, INTO WOODMEAD SHOPPING CENTRE, LEFT INTO MAIN PRETORIA ROAD, INTO GIBSON DRIVE, INTO BARKLEY SHOPPING CENTRE, INTO KELVIN SHOPPING CENTRE, BACK INTO MAIN PRETORIA, INTO WOODLANDS DRIVE, LEFT INTO BOWLING STREET, INTO KRAMERVILLE CBD AREA, INTO CATHRINE STREET, **RIGHT INTO 5TH STREET TAXI RANK**

RETURN WITH THE SAME ROUTE AS ABOVE IN REVERSE

7.1.1.2. ALEXANDRA MAIN TAXI RANK @ 15TH AVENUE (Origin), REEDS SHOPPING CENTRE IN ROOIHUISKRAAL

(Destination) - GPCOJATA0303(1001KI1001KL10051454)FROM ALEXANDRA MAIN TAXI RANK AT 15TH AVENUE, TURN RIGHT INTO ROOSEVELT, TURN LEFT INTO WATT STREET VIA PAN AFRICA TAXI RANK, BACK INTO WATT STREET, TURN RIGHT INTO MAIN PRETORIA ROAD, TURN LEFT INTO MALBORO AVENUE, TURN RIGHT INTO N1 NORTH, TURN LEFT INTO ROOI HUISKRAAL OFF RAMP (121) OLD JOHANNESBURG ROAD (R101), TURN LEFT INTO UITSIG AVENUE, TURN LEFT INTO ROOI HUISKRAAL AVENUE, THE REEDS MALL TAXI RANK AND RETURN VIA THE SAME ROUTE IN REVERSE.

- 7.1.1.3. MIDRAND MAIN TAXI RANK @ HALFWAY HOUSE (Origin), CENTURION TAXI RANK (Destination) -GPCOJATA0305(1001KN1001KT10051455)FROM HALFWAY TAXI RANK, RIGHT INTO OLD PRETORIA MAIN ROAD , RIGHT INTO BRAKFONTEIN ROAD, BACK INTO OLD JOHANNESBURG ROAD (R101), RIGHT INTO ROOIHUISKRAAL AVENUE INTO SHOPPING CENTRE , BACK INTO OLD JOHANNESBURG ROAD, RIGHT INTO SAREL BAARD STREET (M25), DROP OFF AND PICK UP AT VICKI DRIVE (CICULAR), BACK INTO SAREL STREET (M25), RIGHT INTO OLD JOHANNESBURG ROAD (R101), RIGHT INTO LENCHEN-AVENUE, PROCCED INTO LENCHEN-AVENUE NORTH, PROCEED INTO SUID STREET, LEFT INTO THE BUS AND TAXI TERMINAL IN CENTURION AND RETURN VIA THE SAME ROUTE IN REVERSE.
- 7.1.1.4. JOHANNESBURG PARK CENTRAL TAXI RANK/JACK MINCER (Origin), LIMBRO PARK BUSINESS CENTRE TEMPORARY ALLOCATED TAXI RANK (Destination) - GPCOJATA0332(1001KS1001KW00051456)FROM JCK MINCER PARK CENTRAL TAXI RANK, TURN LEFT INTO TWIST, TURN RIGHT INTO CLARANDON PLACE, PROCEED INTO LOUI BOTHA AVE, TURN RIGHT INTO HATHON STREET, TURNLEFT INTO JOSEPH STREET, TURN RIGHT INTO ATHOL, TURN LEFT INTO JHB ROAD, TURN LEFT MODDERFONTEIN ROAD, TURN LEFT WORDSWORTH STREET, TURN RIGHT INTO SHAKESPEAR STREET,
- 7.1.1.5. JOHANNESBURG PARK CENTRAL TAXI RANK/JACK MINCER (Origin), RANDBURG MAIN TAXI RANK @ HOMESTEAD ROAD (Destination) - GPCOJATA0325(1001KS1001L700051457)FROM JOHANNESBURG PARK CENTRAL TAXI RANK, LEFT INTO TWIST STREET PROCEED INTO EMPIRE ROAD, RIGHT INTO JAN SMUTS AVENUE, LEFT INTO RANDBURG TAXI RANK (OFF-LOAD), BACK INTO JAN SMUTS, RIGHT INTO HENDRICK VERWOERD DRIVE, LEFT INTO HOMESTEAD TAXI RANK (OFF-LOAD), BACK INTO HENDRICK VERWOERD INTO MAIN ROAD, TURN LEFT INTO WILLIAM NICOL, INTO SLOWNS SHOPPING CENTRE, BACK INTO WILLIAM NICOL, RIGHT INTO PETER PLACE, INTO HOMESTEAD TAXI RANK. RETURN WITH THE SAME ROUTE AS ABOVE
- 7.1.1.6. JOHANNESBURG PARK CENTRAL TAXI RANK/JACK MINCER (Origin), SANDTON MAIN TAXI RANK @ 5TH STREET (Destination) - GPCOJATA0329(1001KS1001KU00051458)FROM JOHANNESBURG PARK CENTRAL TAXI RANK, LEFT INTO TWIST STREET, RIGHT CLARENDON PLACE, PROCEED TO LOUIS BOTHA, LEFT HOUGHTON DRIVE, PROCEED TO JOE SLOVO DRIVE TURN INTO RIGHT 2ND STREET, LEFT INTO WEST STREET, PROCEED INTO CENTRAL STREET, RIGHT INTO KRUGER STREET, LEFT INTO ATHOL OAKLANDS, VIA BERNAM, LEFT INTO CORLETT DRIVE, RIGHT INTO RUDD, VIA ILLOVO, INTO RIVONIA ROAD, LEFT INTO WITKOPPEN, INTO CAMBRIDGE ROAD IN PETERVALE. BACK TO SANDTON MAIN TAXI RANK AT 5TH STREET AND BACK IN THE SAME ROUTE IN REVERSE.
- 7.1.1.7. JOHANNESBURG PARK CENTRAL TAXI RANK/JACK MINCER (Origin), CENTURION TAXI RANK (Destination) -GPCOJATA0310(1001KS1001KT10051459)FROM JOHANNESBURG PARK CENTRAL TAXI RANK, LEFT INTO TWIST STREET, TURN RIGHT CLARENDON PLACE, PROCEED INTO LOUIS BOTHA AVENUE, LEFT INTO HOUGHTON DRIVE, PROCEED TO JOE SLOVO DRIVE PROCEED INTO N1 NORTH, RIGHT INTO OLIFANTSFONTEIN OFF RAMP, LEFT INTO OLD PRETORIA ROAD, RIGHT BRAKFONTEIN ROAD, PROCEED INTO HIGHVELD CBD AREA, BACK INTO OLD PRETORIA ROAD, BACK INTO OLD JOHANESSBURG ROAD, RIGHT INTO ROOIHUIS KRAAL AVE INTO THE SHOPPING COMPLEX, BACK INTO OLD JOHANESBURG ROAD R101, RIGHT INTO SAREL BAAND STREET, M25,PROCEED VICKI DRIVE (CICULAR), SAREL STREET (M25),RIGHT INTO OLD JOHANESSBURG ROAD, (R101), RIGHT INTO LENCHEN AVENUE, NORTH, SUID STREET, TO CENTURION EXISTING TAXI RANK AND RETURN VIA THE SAME ROUTE.
- 7.1.1.8. JOHANNESBURG PARK CENTRAL TAXI RANK/JACK MINCER (Origin), WATERFRONT/AVENTURA GOLF MAIN TAXI RANK (Destination) - GPCOJATA0318(1001KS1001L100051460)FROM JOHANNESBURG PARK CENTRAL TAXI RANK, LEFT INTO TWIST, PROCEED TO CLAREDON PLACE, PROCEED TO EMPIRE ROAD, RIGHT INTO JAN SMUTS, LEFT INTO REPUBLIC ROAD, LEFT INTO WATER FRONT SHOPPING CENTRE (AVENTURA GOLF MAIN TAXI RANK).

RETURN: THE SAME ROUTE IN REVERSE UP TO EMPIRE ROAD, RIGHT INTO CLAREDON PLACE, RIGHT INTO CLAIM STREET, RIGHT INTO PLEIN STREETINTO JACK MINCER TAXI RANK

7.1.1.9. JOHANNESBURG PARK CENTRAL TAXI RANK/JACK MINCER (Origin), BRYANSTON TEMPORARY ALLOCATED TAXI RANK (Destination) - GPCOJATA0317(1001KS1001L000051461)FROM JOHANNESBURG PARK CENTRAL TAXI RANK, TURN LEFT INTO TWIST STREET, INTO EMPIRE ROAD, RIGHT INTO JAN SMUTS AVENUE, RIGHT INTO WILLIAM NICOL HIGHWAY, INTO BRYANSTON SHOPPING CENTRE TEMPORARY ALLOCATED TAXI RANK AT CORNER HOBART ROAD AND WILLIAM NICOL HIGHWAY.

RETURN: INTO WILLIAM NICOL, VIA SILOWNS BACK INT WILLIAM NICOL, INTO JAN SMUTS, LEFT INTO EMPIRE, RIGHT INTO CLAIM STREET, AND RIGHT INTO PLEIN STREET INTO PARK CENTRAL.

- 7.1.1.1 JOHANNESBURG PARK CENTRAL TAXI RANK/JACK MINCER (Origin), LIMBRO PARK BUSINESS CENTRE TEMPORARY ALLOCATED TAXI RANK (Destination) - GPCOJATA0313(1001KS1001KW00051462)FROM JOHANNESBURG PARK CENTRAL TAXI RANK, TURN RIGHT INTO TWIST, CLAREDON PLACE, LOUIS BOTHA AVENUE, RIGHT INTO DUNNATOR, HATHORN, LEFT VILJOEN, JOSEPH AVENUE, ATHOL, JOHANESSBURG ROAD. LEFT INTO 2ND STREET, CORLET DRIVE, VAN DER LINDE, CANNING ROAD, MAIN ROAD, SHAKESPEARE ROAD, RIGHT VICTORIA ROAD, LEFT INTO SHERDIDAN ROAD, RIGHT INTO LONDON ROAD, LEFT INTO 1ST ROAD, LEFT INTO 2ND AVENUE, RIGHT INTO 3RD ROAD, LEFT INTO MALBORO ROAD, RIGHT INTO LIMBRO PARK BUSINESS CENTRE TEMPORARY ALLOCATED TAXI RANK AND RETURN WITH THE SAME ROUTE IN REVERSE.
- 7.1.1.1 JOHANNESBURG PARK CENTRAL TAXI RANK/JACK MINCER (Origin), MIDRAND MAIN TAXI RANK @ HALFWAY HOUSE (Destination) - GPCOJATA0339(1001KS1001KN00051463)FROM JOHANNESBURG PARK CENTRAL TAXI RANK/ JACK MINCER IN NOORD STREET INTO TWIST STREET, INTO CLARENDON PLACE, INTO LOUIS BOTHA AVENUE, INTO HOUGHTON DRIVE, INTO N1 NORTH. RIGHT MALBORO DRIVE, LEFT INTO MAIN PRETORIA ROAD VIA KELVIN, RIGHT INTO GIBSON DRIVE, INTO BUCCLEUCH SHOPPING CENTRE, BACK INTO MAIN PRETORIA ROAD, RIGHT INTO WOODMEAD DRIVE, RIGHT INTO WOODMEAD SHOPPING CENTRE (OFF-LOAD & PICK-UP PASSENGERS), BACK INTO WOODMEAD DRIVE, TURN RIGHT INTO R564, WOODMEAD NORTH, TURN LEFT INTO MAIN PRETORIA ROAD, TURN LEFT INTO ALLANDALE DRIVE, TURN RIGHT INTO BEKKER STREET, INTO WATERFALL PARK (OFF-LOAD & PICK-UP PASSENGERS), PROCEED INTO VORNA VALLEY SHOPPING CENTRE, BACK INTO LEVER ROAD, PROCEED TO HALFWAY SHOPPING CENTRE, BACK TO LEVER ROAD, INTO MIDWAY SHOPPING CENTRE, PROCEED TO SUPER SPAR SHOPPING CENTRE, PROCEED TO CARLSWALD SURBURB, BACK INTO LEVER ROAD, PROCEED TO MIDWAY SHOPPING CENTRE, PROCEED INTO VODA WORLD, THEN PROCEED TO NOORDWYK SHOPPING CENTRE, BACK INTO LEVER ROAD, INTO LE ROUX AVE, VIA CENETARY CENTRE, INTO GRAND CENTRAL (OFF-LOAD & PICK UP PASSENGERS), BACK INTO RICHARDS AVENUE, VIA GALLAGER ESTATE, TURN INTO MAIN PRETORIA ROAD, INTO HALFWAY HOUSE TAXI RANK. TURN RIGHT INTO MAIN PRETORIA ROAD VIA CROWTHRONE, BACK INTO MAIN PRETORIA ROAD, INTO COOPERATE PARK INDUSTRY, BACK TO PRETORIA ROAD INTO COOPERATES PARK NORTH, TURN RIGHT INTO SAMRAND PARK, TURN LEFT INTO OLIEVENHOUTBOSCH VIA KOSMOSDAL INDUSTRY (PICK UP & OFF-LOAD), INTO SAMRAND INDUSTRIAL AREA, BACK WITH THE SAME ROUTE TO JOHANNESBURG IN REVERSE.
- 7.1.1.1 JOHANNESBURG PARK CENTRAL TAXI RANK/JACK MINCER (Origin), NORWOOD BUS AND TAXI TERMINAL AT ATHOL AND HAMLIN STREET (Destination) - GPCOJATA0321(1001KS1001L300051464)FROM JOHANNESBURG PARK CENTRAL TAXI RANK/ JACK MINCER TAXI RANK, LEFT INTO TWIST STREET, INTO CLAREDON PLACE, LOUIS BOTHA, TURN LEFT INTO OSBORN DRIVE, TURN RIGHT INTO GRANT AVENUE, PROCEED INTO 6TH AVENUE, TURN RIGHT INTO NORWOOD SHOPPING CENTRE, BACK INTO 6TH AVENUE, TURN RIGHT INTO HAMLIN EXTENSION, TURN INTO BUS AND TAXI TERMINAL AT ATHOL ROAD, BACK INTO HAMLIN STREET, TURN RIGHT INTO SCOTTS STREET (OFF-LOAD & PICK UP PASSENGERS), BACK INTO HAMLIN STREET, INTO BUS & TAXI TERMINAL AND RETURN VIA THE SAME ROUTE IN REVERSE.
- 7.1.1.1 JOHANNESBURG PARK CENTRAL TAXI RANK/JACK MINCER (Origin), MODDERFONTEIN BUS AND TAXI TERMINUS (Destination) - GPCOJATA0322(1001KS1001L400051465)FROM JOHANNESBURG PARK CENTRAL TAXI RANK/ JACK MINCER, TURN LEFT INTO TWIST STREET AND TURN RIGHT INTO CLARENDON PLACE JOINING LOUIS BOTHA AVENUE. PROCEEDING TO ORANGE GROVE AND RIGHT INTO DUNNATOR STREET, LEFT INTO HATHORN STREET STRAIGHT INTO GEORGE AVENUE AND RIGHT INTO CLUB STREET, RIGHT INTO 8TH AVENUE, RIGHT INTO 4TH STREET, TURN LEFT INTO VAN RIEBEECK IN EDENVALE AND PROCEED WITH VAN RIEBEECK STREET, TURN RIGHT INTO GREENSTONE SHOPPING CENTRE, BACK INTO EDENVALE ROAD THEN PROCEED LONGMEADOW BUSSINESS PARK (OFF-LOAD AND LOAD PASSENGERS AT EAST CIRCLE), TURN LEFT INTO MODDERFONTEIN ROAD, (R25), CURVE LEFT INTO JOHANNESBURG ROAD, PROCEEDING INTO CANRENARY STREET, LEFT HIGH STREET, LEFT AGAIN INTO BLOEMFONTEIN AVENUE, UP TO MODDERFONTEIN BUS AND TAXI TERMINUS.

RETURN JOURNEY: BACK INTO BLOEFONTEIN AVENUE, INTO GEORGE STREET, RIGHT INTO MODDERFONTEIN ROAD (R25) CIRCLE, INTO FOUNDERS VIEW BUSINESS INDUSTRY, BACK INTO MODDERFONTEIN ROAD (R25) INTO THE SAME ROUTE DESCRIBED ABOVE TO JOHANNESBURG.

7.1.1.1 JOHANNESBURG PARK CENTRAL TAXI RANK/JACK MINCER (Origin), FOURWAYS SHOPPING CENTRE MAIN TAXI RANK (Destination) - GPCOJATA0338(1001KS1001LE00051466)FROM JOHANNESBURG PARK CENTRAL TAXI RANK/ JACK MINCER, TURN LEFT INTO TWIST STREET, TURN RIGHT INTO CLAREDON PLACE, PROCEED TO LOUIS BOTHA AVENUE, TURN LEFT INTO HOUGHTON DRIVE, PROCEED TO JOE SLOVO DRIVE, INTO N1 NORTH , PROCEED TO BEN SCHOEMAN INTO ROODEPOORT HIGHWAY, TURN LEFT R511 WILLIAM NICOL DRIVE, TURN SLOWNS SHOPPING CENTER, BACK INTO WILLIAM NICOL, LEFT INTO KING FISCHER STREET, INTO DOUGLASDALE SHOPPING CENTRE, BACK INTO WILLIAM NICOL, TURN RIGHT INTO MONTE CASINO BULARVARD, INTO TAXI RANK AT MONTE CASINO (OFF-LOADING & PICK UP PASSENGERS), TURN LEFT INTO WITTENKOPEN ROAD, RIGHT INTO PINELOPE STREET, INTO FOURWAYS CROSSING SHOPPING CENTRE, LEFT INTO WILLIAM NICOL, INTO GRAIGAVON STREET, INTO FOURWAY SHOPPING CENTRE (OFF-LOADING PASSENGERS), PROCEED TO ROOS STREET, TURN RIGHT INTO URANIUM STREET, RIGHT INTO LONEHILL BULAVARD INTO LONHILLE SHOPPING CENTRE, INTO TAXI LOADING BAY,

RETURN JOURNEY:

TURN RIGHT INTO LONEHILLE BOULEVARD, TURN LEFT INTO MAIN ROAD LEFT INTO ZINNIA ROAD INTO CASTLE KAYALAMI. BACK INTO MAIN ROAD. TURN RIGHT INTO WITKOPPEN ROAD, RIGHT INTO WILLIAM NICOL, AND LEFT INTO GRAIGAVON INTO FOURWAYS TAXI RANK. BACK TO JOHANNESBURG USING THE SAME ROUTE.

- 7.1.1.1 JOHANNESBURG PARK CENTRAL TAXI RANK/JACK MINCER (Origin), SANDTON MAIN TAXI RANK @ 5TH STREET (Destination) - GPCOJATA0328(1001KS1001KU00051467)FROM JOHANNESBURG PARK CENTRAL TAXI RANK/ JACK MINCER, TURN LEFT INTO TWIST, TURN RIGHT INTO CLARENDEN PLACE, PROCEED TO LOUIS BOTHA AVENUE, LEFT INTO HOUGHTON DRIVE INTO JOE SLOVO DRIVE, TURN RIGHT INTO NEWTON ROAD, TURN LEFT WEST STREET, PROCEED STRAIGHT INTO CENTRAL STREET. TURN RIGHT INTO PRETORIA STREET VIA OAKLANDS, LEFT INTO KRUGER STREET, TURN LEFT INTO ATHOL OAKLANDS ROADS VIA BERNAM, TURN LEFT INTO CENTRAL AVENUE, TURN RIGHT INTO RIVONIA ROAD. LEFT INTO SANDTON TAXI RANK, BACK INTO RIVONIA ROAD, TURN LEFT INTO GRAYSTON DRIVE, TURN RIGHT INTO 11TH STREET IN BENMORE. VIA PARKMORE BUS AND TAXI TERMINAL , PROCEED TO PARKMORE GARDERNS, TURN RIGHT INTO OLYMPIA AVENUE, PROCEED INTO COLERAINE DRIVE TURN LEFT INTO BALLYCLARE DRIVE, RIGHT INTO RIVER CLUB SHOPPING CETRE, LFET INTO COLERAINE DRIVE, TURN LEFT INTO SUMMIT DRIVE INTO RIVERSIDE SHOPING CENTRE, BACK INTO BRYNSTON DRIVE, BACK INTO SUMMIT DRIVE VIA MORNING SHOPPING CENTRE, PROCEED TO MORNING SIDE MANOR, BACK INTO RIVONIA ROAD, RIGHT INTO RIVONIA BOULERVARD, LEFT INTO 12TH STREET, PETER VALE BACK INTO RIVONIA ROAD, LEFT INTO WITKOPEN, R564, LEFT INTO CAMBRIDGE BUSINESS PARK, INTO CAMBRIDGE ROAD INTO PETER VALE, TURN RIGHT INTO PAULSHOF PROCEED TO UMHLANGA AVENUE, LEFT INTO WITKOPEN ROAD(R564), LEFT INTO RIVONIA ROAD, PROCEED TO LEEUKOP GOLF COURSE.RETURN TO LEEUKOP ROAD INTO THE SHOPPING CENTER, INTO RIVONIA ROAD, LEFT INTO WITKOPEN, LEFT INTO NANYUKI ROAD INT SUNNINGHILL BUSINNES PARK, BACK INTO NANYUKI ROAD INTO BOLLING AVENUE, INTO GALOR MANOR, RIGHT INTO GALOR MANOR SHOPPING CENTER, BACK INTO BOLLING ROAD, STRAIGHT INTO KRAMER VILLE CBD AREA, PROCEED TO CATHRINE STREET, INTO 5TH STREET TAXI RANK IN SANDTON.
- 7.1.1.1 JOHANNESBURG PARK CENTRAL TAXI RANK/JACK MINCER (Origin), JABULA MAIN TAXI RANK IN EDENVALE (Destination) - GPCOJATA0334(1001KS1001LB10051468)FROM JOHNNESBURG PARK CENTRAL TAXI RANK, TURN LEFT INTO TWIST STREET, TURN RIGHT INTO CLARENDON PLACE, PROCEED TO LOUIS BOTHA, TURN RIGHT INTO 7TH STR, LEFT INTO 9TH, RIGHT INTO 8TH AVENUE, PROCEED TO CLUB STR PROCEED INTO LINKSFIELD ROAD VIA GLENDOWER, INTO 8TH AVENUE, RIGHT INTO 4TH STREET, RIGHT INTO VAN RIEBECK AVENUE (OFF-LOAD AT EDENMALL RANK) BACK INTO VAN RIEBECK STREET (OFF-LOADING AT EASTLEIGH), BACK INTO EDENVALE ROAD, RIGHT INTO GREENSTONE SHOPPING CENTRE, BACK INTO EDENVALE ROAD INTO LONG MEADOW CIRCLE, BACK INTO EDENVALE ROAD, INTO VAN RIEBECK STREET, RIGHT INTO 7TH STREET, PROCEED INTO JABULA TAXI RANK IN EDENVALE.

RETURN: FROM 7TH STREET, TURN RIGHT INTO POTGIETER STREET, USING THE SAME ROUTE AS ABOVE IN REVERSE.

7.1.1.1 MIDRAND MAIN TAXI RANK @ HALFWAY HOUSE (Origin), BELLE OMBRE BUS AND TAXI TERMINUS (Destination) -GPCOJATA0307(1001KN1001KK10051469)FROM MIDRAND MAIN TAXI RANK, TURN RIGHT INTO MAIN STREET, TURN RIGHT INTO PRETORIA MAIN ROAD, TURN RIGHT INTO BRAKFONTEIN ROAD, PROCEED TO HIGHVELD

CBD AREA, BACK INTO OLD JOHANNESBURG ROAD, TURN RIGHT INTO ROOIHUISKRAAL INTO THE SHOPPING COMPLEX, BACK INTO OLD JOHANNESBURG ROAD, VIA VALHALLA, PROCEED TO VOORTREKKER HOOGTE, INTO POTGIETER STREET, INTO BELLE OMBRE TAXI AND BUS TERMINALS. RETURN JOURNEY INTO SCHUBART STREET INTO THE SAME ROUTE DESCRIBED ABOVE.

- 7.1.1.1 MIDRAND MAIN TAXI RANK @ HALFWAY HOUSE (Origin), RIET-GAT TAXI RANK (MABOPANE) (Destination) -GPCOJATA0333(1001KN1001KJ10051470)FROM MIDRAND TAXI RANK, LOAD, TURN RIGHT INTO SOUTH STREET, tURN RIGHT INTO OLD PRETORIA MAIN ROAD, PROCEED STRAIGHT INTO VALLALA VOORTREKKER HOOGTER, PROCEED STRAIGHT INTO POTGIETER STREET, TURN LEFT BLOED STREET, TURN RIGHT INTO DF MALAN DRIVE WEST, TURN LEFT INTO R80 (MABOPANE HIGHWAY), PROCEED AND TURN LEFT INTO MABOPANE STATION REITGAT TAXI RANK, DROP OFF AND LOAD
- 7.1.1.1 RANDBURG MALL TAXI RANK @ JAN SMUTS & HENDRICK VERWOERD DRIVE (Origin), JOHANNESBURG PARK CENTRAL TAXI RANK/JACK MINCER (Destination) - GPCOJATA0340(1001L81001KS00051471)FROM RANDBURG MALL TAXI RANK AT JAN SMUTS AND HENDRICK VERWOERD AVENUES, TURN RIGHT INTO JAN SMUTS AVENUE, LEFT INTO WELLS AVENUE, PROCEED INTO MAIN AVENUE, RIGHT INTO 4TH AVENUE, PROCEED INTO 7TH AVENUE, LEFT INTO NEW TOWN AVENUE, VIA KILLARNEY, RIGHT INTO JOE SLOVO DRIVE, PROCEED INTO HOUGHTON DRIVE, RIGHT INTO LOUIS BOTHA AVENUE, TURN LEFT INTO CLAIM STREET, TURN RIGHT INTO PLEIN STREET INTO JACK MINCER/PARK CENTRAL TAXI RANK.

RETURN JOURNEY: LEFT INTO TWIST STREET, RIGHT INTO CLAREDON PLACE, THEN FOLLOW THE ROUTE AS ABOVE.

7.1.1.2 SANDTON MAIN TAXI RANK @ 5TH STREET (Origin), BELLE OMBRE BUS AND TAXI TERMINUS (Destination) -GPCOJATA0311(1001KU1001KK10051472)FROM SANDTON MAIN TAXI RANK AT 5TH STREET, INTO KATHRINE STREET TURN RIGHT INTO MARLBORO DRIVE, TURN LEFT INTO N1 NORTH PROCEED INTO POTGIETER STREET, INTO BELLE OMBRE TAXI AND BUS AND TERMINALS.

RETURN JOURNEY : INTO SCHUBART AND INTO N1 NO SOUTH, TURN LEFT INTO ROODEPOORT HIGHWAY, TURN LEFT INTO RIVONIA OFF-RAMP INTO RIVONIA ROAD VIA RIVONIA MORNING SIDE , TURN RIGHT INTO SANDTON TAXI RANK.

7.1.1.2 ALEXANDRA MAIN TAXI RANK @ 15TH AVENUE (Origin), EASTGATE MAIN TAXI RANK @ THE SHOPPING CENTRE (Destination) - GPCOJATA0336(1001KI1001LD10051473)STARTING FROM ALEXANDRA MAIN TAXI RANK AT 15TH AVENUE TAXI RANK, TURN RIGHT INTO ROOSEVELDT, RIGHT INTO WATT STREET, INTO PAN AFRICA TAXI RANK, LEFT INTO 3RD STREET, RIGHT INTO WATT STREET, LEFT INTO MAIN PRETORIA ROAD, PROCEED TO LOUIS BOTHA AVENUE, LEFT INTO ATHOL AVENUE, PROCEED LEFT INTO FREDERICK STREET. PROCEED INTO FRIEDLAND AVENUE, INTO QUEENS STREET, LEFT INTO CUMBERLAND ROAD, PROCEED INTO BRADFORD ROAD, LEFT INTO EASTGATE TAXI RANK. (OFFLOAD AND PICK-UP PASSENGERS). RETURN INTO CUMBERLAND ROAD, LEFT INTO BEDFORDVIEW SHOPPING COMPLEX, BACK INTO CUMBERLAND ROAD, LEFT INTO KITCHENER AVENUE THROUGH TO MARATHON STREET, RIGHT INTO JULES STREET, TURN LEFT INTO 1ST STREET JOIN MAIN REEF ROAD, LEFT INTO LOWER GERMISTON ROAD, BACK TO MAIN REEF ROAD, USING THE SAME ROUTES UP TO EASTGATE TAXI RANK.

RETURN JOURNEY: USING THE SAME ROUTE TO PAN AFRICA TAXI RANK, LEFT INTO 2ND STREET, PROCEED TO SELBOURNE, LEFT INTO 12TH AVENUE, RIGHT INTO SELBOURNE NORTH, RIGHT INTO 15TH AVENUE, LEFT INTO SELBOURNE, RIGHT INTO 18TH AVENUE VIA EASTBANK, VIA FAR EASTBANK, RIGHT INTO FAR EASTBANK DRIVE, LEFT INTO SA AVENUE, PROCEED TO SA CRESCENT INTO TSUTSUMANI VILLAGE, BACK INTO TAXI RANK @ 15TH AVENUE

7.1.1.2 ALEXANDRA MAIN TAXI RANK @ 15TH AVENUE (Origin), RANDBURG MAIN TAXI RANK @ HOMESTEAD AND HENDRICK VERWOERD DRIVE (Destination) - GPCOJATA0330(1001KI1001LA00051474)FROM 15TH AVENUE TAXI RANK, TURN RIGHT INTO ROOSEVELT, TURN RIGHT WATT STREET, INTO PAN AFRICA TAXI RANK, LEFT INTO 3RD STREET, RIGHT INTO WATT, LEFT INTO MAIN PRETORIA ROAD, TURN RIGHT ARKWRIGHT ROAD, PROCEED INTO KATHRINE STREET, PROCEED TO GRAYSTON DRIVE, TURN RIGHT INTO SANDTON DRIVE, TURN RIGHT INTO WILLIAM NICO, TURN LEFT REPUBLIC ROAD, TURN RIGHT JAN SMUTS AVENUE, LEFT INTO RANDBURG MALL TAXI RANK(OFF-LOAD & PICK- UP), LEFT INTO JAN SMUTS AVENUE, RIGHT INTO HENDRICK VERWOERD DRIVE, LEFT INTO HOMESTEAD TAXI RANK

RETURN: TURN LEFT INTO HENDRIK VERWORED DRIVE, RIGHT INTO PETER PLACE, LEFT INTO THE SHOPPING CENTER, RETURN TO HENDRIK VERWOERD DRIVE, LEFT INTO JAN SMUTS, RIGHT INTO RANBURG MALL TAXI RANK, PICK-UP, TRAVEL BACK WITH THE SAME ROUTE AS ABOVE.

7.1.1.2 ALEXANDRA MAIN TAXI RANK @ 15TH AVENUE (Origin), MIDRAND MAIN TAXI RANK @ HALFWAY HOUSE (Destination) - GPCOJATA0337(1001KI1001KN00051475)FROM ALEXANDRA MAIN TAXI RANK @ 15TH AVENUE, RIGHT INTO ROOSEVELDT STREET, RIGHT INTO WATT STREET, INTO PAN AFRICA TAXI RANK, LEFT INTO 3RD STREET, RIGHT INTO WATT STREET, RIGHT INTO PRETORIA MAIN ROAD, VIA KELVIN, LEFT INTO ALLANDALE ROAD, RIGHT INTO PRETORIA MAIN ROAD, RIGHT INTO PRETORIA MAIN STREET AT MIDRAND MAIN TAXI RANK (OFF-LOAD), BACK TO MAIN STREET, RIGHT INTO OLD PRETORIA ROAD, RIGHT INTO GRAND CENTRAL (OFF-LOAD PASSENGERS), BACK TO PRETORIA MAIN ROAD, LEFT INTO COOPERATE PARK, BACK TO MAIN PRETORIA ROAD, INTO COOPERATE PARK NORTH, RETURN TO MAIN PRETORIA ROAD, RIGHT INTO OLIFANTS ROAD, LEFT INTO LEVER ROAD IN NOORDWYK, LEFT INTO VODA WORLD, LEFT INTO LE ROUX AVENUE, PROCEED TO CRESWALD STREET, PROCEED TO MIDWAY SHOPPING CENTRE, PROCEED VORNA VALLEY, BACK TO LEVER ROAD, INTO LE ROUX TO HALFWAY HOUSE MAIN TAXI RANK IN MIDRAND.

RETURN JOURNEY: AS DESCRIBED ABOVE IN REVERSE.

7.1.1.2 ALEXANDRA MAIN TAXI RANK @ 15TH AVENUE (Origin), JOHANNESBURG PARK CENTRAL TAXI RANK/JACK MINCER (Destination) - GPCOJATA0326(1001KI1001KS00051476)FROM ALEXANDRA MAIN TAXI RANK @ 15TH AVENUE, RIGHT INTO ROOSEVELDT, RIGHT INTO WATT STREET INTO PAN AFRICA TAXI RANK, LEFT INTO 3RD STREET, RIGHT INTO WATT STREET, LEFT INTO MAIN PRETORIA ROAD PROCEED INTO LOUIS BOTHA AVENUE VIA BALFOUR SHOPPING CENTRE VIA ORANGE GROVE VIA YEOVILLE PROCEED TO CLAREDON PLACE PROCEED TO KLEIN STREET, LEFT INTO BREE STREET, LEFT INTO TWIST STREET INTO JACK MINCER/PARK CENTRAL TAXI RANK.

RETURN JOURNEY: TURN LEFT INTO TWIST INTO CLAREDON PLACE THEN USE THE SAME ROUTE AS ABOVE.

ALTERNATIVE RETURN JOURNEY:

FROM JACK MINCER, LEFT INTO TWIST, TURN RIGHT INTO CLAREDON PLACE, PROCEED TO LOUIS BOTHA, TURN LEFT INTO HOUGHTON DRIVE, PROCEED TO JOE SLOVO DRIVE, RIGHT INTO N1 SOUTH INTO N1 NORTH, OFF-RAMP INTO GREYSTON DRIVE, TURN RIGHT INTO GREYSTON DRIVE, PROCEED TO RAUTENBACH STREET, LEFT INTO FOX STREET, RIGHT INTO THORA CRESENT, LEFT MAIN PRETORIA ROAD, RIGHT INTO 4TH STREET IN MALBORO, RIGHT INTO 1ST AVENUE, LEFT INTO VASCO DA GAMA, RIGHT INTO 16TH AVENUE, RIGHT INTO SELBOURNE STREET INTO 15 TH AVENUE MAIN TAXI RANK.

7.1.1.2 ALEXANDRA MAIN TAXI RANK @ 15TH AVENUE (Origin), DENVER BUS AND TAXI TERMINUS @ MAIN REEF ROAD (Destination) - GPCOJATA0335(1001KI1001LC10051477)FROM ALEXANDRA MAIN TAXI RANK @ 15TH AVENUE, TURN RIGHT INTO ROOSEVELDT STREET, RIGHT INTO WATT STREET, INTO PAN AFRICA TAXI RANK, LEFT INTO 3RD STREET, RIGHT INTO WATT STREET, INTO MAIN PRETORIA ROAD, PROCEED TO LOUIS BOTHA, TURN , LEFT INTO ACORN AVENUE, LEFT INTO ST PETER ROAD, PROCEED TO BEZUIDENHOUT STREET, PROCEED ECKSTEIN STREET, PROCEED INNES STREET, PROCEED INTO OBSERVATORY AVENUE, JOINING THE CURVE, 5TH STREET, INTO KITCHENER AVENUE, PROCEED TO MARATHON STREET, RIGHT INTO JULES STREET, THEN LEFT INTO 1ST STREET, PROCEED INTO MAIN REEF IN DENVER PROCEED THROUGH TO LOWER GERMISTON(OFF-LOAD AND PICK-UP)

RETURN: USE SAME ROAD UNTIL PAN AFRICA TAXI RANK, LEFT INTO 2ND STREET, PROCEED INTO SELBOURNE, LEFT TO 12TH AVENUE, RIGHT INTO SELBOURNE NORTH, RIGHT INTO 15TH AVENUE, LEFT INTO SELBOURNE, RIGHT TO 18TH AVENUE, LEFT TO ROOSEVELDT VIA EASTBANK, VIA FAR EASTBANK, RIGHT INOT FAR EASTBANK DRIVE,LEFT INTO SOUTH AFRICA CRESCENT IN TSUTSUMANI VILLAGE. BACK TO TAXI RANK IN 15TH AVENUE.

7.1.1.2 ALEXANDRA MAIN TAXI RANK @ 15TH AVENUE (Origin), NATALSPRUIT HOSPITAL TAXI RANK IN KATLEHONG (Destination) - GPCOJATA0323(1001KI1001L510051478)FROM ALEXANDRA MAIN TAXI RANK @ 15TH AVENUE, TURN RIGHT INTO ROOSEVELT, TURN RIGHT INTO WATT STREET, TURN LEFT INTO 2ND STREET, TURN INTO PAN AFRICA TAXI RANK, TURN LEFT INTO LONDON ROAD, TURN RIGHT INTO CANNING ROAD, INTO MAIN ROAD THEN PROCEED TO WORDSWORTH ROAD, TURN LEFT INTO MODDERFONTEIN ROAD, LEFT INTO N3, LEFT INTO R103, INTO REEF ROAD, INTO MASAKHANE STREET, INTO KGOTSO STREET, RIGHT INTO NATALSPRUIT TAXI RANK IN KATLEHONG.

RETURN JOURNEY: FROM KATLEHONG WITH THE SAME ROUTE UP TO PAN AFRICA TAXI RANK, LEFT INTO SECOND STREET, RIGHT INTO SELBOURNE STREET, LEFT INTO 12TH AVENUE, RIGHT INTO SELBOURNE NORTH, RIGHT INTO 15TH AVENUE, LEFT INTO SELBOURNE, RIGHT INTO 18TH AVENUE, LEFT INTO ROOSEVELDT VIA FAR EASTBANK, RIGHT INTO FAR EASTBANK DRIVE, LEFT INTO AFRICA STREET, INTO SOUTH AFIRICA CRESCENT INTO TSUTSUMANI VILLAGE AND RETURN TO 15TH AVENUE TAXI RANK.

- 7.1.1.2 ALEXANDRA MAIN TAXI RANK @ 15TH AVENUE (Origin), KEMPTON PARK STATION TAXI RANK (Destination) -GPCOJATA0309(1001KI1001K610051479)FROM ALEXANDRA MAIN TAXI RANK AT 15TH AVENUE, TURN RIGHT INTO ROOSEVELT ROAD, RIGHT INTO WATT STREET, INTO PAN AFRICA TAXI RANK, RIGHT INTO 2ND STREET, TURN LEFT INTO LONDON ROAD, RIGHT INTO CANNING ROAD, PROCEED INTO MAIN ROAD, PROCEED INTO WORDSWORTH ROAD, TURN LEFT INTO MODDERFONTEIN ROAD, CURVE RIGHT INTO JOHANNESBURG ROAD, PROCEED INTO CENTENARY ROAD, LEFT INTO HIGH STREET, LEFT INTO BLOEMFONTEIN AVENUE, INTO BUS AND TAXI TERMINALS IN MODDERFONTEIN, RETURN BACK INTO BLOEMFONTIEN AVENUE, VIA HIGH STREET, VIA FOUNDERS VIEW (DROP OFF & PICK UP) LEFT INTO (R25) KEMPTON PARK PROCEED TO (M39) KEMPTON PARK, TURN LEFT INTO C.R. SWART STREET, TURN RIGHT INTO PRETORIA ROAD, TURN RIGHT INTO KEMPTON PARK TAXI RANK AND BACK, RETURN THE SAME ROUTE IN REVERSE.
- 7.1.1.2 ALEXANDRA MAIN TAXI RANK @ 15TH AVENUE (Origin), CRADOCK MAIN TAXI RANK IN ROSEBANK (Destination) - GPCOJATA0320(1001KI1001L200051480)FROM ALEXANDRA MAIN TAXI RANK AT 15TH AVENUE, TURN RIGHT INTO ROOSEVELDT, RIGHT INTO WATT STREET, INTO PAN AFRICA TAXI RANK, LEFT INTO 3RD STREET, RIGHT INTO WATT STREET, LEFT INTO MAIN PRETORIA STREET, PROCEED IN LOUIS BOTHA AVENUE, RIGHT INTO CORLETTE DRIVE, LEFT INTO OXFORD ROAD, RIGHT INTO JELLICO STREET, LEFT INTO JAN SMUTS AVENUE, LEFT INTO BOLTON DRIVE, LEFT INTO OXFORD ROAD, TURN LEFT INTO BIERMAN ROAD, RIGHT INTO CRADOCK TAXI RANK IN ROSEBANK AND RETURN SAME ROUTE IN REVERSE.
- 7.1.1.2 ALEXANDRA MAIN TAXI RANK @ 15TH AVENUE (Origin), GATEWAY/CENTURION MAIN TAXI RANK (Destination) -GPCOJATA0304(1001KI1001KM10051481)FROM ALEXANDRA MAIN TAXI RANK AT 15TH AVENUE, TURN RIGHT INTO ROOSEVELDT, TURN LEFT INTO WATT STREET, VIA PAN AFRICA TAXI RANK, TURN RIGHT INTO MAIN PRETORIA ROAD VIA HALFWAY HOUSE TAXI RANK TURN INTO MAIN PRETORIA ROAD, TURN RIGHT INTO BRAKFONTEIN ROAD OFF-LOAD PROCEED INTO HIGHVELD CBD AREA, BACK INTO OLD JOHANESSBURG ROAD, TURN RIGHT INTO ROOIHUISKRAAL AVENUE, TURN INTO SHOPPING COMPLEX IN CENTURION, BACK TO OLD JOHANNESBURG ROAD TURN RIGHT INTO AT VICKI DRIVE CICULAR), BACK TO SAREL BAARD STREET (M25), BACK TO OLD JOHANESSBURG ROAD (101), RIGHT INTO LENCHEN-AVENUE, PROCEED INTO LENCHEN-AVENUE NORTH, INTO SUID STREET, LEFT INTO THE EXISTING TAXI RANK IN CENTURION AND RETURN VIA THE SAME ROUTE IN REVERSE.
- 7.1.1.3 ALEXANDRA MAIN TAXI RANK @ 15TH AVENUE (Origin), CRAIGHALL PARK TEMPORARY ALLOCATED TAXI RANK (Destination) - GPCOJATA0316(1001KI1001KZ00051482)FROM ALEXANDRA MAIN TAXI RANK AT 15TH AVENUE, TURN RIGHT ROOSEVELT, RIGHT INTO WATT STREET,INTO PAN AFRICA TAXI RANK, LEFT INT 3RD STREET TURN RIGHT INTO WATT STREET, LEFT INTO PRETORIA MAIN ROAD, PROCEED TO LOUIS BOTHA AVENUE, TURN RIGHT INTO CORLETT DRIVE, TURN LEFT INTO OXFORD, TURN RIGHT INTO JELLICOE, TURN RIGHT INTO JAN SMUTS AVENUE, TURN LEFT INTO CORNRAD DRIVE, TURN LEFT INTO BARKSTON, TURN BACK AT THE PINEGORIE POST OFFICE INTO CORNARD DRIVE, TURN LEFT INTO JAN SMUTS AVENUE, TURN LEFT INTO RANDBURG TAXI MALL.

RETURN JOURNEY: RIGHT INTO JAN SMUTS, LEFT INTO BOMBAS STREET, LEFT INTO OXFORD ROAD, RIGHT INTO CORLETT DRIVE, LEFT INTO LOUIS BOTHA AVENUE, INTO MAIN PRETORIA ROAD, LEFT INTO WATT STREET VIA PAN AFRICA TAXI RANK, LEFT INTO 2ND STREET INTO SELBOURNE, LEFT INTO 12TH AVENUE, RIGHT INTO SELBOURNE NORTH, RIGHT INTO 15TH AVENUE, LEFT INTO SELBOURNE RIGHT INTO 18TH AVENUE, LEFT INTO ROOSEVELDT, VIA EASTBANK, VIA FAR EASTBANK, RIGHT INTO EASTBANK DRIVE, LEFT INTO SOUTH AFRICA, INTO TSUTSUMANI VILLAGE, TRAVEL BACK USING SAME ROUTE TO 15TH AVENUE TAXI RANK

- 7.1.1.3 ALEXANDRA MAIN TAXI RANK @ 15TH AVENUE (Origin), ALEXANDRA LOCAL OPERATIONS (Destination) -GPCOJATA0327(1001KI1001L900051483)FROM ALEXANDRA MAIN TAXI RANK AT 15TH AVENUE ALEXANDRA VIA THE FOLLOWING ROUTES TO PAN AFRICA: SELBOURNE STREET, INTO JOE NHLANHLA STREET, VASCO DA GAM, MALBORO, ROOSEVELT, EASTBANK, TSUTSUMANI VILLAGE AND LONDON ROAD, AND BACK INTO THE RANK AT 15TH AVENUE RANK, IN REVERSE.
- 7.1.1.3 ALEXANDRA MAIN TAXI RANK @ 15TH AVENUE (Origin), JOHANNESBURG TEMPORARY ALLOCATED TAXI RANK @ CNR ALBERT & DELVERS STREET (Destination) - GPCOJATA0324(1001KI1001L600051484)FROM ALEXANDRA MAIN TAXI RANK AT 15TH AVENUE, RIGHT INTO ROOSEVELDT STREET, RIGHT INTO WATT STREET INTO PAN AFRICA TAXI RANK, LEFT INTO 3RD STREET, RIGHT INTO WATT STREET, LEFT INTO MAIN PRETORIA ROAD, PROCEED TO LOUIS BOTHA AVENUE, PROCEED TO CLARENDON PLACE, PROCEED TO KLEIN STREET, PROCEED INTO VON WILLIEGH STREET, LEFT INTO JOHANNESBURG TEMPOARY ALLOCATED TAXI RANK @ CORNER OF ALBERT AND DELVERS STREET).

RETURN JOURNEY, WITH THE SAME ROUTE UP TO PAN AFRICA TAXI RANK, LEFT INTO 2ND STREET, PROCEED TO SELBOURNE STREET, LEFT INTO 12TH AVENUE, RIGHT INTO SELBOURNE NORTH, RIGHT INTO 15TH AVENUE, LEFT INTO SELBOURNE, RIGHT INTO 18TH AVENUE, LEFT INTO ROOSEVELDT VIA EASTBANK,

FAR EASTBANK, RIGHT INTO FAR EASTBANK DRIVE, LEFT INTO SOUTH AFRICA CRESCENT IN TSUTSUMANI VILLAGE, BACK USING SAME ROUTE TO 15TH AVENUE TAXI RANK.

- 7.1.1.3 ALEXANDRA MAIN TAXI RANK @ 15TH AVENUE (Origin), RIET-GAT TAXI RANK (MABOPANE) (Destination) -GPCOJATA0301(1001KI1001KJ10051486)FROM ALEXANDRA MAIN TAXI RANK AT 15TH AVENUE, RIGHT INTO ROOSEVELT, INTO WATT STREET, VIA PAN AFRICA TAXI RANK, BACK TO INTO MAIN PRETORIA ROAD VIA HALFWAY HOUSE INTO OLD JOHANNESBURG ROAD VIA VALHALLA AND VOORTREKKER HOOGTE INTO POTGIETER STREET. TURN LEFT INTO BLOED STREET, TURN RIGHT INTO D.F MALAN DRIVE WEST, LEFT INTO R80, LEFT CURVE AND PROCEED STRAIGHT INTO R80, TURN RIGHT INTO MABOPANE STATION INTO RIET-GAT TAXI RANK, RETURN VIA THE SAME ROUTE IN REVERSE.
- 7.1.1.3 ALEXANDRA MAIN TAXI RANK @ 15TH AVENUE (Origin), BELLE OMBRE BUS AND TAXI TERMINUS (Destination) -GPCOJATA0302(1001KI1001KK10051487)FROM ALEXANDRA MAIN TAXI RANK AT 15TH AVENUE, TURN RIGHT INTO ROOSEVELDT STREET, INTO WATT STREET, VIA PAN AFRICA TAXI RANK, BACK INTO WATT STREET, TURN LEFT INTO MAIN PRETORIA ROAD VIA HALFWAY HOUSE, INTO OLD JOHANESSBURG ROAD VIA VALHALLA, VIA VOORTREKKER HOOGTE INTO POTGIETER STREET, TURN RIGHT INTO SCHUBART STREET, INTO BELLE OMBRE BUS AND TAXI TERMINUS, RETURN VIA SCHUBART STREET, TURN RIGHT INTO STRUBEN STREET, TURN RIGHT INTO POTGIETER STREET AND RETURN VIA THE SAME ROUTE IN REVERSE.
- 7.1.1.3 ALEXANDRA MAIN TAXI RANK @ 15TH AVENUE (Origin), DOORNFONEIN BUS AND TAXI TERMINALS (RANK) (Destination) - GPCOJATA0314(1001KI1001KX00051488)FROM ALEXANDRA MAIN TAXI RANK AT 15TH AVENUE, TURN RIGHT INTO ROOSEVELDT, RIGHT INTO WATT STREET, PROCEED TO PAN AFRICA TAXI RANK TURN LEFT INTO 3RD STREET, TURN RIGHT INTO WATT STREET, TURN LEFT INTO MAIN PRETORIA ROAD PROCEED INTO LOUIS BOTHA AVENUE, TURN LEFT INTO JOE SLOVO DRIVE, LEFT INTO ST ANDREWS STREET, TURN RIGHT INTO BUS AND TAXI TERMINALS IN DOORFONTEIN.

RETURN JOURNEY: TURN RIGHT INTO CHARLES STREET, BACK INTO JOE SLOVO, RETURN JOUNEY AS DESCRIBED ABOVE IN REVERSE.

7.1.1.3 ALEXANDRA MAIN TAXI RANK @ 15TH AVENUE (Origin), SANDRINGHAM MAIN TAXI RANK (Destination) -GPCOJATA0312(1001KI1001KV00051489)FROM ALEXANDRA MAIN TAXI RANK AT 15TH AVENUE, TURN RIGHT INTO ROOSEVELDT, RIGHT INTO WATT STREET, TURN RIGHT INTO PAN AFRICA TAXI RANK, TURN RIGHT INTO 2ND STREET,TURN LEFT INTO JOHANNESBURG ROAD, PROCEED TO PRETORIA ROAD, LEFT INTO MODDERFONTEIN ROAD, PROCEED INTO GEORGE AVENUE, LEFT INTO ANNE STREET, INTO THE SANDRINGHAM MAIN TAXI RANK.

RETURN JOURNEY: SAME AS ROUTE VERIFIED BY KHUTHELE! (* TO BE COPIED AND PASTE)

- 7.1.1.3 ALEXANDRA MAIN TAXI RANK @ 15TH AVENUE (Origin), EDEN MALL MAIN TAXI RANK (EDENVALE) (Destination) - GPCOJATA0308(1001KI1001KQ00051490)FROM ALEXANDRA MAIN TAXI RANK AT 15TH AVENUE, TURN RIGHT INTO ROOSEVELDT, RIGHT INTO WATT STREET, VIA PAN AFRICA TAXI RANK. TURN RIGHT INTO 2NDSTREET, TURN LEFT INTO LONDON ROAD, RIGHT INTO CANNING AVENUE, PROCEED INTO MAIN ROAD, PROCEED INTO WORDSWORTH ROAD, LEFT INTO MODDERFONTEIN ROAD, RIGHT INTO M37 EDENVALE ROAD, LEFT INTO TERRACE ROAD, VIA SHAKA TAXI RANK, BACK INTO TERRACE ROAD, RIGHT INTO COLUMBUS STREET, PROCEED INTO FOUNTAIN ROAD, TURN LEFT INTO EDENVALE ROAD, OFF LOAD AND PICK UP AT EASTELEIGH TAXI RANK. PROCEED INTO EDENVALE ROAD, TURN LEFT INTO VOORTREKKER AVENUE, TURN LEFT INTO EDEN MALL TAXI RANK, TURN LEFT INTO THIRD STREET, RIGHT INTO VAN RIEBEECK AVENUE, IN RETURN USING THE SAME ROUTES INDICATED ABOVE.
- 7.1.1.3 ALEXANDRA MAIN TAXI RANK @ 15TH AVENUE (Origin), KILLARNEY TEMPORARY ALLOCATED TAXI RANK @KILLARNEY AVENUE AND 3RD STREET (Destination) - GPCOJATA0315(1001KI1001KY00051492)FROM ALEXANDRA MAIN TAXI RANK AT 15TH AVENUE, TURN RIGHT INTO ROOSEVELDT, RIGHT INTO WATT STREET, INTO PAN AFRICA TAXI RANK, LEFT INTO 3RD STREET, RIGHT INTO WATT STREET, LEFT INTO MAIN PRETORIA ROAD, PROCEED TO LOUIS BOTHA AVENUE, RIGHT INTO CORLETT DRIVE, LEFT INTO SCOTT STREET, PROCEED TO ATHOL OAKLANDS STREET, RIGHT INTO KRUGER STREEET, RIGHT INTO 17TH STREET, LEFT INTO CENTRE STREET, RIGHT INTO RIVIERA ROAD, LEFT INTO KILLARNEY AVENUE, INTO 3RD STREET AVENUE TAXI RANK.

RETURN JOURNEY: INTO 3TH STREET, INTO KILLARNEY AVENUE INTO 5TH STREET, BECOMES THE SAME AS ABOVE UP TO PAN AFRICA TAXI RANK. OFF-LOAD PASSENGERS THEN TURN LEFT IN 2ND STREET, RIGHT INTO SELBOURNE, LEFT INTO 12TH AVENUE, RIGHT INTO SELBOURNE NORTH, RIGHT INTO 15TH AVENUE, LEFT INTO SELBOURNE, RIGHT INTO 18TH AVENUE, LEFT INTO ROOSEVELDT, RIGHT INTO FAR EASTBANK DRIVE, LEFT INTO SA AVENUE, RIGHT INTO SA CRESCENT INTO TSUTSUNAMI VILLAGE AND RETURN TO 15TH AVENUE TAXI RANK.

7.1.1.3 JOHANNESBURG JACK MINCER TAXI RANK (Origin), QUEENS (Parktown Estate) (Destination) -GPCOJATA0341(1001YI135KIH00058476)FROM JOHANNESBURG PARK CENTRAL / JACK MINCER TAXI RANK, LOAD, TURN RIGHT INTO TWIST STREET, TURN LEFT INTO CLARENDON PLACE, TURN LEFT INTO BOUNDARY ROAD, TURN LEFT INTO RIDGE ROAD, TURN RIGHT INTO YORK STREET, PROCEED INTO JUBILEE STREET, TURN RIGHT INTO QUEENS STREET, PROCEED TO JOHANNESBURG HOSPITAL TAXI RANK, DROP OFF AND LOAD.

RETURN ROUTE

FROM JOHANNEBSURG HOSPITAL TAXI RANK, LOAD, TURN LEFT INTO JUBILEE STREET, PROCEED AND TURN LEFT INTO RIDGE ROAD, TURN RIGHT INTO BOUNDARY ROAD, TURN RIGHT INTO WILLIES ROAD, TURN LEFT INTO CLAIM STREET, TURN RIGHT INTO PLEIN STREET, PROCEED INTO JOHANNESBURG PARK CENTRAL TAXI RANK, DROP OFF AND LOAD.

7.1.1.4 JOHANNESBURG JACK MINCER TAXI RANK (Origin), Cresta Mall (Beyers Naude Street) (Destination) -GPCOJ(ATA)0348(1001YI1000EL00123462)FROM 15TH AVENUE TAXI RANK, LOAD, PROCEED INTO ROOSEVELT STREET, PROCEED INTO WATT STREET, PROCEED INTO PAN AFRICA TAXI RANK, PROCEED INTO OLD MAIN PRETORIA ROAD, PROCEED INTO LOUIS BOTHA AVENUE, TURN RIGHT INTO CORLETT DRIVE, TURN LEFT INTO OXFORD ROAD, TURN RIGHT INTO JILICOE DRIVE, TURN LEFT INTO JAN SMUTS AVENUE, TURN RIGHT INTO 7TH AVENUE, PROCEED PASS PARKHURST INTO TANA ROAD, TURN RIGHT INTO LINDEN ROAD, PROCEED INTO 3RD AVENUE, PROCEED AND PASS LINDEN, PROCEED INTO REPUBLIC ROAD, TURN LEFT INTO CRESTA SHOPPING CENTER PARKING AND RETURN

JOHANNESBURG

Address to which representations must be submitted: The Secretary, Local Road Transportation Board, Private Bag X12, Johannesburg, 2000, and the respective applicant.

Adres waarheen vertoë gerig moet word: Die Sekretaris, Plaaslike Padvervoerraad, Privaat Sak X12, Johannesburg, 2000, en die betrokke applikant.

Full particulars in respect of each application are open to inspection at the Local Road Transportation Board's office.

Volle besonderhede ten opsigte van elke aansoek lê ter insae by die Plaaslike Padvervoerraad se kantoor.

GPGWR369

1) AOGPGP01264 3	79 2) SB GUMEDE 7608065307087	3) P.O BOX, KAGISO II, KAGISO, 1754		
4) not available 6)	New OL	5) 1 x 15 (Seating) Gazette Number: GPGWR369 NMBT (05 Mar 2019)		
7.1.) Proposed List 7.1.1.) Charter ser				
GPBRCCH National R Board rout Destination within the Origin: Fro Description within the the Provin	HARTER(12059J12059J00204008)The con- toute code: n: To points with a common destination with province of Gauteng. Im points situated within the Province of Gau n: Trips must be between points situated with	in the boundaries of the Republic of South Africa and back to points		
7 4) not available	39 2) GOLDEN COMPASS GOLDEN COMPASS CC 2007/238425/23 New OL	 3) 4 KRUIN COMPASS, KLOPPER PARK, KEMPTON PARK, 1619 5) 1 x 18 (Seating) 		
6)		Gazette Number: GPGWR369 NMBT (05 Mar 2019)		
7.1.) Proposed List 7.1.1.) Charter ser				
GPBRCCH National R Board rout Destination within the Origin: Fro Description within the the Provin	HARTER(12059J12059J00204008)The con- coute code: n: To points with a common destination with province of Gauteng. om points situated within the Province of Gau n: Trips must be between points situated with	in the boundaries of the Republic of South Africa and back to points		
 AOGPGP01265- 2 not available 	40 2) GOLDEN COMPASS GOLDEN COMPASS CC 2007/238425/23 New OL	 3) 4 KRUIN COMPASS, KLOPPER PARK, KEMPTON PARK, 1619 5) 1 v 42 (Secting) 		
6)	New OL	5) 1 x 42 (Seating) Gazette Number: GPGWR369 NMBT (05 Mar 2019)		
7.1.) Proposed List 7.1.1.) Charter ser				
 7.1.1.1 Johannesburg Other (Johannesburg South) (Origin), Johannesburg Other (Johannesburg South) (Destination) - GPBRCCHARTER(12059J12059J00204008)The conveyance : Charter type service. National Route code: Board route code: Destination: To points with a common destination within the boundaries of the Republic of South Africa and back to points within the province of Gauteng. Origin: From points situated within the Province of Gauteng. Description: Trips must be between points situated within the Province of Gauteng to points with a common destination within the Province of Gauteng to points with a common destination within the Province of Gauteng to points with a common destination within the Province of Gauteng to points with a common destination within the Province of Gauteng. Description: Trips must be between points situated within the Province of Gauteng to points with a common destination within the Province of Gauteng. Description: Trips must be between points situated within the Province of Gauteng to points with a common destination within the Province of Gauteng. Description: Trips must be between points situated within the Province of Gauteng to points with a common destination within the Province of Gauteng. Time Tables: Pre-arranged trips. 				
1) AOGPGP01265 8	96 2) RAMAHOKO VICTOR SEEKO 8204075796086	3) 3115 NKOSI STREET, BEKKERSDAL, WESTONARIA, 1779		
o4) not available6)	New OL	5) 1 x 13 (Seating) Gazette Number: GPGWR369 NMBT (05 Mar 2019)		
01				

~,

7.1.) Proposed List of Routes

7.1.1.) Scholar Transport

7.1.1.1. Area of Operation - From Holding/Parking area in no.3115 Nkosi Street,Bekkersdal to Izanokhanyo Primary School in Simunye to points within the Rand West Local Municiplaity. - GPBRCEDUSEEKORV(GPGPBRCEDUSEE0308014)From Holding/Parking area in no.3115 Nkosi Street,Bekkersdal to Izanokhanyo Primary School in Simunye to points within the Rand West Local Municiplaity.

7.1.2.) Charter service

7.1.2.1. Johannesburg Other (Johannesburg South) (Origin), Johannesburg Other (Johannesburg South) (Destination) - GPBRCCHARTER(12059J12059J00204008)The conveyance : Charter type service.

- National Route code:
- Board route code:

Destination: To points with a common destination within the boundaries of the Republic of South Africa and back to points within the province of Gauteng.

Origin: From points situated within the Province of Gauteng.

Description: Trips must be between points situated within the Province of Gauteng to points with a common destination within the boundaries of the Republic of South Africa and transporting the same group back to the starting points within the Province of Gauteng.

3) 20 ZOUTRANSBERG STR, FINSBURY,

Gazette Number: GPGWR369 NMBT (05 Mar 2019)

RANDFONTEIN, 1759

5) 1 x 49 (Seating)

Time Tables: Pre-arranged trips.

1) AOGPGP0126706 2) THABISO MICHAEL SEBOPA 3 7411185315084

- 4) not available New OL
- 6)

7.1.) Proposed List of Routes

7.1.1.) Scholar Transport

7.1.1.1. Area of Operation - From Holding/Parking area in no. 20 Zoutpansberg Str,Finsburi in Randfontein to Annatjie Academy Pre-School and Naswa Boswa Public School to points within the Rand West City Local Municipality -GPBRCEDUSEBOPATM(GPGPBRCEDUSEB0309103)From Holding/Parking area in no. 20 Zoutpansberg Str,Finsburi in Randfontein to Annatjie Academy Pre-School and Naswa Boswa Public School to points within the Rand West City Local Municipality

- 7.1.2.) Charter service
- 7.1.2.1. Johannesburg Other (Johannesburg South) (Origin), Johannesburg Other (Johannesburg South) (Destination) -GPBRCCHARTER(12059J12059J00204008)The conveyance : Charter type service. National Route code:
 - Board route code:

Destination: To points with a common destination within the boundaries of the Republic of South Africa and back to points within the province of Gauteng.

Origin: From points situated within the Province of Gauteng.

Description: Trips must be between points situated within the Province of Gauteng to points with a common destination within the boundaries of the Republic of South Africa and transporting the same group back to the starting points within the Province of Gauteng.

Time Tables: Pre-arranged trips.

1) AOGPGP0126711 2) B.E. MASENGEMI 7211105398081 0	 35 BLOCKC HOSTIL, DAVETON, BENONI, 1520 Benoni Taxi Association
4) not available New OL6)	5) 1 x 15 (Seating) Gazette Number: GPGWR369 NMBT (05 Mar 2019)
7.1.) Proposed List of Routes	

7.1.1.) Minibus taxi-type service

7.1.1.1. BARCELONA TAXI RANK (Origin), DUNSWART STATION TAXI RANK (Destination) -GPEMMBTA0111(1000P81000J100050971)FROM BARCELONA TAXI RANK LOAD, PROCEED STRAIGHT INTO ETWATWA WEST TAXI RANK LOAD,PROCEED STRAIGHT INTO KOPIE MOTEBANG AVENUE,TURN RIGHT INTO HOLLFONTEIN ROAD,TURN RIGHT INTO N12,OFF RAMP INTO ATLAS ROAD, TURN RIGHT INTO COMMISIONER STREET,PROCEED STRAIGHT INTO DUNSWARD STATION TAXI RANK DROP OFF AND LOAD AND RETURN BACK SAME ROUTE TO BARCELONA TAXI RANK.

- 7.1.1.2. DAVEYTON MAIN TAXI RANK (Origin), DUNSWART STATION TAXI RANK (Destination) -GPEMMBTA0112(1000XP1000P800050972)FROM DAVEYTON MAIN TAXI RANK LOAD, PROCEED STRAIGHT INTO EISELEN STREET, PROCEED STRAIGHT AND JOIN HEALD STREET, PROCEED STRAIGHT INTO DAVEYTON ROAD, TURN RIGHT INTO NEW MODDER ROAD, PROCEED STRAIGHT AND JOIN AMPHILL AVENUE, PROCEED STRAIGHT AND JOIN MAIN REEF ROAD, TURN LEFT INTO COMMISSIONER STREET, TURN RIGHT INTO DUNSWART TAXI RANK DROP OFF AND LOAD AND RETURN BACK SAME ROUTE TO DAVEYTON MAIN TAXI RANK.
- 7.1.1.3. BENONI MARKET TAXI RANK (Origin), MAMKELI STREET TEMPORARY ALLOCATED TAXI RANK (WATTVILLE) (Destination) - GPEMMBTA0115(1000XP1000P100050973)FROM BENONI MARKET TAXI RANK LOAD, TURN RIGHT INTO LURTON ROAD, TURN LEFT INTO BIRMINGHAM ROAD, TURN RIGHT INTO READING ROAD, PROCEED STRAIGHT AND JOIN MABUYA STREET DROP OFF AND LOAD, TURN LEFT INTO DUBE STREET DROP OFF AND LOAD, PROCEED STRAIGHT AND TURN RIGHT INTO XABA STREET DROP OFF AND LOAD, PROCEED STRAIGHT INTO MAMKELI STREET DROP OFF AND LOAD AND RETURN BACK SAME ROUTE TO BENONI MARKET TAXI RANK.
- 7.1.1.4. BENONI STATION TAXI RANK (Origin), OAKMORE STATION TAXI RANK (Destination) -GPEMMBTA0129(1000P81000OS00051007)FROM BENONI STATION TAXI RANK LOAD, TURN LEFT INTO LURTON ROAD, TURN LEFT INTO LIVERPOOL ROAD, TURN RIGHT INTO HARPUR AVENUE, TURN LEFT INTO BUNYAN STREET, PROCEED STRAIGHT INTO GREAT NORTH ROAD, TURN RIGHT INTO HIGH ROAD, PROCEED STRAIGHT INTO R23, TURN RIGHT INTO WORTHS STREET, TURN LEFT INTO OAKMORE STATION TAXI RANK DROP OFF AND LOAD AND RETURN BACK SAME ROUTE TO BENONI STATION TAXI RANK.
- 7.1.1.5. BENONI STATION TAXI RANK (Origin), KEMPTON PARK STATION TAXI RANK (Destination) -GPEMMBTA0128(1000J41000P800051006)FROM BENONI STATION TAXI RANK LOAD,TURN LEFT INTO LURTON ROAD,TURN LEFT INTO LIVERPOOL ROAD,TURN RIGHT INTO HAPUR AVENUE,TURN LEFT INTO BUNYAN STREET ,PROCEED STRAIGHT INTO GREAT NORTH ROAD, POMONA M32,TURN LEFT INTO ALBERTROSS ROAD,TURN RIGHT INTO LANGHOVEN STREET,TURN LEFT INTO CENTRAL AVENUE, TURN LEFT INTO PRETORIA ROAD,TURN RIGHT INTO KEPMTON PARK STATION TAXI RANK DROP OFF AND LOAD AND RETURN BACK SAME ROUTE TO BENONI STATION TAXI RANK.
- 7.1.1.6. BENONI STATION TAXI RANK (Origin), BARCELONA TAXI RANK (Destination) -GPEMMBTA0127(1000P81000PM10051005)FROM BENONI STATION TAXI RANK LOAD, TURN LEFT INTO LURTON ROAD, TURN LEFT INTO LIVERPOOL ROAD, TURN RIGHT INTO HAPUR AVENUE, TURN LEFT INTO BUNYAN STREET, TURN RIGHT INTO N12, OFF-RAMP AND TURN LEFT INTO PUTFONTEIN ROAD DROP OFF AND LOAD, TURN LEFT INTO R51 DROP OFF AND LOAD, PROCEED STRAIGHT INTO DURANT ROAD DROP OFF AND LOAD, PROCEED STRAIGHT INTO MORGAN TEBATABA ROAD DROP OFF AND LOAD, PROCEED STRAIGHT INTO BARCELONA TAXI RANK DROP OFF AND LOAD AND RETURN BACK SAME ROUTE TO BENONI STATION TAXI RANK,
- 7.1.1.7. LAS VEGAS TAXI RANK (ETWATWA) (Origin), ATLASVILLE TAXI RANK (Destination) -GPEMMBTA0126(1000PE1205LI00051004)FROM LASVEGAS TAXI RANK(ETWATWA) LOAD,TURN LEFT INTO EISELEN STREET,TURN RIGHT INTO MADIKIZELA STREET,TURN RIGHT INTO HOLLFONTEIN ROAD,TURN RIGHT INTO N12,OFF RAMP AND TURN RIGHT INTO ATLAS ROAD DROP OFF AND LOAD,TURN RIGHT INTO FINCH ROAD,TURN LEFT INTO FINCH ROAD DROP OFF AND LOAD AND RETURN BACK SAME ROUTE TO ETWATWA TAXI RANK (ETWATWA).
- 7.1.1.8. DAVEYTON CENTRAL TAXI RANK (Origin), ATLASVILLE TAXI RANK (Destination) -GPEMMBTA0125(1000P81205LI00051002)FROM DAVEYTON CENTRAL TAXI RANK LOAD, PROCEED STRAIGHT INTO TURTON STREET, PROCEED STRAIGHT AND JOIN LURRIE ROAD, TURN LEFT INTO KERK STREET, TURN LEFT INTO R51 PAUL KRUGER ROAD, DROP OFF AND LOAD, TURN RIGHT INTO BEDFONTEIN ROAD DROP OFF AND LOAD, TURN RIGHT INTO N12, OFF RAMP AND TURN RIGHT INTO ATLAS ROAD DROP OFF AND LOAD ALONG THE ROUTE, TURN RIGHT INTO FINCH ROAD, TURN LEFT INTO ATLAS TAXI RANK DROP OFF AND LOAD AND RETURN BACK SAME ROUTE TO DAVEYTON CENTRAL TAXI RANK.
- 7.1.1.9. LAS VEGAS TAXI RANK (ETWATWA) (Origin), SPRINGS STATION MAIN TAXI RANK (Destination) -GPEMMBTA0124(1000PE1000OS00051000)FROM LASVEGAS TAXI RANK (ETHWATHWA) LOAD, TURN LEFT INTO EISELEN STREET, TURN RIGHT INTO R555, PROCEED STRAIGHT INTO PANSY STREET, PROCEED STRAIGHT INTO MAIN WELGEDACHT DROP OFF AND LOAD, TURN LEFT INTO R29 SPRINGS ROAD DROP OFF AND LOAD, TURN RIGHT INTO SECOND STREET DROP OFF AND LOAD, PROCEED STRAIGHT INTO SPRINGS STATION TAXI RANK DROP OFF AND LOAD AND RETURN BACK SAME ROUTE TO LASVEGAS TAXI RANK(ETHWATHWA).
- 7.1.1.1 DUNSWART STATION TAXI RANK (Origin), ATLAS TAXI RANK (Destination) -GPEMMBTA0123(1000P81000J400050998)FROM DUNSWART STATION TAXI RANK LOAD, TURN LEFT INTO COMMISIONER STREET, TURN RIGHT INTO MAIN REEF ROAD, TURN LEFT INTO EDWARD STREET DROP OFF

AND LOAD, TURN RIGHT INTO SUNNYSIDE STREET DROP OFF AND LOAD, TURN RIGHT INTO LAKEFIELD ROAD DROP OFF AND LOAD, PROCEED STRAIGHT INTO MAIN REEF ROAD DROP OFF AND LOAD, TURN LEFT INTO FUELED STREET DROP OFF AND LOAD, PROCEED STRAIGHT INTO MERCURY STREET DROP OFF AND LOAD, PROCEED STRAIGHT INTO ATLAS TAXI RANK DROP OFF AND LOAD AND RETURN BACK SAME ROUTE TO DUNSWART STATION TAXI RANK.

- 7.1.1.1 BENONI STATION TAXI RANK (Origin), OAKMOOR A (OAKMOOR STATION) (Destination) -GPEMMBTA0121(1000P11000J00050997)FROM BENONI STATION TAXI RANK LOAD,TURN LEFT INTO LURTON ROAD,TURN LEFT INTO LIVERPOOL ROAD, TURN RIGHT INTO HARPUR AVENUE,TURN LEFT INTO BUNYAN STREET, PROCEED STRAIGHT INTO GREAT NORTH ROAD,TURN RIGHT INTO HIGH ROAD,PROCEED STRAIGHT INTO R23,TURN RIGHT INTO WORTHS STREET,TURN LEFT INTO OAKMORE STATION TAXI RANK DROP OFF AND LOAD AND RETURN BACK SAME ROUTE TO BENONI STATION TAXI RANK.
- 7.1.1.1 LAKESIDE TAXI RANK (Lake Side Mall) (Origin), SEYISO & EISELEN STREET TEMPORARY ALLOCATED TAXI RANK (DAVEYTON) (Destination) - GPEMMBTA0103(1384361A2UYM00050996)FROM TEMPORARY ALLOCATED TAXI RANK NEXT TO LAKESIDE MALL IN BENONI LOAD, TURN LEFT INTO VOORTREKKER STREET, TURN LEFT INTO KEMPSTON STREET, TURN RIGHT INTO WILLSTEAD STREET, TURN LEFT INTO PRINCESS STREET, PROCEED STRAIGHT AND JOIN NEW MODDER ROAD, TURN LEFT INTO DAVEYTON ROAD, PROCEED STRAIGHT INTO HEALD STREET DROP OFF AND LOAD, PROCEED STRAIGHT INTO MATHEWSON STREET DROP OFF AND LOAD, PROCEED STRAIGHT INTO PHASWANA STREET DROP OFF AND LOAD, PROCEED STREET INTO NGOMANE STREET DROP OFF AND LOAD, PROCEED STRAIGHT INTO MPISANE STREET DROP OFF AND LOAD.PROCEED STRAIGHT INTO TRAFFIC CIRCLE DROP OFF AND LOAD.PROCEED STRAIGHT INTO EISELEN STREEET DROP OFF AND LOAD, PROCEED STRAIGHT INTO DAVEYTON MALL TAXI RANK DROP OFF AND LOAD, PROCEED STRAIGHT INTO EISELEN AND DUNGENI STREET DROP OFF AND LOAD, PROCEED STRAIGHT INTO WESLEY, PROCEED STRAIGHT INTO GUMEDE STREET, PROCEED STRAIGHT INTO THITHA THEATRE DROP OFF AND LOAD, PROCEED STRAIGHT INTO TUTON STREET DROP OFF AND LOAD, PROCEED STRAIGHT INTO CATHOLIC CHURCH DROP OFF AND LOAD, PROCEED STRAIGHT INTO GUMBI STREET DROP OFF AND LOAD PROCEEED STRAIGHT INTO KWA KHUMALO SHOP DROP OFF AND LOAD PROCEED STRAIGHT INTO POLONY PASSAGE DROP OFF AND LOAD. PROCEED STRAIGHT INTO NKABINDE STREET DROP OFF AND LOAD, PROCEED STRAIGHT INTO BHEKUZULU AND EISELEN STREET DROP OFF AND LOAD, PROCEED STRAIGHT INTO INAMA STREET DROP OFF AND LOAD, PROCEED STRAIGHT INTO SEYISO AND EISELEN TEMPORARY ALLOCATED TAXI RANK DROP- OFF AND LOAD AND RETURN BACK SAME ROUTE TO LAKESIDE TAXI RANK.
- 7.1.1.1 DAVEYTON CENTRAL TAXI RANK (Origin), ATLASVILLE TAXI RANK (Destination) -GPEMMBTA0134(1000P81000P700050995)FROM DAVEYTON CENTRAL TAXI RANK LOAD, PROCEED STRAIGHT INTO TURTON STREET, PROCEED STRAIGHT AND JOIN LURRIE ROAD, TURN LEFT INTO KERK STREET, TURN LEFT INTO R51 PAUL KRUGER ROAD, DROP OFF AND LOAD, TURN RIGHT INTO BEDFONTEIN ROAD DROP OFF AND LOAD, TURN RIGHT INTO N12, OFF RAMP AND TURN RIGHT INTO ATLAS ROAD DROP OFF AND LOAD ALONG THE ROUTE, TURN RIGHT INTO FINCH ROAD, TURN LEFT INTO ATLAS TAXI RANK DROP OFF AND LOAD AND RETURN BACK SAME ROUTE TO DAVEYTON CENTRAL TAXI RANK.
- 7.1.1.1 BARCELONA TAXI RANK (Origin), RYNFIELD TEMPORARY ALLOCATED TAXI RANK (Destination) -GPEMMBTA0133(1000PD1203E900050994)FROM BARCELONA TAXI RANK LOAD, PROCEED STRAIGHT INTO MORGAN MTEBATEBA ROAD, PROCEED STRAIGHT INTO DURANT ROAD, PROCEED STRAIGHT INTO SPRINGS ROAD DROP OFF AND LOAD, TURN LEFT INTO PRETORIA ROAD DROP OFF AND LOAD, PROCEED STRAIGHT INTO HASSIE PARK IN RYNFIELD DROP OFF AND LOAD AND RETURN BACK SAME ROUTE TO BARCELONA TAXI RANK.
- 7.1.1.1 LAS VEGAS TAXI RANK (ETWATWA) (Origin), SPRINGS STATION MAIN TAXI RANK (Destination) -GPEMMBTA0132(1000BX1000P500050993)FROM LASVEGAS TAXI RANK (ETWATWA) LOAD,TURN LEFT INTO EISELEN STREET,TURN RIGHT INTO R555, PROCEED STRAIGHT INTO PANSY STREET,PROCEED STRAIGHT INTO MAIN WELGEDACHT DROP OFF AND LOAD,TURN LEFT INTO R29 SPRINGS ROAD DROP OFF AND LOAD,TURN RIGHT INTO SECOND STREET DROP OFF AND LOAD,PROCEED STRAIGHT INTO SPRINGS STATION TAXI RANK DROP OFF AND LOAD AND RETURN BACK SAME ROUTE TO LASVEGAS TAXI RANK(ETWATWA).
- 7.1.1.1 LAKESIDE TAXI RANK (Lake Side Mall) (Origin), DUNGENI (Daveyton) (Destination) -GPEMMBTA0102(1000P21383T900050992)FROM LAKESIDE MALL TAXI RANK LOAD, TURN LEFT INTO VOORTREKKER STREET, TURN LEFT INTO KEMPSTON STREET, TURN RIGHT INTO WILLSTEAD STREET, TURN LEFT INTO PRINCESS STREET, PROCEED STRAIGHT AND JOIN NEW MODDE ROAD, TURN LEFT INTO DAVEYTON ROAD, PROCEED STRAIGHT INTO HEALD STREET DROP OFF AND LOAD , PROCEED STRAIGHT INTO MATHEWSON STREET DROP OFF AND LOAD, PROCEED STRAIGHT INTO BRITS STREET DROP OFF AND LOAD, U-TURN AT MATHEWSON STREET, TURN LEFT INTO SEHOKO STREET DROP OFF AND LOAD, PROCEED STRAIGHT INTO THONGA STREET DROP OFF AND LOAD, TURN LEFT INTO DUNGENI STREET DROP OFF AND LOAD, U-TURN AT DUNGENI STREET, INTO EISELEN STREET DROP OFF AND LOAD AND RETURN BACK SAME ROUTE TO LAKESIDE TAXI RANK.
- 7.1.1.1 BENONI STATION TAXI RANK (Origin), Groblersdal (Groblersdal) (Destination) -GPEMM(BTALD)0169(1000P15201NM10198865)FROM BENONI STATION TAXI RANK LOAD, TURN LEFT INTO

LUTON ROAD, TURN LEFT INTO LIVERPOOL ROAD, TURN RIGHT INTO HARPUR AVENUE, TURN RIGHT INTO VOORTREKKER STREET, TURN LEFT INTO R23, PROCEED STRAIGHT AND JOIN SNAKE ROAD, PROCEED STRAIGHT AND JOIN PRETORIA ROAD R25 (BAPSFONTEIN), PROCEED STRAIGHT AND PASS BRONKHORSPRUIT, PAS VERENA, PROCEED STRAIGHT AND PAASS DENNILTON. TURNRIGHTITNO R25, PROCEED STRAIGHT AND JOIN VAN RIEBEECK STREET, TURN RIGHT INTO VOORTREKKER STREET, TURN LEFT INTO KLIP STREET INTO GROBLERSDAL TAXI RANK DROP OFF AND LOAD AND RETURN BACK SAME ROUTE TO BENONI STATION TAXI RANK.

- 7.1.1.1 DUNSWART STATION TAXI RANK (Origin), SIYABUSWA TAXI RANK (Destination) -GPEMM(BTALD)0166(1001JS10024O10198864)FROM DUNSWART STATION TAXI RANK LOAD, TURN LEFT COMMISSIONER STREET, TURN RIGHT INTO MAIN REEF ROAD PROCEED STRAIGHT AND JOIN PRINCESS AVENUE, PROCEED STRAIGHT AND JOIN NEW MODDER ROAD,TURN LEFT INTO SNAKE ROAD,PROCEED STRAIGHT AND JOIN PRETORIA ROAD, PROCEED STRAIGHT AND JOIN BAPSFONTAIN R25, TURN LEFT INTO EKANDUSTRIA R568,PROCEED STRAIGHT AND PASS KWA-MHLANGA, PROCEED STRAIGHT AND PASS VAALBANK TURN RIGHT INTO MAPHOHLA INTO SIYABUSWA TAXI RANK DROP OFF AND LOAD AND RETURN BACK SAME ROUTE TO DUNSWART STATION TAXI RANK.
- 7.1.1.1 DUNSWART STATION TAXI RANK (Origin), Dennilton (Greater Groblersdal Rural) (Destination) -GPEMM(BTALD)0145(1001JS5200UX10198863)FROM DUNSWART STATION TAXI RANK LOAD, TURN LEFT INTO COMMISIONER STREET,TURN RIGHT INTO MAIN REEF,PROCEED STRAIGHT INTO PRINCESS, PROCEED STRAIGHT AND JOIN NEW MODDER ROAD,TURN LEFT INTO SNAKE ROAD,INTO PRETORIA ROAD, PROCEED STRAIGHT INTO R25 (BAPSFONTEIN),PROCEED STRAIGHT AND PASS BRONKHORSTPRUIT,PROCEED STRAIGHT AND PASS VERENA DROP OFF ALONG THE ROUTE,PROCEED STRAIGHT INTO DENNILTON, TURN RIGHT INTO DENNILTON TAXI RANK DROP OFF AND LOAD AND RETURN SAME ROUTE TO DUNSWART STATION AXI RANK.
- 7.1.1.2 BENONI STATION TAXI RANK (Origin), Piet Retief (Piet Retief) (Destination) -GPEMM(BTALD)0141(1000P18201I410198861)FROM BENONI STATION TAXI RANK LOAD, TURN LEFT INTO LUTON ROAD, TURN RIGHT INTO LIVERPOOL ROAD, TURN LEFT INTO LANCASTER ROAD,TURN LEFT INTO R23,TURN RIGHT INTO MAIN REEF ROAD, TURN RIGHT INTO R51,TURN LEFT INTO FOURTH STREET,TURN LEFT INTO R29,ERMELO ROAD,PROCEED STRAIGHT AND PASS BETHAL N17,PROCEED STRAIGHT INTO ERMELLO R29,PROCEED STRAIGHT AND TURN RIGHT INTO PIET RETIEF ,TURN RIGHT INTO VOORTREKKER STREET INTO PIET RETIEF TAXI RANK DROP OFF AND LOAD AND RETURN BACK SAME ROUTE TO BENONI STATION TAXI RANK.
- 7.1.1.2 ETWATWA WEST TAXI RANK (Origin), BENONI TRAFFIC CIRCLE CORNER OF LIVERPOOL, BIRNMINGHAM & READING STREET (Destination) GPEMMBTA0116A2(1001JI1000XP00051289)FROM BARCELONA TAXI RANK LOAD,PROCEED STRAIGHT INTO ETWATWA WEST TAXI RANK LOAD,PROCEED STRAIGHT INTO KOPIE MOTEBANG AVENUE,TURN RIGHT INTO HOLLFONTEIN ROAD,TURN RIGHT INTO N12,OFF RAMP INTO SNAKE ROAD,TURN RIGHT INTO NEW MODDER ROAD,PROCEED STRAIGHT AND JOIN AMPHILL ROAD DROP OFF AND LOAD, TURN LEFT INTO KIMBOLTON ROAD DROP OFF AND LOAD,PROCEED STRAIGHT AND JOIN LIVERPOOL ROAD,TURN RIGHT INTO LURTON ROAD DROP OFF AND LOAD,TURN LEFT INTO BIRMINGHAM ROAD DROP OFF AND LOAD,PROCEED STRAIGHT INTO BIRMINGHAM ROAD DROP OFF AND LOAD,PROCEED STRAIGHT INTO TRAFFIC CIRCLE AT BIRMINGHAM,LIVERPOOL AND READING STREET DROP OFF AND LOAD AND RETURN BACK SAME ROUTE TO ETWATWA WEST TAXI RANK.
- 7.1.1.2 ETWATWA WEST TAXI RANK (Origin), BENONI TRAFFIC CIRCLE CORNER OF LIVERPOOL, BIRNMINGHAM & READING STREET (Destination) GPEMMBTA0116A1(1001JI1000XP00051288)FROM BARCELONA TAXI RANK LOAD,PROCEED STRAIGHT INTO ETWATWA WEST TAXI RANK LOAD,PROCEED STRAIGHT INTO KOPIE MOTEBANG AVENUE,TURN RIGHT INTO HOLLFONTEIN ROAD,TURN RIGHT INTO N12,OFF RAMP INTO TOM JONES,TURN RIGHT INTO HARPUR STREET DROP OFF AND LOAD,TURN LEFT INTO LIVERPOOL STREET DROP OFF AND LOAD ,TURN LEFT INTO BIRMINGHAM ROAD DROP OFF AND LOAD,PROCEED STRAIGHT INTO BIRMINGHAM ROAD DROP OFF AND LOAD,PROCEED STRAIGHT INTO AND READING STREET DROP OFF AND LOAD AND RETURN BACK SAME ROUTE TO ETWATWA WEST TAXI RANK.
- 7.1.1.2 LAKESIDE TAXI RANK (Lake Side Mall) (Origin), FOURWAY STOP BP GARAGE TEMPORARY ALLOCATED TAXI RANK (BAPSFONTEIN) (Destination) - GPEMMBTA0110(1000P21000P800051282)FROM BENONI LAKESIDE TAXI RANK LOAD, TURN RIGHT INTO VOORTREKKER STREET, PROCEED AND JOIN SEVENTH STREET, TURN RIGHT INTO FIFTH STREET, TURN LEFT INTO PRETORIA ROAD, PROCEED STRAIGHT INTO BAPSFONTEIN FOURWAY STOP BP GARAGE TEMPORARY ALLOCATED TAXI RANK DROP OFF AND LOAD AND RETURN BACK SAME ROUTE TO BENONI LAKESIDE TAXI RANK.
- 7.1.1.2 LAKESIDE TAXI RANK (Lake Side Mall) (Origin), NORTHMEAD TAXI RANK (Destination) -GPEMMBTA0109(1000P21000J400051281)FROM BENONI LAKESIDE TAXI RANK LOAD, PROCEED STRAIGHT

INTO KEMPSTON STREET, TURN RIGHT INTO VOORTREKKER STREET, PROCEED STRAIGHT AND JOIN SEVENTH STREET, TURN RIGHT INTO WEBB STREET, PROCEED STRAIGHT AND JOIN HANNEKOM STREET, TURN LEFT INTO OAK STREET, PROCEED STRAIGHT AND JOIN BENONI ROAD, TURN RIGHT INTO QUEENSBERRY STREET DROP OFF AND LOAD, TURN LEFT AND TURN RIGHT INTO HIGH ROAD, PROCEED STRAIGHT INTO GREAT NORTH ROAD DROP OFF AND LOAD, TURN RIGHT INTO BAILEY STREET DROP OFF AND LOAD, PROCEED STRAIGHT INTO STOCKROSS STREET, PROCEED STRAIGHT INTO SOUTHY STREET DROP OFF AND LOAD, PROCEED STRAIGHT INTO MAIN ROAD, PROCEED STRAIGHT INTO NORTHMEAD TAXI RANK DROP OFF AND LOAD AND RETURN BACK SAME ROUTE BACK TO BENONI LAKESIDE TAXI RANK.

- 7.1.1.2 DAVEYTON CENTRAL TAXI RANK (Origin), FARAMEYER HOSPITAL ROAD TAXI RANK (Destination) -GPEMMBTA0108(1000P81000KP00051280)FROM DAVEYTON CENTRAL TAXI RANK LOAD,PROCEED STRAIGHT INTO TURTON STREET,PROCEED STRAIGHT AND JOIN LURRIE ROAD,TURN LEFT INTO KERK STREET,PROCEED STRAIGHT INTO KINGSWAY ROAD, TURN RIGHT INTO PUTFONTEIN, PROCEED STRAIGHT INTO N12,TURN LEFT INTO TOM JONES STREET,TURN RIGHT INTO GREAT NORTH ROAD,TURN LEFT INTO MAIN ROAD,TURN RIGHT INTO BAILEY ROAD,PROCEED STRAIGHT AND JOIN MERCURY STREET,TURN RIGHT INTO SOUTHY STREET,PROCEED STRAIGHT INTO KEI STREET,PROCEED STRAIGHT INTO HOSPITAL ROAD TURN LEFT INTO HOSPITAL TAXI RANK DROP OFF AND LOAD AND RETURN BACK SAME ROUTE TO DAVEYTON CENTRAL TAXI RANK.
- 7.1.1.2 ETWATWA WEST TAXI RANK (Origin), DUNSWART STATION TAXI RANK (Destination) -GPEMMBTA0107A1(1001JI1000J300051279)FROM BARCELONA TAXI RANK LOAD,PROCEED STRAIGHT INTO TWATWA WEST TAXI RANK LOAD,PROCEED STRAIGHT INTO KOPIE MOTEBANG AVENUE,TURN RIGHT INTO HOLLFONTEIN ROAD,TURN RIGHT INTO N12,OFF RAMP INTO ATLAS ROAD, TURN RIGHT INTO COMMISIONER STREET,PROCEED STRAIGHT INTO DUNSWARD STATION TAXI RANK DROP OFF AND LOAD AND RETURN BACK SAME ROUTE TO TWATWA WEST TAXI RANK.
- 7.1.1.2 ETWATWA EAST LASVEGAS TAXI RANK (Origin), DUNSWART STATION TAXI RANK (Destination) -GPEMMBTA0107(1001JI1000J200051278)FROM ETWATWA EAST LASVEGAS TAXI RANK LOAD,PROCEED STRAIGHT INTO EISELEN STREET,TURN RIGHT INTO MADIKIZELA STREET ,PROCEED STRAIGHT AND TURN RIGHT INTO HOLLFONTEIN ROAD,TURN RIGHT INTO N12,OFF RAMP INTO ATLAS ROAD,TURN RIGHT INTO COMMISIONER STREET,PROCEED STRAIGHT INTO DUNSWARD STATION TAXI RANK DROP OFF AND LOAD AND RETURN BACK SAME ROUTE TO THWATHWA EAST LASVEGAS TAXI RANK.
- 7.1.1.2 BENONI STATION TAXI RANK (Origin), BARCELONA TAXI RANK (Destination) -GPEMMBTA0119(1000P11000PD00050981)FROM BENONI STATION TAXI RANK LOAD, TURN LEFT INTO LURTON ROAD, TURN LEFT INTO LIVERPOOL ROAD, TURN RIGHT INTO HAPUR AVENUE, TURN LEFT INTO BUNYAN STREET, TURN RIGHT INTO N12, OFF-RAMP AND TURN LEFT INTO PUTFONTEIN ROAD DROP OFF AND LOAD, TURN LEFT INTO R51 DROP OFF AND LOAD, PROCEED STRAIGHT INTO DURANT ROAD DROP OFF AND LOAD, PROCEED STRAIGHT INTO MORGAN TEBATABA ROAD DROP OFF AND LOAD, PROCEED STRAIGHT INTO BARCELONA TAXI RANK DROP OFF AND LOAD AND RETURN BACK SAME ROUTE TO BENONI STATION TAXI RANK,
- 7.1.1.2 DAVEYTON MAIN TAXI RANK (Origin), OAKMORE STATION TAXI RANK (Destination) -GPEMMBTA0118(1000J21000J300050980)FROM DAVEYTON MAIN TAXI RANK LOAD, TURN RIGHT INTO EISELEN STREET, PROCEED STRAIGHT INTO HEALD STREET, TURN RIGHT INTO KINGSWAY ROAD, TURN RIGHT INTO R51, TURN LEFT INTO SPRINGS ROAD, PROCEED STRAIGHT AND TURN RIGHT INTO PRETORIA ROAD, TURN LEFT INTO PUTFONTEIN ROAD, TURN RIGHT INTO R23, TURN RIGHT INTO OLD PRETORIA ROAD, TURN LEFT INTO OAKMOOR STATION TAXI RANK DROP OFF AND LOAD AND RETURN BACK SAME ROUTE TO DAVEYTON MAIN TAXI RANK.
- 7.1.1.3 ETWATWA EAST LASVEGAS TAXI RANK (Origin), BENONI TRAFFIC CIRCLE CORNER OF LIVERPOOL, BIRNMINGHAM & READING STREET (Destination) - GPEMMBTA0116(1000P81000XP00050977)FROM ETWATWA EAST LASVEGAS TAXI RANK LOAD,INTO EISELEN STREET,PROCEED STRAIGHT AND TURN RIGHT INTO MADIKIZELA STREET,TURN RIGHT INTO HOLLFONTEIN PROCEED STRAIGHT AND JOIN N12, OFF RAMP INTO SNAKE ROAD TURN RIGHT INTO NEW MODDER ROAD,PROCEED STRAIGHT AND JOIN AMPHILL ROAD DROP OFF AND LOAD, TURN LEFT INTO TOM JONES STREET DROP OFF AND LOAD,TURN RIGHT INTO HAPUR AVENUE DROP OFF AND LOAD, TURN LEFT INTO LIVERPOOL ROAD,TURN RIGHT INTO LURTON ROAD DROP OFF AND LOAD,TURN LEFT INTO BIRMINGHAM ROAD DROP OFF AND LOAD,PROCEED STRAIGHT INTO TRAFFIC CIRCLE AT BIRMINGHAM,LIVERPOOL AND READING DROP OFF AND LOAD AND RETURN BACK SAME ROUTE TO ETWATWA EAST LASVEGAS TAXI RANK.
- 7.1.1.3 DAVEYTON MAIN TAXI RANK (Origin), NORTHMEAD TAXI RANK (Destination) -GPEMMBTA0131(1205LB1000P500050976)FROM DAVEYTON TAXI RANK LOAD,PROCEED STRAIGHT INTO TURTON STREET, PROCEED STRAIGHT INTO LURRIE ROAD,TURN LEFT INTO KERK STREET,TURN LEFT INTO R51,TURN RIGHT INTO PUTFONTEIN ROAD,TURN RIGHT INTO N12, OFF RAMP INTO SNAKE ROAD,TURN RIGHT INTO PRETORIA ROAD,TURN LEFT INTO ELEVENTH STREET,TURN RIGHT INTO O'LERRYMEIL STREET,PROCEED STRAIGHT INTO STOCKROSS STREET,PROCEED STRAIGHT AND JOIN HANNEKOM

STREET, PROCEED STRAIGHT INTO WEBB STREET DROP OFF AND LOAD, TURN RIGHT INTO GREAT NBORTH ROAD DROP OFF AND LOAD, TURN LEFT INTO HOSPITAL ROAD DROP OFF AND LOAD, TURN LEFT INTO NORTHMEAD TAXI RANK DROP OFF AND LOAD AND RETURN BACK SAME ROUTE TO DAVEYTON TAXI RANK .

- 7.1.1.3 BENONI STATION TAXI RANK (Origin), PRETORIA BOSMAN STATION TAXI RANK (Destination) -GPEMMBTA0114(1000P71000L810050975)FROM BENONI STATION TAXI RANK LOAD,PROCEED STRAIGHT INTO LURTON ROAD, TURN LEFT INTO LIVERPOOL STREET,TURN RIGHT INTO HARPUR AVENUE,TURN LEFT INTO BUNYAN STREET,PROCEED STRAIGHT AND JOIN GREAT NORTH ROAD,TURN RIGHT INTO HIGH ROAD,PROCEED STRAIGHT AND JOIN R25 (OLIFANTS ROAD) TURN RIGHT INTO FREEWAY R21,PROCEED STRAIGHT INTO MANDELA DRIVE ,TURN LEFT INTO BOSMAN STREET, PROCEED STRAIGHT INTO BOSMAN STATION TAXI RANK DROP OFF AND LOAD AND RETURN BACK SAME ROUTE TO BENONI TAXI RANK.
- 7.1.1.3 BENONI STATION TAXI RANK (Origin), DAVEYTON MAIN TAXI RANK (Destination) -GPEMMBTA0113(1000XP1001FJ10050974)FROM BENONI STATION TAXI RANK LOAD, TURN LEFT INTO LIVERPOOL ROAD, TURN RIGHT INTO HARPER AVENUE, TURN RIGHT INTO VOORTREKKER STREET, TURN LEFT INTO SNAKE ROAD, TURN RIGHT INTO MAIN REEF ROAD, TURN LEFT INTO DAVEYTON ROAD, PROCEED STRAIGHT AND JOIN HEALD STREET, PROCEED STRAIGHT INTO PHASWANE STREET DROP OFF AND LOAD, PROCEED STRAIGHT INTO NGOMANE STREET DROP OFF AND LOAD, PROCEED STRAIGHT INTO DUNGENI STREET DROP OFF AND LOAD, PROCEED STRAIGHT INTO SEHOKO STREET DROP OFF AND LOAD, PROCEED STRAIGHT INTO MOCKE STREET DROP OFF AND LOAD, PROCEED STRAIGHT INTO RAMZA STREET DROP OFF AND LOAD, PROCEED STRAIGHT INTO SEHOKO STREET DROP OFF AND DONG STREET DROP OFF AND LOAD, PROCEED STRAIGHT INTO GUMEDE STREET DROP OFF AND LOAD, PROCEED STRAIGHT INTO THONGA STREET DROP OFF AND LOAD, PROCEED STRAIGHT INTO ISIGALO STREET DROP OFF AND LOAD, PROCEED STRAIGHT INTO GUMEDE STREET DROP OFF AND LOAD, PROCEED STRAIGHT INTO TURTON STREET DROP OFF AND LOAD, PROCEED STRAIGHT INTO MOLOKO STREET DROP OFF AND LOAD,PROCEED STRAIGHT INTO EISELEN STREET DROP OFF AND LOAD,TURN LEFT INTO SEYISO STREET,TURN RIGHT INTO MOLOKO STREET DROP OFF AND LOAD,TURN LEFT INTO EISELEN STREET,PROCEED STRAIGHT INTO DAVEYTON MAIN TAXI RANK DROP OFF AND LOAD AND RETURN BACK SAME ROUTE TO BENONI STATION TAXI RANK.
- 7.1.1.3 DAVEYTON CENTRAL TAXI RANK (Origin), KING WILLIAMSTOWN TAXI RANK (Destination) -GPEMM(BTALD)1121(1001JU10024Q00198871)FROM DAVEYTON CBD TAXI RANK LOAD,TURN RIGHT INTO EISELEN STREET, PROCEED STRAIGHT INTO HEADLD STREET,TURN RIGHT INTO KINGSWAY ROAD,TURN LEFT INTO PAUL KRUGER ROAD R51, TURN LEFT INTO N1, TURN RIGHT INTO 12, PROCEED STRAIGHT AND PASS THE FOLLOWING TOWNS :SASOL, KROONSTAD, VENTERSBURG,WYNBURG,BLOEMFONTEIN, RIEDERSBURG,SMITHFIELD,ROUXVILLE,PROCEED STRAIGHT INTO ALIWAL NORTH, DROP OFF,PROCEED STRAIGHT INTO JAMESTOWN DROP OFF,PROCEED STRAIGHT INTO QUEENSTOWN DROP OFF,PROCEED STRAIGHT INTO CATHCART DROP OFF,PROCEED STRAIGHT INTO STUTTERHEIM DROP OFF,PROCEED STRAIGHT AND TURN RIGHT INTO R46,PROCEED STRAIGHT INTO KING WILLIAM STOWN ,INTO KING WILLIAMSTOWN TAXI RANK DROP OFF AND LOAD AND RETURN BACK SAME ROUTE TO DAVEYTON CBD TAXI RANK .
- 7.1.1.3 DAVEYTON CENTRAL TAXI RANK (Origin), Ermelo (Ermelo) (Destination) -GPEMM(BTALD)0140(1001JU82026010198869)FROM DAVEYTON CBD TAXI RANK LOAD,TURN RIGHT INTO EISELEN STREET,PROCEED STRAIGHT AND JOIN HEALD STREET, TURN RIGHT KINGSWAY ROAD, TURN LEFT INTO PAUL KRUGER ROAD R51,TURN LEFT INTO FOURTH STREET, TURN LEFT INTO ERMELO ROAD R29 ,PROCEED STRAIGHT AND PASS BETHAL N17 ,PROCEED STRAIGHT AND TURN RIGHT INTO ERMELO TAXI RANK DROP OFF AND LOAD AND RETURN BACK SAME ROUTE TO DAVEYTON CBD TAXI RANK.
- 7.1.1.3 BENONI STATION TAXI RANK (Origin), Vryheid Taxi Rank (Destination) -GPEMM(BTALD)1133(1000P12001A410198868)BENONI STATION TAXI RANK VRYHEID TAXI RANK FROM BENONI STATION TAXI RANK LOAD, TURN RIGHT INTO LUTON ROAD, TURN RIGHT INTO LIVERPOOL STREET, TURN LEFT INTO LANCASTER ROAD, TURN RIGHT INTO R23 HEIDELBURG ROAD, TURN LEFT INTO N3, TURN LEFT ITNO R23, PROCEED STRAIGHT INTO BALFOUR ROAD, PROCEED STRAIGHT INTO STANDERTON, TURN RIGHT INTO WALTER SISULU DRIVE, TURN LEFT INTO DR. NELSON MANDELA DRIVE, RETURN BACK TO R23.PROCEED STRAIGHT INTO DAN PIENAAR STREET IN VOLKRUST TURN LEFT INTO JOUBERT STREET. TURN RIGHT INTO LAINGSNEK STREET, PROCEED STRAIGHT INTO N11, PROCEED STRAIGHT AND TURN RIGHT INTO ALLEN STREET IN NEW CASTLE, INTO NEWCASTLE TAXI RANK DROP OFF, TURN LEFT INTO ALLEN STREET, PROCEED STRAIGHT AND JOIN N11, PROCEED STRAIGHT AND TURN LEFT INTO R68, TURN LEFT INTO R621, PROCEED STRAIGHT INTO KARREL LANDMAN STREET, TURN LEFT INTO VICTORIA STREET, INTO DUNDEE TAXI RANK DROP OFF, PROCEED STRAIGHT INTO R34, PROCEED STRAIGHT AND PASS KNGSLEY, BLOODRIVER, PROCEED STRAIGHT INTO CHURH STREEET, TURNLEFT INTO VRYHEID TAXI RANK DROP OFF AND LOAD AND RETURN BACK SAME ROUTE TO BENONI STATION TAXI RANK.
- 7.1.1.3 Daveyton Central (Daveyton Central) (Origin), Burgersfort Taxi Rank (Destination) -GPEMM(BTALD)0147(1000P85000ZA10198850)FROM DAVEYTON CBD TAXI RANK LOAD ,TURN RIGHT INTO EISELEN STREET,PROCEED STRAIGHT AND JOIN HEALD STREET, TURN RIGHT INTO KINGSWAY STREET, TURN LEFT INTO PAUL KRUGER ROAD R51, TURN LEFT INTO N12 WITBANK, PROCEED STRAIGHT AND JOIN N4,PROCEED STRAIGHT AND PASS TOLL GATE,TURN LEFT INTO VAN DYKSDRIFT,TURN RIGHT INTO HOSPITAL ROAD,PROCEED STRAIGHT INTO CHURCH STREET,TURN RIGHT INTO COWAN NTULI

STREET, TURN LEFT INTO MEYER STREET, PROCEED STRAIGHT INTO R555, PROCEED STRAIGHT AND PASS STEELPOORT, TURN RIGHT INTO R555, TURN LEFT INTO BURGESFORT TAXI RANK DROP OFF AND LOAD AND RETURN BACK SAME ROUTE TO DAVEYTON CBD TAXI RANK.

- 7.1.1.3 BENONI STATION TAXI RANK (Origin), Jane Furse Taxi rank(Ngwaritsi) (Destination) -GPEMM(BTALD)0143(1000P15000ZM10198782)FROM BENONI STATION RAXI RANK LOAD TURN LEFT INOT LUTON ROAD TURN RIGHT INTO LIVERPOOL ROAD TURN LEFT IOHARPUR STREET TURN RIGHT INO VOORTREEKEER TURN LEFT IO SNAKE ROAD PROCEED STRAIGHT ADNJOIN PRETORIA ROAD PROCEED STRAIGHT INO BAPSFONTEIN R25 PROCEED STRAIGHT INTO BRONKHORSTSPRUIT PROCEES INO DENNILTON PROCEED STRAIGHT INO GROBLESDAL PROCEED INTO STRAIGHT INO MOTETEMA PROCEED STRAIGHT INO TEFELKOP PROCEED STRAIGHT INTO MOSTERLOOS PROCEED STRAIGHT INO VLEISBOOM (MALAITA) PROCEED STRAIGHT INO NEBO PROCEED STRAIGHT INO GLENCOWIE PROCEED STRAIGHT INTO JANE FURSE TAXI RANK DROP OFF AND LOAD AND RETURN BACK SME ROUTE TO BENONI STATION TAXI RANK. KRUGER ROAD R51 TURN LEFT INTO N12 WITBANK PROCEED STRAIGHT AND JOIN N4 TURN LEFT INTO R40 WHIT RIVER DROP OFF ALONG THE ROUTE PROCEED STRAIGHT WITH R40 TO RETURN BACK SAME ROUTE TO DAVEYTON CBD TAXI RANK.
- 7.1.1.3 Daveyton Central (Daveyton Central) (Origin), Bushbuckridge (Bushbuckridge Rural) (Destination) -GPEMM(BTALD)0144(1000P8820AMP10198781)FROM DAVEYTON CBD TAXI RANK LOAD ,TURN RIGHT INTO EISELEN STREET,PROCEED STRAIGHT AND JOIN HEALD STREET, TURN RIGHT INTO KINGSWAY STREET, TURN LEFT INTO PAUL KRUGER ROAD R51, TURN LEFT INTO N12 WITBANK, PROCEED STRAIGHT AND JOIN N4,TURN LEFT INTO R40 WHITE RIVER,DROP OFF ALONG THE ROUTE,PROCEED STRAIGHT WITH R40 TO HAZYVIEW DROP OFF,PROCEED STRAIGHT INTO PAULIAN DRO OFF,PROCEED STRAIGHT WITH R40 TO BUSHBUCKRIDGE TAXI RANK DROP OFF AND LOAD AND RETURN BACK SAME ROUTE TO DAVEYTON CBD TAXI RANK.
- 7.1.1.4 Daveyton Central (Daveyton Central) (Origin), Umtata Main Rank (Destination) -GPEMM(BTALD)0120A1(1000P830014B10198780)FROM DAVEYTON CBD TAXI RANK LOAD, TURN RIGHT INTO EISELEN STREET, PROCEED STRAIGHT INTO HEADLD STREET, TURN RIGHT INTO KINGSWAY ROAD, TURN LEFT INTO PAUL KRUGER ROAD R51, TURN RIGHT INTO N12, PROCEED STRAIGHT AND PASS HEIDELBURG, VILLIERS, WARDEN, HARRY SMITH, ESCOURT, MOOI RIVER, HOWICK, OFF RAMP INTO R99, TURN RIGHT INTO PIETERMARITZBURG, PROCEED STRAIGHT AMND PASS THE FOLLWING TOWNS RICHMOND, IXOPO, DROP OFF, PROCEED STRAIGHT AINOT UM, ZIMKHULU TAXI RANK DROP OFF, PROCEED STRAIGHT INTO KOKSTAD, DROP OFF, PROCEED STRAIGHT INTO MOUNT AYLIFF, DROP OFF, PROCEED STRAIGHT INTO MOUNT FRERE, DROP OFF, PROCEED STRAIGHT INTO QUMBU DROP OFF, PROCEED STRAIGHT INTO TSOLO DROP OFF, PROCEED STRAIGHT AND TURN RIGHT INTO MADEIRA STREET INTO EAGLES STREET TEMPORARY ALLOCATED TAXI RANK AND RETUIRN BACK SAME ROUTE TO DAVEYTTON CBD TAXI RANK.
- 7.1.1.4 Daveyton Central (Daveyton Central) (Origin), Umtata Main Rank (Destination) -GPEMM(BTALD)0120(1000P830014B10198779)FROM DAVEYTON CBD TAXI RANK LOAD, TURN RIGHT INTO EISELEN STREET, PROCEED STRAIGHT INTO HEALD STREET, TURN RIGHT INTO KINGSWAY ROAD, TURN LEFT INTO PAUL KRUGER ROAD R51, TURN RIGHT INTO N12, TURN LEFT INTO N1, TURN RIGHT INTO 12, PROCEED STRAIGHT AND PASS THE FOLLOWING TOWNS SASOL, KROONSTAD, VENTERSBURG, WYNBURG, BLOEMFONTEIN, RIEDERSBURG, SMITHFIELD, ROUXVILLE, PROCEED STRAIGHT INTO ALIWAL NORTH, DROP OFF, PROCEED STRAIGHT INTO JAMESTOWN DROP OFF, PROCEED STRAIGHT INTO DODRECHT DROP OFF, PROCEED STRAIGHT INTO INDWE DROP OFF, PROCEED STRAIGHT INTO ELLIOT DROP OFF, PROCEED STRAIGHT INTO CALA DROP OFF, PROCEED STRAIGHT INTO ENGCOBO, DROP OFF, PROCEED STRAIGHT INTO UMTATA EAGLES TEMPORARY ALLOCATED TAXI RANK, DROP OFF AND LOD AND RETURN BACK SAME ROUTE TO DAVEYTON CBD TAXI RANK.
- 7.1.1.4 BENONI STATION TAXI RANK (Origin), Kwamhlanga (Kwamahlanga) (Destination) -GPEMM(BTALD)0101(1000P18201D610198778)FROM BENONI STATION TAXI RANK LOAD,PROCEED STRAIGHT INTO LUTON ROAD,TURN LEFT INTO LIVERPOOL ROAD,TURN RIGHT INTO HARPUR AVENUE,TURN RIGHT INTO VOORTREKKER STREET,TURN LEFT INTO RANGEVIEW ROAD,PROCEED STRAIGHT AND JOIN SNAKE ROAD,PROCEED STRAIGHT AND JOIN PRETORIA ROAD,PROCEED STRAIGHT AND JOIN R25,BAPSFONTEIN ROAD,TURN LEFT INTO R568,PROCEED STRAIGHT INTO EKANGALA DROP OFF ALONG THE ROUTE,PROCEED STRAIGHT INTO KWAMHLANGA DROP OFF ALONG THE ROUTE, PROCEED STRAIGHT AND TURN RIGHT INTO KWA MHLANGA TAXI RANK DROP OFF AND LOAD AND RETURN BACK SAME ROUTE TO BENONI STATION TAXI RANK.
- 7.1.1.4 Benoni Taxi Rank (Origin), Leporogong(Lebowakgomo) (Lepelle-Nkumpi Rural) (Destination) -GPEMM(BTALD)0138B(1000XP520ALB10198777)FROM BENONI STATION TAXI RANK LOAD,ITURN LEFT INTO LUTON ROAD,TURN LEFT INTO LIVERPOOL ROAD, TURN RIGHT INTO HAPUR AVENUE,TURN LEFT INTO BUNYAN STREET,PROCEED STRAIGHT AND JOIN GREAT NORTH, TURN RIGHT INTO HIGH ROAD,TURN RIGHT INTO R21,OFF-RAMP AND TURN RIGHT INTO N1, OFF-RAMP AND TURN RIGHT INTO SETTLERS, PROCEED

STRAIGHT AND PASS ROADTAN, ZEBEDIELA, GROOTHOEK, TURN RIGHT TO LEBOWA-KGOMO, HABAKUK CHIKOANE TAXI RANK DROP OFF AND LOAD AND RETURN BACK SAME ROUTE TO BENONI STATION TAXI RANK.

- 7.1.1.4 BENONI STATION TAXI RANK (Origin), Polokwane Indian Centre Taxi rank (Destination) -GPEMM(BTA-LD)0137(1000P150023G10198710)BENONI STATION TAXI RANK TO POLOKWANE TAXI RANK FROM BENONI STATION TAXI RANK LOAD,TURN RIGHT INTO LUTON ROAD,TURN LEFT INTO LIVERPOOL STREET,TURN RIGHT INTO HARPUR STREET,TURN LEFT INTO BUNYAN STREET,PROCEED STRAIGHT AND JOIN GREAT NORTH,TURN RIGHT INTO HIGH ROAD,PROCEED STRAIGHT AND JOIN R23,TURN RIGHT INTO R21,OFF RAMP INTO NI NORTH,TURN LEFT INTO R101,PROCEED STRAIGHT AND PASS NABOOMSPRUIT,POTGIETERRUS,PROCEED STRAIGHT WITH R101, PROCEED STRAIGHT INTO POLOKWANE TOWNLANDS,TURN RIGHT INTO POLOKWANE TAXI RANK DROP OFF AND LOAD AND RETURN BACK SAME ROUTE TO BENONI STATION TAXI RANK.
- 7.1.1.4 DAVEYTON CENTRAL TAXI RANK (Origin), ETWATWA EAST LASVEGAS TAXI RANK (Destination) -GPEMMBTA0158(1000P61001JI00051307)FROM DAVEYTON MAIN TAXI RANK LOAD, TURN LEFT INTO EISELEN STREET,TURN RIGHT INTO EISELEN STREET,TURN LEFT INTO KOPPIE MOTIBANG STREET DROP OFF AND LOAD,PROCEED STRAIGHT INTO LONDON CITY STREET DROP OFF AND LOAD,TURN LEFT INTO NGUNGUNYANE STREET DROP OFF AND LOD,TURN RIGHT ITO EMPILWENI STREET DROP OFF AND LOAD,PROCEED STRAIGHT INTO STATION STREET DROP OFF AND LOAD,TURN LEFT INTO EISELEN STREET DROP OFF AND LOAD,TURN LEFT INTO CHRIS HANI DRIVE DROP OFF AND LOAD, TURN RIGHT INTO MADIKIZELA ROAD DROP OFF AND LOAD,TURN RIGHT INTO GUINEA FOUL STREET DROP OFF AND LOAD,PROCEED STRAIGHT INTO MAIN STREET DROP OFF AND LOAD,TURN LEFT INTO EISELEN STREET DROP OFF AND LOAD TURN RIGHT INTO MAIN STREET DROP OFF AND LOAD,TURN LEFT INTO EISELEN STREET DROP OFF AND LOAD TURN RIGHT INTO ETWATWA EAST (LASVEGAS) TAXI RANK DROP OFF AND LOAD AND RETURN BACK SAME ROUTE TO DAVEYTON MAIN TAXI RANK.
- 7.1.1.4 DAVEYTON MAIN TAXI RANK (Origin), PRETORIA LONG DISTANCE TAX RANK (Destination) -GPEMMBTA0156(1000P81001FJ10051306)FROM DAVEYTON TAXI RANK LOAD,PROCEED STRAIGHT INTO EISELEN STREET,TURN LEFT INTO TURTON STREET,PROCEED STRAIGHT INTO LURRIE ROAD,TURN RIGHT INTO KERK STREET,TURN LEFT INTO GELDENHUIS STREET R32,PROCEED STRAIGHT INTO BIRCH ROAD,PROCEED STRAIGHT AND JOIN ELMA ROAD,PROCEED STRAIGHT AND JOIN THIRD STREET,TURN RIGHT INTO R23,TURN RIGHT INTO R21,PROCEED STRAIGHT INTO MANDELA DRIVE,TURN LEFT INTO BOSMAN STREET,PROCEED STRAIGHT INTO PRETORIA LONG DISTANCE TAXI RANK DROP OFF AND LOAD,AND RETURN BACK SAME ROUTE TO DAVEYTON TAXI RANK.
- 7.1.1.4 BARCELONA TAXI RANK (Origin), RYNFIELD TEMPORARY ALLOCATED TAXI RANK (Destination) -GPEMMBTA0155(1000PD1203E900051305)FROM BARCELONA TAXI RANK LOAD, PROCEED STRAIGHT INTO MORGAN MTEBATEBA ROAD, PROCEED STRAIGHT INTO DURANT ROAD, PROCEED STRAIGHT INTO SPRINGS ROAD DROP OFF AND LOAD, TURN LEFT INTO PRETORIA ROAD DROP OFF AND LOAD, PROCEED STRAIGHT INTO HASSIE PARK IN RYNFIELD DROP OFF AND LOAD AND RETURN BACK SAME ROUTE TO BARCELONA TAXI RANK.
- 7.1.1.4 MAHAMBA TAXI RANK (Origin), KINGSWAY TAXI RANK (Destination) -GPEMMBTA0154(1000BX1000P500051304)FROM APEX INDUSTRIAL TEMPORARY ALLOCATED TAXI RANK LOAD, PROCEED STRAIGHT INTO APEX STREET, TURN RIGHT INTO DE TROIT ROAD, PROCEED STRAIGHT INTO APEX ROAD, TURN LEFT INTO MAIN REEF ROAD, TURN RIGHT INTO R29, TURN LEFT INTO R51 DROP OFF AND LOAD, TURN LEFT INTO KINGSWAY TAXI RANK DROP OFF AND LOAD AND RETURN BACK SAME ROUTE TO APEX INDUSTRIAL TEMPORARY ALLOCATED TAXI RANK.,
- 7.1.1.4 ACTONVILLE CIRCLE TAXI RANK (Origin), KINGSWAY TAXI RANK (Destination) -GPEMMBTA0153(1000BW1000P500051303)FROM ACTONVILLE CIRCLE TAXI RANK LOAD,PROCEED STRAIGHT INTO READING ROAD,TURN LEFT INTO LANCASTER ROAD,TURN LEFT INTO R23,TURN RTGHT INTO MAIN REEF ROAD,TURN LOEFT INTO R29,TURN LEFT INTO R51, DROP OFF AND LOAD,TURN LEFT INTO KINGSWAY TAXI RANK DROP OFF AND LOAD AND RETURN BACK SAME ROUTE TO ACTONVILLE CIRCLE TAXI RANK.
- 7.1.1.5 DUNSWART STATION TAXI RANK (Origin), KINGSWAY TAXI RANK (Destination) -GPEMMBTA0151(1000J31000P500051302)FROM DUNSWART STATION TAXI RANK LOAD, TURN LEFT INTO LINCOLN STREET, TURN RIGHT INTO BENLEY STREET, TURN LEFT INTO READING ROAD, TURN LEFT INTO LANCASTER STREET, TURN LEFT INTO R23, TURN RIGHT INTO MAIN REEF ROAD, TURN LEFT INTO R29, TURN LEFT INTO R51, DROP OFF AND LOAD, TURN LEFT INTO KINGSWAY TAXI RANK DROP OFF LOAD AND RETURN BACK SAME ROUTE TO DUNSWART STATION TAXI RANK.
- 7.1.1.5 DAVEYTON MAIN TAXI RANK (Origin), SPRINGS STATION MAIN TAXI RANK (Destination) -GPEMMBTA0142(1000P81000OS00051301)FROM DAVEYTON STATION TAXI RANK LOAD, TURN RIGHT INTO EISELEN STREET, PROCEED STRAIGHT INTO HEALD ROAD, TURN RIGHT INTO KINGSWAY ROAD, TURN LEFT INTO R51 PAUL KRUGER ROAD, TURN LEFT INTO FOURTH AVENUE DROP OFF AND LOAD, TURN RIGHT INTO FIRST AVENUE DROP OFF AND LOAD, TURN LEFT INTO FIRST STREET DROP OFF AND LOAD, PROCEED

STRAIGHT INTO SPRINGS STATION TAXI RANK DROP OFF AND LOAD AND RETURN BACK SAME ROUTE TO DAVEYTON MAIN TAXI RANK.

- 7.1.1.5 NORTHMEAD MALL TAXI RANK (Origin), DAVEYTON MAIN TAXI RANK (Destination) -GPEMMBTA0139(1000J41000P800051300)FROM NORTHMEAD MALL TAXI RANK LOAD, PROCEED STRAIGHT INTO SECOND STREET TURN LEFT INTO FIFTH STREET TURN RIGHT INTO SNAKE ROAD TURN LEFT INTO N12. OFF-RAMP AND TURN LEFT INTO R51 PAUL KRUGER ROAD, TURN RIGHT INTO KINGSWAY ROAD, TURN LEFT INTO HEALD ROAD DROP OFF AND LOAD, TURN LEFT INTO PASWANE STREET DROP OFF AND LOAD, TURN LEFT INTO NGOMANE STREET DROP OFF AND LOAD, TURN RIGHT INTO SEHOKO STREET DROP OFF AND LOAD, PROCEED STRAIGHT INTO SIGALO STREET DROP OFF AND LOAD ALONG THE ROUTE, PROCEED STRAIGHT INTO TONGA STREET DROP 0FF ALONG THE ROUTE , PROCEED STRAIGHT INTO RAMZA STREET DROP OFF AND LOAD ALONG THE ROUTE PROCEED STRAIGHT INTO DUNGENI STREET DROP OFF AND LOAD ALONG THE ROUTE, TURN RIGHT INTO GUMEDE STREETDROP OFF AND LOAD ALONG THE ROUTE, PROCEED STRAIGHT INTO TURTON STREET DROP OFF AND LOAD, PROCEED STRAIGHT INTO MOCKE STREET DROP OFF AND LOAD ALONG THE ROUTE, PROCEED STRAIGHT INTO EISELEN STREET DROP OFF AND LOAD, TURN RIGHT INTO SEVISO STREET DROP OFF AND LOAD, TURN RIGHT INTO MOLOKO STREET DROP OFF AND LOAD, TURN RIGHT INTO INAMA STREET DROP OFF AND LOAD, TURN LEFT INTO EISELEN STREET DROP OFF AND LOAD ALONG THE ROUTE, PROCEED STRAIGHT INTO DAVEYTON MAIN TAXI RANK DROP OFF AND LOAD AND RETURN BACK SAME ROUTE TO NORTHMEAD MALL TAXI RANK.
- 7.1.1.5 DAVEYTON MAIN TAXI RANK (Origin), MAMELODI DENNEBOOM TAXI RANK (Destination) -GPEMMBTA0136(1000P81000PM10051299)FROM DAVEYTON MAIN TAXI RANK LOAD, TURN LEFT INTO EISELEN STREET, TURN LEFT INTO TURTON STREET PROCEED STRAIGHT AND JOIN LURRIE ROAD, TURN RIGHT INTO KERK STREET, TURN LEFT INTO GELDENHUIS ROAD, TURN RIGHT INTO R25 BAPSFONTEIN ROAD, TURN LEFT INTO WAPADRAND LYNWOOD ROAD, PROCEED STRAIGHT INTO SIMON VERMOOD ROAD, TURN RIGHT INTO WATLOO ROAD TURN RIGHT INTO TSAMAYA ROAD, TURN RIGHT INTO MAMELODI DENNEBOOM TAXI RANK DROP 0FF AND LOAD AND RETURN BACK SAME TO DAVEYTON MAIN TAXI RANK.
- 7.1.1.5 LAS VEGAS TAXI RANK (ETWATWA) (Origin), ATLAS TAXI RANK (Destination) -GPEMMBTA0135(1000PE1205LI00051298)FROM LASVEGAS TAXI RANK(ETWATWA) LOAD, TURN LEFT INTO EISELEN STREET, TURN RIGHT INTO MADIKIZELA STREET, TURN RIGHT INTO HOLLFONTEIN ROAD, TURN RIGHT INTO N12, OFF RAMP AND TURN RIGHT INTO ATLAS ROAD DROP OFF AND LOAD, TURN RIGHT INTO FINCH ROAD, TURN LEFT INTO FINCH ROADAT ATLAS TAXI RANK DROP OFF AND LOAD AND RETURN BACK SAME ROUTE TO LASVEGAS TAXI RANK(ETWATWA).
- 7.1.1.5 ETWATWA WEST TAXI RANK (Origin), HOSPITAL ROAD TAXI RANK (NORTHMEAD) (Destination) -GPEMMBTA0106A1(1001JI1000KP00051277)FROM BARCELONA TAXI RANK LOAD, PROCEED STRAIGHT INTO ETWATWA WEST TAXI RANK LOAD, PROCEED STRAIGHT INTO KOPIE MOTEBANG AVENUE, TURN RIGHT INTO HOLLFONTEIN ROAD, TURN RIGHT INTO N12, OFF RAMP INTO SNAKE ROAD, TURN RIGHT INTO PRETORIA ROAD, TURN LEFT INTO 11TH STREET, TURN RIGHT INTO O'LLERYMEIL STREET DROP- OFF AND LOAD, PROCEED STRAIGHT INTO STOCKROS STREET, DROP OFF AND LOAD, PROCEED STRAIGHT INTO HANNEKOM STREET DROP OFF AND LOAD ALONG THE ROUTE, PROCEED STRAIGHT INTO OAKS STREET DROP OFF AND LOAD ALONG THE ROUTE, PROCEED STRAIGHT INTO OAKS STREET DROP OFF AND LOAD ALONG THE ROUTE, PROCEED STRAIGHT INTO WEBB STREET DROP OFF, PROCEED STRAIGHT INTO HOSPITAL ROAD DROP OFF, AND LOAD AND RETURN BACK SAME ROUTE TO ETWATWA WEST TAXI RANK.
- 7.1.1.5 ETWATWA EAST LASVEGAS TAXI RANK (Origin), HOSPITAL ROAD TAXI RANK (NORTHMEAD) (Destination) -GPEMMBTA0106(1001JI1000KP00051276)FROM ETWATWA EAST LASVEGAS TAXI RANK LOAD,PROCEED STRAIGHT INTO EISELEN STREET, TURN RIGHT INTO MADIKIZELA STREET,TURN RIGHT INTO HOLLFONTEIN ROAD TURN RIGHT INTO N12,OFF RAMP INTO SNAKE ROAD,TURN RIGHT INTO PRETORIA ROAD,TURN LEFT INTO 11TH STREET,TURN RIGHT INTO O'LLERYMEIL STREET DROP- OFF AND LOAD,PROCEED STRAIGHT INTO STOCKROS STREET,DROP OFF AND LOAD,PROCEED STRAIGHT INTO HANNEKOM STREET DROP OFF AND LOAD ALONG THE ROUTE,PROCEED STRAIGHT INTO OAKS STREET DROP OFF AND LOAD ALONG THE ROUTE,PROCEED STRAIGHT INTO GREAT NORTH ROAD DROP OFF ALONG THE ROUTE,PROCEED STRAIGHT INTO HOSPITAL ROAD DROP OFF,PROCEED STRAIGHT INTO WEBB STREET DROP OFF,PROCEED STRAIGHT INTO HOSPITAL ROAD TAXI RANK DROP OFF AND LOAD AND RETURN BACK SAME ROUTE TO ETWATWA EAST LASVEGAS TAXI RANK.
- 7.1.1.5 BARCELONA TAXI RANK & ETWATWA WEST TAXI RANK (Origin), HOSPITAL ROAD TAXI RANK (FARAMEYER) (Destination) - GPEMMBTA0105A1(1000PD1000KP00051275)FROM BARCELONA TAXI RANK LOAD,PROCEED STRAIGHT INTO ETWATWA WEST TAXI RANK LOAD,PROCEED STRAIGHT INTO KOPIE MOTEBANG AVENUE,TURN RIGHT INTO HOLLFONTEIN ROAD,TURN RIGHT INTO N12,OFF RAMP INTO TOM JONES,TURN RIGHT INTO GREAT NORTH ROAD,TURN LEFT INTO MAIN STREET,TURN RIGHT INTO BAYLEY STREET,PROCEED STRAIGHT INTO SOUTHY STREET,PROCEED STRAIGHT INTO KEI ROAD,TURN LEFT INTO HOSPITAL ROAD TAXI RANK DROP OFF AND LOAD AND RETURN BACK SAME ROUTE TO THWATHWA EAST LASVEGAS TAXI RANK.
- 7.1.1.5 ETWATWA EAST LASVEGAS TAXI RANK (Origin), HOSPITAL ROAD TAXI RANK (FARAMEYER) (Destination) -

GPEMMBTA0105(1001JI1000KP00051274)FROM ETWATWA EAST LASVEGAS TAXI RANK LOAD, PROCEED STRAIGHT EISELEN STREET, TURN RIGHT INTO MADIKIZELA STREET, PROCEED STRAIGHT AND TURN RIGHT INTO HOLLFONTEIN ROAD, TURN RIGHT INTO N12, OFF RAMP INTO TOM JONES, TURN RIGHT INTO GREAT NORTH ROAD, TURN LEFT INTO MAIN STREET, TURN RIGHT INTO BAYLEY STREET, PROCEED STRAIGHT INTO SOUTH STREET, PROCEED STRAIGHT INTO KEI ROAD, TURN LEFT INTO HOSPITAL ROAD TAXI RANK DROP OFF AND LOAD AND RETURN BACK SAME ROUTE TO THWATHWA EAST LASVEGAS TAXI RANK.

- 7.1.1.5 SEYISO & EISELEN STREET TEMPORARY ALLOCATED TAXI RANK (DAVEYTON) (Origin), BENONI TRAFFIC CIRCLE CORNER OF LIVERPOOL, BIRNMINGHAM & READING STREET (Destination) GPEMMBTA0104(1000P81000XP00051273)FROM SEYISO & EISELEN TEMPORARY ALLOCATED TAXI RANK LOAD, TURN RIGHT INTO MOCKE STREET, TURN RIGHT5 INTO EISELEN STREET, PROCEED STRAIGHT INTO HEALD STREET, PROCEED STRAIGHT INTO DAVEYTON ROAD, TURN RIGHT INTO NEW MODDER ROAD, TURN RIGHT INTO AMPHILL AVENUE DROP OFF AND LOAD ALONG THE ROUTE, PROCEED STRAIGHT INTO KIMBOLTON ROAD DROP OFF ANHD LOAD ALONG THE ROUTE, PROCEED STRAIGHT INTO LIVERPOOL ROAD, TURN RIGHT INTO LUTON ROAD DROP OFF AND LOAD ALONG THE ROUTE, PROCEED STRAIGHT INTO LIVERPOOL ROAD, TURN RIGHT INTO LUTON ROAD DROP OFF AND LOAD ALONG THE ROUTE, PROCEED STRAIGHT AND TURN LEFT INTO BIRMINGHAM ROAD DROP OFF AND LOAD ALONG THE ROUTE PROCEED STRAIGHT INTO RAFRIC CIRCLE CORNER OF LIVERPOOL, BIRMINGHSAM AND READING STREET DROP OFF AND LOAD AND RETRUN BACK SAME ROUTE TO SEYISO & EISELEN TEMPORARY ALLOCATED TAXI RANK. ORIGIN & DESTINATION VISA VERSA???????
- 7.1.1.6 LAKESIDE TAXI RANK (Lake Side Mall) (Origin), SEYISO & EISELEN STREET TEMPORARY ALLOCATED TAXI RANK (DAVEYTON) (Destination) - GPEMMBTA0103A5(1000P21000P800051272)FROM TEMPORARY ALLOCATED TAXI RANK NEXT TO LAKESIDE MALL IN BENONI LOAD,TURN RIGHT INTO VOORTREKKER STREET,PROCEED STRAIGHT AND JOIN 7TH STREET,TURN RIGHT INTO 5TH STREET,TURN LEFT INTO 2ND STREET DROP OFF AND LOAD,TURN RIGHT INTO ELEVENTH STREET DROP OFF AND LOAD,TURN LEFT INTO PRETORIA ROAD DROP OFF AND LOAD,TURN RIGHT INTO SPRINGS ROAD R51 DROP OFF AND LOAD,TURN RIGHT INTO CONCOURT STREET/SENTRAST STREET DROP OFF AND LOAD,TURN LEFT INTO TOTIUS STREET DROP OFF AND LOAD,TURN RIGHT AND JOIN SPRINGS ROAD DROP OFFAND LOAD,TURN RIGHT INTO KINGSWAY ROAD DROP OFF AND LOAD,TURN LEFT INTO HEALD STREET, DROP OFF AND LOAD AND PROCEED STRAIGHT INTO VARIOUS ALTERNATIVES,DROP OFF AND LOAD AND RETURN BACK TO LAKESIDE TAXI RANK.
- 7.1.1.6 LAKESIDE TAXI RANK (Lake Side Mall) (Origin), SEYISO & EISELEN STREET TEMPORARY ALLOCATED TAXI RANK (DAVEYTON) (Destination) - GPEMMBTA0103A4(1000P21000P800051271)FROM TEMPORARY ALLOCATED TAXI RANK NEXT TO LAKESIDE MALL LOAD,TURN LEFT INTO VOORTREKKER STREET,TURN LEFT INTO KEMPSTON STREET,TURN RIGHT INTO WILLSTEAD STREET,TURN LEFT INTO PRINCESS STREET,PROCEED STRAIGHT AND JOIN NEW MODDE ROAD,TURN LEFT INTO DAVEYTON ROAD,PROCEED STRAIGHT INTO HEALD STREET DROP OFF AND LOAD,PROCEED STRAIGHT AND JOIN EISELEN STREET,TURN LEFT INTO MOCKE STREET DROP OFF AND LOAD,PROCEED STRAIGHT AND TURN LEFT INTO EISELEN STREET,PROCEED STRAIGHT INTO SEYISO AND EISELEN TEMPORARY ALLOCATED TAXI RANK DROP OFF AND LOAD,AND RETURN BACK SAME ROUTE TO LAKESIDE TAXI RANK.
- 7.1.1.6 LAKESIDE TAXI RANK (Lake Side Mall) (Origin), SEYISO & EISELEN STREET TEMPORARY ALLOCATED TAXI RANK (DAVEYTON) (Destination) - GPEMMBTA0103A3(1000P21000P800051269)FROM TEMPORARY ALLOCATED TAXI RANK NEXT TO LAKESIDE MALL IN BENONI LOAD,TURN LEFT INTO VOORTREKKER STREET,TURN LEFT INTO KEMPSTON STREET,TURN RIGHT INTO WILLSTEAD STREET,TURN LEFT INTO PRINCESS STREET,PROCEED STRAIGHT AND JOIN NEW MODDER ROAD,TURN LEFT INTO DAVEYTON ROAD,PROCEED STRAIGHT INTO HEALD STREET DROP OFF AND LOAD,TURN LEFT INTO NGOMANI STREET DROP OFF AND LOAD,TUN RIGHT INTO SIGALO STREET DROP OFF AND LOAD,TURN RIGHT INTI GIJA STREET DROP-OFF AND LOAD,PROCEED STRAIGHT INTO HLAKWANE STREET DROP OFF AND LOAD,PROCEED STRAIGHT INTO EISELEN DROP OFF AND LOAD,PROCEED STRAIGHT INTO HLAKWANE STREET DROP OFF AND TURN RIGHT INTO EISELEN DROP OFF AND LOAD,PROCEED STRAIGHT INTO SEYISO AND EISELEN STREET TEMPORARY ALLCATED TAXI RANK DROP OFF AND LOAD AND RETURN BACK SAME ROUTE TO LAKESIDE MALL TAXI RANK(BENONI).
- 7.1.1.6 LAKESIDE TAXI RANK (Lake Side Mall) (Origin), SEYISO & EISELEN STREET TEMPORARY ALLOCATED TAXI RANK (DAVEYTON) (Destination) - GPEMMBTA0103A2(1000P21000P800051268)FROM TEMPORARY ALLOCATED TAXI RANK NEXT TO LAKESIDE MALL IN BENONI LOAD,TURN LEFT INTO VOORTREKKER STREET,TURN LEFT INTO KEMPSTON STREET,TURN RIGHT INTO WILLSTEAD STREET,TURN LEFT INTO PRINCESS STREET,PROCEED STRAIGHT AND JOIN NEW MODDER ROAD,TURN LEFT INTO DAVEYTON ROAD,PROCEED STRAIGHT INTO HEALD STREET DROP OFF AND LOAD,PROCEED STRAIGHT INTO MATHEWSON STREET DROP OFF AND LOAD,TURN LEFT INTO PHASWANA STREET DROP OFF AND LOAD,PROCEED STRAIGHT AND TURN RIGHT INTO SEHOKO STREET DROP OFF AND LOAD,PROCEED STRAIGHT INTO THONGA STREET,DROP OFF AND LOAD, PROCEED STRAIGHT INTO RHAMZA STREET DROP OFF AND LOAD,PROCEED STRAIGHT AND TURN RIGHT INTO GUMEDE STREET DROP- OFF AND LOAD,TURN LEFT INTO MOCKE STREET DROP OFF AND LOAD, PROCEED STRAIGHT INTO RHAMZA STREET DROP OFF AND LOAD,PROCEED STRAIGHT AND TURN RIGHT INTO EISELEN STREET DROP- OFF AND LOAD,TURN LEFT INTO MOCKE STREET DROP OFF AND LOAD,TURN LEFT INTO EISELEN STREET DROP-OFF AND LOAD,PROCEED STRAIGHT INTO EISELEN STREET TEMPORARY ALLOCATED TAXI RANK DROP OFF AND LOAD AND RETURN BACK SAME ROUTE TO LAKESIDE MALL TAXI RANK(BENONI).
- 7.1.1.6 LAKESIDE TAXI RANK (Lake Side Mall) (Origin), SEYISO & EISELEN STREET TEMPORARY ALLOCATED TAXI RANK (DAVEYTON) (Destination) - GPEMMBTA0103A1(1000P21000P800051265)FROM TEMPORARY ALLOCATED TAXI RANK NEXT TO LAKESIDE MALL IN BENONI LOAD,TURN LEFT INTO VOORTREKKER STREET,TURN LEFT

INTO KEMPSTON STREET, TURN RIGHT INTO WILLSTEAD STREET, TURN LEFT INTO PRINCESS STREET, PROCEED STRAIGHT AND JOIN NEW MODDER ROAD, TURN LEFT INTO DAVEYTON ROAD, PROCEED STRAIGHT INTO HEALD STREET DROP OFF AND LOAD , PROCEED STRAIGHT INTO MATHEWSON STREET DROP OFF AND LOAD, PROCEED STRAIGHT INTO BRITS STREET DROP OFF AND LOAD, U-TURN AT MATHEWSON STREET, TURN LEFT INTO SEHOKO STREET DROP OFF AND LOAD, PROCEED STRAIGHT INTO THONGA STREET DROP OFF AND LOAD, TURN LEFT INTO DUNGENI STREET DROP OFF AND LOAD, U-TURN AT DUNGENI STREET, INTO EISELEN STREET TEMPORARY ALLOCATED TAXI RANK DROP OFF AND LOAD AND RETURN BACK SAME ROUTE TO LAKESIDE TAXI RANK.

- 7.1.1.6 DAVEYTON MAIN TAXI RANK (Origin), APEX-INDUSTRIES TAXI RANK (Destination) -GPEMMBTA0130(1000J11000P500051009)FROM DAVEYTON TAXI RANK LOAD, TURN RIGHT INTO EISELEN STREET, PROCEED STRAIGHT INTO HEALD STREET, PROCEED STRAIGHT INTO DAVEYTON ROAD, TURN LEFT INTO MAIN REEF ROAD, TURN RIGHT INTO APEX ROAD DROP OFF AND LOAD, TURN LEFT INTO DE TROIT ROAD, TURN RIGHT INTO APEX STREET, IN APEX INDUSTRIES DROP OFF AND LOAD AND RETURN BACK SAME ROUTE TO DAVEYTON TAXI RANK.
- 7.1.1.6 DAVEYTON MAIN TAXI RANK (Origin), Graskop (Graskop) (Destination) -GPEMM(BTALD)0159(1001K08200XO10225148)FROM DAVEYTON TAXI RANK TO MATIBIDI TAXI RANK.

FORWARD JOURNEY:

FROM DAVEYTON MAIN TAXI RANK, DAVEYTON, DISTRICT BENONI IN EKURHULENI METROPOLITAN MUNICIPALITY AT GAUTENG PROVINCE, PROCEED TO HEALD STREET, TURN LEFT INTO KINGSWAY AND CONTINUE WITH KINGSWAY TO THE R22 ON-RAMP. PROCEED ALONG THE R22 TO WITBANK WHERE THE R22 BECOMES THE N4. CONTINUE ON THE N4 VIA MIDDLEBURG TO BELFAST. AT BELFAST TURN ONTO THE R540 TO LYDENBURG AT LYDENBURG TURN ONTO THE R36 AND TRAVEL VIA OHRIGSTAD TO MOGABA WHERETHE VEHILCE WILL TURN ONTO R532 AND TRAVEL TO 96 MATIBIDI LOCATION, SITUATED ON ELANDSFONTEIN 435, DISTRUCT PLIGRIMS REST IN MPUMALANGA PROVINCE.

RETURN JOURNEY:

FROM 96 MATIBIDI LOCATION, SITUATED ON ELANDSFONTEIN 435 DISTRICT PILGRIMS REST, THE VEHICLE WILL TRAVEL ALONG R532 TO MOGABA AND THEN TURN ONTO THE R36 AND TRAVEL VIA OHRIGSTAD TO LYDENBURG AT LYDENBURG THE VEHICLE WILL TURN ONTO THE R540 AND TRAVEL TO BELFAST AT BELFAST CONTINUE ON THE N4 VIA MIDDLEBURG PROCEED ALONG N4 TO WITBANK WHERE THE N4 BECOMES THE R22 TAKE THE R22 OFF-RAMP AND TRAVEL TO KINGSWAY AND CONTINUE WITH KINGSWAY TURNING RIGHT INTO HEALD STREET AND PROCEED TO DAVEYTON MAIN TAXI RANK, DAVEYTON DISTRICT BENONI AT EKURHULENI METROPOLITAN MUNICIPALITY IN GAUTENG PROVINCE.

1)	AOGPGP0126719	2) MHAWU JOSEPH MPONTSHANE	3) CC4 FAMILY UN	IIT, LIBANON, WESTONARIA, 1779
	2	6710055224081		
4)	not available	New OL	5) 1 x 15 (Seating)	
6)			Gazette Number:	GPGWR369 NMBT (05 Mar 2019)
0)			Guzette Mulliber.	

7.1.) Proposed List of Routes

7.1.1.) Scholar Transport

- 7.1.1.1. Area of Operation From Holding/Prking area in no.Nkululeko Flat CC4,Libanon in Westonaria to Kamogel Primary School to points within the Rand West City Local Municipality. -GPBRCEDUMPONTSHANEMJ(GPGPBRCEDUMPO0309178)From Holding/Prking area in no.Nkululeko Flat CC4,Libanon in Westonaria to Kamogel Primary School to points within the Rand West City Local Municipality.
- 7.1.2.) Charter service

7.1.2.1. Johannesburg Other (Johannesburg South) (Origin), Johannesburg Other (Johannesburg South) (Destination) -GPBRCCHARTER(12059J12059J00204008)The conveyance : Charter type service. National Route code:

Board route code:

Time Tables: Pre-arranged trips.

Destination: To points with a common destination within the boundaries of the Republic of South Africa and back to points within the province of Gauteng.

Origin: From points situated within the Province of Gauteng.

Description: Trips must be between points situated within the Province of Gauteng to points with a common destination within the boundaries of the Republic of South Africa and transporting the same group back to the starting points within the Province of Gauteng.

JOHANNESBURG

Address to which representations must be submitted: The Secretary, Local Road Transportation Board, Private Bag X12, Johannesburg, 2000, and the respective applicant.

Adres waarheen vertoë gerig moet word: Die Sekretaris, Plaaslike Padvervoerraad, Privaat Sak X12, Johannesburg, 2000, en die betrokke applikant.

Full particulars in respect of each application are open to inspection at the Local Road Transportation Board's office.

Volle besonderhede ten opsigte van elke aansoek lê ter insae by die Plaaslike Padvervoerraad se kantoor.

GPGWR370

5) 1 x 15 (Seating)

1) AOGPGP0125665 2) AM SIKGAKGANE 6902145835089

 2369 LUSAKA STREET, SWANEVILLE, SWANEVILLE, 1754 Lusaka United Taxi Association

Gazette Number: GPGWR370 (11 Mar 2019)

4) not available New OL

6)

7

- 7.1.) Proposed List of Routes
- 7.1.1.) Minibus taxi-type service
- 7.1.1.1. SWANNEVILLE MAIN TAXI RANK (LUSAKA) (Origin), WESTGATE COMPLEX MAIN TAXI RANK (Destination) -GPWRDMLUTA1206(1001HF1001HH00050513)FROM SWANNEVILLE (LUSAKA) MAIN TAXI RANK, LOAD, TURN RIGHT INTO SAN PIPER ROAD, PROCEED INTO KAGISO AVENUE, PROCEED AND PASS KAGISO EXTENSION 12, TURN RIGHT INTO GEBA STREET, TURN RIGHT TO MAIN REEF ROAD, TURN LEFT INTO ADCOCK STREET, PROCEED TO CHAMDOR, TURN RIGHT INTO MAIN ROAD, PROCEED TO WITPOORTJIE, OFFLOAD; PROCEED INTO MAIN ROAD TO HORIZON STATION, OFFLOAD; PROCEED ON MAIN ROAD, PROCEED TO WILGESPRUIT DRIVE, DROP OFF, PROCEED TO BONNE-DOONE DRIVE, DROP OFF AND PROCEED INTO WESTGATE SHOPPING COMPLEX MAIN TAXI RANK, DROP OFF AND LOAD RETURN ROUTE: SAME ROUTE BACK TO SWANNEVILLE (LUSAKA) MAIN TAXI RANK
- 7.1.1.2. SWANNEVILLE MAIN TAXI RANK (LUSAKA) (Origin), KAGISO MAIN TAXI RANK (SONOP GARAGE) (Destination) -GPWRDMLUTA1204(1001HF1001F900050511)FROM SWANNEVILLE(LUSAKA) MAIN TAXI RANK, LOAD, TURN RIGHT INTO SAN PIPER ROAD, PROCEED INTO KAGISO AVENUE, PROCEED AND PASS KAGISO EXTENSION 12, EXTENSION 14 AND EXTENSION 9, PROCEED INTO KAGISO AVENUE, PROCEED AND TURN AROUND AT NEW SHOP SUPERMARKET, PROCEED TO KAGISO AVENUE, TURN LEFT INTO KAGISO (SONOP GARAGE) MAIN TAXI RANK, DROP OFF AND LOAD. RETURN ROUTE AS FOLLOWS:

TURN RIGHT INTO KAGISO AVENUE, PROCEED TO EXTENSION 9,14,12; PROCEED TO SAN PIPER STREET, TURN LEFT INTO SWANNEVILLE (LUSAKA) MAIN TAXI RANK

ON RETURN TRIPS THEY PICK UP PASSENGERS FROM KAGISO MALL AND BEYOND.

7.1.1.3. SWANNEVILLE MAIN TAXI RANK (LUSAKA) (Origin), KRUGERSDORP MAIN TAXI RANK (Pretoria Street) (Destination) - GPWRDMLUTA1201(1001HF1000CD00050510)FROM SWANNEVILLE(LUSAKA) MAIN TAXI RANK, LOAD, TURN RIGHT INTO SAN PIPER ROAD, PROCEED INTO KAGISO AVENUE, PROCEED AND PASS KAGISO EXT12, EXT14, AND EXT 9, TURN LEFT INTO OLD RANDFONTEIN ROAD, PASS KAGISO EXTENSION 6, TURN RIGHT INTO K13, PASS KAGISO EXTENSION 8, PROCEED TO PERDEKRAAL ROAD, TURN LEFT INTO COMMISSIONER STREET, DROP OFF AT BUS STOP OPPOSITE FIRE STATION IN KRUGERDORP, PROCEED INTO COMMISSIONER STREET, DROP OFF AT ACKERMANS STORE DROP OFF POINT, PROCEED INTO COMMISSIONER STREET, TURN RIGHT INTO FOUNTAIN STREET, DROP OFF AT DROP OFF POINT NEXT TO TRAFFIC DEPARTMENT, PROCEED INTO FOUNTAIN STREET, TURN RIGHT INTO PRETORIA STREET INTO KRUGERSDORP PRETORIA STREET MAIN TAXI RANK, DROP OFF; PROCEED INTO PRETORIA STREET, TURN LEFT INTO MARKET STREET, TURN LEFT INTO R28, TURN LEFT INTO KEYWEST SHOPPING MALL, DROP OFF.

RETURN TRIP TO THE KRUGERSDORP PRETORIA STREET MAIN TAXI RANK FROM KEY-WEST MALL TURN RIGHT INTO R28, TURN RIGHT INTO MARKET STREET, TURN RIGHT INTO PRETORIA STREET INTO KRUGERSDORP PRETORIA STREET MAIN TAXI RANK

RETURN TRIP TO SWANNEVILLE LUSAKA MAIN TAXI RANK: LOAD, TURN LEFT INTO PRETORIA STREET, PROCEED INTO FOUNTAIN STREET, TURN LEFT INTO COMMISSIONER STREET, TURN RIGHT INTO PERDEKRAAL STREET, PROCEED INTO K13, PASS KAGISO EXTENSION 8, TURN LEFT INTO OLD RANDFONTEIN ROAD, TURN RIGHT INTO KAGISO AVENUE, DROP OFF AT EXTENSION 9, 14, 12; PROCEED AND TURN LEFT INTO SAN PIPER STREET, TURN LEFT INTO SWANNEVILLE (LUSAKA) MAIN TAXI RANK.

- 7.1.1.4. SWANNEVILLE MAIN TAXI RANK (LUSAKA) (Origin), CHAMDOR TEMPORARY ALLOCATED TAXI RANK (@ JACKOB STREET) (Destination) - GPWRDMLUTA1202(1001HF1001HG00050509)FROM SWANNEVILLE MAIN TAXI RANK, LOAD TURN RIGHT INTO SAN PIPER STREET, PROCEED TO KAGISO EXT 12, DROP OFF, TURN RIGHT INTO GEBA STREET, PROCEED TO KAGISO EXTENSION 6, DROP OFF, PROCEED TO KAGISO EAST PARK, DROP OFF, PROCEED TO KAGISO TSAKANI, DROP OFF, TURN LEFT INTO JACOB STREET, TURN RIGHT INTO CHAMDOR (TEMPORARY ALLOCATED TAXI RANK) AT JACOB STREET, DROP OFF AND LOAD.BACK THE SAME ROUTE TO SWANNEVILLE MAIN TAXI RANK
- 7.1.1.5. SWANNEVILLE MAIN TAXI RANK (LUSAKA) (Origin), LERATONG HOSPITAL MAIN TAXI RANK (Destination) -GPWRDMLUTA1203(1001HF1001FB00050487)FROM SWANNEVILLE (LUSAKA) MAIN TAXI RANK, LOAD, TURN RIGHT INTO SAN PIPER STREET, PROCEED TO KAGISO EXT 12, DROP OFF, TURN RIGHT INTO GEBA STREET, PROCEED AND TURN RIGHT INTO MAIN REEF ROAD, TURN LEFT INTO ADCOCK ROAD AND TURN LEFT INTO LERATONG HOSPITAL MAIN TAXI RANK, DROP OFF AND LOAD AND BACK THE SAME ROUTE TO SWANNEVILLE (LUSAKA) MAIN TAXI RANK. ON RETURN TRIP THE DROP POINTS ARE PICK UP POINTS.

7.1.1.6. SWANNEVILLE MAIN TAXI RANK (LUSAKA) (Origin), LUIPAARDSVLEI STATION MAIN TAXI RANK (Destination) -GPWRDMLUTA1205(1001HF1000CV00050486)FROM SWANNEVILLE (LUSAKA) MAIN TAXI RANK, LOAD, TURN RIGHT INTO SAN PIPER ROAD, PROCEED INTO KAGISO AVENUE, PROCEED AND PASS KAGISO EXTENSION 12, TURN RIGHT INTO GEBA STREET, PROCEED TO CHAMDOR AND TURN RIGHT INTO FRANSEN STREET, TURN RIGHT INTO MACLEAN STREET, TURN LEFT INTO ADCOCK ROAD, TURN LEFT INTO BARRAT ROAD, TURN LEFT AGAIN INTO LUIPARRDSVLEI STATION MAIN TAXI RANK, DROP OFF AND LOAD.RETURN ROUTE: SAME ROUTE BACK TO SWANNEVILLE (LUSAKA) MAIN TAXI RANK

1) AOGPGP0125685 2) TN MTHEMBU 6805030661082 1

New OI

 14866 FRANS KALANE STR, KAGISO EXT 11, KAGISO, 1754 KAGISO JHB BARA TRANSPORT SERVICES
 1 x 15 (Seating) Gazette Number: GPGWR370 (11 Mar 2019)

7.1.) Proposed List of Routes

4) not available

6)

7.1.1.) Minibus taxi-type service

7.1.1.1. SWANNEVILLE (LUSAKA) EXT 2&3 MAIN TAXI RANK (Origin), KRUGERSDORP (PRETORIUS STREET) TAXI RANK (Destination) - GPWRDMKJBTS0614(1001HF1000CE00053960)FROM RIETVLEI EXT 1 VIA EXT 2 & 3, TURN RIGHT INTO MAIN REEF ROAD, LEFT INTO K13 TO KRUGERSDORP, PRETORIUS STREET TAXI RANK. SAME IN RETURN

CANCELLED REFER TO ROUTE WRDM0152

7.1.1.2. SWANEVILLE (LUSAKA) TEMPORARY ALLOCATED TAXI RANK AT THE BEGINNING OF SAN PIPER STREET (Origin), ROODEPOORT AT LAPIES TEMPORARY TAXI RANK IN VAN WYK STREET (Destination) -GPWRDMKJBTS0613(1001HF1001HI10053959)FROM SWANNEVILLE TEMPORARY ALLOCATED TAXI RANK AT THE BEGINNING OF SAN PIPER STREET, PROCEED AND TURN RIGHT INTO GEBA STREET, PASS EXT 12 TURN RIGHT INTO MAIN REEF RD R41, PASS WITPOORTJIE INTO ROODEPOORT, TURN LEFT INTO DURBAN DEEP CROSSING INTO GUSTAV RD, TURN LEFT INTO GOUD, JOIN HADEL STREET, TURN RIGHT INTO PRESIDENT SQUARE STREET, JOIN VAN WYK, ENTER TEMPORARY RANK AT CONER VAN WYK AND GOVERNMENT STREETS,

RETURN,

FROM ROODEPOORT AT LAPIES TEMPORARY TAXI RAXI RANK IN VAN WYK STREET TURN RIGHT INTO GOV STREET, TURN RIGHT INTO MARE STREET, TURN LEFT INTO GUSTAV, TURN RIGHT INTO MAIN REEF RD R41, PROCEED ALONG R41, TURN LEFT INTO GEBA STREET, TURN LEFT INTO SAN PIPER AND ENTER SWANNEVILLE TEMPORARY ALLOCATED TAXI RANK AT THE BEGINNING OF SAN PIPER STREET

PICK UPS AND DROP OFFS ON BOTH FORWARD AND RETURN TRIPS ALONG THE ROUTE

 7.1.1.3. SWANNEVILLE (LUSAKA) EXT 2&3 MAIN TAXI RANK (Origin), LERATONG HOSPITAL MAIN TAXI RANK (Destination)

 GPWRDMKJBTS0612(1001HF1001FB00053958)FROM SWANNEVILLE (LUSAKA) MAIN TAXI RANK EXT 2 & 3 , TURN RIGHT INTO 3RD, TURN LEFT INTO 1ST AVE, TURN RIGHT INTO R41 MAIN REEF RD, PASS EXT12, PROCEED TO LERATONG HOSPITAL, TURN LEFT INTO ADCOCK, TURN LEFT INTO LERATONG HOSPITAL MAIN TAXI RANK

RETURN ROUTE, FROM THE LERATON HOSPITAL MAIN TAXI RANK, TURN RIGHT INTO ADCOCK, TURN RIGHT INTO MAIN REEF R41, PROCEED ALONG R41, TURN LEFT INTO 1ST, TURN RIGHT INTO 3RD AVE AND ENTER ENTER SWANNEVILLE (LUSAKA) MAIN TAXI RANK EXT 2 & 3

FORWARD AND RETURN TRIPS DROP OFFS AND PICK UPS ALONG THE ROUTE

7.1.1.4. SWANEVILLE (LUSAKA) TEMPORARY ALLOCATED TAXI RANK AT THE BEGINNING OF SAN PIPER STREET (Origin), LERATONG HOSPITAL MAIN TAXI RANK (Destination) -GPWRDMKJBTS0611(1001HF1001FB00053957)FROM SWANEVILLE (LUSAKA) TEMPORARY ALLOCATED TAXI RANKB AT THE BEGINNING OF SAN PIPER STREET, ENTER SAN PIPER, PASS EXT 12, TURN RIGHT GEBA STREET, TURN RIGHT INTO MAIN REEF RD R41, TURN LEFT INTO ADCOCK, TURN LEFT INTO THE LERATONG HOSPITAL MAIN TAXI RANK

FROM, TURN RIGHT INTO ADCOCK, TURN RIGHT INTO MAIN REEF RD R41, TURN LEFT INTO GEBA TREET, TURN LEFT INTO SAN PIPER AND ENTER THE SWANNEVILLVE (LUSAKA) TEMPORARY ALLOCATED MAIN TAXI RANK AT THE BEGINING

LEFT ONTO SWANEVILLE ROAD VIA EXTENSION 12, TURN RIGHT INTO MAIN REEF ROAD R41, TURN LEFT INTO

IMPALA ROAD RANK ON THE LEFT SIDE SAME IN RETURN.

PICK UP ON FORWARD TRIP AND RETURN TRIP ALONG THE ROUTE

7.1.1.5. SWANNEVILLE (LUSAKA) EXT 2&3 MAIN TAXI RANK (Origin), KRUGERSDORP PRETORIA STREET MAIN TAXI RANK (Destination) - GPWRDMKJBTS0610(1001HF1001GA00053956)FROM SWANNEVILLE (LUSAKA) MAIN TAXI RANK EXT 2 & 3, TURN RIGHT INTO FIRST AVENUE, PROCEED TO THE T-JUNCTION AND TURN RIGHT INTO R41, TURN LEFT INTO M13, PROCEED TO R28 AND TURN LEFT, TURN RIGHT INTO MONUMENT STREET, TURN RIGHT INTO KRUGER STREET, TURN LEFT INTO COMMISSIONER STREET, TURN RIGHT INTO FOUNTAIN STREET AND ENTER THE KRUGERSDORP PRETORIA STREET MAIN TAXI RANK.

RETURN TRIP

FROM KRUGERSDORP PRETORIA STREET MAIN TAXI RANK, TURN LEFT INTO PRETOIA STREET, TURN RIGHT INTO PARDEKRAAL AVENUE, PROCEED TO M13, TURN RIGHT INTO MAIN REEF RD R41, TURN LEFT INTO FIRST AVE, TURN RIGHT INTO THIRD AVE LEADING TO THE SWANNEVILLE (LUSAKA) MAIN TAXI RANK EXT 2 AND 3

FORWAD PICK UP ALONG THE ROUTE TO KRUGERSDORP, ON RETURN TRIP START PICK UP FROM M13.

7.1.1.6. SWANNEVILLE (LUSAKA) EXT 2&3 MAIN TAXI RANK (Origin), RANDFONTEIN STATION MAIN TAXI RANK (Destination) - GPWRDMKJBTS0609(1001HF1001G110053955)FORM SWANNEVILLE (LUSAKA) EXT2 & 3 MAIN TAXI RANK, TURN RIGHT INTO THIRD AVE, TURN LEFT INTO FIRST AVE, TURN LEFT INTO MAIN FEEF RD R41, PROCEED AND TURN LEFT INTO MALGHUM RD, PASS RANDFONTEIN POLICE STATION INTO SUTHERLAND AVE, TURN RIGHT INTO STATION RD INTO MAIN RANK

RETURN ROUTE: FROM THE STATION MAIN RANK TURN LEFT INTPO STATION MAIN RD, ENTER RAILWAY STREET, TURN RIGHT INTO 9TH STREET TURN LEFT INTO MAIN REEF RD R28, TURN RIGHT INTO MAIN REEF RD R41, TURN RIGHT INTO FIRST AVE, TURN RIGHT INTO THIRD AVE AND ENTER THE MAIN RANK

FROM MALGHUM RD DROP OFF ONLY ALONG THE RD ON THE FOWARD TRI, BACK TRIPS PICK-UPS ONLY AS FROM R41

7.1.1.7. SWANEVILLE (LUSAKA) TEMPORARY ALLOCATED TAXI RANK AT THE BEGINNING OF SAN PIPER STREET (Origin), RANDFONTEIN MAIN TAXI RANK (Destination) - GPWRDMKJBTS0608(1001HF1001G510053954)FROM SWANEVILLE MAIN TAXI RANK ROAD PASS EXT 12, ENTER GEBA STREET INTO KAGISO AVENUE, TURN LEFT INTO MAIN REEF ROAD, R41, PROCEED AND TURN RIGHT INTO M13, ALTERNATIVELY STRAIGHT THROUGHT R41 UNTIL YOU ENTER OLD MAIN REEF ROAD, ENTER AZAADVILLE, TURN LEFT INTO TAJ MAHAL, TURN RIGHT INTO AZAADVILE AVE, TURN RIGHT INTO OLD MAIN REEF ROAD, PASS PONGWENI, TURN LEFT INTO MAIN REEF R28, TURN INTO CEMETRY RD, LEFT INTO RAILWAY STREET, TURN RIGHT INTO SUTHERLAND, TURN RIGHT INTO THE STATION MAIN TAXI RANK. RETURN BACK THE SAME ROUTE.

DROP OFF IN AZAADVILLE ON FORWARD TRIP AND PICK UP ON RETURN TRIP.

- 7.1.1.8. LERATONG HOSPITAL MAIN TAXI RANK (Origin), LENASIA STATION MAIN TAXI RANK (Destination) -GPWRDMKJBTS0607(1001FB1001HJ10053953)DEPART FROM LERATONG MAIN TAXI RANK, TURN RIGHT INTO ADCOCK ROAD, ENTER INTO IMPALA ROAD,PROCEED INTO R558, PASS GREEN VILLAGE AND PROTEA GLEN T-JUCTION, TURN LEFT INTO R559, CROSS POTCH ROAD. TURN LEFT INTO R558 TO LENZ/SYFERFONTEIN. PROCEED ON R558 LENS ROAD, CROSS OVER RAIL LINE AND TURN RIGHT INTO LENASIA DRIVE - INTO THE LENASIA STATION MAIN RANK ON THE LEFT. VARIOUS PICK-UPS AND DROP-OFFS ALONG THE ROAD TO AND FROM
- 7.1.1.9. SWANEVILLE (LUSAKA) TEMPORARY ALLOCATED TAXI RANK AT THE BEGINNING OF SAN PIPER STREET (Origin), BARAGWANATH MAIN TAXI RANK (JOHANNESBURG) (Destination) -GPWRDMKJBTS0606(1001HF1001GE10053952)DEPART FROM SWANNEVILLE (LUSAKA) TEMPORARY ALLOCATED TAXI RANK AT THE BEGINNING OF SAN PIPER STREET, PROCEED AND TURN RIGHT INTO MAIN REEF ROAD, PRCEED AND TURN LEFT INTO IMPALA ROAD RIGHT THROUGH UP TO PROTEA GLEN, TURN LEFT INTO BOULEVARD ROAD, PROCEED TO MDLALOSE ROAD, TURN RIGHT INTO INDABA DRIVE, TURN LEFT INTO M68, PROCEED RIGHT THROUGH UP TO BARAGWANATH HOSPTAL MAIN TAXI RANK. RETURN USING SAME ROUTE DURING THE TRIPS TO BARAGWANATH HOSPITAL MAIN TAXI RANK THERE IS ONLY OFFLOADING AND

DURING THE TRIPS TO BARAGWANATH HOSPITAL MAIN TAXI RANK THERE IS ONLY OFFLOADING AND PICK-UPS ON RETURN TRIPS ONLY.

- 7.1.1.1 LERATONG HOSPITAL MAIN TAXI RANK (Origin), BARAGWANATH MAIN TAXI RANK (JOHANNESBURG) (Destination) - GPWRDMKJBTS0605(1001FB1001GE10053951)DEPART FROM LERATONG HOSPITAL MAIN TAXI RANK, TURN RIGHT INTO ADCOCK ROAD, PROCEED INTO IMPALA ROAD RIGHT THROUGH UP TO PROTEA GLEN, TURN LEFT BOULEVARD ROAD, PROCEED TO MDLALOSE ROAD, TURN RIGHT INTO NDABA STREET, TURN LEFT INTO M68, PROCEED RIGHT THROUGH UP TO BARAGWANATH HOSPTAL MAIN TAXI RANK. RETURN USING SAME ROUTE DURING THE TRIPS TO BARAGWANATH HOSPITAL MAIN TAXI RANK THERE IS ONLY OFFLOADING AND PICK-UPS ON RETURN TRIPS ONLY.
- 7.1.1.1 SWANEVILLE (LUSAKA) TEMPORARY ALLOCATED TAXI RANK AT THE BEGINNING OF SAN PIPER STREET (Origin), JOHANNESBURG PARK CITY MAIN TAXI RANK (Destination) -GPWRDMKJBTS0604(1001HF1001KS10053950)DEPART FROM SWANEVILLE(LUSAKA) TEMPORARY ALLOCATED TAXI RANK AT THE BEGINNING OF SAN PIPER STREET,PROCEED AND TURN RIGHT INTO GEBA STREET, PROCEED AND TURN RIGHT INTO MAIN REEF ROAD RIGHT THROUGH TO JHB, PROCEED INTO MARKET STREET AND TURN LEFT INTO SAUER STREET, TURN RIGHT INTO BREE STREET AND TURN LEFT INTO RISSIK, TURN RIGHT INTO DE VILLIERS AND LEFT INTO WANDERES, TURN LEFT INTO THE PARK CITY MAIN TAXI RANK

RETURN TRIP :

FROM JHB PARK CITY MAIN TAXI RANK, TURN RIGHT INTO WANDERERS STREET, TURN RIGHT INTO DE VILIERS, TURN RIGHT INTO RISSIK STREET, PROCEED AND TURN LEFT INTO WOLMARANS STREET, PROCEED AND TURN RIGHT INTO M1 SOUTH, PROCEED AND TURN RIGHT INTO M2 WEST, PROCEED AND TURN LEFT INTO MAIN REEF ROAD STRAIGHT RIGHT THROUGH UNTILL YOU TURN LEFT INTO GEBA STREET, TURN LEFT INTO SAN PIPER STREET, PROCEED TO SWANEVILLE (LUSAKA) TEMPORARY ALLOCATED TAXI RANK AT THE BEGINNING OF SAN PIPER STREET.

DURING THE TRIPS, BOTH TO AND FROM THERE ARE DROP OFFS AND PICK-UPS, UP-TO HIGHGATE AND AFTER HIGHGATE ON RETURN TRIPS.

7.1.1.1 SWANNEVILLE (LUSAKA) EXT 2&3 MAIN TAXI RANK (Origin), JOHANNESBURG PARK CITY MAIN TAXI RANK (Destination) - GPWRDMKJBTS0603(1001HF1001KS10053949)DEPART FROM SWANNEVILLE (LUSAKA) EXT 2 AND 3, TURN RIGHT INTO THIRD AVENUE, PROCEED AND TURN LEFT INTO FIRST AVENUE, PROCEED AND TURN RIGHT INTO MAIN REEF ROAD RIGHT THROUGH TO JHB, PROCEED INTO MARKET STREET AND TURN LEFT INTO SOUR STREET, TURN RIGHT INTO BREE STREET AND TURN LEFT INTO RISSIK AND LEFT INTO WANDERES, TURN LEFT INTO THE PARK CITY MAIN TAXI RANK

RETURN TRIP :

FROM JHB PARK CITY MAIN TAXI RANK, TURN RIGHT INTO WANDERERS STREET, TURN RIGHT INTO DE VILIERS, TURN RIGHT INTO RISSIK STREET, PROCEED AND TURN LEFT INTO WOLMARANS STREET, PROCEED AND TURN RIGHT INTO M1 SOUTH, PROCEED AND TURN RIGHT INTO M2 WEST, PROCEED AND TURN LEFT INTO MAIN REEF ROAD STRAIGHT RIGHT THROUGH UNTILL YOU TURN LEFT INTO FIRST AVENUE, TURN RIGHT INTO THIRD AVENUE, TURN LEFT INTO THE SWANNEVILLE (LUSAKA) MAIN TAXI RANK EXT 2 AND 3

DURING THE TRIPS, BOTH TO AND FROM THERE ARE DROP OFFS AND PICK-UPS, UP-TO AND AFTER HIGH GATE SHOPPNG CENTER.

7.1.1.1 KRUGERSDORP STATION MAIN TAXI RANK (Origin), JOHANNESBURG PARK CENTRAL TAXI RANK/JACK MINCER (Destination) - GPWRDMKJBTS0602(1000CE1001KS10053948)DEPART FROM KRUGERSDORP STATION MAIN TAXI RANK,TURN RIGHT INTO MARKET STREET, PROCEED AND TURN RIGHT INTO LUIPARD STREET, PROCEED INTO MAIN ROAD, PROCEED AND PASS LUIPARDSVLEI STATION, PROCEED AND TURN RIGHT INTO ONDERKKERS ROAD, PROCEED RIGHT UP TO BRAAMFONTEIN, PROCEED INTO SMITH STREET, TURN RIGHT INTO HARRISON, TURN LEFT INTO DEVILLIERS, TURN LEFT INTO WONDERES AND LEFT INTO JHB PARK CITY MAIN TAXI RANK. BACK THE SAME ROUTE

DURING THE TRIPS, BOTH TO AND FROM THERE ARE DROP OFFS AND PICK-UPS, UP-TO AND AFTER HENDRIEK POTGIETER.

7.1.1.1 LERATONG HOSPITAL MAIN TAXI RANK (Origin), JOHANNESBURG PARK CITY MAIN TAXI RANK (Destination) -GPWRDMKJBTS0601(1001H91001KS10053947)DEPART FROM LERATONG HOSPITAL MAIN TAXI RANK, TURN RIGHT INTO ADCOCK STREET, PROCEED TO THE INTERCECTION AND TURN LEFT INTO MAIN REEF ROAD, PROCEED PASS ROODEPOORT, PASS ROBERTSVILLE, PASS STORMHILL, PASS HIGH GATE SHOPPING CENTER, PROCEED WITH R41 PASS CRISIS, PAS FORDSBURG, PROCEDD PASS JHB CENTRAL POLICE STATION INTO MARKET STREET, TURN LEFT INTO SOUR STREET, PROCEED AND TURN RIGHT INTO BREE STREE, PROCEED AND TURN LEFT INTO RISSIK STREET, TURN RIGHT INTO DE VILLIERS STREET,TURN LEFT

INTO WANDERES STREET, PROCEED INTO JHB PARK CITY MAIN TAXI RANK.

RETURN TRIP: TURN RIGHT INTO WONDERES STREET, TURN RIGHT INTO DE VILLIERS, TURN RIGHT INTO RISSKIK, PROCEED AND TURN LEFT INTO WOLMARANS STREET, PROCEED AND TURN RIGHT INTO MI SOUTH, TURN RIGHT INTO M2 WEST ROODEPORT, PROCEED INTO MAIN REEF ROAD AND TURN RIGHT INTO ADCOCK STREET AND TURN LEFT INTO LERATONG HOSPITAL MAIN TAXI RANK DURING THE TRIPS, BOTH TO AND FROM THERE ARE DROP OFFS AND LOADS.

7.1.1.1 TSEPISONG LOCATION EXT 1 MAIN TAXI RANK (Origin), LENASIA MAIN TAXI RANK (Destination) -GPWRDMKJBTS0617(1001HI1001HJ00053964)FROM TSEPISONG LOCATION EXT 1 MAIN TAXI RANK, PROCEED TO EXT 2 MAIN RANK PICK UP POINT, ENTER INTO IMPALA ROAD,PROCEED INTO R558, PASS GREEN VILLAGE AND PROTEA GLEN T-JUCTION, TURN LEFT INTO R559, CROSS POTCH ROAD. TURN LEFT INTO R558 TO LENZ/SYFERFONTEIN. PROCEED ON R558 LENS ROAD, CROSS OVER RAIL LINE AND TURN RIGHT INTO LENASIA DRIVE - INTO THE LENASIA STATION MAIN RANK ON THE LEFT. RETURN BACK THE SAME ROUTE

VARIOUS PICK-UPS AND DROP-OFFS ALONG THE ROAD TO AND FROM

7.1.1.1 TSEPISONG LOCATION EXT 1 MAIN TAXI RANK (Origin), JOHANNESBURG (FRAZER STREET) TEMPORARY ALLOCATED STREET (Destination) - GPWRDMKJBTS0616(1001HI1001RY00053963)FROM TSIPISONG LOCATION EXT 1 MAIN TAXI RANK, PROCEED TO EXT 2 MAIN RANK PICK UP POINT, PROCEED AND TURN LEFT INTO TO IMPALA RD, TURN RIGHT INTO MAIN REEF RD, PROCEED PASS ROODEPOORT, PASS ROBERTSVILLE, PASS STORMHILL, PASS HIGH GATE SHOPPING CENTER, PROCEED WITH R41 PASS CRISIS, PAS FORDSBURG, PROCEDD PASS JHB CENTRAL POLICE STATION INTO MARKET STREET, TURN LEFT INTO SOUR STREET, PROCEED AND TURN RIGHT INTO BREE STREET, TURN RIGHT INTO FRAZER STREET, ENTER TEMPORARY ALLOCATED TAXI RANK.

RETURN TRIP, TURN RIGHT INTO JEPPE, TURN RIGHT INTO SAUER STREET, STRAIGHT ALONG QUEEN ELIZABERTH BRIDGE, PROCEED AND TURN LEFT INTO WOLMARANS STREET, PROCEED AND TURN RIGHT INTO MI SOUTH, TURN RIGHT INTO M2 WEST ROODEPORT, PROCEED INTO MAIN REEF ROAD. TURN LEFT INTO IMPALA AND RIGHT INTO TSEPISONG LOCATION EXT 2 PICK UP POINT AND PROCEED TO EXT 1 MAIN TAXI RANK.

ON BACKWARD TRIP PICK UP FROM HIGHGATE, FORWARD TRIP ONLY OFFLOAD FROM HIGHGATE TO JHB

7.1.1.1 TSEPISONG LOCATION EXT 1 MAIN TAXI RANK (Origin), BARAGWANATH MAIN TAXI RANK (JOHANNESBURG) (Destination) - GPWRDMKJBTS0615(1001HI1001GE00053962)FROM TSEPISONG LOCATION EXT 1 MAIN TAXI RANK, PROCEED TO EXT 2 MAIN RANK PICK UP POINT, PROCEED INTO IMPALA ROAD RIGHT THROUGH UP TO PROTEA GLEN, TURN LEFT INTO BOULEVARD ROAD, PROCEED TO MDLALOSE ROAD, TURN RIGHT INTO NDABA STREET, TURN LEFT INTO M68, PROCEED RIGHT THROUGH UP TO BARAGWANATH HOSPTAL MAIN TAXI RANK. RETURN USING SAME ROUTE DURING THE TRIPS TO BARAGWANATH HOSPITAL MAIN TAXI RANK THERE IS ONLY OFFLOADING AND PICK-UPS ON RETURN TRIPS ONLY.

1) AOGPGP0126002 2) SP MADUWA 6307155327086 7	3) 5208 RAMASIA STREET, MOHLAKENG, RANFONTEIN, 1759 RANDFONTEIN TAXI OWNERS ASSOCIATION	
4) not available New OL	5) 1 x 15 (Seating)	
6)	Gazette Number: GPGWR370 (11 Mar 2019)	

- 7.1.) Proposed List of Routes
- 7.1.1.) Minibus taxi-type service
- 7.1.1.1. MOHLAKENG MAIN TAXI RANK (@ Four Square shopping complex) (Origin), RANDFONTEIN STATION MAIN TAXI RANK (VIA AUREUS INDUSTRIAL AREA) (Destination) - GPWRDMRATOA1623(1001FZ1001GB00050245)FROM MOHLAKENG MAIN TAXI RANK AT FOUR SQUARE SHOPPING MALL, LOAD, TURN LEFT INTO RALERATA STREET, PROCEED PAST MUNICIPALITY OFFICES, PROCEED EXITING MOHLAKENG LOCATION, TURN LEFT INTO R559, PROCEED AND CROSS R28 FOURWAY-STOP, PROCEED TURN LEFT INTO DODGE STREET, PROCEED TURN LEFT INTO STEYER STREET, PROCEED TO AUREUS, PROCEED TO PANELBEATERS, DROP OFF AND LOAD, PROCEED INTO FEDLER STREET, DROP OFF AND LOAD, PROCEED TURN LEFT INTO THE RANDFONTEIN STATION MAIN TAXI RANK, DROP OFF AND LOAD

ALTERNATIVELY: FROM R559; PROCEED WITH R559 PASS DODGE STREET AND TURN RIGHT INTO BUSSING

STREET DROP OFF AND LOAD, PROCEED TO AUREUS, PROCEED AND TURN RIGHT INTO MERCEDES STREET, PROCEED TURN LEFT INTO FEDLER, PROCEED AND TURN LEFT INTO RANDFONTEIN MAIN TAXI RANK, DROP OFF AND LOAD.BACK THE SAME ROUTE

- 7.1.1.2. MOHLAKENG MAIN TAXI RANK (@ Four Square shopping complex) (Origin), COOKE 1,2 & 3 MINE MINI TAXI RANK (Destination) GPWRDMRATOA1622(1001FZ1001G800050248)FROM MOHLAKENG MAIN TAXI RANK AT FOURSQUARE SHOPPING MALL, LOAD, TURN RIGHT INTO RALERATA STREET, PROCEED PASS MUNICIPALITY OFFICES, PROCEED EXITING MOHLAKENG TOWNSHIP, TURN RIGHT INTO ZUURBEKOM ROAD, PROCEED PASS TOEKOMSRUS, PROCEED PASS MOHLAKENG EXTENSION SEVEN, PROCEED TURN RIGHT INTO COOKE 1 MINI TAXI RANK, DROP OFF AND LOAD, AND TURN BACK TO ZUURBEKOM ROAD, TURN RIGHT INTO ZUURBEKOM ROAD, PROCEED TURN RIGHT INTO ZUURBEKOM ROAD, PROCEED TURN RIGHT INTO R28 (WESTONARIA ROAD), PROCEED AND TURN LEFT INTO COOKE 2 MINI TAXI RANK, DROP OFF AND LOAD, PROCEED TO COOKE 3 MINI TAXI RANK, DROP AND LOAD, PROCEED TO COOKE 3 MINI TAXI RAN
- 7.1.1.3. MOHLAKENG MINI TAXI RANK (Origin), LERATONG HOSPITAL MAIN TAXI RANK (Destination) -GPWRDMRATOA1603(1001G31001FB10050249)FROM MOHLAKENG MINI RANK AT RALERATA STREET, LOAD, PROCEED TO RALERATA STREET, TURN LEFT INTO R559 AND AT 4-WAY STOP TURN RIGHT INTO R28, PROCEED TO MAIN REEF ROAD, TURN RIGHT INTO LISTER STREET, DROP OFF AND LOAD AT SIR ALBERT HOSPITAL, PROCEED TO BHONGWENI VILLAGE, DROP OFF AND LOAD, PROCEED AND TURN RIGHT INTO OLD MAIN REEF ROAD, PROCEED TO AZAADVILLE, DROP OFF AND LOAD, PROCEED PASS POWER STATION, DROP OFF AND LOAD AT KAGISO MALL, PROCEED, PROCEED UNTILL T-JUNCTION, TURN RIGHT INTO GEBA ROAD, PROCEED TO THE ROBOTS, DROP OFF AND LOAD, TURN LEFT INTO MAIN REEF ROAD. PROCEED AND TURN LEFT INTO ADCOCK ROAD, PROCEED AND TURN LEFT INTO LERATONG HOSPITAL MAIN TAXI RANK, DROP OFF AND LOAD. AND BACK THE SAME ROUTE

ALTERNATIVELY FROM MAIN REEF ROAD, PROCEED PASS LISTER STREET, PROCEED AND TURN RIGHT INTO OLD MAIN REEF ROAD AT UNCLE HARRY'S, PROCEED TO AZAADVILLE, DROP OFF AND LOAD, PROCEED PASS POWER STATION, DROP OFF AND LOAD AT KAGISO MALL, PROCEED, PROCEED UNTILL T-JUNCTION, TURN RIGHT INTO GEBA ROAD, PROCEED TO THE ROBOTS, DROP OFF AND LOAD, TURN LEFT INTO MAIN REEF ROAD. PROCEED AND TURN LEFT INTO ADCOCK ROAD, PROCEED AND TURN LEFT INTO LERATONG HOSPITAL MAIN TAXI RANK, DROP OFF AND LOAD. AND BACK THE SAME ROUTE

AFTER 8:30 AM: DEPARTURE COMMENSES FROM RANDFONTEIN STATION MAIN TAXI RANK AS FOLLOWS: TURN LEFT INTO RAILWAY STREET, PROCEED AND TURN LEFT INTO MAIN REEF ROAD. PROCEED AND TURN RIGHT INTO OLD MAIN REEF, PROCEED TO AZAADVILLE, DROP OFF AND LOAD, PROCEED PASS POWER STATION, DROP OFF AND LOAD AT KAGISO MALL, PROCEED, PROCEED UNTILL T-JUNCTION, TURN RIGHT INTO GEBA ROAD, PROCEED TO THE ROBOTS, DROP OFF AND LOAD, TURN LEFT INTO MAIN REEF ROAD. PROCEED AND TURN LEFT INTO ADCOCK ROAD, PROCEED AND TURN LEFT INTO LERATONG HOSPITAL MAIN TAXI RANK, DROP OFF AND LOAD AND BACK THE SAME ROUTE

7.1.1.4. RANDFONTEIN STATION MAIN TAXI RANK (Origin), BARAGWANATH MAIN TAXI RANK (JOHANNESBURG) (Destination) - GPWRDMRATOA1620(1001G11001GE10050260)FROM RANDFONTEIN STATION MAIN TAXI RANK, LOAD, TURN RIGHT INTO STATION STREET, TURN LEFT INTO SUTHERLAND, PROCEED AND TURN RIGHT INTO R28, PROCEED AND TURN LEFT INTO R559, PROCEED AND TURN LEFT INTO ROODEPOORT ROAD, PROCEED UNTIL T-JUNCTION, TURN RIGHT INTO R558, PROCEED TO PROTEA GLEN, DROP OFF, PROCEED AND TURN LEFT INTO REDCURREN STREET, DROP OFF, PROCEED INTO NDABA ROAD, PROCEED TO T-JUNCTION, DROP OFF, TURN LEFT INTO OLD POSCHEFSTROOM ROAD, PROCEED AND TURN LEFT INTO BARAGWANATH MAIN TAXI RANK, DROP OFF AND LOAD.

RETURN BACK USING SAME ROUTE.

- 7.1.1.5. RANDFONTEIN STATION MAIN TAXI RANK (Origin), CARLETONVILLE MAIN TAXI RANK (Destination) -GPWRDMRATOA1613(1001G110000M10050259)FROM RANDFONTEIN STATION MAIN TAXI RANK, LOAD, TURN RIGHT INTO STATION STREET, TURN LEFT INTO SUTHERLAND STREET, TURN RIGHT INTO FEDLER, PROCEED AND TURN RIGHT INTO MERCEDES ROAD, PROCEED AND TURN RIGHT INTO R559, PROCEED PASS FINSBURY, PROCEED PASS HIGHWAY SPAR, PROCEED PASS VLEIKOP, PROCEED AND TURN RIGHT INTO R501, PROCEED PASS BLYBANK, PROCEED AND JOIN RAILWAY STREET, PROCEED AND TURN LEFT INTO ANNAN ROAD, PROCEED AND TURN RIGHT AT FOURWAY STOP INTO ONYX DRIVE, TURN LEFT INTO CARLTONVILLE MAIN TAXI RANK, DROP OFF AND LOAD.RETURN USING SAME ROUTE
- 7.1.1.6. RANDFONTEIN STATION MAIN TAXI RANK (Origin), BRANDVLEI MINI TEMPORARY ALLOCATED TAXI RANK (Destination) - GPWRDMRATOA1609(1001G11001G600050258)FROM RANDFONTEIN STATION MAIN TAXI RANK, LOAD, TURN RIGHT INTO STATION STREET, TURN LEFT INTO SUTHERLAND STREET, PROCEED TURN LEFT

INTO POLLOCK STREET, PROCEED INTO 6TH STREET, PROCEED, TURN RIGHT INTO UNIE STREET IN RANDGATE, DROP OFF AND LOAD, PROCEED TURN LEFT INTO STEGMAN, PROCEED TURN RIGHT INTO BOTHA, PROCEED JOIN R41 PAST MASTER SHOPPING COMPLEX, DROP OFF AND LOAD, PROCEED PAST SUNGATE, DROP OFF AND LOAD, PROCEED PAST ELANDSVLEI DROP OFF AND LOAD, PROCEED PAST RAND RIDGE DROP OFF AND LOAD, PROCEED UP TO FOURWAY STOP, PROCEED PASS BRADVLEI TEMPORARY ALLOCATED TAXI RANK AND TURN LEFT INTO N14, DROP OFF AND LOAD AT SUNRISE SUPERMARKERT, PROCEED WITH N14 PAST DENNY'S MUSHROOM, DROP OFF AND LOAD, PROCEED TURN LEFT TO VOLSTRUISE R41, PROCEED PAST BOTHA FARM DROP OFF AND LOAD, RETURN TO BRANVLEI TEMPORARY ALLOCATED TAXI RANK, DROP OFF AND LOAD AND BACK SAME ROUTE TO RANDFONTEIN STATION MAIN TAXI RANK

- 7.1.1.7. RANDFONTEIN STATION MAIN TAXI RANK (Origin), VEREENIGING MAIN TAXI RANK (Destination) -GPWRDMRATOA1611(1001G11001GD10050257)FROM RANDFONTEIN STATION MAIN TAXI RANK, LOAD, TURN RIGHT INTO STATION STREET, TURN LEFT INTO SUTHERLAND STREET, PROCEED AND TURN RIGHT INTO R28, PROCEED PASS MOHLAKENG TOWNSHIP, PROCEED PASS WESTONARIA, PROCEED PASS POORTJIE, PROCEED UNTIL T-JUNCTION, TURN RIGHT INTO GOLDEN HIGHWAY, TURN LEFT INTO MOSHOESHOE STREET IMMEDIATELY TURN RIGHT INTO ADAM ROAD, DROP OFF AND LOAD, PROCEED STRAIGHT TO SEBOKENG ZONE 14, DROP OFF AND LOAD, PROCEED TO VEREENIGING MAIN TAXI RANK ON BASE 24, DROP OFF AND LOAD.RETURN BACK WITH SAME ROUTE.
- 7.1.1.8. RANDFONTEIN MAIN TAXI RANK (Origin), LENASIA MAIN TAXI RANK (JOHANNESBURG) (Destination) -GPWRDMRATOA1606(1001G51001FY10050256)FROM RANDFONTEIN STATION MAIN TAXI RANK, LOAD, TURN RIGHT INTO STATION STREET, TURN LEFT INTO SUTHERLAND STREET, PROCEED AND TURN RIGHT INTO R28, PROCEED AND TURN LEFT INTO R559, PROCEED AND TURN RIGHT INTO R558, PROCEED AND TURN LEFT INTO LENASIA ROAD, PROCEED AND CROSS RAILWAY LINE, PROCEED AND TURN RIGHT INTO LENASIA DRIVE, DROP OFF, PROCEED AND TURN LEFT INTO ROSE AVENUE, DROP OFF, TURN LEFT INTO LENASIA MAIN TAXI RANK. DROP OFF AND LOAD.RETURN SAME ROUTE
- 7.1.1.9. MOHLAKENG MAIN TAXI RANK (@ Four Square shopping complex) (Origin), GREENHILLS/ RANDGATE MAIN TAXI RANK (Destination) GPWRDMRATOA1624(1001FZ1001G900050244)FROM MOHLAKENG MAIN TAXI RANK AT FOURSQUARE SHOPPING MALL, LOAD, TURN LEFT INTO RALERATA STREET, PROCEED AND EXIT MOHLAKENG TOWNSHIP, TURN LEFT INTO R559, PROCEED AND TURN LEFT INTO R28 PROCEED AND JOIN MAIN REEF ROAD, PROCEED AND PASS RANDFONTEIN TOWN, PROCEED TO CENTRAL SHOPPING COMPLEX, DROP OFF AND LOAD, PROCEED AND TURN RIGHT INTO NOORD STREET, PROCEED OVER THE BRIDGE, PASS HOMESTEAD AVENUE, PROCEED AND TURN LEFT INTO GREENHILL AVENUE, DROP OFF AND LOAD, PROCEED AND TURN LEFT INTO GREENHILL AVENUE, DROP OFF AND LOAD, PROCEED AND TURN LEFT INTO GREENHILL AVENUE, DROP OFF AND LOAD, PROCEED TO GREENHILLS MAIN TAXI RANK, DROP OFF AND LOAD, PROCEED AND TURN RIGHT INTO STEGMAN STREET, DROP OFF AND LOAD, PROCEED AND TURN LEFT INTO LAZAR STREET, PROCEED INTO 6TH STREET, TURN RIGHT INTO TUBBS STREET, PROCEED AND TURN LEFT INTO SUTHERLAND, PROCEED AND TURN RIGHT INTO RANDFONTEIN STATION MAIN TAXI RANK. RETURN BACK USING SAME ROUTE
- 7.1.1.1 MOHLAKENG MAIN TAXI RANK (@ Four Square shopping complex) (Origin), KRUGERSDORP STATION MAIN TAXI RANK (Destination) GPWRDMRATOA1627(1001FZ1001GA10050242)FROM MOHLAKENG FOUR SQUARE MAIN TAXI RANK, LOAD, TURN LEFT INTO RALERATA STREET, PROCEED AND TURN LEFT INTO R559, PROCEED TO FOURWAY STOP, TURN RIGHT INTO R28, PROCEED AND TURN LEFT INTO FIRST STREET, PROCEED TO T-JUNCTION, TURN RIGHT INTO FEDLER STREET, PROCEED INTO RAILWAY STREET, PROCEED TO DELMAS 3-WAY STOP, TURN LEFT INTO R28, PROCEED PASS UNCLE HARRY'S ROADHOUSE, PROCEED PASS ROBENSON STATION, PROCEED MILLSIDE STATION, DROP OFF AND LOAD, PROCEED PASS ROBENSON STATION, PROCEED MILLSIDE STATION, DROP OFF AND LOAD, PROCEED TO WESTRAND MINE, DROP OFF AND LOAD, TURN LEFT INTO MONUMENT STREET, PROCEED AND TURN LEFT INTO STATION STREET, DROP OFF AND LOAD, PROCEED AND TURN LEFT INTO KRUGERSDORP STATION MAIN TAXI RANK, PROCEED AND TURN LEFT INTO MARKET STREET, PROCEED AND TURN LEFT INTO COMMISSIONER STREET, PROCEED TO ACKERMANS STORE DROP OFF, PROCEED AND TURN LEFT INTO MONUMENT STREET, PROCEED TO KRUGERSDORP STATION MAIN TAXI RANK, DROP OFF AND LOAD.

RETURN ON SAME ROUTE

7.1.1.1 MOHLAKENG MAIN TAXI RANK (@ Four Square shopping complex) (Origin), RANDFONTEIN STATION MAIN TAXI RANK (and Village Street Taxi Rank) (Destination) - GPWRDMRATOA1601(1001FZ1001G000050240)FROM MOHLAKENG FOUR SQUARE MAIN TAXI RANK, LOAD, TURN LEFT INTO RALERATA STREET AND PROCEED THROUGH RALERATA STREET AND TURN LEFT INTO R559, AT 4-WAY STOP TURN RIGHT INTO R28, TURN RIGHT INTO FIRST STREET, PROCEED AND TURN LEFT INTO FEDLER STREET, TURN LEFT INTO RANDFONTEIN STATION MAIN TAXI RANK, DROP OFF AND LOAD. RETURN SAME ROUTE ALTERNATIVELY AFTER R28, PROCEED AND TURN LEFT INTO SECOND STREET, TURN RIGHT INTO VILLAGE STREET, DROP OFF AND LOAD AT VILLAGE TAXI RANK, PROCEED AND TURN LEFT INTO SUTHERLAND STREET, PROCEED AND TURN RIGHT INTO FEDLER STREET AND TURN LEFT INTO THE RANDFONTEIN STATION MAIN TAXI RANK, DROP OFF AND LOAD.

AND RETURN BACK ON THE SAME ROUTE.

7.1.1.1 RANDFONTEIN STATION MAIN TAXI RANK (Origin), PARK CITY MAIN TAXI RANK (Johannesburg) (Destination) -GPWRDMRATOA1604(1001G11000Z710050239)DEPARTURE FROM RANDFONTEIN STATION MAIN TAXI RANK, LOAD, TURN LEFT INTO RAILWAY STREET, PROCEED AND TURN RIGHT INTO NINETH STREET PROCEED AND TURN LEFT INTO R28 (MAIN REEF ROAD) UP TO THE ROBOTS, TURN RIGHT INTO R41, PROCEED AND PASS RIETVALLEI, PROCEED PASS LERATONG FOUR-WAY STOP, PROCEED PASS WITPOORTJIE, PROCEED PASS ROODEPOORT, PROCEED PASS ROBERTVILLE DROP OFF, PROCEED HIGHGATE DROP OFF, PROCEED PASS CRISIS STATION DROP OFF, PROCEED PASS LANGLAAGTE STATION, PROCEED PASS FORDSBURG, DROP OFF, PROCEED INTO MARKET STREET, PROCEED PASS WEST STREET DROP OFF, PROCEED PASS SOUR STREET, PROCEED PASS TO LOVEDAY STREET DROP OFF, PROCEED TO RISSIK STREET, DROP OFF, PROCEED TO KERK STREET DROP OFF, PROCEED AND TURN RIGHT INTO DE VILILERS, TURN LEFT INTO WANDERERS MAIN TAXI RANK, DROP OFF AND LOAD.

RETURN FROM PARK CITY TAXI RANK, TURN LEFT INTO WANDERERS STREET LEFT INTO WOLMARANS, PROCEED AND JOIN SMITH STREET, PROCEED AND JOIN M2 WEST, PROCEED TO MAIN REEF ROAD IN ROODEPOORT, PROCEED TO R41 UP TO RANDFONTEIN MAIN REEF ROAD, TURN LEFT INTO R28, TURN RIGHT INTO 8TH STREET TURN LEFT INTO RAILWAY STREET, TURN RIGHT INTO RANDFONTEIN MAIN TAXI RANK.

7.1.1.1 RANDFONTEIN STATION MAIN TAXI RANK (Origin), RIETVLEI EXT 1 & 2 TAXI RANK (Destination) -GPWRDMRATOA1605(1001G11001G400050237)REITVLEI 1

FROM RANDFONTEIN STATION MAIN TAXI RAŃK, LOAD, TURN LEFT INTO RAILWAY STREET, TURN RIGHT INTO 9TH STREET, TURN LEFT INTO MAIN REEF ROAD, TURN RIGHT INTO R41 ROAD, PROCEED PASS REITVALLEI EXT 2&3, TURN RIGHT INTO SAN PIPER, PROCEED AND TURN LEFT INTO SWANNEVILL MAIN TAXI RANK, DROP OFF AND LOAD.

RETURN USING THE SAME ROUTE.

REITVLEI 2

FROM RANDFONTEIN STATION MAIN TAXI RANK, LOAD TURN LEFT INTO RAILWAY STREET, TURN RIGHT INTO 9TH STREET, TURN LEFT INTO MAIN REEF ROAD, TURN RIGHT INTO R41 ROAD, PROCEED AND TURN RIGHT INTO BASHAAD AVENUE, DROP OFF, TURN RIGHT INTO THIRD AVENUE, DROP OFF, PROCEED AND TURN LEFT INTO REITVALEI MAIN TAXI RANK, DROP OFF AND LOAD BACK THE SAME ROUTE.

7.1.1.1 RANDFONTEIN STATION MAIN TAXI RANK (Origin), WESTONARIA MAIN TAXI RANK (DAVIES STREET) (Destination) - GPWRDMRATOA1618(1001G11000VO10050255)FROM RANDFONTEIN STATION MAIN TAXI RANK, LOAD, TURN RIGHT INTO STATION STREET, PROCEED AND TURN LEFT INTO SUTHERLAND STREET, PROCEED AND TURN RIGHT INTO MAIN REEF ROAD PROCEED EXITING RANDFONTEIN TOWN, PROCEED PASS MOHLAKENG, PROCEED PASS DONALDSON DAM, PROCEED PASS BEKKERSDAL ROAD, PROCEED AND TURN RIGHT INTO EDWARD STREET, DROP OFF, PROCEED TO FOURWAY STOP, DROP OFF, PROCEED PASS FOURWAY STOP, PROCEED INTO EDWARD STREET AND ENTER WESTONARIA MAIN TAXI RANK, DROP OFF AND LOAD.

RETURN ROUTE: TURN RIGHT INTO FORBES STREET, TURN LEFT INTO BOTHA STREET, TURN RIGHT INTO EDWARDS, AND PROCEED ON SAME ROUTE AS ON FORWARD TRIP FROM HERE ONWARDS.

- 7.1.1.1 RANDFONTEIN STATION MAIN TAXI RANK (Origin), KRUGERSDORP STATION MAIN TAXI RANK (Destination) -GPWRDMRATOA1619(1001G11001GA10050250)FROM RANDFONTEIN STATION MAIN TAXI RANK, LOAD, TURN LEFT INTO RAILWAY STREET, PROCEED TO DELMAS 3-WAY STOP, TURN LEFT INTO R28 PASS UNCLE HARRY'S ROADHOUSE, DROP OFF AND LOAD, PROCEED TO ROBENSON STATION, DROP OFF AND LOAD, PROCEED TO MILLSIDE, DROP OFF AND LOAD, PROCEED TO WESTRAND MINE, DROP OFF AND LOAD, PROCEED AND TURN LEFT INTO MONUMENT STREET, PROCEED AND TURN RIGHT INTO STATION STREET, PROCEED TO KRUGERSDORP STATION RANK, PROCEED AND TURN LEFT INTO MARKET STREET, DROP OFF, PROCEED AND TURN LEFT INTO COMMISSIONER, PROCEED TO ACKERMANS STORE, DROP OFF, PROCEED AND TURN LEFT INTO MONUMENT STREET, PROCEED TO ACKERMANS STORE, DROP OFF, PROCEED AND TURN LEFT INTO MONUMENT STREET, PROCEED TO ACKERMANS STORE, DROP OFF, PROCEED AND TURN LEFT INTO MONUMENT STREET, PROCEED TO ACKERMANS STORE, DROP OFF, PROCEED AND TURN LEFT INTO MONUMENT STREET, PROCEED AND ENTER THE KRUGERSDORP STATION MAIN TAXI RANK, DROP OFF AND LOAD. BACK THE SAME ROUTE
- 7.1.1.1 RANDFONTEIN STATION MAIN TAXI RANK (Origin), WESTGATE SHOPPING MALL MAIN TAXI RANK (Destination) GPWRDMRATOA1602(1001G11001GC10050251)FROM RANDFONTEIN STATION MAIN TAXI RANK, LOAD, TURN

LEFT INTO RAILWAY STREET, TURN LEFT INTO MAIN REEF ROAD R28 AND PROCEED UNTIL ROBOTS, PROCEED AND JOIN WINDSOR ROAD, PROCEED AND TURN RIGHT INTO MAIN REEF ROAD TO ROODEPOORT, TURN LEFT INTO WILGESPRUIT ROAD, TURN RIGHT INTO WESTGATE SHOPPING COMPLEX AND TURN RIGHT AGAIN INTO THE WESTGATE MALL MAIN TAXI RANK, DROP OFF AND LOAD.RETURN USING SAME ROUTE

7.1.1.1 RANDFONTEIN STATION MAIN TAXI RANK (Origin), FINSBURY TEMPORARY ALLOCATED TAXI RANK (Destination) - GPWRDMRATOA1612(1001G11001G700050253)FROM RANDFONTEIN STATION MAIN TAXI RANK, LOAD, TURN RIGHT INTO STATION STREET, PROCEED AND TURN LEFT INTO 2ND STREET, PROCEED AND TURN RIGHT INTO FEDLER STREET, PROCEED AND TURN RIGHT INTO MERCEDES ROAD, PROCEED AND TURN RIGHT INTO R559, PROCEED UNTIL FOURWAY-STOP, TURN RIGHT KOPER STREET, TURN LEFT INTO AMATOLA STREET, DROP OFF AND LOAD, PROCEED AND TURN RIGHT INTO BLOUBERG STREET, DROP OFF AND LOAD, PROCEED AND TURN LEFT INTO HEXRIVIER, DROP OFF AND LOAD, PROCEED AND TURN RIGHT INTO DRAKENSBURG STREET, DROP OFF AND LOAD, PROCEED TO MARK STREET PASS FINSBURY TAXI RANK, DROP OFF AND LOAD, PROCEED AND TURN RIGHT INTO PEACEHEAVEN TAXI RANK, DROP OFF AND LOAD, TURN RIGHT AND JOIN MARK STREET, PROCEED AND TURN RIGHT INTO STATION STREET, DROP OFF AND LOAD, PROCEED AND TURN LEFT INTO R559, PROCEED PASS HIGHWAY SPAR, DROP OFF AND LOAD, PROCEED TO VLEIKOP, DROP OFF AND LOAD, PROCEED UNTILL MARTINS FUNERAL PARLOUR. RETURN BACK THE SAME ROUTE, THROUGH FINSBURY TEMPORARY ALLOCATED TAXI RANK AND BACK TO RANDFONTEIN STATION MAIN TAXI RANK.

1) AOGPGP0126036 2) MJP DIALE 5809080858086	3) P O BOX 1543, WESTONARIA, WESTONARIA, 1780	
4	GREATER WESTONARIA TRANSPORT SERVICES	
4) not available New OL6)	5) 1 x 15 (Seating) Gazette Number: GPGWR370 (11 Mar 2019)	

7.1.) Proposed List of Routes

7.1.1.) Minibus taxi-type service

- 7.1.1.1. WESTONARIA MAIN TAXI RANK (DAVIES STREET) (Origin), VENTERSPOST AND TOWNSHIP PICK UP POINT NEXT TO POST OFFICE (Destination) - GPWRDMGWTS0520(1001GU1001H100050406)FROM WESTONARIA FORBES RANK, LOAD, TURN LEFT INTO FORBES STREET, THEN LEFT INTO CONDRINGTON STREET, THEN RIGHT OVER THE RAILWAY CROSSING, PROCEED AND TURN LEFT INTO VANDERBIJL STREET, PROCEED STRAIGHT TO VENTERPOST MINE, DROP OFF AND LOAD, THEN PROCEED TO VENTERPOST TOWNSHIP, DROP OFF AND LOAD. AND RETURN THE SAME ROUTE.
- 7.1.1.2. WESTONARIA MAIN TAXI RANK (EDWARD STREET) (Origin), COOKE 3 MINE TAXI RANK (Destination) -GPWRDMGWTS0527(1001GU1001HB10050405)FROM WESTONARIA EDWARD STREET MAIN TAXI RANK, LOAD, TURN RIGHT FORBES STREET, PROCEED AND TURN LEFT INTO VAN REEBIEK STREET, TURN LEFT INTO NEPTUNUS STREET, TURN RIGHT INTO R28, TURN LEFT INTO N12, PROCEED PASS SIMUNYE EXT 4, TURN LEFT INTO COOK SECTION PRIVATE RD, PROCEED ACROSS RAILWAY LINE, PROCEED AND ENTER COOK 3 MINE TAXI RANK, DROP OFF AND LOAD. RETURN THE SAME ROUTE
- 7.1.1.3. BEKKERSDAL MAIN TAXI RANK KHOMO-EA-HLABA (Origin), LEEUDOORN MINE TAXI RANK (Destination) -GPWRDMGWTS0511(1001H51001GY00051613)FROM BEKKERSDAL MAIN TAXI RANK, LOAD, TURN RIGHT INTO KHOMO-EA-HLABA STREET, PROCEED TO R28 ROAD, TURN LEFT INTO R28, THEN TURN RIGHT INTO N12, LEADING TO POTCHEFSTROOM, THEN TURN LEFT INTO A PRIVATE ROAD, DROP OFF AND LOAD, PROCEED PASS GLENHARVIE, THEN TURN RIGHT INTO A PRIVATE ROAD LEADING TO LEEUDORN MINE TAXI RANK DROP OFF AND LOAD AND RETURN THE SAME ROUTE.
- 7.1.1.4. WESTONARIA MAIN TAXI RANK (FORGES STREET) (Origin), RANDFONTEIN STATION MAIN TAXI RANK (Destination) - GPWRDMGWTS0501(1001GT1001G110050397)FROM WESTONARIA FORBES STREET MAIN TAXI RANK, LOAD, PROCEED INTO FORBES STREET, PROCEED INTO BOTHA STREET, PROCEED TO EDWARD STREET, PROCEED INTO R28, DROP-OFF AND LOAD NEXT TO SEGAETSHO ROAD, PROCEED TO NGQONYELA STREET, DROP -OFF AND PICK UP, PROCEED TO FOUR WAYS STOP, DROP OFF, PROCEED TO RANDFONTEIN MAIN REEF ROAD AND THEN TURN LEFT INTO TWEEDE STREET, TURN RIGHT INTO VILLAGE STREET, DROP OFF, PROCEED TO SUTHERLAND STREET, TURN RIGHT INTO RANDFONTEIN STATION MAIN TAXI RANK, DROP OFF AND LOAD. RETURN THE SAME ROUTE
- 7.1.1.5. BEKKERSDAL MAIN TAXI RANK KHOMO-EA-HLABA (Origin), MACHAENENG TAXI RANK (Destination) -GPWRDMGWTS0547(1000141001H800050395)FROM BEKKERSDAL TAXI RANK, LOAD, TURN LEFT INTO KHOMO-EA-HLABA STREET, PROCEED AND TURN LEFT INTO R28 TO VEREENIGING, PROCEED AND PASS THE

JHB-POTCH FOUR-WAY STOP. PROCEED ON R28 AND TURN LEFT INTO GOLDEN HIGHWAY, AND TURN RIGHT INTO EVATON. COLLECT HAWKERS FROM THE FOLLOWING ADDRESS – 293 AVENDAL RD, 276 BATES ROAD, 293 WEST ROAD, 380 AVONDAL ROAD, 277 AVONDAL RD BACK THE SAME ROUTE

- 7.1.1.6. BEKKERSDAL MAIN TAXI RANK KHOMO-EA-HLABA (Origin), JOHANNESBURG WANDERES MAIN RANK (Destination) - GPWRDMGWTS0524(1000141001H600050394)FROM BEKKERSDAL TAXI RANK, LOAD, PROCEED INTO KHOMO-EA-HLABA STREET, PROCEED PASS BEKKERSDAL WEST CLINIC UNTIL STOP SIGN, TURN RIGHT INTO R28. AT THE FOUR-WAY STOP, TURN LEFT INTO N12, PROCEED PASS ZUURBEKOM GARAGE, DROP OFF AND PICK UP, PROCEED TO LENZ N12 ROBOT, DROP OFF ALONG THE ROAD, PROCEED PASS THE SOWETO TURN-OFF, PROCEED ON N12, TURN LEFT INTO M2 EAST AND THEN TURN INTO RISSIK STREET. TURN RIGHT INTO BREE STREET AND THEN TURN LEFT INTO WANDERERS STREET, PROCEED AND ENTER WANDERES TAXI RANK. DROP OFF AND LOAD AND BACK THE SAME ROUTE.
- 7.1.1.7. BEKKERSDAL MAIN TAXI RANK KHOMO-EA-HLABA (Origin), CARLETONVILLE MAIN TAXI RANK (Destination) -GPWRDMGWTS0529(10001410000M10050393)FROM BEKKERSDAL TAXI RANK ON KHOMO-EA-HLABA STREET, LOAD, TURN LEFT INTO R28, PROCEED PAST SIMUNYE SETTLEMENT UNTIL FOURWAY STOP (JOHANNESBURG-POTCHEFSTROOM). TURN RIGHT INTO N12 WEST, PROCEED AND TURN RIGHT INTO R501, PROCEED TO COROBRICK, DROP OFF, PROCEED TO EAST-DRIEFONTEIN ROAD, DROP OFF, PROCEED TO WEST-DRIEFONTEIN ROAD, DROP OFF, PROCEED TO FOURWAY STOP, TURN RIGHT INTO AGNEW ROAD, PROCEED OVER RAILWAY LINE INTO AGATE STREET, PROCEED PASS ANNAN ROAD, THEN TURN INTO ONXY AVENUE, AND THEN TURN LEFT INTO CARLETONVILLE TAXI RANK, DROP OFF AND LOAD AND BACK THE SAME ROUTE
- 7.1.1.8. BEKKERSDAL MAIN TAXI RANK KHOMO-EA-HLABA (Origin), WESTONARIA MAIN TAXI RANK (EDWARD STREET) (Destination) - GPWRDMGWTS0505(1000141001GU00050392)FROM BEKKERSDAL MAIN TAXI RANK, LOAD, TURN RIGHT INTO KHOMO-EA-HLABA STREET, PROCEED AND TURN LEFT INTO R28, PROCEED AND TURN RIGHT INTO VAN DER BEIJL STREET. DROP OFF AND PICK UP, PROCEED TO GRINAKER, DROP OFF AND PICK UP, THEN TURN LEFT TO RAILWAY CROSSING, THEN TURN RIGHT INTO INDUSTRIAL AREA INTO DARFCALL STREET, PROCEED AND TURN LEFT INTO EDWARD AVENUE, PROCEED AND TURN RIGHT INTO THE WESTONARIA EDWARD STREET TAXI RANK. DROP OFF AND LOAD.

RETURN THE SAM EROUTE

ALTERNATIVELY: FROM R28, DROP OFF AT REAKAGA ROAD, PROCEED AND TURN BACK INTO EDWARD STREET, PROCEED ON EDWARD AND DROP OFF ALONG THE ROAD, PROCEED UNTIL YOU EBTER THE WESTONARION EDWARD STREET TAXI RANK

RETURN: TURN RIGHT INTO FORBES STREET, TURN LEFT INTO BOTHA STREET, TURN RIGHT INTO EDWARD STREET, AND PROCEED THROUGH THE SAME ROUTE TO BEKKERSDAL MAIN TAXI RANK.

- 7.1.1.9. BEKKERSDAL MAIN TAXI RANK KHOMO-EA-HLABA (Origin), WESTERN AREAS MINE MAIN TAXI RANK (Destination) - GPWRDMGWTS0517(1000141001GV00050391)FROM BEKKERSDAL MAIN RANK KHOMO-EA-HLABA STREET, LOAD,TURN LEFT INTO R28 PROCEED, PROCEED PAST SIMUNYE SETTLEMENT, PROCEED TO FOUR WAY STOP, DROP OFF AND LOAD THEN TURN LEFT INTO N12, THEN TURN RIGHT INTO A PRIVATE ROAD LEADING STRAIGHT TO WESTERN AREAS MINE TAXI RANK, DROP OFF AND LOAD AND RETURN THE SAME ROUTE
- 7.1.1.1 BEKKERSDAL MAIN TAXI RANK KHOMO-EA-HLABA (Origin), LENASIA & BARA MAIN TAXI RANK (STATRADE ROUTE MALL) (Destination) - GPWRDMGWTS0521(1000141001H200050390)FROM BEKKERSDAL MAIN RANK, RIGHT INTO KHOMO-EA-HLABA STREET, LOAD, THEN TURN LEFT INTO R28, THEN TURN LEFT INTO N12 LEADING TO JOHANNESBURG, THEN TURN RIGHT INTO R558 LEADING TO LENASIA, THEN TURN LEFT AND PROCEED OVER THE RAILWAY CROSSING, PROCEED TO MAIN RANK TRADE ROUTE MALL, DROP OFF, THEN BACK TO N12 LEADING TO JOHANNESBURG, THEN TURN LEFT INTO OLD POTCHEFSTROOM ROAD, STRAIGHT, PASS PROTEA GARDENS MALL, DROP OFF, PROCEED TO MOROKA POLICE STATION, DROP OFF ALONG THE ROAD, PROCEED TO PIMVILLE, DROP OFF, PROCEED TO BARAGWANATH TAXI RANK, DROP OFF AND LOAD AND RETURN THE SAME ROUTE.
- 7.1.1.1 BEKKERSDAL MAIN TAXI RANK KHOMO-EA-HLABA (Origin), COOKE 1, 2,3 & DOORNKOP MINE TAXI RANK (Destination) - GPWRDMGWTS0530(1000141001HA10050389)FROM BEKKERSDAL MAIN RANK, LOAD, TURN LEFT INTO KHOMO-EA-HLABA STREET, TURN LEFT INTO PANYA-PANYA STREET, THEN PROCEED TOWARDS THE NORTH-WEST, EXIT INTO THE ROAD BETWEEN R28 & R559, THEN TURN RIGHT INTO COOKE 2 MINE RANK, DROP OFF AND LOAD, PROCEED TO COOKE 3 MINE RANK, DROP OFF AND LOAD,PROCEED TO COOKE 1 MINE RANK, DROP OFF AND LOAD,RETURN BACK TO R559, PROCEED AND TURN LEFT INTO R558, PROCEED AND RETURN THE SAME ROUTE TO BEKKERSDAL

- 7.1.1.1 BEKKERSDAL MAIN TAXI RANK KHOMO-EA-HLABA (Origin), LERATON HOSPITAL TAXI RANK (Destination) -GPWRDMGWTS0531(1000141001H910050388)FROM BEKKERSDAL MAIN RANK, LOAD, TURN LEFT INTO KHOMO-EA-HLABA STREET, TURN LEFT INTO PANYA-PANYA STREET, PROCEED TO THE NORTH WEST EXIT, TURN RIGHT INTO THE ROAD BETWEEN R28 & R558, THEN STRAIGHT AND TURN LEFT INTO R559. THEN STRAIGHT AND PASS A FOURWAY STOP, AND LEFT INTO LERATONG HOSPITAL MAIN TAXI RANK, DROP OFF AND LOAD. AND RETURN SAME ROUTE
- 7.1.1.1 BEKKERSDAL MAIN TAXI RANK KHOMO-EA-HLABA (Origin), VENTERSPOST AND TOWNSHIP PICK UP POINT NEXT TO POST OFFICE (Destination) - GPWRDMGWTS0532(1000141001H100050387)FROM BEKKERSDAL MAIN RANK, LOAD, TURN LEFT INTO KHOMO-EA-HLABA STREET, PROCEED STRAIGHT AND PASS THE R28, TURN RIGHT INTO A ROAD LEADING TO VENTERSPOST, PROCEED AND DROP OFF AT STOP SIGN, TURN RIGHT INTO VENTERSPOST PRIVATE ROAD, PROCEED AND ENTER VENTERSPOST TOWNSHIP TEMPORARY TAXI RANK NEXT TO POST OFFICE, DROP OFF AND LOAD. RETURN BACK THE SAME ROUTE
- 7.1.1.1 BEKKERSDAL MAIN TAXI RANK KHOMO-EA-HLABA (Origin), ELISBURG MINE TAXI RANK (Destination) -GPWRDMGWTS0537(1000141001GW00050386)FROM BEKKERSDAL MAIN RANK, LOAD, TURN LEFT INTO KHOMO-EA-HLABA STREET, PROCEED AND TURN LEFT INTO R28,TURN RIGHT INTO N12, PROCEED STRAIGHT UNTIL TURNING RIGHT INTO ROAD PASSING HILLSHAVEN, TURN LEFT INTO ROAD LEADING TO ELISBURG MINE TAXI RANK, DROP OFF AND LOAD AND RETURN BACK TO BEKKERSDAL PASS WESTONARIA
- 7.1.1.1 BEKKERSDAL MAIN TAXI RANK KHOMO-EA-HLABA (Origin), CARLETONVILLE MAIN TAXI RANK (Destination) -GPWRDMGWTS0535(10001410000M10050385)FROM BEKKERSDAL MAIN RANK, LOAD, TURN LEFT INTO KHOMO-EA-HLABA STREET, PROCEED AND TURN LEFT INTO R28, PROCEED TILL FOUR-WAY STOP (JHB-POTCH), TURN RIGHT INTO N12 WEST, PROCEED AND TURN RIGHT INTO R501, PROCEED UNTIL FOUR-WAY STOP, TURN RIGHT INTO ADNEW STREET, PROCEED OVER RAILWAY LINE INTO AGATE STREET, PROCEED ACROSS ANNAN ROAD, PROCEED INTO ONXY AVENUE, THEN TURN LEFT INTO CARLETONVILLE TAXI RANK, DROP OFF AND LOAD AND BACK THE SAME ROUTE
- 7.1.1.1 BEKKERSDAL MAIN TAXI RANK KHOMO-EA-HLABA (Origin), KLOOF MINE TAXI RANK (Destination) -GWRDMGWTS0536(1000141001GX00050384)FROM BEKKERSDAL MAIN RANK, LOAD, TURN LEFT INTO KHOMO-EA-HLABA STREET, PROCEED AND TURN LEFT INTO R28, TURN RIGHT INTO N12, THEN TURN LEFT INTO ROAD PASSING GLENHARVIE, THEN TURN LEFT INTO PRIVATE ROAD LEADING STRAIGHT TO KLOOF MINE TAXI RANK, DROP OFF AND LOAD AND RETURN BACK SAME ROUTE
- 7.1.1.1 BEKKERSDAL MAIN TAXI RANK KHOMO-EA-HLABA (Origin), LIBANON MINE TAXI RANK (Destination) -GPWRDMGWTS0534(1000141001GZ00050383)FROM BEKEKRSDAL MAIN RANK, LOAD, TURN LEFT INTO KHOMO-EA-HLABA STREET, PROCEED AND TURN LEFT INTO R28, TURN RIGHT INTO VANDERBIJL STREET, TURN LEFT AND PROCEED OVER RAILWAY LINE, TURN RIGHT INTO BRIDGES STREET, THEN PROCEED STRAIGHT TO LIBANON MINE TAXI RANK, DROP OFF AND LOAD RETURN USING SAME ROUTE BACK TO BEKKERSDAL
- 7.1.1.1 BEKKERSDAL MAIN TAXI RANK KHOMO-EA-HLABA (Origin), LEEUDOORN MINE TAXI RANK (Destination) -GPWRDMGWTS0533(1000141001GY00050382)FROM BEKKERSDAL MAIN RANK, LOAD, TURN LEFT INTO KHOMO-EA-HLABA STREET, PROCEED AND TURN LEFT INTO R28, THEN TURN RIGHT INTO N12, TURN LEFT INTO PRIVATE ROAD PASSING GLENHARVIE, THEN TURN RIGHT INTO LEEUDORN MINE TAXI RANK, DROP OFF AND LOAD. AND RETURN SAME ROUTE
- 7.1.1.1 WESTONARIA MAIN TAXI RANK (DAVIES STREET) (Origin), WESTERN AREAS MINE MAIN TAXI RANK (Destination) - GPWRDMGWTS0508(1000141001GV00050381)FROM WESTONARIA DAVIES STREET RANK, LOAD, PROCEED INTO PRESIDENT STREET, PROCEED INTO VAN RIEBECK STREET, PROCEED INTO NEPTUNUS STREET, THEN TURN RIGHT INTO R28, PROCEED AND TURN LEFT INTO N12, THEN TURN RIGHT INTO A PRIVATE ROAD LEADING STRAIGHT TO WESTERN AREAS MINE TAXI RANK, DROP OFF AND LOAD AND RETURN THE SAME ROUTE.
- 7.1.1.2 BEKKERSDAL MAIN TAXI RANK KHOMO-EA-HLABA (Origin), POORTJIE MAIN TAXI RANK (Destination) -GPWRDMGWTS0516(1000141001H000050380)FROM BEKKERSDAL MAIN RANK KHOMO-EA-HLABA STREET, LOAD, TURN LEFT INTO R28, PROCEED PAST SIMUNYE SETTLEMENT, PROCEED PASS FOUR WAY STOP, PROCEED ALONG R28 TO ENGEN GARAGE, DROP OFF AND PICK UP, THEN PROCEED STRAIGHT ALONG A ROAD LEADING TO VEREENIGING THEN TURN LEFT INTO A ROAD LEADING TO POORTJIE TAXI RANK, DROP

OFF AND LOAD AND RETURN THE SAME ROUTE.

- 7.1.1.2 BEKKERSDAL MAIN TAXI RANK KHOMO-EA-HLABA (Origin), ELISBURG MINE TAXI RANK (Destination) -GPWRDMGWTS0518(1000141001GW00050379)FROM BEKKERSDAL MAIN RANK INTO KHOMO-EA-HLABA STREET, LOAD; PROCEED TO R28 ROAD, TURN LEFT INTO R28, THEN PROCEED STRAIGHT AND CROSS THE FOUR WAY STOP, DROP OFF AND PICK UP, THEN TURN RIGHT INTO A ROAD WHICH PASSES HILLSHAVEN, THEN TURN LEFT INTO A ROAD LEADING TOWARD THE MINE AND TURN LEFT INTO A PRIVATE MINE ROAD LEADING TO ELISBURG MINE RANK AND RETURN THE SAME ROUTE
- 7.1.1.2 WESTONARIA MAIN TAXI RANK (DAVIES STREET) (Origin), KLOOF MINE TAXI RANK (Destination) -GPWRDMGWTS0510(1000VO1001GX00050404)FROM WESTONARIA DAVIES STREET TAXI RANK, LOAD, TURN LEFT INTO PRESIDENT STYN STREET, TURN RIGHT INTO VAN RIEBEECK STREET, TURN RIGHT INTO JAN BLIGNAUT STREET, THEN TURN RIGHT INTO N12 LEADING TO POTCHEFSTROOM, THEN TURN LEFT INTO A PRIVATE ROAD, DROP OFF AND PICK UP, TURN LEFT INTO BURNSKLOOF DRIVE, DROP OFF NEXT TO TOTAL GARAGE, PROCEED AND TURN LEFT INTO WATERKLOOF STREET, PROCEED PASS FOURWAY STOP, TURN RIGHT INTO BLOMSKLOOF DRIVE, PROCEED AND DROP OFF AND PICK UP AT SPAR, PROCEED AND TURN RIGHT INTO DE VILLIERSKLOOF STREET, DROP OFF, PROCEED AND TURN LEFT INTO PROTEA AVENUE, DROP OFF, TURN BACK AT PINE STREET AND RETURN ALONG PROTEA AVENUE, TURN LEFT INTO GLENHARVIE ROAD, PROCEED PASS KLOOF MINE MAIN OFFICES, PROCEED AND TURN LEFT INTO THE KLOOF OLD POST OFFICES, PROCEED AND TURN RIGHT INTO THE MINE MAIN GATE, PROCEED INTO THE MINE TAXI RANK, DROP OFF AND LOAD.RETURN THE SAME ROUTE
- 7.1.1.2 WESTONARIA MAIN TAXI RANK (DAVIES STREET) (Origin), LENASIA & BARA STATION MAIN TAXI RANK (TRADE ROUTE MALL) (Destination) GPWRDMGWTS0522(1000VO1001H300050403)FROM WESTONARIA DAVIES STREET RANK, LOAD, PROCEED INTO PRESIDENT STREET, PROCEED INTO VAN RIEBEECK STREET, PROCEED INTO NEPUTUNUS STREET, TURN RIGHT INTO R28, THEN LEFT INTO N12, PROCEED TO ZUURBEKOM GARAGE, DROP OFF AND LOAD, PROCEED INTO R558, LEADING TO LENASIA, PROCEED OVER THE RAILWAY CROSSING, PROCEED TO TRADE ROUTE MALL MAIN RANK, DROP OFF BACK, RETURN BACK TO N12 LEADING TO JOHANNESBURG, THEN TURN LEFT INTO OLD POTCHEFSTROOM ROAD, PROCEED TO PROTEA GARDEN MALL, DROP OFF, PROCEED TO MOROKA POLICE STATION, DROP OFF ALONG THE ROAD, PROCEED TO PIMVILLE, DROP OFF ALONG THE ROAD , PROCEED TO BARAGWANATH TAXI RANK, DROP OFF AND LOAD.

AND RETURN THE SAME ROUTE

- 7.1.1.2 WESTONARIA MAIN TAXI RANK (DAVIES STREET) (Origin), ELISBURG MINE TAXI RANK (Destination) -GPWRDMGWTS0509(1000VO1001GW00050402)FROM WESTONARIA DAVIES STREET RANK, LOAD, PROCEED INTO PRESIDENT STREET, PROCEED INTO VAN RIEBEECK STREET, PROCEED INTO NEPTUNUS STREET, THEN TURN RIGHT INTO R28, PROCEED PASS FOUR WAY STOP, DROP OFF AND PICK UP ALONG R28, PROCEED INTO R28 ROAD LEADING TO VEREENIGING, THEN TURN RIGHT INTO A PRIVATE ROAD PASSING HILLSHAVEN, DROP OFF AND PICK UP, THEN PROCEED INTO D1520 ROAD, TURN LEFT INTO A PRIVATE ROAD LEADING TO ELISBURG MINE TAXI RANK. DROP OFF AND LOAD AND RETURN THE SAME ROUTE.
- 7.1.1.2 BEKKERSDAL MAIN TAXI RANK KHOMO-EA-HLABA (Origin), WESTERN AREAS MINE MAIN TAXI RANK (Destination) - GPWRDMGWTS0538(1000VO1001GV00050401)FROM BEKKERSDAL MAIN TAXI RANK, LOAD, TURN LEFT INTO KHOMO-EA-HLABA STREET, TURN LEFT INTO R28, PROCEED PAST SIMUNYE SETTLEMENT, TURN LEFT INTO N12, THEN TURN RIGHT INTO PRIVATE ROAD LEADING TO WESTERN AREAS MINE TAXI RANK, DROP OFF AND LOAD. AND RETURN THE SAME ROUTE
- 7.1.1.2 WESTONARIA MAIN TAXI RANK (DAVIES STREET) (Origin), CARLETONVILLE MAIN TAXI RANK (Destination) -GPWRDMGWTS0528(1000VO10000M10051617)FROM DAVIES STREET TAXI RANK, LOAD, PROCEED INTO ALLEN STREET, TURN RIGHT INTO BOTHA STREET, TURN LEFT INTO LIBANON GOLD MINE PRIVATE ROAD, THEN TURN RIGHT INTO N12 (JOHANNESBURG-POTCHEFSTROOM ROAD), THEN TURN RIGHT INTO R501, PROCEED PASS COROBRICK, DROP OFF, PROCEED TO EAST-DRIEFONTEIN ROAD, DROP OFF, PROCEED TO WEST-DRIEFONTEIN ROAD, DROP OFF, PROCEED TO FOUR WAY STOP, TURN INTO AGNEW STREET, PROCEED OVER RAILWAY LINE INTO AGATE STREET,PROCEED PASS ANNAN ROAD, THEN TURN INTO ONYX AVENUE, THEN TURN LEFT INTO CARLETONVILLE TAXI RANK, DROP OFF AND LOAD. AND BACK SAME ROUTE.
- 7.1.1.2 WESTONARIA MAIN TAXI RANK (DAVIES STREET) (Origin), LIBANON MINE TAXI RANK (Destination) -GPWRDMGWTS0514(1000VO1001GZ00051614)FROM WESTONARIA DAVIES STREET TAXI RANK, LOAD, TURN LEFT INTO PRESIDENT STYN STREET, TURN RIGHT INTO BOTHA STREET WHICH JOINS BRIDGES STREET,

THEN PROCEED STRAIGHT TO LIBANON MINE TAXI RANK. DROP OFF AND LOAD. AND RETURN THE SAME ROUTE

- 7.1.1.2 BEKKERSDAL MAIN TAXI RANK KHOMO-EA-HLABA (Origin), KLOOF MINE TAXI RANK (Destination) -GPWRDMGWTS0519(1001H51001GX00050378)FROM BEKKERSDAL MAIN RANK INTO KHOMO-EA-HLABA STREET, LOAD, TURN LEFT INTO R28, PROCEED PAST SIMUNYE SETTLEMENT INTO FOURWAY STOP, THEN TURN RIGHT INTO N12, PROCEED TILL PROTEA, DROP OFF AND LOAD ALONG THE ROAD, PROCEED TILL LIBANON PRIVATE ROAD, DROP OFF AND PICK UP ALONG THE ROAD, PROCEED AND TURN LEFT INTO GLENHARVIE PRIVATE ROAD, PROCEED AND TURN LEFT INTO BARNSKLOOF DRIVE, DROP OFF AND PICK UP NEXT TO TOTAL GARAGE, PROCEED AND TURN LEFT INTO BARNSKLOOF DRIVE, DROP OFF AND PICK UP NEXT TO TOTAL GARAGE, PROCEED AND DROP OFF ALONG THE ROAD TILL STOP SIGN, THEN TURN LEFT INTO WATERSKLOOF STREET, PROCEED PASSING FOUR-WAY STOP, TURN RIGHT INTO BLOMSKLOOF STREET, DROP OFF AND PICK UP AT SPAR, PROCEED AND TURN RIGHT INTO DEVILLIERS KLOOF STREET, DROP OFF AND PICK UP AT SPAR, PROCEED AND TURN RIGHT INTO DEVILLIERS KLOOF STREET, DROP OFF AND PICK UP AT SPAR, PROCEED AND TURN RIGHT INTO DEVILLIERS KLOOF STREET, DROP OFF AND PICK UP AT SPAR, PROCEED AND TURN RIGHT INTO DEVILLIERS KLOOF STREET, DROP OFF AND PICK UP TILL T-JUNCTION, TURN LEFT INTO PROTEA STREET, PROCEED AND DROP OFF/PICK UP TILL PINE STREET AND RETURN THE SAME ROUTE, TURN LEFT INTO GLENHARVIE/KLOOF PRIVATE ROAD, PROCEED PASS KLOOF MINE OFFICES, DROP OFF AND PICK UP ALONG THE ROAD, PROCEED TO THREE WAY STOP AND TURN LEFT INTO KLOOF MINE TAXI RANK, DROP OFF AND LOAD AND BACK THE SAME ROUTE.
- 7.1.1.2 BEKKERSDAL MAIN TAXI RANK KHOMO-EA-HLABA (Origin), POORTJIE MAIN TAXI RANK (Destination) -GWRDMGWTS0539(1001H51001H000050377)FROM BEKKERSDAL KHOMO-EA-HLABA TAXI RANK, LOAD, TURN LEFT INTO KHOMO-EA-HLABA STREET, PROCEED AND TURN LEFT INTO R28, PROCEED PASS FOURWAY STOP (JHB-POTCH), PROCEED ON R28 AND ENTER POORTJIE MAIN TAXI RANK, DROP OFF AND LOAD AND BACK USING SAME ROUTE TO BEKKERSDAL VIA WESTONARIA
- 7.1.1.3 BEKKERSDAL MAIN TAXI RANK KHOMO-EA-HLABA (Origin), LIBANON MINE TAXI RANK (Destination) -GPWRDMGWTS0513(1001H51001GZ00050376)FROM BEKEKRSDAL MAIN RANK, LOAD, TURN LEFT INTO KHOMO-EA-HLABA STREET, PROCEED TO R28 ROAD,TURN LEFT INTO R28, TURN RIGHT INTO VANDERBIJL STREET, TURN LEFT AND PROCEED OVER THE RAIL-WAY CROSSING,THEN TURN RIGHT AND LEFT THEN PROCEED STRAIGHT AND TURN RIGHT INTO BRIDGES STREET, PROCEED STRAIGHT TO LIBANON MINE TAXI RANK, DROP OFF AND LOAD RETURN USING SAME ROUTE BACK TO BEKKERSDAL
- 7.1.1.3 WESTONARIA MAIN TAXI RANK (DAVIES STREET) (Origin), RANDFONTEIN STATION MAIN TAXI RANK (Destination) - GPWRDMGWTS0526(1001GT1001G110050407)FROM FORBES STREET TAXI RANK, LOAD, PROCEED INTO FORBES STREET, PROCEED INTO BOTHA STREET, PROCEED UP TO EDWARDS STREET, TURN RIGHT INTO R28, PROCEED TO PEZVALLEY ROAD, DROP OFF, PROCEED TO SEGAETSHO ROAD DROP OFF, PROCEED TO NGQONYELA STREET, DROP OFF, PROCEED TO FOUR-WAY STOP, DROP OFF, PROCEED TO MAIN REEF ROAD IN RANDFONTEIN, TURN LEFT INTO TWEEDE STREET, TURN RIGHT INTO VILLAGE STREET, DROP OFF, PROCEED TO SUTHERLAND STREET, TURN LEFT INTO RANDFONTEIN STATION TAXI RANK, DROP OFF AND LOAD AND RETURN THE SAME ROUTE.
- 7.1.1.3 WESTONARIA MAIN TAXI RANK (DAVIES STREET) (Origin), POORTJIE MAIN TAXI RANK (Destination) -GPWRDMGWTS0515(1000VO1001H000050400)FROM WESTONARIA DAVIES STREET RANK, LOAD, PROCEED INTO PRESIDENT STREET, PROCEED INTO NEPTUNUS STREET, THEN TURN RIGHT INTO R28, PROCEED PASS FOUR WAY STOP, ALONG R28 DROP OFF, PROCEED TO ENGEN GARAGE DROP OFF AND PICK UP, PROCEED TO JACHFONTEIN, DROP OFF AND PICK UP, PROCEED AND TURN LEFT INTO A ROAD LEADING TO POORTJIE MAIN RANK, DROP OFF AND LOAD AND RETURN THE SAME ROUTE
- 7.1.1.3 WESTONARIA MAIN TAXI RANK (DAVIES STREET) (Origin), LEEUDOORN MINE TAXI RANK (Destination) -GPWRDMGWTS0512(1000VO1001GY00050399)FROM WESTONARIA DAVIES STREET MAIN RANK, LOAD, TURN LEFT INTO PRESIDENT STEIN STREET, PROCEED AND TURN RIGHT INTO VAN BIEBEEK STREET, TURN RIGHT INTO JAN BLIGNAUT ROAD, PROCEED AND JOIN N12 LEADING TO POTCEFSTROOM, THEN TURN LEFT INTO A PRIVATE ROAD, DROP OFF AND LOAD, PROCEED PASS GLENHARVIE, THEN TURN RIGHT INTO A PRIVATE ROAD LEADING TO LEEUDORN MINE TAXI RANK, DROP OFF AND LOAD AND RETURN THE SAME ROUTE
- 7.1.1.3 BEKKERSDAL MAIN TAXI RANK KHOMO-EA-HLABA (Origin), RANDFONTEIN STATION MAIN TAXI RANK (Destination) - GPWRDMGWTS0525(1000141001G110050398)FROM KHOMO-EA-HLABA STREET, LOAD, TURN RIGHT INTO R28 TO RANDFONTEIN, PROCEED TO PELZVALLEY ROAD, DROP OFF AND PICK UP ALONG THE ROAD, PROCEED TO SEGAETSHO ROAD, DROP OFF AND PICK UP, PROCEED TO NGQONYELA STREET, DROP OFF AND PICK UP, PROCEED TO FOUR WAY STOP, DROP OFF, PROCEED TO RANDFONTEIN MAIN REEF ROAD, TURN LEFT INTO TWEEDE STREET, AND TURN RIGHT INTO VILLAGE STREET, DROP OFF, PROCEED TO SUTHERLAND STREET, TURN LEFT AND ENTER RANDFONTEIN STATION MAIN TAXI RANK, DROP OFF AND LOAD AND RETURN SAME ROUTE.

1) AOGPGP0126036 2) MJP DIALE 5809080858086	3) P O BOX 1543, WESTONARIA, WESTONARIA, 1780	
5	GREATER WESTONARIA TRANSPORT SERVICES	
4) not available New OL	5) 1 x 15 (Seating)	
6)	Gazette Number: GPGWR370 (11 Mar 2019)	
8)	Gazette Number. GFGWR370 (11 Mai 2019)	

7.1.) Proposed List of Routes

7.1.1.) Minibus taxi-type service

- 7.1.1.1. BEKKERSDAL MAIN TAXI RANK KHOMO-EA-HLABA (Origin), CARLETONVILLE MAIN TAXI RANK (Destination) -GPWRDMGWTS0529(10001410000M10050393)FROM BEKKERSDAL TAXI RANK ON KHOMO-EA-HLABA STREET, LOAD, TURN LEFT INTO R28, PROCEED PAST SIMUNYE SETTLEMENT UNTIL FOURWAY STOP (JOHANNESBURG-POTCHEFSTROOM). TURN RIGHT INTO N12 WEST, PROCEED AND TURN RIGHT INTO R501, PROCEED TO COROBRICK, DROP OFF, PROCEED TO EAST-DRIEFONTEIN ROAD, DROP OFF, PROCEED TO WEST-DRIEFONTEIN ROAD, DROP OFF, PROCEED TO FOURWAY STOP, TURN RIGHT INTO AGNEW ROAD, PROCEED OVER RAILWAY LINE INTO AGATE STREET, PROCEED PASS ANNAN ROAD, THEN TURN INTO ONXY AVENUE, AND THEN TURN LEFT INTO CARLETONVILLE TAXI RANK, DROP OFF AND LOAD AND BACK THE SAME ROUTE
- 7.1.1.2. BEKKERSDAL MAIN TAXI RANK KHOMO-EA-HLABA (Origin), JOHANNESBURG WANDERES MAIN RANK (Destination) - GPWRDMGWTS0524(1000141001H600050394)FROM BEKKERSDAL TAXI RANK, LOAD, PROCEED INTO KHOMO-EA-HLABA STREET, PROCEED PASS BEKKERSDAL WEST CLINIC UNTIL STOP SIGN, TURN RIGHT INTO R28. AT THE FOUR-WAY STOP, TURN LEFT INTO N12, PROCEED PASS ZUURBEKOM GARAGE, DROP OFF AND PICK UP, PROCEED TO LENZ N12 ROBOT, DROP OFF ALONG THE ROAD, PROCEED PASS THE SOWETO TURN-OFF, PROCEED ON N12, TURN LEFT INTO M2 EAST AND THEN TURN INTO RISSIK STREET. TURN RIGHT INTO BREE STREET AND THEN TURN LEFT INTO WANDERERS STREET, PROCEED AND ENTER WANDERES TAXI RANK. DROP OFF AND LOAD AND BACK THE SAME ROUTE.
- 7.1.1.3. BEKKERSDAL MAIN TAXI RANK KHOMO-EA-HLABA (Origin), MACHAENENG TAXI RANK (Destination) -GPWRDMGWTS0547(1000141001H800050395)FROM BEKKERSDAL TAXI RANK, LOAD, TURN LEFT INTO KHOMO-EA-HLABA STREET, PROCEED AND TURN LEFT INTO R28 TO VEREENIGING, PROCEED AND PASS THE JHB-POTCH FOUR-WAY STOP. PROCEED ON R28 AND TURN LEFT INTO GOLDEN HIGHWAY, AND TURN RIGHT INTO EVATON. COLLECT HAWKERS FROM THE FOLLOWING ADDRESS – 293 AVENDAL RD, 276 BATES ROAD, 293 WEST ROAD, 380 AVONDAL ROAD, 277 AVONDAL RD BACK THE SAME ROUTE
- 7.1.1.4. WESTONARIA MAIN TAXI RANK (FORGES STREET) (Origin), RANDFONTEIN STATION MAIN TAXI RANK (Destination) - GPWRDMGWTS0501(1001GT1001G110050397)FROM WESTONARIA FORBES STREET MAIN TAXI RANK, LOAD, PROCEED INTO FORBES STREET, PROCEED INTO BOTHA STREET, PROCEED TO EDWARD STREET, PROCEED INTO R28, DROP-OFF AND LOAD NEXT TO SEGAETSHO ROAD, PROCEED TO NGQONYELA STREET, DROP -OFF AND PICK UP, PROCEED TO FOUR WAYS STOP, DROP OFF, PROCEED TO RANDFONTEIN MAIN REEF ROAD AND THEN TURN LEFT INTO TWEEDE STREET, TURN RIGHT INTO VILLAGE STREET, DROP OFF, PROCEED TO SUTHERLAND STREET, TURN RIGHT INTO RANDFONTEIN STATION MAIN TAXI RANK, DROP OFF AND LOAD. RETURN THE SAME ROUTE
- 7.1.1.5. BEKKERSDAL MAIN TAXI RANK KHOMO-EA-HLABA (Origin), RANDFONTEIN STATION MAIN TAXI RANK (Destination) - GPWRDMGWTS0525(1000141001G110050398)FROM KHOMO-EA-HLABA STREET, LOAD, TURN RIGHT INTO R28 TO RANDFONTEIN, PROCEED TO PELZVALLEY ROAD, DROP OFF AND PICK UP ALONG THE ROAD, PROCEED TO SEGAETSHO ROAD, DROP OFF AND PICK UP, PROCEED TO NGQONYELA STREET, DROP OFF AND PICK UP, PROCEED TO FOUR WAY STOP, DROP OFF, PROCEED TO RANDFONTEIN MAIN REEF ROAD, TURN LEFT INTO TWEEDE STREET, AND TURN RIGHT INTO VILLAGE STREET, DROP OFF, PROCEED TO SUTHERLAND STREET, TURN LEFT AND ENTER RANDFONTEIN STATION MAIN TAXI RANK, DROP OFF AND LOAD AND RETURN SAME ROUTE.
- 7.1.1.6. WESTONARIA MAIN TAXI RANK (DAVIES STREET) (Origin), LEEUDOORN MINE TAXI RANK (Destination) -GPWRDMGWTS0512(1000VO1001GY00050399)FROM WESTONARIA DAVIES STREET MAIN RANK, LOAD, TURN LEFT INTO PRESIDENT STEIN STREET, PROCEED AND TURN RIGHT INTO VAN BIEBEEK STREET, TURN RIGHT INTO JAN BLIGNAUT ROAD, PROCEED AND JOIN N12 LEADING TO POTCEFSTROOM, THEN TURN LEFT INTO A PRIVATE ROAD, DROP OFF AND LOAD, PROCEED PASS GLENHARVIE, THEN TURN RIGHT INTO A PRIVATE ROAD LEADING TO LEEUDORN MINE TAXI RANK, DROP OFF AND LOAD AND RETURN THE SAME ROUTE
- 7.1.1.7. WESTONARIA MAIN TAXI RANK (DAVIES STREET) (Origin), POORTJIE MAIN TAXI RANK (Destination) -GPWRDMGWTS0515(1000VO1001H000050400)FROM WESTONARIA DAVIES STREET RANK, LOAD, PROCEED INTO PRESIDENT STREET, PROCEED INTO NEPTUNUS STREET, THEN TURN RIGHT INTO R28, PROCEED PASS

FOUR WAY STOP, ALONG R28 DROP OFF, PROCEED TO ENGEN GARAGE DROP OFF AND PICK UP, PROCEED TO JACHFONTEIN, DROP OFF AND PICK UP, PROCEED AND TURN LEFT INTO A ROAD LEADING TO POORTJIE MAIN RANK, DROP OFF AND LOAD AND RETURN THE SAME ROUTE

- 7.1.1.8. BEKKERSDAL MAIN TAXI RANK KHOMO-EA-HLABA (Origin), WESTERN AREAS MINE MAIN TAXI RANK (Destination) - GPWRDMGWTS0538(1000VO1001GV00050401)FROM BEKKERSDAL MAIN TAXI RANK, LOAD, TURN LEFT INTO KHOMO-EA-HLABA STREET, TURN LEFT INTO R28, PROCEED PAST SIMUNYE SETTLEMENT, TURN LEFT INTO N12, THEN TURN RIGHT INTO PRIVATE ROAD LEADING TO WESTERN AREAS MINE TAXI RANK, DROP OFF AND LOAD. AND RETURN THE SAME ROUTE
- 7.1.1.9. WESTONARIA MAIN TAXI RANK (DAVIES STREET) (Origin), ELISBURG MINE TAXI RANK (Destination) -GPWRDMGWTS0509(1000VO1001GW00050402)FROM WESTONARIA DAVIES STREET RANK, LOAD, PROCEED INTO PRESIDENT STREET, PROCEED INTO VAN RIEBEECK STREET, PROCEED INTO NEPTUNUS STREET, THEN TURN RIGHT INTO R28, PROCEED PASS FOUR WAY STOP, DROP OFF AND PICK UP ALONG R28, PROCEED INTO R28 ROAD LEADING TO VEREENIGING, THEN TURN RIGHT INTO A PRIVATE ROAD PASSING HILLSHAVEN, DROP OFF AND PICK UP, THEN PROCEED INTO D1520 ROAD, TURN LEFT INTO A PRIVATE ROAD LEADING TO ELISBURG MINE TAXI RANK. DROP OFF AND LOAD AND RETURN THE SAME ROUTE.
- 7.1.1.1 WESTONARIA MAIN TAXI RANK (DAVIES STREET) (Origin), LENASIA & BARA STATION MAIN TAXI RANK (TRADE ROUTE MALL) (Destination) - GPWRDMGWTS0522(1000VO1001H300050403)FROM WESTONARIA DAVIES STREET RANK, LOAD, PROCEED INTO PRESIDENT STREET, PROCEED INTO VAN RIEBEECK STREET, PROCEED INTO NEPUTUNUS STREET, TURN RIGHT INTO R28, THEN LEFT INTO N12, PROCEED TO ZUURBEKOM GARAGE, DROP OFF AND LOAD, PROCEED INTO R558, LEADING TO LENASIA, PROCEED OVER THE RAILWAY CROSSING, PROCEED TO TRADE ROUTE MALL MAIN RANK, DROP OFF BACK, RETURN BACK TO N12 LEADING TO JOHANNESBURG, THEN TURN LEFT INTO OLD POTCHEFSTROOM ROAD, PROCEED TO PROTEA GARDEN MALL, DROP OFF, PROCEED TO MOROKA POLICE STATION, DROP OFF ALONG THE ROAD, PROCEED TO PIMVILLE, DROP OFF ALONG THE ROAD , PROCEED TO BARAGWANATH TAXI RANK, DROP OFF AND LOAD.
 - AND RETURN THE SAME ROUTE
- 7.1.1.1 WESTONARIA MAIN TAXI RANK (DAVIES STREET) (Origin), KLOOF MINE TAXI RANK (Destination) -GPWRDMGWTS0510(1000VO1001GX00050404)FROM WESTONARIA DAVIES STREET TAXI RANK, LOAD, TURN LEFT INTO PRESIDENT STYN STREET, TURN RIGHT INTO VAN RIEBEECK STREET, TURN RIGHT INTO JAN BLIGNAUT STREET, THEN TURN RIGHT INTO N12 LEADING TO POTCHEFSTROOM, THEN TURN LEFT INTO A PRIVATE ROAD, DROP OFF AND PICK UP, TURN LEFT INTO BURNSKLOOF DRIVE, DROP OFF NEXT TO TOTAL GARAGE, PROCEED AND TURN LEFT INTO WATERKLOOF STREET, PROCEED PASS FOURWAY STOP, TURN RIGHT INTO BLOMSKLOOF DRIVE, PROCEED AND DROP OFF AND PICK UP AT SPAR, PROCEED AND TURN RIGHT INTO DE VILLIERSKLOOF STREET, DROP OFF, PROCEED AND TURN LEFT INTO PROTEA AVENUE, DROP OFF, TURN BACK AT PINE STREET AND RETURN ALONG PROTEA AVENUE, TURN LEFT INTO GLENHARVIE ROAD, PROCEED PASS KLOOF MINE MAIN OFFICES, PROCEED AND TURN LEFT NEXT TO THE KLOOF OLD POST OFFICES, PROCEED AND TURN RIGHT INTO THE MINE MAIN GATE, PROCEED INTO THE MINE TAXI RANK, DROP OFF AND LOAD.RETURN THE SAME ROUTE
- 7.1.1.1 WESTONARIA MAIN TAXI RANK (EDWARD STREET) (Origin), COOKE 3 MINE TAXI RANK (Destination) -GPWRDMGWTS0527(1001GU1001HB10050405)FROM WESTONARIA EDWARD STREET MAIN TAXI RANK, LOAD, TURN RIGHT FORBES STREET, PROCEED AND TURN LEFT INTO VAN REEBIEK STREET, TURN LEFT INTO NEPTUNUS STREET, TURN RIGHT INTO R28, TURN LEFT INTO N12, PROCEED PASS SIMUNYE EXT 4, TURN LEFT INTO COOK SECTION PRIVATE RD, PROCEED ACROSS RAILWAY LINE, PROCEED AND ENTER COOK 3 MINE TAXI RANK, DROP OFF AND LOAD. RETURN THE SAME ROUTE
- 7.1.1.1 WESTONARIA MAIN TAXI RANK (DAVIES STREET) (Origin), VENTERSPOST AND TOWNSHIP PICK UP POINT NEXT TO POST OFFICE (Destination) - GPWRDMGWTS0520(1001GU1001H100050406)FROM WESTONARIA FORBES RANK, LOAD, TURN LEFT INTO FORBES STREET, THEN LEFT INTO CONDRINGTON STREET, THEN RIGHT OVER THE RAILWAY CROSSING, PROCEED AND TURN LEFT INTO VANDERBIJL STREET, PROCEED STRAIGHT TO VENTERPOST MINE, DROP OFF AND LOAD, THEN PROCEED TO VENTERPOST TOWNSHIP, DROP OFF AND LOAD. AND RETURN THE SAME ROUTE.
- 7.1.1.1 WESTONARIA MAIN TAXI RANK (DAVIES STREET) (Origin), RANDFONTEIN STATION MAIN TAXI RANK (Destination) - GPWRDMGWTS0526(1001GT1001G110050407)FROM FORBES STREET TAXI RANK, LOAD, PROCEED INTO FORBES STREET, PROCEED INTO BOTHA STREET, PROCEED UP TO EDWARDS STREET,

TURN RIGHT INTO R28, PROCEED TO PEZVALLEY ROAD, DROP OFF, PROCEED TO SEGAETSHO ROAD DROP OFF, PROCEED TO NGQONYELA STREET, DROP OFF, PROCEED TO FOUR-WAY STOP, DROP OFF, PROCEED TO MAIN REEF ROAD IN RANDFONTEIN, TURN LEFT INTO TWEEDE STREET, TURN RIGHT INTO VILLAGE STREET, DROP OFF, PROCEED TO SUTHERLAND STREET, TURN LEFT INTO RANDFONTEIN STATION TAXI RANK, DROP OFF AND LOAD AND RETURN THE SAME ROUTE.

- 7.1.1.1 BEKKERSDAL MAIN TAXI RANK KHOMO-EA-HLABA (Origin), LIBANON MINE TAXI RANK (Destination) -GPWRDMGWTS0513(1001H51001GZ00050376)FROM BEKEKRSDAL MAIN RANK, LOAD, TURN LEFT INTO KHOMO-EA-HLABA STREET, PROCEED TO R28 ROAD,TURN LEFT INTO R28, TURN RIGHT INTO VANDERBIJL STREET, TURN LEFT AND PROCEED OVER THE RAIL-WAY CROSSING,THEN TURN RIGHT AND LEFT THEN PROCEED STRAIGHT AND TURN RIGHT INTO BRIDGES STREET, PROCEED STRAIGHT TO LIBANON MINE TAXI RANK, DROP OFF AND LOAD RETURN USING SAME ROUTE BACK TO BEKKERSDAL
- 7.1.1.1 BEKKERSDAL MAIN TAXI RANK KHOMO-EA-HLABA (Origin), POORTJIE MAIN TAXI RANK (Destination) -GWRDMGWTS0539(1001H51001H000050377)FROM BEKKERSDAL KHOMO-EA-HLABA TAXI RANK, LOAD, TURN LEFT INTO KHOMO-EA-HLABA STREET, PROCEED AND TURN LEFT INTO R28, PROCEED PASS FOURWAY STOP (JHB-POTCH), PROCEED ON R28 AND ENTER POORTJIE MAIN TAXI RANK, DROP OFF AND LOAD AND BACK USING SAME ROUTE TO BEKKERSDAL VIA WESTONARIA
- 7.1.1.1 BEKKERSDAL MAIN TAXI RANK KHOMO-EA-HLABA (Origin), KLOOF MINE TAXI RANK (Destination) -GPWRDMGWTS0519(1001H51001GX00050378)FROM BEKKERSDAL MAIN RANK INTO KHOMO-EA-HLABA STREET, LOAD, TURN LEFT INTO R28, PROCEED PAST SIMUNYE SETTLEMENT INTO FOURWAY STOP, THEN TURN RIGHT INTO N12, PROCEED TILL PROTEA, DROP OFF AND LOAD ALONG THE ROAD, PROCEED TILL LIBANON PRIVATE ROAD, DROP OFF AND PICK UP ALONG THE ROAD, PROCEED AND TURN LEFT INTO GLENHARVIE PRIVATE ROAD, PROCEED AND TURN LEFT INTO BARNSKLOOF DRIVE, DROP OFF AND PICK UP NEXT TO TOTAL GARAGE, PROCEED AND TURN LEFT INTO BARNSKLOOF DRIVE, DROP OFF AND PICK UP NEXT TO TOTAL GARAGE, PROCEED AND DROP OFF ALONG THE ROAD TILL STOP SIGN, THEN TURN LEFT INTO WATERSKLOOF STREET, PROCEED PASSING FOUR-WAY STOP, TURN RIGHT INTO BLOMSKLOOF STREET, DROP OFF AND PICK UP AT SPAR, PROCEED AND TURN RIGHT INTO DEVILLIERS KLOOF STREET, DROP OFF AND PICK UP AT SPAR, PROCEED AND TURN RIGHT INTO DEVILLIERS KLOOF STREET, DROP OFF AND PICK UP AT SPAR, PROCEED AND TURN LEFT INTO GLENHARVIE/KLOOF PRIVATE ROAD, PROCEED PASS KLOOF MINE OFFICES, DROP OFF AND PICK UP ALONG THE ROAD, PROCEED AND DROP OFF/PICK WAY STOP AND TURN LEFT INTO KLOOF MINE TAXI RANK, DROP OFF AND LOAD AND BACK THE SAME ROUTE.
- 7.1.1.1 BEKKERSDAL MAIN TAXI RANK KHOMO-EA-HLABA (Origin), ELISBURG MINE TAXI RANK (Destination) -GPWRDMGWTS0518(1000141001GW00050379)FROM BEKKERSDAL MAIN RANK INTO KHOMO-EA-HLABA STREET, LOAD; PROCEED TO R28 ROAD, TURN LEFT INTO R28, THEN PROCEED STRAIGHT AND CROSS THE FOUR WAY STOP, DROP OFF AND PICK UP, THEN TURN RIGHT INTO A ROAD WHICH PASSES HILLSHAVEN, THEN TURN LEFT INTO A ROAD LEADING TOWARD THE MINE AND TURN LEFT INTO A PRIVATE MINE ROAD LEADING TO ELISBURG MINE RANK AND RETURN THE SAME ROUTE
- 7.1.1.1 BEKKERSDAL MAIN TAXI RANK KHOMO-EA-HLABA (Origin), POORTJIE MAIN TAXI RANK (Destination) -GPWRDMGWTS0516(1000141001H000050380)FROM BEKKERSDAL MAIN RANK KHOMO-EA-HLABA STREET, LOAD, TURN LEFT INTO R28, PROCEED PAST SIMUNYE SETTLEMENT, PROCEED PASS FOUR WAY STOP, PROCEED ALONG R28 TO ENGEN GARAGE, DROP OFF AND PICK UP, THEN PROCEED STRAIGHT ALONG A ROAD LEADING TO VEREENIGING THEN TURN LEFT INTO A ROAD LEADING TO POORTJIE TAXI RANK, DROP OFF AND LOAD AND RETURN THE SAME ROUTE.
- 7.1.1.2 WESTONARIA MAIN TAXI RANK (DAVIES STREET) (Origin), WESTERN AREAS MINE MAIN TAXI RANK (Destination) - GPWRDMGWTS0508(1000141001GV00050381)FROM WESTONARIA DAVIES STREET RANK, LOAD, PROCEED INTO PRESIDENT STREET, PROCEED INTO VAN RIEBECK STREET, PROCEED INTO NEPTUNUS STREET, THEN TURN RIGHT INTO R28, PROCEED AND TURN LEFT INTO N12, THEN TURN RIGHT INTO A PRIVATE ROAD LEADING STRAIGHT TO WESTERN AREAS MINE TAXI RANK, DROP OFF AND LOAD AND RETURN THE SAME ROUTE.
- 7.1.1.2 BEKKERSDAL MAIN TAXI RANK KHOMO-EA-HLABA (Origin), LEEUDOORN MINE TAXI RANK (Destination) -GPWRDMGWTS0533(1000141001GY00050382)FROM BEKKERSDAL MAIN RANK, LOAD, TURN LEFT INTO KHOMO-EA-HLABA STREET, PROCEED AND TURN LEFT INTO R28, THEN TURN RIGHT INTO N12, TURN LEFT INTO PRIVATE ROAD PASSING GLENHARVIE, THEN TURN RIGHT INTO LEEUDORN MINE TAXI RANK, DROP OFF AND LOAD. AND RETURN SAME ROUTE

- 7.1.1.2 BEKKERSDAL MAIN TAXI RANK KHOMO-EA-HLABA (Origin), LIBANON MINE TAXI RANK (Destination) -GPWRDMGWTS0534(1000141001GZ00050383)FROM BEKEKRSDAL MAIN RANK, LOAD, TURN LEFT INTO KHOMO-EA-HLABA STREET, PROCEED AND TURN LEFT INTO R28, TURN RIGHT INTO VANDERBIJL STREET, TURN LEFT AND PROCEED OVER RAILWAY LINE, TURN RIGHT INTO BRIDGES STREET, THEN PROCEED STRAIGHT TO LIBANON MINE TAXI RANK, DROP OFF AND LOAD RETURN USING SAME ROUTE BACK TO BEKKERSDAL
- 7.1.1.2 BEKKERSDAL MAIN TAXI RANK KHOMO-EA-HLABA (Origin), KLOOF MINE TAXI RANK (Destination) -GWRDMGWTS0536(1000141001GX00050384)FROM BEKKERSDAL MAIN RANK, LOAD, TURN LEFT INTO KHOMO-EA-HLABA STREET, PROCEED AND TURN LEFT INTO R28, TURN RIGHT INTO N12, THEN TURN LEFT INTO ROAD PASSING GLENHARVIE, THEN TURN LEFT INTO PRIVATE ROAD LEADING STRAIGHT TO KLOOF MINE TAXI RANK, DROP OFF AND LOAD AND RETURN BACK SAME ROUTE
- 7.1.1.2 BEKKERSDAL MAIN TAXI RANK KHOMO-EA-HLABA (Origin), CARLETONVILLE MAIN TAXI RANK (Destination) -GPWRDMGWTS0535(10001410000M10050385)FROM BEKKERSDAL MAIN RANK, LOAD, TURN LEFT INTO KHOMO-EA-HLABA STREET, PROCEED AND TURN LEFT INTO R28, PROCEED TILL FOUR-WAY STOP (JHB-POTCH), TURN RIGHT INTO N12 WEST, PROCEED AND TURN RIGHT INTO R501, PROCEED UNTIL FOUR-WAY STOP, TURN RIGHT INTO ADNEW STREET, PROCEED OVER RAILWAY LINE INTO AGATE STREET, PROCEED ACROSS ANNAN ROAD, PROCEED INTO ONXY AVENUE, THEN TURN LEFT INTO CARLETONVILLE TAXI RANK, DROP OFF AND LOAD AND BACK THE SAME ROUTE
- 7.1.1.2 BEKKERSDAL MAIN TAXI RANK KHOMO-EA-HLABA (Origin), ELISBURG MINE TAXI RANK (Destination) -GPWRDMGWTS0537(1000141001GW00050386)FROM BEKKERSDAL MAIN RANK, LOAD, TURN LEFT INTO KHOMO-EA-HLABA STREET, PROCEED AND TURN LEFT INTO R28,TURN RIGHT INTO N12, PROCEED STRAIGHT UNTIL TURNING RIGHT INTO ROAD PASSING HILLSHAVEN, TURN LEFT INTO ROAD LEADING TO ELISBURG MINE TAXI RANK, DROP OFF AND LOAD AND RETURN BACK TO BEKKERSDAL PASS WESTONARIA
- 7.1.1.2 BEKKERSDAL MAIN TAXI RANK KHOMO-EA-HLABA (Origin), VENTERSPOST AND TOWNSHIP PICK UP POINT NEXT TO POST OFFICE (Destination) - GPWRDMGWTS0532(1000141001H100050387)FROM BEKKERSDAL MAIN RANK, LOAD, TURN LEFT INTO KHOMO-EA-HLABA STREET, PROCEED STRAIGHT AND PASS THE R28, TURN RIGHT INTO A ROAD LEADING TO VENTERSPOST, PROCEED AND DROP OFF AT STOP SIGN, TURN RIGHT INTO VENTERSPOST PRIVATE ROAD, PROCEED AND ENTER VENTERSPOST TOWNSHIP TEMPORARY TAXI RANK NEXT TO POST OFFICE, DROP OFF AND LOAD. RETURN BACK THE SAME ROUTE
- 7.1.1.2 BEKKERSDAL MAIN TAXI RANK KHOMO-EA-HLABA (Origin), LERATON HOSPITAL TAXI RANK (Destination) -GPWRDMGWTS0531(1000141001H910050388)FROM BEKKERSDAL MAIN RANK, LOAD, TURN LEFT INTO KHOMO-EA-HLABA STREET, TURN LEFT INTO PANYA-PANYA STREET, PROCEED TO THE NORTH WEST EXIT, TURN RIGHT INTO THE ROAD BETWEEN R28 & R558, THEN STRAIGHT AND TURN LEFT INTO R559. THEN STRAIGHT AND PASS A FOURWAY STOP, AND LEFT INTO LERATONG HOSPITAL MAIN TAXI RANK, DROP OFF AND LOAD. AND RETURN SAME ROUTE
- 7.1.1.2 BEKKERSDAL MAIN TAXI RANK KHOMO-EA-HLABA (Origin), COOKE 1, 2,3 & DOORNKOP MINE TAXI RANK (Destination) - GPWRDMGWTS0530(1000141001HA10050389)FROM BEKKERSDAL MAIN RANK, LOAD, TURN LEFT INTO KHOMO-EA-HLABA STREET, TURN LEFT INTO PANYA-PANYA STREET, THEN PROCEED TOWARDS THE NORTH-WEST, EXIT INTO THE ROAD BETWEEN R28 & R559, THEN TURN RIGHT INTO COOKE 2 MINE RANK, DROP OFF AND LOAD, PROCEED TO COOKE 3 MINE RANK, DROP OFF AND LOAD,PROCEED TO COOKE 1 MINE RANK, DROP OFF AND LOAD,RETURN BACK TO R559, PROCEED AND TURN LEFT INTO R558, PROCEED AND RETURN THE SAME ROUTE TO BEKKERSDAL
- 7.1.1.2 BEKKERSDAL MAIN TAXI RANK KHOMO-EA-HLABA (Origin), LENASIA & BARA MAIN TAXI RANK (STATRADE ROUTE MALL) (Destination) - GPWRDMGWTS0521(1000141001H200050390)FROM BEKKERSDAL MAIN RANK, RIGHT INTO KHOMO-EA-HLABA STREET, LOAD, THEN TURN LEFT INTO R28, THEN TURN LEFT INTO N12 LEADING TO JOHANNESBURG, THEN TURN RIGHT INTO R558 LEADING TO LENASIA, THEN TURN LEFT AND PROCEED OVER THE RAILWAY CROSSING, PROCEED TO MAIN RANK TRADE ROUTE MALL, DROP OFF, THEN BACK TO N12 LEADING TO JOHANNESBURG, THEN TURN LEFT INTO OLD POTCHEFSTROOM ROAD, STRAIGHT, PASS PROTEA GARDENS MALL, DROP OFF, PROCEED TO MOROKA POLICE STATION, DROP OFF ALONG THE ROAD, PROCEED TO PIMVILLE, DROP OFF, PROCEED TO BARAGWANATH TAXI RANK, DROP OFF AND LOAD AND RETURN THE SAME ROUTE.
- 7.1.1.3 BEKKERSDAL MAIN TAXI RANK KHOMO-EA-HLABA (Origin), WESTERN AREAS MINE MAIN TAXI RANK

(Destination) - GPWRDMGWTS0517(1000141001GV00050391)FROM BEKKERSDAL MAIN RANK KHOMO-EA-HLABA STREET, LOAD, TURN LEFT INTO R28 PROCEED, PROCEED PAST SIMUNYE SETTLEMENT, PROCEED TO FOUR WAY STOP, DROP OFF AND LOAD THEN TURN LEFT INTO N12, THEN TURN RIGHT INTO A PRIVATE ROAD LEADING STRAIGHT TO WESTERN AREAS MINE TAXI RANK, DROP OFF AND LOAD AND RETURN THE SAME ROUTE

7.1.1.3 BEKKERSDAL MAIN TAXI RANK KHOMO-EA-HLABA (Origin), WESTONARIA MAIN TAXI RANK (EDWARD STREET) (Destination) - GPWRDMGWTS0505(1000141001GU00050392)FROM BEKKERSDAL MAIN TAXI RANK, LOAD, TURN RIGHT INTO KHOMO-EA-HLABA STREET, PROCEED AND TURN LEFT INTO R28, PROCEED AND TURN RIGHT INTO VAN DER BEIJL STREET. DROP OFF AND PICK UP, PROCEED TO GRINAKER, DROP OFF AND PICK UP, THEN TURN LEFT TO RAILWAY CROSSING, THEN TURN RIGHT INTO INDUSTRIAL AREA INTO DARFCALL STREET, PROCEED AND TURN LEFT INTO EDWARD AVENUE, PROCEED AND TURN RIGHT INTO THE WESTONARIA EDWARD STREET TAXI RANK. DROP OFF AND LOAD.

RETURN THE SAM EROUTE

ALTERNATIVELY: FROM R28, DROP OFF AT REAKAGA ROAD, PROCEED AND TURN BACK INTO EDWARD STREET, PROCEED ON EDWARD AND DROP OFF ALONG THE ROAD, PROCEED UNTIL YOU EBTER THE WESTONARION EDWARD STREET TAXI RANK

RETURN: TURN RIGHT INTO FORBES STREET, TURN LEFT INTO BOTHA STREET, TURN RIGHT INTO EDWARD STREET, AND PROCEED THROUGH THE SAME ROUTE TO BEKKERSDAL MAIN TAXI RANK.

- 7.1.1.3 BEKKERSDAL MAIN TAXI RANK KHOMO-EA-HLABA (Origin), LEEUDOORN MINE TAXI RANK (Destination) -GPWRDMGWTS0511(1001H51001GY00051613)FROM BEKKERSDAL MAIN TAXI RANK, LOAD, TURN RIGHT INTO KHOMO-EA-HLABA STREET, PROCEED TO R28 ROAD, TURN LEFT INTO R28, THEN TURN RIGHT INTO N12, LEADING TO POTCHEFSTROOM, THEN TURN LEFT INTO A PRIVATE ROAD, DROP OFF AND LOAD, PROCEED PASS GLENHARVIE, THEN TURN RIGHT INTO A PRIVATE ROAD LEADING TO LEEUDORN MINE TAXI RANK DROP OFF AND LOAD AND RETURN THE SAME ROUTE.
- 7.1.1.3 WESTONARIA MAIN TAXI RANK (DAVIES STREET) (Origin), LIBANON MINE TAXI RANK (Destination) -GPWRDMGWTS0514(1000VO1001GZ00051614)FROM WESTONARIA DAVIES STREET TAXI RANK, LOAD, TURN LEFT INTO PRESIDENT STYN STREET, TURN RIGHT INTO BOTHA STREET WHICH JOINS BRIDGES STREET, THEN PROCEED STRAIGHT TO LIBANON MINE TAXI RANK. DROP OFF AND LOAD. AND RETURN THE SAME ROUTE
- 7.1.1.3 WESTONARIA MAIN TAXI RANK (DAVIES STREET) (Origin), CARLETONVILLE MAIN TAXI RANK (Destination) -GPWRDMGWTS0528(1000VO10000M10051617)FROM DAVIES STREET TAXI RANK, LOAD, PROCEED INTO ALLEN STREET, TURN RIGHT INTO BOTHA STREET, TURN LEFT INTO LIBANON GOLD MINE PRIVATE ROAD, THEN TURN RIGHT INTO N12 (JOHANNESBURG-POTCHEFSTROOM ROAD), THEN TURN RIGHT INTO R501, PROCEED PASS COROBRICK, DROP OFF, PROCEED TO EAST-DRIEFONTEIN ROAD, DROP OFF, PROCEED TO WEST-DRIEFONTEIN ROAD, DROP OFF, PROCEED TO FOUR WAY STOP, TURN INTO AGNEW STREET, PROCEED OVER RAILWAY LINE INTO AGATE STREET,PROCEED PASS ANNAN ROAD, THEN TURN INTO ONYX AVENUE, THEN TURN LEFT INTO CARLETONVILLE TAXI RANK, DROP OFF AND LOAD. AND BACK SAME ROUTE.

3) 16967 STOUTPANSBERG STR, KAGISO 2, KAGISO,

1754 KRUGERSDORP & DISTRICT TAXI UNION

Gazette Number: GPGWR370 (11 Mar 2019)

- 1) AOGPGP0126038 2) RM MASANGO 7409165900081
- 4) not available New OL

6)

- 7.1.) Proposed List of Routes
- 7.1.1.) Minibus taxi-type service
- 7.1.1.1. KRUGERSDORP MAIN TAXI RANK (LUIPAARD STREET) (Origin), MAGALIESBURG MAIN TAXI RANK (Destination) -GPWRDMKRUDITU0806(1000CF1001GK00050268)FROM LUIPAARD STREET MAIN TAXI RANK, TURN LEFT INTO LUIPAARD STREET INTO INDUSTRIA STREET, TURN LEFT INTO R24 PROCEED TO TARLTON, DROP OFF AND LOAD, PROCEED TO ORIENT, DROP OFF AND LOAD, PROCEED TO MAGALIESBURG TAXI RANK.

5) 1 x 15 (Seating)

RETURN SAME ON ROUTE

7.1.1.2. KRUGERSDORP MAIN TAXI RANK (Pretoria Street) (Origin), MULDERSDRIFT KOEDOE CAFE TEMPORARY ALLOCATED TAXI RANK (Destination) - GPWRDMKRUDITU0804(1000CD1001GG00050272)KRUGERSDORP PRETORIA STREET TAXI RANK, TURN LEFT INTO PRETORIA STREET, LEFT INTO MARKET STREET PROCEED ONTO THE R28 KADIMA COUNTRY CLUB, DROP OFF AND LOAD, PROCEED TO CHANCLIFF, DROP OFF,

PROCEED TO PINEHAVEN GARAGE, DROP OFF AND LOAD, PROCEED AND OFFRAMP AND TURN RIGHT INTO OLD PRETORIA ROAD TO MULDER'S DRIFT CBD, DROP OFF AND LOAD, PROCEED AND RIGHT INTO BEYERS NAUDE, TURN LEFT INTO OLD PRETORIA ROAD, PROCEED TO LION PARK, DROP OFF AND LOAD, PROCEED TO KUDOE CAFÉ, DROP OFF AND LOAD.

RETURN ON SAME ROUTE.

7.1.1.3. KRUGERSDORP MAIN TAXI RANK (LUIPAARD STREET) (Origin), KOSTER MAIN TAXI RANK (Destination) -GPWRDMKRUDITU0808(1000CF1001GH00050273)KRUGERSDORP STATION TAXI RANK, TURN RIGHT INTO GEORGE NORTON STREET, TURN RIGHT INTO KRUGER STREET, TURN LEFT INTO LUIPAARD STREET, PROCEED INTO INDUSTRIA STREET, PROCEEDS INTO R24 TO TARLTON PASS MAGALIESBURG, TURN LEFT INTO THE R509, PROCEED PASS DERBY, PROCEED TO KOSTER, PROCEED AND TURN RIGHT INTO TAXI RANK AND

RETURN ON SAME ROUTE DROP OFF AND LOAD ALONG THE ROUTE.

7.1.1.4. KRUGERSDORP STATION MAIN TAXI RANK (Origin), PARK CITY MAIN TAXI RANK (Johannesburg) (Destination) -GPWRDMKRUDITU0814(1000CE1000Z710050274)KRUGERSDORP STATION TAXI RANK, TURN RIGHT INTO MARKET STREET, PROCEED AND TURN RIGHT INTO LUIPAARD STREET, PROCEED INTO COMMISSIONER, TURN LEFT INTO BARRATT ROAD, PROCEED PASS LUIPAARDSVLEI STATION, PROCEED AND TURN RIGHT INTO VOORTREKKER ROAD, PROCEED INTO ONDEKKERS ROAD, PROCEED PASS WILROGATE, PROCEED PASS WESTGATE SHOPPING CENTRE, PROCEED DROP OFF AND LOAD AT HORIZON VIEW, PROCEED DROP OFF AND LOAD AT FLORIDA JUNCTION, PROCEED AND DROP OFF AND LOAD AT FLORA CENTRE, PROCEED AND PASS HENDRIK POTGIETER INTERSECTION, PROCEED TO NEWLANDS, BRIXTON, OFF-LOAD. PROCEED TO BRAAMFONTEIN INTO SMITH STREET, TURN RIGHT INTO HARRISON STREET, PROCEED AND TURN LEFT INTO DEVILLIERS STREET, PROCEED AND TURN LEFT INTO WANDERERS STREET, TURN LEFT INTO PARK CITY MAIN TAXI RANK.

RETURN ROUTE

TURN RIGHT INTO WANDERERS STREET, TURN RIGHT INTO DEVILLIERS STREET, RIGHT INTO RISSIK STREET, PROCEED AND TURN LEFT INTO WOLMARANS STREET, PROCEED TO BRAAMFONTEIN, BRIXTON, NEWLANDS, DROP OFF AND LOAD, PROCEED INTO ONDEKKERS ROAD, FLORA CENTRE, DROP OFF AND LOAD, FLORIDA JUNCTION, DROP OFF AND LOAD, HORIZON VIEW, DROP OFF AND LOAD, PROCEED TO WESTGATE SHOPPING CENTRE, DROP OFF, PROCEED TO WILROGATE, DROP OFF, PROCEED TO WITPOORTJIE STATION, DROP OFF, PROCEED AND TURN LEFT INTO BARRATT ROAD, PROCEED TO LUIPAARDSVLEI STATION, DROP OFF, PROCEED AND TURN RIGHT INTO COMMISSIONER STREET, TURN LEFT INTO LUIPAARD STREET, TURN LEFT INTO MARKET STREET AND LEFT INTO KRUGERSDORP STATION MAIN TAXI RANK.

- 7.1.1.5. KRUGERSDORP MAIN TAXI RANK (LUIPAARD STREET) (Origin), MAGALIESBURG MAIN TAXI RANK (Destination) -GPWRDMKRUDITU0812(1000CF1001GK00050275)LUIPAARD STREET MAIN TAXI RANK LEFT INTO LUIPAARD STREET INTO INDUSTRIA STREET, LEFT INTO R24, PROCEED TO TARLTON, DROP OFF AND LOAD, PROCEED TO ORIENT, DROP OFF AND LOAD, PROCEED TO MAGALIESBURG MAIN TAXI RANK AND PROCEED AND TURN LEFT TO R509, RIGHT INTO THEMBALETHU STREET, PROCEED INTO BLAAUWBANK (MOGALE TOWNSHIP) DROP OFF ONLY AND LOAD ON RETURN TO THE MAGALIESBURG MAIN RANK AND RETURN THE SAME ROUTE, DROP OFF AND LOAD TO LUIPAARD STREET MAIN TAXI RANK. RETURN SAME ROUTE
- 7.1.1.6. KEY-WEST TEMPORARY ALLOCATRED TAXI RANK (KRUGERSDORP) (Origin), BEKKERSDAL MAIN TAXI RANK (WESTONARIA) (Destination) - GPWRDMKRUDITU0821(1001GS10001410050277)FROM KRUGERSDORP (KEY-WEST) TEMPORARY ALLOCATED TAXI RANK, TURN RIGHT PAARDEKRAAL DRIVE, TURN RIGHT INTO WINDSOR ROAD, R28, PROCEED INTO MAIN REEF ROAD, PROCEED TO RANDFONTEIN, PROCEED AND TURN LEFT INTO KGOMOYATLHABA, PROCEED TO BEKKERSDAL MAIN TAXI RANK AND BACK ON THE SAME ROUTE TO KRUGERSDORP (KEY-WEST) TEMPORARY ALLOCATED TAXI RANK. RETURN BACK THE SAME ROUTE
- 7.1.1.7. KAGISO (Kagiso Ext) (Origin), Luipaardsvlei (Krugersdorp) (Destination) -GPWRDM(KRUDITU)0802(135EVF1204SM00132916)FROM KAGISO EXT.12 TEMPORARY ALLOCATED TAXI RANK, LOAD, TURN RIGHT INTO GEBA STREET, PROCEED AND PASS MAIN REEF ROAD, LOAD AND OFFLOAD, PROCEED AND TURN LEFT INTO SEBENZISA DRIVE, PROCEED AND TURN RIGHT INTO KAGISO AVENUE, PROCEED TO KAGISO 1, TURN RIGHT INTO DASTILE STREET, PROCEED AND TURN LEFT INTO AINSLIE AVENUE, PROCEED AND TURN LEFT INTO MACLEAN STREET, PROCEE AND TURN RIGHT INTO TUDOR ROAD, PROCEED AND TURN LEFT INTO MACLEAN STREET, PROCEE AND TURN RIGHT INTO TUDOR ROAD, PROCEED AND TURN LEFT INTO STATION ROAD, PROCEED AND TURN RIGHT INTO WINSOR ROAD, PROCEED AND TURN MAIN REEF ROAD, PROCEE AND TURN RIGHT INTO BARRAT ROAD, PROCEED AND TURN RIGHT INTO THE LUIPAARDSVLEI STATION MAIN TAXI RANK, DROP OFF AND LOAD

DROP OFF AND PICK UP ALONG THE ROUTE.

RETURN ROUTE THE SAME UNTIL SEBENZISA DRIVE:

TURN RIGHT INTO SEBENZISA DRIVE, PROCEED TO RIVERSIDE, TURN LEFT INTO MOOROSI STREET, PROCEED AND TURN LEFT INTO THEMBA DRIVE, PROCEED AND TURN RIGHT INTO KAGISO AVENUE, PROCEED PASS KAGISO MALL, PROCEED AND PASS OLD RANDFONTEIN ROAD, PROCEED AND PASS KAGISO EXT 9, PROCEED INTO SAN PIPER STREET, PROCEED AND TURN LEFT INTO GEBA STREET, PROCEED AND TURN RIGHT INTO KAGISO EXT. 12 TEMPORARY ALLOCATED TAXI RANK, DROP OFF AND LOAD.

- 7.1.1.8. MAIN REEF (R28) (Krugersdorp) (Origin), R375 (Mareetsane) (Destination) -GPWRDM(KRUDITU)0816(135HA8632MQD10132918)FROM LUIPAARDSVLEI (MAIN REEF ROAD) TAXI RANK LOAD, TURN RIGHT MAIN REEF ROAD ONTO R28, TURN INTO DUNCAN, TURN RIGHT INTO BOTHA. PROCEED TO R47, PASS VENTERSDORP VIA COLIGNY, AND TURN RIGHT INTO R505. PROCEED AND TURN LEFT INTO R61 WHICH BECOMES R11. PROCEED AND TURN RIGHT INTO R375. TURN LEFT ONTO GRAVEL ROAD INTO KHUNWANA AND RETURN ON THE SAME ROUTE.
- 7.1.1.9. KRUGERSDORP STATION MAIN TAXI RANK (Origin), HEUNINGKLIP TEMPORARY ALLOCATED TAXI RANK (Pineheaven Loading Area) (Destination) - GPWRDMKRUDITU0833(1000CE1001GQ00050278)FROM KRUGERSDORP MAIN TAXI RANK, LOAD, TURN LEFT INTO FOUNTAIN STREET PROCEED INTO PRETORIA STREET, TURN LEFT INTO MARKET STREET, PROCEED AND TURN LEFT INTO PAARDEKRAAL ROAD, PROCEED STRAIGHT INTO R28, PROCEED TO PINEHEAVEN, TURN INTO N14, PROCEED TO HEUNINGKLIP, DROP OFF AND LOAD, PROCEED TO KROMDRAAI, MAKE A U-TURN AND RETURN BACK TO PINEHEAVEN TEMPORARY ALLOCATED TAXI RANK.

RETURN BACK USING SAME ROUTE.

- 7.1.1.1 KRUGERSDORP MAIN TAXI RANK (LUIPAARD STREET) (Origin), KROMDRAAI TEMPORARY ALLOCATED TAXI RANK (Destination) - GPWRDMKRUDITU0832(1000CF1001GP00050279)FROM KRUGERSDORP MAIN TAXI RANK, LOAD, TURN RIGHT INTO FOUNTAIN STREET, TURN RIGHT INTO FOURTH STREET, TURN LEFT INTO ROBERT BROOM STREET, AND TURN RIGHT INTO R563 TO STERKFONTEIN, DROP OFF AND LOAD, PROCEED AND TURN RIGHT INTO KROMDRAAI ROAD, PROCEED INTO KROMDRAAI TEMPORARY ALLOCATED TAXI RANK. DROP OFF AND LOAD. RETURN BACK USING SAME ROUTE.
- 7.1.1.1 KRUGERSDORP MAIN TAXI RANK (LUIPAARD STREET) (Origin), HEKPOORT TEMPORARY ALLOCATED TAXI RANK (Destination) - GPWRDMKRUDITU0834(1000CF1001GR00050280)FROM KRUGERSDORP MAIN TAXI RANK, LOAD, TURN RIGHT INTO FOUNTAIN STREET, TURN RIGHT INTO FOURTH STREET, TURN LEFT INTO ROBERT BROOM STREET, AND TURN RIGHT INTO R563 TO STERKFONTEIN, DROP OFF AND LOAD, PROCEED TO T-JUNCTION TURN RIGHT INTO R560, PROCEED TO SHAMBECK, DROP OFF AND LOAD, MAKE A U-TURN AND PROCEED WITH R560 TO HEKPOORT TEMPORARY ALLOCATED TAXI RANK. DROP OFF AND LOAD
- 7.1.1.1 KRUGERSDORP MAIN TAXI RANK (Pretoria Street) (Origin), TSHEPISONG TEMPORARY ALLOCATED TAXI RANK (Destination) GPWRDMKRUDITU0828(1000CD1001GN00050281)KRUGERSDORP MAIN TAXI RANK, TURN LEFT INTO PRETORIA STREET, PROCEED AND TURN RIGHT INTO PARDEKRAAL DRIVE AND LEFT INTO WINDSOR ROAD PROCEED AND TURN RIGHT INTO STATION ROAD, TURN RIGHT INTO TUDOR ROAD, LEFT INTO MCLEAN STREET PROCEED AND TURN RIGHT INTO ADCOCK (R558), PROCEED AND TURN RIGHT INTO LERATONG MAIN TAXI RANK, DROP OFF AND TURN RIGHT INTO ADCOCK (R558), PROCEED INTO IMPALA ROAD (R558) TURN RIGHT AT THE SECOND TURN OFF INTO TSHEPISONG, DROP OFF AND LOAD, PROCEED TO EBUMNANDINI, DROP OFF AND LOAD, PROCEED AND TURN RIGHT INTO SANDPIPER STREET, LOAD AND OFF-LOAD, PROCEED TO KAGISO AVENUE, LOAD AND OFF-LOAD, TURN LEFT INTO OLD RANDFONTIEN ROAD, TURN RIGHT INTO K13, TURN LEFT INTO LIUPAARD STREET, TURN RIGHT INTO MARKET STREET, DROP OFF AT KRUGERSDORP LIBRARY, PROCEED AND TURN LEFT INTO COMMISSIONER STREET, DROP OFF AT ACKERMANS, PROCEED AND TURN RIGHT INTO FOUNTAIN STREET, DROP OFF, TURN RIGHT INTO PRETORIA STREET AND LEFT INTO KRUGERSDORP MAIN TAXI RANK.
- 7.1.1.1 KRUGERSDORP MAIN TAXI RANK (LUIPAARD STREET) (Origin), BRANDVLEI DROP OFF POINT AT RISING SUN STORE (Destination) - GPWRDMKRUDITU0831(1000CF1001GO00050282)LUIPAARD STREET MAIN TAXI RANK, TURN LEFT INTO LUIPAARDS STREET, PROCEED INTO INDUSTRIAL ROAD, PROCEED LEFT INTO R24, PROCEED TO TARLTON POST OFFICE, LOAD AND OFF LOAD, TURN LEFT INTO R41, PROCEED TO BRANDVLEI RISING SUN SUPERMARKET, DROP OFF AND LOAD, AND RETURN SAME ROUTE TO LUIPAARD STREET MAIN TAXI RANK.RETURN USING SAME ROUTE
- 7.1.1.1 KAGISO EXT. 12 TEMPORARY ALLOCATED TAXI RANK (Origin), KRUGERSDORP KEY-WEST SHOPPING CENTER MAIN TAXI RANK (Destination) - GPWRDMKRUDITU0809(1001GF1000CG00050263)FROM KAGISO EXT. 12

TEMPORARY ALLOCATED TAXI RANK, TURN RIGHT INTO GEBA STREET, PROCEED AND PASS MAIN REEF ROAD, LOAD AND OFFLOAD, PROCEED AND TURN LEFT INTO SEBENZISA DRIVE, PROCEED AND TURN RIGHT INTO KAGISO AVENUE, PROCEED TO KAGISO 1, TURN RIGHT INTO DASTILE STREET, PROCEED AND TURN LEFT INTO AINSLIE AVE, PROCEED AND TURN LEFT INTO MACLEAN STREET, PROCEED AND TURN RIGHT INTO TUDOR ROAD, PROCEED AND TURN LEFT INTO STATION ROAD, PROCEED AND TURN RIGHT INTO WINSOR ROAD, PROCEED AND TURN LEFT INTO MAIN REEF ROAD, PROCEED AND TURN RIGHT INTO BARRAT ROAD, TURN LEFT RESNICK STREET, PROCEED AND TURN LEFT INTO VOORTREKKER ROAD, PASS MONUMENT MALL, PROCEED AND PASS ATHOS CENTER, PROCEED INTO VILJOEN STREET, TURN RIGHT INTO CECIL KNIGHT STREET, PROCEED AND TURN RIGHT INTO RANT-EN-DAL SHOPPING COMPLEX AT CNR ROBERT BROOM DRIVE AND CECIL KNIGHT STREETS, DROP OFF, TURN LEFT AND RETURN TO CECIL KNIGHT STREET, PASS VILJOEN STREET, PROCEED AND TURN LEFT INTO KEY-WEST SHOPPING CENTER TAXI RANK.

PICK UP AND DROP OFF ALONG THE ROUTE.

7.1.1.1 KAGISO EXT. 12 TEMPORARY ALLOCATED TAXI RANK (Origin), KRUGERSDORP MAIN TAXI RANK (Pretoria Street) (Destination) - GPWRDMKRUDITU0802(1001GF1000CD00050262)FROM KAGISO EXT. 12 TEMPORARY ALLOCATED TAXI RANK, TURN RIGHT INTO GEBA STREET, PROCEED AND PASS MAIN REEF ROAD, LOAD AND OFFLOAD, PROCEED AND TURN LEFT INTO SEBENZISA DRIVE, PROCEED AND TURN RIGHT INTO KAGISO AVENUE, PROCEED TO KAGISO 1, TURN RIGHT INTO DASTILE STREET, PROCEED AND TURN LEFT INTO AINSLIE AVE, PROCEED AND TURN LEFT INTO MACLEAN STREET, PROCEED AND TURN RIGHT INTO TUDOR ROAD, PROCEED AND TURN LEFT INTO STATION ROAD, PROCEED AND TURN RIGHT INTO TUDOR ROAD, PROCEED AND TURN RIGHT INTO R28 PAARDEKRAAL ROAD, TURN LEFT INTO COMMISSIONER STREET, TURN RIGHT INTO FOUNTAIN STREET, PROCEED AND TURN RIGHT INTO PRETORIA STREET, PROCEED AND TURN RIGHT INTO R28 PAARDEKRAAL ROAD, TURN LEFT INTO COMMISSIONER STREET, TURN RIGHT INTO FOUNTAIN STREET, PROCEED AND TURN RIGHT INTO PRETORIA STREET, PROCEED AND TURN RIGHT INTO R28 PAARDEKRAAL ROAD, TURN LEFT INTO COMMISSIONER STREET, TURN RIGHT INTO FOUNTAIN STREET, PROCEED AND TURN RIGHT INTO PRETORIA STREET, PROCEED AND TURN RIGHT INTO FOUNTAIN STREET, PROCEED AND TURN RIGHT INTO PRETORIA STREET, PROCEED AND TURN RIGHT INTO FOUNTAIN STREET, PROCEED AND TURN RIGHT INTO PRETORIA STREET, PROCEED AND TURN RIGHT INTO FOUNTAIN STREET, PROCEED AND TURN RIGHT INTO PRETORIA STREET, PROCEED AND TURN RIGHT INTO FOUNTAIN STREET, PROCEED AND TURN RIGHT INTO PRETORIA STREET, PROCEED AND TURN RIGHT INTO FOUNTAIN STREET, PROCEED AND TURN RIGHT INTO PRETORIA STREET, PROCEED AND TURN RIGHT INTO FOUNTAIN STREET, PROCEED AND TURN RIGHT INTO PRETORIA STREET, PROCEED AND FOUNTAIN STREET, PROCEED AND TURN RIGHT INTO PRETORIA STREET, PROCEED AND ENTER THE KRUGERSDORP PRETORIA STREET MAIN TAXI RANK.

ALTENATIVE ROUTE:

FROM CNR SEBENZISA AND KAGISO DRIVE MINI RANK, TURN LEFT INTO SEBENZISA DRIVE, PROCEED AND PASS KAGISO AVENUE, PROCEED AND TURN LEFT INTO MOOROSI STREET, PROCEED AND TURN LEFT INTO THEMBA DRIVE, PROCEED AND TURN LEFT INTO KAGISO AVENUE, PROCEED AND TURN LEFT INTO OTLEGA DRIVE, PROCEED AND TURN RIGHT INTO K13, PROCEED INTO PAARDEKRAAL DRIVE R28, PROCEED AND TURN LEFT INTO LUIPAARD STREET, PROCEED AND TURN RIGHT INTO MARKET STREET, PROCEED AND TURN LEFT INTO COMMISSIONER STREET, PROCEED AND TURN RIGHT INTO FOUNTAIN STREET, PROCEED AND TURN RIGHT INTO FOUNTAIN STREET, PROCEED AND TURN RIGHT INTO PRETORIA STREET, PROCEED AND ENTER THE KRUGERSDORP PRETORIA STREET MAIN TAXI RANK.

7.1.1.1 KRUGERSDORP KEY-WEST SHOPPING CENTER MAIN TAXI RANK (Origin), CARLETONVILLE MAIN TAXI RANK (Destination) - GPWRDMKRUDITU0830(1000CG10000M10050276)FROM KEY-WEST TAXI RANK, TURN INTO PAARDEKRAAL AVENUE, PROCEED AND TURN RIGHT INTO WINDSOR ROAD, PROCEED INTO MAIN REEF ROAD, PROCEED AND TURN RIGHT INTO R559, PROCEED AND PASS FINSBURY, PROCEED AND PASS THE HIGHWAY SPAR, PROCEED AND PASS VLEIKOP, PROCEED AND TURN RIGHT INTO R501, PROCEED PASS BLYBANK, PROCEED AND PASS RAILWAY STREET, PROCEED AND TURN LEFT INTO ANNAN ROAD, PROCEED AND TURN RIGHT INTO ONYX, PROCEED AND TURN LEFT INTO CARLTONVILLE MAIN TAXI RANK.

RETURN USING THE SAME ROUTE

- 7.1.1.1 KAGISO EXT. 12 TEMPORARY ALLOCATED TAXI RANK (Origin), MONUMENT ATHOS CENTER TEMPORARY TAXI RANK (Destination) - GPWRDMKRUDITU0815(1001GF1001GL00050261)FROM KAGISO EXT. 12 TEMPORARY ALLOCATED TAXI RANK, TURN RIGHT INTO GEBA STREET, PROCEED AND CROSS MAIN REEF ROAD, LOAD AND PROCEED AND TURN LEFT INTO SEBENZISA DRIVE, PROCEED AND TURN RIGHT INTO KAGISO AVENUE, PROCEED TO KAGISO 1, TURN RIGHT INTO DASTILE STREET, PROCEED AND TURN LEFT INTO AINSLIE AVE, PROCEED AND TURN LEFT INTO MACLEAN STREET, PROCEED AND TURN RIGHT INTO TUDOR ROAD, PROCEED AND TURN LEFT INTO STATION ROAD, PROCEED AND TURN RIGHT INTO TUDOR ROAD, PROCEED AND TURN LEFT INTO STATION ROAD, PROCEED AND TURN RIGHT INTO WINSOR ROAD, PROCEED AND TURN LEFT MAIN REEF ROAD, PROCEED AND TURN RIGHT INTO BARRAT ROAD, TURN LEFT RESNICK STREET, PROCEED AND TURN LEFT INTO VOORTREKKER ROAD, PROCEED AND TURN RIGHT INTO ATHOS CENTER TEMPORARY ALLOCATED TAXI RANK.RETURN USING SAME ROUTE.
- 7.1.1.1 KAGISO EXT. 12 TEMPORARY ALLOCATED TAXI RANK (Origin), BOLITONIA MILL STREET DROP OFF POINT (Destination) - GPWRDMKRUDITU0811(1001GF1001GJ00050264)FROM KAGISO EXT. 12 TEMPORARY ALLOCATED TAXI RANK, TURN RIGHT INTO GEBA STREET, PROCEED AND PASS MAIN REEF ROAD, LOAD AND OFFLOAD, PROCEED AND TURN LEFT INTO SEBENZISA DRIVE, PROCEED AND TURN RIGHT INTO KAGISO AVENUE, PROCEED TO KAGISO 1, TURN RIGHT INTO DASTILE STREET, PROCEED AND TURN LEFT INTO AINSLIE AVE, PROCEED AND TURN LEFT INTO MACLEAN STREET, PROCEED AND TURN RIGHT INTO TUDOR ROAD, PROCEED AND TURN LEFT INTO STATION ROAD, PROCEED AND TURN RIGHT INTO WINSOR ROAD, PROCEED AND TURN RIGHT R28 PAARDEKRAAL ROAD, TURN LEFT LUIPAARD STREET, PROCEED AND TURN LEFT INTO MILL STREET DROP OFF POINT,

RETURN TO PRETORIA STREET MAIN TAXI RANK: USING THE FOLLOWING ROUTE: FROM MILL STREET TURN RIGHT TURN RIGHT INTO LUIPAARD STREET, PROCEED AND TURN LEFT INTO KRUGER STREET, TURN LEFT INTO PETORIA STREET, RIGHT INTO THE PRETORIA STREET MAIN RANK.

7.1.1.1 KAGISO EXT. 12 TEMPORARY ALLOCATED TAXI RANK (Origin), LUIPAARDSVLEI STATION MAIN TAXI RANK (Destination) - GPWRDMKRUDITU0801(1001GF1000CV00050265)FROM KAGISO EXT.12 TEMPORARY ALLOCATED TAXI RANK, TURN RIGHT INTO GEBA STREET, PROCEED AND PASS MAIN REEF ROAD, LOAD AND OFFLOAD, PROCEED AND TURN LEFT INTO SEBENZISA DRIVE, PROCEED AND TURN RIGHT INTO KAGISO AVENUE, PROCEED TO KAGISO 1, TURN RIGHT INTO DASTILE STREET, PROCEED AND TURN LEFT INTO AINSLIE AVENUE, PROCEED AND TURN LEFT INTO MACLEAN STREET, PROCEE AND TURN RIGHT INTO TUDOR ROAD, PROCEED AND TURN LEFT INTO STATION ROAD, PROCEED AND TURN RIGHT INTO STATION ROAD, PROCEED AND TURN RIGHT INTO WINSOR ROAD, PROCEED AND TURN MAIN REEF ROAD, PROCEE AND TURN RIGHT INTO BARRAT ROAD, PROCEED AND TURN RIGHT INTO THE LUIPAARDSVLEI STATION MAIN TAXI RANK.

DROP OFF AND PICK UP ALONG THE ROUTE.

RETURN ROUTE THE SAME UNTIL SEBENZISA DRIVE:

TURN RIGHT INTO SEBENZISA DRIVE, PROCEED TO RIVERSIDE, TURN LEFT INTO MOOROSI STREET, PROCEED AND TURN LEFT INTO THEMBA DRIVE, PROCEED AND TURN RIGHT INTO KAGISO AVENUE, PROCEED PASS KAGISO MALL, PROCEED AND PASS OLD RANDFONTEIN ROAD, PROCEED AND PASS KAGISO EXT 9, PROCEED INTO SAN PIPER STREET, PROCEED AND TURN LEFT INTO GEBA STREET, PROCEED AND TURN RIGHT INTO KAGISO EXT. 12 TEMPORARY ALLOCATED TAXI RANK

- 7.1.1.2 KRUGERSDORP MAIN TAXI RANK (Pretoria Street) (Origin), WESTGATE SHOPPING MALL MAIN TAXI RANK (Destination) - GPWRDMKRUDITU0813(1000CD1001GC10050266)FROM KRUGERSDORP MAIN TAXI RANK, TURN LEFT INTO PRETORIA STREET, LEFT INTO MARKET STREET, LEFT INTO R28, RIGHT INTO VOORTREKKERS STREET, PROCEED AND PASS ANTHOS CENTRE, DROP OFF AND LOAD, PROCEED TO MONUMENT MALL, DROP OFF AND LOAD, PROCEED TO WITPOORTJIE STATION, DROP OFF AND LOAD, PROCEED TO WILROGATE, DROP OFF, TURN RIGHT INTO RUHAMAH DRIVE, TURN LEFT INTO BONY-DOONE STREET, TURN LEFT INTO WESTGATE TAXI RANK AND BACK SAME ROUTE.
- 7.1.1.2 KRUGERSDORP STATION MAIN TAXI RANK (Origin), RANDFONTEIN STATION MAIN TAXI RANK (Destination) -GPWRDMKRUDITU0803(1000CE1001G110050267)FROM KRUGERSDORP STATION TAXI RANK, TURN RIGHT INTO GEORGE NORTON STREET, TURN RIGHT INTO KRUGER STREET AND LEFT INTO MONUMENT STREET, TURN RIGHT INTO R28, DROP OFF AND LOAD AT LINDELANI, PROCEED TO ROAD HOUSE, DROP OFF AND LOAD PROCEED TO DELMAS MILLING COMPANY, DROP OFF AND LOAD, RIGHT INTO CEMETERY STREET,TURN LEFT INTO RAILWAY STREET PROCEED TO RANDFONTEIN STATION TAXI RANK AND

BACK THE SAME ROUTE TO KRUGERSDORP STATION TAXI RANK.

7.1.1.2 KRUGERSDORP STATION MAIN TAXI RANK (Origin), Burgersfort Taxi Rank (Destination) -GPWRDM(KRUDITU)0824(1000CE5000ZA10132917)FROM KAGISO LERATONG MAIN TAXI RANK LOAD, TURN RIGHT INTO ADCOCK STREET, TURN RIGHT INTO MAIN REEF ROAD TO RANDFONTEIN, PROCEED AND TURN RIGHT INTO M13 PROCEED STRAIGHT AND JOIN R28, PROCEED STRAIGHT AND JOIN N1, OFF RAMP INTO ZAMBEZI TURN LEFT INTO MOLOTO ROAD PROCEED AND TURN RIGHT INTO DENNILTON GROBLERSDAL ROAD PROCEED STRAIGHT AND TURN LEFT INTO R25, PROCEED STRAIGHT AND PASS GROBLERSDAL, PASS MOTETEMA, PASS TAFELKOP, PROCEED TO JANE FURSE PROCEED STRAIGHT INTO BURGERSFORT TAXI RANK, DROP OFF AND LOAD

RETURN BACK THE SAME ROUTE. FROM KRUGERSDORP MAIN TAXI RANK LOAD, PROCEED STRAIGHT INTO FOUNTAIN STREET, TURN RIGHT INTO VON BRANDIS STREET, TURN RIGHT INTO FOURTH AVENUE, TURN LEFT INTO ROBERT BROOM STREET, TURN RIGHT INTO R563, PROCEED INTO FOURWAY STOP, PROCEED AND PASS STERKFONTEIN HOSPITAL, PROCEED STRAIGHT INTO MARUPENG, PROCEED STRAIGHT INTO FESTIVE, PROCEED AND TURN LEFT INTO R560 TO BEKKERSKOOL, PROCEED STRAIGHT INTO SCHUMBURG SCHOOL, PROCEED STRAIGHT AND PASS SKEERPOORT DROP OF AND LOAD, PROCEED AND TURN LEFT INTO R511, TURN RIGHT INTO CROCODILE ROAD, PROCEED STRAIGHT INTO BRITS MAIN TAXI RANK DROP OFF AND LOAD, AND RETURN BACK SAME ROUTE TO KRUGERSDORP MAIN TAXI RANK.

3) 16967 STOUTPANSBERG STR, KAGISO 2, KAGISO, 1754 KRUGERSDORP & DISTRICT TAXI UNION
5) 1 x 15 (Seating)
Gazette Number: GPGWR370 (11 Mar 2019)

7.1.) Proposed List of Routes

¹⁾ AOGPGP0126038 2) RM MASANGO 7409165900081

¹

⁴⁾ not available New OL

⁶⁾

- 7.1.1.) Minibus taxi-type service
- 7.1.1.1. KRUGERSDORP STATION MAIN TAXI RANK (Origin), Burgersfort Taxi Rank (Destination) -

GPWRDM(KRUDITU)0824(1000CE5000ZA10132917)FROM KAGISO LERATONG MAIN TAXI RANK LOAD, TURN RIGHT INTO ADCOCK STREET, TURN RIGHT INTO MAIN REEF ROAD TO RANDFONTEIN, PROCEED AND TURN RIGHT INTO M13 PROCEED STRAIGHT AND JOIN R28, PROCEED STRAIGHT AND JOIN N1, OFF RAMP INTO ZAMBEZI TURN LEFT INTO MOLOTO ROAD PROCEED AND TURN RIGHT INTO DENNILTON GROBLERSDAL ROAD PROCEED STRAIGHT AND TURN LEFT INTO R25, PROCEED STRAIGHT AND PASS GROBLERSDAL, PASS MOTETEMA, PASS TAFELKOP, PROCEED TO JANE FURSE PROCEED STRAIGHT INTO BURGERSFORT TAXI RANK, DROP OFF AND LOAD

RETURN BACK THE SAME ROUTE.

FROM KRUGERSDORP MAIN TAXI RANK LOAD, PROCEED STRAIGHT INTO FOUNTAIN STREET, TURN RIGHT INTO VON BRANDIS STREET, TURN RIGHT INTO FOURTH AVENUE, TURN LEFT INTO ROBERT BROOM STREET, TURN RIGHT INTO R563, PROCEED INTO FOURWAY STOP, PROCEED AND PASS STERKFONTEIN HOSPITAL, PROCEED STRAIGHT INTO MARUPENG, PROCEED STRAIGHT INTO FESTIVE, PROCEED AND TURN LEFT INTO R560 TO BEKKERSKOOL, PROCEED STRAIGHT INTO SCHUMBURG SCHOOL, PROCEED STRAIGHT AND PASS SKEERPOORT DROP OF AND LOAD, PROCEED AND TURN LEFT INTO R511, TURN RIGHT INTO CROCODILE ROAD, PROCEED STRAIGHT INTO BRITS MAIN TAXI RANK DROP OFF AND LOAD, AND RETURN BACK SAME ROUTE TO KRUGERSDORP MAIN TAXI RANK.

7.1.1.2. KRUGERSDORP STATION MAIN TAXI RANK (Origin), RANDFONTEIN STATION MAIN TAXI RANK (Destination) -GPWRDMKRUDITU0803(1000CE1001G110050267)FROM KRUGERSDORP STATION TAXI RANK, TURN RIGHT INTO GEORGE NORTON STREET, TURN RIGHT INTO KRUGER STREET AND LEFT INTO MONUMENT STREET, TURN RIGHT INTO R28, DROP OFF AND LOAD AT LINDELANI, PROCEED TO ROAD HOUSE, DROP OFF AND LOAD PROCEED TO DELMAS MILLING COMPANY, DROP OFF AND LOAD, RIGHT INTO CEMETERY STREET,TURN LEFT INTO RAILWAY STREET PROCEED TO RANDFONTEIN STATION TAXI RANK AND

BACK THE SAME ROUTE TO KRUGERSDORP STATION TAXI RANK.

7.1.1.3. KAGISO EXT. 12 TEMPORARY ALLOCATED TAXI RANK (Origin), LUIPAARDSVLEI STATION MAIN TAXI RANK (Destination) - GPWRDMKRUDITU0801(1001GF1000CV00050265)FROM KAGISO EXT.12 TEMPORARY ALLOCATED TAXI RANK, TURN RIGHT INTO GEBA STREET, PROCEED AND PASS MAIN REEF ROAD, LOAD AND OFFLOAD, PROCEED AND TURN LEFT INTO SEBENZISA DRIVE, PROCEED AND TURN RIGHT INTO KAGISO AVENUE, PROCEED TO KAGISO 1, TURN RIGHT INTO DASTILE STREET, PROCEED AND TURN LEFT INTO AINSLIE AVENUE, PROCEED AND TURN LEFT INTO MACLEAN STREET, PROCEE AND TURN RIGHT INTO TUDOR ROAD, PROCEED AND TURN LEFT INTO STATION ROAD, PROCEED AND TURN RIGHT INTO WINSOR ROAD, PROCEED AND TURN MAIN REFF ROAD, PROCEE AND TURN RIGHT INTO BARRAT ROAD, PROCEED AND TURN RIGHT INTO THE LUIPAARDSVLEI STATION MAIN TAXI RANK.

DROP OFF AND PICK UP ALONG THE ROUTE.

RETURN ROUTE THE SAME UNTIL SEBENZISA DRIVE:

TURN RIGHT INTO SEBENZISA DRIVE, PROCEED TO RIVERSIDE, TURN LEFT INTO MOOROSI STREET, PROCEED AND TURN LEFT INTO THEMBA DRIVE, PROCEED AND TURN RIGHT INTO KAGISO AVENUE, PROCEED PASS KAGISO MALL, PROCEED AND PASS OLD RANDFONTEIN ROAD, PROCEED AND PASS KAGISO EXT 9, PROCEED INTO SAN PIPER STREET, PROCEED AND TURN LEFT INTO GEBA STREET, PROCEED AND TURN RIGHT INTO KAGISO EXT. 12 TEMPORARY ALLOCATED TAXI RANK

- 7.1.1.4. KRUGERSDORP MAIN TAXI RANK (Pretoria Street) (Origin), WESTGATE SHOPPING MALL MAIN TAXI RANK (Destination) - GPWRDMKRUDITU0813(1000CD1001GC10050266)FROM KRUGERSDORP MAIN TAXI RANK, TURN LEFT INTO PRETORIA STREET, LEFT INTO MARKET STREET, LEFT INTO R28, RIGHT INTO VOORTREKKERS STREET, PROCEED AND PASS ANTHOS CENTRE, DROP OFF AND LOAD, PROCEED TO MONUMENT MALL, DROP OFF AND LOAD, PROCEED TO WITPOORTJIE STATION, DROP OFF AND LOAD, PROCEED TO WILROGATE, DROP OFF, TURN RIGHT INTO RUHAMAH DRIVE, TURN LEFT INTO BONY-DOONE STREET, TURN LEFT INTO WESTGATE TAXI RANK AND BACK SAME ROUTE.
- 7.1.1.5. KAGISO EXT. 12 TEMPORARY ALLOCATED TAXI RANK (Origin), KRUGERSDORP KEY-WEST SHOPPING CENTER MAIN TAXI RANK (Destination) - GPWRDMKRUDITU0809(1001GF1000CG00050263)FROM KAGISO EXT. 12 TEMPORARY ALLOCATED TAXI RANK, TURN RIGHT INTO GEBA STREET, PROCEED AND PASS MAIN REEF ROAD, LOAD AND OFFLOAD, PROCEED AND TURN LEFT INTO SEBENZISA DRIVE, PROCEED AND TURN RIGHT INTO KAGISO AVENUE, PROCEED TO KAGISO 1, TURN RIGHT INTO DASTILE STREET, PROCEED AND TURN RIGHT INTO KAGISO AVENUE, PROCEED AND TURN LEFT INTO MACLEAN STREET, PROCEED AND TURN RIGHT INTO TUDOR ROAD, PROCEED AND TURN LEFT INTO MACLEAN STREET, PROCEED AND TURN RIGHT INTO TUDOR ROAD, PROCEED AND TURN LEFT INTO STATION ROAD, PROCEED AND TURN RIGHT INTO WINSOR ROAD, PROCEED AND TURN LEFT INTO MAIN REEF ROAD, PROCEED AND TURN RIGHT INTO BARRAT ROAD, TURN LEFT RESNICK STREET, PROCEED AND TURN LEFT INTO VOORTREKKER ROAD, PASS MONUMENT MALL, PROCEED AND PASS ATHOS CENTER, PROCEED INTO VILJOEN STREET, TURN RIGHT INTO CECIL KNIGHT STREET, PROCEED AND TURN RIGHT INTO RANT-EN-DAL SHOPPING COMPLEX AT CNR

ROBERT BROOM DRIVE AND CECIL KNIGHT STREETS, DROP OFF, TURN LEFT AND RETURN TO CECIL KNIGHT STREET, PASS VILJOEN STREET, PROCEED AND TURN LEFT INTO KEY-WEST SHOPPING CENTER TAXI RANK.

PICK UP AND DROP OFF ALONG THE ROUTE.

7.1.1.6. KAGISO EXT. 12 TEMPORARY ALLOCATED TAXI RANK (Origin), BOLITONIA MILL STREET DROP OFF POINT (Destination) - GPWRDMKRUDITU0811(1001GF1001GJ00050264)FROM KAGISO EXT. 12 TEMPORARY ALLOCATED TAXI RANK, TURN RIGHT INTO GEBA STREET, PROCEED AND PASS MAIN REEF ROAD, LOAD AND OFFLOAD, PROCEED AND TURN LEFT INTO SEBENZISA DRIVE, PROCEED AND TURN RIGHT INTO KAGISO AVENUE, PROCEED TO KAGISO 1, TURN RIGHT INTO DASTILE STREET, PROCEED AND TURN LEFT INTO AINSLIE AVE, PROCEED AND TURN LEFT INTO MACLEAN STREET, PROCEED AND TURN RIGHT INTO TUDOR ROAD, PROCEED AND TURN LEFT INTO STATION ROAD, PROCEED AND TURN RIGHT INTO WINSOR ROAD, PROCEED AND TURN RIGHT R28 PAARDEKRAAL ROAD, TURN LEFT LUIPAARD STREET, PROCEED AND TURN LEFT INTO MILL STREET DROP OFF POINT,

RETURN TO PRETORIA STREET MAIN TAXI RANK: USING THE FOLLOWING ROUTE: FROM MILL STREET TURN RIGHT TURN RIGHT INTO LUIPAARD STREET, PROCEED AND TURN LEFT INTO KRUGER STREET, TURN LEFT INTO PETORIA STREET, RIGHT INTO THE PRETORIA STREET MAIN RANK.

7.1.1.7. KRUGERSDORP KEY-WEST SHOPPING CENTER MAIN TAXI RANK (Origin), CARLETONVILLE MAIN TAXI RANK (Destination) - GPWRDMKRUDITU0830(1000CG10000M10050276)FROM KEY-WEST TAXI RANK, TURN INTO PAARDEKRAAL AVENUE, PROCEED AND TURN RIGHT INTO WINDSOR ROAD, PROCEED INTO MAIN REEF ROAD, PROCEED AND TURN RIGHT INTO R559, PROCEED AND PASS FINSBURY, PROCEED AND PASS THE HIGHWAY SPAR, PROCEED AND PASS VLEIKOP, PROCEED AND TURN RIGHT INTO R501, PROCEED PASS BLYBANK, PROCEED AND PASS RAILWAY STREET, PROCEED AND TURN LEFT INTO ANNAN ROAD, PROCEED AND TURN RIGHT INTO ONYX, PROCEED AND TURN LEFT INTO CARLTONVILLE MAIN TAXI RANK.

RETURN USING THE SAME ROUTE

- 7.1.1.8. KRUGERSDORP MAIN TAXI RANK (LUIPAARD STREET) (Origin), BRANDVLEI DROP OFF POINT AT RISING SUN STORE (Destination) - GPWRDMKRUDITU0831(1000CF1001GO00050282)LUIPAARD STREET MAIN TAXI RANK, TURN LEFT INTO LUIPAARDS STREET, PROCEED INTO INDUSTRIAL ROAD, PROCEED LEFT INTO R24, PROCEED TO TARLTON POST OFFICE, LOAD AND OFF LOAD, TURN LEFT INTO R41, PROCEED TO BRANDVLEI RISING SUN SUPERMARKET, DROP OFF AND LOAD, AND RETURN SAME ROUTE TO LUIPAARD STREET MAIN TAXI RANK.RETURN USING SAME ROUTE
- 7.1.1.9. KAGISO EXT. 12 TEMPORARY ALLOCATED TAXI RANK (Origin), KRUGERSDORP MAIN TAXI RANK (Pretoria Street) (Destination) GPWRDMKRUDITU0802(1001GF1000CD00050262)FROM KAGISO EXT. 12 TEMPORARY ALLOCATED TAXI RANK, TURN RIGHT INTO GEBA STREET, PROCEED AND PASS MAIN REEF ROAD, LOAD AND OFFLOAD, PROCEED AND TURN LEFT INTO SEBENZISA DRIVE, PROCEED AND TURN RIGHT INTO KAGISO AVENUE, PROCEED TO KAGISO 1, TURN RIGHT INTO DASTILE STREET, PROCEED AND TURN LEFT INTO AINSLIE AVE, PROCEED AND TURN LEFT INTO MACLEAN STREET, PROCEED AND TURN RIGHT INTO TUDOR ROAD, PROCEED AND TURN LEFT INTO STATION ROAD, PROCEED AND TURN RIGHT INTO TUDOR ROAD, PROCEED AND TURN RIGHT INTO R28 PAARDEKRAAL ROAD, TURN LEFT INTO COMMISSIONER STREET, TURN RIGHT INTO FOUNTAIN STREET, PROCEED AND TURN RIGHT INTO PRETORIA STREET, PROCEED AND TURN RIGHT INTO R28 PAARDEKRAAL ROAD, TURN LEFT INTO PRETORIA STREET, PROCEED AND TURN RIGHT INTO FOUNTAIN STREET, PROCEED AND TURN RIGHT INTO FOUNTAIN STREET, PROCEED AND TURN RIGHT INTO PRETORIA STREET, PROCEED AND TURN RIGHT INTO R28 PAARDEKRAAL ROAD, TURN RIGHT INTO PRETORIA STREET, PROCEED AND TURN RIGHT INTO FOUNTAIN STREET, PROCEED AND TURN RIGHT INTO PRETORIA STREET, PROCEED AND TURN RIGHT INTO FOUNTAIN STREET, PROCEED AND TURN RIGHT INTO PRETORIA STREET, PROCEED AND TURN RIGHT INTO FOUNTAIN STREET, PROCEED AND TURN RIGHT INTO PRETORIA STREET, PROCEED AND TURN RIGHT INTO FOUNTAIN STREET, PROCEED AND TURN RIGHT INTO PRETORIA STREET, PROCEED AND TURN RIGHT INTO FOUNTAIN STREET, PROCEED AND TURN RIGHT INTO PRETORIA STREET, PROCEED AND TURN RIGHT INTO FOUNTAIN STREET, PROCEED AND TURN RIGHT INTO PRETORIA STREET, PROCEED AND TURN RIGHT INTO FOUNTAIN STREET, PROCEED AND TURN RIGHT INTO PRETORIA STREET, PROCEED AND ENTER THE KRUGERSDORP PRETORIA STREET MAIN TAXI RANK.

ALTENATIVE ROUTE:

FROM CNR SEBENZISA AND KAGISO DRIVE MINI RANK, TURN LEFT INTO SEBENZISA DRIVE, PROCEED AND PASS KAGISO AVENUE, PROCEED AND TURN LEFT INTO MOOROSI STREET, PROCEED AND TURN LEFT INTO THEMBA DRIVE, PROCEED AND TURN LEFT INTO KAGISO AVENUE, PROCEED AND TURN LEFT INTO OTLEGA DRIVE, PROCEED AND TURN RIGHT INTO K13, PROCEED INTO PAARDEKRAAL DRIVE R28, PROCEED AND TURN LEFT INTO LUIPAARD STREET, PROCEED AND TURN RIGHT INTO MARKET STREET, PROCEED AND TURN LEFT INTO COMMISSIONER STREET, PROCEED AND TURN RIGHT INTO FOUNTAIN STREET, PROCEED AND ENTER THE KRUGERSDORP PRETORIA STREET MAIN TAXI RANK.

7.1.1.1 KRUGERSDORP MAIN TAXI RANK (LUIPAARD STREET) (Origin), HEKPOORT TEMPORARY ALLOCATED TAXI RANK (Destination) - GPWRDMKRUDITU0834(1000CF1001GR00050280)FROM KRUGERSDORP MAIN TAXI RANK, LOAD, TURN RIGHT INTO FOUNTAIN STREET, TURN RIGHT INTO FOURTH STREET, TURN LEFT INTO ROBERT BROOM STREET, AND TURN RIGHT INTO R563 TO STERKFONTEIN, DROP OFF AND LOAD, PROCEED TO T-JUNCTION TURN RIGHT INTO R560, PROCEED TO SHAMBECK, DROP OFF AND LOAD, MAKE A U-TURN AND PROCEED WITH R560 TO HEKPOORT TEMPORARY ALLOCATED TAXI RANK. DROP OFF AND LOAD

- 7.1.1.1 KRUGERSDORP MAIN TAXI RANK (Pretoria Street) (Origin), TSHEPISONG TEMPORARY ALLOCATED TAXI RANK (Destination) GPWRDMKRUDITU0828(1000CD1001GN00050281)KRUGERSDORP MAIN TAXI RANK, TURN LEFT INTO PRETORIA STREET, PROCEED AND TURN RIGHT INTO PARDEKRAAL DRIVE AND LEFT INTO WINDSOR ROAD PROCEED AND TURN RIGHT INTO STATION ROAD, TURN RIGHT INTO TUDOR ROAD, LEFT INTO MCLEAN STREET PROCEED AND TURN RIGHT INTO ADCOCK (R558), PROCEED AND TURN RIGHT INTO LERATONG MAIN TAXI RANK, DROP OFF AND TURN RIGHT INTO ADCOCK (R558), PROCEED INTO IMPALA ROAD (R558) TURN RIGHT AT THE SECOND TURN OFF INTO TSHEPISONG, DROP OFF AND LOAD, PROCEED TO EBUMNANDINI, DROP OFF AND LOAD, PROCEED AND TURN RIGHT INTO SADDPIPER STREET, LOAD AND OFF-LOAD, PROCEED TO KAGISO AVENUE, LOAD AND OFF-LOAD, TURN LEFT INTO OLD RANDFONTIEN ROAD, TURN RIGHT INTO K13, TURN LEFT INTO LIUPAARD STREET, TURN RIGHT INTO MARKET STREET, DROP OFF AT ACKERMANS, PROCEED AND TURN RIGHT INTO FOUNTAIN STREET, DROP OFF AT ACKERMANS, PROCEED AND TURN RIGHT INTO FOUNTAIN STREET, DROP OFF, TURN RIGHT INTO PRETORIA STREET AND LEFT INTO KRUGERSDORP MAIN TAXI RANK.
- 7.1.1.1 KRUGERSDORP STATION MAIN TAXI RANK (Origin), HEUNINGKLIP TEMPORARY ALLOCATED TAXI RANK (Pineheaven Loading Area) (Destination) - GPWRDMKRUDITU0833(1000CE1001GQ00050278)FROM KRUGERSDORP MAIN TAXI RANK, LOAD, TURN LEFT INTO FOUNTAIN STREET PROCEED INTO PRETORIA STREET, TURN LEFT INTO MARKET STREET, PROCEED AND TURN LEFT INTO PAARDEKRAAL ROAD, PROCEED STRAIGHT INTO R28, PROCEED TO PINEHEAVEN, TURN INTO N14, PROCEED TO HEUNINGKLIP, DROP OFF AND LOAD, PROCEED TO KROMDRAAI, MAKE A U-TURN AND RETURN BACK TO PINEHEAVEN TEMPORARY ALLOCATED TAXI RANK.

RETURN BACK USING SAME ROUTE.

- 7.1.1.1 KRUGERSDORP MAIN TAXI RANK (LUIPAARD STREET) (Origin), KROMDRAAI TEMPORARY ALLOCATED TAXI RANK (Destination) - GPWRDMKRUDITU0832(1000CF1001GP00050279)FROM KRUGERSDORP MAIN TAXI RANK, LOAD, TURN RIGHT INTO FOUNTAIN STREET, TURN RIGHT INTO FOURTH STREET, TURN LEFT INTO ROBERT BROOM STREET, AND TURN RIGHT INTO R563 TO STERKFONTEIN, DROP OFF AND LOAD, PROCEED AND TURN RIGHT INTO KROMDRAAI ROAD, PROCEED INTO KROMDRAAI TEMPORARY ALLOCATED TAXI RANK. DROP OFF AND LOAD. RETURN BACK USING SAME ROUTE.
- 7.1.1.1 MAIN REEF (R28) (Krugersdorp) (Origin), R375 (Mareetsane) (Destination) -GPWRDM(KRUDITU)0816(135HA8632MQD10132918)FROM LUIPAARDSVLEI (MAIN REEF ROAD) TAXI RANK LOAD, TURN RIGHT MAIN REEF ROAD ONTO R28, TURN INTO DUNCAN, TURN RIGHT INTO BOTHA. PROCEED TO R47, PASS VENTERSDORP VIA COLIGNY, AND TURN RIGHT INTO R505. PROCEED AND TURN LEFT INTO R61 WHICH BECOMES R11. PROCEED AND TURN RIGHT INTO R375. TURN LEFT ONTO GRAVEL ROAD INTO KHUNWANA AND RETURN ON THE SAME ROUTE.
- 7.1.1.1 KAGISO (Kagiso Ext) (Origin), Luipaardsvlei (Krugersdorp) (Destination) -GPWRDM(KRUDITU)0802(135EVF1204SM00132916)FROM KAGISO EXT.12 TEMPORARY ALLOCATED TAXI RANK, LOAD, TURN RIGHT INTO GEBA STREET, PROCEED AND PASS MAIN REEF ROAD, LOAD AND OFFLOAD, PROCEED AND TURN LEFT INTO SEBENZISA DRIVE, PROCEED AND TURN RIGHT INTO KAGISO AVENUE, PROCEED TO KAGISO 1, TURN RIGHT INTO DASTILE STREET, PROCEED AND TURN LEFT INTO AINSLIE AVENUE, PROCEED AND TURN LEFT INTO MACLEAN STREET, PROCEE AND TURN RIGHT INTO TUDOR ROAD, PROCEED AND TURN LEFT INTO STATION ROAD, PROCEED AND TURN RIGHT INTO WINSOR ROAD, PROCEED AND TURN MAIN REEF ROAD, PROCEE AND TURN RIGHT INTO BARRAT ROAD, PROCEED AND TURN RIGHT INTO THE LUIPAARDSVLEI STATION MAIN TAXI RANK, DROP OFF AND LOAD

DROP OFF AND PICK UP ALONG THE ROUTE.

RETURN ROUTE THE SAME UNTIL SEBENZISA DRIVE:

TURN RIGHT INTO SEBENZISA DRIVE, PROCEED TO RIVERSIDE, TURN LEFT INTO MOOROSI STREET, PROCEED AND TURN LEFT INTO THEMBA DRIVE, PROCEED AND TURN RIGHT INTO KAGISO AVENUE, PROCEED PASS KAGISO MALL, PROCEED AND PASS OLD RANDFONTEIN ROAD, PROCEED AND PASS KAGISO EXT 9, PROCEED INTO SAN PIPER STREET, PROCEED AND TURN LEFT INTO GEBA STREET, PROCEED AND TURN RIGHT INTO KAGISO EXT. 12 TEMPORARY ALLOCATED TAXI RANK, DROP OFF AND LOAD.

7.1.1.1 KEY-WEST TEMPORARY ALLOCATRED TAXI RANK (KRUGERSDORP) (Origin), BEKKERSDAL MAIN TAXI RANK (WESTONARIA) (Destination) - GPWRDMKRUDITU0821(1001GS10001410050277)FROM KRUGERSDORP (KEY-WEST) TEMPORARY ALLOCATED TAXI RANK, TURN RIGHT PAARDEKRAAL DRIVE, TURN RIGHT INTO WINDSOR ROAD, R28, PROCEED INTO MAIN REEF ROAD, PROCEED TO RANDFONTEIN, PROCEED AND TURN LEFT INTO KGOMOYATLHABA, PROCEED TO BEKKERSDAL MAIN TAXI RANK AND BACK ON THE SAME ROUTE TO KRUGERSDORP (KEY-WEST) TEMPORARY ALLOCATED TAXI RANK. RETURN BACK THE SAME ROUTE

714 No. 42300

7.1.1.1 KRUGERSDORP STATION MAIN TAXI RANK (Origin), PARK CITY MAIN TAXI RANK (Johannesburg) (Destination) -GPWRDMKRUDITU0814(1000CE1000Z710050274)KRUGERSDORP STATION TAXI RANK, TURN RIGHT INTO MARKET STREET, PROCEED AND TURN RIGHT INTO LUIPAARD STREET, PROCEED INTO COMMISSIONER, TURN LEFT INTO BARRATT ROAD, PROCEED PASS LUIPAARDSVLEI STATION, PROCEED AND TURN RIGHT INTO VOORTREKKER ROAD, PROCEED INTO ONDEKKERS ROAD, PROCEED PASS WILROGATE, PROCEED PASS WESTGATE SHOPPING CENTRE, PROCEED DROP OFF AND LOAD AT HORIZON VIEW, PROCEED DROP OFF AND LOAD AT FLORIDA JUNCTION, PROCEED AND DROP OFF AND LOAD AT FLORA CENTRE, PROCEED AND PASS HENDRIK POTGIETER INTERSECTION, PROCEED TO NEWLANDS, BRIXTON, OFF-LOAD. PROCEED TO BRAAMFONTEIN INTO SMITH STREET, TURN RIGHT INTO HARRISON STREET, PROCEED AND TURN LEFT INTO DEVILLIERS STREET, PROCEED AND TURN LEFT INTO WANDERERS STREET, TURN LEFT INTO PARK CITY MAIN TAXI RANK.

RETURN ROUTE

TURN RIGHT INTO WANDERERS STREET, TURN RIGHT INTO DEVILLIERS STREET, RIGHT INTO RISSIK STREET, PROCEED AND TURN LEFT INTO WOLMARANS STREET, PROCEED TO BRAAMFONTEIN, BRIXTON, NEWLANDS, DROP OFF AND LOAD, PROCEED INTO ONDEKKERS ROAD, FLORA CENTRE, DROP OFF AND LOAD, FLORIDA JUNCTION, DROP OFF AND LOAD, HORIZON VIEW, DROP OFF AND LOAD, PROCEED TO WESTGATE SHOPPING CENTRE, DROP OFF, PROCEED TO WILROGATE, DROP OFF, PROCEED TO WITPOORTJIE STATION, DROP OFF, PROCEED AND TURN LEFT INTO BARRATT ROAD, PROCEED TO LUIPAARDSVLEI STATION, DROP OFF, PROCEED AND TURN RIGHT INTO COMMISSIONER STREET, TURN LEFT INTO LUIPAARD STREET, TURN LEFT INTO MARKET STREET AND LEFT INTO KRUGERSDORP STATION MAIN TAXI RANK.

- 7.1.1.1 KRUGERSDORP MAIN TAXI RANK (LUIPAARD STREET) (Origin), MAGALIESBURG MAIN TAXI RANK (Destination) -GPWRDMKRUDITU0812(1000CF1001GK00050275)LUIPAARD STREET MAIN TAXI RANK LEFT INTO LUIPAARD STREET INTO INDUSTRIA STREET, LEFT INTO R24, PROCEED TO TARLTON, DROP OFF AND LOAD, PROCEED TO ORIENT, DROP OFF AND LOAD, PROCEED TO MAGALIESBURG MAIN TAXI RANK AND PROCEED AND TURN LEFT TO R509, RIGHT INTO THEMBALETHU STREET, PROCEED INTO BLAAUWBANK (MOGALE TOWNSHIP) DROP OFF ONLY AND LOAD ON RETURN TO THE MAGALIESBURG MAIN RANK AND RETURN THE SAME ROUTE, DROP OFF AND LOAD TO LUIPAARD STREET MAIN TAXI RANK. RETURN SAME ROUTE
- 7.1.1.1 KRUGERSDORP MAIN TAXI RANK (Pretoria Street) (Origin), MULDERSDRIFT KOEDOE CAFE TEMPORARY ALLOCATED TAXI RANK (Destination) - GPWRDMKRUDITU0804(1000CD1001GG00050272)KRUGERSDORP PRETORIA STREET TAXI RANK, TURN LEFT INTO PRETORIA STREET, LEFT INTO MARKET STREET PROCEED ONTO THE R28 KADIMA COUNTRY CLUB, DROP OFF AND LOAD, PROCEED TO CHANCLIFF, DROP OFF, PROCEED TO PINEHAVEN GARAGE, DROP OFF AND LOAD, PROCEED AND OFFRAMP AND TURN RIGHT INTO OLD PRETORIA ROAD TO MULDER'S DRIFT CBD, DROP OFF AND LOAD, PROCEED AND RIGHT INTO BEYERS NAUDE, TURN LEFT INTO OLD PRETORIA ROAD, PROCEED TO LION PARK, DROP OFF AND LOAD, PROCEED TO KUDOE CAFÉ, DROP OFF AND LOAD.

RETURN ON SAME ROUTE.

7.1.1.2 KRUGERSDORP MAIN TAXI RANK (LUIPAARD STREET) (Origin), KOSTER MAIN TAXI RANK (Destination) -GPWRDMKRUDITU0808(1000CF1001GH00050273)KRUGERSDORP STATION TAXI RANK, TURN RIGHT INTO GEORGE NORTON STREET, TURN RIGHT INTO KRUGER STREET, TURN LEFT INTO LUIPAARD STREET, PROCEED INTO INDUSTRIA STREET, PROCEEDS INTO R24 TO TARLTON PASS MAGALIESBURG, TURN LEFT INTO THE R509, PROCEED PASS DERBY, PROCEED TO KOSTER, PROCEED AND TURN RIGHT INTO TAXI RANK AND

RETURN ON SAME ROUTE DROP OFF AND LOAD ALONG THE ROUTE.

- 7.1.1.2 KAGISO EXT. 12 TEMPORARY ALLOCATED TAXI RANK (Origin), MONUMENT ATHOS CENTER TEMPORARY TAXI RANK (Destination) - GPWRDMKRUDITU0815(1001GF1001GL00050261)FROM KAGISO EXT. 12 TEMPORARY ALLOCATED TAXI RANK, TURN RIGHT INTO GEBA STREET, PROCEED AND CROSS MAIN REEF ROAD, LOAD AND PROCEED AND TURN LEFT INTO SEBENZISA DRIVE, PROCEED AND TURN RIGHT INTO KAGISO AVENUE, PROCEED TO KAGISO 1, TURN RIGHT INTO DASTILE STREET, PROCEED AND TURN LEFT INTO AINSLIE AVE, PROCEED AND TURN LEFT INTO MACLEAN STREET, PROCEED AND TURN RIGHT INTO TUDOR ROAD, PROCEED AND TURN LEFT INTO STATION ROAD, PROCEED AND TURN RIGHT INTO TUDOR ROAD, PROCEED AND TURN LEFT INTO STATION ROAD, PROCEED AND TURN RIGHT INTO WINSOR ROAD, PROCEED AND TURN LEFT MAIN REEF ROAD, PROCEED AND TURN RIGHT INTO BARRAT ROAD, TURN LEFT RESNICK STREET, PROCEED AND TURN LEFT INTO VOORTREKKER ROAD, PROCEED AND TURN RIGHT INTO ATHOS CENTER TEMPORARY ALLOCATED TAXI RANK.RETURN USING SAME ROUTE.
- 7.1.1.2 KRUGERSDORP MAIN TAXI RANK (LUIPAARD STREET) (Origin), MAGALIESBURG MAIN TAXI RANK (Destination) -GPWRDMKRUDITU0806(1000CF1001GK00050268)FROM LUIPAARD STREET MAIN TAXI RANK, TURN LEFT INTO LUIPAARD STREET INTO INDUSTRIA STREET, TURN LEFT INTO R24 PROCEED TO TARLTON, DROP OFF AND

LOAD, PROCEED TO ORIENT, DROP OFF AND LOAD, PROCEED TO MAGALIESBURG TAXI RANK.

RETURN SAME ON ROUTE

1) AOGPGP0126376 2) T.E TSETA 6807285795086	3) 13357 OREGA DRIVE, P.O. KAGISO, KAGISO, 1754	
7	KRUGERSDORP & DISTRICT TAXI UNION	
 4) not available New OL 6) 	5) 1 x 13 (Seating) Gazette Number: GPGWR370 (11 Mar 2019)	

7.1.) Proposed List of Routes

7.1.1.) Minibus taxi-type service

7.1.1.1. KRUGERSDORP MAIN TAXI RANK (LUIPAARD STREET) (Origin), MAGALIESBURG MAIN TAXI RANK (Destination) -GPWRDMKRUDITU0806(1000CF1001GK00050268)FROM LUIPAARD STREET MAIN TAXI RANK, TURN LEFT INTO LUIPAARD STREET INTO INDUSTRIA STREET, TURN LEFT INTO R24 PROCEED TO TARLTON, DROP OFF AND LOAD, PROCEED TO ORIENT, DROP OFF AND LOAD, PROCEED TO MAGALIESBURG TAXI RANK.

RETURN SAME ON ROUTE

7.1.1.2. KRUGERSDORP MAIN TAXI RANK (Pretoria Street) (Origin), MULDERSDRIFT KOEDOE CAFE TEMPORARY ALLOCATED TAXI RANK (Destination) - GPWRDMKRUDITU0804(1000CD1001GG00050272)KRUGERSDORP PRETORIA STREET TAXI RANK, TURN LEFT INTO PRETORIA STREET, LEFT INTO MARKET STREET PROCEED ONTO THE R28 KADIMA COUNTRY CLUB, DROP OFF AND LOAD, PROCEED TO CHANCLIFF, DROP OFF, PROCEED TO PINEHAVEN GARAGE, DROP OFF AND LOAD, PROCEED AND OFFRAMP AND TURN RIGHT INTO OLD PRETORIA ROAD TO MULDER'S DRIFT CBD, DROP OFF AND LOAD, PROCEED AND RIGHT INTO BEYERS NAUDE, TURN LEFT INTO OLD PRETORIA ROAD, PROCEED TO LION PARK, DROP OFF AND LOAD, PROCEED TO KUDOE CAFÉ, DROP OFF AND LOAD.

RETURN ON SAME ROUTE.

7.1.1.3. KRUGERSDORP MAIN TAXI RANK (LUIPAARD STREET) (Origin), KOSTER MAIN TAXI RANK (Destination) -GPWRDMKRUDITU0808(1000CF1001GH00050273)KRUGERSDORP STATION TAXI RANK, TURN RIGHT INTO GEORGE NORTON STREET, TURN RIGHT INTO KRUGER STREET, TURN LEFT INTO LUIPAARD STREET, PROCEED INTO INDUSTRIA STREET, PROCEEDS INTO R24 TO TARLTON PASS MAGALIESBURG, TURN LEFT INTO THE R509, PROCEED PASS DERBY, PROCEED TO KOSTER, PROCEED AND TURN RIGHT INTO TAXI RANK AND

RETURN ON SAME ROUTE DROP OFF AND LOAD ALONG THE ROUTE.

7.1.1.4. KRUGERSDORP STATION MAIN TAXI RANK (Origin), PARK CITY MAIN TAXI RANK (Johannesburg) (Destination) -GPWRDMKRUDITU0814(1000CE1000Z710050274)KRUGERSDORP STATION TAXI RANK, TURN RIGHT INTO MARKET STREET, PROCEED AND TURN RIGHT INTO LUIPAARD STREET, PROCEED INTO COMMISSIONER, TURN LEFT INTO BARRATT ROAD, PROCEED PASS LUIPAARDSVLEI STATION, PROCEED AND TURN RIGHT INTO VOORTREKKER ROAD, PROCEED INTO ONDEKKERS ROAD, PROCEED PASS WILROGATE, PROCEED PASS WESTGATE SHOPPING CENTRE, PROCEED DROP OFF AND LOAD AT HORIZON VIEW, PROCEED DROP OFF AND LOAD AT FLORIDA JUNCTION, PROCEED AND DROP OFF AND LOAD AT FLORA CENTRE, PROCEED AND PASS HENDRIK POTGIETER INTERSECTION, PROCEED TO NEWLANDS, BRIXTON, OFF-LOAD. PROCEED TO BRAAMFONTEIN INTO SMITH STREET, TURN RIGHT INTO HARRISON STREET, PROCEED AND TURN LEFT INTO DEVILLIERS STREET, PROCEED AND TURN LEFT INTO WANDERERS STREET, TURN LEFT INTO PARK CITY MAIN TAXI RANK.

RETURN ROUTE

TURN RIGHT INTO WANDERERS STREET, TURN RIGHT INTO DEVILLIERS STREET, RIGHT INTO RISSIK STREET, PROCEED AND TURN LEFT INTO WOLMARANS STREET, PROCEED TO BRAAMFONTEIN, BRIXTON, NEWLANDS, DROP OFF AND LOAD, PROCEED INTO ONDEKKERS ROAD, FLORA CENTRE, DROP OFF AND LOAD, FLORIDA JUNCTION, DROP OFF AND LOAD, HORIZON VIEW, DROP OFF AND LOAD, PROCEED TO WESTGATE SHOPPING CENTRE, DROP OFF, PROCEED TO WILROGATE, DROP OFF, PROCEED TO WITPOORTJIE STATION, DROP OFF, PROCEED AND TURN LEFT INTO BARRATT ROAD, PROCEED TO LUIPAARDSVLEI STATION, DROP OFF, PROCEED AND TURN RIGHT INTO COMMISSIONER STREET, TURN LEFT INTO LUIPAARD STREET, TURN LEFT INTO MARKET STREET AND LEFT INTO KRUGERSDORP STATION MAIN TAXI RANK.

7.1.1.5. KRUGERSDORP MAIN TAXI RANK (LUIPAARD STREET) (Origin), MAGALIESBURG MAIN TAXI RANK (Destination) -

GPWRDMKRUDITU0812(1000CF1001GK00050275)LUIPAARD STREET MAIN TAXI RANK LEFT INTO LUIPAARD STREET INTO INDUSTRIA STREET, LEFT INTO R24, PROCEED TO TARLTON, DROP OFF AND LOAD, PROCEED TO ORIENT, DROP OFF AND LOAD, PROCEED TO MAGALIESBURG MAIN TAXI RANK AND PROCEED AND TURN LEFT TO R509, RIGHT INTO THEMBALETHU STREET, PROCEED INTO BLAAUWBANK (MOGALE TOWNSHIP) DROP OFF ONLY AND LOAD ON RETURN TO THE MAGALIESBURG MAIN RANK AND RETURN THE SAME ROUTE, DROP OFF AND LOAD TO LUIPAARD STREET MAIN TAXI RANK. RETURN SAME ROUTE

- 7.1.1.6. KEY-WEST TEMPORARY ALLOCATRED TAXI RANK (KRUGERSDORP) (Origin), BEKKERSDAL MAIN TAXI RANK (WESTONARIA) (Destination) - GPWRDMKRUDITU0821(1001GS10001410050277)FROM KRUGERSDORP (KEY-WEST) TEMPORARY ALLOCATED TAXI RANK, TURN RIGHT PAARDEKRAAL DRIVE, TURN RIGHT INTO WINDSOR ROAD, R28, PROCEED INTO MAIN REEF ROAD, PROCEED TO RANDFONTEIN, PROCEED AND TURN LEFT INTO KGOMOYATLHABA, PROCEED TO BEKKERSDAL MAIN TAXI RANK AND BACK ON THE SAME ROUTE TO KRUGERSDORP (KEY-WEST) TEMPORARY ALLOCATED TAXI RANK. RETURN BACK THE SAME ROUTE
- 7.1.1.7. MAIN REEF (R28) (Krugersdorp) (Origin), R375 (Mareetsane) (Destination) -GPWRDM(KRUDITU)0816(135HA8632MQD10132918)FROM LUIPAARDSVLEI (MAIN REEF ROAD) TAXI RANK LOAD, TURN RIGHT MAIN REEF ROAD ONTO R28, TURN INTO DUNCAN, TURN RIGHT INTO BOTHA. PROCEED TO R47, PASS VENTERSDORP VIA COLIGNY, AND TURN RIGHT INTO R505. PROCEED AND TURN LEFT INTO R61 WHICH BECOMES R11. PROCEED AND TURN RIGHT INTO R375. TURN LEFT ONTO GRAVEL ROAD INTO KHUNWANA AND RETURN ON THE SAME ROUTE.
- 7.1.1.8. KAGISO (Kagiso Ext) (Origin), Luipaardsvlei (Krugersdorp) (Destination) -GPWRDM(KRUDITU)0802(135EVF1204SM00132916)FROM KAGISO EXT.12 TEMPORARY ALLOCATED TAXI RANK, LOAD, TURN RIGHT INTO GEBA STREET, PROCEED AND PASS MAIN REEF ROAD, LOAD AND OFFLOAD, PROCEED AND TURN LEFT INTO SEBENZISA DRIVE, PROCEED AND TURN RIGHT INTO KAGISO AVENUE, PROCEED TO KAGISO 1, TURN RIGHT INTO DASTILE STREET, PROCEED AND TURN LEFT INTO AINSLIE AVENUE, PROCEED AND TURN LEFT INTO MACLEAN STREET, PROCEE AND TURN RIGHT INTO TUDOR ROAD, PROCEED AND TURN LEFT INTO MACLEAN STREET, PROCEE AND TURN RIGHT INTO TUDOR ROAD, PROCEED AND TURN LEFT INTO STATION ROAD, PROCEED AND TURN RIGHT INTO WINSOR ROAD, PROCEED AND TURN MAIN REEF ROAD, PROCEE AND TURN RIGHT INTO BARRAT ROAD, PROCEED AND TURN RIGHT INTO THE LUIPAARDSVLEI STATION MAIN TAXI RANK, DROP OFF AND LOAD

DROP OFF AND PICK UP ALONG THE ROUTE.

RETURN ROUTE THE SAME UNTIL SEBENZISA DRIVE:

TURN RIGHT INTO SEBENZISA DRIVE, PROCEED TO RIVERSIDE, TURN LEFT INTO MOOROSI STREET, PROCEED AND TURN LEFT INTO THEMBA DRIVE, PROCEED AND TURN RIGHT INTO KAGISO AVENUE, PROCEED PASS KAGISO MALL, PROCEED AND PASS OLD RANDFONTEIN ROAD, PROCEED AND PASS KAGISO EXT 9, PROCEED INTO SAN PIPER STREET, PROCEED AND TURN LEFT INTO GEBA STREET, PROCEED AND TURN RIGHT INTO KAGISO EXT. 12 TEMPORARY ALLOCATED TAXI RANK, DROP OFF AND LOAD.

- 7.1.1.9. KRUGERSDORP MAIN TAXI RANK (LUIPAARD STREET) (Origin), KROMDRAAI TEMPORARY ALLOCATED TAXI RANK (Destination) - GPWRDMKRUDITU0832(1000CF1001GP00050279)FROM KRUGERSDORP MAIN TAXI RANK, LOAD, TURN RIGHT INTO FOUNTAIN STREET, TURN RIGHT INTO FOURTH STREET, TURN LEFT INTO ROBERT BROOM STREET, AND TURN RIGHT INTO R563 TO STERKFONTEIN, DROP OFF AND LOAD, PROCEED AND TURN RIGHT INTO KROMDRAAI ROAD, PROCEED INTO KROMDRAAI TEMPORARY ALLOCATED TAXI RANK. DROP OFF AND LOAD. RETURN BACK USING SAME ROUTE.
- 7.1.1.1 KRUGERSDORP STATION MAIN TAXI RANK (Origin), HEUNINGKLIP TEMPORARY ALLOCATED TAXI RANK (Pineheaven Loading Area) (Destination) - GPWRDMKRUDITU0833(1000CE1001GQ00050278)FROM KRUGERSDORP MAIN TAXI RANK, LOAD, TURN LEFT INTO FOUNTAIN STREET PROCEED INTO PRETORIA STREET, TURN LEFT INTO MARKET STREET, PROCEED AND TURN LEFT INTO PAARDEKRAAL ROAD, PROCEED STRAIGHT INTO R28, PROCEED TO PINEHEAVEN, TURN INTO N14, PROCEED TO HEUNINGKLIP, DROP OFF AND LOAD, PROCEED TO KROMDRAAI, MAKE A U-TURN AND RETURN BACK TO PINEHEAVEN TEMPORARY ALLOCATED TAXI RANK.

RETURN BACK USING SAME ROUTE.

7.1.1.1 KRUGERSDORP MAIN TAXI RANK (Pretoria Street) (Origin), TSHEPISONG TEMPORARY ALLOCATED TAXI RANK (Destination) - GPWRDMKRUDITU0828(1000CD1001GN00050281)KRUGERSDORP MAIN TAXI RANK, TURN LEFT INTO PRETORIA STREET, PROCEED AND TURN RIGHT INTO PARDEKRAAL DRIVE AND LEFT INTO WINDSOR ROAD PROCEED AND TURN RIGHT INTO STATION ROAD, TURN RIGHT INTO TUDOR ROAD, LEFT INTO MCLEAN STREET PROCEED AND TURN RIGHT INTO ADCOCK (R558), PROCEED AND TURN RIGHT INTO LERATONG MAIN TAXI RANK, DROP OFF AND TURN RIGHT INTO ADCOCK (R558), PROCEED INTO IMPALA

ROAD (R558) TURN RIGHT AT THE SECOND TURN OFF INTO TSHEPISONG, DROP OFF AND LOAD, PROCEED TO EBUMNANDINI, DROP OFF AND LOAD, PROCEED AND TURN RIGHT INTO SANDPIPER STREET, LOAD AND OFF-LOAD, PROCEED TO KAGISO AVENUE, LOAD AND OFF-LOAD, TURN LEFT INTO OLD RANDFONTIEN ROAD, TURN RIGHT INTO K13, TURN LEFT INTO LIUPAARD STREET, TURN RIGHT INTO MARKET STREET, DROP OFF AT KRUGERSDORP LIBRARY, PROCEED AND TURN LEFT INTO COMMISSIONER STREET, DROP OFF AT ACKERMANS, PROCEED AND TURN RIGHT INTO FOUNTAIN STREET, DROP OFF, TURN RIGHT INTO PRETORIA STREET AND LEFT INTO KRUGERSDORP MAIN TAXI RANK.

- 7.1.1.1 KRUGERSDORP MAIN TAXI RANK (LUIPAARD STREET) (Origin), HEKPOORT TEMPORARY ALLOCATED TAXI RANK (Destination) - GPWRDMKRUDITU0834(1000CF1001GR00050280)FROM KRUGERSDORP MAIN TAXI RANK, LOAD, TURN RIGHT INTO FOUNTAIN STREET, TURN RIGHT INTO FOURTH STREET, TURN LEFT INTO ROBERT BROOM STREET, AND TURN RIGHT INTO R563 TO STERKFONTEIN, DROP OFF AND LOAD, PROCEED TO T-JUNCTION TURN RIGHT INTO R560, PROCEED TO SHAMBECK, DROP OFF AND LOAD, MAKE A U-TURN AND PROCEED WITH R560 TO HEKPOORT TEMPORARY ALLOCATED TAXI RANK. DROP OFF AND LOAD
- 7.1.1.1 KRUGERSDORP KEY-WEST SHOPPING CENTER MAIN TAXI RANK (Origin), CARLETONVILLE MAIN TAXI RANK (Destination) GPWRDMKRUDITU0830(1000CG10000M10050276)FROM KEY-WEST TAXI RANK, TURN INTO PAARDEKRAAL AVENUE, PROCEED AND TURN RIGHT INTO WINDSOR ROAD, PROCEED INTO MAIN REEF ROAD, PROCEED AND TURN RIGHT INTO R559, PROCEED AND PASS FINSBURY, PROCEED AND PASS THE HIGHWAY SPAR, PROCEED AND PASS VLEIKOP, PROCEED AND TURN RIGHT INTO R501, PROCEED PASS BLYBANK, PROCEED AND PASS RAILWAY STREET, PROCEED AND TURN LEFT INTO ANNAN ROAD, PROCEED AND TURN RIGHT INTO ONYX, PROCEED AND TURN LEFT INTO CARLTONVILLE MAIN TAXI RANK.

RETURN USING THE SAME ROUTE

- 7.1.1.1 KAGISO EXT. 12 TEMPORARY ALLOCATED TAXI RANK (Origin), MONUMENT ATHOS CENTER TEMPORARY TAXI RANK (Destination) - GPWRDMKRUDITU0815(1001GF1001GL00050261)FROM KAGISO EXT. 12 TEMPORARY ALLOCATED TAXI RANK, TURN RIGHT INTO GEBA STREET, PROCEED AND CROSS MAIN REEF ROAD, LOAD AND PROCEED AND TURN LEFT INTO SEBENZISA DRIVE, PROCEED AND TURN RIGHT INTO KAGISO AVENUE, PROCEED TO KAGISO 1, TURN RIGHT INTO DASTILE STREET, PROCEED AND TURN LEFT INTO AINSLIE AVE, PROCEED AND TURN LEFT INTO MACLEAN STREET, PROCEED AND TURN RIGHT INTO TUDOR ROAD, PROCEED AND TURN LEFT INTO STATION ROAD, PROCEED AND TURN RIGHT INTO TUDOR ROAD, PROCEED AND TURN LEFT INTO STATION ROAD, PROCEED AND TURN RIGHT INTO WINSOR ROAD, PROCEED AND TURN LEFT MAIN REEF ROAD, PROCEED AND TURN RIGHT INTO BARRAT ROAD, TURN LEFT RESNICK STREET, PROCEED AND TURN LEFT INTO VOORTREKKER ROAD, PROCEED AND TURN RIGHT INTO ATHOS CENTER TEMPORARY ALLOCATED TAXI RANK.RETURN USING SAME ROUTE.
- 7.1.1.1 KAGISO EXT. 12 TEMPORARY ALLOCATED TAXI RANK (Origin), KRUGERSDORP MAIN TAXI RANK (Pretoria Street) (Destination) GPWRDMKRUDITU0802(1001GF1000CD00050262)FROM KAGISO EXT. 12 TEMPORARY ALLOCATED TAXI RANK, TURN RIGHT INTO GEBA STREET, PROCEED AND PASS MAIN REEF ROAD, LOAD AND OFFLOAD, PROCEED AND TURN LEFT INTO SEBENZISA DRIVE, PROCEED AND TURN RIGHT INTO KAGISO AVENUE, PROCEED TO KAGISO 1, TURN RIGHT INTO DASTILE STREET, PROCEED AND TURN LEFT INTO AINSLIE AVE, PROCEED AND TURN LEFT INTO MACLEAN STREET, PROCEE AND TURN RIGHT INTO TUDOR ROAD, PROCEED AND TURN LEFT INTO STATION ROAD, PROCEED AND TURN RIGHT INTO TO STATION ROAD, PROCEED AND TURN RIGHT INTO ROAD, PROCEED AND TURN RIGHT INTO RET, PROCEED AND TURN RIGHT INTO ROAD, PROCEED AND TURN RIGHT INTO ROAD, PROCEED AND TURN RIGHT INTO RET, PROCEED AND TURN RIGHT INTO RET, PROCEED AND TURN RIGHT INTO ROAD, PROCEED AND TURN RIGHT INTO RET, PROCEED AND TURN RIGHT INTO FOUNTAIN STREET, PROCEED AND TURN RIGHT INTO FOUNTAIN STREET, PROCEED AND TURN RIGHT INTO PRETORIA STREET, PROCEED AND ENTER THE KRUGERSDORP PRETORIA STREET MAIN TAXI RANK.

ALTENATIVE ROUTE:

FROM CNR SEBENZISA AND KAGISO DRIVE MINI RANK, TURN LEFT INTO SEBENZISA DRIVE, PROCEED AND PASS KAGISO AVENUE, PROCEED AND TURN LEFT INTO MOOROSI STREET, PROCEED AND TURN LEFT INTO THEMBA DRIVE, PROCEED AND TURN LEFT INTO KAGISO AVENUE, PROCEED AND TURN LEFT INTO OTLEGA DRIVE, PROCEED AND TURN RIGHT INTO K13, PROCEED INTO PAARDEKRAAL DRIVE R28, PROCEED AND TURN LEFT INTO LUIPAARD STREET, PROCEED AND TURN RIGHT INTO MARKET STREET, PROCEED AND TURN LEFT INTO COMMISSIONER STREET, PROCEED AND TURN RIGHT INTO FOUNTAIN STREET, PROCEED AND TURN RIGHT INTO FOUNTAIN STREET, PROCEED AND TURN RIGHT INTO PRETORIA STREET, PROCEED AND ENTER THE KRUGERSDORP PRETORIA STREET MAIN TAXI RANK.

7.1.1.1 KRUGERSDORP MAIN TAXI RANK (LUIPAARD STREET) (Origin), BRANDVLEI DROP OFF POINT AT RISING SUN STORE (Destination) - GPWRDMKRUDITU0831(1000CF1001GO00050282)LUIPAARD STREET MAIN TAXI RANK, TURN LEFT INTO LUIPAARDS STREET, PROCEED INTO INDUSTRIAL ROAD, PROCEED LEFT INTO R24, PROCEED TO TARLTON POST OFFICE, LOAD AND OFF LOAD, TURN LEFT INTO R41, PROCEED TO BRANDVLEI RISING SUN SUPERMARKET, DROP OFF AND LOAD, AND RETURN SAME ROUTE TO LUIPAARD STREET MAIN TAXI RANK.RETURN USING SAME ROUTE 7.1.1.1 KAGISO EXT. 12 TEMPORARY ALLOCATED TAXI RANK (Origin), KRUGERSDORP KEY-WEST SHOPPING CENTER MAIN TAXI RANK (Destination) - GPWRDMKRUDITU0809(1001GF1000CG00050263)FROM KAGISO EXT. 12 TEMPORARY ALLOCATED TAXI RANK, TURN RIGHT INTO GEBA STREET, PROCEED AND PASS MAIN REEF ROAD, LOAD AND OFFLOAD, PROCEED AND TURN LEFT INTO SEBENZISA DRIVE, PROCEED AND TURN RIGHT INTO KAGISO AVENUE, PROCEED TO KAGISO 1, TURN RIGHT INTO DASTILE STREET, PROCEED AND TURN RIGHT INTO AINSLIE AVE, PROCEED AND TURN LEFT INTO MACLEAN STREET, PROCEED AND TURN RIGHT INTO TUDOR ROAD, PROCEED AND TURN LEFT INTO MACLEAN STREET, PROCEED AND TURN RIGHT INTO TUDOR ROAD, PROCEED AND TURN LEFT INTO MAIN REEF ROAD, PROCEED AND TURN RIGHT INTO WINSOR ROAD, PROCEED AND TURN LEFT INTO MAIN REEF ROAD, PROCEED AND TURN RIGHT INTO BARRAT ROAD, TURN LEFT RESNICK STREET, PROCEED AND TURN LEFT INTO VOORTREKKER ROAD, PASS MONUMENT MALL, PROCEED AND PASS ATHOS CENTER, PROCEED INTO VILJOEN STREET, TURN RIGHT INTO CECIL KNIGHT STREET, PROCEED AND TURN RIGHT INTO RANT-EN-DAL SHOPPING COMPLEX AT CNR ROBERT BROOM DRIVE AND CECIL KNIGHT STREETS, DROP OFF, TURN LEFT AND RETURN TO CECIL KNIGHT STREET, PASS VILJOEN STREET, PROCEED AND TURN LEFT INTO KEY-WEST SHOPPING CENTER TAXI RANK.

PICK UP AND DROP OFF ALONG THE ROUTE.

7.1.1.1 KAGISO EXT. 12 TEMPORARY ALLOCATED TAXI RANK (Origin), BOLITONIA MILL STREET DROP OFF POINT (Destination) - GPWRDMKRUDITU0811(1001GF1001GJ00050264)FROM KAGISO EXT. 12 TEMPORARY ALLOCATED TAXI RANK, TURN RIGHT INTO GEBA STREET, PROCEED AND PASS MAIN REEF ROAD, LOAD AND OFFLOAD, PROCEED AND TURN LEFT INTO SEBENZISA DRIVE, PROCEED AND TURN RIGHT INTO KAGISO AVENUE, PROCEED TO KAGISO 1, TURN RIGHT INTO DASTILE STREET, PROCEED AND TURN LEFT INTO AINSLIE AVE, PROCEED AND TURN LEFT INTO MACLEAN STREET, PROCEED AND TURN RIGHT INTO TUDOR ROAD, PROCEED AND TURN LEFT INTO STATION ROAD, PROCEED AND TURN RIGHT INTO WINSOR ROAD, PROCEED AND TURN RIGHT R28 PAARDEKRAAL ROAD, TURN LEFT LUIPAARD STREET, PROCEED AND TURN LEFT INTO MILL STREET DROP OFF POINT,

RETURN TO PRETORIA STREET MAIN TAXI RANK: USING THE FOLLOWING ROUTE: FROM MILL STREET TURN RIGHT TURN RIGHT INTO LUIPAARD STREET, PROCEED AND TURN LEFT INTO KRUGER STREET, TURN LEFT INTO PETORIA STREET, RIGHT INTO THE PRETORIA STREET MAIN RANK.

- 7.1.1.1 KRUGERSDORP MAIN TAXI RANK (Pretoria Street) (Origin), WESTGATE SHOPPING MALL MAIN TAXI RANK (Destination) - GPWRDMKRUDITU0813(1000CD1001GC10050266)FROM KRUGERSDORP MAIN TAXI RANK, TURN LEFT INTO PRETORIA STREET, LEFT INTO MARKET STREET, LEFT INTO R28, RIGHT INTO VOORTREKKERS STREET, PROCEED AND PASS ANTHOS CENTRE, DROP OFF AND LOAD, PROCEED TO MONUMENT MALL, DROP OFF AND LOAD, PROCEED TO WITPOORTJIE STATION, DROP OFF AND LOAD, PROCEED TO WILROGATE, DROP OFF, TURN RIGHT INTO RUHAMAH DRIVE, TURN LEFT INTO BONY-DOONE STREET, TURN LEFT INTO WESTGATE TAXI RANK AND BACK SAME ROUTE.
- 7.1.1.2 KAGISO EXT. 12 TEMPORARY ALLOCATED TAXI RANK (Origin), LUIPAARDSVLEI STATION MAIN TAXI RANK (Destination) GPWRDMKRUDITU0801(1001GF1000CV00050265)FROM KAGISO EXT.12 TEMPORARY ALLOCATED TAXI RANK, TURN RIGHT INTO GEBA STREET, PROCEED AND PASS MAIN REEF ROAD, LOAD AND OFFLOAD, PROCEED AND TURN LEFT INTO SEBENZISA DRIVE, PROCEED AND TURN RIGHT INTO KAGISO AVENUE, PROCEED TO KAGISO 1, TURN RIGHT INTO DASTILE STREET, PROCEED AND TURN LEFT INTO AINSLIE AVENUE, PROCEED AND TURN LEFT INTO MACLEAN STREET, PROCEE AND TURN RIGHT INTO AINSLIE AVENUE, PROCEED AND TURN LEFT INTO MACLEAN STREET, PROCEE AND TURN RIGHT INTO TUDOR ROAD, PROCEED AND TURN LEFT INTO STATION ROAD, PROCEED AND TURN RIGHT INTO WINSOR ROAD, PROCEED AND TURN MAIN REFF ROAD, PROCEED AND TURN RIGHT INTO WINSOR ROAD, PROCEED AND TURN MAIN REFF ROAD, PROCEED AND TURN RIGHT INTO BARRAT ROAD, PROCEED AND TURN RIGHT INTO THE LUIPAARDSVLEI STATION MAIN TAXI RANK.

DROP OFF AND PICK UP ALONG THE ROUTE.

RETURN ROUTE THE SAME UNTIL SEBENZISA DRIVE:

TURN RIGHT INTO SEBENZISA DRIVE, PROCEED TO RIVERSIDE, TURN LEFT INTO MOOROSI STREET, PROCEED AND TURN LEFT INTO THEMBA DRIVE, PROCEED AND TURN RIGHT INTO KAGISO AVENUE, PROCEED PASS KAGISO MALL, PROCEED AND PASS OLD RANDFONTEIN ROAD, PROCEED AND PASS KAGISO EXT 9, PROCEED INTO SAN PIPER STREET, PROCEED AND TURN LEFT INTO GEBA STREET, PROCEED AND TURN RIGHT INTO KAGISO EXT. 12 TEMPORARY ALLOCATED TAXI RANK

7.1.1.2 KRUGERSDORP STATION MAIN TAXI RANK (Origin), RANDFONTEIN STATION MAIN TAXI RANK (Destination) -GPWRDMKRUDITU0803(1000CE1001G110050267)FROM KRUGERSDORP STATION TAXI RANK, TURN RIGHT INTO GEORGE NORTON STREET, TURN RIGHT INTO KRUGER STREET AND LEFT INTO MONUMENT STREET, TURN RIGHT INTO R28, DROP OFF AND LOAD AT LINDELANI, PROCEED TO ROAD HOUSE, DROP OFF AND LOAD PROCEED TO DELMAS MILLING COMPANY, DROP OFF AND LOAD, RIGHT INTO CEMETERY STREET,TURN LEFT INTO RAILWAY STREET PROCEED TO RANDFONTEIN STATION TAXI RANK AND

BACK THE SAME ROUTE TO KRUGERSDORP STATION TAXI RANK.

7.1.1.2 KRUGERSDORP STATION MAIN TAXI RANK (Origin), Burgersfort Taxi Rank (Destination) -

GPWRDM(KRUDITU)0824(1000CE5000ZA10132917)FROM KAGISO LERATONG MAIN TAXI RANK LOAD, TURN RIGHT INTO ADCOCK STREET, TURN RIGHT INTO MAIN REEF ROAD TO RANDFONTEIN, PROCEED AND TURN RIGHT INTO M13 PROCEED STRAIGHT AND JOIN R28, PROCEED STRAIGHT AND JOIN N1, OFF RAMP INTO ZAMBEZI TURN LEFT INTO MOLOTO ROAD PROCEED AND TURN RIGHT INTO DENNILTON GROBLERSDAL ROAD PROCEED STRAIGHT AND TURN LEFT INTO R25, PROCEED STRAIGHT AND PASS GROBLERSDAL, PASS MOTETEMA, PASS TAFELKOP, PROCEED TO JANE FURSE PROCEED STRAIGHT INTO BURGERSFORT TAXI RANK, DROP OFF AND LOAD

RETURN BACK THE SAME ROUTE. FROM KRUGERSDORP MAIN TAXI RANK LOAD, PROCEED STRAIGHT INTO FOUNTAIN STREET, TURN RIGHT INTO VON BRANDIS STREET, TURN RIGHT INTO FOURTH AVENUE, TURN LEFT INTO ROBERT BROOM STREET, TURN RIGHT INTO R563, PROCEED INTO FOURWAY STOP, PROCEED AND PASS STERKFONTEIN HOSPITAL, PROCEED STRAIGHT INTO MARUPENG, PROCEED STRAIGHT INTO FESTIVE, PROCEED AND TURN LEFT INTO R560 TO BEKKERSKOOL, PROCEED STRAIGHT INTO SCHUMBURG SCHOOL, PROCEED STRAIGHT AND PASS SKEERPOORT DROP OF AND LOAD, PROCEED AND TURN LEFT INTO R511, TURN RIGHT INTO CROCODILE ROAD, PROCEED STRAIGHT INTO BRITS MAIN TAXI RANK DROP OFF AND LOAD, AND RETURN BACK SAME ROUTE TO KRUGERSDORP MAIN TAXI RANK.

1) AOGPGP0126383 2) ELIZABETH NTSWAKI MODIKOE 1 5006250603083	3) 3686 NDABAZABANTU STREET, MOHLAKENG, RANDFONTEIN, 1760 RANDFONTEIN TAXI OWNERS ASSOCIATION
4) LGPGP015632 Transfer of OL6)	5) 1 x 15 (Seating) Gazette Number: GPGWR370 (11 Mar 2019)

- 7.1.) Proposed List of Routes
- 7.1.1.) Minibus taxi-type service
- 7.1.1.1. MOHLAKENG MAIN TAXI RANK (@ Four Square shopping complex) (Origin), RANDFONTEIN STATION MAIN TAXI RANK (and Village Street Taxi Rank) (Destination) - GPWRDMRATOA1601(1001FZ1001G000050240)FROM MOHLAKENG FOUR SQUARE MAIN TAXI RANK, LOAD, TURN LEFT INTO RALERATA STREET AND PROCEED THROUGH RALERATA STREET AND TURN LEFT INTO R559, AT 4-WAY STOP TURN RIGHT INTO R28, TURN RIGHT INTO FIRST STREET, PROCEED AND TURN LEFT INTO FEDLER STREET, TURN LEFT INTO RANDFONTEIN STATION MAIN TAXI RANK, DROP OFF AND LOAD. RETURN SAME ROUTE

ALTERNATIVELY AFTER R28, PROCEED AND TURN LEFT INTO SECOND STREET, TURN RIGHT INTO VILLAGE STREET, DROP OFF AND LOAD AT VILLAGE TAXI RANK, PROCEED AND TURN LEFT INTO SUTHERLAND STREET, PROCEED AND TURN RIGHT INTO FEDLER STREET AND TURN LEFT INTO THE RANDFONTEIN STATION MAIN TAXI RANK, DROP OFF AND LOAD.

AND RETURN BACK ON THE SAME ROUTE.

1) AOGPGP0126421 2) ME Zikhali 7008095526089	3) 28 Lewis Street, Lewisham, Carletonville, 1739	
4	KRUGERSDORP & DISTRICT TAXI UNION	
4) not available New OL6)	5) 1 x 15 (Seating) Gazette Number: GPGWR370 (11 Mar 2019)	

7.1.) Proposed List of Routes

7.1.1.) Minibus taxi-type service

7.1.1.1. KAGISO (Kagiso Ext) (Origin), Luipaardsvlei (Krugersdorp) (Destination) -

GPWRDM(KRUDITU)0802(135EVF1204SM00132916)FROM KAGISO EXT.12 TEMPORARY ALLOCATED TAXI RANK, LOAD, TURN RIGHT INTO GEBA STREET, PROCEED AND PASS MAIN REEF ROAD, LOAD AND OFFLOAD, PROCEED AND TURN LEFT INTO SEBENZISA DRIVE, PROCEED AND TURN RIGHT INTO KAGISO AVENUE, PROCEED TO KAGISO 1, TURN RIGHT INTO DASTILE STREET, PROCEED AND TURN LEFT INTO AINSLIE AVENUE, PROCEED AND TURN LEFT INTO MACLEAN STREET, PROCEE AND TURN RIGHT INTO TUDOR ROAD, PROCEED AND TURN LEFT INTO MACLEAN STREET, PROCEE AND TURN RIGHT INTO TUDOR ROAD, PROCEED AND TURN LEFT INTO STATION ROAD, PROCEED AND TURN RIGHT INTO WINSOR ROAD, PROCEED AND TURN MAIN REEF ROAD, PROCEE AND TURN RIGHT INTO BARRAT ROAD, PROCEED AND TURN RIGHT INTO THE LUIPAARDSVLEI STATION MAIN TAXI RANK, DROP OFF AND LOAD

DROP OFF AND PICK UP ALONG THE ROUTE.

RETURN ROUTE THE SAME UNTIL SEBENZISA DRIVE:

TURN RIGHT INTO SEBENZISA DRIVE, PROCEED TO RIVERSIDE, TURN LEFT INTO MOOROSI STREET, PROCEED AND TURN LEFT INTO THEMBA DRIVE, PROCEED AND TURN RIGHT INTO KAGISO AVENUE,

PROCEED PASS KAGISO MALL, PROCEED AND PASS OLD RANDFONTEIN ROAD, PROCEED AND PASS KAGISO EXT 9, PROCEED INTO SAN PIPER STREET, PROCEED AND TURN LEFT INTO GEBA STREET, PROCEED AND TURN RIGHT INTO KAGISO EXT. 12 TEMPORARY ALLOCATED TAXI RANK, DROP OFF AND LOAD.

7.1.1.2. MAIN REEF (R28) (Krugersdorp) (Origin), R375 (Mareetsane) (Destination) -GPWRDM(KRUDITU)0816(135HA8632MQD10132918)FROM LUIPAARDSVLEI (MAIN REEF ROAD) TAXI RANK LOAD, TURN RIGHT MAIN REEF ROAD ONTO R28, TURN INTO DUNCAN, TURN RIGHT INTO BOTHA. PROCEED TO R47, PASS VENTERSDORP VIA COLIGNY, AND TURN RIGHT INTO R505. PROCEED AND TURN LEFT INTO R61 WHICH BECOMES R11. PROCEED AND TURN RIGHT INTO R375. TURN LEFT ONTO GRAVEL ROAD INTO KHUNWANA AND RETURN ON THE SAME ROUTE.

7.1.1.3. KRUGERSDORP STATION MAIN TAXI RANK (Origin), Burgersfort Taxi Rank (Destination) -GPWRDM(KRUDITU)0824(1000CE5000ZA10132917)FROM KAGISO LERATONG MAIN TAXI RANK LOAD, TURN RIGHT INTO ADCOCK STREET, TURN RIGHT INTO MAIN REEF ROAD TO RANDFONTEIN, PROCEED AND TURN RIGHT INTO M13 PROCEED STRAIGHT AND JOIN R28, PROCEED STRAIGHT AND JOIN N1, OFF RAMP INTO ZAMBEZI TURN LEFT INTO MOLOTO ROAD PROCEED AND TURN RIGHT INTO DENNILTON GROBLERSDAL ROAD PROCEED STRAIGHT AND TURN LEFT INTO R25, PROCEED STRAIGHT AND PASS GROBLERSDAL, PASS MOTETEMA, PASS TAFELKOP, PROCEED TO JANE FURSE PROCEED STRAIGHT INTO BURGERSFORT TAXI RANK, DROP OFF AND LOAD

RETURN BACK THE SAME ROUTE.

FROM KRUGERSDORP MAIN TAXI RANK LOAD, PROCEED STRAIGHT INTO FOUNTAIN STREET, TURN RIGHT INTO VON BRANDIS STREET, TURN RIGHT INTO FOURTH AVENUE, TURN LEFT INTO ROBERT BROOM STREET, TURN RIGHT INTO R563, PROCEED INTO FOURWAY STOP, PROCEED AND PASS STERKFONTEIN HOSPITAL, PROCEED STRAIGHT INTO MARUPENG, PROCEED STRAIGHT INTO FESTIVE, PROCEED AND TURN LEFT INTO R560 TO BEKKERSKOOL, PROCEED STRAIGHT INTO SCHUMBURG SCHOOL, PROCEED STRAIGHT AND PASS SKEERPOORT DROP OF AND LOAD, PROCEED AND TURN LEFT INTO R511, TURN RIGHT INTO CROCODILE ROAD, PROCEED STRAIGHT INTO BRITS MAIN TAXI RANK DROP OFF AND LOAD, AND RETURN BACK SAME ROUTE TO KRUGERSDORP MAIN TAXI RANK.

- 7.1.1.4. KRUGERSDORP MAIN TAXI RANK (Pretoria Street) (Origin), TSHEPISONG TEMPORARY ALLOCATED TAXI RANK (Destination) GPWRDMKRUDITU0828(1000CD1001GN00050281)KRUGERSDORP MAIN TAXI RANK, TURN LEFT INTO PRETORIA STREET, PROCEED AND TURN RIGHT INTO PARDEKRAAL DRIVE AND LEFT INTO WINDSOR ROAD PROCEED AND TURN RIGHT INTO STATION ROAD, TURN RIGHT INTO TUDOR ROAD, LEFT INTO MCLEAN STREET PROCEED AND TURN RIGHT INTO ADCOCK (R558), PROCEED AND TURN RIGHT INTO LERATONG MAIN TAXI RANK, DROP OFF AND TURN RIGHT INTO ADCOCK (R558), PROCEED INTO IMPALA ROAD (R558) TURN RIGHT AT THE SECOND TURN OFF INTO TSHEPISONG, DROP OFF AND LOAD, PROCEED TO EBUMNANDINI, DROP OFF AND LOAD, PROCEED AND TURN RIGHT INTO SANDPIPER STREET, LOAD AND OFF-LOAD, PROCEED TO KAGISO AVENUE, LOAD AND OFF-LOAD, TURN LEFT INTO MARKET STREET, DROP OFF AT KRUGERSDORP LIBRARY, PROCEED AND TURN LEFT INTO COMMISSIONER STREET, DROP OFF AT ACKERMANS, PROCEED AND TURN RIGHT INTO FOUNTAIN STREET, DROP OFF AT ACKERMANS, PROCEED AND TURN RIGHT INTO FOUNTAIN STREET, DROP OFF, TURN RIGHT INTO PRETORIA STREET AND LEFT INTO KRUGERSDORP MAIN TAXI RANK.
- 7.1.1.5. KRUGERSDORP MAIN TAXI RANK (LUIPAARD STREET) (Origin), BRANDVLEI DROP OFF POINT AT RISING SUN STORE (Destination) - GPWRDMKRUDITU0831(1000CF1001GO00050282)LUIPAARD STREET MAIN TAXI RANK, TURN LEFT INTO LUIPAARDS STREET, PROCEED INTO INDUSTRIAL ROAD, PROCEED LEFT INTO R24, PROCEED TO TARLTON POST OFFICE, LOAD AND OFF LOAD, TURN LEFT INTO R41, PROCEED TO BRANDVLEI RISING SUN SUPERMARKET, DROP OFF AND LOAD, AND RETURN SAME ROUTE TO LUIPAARD STREET MAIN TAXI RANK.RETURN USING SAME ROUTE
- 7.1.1.6. KRUGERSDORP MAIN TAXI RANK (LUIPAARD STREET) (Origin), KROMDRAAI TEMPORARY ALLOCATED TAXI RANK (Destination) - GPWRDMKRUDITU0832(1000CF1001GP00050279)FROM KRUGERSDORP MAIN TAXI RANK, LOAD, TURN RIGHT INTO FOUNTAIN STREET, TURN RIGHT INTO FOURTH STREET, TURN LEFT INTO ROBERT BROOM STREET, AND TURN RIGHT INTO R563 TO STERKFONTEIN, DROP OFF AND LOAD, PROCEED AND TURN RIGHT INTO KROMDRAAI ROAD, PROCEED INTO KROMDRAAI TEMPORARY ALLOCATED TAXI RANK. DROP OFF AND LOAD. RETURN BACK USING SAME ROUTE.
- 7.1.1.7. KRUGERSDORP MAIN TAXI RANK (LUIPAARD STREET) (Origin), HEKPOORT TEMPORARY ALLOCATED TAXI RANK (Destination) - GPWRDMKRUDITU0834(1000CF1001GR00050280)FROM KRUGERSDORP MAIN TAXI RANK, LOAD, TURN RIGHT INTO FOUNTAIN STREET, TURN RIGHT INTO FOURTH STREET, TURN LEFT INTO ROBERT BROOM STREET, AND TURN RIGHT INTO R563 TO STERKFONTEIN, DROP OFF AND LOAD, PROCEED TO T-JUNCTION TURN RIGHT INTO R560, PROCEED TO SHAMBECK, DROP OFF AND LOAD, MAKE A U-TURN AND PROCEED WITH R560 TO HEKPOORT TEMPORARY ALLOCATED TAXI RANK. DROP OFF AND LOAD
- 7.1.1.8. KRUGERSDORP MAIN TAXI RANK (LUIPAARD STREET) (Origin), MAGALIESBURG MAIN TAXI RANK (Destination) -GPWRDMKRUDITU0806(1000CF1001GK00050268)FROM LUIPAARD STREET MAIN TAXI RANK, TURN LEFT INTO

LUIPAARD STREET INTO INDUSTRIA STREET, TURN LEFT INTO R24 PROCEED TO TARLTON, DROP OFF AND LOAD, PROCEED TO ORIENT, DROP OFF AND LOAD, PROCEED TO MAGALIESBURG TAXI RANK.

RETURN SAME ON ROUTE

7.1.1.9. KRUGERSDORP MAIN TAXI RANK (Pretoria Street) (Origin), MULDERSDRIFT KOEDOE CAFE TEMPORARY ALLOCATED TAXI RANK (Destination) - GPWRDMKRUDITU0804(1000CD1001GG00050272)KRUGERSDORP PRETORIA STREET TAXI RANK, TURN LEFT INTO PRETORIA STREET, LEFT INTO MARKET STREET PROCEED ONTO THE R28 KADIMA COUNTRY CLUB, DROP OFF AND LOAD, PROCEED TO CHANCLIFF, DROP OFF, PROCEED TO PINEHAVEN GARAGE, DROP OFF AND LOAD, PROCEED AND OFFRAMP AND TURN RIGHT INTO OLD PRETORIA ROAD TO MULDER'S DRIFT CBD, DROP OFF AND LOAD, PROCEED AND RIGHT INTO BEYERS NAUDE, TURN LEFT INTO OLD PRETORIA ROAD, PROCEED TO LION PARK, DROP OFF AND LOAD, PROCEED TO KUDOE CAFÉ, DROP OFF AND LOAD.

RETURN ON SAME ROUTE.

7.1.1.1 KRUGERSDORP MAIN TAXI RANK (LUIPAARD STREET) (Origin), KOSTER MAIN TAXI RANK (Destination) -GPWRDMKRUDITU0808(1000CF1001GH00050273)KRUGERSDORP STATION TAXI RANK, TURN RIGHT INTO GEORGE NORTON STREET, TURN RIGHT INTO KRUGER STREET, TURN LEFT INTO LUIPAARD STREET, PROCEED INTO INDUSTRIA STREET, PROCEEDS INTO R24 TO TARLTON PASS MAGALIESBURG, TURN LEFT INTO THE R509, PROCEED PASS DERBY, PROCEED TO KOSTER, PROCEED AND TURN RIGHT INTO TAXI RANK AND

RETURN ON SAME ROUTE DROP OFF AND LOAD ALONG THE ROUTE.

7.1.1.1 KRUGERSDORP STATION MAIN TAXI RANK (Origin), PARK CITY MAIN TAXI RANK (Johannesburg) (Destination) -GPWRDMKRUDITU0814(1000CE1000Z710050274)KRUGERSDORP STATION TAXI RANK, TURN RIGHT INTO MARKET STREET, PROCEED AND TURN RIGHT INTO LUIPAARD STREET, PROCEED INTO COMMISSIONER, TURN LEFT INTO BARRATT ROAD, PROCEED PASS LUIPAARDSVLEI STATION, PROCEED AND TURN RIGHT INTO VOORTREKKER ROAD, PROCEED INTO ONDEKKERS ROAD, PROCEED PASS WILROGATE, PROCEED PASS WESTGATE SHOPPING CENTRE, PROCEED DROP OFF AND LOAD AT HORIZON VIEW, PROCEED DROP OFF AND LOAD AT FLORIDA JUNCTION, PROCEED AND DROP OFF AND LOAD AT HORIZON VIEW, PROCEED AND PASS HENDRIK POTGIETER INTERSECTION, PROCEED TO NEWLANDS, BRIXTON, OFF-LOAD. PROCEED TO BRAAMFONTEIN INTO SMITH STREET, TURN RIGHT INTO HARRISON STREET, PROCEED AND TURN LEFT INTO DEVILLIERS STREET, PROCEED AND TURN LEFT INTO WANDERERS STREET, TURN LEFT INTO PARK CITY MAIN TAXI RANK.

RETURN ROUTE

TURN RIGHT INTO WANDERERS STREET, TURN RIGHT INTO DEVILLIERS STREET, RIGHT INTO RISSIK STREET, PROCEED AND TURN LEFT INTO WOLMARANS STREET, PROCEED TO BRAAMFONTEIN, BRIXTON, NEWLANDS, DROP OFF AND LOAD, PROCEED INTO ONDEKKERS ROAD, FLORA CENTRE, DROP OFF AND LOAD, FLORIDA JUNCTION, DROP OFF AND LOAD, HORIZON VIEW, DROP OFF AND LOAD, PROCEED TO WESTGATE SHOPPING CENTRE, DROP OFF, PROCEED TO WILROGATE, DROP OFF, PROCEED TO WITPOORTJIE STATION, DROP OFF, PROCEED AND TURN LEFT INTO BARRATT ROAD, PROCEED TO LUIPAARDSVLEI STATION, DROP OFF, PROCEED AND TURN RIGHT INTO COMMISSIONER STREET, TURN LEFT INTO LUIPAARD STREET, TURN LEFT INTO MARKET STREET AND LEFT INTO KRUGERSDORP STATION MAIN TAXI RANK.

- 7.1.1.1 KRUGERSDORP MAIN TAXI RANK (LUIPAARD STREET) (Origin), MAGALIESBURG MAIN TAXI RANK (Destination) -GPWRDMKRUDITU0812(1000CF1001GK00050275)LUIPAARD STREET MAIN TAXI RANK LEFT INTO LUIPAARD STREET INTO INDUSTRIA STREET, LEFT INTO R24, PROCEED TO TARLTON, DROP OFF AND LOAD, PROCEED TO ORIENT, DROP OFF AND LOAD, PROCEED TO MAGALIESBURG MAIN TAXI RANK AND PROCEED AND TURN LEFT TO R509, RIGHT INTO THEMBALETHU STREET, PROCEED INTO BLAAUWBANK (MOGALE TOWNSHIP) DROP OFF ONLY AND LOAD ON RETURN TO THE MAGALIESBURG MAIN RANK AND RETURN THE SAME ROUTE, DROP OFF AND LOAD TO LUIPAARD STREET MAIN TAXI RANK. RETURN SAME ROUTE
- 7.1.1.1 KRUGERSDORP KEY-WEST SHOPPING CENTER MAIN TAXI RANK (Origin), CARLETONVILLE MAIN TAXI RANK (Destination) GPWRDMKRUDITU0830(1000CG10000M10050276)FROM KEY-WEST TAXI RANK, TURN INTO PAARDEKRAAL AVENUE, PROCEED AND TURN RIGHT INTO WINDSOR ROAD, PROCEED INTO MAIN REEF ROAD, PROCEED AND TURN RIGHT INTO R559, PROCEED AND PASS FINSBURY, PROCEED AND PASS THE HIGHWAY SPAR, PROCEED AND PASS VLEIKOP, PROCEED AND TURN RIGHT INTO R501, PROCEED PASS BLYBANK, PROCEED AND PASS RAILWAY STREET, PROCEED AND TURN LEFT INTO ANNAN ROAD, PROCEED AND TURN RIGHT INTO ONYX, PROCEED AND TURN LEFT INTO CARLTONVILLE MAIN TAXI RANK.

RETURN USING THE SAME ROUTE

- 7.1.1.1 KEY-WEST TEMPORARY ALLOCATRED TAXI RANK (KRUGERSDORP) (Origin), BEKKERSDAL MAIN TAXI RANK (WESTONARIA) (Destination) - GPWRDMKRUDITU0821(1001GS10001410050277)FROM KRUGERSDORP (KEY-WEST) TEMPORARY ALLOCATED TAXI RANK, TURN RIGHT PAARDEKRAAL DRIVE, TURN RIGHT INTO WINDSOR ROAD, R28, PROCEED INTO MAIN REEF ROAD, PROCEED TO RANDFONTEIN, PROCEED AND TURN LEFT INTO KGOMOYATLHABA, PROCEED TO BEKKERSDAL MAIN TAXI RANK AND BACK ON THE SAME ROUTE TO KRUGERSDORP (KEY-WEST) TEMPORARY ALLOCATED TAXI RANK. RETURN BACK THE SAME ROUTE
- 7.1.1.1 KRUGERSDORP STATION MAIN TAXI RANK (Origin), HEUNINGKLIP TEMPORARY ALLOCATED TAXI RANK (Pineheaven Loading Area) (Destination) - GPWRDMKRUDITU0833(1000CE1001GQ00050278)FROM KRUGERSDORP MAIN TAXI RANK, LOAD, TURN LEFT INTO FOUNTAIN STREET PROCEED INTO PRETORIA STREET, TURN LEFT INTO MARKET STREET, PROCEED AND TURN LEFT INTO PAARDEKRAAL ROAD, PROCEED STRAIGHT INTO R28, PROCEED TO PINEHEAVEN, TURN INTO N14, PROCEED TO HEUNINGKLIP, DROP OFF AND LOAD, PROCEED TO KROMDRAAI, MAKE A U-TURN AND RETURN BACK TO PINEHEAVEN TEMPORARY ALLOCATED TAXI RANK.

RETURN BACK USING SAME ROUTE.

- 7.1.1.1 KAGISO EXT. 12 TEMPORARY ALLOCATED TAXI RANK (Origin), MONUMENT ATHOS CENTER TEMPORARY TAXI RANK (Destination) - GPWRDMKRUDITU0815(1001GF1001GL00050261)FROM KAGISO EXT. 12 TEMPORARY ALLOCATED TAXI RANK, TURN RIGHT INTO GEBA STREET, PROCEED AND CROSS MAIN REEF ROAD, LOAD AND PROCEED AND TURN LEFT INTO SEBENZISA DRIVE, PROCEED AND TURN RIGHT INTO KAGISO AVENUE, PROCEED TO KAGISO 1, TURN RIGHT INTO DASTILE STREET, PROCEED AND TURN LEFT INTO AINSLIE AVE, PROCEED AND TURN LEFT INTO MACLEAN STREET, PROCEED AND TURN RIGHT INTO TUDOR ROAD, PROCEED AND TURN LEFT INTO STATION ROAD, PROCEED AND TURN RIGHT INTO TUDOR ROAD, PROCEED AND TURN LEFT INTO STATION ROAD, PROCEED AND TURN RIGHT INTO WINSOR ROAD, PROCEED AND TURN LEFT MAIN REEF ROAD, PROCEED AND TURN RIGHT INTO BARRAT ROAD, TURN LEFT RESNICK STREET, PROCEED AND TURN LEFT INTO VOORTREKKER ROAD, PROCEED AND TURN RIGHT INTO ATHOS CENTER TEMPORARY ALLOCATED TAXI RANK.RETURN USING SAME ROUTE.
- 7.1.1.1 KAGISO EXT. 12 TEMPORARY ALLOCATED TAXI RANK (Origin), KRUGERSDORP MAIN TAXI RANK (Pretoria Street) (Destination) GPWRDMKRUDITU0802(1001GF1000CD00050262)FROM KAGISO EXT. 12 TEMPORARY ALLOCATED TAXI RANK, TURN RIGHT INTO GEBA STREET, PROCEED AND PASS MAIN REEF ROAD, LOAD AND OFFLOAD, PROCEED AND TURN LEFT INTO SEBENZISA DRIVE, PROCEED AND TURN RIGHT INTO KAGISO AVENUE, PROCEED TO KAGISO 1, TURN RIGHT INTO DASTILE STREET, PROCEED AND TURN LEFT INTO AINSLIE AVE, PROCEED AND TURN LEFT INTO MACLEAN STREET, PROCEE AND TURN RIGHT INTO TUDOR ROAD, PROCEED AND TURN LEFT INTO STATION ROAD, PROCEED AND TURN RIGHT INTO TODOR ROAD, DROCEED AND TURN RIGHT INTO R28 PAARDEKRAAL ROAD, TURN LEFT INTO COMMISSIONER STREET, TURN RIGHT INTO FOUNTAIN STREET, PROCEED AND TURN RIGHT INTO PRETORIA STREET, PROCEED AND STREET, PROCEED AND TURN RIGHT INTO R28 PAARDEKRAAL ROAD, TURN LEFT INTO PRETORIA STREET, PROCEED AND TURN RIGHT INTO FOUNTAIN STREET, PROCEED AND TURN RIGHT INTO PRETORIA STREET, PROCEED AND TURN RIGHT INTO FOUNTAIN STREET, PROCEED AND TURN RIGHT INTO PRETORIA STREET, PROCEED AND TURN RIGHT INTO FOUNTAIN STREET, PROCEED AND TURN RIGHT INTO PRETORIA STREET, PROCEED AND TURN RIGHT INTO FOUNTAIN STREET, PROCEED AND TURN RIGHT INTO PRETORIA STREET, PROCEED AND TURN RIGHT INTO FOUNTAIN STREET, PROCEED AND TURN RIGHT INTO PRETORIA STREET, PROCEED AND TURN RIGHT INTO FOUNTAIN STREET, PROCEED AND TURN RIGHT INTO PRETORIA STREET, PROCEED AND TURN RIGHT INTO PRETORIA STREET, PROCEED AND FOUNTAIN STREET, PROCEED AND TURN RIGHT INTO PRETORIA STREET, PROCEED AND FOUNTAIN STREET, PROCEED AND TURN RIGHT INTO PRETORIA STREET, PROCEED AND TURN RIGHT INTO FOUNTAIN STREET, PROCEED AND TURN RIGHT INTO PRETORIA STREET, PROCEED AND FOUNTAIN FOUNTAIN STREET, PROCEED AND TURN RIGHT INTO PRETORIA STREET, PROCEED AND FOUNTAIN FOUNTAIN STREET, PROCEED AND TURN RIGHT INTO PRETORIA STREET, PROCEED AND FOUNTAIN FOUNTAIN STREET, PROCEED AND TURN RIGHT INTO PRETORIA STREET, PROCEED AND FOUNTAIN FOUNTAIN STREET, PROCEED AND FOUNTAIN FOUNTAIN

ALTENATIVE ROUTE:

FROM CNR SEBENZISA AND KAGISO DRIVE MINI RANK, TURN LEFT INTO SEBENZISA DRIVE, PROCEED AND PASS KAGISO AVENUE, PROCEED AND TURN LEFT INTO MOOROSI STREET, PROCEED AND TURN LEFT INTO THEMBA DRIVE, PROCEED AND TURN LEFT INTO KAGISO AVENUE, PROCEED AND TURN LEFT INTO OTLEGA DRIVE, PROCEED AND TURN RIGHT INTO K13, PROCEED INTO PAARDEKRAAL DRIVE R28, PROCEED AND TURN LEFT INTO LUIPAARD STREET, PROCEED AND TURN RIGHT INTO MARKET STREET, PROCEED AND TURN LEFT INTO COMMISSIONER STREET, PROCEED AND TURN RIGHT INTO FOUNTAIN STREET, PROCEED AND TURN RIGHT INTO FOUNTAIN STREET, PROCEED AND TURN RIGHT INTO PRETORIA STREET, PROCEED AND ENTER THE KRUGERSDORP PRETORIA STREET MAIN TAXI RANK.

7.1.1.1 KAGISO EXT. 12 TEMPORARY ALLOCATED TAXI RANK (Origin), KRUGERSDORP KEY-WEST SHOPPING CENTER MAIN TAXI RANK (Destination) - GPWRDMKRUDITU0809(1001GF1000CG00050263)FROM KAGISO EXT. 12 TEMPORARY ALLOCATED TAXI RANK, TURN RIGHT INTO GEBA STREET, PROCEED AND PASS MAIN REEF ROAD, LOAD AND OFFLOAD, PROCEED AND TURN LEFT INTO SEBENZISA DRIVE, PROCEED AND TURN RIGHT INTO KAGISO AVENUE, PROCEED TO KAGISO 1, TURN RIGHT INTO DASTILE STREET, PROCEED AND TURN RIGHT INTO KAGISO AVENUE, PROCEED AND TURN LEFT INTO MACLEAN STREET, PROCEED AND TURN RIGHT INTO TUDOR ROAD, PROCEED AND TURN LEFT INTO MACLEAN STREET, PROCEED AND TURN RIGHT INTO TUDOR ROAD, PROCEED AND TURN LEFT INTO MAIN REEF ROAD, PROCEED AND TURN RIGHT INTO WINSOR ROAD, PROCEED AND TURN LEFT INTO MAIN REEF ROAD, PROCEED AND TURN RIGHT INTO BARRAT ROAD, TURN LEFT RESNICK STREET, PROCEED AND TURN LEFT INTO VOORTREKKER ROAD, PASS MONUMENT MALL, PROCEED AND PASS ATHOS CENTER, PROCEED INTO VILJOEN STREET, TURN RIGHT INTO CECIL KNIGHT STREET, PROCEED AND TURN RIGHT INTO RANT-EN-DAL SHOPPING COMPLEX AT CNR ROBERT BROOM DRIVE AND CECIL KNIGHT STREETS, DROP OFF, TURN LEFT AND RETURN TO CECIL KNIGHT STREET, PASS VILJOEN STREET, PROCEED AND TURN LEFT INTO KEY-WEST SHOPPING CENTER TAXI RANK.

PICK UP AND DROP OFF ALONG THE ROUTE.

7.1.1.1 KAGISO EXT. 12 TEMPORARY ALLOCATED TAXI RANK (Origin), BOLITONIA MILL STREET DROP OFF POINT (Destination) - GPWRDMKRUDITU0811(1001GF1001GJ00050264)FROM KAGISO EXT. 12 TEMPORARY ALLOCATED TAXI RANK, TURN RIGHT INTO GEBA STREET, PROCEED AND PASS MAIN REEF ROAD, LOAD AND OFFLOAD, PROCEED AND TURN LEFT INTO SEBENZISA DRIVE, PROCEED AND TURN RIGHT INTO KAGISO AVENUE, PROCEED TO KAGISO 1, TURN RIGHT INTO DASTILE STREET, PROCEED AND TURN LEFT INTO AINSLIE AVE, PROCEED AND TURN LEFT INTO MACLEAN STREET, PROCEED AND TURN RIGHT INTO TUDOR ROAD, PROCEED AND TURN LEFT INTO STATION ROAD, PROCEED AND TURN RIGHT INTO WINSOR ROAD, PROCEED AND TURN RIGHT R28 PAARDEKRAAL ROAD, TURN LEFT LUIPAARD STREET, PROCEED AND TURN LEFT INTO MILL STREET DROP OFF POINT,

RETURN TO PRETORIA STREET MAIN TAXI RANK: USING THE FOLLOWING ROUTE: FROM MILL STREET TURN RIGHT TURN RIGHT INTO LUIPAARD STREET, PROCEED AND TURN LEFT INTO KRUGER STREET, TURN LEFT INTO PETORIA STREET, RIGHT INTO THE PRETORIA STREET MAIN RANK.

7.1.1.2 KAGISO EXT. 12 TEMPORARY ALLOCATED TAXI RANK (Origin), LUIPAARDSVLEI STATION MAIN TAXI RANK (Destination) - GPWRDMKRUDITU0801(1001GF1000CV00050265)FROM KAGISO EXT.12 TEMPORARY ALLOCATED TAXI RANK, TURN RIGHT INTO GEBA STREET, PROCEED AND PASS MAIN REEF ROAD, LOAD AND OFFLOAD, PROCEED AND TURN LEFT INTO SEBENZISA DRIVE, PROCEED AND TURN RIGHT INTO KAGISO AVENUE, PROCEED TO KAGISO 1, TURN RIGHT INTO DASTILE STREET, PROCEED AND TURN LEFT INTO AINSLIE AVENUE, PROCEED AND TURN LEFT INTO MACLEAN STREET, PROCEE AND TURN RIGHT INTO TUDOR ROAD, PROCEED AND TURN LEFT INTO STATION ROAD, PROCEED AND TURN RIGHT INTO WINSOR ROAD, PROCEED AND TURN MAIN REEF ROAD, PROCEED AND TURN RIGHT INTO STATION ROAD, PROCEED AND TURN RIGHT INTO WINSOR ROAD, PROCEED AND TURN MAIN REEF ROAD, PROCEE AND TURN RIGHT INTO BARRAT ROAD, PROCEED AND TURN RIGHT INTO THE LUIPAARDSVLEI STATION MAIN TAXI RANK.

DROP OFF AND PICK UP ALONG THE ROUTE.

RETURN ROUTE THE SAME UNTIL SEBENZISA DRIVE:

TURN RIGHT INTO SEBENZISA DRIVE, PROCEED TO RIVERSIDE, TURN LEFT INTO MOOROSI STREET, PROCEED AND TURN LEFT INTO THEMBA DRIVE, PROCEED AND TURN RIGHT INTO KAGISO AVENUE, PROCEED PASS KAGISO MALL, PROCEED AND PASS OLD RANDFONTEIN ROAD, PROCEED AND PASS KAGISO EXT 9, PROCEED INTO SAN PIPER STREET, PROCEED AND TURN LEFT INTO GEBA STREET, PROCEED AND TURN RIGHT INTO KAGISO EXT. 12 TEMPORARY ALLOCATED TAXI RANK

- 7.1.1.2 KRUGERSDORP MAIN TAXI RANK (Pretoria Street) (Origin), WESTGATE SHOPPING MALL MAIN TAXI RANK (Destination) - GPWRDMKRUDITU0813(1000CD1001GC10050266)FROM KRUGERSDORP MAIN TAXI RANK, TURN LEFT INTO PRETORIA STREET, LEFT INTO MARKET STREET, LEFT INTO R28, RIGHT INTO VOORTREKKERS STREET, PROCEED AND PASS ANTHOS CENTRE, DROP OFF AND LOAD, PROCEED TO MONUMENT MALL, DROP OFF AND LOAD, PROCEED TO WITPOORTJIE STATION, DROP OFF AND LOAD, PROCEED TO WILROGATE, DROP OFF, TURN RIGHT INTO RUHAMAH DRIVE, TURN LEFT INTO BONY-DOONE STREET, TURN LEFT INTO WESTGATE TAXI RANK AND BACK SAME ROUTE.
- 7.1.1.2 KRUGERSDORP STATION MAIN TAXI RANK (Origin), RANDFONTEIN STATION MAIN TAXI RANK (Destination) -GPWRDMKRUDITU0803(1000CE1001G110050267)FROM KRUGERSDORP STATION TAXI RANK, TURN RIGHT INTO GEORGE NORTON STREET, TURN RIGHT INTO KRUGER STREET AND LEFT INTO MONUMENT STREET, TURN RIGHT INTO R28, DROP OFF AND LOAD AT LINDELANI, PROCEED TO ROAD HOUSE, DROP OFF AND LOAD PROCEED TO DELMAS MILLING COMPANY, DROP OFF AND LOAD, RIGHT INTO CEMETERY STREET,TURN LEFT INTO RAILWAY STREET PROCEED TO RANDFONTEIN STATION TAXI RANK AND

BACK THE SAME ROUTE TO KRUGERSDORP STATION TAXI RANK.

1) AOGPGP0126522 2) JS MODISANE 4612025535087

8

4) LGPGP01159289 Amendment of Route

6)

7.1.) Proposed List of Routes

7.1.1.) Minibus taxi-type service

7.1.1.1. RANDFONTEIN MAIN TAXI RANK (Origin), Vryburg Town Rank(Vryburg) (Destination) - GPWRDM(RATOA)1616 INP(1001H76000Z510193383)FROM RANDFONTEIN MAIN TAXI RANK LOAD, TURN RIGHT INTO STATION STREET, TURN LEFT INTO SUTHERLAND STREET, TURN LEFT INTO POLLOCK STREET, PROCEED STRAIGHT

5) 1 x 22 (Seating)

35

3) P.O BOX 848, RANDFONTEIN, WESTONARIA, 1760 RANDFONTEIN TAXI OWNERS ASSOCIATION

Gazette Number: GPGWR370 (11 Mar 2019)

INTO 6TH STREET, PROCEED INTO LAZAAR STREET, PROCEED AND TURN RIGHT INTOM POTTER STTREET, PROCEED STRAIGHT INTO R41, ELANGSVLEI, PROCEED STRAIGHT UNTIL BRANDVLEI FOURWAY STOP TURN LEFT INTO N14, PROCEED UNTIL VENTERDORP FOURWAYSTOP, PROCEED STRAIGHT INTO COLLEN . TURN LEFT INTO BESIESVLEI PASS SUNNYSHOF, GENERAL STREET INTO DELAREYVLLE, PROCEED AND TURN RIGHT INTO N14, PROCED AND TURN RIGHT INTO MARKET STREE, TURN LEFT INTO MOLOPO STREET, TURN RIGHT INTO VRYBURG MAIN TAXI RANK DROP OFF AND LOAD. RETURN BACK SAME ROUTE.

7.1.1.2. RANDFONTEIN MAIN TAXI RANK (Origin), Taung Taxi Rank (Destination) - GPWRDM(RATOA)1615 INP(1001H76000RK10193384)FROM RANDFONTEIN MAIN TAXI RANK LOAD, TURN RIGHT INTO STATION STREET, PROCEED AND TURN LEFT INTO SECOND STREET, TURN RIGHT INTO FEDLER STREET, TURN RIGHT INTO MERCEDES ROAD, PROCEED AND TURN RIGHT INTO R559,PROCEED AND PASS FINSBURY, PROCEED STRAIGHT AND PASS VLEIKOP,PROCEED STRAIGHT AND PASS CARLETONVILLE,PASS WELFONTEIN,PROCEED STRAIGHT INTO R501, PROCEED AN DPASS BOSKOP,PROCEED AINTO KERK STREET,TURN RIGHT INTO VANDERT WALT STREET, TURN LEFT INTO KRUGER STRREET ,TURN RIGHT INTO POTGIETER STREET, PROCEED INTO N12,PROCEED AND PASS STLLFONTEIN,PROCEED INTO JOE SLOVO, PROCEED STRAIGHT INTO R29 INTO WOLMARANSTAD,PROCEED AINOT BARDEN STREET, PROCEED AND TURN RIGHT INTO KRUGER STREET PROCEED INTO 7504,TO SCHWEIZERENEK,PPROCEES AND ENTER INTO SSCHWEIZER STREET,TIURN LEFT INTO OLIVIE3R STREET,PROCEED AND TURN RIGHT INTO R506 TO CHRISTIA,PROCEED STRAIGHT AND TUTRN RIGHT INTO MATSHENG ROAD R 372,PROCFEED AND PASS MATSHING, PASS MANTHE,TAUNG COMMUNITY HALL PROCEED STRAIGHT INTO TAUNG MAIN TAXI RANK DROP OFF AND LOAD.

RETURN BACK SAME ROUTE.

- 7.1.1.3. RANDFONTEIN MAIN TAXI RANK (Origin), Rustenburg Taxi Rank(Rustenburg) (Destination) GPWRDM(RATOA)1614 INP(1001H76000YJ10193385)FROM RANDFONTEIN MAIN TAXI RANK LOAD, TURN RIGHT INTO STATION STREET, TURN LEFT INTO SUTHERLAND STREET, TURN LEFT INTO POLLOCK STREET, PROCEED STRAIGHT INTO 6TH STREET,PROCEED INTO LAZAAR STREET, PROCEED AND TURN RIGHT INTO POTTER STREET,PROCEED STRAIGHT INTO R41,ELANGSVLEI,PROCEED STRAIGHT UNTIL BRANDVLEI FOURWAY STOP,PROCEED STRAIGHT AND PASS GOLDEN HARVEST,PROCEED AND TURN LEFT TO R24, PROCEED TO TARLTON, PASS MAGALIESBURG VIA MANHARRAND, PROCEED ON R24, TURN LEFT INTO VAN STADEN STREET, PROCEED AND TURN RIGHT INTO PLEIN STREET, PROCEED AND TURN LEFT INTO TO RUSTENBURG MAIN TAXI RANK, DROP OFF AND LOAD AND RETURN BACK SAME ROUTE.
- 7.1.1.4. RANDFONTEIN MAIN TAXI RANK (Origin), Klerksdorp Taxi Rank(Klerksdorp) (Destination) GPWRDM(RATOA)1607 INP(1001H76000XZ10193386)FROM RANDFONTEIN MAIN TAXI RANK LOAD, TURN RIGHT INTO STATION STREET , PROCEED AND TURN LEFT INTO SECOND STREET, TURN RIGHT INTO FEDLER STREET, TURN RIGHT INTO MERCEDES ROAD, PROCEED AND TURN RIGHT INTO R559,PROCEED AND PASS FINSBURY, PROCEED STRAIGHT AND PASS VLEIKOP,PROCEED STRAIGHT AND PASS CARLETONVILLE,PASS WELFONTEIN,PROCEED STRAIGHT INTO R501, PROCEED AND PASS BOSKOP,PROCEED INTO KERK STREET,TURN RIGHT INTO VANDER WALT STREET, TURN LEFT INTO KRUGER STRREET ,TURN RIGHT INTO POTGIETER STREET, PROCEED INTO N12,PROCEED AND PASS STLLFONTEIN,PROCEED INTO JOE SLOVO,TURN LEFT INTO DESMOND TUTU DRIVE,AND TURN LEFT INTO KLERKSFORP MAIN TAXI RANK.

RETURN BACK SAME ROUTE.

7.1.1.5. RANDFONTEIN MAIN TAXI RANK (Origin), Mahikeng Taxi Rank (Destination) - GPWRDM(RATOA) 1621 INP(1001H76000YX10193387)FROM RANDFONTEIN MAIN TAXI RANK LOAD, TURN RIGHT INTO STATION STREET, TURN LEFT INTO SUTHERLAND STREET, TURN LEFT INTO POLLOCK STREET, PROCEED STRAIGHT INTO 6TH STREET,PROCEED INTO LAZAAR STREET, PROCEED AND TURN RIGHT INTOM POTTER STTREET,PROCEED STRAIGHT INTO R41,ELANGSVLEI,PROCEED STRAIGHT UNTIL BRANDVLEI FOURWAY STOP TURN LEFT INTO N14, PROCEED UNTIL VENTERDORP FOURWAYSTOP PROCEED STRAIGHT INTO VENTERSDORP, PASS COLLIGNY, TURN LEFT INTO DE LANGE ,TURN RIGHT INTO BUITE STREET,PROCEED AN DTURN LEFT INTO N14, PROCEED STRAIGHT INTO NALORE ADRIVE, TURN LEFT INTO AOCHASRD STREET, PROCEED STRAIGHT INTO MAFIKENG MAIN TAXI RANK.

RETURN BACK SAME ROUTE .

7.1.1.6. RANDFONTEIN MAIN TAXI RANK (Origin), Delareyville Taxi Rank(Delareyville) (Destination) - GPWRDM(RATOA 1617 INP(1001H76000YW10193388)FROM RANDFONTEIN MAIN TAXI RANK LOAD, TURN RIGHT INTO STATION STREET, TURN LEFT INTO SUTHERLAND STREET, TURN LEFT INTO POLLOCK STREET, PROCEED STRAIGHT INTO 6TH STREET,PROCEED INTO LAZAAR STREET, PROCEED AND TURN RIGHT INTOM POTTER STREET,PROCEED STRAIGHT INTO R41,ELANGSVLEI,PROCEED STRAIGHT UNTIL BRANDVLEI FOURWAY STOP TURN LEFT INTO N14, PROCEED UNTIL VENTERDORP FOURWAYSTOP, PROCEED STRAIGHT INTO COLLEN . TURN LEFT INTO BESIESVLEI PASS SUNNYSHOF,GENERAL STREET INTO DELAREYVLLE,PROCEED AND TURN RIGHT INTO DUTOIT STREET, TURN LEFT INTO VENTER STREET AMND TURN RIGHT INTO DELAREYVILLE TAXI RANKDROP OFF AND LOAD.

- 7.2.) Current List of Routes
- 7.2.1.) Minibus taxi-type service
- 7.2.1.1. RANDFONTEIN STATION MAIN TAXI RANK (Origin), RIETVLEI EXT 1 & 2 TAXI RANK (Destination) -GPWRDMRATOA1605(1001G11001G400050237)REITVLEI 1 FROM RANDFONTEIN STATION MAIN TAXI RANK, LOAD, TURN LEFT INTO RAILWAY STREET, TURN RIGHT INTO 9TH STREET, TURN LEFT INTO MAIN REEF ROAD, TURN RIGHT INTO R41 ROAD, PROCEED PASS REITVALLEI EXT 2&3, TURN RIGHT INTO SAN PIPER, PROCEED AND TURN LEFT INTO SWANNEVILL MAIN TAXI RANK, DROP OFF AND LOAD. RETURN USING THE SAME ROUTE. REITVLEI 2 FROM RANDFONTEIN STATION MAIN TAXI RANK, LOAD TURN LEFT INTO RAILWAY STREET, TURN RIGHT INTO 9TH STREET, TURN LEFT INTO MAIN REEF ROAD, TURN RIGHT INTO RAILWAY STREET, TURN RIGHT INTO 9TH STREET, TURN LEFT INTO MAIN REEF ROAD, TURN RIGHT INTO R41 ROAD, PROCEED AND TURN RIGHT INTO BASHAAD AVENUE, DROP OFF, TURN RIGHT INTO THIRD AVENUE, DROP OFF, PROCEED AND TURN LEFT INTO REITVALEI MAIN TAXI RANK, DROP OFF AND LOAD BACK THE SAME ROUTE.
- 7.2.1.2. MOHLAKENG MAIN TAXI RANK (@ Four Square shopping complex) (Origin), KRUGERSDORP STATION MAIN TAXI RANK (Destination) - GPWRDMRATOA1627(1001FZ1001GA10050242)FROM MOHLAKENG FOUR SQUARE MAIN TAXI RANK, LOAD, TURN LEFT INTO RALERATA STREET, PROCEED AND TURN LEFT INTO R559, PROCEED TO FOURWAY STOP, TURN RIGHT INTO R28, PROCEED AND TURN LEFT INTO FIRST STREET, PROCEED TO T-JUNCTION, TURN RIGHT INTO FEDLER STREET, PROCEED INTO RAILWAY STREET, PROCEED TO DELMAS 3-WAY STOP, TURN LEFT INTO R28, PROCEED PASS UNCLE HARRY'S ROADHOUSE, PROCEED PASS ROBENSON STATION, PROCEED MILLSIDE STATION, DROP OFF AND LOAD, PROCEED TO WESTRAND MINE, DROP OFF AND LOAD, TURN LEFT INTO MONUMENT STREET, PROCEED AND TURN RIGHT INTO STATION STREET, DROP OFF AND LOAD, PROCEED AND TURN LEFT INTO KUGGERSDORP STATION MAIN TAXI RANK, PROCEED AND TURN LEFT INTO MARKET STREET, PROCEED AND TURN LEFT INTO COMMISSIONER STREET, PROCEED TO ACKERMANS STORE DROP OFF, PROCEED AND TURN LEFT INTO MONUMENT STREET, PROCEED TO ACKERMANS STORE DROP OFF, PROCEED AND TURN LEFT INTO MONUMENT STREET, PROCEED TO KRUGERSDORP STATION MAIN TAXI RANK, DROP OFF AND LOAD.

RETURN ON SAME ROUTE

- 7.2.1.3. MOHLAKENG MAIN TAXI RANK (@ Four Square shopping complex) (Origin), GREENHILLS/ RANDGATE MAIN TAXI RANK (Destination) - GPWRDMRATOA1624(1001FZ1001G900050244)FROM MOHLAKENG MAIN TAXI RANK AT FOURSQUARE SHOPPING MALL, LOAD, TURN LEFT INTO RALERATA STREET, PROCEED AND EXIT MOHLAKENG TOWNSHIP, TURN LEFT INTO R559, PROCEED AND TURN LEFT INTO R28 PROCEED AND JOIN MAIN REEF ROAD, PROCEED AND PASS RANDFONTEIN TOWN, PROCEED TO CENTRAL SHOPPING COMPLEX, DROP OFF AND LOAD, PROCEED AND TURN RIGHT INTO NOORD STREET, PROCEED OVER THE BRIDGE, PASS HOMESTEAD AVENUE, PROCEED AND TURN LEFT INTO GREENHILL AVENUE, DROP OFF AND LOAD, PROCEED TO GREENHILLS MAIN TAXI RANK, DROP OFF AND LOAD, PROCEED AND TURN RIGHT INTO STEGMAN STREET, DROP OFF AND LOAD, PROCEED AND TURN LEFT INTO UNIE STREET, PROCEED TO RANGRATE SPAR, DROP OFF AND LOAD, TURN LEFT INTO LAZAAR STREET, PROCEED INTO 6TH STREET, TURN RIGHT INTO TUBBS STREET, PROCEED AND TURN RIGHT INTO SUTHERLAND, PROCEED AND TURN RIGHT INTO TUBBS STREET, TURN LEFT INTO RANDFONTEIN STATION MAIN TAXI RANK. RETURN BACK USING SAME ROUTE
- 7.2.1.4. MOHLAKENG MAIN TAXI RANK (@ Four Square shopping complex) (Origin), RANDFONTEIN STATION MAIN TAXI RANK (VIA AUREUS INDUSTRIAL AREA) (Destination) - GPWRDMRATOA1623(1001FZ1001GB00050245)FROM MOHLAKENG MAIN TAXI RANK AT FOUR SQUARE SHOPPING MALL, LOAD, TURN LEFT INTO RALERATA STREET, PROCEED PAST MUNICIPALITY OFFICES, PROCEED EXITING MOHLAKENG LOCATION, TURN LEFT INTO R559, PROCEED AND CROSS R28 FOURWAY-STOP, PROCEED TURN LEFT INTO DODGE STREET, PROCEED TURN LEFT INTO STEYER STREET, PROCEED TO AUREUS, PROCEED TO PANELBEATERS, DROP OFF AND LOAD, PROCEED INTO FEDLER STREET, DROP OFF AND LOAD, PROCEED TURN LEFT INTO THE RANDFONTEIN STATION MAIN TAXI RANK, DROP OFF AND LOAD

ALTERNATIVELY: FROM R559; PROCEED WITH R559 PASS DODGE STREET AND TURN RIGHT INTO BUSSING STREET DROP OFF AND LOAD, PROCEED TO AUREUS, PROCEED AND TURN RIGHT INTO MERCEDES STREET, PROCEED TURN LEFT INTO FEDLER, PROCEED AND TURN LEFT INTO RANDFONTEIN MAIN TAXI RANK, DROP OFF AND LOAD.BACK THE SAME ROUTE

7.2.1.5. MOHLAKENG MAIN TAXI RANK (@ Four Square shopping complex) (Origin), COOKE 1,2 & 3 MINE MINI TAXI RANK

(Destination) - GPWRDMRATOA1622(1001FZ1001G800050248)FROM MOHLAKENG MAIN TAXI RANK AT FOURSQUARE SHOPPING MALL, LOAD, TURN RIGHT INTO RALERATA STREET, PROCEED PASS MUNICIPALITY OFFICES, PROCEED EXITING MOHLAKENG TOWNSHIP, TURN RIGHT INTO ZUURBEKOM ROAD, PROCEED PASS TOEKOMSRUS, PROCEED PASS MOHLAKENG EXTENSION SEVEN, PROCEED TURN RIGHT INTO COOKE 1 MINI TAXI RANK, DROP OFF AND LOAD, AND TURN BACK TO ZUURBEKOM ROAD, TURN RIGHT INTO ZUURBEKOM ROAD, PROCEED TURN RIGHT INTO R28 (WESTONARIA ROAD), PROCEED AND TURN LEFT INTO COOKE 2 MINI TAXI RANK, DROP OFF AND LOAD, PROCEED TO COOKE 3 MINI TAXI RANK, DROP OFF AND LOAD.BACK SAME ROUTE.

7.2.1.6. MOHLAKENG MINI TAXI RANK (Origin), LERATONG HOSPITAL MAIN TAXI RANK (Destination) -GPWRDMRATOA1603(1001G31001FB10050249)FROM MOHLAKENG MINI RANK AT RALERATA STREET, LOAD, PROCEED TO RALERATA STREET, TURN LEFT INTO R559 AND AT 4-WAY STOP TURN RIGHT INTO R28, PROCEED TO MAIN REEF ROAD, TURN RIGHT INTO LISTER STREET, DROP OFF AND LOAD AT SIR ALBERT HOSPITAL, PROCEED TO BHONGWENI VILLAGE, DROP OFF AND LOAD, PROCEED AND TURN RIGHT INTO OLD MAIN REEF ROAD, PROCEED TO AZAADVILLE, DROP OFF AND LOAD, PROCEED PASS POWER STATION, DROP OFF AND LOAD AT KAGISO MALL, PROCEED, PROCEED UNTILL T-JUNCTION, TURN RIGHT INTO GEBA ROAD, PROCEED TO THE ROBOTS, DROP OFF AND LOAD, TURN LEFT INTO MAIN REEF ROAD. PROCEED AND TURN LEFT INTO ADCOCK ROAD, PROCEED AND TURN LEFT INTO LERATONG HOSPITAL MAIN TAXI RANK, DROP OFF AND LOAD. AND BACK THE SAME ROUTE

ALTERNATIVELY FROM MAIN REEF ROAD, PROCEED PASS LISTER STREET, PROCEED AND TURN RIGHT INTO OLD MAIN REEF ROAD AT UNCLE HARRY'S, PROCEED TO AZAADVILLE, DROP OFF AND LOAD, PROCEED PASS POWER STATION, DROP OFF AND LOAD AT KAGISO MALL, PROCEED, PROCEED UNTILL T-JUNCTION, TURN RIGHT INTO GEBA ROAD, PROCEED TO THE ROBOTS, DROP OFF AND LOAD, TURN LEFT INTO MAIN REEF ROAD. PROCEED AND TURN LEFT INTO ADCOCK ROAD, PROCEED AND TURN LEFT INTO LERATONG HOSPITAL MAIN TAXI RANK, DROP OFF AND LOAD. AND BACK THE SAME ROUTE

AFTER 8:30 AM: DEPARTURE COMMENSES FROM RANDFONTEIN STATION MAIN TAXI RANK AS FOLLOWS: TURN LEFT INTO RAILWAY STREET, PROCEED AND TURN LEFT INTO MAIN REEF ROAD. PROCEED AND TURN RIGHT INTO OLD MAIN REEF, PROCEED TO AZAADVILLE, DROP OFF AND LOAD, PROCEED PASS POWER STATION, DROP OFF AND LOAD AT KAGISO MALL, PROCEED, PROCEED UNTILL T-JUNCTION, TURN RIGHT INTO GEBA ROAD, PROCEED TO THE ROBOTS, DROP OFF AND LOAD, TURN LEFT INTO MAIN REEF ROAD. PROCEED AND TURN LEFT INTO ADCOCK ROAD, PROCEED AND TURN LEFT INTO LERATONG HOSPITAL MAIN TAXI RANK, DROP OFF AND LOAD AND BACK THE SAME ROUTE

- 7.2.1.7. RANDFONTEIN STATION MAIN TAXI RANK (Origin), KRUGERSDORP STATION MAIN TAXI RANK (Destination) -GPWRDMRATOA1619(1001G11001GA10050250)FROM RANDFONTEIN STATION MAIN TAXI RANK, LOAD, TURN LEFT INTO RAILWAY STREET, PROCEED TO DELMAS 3-WAY STOP, TURN LEFT INTO R28 PASS UNCLE HARRY'S ROADHOUSE, DROP OFF AND LOAD, PROCEED TO ROBENSON STATION, DROP OFF AND LOAD, PROCEED TO MILLSIDE, DROP OFF AND LOAD, PROCEED TO WESTRAND MINE, DROP OFF AND LOAD, PROCEED AND TURN LEFT INTO MONUMENT STREET, PROCEED AND TURN RIGHT INTO STATION STREET, PROCEED TO KRUGERSDORP STATION RANK, PROCEED AND TURN LEFT INTO MARKET STREET, DROP OFF, PROCEED AND TURN LEFT INTO COMMISSIONER, PROCEED TO ACKERMANS STORE, DROP OFF, PROCEED AND TURN LEFT INTO MONUMENT STREET, PROCEED TO ACKERMANS STORE, DROP OFF, PROCEED AND TURN LEFT INTO MONUMENT STREET, PROCEED TO ACKERMANS STORE, DROP OFF, PROCEED AND TURN LEFT INTO MONUMENT STREET, PROCEED TO ACKERMANS STORE, DROP OFF, PROCEED AND TURN LEFT INTO MONUMENT STREET, PROCEED AND ENTER THE KRUGERSDORP STATION MAIN TAXI RANK, DROP OFF AND LOAD. BACK THE SAME ROUTE
- 7.2.1.8. RANDFONTEIN STATION MAIN TAXI RANK (Origin), WESTGATE SHOPPING MALL MAIN TAXI RANK (Destination) -GPWRDMRATOA1602(1001G11001GC10050251)FROM RANDFONTEIN STATION MAIN TAXI RANK, LOAD, TURN LEFT INTO RAILWAY STREET, TURN LEFT INTO MAIN REEF ROAD R28 AND PROCEED UNTIL ROBOTS, PROCEED AND JOIN WINDSOR ROAD, PROCEED AND TURN RIGHT INTO MAIN REEF ROAD TO ROODEPOORT, TURN LEFT INTO WILGESPRUIT ROAD, TURN RIGHT INTO WESTGATE SHOPPING COMPLEX AND TURN RIGHT AGAIN INTO THE WESTGATE MALL MAIN TAXI RANK, DROP OFF AND LOAD.RETURN USING SAME ROUTE
- 7.2.1.9. RANDFONTEIN STATION MAIN TAXI RANK (Origin), FINSBURY TEMPORARY ALLOCATED TAXI RANK (Destination) - GPWRDMRATOA1612(1001G11001G700050253)FROM RANDFONTEIN STATION MAIN TAXI RANK, LOAD, TURN RIGHT INTO STATION STREET, PROCEED AND TURN LEFT INTO 2ND STREET, PROCEED AND TURN RIGHT INTO FEDLER STREET, PROCEED AND TURN RIGHT INTO MERCEDES ROAD, PROCEED AND TURN RIGHT INTO R559, PROCEED UNTIL FOURWAY-STOP, TURN RIGHT KOPER STREET, TURN LEFT INTO AMATOLA STREET, DROP OFF AND LOAD, PROCEED AND TURN RIGHT INTO BLOUBERG STREET, DROP OFF AND LOAD, PROCEED AND TURN LEFT INTO HEXRIVIER, DROP OFF AND LOAD, PROCEED AND TURN RIGHT INTO DRAKENSBURG STREET, DROP OFF AND LOAD, PROCEED TO MARK STREET PASS FINSBURY TAXI RANK, DROP OFF AND LOAD, PROCEED AND TURN LEFT INTO PEACEHEAVEN TAXI RANK, DROP OFF AND LOAD, TURN RIGHT AND JOIN MARK STREET, PROCEED AND TURN RIGHT INTO STATION STREET, DROP OFF AND

LOAD, PROCEED AND TURN LEFT INTO R559, PROCEED PASS HIGHWAY SPAR, DROP OFF AND LOAD, PROCEED TO VLEIKOP, DROP OFF AND LOAD, PROCEED UNTILL MARTINS FUNERAL PARLOUR. RETURN BACK THE SAME ROUTE, THROUGH FINSBURY TEMPORARY ALLOCATED TAXI RANK AND BACK TO RANDFONTEIN STATION MAIN TAXI RANK.

7.2.1.1 RANDFONTEIN STATION MAIN TAXI RANK (Origin), WESTONARIA MAIN TAXI RANK (DAVIES STREET) (Destination) - GPWRDMRATOA1618(1001G11000VO10050255)FROM RANDFONTEIN STATION MAIN TAXI RANK, LOAD, TURN RIGHT INTO STATION STREET, PROCEED AND TURN LEFT INTO SUTHERLAND STREET, PROCEED AND TURN RIGHT INTO MAIN REEF ROAD PROCEED EXITING RANDFONTEIN TOWN, PROCEED PASS MOHLAKENG, PROCEED PASS DONALDSON DAM, PROCEED PASS BEKKERSDAL ROAD, PROCEED AND TURN RIGHT INTO EDWARD STREET, DROP OFF, PROCEED TO FOURWAY STOP, DROP OFF, PROCEED PASS FOURWAY STOP, PROCEED INTO EDWARD STREET AND ENTER WESTONARIA MAIN TAXI RANK, DROP OFF AND LOAD.

RETURN ROUTE:

TURN RIGHT INTO FORBES STREET, TURN LEFT INTO BOTHA STREET, TURN RIGHT INTO EDWARDS, AND PROCEED ON SAME ROUTE AS ON FORWARD TRIP FROM HERE ONWARDS.

- 7.2.1.1 RANDFONTEIN MAIN TAXI RANK (Origin), LENASIA MAIN TAXI RANK (JOHANNESBURG) (Destination) -GPWRDMRATOA1606(1001G51001FY10050256)FROM RANDFONTEIN STATION MAIN TAXI RANK, LOAD, TURN RIGHT INTO STATION STREET, TURN LEFT INTO SUTHERLAND STREET, PROCEED AND TURN RIGHT INTO R28, PROCEED AND TURN LEFT INTO R559, PROCEED AND TURN RIGHT INTO R558, PROCEED AND TURN LEFT INTO LENASIA ROAD, PROCEED AND CROSS RAILWAY LINE, PROCEED AND TURN RIGHT INTO LENASIA DRIVE, DROP OFF, PROCEED AND TURN LEFT INTO ROSE AVENUE, DROP OFF, TURN LEFT INTO LENASIA MAIN TAXI RANK. DROP OFF AND LOAD.RETURN SAME ROUTE
- 7.2.1.1 RANDFONTEIN STATION MAIN TAXI RANK (Origin), VEREENIGING MAIN TAXI RANK (Destination) -GPWRDMRATOA1611(1001G11001GD10050257)FROM RANDFONTEIN STATION MAIN TAXI RANK, LOAD, TURN RIGHT INTO STATION STREET, TURN LEFT INTO SUTHERLAND STREET, PROCEED AND TURN RIGHT INTO R28, PROCEED PASS MOHLAKENG TOWNSHIP, PROCEED PASS WESTONARIA, PROCEED PASS POORTJIE, PROCEED UNTIL T-JUNCTION, TURN RIGHT INTO GOLDEN HIGHWAY, TURN LEFT INTO MOSHOESHOE STREET IMMEDIATELY TURN RIGHT INTO ADAM ROAD, DROP OFF AND LOAD, PROCEED STRAIGHT TO SEBOKENG ZONE 14, DROP OFF AND LOAD, PROCEED TO VEREENIGING MAIN TAXI RANK ON BASE 24, DROP OFF AND LOAD.RETURN BACK WITH SAME ROUTE.
- 7.2.1.1 RANDFONTEIN STATION MAIN TAXI RANK (Origin), BRANDVLEI MINI TEMPORARY ALLOCATED TAXI RANK (Destination) GPWRDMRATOA1609(1001G11001G600050258)FROM RANDFONTEIN STATION MAIN TAXI RANK, LOAD, TURN RIGHT INTO STATION STREET, TURN LEFT INTO SUTHERLAND STREET, PROCEED TURN LEFT INTO POLLOCK STREET, PROCEED INTO 6TH STREET, PROCEED, TURN RIGHT INTO UNIE STREET IN RANDGATE, DROP OFF AND LOAD, PROCEED TURN LEFT INTO STEGMAN, PROCEED TURN RIGHT INTO BOTHA, PROCEED JOIN R41 PAST MASTER SHOPPING COMPLEX, DROP OFF AND LOAD, PROCEED PAST SUNGATE, DROP OFF AND LOAD, PROCEED UP TO FOURWAY STOP, PROCEED PASS BRADVLEI TEMPORARY ALLOCATED TAXI RANK AND TURN LEFT INTO N14, DROP OFF AND LOAD AT SUNRISE SUPERMARKERT, PROCEED WITH N14 PAST DENNY'S MUSHROOM, DROP OFF AND LOAD, RETURN TO BRANVLEI TEMPORARY ALLOCATED TAXI RANK, DROP OFF AND LOAD AND BACK SAME ROUTE TO RANDFONTEIN STATION MAIN TAXI RANK
- 7.2.1.1 RANDFONTEIN STATION MAIN TAXI RANK (Origin), CARLETONVILLE MAIN TAXI RANK (Destination) -GPWRDMRATOA1613(1001G110000M10050259)FROM RANDFONTEIN STATION MAIN TAXI RANK, LOAD, TURN RIGHT INTO STATION STREET, TURN LEFT INTO SUTHERLAND STREET, TURN RIGHT INTO FEDLER, PROCEED AND TURN RIGHT INTO MERCEDES ROAD, PROCEED AND TURN RIGHT INTO R559, PROCEED PASS FINSBURY, PROCEED PASS HIGHWAY SPAR, PROCEED PASS VLEIKOP, PROCEED AND TURN RIGHT INTO R501, PROCEED PASS BLYBANK, PROCEED AND JOIN RAILWAY STREET, PROCEED AND TURN LEFT INTO ANNAN ROAD, PROCEED AND TURN RIGHT AT FOURWAY STOP INTO ONYX DRIVE, TURN LEFT INTO CARLTONVILLE MAIN TAXI RANK, DROP OFF AND LOAD.RETURN USING SAME ROUTE
- 7.2.1.1 RANDFONTEIN STATION MAIN TAXI RANK (Origin), BARAGWANATH MAIN TAXI RANK (JOHANNESBURG) (Destination) - GPWRDMRATOA1620(1001G11001GE10050260)FROM RANDFONTEIN STATION MAIN TAXI RANK, LOAD, TURN RIGHT INTO STATION STREET, TURN LEFT INTO SUTHERLAND, PROCEED AND TURN RIGHT INTO R28, PROCEED AND TURN LEFT INTO R559, PROCEED AND TURN LEFT INTO ROODEPOORT ROAD, PROCEED UNTIL T-JUNCTION, TURN RIGHT INTO R558, PROCEED TO PROTEA GLEN, DROP OFF, PROCEED AND TURN LEFT INTO REDCURREN STREET, DROP OFF, PROCEED INTO NDABA ROAD, PROCEED TO T-JUNCTION, DROP OFF, TURN LEFT INTO OLD POSCHEFSTROOM ROAD, PROCEED AND TURN LEFT INTO BARAGWANATH MAIN

TAXI RANK, DROP OFF AND LOAD.

RETURN BACK USING SAME ROUTE.

7.2.1.1 RANDFONTEIN STATION MAIN TAXI RANK (Origin), PARK CITY MAIN TAXI RANK (Johannesburg) (Destination) -GPWRDMRATOA1604(1001G11000Z710050239)DEPARTURE FROM RANDFONTEIN STATION MAIN TAXI RANK, LOAD, TURN LEFT INTO RAILWAY STREET, PROCEED AND TURN RIGHT INTO NINETH STREET PROCEED AND TURN LEFT INTO R28 (MAIN REEF ROAD) UP TO THE ROBOTS, TURN RIGHT INTO R41, PROCEED AND PASS RIETVALLEI, PROCEED PASS LERATONG FOUR-WAY STOP, PROCEED PASS WITPOORTJIE, PROCEED PASS ROODEPOORT, PROCEED PASS ROBERTVILLE DROP OFF, PROCEED HIGHGATE DROP OFF, PROCEED PASS CRISIS STATION DROP OFF, PROCEED PASS LANGLAAGTE STATION, PROCEED PASS FORDSBURG, DROP OFF, PROCEED INTO MARKET STREET, PROCEED PASS WEST STREET DROP OFF, PROCEED PASS SOUR STREET, PROCEED PASS TO LOVEDAY STREET DROP OFF, PROCEED TO RISSIK STREET, DROP OFF, PROCEED TO KERK STREET DROP OFF, PROCEED AND TURN RIGHT INTO DE VILILERS, TURN LEFT INTO WANDERERS MAIN TAXI RANK, DROP OFF AND LOAD.

RETURN FROM PARK CITY TAXI RANK, TURN LEFT INTO WANDERERS STREET LEFT INTO WOLMARANS, PROCEED AND JOIN SMITH STREET, PROCEED AND JOIN M2 WEST, PROCEED TO MAIN REEF ROAD IN ROODEPOORT, PROCEED TO R41 UP TO RANDFONTEIN MAIN REEF ROAD, TURN LEFT INTO R28, TURN RIGHT INTO 8TH STREET TURN LEFT INTO RAILWAY STREET, TURN RIGHT INTO RANDFONTEIN MAIN TAXI RANK.

7.2.1.1 MOHLAKENG MAIN TAXI RANK (@ Four Square shopping complex) (Origin), RANDFONTEIN STATION MAIN TAXI RANK (and Village Street Taxi Rank) (Destination) - GPWRDMRATOA1601(1001FZ1001G000050240)FROM MOHLAKENG FOUR SQUARE MAIN TAXI RANK, LOAD, TURN LEFT INTO RALERATA STREET AND PROCEED THROUGH RALERATA STREET AND TURN LEFT INTO R559, AT 4-WAY STOP TURN RIGHT INTO R28, TURN RIGHT INTO FIRST STREET, PROCEED AND TURN LEFT INTO FEDLER STREET, TURN LEFT INTO RANDFONTEIN STATION MAIN TAXI RANK, DROP OFF AND LOAD. RETURN SAME ROUTE

ALTERNATIVELY AFTER R28, PROCEED AND TURN LEFT INTO SECOND STREET, TURN RIGHT INTO VILLAGE STREET, DROP OFF AND LOAD AT VILLAGE TAXI RANK, PROCEED AND TURN LEFT INTO SUTHERLAND STREET, PROCEED AND TURN RIGHT INTO FEDLER STREET AND TURN LEFT INTO THE RANDFONTEIN STATION MAIN TAXI RANK, DROP OFF AND LOAD.

AND RETURN BACK ON THE SAME ROUTE.

1) AOGPGP0126571 2) JK SEGATLHE 6306020579087	3) 10657 EXT 6, KAGISO, MOGALE CITY, 1754
9	GREATER KRUGERSDORP TAXI ASSOCIATION
 4) not available New OL 6) 	5) 1 x 15 (Seating) Gazette Number: GPGWR370 (11 Mar 2019)

7.1.) Proposed List of Routes

7.1.1.) Minibus taxi-type service

- 7.1.1.1. KAGISO MAIN TAXI RANK (SONOP GARAGE) (Origin), Kagiso Ext 12 Main Taxi Rank (Destination) -GPWRDMGKTA0411(1001F91001FC00050146)FROM KAGISO SONOP MAIN RANK, LOAD TURN RIGHT INTO SEBENZISA STREET, TURN RIGHT TO GEBA STREET, PROCEED PASS MAIN REEF ROAD UNTIL KAGISO EXT 12 MAIN TAXI RANK, DROP OFF AND PICK UP, TURN LEFT INTO SANPIPER STREET, PROCEED TO SWANNEVILLE AND DROP OFF ALONG THE ROUTE. RETURN TO KAGISO SONOP ON THE SAME ROUTE
- 7.1.1.2. Kagiso Main Taxi Rank (Kagiso) (Origin), Witpoortjie Shopping Center Temporary allocated Taxi Rank (Destination) -GPWRDMGKTA0402(1000CB1001F500050147)FROM KAGISO MAIN TAXI RANK, LOAD, TURN RIGHT INTO SEBENZISA DRIVE, TURN LEFT INTO GEBA STREET, TURN RIGHT INTO ADCOCK STREET, TURN RIGHT INTO SHANON STREET, TURN LEFT INTO BELL STREET, PROCEED AND TURN RIGHT INTO DUBLIN STREET, PROCEED AND TURN RIGHT INTO OLIVER STREET, TURN RIGHT INTO WITPOORTJIE SHOPPING CENTER TEMPORARY ALLOCATED TAXI RANK. DROP OFF AND LOAD AND RETURN BACK USING SAME ROUTE.
- 7.1.1.3. Kagiso Main Taxi Rank (Kagiso) (Origin), Vlakfontein Temporary Allocated Taxi Rank (Destination) -GPWRDMGKTA0401(1000CB1001F310050148)FROM KAGISO MAIN TAXI RANK, LOAD, TURN RIGHT INTO SEBENZISA DRIVE, TURN LEFT INTO GEBA STREET, PROCEED AND TURN RIGHT INTO JACOB STREET, TURN RIGHT INTO ADCOCK STREET, PROCEED INTO IMPALA ROAD, PROCEED TO VLAKFONTEIN TEMPORARY ALLOCATED TAXI RANK, DROP OFF AND LOAD AND RETURN USING SAME ROUTE

- 7.1.1.4. KAGISO EXT 8 TEMPORARY ALLOCATED TAXI RANK (OTLEGA STREET) (Origin), Leratong Hospital Main Taxi Rank (Destination) - GPWRDMGKTA0422(1001FG1000C000050149)FROM KAGISO EXT 8 TEMPORARY ALLOCATED TAXI RANK, LOAD, PROCEED INTO OTLEGA STREET, TURN LEFT INTO GEBA STREET, TURN RIGHT INTO JACOB STREET, TURN RIGHT INTO ADCOCK STREET, TURN RIGHT INTO LERATONG HOSPITAL MAIN TAXI RANK, DROP OFF AND LOAD.RETURN USING THE SAME ROUTE
- 7.1.1.5. KAGISO MAIN TAXI RANK (SONOP GARAGE) (Origin), Johannesburg Temporary allocated Taxi Rank (C/o Plein and King George Street) (Destination) - GPWRDMGKTA0404(1001F91001F710050136)FROM KAGISO MAIN TAXI RANK, LOAD, TURN RIGHT INTO KAGISO AVENUE, PROCEED AND JOIN TUDOR ROAD. TURN LEFT INTO STATION STREET AND TURN RIGHT INTO WINDSOR ROAD, PROCEED AND TURN LEFT INTO LUIPAARD STREET, TURN RIGHT INTO BARRAT ROAD, PROCEED INTO ONTDEKKERS ROAD, PROCEED INTO SMITH STREET, TURN RIGHT INTO KING GEORGE STREET, TURN RIGHT INTO NOORD STREET, DROP OFF AND LOAD.
- 7.1.1.6. Kagiso Main Taxi Rank (Kagiso) (Origin), Chamdor Industrial area (* Round route back to origin) (Destination) -GPWRDMGKTA0403(1000CB1001F600050137)FROM KAGISO MAIN TAXI RANK, LOAD, TURN RIGHT INTO KAGISO AVENUE, TURN RIGHT INTO JACOB STREET, PROCEED AND TURN LEFT INTO FRANSEN STREET, PROCEED AND TURN RIGHT INTO MACLEAN STREET, TURN RIGHT INTO ADCOCK STREET IN CHAMDOR, DROP OFF AND LOAD, TURN BACK AND RETURN BACK USING SAME ROUTE TO KAGISO MAIN TAXI RANK.
- 7.1.1.7. Leratong Hospital Main Taxi Rank (Origin), WITPOORTJIE SHOPPING CENTER MAIN TAXI RANK (Destination) -GPWRDMGKTA0420(1000CO1001FI00050138)FROM LERATONG HOSPITAL MAIN TAXI RANK, LOAD, TURN LEFT INTO ADCOCK STREET, TURN RIGHT INTO SHANNON STREET, TURN LEFT INTO BELL STREET, TURN RIGHT INTO DUBLIN STREET AND TURN RIGHT INTO OLIVER STREET, PROCEED UNTIL PICK N' PAY SHOPPING CENTRE, DROP OFF AND LOAD. RETURN BACK USING SAME ROUTE
- 7.1.1.8. Leratong Hospital Main Taxi Rank (Origin), CHAMDOR DROP OFF AND PICK UP POINT AT FRANSEN STREET (Destination) - GPWRDMGKTA0412(1000CO1001FD00050139)FROM LERATONG HOSPITAL MAIN TAXI RANK, LOAD, TURN LEFT INTO ADCOCK STREET, TURN LEFT INTO MCLEAN STREET, PROCEED AND TURN LEFT INTO FRANSEN STREET, TURN LEFT INTO JACOB STREET AND TURN RIGHT INTO ADCOCK AVENUE, PROCEED AND TURN RIGHT INTO LERATONG HOSPITAL MAIN TAXI RANK.DROP OFF AND PICK UP ALONG THE ROUTE
- 7.1.1.9. KAGISO MAIN TAXI RANK (SONOP GARAGE) (Origin), LERATONG HOSPITAL MAIN TAXI RANK (Destination) -GPWRDMGKTA0410(1001F91001FB00050140)FROM KAGISO SONOP MAIN TAXI RANK, LOAD, TURN RIGHT INTO SEBENZISA STREET, TURN LEFT INTO MOOROSI, TURN LEFT INTO THEMBA STREET, AND TURN LEFT INTO KAGISO AVENUE, AND TURN RIGHT INTO SEBENZISA STREET, AND TURN LEFT INTO GEBA STREET, AND TURN RIGHT INTO JACOB STREET, AND TURN RIGHT INTO ADCOCK STREET, AND ENTER THE LERATONG HOSPITAL MAIN TAXI RANK, DROP OFF AND LOAD AND RETURN USING SAME ROUTE.
- 7.1.1.1 KAGISO MAIN TAXI RANK (SONOP GARAGE) (Origin), PRETORIA STATION MAIN TAXI RANK (BOSMAN STREET) (Destination) - GPWRDMGKTA0407(1001F91001FJ10050141)FROM KAGISO SONOP MAIN TAXI RANK, LOAD, TURN RIGHT INTO KAGISO AVENUE, TURN LEFT INTO STATION ROAD, TURN LEFT INTO WINDSOR STREET, TURN RIGHT INTO PARDEKRAAL ROAD, TURN LEFT INTO LUIPAARD STREET, TURN RIGHT INTO MARKET, PROCEED INTO R28, PROCEED AND JOIN N14, PROCEED UNTIL YOU ENTER BEN SCHOEMAN ROAD, PROCEED AND ENTER PRETORIA AT C-MAXIMUM PRISON ON POTGIETER STREET, TURN RIGHT INTO JACOB MAREE STREET, PROCEED AND ENTER BOSMAN STREET MAIN TAXI RANK, DROP OFF AND LOAD,

ALTENATIVELY,

FROM POTGIETER STREET, TURN LEFT INTO PROES STREET, TURN LEFT INTO JERUSALEM STREET AND PROCEED TO MARABASTAD TAXI RANK, OFFLOAD ONLY AND RETURN BACK TO BOSMAN STATION MAIN TAXI RANK.RETURN BACK THE SAME ROUTE TO KAGISO SONOP MAIN TAXI RANK

7.1.1.1 KAGISO MAIN TAXI RANK (SONOP GARAGE) (Origin), KRUGERSDORP MAIN TAXI RANK (Pretoria Street) (Destination) - GPWRDMGKTA0409(1001F91000CD00050142)FROM KAGISO SONOP MAIN TAXI RANK, LOAD, TURN RIGHT INTO KAGISO AVENUE, PROCEED TO KAGISO 1, TURN RIGHT INTO DASTILE STREET, PROCEED AND TURN LEFT INTO AINSLIE AVENUE, PROCEED AND TURN LEFT INTO MACLEAN STREET, PROCEED AND TURN RIGHT INTO TUDOR ROAD, PROCEED AND TURN LEFT INTO STATION ROAD, PROCEED AND TURN LEFT INTO WINSOR ROAD, PROCEED AND TURN RIGHT INTO R28 PAARDEKRAAL ROAD, TURN LEFT INTO COMMISSIONER STREET, TURN RIGHT INTO FOUNTAIN STREET, PROCEED AND TURN RIGHT INTO PRETORIA STREET, PROCEED AND ENTER THE KRUGERSDORP PRETORIA STREET MAIN TAXI RANK, DROP OF AND LOAD.

ALTERNATIVE ROUTE:

FROM CNR SEBENZISA AND KAGISO DRIVE MINI RANK, TURN LEFT INTO SEBENZISA DRIVE, PROCEED AND PASS KAGISO AVENUE, PROCEED AND TURN LEFT INTO MOOROSI STREET, PROCEED AND TURN LEFT INTO THEMBA DRIVE, PROCEED AND TURN LEFT INTO KAGISO AVENUE, PROCEED AND TURN LEFT INTO OTLEGA DRIVE, PROCEED AND TURN RIGHT INTO K13, PROCEED INTO PAARDEKRAAL DRIVE R28, PROCEED AND TURN LEFT INTO LUIPAARD STREET, PROCEED AND TURN RIGHT INTO MARKET STREET, PROCEED AND TURN LEFT INTO COMMISSIONER STREET,PROCEED AND TURN RIGHT INTO FOUNTAIN STREET, PROCEED

AND TURN RIGHT INTO PRETORIA STREET. PROCEED AND ENTER THE KRUGERSDORP PRETORIA STREET MAIN TAXI RANK

RETURN USING SAME ROUTES

- 7.1.1.1 KAGISO MAIN TAXI RANK (SONOP GARAGE) (Origin), LUIPAARDSVLEI STATION MAIN TAXI RANK (Destination) -GPWRDMGKTA0408(1001F91000CV00050143)FROM KAGISO SONOP MAIN TAXI RANK, LOAD, TURN RIGHT INTO KAGISO AVENUE, PROCEED TO KAGISO 1, TURN RIGHT INTO DASTILE STREET, PROCEED AND TURN LEFT INTO AINSLIE AVENUE, PROCEED AND TURN LEFT INTO MACLEAN STREET, PROCEED AND TURN RIGHT INTO TUDOR ROAD, PROCEED AND TURN LEFT INTO STATION ROAD, PROCEED AND TURN RIGHT INTO WINSOR ROAD, PROCEED AND TURN LEFT MAIN REEF ROAD, PROCEED AND TURN RIGHT INTO BARRAT ROAD, PROCEED AND TURN RIGHT INTO THE LUIPAARDSVLEI STATION MAIN TAXI RANK, DROP OFF AND LOAD. RETURN THE SAME ROUTE DROP OFF AND PICK UP ALONG THE ROUTE.
- 7.1.1.1 KAGISO MAIN TAXI RANK (SONOP GARAGE) (Origin), Monument Shopping Center Taxi Rank (Krugersdorp) (Destination) - GPWRDMGKTA0405(1001F91000CW00050144)FROM KAGIŠO SONOP MAIN TAXI RANK, LOAD, TURN RIGHT INTO KAGISO AVENUE, PROCEED TO KAGISO 1, TURN RIGHT INTO DASTILE STREET, PROCEED AND TURN LEFT INTO AINSLIE AVE, PROCEED AND TURN LEFT INTO MACLEAN STREET, PROCEED AND TURN RIGHT INTO TUDOR ROAD, PROCEED AND TURN LEFT INTO STATION ROAD, PROCEED AND TURN RIGHT INTO WINSOR ROAD, PROCEED AND TURN LEFT MAIN REEF ROAD, PROCEED AND TURN RIGHT INTO BARRAT ROAD. TURN LEFT RESNICK STREET. PROCEED AND TURN LEFT INTO VOORTREKKER ROAD. PROCEED AND TURN RIGHT INTO ATHOS CENTER TEMPORARY ALLOCATED TAXI RANK DROP OFF AND LOAD AND RETURN BACK USING SAME ROUTE.
- 7.1.1.1 KAGISO MAIN TAXI RANK (SONOP GARAGE) (Origin), Westgate Main Taxi Rank (Roodepoort) (Destination) -GPWRDMGKTA0406(1001F91001F810050145)FROM KAGISO SONOP MAIN TAXI RANK, LOAD, TURN RIGHT INTO KAGISO AVENUE, PROCEED INTO TUDOR ROAD, PROCEED AND TURN LEFT INTO STATION STREET, TURN LEFT INTO WINDSOR ROAD, AND TURN LEFT INTO LUIPAARD ROAD, PROCEED AND TURN RIGHT INTO BARRAT ROAD, TURN RIGHT INTO ONTDEKKERS ROAD, PROCEED AND TURN RIGHT INTO BOONEY-DOONE STREET, TURN RIGHT INTO WEST GATE SHOPPING CENTRE MAIN TAXI RANK. DROP OFF AND LOAD RETURN BACK USING SAME ROUTE DROP OFF AND LOAD AT WILRO GATE AND PRINCESS CROSSING ON FORWARD AND RETURN TRIPS.
- 7.1.1.1 Kagiso Ext 12 Main Taxi Rank (Origin), Leratong Hospital Main Taxi Rank (Destination) -GPWRDMGKTA0418(1001FC1000CO00050130)FROM KAGISO EXT 12 MAIN TAXI RANK, LOAD, TURN RIGHT INTO GEBA STREET, PROCEED AND TURN RIGHT INTO MAIN REEF ROAD, PROCEED AND TURN LEFT INTO ADCOCK STREET, TURN LEFT INTO THE LERATONG HOSPITAL MAIN TAXI RANK, DROP OFF AND LOAD.RETURN BACK USING SAME ROUTE
- 7.1.1.1 Kagiso Ext 12 Main Taxi Rank (Origin), CHAMDOR PILLANS STREET DROP OFF AND PICK UP POINT (Destination) -GPWRDMGKTA0419(1001FC1001FÉ00050131)FROM KAGISO EXT 12 MAIN TAXI RANK, LOAD, TURN RIGHT INTO GEBA STREET, TURN LEFT INTO JACOB STREET, PROCEED AND TURN RIGHT INTO FRANSEN STREET, TURN LEFT INTO MCLEAN STREET AND TURN LEFT INTO PILLANS STREET, DROP OFF AND LOAD, PROCEED AND TURN LEFT INTO JACOB STREET, TURN RIGHT INTO GEBA AND PROCEED TO KAGISO EXT 12 MAIN TAXI RANK.
- 7.1.1.1 KAGISO EXT 12, 13, 14 MAIN TAXI RANK AT GEBA STREET (Origin), Monument Shopping Center Taxi Rank (Krugersdorp) (Destination) - GPWRDMGKTA0417(1001FF1000CW00050132)FROM KAGIŠO EXT 12, 13, 14 MAIN TAXI RANK AT GEBA STREET, LOAD, TURN RIGHT INTO GEBA STREET, TURN LEFT INTO JACOB STREET, AND TURN RIGHT FRASEN STREET, TURN RIGHT INTO MCLEAN, TURN LEFT INTO ADCOCK STREET, PROCEED PASS MAIN STREET, TURN RIGHT INTO BARRAT STREET, TURN LEFT INTO VOORTREKKER ROAD, PROCEED AND TURN RIGHT INTO MONUMENT SHOPPING COMPLEX MAIN TAXI RANK, DROP OFF AND LOAD, RETURN USING THE SAME ROUTE BACK TO KAGISO EXT 12, 13 AND 14 TAXI RANK AT GEBA STREET.
- 7.1.1.1 KAGISO EXT 6 TEMPORARY ALLOCATED TAXI RANK (BOMENO STREET) (Origin), LERATONG HOSPITAL MAIN TAXI RANK (Destination) - GPWRDMGKTA0421(1001FH1001FB00050133)FROM KAGISO EXT 6 TEMPORARY ALLOCATED TAXI RANK, LOAD, PROCEED INTO BOMENO STREET, TURN LEFT INTO UTHWANONG STREET, PROCEED AND TURN RIGHT INTO GEBA STREET, TURN LEFT INTO MAIN REEF ROAD, TURN LEFT INTO ADCOCK STREET, PROCEED AND TURN LEFT INTO LERATONG HOSPITAL MAIN TAXI RANK, DROP OFF AND LOAD.RETURN USING SAME ROUTE.
- 7.1.1.1 Kagiso Ext 12 Main Taxi Rank (Origin), LUIPAARDSVLEI STATION MAIN TAXI RANK (Destination) -GPWRDMGKTA0416(1001FC1000CV00050134)FROM KAGISO EXT.12 MAIN TAXI RANK, LOAD, TURN RIGHT INTO GEBA STREET, PROCEED AND TURN LEFT INTO JACOB STREET, PROCEED AND TURN RIGHT INTO FRANSEN STREET, PROCEED AND TURN RIGHT INTO MACLEAN STREET, PROCEED AND TURN LEFT INTO ADCOCK STREET, PROCEED PASS MAIN REEF ROAD, TURN LEFT INTO BARRAT ROAD, TURN LEFT INTO THE LUIPAARDSVLEI STATION MAIN TAXI RANK, DROP OFF AND LOAD. RETURN USING THE SAME ROUTE BACK TO KAGISO MAIN TAXI RANK

7.1.1.2 Kagiso Main Taxi Rank (Kagiso) (Origin), Leratong Hospital Main Taxi Rank (Destination) -GPWRDMGKTA0423(1000CB1000C000050135)FROM KAGISO MAIN TAXI RANK, LOAD, TURN LEFT INTO KAGISO AVENUE, PROCEED TO KAGISO MALL, DROP OFF, TURN LEFT INTO MAIN REEF AND TURN LEFT NTO ADCOCK STREET, PROCEED AND TURN LEFT INTO LERATONG HOSPITAL MAIN TAXI RANK, DROP OFF AND LOAD. RETURN USING SAME ROUTE.

1) AOGPGP0126595 2) M.S. TSOTETSI 8210050986089 8	3) 10703 ULTLWANONG STREET EXT 6, KRUGERSDORP, WEST RAND, 1954 KAGISO JHB BARA TRANSPORT SERVICES
4) LGPGP0155241 Transfer of OL6)	5) 1 x 15 (Seating) Gazette Number: GPGWR370 (11 Mar 2019)

7.1.) Proposed List of Routes

7.1.1.) Minibus taxi-type service

7.1.1.1. LERATONG HOSPITAL MAIN TAXI RANK (Origin), JOHANNESBURG PARK CITY MAIN TAXI RANK (Destination) -GPWRDMKJBTS0601(1001H91001KS10053947)DEPART FROM LERATONG HOSPITAL MAIN TAXI RANK, TURN RIGHT INTO ADCOCK STREET, PROCEED TO THE INTERCECTION AND TURN LEFT INTO MAIN REEF ROAD, PROCEED PASS ROODEPOORT, PASS ROBERTSVILLE, PASS STORMHILL, PASS HIGH GATE SHOPPING CENTER, PROCEED WITH R41 PASS CRISIS, PAS FORDSBURG, PROCEDD PASS JHB CENTRAL POLICE STATION INTO MARKET STREET, TURN LEFT INTO SOUR STREET, PROCEED AND TURN RIGHT INTO BREE STREE, PROCEED AND TURN LEFT INTO RISSIK STREET, TURN RIGHT INTO DE VILLIERS STREET, TURN LEFT INTO WANDERES STREET, PROCEED INTO JHB PARK CITY MAIN TAXI RANK.

RETURN TRIP: TURN RIGHT INTO WONDERES STREET, TURN RIGHT INTO DE VILLIERS, TURN RIGHT INTO RISSKIK, PROCEED AND TURN LEFT INTO WOLMARANS STREET, PROCEED AND TURN RIGHT INTO MI SOUTH, TURN RIGHT INTO M2 WEST ROODEPORT, PROCEED INTO MAIN REEF ROAD AND TURN RIGHT INTO ADCOCK STREET AND TURN LEFT INTO LERATONG HOSPITAL MAIN TAXI RANK DURING THE TRIPS, BOTH TO AND FROM THERE ARE DROP OFFS AND LOADS.

7.1.1.2. KRUGERSDORP STATION MAIN TAXI RANK (Origin), JOHANNESBURG PARK CENTRAL TAXI RANK/JACK MINCER (Destination) - GPWRDMKJBTS0602(1000CE1001KS10053948)DEPART FROM KRUGERSDORP STATION MAIN TAXI RANK,TURN RIGHT INTO MARKET STREET, PROCEED AND TURN RIGHT INTO LUIPARD STREET, PROCEED INTO MAIN ROAD, PROCEED AND PASS LUIPARDSVLEI STATION, PROCEED AND TURN RIGHT INTO ONDERKKERS ROAD, PROCEED RIGHT UP TO BRAAMFONTEIN, PROCEED INTO SMITH STREET, TURN RIGHT INTO HARRISON, TURN LEFT INTO DEVILLIERS, TURN LEFT INTO WONDERES AND LEFT INTO JHB PARK CITY MAIN TAXI RANK. BACK THE SAME ROUTE

DURING THE TRIPS, BOTH TO AND FROM THERE ARE DROP OFFS AND PICK-UPS, UP-TO AND AFTER HENDRIEK POTGIETER.

7.1.1.3. SWANNEVILLE (LUSAKA) EXT 2&3 MAIN TAXI RANK (Origin), JOHANNESBURG PARK CITY MAIN TAXI RANK (Destination) - GPWRDMKJBTS0603(1001HF1001KS10053949)DEPART FROM SWANNEVILLE (LUSAKA) EXT 2 AND 3, TURN RIGHT INTO THIRD AVENUE, PROCEED AND TURN LEFT INTO FIRST AVENUE, PROCEED AND TURN RIGHT INTO MAIN REEF ROAD RIGHT THROUGH TO JHB, PROCEED INTO MARKET STREET AND TURN LEFT INTO SOUR STREET, TURN RIGHT INTO BREE STREET AND TURN LEFT INTO RISSIK AND LEFT INTO WANDERES, TURN LEFT INTO THE PARK CITY MAIN TAXI RANK

RETURN TRIP :

FROM JHB PARK CITY MAIN TAXI RANK, TURN RIGHT INTO WANDERERS STREET, TURN RIGHT INTO DE VILIERS, TURN RIGHT INTO RISSIK STREET, PROCEED AND TURN LEFT INTO WOLMARANS STREET, PROCEED AND TURN RIGHT INTO M1 SOUTH, PROCEED AND TURN RIGHT INTO M2 WEST, PROCEED AND TURN LEFT INTO MAIN REEF ROAD STRAIGHT RIGHT THROUGH UNTILL YOU TURN LEFT INTO FIRST AVENUE, TURN RIGHT INTO THIRD AVENUE, TURN LEFT INTO THE SWANNEVILLE (LUSAKA) MAIN TAXI RANK EXT 2 AND

DURING THE TRIPS, BOTH TO AND FROM THERE ARE DROP OFFS AND PICK-UPS, UP-TO AND AFTER HIGH GATE SHOPPNG CENTER.

7.1.1.4. SWANEVILLE (LUSAKA) TEMPORARY ALLOCATED TAXI RANK AT THE BEGINNING OF SAN PIPER STREET (Origin), JOHANNESBURG PARK CITY MAIN TAXI RANK (Destination) -GPWRDMKJBTS0604(1001HF1001KS10053950)DEPART FROM SWANEVILLE(LUSAKA) TEMPORARY ALLOCATED

TAXI RANK AT THE BEGINNING OF SAN PIPER STREET, PROCEED AND TURN RIGHT INTO GEBA STREET, PROCEED AND TURN RIGHT INTO MAIN REEF ROAD RIGHT THROUGH TO JHB, PROCEED INTO MARKET STREET AND TURN LEFT INTO SAUER STREET, TURN RIGHT INTO BREE STREET AND TURN LEFT INTO RISSIK, TURN RIGHT INTO DE VILLIERS AND LEFT INTO WANDERES, TURN LEFT INTO THE PARK CITY MAIN TAXI RANK

RETURN TRIP :

FROM JHB PARK CITY MAIN TAXI RANK, TURN RIGHT INTO WANDERERS STREET, TURN RIGHT INTO DE VILIERS, TURN RIGHT INTO RISSIK STREET, PROCEED AND TURN LEFT INTO WOLMARANS STREET, PROCEED AND TURN RIGHT INTO M1 SOUTH, PROCEED AND TURN RIGHT INTO M2 WEST, PROCEED AND TURN LEFT INTO MAIN REEF ROAD STRAIGHT RIGHT THROUGH UNTILL YOU TURN LEFT INTO GEBA STREET, TURN LEFT INTO SAN PIPER STREET,PROCEED TO SWANEVILLE (LUSAKA) TEMPORARY ALLOCATED TAXI RANK AT THE BEGINNING OF SAN PIPER STREET.

DURING THE TRIPS, BOTH TO AND FROM THERE ARE DROP OFFS AND PICK-UPS, UP-TO HIGHGATE AND AFTER HIGHGATE ON RETURN TRIPS.

7.1.1.5. LERATONG HOSPITAL MAIN TAXI RANK (Origin), BARAGWANATH MAIN TAXI RANK (JOHANNESBURG) (Destination) - GPWRDMKJBTS0605(1001FB1001GE10053951)DEPART FROM LERATONG HOSPITAL MAIN TAXI RANK, TURN RIGHT INTO ADCOCK ROAD, PROCEED INTO IMPALA ROAD RIGHT THROUGH UP TO PROTEA GLEN, TURN LEFT BOULEVARD ROAD, PROCEED TO MDLALOSE ROAD, TURN RIGHT INTO NDABA STREET, TURN LEFT INTO M68, PROCEED RIGHT THROUGH UP TO BARAGWANATH HOSPTAL MAIN TAXI RANK. RETURN USING SAME ROUTE DURING THE TRIPS TO BARAGWANATH HOSPITAL MAIN TAXI RANK THERE IS ONLY OFFLOADING AND PICK-UPS ON RETURN TRIPS ONLY.

7.1.1.6. SWANEVILLE (LUSAKA) TEMPORARY ALLOCATED TAXI RANK AT THE BEGINNING OF SAN PIPER STREET (Origin), BARAGWANATH MAIN TAXI RANK (JOHANNESBURG) (Destination) -GPWRDMKJBTS0606(1001HF1001GE10053952)DEPART FROM SWANNEVILLE (LUSAKA) TEMPORARY ALLOCATED TAXI RANK AT THE BEGINNING OF SAN PIPER STREET, PROCEED AND TURN RIGHT INTO MAIN REEF ROAD, PRCEED AND TURN LEFT INTO IMPALA ROAD RIGHT THROUGH UP TO PROTEA GLEN, TURN LEFT INTO BOULEVARD ROAD, PROCEED TO MDLALOSE ROAD, TURN RIGHT INTO INDABA DRIVE, TURN LEFT INTO M68, PROCEED RIGHT THROUGH UP TO BARAGWANATH HOSPTAL MAIN TAXI RANK. RETURN USING SAME ROUTE DURING THE TRIPS TO BARAGWANATH HOSPITAL MAIN TAXI RANK THERE IS ONLY OFFLOADING AND

PICK-UPS ON RETURN TRIPS ONLY.

- 7.1.1.7. LERATONG HOSPITAL MAIN TAXI RANK (Origin), LENASIA STATION MAIN TAXI RANK (Destination) -GPWRDMKJBTS0607(1001FB1001HJ10053953)DEPART FROM LERATONG MAIN TAXI RANK, TURN RIGHT INTO ADCOCK ROAD, ENTER INTO IMPALA ROAD,PROCEED INTO R558, PASS GREEN VILLAGE AND PROTEA GLEN T-JUCTION, TURN LEFT INTO R559, CROSS POTCH ROAD. TURN LEFT INTO R558 TO LENZ/SYFERFONTEIN. PROCEED ON R558 LENS ROAD, CROSS OVER RAIL LINE AND TURN RIGHT INTO LENASIA DRIVE - INTO THE LENASIA STATION MAIN RANK ON THE LEFT. VARIOUS PICK-UPS AND DROP-OFFS ALONG THE ROAD TO AND FROM
- 7.1.1.8. SWANEVILLE (LUSAKA) TEMPORARY ALLOCATED TAXI RANK AT THE BEGINNING OF SAN PIPER STREET (Origin), RANDFONTEIN MAIN TAXI RANK (Destination) - GPWRDMKJBTS0608(1001HF1001G510053954)FROM SWANEVILLE MAIN TAXI RANK ROAD PASS EXT 12, ENTER GEBA STREET INTO KAGISO AVENUE, TURN LEFT INTO MAIN REEF ROAD, R41, PROCEED AND TURN RIGHT INTO M13, ALTERNATIVELY STRAIGHT THROUGHT R41 UNTIL YOU ENTER OLD MAIN REEF ROAD, ENTER AZAADVILLE, TURN LEFT INTO TAJ MAHAL, TURN RIGHT INTO AZAADVILE AVE, TURN RIGHT INTO OLD MAIN REEF ROAD, PASS PONGWENI, TURN LEFT INTO MAIN REEF R28, TURN INTO CEMETRY RD, LEFT INTO RAILWAY STREET, TURN RIGHT INTO SUTHERLAND, TURN RIGHT INTO THE STATION MAIN TAXI RANK. RETURN BACK THE SAME ROUTE.

DROP OFF IN AZAADVILLE ON FORWARD TRIP AND PICK UP ON RETURN TRIP.

7.1.1.9. SWANNEVILLE (LUSAKA) EXT 2&3 MAIN TAXI RANK (Origin), RANDFONTEIN STATION MAIN TAXI RANK (Destination) - GPWRDMKJBTS0609(1001HF1001G110053955)FORM SWANNEVILLE (LUSAKA) EXT2 & 3 MAIN TAXI RANK, TURN RIGHT INTO THIRD AVE, TURN LEFT INTO FIRST AVE, TURN LEFT INTO MAIN FEEF RD R41, PROCEED AND TURN LEFT INTO MALGHUM RD, PASS RANDFONTEIN POLICE STATION INTO SUTHERLAND AVE, TURN RIGHT INTO STATION RD INTO MAIN RANK

RETURN ROUTE: FROM THE STATION MAIN RANK TURN LEFT INTPO STATION MAIN RD, ENTER RAILWAY
44

STREET, TURN RIGHT INTO 9TH STREET TURN LEFT INTO MAIN REEF RD R28, TURN RIGHT INTO MAIN REEF RD R41, TURN RIGHT INTO FIRST AVE, TURN RIGHT INTO THIRD AVE AND ENTER THE MAIN RANK

FROM MALGHUM RD DROP OFF ONLY ALONG THE RD ON THE FOWARD TRI, BACK TRIPS PICK-UPS ONLY AS FROM R41

7.1.1.1 SWANNEVILLE (LUSAKA) EXT 2&3 MAIN TAXI RANK (Origin), KRUGERSDORP PRETORIA STREET MAIN TAXI RANK (Destination) - GPWRDMKJBTS0610(1001HF1001GA00053956)FROM SWANNEVILLE (LUSAKA) MAIN TAXI RANK EXT 2 & 3, TURN RIGHT INTO FIRST AVENUE, PROCEED TO THE T-JUNCTION AND TURN RIGHT INTO R41, TURN LEFT INTO M13, PROCEED TO R28 AND TURN LEFT, TURN RIGHT INTO MONUMENT STREET, TURN RIGHT INTO KRUGER STREET, TURN LEFT INTO COMMISSIONER STREET, TURN RIGHT INTO FOUNTAIN STREET AND ENTER THE KRUGERSDORP PRETORIA STREET MAIN TAXI RANK.

RETURN TRIP

FROM KRUGERSDORP PRETORIA STREET MAIN TAXI RANK, TURN LEFT INTO PRETOIA STREET, TURN RIGHT INTO PARDEKRAAL AVENUE, PROCEED TO M13, TURN RIGHT INTO MAIN REEF RD R41, TURN LEFT INTO FIRST AVE, TURN RIGHT INTO THIRD AVE LEADING TO THE SWANNEVILLE (LUSAKA) MAIN TAXI RANK EXT 2 AND 3

FORWAD PICK UP ALONG THE ROUTE TO KRUGERSDORP, ON RETURN TRIP START PICK UP FROM M13.

7.1.1.1 SWANEVILLE (LUSAKA) TEMPORARY ALLOCATED TAXI RANK AT THE BEGINNING OF SAN PIPER STREET (Origin), LERATONG HOSPITAL MAIN TAXI RANK (Destination) -GPWRDMKJBTS0611(1001HF1001FB00053957)FROM SWANEVILLE (LUSAKA) TEMPORARY ALLOCATED TAXI RANKB AT THE BEGINNING OF SAN PIPER STREET , ENTER SAN PIPER, PASS EXT 12, TURN RIGHT GEBA STREET, TURN RIGHT INTO MAIN REEF RD R41, TURN LEFT INTO ADCOCK, TURN LEFT INTO THE LERATONG HOSPITAL MAIN TAXI RANK

FROM, TURN RIGHT INTO ADCOCK, TURN RIGHT INTO MAIN REEF RD R41, TURN LEFT INTO GEBA TREET, TURN LEFT INTO SAN PIPER AND ENTER THE SWANNEVILLVE (LUSAKA) TEMPORARY ALLOCATED MAIN TAXI RANK AT THE BEGINING

LEFT ONTO SWANEVILLE ROAD VIA EXTENSION 12, TURN RIGHT INTO MAIN REEF ROAD R41, TURN LEFT INTO IMPALA ROAD RANK ON THE LEFT SIDE SAME IN RETURN.

PICK UP ON FORWARD TRIP AND RETURN TRIP ALONG THE ROUTE

 7.1.1.1 SWANNEVILLE (LUSAKA) EXT 2&3 MAIN TAXI RANK (Origin), LERATONG HOSPITAL MAIN TAXI RANK (Destination)

 GPWRDMKJBTS0612(1001HF1001FB00053958)FROM SWANNEVILLE (LUSAKA) MAIN TAXI RANK EXT 2 & 3 , TURN RIGHT INTO 3RD, TURN LEFT INTO 1ST AVE, TURN RIGHT INTO R41 MAIN REEF RD, PASS EXT12, PROCEED TO LERATONG HOSPITAL, TURN LEFT INTO ADCOCK, TURN LEFT INTO LERATONG HOSPITAL MAIN TAXI RANK

RETURN ROUTE,

FROM THE LERATON HOSPITAL MAIN TAXI RANK, TURN RIGHT INTO ADCOCK, TURN RIGHT INTO MAIN REEF R41, PROCEED ALONG R41, TURN LEFT INTO 1ST, TURN RIGHT INTO 3RD AVE AND ENTER ENTER SWANNEVILLE (LUSAKA) MAIN TAXI RANK EXT 2 & 3

FORWARD AND RETURN TRIPS DROP OFFS AND PICK UPS ALONG THE ROUTE

7.1.1.1 SWANEVILLE (LUSAKA) TEMPORARY ALLOCATED TAXI RANK AT THE BEGINNING OF SAN PIPER STREET (Origin), ROODEPOORT AT LAPIES TEMPORARY TAXI RANK IN VAN WYK STREET (Destination) -GPWRDMKJBTS0613(1001HF1001HI10053959)FROM SWANNEVILLE TEMPORARY ALLOCATED TAXI RANK AT THE BEGINNING OF SAN PIPER STREET, PROCEED AND TURN RIGHT INTO GEBA STREET, PASS EXT 12 TURN RIGHT INTO MAIN REEF RD R41, PASS WITPOORTJIE INTO ROODEPOORT, TURN LEFT INTO DURBAN DEEP CROSSING INTO GUSTAV RD, TURN LEFT INTO GOUD, JOIN HADEL STREET, TURN RIGHT INTO PRESIDENT SQUARE STREET, JOIN VAN WYK, ENTER TEMPORARY RANK AT CONER VAN WYK AND GOVERNMENT STREETS,

RETURN,

FROM ROODEPOORT AT LAPIES TEMPORARY TAXI RAXI RANK IN VAN WYK STREET TURN RIGHT INTO GOV STREET, TURN RIGHT INTO MARE STREET, TURN LEFT INTO GUSTAV, TURN RIGHT INTO MAIN REEF RD R41, PROCEED ALONG R41, TURN LEFT INTO GEBA STREET, TURN LEFT INTO SAN PIPER AND ENTER SWANNEVILLE TEMPORARY ALLOCATED TAXI RANK AT THE BEGINNING OF SAN PIPER STREET

PICK UPS AND DROP OFFS ON BOTH FORWARD AND RETURN TRIPS ALONG THE ROUTE

7.1.1.1 SWANNEVILLE (LUSAKA) EXT 2&3 MAIN TAXI RANK (Origin), KRUGERSDORP (PRETORIUS STREET) TAXI RANK (Destination) - GPWRDMKJBTS0614(1001HF1000CE00053960)FROM RIETVLEI EXT 1 VIA EXT 2 & 3, TURN RIGHT INTO MAIN REEF ROAD, LEFT INTO K13 TO KRUGERSDORP, PRETORIUS STREET TAXI RANK. SAME IN RETURN

CANCELLED REFER TO ROUTE WRDM0152

7.1.1.1 TSEPISONG LOCATION EXT 1 MAIN TAXI RANK (Origin), BARAGWANATH MAIN TAXI RANK (JOHANNESBURG) (Destination) - GPWRDMKJBTS0615(1001HI1001GE00053962)FROM TSEPISONG LOCATION EXT 1 MAIN TAXI RANK, PROCEED TO EXT 2 MAIN RANK PICK UP POINT, PROCEED INTO IMPALA ROAD RIGHT THROUGH UP TO PROTEA GLEN, TURN LEFT INTO BOULEVARD ROAD, PROCEED TO MDLALOSE ROAD, TURN RIGHT INTO NDABA STREET, TURN LEFT INTO M68, PROCEED RIGHT THROUGH UP TO BARAGWANATH HOSPTAL MAIN TAXI RANK. RETURN USING SAME ROUTE DURING THE TRIPS TO BARAGWANATH HOSPITAL MAIN TAXI RANK THERE IS ONLY OFFLOADING AND PICK-UPS ON RETURN TRIPS ONLY.

7.1.1.1 TSEPISONG LOCATION EXT 1 MAIN TAXI RANK (Origin), JOHANNESBURG (FRAZER STREET) TEMPORARY ALLOCATED STREET (Destination) - GPWRDMKJBTS0616(1001HI1001RY00053963)FROM TSIPISONG LOCATION EXT 1 MAIN TAXI RANK, PROCEED TO EXT 2 MAIN RANK PICK UP POINT, PROCEED AND TURN LEFT INTO TO IMPALA RD, TURN RIGHT INTO MAIN REEF RD, PROCEED PASS ROODEPOORT, PASS ROBERTSVILLE, PASS STORMHILL, PASS HIGH GATE SHOPPING CENTER, PROCEED WITH R41 PASS CRISIS, PAS FORDSBURG, PROCEDD PASS JHB CENTRAL POLICE STATION INTO MARKET STREET, TURN LEFT INTO SOUR STREET, PROCEED AND TURN RIGHT INTO BREE STREET, TURN RIGHT INTO FRAZER STREET, ENTER TEMPORARY ALLOCATED TAXI RANK.

RETURN TRIP, TURN RIGHT INTO JEPPE, TURN RIGHT INTO SAUER STREET, STRAIGHT ALONG QUEEN ELIZABERTH BRIDGE, PROCEED AND TURN LEFT INTO WOLMARANS STREET, PROCEED AND TURN RIGHT INTO MI SOUTH, TURN RIGHT INTO M2 WEST ROODEPORT, PROCEED INTO MAIN REEF ROAD. TURN LEFT INTO IMPALA AND RIGHT INTO TSEPISONG LOCATION EXT 2 PICK UP POINT AND PROCEED TO EXT 1 MAIN TAXI RANK.

ON BACKWARD TRIP PICK UP FROM HIGHGATE, FORWARD TRIP ONLY OFFLOAD FROM HIGHGATE TO JHB

7.1.1.1 TSEPISONG LOCATION EXT 1 MAIN TAXI RANK (Origin), LENASIA MAIN TAXI RANK (Destination) -GPWRDMKJBTS0617(1001HI1001HJ00053964)FROM TSEPISONG LOCATION EXT 1 MAIN TAXI RANK, PROCEED TO EXT 2 MAIN RANK PICK UP POINT, ENTER INTO IMPALA ROAD,PROCEED INTO R558, PASS GREEN VILLAGE AND PROTEA GLEN T-JUCTION, TURN LEFT INTO R559, CROSS POTCH ROAD. TURN LEFT INTO R558 TO LENZ/SYFERFONTEIN. PROCEED ON R558 LENS ROAD, CROSS OVER RAIL LINE AND TURN RIGHT INTO LENASIA DRIVE - INTO THE LENASIA STATION MAIN RANK ON THE LEFT. RETURN BACK THE SAME ROUTE

VARIOUS PICK-UPS AND DROP-OFFS ALONG THE ROAD TO AND FROM

1) AOGPGP0126601 2) MABULANE VALOYI 8312025762080 4	3) 12218 ORITAIS STR, MOHLAKENG, RANDFONTEIN, 1759 RANDFONTEIN TAXI OWNERS ASSOCIATION
4) LGPGP0179076 Transfer of OL	5) 1 x 15 (Seating)
6)	Gazette Number: GPGWR370 (11 Mar 2019)

- 7.1.) Proposed List of Routes
- 7.1.1.) Minibus taxi-type service
- 7.1.1.1. MOHLAKENG MAIN TAXI RANK (@ Four Square shopping complex) (Origin), RANDFONTEIN STATION MAIN TAXI RANK (and Village Street Taxi Rank) (Destination) - GPWRDMRATOA1601(1001FZ1001G000050240)FROM MOHLAKENG FOUR SQUARE MAIN TAXI RANK, LOAD, TURN LEFT INTO RALERATA STREET AND PROCEED THROUGH RALERATA STREET AND TURN LEFT INTO R559, AT 4-WAY STOP TURN RIGHT INTO R28, TURN RIGHT INTO FIRST STREET, PROCEED AND TURN LEFT INTO FEDLER STREET, TURN LEFT INTO RANDFONTEIN STATION MAIN TAXI RANK, DROP OFF AND LOAD. RETURN SAME ROUTE

ALTERNATIVELY AFTER R28, PROCEED AND TURN LEFT INTO SECOND STREET, TURN RIGHT INTO VILLAGE STREET, DROP OFF AND LOAD AT VILLAGE TAXI RANK, PROCEED AND TURN LEFT INTO SUTHERLAND STREET, PROCEED AND TURN RIGHT INTO FEDLER STREET AND TURN LEFT INTO THE RANDFONTEIN STATION MAIN TAXI RANK, DROP OFF AND LOAD.

AND RETURN BACK ON THE SAME ROUTE.

7.1.1.2. RANDFONTEIN STATION MAIN TAXI RANK (Origin), BARAGWANATH MAIN TAXI RANK (JOHANNESBURG) (Destination) - GPWRDMRATOA1620(1001G11001GE10050260)FROM RANDFONTEIN STATION MAIN TAXI RANK, LOAD, TURN RIGHT INTO STATION STREET, TURN LEFT INTO SUTHERLAND, PROCEED AND TURN RIGHT INTO R28, PROCEED AND TURN LEFT INTO R559, PROCEED AND TURN LEFT INTO ROODEPOORT ROAD, PROCEED UNTIL T-JUNCTION, TURN RIGHT INTO R558, PROCEED TO PROTEA GLEN, DROP OFF, PROCEED AND TURN LEFT INTO REDCURREN STREET, DROP OFF, PROCEED INTO NDABA ROAD, PROCEED TO T-JUNCTION, DROP OFF, TURN LEFT INTO OLD POSCHEFSTROOM ROAD, PROCEED AND TURN LEFT INTO BARAGWANATH MAIN TAXI RANK, DROP OFF AND LOAD.

RETURN BACK USING SAME ROUTE.

- 7.1.1.3. RANDFONTEIN STATION MAIN TAXI RANK (Origin), BRANDVLEI MINI TEMPORARY ALLOCATED TAXI RANK (Destination) GPWRDMRATOA1609(1001G11001G600050258)FROM RANDFONTEIN STATION MAIN TAXI RANK, LOAD, TURN RIGHT INTO STATION STREET, TURN LEFT INTO SUTHERLAND STREET, PROCEED TURN LEFT INTO POLLOCK STREET, PROCEED INTO 6TH STREET, PROCEED, TURN RIGHT INTO UNIE STREET IN RANDGATE, DROP OFF AND LOAD, PROCEED TURN LEFT INTO STEGMAN, PROCEED TURN RIGHT INTO BOTHA, PROCEED JOIN R41 PAST MASTER SHOPPING COMPLEX, DROP OFF AND LOAD, PROCEED PAST SUNGATE, DROP OFF AND LOAD, PROCEED VERN ELANDSVLEI DROP OFF AND LOAD, PROCEED PAST RAND RIDGE DROP OFF AND LOAD, PROCEED UP TO FOURWAY STOP, PROCEED PASS BRADVLEI TEMPORARY ALLOCATED TAXI RANK AND TURN LEFT INTO N14, DROP OFF AND LOAD, PROCEED TURN LEFT TO VOLSTRUISE R41, PROCEED PAST BOTHA FARM DROP OFF AND LOAD, RETURN TO BRANVLEI TEMPORARY ALLOCATED TAXI RANK, DROP OFF AND LOAD AND BACK SAME ROUTE TO RANDFONTEIN STATION MAIN TAXI RANK
- 7.1.1.4. RANDFONTEIN STATION MAIN TAXI RANK (Origin), CARLETONVILLE MAIN TAXI RANK (Destination) -GPWRDMRATOA1613(1001G110000M10050259)FROM RANDFONTEIN STATION MAIN TAXI RANK, LOAD, TURN RIGHT INTO STATION STREET, TURN LEFT INTO SUTHERLAND STREET, TURN RIGHT INTO FEDLER, PROCEED AND TURN RIGHT INTO MERCEDES ROAD, PROCEED AND TURN RIGHT INTO R559, PROCEED PASS FINSBURY, PROCEED PASS HIGHWAY SPAR, PROCEED PASS VLEIKOP, PROCEED AND TURN RIGHT INTO R501, PROCEED PASS BLYBANK, PROCEED AND JOIN RAILWAY STREET, PROCEED AND TURN LEFT INTO ANNAN ROAD, PROCEED AND TURN RIGHT AT FOURWAY STOP INTO ONYX DRIVE, TURN LEFT INTO CARLTONVILLE MAIN TAXI RANK, DROP OFF AND LOAD.RETURN USING SAME ROUTE
- 7.1.1.5. RANDFONTEIN MAIN TAXI RANK (Origin), LENASIA MAIN TAXI RANK (JOHANNESBURG) (Destination) -GPWRDMRATOA1606(1001G51001FY10050256)FROM RANDFONTEIN STATION MAIN TAXI RANK, LOAD, TURN RIGHT INTO STATION STREET, TURN LEFT INTO SUTHERLAND STREET, PROCEED AND TURN RIGHT INTO R28, PROCEED AND TURN LEFT INTO R559, PROCEED AND TURN RIGHT INTO R558, PROCEED AND TURN LEFT INTO LENASIA ROAD, PROCEED AND CROSS RAILWAY LINE, PROCEED AND TURN RIGHT INTO LENASIA DRIVE, DROP OFF, PROCEED AND TURN LEFT INTO ROSE AVENUE, DROP OFF, TURN LEFT INTO LENASIA MAIN TAXI RANK. DROP OFF AND LOAD.RETURN SAME ROUTE
- 7.1.1.6. RANDFONTEIN STATION MAIN TAXI RANK (Origin), VEREENIGING MAIN TAXI RANK (Destination) -GPWRDMRATOA1611(1001G11001GD10050257)FROM RANDFONTEIN STATION MAIN TAXI RANK, LOAD, TURN RIGHT INTO STATION STREET, TURN LEFT INTO SUTHERLAND STREET, PROCEED AND TURN RIGHT INTO R28, PROCEED PASS MOHLAKENG TOWNSHIP, PROCEED PASS WESTONARIA, PROCEED PASS POORTJIE, PROCEED UNTIL T-JUNCTION, TURN RIGHT INTO GOLDEN HIGHWAY, TURN LEFT INTO MOSHOESHOE STREET IMMEDIATELY TURN RIGHT INTO ADAM ROAD, DROP OFF AND LOAD, PROCEED STRAIGHT TO SEBOKENG ZONE 14, DROP OFF AND LOAD, PROCEED TO VEREENIGING MAIN TAXI RANK ON BASE 24, DROP OFF AND LOAD.RETURN BACK WITH SAME ROUTE.
- 7.1.1.7. RANDFONTEIN STATION MAIN TAXI RANK (Origin), FINSBURY TEMPORARY ALLOCATED TAXI RANK (Destination) - GPWRDMRATOA1612(1001G11001G700050253)FROM RANDFONTEIN STATION MAIN TAXI RANK, LOAD, TURN RIGHT INTO STATION STREET, PROCEED AND TURN LEFT INTO 2ND STREET, PROCEED AND TURN RIGHT INTO FEDLER STREET, PROCEED AND TURN RIGHT INTO MERCEDES ROAD, PROCEED AND TURN RIGHT INTO R559, PROCEED UNTIL FOURWAY-STOP, TURN RIGHT KOPER STREET, TURN LEFT INTO AMATOLA STREET, DROP OFF AND LOAD, PROCEED AND TURN RIGHT INTO BLOUBERG STREET, DROP OFF AND LOAD, PROCEED AND TURN LEFT INTO HEXRIVIER, DROP OFF AND LOAD, PROCEED AND TURN RIGHT INTO DRAKENSBURG STREET, DROP OFF AND LOAD, PROCEED TO MARK STREET PASS FINSBURY TAXI RANK, DROP OFF AND LOAD, PROCEED AND TURN RIGHT INTO STATION STREET, DROP OFF AND LOAD, PROCEED AND TURN LEFT INTO R559, PROCEED AND TURN RIGHT INTO STATION STREET, DROP OFF AND LOAD, PROCEED AND TURN LEFT INTO R559, PROCEED PASS HIGHWAY SPAR, DROP OFF AND LOAD,

PROCEED TO VLEIKOP, DROP OFF AND LOAD, PROCEED UNTILL MARTINS FUNERAL PARLOUR. RETURN BACK THE SAME ROUTE, THROUGH FINSBURY TEMPORARY ALLOCATED TAXI RANK AND BACK TO RANDFONTEIN STATION MAIN TAXI RANK.

7.1.1.8. RANDFONTEIN STATION MAIN TAXI RANK (Origin), WESTONARIA MAIN TAXI RANK (DAVIES STREET) (Destination) - GPWRDMRATOA1618(1001G11000VO10050255)FROM RANDFONTEIN STATION MAIN TAXI RANK, LOAD, TURN RIGHT INTO STATION STREET, PROCEED AND TURN LEFT INTO SUTHERLAND STREET, PROCEED AND TURN RIGHT INTO MAIN REEF ROAD PROCEED EXITING RANDFONTEIN TOWN, PROCEED PASS MOHLAKENG, PROCEED PASS DONALDSON DAM, PROCEED PASS BEKKERSDAL ROAD, PROCEED AND TURN RIGHT INTO EDWARD STREET, DROP OFF, PROCEED TO FOURWAY STOP, DROP OFF, PROCEED PASS FOURWAY STOP, PROCEED INTO EDWARD STREET AND ENTER WESTONARIA MAIN TAXI RANK, DROP OFF AND LOAD.

RETURN ROUTE:

TURN RIGHT INTO FORBES STREET, TURN LEFT INTO BOTHA STREET, TURN RIGHT INTO EDWARDS, AND PROCEED ON SAME ROUTE AS ON FORWARD TRIP FROM HERE ONWARDS.

- 7.1.1.9. RANDFONTEIN STATION MAIN TAXI RANK (Origin), KRUGERSDORP STATION MAIN TAXI RANK (Destination) -GPWRDMRATOA1619(1001G11001GA10050250)FROM RANDFONTEIN STATION MAIN TAXI RANK, LOAD, TURN LEFT INTO RAILWAY STREET, PROCEED TO DELMAS 3-WAY STOP, TURN LEFT INTO R28 PASS UNCLE HARRY'S ROADHOUSE, DROP OFF AND LOAD, PROCEED TO ROBENSON STATION, DROP OFF AND LOAD, PROCEED TO MILLSIDE, DROP OFF AND LOAD, PROCEED TO WESTRAND MINE, DROP OFF AND LOAD, PROCEED AND TURN LEFT INTO MONUMENT STREET, PROCEED AND TURN RIGHT INTO STATION STREET, PROCEED TO KRUGERSDORP STATION RANK, PROCEED AND TURN LEFT INTO MARKET STREET, DROP OFF, PROCEED AND TURN LEFT INTO COMMISSIONER, PROCEED TO ACKERMANS STORE, DROP OFF, PROCEED AND TURN LEFT INTO MONUMENT STREET, PROCEED TO ACKERMANS STORE, DROP OFF, PROCEED AND TURN LEFT INTO MONUMENT STREET, PROCEED TO ACKERMANS STORE, DROP OFF, PROCEED AND TURN LEFT INTO MONUMENT STREET, PROCEED AND ENTER THE KRUGERSDORP STATION MAIN TAXI RANK, DROP OFF AND LOAD. BACK THE SAME ROUTE
- 7.1.1.1 RANDFONTEIN STATION MAIN TAXI RANK (Origin), WESTGATE SHOPPING MALL MAIN TAXI RANK (Destination) -GPWRDMRATOA1602(1001G11001GC10050251)FROM RANDFONTEIN STATION MAIN TAXI RANK, LOAD, TURN LEFT INTO RAILWAY STREET, TURN LEFT INTO MAIN REEF ROAD R28 AND PROCEED UNTIL ROBOTS, PROCEED AND JOIN WINDSOR ROAD, PROCEED AND TURN RIGHT INTO MAIN REEF ROAD TO ROODEPOORT, TURN LEFT INTO WILGESPRUIT ROAD, TURN RIGHT INTO WESTGATE SHOPPING COMPLEX AND TURN RIGHT AGAIN INTO THE WESTGATE MALL MAIN TAXI RANK, DROP OFF AND LOAD.RETURN USING SAME ROUTE
- 7.1.1.1 MOHLAKENG MAIN TAXI RANK (@ Four Square shopping complex) (Origin), COOKE 1,2 & 3 MINE MINI TAXI RANK (Destination) GPWRDMRATOA1622(1001FZ1001G800050248)FROM MOHLAKENG MAIN TAXI RANK AT FOURSQUARE SHOPPING MALL, LOAD, TURN RIGHT INTO RALERATA STREET, PROCEED PASS MUNICIPALITY OFFICES, PROCEED EXITING MOHLAKENG TOWNSHIP, TURN RIGHT INTO ZUURBEKOM ROAD, PROCEED PASS TOEKOMSRUS, PROCEED PASS MOHLAKENG EXTENSION SEVEN, PROCEED TURN RIGHT INTO COOKE 1 MINI TAXI RANK, DROP OFF AND LOAD, AND TURN BACK TO ZUURBEKOM ROAD, TURN RIGHT INTO ZUURBEKOM ROAD, PROCEED TURN RIGHT INTO ZUURBEKOM ROAD, PROCEED TURN RIGHT INTO ZUURBEKOM ROAD, PROCEED TURN RIGHT INTO COOKE 2 MINI TAXI RANK, DROP OFF AND LOAD, PROCEED TO COOKE 3 MINI TAXI RANK A TAX
- 7.1.1.1 MOHLAKENG MINI TAXI RANK (Origin), LERATONG HOSPITAL MAIN TAXI RANK (Destination) -GPWRDMRATOA1603(1001G31001FB10050249)FROM MOHLAKENG MINI RANK AT RALERATA STREET, LOAD, PROCEED TO RALERATA STREET, TURN LEFT INTO R559 AND AT 4-WAY STOP TURN RIGHT INTO R28, PROCEED TO MAIN REEF ROAD, TURN RIGHT INTO LISTER STREET, DROP OFF AND LOAD AT SIR ALBERT HOSPITAL, PROCEED TO BHONGWENI VILLAGE, DROP OFF AND LOAD, PROCEED AND TURN RIGHT INTO OLD MAIN REEF ROAD, PROCEED TO AZAADVILLE, DROP OFF AND LOAD, PROCEED PASS POWER STATION, DROP OFF AND LOAD AT KAGISO MALL, PROCEED, PROCEED UNTILL T-JUNCTION, TURN RIGHT INTO GEBA ROAD, PROCEED TO THE ROBOTS, DROP OFF AND LOAD, TURN LEFT INTO MAIN REEF ROAD. PROCEED AND TURN LEFT INTO ADCOCK ROAD, PROCEED AND TURN LEFT INTO LERATONG HOSPITAL MAIN TAXI RANK, DROP OFF AND LOAD. AND BACK THE SAME ROUTE

ALTERNATIVELY FROM MAIN REEF ROAD, PROCEED PASS LISTER STREET, PROCEED AND TURN RIGHT INTO OLD MAIN REEF ROAD AT UNCLE HARRY'S, PROCEED TO AZAADVILLE, DROP OFF AND LOAD, PROCEED PASS POWER STATION, DROP OFF AND LOAD AT KAGISO MALL, PROCEED, PROCEED UNTILL T-JUNCTION, TURN RIGHT INTO GEBA ROAD, PROCEED TO THE ROBOTS, DROP OFF AND LOAD, TURN LEFT INTO MAIN REEF ROAD. PROCEED AND TURN LEFT INTO ADCOCK ROAD, PROCEED AND TURN LEFT INTO LERATONG HOSPITAL MAIN TAXI RANK, DROP OFF AND LOAD. AND BACK THE SAME ROUTE

AFTER 8:30 AM: DEPARTURE COMMENSES FROM RANDFONTEIN STATION MAIN TAXI RANK AS FOLLOWS: TURN LEFT INTO RAILWAY STREET, PROCEED AND TURN LEFT INTO MAIN REEF ROAD. PROCEED AND TURN RIGHT INTO OLD MAIN REEF, PROCEED TO AZAADVILLE, DROP OFF AND LOAD, PROCEED PASS POWER STATION, DROP OFF AND LOAD AT KAGISO MALL, PROCEED, PROCEED UNTILL T-JUNCTION, TURN RIGHT INTO GEBA ROAD, PROCEED TO THE ROBOTS, DROP OFF AND LOAD, TURN LEFT INTO MAIN REEF ROAD. PROCEED AND TURN LEFT INTO ADCOCK ROAD, PROCEED AND TURN LEFT INTO LERATONG HOSPITAL MAIN TAXI RANK, DROP OFF AND LOAD AND BACK THE SAME ROUTE

- 7.1.1.1 MOHLAKENG MAIN TAXI RANK (@ Four Square shopping complex) (Origin), GREENHILLS/ RANDGATE MAIN TAXI RANK (Destination) GPWRDMRATOA1624(1001FZ1001G900050244)FROM MOHLAKENG MAIN TAXI RANK AT FOURSQUARE SHOPPING MALL, LOAD, TURN LEFT INTO RALERATA STREET, PROCEED AND EXIT MOHLAKENG TOWNSHIP, TURN LEFT INTO R559, PROCEED AND TURN LEFT INTO R28 PROCEED AND JOIN MAIN REEF ROAD, PROCEED AND PASS RANDFONTEIN TOWN, PROCEED TO CENTRAL SHOPPING COMPLEX, DROP OFF AND LOAD, PROCEED AND TURN RIGHT INTO NOORD STREET, PROCEED OVER THE BRIDGE, PASS HOMESTEAD AVENUE, PROCEED AND TURN LEFT INTO GREENHILL AVENUE, DROP OFF AND LOAD, PROCEED AND TURN LEFT INTO GREENHILL AVENUE, DROP OFF AND LOAD, PROCEED AND TURN RIGHT INTO NOORD STREET, PROCEED AND TURN RIGHT INTO STEGMAN STREET, DROP OFF AND LOAD, PROCEED AND TURN LEFT INTO GREENHILL AVENUE, DROP OFF AND LOAD, PROCEED TO STEGMAN STREET, DROP OFF AND LOAD, PROCEED AND TURN RIGHT INTO STEGMAN STREET, DROP OFF AND LOAD, PROCEED AND TURN RIGHT INTO STEGMAN STREET, DROP OFF AND LOAD, TURN LEFT INTO LAZAAR STREET, PROCEED INTO 6TH STREET, TURN RIGHT INTO TUBBS STREET, PROCEED AND TURN LEFT INTO SUTHERLAND, PROCEED AND TURN RIGHT STREET, TURN RIGHT INTO STREET, TURN LEFT INTO RANDFONTEIN STATION MAIN TAXI RANK. RETURN BACK USING SAME ROUTE
- 7.1.1.1 MOHLAKENG MAIN TAXI RANK (@ Four Square shopping complex) (Origin), RANDFONTEIN STATION MAIN TAXI RANK (VIA AUREUS INDUSTRIAL AREA) (Destination) - GPWRDMRATOA1623(1001FZ1001GB00050245)FROM MOHLAKENG MAIN TAXI RANK AT FOUR SQUARE SHOPPING MALL, LOAD, TURN LEFT INTO RALERATA STREET, PROCEED PAST MUNICIPALITY OFFICES, PROCEED EXITING MOHLAKENG LOCATION, TURN LEFT INTO R559, PROCEED AND CROSS R28 FOURWAY-STOP, PROCEED TURN LEFT INTO DODGE STREET, PROCEED TURN LEFT INTO STEYER STREET, PROCEED TO AUREUS, PROCEED TO PANELBEATERS, DROP OFF AND LOAD, PROCEED INTO FEDLER STREET, DROP OFF AND LOAD, PROCEED TURN LEFT INTO THE RANDFONTEIN STATION MAIN TAXI RANK, DROP OFF AND LOAD

ALTERNATIVELY: FROM R559; PROCEED WITH R559 PASS DODGE STREET AND TURN RIGHT INTO BUSSING STREET DROP OFF AND LOAD, PROCEED TO AUREUS, PROCEED AND TURN RIGHT INTO MERCEDES STREET, PROCEED TURN LEFT INTO FEDLER, PROCEED AND TURN LEFT INTO RANDFONTEIN MAIN TAXI RANK, DROP OFF AND LOAD.BACK THE SAME ROUTE

7.1.1.1 RANDFONTEIN STATION MAIN TAXI RANK (Origin), RIETVLEI EXT 1 & 2 TAXI RANK (Destination) -GPWRDMRATOA1605(1001G11001G400050237)REITVLEI 1 FROM RANDFONTEIN STATION MAIN TAXI RANK, LOAD, TURN LEFT INTO RAILWAY STREET, TURN RIGHT INTO 9TH STREET, TURN LEFT INTO MAIN REEF ROAD, TURN RIGHT INTO R41 ROAD, PROCEED PASS REITVALLEI EXT 2&3, TURN RIGHT INTO SAN PIPER, PROCEED AND TURN LEFT INTO SWANNEVILL MAIN TAXI RANK, DROP OFF AND LOAD. RETURN USING THE SAME ROUTE.

REITVLEI 2

FROM RANDFONTEIN STATION MAIN TAXI RANK, LOAD TURN LEFT INTO RAILWAY STREET, TURN RIGHT INTO 9TH STREET, TURN LEFT INTO MAIN REEF ROAD, TURN RIGHT INTO R41 ROAD, PROCEED AND TURN RIGHT INTO BASHAAD AVENUE, DROP OFF, TURN RIGHT INTO THIRD AVENUE, DROP OFF, PROCEED AND TURN LEFT INTO REITVALEI MAIN TAXI RANK, DROP OFF AND LOAD BACK THE SAME ROUTE.

7.1.1.1 RANDFONTEIN STATION MAIN TAXI RANK (Origin), PARK CITY MAIN TAXI RANK (Johannesburg) (Destination) -GPWRDMRATOA1604(1001G11000Z710050239)DEPARTURE FROM RANDFONTEIN STATION MAIN TAXI RANK, LOAD, TURN LEFT INTO RAILWAY STREET, PROCEED AND TURN RIGHT INTO NINETH STREET PROCEED AND TURN LEFT INTO R28 (MAIN REEF ROAD) UP TO THE ROBOTS, TURN RIGHT INTO R41, PROCEED AND PASS RIETVALLEI, PROCEED PASS LERATONG FOUR-WAY STOP, PROCEED PASS WITPOORTJIE, PROCEED PASS ROODEPOORT, PROCEED PASS ROBERTVILLE DROP OFF, PROCEED HIGHGATE DROP OFF, PROCEED PASS CRISIS STATION DROP OFF, PROCEED PASS LANGLAAGTE STATION, PROCEED PASS FORDSBURG, DROP OFF, PROCEED INTO MARKET STREET, PROCEED PASS WEST STREET DROP OFF, PROCEED PASS SOUR STREET, PROCEED PASS TO LOVEDAY STREET DROP OFF, PROCEED TO RISSIK STREET, DROP OFF, PROCEED TO KERK STREET DROP OFF, PROCEED AND TURN RIGHT INTO DE VILILERS, TURN LEFT INTO WANDERERS MAIN TAXI RANK, DROP OFF AND LOAD.

RETURN FROM PARK CITY TAXI RANK, TURN LEFT INTO WANDERERS STREET LEFT INTO WOLMARANS, PROCEED AND JOIN SMITH STREET, PROCEED AND JOIN M2 WEST, PROCEED TO MAIN REEF ROAD IN ROODEPOORT, PROCEED TO R41 UP TO RANDFONTEIN MAIN REEF ROAD, TURN LEFT INTO R28, TURN RIGHT

INTO 8TH STREET TURN LEFT INTO RAILWAY STREET, TURN RIGHT INTO RANDFONTEIN MAIN TAXI RANK.

7.1.1.1 MOHLAKENG MAIN TAXI RANK (@ Four Square shopping complex) (Origin), KRUGERSDORP STATION MAIN TAXI RANK (Destination) - GPWRDMRATOA1627(1001FZ1001GA10050242)FROM MOHLAKENG FOUR SQUARE MAIN TAXI RANK, LOAD, TURN LEFT INTO RALERATA STREET, PROCEED AND TURN LEFT INTO R559, PROCEED TO FOURWAY STOP, TURN RIGHT INTO R28, PROCEED AND TURN LEFT INTO FIRST STREET, PROCEED TO T-JUNCTION, TURN RIGHT INTO FEDLER STREET, PROCEED INTO RAILWAY STREET, PROCEED TO DELMAS 3-WAY STOP, TURN LEFT INTO R28, PROCEED PASS UNCLE HARRY'S ROADHOUSE, PROCEED TO DELMAS 3-WAY STOP, TURN LEFT INTO R28, PROCEED PASS UNCLE HARRY'S ROADHOUSE, PROCEED PASS ROBENSON STATION, PROCEED MILLSIDE STATION, DROP OFF AND LOAD, PROCEED TO WESTRAND MINE, DROP OFF AND LOAD, TURN LEFT INTO MONUMENT STREET, PROCEED AND TURN RIGHT INTO STATION STREET, DROP OFF AND LOAD, PROCEED AND TURN LEFT INTO KRUGERSDORP STATION MAIN TAXI RANK, PROCEED AND TURN LEFT INTO MARKET STREET, PROCEED AND TURN LEFT INTO COMMISSIONER STREET, PROCEED TO ACKERMANS STORE DROP OFF, PROCEED AND TURN LEFT INTO MONUMENT STREET, PROCEED TO KRUGERSDORP STATION MAIN TAXI RANK, DROP OFF AND LOAD.

RETURN ON SAME ROUTE

1) AOGPGP0126626 2) SA MKHIZE 7412205614084 2	3) 9485 SIBANYONI STREET, KAGISO, WESTRAND, 1754 GREATER KRUGERSDORP TAXI ASSOCIATION
4) not available New OL6)	5) 1 x 15 (Seating) Gazette Number: GPGWR370 (11 Mar 2019)

7.1.) Proposed List of Routes

7.1.1.) Minibus taxi-type service

- 7.1.1.1. Kagiso Main Taxi Rank (Kagiso) (Origin), Leratong Hospital Main Taxi Rank (Destination) -GPWRDMGKTA0423(1000CB1000CO00050135)FROM KAGISO MAIN TAXI RANK, LOAD, TURN LEFT INTO KAGISO AVENUE, PROCEED TO KAGISO MALL, DROP OFF, TURN LEFT INTO MAIN REEF AND TURN LEFT NTO ADCOCK STREET, PROCEED AND TURN LEFT INTO LERATONG HOSPITAL MAIN TAXI RANK, DROP OFF AND LOAD. RETURN USING SAME ROUTE.
- 7.1.1.2. KAGISO MAIN TAXI RANK (SONOP GARAGE) (Origin), Johannesburg Temporary allocated Taxi Rank (C/o Plein and King George Street) (Destination) - GPWRDMGKTA0404(1001F91001F710050136)FROM KAGISO MAIN TAXI RANK, LOAD, TURN RIGHT INTO KAGISO AVENUE, PROCEED AND JOIN TUDOR ROAD. TURN LEFT INTO STATION STREET AND TURN RIGHT INTO WINDSOR ROAD, PROCEED AND TURN LEFT INTO LUIPAARD STREET, TURN RIGHT INTO BARRAT ROAD, PROCEED INTO ONTDEKKERS ROAD, PROCEED INTO SMITH STREET, TURN RIGHT INTO KING GEORGE STREET, TURN RIGHT INTO NOORD STREET, DROP OFF AND LOAD.
- 7.1.1.3. KAGISO EXT 6 TEMPORARY ALLOCATED TAXI RANK (BOMENO STREET) (Origin), LERATONG HOSPITAL MAIN TAXI RANK (Destination) - GPWRDMGKTA0421(1001FH1001FB00050133)FROM KAGISO EXT 6 TEMPORARY ALLOCATED TAXI RANK, LOAD, PROCEED INTO BOMENO STREET, TURN LEFT INTO UTHWANONG STREET, PROCEED AND TURN RIGHT INTO GEBA STREET, TURN LEFT INTO MAIN REEF ROAD, TURN LEFT INTO ADCOCK STREET, PROCEED AND TURN LEFT INTO LERATONG HOSPITAL MAIN TAXI RANK, DROP OFF AND LOAD.RETURN USING SAME ROUTE.
- 7.1.1.4. Kagiso Ext 12 Main Taxi Rank (Origin), LUIPAARDSVLEI STATION MAIN TAXI RANK (Destination) -GPWRDMGKTA0416(1001FC1000CV00050134)FROM KAGISO EXT.12 MAIN TAXI RANK, LOAD, TURN RIGHT INTO GEBA STREET, PROCEED AND TURN LEFT INTO JACOB STREET, PROCEED AND TURN RIGHT INTO FRANSEN STREET, PROCEED AND TURN RIGHT INTO MACLEAN STREET, PROCEED AND TURN LEFT INTO ADCOCK STREET, PROCEED PASS MAIN REEF ROAD, TURN LEFT INTO BARRAT ROAD, TURN LEFT INTO THE LUIPAARDSVLEI STATION MAIN TAXI RANK, DROP OFF AND LOAD. RETURN USING THE SAME ROUTE BACK TO KAGISO MAIN TAXI RANK
- 7.1.1.5. Kagiso Ext 12 Main Taxi Rank (Origin), Leratong Hospital Main Taxi Rank (Destination) -GPWRDMGKTA0418(1001FC1000CO00050130)FROM KAGISO EXT 12 MAIN TAXI RANK, LOAD, TURN RIGHT INTO GEBA STREET, PROCEED AND TURN RIGHT INTO MAIN REEF ROAD, PROCEED AND TURN LEFT INTO ADCOCK STREET, TURN LEFT INTO THE LERATONG HOSPITAL MAIN TAXI RANK, DROP OFF AND LOAD.RETURN BACK USING SAME ROUTE
- 7.1.1.6. Kagiso Ext 12 Main Taxi Rank (Origin), CHAMDOR PILLANS STREET DROP OFF AND PICK UP POINT (Destination) -GPWRDMGKTA0419(1001FC1001FE00050131)FROM KAGISO EXT 12 MAIN TAXI RANK, LOAD, TURN RIGHT INTO GEBA STREET, TURN LEFT INTO JACOB STREET, PROCEED AND TURN RIGHT INTO FRANSEN STREET, TURN LEFT INTO MCLEAN STREET AND TURN LEFT INTO PILLANS STREET, DROP OFF AND LOAD, PROCEED AND TURN LEFT INTO JACOB STREET, TURN RIGHT INTO GEBA AND PROCEED TO KAGISO EXT 12

MAIN TAXI RANK.

- 7.1.1.7. KAGISO EXT 12, 13, 14 MAIN TAXI RANK AT GEBA STREET (Origin), Monument Shopping Center Taxi Rank (Krugersdorp) (Destination) - GPWRDMGKTA0417(1001FF1000CW00050132)FROM KAGISO EXT 12, 13, 14 MAIN TAXI RANK AT GEBA STREET, LOAD, TURN RIGHT INTO GEBA STREET, TURN LEFT INTO JACOB STREET, AND TURN RIGHT FRASEN STREET, TURN RIGHT INTO MCLEAN, TURN LEFT INTO ADCOCK STREET, PROCEED PASS MAIN STREET, TURN RIGHT INTO BARRAT STREET, TURN LEFT INTO VOORTREKKER ROAD, PROCEED AND TURN RIGHT INTO MONUMENT SHOPPING COMPLEX MAIN TAXI RANK, DROP OFF AND LOAD, RETURN USING THE SAME ROUTE BACK TO KAGISO EXT 12, 13 AND 14 TAXI RANK AT GEBA STREET.
- 7.1.1.8. KAGISO MAIN TAXI RANK (SONOP GARAGE) (Origin), LUIPAARDSVLEI STATION MAIN TAXI RANK (Destination) -GPWRDMGKTA0408(1001F91000CV00050143)FROM KAGISO SONOP MAIN TAXI RANK, LOAD, TURN RIGHT INTO KAGISO AVENUE, PROCEED TO KAGISO 1, TURN RIGHT INTO DASTILE STREET, PROCEED AND TURN LEFT INTO AINSLIE AVENUE, PROCEED AND TURN LEFT INTO MACLEAN STREET, PROCEED AND TURN RIGHT INTO TUDOR ROAD, PROCEED AND TURN LEFT INTO STATION ROAD, PROCEED AND TURN RIGHT INTO WINSOR ROAD, PROCEED AND TURN LEFT MAIN REEF ROAD, PROCEED AND TURN RIGHT INTO BARRAT ROAD, PROCEED AND TURN RIGHT INTO THE LUIPAARDSVLEI STATION MAIN TAXI RANK, DROP OFF AND LOAD. RETURN THE SAME ROUTE DROP OFF AND PICK UP ALONG THE ROUTE.
- 7.1.1.9. KAGISO MAIN TAXI RANK (SONOP GARAGE) (Origin), Monument Shopping Center Taxi Rank (Krugersdorp) (Destination) - GPWRDMGKTA0405(1001F91000CW00050144)FROM KAGISO SONOP MAIN TAXI RANK, LOAD, TURN RIGHT INTO KAGISO AVENUE, PROCEED TO KAGISO 1, TURN RIGHT INTO DASTILE STREET, PROCEED AND TURN LEFT INTO AINSLIE AVE, PROCEED AND TURN LEFT INTO MACLEAN STREET, PROCEED AND TURN RIGHT INTO TUDOR ROAD, PROCEED AND TURN LEFT INTO STATION ROAD, PROCEED AND TURN RIGHT INTO WINSOR ROAD, PROCEED AND TURN LEFT MAIN REEF ROAD, PROCEED AND TURN RIGHT INTO BARRAT ROAD, TURN LEFT RESNICK STREET, PROCEED AND TURN LEFT INTO VOORTREKKER ROAD, PROCEED AND TURN RIGHT INTO ATHOS CENTER TEMPORARY ALLOCATED TAXI RANK DROP OFF AND LOAD AND RETURN BACK USING SAME ROUTE.
- 7.1.1.1 KAGISO MAIN TAXI RANK (SONOP GARAGE) (Origin), PRETORIA STATION MAIN TAXI RANK (BOSMAN STREET) (Destination) - GPWRDMGKTA0407(1001F91001FJ10050141)FROM KAGISO SONOP MAIN TAXI RANK, LOAD, TURN RIGHT INTO KAGISO AVENUE, TURN LEFT INTO STATION ROAD, TURN LEFT INTO WINDSOR STREET, TURN RIGHT INTO PARDEKRAAL ROAD, TURN LEFT INTO LUIPAARD STREET, TURN RIGHT INTO MARKET, PROCEED INTO R28, PROCEED AND JOIN N14, PROCEED UNTIL YOU ENTER BEN SCHOEMAN ROAD, PROCEED AND ENTER PRETORIA AT C-MAXIMUM PRISON ON POTGIETER STREET, TURN RIGHT INTO JACOB MAREE STREET, PROCEED AND ENTER BOSMAN STREET MAIN TAXI RANK, DROP OFF AND LOAD,

ALTENATIVELY,

FROM POTGIETER STREET, TURN LEFT INTO PROES STREET, TURN LEFT INTO JERUSALEM STREET AND PROCEED TO MARABASTAD TAXI RANK, OFFLOAD ONLY AND RETURN BACK TO BOSMAN STATION MAIN TAXI RANK.RETURN BACK THE SAME ROUTE TO KAGISO SONOP MAIN TAXI RANK

7.1.1.1 KAGISO MAIN TAXI RANK (SONOP GARAGE) (Origin), KRUGERSDORP MAIN TAXI RANK (Pretoria Street) (Destination) - GPWRDMGKTA0409(1001F91000CD00050142)FROM KAGISO SONOP MAIN TAXI RANK, LOAD, TURN RIGHT INTO KAGISO AVENUE, PROCEED TO KAGISO 1, TURN RIGHT INTO DASTILE STREET, PROCEED AND TURN RIGHT INTO AINSLIE AVENUE, PROCEED AND TURN LEFT INTO MACLEAN STREET, PROCEED AND TURN RIGHT INTO TUDOR ROAD, PROCEED AND TURN LEFT INTO STATION ROAD, PROCEED AND TURN LEFT INTO WINSOR ROAD, PROCEED AND TURN RIGHT INTO R28 PAARDEKRAAL ROAD, TURN LEFT INTO COMMISSIONER STREET, TURN RIGHT INTO FOUNTAIN STREET, PROCEED AND TURN RIGHT INTO PRETORIA STREET, PROCEED AND DIRN LEFT INTO MACLEAN STREET, TURN RIGHT INTO FOUNTAIN STREET, PROCEED AND TURN LEFT INTO LOAD, TURN LEFT INTO WINSOR ROAD, PROCEED AND TURN RIGHT INTO R28 PAARDEKRAAL ROAD, TURN RIGHT INTO PRETORIA STREET, PROCEED AND TURN RIGHT INTO FOUNTAIN STREET, PROCEED AND TURN RIGHT INTO PRETORIA STREET, PROCEED AND TURN RIGHT INTO PRETORIA STREET, PROCEED AND TURN RIGHT INTO FOUNTAIN STREET MAIN TAXI RANK, DROP OF AND LOAD.

ALTERNATIVE ROUTE:

FROM CNR SEBENZISA AND KAGISO DRIVE MINI RANK, TURN LEFT INTO SEBENZISA DRIVE, PROCEED AND PASS KAGISO AVENUE, PROCEED AND TURN LEFT INTO MOOROSI STREET, PROCEED AND TURN LEFT INTO THEMBA DRIVE, PROCEED AND TURN LEFT INTO KAGISO AVENUE, PROCEED AND TURN LEFT INTO OTLEGA DRIVE, PROCEED AND TURN RIGHT INTO K13, PROCEED INTO PAARDEKRAAL DRIVE R28, PROCEED AND TURN LEFT INTO LUIPAARD STREET, PROCEED AND TURN RIGHT INTO MARKET STREET, PROCEED AND TURN LEFT INTO COMMISSIONER STREET,PROCEED AND TURN RIGHT INTO FOUNTAIN STREET, PROCEED AND TURN RIGHT INTO FOUNTAIN STREET, PROCEED AND TURN RIGHT INTO PRETORIA STREET, PROCEED AND ENTER THE KRUGERSDORP PRETORIA STREET MAIN TAXI RANK.

RETURN USING SAME ROUTES

7.1.1.1 Leratong Hospital Main Taxi Rank (Origin), CHAMDOR DROP OFF AND PICK UP POINT AT FRANSEN STREET (Destination) - GPWRDMGKTA0412(1000CO1001FD00050139)FROM LERATONG HOSPITAL MAIN TAXI RANK, LOAD, TURN LEFT INTO ADCOCK STREET, TURN LEFT INTO MCLEAN STREET, PROCEED AND TURN LEFT INTO FRANSEN STREET, TURN LEFT INTO JACOB STREET AND TURN RIGHT INTO ADCOCK AVENUE,

PROCEED AND TURN RIGHT INTO LERATONG HOSPITAL MAIN TAXI RANK.DROP OFF AND PICK UP ALONG THE ROUTE

- 7.1.1.1 KAGISO MAIN TAXI RANK (SONOP GARAGE) (Origin), LERATONG HOSPITAL MAIN TAXI RANK (Destination) -GPWRDMGKTA0410(1001F91001FB00050140)FROM KAGISO SONOP MAIN TAXI RANK, LOAD, TURN RIGHT INTO SEBENZISA STREET, TURN LEFT INTO MOOROSI, TURN LEFT INTO THEMBA STREET, AND TURN LEFT INTO KAGISO AVENUE, AND TURN RIGHT INTO SEBENZISA STREET, AND TURN LEFT INTO GEBA STREET, AND TURN RIGHT INTO JACOB STREET, AND TURN RIGHT INTO ADCOCK STREET, AND ENTER THE LERATONG HOSPITAL MAIN TAXI RANK, DROP OFF AND LOAD AND RETURN USING SAME ROUTE.
- 7.1.1.1 Kagiso Main Taxi Rank (Kagiso) (Origin), Chamdor Industrial area (* Round route back to origin) (Destination) -GPWRDMGKTA0403(1000CB1001F600050137)FROM KAGISO MAIN TAXI RANK, LOAD, TURN RIGHT INTO KAGISO AVENUE, TURN RIGHT INTO JACOB STREET, PROCEED AND TURN LEFT INTO FRANSEN STREET, PROCEED AND TURN RIGHT INTO MACLEAN STREET, TURN RIGHT INTO ADCOCK STREET IN CHAMDOR, DROP OFF AND LOAD, TURN BACK AND RETURN BACK USING SAME ROUTE TO KAGISO MAIN TAXI RANK.
- 7.1.1.1 Leratong Hospital Main Taxi Rank (Origin), WITPOORTJIE SHOPPING CENTER MAIN TAXI RANK (Destination) -GPWRDMGKTA0420(1000CO1001FI00050138)FROM LERATONG HOSPITAL MAIN TAXI RANK, LOAD, TURN LEFT INTO ADCOCK STREET, TURN RIGHT INTO SHANNON STREET, TURN LEFT INTO BELL STREET, TURN RIGHT INTO DUBLIN STREET AND TURN RIGHT INTO OLIVER STREET, PROCEED UNTIL PICK N' PAY SHOPPING CENTRE, DROP OFF AND LOAD. RETURN BACK USING SAME ROUTE
- 7.1.1.1 KAGISO EXT 8 TEMPORARY ALLOCATED TAXI RANK (OTLEGA STREET) (Origin), Leratong Hospital Main Taxi Rank (Destination) - GPWRDMGKTA0422(1001FG1000CO00050149)FROM KAGISO EXT 8 TEMPORARY ALLOCATED TAXI RANK, LOAD, PROCEED INTO OTLEGA STREET, TURN LEFT INTO GEBA STREET, TURN RIGHT INTO JACOB STREET, TURN RIGHT INTO ADCOCK STREET, TURN RIGHT INTO LERATONG HOSPITAL MAIN TAXI RANK, DROP OFF AND LOAD.RETURN USING THE SAME ROUTE
- 7.1.1.1 Kagiso Main Taxi Rank (Kagiso) (Origin), Witpoortjie Shopping Center Temporary allocated Taxi Rank (Destination) -GPWRDMGKTA0402(1000CB1001F500050147)FROM KAGISO MAIN TAXI RANK, LOAD, TURN RIGHT INTO SEBENZISA DRIVE, TURN LEFT INTO GEBA STREET, TURN RIGHT INTO ADCOCK STREET, TURN RIGHT INTO SHANON STREET, TURN LEFT INTO BELL STREET, PROCEED AND TURN RIGHT INTO DUBLIN STREET, PROCEED AND TURN RIGHT INTO OLIVER STREET, TURN RIGHT INTO WITPOORTJIE SHOPPING CENTER TEMPORARY ALLOCATED TAXI RANK. DROP OFF AND LOAD AND RETURN BACK USING SAME ROUTE.
- 7.1.1.1 Kagiso Main Taxi Rank (Kagiso) (Origin), Vlakfontein Temporary Allocated Taxi Rank (Destination) -GPWRDMGKTA0401(1000CB1001F310050148)FROM KAGISO MAIN TAXI RANK, LOAD, TURN RIGHT INTO SEBENZISA DRIVE, TURN LEFT INTO GEBA STREET, PROCEED AND TURN RIGHT INTO JACOB STREET, TURN RIGHT INTO ADCOCK STREET, PROCEED INTO IMPALA ROAD, PROCEED TO VLAKFONTEIN TEMPORARY ALLOCATED TAXI RANK, DROP OFF AND LOAD AND RETURN USING SAME ROUTE
- 7.1.1.1 KAGISO MAIN TAXI RANK (SONOP GARAGE) (Origin), Westgate Main Taxi Rank (Roodepoort) (Destination) -GPWRDMGKTA0406(1001F91001F810050145)FROM KAGISO SONOP MAIN TAXI RANK, LOAD, TURN RIGHT INTO KAGISO AVENUE, PROCEED INTO TUDOR ROAD, PROCEED AND TURN LEFT INTO STATION STREET, TURN LEFT INTO WINDSOR ROAD, AND TURN LEFT INTO LUIPAARD ROAD, PROCEED AND TURN RIGHT INTO BARRAT ROAD, TURN RIGHT INTO ONTDEKKERS ROAD, PROCEED AND TURN RIGHT INTO BOONEY-DOONE STREET, TURN RIGHT INTO WEST GATE SHOPPING CENTRE MAIN TAXI RANK. DROP OFF AND LOAD.RETURN BACK USING SAME ROUTE DROP OFF AND LOAD AT WILRO GATE AND PRINCESS CROSSING ON FORWARD AND RETURN TRIPS.
- 7.1.1.2 KAGISO MAIN TAXI RANK (SONOP GARAGE) (Origin), Kagiso Ext 12 Main Taxi Rank (Destination) -GPWRDMGKTA0411(1001F91001FC00050146)FROM KAGISO SONOP MAIN RANK, LOAD TURN RIGHT INTO SEBENZISA STREET, TURN RIGHT TO GEBA STREET, PROCEED PASS MAIN REEF ROAD UNTIL KAGISO EXT 12 MAIN TAXI RANK, DROP OFF AND PICK UP, TURN LEFT INTO SANPIPER STREET, PROCEED TO SWANNEVILLE AND DROP OFF ALONG THE ROUTE. RETURN TO KAGISO SONOP ON THE SAME ROUTE

, , ,	HUMBULANI COLBERT KONE 6002026910083	́К			, KAGISO EXT 14, 54 Magaliesburg Rural Taxi
 4) not available Ne 6) 	ew OL	,	x 14 (Seating) ette Number:		GWR370 (11 Mar 2019)
7.1.) Proposed List of Ro7.1.1.) Minibus taxi-type					
7.1.1.1. MAGALIESBUR	RG MAIN TAXI RANK (Origin), KRUGER	SDOF	RP MAIN TAXI	RAN	K (LUIPAARD STREET) (Destination) - 52

GPWRDM(MARUTA)1304(1001GK1000CF00154505)FROM MAGALIESBURG TOWNSHIP FOURWAY STOP ON SCHOEMAN AND RELEBOGILE STREETS, LOAD, PROCEED STRAIGHT INTO SCHOEMAN STREET, TURN LEFT INTO R509, PROCEED TO MAGALIESBURG MAIN TAXI RANK DROP OFF AND LOAD, PROCEED BACK INTO R509, PROCEED TO R24, PROCEED TO ORIENT HILLS DROP OFF AND LOAD, PROCEED TO TARALTON DROP OFF ONLY, PROCEED TO WATERVAL DROP OFF ONLY, PROCEED AND TURN RIGHT INTO LUIPAARD STREET AND TURN RIGHT INTO KRUGERSDORP MAIN TAXI RANK ON LUIPAARD STREET, DROP OFF AND LOAD. RETURN BACK ON SAME ROUTE TO MAGALIESBURG FOURWAY STOP ON SCHOEMAN AND RELEBOGILE STREET

- 7.1.1.2. MAGALIES MAIN TAXI RANK (R24) (Origin), RANDFONTEIN STATION MAIN TAXI RANK (Destination) -GPWRDM(MARUTA)1303(1000C01001G110154503)FROM MAGALIESBURG MAIN TAXI RANK, LOAD, TURN LEFT INTO FIRST STREET, TURN RIGHT INTO R509, PROCEED INTO R24, TURN RIGHT INTO ORIENT RAIL ROAD, PROCEED STRAIGHT TO BRAANDVLEI, PROCEED STRAIGHT TO BOTHA STREET, TURN LEFT INTO LAZAR AVENUE, TURN RIGHT INTO STEP STREET, TURN RIGHT INTO SUTHERLAND STREET, TURN LEFT INTO STATION STREET INTO RANDFONTEIN STATION MAIN TAXI RANK, DROP OFF AND LOAD. RETURN BACK ON SAME ROUTE
- 7.1.1.3. MAGALIESBURG MAIN TAXI RANK (Origin), Rustenburg Taxi Rank(Rustenburg) (Destination) -GPWRDM(MARUTA)1302(1001GK6000YJ10163962)FROM MAGALIESBURG TAXI RANK LOAD, TURN LEFT TO FIRST STREET, TURN LEFT INTO R509, TURN RIGHT INTO R24,PROCEED STRAIGHT INTO MANHARAAND DROP OFF AND LOAD,TURN LEFT INTO VAN STADEN IN RUSTENBURG,TURN RIGHT INTO THABO MBEKI STREET,TURN RIGHT INTO RUSTENBURG TAXI RANK DROP OFF AND LOAD. RETURN ROUTE:FROM THE RANK TURN LEFT INTO R560,DOORNSRUIT,PROCEED STRAIGHT TO HEKPOORT,PROCEED AND TURN RIGHT INTO R563,TURN RIGHT INTO WATERVAL BEKKERSKOOL, TURN LEFT INTO R24,TURN LEFT INTO R509,TURN RIGHT INTO FIRST STREET,INTO MAGALIESBURG TAXI RANK.
- 7.1.1.4. MAGALIESBURG MAIN TAXI RANK (Origin), Swartruggens (Swartruggens) (Destination) -GPWWRDM(MARUTA)1301(1001GK62014J10163960)FROM MAGALIESBURG TAXI RANK LOAD, TURN LEFT INTO FIRST STREET, TURN LEFT INTO R24, TURN LEFT R509, PROCEED STRAIGHT INTO BOONS DROP OFF AND LOAD, ALONG THE ROUTE, PROCEED STRAIGHT INTO DERBY, DROP OF AND LOAD, PROCED STRAIGHT INTO KOSTER, DROP OFF AND LOAD, TURN RIGHT INTO GERMISON STREET IN KOSTER, TURN LEFT INTO N4, PROCEED STRAIGHT INTO SWARTRUGGENS, TURN RIGHT INTO SWARTRUGGENS TAXI RANK DROP OFF AND LOAD AND RETURN BACK SAME ROUTE TO MAGALIESBURG MAIN TAXI RANK.
- 1) AOGPGP0126640 2) Kholiwe Mpati 8805110357088
73) 6684 Mehlomakhulu Street, Mogale City, Mogale City,
1754 Lusaka United Taxi Association4) not availableNew OL5) 1 x 15 (Seating)
Gazette Number:6)GPGWR370 (11 Mar 2019)
- 7.1.) Proposed List of Routes
- 7.1.1.) Minibus taxi-type service
- 7.1.1.1. SWANNEVILLE MAIN TAXI RANK (LUSAKA) (Origin), WESTGATE COMPLEX MAIN TAXI RANK (Destination) -GPWRDMLUTA1206(1001HF1001HH00050513)FROM SWANNEVILLE (LUSAKA) MAIN TAXI RANK, LOAD, TURN RIGHT INTO SAN PIPER ROAD, PROCEED INTO KAGISO AVENUE, PROCEED AND PASS KAGISO EXTENSION 12, TURN RIGHT INTO GEBA STREET, TURN RIGHT TO MAIN REEF ROAD, TURN LEFT INTO ADCOCK STREET, PROCEED TO CHAMDOR, TURN RIGHT INTO MAIN ROAD, PROCEED TO WITPOORTJIE, OFFLOAD; PROCEED INTO MAIN ROAD TO HORIZON STATION, OFFLOAD; PROCEED ON MAIN ROAD, PROCEED TO WILGESPRUIT DRIVE, DROP OFF, PROCEED TO BONNE-DOONE DRIVE, DROP OFF AND PROCEED INTO WESTGATE SHOPPING COMPLEX MAIN TAXI RANK, DROP OFF AND LOAD RETURN ROUTE: SAME ROUTE BACK TO SWANNEVILLE (LUSAKA) MAIN TAXI RANK
- 7.1.1.2. SWANNEVILLE MAIN TAXI RANK (LUSAKA) (Origin), LERATONG HOSPITAL MAIN TAXI RANK (Destination) -GPWRDMLUTA1203(1001HF1001FB00050487)FROM SWANNEVILLE (LUSAKA) MAIN TAXI RANK, LOAD, TURN RIGHT INTO SAN PIPER STREET, PROCEED TO KAGISO EXT 12, DROP OFF, TURN RIGHT INTO GEBA STREET, PROCEED AND TURN RIGHT INTO MAIN REEF ROAD, TURN LEFT INTO ADCOCK ROAD AND TURN LEFT INTO LERATONG HOSPITAL MAIN TAXI RANK, DROP OFF AND LOAD AND BACK THE SAME ROUTE TO SWANNEVILLE (LUSAKA) MAIN TAXI RANK. ON RETURN TRIP THE DROP POINTS ARE PICK UP POINTS.
- 7.1.1.3. SWANNEVILLE MAIN TAXI RANK (LUSAKA) (Origin), CHAMDOR TEMPORARY ALLOCATED TAXI RANK (@ JACKOB STREET) (Destination) - GPWRDMLUTA1202(1001HF1001HG00050509)FROM SWANNEVILLE MAIN TAXI RANK, LOAD TURN RIGHT INTO SAN PIPER STREET, PROCEED TO KAGISO EXT 12, DROP OFF, TURN RIGHT INTO GEBA STREET, PROCEED TO KAGISO EXTENSION 6, DROP OFF, PROCEED TO KAGISO EAST PARK, DROP OFF, PROCEED TO KAGISO TSAKANI, DROP OFF, TURN LEFT INTO JACOB STREET, TURN RIGHT INTO CHAMDOR (TEMPORARY ALLOCATED TAXI RANK) AT JACOB STREET, DROP OFF AND LOAD.BACK THE SAME ROUTE TO SWANNEVILLE MAIN TAXI RANK

7.1.1.4. SWANNEVILLE MAIN TAXI RANK (LUSAKA) (Origin), KRUGERSDORP MAIN TAXI RANK (Pretoria Street) (Destination) - GPWRDMLUTA1201(1001HF1000CD00050510)FROM SWANNEVILLE(LUSAKA) MAIN TAXI RANK, LOAD, TURN RIGHT INTO SAN PIPER ROAD, PROCEED INTO KAGISO AVENUE, PROCEED AND PASS KAGISO EXT12, EXT14, AND EXT 9, TURN LEFT INTO OLD RANDFONTEIN ROAD, PASS KAGISO EXTENSION 6, TURN RIGHT INTO K13, PASS KAGISO EXTENSION 8, PROCEED TO PERDEKRAAL ROAD, TURN LEFT INTO COMMISSIONER STREET, DROP OFF AT BUS STOP OPPOSITE FIRE STATION IN KRUGERDORP, PROCEED INTO COMMISSIONER STREET, DROP OFF AT ACKERMANS STORE DROP OFF POINT, PROCEED INTO COMMISSIONER STREET, TURN RIGHT INTO FOUNTAIN STREET, DROP OFF AT ACKERMANS STORE DROP OFF AT DROP OFF POINT NEXT TO TRAFFIC DEPARTMENT, PROCEED INTO FOUNTAIN STREET, TURN RIGHT INTO PRETORIA STREET INTO KRUGERSDORP PRETORIA STREET MAIN TAXI RANK, DROP OFF; PROCEED INTO PRETORIA STREET, TURN LEFT INTO R28, TURN LEFT INTO KEYWEST SHOPPING MALL, DROP OFF.

RETURN TRIP TO THE KRUGERSDORP PRETORIA STREET MAIN TAXI RANK FROM KEY-WEST MALL TURN RIGHT INTO R28, TURN RIGHT INTO MARKET STREET, TURN RIGHT INTO PRETORIA STREET INTO KRUGERSDORP PRETORIA STREET MAIN TAXI RANK

RETURN TRIP TO SWANNEVILLE LUSAKA MAIN TAXI RANK: LOAD, TURN LEFT INTO PRETORIA STREET, PROCEED INTO FOUNTAIN STREET, TURN LEFT INTO COMMISSIONER STREET, TURN RIGHT INTO PERDEKRAAL STREET, PROCEED INTO K13, PASS KAGISO EXTENSION 8, TURN LEFT INTO OLD RANDFONTEIN ROAD, TURN RIGHT INTO KAGISO AVENUE, DROP OFF AT EXTENSION 9, 14, 12; PROCEED AND TURN LEFT INTO SAN PIPER STREET, TURN LEFT INTO SWANNEVILLE (LUSAKA) MAIN TAXI RANK.

7.1.1.5. SWANNEVILLE MAIN TAXI RANK (LUSAKA) (Origin), KAGISO MAIN TAXI RANK (SONOP GARAGE) (Destination) -GPWRDMLUTA1204(1001HF1001F900050511)FROM SWANNEVILLE(LUSAKA) MAIN TAXI RANK, LOAD, TURN RIGHT INTO SAN PIPER ROAD, PROCEED INTO KAGISO AVENUE, PROCEED AND PASS KAGISO EXTENSION 12, EXTENSION 14 AND EXTENSION 9, PROCEED INTO KAGISO AVENUE, PROCEED AND TURN AROUND AT NEW SHOP SUPERMARKET, PROCEED TO KAGISO AVENUE, TURN LEFT INTO KAGISO (SONOP GARAGE) MAIN TAXI RANK, DROP OFF AND LOAD. RETURN ROUTE AS FOLLOWS:

TURN RIGHT INTO KAGISO AVENUE, PROCEED TO EXTENSION 9,14,12; PROCEED TO SAN PIPER STREET, TURN LEFT INTO SWANNEVILLE (LUSAKA) MAIN TAXI RANK

ON RETURN TRIPS THEY PICK UP PASSENGERS FROM KAGISO MALL AND BEYOND.

7.1.1.6. SWANNEVILLE MAIN TAXI RANK (LUSAKA) (Origin), LUIPAARDSVLEI STATION MAIN TAXI RANK (Destination) -GPWRDMLUTA1205(1001HF1000CV00050486)FROM SWANNEVILLE (LUSAKA) MAIN TAXI RANK, LOAD, TURN RIGHT INTO SAN PIPER ROAD, PROCEED INTO KAGISO AVENUE, PROCEED AND PASS KAGISO EXTENSION 12, TURN RIGHT INTO GEBA STREET, PROCEED TO CHAMDOR AND TURN RIGHT INTO FRANSEN STREET, TURN RIGHT INTO MACLEAN STREET, TURN LEFT INTO ADCOCK ROAD, TURN LEFT INTO BARRAT ROAD, TURN LEFT AGAIN INTO LUIPARRDSVLEI STATION MAIN TAXI RANK, DROP OFF AND LOAD.RETURN ROUTE: SAME ROUTE BACK TO SWANNEVILLE (LUSAKA) MAIN TAXI RANK

1) AOGPGP0126643 2) Kholiwe Mpati 8805110357088	 6684 Mehlomakhulu Street, Mogale City, Mogale City,
3	1754 Lusaka United Taxi Association
 4) not available New OL 6) 	5) 1 x 15 (Seating) Gazette Number: GPGWR370 (11 Mar 2019)

7.1.) Proposed List of Routes

7.1.1.) Minibus taxi-type service

- 7.1.1.1. SWANNEVILLE MAIN TAXI RANK (LUSAKA) (Origin), LUIPAARDSVLEI STATION MAIN TAXI RANK (Destination) -GPWRDMLUTA1205(1001HF1000CV00050486)FROM SWANNEVILLE (LUSAKA) MAIN TAXI RANK, LOAD, TURN RIGHT INTO SAN PIPER ROAD, PROCEED INTO KAGISO AVENUE, PROCEED AND PASS KAGISO EXTENSION 12, TURN RIGHT INTO GEBA STREET, PROCEED TO CHAMDOR AND TURN RIGHT INTO FRANSEN STREET, TURN RIGHT INTO MACLEAN STREET, TURN LEFT INTO ADCOCK ROAD, TURN LEFT INTO BARRAT ROAD, TURN LEFT AGAIN INTO LUIPARRDSVLEI STATION MAIN TAXI RANK, DROP OFF AND LOAD.RETURN ROUTE: SAME ROUTE BACK TO SWANNEVILLE (LUSAKA) MAIN TAXI RANK
- 7.1.1.2. SWANNEVILLE MAIN TAXI RANK (LUSAKA) (Origin), LERATONG HOSPITAL MAIN TAXI RANK (Destination) -GPWRDMLUTA1203(1001HF1001FB00050487)FROM SWANNEVILLE (LUSAKA) MAIN TAXI RANK, LOAD, TURN RIGHT INTO SAN PIPER STREET, PROCEED TO KAGISO EXT 12, DROP OFF, TURN RIGHT INTO GEBA STREET, PROCEED AND TURN RIGHT INTO MAIN REEF ROAD, TURN LEFT INTO ADCOCK ROAD AND TURN LEFT INTO LERATONG HOSPITAL MAIN TAXI RANK, DROP OFF AND LOAD AND BACK THE SAME ROUTE TO SWANNEVILLE (LUSAKA) MAIN TAXI RANK. ON RETURN TRIP THE DROP POINTS ARE PICK UP POINTS.

7.1.1.3. SWANNEVILLE MAIN TAXI RANK (LUSAKA) (Origin), KAGISO MAIN TAXI RANK (SONOP GARAGE) (Destination) -GPWRDMLUTA1204(1001HF1001F900050511)FROM SWANNEVILLE(LUSAKA) MAIN TAXI RANK, LOAD, TURN RIGHT INTO SAN PIPER ROAD, PROCEED INTO KAGISO AVENUE, PROCEED AND PASS KAGISO EXTENSION 12, EXTENSION 14 AND EXTENSION 9, PROCEED INTO KAGISO AVENUE, PROCEED AND TURN AROUND AT NEW SHOP SUPERMARKET, PROCEED TO KAGISO AVENUE, TURN LEFT INTO KAGISO (SONOP GARAGE) MAIN TAXI RANK, DROP OFF AND LOAD.

RETURN ROUTE AS FOLLOWS:

TURN RIGHT INTO KAGISO AVENUE, PROCEED TO EXTENSION 9,14,12; PROCEED TO SAN PIPER STREET, TURN LEFT INTO SWANNEVILLE (LUSAKA) MAIN TAXI RANK

ON RETURN TRIPS THEY PICK UP PASSENGERS FROM KAGISO MALL AND BEYOND.

- 7.1.1.4. SWANNEVILLE MAIN TAXI RANK (LUSAKA) (Origin), WESTGATE COMPLEX MAIN TAXI RANK (Destination) -GPWRDMLUTA1206(1001HF1001HH00050513)FROM SWANNEVILLE (LUSAKA) MAIN TAXI RANK, LOAD, TURN RIGHT INTO SAN PIPER ROAD, PROCEED INTO KAGISO AVENUE, PROCEED AND PASS KAGISO EXTENSION 12, TURN RIGHT INTO GEBA STREET, TURN RIGHT TO MAIN REEF ROAD, TURN LEFT INTO ADCOCK STREET, PROCEED TO CHAMDOR, TURN RIGHT INTO MAIN ROAD, PROCEED TO WITPOORTJIE, OFFLOAD; PROCEED INTO MAIN ROAD TO HORIZON STATION, OFFLOAD; PROCEED ON MAIN ROAD, PROCEED TO WILGESPRUIT DRIVE, DROP OFF, PROCEED TO BONNE-DOONE DRIVE, DROP OFF AND PROCEED INTO WESTGATE SHOPPING COMPLEX MAIN TAXI RANK, DROP OFF AND LOAD RETURN ROUTE: SAME ROUTE BACK TO SWANNEVILLE (LUSAKA) MAIN TAXI RANK
- 7.1.1.5. SWANNEVILLE MAIN TAXI RANK (LUSAKA) (Origin), CHAMDOR TEMPORARY ALLOCATED TAXI RANK (@ JACKOB STREET) (Destination) - GPWRDMLUTA1202(1001HF1001HG00050509)FROM SWANNEVILLE MAIN TAXI RANK, LOAD TURN RIGHT INTO SAN PIPER STREET, PROCEED TO KAGISO EXT 12, DROP OFF, TURN RIGHT INTO GEBA STREET, PROCEED TO KAGISO EXTENSION 6, DROP OFF, PROCEED TO KAGISO EAST PARK, DROP OFF, PROCEED TO KAGISO TSAKANI, DROP OFF, TURN LEFT INTO JACOB STREET, TURN RIGHT INTO CHAMDOR (TEMPORARY ALLOCATED TAXI RANK) AT JACOB STREET, DROP OFF AND LOAD.BACK THE SAME ROUTE TO SWANNEVILLE MAIN TAXI RANK
- 7.1.1.6. SWANNEVILLE MAIN TAXI RANK (LUSAKA) (Origin), KRUGERSDORP MAIN TAXI RANK (Pretoria Street) (Destination) - GPWRDMLUTA1201(1001HF1000CD00050510)FROM SWANNEVILLE(LUSAKA) MAIN TAXI RANK, LOAD, TURN RIGHT INTO SAN PIPER ROAD, PROCEED INTO KAGISO AVENUE, PROCEED AND PASS KAGISO EXT12, EXT14, AND EXT 9, TURN LEFT INTO OLD RANDFONTEIN ROAD, PASS KAGISO EXTENSION 6, TURN RIGHT INTO K13, PASS KAGISO EXTENSION 8, PROCEED TO PERDEKRAAL ROAD, TURN LEFT INTO COMMISSIONER STREET, DROP OFF AT BUS STOP OPPOSITE FIRE STATION IN KRUGERDORP, PROCEED INTO COMMISSIONER STREET, DROP OFF AT ACKERMANS STORE DROP OFF POINT, PROCEED INTO COMMISSIONER STREET, TURN RIGHT INTO FOUNTAIN STREET, DROP OFF AT DROP OFF POINT NEXT TO TRAFFIC DEPARTMENT, PROCEED INTO FOUNTAIN STREET, TURN RIGHT INTO PRETORIA STREET INTO KRUGERSDORP PRETORIA STREET MAIN TAXI RANK, DROP OFF; PROCEED INTO PRETORIA STREET, TURN LEFT INTO MARKET STREET, TURN LEFT INTO R28, TURN LEFT INTO KEYWEST SHOPPING MALL, DROP OFF.

RETURN TRIP TO THE KRUGERSDORP PRETORIA STREET MAIN TAXI RANK FROM KEY-WEST MALL TURN RIGHT INTO R28, TURN RIGHT INTO MARKET STREET, TURN RIGHT INTO PRETORIA STREET INTO KRUGERSDORP PRETORIA STREET MAIN TAXI RANK

RETURN TRIP TO SWANNEVILLE LUSAKA MAIN TAXI RANK: LOAD, TURN LEFT INTO PRETORIA STREET, PROCEED INTO FOUNTAIN STREET, TURN LEFT INTO COMMISSIONER STREET, TURN RIGHT INTO PERDEKRAAL STREET, PROCEED INTO K13, PASS KAGISO EXTENSION 8, TURN LEFT INTO OLD RANDFONTEIN ROAD, TURN RIGHT INTO KAGISO AVENUE, DROP OFF AT EXTENSION 9, 14, 12; PROCEED AND TURN LEFT INTO SAN PIPER STREET, TURN LEFT INTO SWANNEVILLE (LUSAKA) MAIN TAXI RANK.

1) AOGPGP0126651 2) T.W BUTHELEZI 7507055344086	3) KAGISO 2, MOGALE CITY, KAGISO, 1754 GREATER
1	KRUGERSDORP TAXI ASSOCIATION
4) not available New OL6)	5) 1 x 15 (Seating) Gazette Number: GPGWR370 (11 Mar 2019)

7.1.) Proposed List of Routes

7.1.1.) Minibus taxi-type service

7.1.1.1. KAGISO EXT 12, 13, 14 MAIN TAXI RANK AT GEBA STREET (Origin), Monument Shopping Center Taxi Rank (Krugersdorp) (Destination) - GPWRDMGKTA0417(1001FF1000CW00050132)FROM KAGISO EXT 12, 13, 14 MAIN TAXI RANK AT GEBA STREET, LOAD, TURN RIGHT INTO GEBA STREET, TURN LEFT INTO JACOB STREET, AND TURN RIGHT FRASEN STREET, TURN RIGHT INTO MCLEAN, TURN LEFT INTO ADCOCK STREET, PROCEED PASS MAIN STREET, TURN RIGHT INTO BARRAT STREET, TURN LEFT INTO VOORTREKKER ROAD, PROCEED AND TURN RIGHT INTO MONUMENT SHOPPING COMPLEX MAIN TAXI RANK, DROP OFF AND LOAD, RETURN

USING THE SAME ROUTE BACK TO KAGISO EXT 12, 13 AND 14 TAXI RANK AT GEBA STREET.

- 7.1.1.2. Kagiso Ext 12 Main Taxi Rank (Origin), LUIPAARDSVLEI STATION MAIN TAXI RANK (Destination) -GPWRDMGKTA0416(1001FC1000CV00050134)FROM KAGISO EXT.12 MAIN TAXI RANK, LOAD, TURN RIGHT INTO GEBA STREET, PROCEED AND TURN LEFT INTO JACOB STREET, PROCEED AND TURN RIGHT INTO FRANSEN STREET, PROCEED AND TURN RIGHT INTO MACLEAN STREET, PROCEED AND TURN LEFT INTO ADCOCK STREET, PROCEED PASS MAIN REEF ROAD, TURN LEFT INTO BARRAT ROAD, TURN LEFT INTO THE LUIPAARDSVLEI STATION MAIN TAXI RANK, DROP OFF AND LOAD. RETURN USING THE SAME ROUTE BACK TO KAGISO MAIN TAXI RANK
- 7.1.1.3. KAGISO MAIN TAXI RANK (SONOP GARAGE) (Origin), Johannesburg Temporary allocated Taxi Rank (C/o Plein and King George Street) (Destination) GPWRDMGKTA0404(1001F91001F710050136)FROM KAGISO MAIN TAXI RANK, LOAD, TURN RIGHT INTO KAGISO AVENUE, PROCEED AND JOIN TUDOR ROAD. TURN LEFT INTO STATION STREET AND TURN RIGHT INTO WINDSOR ROAD, PROCEED AND TURN LEFT INTO LUIPAARD STREET, TURN RIGHT INTO BARRAT ROAD, PROCEED INTO ONTDEKKERS ROAD, PROCEED INTO SMITH STREET, TURN RIGHT INTO KING GEORGE STREET, TURN RIGHT INTO KORD STREET, TURN RIGHT INTO KING GEORGE STREET, TURN RIGHT INTO KORD STREET, TURN RIGHT INTO KING GEORGE STREET, TURN RIGHT INTO NOORD STREET, DROP OFF AND LOAD.
- 7.1.1.4. KAGISO MAIN TAXI RANK (SONOP GARAGE) (Origin), Kagiso Ext 12 Main Taxi Rank (Destination) -GPWRDMGKTA0411(1001F91001FC00050146)FROM KAGISO SONOP MAIN RANK, LOAD TURN RIGHT INTO SEBENZISA STREET, TURN RIGHT TO GEBA STREET, PROCEED PASS MAIN REEF ROAD UNTIL KAGISO EXT 12 MAIN TAXI RANK, DROP OFF AND PICK UP, TURN LEFT INTO SANPIPER STREET, PROCEED TO SWANNEVILLE AND DROP OFF ALONG THE ROUTE. RETURN TO KAGISO SONOP ON THE SAME ROUTE
- 7.1.1.5. KAGISO MAIN TAXI RANK (SONOP GARAGE) (Origin), Westgate Main Taxi Rank (Roodepoort) (Destination) -GPWRDMGKTA0406(1001F91001F810050145)FROM KAGISO SONOP MAIN TAXI RANK, LOAD, TURN RIGHT INTO KAGISO AVENUE, PROCEED INTO TUDOR ROAD, PROCEED AND TURN LEFT INTO STATION STREET, TURN LEFT INTO WINDSOR ROAD, AND TURN LEFT INTO LUIPAARD ROAD, PROCEED AND TURN RIGHT INTO BARRAT ROAD, TURN RIGHT INTO ONTDEKKERS ROAD, PROCEED AND TURN RIGHT INTO BOONEY-DOONE STREET, TURN RIGHT INTO WEST GATE SHOPPING CENTRE MAIN TAXI RANK. DROP OFF AND LOAD.RETURN BACK USING SAME ROUTE DROP OFF AND LOAD AT WILRO GATE AND PRINCESS CROSSING ON FORWARD AND RETURN TRIPS.
- 7.1.1.6. Kagiso Main Taxi Rank (Kagiso) (Origin), Witpoortjie Shopping Center Temporary allocated Taxi Rank (Destination) -GPWRDMGKTA0402(1000CB1001F500050147)FROM KAGISO MAIN TAXI RANK, LOAD, TURN RIGHT INTO SEBENZISA DRIVE, TURN LEFT INTO GEBA STREET, TURN RIGHT INTO ADCOCK STREET, TURN RIGHT INTO SHANON STREET, TURN LEFT INTO BELL STREET, PROCEED AND TURN RIGHT INTO DUBLIN STREET, PROCEED AND TURN RIGHT INTO OLIVER STREET, TURN RIGHT INTO WITPOORTJIE SHOPPING CENTER TEMPORARY ALLOCATED TAXI RANK. DROP OFF AND LOAD AND RETURN BACK USING SAME ROUTE.
- 7.1.1.7. Kagiso Main Taxi Rank (Kagiso) (Origin), Vlakfontein Temporary Allocated Taxi Rank (Destination) -GPWRDMGKTA0401(1000CB1001F310050148)FROM KAGISO MAIN TAXI RANK, LOAD, TURN RIGHT INTO SEBENZISA DRIVE, TURN LEFT INTO GEBA STREET, PROCEED AND TURN RIGHT INTO JACOB STREET, TURN RIGHT INTO ADCOCK STREET, PROCEED INTO IMPALA ROAD, PROCEED TO VLAKFONTEIN TEMPORARY ALLOCATED TAXI RANK, DROP OFF AND LOAD AND RETURN USING SAME ROUTE
- 7.1.1.8. KAGISO EXT 8 TEMPORARY ALLOCATED TAXI RANK (OTLEGA STREET) (Origin), Leratong Hospital Main Taxi Rank (Destination) - GPWRDMGKTA0422(1001FG1000CO00050149)FROM KAGISO EXT 8 TEMPORARY ALLOCATED TAXI RANK, LOAD, PROCEED INTO OTLEGA STREET, TURN LEFT INTO GEBA STREET, TURN RIGHT INTO JACOB STREET, TURN RIGHT INTO ADCOCK STREET, TURN RIGHT INTO LERATONG HOSPITAL MAIN TAXI RANK, DROP OFF AND LOAD.RETURN USING THE SAME ROUTE
- 7.1.1.9. Leratong Hospital Main Taxi Rank (Origin), WITPOORTJIE SHOPPING CENTER MAIN TAXI RANK (Destination) -GPWRDMGKTA0420(1000CO1001FI00050138)FROM LERATONG HOSPITAL MAIN TAXI RANK, LOAD, TURN LEFT INTO ADCOCK STREET, TURN RIGHT INTO SHANNON STREET, TURN LEFT INTO BELL STREET, TURN RIGHT INTO DUBLIN STREET AND TURN RIGHT INTO OLIVER STREET, PROCEED UNTIL PICK N' PAY SHOPPING CENTRE, DROP OFF AND LOAD. RETURN BACK USING SAME ROUTE
- 7.1.1.1 KAGISO EXT 6 TEMPORARY ALLOCATED TAXI RANK (BOMENO STREET) (Origin), LERATONG HOSPITAL MAIN TAXI RANK (Destination) - GPWRDMGKTA0421(1001FH1001FB00050133)FROM KAGISO EXT 6 TEMPORARY ALLOCATED TAXI RANK, LOAD, PROCEED INTO BOMENO STREET, TURN LEFT INTO UTHWANONG STREET, PROCEED AND TURN RIGHT INTO GEBA STREET, TURN LEFT INTO MAIN REEF ROAD, TURN LEFT INTO ADCOCK STREET, PROCEED AND TURN LEFT INTO LERATONG HOSPITAL MAIN TAXI RANK, DROP OFF AND LOAD.RETURN USING SAME ROUTE.
- 7.1.1.1 Kagiso Main Taxi Rank (Kagiso) (Origin), Leratong Hospital Main Taxi Rank (Destination) -GPWRDMGKTA0423(1000CB1000CO00050135)FROM KAGISO MAIN TAXI RANK, LOAD, TURN LEFT INTO KAGISO AVENUE, PROCEED TO KAGISO MALL, DROP OFF, TURN LEFT INTO MAIN REEF AND TURN LEFT NTO ADCOCK

STREET, PROCEED AND TURN LEFT INTO LERATONG HOSPITAL MAIN TAXI RANK, DROP OFF AND LOAD. RETURN USING SAME ROUTE.

- 7.1.1.1 KAGISO MAIN TAXI RANK (SONOP GARAGE) (Origin), LERATONG HOSPITAL MAIN TAXI RANK (Destination) -GPWRDMGKTA0410(1001F91001FB00050140)FROM KAGISO SONOP MAIN TAXI RANK, LOAD, TURN RIGHT INTO SEBENZISA STREET, TURN LEFT INTO MOOROSI, TURN LEFT INTO THEMBA STREET, AND TURN LEFT INTO KAGISO AVENUE, AND TURN RIGHT INTO SEBENZISA STREET, AND TURN LEFT INTO GEBA STREET, AND TURN RIGHT INTO JACOB STREET, AND TURN RIGHT INTO ADCOCK STREET, AND ENTER THE LERATONG HOSPITAL MAIN TAXI RANK, DROP OFF AND LOAD AND RETURN USING SAME ROUTE.
- 7.1.1.1 Kagiso Main Taxi Rank (Kagiso) (Origin), Chamdor Industrial area (* Round route back to origin) (Destination) -GPWRDMGKTA0403(1000CB1001F600050137)FROM KAGISO MAIN TAXI RANK, LOAD, TURN RIGHT INTO KAGISO AVENUE, TURN RIGHT INTO JACOB STREET, PROCEED AND TURN LEFT INTO FRANSEN STREET, PROCEED AND TURN RIGHT INTO MACLEAN STREET, TURN RIGHT INTO ADCOCK STREET IN CHAMDOR, DROP OFF AND LOAD, TURN BACK AND RETURN BACK USING SAME ROUTE TO KAGISO MAIN TAXI RANK.
- 7.1.1.1 Leratong Hospital Main Taxi Rank (Origin), CHAMDOR DROP OFF AND PICK UP POINT AT FRANSEN STREET (Destination) - GPWRDMGKTA0412(1000CO1001FD00050139)FROM LERATONG HOSPITAL MAIN TAXI RANK, LOAD, TURN LEFT INTO ADCOCK STREET, TURN LEFT INTO MCLEAN STREET, PROCEED AND TURN LEFT INTO FRANSEN STREET, TURN LEFT INTO JACOB STREET AND TURN RIGHT INTO ADCOCK AVENUE, PROCEED AND TURN RIGHT INTO LERATONG HOSPITAL MAIN TAXI RANK.DROP OFF AND PICK UP ALONG THE ROUTE
- 7.1.1.1 KAGISO MAIN TAXI RANK (SONOP GARAGE) (Origin), KRUGERSDORP MAIN TAXI RANK (Pretoria Street) (Destination) - GPWRDMGKTA0409(1001F91000CD00050142)FROM KAGISO SONOP MAIN TAXI RANK, LOAD, TURN RIGHT INTO KAGISO AVENUE, PROCEED TO KAGISO 1, TURN RIGHT INTO DASTILE STREET, PROCEED AND TURN LEFT INTO AINSLIE AVENUE, PROCEED AND TURN LEFT INTO MACLEAN STREET, PROCEED AND TURN RIGHT INTO TUDOR ROAD, PROCEED AND TURN LEFT INTO STATION ROAD, PROCEED AND TURN LEFT INTO WINSOR ROAD, PROCEED AND TURN RIGHT INTO R28 PAARDEKRAAL ROAD, TURN LEFT INTO COMMISSIONER STREET, TURN RIGHT INTO FOUNTAIN STREET, PROCEED AND TURN RIGHT INTO PRETORIA STREET, PROCEED AND ENTER THE KRUGERSDORP PRETORIA STREET MAIN TAXI RANK, DROP OF AND LOAD.

ALTERNATIVE ROUTE:

FROM CNR SEBENZISA AND KAGISO DRIVE MINI RANK, TURN LEFT INTO SEBENZISA DRIVE, PROCEED AND PASS KAGISO AVENUE, PROCEED AND TURN LEFT INTO MOOROSI STREET, PROCEED AND TURN LEFT INTO THEMBA DRIVE, PROCEED AND TURN LEFT INTO KAGISO AVENUE, PROCEED AND TURN LEFT INTO OTLEGA DRIVE, PROCEED AND TURN RIGHT INTO K13, PROCEED INTO PAARDEKRAAL DRIVE R28, PROCEED AND TURN LEFT INTO LUIPAARD STREET, PROCEED AND TURN RIGHT INTO MARKET STREET, PROCEED AND TURN LEFT INTO COMMISSIONER STREET, PROCEED AND TURN RIGHT INTO FOUNTAIN STREET, PROCEED AND TURN RIGHT INTO FOUNTAIN STREET, PROCEED AND TURN RIGHT INTO FOUNTAIN STREET, PROCEED AND TURN RIGHT INTO PRETORIA STREET, PROCEED AND ENTER THE KRUGERSDORP PRETORIA STREET MAIN TAXI RANK.

RETURN USING SAME ROUTES

- 7.1.1.1 KAGISO MAIN TAXI RANK (SONOP GARAGE) (Origin), Monument Shopping Center Taxi Rank (Krugersdorp) (Destination) GPWRDMGKTA0405(1001F91000CW00050144)FROM KAGISO SONOP MAIN TAXI RANK, LOAD, TURN RIGHT INTO KAGISO AVENUE, PROCEED TO KAGISO 1, TURN RIGHT INTO DASTILE STREET, PROCEED AND TURN LEFT INTO MACLEAN STREET, PROCEED AND TURN LEFT INTO TUDOR ROAD, PROCEED AND TURN LEFT INTO STATION ROAD, PROCEED AND TURN RIGHT INTO WINSOR ROAD, PROCEED AND TURN LEFT MAIN REF ROAD, PROCEED AND TURN RIGHT INTO BARRAT ROAD, TURN LEFT RESNICK STREET, PROCEED AND TURN LEFT INTO VOORTREKKER ROAD, PROCEED AND TURN SCENTER TEMPORARY ALLOCATED TAXI RANK DROP OFF AND LOAD AND RETURN BACK USING SAME ROUTE.
- 7.1.1.1 KAGISO MAIN TAXI RANK (SONOP GARAGE) (Origin), PRETORIA STATION MAIN TAXI RANK (BOSMAN STREET) (Destination) - GPWRDMGKTA0407(1001F91001FJ10050141)FROM KAGISO SONOP MAIN TAXI RANK, LOAD, TURN RIGHT INTO KAGISO AVENUE, TURN LEFT INTO STATION ROAD, TURN LEFT INTO WINDSOR STREET, TURN RIGHT INTO PARDEKRAAL ROAD, TURN LEFT INTO LUIPAARD STREET, TURN RIGHT INTO MARKET, PROCEED INTO R28, PROCEED AND JOIN N14, PROCEED UNTIL YOU ENTER BEN SCHOEMAN ROAD, PROCEED AND ENTER PRETORIA AT C-MAXIMUM PRISON ON POTGIETER STREET, TURN RIGHT INTO JACOB MAREE STREET, PROCEED AND ENTER BOSMAN STREET MAIN TAXI RANK, DROP OFF AND LOAD,

ALTENATIVELY,

FROM POTGIETER STREET, TURN LEFT INTO PROES STREET, TURN LEFT INTO JERUSALEM STREET AND PROCEED TO MARABASTAD TAXI RANK, OFFLOAD ONLY AND RETURN BACK TO BOSMAN STATION MAIN TAXI RANK.RETURN BACK THE SAME ROUTE TO KAGISO SONOP MAIN TAXI RANK

- 746 No. 42300
- 7.1.1.1 KAGISO MAIN TAXI RANK (SONOP GARAGE) (Origin), LUIPAARDSVLEI STATION MAIN TAXI RANK (Destination) -GPWRDMGKTA0408(1001F91000CV00050143)FROM KAGISO SONOP MAIN TAXI RANK, LOAD, TURN RIGHT INTO KAGISO AVENUE, PROCEED TO KAGISO 1, TURN RIGHT INTO DASTILE STREET, PROCEED AND TURN RIGHT INTO KAGISO AVENUE, PROCEED AND TURN LEFT INTO MACLEAN STREET, PROCEED AND TURN RIGHT INTO TUDOR ROAD, PROCEED AND TURN LEFT INTO STATION ROAD, PROCEED AND TURN RIGHT INTO WINSOR ROAD, PROCEED AND TURN LEFT MAIN REEF ROAD, PROCEED AND TURN RIGHT INTO BARRAT ROAD, PROCEED AND TURN RIGHT INTO THE LUIPAARDSVLEI STATION MAIN TAXI RANK, DROP OFF AND LOAD. RETURN THE SAME ROUTE DROP OFF AND PICK UP ALONG THE ROUTE.
- 7.1.1.1 Kagiso Ext 12 Main Taxi Rank (Origin), CHAMDOR PILLANS STREET DROP OFF AND PICK UP POINT (Destination) -GPWRDMGKTA0419(1001FC1001FE00050131)FROM KAGISO EXT 12 MAIN TAXI RANK, LOAD, TURN RIGHT INTO GEBA STREET, TURN LEFT INTO JACOB STREET, PROCEED AND TURN RIGHT INTO FRANSEN STREET, TURN LEFT INTO MCLEAN STREET AND TURN LEFT INTO PILLANS STREET, DROP OFF AND LOAD, PROCEED AND TURN LEFT INTO JACOB STREET, TURN RIGHT INTO GEBA AND PROCEED TO KAGISO EXT 12 MAIN TAXI RANK.
- 7.1.1.2 Kagiso Ext 12 Main Taxi Rank (Origin), Leratong Hospital Main Taxi Rank (Destination) -GPWRDMGKTA0418(1001FC1000C000050130)FROM KAGISO EXT 12 MAIN TAXI RANK, LOAD, TURN RIGHT INTO GEBA STREET, PROCEED AND TURN RIGHT INTO MAIN REEF ROAD, PROCEED AND TURN LEFT INTO ADCOCK STREET, TURN LEFT INTO THE LERATONG HOSPITAL MAIN TAXI RANK, DROP OFF AND LOAD.RETURN BACK USING SAME ROUTE

1) AOGPGP0126657 2) LJ MOLAKENG 6608175281082	 1250 EVATON NORTH, EVATON, MAFATSANA, 1984
5	Poortjie Taxi Association
4) not available New OL6)	5) 1 x 15 (Seating) Gazette Number: GPGWR370 (11 Mar 2019)

7.1.) Proposed List of Routes

7.1.1.) Minibus taxi-type service

- 7.1.1.1. POORTJIE MAIN TAXI RANK (Origin), ELSBURG GOLD MINE MAIN TAXI RANK (Destination) -GPWRDMPOTA1508(1001FN1001FW00050230)FROM POORTJIE MAIN TAXI RANK, LOAD, TURN LEFT INTO POORTJIE MAIN STREET, PROCEED TO THUSA SECHABA SECONDARY SCHOOL, TURN RIGHT INTO R28, PROCEED TO JACHTFONTEIN (INFORMAL SETTLEMENT) DROP OFF AND LOAD, PROCEED TO FOCHVILLE JUNCTION, TURN LEFT INTO FOCHTVILLE, DROP OFF AND LOAD, PROCEED TO SPERUPERU (INFORMAL SETTLEMENT) DROP OFF AND LOAD, PROCEED TO FUNANI STORES, DROP OFF AND LOAD, PROCEED ON FOCHVILLE ROAD TO MAKHULU STORES, DROP OFF AND LOAD, TURN RIGHT INTO KLOOF ROAD, PROCEED TO ELSBURG MAIN STREET AND TURN RIGHT, PROCEED TO ELSBURG GOLD MINE MAIN TAXI RANK, DROP OFF AND LOAD. RETURN BACK ON THE SAME ROUTE
- 7.1.1.2. POORTJIE MAIN TAXI RANK (Origin), FOCHVILLE MAIN TAXI RANK (Destination) -GPWRDMPOTA1511(1001FN1001FX10050232)FROM POORTJIE MAIN TAXI RANK, LOAD, TURN LEFT INTO POORTJIE MAIN STREET, PROCEED TO THUSA SECHABA SECONDARY SCHOOL, TURN RIGHT INTO R28, PROCEED TO JACHTFONTEIN (INFORMAL SETTLEMENT), DROP OFF AND LOAD, PROCEED TO FOCHVILLE JUNCTION, PROCEED TO MAKHULU STORES, DROP OFF AND LOAD, TURN LEFT INTO FOCHVILLE, DROP OFF AND LOAD, PROCEED TO ESKOM POWER STATION, DROP AND LOAD, PROCEED AND CROSS PARYS ROAD, PROCEED AND ENTER FOCHVILLE MAIN TAXI RANK, DRO OFF AND LOAD.RETURN BACK THE SAME ROUTE
- 7.1.1.3. POORTJIE MAIN TAXI RANK (Origin), WESTONARIA MAIN TAXI RANK (DAVIES STREET) (Destination) -GPWRDMPOTA1509(1001FN1000VO10050228)FROM POORTJIE MAIN TAXI RANK, LOAD, TURN LEFT INTO POORTJIE MAIN STREET, PROCEED TO THUSA SECHABA SECONDARY SCHOOL, TURN RIGHT INTO R28, PROCEED ON R28 TO JACHTFONTEIN, DROP OFF AND LOAD, PROCEED TO ROOISTAD, DROP OFF AND LOAD, PROCEED TO PAPALALA, DROP OFF AND LOAD, PROCEED TO FOCHVILLE JUNCTION, DROP OFF AND LOAD, PROCEED TO BASEL ORE MOTORS, DROP OFF AND LOAD, PROCEED TO HILLSHEAVEN, PROCEED TO JOHANNESBURG AND POTCHEFSTROON FOURWAY STOP, DROP OFF AND LOAD, TURN LEFT INTO NEPTNUS STREET, PROCEED TO WARDS MUNICIPALITY OFFICES, PROCEED TO THE TRAFFIC CIRCLE, JOIN VAN REEBEK STREET, PROCEED TO Y-JUNCTION AND JOIN PRESIDENT STREET, PROCEED TO THE FOURAWY STOP, TURN RIGHT INTO DAVIES STREET, TURN LEFT INTO WESTONARIA MAIN TAXI RANK, DROP OFF AND LOAD.

RETURN BACK THE SAME ROUTE

7.1.1.4. POORTJIE MAIN TAXI RANK (Origin), BEKKERSDAL MAIN TAXI RANK (Destination) -GPWRDMPOTA1504(1001FN1001FS00050227)FROM POORTJIE MAIN TAXI RANK, LOAD, TURN LEFT INTO POORTJIE MAIN STREET, PROCEED TO THUSA SECHABA SECONDARY SCHOOL, TURN RIGHT INTO R28, PROCEED ON R28 TO JACHTFONTEIN, DROP OFF AND LOAD, PROCEED TO ROOISTAD, DROP OFF AND LOAD,

PROCEED TO PAPALALA, DROP OFF AND LOAD, PROCEED TO FOCHTVILLE JUNCTION, DROP OFF AND LOAD, PROCEED BASEL ORE MOTORS, DROP OFF AND LOAD, PROCEED TO HILLSHEAVEN, DROP OFF AND LOAD, PROCEED TO POTCHEFSTROOM FOURWAY STOP, DROP OFF AND LOAD, PROCEED TO SIMUNYE TOWNSHIP, DROP OFF ALONG THE R28 NEXT TO TOWNSHIP GATES 1,2 AND 3, PROCEED INTO NKOM'IYAHLABA JUNCTION AND TURN RIGHT INTO BEKKERSDAL MAIN TAXI RANK, DROP OFF AND LOAD. RETURN BACK THE SAME ROUTE.

- 7.1.1.5. POORTJIE MAIN TAXI RANK (Origin), LENASIA MAIN TAXI RANK (JOHANNESBURG) (Destination) -GPWRDMPOTA1510(1001FN1001FY10050226)FROM POORTJIE MAIN TAXI RANK, LOAD, TURN LEFT INTO POORTJIE MAIN STREET, PROCEED TO THUSA SECHABA SECONDARY SCHOOL, PROCEED TO POORTJIE MAIN STREET, TURN RIGHT INTO R28, PROCEED ON R28, TURN RIGHT INTO LENASIA ROAD (R558), PROCEED TO ELSFONTEIN, DROP OFF AND LOAD, PROCEED TO HILTONIA, DROP OFF AND LOAD, PROCEED TO LAWLEY TOWNSHIP, DROP OFF, PROCEED TO LAWLEY RAIWAY STATION, DROP OFF, PROCEED TO LENASIA ROSE AVENUE MAIN TAXI RANK, DROP OFF AND LOAD.RETURN BACK THE SAME ROUTE
- 7.1.1.6. POORTJIE MAIN TAXI RANK (Origin), VEREENIGING TAXIDO JUCTION MAIN TAXI RANK (Destination) -GPWRDMPOTA1503(1001FN1001FR00050225)FROM POORTJIE MAIN TAXI RANK, LOAD, TURN LEFT INTO POORTJIE MAIN STREET, PROCEED TO THUSA SECHABA SECONDARY SCHOOL, PROCEED ON MAIN STREET, TURN LEFT INTO R28, PROCEED AND PASS FOCHVILLE AND GRASMERE JUNCTION, PROCEED TO BEVERLY HILLS, TURN RIGHT INTO GOLDEN HIGHWAY AT JUNCTION, TURN LEFT INTO BAKONSFIELD ROAD, PROCEED TO SHARPVILLE JUNCTION, DROP OFF, PROCEED TO VEREENIGING TAXIDO JUNCTION MAIN TAXI RANK, DROP OFF AND LOAD

AND BACK THE SAME ROUTE

- 7.1.1.7. GRASMERE AND FOCHVILLE JUCTION TAXI RANK (Origin), VEREENIGING TAXIDO JUCTION MAIN TAXI RANK (Destination) - GPWRDMPOTA1503A(1001FQ1001FR00050224)FROM GRASMERE AND FOCHVILLE JUNCTION TAXI RANK, LOAD, PROCEED TO BEVERLY HILLS, TURN RIGHT INTO GOLDEN HIGHWAY AT JUNCTION, TURN LEFT INTO BAKONSFIELD ROAD, PROCEED TO SHARPVILLE JUNCTION, DROP OFF, PROCEED TO VEREENIGING TAXIDO JUNCTION MAIN TAXI RANK, DROP OFF AND LOAD. AND BACK THE SAME ROUTE
- 7.1.1.8. POORTJIE MAIN TAXI RANK (Origin), EVATON SHOPPING COMPLEX MAIN TAXI RANK (Destination) -GPWRDMPOTA1507(1001FN1001FV00050223)FROM POORTJIE MAIN TAXI RANK, LOAD, TURN LEFT INTO POORTJIE MAIN STREET, PROCEED TO THUSA SECHABA SECONDARY SCHOOL, PROCEED INTO MAIN STREET, TURN LEFT INTO R28, PROCEED TO FOCHVILLE AND GRASMERE JUNCTION, PROCEED TO BEVERLY HILLS STREET, DROP OFF AND LOAD AT TOTAL GARAGE, PROCEED TO THE (NEW SHOPPING MALL) DROP OFF AND LOAD, PROCEED AND CROSS GOLDEN HIGHWAY, TURN RIGHT INTO MOSHOESHOE STREET AT FOURWAY STOP, PROCEED TO EVATON SHOPPING COMPLEX, DROP OFF AND LOAD, AND RETURN ON THE SAME ROUTE
- 7.1.1.9. ELSBURG MINE MAIN TAXI RANK (Origin), ZULWINI MINE MAIN TAXI RANK (Destination) -GPWRDMPOTA1501(1001FL1001FM00050222)FROM ELSBURG MINE MAIN TAXI RANK, LOAD, TURN LEFT INTO THE MINE MAIN ROAD, TURN LEFT INTO KLOOF ROAD, TURN LEFT INTO FOCHVILLE ROAD, DROP OFF AND LOAD AT FUNANI STORES, PROCEED ON FOCHVILLE ROAD TO MAKHULU STORES DROP OFF AND LOAD, PROCEED ON FOCHVILLE ROAD TO THUSANANI INFORMAL SETTLEMENT, DROP OFF AND LOAD, PROCEED ON FOCHVILLE ROAD TO JOHANNES PLOT, DROP OFF AND LOAD, PROCEED ON FOCHVILLE ROAD TO MUSIWAWA FARM, DROP OFF AND LOAD, PROCEED ON FOCHVILLE ROAD TO MUSIWAWA FARM, DROP OFF AND LOAD, PROCEED ON FOCHVILLE ROAD TO ZULWINI MINE MAIN STREET, PROCEED ON THE ZULWINI MINE MAIN STREET TO TAVLAND FARM, DROP OFF AND LOAD, PROCEED ON ZULWINI MINE MAIN ROAD, TURN RIGHT AND PASS ZULWINI MINE MAIN GATE INTO THE ZULWINI MINE MAIN TAXI RANK, DROP OFF AND LOAD. RETURN BACK ON THE SAME ROUTE
- 7.1.1.1 POORTJIE MAIN TAXI RANK (Origin), VON BRANDIS STREET TEMPORARY ALLOCATED TAXI RANK (JOHANNESBURG) (Destination) - GPWRDMPOTA1506(1001FN1001FU10050233)FROM POORTJIE MAIN TAXI RANK, TURN LEFT INTO POORTJIE MAIN STREET, PROCEED TO THUSA SECHABA SECONDARY SCHOOL AND TURN RIGHT INTO R28, PROCEED AND TURN RIGHT INTO R558, PROCEED TO ELANDSFONTEIN, DROP OFF AND LOAD, PROCEED TO HILTONIA, DROP OFF AND LOAD, PROCEED TO LAWLEY, DROP OFF, PROCEED TO LAWLEY STATION DROP OFF, PROCEED AND TURN RIGHT INTO R554, PROCEED AND TURN RIGHT INTO TOTAL GARAGE, DROP OFF, PROCEED AND TURN LEFT INTO M10, PROCEED TO THEMBELIHLE INFORMAL SETTLEMENT, DROP OFF, PROCEED TO LENMED CLINIC, DROP OFF, PROCEED TO LENASIA NEW MALL, DROP OFF, PROCEED AND TURN LEFT INTO BOOYSENS ROAD, PROCEED AND JOIN SAUER STREET, DROP OFF, PROCEED TO ANDERSON STREET, DROP OFF, PROCEED TO COMMISSIONER STREET, DROP OFF, PROCEED TO ANDERSON STREET, DROP OFF, PROCEED TO HARRISON STREET, DROP OFF, PROCEED TO ELOFF STREET, DROP OFF, PROCEED AND TURN RIGHT INTO VON WIELLIGH STREET, DROP OFF, PROCEED AND TURN RIGHT INTO BREE STREET, DROP OFF, PROCEED TO HARRISON STREET, DROP OFF, PROCEED AND TURN RIGHT INTO BREE STREET, DROP OFF, PROCEED TO HARRISON STREET, DROP OFF, PROCEED AND TURN RIGHT INTO JEPPE STREET, PROCEED AND TURN LEFT INTO VAN BRANDIS

STREET TEMPORARY ALLOCATED TAXI RANK,

RETURN ROUTE:

FORM VON BRANDIS STREET, TURN RIGHT INTO PRICHARDS STREET, PROCEED AND TURN LEFT INTO SIMMONDS STREET, PROCEED AND TURN RIGHT INTO TRAMP STREET, PROCEED INTO M2 SOUTH, PROCEED TO M1 SOUTH, PROCEED AND JOIN N12 TO KIMBERLY, PROCEED AND OFF RAMP INTO M10, TURN LEFT AND PROCEED WITH THE SAME ROUTE BACK TO POORTJIE MAIN TAXI RANK.

- 7.1.1.1 POORTJIE MAIN TAXI RANK (Origin), KLOOF GOLD MINE MAIN TAXI RANK (Destination) -GPWRDMPOTA1505(1001FN1001FT00050235)FROM POORTJIE MAIN TAXI RANK, LOAD, TURN LEFT INTO POORTJIE MAIN STREET, PROCEED TO THUSA SECHABA SECONDARY SCHOOL, TURN RIGHT INTO R28, PROCEED TO JACHTFONTEIN (INFORMAL SETTLEMENT), DROP OFF AND LOAD, PROCEED TO FOCHVILLE JUNCTION, TURN LEFT INTO FOCHTVILLE, DROP OFF AND LOAD, PROCEED TO ESKOM POWER STATION, DROP AND LOAD, PROCEED TO GLENHAVEN ROAD JUNCTION, DROP OFF AND LOAD, PROCEED ANDTURN RIGHT INTO KLOOF STREET, DROP OFF AND LOAD, PROCEED AND TURN LEFT INTO LEEUDORN MAIN STREET TAXI RANK, DROP OFF, TURN LEFT AT FOURWAY STOP TO MAMPONDO SHOPPING COMPLEX, DROP OFF AND LOAD, PROCEED TO KLOOF MINE MAIN TAXI RANK, DROP OFF AND LOAD. RETURN USING THE SAME ROUTE.
- 7.1.1.1 POORTJIE MAIN TAXI RANK (Origin), ZULWINI GOLD MINE MAIN TAXI RANK (Destination) -GPWRDMPOTA1502(1001FN1001FO00050234)FROM POORTJIE MAIN TAXI RANK, LOAD, TURN LEFT INTO POORTJIE MAIN STREET, PROCEED TO THUSA SECHABA SECONDARY SCHOOL, TURN RIGHT INTO R28, PROCEED TO LENASIA JUNCTION, PROCEED TO JACHTFONTEIN, DROP OFF AND LOAD, PROCEED ON R28 TO ROOISTAD (INFORMAL SETTLEMENT) DROP OFF AND LOAD, PROCEED TO PAPALALA (INFORMAL SETTLENT), DROP OFF AND LOAD, PROCEED TO FOCHVILLE JUNCTION, DROP OFF AND LOAD, PROCEED TO BASEL ORE MOTORS, DROP AND LOAD, PROCEED ON R28, TURN RIGHT INTO ZULWINI GOLD MINE MAIN STREET, PROCEED TO TAVLAND, DROP OFF AND LOAD, PROCEED ABOUT AND TURN RIGHT TO ZULWINI GOLD MINE MAIN GATE, PROCEED TO THE ZULWINI GOLD MINE TAXI RANK, DROP OFF AND LOAD.RETURN BACK USING SAME ROUTE
- 1) AOGPGP0126672 2) MP MASEDI 6710075324085 5
- 4) LGPGP01133813 Transfer of OL6)

- 3) 158 KHUTSONG SOUTH, KHUTSONG, CARLETONVILLE, 2499 CARLETONVILLE UNITED TAXI ASSOCIATION
 5) 1 x 14 (Seating)
- Gazette Number: GPGWR370 (11 Mar 2019)

- 7.1.) Proposed List of Routes
- 7.1.1.) Minibus taxi-type service
- 7.1.1.1. CARLETONVILLE MAIN TAXI RANK (Origin), JOHANNESBURG PARK CITY MAIN TAXI RANK (Destination) -GPWRDM(CUTA)0313(10000M1001S010119737)FROM CARLETONVILLE MAIN TAXI RANK)TURN RIGHT INTO ONYX DRIVE, PROCEED INTO AGATE STR, TURN RIGHT INTO AGNEW ROAD, TURN LEFT INTO N12 TO JOHANNESBURG, TURN RIGHT INTO R558, TURN LEFT AND PROCEED ACROSS RAILWAY LINE INTO LENASIA DRIVE, ENTER LENASIA MAIN TAXI RANK DROP OFF AND PROCEED INTO NERVANE DRIVE, TURN RIGHT INTO N12, TURN LEFT INTO SOUTH GATE SHOPPING MALL MAIN TAXI RANK, DROP OFF ONLY, RETURN TO N12, PROCEED AND TURN LEFT INTO RISSIK STREET, PROCEED AND TURN RIGHT INTO DE VILLIERS STR.. PROCEED AND TURN LEFT INTO WANDERES STREET, PROCEED AND TURN LEFT INTO PARK CITY MAIN TAXI RANK DROP OFF LOAD

AND BACK SAME ROUTE.

7.1.1.2. CARLETONVILLE MAIN TAXI RANK (Origin), HARMONY GOLD MINE TAXI RANK (Destination) -GPWRDMCUTA0337(10000M1001EY00049956)FROM THE CARLETONVILLE MAIN TAXI RANK, TURN LEFT INTO ONYX DRIVE. PROCEED TO CHECKERS, DROP OFF AND LOAD, PROCEED AND TURN RIGHT INTO N12 / R29, PROCEED AND TURN LEFT INTO HARMONEY DRIVE, PROCEED INTO HARMONY MINE NO.1 TAXI RANK, DROP OFF AND PICK UP, RETURN TO HARMONY DRIVE AND PROCEED TO HARMONY MINE NO. 3 TAXI RANK DROP AND PICK UP,

RETURN THE SAME ROUTE

7.1.1.3. CARLETONVILLE MAIN TAXI RANK (Origin), KHUTSONG EXTENSION 3 MAIN TAXI RANK (NXUMALO STREET) (Destination) - GPWRDMCUTA0303(10000M10000E00049932)FROM CARLETONVILLE MAIN TAXI RANK)TURN RIGHT INTO ONYX DRIVE, PROCEED INTO AGATE STR, TURN RIGHT INTO AGNEW ROAD, TURN LEFT INTO N12 TO JOHANNESBURG, TURN RIGHT INTO R558, TURN LEFT AND PROCEED ACROSS RAILWAY LINE INTO LENASIA DRIVE, ENTER LENASIA MAIN TAXI RANK DROP OFF AND PROCEED INTO NERVANE DRIVE, TURN

RIGHT INTO N12, TURN LEFT INTO SOUTH GATE SHOPPING MALL MAIN TAXI RANK, DROP OFF ONLY, RETURN TO N12, PROCEED AND TURN LEFT INTO RISSIK STREET, PROCEED AND TURN RIGHT INTO DE VILLIERS STR.. PROCEED AND TURN LEFT INTO WANDERES STREET, PROCEED AND TURN LEFT INTO PARK CITY MAIN TAXI RANK DROP OFF LOAD

AND BACK SAME ROUTE.

7.1.1.4. CARLETONVILLE MAIN TAXI RANK (Origin), Deelkraal Mine Taxi Rank (Deelkraal) (Destination) -GPWRDMCUTA0319(10000M10000700049935)FROM CARLETONVILLE MAIN TAXI RANK, TURN LEFT INTO ONYX DRIVE. PROCEED AND TURN RIGHT INTO N12/ R29, TURN LEFT INTO WELVERDIEND / EANDSRAND DRIVE, PROCEED AND TURN RIGHT INTO DEELKRAAL DRIVE, PROCEED AND TURN LEFT INTO DEELKRAAL VILLAGE, DROP OFF AND PICK UP AND PROCEED INTO DEELKRAAL MINE MAIN TAXI RANK DROP PICKUP

AND BACK SAME ROUTE.

7.1.1.5. CARLETONVILLE MAIN TAXI RANK (Origin), Blyvoor Mine Taxi Rank (Blyvoor Rank) (Destination) -GPWRDMCUTA0305(10000M10000C00049937)FROM CARLETONVILLE MAIN TAXI RANK, TURN LEFT, INTO ONYX DRIVE, PROCEED, TURN LEFT INTO DOLOMITE DRIVE, PROCEED AND TURN RIGHT INTO N12 / R 29, TURN LEFT INTO BLYVOOR DRIVE, TURN LEFT INTO BLYVOOR VILLAGE MAIN TAXI RANK, DROP OFF AND PICKUP, PROCEED TO NEW VILLAGE SETTLEMENT, TURN RIGHT INTO VALHALLA STREET DROP OFF AND PICK UP, PROCEED INTO 40TH AVE, PROCEED AND CURVE INTO 35TH AVENUE, PROCEED INTO NO. 2 AND NO. 3 MINE TAXI RANK DROP OFF PICKUP

AND BACK SAME ROUTE.

7.1.1.6. CARLETONVILLE MAIN TAXI RANK (Origin), Tshwane Main Taxi Rank (Bloed Street) (Destination) -GPWRDMCUTA0345(10000M1001EV10049938)FROM CARLETONVILLE MAIN TAXI RANK, TURN RIGHT INTO ONYX DRIVE, TURN LEFT INTO ANNAN ROAD, TURN LEFT INTO STATION STREET, TURN LEFT INTO TARLTON, PROCEED INTO R500 PASS TRAFFIC DEPARTMENT, PASS DE PAN SETTLEMENT, TURN RIGHT INTO N14, TURN RIGHT AT THE T-JUNCTION INTO HEKPOORT/KRUGERSDORP ROAD, TURN LEFT TO REJOIN N14, TURN LEFT AT 4 WAY- STOP AT MULDERSDRIFT GARAGE, DROP OFF ONLY PROCEED AND TURN LEFT INTO CENTURION MAIN TAXI RANK, DROP OFF ONLY, PROCEED INTO R28 AND ENTER BOSMAN STREET TURN RIGHT INTO SOUTHPANSBERG STREET AND ENTER BLOED STREET MAIN TAXI RANK DROP OFF,

RETURN: TURN LEFT INTO SCHUBBAT STREET, PROCEED TO R28, PROCEED AND RETURN BACK THE SAME ROUTE

7.1.1.7. CARLETONVILLE MAIN TAXI RANK (Origin), Baragwanath Hospital Main Taxi Rank (old Potchefstroom Road) (Destination) - GPWRDMCUTA0312(10000M10008210049939)FROM CARLETONVILLE MAIN TAXI RANK, TURN RIGHT INTO ONYX DRIVE, PROCEED INTO AGATE STREET, TURN RIGHT INTO AGNEW ROAD, TURN LEFT INTO N12 TO JOHANNESBURG, TURN LEFT INTO R68, TURN RIGHT INTO OLD POTCH RD (SOWETO), PROCEED PASS MOROKA POLICE STATION INTO BARAGWANATH HOSPITAL MAIN TAXI RANK, DROP OFF AND LOAD

AND BACK SAME ROUTE.

7.1.1.8. CARLETONVILLE MAIN TAXI RANK (Origin), Leratong Hospital Main Taxi Rank (Destination) -GPWRDMCUTA0315(10000M1000CO10049941)FROM CARLETONVILLE MAIN TAXI RANK, TURN RIGHT INTO ONYX DRIVE. PROCEED INTO AGATE STREET. TURN RIGHT INTO AGNEW ROAD, TURN LEFT INTO N12 TO JOHANNESBURG, TURN LEFT INTO R28, PROCEED PASS RANDFONTEIN INTO MAIN REEF ROAD TO KRUGERSDORP, TURN LEFT INTO MONUMENT ROAD, PROCEED INTO KRUGER STREET, TURN LEFT INTO LUIPAARD MAIN TAXI RANK DROP OFF ONLY AND PROCEED LEFT INTO PRETORIA STREET, PROCEED INTO KRUGERSDORP MAIN TAXI RANK, DROP OFF ONLY, PROCEED AND TURN RIGHT INTO R558, PROCEED INTO ADCOCK ROAD, PROCEED INTO LERATONG HOSPITAL MAIN TAXI RANK DROP AND LOAD,

BACK THE SAME ROUTE

7.1.1.9. CARLETONVILLE MAIN TAXI RANK (Origin), WESTONARIA MAIN TAXI RANK (DAVIES STREET) (Destination) -GPWRDMCUTA0338(10000M1000VO10049942)FROM CARLETONVILLE MAIN TAXI RANK, TURN RIGHT INTO ONYX DRIVE, PROCEED INTO AGATE STREET. TURN RIGHT INTO AGNEW ROAD, TURN LEFT INTO N12, PROCEED AND TURN RIGHT INTO BLIGNAUT LAAN, PROCEED INTO VAN REEBECK STREET, TURN LEFT INTO DAVIE STREET, PROCEED AND ENTER THE WESTONARIA MAIN TAXI RANK,

RETURN THE SAME ROUTE

7.1.1.1 CARLETONVILLE MAIN TAXI RANK (Origin), COROBRICKOR MAIN TAXI RANK (Destination) -GPWRDMCUTA0328(10000M1001F000049944)FROM CARLETONVILLE MAIN TAXI RANK, TURN RIGHT INTO ONYX DRIVE, PROCEED INTO AGATE STREET. TURN RIGHT INTO AGNEW ROAD, TURN LEFT INTO N12, PROCEED TO CEMENTATION, DROP OFF ONLY, PROCEED AND TURN RIGHT INTO LEEUWPOORT DRIVE,

PROCEED TO LEEUWPOORT SQUATERS CAMP, PROCEED TO LEEUWPOORT MAIN TAXI RANK, DROP-PICKUP, AND REJOIN LEEUWPOORT DR. TURN RIGHT INTO N12, TURN LEFT INTO COROBRICKOR MAIN TAXI RANK

AND BACK THE SAME ROUTE

7.1.1.1 CARLETONVILLE MAIN TAXI RANK (Origin), WELVERDIEND MAIN TAXI RANK (on 10th Avenue) (Destination) -GPWRDMCUTA0304(10000M10000100049945)FROM CARLETONVILLE MAIN TAXI RANK, TURN RIGHT INTO ONYX DRIVE, TURN LEFT INTO ANNAN ROAD, AND TURN LEFT INTO STATION STREET. PROCEED INTO OBERHOLZER MAIN TAXI RANK PICKUP ONLY, AND PROCEED PASS FRIENDLY SUPERMARKET, PROCEED INTO R501, PROCEED PASS WELVERDIEND POLICE STATION, OFFLOAD AND PICK UP, MAKE A U-TURN AT POLICE STATION AND REJOIN R501, TURN LEFT AND CROSS RAIL-LINE INTO 17TH AVENUE, TURN LEFT INTO 10TH AVENUE, TURN RIGHT INTO WELVERDIEND MAIN TAXI RANK AND

RETURN USING SAME ROUTE

7.1.1.1 CARLETONVILLE MAIN TAXI RANK (Origin), EAST DRIEFONTEIN MINE TAXI RANK (Driefontein) (Destination) -GPWRDMCUTA0321(10000M10000P00049946)FROM CARLETONVILLE MAIN TAXI RANK,TURN RIGHT INTO ONYX DRIVE, PROCEED INTO AGATE STREET, TURN RIGHT INTO AGNEW ROAD, TURN LEFT INTO N12, PROCEED TO CEMENTATION, DROP OFF, PROCEED AND TURN RIGHT INTO LEEUWPOORT DRIVE, TURN RIGHT INTO EAST DRIEFONTEIN MINE TAXI RANK AND

BACK THE SAME ROUTE.

- 7.1.1.1 CARLETONVILLE MAIN TAXI RANK (Origin), WESTDRIEFONTEIN MINE TAXI RANK (Westdriefontein) (Destination) -GPWRDMCUTA0322(10000M10000Q00049947)FROM CARLETONVILLE MAIN TAXI RANK, TURN RIGHT INTO ONYX DRIVE, PROCEED INTO AGATE STREET, TURN RIGHT INTO AGNEW ROAD, TURN LEFT INTO N12, TURN RIGHT INTO PRIVATE ROAD, DROP OFF AT MARRIED COUTERS, PROCEED TO NO. 4 MINE TAXI RANK, DROP OFF AND PICK UP, RETURN THE SAME ROUTE
- 7.1.1.1 CARLETONVILLE MAIN TAXI RANK (Origin), KHUTSONG EXTENSION 3 MAIN TAXI RANK (NXUMALO STREET) (Destination) - GPWRDMCUTA0331(10000M10000E00049948)FROM CARLTONVILLE MAIN TAXI RANK, LOAD, TURN RIGHT INTO ONYX DRIVE, TURN LEFT ANNAN ROAD,TURN LEFT INTO SOUTH STREET, TURN RIGHT INTO ADA STREET, PROCEED AND TURN LEFT INTO WELVERDIEND ROAD, TURN LEFT INTO KHUTSONG SOUTH MAIN TAXI RANK. DROP AND PICK UP, TURN RIGHT INTO SOMPANO STREET, PROCEED AND TURN LEFT INTO MOFOBE STREET, TURN LEFT INTO NXUMALO DRIVE, PROCEED AND TURN RIGHT INTO NZWANZWA DRIVE, TURN LEFT INTO NXUMALO DRIVE, PROCEED INTO KHUTSONG MAIN TAXI RANK ON NXUMALO STREET, DROP OFF AND LOAD,

RETURN THE SAME ROUTE

- 7.1.1.1 CARLETONVILLE MAIN TAXI RANK (Origin), Khutsong South Taxi Rank (Khutsong South) (Destination) -GPWRDMCUTA0303A(10000M10000800049949)FROM CARLTONVILLE MAIN TAXI RANK, LOAD, TURN RIGHT INTO ONYX DRIVE, TURN LEFT INTO ANNAN ROAD, PROCEED AND TURN LEFT INTO SOUTH STREET, TURN RIGHT INTO ADA STREET, PROCEED AND TURN RIGHT INTO OBERHOLZER MAIN TAXI RANK, LOAD AND PROCEED PASS TRAFFIC DEPARTMENT AND JOIN R500, TURN LEFT INTO WELVERDIEND ROAD AND PROCEED TO WATERSEDGE GARAGE, DROP OFF, PROCEED TO LIVING GOLD, DROP OFF AND LOAD, PROCEED AND TURN LEFT INTO KHUTSONG SOUTH MAIN TAXI RANK,DROP OFF AND LOAD ALTERNATE TO ROUTE GPWRDMCUTA0303
- 7.1.1.1 CARLETONVILLE MAIN TAXI RANK (Origin), MPONENG MINE TAXI RANK (Western Deep levels South) (Destination) -GPWRDMCUTA0324(10000M1001EZ00049950)FROM CARLTONVILLE MAIN TAXI RANK, TURN RIGHT INTO ONYX DRIVE, TURN RIGHT INTO ANNAN ROAD, PROCEED INTO R500, PROCEED TO WALMASERU SETTLEMENT, DROP OFF AND PICK UP, TURN RIGHT INTO PRIVATE ROAD AND PROCEED TO MPONENG MINE TAXI RANK AND

RETURN THE SAME ROUTE

- 7.1.1.1 CARLETONVILLE MAIN TAXI RANK (Origin), DEPAN FARMS AND BRANDVLEI FARMS (Destination) -GPWRDMCUTA0329(10000M1001F100049951)FROM CARLTONVILLE MAIN TAXI RANK, TURN RIGHT ONXY DRIVE, TURN RIGHT INTO ANNAN ROAD, PROCEED INTO STATION STREET, TURN LEFT INTO VAN ZYL STREET, LOAD, TURN LEFT INTO ADA ROAD, PROCEED INTO R500, PROCEED TO DEPAN FARMS, DROP OFF AND LOAD, PROCEED PASS FOURWAY STOP, TURN RIGHT INTO KRUGERSDORP ROAD, PROCEED TO BRANDTVLEI, DROP OFF AND PICK UP AT BRANDTVLEI GARAGE, MAKE A U-TURN AND RETURN BACK THE SAME ROUTE
- 7.1.1.1 CARLETONVILLE MAIN TAXI RANK (Origin), NEW INDUSTRIAL (HAWLAGE STREET TAXI RANK) (Destination) -GPWRDMCUTA0333(10000M1001EX00049952)FROM CARLTONVILLE MAIN TAXI RANK,TURN RIGHT INTO ONYX DRIVE, PROCEED INTO ARGATE STREET, TURN RIGHT INTO AGNEW ROAD, PROCEED ACROSS RAILWAY LINE, TURN LEFT INTO HAWLAGE STREET, PROCEED AND ENTER INTO INDUSTRIA AREA HAWLAGE STREET 62

TAXI RANK,

RETURN THE SAME ROUTE

7.1.1.1 KHUTSONG EXTENSION 3 MAIN TAXI RANK (NXUMALO STREET) (Origin), WELVERDIEND MAIN TAXI RANK (on 10th Avenue) (Destination) - GPWRDMCUTA0336(10000E10000100049953)FROM KHUTSONG MAIN TAXI RANK ON NXUMALO STREET, TURN LEFT INTO NZWANZWA DRIVE, PROCEED AND TURN RIGHT INTO SOMPANE DRIVE, PROCEED AND TURN RIGHT INTO WEVERDIEND ROAD, DROP OFF AND LOAD, PROCEED AND TURN LEFT INTO SEVENTEETH AVENUE, TURN RIGHT INTO TENTH AVENUE, PROCEED AND ENTER THE WELVERDIEND MAIN TAXI RANK ON 10TH AVENUE,

RETURN BACK THE SAME ROUTE

7.1.1.2 KHUTSONG EXTENSION 3 MAIN TAXI RANK (NXUMALO STREET) (Origin), Carletonville Taxi Rank (EXT 7& 9) (Destination) - GPWRDMCUTA0334(10000E1001EW00049954)FROM KHUTSONG MAIN TAXI RANK ON NXUMALO STREET, TURN LEFT INTO NZWANZWA DRIVE, PROCEED AND TURN RIGHT INTO SOMPANE DRIVE, TURN LEFT INTO WELVERDIEND ROAD, PROCEED AND TURN RIGHT INTO R500, PROCEED AND TURN LEFT AFTER THE BRIDGE INTO STATION STREET, PROCEED AND TURN LEFT INTO PAUL KRUGER STREET, TURN RIGHT INTO ONYX DRIVE, TURN RIGHT INTO CORRONATION STREET, TURN LEFT INTO BLOUBERG STREET, DROP OFF AND PICK UP ALL THE WAY

AND RETURN ALONG THE SAME ROUTE

7.1.1.2 KHUTSONG EXTENSION 3 MAIN TAXI RANK (NXUMALO STREET) (Origin), Carletonville Taxi Rank (EXT 7& 9) (Destination) - GPWRDMCUTA0335(10000E1001EW00049955)FROM KHUTSONG MAIN TAXI RANK ON NXUMALO STREET, TURN LEFT INTO NZWANZWA DRIVE, PROCEED AND TURN RIGHT INTO SOMPANE DRIVE, TURN LEFT INTO WELVERDIEND ROAD, PROCEED AND TURN RIGHT INTO R500, PROCEED AND TURN LEFT AFTER THE BRIDGE INTO STATION STREET, PROCEED AND TURN LEFT INTO PAUL KRUGER STREET, TURN RIGHT INTO ONYX DRIVE, TURN RIGHT INTO CORRONATION STREET, TURN LEFT INTO BLOUBERG STREET, DROP OFF, PICK UP ALL THE WAY ON RETURN DROP OFF AND PICK UP AT CHECKER'S STORE

AND RETURN ALONG THE SAME ROUTE

1) AOGPGP0126673 2) L.K.B MOETI 6010106311080 7

4) LGPGP0191764 Transfer of OL

 8033/24 FLORIDA STR, BEVERLY HILLS, EVATON, 1984 EVATON WEST TAXI ASSOCIATION
 1 x 15 (Seating)
 Gazette Number: GPGWR370 (11 Mar 2019)

6)

7.1.) Proposed List of Routes

7.1.1.) Minibus taxi-type service

- 7.1.1.1. EVATON TEMPORARY ALLOCATED TAXI RANK (Origin), PARKTOWN NUMBER 1 CEMENTRY (Destination) -GPSDMEWTA0201(1001ID134AN900050849)FROM EVATON TERMINUS TEMPORARY ALLOCATED TAXI RANK LOAD TURN LEFT INTO WEST ROAD TURN RIGHT INTO EASTERN ROAD AND TURN LEFT INTO AVONDALE ROAD ALONG THE ROUTE DROP OFF AND LOAD PROCEED STRAIGHT UNTIL PARKTOWN NUMBER 1 CEMETERY DROP OFF AND LOAD RETURN BACK THE SAME ROUTE TO EVATON TERMINUS TEMPORARY ALLOCATED TAXI RANK.
- 7.1.1.2. EVATON TEMPORARY ALLOCATED TAXI RANK (Origin), CARLETONVILLE MAIN TAXI RANK (Destination) -GPSDMEWTA0202(1001ID10000M10050851)FROM EVATON TERMINUS TEMPORARY ALLOCATED TAXI RANK LOAD TURN RIGHT INTO ADAMS ROAD TURN LEFT INTO MOSHOESHOE ROAD AT ZENNEX GARAGE TURN RIGHT AND LEFT INTO GOLDEN HIGHWAY R553 PROCEED STRAIGHT TO FOURWAY STOP, TURN RIGHT INTO FOCHVILLE ROAD PROCEED STRAIGHT UNTIL FOCHVILLE TOWN AND TURN LEFT AND RIGHT INTO FOCHVILLE TAXI RANK DROP OFF AND LOAD FROM THE TAXI RANK TURN LEFT INTO R559 PROCEED STRAIGHT AND TURN LEFT AND RIGHT INTO CARLTONVILLE TAXI RANK DROP OFF AND LOAD RETURN BACK THE SAME ROUTE TO EVATON TERMINUS TEMPORARY ALLOCATED TAXI RANK.
- 7.1.1.3. EVATON TEMPORARY ALLOCATED TAXI RANK (Origin), DRIEZIEK (Destination) -GPSDMEWTA0203(1001ID1205SE00050853)FROM EVATON TERMINUS TEMPORARY ALLOCATED TAXI RANK LOAD TURN RIGHT INTO ADAMS ROAD DROP OFF AND LOAD BOUNDARY STORES TURN RIGHT INTO OLD GOLDEN HIGHWAY TURN LEFT INTO EASTERN ROAD TURN RIGHT INTO R553 GOLDEN HIGHWAY DROP OFF AND LOAD PROCEED ON R553 DROP OFF AND LOAD AT EVATON EXT 11 AT GRACELAND EXT 2,3 AND 4 DROP OFF AND LOAD PROCEED STRAIGHT UNTIL DRIEZIEK FOURWAY STOP NEXT TO ENGEN GARAGE DROP OFF

AND LOAD RETURN BACK THE SAME ROUTE TO EVATON TERMINUS TEMPORARY ALLOCATED TAXI RANK.

- 7.1.1.4. EVATON WEST EXT 15 (TEMPORARY ALLOCATED TAXI RANK) (Origin), RESIDENSIA TEMPORARY ALLOCATED TAXI RANK (Destination) - GPSDMEWTA0204(1001ID1001HT00050854)FROM EVATON WEST EXTENSION 15 TEMPORARY ALLOCATED TAXI RANK LOAD TURN RIGHT INTO EASTERN ROAD DROP OFF AND LOAD CORNER EASTERN ROAD AND R553 PROCEED STRAIGHT ALONG EASTERN ROAD JOIN UNION STREET TURN RIGHT INTO SEBE STREET TURN LEFT INTO NYEMBEZI STREET UP TO RESIDESIA STATION DROP OFF AND LOAD RETURN BACK TO RESIDENSIA TEMPORARY ALLOCATED TAXI RANK DROP OFF AND LOAD RETURN BACK THE SAME ROUTE TO EVATON WEST EXTENSION 15 TEMPORARY ALLOCATED TAXI RANK.
- 7.1.1.5. EVATON WEST EXTENSION 11 (TEMPORARY ALLOCATED TAXI RANK) (Origin), RESIDENSIA TEMPORARY ALLOCATED TAXI RANK (Destination) - GPSDMEWTA0204A(1001ID1001HT00050856)FROM EVATON WEST EXTENSION 11 TEMPORARY ALLOCATED TAXI RANK LOAD TURN LEFT INTO MOSHOESHOE ROAD TURN RIGHT INTO GOLDEN HIGHWAY R553 TURN LEFT INTO EASTERN DROP OFF AND LOAD CORNER EASTERN ROAD AND R553 PROCEED STRAIGHT ALONG EASTERN ROAD JOIN UNION STREET TURN RIGHT INTO SEBE STREET TURN LEFT INTO NYEMBEZI STREET UP TO RESIDESIA STATION DROP OFF AND LOAD RETURN BACK TO RESIDENSIA TEMPORARY ALLOCATED TAXI RANK DROP OFF AND LOAD RETURN BACK THE SAME ROUTE TO EVATON WEST EXTENSION 11 TEMPORARY ALLOCATED TAXI RANK.
- 7.1.1.6. EVATON TERMINUS TEMPORARY ALLOCATED TAXI RANK (Origin), EVATON WEST EXT 11 (TEMPORARY ALLOCATED TAXI RANK) (Destination) - GPSDMEWTA0205(1001LR1001IM00051522)FROM EVATON TERMINUS TEMPORARY ALLOCATED TAXI RANK LOAD TURN RIGHT INTO ADAMS ROAD DROP OFF AND LOAD AT BOUNDARY STORES TURN RIGHT INTO OLD GOLDEN HIGHWAY TURN LEFT INTO EASTERN ROAD TURN RIGHT INTO R553 GOLDEN HIGHWAY DROP OFF AND LOAD PROCEED ON R553 TURN LEFT INTO MOSHOESHOE ROAD AND TURN RIGHT INTO EVATON WEST EXT 11 TEMPORARY ALLOCATED TAXI RANK DROP OFF AND LOAD RETURN BACK THE SAME ROUTE TO EVATON TERMINUS TEMPORARY ALLOCATED TAXI RANK.
- 7.1.1.7. EVATON TERMINUS TEMPORARY ALLOCATED TAXI RANK (Origin), EVATON WEST EXT 15 (TEMPORARY ALLOCATED TAXI RANK) (Destination) - GPSDMEWTA0206(1001LR1001IL00051525)FROM EVATON TERMINUS TEMPORARY ALLOCATED TAXI RANK LOAD TURN RIGHT INTO ADAMS ROAD DROP OFF AND LOAD AT BOUNDARY STORES TURN RIGHT INTO OLD GOLDEN HIGHWAY TURN LEFT INTO EASTERN ROAD PROCEED STRAIGHT TO EVATON WEST EXT 15 TEMPORARY ALLOCATED TAXI RANK DROP OFF AND LOAD AND RETURN BACK THE SAME ROUTE TO EVATON TERMINUS TEMPORARY ALLOCATED TAXI RANK.
- 7.1.1.8. EVATON WEST EXT 11 (TEMPORARY ALLOCATED TAXI RANK) (Origin), MOTLALEPULA TAXI RANK (Destination) -GPSDMEWTA0207(1001IM1001LF00051526)FROM EVATON WEST EXT 11 TEMPORARY ALLOCATED TAXI RANK LOAD TURN RIGHT INTO MOSHOESHOE ROAD TURN LEFT INTO R553 GOLDEN HIGHWAY PROCEED STRAIGHT TURN LEFT TO ZENNEX GARAGE AND TURN RIGHT INTO MOSHOESHOE ROAD DROP OFF AT THIS POINTS: ZONE 12, 11, 10, MASOHENG POST OFFICE, SEBOKENG HOSTEL AND TURN LEFT INTO MOTLALEPULA TAXI RANK DROP OFF PROCEED TO MOSHOESHOE ROAD DROP OFF AT SEBOKENG HOSPITAL JOIN FRIKKIE MEYER EXTENSION DROP OFF AT HOUTKOPHEUWEL SOCIAL WELFARE AND TURN RIGHT TO VAAL UNIVERSITY OF TECHNOLOGY DROP OFF AND LOAD VIA THE SAME ROUTE TO MOTLALEPULA TAXI RANK LOAD AND RETURN BACK THE SAME ROUTE TO EVATON WEST EXT 11 TEMPORARY ALLOCATED TAXI RANK.
- 7.1.1.9. EVATON TERMINUS TEMPORARY ALLOCATED TAXI RANK (Origin), BOITUMELO TEMPORARY ALLOCATED TAX RANK (Destination) - GPSDMEWTA0208(1001IM1001J900051527)FROM EVATON TERMINUS TEMPORARY ALLOCATED TAXI RANK LOAD TURN RIGHT INTO ADAMS ROAD DROP OFF AND LOAD TURN LEFT INTO MOSHOESHOE ROAD DROP OFF AND LOAD TURN RIGHT TO ZENNEX GARAGE TURN LEFT INTO GOLDEN HIGHWAY R553 AT THE FOURWAY STOP TURN RIGHT INTO MANDELA DRIVE PROCEED TO BOITUMELO TEMPORARY ALLOCATED TAXI RANK DROP OFF AND LOAD RETURN BACK THE SAME ROUTE TO EVATON TERMINUS TEMPORARY ALLOCATED TAXI RANK.
- 7.1.1.1 EVATON TERMINUS TEMPORARY ALLOCATED TAXI RANK (Origin), Johandeo (Johandeo / Polokong) (Destination) -GPSDMEWTA0209(1001LR10001Q00051528)FROM EVATON TERMINUS TEMPORARY ALLOCATED TAXI RANK LOAD TURN RIGHT INTO ADAMS ROAD DROP OFF AND LOAD TURN LEFT INTO MOSHOESHOE ROAD DROP OFF AND LOAD TURN RIGHT TO ZENNEX GARAGE TURN LEFT INTO GOLDEN HIGHWAY R553 PROCEED STRAIGHT AND TURN RIGHT INTO DE WALL STREET TURN LEFT INTO JOHANDEO POLOKONG TEMPORARY ALLOCATED TAXI RANK DROP OFF AND LOAD RETURN BACK THE SAME ROUTE TO EVATON TERMINUS TEMPORARY ALLOCATED TAXI RANK.

 1) AOGPGP0126675 2) Jan Abisang Palime 8004075240089
 4
 3) 3585 Kala Street, KOKOSI LOCATION, FOCHVILLE, 2515 GREATER FOCHVILLE TRANSPORT SERVICES

4) not available New OL

6)

5) 1 x 15 (Seating)

Gazette Number: GPGWR370 (11 Mar 2019)

7.1.) Proposed List of Routes

7.1.1.) Minibus taxi-type service

7.1.1.1. FOCHVILLE MAIN TAXI RANK (Origin), JOHANNESBURG WANDERES MAIN RANK (Destination) -GPWRDM(KTA)0701(1001FX1001M410187311)FROM FOCHVILLE LOSBERG TAXI RANK PROCEED STRAIGHT WITH LOSBERG STREET TO R500 INTO N12 EAST AND, JOIN M1 NORTH DRIVE UNTIL M2 EAST TO RISSIK STREET OFF RAMP PROCEED STRAIGHT AND TURN RIGHT INTO BREE STR AND THEN LEFT INTO WANDERERS TAXI RANK.OFF LOAD AND LOAD GO BACK THROUGH WOLMARANS STR. ONTO M2 WEST TILL N12 AND STREIGHT BACK TO FOCHVILLE THE SAME WAY.

7.1.1.2. FOCHVILLE MAIN TAXI RANK (Origin), CARLETONVILLE MAIN TAXI RANK (Destination) -GPWRDM(KTA)0703(1001FX10000M10187310)FROM FOCHVILLE LOSBERG TAXI RANK TO LOSBERG STREET ,INTO R500, PROCEED UNTILL N12 FOURWAY STOP, DRIVE STRAIGHT PAST UP TO CARLTONVILLE AND TURN LEFT INTO CARLTONVILLE TAXI RANK, OFF LOAD AND LOAD AND DRIVE BACK THE SAME ROUTE.

- 7.1.1.3. Kokosi EXT 1 (Mogale Street) (Origin), FOCHVILLE MAIN TAXI RANK (Destination) -GPWRDM(KTÀ)0704(10000Ś1001FX00187308)FROM KOKOSI TAXI RANK (BEN SHIBURI STREET) INTO CHURCH STREET AND TURN RIGHT INTO DU PREEZ STREET, TURN LEFT INTO SKOOL STREET, TURN RIGHT INTO LOSBERG STREET AND TURN LEFT INTO FOCHVILLE TAXI RANK AND GO BACK THE SAME WAY AFTER OFF LOADING AND LOADING.
- 7.1.1.4. FOCHVILLE MAIN TAXI RANK (Origin), VEREENIGING TAXIDO JUCTION TAXI RANK (Destination) -GPWRDM(KTA)0705(1001FX1001I310187307)FROM FOCHVILLE LOSBERG TAXI RANK TO LOOPSPRUIT STREET, INTO R500 TO R54 INTO R553 AND TURN RIGHT UNTIL TO VEREENIGING TAXI RANK OFF LOAD AND LOAD AND GO BACK THE SAME WAY.
- 7.1.1.5. MPONENG MINE TAXI RANK (Western Deep levels South) (Origin), Ladybrand (Ladybrand) (Destination) -GPWRDM(GFTS)0709(1001EZ72012T10208339)DEPARTURE FROM MPONENG-MINE TO DESTINATION MASERU - BORDER

FROM MPONENG MINE TAXI RANK TURN LEFT INTO N12, PROCEED ON ROUTE TURN RIGHT INTO R500 PROCEED ENTER PARYS TOWN PROCEED ON BREE STREET THROUGH VREDEFORD PROCEED ON R72 TO KROONSTAD JOIN N1 HIGHWAY PROCEED ON R76 PROCEED ON R720 VIA STEYNSRUS PROCEED ON R70 VIA SENEGAL PROCEED ON R707 VIA MARGUAD PROCEED ON R708 VIA CLOCOLAN PROCEED ON R26 VIA PREHISTORIC ROCK PRINTINGS VIA LADYBRAND STRAIGHT TO MASERU BORDER IN THE REPUBLIC OF SOUTH AFRICA AND RETURN.

7.1.1.6. FOCHVILLE MAIN TAXI RANK (Origin), Mahikeng Taxi Rank (Destination) -GPWRDM(GFTS)0706(1001HD6000YX10208333)DEPARTURE FROM GREATER FOCHVILLE TAXI RANK TO **DESTINATION MAHIKENG** FROM FOCHVILLE TAXI RANK INTO LOSBERG STREET PROCEED TURN LEFT INTO SKOOL STREET PROCEED TURN RIGHT INTO COIN STREET PROCEED TURN LEFT INTO CHURCH STREET PROCEED LEFT INTO N12 PROCEED TRUN RIGHT INTO BLYVOOR MINE PROCEED TURN LEFT TO WELVERDIND PROCEED WELVERDIEND STRAIGHT TO KLERKSKRAAL PROCEED LEFT TO VENTERSDORP PROCEED STRAIGHT TO COLIGNY PROCEED STRAIGHT TO LICHTENBERG PROCEED STRAIGHT TO ITSOSENG PROCEED STRAIGHT TO MAHIKENG MAIN TAXI RANK AND RETURN.

7.1.1.7. FOCHVILLE MAIN TAXI RANK (Origin), Potchefstroom Taxi Rank (Destination) -GPWRDM(GFTS)0708(1001HD60011A10208338)DEPARTURE FROM GREATER FOCHVILLE TAXI RANK TO DESTINATION POTCHEFSROOM FROM FOCHVILLE TAXI RANK INTO TO LOSBERG STREET PROCEED TURN LEFT INTO SKOOL STREET PROCEED TURN RIGHT INTO COIN STREET PROCEED TURN LEFT INTO CHURCH STREET PROCEED TURN LEFT INTO N12 PROCEED STRAIGHT INTO POTCHEFSTROOM TOWN TURN RIGHT INTO POTGIETER STREET PROCEED INTO GOUW STRAIGHT INTO MAIN TAXI RANK AND RETURN.

1) AOGPGP0126682 2) J.W MATEBULA 6901045381087 1	3) 376 MAKULONG SECTION, TEMBISA , EKURHULENI, 1632 CARLETONVILLE UNITED TAXI ASSOCIATION
4) LGPGP01111296 Transfer of OL6)	5) 1 x 15 (Seating) Gazette Number: GPGWR370 (11 Mar 2019)

- 7.1.) Proposed List of Routes
- 7.1.1.) Minibus taxi-type service
- 7.1.1.1. CARLETONVILLE MAIN TAXI RANK (Origin), JOHANNESBURG PARK CITY MAIN TAXI RANK (Destination) -GPWRDM(CUTA)0313(10000M1001S010119737)FROM CARLETONVILLE MAIN TAXI RANK)TURN RIGHT INTO ONYX DRIVE, PROCEED INTO AGATE STR, TURN RIGHT INTO AGNEW ROAD, TURN LEFT INTO N12 TO JOHANNESBURG, TURN RIGHT INTO R558, TURN LEFT AND PROCEED ACROSS RAILWAY LINE INTO LENASIA DRIVE, ENTER LENASIA MAIN TAXI RANK DROP OFF AND PROCEED INTO NERVANE DRIVE, TURN RIGHT INTO N12, TURN LEFT INTO SOUTH GATE SHOPPING MALL MAIN TAXI RANK, DROP OFF ONLY, RETURN TO N12, PROCEED AND TURN LEFT INTO RISSIK STREET, PROCEED AND TURN RIGHT INTO DE VILLIERS STR... PROCEED AND TURN LEFT INTO WANDERES STREET, PROCEED AND TURN LEFT INTO PARK CITY MAIN TAXI RANK DROP OFF LOAD

AND BACK SAME ROUTE.

7.1.1.2. CARLETONVILLE MAIN TAXI RANK (Origin), Blyvoor Mine Taxi Rank (Blyvoor Rank) (Destination) -GPWRDMCUTA0305(10000M10000C00049937)FROM CARLETONVILLE MAIN TAXI RANK, TURN LEFT, INTO ONYX DRIVE, PROCEED, TURN LEFT INTO DOLOMITE DRIVE, PROCEED AND TURN RIGHT INTO N12 / R 29, TURN LEFT INTO BLYVOOR DRIVE, TURN LEFT INTO BLYVOOR VILLAGE MAIN TAXI RANK, DROP OFF AND PICKUP, PROCEED TO NEW VILLAGE SETTLEMENT, TURN RIGHT INTO VALHALLA STREET DROP OFF AND PICK UP, PROCEED INTO 40TH AVE, PROCEED AND CURVE INTO 35TH AVENUE, PROCEED INTO NO. 2 AND NO. 3 MINE TAXI RANK DROP OFF PICKUP

AND BACK SAME ROUTE.

7.1.1.3. CARLETONVILLE MAIN TAXI RANK (Origin), Deelkraal Mine Taxi Rank (Deelkraal) (Destination) -GPWRDMCUTA0319(10000M10000700049935)FROM CARLETONVILLE MAIN TAXI RANK, TURN LEFT INTO ONYX DRIVE. PROCEED AND TURN RIGHT INTO N12/ R29, TURN LEFT INTO WELVERDIEND / EANDSRAND DRIVE, PROCEED AND TURN RIGHT INTO DEELKRAAL DRIVE, PROCEED AND TURN LEFT INTO DEELKRAAL VILLAGE, DROP OFF AND PICK UP AND PROCEED INTO DEELKRAAL MINE MAIN TAXI RANK DROP PICKUP

AND BACK SAME ROUTE.

7.1.1.4. CARLETONVILLE MAIN TAXI RANK (Origin), KHUTSONG EXTENSION 3 MAIN TAXI RANK (NXUMALO STREET) (Destination) - GPWRDMCUTA0303(10000M10000E00049932)FROM CARLETONVILLE MAIN TAXI RANK)TURN RIGHT INTO ONYX DRIVE, PROCEED INTO AGATE STR, TURN RIGHT INTO AGNEW ROAD, TURN LEFT INTO N12 TO JOHANNESBURG, TURN RIGHT INTO R558, TURN LEFT AND PROCEED ACROSS RAILWAY LINE INTO LENASIA DRIVE, ENTER LENASIA MAIN TAXI RANK DROP OFF AND PROCEED INTO NERVANE DRIVE, TURN RIGHT INTO N12, TURN LEFT INTO SOUTH GATE SHOPPING MALL MAIN TAXI RANK, DROP OFF ONLY, RETURN TO N12, PROCEED AND TURN LEFT INTO RISSIK STREET, PROCEED AND TURN RIGHT INTO DE VILLIERS STR... PROCEED AND TURN LEFT INTO WANDERES STREET, PROCEED AND TURN LEFT INTO PARK CITY MAIN TAXI RANK DROP OFF LOAD

AND BACK SAME ROUTE.

7.1.1.5. CARLETONVILLE MAIN TAXI RANK (Origin), Leratong Hospital Main Taxi Rank (Destination) -GPWRDMCUTA0315(10000M1000CO10049941)FROM CARLETONVILLE MAIN TAXI RANK, TURN RIGHT INTO ONYX DRIVE. PROCEED INTO AGATE STREET. TURN RIGHT INTO AGNEW ROAD, TURN LEFT INTO N12 TO JOHANNESBURG, TURN LEFT INTO R28, PROCEED PASS RANDFONTEIN INTO MAIN REEF ROAD TO KRUGERSDORP, TURN LEFT INTO MONUMENT ROAD, PROCEED INTO KRUGER STREET, TURN LEFT INTO LUIPAARD MAIN TAXI RANK DROP OFF ONLY AND PROCEED LEFT INTO PRETORIA STREET, PROCEED INTO KRUGERSDORP MAIN TAXI RANK, DROP OFF ONLY, PROCEED AND TURN RIGHT INTO R558, PROCEED INTO ADCOCK ROAD, PROCEED INTO LERATONG HOSPITAL MAIN TAXI RANK DROP AND LOAD,

BACK THE SAME ROUTE

7.1.1.6. CARLETONVILLE MAIN TAXI RANK (Origin), Baragwanath Hospital Main Taxi Rank (old Potchefstroom Road) (Destination) - GPWRDMCUTA0312(10000M10008210049939)FROM CARLETONVILLE MAIN TAXI RANK, TURN RIGHT INTO ONYX DRIVE, PROCEED INTO AGATE STREET, TURN RIGHT INTO AGNEW ROAD, TURN LEFT INTO N12 TO JOHANNESBURG, TURN LEFT INTO R68, TURN RIGHT INTO OLD POTCH RD (SOWETO), PROCEED PASS MOROKA POLICE STATION INTO BARAGWANATH HOSPITAL MAIN TAXI RANK, DROP OFF AND LOAD

AND BACK SAME ROUTE.

7.1.1.7. CARLETONVILLE MAIN TAXI RANK (Origin), Tshwane Main Taxi Rank (Bloed Street) (Destination) -GPWRDMCUTA0345(10000M1001EV10049938)FROM CARLETONVILLE MAIN TAXI RANK, TURN RIGHT INTO ONYX DRIVE, TURN LEFT INTO ANNAN ROAD, TURN LEFT INTO STATION STREET, TURN LEFT INTO TARLTON, PROCEED INTO R500 PASS TRAFFIC DEPARTMENT, PASS DE PAN SETTLEMENT, TURN RIGHT INTO

N14, TURN RIGHT AT THE T-JUNCTION INTO HEKPOORT/KRUGERSDORP ROAD, TURN LEFT TO REJOIN N14, TURN LEFT AT 4 WAY- STOP AT MULDERSDRIFT GARAGE, DROP OFF ONLY PROCEED AND TURN LEFT INTO CENTURION MAIN TAXI RANK, DROP OFF ONLY, PROCEED INTO R28 AND ENTER BOSMAN STREET TURN RIGHT INTO SOUTHPANSBERG STREET AND ENTER BLOED STREET MAIN TAXI RANK DROP OFF,

RETURN: TURN LEFT INTO SCHUBBAT STREET, PROCEED TO R28, PROCEED AND RETURN BACK THE SAME ROUTE

7.1.1.8. CARLETONVILLE MAIN TAXI RANK (Origin), COROBRICKOR MAIN TAXI RANK (Destination) -GPWRDMCUTA0328(10000M1001F000049944)FROM CARLETONVILLE MAIN TAXI RANK, TURN RIGHT INTO ONYX DRIVE, PROCEED INTO AGATE STREET. TURN RIGHT INTO AGNEW ROAD, TURN LEFT INTO N12, PROCEED TO CEMENTATION, DROP OFF ONLY, PROCEED AND TURN RIGHT INTO LEEUWPOORT DRIVE, PROCEED TO LEEUWPOORT SQUATERS CAMP, PROCEED TO LEEUWPOORT MAIN TAXI RANK, DROP-PICKUP, AND REJOIN LEEUWPOORT DR. TURN RIGHT INTO N12, TURN LEFT INTO COROBRICKOR MAIN TAXI RANK

AND BACK THE SAME ROUTE

7.1.1.9. CARLETONVILLE MAIN TAXI RANK (Origin), WELVERDIEND MAIN TAXI RANK (on 10th Avenue) (Destination) -GPWRDMCUTA0304(10000M10000100049945)FROM CARLETONVILLE MAIN TAXI RANK, TURN RIGHT INTO ONYX DRIVE, TURN LEFT INTO ANNAN ROAD, AND TURN LEFT INTO STATION STREET. PROCEED INTO OBERHOLZER MAIN TAXI RANK PICKUP ONLY, AND PROCEED PASS FRIENDLY SUPERMARKET, PROCEED INTO R501, PROCEED PASS WELVERDIEND POLICE STATION, OFFLOAD AND PICK UP, MAKE A U-TURN AT POLICE STATION AND REJOIN R501, TURN LEFT AND CROSS RAIL-LINE INTO 17TH AVENUE, TURN LEFT INTO 10TH AVENUE, TURN RIGHT INTO WELVERDIEND MAIN TAXI RANK AND

RETURN USING SAME ROUTE

7.1.1.1 CARLETONVILLE MAIN TAXI RANK (Origin), EAST DRIEFONTEIN MINE TAXI RANK (Driefontein) (Destination) -GPWRDMCUTA0321(10000M10000P00049946)FROM CARLETONVILLE MAIN TAXI RANK,TURN RIGHT INTO ONYX DRIVE, PROCEED INTO AGATE STREET, TURN RIGHT INTO AGNEW ROAD, TURN LEFT INTO N12, PROCEED TO CEMENTATION, DROP OFF, PROCEED AND TURN RIGHT INTO LEEUWPOORT DRIVE, TURN RIGHT INTO EAST DRIEFONTEIN MINE TAXI RANK AND

BACK THE SAME ROUTE.

- 7.1.1.1 CARLETONVILLE MAIN TAXI RANK (Origin), WESTDRIEFONTEIN MINE TAXI RANK (Westdriefontein) (Destination) -GPWRDMCUTA0322(10000M10000Q00049947)FROM CARLETONVILLE MAIN TAXI RANK, TURN RIGHT INTO ONYX DRIVE, PROCEED INTO AGATE STREET, TURN RIGHT INTO AGNEW ROAD, TURN LEFT INTO N12, TURN RIGHT INTO PRIVATE ROAD, DROP OFF AT MARRIED COUTERS, PROCEED TO NO. 4 MINE TAXI RANK, DROP OFF AND PICK UP, RETURN THE SAME ROUTE
- 7.1.1.1 CARLETONVILLE MAIN TAXI RANK (Origin), KHUTSONG EXTENSION 3 MAIN TAXI RANK (NXUMALO STREET) (Destination) - GPWRDMCUTA0331(10000M10000E00049948)FROM CARLTONVILLE MAIN TAXI RANK, LOAD, TURN RIGHT INTO ONYX DRIVE, TURN LEFT ANNAN ROAD,TURN LEFT INTO SOUTH STREET, TURN RIGHT INTO ADA STREET, PROCEED AND TURN LEFT INTO WELVERDIEND ROAD, TURN LEFT INTO KHUTSONG SOUTH MAIN TAXI RANK. DROP AND PICK UP, TURN RIGHT INTO SOMPANO STREET, PROCEED AND TURN LEFT INTO MOFOBE STREET, TURN LEFT INTO NXUMALO DRIVE, PROCEED AND TURN RIGHT INTO NZWANZWA DRIVE, TURN LEFT INTO NXUMALO DRIVE, PROCEED INTO KHUTSONG MAIN TAXI RANK ON NXUMALO STREET, DROP OFF AND LOAD,

RETURN THE SAME ROUTE

- 7.1.1.1 CARLETONVILLE MAIN TAXI RANK (Origin), Khutsong South Taxi Rank (Khutsong South) (Destination) -GPWRDMCUTA0303A(10000M10000800049949)FROM CARLTONVILLE MAIN TAXI RANK, LOAD, TURN RIGHT INTO ONYX DRIVE, TURN LEFT INTO ANNAN ROAD, PROCEED AND TURN LEFT INTO SOUTH STREET, TURN RIGHT INTO ADA STREET, PROCEED AND TURN RIGHT INTO OBERHOLZER MAIN TAXI RANK, LOAD AND PROCEED PASS TRAFFIC DEPARTMENT AND JOIN R500, TURN LEFT INTO WELVERDIEND ROAD AND PROCEED TO WATERSEDGE GARAGE, DROP OFF, PROCEED TO LIVING GOLD, DROP OFF AND LOAD, PROCEED AND TURN LEFT INTO KHUTSONG SOUTH MAIN TAXI RANK,DROP OFF AND LOAD ALTERNATE TO ROUTE GPWRDMCUTA0303
- 7.1.1.1 CARLETONVILLE MAIN TAXI RANK (Origin), MPONENG MINE TAXI RANK (Western Deep levels South) (Destination) -GPWRDMCUTA0324(10000M1001EZ00049950)FROM CARLTONVILLE MAIN TAXI RANK, TURN RIGHT INTO ONYX DRIVE, TURN RIGHT INTO ANNAN ROAD, PROCEED INTO R500, PROCEED TO WALMASERU SETTLEMENT, DROP OFF AND PICK UP, TURN RIGHT INTO PRIVATE ROAD AND PROCEED TO MPONENG MINE TAXI RANK AND

RETURN THE SAME ROUTE

- 7.1.1.1 CARLETONVILLE MAIN TAXI RANK (Origin), DEPAN FARMS AND BRANDVLEI FARMS (Destination) -GPWRDMCUTA0329(10000M1001F100049951)FROM CARLTONVILLE MAIN TAXI RANK, TURN RIGHT ONXY DRIVE, TURN RIGHT INTO ANNAN ROAD, PROCEED INTO STATION STREET, TURN LEFT INTO VAN ZYL STREET, LOAD, TURN LEFT INTO ADA ROAD, PROCEED INTO R500, PROCEED TO DEPAN FARMS, DROP OFF AND LOAD, PROCEED PASS FOURWAY STOP, TURN RIGHT INTO KRUGERSDORP ROAD, PROCEED TO BRANDTVLEI, DROP OFF AND PICK UP AT BRANDTVLEI GARAGE, MAKE A U-TURN AND RETURN BACK THE SAME ROUTE
- 7.1.1.1 CARLETONVILLE MAIN TAXI RANK (Origin), NEW INDUSTRIAL (HAWLAGE STREET TAXI RANK) (Destination) -GPWRDMCUTA0333(10000M1001EX00049952)FROM CARLTONVILLE MAIN TAXI RANK,TURN RIGHT INTO ONYX DRIVE, PROCEED INTO ARGATE STREET, TURN RIGHT INTO AGNEW ROAD, PROCEED ACROSS RAILWAY LINE, TURN LEFT INTO HAWLAGE STREET, PROCEED AND ENTER INTO INDUSTRIA AREA HAWLAGE STREET TAXI RANK,

RETURN THE SAME ROUTE

7.1.1.1 KHUTSONG EXTENSION 3 MAIN TAXI RANK (NXUMALO STREET) (Origin), WELVERDIEND MAIN TAXI RANK (on 10th Avenue) (Destination) - GPWRDMCUTA0336(10000E10000100049953)FROM KHUTSONG MAIN TAXI RANK ON NXUMALO STREET, TURN LEFT INTO NZWANZWA DRIVE, PROCEED AND TURN RIGHT INTO SOMPANE DRIVE, PROCEED AND TURN RIGHT INTO WEVERDIEND ROAD, DROP OFF AND LOAD, PROCEED AND TURN LEFT INTO SEVENTEETH AVENUE, TURN RIGHT INTO TENTH AVENUE, PROCEED AND ENTER THE WELVERDIEND MAIN TAXI RANK ON 10TH AVENUE,

RETURN BACK THE SAME ROUTE

7.1.1.1 KHUTSONG EXTENSION 3 MAIN TAXI RANK (NXUMALO STREET) (Origin), Carletonville Taxi Rank (EXT 7& 9) (Destination) - GPWRDMCUTA0334(10000E1001EW00049954)FROM KHUTSONG MAIN TAXI RANK ON NXUMALO STREET, TURN LEFT INTO NZWANZWA DRIVE, PROCEED AND TURN RIGHT INTO SOMPANE DRIVE, TURN LEFT INTO WELVERDIEND ROAD, PROCEED AND TURN RIGHT INTO R500, PROCEED AND TURN LEFT AFTER THE BRIDGE INTO STATION STREET, PROCEED AND TURN LEFT INTO PAUL KRUGER STREET, TURN RIGHT INTO ONYX DRIVE, TURN RIGHT INTO CORRONATION STREET, TURN LEFT INTO BLOUBERG STREET, DROP OFF AND PICK UP ALL THE WAY

AND RETURN ALONG THE SAME ROUTE

7.1.1.1 KHUTSONG EXTENSION 3 MAIN TAXI RANK (NXUMALO STREET) (Origin), Carletonville Taxi Rank (EXT 7& 9) (Destination) - GPWRDMCUTA0335(10000E1001EW00049955)FROM KHUTSONG MAIN TAXI RANK ON NXUMALO STREET, TURN LEFT INTO NZWANZWA DRIVE, PROCEED AND TURN RIGHT INTO SOMPANE DRIVE, TURN LEFT INTO WELVERDIEND ROAD, PROCEED AND TURN RIGHT INTO R500, PROCEED AND TURN LEFT AFTER THE BRIDGE INTO STATION STREET, PROCEED AND TURN LEFT INTO PAUL KRUGER STREET, TURN RIGHT INTO ONYX DRIVE, TURN RIGHT INTO CORRONATION STREET, TURN LEFT INTO BLOUBERG STREET, DROP OFF, PICK UP ALL THE WAY ON RETURN DROP OFF AND PICK UP AT CHECKER'S STORE

AND RETURN ALONG THE SAME ROUTE

7.1.1.2 CARLETONVILLE MAIN TAXI RANK (Origin), HARMONY GOLD MINE TAXI RANK (Destination) -GPWRDMCUTA0337(10000M1001EY00049956)FROM THE CARLETONVILLE MAIN TAXI RANK, TURN LEFT INTO ONYX DRIVE. PROCEED TO CHECKERS, DROP OFF AND LOAD, PROCEED AND TURN RIGHT INTO N12 / R29, PROCEED AND TURN LEFT INTO HARMONEY DRIVE, PROCEED INTO HARMONY MINE NO.1 TAXI RANK, DROP OFF AND PICK UP, RETURN TO HARMONY DRIVE AND PROCEED TO HARMONY MINE NO. 3 TAXI RANK DROP AND PICK UP.

RETURN THE SAME ROUTE

7.1.1.2 CARLETONVILLE MAIN TAXI RANK (Origin), WESTONARIA MAIN TAXI RANK (DAVIES STREET) (Destination) -GPWRDMCUTA0338(10000M1000VO10049942)FROM CARLETONVILLE MAIN TAXI RANK, TURN RIGHT INTO ONYX DRIVE, PROCEED INTO AGATE STREET. TURN RIGHT INTO AGNEW ROAD, TURN LEFT INTO N12, PROCEED AND TURN RIGHT INTO BLIGNAUT LAAN, PROCEED INTO VAN REEBECK STREET, TURN LEFT INTO DAVIE STREET, PROCEED AND ENTER THE WESTONARIA MAIN TAXI RANK,

RETURN THE SAME ROUTE

1) AOGPGP0126683 2) Tamsanqa Ponie Notyiwa 6112125155082, 3970 Balani Street Ext I, Kokosi Township, Fochville,

5		2515 GREATER FOCHVILLE TRANSPORT SERVICES
4) not available	New OL	5) 1 x 15 (Seating)
6)		Gazette Number: GPGWR370 (11 Mar 2019)

7.1.) Proposed List of Routes

7.1.1.) Minibus taxi-type service

- 7.1.1.1. FOCHVILLE MAIN TAXI RANK (Origin), Mahikeng Taxi Rank (Destination) -GPWRDM(GFTS)0706(1001HD6000YX10208333)DEPARTURE FROM GREATER FOCHVILLE TAXI RANK TO DESTINATION MAHIKENG FROM FOCHVILLE TAXI RANK INTO LOSBERG STREET PROCEED TURN LEFT INTO SKOOL STREET PROCEED TURN RIGHT INTO COIN STREET PROCEED TURN LEFT INTO CHURCH STREET PROCEED LEFT INTO N12 PROCEED TRUN RIGHT INTO BLYVOOR MINE PROCEED TURN LEFT TO WELVERDIND PROCEED WELVERDIEND STRAIGHT TO KLERKSKRAAL PROCEED LEFT TO VENTERSDORP PROCEED STRAIGHT TO COLIGNY PROCEED STRAIGHT TO LICHTENBERG PROCEED STRAIGHT TO ITSOSENG PROCEED STRAIGHT TO MAHIKENG MAIN TAXI RANK AND RETURN.
- 7.1.1.2. FOCHVILLE MAIN TAXI RANK (Origin), Potchefstroom Taxi Rank (Destination) -GPWRDM(GFTS)0708(1001HD60011A10208338)DEPARTURE FROM GREATER FOCHVILLE TAXI RANK TO DESTINATION POTCHEFSROOM FROM FOCHVILLE TAXI RANK INTO TO LOSBERG STREET PROCEED TURN LEFT INTO SKOOL STREET PROCEED TURN RIGHT INTO COIN STREET PROCEED TURN LEFT INTO CHURCH STREET PROCEED TURN LEFT INTO N12 PROCEED STRAIGHT INTO POTCHEFSTROOM TOWN TURN RIGHT INTO POTGIETER STREET PROCEED INTO GOUW STRAIGHT INTO MAIN TAXI RANK AND RETURN.
- 7.1.1.3. MPONENG MINE TAXI RANK (Western Deep levels South) (Origin), Ladybrand (Ladybrand) (Destination) -GPWRDM(GFTS)0709(1001EZ72012T10208339)DEPARTURE FROM MPONENG-MINE TO DESTINATION MASERU – BORDER

FROM MPONENG MINE TAXI RANK TURN LEFT INTO N12, PROCEED ON ROUTE TURN RIGHT INTO R500 PROCEED ENTER PARYS TOWN PROCEED ON BREE STREET THROUGH VREDEFORD PROCEED ON R72 TO KROONSTAD JOIN N1 HIGHWAY PROCEED ON R76 PROCEED ON R720 VIA STEYNSRUS PROCEED ON R70 VIA SENEGAL PROCEED ON R707 VIA MARGUAD PROCEED ON R708 VIA CLOCOLAN PROCEED ON R26 VIA PREHISTORIC ROCK PRINTINGS VIA LADYBRAND STRAIGHT TO MASERU BORDER IN THE REPUBLIC OF SOUTH AFRICA AND RETURN.

7.1.1.4. FOCHVILLE MAIN TAXI RANK (Origin), CARLETONVILLE MAIN TAXI RANK (Destination) -GPWRDM(KTA)0703(1001FX10000M10187310)FROM FOCHVILLE LOSBERG TAXI RANK TO LOSBERG STREET ,INTO R500,PROCEED UNTILL N12 FOURWAY STOP,DRIVE STRAIGHT PAST UP TO CARLTONVILLE AND TURN LEFT INTO CARLTONVILLE TAXI RANK,OFF LOAD AND LOAD AND DRIVE BACK THE SAME ROUTE.

7.1.1.5. Kokosi EXT 1 (Mogale Street) (Origin), FOCHVILLE MAIN TAXI RANK (Destination) -GPWRDM(KTA)0704(10000S1001FX00187308)FROM KOKOSI TAXI RANK (BEN SHIBURI STREET) INTO CHURCH STREET AND TURN RIGHT INTO DU PREEZ STREET,TURN LEFT INTO SKOOL STREET ,TURN RIGHT INTO LOSBERG STREET AND TURN LEFT INTO FOCHVILLE TAXI RANK AND GO BACK THE SAME WAY AFTER OFF LOADING AND LOADING.

- 7.1.1.6. FOCHVILLE MAIN TAXI RANK (Origin), JOHANNESBURG WANDERES MAIN RANK (Destination) -GPWRDM(KTA)0701(1001FX1001M410187311)FROM FOCHVILLE LOSBERG TAXI RANK PROCEED STRAIGHT WITH LOSBERG STREET TO R500 INTO N12 EAST AND, JOIN M1 NORTH DRIVE UNTIL M2 EAST TO RISSIK STREET OFF RAMP PROCEED STRAIGHT AND TURN RIGHT INTO BREE STR.AND THEN LEFT INTO WANDERERS TAXI RANK.OFF LOAD AND LOAD GO BACK THROUGH WOLMARANS STR. ONTO M2 WEST TILL N12 AND STREIGHT BACK TO FOCHVILLE THE SAME WAY.
- 7.1.1.7. FOCHVILLE MAIN TAXI RANK (Origin), VEREENIGING TAXIDO JUCTION TAXI RANK (Destination) -GPWRDM(KTA)0705(1001FX1001I310187307)FROM FOCHVILLE LOSBERG TAXI RANK TO LOOPSPRUIT STREET, INTO R500 TO R54 INTO R553 AND TURN RIGHT UNTIL TO VEREENIGING TAXI RANK.OFF LOAD AND LOAD AND GO BACK THE SAME WAY.

1) AOGPGP0126683	2) Tamsanqa Ponie Notyiwa 61121251550	,		le,
8		2515 GREATER	R FOCHVILLE TRANSPORT	
		SERVICES		
not available	New OL	5) 1 x 15 (Seating))	
6)		Gazette Number:	GPGWR370 (11 Mar 2019)	
				60

Calotto (11 anno 1. C) C (11 that Lo ()

٠,

7.1.) Proposed List of Routes

7.1.1.) Minibus taxi-type service

7.1.1.) Minibus taxi-type service

- 7.1.1.1. FOCHVILLE MAIN TAXI RANK (Origin), JOHANNESBURG WANDERES MAIN RANK (Destination) -GPWRDM(KTA)0701(1001FX1001M410187311)FROM FOCHVILLE LOSBERG TAXI RANK PROCEED STRAIGHT WITH LOSBERG STREET TO R500 INTO N12 EAST AND, JOIN M1 NORTH DRIVE UNTIL M2 EAST TO RISSIK STREET OFF RAMP PROCEED STRAIGHT AND TURN RIGHT INTO BREE STR.AND THEN LEFT INTO WANDERERS TAXI RANK.OFF LOAD AND LOAD GO BACK THROUGH WOLMARANS STR. ONTO M2 WEST TILL N12 AND STREIGHT BACK TO FOCHVILLE THE SAME WAY.
- 7.1.1.2. Kokosi EXT 1 (Mogale Street) (Origin), FOCHVILLE MAIN TAXI RANK (Destination) -GPWRDM(KTA)0704(10000S1001FX00187308)FROM KOKOSI TAXI RANK (BEN SHIBURI STREET) INTO CHURCH STREET AND TURN RIGHT INTO DU PREEZ STREET,TURN LEFT INTO SKOOL STREET,TURN RIGHT INTO LOSBERG STREET AND TURN LEFT INTO FOCHVILLE TAXI RANK AND GO BACK THE SAME WAY AFTER OFF LOADING AND LOADING.
- 7.1.1.3. FOCHVILLE MAIN TAXI RANK (Origin), VEREENIGING TAXIDO JUCTION TAXI RANK (Destination) -GPWRDM(KTA)0705(1001FX1001I310187307)FROM FOCHVILLE LOSBERG TAXI RANK TO LOOPSPRUIT STREET, INTO R500 TO R54 INTO R553 AND TURN RIGHT UNTIL TO VEREENIGING TAXI RANK.OFF LOAD AND LOAD AND GO BACK THE SAME WAY.
- 7.1.1.4. FOCHVILLE MAIN TAXI RANK (Origin), CARLETONVILLE MAIN TAXI RANK (Destination) -GPWRDM(KTA)0703(1001FX10000M10187310)FROM FOCHVILLE LOSBERG TAXI RANK TO LOSBERG STREET ,INTO R500,PROCEED UNTILL N12 FOURWAY STOP,DRIVE STRAIGHT PAST UP TO CARLTONVILLE AND TURN LEFT INTO CARLTONVILLE TAXI RANK,OFF LOAD AND LOAD AND DRIVE BACK THE SAME ROUTE.
- 7.1.1.5. MPONENG MINE TAXI RANK (Western Deep levels South) (Origin), Ladybrand (Ladybrand) (Destination) -GPWRDM(GFTS)0709(1001EZ72012T10208339)DEPARTURE FROM MPONENG-MINE TO DESTINATION MASERU – BORDER
 FROM MPONENG MINE TAXI RANK TURN LEFT INTO N12, PROCEED ON ROUTE TURN RIGHT INTO R500
 PROCEED ENTER PARYS TOWN PROCEED ON BREE STREET THROUGH VREDEFORD PROCEED ON R72 TO KROONSTAD JOIN N1 HIGHWAY PROCEED ON R76 PROCEED ON R720 VIA STEYNSRUS PROCEED ON R70 VIA SENEGAL PROCEED ON R707 VIA MARGUAD PROCEED ON R708 VIA CLOCOLAN PROCEED ON R26 VIA PREHISTORIC ROCK PRINTINGS VIA LADYBRAND STRAIGHT TO MASERU BORDER IN THE REPUBLIC OF SOUTH AFRICA AND RETURN.
- 7.1.1.6. FOCHVILLE MAIN TAXI RANK (Origin), Potchefstroom Taxi Rank (Destination) -GPWRDM(GFTS)0708(1001HD60011A10208338)DEPARTURE FROM GREATER FOCHVILLE TAXI RANK TO DESTINATION POTCHEFSROOM FROM FOCHVILLE TAXI RANK INTO TO LOSBERG STREET PROCEED TURN LEFT INTO SKOOL STREET PROCEED TURN RIGHT INTO COIN STREET PROCEED TURN LEFT INTO CHURCH STREET PROCEED TURN LEFT INTO N12 PROCEED STRAIGHT INTO POTCHEFSTROOM TOWN TURN RIGHT INTO POTGIETER STREET PROCEED INTO GOUW STRAIGHT INTO MAIN TAXI RANK AND RETURN.
- 7.1.1.7. FOCHVILLE MAIN TAXI RANK (Origin), Mahikeng Taxi Rank (Destination) -GPWRDM(GFTS)0706(1001HD6000YX10208333)DEPARTURE FROM GREATER FOCHVILLE TAXI RANK TO DESTINATION MAHIKENG FROM FOCHVILLE TAXI RANK INTO LOSBERG STREET PROCEED TURN LEFT INTO SKOOL STREET PROCEED TURN RIGHT INTO COIN STREET PROCEED TURN LEFT INTO CHURCH STREET PROCEED LEFT INTO N12 PROCEED TRUN RIGHT INTO BLYVOOR MINE PROCEED TURN LEFT TO WELVERDIND PROCEED WELVERDIEND STRAIGHT TO KLERKSKRAAL PROCEED LEFT TO VENTERSDORP PROCEED STRAIGHT TO COLIGNY PROCEED STRAIGHT TO LICHTENBERG PROCEED STRAIGHT TO ITSOSENG PROCEED STRAIGHT TO MAHIKENG MAIN TAXI RANK AND RETURN.

1) AOGPGP0126705 2) JM MATABANE 7508085345085 7	3) 4416 THERESO STREET, SIMUNYE, WESTONARIA, 1779 GREATER WESTONARIA TRANSPORT SERVICES
4) not available New OL	5) 1 x 15 (Seating)
6)	Gazette Number: GPGWR370 (11 Mar 2019)
7.1.) Proposed List of Routes	

- 7.1.1.1. WESTONARIA MAIN TAXI RANK (DAVIES STREET) (Origin), LIBANON MINE TAXI RANK (Destination) -GPWRDMGWTS0514(1000VO1001GZ00051614)FROM WESTONARIA DAVIES STREET TAXI RANK, LOAD, TURN LEFT INTO PRESIDENT STYN STREET, TURN RIGHT INTO BOTHA STREET WHICH JOINS BRIDGES STREET, THEN PROCEED STRAIGHT TO LIBANON MINE TAXI RANK. DROP OFF AND LOAD. AND RETURN THE SAME ROUTE
- 7.1.1.2. WESTONARIA MAIN TAXI RANK (DAVIES STREET) (Origin), CARLETONVILLE MAIN TAXI RANK (Destination) -GPWRDMGWTS0528(1000VO10000M10051617)FROM DAVIES STREET TAXI RANK, LOAD, PROCEED INTO ALLEN STREET, TURN RIGHT INTO BOTHA STREET, TURN LEFT INTO LIBANON GOLD MINE PRIVATE ROAD, THEN TURN RIGHT INTO N12 (JOHANNESBURG-POTCHEFSTROOM ROAD), THEN TURN RIGHT INTO R501, PROCEED PASS COROBRICK, DROP OFF, PROCEED TO EAST-DRIEFONTEIN ROAD, DROP OFF, PROCEED TO WEST-DRIEFONTEIN ROAD, DROP OFF, PROCEED TO FOUR WAY STOP, TURN INTO AGNEW STREET, PROCEED OVER RAILWAY LINE INTO AGATE STREET,PROCEED PASS ANNAN ROAD, THEN TURN INTO ONYX AVENUE, THEN TURN LEFT INTO CARLETONVILLE TAXI RANK, DROP OFF AND LOAD. AND BACK SAME ROUTE.
- 7.1.1.3. BEKKERSDAL MAIN TAXI RANK KHOMO-EA-HLABA (Origin), LEEUDOORN MINE TAXI RANK (Destination) -GPWRDMGWTS0511(1001H51001GY00051613)FROM BEKKERSDAL MAIN TAXI RANK, LOAD, TURN RIGHT INTO KHOMO-EA-HLABA STREET, PROCEED TO R28 ROAD, TURN LEFT INTO R28, THEN TURN RIGHT INTO N12, LEADING TO POTCHEFSTROOM, THEN TURN LEFT INTO A PRIVATE ROAD, DROP OFF AND LOAD, PROCEED PASS GLENHARVIE, THEN TURN RIGHT INTO A PRIVATE ROAD LEADING TO LEEUDORN MINE TAXI RANK DROP OFF AND LOAD AND RETURN THE SAME ROUTE.
- 7.1.1.4. WESTONARIA MAIN TAXI RANK (EDWARD STREET) (Origin), COOKE 3 MINE TAXI RANK (Destination) -GPWRDMGWTS0527(1001GU1001HB10050405)FROM WESTONARIA EDWARD STREET MAIN TAXI RANK, LOAD, TURN RIGHT FORBES STREET, PROCEED AND TURN LEFT INTO VAN REEBIEK STREET, TURN LEFT INTO NEPTUNUS STREET, TURN RIGHT INTO R28, TURN LEFT INTO N12, PROCEED PASS SIMUNYE EXT 4, TURN LEFT INTO COOK SECTION PRIVATE RD, PROCEED ACROSS RAILWAY LINE, PROCEED AND ENTER COOK 3 MINE TAXI RANK, DROP OFF AND LOAD. RETURN THE SAME ROUTE
- 7.1.1.5. WESTONARIA MAIN TAXI RANK (DAVIES STREET) (Origin), VENTERSPOST AND TOWNSHIP PICK UP POINT NEXT TO POST OFFICE (Destination) - GPWRDMGWTS0520(1001GU1001H100050406)FROM WESTONARIA FORBES RANK, LOAD, TURN LEFT INTO FORBES STREET, THEN LEFT INTO CONDRINGTON STREET, THEN RIGHT OVER THE RAILWAY CROSSING, PROCEED AND TURN LEFT INTO VANDERBIJL STREET, PROCEED STRAIGHT TO VENTERPOST MINE, DROP OFF AND LOAD, THEN PROCEED TO VENTERPOST TOWNSHIP, DROP OFF AND LOAD. AND RETURN THE SAME ROUTE.
- 7.1.1.6. WESTONARIA MAIN TAXI RANK (DAVIES STREET) (Origin), RANDFONTEIN STATION MAIN TAXI RANK (Destination) - GPWRDMGWTS0526(1001GT1001G110050407)FROM FORBES STREET TAXI RANK, LOAD, PROCEED INTO FORBES STREET, PROCEED INTO BOTHA STREET, PROCEED UP TO EDWARDS STREET, TURN RIGHT INTO R28, PROCEED TO PEZVALLEY ROAD, DROP OFF, PROCEED TO SEGAETSHO ROAD DROP OFF, PROCEED TO NGQONYELA STREET, DROP OFF, PROCEED TO FOUR-WAY STOP, DROP OFF, PROCEED TO MAIN REEF ROAD IN RANDFONTEIN, TURN LEFT INTO TWEEDE STREET, TURN RIGHT INTO VILLAGE STREET, DROP OFF, PROCEED TO SUTHERLAND STREET, TURN LEFT INTO RANDFONTEIN STATION TAXI RANK, DROP OFF AND LOAD AND RETURN THE SAME ROUTE.
- 7.1.1.7. BEKKERSDAL MAIN TAXI RANK KHOMO-EA-HLABA (Origin), WESTERN AREAS MINE MAIN TAXI RANK (Destination) - GPWRDMGWTS0538(1000VO1001GV00050401)FROM BEKKERSDAL MAIN TAXI RANK, LOAD, TURN LEFT INTO KHOMO-EA-HLABA STREET, TURN LEFT INTO R28, PROCEED PAST SIMUNYE SETTLEMENT, TURN LEFT INTO N12, THEN TURN RIGHT INTO PRIVATE ROAD LEADING TO WESTERN AREAS MINE TAXI RANK, DROP OFF AND LOAD. AND RETURN THE SAME ROUTE
- 7.1.1.8. WESTONARIA MAIN TAXI RANK (DAVIES STREET) (Origin), ELISBURG MINE TAXI RANK (Destination) -GPWRDMGWTS0509(1000VO1001GW00050402)FROM WESTONARIA DAVIES STREET RANK, LOAD, PROCEED INTO PRESIDENT STREET, PROCEED INTO VAN RIEBEECK STREET, PROCEED INTO NEPTUNUS STREET, THEN TURN RIGHT INTO R28, PROCEED PASS FOUR WAY STOP, DROP OFF AND PICK UP ALONG R28, PROCEED INTO R28 ROAD LEADING TO VEREENIGING, THEN TURN RIGHT INTO A PRIVATE ROAD PASSING HILLSHAVEN, DROP OFF AND PICK UP, THEN PROCEED INTO D1520 ROAD, TURN LEFT INTO A PRIVATE ROAD LEADING TO ELISBURG MINE TAXI RANK. DROP OFF AND LOAD AND RETURN THE SAME ROUTE.
- 7.1.1.9. WESTONARIA MAIN TAXI RANK (DAVIES STREET) (Origin), LENASIA & BARA STATION MAIN TAXI RANK (TRADE ROUTE MALL) (Destination) GPWRDMGWTS0522(1000VO1001H300050403)FROM WESTONARIA DAVIES

STREET RANK, LOAD, PROCEED INTO PRESIDENT STREET, PROCEED INTO VAN RIEBEECK STREET, PROCEED INTO NEPUTUNUS STREET, TURN RIGHT INTO R28, THEN LEFT INTO N12, PROCEED TO ZUURBEKOM GARAGE, DROP OFF AND LOAD, PROCEED INTO R558, LEADING TO LENASIA, PROCEED OVER THE RAILWAY CROSSING, PROCEED TO TRADE ROUTE MALL MAIN RANK, DROP OFF BACK, RETURN BACK TO N12 LEADING TO JOHANNESBURG, THEN TURN LEFT INTO OLD POTCHEFSTROOM ROAD, PROCEED TO PROTEA GARDEN MALL, DROP OFF, PROCEED TO MOROKA POLICE STATION, DROP OFF ALONG THE ROAD, PROCEED TO PROTEED TO PIMVILLE, DROP OFF ALONG THE ROAD , PROCEED TO BARAGWANATH TAXI RANK, DROP OFF AND LOAD.

AND RETURN THE SAME ROUTE

- 7.1.1.1 WESTONARIA MAIN TAXI RANK (DAVIES STREET) (Origin), KLOOF MINE TAXI RANK (Destination) -GPWRDMGWTS0510(1000VO1001GX00050404)FROM WESTONARIA DAVIES STREET TAXI RANK, LOAD, TURN LEFT INTO PRESIDENT STYN STREET, TURN RIGHT INTO VAN RIEBEECK STREET, TURN RIGHT INTO JAN BLIGNAUT STREET, THEN TURN RIGHT INTO N12 LEADING TO POTCHEFSTROOM, THEN TURN LEFT INTO A PRIVATE ROAD, DROP OFF AND PICK UP, TURN LEFT INTO BURNSKLOOF DRIVE, DROP OFF NEXT TO TOTAL GARAGE, PROCEED AND TURN LEFT INTO WATERKLOOF STREET, PROCEED PASS FOURWAY STOP, TURN RIGHT INTO BLOMSKLOOF DRIVE, PROCEED AND DROP OFF AND PICK UP AT SPAR, PROCEED AND TURN RIGHT INTO DE VILLIERSKLOOF STREET, DROP OFF, PROCEED AND TURN LEFT INTO BLOP OFF, TURN BACK AT PINE STREET AND RETURN ALONG PROTEA AVENUE, TURN LEFT INTO GLENHARVIE ROAD, PROCEED PASS KLOOF MINE MAIN OFFICES, PROCEED AND TURN LEFT INTO KLOOF OLD POST OFFICES, PROCEED AND TURN RIGHT INTO THE MINE MAIN GATE, PROCEED INTO THE MINE TAXI RANK, DROP OFF AND LOAD.RETURN THE SAME ROUTE
- 7.1.1.1 BEKKERSDAL MAIN TAXI RANK KHOMO-EA-HLABA (Origin), WESTONARIA MAIN TAXI RANK (EDWARD STREET) (Destination) - GPWRDMGWTS0505(1000141001GU00050392)FROM BEKKERSDAL MAIN TAXI RANK, LOAD, TURN RIGHT INTO KHOMO-EA-HLABA STREET, PROCEED AND TURN LEFT INTO R28, PROCEED AND TURN RIGHT INTO VAN DER BEIJL STREET. DROP OFF AND PICK UP, PROCEED TO GRINAKER, DROP OFF AND PICK UP, THEN TURN LEFT TO RAILWAY CROSSING, THEN TURN RIGHT INTO INDUSTRIAL AREA INTO DARFCALL STREET, PROCEED AND TURN LEFT INTO EDWARD AVENUE, PROCEED AND TURN RIGHT INTO THE WESTONARIA EDWARD STREET TAXI RANK. DROP OFF AND LOAD.

RETURN THE SAM EROUTE

ALTERNATIVELY: FROM R28, DROP OFF AT REAKAGA ROAD, PROCEED AND TURN BACK INTO EDWARD STREET, PROCEED ON EDWARD AND DROP OFF ALONG THE ROAD, PROCEED UNTIL YOU EBTER THE WESTONARION EDWARD STREET TAXI RANK

RETURN: TURN RIGHT INTO FORBES STREET, TURN LEFT INTO BOTHA STREET, TURN RIGHT INTO EDWARD STREET, AND PROCEED THROUGH THE SAME ROUTE TO BEKKERSDAL MAIN TAXI RANK.

- 7.1.1.1 BEKKERSDAL MAIN TAXI RANK KHOMO-EA-HLABA (Origin), CARLETONVILLE MAIN TAXI RANK (Destination) -GPWRDMGWTS0529(10001410000M10050393)FROM BEKKERSDAL TAXI RANK ON KHOMO-EA-HLABA STREET, LOAD, TURN LEFT INTO R28, PROCEED PAST SIMUNYE SETTLEMENT UNTIL FOURWAY STOP (JOHANNESBURG-POTCHEFSTROOM). TURN RIGHT INTO N12 WEST, PROCEED AND TURN RIGHT INTO R501, PROCEED TO COROBRICK, DROP OFF, PROCEED TO EAST-DRIEFONTEIN ROAD, DROP OFF, PROCEED TO WEST-DRIEFONTEIN ROAD, DROP OFF, PROCEED TO FOURWAY STOP, TURN RIGHT INTO AGNEW ROAD, PROCEED OVER RAILWAY LINE INTO AGATE STREET, PROCEED PASS ANNAN ROAD, THEN TURN INTO ONXY AVENUE, AND THEN TURN LEFT INTO CARLETONVILLE TAXI RANK, DROP OFF AND LOAD AND BACK THE SAME ROUTE
- 7.1.1.1 BEKKERSDAL MAIN TAXI RANK KHOMO-EA-HLABA (Origin), JOHANNESBURG WANDERES MAIN RANK (Destination) - GPWRDMGWTS0524(1000141001H600050394)FROM BEKKERSDAL TAXI RANK, LOAD, PROCEED INTO KHOMO-EA-HLABA STREET, PROCEED PASS BEKKERSDAL WEST CLINIC UNTIL STOP SIGN, TURN RIGHT INTO R28. AT THE FOUR-WAY STOP, TURN LEFT INTO N12, PROCEED PASS ZUURBEKOM GARAGE, DROP OFF AND PICK UP, PROCEED TO LENZ N12 ROBOT, DROP OFF ALONG THE ROAD, PROCEED PASS THE SOWETO TURN-OFF, PROCEED ON N12, TURN LEFT INTO M2 EAST AND THEN TURN INTO RISSIK STREET. TURN RIGHT INTO BREE STREET AND THEN TURN LEFT INTO WANDERERS STREET, PROCEED AND ENTER WANDERES TAXI RANK. DROP OFF AND LOAD AND BACK THE SAME ROUTE.
- 7.1.1.1 BEKKERSDAL MAIN TAXI RANK KHOMO-EA-HLABA (Origin), MACHAENENG TAXI RANK (Destination) -GPWRDMGWTS0547(1000141001H800050395)FROM BEKKERSDAL TAXI RANK, LOAD, TURN LEFT INTO KHOMO-EA-HLABA STREET, PROCEED AND TURN LEFT INTO R28 TO VEREENIGING, PROCEED AND PASS THE JHB-POTCH FOUR-WAY STOP. PROCEED ON R28 AND TURN LEFT INTO GOLDEN HIGHWAY, AND TURN RIGHT INTO EVATON. COLLECT HAWKERS FROM THE FOLLOWING ADDRESS – 293 AVENDAL RD, 276 BATES ROAD, 293 WEST ROAD, 380 AVONDAL ROAD, 277 AVONDAL RD BACK THE SAME ROUTE

- 7.1.1.1 WESTONARIA MAIN TAXI RANK (FORGES STREET) (Origin), RANDFONTEIN STATION MAIN TAXI RANK (Destination) - GPWRDMGWTS0501(1001GT1001G110050397)FROM WESTONARIA FORBES STREET MAIN TAXI RANK, LOAD, PROCEED INTO FORBES STREET, PROCEED INTO BOTHA STREET, PROCEED TO EDWARD STREET, PROCEED INTO R28, DROP-OFF AND LOAD NEXT TO SEGAETSHO ROAD, PROCEED TO NGQONYELA STREET, DROP -OFF AND PICK UP, PROCEED TO FOUR WAYS STOP, DROP OFF, PROCEED TO RANDFONTEIN MAIN REEF ROAD AND THEN TURN LEFT INTO TWEEDE STREET, TURN RIGHT INTO VILLAGE STREET, DROP OFF, PROCEED TO SUTHERLAND STREET, TURN RIGHT INTO RANDFONTEIN STATION MAIN TAXI RANK, DROP OFF AND LOAD. RETURN THE SAME ROUTE
- 7.1.1.1 BEKKERSDAL MAIN TAXI RANK KHOMO-EA-HLABA (Origin), RANDFONTEIN STATION MAIN TAXI RANK (Destination) - GPWRDMGWTS0525(1000141001G110050398)FROM KHOMO-EA-HLABA STREET, LOAD, TURN RIGHT INTO R28 TO RANDFONTEIN, PROCEED TO PELZVALLEY ROAD, DROP OFF AND PICK UP ALONG THE ROAD, PROCEED TO SEGAETSHO ROAD, DROP OFF AND PICK UP, PROCEED TO NGQONYELA STREET, DROP OFF AND PICK UP, PROCEED TO FOUR WAY STOP, DROP OFF, PROCEED TO RANDFONTEIN MAIN REEF ROAD, TURN LEFT INTO TWEEDE STREET, AND TURN RIGHT INTO VILLAGE STREET, DROP OFF, PROCEED TO SUTHERLAND STREET, TURN LEFT AND ENTER RANDFONTEIN STATION MAIN TAXI RANK, DROP OFF AND LOAD AND RETURN SAME ROUTE.
- 7.1.1.1 WESTONARIA MAIN TAXI RANK (DAVIES STREET) (Origin), LEEUDOORN MINE TAXI RANK (Destination) -GPWRDMGWTS0512(1000VO1001GY00050399)FROM WESTONARIA DAVIES STREET MAIN RANK, LOAD, TURN LEFT INTO PRESIDENT STEIN STREET, PROCEED AND TURN RIGHT INTO VAN BIEBEEK STREET, TURN RIGHT INTO JAN BLIGNAUT ROAD, PROCEED AND JOIN N12 LEADING TO POTCEFSTROOM, THEN TURN LEFT INTO A PRIVATE ROAD, DROP OFF AND LOAD, PROCEED PASS GLENHARVIE, THEN TURN RIGHT INTO A PRIVATE ROAD LEADING TO LEEUDORN MINE TAXI RANK, DROP OFF AND LOAD AND RETURN THE SAME ROUTE
- 7.1.1.1 WESTONARIA MAIN TAXI RANK (DAVIES STREET) (Origin), POORTJIE MAIN TAXI RANK (Destination) -GPWRDMGWTS0515(1000VO1001H000050400)FROM WESTONARIA DAVIES STREET RANK, LOAD, PROCEED INTO PRESIDENT STREET, PROCEED INTO NEPTUNUS STREET, THEN TURN RIGHT INTO R28, PROCEED PASS FOUR WAY STOP, ALONG R28 DROP OFF, PROCEED TO ENGEN GARAGE DROP OFF AND PICK UP, PROCEED TO JACHFONTEIN, DROP OFF AND PICK UP, PROCEED AND TURN LEFT INTO A ROAD LEADING TO POORTJIE MAIN RANK, DROP OFF AND LOAD AND RETURN THE SAME ROUTE
- 7.1.1.1 BEKKERSDAL MAIN TAXI RANK KHOMO-EA-HLABA (Origin), LIBANON MINE TAXI RANK (Destination) -GPWRDMGWTS0513(1001H51001GZ00050376)FROM BEKEKRSDAL MAIN RANK, LOAD, TURN LEFT INTO KHOMO-EA-HLABA STREET, PROCEED TO R28 ROAD,TURN LEFT INTO R28, TURN RIGHT INTO VANDERBIJL STREET, TURN LEFT AND PROCEED OVER THE RAIL-WAY CROSSING,THEN TURN RIGHT AND LEFT THEN PROCEED STRAIGHT AND TURN RIGHT INTO BRIDGES STREET, PROCEED STRAIGHT TO LIBANON MINE TAXI RANK, DROP OFF AND LOAD RETURN USING SAME ROUTE BACK TO BEKKERSDAL
- 7.1.1.2 BEKKERSDAL MAIN TAXI RANK KHOMO-EA-HLABA (Origin), POORTJIE MAIN TAXI RANK (Destination) -GWRDMGWTS0539(1001H51001H000050377)FROM BEKKERSDAL KHOMO-EA-HLABA TAXI RANK, LOAD, TURN LEFT INTO KHOMO-EA-HLABA STREET, PROCEED AND TURN LEFT INTO R28, PROCEED PASS FOURWAY STOP (JHB-POTCH), PROCEED ON R28 AND ENTER POORTJIE MAIN TAXI RANK, DROP OFF AND LOAD AND BACK USING SAME ROUTE TO BEKKERSDAL VIA WESTONARIA
- 7.1.1.2 BEKKERSDAL MAIN TAXI RANK KHOMO-EA-HLABA (Origin), KLOOF MINE TAXI RANK (Destination) -GPWRDMGWTS0519(1001H51001GX00050378)FROM BEKKERSDAL MAIN RANK INTO KHOMO-EA-HLABA STREET, LOAD, TURN LEFT INTO R28, PROCEED PAST SIMUNYE SETTLEMENT INTO FOURWAY STOP, THEN TURN RIGHT INTO N12, PROCEED TILL PROTEA, DROP OFF AND LOAD ALONG THE ROAD, PROCEED TILL LIBANON PRIVATE ROAD, DROP OFF AND PICK UP ALONG THE ROAD, PROCEED AND TURN LEFT INTO GLENHARVIE PRIVATE ROAD, PROCEED AND TURN LEFT INTO BARNSKLOOF DRIVE, DROP OFF AND PICK UP NEXT TO TOTAL GARAGE, PROCEED AND DROP OFF ALONG THE ROAD TILL STOP SIGN, THEN TURN LEFT INTO WATERSKLOOF STREET, PROCEED PASSING FOUR-WAY STOP, TURN RIGHT INTO BLOMSKLOOF STREET, DROP OFF AND PICK UP AT SPAR, PROCEED AND TURN RIGHT INTO DEVILLIERS KLOOF STREET, DROP OFF AND PICK UP AT SPAR, PROCEED AND TURN LEFT INTO GLENHARVIE/KLOOF PRIVATE ROAD, PROCEED PASS KLOOF MINE OFFICES, DROP OFF AND PICK UP ALONG THE ROAD, PROCEED AND DROP OFF/PICK UP TILL PINE STREET AND RETURN THE SAME ROUTE, TURN LEFT INTO GLENHARVIE/KLOOF PRIVATE ROAD, PROCEED PASS KLOOF MINE OFFICES, DROP OFF AND PICK UP ALONG THE ROAD, PROCEED TO THREE WAY STOP AND TURN LEFT INTO KLOOF MINE TAXI RANK, DROP OFF AND LOAD AND BACK THE SAME ROUTE.
- 7.1.1.2 BEKKERSDAL MAIN TAXI RANK KHOMO-EA-HLABA (Origin), ELISBURG MINE TAXI RANK (Destination) -

GPWRDMGWTS0518(1000141001GW00050379)FROM BEKKERSDAL MAIN RANK INTO KHOMO-EA-HLABA STREET, LOAD; PROCEED TO R28 ROAD, TURN LEFT INTO R28, THEN PROCEED STRAIGHT AND CROSS THE FOUR WAY STOP, DROP OFF AND PICK UP, THEN TURN RIGHT INTO A ROAD WHICH PASSES HILLSHAVEN, THEN TURN LEFT INTO A ROAD LEADING TOWARD THE MINE AND TURN LEFT INTO A PRIVATE MINE ROAD LEADING TO ELISBURG MINE RANK AND RETURN THE SAME ROUTE

- 7.1.1.2 BEKKERSDAL MAIN TAXI RANK KHOMO-EA-HLABA (Origin), POORTJIE MAIN TAXI RANK (Destination) -GPWRDMGWTS0516(1000141001H000050380)FROM BEKKERSDAL MAIN RANK KHOMO-EA-HLABA STREET, LOAD, TURN LEFT INTO R28, PROCEED PAST SIMUNYE SETTLEMENT, PROCEED PASS FOUR WAY STOP, PROCEED ALONG R28 TO ENGEN GARAGE, DROP OFF AND PICK UP, THEN PROCEED STRAIGHT ALONG A ROAD LEADING TO VEREENIGING THEN TURN LEFT INTO A ROAD LEADING TO POORTJIE TAXI RANK, DROP OFF AND LOAD AND RETURN THE SAME ROUTE.
- 7.1.1.2 WESTONARIA MAIN TAXI RANK (DAVIES STREET) (Origin), WESTERN AREAS MINE MAIN TAXI RANK (Destination) - GPWRDMGWTS0508(1000141001GV00050381)FROM WESTONARIA DAVIES STREET RANK, LOAD, PROCEED INTO PRESIDENT STREET, PROCEED INTO VAN RIEBECK STREET, PROCEED INTO NEPTUNUS STREET, THEN TURN RIGHT INTO R28, PROCEED AND TURN LEFT INTO N12, THEN TURN RIGHT INTO A PRIVATE ROAD LEADING STRAIGHT TO WESTERN AREAS MINE TAXI RANK, DROP OFF AND LOAD AND RETURN THE SAME ROUTE.
- 7.1.1.2 BEKKERSDAL MAIN TAXI RANK KHOMO-EA-HLABA (Origin), LEEUDOORN MINE TAXI RANK (Destination) -GPWRDMGWTS0533(1000141001GY00050382)FROM BEKKERSDAL MAIN RANK, LOAD, TURN LEFT INTO KHOMO-EA-HLABA STREET, PROCEED AND TURN LEFT INTO R28, THEN TURN RIGHT INTO N12, TURN LEFT INTO PRIVATE ROAD PASSING GLENHARVIE, THEN TURN RIGHT INTO LEEUDORN MINE TAXI RANK, DROP OFF AND LOAD. AND RETURN SAME ROUTE
- 7.1.1.2 BEKKERSDAL MAIN TAXI RANK KHOMO-EA-HLABA (Origin), LIBANON MINE TAXI RANK (Destination) -GPWRDMGWTS0534(1000141001GZ00050383)FROM BEKEKRSDAL MAIN RANK, LOAD, TURN LEFT INTO KHOMO-EA-HLABA STREET, PROCEED AND TURN LEFT INTO R28, TURN RIGHT INTO VANDERBIJL STREET, TURN LEFT AND PROCEED OVER RAILWAY LINE, TURN RIGHT INTO BRIDGES STREET, THEN PROCEED STRAIGHT TO LIBANON MINE TAXI RANK, DROP OFF AND LOAD RETURN USING SAME ROUTE BACK TO BEKKERSDAL
- 7.1.1.2 BEKKERSDAL MAIN TAXI RANK KHOMO-EA-HLABA (Origin), KLOOF MINE TAXI RANK (Destination) -GWRDMGWTS0536(1000141001GX00050384)FROM BEKKERSDAL MAIN RANK, LOAD, TURN LEFT INTO KHOMO-EA-HLABA STREET, PROCEED AND TURN LEFT INTO R28, TURN RIGHT INTO N12, THEN TURN LEFT INTO ROAD PASSING GLENHARVIE, THEN TURN LEFT INTO PRIVATE ROAD LEADING STRAIGHT TO KLOOF MINE TAXI RANK, DROP OFF AND LOAD AND RETURN BACK SAME ROUTE
- 7.1.1.2 BEKKERSDAL MAIN TAXI RANK KHOMO-EA-HLABA (Origin), CARLETONVILLE MAIN TAXI RANK (Destination) -GPWRDMGWTS0535(10001410000M10050385)FROM BEKKERSDAL MAIN RANK, LOAD, TURN LEFT INTO KHOMO-EA-HLABA STREET, PROCEED AND TURN LEFT INTO R28, PROCEED TILL FOUR-WAY STOP (JHB-POTCH), TURN RIGHT INTO N12 WEST, PROCEED AND TURN RIGHT INTO R501, PROCEED UNTIL FOUR-WAY STOP, TURN RIGHT INTO ADNEW STREET, PROCEED OVER RAILWAY LINE INTO AGATE STREET, PROCEED ACROSS ANNAN ROAD, PROCEED INTO ONXY AVENUE, THEN TURN LEFT INTO CARLETONVILLE TAXI RANK, DROP OFF AND LOAD AND BACK THE SAME ROUTE
- 7.1.1.2 BEKKERSDAL MAIN TAXI RANK KHOMO-EA-HLABA (Origin), ELISBURG MINE TAXI RANK (Destination) -GPWRDMGWTS0537(1000141001GW00050386)FROM BEKKERSDAL MAIN RANK, LOAD, TURN LEFT INTO KHOMO-EA-HLABA STREET, PROCEED AND TURN LEFT INTO R28,TURN RIGHT INTO N12, PROCEED STRAIGHT UNTIL TURNING RIGHT INTO ROAD PASSING HILLSHAVEN, TURN LEFT INTO ROAD LEADING TO ELISBURG MINE TAXI RANK, DROP OFF AND LOAD AND RETURN BACK TO BEKKERSDAL PASS WESTONARIA
- 7.1.1.3 BEKKERSDAL MAIN TAXI RANK KHOMO-EA-HLABA (Origin), VENTERSPOST AND TOWNSHIP PICK UP POINT NEXT TO POST OFFICE (Destination) - GPWRDMGWTS0532(1000141001H100050387)FROM BEKKERSDAL MAIN RANK, LOAD, TURN LEFT INTO KHOMO-EA-HLABA STREET, PROCEED STRAIGHT AND PASS THE R28, TURN RIGHT INTO A ROAD LEADING TO VENTERSPOST, PROCEED AND DROP OFF AT STOP SIGN, TURN RIGHT INTO VENTERSPOST PRIVATE ROAD, PROCEED AND ENTER VENTERSPOST TOWNSHIP TEMPORARY TAXI RANK NEXT TO POST OFFICE, DROP OFF AND LOAD. RETURN BACK THE SAME ROUTE

- 7.1.1.3 BEKKERSDAL MAIN TAXI RANK KHOMO-EA-HLABA (Origin), LERATON HOSPITAL TAXI RANK (Destination) -GPWRDMGWTS0531(1000141001H910050388)FROM BEKKERSDAL MAIN RANK, LOAD, TURN LEFT INTO KHOMO-EA-HLABA STREET, TURN LEFT INTO PANYA-PANYA STREET, PROCEED TO THE NORTH WEST EXIT, TURN RIGHT INTO THE ROAD BETWEEN R28 & R558, THEN STRAIGHT AND TURN LEFT INTO R559. THEN STRAIGHT AND PASS A FOURWAY STOP, AND LEFT INTO LERATONG HOSPITAL MAIN TAXI RANK, DROP OFF AND LOAD. AND RETURN SAME ROUTE
- 7.1.1.3 BEKKERSDAL MAIN TAXI RANK KHOMO-EA-HLABA (Origin), COOKE 1, 2,3 & DOORNKOP MINE TAXI RANK (Destination) - GPWRDMGWTS0530(1000141001HA10050389)FROM BEKKERSDAL MAIN RANK, LOAD, TURN LEFT INTO KHOMO-EA-HLABA STREET, TURN LEFT INTO PANYA-PANYA STREET, THEN PROCEED TOWARDS THE NORTH-WEST, EXIT INTO THE ROAD BETWEEN R28 & R559, THEN TURN RIGHT INTO COOKE 2 MINE RANK, DROP OFF AND LOAD, PROCEED TO COOKE 3 MINE RANK, DROP OFF AND LOAD,PROCEED TO COOKE 1 MINE RANK, DROP OFF AND LOAD,RETURN BACK TO R559, PROCEED AND TURN LEFT INTO R558, PROCEED AND RETURN THE SAME ROUTE TO BEKKERSDAL
- 7.1.1.3 BEKKERSDAL MAIN TAXI RANK KHOMO-EA-HLABA (Origin), LENASIA & BARA MAIN TAXI RANK (STATRADE ROUTE MALL) (Destination) GPWRDMGWTS0521(1000141001H200050390)FROM BEKKERSDAL MAIN RANK, RIGHT INTO KHOMO-EA-HLABA STREET, LOAD, THEN TURN LEFT INTO R28, THEN TURN LEFT INTO N12 LEADING TO JOHANNESBURG, THEN TURN RIGHT INTO R558 LEADING TO LENASIA, THEN TURN LEFT AND PROCEED OVER THE RAILWAY CROSSING, PROCEED TO MAIN RANK TRADE ROUTE MALL, DROP OFF, THEN BACK TO N12 LEADING TO JOHANNESBURG, THEN TURN LEFT INTO OLD POTCHEFSTROOM ROAD, STRAIGHT, PASS PROTEA GARDENS MALL, DROP OFF, PROCEED TO MOROKA POLICE STATION, DROP OFF ALONG THE ROAD, PROCEED TO PIMVILLE, DROP OFF, PROCEED TO BARAGWANATH TAXI RANK, DROP OFF AND LOAD AND RETURN THE SAME ROUTE.
- 7.1.1.3 BEKKERSDAL MAIN TAXI RANK KHOMO-EA-HLABA (Origin), WESTERN AREAS MINE MAIN TAXI RANK (Destination) - GPWRDMGWTS0517(1000141001GV00050391)FROM BEKKERSDAL MAIN RANK KHOMO-EA-HLABA STREET, LOAD, TURN LEFT INTO R28 PROCEED, PROCEED PAST SIMUNYE SETTLEMENT, PROCEED TO FOUR WAY STOP, DROP OFF AND LOAD THEN TURN LEFT INTO N12, THEN TURN RIGHT INTO A PRIVATE ROAD LEADING STRAIGHT TO WESTERN AREAS MINE TAXI RANK, DROP OFF AND LOAD AND RETURN THE SAME ROUTE

1) AOGPGP0126705 2) JM MATABANE 7508085345085 9	3) 4416 THERESO STREET, SIMUNYE, WESTONARIA, 1779 GREATER WESTONARIA TRANSPORT SERVICES
4) not available New OL6)	5) 1 x 15 (Seating) Gazette Number: GPGWR370 (11 Mar 2019)

7.1.) Proposed List of Routes

7.1.1.) Minibus taxi-type service

- 7.1.1.1. BEKKERSDAL MAIN TAXI RANK KHOMO-EA-HLABA (Origin), WESTERN AREAS MINE MAIN TAXI RANK (Destination) - GPWRDMGWTS0517(1000141001GV00050391)FROM BEKKERSDAL MAIN RANK KHOMO-EA-HLABA STREET, LOAD,TURN LEFT INTO R28 PROCEED, PROCEED PAST SIMUNYE SETTLEMENT, PROCEED TO FOUR WAY STOP, DROP OFF AND LOAD THEN TURN LEFT INTO N12, THEN TURN RIGHT INTO A PRIVATE ROAD LEADING STRAIGHT TO WESTERN AREAS MINE TAXI RANK, DROP OFF AND LOAD AND RETURN THE SAME ROUTE
- 7.1.1.2. BEKKERSDAL MAIN TAXI RANK KHOMO-EA-HLABA (Origin), WESTONARIA MAIN TAXI RANK (EDWARD STREET) (Destination) - GPWRDMGWTS0505(1000141001GU00050392)FROM BEKKERSDAL MAIN TAXI RANK, LOAD, TURN RIGHT INTO KHOMO-EA-HLABA STREET, PROCEED AND TURN LEFT INTO R28, PROCEED AND TURN RIGHT INTO VAN DER BEIJL STREET. DROP OFF AND PICK UP, PROCEED TO GRINAKER, DROP OFF AND PICK UP, THEN TURN LEFT TO RAILWAY CROSSING, THEN TURN RIGHT INTO INDUSTRIAL AREA INTO DARFCALL STREET, PROCEED AND TURN LEFT INTO EDWARD AVENUE, PROCEED AND TURN RIGHT INTO THE WESTONARIA EDWARD STREET TAXI RANK. DROP OFF AND LOAD.

RETURN THE SAM EROUTE

ALTERNATIVELY: FROM R28, DROP OFF AT REAKAGA ROAD, PROCEED AND TURN BACK INTO EDWARD STREET, PROCEED ON EDWARD AND DROP OFF ALONG THE ROAD, PROCEED UNTIL YOU EBTER THE WESTONARION EDWARD STREET TAXI RANK

RETURN: TURN RIGHT INTO FORBES STREET, TURN LEFT INTO BOTHA STREET, TURN RIGHT INTO EDWARD STREET, AND PROCEED THROUGH THE SAME ROUTE TO BEKKERSDAL MAIN TAXI RANK.

- 7.1.1.3. BEKKERSDAL MAIN TAXI RANK KHOMO-EA-HLABA (Origin), COOKE 1, 2,3 & DOORNKOP MINE TAXI RANK (Destination) - GPWRDMGWTS0530(1000141001HA10050389)FROM BEKKERSDAL MAIN RANK, LOAD, TURN LEFT INTO KHOMO-EA-HLABA STREET, TURN LEFT INTO PANYA-PANYA STREET, THEN PROCEED TOWARDS THE NORTH-WEST, EXIT INTO THE ROAD BETWEEN R28 & R559, THEN TURN RIGHT INTO COOKE 2 MINE RANK, DROP OFF AND LOAD, PROCEED TO COOKE 3 MINE RANK, DROP OFF AND LOAD,PROCEED TO COOKE 1 MINE RANK, DROP OFF AND LOAD,RETURN BACK TO R559, PROCEED AND TURN LEFT INTO R558, PROCEED AND RETURN THE SAME ROUTE TO BEKKERSDAL
- 7.1.1.4. BEKKERSDAL MAIN TAXI RANK KHOMO-EA-HLABA (Origin), LENASIA & BARA MAIN TAXI RANK (STATRADE ROUTE MALL) (Destination) GPWRDMGWTS0521(1000141001H200050390)FROM BEKKERSDAL MAIN RANK, RIGHT INTO KHOMO-EA-HLABA STREET, LOAD, THEN TURN LEFT INTO R28, THEN TURN LEFT INTO N12 LEADING TO JOHANNESBURG, THEN TURN RIGHT INTO R558 LEADING TO LENASIA, THEN TURN LEFT AND PROCEED OVER THE RAILWAY CROSSING, PROCEED TO MAIN RANK TRADE ROUTE MALL, DROP OFF, THEN BACK TO N12 LEADING TO JOHANNESBURG, THEN TURN LEFT INTO OLD POTCHEFSTROOM ROAD, STRAIGHT, PASS PROTEA GARDENS MALL, DROP OFF, PROCEED TO MOROKA POLICE STATION, DROP OFF ALONG THE ROAD, PROCEED TO PIMVILLE, DROP OFF, PROCEED TO BARAGWANATH TAXI RANK, DROP OFF AND LOAD AND RETURN THE SAME ROUTE.
- 7.1.1.5. BEKKERSDAL MAIN TAXI RANK KHOMO-EA-HLABA (Origin), VENTERSPOST AND TOWNSHIP PICK UP POINT NEXT TO POST OFFICE (Destination) - GPWRDMGWTS0532(1000141001H100050387)FROM BEKKERSDAL MAIN RANK, LOAD, TURN LEFT INTO KHOMO-EA-HLABA STREET, PROCEED STRAIGHT AND PASS THE R28, TURN RIGHT INTO A ROAD LEADING TO VENTERSPOST, PROCEED AND DROP OFF AT STOP SIGN, TURN RIGHT INTO VENTERSPOST PRIVATE ROAD, PROCEED AND ENTER VENTERSPOST TOWNSHIP TEMPORARY TAXI RANK NEXT TO POST OFFICE, DROP OFF AND LOAD. RETURN BACK THE SAME ROUTE
- 7.1.1.6. BEKKERSDAL MAIN TAXI RANK KHOMO-EA-HLABA (Origin), LERATON HOSPITAL TAXI RANK (Destination) -GPWRDMGWTS0531(1000141001H910050388)FROM BEKKERSDAL MAIN RANK, LOAD, TURN LEFT INTO KHOMO-EA-HLABA STREET, TURN LEFT INTO PANYA-PANYA STREET, PROCEED TO THE NORTH WEST EXIT, TURN RIGHT INTO THE ROAD BETWEEN R28 & R558, THEN STRAIGHT AND TURN LEFT INTO R559. THEN STRAIGHT AND PASS A FOURWAY STOP, AND LEFT INTO LERATONG HOSPITAL MAIN TAXI RANK, DROP OFF AND LOAD. AND RETURN SAME ROUTE
- 7.1.1.7. BEKKERSDAL MAIN TAXI RANK KHOMO-EA-HLABA (Origin), CARLETONVILLE MAIN TAXI RANK (Destination) -GPWRDMGWTS0535(10001410000M10050385)FROM BEKKERSDAL MAIN RANK, LOAD, TURN LEFT INTO KHOMO-EA-HLABA STREET, PROCEED AND TURN LEFT INTO R28, PROCEED TILL FOUR-WAY STOP (JHB-POTCH), TURN RIGHT INTO N12 WEST, PROCEED AND TURN RIGHT INTO R501, PROCEED UNTIL FOUR-WAY STOP, TURN RIGHT INTO ADNEW STREET, PROCEED OVER RAILWAY LINE INTO AGATE STREET, PROCEED ACROSS ANNAN ROAD, PROCEED INTO ONXY AVENUE, THEN TURN LEFT INTO CARLETONVILLE TAXI RANK, DROP OFF AND LOAD AND BACK THE SAME ROUTE
- 7.1.1.8. BEKKERSDAL MAIN TAXI RANK KHOMO-EA-HLABA (Origin), ELISBURG MINE TAXI RANK (Destination) -GPWRDMGWTS0537(1000141001GW00050386)FROM BEKKERSDAL MAIN RANK, LOAD, TURN LEFT INTO KHOMO-EA-HLABA STREET, PROCEED AND TURN LEFT INTO R28,TURN RIGHT INTO N12, PROCEED STRAIGHT UNTIL TURNING RIGHT INTO ROAD PASSING HILLSHAVEN, TURN LEFT INTO ROAD LEADING TO ELISBURG MINE TAXI RANK, DROP OFF AND LOAD AND RETURN BACK TO BEKKERSDAL PASS WESTONARIA
- 7.1.1.9. BEKKERSDAL MAIN TAXI RANK KHOMO-EA-HLABA (Origin), LIBANON MINE TAXI RANK (Destination) -GPWRDMGWTS0534(1000141001GZ00050383)FROM BEKEKRSDAL MAIN RANK, LOAD, TURN LEFT INTO KHOMO-EA-HLABA STREET, PROCEED AND TURN LEFT INTO R28, TURN RIGHT INTO VANDERBIJL STREET, TURN LEFT AND PROCEED OVER RAILWAY LINE, TURN RIGHT INTO BRIDGES STREET, THEN PROCEED STRAIGHT TO LIBANON MINE TAXI RANK, DROP OFF AND LOAD RETURN USING SAME ROUTE BACK TO BEKKERSDAL
- 7.1.1.1 BEKKERSDAL MAIN TAXI RANK KHOMO-EA-HLABA (Origin), KLOOF MINE TAXI RANK (Destination) -GWRDMGWTS0536(1000141001GX00050384)FROM BEKKERSDAL MAIN RANK, LOAD, TURN LEFT INTO KHOMO-EA-HLABA STREET, PROCEED AND TURN LEFT INTO R28, TURN RIGHT INTO N12, THEN TURN LEFT INTO ROAD PASSING GLENHARVIE, THEN TURN LEFT INTO PRIVATE ROAD LEADING STRAIGHT TO KLOOF 76

This gazette is also available free online at www.gpwonline.co.za

MINE TAXI RANK, DROP OFF AND LOAD AND RETURN BACK SAME ROUTE

- 7.1.1.1 WESTONARIA MAIN TAXI RANK (DAVIES STREET) (Origin), WESTERN AREAS MINE MAIN TAXI RANK (Destination) - GPWRDMGWTS0508(1000141001GV00050381)FROM WESTONARIA DAVIES STREET RANK, LOAD, PROCEED INTO PRESIDENT STREET, PROCEED INTO VAN RIEBECK STREET, PROCEED INTO NEPTUNUS STREET, THEN TURN RIGHT INTO R28, PROCEED AND TURN LEFT INTO N12, THEN TURN RIGHT INTO A PRIVATE ROAD LEADING STRAIGHT TO WESTERN AREAS MINE TAXI RANK, DROP OFF AND LOAD AND RETURN THE SAME ROUTE.
- 7.1.1.1 BEKKERSDAL MAIN TAXI RANK KHOMO-EA-HLABA (Origin), LEEUDOORN MINE TAXI RANK (Destination) -GPWRDMGWTS0533(1000141001GY00050382)FROM BEKKERSDAL MAIN RANK, LOAD, TURN LEFT INTO KHOMO-EA-HLABA STREET, PROCEED AND TURN LEFT INTO R28, THEN TURN RIGHT INTO N12, TURN LEFT INTO PRIVATE ROAD PASSING GLENHARVIE, THEN TURN RIGHT INTO LEEUDORN MINE TAXI RANK, DROP OFF AND LOAD. AND RETURN SAME ROUTE
- 7.1.1.1 BEKKERSDAL MAIN TAXI RANK KHOMO-EA-HLABA (Origin), ELISBURG MINE TAXI RANK (Destination) -GPWRDMGWTS0518(1000141001GW00050379)FROM BEKKERSDAL MAIN RANK INTO KHOMO-EA-HLABA STREET, LOAD; PROCEED TO R28 ROAD, TURN LEFT INTO R28, THEN PROCEED STRAIGHT AND CROSS THE FOUR WAY STOP, DROP OFF AND PICK UP, THEN TURN RIGHT INTO A ROAD WHICH PASSES HILLSHAVEN, THEN TURN LEFT INTO A ROAD LEADING TOWARD THE MINE AND TURN LEFT INTO A PRIVATE MINE ROAD LEADING TO ELISBURG MINE RANK AND RETURN THE SAME ROUTE
- 7.1.1.1 BEKKERSDAL MAIN TAXI RANK KHOMO-EA-HLABA (Origin), POORTJIE MAIN TAXI RANK (Destination) -GPWRDMGWTS0516(1000141001H000050380)FROM BEKKERSDAL MAIN RANK KHOMO-EA-HLABA STREET, LOAD, TURN LEFT INTO R28, PROCEED PAST SIMUNYE SETTLEMENT, PROCEED PASS FOUR WAY STOP, PROCEED ALONG R28 TO ENGEN GARAGE, DROP OFF AND PICK UP, THEN PROCEED STRAIGHT ALONG A ROAD LEADING TO VEREENIGING THEN TURN LEFT INTO A ROAD LEADING TO POORTJIE TAXI RANK, DROP OFF AND LOAD AND RETURN THE SAME ROUTE.
- 7.1.1.1 BEKKERSDAL MAIN TAXI RANK KHOMO-EA-HLABA (Origin), POORTJIE MAIN TAXI RANK (Destination) -GWRDMGWTS0539(1001H51001H000050377)FROM BEKKERSDAL KHOMO-EA-HLABA TAXI RANK, LOAD, TURN LEFT INTO KHOMO-EA-HLABA STREET, PROCEED AND TURN LEFT INTO R28, PROCEED PASS FOURWAY STOP (JHB-POTCH), PROCEED ON R28 AND ENTER POORTJIE MAIN TAXI RANK, DROP OFF AND LOAD AND BACK USING SAME ROUTE TO BEKKERSDAL VIA WESTONARIA
- 7.1.1.1 BEKKERSDAL MAIN TAXI RANK KHOMO-EA-HLABA (Origin), KLOOF MINE TAXI RANK (Destination) -GPWRDMGWTS0519(1001H51001GX00050378)FROM BEKKERSDAL MAIN RANK INTO KHOMO-EA-HLABA STREET, LOAD, TURN LEFT INTO R28, PROCEED PAST SIMUNYE SETTLEMENT INTO FOURWAY STOP, THEN TURN RIGHT INTO N12, PROCEED TILL PROTEA, DROP OFF AND LOAD ALONG THE ROAD, PROCEED TILL LIBANON PRIVATE ROAD, DROP OFF AND PICK UP ALONG THE ROAD, PROCEED AND TURN LEFT INTO GLENHARVIE PRIVATE ROAD, PROCEED AND TURN LEFT INTO BARNSKLOOF DRIVE, DROP OFF AND PICK UP NEXT TO TOTAL GARAGE, PROCEED AND DROP OFF ALONG THE ROAD TILL STOP SIGN, THEN TURN LEFT INTO WATERSKLOOF STREET, PROCEED PASSING FOUR-WAY STOP, TURN RIGHT INTO BLOMSKLOOF STREET, DROP OFF AND PICK UP AT SPAR, PROCEED AND TURN RIGHT INTO DEVILLIERS KLOOF STREET, DROP OFF AND PICK UP AT SPAR, PROCEED AND TURN RIGHT INTO DEVILLIERS KLOOF STREET, DROP OFF AND PICK UP AT SPAR, PROCEED AND TURN RIGHT INTO DEVILLIERS KLOOF STREET, DROP OFF AND PICK UP AT SPAR, PROCEED AND TURN RIGHT INTO DEVILLIERS KLOOF STREET, DROP OFF AND PICK UP TILL T-JUNCTION, TURN LEFT INTO PROTEA STREET, PROCEED AND DROP OFF/PICK UP TILL PINE STREET AND RETURN THE SAME ROUTE, TURN LEFT INTO GLENHARVIE/KLOOF PRIVATE ROAD, PROCEED PASS KLOOF MINE OFFICES, DROP OFF AND PICK UP ALONG THE ROAD, PROCEED TO THREE WAY STOP AND TURN LEFT INTO KLOOF MINE TAXI RANK, DROP OFF AND LOAD AND BACK THE SAME ROUTE.
- 7.1.1.1 WESTONARIA MAIN TAXI RANK (DAVIES STREET) (Origin), POORTJIE MAIN TAXI RANK (Destination) -GPWRDMGWTS0515(1000VO1001H000050400)FROM WESTONARIA DAVIES STREET RANK, LOAD, PROCEED INTO PRESIDENT STREET, PROCEED INTO NEPTUNUS STREET, THEN TURN RIGHT INTO R28, PROCEED PASS FOUR WAY STOP, ALONG R28 DROP OFF, PROCEED TO ENGEN GARAGE DROP OFF AND PICK UP, PROCEED TO JACHFONTEIN, DROP OFF AND PICK UP, PROCEED AND TURN LEFT INTO A ROAD LEADING TO POORTJIE MAIN RANK, DROP OFF AND LOAD AND RETURN THE SAME ROUTE
- 7.1.1.1 BEKKERSDAL MAIN TAXI RANK KHOMO-EA-HLABA (Origin), WESTERN AREAS MINE MAIN TAXI RANK (Destination) - GPWRDMGWTS0538(1000VO1001GV00050401)FROM BEKKERSDAL MAIN TAXI RANK, LOAD, TURN LEFT INTO KHOMO-EA-HLABA STREET, TURN LEFT INTO R28, PROCEED PAST SIMUNYE SETTLEMENT, TURN LEFT INTO N12, THEN TURN RIGHT INTO PRIVATE ROAD LEADING TO WESTERN AREAS MINE TAXI RANK,

DROP OFF AND LOAD. AND RETURN THE SAME ROUTE

- 7.1.1.1 BEKKERSDAL MAIN TAXI RANK KHOMO-EA-HLABA (Origin), RANDFONTEIN STATION MAIN TAXI RANK (Destination) - GPWRDMGWTS0525(1000141001G110050398)FROM KHOMO-EA-HLABA STREET, LOAD, TURN RIGHT INTO R28 TO RANDFONTEIN, PROCEED TO PELZVALLEY ROAD, DROP OFF AND PICK UP ALONG THE ROAD, PROCEED TO SEGAETSHO ROAD, DROP OFF AND PICK UP, PROCEED TO NGQONYELA STREET, DROP OFF AND PICK UP, PROCEED TO FOUR WAY STOP, DROP OFF, PROCEED TO RANDFONTEIN MAIN REEF ROAD, TURN LEFT INTO TWEEDE STREET, AND TURN RIGHT INTO VILLAGE STREET, DROP OFF, PROCEED TO SUTHERLAND STREET, TURN LEFT AND ENTER RANDFONTEIN STATION MAIN TAXI RANK, DROP OFF AND LOAD AND RETURN SAME ROUTE.
- 7.1.1.2 WESTONARIA MAIN TAXI RANK (DAVIES STREET) (Origin), LEEUDOORN MINE TAXI RANK (Destination) -GPWRDMGWTS0512(1000VO1001GY00050399)FROM WESTONARIA DAVIES STREET MAIN RANK, LOAD, TURN LEFT INTO PRESIDENT STEIN STREET, PROCEED AND TURN RIGHT INTO VAN BIEBEEK STREET, TURN RIGHT INTO JAN BLIGNAUT ROAD, PROCEED AND JOIN N12 LEADING TO POTCEFSTROOM, THEN TURN LEFT INTO A PRIVATE ROAD, DROP OFF AND LOAD, PROCEED PASS GLENHARVIE, THEN TURN RIGHT INTO A PRIVATE ROAD LEADING TO LEEUDORN MINE TAXI RANK, DROP OFF AND LOAD AND RETURN THE SAME ROUTE
- 7.1.1.2 BEKKERSDAL MAIN TAXI RANK KHOMO-EA-HLABA (Origin), MACHAENENG TAXI RANK (Destination) -GPWRDMGWTS0547(1000141001H800050395)FROM BEKKERSDAL TAXI RANK, LOAD, TURN LEFT INTO KHOMO-EA-HLABA STREET, PROCEED AND TURN LEFT INTO R28 TO VEREENIGING, PROCEED AND PASS THE JHB-POTCH FOUR-WAY STOP. PROCEED ON R28 AND TURN LEFT INTO GOLDEN HIGHWAY, AND TURN RIGHT INTO EVATON. COLLECT HAWKERS FROM THE FOLLOWING ADDRESS – 293 AVENDAL RD, 276 BATES ROAD, 293 WEST ROAD, 380 AVONDAL ROAD, 277 AVONDAL RD BACK THE SAME ROUTE
- 7.1.1.2 WESTONARIA MAIN TAXI RANK (FORGES STREET) (Origin), RANDFONTEIN STATION MAIN TAXI RANK (Destination) - GPWRDMGWTS0501(1001GT1001G110050397)FROM WESTONARIA FORBES STREET MAIN TAXI RANK, LOAD, PROCEED INTO FORBES STREET, PROCEED INTO BOTHA STREET, PROCEED TO EDWARD STREET, PROCEED INTO R28, DROP-OFF AND LOAD NEXT TO SEGAETSHO ROAD, PROCEED TO NGQONYELA STREET, DROP -OFF AND PICK UP, PROCEED TO FOUR WAYS STOP, DROP OFF, PROCEED TO RANDFONTEIN MAIN REEF ROAD AND THEN TURN LEFT INTO TWEEDE STREET, TURN RIGHT INTO VILLAGE STREET, DROP OFF, PROCEED TO SUTHERLAND STREET, TURN RIGHT INTO RANDFONTEIN STATION MAIN TAXI RANK, DROP OFF AND LOAD. RETURN THE SAME ROUTE
- 7.1.1.2 BEKKERSDAL MAIN TAXI RANK KHOMO-EA-HLABA (Origin), CARLETONVILLE MAIN TAXI RANK (Destination) -GPWRDMGWTS0529(10001410000M10050393)FROM BEKKERSDAL TAXI RANK ON KHOMO-EA-HLABA STREET, LOAD, TURN LEFT INTO R28, PROCEED PAST SIMUNYE SETTLEMENT UNTIL FOURWAY STOP (JOHANNESBURG-POTCHEFSTROOM). TURN RIGHT INTO N12 WEST, PROCEED AND TURN RIGHT INTO R501, PROCEED TO COROBRICK, DROP OFF, PROCEED TO EAST-DRIEFONTEIN ROAD, DROP OFF, PROCEED TO WEST-DRIEFONTEIN ROAD, DROP OFF, PROCEED TO FOURWAY STOP, TURN RIGHT INTO AGNEW ROAD, PROCEED OVER RAILWAY LINE INTO AGATE STREET, PROCEED PASS ANNAN ROAD, THEN TURN INTO ONXY AVENUE, AND THEN TURN LEFT INTO CARLETONVILLE TAXI RANK, DROP OFF AND LOAD AND BACK THE SAME ROUTE
- 7.1.1.2 BEKKERSDAL MAIN TAXI RANK KHOMO-EA-HLABA (Origin), JOHANNESBURG WANDERES MAIN RANK (Destination) - GPWRDMGWTS0524(1000141001H600050394)FROM BEKKERSDAL TAXI RANK, LOAD, PROCEED INTO KHOMO-EA-HLABA STREET, PROCEED PASS BEKKERSDAL WEST CLINIC UNTIL STOP SIGN, TURN RIGHT INTO R28. AT THE FOUR-WAY STOP, TURN LEFT INTO N12, PROCEED PASS ZUURBEKOM GARAGE, DROP OFF AND PICK UP, PROCEED TO LENZ N12 ROBOT, DROP OFF ALONG THE ROAD, PROCEED PASS THE SOWETO TURN-OFF, PROCEED ON N12, TURN LEFT INTO M2 EAST AND THEN TURN INTO RISSIK STREET. TURN RIGHT INTO BREE STREET AND THEN TURN LEFT INTO WANDERERS STREET, PROCEED AND ENTER WANDERES TAXI RANK. DROP OFF AND LOAD AND BACK THE SAME ROUTE.
- 7.1.1.2 WESTONARIA MAIN TAXI RANK (DAVIES STREET) (Origin), KLOOF MINE TAXI RANK (Destination) -GPWRDMGWTS0510(1000VO1001GX00050404)FROM WESTONARIA DAVIES STREET TAXI RANK, LOAD, TURN LEFT INTO PRESIDENT STYN STREET, TURN RIGHT INTO VAN RIEBEECK STREET, TURN RIGHT INTO JAN BLIGNAUT STREET, THEN TURN RIGHT INTO N12 LEADING TO POTCHEFSTROOM, THEN TURN LEFT INTO A PRIVATE ROAD, DROP OFF AND PICK UP, TURN LEFT INTO BURNSKLOOF DRIVE, DROP OFF NEXT TO TOTAL GARAGE, PROCEED AND TURN LEFT INTO WATERKLOOF STREET, PROCEED PASS FOURWAY STOP, TURN RIGHT INTO BLOMSKLOOF DRIVE, PROCEED AND DROP OFF AND PICK UP AT SPAR, PROCEED AND TURN RIGHT INTO DE VILLIERSKLOOF STREET, DROP OFF, PROCEED AND TURN LEFT INTO PROTEA AVENUE, DROP OFF, TURN BACK AT PINE STREET AND RETURN ALONG PROTEA AVENUE, TURN LEFT INTO

GLENHARVIE ROAD, PROCEED PASS KLOOF MINE MAIN OFFICES, PROCEED AND TURN LEFT NEXT TO THE KLOOF OLD POST OFFICES, PROCEED AND TURN RIGHT INTO THE MINE MAIN GATE, PROCEED INTO THE MINE TAXI RANK, DROP OFF AND LOAD.RETURN THE SAME ROUTE

- 7.1.1.2 WESTONARIA MAIN TAXI RANK (EDWARD STREET) (Origin), COOKE 3 MINE TAXI RANK (Destination) -GPWRDMGWTS0527(1001GU1001HB10050405)FROM WESTONARIA EDWARD STREET MAIN TAXI RANK, LOAD, TURN RIGHT FORBES STREET, PROCEED AND TURN LEFT INTO VAN REEBIEK STREET, TURN LEFT INTO NEPTUNUS STREET, TURN RIGHT INTO R28, TURN LEFT INTO N12, PROCEED PASS SIMUNYE EXT 4, TURN LEFT INTO COOK SECTION PRIVATE RD, PROCEED ACROSS RAILWAY LINE, PROCEED AND ENTER COOK 3 MINE TAXI RANK, DROP OFF AND LOAD. RETURN THE SAME ROUTE
- 7.1.1.2 WESTONARIA MAIN TAXI RANK (DAVIES STREET) (Origin), ELISBURG MINE TAXI RANK (Destination) -GPWRDMGWTS0509(1000VO1001GW00050402)FROM WESTONARIA DAVIES STREET RANK, LOAD, PROCEED INTO PRESIDENT STREET, PROCEED INTO VAN RIEBEECK STREET, PROCEED INTO NEPTUNUS STREET, THEN TURN RIGHT INTO R28, PROCEED PASS FOUR WAY STOP, DROP OFF AND PICK UP ALONG R28, PROCEED INTO R28 ROAD LEADING TO VEREENIGING, THEN TURN RIGHT INTO A PRIVATE ROAD PASSING HILLSHAVEN, DROP OFF AND PICK UP, THEN PROCEED INTO D1520 ROAD, TURN LEFT INTO A PRIVATE ROAD LEADING TO ELISBURG MINE TAXI RANK. DROP OFF AND LOAD AND RETURN THE SAME ROUTE.
- 7.1.1.2 WESTONARIA MAIN TAXI RANK (DAVIES STREET) (Origin), LENASIA & BARA STATION MAIN TAXI RANK (TRADE ROUTE MALL) (Destination) GPWRDMGWTS0522(1000VO1001H300050403)FROM WESTONARIA DAVIES STREET RANK, LOAD, PROCEED INTO PRESIDENT STREET, PROCEED INTO VAN RIEBEECK STREET, PROCEED INTO NEPUTUNUS STREET, TURN RIGHT INTO R28, THEN LEFT INTO N12, PROCEED TO ZUURBEKOM GARAGE, DROP OFF AND LOAD, PROCEED INTO R558, LEADING TO LENASIA, PROCEED OVER THE RAILWAY CROSSING, PROCEED TO TRADE ROUTE MALL MAIN RANK, DROP OFF BACK, RETURN BACK TO N12 LEADING TO JOHANNESBURG, THEN TURN LEFT INTO OLD POTCHEFSTROOM ROAD, PROCEED TO PROTEA GARDEN MALL, DROP OFF, PROCEED TO MOROKA POLICE STATION, DROP OFF ALONG THE ROAD, PROCEED TO PIMVILLE, DROP OFF ALONG THE ROAD , PROCEED TO BARAGWANATH TAXI RANK, DROP OFF AND LOAD.

AND RETURN THE SAME ROUTE

- 7.1.1.2 WESTONARIA MAIN TAXI RANK (DAVIES STREET) (Origin), VENTERSPOST AND TOWNSHIP PICK UP POINT NEXT TO POST OFFICE (Destination) - GPWRDMGWTS0520(1001GU1001H100050406)FROM WESTONARIA FORBES RANK, LOAD, TURN LEFT INTO FORBES STREET, THEN LEFT INTO CONDRINGTON STREET, THEN RIGHT OVER THE RAILWAY CROSSING, PROCEED AND TURN LEFT INTO VANDERBIJL STREET, PROCEED STRAIGHT TO VENTERPOST MINE, DROP OFF AND LOAD, THEN PROCEED TO VENTERPOST TOWNSHIP, DROP OFF AND LOAD. AND RETURN THE SAME ROUTE.
- 7.1.1.3 WESTONARIA MAIN TAXI RANK (DAVIES STREET) (Origin), RANDFONTEIN STATION MAIN TAXI RANK (Destination) - GPWRDMGWTS0526(1001GT1001G110050407)FROM FORBES STREET TAXI RANK, LOAD, PROCEED INTO FORBES STREET, PROCEED INTO BOTHA STREET, PROCEED UP TO EDWARDS STREET, TURN RIGHT INTO R28, PROCEED TO PEZVALLEY ROAD, DROP OFF, PROCEED TO SEGAETSHO ROAD DROP OFF, PROCEED TO NGQONYELA STREET, DROP OFF, PROCEED TO FOUR-WAY STOP, DROP OFF, PROCEED TO MAIN REEF ROAD IN RANDFONTEIN, TURN LEFT INTO TWEEDE STREET, TURN RIGHT INTO VILLAGE STREET, DROP OFF, PROCEED TO SUTHERLAND STREET, TURN LEFT INTO RANDFONTEIN STATION TAXI RANK, DROP OFF AND LOAD AND RETURN THE SAME ROUTE.
- 7.1.1.3 BEKKERSDAL MAIN TAXI RANK KHOMO-EA-HLABA (Origin), LEEUDOORN MINE TAXI RANK (Destination) -GPWRDMGWTS0511(1001H51001GY00051613)FROM BEKKERSDAL MAIN TAXI RANK, LOAD, TURN RIGHT INTO KHOMO-EA-HLABA STREET, PROCEED TO R28 ROAD, TURN LEFT INTO R28, THEN TURN RIGHT INTO N12, LEADING TO POTCHEFSTROOM, THEN TURN LEFT INTO A PRIVATE ROAD, DROP OFF AND LOAD, PROCEED PASS GLENHARVIE, THEN TURN RIGHT INTO A PRIVATE ROAD LEADING TO LEEUDORN MINE TAXI RANK DROP OFF AND LOAD AND RETURN THE SAME ROUTE.
- 7.1.1.3 WESTONARIA MAIN TAXI RANK (DAVIES STREET) (Origin), LIBANON MINE TAXI RANK (Destination) -GPWRDMGWTS0514(1000VO1001GZ00051614)FROM WESTONARIA DAVIES STREET TAXI RANK, LOAD, TURN LEFT INTO PRESIDENT STYN STREET, TURN RIGHT INTO BOTHA STREET WHICH JOINS BRIDGES STREET, THEN PROCEED STRAIGHT TO LIBANON MINE TAXI RANK. DROP OFF AND LOAD. AND RETURN THE SAME ROUTE
- 7.1.1.3 WESTONARIA MAIN TAXI RANK (DAVIES STREET) (Origin), CARLETONVILLE MAIN TAXI RANK (Destination) -GPWRDMGWTS0528(1000VO10000M10051617)FROM DAVIES STREET TAXI RANK, LOAD, PROCEED INTO ALLEN STREET, TURN RIGHT INTO BOTHA STREET, TURN LEFT INTO LIBANON GOLD MINE PRIVATE ROAD,

CONTINUES ON PAGE 770 - PART 7

This gazette is also available free online at www.gpwonline.co.za



Government Gazette Staatskoerant REPUBLIC OF SOUTH AFRICA REPUBLIEK VAN SUID AFRIKA

	Vol. 645	15 March Maart 20	119	No. 42300	
	F	Part 7 of 1	0		
Q	N.B. The Governmen not be held responsi "Hard Copies" or ' submitted for publ	t Printing Works will ble for the quality of 'Electronic Files'' ication purposes	ISSN 1682-		2300
AII	DS HELPLINE:	0800-0123-22			

THEN TURN RIGHT INTO N12 (JOHANNESBURG-POTCHEFSTROOM ROAD), THEN TURN RIGHT INTO R501, PROCEED PASS COROBRICK, DROP OFF, PROCEED TO EAST-DRIEFONTEIN ROAD, DROP OFF, PROCEED TO WEST-DRIEFONTEIN ROAD, DROP OFF, PROCEED TO FOUR WAY STOP, TURN INTO AGNEW STREET, PROCEED OVER RAILWAY LINE INTO AGATE STREET, PROCEED PASS ANNAN ROAD, THEN TURN INTO ONYX AVENUE, THEN TURN LEFT INTO CARLETONVILLE TAXI RANK, DROP OFF AND LOAD. AND BACK SAME ROUTE.

7.1.1.3 BEKKERSDAL MAIN TAXI RANK KHOMO-EA-HLABA (Origin), LIBANON MINE TAXI RANK (Destination) -GPWRDMGWTS0513(1001H51001GZ00050376)FROM BEKEKRSDAL MAIN RANK, LOAD, TURN LEFT INTO KHOMO-EA-HLABA STREET, PROCEED TO R28 ROAD, TURN LEFT INTO R28, TURN RIGHT INTO VANDERBIJL STREET, TURN LEFT AND PROCEED OVER THE RAIL-WAY CROSSING, THEN TURN RIGHT AND LEFT THEN PROCEED STRAIGHT AND TURN RIGHT INTO BRIDGES STREET, PROCEED STRAIGHT TO LIBANON MINE TAXI RANK. DROP OFF AND LOAD

RETURN USING SAME ROUTE BACK TO BEKKERSDAL

1) AOGPGP0126710 2) MHLANGABEZI MLUNGISI027		3) 12770/78 JULIUS NYERERE STREET, KAGISO,
6	DLOKWENI 8110106083081	MOGALE CITY, 1754 GREATER KRUGERSDORP
		TAXI ASSOCIATION
not available	New OL	5) 1 x 15 (Seating)
6)		Gazette Number: GPGWR370 (11 Mar 2019)

7.1.) Proposed List of Routes

- 7.1.1.) Minibus taxi-type service
- 7.1.1.1. KAGISO MAIN TAXI RANK (SONOP GARAGE) (Origin), Johannesburg Temporary allocated Taxi Rank (C/o Plein and King George Street) (Destination) - GPWRDMGKTA0404(1001F91001F710050136)FROM KAGISO MAIN TAXI RANK, LOAD, TURN RIGHT INTO KAGISO AVENUE, PROCEED AND JOIN TUDOR ROAD. TURN LEFT INTO STATION STREET AND TURN RIGHT INTO WINDSOR ROAD, PROCEED AND TURN LEFT INTO LUIPAARD STREET, TURN RIGHT INTO BARRAT ROAD, PROCEED INTO ONTDEKKERS ROAD, PROCEED INTO SMITH STREET, TURN RIGHT INTO KING GEORGE STREET, TURN RIGHT INTO NOORD STREET, DROP OFF AND LOAD.
- 7.1.1.2. Kagiso Main Taxi Rank (Kagiso) (Origin), Leratong Hospital Main Taxi Rank (Destination) -GPWRDMGKTA0423(1000CB1000CO00050135)FROM KAGISO MAIN TAXI RANK, LOAD, TURN LEFT INTO KAGISO AVENUE, PROCEED TO KAGISO MALL, DROP OFF, TURN LEFT INTO MAIN REEF AND TURN LEFT NTO ADCOCK STREET, PROCEED AND TURN LEFT INTO LERATONG HOSPITAL MAIN TAXI RANK, DROP OFF AND LOAD. RETURN USING SAME ROUTE.
- 7.1.1.3. KAGISO EXT 6 TEMPORARY ALLOCATED TAXI RANK (BOMENO STREET) (Origin), LERATONG HOSPITAL MAIN TAXI RANK (Destination) - GPWRDMGKTA0421(1001FH1001FB00050133)FROM KAGISO EXT 6 TEMPORARY ALLOCATED TAXI RANK, LOAD, PROCEED INTO BOMENO STREET, TÚRN LEFT INTO UTHWANONG STREET, PROCEED AND TURN RIGHT INTO GEBA STREET, TURN LEFT INTO MAIN REEF ROAD, TURN LEFT INTO ADCOCK STREET, PROCEED AND TURN LEFT INTO LERATONG HOSPITAL MAIN TAXI RANK, DROP OFF AND LOAD.RETURN USING SAME ROUTE.
- 7.1.1.4. Kagiso Ext 12 Main Taxi Rank (Origin), LUIPAARDSVLEI STATION MAIN TAXI RANK (Destination) -GPWRDMGKTA0416(1001FC1000CV00050134)FROM KAGISO EXT.12 MAIN TAXI RANK, LOAD, TURN RIGHT INTO GEBA STREET, PROCEED AND TURN LEFT INTO JACOB STREET, PROCEED AND TURN RIGHT INTO FRANSEN STREET, PROCEED AND TURN RIGHT INTO MACLEAN STREET, PROCEED AND TURN LEFT INTO ADCOCK STREET, PROCEED PASS MAIN REEF ROAD, TURN LEFT INTO BARRAT ROAD, TURN LEFT INTO THE LUIPAARDSVLEI STATION MAIN TAXI RANK, DROP OFF AND LOAD. RETURN USING THE SAME ROUTE BACK TO KAGISO MAIN TAXI RANK
- 7.1.1.5. Kagiso Ext 12 Main Taxi Rank (Origin), CHAMDOR PILLANS STREET DROP OFF AND PICK UP POINT (Destination) -GPWRDMGKTA0419(1001FC1001FE00050131)FROM KAGISO EXT 12 MAIN TAXI RANK, LOAD, TURN RIGHT INTO GEBA STREET, TURN LEFT INTO JACOB STREET, PROCEED AND TURN RIGHT INTO FRANSEN STREET, TURN LEFT INTO MCLEAN STREET AND TURN LEFT INTO PILLANS STREET, DROP OFF AND LOAD, PROCEED AND TURN LEFT INTO JACOB STREET, TURN RIGHT INTO GEBA AND PROCEED TO KAGISO EXT 12 MAIN TAXI RANK.
- 7.1.1.6. KAGISO EXT 12, 13, 14 MAIN TAXI RANK AT GEBA STREET (Origin), Monument Shopping Center Taxi Rank (Krugersdorp) (Destination) - GPWRDMGKTA0417(1001FF1000CW00050132)FROM KAGISO EXT 12, 13, 14 MAIN TAXI RANK AT GEBA STREET, LOAD, TURN RIGHT INTO GEBA STREET, TURN LEFT INTO JACOB STREET, AND TURN RIGHT FRASEN STREET, TURN RIGHT INTO MCLEAN, TURN LEFT INTO ADCOCK STREET, PROCEED PASS MAIN STREET, TURN RIGHT INTO BARRAT STREET, TURN LEFT INTO VOORTREKKER ROAD, PROCEED AND TURN RIGHT INTO MONUMENT SHOPPING COMPLEX MAIN TAXI RANK, DROP OFF AND LOAD, RETURN USING THE SAME ROUTE BACK TO KAGISO EXT 12, 13 AND 14 TAXI RANK AT GEBA STREET.

- 7.1.1.7. Kagiso Ext 12 Main Taxi Rank (Origin), Leratong Hospital Main Taxi Rank (Destination) -GPWRDMGKTA0418(1001FC1000C000050130)FROM KAGISO EXT 12 MAIN TAXI RANK, LOAD, TURN RIGHT INTO GEBA STREET, PROCEED AND TURN RIGHT INTO MAIN REEF ROAD, PROCEED AND TURN LEFT INTO ADCOCK STREET, TURN LEFT INTO THE LERATONG HOSPITAL MAIN TAXI RANK, DROP OFF AND LOAD.RETURN BACK USING SAME ROUTE
- 7.1.1.8. KAGISO MAIN TAXI RANK (SONOP GARAGE) (Origin), Westgate Main Taxi Rank (Roodepoort) (Destination) -GPWRDMGKTA0406(1001F91001F810050145)FROM KAGISO SONOP MAIN TAXI RANK, LOAD, TURN RIGHT INTO KAGISO AVENUE, PROCEED INTO TUDOR ROAD, PROCEED AND TURN LEFT INTO STATION STREET, TURN LEFT INTO WINDSOR ROAD, AND TURN LEFT INTO LUIPAARD ROAD, PROCEED AND TURN RIGHT INTO BARRAT ROAD, TURN RIGHT INTO ONTDEKKERS ROAD, PROCEED AND TURN RIGHT INTO BOONEY-DOONE STREET, TURN RIGHT INTO WEST GATE SHOPPING CENTRE MAIN TAXI RANK. DROP OFF AND LOAD.RETURN BACK USING SAME ROUTE DROP OFF AND LOAD AT WILRO GATE AND PRINCESS CROSSING ON FORWARD AND RETURN TRIPS.
- 7.1.1.9. KAGISO MAIN TAXI RANK (SONOP GARAGE) (Origin), Monument Shopping Center Taxi Rank (Krugersdorp) (Destination) - GPWRDMGKTA0405(1001F91000CW00050144)FROM KAGISO SONOP MAIN TAXI RANK, LOAD, TURN RIGHT INTO KAGISO AVENUE, PROCEED TO KAGISO 1, TURN RIGHT INTO DASTILE STREET, PROCEED AND TURN LEFT INTO AINSLIE AVE, PROCEED AND TURN LEFT INTO MACLEAN STREET, PROCEED AND TURN RIGHT INTO TUDOR ROAD, PROCEED AND TURN LEFT INTO STATION ROAD, PROCEED AND TURN RIGHT INTO WINSOR ROAD, PROCEED AND TURN LEFT MAIN REEF ROAD, PROCEED AND TURN RIGHT INTO BARRAT ROAD, TURN LEFT RESNICK STREET, PROCEED AND TURN LEFT INTO VOORTREKKER ROAD, PROCEED AND TURN RIGHT INTO ATHOS CENTER TEMPORARY ALLOCATED TAXI RANK DROP OFF AND LOAD AND RETURN BACK USING SAME ROUTE.
- 7.1.1.1 KAGISO MAIN TAXI RANK (SONOP GARAGE) (Origin), KRUGERSDORP MAIN TAXI RANK (Pretoria Street) (Destination) - GPWRDMGKTA0409(1001F91000CD00050142)FROM KAGISO SONOP MAIN TAXI RANK, LOAD, TURN RIGHT INTO KAGISO AVENUE, PROCEED TO KAGISO 1, TURN RIGHT INTO DASTILE STREET, PROCEED AND TURN LEFT INTO AINSLIE AVENUE, PROCEED AND TURN LEFT INTO MACLEAN STREET, PROCEED AND TURN RIGHT INTO TUDOR ROAD, PROCEED AND TURN LEFT INTO STATION ROAD, PROCEED AND TURN LEFT INTO WINSOR ROAD, PROCEED AND TURN RIGHT INTO R28 PAARDEKRAAL ROAD, TURN LEFT INTO COMMISSIONER STREET, TURN RIGHT INTO FOUNTAIN STREET, PROCEED AND TURN RIGHT INTO PRETORIA STREET, PROCEED AND ENTER THE KRUGERSDORP PRETORIA STREET MAIN TAXI RANK, DROP OF AND LOAD.

ALTERNATIVE ROUTE: FROM CNR SEBENZISA AND KAGISO DRIVE MINI RANK, TURN LEFT INTO SEBENZISA DRIVE, PROCEED AND PASS KAGISO AVENUE, PROCEED AND TURN LEFT INTO MOOROSI STREET, PROCEED AND TURN LEFT INTO THEMBA DRIVE, PROCEED AND TURN LEFT INTO KAGISO AVENUE, PROCEED AND TURN LEFT INTO OTLEGA DRIVE, PROCEED AND TURN RIGHT INTO K13, PROCEED INTO PAARDEKRAAL DRIVE R28, PROCEED AND TURN LEFT INTO LUIPAARD STREET, PROCEED AND TURN RIGHT INTO MARKET STREET, PROCEED AND TURN LEFT INTO COMMISSIONER STREET,PROCEED AND TURN RIGHT INTO FOUNTAIN STREET, PROCEED AND TURN RIGHT INTO PRETORIA STREET, PROCEED AND ENTER THE KRUGERSDORP PRETORIA STREET MAIN TAXI RANK.

- RETURN USING SAME ROUTES
- 7.1.1.1 KAGISO MAIN TAXI RANK (SONOP GARAGE) (Origin), LUIPAARDSVLEI STATION MAIN TAXI RANK (Destination) -GPWRDMGKTA0408(1001F91000CV00050143)FROM KAGISO SONOP MAIN TAXI RANK, LOAD, TURN RIGHT INTO KAGISO AVENUE, PROCEED TO KAGISO 1, TURN RIGHT INTO DASTILE STREET, PROCEED AND TURN RIGHT INTO INTO AINSLIE AVENUE, PROCEED AND TURN LEFT INTO MACLEAN STREET, PROCEED AND TURN RIGHT INTO TUDOR ROAD, PROCEED AND TURN LEFT INTO STATION ROAD, PROCEED AND TURN RIGHT INTO WINSOR ROAD, PROCEED AND TURN LEFT MAIN REEF ROAD, PROCEED AND TURN RIGHT INTO BARRAT ROAD, PROCEED AND TURN RIGHT INTO THE LUIPAARDSVLEI STATION MAIN TAXI RANK, DROP OFF AND LOAD. RETURN THE SAME ROUTE DROP OFF AND PICK UP ALONG THE ROUTE.
- 7.1.1.1 KAGISO MAIN TAXI RANK (SONOP GARAGE) (Origin), PRETORIA STATION MAIN TAXI RANK (BOSMAN STREET) (Destination) - GPWRDMGKTA0407(1001F91001FJ10050141)FROM KAGISO SONOP MAIN TAXI RANK, LOAD, TURN RIGHT INTO KAGISO AVENUE, TURN LEFT INTO STATION ROAD, TURN LEFT INTO WINDSOR STREET, TURN RIGHT INTO PARDEKRAAL ROAD, TURN LEFT INTO LUIPAARD STREET, TURN RIGHT INTO MARKET, PROCEED INTO R28, PROCEED AND JOIN N14, PROCEED UNTIL YOU ENTER BEN SCHOEMAN ROAD, PROCEED AND ENTER PRETORIA AT C-MAXIMUM PRISON ON POTGIETER STREET, TURN RIGHT INTO JACOB MAREE STREET, PROCEED AND ENTER BOSMAN STREET MAIN TAXI RANK, DROP OFF AND LOAD,

ALTENATIVELY,

FROM POTGIETER STREET, TURN LEFT INTO PROES STREET, TURN LEFT INTO JERUSALEM STREET AND PROCEED TO MARABASTAD TAXI RANK, OFFLOAD ONLY AND RETURN BACK TO BOSMAN STATION MAIN TAXI

RANK.RETURN BACK THE SAME ROUTE TO KAGISO SONOP MAIN TAXI RANK

- 7.1.1.1 Leratong Hospital Main Taxi Rank (Origin), CHAMDOR DROP OFF AND PICK UP POINT AT FRANSEN STREET (Destination) - GPWRDMGKTA0412(1000CO1001FD00050139)FROM LERATONG HOSPITAL MAIN TAXI RANK, LOAD, TURN LEFT INTO ADCOCK STREET, TURN LEFT INTO MCLEAN STREET, PROCEED AND TURN LEFT INTO FRANSEN STREET, TURN LEFT INTO JACOB STREET AND TURN RIGHT INTO ADCOCK AVENUE, PROCEED AND TURN RIGHT INTO LERATONG HOSPITAL MAIN TAXI RANK.DROP OFF AND PICK UP ALONG THE ROUTE
- 7.1.1.1 KAGISO MAIN TAXI RANK (SONOP GARAGE) (Origin), LERATONG HOSPITAL MAIN TAXI RANK (Destination) -GPWRDMGKTA0410(1001F91001FB00050140)FROM KAGISO SONOP MAIN TAXI RANK, LOAD, TURN RIGHT INTO SEBENZISA STREET, TURN LEFT INTO MOOROSI, TURN LEFT INTO THEMBA STREET, AND TURN LEFT INTO KAGISO AVENUE, AND TURN RIGHT INTO SEBENZISA STREET, AND TURN LEFT INTO GEBA STREET, AND TURN RIGHT INTO JACOB STREET, AND TURN RIGHT INTO ADCOCK STREET, AND ENTER THE LERATONG HOSPITAL MAIN TAXI RANK, DROP OFF AND LOAD AND RETURN USING SAME ROUTE.
- 7.1.1.1 Kagiso Main Taxi Rank (Kagiso) (Origin), Chamdor Industrial area (* Round route back to origin) (Destination) -GPWRDMGKTA0403(1000CB1001F600050137)FROM KAGISO MAIN TAXI RANK, LOAD, TURN RIGHT INTO KAGISO AVENUE, TURN RIGHT INTO JACOB STREET, PROCEED AND TURN LEFT INTO FRANSEN STREET, PROCEED AND TURN RIGHT INTO MACLEAN STREET, TURN RIGHT INTO ADCOCK STREET IN CHAMDOR, DROP OFF AND LOAD, TURN BACK AND RETURN BACK USING SAME ROUTE TO KAGISO MAIN TAXI RANK.
- 7.1.1.1 Leratong Hospital Main Taxi Rank (Origin), WITPOORTJIE SHOPPING CENTER MAIN TAXI RANK (Destination) -GPWRDMGKTA0420(1000CO1001FI00050138)FROM LERATONG HOSPITAL MAIN TAXI RANK, LOAD, TURN LEFT INTO ADCOCK STREET, TURN RIGHT INTO SHANNON STREET, TURN LEFT INTO BELL STREET, TURN RIGHT INTO DUBLIN STREET AND TURN RIGHT INTO OLIVER STREET, PROCEED UNTIL PICK N' PAY SHOPPING CENTRE, DROP OFF AND LOAD. RETURN BACK USING SAME ROUTE
- 7.1.1.1 KAGISO EXT 8 TEMPORARY ALLOCATED TAXI RANK (OTLEGA STREET) (Origin), Leratong Hospital Main Taxi Rank (Destination) - GPWRDMGKTA0422(1001FG1000CO00050149)FROM KAGISO EXT 8 TEMPORARY ALLOCATED TAXI RANK, LOAD, PROCEED INTO OTLEGA STREET, TURN LEFT INTO GEBA STREET, TURN RIGHT INTO JACOB STREET, TURN RIGHT INTO ADCOCK STREET, TURN RIGHT INTO LERATONG HOSPITAL MAIN TAXI RANK, DROP OFF AND LOAD.RETURN USING THE SAME ROUTE
- 7.1.1.1 Kagiso Main Taxi Rank (Kagiso) (Origin), Vlakfontein Temporary Allocated Taxi Rank (Destination) -GPWRDMGKTA0401(1000CB1001F310050148)FROM KAGISO MAIN TAXI RANK, LOAD, TURN RIGHT INTO SEBENZISA DRIVE, TURN LEFT INTO GEBA STREET, PROCEED AND TURN RIGHT INTO JACOB STREET, TURN RIGHT INTO ADCOCK STREET, PROCEED INTO IMPALA ROAD, PROCEED TO VLAKFONTEIN TEMPORARY ALLOCATED TAXI RANK, DROP OFF AND LOAD AND RETURN USING SAME ROUTE
- 7.1.1.1 Kagiso Main Taxi Rank (Kagiso) (Origin), Witpoortjie Shopping Center Temporary allocated Taxi Rank (Destination) -GPWRDMGKTA0402(1000CB1001F500050147)FROM KAGISO MAIN TAXI RANK, LOAD, TURN RIGHT INTO SEBENZISA DRIVE, TURN LEFT INTO GEBA STREET, TURN RIGHT INTO ADCOCK STREET, TURN RIGHT INTO SHANON STREET, TURN LEFT INTO BELL STREET, PROCEED AND TURN RIGHT INTO DUBLIN STREET, PROCEED AND TURN RIGHT INTO OLIVER STREET, TURN RIGHT INTO WITPOORTJIE SHOPPING CENTER TEMPORARY ALLOCATED TAXI RANK. DROP OFF AND LOAD AND RETURN BACK USING SAME ROUTE.
- 7.1.1.2 KAGISO MAIN TAXI RANK (SONOP GARAGE) (Origin), Kagiso Ext 12 Main Taxi Rank (Destination) -GPWRDMGKTA0411(1001F91001FC00050146)FROM KAGISO SONOP MAIN RANK, LOAD TURN RIGHT INTO SEBENZISA STREET, TURN RIGHT TO GEBA STREET, PROCEED PASS MAIN REEF ROAD UNTIL KAGISO EXT 12 MAIN TAXI RANK, DROP OFF AND PICK UP, TURN LEFT INTO SANPIPER STREET, PROCEED TO SWANNEVILLE AND DROP OFF ALONG THE ROUTE. RETURN TO KAGISO SONOP ON THE SAME ROUTE

1) AOGPGP0126711 2) SJ Khumalo 5506265815085	 15506 GEBA STREET, KAGISO EXT12, KRUGERSDORP, 1754 Krugersdorp Zeerust Long
-	Distance Transport Association
4) not available New OL	5) 1 x 15 (Seating)
6)	Gazette Number: GPGWR370 (11 Mar 2019)
7.1.) Proposed List of Routes	

7.1.1.) Minibus taxi-type service

7.1.1.1. KRUGERSDORP STATION MAIN TAXI RANK (Origin), ROODEPOORT MAIN TAXI RANK (Destination) -GPWRDMKRUZELDTA1001(1000CE1001HI10050505)KRUGERSDORP STATION MAIN TAXI RANK, LOAD, TURN RIGHT MARKET STREET, TURN RIGHT AT LUIPAARD STREET, PROCEED STRAIGHT INTO BARRAT ROAD, TURN RIGHT INTO ONTDEKKERS ROAD, PASS WITPOORTJIE STATION. TURN RIGHT AT PROGRESS STREET,

ENTER MAIN STREET AND TURN LEFT AT STATION STREET, ENTER ROODEPOORT TAXI RANK , DROP OFF AND LOAD AND BACK THE SAME ROUTE.

7.1.1.2. KRUGERSDORP STATION MAIN TAXI RANK (Origin), PARK CITY MAIN TAXI RANK (Johannesburg) (Destination) -GPWRDMKRUZELDTA1002(1000CE1000Z710050501)KRUGERSDORP STATION MAIN TAXI RANK, LOAD, PROCEED AND ENTER MARKET STREET, TURN RIGHT INTO LUIPAARD STREET, PROCEED INTO BARRAT ROAD. TURN RIGHT INTO ONTDEKKERS ROAD, PROCEED AND PASS NEWLANDS AT BRIXTON, PROCEED TO SMIT STREET AND TURN RIGHT INTO WANDERERS STREET TAXI RANK, DROP OFF AND LOAD.

RETURN TRIP

FROM JHB PARK CITY MAIN TAXI RANK, TURN RIGHT INTO WANDERES STREET, TURN RIGHT INTO DE VILLIERS STREET, TURN RIGHT INTO RISSIK STREET, TURN LEFT INTO WOLMARANS STREET, PROCEED STRAIGHT THROUGH TO ONDEKKERS, TURN LEFT INTO VOORTREKKER STREET, PROCEED AND TURN RIGHT INT MAIN ROAD, PROCEED INTO LUIPARD STREET, TURN LEFT INTO MARKET STREET, PROCEED INTO KRUGERSDORP MAIN TAXI RANK, DROP OFF AND LOAD. PICK-UP POINTS UP TO DE LA REY, ON FORWARD ROUTE. AND DROP OFF AND PICK UP FROM BRIXTON ON RETURN TRIP.

7.1.1.3. KRUGERSDORP STATION MAIN TAXI RANK (Origin), RANDFONTEIN STATION MAIN TAXI RANK (Destination) -GPWRDM(KRUZELDTA)0903(1000CE1001G110121845)KRUGERSDORP STATION MAIN TAXI RANK, LOAD, PROCEED INTO GEORGE NORTON STREET, TURN LEFT INTO MILLS STREET, TURN RIGHT INTO R28, TURN RIGHT AT RAILWAY STREET. PROCEED TO RANDFONTEIN STATION MAIN TAXI RANK, DROP OFF AND LOAD. RETURN USING THE SAME ROUTE.

VARIOUS DROP OFFS AND PICK UPS ALONG THE SAME ROUTE

1) AOGPGP0126715 2) SJ Khumalo 5506265815085 4	 15506 GEBA STREET, KAGISO EXT12, KRUGERSDORP, 1754 Krugersdorp Zeerust Long Distance Transport Association
4) not available New OL6)	5) 1 x 22 (Seating) Gazette Number: GPGWR370 (11 Mar 2019)

7.1.) Proposed List of Routes

- 7.1.1.) Minibus taxi-type service
- 7.1.1.1. KRUGERSDORP STATION MAIN TAXI RANK (Origin), RANDFONTEIN STATION MAIN TAXI RANK (Destination) -GPWRDM(KRUZELDTA)0903(1000CE1001G110121845)KRUGERSDORP STATION MAIN TAXI RANK, LOAD, PROCEED INTO GEORGE NORTON STREET, TURN LEFT INTO MILLS STREET, TURN RIGHT INTO R28, TURN RIGHT AT RAILWAY STREET. PROCEED TO RANDFONTEIN STATION MAIN TAXI RANK, DROP OFF AND LOAD. RETURN USING THE SAME ROUTE.

VARIOUS DROP OFFS AND PICK UPS ALONG THE SAME ROUTE

7.1.1.2. KRUGERSDORP STATION MAIN TAXI RANK (Origin), PARK CITY MAIN TAXI RANK (Johannesburg) (Destination) -GPWRDMKRUZELDTA1002(1000CE1000Z710050501)KRUGERSDORP STATION MAIN TAXI RANK, LOAD, PROCEED AND ENTER MARKET STREET, TURN RIGHT INTO LUIPAARD STREET, PROCEED INTO BARRAT ROAD. TURN RIGHT INTO ONTDEKKERS ROAD, PROCEED AND PASS NEWLANDS AT BRIXTON, PROCEED TO SMIT STREET AND TURN RIGHT INTO WANDERERS STREET TAXI RANK, DROP OFF AND LOAD.

RETURN TRIP

FROM JHB PARK CITY MAIN TAXI RANK, TURN RIGHT INTO WANDERES STREET, TURN RIGHT INTO DE VILLIERS STREET, TURN RIGHT INTO RISSIK STREET, TURN LEFT INTO WOLMARANS STREET, PROCEED STRAIGHT THROUGH TO ONDEKKERS, TURN LEFT INTO VOORTREKKER STREET, PROCEED AND TURN RIGHT INT MAIN ROAD, PROCEED INTO LUIPARD STREET, TURN LEFT INTO MARKET STREET, PROCEED INTO KRUGERSDORP MAIN TAXI RANK, DROP OFF AND LOAD. PICK-UP POINTS UP TO DE LA REY, ON FORWARD ROUTE. AND DROP OFF AND PICK UP FROM BRIXTON ON RETURN TRIP

7.1.1.3. KRUGERSDORP STATION MAIN TAXI RANK (Origin), ROODEPOORT MAIN TAXI RANK (Destination) -GPWRDMKRUZELDTA1001(1000CE1001HI10050505)KRUGERSDORP STATION MAIN TAXI RANK, LOAD, TURN RIGHT MARKET STREET, TURN RIGHT AT LUIPAARD STREET, PROCEED STRAIGHT INTO BARRAT ROAD, TURN RIGHT INTO ONTDEKKERS ROAD, PASS WITPOORTJIE STATION. TURN RIGHT AT PROGRESS STREET, ENTER MAIN STREET AND TURN LEFT AT STATION STREET, ENTER ROODEPOORT TAXI RANK, DROP OFF AND LOAD AND BACK THE SAME ROUTE.

1) AOGPGP0126717 2) RN MANGENA 7602025497088		3) 30 TAGALE STREET, GAMOHALE, MAGALIESBURG,	
 9 4) not available 	New OL	1739 Magaliesburg Rural Taxi Association 5) 1 x 15 (Seating)	
6)		Gazette Number: GPGWR370 (11 Mar 2019)	

7.1.) Proposed List of Routes

7.1.1.) Minibus taxi-type service

- 7.1.1.1. MAGALIESBURG MAIN TAXI RANK (Origin), Rustenburg Taxi Rank(Rustenburg) (Destination) -GPWRDM(MARUTA)1302(1001GK6000YJ10163962)FROM MAGALIESBURG TAXI RANK LOAD, TURN LEFT TO FIRST STREET, TURN LEFT INTO R509, TURN RIGHT INTO R24,PROCEED STRAIGHT INTO MANHARAAND DROP OFF AND LOAD,TURN LEFT INTO VAN STADEN IN RUSTENBURG,TURN RIGHT INTO THABO MBEKI STREET,TURN RIGHT INTO RUSTENBURG TAXI RANK DROP OFF AND LOAD. RETURN ROUTE:FROM THE RANK TURN LEFT INTO R560,DOORNSRUIT,PROCEED STRAIGHT TO HEKPOORT,PROCEED AND TURN RIGHT INTO R563,TURN RIGHT INTO WATERVAL BEKKERSKOOL, TURN LEFT INTO R24,TURN LEFT INTO R509,TURN RIGHT INTO FIRST STREET,INTO MAGALIESBURG TAXI RANK.
- 7.1.1.2. MAGALIES MAIN TAXI RANK (R24) (Origin), RANDFONTEIN STATION MAIN TAXI RANK (Destination) -GPWRDM(MARUTA)1303(1000C01001G110154503)FROM MAGALIESBURG MAIN TAXI RANK, LOAD, TURN LEFT INTO FIRST STREET, TURN RIGHT INTO R509, PROCEED INTO R24, TURN RIGHT INTO ORIENT RAIL ROAD, PROCEED STRAIGHT TO BRAANDVLEI, PROCEED STRAIGHT TO BOTHA STREET, TURN LEFT INTO LAZAR AVENUE, TURN RIGHT INTO STEP STREET, TURN RIGHT INTO SUTHERLAND STREET, TURN LEFT INTO STATION STREET INTO RANDFONTEIN STATION MAIN TAXI RANK, DROP OFF AND LOAD. RETURN BACK ON SAME ROUTE
- 7.1.1.3. MAGALIESBURG MAIN TAXI RANK (Origin), KRUGERSDORP MAIN TAXI RANK (LUIPAARD STREET) (Destination) -GPWRDM(MARUTA)1304(1001GK1000CF00154505)FROM MAGALIESBURG TOWNSHIP FOURWAY STOP ON SCHOEMAN AND RELEBOGILE STREETS, LOAD, PROCEED STRAIGHT INTO SCHOEMAN STREET, TURN LEFT INTO R509, PROCEED TO MAGALIESBURG MAIN TAXI RANK DROP OFF AND LOAD, PROCEED BACK INTO R509, PROCEED TO R24, PROCEED TO ORIENT HILLS DROP OFF AND LOAD, PROCEED TO TARALTON DROP OFF ONLY, PROCEED TO WATERVAL DROP OFF ONLY, PROCEED AND TURN RIGHT INTO LUIPAARD STREET AND TURN RIGHT INTO KRUGERSDORP MAIN TAXI RANK ON LUIPAARD STREET, DROP OFF AND LOAD. RETURN BACK ON SAME ROUTE TO MAGALIESBURG FOURWAY STOP ON SCHOEMAN AND RELEBOGILE STREET
- 7.1.1.4. MAGALIESBURG MAIN TAXI RANK (Origin), Swartruggens (Swartruggens) (Destination) -GPWWRDM(MARUTA)1301(1001GK62014J10163960)FROM MAGALIESBURG TAXI RANK LOAD, TURN LEFT INTO FIRST STREET, TURN LEFT INTO R24, TURN LEFT R509, PROCEED STRAIGHT INTO BOONS DROP OFF AND LOAD, ALONG THE ROUTE, PROCEED STRAIGHT INTO DERBY, DROP OF AND LOAD, PROCED STRAIGHT INTO KOSTER, DROP OFF AND LOAD, TURN RIGHT INTO GERMISON STREET IN KOSTER, TURN LEFT INTO N4, PROCEED STRAIGHT INTO SWARTRUGGENS, TURN RIGHT INTO SWARTRUGGENS TAXI RANK DROP OFF AND LOAD AND RETURN BACK SAME ROUTE TO MAGALIESBURG MAIN TAXI RANK.
- 1) AOGPGP0126718 2) RN MANGENA 7602025497088
03) 30 TAGALE STREET, GAMOHALE, MAGALIESBURG,
1739 Magaliesburg Rural Taxi Association4) not availableNew OL5) 1 x 15 (Seating)6)Gazette Number:GPGWR370 (11 Mar 2019)
- 7.1.) Proposed List of Routes
- 7.1.1.) Minibus taxi-type service
- 7.1.1.1. MAGALIESBURG MAIN TAXI RANK (Origin), Swartruggens (Swartruggens) (Destination) -GPWWRDM(MARUTA)1301(1001GK62014J10163960)FROM MAGALIESBURG TAXI RANK LOAD, TURN LEFT INTO FIRST STREET, TURN LEFT INTO R24, TURN LEFT R509, PROCEED STRAIGHT INTO BOONS DROP OFF AND LOAD, ALONG THE ROUTE, PROCEED STRAIGHT INTO DERBY, DROP OF AND LOAD, PROCED STRAIGHT INTO KOSTER, DROP OFF AND LOAD, TURN RIGHT INTO GERMISON STREET IN KOSTER, TURN LEFT INTO N4, PROCEED STRAIGHT INTO SWARTRUGGENS, TURN RIGHT INTO SWARTRUGGENS TAXI RANK DROP OFF AND LOAD AND RETURN BACK SAME ROUTE TO MAGALIESBURG MAIN TAXI RANK.
- 7.1.1.2. MAGALIESBURG MAIN TAXI RANK (Origin), Rustenburg Taxi Rank(Rustenburg) (Destination) -GPWRDM(MARUTA)1302(1001GK6000YJ10163962)FROM MAGALIESBURG TAXI RANK LOAD, TURN LEFT TO FIRST STREET, TURN LEFT INTO R509, TURN RIGHT INTO R24,PROCEED STRAIGHT INTO MANHARAAND DROP OFF AND LOAD,TURN LEFT INTO VAN STADEN IN RUSTENBURG,TURN RIGHT INTO THABO MBEKI STREET,TURN RIGHT INTO RUSTENBURG TAXI RANK DROP OFF AND LOAD. RETURN ROUTE:FROM THE RANK TURN LEFT INTO R560,DOORNSRUIT,PROCEED STRAIGHT TO

HEKPOORT, PROCEED AND TURN RIGHT INTO R563, TURN RIGHT INTO WATERVAL BEKKERSKOOL, TURN LEFT INTO R24, TURN LEFT INTO R509, TURN RIGHT INTO FIRST STREET, INTO MAGALIESBURG TAXI RANK.

- 7.1.1.3. MAGALIES MAIN TAXI RANK (R24) (Origin), RANDFONTEIN STATION MAIN TAXI RANK (Destination) -GPWRDM(MARUTA)1303(1000C01001G110154503)FROM MAGALIESBURG MAIN TAXI RANK, LOAD, TURN LEFT INTO FIRST STREET, TURN RIGHT INTO R509, PROCEED INTO R24, TURN RIGHT INTO ORIENT RAIL ROAD, PROCEED STRAIGHT TO BRAANDVLEI, PROCEED STRAIGHT TO BOTHA STREET, TURN LEFT INTO LAZAR AVENUE, TURN RIGHT INTO STEP STREET, TURN RIGHT INTO SUTHERLAND STREET, TURN LEFT INTO STATION STREET INTO RANDFONTEIN STATION MAIN TAXI RANK, DROP OFF AND LOAD. RETURN BACK ON SAME ROUTE
- 7.1.1.4. MAGALIESBURG MAIN TAXI RANK (Origin), KRUGERSDORP MAIN TAXI RANK (LUIPAARD STREET) (Destination) -GPWRDM(MARUTA)1304(1001GK1000CF00154505)FROM MAGALIESBURG TOWNSHIP FOURWAY STOP ON SCHOEMAN AND RELEBOGILE STREETS, LOAD, PROCEED STRAIGHT INTO SCHOEMAN STREET, TURN LEFT INTO R509, PROCEED TO MAGALIESBURG MAIN TAXI RANK DROP OFF AND LOAD, PROCEED BACK INTO R509, PROCEED TO R24, PROCEED TO ORIENT HILLS DROP OFF AND LOAD, PROCEED TO TARALTON DROP OFF ONLY, PROCEED TO WATERVAL DROP OFF ONLY, PROCEED AND TURN RIGHT INTO LUIPAARD STREET AND TURN RIGHT INTO KRUGERSDORP MAIN TAXI RANK ON LUIPAARD STREET, DROP OFF AND LOAD. RETURN BACK ON SAME ROUTE TO MAGALIESBURG FOURWAY STOP ON SCHOEMAN AND RELEBOGILE STREET

1) AOGPGP0126718 2) FELIX DIAMANTINO MADINGA 8 7504256261086	3) 438 EXT04 KHUTSONG SOUTH, KHUTSONG, CARLETONVILLE, 2499 CARLETONVILLE UNITED TAXI ASSOCIATION
4) LGPGP0110794 Transfer of OL6)	5) 1 x 15 (Seating) Gazette Number: GPGWR370 (11 Mar 2019)

7.1.) Proposed List of Routes

7.1.1.) Minibus taxi-type service

7.1.1.1. CARLETONVILLE MAIN TAXI RANK (Origin), KHUTSONG EXTENSION 3 MAIN TAXI RANK (NXUMALO STREET) (Destination) - GPWRDMCUTA0303(10000M10000E00049932)FROM CARLETONVILLE MAIN TAXI RANK)TURN RIGHT INTO ONYX DRIVE, PROCEED INTO AGATE STR, TURN RIGHT INTO AGNEW ROAD, TURN LEFT INTO N12 TO JOHANNESBURG, TURN RIGHT INTO R558, TURN LEFT AND PROCEED ACROSS RAILWAY LINE INTO LENASIA DRIVE, ENTER LENASIA MAIN TAXI RANK DROP OFF AND PROCEED INTO NERVANE DRIVE, TURN RIGHT INTO N12, TURN LEFT INTO SOUTH GATE SHOPPING MALL MAIN TAXI RANK, DROP OFF ONLY, RETURN TO N12, PROCEED AND TURN LEFT INTO RISSIK STREET, PROCEED AND TURN RIGHT INTO DE VILLIERS STR.. PROCEED AND TURN LEFT INTO WANDERES STREET, PROCEED AND TURN LEFT INTO PARK CITY MAIN TAXI RANK DROP OFF LOAD

AND BACK SAME ROUTE.

7.1.1.2. CARLETONVILLE MAIN TAXI RANK (Origin), WELVERDIEND MAIN TAXI RANK (on 10th Avenue) (Destination) -GPWRDMCUTA0304(10000M10000100049945)FROM CARLETONVILLE MAIN TAXI RANK, TURN RIGHT INTO ONYX DRIVE, TURN LEFT INTO ANNAN ROAD, AND TURN LEFT INTO STATION STREET. PROCEED INTO OBERHOLZER MAIN TAXI RANK PICKUP ONLY, AND PROCEED PASS FRIENDLY SUPERMARKET, PROCEED INTO R501, PROCEED PASS WELVERDIEND POLICE STATION, OFFLOAD AND PICK UP, MAKE A U-TURN AT POLICE STATION AND REJOIN R501, TURN LEFT AND CROSS RAIL-LINE INTO 17TH AVENUE, TURN LEFT INTO 10TH AVENUE, TURN RIGHT INTO WELVERDIEND MAIN TAXI RANK AND

RETURN USING SAME ROUTE

7.1.1.3. KHUTSONG EXTENSION 3 MAIN TAXI RANK (NXUMALO STREET) (Origin), Carletonville Taxi Rank (EXT 7& 9) (Destination) - GPWRDMCUTA0335(10000E1001EW00049955)FROM KHUTSONG MAIN TAXI RANK ON NXUMALO STREET, TURN LEFT INTO NZWANZWA DRIVE, PROCEED AND TURN RIGHT INTO SOMPANE DRIVE, TURN LEFT INTO WELVERDIEND ROAD, PROCEED AND TURN RIGHT INTO R500, PROCEED AND TURN LEFT AFTER THE BRIDGE INTO STATION STREET, PROCEED AND TURN LEFT INTO PAUL KRUGER STREET, TURN RIGHT INTO ONYX DRIVE, TURN RIGHT INTO CORRONATION STREET, TURN LEFT INTO BLOUBERG STREET, DROP OFF, PICK UP ALL THE WAY

ON RETURN DROP OFF AND PICK UP AT CHECKER'S STORE

AND RETURN ALONG THE SAME ROUTE

7.1.1.4. KHUTSONG EXTENSION 3 MAIN TAXI RANK (NXUMALO STREET) (Origin), WELVERDIEND MAIN TAXI RANK (on 10th Avenue) (Destination) - GPWRDMCUTA0336(10000E10000100049953)FROM KHUTSONG MAIN TAXI RANK ON NXUMALO STREET, TURN LEFT INTO NZWANZWA DRIVE, PROCEED AND TURN RIGHT INTO SOMPANE DRIVE, PROCEED AND TURN RIGHT INTO WEVERDIEND ROAD, DROP OFF AND LOAD, PROCEED AND TURN LEFT INTO SEVENTEETH AVENUE, TURN RIGHT INTO TENTH AVENUE, PROCEED AND ENTER THE WELVERDIEND

MAIN TAXI RANK ON 10TH AVENUE,

RETURN BACK THE SAME ROUTE

7.1.1.5. KHUTSONG EXTENSION 3 MAIN TAXI RANK (NXUMALO STREET) (Origin), Carletonville Taxi Rank (EXT 7& 9) (Destination) - GPWRDMCUTA0334(10000E1001EW00049954)FROM KHUTSONG MAIN TAXI RANK ON NXUMALO STREET, TURN LEFT INTO NZWANZWA DRIVE, PROCEED AND TURN RIGHT INTO SOMPANE DRIVE, TURN LEFT INTO WELVERDIEND ROAD, PROCEED AND TURN RIGHT INTO R500, PROCEED AND TURN LEFT AFTER THE BRIDGE INTO STATION STREET, PROCEED AND TURN LEFT INTO PAUL KRUGER STREET, TURN RIGHT INTO ONYX DRIVE, TURN RIGHT INTO CORRONATION STREET, TURN LEFT INTO BLOUBERG STREET, DROP OFF AND PICK UP ALL THE WAY

AND RETURN ALONG THE SAME ROUTE

- 7.1.1.6. CARLETONVILLE MAIN TAXI RANK (Origin), DEPAN FARMS AND BRANDVLEI FARMS (Destination) -GPWRDMCUTA0329(10000M1001F100049951)FROM CARLTONVILLE MAIN TAXI RANK, TURN RIGHT ONXY DRIVE, TURN RIGHT INTO ANNAN ROAD, PROCEED INTO STATION STREET, TURN LEFT INTO VAN ZYL STREET, LOAD, TURN LEFT INTO ADA ROAD, PROCEED INTO R500, PROCEED TO DEPAN FARMS, DROP OFF AND LOAD, PROCEED PASS FOURWAY STOP, TURN RIGHT INTO KRUGERSDORP ROAD, PROCEED TO BRANDTVLEI, DROP OFF AND PICK UP AT BRANDTVLEI GARAGE, MAKE A U-TURN AND RETURN BACK THE SAME ROUTE
- 7.1.1.7. CARLETONVILLE MAIN TAXI RANK (Origin), KHUTSONG EXTENSION 3 MAIN TAXI RANK (NXUMALO STREET) (Destination) - GPWRDMCUTA0331(10000M10000E00049948)FROM CARLTONVILLE MAIN TAXI RANK, LOAD, TURN RIGHT INTO ONYX DRIVE, TURN LEFT ANNAN ROAD, TURN LEFT INTO SOUTH STREET, TURN RIGHT INTO ADA STREET, PROCEED AND TURN LEFT INTO WELVERDIEND ROAD, TURN LEFT INTO KHUTSONG SOUTH MAIN TAXI RANK. DROP AND PICK UP, TURN RIGHT INTO SOMPANO STREET, PROCEED AND TURN LEFT INTO MOFOBE STREET, TURN LEFT INTO NXUMALO DRIVE, PROCEED AND TURN RIGHT INTO NZWANZWA DRIVE, TURN LEFT INTO NXUMALO DRIVE, PROCEED INTO KHUTSONG MAIN TAXI RANK ON NXUMALO STREET, DROP OFF AND LOAD,

RETURN THE SAME ROUTE

7.1.1.8. CARLETONVILLE MAIN TAXI RANK (Origin), Khutsong South Taxi Rank (Khutsong South) (Destination) -GPWRDMCUTA0303A(10000M10000800049949)FROM CARLTONVILLE MAIN TAXI RANK, LOAD, TURN RIGHT INTO ONYX DRIVE, TURN LEFT INTO ANNAN ROAD, PROCEED AND TURN LEFT INTO SOUTH STREET, TURN RIGHT INTO ADA STREET, PROCEED AND TURN RIGHT INTO OBERHOLZER MAIN TAXI RANK, LOAD AND PROCEED PASS TRAFFIC DEPARTMENT AND JOIN R500, TURN LEFT INTO WELVERDIEND ROAD AND PROCEED TO WATERSEDGE GARAGE, DROP OFF, PROCEED TO LIVING GOLD, DROP OFF AND LOAD, PROCEED AND TURN LEFT INTO KHUTSONG SOUTH MAIN TAXI RANK,DROP OFF AND LOAD ALTERNATE TO ROUTE GPWRDMCUTA0303

1) AOGPGP0126721 2) W ZUNGU 8402116000084 0	 32 FEDLER STREET, RANDFONTEIN, WEST RAND, 1760 Leratong Randfontein Baragwanath Taxi Association
 4) not available New OL 6) 	5) 1 x 15 (Seating) Gazette Number: GPGWR370 (11 Mar 2019)

7.1.) Proposed List of Routes

7.1.1.) Minibus taxi-type service

- 7.1.1.1. LERATON HOSPITAL TAXI RANK (Origin), RANDFONTEIN MAIN TAXI RANK (Destination) -
 - GPWRDMLERABATA1101A(1001H91001G510050831)FROM LERATONG HOSPITAL MAIN TAXI RANK, LOAD, TURN RIGHT INTO ADCOCK RAOD, TURN RIGHT AT ROBOT INTO MAIN REEF ROAD, PICK UP AT THE ROBOTS, PROCEED TO EXT 12 AND DROP OFF AND LOAD AT THE ROBOTS, PROCEED TO EXT 14, TURN RIGHT INTO OLD RANDFONTEIN ROAD, DROP OFF AND LOAD, PROCEED TO EXTENSION 9, DROP OFF AND LOAD, PROCEED TO FOURWAY STOP AT KAGISO MALL DROP OFF AND LOAD, PROCEED AND PASS NEXT TO AZAADVILLE TOWNSHIP, DROP OFF AND LOAD, PROCEED ACROSS THE RAILWAY LINE, TURN LEFT INTO BONGWENI ROAD, PROCEED STRAIGHT TO ROADHOUSE AND TURN LEFT INTO MAIN REEF ROAD ENTER RANDFONTEIN, PROCEED AND TURN RIGHT INTO SUTHERLAND STREET, PROCEED AND TURN RIGHT INTO STATION STREET AND TURN LEFT INTO RANDFONTEIN STATION MAIN RANK, DROP OFF AND LOAD

RETURN SAME ROUTE

7.1.1.2. LERATONG HOSPITAL MAIN TAXI RANK (Origin), MOHLAKENG MAIN TAXI RANK (@ RALIRATA STREET) (Destination) - GPWRDMLERABATA1102(1001FB1001IB10050837)FROM LERATONG HOSPITAL MAIN TAXI RANK, LOAD, TURN RIGHT INTO ADCOCK ROAD, PROCEED STRAIGHT TO FOURWAY STOP, TURN RIGHT INTO MAIN REEF ROAD, PROCEED STRAIGHT ON MAIN REEF ROAD TO NEW MAIN REEF ROAD TO RANDFONTEIN, TURN LEFT AT THE TOTAL GARAGE INTO CECIL STREET, TURN LEFT INTO MAIN REEF ROAD, PASS LICENSING DEP, TURN RIGHT INTO PIET UYS STREET, DROP OFF, PROCEED STRAIGHT UNTILL THE ROBOTS, JOIN RALIRATA STREET, PASS MUNICEPAL OFFICES, TURN LEFT INTO INGONYELA STREET. PROCEED STRAIGHT UNTILL FOURWAY STOP, TURN RIGHT INTO MAGALIFA STREET, PROCEED ON MAGALIFA STREET UNTIL THREEWAY STOP, AND TURN RIGHT INTO SELOPE THEMA, PROCEED TO THREE WAY STOP AND TURN LEFT AND JOIN RALIRATA, PORCEED UNTILL FOURWAY STOP AND TURN RIGHT INTO LEBOSA STREET, PROCEED AND TURN RIGHT INTO TURBANAL STREET, PROCEED UNTILL FOURWAY STOP, TURN DUTILL FOURWAY STOP, TURN RIGHT INTO SELOPE THEMA, PROCEED TO THREE WAY STOP, AND TURN RIGHT INTO SELOPE THEMA, PROCEED TO THREE WAY STOP AND TURN LEFT AND JOIN RALIRATA, PORCEED UNTILL FOURWAY STOP AND TURN RIGHT INTO LEBOSA STREET, PROCEED AND TURN RIGHT INTO TURBANAL STREET, PROCEED UNTILL FOURWAY STOP, TURN LEFT INTO NHLAPO STREET, PROCEED ON NHLAPO UNTIL ROBOTS, TURN RIGHT INTO LEMBEDE STREET, PROCEED UNTILL THREE WAY STOP, TURN LEFT INTO TURBENAL STREET, PROCEED AND JOIN RALIRATA STREET, ENTER MOHLAKENG TAXI RANK ON RALIRATA. STREET, DROP OFF AND LOAD.

RETURN THROUGH RALIRATA, TURN LEFT INTO R559, TURN RIGHT INTO R28, PASS CITY CENTER UNTILL DELMAS, ALTERNATIVELY INTO LISTER ROAD OR OLD RANDFONTEIN ROAD, PROCEED ACROSS THE RAILWAY LINE, DROP AND PICK UP NEXT TO AZAADVILLE, PROCEED AND PASS KAGISO EXT 6, DROP OFF AND LOAD AT KAGISO MALL, PASS EXT14 AND 12, DROP OFF AND LOAD, TURN LEFT INTO NEW MAIN REEF ROAD, PROCEED ACROSS EXT 12 ROBOTS, DROP OFF AND LOAD, UNTILL ADCOCK ROBOTS, TURN LEFT AND PROCEED UNTIL LERATONG MAIN TAXI RANK.

- 7.1.1.3. LERATONG HOSPITAL MAIN TAXI RANK (Origin), RANDFONTEIN STATION MAIN TAXI RANK (Destination) -GPWRDMLERABATA1101(1001FB1001G110050838)FROM LERATONG HOSPITAL MAIN TAXI RANK, LOAD, TURN RIGHT INTO ADCOCK ROAD, TURN RIGHT AT ROBOT INTO MAIN REEF ROAD, PICK UP AT THE ROBOTS, PROCEED TO EXT 12, DROP OFF AND LOAD AT THE ROBOTS, PROCEED TO EXT 14, TURN RIGHT INTO OLD RANDFONTEIN ROAD, DROP OFF AND LOAD, PROCEED TO EXTENSION 9, DROP OFF AND LOAD, PROCEED TO FOURWAY STOP AT KAGISO MALL DROP OFF AND LOAD, PROCEED AND PASS NEXT TO AZAADVILLE TOWNSHIP, DROP OFF AND LOAD, PROCEED ACROSS THE RAILWAY LINE, TURN LEFT INTO BONGWENI ROAD, DROP OFF AND LOAD, PROCEED TO SIR ALBERT HOSPITAL, DROP OFF AND LOAD, PROCEED AND TURN LEFT AT THE T-JUNCTION INTO MAIN REEF ROAD, ENTER RANDFONTEIN, PROCEED AND TURN LEFT AT THE T-JUNCTION INTO MAIN REEF ROAD, ENTER RANDFONTEIN, PROCEED AND TURN RIGHT INTO SUTHERLAND STREET, PROCEED AND TURN RIGHT INTO STATION STREET AND TURN LEFT INTO RANDFONTEIN STATION MAIN TAXI RANK, DROP OFF AND LOAD. RETURN BACK USING SAME ROUTE
- 7.1.1.4. RANDFONTEIN STATION MAIN TAXI RANK (Origin), BARAGWANATH MAIN TAXI RANK (JOHANNESBURG) (Destination) - GPWRDMLERABATA1103(1001G11001GE10050839)FROM RANDFONTEIN MAIN STATION RANK, LOAD, TURN LEFT INTO SUTHERLAND ROAD, PROCEED TO THE ROBOT, TURN RIGHT INTO MAIN REEF ROAD, PROCEED STRAIGHT PASS RANDFONTEIN LICENSING DEPARTMENT, TURN LEFT AT FOURWAY STOP, TURN LEFT INTO ZULBER ROAD, PROCEED PASS KOOKWAAN MINE, TURN LEFT INTO DOBSONVILLE ROAD, PROCEED UNTILL T-JUNCTIONN, TURN RIGHT INTO ADCOCK R558, PROCEED AND ENTER PROTEA GLEN, DROP OFF, PROCEED PASS THE ROBOT, TURN LEFT INTO RED CURRENT ROAD, PROCEED STRAIGHT UNTIL THREE WAY STOP, TURN RIGHT AND JOIN NDABA ROAD, PROCEED STRAIGHT UNTILL THE ROBOT, TURN LEFT INTO THE OLD POTCHEFSTROOM ROAD AT PROTEA SOUTH, DROP OFF ON DEDICATED STOPS ON THE ROAD, PROCEED TO BARAGWANATH MAIN TAXI RANK, DROP OFF AND LOAD. RETURN USING THE SAME ROUTE.

7.1.1.5. RANDFONTEIN STATION MAIN TAXI RANK (Origin), PHUMLANI MAIN TAXI RANK (Destination) -GPWRDMLERABATA1104(1001G11001IC00050840)FROM RANDFONTEIN TAXI RANK, LOAD, TURN LEFT INTO SEVENTH AVENUE, PROCEED AND TURN LEFT INTO MAIN REEF ROAD, PROCEED TO DELMAS MILLING COMPANY, DROP OFF, TURN RIGHT INTO LISTER STREET, PROCEED TO SIR ALBERT HOSPITAL, DROP OFF AND LOAD, PROCEED STRAIGHT TO BONGWENI VILLAGE, DROP OFF AND LOAD ALTERNATIVELY: FROM BONGWENI VILLAGE, ENTER PHUMLANI MAIN TAXI RANK, DROP OFF AND LOAD, TURN LEFT INTO MAIN REEF ROAD, PROCEED BACK TO THE RANDFONTEIN TAXI RANK, DROP OFF AND LOAD.

1) AOGPGP0126724 2) M MALITSHA 8209125628080 2	3) KROMDRAAI PLOT 10, KRUGERSDORP, KRUGERSDORP, 1740 KRUGERSDORP & DISTRICT TAXI UNION
4) not available New OL6)	5) 1 x 15 (Seating) Gazette Number: GPGWR370 (11 Mar 2019)

7.1.) Proposed List of Routes

- 7.1.1.) Minibus taxi-type service
- 7.1.1.1. KAGISO (Kagiso Ext) (Origin), Luipaardsvlei (Krugersdorp) (Destination) -

GPWRDM(KRUDITU)0802(135EVF1204SM00132916)FROM KAGISO EXT.12 TEMPORARY ALLOCATED TAXI RANK, LOAD, TURN RIGHT INTO GEBA STREET, PROCEED AND PASS MAIN REEF ROAD, LOAD AND OFFLOAD, PROCEED AND TURN LEFT INTO SEBENZISA DRIVE, PROCEED AND TURN RIGHT INTO KAGISO AVENUE, PROCEED TO KAGISO 1, TURN RIGHT INTO DASTILE STREET, PROCEED AND TURN LEFT INTO AINSLIE AVENUE, PROCEED AND TURN LEFT INTO MACLEAN STREET, PROCEE AND TURN RIGHT INTO TUDOR ROAD, PROCEED AND TURN LEFT INTO STATION ROAD, PROCEED AND TURN RIGHT INTO WINSOR ROAD, PROCEED AND TURN MAIN REEF ROAD, PROCEE AND TURN RIGHT INTO BARRAT ROAD, PROCEED AND TURN RIGHT INTO THE LUIPAARDSVLEI STATION MAIN TAXI RANK, DROP OFF AND LOAD

DROP OFF AND PICK UP ALONG THE ROUTE.

RETURN ROUTE THE SAME UNTIL SEBENZISA DRIVE:

TURN RIGHT INTO SEBENZISA DRIVE, PROCEED TO RIVERSIDE, TURN LEFT INTO MOOROSI STREET, PROCEED AND TURN LEFT INTO THEMBA DRIVE, PROCEED AND TURN RIGHT INTO KAGISO AVENUE, PROCEED PASS KAGISO MALL, PROCEED AND PASS OLD RANDFONTEIN ROAD, PROCEED AND PASS KAGISO EXT 9, PROCEED INTO SAN PIPER STREET, PROCEED AND TURN LEFT INTO GEBA STREET, PROCEED AND TURN RIGHT INTO KAGISO EXT. 12 TEMPORARY ALLOCATED TAXI RANK, DROP OFF AND LOAD.

- 7.1.1.2. MAIN REEF (R28) (Krugersdorp) (Origin), R375 (Mareetsane) (Destination) -GPWRDM(KRUDITU)0816(135HA8632MQD10132918)FROM LUIPAARDSVLEI (MAIN REEF ROAD) TAXI RANK LOAD, TURN RIGHT MAIN REEF ROAD ONTO R28, TURN INTO DUNCAN, TURN RIGHT INTO BOTHA. PROCEED TO R47, PASS VENTERSDORP VIA COLIGNY, AND TURN RIGHT INTO R505. PROCEED AND TURN LEFT INTO R61 WHICH BECOMES R11. PROCEED AND TURN RIGHT INTO R375. TURN LEFT ONTO GRAVEL ROAD INTO KHUNWANA AND RETURN ON THE SAME ROUTE.
- 7.1.1.3. KRUGERSDORP STATION MAIN TAXI RANK (Origin), Burgersfort Taxi Rank (Destination) -GPWRDM(KRUDITU)0824(1000CE5000ZA10132917)FROM KAGISO LERATONG MAIN TAXI RANK LOAD, TURN RIGHT INTO ADCOCK STREET, TURN RIGHT INTO MAIN REEF ROAD TO RANDFONTEIN, PROCEED AND TURN RIGHT INTO M13 PROCEED STRAIGHT AND JOIN R28, PROCEED STRAIGHT AND JOIN N1, OFF RAMP INTO ZAMBEZI TURN LEFT INTO MOLOTO ROAD PROCEED AND TURN RIGHT INTO DENNILTON GROBLERSDAL ROAD PROCEED STRAIGHT AND TURN LEFT INTO R25, PROCEED STRAIGHT AND PASS GROBLERSDAL, PASS MOTETEMA, PASS TAFELKOP, PROCEED TO JANE FURSE PROCEED STRAIGHT INTO BURGERSFORT TAXI RANK, DROP OFF AND LOAD

RETURN BACK THE SAME ROUTE. FROM KRUGERSDORP MAIN TAXI RANK LOAD, PROCEED STRAIGHT INTO FOUNTAIN STREET, TURN RIGHT INTO VON BRANDIS STREET, TURN RIGHT INTO FOURTH AVENUE, TURN LEFT INTO ROBERT BROOM STREET, TURN RIGHT INTO R563, PROCEED INTO FOURWAY STOP, PROCEED AND PASS STERKFONTEIN HOSPITAL, PROCEED STRAIGHT INTO MARUPENG, PROCEED STRAIGHT INTO FESTIVE, PROCEED AND TURN LEFT INTO R560 TO BEKKERSKOOL, PROCEED STRAIGHT INTO SCHUMBURG SCHOOL, PROCEED STRAIGHT AND PASS SKEERPOORT DROP OF AND LOAD, PROCEED AND TURN LEFT INTO R511, TURN RIGHT INTO CROCODILE ROAD, PROCEED STRAIGHT INTO BRITS MAIN TAXI RANK DROP OFF AND LOAD, AND RETURN BACK SAME ROUTE TO KRUGERSDORP MAIN TAXI RANK.

7.1.1.4. KRUGERSDORP STATION MAIN TAXI RANK (Origin), RANDFONTEIN STATION MAIN TAXI RANK (Destination) -GPWRDMKRUDITU0803(1000CE1001G110050267)FROM KRUGERSDORP STATION TAXI RANK, TURN RIGHT INTO GEORGE NORTON STREET, TURN RIGHT INTO KRUGER STREET AND LEFT INTO MONUMENT STREET, TURN RIGHT INTO R28, DROP OFF AND LOAD AT LINDELANI, PROCEED TO ROAD HOUSE, DROP OFF AND LOAD PROCEED TO DELMAS MILLING COMPANY, DROP OFF AND LOAD, RIGHT INTO CEMETERY STREET,TURN LEFT INTO RAILWAY STREET PROCEED TO RANDFONTEIN STATION TAXI RANK AND

BACK THE SAME ROUTE TO KRUGERSDORP STATION TAXI RANK.

7.1.1.5. KRUGERSDORP MAIN TAXI RANK (LUIPAARD STREET) (Origin), MAGALIESBURG MAIN TAXI RANK (Destination) -GPWRDMKRUDITU0806(1000CF1001GK00050268)FROM LUIPAARD STREET MAIN TAXI RANK, TURN LEFT INTO LUIPAARD STREET INTO INDUSTRIA STREET, TURN LEFT INTO R24 PROCEED TO TARLTON, DROP OFF AND LOAD, PROCEED TO ORIENT, DROP OFF AND LOAD, PROCEED TO MAGALIESBURG TAXI RANK.

RETURN SAME ON ROUTE

7.1.1.6. KAGISO EXT. 12 TEMPORARY ALLOCATED TAXI RANK (Origin), LUIPAARDSVLEI STATION MAIN TAXI RANK (Destination) - GPWRDMKRUDITU0801(1001GF1000CV00050265)FROM KAGISO EXT.12 TEMPORARY ALLOCATED TAXI RANK, TURN RIGHT INTO GEBA STREET, PROCEED AND PASS MAIN REEF ROAD, LOAD AND OFFLOAD, PROCEED AND TURN LEFT INTO SEBENZISA DRIVE, PROCEED AND TURN RIGHT INTO KAGISO AVENUE, PROCEED TO KAGISO 1, TURN RIGHT INTO DASTILE STREET, PROCEED AND TURN LEFT INTO AINSLIE AVENUE, PROCEED AND TURN LEFT INTO MACLEAN STREET, PROCEE AND TURN RIGHT INTO TUDOR ROAD,

PROCEED AND TURN LEFT INTO STATION ROAD, PROCEED AND TURN RIGHT INTO WINSOR ROAD, PROCEED AND TURN MAIN REEF ROAD, PROCEE AND TURN RIGHT INTO BARRAT ROAD, PROCEED AND TURN RIGHT INTO THE LUIPAARDSVLEI STATION MAIN TAXI RANK.

DROP OFF AND PICK UP ALONG THE ROUTE.

RETURN ROUTE THE SAME UNTIL SEBENZISA DRIVE:

TURN RIGHT INTO SEBENZISA DRIVE, PROCEED TO RIVERSIDE, TURN LEFT INTO MOOROSI STREET, PROCEED AND TURN LEFT INTO THEMBA DRIVE, PROCEED AND TURN RIGHT INTO KAGISO AVENUE, PROCEED PASS KAGISO MALL, PROCEED AND PASS OLD RANDFONTEIN ROAD, PROCEED AND PASS KAGISO EXT 9, PROCEED INTO SAN PIPER STREET, PROCEED AND TURN LEFT INTO GEBA STREET, PROCEED AND TURN RIGHT INTO KAGISO EXT. 12 TEMPORARY ALLOCATED TAXI RANK

- 7.1.1.7. KRUGERSDORP MAIN TAXI RANK (Pretoria Street) (Origin), WESTGATE SHOPPING MALL MAIN TAXI RANK (Destination) - GPWRDMKRUDITU0813(1000CD1001GC10050266)FROM KRUGERSDORP MAIN TAXI RANK, TURN LEFT INTO PRETORIA STREET, LEFT INTO MARKET STREET, LEFT INTO R28, RIGHT INTO VOORTREKKERS STREET, PROCEED AND PASS ANTHOS CENTRE, DROP OFF AND LOAD, PROCEED TO MONUMENT MALL, DROP OFF AND LOAD, PROCEED TO WITPOORTJIE STATION, DROP OFF AND LOAD, PROCEED TO WILROGATE, DROP OFF, TURN RIGHT INTO RUHAMAH DRIVE, TURN LEFT INTO BONY-DOONE STREET, TURN LEFT INTO WESTGATE TAXI RANK AND BACK SAME ROUTF
- 7.1.1.8. KAGISO EXT. 12 TEMPORARY ALLOCATED TAXI RANK (Origin), KRUGERSDORP KEY-WEST SHOPPING CENTER MAIN TAXI RANK (Destination) - GPWRDMKRUDITU0809(1001GF1000CG00050263)FROM KAGISO EXT. 12 TEMPORARY ALLOCATED TAXI RANK, TURN RIGHT INTO GEBA STREET, PROCEED AND PASS MAIN REEF ROAD, LOAD AND OFFLOAD, PROCEED AND TURN LEFT INTO SEBENZISA DRIVE, PROCEED AND TURN RIGHT INTO KAGISO AVENUE, PROCEED TO KAGISO 1, TURN RIGHT INTO DASTILE STREET, PROCEED AND TURN RIGHT INTO KAGISO AVENUE, PROCEED AND TURN LEFT INTO MACLEAN STREET, PROCEED AND TURN RIGHT INTO TUDOR ROAD, PROCEED AND TURN LEFT INTO MACLEAN STREET, PROCEED AND TURN RIGHT INTO TUDOR ROAD, PROCEED AND TURN LEFT INTO STATION ROAD, PROCEED AND TURN RIGHT INTO WINSOR ROAD, PROCEED AND TURN LEFT INTO MAIN REEF ROAD, PROCEED AND TURN RIGHT INTO BARRAT ROAD, TURN LEFT RESNICK STREET, PROCEED AND TURN LEFT INTO VOORTREKKER ROAD, PASS MONUMENT MALL, PROCEED AND PASS ATHOS CENTER, PROCEED INTO VILJOEN STREET, TURN RIGHT INTO CECIL KNIGHT STREET, PROCEED AND TURN RIGHT INTO RANT-EN-DAL SHOPPING COMPLEX AT CNR ROBERT BROOM DRIVE AND CECIL KNIGHT STREETS, DROP OFF, TURN LEFT AND RETURN TO CECIL KNIGHT STREET, PASS VILJOEN STREET, PROCEED AND TURN LEFT INTO KEY-WEST SHOPPING CENTER TAXI RANK.

PICK UP AND DROP OFF ALONG THE ROUTE.

7.1.1.9. KAGISO EXT. 12 TEMPORARY ALLOCATED TAXI RANK (Origin), BOLITONIA MILL STREET DROP OFF POINT (Destination) - GPWRDMKRUDITU0811(1001GF1001GJ00050264)FROM KAGISO EXT. 12 TEMPORARY ALLOCATED TAXI RANK, TURN RIGHT INTO GEBA STREET, PROCEED AND PASS MAIN REEF ROAD, LOAD AND OFFLOAD, PROCEED AND TURN LEFT INTO SEBENZISA DRIVE, PROCEED AND TURN RIGHT INTO KAGISO AVENUE, PROCEED TO KAGISO 1, TURN RIGHT INTO DASTILE STREET, PROCEED AND TURN LEFT INTO AINSLIE AVE, PROCEED AND TURN LEFT INTO MACLEAN STREET, PROCEED AND TURN RIGHT INTO TUDOR ROAD, PROCEED AND TURN LEFT INTO STATION ROAD, PROCEED AND TURN RIGHT INTO WINSOR ROAD, PROCEED AND TURN RIGHT R28 PAARDEKRAAL ROAD, TURN LEFT LUIPAARD STREET, PROCEED AND TURN LEFT INTO MILL STREET DROP OFF POINT,

RETURN TO PRETORIA STREET MAIN TAXI RANK: USING THE FOLLOWING ROUTE: FROM MILL STREET TURN RIGHT TURN RIGHT INTO LUIPAARD STREET, PROCEED AND TURN LEFT INTO KRUGER STREET, TURN LEFT INTO PETORIA STREET, RIGHT INTO THE PRETORIA STREET MAIN RANK.

- 7.1.1.1 KAGISO EXT. 12 TEMPORARY ALLOCATED TAXI RANK (Origin), MONUMENT ATHOS CENTER TEMPORARY TAXI RANK (Destination) - GPWRDMKRUDITU0815(1001GF1001GL00050261)FROM KAGISO EXT. 12 TEMPORARY ALLOCATED TAXI RANK, TURN RIGHT INTO GEBA STREET, PROCEED AND CROSS MAIN REEF ROAD, LOAD AND PROCEED AND TURN LEFT INTO SEBENZISA DRIVE, PROCEED AND TURN RIGHT INTO KAGISO AVENUE, PROCEED TO KAGISO 1, TURN RIGHT INTO DASTILE STREET, PROCEED AND TURN LEFT INTO AINSLIE AVE, PROCEED AND TURN LEFT INTO MACLEAN STREET, PROCEED AND TURN RIGHT INTO TUDOR ROAD, PROCEED AND TURN LEFT INTO STATION ROAD, PROCEED AND TURN RIGHT INTO TUDOR ROAD, PROCEED AND TURN LEFT INTO STATION ROAD, PROCEED AND TURN RIGHT INTO WINSOR ROAD, PROCEED AND TURN LEFT MAIN REEF ROAD, PROCEED AND TURN RIGHT INTO BARRAT ROAD, TURN LEFT RESNICK STREET, PROCEED AND TURN LEFT INTO VOORTREKKER ROAD, PROCEED AND TURN RIGHT INTO ATHOS CENTER TEMPORARY ALLOCATED TAXI RANK.RETURN USING SAME ROUTE.
- 7.1.1.1 KAGISO EXT. 12 TEMPORARY ALLOCATED TAXI RANK (Origin), KRUGERSDORP MAIN TAXI RANK (Pretoria Street) (Destination) GPWRDMKRUDITU0802(1001GF1000CD00050262)FROM KAGISO EXT. 12 TEMPORARY ALLOCATED TAXI RANK, TURN RIGHT INTO GEBA STREET, PROCEED AND PASS MAIN REEF ROAD, LOAD AND OFFLOAD, PROCEED AND TURN LEFT INTO SEBENZISA DRIVE, PROCEED AND TURN RIGHT INTO KAGISO

AVENUE, PROCEED TO KAGISO 1, TURN RIGHT INTO DASTILE STREET, PROCEED AND TURN LEFT INTO AINSLIE AVE, PROCEED AND TURN LEFT INTO MACLEAN STREET, PROCEE AND TURN RIGHT INTO TUDOR ROAD, PROCEED AND TURN LEFT INTO STATION ROAD, PROCEED AND TURN LEFT INTO WINSOR ROAD, PROCEED AND TURN RIGHT INTO R28 PAARDEKRAAL ROAD, TURN LEFT INTO COMMISSIONER STREET, TURN RIGHT INTO FOUNTAIN STREET, PROCEED AND TURN RIGHT INTO PRETORIA STREET, PROCEED AND ENTER THE KRUGERSDORP PRETORIA STREET MAIN TAXI RANK.

ALTENATIVE ROUTE:

FROM CNR SEBENZISA AND KAGISO DRIVE MINI RANK, TURN LEFT INTO SEBENZISA DRIVE, PROCEED AND PASS KAGISO AVENUE, PROCEED AND TURN LEFT INTO MOOROSI STREET, PROCEED AND TURN LEFT INTO THEMBA DRIVE, PROCEED AND TURN LEFT INTO KAGISO AVENUE, PROCEED AND TURN LEFT INTO OTLEGA DRIVE, PROCEED AND TURN RIGHT INTO K13, PROCEED INTO PAARDEKRAAL DRIVE R28, PROCEED AND TURN LEFT INTO LUIPAARD STREET, PROCEED AND TURN RIGHT INTO MARKET STREET, PROCEED AND TURN LEFT INTO COMMISSIONER STREET, PROCEED AND TURN RIGHT INTO FOUNTAIN STREET, PROCEED AND TURN RIGHT INTO FOUNTAIN STREET, PROCEED AND TURN RIGHT INTO PRETORIA STREET, PROCEED AND ENTER THE KRUGERSDORP PRETORIA STREET MAIN TAXI RANK.

7.1.1.1 KRUGERSDORP STATION MAIN TAXI RANK (Origin), HEUNINGKLIP TEMPORARY ALLOCATED TAXI RANK (Pineheaven Loading Area) (Destination) - GPWRDMKRUDITU0833(1000CE1001GQ00050278)FROM KRUGERSDORP MAIN TAXI RANK, LOAD, TURN LEFT INTO FOUNTAIN STREET PROCEED INTO PRETORIA STREET, TURN LEFT INTO MARKET STREET, PROCEED AND TURN LEFT INTO PAARDEKRAAL ROAD, PROCEED STRAIGHT INTO R28, PROCEED TO PINEHEAVEN, TURN INTO N14, PROCEED TO HEUNINGKLIP, DROP OFF AND LOAD, PROCEED TO KROMDRAAI, MAKE A U-TURN AND RETURN BACK TO PINEHEAVEN TEMPORARY ALLOCATED TAXI RANK.

RETURN BACK USING SAME ROUTE.

- 7.1.1.1 KRUGERSDORP MAIN TAXI RANK (LUIPAARD STREET) (Origin), KROMDRAAI TEMPORARY ALLOCATED TAXI RANK (Destination) - GPWRDMKRUDITU0832(1000CF1001GP00050279)FROM KRUGERSDORP MAIN TAXI RANK, LOAD, TURN RIGHT INTO FOUNTAIN STREET, TURN RIGHT INTO FOURTH STREET, TURN LEFT INTO ROBERT BROOM STREET, AND TURN RIGHT INTO R563 TO STERKFONTEIN, DROP OFF AND LOAD, PROCEED AND TURN RIGHT INTO KROMDRAAI ROAD, PROCEED INTO KROMDRAAI TEMPORARY ALLOCATED TAXI RANK. DROP OFF AND LOAD. RETURN BACK USING SAME ROUTE.
- 7.1.1.1 KRUGERSDORP KEY-WEST SHOPPING CENTER MAIN TAXI RANK (Origin), CARLETONVILLE MAIN TAXI RANK (Destination) GPWRDMKRUDITU0830(1000CG10000M10050276)FROM KEY-WEST TAXI RANK, TURN INTO PAARDEKRAAL AVENUE, PROCEED AND TURN RIGHT INTO WINDSOR ROAD, PROCEED INTO MAIN REEF ROAD, PROCEED AND TURN RIGHT INTO R559, PROCEED AND PASS FINSBURY, PROCEED AND PASS THE HIGHWAY SPAR, PROCEED AND PASS VLEIKOP, PROCEED AND TURN RIGHT INTO R501, PROCEED PASS BLYBANK, PROCEED AND PASS RAILWAY STREET, PROCEED AND TURN LEFT INTO ANNAN ROAD, PROCEED AND TURN RIGHT INTO ONYX, PROCEED AND TURN LEFT INTO CARLTONVILLE MAIN TAXI RANK.

RETURN USING THE SAME ROUTE

- 7.1.1.1 KEY-WEST TEMPORARY ALLOCATRED TAXI RANK (KRUGERSDORP) (Origin), BEKKERSDAL MAIN TAXI RANK (WESTONARIA) (Destination) - GPWRDMKRUDITU0821(1001GS10001410050277)FROM KRUGERSDORP (KEY-WEST) TEMPORARY ALLOCATED TAXI RANK, TURN RIGHT PAARDEKRAAL DRIVE, TURN RIGHT INTO WINDSOR ROAD, R28, PROCEED INTO MAIN REEF ROAD, PROCEED TO RANDFONTEIN, PROCEED AND TURN LEFT INTO KGOMOYATLHABA, PROCEED TO BEKKERSDAL MAIN TAXI RANK AND BACK ON THE SAME ROUTE TO KRUGERSDORP (KEY-WEST) TEMPORARY ALLOCATED TAXI RANK. RETURN BACK THE SAME ROUTE
- 7.1.1.1 KRUGERSDORP STATION MAIN TAXI RANK (Origin), PARK CITY MAIN TAXI RANK (Johannesburg) (Destination) -GPWRDMKRUDITU0814(1000CE1000Z710050274)KRUGERSDORP STATION TAXI RANK, TURN RIGHT INTO MARKET STREET, PROCEED AND TURN RIGHT INTO LUIPAARD STREET, PROCEED INTO COMMISSIONER, TURN LEFT INTO BARRATT ROAD, PROCEED PASS LUIPAARDSVLEI STATION, PROCEED AND TURN RIGHT INTO VOORTREKKER ROAD, PROCEED INTO ONDEKKERS ROAD, PROCEED PASS WILROGATE, PROCEED PASS WESTGATE SHOPPING CENTRE, PROCEED DROP OFF AND LOAD AT HORIZON VIEW, PROCEED DROP OFF AND LOAD AT FLORIDA JUNCTION, PROCEED AND DROP OFF AND LOAD AT FLORA CENTRE, PROCEED AND PASS HENDRIK POTGIETER INTERSECTION, PROCEED TO NEWLANDS, BRIXTON, OFF-LOAD. PROCEED TO BRAAMFONTEIN INTO SMITH STREET, TURN RIGHT INTO HARRISON STREET, PROCEED AND TURN LEFT INTO DEVILLIERS STREET, PROCEED AND TURN LEFT INTO WANDERERS STREET, TURN LEFT INTO PARK CITY MAIN TAXI RANK.

RETURN ROUTE

TURN RIGHT INTO WANDERERS STREET, TURN RIGHT INTO DEVILLIERS STREET, RIGHT INTO RISSIK STREET, PROCEED AND TURN LEFT INTO WOLMARANS STREET, PROCEED TO BRAAMFONTEIN, BRIXTON, NEWLANDS, DROP OFF AND LOAD, PROCEED INTO ONDEKKERS ROAD, FLORA CENTRE, DROP OFF AND LOAD, FLORIDA JUNCTION, DROP OFF AND LOAD, HORIZON VIEW, DROP OFF AND LOAD, PROCEED TO WESTGATE SHOPPING CENTRE, DROP OFF, PROCEED TO WILROGATE, DROP OFF, PROCEED TO WITPOORTJIE STATION, DROP OFF, PROCEED AND TURN LEFT INTO BARRATT ROAD, PROCEED TO LUIPAARDSVLEI STATION, DROP OFF, PROCEED AND TURN RIGHT INTO COMMISSIONER STREET, TURN LEFT INTO LUIPAARD STREET, TURN LEFT INTO MARKET STREET AND LEFT INTO KRUGERSDORP STATION MAIN TAXI RANK.

- 7.1.1.1 KRUGERSDORP MAIN TAXI RANK (LUIPAARD STREET) (Origin), MAGALIESBURG MAIN TAXI RANK (Destination) -GPWRDMKRUDITU0812(1000CF1001GK00050275)LUIPAARD STREET MAIN TAXI RANK LEFT INTO LUIPAARD STREET INTO INDUSTRIA STREET, LEFT INTO R24, PROCEED TO TARLTON, DROP OFF AND LOAD, PROCEED TO ORIENT, DROP OFF AND LOAD, PROCEED TO MAGALIESBURG MAIN TAXI RANK AND PROCEED AND TURN LEFT TO R509, RIGHT INTO THEMBALETHU STREET, PROCEED INTO BLAAUWBANK (MOGALE TOWNSHIP) DROP OFF ONLY AND LOAD ON RETURN TO THE MAGALIESBURG MAIN RANK AND RETURN THE SAME ROUTE, DROP OFF AND LOAD TO LUIPAARD STREET MAIN TAXI RANK. RETURN SAME ROUTE
- 7.1.1.1 KRUGERSDORP MAIN TAXI RANK (Pretoria Street) (Origin), MULDERSDRIFT KOEDOE CAFE TEMPORARY ALLOCATED TAXI RANK (Destination) - GPWRDMKRUDITU0804(1000CD1001GG00050272)KRUGERSDORP PRETORIA STREET TAXI RANK, TURN LEFT INTO PRETORIA STREET, LEFT INTO MARKET STREET PROCEED ONTO THE R28 KADIMA COUNTRY CLUB, DROP OFF AND LOAD, PROCEED TO CHANCLIFF, DROP OFF, PROCEED TO PINEHAVEN GARAGE, DROP OFF AND LOAD, PROCEED AND OFFRAMP AND TURN RIGHT INTO OLD PRETORIA ROAD TO MULDER'S DRIFT CBD, DROP OFF AND LOAD, PROCEED AND RIGHT INTO BEYERS NAUDE, TURN LEFT INTO OLD PRETORIA ROAD, PROCEED TO LION PARK, DROP OFF AND LOAD, PROCEED TO KUDOE CAFÉ, DROP OFF AND LOAD.

RETURN ON SAME ROUTE.

7.1.1.1 KRUGERSDORP MAIN TAXI RANK (LUIPAARD STREET) (Origin), KOSTER MAIN TAXI RANK (Destination) -GPWRDMKRUDITU0808(1000CF1001GH00050273)KRUGERSDORP STATION TAXI RANK, TURN RIGHT INTO GEORGE NORTON STREET, TURN RIGHT INTO KRUGER STREET, TURN LEFT INTO LUIPAARD STREET, PROCEED INTO INDUSTRIA STREET, PROCEEDS INTO R24 TO TARLTON PASS MAGALIESBURG, TURN LEFT INTO THE R509, PROCEED PASS DERBY, PROCEED TO KOSTER, PROCEED AND TURN RIGHT INTO TAXI RANK AND

RETURN ON SAME ROUTE DROP OFF AND LOAD ALONG THE ROUTE.

- 7.1.1.2 KRUGERSDORP MAIN TAXI RANK (LUIPAARD STREET) (Origin), HEKPOORT TEMPORARY ALLOCATED TAXI RANK (Destination) - GPWRDMKRUDITU0834(1000CF1001GR00050280)FROM KRUGERSDORP MAIN TAXI RANK, LOAD, TURN RIGHT INTO FOUNTAIN STREET, TURN RIGHT INTO FOURTH STREET, TURN LEFT INTO ROBERT BROOM STREET, AND TURN RIGHT INTO R563 TO STERKFONTEIN, DROP OFF AND LOAD, PROCEED TO T-JUNCTION TURN RIGHT INTO R560, PROCEED TO SHAMBECK, DROP OFF AND LOAD, MAKE A U-TURN AND PROCEED WITH R560 TO HEKPOORT TEMPORARY ALLOCATED TAXI RANK. DROP OFF AND LOAD
- 7.1.1.2 KRUGERSDORP MAIN TAXI RANK (Pretoria Street) (Origin), TSHEPISONG TEMPORARY ALLOCATED TAXI RANK (Destination) GPWRDMKRUDITU0828(1000CD1001GN00050281)KRUGERSDORP MAIN TAXI RANK, TURN LEFT INTO PRETORIA STREET, PROCEED AND TURN RIGHT INTO PARDEKRAAL DRIVE AND LEFT INTO WINDSOR ROAD PROCEED AND TURN RIGHT INTO STATION ROAD, TURN RIGHT INTO TUDOR ROAD, LEFT INTO MCLEAN STREET PROCEED AND TURN RIGHT INTO ADCOCK (R558), PROCEED AND TURN RIGHT INTO LERATONG MAIN TAXI RANK, DROP OFF AND TURN RIGHT INTO ADCOCK (R558), PROCEED INTO IMPALA ROAD (R558) TURN RIGHT AT THE SECOND TURN OFF INTO TSHEPISONG, DROP OFF AND LOAD, PROCEED TO EBUMNANDINI, DROP OFF AND LOAD, PROCEED AND TURN RIGHT INTO SANDPIPER STREET, LOAD AND OFF-LOAD, PROCEED TO KAGISO AVENUE, LOAD AND OFF-LOAD, TURN LEFT INTO OLD RANDFONTIEN ROAD, TURN RIGHT INTO K13, TURN LEFT INTO LIUPAARD STREET, TURN RIGHT INTO MARKET STREET, DROP OFF AT KRUGERSDORP LIBRARY, PROCEED AND TURN LEFT INTO COMMISSIONER STREET, DROP OFF AT ACKERMANS, PROCEED AND TURN RIGHT INTO FOUNTAIN STREET, DROP OFF, AT KRUGERSDORP LIBRARY, PROCEED AND TURN LEFT INTO FOUNTAIN STREET, DROP OFF, AT ACKERMANS, PROCEED AND TURN RIGHT INTO FOUNTAIN STREET, DROP OFF, TURN RIGHT INTO PRETORIA STREET AND LEFT INTO KRUGERSDORP MAIN TAXI RANK.
- 7.1.1.2 KRUGERSDORP MAIN TAXI RANK (LUIPAARD STREET) (Origin), BRANDVLEI DROP OFF POINT AT RISING SUN STORE (Destination) GPWRDMKRUDITU0831(1000CF1001GO00050282)LUIPAARD STREET MAIN TAXI RANK, TURN LEFT INTO LUIPAARDS STREET, PROCEED INTO INDUSTRIAL ROAD, PROCEED LEFT INTO R24,

PROCEED TO TARLTON POST OFFICE, LOAD AND OFF LOAD, TURN LEFT INTO R41, PROCEED TO BRANDVLEI RISING SUN SUPERMARKET, DROP OFF AND LOAD, AND RETURN SAME ROUTE TO LUIPAARD STREET MAIN TAXI RANK.RETURN USING SAME ROUTE

1) AOGPGP0126724 2) M MALITSHA 8209125628080 3	3) KROMDRAAI PLOT 10, KRUGERSDORP, KRUGERSDORP, 1740 KRUGERSDORP & DISTRICT TAXI UNION
4) not available New OL6)	5) 1 x 15 (Seating) Gazette Number: GPGWR370 (11 Mar 2019)

7.1.) Proposed List of Routes

- 7.1.1.) Minibus taxi-type service
- 7.1.1.1. KRUGERSDORP MAIN TAXI RANK (Pretoria Street) (Origin), TSHEPISONG TEMPORARY ALLOCATED TAXI RANK (Destination) GPWRDMKRUDITU0828(1000CD1001GN00050281)KRUGERSDORP MAIN TAXI RANK, TURN LEFT INTO PRETORIA STREET, PROCEED AND TURN RIGHT INTO PARDEKRAAL DRIVE AND LEFT INTO WINDSOR ROAD PROCEED AND TURN RIGHT INTO STATION ROAD, TURN RIGHT INTO TUDOR ROAD, LEFT INTO MCLEAN STREET PROCEED AND TURN RIGHT INTO ADCOCK (R558), PROCEED AND TURN RIGHT INTO LERATONG MAIN TAXI RANK, DROP OFF AND TURN RIGHT INTO ADCOCK (R558), PROCEED INTO IMPALA ROAD (R558) TURN RIGHT AT THE SECOND TURN OFF INTO TSHEPISONG, DROP OFF AND LOAD, PROCEED TO EBUMNANDINI, DROP OFF AND LOAD, PROCEED AND TURN RIGHT INTO SANDPIPER STREET, LOAD AND OFF-LOAD, PROCEED TO KAGISO AVENUE, LOAD AND OFF-LOAD, TURN LEFT INTO OLD RANDFONTIEN ROAD, TURN RIGHT INTO K13, TURN LEFT INTO LIUPAARD STREET, TURN RIGHT INTO MARKET STREET, DROP OFF AT KRUGERSDORP LIBRARY, PROCEED AND TURN LEFT INTO COMMISSIONER STREET, DROP OFF AT ACKERMANS, PROCEED AND TURN RIGHT INTO FOUNTAIN STREET, DROP OFF, AT KRUGERSDORP LIBRARY, PROCEED AND TURN LEFT INTO COMMISSIONER STREET, DROP OFF AT ACKERMANS, PROCEED AND TURN RIGHT INTO FOUNTAIN STREET, DROP OFF, TURN RIGHT INTO PRETORIA STREET AND LEFT INTO KRUGERSDORP MAIN TAXI RANK.
- 7.1.1.2. KRUGERSDORP MAIN TAXI RANK (LUIPAARD STREET) (Origin), HEKPOORT TEMPORARY ALLOCATED TAXI RANK (Destination) - GPWRDMKRUDITU0834(1000CF1001GR00050280)FROM KRUGERSDORP MAIN TAXI RANK, LOAD, TURN RIGHT INTO FOUNTAIN STREET, TURN RIGHT INTO FOURTH STREET, TURN LEFT INTO ROBERT BROOM STREET, AND TURN RIGHT INTO R563 TO STERKFONTEIN, DROP OFF AND LOAD, PROCEED TO T-JUNCTION TURN RIGHT INTO R560, PROCEED TO SHAMBECK, DROP OFF AND LOAD, MAKE A U-TURN AND PROCEED WITH R560 TO HEKPOORT TEMPORARY ALLOCATED TAXI RANK. DROP OFF AND LOAD
- 7.1.1.3. KRUGERSDORP MAIN TAXI RANK (LUIPAARD STREET) (Origin), BRANDVLEI DROP OFF POINT AT RISING SUN STORE (Destination) - GPWRDMKRUDITU0831(1000CF1001GO00050282)LUIPAARD STREET MAIN TAXI RANK, TURN LEFT INTO LUIPAARDS STREET, PROCEED INTO INDUSTRIAL ROAD, PROCEED LEFT INTO R24, PROCEED TO TARLTON POST OFFICE, LOAD AND OFF LOAD, TURN LEFT INTO R41, PROCEED TO BRANDVLEI RISING SUN SUPERMARKET, DROP OFF AND LOAD, AND RETURN SAME ROUTE TO LUIPAARD STREET MAIN TAXI RANK.RETURN USING SAME ROUTE
- 7.1.1.4. KRUGERSDORP MAIN TAXI RANK (LUIPAARD STREET) (Origin), KOSTER MAIN TAXI RANK (Destination) -GPWRDMKRUDITU0808(1000CF1001GH00050273)KRUGERSDORP STATION TAXI RANK, TURN RIGHT INTO GEORGE NORTON STREET, TURN RIGHT INTO KRUGER STREET, TURN LEFT INTO LUIPAARD STREET, PROCEED INTO INDUSTRIA STREET, PROCEEDS INTO R24 TO TARLTON PASS MAGALIESBURG, TURN LEFT INTO THE R509, PROCEED PASS DERBY, PROCEED TO KOSTER, PROCEED AND TURN RIGHT INTO TAXI RANK AND

RETURN ON SAME ROUTE DROP OFF AND LOAD ALONG THE ROUTE.

7.1.1.5. KRUGERSDORP MAIN TAXI RANK (Pretoria Street) (Origin), MULDERSDRIFT KOEDOE CAFE TEMPORARY ALLOCATED TAXI RANK (Destination) - GPWRDMKRUDITU0804(1000CD1001GG00050272)KRUGERSDORP PRETORIA STREET TAXI RANK, TURN LEFT INTO PRETORIA STREET, LEFT INTO MARKET STREET PROCEED ONTO THE R28 KADIMA COUNTRY CLUB, DROP OFF AND LOAD, PROCEED TO CHANCLIFF, DROP OFF, PROCEED TO PINEHAVEN GARAGE, DROP OFF AND LOAD, PROCEED AND OFFRAMP AND TURN RIGHT INTO OLD PRETORIA ROAD TO MULDER'S DRIFT CBD, DROP OFF AND LOAD, PROCEED AND RIGHT INTO BEYERS NAUDE, TURN LEFT INTO OLD PRETORIA ROAD, PROCEED TO LION PARK, DROP OFF AND LOAD, PROCEED TO KUDOE CAFÉ, DROP OFF AND LOAD.

RETURN ON SAME ROUTE.

- 7.1.1.6. KRUGERSDORP MAIN TAXI RANK (LUIPAARD STREET) (Origin), MAGALIESBURG MAIN TAXI RANK (Destination) -GPWRDMKRUDITU0812(1000CF1001GK00050275)LUIPAARD STREET MAIN TAXI RANK LEFT INTO LUIPAARD STREET INTO INDUSTRIA STREET, LEFT INTO R24, PROCEED TO TARLTON, DROP OFF AND LOAD, PROCEED TO ORIENT, DROP OFF AND LOAD, PROCEED TO MAGALIESBURG MAIN TAXI RANK AND PROCEED AND TURN LEFT TO R509, RIGHT INTO THEMBALETHU STREET, PROCEED INTO BLAAUWBANK (MOGALE TOWNSHIP) DROP OFF ONLY AND LOAD ON RETURN TO THE MAGALIESBURG MAIN RANK AND RETURN THE SAME ROUTE, DROP OFF AND LOAD TO LUIPAARD STREET MAIN TAXI RANK. RETURN SAME ROUTE
- 7.1.1.7. KRUGERSDORP STATION MAIN TAXI RANK (Origin), PARK CITY MAIN TAXI RANK (Johannesburg) (Destination) -GPWRDMKRUDITU0814(1000CE1000Z710050274)KRUGERSDORP STATION TAXI RANK, TURN RIGHT INTO MARKET STREET, PROCEED AND TURN RIGHT INTO LUIPAARD STREET, PROCEED INTO COMMISSIONER, TURN LEFT INTO BARRATT ROAD, PROCEED PASS LUIPAARDSVLEI STATION, PROCEED AND TURN RIGHT INTO VOORTREKKER ROAD, PROCEED INTO ONDEKKERS ROAD, PROCEED PASS WILROGATE, PROCEED PASS WESTGATE SHOPPING CENTRE, PROCEED DROP OFF AND LOAD AT HORIZON VIEW, PROCEED DROP OFF AND LOAD AT FLORIDA JUNCTION, PROCEED AND DROP OFF AND LOAD AT HORIZON VIEW, PROCEED AND PASS HENDRIK POTGIETER INTERSECTION, PROCEED TO NEWLANDS, BRIXTON, OFF-LOAD. PROCEED TO BRAAMFONTEIN INTO SMITH STREET, TURN RIGHT INTO HARRISON STREET, PROCEED AND TURN LEFT INTO DEVILLIERS STREET, PROCEED AND TURN LEFT INTO WANDERERS STREET, TURN LEFT INTO PARK CITY MAIN TAXI RANK.

RETURN ROUTE

TURN RIGHT INTO WANDERERS STREET, TURN RIGHT INTO DEVILLIERS STREET, RIGHT INTO RISSIK STREET, PROCEED AND TURN LEFT INTO WOLMARANS STREET, PROCEED TO BRAAMFONTEIN, BRIXTON, NEWLANDS, DROP OFF AND LOAD, PROCEED INTO ONDEKKERS ROAD, FLORA CENTRE, DROP OFF AND LOAD, FLORIDA JUNCTION, DROP OFF AND LOAD, HORIZON VIEW, DROP OFF AND LOAD, PROCEED TO WESTGATE SHOPPING CENTRE, DROP OFF, PROCEED TO WILROGATE, DROP OFF, PROCEED TO WITPOORTJIE STATION, DROP OFF, PROCEED AND TURN LEFT INTO BARRATT ROAD, PROCEED TO LUIPAARDSVLEI STATION, DROP OFF, PROCEED AND TURN RIGHT INTO COMMISSIONER STREET, TURN LEFT INTO LUIPAARD STREET, TURN LEFT INTO MARKET STREET AND LEFT INTO KRUGERSDORP STATION MAIN TAXI RANK.

- 7.1.1.8. KEY-WEST TEMPORARY ALLOCATRED TAXI RANK (KRUGERSDORP) (Origin), BEKKERSDAL MAIN TAXI RANK (WESTONARIA) (Destination) - GPWRDMKRUDITU0821(1001GS10001410050277)FROM KRUGERSDORP (KEY-WEST) TEMPORARY ALLOCATED TAXI RANK, TURN RIGHT PAARDEKRAAL DRIVE, TURN RIGHT INTO WINDSOR ROAD, R28, PROCEED INTO MAIN REEF ROAD, PROCEED TO RANDFONTEIN, PROCEED AND TURN LEFT INTO KGOMOYATLHABA, PROCEED TO BEKKERSDAL MAIN TAXI RANK AND BACK ON THE SAME ROUTE TO KRUGERSDORP (KEY-WEST) TEMPORARY ALLOCATED TAXI RANK. RETURN BACK THE SAME ROUTE
- 7.1.1.9. KRUGERSDORP KEY-WEST SHOPPING CENTER MAIN TAXI RANK (Origin), CARLETONVILLE MAIN TAXI RANK (Destination) GPWRDMKRUDITU0830(1000CG10000M10050276)FROM KEY-WEST TAXI RANK, TURN INTO PAARDEKRAAL AVENUE, PROCEED AND TURN RIGHT INTO WINDSOR ROAD, PROCEED INTO MAIN REEF ROAD, PROCEED AND TURN RIGHT INTO R559, PROCEED AND PASS FINSBURY, PROCEED AND PASS THE HIGHWAY SPAR, PROCEED AND PASS VLEIKOP, PROCEED AND TURN RIGHT INTO R501, PROCEED PASS BLYBANK, PROCEED AND PASS RAILWAY STREET, PROCEED AND TURN LEFT INTO ANNAN ROAD, PROCEED AND TURN RIGHT INTO ONYX, PROCEED AND TURN LEFT INTO CARLTONVILLE MAIN TAXI RANK.

RETURN USING THE SAME ROUTE

- 7.1.1.1 KRUGERSDORP MAIN TAXI RANK (LUIPAARD STREET) (Origin), KROMDRAAI TEMPORARY ALLOCATED TAXI RANK (Destination) - GPWRDMKRUDITU0832(1000CF1001GP00050279)FROM KRUGERSDORP MAIN TAXI RANK, LOAD, TURN RIGHT INTO FOUNTAIN STREET, TURN RIGHT INTO FOURTH STREET, TURN LEFT INTO ROBERT BROOM STREET, AND TURN RIGHT INTO R563 TO STERKFONTEIN, DROP OFF AND LOAD, PROCEED AND TURN RIGHT INTO KROMDRAAI ROAD, PROCEED INTO KROMDRAAI TEMPORARY ALLOCATED TAXI RANK. DROP OFF AND LOAD. RETURN BACK USING SAME ROUTE.
- 7.1.1.1 KRUGERSDORP STATION MAIN TAXI RANK (Origin), HEUNINGKLIP TEMPORARY ALLOCATED TAXI RANK (Pineheaven Loading Area) (Destination) - GPWRDMKRUDITU0833(1000CE1001GQ00050278)FROM KRUGERSDORP MAIN TAXI RANK, LOAD, TURN LEFT INTO FOUNTAIN STREET PROCEED INTO PRETORIA STREET, TURN LEFT INTO MARKET STREET, PROCEED AND TURN LEFT INTO PAARDEKRAAL ROAD, PROCEED STRAIGHT INTO R28, PROCEED TO PINEHEAVEN, TURN INTO N14, PROCEED TO HEUNINGKLIP, DROP OFF AND LOAD, PROCEED TO KROMDRAAI, MAKE A U-TURN AND RETURN BACK TO PINEHEAVEN TEMPORARY ALLOCATED TAXI RANK.

RETURN BACK USING SAME ROUTE.

7.1.1.1 KAGISO EXT. 12 TEMPORARY ALLOCATED TAXI RANK (Origin), KRUGERSDORP MAIN TAXI RANK (Pretoria Street) (Destination) - GPWRDMKRUDITU0802(1001GF1000CD00050262)FROM KAGISO EXT. 12 TEMPORARY ALLOCATED TAXI RANK, TURN RIGHT INTO GEBA STREET, PROCEED AND PASS MAIN REEF ROAD, LOAD AND OFFLOAD, PROCEED AND TURN LEFT INTO SEBENZISA DRIVE, PROCEED AND TURN RIGHT INTO KAGISO AVENUE, PROCEED TO KAGISO 1, TURN RIGHT INTO DASTILE STREET, PROCEED AND TURN LEFT INTO AINSLIE AVE, PROCEED AND TURN LEFT INTO MACLEAN STREET, PROCEE AND TURN RIGHT INTO TUDOR ROAD, PROCEED AND TURN LEFT INTO STATION ROAD, PROCEED AND TURN RIGHT INTO TUDOR ROAD, DROCEED AND TURN RIGHT INTO R28 PAARDEKRAAL ROAD, TURN LEFT INTO COMMISSIONER STREET, TURN RIGHT INTO FOUNTAIN STREET, PROCEED AND TURN RIGHT INTO PRETORIA STREET, PROCEED AND TURN RIGHT INTO R28 PAARDEKRAAL ROAD, TURN LEFT INTO COMMISSIONER STREET, TURN RIGHT INTO FOUNTAIN STREET, PROCEED AND TURN RIGHT INTO PRETORIA STREET, PROCEED AND TURN RIGHT INTO FOUNTAIN STREET, PROCEED AND TURN RIGHT INTO PRETORIA STREET, PROCEED AND TURN RIGHT INTO FOUNTAIN STREET, PROCEED AND TURN RIGHT INTO PRETORIA STREET, PROCEED AND TURN RIGHT INTO FOUNTAIN STREET, PROCEED AND TURN RIGHT INTO PRETORIA STREET, PROCEED AND TURN RIGHT INTO FOUNTAIN STREET, PROCEED AND TURN RIGHT INTO PRETORIA STREET, PROCEED AND TURN RIGHT INTO FOUNTAIN STREET, PROCEED AND TURN RIGHT INTO PRETORIA STREET, PROCEED AND TURN RIGHT INTO FOUNTAIN STREET, PROCEED AND TURN RIGHT INTO PRETORIA STREET, PROCEED AND PROCEED AND TURN RIGHT INTO PRETORIA STREET, PROCEED AND PROCEED AND TURN RIGHT INTO PRETORIA STREET, PROCEED AND PROCEED AND PROCEED AND PROCEED AND PROCEED AND PROCEED

ALTENATIVE ROUTE:

FROM CNR SEBENZISA AND KAGISO DRIVE MINI RANK, TURN LEFT INTO SEBENZISA DRIVE, PROCEED AND PASS KAGISO AVENUE, PROCEED AND TURN LEFT INTO MOOROSI STREET, PROCEED AND TURN LEFT INTO THEMBA DRIVE, PROCEED AND TURN LEFT INTO KAGISO AVENUE, PROCEED AND TURN LEFT INTO OTLEGA DRIVE, PROCEED AND TURN RIGHT INTO K13, PROCEED INTO PAARDEKRAAL DRIVE R28, PROCEED AND TURN LEFT INTO LUIPAARD STREET, PROCEED AND TURN RIGHT INTO MARKET STREET, PROCEED AND TURN LEFT INTO COMMISSIONER STREET, PROCEED AND TURN RIGHT INTO FOUNTAIN STREET, PROCEED AND ENTER THE KRUGERSDORP PRETORIA STREET MAIN TAXI RANK.

- 7.1.1.1 KAGISO EXT. 12 TEMPORARY ALLOCATED TAXI RANK (Origin), MONUMENT ATHOS CENTER TEMPORARY TAXI RANK (Destination) - GPWRDMKRUDITU0815(1001GF1001GL00050261)FROM KAGISO EXT. 12 TEMPORARY ALLOCATED TAXI RANK, TURN RIGHT INTO GEBA STREET, PROCEED AND CROSS MAIN REEF ROAD, LOAD AND PROCEED AND TURN LEFT INTO SEBENZISA DRIVE, PROCEED AND TURN RIGHT INTO KAGISO AVENUE, PROCEED TO KAGISO 1, TURN RIGHT INTO DASTILE STREET, PROCEED AND TURN LEFT INTO AINSLIE AVE, PROCEED AND TURN LEFT INTO MACLEAN STREET, PROCEED AND TURN RIGHT INTO TUDOR ROAD, PROCEED AND TURN LEFT INTO STATION ROAD, PROCEED AND TURN RIGHT INTO TUDOR ROAD, PROCEED AND TURN LEFT INTO STATION ROAD, PROCEED AND TURN RIGHT INTO WINSOR ROAD, PROCEED AND TURN LEFT MAIN REEF ROAD, PROCEED AND TURN RIGHT INTO BARRAT ROAD, TURN LEFT RESNICK STREET, PROCEED AND TURN LEFT INTO VOORTREKKER ROAD, PROCEED AND TURN RIGHT INTO ATHOS CENTER TEMPORARY ALLOCATED TAXI RANK.RETURN USING SAME ROUTE.
- 7.1.1.1 KAGISO EXT. 12 TEMPORARY ALLOCATED TAXI RANK (Origin), BOLITONIA MILL STREET DROP OFF POINT (Destination) - GPWRDMKRUDITU0811(1001GF1001GJ00050264)FROM KAGISO EXT. 12 TEMPORARY ALLOCATED TAXI RANK, TURN RIGHT INTO GEBA STREET, PROCEED AND PASS MAIN REEF ROAD, LOAD AND OFFLOAD, PROCEED AND TURN LEFT INTO SEBENZISA DRIVE, PROCEED AND TURN RIGHT INTO KAGISO AVENUE, PROCEED TO KAGISO 1, TURN RIGHT INTO DASTILE STREET, PROCEED AND TURN LEFT INTO AINSLIE AVE, PROCEED AND TURN LEFT INTO MACLEAN STREET, PROCEED AND TURN RIGHT INTO TUDOR ROAD, PROCEED AND TURN LEFT INTO STATION ROAD, PROCEED AND TURN RIGHT INTO WINSOR ROAD, PROCEED AND TURN RIGHT R28 PAARDEKRAAL ROAD, TURN LEFT LUIPAARD STREET, PROCEED AND TURN LEFT INTO MILL STREET DROP OFF POINT,

RETURN TO PRETORIA STREET MAIN TAXI RANK: USING THE FOLLOWING ROUTE: FROM MILL STREET TURN RIGHT TURN RIGHT INTO LUIPAARD STREET, PROCEED AND TURN LEFT INTO KRUGER STREET, TURN LEFT INTO PETORIA STREET, RIGHT INTO THE PRETORIA STREET MAIN RANK.

7.1.1.1 KAGISO EXT. 12 TEMPORARY ALLOCATED TAXI RANK (Origin), KRUGERSDORP KEY-WEST SHOPPING CENTER MAIN TAXI RANK (Destination) - GPWRDMKRUDITU0809(1001GF1000CG00050263)FROM KAGISO EXT. 12 TEMPORARY ALLOCATED TAXI RANK, TURN RIGHT INTO GEBA STREET, PROCEED AND PASS MAIN REEF ROAD, LOAD AND OFFLOAD, PROCEED AND TURN LEFT INTO SEBENZISA DRIVE, PROCEED AND TURN RIGHT INTO KAGISO AVENUE, PROCEED TO KAGISO 1, TURN RIGHT INTO DASTILE STREET, PROCEED AND TURN RIGHT INTO KAGISO AVENUE, PROCEED AND TURN LEFT INTO MACLEAN STREET, PROCEED AND TURN RIGHT INTO TUDOR ROAD, PROCEED AND TURN LEFT INTO MACLEAN STREET, PROCEED AND TURN RIGHT INTO TUDOR ROAD, PROCEED AND TURN LEFT INTO STATION ROAD, PROCEED AND TURN RIGHT INTO WINSOR ROAD, PROCEED AND TURN LEFT INTO MAIN REEF ROAD, PROCEED AND TURN RIGHT INTO BARRAT ROAD, TURN LEFT RESNICK STREET, PROCEED AND TURN LEFT INTO VOORTREKKER ROAD, PASS MONUMENT MALL, PROCEED AND PASS ATHOS CENTER, PROCEED INTO VILJOEN STREET, TURN RIGHT INTO CECIL KNIGHT STREET, PROCEED AND TURN RIGHT INTO RANT-EN-DAL SHOPPING COMPLEX AT CNR ROBERT BROOM DRIVE AND CECIL KNIGHT STREETS, DROP OFF, TURN LEFT AND RETURN TO CECIL KNIGHT STREET, PASS VILJOEN STREET, PROCEED AND TURN LEFT INTO KEY-WEST SHOPPING CENTER TAXI RANK.

PICK UP AND DROP OFF ALONG THE ROUTE.

7.1.1.1 KRUGERSDORP MAIN TAXI RANK (Pretoria Street) (Origin), WESTGATE SHOPPING MALL MAIN TAXI RANK (Destination) - GPWRDMKRUDITU0813(1000CD1001GC10050266)FROM KRUGERSDORP MAIN TAXI RANK, TURN LEFT INTO PRETORIA STREET, LEFT INTO MARKET STREET, LEFT INTO R28, RIGHT INTO VOORTREKKERS

STREET, PROCEED AND PASS ANTHOS CENTRE, DROP OFF AND LOAD, PROCEED TO MONUMENT MALL, DROP OFF AND LOAD, PROCEED TO WITPOORTJIE STATION, DROP OFF AND LOAD, PROCEED TO WILROGATE, DROP OFF, TURN RIGHT INTO RUHAMAH DRIVE, TURN LEFT INTO BONY-DOONE STREET, TURN LEFT INTO WESTGATE TAXI RANK AND BACK SAME ROUTE.

7.1.1.1 KAGISO EXT. 12 TEMPORARY ALLOCATED TAXI RANK (Origin), LUIPAARDSVLEI STATION MAIN TAXI RANK (Destination) - GPWRDMKRUDITU0801(1001GF1000CV00050265)FROM KAGISO EXT.12 TEMPORARY ALLOCATED TAXI RANK, TURN RIGHT INTO GEBA STREET, PROCEED AND PASS MAIN REEF ROAD, LOAD AND OFFLOAD, PROCEED AND TURN LEFT INTO SEBENZISA DRIVE, PROCEED AND TURN RIGHT INTO KAGISO AVENUE, PROCEED TO KAGISO 1, TURN RIGHT INTO DASTILE STREET, PROCEED AND TURN LEFT INTO AINSLIE AVENUE, PROCEED AND TURN LEFT INTO MACLEAN STREET, PROCEE AND TURN RIGHT INTO TUDOR ROAD, PROCEED AND TURN LEFT INTO STATION ROAD, PROCEED AND TURN RIGHT INTO TUDOR ROAD, PROCEED AND TURN LEFT INTO STATION ROAD, PROCEED AND TURN RIGHT INTO WINSOR ROAD, PROCEED AND TURN RIGHT INTO WINSOR ROAD, PROCEED AND TURN MAIN TAXI RANK.

DROP OFF AND PICK UP ALONG THE ROUTE.

RETURN ROUTE THE SAME UNTIL SEBENZISA DRIVE:

TURN RIGHT INTO SEBENZISA DRIVE, PROCEED TO RIVERSIDE, TURN LEFT INTO MOOROSI STREET, PROCEED AND TURN LEFT INTO THEMBA DRIVE, PROCEED AND TURN RIGHT INTO KAGISO AVENUE, PROCEED PASS KAGISO MALL, PROCEED AND PASS OLD RANDFONTEIN ROAD, PROCEED AND PASS KAGISO EXT 9, PROCEED INTO SAN PIPER STREET, PROCEED AND TURN LEFT INTO GEBA STREET, PROCEED AND TURN RIGHT INTO KAGISO EXT. 12 TEMPORARY ALLOCATED TAXI RANK

7.1.1.1 KRUGERSDORP MAIN TAXI RANK (LUIPAARD STREET) (Origin), MAGALIESBURG MAIN TAXI RANK (Destination) -GPWRDMKRUDITU0806(1000CF1001GK00050268)FROM LUIPAARD STREET MAIN TAXI RANK, TURN LEFT INTO LUIPAARD STREET INTO INDUSTRIA STREET, TURN LEFT INTO R24 PROCEED TO TARLTON, DROP OFF AND LOAD, PROCEED TO ORIENT, DROP OFF AND LOAD, PROCEED TO MAGALIESBURG TAXI RANK.

RETURN SAME ON ROUTE

7.1.1.1 KRUGERSDORP STATION MAIN TAXI RANK (Origin), RANDFONTEIN STATION MAIN TAXI RANK (Destination) -GPWRDMKRUDITU0803(1000CE1001G110050267)FROM KRUGERSDORP STATION TAXI RANK, TURN RIGHT INTO GEORGE NORTON STREET, TURN RIGHT INTO KRUGER STREET AND LEFT INTO MONUMENT STREET, TURN RIGHT INTO R28, DROP OFF AND LOAD AT LINDELANI, PROCEED TO ROAD HOUSE, DROP OFF AND LOAD PROCEED TO DELMAS MILLING COMPANY, DROP OFF AND LOAD, RIGHT INTO CEMETERY STREET,TURN LEFT INTO RAILWAY STREET PROCEED TO RANDFONTEIN STATION TAXI RANK AND

BACK THE SAME ROUTE TO KRUGERSDORP STATION TAXI RANK.

7.1.1.2 KRUGERSDORP STATION MAIN TAXI RANK (Origin), Burgersfort Taxi Rank (Destination) -GPWRDM(KRUDITU)0824(1000CE5000ZA10132917)FROM KAGISO LERATONG MAIN TAXI RANK LOAD, TURN RIGHT INTO ADCOCK STREET, TURN RIGHT INTO MAIN REEF ROAD TO RANDFONTEIN, PROCEED AND TURN RIGHT INTO M13 PROCEED STRAIGHT AND JOIN R28, PROCEED STRAIGHT AND JOIN N1, OFF RAMP INTO ZAMBEZI TURN LEFT INTO MOLOTO ROAD PROCEED AND TURN RIGHT INTO DENNILTON GROBLERSDAL ROAD PROCEED STRAIGHT AND TURN LEFT INTO R25, PROCEED STRAIGHT AND PASS GROBLERSDAL, PASS MOTETEMA, PASS TAFELKOP, PROCEED TO JANE FURSE PROCEED STRAIGHT INTO BURGERSFORT TAXI RANK, DROP OFF AND LOAD

RETURN BACK THE SAME ROUTE.

FROM KRUGERSDORP MAIN TAXI RANK LOAD, PROCEED STRAIGHT INTO FOUNTAIN STREET, TURN RIGHT INTO VON BRANDIS STREET, TURN RIGHT INTO FOURTH AVENUE, TURN LEFT INTO ROBERT BROOM STREET, TURN RIGHT INTO R563, PROCEED INTO FOURWAY STOP, PROCEED AND PASS STERKFONTEIN HOSPITAL, PROCEED STRAIGHT INTO MARUPENG, PROCEED STRAIGHT INTO FESTIVE, PROCEED AND TURN LEFT INTO R560 TO BEKKERSKOOL, PROCEED STRAIGHT INTO SCHUMBURG SCHOOL, PROCEED STRAIGHT AND PASS SKEERPOORT DROP OF AND LOAD, PROCEED AND TURN LEFT INTO R511, TURN RIGHT INTO CROCODILE ROAD, PROCEED STRAIGHT INTO BRITS MAIN TAXI RANK DROP OFF AND LOAD, AND RETURN BACK SAME ROUTE TO KRUGERSDORP MAIN TAXI RANK.

- 7.1.1.2 MAIN REEF (R28) (Krugersdorp) (Origin), R375 (Mareetsane) (Destination) -GPWRDM(KRUDITU)0816(135HA8632MQD10132918)FROM LUIPAARDSVLEI (MAIN REEF ROAD) TAXI RANK LOAD, TURN RIGHT MAIN REEF ROAD ONTO R28, TURN INTO DUNCAN, TURN RIGHT INTO BOTHA. PROCEED TO R47, PASS VENTERSDORP VIA COLIGNY, AND TURN RIGHT INTO R505. PROCEED AND TURN LEFT INTO R61 WHICH BECOMES R11. PROCEED AND TURN RIGHT INTO R375. TURN LEFT ONTO GRAVEL ROAD INTO KHUNWANA AND RETURN ON THE SAME ROUTE.
- 7.1.1.2 KAGISO (Kagiso Ext) (Origin), Luipaardsvlei (Krugersdorp) (Destination) -

GPWRDM(KRUDITU)0802(135EVF1204SM00132916)FROM KAGISO EXT.12 TEMPORARY ALLOCATED TAXI RANK, LOAD, TURN RIGHT INTO GEBA STREET, PROCEED AND PASS MAIN REEF ROAD, LOAD AND OFFLOAD, PROCEED AND TURN LEFT INTO SEBENZISA DRIVE, PROCEED AND TURN RIGHT INTO KAGISO AVENUE, PROCEED TO KAGISO 1, TURN RIGHT INTO DASTILE STREET, PROCEED AND TURN LEFT INTO AINSLIE AVENUE, PROCEED AND TURN LEFT INTO MACLEAN STREET, PROCEE AND TURN RIGHT INTO TUDOR ROAD, PROCEED AND TURN LEFT INTO STATION ROAD, PROCEED AND TURN RIGHT INTO WINSOR ROAD, PROCEED AND TURN MAIN REEF ROAD, PROCEE AND TURN RIGHT INTO BARRAT ROAD, PROCEED AND TURN RIGHT INTO THE LUIPAARDSVLEI STATION MAIN TAXI RANK, DROP OFF AND LOAD

DROP OFF AND PICK UP ALONG THE ROUTE.

RETURN ROUTE THE SAME UNTIL SEBENZISA DRIVE:

TURN RIGHT INTO SEBENZISA DRIVE, PROCEED TO RIVERSIDE, TURN LEFT INTO MOOROSI STREET, PROCEED AND TURN LEFT INTO THEMBA DRIVE, PROCEED AND TURN RIGHT INTO KAGISO AVENUE, PROCEED PASS KAGISO MALL, PROCEED AND PASS OLD RANDFONTEIN ROAD, PROCEED AND PASS KAGISO EXT 9, PROCEED INTO SAN PIPER STREET, PROCEED AND TURN LEFT INTO GEBA STREET, PROCEED AND TURN RIGHT INTO KAGISO EXT. 12 TEMPORARY ALLOCATED TAXI RANK, DROP OFF AND LOAD.

1) AOGPGP0126760 2) JOHANNA LEBOGANG SELEKE 8 6106030794084	3) 1846 KAMAGORO STREET, KAGISO, MOGALE CITY, 1754 GREATER KRUGERSDORP TAXI ASSOCIATION
4) LGPGP01120703 Transfer of OL6)	5) 1 x 15 (Seating) Gazette Number: GPGWR370 (11 Mar 2019)

7.1.) Proposed List of Routes

7.1.1.) Minibus taxi-type service

7.1.1.1. Kagiso Ext 12 Main Taxi Rank (Origin), Leratong Hospital Main Taxi Rank (Destination) -GPWRDMGKTA0418(1001FC1000CO00050130)FROM KAGISO EXT 12 MAIN TAXI RANK, LOAD, TURN RIGHT INTO GEBA STREET, PROCEED AND TURN RIGHT INTO MAIN REEF ROAD, PROCEED AND TURN LEFT INTO ADCOCK STREET, TURN LEFT INTO THE LERATONG HOSPITAL MAIN TAXI RANK, DROP OFF AND LOAD.RETURN BACK USING SAME ROUTE

- 7.1.1.2. Leratong Hospital Main Taxi Rank (Origin), WITPOORTJIE SHOPPING CENTER MAIN TAXI RANK (Destination) -GPWRDMGKTA0420(1000CO1001FI00050138)FROM LERATONG HOSPITAL MAIN TAXI RANK, LOAD, TURN LEFT INTO ADCOCK STREET, TURN RIGHT INTO SHANNON STREET, TURN LEFT INTO BELL STREET, TURN RIGHT INTO DUBLIN STREET AND TURN RIGHT INTO OLIVER STREET, PROCEED UNTIL PICK N' PAY SHOPPING CENTRE, DROP OFF AND LOAD. RETURN BACK USING SAME ROUTE
- 7.1.1.3. Leratong Hospital Main Taxi Rank (Origin), CHAMDOR DROP OFF AND PICK UP POINT AT FRANSEN STREET (Destination) - GPWRDMGKTA0412(1000CO1001FD00050139)FROM LERATONG HOSPITAL MAIN TAXI RANK, LOAD, TURN LEFT INTO ADCOCK STREET, TURN LEFT INTO MCLEAN STREET, PROCEED AND TURN LEFT INTO FRANSEN STREET, TURN LEFT INTO JACOB STREET AND TURN RIGHT INTO ADCOCK AVENUE, PROCEED AND TURN RIGHT INTO LERATONG HOSPITAL MAIN TAXI RANK.DROP OFF AND PICK UP ALONG THE ROUTE
- 7.1.1.4. KAGISO MAIN TAXI RANK (SONOP GARAGE) (Origin), LERATONG HOSPITAL MAIN TAXI RANK (Destination) -GPWRDMGKTA0410(1001F91001FB00050140)FROM KAGISO SONOP MAIN TAXI RANK, LOAD, TURN RIGHT INTO SEBENZISA STREET, TURN LEFT INTO MOOROSI, TURN LEFT INTO THEMBA STREET, AND TURN LEFT INTO KAGISO AVENUE, AND TURN RIGHT INTO SEBENZISA STREET, AND TURN LEFT INTO GEBA STREET, AND TURN RIGHT INTO JACOB STREET, AND TURN RIGHT INTO ADCOCK STREET, AND ENTER THE LERATONG HOSPITAL MAIN TAXI RANK, DROP OFF AND LOAD AND RETURN USING SAME ROUTE.
- 7.1.1.5. KAGISO MAIN TAXI RANK (SONOP GARAGE) (Origin), PRETORIA STATION MAIN TAXI RANK (BOSMAN STREET) (Destination) - GPWRDMGKTA0407(1001F91001FJ10050141)FROM KAGISO SONOP MAIN TAXI RANK, LOAD, TURN RIGHT INTO KAGISO AVENUE, TURN LEFT INTO STATION ROAD, TURN LEFT INTO WINDSOR STREET, TURN RIGHT INTO PARDEKRAAL ROAD, TURN LEFT INTO LUIPAARD STREET, TURN RIGHT INTO MARKET, PROCEED INTO R28, PROCEED AND JOIN N14, PROCEED UNTIL YOU ENTER BEN SCHOEMAN ROAD, PROCEED AND ENTER PRETORIA AT C-MAXIMUM PRISON ON POTGIETER STREET, TURN RIGHT INTO JACOB MAREE STREET, PROCEED AND ENTER BOSMAN STREET MAIN TAXI RANK, DROP OFF AND LOAD,

ALTENATIVELY,

FROM POTGIETER STREET, TURN LEFT INTO PROES STREET, TURN LEFT INTO JERUSALEM STREET AND PROCEED TO MARABASTAD TAXI RANK, OFFLOAD ONLY AND RETURN BACK TO BOSMAN STATION MAIN TAXI RANK.RETURN BACK THE SAME ROUTE TO KAGISO SONOP MAIN TAXI RANK

7.1.1.6. KAGISO MAIN TAXI RANK (SONOP GARAGE) (Origin), KRUGERSDORP MAIN TAXI RANK (Pretoria Street) (Destination) - GPWRDMGKTA0409(1001F91000CD00050142)FROM KAGISO SONOP MAIN TAXI RANK, LOAD, TURN RIGHT INTO KAGISO AVENUE, PROCEED TO KAGISO 1, TURN RIGHT INTO DASTILE STREET, PROCEED AND TURN LEFT INTO AINSLIE AVENUE, PROCEED AND TURN LEFT INTO MACLEAN STREET, PROCEED AND TURN RIGHT INTO TUDOR ROAD, PROCEED AND TURN LEFT INTO STATION ROAD, PROCEED AND TURN LEFT INTO WINSOR ROAD, PROCEED AND TURN RIGHT INTO R28 PAARDEKRAAL ROAD, TURN LEFT INTO COMMISSIONER STREET, TURN RIGHT INTO FOUNTAIN STREET, PROCEED AND TURN RIGHT INTO PRETORIA STREET, PROCEED AND ENTER THE KRUGERSDORP PRETORIA STREET MAIN TAXI RANK, DROP OF AND LOAD.

ALTERNATIVE ROUTE:

FROM CNR SEBENZISA AND KAGISO DRIVE MINI RANK, TURN LEFT INTO SEBENZISA DRIVE, PROCEED AND PASS KAGISO AVENUE, PROCEED AND TURN LEFT INTO MOOROSI STREET, PROCEED AND TURN LEFT INTO THEMBA DRIVE, PROCEED AND TURN LEFT INTO KAGISO AVENUE, PROCEED AND TURN LEFT INTO OTLEGA DRIVE, PROCEED AND TURN RIGHT INTO K13, PROCEED INTO PAARDEKRAAL DRIVE R28, PROCEED AND TURN LEFT INTO LUIPAARD STREET, PROCEED AND TURN RIGHT INTO MARKET STREET, PROCEED AND TURN LEFT INTO COMMISSIONER STREET, PROCEED AND TURN RIGHT INTO FOUNTAIN STREET, PROCEED AND TURN RIGHT INTO FOUNTAIN STREET, PROCEED AND TURN RIGHT INTO PRETORIA STREET, PROCEED AND ENTER THE KRUGERSDORP PRETORIA STREET MAIN TAXI RANK.

RETURN USING SAME ROUTES

- 7.1.1.7. KAGISO MAIN TAXI RANK (SONOP GARAGE) (Origin), LUIPAARDSVLEI STATION MAIN TAXI RANK (Destination) -GPWRDMGKTA0408(1001F91000CV00050143)FROM KAGISO SONOP MAIN TAXI RANK, LOAD, TURN RIGHT INTO KAGISO AVENUE, PROCEED TO KAGISO 1, TURN RIGHT INTO DASTILE STREET, PROCEED AND TURN LEFT INTO AINSLIE AVENUE, PROCEED AND TURN LEFT INTO MACLEAN STREET, PROCEED AND TURN RIGHT INTO TUDOR ROAD, PROCEED AND TURN LEFT INTO STATION ROAD, PROCEED AND TURN RIGHT INTO WINSOR ROAD, PROCEED AND TURN LEFT MAIN REEF ROAD, PROCEED AND TURN RIGHT INTO BARRAT ROAD, PROCEED AND TURN RIGHT INTO THE LUIPAARDSVLEI STATION MAIN TAXI RANK, DROP OFF AND LOAD. RETURN THE SAME ROUTE DROP OFF AND PICK UP ALONG THE ROUTE.
- 7.1.1.8. KAGISO MAIN TAXI RANK (SONOP GARAGE) (Origin), Monument Shopping Center Taxi Rank (Krugersdorp) (Destination) - GPWRDMGKTA0405(1001F91000CW00050144)FROM KAGISO SONOP MAIN TAXI RANK, LOAD, TURN RIGHT INTO KAGISO AVENUE, PROCEED TO KAGISO 1, TURN RIGHT INTO DASTILE STREET, PROCEED AND TURN LEFT INTO AINSLIE AVE, PROCEED AND TURN LEFT INTO MACLEAN STREET, PROCEED AND TURN RIGHT INTO TUDOR ROAD, PROCEED AND TURN LEFT INTO STATION ROAD, PROCEED AND TURN RIGHT INTO WINSOR ROAD, PROCEED AND TURN LEFT MAIN REEF ROAD, PROCEED AND TURN RIGHT INTO BARRAT ROAD, TURN LEFT RESNICK STREET, PROCEED AND TURN LEFT INTO VOORTREKKER ROAD, PROCEED AND TURN RIGHT INTO ATHOS CENTER TEMPORARY ALLOCATED TAXI RANK DROP OFF AND LOAD AND RETURN BACK USING SAME ROUTE.
- 7.1.1.9. KAGISO MAIN TAXI RANK (SONOP GARAGE) (Origin), Westgate Main Taxi Rank (Roodepoort) (Destination) -GPWRDMGKTA0406(1001F91001F810050145)FROM KAGISO SONOP MAIN TAXI RANK, LOAD, TURN RIGHT INTO KAGISO AVENUE, PROCEED INTO TUDOR ROAD, PROCEED AND TURN LEFT INTO STATION STREET, TURN LEFT INTO WINDSOR ROAD, AND TURN LEFT INTO LUIPAARD ROAD, PROCEED AND TURN RIGHT INTO BARRAT ROAD, TURN RIGHT INTO ONTDEKKERS ROAD, PROCEED AND TURN RIGHT INTO BOONEY-DOONE STREET, TURN RIGHT INTO WEST GATE SHOPPING CENTRE MAIN TAXI RANK. DROP OFF AND LOAD.RETURN BACK USING SAME ROUTE DROP OFF AND LOAD AT WILRO GATE AND PRINCESS CROSSING ON FORWARD AND RETURN TRIPS.
- 7.1.1.1 KAGISO MAIN TAXI RANK (SONOP GARAGE) (Origin), Kagiso Ext 12 Main Taxi Rank (Destination) -GPWRDMGKTA0411(1001F91001FC00050146)FROM KAGISO SONOP MAIN RANK, LOAD TURN RIGHT INTO SEBENZISA STREET, TURN RIGHT TO GEBA STREET, PROCEED PASS MAIN REEF ROAD UNTIL KAGISO EXT 12 MAIN TAXI RANK, DROP OFF AND PICK UP, TURN LEFT INTO SANPIPER STREET, PROCEED TO SWANNEVILLE AND DROP OFF ALONG THE ROUTE. RETURN TO KAGISO SONOP ON THE SAME ROUTE
- 7.1.1.1 Kagiso Main Taxi Rank (Kagiso) (Origin), Witpoortjie Shopping Center Temporary allocated Taxi Rank (Destination) -GPWRDMGKTA0402(1000CB1001F500050147)FROM KAGISO MAIN TAXI RANK, LOAD, TURN RIGHT INTO SEBENZISA DRIVE, TURN LEFT INTO GEBA STREET, TURN RIGHT INTO ADCOCK STREET, TURN RIGHT INTO SHANON STREET, TURN LEFT INTO BELL STREET, PROCEED AND TURN RIGHT INTO DUBLIN STREET, PROCEED AND TURN RIGHT INTO OLIVER STREET, TURN RIGHT INTO WITPOORTJIE SHOPPING CENTER TEMPORARY ALLOCATED TAXI RANK. DROP OFF AND LOAD AND RETURN BACK USING SAME ROUTE.
- 7.1.1.1 Kagiso Main Taxi Rank (Kagiso) (Origin), Vlakfontein Temporary Allocated Taxi Rank (Destination) -GPWRDMGKTA0401(1000CB1001F310050148)FROM KAGISO MAIN TAXI RANK, LOAD, TURN RIGHT INTO SEBENZISA DRIVE, TURN LEFT INTO GEBA STREET, PROCEED AND TURN RIGHT INTO JACOB STREET, TURN RIGHT INTO ADCOCK STREET, PROCEED INTO IMPALA ROAD, PROCEED TO VLAKFONTEIN TEMPORARY ALLOCATED TAXI RANK, DROP OFF AND LOAD AND RETURN USING SAME ROUTE

- 7.1.1.1 KAGISO EXT 8 TEMPORARY ALLOCATED TAXI RANK (OTLEGA STREET) (Origin), Leratong Hospital Main Taxi Rank (Destination) - GPWRDMGKTA0422(1001FG1000CO00050149)FROM KAGISO EXT 8 TEMPORARY ALLOCATED TAXI RANK, LOAD, PROCEED INTO OTLEGA STREET, TURN LEFT INTO GEBA STREET, TURN RIGHT INTO JACOB STREET, TURN RIGHT INTO ADCOCK STREET, TURN RIGHT INTO LERATONG HOSPITAL MAIN TAXI RANK, DROP OFF AND LOAD.RETURN USING THE SAME ROUTE
- 7.1.1.1 Kagiso Ext 12 Main Taxi Rank (Origin), CHAMDOR PILLANS STREET DROP OFF AND PICK UP POINT (Destination) -GPWRDMGKTA0419(1001FC1001FE00050131)FROM KAGISO EXT 12 MAIN TAXI RANK, LOAD, TURN RIGHT INTO GEBA STREET, TURN LEFT INTO JACOB STREET, PROCEED AND TURN RIGHT INTO FRANSEN STREET, TURN LEFT INTO MCLEAN STREET AND TURN LEFT INTO PILLANS STREET, DROP OFF AND LOAD, PROCEED AND TURN LEFT INTO JACOB STREET, TURN RIGHT INTO GEBA AND PROCEED TO KAGISO EXT 12 MAIN TAXI RANK.
- 7.1.1.1 KAGISO EXT 12, 13, 14 MAIN TAXI RANK AT GEBA STREET (Origin), Monument Shopping Center Taxi Rank (Krugersdorp) (Destination) - GPWRDMGKTA0417(1001FF1000CW00050132)FROM KAGISO EXT 12, 13, 14 MAIN TAXI RANK AT GEBA STREET, LOAD, TURN RIGHT INTO GEBA STREET, TURN LEFT INTO JACOB STREET, AND TURN RIGHT FRASEN STREET, TURN RIGHT INTO MCLEAN, TURN LEFT INTO ADCOCK STREET, PROCEED PASS MAIN STREET, TURN RIGHT INTO BARRAT STREET, TURN LEFT INTO VOORTREKKER ROAD, PROCEED AND TURN RIGHT INTO MONUMENT SHOPPING COMPLEX MAIN TAXI RANK, DROP OFF AND LOAD, RETURN USING THE SAME ROUTE BACK TO KAGISO EXT 12, 13 AND 14 TAXI RANK AT GEBA STREET.
- 7.1.1.1 KAGISO EXT 6 TEMPORARY ALLOCATED TAXI RANK (BOMENO STREET) (Origin), LERATONG HOSPITAL MAIN TAXI RANK (Destination) - GPWRDMGKTA0421(1001FH1001FB00050133)FROM KAGISO EXT 6 TEMPORARY ALLOCATED TAXI RANK, LOAD, PROCEED INTO BOMENO STREET, TURN LEFT INTO UTHWANONG STREET, PROCEED AND TURN RIGHT INTO GEBA STREET, TURN LEFT INTO MAIN REEF ROAD, TURN LEFT INTO ADCOCK STREET, PROCEED AND TURN LEFT INTO LERATONG HOSPITAL MAIN TAXI RANK, DROP OFF AND LOAD.RETURN USING SAME ROUTE.
- 7.1.1.1 Kagiso Main Taxi Rank (Kagiso) (Origin), Leratong Hospital Main Taxi Rank (Destination) -GPWRDMGKTA0423(1000CB1000CO00050135)FROM KAGISO MAIN TAXI RANK, LOAD, TURN LEFT INTO KAGISO AVENUE, PROCEED TO KAGISO MALL, DROP OFF, TURN LEFT INTO MAIN REEF AND TURN LEFT NTO ADCOCK STREET, PROCEED AND TURN LEFT INTO LERATONG HOSPITAL MAIN TAXI RANK, DROP OFF AND LOAD. RETURN USING SAME ROUTE.
- 7.1.1.1 KAGISO MAIN TAXI RANK (SONOP GARAGE) (Origin), Johannesburg Temporary allocated Taxi Rank (C/o Plein and King George Street) (Destination) GPWRDMGKTA0404(1001F91001F710050136)FROM KAGISO MAIN TAXI RANK, LOAD, TURN RIGHT INTO KAGISO AVENUE, PROCEED AND JOIN TUDOR ROAD. TURN LEFT INTO STATION STREET AND TURN RIGHT INTO WINDSOR ROAD, PROCEED AND TURN LEFT INTO LUIPAARD STREET, TURN RIGHT INTO BARRAT ROAD, PROCEED INTO ONTDEKKERS ROAD, PROCEED INTO SMITH STREET, TURN RIGHT INTO KING GEORGE STREET, TURN RIGHT INTO NOORD STREET, DROP OFF AND LOAD.
- 7.1.1.1 Kagiso Main Taxi Rank (Kagiso) (Origin), Chamdor Industrial area (* Round route back to origin) (Destination) -GPWRDMGKTA0403(1000CB1001F600050137)FROM KAGISO MAIN TAXI RANK, LOAD, TURN RIGHT INTO KAGISO AVENUE, TURN RIGHT INTO JACOB STREET, PROCEED AND TURN LEFT INTO FRANSEN STREET, PROCEED AND TURN RIGHT INTO MACLEAN STREET, TURN RIGHT INTO ADCOCK STREET IN CHAMDOR, DROP OFF AND LOAD, TURN BACK AND RETURN BACK USING SAME ROUTE TO KAGISO MAIN TAXI RANK.
- 7.1.1.2 Kagiso Ext 12 Main Taxi Rank (Origin), LUIPAARDSVLEI STATION MAIN TAXI RANK (Destination) -GPWRDMGKTA0416(1001FC1000CV00050134)FROM KAGISO EXT.12 MAIN TAXI RANK, LOAD, TURN RIGHT INTO GEBA STREET, PROCEED AND TURN LEFT INTO JACOB STREET, PROCEED AND TURN RIGHT INTO FRANSEN STREET, PROCEED AND TURN RIGHT INTO MACLEAN STREET, PROCEED AND TURN LEFT INTO ADCOCK STREET, PROCEED PASS MAIN REEF ROAD, TURN LEFT INTO BARRAT ROAD, TURN LEFT INTO THE LUIPAARDSVLEI STATION MAIN TAXI RANK, DROP OFF AND LOAD. RETURN USING THE SAME ROUTE BACK TO KAGISO MAIN TAXI RANK

, , ,	ELINAH MALESHOANE MAGANO 05210759086	,	S STREET, MOHLAKENG, , 1759 RANDFONTEIN TAXI OWNERS
4) LGPGP015627 Transf	fer of OL	5) 1 x 13 (Seating)	
6)		Gazette Number:	GPGWR370 (11 Mar 2019)
71) Proposed List of Poute			
7.1.) Proposed List of Route	es		

- 7.1.1.) Minibus taxi-type service
- 7.1.1.1. MOHLAKENG MAIN TAXI RANK (@ Four Square shopping complex) (Origin), RANDFONTEIN STATION MAIN TAXI RANK (and Village Street Taxi Rank) (Destination) GPWRDMRATOA1601(1001FZ1001G000050240)FROM

MOHLAKENG FOUR SQUARE MAIN TAXI RANK, LOAD, TURN LEFT INTO RALERATA STREET AND PROCEED THROUGH RALERATA STREET AND TURN LEFT INTO R559, AT 4-WAY STOP TURN RIGHT INTO R28, TURN RIGHT INTO FIRST STREET, PROCEED AND TURN LEFT INTO FEDLER STREET, TURN LEFT INTO RANDFONTEIN STATION MAIN TAXI RANK, DROP OFF AND LOAD. RETURN SAME ROUTE

ALTERNATIVELY AFTER R28, PROCEED AND TURN LEFT INTO SECOND STREET, TURN RIGHT INTO VILLAGE STREET, DROP OFF AND LOAD AT VILLAGE TAXI RANK, PROCEED AND TURN LEFT INTO SUTHERLAND STREET, PROCEED AND TURN RIGHT INTO FEDLER STREET AND TURN LEFT INTO THE RANDFONTEIN STATION MAIN TAXI RANK, DROP OFF AND LOAD.

AND RETURN BACK ON THE SAME ROUTE.

JOHANNESBURG

Address to which representations must be submitted: The Secretary, Local Road Transportation Board, Private Bag X12, Johannesburg, 2000, and the respective applicant.

Adres waarheen vertoë gerig moet word: Die Sekretaris, Plaaslike Padvervoerraad, Privaat Sak X12, Johannesburg, 2000, en die betrokke applikant.

Full particulars in respect of each application are open to inspection at the Local Road Transportation Board's office.

Volle besonderhede ten opsigte van elke aansoek lê ter insae by die Plaaslike Padvervoerraad se kantoor.

NMBJHB414				
1) AOGPGP0126203 2) EVE THENGA MLALAZI 9309141443083) 2 MANSION COURT, 46 PHILLIP STREET, JHB, 2190 4				
4) not available New OL6)	5) 1 x 4 (Seating) Gazette Number: nmbjhb414 (05 Feb 2019)			
7.1.) Proposed List of Routes7.1.1.) Metered taxi				
7.1.1.1. Area of Operation - From points 46 Phillip street in the (Johannesburg Metro) within the Boundaries of RSA GPBRCMETMLALAZIE(GPGPBRCMETMLA0301136)From points 46 Phillip street in the (Johannesburg Metro) within the Boundaries of RSA.				
1) AOGPGP0126204 2) BLESSING MICHEAL SAMUEL 7 8907036389185	3) 87 NELSON BOOUSENS, JHB CBD, JHB, 2190			
 4) not available New OL 6) 	5) 1 x 4 (Seating) Gazette Number: nmbjhb414 (05 Feb 2019)			
7.1.) Proposed List of Routes7.1.1.) Metered taxi				
7.1.1.1. Area of Operation - FROM 87 NELSON ROAD BOOYSENS IN JOHANNESBURG METRO WITHIN THE BORDERS OF SOUTH AFRICA GPBRCMETSAMUELBM(GPGPBRCMETSAM0301133)FROM 87 NELSON ROAD BOOYSENS IN JOHANNESBURG METRO WITHIN THE BORDERS OF SOUTH AFRICA.				
 AOGPGP0126241 2) DANIE BONGANI MAHLANGU 3 8403055664088 4) not available New OL 6) 	 3) PIONEER ROAD, A2-12 OCTAVIA HILL FLATS, FORDSBURG, 2092 5) 1 x 4 (Seating) Gazette Number: nmbjhb414 (05 Feb 2019) 			
7.1.) Proposed List of Routes 7.1.1.) Metered taxi				
 7.1.1.) Metered taxi 7.1.1.) Area of Operation - From A2 12 Octavia hill flats Fordsburg(Johannesburg Metro) within the boundries of RSA GPBRCMETMAHLANGUDB(GPGPBRCMETMAH0301883)From A2 12 Octavia hill flats Fordsburg(Johannesburg Metro) within the boundries of RSA. 				
1) AOGPGP0126280 2) BONGANI NTSOMPIANA MKHUMA 6 9611145314089	3) 54TH -5TH, ORANGE GROOVE, JHB, 2001			
 4) not available New OL 6) 	5) 1 x 4 (Seating) Gazette Number: nmbjhb414 (05 Feb 2019)			
7.1.) Proposed List of Routes7.1.1.) Metered taxi				
 7.1.1.1. Area of Operation - The conveyance: Metered taxi service. National Route code: Board route code: Destination: To any where in the Republic of South Africa. (This must be in accordance with the application made before the Gauteng Provincial Regulatory Entity.). Origin: The operator is allowed to start the journey from CORNER THIRD & SEVENTH AVENUE (PARKTOWN NORTH) IN JHB METRO Description: Time Tables: Not applicable Service conditions imposed by the Gauteng Provincial Regulatory Entity: 1. This operating license is subject to all relevant provisions of the National Land Transport Act 05 of 2009, the National Land Transport Regulations of 2009, the Regulations of Gauteng Public Transport Regulatory Entity of 2011, National Road Traffic Act 93 of 1996, Regulations in terms of the National Road Traffic Act, 1996 and all the by-laws relevant to the local authorities where the operator operates. 2. A valid certificate of fitness (COF) must be submitted to the Gauteng Provincial Regulatory Entity., on an annual basis, that is, one year from the date of issue. 3. The distinguishing mark issued with the operating licence must be displayed on the vehicle at all times in the manner prescribed. 4. The operator is allowed to operate a public transport service by means of a motor vehicle which is designed, or lawfully adapted, in compliance with the National Road Traffic Act, No. 93 of 1996), to carry fewer than 7 seated persons, 				

including the driver, where that vehicle: (a) is available for hire by hailing, by telephone or otherwise; (b) may stand for hire at a rank as defined above; and (c) is equipped with a sealed meter calibrated to the specific vehicle in use, in good working order, for the purpose of determining the fare payable. 5. Metered taxis may leave their defined areas of operation if: They carry the same passengers to and from their destinations or if the taxi returns empty. 6. The vehicle must be marked in the prescribed manner. 7. The vehicle that was approved for the operations shall not be altered without the Gauteng Provincial Regulatory Entity's approval. 8. A metered taxi may be operated at a fare not determined by the meter if the fare for the particular journey is agreed before the journey begins. 9. The authority and conditions contained herein may be reviewed at any time. NOTE: THESE CONDITIONS MUST BE DISPLAYED WITHIN THE VEHICLE AT ALL TIMES. - GPBRCMETTSA(1205H91205H900208674)The conveyance: Metered taxi service. National Route code: Board route code: Destination: To any where in the Republic of South Africa. (This must be in accordance with the application made before the Gauteng Provincial Regulatory Entity.). Origin: The operator is allowed to start the journey from CORNER THIRD & SEVENTH AVENUE (PARKTOWN NORTH) IN JHB METRO Description: Time Tables: Not applicable Service conditions imposed by the Gauteng Provincial Regulatory Entity: 1. This operating license is subject to all relevant provisions of the National Land Transport Act 05 of 2009, the National Land Transport Regulations of 2009, the Regulations of Gauteng Public Transport Regulatory Entity of 2011, National Road Traffic Act 93 of 1996, Regulations in terms of the National Road Traffic Act, 1996 and all the by-laws relevant to the local authorities where the operator operates. 2. A valid certificate of fitness (COF) must be submitted to the Gauteng Provincial Regulatory Entity., on an annual basis, that is, one year from the date of issue. 3. The distinguishing mark issued with the operating licence must be displayed on the vehicle at all times in the manner prescribed. 4. The operator is allowed to operate a public transport service by means of a motor vehicle which is designed, or lawfully adapted, in compliance with the National Road Traffic Act, (Act No. 93 of 1996), to carry fewer than 7 seated persons, including the driver, where that vehicle: (a) is available for hire by hailing, by telephone or otherwise; (b) may stand for hire at a rank as defined above; and (c) is equipped with a sealed meter calibrated to the specific vehicle in use, in good working order, for the purpose of determining the fare payable. 5. Metered taxis may leave their defined areas of operation if: They carry the same passengers to and from their destinations or if the taxi returns empty. 6. The vehicle must be marked in the prescribed manner. 7. The vehicle that was approved for the operations shall not be altered without the Gauteng Provincial Regulatory Entity's approval. 8. A metered taxi may be operated at a fare not determined by the meter if the fare for the particular journey is agreed before the journey begins. 9. The authority and conditions contained herein may be reviewed at any time. NOTE: THESE CONDITIONS MUST BE DISPLAYED WITHIN THE VEHICLE AT ALL TIMES. 1) AOGPGP0126342 2) THEMBIZA NYATHI 7503195788084 3) 376 LONE AVEUNE, FENARDE, JHB, 2190 4) not available 5) 1 x 4 (Seating) New OL Gazette Number: nmbjhb414 (05 Feb 2019) 7.1.) Proposed List of Routes 7.1.1.) Metered taxi 7.1.1.1. Area of Operation - From Holding/Parking area in no. 376 Long Ave, Ferndale in Randburg to points within the boundaries of RSA. - GPBRCMETNYATHITHEMBIZA(GPGPBRCMETNYA0303131)From Holding/Parking area in no. 376 Long Ave, Ferndale in Randburg to points within the boundaries of RSA.

1) AOGPGP0126374 2) BONGUMUSA BIGBOY KUBEKA

6)

3) NO 1 ARETHUSA STREET, JHB, GAUTENG, 2094

7 4) not available 6)	7910245616084 New OL	5) 1 x 4 (Seating) Gazette Number:	nmbjhb414 (05 Feb 2019)
7.1.) Proposed Lis 7.1.1.) Metered ta			
7.1.1.1. Area of O RSA GF	peration - From No:1 Arethusa Street, Kens PBRCMETBBKUBEKA(GPGPBRCMETBBK ALITY) to points within the boundaries of RS	0304458)From No:1 A	
1) AOGPGP01263 2	75 2) LINDA EUGENE MASUKU 9101035322087	3) 409 MSUNDUF 1818	RI STREET, TSHIAWELO, SENAANE,
 4) not available 6) 	New OL	5) 1 x 4 (Seating) Gazette Number:	nmbjhb414 (05 Feb 2019)
7.1.) Proposed Lis 7.1.1.) Metered ta			
 7.1.1.1 Area of O National F Board rou Destination the Gaute Origin: Th Description Time Table Service of 1.This ope Land Tran Road Tran the local a 2.A valid of that is, on 3.The dist prescribed 4.The ope adapted, i including 1 (a) is avai (b) may sl (c) is equi determinin 5.Metered They carry the taxi re 6.The veh 7.The veh approval. 8.A meter before the 9The auth NOTE: Th - GPBRC National F Board rou Destination the Gaute Origin: Th Description Time Table Service of 1.This ope Land Tran Road Trad the local a 2.A valid of 	peration - The conveyance: Metered taxi se Route code: te code: n: To any where in the Republic of South Ai ng Provincial Regulatory Entity.). e operator is allowed to start the journey fro n: es: Not applicable onditions imposed by the Gauteng Provincial arating license is subject to all relevant provi asport Regulations of 2009, the Regulations fic Act 93 of 1996, Regulations in terms of the suthorities where the operator operates. certificate of fitness (COF) must be submitted e year from the date of issue. inguishing mark issued with the operating lied. arator is allowed to operate a public transport n compliance with the National Road Traffic the driver, where that vehicle: lable for hire by hailing, by telephone or other and for hire at a rank as defined above; and pped with a sealed meter calibrated to the shi g the fare payable. I taxis may leave their defined areas of oper y the same passengers to and from their det turns empty. icle must be marked in the prescribed manr icle that was approved for the operations shi ed taxi may be operated at a fare not determ a journey begins. ority and conditions contained herein may be tese CONDITIONS MUST BE DISPLAYED METHTS(1205AG1205AG00239938)The context and provincial Regulatory Entity.). e operator is allowed to start the journey fro mit is allowed to start the journey fro mit may be operated at a fare not determ a porticial Regulatory Entity.). e operator is allowed to start the journey fro mit may be in the Republic of South At ng Provincial Regulatory Entity.). e operator is allowed to start the journey fro mit may be in the Republic of South At ng Provincial Regulatory Entity.). e operator is allowed to start the journey fro mit may be the operator operates.	frica. (This must be in a m cnr Hay & Tramway I Regulatory Entity: sions of the National L of Gauteng Public Tra he National Road Traff d to the Gauteng Prov cence must be display t service by means of Act, (Act No. 93 of 19 erwise; pecific vehicle in use, ation if: stinations or if her. hall not be altered withe nined by the meter if th pe reviewed at any time 0 WITHIN THE VEHICI onveyance: Metered ta frica. (This must be in a m cnr Hay & Tramway I Regulatory Entity: sions of the National L of Gauteng Public Traff	nsport Regulatory Entity of 2011, National fic Act, 1996 and all the by-laws relevant to incial Regulatory Entity., on an annual basis, ed on the vehicle at all times in the manner a motor vehicle which is designed, or lawfully 96), to carry fewer than 7 seated persons, in good working order, for the purpose of but the Gauteng Provincial Regulatory Entity's ne fare for the particular journey is agreed e. LE AT ALL TIMES. axi service. accordance with the application made before r Street (Turffontein) in Johannesburg metro cand Transport Act 05 of 2009, the National nsport Regulatory Entity of 2011, National

3. The distinguishing mark issued with the operating licence must be displayed on the vehicle at all times in the manner prescribed.

⁴. The operator is allowed to operate a public transport service by means of a motor vehicle which is designed, or lawfully adapted, in compliance with the National Road Traffic Act, (Act No. 93 of 1996), to carry fewer than 7 seated persons, including the driver, where that vehicle:

(a) is available for hire by hailing, by telephone or otherwise;

(b) may stand for hire at a rank as defined above; and

(c) is equipped with a sealed meter calibrated to the specific vehicle in use, in good working order, for the purpose of determining the fare payable.

5.Metered taxis may leave their defined areas of operation if:

They carry the same passengers to and from their destinations or if

the taxi returns empty.

6. The vehicle must be marked in the prescribed manner.

7. The vehicle that was approved for the operations shall not be altered without the Gauteng Provincial Regulatory Entity's approval.

8.A metered taxi may be operated at a fare not determined by the meter if the fare for the particular journey is agreed before the journey begins.

9The authority and conditions contained herein may be reviewed at any time.

NOTE: THESE CONDITIONS MUST BE DISPLAYED WITHIN THE VEHICLE AT ALL TIMES.

1) AOGPGP0126375 2) GRAEME BRUCE HOCHSCHILD 3 7205035111085	 205 DEVON PLACE, NORTH AND MAIN ROAD, KELLARNEY/JHB, 2001
4) not available New OL	5) 1 x 4 (Seating)
6)	Gazette Number: nmbjhb414 (05 Feb 2019)

7.1.) Proposed List of Routes

7.1.1.) Metered taxi

7.1.1.1. Area of Operation - The conveyance: Metered taxi service.

National Route code:

Board route code:

Destination: To any where in the Republic of South Africa. (This must be in accordance with the application made before the Gauteng Provincial Regulatory Entity.).

Origin: The operator is allowed to start the journey from cnr Hay & Tramway Street (Turffontein) in Johannesburg metro Description:

Time Tables: Not applicable

Service conditions imposed by the Gauteng Provincial Regulatory Entity:

1. This operating license is subject to all relevant provisions of the National Land Transport Act 05 of 2009, the National Land Transport Regulations of 2009, the Regulations of Gauteng Public Transport Regulatory Entity of 2011, National Road Traffic Act 93 of 1996, Regulations in terms of the National Road Traffic Act, 1996 and all the by-laws relevant to the local authorities where the operator operates.

2.A valid certificate of fitness (COF) must be submitted to the Gauteng Provincial Regulatory Entity., on an annual basis, that is, one year from the date of issue.

3. The distinguishing mark issued with the operating licence must be displayed on the vehicle at all times in the manner prescribed.

4. The operator is allowed to operate a public transport service by means of a motor vehicle which is designed, or lawfully adapted, in compliance with the National Road Traffic Act, (Act No. 93 of 1996), to carry fewer than 7 seated persons, including the driver, where that vehicle:

(a) is available for hire by hailing, by telephone or otherwise;

(b) may stand for hire at a rank as defined above; and (c) is equipped with a sealed meter calibrated to the specific

(c) is equipped with a sealed meter calibrated to the specific vehicle in use, in good working order, for the purpose of determining the fare payable.

5.Metered taxis may leave their defined areas of operation if:

They carry the same passengers to and from their destinations or if

the taxi returns empty.

6.The vehicle must be marked in the prescribed manner.

7. The vehicle that was approved for the operations shall not be altered without the Gauteng Provincial Regulatory Entity's approval.

8. A metered taxi may be operated at a fare not determined by the meter if the fare for the particular journey is agreed before the journey begins.

9The authority and conditions contained herein may be reviewed at any time.

NOTE: THESE CONDITIONS MUST BE DISPLAYED WITHIN THE VEHICLE AT ALL TIMES.

- GPBRCMETHTS(1205AG1205AG00239938)The conveyance: Metered taxi service.

National Route code:

Board route code:

Destination: To any where in the Republic of South Africa. (This must be in accordance with the application made before the Gauteng Provincial Regulatory Entity.).

Origin: The operator is allowed to start the journey from cnr Hay & Tramway Street (Turffontein) in Johannesburg metro

Description:

Time Tables: Not applicable

Service conditions imposed by the Gauteng Provincial Regulatory Entity:

1. This operating license is subject to all relevant provisions of the National Land Transport Act 05 of 2009, the National Land Transport Regulations of 2009, the Regulations of Gauteng Public Transport Regulatory Entity of 2011, National Road Traffic Act 93 of 1996, Regulations in terms of the National Road Traffic Act, 1996 and all the by-laws relevant to the local authorities where the operator operates.

2.A valid certificate of fitness (COF) must be submitted to the Gauteng Provincial Regulatory Entity., on an annual basis, that is, one year from the date of issue.

3. The distinguishing mark issued with the operating licence must be displayed on the vehicle at all times in the manner prescribed.

4. The operator is allowed to operate a public transport service by means of a motor vehicle which is designed, or lawfully adapted, in compliance with the National Road Traffic Act, (Act No. 93 of 1996), to carry fewer than 7 seated persons, including the driver, where that vehicle:

(a) is available for hire by hailing, by telephone or otherwise;

(b) may stand for hire at a rank as defined above; and

(c) is equipped with a sealed meter calibrated to the specific vehicle in use, in good working order, for the purpose of determining the fare payable.

5.Metered taxis may leave their defined areas of operation if:

They carry the same passengers to and from their destinations or if

the taxi returns empty.

6.The vehicle must be marked in the prescribed manner.

7. The vehicle that was approved for the operations shall not be altered without the Gauteng Provincial Regulatory Entity's approval.

8. A metered taxi may be operated at a fare not determined by the meter if the fare for the particular journey is agreed before the journey begins.

9The authority and conditions contained herein may be reviewed at any time.

NOTE: THESE CONDITIONS MUST BE DISPLAYED WITHIN THE VEHICLE AT ALL TIMES.

1) AOGPGP0126379 2) JESSIE CECELIA MC DOWELL 1 5302200004088	3) 38M PLEIN STREET, ALEBERTVILLE, JHB, 2195
4) not available New OL	5) 1 x 4 (Seating)
6)	Gazette Number: nmbjhb414 (05 Feb 2019)
7.1.) Proposed List of Routes	
7.1.1.) Metered taxi	
 the Gauteng Provincial Regulatory Entity.). Origin: The operator is allowed to start the journey from METRO. Description: Time Tables: Not applicable Service conditions imposed by the Gauteng Provincial 1. This operating license is subject to all relevant provi Land Transport Regulations of 2009, the Regulations of Road Traffic Act 93 of 1996, Regulations in terms of the local authorities where the operator operates. 2. A valid certificate of fitness (COF) must be submittee that is, one year from the date of issue. 3. The distinguishing mark issued with the operating lice prescribed. 4. The operator is allowed to operate a public transport adapted, in compliance with the National Road Traffic including the driver, where that vehicle: (a) is available for hire by hailing, by telephone or othe (b) may stand for hire at a rank as defined above; and (c) is equipped with a sealed meter calibrated to the spectrum of the fare payable. 5. Metered taxis may leave their defined areas of oper They carry the same passengers to and from their des the taxi returns empty. 6. The vehicle must be marked in the prescribed mann 	ica. (This must be in accordance with the application made before in Cnr HARRISON & COMMISSIONER Street in JOHANNESBURG Regulatory Entity: sions of the National Land Transport Act 05 of 2009, the National of Gauteng Public Transport Regulatory Entity of 2011, National e National Road Traffic Act, 1996 and all the by-laws relevant to d to the Gauteng Provincial Regulatory Entity., on an annual basis, cence must be displayed on the vehicle at all times in the manner t service by means of a motor vehicle which is designed, or lawfully Act, (Act No. 93 of 1996), to carry fewer than 7 seated persons, rwise; becific vehicle in use, in good working order, for the purpose of ration if: tinations or if
	5

8. A metered taxi may be operated at a fare not determined by the meter if the fare for the particular journey is agreed before the journey begins.

9. The authority and conditions contained herein may be reviewed at any time.

NOTE: THESE CONDITIONS MUST BE DISPLAYED WITHIN THE VEHICLE AT ALL TIMES.

- GPBRCMETHC1(1360LT12059J00204039)The conveyance: Metered taxi service.

National Route code:

Board route code:

Destination: To any where in the Republic of South Africa. (This must be in accordance with the application made before the Gauteng Provincial Regulatory Entity.).

Origin: The operator is allowed to start the journey from Cnr HARRISON & COMMISSIONER Street in JOHANNESBURG METRO.

Description:

Time Tables: Not applicable

Service conditions imposed by the Gauteng Provincial Regulatory Entity:

1. This operating license is subject to all relevant provisions of the National Land Transport Act 05 of 2009, the National Land Transport Regulations of 2009, the Regulations of Gauteng Public Transport Regulatory Entity of 2011, National Road Traffic Act 93 of 1996, Regulations in terms of the National Road Traffic Act, 1996 and all the by-laws relevant to the local authorities where the operator operates.

2. A valid certificate of fitness (COF) must be submitted to the Gauteng Provincial Regulatory Entity., on an annual basis, that is, one year from the date of issue.

3. The distinguishing mark issued with the operating licence must be displayed on the vehicle at all times in the manner prescribed.

⁴. The operator is allowed to operate a public transport service by means of a motor vehicle which is designed, or lawfully adapted, in compliance with the National Road Traffic Act, (Act No. 93 of 1996), to carry fewer than 7 seated persons, including the driver, where that vehicle:

(a) is available for hire by hailing, by telephone or otherwise;

(b) may stand for hire at a rank as defined above; and

(c) is equipped with a sealed meter calibrated to the specific vehicle in use, in good working order, for the purpose of determining the fare payable.

5. Metered taxis may leave their defined areas of operation if:

They carry the same passengers to and from their destinations or if

the taxi returns empty.

6. The vehicle must be marked in the prescribed manner.

7. The vehicle that was approved for the operations shall not be altered without the Gauteng Provincial Regulatory Entity's approval.

8. A metered taxi may be operated at a fare not determined by the meter if the fare for the particular journey is agreed before the journey begins.

9. The authority and conditions contained herein may be reviewed at any time.

NOTE: THESE CONDITIONS MUST BE DISPLAYED WITHIN THE VEHICLE AT ALL TIMES.

1) AOGPGP0126382	2 2) KGOMOTSO NGESI 8309070615080	3) 2350 KIND FLO JHB, 1791	KILER STREET, EXT 26 FLURHOF,
4) not available	New OL	5) 1 x 4 (Seating)	
6)		Gazette Number:	nmbjhb414 (05 Feb 2019)

7.1.) Proposed List of Routes

7.1.1.) Metered taxi

7.1.1.1. Area of Operation - FROM 2350 EXT 26 WINDFLOWER STREET FLEURHOF FLORIDA IN JOHANNESBURG METRO TO POINTS WITHIN THE BORDERS OF SOUTH AFRICA - GPBRCMETNGESIK(GPGPBRCMETNGE0304534)FROM 2350 EXT 26 WINDFLOWER STREET FLEURHOF FLORIDA IN JOHANNESBURG METRO TO POINTS WITHIN THE BORDERS OF SOUTH AFRICA

1) AC 7	0GPGP0126389 2) KHARISHMA SINGH 8009220222080	 108 ON BLANDFORD, 69A BLANFORD ROAD NOORDHONG EXT 3, JHB, 2181
4) no	t available New OL	5) 1 x 4 (Seating)
6)		Gazette Number: nmbjhb414 (05 Feb 2019)
, 7.1.1.	 Proposed List of Routes Metered taxi Area of Operation - The conveyance: Metered taxi serv National Route code: Board route code: Destination: To any where in the Republic of South Afri the Gauteng Provincial Regulatory Entity.). 	ice. ca. (This must be in accordance with the application made before

Origin: The operator is allowed to start the journey from TURF ROAD AND TURF CLUB STREET IN ROSETTENVILLE (JHB METRO) Description: Time Tables: Not applicable Service conditions imposed by the Gauteng Provincial Regulatory Entity: 1. This operating license is subject to all relevant provisions of the National Land Transport Act 05 of 2009, the National Land Transport Regulations of 2009, the Regulations of Gauteng Public Transport Regulatory Entity of 2011, National Road Traffic Act 93 of 1996, Regulations in terms of the National Road Traffic Act, 1996 and all the by-laws relevant to the local authorities where the operator operates. 2. A valid certificate of fitness (COF) must be submitted to the Gauteng Provincial Regulatory Entity., on an annual basis, that is, one year from the date of issue. 3. The distinguishing mark issued with the operating licence must be displayed on the vehicle at all times in the manner prescribed. 4. The operator is allowed to operate a public transport service by means of a motor vehicle which is designed, or lawfully adapted, in compliance with the National Road Traffic Act, (Act No. 93 of 1996), to carry fewer than 7 seated persons, including the driver, where that vehicle: (a) is available for hire by hailing, by telephone or otherwise; (b) may stand for hire at a rank as defined above; and (c) is equipped with a sealed meter calibrated to the specific vehicle in use, in good working order, for the purpose of determining the fare payable. 5. Metered taxis may leave their defined areas of operation if: They carry the same passengers to and from their destinations or if the taxi returns empty. 6. The vehicle must be marked in the prescribed manner. 7. The vehicle that was approved for the operations shall not be altered without the Gauteng Provincial Regulatory Entity's approval. 8. A metered taxi may be operated at a fare not determined by the meter if the fare for the particular journey is agreed before the journey begins. 9. The authority and conditions contained herein may be reviewed at any time. NOTE: THESE CONDITIONS MUST BE DISPLAYED WITHIN THE VEHICLE AT ALL TIMES. - GPBRCMETTT(1205BB1205BB00207005)The conveyance: Metered taxi service. National Route code: Board route code: Destination: To any where in the Republic of South Africa. (This must be in accordance with the application made before the Gauteng Provincial Regulatory Entity.). Origin: The operator is allowed to start the journey from TURF ROAD AND TURF CLUB STREET IN ROSETTENVILLE (JHB METRO) Description: Time Tables: Not applicable Service conditions imposed by the Gauteng Provincial Regulatory Entity: 1. This operating license is subject to all relevant provisions of the National Land Transport Act 05 of 2009, the National Land Transport Regulations of 2009, the Regulations of Gauteng Public Transport Regulatory Entity of 2011, National Road Traffic Act 93 of 1996, Regulations in terms of the National Road Traffic Act, 1996 and all the by-laws relevant to the local authorities where the operator operates. 2. A valid certificate of fitness (COF) must be submitted to the Gauteng Provincial Regulatory Entity., on an annual basis, that is, one year from the date of issue. 3. The distinguishing mark issued with the operating licence must be displayed on the vehicle at all times in the manner prescribed. 4. The operator is allowed to operate a public transport service by means of a motor vehicle which is designed, or lawfully adapted, in compliance with the National Road Traffic Act, (Act No. 93 of 1996), to carry fewer than 7 seated persons, including the driver, where that vehicle: (a) is available for hire by hailing, by telephone or otherwise; (b) may stand for hire at a rank as defined above; and (c) is equipped with a sealed meter calibrated to the specific vehicle in use, in good working order, for the purpose of determining the fare payable. 5. Metered taxis may leave their defined areas of operation if: They carry the same passengers to and from their destinations or if the taxi returns empty. 6. The vehicle must be marked in the prescribed manner. 7. The vehicle that was approved for the operations shall not be altered without the Gauteng Provincial Regulatory Entity's approval. 8. A metered taxi may be operated at a fare not determined by the meter if the fare for the particular journey is agreed before the journey begins.

9. The authority and conditions contained herein may be reviewed at any time.

NOTE: THESE CONDITIONS MUST BE DISPLAYED WITHIN THE VEHICLE AT ALL TIMES.

1) AOGPGP0126389 2) STENLY MANTSA 8811085565085 9 3) 1238 MOKAKOL STREET, MOLETSANE KWA-XUMA, SOWETO, 1882

5) 1 x 4 (Seating)

Gazette Number:

nmbjhb414 (05 Feb 2019)

4) not available New OL

6)

7.1.) Proposed List of Routes

7.1.1.) Metered taxi

7.1.1.1. Area of Operation - The conveyance: Metered taxi service.

National Route code:

Board route code:

Destination: To any where in the Republic of South Africa. (This must be in accordance with the application made before the Gauteng Provincial Regulatory Entity.).

Origin: The operator is allowed to start the journey from TURF ROAD AND TURF CLUB STREET IN ROSETTENVILLE (JHB METRO)

Description:

Time Tables: Not applicable

Service conditions imposed by the Gauteng Provincial Regulatory Entity:

1. This operating license is subject to all relevant provisions of the National Land Transport Act 05 of 2009, the National Land Transport Regulations of 2009, the Regulations of Gauteng Public Transport Regulatory Entity of 2011, National Road Traffic Act 93 of 1996, Regulations in terms of the National Road Traffic Act, 1996 and all the by-laws relevant to the local authorities where the operator operates.

2. A valid certificate of fitness (COF) must be submitted to the Gauteng Provincial Regulatory Entity., on an annual basis, that is, one year from the date of issue.

3. The distinguishing mark issued with the operating licence must be displayed on the vehicle at all times in the manner prescribed.

4. The operator is allowed to operate a public transport service by means of a motor vehicle which is designed, or lawfully adapted, in compliance with the National Road Traffic Act, (Act No. 93 of 1996), to carry fewer than 7 seated persons, including the driver, where that vehicle:

(a) is available for hire by hailing, by telephone or otherwise;

(b) may stand for hire at a rank as defined above; and

(c) is equipped with a sealed meter calibrated to the specific vehicle in use, in good working order, for the purpose of determining the fare payable.

5. Metered taxis may leave their defined areas of operation if:

They carry the same passengers to and from their destinations or if

the taxi returns empty.

6. The vehicle must be marked in the prescribed manner.

7. The vehicle that was approved for the operations shall not be altered without the Gauteng Provincial Regulatory Entity's approval.

8. A metered taxi may be operated at a fare not determined by the meter if the fare for the particular journey is agreed before the journey begins.

9. The authority and conditions contained herein may be reviewed at any time.

NOTE: THESÉ CONDITIONS MUST BE DISPLAYÉD WITHIN THE VEHICLE AT ALL TIMES.

- GPBRCMETTT(1205BB1205BB00207005)The conveyance: Metered taxi service.

National Route code:

Board route code:

Destination: To any where in the Republic of South Africa. (This must be in accordance with the application made before the Gauteng Provincial Regulatory Entity.).

Origin: The operator is allowed to start the journey from TURF ROAD AND TURF CLUB STREET IN ROSETTENVILLE (JHB METRO)

Description:

Time Tables: Not applicable

Service conditions imposed by the Gauteng Provincial Regulatory Entity:

1. This operating license is subject to all relevant provisions of the National Land Transport Act 05 of 2009, the National Land Transport Regulations of 2009, the Regulations of Gauteng Public Transport Regulatory Entity of 2011, National Road Traffic Act 93 of 1996, Regulations in terms of the National Road Traffic Act, 1996 and all the by-laws relevant to the local authorities where the operator operates.

2. A valid certificate of fitness (COF) must be submitted to the Gauteng Provincial Regulatory Entity., on an annual basis, that is, one year from the date of issue.

3. The distinguishing mark issued with the operating licence must be displayed on the vehicle at all times in the manner prescribed.

4. The operator is allowed to operate a public transport service by means of a motor vehicle which is designed, or lawfully adapted, in compliance with the National Road Traffic Act, (Act No. 93 of 1996), to carry fewer than 7 seated persons, including the driver, where that vehicle:

(a) is available for hire by hailing, by telephone or otherwise;

(b) may stand for hire at a rank as defined above; and

(c) is equipped with a sealed meter calibrated to the specific vehicle in use, in good working order, for the purpose of determining the fare payable.

5. Metered taxis may leave their defined areas of operation if:

They carry the same passengers to and from their destinations or if

the taxi returns empty.

6. The vehicle must be marked in the prescribed manner.

7. The vehicle that was approved for the operations shall not be altered without the Gauteng Provincial Regulatory Entity's approval.

8. A metered taxi may be operated at a fare not determined by the meter if the fare for the particular journey is agreed before the journey begins.

9. The authority and conditions contained herein may be reviewed at any time.

NOTE: THESE CONDITIONS MUST BE DISPLAYED WITHIN THE VEHICLE AT ALL TIMES.

1) AOGPGP0126390 2) MALEBU KIETH RAMATSHWE 1 7208165325087	3) 36578 B ZONE 3, PIMVILLE, SOWETO, 1809
 4) not available New OL 6) 	5) 1 x 4 (Seating) Gazette Number: nmbjhb414 (05 Feb 2019)
7.1 Drange d List of Doutes	

7.1.) Proposed List of Routes

7.1.1.) Metered taxi

7.1.1.1. Area of Operation - The conveyance: Metered taxi service.

National Route code: Board route code:

Destination: To any where in the Republic of South Africa. (This must be in accordance with the application made before the Gauteng Provincial Regulatory Entity.).

Origin: The operator is allowed to start the journey from CORNER RISSIK & COMMISSIONER STREET (CBD) in Jhb Metro

Description:

Time Tables: Not applicable

Service conditions imposed by the Gauteng Provincial Regulatory Entity:

1. This operating license is subject to all relevant provisions of the National Land Transport Act 05 of 2009, the National Land Transport Regulations of 2009, the Regulations of Gauteng Public Transport Regulatory Entity of 2011, National Road Traffic Act 93 of 1996, Regulations in terms of the National Road Traffic Act, 1996 and all the by-laws relevant to the local authorities where the operator operates.

2. A valid certificate of fitness (COF) must be submitted to the Gauteng Provincial Regulatory Entity., on an annual basis, that is, one year from the date of issue.

3. The distinguishing mark issued with the operating licence must be displayed on the vehicle at all times in the manner prescribed.

4. The operator is allowed to operate a public transport service by means of a motor vehicle which is designed, or lawfully adapted, in compliance with the National Road Traffic Act, (Act No. 93 of 1996), to carry fewer than 7 seated persons, including the driver, where that vehicle:

(a) is available for hire by hailing, by telephone or otherwise;

(b) may stand for hire at a rank as defined above; and

(c) is equipped with a sealed meter calibrated to the specific vehicle in use, in good working order, for the purpose of determining the fare payable.

5. Metered taxis may leave their defined areas of operation if:

They carry the same passengers to and from their destinations or if

the taxi returns empty.

6. The vehicle must be marked in the prescribed manner.

7. The vehicle that was approved for the operations shall not be altered without the Gauteng Provincial Regulatory Entity's approval.

A metered taxi may be operated at a fare not determined by the 8. meter if the fare for the particular journey is agreed before the journey begins.

9. The authority and conditions contained herein may be reviewed at any time.

NOTE: THESÉ CONDITIONS MUST BE DISPLAYED WITHIN THE VEHICLE AT ALL TIMES.

- GPBRCMETRC(135ZKG135ZKG00207938)The conveyance: Metered taxi service.

National Route code:

Board route code:

Destination: To any where in the Republic of South Africa. (This must be in accordance with the application made before the Gauteng Provincial Regulatory Entity.).

Origin: The operator is allowed to start the journey from CORNER RISSIK & COMMISSIONER STREET (CBD) in Jhb Metro

Description:

Time Tables: Not applicable

Service conditions imposed by the Gauteng Provincial Regulatory Entity:

1. This operating license is subject to all relevant provisions of the National Land Transport Act 05 of 2009, the National Land Transport Regulations of 2009, the Regulations of Gauteng Public Transport Regulatory Entity of 2011, National Road Traffic Act 93 of 1996, Regulations in terms of the National Road Traffic Act, 1996 and all the by-laws relevant to the local authorities where the operator operates.

2. A valid certificate of fitness (COF) must be submitted to the Gauteng Provincial Regulatory Entity., on an annual basis, that is, one year from the date of issue.

3. The distinguishing mark issued with the operating licence must be displayed on the vehicle at all times in the manner prescribed.

4. The operator is allowed to operate a public transport service by means of a motor vehicle which is designed, or lawfully adapted, in compliance with the National Road Traffic Act, (Act No. 93 of 1996), to carry fewer than 7 seated persons, including the driver, where that vehicle:

(a) is available for hire by hailing, by telephone or otherwise;

(b) may stand for hire at a rank as defined above; and

(c) is equipped with a sealed meter calibrated to the specific vehicle in use, in good working order, for the purpose of determining the fare payable.

5. Metered taxis may leave their defined areas of operation if:

They carry the same passengers to and from their destinations or if

the taxi returns empty.

6. The vehicle must be marked in the prescribed manner.

7. The vehicle that was approved for the operations shall not be altered without the Gauteng Provincial Regulatory Entity's approval.

A metered taxi may be operated at a fare not determined by the 8. meter if the fare for the particular journey is agreed before the journey begins.

9. The authority and conditions contained herein may be reviewed at any time.

NOTE: THESE CONDITIONS MUST BE DISPLAYED WITHIN THE VEHICLE AT ALL TIMES.

1) AOGPGP0126391 2) SAGLO AUTO (PTY) LTD 3) POSTNET SUITE 369. P/BAG X1 MELROSE ARCH. 6 2015/080722/07 GAUTENG, 2076 4) not available New OL 5) 1 x 4 (Seating) Gazette Number: nmbjhb414 (05 Feb 2019) 6)

7.1.) Proposed List of Routes

7.1.1.) Metered taxi

7.1.1.1. Area of Operation - The conveyance: Metered taxi service.

National Route code: Board route code:

Destination: To any where in the Republic of South Africa. (This must be in accordance with the application made before the Gauteng Provincial Regulatory Entity.).

Origin: The operator is allowed to start the journey from 34-14TH STREET IN MALBORO NORTH(JHB METRO) Description:

Time Tables: Not applicable

Service conditions imposed by the Gauteng Provincial Regulatory Entity:

1. This operating license is subject to all relevant provisions of the National Land Transport Act 05 of 2009, the National Land Transport Regulations of 2009, the Regulations of Gauteng Public Transport Regulatory Entity of 2011, National Road Traffic Act 93 of 1996, Regulations in terms of the National Road Traffic Act, 1996 and all the by-laws relevant to the local authorities where the operator operates.

2. A valid certificate of fitness (COF) must be submitted to the Gauteng Provincial Regulatory Entity., on an annual basis, that is, one year from the date of issue.

3. The distinguishing mark issued with the operating licence must be displayed on the vehicle at all times in the manner prescribed.

4. The operator is allowed to operate a public transport service by means of a motor vehicle which is designed, or lawfully adapted, in compliance with the National Road Traffic Act, (Act No. 93 of 1996), to carry fewer than 7 seated persons, including the driver, where that vehicle:

(a) is available for hire by hailing, by telephone or otherwise;

(b) may stand for hire at a rank as defined above; and

(c) is equipped with a sealed meter calibrated to the specific vehicle in use, in good working order, for the purpose of determining the fare payable.

5. Metered taxis may leave their defined areas of operation if:

They carry the same passengers to and from their destinations or if

the taxi returns empty.

6. The vehicle must be marked in the prescribed manner.

7. The vehicle that was approved for the operations shall not be altered without the Gauteng Provincial Regulatory Entity's approval.

8. A metered taxi may be operated at a fare not determined by the meter if the fare for the particular journey is agreed before the journey begins.

9. The authority and conditions contained herein may be reviewed at any time.

NOTE: THESE CONDITIONS MUST BE DISPLAYED WITHIN THE VEHICLE AT ALL TIMES.

- GPBRCMETSAGLO(1205JB1205HF00226145)The conveyance: Metered taxi service.

National Route code:

Board route code:

Destination: To any where in the Republic of South Africa. (This must be in accordance with the application made before the Gauteng Provincial Regulatory Entity.).

Origin: The operator is allowed to start the journey from 34-14TH STREET IN MALBORO NORTH(JHB METRO) Description:

Time Tables: Not applicable

Service conditions imposed by the Gauteng Provincial Regulatory Entity:

1. This operating license is subject to all relevant provisions of the National Land Transport Act 05 of 2009, the National Land Transport Regulations of 2009, the Regulations of Gauteng Public Transport Regulatory Entity of 2011, National Road Traffic Act 93 of 1996, Regulations in terms of the National Road Traffic Act, 1996 and all the by-laws relevant to the local authorities where the operator operates.

2. A valid certificate of fitness (COF) must be submitted to the Gauteng Provincial Regulatory Entity., on an annual basis, that is, one year from the date of issue.

3. The distinguishing mark issued with the operating licence must be displayed on the vehicle at all times in the manner prescribed.

4. The operator is allowed to operate a public transport service by means of a motor vehicle which is designed, or lawfully adapted, in compliance with the National Road Traffic Act, (Act No. 93 of 1996), to carry fewer than 7 seated persons, including the driver, where that vehicle:

(a) is available for hire by hailing, by telephone or otherwise;

(b) may stand for hire at a rank as defined above; and

(c) is equipped with a sealed meter calibrated to the specific vehicle in use, in good working order, for the purpose of determining the fare payable.

5. Metered taxis may leave their defined areas of operation if:

They carry the same passengers to and from their destinations or if

the taxi returns empty.

6. The vehicle must be marked in the prescribed manner.

7. The vehicle that was approved for the operations shall not be altered without the Gauteng Provincial Regulatory Entity's approval.

8. A metered taxi may be operated at a fare not determined by the meter if the fare for the particular journey is agreed before the journey begins.

GAUTENG, 2076

5) 1 x 4 (Seating)

3) POSTNET SUITE 369, P/BAG X1 MELROSE ARCH,

Gazette Number: nmbjhb414 (05 Feb 2019)

9. The authority and conditions contained herein may be reviewed at any time.

NOTE: THESE CONDITIONS MUST BE DISPLAYED WITHIN THE VEHICLE AT ALL TIMES.

1) AOGPGP0126392 2) SAGLO AUTO (PTY) LTD 2 2015/080722/07

4) not available New OL

6)

7.1.) Proposed List of Routes

7.1.1.) Metered taxi

7.1.1.1. Area of Operation - The conveyance: Metered taxi service.

National Route code:

Board route code:

Destination: To any where in the Republic of South Africa. (This must be in accordance with the application made before the Gauteng Provincial Regulatory Entity.).

Origin: The operator is allowed to start the journey from 34-14TH STREET IN MALBORO NORTH(JHB METRO) Description:

Time Tables: Not applicable

Service conditions imposed by the Gauteng Provincial Regulatory Entity:

1. This operating license is subject to all relevant provisions of the National Land Transport Act 05 of 2009, the National Land Transport Regulations of 2009, the Regulations of Gauteng Public Transport Regulatory Entity of 2011, National Road Traffic Act 93 of 1996, Regulations in terms of the National Road Traffic Act, 1996 and all the by-laws relevant to the local authorities where the operator operates.

2. A valid certificate of fitness (COF) must be submitted to the Gauteng Provincial Regulatory Entity., on an annual basis, that is, one year from the date of issue.

3. The distinguishing mark issued with the operating licence must be displayed on the vehicle at all times in the manner prescribed.

4. The operator is allowed to operate a public transport service by means of a motor vehicle which is designed, or lawfully adapted, in compliance with the National Road Traffic Act, (Act No. 93 of 1996), to carry fewer than 7 seated persons, including the driver, where that vehicle:

(a) is available for hire by hailing, by telephone or otherwise;

(b) may stand for hire at a rank as defined above; and

(c) is equipped with a sealed meter calibrated to the specific vehicle in use, in good working order, for the purpose of determining the fare payable.

5. Metered taxis may leave their defined areas of operation if:

They carry the same passengers to and from their destinations or if

the taxi returns empty.

6. The vehicle must be marked in the prescribed manner.

7. The vehicle that was approved for the operations shall not be altered without the Gauteng Provincial Regulatory Entity's approval.

8. A metered taxi may be operated at a fare not determined by the meter if the fare for the particular journey is agreed before the journey begins.

9. The authority and conditions contained herein may be reviewed at any time.

NOTE: THESE CONDITIONS MUST BE DISPLAYED WITHIN THE VEHICLE AT ALL TIMES.

- GPBRCMETSAGLO(1205JB1205HF00226145)The conveyance: Metered taxi service.

National Route code:

Board route code:

Destination: To any where in the Republic of South Africa. (This must be in accordance with the application made before the Gauteng Provincial Regulatory Entity.).

Origin: The operator is allowed to start the journey from 34-14TH STREET IN MALBORO NORTH(JHB METRO) Description:

Time Tables: Not applicable

Service conditions imposed by the Gauteng Provincial Regulatory Entity:

1. This operating license is subject to all relevant provisions of the National Land Transport Act 05 of 2009, the National Land Transport Regulations of 2009, the Regulations of Gauteng Public Transport Regulatory Entity of 2011, National Road Traffic Act 93 of 1996, Regulations in terms of the National Road Traffic Act, 1996 and all the by-laws relevant to the local authorities where the operator operates.

2. A valid certificate of fitness (COF) must be submitted to the Gauteng Provincial Regulatory Entity., on an annual basis, that is, one year from the date of issue.

3. The distinguishing mark issued with the operating licence must be displayed on the vehicle at all times in the manner prescribed.

4. The operator is allowed to operate a public transport service by means of a motor vehicle which is designed, or lawfully adapted, in compliance with the National Road Traffic Act, (Act No. 93 of 1996), to carry fewer than 7 seated persons, including the driver, where that vehicle:

(a) is available for hire by hailing, by telephone or otherwise;

(b) may stand for hire at a rank as defined above; and

(c) is equipped with a sealed meter calibrated to the specific vehicle in use, in good working order, for the purpose of determining the fare payable.

5. Metered taxis may leave their defined areas of operation if:

They carry the same passengers to and from their destinations or if

the taxi returns empty.

6. The vehicle must be marked in the prescribed manner.

7. The vehicle that was approved for the operations shall not be altered without the Gauteng Provincial Regulatory Entity's approval.

8. A metered taxi may be operated at a fare not determined by the meter if the fare for the particular journey is agreed before the journey begins.

9. The authority and conditions contained herein may be reviewed at any time.

NOTE: THESE CONDITIONS MUST BE DISPLAYED WITHIN THE VEHICLE AT ALL TIMES.

1) AOGPGP0126393	2) SAGLO AUTO (PTY) LTD	3) POSTNET SUITE 369, P/BAG X1 MELROSE ARCH,
3	2015/080722/07	GAUTENG, 2076
not available	New OL	5) 1 x 4 (Seating)
6)		Gazette Number: nmbjhb414 (05 Feb 2019)

7.1.) Proposed List of Routes

7.1.1.) Metered taxi

7.1.1.1. Area of Operation - The conveyance: Metered taxi service.

National Route code: Board route code:

Destination: To any where in the Republic of South Africa. (This must be in accordance with the application made before the Gauteng Provincial Regulatory Entity.).

Origin: The operator is allowed to start the journey from 34-14TH STREET IN MALBORO NORTH(JHB METRO) Description:

Time Tables: Not applicable

Service conditions imposed by the Gauteng Provincial Regulatory Entity:

1. This operating license is subject to all relevant provisions of the National Land Transport Act 05 of 2009, the National Land Transport Regulations of 2009, the Regulations of Gauteng Public Transport Regulatory Entity of 2011, National Road Traffic Act 93 of 1996, Regulations in terms of the National Road Traffic Act, 1996 and all the by-laws relevant to the local authorities where the operator operates.

2. A valid certificate of fitness (COF) must be submitted to the Gauteng Provincial Regulatory Entity., on an annual basis, that is, one year from the date of issue.

3. The distinguishing mark issued with the operating licence must be displayed on the vehicle at all times in the manner prescribed.

⁴. The operator is allowed to operate a public transport service by means of a motor vehicle which is designed, or lawfully adapted, in compliance with the National Road Traffic Act, (Act No. 93 of 1996), to carry fewer than 7 seated persons, including the driver, where that vehicle:

(a) is available for hire by hailing, by telephone or otherwise;

(b) may stand for hire at a rank as defined above; and

(c) is equipped with a sealed meter calibrated to the specific vehicle in use, in good working order, for the purpose of determining the fare payable.

5. Metered taxis may leave their defined areas of operation if:

They carry the same passengers to and from their destinations or if

the taxi returns empty.

6. The vehicle must be marked in the prescribed manner.

7. The vehicle that was approved for the operations shall not be altered without the Gauteng Provincial Regulatory Entity's approval.

8. A metered taxi may be operated at a fare not determined by the meter if the fare for the particular journey is agreed before the journey begins.

9. The authority and conditions contained herein may be reviewed at any time.

NOTE: THESÉ CONDITIONS MUST BE DISPLAYÉD WITHIN THE VEHICLE AT ALL TIMES.

- GPBRCMETSAGLO(1205JB1205HF00226145)The conveyance: Metered taxi service.

National Route code:

Board route code:

Destination: To any where in the Republic of South Africa. (This must be in accordance with the application made before the Gauteng Provincial Regulatory Entity.).

Origin: The operator is allowed to start the journey from 34-14TH STREET IN MALBORO NORTH(JHB METRO) Description:

Description:

Time Tables: Not applicable

Service conditions imposed by the Gauteng Provincial Regulatory Entity:

1. This operating license is subject to all relevant provisions of the National Land Transport Act 05 of 2009, the National Land Transport Regulations of 2009, the Regulations of Gauteng Public Transport Regulatory Entity of 2011, National Road Traffic Act 93 of 1996, Regulations in terms of the National Road Traffic Act, 1996 and all the by-laws relevant to the local authorities where the operator operates.

2. A valid certificate of fitness (COF) must be submitted to the Gauteng Provincial Regulatory Entity., on an annual basis, that is, one year from the date of issue.

3. The distinguishing mark issued with the operating licence must be displayed on the vehicle at all times in the manner prescribed.

4. The operator is allowed to operate a public transport service by means of a motor vehicle which is designed, or lawfully adapted, in compliance with the National Road Traffic Act, (Act No. 93 of 1996), to carry fewer than 7 seated persons, including the driver, where that vehicle:

(a) is available for hire by hailing, by telephone or otherwise;

(b) may stand for hire at a rank as defined above; and

(c) is equipped with a sealed meter calibrated to the specific vehicle in use, in good working order, for the purpose of determining the fare payable.

5. Metered taxis may leave their defined areas of operation if:

They carry the same passengers to and from their destinations or if

the taxi returns empty.

6. The vehicle must be marked in the prescribed manner.

7. The vehicle that was approved for the operations shall not be altered without the Gauteng Provincial Regulatory Entity's approval.

8. A metered taxi may be operated at a fare not determined by the meter if the fare for the particular journey is agreed before the journey begins.

9. The authority and conditions contained herein may be reviewed at any time.

NOTE: THESE CONDITIONS MUST BE DISPLAYED WITHIN THE VEHICLE AT ALL TIMES.

1) AOGPGP0126393 2) SAGLO AUTO (PTY) LTD	3) POSTNET SUITE 369, P/BAG X1 MELROSE ARCH,
4 2015/080722/07	GAUTENG, 2076
4) not available New OL	5) 1 x 4 (Seating)
6)	Gazette Number: nmbihb414 (05 Feb 2019)

6)

7.1.) Proposed List of Routes

7.1.1.) Metered taxi

7.1.1.1. Area of Operation - The conveyance: Metered taxi service.

National Route code:

Board route code:

Destination: To any where in the Republic of South Africa. (This must be in accordance with the application made before the Gauteng Provincial Regulatory Entity.).

Origin: The operator is allowed to start the journey from 34-14TH STREET IN MALBORO NORTH(JHB METRO)

Description:

Time Tables: Not applicable

Service conditions imposed by the Gauteng Provincial Regulatory Entity:

1. This operating license is subject to all relevant provisions of the National Land Transport Act 05 of 2009, the National Land Transport Regulations of 2009, the Regulations of Gauteng Public Transport Regulatory Entity of 2011, National Road Traffic Act 93 of 1996, Regulations in terms of the National Road Traffic Act, 1996 and all the by-laws relevant to the local authorities where the operator operates.

2. A valid certificate of fitness (COF) must be submitted to the Gauteng Provincial Regulatory Entity., on an annual basis, that is, one year from the date of issue.

3. The distinguishing mark issued with the operating licence must be displayed on the vehicle at all times in the manner prescribed. 4. The operator is allowed to operate a public transport service by means of a motor vehicle which is designed, or lawfully adapted, in compliance with the National Road Traffic Act, (Act No. 93 of 1996), to carry fewer than 7 seated persons, including the driver, where that vehicle: (a) is available for hire by hailing, by telephone or otherwise; (b) may stand for hire at a rank as defined above; and (c) is equipped with a sealed meter calibrated to the specific vehicle in use, in good working order, for the purpose of determining the fare payable. 5. Metered taxis may leave their defined areas of operation if: They carry the same passengers to and from their destinations or if the taxi returns empty. 6. The vehicle must be marked in the prescribed manner. 7. The vehicle that was approved for the operations shall not be altered without the Gauteng Provincial Regulatory Entity's approval. 8. A metered taxi may be operated at a fare not determined by the meter if the fare for the particular journey is agreed before the journey begins. 9. The authority and conditions contained herein may be reviewed at any time. NOTE: THESE CONDITIONS MUST BE DISPLAYED WITHIN THE VEHICLE AT ALL TIMES. - GPBRCMETSAGLO(1205JB1205HF00226145)The conveyance: Metered taxi service. National Route code: Board route code: Destination: To any where in the Republic of South Africa. (This must be in accordance with the application made before the Gauteng Provincial Regulatory Entity.). Origin: The operator is allowed to start the journey from 34-14TH STREET IN MALBORO NORTH(JHB METRO) Description: Time Tables: Not applicable Service conditions imposed by the Gauteng Provincial Regulatory Entity: 1. This operating license is subject to all relevant provisions of the National Land Transport Act 05 of 2009, the National Land Transport Regulations of 2009, the Regulations of Gauteng Public Transport Regulatory Entity of 2011, National Road Traffic Act 93 of 1996, Regulations in terms of the National Road Traffic Act, 1996 and all the by-laws relevant to the local authorities where the operator operates. 2. A valid certificate of fitness (COF) must be submitted to the Gauteng Provincial Regulatory Entity., on an annual basis, that is, one year from the date of issue. 3. The distinguishing mark issued with the operating licence must be displayed on the vehicle at all times in the manner prescribed. 4. The operator is allowed to operate a public transport service by means of a motor vehicle which is designed, or lawfully adapted, in compliance with the National Road Traffic Act, (Act No. 93 of 1996), to carry fewer than 7 seated persons, including the driver, where that vehicle: (a) is available for hire by hailing, by telephone or otherwise; (b) may stand for hire at a rank as defined above; and (c) is equipped with a sealed meter calibrated to the specific vehicle in use, in good working order, for the purpose of determining the fare payable. 5. Metered taxis may leave their defined areas of operation if: They carry the same passengers to and from their destinations or if the taxi returns empty. 6. The vehicle must be marked in the prescribed manner. 7. The vehicle that was approved for the operations shall not be altered without the Gauteng Provincial Regulatory Entity's approval. 8. A metered taxi may be operated at a fare not determined by the meter if the fare for the particular journey is agreed

8. A metered taxi may be operated at a fare not determined by the meter if the fare for the particular journey is agreed before the journey begins.

9. The authority and conditions contained herein may be reviewed at any time.

NOTE: THESE CONDITIONS MUST BE DISPLAYED WITHIN THE VEHICLE AT ALL TIMES.

1) AOGPGP0126393 2) SAGLO AUTO (PTY) LTD 5 2015/080722/07 4) not available New OL 6)	 3) POSTNET SUITE 369, P/BAG X1 MELROSE ARCH, GAUTENG, 2076 5) 1 x 4 (Seating) Gazette Number: nmbjhb414 (05 Feb 2019)
7.1.) Proposed List of Routes	

7.1.1.) Metered taxi

7.1.1.1. Area of Operation - The conveyance: Metered taxi service.

National Route code: Board route code:

Destination: To any where in the Republic of South Africa. (This must be in accordance with the application made before the Gauteng Provincial Regulatory Entity.).

Origin: The operator is allowed to start the journey from 34-14TH STREET IN MALBORO NORTH(JHB METRO)

Description:

Time Tables: Not applicable

Service conditions imposed by the Gauteng Provincial Regulatory Entity:

1. This operating license is subject to all relevant provisions of the National Land Transport Act 05 of 2009, the National Land Transport Regulations of 2009, the Regulations of Gauteng Public Transport Regulatory Entity of 2011, National Road Traffic Act 93 of 1996, Regulations in terms of the National Road Traffic Act, 1996 and all the by-laws relevant to the local authorities where the operator operates.

2. A valid certificate of fitness (COF) must be submitted to the Gauteng Provincial Regulatory Entity., on an annual basis, that is, one year from the date of issue.

3. The distinguishing mark issued with the operating licence must be displayed on the vehicle at all times in the manner prescribed.

4. The operator is allowed to operate a public transport service by means of a motor vehicle which is designed, or lawfully adapted, in compliance with the National Road Traffic Act, (Act No. 93 of 1996), to carry fewer than 7 seated persons, including the driver, where that vehicle:

(a) is available for hire by hailing, by telephone or otherwise;

(b) may stand for hire at a rank as defined above; and

(c) is equipped with a sealed meter calibrated to the specific vehicle in use, in good working order, for the purpose of determining the fare payable.

5. Metered taxis may leave their defined areas of operation if:

They carry the same passengers to and from their destinations or if the taxi returns empty.

6. The vehicle must be marked in the prescribed manner.

7. The vehicle that was approved for the operations shall not be altered without the Gauteng Provincial Regulatory Entity's approval.

8. A metered taxi may be operated at a fare not determined by the meter if the fare for the particular journey is agreed before the journey begins.

9. The authority and conditions contained herein may be reviewed at any time.

NOTE: THESE CONDITIONS MUST BE DISPLAYED WITHIN THE VEHICLE AT ALL TIMES.

- GPBRCMETSAGLO(1205JB1205HF00226145)The conveyance: Metered taxi service.

National Route code:

Board route code:

Destination: To any where in the Republic of South Africa. (This must be in accordance with the application made before the Gauteng Provincial Regulatory Entity.).

Origin: The operator is allowed to start the journey from 34-14TH STREET IN MALBORO NORTH(JHB METRO) Description:

Time Tables: Not applicable

Service conditions imposed by the Gauteng Provincial Regulatory Entity:

1. This operating license is subject to all relevant provisions of the National Land Transport Act 05 of 2009, the National Land Transport Regulations of 2009, the Regulations of Gauteng Public Transport Regulatory Entity of 2011, National Road Traffic Act 93 of 1996, Regulations in terms of the National Road Traffic Act, 1996 and all the by-laws relevant to the local authorities where the operator operates.

2. A valid certificate of fitness (COF) must be submitted to the Gauteng Provincial Regulatory Entity., on an annual basis, that is, one year from the date of issue.

3. The distinguishing mark issued with the operating licence must be displayed on the vehicle at all times in the manner prescribed.

4. The operator is allowed to operate a public transport service by means of a motor vehicle which is designed, or lawfully adapted, in compliance with the National Road Traffic Act, (Act No. 93 of 1996), to carry fewer than 7 seated persons, including the driver, where that vehicle:

(a) is available for hire by hailing, by telephone or otherwise;

(b) may stand for hire at a rank as defined above; and

(c) is equipped with a sealed meter calibrated to the specific vehicle in use, in good working order, for the purpose of determining the fare payable.

5. Metered taxis may leave their defined areas of operation if:

They carry the same passengers to and from their destinations or if

the taxi returns empty.

6. The vehicle must be marked in the prescribed manner.

7. The vehicle that was approved for the operations shall not be altered without the Gauteng Provincial Regulatory Entity's approval.

8. A metered taxi may be operated at a fare not determined by the meter if the fare for the particular journey is agreed before the journey begins.

9. The authority and conditions contained herein may be reviewed at any time.

NOTE: THESE CONDITIONS MUST BE DISPLAYED WITHIN THE VEHICLE AT ALL TIMES.

1) AOGPGP0126393 2) SAGLO AUTO (PTY) LTD

6 2015/080722/07

not available New OL

6)

3) POSTNET SUITE 369, P/BAG X1 MELROSE ARCH, GAUTENG, 2076
5) 1 x 4 (Seating)
Gazette Number: nmbjhb414 (05 Feb 2019)

7.1.) Proposed List of Routes

7.1.1.) Metered taxi

7.1.1.1. Area of Operation - The conveyance: Metered taxi service.

National Route code: Board route code:

Destination: To any where in the Republic of South Africa. (This must be in accordance with the application made before the Gauteng Provincial Regulatory Entity.).

Origin: The operator is allowed to start the journey from 34-14TH STREET IN MALBORO NORTH(JHB METRO) Description:

Time Tables: Not applicable

Service conditions imposed by the Gauteng Provincial Regulatory Entity:

1. This operating license is subject to all relevant provisions of the National Land Transport Act 05 of 2009, the National Land Transport Regulations of 2009, the Regulations of Gauteng Public Transport Regulatory Entity of 2011, National Road Traffic Act 93 of 1996, Regulations in terms of the National Road Traffic Act, 1996 and all the by-laws relevant to the local authorities where the operator operates.

2. A valid certificate of fitness (COF) must be submitted to the Gauteng Provincial Regulatory Entity., on an annual basis, that is, one year from the date of issue.

3. The distinguishing mark issued with the operating licence must be displayed on the vehicle at all times in the manner prescribed.

⁴. The operator is allowed to operate a public transport service by means of a motor vehicle which is designed, or lawfully adapted, in compliance with the National Road Traffic Act, (Act No. 93 of 1996), to carry fewer than 7 seated persons, including the driver, where that vehicle:

(a) is available for hire by hailing, by telephone or otherwise;

(b) may stand for hire at a rank as defined above; and

(c) is equipped with a sealed meter calibrated to the specific vehicle in use, in good working order, for the purpose of determining the fare payable.

5. Metered taxis may leave their defined areas of operation if:

They carry the same passengers to and from their destinations or if

the taxi returns empty.

6. The vehicle must be marked in the prescribed manner.

7. The vehicle that was approved for the operations shall not be altered without the Gauteng Provincial Regulatory Entity's approval.

8. A metered taxi may be operated at a fare not determined by the meter if the fare for the particular journey is agreed before the journey begins.

9. The authority and conditions contained herein may be reviewed at any time.

NOTE: THESE CONDITIONS MUST BE DISPLAYED WITHIN THE VEHICLE AT ALL TIMES.

- GPBRCMETSAGLO(1205JB1205HF00226145)The conveyance: Metered taxi service.

National Route code:

Board route code:

Destination: To any where in the Republic of South Africa. (This must be in accordance with the application made before the Gauteng Provincial Regulatory Entity.).

Origin: The operator is allowed to start the journey from 34-14TH STREET IN MALBORO NORTH(JHB METRO) Description:

Time Tables: Not applicable

Service conditions imposed by the Gauteng Provincial Regulatory Entity:

1. This operating license is subject to all relevant provisions of the National Land Transport Act 05 of 2009, the National Land Transport Regulations of 2009, the Regulations of Gauteng Public Transport Regulatory Entity of 2011, National Road Traffic Act 93 of 1996, Regulations in terms of the National Road Traffic Act, 1996 and all the by-laws relevant to the local authorities where the operator operates.

2. A valid certificate of fitness (COF) must be submitted to the Gauteng Provincial Regulatory Entity., on an annual basis, that is, one year from the date of issue.

3. The distinguishing mark issued with the operating licence must be displayed on the vehicle at all times in the manner prescribed.

4. The operator is allowed to operate a public transport service by means of a motor vehicle which is designed, or lawfully adapted, in compliance with the National Road Traffic Act, (Act No. 93 of 1996), to carry fewer than 7 seated persons, including the driver, where that vehicle:

(a) is available for hire by hailing, by telephone or otherwise;

(b) may stand for hire at a rank as defined above; and

(c) is equipped with a sealed meter calibrated to the specific vehicle in use, in good working order, for the purpose of determining the fare payable.

5. Metered taxis may leave their defined areas of operation if:

They carry the same passengers to and from their destinations or if

the taxi returns empty.

6. The vehicle must be marked in the prescribed manner.

7. The vehicle that was approved for the operations shall not be altered without the Gauteng Provincial Regulatory Entity's approval.

8. A metered taxi may be operated at a fare not determined by the meter if the fare for the particular journey is agreed before the journey begins.

9. The authority and conditions contained herein may be reviewed at any time.

NOTE: THESE CONDITIONS MUST BE DISPLAYED WITHIN THE VEHICLE AT ALL TIMES.

1) AOGPGP0126393 2) SAGLO AUTO (PTY) LTD 7 2015/080722/07	 POSTNET SUITE 369, P/BAG X1 MELROSE ARCH, GAUTENG, 2076
4) not available New OL	5) 1 x 4 (Seating)
6)	Gazette Number: nmbjhb414 (05 Feb 2019)
7.1.) Proposed List of Routes7.1.1.) Metered taxi	
,	
7.1.1.1. Area of Operation - The conveyance: Metered taxi serve National Route code: Board route code:	ICe.
	ca. (This must be in accordance with the application made before
Description:	1 34-14TH STREET IN MALBORO NORTH(JHB METRO)
Time Tables: Not applicable	Pogulaton (Entity)
Service conditions imposed by the Gauteng Provincial 1. This operating license is subject to all relevant provision	sions of the National Land Transport Act 05 of 2009, the National
Land Transport Regulations of 2009, the Regulations of Road Traffic Act 93 of 1996, Regulations in terms of the	f Gauteng Public Transport Regulatory Entity of 2011, National e National Road Traffic Act, 1996 and all the by-laws relevant to
the local authorities where the operator operates.A valid certificate of fitness (COF) must be submitted that is, one year from the date of issue.	to the Gauteng Provincial Regulatory Entity., on an annual basis,
	ence must be displayed on the vehicle at all times in the manner
4. The operator is allowed to operate a public transport	service by means of a motor vehicle which is designed, or lawfully Act, (Act No. 93 of 1996), to carry fewer than 7 seated persons,
including the driver, where that vehicle:	
(a) is available for hire by hailing, by telephone or other	wise;
(b) may stand for hire at a rank as defined above; and (c) is equipped with a sealed meter calibrated to the sp	ecific vehicle in use, in good working order, for the purpose of
determining the fare payable.	
5. Metered taxis may leave their defined areas of operative	
They carry the same passengers to and from their desi	inations or if
the taxi returns empty. 6. The vehicle must be marked in the prescribed mann	er
	all not be altered without the Gauteng Provincial Regulatory
Entity's approval.	
	ined by the meter if the fare for the particular journey is agreed
before the journey begins. 9. The authority and conditions contained herein may b	o reviewed at any time
NOTE: THESE CONDITIONS MUST BE DISPLAYED	
- GPBRCMETSAGLO(1205JB1205HF00226145)The	
National Route code:	
Board route code:	. This must be in accordance with the explication mode before
the Gauteng Provincial Regulatory Entity.).	ca. (This must be in accordance with the application made before
	34-14TH STREET IN MALBORO NORTH(JHB METRO)
Description:	
Time Tables: Not applicable	
Service conditions imposed by the Gauteng Provincial	
	sions of the National Land Transport Act 05 of 2009, the National f Gauteng Public Transport Regulatory Entity of 2011, National
	e National Road Traffic Act, 1996 and all the by-laws relevant to
the local authorities where the operator operates.	- · · · · · · · · · · · · · · · · · · ·
	t to the Gauteng Provincial Regulatory Entity., on an annual basis,
that is, one year from the date of issue.	ance must be displayed on the vehicle at all times in the manner
 The distinguishing mark issued with the operating lic prescribed. 	ence must be displayed on the vehicle at all times in the manner
	service by means of a motor vehicle which is designed, or lawfully
adapted, in compliance with the National Road Traffic including the driver, where that vehicle:	Act, (Act No. 93 of 1996), to carry fewer than 7 seated persons,
(a) is available for hire by hailing, by telephone or other	wise;
(b) may stand for hire at a rank as defined above; and	acific vahiolo in upo in good working order for the surnage of
(c) is equipped with a sealed meter calibrated to the sp determining the fare payable.	ecific vehicle in use, in good working order, for the purpose of

5. Metered taxis may leave their defined areas of operation if: They carry the same passengers to and from their destinations or if

the taxi returns empty. 6. The vehicle must be marked in the prescribed manner. 7. The vehicle that was approved for the operations shall not be altered without the Gauteng Provincial Regulatory Entity's approval. 8. A metered taxi may be operated at a fare not determined by the meter if the fare for the particular journey is agreed before the journey begins. 9. The authority and conditions contained herein may be reviewed at any time. NOTE: THESÉ CONDITIONS MUST BE DISPLAYED WITHIN THE VEHICLE AT ALL TIMES. 1) AOGPGP0126393 2) SAGLO AUTO (PTY) LTD 3) POSTNET SUITE 369, P/BAG X1 MELROSE ARCH, GAUTENG, 2076 2015/080722/07 8 4) not available New OL 5) 1 x 4 (Seating) 6) Gazette Number: nmbjhb414 (05 Feb 2019) 7.1.) Proposed List of Routes 7.1.1.) Metered taxi 7.1.1.1. Area of Operation - The conveyance: Metered taxi service. National Route code: Board route code: Destination: To any where in the Republic of South Africa. (This must be in accordance with the application made before the Gauteng Provincial Regulatory Entity.). Origin: The operator is allowed to start the journey from 34-14TH STREET IN MALBORO NORTH(JHB METRO) Description: Time Tables: Not applicable Service conditions imposed by the Gauteng Provincial Regulatory Entity: 1. This operating license is subject to all relevant provisions of the National Land Transport Act 05 of 2009, the National Land Transport Regulations of 2009, the Regulations of Gauteng Public Transport Regulatory Entity of 2011, National Road Traffic Act 93 of 1996, Regulations in terms of the National Road Traffic Act, 1996 and all the by-laws relevant to the local authorities where the operator operates. 2. A valid certificate of fitness (COF) must be submitted to the Gauteng Provincial Regulatory Entity., on an annual basis, that is, one year from the date of issue. 3. The distinguishing mark issued with the operating licence must be displayed on the vehicle at all times in the manner prescribed. 4. The operator is allowed to operate a public transport service by means of a motor vehicle which is designed, or lawfully adapted, in compliance with the National Road Traffic Act, (Act No. 93 of 1996), to carry fewer than 7 seated persons, including the driver, where that vehicle: (a) is available for hire by hailing, by telephone or otherwise; (b) may stand for hire at a rank as defined above; and (c) is equipped with a sealed meter calibrated to the specific vehicle in use, in good working order, for the purpose of determining the fare payable. 5. Metered taxis may leave their defined areas of operation if: They carry the same passengers to and from their destinations or if the taxi returns empty. 6. The vehicle must be marked in the prescribed manner. 7. The vehicle that was approved for the operations shall not be altered without the Gauteng Provincial Regulatory Entity's approval. 8. A metered taxi may be operated at a fare not determined by the meter if the fare for the particular journey is agreed before the journey begins. 9. The authority and conditions contained herein may be reviewed at any time. NOTE: THESE CONDITIONS MUST BE DISPLAYED WITHIN THE VEHICLE AT ALL TIMES. GPBRCMETSAGLO(1205JB1205HF00226145)The conveyance: Metered taxi service. National Route code: Board route code: Destination: To any where in the Republic of South Africa. (This must be in accordance with the application made before the Gauteng Provincial Regulatory Entity.). Origin: The operator is allowed to start the journey from 34-14TH STREET IN MALBORO NORTH(JHB METRO) Description: Time Tables: Not applicable Service conditions imposed by the Gauteng Provincial Regulatory Entity: 1. This operating license is subject to all relevant provisions of the National Land Transport Act 05 of 2009, the National Land Transport Regulations of 2009, the Regulations of Gauteng Public Transport Regulatory Entity of 2011, National Road Traffic Act 93 of 1996, Regulations in terms of the National Road Traffic Act, 1996 and all the by-laws relevant to the local authorities where the operator operates. 2. A valid certificate of fitness (COF) must be submitted to the Gauteng Provincial Regulatory Entity., on an annual basis, that is, one year from the date of issue. 18

3. The distinguishing mark issued with the operating licence must be displayed on the vehicle at all times in the manner prescribed.

4. The operator is allowed to operate a public transport service by means of a motor vehicle which is designed, or lawfully adapted, in compliance with the National Road Traffic Act, (Act No. 93 of 1996), to carry fewer than 7 seated persons, including the driver, where that vehicle:

(a) is available for hire by hailing, by telephone or otherwise;

(b) may stand for hire at a rank as defined above; and

(c) is equipped with a sealed meter calibrated to the specific vehicle in use, in good working order, for the purpose of determining the fare payable.

5. Metered taxis may leave their defined areas of operation if:

They carry the same passengers to and from their destinations or if

the taxi returns empty.

6. The vehicle must be marked in the prescribed manner.

7. The vehicle that was approved for the operations shall not be altered without the Gauteng Provincial Regulatory Entity's approval.

8. A metered taxi may be operated at a fare not determined by the meter if the fare for the particular journey is agreed before the journey begins.

9. The authority and conditions contained herein may be reviewed at any time.

NOTE: THESE CONDITIONS MUST BE DISPLAYED WITHIN THE VEHICLE AT ALL TIMES.

1) AOGPGP01263	93 2) SAGLO AUTO (PTY) LTD	3) POSTNET SUITE 369, P/BAG X1 MELROSE	ARCH,
9	2015/080722/07	GAUTENG, 2076	
not available	New OL	5) 1 x 4 (Seating)	
6)		Gazette Number: nmbjhb414 (05 Feb 2019)	

7.1.) Proposed List of Routes

7.1.1.) Metered taxi

7.1.1.1. Area of Operation - The conveyance: Metered taxi service.

National Route code:

Board route code:

Destination: To any where in the Republic of South Africa. (This must be in accordance with the application made before the Gauteng Provincial Regulatory Entity.).

Origin: The operator is allowed to start the journey from 34-14TH STREET IN MALBORO NORTH(JHB METRO) Description:

Time Tables: Not applicable

Service conditions imposed by the Gauteng Provincial Regulatory Entity:

1. This operating license is subject to all relevant provisions of the National Land Transport Act 05 of 2009, the National Land Transport Regulations of 2009, the Regulations of Gauteng Public Transport Regulatory Entity of 2011, National Road Traffic Act 93 of 1996, Regulations in terms of the National Road Traffic Act, 1996 and all the by-laws relevant to the local authorities where the operator operates.

2. A valid certificate of fitness (COF) must be submitted to the Gauteng Provincial Regulatory Entity., on an annual basis, that is, one year from the date of issue.

3. The distinguishing mark issued with the operating licence must be displayed on the vehicle at all times in the manner prescribed.

4. The operator is allowed to operate a public transport service by means of a motor vehicle which is designed, or lawfully adapted, in compliance with the National Road Traffic Act, (Act No. 93 of 1996), to carry fewer than 7 seated persons, including the driver, where that vehicle:

(a) is available for hire by hailing, by telephone or otherwise;

(b) may stand for hire at a rank as defined above; and

(c) is equipped with a sealed meter calibrated to the specific vehicle in use, in good working order, for the purpose of determining the fare payable.

5. Metered taxis may leave their defined areas of operation if:

They carry the same passengers to and from their destinations or if

the taxi returns empty.

6. The vehicle must be marked in the prescribed manner.

7. The vehicle that was approved for the operations shall not be altered without the Gauteng Provincial Regulatory Entity's approval.

8. A metered taxi may be operated at a fare not determined by the meter if the fare for the particular journey is agreed before the journey begins.

9. The authority and conditions contained herein may be reviewed at any time.

NOTE: THESE CONDITIONS MUST BE DISPLAYED WITHIN THE VEHICLE AT ALL TIMES.

- GPBRCMETSAGLO(1205JB1205HF00226145)The conveyance: Metered taxi service.

National Route code:

Board route code:

Destination: To any where in the Republic of South Africa. (This must be in accordance with the application made before the Gauteng Provincial Regulatory Entity.).

Origin: The operator is allowed to start the journey from 34-14TH STREET IN MALBORO NORTH(JHB METRO)

Description:

Time Tables: Not applicable

Service conditions imposed by the Gauteng Provincial Regulatory Entity:

1. This operating license is subject to all relevant provisions of the National Land Transport Act 05 of 2009, the National Land Transport Regulations of 2009, the Regulations of Gauteng Public Transport Regulatory Entity of 2011, National Road Traffic Act 93 of 1996, Regulations in terms of the National Road Traffic Act, 1996 and all the by-laws relevant to the local authorities where the operator operates.

2. A valid certificate of fitness (COF) must be submitted to the Gauteng Provincial Regulatory Entity., on an annual basis, that is, one year from the date of issue.

3. The distinguishing mark issued with the operating licence must be displayed on the vehicle at all times in the manner prescribed.

4. The operator is allowed to operate a public transport service by means of a motor vehicle which is designed, or lawfully adapted, in compliance with the National Road Traffic Act, (Act No. 93 of 1996), to carry fewer than 7 seated persons, including the driver, where that vehicle:

(a) is available for hire by hailing, by telephone or otherwise;

(b) may stand for hire at a rank as defined above; and

(c) is equipped with a sealed meter calibrated to the specific vehicle in use, in good working order, for the purpose of determining the fare payable.

5. Metered taxis may leave their defined areas of operation if:

They carry the same passengers to and from their destinations or if the taxi returns empty.

6. The vehicle must be marked in the prescribed manner.

7. The vehicle that was approved for the operations shall not be altered without the Gauteng Provincial Regulatory Entity's approval.

8. A metered taxi may be operated at a fare not determined by the meter if the fare for the particular journey is agreed before the journey begins.

GAUTENG, 2076

5) 1 x 4 (Seating)

3) POSTNET SUITE 369, P/BAG X1 MELROSE ARCH,

Gazette Number: nmbjhb414 (05 Feb 2019)

9. The authority and conditions contained herein may be reviewed at any time.

NOTE: THESE CONDITIONS MUST BE DISPLAYED WITHIN THE VEHICLE AT ALL TIMES.

1) AOGPGP0126394 2) SAGLO AUTO (PTY) LTD 1 2015/080722/07

- 2015/06
- 4) not available New OL

6)

7.1.) Proposed List of Routes

7.1.1.) Metered taxi

7.1.1.1. Area of Operation - The conveyance: Metered taxi service.

National Route code:

Board route code:

Destination: To any where in the Republic of South Africa. (This must be in accordance with the application made before the Gauteng Provincial Regulatory Entity.).

Origin: The operator is allowed to start the journey from 34-14TH STREET IN MALBORO NORTH(JHB METRO) Description:

Time Tables: Not applicable

Service conditions imposed by the Gauteng Provincial Regulatory Entity:

1. This operating license is subject to all relevant provisions of the National Land Transport Act 05 of 2009, the National Land Transport Regulations of 2009, the Regulations of Gauteng Public Transport Regulatory Entity of 2011, National Road Traffic Act 93 of 1996, Regulations in terms of the National Road Traffic Act, 1996 and all the by-laws relevant to the local authorities where the operator operates.

2. A valid certificate of fitness (COF) must be submitted to the Gauteng Provincial Regulatory Entity., on an annual basis, that is, one year from the date of issue.

3. The distinguishing mark issued with the operating licence must be displayed on the vehicle at all times in the manner prescribed.

4. The operator is allowed to operate a public transport service by means of a motor vehicle which is designed, or lawfully adapted, in compliance with the National Road Traffic Act, (Act No. 93 of 1996), to carry fewer than 7 seated persons, including the driver, where that vehicle:

(a) is available for hire by hailing, by telephone or otherwise;

(b) may stand for hire at a rank as defined above; and

(c) is equipped with a sealed meter calibrated to the specific vehicle in use, in good working order, for the purpose of determining the fare payable.

5. Metered taxis may leave their defined areas of operation if:

They carry the same passengers to and from their destinations or if

the taxi returns empty.

6. The vehicle must be marked in the prescribed manner.

7. The vehicle that was approved for the operations shall not be altered without the Gauteng Provincial Regulatory Entity's approval.

8. A metered taxi may be operated at a fare not determined by the meter if the fare for the particular journey is agreed

before the journey begins.

9. The authority and conditions contained herein may be reviewed at any time.

NOTE: THESE CONDITIONS MUST BE DISPLAYED WITHIN THE VEHICLE AT ALL TIMES.

- GPBRCMETSAGLO(1205JB1205HF00226145)The conveyance: Metered taxi service.

National Route code:

Board route code:

Destination: To any where in the Republic of South Africa. (This must be in accordance with the application made before the Gauteng Provincial Regulatory Entity.).

Origin: The operator is allowed to start the journey from 34-14TH STREET IN MALBORO NORTH(JHB METRO) Description:

Time Tables: Not applicable

Service conditions imposed by the Gauteng Provincial Regulatory Entity:

1. This operating license is subject to all relevant provisions of the National Land Transport Act 05 of 2009, the National Land Transport Regulations of 2009, the Regulations of Gauteng Public Transport Regulatory Entity of 2011, National Road Traffic Act 93 of 1996, Regulations in terms of the National Road Traffic Act, 1996 and all the by-laws relevant to the local authorities where the operator operates.

2. A valid certificate of fitness (COF) must be submitted to the Gauteng Provincial Regulatory Entity., on an annual basis, that is, one year from the date of issue.

3. The distinguishing mark issued with the operating licence must be displayed on the vehicle at all times in the manner prescribed.

4. The operator is allowed to operate a public transport service by means of a motor vehicle which is designed, or lawfully adapted, in compliance with the National Road Traffic Act, (Act No. 93 of 1996), to carry fewer than 7 seated persons, including the driver, where that vehicle:

(a) is available for hire by hailing, by telephone or otherwise;

(b) may stand for hire at a rank as defined above; and

(c) is equipped with a sealed meter calibrated to the specific vehicle in use, in good working order, for the purpose of determining the fare payable.

5. Metered taxis may leave their defined areas of operation if:

They carry the same passengers to and from their destinations or if

the taxi returns empty.

6. The vehicle must be marked in the prescribed manner.

7. The vehicle that was approved for the operations shall not be altered without the Gauteng Provincial Regulatory Entity's approval.

8. A metered taxi may be operated at a fare not determined by the meter if the fare for the particular journey is agreed before the journey begins.

9. The authority and conditions contained herein may be reviewed at any time.

NOTE: THESE CONDITIONS MUST BE DISPLAYED WITHIN THE VEHICLE AT ALL TIMES.

1) AOGPGP0126394 2) SAGLO AUTO (PTY) LTD	3) POSTNET SUITE 369, P/BAG X1 MELROSE ARCH,
2 2015/080722/07	GAUTENG, 2076
4) not available New OL	5) 1 x 4 (Seating)
6)	Gazette Number: nmbjhb414 (05 Feb 2019)

7.1.) Proposed List of Routes

7.1.1.) Metered taxi

7.1.1.1. Area of Operation - The conveyance: Metered taxi service.

National Route code:

Board route code:

Destination: To any where in the Republic of South Africa. (This must be in accordance with the application made before the Gauteng Provincial Regulatory Entity.).

Origin: The operator is allowed to start the journey from 34-14TH STREET IN MALBORO NORTH(JHB METRO) Description:

Time Tables: Not applicable

Service conditions imposed by the Gauteng Provincial Regulatory Entity:

1. This operating license is subject to all relevant provisions of the National Land Transport Act 05 of 2009, the National Land Transport Regulations of 2009, the Regulations of Gauteng Public Transport Regulatory Entity of 2011, National Road Traffic Act 93 of 1996, Regulations in terms of the National Road Traffic Act, 1996 and all the by-laws relevant to the local authorities where the operator operates.

2. A valid certificate of fitness (COF) must be submitted to the Gauteng Provincial Regulatory Entity., on an annual basis, that is, one year from the date of issue.

3. The distinguishing mark issued with the operating licence must be displayed on the vehicle at all times in the manner prescribed.

4. The operator is allowed to operate a public transport service by means of a motor vehicle which is designed, or lawfully adapted, in compliance with the National Road Traffic Act, (Act No. 93 of 1996), to carry fewer than 7 seated persons, including the driver, where that vehicle:

(a) is available for hire by hailing, by telephone or otherwise;

(b) may stand for hire at a rank as defined above; and

(c) is equipped with a sealed meter calibrated to the specific vehicle in use, in good working order, for the purpose of determining the fare payable.

5. Metered taxis may leave their defined areas of operation if:

They carry the same passengers to and from their destinations or if

the taxi returns empty.

6. The vehicle must be marked in the prescribed manner.

7. The vehicle that was approved for the operations shall not be altered without the Gauteng Provincial Regulatory Entity's approval.

8. A metered taxi may be operated at a fare not determined by the meter if the fare for the particular journey is agreed before the journey begins.

9. The authority and conditions contained herein may be reviewed at any time.

NOTE: THESE CONDITIONS MUST BE DISPLAYED WITHIN THE VEHICLE AT ALL TIMES.

- GPBRCMETSAGLO(1205JB1205HF00226145)The conveyance: Metered taxi service.

National Route code:

Board route code:

Destination: To any where in the Republic of South Africa. (This must be in accordance with the application made before the Gauteng Provincial Regulatory Entity.).

Origin: The operator is allowed to start the journey from 34-14TH STREET IN MALBORO NORTH(JHB METRO) Description:

Time Tables: Not applicable

Service conditions imposed by the Gauteng Provincial Regulatory Entity:

1. This operating license is subject to all relevant provisions of the National Land Transport Act 05 of 2009, the National Land Transport Regulations of 2009, the Regulations of Gauteng Public Transport Regulatory Entity of 2011, National Road Traffic Act 93 of 1996, Regulations in terms of the National Road Traffic Act, 1996 and all the by-laws relevant to the local authorities where the operator operates.

2. A valid certificate of fitness (COF) must be submitted to the Gauteng Provincial Regulatory Entity., on an annual basis, that is, one year from the date of issue.

3. The distinguishing mark issued with the operating licence must be displayed on the vehicle at all times in the manner prescribed.

4. The operator is allowed to operate a public transport service by means of a motor vehicle which is designed, or lawfully adapted, in compliance with the National Road Traffic Act, (Act No. 93 of 1996), to carry fewer than 7 seated persons, including the driver, where that vehicle:

(a) is available for hire by hailing, by telephone or otherwise;

(b) may stand for hire at a rank as defined above; and

(c) is equipped with a sealed meter calibrated to the specific vehicle in use, in good working order, for the purpose of determining the fare payable.

5. Metered taxis may leave their defined areas of operation if:

They carry the same passengers to and from their destinations or if

the taxi returns empty.

6. The vehicle must be marked in the prescribed manner.

7. The vehicle that was approved for the operations shall not be altered without the Gauteng Provincial Regulatory Entity's approval.

8. A metered taxi may be operated at a fare not determined by the meter if the fare for the particular journey is agreed before the journey begins.

9. The authority and conditions contained herein may be reviewed at any time.

NOTE: THESE CONDITIONS MUST BE DISPLAYED WITHIN THE VEHICLE AT ALL TIMES.

1) AOGPGP0126394 2) SAGLO AUTO (PTY) LTD 3 2015/080722/07	3) POSTNET SUITE 369, P/BAG X1 MELROSE ARCH, GAUTENG, 2076
4) not available New OL6)	5) 1 x 4 (Seating) Gazette Number: nmbjhb414 (05 Feb 2019)
7.1.) Proposed List of Routes	

7.1.1.) Metered taxi

7.1.1.1. Area of Operation - The conveyance: Metered taxi service.

National Route code: Board route code:

Destination: To any where in the Republic of South Africa. (This must be in accordance with the application made before the Gauteng Provincial Regulatory Entity.).

Origin: The operator is allowed to start the journey from 34-14TH STREET IN MALBORO NORTH(JHB METRO)

Description:

Time Tables: Not applicable

Service conditions imposed by the Gauteng Provincial Regulatory Entity:

1. This operating license is subject to all relevant provisions of the National Land Transport Act 05 of 2009, the National Land Transport Regulations of 2009, the Regulations of Gauteng Public Transport Regulatory Entity of 2011, National Road Traffic Act 93 of 1996, Regulations in terms of the National Road Traffic Act, 1996 and all the by-laws relevant to the local authorities where the operator operates.

2. A valid certificate of fitness (COF) must be submitted to the Gauteng Provincial Regulatory Entity., on an annual basis, that is, one year from the date of issue.

3. The distinguishing mark issued with the operating licence must be displayed on the vehicle at all times in the manner prescribed.

4. The operator is allowed to operate a public transport service by means of a motor vehicle which is designed, or lawfully adapted, in compliance with the National Road Traffic Act, (Act No. 93 of 1996), to carry fewer than 7 seated persons, including the driver, where that vehicle:

(a) is available for hire by hailing, by telephone or otherwise;

(b) may stand for hire at a rank as defined above; and

(c) is equipped with a sealed meter calibrated to the specific vehicle in use, in good working order, for the purpose of determining the fare payable.

5. Metered taxis may leave their defined areas of operation if:

They carry the same passengers to and from their destinations or if

the taxi returns empty.

6. The vehicle must be marked in the prescribed manner.

7. The vehicle that was approved for the operations shall not be altered without the Gauteng Provincial Regulatory Entity's approval.

8. A metered taxi may be operated at a fare not determined by the meter if the fare for the particular journey is agreed before the journey begins.

9. The authority and conditions contained herein may be reviewed at any time.

NOTE: THESE CONDITIONS MUST BE DISPLAYED WITHIN THE VEHICLE AT ALL TIMES.

- GPBRCMETSAGLO(1205JB1205HF00226145)The conveyance: Metered taxi service.

National Route code:

Board route code:

Destination: To any where in the Republic of South Africa. (This must be in accordance with the application made before the Gauteng Provincial Regulatory Entity.).

Origin: The operator is allowed to start the journey from 34-14TH STREET IN MALBORO NORTH(JHB METRO)

Description:

Time Tables: Not applicable

Service conditions imposed by the Gauteng Provincial Regulatory Entity:

1. This operating license is subject to all relevant provisions of the National Land Transport Act 05 of 2009, the National Land Transport Regulations of 2009, the Regulations of Gauteng Public Transport Regulatory Entity of 2011, National Road Traffic Act 93 of 1996, Regulations in terms of the National Road Traffic Act, 1996 and all the by-laws relevant to the local authorities where the operator operates.

2. A valid certificate of fitness (COF) must be submitted to the Gauteng Provincial Regulatory Entity., on an annual basis, that is, one year from the date of issue.

3. The distinguishing mark issued with the operating licence must be displayed on the vehicle at all times in the manner prescribed.

4. The operator is allowed to operate a public transport service by means of a motor vehicle which is designed, or lawfully adapted, in compliance with the National Road Traffic Act, (Act No. 93 of 1996), to carry fewer than 7 seated persons, including the driver, where that vehicle:

(a) is available for hire by hailing, by telephone or otherwise;

(b) may stand for hire at a rank as defined above; and

(c) is equipped with a sealed meter calibrated to the specific vehicle in use, in good working order, for the purpose of determining the fare payable.

5. Metered taxis may leave their defined areas of operation if:

They carry the same passengers to and from their destinations or if

the taxi returns empty.

6. The vehicle must be marked in the prescribed manner.

7. The vehicle that was approved for the operations shall not be altered without the Gauteng Provincial Regulatory Entity's approval.

8. A metered taxi may be operated at a fare not determined by the meter if the fare for the particular journey is agreed before the journey begins.

9. The authority and conditions contained herein may be reviewed at any time.

NOTE: THESE CONDITIONS MUST BE DISPLAYED WITHIN THE VEHICLE AT ALL TIMES.

1) AOGPGP0126397 2) ANGELS IN TRANSIT 2018/223420/07 3) PO BOX 4156, WITBEECK, WILROPARK, 1729

4) not available New OL

6)

9

5) 1 x 15 (Seating) Gazette Number: nmbjhb414 (05 Feb 2019)

7.1.) Proposed List of Routes

7.1.1.) Scholar Transport

7.1.1.1. Area of Operation - From Holding/Parking area in no.22 Palala Road in Roodepoort to Helderkruin,Roodepoort to point within the Johannesburg Metro. - GPBRCEDUANGELS(GPGPBRCEDUANG0304866)From Holding/Parking area in no.22 Palala Road in Roodepoort to Helderkruin,Roodepoort to point within the Johannesburg Metro.

´1	98 2) MOLOKO MICHAEL MPOLOBOSHO 6908015801085	 16778 EXT 8, TECHNOLOGY ST IVORY PARK, MIDRAND, 1685
4) not available	New OL	5) 1 x 4 (Seating)
6)		Gazette Number: nmbjhb414 (05 Feb 2019)
7.1.) Proposed List 7.1.1.) Metered tax		
boundaries		ry Park Ext 8 (JHB MUNICIPALITY) to points within the GPGPBRCMETMPO0304697)From 16778 Technology Street, the boundaries of RSA.
1) AOGPGP012639 2	98 2) ANGELS IN TRANSIT 2018/223420/0	7 3) PO BOX 4156, WITBEECK, WILROPARK, 1729
4) not available	New OL	5) 1 x 7 (Seating)
6)		Gazette Number: nmbjhb414 (05 Feb 2019)
7.1.) Proposed List 7.1.1.) Metered tax		
boundaries		Palala RD,Roodepoord in Johannesburg to points within the METANG0305941)From Holding/Parking area in no.22 Palala bundaries of RSA.
1) AOGPGP012639 5	98 2) NKOS'IMPHILE GIVEN MGWENYA 8403121267080	3) 2913 KENANA EXT 5, RABIE RIDGE EXT 1, TEMBISA, 1632
4) not available	New OL	5) 1 x 4 (Seating)
6)		Gazette Number: nmbjhb414 (05 Feb 2019)
7.1.) Proposed List 7.1.1.) Metered tax		
WITHIN T	HE BORDERS OF SOUTH AFRICA GPBR	E RIDGE EXT 1 IN JOHANNESBURG METRO TO POINTS CMETNGWENYANG(GPGPBRCMETNGW0304508)FROM 2913 JURG METRO TO POINTS WITHIN THE BORDERS OF SOUTH
1) AOGPGP01263	98 2) WASHINGTON MHANGWA	3) 11 TRSTAN PLACE, MAPLE DR NORTHRIDING,
7	7605315712181 New OL	RANDBURG, 2162
 4) not available 6) 	New OL	5) 1 x 4 (Seating) Gazette Number: nmbjhb414 (05 Feb 2019)
7.1.) Proposed List 7.1.1.) Metered tax		
7.1.1.1. Area of Op BOUNDAF	peration - FROM 11 TRISTAN PLACE, MAPL	E DRIVE, RANDBURG, 2162 TO POINTS WITHIN THE GPBRCMETMHA0305972)FROM 11 TRISTAN PLACE, MAPLE BOUNDARIES OF RSA
1) AOGPGP012639 8	98 2) AZWITAMISI DANIEL TSHIBAVHALEI 6612166253084	/IBM/ F813 NORVERMA COURT, CORNER CLAIM AND PAUL NEC, HILLBROW, 2020
4) not available	New OL	5) 1 x 4 (Seating)
6)		Gazette Number: nmbjhb414 (05 Feb 2019)
7.1.) Proposed List 7.1.1.) Metered tax		
Johannest GPBRCM	ourg to points within the boundaries of RSA. ETTSHIBAVHALEMBAAD(GPGPBRCMETT	813 Norvena Court,Corner Claim and Paul Nel Street,Hillbrow in SH0305949)From Holding/Parking area in no. F813 Norvena annesburg to points within the boundaries of RSA. 24

1) AOGPGP0126398 9	3 2) THE PINK CABS 2017/123114/07	3) 42 PRINCESS	AVENUE, RANDBURG, JHB, 2194
4) not available6)	New OL	5) 1 x 4 (Seating) Gazette Number:	nmbjhb414 (05 Feb 2019)
7.1.) Proposed List c	of Routes		,
7.1.1.) Metered taxi			
BOUNDARI	eration - FROM 44 PRINCESSES AV, RANE IES OF RSA - GPBRCMETPINKCABS(GPG G, WINDSOR, 2194 TO POINTS WITHIN TH	PBRCMETPIN0305	967)FROM 44 PRINCESSES AV,
1) AOGPGP0126399 2	9 2) MPUMEZO NONGOGO 870509566408	388) 8013 B IMMIK 1862	DR, DIEPKLOOF ZONE 6, SOWETO,
4) not available	New OL	5) 1 x 4 (Seating)	
6)		Gazette Number:	nmbjhb414 (05 Feb 2019)
7.1.) Proposed List c 7.1.1.) Metered taxi	of Routes		
RSA GPB	eration - From Holding/Parking area in no.80 RCMETNONGOGOM(GPGPBRCMETNON one6 in Soweto to points within the boundar	10305979)From Hold	θ in Soweto to points within the boundaris of ling/Parking area in no.8013b
1) AOGPGP0126399	9 2) FORTUNE CHISALE 6909066182185	3) 10-8TH STREE	T, LA RUCHELLE, JHB, 2490
4) not available	New OL	5) 1 x 4 (Seating)	
6)		Gazette Number:	nmbjhb414 (05 Feb 2019)
7.1.) Proposed List c7.1.1.) Metered taxi	of Routes		
GPBRCME	eration - FROM 10, 8TH STREET, LA ROCH TCHISALE(GPGPBRCMETCHI0305947)FR E BOUNDARIES OF RSA		INTS WITHIN THE BOUNDARIES OF RSA - ET, LA ROCHELLE, 2190 TO POINTS
1) AOGPGP0126399 4	9 2) FORTUNE CHISALE 6909066182185	3) 10-8TH STREE	T, LA RUCHELLE, JHB, 2490
 4) not available 6) 	New OL	5) 1 x 4 (Seating) Gazette Number:	nmbjhb414 (05 Feb 2019)
7.1.) Proposed List c 7.1.1.) Metered taxi	of Routes		
GPBRCME	eration - FROM 10, 8TH STREET, LA ROCH TCHISALE(GPGPBRCMETCHI0305947)FR E BOUNDARIES OF RSA	'	INTS WITHIN THE BOUNDARIES OF RSA - ET, LA ROCHELLE, 2190 TO POINTS
1) AOGPGP0126399 5	9 2) THABISO TLHONG 9008216106082	3) 7807 SINKWE S SOWETO, 1819	STREET, PROTEA GLEN EXT 11, 9
4) not available	New OL	5) 1 x 4 (Seating)	nmbibb414 (05 Ech 2010)
6)		Gazette Number:	nmbjhb414 (05 Feb 2019)
7.1.) Proposed List c 7.1.1.) Metered taxi	of Routes		
within the bo	eration - From Holding/Parking area in no.78 oundaries of RSA GPBRCMETTLHONGT ikwe Street,Protea Ext 11 ,Protea Glen in So	(GPGPBRCMETTLH	

4 9204105616089	esburg South) (Destination) - e. blic of South Africa and back to points o points with a common destination up back to the starting points within DENS, LINDHAVEN, b414 (05 Feb 2019) EET, LINDHAVEN, 1724 TO POINTS NKA0306036)FROM 66
 7.1.1. Charter service 7.1.1. Johannesburg Other (Johannesburg South) (Origin), Johannesburg Other (Johanne GPBRCCHARTER(12059J12059J00204008)The conveyance : Charter type service National Route code: Board route code: Destination: To points with a common destination within the boundaries of the Repul within the province of Gauteng. Origin: From points situated within the Province of Gauteng. Description: Trips must be between points situated within the Province of Gauteng to within the boundaries of the Republic of South Africa and transporting the same grow the Province of Gauteng. Time Tables: Pre-arranged trips. 1) AOGPGP0126400 2) EUCLID THOBANJALO NKABINDE 3) 66 WESTWOOD GARE ROODEPOORT, 1724 4) not available New OL 5) 1 x 4 (Seating) 6) Gazette Number: nmbjhi 7.1.1. Area of Operation - FROM 66 WESTWOOD GARDENS, PHASE 2, DEMPER STREE WITHIN THE BOUNDARIES OF RSA - GPBRCMETNKABINDEET(GPGPBRCMET WESTWOOD GARDENS, PHASE 2, DEMPER STREET, UNDHAVEN, 1724 TO POOF RSA 1) AOGPGP0126400 2) FEZILE DAVID KHUMALO 3) 8930 BELARAUS STRE 4 9204105616089 	e. blic of South Africa and back to points o points with a common destination up back to the starting points within DENS, LINDHAVEN, b414 (05 Feb 2019) EET, LINDHAVEN, 1724 TO POINTS NKA0306036)FROM 66
GPBRCCHARTER(12059J12059J00204008)The conveyance : Charter type service National Route code: Board route code: Board route code: Destination: To points with a common destination within the boundaries of the Repul within the province of Gauteng. Origin: From points situated within the Province of Gauteng. Description: Trips must be between points situated within the Province of Gauteng treatment within the boundaries of the Republic of South Africa and transporting the same growthe Province of Gauteng. Time Tables: Pre-arranged trips. I) AOGPGP0126400 2) EUCLID THOBANJALO NKABINDE 3) 66 WESTWOOD GARD 3 7510295289087 ROODEPOORT, 1724 4) not available New OL 5) 1 x 4 (Seating) 63) Gazette Number: nmbjhi 7.1.) Proposed List of Routes 7.1.1.) Metered taxi 7.1.1.1. Area of Operation - FROM 66 WESTWOOD GARDENS, PHASE 2, DEMPER STREE WITHIN THE BOUNDARIES OF RSA - GPBRCMETNKABINDEET(GPGPBRCMET WESTWOOD GARDENS, PHASE 2, DEMPER STREE, LINDHAVEN, 1724 TO POOF RSA 1) AOGPGP0126400 2) FEZILE DAVID KHUMALO 3) 8930 BELARAUS STRE 4 9204105616089 3) 8930 BELARAUS STRE	e. blic of South Africa and back to points o points with a common destination up back to the starting points within DENS, LINDHAVEN, b414 (05 Feb 2019) EET, LINDHAVEN, 1724 TO POINTS NKA0306036)FROM 66
3 7510295289087 ROODEPOORT, 1724 4) not available New OL 5) 1 x 4 (Seating) 5) Gazette Number: nmbjhl 7.1.) Proposed List of Routes 7.1.1.) Metered taxi 7.1.1.1 Area of Operation - FROM 66 WESTWOOD GARDENS, PHASE 2, DEMPER STRE WITHIN THE BOUNDARIES OF RSA - GPBRCMETNKABINDEET(GPGPBRCMET WESTWOOD GARDENS, PHASE 2, DEMPER STREET, LINDHAVEN, 1724 TO PO OF RSA 1) AOGPGP0126400 2) FEZILE DAVID KHUMALO 9204105616089 3) 8930 BELARAUS STREET	b414 (05 Feb 2019) EET, LINDHAVEN, 1724 TO POINTS NKA0306036)FROM 66
 Gazette Number: nmbjhl T.1.) Proposed List of Routes T.1.1. Area of Operation - FROM 66 WESTWOOD GARDENS, PHASE 2, DEMPER STRE WITHIN THE BOUNDARIES OF RSA - GPBRCMETNKABINDEET(GPGPBRCMET WESTWOOD GARDENS, PHASE 2, DEMPER STREET, LINDHAVEN, 1724 TO PO OF RSA AOGPGP0126400 2) FEZILE DAVID KHUMALO 3) 8930 BELARAUS STRE 4 9204105616089 	EET, LINDHAVEN, 1724 TO POINTS NKA0306036)FROM 66
 7.1.) Proposed List of Routes 7.1.) Metered taxi 7.1.1.1. Area of Operation - FROM 66 WESTWOOD GARDENS, PHASE 2, DEMPER STRE WITHIN THE BOUNDARIES OF RSA - GPBRCMETNKABINDEET(GPGPBRCMET WESTWOOD GARDENS, PHASE 2, DEMPER STREET, LINDHAVEN, 1724 TO PO OF RSA AOGPGP0126400 2) FEZILE DAVID KHUMALO 4 9204105616089 3) 8930 BELARAUS STRE 	EET, LINDHAVEN, 1724 TO POINTS NKA0306036)FROM 66
 Y.1.1.) Metered taxi Y.1.1.1. Area of Operation - FROM 66 WESTWOOD GARDENS, PHASE 2, DEMPER STREE WITHIN THE BOUNDARIES OF RSA - GPBRCMETNKABINDEET(GPGPBRCMET WESTWOOD GARDENS, PHASE 2, DEMPER STREET, LINDHAVEN, 1724 TO PO OF RSA AOGPGP0126400 2) FEZILE DAVID KHUMALO 3) 8930 BELARAUS STREE 4 9204105616089 	NKA0306036)FROM 66
WITHIN THE BOUNDARIES OF RSA - GPBRCMETNKÅBINDEET (GPGPBRCMET WESTWOOD GARDENS, PHASE 2, DEMPER STREET, LINDHAVEN, 1724 TO PO OF RSA) AOGPGP0126400 2) FEZILE DAVID KHUMALO 4 9204105616089	NKA0306036)FROM 66
4 9204105616089	
λ not available New OI	EET, COSMO CITY, JHB, 2001
) not available New OL 5) 1 x 4 (Seating) (i) Gazette Number: nmbjhl	b414 (05 Feb 2019)
7.1.) Proposed List of Routes 7.1.1.) Metered taxi	
7.1.1.1. Area of Operation - FROM 8930 BELARALUS STREET, COSMO CITY, 2188 TO PO OF RSA - GPBRCMETKHUMALOFD(GPGPBRCMETKHU0306041)FROM 8930 BE 2188 TO POINTS WITHIN THE BOUNDARIES OF RSA	
) AOGPGP0126403 2) SYDNEY LUFUNO MUKWEVHO 3) 1 LILY AVENUE, BERE 7 8305156157088	EA, JHB, 2001
) not available New OL 5) 1 x 4 (Seating)	
Gazette Number: nmbjh	b414 (05 Feb 2019)
.1.) Proposed List of Routes .1.1.) Metered taxi	
.1.1.1. Area of Operation - The conveyance: Metered taxi service. National Route code:	
Board route code: Destination: To any where in the Republic of South Africa. (This must be in accordar the Gauteng Provincial Regulatory Entity.). Origin: The operator is allowed to start the journey from CORNER THIRD & SEVEN IN JHB METRO Description:	

Service conditions imposed by the Gauteng Provincial Regulatory Entity:

1. This operating license is subject to all relevant provisions of the National Land Transport Act 05 of 2009, the National Land Transport Regulations of 2009, the Regulations of Gauteng Public Transport Regulatory Entity of 2011, National Road Traffic Act 93 of 1996, Regulations in terms of the National Road Traffic Act, 1996 and all the by-laws relevant to the local authorities where the operator operates.

2. A valid certificate of fitness (COF) must be submitted to the Gauteng Provincial Regulatory Entity., on an annual basis, that is, one year from the date of issue.

3. The distinguishing mark issued with the operating licence must be displayed on the vehicle at all times in the manner prescribed.

4. The operator is allowed to operate a public transport service by means of a motor vehicle which is designed, or lawfully adapted, in compliance with the National Road Traffic Act, (Act No. 93 of 1996), to carry fewer than 7 seated persons, including the driver, where that vehicle:

(a) is available for hire by hailing, by telephone or otherwise;

(b) may stand for hire at a rank as defined above; and

(c) is equipped with a sealed meter calibrated to the specific vehicle in use, in good working order, for the purpose of determining the fare payable.

5. Metered taxis may leave their defined areas of operation if:

They carry the same passengers to and from their destinations or if

the taxi returns empty.

6. The vehicle must be marked in the prescribed manner.

7. The vehicle that was approved for the operations shall not be altered without the Gauteng Provincial Regulatory Entity's approval.

8. A metered taxi may be operated at a fare not determined by the meter if the fare for the particular journey is agreed before the journey begins.

9. The authority and conditions contained herein may be reviewed at any time.

NOTE: THESE CONDITIONS MUST BE DISPLAYED WITHIN THE VEHICLE AT ALL TIMES.

- GPBRCMETTSA(1205H91205H900208674)The conveyance: Metered taxi service.

National Route code:

Board route code:

Destination: To any where in the Republic of South Africa. (This must be in accordance with the application made before the Gauteng Provincial Regulatory Entity.).

Origin: The operator is allowed to start the journey from CORNER THIRD & SEVENTH AVENUE (PARKTOWN NORTH) IN JHB METRO

Description:

Time Tables: Not applicable

Service conditions imposed by the Gauteng Provincial Regulatory Entity:

1. This operating license is subject to all relevant provisions of the National Land Transport Act 05 of 2009, the National Land Transport Regulations of 2009, the Regulations of Gauteng Public Transport Regulatory Entity of 2011, National Road Traffic Act 93 of 1996, Regulations in terms of the National Road Traffic Act, 1996 and all the by-laws relevant to the local authorities where the operator operates.

2. A valid certificate of fitness (COF) must be submitted to the Gauteng Provincial Regulatory Entity., on an annual basis, that is, one year from the date of issue.

3. The distinguishing mark issued with the operating licence must be displayed on the vehicle at all times in the manner prescribed.

4. The operator is allowed to operate a public transport service by means of a motor vehicle which is designed, or lawfully adapted, in compliance with the National Road Traffic Act, (Act No. 93 of 1996), to carry fewer than 7 seated persons, including the driver, where that vehicle:

(a) is available for hire by hailing, by telephone or otherwise;

(b) may stand for hire at a rank as defined above; and

(c) is equipped with a sealed meter calibrated to the specific vehicle in use, in good working order, for the purpose of determining the fare payable.

5. Metered taxis may leave their defined areas of operation if:

They carry the same passengers to and from their destinations or if

the taxi returns empty.

6. The vehicle must be marked in the prescribed manner.

7. The vehicle that was approved for the operations shall not be altered without the Gauteng Provincial Regulatory Entity's approval.

8. A metered taxi may be operated at a fare not determined by the meter if the fare for the particular journey is agreed before the journey begins.

9. The authority and conditions contained herein may be reviewed at any time.

NOTE: THESE CONDITIONS MUST BE DISPLAYED WITHIN THE VEHICLE AT ALL TIMES.

1) AOGPGP0126405 2) NKULULEKO MADONDO 9103225488082 310 SIPHIWEVILLAGE, DOBSONVILLE, SOWETO,

4) not available

6)

New OL

1864 5) 1 x 6 (Seating) Gazette Number nmbihb414 (05 Feb 2019)

~	1

7.1.) Proposed List of Routes

7.1.1.) Metered taxi

7.1.1.1. Area of Operation - FROM 310 SIPHIWE VILLAGE, DOBSONVILLE, SOWETO, 1863 TO POINTS WITHIN THE BOUNDARIES OF RSA - GPBRCMETMADONKU(GPGPBRCMETMAD0306075)FROM 310 SIPHIWE VILLAGE, DOBSONVILLE, SOWETO, 1863 TO POINTS WITHIN THE BOUNDARIES OF RSA

1) AOGPGP012640 1	6 2) SOWETO OCEAN TOUR (PTY) LTD 2018/208841/07	3) 4231 MONNAF ZONE 3, SOWE	GLLAMOTHA STREET, DIEPKLOOF ETO, 1864
 4) not available 6) 	New OL	5) 1 x 22 (Seating) Gazette Number:) nmbihb414 (05 Feb 2019)
,		Gazette Number.	
7.1.) Proposed List (7.1.1.) Charter serv			
,	urg Other (Johannesburg South) (Origin), Jo	hanneshura Other ()	Inhanneshurg South) (Destination) -
GPBRCCH National Ro Board route	ARTER(12059J12059J00204008)The conve oute code: e code:	eyance : Charter type	e service.
within the p	rovince of Gauteng.		ne Republic of South Africa and back to points
Description within the b	n points situated within the Province of Gau : Trips must be between points situated with oundaries of the Republic of South Africa ar	in the Province of Ga	
	e of Gauteng. s: Pre-arranged trips.		
1) AOGPGP012640 5	6 2) LUKHANYISO MANCOBA AVUYILE QANGULE 9009135509083	3) NO.40 HANS C	RESCENT, BRYANSTON, JHB, 2021
4) not available	New OL	5) 1 x 4 (Seating)	
6)		Gazette Number:	nmbjhb414 (05 Feb 2019)
7.1.) Proposed List	of Routes		
7.1.1.) Metered taxi			
RSA - GPB			TO POINTS WITHIN THE BOUNDARIES OF HANS CRESCENT, BRYANSTON,2021 TO
	7 2) ENERST NKOSINATHI NDHLOVU		REET CROWN, COURT YEOVILLE,
9	8111245360083	JHB, 2198	
4) not available	New OL	5) 1 x 4 (Seating) Gazette Number:	rmbibb(114)(05) [ab 2010]
6)		Gazelle Number.	nmbjhb414 (05 Feb 2019)
7.1.) Proposed List (7.1.1.) Metered taxi			
THE BOUN	eration - FROM FLAT 12 CROWN COURT, IDARIES OF RSA - GPBRCMETNDHLOVU ? MINORS STREET, YEOVILLE, 2198 TO F	EN(GPGPBRCMETN	DH0306122)FROM FLAT 12 CROWN
1) AOGPGP012640 3	9 2) CLEMENT KHAZAMULA KANYANE 8107235504086	3) FRUSQUIN STF 2094	REET, GLEIN MARAISE, MARLVEN,
4) not available	New OL	5) 1 x 4 (Seating)	
6)		Gazette Number:	nmbjhb414 (05 Feb 2019)
7.1.) Proposed List (7.1.1.) Metered taxi			
7.1.1.1. Area of Ope National Ro	eration - The conveyance: Metered taxi serv	ice.	
National RC			28

Board route code:

Destination: To any where in the Republic of South Africa. (This must be in accordance with the application made before the Gauteng Provincial Regulatory Entity.).

Origin: The operator is allowed to start the journey from TURF ROAD AND TURF CLUB STREET IN ROSETTENVILLE (JHB METRO)

Description:

Time Tables: Not applicable

Service conditions imposed by the Gauteng Provincial Regulatory Entity:

1. This operating license is subject to all relevant provisions of the National Land Transport Act 05 of 2009, the National Land Transport Regulations of 2009, the Regulations of Gauteng Public Transport Regulatory Entity of 2011, National Road Traffic Act 93 of 1996, Regulations in terms of the National Road Traffic Act, 1996 and all the by-laws relevant to the local authorities where the operator operates.

2. A valid certificate of fitness (COF) must be submitted to the Gauteng Provincial Regulatory Entity., on an annual basis, that is, one year from the date of issue.

3. The distinguishing mark issued with the operating licence must be displayed on the vehicle at all times in the manner prescribed.

4. The operator is allowed to operate a public transport service by means of a motor vehicle which is designed, or lawfully adapted, in compliance with the National Road Traffic Act, (Act No. 93 of 1996), to carry fewer than 7 seated persons, including the driver, where that vehicle:

(a) is available for hire by hailing, by telephone or otherwise;

(b) may stand for hire at a rank as defined above; and

(c) is equipped with a sealed meter calibrated to the specific vehicle in use, in good working order, for the purpose of determining the fare payable.

5. Metered taxis may leave their defined areas of operation if:

They carry the same passengers to and from their destinations or if

the taxi returns empty.

6. The vehicle must be marked in the prescribed manner.

7. The vehicle that was approved for the operations shall not be altered without the Gauteng Provincial Regulatory Entity's approval.

8. A metered taxi may be operated at a fare not determined by the meter if the fare for the particular journey is agreed before the journey begins.

9. The authority and conditions contained herein may be reviewed at any time.

NOTE: THESE CONDITIONS MUST BE DISPLAYED WITHIN THE VEHICLE AT ALL TIMES.

- GPBRCMETTT(1205BB1205BB00207005)The conveyance: Metered taxi service.

National Route code:

Board route code:

Destination: To any where in the Republic of South Africa. (This must be in accordance with the application made before the Gauteng Provincial Regulatory Entity.).

Origin: The operator is allowed to start the journey from TURF ROAD AND TURF CLUB STREET IN ROSETTENVILLE (JHB METRO)

Description:

Time Tables: Not applicable

Service conditions imposed by the Gauteng Provincial Regulatory Entity:

1. This operating license is subject to all relevant provisions of the National Land Transport Act 05 of 2009, the National Land Transport Regulations of 2009, the Regulations of Gauteng Public Transport Regulatory Entity of 2011, National Road Traffic Act 93 of 1996, Regulations in terms of the National Road Traffic Act, 1996 and all the by-laws relevant to the local authorities where the operator operates.

2. A valid certificate of fitness (COF) must be submitted to the Gauteng Provincial Regulatory Entity., on an annual basis, that is, one year from the date of issue.

3. The distinguishing mark issued with the operating licence must be displayed on the vehicle at all times in the manner prescribed.

4. The operator is allowed to operate a public transport service by means of a motor vehicle which is designed, or lawfully adapted, in compliance with the National Road Traffic Act, (Act No. 93 of 1996), to carry fewer than 7 seated persons, including the driver, where that vehicle:

(a) is available for hire by hailing, by telephone or otherwise;

(b) may stand for hire at a rank as defined above; and

(c) is equipped with a sealed meter calibrated to the specific vehicle in use, in good working order, for the purpose of determining the fare payable.

5. Metered taxis may leave their defined areas of operation if:

They carry the same passengers to and from their destinations or if

the taxi returns empty.

6. The vehicle must be marked in the prescribed manner.

7. The vehicle that was approved for the operations shall not be altered without the Gauteng Provincial Regulatory Entity's approval.

8. A metered taxi may be operated at a fare not determined by the meter if the fare for the particular journey is agreed before the journey begins.

9. The authority and conditions contained herein may be reviewed at any time.

NOTE: THESE CONDITIONS MUST BE DISPLAYED WITHIN THE VEHICLE AT ALL TIMES.

1) AOGPGP01264 5	09 2) L.F. MATHYE 5210130621089	3) NO 3 ELEVENTH AVENUE, MARAISBURG, JHB, 2001
4) not available	New OL	5) 1 x 15 (Seating)
6)		Gazette Number: nmbjhb414 (05 Feb 2019)
7.1.) Proposed List	t of Routes	
7.1.1.) Charter ser	vice	
GPBRCCI National R	HARTER(12059J12059J00204008)The conv Route code:	Johannesburg Other (Johannesburg South) (Destination) - veyance: Charter type service.
within the Origin: Fro Descriptio within the	n: To points with a common destination with province of Gauteng. om points situated within the Province of Gau n: Trips must be between points situated wit	in the boundaries of the Republic of South Africa and back to points uteng. thin the Province of Gauteng to points with a common destination and transporting the same group back to the starting points within
	es: Pre-arranged trips.	
1) AOGPGP01264 6	09 2) THUTHUKANI INNOCENT DLOMO 8101105670085	3) 43 EDITHCAVEL STREET, HILLBROW, JHB, 2001
 4) not available 6) 	New OL	5) 1 x 4 (Seating) Gazette Number: nmbjhb414 (05 Feb 2019)
,	of Poutoo	
7.1.) Proposed List 7.1.1.) Metered ta:		
WITHIN T	HE BOUNDATIES OF RSA - GPBRCMETD	H CAVEL & ESSELEN STREET, HILLBROW, 2001 TO POINTS ILOMOT(GPGPBRCMETDLO0306134)FROM ROYAL LODGE 03, 001 TO POINTS WITHIN THE BOUNDATIES OF RSA
1) AOGPGP01264 2	11 2) KAY MHLANGA 7708065662083	3) 17245 MARITHINUS SMUTS STREET, DIEPKLOOF ZONE 4, SOWETO, 1868
 not available 6) 	New OL	5) 1 x 4 (Seating) Gazette Number: nmbjhb414 (05 Feb 2019)
7.1.) Proposed List 7.1.1.) Metered ta:		
7.1.1.1. Area of Op within the	peration - From 17245 Marthinus Smuts Stre	eet, Diepkloof Zone 4, Soweto (JHB MUNICIPALITY) to points GAKAY(GPGPBRCMETMHL0304685)From 17245 Marthinus Smuts Y) to points within the boundaries of RSA.
1) AOGPGP01264 5	11 2) RISHAAD MOOSA 8311245247088	3) 50 3RD AVENUE, MAYFAIR, JHB, 2092
4) not available 6)	New OL	5) 1 x 4 (Seating) Gazette Number: nmbjhb414 (05 Feb 2019)
7.1.) Proposed List 7.1.1.) Metered ta:		
BOUNDA	RIES OF THE REPUBLIC OF SOUTH AFRI D AVENUE MAYFAIR (JOHANNESBURG)	FAIR (JOHANNESBURG) TO POINTS WITHIN THE CA - GPBRCMETMOOSAR(GPGPBRCMETMOO0286551)FROM TO POINTS WITHIN THE BOUNDARIES OF THE REPUBLIC OF
1) AOGPGP01264 7	11 2) RISHAAD MOOSA 8311245247088	3) 50 3RD AVENUE, MAYFAIR, JHB, 2092
4) not available	New OL	5) 1 x 4 (Seating)
6)		Gazette Number: nmbjhb414 (05 Feb 2019)
		30

7.1.) Proposed List of Routes

7.1.1.) Metered taxi

7.1.1.1. Area of Operation - FROM NO 50 3RD AVENUE MAYFAIR (JOHANNESBURG) TO POINTS WITHIN THE BOUNDARIES OF THE REPUBLIC OF SOUTH AFRICA - GPBRCMETMOOSAR(GPGPBRCMETMOO0286551)FROM NO 50 3RD AVENUE MAYFAIR (JOHANNESBURG) TO POINTS WITHIN THE BOUNDARIES OF THE REPUBLIC OF SOUTH AFRICA

1) AOGPGP0126411 2) RISHAAD MOOSA 8311245247088	3) 50 3RD AVENUE, MAYFAIR, JHB, 2092
4) not available New OL6)	5) 1 x 4 (Seating) Gazette Number: nmbjhb414 (05 Feb 2019)
7.1.) Proposed List of Routes7.1.1.) Metered taxi	
	AYFAIR (JOHANNESBURG) TO POINTS WITHIN THE RICA - GPBRCMETMOOSAR(GPGPBRCMETMOO0286551)FROM 5) TO POINTS WITHIN THE BOUNDARIES OF THE REPUBLIC OF
1) AOGPGP0126411 2) SIPHAMANDLA NQAMBULE 9 8802255896087	3) 10606 MMASICHABA STREET, KAGISO EXT 6, ROODEPOORT, 1754
4) not available New OL6)	5) 1 x 4 (Seating) Gazette Number: nmbjhb414 (05 Feb 2019)
7.1.) Proposed List of Routes7.1.1.) Metered taxi	
7.1.1.1. Area of Operation - FROM 10606 MASICHARA STF BOUNDARIES OF RSA - GPBRCMETNQAMB(GPC 6, KAGISO, 1754 TO POINTS WITHIN THE BOUND	GPBRCMETNQA0306146)FROM 10606 MASICHARA STREET, EXT
1) AOGPGP0126413 2) J Mathebula 6705030269086	 27 RONDEBOSCH STR, CRYSTAL PARK, BENONI, 1520 Benoni Taxi Association
4) not available New OL6)	5) 1 x 15 (Seating) Gazette Number: nmbjhb414 (05 Feb 2019)
7.1.) Proposed List of Routes7.1.1.) Minibus taxi-type service	
ROAD, TURN LEFT INTO LIVERPOOL ROAD, TUR	NA TAXI RANK (Destination) - BENONI STATION TAXI RANK LOAD,TURN LEFT INTO LURTON N RIGHT INTO HAPUR AVENUE,TURN LEFT INTO BUNYAN D TURN LEFT INTO PUTFONTEIN ROAD DROP OFF AND

STREET, TURN RIGHT INTO N12, OFF-RAMP AND TURN LEFT INTO PUTFONTEIN ROAD DROP OFF AND LOAD, TURN LEFT INTO R51 DROP OFF AND LOAD, PROCEED STRAIGHT INTO DURANT ROAD DROP OFF AND LOAD, PROCEED STRAIGHT INTO MORGAN TEBATABA ROAD DROP OFF AND LOAD, PROCEED STRAIGHT INTO BARCELONA TAXI RANK DROP OFF AND LOAD AND RETURN BACK SAME ROUTE TO BENONI STATION TAXI RANK,

7.1.1.2. DAVEYTON MAIN TAXI RANK (Origin), Graskop (Graskop) (Destination) -GPEMM(BTALD)0159(1001K08200XO10225148)FROM DAVEYTON TAXI RANK TO MATIBIDI TAXI RANK.

FORWARD JOURNEY:

FROM DAVEYTON MAIN TAXI RANK, DAVEYTON, DISTRICT BENONI IN EKURHULENI METROPOLITAN MUNICIPALITY AT GAUTENG PROVINCE, PROCEED TO HEALD STREET, TURN LEFT INTO KINGSWAY AND CONTINUE WITH KINGSWAY TO THE R22 ON-RAMP. PROCEED ALONG THE R22 TO WITBANK WHERE THE R22 BECOMES THE N4. CONTINUE ON THE N4 VIA MIDDLEBURG TO BELFAST. AT BELFAST TURN ONTO THE R540 TO LYDENBURG AT LYDENBURG TURN ONTO THE R36 AND TRAVEL VIA OHRIGSTAD TO MOGABA WHERETHE VEHILCE WILL TURN ONTO R532 AND TRAVEL TO 96 MATIBIDI LOCATION, SITUATED ON ELANDSFONTEIN 435, DISTRUCT PLIGRIMS REST IN MPUMALANGA PROVINCE. **RETURN JOURNEY:**

FROM 96 MATIBIDI LOCATION, SITUATED ON ELANDSFONTEIN 435 DISTRICT PILGRIMS REST, THE VEHICLE WILL TRAVEL ALONG R532 TO MOGABA AND THEN TURN ONTO THE R36 AND TRAVEL VIA OHRIGSTAD TO LYDENBURG AT LYDENBURG THE VEHICLE WILL TURN ONTO THE R540 AND TRAVEL TO BELFAST AT BELFAST CONTINUE ON THE N4 VIA MIDDLEBURG PROCEED ALONG N4 TO WITBANK WHERE THE N4 BECOMES THE R22 TAKE THE R22 OFF-RAMP AND TRAVEL TO KINGSWAY AND CONTINUE WITH KINGSWAY TURNING RIGHT INTO HEALD STREET AND PROCEED TO DAVEYTON MAIN TAXI RANK, DAVEYTON DISTRICT BENONI AT EKURHULENI METROPOLITAN MUNICIPALITY IN GAUTENG PROVINCE.

- 7.1.1.3. DAVEYTON CENTRAL TAXI RANK (Origin), ETWATWA EAST LASVEGAS TAXI RANK (Destination) -GPEMMBTA0158(1000P61001JI00051307)FROM DAVEYTON MAIN TAXI RANK LOAD, TURN LEFT INTO EISELEN STREET,TURN RIGHT INTO EISELEN STREET,TURN LEFT INTO KOPPIE MOTIBANG STREET DROP OFF AND LOAD,PROCEED STRAIGHT INTO LONDON CITY STREET DROP OFF AND LOAD,TURN LEFT INTO NGUNGUNYANE STREET DROP OFF AND LOD,TURN RIGHT ITO EMPILWENI STREET DROP OFF AND LOAD,PROCEED STRAIGHT INTO STATION STREET DROP OFF AND LOAD,TURN LEFT INTO BROP OFF AND LOAD,TURN LEFT INTO CHRIS HANI DRIVE DROP OFF AND LOAD, TURN RIGHT INTO MADIKIZELA ROAD DROP OFF AND LOAD,TURN RIGHT INTO GUINEA FOUL STREET DROP OFF AND LOAD,PROCEED STRAIGHT INTO MAIN STREET DROP OFF AND LOAD,TURN LEFT INTO MADIKIZELA ROAD DROP OFF AND LOAD,TURN RIGHT INTO GUINEA FOUL STREET DROP OFF AND LOAD,PROCEED STRAIGHT INTO MAIN STREET DROP OFF AND LOAD,TURN LEFT INTO EISELEN STREET DROP OFF AND LOAD TURN RIGHT INTO ETWATWA EAST (LASVEGAS) TAXI RANK DROP OFF AND LOAD AND RETURN BACK SAME ROUTE TO DAVEYTON MAIN TAXI RANK.
- 7.1.1.4. BENONI STATION TAXI RANK (Origin), Polokwane Indian Centre Taxi rank (Destination) -GPEMM(BTA-LD)0137(1000P150023G10198710)BENONI STATION TAXI RANK TO POLOKWANE TAXI RANK FROM BENONI STATION TAXI RANK LOAD,TURN RIGHT INTO LUTON ROAD,TURN LEFT INTO LIVERPOOL STREET,TURN RIGHT INTO HARPUR STREET,TURN LEFT INTO BUNYAN STREET,PROCEED STRAIGHT AND JOIN GREAT NORTH,TURN RIGHT INTO HIGH ROAD,PROCEED STRAIGHT AND JOIN R23,TURN RIGHT INTO R21,OFF RAMP INTO NI NORTH,TURN LEFT INTO R101,PROCEED STRAIGHT AND PASS NABOOMSPRUIT,POTGIETERRUS,PROCEED STRAIGHT WITH R101, PROCEED STRAIGHT INTO POLOKWANE TOWNLANDS,TURN RIGHT INTO POLOKWANE TAXI RANK DROP OFF AND LOAD AND RETURN BACK SAME ROUTE TO BENONI STATION TAXI RANK.
- 7.1.1.5. Benoni Taxi Rank (Origin), Leporogong(Lebowakgomo) (Lepelle-Nkumpi Rural) (Destination) -GPEMM(BTALD)0138B(1000XP520ALB10198777)FROM BENONI STATION TAXI RANK LOAD,ITURN LEFT INTO LUTON ROAD,TURN LEFT INTO LIVERPOOL ROAD, TURN RIGHT INTO HAPUR AVENUE,TURN LEFT INTO BUNYAN STREET,PROCEED STRAIGHT AND JOIN GREAT NORTH, TURN RIGHT INTO HIGH ROAD,TURN RIGHT INTO R21,OFF-RAMP AND TURN RIGHT INTO N1, OFF-RAMP AND TURN RIGHT INTO SETTLERS, PROCEED STRAIGHT AND PASS ROADTAN, ZEBEDIELA, GROOTHOEK, TURN RIGHT TO LEBOWA-KGOMO, HABAKUK CHIKOANE TAXI RANK DROP OFF AND LOAD AND RETURN BACK SAME ROUTE TO BENONI STATION TAXI RANK.
- 7.1.1.6. BENONI STATION TAXI RANK (Origin), Kwamhlanga (Kwamahlanga) (Destination) -GPEMM(BTALD)0101(1000P18201D610198778)FROM BENONI STATION TAXI RANK LOAD,PROCEED STRAIGHT INTO LUTON ROAD,TURN LEFT INTO LIVERPOOL ROAD,TURN RIGHT INTO HARPUR AVENUE,TURN RIGHT INTO VOORTREKKER STREET,TURN LEFT INTO RANGEVIEW ROAD,PROCEED STRAIGHT AND JOIN SNAKE ROAD,PROCEED STRAIGHT AND JOIN PRETORIA ROAD,PROCEED STRAIGHT AND JOIN R25,BAPSFONTEIN ROAD,TURN LEFT INTO R568,PROCEED STRAIGHT INTO EKANGALA DROP OFF ALONG THE ROUTE,PROCEED STRAIGHT INTO KWAMHLANGA DROP OFF ALONG THE ROUTE, PROCEED STRAIGHT AND TURN RIGHT INTO KWA MHLANGA TAXI RANK DROP OFF AND LOAD AND RETURN BACK SAME ROUTE TO BENONI STATION TAXI RANK.
- 7.1.1.7. Daveyton Central (Daveyton Central) (Origin), Umtata Main Rank (Destination) -GPEMM(BTALD)0120(1000P830014B10198779)FROM DAVEYTON CBD TAXI RANK LOAD, TURN RIGHT INTO EISELEN STREET, PROCEED STRAIGHT INTO HEALD STREET, TURN RIGHT INTO KINGSWAY ROAD, TURN LEFT INTO PAUL KRUGER ROAD R51, TURN RIGHT INTO N12, TURN LEFT INTO N1, TURN RIGHT INTO 12, PROCEED STRAIGHT AND PASS THE FOLLOWING TOWNS SASOL, KROONSTAD, VENTERSBURG,WYNBURG,BLOEMFONTEIN, RIEDERSBURG,SMITHFIELD,ROUXVILLE,PROCEED STRAIGHT INTO ALIWAL NORTH, DROP OFF,PROCEED STRAIGHT INTO JAMESTOWN DROP OFF,PROCEED STRAIGHT INTO DODRECHT DROP OFF,PROCEED STRAIGHT INTO INDWE DROP OFF, PROCEED STRAIGHT INTO ELLIOT DROP OFF, PROCEED STRAIGHT INTO CALA DROP OFF,PROCEED STRAIGHT INTO ENGCOBO, DROP OFF,PROCEED STRAIGHT INTO UMTATA EAGLES TEMPORARY ALLOCATED TAXI RANK, DROP OFF AND LOD AND RETURN BACK SAME ROUTE TO DAVEYTON CBD TAXI RANK.
- 7.1.1.8. Daveyton Central (Daveyton Central) (Origin), Umtata Main Rank (Destination) -GPEMM(BTALD)0120A1(1000P830014B10198780)FROM DAVEYTON CBD TAXI RANK LOAD, TURN RIGHT INTO EISELEN STREET, PROCEED STRAIGHT INTO HEADLD STREET, TURN RIGHT INTO KINGSWAY ROAD, TURN

LEFT INTO PAUL KRUGER ROAD R51,TURN RIGHT INTO N12, PROCEED STRAIGHT AND PASS HEIDELBURG,VILLIERS,WARDEN,HARRY SMITH,ESCOURT,MOOI RIVER,HOWICK,OFF RAMP INTO R99, TURN RIGHT INTO PIETERMARITZBURG,PROCEED STRAIGHT AINOD PASS THE FOLLWING TOWNS RICHMOND,IXOPO,DROP OFF,PROCEED STRAIGHT AINOT UM,ZIMKHULU TAXI RANK DROP OFF,PROCEED STRAIGHT INTO KOKSTAD, DROP OFF,PROCEED STRAIGHT INTO MOUNT AYLIFF, DROP OFF,PROCEED STRAIGHT INTO MOUNT FRERE, DROP OFF,PROCEED STRAIGHT INTO QUMBU DROP OFF,PROCEED STRAIGHT INTO TSOLO DROP OFF,PROCEED STRAIGHT AND TURN RIGHT INTO MADEIRA STREET INTO EAGLES STREET TEMPORARY ALLOCATED TAXI RANK AND RETUIRN BACK SAME ROUTE TO DAVEYTTON CBD TAXI RANK.

- 7.1.1.9. Daveyton Central (Daveyton Central) (Origin), Bushbuckridge (Bushbuckridge Rural) (Destination) -GPEMM(BTALD)0144(1000P8820AMP10198781)FROM DAVEYTON CBD TAXI RANK LOAD ,TURN RIGHT INTO EISELEN STREET,PROCEED STRAIGHT AND JOIN HEALD STREET, TURN RIGHT INTO KINGSWAY STREET, TURN LEFT INTO PAUL KRUGER ROAD R51, TURN LEFT INTO N12 WITBANK, PROCEED STRAIGHT AND JOIN N4,TURN LEFT INTO R40 WHITE RIVER,DROP OFF ALONG THE ROUTE,PROCEED STRAIGHT WITH R40 TO HAZYVIEW DROP OFF,PROCEED STRAIGHT INTO PAULIAN DRO OFF,PROCEED STRAIGHT WITH R40 TO BUSHBUCKRIDGE TAXI RANK DROP OFF AND LOAD AND RETURN BACK SAME ROUTE TO DAVEYTON CBD TAXI RANK.
- 7.1.1.1 BENONI STATION TAXI RANK (Origin), Jane Furse Taxi rank(Ngwaritsi) (Destination) -GPEMM(BTALD)0143(1000P15000ZM10198782)FROM BENONI STATION RAXI RANK LOAD TURN LEFT INOT LUTON ROAD TURN RIGHT INTO LIVERPOOL ROAD TURN LEFT IOHARPUR STREET TURN RIGHT INO VOORTREEKEER TURN LEFT IO SNAKE ROAD PROCEED STRAIGHT ADNJOIN PRETORIA ROAD PROCEED STRAIGHT INO BAPSFONTEIN R25 PROCEED STRAIGHT INTO BRONKHORSTSPRUIT PROCEES INO DENNILTON PROCEED STRAIGHT INO GROBLESDAL PROCEED INTO STRAIGHT INO MOTETEMA PROCEED STRAIGHT INO TEFELKOP PROCEED STRAIGHT INTO MOSTERLOOS PROCEED STRAIGHT INO VLEISBOOM (MALAITA) PROCEED STRAIGHT INO NEBO PROCEED STRAIGHT INO GLENCOWIE PROCEED STRAIGHT INTO JANE FURSE TAXI RANK DROP OFF AND LOAD AND RETURN BACK SME ROUTE TO BENONI STATION TAXI RANK. KRUGER ROAD R51 TURN LEFT INTO N12 WITBANK PROCEED STRAIGHT AND JOIN N4 TURN LEFT INTO R40 WHIT RIVER DROP OFF ALONG THE ROUTE PROCEED STRAIGHT WITH R40 TO RETURN BACK SAME ROUTE TO DAVEYTON CBD TAXI RANK.
- 7.1.1.1 Daveyton Central (Daveyton Central) (Origin), Burgersfort Taxi Rank (Destination) -GPEMM(BTALD)0147(1000P85000ZA10198850)FROM DAVEYTON CBD TAXI RANK LOAD ,TURN RIGHT INTO EISELEN STREET,PROCEED STRAIGHT AND JOIN HEALD STREET, TURN RIGHT INTO KINGSWAY STREET, TURN LEFT INTO PAUL KRUGER ROAD R51, TURN LEFT INTO N12 WITBANK, PROCEED STRAIGHT AND JOIN N4,PROCEED STRAIGHT AND PASS TOLL GATE,TURN LEFT INTO VAN DYKSDRIFT,TURN RIGHT INTO HOSPITAL ROAD,PROCEED STRAIGHT INTO CHURCH STREET,TURN RIGHT INTO COWAN NTULI STREET,TURN LEFT INTO MEYER STREET,PROCEED STRAIGHT INTO R555,PROCEED STRAIGHT AND PASS STEELPOORT, TURN RIGHT INTO R555,TURN LEFT INTO BURGESFORT TAXI RANK DROP OFF AND LOAD AND RETURN BACK SAME ROUTE TO DAVEYTON CBD TAXI RANK.
- 7.1.1.1 BENONI STATION TAXI RANK (Origin), Piet Retief (Piet Retief) (Destination) -GPEMM(BTALD)0141(1000P18201I410198861)FROM BENONI STATION TAXI RANK LOAD, TURN LEFT INTO LUTON ROAD, TURN RIGHT INTO LIVERPOOL ROAD, TURN LEFT INTO LANCASTER ROAD,TURN LEFT INTO R23,TURN RIGHT INTO MAIN REEF ROAD, TURN RIGHT INTO R51,TURN LEFT INTO FOURTH STREET,TURN LEFT INTO R29,ERMELO ROAD,PROCEED STRAIGHT AND PASS BETHAL N17,PROCEED STRAIGHT INTO ERMELLO R29,PROCEED STRAIGHT AND TURN RIGHT INTO PIET RETIEF ,TURN RIGHT INTO VOORTREKKER STREET INTO PIET RETIEF TAXI RANK DROP OFF AND LOAD AND RETURN BACK SAME ROUTE TO BENONI STATION TAXI RANK.
- 7.1.1.1 DUNSWART STATION TAXI RANK (Origin), Dennilton (Greater Groblersdal Rural) (Destination) -GPEMM(BTALD)0145(1001JS5200UX10198863)FROM DUNSWART STATION TAXI RANK LOAD, TURN LEFT INTO COMMISIONER STREET,TURN RIGHT INTO MAIN REEF,PROCEED STRAIGHT INTO PRINCESS, PROCEED STRAIGHT AND JOIN NEW MODDER ROAD,TURN LEFT INTO SNAKE ROAD,INTO PRETORIA ROAD, PROCEED STRAIGHT INTO R25 (BAPSFONTEIN),PROCEED STRAIGHT AND PASS BRONKHORSTPRUIT,PROCEED STRAIGHT AND PASS VERENA DROP OFF ALONG THE ROUTE,PROCEED STRAIGHT INTO DENNILTON, TURN RIGHT INTO DENNILTON TAXI RANK DROP OFF AND LOAD AND RETURN SAME ROUTE TO DUNSWART STATION AXI RANK.
- 7.1.1.1 DUNSWART STATION TAXI RANK (Origin), SIYABUSWA TAXI RANK (Destination) -GPEMM(BTALD)0166(1001JS10024O10198864)FROM DUNSWART STATION TAXI RANK LOAD, TURN LEFT COMMISSIONER STREET, TURN RIGHT INTO MAIN REEF ROAD PROCEED STRAIGHT AND JOIN PRINCESS AVENUE, PROCEED STRAIGHT AND JOIN NEW MODDER ROAD,TURN LEFT INTO SNAKE ROAD,PROCEED

STRAIGHT AND JOIN PRETORIA ROAD, PROCEED STRAIGHT AND JOIN BAPSFONTAIN R25, TURN LEFT INTO EKANDUSTRIA R568,PROCEED STRAIGHT AND PASS KWA-MHLANGA, PROCEED STRAIGHT AND PASS VAALBANK TURN RIGHT INTO MAPHOHLA INTO SIYABUSWA TAXI RANK DROP OFF AND LOAD AND RETURN BACK SAME ROUTE TO DUNSWART STATION TAXI RANK.

- 7.1.1.1 BENONI STATION TAXI RANK (Origin), Groblersdal (Groblersdal) (Destination) -GPEMM(BTALD)0169(1000P15201NM10198865)FROM BENONI STATION TAXI RANK LOAD, TURN LEFT INTO LUTON ROAD, TURN LEFT INTO LIVERPOOL ROAD, TURN RIGHT INTO HARPUR AVENUE, TURN RIGHT INTO VOORTREKKER STREET, TURN LEFT INTO R23, PROCEED STRAIGHT AND JOIN SNAKE ROAD, PROCEED STRAIGHT AND JOIN PRETORIA ROAD R25 (BAPSFONTEIN), PROCEED STRAIGHT AND PASS BRONKHORSPRUIT, PAS VERENA, PROCEED STRAIGHT AND PASS DENNILTON .TURNRIGHTITNO R25, PROCEED STRAIGHT AND JOIN VAN RIEBEECK STREET, TURN RIGHT INTO VOORTREKKER STREET, TURN LEFT INTO KLIP STREET INTO GROBLERSDAL TAXI RANK DROP OFF AND LOAD AND RETURN BACK SAME ROUTE TO BENONI STATION TAXI RANK.
- 7.1.1.1 BENONI STATION TAXI RANK (Origin), Vryheid Taxi Rank (Destination) -GPEMM(BTALD)1133(1000P12001A410198868)BENONI STATION TAXI RANK VRYHEID TAXI RANK FROM BENONI STATION TAXI RANK LOAD, TURN RIGHT INTO LUTON ROAD, TURN RIGHT INTO LIVERPOOL STREET, TURN LEFT INTO LANCASTER ROAD, TURN RIGHT INTO R23 HEIDELBURG ROAD, TURN LEFT INTO N3, TURN LEFT INTO WALTER SISULU DRIVE, TURN LEFT INTO DR. NELSON MANDELA DRIVE, RETURN BACK TO R23, PROCEED STRAIGHT INTO DAN PIENAAR STREET IN VOLKRUST, TURN LEFT INTO JOUBERT STREET, TURN RIGHT INTO LAINGSNEK STREET, PROCEED STRAIGHT INTO N11, PROCEED STRAIGHT AND TURN RIGHT INTO ALLEN STREET IN NEW CASTLE, INTO NEWCASTLE TAXI RANK DROP OFF, TURN LEFT INTO ALLEN STREET, PROCEED STRAIGHT AND JOIN N11, PROCEED STRAIGHT AND TURN LEFT INTO ALLEN STREET, PROCEED STRAIGHT INTO KARREL LANDMAN STREET, TURN LEFT INTO VICTORIA STREET, INTO DUNDEE TAXI RANK DROP OFF, PROCEED STRAIGHT INTO R34, PROCEED STRAIGHT AND PASS KNGSLEY, BLOODRIVER, PROCEED STRAIGHT INTO CHURH STREET, TURNLEFT INTO VRYHEID TAXI RANK DROP OFF AND LOAD AND RETURN BACK SAME ROUTE TO BENONI STATION TAXI RANK.
- 7.1.1.1 DAVEYTON CENTRAL TAXI RANK (Origin), Ermelo (Ermelo) (Destination) -GPEMM(BTALD)0140(1001JU82026010198869)FROM DAVEYTON CBD TAXI RANK LOAD,TURN RIGHT INTO EISELEN STREET,PROCEED STRAIGHT AND JOIN HEALD STREET, TURN RIGHT KINGSWAY ROAD, TURN LEFT INTO PAUL KRUGER ROAD R51,TURN LEFT INTO FOURTH STREET, TURN LEFT INTO ERMELO ROAD R29 ,PROCEED STRAIGHT AND PASS BETHAL N17 ,PROCEED STRAIGHT AND TURN RIGHT INTO ERMELO TAXI RANK DROP OFF AND LOAD AND RETURN BACK SAME ROUTE TO DAVEYTON CBD TAXI RANK.
- 7.1.1.1 DAVEYTON CENTRAL TAXI RANK (Origin), KING WILLIAMSTOWN TAXI RANK (Destination) -GPEMM(BTALD)1121(1001JU10024Q00198871)FROM DAVEYTON CBD TAXI RANK LOAD,TURN RIGHT INTO EISELEN STREET, PROCEED STRAIGHT INTO HEADLD STREET,TURN RIGHT INTO KINGSWAY ROAD,TURN LEFT INTO PAUL KRUGER ROAD R51, TURN LEFT INTO N1, TURN RIGHT INTO 12, PROCEED STRAIGHT AND PASS THE FOLLOWING TOWNS :SASOL, KROONSTAD, VENTERSBURG,WYNBURG,BLOEMFONTEIN, RIEDERSBURG,SMITHFIELD,ROUXVILLE,PROCEED STRAIGHT INTO ALIWAL NORTH, DROP OFF,PROCEED STRAIGHT INTO JAMESTOWN DROP OFF,PROCEED STRAIGHT INTO ALIWAL NORTH, DROP OFF,PROCEED STRAIGHT INTO CATHCART DROP OFF,PROCEED STRAIGHT INTO STUTTERHEIM DROP OFF,PROCEED STRAIGHT AND TURN RIGHT INTO R46,PROCEED STRAIGHT INTO KING WILLIAM STOWN, INTO KING WILLIAMSTOWN TAXI RANK DROP OFF AND LOAD AND RETURN BACK SAME ROUTE TO DAVEYTON CBD TAXI RANK.
- 7.1.1.1 BARCELONA TAXI RANK & ETWATWA WEST TAXI RANK (Origin), HOSPITAL ROAD TAXI RANK (FARAMEYER) (Destination) - GPEMMBTA0105A1(1000PD1000KP00051275)FROM BARCELONA TAXI RANK LOAD,PROCEED STRAIGHT INTO ETWATWA WEST TAXI RANK LOAD,PROCEED STRAIGHT INTO KOPIE MOTEBANG AVENUE,TURN RIGHT INTO HOLLFONTEIN ROAD,TURN RIGHT INTO N12,OFF RAMP INTO TOM JONES,TURN RIGHT INTO GREAT NORTH ROAD,TURN LEFT INTO MAIN STREET,TURN RIGHT INTO BAYLEY STREET,PROCEED STRAIGHT INTO SOUTHY STREET,PROCEED STRAIGHT INTO KEI ROAD,TURN LEFT INTO HOSPITAL ROAD TAXI RANK DROP OFF AND LOAD AND RETURN BACK SAME ROUTE TO THWATHWA EAST LASVEGAS TAXI RANK.
- 7.1.1.2 ETWATWA EAST LASVEGAS TAXI RANK (Origin), HOSPITAL ROAD TAXI RANK (NORTHMEAD) (Destination) -GPEMMBTA0106(1001JI1000KP00051276)FROM ETWATWA EAST LASVEGAS TAXI RANK LOAD,PROCEED STRAIGHT INTO EISELEN STREET, TURN RIGHT INTO MADIKIZELA STREET,TURN RIGHT INTO HOLLFONTEIN ROAD TURN RIGHT INTO N12,OFF RAMP INTO SNAKE ROAD ,TURN RIGHT INTO PRETORIA ROAD,TURN LEFT INTO 11TH STREET,TURN RIGHT INTO O'LLERYMEIL STREET DROP- OFF AND LOAD,PROCEED STRAIGHT INTO STOCKROS STREET,DROP OFF AND LOAD,PROCEED STRAIGHT INTO HANNEKOM STREET DROP OFF AND LOAD ALONG THE ROUTE,PROCEED STRAIGHT INTO OAKS STREET DROP OFF AND LOAD ALONG THE ROUTE,PROCEED STRAIGHT INTO GREAT NORTH ROAD DROP OFF ALONG THE ROUTE,PROCEED STRAIGHT

INTO HOSPITAL ROAD DROP OFF, PROCEED STRAIGHT INTO WEBB STREET DROP OFF, PROCEED STRAIGHT INTO HOSPITAL ROAD TAXI RANK DROP OFF AND LOAD AND RETURN BACK SAME ROUTE TO ETWATWA EAST LASVEGAS TAXI RANK.

- 7.1.1.2 ETWATWA WEST TAXI RANK (Origin), HOSPITAL ROAD TAXI RANK (NORTHMEAD) (Destination) -GPEMMBTA0106A1(1001JI1000KP00051277)FROM BARCELONA TAXI RANK LOAD,PROCEED STRAIGHT INTO ETWATWA WEST TAXI RANK LOAD,PROCEED STRAIGHT INTO KOPIE MOTEBANG AVENUE,TURN RIGHT INTO HOLLFONTEIN ROAD,TURN RIGHT INTO N12,OFF RAMP INTO SNAKE ROAD,TURN RIGHT INTO PRETORIA ROAD,TURN LEFT INTO 11TH STREET,TURN RIGHT INTO O'LLERYMEIL STREET DROP- OFF AND LOAD,PROCEED STRAIGHT INTO STOCKROS STREET,DROP OFF AND LOAD,PROCEED STRAIGHT INTO HANNEKOM STREET DROP OFF AND LOAD ALONG THE ROUTE,PROCEED STRAIGHT INTO OAKS STREET DROP OFF AND LOAD ALONG THE ROUTE,PROCEED STRAIGHT INTO OFF ALONG THE ROUTE,PROCEED STRAIGHT INTO HOSPITAL ROAD DROP OFF,PROCEED STRAIGHT INTO WEBB STREET DROP OFF,PROCEED STRAIGHT INTO HOSPITAL ROAD TAXI RANK DROP OFF AND LOAD AND RETURN BACK SAME ROUTE TO ETWATWA WEST TAXI RANK.
- 7.1.1.2 ETWATWA EAST LASVEGAS TAXI RANK (Origin), DUNSWART STATION TAXI RANK (Destination) -GPEMMBTA0107(1001JI1000J200051278)FROM ETWATWA EAST LASVEGAS TAXI RANK LOAD,PROCEED STRAIGHT INTO EISELEN STREET,TURN RIGHT INTO MADIKIZELA STREET ,PROCEED STRAIGHT AND TURN RIGHT INTO HOLLFONTEIN ROAD,TURN RIGHT INTO N12,OFF RAMP INTO ATLAS ROAD,TURN RIGHT INTO COMMISIONER STREET,PROCEED STRAIGHT INTO DUNSWARD STATION TAXI RANK DROP OFF AND LOAD AND RETURN BACK SAME ROUTE TO THWATHWA EAST LASVEGAS TAXI RANK.
- 7.1.1.2 ETWATWA WEST TAXI RANK (Origin), DUNSWART STATION TAXI RANK (Destination) -GPEMMBTA0107A1(1001JI1000J300051279)FROM BARCELONA TAXI RANK LOAD,PROCEED STRAIGHT INTO TWATWA WEST TAXI RANK LOAD,PROCEED STRAIGHT INTO KOPIE MOTEBANG AVENUE,TURN RIGHT INTO HOLLFONTEIN ROAD,TURN RIGHT INTO N12,OFF RAMP INTO ATLAS ROAD, TURN RIGHT INTO COMMISIONER STREET,PROCEED STRAIGHT INTO DUNSWARD STATION TAXI RANK DROP OFF AND LOAD AND RETURN BACK SAME ROUTE TO TWATWA WEST TAXI RANK.
- 7.1.1.2 DAVEYTON CENTRAL TAXI RANK (Origin), FARAMEYER HOSPITAL ROAD TAXI RANK (Destination) -GPEMMBTA0108(1000P81000KP00051280)FROM DAVEYTON CENTRAL TAXI RANK LOAD,PROCEED STRAIGHT INTO TURTON STREET,PROCEED STRAIGHT AND JOIN LURRIE ROAD,TURN LEFT INTO KERK STREET,PROCEED STRAIGHT INTO KINGSWAY ROAD, TURN RIGHT INTO PUTFONTEIN, PROCEED STRAIGHT INTO N12,TURN LEFT INTO TOM JONES STREET,TURN RIGHT INTO GREAT NORTH ROAD,TURN LEFT INTO MAIN ROAD,TURN RIGHT INTO BAILEY ROAD,PROCEED STRAIGHT AND JOIN MERCURY STREET,TURN RIGHT INTO SOUTHY STREET,PROCEED STRAIGHT INTO KEI STREET,PROCEED STRAIGHT INTO HOSPITAL ROAD TURN LEFT INTO HOSPITAL TAXI RANK DROP OFF AND LOAD AND RETURN BACK SAME ROUTE TO DAVEYTON CENTRAL TAXI RANK.
- 7.1.1.2 LAKESIDE TAXI RANK (Lake Side Mall) (Origin), NORTHMEAD TAXI RANK (Destination) -GPEMMBTA0109(1000P21000J400051281)FROM BENONI LAKESIDE TAXI RANK LOAD, PROCEED STRAIGHT INTO KEMPSTON STREET, TURN RIGHT INTO VOORTREKKER STREET, PROCEED STRAIGHT AND JOIN SEVENTH STREET, TURN RIGHT INTO WEBB STREET, PROCEED STRAIGHT AND JOIN HANNEKOM STREET, TURN LEFT INTO OAK STREET, PROCEED STRAIGHT AND JOIN BENONI ROAD, TURN RIGHT INTO QUEENSBERRY STREET DROP OFF AND LOAD, TURN LEFT AND TURN RIGHT INTO HIGH ROAD, PROCEED STRAIGHT INTO GREAT NORTH ROAD DROP OFF AND LOAD, TURN RIGHT INTO BAILEY STREET DROP OFF AND LOAD, PROCEED STRAIGHT INTO STOCKROSS STREET, PROCEED STRAIGHT INTO NORTHMEAD TAXI RANK DROP OFF AND LOAD AND RETURN BACK SAME ROUTE BACK TO BENONI LAKESIDE TAXI RANK.
- 7.1.1.2 LAKESIDE TAXI RANK (Lake Side Mall) (Origin), FOURWAY STOP BP GARAGE TEMPORARY ALLOCATED TAXI RANK (BAPSFONTEIN) (Destination) - GPEMMBTA0110(1000P21000P800051282)FROM BENONI LAKESIDE TAXI RANK LOAD, TURN RIGHT INTO VOORTREKKER STREET, PROCEED AND JOIN SEVENTH STREET, TURN RIGHT INTO FIFTH STREET, TURN LEFT INTO PRETORIA ROAD, PROCEED STRAIGHT INTO BAPSFONTEIN FOURWAY STOP BP GARAGE TEMPORARY ALLOCATED TAXI RANK DROP OFF AND LOAD AND RETURN BACK SAME ROUTE TO BENONI LAKESIDE TAXI RANK.
- 7.1.1.2 ETWATWA WEST TAXI RANK (Origin), BENONI TRAFFIC CIRCLE CORNER OF LIVERPOOL, BIRNMINGHAM & READING STREET (Destination) GPEMMBTA0116A1(1001JI1000XP00051288)FROM BARCELONA TAXI RANK LOAD,PROCEED STRAIGHT INTO ETWATWA WEST TAXI RANK LOAD,PROCEED STRAIGHT INTO KOPIE MOTEBANG AVENUE,TURN RIGHT INTO HOLLFONTEIN ROAD,TURN RIGHT INTO N12,OFF RAMP INTO TOM JONES,TURN RIGHT INTO HARPUR STREET DROP OFF AND LOAD,TURN LEFT INTO LIVERPOOL STREET DROP OFF AND LOAD ,TURN LEFT INTO BIRMINGHAM ROAD DROP OFF AND LOAD,PROCEED STRAIGHT INTO BIRMINGHAM ROAD DROP OFF AND LOAD,PROCEED STRAIGHT INTO TRAFFIC CIRCLE AT BIRMINGHAM,LIVERPOOL AND READING STREET DROP OFF AND LOAD AND RETURN BACK SAME ROUTE TO ETWATWA WEST TAXI RANK.
- 7.1.1.2 ETWATWA WEST TAXI RANK (Origin), BENONI TRAFFIC CIRCLE CORNER OF LIVERPOOL, BIRNMINGHAM & 35

READING STREET (Destination) - GPEMMBTA0116A2(1001JI1000XP00051289)FROM BARCELONA TAXI RANK LOAD,PROCEED STRAIGHT INTO ETWATWA WEST TAXI RANK LOAD,PROCEED STRAIGHT INTO KOPIE MOTEBANG AVENUE,TURN RIGHT INTO HOLLFONTEIN ROAD,TURN RIGHT INTO N12,OFF RAMP INTO SNAKE ROAD,TURN RIGHT INTO NEW MODDER ROAD,PROCEED STRAIGHT AND JOIN AMPHILL ROAD DROP OFF AND LOAD, TURN LEFT INTO KIMBOLTON ROAD DROP OFF AND LOAD,PROCEED STRAIGHT AND JOIN LIVERPOOL ROAD,TURN RIGHT INTO LURTON ROAD DROP OFF AND LOAD,TURN LEFT INTO BIRMINGHAM ROAD DROP OFF AND LOAD,PROCEED STRAIGHT INTO TRAFFIC CIRCLE AT BIRMINGHAM,LIVERPOOL AND READING STREET DROP OFF AND LOAD AND RETURN BACK SAME ROUTE TO ETWATWA WEST TAXI RANK.

- 7.1.1.2 LAS VEGAS TAXI RANK (ETWATWA) (Origin), ATLAS TAXI RANK (Destination) -GPEMMBTA0135(1000PE1205LI00051298)FROM LASVEGAS TAXI RANK(ETWATWA) LOAD, TURN LEFT INTO EISELEN STREET, TURN RIGHT INTO MADIKIZELA STREET, TURN RIGHT INTO HOLLFONTEIN ROAD, TURN RIGHT INTO N12, OFF RAMP AND TURN RIGHT INTO ATLAS ROAD DROP OFF AND LOAD, TURN RIGHT INTO FINCH ROAD, TURN LEFT INTO FINCH ROADAT ATLAS TAXI RANK DROP OFF AND LOAD AND RETURN BACK SAME ROUTE TO LASVEGAS TAXI RANK(ETWATWA).
- 7.1.1.3 SEYISO & EISELEN STREET TEMPORARY ALLOCATED TAXI RANK (DAVEYTON) (Origin), BENONI TRAFFIC CIRCLE CORNER OF LIVERPOOL, BIRNMINGHAM & READING STREET (Destination) GPEMMBTA0104(1000P81000XP00051273)FROM SEYISO & EISELEN TEMPORARY ALLOCATED TAXI RANK LOAD, TURN RIGHT INTO MOCKE STREET, TURN RIGHT5 INTO EISELEN STREET, PROCEED STRAIGHT INTO HEALD STREET, PROCEED STRAIGHT INTO DAVEYTON ROAD, TURN RIGHT INTO NEW MODDER ROAD, TURN RIGHT INTO AMPHILL AVENUE DROP OFF AND LOAD ALONG THE ROUTE, PROCEED STRAIGHT INTO KIMBOLTON ROAD DROP OFF ANHD LOAD ALONG THE ROUTE, PROCEED STRAIGHT INTO LUVERPOOL ROAD, TURN RIGHT INTO LUTON ROAD DROP OFF AND LOAD ALONG THE ROUTE, PROCEED STRAIGHT AND TURN LEFT INTO LUTON ROAD DROP OFF AND LOAD ALONG THE ROUTE, PROCEED STRAIGHT AND TURN LEFT INTO BIRMINGHAM ROAD DROP OFF AND LOAD ALONG THE ROUTE PROCEED STRAIGHT AND TURN LEFT INTO BIRMINGHAM ROAD DROP OFF AND LOAD ALONG THE ROUTE DROP OFF AND TURN LEFT INTO BIRMINGHAM ROAD DROP OFF AND LOAD ALONG THE ROUTE DROP OFF AND LOAD AND RETRUN BACK SAME ROUTE TO SEYISO & EISELEN TEMPORARY ALLOCATED TAXI RANK. ORIGIN & DESTINATION VISA VERSA???????
- 7.1.1.3 LAKESIDE TAXI RANK (Lake Side Mall) (Origin), SEYISO & EISELEN STREET TEMPORARY ALLOCATED TAXI RANK (DAVEYTON) (Destination) - GPEMMBTA0103A5(1000P21000P800051272)FROM TEMPORARY ALLOCATED TAXI RANK NEXT TO LAKESIDE MALL IN BENONI LOAD,TURN RIGHT INTO VOORTREKKER STREET,PROCEED STRAIGHT AND JOIN 7TH STREET,TURN RIGHT INTO 5TH STREET,TURN LEFT INTO 2ND STREET DROP OFF AND LOAD,TURN RIGHT INTO ELEVENTH STREET DROP OFF AND LOAD,TURN LEFT INTO PRETORIA ROAD DROP OFF AND LOAD,TURN RIGHT INTO SPRINGS ROAD R51 DROP OFF AND LOAD,TURN RIGHT INTO CONCOURT STREET/SENTRAST STREET DROP OFF AND LOAD,TURN LEFT INTO TOTIUS STREET DROP OFF AND LOAD,TURN RIGHT AND JOIN SPRINGS ROAD DROP OFFAND LOAD,TURN RIGHT INTO KINGS WAY ROAD DROP OFF AND LOAD,TURN LEFT INTO HEALD STREET, DROP OFF AND LOAD,TURN RIGHT INTO KINGSWAY ROAD DROP OFF AND LOAD,TURN LEFT INTO HEALD STREET, DROP OFF AND LOAD AND PROCEED STRAIGHT INTO VARIOUS ALTERNATIVES,DROP OFF AND LOAD AND RETURN BACK TO LAKESIDE TAXI RANK.
- 7.1.1.3 BARCELONA TAXI RANK (Origin), RYNFIELD TEMPORARY ALLOCATED TAXI RANK (Destination) -GPEMMBTA0155(1000PD1203E900051305)FROM BARCELONA TAXI RANK LOAD, PROCEED STRAIGHT INTO MORGAN MTEBATEBA ROAD, PROCEED STRAIGHT INTO DURANT ROAD, PROCEED STRAIGHT INTO SPRINGS ROAD DROP OFF AND LOAD, TURN LEFT INTO PRETORIA ROAD DROP OFF AND LOAD, PROCEED STRAIGHT INTO HASSIE PARK IN RYNFIELD DROP OFF AND LOAD AND RETURN BACK SAME ROUTE TO BARCELONA TAXI RANK.
- 7.1.1.3 DAVEYTON MAIN TAXI RANK (Origin), PRETORIA LONG DISTANCE TAX RANK (Destination) -GPEMMBTA0156(1000P81001FJ10051306)FROM DAVEYTON TAXI RANK LOAD,PROCEED STRAIGHT INTO EISELEN STREET,TURN LEFT INTO TURTON STREET,PROCEED STRAIGHT INTO LURRIE ROAD,TURN RIGHT INTO KERK STREET,TURN LEFT INTO GELDENHUIS STREET R32,PROCEED STRAIGHT INTO BIRCH ROAD,PROCEED STRAIGHT AND JOIN ELMA ROAD,PROCEED STRAIGHT AND JOIN THIRD STREET,TURN RIGHT INTO R23,TURN RIGHT INTO R21,PROCEED STRAIGHT INTO MANDELA DRIVE,TURN LEFT INTO BOSMAN STREET,PROCEED STRAIGHT INTO PRETORIA LONG DISTANCE TAXI RANK DROP OFF AND LOAD,AND RETURN BACK SAME ROUTE TO DAVEYTON TAXI RANK.
- 7.1.1.3 LAKESIDE TAXI RANK (Lake Side Mall) (Origin), SEYISO & EISELEN STREET TEMPORARY ALLOCATED TAXI RANK (DAVEYTON) (Destination) - GPEMMBTA0103A4(1000P21000P800051271)FROM TEMPORARY ALLOCATED TAXI RANK NEXT TO LAKESIDE MALL LOAD, TURN LEFT INTO VOORTREKKER STREET, TURN LEFT INTO KEMPSTON STREET, TURN RIGHT INTO WILLSTEAD STREET, TURN LEFT INTO PRINCESS STREET, PROCEED STRAIGHT AND JOIN NEW MODDE ROAD, TURN LEFT INTO DAVEYTON ROAD, PROCEED STRAIGHT INTO HEALD STREET DROP OFF AND LOAD, PROCEED STRAIGHT AND JOIN EISELEN STREET, TURN LEFT INTO MOCKE STREET DROP OFF AND LOAD, PROCEED STRAIGHT AND TURN LEFT INTO EISELEN STREET, PROCEED STRAIGHT INTO SEYISO AND EISELEN TEMPORARY ALLOCATED TAXI RANK DROP OFF AND LOAD, AND RETURN BACK SAME ROUTE TO LAKESIDE TAXI RANK.
- 7.1.1.3 LAKESIDE TAXI RANK (Lake Side Mall) (Origin), SEYISO & EISELEN STREET TEMPORARY ALLOCATED TAXI RANK (DAVEYTON) (Destination) - GPEMMBTA0103A3(1000P21000P800051269)FROM TEMPORARY ALLOCATED TAXI RANK NEXT TO LAKESIDE MALL IN BENONI LOAD,TURN LEFT INTO VOORTREKKER STREET,TURN LEFT

INTO KEMPSTON STREET, TURN RIGHT INTO WILLSTEAD STREET, TURN LEFT INTO PRINCESS STREET, PROCEED STRAIGHT AND JOIN NEW MODDER ROAD, TURN LEFT INTO DAVEYTON ROAD, PROCEED STRAIGHT INTO HEALD STREET DROP OFF AND LOAD, TURN LEFT INTO NGOMANI STREET DROP OFF AND LOAD, TUN RIGHT INTO SIGALO STREET DROP OFF AND LOAD, TURN RIGHT INTI GIJA STREET DROP-OFF AND LOAD, PROCEED STRAIGHT INTO HLAKWANE STREET DROP OFF AND LOAD, PROCEED STRAIGHT AND TURN LEFT INTO TUTON STREET DROP-OFF AND LOAD, PROCEED STRAIGHT INTO EISELEN DROP OFF AND LOAD, PROCEED STRAIGHT INTO SEYISO AND EISELEN STREET TEMPORARY ALLCATED TAXI RANK DROP OFF AND LOAD AND RETURN BACK SAME ROUTE TO LAKESIDE MALL TAXI RANK(BENONI).

- 7.1.1.3 LAKESIDE TAXI RANK (Lake Side Mall) (Origin), SEYISO & EISELEN STREET TEMPORARY ALLOCATED TAXI RANK (DAVEYTON) (Destination) - GPEMMBTA0103A2(1000P21000P800051268)FROM TEMPORARY ALLOCATED TAXI RANK NEXT TO LAKESIDE MALL IN BENONI LOAD, TURN LEFT INTO VOORTREKKER STREET, TURN LEFT INTO KEMPSTON STREET, TURN RIGHT INTO WILLSTEAD STREET, TURN LEFT INTO PRINCESS STREET, PROCEED STRAIGHT AND JOIN NEW MODDER ROAD, TURN LEFT INTO DAVEYTON ROAD, PROCEED STRAIGHT INTO HEALD STREET DROP OFF AND LOAD, PROCEED STRAIGHT INTO MATHEWSON STREET DROP OFF AND LOAD, TURN LEFT INTO PHASWANA STREET DROP OFF AND LOAD, PROCEED STRAIGHT AND TURN RIGHT INTO SEHOKO STREET DROP OFF AND LOAD, PROCEED STRAIGHT INTO THONGA STREET, DROP OFF AND LOAD, PROCEED STRAIGHT INTO RHAMZA STREET DROP OFF AND LOAD, PROCEED STRAIGHT AND TURN RIGHT INTO GUMEDE STREET DROP- OFF AND LOAD, TURN LEFT INTO MOCKE STREET DROP OFF AND LOAD, PROCEED STRAIGHT INTO RHAMZA STREET DROP OFF AND LOAD, PROCEED STRAIGHT AND TURN RIGHT INTO GUMEDE STREET DROP- OFF AND LOAD, TURN LEFT INTO MOCKE STREET DROP OFF AND LOAD, TURN LEFT INTO EISELEN STREET DROP-OFF AND LOAD, PROCEED STRAIGHT INTO EISELEN STREET TEMPORARY ALLOCATED TAXI RANK DROP OFF AND LOAD AND RETURN BACK SAME ROUTE TO LAKESIDE MALL TAXI RANK(BENONI).
- 7.1.1.3 LAKESIDE TAXI RANK (Lake Side Mall) (Origin), SEYISO & EISELEN STREET TEMPORARY ALLOCATED TAXI RANK (DAVEYTON) (Destination) - GPEMMBTA0103A1(1000P21000P800051265)FROM TEMPORARY ALLOCATED TAXI RANK NEXT TO LAKESIDE MALL IN BENONI LOAD,TURN LEFT INTO VOORTREKKER STREET,TURN LEFT INTO KEMPSTON STREET,TURN RIGHT INTO WILLSTEAD STREET,TURN LEFT INTO PRINCESS STREET,PROCEED STRAIGHT AND JOIN NEW MODDER ROAD,TURN LEFT INTO DAVEYTON ROAD,PROCEED STRAIGHT INTO HEALD STREET DROP OFF AND LOAD ,PROCEED STRAIGHT INTO MATHEWSON STREET DROP OFF AND LOAD,PROCEED STRAIGHT INTO BRITS STREET DROP OFF AND LOAD,U-TURN AT MATHEWSON STREET,TURN LEFT INTO SEHOKO STREET DROP OFF AND LOAD,PROCEED STRAIGHT INTO THONGA STREET DROP OFF AND LOAD, TURN LEFT INTO DUNGENI STREET DROP OFF AND LOAD,U-TURN AT DUNGENI STREET, INTO EISELEN STREET TEMPORARY ALLOCATED TAXI RANK DROP OFF AND LOAD,U-TURN AT DUNGENI STREET, INTO EISELEN STREET TEMPORARY ALLOCATED TAXI RANK DROP OFF AND LOAD AND RETURN BACK SAME ROUTE TO LAKESIDE TAXI RANK.
- 7.1.1.3 DAVEYTON MAIN TAXI RANK (Origin), APEX-INDUSTRIES TAXI RANK (Destination) -GPEMMBTA0130(1000J11000P500051009)FROM DAVEYTON TAXI RANK LOAD, TURN RIGHT INTO EISELEN STREET, PROCEED STRAIGHT INTO HEALD STREET, PROCEED STRAIGHT INTO DAVEYTON ROAD, TURN LEFT INTO MAIN REEF ROAD, TURN RIGHT INTO APEX ROAD DROP OFF AND LOAD, TURN LEFT INTO DE TROIT ROAD, TURN RIGHT INTO APEX STREET, IN APEX INDUSTRIES DROP OFF AND LOAD AND RETURN BACK SAME ROUTE TO DAVEYTON TAXI RANK.
- 7.1.1.3 BENONI STATION TAXI RANK (Origin), OAKMORE STATION TAXI RANK (Destination) -GPEMMBTA0129(1000P81000OS00051007)FROM BENONI STATION TAXI RANK LOAD,TURN LEFT INTO LURTON ROAD,TURN LEFT INTO LIVERPOOL ROAD, TURN RIGHT INTO HARPUR AVENUE,TURN LEFT INTO BUNYAN STREET, PROCEED STRAIGHT INTO GREAT NORTH ROAD,TURN RIGHT INTO HIGH ROAD,PROCEED STRAIGHT INTO R23,TURN RIGHT INTO WORTHS STREET,TURN LEFT INTO OAKMORE STATION TAXI RANK DROP OFF AND LOAD AND RETURN BACK SAME ROUTE TO BENONI STATION TAXI RANK.
- 7.1.1.4 BENONI STATION TAXI RANK (Origin), KEMPTON PARK STATION TAXI RANK (Destination) -GPEMMBTA0128(1000J41000P800051006)FROM BENONI STATION TAXI RANK LOAD,TURN LEFT INTO LURTON ROAD,TURN LEFT INTO LIVERPOOL ROAD,TURN RIGHT INTO HAPUR AVENUE,TURN LEFT INTO BUNYAN STREET ,PROCEED STRAIGHT INTO GREAT NORTH ROAD, POMONA M32,TURN LEFT INTO ALBERTROSS ROAD,TURN RIGHT INTO LANGHOVEN STREET,TURN LEFT INTO CENTRAL AVENUE, TURN LEFT INTO PRETORIA ROAD,TURN RIGHT INTO KEPMTON PARK STATION TAXI RANK DROP OFF AND LOAD AND RETURN BACK SAME ROUTE TO BENONI STATION TAXI RANK.
- 7.1.1.4 BENONI STATION TAXI RANK (Origin), BARCELONA TAXI RANK (Destination) -GPEMMBTA0127(1000P81000PM10051005)FROM BENONI STATION TAXI RANK LOAD, TURN LEFT INTO LURTON ROAD, TURN LEFT INTO LIVERPOOL ROAD, TURN RIGHT INTO HAPUR AVENUE, TURN LEFT INTO BUNYAN STREET, TURN RIGHT INTO N12, OFF-RAMP AND TURN LEFT INTO PUTFONTEIN ROAD DROP OFF AND LOAD, TURN LEFT INTO R51 DROP OFF AND LOAD, PROCEED STRAIGHT INTO DURANT ROAD DROP OFF AND LOAD, PROCEED STRAIGHT INTO MORGAN TEBATABA ROAD DROP OFF AND LOAD, PROCEED STRAIGHT INTO BARCELONA TAXI RANK DROP OFF AND LOAD AND RETURN BACK SAME ROUTE TO BENONI STATION TAXI RANK,
- 7.1.1.4 LAS VEGAS TAXI RANK (ETWATWA) (Origin), ATLASVILLE TAXI RANK (Destination) -GPEMMBTA0126(1000PE1205LI00051004)FROM LASVEGAS TAXI RANK(ETWATWA) LOAD, TURN LEFT INTO EISELEN STREET, TURN RIGHT INTO MADIKIZELA STREET, TURN RIGHT INTO HOLLFONTEIN ROAD, TURN

RIGHT INTO N12,OFF RAMP AND TURN RIGHT INTO ATLAS ROAD DROP OFF AND LOAD,TURN RIGHT INTO FINCH ROAD,TURN LEFT INTO FINCH ROAD DROP OFF AND LOAD AND RETURN BACK SAME ROUTE TO ETWATWA TAXI RANK (ETWATWA).

- 7.1.1.4 DAVEYTON CENTRAL TAXI RANK (Origin), ATLASVILLE TAXI RANK (Destination) -GPEMMBTA0125(1000P81205LI00051002)FROM DAVEYTON CENTRAL TAXI RANK LOAD, PROCEED STRAIGHT INTO TURTON STREET, PROCEED STRAIGHT AND JOIN LURRIE ROAD, TURN LEFT INTO KERK STREET, TURN LEFT INTO R51 PAUL KRUGER ROAD, DROP OFF AND LOAD, TURN RIGHT INTO BEDFONTEIN ROAD DROP OFF AND LOAD, TURN RIGHT INTO N12, OFF RAMP AND TURN RIGHT INTO ATLAS ROAD DROP OFF AND LOAD ALONG THE ROUTE, TURN RIGHT INTO FINCH ROAD, TURN LEFT INTO ATLAS TAXI RANK DROP OFF AND LOAD AND RETURN BACK SAME ROUTE TO DAVEYTON CENTRAL TAXI RANK.
- 7.1.1.4 LAS VEGAS TAXI RANK (ETWATWA) (Origin), SPRINGS STATION MAIN TAXI RANK (Destination) -GPEMMBTA0124(1000PE1000OS00051000)FROM LASVEGAS TAXI RANK (ETHWATHWA) LOAD, TURN LEFT INTO EISELEN STREET, TURN RIGHT INTO R555, PROCEED STRAIGHT INTO PANSY STREET, PROCEED STRAIGHT INTO MAIN WELGEDACHT DROP OFF AND LOAD, TURN LEFT INTO R29 SPRINGS ROAD DROP OFF AND LOAD, TURN RIGHT INTO SECOND STREET DROP OFF AND LOAD, PROCEED STRAIGHT INTO SPRINGS STATION TAXI RANK DROP OFF AND LOAD AND RETURN BACK SAME ROUTE TO LASVEGAS TAXI RANK(ETHWATHWA).
- 7.1.1.4 DUNSWART STATION TAXI RANK (Origin), ATLAS TAXI RANK (Destination) -GPEMMBTA0123(1000P81000J400050998)FROM DUNSWART STATION TAXI RANK LOAD, TURN LEFT INTO COMMISIONER STREET, TURN RIGHT INTO MAIN REEF ROAD, TURN LEFT INTO EDWARD STREET DROP OFF AND LOAD, TURN RIGHT INTO SUNNYSIDE STREET DROP OFF AND LOAD, TURN RIGHT INTO LAKEFIELD ROAD DROP OFF AND LOAD, PROCEED STRAIGHT INTO MAIN REEF ROAD DROP OFF AND LOAD , TURN LEFT INTO FUELED STREET DROP OFF AND LOAD, PROCEED STRAIGHT INTO MAIN REEF ROAD DROP OFF AND LOAD , TURN LEFT INTO FUELED STREET DROP OFF AND LOAD, PROCEED STRAIGHT INTO MERCURY STREET DROP OFF AND LOAD, PROCEED STRAIGHT INTO ATLAS TAXI RANK DROP OFF AND LOAD AND RETURN BACK SAME ROUTE TO DUNSWART STATION TAXI RANK.
- 7.1.1.4 BENONI STATION TAXI RANK (Origin), OAKMOOR A (OAKMOOR STATION) (Destination) -GPEMMBTA0121(1000P11000J00050997)FROM BENONI STATION TAXI RANK LOAD, TURN LEFT INTO LURTON ROAD, TURN LEFT INTO LIVERPOOL ROAD, TURN RIGHT INTO HARPUR AVENUE, TURN LEFT INTO BUNYAN STREET, PROCEED STRAIGHT INTO GREAT NORTH ROAD, TURN RIGHT INTO HIGH ROAD, PROCEED STRAIGHT INTO R23, TURN RIGHT INTO WORTHS STREET, TURN LEFT INTO OAKMORE STATION TAXI RANK DROP OFF AND LOAD AND RETURN BACK SAME ROUTE TO BENONI STATION TAXI RANK.
- 7.1.1.4 LAKESIDE TAXI RANK (Lake Side Mall) (Origin), SEYISO & EISELEN STREET TEMPORARY ALLOCATED TAXI RANK (DAVEYTON) (Destination) - GPEMMBTA0103(1384361A2UYM00050996)FROM TEMPORARY ALLOCATED TAXI RANK NEXT TO LAKESIDE MALL IN BENONI LOAD TURN LEFT INTO VOORTREKKER STREET TURN LEFT INTO KEMPSTON STREET, TURN RIGHT INTO WILLSTEAD STREET, TURN LEFT INTO PRINCESS STREET, PROCEED STRAIGHT AND JOIN NEW MODDER ROAD, TURN LEFT INTO DAVEYTON ROAD, PROCEED STRAIGHT INTO HEALD STREET DROP OFF AND LOAD.PROCEED STRAIGHT INTO MATHEWSON STREET DROP OFF AND LOAD, PROCEED STRAIGHT INTO PHASWANA STREET DROP OFF AND LOAD, PROCEED STREET INTO NGOMANE STREET DROP OFF AND LOAD, PROCEED STRAIGHT INTO MPISANE STREET DROP OFF AND LOAD, PROCEED STRAIGHT INTO TRAFFIC CIRCLE DROP OFF AND LOAD, PROCEED STRAIGHT INTO EISELEN STREEET DROP OFF AND LOAD, PROCEED STRAIGHT INTO DAVEYTON MALL TAXI RANK DROP OFF AND LOAD, PROCEED STRAIGHT INTO EISELEN AND DUNGENI STREET DROP OFF AND LOAD, PROCEED STRAIGHT INTO WESLEY PROCEED STRAIGHT INTO GUMEDE STREET PROCEED STRAIGHT INTO THITHA THEATRE DROP OFF AND LOAD, PROCEED STRAIGHT INTO TUTON STREET DROP OFF AND LOAD, PROCEED STRAIGHT INTO CATHOLIC CHURCH DROP OFF AND LOAD, PROCEED STRAIGHT INTO GUMBI STREET DROP OFF AND LOAD, PROCEEED STRAIGHT INTO KWA KHUMALO SHOP DROP OFF AND LOAD, PROCEED STRAIGHT INTO POLONY PASSAGE DROP OFF AND LOAD , PROCEED STRAIGHT INTO NKABINDE STREET DROP OFF AND LOAD, PROCEED STRAIGHT INTO BHEKUZULU AND EISELEN STREET DROP OFF AND LOAD, PROCEED STRAIGHT INTO INAMA STREET DROP OFF AND LOAD PROCEED STRAIGHT INTO SEYISO AND EISELEN TEMPORARY ALLOCATED TAXI RANK DROP- OFF AND LOAD AND RETURN BACK SAME ROUTE TO LAKESIDE TAXI RANK.
- 7.1.1.4 ETWATWA EAST LASVEGAS TAXI RANK (Origin), HOSPITAL ROAD TAXI RANK (FARAMEYER) (Destination) -GPEMMBTA0105(1001JI1000KP00051274)FROM ETWATWA EAST LASVEGAS TAXI RANK LOAD,PROCEED STRAIGHT EISELEN STREET,TURN RIGHT INTO MADIKIZELA STREET ,PROCEED STRAIGHT AND TURN RIGHT INTO HOLLFONTEIN ROAD,TURN RIGHT INTO N12,OFF RAMP INTO TOM JONES,TURN RIGHT INTO GREAT NORTH ROAD,TURN LEFT INTO MAIN STREET,TURN RIGHT INTO BAYLEY STREET,PROCEED STRAIGHT INTO SOUTH STREET,PROCEED STRAIGHT INTO KEI ROAD,TURN LEFT INTO HOSPITAL ROAD TAXI RANK DROP OFF AND LOAD AND RETURN BACK SAME ROUTE TO THWATHWA EAST LASVEGAS TAXI RANK.
- 7.1.1.4 BARCELONA TAXI RANK (Origin), DUNSWART STATION TAXI RANK (Destination) -GPEMMBTA0111(1000P81000J100050971)FROM BARCELONA TAXI RANK LOAD, PROCEED STRAIGHT INTO ETWATWA WEST TAXI RANK LOAD,PROCEED STRAIGHT INTO KOPIE MOTEBANG AVENUE,TURN RIGHT INTO HOLLFONTEIN ROAD,TURN RIGHT INTO N12,OFF RAMP INTO ATLAS ROAD, TURN RIGHT INTO COMMISIONER

STREET, PROCEED STRAIGHT INTO DUNSWARD STATION TAXI RANK DROP OFF AND LOAD AND RETURN BACK SAME ROUTE TO BARCELONA TAXI RANK.

- 7.1.1.5 MAHAMBA TAXI RANK (Origin), KINGSWAY TAXI RANK (Destination) -GPEMMBTA0154(1000BX1000P500051304)FROM APEX INDUSTRIAL TEMPORARY ALLOCATED TAXI RANK LOAD, PROCEED STRAIGHT INTO APEX STREET, TURN RIGHT INTO DE TROIT ROAD, PROCEED STRAIGHT INTO APEX ROAD, TURN LEFT INTO MAIN REEF ROAD, TURN RIGHT INTO R29, TURN LEFT INTO R51 DROP OFF AND LOAD, TURN LEFT INTO KINGSWAY TAXI RANK DROP OFF AND LOAD AND RETURN BACK SAME ROUTE TO APEX INDUSTRIAL TEMPORARY ALLOCATED TAXI RANK.,
- 7.1.1.5 DAVEYTON MAIN TAXI RANK (Origin), MAMELODI DENNEBOOM TAXI RANK (Destination) -GPEMMBTA0136(1000P81000PM10051299)FROM DAVEYTON MAIN TAXI RANK LOAD,TURN LEFT INTO EISELEN STREET,TURN LEFT INTO TURTON STREET PROCEED STRAIGHT AND JOIN LURRIE ROAD,TURN RIGHT INTO KERK STREET,TURN LEFT INTO GELDENHUIS ROAD,TURN RIGHT INTO R25 BAPSFONTEIN ROAD,TURN LEFT INTO WAPADRAND LYNWOOD ROAD,PROCEED STRAIGHT INTO SIMON VERMOOD ROAD,TURN RIGHT INTO WATLOO ROAD TURN RIGHT INTO TSAMAYA ROAD,TURN RIGHT INTO MAMELODI DENNEBOOM TAXI RANK DROP 0FF AND LOAD AND RETURN BACK SAME TO DAVEYTON MAIN TAXI RANK.
- 7.1.1.5 NORTHMEAD MALL TAXI RANK (Origin), DAVEYTON MAIN TAXI RANK (Destination) -GPEMMBTA0139(1000J41000P800051300)FROM NORTHMEAD MALL TAXI RANK LOAD, PROCEED STRAIGHT INTO SECOND STREET, TURN LEFT INTO FIFTH STREET, TURN RIGHT INTO SNAKE ROAD, TURN LEFT INTO N12, OFF-RAMP AND TURN LEFT INTO R51 PAUL KRUGER ROAD TURN RIGHT INTO KINGSWAY ROAD TURN LEFT INTO HEALD ROAD DROP OFF AND LOAD, TURN LEFT INTO PASWANE STREET DROP OFF AND LOAD, TURN LEFT INTO NGOMANE STREET DROP OFF AND LOAD, TURN RIGHT INTO SEHOKO STREET DROP OFF AND LOAD, PROCEED STRAIGHT INTO SIGALO STREET DROP OFF AND LOAD ALONG THE ROUTE, PROCEED STRAIGHT INTO TONGA STREET DROP 0FF ALONG THE ROUTE , PROCEED STRAIGHT INTO RAMZA STREET DROP OFF AND LOAD ALONG THE ROUTE, PROCEED STRAIGHT INTO DUNGENI STREET DROP OFF AND LOAD ALONG THE ROUTE.TURN RIGHT INTO GUMEDE STREETDROP OFF AND LOAD ALONG THE ROUTE.PROCEED STRAIGHT INTO TURTON STREET DROP OFF AND LOAD, PROCEED STRAIGHT INTO MOCKE STREET DROP OFF AND LOAD ALONG THE ROUTE, PROCEED STRAIGHT INTO EISELEN STREET DROP OFF AND LOAD, TURN RIGHT INTO SEYISO STREET DROP OFF AND LOAD, TURN RIGHT INTO MOLOKO STREET DROP OFF AND LOAD, TURN RIGHT INTO INAMA STREET DROP OFF AND LOAD, TURN LEFT INTO EISELEN STREET DROP OFF AND LOAD ALONG THE ROUTE, PROCEED STRAIGHT INTO DAVEYTON MAIN TAXI RANK DROP OFF AND LOAD AND RETURN BACK SAME ROUTE TO NORTHMEAD MALL TAXI RANK.
- 7.1.1.5 DAVEYTON MAIN TAXI RANK (Origin), SPRINGS STATION MAIN TAXI RANK (Destination) -GPEMMBTA0142(1000P81000OS00051301)FROM DAVEYTON STATION TAXI RANK LOAD,TURN RIGHT INTO EISELEN STREET, PROCEED STRAIGHT INTO HEALD ROAD,TURN RIGHT INTO KINGSWAY ROAD,TURN LEFT INTO R51 PAUL KRUGER ROAD,TURN LEFT INTO FOURTH AVENUE DROP OFF AND LOAD,TURN RIGHT INTO FIRST AVENUE DROP OFF AND LOAD,TURN LEFT INTO FIRST STREET DROP OFF AND LOAD,PROCEED STRAIGHT INTO SPRINGS STATION TAXI RANK DROP OFF AND LOAD AND RETURN BACK SAME ROUTE TO DAVEYTON MAIN TAXI RANK.
- 7.1.1.5 DUNSWART STATION TAXI RANK (Origin), KINGSWAY TAXI RANK (Destination) -GPEMMBTA0151(1000J31000P500051302)FROM DUNSWART STATION TAXI RANK LOAD, TURN LEFT INTO LINCOLN STREET, TURN RIGHT INTO BENLEY STREET, TURN LEFT INTO READING ROAD, TURN LEFT INTO LANCASTER STREET, TURN LEFT INTO R23, TURN RIGHT INTO MAIN REEF ROAD, TURN LEFT INTO R29, TURN LEFT INTO R51, DROP OFF AND LOAD, TURN LEFT INTO KINGSWAY TAXI RANK DROP OFF LOAD AND RETURN BACK SAME ROUTE TO DUNSWART STATION TAXI RANK.
- 7.1.1.5 ACTONVILLE CIRCLE TAXI RANK (Origin), KINGSWAY TAXI RANK (Destination) -GPEMMBTA0153(1000BW1000P500051303)FROM ACTONVILLE CIRCLE TAXI RANK LOAD, PROCEED STRAIGHT INTO READING ROAD, TURN LEFT INTO LANCASTER ROAD, TURN LEFT INTO R23, TURN RTGHT INTO MAIN REEF ROAD, TURN LOEFT INTO R29, TURN LEFT INTO R51, DROP OFF AND LOAD, TURN LEFT INTO KINGSWAY TAXI RANK DROP OFF AND LOAD AND RETURN BACK SAME ROUTE TO ACTONVILLE CIRCLE TAXI RANK.
- 7.1.1.5 LAS VEGAS TAXI RANK (ETWATWA) (Origin), SPRINGS STATION MAIN TAXI RANK (Destination) -GPEMMBTA0132(1000BX1000P500050993)FROM LASVEGAS TAXI RANK (ETWATWA) LOAD, TURN LEFT INTO EISELEN STREET, TURN RIGHT INTO R555, PROCEED STRAIGHT INTO PANSY STREET, PROCEED STRAIGHT INTO MAIN WELGEDACHT DROP OFF AND LOAD, TURN LEFT INTO R29 SPRINGS ROAD DROP OFF AND LOAD, TURN RIGHT INTO SECOND STREET DROP OFF AND LOAD, PROCEED STRAIGHT INTO SPRINGS STATION TAXI RANK DROP OFF AND LOAD AND RETURN BACK SAME ROUTE TO LASVEGAS TAXI RANK(ETWATWA).
- 7.1.1.5 LAKESIDE TAXI RANK (Lake Side Mall) (Origin), DUNGENI (Daveyton) (Destination) -GPEMMBTA0102(1000P21383T900050992)FROM LAKESIDE MALL TAXI RANK LOAD,TURN LEFT INTO VOORTREKKER STREET,TURN LEFT INTO KEMPSTON STREET,TURN RIGHT INTO WILLSTEAD STREET,TURN LEFT INTO PRINCESS STREET,PROCEED STRAIGHT AND JOIN NEW MODDE ROAD,TURN LEFT INTO DAVEYTON ROAD,PROCEED STRAIGHT INTO HEALD STREET DROP OFF AND LOAD ,PROCEED STRAIGHT

INTO MATHEWSON STREET DROP OFF AND LOAD, PROCEED STRAIGHT INTO BRITS STREET DROP OFF AND LOAD, U-TURN AT MATHEWSON STREET, TURN LEFT INTO SEHOKO STREET DROP OFF AND LOAD, PROCEED STRAIGHT INTO THONGA STREET DROP OFF AND LOAD, TURN LEFT INTO DUNGENI STREET DROP OFF AND LOAD, U-TURN AT DUNGENI STREET, INTO EISELEN STREET DROP OFF AND LOAD AND RETURN BACK SAME ROUTE TO LAKESIDE TAXI RANK.

- 7.1.1.5 DAVEYTON MAIN TAXI RANK (Origin), DUNSWART STATION TAXI RANK (Destination) -GPEMMBTA0112(1000XP1000P800050972)FROM DAVEYTON MAIN TAXI RANK LOAD,PROCEED STRAIGHT INTO EISELEN STREET,PROCEED STRAIGHT AND JOIN HEALD STREET,PROCEED STRAIGHT INTO DAVEYTON ROAD,TURN RIGHT INTO NEW MODDER ROAD,PROCEED STRAIGHT AND JOIN AMPHILL AVENUE,PROCEED STRAIGHT AND JOIN MAIN REEF ROAD,TURN LEFT INTO COMMISSIONER STREET,TURN RIGHT INTO DUNSWART TAXI RANK DROP OFF AND LOAD AND RETURN BACK SAME ROUTE TO DAVEYTON MAIN TAXI RANK.
- 7.1.1.5 BENONI MARKET TAXI RANK (Origin), MAMKELI STREET TEMPORARY ALLOCATED TAXI RANK (WATTVILLE) (Destination) - GPEMMBTA0115(1000XP1000P100050973)FROM BENONI MARKET TAXI RANK LOAD, TURN RIGHT INTO LURTON ROAD, TURN LEFT INTO BIRMINGHAM ROAD, TURN RIGHT INTO READING ROAD, PROCEED STRAIGHT AND JOIN MABUYA STREET DROP OFF AND LOAD, TURN LEFT INTO DUBE STREET DROP OFF AND LOAD, PROCEED STRAIGHT AND TURN RIGHT INTO XABA STREET DROP OFF AND LOAD, PROCEED STRAIGHT INTO MAMKELI STREET DROP OFF AND LOAD AND RETURN BACK SAME ROUTE TO BENONI MARKET TAXI RANK.
- 7.1.1.6 BENONI STATION TAXI RANK (Origin), DAVEYTON MAIN TAXI RANK (Destination) -GPEMMBTA0113(1000XP1001FJ10050974)FROM BENONI STATION TAXI RANK LOAD, TURN LEFT INTO LIVERPOOL ROAD, TURN RIGHT INTO HARPER AVENUE, TURN RIGHT INTO VOORTREKKER STREET, TURN LEFT INTO SNAKE ROAD, TURN RIGHT INTO MAIN REEF ROAD, TURN LEFT INTO DAVEYTON ROAD, PROCEED STRAIGHT AND JOIN HEALD STREET, PROCEED STRAIGHT INTO PHASWANE STREET DROP OFF AND LOAD, PROCEED STRAIGHT INTO NGOMANE STREET DROP OFF AND LOAD, PROCEED STRAIGHT INTO NGOMANE STREET DROP OFF AND LOAD, PROCEED STRAIGHT INTO MOLOKE STREET DROP OFF AND LOAD, PROCEED STRAIGHT INTO MOCKE STREET DROP OFF AND LOAD, PROCEED STRAIGHT INTO RAMZA STREET DROP OFF AND LOAD, PROCEED STRAIGHT INTO SEHOKO STREET DROP OFF AND LOAD, PROCEED STRAIGHT INTO MOCKE STREET DROP OFF AND LOAD, PROCEED STRAIGHT INTO RAMZA STREET DROP OFF AND LOAD, PROCEED STRAIGHT INTO ITHONGA STREET DROP OFF AND LOAD, PROCEED STRAIGHT INTO ISIGALO STREET DROP OFF AND LOAD, PROCEED STRAIGHT INTO GUMEDE STREET DROP OFF AND LOAD, PROCEED STRAIGHT INTO TURTON STREET DROP OFF AND LOAD, PROCEED STRAIGHT INTO MOLOKO STREET DROP OFF AND LOAD, PROCEED STRAIGHT INTO EISELEN STREET DROP OFF AND LOAD, TURN LEFT INTO SEYISO STREET, TURN RIGHT INTO MOLOKO STREET TROP OFF AND LOAD, TURN LEFT INTO SEYISO STREET, PROCEED STRAIGHT INTO DAVEYTON MAIN TAXI RANK DROP OFF AND LOAD AND RETURN BACK SAME ROUTE TO BENONI STATION TAXI RANK.
- 7.1.1.6 BENONI STATION TAXI RANK (Origin), PRETORIA BOSMAN STATION TAXI RANK (Destination) -GPEMMBTA0114(1000P71000L810050975)FROM BENONI STATION TAXI RANK LOAD,PROCEED STRAIGHT INTO LURTON ROAD, TURN LEFT INTO LIVERPOOL STREET,TURN RIGHT INTO HARPUR AVENUE,TURN LEFT INTO BUNYAN STREET,PROCEED STRAIGHT AND JOIN GREAT NORTH ROAD,TURN RIGHT INTO HIGH ROAD,PROCEED STRAIGHT AND JOIN R25 (OLIFANTS ROAD) TURN RIGHT INTO FREEWAY R21,PROCEED STRAIGHT INTO MANDELA DRIVE ,TURN LEFT INTO BOSMAN STREET, PROCEED STRAIGHT INTO BOSMAN STATION TAXI RANK DROP OFF AND LOAD AND RETURN BACK SAME ROUTE TO BENONI TAXI RANK.
- 7.1.1.6 ETWATWA EAST LASVEGAS TAXI RANK (Origin), BENONI TRAFFIC CIRCLE CORNER OF LIVERPOOL, BIRNMINGHAM & READING STREET (Destination) - GPEMMBTA0116(1000P81000XP00050977)FROM ETWATWA EAST LASVEGAS TAXI RANK LOAD,INTO EISELEN STREET,PROCEED STRAIGHT AND TURN RIGHT INTO MADIKIZELA STREET,TURN RIGHT INTO HOLLFONTEIN PROCEED STRAIGHT AND JOIN N12, OFF RAMP INTO SNAKE ROAD TURN RIGHT INTO NEW MODDER ROAD,PROCEED STRAIGHT AND JOIN AMPHILL ROAD DROP OFF AND LOAD, TURN LEFT INTO TOM JONES STREET DROP OFF AND LOAD,TURN RIGHT INTO HAPUR AVENUE DROP OFF AND LOAD, TURN LEFT INTO LIVERPOOL ROAD,TURN RIGHT INTO LURTON ROAD DROP OFF AND LOAD,TURN LEFT INTO BIRMINGHAM ROAD DROP OFF AND LOAD,PROCEED STRAIGHT INTO TRAFFIC CIRCLE AT BIRMINGHAM,LIVERPOOL AND READING DROP OFF AND LOAD AND RETURN BACK SAME ROUTE TO ETWATWA EAST LASVEGAS TAXI RANK.
- 7.1.1.6 DAVEYTON MAIN TAXI RANK (Origin), NORTHMEAD TAXI RANK (Destination) -GPEMMBTA0131(1205LB1000P500050976)FROM DAVEYTON TAXI RANK LOAD, PROCEED STRAIGHT INTO TURTON STREET, PROCEED STRAIGHT INTO LURRIE ROAD, TURN LEFT INTO KERK STREET, TURN LEFT INTO R51, TURN RIGHT INTO PUTFONTEIN ROAD, TURN RIGHT INTO N12, OFF RAMP INTO SNAKE ROAD, TURN RIGHT INTO PRETORIA ROAD, TURN LEFT INTO ELEVENTH STREET, TURN RIGHT INTO O'LERRYMEIL STREET, PROCEED STRAIGHT INTO STOCKROSS STREET, PROCEED STRAIGHT AND JOIN HANNEKOM STREET, PROCEED STRAIGHT INTO WEBB STREET DROP OFF AND LOAD, TURN RIGHT INTO GREAT NBORTH ROAD DROP OFF AND LOAD, TURN LEFT INTO HOSPITAL ROAD DROP OFF AND LOAD, TURN LEFT INTO NORTHMEAD TAXI RANK DROP OFF AND LOAD AND RETURN BACK SAME ROUTE TO DAVEYTON TAXI RANK.
- 7.1.1.6 DAVEYTON MAIN TAXI RANK (Origin), OAKMORE STATION TAXI RANK (Destination) -

GPEMMBTA0118(1000J21000J300050980)FROM DAVEYTON MAIN TAXI RANK LOAD, TURN RIGHT INTO EISELEN STREET, PROCEED STRAIGHT INTO HEALD STREET, TURN RIGHT INTO KINGSWAY ROAD, TURN RIGHT INTO R51, TURN LEFT INTO SPRINGS ROAD, PROCEED STRAIGHT AND TURN RIGHT INTO PRETORIA ROAD, TURN LEFT INTO PUTFONTEIN ROAD, TURN RIGHT INTO R23, TURN RIGHT INTO OLD PRETORIA ROAD, TURN LEFT INTO OAKMOOR STATION TAXI RANK DROP OFF AND LOAD AND RETURN BACK SAME ROUTE TO DAVEYTON MAIN TAXI RANK .

- 7.1.1.6 DAVEYTON CENTRAL TAXI RANK (Origin), ATLASVILLE TAXI RANK (Destination) -GPEMMBTA0134(1000P81000P700050995)FROM DAVEYTON CENTRAL TAXI RANK LOAD, PROCEED STRAIGHT INTO TURTON STREET, PROCEED STRAIGHT AND JOIN LURRIE ROAD, TURN LEFT INTO KERK STREET, TURN LEFT INTO R51 PAUL KRUGER ROAD, DROP OFF AND LOAD, TURN RIGHT INTO BEDFONTEIN ROAD DROP OFF AND LOAD, TURN RIGHT INTO N12, OFF RAMP AND TURN RIGHT INTO ATLAS ROAD DROP OFF AND LOAD ALONG THE ROUTE, TURN RIGHT INTO FINCH ROAD, TURN LEFT INTO ATLAS TAXI RANK DROP OFF AND LOAD AND RETURN BACK SAME ROUTE TO DAVEYTON CENTRAL TAXI RANK.
- 7.1.1.6 BARCELONA TAXI RANK (Origin), RYNFIELD TEMPORARY ALLOCATED TAXI RANK (Destination) -GPEMMBTA0133(1000PD1203E900050994)FROM BARCELONA TAXI RANK LOAD, PROCEED STRAIGHT INTO MORGAN MTEBATEBA ROAD, PROCEED STRAIGHT INTO DURANT ROAD, PROCEED STRAIGHT INTO SPRINGS ROAD DROP OFF AND LOAD, TURN LEFT INTO PRETORIA ROAD DROP OFF AND LOAD, PROCEED STRAIGHT INTO HASSIE PARK IN RYNFIELD DROP OFF AND LOAD AND RETURN BACK SAME ROUTE TO BARCELONA TAXI RANK.

1) AOGPGP0126414 2) MBUYISENI SAMUEL DLONGOLO 4 8607276238080	3) 1372A KGAKEBE STREET, NALEDI, SOWETO, 1861
4) not available New OL	5) 1 x 4 (Seating)
6)	Gazette Number: nmbjhb414 (05 Feb 2019)
7.1.) Proposed List of Routes	
7.1.1.) Metered taxi	
	NALEDI, 1861 TO POINTS WITHIN THE BOUNDARIES OF RSA - 76)FROM 1372 KGAREBE STREET, NALEDI, 1861 TO POINTS
1) AOGPGP0126414 2) KGOTSO DESMOND MASHIGOANE 6 8308025734087	 15 LETABA QUEENS AVENUE, KINDSOR EAST, RANDBURG, 2149
4) not available New OL	5) 1 x 4 (Seating)
6)	Gazette Number: nmbjhb414 (05 Feb 2019)
7.1.) Proposed List of Routes7.1.1.) Metered taxi	
7.1.1.1. Area of Operation - FROM 15 LETABA QUEENS AVE BOUNDARIES OF RSA - GPBRCMETMASHIGOANE AVENUE, WINDSOR EAST, JHB, 2194 TO POINTS V	(GPGPBRCMETMAS0306199)FROM 15 LETABA QUEENS
1) AOGPGP0126416 2) NKULULEKO PRAISE- GOD OLIPHA 0 7809085364088	NT3) 0161 STONE ARCHVILLAGE, SUNSTONE ROAD, CASTLEVIEW/GERMISTON, 1400
4) not available New OL	5) 1 x 4 (Seating)
6)	Gazette Number: nmbjhb414 (05 Feb 2019)
7.1.) Proposed List of Routes	
7.1.1.) Metered taxi	
the Gauteng Provincial Regulatory Entity.).	rica. (This must be in accordance with the application made before n TURF ROAD AND TURF CLUB STREET IN ROSETTENVILLE

1. This operating license is subject to all relevant provisions of the National Land Transport Act 05 of 2009, the National Land Transport Regulations of 2009, the Regulations of Gauteng Public Transport Regulatory Entity of 2011, National Road Traffic Act 93 of 1996, Regulations in terms of the National Road Traffic Act, 1996 and all the by-laws relevant to the local authorities where the operator operates.

2. A valid certificate of fitness (COF) must be submitted to the Gauteng Provincial Regulatory Entity., on an annual basis, that is, one year from the date of issue.

3. The distinguishing mark issued with the operating licence must be displayed on the vehicle at all times in the manner prescribed.

4. The operator is allowed to operate a public transport service by means of a motor vehicle which is designed, or lawfully adapted, in compliance with the National Road Traffic Act, (Act No. 93 of 1996), to carry fewer than 7 seated persons, including the driver, where that vehicle:

(a) is available for hire by hailing, by telephone or otherwise;

(b) may stand for hire at a rank as defined above; and

(c) is equipped with a sealed meter calibrated to the specific vehicle in use, in good working order, for the purpose of determining the fare payable.

5. Metered taxis may leave their defined areas of operation if:

They carry the same passengers to and from their destinations or if

the taxi returns empty.

6. The vehicle must be marked in the prescribed manner.

7. The vehicle that was approved for the operations shall not be altered without the Gauteng Provincial Regulatory Entity's approval.

8. A metered taxi may be operated at a fare not determined by the meter if the fare for the particular journey is agreed before the journey begins.

9. The authority and conditions contained herein may be reviewed at any time.

NOTE: THESE CONDITIONS MUST BE DISPLAYED WITHIN THE VEHICLE AT ALL TIMES.

- GPBRCMETTT(1205BB1205BB00207005)The conveyance: Metered taxi service.

National Route code:

Board route code:

Destination: To any where in the Republic of South Africa. (This must be in accordance with the application made before the Gauteng Provincial Regulatory Entity.).

Origin: The operator is allowed to start the journey from TURF ROAD AND TURF CLUB STREET IN ROSETTENVILLE (JHB METRO)

Description:

Time Tables: Not applicable

Service conditions imposed by the Gauteng Provincial Regulatory Entity:

1. This operating license is subject to all relevant provisions of the National Land Transport Act 05 of 2009, the National Land Transport Regulations of 2009, the Regulations of Gauteng Public Transport Regulatory Entity of 2011, National Road Traffic Act 93 of 1996, Regulations in terms of the National Road Traffic Act, 1996 and all the by-laws relevant to the local authorities where the operator operates.

2. A valid certificate of fitness (COF) must be submitted to the Gauteng Provincial Regulatory Entity., on an annual basis, that is, one year from the date of issue.

3. The distinguishing mark issued with the operating licence must be displayed on the vehicle at all times in the manner prescribed.

4. The operator is allowed to operate a public transport service by means of a motor vehicle which is designed, or lawfully adapted, in compliance with the National Road Traffic Act, (Act No. 93 of 1996), to carry fewer than 7 seated persons, including the driver, where that vehicle:

(a) is available for hire by hailing, by telephone or otherwise;

(b) may stand for hire at a rank as defined above; and

(c) is equipped with a sealed meter calibrated to the specific vehicle in use, in good working order, for the purpose of determining the fare payable.

5. Metered taxis may leave their defined areas of operation if:

They carry the same passengers to and from their destinations or if

the taxi returns empty.

6. The vehicle must be marked in the prescribed manner.

7. The vehicle that was approved for the operations shall not be altered without the Gauteng Provincial Regulatory Entity's approval.

8. A metered taxi may be operated at a fare not determined by the meter if the fare for the particular journey is agreed before the journey begins.

9. The authority and conditions contained herein may be reviewed at any time.

NOTE: THESE CONDITIONS MUST BE DISPLAYED WITHIN THE VEHICLE AT ALL TIMES.

1) AOGPGP0126416 2) MESHACK DAPHNEY NKWANA

2 9112141148084

4) not available New OL

6)

3) ROOM NO 14 202 A2, EKHAYA JUNCTION PRESIDENCE 342 WEER, PRETORIA, 0082
5) 1 x 8 (Seating)
Gazette Number: nmbjhb414 (05 Feb 2019)

7.1.) Proposed List of Routes

7.1.1.1. Area of Operation - The conveyance: Metered taxi service.

National Route code:

Board route code:

Destination: To any where in the Republic of South Africa. (This must be in accordance with the application made before the Gauteng Provincial Regulatory Entity.).

Origin: The operator is allowed to start the journey from TURF ROAD AND TURF CLUB STREET IN ROSETTENVILLE (JHB METRO)

Description:

Time Tables: Not applicable

Service conditions imposed by the Gauteng Provincial Regulatory Entity:

1. This operating license is subject to all relevant provisions of the National Land Transport Act 05 of 2009, the National Land Transport Regulations of 2009, the Regulations of Gauteng Public Transport Regulatory Entity of 2011, National Road Traffic Act 93 of 1996, Regulations in terms of the National Road Traffic Act, 1996 and all the by-laws relevant to the local authorities where the operator operates.

2. A valid certificate of fitness (COF) must be submitted to the Gauteng Provincial Regulatory Entity., on an annual basis, that is, one year from the date of issue.

3. The distinguishing mark issued with the operating licence must be displayed on the vehicle at all times in the manner prescribed.

⁴. The operator is allowed to operate a public transport service by means of a motor vehicle which is designed, or lawfully adapted, in compliance with the National Road Traffic Act, (Act No. 93 of 1996), to carry fewer than 7 seated persons, including the driver, where that vehicle:

(a) is available for hire by hailing, by telephone or otherwise;

(b) may stand for hire at a rank as defined above; and

(c) is equipped with a sealed meter calibrated to the specific vehicle in use, in good working order, for the purpose of determining the fare payable.

5. Metered taxis may leave their defined areas of operation if:

They carry the same passengers to and from their destinations or if

the taxi returns empty.

6. The vehicle must be marked in the prescribed manner.

7. The vehicle that was approved for the operations shall not be altered without the Gauteng Provincial Regulatory Entity's approval.

8. A metered taxi may be operated at a fare not determined by the meter if the fare for the particular journey is agreed before the journey begins.

9. The authority and conditions contained herein may be reviewed at any time.

NOTE: THESE CONDITIONS MUST BE DISPLAYED WITHIN THE VEHICLE AT ALL TIMES.

- GPBRCMETTT(1205BB1205BB00207005)The conveyance: Metered taxi service.

National Route code:

Board route code:

Destination: To any where in the Republic of South Africa. (This must be in accordance with the application made before the Gauteng Provincial Regulatory Entity.).

Origin: The operator is allowed to start the journey from TURF ROAD AND TURF CLUB STREET IN ROSETTENVILLE (JHB METRO)

Description:

Time Tables: Not applicable

Service conditions imposed by the Gauteng Provincial Regulatory Entity:

1. This operating license is subject to all relevant provisions of the National Land Transport Act 05 of 2009, the National Land Transport Regulations of 2009, the Regulations of Gauteng Public Transport Regulatory Entity of 2011, National Road Traffic Act 93 of 1996, Regulations in terms of the National Road Traffic Act, 1996 and all the by-laws relevant to the local authorities where the operator operates.

2. A valid certificate of fitness (COF) must be submitted to the Gauteng Provincial Regulatory Entity., on an annual basis, that is, one year from the date of issue.

3. The distinguishing mark issued with the operating licence must be displayed on the vehicle at all times in the manner prescribed.

4. The operator is allowed to operate a public transport service by means of a motor vehicle which is designed, or lawfully adapted, in compliance with the National Road Traffic Act, (Act No. 93 of 1996), to carry fewer than 7 seated persons, including the driver, where that vehicle:

(a) is available for hire by hailing, by telephone or otherwise;

(b) may stand for hire at a rank as defined above; and

(c) is equipped with a sealed meter calibrated to the specific vehicle in use, in good working order, for the purpose of determining the fare payable.

5. Metered taxis may leave their defined areas of operation if:

They carry the same passengers to and from their destinations or if

the taxi returns empty.

6. The vehicle must be marked in the prescribed manner.

7. The vehicle that was approved for the operations shall not be altered without the Gauteng Provincial Regulatory Entity's approval.

8. A metered taxi may be operated at a fare not determined by the meter if the fare for the particular journey is agreed before the journey begins.

.....

9. The authority and conditions contained herein may be reviewed at any time. NOTE: THESE CONDITIONS MUST BE DISPLAYED WITHIN THE VEHICLE AT ALL TIMES.

1) AOGPGP0126416 4	2) YUSUF MAHOMED 4611285127080	3) NO; 50, 3RD AV	/ENUE MAYFAIR, JHB, 2090
 4) not available 6) 	New OL	5) 1 x 4 (Seating) Gazette Number:	nmbjhb414 (05 Feb 2019)
7.1.) Proposed List o 7.1.1.) Metered taxi	fRoutes		
 7.1.1.1. Area of Ope National Rou Board route Destination: the Gauteng Origin: The G (JHB METR Description: Time Tables Service cond 1. This opera Land Transp Road Traffic the local aut 2. A valid ce that is, one y 3. The distin prescribed. 4. The opera adapted, in c including the (a) is availat (b) may stan (c) is equipp determining 	code: To any where in the Republic of South Afric Provincial Regulatory Entity.). operator is allowed to start the journey from O) : Not applicable ditions imposed by the Gauteng Provincial R ating license is subject to all relevant provisi ort Regulations of 2009, the Regulations of Act 93 of 1996, Regulations in terms of the horities where the operator operates. ertificate of fitness (COF) must be submitted year from the date of issue. guishing mark issued with the operating lice	a. (This must be in a TURF ROAD AND T Regulatory Entity: ons of the National L Gauteng Public Trar National Road Traffi to the Gauteng Prov ence must be display service by means of ct, (Act No. 93 of 199 vise;	nsport Regulatory Entity of 2011, National ic Act, 1996 and all the by-laws relevant to vincial Regulatory Entity., on an annual basis, ed on the vehicle at all times in the manner a motor vehicle which is designed, or lawfully 96), to carry fewer than 7 seated persons,
They carry the the taxi retur 6. The vehic 7. The vehic Entity's appr 8. A metered before the jo 9. The autho NOTE: THE - GPBRCMI National Roo Board route	he same passengers to and from their destiins ns empty. le must be marked in the prescribed manne le that was approved for the operations shai oval. It taxi may be operated at a fare not determin urney begins. writy and conditions contained herein may be SE CONDITIONS MUST BE DISPLAYED V ETTT(1205BB1205BB00207005)The conve- ute code: code:	nations or if r. Il not be altered with ned by the meter if th e reviewed at any tim WITHIN THE VEHICI yance: Metered taxi	ne fare for the particular journey is agreed ne. LE AT ALL TIMES. service.
the Gauteng Origin: The G (JHB METR Description: Time Tables Service cond 1. This oper Land Transp Road Traffic the local aut 2. A valid ce that is, one y 3. The distin prescribed. 4. The opera adapted, in G including the	Provincial Regulatory Entity.). operator is allowed to start the journey from O) : Not applicable ditions imposed by the Gauteng Provincial R ating license is subject to all relevant provisi ort Regulations of 2009, the Regulations of Act 93 of 1996, Regulations in terms of the horities where the operator operates. ertificate of fitness (COF) must be submitted year from the date of issue. guishing mark issued with the operating lice	TURF ROAD AND T Regulatory Entity: ons of the National L Gauteng Public Trar National Road Traffi to the Gauteng Prov nce must be display service by means of ct, (Act No. 93 of 199	nsport Regulatory Entity of 2011, National ic Act, 1996 and all the by-laws relevant to vincial Regulatory Entity., on an annual basis, ed on the vehicle at all times in the manner a motor vehicle which is designed, or lawfully

(c) is equipped with a sealed meter calibrated to the specific vehicle in use, in good working order, for the purpose of

(b) may stand for hire at a rank as defined above; and

determining the fare payable. 5. Metered taxis may leave their defined areas of operation if: They carry the same passengers to and from their destinations or if the taxi returns empty. 6. The vehicle must be marked in the prescribed manner. 7. The vehicle that was approved for the operations shall not be altered without the Gauteng Provincial Regulatory Entity's approval. 8. A metered taxi may be operated at a fare not determined by the meter if the fare for the particular journey is agreed before the journey begins. 9. The authority and conditions contained herein may be reviewed at any time. NOTE: THESE CONDITIONS MUST BE DISPLAYED WITHIN THE VEHICLE AT ALL TIMES. 1) AOGPGP0126418 2) MOPEGI (PTY) LTD 2018/365208/07 3) 27 KAR RIBIESE STREET, UNIT 9 NOTTING HILLPARK, RANDBURG, 2169 0 4) not available New OL 5) 1 x 7 (Seating) Gazette Number: nmbjhb414 (05 Feb 2019) 6) 7.1.) Proposed List of Routes 7.1.1.) Charter service 7.1.1.1. Johannesburg Other (Johannesburg South) (Origin), Johannesburg Other (Johannesburg South) (Destination) -GPBRCCHARTER(12059J12059J00204008)The conveyance : Charter type service. National Route code: Board route code: Destination: To points with a common destination within the boundaries of the Republic of South Africa and back to points within the province of Gauteng Origin: From points situated within the Province of Gauteng. Description: Trips must be between points situated within the Province of Gauteng to points with a common destination within the boundaries of the Republic of South Africa and transporting the same group back to the starting points within the Province of Gauteng. Time Tables: Pre-arranged trips. 1) AOGPGP0126418 2) MAHLANE FRANS MODIPANE 3) 108 JEPPE STREET, 535 NEWGATE, JHB, 2001 3 9007206256089 4) not available New OL 5) 1 x 4 (Seating) Gazette Number: nmbjhb414 (05 Feb 2019) 6) 7.1.) Proposed List of Routes 7.1.1.) Metered taxi 7.1.1.1. Area of Operation - FROM 535 NEWGATE, 108 JEPPE STREET, NEWTOWN, JHB TO POINTS WITHIN THE BOUNDARIES OF RSA - GPBRCMET MODIPANE(GPGPBRCMET MO0306217)FROM 535 NEWGATE, 108 JEPPE STREET, NEWTOWN, JHB TO POINTS WITHIN THE BOUNDARIES OF RSA 1) AOGPGP0126418 2) VIKI SAMUEL RADEBE 79061056760853) 32B PERIMMON STREET, MALVERN, JHB, 2090 4 4) not available New OL 5) 1 x 4 (Seating) nmbjhb414 (05 Feb 2019) 6) Gazette Number: 7.1.) Proposed List of Routes 7.1.1.) Metered taxi 7.1.1.1. Area of Operation - FROM 326 KERSMON STREET, MALVERN, JHB, 2094 TO POINTS WITHIN THE BOUNDARIES OF RSA - GPBRCMETRADEBEVS(GPGPBRCMETRAD0306221)FROM 326 KERSMON STREET, MALVERN, JHB, 2094 TO POINTS WITHIN THE BOUNDARIES OF RSA 1) AOGPGP0126422 2) BIG BROTHER PROJECTS AND 3) 62 TRAMWAN STREET, TURFFORTEIN, JHB, 2190 SECURITY SERVICES (PTY) LTD 2013/032069/07 4) not available New OL 5) 1 x 4 (Seating) 45

6)

Gazette Number: nmbjhb414 (05 Feb 2019)

7.1.) Proposed List of Routes

7.1.1.) Metered taxi

7.1.1.1. Area of Operation - The conveyance: Metered taxi service.

National Route code:

Board route code:

Destination: To any where in the Republic of South Africa. (This must be in accordance with the application made before the Gauteng Provincial Regulatory Entity.).

Origin: The operator is allowed to start the journey from CORNER THIRD & SEVENTH AVENUE (PARKTOWN NORTH) IN JHB METRO

Description:

Time Tables: Not applicable

Service conditions imposed by the Gauteng Provincial Regulatory Entity:

1. This operating license is subject to all relevant provisions of the National Land Transport Act 05 of 2009, the National Land Transport Regulations of 2009, the Regulations of Gauteng Public Transport Regulatory Entity of 2011, National Road Traffic Act 93 of 1996, Regulations in terms of the National Road Traffic Act, 1996 and all the by-laws relevant to the local authorities where the operator operates.

2. A valid certificate of fitness (COF) must be submitted to the Gauteng Provincial Regulatory Entity., on an annual basis, that is, one year from the date of issue.

3. The distinguishing mark issued with the operating licence must be displayed on the vehicle at all times in the manner prescribed.

4. The operator is allowed to operate a public transport service by means of a motor vehicle which is designed, or lawfully adapted, in compliance with the National Road Traffic Act, (Act No. 93 of 1996), to carry fewer than 7 seated persons, including the driver, where that vehicle:

(a) is available for hire by hailing, by telephone or otherwise;

(b) may stand for hire at a rank as defined above; and

(c) is equipped with a sealed meter calibrated to the specific vehicle in use, in good working order, for the purpose of determining the fare payable.

5. Metered taxis may leave their defined areas of operation if:

They carry the same passengers to and from their destinations or if

the taxi returns empty.

6. The vehicle must be marked in the prescribed manner.

7. The vehicle that was approved for the operations shall not be altered without the Gauteng Provincial Regulatory Entity's approval.

8. A metered taxi may be operated at a fare not determined by the meter if the fare for the particular journey is agreed before the journey begins.

9. The authority and conditions contained herein may be reviewed at any time.

NOTE: THESE CONDITIONS MUST BE DISPLAYED WITHIN THE VEHICLE AT ALL TIMES.

- GPBRCMETTSA(1205H91205H900208674)The conveyance: Metered taxi service.

National Route code:

Board route code:

Destination: To any where in the Republic of South Africa. (This must be in accordance with the application made before the Gauteng Provincial Regulatory Entity.).

Origin: The operator is allowed to start the journey from CORNER THIRD & SEVENTH AVENUE (PARKTOWN NORTH) IN JHB METRO

Description:

Time Tables: Not applicable

Service conditions imposed by the Gauteng Provincial Regulatory Entity:

1. This operating license is subject to all relevant provisions of the National Land Transport Act 05 of 2009, the National Land Transport Regulations of 2009, the Regulations of Gauteng Public Transport Regulatory Entity of 2011, National Road Traffic Act 93 of 1996, Regulations in terms of the National Road Traffic Act, 1996 and all the by-laws relevant to the local authorities where the operator operates.

2. A valid certificate of fitness (COF) must be submitted to the Gauteng Provincial Regulatory Entity., on an annual basis, that is, one year from the date of issue.

3. The distinguishing mark issued with the operating licence must be displayed on the vehicle at all times in the manner prescribed.

4. The operator is allowed to operate a public transport service by means of a motor vehicle which is designed, or lawfully adapted, in compliance with the National Road Traffic Act, (Act No. 93 of 1996), to carry fewer than 7 seated persons, including the driver, where that vehicle:

(a) is available for hire by hailing, by telephone or otherwise;

(b) may stand for hire at a rank as defined above; and

(c) is equipped with a sealed meter calibrated to the specific vehicle in use, in good working order, for the purpose of determining the fare payable.

5. Metered taxis may leave their defined areas of operation if:

They carry the same passengers to and from their destinations or if

the taxi returns empty.

6. The vehicle must be marked in the prescribed manner.

7. The vehicle that was approved for the operations shall not be altered without the Gauteng Provincial Regulatory Entity's approval.

8. A metered taxi may be operated at a fare not determined by the meter if the fare for the particular journey is agreed before the journey begins.

9. The authority and conditions contained herein may be reviewed at any time.

NOTE: THESE CONDITIONS MUST BE DISPLAYED WITHIN THE VEHICLE AT ALL TIMES.

1) AOGPGP0126423 2) SAMUEL ANTONIE MARTHINUS 3) P.O BOX 82719, SOUTHDALE, SOUTHDALE, 2135 3 GOOSEN 6405185037087 4) not available New OI 5) 1 x 4 (Seating) Gazette Number: nmbjhb414 (05 Feb 2019) 6) 7.1.) Proposed List of Routes 7.1.1.) Metered taxi 7.1.1.1. Area of Operation - The conveyance: Metered taxi service. National Route code: Board route code: Destination: To any where in the Republic of South Africa. (This must be in accordance with the application made before the Gauteng Provincial Regulatory Entity.). Origin: The operator is allowed to start the journey from CORNER THIRD & SEVENTH AVENUE (PARKTOWN NORTH) IN JHB METRO Description: Time Tables: Not applicable Service conditions imposed by the Gauteng Provincial Regulatory Entity: 1. This operating license is subject to all relevant provisions of the National Land Transport Act 05 of 2009, the National Land Transport Regulations of 2009, the Regulations of Gauteng Public Transport Regulatory Entity of 2011, National Road Traffic Act 93 of 1996, Regulations in terms of the National Road Traffic Act, 1996 and all the by-laws relevant to the local authorities where the operator operates. 2. A valid certificate of fitness (COF) must be submitted to the Gauteng Provincial Regulatory Entity., on an annual basis, that is, one year from the date of issue. 3. The distinguishing mark issued with the operating licence must be displayed on the vehicle at all times in the manner prescribed. 4. The operator is allowed to operate a public transport service by means of a motor vehicle which is designed, or lawfully adapted, in compliance with the National Road Traffic Act, (Act No. 93 of 1996), to carry fewer than 7 seated persons, including the driver, where that vehicle: (a) is available for hire by hailing, by telephone or otherwise; (b) may stand for hire at a rank as defined above; and (c) is equipped with a sealed meter calibrated to the specific vehicle in use, in good working order, for the purpose of determining the fare payable. 5. Metered taxis may leave their defined areas of operation if: They carry the same passengers to and from their destinations or if the taxi returns empty. 6. The vehicle must be marked in the prescribed manner. 7. The vehicle that was approved for the operations shall not be altered without the Gauteng Provincial Regulatory Entity's approval. 8. A metered taxi may be operated at a fare not determined by the meter if the fare for the particular journey is agreed before the journey begins. 9. The authority and conditions contained herein may be reviewed at any time. NOTE: THESE CONDITIONS MUST BE DISPLAYED WITHIN THE VEHICLE AT ALL TIMES. - GPBRCMETTSA(1205H91205H900208674)The conveyance: Metered taxi service. National Route code: Board route code: Destination: To any where in the Republic of South Africa. (This must be in accordance with the application made before the Gauteng Provincial Regulatory Entity.). Origin: The operator is allowed to start the journey from CORNER THIRD & SEVENTH AVENUE (PARKTOWN NORTH) IN JHB METRO Description: Time Tables: Not applicable Service conditions imposed by the Gauteng Provincial Regulatory Entity: 1. This operating license is subject to all relevant provisions of the National Land Transport Act 05 of 2009, the National Land Transport Regulations of 2009, the Regulations of Gauteng Public Transport Regulatory Entity of 2011, National Road Traffic Act 93 of 1996, Regulations in terms of the National Road Traffic Act, 1996 and all the by-laws relevant to the local authorities where the operator operates. 2. A valid certificate of fitness (COF) must be submitted to the Gauteng Provincial Regulatory Entity., on an annual basis, that is, one year from the date of issue. 47

3. The distinguishing mark issued with the operating licence must be displayed on the vehicle at all times in the manner prescribed.

4. The operator is allowed to operate a public transport service by means of a motor vehicle which is designed, or lawfully adapted, in compliance with the National Road Traffic Act, (Act No. 93 of 1996), to carry fewer than 7 seated persons, including the driver, where that vehicle:

(a) is available for hire by hailing, by telephone or otherwise;

(b) may stand for hire at a rank as defined above; and

(c) is equipped with a sealed meter calibrated to the specific vehicle in use, in good working order, for the purpose of determining the fare payable.

5. Metered taxis may leave their defined areas of operation if:

They carry the same passengers to and from their destinations or if

the taxi returns empty.

6. The vehicle must be marked in the prescribed manner.

7. The vehicle that was approved for the operations shall not be altered without the Gauteng Provincial Regulatory Entity's approval.

8. A metered taxi may be operated at a fare not determined by the meter if the fare for the particular journey is agreed before the journey begins.

9. The authority and conditions contained herein may be reviewed at any time.

NOTE: THESE CONDITIONS MUST BE DISPLAYED WITHIN THE VEHICLE AT ALL TIMES.

1) AOGPGP0126424 2) SAMUEL ANTONIE MARTHINUS
0 GOOSEN 64051850370873) P.O BOX 82719, SOUTHDALE, SOUTHDALE, 21354) not availableNew OL5) 1 x 4 (Seating)6)Gazette Number:nmbjhb414 (05 Feb 2019)

7.1.) Proposed List of Routes

7.1.1.) Metered taxi

7.1.1.1. Area of Operation - The conveyance: Metered taxi service.

National Route code:

Board route code:

Destination: To any where in the Republic of South Africa. (This must be in accordance with the application made before the Gauteng Provincial Regulatory Entity.).

Origin: The operator is allowed to start the journey from CORNER THIRD & SEVENTH AVENUE (PARKTOWN NORTH) IN JHB METRO

Description:

Time Tables: Not applicable

Service conditions imposed by the Gauteng Provincial Regulatory Entity:

1. This operating license is subject to all relevant provisions of the National Land Transport Act 05 of 2009, the National Land Transport Regulations of 2009, the Regulations of Gauteng Public Transport Regulatory Entity of 2011, National Road Traffic Act 93 of 1996, Regulations in terms of the National Road Traffic Act, 1996 and all the by-laws relevant to the local authorities where the operator operates.

2. A valid certificate of fitness (COF) must be submitted to the Gauteng Provincial Regulatory Entity., on an annual basis, that is, one year from the date of issue.

3. The distinguishing mark issued with the operating licence must be displayed on the vehicle at all times in the manner prescribed.

4. The operator is allowed to operate a public transport service by means of a motor vehicle which is designed, or lawfully adapted, in compliance with the National Road Traffic Act, (Act No. 93 of 1996), to carry fewer than 7 seated persons, including the driver, where that vehicle:

(a) is available for hire by hailing, by telephone or otherwise;

(b) may stand for hire at a rank as defined above; and

(c) is equipped with a sealed meter calibrated to the specific vehicle in use, in good working order, for the purpose of determining the fare payable.

5. Metered taxis may leave their defined areas of operation if:

They carry the same passengers to and from their destinations or if

the taxi returns empty.

6. The vehicle must be marked in the prescribed manner.

7. The vehicle that was approved for the operations shall not be altered without the Gauteng Provincial Regulatory Entity's approval.

8. A metered taxi may be operated at a fare not determined by the meter if the fare for the particular journey is agreed before the journey begins.

9. The authority and conditions contained herein may be reviewed at any time.

NOTE: THESE CONDITIONS MUST BE DISPLAYED WITHIN THE VEHICLE AT ALL TIMES.

- GPBRCMETTSA(1205H91205H900208674)The conveyance: Metered taxi service. National Route code:

Board route code:

Destination: To any where in the Republic of South Africa. (This must be in accordance with the application made before the Gauteng Provincial Regulatory Entity.).

Origin: The operator is allowed to start the journey from CORNER THIRD & SEVENTH AVENUE (PARKTOWN NORTH) IN JHB METRO

Description:

Time Tables: Not applicable

Service conditions imposed by the Gauteng Provincial Regulatory Entity:

1. This operating license is subject to all relevant provisions of the National Land Transport Act 05 of 2009, the National Land Transport Regulations of 2009, the Regulations of Gauteng Public Transport Regulatory Entity of 2011, National Road Traffic Act 93 of 1996, Regulations in terms of the National Road Traffic Act, 1996 and all the by-laws relevant to the local authorities where the operator operates.

2. A valid certificate of fitness (COF) must be submitted to the Gauteng Provincial Regulatory Entity., on an annual basis, that is, one year from the date of issue.

3. The distinguishing mark issued with the operating licence must be displayed on the vehicle at all times in the manner prescribed.

4. The operator is allowed to operate a public transport service by means of a motor vehicle which is designed, or lawfully adapted, in compliance with the National Road Traffic Act, (Act No. 93 of 1996), to carry fewer than 7 seated persons, including the driver, where that vehicle:

(a) is available for hire by hailing, by telephone or otherwise;

(b) may stand for hire at a rank as defined above; and

(c) is equipped with a sealed meter calibrated to the specific vehicle in use, in good working order, for the purpose of determining the fare payable.

5. Metered taxis may leave their defined areas of operation if:

They carry the same passengers to and from their destinations or if

the taxi returns empty.

6. The vehicle must be marked in the prescribed manner.

7. The vehicle that was approved for the operations shall not be altered without the Gauteng Provincial Regulatory Entity's approval.

8. A metered taxi may be operated at a fare not determined by the meter if the fare for the particular journey is agreed before the journey begins.

9. The authority and conditions contained herein may be reviewed at any time.

NOTE: THESE CONDITIONS MUST BE DISPLAYED WITHIN THE VEHICLE AT ALL TIMES.

1) AOGPGP0126424 2) XOLISWA KUBEKA 8807100167089 3) 51 MICA STREET, ENNEDRDALE, EXT 14, 1830

4) not available New OL

5) 1 x 4 (Seating) Gazette Number: nmbihb414 (05 Feb 2019)

7.1.) Proposed List of Routes

6)

7.1.1.) Metered taxi

7.1.1.1. Area of Operation - FROM 51 MICA STREET, ENNERDALE, JHB, 1830 TO POINTS WITHIN THE BOUNDARIES OF RSA - GPBRCMETKUBEKAX(GPGPBRCMETKUB0306261)FROM 51 MICA STREET, ENNERDALE, JHB, 1830 TO POINTS WITHIN THE BOUNDARIES OF RSA

1) AOGPGP0126427 2) ALFRED PAKISO MASENYA 6 8701176044084	3) 374 EXT 2, BRYNSTON, DIEPSLOOT, 2189	
4) not available New OL	5) 1 x 4 (Seating)	
6)	Gazette Number: nmbjhb414 (05 Feb 2019)	
7.1.) Proposed List of Routes		
7.1.1.) Metered taxi		
 7.1.1.1. Area of Operation - The conveyance: Metered taxi service. National Route code: Board route code: 		
Destination: To any where in the Republic of South Africa. (This must be in accordance with the application made before the Gauteng Provincial Regulatory Entity.).		
Origin. The encypton is allowed to start the issues of frame		

Origin: The operator is allowed to start the journey from CORNER THIRD & SEVENTH AVENUE (PARKTOWN NORTH) IN JHB METRO

Description:

Time Tables: Not applicable

Service conditions imposed by the Gauteng Provincial Regulatory Entity:

1. This operating license is subject to all relevant provisions of the National Land Transport Act 05 of 2009, the National Land Transport Regulations of 2009, the Regulations of Gauteng Public Transport Regulatory Entity of 2011, National

Road Traffic Act 93 of 1996, Regulations in terms of the National Road Traffic Act, 1996 and all the by-laws relevant to the local authorities where the operator operates.

2. A valid certificate of fitness (COF) must be submitted to the Gauteng Provincial Regulatory Entity., on an annual basis, that is, one year from the date of issue.

3. The distinguishing mark issued with the operating licence must be displayed on the vehicle at all times in the manner prescribed.

4. The operator is allowed to operate a public transport service by means of a motor vehicle which is designed, or lawfully adapted, in compliance with the National Road Traffic Act, (Act No. 93 of 1996), to carry fewer than 7 seated persons, including the driver, where that vehicle:

(a) is available for hire by hailing, by telephone or otherwise;

(b) may stand for hire at a rank as defined above; and

(c) is equipped with a sealed meter calibrated to the specific vehicle in use, in good working order, for the purpose of determining the fare payable.

5. Metered taxis may leave their defined areas of operation if:

They carry the same passengers to and from their destinations or if

the taxi returns empty.

6. The vehicle must be marked in the prescribed manner.

7. The vehicle that was approved for the operations shall not be altered without the Gauteng Provincial Regulatory Entity's approval.

8. A metered taxi may be operated at a fare not determined by the meter if the fare for the particular journey is agreed before the journey begins.

9. The authority and conditions contained herein may be reviewed at any time.

NOTE: THESE CONDITIONS MUST BE DISPLAYED WITHIN THE VEHICLE AT ALL TIMES.

- GPBRCMETTSA(1205H91205H900208674)The conveyance: Metered taxi service.

National Route code:

Board route code:

Destination: To any where in the Republic of South Africa. (This must be in accordance with the application made before the Gauteng Provincial Regulatory Entity.).

Origin: The operator is allowed to start the journey from CORNER THIRD & SEVENTH AVENUE (PARKTOWN NORTH) IN JHB METRO

Description:

Time Tables: Not applicable

Service conditions imposed by the Gauteng Provincial Regulatory Entity:

1. This operating license is subject to all relevant provisions of the National Land Transport Act 05 of 2009, the National Land Transport Regulations of 2009, the Regulations of Gauteng Public Transport Regulatory Entity of 2011, National Road Traffic Act 93 of 1996, Regulations in terms of the National Road Traffic Act, 1996 and all the by-laws relevant to the local authorities where the operator operates.

2. A valid certificate of fitness (COF) must be submitted to the Gauteng Provincial Regulatory Entity., on an annual basis, that is, one year from the date of issue.

3. The distinguishing mark issued with the operating licence must be displayed on the vehicle at all times in the manner prescribed.

4. The operator is allowed to operate a public transport service by means of a motor vehicle which is designed, or lawfully adapted, in compliance with the National Road Traffic Act, (Act No. 93 of 1996), to carry fewer than 7 seated persons, including the driver, where that vehicle:

(a) is available for hire by hailing, by telephone or otherwise;

(b) may stand for hire at a rank as defined above; and

(c) is equipped with a sealed meter calibrated to the specific vehicle in use, in good working order, for the purpose of determining the fare payable.

5. Metered taxis may leave their defined areas of operation if:

They carry the same passengers to and from their destinations or if

the taxi returns empty.

6. The vehicle must be marked in the prescribed manner.

7. The vehicle that was approved for the operations shall not be altered without the Gauteng Provincial Regulatory Entity's approval.

8. A metered taxi may be operated at a fare not determined by the meter if the fare for the particular journey is agreed before the journey begins.

9. The authority and conditions contained herein may be reviewed at any time.

NOTE: THESE CONDITIONS MUST BE DISPLAYED WITHIN THE VEHICLE AT ALL TIMES.

1) AOGPGP0126427 2)	PENLOPE GUGULETHU NGWENYA	3)	829 USA A\
7	9107061045088		RANDBURG

not available New OL

6)

3) 829 USA AVENUE, COSMO CITY EXT 1, RANDBURG, 2188
5) 1 x 4 (Seating)
Gazette Number: nmbjhb414 (05 Feb 2019)

7.1.) Proposed List of Routes

7.1.1.) Metered taxi

7.1.1.1. Area of Operation - The conveyance: Metered taxi service.

National Route code:

Board route code:

Destination: To any where in the Republic of South Africa. (This must be in accordance with the application made before the Gauteng Provincial Regulatory Entity.).

Origin: The operator is allowed to start the journey from TURF ROAD AND TURF CLUB STREET IN ROSETTENVILLE (JHB METRO)

Description:

Time Tables: Not applicable

Service conditions imposed by the Gauteng Provincial Regulatory Entity:

1. This operating license is subject to all relevant provisions of the National Land Transport Act 05 of 2009, the National Land Transport Regulations of 2009, the Regulations of Gauteng Public Transport Regulatory Entity of 2011, National Road Traffic Act 93 of 1996, Regulations in terms of the National Road Traffic Act, 1996 and all the by-laws relevant to the local authorities where the operator operates.

2. A valid certificate of fitness (COF) must be submitted to the Gauteng Provincial Regulatory Entity., on an annual basis, that is, one year from the date of issue.

3. The distinguishing mark issued with the operating licence must be displayed on the vehicle at all times in the manner prescribed.

⁴. The operator is allowed to operate a public transport service by means of a motor vehicle which is designed, or lawfully adapted, in compliance with the National Road Traffic Act, (Act No. 93 of 1996), to carry fewer than 7 seated persons, including the driver, where that vehicle:

(a) is available for hire by hailing, by telephone or otherwise;

(b) may stand for hire at a rank as defined above; and

(c) is equipped with a sealed meter calibrated to the specific vehicle in use, in good working order, for the purpose of determining the fare payable.

5. Metered taxis may leave their defined areas of operation if:

They carry the same passengers to and from their destinations or if

the taxi returns empty.

6. The vehicle must be marked in the prescribed manner.

7. The vehicle that was approved for the operations shall not be altered without the Gauteng Provincial Regulatory Entity's approval.

8. A metered taxi may be operated at a fare not determined by the meter if the fare for the particular journey is agreed before the journey begins.

9. The authority and conditions contained herein may be reviewed at any time.

NOTE: THESE CONDITIONS MUST BE DISPLAYED WITHIN THE VEHICLE AT ALL TIMES.

- GPBRCMETTT(1205BB1205BB00207005)The conveyance: Metered taxi service.

National Route code:

Board route code:

Destination: To any where in the Republic of South Africa. (This must be in accordance with the application made before the Gauteng Provincial Regulatory Entity.).

Origin: The operator is allowed to start the journey from TURF ROAD AND TURF CLUB STREET IN ROSETTENVILLE (JHB METRO)

Description:

Time Tables: Not applicable

Service conditions imposed by the Gauteng Provincial Regulatory Entity:

1. This operating license is subject to all relevant provisions of the National Land Transport Act 05 of 2009, the National Land Transport Regulations of 2009, the Regulations of Gauteng Public Transport Regulatory Entity of 2011, National Road Traffic Act 93 of 1996, Regulations in terms of the National Road Traffic Act, 1996 and all the by-laws relevant to the local authorities where the operator operates.

2. A valid certificate of fitness (COF) must be submitted to the Gauteng Provincial Regulatory Entity., on an annual basis, that is, one year from the date of issue.

3. The distinguishing mark issued with the operating licence must be displayed on the vehicle at all times in the manner prescribed.

4. The operator is allowed to operate a public transport service by means of a motor vehicle which is designed, or lawfully adapted, in compliance with the National Road Traffic Act, (Act No. 93 of 1996), to carry fewer than 7 seated persons, including the driver, where that vehicle:

(a) is available for hire by hailing, by telephone or otherwise;

(b) may stand for hire at a rank as defined above; and

(c) is equipped with a sealed meter calibrated to the specific vehicle in use, in good working order, for the purpose of determining the fare payable.

5. Metered taxis may leave their defined areas of operation if:

They carry the same passengers to and from their destinations or if

the taxi returns empty.

6. The vehicle must be marked in the prescribed manner.

7. The vehicle that was approved for the operations shall not be altered without the Gauteng Provincial Regulatory Entity's approval.

8. A metered taxi may be operated at a fare not determined by the meter if the fare for the particular journey is agreed before the journey begins.

.....

9. The authority and conditions contained herein may be reviewed at any time. NOTE: THESE CONDITIONS MUST BE DISPLAYED WITHIN THE VEHICLE AT ALL TIMES.

1) AOGPGP012642	7 2) BONGANI MBATHA 8205145815087	3) 295 ROOS STF VANDERBIJLP	REET, JOHAN-DEO POLOKONG,
4) not available	New OL	5) 1 x 7 (Seating)	
6)		Gazette Number:	nmbjhb414 (05 Feb 2019)
7.1.) Proposed List of7.1.1.) Metered taxi	of Routes		
BOUNDAR	eration - FROM HOUSE 295, JOHAN DEO, IES OF RSA - GPBRCMETMBATHAB(GPG JLPARK1908 TO POINTS WITHIN THE BC	PBRCMETMBA030	6235)FROM HOUSE 295, JOHAN DEO,
1) AOGPGP0126428 2	3 2) MOLATELO GERMINAH SELETI 8303090543083	3) UNIT 4 PALOM 2090	A MEWS, 33 SECOND AVENUE, KEW,
 4) not available 6) 	New OL	5) 1 x 4 (Seating) Gazette Number:	nmbjhb414 (05 Feb 2019)
7.1.) Proposed List of7.1.1.) Metered taxi	of Routes		
 7.1.1.1. Area of Ope National Ro Board route Destination: the Gauteny Origin: The (JHB METR Description: Time Tables Service con 1. This oper Land Transi Road Traffid the local au 2. A valid c that is, one 3. The distir prescribed. 4. The oper adapted, in including the (a) is availa (b) may stai (c) is equipp determining 5. Metered They carry f the taxi retu 6. The vehic 7. The vehic Entity's app 8. A metere before the ju 9. The auth NOTE: THF GPBRCM National Ro Board route Destination: the Gauteny 	code: To any where in the Republic of South Afria Provincial Regulatory Entity.). operator is allowed to start the journey from (O) S: Not applicable ditions imposed by the Gauteng Provincial I rating license is subject to all relevant provis port Regulations of 2009, the Regulations of c Act 93 of 1996, Regulations in terms of the thorities where the operator operates. ertificate of fitness (COF) must be submitted year from the date of issue. nguishing mark issued with the operating lice ator is allowed to operate a public transport compliance with the National Road Traffic A e driver, where that vehicle: ble for hire by hailing, by telephone or other nd for hire at a rank as defined above; and bed with a sealed meter calibrated to the spe- the fare payable. taxis may leave their defined areas of opera- the same passengers to and from their desti- rns empty. Le must be marked in the prescribed manne- cle that was approved for the operations sha- roval. d taxi may be operated at a fare not determ burney begins. ority and conditions contained herein may b- SE CONDITIONS MUST BE DISPLAYED IETTT(1205BB1205BB00207005)The conve- ute code: To any where in the Republic of South Afric g Provincial Regulatory Entity.). operator is allowed to start the journey from	ca. (This must be in a TURF ROAD AND Regulatory Entity: ions of the National I f Gauteng Public Tra a National Road Traff d to the Gauteng Pro ence must be display service by means of Nct, (Act No. 93 of 19 wise; ecific vehicle in use, ation if: inations or if er. all not be altered with ined by the meter if t e reviewed at any tin WITHIN THE VEHIC eyance: Metered taxi ca. (This must be in a	fic Act, 1996 and all the by-laws relevant to vincial Regulatory Entity., on an annual basis, red on the vehicle at all times in the manner a motor vehicle which is designed, or lawfully 96), to carry fewer than 7 seated persons, in good working order, for the purpose of out the Gauteng Provincial Regulatory he fare for the particular journey is agreed ne. LE AT ALL TIMES.
Description			

Time Tables: Not applicable

Service conditions imposed by the Gauteng Provincial Regulatory Entity:

1. This operating license is subject to all relevant provisions of the National Land Transport Act 05 of 2009, the National Land Transport Regulations of 2009, the Regulations of Gauteng Public Transport Regulatory Entity of 2011, National Road Traffic Act 93 of 1996, Regulations in terms of the National Road Traffic Act, 1996 and all the by-laws relevant to the local authorities where the operator operates.

2. A valid certificate of fitness (COF) must be submitted to the Gauteng Provincial Regulatory Entity., on an annual basis, that is, one year from the date of issue.

3. The distinguishing mark issued with the operating licence must be displayed on the vehicle at all times in the manner prescribed.

4. The operator is allowed to operate a public transport service by means of a motor vehicle which is designed, or lawfully adapted, in compliance with the National Road Traffic Act, (Act No. 93 of 1996), to carry fewer than 7 seated persons, including the driver, where that vehicle:

(a) is available for hire by hailing, by telephone or otherwise;

(b) may stand for hire at a rank as defined above; and

(c) is equipped with a sealed meter calibrated to the specific vehicle in use, in good working order, for the purpose of determining the fare payable.

5. Metered taxis may leave their defined areas of operation if:

They carry the same passengers to and from their destinations or if

the taxi returns empty.

6. The vehicle must be marked in the prescribed manner.

7. The vehicle that was approved for the operations shall not be altered without the Gauteng Provincial Regulatory Entity's approval.

8. A metered taxi may be operated at a fare not determined by the meter if the fare for the particular journey is agreed before the journey begins.

9. The authority and conditions contained herein may be reviewed at any time.

NOTE: THESE CONDITIONS MUST BE DISPLAYED WITHIN THE VEHICLE AT ALL TIMES.

1) AOGPGP0126428 2) 4	BEAUTY NOKWAZI MTSHALI 7812100430082	3) 35A VICTIRIA RAC PARK, 2192	OD, REGENT PARK, REGENT
4) not available Ne	ew OL	5) 1 x 4 (Seating)	
6)		Gazette Number: nr	mbjhb414 (05 Feb 2019)
7.1.) Proposed List of R	outes		
7.1.1.) Metered taxi			
National Route Board route coo Destination: To the Gauteng Pr Origin: The ope IN JHB METRO Description: Time Tables: N Service condition 1. This operation Land Transport Road Traffic Ao the local author 2. A valid certifit that is, one yea 3. The distingui prescribed. 4. The operator adapted, in con including the dr (a) is available (b) may stand fi (c) is equipped determining the 5. Metered taxi	de: any where in the Republic of South Afric rovincial Regulatory Entity.). erator is allowed to start the journey from observed by the Gauteng Provincial R ing license is subject to all relevant provision Regulations of 2009, the Regulations of t 93 of 1996, Regulations in terms of the rities where the operator operates. ficate of fitness (COF) must be submitted r from the date of issue. Ishing mark issued with the operating lice r is allowed to operate a public transport s inpliance with the National Road Traffic Activer, where that vehicle: for hire by hailing, by telephone or otherw or hire at a rank as defined above; and with a sealed meter calibrated to the spe a fare payable. Is may leave their defined areas of operal same passengers to and from their destir	a. (This must be in according to the National Lan Gorner THIRD & SE egulatory Entity: ons of the National Lan Gauteng Public Transp National Road Traffic A to the Gauteng Province nce must be displayed service by means of a n ct, (Act No. 93 of 1996) vise; cific vehicle in use, in g tion if:	port Regulatory Entity of 2011, National Act, 1996 and all the by-laws relevant to cial Regulatory Entity., on an annual basis, on the vehicle at all times in the manner motor vehicle which is designed, or lawfully), to carry fewer than 7 seated persons,

6. The vehicle must be marked in the prescribed manner.

7. The vehicle that was approved for the operations shall not be altered without the Gauteng Provincial Regulatory

Entity's approval.

8. A metered taxi may be operated at a fare not determined by the meter if the fare for the particular journey is agreed

before the journey begins.

- 9. The authority and conditions contained herein may be reviewed at any time.
- NOTE: THESE CONDITIONS MUST BE DISPLAYED WITHIN THE VEHICLE AT ALL TIMES.

- GPBRCMETTSA(1205H91205H900208674)The conveyance: Metered taxi service.

National Route code:

Board route code:

Destination: To any where in the Republic of South Africa. (This must be in accordance with the application made before the Gauteng Provincial Regulatory Entity.).

Origin: The operator is allowed to start the journey from CORNER THIRD & SEVENTH AVENUE (PARKTOWN NORTH) IN JHB METRO

Description:

Time Tables: Not applicable

Service conditions imposed by the Gauteng Provincial Regulatory Entity:

1. This operating license is subject to all relevant provisions of the National Land Transport Act 05 of 2009, the National Land Transport Regulations of 2009, the Regulations of Gauteng Public Transport Regulatory Entity of 2011, National Road Traffic Act 93 of 1996, Regulations in terms of the National Road Traffic Act, 1996 and all the by-laws relevant to the local authorities where the operator operates.

2. A valid certificate of fitness (COF) must be submitted to the Gauteng Provincial Regulatory Entity., on an annual basis, that is, one year from the date of issue.

3. The distinguishing mark issued with the operating licence must be displayed on the vehicle at all times in the manner prescribed.

⁴. The operator is allowed to operate a public transport service by means of a motor vehicle which is designed, or lawfully adapted, in compliance with the National Road Traffic Act, (Act No. 93 of 1996), to carry fewer than 7 seated persons, including the driver, where that vehicle:

(a) is available for hire by hailing, by telephone or otherwise;

(b) may stand for hire at a rank as defined above; and

(c) is equipped with a sealed meter calibrated to the specific vehicle in use, in good working order, for the purpose of determining the fare payable.

5. Metered taxis may leave their defined areas of operation if:

They carry the same passengers to and from their destinations or if

the taxi returns empty.

6. The vehicle must be marked in the prescribed manner.

7. The vehicle that was approved for the operations shall not be altered without the Gauteng Provincial Regulatory Entity's approval.

8. A metered taxi may be operated at a fare not determined by the meter if the fare for the particular journey is agreed before the journey begins.

9. The authority and conditions contained herein may be reviewed at any time.

NOTE: THESE CONDITIONS MUST BE DISPLAYED WITHIN THE VEHICLE AT ALL TIMES.

1) AOGPGP01264	29 2) MOLIFI ABRAM MOTSHEGARE	3) 15 EROLL TOBIAS STREET, UNITAS PARK,
7	7801115393088	VEREENIGING, 1937
not available	New OL	5) 1 x 15 (Seating)
6)		Gazette Number: nmbjhb414 (05 Feb 2019)

7.1.) Proposed List of Routes

7.1.1.) Scholar Transport

7.1.1.1. Area of Operation - 01 BOK STREET TO ARCON PARK PRIMARY SCHOOL IN VEREENIGING -GPBRCEDUMMA2(GPGPBRCEDUMMA0306320)01 BOK STREET TO ARCON PARK PRIMARY SCHOOL IN VEREENIGING

7.1.2.) Charter service

7.1.2.1. Johannesburg Other (Johannesburg South) (Origin), Johannesburg Other (Johannesburg South) (Destination) -GPBRCCHARTER(12059J12059J00204008)The conveyance : Charter type service.

National Route code: Board route code:

Destination: To points with a common destination within the boundaries of the Republic of South Africa and back to points within the province of Gauteng.

Origin: From points situated within the Province of Gauteng.

Description: Trips must be between points situated within the Province of Gauteng to points with a common destination within the boundaries of the Republic of South Africa and transporting the same group back to the starting points within the Province of Gauteng.

Time Tables: Pre-arranged trips.

1) AOGPGP0126429 2) CELANI JOSEPH MAZIBUKO 8 8212166145089	3) 110 MOFOKENG STREET, ORLANDO EAST, SOWETO, 1804
4) not available New OL6)	5) 1 x 4 (Seating) Gazette Number: nmbjhb414 (05 Feb 2019)
7.1.) Proposed List of Routes7.1.1.) Metered taxi	
	REET, KLIPSPRUIT, 1809 TO POINTS WITHIN THE BOUNDARIES OF TMAZ0306282)FROM 110 MOFOKENG STREET, KLIPSPRUIT, 1809 A
1) AOGPGP0126429 2) AYANDA WISEMAN NTANZI 9 8204205509086	3) 21 ANNIN COURT CNR, T PETTERSEN, JOHANNESBURG, 2001
4) not available New OL 6)	5) 1 x 4 (Seating) Gazette Number: nmbjhb414 (05 Feb 2019)
7.1.) Proposed List of Routes 7.1.1.) Metered taxi	
7.1.1.1 Area of Operation - The conveyance: Metered tax National Route code:	xi service.
Board route code: Destination: To any where in the Republic of Sou	th Africa. (This must be in accordance with the application made before
the Gauteng Provincial Regulatory Entity.). Origin: The operator is allowed to start the journe IN JHB METRO	y from CORNER THIRD & SEVENTH AVENUE (PARKTOWN NORTH)
Description: Time Tables: Not applicable	
	provisions of the National Land Transport Act 05 of 2009, the National
	ions of Gauteng Public Transport Regulatory Entity of 2011, National s of the National Road Traffic Act, 1996 and all the by-laws relevant to
A valid certificate of fitness (COF) must be sub that is, one year from the date of issue.	omitted to the Gauteng Provincial Regulatory Entity., on an annual basis,
prescribed.	ing licence must be displayed on the vehicle at all times in the manner
	nsport service by means of a motor vehicle which is designed, or lawfully raffic Act, (Act No. 93 of 1996), to carry fewer than 7 seated persons,
(a) is available for hire by hailing, by telephone or(b) may stand for hire at a rank as defined above	; and
determining the fare payable.	the specific vehicle in use, in good working order, for the purpose of
 Metered taxis may leave their defined areas or They carry the same passengers to and from their the taxi returns empty. 	
6. The vehicle must be marked in the prescribed	manner. ns shall not be altered without the Gauteng Provincial Regulatory
Entity's approval. 8. A metered taxi may be operated at a fare not d	letermined by the meter if the fare for the particular journey is agreed
before the journey begins. 9. The authority and conditions contained herein NOTE: THESE CONDITIONS MUST BE DISPLA	
- GPBRCMETTSA(1205H91205H900208674)Th National Route code:	e conveyance: Metered taxi service.
Board route code:	th Africa. (This must be in accordance with the application made before
the Gauteng Provincial Regulatory Entity.). Origin: The operator is allowed to start the journe IN JHB METRO	y from CORNER THIRD & SEVENTH AVENUE (PARKTOWN NORTH)
Description: Time Tables: Not applicable Service conditions imposed by the Gauteng Prov	incial Regulatory Entity:
	provisions of the National Land Transport Act 05 of 2009, the National 55

Land Transport Regulations of 2009, the Regulations of Gauteng Public Transport Regulatory Entity of 2011, National Road Traffic Act 93 of 1996, Regulations in terms of the National Road Traffic Act, 1996 and all the by-laws relevant to the local authorities where the operator operates.

2. A valid certificate of fitness (COF) must be submitted to the Gauteng Provincial Regulatory Entity., on an annual basis, that is, one year from the date of issue.

The distinguishing mark issued with the operating licence must be displayed on the vehicle at all times in the manner prescribed.

4. The operator is allowed to operate a public transport service by means of a motor vehicle which is designed, or lawfully adapted, in compliance with the National Road Traffic Act, (Act No. 93 of 1996), to carry fewer than 7 seated persons, including the driver, where that vehicle:

(a) is available for hire by hailing, by telephone or otherwise;

(b) may stand for hire at a rank as defined above; and

(c) is equipped with a sealed meter calibrated to the specific vehicle in use, in good working order, for the purpose of determining the fare payable.

5. Metered taxis may leave their defined areas of operation if:

They carry the same passengers to and from their destinations or if

the taxi returns empty.

6. The vehicle must be marked in the prescribed manner.

7. The vehicle that was approved for the operations shall not be altered without the Gauteng Provincial Regulatory Entity's approval.

8. A metered taxi may be operated at a fare not determined by the meter if the fare for the particular journey is agreed before the journey begins.

9. The authority and conditions contained herein may be reviewed at any time.

NOTE: THESE CONDITIONS MUST BE DISPLAYED WITHIN THE VEHICLE AT ALL TIMES.

 AOGPGP0126430 2) ML MAHAPELETJA 8109225915082 7
 a) 112 PRITCHARD STREET, JOHANNESBURG, JOHANNESBURG, 2001
 b) New OL
 c) 1 x 15 (Seating) Gazette Number: nmbjhb414 (05 Feb 2019)
 7.1.) Proposed List of Routes
 7.1.1.) Charter service
 7.1.1. Johannesburg Other (Johannesburg South) (Origin), Johannesburg Other (Johannesburg South) (Destination) -

GPBRCCHARTER(12059J12059J00204008)The conveyance : Charter type service.

National Route code: Board route code:

Destination: To points with a common destination within the boundaries of the Republic of South Africa and back to points within the province of Gauteng.

Origin: From points situated within the Province of Gauteng.

Description: Trips must be between points situated within the Province of Gauteng to points with a common destination within the boundaries of the Republic of South Africa and transporting the same group back to the starting points within the Province of Gauteng.

Time Tables: Pre-arranged trips.

1) AOGPGP0126431 2) MAMPE GIFT MALEKA 90090854780813) 41 OERBY ROAD, BERTRAMS, JHB, 2024

4) not available New OL

6)

6

7.1.) Proposed List of Routes

7.1.1.) Metered taxi

7.1.1.1. Area of Operation - The conveyance: Metered taxi service.

National Route code:

Board route code:

Destination: To any where in the Republic of South Africa. (This must be in accordance with the application made before the Gauteng Provincial Regulatory Entity.).

5) 1 x 4 (Seating)

Gazette Number:

nmbjhb414 (05 Feb 2019)

Origin: The operator is allowed to start the journey from CORNER THIRD & SEVENTH AVENUE (PARKTOWN NORTH) IN JHB METRO

Description:

Time Tables: Not applicable

Service conditions imposed by the Gauteng Provincial Regulatory Entity:

1. This operating license is subject to all relevant provisions of the National Land Transport Act 05 of 2009, the National Land Transport Regulations of 2009, the Regulations of Gauteng Public Transport Regulatory Entity of 2011, National

Road Traffic Act 93 of 1996, Regulations in terms of the National Road Traffic Act, 1996 and all the by-laws relevant to the local authorities where the operator operates.

2. A valid certificate of fitness (COF) must be submitted to the Gauteng Provincial Regulatory Entity., on an annual basis, that is, one year from the date of issue.

3. The distinguishing mark issued with the operating licence must be displayed on the vehicle at all times in the manner prescribed.

4. The operator is allowed to operate a public transport service by means of a motor vehicle which is designed, or lawfully adapted, in compliance with the National Road Traffic Act, (Act No. 93 of 1996), to carry fewer than 7 seated persons, including the driver, where that vehicle:

(a) is available for hire by hailing, by telephone or otherwise;

(b) may stand for hire at a rank as defined above; and

(c) is equipped with a sealed meter calibrated to the specific vehicle in use, in good working order, for the purpose of determining the fare payable.

5. Metered taxis may leave their defined areas of operation if:

They carry the same passengers to and from their destinations or if

the taxi returns empty.

6. The vehicle must be marked in the prescribed manner.

7. The vehicle that was approved for the operations shall not be altered without the Gauteng Provincial Regulatory Entity's approval.

8. A metered taxi may be operated at a fare not determined by the meter if the fare for the particular journey is agreed before the journey begins.

9. The authority and conditions contained herein may be reviewed at any time.

NOTE: THESE CONDITIONS MUST BE DISPLAYED WITHIN THE VEHICLE AT ALL TIMES.

- GPBRCMETTSA(1205H91205H900208674)The conveyance: Metered taxi service.

National Route code:

Board route code:

Destination: To any where in the Republic of South Africa. (This must be in accordance with the application made before the Gauteng Provincial Regulatory Entity.).

Origin: The operator is allowed to start the journey from CORNER THIRD & SEVENTH AVENUE (PARKTOWN NORTH) IN JHB METRO

Description:

Time Tables: Not applicable

Service conditions imposed by the Gauteng Provincial Regulatory Entity:

1. This operating license is subject to all relevant provisions of the National Land Transport Act 05 of 2009, the National Land Transport Regulations of 2009, the Regulations of Gauteng Public Transport Regulatory Entity of 2011, National Road Traffic Act 93 of 1996, Regulations in terms of the National Road Traffic Act, 1996 and all the by-laws relevant to the local authorities where the operator operates.

2. A valid certificate of fitness (COF) must be submitted to the Gauteng Provincial Regulatory Entity., on an annual basis, that is, one year from the date of issue.

3. The distinguishing mark issued with the operating licence must be displayed on the vehicle at all times in the manner prescribed.

4. The operator is allowed to operate a public transport service by means of a motor vehicle which is designed, or lawfully adapted, in compliance with the National Road Traffic Act, (Act No. 93 of 1996), to carry fewer than 7 seated persons, including the driver, where that vehicle:

(a) is available for hire by hailing, by telephone or otherwise;

(b) may stand for hire at a rank as defined above; and

(c) is equipped with a sealed meter calibrated to the specific vehicle in use, in good working order, for the purpose of determining the fare payable.

5. Metered taxis may leave their defined areas of operation if:

They carry the same passengers to and from their destinations or if

the taxi returns empty.

6. The vehicle must be marked in the prescribed manner.

7. The vehicle that was approved for the operations shall not be altered without the Gauteng Provincial Regulatory Entity's approval.

8. A metered taxi may be operated at a fare not determined by the meter if the fare for the particular journey is agreed before the journey begins.

9. The authority and conditions contained herein may be reviewed at any time.

NOTE: THESE CONDITIONS MUST BE DISPLAYED WITHIN THE VEHICLE AT ALL TIMES.

1) AOGPGP0126432 2) FLO	RENCE MAPULA RASESU	3) 13923 EXT 13,	PROTEA GLEN, SOWETO, 1818
9 7609 4) not available New OL	9300372084	5) 1 x 4 (Seating)	
6)	-	, (0,	nmbjhb414 (05 Feb 2019)
,			, , , , , , , , , , , , , , , , , , ,

7.1.) Proposed List of Routes

7.1.1.) Metered taxi

7.1.1.1. Area of Operation - FROM 13923 EXT 13, PROTEA GLEN, TSHIAWELO, 1818 TO POINTS WITHIN THE BOUNDARIES OF RSA - GPBRMETRASESU(GPGPBRMETRASE0306354)FROM 13923 EXT 13, PROTEA GLEN, TSHIAWELO, 1818 TO POINTS WITHIN THE BOUNDARIES OF RSA

1) AOGPGP012643 0	33 2) HLUPHE JIMMY BALOYI	72031657230834) 13036, MOKEN	G BREE, IVORY PARK, 1695
 4) not available 6) 	New OL	5) 1 x 4 (Seating) Gazette Number:	nmbjhb414 (05 Feb 2019)
7.1.) Proposed List 7.1.1.) Metered tax			
National R Board rout Destination the Gauter Origin: The IN JHB ME Description Time Table Service cc 1. This opp Land Tran Road Traff the local a 2. A valid that is, one 3. The dist prescribed 4. The ope adapted, in including t (a) is avail (b) may st (c) is equif determinin 5. Metere They carry the taxi ref 6. The veh 7. The veh 7. The veh 7. The veh 8. A meter before the 9. The aut NOTE: Th - GPBRCI National R Board rout Destination the Gauter	n: To any where in the Republic ng Provincial Regulatory Entity. e operator is allowed to start the ETRO n: es: Not applicable inditions imposed by the Gauten erating license is subject to all re- sport Regulations of 2009, the R fic Act 93 of 1996, Regulations in uthorities where the operator op certificate of fitness (COF) must e year from the date of issue. tinguishing mark issued with the l. erator is allowed to operate a pull n compliance with the National R he driver, where that vehicle: able for hire by hailing, by telept and for hire at a rank as defined oped with a sealed meter calibra ig the fare payable. d taxis may leave their defined a r the same passengers to and fro turns empty. icle must be marked in the press icle that was approved for the o proval. ed taxi may be operated at a far journey begins. hority and conditions contained I IESE CONDITIONS MUST BE I METTSA(1205H91205H900208 toute code: te code: n: To any where in the Republic ng Provincial Regulatory Entity.	of South Africa. (This must be in a), journey from CORNER THIRD & g Provincial Regulatory Entity: levant provisions of the National L tegulations of Gauteng Public Tran in terms of the National Road Traffi erates. be submitted to the Gauteng Prov operating licence must be display olic transport service by means of Road Traffic Act, (Act No. 93 of 199 none or otherwise; above; and ted to the specific vehicle in use, in preas of operation if: om their destinations or if cribed manner. perations shall not be altered withous e not determined by the meter if the nerein may be reviewed at any tim DISPLAYED WITHIN THE VEHICI 674)The conveyance: Metered tax of South Africa. (This must be in a).	LE AT ALL TIMES.
Service co 1. This ope	n: es: Not applicable inditions imposed by the Gauten erating license is subject to all re	levant provisions of the National L	and Transport Act 05 of 2009, the National
Road Trafi the local a	fic Act 93 of 1996, Regulations in uthorities where the operator op	n terms of the National Road Traffi erates.	nsport Regulatory Entity of 2011, National ic Act, 1996 and all the by-laws relevant to vincial Regulatory Entity., on an annual basis.
that is, one	e year from the date of issue.	_	ed on the vehicle at all times in the manner

prescribed.

4. The operator is allowed to operate a public transport service by means of a motor vehicle which is designed, or lawfully adapted, in compliance with the National Road Traffic Act, (Act No. 93 of 1996), to carry fewer than 7 seated persons, including the driver, where that vehicle:

(a) is available for hire by hailing, by telephone or otherwise;

(b) may stand for hire at a rank as defined above; and

(c) is equipped with a sealed meter calibrated to the specific vehicle in use, in good working order, for the purpose of determining the fare payable.

5. Metered taxis may leave their defined areas of operation if:

They carry the same passengers to and from their destinations or if

the taxi returns empty.

6. The vehicle must be marked in the prescribed manner.

7. The vehicle that was approved for the operations shall not be altered without the Gauteng Provincial Regulatory Entity's approval.

8. A metered taxi may be operated at a fare not determined by the meter if the fare for the particular journey is agreed before the journey begins.

9. The authority and conditions contained herein may be reviewed at any time.

NOTE: THESE CONDITIONS MUST BE DISPLAYED WITHIN THE VEHICLE AT ALL TIMES.

1) AOGPGP0126433 2) PATIENCE FIKILE NDLOVU	3) 78-12 STREET PARKMORE, SANDTON, JHB, 2190
1 6910230129086	
4) not available New OL	5) 1 x 4 (Seating)
6)	Gazette Number: nmbjhb414 (05 Feb 2019)

7.1.) Proposed List of Routes

7.1.1.) Metered taxi

7.1.1.1. Area of Operation - FROM 78 12TH STREET, PARKMORE, SANDTON, 2196 TO POINTS WITHIN THE BOUNDARIES OF RSA - GPBRMETNDLOVUPF(GPGPBRMETNDLO0306361)FROM 78 12TH STREET, PARKMORE, SANDTON, 2196 TO POINTS WITHIN THE BOUNDARIES OF RSA

1) AOGPGP0126433 2) KHANYISA TYALA 8607010868085 2	 B412 PHOENIX REGENT 2, PLATBERG STREET NOORDWYK EXT 6, JHB, 1687
4) not available New OL	5) 1 x 4 (Seating)
6)	Gazette Number: nmbjhb414 (05 Feb 2019)
7.1.) Proposed List of Routes7.1.1.) Metered taxi	
 7.1.1.1. Area of Operation - The conveyance: Metered taxi servi National Route code: Board route code: Destination: To any where in the Republic of South Afrid the Gauteng Provincial Regulatory Entity.). Origin: The operator is allowed to start the journey from IN JHB METRO Description: Time Tables: Not applicable Service conditions imposed by the Gauteng Provincial F 1. This operating license is subject to all relevant provis Land Transport Regulations of 2009, the Regulations of Road Traffic Act 93 of 1996, Regulations in terms of the the local authorities where the operator operates. 2. A valid certificate of fitness (COF) must be submitted that is, one year from the date of issue. 3. The distinguishing mark issued with the operating license prescribed. 4. The operator is allowed to operate a public transport 	ca. (This must be in accordance with the application made before CORNER THIRD & SEVENTH AVENUE (PARKTOWN NORTH) Regulatory Entity: ions of the National Land Transport Act 05 of 2009, the National Gauteng Public Transport Regulatory Entity of 2011, National National Road Traffic Act, 1996 and all the by-laws relevant to d to the Gauteng Provincial Regulatory Entity., on an annual basis, ence must be displayed on the vehicle at all times in the manner service by means of a motor vehicle which is designed, or lawfully act, (Act No. 93 of 1996), to carry fewer than 7 seated persons,
(c) is equipped with a sealed meter calibrated to the spe	ecific vehicle in use, in good working order, for the purpose of

determining the fare payable.

5. Metered taxis may leave their defined areas of operation if:

They carry the same passengers to and from their destinations or if

the taxi returns empty.

6. The vehicle must be marked in the prescribed manner.

7. The vehicle that was approved for the operations shall not be altered without the Gauteng Provincial Regulatory Entity's approval.

8. A metered taxi may be operated at a fare not determined by the meter if the fare for the particular journey is agreed before the journey begins.

9. The authority and conditions contained herein may be reviewed at any time.

NOTE: THESE CONDITIONS MUST BE DISPLAYED WITHIN THE VEHICLE AT ALL TIMES.

- GPBRCMETTSA(1205H91205H900208674)The conveyance: Metered taxi service.

National Route code:

Board route code:

Destination: To any where in the Republic of South Africa. (This must be in accordance with the application made before the Gauteng Provincial Regulatory Entity.).

Origin: The operator is allowed to start the journey from CORNER THIRD & SEVENTH AVENUE (PARKTOWN NORTH) IN JHB METRO

Description:

Time Tables: Not applicable

Service conditions imposed by the Gauteng Provincial Regulatory Entity:

1. This operating license is subject to all relevant provisions of the National Land Transport Act 05 of 2009, the National Land Transport Regulations of 2009, the Regulations of Gauteng Public Transport Regulatory Entity of 2011, National Road Traffic Act 93 of 1996, Regulations in terms of the National Road Traffic Act, 1996 and all the by-laws relevant to the local authorities where the operator operates.

2. A valid certificate of fitness (COF) must be submitted to the Gauteng Provincial Regulatory Entity., on an annual basis, that is, one year from the date of issue.

3. The distinguishing mark issued with the operating licence must be displayed on the vehicle at all times in the manner prescribed.

4. The operator is allowed to operate a public transport service by means of a motor vehicle which is designed, or lawfully adapted, in compliance with the National Road Traffic Act, (Act No. 93 of 1996), to carry fewer than 7 seated persons, including the driver, where that vehicle:

(a) is available for hire by hailing, by telephone or otherwise;

(b) may stand for hire at a rank as defined above; and

(c) is equipped with a sealed meter calibrated to the specific vehicle in use, in good working order, for the purpose of determining the fare payable.

5. Metered taxis may leave their defined areas of operation if:

They carry the same passengers to and from their destinations or if

the taxi returns empty.

6. The vehicle must be marked in the prescribed manner.

7. The vehicle that was approved for the operations shall not be altered without the Gauteng Provincial Regulatory Entity's approval.

8. A metered taxi may be operated at a fare not determined by the meter if the fare for the particular journey is agreed before the journey begins.

9. The authority and conditions contained herein may be reviewed at any time.

NOTE: THESE CONDITIONS MUST BE DISPLAYED WITHIN THE VEHICLE AT ALL TIMES.

1) AOGPGP0126433 3	3 2) NABEEL ABOO BAKER 920227549708	28) 183 FRANCES JOHANNESBUI	
4) not available	New OL	5) 1 x 4 (Seating)	
6)		Gazette Number:	nmbjhb414 (05 Feb 2019)
7.1.) Proposed List of7.1.1.) Metered taxi	of Routes		
 7.1.1.) Metered taxi 7.1.1.1. Area of Operation - The conveyance: Metered taxi service. National Route code: Board route code: Destination: To any where in the Republic of South Africa. (This must be in accordance with the application made before the Gauteng Provincial Regulatory Entity.). Origin: The operator is allowed to start the journey from CORNER THIRD & SEVENTH AVENUE (PARKTOWN NORTH) IN JHB METRO Description: Time Tables: Not applicable Service conditions imposed by the Gauteng Provincial Regulatory Entity: 1. This operating license is subject to all relevant provisions of the National Land Transport Act 05 of 2009, the National Land Transport Regulations of 2009, the Regulations of Gauteng Public Transport Regulatory Entity of 2011, National Road Traffic Act 93 of 1996, Regulations in terms of the National Road Traffic Act, 1996 and all the by-laws relevant to 			SEVENTH AVENUE (PARKTOWN NORTH) Land Transport Act 05 of 2009, the National nsport Regulatory Entity of 2011, National

2. A valid certificate of fitness (COF) must be submitted to the Gauteng Provincial Regulatory Entity., on an annual basis, that is, one year from the date of issue. 3. The distinguishing mark issued with the operating licence must be displayed on the vehicle at all times in the manner prescribed. 4. The operator is allowed to operate a public transport service by means of a motor vehicle which is designed, or lawfully adapted, in compliance with the National Road Traffic Act, (Act No. 93 of 1996), to carry fewer than 7 seated persons, including the driver, where that vehicle: (a) is available for hire by hailing, by telephone or otherwise; (b) may stand for hire at a rank as defined above; and (c) is equipped with a sealed meter calibrated to the specific vehicle in use, in good working order, for the purpose of determining the fare payable. 5. Metered taxis may leave their defined areas of operation if: They carry the same passengers to and from their destinations or if the taxi returns empty. 6. The vehicle must be marked in the prescribed manner. 7. The vehicle that was approved for the operations shall not be altered without the Gauteng Provincial Regulatory Entity's approval. 8. A metered taxi may be operated at a fare not determined by the meter if the fare for the particular journey is agreed before the journey begins. 9. The authority and conditions contained herein may be reviewed at any time. NOTE: THESE CONDITIONS MUST BE DISPLAYED WITHIN THE VEHICLE AT ALL TIMES. - GPBRCMETTSA(1205H91205H900208674)The conveyance: Metered taxi service. National Route code: Board route code: Destination: To any where in the Republic of South Africa. (This must be in accordance with the application made before the Gauteng Provincial Regulatory Entity.). Origin: The operator is allowed to start the journey from CORNER THIRD & SEVENTH AVENUE (PARKTOWN NORTH) IN JHB METRO Description: Time Tables: Not applicable Service conditions imposed by the Gauteng Provincial Regulatory Entity: 1. This operating license is subject to all relevant provisions of the National Land Transport Act 05 of 2009, the National Land Transport Regulations of 2009, the Regulations of Gauteng Public Transport Regulatory Entity of 2011, National Road Traffic Act 93 of 1996. Regulations in terms of the National Road Traffic Act, 1996 and all the by-laws relevant to the local authorities where the operator operates. 2. A valid certificate of fitness (COF) must be submitted to the Gauteng Provincial Regulatory Entity., on an annual basis, that is, one year from the date of issue. 3. The distinguishing mark issued with the operating licence must be displayed on the vehicle at all times in the manner prescribed. 4. The operator is allowed to operate a public transport service by means of a motor vehicle which is designed, or lawfully adapted, in compliance with the National Road Traffic Act, (Act No. 93 of 1996), to carry fewer than 7 seated persons, including the driver, where that vehicle: (a) is available for hire by hailing, by telephone or otherwise; (b) may stand for hire at a rank as defined above; and (c) is equipped with a sealed meter calibrated to the specific vehicle in use, in good working order, for the purpose of determining the fare payable. 5. Metered taxis may leave their defined areas of operation if: They carry the same passengers to and from their destinations or if the taxi returns empty. 6. The vehicle must be marked in the prescribed manner. The vehicle that was approved for the operations shall not be altered without the Gauteng Provincial Regulatory Entity's approval. 8. A metered taxi may be operated at a fare not determined by the meter if the fare for the particular journey is agreed before the journey begins. 9. The authority and conditions contained herein may be reviewed at any time. NOTE: THESE CONDITIONS MUST BE DISPLAYED WITHIN THE VEHICLE AT ALL TIMES.

1) AOGPGP0126433	2) DALTON VUSI M	INCUBE 7910096043083)	KLIEN AND VANDER MERWE, SUN	SET PLACE,
6			HILLBROW, 2001	
not available	New OL	5)	1 x 4 (Seating)	

6)

....

7.1.) Proposed List of Routes7.1.1.) Metered taxi

7.1.1.1. Area of Operation - FROM 205 SUNSET PLACE, KLEIN & VAN DER MERWE STREET, HILLBROW, JHB, 2000 TO

Gazette Number:

nmbjhb414 (05 Feb 2019)

POINTS WITHIN THE BOUNDARIES OF RSA - GPBRCMETMNCUBEDV(GPGPBRCMETMNC0306393)FROM 205 SUNSET PLACE, KLEIN & VAN DER MERWE STREET, HILLBROW, JHB, 2000 TO POINTS WITHIN THE BOUNDARIES OF RSA

NOTE: THESE CONDITIONS MUST BE DISPLAYED WITHIN THE VEHICLE AT ALL TIMES.

- GPBRCMETTSA(1205H91205H900208674)The conveyance: Metered taxi service.

National Route code:

Board route code:

Destination: To any where in the Republic of South Africa. (This must be in accordance with the application made before the Gauteng Provincial Regulatory Entity.).

Origin: The operator is allowed to start the journey from CORNER THIRD & SEVENTH AVENUE (PARKTOWN NORTH) IN JHB METRO

Description:

Time Tables: Not applicable

Service conditions imposed by the Gauteng Provincial Regulatory Entity:

1. This operating license is subject to all relevant provisions of the National Land Transport Act 05 of 2009, the National Land Transport Regulations of 2009, the Regulations of Gauteng Public Transport Regulatory Entity of 2011, National Road Traffic Act 93 of 1996, Regulations in terms of the National Road Traffic Act, 1996 and all the by-laws relevant to the local authorities where the operator operates.

2. A valid certificate of fitness (COF) must be submitted to the Gauteng Provincial Regulatory Entity., on an annual basis, that is, one year from the date of issue.

3. The distinguishing mark issued with the operating licence must be displayed on the vehicle at all times in the manner prescribed.

4. The operator is allowed to operate a public transport service by means of a motor vehicle which is designed, or lawfully adapted, in compliance with the National Road Traffic Act, (Act No. 93 of 1996), to carry fewer than 7 seated persons, including the driver, where that vehicle:

(a) is available for hire by hailing, by telephone or otherwise;

(b) may stand for hire at a rank as defined above; and

(c) is equipped with a sealed meter calibrated to the specific vehicle in use, in good working order, for the purpose of determining the fare payable.

5. Metered taxis may leave their defined areas of operation if:

They carry the same passengers to and from their destinations or if

the taxi returns empty.

6. The vehicle must be marked in the prescribed manner.

7. The vehicle that was approved for the operations shall not be altered without the Gauteng Provincial Regulatory Entity's approval.

8. A metered taxi may be operated at a fare not determined by the meter if the fare for the particular journey is agreed before the journey begins.

9. The authority and conditions contained herein may be reviewed at any time.

NOTE: THESE CONDITIONS MUST BE DISPLAYED WITHIN THE VEHICLE AT ALL TIMES.

1) AOGPGP012643	38 2) BRADLEY NEIL KOPPING	3) 103 RAGLAN STREET, SYDENHAM, JHB, 2192
7	9008145083089	
not available	New OL	5) 1 x 4 (Seating)
6)		Gazette Number: nmbjhb414 (05 Feb 2019)

7.1.) Proposed List of Routes

7.1.1.) Metered taxi

7.1.1.1. Area of Operation - FROM 103 RAGLAN STREET, SYDENHAM, JHB, 2192 TO POINTS WITHIN THE BOUNDARIES OF RSA - GPBRCMETKOPPING(GPGPBRCMETKOP0306418)FROM 103 RAGLAN STREET, SYDENHAM, JHB, 2192 TO POINTS WITHIN THE BOUNDARIES OF RSA

 AOGPGP0126438 2) DOLLY NXUMALO 8203270784087 not available New OL 6) 	 A910 HILL OF GOOD HOPE, 9A NEW ROAD, MIDRAND, 1682 1 x 8 (Seating) Gazette Number: nmbjhb414 (05 Feb 2019)
7.1.) Proposed List of Routes7.1.1.) Charter service	

7.1.1.1. Johannesburg Other (Johannesburg South) (Origin), Johannesburg Other (Johannesburg South) (Destination) -GPBRCCHARTER(12059J12059J00204008)The conveyance : Charter type service. National Route code: Board route code:

Destination: To points with a common destination within the boundaries of the Republic of South Africa and back to points within the province of Gauteng.

Origin: From points situated within the Province of Gauteng.

Description: Trips must be between points situated within the Province of Gauteng to points with a common destination within the boundaries of the Republic of South Africa and transporting the same group back to the starting points within the Province of Gauteng. Time Tables: Pre-arranged trips.

1) AOGPGP012643 2	9 2) SIMPHIWE MANANA 8601250639082	3) 5825 VLUKFON	NTEIN, LANESIA SOUTH, JHB, 1829
4) not available 6)	New OL	5) 1 x 6 (Seating) Gazette Number:	nmbjhb414 (05 Feb 2019)
7.1.) Proposed List (7.1.1.) Staff service			
province	eration - From 5825 chaemeleon street in VI GPBRCSTAFFMANANAS(GPGPBRCSTAF (JHB Metro)to Midrand in Gauteng province	FM0306405)From 5	
1) AOGPGP012643	9 2) DUNISANI SIPHO CHAUKE 9009235886084	3) 4231 VUKEYA SOWETO, 1818	STREET, CHIAWELO EXT 2,
4) not available6)	New OL	5) 1 x 4 (Seating) Gazette Number:	
7.1.) Proposed List (7.1.1.) Metered taxi			
National Rc Board route Destination the Gauten Origin: The IN JHB ME Description Time Table Service cor 1. This opel Land Trans Road Traffit the local au 2. A valid of that is, one 3. The distif prescribed. 4. The oper adapted, in including th (a) is availa (b) may sta (c) is equipped determining 5. Metered They carry the taxi retu 6. The vehii 7. The vehii Entity's app 8. A meteres before the j 9. The auth NOTE: THI - GPBRCM National Rc Board routes	e code: : To any where in the Republic of South Afri g Provincial Regulatory Entity.). operator is allowed to start the journey from TRO : s: Not applicable iditions imposed by the Gauteng Provincial I rating license is subject to all relevant provis port Regulations of 2009, the Regulations of c Act 93 of 1996, Regulations in terms of the thorities where the operator operates. certificate of fitness (COF) must be submitted year from the date of issue. inguishing mark issued with the operating licen- rator is allowed to operate a public transport compliance with the National Road Traffic A e driver, where that vehicle: ble for hire by hailing, by telephone or other ind for hire at a rank as defined above; and ped with a sealed meter calibrated to the spe the same passengers to and from their dest irns empty. cle must be marked in the prescribed manned cle that was approved for the operations sharoval. ad taxi may be operated at a fare not determ ourney begins. ority and conditions contained herein may b ESE CONDITIONS MUST BE DISPLAYED IETTSA(1205H91205H900208674)The com- pute code: a code:	ca. (This must be in a CORNER THIRD & Regulatory Entity: ions of the National I f Gauteng Public Tra e National Road Traff d to the Gauteng Pro ence must be display service by means of Act, (Act No. 93 of 19 wise; ecific vehicle in use, ation if: inations or if er. all not be altered with ined by the meter if t e reviewed at any tin WITHIN THE VEHIC veyance: Metered ta:	fic Act, 1996 and all the by-laws relevant to vincial Regulatory Entity., on an annual basis red on the vehicle at all times in the manner a motor vehicle which is designed, or lawfully 96), to carry fewer than 7 seated persons, in good working order, for the purpose of nout the Gauteng Provincial Regulatory he fare for the particular journey is agreed ne. ELE AT ALL TIMES.

Origin: The operator is allowed to start the journey from CORNER THIRD & SEVENTH AVENUE (PARKTOWN NORTH) IN JHB METRO

Description:

Time Tables: Not applicable

Service conditions imposed by the Gauteng Provincial Regulatory Entity:

1. This operating license is subject to all relevant provisions of the National Land Transport Act 05 of 2009, the National Land Transport Regulations of 2009, the Regulations of Gauteng Public Transport Regulatory Entity of 2011, National Road Traffic Act 93 of 1996, Regulations in terms of the National Road Traffic Act, 1996 and all the by-laws relevant to the local authorities where the operator operates.

2. A valid certificate of fitness (COF) must be submitted to the Gauteng Provincial Regulatory Entity., on an annual basis, that is, one year from the date of issue.

3. The distinguishing mark issued with the operating licence must be displayed on the vehicle at all times in the manner prescribed.

4. The operator is allowed to operate a public transport service by means of a motor vehicle which is designed, or lawfully adapted, in compliance with the National Road Traffic Act, (Act No. 93 of 1996), to carry fewer than 7 seated persons, including the driver, where that vehicle:

(a) is available for hire by hailing, by telephone or otherwise;

(b) may stand for hire at a rank as defined above; and

(c) is equipped with a sealed meter calibrated to the specific vehicle in use, in good working order, for the purpose of determining the fare payable.

5. Metered taxis may leave their defined areas of operation if:

They carry the same passengers to and from their destinations or if

the taxi returns empty.

6. The vehicle must be marked in the prescribed manner.

7. The vehicle that was approved for the operations shall not be altered without the Gauteng Provincial Regulatory Entity's approval

8. A metered taxi may be operated at a fare not determined by the meter if the fare for the particular journey is agreed before the journey begins.

9. The authority and conditions contained herein may be reviewed at any time.

NOTE: THESE CONDITIONS MUST BE DISPLAYED WITHIN THE VEHICLE AT ALL TIMES.

1) AOGPGP0126440 2) PEARL THABISILE MOTHAPO	3) 203 MMESI PARK, DOBSONVILLE, SOWETO, 1863
5 7402180299084	
4) not available New OL	5) 1 x 4 (Seating)
6)	Gazette Number: nmbjhb414 (05 Feb 2019)

6)

7.1.) Proposed List of Routes

7.1.1.) Metered taxi

7.1.1.1. Area of Operation - The conveyance: Metered taxi service.

National Route code: Board route code:

Destination: To any where in the Republic of South Africa. (This must be in accordance with the application made before the Gauteng Provincial Regulatory Entity.).

Origin: The operator is allowed to start the journey from CORNER THIRD & SEVENTH AVENUE (PARKTOWN NORTH) IN JHB METRO

Description:

Time Tables: Not applicable

Service conditions imposed by the Gauteng Provincial Regulatory Entity:

1. This operating license is subject to all relevant provisions of the National Land Transport Act 05 of 2009, the National Land Transport Regulations of 2009, the Regulations of Gauteng Public Transport Regulatory Entity of 2011, National Road Traffic Act 93 of 1996, Regulations in terms of the National Road Traffic Act, 1996 and all the by-laws relevant to the local authorities where the operator operates.

2. A valid certificate of fitness (COF) must be submitted to the Gauteng Provincial Regulatory Entity., on an annual basis, that is, one year from the date of issue,

3. The distinguishing mark issued with the operating licence must be displayed on the vehicle at all times in the manner prescribed.

4. The operator is allowed to operate a public transport service by means of a motor vehicle which is designed, or lawfully adapted, in compliance with the National Road Traffic Act, (Act No. 93 of 1996), to carry fewer than 7 seated persons, including the driver, where that vehicle:

(a) is available for hire by hailing, by telephone or otherwise;

(b) may stand for hire at a rank as defined above; and

(c) is equipped with a sealed meter calibrated to the specific vehicle in use, in good working order, for the purpose of determining the fare payable.

5. Metered taxis may leave their defined areas of operation if:

They carry the same passengers to and from their destinations or if the taxi returns empty.

6. The vehicle must be marked in the prescribed manner.

7. The vehicle that was approved for the operations shall not be altered without the Gauteng Provincial Regulatory Entity's approval.

8. A metered taxi may be operated at a fare not determined by the meter if the fare for the particular journey is agreed before the journey begins.

9. The authority and conditions contained herein may be reviewed at any time.

NOTE: THESÉ CONDITIONS MUST BE DISPLAYED WITHIN THE VEHICLE AT ALL TIMES.

- GPBRCMETTSA(1205H91205H900208674)The conveyance: Metered taxi service.

National Route code:

Board route code:

Destination: To any where in the Republic of South Africa. (This must be in accordance with the application made before the Gauteng Provincial Regulatory Entity.).

Origin: The operator is allowed to start the journey from CORNER THIRD & SEVENTH AVENUE (PARKTOWN NORTH) IN JHB METRO

Description:

Time Tables: Not applicable

Service conditions imposed by the Gauteng Provincial Regulatory Entity:

1. This operating license is subject to all relevant provisions of the National Land Transport Act 05 of 2009, the National Land Transport Regulations of 2009, the Regulations of Gauteng Public Transport Regulatory Entity of 2011, National Road Traffic Act 93 of 1996, Regulations in terms of the National Road Traffic Act, 1996 and all the by-laws relevant to the local authorities where the operator operates.

2. A valid certificate of fitness (COF) must be submitted to the Gauteng Provincial Regulatory Entity., on an annual basis, that is, one year from the date of issue.

3. The distinguishing mark issued with the operating licence must be displayed on the vehicle at all times in the manner prescribed

4. The operator is allowed to operate a public transport service by means of a motor vehicle which is designed, or lawfully adapted, in compliance with the National Road Traffic Act, (Act No. 93 of 1996), to carry fewer than 7 seated persons, including the driver, where that vehicle:

(a) is available for hire by hailing, by telephone or otherwise;

(b) may stand for hire at a rank as defined above; and

(c) is equipped with a sealed meter calibrated to the specific vehicle in use, in good working order, for the purpose of determining the fare payable.

5. Metered taxis may leave their defined areas of operation if:

They carry the same passengers to and from their destinations or if

the taxi returns empty.

6. The vehicle must be marked in the prescribed manner.

7. The vehicle that was approved for the operations shall not be altered without the Gauteng Provincial Regulatory Entity's approval.

8. A metered taxi may be operated at a fare not determined by the meter if the fare for the particular journey is agreed before the journey begins.

9. The authority and conditions contained herein may be reviewed at any time.

NOTE: THESE CONDITIONS MUST BE DISPLAYED WITHIN THE VEHICLE AT ALL TIMES.

1) AOGPGP0126440 2) TENENS GROUP (PTY) LTD	3) 71 ISIPINGO ROAD, PAULSHOF, SANDTON, 2056
7 2017/345691/07 4) not available New OL	5) 1 x 4 (Seating)
6)	Gazette Number: nmbjhb414 (05 Feb 2019)

7.1.) Proposed List of Routes

7.1.1.) Metered taxi

7.1.1.1. Area of Operation - The conveyance: Metered taxi service.

National Route code:

Board route code:

Destination: To any where in the Republic of South Africa. (This must be in accordance with the application made before the Gauteng Provincial Regulatory Entity.).

Origin: The operator is allowed to start the journey from CORNER THIRD & SEVENTH AVENUE (PARKTOWN NORTH) IN JHB METRO

Description:

Time Tables: Not applicable

Service conditions imposed by the Gauteng Provincial Regulatory Entity:

1. This operating license is subject to all relevant provisions of the National Land Transport Act 05 of 2009, the National Land Transport Regulations of 2009, the Regulations of Gauteng Public Transport Regulatory Entity of 2011, National Road Traffic Act 93 of 1996, Regulations in terms of the National Road Traffic Act, 1996 and all the by-laws relevant to the local authorities where the operator operates.

2. A valid certificate of fitness (COF) must be submitted to the Gauteng Provincial Regulatory Entity., on an annual basis,

that is, one year from the date of issue.

3. The distinguishing mark issued with the operating licence must be displayed on the vehicle at all times in the manner prescribed.

4. The operator is allowed to operate a public transport service by means of a motor vehicle which is designed, or lawfully adapted, in compliance with the National Road Traffic Act, (Act No. 93 of 1996), to carry fewer than 7 seated persons, including the driver, where that vehicle:

(a) is available for hire by hailing, by telephone or otherwise;

(b) may stand for hire at a rank as defined above; and

(c) is equipped with a sealed meter calibrated to the specific vehicle in use, in good working order, for the purpose of determining the fare payable.

5. Metered taxis may leave their defined areas of operation if:

They carry the same passengers to and from their destinations or if

the taxi returns empty.

6. The vehicle must be marked in the prescribed manner.

7. The vehicle that was approved for the operations shall not be altered without the Gauteng Provincial Regulatory Entity's approval.

8. A metered taxi may be operated at a fare not determined by the meter if the fare for the particular journey is agreed before the journey begins.

9. The authority and conditions contained herein may be reviewed at any time.

NOTE: THESE CONDITIONS MUST BE DISPLAYED WITHIN THE VEHICLE AT ALL TIMES.

- GPBRCMETTSA(1205H91205H900208674)The conveyance: Metered taxi service.

National Route code:

Board route code:

Destination: To any where in the Republic of South Africa. (This must be in accordance with the application made before the Gauteng Provincial Regulatory Entity.).

Origin: The operator is allowed to start the journey from CORNER THIRD & SEVENTH AVENUE (PARKTOWN NORTH) IN JHB METRO

Description:

Time Tables: Not applicable

Service conditions imposed by the Gauteng Provincial Regulatory Entity:

1. This operating license is subject to all relevant provisions of the National Land Transport Act 05 of 2009, the National Land Transport Regulations of 2009, the Regulations of Gauteng Public Transport Regulatory Entity of 2011, National Road Traffic Act 93 of 1996, Regulations in terms of the National Road Traffic Act, 1996 and all the by-laws relevant to the local authorities where the operator operates.

2. A valid certificate of fitness (COF) must be submitted to the Gauteng Provincial Regulatory Entity., on an annual basis, that is, one year from the date of issue.

3. The distinguishing mark issued with the operating licence must be displayed on the vehicle at all times in the manner prescribed.

4. The operator is allowed to operate a public transport service by means of a motor vehicle which is designed, or lawfully adapted, in compliance with the National Road Traffic Act, (Act No. 93 of 1996), to carry fewer than 7 seated persons, including the driver, where that vehicle:

(a) is available for hire by hailing, by telephone or otherwise;

(b) may stand for hire at a rank as defined above; and

(c) is equipped with a sealed meter calibrated to the specific vehicle in use, in good working order, for the purpose of determining the fare payable.

5. Metered taxis may leave their defined areas of operation if:

They carry the same passengers to and from their destinations or if

the taxi returns empty.

6. The vehicle must be marked in the prescribed manner.

7. The vehicle that was approved for the operations shall not be altered without the Gauteng Provincial Regulatory Entity's approval.

8. A metered taxi may be operated at a fare not determined by the meter if the fare for the particular journey is agreed before the journey begins.

9. The authority and conditions contained herein may be reviewed at any time.

NOTE: THESE CONDITIONS MUST BE DISPLAYED WITHIN THE VEHICLE AT ALL TIMES.

, , ,	SHMAEL ANTHONY MMAKWENA EMENYA 5904305403089	3) PO BOX 4038, .	IHB, JHB, 2001
 4) not available New 6) 		5) 1 x 4 (Seating) Gazette Number:	nmbjhb414 (05 Feb 2019)

7.1.) Proposed List of Routes

7.1.1.) Metered taxi

7.1.1.1. Area of Operation - FROM 51 BRETON AVENUE, WATERFALL EQUESTRIAN ESTATE, KYALAMI, 1684 TO POINTS WITHIN THE BOUNDARIES OF RSA - GPBRCMETSEMENYAIAM(GPGPBRCMETSEM0306467)FROM 51 BRETON

AVENUE, WATERFALL EQUESTRIAN ESTATE, KYALAMI, 1684 TO POINTS WITHIN THE BOUNDARIES OF RSA

1) AOGPGP0126442 2) BRAIN RADEBE 8306066	044085 3) 506 MIDHILL GARDENS, CNR OCKERS AND EDITH CAVEL, HILLBROW, 2001
4) not available New OL	5) 1 x 4 (Seating)
6)	Gazette Number: nmbjhb414 (05 Feb 2019)
7.1.) Proposed List of Routes7.1.1.) Metered taxi	
POINTS WITHIN THE BOUNDARIES OF F	ARDENS, CNR OCKERS EDITH CAVELL STREET, HILLBROW, JHB TO RSA - GPBRCMETRADEBEB(GPGPBRCMETRAD0306495)FROM 506 H CAVELL STREET, HILLBROW, JHB TO POINTS WITHIN THE
1) AOGPGP0126442 2) BRAIN RADEBE 8306066	044085 3) 506 MIDHILL GARDENS, CNR OCKERS AND EDITH CAVEL, HILLBROW, 2001
4) not available New OL	5) 1 x 4 (Seating)
6)	Gazette Number: nmbjhb414 (05 Feb 2019)
7.1.) Proposed List of Routes7.1.1.) Metered taxi	
POINTS WITHIN THE BOUNDARIES OF F	ARDENS, CNR OCKERS EDITH CAVELL STREET, HILLBROW, JHB TO RSA - GPBRCMETRADEBEB(GPGPBRCMETRAD0306495)FROM 506 H CAVELL STREET, HILLBROW, JHB TO POINTS WITHIN THE
1) AOGPGP0126442 2) BRAIN RADEBE 8306066	044085 3) 506 MIDHILL GARDENS, CNR OCKERS AND EDITH CAVEL, HILLBROW, 2001
4) not available New OL	5) 1 x 4 (Seating)
6)	Gazette Number: nmbjhb414 (05 Feb 2019)
7.1.) Proposed List of Routes7.1.1.) Metered taxi	
POINTS WITHIN THE BOUNDARIES OF F	ARDENS, CNR OCKERS EDITH CAVELL STREET, HILLBROW, JHB TO RSA - GPBRCMETRADEBEB(GPGPBRCMETRAD0306495)FROM 506 H CAVELL STREET, HILLBROW, JHB TO POINTS WITHIN THE
1) AOGPGP0126444 2) TREJUVENATESPA 2016 8	5/039624/07 3) 28 PORONATRON ROAD, TRIOMF, JHB, 2001
4) not available New OL	5) 1 x 4 (Seating)
6)	Gazette Number: nmbjhb414 (05 Feb 2019)
7.1.) Proposed List of Routes7.1.1.) Metered taxi	
 7.1.1.1. Area of Operation - The conveyance: Metered taxi service. National Route code: Board route code: Destination: To any where in the Republic of South Africa. (This must be in accordance with the application made before the Gauteng Provincial Regulatory Entity.). Origin: The operator is allowed to start the journey from CORNER THIRD & SEVENTH AVENUE (PARKTOWN NORTH) IN JHB METRO Description: Time Tables: Not applicable Service conditions imposed by the Gauteng Provincial Regulatory Entity: 1. This operating license is subject to all relevant provisions of the National Land Transport Act 05 of 2009, the National Land Transport Regulations of 2009, the Regulations of Gauteng Public Transport Regulatory Entity of 2011, National Road Traffic Act 93 of 1996, Regulations in terms of the National Road Traffic Act, 1996 and all the by-laws relevant to 	

the local authorities where the operator operates.

2. A valid certificate of fitness (COF) must be submitted to the Gauteng Provincial Regulatory Entity., on an annual basis, that is, one year from the date of issue.

3. The distinguishing mark issued with the operating licence must be displayed on the vehicle at all times in the manner prescribed.

4. The operator is allowed to operate a public transport service by means of a motor vehicle which is designed, or lawfully adapted, in compliance with the National Road Traffic Act, (Act No. 93 of 1996), to carry fewer than 7 seated persons, including the driver, where that vehicle:

(a) is available for hire by hailing, by telephone or otherwise;

(b) may stand for hire at a rank as defined above; and

(c) is equipped with a sealed meter calibrated to the specific vehicle in use, in good working order, for the purpose of determining the fare payable.

5. Metered taxis may leave their defined areas of operation if:

They carry the same passengers to and from their destinations or if

the taxi returns empty.

6. The vehicle must be marked in the prescribed manner.

7. The vehicle that was approved for the operations shall not be altered without the Gauteng Provincial Regulatory Entity's approval.

8. A metered taxi may be operated at a fare not determined by the meter if the fare for the particular journey is agreed before the journey begins.

9. The authority and conditions contained herein may be reviewed at any time.

NOTE: THESE CONDITIONS MUST BE DISPLAYED WITHIN THE VEHICLE AT ALL TIMES.

- GPBRCMETTSA(1205H91205H900208674)The conveyance: Metered taxi service.

National Route code:

Board route code:

Destination: To any where in the Republic of South Africa. (This must be in accordance with the application made before the Gauteng Provincial Regulatory Entity.).

Origin: The operator is allowed to start the journey from CORNER THIRD & SEVENTH AVENUE (PARKTOWN NORTH) IN JHB METRO

Description:

Time Tables: Not applicable

Service conditions imposed by the Gauteng Provincial Regulatory Entity:

1. This operating license is subject to all relevant provisions of the National Land Transport Act 05 of 2009, the National Land Transport Regulations of 2009, the Regulations of Gauteng Public Transport Regulatory Entity of 2011, National Road Traffic Act 93 of 1996, Regulations in terms of the National Road Traffic Act, 1996 and all the by-laws relevant to the local authorities where the operator operates.

2. A valid certificate of fitness (COF) must be submitted to the Gauteng Provincial Regulatory Entity., on an annual basis, that is, one year from the date of issue.

3. The distinguishing mark issued with the operating licence must be displayed on the vehicle at all times in the manner prescribed.

4. The operator is allowed to operate a public transport service by means of a motor vehicle which is designed, or lawfully adapted, in compliance with the National Road Traffic Act, (Act No. 93 of 1996), to carry fewer than 7 seated persons, including the driver, where that vehicle:

(a) is available for hire by hailing, by telephone or otherwise;

(b) may stand for hire at a rank as defined above; and

(c) is equipped with a sealed meter calibrated to the specific vehicle in use, in good working order, for the purpose of determining the fare payable.

5. Metered taxis may leave their defined areas of operation if:

They carry the same passengers to and from their destinations or if

the taxi returns empty.

6. The vehicle must be marked in the prescribed manner.

7. The vehicle that was approved for the operations shall not be altered without the Gauteng Provincial Regulatory Entity's approval.

8. A metered taxi may be operated at a fare not determined by the meter if the fare for the particular journey is agreed before the journey begins.

9. The authority and conditions contained herein may be reviewed at any time.

NOTE: THESE CONDITIONS MUST BE DISPLAYED WITHIN THE VEHICLE AT ALL TIMES.

1) AOGPGP0126446 2)	THAMSANQA TEENAGE ZULU	3)
3	9403256235083	

4) not available New OL

6)

7.1.) Proposed List of Routes

7.1.1.) Metered taxi

3) 9459 CHINA CRESECENT, COSMO CITY, COSMO CITY, 2086
5) 1 x 4 (Seating)
Gazette Number: nmbjhb414 (05 Feb 2019) 7.1.1.1. Area of Operation - The conveyance: Metered taxi service.

National Route code:

Board route code:

Destination: To any where in the Republic of South Africa. (This must be in accordance with the application made before the Gauteng Provincial Regulatory Entity.).

Origin: The operator is allowed to start the journey from CORNER THIRD & SEVENTH AVENUE (PARKTOWN NORTH) IN JHB METRO

Description:

Time Tables: Not applicable

Service conditions imposed by the Gauteng Provincial Regulatory Entity:

1. This operating license is subject to all relevant provisions of the National Land Transport Act 05 of 2009, the National Land Transport Regulations of 2009, the Regulations of Gauteng Public Transport Regulatory Entity of 2011, National Road Traffic Act 93 of 1996, Regulations in terms of the National Road Traffic Act, 1996 and all the by-laws relevant to the local authorities where the operator operates.

2. A valid certificate of fitness (COF) must be submitted to the Gauteng Provincial Regulatory Entity., on an annual basis, that is, one year from the date of issue.

3. The distinguishing mark issued with the operating licence must be displayed on the vehicle at all times in the manner prescribed.

4. The operator is allowed to operate a public transport service by means of a motor vehicle which is designed, or lawfully adapted, in compliance with the National Road Traffic Act, (Act No. 93 of 1996), to carry fewer than 7 seated persons, including the driver, where that vehicle:

(a) is available for hire by hailing, by telephone or otherwise;

(b) may stand for hire at a rank as defined above; and

(c) is equipped with a sealed meter calibrated to the specific vehicle in use, in good working order, for the purpose of determining the fare payable.

5. Metered taxis may leave their defined areas of operation if:

They carry the same passengers to and from their destinations or if

the taxi returns empty.

6. The vehicle must be marked in the prescribed manner.

7. The vehicle that was approved for the operations shall not be altered without the Gauteng Provincial Regulatory Entity's approval.

8. A metered taxi may be operated at a fare not determined by the meter if the fare for the particular journey is agreed before the journey begins.

9. The authority and conditions contained herein may be reviewed at any time.

NOTE: THESE CONDITIONS MUST BE DISPLAYED WITHIN THE VEHICLE AT ALL TIMES.

- GPBRCMETTSA(1205H91205H900208674)The conveyance: Metered taxi service.

National Route code:

Board route code:

Destination: To any where in the Republic of South Africa. (This must be in accordance with the application made before the Gauteng Provincial Regulatory Entity.).

Origin: The operator is allowed to start the journey from CORNER THIRD & SEVENTH AVENUE (PARKTOWN NORTH) IN JHB METRO

Description:

Time Tables: Not applicable

Service conditions imposed by the Gauteng Provincial Regulatory Entity:

1. This operating license is subject to all relevant provisions of the National Land Transport Act 05 of 2009, the National Land Transport Regulations of 2009, the Regulations of Gauteng Public Transport Regulatory Entity of 2011, National Road Traffic Act 93 of 1996, Regulations in terms of the National Road Traffic Act, 1996 and all the by-laws relevant to the local authorities where the operator operates.

2. A valid certificate of fitness (COF) must be submitted to the Gauteng Provincial Regulatory Entity., on an annual basis, that is, one year from the date of issue.

3. The distinguishing mark issued with the operating licence must be displayed on the vehicle at all times in the manner prescribed.

4. The operator is allowed to operate a public transport service by means of a motor vehicle which is designed, or lawfully adapted, in compliance with the National Road Traffic Act, (Act No. 93 of 1996), to carry fewer than 7 seated persons, including the driver, where that vehicle:

(a) is available for hire by hailing, by telephone or otherwise;

(b) may stand for hire at a rank as defined above; and

(c) is equipped with a sealed meter calibrated to the specific vehicle in use, in good working order, for the purpose of determining the fare payable.

5. Metered taxis may leave their defined areas of operation if:

They carry the same passengers to and from their destinations or if

the taxi returns empty.

6. The vehicle must be marked in the prescribed manner.

7. The vehicle that was approved for the operations shall not be altered without the Gauteng Provincial Regulatory Entity's approval.

8. A metered taxi may be operated at a fare not determined by the meter if the fare for the particular journey is agreed before the journey begins.

9. The authority and conditions contained herein may be reviewed at any time.

NOTE: THESE CONDITIONS MUST BE DISPLAYED WITHIN THE VEHICLE AT ALL TIMES.

1) AOGPGP0126446 2) VINCENT ZWANE 6510175575085 5	3) 9274 EXT 6B, ORANGE FARM, JHB, 2013
4) not available New OL6)	5) 1 x 4 (Seating) Gazette Number: nmbjhb414 (05 Feb 2019)
7.1.) Proposed List of Routes7.1.1.) Metered taxi	
7.1.1.1. Area of Operation - FROM 9274 EXT 6B ORANGE FA BORDERES OF SOUTH AFRICA - GPBRCMETZWAN FARM IN JOHANNESBRG METRO TO POINTS WITH	NEV(GPGPBRCMETZWA0306510)FROM 9274 EXT 6B ORANGE
1) AOGPGP0126446 2) KGATUTU BENNY NTHITE 6 7605275309085	3) 47 DE NOORD CRESCENT, BLOUBSRAND, JHB, 2188
4) not available New OL6)	5) 1 x 7 (Seating) Gazette Number: nmbjhb414 (05 Feb 2019)
7.1.) Proposed List of Routes7.1.1.) Metered taxi	
 the Gauteng Provincial Regulatory Entity.). Origin: The operator is allowed to start the journey from (JHB METRO) Description: Time Tables: Not applicable Service conditions imposed by the Gauteng Provincial 1. This operating license is subject to all relevant provis Land Transport Regulations of 2009, the Regulations of Road Traffic Act 93 of 1996, Regulations in terms of th the local authorities where the operator operates. 2. A valid certificate of fitness (COF) must be submitted that is, one year from the date of issue. 3. The distinguishing mark issued with the operating lic prescribed. 4. The operator is allowed to operate a public transport adapted, in compliance with the National Road Traffic A including the driver, where that vehicle: (a) is available for hire by hailing, by telephone or other (b) may stand for hire at a rank as defined above; and (c) is equipped with a sealed meter calibrated to the spidetermining the fare payable. 5. Metered taxis may leave their defined areas of oper They carry the same passengers to and from their desite that ir returns empty. 6. The vehicle must be marked in the prescribed mann 7. The vehicle that was approved for the operations sh Entity's approval. 8. A metered taxi may be operated at a fare not determ before the journey begins. 9. The authority and conditions contained herein may the NOTE: THESE CONDITIONS MUST BE DISPLAYED - GPBRCMETTT(1205BB1205BB00207005)The conv National Route code: 	sions of the National Land Transport Act 05 of 2009, the National of Gauteng Public Transport Regulatory Entity of 2011, National e National Road Traffic Act, 1996 and all the by-laws relevant to d to the Gauteng Provincial Regulatory Entity., on an annual basis, sence must be displayed on the vehicle at all times in the manner t service by means of a motor vehicle which is designed, or lawfully Act, (Act No. 93 of 1996), to carry fewer than 7 seated persons, rwise; wecific vehicle in use, in good working order, for the purpose of ration if: tinations or if er. all not be altered without the Gauteng Provincial Regulatory nined by the meter if the fare for the particular journey is agreed be reviewed at any time. WITHIN THE VEHICLE AT ALL TIMES.
(JHB METRO) Description:	1 TURF ROAD AND TURF CLUB STREET IN ROSETTENVILLE
	71

Time Tables: Not applicable

Service conditions imposed by the Gauteng Provincial Regulatory Entity:

1. This operating license is subject to all relevant provisions of the National Land Transport Act 05 of 2009, the National Land Transport Regulations of 2009, the Regulations of Gauteng Public Transport Regulatory Entity of 2011, National Road Traffic Act 93 of 1996, Regulations in terms of the National Road Traffic Act, 1996 and all the by-laws relevant to the local authorities where the operator operates.

2. A valid certificate of fitness (COF) must be submitted to the Gauteng Provincial Regulatory Entity., on an annual basis, that is, one year from the date of issue.

3. The distinguishing mark issued with the operating licence must be displayed on the vehicle at all times in the manner prescribed.

4. The operator is allowed to operate a public transport service by means of a motor vehicle which is designed, or lawfully adapted, in compliance with the National Road Traffic Act, (Act No. 93 of 1996), to carry fewer than 7 seated persons, including the driver, where that vehicle:

(a) is available for hire by hailing, by telephone or otherwise;

(b) may stand for hire at a rank as defined above; and

(c) is equipped with a sealed meter calibrated to the specific vehicle in use, in good working order, for the purpose of determining the fare payable.

5. Metered taxis may leave their defined areas of operation if:

They carry the same passengers to and from their destinations or if

the taxi returns empty.

6. The vehicle must be marked in the prescribed manner.

7. The vehicle that was approved for the operations shall not be altered without the Gauteng Provincial Regulatory Entity's approval.

8. A metered taxi may be operated at a fare not determined by the meter if the fare for the particular journey is agreed before the journey begins.

9. The authority and conditions contained herein may be reviewed at any time.

NOTE: THESÉ CONDITIONS MUST BE DISPLAYED WITHIN THE VEHICLE AT ALL TIMES.

1) AOGPGP0126446 2) SIPHETHANGANI MOYO DN587808 3) UNIT 12, 81/79 MITCHELLS, BEREA, 2001 7

4) not available New OL

6)

7.1.) Proposed List of Routes

7.1.1.) Metered taxi

7.1.1.1. Area of Operation - The conveyance: Metered taxi service.

National Route code:

Board route code:

Destination: To any where in the Republic of South Africa. (This must be in accordance with the application made before the Gauteng Provincial Regulatory Entity.).

5) 1 x 4 (Seating) Gazette Number:

nmbjhb414 (05 Feb 2019)

Origin: The operator is allowed to start the journey from CORNER THIRD & SEVENTH AVENUE (PARKTOWN NORTH) IN JHB METRO

Description:

Time Tables: Not applicable

Service conditions imposed by the Gauteng Provincial Regulatory Entity:

1. This operating license is subject to all relevant provisions of the National Land Transport Act 05 of 2009, the National Land Transport Regulations of 2009, the Regulations of Gauteng Public Transport Regulatory Entity of 2011, National Road Traffic Act 93 of 1996, Regulations in terms of the National Road Traffic Act, 1996 and all the by-laws relevant to the local authorities where the operator operates.

2. A valid certificate of fitness (COF) must be submitted to the Gauteng Provincial Regulatory Entity., on an annual basis, that is, one year from the date of issue.

3. The distinguishing mark issued with the operating licence must be displayed on the vehicle at all times in the manner prescribed.

4. The operator is allowed to operate a public transport service by means of a motor vehicle which is designed, or lawfully adapted, in compliance with the National Road Traffic Act, (Act No. 93 of 1996), to carry fewer than 7 seated persons, including the driver, where that vehicle:

(a) is available for hire by hailing, by telephone or otherwise;

(b) may stand for hire at a rank as defined above; and

(c) is equipped with a sealed meter calibrated to the specific vehicle in use, in good working order, for the purpose of determining the fare payable.

5. Metered taxis may leave their defined areas of operation if:

They carry the same passengers to and from their destinations or if

the taxi returns empty.

6. The vehicle must be marked in the prescribed manner.

7. The vehicle that was approved for the operations shall not be altered without the Gauteng Provincial Regulatory Entity's approval.

8. A metered taxi may be operated at a fare not determined by the meter if the fare for the particular journey is agreed

before the journey begins.

9. The authority and conditions contained herein may be reviewed at any time.

NOTE: THESE CONDITIONS MUST BE DISPLAYED WITHIN THE VEHICLE AT ALL TIMES.

- GPBRCMETTSA(1205H91205H900208674)The conveyance: Metered taxi service.

National Route code:

Board route code:

Destination: To any where in the Republic of South Africa. (This must be in accordance with the application made before the Gauteng Provincial Regulatory Entity.).

Origin: The operator is allowed to start the journey from CORNER THIRD & SEVENTH AVENUE (PARKTOWN NORTH) IN JHB METRO

Description:

Time Tables: Not applicable

Service conditions imposed by the Gauteng Provincial Regulatory Entity:

1. This operating license is subject to all relevant provisions of the National Land Transport Act 05 of 2009, the National Land Transport Regulations of 2009, the Regulations of Gauteng Public Transport Regulatory Entity of 2011, National Road Traffic Act 93 of 1996, Regulations in terms of the National Road Traffic Act, 1996 and all the by-laws relevant to the local authorities where the operator operates.

2. A valid certificate of fitness (COF) must be submitted to the Gauteng Provincial Regulatory Entity., on an annual basis, that is, one year from the date of issue.

3. The distinguishing mark issued with the operating licence must be displayed on the vehicle at all times in the manner prescribed.

⁴. The operator is allowed to operate a public transport service by means of a motor vehicle which is designed, or lawfully adapted, in compliance with the National Road Traffic Act, (Act No. 93 of 1996), to carry fewer than 7 seated persons, including the driver, where that vehicle:

(a) is available for hire by hailing, by telephone or otherwise;

(b) may stand for hire at a rank as defined above; and

(c) is equipped with a sealed meter calibrated to the specific vehicle in use, in good working order, for the purpose of determining the fare payable.

5. Metered taxis may leave their defined areas of operation if:

They carry the same passengers to and from their destinations or if

the taxi returns empty.

6. The vehicle must be marked in the prescribed manner.

7. The vehicle that was approved for the operations shall not be altered without the Gauteng Provincial Regulatory Entity's approval.

8. A metered taxi may be operated at a fare not determined by the meter if the fare for the particular journey is agreed before the journey begins.

9. The authority and conditions contained herein may be reviewed at any time.

NOTE: THESE CONDITIONS MUST BE DISPLAYED WITHIN THE VEHICLE AT ALL TIMES.

1) AOGPGP0126446 2) TAKALANI ETHEL MAKAMU 9 8002120479082	3) 3B28 BLOCK 4, DOORNKORP, DOBSONVILLE, 1874
4) not available New OL	5) 1 x 4 (Seating)
6)	Gazette Number: nmbjhb414 (05 Feb 2019)

7.1.) Proposed List of Routes

7.1.1.) Metered taxi

7.1.1.1. Area of Operation - The conveyance: Metered taxi service.

National Route code:

Board route code:

Destination: To any where in the Republic of South Africa. (This must be in accordance with the application made before the Gauteng Provincial Regulatory Entity.).

Origin: The operator is allowed to start the journey from TURF ROAD AND TURF CLUB STREET IN ROSETTENVILLE (JHB METRO)

Description:

Time Tables: Not applicable

Service conditions imposed by the Gauteng Provincial Regulatory Entity:

1. This operating license is subject to all relevant provisions of the National Land Transport Act 05 of 2009, the National Land Transport Regulations of 2009, the Regulations of Gauteng Public Transport Regulatory Entity of 2011, National Road Traffic Act 93 of 1996, Regulations in terms of the National Road Traffic Act, 1996 and all the by-laws relevant to the local authorities where the operator operates.

2. A valid certificate of fitness (COF) must be submitted to the Gauteng Provincial Regulatory Entity., on an annual basis, that is, one year from the date of issue.

3. The distinguishing mark issued with the operating licence must be displayed on the vehicle at all times in the manner prescribed.

4. The operator is allowed to operate a public transport service by means of a motor vehicle which is designed, or lawfully

2

6)

adapted, in compliance with the National Road Traffic Act, (Act No. 93 of 1996), to carry fewer than 7 seated persons, including the driver, where that vehicle: (a) is available for hire by hailing, by telephone or otherwise; (b) may stand for hire at a rank as defined above; and (c) is equipped with a sealed meter calibrated to the specific vehicle in use, in good working order, for the purpose of determining the fare payable. 5. Metered taxis may leave their defined areas of operation if: They carry the same passengers to and from their destinations or if the taxi returns empty. 6. The vehicle must be marked in the prescribed manner. 7. The vehicle that was approved for the operations shall not be altered without the Gauteng Provincial Regulatory Entity's approval 8. A metered taxi may be operated at a fare not determined by the meter if the fare for the particular journey is agreed before the journey begins. 9. The authority and conditions contained herein may be reviewed at any time. NOTE: THESE CONDITIONS MUST BE DISPLAYED WITHIN THE VEHICLE AT ALL TIMES. - GPBRCMETTT(1205BB1205BB00207005)The conveyance: Metered taxi service. National Route code: Board route code: Destination: To any where in the Republic of South Africa. (This must be in accordance with the application made before the Gauteng Provincial Regulatory Entity.). Origin: The operator is allowed to start the journey from TURF ROAD AND TURF CLUB STREET IN ROSETTENVILLE (JHB METRO) Description: Time Tables: Not applicable Service conditions imposed by the Gauteng Provincial Regulatory Entity: 1. This operating license is subject to all relevant provisions of the National Land Transport Act 05 of 2009, the National Land Transport Regulations of 2009, the Regulations of Gauteng Public Transport Regulatory Entity of 2011, National Road Traffic Act 93 of 1996, Regulations in terms of the National Road Traffic Act, 1996 and all the by-laws relevant to the local authorities where the operator operates. 2. A valid certificate of fitness (COF) must be submitted to the Gauteng Provincial Regulatory Entity., on an annual basis, that is, one year from the date of issue. 3. The distinguishing mark issued with the operating licence must be displayed on the vehicle at all times in the manner prescribed. 4. The operator is allowed to operate a public transport service by means of a motor vehicle which is designed, or lawfully adapted, in compliance with the National Road Traffic Act, (Act No. 93 of 1996), to carry fewer than 7 seated persons, including the driver, where that vehicle: (a) is available for hire by hailing, by telephone or otherwise; (b) may stand for hire at a rank as defined above; and (c) is equipped with a sealed meter calibrated to the specific vehicle in use, in good working order, for the purpose of determining the fare payable. 5. Metered taxis may leave their defined areas of operation if: They carry the same passengers to and from their destinations or if the taxi returns empty. 6. The vehicle must be marked in the prescribed manner. 7. The vehicle that was approved for the operations shall not be altered without the Gauteng Provincial Regulatory Entity's approval. 8. A metered taxi may be operated at a fare not determined by the meter if the fare for the particular journey is agreed before the journey begins. 9. The authority and conditions contained herein may be reviewed at any time. NOTE: THESE CONDITIONS MUST BE DISPLAYED WITHIN THE VEHICLE AT ALL TIMES. 1) AOGPGP0126447 2) VUSI MANUEL KUBHEKA 3) FLAT NO 305 2 PARK ROAD, PALMER PLACE, 8212016334081 PARKTOWN, 2090 4) not available New OL 5) 1 x 4 (Seating) Gazette Number: nmbjhb414 (05 Feb 2019) 7.1.) Proposed List of Routes 7.1.1.) Metered taxi 7.1.1.1. Area of Operation - The conveyance: Metered taxi service. National Route code: Board route code: Destination: To any where in the Republic of South Africa. (This must be in accordance with the application made before the Gauteng Provincial Regulatory Entity.).

Origin: The operator is allowed to start the journey from CORNER THIRD & SEVENTH AVENUE (PARKTOWN NORTH) IN JHB METRO Description:

Time Tables: Not applicable

Service conditions imposed by the Gauteng Provincial Regulatory Entity:

1. This operating license is subject to all relevant provisions of the National Land Transport Act 05 of 2009, the National Land Transport Regulations of 2009, the Regulations of Gauteng Public Transport Regulatory Entity of 2011, National Road Traffic Act 93 of 1996, Regulations in terms of the National Road Traffic Act, 1996 and all the by-laws relevant to the local authorities where the operator operates.

2. A valid certificate of fitness (COF) must be submitted to the Gauteng Provincial Regulatory Entity., on an annual basis, that is, one year from the date of issue.

3. The distinguishing mark issued with the operating licence must be displayed on the vehicle at all times in the manner prescribed.

4. The operator is allowed to operate a public transport service by means of a motor vehicle which is designed, or lawfully adapted, in compliance with the National Road Traffic Act, (Act No. 93 of 1996), to carry fewer than 7 seated persons, including the driver, where that vehicle:

(a) is available for hire by hailing, by telephone or otherwise;

(b) may stand for hire at a rank as defined above; and

(c) is equipped with a sealed meter calibrated to the specific vehicle in use, in good working order, for the purpose of determining the fare payable.

5. Metered taxis may leave their defined areas of operation if:

They carry the same passengers to and from their destinations or if

the taxi returns empty.

6. The vehicle must be marked in the prescribed manner.

7. The vehicle that was approved for the operations shall not be altered without the Gauteng Provincial Regulatory Entity's approval.

8. A metered taxi may be operated at a fare not determined by the meter if the fare for the particular journey is agreed before the journey begins.

9. The authority and conditions contained herein may be reviewed at any time.

NOTE: THESE CONDITIONS MUST BE DISPLAYED WITHIN THE VEHICLE AT ALL TIMES.

- GPBRCMETTSA(1205H91205H900208674)The conveyance: Metered taxi service.

National Route code:

Board route code:

Destination: To any where in the Republic of South Africa. (This must be in accordance with the application made before the Gauteng Provincial Regulatory Entity.).

Origin: The operator is allowed to start the journey from CORNER THIRD & SEVENTH AVENUE (PARKTOWN NORTH) IN JHB METRO

Description:

Time Tables: Not applicable

Service conditions imposed by the Gauteng Provincial Regulatory Entity:

1. This operating license is subject to all relevant provisions of the National Land Transport Act 05 of 2009, the National Land Transport Regulations of 2009, the Regulations of Gauteng Public Transport Regulatory Entity of 2011, National Road Traffic Act 93 of 1996, Regulations in terms of the National Road Traffic Act, 1996 and all the by-laws relevant to the local authorities where the operator operates.

2. A valid certificate of fitness (COF) must be submitted to the Gauteng Provincial Regulatory Entity., on an annual basis, that is, one year from the date of issue.

3. The distinguishing mark issued with the operating licence must be displayed on the vehicle at all times in the manner prescribed.

4. The operator is allowed to operate a public transport service by means of a motor vehicle which is designed, or lawfully adapted, in compliance with the National Road Traffic Act, (Act No. 93 of 1996), to carry fewer than 7 seated persons, including the driver, where that vehicle:

(a) is available for hire by hailing, by telephone or otherwise;

(b) may stand for hire at a rank as defined above; and

(c) is equipped with a sealed meter calibrated to the specific vehicle in use, in good working order, for the purpose of determining the fare payable.

5. Metered taxis may leave their defined areas of operation if:

They carry the same passengers to and from their destinations or if

the taxi returns empty.

6. The vehicle must be marked in the prescribed manner.

7. The vehicle that was approved for the operations shall not be altered without the Gauteng Provincial Regulatory Entity's approval.

8. A metered taxi may be operated at a fare not determined by the meter if the fare for the particular journey is agreed before the journey begins.

9. The authority and conditions contained herein may be reviewed at any time.

NOTE: THESE CONDITIONS MUST BE DISPLAYED WITHIN THE VEHICLE AT ALL TIMES.

1) AOGPGP0126448 2) ASIVHANGA TRANSPORT 3 2006/000401/23 3) STAND 686 TSHIKHUDINI VILLAGE, VENDA,

VHEMBE, 0950 5) 1 x 44 (Seating)

4) not available New OL

6)

Gazette Number: nmbjhb414 (05 Feb 2019)

3) STAND 686 TSHIKHUDINI VILLAGE, VENDA,

Gazette Number: nmbjhb414 (05 Feb 2019)

3) STAND 686 TSHIKHUDINI VILLAGE, VENDA,

Gazette Number: nmbjhb414 (05 Feb 2019)

7.1.) Proposed List of Routes

7.1.1.) Scholar Transport

- 7.1.1.1. Area of Operation From 4u Liebenberg road half way house Noordwyk ext 81 in (JHB METRO)within Gauteng Province. - GPBRCEDUASIVHANGATS(GPGPBRCEDUASI0306259)From 4u Liebenberg road half way house Noordwyk ext 81 in (JHB METRO)within Gauteng Province.
- 7.1.2.) Charter service
- 7.1.2.1. Johannesburg Other (Johannesburg South) (Origin), Johannesburg Other (Johannesburg South) (Destination) GPBRCCHARTER(12059J12059J00204008)The conveyance : Charter type service.
 - National Route code:
 - Board route code:

Destination: To points with a common destination within the boundaries of the Republic of South Africa and back to points within the province of Gauteng.

Origin: From points situated within the Province of Gauteng.

Description: Trips must be between points situated within the Province of Gauteng to points with a common destination within the boundaries of the Republic of South Africa and transporting the same group back to the starting points within the Province of Gauteng.

VHEMBE, 0950

5) 1 x 60 (Seating)

Time Tables: Pre-arranged trips.

1) AOGPGP0126448 2) ASIVHANGA TRANSPORT 4 2006/000401/23

4) not available New OL

6)

7.1.) Proposed List of Routes

7.1.1.) Scholar Transport

7.1.1.1. Area of Operation - From 4u Liebenberg road half way house Noordwyk ext 81 in (JHB METRO)within Gauteng Province. - GPBRCEDUASIVHANGATS(GPGPBRCEDUASI0306259)From 4u Liebenberg road half way house Noordwyk ext 81 in (JHB METRO)within Gauteng Province.

7.1.2.) Charter service

7.1.2.1. Johannesburg Other (Johannesburg South) (Origin), Johannesburg Other (Johannesburg South) (Destination) -GPBRCCHARTER(12059J12059J00204008)The conveyance : Charter type service. National Route code:

Board route code:

Destination: To points with a common destination within the boundaries of the Republic of South Africa and back to points within the province of Gauteng.

Origin: From points situated within the Province of Gauteng.

Description: Trips must be between points situated within the Province of Gauteng to points with a common destination within the boundaries of the Republic of South Africa and transporting the same group back to the starting points within the Province of Gauteng.

VHEMBE, 0950

5) 1 x 44 (Seating)

Time Tables: Pre-arranged trips.

AOGPGP0126448 2) ASIVHANGA TRANSPORT
 8 2006/000401/23
 4) not available New OL

6)

7.1.) Proposed List of Routes

7.1.1.) Scholar Transport

7.1.1.1. Area of Operation From Aultiche

7.1.1.1. Area of Operation - From 4u Liebenberg road half way house Noordwyk ext 81 in (JHB METRO)within Gauteng Province. - GPBRCEDUASIVHANGATS(GPGPBRCEDUASI0306259)From 4u Liebenberg road half way house Noordwyk ext 81 in (JHB METRO)within Gauteng Province.

7.1.2.) Charter service

7.1.2.1. Johannesburg Other (Johannesburg South) (Origin), Johannesburg Other (Johannesburg South) (Destination) - GPBRCCHARTER(12059J12059J00204008)The conveyance : Charter type service.

National Route code: Board route code:

Destination: To points with a common destination within the boundaries of the Republic of South Africa and back to points within the province of Gauteng. Origin: From points situated within the Province of Gauteng. Description: Trips must be between points situated within the Province of Gauteng to points with a common destination within the boundaries of the Republic of South Africa and transporting the same group back to the starting points within the Province of Gautena. Time Tables: Pre-arranged trips. 1) AOGPGP0126448 2) MLAMBOS MUSIC PROMOTIONS 3) 16 QUEENSMORE, 63 MULLER STREET, YEOVILLE, 2016/068105/07 9 2198 4) not available New OL 5) 1 x 4 (Seating) Gazette Number: 6) nmbjhb414 (05 Feb 2019) 7.1.) Proposed List of Routes 7.1.1.) Metered taxi 7.1.1.1. Area of Operation - The conveyance: Metered taxi service. National Route code: Board route code: Destination: To any where in the Republic of South Africa. (This must be in accordance with the application made before the Gauteng Provincial Regulatory Entity.). Origin: The operator is allowed to start the journey from CORNER THIRD & SEVENTH AVENUE (PARKTOWN NORTH) IN JHB METRO Description: Time Tables: Not applicable Service conditions imposed by the Gauteng Provincial Regulatory Entity: 1. This operating license is subject to all relevant provisions of the National Land Transport Act 05 of 2009, the National Land Transport Regulations of 2009, the Regulations of Gauteng Public Transport Regulatory Entity of 2011, National Road Traffic Act 93 of 1996, Regulations in terms of the National Road Traffic Act, 1996 and all the by-laws relevant to the local authorities where the operator operates. 2. A valid certificate of fitness (COF) must be submitted to the Gauteng Provincial Regulatory Entity., on an annual basis, that is, one year from the date of issue. 3. The distinguishing mark issued with the operating licence must be displayed on the vehicle at all times in the manner prescribed. 4. The operator is allowed to operate a public transport service by means of a motor vehicle which is designed, or lawfully adapted, in compliance with the National Road Traffic Act, (Act No. 93 of 1996), to carry fewer than 7 seated persons, including the driver, where that vehicle: (a) is available for hire by hailing, by telephone or otherwise; (b) may stand for hire at a rank as defined above; and (c) is equipped with a sealed meter calibrated to the specific vehicle in use, in good working order, for the purpose of determining the fare payable. 5. Metered taxis may leave their defined areas of operation if: They carry the same passengers to and from their destinations or if the taxi returns empty. 6. The vehicle must be marked in the prescribed manner. 7. The vehicle that was approved for the operations shall not be altered without the Gauteng Provincial Regulatory Entity's approval. 8. A metered taxi may be operated at a fare not determined by the meter if the fare for the particular journey is agreed before the journey begins. 9. The authority and conditions contained herein may be reviewed at any time. NOTE: THESE CONDITIONS MUST BE DISPLAYED WITHIN THE VEHICLE AT ALL TIMES. - GPBRCMETTSA(1205H91205H900208674)The conveyance: Metered taxi service. National Route code: Board route code: Destination: To any where in the Republic of South Africa. (This must be in accordance with the application made before the Gauteng Provincial Regulatory Entity.). Origin: The operator is allowed to start the journey from CORNER THIRD & SEVENTH AVENUE (PARKTOWN NORTH) IN JHB METRO Description: Time Tables: Not applicable Service conditions imposed by the Gauteng Provincial Regulatory Entity: 1. This operating license is subject to all relevant provisions of the National Land Transport Act 05 of 2009, the National Land Transport Regulations of 2009, the Regulations of Gauteng Public Transport Regulatory Entity of 2011, National Road Traffic Act 93 of 1996, Regulations in terms of the National Road Traffic Act, 1996 and all the by-laws relevant to the local authorities where the operator operates. 77

2. A valid certificate of fitness (COF) must be submitted to the Gauteng Provincial Regulatory Entity., on an annual basis, that is, one year from the date of issue.

3. The distinguishing mark issued with the operating licence must be displayed on the vehicle at all times in the manner prescribed.

4. The operator is allowed to operate a public transport service by means of a motor vehicle which is designed, or lawfully adapted, in compliance with the National Road Traffic Act, (Act No. 93 of 1996), to carry fewer than 7 seated persons, including the driver, where that vehicle:

(a) is available for hire by hailing, by telephone or otherwise;

(b) may stand for hire at a rank as defined above; and

(c) is equipped with a sealed meter calibrated to the specific vehicle in use, in good working order, for the purpose of determining the fare payable.

5. Metered taxis may leave their defined areas of operation if:

They carry the same passengers to and from their destinations or if

the taxi returns empty.

6. The vehicle must be marked in the prescribed manner.

7. The vehicle that was approved for the operations shall not be altered without the Gauteng Provincial Regulatory Entity's approval.

8. A metered taxi may be operated at a fare not determined by the meter if the fare for the particular journey is agreed before the journey begins.

9. The authority and conditions contained herein may be reviewed at any time.

NOTE: THESE CONDITIONS MUST BE DISPLAYED WITHIN THE VEHICLE AT ALL TIMES.

0	9 2) ASIVHANGA TRANSPORT 2006/000401/23	 STAND 686 TSHIKHUDINI VILLAGE, VENDA, VHEMBE, 0950 	
4) not available	New OL	5) 1 x 60 (Seating)	
6)		Gazette Number: nmbjhb414 (05 Feb 2019)	
7.1.) Proposed List			
7.1.1.) Scholar Trar	nsport		
Province		house Noordwyk ext 81 in (JHB METRO)within Gauteng DUASI0306259)From 4u Liebenberg road half way house vince.	
7.1.2.) Charter serv	ice		
GPBRCCH National Ro Board route	ARTER(12059J12059J00204008)The conv pute code: e code:		
	I o points with a common destination within rovince of Gauteng.	n the boundaries of the Republic of South Africa and back to	points
Origin: Fror	n points situated within the Province of Gau	teng.	
Description		nin the Province of Gauteng to points with a common destination	ation
within the b	oundaries of the Republic of South Africa a	nd transporting the same group back to the starting points w	ithin
the Provinc	e of Gauteng.	nd transporting the same group back to the starting points w	ithin
the Provinc	oundaries of the Republic of South Africa a e of Gauteng. s: Pre-arranged trips.	nd transporting the same group back to the starting points w	ithin
the Provinc	e of Gauteng.	nd transporting the same group back to the starting points w	ithin
the Provinc Time Table	e of Gauteng.	 a) 3563 ZONE 3 MAKHUTSO STREET, DIEPKLOOF, SOWETO, 1864 	ithin
the Provinc Time Table 1) AOGPGP012644	e of Gauteng. s: Pre-arranged trips.	 3) 3563 ZONE 3 MAKHUTSO STREET, DIEPKLOOF, SOWETO, 1864 5) 1 x 4 (Seating) 	ithin
the Provinc Time Table 1) AOGPGP012644 1	e of Gauteng. s: Pre-arranged trips. 9 2) TONNIE LESEKE 7708125632084	3) 3563 ZONE 3 MAKHUTSO STREET, DIEPKLOOF, SOWETO, 1864	ithin
the Provinc Time Table 1) AOGPGP012644 1 4) not available 6) 7.1.) Proposed List	e of Gauteng. s: Pre-arranged trips. 9 2) TONNIE LESEKE 7708125632084 New OL of Routes	 3) 3563 ZONE 3 MAKHUTSO STREET, DIEPKLOOF, SOWETO, 1864 5) 1 x 4 (Seating) 	ithin
the Provinc Time Table 1) AOGPGP012644 1 4) not available 6) 7.1.) Proposed List 7.1.1.) Metered taxi 7.1.1.1. Area of Op	e of Gauteng. s: Pre-arranged trips. 9 2) TONNIE LESEKE 7708125632084 New OL of Routes eration - FROM HENAL COURT 3, 394 SOI	 3) 3563 ZONE 3 MAKHUTSO STREET, DIEPKLOOF, SOWETO, 1864 5) 1 x 4 (Seating) Gazette Number: nmbjhb414 (05 Feb 2019) PHIA ROAD, WEST TURFFONTEIN, 2109 TO POINTS WIT 	
the Provinc Time Table 1) AOGPGP012644 1 4) not available 6) 7.1.) Proposed List 7.1.1.) Metered tax 7.1.1.1. Area of Op THE BOUN	e of Gauteng. s: Pre-arranged trips. 9 2) TONNIE LESEKE 7708125632084 New OL of Routes eration - FROM HENAL COURT 3, 394 SOI	 3) 3563 ZONE 3 MAKHUTSO STREET, DIEPKLOOF, SOWETO, 1864 5) 1 x 4 (Seating) Gazette Number: nmbjhb414 (05 Feb 2019) PHIA ROAD, WEST TURFFONTEIN, 2109 TO POINTS WIT SPGPBRCMETLES0306498)FROM HENAL COURT 3, 394 	
the Provinc Time Table 1) AOGPGP012644 1 4) not available 6) 7.1.) Proposed List 7.1.1.) Metered tax 7.1.1.1. Area of Op THE BOUN	e of Gauteng. s: Pre-arranged trips. 9 2) TONNIE LESEKE 7708125632084 New OL of Routes eration - FROM HENAL COURT 3, 394 SOI IDARIES OF RSA - GPBRCMETLESEKE(C	 3) 3563 ZONE 3 MAKHUTSO STREET, DIEPKLOOF, SOWETO, 1864 5) 1 x 4 (Seating) Gazette Number: nmbjhb414 (05 Feb 2019) PHIA ROAD, WEST TURFFONTEIN, 2109 TO POINTS WIT SPGPBRCMETLES0306498)FROM HENAL COURT 3, 394 	
the Provinc Time Table 1) AOGPGP012644 1 4) not available 6) 7.1.) Proposed List 7.1.1.) Metered tax 7.1.1.1. Area of Op THE BOUN SOPHIA Re	e of Gauteng. s: Pre-arranged trips. 9 2) TONNIE LESEKE 7708125632084 New OL of Routes eration - FROM HENAL COURT 3, 394 SOI IDARIES OF RSA - GPBRCMETLESEKE(C	 3) 3563 ZONE 3 MAKHUTSO STREET, DIEPKLOOF, SOWETO, 1864 5) 1 x 4 (Seating) Gazette Number: nmbjhb414 (05 Feb 2019) PHIA ROAD, WEST TURFFONTEIN, 2109 TO POINTS WIT SPGPBRCMETLES0306498)FROM HENAL COURT 3, 394 	
the Provinc Time Table 1) AOGPGP012644 1 4) not available 6) 7.1.) Proposed List 7.1.1.) Metered taxi 7.1.1.1. Area of Op THE BOUN SOPHIA RU	e of Gauteng. s: Pre-arranged trips. 9 2) TONNIE LESEKE 7708125632084 New OL of Routes eration - FROM HENAL COURT 3, 394 SOI IDARIES OF RSA - GPBRCMETLESEKE(C DAD, WEST TURFFONTEIN, 2109 TO POI	 3) 3563 ZONE 3 MAKHUTSO STREET, DIEPKLOOF, SOWETO, 1864 5) 1 x 4 (Seating) Gazette Number: nmbjhb414 (05 Feb 2019) PHIA ROAD, WEST TURFFONTEIN, 2109 TO POINTS WIT PGPBRCMETLES0306498)FROM HENAL COURT 3, 394 NTS WITHIN THE BOUNDARIES OF RSA 3) STAND 686 TSHIKHUDINI VILLAGE, VENDA, 	

Gazette Number: nmbjhb414 (05 Feb 2019)

3) STAND 686 TSHIKHUDINI VILLAGE, VENDA,

Gazette Number: nmbjhb414 (05 Feb 2019)

7.1.) Proposed List of Routes

7.1.1.) Scholar Transport

6)

- 7.1.1.1. Area of Operation From 4u Liebenberg road half way house Noordwyk ext 81 in (JHB METRO)within Gauteng Province. - GPBRCEDUASIVHANGATS(GPGPBRCEDUASI0306259)From 4u Liebenberg road half way house Noordwyk ext 81 in (JHB METRO)within Gauteng Province.
- 7.1.2.) Charter service
- 7.1.2.1. Johannesburg Other (Johannesburg South) (Origin), Johannesburg Other (Johannesburg South) (Destination) GPBRCCHARTER(12059J12059J00204008)The conveyance : Charter type service.
 - National Route code:
 - Board route code:

Destination: To points with a common destination within the boundaries of the Republic of South Africa and back to points within the province of Gauteng.

Origin: From points situated within the Province of Gauteng.

Description: Trips must be between points situated within the Province of Gauteng to points with a common destination within the boundaries of the Republic of South Africa and transporting the same group back to the starting points within the Province of Gauteng.

VHEMBE, 0950

5) 1 x 60 (Seating)

Time Tables: Pre-arranged trips.

1) AOGPGP0126449 2) ASIVHANGA TRANSPORT 4 2006/000401/23

4) not available New OL

6)

7.1.) Proposed List of Routes

7.1.1.) Scholar Transport

7.1.1.1. Area of Operation - From 4u Liebenberg road half way house Noordwyk ext 81 in (JHB METRO)within Gauteng Province. - GPBRCEDUASIVHANGATS(GPGPBRCEDUASI0306259)From 4u Liebenberg road half way house Noordwyk ext 81 in (JHB METRO)within Gauteng Province.

7.1.2.) Charter service

7.1.2.1. Johannesburg Other (Johannesburg South) (Origin), Johannesburg Other (Johannesburg South) (Destination) -GPBRCCHARTER(12059J12059J00204008)The conveyance : Charter type service. National Route code:

Board route code:

Destination: To points with a common destination within the boundaries of the Republic of South Africa and back to points within the province of Gauteng.

Origin: From points situated within the Province of Gauteng.

Description: Trips must be between points situated within the Province of Gauteng to points with a common destination within the boundaries of the Republic of South Africa and transporting the same group back to the starting points within the Province of Gauteng.

Time Tables: Pre-arranged trips.

1) AOGPGP0126450 2) TSAKANI FLORAH MANGANYI
5 65021007030803) 4974 SKOSANA STREET, ORLANDO EAST,
SOWETO, 18184) not availableNew OL5) 1 x 4 (Seating)6)Gazette Number:
nmbjhb414 (05 Feb 2019)

7.1.) Proposed List of Routes

7.1.1.) Metered taxi

7.1.1.1. Area of Operation - The conveyance: Metered taxi service.

National Route code:

Board route code:

Destination: To any where in the Republic of South Africa. (This must be in accordance with the application made before the Gauteng Provincial Regulatory Entity.).

Origin: The operator is allowed to start the journey from CORNER THIRD & SEVENTH AVENUE (PARKTOWN NORTH) IN JHB METRO Description:

Time Tables: Not applicable

Service conditions imposed by the Gauteng Provincial Regulatory Entity:

1. This operating license is subject to all relevant provisions of the National Land Transport Act 05 of 2009, the National Land Transport Regulations of 2009, the Regulations of Gauteng Public Transport Regulatory Entity of 2011, National Road Traffic Act 93 of 1996, Regulations in terms of the National Road Traffic Act, 1996 and all the by-laws relevant to the local authorities where the operator operates.

2. A valid certificate of fitness (COF) must be submitted to the Gauteng Provincial Regulatory Entity., on an annual basis, that is, one year from the date of issue.

3. The distinguishing mark issued with the operating licence must be displayed on the vehicle at all times in the manner prescribed.

4. The operator is allowed to operate a public transport service by means of a motor vehicle which is designed, or lawfully adapted, in compliance with the National Road Traffic Act, (Act No. 93 of 1996), to carry fewer than 7 seated persons, including the driver, where that vehicle:

(a) is available for hire by hailing, by telephone or otherwise;

(b) may stand for hire at a rank as defined above; and

(c) is equipped with a sealed meter calibrated to the specific vehicle in use, in good working order, for the purpose of determining the fare payable.

5. Metered taxis may leave their defined areas of operation if:

They carry the same passengers to and from their destinations or if

the taxi returns empty.

6. The vehicle must be marked in the prescribed manner.

7. The vehicle that was approved for the operations shall not be altered without the Gauteng Provincial Regulatory Entity's approval.

8. A metered taxi may be operated at a fare not determined by the meter if the fare for the particular journey is agreed before the journey begins.

9. The authority and conditions contained herein may be reviewed at any time.

NOTE: THESE CONDITIONS MUST BE DISPLAYED WITHIN THE VEHICLE AT ALL TIMES.

- GPBRCMETTSA(1205H91205H900208674)The conveyance: Metered taxi service.

National Route code:

Board route code:

Destination: To any where in the Republic of South Africa. (This must be in accordance with the application made before the Gauteng Provincial Regulatory Entity.).

Origin: The operator is allowed to start the journey from CORNER THIRD & SEVENTH AVENUE (PARKTOWN NORTH) IN JHB METRO

Description:

Time Tables: Not applicable

Service conditions imposed by the Gauteng Provincial Regulatory Entity:

1. This operating license is subject to all relevant provisions of the National Land Transport Act 05 of 2009, the National Land Transport Regulations of 2009, the Regulations of Gauteng Public Transport Regulatory Entity of 2011, National Road Traffic Act 93 of 1996, Regulations in terms of the National Road Traffic Act, 1996 and all the by-laws relevant to the local authorities where the operator operates.

2. A valid certificate of fitness (COF) must be submitted to the Gauteng Provincial Regulatory Entity., on an annual basis, that is, one year from the date of issue.

3. The distinguishing mark issued with the operating licence must be displayed on the vehicle at all times in the manner prescribed.

4. The operator is allowed to operate a public transport service by means of a motor vehicle which is designed, or lawfully adapted, in compliance with the National Road Traffic Act, (Act No. 93 of 1996), to carry fewer than 7 seated persons, including the driver, where that vehicle:

(a) is available for hire by hailing, by telephone or otherwise;

(b) may stand for hire at a rank as defined above; and

(c) is equipped with a sealed meter calibrated to the specific vehicle in use, in good working order, for the purpose of determining the fare payable.

5. Metered taxis may leave their defined areas of operation if:

They carry the same passengers to and from their destinations or if

the taxi returns empty.

6. The vehicle must be marked in the prescribed manner.

7. The vehicle that was approved for the operations shall not be altered without the Gauteng Provincial Regulatory Entity's approval.

8. A metered taxi may be operated at a fare not determined by the meter if the fare for the particular journey is agreed before the journey begins.

9. The authority and conditions contained herein may be reviewed at any time.

NOTE: THESE CONDITIONS MUST BE DISPLAYED WITHIN THE VEHICLE AT ALL TIMES.

1) AOGPGP0126452 2) ISHMAEL KAPARA DN695608

3) 82 PHILIPHI STREET, ROSETTENVILLE, JHB, 2190

4) not available New OL

5) 1 x 4 (Seating)

Gazette Number: nmbjhb414 (05 Feb 2019)

7.1.) Proposed List of Routes

7.1.1.) Metered taxi

6)

7.1.1.1. Area of Operation - The conveyance: Metered taxi service.

National Route code:

Board route code:

Destination: To any where in the Republic of South Africa. (This must be in accordance with the application made before the Gauteng Provincial Regulatory Entity.).

Origin: The operator is allowed to start the journey from CORNER THIRD & SEVENTH AVENUE (PARKTOWN NORTH) IN JHB METRO

Description:

Time Tables: Not applicable

Service conditions imposed by the Gauteng Provincial Regulatory Entity:

1. This operating license is subject to all relevant provisions of the National Land Transport Act 05 of 2009, the National Land Transport Regulations of 2009, the Regulations of Gauteng Public Transport Regulatory Entity of 2011, National Road Traffic Act 93 of 1996, Regulations in terms of the National Road Traffic Act, 1996 and all the by-laws relevant to the local authorities where the operator operates.

2. A valid certificate of fitness (COF) must be submitted to the Gauteng Provincial Regulatory Entity., on an annual basis, that is, one year from the date of issue.

3. The distinguishing mark issued with the operating licence must be displayed on the vehicle at all times in the manner prescribed.

4. The operator is allowed to operate a public transport service by means of a motor vehicle which is designed, or lawfully adapted, in compliance with the National Road Traffic Act, (Act No. 93 of 1996), to carry fewer than 7 seated persons, including the driver, where that vehicle:

(a) is available for hire by hailing, by telephone or otherwise;

(b) may stand for hire at a rank as defined above; and

(c) is equipped with a sealed meter calibrated to the specific vehicle in use, in good working order, for the purpose of determining the fare payable.

5. Metered taxis may leave their defined areas of operation if:

They carry the same passengers to and from their destinations or if

the taxi returns empty.

6. The vehicle must be marked in the prescribed manner.

7. The vehicle that was approved for the operations shall not be altered without the Gauteng Provincial Regulatory Entity's approval.

8. A metered taxi may be operated at a fare not determined by the meter if the fare for the particular journey is agreed before the journey begins.

9. The authority and conditions contained herein may be reviewed at any time.

NOTE: THESE CONDITIONS MUST BE DISPLAYED WITHIN THE VEHICLE AT ALL TIMES.

- GPBRCMETTSA(1205H91205H900208674)The conveyance: Metered taxi service.

National Route code:

Board route code:

Destination: To any where in the Republic of South Africa. (This must be in accordance with the application made before the Gauteng Provincial Regulatory Entity.).

Origin: The operator is allowed to start the journey from CORNER THIRD & SEVENTH AVENUE (PARKTOWN NORTH) IN JHB METRO

Description:

Time Tables: Not applicable

Service conditions imposed by the Gauteng Provincial Regulatory Entity:

1. This operating license is subject to all relevant provisions of the National Land Transport Act 05 of 2009, the National Land Transport Regulations of 2009, the Regulations of Gauteng Public Transport Regulatory Entity of 2011, National Road Traffic Act 93 of 1996, Regulations in terms of the National Road Traffic Act, 1996 and all the by-laws relevant to the local authorities where the operator operates.

2. A valid certificate of fitness (COF) must be submitted to the Gauteng Provincial Regulatory Entity., on an annual basis, that is, one year from the date of issue.

3. The distinguishing mark issued with the operating licence must be displayed on the vehicle at all times in the manner prescribed.

4. The operator is allowed to operate a public transport service by means of a motor vehicle which is designed, or lawfully adapted, in compliance with the National Road Traffic Act, (Act No. 93 of 1996), to carry fewer than 7 seated persons, including the driver, where that vehicle:

(a) is available for hire by hailing, by telephone or otherwise;

(b) may stand for hire at a rank as defined above; and

(c) is equipped with a sealed meter calibrated to the specific vehicle in use, in good working order, for the purpose of determining the fare payable.

5. Metered taxis may leave their defined areas of operation if:

They carry the same passengers to and from their destinations or if

the taxi returns empty.

6. The vehicle must be marked in the prescribed manner.

7. The vehicle that was approved for the operations shall not be altered without the Gauteng Provincial Regulatory Entity's approval.

8. A metered taxi may be operated at a fare not determined by the meter if the fare for the particular journey is agreed before the journey begins.

3) POSTNET SUITE 369, P/BAG X1 MELROSE ARCH,

Gazette Number: nmbjhb414 (05 Feb 2019)

9. The authority and conditions contained herein may be reviewed at any time.

NOTE: THESE CONDITIONS MUST BE DISPLAYED WITHIN THE VEHICLE AT ALL TIMES.

1) AOGPGP0126452 2) SAGLO AUTO (PTY) LTD 5 2015/080722/07 4) not available New OL

6)

7.1.) Proposed List of Routes

7.1.1.) Metered taxi

7.1.1.1. Area of Operation - The conveyance: Metered taxi service.

National Route code:

Destination: To any where in the Republic of South Africa. (This must be in accordance with the application made before the Gauteng Provincial Regulatory Entity.).

GAUTENG, 2076

5) 1 x 4 (Seating)

Origin: The operator is allowed to start the journey from 34-14TH STREET IN MALBORO NORTH(JHB METRO) Description:

Time Tables: Not applicable

Service conditions imposed by the Gauteng Provincial Regulatory Entity:

1. This operating license is subject to all relevant provisions of the National Land Transport Act 05 of 2009, the National Land Transport Regulations of 2009, the Regulations of Gauteng Public Transport Regulatory Entity of 2011, National Road Traffic Act 93 of 1996, Regulations in terms of the National Road Traffic Act, 1996 and all the by-laws relevant to the local authorities where the operator operates.

2. A valid certificate of fitness (COF) must be submitted to the Gauteng Provincial Regulatory Entity., on an annual basis, that is, one year from the date of issue.

3. The distinguishing mark issued with the operating licence must be displayed on the vehicle at all times in the manner prescribed.

4. The operator is allowed to operate a public transport service by means of a motor vehicle which is designed, or lawfully adapted, in compliance with the National Road Traffic Act, (Act No. 93 of 1996), to carry fewer than 7 seated persons, including the driver, where that vehicle:

(a) is available for hire by hailing, by telephone or otherwise;

(b) may stand for hire at a rank as defined above; and

(c) is equipped with a sealed meter calibrated to the specific vehicle in use, in good working order, for the purpose of determining the fare payable.

5. Metered taxis may leave their defined areas of operation if:

They carry the same passengers to and from their destinations or if

the taxi returns empty.

6. The vehicle must be marked in the prescribed manner.

7. The vehicle that was approved for the operations shall not be altered without the Gauteng Provincial Regulatory Entity's approval.

8. A metered taxi may be operated at a fare not determined by the meter if the fare for the particular journey is agreed before the journey begins.

9. The authority and conditions contained herein may be reviewed at any time.

NOTE: THESÉ CONDITIONS MUST BE DISPLAYED WITHIN THE VEHICLE AT ALL TIMES.

- GPBRCMETSAGLO(1205JB1205HF00226145)The conveyance: Metered taxi service.

National Route code:

Board route code:

Destination: To any where in the Republic of South Africa. (This must be in accordance with the application made before the Gauteng Provincial Regulatory Entity.).

Origin: The operator is allowed to start the journey from 34-14TH STREET IN MALBORO NORTH(JHB METRO) Description:

Time Tables: Not applicable

Service conditions imposed by the Gauteng Provincial Regulatory Entity:

1. This operating license is subject to all relevant provisions of the National Land Transport Act 05 of 2009, the National Land Transport Regulations of 2009, the Regulations of Gauteng Public Transport Regulatory Entity of 2011, National Road Traffic Act 93 of 1996, Regulations in terms of the National Road Traffic Act, 1996 and all the by-laws relevant to the local authorities where the operator operates.

2. A valid certificate of fitness (COF) must be submitted to the Gauteng Provincial Regulatory Entity., on an annual basis, that is, one year from the date of issue.

3. The distinguishing mark issued with the operating licence must be displayed on the vehicle at all times in the manner prescribed.

4. The operator is allowed to operate a public transport service by means of a motor vehicle which is designed, or lawfully

adapted, in compliance with the National Road Traffic Act, (Act No. 93 of 1996), to carry fewer than 7 seated persons, including the driver, where that vehicle:

(a) is available for hire by hailing, by telephone or otherwise;

(b) may stand for hire at a rank as defined above; and

(c) is equipped with a sealed meter calibrated to the specific vehicle in use, in good working order, for the purpose of determining the fare payable.

5. Metered taxis may leave their defined areas of operation if:

They carry the same passengers to and from their destinations or if

the taxi returns empty.

6. The vehicle must be marked in the prescribed manner.

7. The vehicle that was approved for the operations shall not be altered without the Gauteng Provincial Regulatory Entity's approval.

8. A metered taxi may be operated at a fare not determined by the meter if the fare for the particular journey is agreed before the journey begins.

9. The authority and conditions contained herein may be reviewed at any time.

NOTE: THESE CONDITIONS MUST BE DISPLAYED WITHIN THE VEHICLE AT ALL TIMES.

1) AOGPGP01264	52 2) SAGLO AUTO (PTY) LTD	3) POSTNET SUITE 369, P/BAG X1 MELROSE AR	CH,
7	2015/080722/07	GAUTENG, 2076	
not available	New OL	5) 1 x 4 (Seating)	
6)		Gazette Number: nmbjhb414 (05 Feb 2019)	

7.1.) Proposed List of Routes

7.1.1.) Metered taxi

7.1.1.1. Area of Operation - The conveyance: Metered taxi service.

National Route code:

Board route code:

Destination: To any where in the Republic of South Africa. (This must be in accordance with the application made before the Gauteng Provincial Regulatory Entity.).

Origin: The operator is allowed to start the journey from 34-14TH STREET IN MALBORO NORTH(JHB METRO) Description:

Time Tables: Not applicable

Service conditions imposed by the Gauteng Provincial Regulatory Entity:

1. This operating license is subject to all relevant provisions of the National Land Transport Act 05 of 2009, the National Land Transport Regulations of 2009, the Regulations of Gauteng Public Transport Regulatory Entity of 2011, National Road Traffic Act 93 of 1996, Regulations in terms of the National Road Traffic Act, 1996 and all the by-laws relevant to the local authorities where the operator operates.

2. A valid certificate of fitness (COF) must be submitted to the Gauteng Provincial Regulatory Entity., on an annual basis, that is, one year from the date of issue.

3. The distinguishing mark issued with the operating licence must be displayed on the vehicle at all times in the manner prescribed.

4. The operator is allowed to operate a public transport service by means of a motor vehicle which is designed, or lawfully adapted, in compliance with the National Road Traffic Act, (Act No. 93 of 1996), to carry fewer than 7 seated persons, including the driver, where that vehicle:

(a) is available for hire by hailing, by telephone or otherwise;

(b) may stand for hire at a rank as defined above; and

(c) is equipped with a sealed meter calibrated to the specific vehicle in use, in good working order, for the purpose of determining the fare payable.

5. Metered taxis may leave their defined areas of operation if:

They carry the same passengers to and from their destinations or if

the taxi returns empty.

6. The vehicle must be marked in the prescribed manner.

7. The vehicle that was approved for the operations shall not be altered without the Gauteng Provincial Regulatory Entity's approval.

8. A metered taxi may be operated at a fare not determined by the meter if the fare for the particular journey is agreed before the journey begins.

9. The authority and conditions contained herein may be reviewed at any time.

NOTE: THESE CONDITIONS MUST BE DISPLAYED WITHIN THE VEHICLE AT ALL TIMES.

- GPBRCMETSAGLO(1205JB1205HF00226145)The conveyance: Metered taxi service.

National Route code:

Board route code:

Destination: To any where in the Republic of South Africa. (This must be in accordance with the application made before the Gauteng Provincial Regulatory Entity.).

Origin: The operator is allowed to start the journey from 34-14TH STREET IN MALBORO NORTH(JHB METRO) Description:

Time Tables: Not applicable

Service conditions imposed by the Gauteng Provincial Regulatory Entity:

1. This operating license is subject to all relevant provisions of the National Land Transport Act 05 of 2009, the National Land Transport Regulations of 2009, the Regulations of Gauteng Public Transport Regulatory Entity of 2011, National Road Traffic Act 93 of 1996, Regulations in terms of the National Road Traffic Act, 1996 and all the by-laws relevant to the local authorities where the operator operates.

2. A valid certificate of fitness (COF) must be submitted to the Gauteng Provincial Regulatory Entity., on an annual basis, that is, one year from the date of issue.

3. The distinguishing mark issued with the operating licence must be displayed on the vehicle at all times in the manner prescribed.

4. The operator is allowed to operate a public transport service by means of a motor vehicle which is designed, or lawfully adapted, in compliance with the National Road Traffic Act, (Act No. 93 of 1996), to carry fewer than 7 seated persons, including the driver, where that vehicle:

(a) is available for hire by hailing, by telephone or otherwise;

(b) may stand for hire at a rank as defined above; and

(c) is equipped with a sealed meter calibrated to the specific vehicle in use, in good working order, for the purpose of determining the fare payable.

5. Metered taxis may leave their defined areas of operation if:

They carry the same passengers to and from their destinations or if

the taxi returns empty.

6. The vehicle must be marked in the prescribed manner.

7. The vehicle that was approved for the operations shall not be altered without the Gauteng Provincial Regulatory Entity's approval.

8. A metered taxi may be operated at a fare not determined by the meter if the fare for the particular journey is agreed before the journey begins.

9. The authority and conditions contained herein may be reviewed at any time.

NOTE: THESE CONDITIONS MUST BE DISPLAYED WITHIN THE VEHICLE AT ALL TIMES.

1) AOGPGP0126452 2) SAGLO AUTO (PTY) LTD 3) POSTNET SUITE 369, P/BAG X1 MELROSE ARCH, 2015/080722/07 GAUTENG, 2076 4) not available New OL 5) 1 x 4 (Seating) Gazette Number: nmbjhb414 (05 Feb 2019) 6) 7.1.) Proposed List of Routes 7.1.1.) Metered taxi 7.1.1.1. Area of Operation - The conveyance: Metered taxi service. National Route code: Board route code: Destination: To any where in the Republic of South Africa. (This must be in accordance with the application made before the Gauteng Provincial Regulatory Entity.). Origin: The operator is allowed to start the journey from 34-14TH STREET IN MALBORO NORTH(JHB METRO) Description: Time Tables: Not applicable Service conditions imposed by the Gauteng Provincial Regulatory Entity: 1. This operating license is subject to all relevant provisions of the National Land Transport Act 05 of 2009, the National Land Transport Regulations of 2009, the Regulations of Gauteng Public Transport Regulatory Entity of 2011, National Road Traffic Act 93 of 1996, Regulations in terms of the National Road Traffic Act, 1996 and all the by-laws relevant to the local authorities where the operator operates. 2. A valid certificate of fitness (COF) must be submitted to the Gauteng Provincial Regulatory Entity., on an annual basis, that is, one year from the date of issue. 3. The distinguishing mark issued with the operating licence must be displayed on the vehicle at all times in the manner prescribed. 4. The operator is allowed to operate a public transport service by means of a motor vehicle which is designed, or lawfully adapted, in compliance with the National Road Traffic Act, (Act No. 93 of 1996), to carry fewer than 7 seated persons, including the driver, where that vehicle: (a) is available for hire by hailing, by telephone or otherwise; (b) may stand for hire at a rank as defined above; and (c) is equipped with a sealed meter calibrated to the specific vehicle in use, in good working order, for the purpose of determining the fare payable. 5. Metered taxis may leave their defined areas of operation if: They carry the same passengers to and from their destinations or if the taxi returns empty. 6. The vehicle must be marked in the prescribed manner. 7. The vehicle that was approved for the operations shall not be altered without the Gauteng Provincial Regulatory Entity's approval. 8. A metered taxi may be operated at a fare not determined by the meter if the fare for the particular journey is agreed before the journey begins. 9. The authority and conditions contained herein may be reviewed at any time. NOTE: THESE CONDITIONS MUST BE DISPLAYED WITHIN THE VEHICLE AT ALL TIMES. 84

- GPBRCMETSAGLO(1205JB1205HF00226145)The conveyance: Metered taxi service.

National Route code:

Board route code:

Destination: To any where in the Republic of South Africa. (This must be in accordance with the application made before the Gauteng Provincial Regulatory Entity.).

Origin: The operator is allowed to start the journey from 34-14TH STREET IN MALBORO NORTH(JHB METRO) Description:

Time Tables: Not applicable

Service conditions imposed by the Gauteng Provincial Regulatory Entity:

1. This operating license is subject to all relevant provisions of the National Land Transport Act 05 of 2009, the National Land Transport Regulations of 2009, the Regulations of Gauteng Public Transport Regulatory Entity of 2011, National Road Traffic Act 93 of 1996, Regulations in terms of the National Road Traffic Act, 1996 and all the by-laws relevant to the local authorities where the operator operates.

2. A valid certificate of fitness (COF) must be submitted to the Gauteng Provincial Regulatory Entity., on an annual basis, that is, one year from the date of issue.

3. The distinguishing mark issued with the operating licence must be displayed on the vehicle at all times in the manner prescribed.

4. The operator is allowed to operate a public transport service by means of a motor vehicle which is designed, or lawfully adapted, in compliance with the National Road Traffic Act, (Act No. 93 of 1996), to carry fewer than 7 seated persons, including the driver, where that vehicle:

(a) is available for hire by hailing, by telephone or otherwise;

(b) may stand for hire at a rank as defined above; and

(c) is equipped with a sealed meter calibrated to the specific vehicle in use, in good working order, for the purpose of determining the fare payable.

5. Metered taxis may leave their defined areas of operation if:

They carry the same passengers to and from their destinations or if

the taxi returns empty.

6. The vehicle must be marked in the prescribed manner.

7. The vehicle that was approved for the operations shall not be altered without the Gauteng Provincial Regulatory Entity's approval.

8. A metered taxi may be operated at a fare not determined by the meter if the fare for the particular journey is agreed before the journey begins.

9. The authority and conditions contained herein may be reviewed at any time.

NOTE: THESE CONDITIONS MUST BE DISPLAYED WITHIN THE VEHICLE AT ALL TIMES.

1) AOGPGP01264	53 2) SAGLO AUTO (PTY) LTD	3) POSTNET SUITE 369, P/BAG X1 MELROSE AR	CH,
0	2015/080722/07	GAUTENG, 2076	
not available	New OL	5) 1 x 4 (Seating)	
6)		Gazette Number: nmbjhb414 (05 Feb 2019)	

7.1.) Proposed List of Routes

7.1.1.) Metered taxi

7.1.1.1. Area of Operation - The conveyance: Metered taxi service.

National Route code:

Board route code:

Destination: To any where in the Republic of South Africa. (This must be in accordance with the application made before the Gauteng Provincial Regulatory Entity.).

Origin: The operator is allowed to start the journey from 34-14TH STREET IN MALBORO NORTH(JHB METRO) Description:

Time Tables: Not applicable

Service conditions imposed by the Gauteng Provincial Regulatory Entity:

1. This operating license is subject to all relevant provisions of the National Land Transport Act 05 of 2009, the National Land Transport Regulations of 2009, the Regulations of Gauteng Public Transport Regulatory Entity of 2011, National Road Traffic Act 93 of 1996, Regulations in terms of the National Road Traffic Act, 1996 and all the by-laws relevant to the local authorities where the operator operates.

2. A valid certificate of fitness (COF) must be submitted to the Gauteng Provincial Regulatory Entity., on an annual basis, that is, one year from the date of issue.

3. The distinguishing mark issued with the operating licence must be displayed on the vehicle at all times in the manner prescribed.

4. The operator is allowed to operate a public transport service by means of a motor vehicle which is designed, or lawfully adapted, in compliance with the National Road Traffic Act, (Act No. 93 of 1996), to carry fewer than 7 seated persons, including the driver, where that vehicle:

(a) is available for hire by hailing, by telephone or otherwise;

(b) may stand for hire at a rank as defined above; and

(c) is equipped with a sealed meter calibrated to the specific vehicle in use, in good working order, for the purpose of determining the fare payable.

5. Metered taxis may leave their defined areas of operation if:

the taxi returns empty. 6. The vehicle must be marked in the prescribed manner. 7. The vehicle that was approved for the operations shall not be altered without the Gauteng Provincial Regulatory Entity's approval. 8. A metered taxi may be operated at a fare not determined by the meter if the fare for the particular journey is agreed before the journey begins. 9. The authority and conditions contained herein may be reviewed at any time. NOTE: THESE CONDITIONS MUST BE DISPLAYED WITHIN THE VEHICLE AT ALL TIMES. - GPBRCMETSAGLO(1205JB1205HF00226145)The conveyance: Metered taxi service. National Route code: Board route code: Destination: To any where in the Republic of South Africa. (This must be in accordance with the application made before the Gauteng Provincial Regulatory Entity.). Origin: The operator is allowed to start the journey from 34-14TH STREET IN MALBORO NORTH(JHB METRO) Description: Time Tables: Not applicable

Service conditions imposed by the Gauteng Provincial Regulatory Entity:

They carry the same passengers to and from their destinations or if

1. This operating license is subject to all relevant provisions of the National Land Transport Act 05 of 2009, the National Land Transport Regulations of 2009, the Regulations of Gauteng Public Transport Regulatory Entity of 2011, National Road Traffic Act 93 of 1996, Regulations in terms of the National Road Traffic Act, 1996 and all the by-laws relevant to the local authorities where the operator operates.

2. A valid certificate of fitness (COF) must be submitted to the Gauteng Provincial Regulatory Entity., on an annual basis, that is, one year from the date of issue.

3. The distinguishing mark issued with the operating licence must be displayed on the vehicle at all times in the manner prescribed.

4. The operator is allowed to operate a public transport service by means of a motor vehicle which is designed, or lawfully adapted, in compliance with the National Road Traffic Act, (Act No. 93 of 1996), to carry fewer than 7 seated persons, including the driver, where that vehicle:

(a) is available for hire by hailing, by telephone or otherwise;

(b) may stand for hire at a rank as defined above; and

(c) is equipped with a sealed meter calibrated to the specific vehicle in use, in good working order, for the purpose of determining the fare payable.

5. Metered taxis may leave their defined areas of operation if:

They carry the same passengers to and from their destinations or if

the taxi returns empty.

6. The vehicle must be marked in the prescribed manner.

7. The vehicle that was approved for the operations shall not be altered without the Gauteng Provincial Regulatory Entity's approval.

8. A metered taxi may be operated at a fare not determined by the meter if the fare for the particular journey is agreed before the journey begins.

GAUTENG, 2076

5) 1 x 4 (Seating)

3) POSTNET SUITE 369, P/BAG X1 MELROSE ARCH,

Gazette Number: nmbjhb414 (05 Feb 2019)

9. The authority and conditions contained herein may be reviewed at any time.

NOTE: THESE CONDITIONS MUST BE DISPLAYED WITHIN THE VEHICLE AT ALL TIMES.

1) AOGPGP0126453 2) SAGLO AUTO (PTY) LTD 2 2015/080722/07

4) not available New OL

6)

7.1.) Proposed List of Routes

7.1.1.) Metered taxi

7.1.1.1. Area of Operation - The conveyance: Metered taxi service.

National Route code:

Board route code:

Destination: To any where in the Republic of South Africa. (This must be in accordance with the application made before the Gauteng Provincial Regulatory Entity.).

Origin: The operator is allowed to start the journey from 34-14TH STREET IN MALBORO NORTH(JHB METRO) Description:

Time Tables: Not applicable

Service conditions imposed by the Gauteng Provincial Regulatory Entity:

1. This operating license is subject to all relevant provisions of the National Land Transport Act 05 of 2009, the National Land Transport Regulations of 2009, the Regulations of Gauteng Public Transport Regulatory Entity of 2011, National Road Traffic Act 93 of 1996, Regulations in terms of the National Road Traffic Act, 1996 and all the by-laws relevant to the local authorities where the operator operates.

2. A valid certificate of fitness (COF) must be submitted to the Gauteng Provincial Regulatory Entity., on an annual basis, that is, one year from the date of issue.

3. The distinguishing mark issued with the operating licence must be displayed on the vehicle at all times in the manner

prescribed.

4. The operator is allowed to operate a public transport service by means of a motor vehicle which is designed, or lawfully adapted, in compliance with the National Road Traffic Act, (Act No. 93 of 1996), to carry fewer than 7 seated persons, including the driver, where that vehicle:

(a) is available for hire by hailing, by telephone or otherwise;

(b) may stand for hire at a rank as defined above; and

(c) is equipped with a sealed meter calibrated to the specific vehicle in use, in good working order, for the purpose of determining the fare payable.

5. Metered taxis may leave their defined areas of operation if:

They carry the same passengers to and from their destinations or if

the taxi returns empty.

6. The vehicle must be marked in the prescribed manner.

7. The vehicle that was approved for the operations shall not be altered without the Gauteng Provincial Regulatory Entity's approval.

8. A metered taxi may be operated at a fare not determined by the meter if the fare for the particular journey is agreed before the journey begins.

9. The authority and conditions contained herein may be reviewed at any time.

NOTE: THESE CONDITIONS MUST BE DISPLAYED WITHIN THE VEHICLE AT ALL TIMES.

- GPBRCMETSAGLO(1205JB1205HF00226145)The conveyance: Metered taxi service.

National Route code:

Board route code:

Destination: To any where in the Republic of South Africa. (This must be in accordance with the application made before the Gauteng Provincial Regulatory Entity.).

Origin: The operator is allowed to start the journey from 34-14TH STREET IN MALBORO NORTH(JHB METRO) Description:

Time Tables: Not applicable

Service conditions imposed by the Gauteng Provincial Regulatory Entity:

1. This operating license is subject to all relevant provisions of the National Land Transport Act 05 of 2009, the National Land Transport Regulations of 2009, the Regulations of Gauteng Public Transport Regulatory Entity of 2011, National Road Traffic Act 93 of 1996, Regulations in terms of the National Road Traffic Act, 1996 and all the by-laws relevant to the local authorities where the operator operates.

2. A valid certificate of fitness (COF) must be submitted to the Gauteng Provincial Regulatory Entity., on an annual basis, that is, one year from the date of issue.

3. The distinguishing mark issued with the operating licence must be displayed on the vehicle at all times in the manner prescribed.

4. The operator is allowed to operate a public transport service by means of a motor vehicle which is designed, or lawfully adapted, in compliance with the National Road Traffic Act, (Act No. 93 of 1996), to carry fewer than 7 seated persons, including the driver, where that vehicle:

(a) is available for hire by hailing, by telephone or otherwise;

(b) may stand for hire at a rank as defined above; and

(c) is equipped with a sealed meter calibrated to the specific vehicle in use, in good working order, for the purpose of determining the fare payable.

5. Metered taxis may leave their defined areas of operation if:

They carry the same passengers to and from their destinations or if

the taxi returns empty.

6. The vehicle must be marked in the prescribed manner.

7. The vehicle that was approved for the operations shall not be altered without the Gauteng Provincial Regulatory Entity's approval.

8. A metered taxi may be operated at a fare not determined by the meter if the fare for the particular journey is agreed before the journey begins.

9. The authority and conditions contained herein may be reviewed at any time.

NOTE: THESE CONDITIONS MUST BE DISPLAYED WITHIN THE VEHICLE AT ALL TIMES.

OKOENA 3) 5101 LETTOLI STREET, PROTEA GLEN EXT 4,
SOWETO, 1818
5) 1 x 4 (Seating)
Gazette Number: nmbjhb414 (05 Feb 2019)

7.1.) Proposed List of Routes

7.1.1.) Metered taxi

7.1.1.1. Area of Operation - The conveyance: Metered taxi service.

National Route code:

Board route code:

Destination: To any where in the Republic of South Africa. (This must be in accordance with the application made before the Gauteng Provincial Regulatory Entity.).

Origin: The operator is allowed to start the journey from CORNER THIRD & SEVENTH AVENUE (PARKTOWN NORTH) IN JHB METRO

Description:

Time Tables: Not applicable

Service conditions imposed by the Gauteng Provincial Regulatory Entity:

1. This operating license is subject to all relevant provisions of the National Land Transport Act 05 of 2009, the National Land Transport Regulations of 2009, the Regulations of Gauteng Public Transport Regulatory Entity of 2011, National Road Traffic Act 93 of 1996, Regulations in terms of the National Road Traffic Act, 1996 and all the by-laws relevant to the local authorities where the operator operates.

2. A valid certificate of fitness (COF) must be submitted to the Gauteng Provincial Regulatory Entity., on an annual basis, that is, one year from the date of issue.

3. The distinguishing mark issued with the operating licence must be displayed on the vehicle at all times in the manner prescribed.

4. The operator is allowed to operate a public transport service by means of a motor vehicle which is designed, or lawfully adapted, in compliance with the National Road Traffic Act, (Act No. 93 of 1996), to carry fewer than 7 seated persons, including the driver, where that vehicle:

(a) is available for hire by hailing, by telephone or otherwise;

(b) may stand for hire at a rank as defined above; and

(c) is equipped with a sealed meter calibrated to the specific vehicle in use, in good working order, for the purpose of determining the fare payable.

5. Metered taxis may leave their defined areas of operation if:

They carry the same passengers to and from their destinations or if the taxi returns empty.

6. The vehicle must be marked in the prescribed manner.

7. The vehicle that was approved for the operations shall not be altered without the Gauteng Provincial Regulatory Entity's approval.

8. A metered taxi may be operated at a fare not determined by the meter if the fare for the particular journey is agreed before the journey begins.

9. The authority and conditions contained herein may be reviewed at any time.

NOTE: THESE CONDITIONS MUST BE DISPLAYED WITHIN THE VEHICLE AT ALL TIMES.

- GPBRCMETTSA(1205H91205H900208674)The conveyance: Metered taxi service.

National Route code:

Board route code:

Destination: To any where in the Republic of South Africa. (This must be in accordance with the application made before the Gauteng Provincial Regulatory Entity.).

Origin: The operator is allowed to start the journey from CORNER THIRD & SEVENTH AVENUE (PARKTOWN NORTH) IN JHB METRO

Description:

Time Tables: Not applicable

Service conditions imposed by the Gauteng Provincial Regulatory Entity:

1. This operating license is subject to all relevant provisions of the National Land Transport Act 05 of 2009, the National Land Transport Regulations of 2009, the Regulations of Gauteng Public Transport Regulatory Entity of 2011, National Road Traffic Act 93 of 1996, Regulations in terms of the National Road Traffic Act, 1996 and all the by-laws relevant to the local authorities where the operator operates.

2. A valid certificate of fitness (COF) must be submitted to the Gauteng Provincial Regulatory Entity., on an annual basis, that is, one year from the date of issue.

The distinguishing mark issued with the operating licence must be displayed on the vehicle at all times in the manner prescribed.

4. The operator is allowed to operate a public transport service by means of a motor vehicle which is designed, or lawfully adapted, in compliance with the National Road Traffic Act, (Act No. 93 of 1996), to carry fewer than 7 seated persons, including the driver, where that vehicle:

(a) is available for hire by hailing, by telephone or otherwise;

(b) may stand for hire at a rank as defined above; and

(c) is equipped with a sealed meter calibrated to the specific vehicle in use, in good working order, for the purpose of determining the fare payable.

5. Metered taxis may leave their defined areas of operation if:

They carry the same passengers to and from their destinations or if

the taxi returns empty.

6. The vehicle must be marked in the prescribed manner.

7. The vehicle that was approved for the operations shall not be altered without the Gauteng Provincial Regulatory Entity's approval.

8. A metered taxi may be operated at a fare not determined by the meter if the fare for the particular journey is agreed before the journey begins.

9. The authority and conditions contained herein may be reviewed at any time.

NOTE: THESE CONDITIONS MUST BE DISPLAYED WITHIN THE VEHICLE AT ALL TIMES.

1) AOGPGP0126453 2) SAGLO AUTO (PTY) LTD 4 2015/080722/07 POSTNET SUITE 369, P/BAG X1 MELROSE ARCH, GAUTENG, 2076

4) not available New OL

5) 1 x 4 (Seating)

Gazette Number: nmbjhb414 (05 Feb 2019)

7.1.1.) Metered taxi

6)

7.1.1.1. Area of Operation - The conveyance: Metered taxi service.

National Route code:

Board route code:

Destination: To any where in the Republic of South Africa. (This must be in accordance with the application made before the Gauteng Provincial Regulatory Entity.).

Origin: The operator is allowed to start the journey from 34-14TH STREET IN MALBORO NORTH(JHB METRO) Description:

Time Tables: Not applicable

Service conditions imposed by the Gauteng Provincial Regulatory Entity:

1. This operating license is subject to all relevant provisions of the National Land Transport Act 05 of 2009, the National Land Transport Regulations of 2009, the Regulations of Gauteng Public Transport Regulatory Entity of 2011, National Road Traffic Act 93 of 1996, Regulations in terms of the National Road Traffic Act, 1996 and all the by-laws relevant to the local authorities where the operator operates.

2. A valid certificate of fitness (COF) must be submitted to the Gauteng Provincial Regulatory Entity., on an annual basis, that is, one year from the date of issue.

3. The distinguishing mark issued with the operating licence must be displayed on the vehicle at all times in the manner prescribed.

4. The operator is allowed to operate a public transport service by means of a motor vehicle which is designed, or lawfully adapted, in compliance with the National Road Traffic Act, (Act No. 93 of 1996), to carry fewer than 7 seated persons, including the driver, where that vehicle:

(a) is available for hire by hailing, by telephone or otherwise;

(b) may stand for hire at a rank as defined above; and

(c) is equipped with a sealed meter calibrated to the specific vehicle in use, in good working order, for the purpose of determining the fare payable.

5. Metered taxis may leave their defined areas of operation if:

They carry the same passengers to and from their destinations or if

the taxi returns empty.

6. The vehicle must be marked in the prescribed manner.

7. The vehicle that was approved for the operations shall not be altered without the Gauteng Provincial Regulatory Entity's approval.

8. A metered taxi may be operated at a fare not determined by the meter if the fare for the particular journey is agreed before the journey begins.

9. The authority and conditions contained herein may be reviewed at any time.

NOTE: THESE CONDITIONS MUST BE DISPLAYED WITHIN THE VEHICLE AT ALL TIMES.

- GPBRCMETSAGLO(1205JB1205HF00226145)The conveyance: Metered taxi service.

National Route code:

Board route code:

Destination: To any where in the Republic of South Africa. (This must be in accordance with the application made before the Gauteng Provincial Regulatory Entity.).

Origin: The operator is allowed to start the journey from 34-14TH STREET IN MALBORO NORTH(JHB METRO)

Description:

Time Tables: Not applicable

Service conditions imposed by the Gauteng Provincial Regulatory Entity:

1. This operating license is subject to all relevant provisions of the National Land Transport Act 05 of 2009, the National Land Transport Regulations of 2009, the Regulations of Gauteng Public Transport Regulatory Entity of 2011, National Road Traffic Act 93 of 1996, Regulations in terms of the National Road Traffic Act, 1996 and all the by-laws relevant to the local authorities where the operator operates.

2. A valid certificate of fitness (COF) must be submitted to the Gauteng Provincial Regulatory Entity., on an annual basis, that is, one year from the date of issue.

3. The distinguishing mark issued with the operating licence must be displayed on the vehicle at all times in the manner prescribed.

4. The operator is allowed to operate a public transport service by means of a motor vehicle which is designed, or lawfully adapted, in compliance with the National Road Traffic Act, (Act No. 93 of 1996), to carry fewer than 7 seated persons, including the driver, where that vehicle:

(a) is available for hire by hailing, by telephone or otherwise;

(b) may stand for hire at a rank as defined above; and

(c) is equipped with a sealed meter calibrated to the specific vehicle in use, in good working order, for the purpose of determining the fare payable.

5. Metered taxis may leave their defined areas of operation if:

They carry the same passengers to and from their destinations or if

the taxi returns empty.

6. The vehicle must be marked in the prescribed manner.

7. The vehicle that was approved for the operations shall not be altered without the Gauteng Provincial Regulatory Entity's approval.

8. A metered taxi may be operated at a fare not determined by the meter if the fare for the particular journey is agreed before the journey begins.

9. The authority and conditions contained herein may be reviewed at any time. NOTE: THESE CONDITIONS MUST BE DISPLAYED WITHIN THE VEHICLE AT ALL TIMES.

1) AOGPGP0126453 9	2) SAGLO AUTO (PTY) LTD 2015/080722/07	3) POSTNET SUIT GAUTENG, 207	E 369, P/BAG X1 MELROSE ARCH 6	١,
not available	New OL	5) 1 x 4 (Seating)		
6)		Gazette Number:	nmbjhb414 (05 Feb 2019)	
7.1.) Proposed List o 7.1.1.) Metered taxi	f Routes			
,				
 7.1.) Proposed List o 7.1.1) Metered taxi 7.1.1.1 Area of Ope National Rou Board route Destination: the Gauteng Origin: The of Description: Time Tables Service comotion 1. This opera Land Transp Road Traffic the local aut 2. A valid ce that is, one y 3. The distin prescribed. 4. The opera adapted, in of including the (a) is availab (b) may stan (c) is equipp determining 5. Metered to They carry the the taxi reture 6. The vehic 7. The vehic Entity's appr 8. A metereco before the jc 9. The authon NOTE: THE - GPBRCMI National Rou Board route 	ration - The conveyance: Metered taxi service code: To any where in the Republic of South Afric Provincial Regulatory Entity.). operator is allowed to start the journey from : Not applicable ditions imposed by the Gauteng Provincial R ating license is subject to all relevant provisi- bort Regulations of 2009, the Regulations of Act 93 of 1996, Regulations in terms of the horities where the operator operates. rtificate of fitness (COF) must be submitted ever from the date of issue. guishing mark issued with the operating lice ator is allowed to operate a public transport s compliance with the National Road Traffic Ac e driver, where that vehicle: be for hire by hailing, by telephone or otherw d for hire at a rank as defined above; and ed with a sealed meter calibrated to the spe the fare payable. axis may leave their defined areas of operat he same passengers to and from their destir ns empty. le must be marked in the prescribed manner le that was approved for the operations shal oval. d taxi may be operated at a fare not determini- urney begins. rity and conditions contained herein may be ESE CONDITIONS MUST BE DISPLAYED V ETSAGLO(1205JB1205HF00226145)The co- ute code:	ce. a. (This must be in a 34-14TH STREET II Regulatory Entity: ons of the National I Gauteng Public Trai National Road Traff to the Gauteng Prov nce must be display service by means of ct, (Act No. 93 of 199 vise; cific vehicle in use, i ion if: nations or if r. I not be altered with ned by the meter if the previewed at any tim VITHIN THE VEHIC proveyance: Metered	accordance with the application mad N MALBORO NORTH(JHB METRO) and Transport Act 05 of 2009, the N hsport Regulatory Entity of 2011, Na ic Act, 1996 and all the by-laws relev incial Regulatory Entity., on an annu- ed on the vehicle at all times in the r a motor vehicle which is designed, o 26), to carry fewer than 7 seated per n good working order, for the purpos but the Gauteng Provincial Regulato the fare for the particular journey is at IE AT ALL TIMES. taxi service.	lational tional vant to al basis, nanner or lawfully sons, se of ry greed
the Gauteng Origin: The o Description:	Provincial Regulatory Entity.). operator is allowed to start the journey from : Not applicable			
Service cond 1. This opera Land Transp Road Traffic the local aut 2. A valid ce	ditions imposed by the Gauteng Provincial R ating license is subject to all relevant provision fort Regulations of 2009, the Regulations of Act 93 of 1996, Regulations in terms of the horities where the operator operates. rtificate of fitness (COF) must be submitted	ons of the National L Gauteng Public Tra National Road Traff	nsport Regulatory Entity of 2011, Na ic Act, 1996 and all the by-laws relev	tional /ant to
The distin prescribed.	vear from the date of issue. guishing mark issued with the operating lice			
adapted, in o including the	ator is allowed to operate a public transport s compliance with the National Road Traffic Ac e driver, where that vehicle:	ct, (Act No. 93 of 19		
(a) is availab	ble for hire by hailing, by telephone or otherw	vise;		
				90

(b) may stand for hire at a rank as defined above; and

(c) is equipped with a sealed meter calibrated to the specific vehicle in use, in good working order, for the purpose of determining the fare payable.

5. Metered taxis may leave their defined areas of operation if:

They carry the same passengers to and from their destinations or if

the taxi returns empty.

6. The vehicle must be marked in the prescribed manner.

7. The vehicle that was approved for the operations shall not be altered without the Gauteng Provincial Regulatory Entity's approval.

8. A metered taxi may be operated at a fare not determined by the meter if the fare for the particular journey is agreed before the journey begins.

9. The authority and conditions contained herein may be reviewed at any time.

NOTE: THESE CONDITIONS MUST BE DISPLAYED WITHIN THE VEHICLE AT ALL TIMES.

1) AOGPGP0126454 2) SAGLO AUTO (PTY) LTD 3) POSTNET SUITE 369, P/BAG X1 MELROSE ARCH, GAUTENG, 2076 2015/080722/07 1 New OL 4) not available 5) 1 x 4 (Seating) Gazette Number: nmbjhb414 (05 Feb 2019) 6) 7.1.) Proposed List of Routes 7.1.1.) Metered taxi 7.1.1.1. Area of Operation - The conveyance: Metered taxi service. National Route code: Board route code: Destination: To any where in the Republic of South Africa. (This must be in accordance with the application made before the Gauteng Provincial Regulatory Entity.). Origin: The operator is allowed to start the journey from 34-14TH STREET IN MALBORO NORTH(JHB METRO) Description: Time Tables: Not applicable Service conditions imposed by the Gauteng Provincial Regulatory Entity: 1. This operating license is subject to all relevant provisions of the National Land Transport Act 05 of 2009, the National Land Transport Regulations of 2009, the Regulations of Gauteng Public Transport Regulatory Entity of 2011, National Road Traffic Act 93 of 1996, Regulations in terms of the National Road Traffic Act, 1996 and all the by-laws relevant to the local authorities where the operator operates. 2. A valid certificate of fitness (COF) must be submitted to the Gauteng Provincial Regulatory Entity., on an annual basis, that is, one year from the date of issue. 3. The distinguishing mark issued with the operating licence must be displayed on the vehicle at all times in the manner prescribed. 4. The operator is allowed to operate a public transport service by means of a motor vehicle which is designed, or lawfully adapted, in compliance with the National Road Traffic Act, (Act No. 93 of 1996), to carry fewer than 7 seated persons, including the driver, where that vehicle: (a) is available for hire by hailing, by telephone or otherwise; (b) may stand for hire at a rank as defined above; and (c) is equipped with a sealed meter calibrated to the specific vehicle in use, in good working order, for the purpose of determining the fare payable. 5. Metered taxis may leave their defined areas of operation if: They carry the same passengers to and from their destinations or if the taxi returns empty. 6. The vehicle must be marked in the prescribed manner. 7. The vehicle that was approved for the operations shall not be altered without the Gauteng Provincial Regulatory Entity's approval. 8. A metered taxi may be operated at a fare not determined by the meter if the fare for the particular journey is agreed before the journey begins. 9. The authority and conditions contained herein may be reviewed at any time. NOTE: THESE CONDITIONS MUST BE DISPLAYED WITHIN THE VEHICLE AT ALL TIMES. - GPBRCMETSAGLO(1205JB1205HF00226145)The conveyance: Metered taxi service. National Route code: Board route code: Destination: To any where in the Republic of South Africa. (This must be in accordance with the application made before the Gauteng Provincial Regulatory Entity.). Origin: The operator is allowed to start the journey from 34-14TH STREET IN MALBORO NORTH(JHB METRO) Description: Time Tables: Not applicable Service conditions imposed by the Gauteng Provincial Regulatory Entity: 1. This operating license is subject to all relevant provisions of the National Land Transport Act 05 of 2009, the National Land Transport Regulations of 2009, the Regulations of Gauteng Public Transport Regulatory Entity of 2011, National Road Traffic Act 93 of 1996, Regulations in terms of the National Road Traffic Act, 1996 and all the by-laws relevant to 91

the local authorities where the operator operates.

2. A valid certificate of fitness (COF) must be submitted to the Gauteng Provincial Regulatory Entity., on an annual basis, that is, one year from the date of issue.

3. The distinguishing mark issued with the operating licence must be displayed on the vehicle at all times in the manner prescribed.

4. The operator is allowed to operate a public transport service by means of a motor vehicle which is designed, or lawfully adapted, in compliance with the National Road Traffic Act, (Act No. 93 of 1996), to carry fewer than 7 seated persons, including the driver, where that vehicle:

(a) is available for hire by hailing, by telephone or otherwise;

(b) may stand for hire at a rank as defined above; and

(c) is equipped with a sealed meter calibrated to the specific vehicle in use, in good working order, for the purpose of determining the fare payable.

5. Metered taxis may leave their defined areas of operation if:

They carry the same passengers to and from their destinations or if

the taxi returns empty.

6. The vehicle must be marked in the prescribed manner.

7. The vehicle that was approved for the operations shall not be altered without the Gauteng Provincial Regulatory Entity's approval.

8. A metered taxi may be operated at a fare not determined by the meter if the fare for the particular journey is agreed before the journey begins.

9. The authority and conditions contained herein may be reviewed at any time.

NOTE: THESE CONDITIONS MUST BE DISPLAYED WITHIN THE VEHICLE AT ALL TIMES.

1) AOGPGP0126454 2) SAGLO AUTO (PTY) LTD	3) POSTNET SUITE 369, P/BAG X1 MELROSE ARCH,
4 2015/080722/07	GAUTENG, 2076
4) not available New OL	5) 1 x 4 (Seating)
6)	Gazette Number: nmbjhb414 (05 Feb 2019)

7.1.) Proposed List of Routes

7.1.1.) Metered taxi

7.1.1.1. Area of Operation - The conveyance: Metered taxi service.

National Route code:

Board route code:

Destination: To any where in the Republic of South Africa. (This must be in accordance with the application made before the Gauteng Provincial Regulatory Entity.).

Origin: The operator is allowed to start the journey from 34-14TH STREET IN MALBORO NORTH(JHB METRO) Description:

Time Tables: Not applicable

Service conditions imposed by the Gauteng Provincial Regulatory Entity:

1. This operating license is subject to all relevant provisions of the National Land Transport Act 05 of 2009, the National Land Transport Regulations of 2009, the Regulations of Gauteng Public Transport Regulatory Entity of 2011, National Road Traffic Act 93 of 1996, Regulations in terms of the National Road Traffic Act, 1996 and all the by-laws relevant to the local authorities where the operator operates.

2. A valid certificate of fitness (COF) must be submitted to the Gauteng Provincial Regulatory Entity., on an annual basis, that is, one year from the date of issue.

3. The distinguishing mark issued with the operating licence must be displayed on the vehicle at all times in the manner prescribed.

4. The operator is allowed to operate a public transport service by means of a motor vehicle which is designed, or lawfully adapted, in compliance with the National Road Traffic Act, (Act No. 93 of 1996), to carry fewer than 7 seated persons, including the driver, where that vehicle:

(a) is available for hire by hailing, by telephone or otherwise;

(b) may stand for hire at a rank as defined above; and

(c) is equipped with a sealed meter calibrated to the specific vehicle in use, in good working order, for the purpose of determining the fare payable.

5. Metered taxis may leave their defined areas of operation if:

They carry the same passengers to and from their destinations or if

the taxi returns empty.

6. The vehicle must be marked in the prescribed manner.

7. The vehicle that was approved for the operations shall not be altered without the Gauteng Provincial Regulatory Entity's approval.

8. A metered taxi may be operated at a fare not determined by the meter if the fare for the particular journey is agreed before the journey begins.

9. The authority and conditions contained herein may be reviewed at any time.

NOTE: THESE CONDITIONS MUST BE DISPLAYED WITHIN THE VEHICLE AT ALL TIMES.

- GPBRCMETSAGLO(1205JB1205HF00226145)The conveyance: Metered taxi service.

National Route code:

Board route code:

Destination: To any where in the Republic of South Africa. (This must be in accordance with the application made before the Gauteng Provincial Regulatory Entity.).

Origin: The operator is allowed to start the journey from 34-14TH STREET IN MALBORO NORTH(JHB METRO) Description:

Time Tables: Not applicable

Service conditions imposed by the Gauteng Provincial Regulatory Entity:

1. This operating license is subject to all relevant provisions of the National Land Transport Act 05 of 2009, the National Land Transport Regulations of 2009, the Regulations of Gauteng Public Transport Regulatory Entity of 2011, National Road Traffic Act 93 of 1996, Regulations in terms of the National Road Traffic Act, 1996 and all the by-laws relevant to the local authorities where the operator operates.

2. A valid certificate of fitness (COF) must be submitted to the Gauteng Provincial Regulatory Entity., on an annual basis, that is, one year from the date of issue.

3. The distinguishing mark issued with the operating licence must be displayed on the vehicle at all times in the manner prescribed

4. The operator is allowed to operate a public transport service by means of a motor vehicle which is designed, or lawfully adapted, in compliance with the National Road Traffic Act, (Act No. 93 of 1996), to carry fewer than 7 seated persons, including the driver, where that vehicle:

(a) is available for hire by hailing, by telephone or otherwise;

(b) may stand for hire at a rank as defined above; and

(c) is equipped with a sealed meter calibrated to the specific vehicle in use, in good working order, for the purpose of determining the fare payable.

5. Metered taxis may leave their defined areas of operation if:

They carry the same passengers to and from their destinations or if

the taxi returns empty.

6. The vehicle must be marked in the prescribed manner.

7. The vehicle that was approved for the operations shall not be altered without the Gauteng Provincial Regulatory Entity's approval.

8. A metered taxi may be operated at a fare not determined by the meter if the fare for the particular journey is agreed before the journey begins.

9. The authority and conditions contained herein may be reviewed at any time.

NOTE: THESE CONDITIONS MUST BE DISPLAYED WITHIN THE VEHICLE AT ALL TIMES.

1) AOGPGP0126454	42) SAGLO AUTO (PTY) LTD	3) POSTNET SUITE 369, P/BAG X1 MELROSE ARCH,
5	2015/080722/07	GAUTENG, 2076
not available	New OL	5) 1 x 4 (Seating)
6)		Gazette Number: nmbjhb414 (05 Feb 2019)

)

7.1.) Proposed List of Routes

7.1.1.) Metered taxi

7.1.1.1. Area of Operation - The conveyance: Metered taxi service.

National Route code:

Board route code:

Destination: To any where in the Republic of South Africa. (This must be in accordance with the application made before the Gauteng Provincial Regulatory Entity.).

Origin: The operator is allowed to start the journey from 34-14TH STREET IN MALBORO NORTH(JHB METRO) Description:

Time Tables: Not applicable

Service conditions imposed by the Gauteng Provincial Regulatory Entity:

1. This operating license is subject to all relevant provisions of the National Land Transport Act 05 of 2009, the National Land Transport Regulations of 2009, the Regulations of Gauteng Public Transport Regulatory Entity of 2011, National Road Traffic Act 93 of 1996, Regulations in terms of the National Road Traffic Act, 1996 and all the by-laws relevant to the local authorities where the operator operates.

2. A valid certificate of fitness (COF) must be submitted to the Gauteng Provincial Regulatory Entity., on an annual basis, that is, one year from the date of issue.

3. The distinguishing mark issued with the operating licence must be displayed on the vehicle at all times in the manner prescribed.

4. The operator is allowed to operate a public transport service by means of a motor vehicle which is designed, or lawfully adapted, in compliance with the National Road Traffic Act, (Act No. 93 of 1996), to carry fewer than 7 seated persons, including the driver, where that vehicle:

(a) is available for hire by hailing, by telephone or otherwise;

(b) may stand for hire at a rank as defined above; and

(c) is equipped with a sealed meter calibrated to the specific vehicle in use, in good working order, for the purpose of determining the fare payable.

5. Metered taxis may leave their defined areas of operation if:

They carry the same passengers to and from their destinations or if

the taxi returns empty.

6. The vehicle must be marked in the prescribed manner.

7. The vehicle that was approved for the operations shall not be altered without the Gauteng Provincial Regulatory Entity's approval.

8. A metered taxi may be operated at a fare not determined by the meter if the fare for the particular journey is agreed before the journey begins.

9. The authority and conditions contained herein may be reviewed at any time.

NOTE: THESE CONDITIONS MUST BE DISPLAYED WITHIN THE VEHICLE AT ALL TIMES.

- GPBRCMETSAGLO(1205JB1205HF00226145)The conveyance: Metered taxi service.

National Route code:

Board route code:

Destination: To any where in the Republic of South Africa. (This must be in accordance with the application made before the Gauteng Provincial Regulatory Entity.).

Origin: The operator is allowed to start the journey from 34-14TH STREET IN MALBORO NORTH(JHB METRO)

Description:

Time Tables: Not applicable

Service conditions imposed by the Gauteng Provincial Regulatory Entity:

1. This operating license is subject to all relevant provisions of the National Land Transport Act 05 of 2009, the National Land Transport Regulations of 2009, the Regulations of Gauteng Public Transport Regulatory Entity of 2011, National Road Traffic Act 93 of 1996, Regulations in terms of the National Road Traffic Act, 1996 and all the by-laws relevant to the local authorities where the operator operates.

2. A valid certificate of fitness (COF) must be submitted to the Gauteng Provincial Regulatory Entity., on an annual basis, that is, one year from the date of issue.

3. The distinguishing mark issued with the operating licence must be displayed on the vehicle at all times in the manner prescribed.

4. The operator is allowed to operate a public transport service by means of a motor vehicle which is designed, or lawfully adapted, in compliance with the National Road Traffic Act, (Act No. 93 of 1996), to carry fewer than 7 seated persons, including the driver, where that vehicle:

(a) is available for hire by hailing, by telephone or otherwise;

(b) may stand for hire at a rank as defined above; and

(c) is equipped with a sealed meter calibrated to the specific vehicle in use, in good working order, for the purpose of determining the fare payable.

5. Metered taxis may leave their defined areas of operation if:

They carry the same passengers to and from their destinations or if

the taxi returns empty.

6. The vehicle must be marked in the prescribed manner.

7. The vehicle that was approved for the operations shall not be altered without the Gauteng Provincial Regulatory Entity's approval.

8. A metered taxi may be operated at a fare not determined by the meter if the fare for the particular journey is agreed before the journey begins.

9. The authority and conditions contained herein may be reviewed at any time.

NOTE: THESE CONDITIONS MUST BE DISPLAYED WITHIN THE VEHICLE AT ALL TIMES.

1) AOGPGP0126454	42) SAGLO AUTO (PTY) LTD	3) POSTNET SUIT	E 369, P/BAG X1 MELROSE ARCH,
8	2015/080722/07	GAUTENG, 207	6
not available	New OL	5) 1 x 4 (Seating)	
6)		Gazette Number:	nmbjhb414 (05 Feb 2019)

7.1.) Proposed List of Routes

7.1.1.) Metered taxi

7.1.1.1. Area of Operation - The conveyance: Metered taxi service.

National Route code:

Board route code:

Destination: To any where in the Republic of South Africa. (This must be in accordance with the application made before the Gauteng Provincial Regulatory Entity.).

Origin: The operator is allowed to start the journey from 34-14TH STREET IN MALBORO NORTH(JHB METRO) Description:

Time Tables: Not applicable

Service conditions imposed by the Gauteng Provincial Regulatory Entity:

1. This operating license is subject to all relevant provisions of the National Land Transport Act 05 of 2009, the National Land Transport Regulations of 2009, the Regulations of Gauteng Public Transport Regulatory Entity of 2011, National Road Traffic Act 93 of 1996, Regulations in terms of the National Road Traffic Act, 1996 and all the by-laws relevant to the local authorities where the operator operates.

2. A valid certificate of fitness (COF) must be submitted to the Gauteng Provincial Regulatory Entity., on an annual basis, that is, one year from the date of issue.

3. The distinguishing mark issued with the operating licence must be displayed on the vehicle at all times in the manner prescribed.

4. The operator is allowed to operate a public transport service by means of a motor vehicle which is designed, or lawfully adapted, in compliance with the National Road Traffic Act, (Act No. 93 of 1996), to carry fewer than 7 seated persons,

including the driver, where that vehicle:

(a) is available for hire by hailing, by telephone or otherwise;

(b) may stand for hire at a rank as defined above; and

(c) is equipped with a sealed meter calibrated to the specific vehicle in use, in good working order, for the purpose of determining the fare payable.

5. Metered taxis may leave their defined areas of operation if:

They carry the same passengers to and from their destinations or if

the taxi returns empty.

6. The vehicle must be marked in the prescribed manner.

7. The vehicle that was approved for the operations shall not be altered without the Gauteng Provincial Regulatory Entity's approval.

8. A metered taxi may be operated at a fare not determined by the meter if the fare for the particular journey is agreed before the journey begins.

9. The authority and conditions contained herein may be reviewed at any time.

NOTE: THESE CONDITIONS MUST BE DISPLAYED WITHIN THE VEHICLE AT ALL TIMES.

- GPBRCMETSAGLO(1205JB1205HF00226145)The conveyance: Metered taxi service.

National Route code:

Board route code:

Destination: To any where in the Republic of South Africa. (This must be in accordance with the application made before the Gauteng Provincial Regulatory Entity.).

Origin: The operator is allowed to start the journey from 34-14TH STREET IN MALBORO NORTH(JHB METRO) Description:

Time Tables: Not applicable

Service conditions imposed by the Gauteng Provincial Regulatory Entity:

1. This operating license is subject to all relevant provisions of the National Land Transport Act 05 of 2009, the National Land Transport Regulations of 2009, the Regulations of Gauteng Public Transport Regulatory Entity of 2011, National Road Traffic Act 93 of 1996, Regulations in terms of the National Road Traffic Act, 1996 and all the by-laws relevant to the local authorities where the operator operates.

2. A valid certificate of fitness (COF) must be submitted to the Gauteng Provincial Regulatory Entity., on an annual basis, that is, one year from the date of issue.

3. The distinguishing mark issued with the operating licence must be displayed on the vehicle at all times in the manner prescribed.

4. The operator is allowed to operate a public transport service by means of a motor vehicle which is designed, or lawfully adapted, in compliance with the National Road Traffic Act, (Act No. 93 of 1996), to carry fewer than 7 seated persons, including the driver, where that vehicle:

(a) is available for hire by hailing, by telephone or otherwise;

(b) may stand for hire at a rank as defined above; and

(c) is equipped with a sealed meter calibrated to the specific vehicle in use, in good working order, for the purpose of determining the fare payable.

5. Metered taxis may leave their defined areas of operation if:

They carry the same passengers to and from their destinations or if

the taxi returns empty.

6. The vehicle must be marked in the prescribed manner.

7. The vehicle that was approved for the operations shall not be altered without the Gauteng Provincial Regulatory Entity's approval.

8. A metered taxi may be operated at a fare not determined by the meter if the fare for the particular journey is agreed before the journey begins.

9. The authority and conditions contained herein may be reviewed at any time.

NOTE: THESE CONDITIONS MUST BE DISPLAYED WITHIN THE VEHICLE AT ALL TIMES.

1) AOGPGP0126455 2) SAGLO AUTO (PTY) LTD 0 2015/080722/07	 POSTNET SUITE 369, P/BAG X1 MELROSE ARCH, GAUTENG, 2076
4) not available New OL6)	5) 1 x 4 (Seating) Gazette Number: nmbjhb414 (05 Feb 2019)
7.1.) Proposed List of Routes	

7.1.1.) Metered taxi

7.1.1.1. Area of Operation - The conveyance: Metered taxi service.

National Route code:

Board route code:

Destination: To any where in the Republic of South Africa. (This must be in accordance with the application made before the Gauteng Provincial Regulatory Entity.).

Origin: The operator is allowed to start the journey from 34-14TH STREET IN MALBORO NORTH(JHB METRO) Description:

Time Tables: Not applicable

Service conditions imposed by the Gauteng Provincial Regulatory Entity:

1. This operating license is subject to all relevant provisions of the National Land Transport Act 05 of 2009, the National

Land Transport Regulations of 2009, the Regulations of Gauteng Public Transport Regulatory Entity of 2011, National Road Traffic Act 93 of 1996, Regulations in terms of the National Road Traffic Act, 1996 and all the by-laws relevant to the local authorities where the operator operates.

2. A valid certificate of fitness (COF) must be submitted to the Gauteng Provincial Regulatory Entity., on an annual basis, that is, one year from the date of issue.

3. The distinguishing mark issued with the operating licence must be displayed on the vehicle at all times in the manner prescribed.

4. The operator is allowed to operate a public transport service by means of a motor vehicle which is designed, or lawfully adapted, in compliance with the National Road Traffic Act, (Act No. 93 of 1996), to carry fewer than 7 seated persons, including the driver, where that vehicle:

(a) is available for hire by hailing, by telephone or otherwise;

(b) may stand for hire at a rank as defined above; and

(c) is equipped with a sealed meter calibrated to the specific vehicle in use, in good working order, for the purpose of determining the fare payable.

5. Metered taxis may leave their defined areas of operation if:

They carry the same passengers to and from their destinations or if

the taxi returns empty.

6. The vehicle must be marked in the prescribed manner.

7. The vehicle that was approved for the operations shall not be altered without the Gauteng Provincial Regulatory Entity's approval

8. A metered taxi may be operated at a fare not determined by the meter if the fare for the particular journey is agreed before the journey begins.

9. The authority and conditions contained herein may be reviewed at any time.

NOTE: THESE CONDITIONS MUST BE DISPLAYED WITHIN THE VEHICLE AT ALL TIMES.

- GPBRCMETSAGLO(1205JB1205HF00226145)The conveyance: Metered taxi service.

National Route code:

Board route code:

Destination: To any where in the Republic of South Africa. (This must be in accordance with the application made before the Gauteng Provincial Regulatory Entity.).

Origin: The operator is allowed to start the journey from 34-14TH STREET IN MALBORO NORTH(JHB METRO) Description:

Time Tables: Not applicable

Service conditions imposed by the Gauteng Provincial Regulatory Entity:

1. This operating license is subject to all relevant provisions of the National Land Transport Act 05 of 2009, the National Land Transport Regulations of 2009, the Regulations of Gauteng Public Transport Regulatory Entity of 2011, National Road Traffic Act 93 of 1996, Regulations in terms of the National Road Traffic Act, 1996 and all the by-laws relevant to the local authorities where the operator operates.

2. A valid certificate of fitness (COF) must be submitted to the Gauteng Provincial Regulatory Entity., on an annual basis, that is, one year from the date of issue.

3. The distinguishing mark issued with the operating licence must be displayed on the vehicle at all times in the manner prescribed.

4. The operator is allowed to operate a public transport service by means of a motor vehicle which is designed, or lawfully adapted, in compliance with the National Road Traffic Act, (Act No. 93 of 1996), to carry fewer than 7 seated persons, including the driver, where that vehicle:

(a) is available for hire by hailing, by telephone or otherwise;

(b) may stand for hire at a rank as defined above; and

(c) is equipped with a sealed meter calibrated to the specific vehicle in use, in good working order, for the purpose of determining the fare payable.

5. Metered taxis may leave their defined areas of operation if:

They carry the same passengers to and from their destinations or if

the taxi returns empty.

The vehicle must be marked in the prescribed manner.

7. The vehicle that was approved for the operations shall not be altered without the Gauteng Provincial Regulatory Entity's approval.

8. A metered taxi may be operated at a fare not determined by the meter if the fare for the particular journey is agreed before the journey begins.

GAUTENG, 2076

5) 1 x 4 (Seating) Gazette Number:

3) POSTNET SUITE 369, P/BAG X1 MELROSE ARCH,

nmbjhb414 (05 Feb 2019)

9. The authority and conditions contained herein may be reviewed at any time.

NOTE: THESE CONDITIONS MUST BE DISPLAYED WITHIN THE VEHICLE AT ALL TIMES.

1) AOGPGP0126455 2) SAGLO AUTO (PTY) LTD

2015/080722/07 3 New OL

4) not available

6)

7.1.) Proposed List of Routes

7.1.1.) Metered taxi

7.1.1.1. Area of Operation - The conveyance: Metered taxi service.

National Route code:

Board route code:

Destination: To any where in the Republic of South Africa. (This must be in accordance with the application made before the Gauteng Provincial Regulatory Entity.).

Origin: The operator is allowed to start the journey from 34-14TH STREET IN MALBORO NORTH(JHB METRO) Description:

Time Tables: Not applicable

Service conditions imposed by the Gauteng Provincial Regulatory Entity:

1. This operating license is subject to all relevant provisions of the National Land Transport Act 05 of 2009, the National Land Transport Regulations of 2009, the Regulations of Gauteng Public Transport Regulatory Entity of 2011, National Road Traffic Act 93 of 1996, Regulations in terms of the National Road Traffic Act, 1996 and all the by-laws relevant to the local authorities where the operator operates.

2. A valid certificate of fitness (COF) must be submitted to the Gauteng Provincial Regulatory Entity., on an annual basis, that is, one year from the date of issue.

3. The distinguishing mark issued with the operating licence must be displayed on the vehicle at all times in the manner prescribed.

4. The operator is allowed to operate a public transport service by means of a motor vehicle which is designed, or lawfully adapted, in compliance with the National Road Traffic Act, (Act No. 93 of 1996), to carry fewer than 7 seated persons, including the driver, where that vehicle:

(a) is available for hire by hailing, by telephone or otherwise;

(b) may stand for hire at a rank as defined above; and

(c) is equipped with a sealed meter calibrated to the specific vehicle in use, in good working order, for the purpose of determining the fare payable.

5. Metered taxis may leave their defined areas of operation if:

They carry the same passengers to and from their destinations or if

the taxi returns empty.

6. The vehicle must be marked in the prescribed manner.

7. The vehicle that was approved for the operations shall not be altered without the Gauteng Provincial Regulatory Entity's approval.

8. A metered taxi may be operated at a fare not determined by the meter if the fare for the particular journey is agreed before the journey begins.

9. The authority and conditions contained herein may be reviewed at any time.

NOTE: THESE CONDITIONS MUST BE DISPLAYED WITHIN THE VEHICLE AT ALL TIMES.

- GPBRCMETSAGLO(1205JB1205HF00226145)The conveyance: Metered taxi service.

National Route code:

Board route code:

Destination: To any where in the Republic of South Africa. (This must be in accordance with the application made before the Gauteng Provincial Regulatory Entity.).

Origin: The operator is allowed to start the journey from 34-14TH STREET IN MALBORO NORTH(JHB METRO) Description:

Time Tables: Not applicable

Service conditions imposed by the Gauteng Provincial Regulatory Entity:

1. This operating license is subject to all relevant provisions of the National Land Transport Act 05 of 2009, the National Land Transport Regulations of 2009, the Regulations of Gauteng Public Transport Regulatory Entity of 2011, National Road Traffic Act 93 of 1996, Regulations in terms of the National Road Traffic Act, 1996 and all the by-laws relevant to the local authorities where the operator operates.

2. A valid certificate of fitness (COF) must be submitted to the Gauteng Provincial Regulatory Entity., on an annual basis, that is, one year from the date of issue.

3. The distinguishing mark issued with the operating licence must be displayed on the vehicle at all times in the manner prescribed.

4. The operator is allowed to operate a public transport service by means of a motor vehicle which is designed, or lawfully adapted, in compliance with the National Road Traffic Act, (Act No. 93 of 1996), to carry fewer than 7 seated persons, including the driver, where that vehicle:

(a) is available for hire by hailing, by telephone or otherwise;

(b) may stand for hire at a rank as defined above; and

(c) is equipped with a sealed meter calibrated to the specific vehicle in use, in good working order, for the purpose of determining the fare payable.

5. Metered taxis may leave their defined areas of operation if:

They carry the same passengers to and from their destinations or if

the taxi returns empty.

6. The vehicle must be marked in the prescribed manner.

7. The vehicle that was approved for the operations shall not be altered without the Gauteng Provincial Regulatory Entity's approval.

8. A metered taxi may be operated at a fare not determined by the meter if the fare for the particular journey is agreed before the journey begins.

9. The authority and conditions contained herein may be reviewed at any time.

NOTE: THESÉ CONDITIONS MUST BE DISPLAYED WITHIN THE VEHICLE AT ALL TIMES.

5) 1 x 4 (Seating)

Gazette Number:

- 1) AOGPGP0126456 2) HAPPENESS THABANI NDLOVU 3 7708290863084
- 3) 186 IST STREET, CHARTWELL, CHARTWELL, 2153

nmbjhb414 (05 Feb 2019)

- 7708290863084 ot available New OL
- not available

6)

- 7.1.) Proposed List of Routes
- 7.1.1.) Metered taxi

7.1.1.1. Area of Operation - The conveyance: Metered taxi service.

- National Route code: Board route code:
- Destination: To any where in the Republic of South Africa. (This must be in accordance with the application made before the Gauteng Provincial Regulatory Entity.).
- Origin: The operator is allowed to start the journey from CORNER THIRD & SEVENTH AVENUE (PARKTOWN NORTH) IN JHB METRO
- Description:

Time Tables: Not applicable

Service conditions imposed by the Gauteng Provincial Regulatory Entity:

1. This operating license is subject to all relevant provisions of the National Land Transport Act 05 of 2009, the National Land Transport Regulations of 2009, the Regulations of Gauteng Public Transport Regulatory Entity of 2011, National Road Traffic Act 93 of 1996, Regulations in terms of the National Road Traffic Act, 1996 and all the by-laws relevant to the local authorities where the operator operates.

2. A valid certificate of fitness (COF) must be submitted to the Gauteng Provincial Regulatory Entity., on an annual basis, that is, one year from the date of issue.

3. The distinguishing mark issued with the operating licence must be displayed on the vehicle at all times in the manner prescribed.

4. The operator is allowed to operate a public transport service by means of a motor vehicle which is designed, or lawfully adapted, in compliance with the National Road Traffic Act, (Act No. 93 of 1996), to carry fewer than 7 seated persons, including the driver, where that vehicle:

(a) is available for hire by hailing, by telephone or otherwise;

(b) may stand for hire at a rank as defined above; and

(c) is equipped with a sealed meter calibrated to the specific vehicle in use, in good working order, for the purpose of determining the fare payable.

5. Metered taxis may leave their defined areas of operation if:

They carry the same passengers to and from their destinations or if the taxi returns empty.

C. The vehicle revet he mer

6. The vehicle must be marked in the prescribed manner.

7. The vehicle that was approved for the operations shall not be altered without the Gauteng Provincial Regulatory Entity's approval.

8. A metered taxi may be operated at a fare not determined by the meter if the fare for the particular journey is agreed before the journey begins.

9. The authority and conditions contained herein may be reviewed at any time.

NOTE: THESE CONDITIONS MUST BE DISPLAYED WITHIN THE VEHICLE AT ALL TIMES.

- GPBRCMETTSA(1205H91205H900208674)The conveyance: Metered taxi service.

National Route code:

Board route code:

Destination: To any where in the Republic of South Africa. (This must be in accordance with the application made before the Gauteng Provincial Regulatory Entity.).

Origin: The operator is allowed to start the journey from CORNER THIRD & SEVENTH AVENUE (PARKTOWN NORTH) IN JHB METRO

Description:

Time Tables: Not applicable

Service conditions imposed by the Gauteng Provincial Regulatory Entity:

1. This operating license is subject to all relevant provisions of the National Land Transport Act 05 of 2009, the National Land Transport Regulations of 2009, the Regulations of Gauteng Public Transport Regulatory Entity of 2011, National Road Traffic Act 93 of 1996, Regulations in terms of the National Road Traffic Act, 1996 and all the by-laws relevant to the local authorities where the operator operates.

2. A valid certificate of fitness (COF) must be submitted to the Gauteng Provincial Regulatory Entity., on an annual basis, that is, one year from the date of issue.

3. The distinguishing mark issued with the operating licence must be displayed on the vehicle at all times in the manner prescribed.

4. The operator is allowed to operate a public transport service by means of a motor vehicle which is designed, or lawfully adapted, in compliance with the National Road Traffic Act, (Act No. 93 of 1996), to carry fewer than 7 seated persons, including the driver, where that vehicle:

(a) is available for hire by hailing, by telephone or otherwise;

(b) may stand for hire at a rank as defined above; and

(c) is equipped with a sealed meter calibrated to the specific vehicle in use, in good working order, for the purpose of determining the fare payable.

5. Metered taxis may leave their defined areas of operation if:

They carry the same passengers to and from their destinations or if the taxi returns empty. 6. The vehicle must be marked in the prescribed manner. 7. The vehicle that was approved for the operations shall not be altered without the Gauteng Provincial Regulatory Entity's approval. 8. A metered taxi may be operated at a fare not determined by the meter if the fare for the particular journey is agreed before the journey begins. 9. The authority and conditions contained herein may be reviewed at any time. NOTE: THESE CONDITIONS MUST BE DISPLAYED WITHIN THE VEHICLE AT ALL TIMES. 1) AOGPGP0126456 2) AZWIAMBIWI RICHARD TSHIPAPU 3) 7023 SOLOMON MAHLANGU STREET, DIEPSLOOT 8003075688081 EXT 7, SOWETO, 1818 4 4) not available New OL 5) 1 x 4 (Seating) 6) Gazette Number: nmbjhb414 (05 Feb 2019) 7.1.) Proposed List of Routes 7.1.1.) Metered taxi 7.1.1.1. Area of Operation - FROM 7023 SOLOMON MAHLANGU STREET DIEPSLOOT EXT 10 RANDBURG IN JOHANNESBURG METRO TO POINTS WITHIN THE BORDERS OF SOUTH AFRICA -GPBRCMETTSHIPAPUAR(GPGPBRCMETTSH0306561)FROM 7023 SOLOMON MAHLANGU STREET DIEPSLOOT EXT 10 RANDBURG IN JOHANNESBURG METRO TO POINTS WITHIN THE BORDERS OF SOUTH AFRICA 1) AOGPGP0126458 2) MONDLI MICHAEL CELE 910318571908 291 SURREY STREET, 5TH FLOOR FERNDALE, JHB, 2194 4) not available New OL 5) 1 x 4 (Seating) 6) Gazette Number: nmbjhb414 (05 Feb 2019) 7.1.) Proposed List of Routes 7.1.1.) Metered taxi 7.1.1.1. Area of Operation - The conveyance: Metered taxi service. National Route code: Board route code: Destination: To any where in the Republic of South Africa. (This must be in accordance with the application made before the Gauteng Provincial Regulatory Entity.). Origin: The operator is allowed to start the journey from CORNER GRAYSTON & RIVONIA ROAD (SANDTON) in JHB Metro Description: Time Tables: Not applicable Service conditions imposed by the Gauteng Provincial Regulatory Entity: 1. This operating license is subject to all relevant provisions of the National Land Transport Act 05 of 2009, the National Land Transport Regulations of 2009, the Regulations of Gauteng Public Transport Regulatory Entity of 2011, National Road Traffic Act 93 of 1996, Regulations in terms of the National Road Traffic Act, 1996 and all the by-laws relevant to the local authorities where the operator operates. 2. A valid certificate of fitness (COF) must be submitted to the Gauteng Provincial Regulatory Entity., on an annual basis, that is, one year from the date of issue. 3. The distinguishing mark issued with the operating licence must be displayed on the vehicle at all times in the manner prescribed. 4. The operator is allowed to operate a public transport service by means of a motor vehicle which is designed, or lawfully adapted, in compliance with the National Road Traffic Act, (Act No. 93 of 1996), to carry fewer than 7 seated persons, including the driver, where that vehicle: (a) is available for hire by hailing, by telephone or otherwise; (b) may stand for hire at a rank as defined above; and (c) is equipped with a sealed meter calibrated to the specific vehicle in use, in good working order, for the purpose of determining the fare payable. 5. Metered taxis may leave their defined areas of operation if: They carry the same passengers to and from their destinations or if the taxi returns empty. 6. The vehicle must be marked in the prescribed manner. 7. The vehicle that was approved for the operations shall not be altered without the Gauteng Provincial Regulatory Entity's approval. 8. A metered taxi may be operated at a fare not determined by the meter if the fare for the particular journey is agreed before the journey begins. 9. The authority and conditions contained herein may be reviewed at any time. 99

NOTE: THESE CONDITIONS MUST BE DISPLAYED WITHIN THE VEHICLE AT ALL TIMES.

- GPBRCMETGR4(135MBT135MBT00207926)The conveyance: Metered taxi service.

National Route code: Board route code:

Destination: To any where in the Republic of South Africa. (This must be in accordance with the application made before the Gauteng Provincial Regulatory Entity.).

Origin: The operator is allowed to start the journey from CORNER GRAYSTON & RIVONIA ROAD (SANDTON) in JHB Metro

Description:

Time Tables: Not applicable

Service conditions imposed by the Gauteng Provincial Regulatory Entity:

1. This operating license is subject to all relevant provisions of the National Land Transport Act 05 of 2009, the National Land Transport Regulations of 2009, the Regulations of Gauteng Public Transport Regulatory Entity of 2011, National Road Traffic Act 93 of 1996, Regulations in terms of the National Road Traffic Act, 1996 and all the by-laws relevant to the local authorities where the operator operates.

2. A valid certificate of fitness (COF) must be submitted to the Gauteng Provincial Regulatory Entity., on an annual basis, that is, one year from the date of issue.

3. The distinguishing mark issued with the operating licence must be displayed on the vehicle at all times in the manner prescribed.

4. The operator is allowed to operate a public transport service by means of a motor vehicle which is designed, or lawfully adapted, in compliance with the National Road Traffic Act, (Act No. 93 of 1996), to carry fewer than 7 seated persons, including the driver, where that vehicle:

(a) is available for hire by hailing, by telephone or otherwise;

(b) may stand for hire at a rank as defined above; and

(c) is equipped with a sealed meter calibrated to the specific vehicle in use, in good working order, for the purpose of determining the fare payable.

5. Metered taxis may leave their defined areas of operation if:

They carry the same passengers to and from their destinations or if

the taxi returns empty.

6. The vehicle must be marked in the prescribed manner.

7. The vehicle that was approved for the operations shall not be altered without the Gauteng Provincial Regulatory Entity's approval.

8. A metered taxi may be operated at a fare not determined by the meter if the fare for the particular journey is agreed before the journey begins.

9. The authority and conditions contained herein may be reviewed at any time.

NOTE: THESE CONDITIONS MUST BE DISPLAYED WITHIN THE VEHICLE AT ALL TIMES.

1) AOGPGP01264	58 2) ONICA BANYANA SEKU 68111305	08082) 5B 7 CARLSWALD NORTH, STYLES STAT	ΓE
8		TOMBOTIE, MIDRAND, 2098	
not available	New OL	5) 1 x 4 (Seating)	
6)		Gazette Number: nmbjhb414 (05 Feb 2019)	

7.1.) Proposed List of Routes

7.1.1.) Metered taxi

7.1.1.1. Area of Operation - The conveyance: Metered taxi service.

National Route code:

Board route code:

Destination: To any where in the Republic of South Africa. (This must be in accordance with the application made before the Gauteng Provincial Regulatory Entity.).

Origin: The operator is allowed to start the journey from CORNER GRAYSTON & RIVONIA ROAD (SANDTON) in JHB Metro

Description:

Time Tables: Not applicable

Service conditions imposed by the Gauteng Provincial Regulatory Entity:

1. This operating license is subject to all relevant provisions of the National Land Transport Act 05 of 2009, the National Land Transport Regulations of 2009, the Regulations of Gauteng Public Transport Regulatory Entity of 2011, National Road Traffic Act 93 of 1996, Regulations in terms of the National Road Traffic Act, 1996 and all the by-laws relevant to the local authorities where the operator operates.

2. A valid certificate of fitness (COF) must be submitted to the Gauteng Provincial Regulatory Entity., on an annual basis, that is, one year from the date of issue.

3. The distinguishing mark issued with the operating licence must be displayed on the vehicle at all times in the manner prescribed.

4. The operator is allowed to operate a public transport service by means of a motor vehicle which is designed, or lawfully adapted, in compliance with the National Road Traffic Act, (Act No. 93 of 1996), to carry fewer than 7 seated persons, including the driver, where that vehicle:

(a) is available for hire by hailing, by telephone or otherwise;

(b) may stand for hire at a rank as defined above; and

(c) is equipped with a sealed meter calibrated to the specific vehicle in use, in good working order, for the purpose of determining the fare payable.

5. Metered taxis may leave their defined areas of operation if:

They carry the same passengers to and from their destinations or if

the taxi returns empty.

6. The vehicle must be marked in the prescribed manner.

7. The vehicle that was approved for the operations shall not be altered without the Gauteng Provincial Regulatory Entity's approval.

8. A metered taxi may be operated at a fare not determined by the meter if the fare for the particular journey is agreed before the journey begins.

9. The authority and conditions contained herein may be reviewed at any time.

NOTE: THESÉ CONDITIONS MUST BE DISPLAYED WITHIN THE VEHICLE AT ALL TIMES.

- GPBRCMETGR4(135MBT135MBT00207926)The conveyance: Metered taxi service.

National Route code:

Board route code:

Destination: To any where in the Republic of South Africa. (This must be in accordance with the application made before the Gauteng Provincial Regulatory Entity.).

Origin: The operator is allowed to start the journey from CORNER GRAYSTON & RIVONIA ROAD (SANDTON) in JHB Metro

Description:

Time Tables: Not applicable

Service conditions imposed by the Gauteng Provincial Regulatory Entity:

1. This operating license is subject to all relevant provisions of the National Land Transport Act 05 of 2009, the National Land Transport Regulations of 2009, the Regulations of Gauteng Public Transport Regulatory Entity of 2011, National Road Traffic Act 93 of 1996, Regulations in terms of the National Road Traffic Act, 1996 and all the by-laws relevant to the local authorities where the operator operates.

2. A valid certificate of fitness (COF) must be submitted to the Gauteng Provincial Regulatory Entity., on an annual basis, that is, one year from the date of issue.

3. The distinguishing mark issued with the operating licence must be displayed on the vehicle at all times in the manner prescribed.

4. The operator is allowed to operate a public transport service by means of a motor vehicle which is designed, or lawfully adapted, in compliance with the National Road Traffic Act, (Act No. 93 of 1996), to carry fewer than 7 seated persons, including the driver, where that vehicle:

(a) is available for hire by hailing, by telephone or otherwise;

(b) may stand for hire at a rank as defined above; and

(c) is equipped with a sealed meter calibrated to the specific vehicle in use, in good working order, for the purpose of determining the fare payable.

5. Metered taxis may leave their defined areas of operation if:

They carry the same passengers to and from their destinations or if

the taxi returns empty.

6. The vehicle must be marked in the prescribed manner.

7. The vehicle that was approved for the operations shall not be altered without the Gauteng Provincial Regulatory Entity's approval.

8. A metered taxi may be operated at a fare not determined by the meter if the fare for the particular journey is agreed before the journey begins.

9. The authority and conditions contained herein may be reviewed at any time.

NOTE: THESE CONDITIONS MUST BE DISPLAYED WITHIN THE VEHICLE AT ALL TIMES.

1) AOGPGP0126459 2) M	M.M MOKOENA 7005305346084	3) 933 MOHAPELC	DA STR, ZONE 13, SEBOKENG, 1983
4) not availableNew6)	v OL	5) 1 x 14 (Seating) Gazette Number:	nmbjhb414 (05 Feb 2019)

7.1.) Proposed List of Routes

7.1.1.) Charter service

7.1.1.1. Johannesburg Other (Johannesburg South) (Origin), Johannesburg Other (Johannesburg South) (Destination) -GPBRCCHARTER(12059J12059J00204008)The conveyance : Charter type service. National Route code:

Board route code:

Destination: To points with a common destination within the boundaries of the Republic of South Africa and back to points within the province of Gauteng.

Origin: From points situated within the Province of Gauteng.

Description: Trips must be between points situated within the Province of Gauteng to points with a common destination

within the boundaries of the Republic of South Africa and transporting the same group back to the starting points within the Province of Gauteng. Time Tables: Pre-arranged trips.

JOHANNESBURG

Address to which representations must be submitted: The Secretary, Local Road Transportation Board, Private Bag X12, Johannesburg, 2000, and the respective applicant.

Adres waarheen vertoë gerig moet word: Die Sekretaris, Plaaslike Padvervoerraad, Privaat Sak X12, Johannesburg, 2000, en die betrokke applikant.

Full particulars in respect of each application are open to inspection at the Local Road Transportation Board's office.

Volle besonderhede ten opsigte van elke aansoek lê ter insae by die Plaaslike Padvervoerraad se kantoor.

NMBJHB416

1) AOGPGP01226492) NOKUTHULA PRECIOUS MADONDO 3) 51 CENTRAL ROAD, EXT 1, LINDEN, 2195 9 7808160378088 4) not available New OL 5) 1 x 4 (Seating) Gazette Number: nmbjhb416 (13 Feb 2019) 6) 7.1.) Proposed List of Routes 7.1.1.) Metered taxi 7.1.1.1. Area of Operation - The conveyance: Metered taxi service. National Route code: Board route code: Destination: To any where in the Republic of South Africa. (This must be in accordance with the application made before the Gauteng Provincial Regulatory Entity.). Origin: The operator is allowed to start the journey from CORNER THIRD & SEVENTH AVENUE (PARKTOWN NORTH) IN JHB METRO Description: Time Tables: Not applicable Service conditions imposed by the Gauteng Provincial Regulatory Entity: 1. This operating license is subject to all relevant provisions of the National Land Transport Act 05 of 2009, the National Land Transport Regulations of 2009, the Regulations of Gauteng Public Transport Regulatory Entity of 2011, National Road Traffic Act 93 of 1996, Regulations in terms of the National Road Traffic Act, 1996 and all the by-laws relevant to the local authorities where the operator operates. 2. A valid certificate of fitness (COF) must be submitted to the Gauteng Provincial Regulatory Entity., on an annual basis, that is, one year from the date of issue. 3. The distinguishing mark issued with the operating licence must be displayed on the vehicle at all times in the manner prescribed. 4. The operator is allowed to operate a public transport service by means of a motor vehicle which is designed, or lawfully adapted, in compliance with the National Road Traffic Act, (Act No. 93 of 1996), to carry fewer than 7 seated persons, including the driver, where that vehicle: (a) is available for hire by hailing, by telephone or otherwise; (b) may stand for hire at a rank as defined above; and (c) is equipped with a sealed meter calibrated to the specific vehicle in use, in good working order, for the purpose of determining the fare payable. 5. Metered taxis may leave their defined areas of operation if: They carry the same passengers to and from their destinations or if the taxi returns empty. 6. The vehicle must be marked in the prescribed manner. 7. The vehicle that was approved for the operations shall not be altered without the Gauteng Provincial Regulatory Entity's approval. 8. A metered taxi may be operated at a fare not determined by the meter if the fare for the particular journey is agreed before the journey begins. 9. The authority and conditions contained herein may be reviewed at any time. NOTE: THESE CONDITIONS MUST BE DISPLAYED WITHIN THE VEHICLE AT ALL TIMES. - GPBRCMETTSA(1205H91205H900208674)The conveyance: Metered taxi service. National Route code: Board route code: Destination: To any where in the Republic of South Africa. (This must be in accordance with the application made before the Gauteng Provincial Regulatory Entity.). Origin: The operator is allowed to start the journey from CORNER THIRD & SEVENTH AVENUE (PARKTOWN NORTH) IN JHB METRO Description: Time Tables: Not applicable Service conditions imposed by the Gauteng Provincial Regulatory Entity: 1. This operating license is subject to all relevant provisions of the National Land Transport Act 05 of 2009, the National Land Transport Regulations of 2009, the Regulations of Gauteng Public Transport Regulatory Entity of 2011, National Road Traffic Act 93 of 1996, Regulations in terms of the National Road Traffic Act, 1996 and all the by-laws relevant to the local authorities where the operator operates. 2. A valid certificate of fitness (COF) must be submitted to the Gauteng Provincial Regulatory Entity., on an annual basis, that is, one year from the date of issue. 3. The distinguishing mark issued with the operating licence must be displayed on the vehicle at all times in the manner prescribed. 4. The operator is allowed to operate a public transport service by means of a motor vehicle which is designed, or lawfully adapted, in compliance with the National Road Traffic Act, (Act No. 93 of 1996), to carry fewer than 7 seated persons, including the driver, where that vehicle: (a) is available for hire by hailing, by telephone or otherwise; (b) may stand for hire at a rank as defined above; and (c) is equipped with a sealed meter calibrated to the specific vehicle in use, in good working order, for the purpose of determining the fare payable. 5. Metered taxis may leave their defined areas of operation if: 1

They carry the same passengers to and from their destinations or if the taxi returns empty. 6. The vehicle must be marked in the prescribed manner. 7. The vehicle that was approved for the operations shall not be altered without the Gauteng Provincial Regulatory Entity's approval. 8. A metered taxi may be operated at a fare not determined by the meter if the fare for the particular journey is agreed before the journey begins. 9. The authority and conditions contained herein may be reviewed at any time. NOTE: THESE CONDITIONS MUST BE DISPLAYED WITHIN THE VEHICLE AT ALL TIMES. 1) AOGPGP01227492) BUTI ELIAS SHABALALA 49010353250883) 371 moloi street, ratanda, heidelberg, 1438 9 4) not available New OI 5) 1 x 13 (Seating) Gazette Number nmbihb416 (13 Feb 2019) 7.1.) Proposed List of Routes 7.1.1.) Scholar Transport 7.1.1.1. - GPBRCEDUSHABALALABE(1205PK1205PK00256714)The conveyance of Education service: National Route code: Board route code: Destination: Education, school institutions to be listed. Origin: Places of residence to be listed. Description: The Education service is specifically for the conveyance of learners, students, pre-school children, and supervisors between places of residence (their) and Education, institutions. Time Tables: The schedules for this service is as follows: Departure times: Return times: From Moloi street you turn right to Mpunza street at the stop sign you turn left to Blesbok street at the stop sign you turn left to Vuyo street stop sign you turn right, off to Thewmba street until the stop sign you turn left to Ndlovu street stop sign turn to Khunyile street left stop sign turn to Vaaldam Road turn left after you go straight to Shalimah Primary School. Service conditions imposed by the Gauteng Provincial Regulatory Entity: 1. This operating license is subject to all relevant provisions of the National Land Transport Act 05 of 2009, the National Land Transport Regulations of 2009, the Regulations of Gauteng Public Transport Regulatory Entity of 2011, National Road Traffic Act 93 of 1996, Regulations in terms of the National Road Traffic Act, 1996 and all the by-laws relevant to the local authorities where the operator operates. 2.A valid certificate of fitness (COF) must be submitted to the Board on an annual basis, that is, one year from the date of issue. 3. The distinguishing mark issued with the operating licence must be displayed on the vehicle at all times in the manner prescribed. 4. The operator is also allowed to transport individuals or groups of passengers (Learners and educators) to and from their educational institution on unscheduled trips that are concerned exclusively with education-related activities. 5. The holder of this operating licence must have in their vehicle, at all times, a completed passenger list reflecting the name, contact person, contact number and address of each passenger. 6. The vehicle that was approved for the operations shall not be altered without the Gauteng Provincial Regulatory Entity approval. 7. The authority and conditions contained herein may be reviewed at any time. NOTE: THESE CONDITIONS MUST BE DISPLAYED WITHIN THE VEHICLE AT ALL TIMES. - GPBRCEDUSHABALALABE(1205PK1205PK00256714)The conveyance of Education service: 7.1.1.2. National Route code: Board route code: Destination: Education, school institutions to be listed. Origin: Places of residence to be listed. Description: The Education service is specifically for the conveyance of learners, students, pre-school children, and supervisors between places of residence (their) and Education, institutions. Time Tables: The schedules for this service is as follows: Departure times: Return times From Moloi street you turn right to Mpunza street at the stop sign you turn left to Blesbok street at the stop sign you turn left to Vuyo street stop sign you turn right, off to Thewmba street until the stop sign you turn left to Ndlovu street stop

6)

sign turn to Khunyile street left stop sign turn to Vaaldam Road turn left after you go straight to Shalimah Primary School. Service conditions imposed by the Gauteng Provincial Regulatory Entity:

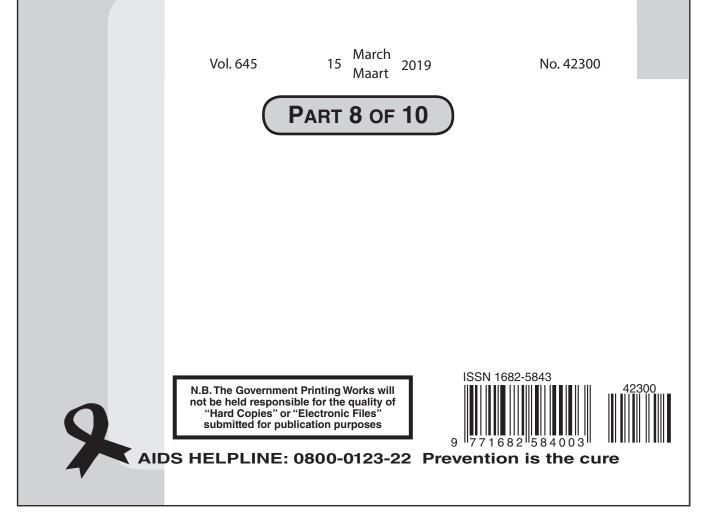
1 This operating license is subject to all relevant provisions of the National Land Transport Act 05 of 2009, the National Land Transport Regulations of 2009, the Regulations of Gauteng Public Transport Regulatory Entity of 2011, National Road Traffic Act 93 of 1996, Regulations in terms of the National Road Traffic Act, 1996 and all the by-laws relevant to the local authorities where the operator operates.

CONTINUES ON PAGE 898 - PART 8

This gazette is also available free online at www.gpwonline.co.za



Gazette over nmen F R \mathbf{O} E T. P 0 Λ



2.A valid certificate of fitness (COF) must be submitted to the Board on an annual basis, that is, one year from the date of issue.

3. The distinguishing mark issued with the operating licence must be displayed on the vehicle at all times in the manner prescribed.

4. The operator is also allowed to transport individuals or groups of passengers (Learners and educators) to and from their educational institution on unscheduled trips that are concerned exclusively with education-related activities.

5. The holder of this operating licence must have in their vehicle, at all times, a completed passenger list reflecting the name, contact person, contact number and address of each passenger.

6.The vehicle that was approved for the operations shall not be altered without the Gauteng Provincial Regulatory Entity approval.

7. The authority and conditions contained herein may be reviewed at any time.

NOTE: THESE CONDITIONS MUST BE DISPLAYED WITHIN THE VEHICLE AT ALL TIMES.

7.1.1.3. Pretoria (Origin), Pretoria (Destination) - GPBRCCHARTER02(1100HM1100HM00210425)THE CONVEYANCE OF : CHARTER TYPE SERVICES.

NATIONAL ROUTE CODE:

BOARD ROUTE CODE: GPBRCCHARTER02

DESTINATION: To points with a common destination within the boundaries of the Republic of South Africa and back to points within the province of Gauteng.

ORIGIN: From points situated within the Province of Gauteng.

DESCRIPTION: Trips must be between points situated within the Province of Gauteng to points with a common destination within the boundaries of the Republic of South Africa and transporting the same group back to the starting points within the Province of Gauteng.

TIME-TABLE: Pre-arranged trips.

SERVICE CONDITIONS IMPOSED BY GAUTENG PROVINCIAL REGULATORY ENTITY :

1. This operating license is subject to all relevant provisions of the National Land Transport Act 05 of 2009, the National Land Transport Regulations of 2009, the Regulations of Gauteng Public Transport Regulatory Entity of 2011, National Road Traffic Act 93 of 1996, Regulations in terms of the National Road Traffic Act, 1996 and all the by-laws relevant to the local authority within the applicant's area of operation.

2. A valid certificate of fitness (COF) must be submitted to the Gauteng Provincial Regulatory Entity on an annual basis, that is, one year from the date of issue.

3. The vehicle that was approved for the operations shall not be altered without the approval of the Gauteng Provincial Regulatory Entity.

4. The distinguishing mark issued with the operating licence must be displayed on the vehicle at all times in the manner prescribed.

5. This service is for the conveyance of groups of passengers on pre-arranged trips including special events with a chauffer driven vehicle.

6. A "special event" means a cultural, marriage, funerals, religious, sporting (supporters or participants), recreational event, or any entertainment, conference, exhibition or show, which is to occur or be held on a specific day or a number of specific consecutive days at a predetermined venue or venues.

7. The vehicle must be marked in the prescribed manner.

8. In the case of a long distance service the holder must keep in the vehicle a complete passenger list as prescribed, namely, name of passenger, contact person, contact number and address.

9. The authority and conditions contained herein may be reviewed at any time.

NOTE: THESE CONDITIONS MUST BE DISPLAYED WITHIN THE VEHICLE AT ALL TIMES.

7.1.1.4. Pretoria (Origin), Pretoria (Destination) - GPBRCCHARTER02(1100HM1100HM00210425)THE CONVEYANCE OF : CHARTER TYPE SERVICES.

NATIONAL ROUTE CODE:

BOARD ROUTE CODE: GPBRCCHARTER02

DESTINATION: To points with a common destination within the boundaries of the Republic of South Africa and back to points within the province of Gauteng.

ORIGIN: From points situated within the Province of Gauteng.

DESCRIPTION: Trips must be between points situated within the Province of Gauteng to points with a common destination within the boundaries of the Republic of South Africa and transporting the same group back to the starting points within the Province of Gauteng.

. TIME-TABLE: Pre-arranged trips

SERVICE CONDITIONS IMPOSED BY GAUTENG PROVINCIAL REGULATORY ENTITY :

1. This operating license is subject to all relevant provisions of the National Land Transport Act 05 of 2009, the National Land Transport Regulations of 2009, the Regulations of Gauteng Public Transport Regulatory Entity of 2011, National Road Traffic Act 93 of 1996, Regulations in terms of the National Road Traffic Act, 1996 and all the by-laws relevant to the local authority within the applicant's area of operation.

2. A valid certificate of fitness (COF) must be submitted to the Gauteng Provincial Regulatory Entity on an annual basis, that is, one year from the date of issue.

3. The vehicle that was approved for the operations shall not be altered without the approval of the Gauteng Provincial Regulatory Entity.

4. The distinguishing mark issued with the operating licence must be displayed on the vehicle at all times in the manner prescribed.

5. This service is for the conveyance of groups of passengers on pre-arranged trips including special events with a chauffer driven vehicle.

6. A "special event" means a cultural, marriage, funerals, religious, sporting (supporters or participants), recreational event, or any entertainment, conference, exhibition or show, which is to occur or be held on a specific day or a number of

specific consecutive days at a predetermined venue or venues.

6)

7. The vehicle must be marked in the prescribed manner. 8. In the case of a long distance service the holder must keep in the vehicle a complete passenger list as prescribed, namely, name of passenger, contact person, contact number and address. 9. The authority and conditions contained herein may be reviewed at any time. NOTE: THESÉ CONDITIONS MUST BE DISPLAYED WITHIN THE VEHICLE AT ALL TIMES. 1) AOGPGP01262642) PAUL MATLALA 7202165480083 3) 1778 MSIMANGA STREET, ORLANDO EAST, **SOWETO**, 1804 3 4) not available New OL 5) 1 x 4 (Seating) Gazette Number: nmbjhb416 (13 Feb 2019) 7.1.) Proposed List of Routes 7.1.1.) Metered taxi 7.1.1.1. Area of Operation - The conveyance: Metered taxi service. National Route code: Board route code: Destination: To any where in the Republic of South Africa. (This must be in accordance with the application made before the Gauteng Provincial Regulatory Entity.). Origin: The operator is allowed to start the journey from CNR COMMISSIONER AND HARRISON STREET IN JHB METRO Description: Time Tables: Not applicable Service conditions imposed by the Gauteng Provincial Regulatory Entity: 1. This operating license is subject to all relevant provisions of the National Land Transport Act 05 of 2009, the National Land Transport Regulations of 2009, the Regulations of Gauteng Public Transport Regulatory Entity of 2011, National Road Traffic Act 93 of 1996, Regulations in terms of the National Road Traffic Act, 1996 and all the by-laws relevant to the local authorities where the operator operates. 2. A valid certificate of fitness (COF) must be submitted to the Gauteng Provincial Regulatory Entity., on an annual basis, that is, one year from the date of issue. 3. The distinguishing mark issued with the operating licence must be displayed on the vehicle at all times in the manner prescribed. 4. The operator is allowed to operate a public transport service by means of a motor vehicle which is designed, or lawfully adapted, in compliance with the National Road Traffic Act, (Act No. 93 of 1996), to carry fewer than 7 seated persons, including the driver, where that vehicle: (a) is available for hire by hailing, by telephone or otherwise; (b) may stand for hire at a rank as defined above; and (c) is equipped with a sealed meter calibrated to the specific vehicle in use, in good working order, for the purpose of determining the fare payable. 5. Metered taxis may leave their defined areas of operation if: They carry the same passengers to and from their destinations or if the taxi returns empty. 6. The vehicle must be marked in the prescribed manner. 7. The vehicle that was approved for the operations shall not be altered without the Gauteng Provincial Regulatory Entity's approval. 8. A metered taxi may be operated at a fare not determined by the meter if the fare for the particular journey is agreed before the journey begins. 9. The authority and conditions contained herein may be reviewed at any time. NOTE: THESE CONDITIONS MUST BE DISPLAYED WITHIN THE VEHICLE AT ALL TIMES. - GPBRCMETHC2(1360LT135KEB00204476)The conveyance: Metered taxi service. National Route code: Board route code: Destination: To any where in the Republic of South Africa. (This must be in accordance with the application made before the Gauteng Provincial Regulatory Entity.). Origin: The operator is allowed to start the journey from CNR COMMISSIONER AND HARRISON STREET IN JHB METRO Description: Time Tables: Not applicable Service conditions imposed by the Gauteng Provincial Regulatory Entity: 1. This operating license is subject to all relevant provisions of the National Land Transport Act 05 of 2009, the National Land Transport Regulations of 2009, the Regulations of Gauteng Public Transport Regulatory Entity of 2011, National Road Traffic Act 93 of 1996, Regulations in terms of the National Road Traffic Act, 1996 and all the by-laws relevant to the local authorities where the operator operates. 2. A valid certificate of fitness (COF) must be submitted to the Gauteng Provincial Regulatory Entity., on an annual basis, that is, one year from the date of issue. 3. The distinguishing mark issued with the operating licence must be displayed on the vehicle at all times in the manner 4

prescribed.

4. The operator is allowed to operate a public transport service by means of a motor vehicle which is designed, or lawfully adapted, in compliance with the National Road Traffic Act, (Act No. 93 of 1996), to carry fewer than 7 seated persons, including the driver, where that vehicle: (a) is available for hire by hailing, by telephone or otherwise; (b) may stand for hire at a rank as defined above; and (c) is equipped with a sealed meter calibrated to the specific vehicle in use, in good working order, for the purpose of determining the fare payable. 5. Metered taxis may leave their defined areas of operation if: They carry the same passengers to and from their destinations or if the taxi returns empty. 6. The vehicle must be marked in the prescribed manner. 7. The vehicle that was approved for the operations shall not be altered without the Gauteng Provincial Regulatory Entity's approval. 8. A metered taxi may be operated at a fare not determined by the meter if the fare for the particular journey is agreed before the journey begins. 9. The authority and conditions contained herein may be reviewed at any time. NOTE: THESE CONDITIONS MUST BE DISPLAYED WITHIN THE VEHICLE AT ALL TIMES. 3) 1339 IFFELY RD, HENLY ON KLIP, MEYERTON, 1961 1) AOGPGP01262642) THEMBA OSLY REGINALD NKOSI 9 8606265611083 4) not available New OL 5) 1 x 4 (Seating) nmbihb416 (13 Feb 2019) 6) Gazette Number: 7.1.) Proposed List of Routes 7.1.1.) Metered taxi 7.1.1.1. Area of Operation - FROM 1339 IFFELY ROAD HENLY ON KLIP VAAL IN SEDIBENG METRO TO POINTS WITHIN THE BORDERS OF SOUTH AFRICA. - GPBRCMETNKOSITOR(GPGPBRCMETNKO0302134)FROM 1339 IFFELY ROAD HENLY ON KLIP VAAL IN SEDIBENG METRO TO POINTS WITHIN THE BORDERS OF SOUTH AFRICA. 1) AOGPGP01264092) GEORGE KAMELA TLALA 3) 1101 LEHOKOBU CRESCENT, EBONY PARK EXT 4, 8 8306016342084 **MIDRAND**, 1684 5) 1 x 4 (Seating) 4) not available New OL 6) Gazette Number: nmbjhb416 (13 Feb 2019) 7.1.) Proposed List of Routes 7.1.1.) Metered taxi 7.1.1.1. Area of Operation - The conveyance: Metered taxi service. National Route code: Board route code: Destination: To any where in the Republic of South Africa. (This must be in accordance with the application made before the Gauteng Provincial Regulatory Entity.). Origin: The operator is allowed to start the journey from CORNER THIRD & SEVENTH AVENUE (PARKTOWN NORTH) IN JHB METRO Description: Time Tables: Not applicable Service conditions imposed by the Gauteng Provincial Regulatory Entity: 1. This operating license is subject to all relevant provisions of the National Land Transport Act 05 of 2009, the National Land Transport Regulations of 2009, the Regulations of Gauteng Public Transport Regulatory Entity of 2011, National Road Traffic Act 93 of 1996, Regulations in terms of the National Road Traffic Act, 1996 and all the by-laws relevant to the local authorities where the operator operates. 2. A valid certificate of fitness (COF) must be submitted to the Gauteng Provincial Regulatory Entity., on an annual basis, that is, one year from the date of issue. 3. The distinguishing mark issued with the operating licence must be displayed on the vehicle at all times in the manner prescribed. 4. The operator is allowed to operate a public transport service by means of a motor vehicle which is designed, or lawfully adapted, in compliance with the National Road Traffic Act, (Act No. 93 of 1996), to carry fewer than 7 seated persons, including the driver, where that vehicle: (a) is available for hire by hailing, by telephone or otherwise; (b) may stand for hire at a rank as defined above; and (c) is equipped with a sealed meter calibrated to the specific vehicle in use, in good working order, for the purpose of determining the fare payable. 5. Metered taxis may leave their defined areas of operation if: They carry the same passengers to and from their destinations or if the taxi returns empty. 5

6. The vehicle must be marked in the prescribed manner.

7. The vehicle that was approved for the operations shall not be altered without the Gauteng Provincial Regulatory Entity's approval.

8. A metered taxi may be operated at a fare not determined by the meter if the fare for the particular journey is agreed before the journey begins.

9. The authority and conditions contained herein may be reviewed at any time.

NOTE: THESE CONDITIONS MUST BE DISPLAYED WITHIN THE VEHICLE AT ALL TIMES.

- GPBRCMETTSA(1205H91205H900208674)The conveyance: Metered taxi service.

National Route code:

Board route code:

Destination: To any where in the Republic of South Africa. (This must be in accordance with the application made before the Gauteng Provincial Regulatory Entity.).

Origin: The operator is allowed to start the journey from CORNER THIRD & SEVENTH AVENUE (PARKTOWN NORTH) IN JHB METRO

Description:

Time Tables: Not applicable

Service conditions imposed by the Gauteng Provincial Regulatory Entity:

1. This operating license is subject to all relevant provisions of the National Land Transport Act 05 of 2009, the National Land Transport Regulations of 2009, the Regulations of Gauteng Public Transport Regulatory Entity of 2011, National Road Traffic Act 93 of 1996, Regulations in terms of the National Road Traffic Act, 1996 and all the by-laws relevant to the local authorities where the operator operates.

2. A valid certificate of fitness (COF) must be submitted to the Gauteng Provincial Regulatory Entity., on an annual basis, that is, one year from the date of issue.

3. The distinguishing mark issued with the operating licence must be displayed on the vehicle at all times in the manner prescribed.

4. The operator is allowed to operate a public transport service by means of a motor vehicle which is designed, or lawfully adapted, in compliance with the National Road Traffic Act, (Act No. 93 of 1996), to carry fewer than 7 seated persons, including the driver, where that vehicle:

(a) is available for hire by hailing, by telephone or otherwise;

(b) may stand for hire at a rank as defined above; and

(c) is equipped with a sealed meter calibrated to the specific vehicle in use, in good working order, for the purpose of determining the fare payable.

5. Metered taxis may leave their defined areas of operation if:

They carry the same passengers to and from their destinations or if

the taxi returns empty.

6. The vehicle must be marked in the prescribed manner.

7. The vehicle that was approved for the operations shall not be altered without the Gauteng Provincial Regulatory Entity's approval.

8. A metered taxi may be operated at a fare not determined by the meter if the fare for the particular journey is agreed before the journey begins.

3) P.O BOX 82719, SOUTHDALE, SOUTHDALE, 2135

Gazette Number: nmbjhb416 (13 Feb 2019)

9. The authority and conditions contained herein may be reviewed at any time.

NOTE: THESE CONDITIONS MUST BE DISPLAYED WITHIN THE VEHICLE AT ALL TIMES.

1) AOGPGP01264232) SAMUEL ANTONIE MARTHINUS

/	GOOSEN 6405185037087
not available	New OI

6)

7.1.) Proposed List of Routes

7.1.1.) Metered taxi

7.1.1.1. Area of Operation - The conveyance: Metered taxi service.

National Route code:

Board route code:

Destination: To any where in the Republic of South Africa. (This must be in accordance with the application made before the Gauteng Provincial Regulatory Entity.).

5) 1 x 4 (Seating)

Origin: The operator is allowed to start the journey from CORNER THIRD & SEVENTH AVENUE (PARKTOWN NORTH) IN JHB METRO

Description:

Time Tables: Not applicable

Service conditions imposed by the Gauteng Provincial Regulatory Entity:

1. This operating license is subject to all relevant provisions of the National Land Transport Act 05 of 2009, the National Land Transport Regulations of 2009, the Regulations of Gauteng Public Transport Regulatory Entity of 2011, National Road Traffic Act 93 of 1996, Regulations in terms of the National Road Traffic Act, 1996 and all the by-laws relevant to the local authorities where the operator operates.

2. A valid certificate of fitness (COF) must be submitted to the Gauteng Provincial Regulatory Entity., on an annual basis,

that is, one year from the date of issue.

3. The distinguishing mark issued with the operating licence must be displayed on the vehicle at all times in the manner prescribed.

4. The operator is allowed to operate a public transport service by means of a motor vehicle which is designed, or lawfully adapted, in compliance with the National Road Traffic Act, (Act No. 93 of 1996), to carry fewer than 7 seated persons, including the driver, where that vehicle:

(a) is available for hire by hailing, by telephone or otherwise;

(b) may stand for hire at a rank as defined above; and

(c) is equipped with a sealed meter calibrated to the specific vehicle in use, in good working order, for the purpose of determining the fare payable.

5. Metered taxis may leave their defined areas of operation if:

They carry the same passengers to and from their destinations or if

the taxi returns empty.

6. The vehicle must be marked in the prescribed manner.

7. The vehicle that was approved for the operations shall not be altered without the Gauteng Provincial Regulatory Entity's approval.

8. A metered taxi may be operated at a fare not determined by the meter if the fare for the particular journey is agreed before the journey begins.

9. The authority and conditions contained herein may be reviewed at any time.

NOTE: THESE CONDITIONS MUST BE DISPLAYED WITHIN THE VEHICLE AT ALL TIMES.

- GPBRCMETTSA(1205H91205H900208674)The conveyance: Metered taxi service.

National Route code:

Board route code:

Destination: To any where in the Republic of South Africa. (This must be in accordance with the application made before the Gauteng Provincial Regulatory Entity.).

Origin: The operator is allowed to start the journey from CORNER THIRD & SEVENTH AVENUE (PARKTOWN NORTH) IN JHB METRO

Description:

Time Tables: Not applicable

Service conditions imposed by the Gauteng Provincial Regulatory Entity:

1. This operating license is subject to all relevant provisions of the National Land Transport Act 05 of 2009, the National Land Transport Regulations of 2009, the Regulations of Gauteng Public Transport Regulatory Entity of 2011, National Road Traffic Act 93 of 1996, Regulations in terms of the National Road Traffic Act, 1996 and all the by-laws relevant to the local authorities where the operator operates.

2. A valid certificate of fitness (COF) must be submitted to the Gauteng Provincial Regulatory Entity., on an annual basis, that is, one year from the date of issue.

3. The distinguishing mark issued with the operating licence must be displayed on the vehicle at all times in the manner prescribed.

4. The operator is allowed to operate a public transport service by means of a motor vehicle which is designed, or lawfully adapted, in compliance with the National Road Traffic Act, (Act No. 93 of 1996), to carry fewer than 7 seated persons, including the driver, where that vehicle:

(a) is available for hire by hailing, by telephone or otherwise;

(b) may stand for hire at a rank as defined above; and

(c) is equipped with a sealed meter calibrated to the specific vehicle in use, in good working order, for the purpose of determining the fare payable.

5. Metered taxis may leave their defined areas of operation if:

They carry the same passengers to and from their destinations or if

the taxi returns empty.

6. The vehicle must be marked in the prescribed manner.

7. The vehicle that was approved for the operations shall not be altered without the Gauteng Provincial Regulatory Entity's approval.

8. A metered taxi may be operated at a fare not determined by the meter if the fare for the particular journey is agreed before the journey begins.

9. The authority and conditions contained herein may be reviewed at any time.

NOTE: THESÉ CONDITIONS MUST BE DISPLAYED WITHIN THE VEHICLE AT ALL TIMES.

	1)	AOGPGP01264532)	MY ROAD HOME 2018/318497/07
--	----	-----------------	-----------------------------

3) 11 HERBERT ROAD, THE CAMBRIDGE UNIT 352, 8 PETERVALE, 2191 4) not available New OL 5) 1 x 4 (Seating) 6) Gazette Number: nmbjhb416 (13 Feb 2019)

7.1.) Proposed List of Routes

7.1.1.) Metered taxi

7.1.1.1. Area of Operation - FROM 11 HERBRT ROAD UNIT 352 THE CAMBRIDGE BRYASTON 78 IN JOHANNESBURG METRO TO POINTS WITHIN THE BORDERS OF SOUTH AFRICA. -

GPBRCMETPURBHOOS(GPGPBRCMETPUR0306559)FROM 11 HERBRT ROAD UNIT 352 THE CAMBRIDGE BRYASTON 78 IN JOHANNESBURG METRO TO POINTS WITHIN THE BORDERS OF SOUTH AFRICA.

1) AOGPGP01264642) LERATO EDNAR MONTSHO 3) 503 SORENTO COURT, 60 LIVIA JOEL ROAD, 8 7802190454084 BEREA, 2198 4) not available New OL 5) 1 x 4 (Seating) 6) Gazette Number: nmbjhb416 (13 Feb 2019) 7.1.) Proposed List of Routes 7.1.1.) Metered taxi 7.1.1.1. Area of Operation - The conveyance: Metered taxi service. National Route code: Board route code: Destination: To any where in the Republic of South Africa. (This must be in accordance with the application made before the Gauteng Provincial Regulatory Entity.). Origin: The operator is allowed to start the journey from CORNER THIRD & SEVENTH AVENUE (PARKTOWN NORTH) IN JHB METRO Description: Time Tables: Not applicable Service conditions imposed by the Gauteng Provincial Regulatory Entity: 1. This operating license is subject to all relevant provisions of the National Land Transport Act 05 of 2009, the National Land Transport Regulations of 2009, the Regulations of Gauteng Public Transport Regulatory Entity of 2011, National Road Traffic Act 93 of 1996, Regulations in terms of the National Road Traffic Act, 1996 and all the by-laws relevant to the local authorities where the operator operates. 2. A valid certificate of fitness (COF) must be submitted to the Gauteng Provincial Regulatory Entity., on an annual basis, that is, one year from the date of issue. 3. The distinguishing mark issued with the operating licence must be displayed on the vehicle at all times in the manner prescribed. 4. The operator is allowed to operate a public transport service by means of a motor vehicle which is designed, or lawfully adapted, in compliance with the National Road Traffic Act, (Act No. 93 of 1996), to carry fewer than 7 seated persons, including the driver, where that vehicle: (a) is available for hire by hailing, by telephone or otherwise; (b) may stand for hire at a rank as defined above; and (c) is equipped with a sealed meter calibrated to the specific vehicle in use, in good working order, for the purpose of determining the fare payable. 5. Metered taxis may leave their defined areas of operation if: They carry the same passengers to and from their destinations or if the taxi returns empty. 6. The vehicle must be marked in the prescribed manner. 7. The vehicle that was approved for the operations shall not be altered without the Gauteng Provincial Regulatory Entity's approval. 8. A metered taxi may be operated at a fare not determined by the meter if the fare for the particular journey is agreed before the journey begins. 9. The authority and conditions contained herein may be reviewed at any time. NOTE: THESE CONDITIONS MUST BE DISPLAYED WITHIN THE VEHICLE AT ALL TIMES. - GPBRCMETTSA(1205H91205H900208674)The conveyance: Metered taxi service. National Route code: Board route code: Destination: To any where in the Republic of South Africa. (This must be in accordance with the application made before the Gauteng Provincial Regulatory Entity.). Origin: The operator is allowed to start the journey from CORNER THIRD & SEVENTH AVENUE (PARKTOWN NORTH) IN JHB METRO Description: Time Tables: Not applicable Service conditions imposed by the Gauteng Provincial Regulatory Entity: 1. This operating license is subject to all relevant provisions of the National Land Transport Act 05 of 2009, the National Land Transport Regulations of 2009, the Regulations of Gauteng Public Transport Regulatory Entity of 2011, National Road Traffic Act 93 of 1996, Regulations in terms of the National Road Traffic Act, 1996 and all the by-laws relevant to the local authorities where the operator operates. 2. A valid certificate of fitness (COF) must be submitted to the Gauteng Provincial Regulatory Entity., on an annual basis, that is, one year from the date of issue. 3. The distinguishing mark issued with the operating licence must be displayed on the vehicle at all times in the manner prescribed. 4. The operator is allowed to operate a public transport service by means of a motor vehicle which is designed, or lawfully adapted, in compliance with the National Road Traffic Act, (Act No. 93 of 1996), to carry fewer than 7 seated persons, including the driver, where that vehicle: 8

(a) is available for hire by hailing, by telephone or otherwise;

(b) may stand for hire at a rank as defined above; and

(c) is equipped with a sealed meter calibrated to the specific vehicle in use, in good working order, for the purpose of determining the fare payable.

5. Metered taxis may leave their defined areas of operation if:

They carry the same passengers to and from their destinations or if

the taxi returns empty.

6. The vehicle must be marked in the prescribed manner.

7. The vehicle that was approved for the operations shall not be altered without the Gauteng Provincial Regulatory Entity's approval.

8. A metered taxi may be operated at a fare not determined by the meter if the fare for the particular journey is agreed before the journey begins.

9. The authority and conditions contained herein may be reviewed at any time.

NOTE: THESE CONDITIONS MUST BE DISPLAYED WITHIN THE VEHICLE AT ALL TIMES.

1) AOGPGP01264652) SIBUSISO DERRICK NCAMA 0 8507255685089

New OI

3) 41 LEONARD STREET, TURFONTEIN, JHB, 21905) 1 x 4 (Seating)

nmbjhb416 (13 Feb 2019)

4) not available

6)

7.1.) Proposed List of Routes

7.1.1.) Metered taxi

7.1.1.1. Area of Operation - The conveyance: Metered taxi service.

National Route code:

Board route code:

Destination: To any where in the Republic of South Africa. (This must be in accordance with the application made before the Gauteng Provincial Regulatory Entity.).

Gazette Number:

Origin: The operator is allowed to start the journey from CORNER THIRD & SEVENTH AVENUE (PARKTOWN NORTH) IN JHB METRO

Description:

Time Tables: Not applicable

Service conditions imposed by the Gauteng Provincial Regulatory Entity:

1. This operating license is subject to all relevant provisions of the National Land Transport Act 05 of 2009, the National Land Transport Regulations of 2009, the Regulations of Gauteng Public Transport Regulatory Entity of 2011, National Road Traffic Act 93 of 1996, Regulations in terms of the National Road Traffic Act, 1996 and all the by-laws relevant to the local authorities where the operator operates.

2. A valid certificate of fitness (COF) must be submitted to the Gauteng Provincial Regulatory Entity., on an annual basis, that is, one year from the date of issue.

3. The distinguishing mark issued with the operating licence must be displayed on the vehicle at all times in the manner prescribed.

4. The operator is allowed to operate a public transport service by means of a motor vehicle which is designed, or lawfully adapted, in compliance with the National Road Traffic Act, (Act No. 93 of 1996), to carry fewer than 7 seated persons, including the driver, where that vehicle:

(a) is available for hire by hailing, by telephone or otherwise;

(b) may stand for hire at a rank as defined above; and

(c) is equipped with a sealed meter calibrated to the specific vehicle in use, in good working order, for the purpose of determining the fare payable.

5. Metered taxis may leave their defined areas of operation if:

They carry the same passengers to and from their destinations or if

the taxi returns empty.

6. The vehicle must be marked in the prescribed manner.

7. The vehicle that was approved for the operations shall not be altered without the Gauteng Provincial Regulatory Entity's approval.

8. A metered taxi may be operated at a fare not determined by the meter if the fare for the particular journey is agreed before the journey begins.

9. The authority and conditions contained herein may be reviewed at any time.

NOTE: THESE CONDITIONS MUST BE DISPLAYED WITHIN THE VEHICLE AT ALL TIMES.

- GPBRCMETTSA(1205H91205H900208674)The conveyance: Metered taxi service. National Route code:

Board route code:

Destination: To any where in the Republic of South Africa. (This must be in accordance with the application made before the Gauteng Provincial Regulatory Entity.).

Origin: The operator is allowed to start the journey from CORNER THIRD & SEVENTH AVENUE (PARKTOWN NORTH) IN JHB METRO

Description:

Time Tables: Not applicable

Service conditions imposed by the Gauteng Provincial Regulatory Entity:

1. This operating license is subject to all relevant provisions of the National Land Transport Act 05 of 2009, the National Land Transport Regulations of 2009, the Regulations of Gauteng Public Transport Regulatory Entity of 2011, National Road Traffic Act 93 of 1996, Regulations in terms of the National Road Traffic Act, 1996 and all the by-laws relevant to the local authorities where the operator operates.

2. A valid certificate of fitness (COF) must be submitted to the Gauteng Provincial Regulatory Entity., on an annual basis, that is, one year from the date of issue.

3. The distinguishing mark issued with the operating licence must be displayed on the vehicle at all times in the manner prescribed.

4. The operator is allowed to operate a public transport service by means of a motor vehicle which is designed, or lawfully adapted, in compliance with the National Road Traffic Act, (Act No. 93 of 1996), to carry fewer than 7 seated persons, including the driver, where that vehicle:

(a) is available for hire by hailing, by telephone or otherwise;

(b) may stand for hire at a rank as defined above; and

(c) is equipped with a sealed meter calibrated to the specific vehicle in use, in good working order, for the purpose of determining the fare payable.

5. Metered taxis may leave their defined areas of operation if:

They carry the same passengers to and from their destinations or if

the taxi returns empty.

6. The vehicle must be marked in the prescribed manner.

7. The vehicle that was approved for the operations shall not be altered without the Gauteng Provincial Regulatory Entity's approval.

8. A metered taxi may be operated at a fare not determined by the meter if the fare for the particular journey is agreed before the journey begins.

9. The authority and conditions contained herein may be reviewed at any time.

NOTE: THESE CONDITIONS MUST BE DISPLAYED WITHIN THE VEHICLE AT ALL TIMES.

1) AOGPGP01264682) SAGLO AUTO (PTY) LTD

1 2015/080722/07 not available New OL

4) not available6)

3) 1708 MOLELEKI SECTION, KATLEHONG, GERMISTON, 1431
5) 1 x 4 (Seating)
Gazette Number: nmbjhb416 (13 Feb 2019)

7.1.) Proposed List of Routes

7.1.1.) Metered taxi

7.1.1.1. Area of Operation - The conveyance: Metered taxi service.

National Route code:

Board route code:

Destination: To any where in the Republic of South Africa. (This must be in accordance with the application made before the Gauteng Provincial Regulatory Entity.).

Origin: The operator is allowed to start the journey from CORNER THIRD & SEVENTH AVENUE (PARKTOWN NORTH) IN JHB METRO

Description:

Time Tables: Not applicable

Service conditions imposed by the Gauteng Provincial Regulatory Entity:

1. This operating license is subject to all relevant provisions of the National Land Transport Act 05 of 2009, the National Land Transport Regulations of 2009, the Regulations of Gauteng Public Transport Regulatory Entity of 2011, National Road Traffic Act 93 of 1996, Regulations in terms of the National Road Traffic Act, 1996 and all the by-laws relevant to the local authorities where the operator operates.

2. A valid certificate of fitness (COF) must be submitted to the Gauteng Provincial Regulatory Entity., on an annual basis, that is, one year from the date of issue.

3. The distinguishing mark issued with the operating licence must be displayed on the vehicle at all times in the manner prescribed.

⁴. The operator is allowed to operate a public transport service by means of a motor vehicle which is designed, or lawfully adapted, in compliance with the National Road Traffic Act, (Act No. 93 of 1996), to carry fewer than 7 seated persons, including the driver, where that vehicle:

(a) is available for hire by hailing, by telephone or otherwise;

(b) may stand for hire at a rank as defined above; and

(c) is equipped with a sealed meter calibrated to the specific vehicle in use, in good working order, for the purpose of determining the fare payable.

5. Metered taxis may leave their defined areas of operation if:

They carry the same passengers to and from their destinations or if

the taxi returns empty.

6. The vehicle must be marked in the prescribed manner.

7. The vehicle that was approved for the operations shall not be altered without the Gauteng Provincial Regulatory Entity's approval.

8. A metered taxi may be operated at a fare not determined by the meter if the fare for the particular journey is agreed before the journey begins.

9. The authority and conditions contained herein may be reviewed at any time.

NOTE: THESE CONDITIONS MUST BE DISPLAYED WITHIN THE VEHICLE AT ALL TIMES.

- GPBRCMETTSA(1205H91205H900208674)The conveyance: Metered taxi service.

National Route code:

Board route code:

Destination: To any where in the Republic of South Africa. (This must be in accordance with the application made before the Gauteng Provincial Regulatory Entity.).

Origin: The operator is allowed to start the journey from CORNER THIRD & SEVENTH AVENUE (PARKTOWN NORTH) IN JHB METRO

Description:

Time Tables: Not applicable

Service conditions imposed by the Gauteng Provincial Regulatory Entity:

1. This operating license is subject to all relevant provisions of the National Land Transport Act 05 of 2009, the National Land Transport Regulations of 2009, the Regulations of Gauteng Public Transport Regulatory Entity of 2011, National Road Traffic Act 93 of 1996, Regulations in terms of the National Road Traffic Act, 1996 and all the by-laws relevant to the local authorities where the operator operates.

2. A valid certificate of fitness (COF) must be submitted to the Gauteng Provincial Regulatory Entity., on an annual basis, that is, one year from the date of issue.

3. The distinguishing mark issued with the operating licence must be displayed on the vehicle at all times in the manner prescribed.

4. The operator is allowed to operate a public transport service by means of a motor vehicle which is designed, or lawfully adapted, in compliance with the National Road Traffic Act, (Act No. 93 of 1996), to carry fewer than 7 seated persons, including the driver, where that vehicle:

(a) is available for hire by hailing, by telephone or otherwise;

(b) may stand for hire at a rank as defined above; and

(c) is equipped with a sealed meter calibrated to the specific vehicle in use, in good working order, for the purpose of determining the fare payable.

5. Metered taxis may leave their defined areas of operation if:

They carry the same passengers to and from their destinations or if the taxi returns empty.

6. The vehicle must be marked in the prescribed manner.

7. The vehicle that was approved for the operations shall not be altered without the Gauteng Provincial Regulatory Entity's approval.

8. A metered taxi may be operated at a fare not determined by the meter if the fare for the particular journey is agreed before the journey begins.

9. The authority and conditions contained herein may be reviewed at any time.

NOTE: THESÉ CONDITIONS MUST BE DISPLAYED WITHIN THE VEHICLE AT ALL TIMES.

1) AOGPGP01264682) SAGLO AUTO (PTY) LTD

5 2015/080722/07 4) not available New OL

4) not available6)

3) 1708 MOLELEKI SECTION, KATLEHONG, GERMISTON, 1431
5) 1 x 4 (Seating)
Gazette Number: nmbjhb416 (13 Feb 2019)

- /

7.1.) Proposed List of Routes

7.1.1.) Metered taxi

7.1.1.1. Area of Operation - The conveyance: Metered taxi service.

National Route code:

Board route code:

Destination: To any where in the Republic of South Africa. (This must be in accordance with the application made before the Gauteng Provincial Regulatory Entity.).

Origin: The operator is allowed to start the journey from CORNER THIRD & SEVENTH AVENUE (PARKTOWN NORTH) IN JHB METRO

Description:

Time Tables: Not applicable

Service conditions imposed by the Gauteng Provincial Regulatory Entity:

1. This operating license is subject to all relevant provisions of the National Land Transport Act 05 of 2009, the National Land Transport Regulations of 2009, the Regulations of Gauteng Public Transport Regulatory Entity of 2011, National Road Traffic Act 93 of 1996, Regulations in terms of the National Road Traffic Act, 1996 and all the by-laws relevant to the local authorities where the operator operates.

2. A valid certificate of fitness (COF) must be submitted to the Gauteng Provincial Regulatory Entity., on an annual basis, that is, one year from the date of issue.

3. The distinguishing mark issued with the operating licence must be displayed on the vehicle at all times in the manner prescribed.

4. The operator is allowed to operate a public transport service by means of a motor vehicle which is designed, or lawfully adapted, in compliance with the National Road Traffic Act, (Act No. 93 of 1996), to carry fewer than 7 seated persons, including the driver, where that vehicle:

(a) is available for hire by hailing, by telephone or otherwise;

(b) may stand for hire at a rank as defined above; and

(c) is equipped with a sealed meter calibrated to the specific vehicle in use, in good working order, for the purpose of determining the fare payable.

5. Metered taxis may leave their defined areas of operation if:

They carry the same passengers to and from their destinations or if

the taxi returns empty.

6. The vehicle must be marked in the prescribed manner.

7. The vehicle that was approved for the operations shall not be altered without the Gauteng Provincial Regulatory Entity's approval.

8. A metered taxi may be operated at a fare not determined by the meter if the fare for the particular journey is agreed before the journey begins.

9. The authority and conditions contained herein may be reviewed at any time.

NOTE: THESE CONDITIONS MUST BE DISPLAYED WITHIN THE VEHICLE AT ALL TIMES.

- GPBRCMETTSA(1205H91205H900208674)The conveyance: Metered taxi service.

National Route code:

Board route code:

Destination: To any where in the Republic of South Africa. (This must be in accordance with the application made before the Gauteng Provincial Regulatory Entity.).

Origin: The operator is allowed to start the journey from CORNER THIRD & SEVENTH AVENUE (PARKTOWN NORTH) IN JHB METRO

Description:

Time Tables: Not applicable

Service conditions imposed by the Gauteng Provincial Regulatory Entity:

1. This operating license is subject to all relevant provisions of the National Land Transport Act 05 of 2009, the National Land Transport Regulations of 2009, the Regulations of Gauteng Public Transport Regulatory Entity of 2011, National Road Traffic Act 93 of 1996, Regulations in terms of the National Road Traffic Act, 1996 and all the by-laws relevant to the local authorities where the operator operates.

2. A valid certificate of fitness (COF) must be submitted to the Gauteng Provincial Regulatory Entity. on an annual basis, that is, one year from the date of issue.

3. The distinguishing mark issued with the operating licence must be displayed on the vehicle at all times in the manner prescribed.

4. The operator is allowed to operate a public transport service by means of a motor vehicle which is designed, or lawfully adapted, in compliance with the National Road Traffic Act, (Act No. 93 of 1996), to carry fewer than 7 seated persons, including the driver, where that vehicle:

(a) is available for hire by hailing, by telephone or otherwise;

(b) may stand for hire at a rank as defined above; and

(c) is equipped with a sealed meter calibrated to the specific vehicle in use, in good working order, for the purpose of determining the fare payable.

5. Metered taxis may leave their defined areas of operation if:

They carry the same passengers to and from their destinations or if

the taxi returns empty.

6. The vehicle must be marked in the prescribed manner.

7. The vehicle that was approved for the operations shall not be altered without the Gauteng Provincial Regulatory Entity's approval.

8. A metered taxi may be operated at a fare not determined by the meter if the fare for the particular journey is agreed before the journey begins.

9. The authority and conditions contained herein may be reviewed at any time.

NOTE: THESE CONDITIONS MUST BE DISPLAYED WITHIN THE VEHICLE AT ALL TIMES.

1) AOGPGP01264682	2) SAGLO AUTO (PTY) LTD	3) 1708 MOLELEK	I SECTION, KATLEHONG,
6	2015/080722/07	GERMISTON, 1	431
not available	New OL	5) 1 x 4 (Seating)	
6)		Gazette Number:	nmbjhb416 (13 Feb 2019)

6)

7.1.) Proposed List of Routes

7.1.1.) Metered taxi

7.1.1.1. Area of Operation - The conveyance: Metered taxi service.

National Route code:

Board route code: Destination: To any where in the Republic of South Africa. (This must be in accordance with the application made before the Gauteng Provincial Regulatory Entity.).

Origin: The operator is allowed to start the journey from CORNER THIRD & SEVENTH AVENUE (PARKTOWN NORTH) IN JHB METRO

Description:

Time Tables: Not applicable

Service conditions imposed by the Gauteng Provincial Regulatory Entity:

1. This operating license is subject to all relevant provisions of the National Land Transport Act 05 of 2009, the National Land Transport Regulations of 2009, the Regulations of Gauteng Public Transport Regulatory Entity of 2011, National Road Traffic Act 93 of 1996, Regulations in terms of the National Road Traffic Act, 1996 and all the by-laws relevant to the local authorities where the operator operates.

2. A valid certificate of fitness (COF) must be submitted to the Gauteng Provincial Regulatory Entity., on an annual basis, that is, one year from the date of issue.

3. The distinguishing mark issued with the operating licence must be displayed on the vehicle at all times in the manner prescribed.

4. The operator is allowed to operate a public transport service by means of a motor vehicle which is designed, or lawfully adapted, in compliance with the National Road Traffic Act, (Act No. 93 of 1996), to carry fewer than 7 seated persons, including the driver, where that vehicle:

(a) is available for hire by hailing, by telephone or otherwise;

(b) may stand for hire at a rank as defined above; and

(c) is equipped with a sealed meter calibrated to the specific vehicle in use, in good working order, for the purpose of determining the fare payable.

5. Metered taxis may leave their defined areas of operation if:

They carry the same passengers to and from their destinations or if

the taxi returns empty.

6. The vehicle must be marked in the prescribed manner.

7. The vehicle that was approved for the operations shall not be altered without the Gauteng Provincial Regulatory Entity's approval.

8. A metered taxi may be operated at a fare not determined by the meter if the fare for the particular journey is agreed before the journey begins.

9. The authority and conditions contained herein may be reviewed at any time.

NOTE: THESE CONDITIONS MUST BE DISPLAYED WITHIN THE VEHICLE AT ALL TIMES.

- GPBRCMETTSA(1205H91205H900208674)The conveyance: Metered taxi service.

National Route code:

Board route code:

Destination: To any where in the Republic of South Africa. (This must be in accordance with the application made before the Gauteng Provincial Regulatory Entity.).

Origin: The operator is allowed to start the journey from CORNER THIRD & SEVENTH AVENUE (PARKTOWN NORTH) IN JHB METRO

Description:

Time Tables: Not applicable

Service conditions imposed by the Gauteng Provincial Regulatory Entity:

1. This operating license is subject to all relevant provisions of the National Land Transport Act 05 of 2009, the National Land Transport Regulations of 2009, the Regulations of Gauteng Public Transport Regulatory Entity of 2011, National Road Traffic Act 93 of 1996, Regulations in terms of the National Road Traffic Act, 1996 and all the by-laws relevant to the local authorities where the operator operates.

2. A valid certificate of fitness (COF) must be submitted to the Gauteng Provincial Regulatory Entity., on an annual basis, that is, one year from the date of issue.

3. The distinguishing mark issued with the operating licence must be displayed on the vehicle at all times in the manner prescribed.

4. The operator is allowed to operate a public transport service by means of a motor vehicle which is designed, or lawfully adapted, in compliance with the National Road Traffic Act, (Act No. 93 of 1996), to carry fewer than 7 seated persons, including the driver, where that vehicle:

(a) is available for hire by hailing, by telephone or otherwise;

(b) may stand for hire at a rank as defined above; and

(c) is equipped with a sealed meter calibrated to the specific vehicle in use, in good working order, for the purpose of determining the fare payable.

5. Metered taxis may leave their defined areas of operation if:

They carry the same passengers to and from their destinations or if

the taxi returns empty.

6. The vehicle must be marked in the prescribed manner.

7. The vehicle that was approved for the operations shall not be altered without the Gauteng Provincial Regulatory Entity's approval.

8. A metered taxi may be operated at a fare not determined by the meter if the fare for the particular journey is agreed before the journey begins.

9. The authority and conditions contained herein may be reviewed at any time.

NOTE: THESE CONDITIONS MUST BE DISPLAYED WITHIN THE VEHICLE AT ALL TIMES.

3) 1708 MOLELEKI SECTION, KATLEHONG,

nmbjhb416 (13 Feb 2019)

GERMISTON, 1431

5) 1 x 4 (Seating)

Gazette Number:

1) AOGPGP01264682) SAGLO AUTO (PTY) LTD 7 2015/080722/07

4) not available New OL

6)

7.1.) Proposed List of Routes

7.1.1.) Metered taxi

7.1.1.1. Area of Operation - The conveyance: Metered taxi service.

National Route code: Board route code:

Destination: To any where in the Republic of South Africa. (This must be in accordance with the application made before the Gauteng Provincial Regulatory Entity.).

Origin: The operator is allowed to start the journey from CORNER THIRD & SEVENTH AVENUE (PARKTOWN NORTH) IN JHB METRO

Description:

Time Tables: Not applicable

Service conditions imposed by the Gauteng Provincial Regulatory Entity:

1. This operating license is subject to all relevant provisions of the National Land Transport Act 05 of 2009, the National Land Transport Regulations of 2009, the Regulations of Gauteng Public Transport Regulatory Entity of 2011, National Road Traffic Act 93 of 1996, Regulations in terms of the National Road Traffic Act, 1996 and all the by-laws relevant to the local authorities where the operator operates.

2. A valid certificate of fitness (COF) must be submitted to the Gauteng Provincial Regulatory Entity., on an annual basis, that is, one year from the date of issue.

3. The distinguishing mark issued with the operating licence must be displayed on the vehicle at all times in the manner prescribed.

4. The operator is allowed to operate a public transport service by means of a motor vehicle which is designed, or lawfully adapted, in compliance with the National Road Traffic Act, (Act No. 93 of 1996), to carry fewer than 7 seated persons, including the driver, where that vehicle:

(a) is available for hire by hailing, by telephone or otherwise;

(b) may stand for hire at a rank as defined above; and

(c) is equipped with a sealed meter calibrated to the specific vehicle in use, in good working order, for the purpose of determining the fare payable.

5. Metered taxis may leave their defined areas of operation if:

They carry the same passengers to and from their destinations or if

the taxi returns empty.

6. The vehicle must be marked in the prescribed manner.

7. The vehicle that was approved for the operations shall not be altered without the Gauteng Provincial Regulatory Entity's approval.

8. A metered taxi may be operated at a fare not determined by the meter if the fare for the particular journey is agreed before the journey begins.

9. The authority and conditions contained herein may be reviewed at any time.

NOTE: THESÉ CONDITIONS MUST BE DISPLAYED WITHIN THE VEHICLE AT ALL TIMES.

- GPBRCMETTSA(1205H91205H900208674)The conveyance: Metered taxi service.

National Route code:

Board route code:

Destination: To any where in the Republic of South Africa. (This must be in accordance with the application made before the Gauteng Provincial Regulatory Entity.).

Origin: The operator is allowed to start the journey from CORNER THIRD & SEVENTH AVENUE (PARKTOWN NORTH) IN JHB METRO

Description:

Time Tables: Not applicable

Service conditions imposed by the Gauteng Provincial Regulatory Entity:

1. This operating license is subject to all relevant provisions of the National Land Transport Act 05 of 2009, the National Land Transport Regulations of 2009, the Regulations of Gauteng Public Transport Regulatory Entity of 2011, National Road Traffic Act 93 of 1996, Regulations in terms of the National Road Traffic Act, 1996 and all the by-laws relevant to the local authorities where the operator operates.

2. A valid certificate of fitness (COF) must be submitted to the Gauteng Provincial Regulatory Entity., on an annual basis, that is, one year from the date of issue.

3. The distinguishing mark issued with the operating licence must be displayed on the vehicle at all times in the manner prescribed.

4. The operator is allowed to operate a public transport service by means of a motor vehicle which is designed, or lawfully adapted, in compliance with the National Road Traffic Act, (Act No. 93 of 1996), to carry fewer than 7 seated persons, including the driver, where that vehicle:

(a) is available for hire by hailing, by telephone or otherwise;

(b) may stand for hire at a rank as defined above; and

(c) is equipped with a sealed meter calibrated to the specific vehicle in use, in good working order, for the purpose of determining the fare payable.

5. Metered taxis may leave their defined areas of operation if:

6)

They carry the same passengers to and from their destinations or if the taxi returns empty. 6. The vehicle must be marked in the prescribed manner. 7. The vehicle that was approved for the operations shall not be altered without the Gauteng Provincial Regulatory Entity's approval. 8. A metered taxi may be operated at a fare not determined by the meter if the fare for the particular journey is agreed before the journey begins. 9. The authority and conditions contained herein may be reviewed at any time. NOTE: THESE CONDITIONS MUST BE DISPLAYED WITHIN THE VEHICLE AT ALL TIMES. 1) AOGPGP01264682) SAGLO AUTO (PTY) LTD 3) 1708 MOLELEKI SECTION, KATLEHONG, 8 2015/080722/07 GERMISTON, 1431 4) not available New OL 5) 1 x 4 (Seating) Gazette Number: nmbjhb416 (13 Feb 2019) 7.1.) Proposed List of Routes 7.1.1.) Metered taxi 7.1.1.1. Area of Operation - The conveyance: Metered taxi service. National Route code: Board route code: Destination: To any where in the Republic of South Africa. (This must be in accordance with the application made before the Gauteng Provincial Regulatory Entity.). Origin: The operator is allowed to start the journey from CORNER THIRD & SEVENTH AVENUE (PARKTOWN NORTH) IN JHB METRO Description: Time Tables: Not applicable Service conditions imposed by the Gauteng Provincial Regulatory Entity: 1. This operating license is subject to all relevant provisions of the National Land Transport Act 05 of 2009, the National Land Transport Regulations of 2009, the Regulations of Gauteng Public Transport Regulatory Entity of 2011, National Road Traffic Act 93 of 1996, Regulations in terms of the National Road Traffic Act, 1996 and all the by-laws relevant to the local authorities where the operator operates. 2. A valid certificate of fitness (COF) must be submitted to the Gauteng Provincial Regulatory Entity., on an annual basis, that is, one year from the date of issue. 3. The distinguishing mark issued with the operating licence must be displayed on the vehicle at all times in the manner prescribed. 4. The operator is allowed to operate a public transport service by means of a motor vehicle which is designed, or lawfully adapted, in compliance with the National Road Traffic Act, (Act No. 93 of 1996), to carry fewer than 7 seated persons, including the driver, where that vehicle: (a) is available for hire by hailing, by telephone or otherwise; (b) may stand for hire at a rank as defined above; and (c) is equipped with a sealed meter calibrated to the specific vehicle in use, in good working order, for the purpose of determining the fare payable. 5. Metered taxis may leave their defined areas of operation if: They carry the same passengers to and from their destinations or if the taxi returns empty. 6. The vehicle must be marked in the prescribed manner. 7. The vehicle that was approved for the operations shall not be altered without the Gauteng Provincial Regulatory Entity's approval. 8. A metered taxi may be operated at a fare not determined by the meter if the fare for the particular journey is agreed before the journey begins. 9. The authority and conditions contained herein may be reviewed at any time. NOTE: THESE CONDITIONS MUST BE DISPLAYED WITHIN THE VEHICLE AT ALL TIMES. - GPBRCMETTSA(1205H91205H900208674)The conveyance: Metered taxi service. National Route code: Board route code: Destination: To any where in the Republic of South Africa. (This must be in accordance with the application made before the Gauteng Provincial Regulatory Entity.). Origin: The operator is allowed to start the journey from CORNER THIRD & SEVENTH AVENUE (PARKTOWN NORTH) IN JHB METRO Description: Time Tables: Not applicable Service conditions imposed by the Gauteng Provincial Regulatory Entity: 1. This operating license is subject to all relevant provisions of the National Land Transport Act 05 of 2009, the National

Land Transport Regulations of 2009, the Regulations of Gauteng Public Transport Regulatory Entity of 2011, National Road Traffic Act 93 of 1996, Regulations in terms of the National Road Traffic Act, 1996 and all the by-laws relevant to

the local authorities where the operator operates.

2. A valid certificate of fitness (COF) must be submitted to the Gauteng Provincial Regulatory Entity., on an annual basis, that is, one year from the date of issue.

3. The distinguishing mark issued with the operating licence must be displayed on the vehicle at all times in the manner prescribed.

4. The operator is allowed to operate a public transport service by means of a motor vehicle which is designed, or lawfully adapted, in compliance with the National Road Traffic Act, (Act No. 93 of 1996), to carry fewer than 7 seated persons, including the driver, where that vehicle:

(a) is available for hire by hailing, by telephone or otherwise;

(b) may stand for hire at a rank as defined above; and

(c) is equipped with a sealed meter calibrated to the specific vehicle in use, in good working order, for the purpose of determining the fare payable.

5. Metered taxis may leave their defined areas of operation if:

They carry the same passengers to and from their destinations or if

the taxi returns empty.

6. The vehicle must be marked in the prescribed manner.

7. The vehicle that was approved for the operations shall not be altered without the Gauteng Provincial Regulatory Entity's approval.

8. A metered taxi may be operated at a fare not determined by the meter if the fare for the particular journey is agreed before the journey begins.

3) 188 DOREN STREET, MALVERN, JHB, 2094

nmbjhb416 (13 Feb 2019)

9. The authority and conditions contained herein may be reviewed at any time.

NOTE: THESE CONDITIONS MUST BE DISPLAYED WITHIN THE VEHICLE AT ALL TIMES.

1) AOGPGP01264692) MTHULISENI NOSI MBELE 1 8109025668089

4) not available New OL

6)

7.1.) Proposed List of Routes

7.1.1.) Metered taxi

7.1.1.1. Area of Operation - The conveyance: Metered taxi service.

National Route code:

Board route code:

Destination: To any where in the Republic of South Africa. (This must be in accordance with the application made before the Gauteng Provincial Regulatory Entity.).

5) 1 x 4 (Seating)

Gazette Number:

Origin: The operator is allowed to start the journey from TURF ROAD AND TURF CLUB STREET IN ROSETTENVILLE (JHB METRO)

Description:

Time Tables: Not applicable

Service conditions imposed by the Gauteng Provincial Regulatory Entity:

1. This operating license is subject to all relevant provisions of the National Land Transport Act 05 of 2009, the National Land Transport Regulations of 2009, the Regulations of Gauteng Public Transport Regulatory Entity of 2011, National Road Traffic Act 93 of 1996, Regulations in terms of the National Road Traffic Act, 1996 and all the by-laws relevant to the local authorities where the operator operates.

2. A valid certificate of fitness (COF) must be submitted to the Gauteng Provincial Regulatory Entity., on an annual basis, that is, one year from the date of issue.

3. The distinguishing mark issued with the operating licence must be displayed on the vehicle at all times in the manner prescribed.

4. The operator is allowed to operate a public transport service by means of a motor vehicle which is designed, or lawfully adapted, in compliance with the National Road Traffic Act, (Act No. 93 of 1996), to carry fewer than 7 seated persons, including the driver, where that vehicle:

(a) is available for hire by hailing, by telephone or otherwise;

(b) may stand for hire at a rank as defined above; and

(c) is equipped with a sealed meter calibrated to the specific vehicle in use, in good working order, for the purpose of determining the fare payable.

5. Metered taxis may leave their defined areas of operation if:

They carry the same passengers to and from their destinations or if

the taxi returns empty.

6. The vehicle must be marked in the prescribed manner.

7. The vehicle that was approved for the operations shall not be altered without the Gauteng Provincial Regulatory Entity's approval.

8. A metered taxi may be operated at a fare not determined by the meter if the fare for the particular journey is agreed before the journey begins.

9. The authority and conditions contained herein may be reviewed at any time.

NOTE: THESE CONDITIONS MUST BE DISPLAYED WITHIN THE VEHICLE AT ALL TIMES.

- GPBRCMETTT(1205BB1205BB00207005)The conveyance: Metered taxi service.

National Route code: Board route code: Destination: To any where in the Republic of South Africa. (This must be in accordance with the application made before the Gauteng Provincial Regulatory Entity.). Origin: The operator is allowed to start the journey from TURF ROAD AND TURF CLUB STREET IN ROSETTENVILLE (JHB METRO) Description: Time Tables: Not applicable Service conditions imposed by the Gauteng Provincial Regulatory Entity: 1. This operating license is subject to all relevant provisions of the National Land Transport Act 05 of 2009, the National Land Transport Regulations of 2009, the Regulations of Gauteng Public Transport Regulatory Entity of 2011, National Road Traffic Act 93 of 1996, Regulations in terms of the National Road Traffic Act, 1996 and all the by-laws relevant to the local authorities where the operator operates. 2. A valid certificate of fitness (COF) must be submitted to the Gauteng Provincial Regulatory Entity., on an annual basis, that is, one year from the date of issue. 3. The distinguishing mark issued with the operating licence must be displayed on the vehicle at all times in the manner prescribed. 4. The operator is allowed to operate a public transport service by means of a motor vehicle which is designed, or lawfully adapted, in compliance with the National Road Traffic Act, (Act No. 93 of 1996), to carry fewer than 7 seated persons, including the driver, where that vehicle: (a) is available for hire by hailing, by telephone or otherwise; (b) may stand for hire at a rank as defined above; and (c) is equipped with a sealed meter calibrated to the specific vehicle in use, in good working order, for the purpose of determining the fare payable. 5. Metered taxis may leave their defined areas of operation if: They carry the same passengers to and from their destinations or if the taxi returns empty. 6. The vehicle must be marked in the prescribed manner. 7. The vehicle that was approved for the operations shall not be altered without the Gauteng Provincial Regulatory Entity's approval. 8. A metered taxi may be operated at a fare not determined by the meter if the fare for the particular journey is agreed before the journey begins. 9. The authority and conditions contained herein may be reviewed at any time. NOTE: THESE CONDITIONS MUST BE DISPLAYED WITHIN THE VEHICLE AT ALL TIMES. 1) AOGPGP01264692) NTOBEKO SIPHAMANDLA MBATHA 3) 213 MALIBU, 4 PERCY STREET, JHB, 2198 5 8001015340086 4) not available New OL 5) 1 x 4 (Seating) 6) Gazette Number: nmbjhb416 (13 Feb 2019) 7.1.) Proposed List of Routes 7.1.1.) Metered taxi 7.1.1.1. Area of Operation - FROM 51 HONEY STREET BEREA IN JOHANNESBURG METRO TO POINTS WITHIN THE BORDERS OF SOUTH AFRICA. - GPBRCMETMBATHANS(GPGPBRCMETMBA0306689)FROM 51 HONEY STREET BEREA IN JOHANNESBURG METRO TO POINTS WITHIN THE BORDERS OF SOUTH AFRICA. 1) AOGPGP01264702) TRAVOR NYARADZO TSHUMA 3) 95 ROBEYN STREET, JUSKEI PARK, RANDBURG, 9505126287084 2188 not available New OL 5) 1 x 4 (Seating) 6) Gazette Number: nmbjhb416 (13 Feb 2019) 7.1.) Proposed List of Routes 7.1.1.) Metered taxi 7.1.1.1. Area of Operation - The conveyance: Metered taxi service. National Route code: Board route code: Destination: To any where in the Republic of South Africa. (This must be in accordance with the application made before the Gauteng Provincial Regulatory Entity.). Origin: The operator is allowed to start the journey from CORNER THIRD & SEVENTH AVENUE (PARKTOWN NORTH) IN JHB METRO Description:

Time Tables: Not applicable

Service conditions imposed by the Gauteng Provincial Regulatory Entity:

1. This operating license is subject to all relevant provisions of the National Land Transport Act 05 of 2009, the National

Land Transport Regulations of 2009, the Regulations of Gauteng Public Transport Regulatory Entity of 2011, National Road Traffic Act 93 of 1996, Regulations in terms of the National Road Traffic Act, 1996 and all the by-laws relevant to the local authorities where the operator operates.

2. A valid certificate of fitness (COF) must be submitted to the Gauteng Provincial Regulatory Entity., on an annual basis, that is, one year from the date of issue.

3. The distinguishing mark issued with the operating licence must be displayed on the vehicle at all times in the manner prescribed.

4. The operator is allowed to operate a public transport service by means of a motor vehicle which is designed, or lawfully adapted, in compliance with the National Road Traffic Act, (Act No. 93 of 1996), to carry fewer than 7 seated persons, including the driver, where that vehicle:

(a) is available for hire by hailing, by telephone or otherwise;

(b) may stand for hire at a rank as defined above; and

(c) is equipped with a sealed meter calibrated to the specific vehicle in use, in good working order, for the purpose of determining the fare payable.

5. Metered taxis may leave their defined areas of operation if:

They carry the same passengers to and from their destinations or if

the taxi returns empty.

6. The vehicle must be marked in the prescribed manner.

7. The vehicle that was approved for the operations shall not be altered without the Gauteng Provincial Regulatory Entity's approval.

8. A metered taxi may be operated at a fare not determined by the meter if the fare for the particular journey is agreed before the journey begins.

9. The authority and conditions contained herein may be reviewed at any time.

NOTE: THESE CONDITIONS MUST BE DISPLAYED WITHIN THE VEHICLE AT ALL TIMES.

- GPBRCMETTSA(1205H91205H900208674)The conveyance: Metered taxi service.

National Route code:

Board route code:

Destination: To any where in the Republic of South Africa. (This must be in accordance with the application made before the Gauteng Provincial Regulatory Entity.).

Origin: The operator is allowed to start the journey from CORNER THIRD & SEVENTH AVENUE (PARKTOWN NORTH) IN JHB METRO

Description:

Time Tables: Not applicable

Service conditions imposed by the Gauteng Provincial Regulatory Entity:

1. This operating license is subject to all relevant provisions of the National Land Transport Act 05 of 2009, the National Land Transport Regulations of 2009, the Regulations of Gauteng Public Transport Regulatory Entity of 2011, National Road Traffic Act 93 of 1996, Regulations in terms of the National Road Traffic Act, 1996 and all the by-laws relevant to the local authorities where the operator operates.

2. A valid certificate of fitness (COF) must be submitted to the Gauteng Provincial Regulatory Entity., on an annual basis, that is, one year from the date of issue.

3. The distinguishing mark issued with the operating licence must be displayed on the vehicle at all times in the manner prescribed.

⁴. The operator is allowed to operate a public transport service by means of a motor vehicle which is designed, or lawfully adapted, in compliance with the National Road Traffic Act, (Act No. 93 of 1996), to carry fewer than 7 seated persons, including the driver, where that vehicle:

(a) is available for hire by hailing, by telephone or otherwise;

(b) may stand for hire at a rank as defined above; and

(c) is equipped with a sealed meter calibrated to the specific vehicle in use, in good working order, for the purpose of determining the fare payable.

5. Metered taxis may leave their defined areas of operation if:

They carry the same passengers to and from their destinations or if

the taxi returns empty.

6. The vehicle must be marked in the prescribed manner.

7. The vehicle that was approved for the operations shall not be altered without the Gauteng Provincial Regulatory Entity's approval.

8. A metered taxi may be operated at a fare not determined by the meter if the fare for the particular journey is agreed before the journey begins.

9. The authority and conditions contained herein may be reviewed at any time.

NOTE: THESE CONDITIONS MUST BE DISPLAYED WITHIN THE VEHICLE AT ALL TIMES.

1) AOGPGP01264712) Tshegedi Jesaya Masemola

5 8601115746080 4) not available New OL

6)

7.1.) Proposed List of Routes

3) Box 1389, Lephalale, Waterberg, 0557

5) 1 x 4 (Seating) Gazette Number: nmbjhb416 (13 Feb 2019)

7.1.1.) Metered taxi

7.1.1.1. Area of Operation - FROM 89 9TH AVENUE BEZUIDENHOUTVALLEI IN JOHANNSBURG METRO TO POINTS WITHIN THE BORDERS OF SOUTH AFRICA. - GPBRCMETMASEMOLATJ(GPGPBRCMETMAS0306707)FROM 89 9TH AVENUE BEZUIDENHOUTVALLEI IN JOHANNSBURG METRO TO POINTS WITHIN THE BORDERS OF SOUTH AFRICA.

1) AOGPGP01264732) JEROME MFUNDO GOBHOZI 3) 566 THE WILLIAM, WILLIAM NICOL DRIVE. 7910125359086 FOURWAYS, 2058 3 not available New OL 5) 1 x 4 (Seating) 6) Gazette Number: nmbjhb416 (13 Feb 2019) 7.1.) Proposed List of Routes 7.1.1.) Metered taxi 7.1.1.1. Area of Operation - FROM 566 THE WILLIAM NICOL DRIVE FOURWAYS EXT 55 IN JOHANNESBURG METRO TO POINTS WITHIN THE BORDERS OF SOUTH AFRICA. -GPBRCMETGOBHOZIJM(GPGPBRCMETGOB0306727)FROM 566 THE WILLIAM NICOL DRIVE FOURWAYS EXT 55 IN JOHANNESBURG METRO TO POINTS WITHIN THE BORDERS OF SOUTH AFRICA. 1) AOGPGP01264732) BRAAMBURG INTERNATIONAL 3) 20 JUNCTION AVENUE, CNR PARKLANE, 5 2017/025955/07 PARKTOWN, 2193 4) not available New OL 5) 1 x 4 (Seating) Gazette Number: nmbihb416 (13 Feb 2019) 6) 7.1.) Proposed List of Routes 7.1.1.) Metered taxi 7.1.1.1. Area of Operation - FROM 20 JUNCTION AVENUE, PARKTOWN, 2193 TO POINTS WITHIN THE BOUNDARIES OF RSA - GPBRCMETBRAAMBURG(GPGPBRCMETBRA0306323) FROM 20 JUNCTION AVENUE, PARKTOWN, 2193 TO POINTS WITHIN THE BOUNDARIES OF RSA 3) 1922 OWL CRISIS STREET, EBONY PARK, 1) AOGPGP01264752) ISHMAEL NDLOVU 9104306185084 0 MIDRAND, 2001 5) 1 x 4 (Seating) 4) not available New OL nmbjhb416 (13 Feb 2019) Gazette Number: 6) 7.1.) Proposed List of Routes 7.1.1.) Metered taxi 7.1.1.1. Area of Operation - THE CONVEYANCE: METERED TAXI SERVICE. NATIONAL ROUTE CODE: BOARD ROUTE CODE: GPBRCMETTALJAARD DESTINATION: To Any Where in the Republic Of South Africa. ORIGIN: The Operator is allowed to start the journey from Unit 42 EI-Roi, Die Wilgers, PRETORIA within TSHWANE Metropolitan Municipality. DESCRIPTION: Conveyance of Metered Taxi passengers may stand for hire at a holding area as defined above and is available for hire by hailing, by telephone or by any other communication the Tshwane Metropolitan Area to anywhere within the Boundaries of the Republic of South Africa. TIME TABLES: Not Applicable SERVICE CONDITIONS IMPOSED BY THE GAUTENG PROVINCIAL REGULATORY ENTITY: 1. This Operating License Is Subject To All Relevant Provisions Of The National Land Transport Act 05 Of 2009, The National Land Transport Regulations Of 2009, The Regulations Of Gauteng Public Transport Regulatory Entity Of 2011, National Road Traffic Act 93 Of 1996, Regulations In Terms Of The National Road Traffic Act, 1996 And All The By-Laws Relevant To The Local Authorities Where The Operator Operates. 2. A Valid Certificate Of Fitness (Cof) Must Be Submitted To The Gauteng Provincial Regulatory Entity. On An Annual Basis, That Is, One Year from the Date of Issue. 3. The Distinguishing Mark Issued With The Operating Licence Must Be Displayed On The Vehicle At All Times In The Manner Prescribed 4. The Operator Is Allowed To Operate A Public Transport Service By Means Of A Motor Vehicle Which Is Designed, Or Lawfully Adapted, In Compliance With The National Road Traffic Act, (Act No. 93 Of 1996), To Carry Fewer Than 7 Seated Persons, Including The Driver, Where That Vehicle: (A) Is Available For Hire By Hailing, By Telephone Or Otherwise; (B) May Stand For Hire At A Rank As Defined Above; And 19

(C) Is Equipped With A Sealed Meter Calibrated To The Specific Vehicle In Use, In Good Working Order, For The Purpose Of Determining The Fare Payable.

5. Metered Taxis May Leave Their Defined Areas of Operation If: They Carry the Same Passengers To and From Their Destinations or If The Taxi Returns Empty.

6. The Vehicle Must Be Marked In The Prescribed Manner.

7. The Vehicle That Was Approved for the Operations Shall Not Be Altered without the Gauteng Provincial Regulatory Entity's Approval.

A Metered Taxi May Be Operated At A Fare Not Determined By The Meter If The Fare For The Particular Journey Is Agreed Before The Journey Begins.

THE AUTHORITY AND CONDITIONS CONTAINED HEREIN MAY BE REVIEWED AT ANY TIME.

NOTE: THESE CONDITIONS MUST BE DISPLAYED WITHIN THE VEHICLE AT ALL TIMES. -

GPBRCMETTALJAARD(1100HM12059J10254543)THE CONVEYANCE: METERED TAXI SERVICE.

NATIONAL ROUTE CODE:

BOARD ROUTE CODE: GPBRCMETTALJAARD

DESTINATION: To Any Where in the Republic Of South Africa.

ORIGIN: The Operator is allowed to start the journey from Unit 42 El-Roi, Die Wilgers, PRETORIA within TSHWANE Metropolitan Municipality.

DESCRIPTION: Conveyance of Metered Taxi passengers may stand for hire at a holding area as defined above and is available for hire by hailing, by telephone or by any other communication the Tshwane Metropolitan Area to anywhere within the Boundaries of the Republic of South Africa.

TIME TABLES: Not Applicable

SERVICE CONDITIONS IMPOSED BY THE GAUTENG PROVINCIAL REGULATORY ENTITY:

1. This Operating License Is Subject To All Relevant Provisions Of The National Land Transport Act 05 Of 2009, The National Land Transport Regulations Of 2009, The Regulations Of Gauteng Public Transport Regulatory Entity Of 2011, National Road Traffic Act 93 Of 1996, Regulations In Terms Of The National Road Traffic Act, 1996 And All The By-Laws Relevant To The Local Authorities Where The Operator Operates.

2. A Valid Certificate Of Fitness (Cof) Must Be Submitted To The Gauteng Provincial Regulatory Entity. On An Annual Basis, That Is, One Year from the Date of Issue.

3. The Distinguishing Mark Issued With The Operating Licence Must Be Displayed On The Vehicle At All Times In The Manner Prescribed.

4. The Operator Is Allowed To Operate A Public Transport Service By Means Of A Motor Vehicle Which Is Designed, Or Lawfully Adapted, In Compliance With The National Road Traffic Act, (Act No. 93 Of 1996), To Carry Fewer Than 7 Seated Persons, Including The Driver, Where That Vehicle:

(A) Is Available For Hire By Hailing, By Telephone Or Otherwise;

(B) May Stand For Hire At A Rank As Defined Above; And

(C) Is Equipped With A Sealed Meter Calibrated To The Specific Vehicle In Use, In Good Working Order, For The Purpose Of Determining The Fare Payable.

5. Metered Taxis May Leave Their Defined Areas of Operation If: They Carry the Same Passengers To and From Their Destinations or If The Taxi Returns Empty.

6. The Vehicle Must Be Marked In The Prescribed Manner.

7. The Vehicle That Was Approved for the Operations Shall Not Be Altered without the Gauteng Provincial Regulatory Entity's Approval.

A Metered Taxi May Be Operated At A Fare Not Determined By The Meter If The Fare For The Particular Journey Is Agreed Before The Journey Begins.

THE AUTHORITY AND CONDITIONS CONTAINED HEREIN MAY BE REVIEWED AT ANY TIME.

NOTE: THESE CONDITIONS MUST BE DISPLAYED WITHIN THE VEHICLE AT ALL TIMES.

1) AOGPGP01264752) SITHEMBILE FRANCE MKONTWANA 3) 57 GREAT BRITAIN STREET, TURFONTEIN, JHB,

2 9005135243087

not available New OL

6)

7.1.) Proposed List of Routes

7.1.1.) Metered taxi

7.1.1.1. Area of Operation - The conveyance: Metered taxi service.

National Route code:

Board route code:

Destination: To any where in the Republic of South Africa. (This must be in accordance with the application made before the Gauteng Provincial Regulatory Entity.).

2001

5) 1 x 4 (Seating)

Gazette Number: nmbjhb416 (13 Feb 2019)

Origin: The operator is allowed to start the journey from CORNER THIRD & SEVENTH AVENUE (PARKTOWN NORTH) IN JHB METRO

Description:

Time Tables: Not applicable

Service conditions imposed by the Gauteng Provincial Regulatory Entity:

1. This operating license is subject to all relevant provisions of the National Land Transport Act 05 of 2009, the National Land Transport Regulations of 2009, the Regulations of Gauteng Public Transport Regulatory Entity of 2011, National Road Traffic Act 93 of 1996, Regulations in terms of the National Road Traffic Act, 1996 and all the by-laws relevant to

the local authorities where the operator operates.

2. A valid certificate of fitness (COF) must be submitted to the Gauteng Provincial Regulatory Entity., on an annual basis, that is, one year from the date of issue.

3. The distinguishing mark issued with the operating licence must be displayed on the vehicle at all times in the manner prescribed.

4. The operator is allowed to operate a public transport service by means of a motor vehicle which is designed, or lawfully adapted, in compliance with the National Road Traffic Act, (Act No. 93 of 1996), to carry fewer than 7 seated persons, including the driver, where that vehicle:

(a) is available for hire by hailing, by telephone or otherwise;

(b) may stand for hire at a rank as defined above; and

(c) is equipped with a sealed meter calibrated to the specific vehicle in use, in good working order, for the purpose of determining the fare payable.

5. Metered taxis may leave their defined areas of operation if:

They carry the same passengers to and from their destinations or if

the taxi returns empty.

6. The vehicle must be marked in the prescribed manner.

7. The vehicle that was approved for the operations shall not be altered without the Gauteng Provincial Regulatory Entity's approval.

8. A metered taxi may be operated at a fare not determined by the meter if the fare for the particular journey is agreed before the journey begins.

9. The authority and conditions contained herein may be reviewed at any time.

NOTE: THESE CONDITIONS MUST BE DISPLAYED WITHIN THE VEHICLE AT ALL TIMES.

- GPBRCMETTSA(1205H91205H900208674)The conveyance: Metered taxi service.

National Route code:

Board route code:

Destination: To any where in the Republic of South Africa. (This must be in accordance with the application made before the Gauteng Provincial Regulatory Entity.).

Origin: The operator is allowed to start the journey from CORNER THIRD & SEVENTH AVENUE (PARKTOWN NORTH) IN JHB METRO

Description:

Time Tables: Not applicable

Service conditions imposed by the Gauteng Provincial Regulatory Entity:

1. This operating license is subject to all relevant provisions of the National Land Transport Act 05 of 2009, the National Land Transport Regulations of 2009, the Regulations of Gauteng Public Transport Regulatory Entity of 2011, National Road Traffic Act 93 of 1996, Regulations in terms of the National Road Traffic Act, 1996 and all the by-laws relevant to the local authorities where the operator operates.

2. A valid certificate of fitness (COF) must be submitted to the Gauteng Provincial Regulatory Entity., on an annual basis, that is, one year from the date of issue.

3. The distinguishing mark issued with the operating licence must be displayed on the vehicle at all times in the manner prescribed.

4. The operator is allowed to operate a public transport service by means of a motor vehicle which is designed, or lawfully adapted, in compliance with the National Road Traffic Act, (Act No. 93 of 1996), to carry fewer than 7 seated persons, including the driver, where that vehicle:

(a) is available for hire by hailing, by telephone or otherwise;

(b) may stand for hire at a rank as defined above; and

(c) is equipped with a sealed meter calibrated to the specific vehicle in use, in good working order, for the purpose of determining the fare payable.

5. Metered taxis may leave their defined areas of operation if:

They carry the same passengers to and from their destinations or if

the taxi returns empty.

6. The vehicle must be marked in the prescribed manner.

7. The vehicle that was approved for the operations shall not be altered without the Gauteng Provincial Regulatory Entity's approval.

8. A metered taxi may be operated at a fare not determined by the meter if the fare for the particular journey is agreed before the journey begins.

9. The authority and conditions contained herein may be reviewed at any time.

NOTE: THESE CONDITIONS MUST BE DISPLAYED WITHIN THE VEHICLE AT ALL TIMES.

1) AOGPGP01264762) KHAYELIHLE ALLEN KHESWA

0 8704246246085

4) not available New OL6)

- /

7.1.) Proposed List of Routes

7.1.1.) Metered taxi

3) 5728 MASOLA STREET, ORLANDO EAST, SOWETO, 1804
5) 1 x 4 (Seating)
Gazette Number: nmbjhb416 (13 Feb 2019)

No. 42300 917

	DWETO ORLANDO EAST IN JOHANNESBURG METRO TO A GPBRCMETKHESWAKA(GPGPBRCMETKHE0306765)FROM N JOHANNESBURG METRO TO POINTS WITHIN THE		
 AOGPGP01264762) LESIBA CAMBRIDGE MONNYA 9 8410245458081 4) not available New OL 6) 	3) 301 KINGSWALDEN LILY STREET, BEREA, JHB, 2198 5) 1 x 4 (Seating) Gazette Number: nmbjhb416 (13 Feb 2019)		
 7.1.) Proposed List of Routes 7.1.1.) Metered taxi 7.1.1.1. Area of Operation - FROM 301 KINGSWALDEN LILY WITHIN THE BORDERS OF SOUTH AFRICA GPBF KINGSWALDEN LILY STREET BEREA IN JOHANNES SOUTH AFRICA. 	STREET BEREA IN JOHANNESBURG METRO TO POINTS RCMETMONNYALC(GPGPBRCMETMON0306771)FROM 301 SBURG METRO TO POINTS WITHIN THE BORDERS OF		
1) AOGPGP01264772) VICTOR CHIKAODIRI AKIDI 8 7610215746180	3) 112 BOUGET STREET, ROSSETTINVILLE, JHB, 2190		
4) not available New OL6)	5) 1 x 4 (Seating) Gazette Number: nmbjhb416 (13 Feb 2019)		
7.1.) Proposed List of Routes7.1.1.) Metered taxi			
	OSETTENVILLE IN JOHANNESBURG METRO TO POINTS RCMETAKIDIVC(GPGPBRCMETAKI0306675)FROM 112 SBURG METRO TO POINTS WITHIN THE BORDERS OF		
1) AOGPGP01264842) OLD SCHOOL COOL 2009/161151/2 9	33) P O BOX 31935, KYALAMI, JOHANNESBURG, 1685		
4) not available New OL6)	5) 1 x 4 (Seating) Gazette Number: nmbjhb416 (13 Feb 2019)		
7.1.) Proposed List of Routes7.1.1.) Scholar Transport			
 7.1.1.1. Marlboro Park (Alexandra) (Origin), Johannesburg Other (Johannesburg South) (Destination) - GPBRCEDUOSCHOOLC(1205ID12059J00213607)The conveyance of Education service: National Route code: Board route code: Destination: KINGSMEAD COLLEGE. 			
Origin:MARLBORO. Description: The Education service is specifically for the conveyance of learners, students, pre-school children, and supervisors between places of residence (their) and Education, institutions. Time Tables: The schedules for this service is as follows: Departure times:6H00 TO 8H00 Return times:14H00 TO 16H00			
Service conditions imposed by the Gauteng Provincial Regulatory Entity: This operating license is subject to all relevant provisions of the National Land Transport Act 05 of 2009, the National Land Transport Regulations of 2009, the Regulations of Gauteng Public Transport Regulatory Entity of 2011, National Road Traffic Act 93 of 1996, Regulations in terms of the National Road Traffic Act, 1996 and all the by-laws relevant to the local authorities where the operator operates.			
of issue.	d to the Board on an annual basis, that is, one year from the date cence must be displayed on the vehicle at all times in the manner		
educational institution on unscheduled trips that are co	ir vehicle, at all times, a completed passenger list reflecting the		
	all not be altered without the the Gauteng Provincial Regulatory 22		

Entity approval. 7.The authority and conditions contained herein may be reviewed at any time. NOTE: THESE CONDITIONS MUST BE DISPLAYED WITHIN THE VEHICLE AT ALL TIMES.

1) AOGPGP0126485	52) OLD SCHOOL COOL 2009/161151/23	33) P O BOX 31935	, KYALAMI, JOHANNESBURG, 1685
2 4) not available 6)	New OL	5) 1 x 4 (Seating) Gazette Number:	nmbjhb416 (13 Feb 2019)
GPBRCEDU National Ro Board route Destination: Origin:MAR Description: supervisors Time Tables Departure ti Return time: Service con This operati Land Transy Road Traffic the local aut 2. A valid ce of issue. 3. The distin prescribed. 4. The opera educational 5. The holde name, conta 6. The vehicl Entity appro 7. The autho	sport ark (Alexandra) (Origin), Johannesburg Oth JOSCHOOLC(1205ID12059J00213607)Th ute code: code: KINGSMEAD COLLEGE. LBORO. The Education service is specifically for the between places of residence (their) and Ec : The schedules for this service is as follow mes:6H00 TO 8H00 s:14H00 TO 16H00 ditions imposed by the Gauteng Provincial ng license is subject to all relevant provision port Regulations of 2009, the Regulations o c Act 93 of 1996, Regulations in terms of the thorities where the operator operates. rtificate of fitness (COF) must be submitted aguishing mark issued with the operating lic tor is also allowed to transport individuals of institution on unscheduled trips that are coo r of this operating licence must have in thei act person, contact number and address of le that was approved for the operations sha	e conveyance of Edu e conveyance of learr lucation, institutions. s: Regulatory Entity: ns of the National Lar f Gauteng Public Trar e National Road Traffi to the Board on an a ence must be display or groups of passenge ncerned exclusively w r vehicle, at all times, each passenger. Il not be altered witho	cation service: hers, students, pre-school children, and nd Transport Act 05 of 2009, the National hsport Regulatory Entity of 2011, National c Act, 1996 and all the by-laws relevant to innual basis, that is, one year from the date red on the vehicle at all times in the manner ers (Learners and educators) to and from their with education-related activities. a completed passenger list reflecting the but the the Gauteng Provincial Regulatory e.
6 4) not available 6) 7.1.) Proposed List of 7.1.1.) Metered taxi 7.1.1.1. Area of Ope POINTS WI	eration - FROM 37 KOTZE STREET 308 TC THIN THE BORDERS OF SOUTH AFRICA STREET 308 TOWERHILL HILLBROW IN 、	2001 5) 1 x 4 (Seating) Gazette Number: WERHILL HILLBRO	LL, 37 KOTZE STREET, HILLBROW, nmbjhb416 (13 Feb 2019) W IN JOHANNESBURG METRO TO JBESN(GPGPBRCMETMNC0306905)FROM ETRO TO POINTS WITHIN THE BORDERS
 AOGPGP0126486 7 not available 7.1.) Proposed List of 7.1.1.) Metered taxi 	52) JABULANI MLILO FN529668 New OL of Routes	5) 1 x 4 (Seating) Gazette Number:	LA-ROCHEL, JHB, 2001 nmbjhb416 (13 Feb 2019)
7.1.1.1. Area of Ope National Ro	eration - The conveyance: Metered taxi serv ute code:	ICE.	20

Board route code:

Destination: To any where in the Republic of South Africa. (This must be in accordance with the application made before the Gauteng Provincial Regulatory Entity.).

Origin: The operator is allowed to start the journey from CORNER THIRD & SEVENTH AVENUE (PARKTOWN NORTH) IN JHB METRO

Description:

Time Tables: Not applicable

Service conditions imposed by the Gauteng Provincial Regulatory Entity:

1. This operating license is subject to all relevant provisions of the National Land Transport Act 05 of 2009, the National Land Transport Regulations of 2009, the Regulations of Gauteng Public Transport Regulatory Entity of 2011, National Road Traffic Act 93 of 1996, Regulations in terms of the National Road Traffic Act, 1996 and all the by-laws relevant to the local authorities where the operator operates.

2. A valid certificate of fitness (COF) must be submitted to the Gauteng Provincial Regulatory Entity., on an annual basis, that is, one year from the date of issue.

3. The distinguishing mark issued with the operating licence must be displayed on the vehicle at all times in the manner prescribed.

4. The operator is allowed to operate a public transport service by means of a motor vehicle which is designed, or lawfully adapted, in compliance with the National Road Traffic Act, (Act No. 93 of 1996), to carry fewer than 7 seated persons, including the driver, where that vehicle:

(a) is available for hire by hailing, by telephone or otherwise;

(b) may stand for hire at a rank as defined above; and

(c) is equipped with a sealed meter calibrated to the specific vehicle in use, in good working order, for the purpose of determining the fare payable.

5. Metered taxis may leave their defined areas of operation if:

They carry the same passengers to and from their destinations or if

the taxi returns empty.

6. The vehicle must be marked in the prescribed manner.

7. The vehicle that was approved for the operations shall not be altered without the Gauteng Provincial Regulatory Entity's approval.

8. A metered taxi may be operated at a fare not determined by the meter if the fare for the particular journey is agreed before the journey begins.

9. The authority and conditions contained herein may be reviewed at any time.

NOTE: THESÉ CONDITIONS MUST BE DISPLAYED WITHIN THE VEHICLE AT ALL TIMES.

- GPBRCMETTSA(1205H91205H900208674)The conveyance: Metered taxi service.

National Route code:

Board route code:

Destination: To any where in the Republic of South Africa. (This must be in accordance with the application made before the Gauteng Provincial Regulatory Entity.).

Origin: The operator is allowed to start the journey from CORNER THIRD & SEVENTH AVENUE (PARKTOWN NORTH) IN JHB METRO

Description:

Time Tables: Not applicable

Service conditions imposed by the Gauteng Provincial Regulatory Entity:

1. This operating license is subject to all relevant provisions of the National Land Transport Act 05 of 2009, the National Land Transport Regulations of 2009, the Regulations of Gauteng Public Transport Regulatory Entity of 2011, National Road Traffic Act 93 of 1996, Regulations in terms of the National Road Traffic Act, 1996 and all the by-laws relevant to the local authorities where the operator operates.

2. A valid certificate of fitness (COF) must be submitted to the Gauteng Provincial Regulatory Entity., on an annual basis, that is, one year from the date of issue.

3. The distinguishing mark issued with the operating licence must be displayed on the vehicle at all times in the manner prescribed.

4. The operator is allowed to operate a public transport service by means of a motor vehicle which is designed, or lawfully adapted, in compliance with the National Road Traffic Act, (Act No. 93 of 1996), to carry fewer than 7 seated persons, including the driver, where that vehicle:

(a) is available for hire by hailing, by telephone or otherwise;

(b) may stand for hire at a rank as defined above; and

(c) is equipped with a sealed meter calibrated to the specific vehicle in use, in good working order, for the purpose of determining the fare payable.

5. Metered taxis may leave their defined areas of operation if:

They carry the same passengers to and from their destinations or if

the taxi returns empty.

6. The vehicle must be marked in the prescribed manner.

7. The vehicle that was approved for the operations shall not be altered without the Gauteng Provincial Regulatory Entity's approval.

8. A metered taxi may be operated at a fare not determined by the meter if the fare for the particular journey is agreed before the journey begins.

9. The authority and conditions contained herein may be reviewed at any time.

NOTE: THESE CONDITIONS MUST BE DISPLAYED WITHIN THE VEHICLE AT ALL TIMES.

1) AOGPGP01264922) LEHLOHONOLO JOSHUA MATOBOLI	E3) 19 OLIFANTS ROAD, OAKDENE, JHB, 2190
5 6007215771089 4) not available New OL 6)	5) 1 x 4 (Seating) Gazette Number: nmbjhb416 (13 Feb 2019)
7.1.) Proposed List of Routes	
 7.1.1.) Metered taxi 7.1.1.1. Area of Operation - FROM19 OLIFANTS ROAD OAKDI BORDERS OF SOUTH AFRICA GPBRCMETMATOE ROAD OAKDENE IN JOHANNESBURG METRO TO P 	OLELJ(GPGPBRCMETMAT0306907)FROM19 OLIFANTS
1) AOGPGP01264932) SAGLO AUTO (PTY) LTD 2 2015/080722/07	3) 1708 MOLELEKI SECTION, KATLEHONG, GERMISTON, 1431
4) not available New OL6)	5) 1 x 4 (Seating) Gazette Number: nmbjhb416 (13 Feb 2019)
7.1.) Proposed List of Routes7.1.1.) Metered taxi	
 7.1.1.1 Area of Operation - The conveyance: Metered taxi serve National Route code: Board route code: Destination: To any where in the Republic of South Africe the Gauteng Provincial Regulatory Entity.). Origin: The operator is allowed to start the journey from IN JHB METRO Description: Time Tables: Not applicable Service conditions imposed by the Gauteng Provincial I 1. This operating license is subject to all relevant provis Land Transport Regulations of 2009, the Regulations of Road Traffic Act 93 of 1996, Regulations in terms of the the local authorities where the operator operates. 2. A valid certificate of fitness (COF) must be submitted that is, one year from the date of issue. 3. The distinguishing mark issued with the operating lice prescribed. 4. The operator is allowed to operate a public transport adapted, in compliance with the National Road Traffic A including the driver, where that vehicle: (a) is available for hire by hailing, by telephone or other (b) may stand for hire at a rank as defined above; and (c) is equipped with a sealed meter calibrated to the spec determining the fare payable. 5. Metered taxis may leave their defined areas of opera They carry the same passengers to and from their dest the taxi returns empty. 6. The vehicle must be marked in the prescribed manne 7. The vehicle that was approved for the operations sha Entity's approval. 	ca. (This must be in accordance with the application made before CORNER THIRD & SEVENTH AVENUE (PARKTOWN NORTH) Regulatory Entity: ions of the National Land Transport Act 05 of 2009, the National Gauteng Public Transport Regulatory Entity of 2011, National National Road Traffic Act, 1996 and all the by-laws relevant to to the Gauteng Provincial Regulatory Entity., on an annual basis, ence must be displayed on the vehicle at all times in the manner service by means of a motor vehicle which is designed, or lawfully ct, (Act No. 93 of 1996), to carry fewer than 7 seated persons, wise; ecific vehicle in use, in good working order, for the purpose of ation if: inations or if er. all not be altered without the Gauteng Provincial Regulatory ined by the meter if the fare for the particular journey is agreed e reviewed at any time.
- GPBRCMETTSA(1205H91205H900208674)The conv National Route code:	
Board route code: Destination: To any where in the Republic of South Afric the Gauteng Provincial Regulatory Entity.). Origin: The operator is allowed to start the journey from IN JHB METRO Description:	ca. (This must be in accordance with the application made before CORNER THIRD & SEVENTH AVENUE (PARKTOWN NORTH)
Time Tables: Not applicable	25

Service conditions imposed by the Gauteng Provincial Regulatory Entity:

1. This operating license is subject to all relevant provisions of the National Land Transport Act 05 of 2009, the National Land Transport Regulations of 2009, the Regulations of Gauteng Public Transport Regulatory Entity of 2011, National Road Traffic Act 93 of 1996, Regulations in terms of the National Road Traffic Act, 1996 and all the by-laws relevant to the local authorities where the operator operates.

2. A valid certificate of fitness (COF) must be submitted to the Gauteng Provincial Regulatory Entity., on an annual basis, that is, one year from the date of issue.

3. The distinguishing mark issued with the operating licence must be displayed on the vehicle at all times in the manner prescribed.

4. The operator is allowed to operate a public transport service by means of a motor vehicle which is designed, or lawfully adapted, in compliance with the National Road Traffic Act, (Act No. 93 of 1996), to carry fewer than 7 seated persons, including the driver, where that vehicle:

(a) is available for hire by hailing, by telephone or otherwise;

(b) may stand for hire at a rank as defined above; and

(c) is equipped with a sealed meter calibrated to the specific vehicle in use, in good working order, for the purpose of determining the fare payable.

5. Metered taxis may leave their defined areas of operation if:

They carry the same passengers to and from their destinations or if

the taxi returns empty.

6. The vehicle must be marked in the prescribed manner.

7. The vehicle that was approved for the operations shall not be altered without the Gauteng Provincial Regulatory Entity's approval.

8. A metered taxi may be operated at a fare not determined by the meter if the fare for the particular journey is agreed before the journey begins.

3) 1708 MOLELEKI SECTION, KATLEHONG,

nmbjhb416 (13 Feb 2019)

GERMISTON, 1431

5) 1 x 4 (Seating) Gazette Number:

9. The authority and conditions contained herein may be reviewed at any time.

NOTE: THESE CONDITIONS MUST BE DISPLAYED WITHIN THE VEHICLE AT ALL TIMES.

1) AOGPGP01264932) SAGLO AUTO (PTY) LTD

3 2015/080722/07

4) not available New OL

6)

7.1.) Proposed List of Routes

7.1.1.) Metered taxi

7.1.1.1. Area of Operation - The conveyance: Metered taxi service.

National Route code: Board route code:

Destination: To any where in the Republic of South Africa. (This must be in accordance with the application made before the Gauteng Provincial Regulatory Entity.).

Origin: The operator is allowed to start the journey from CORNER THIRD & SEVENTH AVENUE (PARKTOWN NORTH) IN JHB METRO

Description:

Time Tables: Not applicable

Service conditions imposed by the Gauteng Provincial Regulatory Entity:

1. This operating license is subject to all relevant provisions of the National Land Transport Act 05 of 2009, the National Land Transport Regulations of 2009, the Regulations of Gauteng Public Transport Regulatory Entity of 2011, National Road Traffic Act 93 of 1996, Regulations in terms of the National Road Traffic Act, 1996 and all the by-laws relevant to the local authorities where the operator operates.

2. A valid certificate of fitness (COF) must be submitted to the Gauteng Provincial Regulatory Entity., on an annual basis, that is, one year from the date of issue.

3. The distinguishing mark issued with the operating licence must be displayed on the vehicle at all times in the manner prescribed.

4. The operator is allowed to operate a public transport service by means of a motor vehicle which is designed, or lawfully adapted, in compliance with the National Road Traffic Act, (Act No. 93 of 1996), to carry fewer than 7 seated persons, including the driver, where that vehicle:

(a) is available for hire by hailing, by telephone or otherwise;

(b) may stand for hire at a rank as defined above; and

(c) is equipped with a sealed meter calibrated to the specific vehicle in use, in good working order, for the purpose of determining the fare payable.

5. Metered taxis may leave their defined areas of operation if:

They carry the same passengers to and from their destinations or if

the taxi returns empty.

6. The vehicle must be marked in the prescribed manner.

7. The vehicle that was approved for the operations shall not be altered without the Gauteng Provincial Regulatory Entity's approval.

8. A metered taxi may be operated at a fare not determined by the meter if the fare for the particular journey is agreed

before the journey begins.

9. The authority and conditions contained herein may be reviewed at any time.

NOTE: THESE CONDITIONS MUST BE DISPLAYED WITHIN THE VEHICLE AT ALL TIMES.

- GPBRCMETTSA(1205H91205H900208674)The conveyance: Metered taxi service.

National Route code:

Board route code:

Destination: To any where in the Republic of South Africa. (This must be in accordance with the application made before the Gauteng Provincial Regulatory Entity.).

Origin: The operator is allowed to start the journey from CORNER THIRD & SEVENTH AVENUE (PARKTOWN NORTH) IN JHB METRO

Description:

Time Tables: Not applicable

Service conditions imposed by the Gauteng Provincial Regulatory Entity:

1. This operating license is subject to all relevant provisions of the National Land Transport Act 05 of 2009, the National Land Transport Regulations of 2009, the Regulations of Gauteng Public Transport Regulatory Entity of 2011, National Road Traffic Act 93 of 1996, Regulations in terms of the National Road Traffic Act, 1996 and all the by-laws relevant to the local authorities where the operator operates.

2. A valid certificate of fitness (COF) must be submitted to the Gauteng Provincial Regulatory Entity., on an annual basis, that is, one year from the date of issue.

3. The distinguishing mark issued with the operating licence must be displayed on the vehicle at all times in the manner prescribed.

4. The operator is allowed to operate a public transport service by means of a motor vehicle which is designed, or lawfully adapted, in compliance with the National Road Traffic Act, (Act No. 93 of 1996), to carry fewer than 7 seated persons, including the driver, where that vehicle:

(a) is available for hire by hailing, by telephone or otherwise;

(b) may stand for hire at a rank as defined above; and

(c) is equipped with a sealed meter calibrated to the specific vehicle in use, in good working order, for the purpose of determining the fare payable.

5. Metered taxis may leave their defined areas of operation if:

They carry the same passengers to and from their destinations or if

the taxi returns empty.

6. The vehicle must be marked in the prescribed manner.

7. The vehicle that was approved for the operations shall not be altered without the Gauteng Provincial Regulatory Entity's approval.

8. A metered taxi may be operated at a fare not determined by the meter if the fare for the particular journey is agreed before the journey begins.

3) 1708 MOLELEKI SECTION, KATLEHONG,

nmbjhb416 (13 Feb 2019)

GERMISTON, 1431

5) 1 x 4 (Seating)

Gazette Number:

9. The authority and conditions contained herein may be reviewed at any time.

NOTE: THESE CONDITIONS MUST BE DISPLAYED WITHIN THE VEHICLE AT ALL TIMES.

1) AOGPGP01264932) SAGLO AUTO (PTY) LTD 4

- 2015/080722/07
- 4) not available New OL

6)

7.1.) Proposed List of Routes

7.1.1.) Metered taxi

7.1.1.1. Area of Operation - The conveyance: Metered taxi service.

National Route code:

Board route code:

Destination: To any where in the Republic of South Africa. (This must be in accordance with the application made before the Gauteng Provincial Regulatory Entity.).

Origin: The operator is allowed to start the journey from CORNER THIRD & SEVENTH AVENUE (PARKTOWN NORTH) IN JHB METRO

Description:

Time Tables: Not applicable

Service conditions imposed by the Gauteng Provincial Regulatory Entity:

1. This operating license is subject to all relevant provisions of the National Land Transport Act 05 of 2009, the National Land Transport Regulations of 2009, the Regulations of Gauteng Public Transport Regulatory Entity of 2011, National Road Traffic Act 93 of 1996, Regulations in terms of the National Road Traffic Act, 1996 and all the by-laws relevant to the local authorities where the operator operates.

2. A valid certificate of fitness (COF) must be submitted to the Gauteng Provincial Regulatory Entity., on an annual basis, that is, one year from the date of issue.

3. The distinguishing mark issued with the operating licence must be displayed on the vehicle at all times in the manner prescribed.

4. The operator is allowed to operate a public transport service by means of a motor vehicle which is designed, or lawfully

adapted, in compliance with the National Road Traffic Act, (Act No. 93 of 1996), to carry fewer than 7 seated persons, including the driver, where that vehicle:

(a) is available for hire by hailing, by telephone or otherwise;

(b) may stand for hire at a rank as defined above; and

(c) is equipped with a sealed meter calibrated to the specific vehicle in use, in good working order, for the purpose of determining the fare payable.

5. Metered taxis may leave their defined areas of operation if:

They carry the same passengers to and from their destinations or if

the taxi returns empty.

6. The vehicle must be marked in the prescribed manner.

7. The vehicle that was approved for the operations shall not be altered without the Gauteng Provincial Regulatory Entity's approval.

8. A metered taxi may be operated at a fare not determined by the meter if the fare for the particular journey is agreed before the journey begins.

9. The authority and conditions contained herein may be reviewed at any time.

NOTE: THESE CONDITIONS MUST BE DISPLAYED WITHIN THE VEHICLE AT ALL TIMES.

- GPBRCMETTSA(1205H91205H900208674)The conveyance: Metered taxi service.

National Route code:

Board route code:

Destination: To any where in the Republic of South Africa. (This must be in accordance with the application made before the Gauteng Provincial Regulatory Entity.).

Origin: The operator is allowed to start the journey from CORNER THIRD & SEVENTH AVENUE (PARKTOWN NORTH) IN JHB METRO

Description:

Time Tables: Not applicable

Service conditions imposed by the Gauteng Provincial Regulatory Entity:

1. This operating license is subject to all relevant provisions of the National Land Transport Act 05 of 2009, the National Land Transport Regulations of 2009, the Regulations of Gauteng Public Transport Regulatory Entity of 2011, National Road Traffic Act 93 of 1996, Regulations in terms of the National Road Traffic Act, 1996 and all the by-laws relevant to the local authorities where the operator operates.

2. A valid certificate of fitness (COF) must be submitted to the Gauteng Provincial Regulatory Entity., on an annual basis, that is, one year from the date of issue.

3. The distinguishing mark issued with the operating licence must be displayed on the vehicle at all times in the manner prescribed.

4. The operator is allowed to operate a public transport service by means of a motor vehicle which is designed, or lawfully adapted, in compliance with the National Road Traffic Act, (Act No. 93 of 1996), to carry fewer than 7 seated persons, including the driver, where that vehicle:

(a) is available for hire by hailing, by telephone or otherwise;

(b) may stand for hire at a rank as defined above; and

(c) is equipped with a sealed meter calibrated to the specific vehicle in use, in good working order, for the purpose of determining the fare payable.

5. Metered taxis may leave their defined areas of operation if:

They carry the same passengers to and from their destinations or if

the taxi returns empty.

6. The vehicle must be marked in the prescribed manner.

7. The vehicle that was approved for the operations shall not be altered without the Gauteng Provincial Regulatory Entity's approval.

8. A metered taxi may be operated at a fare not determined by the meter if the fare for the particular journey is agreed before the journey begins.

9. The authority and conditions contained herein may be reviewed at any time.

NOTE: THESE CONDITIONS MUST BE DISPLAYED WITHIN THE VEHICLE AT ALL TIMES.

1) AOGPGP01264932)	SAGLO AUTO (PTY) LTD
6	2015/080722/07

4) not available New OL

6)

3) 1708 MOLELEKI SECTION, KATLEHONG, GERMISTON, 1431 5) 1 x 4 (Seating) Gazette Number: nmbjhb416 (13 Feb 2019)

7.1.) Proposed List of Routes

7.1.1.) Metered taxi

7.1.1.1. Area of Operation - The conveyance: Metered taxi service.

National Route code: Board route code:

Destination: To any where in the Republic of South Africa. (This must be in accordance with the application made before the Gauteng Provincial Regulatory Entity.).

Origin: The operator is allowed to start the journey from CORNER THIRD & SEVENTH AVENUE (PARKTOWN NORTH)

IN JHB METRO Description:

Time Tables: Not applicable

Service conditions imposed by the Gauteng Provincial Regulatory Entity:

1. This operating license is subject to all relevant provisions of the National Land Transport Act 05 of 2009, the National Land Transport Regulations of 2009, the Regulations of Gauteng Public Transport Regulatory Entity of 2011, National Road Traffic Act 93 of 1996, Regulations in terms of the National Road Traffic Act, 1996 and all the by-laws relevant to the local authorities where the operator operates.

2. A valid certificate of fitness (COF) must be submitted to the Gauteng Provincial Regulatory Entity., on an annual basis, that is, one year from the date of issue.

3. The distinguishing mark issued with the operating licence must be displayed on the vehicle at all times in the manner prescribed.

4. The operator is allowed to operate a public transport service by means of a motor vehicle which is designed, or lawfully adapted, in compliance with the National Road Traffic Act, (Act No. 93 of 1996), to carry fewer than 7 seated persons, including the driver, where that vehicle:

(a) is available for hire by hailing, by telephone or otherwise;

(b) may stand for hire at a rank as defined above; and

(c) is equipped with a sealed meter calibrated to the specific vehicle in use, in good working order, for the purpose of determining the fare payable.

5. Metered taxis may leave their defined areas of operation if:

They carry the same passengers to and from their destinations or if

the taxi returns empty.

6. The vehicle must be marked in the prescribed manner.

7. The vehicle that was approved for the operations shall not be altered without the Gauteng Provincial Regulatory Entity's approval.

8. A metered taxi may be operated at a fare not determined by the meter if the fare for the particular journey is agreed before the journey begins.

9. The authority and conditions contained herein may be reviewed at any time.

NOTE: THESE CONDITIONS MUST BE DISPLAYED WITHIN THE VEHICLE AT ALL TIMES.

- GPBRCMETTSA(1205H91205H900208674)The conveyance: Metered taxi service.

National Route code:

Board route code:

Destination: To any where in the Republic of South Africa. (This must be in accordance with the application made before the Gauteng Provincial Regulatory Entity.).

Origin: The operator is allowed to start the journey from CORNER THIRD & SEVENTH AVENUE (PARKTOWN NORTH) IN JHB METRO

Description:

Time Tables: Not applicable

Service conditions imposed by the Gauteng Provincial Regulatory Entity:

1. This operating license is subject to all relevant provisions of the National Land Transport Act 05 of 2009, the National Land Transport Regulations of 2009, the Regulations of Gauteng Public Transport Regulatory Entity of 2011, National Road Traffic Act 93 of 1996, Regulations in terms of the National Road Traffic Act, 1996 and all the by-laws relevant to the local authorities where the operator operates.

2. A valid certificate of fitness (COF) must be submitted to the Gauteng Provincial Regulatory Entity., on an annual basis, that is, one year from the date of issue.

3. The distinguishing mark issued with the operating licence must be displayed on the vehicle at all times in the manner prescribed.

4. The operator is allowed to operate a public transport service by means of a motor vehicle which is designed, or lawfully adapted, in compliance with the National Road Traffic Act, (Act No. 93 of 1996), to carry fewer than 7 seated persons, including the driver, where that vehicle:

(a) is available for hire by hailing, by telephone or otherwise;

(b) may stand for hire at a rank as defined above; and

(c) is equipped with a sealed meter calibrated to the specific vehicle in use, in good working order, for the purpose of determining the fare payable.

5. Metered taxis may leave their defined areas of operation if:

They carry the same passengers to and from their destinations or if

the taxi returns empty.

6. The vehicle must be marked in the prescribed manner.

7. The vehicle that was approved for the operations shall not be altered without the Gauteng Provincial Regulatory Entity's approval.

8. A metered taxi may be operated at a fare not determined by the meter if the fare for the particular journey is agreed before the journey begins.

9. The authority and conditions contained herein may be reviewed at any time.

NOTE: THESE CONDITIONS MUST BE DISPLAYED WITHIN THE VEHICLE AT ALL TIMES.

1) AOGPGP01264932) SAGLO AUTO (PTY) LTD

3) 1708 MOLELEKI SECTION, KATLEHONG,

GERMISTON, 1431

nmbjhb416 (13 Feb 2019)

5) 1 x 4 (Seating)

Gazette Number:

8 2015/080722/07

4) not available New OL

6)

7.1.) Proposed List of Routes

7.1.1.) Metered taxi

7.1.1.1. Area of Operation - The conveyance: Metered taxi service.

National Route code:

Board route code:

Destination: To any where in the Republic of South Africa. (This must be in accordance with the application made before the Gauteng Provincial Regulatory Entity.).

Origin: The operator is allowed to start the journey from 34-14TH STREET IN MALBORO NORTH(JHB METRO)

Description:

Time Tables: Not applicable

Service conditions imposed by the Gauteng Provincial Regulatory Entity:

1. This operating license is subject to all relevant provisions of the National Land Transport Act 05 of 2009, the National Land Transport Regulations of 2009, the Regulations of Gauteng Public Transport Regulatory Entity of 2011, National Road Traffic Act 93 of 1996, Regulations in terms of the National Road Traffic Act, 1996 and all the by-laws relevant to the local authorities where the operator operates.

2. A valid certificate of fitness (COF) must be submitted to the Gauteng Provincial Regulatory Entity., on an annual basis, that is, one year from the date of issue.

3. The distinguishing mark issued with the operating licence must be displayed on the vehicle at all times in the manner prescribed.

4. The operator is allowed to operate a public transport service by means of a motor vehicle which is designed, or lawfully adapted, in compliance with the National Road Traffic Act, (Act No. 93 of 1996), to carry fewer than 7 seated persons, including the driver, where that vehicle:

(a) is available for hire by hailing, by telephone or otherwise;

(b) may stand for hire at a rank as defined above; and

(c) is equipped with a sealed meter calibrated to the specific vehicle in use, in good working order, for the purpose of determining the fare payable.

5. Metered taxis may leave their defined areas of operation if:

They carry the same passengers to and from their destinations or if

the taxi returns empty.

6. The vehicle must be marked in the prescribed manner.

7. The vehicle that was approved for the operations shall not be altered without the Gauteng Provincial Regulatory Entity's approval.

8. A metered taxi may be operated at a fare not determined by the meter if the fare for the particular journey is agreed before the journey begins.

9. The authority and conditions contained herein may be reviewed at any time.

NOTE: THESE CONDITIONS MUST BE DISPLAYED WITHIN THE VEHICLE AT ALL TIMES.

- GPBRCMETSAGLO(1205JB1205HF00226145)The conveyance: Metered taxi service.

National Route code:

Board route code:

Destination: To any where in the Republic of South Africa. (This must be in accordance with the application made before the Gauteng Provincial Regulatory Entity.).

Origin: The operator is allowed to start the journey from 34-14TH STREET IN MALBORO NORTH(JHB METRO)

Description:

Time Tables: Not applicable

Service conditions imposed by the Gauteng Provincial Regulatory Entity:

1. This operating license is subject to all relevant provisions of the National Land Transport Act 05 of 2009, the National Land Transport Regulations of 2009, the Regulations of Gauteng Public Transport Regulatory Entity of 2011, National Road Traffic Act 93 of 1996, Regulations in terms of the National Road Traffic Act, 1996 and all the by-laws relevant to the local authorities where the operator operates.

2. A valid certificate of fitness (COF) must be submitted to the Gauteng Provincial Regulatory Entity., on an annual basis, that is, one year from the date of issue.

3. The distinguishing mark issued with the operating licence must be displayed on the vehicle at all times in the manner prescribed.

4. The operator is allowed to operate a public transport service by means of a motor vehicle which is designed, or lawfully adapted, in compliance with the National Road Traffic Act, (Act No. 93 of 1996), to carry fewer than 7 seated persons, including the driver, where that vehicle:

(a) is available for hire by hailing, by telephone or otherwise;

(b) may stand for hire at a rank as defined above; and

(c) is equipped with a sealed meter calibrated to the specific vehicle in use, in good working order, for the purpose of determining the fare payable.

5. Metered taxis may leave their defined areas of operation if:

They carry the same passengers to and from their destinations or if the taxi returns empty.

6. The vehicle must be marked in the prescribed manner.

7. The vehicle that was approved for the operations shall not be altered without the Gauteng Provincial Regulatory

Entity's approval.

- 8. A metered taxi may be operated at a fare not determined by the meter if the fare for the particular journey is agreed before the journey begins.
- 9. The authority and conditions contained herein may be reviewed at any time. NOTE: THESE CONDITIONS MUST BE DISPLAYED WITHIN THE VEHICLE AT ALL TIMES.

1) AOGPGP0126493 9	32) SAGLO AUTO (PTY) LTD 2015/080722/07	3) 1708 MOLELEK GERMISTON, 1	KI SECTION, KATLEHONG, 431
 4) not available 6) 	New OL	5) 1 x 4 (Seating) Gazette Number:	nmbjhb416 (13 Feb 2019)
7.1.) Proposed List o 7.1.1.) Metered taxi	of Routes		
National Ro Board route Destination: the Gauteng Origin: The IN JHB MET Description: Time Tables Service con 1. This oper Land Transp Road Traffic the local aut 2. A valid ca that is, one 3. The distir prescribed. 4. The opera adapted, in including the (a) is availal (b) may star (c) is equipp determining 5. Metered They carry to the taxi retu 6. The vehic 7. The vehic Entity's app 8. A metered before the ja 9. The author	code: To any where in the Republic of South Afric g Provincial Regulatory Entity.). operator is allowed to start the journey from TRO : Not applicable ditions imposed by the Gauteng Provincial F ating license is subject to all relevant provis bort Regulations of 2009, the Regulations of : Act 93 of 1996, Regulations in terms of the thorities where the operator operates. ertificate of fitness (COF) must be submitted year from the date of issue. Inguishing mark issued with the operating lice ator is allowed to operate a public transport compliance with the National Road Traffic A e driver, where that vehicle: ble for hire by hailing, by telephone or other nd for hire at a rank as defined above; and bed with a sealed meter calibrated to the spet the fare payable. taxis may leave their defined areas of opera he same passengers to and from their desti- rns empty. che must be marked in the prescribed manne- cle that was approved for the operations shall	a. (This must be in a CORNER THIRD & Regulatory Entity: ions of the National I Gauteng Public Trai National Road Traffi to the Gauteng Pro- ence must be display service by means of ct, (Act No. 93 of 199 wise; ecific vehicle in use, i ation if: nations or if er. Il not be altered with ned by the meter if the	hsport Regulatory Entity of 2011, National ic Act, 1996 and all the by-laws relevant to vincial Regulatory Entity., on an annual basis, red on the vehicle at all times in the manner a motor vehicle which is designed, or lawfully 96), to carry fewer than 7 seated persons, in good working order, for the purpose of out the Gauteng Provincial Regulatory he fare for the particular journey is agreed ne.
National Ro Board route Destination: the Gauteng Origin: The IN JHB MET Description: Time Tables Service con 1. This oper Land Transp Road Traffic the local au 2. A valid ca that is, one	code: To any where in the Republic of South Afric g Provincial Regulatory Entity.). operator is allowed to start the journey from TRO :: Not applicable ditions imposed by the Gauteng Provincial F ating license is subject to all relevant provis oort Regulations of 2009, the Regulations of Act 93 of 1996, Regulations in terms of the thorities where the operator operates. ertificate of fitness (COF) must be submitted year from the date of issue.	a. (This must be in a CORNER THIRD & Regulatory Entity: ions of the National I Gauteng Public Tran National Road Traffi I to the Gauteng Prov	accordance with the application made before SEVENTH AVENUE (PARKTOWN NORTH) and Transport Act 05 of 2009, the National asport Regulatory Entity of 2011, National ac Act, 1996 and all the by-laws relevant to vincial Regulatory Entity., on an annual basis, red on the vehicle at all times in the manner
			.31

4. The operator is allowed to operate a public transport service by means of a motor vehicle which is designed, or lawfully adapted, in compliance with the National Road Traffic Act, (Act No. 93 of 1996), to carry fewer than 7 seated persons, including the driver, where that vehicle:

(a) is available for hire by hailing, by telephone or otherwise;

(b) may stand for hire at a rank as defined above; and

(c) is equipped with a sealed meter calibrated to the specific vehicle in use, in good working order, for the purpose of determining the fare payable.

5. Metered taxis may leave their defined areas of operation if:

They carry the same passengers to and from their destinations or if

the taxi returns empty.

6. The vehicle must be marked in the prescribed manner.

7. The vehicle that was approved for the operations shall not be altered without the Gauteng Provincial Regulatory Entity's approval.

8. A metered taxi may be operated at a fare not determined by the meter if the fare for the particular journey is agreed before the journey begins.

3) 1708 MOLELEKI SECTION, KATLEHONG,

nmbjhb416 (13 Feb 2019)

GERMISTON, 1431

5) 1 x 4 (Seating)

Gazette Number:

9. The authority and conditions contained herein may be reviewed at any time.

NOTE: THESE CONDITIONS MUST BE DISPLAYED WITHIN THE VEHICLE AT ALL TIMES.

1) AOGPGP01264942) SAGLO AUTO (PTY) LTD

1 2015/080722/07 4) not available New OL

6)

7.1.) Proposed List of Routes

7.1.1.) Metered taxi

7.1.1.1. Area of Operation - The conveyance: Metered taxi service.

National Route code:

Board route code:

Destination: To any where in the Republic of South Africa. (This must be in accordance with the application made before the Gauteng Provincial Regulatory Entity.).

Origin: The operator is allowed to start the journey from CORNER THIRD & SEVENTH AVENUE (PARKTOWN NORTH) IN JHB METRO

Description:

Time Tables: Not applicable

Service conditions imposed by the Gauteng Provincial Regulatory Entity:

1. This operating license is subject to all relevant provisions of the National Land Transport Act 05 of 2009, the National Land Transport Regulations of 2009, the Regulations of Gauteng Public Transport Regulatory Entity of 2011, National Road Traffic Act 93 of 1996, Regulations in terms of the National Road Traffic Act, 1996 and all the by-laws relevant to the local authorities where the operator operates.

2. A valid certificate of fitness (COF) must be submitted to the Gauteng Provincial Regulatory Entity., on an annual basis, that is, one year from the date of issue.

3. The distinguishing mark issued with the operating licence must be displayed on the vehicle at all times in the manner prescribed.

4. The operator is allowed to operate a public transport service by means of a motor vehicle which is designed, or lawfully adapted, in compliance with the National Road Traffic Act, (Act No. 93 of 1996), to carry fewer than 7 seated persons, including the driver, where that vehicle:

(a) is available for hire by hailing, by telephone or otherwise;

(b) may stand for hire at a rank as defined above; and

(c) is equipped with a sealed meter calibrated to the specific vehicle in use, in good working order, for the purpose of determining the fare payable.

5. Metered taxis may leave their defined areas of operation if:

They carry the same passengers to and from their destinations or if

the taxi returns empty.

6. The vehicle must be marked in the prescribed manner.

7. The vehicle that was approved for the operations shall not be altered without the Gauteng Provincial Regulatory Entity's approval.

8. A metered taxi may be operated at a fare not determined by the meter if the fare for the particular journey is agreed before the journey begins.

9. The authority and conditions contained herein may be reviewed at any time.

NOTE: THESE CONDITIONS MUST BE DISPLAYED WITHIN THE VEHICLE AT ALL TIMES.

- GPBRCMETTSA(1205H91205H900208674)The conveyance: Metered taxi service.

National Route code:

Board route code:

Destination: To any where in the Republic of South Africa. (This must be in accordance with the application made before the Gauteng Provincial Regulatory Entity.).

Origin: The operator is allowed to start the journey from CORNER THIRD & SEVENTH AVENUE (PARKTOWN NORTH) IN JHB METRO

Description:

Time Tables: Not applicable

Service conditions imposed by the Gauteng Provincial Regulatory Entity:

1. This operating license is subject to all relevant provisions of the National Land Transport Act 05 of 2009, the National Land Transport Regulations of 2009, the Regulations of Gauteng Public Transport Regulatory Entity of 2011, National Road Traffic Act 93 of 1996, Regulations in terms of the National Road Traffic Act, 1996 and all the by-laws relevant to the local authorities where the operator operates.

2. A valid certificate of fitness (COF) must be submitted to the Gauteng Provincial Regulatory Entity., on an annual basis, that is, one year from the date of issue.

3. The distinguishing mark issued with the operating licence must be displayed on the vehicle at all times in the manner prescribed.

4. The operator is allowed to operate a public transport service by means of a motor vehicle which is designed, or lawfully adapted, in compliance with the National Road Traffic Act, (Act No. 93 of 1996), to carry fewer than 7 seated persons, including the driver, where that vehicle:

(a) is available for hire by hailing, by telephone or otherwise;

(b) may stand for hire at a rank as defined above; and

(c) is equipped with a sealed meter calibrated to the specific vehicle in use, in good working order, for the purpose of determining the fare payable.

5. Metered taxis may leave their defined areas of operation if:

They carry the same passengers to and from their destinations or if

the taxi returns empty.

6. The vehicle must be marked in the prescribed manner.

7. The vehicle that was approved for the operations shall not be altered without the Gauteng Provincial Regulatory Entity's approval.

8. A metered taxi may be operated at a fare not determined by the meter if the fare for the particular journey is agreed before the journey begins.

9. The authority and conditions contained herein may be reviewed at any time.

NOTE: THESE CONDITIONS MUST BE DISPLAYED WITHIN THE VEHICLE AT ALL TIMES.

1) AOGPGP01264942) SAGLO AUTO (PTY) LTD

3 2015/080722/07 not available New OL

4) not available
 6)

3) 1708 MOLELEKI SECTION, KATLEHONG, GERMISTON, 1431
5) 1 x 4 (Seating)
Gazette Number: nmbjhb416 (13 Feb 2019)

- 7.1.) Proposed List of Routes

7.1.1.) Metered taxi

7.1.1.1. Area of Operation - The conveyance: Metered taxi service.

National Route code: Board route code:

Destination: To any where in the Republic of South Africa. (This must be in accordance with the application made before the Gauteng Provincial Regulatory Entity.).

Origin: The operator is allowed to start the journey from CORNER THIRD & SEVENTH AVENUE (PARKTOWN NORTH) IN JHB METRO

Description:

Time Tables: Not applicable

Service conditions imposed by the Gauteng Provincial Regulatory Entity:

1. This operating license is subject to all relevant provisions of the National Land Transport Act 05 of 2009, the National Land Transport Regulations of 2009, the Regulations of Gauteng Public Transport Regulatory Entity of 2011, National Road Traffic Act 93 of 1996, Regulations in terms of the National Road Traffic Act, 1996 and all the by-laws relevant to the local authorities where the operator operates.

2. A valid certificate of fitness (COF) must be submitted to the Gauteng Provincial Regulatory Entity., on an annual basis, that is, one year from the date of issue.

3. The distinguishing mark issued with the operating licence must be displayed on the vehicle at all times in the manner prescribed.

4. The operator is allowed to operate a public transport service by means of a motor vehicle which is designed, or lawfully adapted, in compliance with the National Road Traffic Act, (Act No. 93 of 1996), to carry fewer than 7 seated persons, including the driver, where that vehicle:

(a) is available for hire by hailing, by telephone or otherwise;

(b) may stand for hire at a rank as defined above; and

(c) is equipped with a sealed meter calibrated to the specific vehicle in use, in good working order, for the purpose of determining the fare payable.

5. Metered taxis may leave their defined areas of operation if:

They carry the same passengers to and from their destinations or if the taxi returns empty.

6. The vehicle must be marked in the prescribed manner.

7. The vehicle that was approved for the operations shall not be altered without the Gauteng Provincial Regulatory Entity's approval.

8. A metered taxi may be operated at a fare not determined by the meter if the fare for the particular journey is agreed before the journey begins.

9. The authority and conditions contained herein may be reviewed at any time.

NOTE: THESE CONDITIONS MUST BE DISPLAYED WITHIN THE VEHICLE AT ALL TIMES.

- GPBRCMETTSA(1205H91205H900208674)The conveyance: Metered taxi service.

National Route code:

Board route code:

Destination: To any where in the Republic of South Africa. (This must be in accordance with the application made before the Gauteng Provincial Regulatory Entity.).

Origin: The operator is allowed to start the journey from CORNER THIRD & SEVENTH AVENUE (PARKTOWN NORTH) IN JHB METRO

Description:

Time Tables: Not applicable

Service conditions imposed by the Gauteng Provincial Regulatory Entity:

1. This operating license is subject to all relevant provisions of the National Land Transport Act 05 of 2009, the National Land Transport Regulations of 2009, the Regulations of Gauteng Public Transport Regulatory Entity of 2011, National Road Traffic Act 93 of 1996, Regulations in terms of the National Road Traffic Act, 1996 and all the by-laws relevant to the local authorities where the operator operates.

2. A valid certificate of fitness (COF) must be submitted to the Gauteng Provincial Regulatory Entity., on an annual basis, that is, one year from the date of issue.

3. The distinguishing mark issued with the operating licence must be displayed on the vehicle at all times in the manner prescribed.

4. The operator is allowed to operate a public transport service by means of a motor vehicle which is designed, or lawfully adapted, in compliance with the National Road Traffic Act, (Act No. 93 of 1996), to carry fewer than 7 seated persons, including the driver, where that vehicle:

(a) is available for hire by hailing, by telephone or otherwise;

(b) may stand for hire at a rank as defined above; and

(c) is equipped with a sealed meter calibrated to the specific vehicle in use, in good working order, for the purpose of determining the fare payable.

5. Metered taxis may leave their defined areas of operation if:

They carry the same passengers to and from their destinations or if

the taxi returns empty.

6. The vehicle must be marked in the prescribed manner.

7. The vehicle that was approved for the operations shall not be altered without the Gauteng Provincial Regulatory Entity's approval.

8. A metered taxi may be operated at a fare not determined by the meter if the fare for the particular journey is agreed before the journey begins.

3) 1708 MOLELEKI SECTION, KATLEHONG,

nmbjhb416 (13 Feb 2019)

GERMISTON, 1431 5) 1 x 4 (Seating)

Gazette Number:

9. The authority and conditions contained herein may be reviewed at any time.

NOTE: THESE CONDITIONS MUST BE DISPLAYED WITHIN THE VEHICLE AT ALL TIMES.

1) AOGPGP01264942) SAGLO AUTO (PTY) LTD

6	2015/080722/07
) not available	New OL

4) not available

6)

7.1.) Proposed List of Routes

7.1.1.) Metered taxi

7.1.1.1. Area of Operation - The conveyance: Metered taxi service.

National Route code:

Board route code:

Destination: To any where in the Republic of South Africa. (This must be in accordance with the application made before the Gauteng Provincial Regulatory Entity.).

Origin: The operator is allowed to start the journey from CORNER THIRD & SEVENTH AVENUE (PARKTOWN NORTH) IN JHB METRO

Description:

Time Tables: Not applicable

Service conditions imposed by the Gauteng Provincial Regulatory Entity:

1. This operating license is subject to all relevant provisions of the National Land Transport Act 05 of 2009, the National Land Transport Regulations of 2009, the Regulations of Gauteng Public Transport Regulatory Entity of 2011, National Road Traffic Act 93 of 1996, Regulations in terms of the National Road Traffic Act, 1996 and all the by-laws relevant to the local authorities where the operator operates.

2. A valid certificate of fitness (COF) must be submitted to the Gauteng Provincial Regulatory Entity., on an annual basis,

that is, one year from the date of issue.

3. The distinguishing mark issued with the operating licence must be displayed on the vehicle at all times in the manner prescribed.

4. The operator is allowed to operate a public transport service by means of a motor vehicle which is designed, or lawfully adapted, in compliance with the National Road Traffic Act, (Act No. 93 of 1996), to carry fewer than 7 seated persons, including the driver, where that vehicle:

(a) is available for hire by hailing, by telephone or otherwise;

(b) may stand for hire at a rank as defined above; and

(c) is equipped with a sealed meter calibrated to the specific vehicle in use, in good working order, for the purpose of determining the fare payable.

5. Metered taxis may leave their defined areas of operation if:

They carry the same passengers to and from their destinations or if

the taxi returns empty.

6. The vehicle must be marked in the prescribed manner.

7. The vehicle that was approved for the operations shall not be altered without the Gauteng Provincial Regulatory Entity's approval.

8. A metered taxi may be operated at a fare not determined by the meter if the fare for the particular journey is agreed before the journey begins.

9. The authority and conditions contained herein may be reviewed at any time.

NOTE: THESE CONDITIONS MUST BE DISPLAYED WITHIN THE VEHICLE AT ALL TIMES.

- GPBRCMETTSA(1205H91205H900208674)The conveyance: Metered taxi service.

National Route code:

Board route code:

Destination: To any where in the Republic of South Africa. (This must be in accordance with the application made before the Gauteng Provincial Regulatory Entity.).

Origin: The operator is allowed to start the journey from CORNER THIRD & SEVENTH AVENUE (PARKTOWN NORTH) IN JHB METRO

Description:

Time Tables: Not applicable

Service conditions imposed by the Gauteng Provincial Regulatory Entity:

1. This operating license is subject to all relevant provisions of the National Land Transport Act 05 of 2009, the National Land Transport Regulations of 2009, the Regulations of Gauteng Public Transport Regulatory Entity of 2011, National Road Traffic Act 93 of 1996, Regulations in terms of the National Road Traffic Act, 1996 and all the by-laws relevant to the local authorities where the operator operates.

2. A valid certificate of fitness (COF) must be submitted to the Gauteng Provincial Regulatory Entity., on an annual basis, that is, one year from the date of issue.

3. The distinguishing mark issued with the operating licence must be displayed on the vehicle at all times in the manner prescribed.

⁴. The operator is allowed to operate a public transport service by means of a motor vehicle which is designed, or lawfully adapted, in compliance with the National Road Traffic Act, (Act No. 93 of 1996), to carry fewer than 7 seated persons, including the driver, where that vehicle:

(a) is available for hire by hailing, by telephone or otherwise;

(b) may stand for hire at a rank as defined above; and

(c) is equipped with a sealed meter calibrated to the specific vehicle in use, in good working order, for the purpose of determining the fare payable.

5. Metered taxis may leave their defined areas of operation if:

They carry the same passengers to and from their destinations or if

the taxi returns empty.

6. The vehicle must be marked in the prescribed manner.

7. The vehicle that was approved for the operations shall not be altered without the Gauteng Provincial Regulatory Entity's approval.

8. A metered taxi may be operated at a fare not determined by the meter if the fare for the particular journey is agreed before the journey begins.

3) 1708 MOLELEKI SECTION, KATLEHONG,

nmbjhb416 (13 Feb 2019)

GERMISTON, 1431

5) 1 x 4 (Seating)

Gazette Number:

9. The authority and conditions contained herein may be reviewed at any time.

NOTE: THESE CONDITIONS MUST BE DISPLAYED WITHIN THE VEHICLE AT ALL TIMES.

1) AOGPGP01264942) SAGLO AUTO (PTY) LTD

7 2015/080722/07 4) not available New OL

6)

7.1.) Proposed List of Routes

7.1.1.) Metered taxi

7.1.1.1. Area of Operation - The conveyance: Metered taxi service. National Route code: Board route code:

Destination: To any where in the Republic of South Africa. (This must be in accordance with the application made before the Gauteng Provincial Regulatory Entity.).

Origin: The operator is allowed to start the journey from CORNER THIRD & SEVENTH AVENUE (PARKTOWN NORTH) IN JHB METRO

Description:

Time Tables: Not applicable

Service conditions imposed by the Gauteng Provincial Regulatory Entity:

1. This operating license is subject to all relevant provisions of the National Land Transport Act 05 of 2009, the National Land Transport Regulations of 2009, the Regulations of Gauteng Public Transport Regulatory Entity of 2011, National Road Traffic Act 93 of 1996, Regulations in terms of the National Road Traffic Act, 1996 and all the by-laws relevant to the local authorities where the operator operates.

2. A valid certificate of fitness (COF) must be submitted to the Gauteng Provincial Regulatory Entity., on an annual basis, that is, one year from the date of issue.

3. The distinguishing mark issued with the operating licence must be displayed on the vehicle at all times in the manner prescribed.

4. The operator is allowed to operate a public transport service by means of a motor vehicle which is designed, or lawfully adapted, in compliance with the National Road Traffic Act, (Act No. 93 of 1996), to carry fewer than 7 seated persons, including the driver, where that vehicle:

(a) is available for hire by hailing, by telephone or otherwise;

(b) may stand for hire at a rank as defined above; and

(c) is equipped with a sealed meter calibrated to the specific vehicle in use, in good working order, for the purpose of determining the fare payable.

5. Metered taxis may leave their defined areas of operation if:

They carry the same passengers to and from their destinations or if

the taxi returns empty.

6. The vehicle must be marked in the prescribed manner.

7. The vehicle that was approved for the operations shall not be altered without the Gauteng Provincial Regulatory Entity's approval.

8. A metered taxi may be operated at a fare not determined by the meter if the fare for the particular journey is agreed before the journey begins.

9. The authority and conditions contained herein may be reviewed at any time.

NOTE: THESÉ CONDITIONS MUST BE DISPLAYED WITHIN THE VEHICLE AT ALL TIMES.

- GPBRCMETTSA(1205H91205H900208674)The conveyance: Metered taxi service.

National Route code:

Board route code:

Destination: To any where in the Republic of South Africa. (This must be in accordance with the application made before the Gauteng Provincial Regulatory Entity.).

Origin: The operator is allowed to start the journey from CORNER THIRD & SEVENTH AVENUE (PARKTOWN NORTH) IN JHB METRO

Description:

Time Tables: Not applicable

Service conditions imposed by the Gauteng Provincial Regulatory Entity:

1. This operating license is subject to all relevant provisions of the National Land Transport Act 05 of 2009, the National Land Transport Regulations of 2009, the Regulations of Gauteng Public Transport Regulatory Entity of 2011, National Road Traffic Act 93 of 1996, Regulations in terms of the National Road Traffic Act, 1996 and all the by-laws relevant to the local authorities where the operator operates.

2. A valid certificate of fitness (COF) must be submitted to the Gauteng Provincial Regulatory Entity., on an annual basis, that is, one year from the date of issue.

3. The distinguishing mark issued with the operating licence must be displayed on the vehicle at all times in the manner prescribed.

4. The operator is allowed to operate a public transport service by means of a motor vehicle which is designed, or lawfully adapted, in compliance with the National Road Traffic Act, (Act No. 93 of 1996), to carry fewer than 7 seated persons, including the driver, where that vehicle:

(a) is available for hire by hailing, by telephone or otherwise;

(b) may stand for hire at a rank as defined above; and

(c) is equipped with a sealed meter calibrated to the specific vehicle in use, in good working order, for the purpose of determining the fare payable.

5. Metered taxis may leave their defined areas of operation if:

They carry the same passengers to and from their destinations or if

the taxi returns empty.

6. The vehicle must be marked in the prescribed manner.

7. The vehicle that was approved for the operations shall not be altered without the Gauteng Provincial Regulatory Entity's approval.

8. A metered taxi may be operated at a fare not determined by the meter if the fare for the particular journey is agreed before the journey begins.

9. The authority and conditions contained herein may be reviewed at any time.

NOTE: THESE CONDITIONS MUST BE DISPLAYED WITHIN THE VEHICLE AT ALL TIMES.

3) 5141 MBONANI STREET, VOSLOORUS,

nmbjhb416 (13 Feb 2019)

VOSLOORUS, 1475

5) 1 x 4 (Seating) Gazette Number:

1) AOGPGP01264952) ITUMELENG BENECTOR APHANE 7 8807010504082

4) not available New OL

6)

7.1.) Proposed List of Routes

7.1.1.) Metered taxi

7.1.1.1. Area of Operation - The conveyance: Metered taxi service.

- National Route code:
- Board route code:

Destination: To any where in the Republic of South Africa. (This must be in accordance with the application made before the Gauteng Provincial Regulatory Entity.).

Origin: The operator is allowed to start the journey from cnr Hay & Tramway Street (Turffontein) in Johannesburg metro Description:

Time Tables: Not applicable

Service conditions imposed by the Gauteng Provincial Regulatory Entity:

1. This operating license is subject to all relevant provisions of the National Land Transport Act 05 of 2009, the National Land Transport Regulations of 2009, the Regulations of Gauteng Public Transport Regulatory Entity of 2011, National Road Traffic Act 93 of 1996, Regulations in terms of the National Road Traffic Act, 1996 and all the by-laws relevant to the local authorities where the operator operates.

2.A valid certificate of fitness (COF) must be submitted to the Gauteng Provincial Regulatory Entity., on an annual basis, that is, one year from the date of issue.

3. The distinguishing mark issued with the operating licence must be displayed on the vehicle at all times in the manner prescribed.

4. The operator is allowed to operate a public transport service by means of a motor vehicle which is designed, or lawfully adapted, in compliance with the National Road Traffic Act, (Act No. 93 of 1996), to carry fewer than 7 seated persons, including the driver, where that vehicle:

(a) is available for hire by hailing, by telephone or otherwise;

(b) may stand for hire at a rank as defined above; and

(c) is equipped with a sealed meter calibrated to the specific vehicle in use, in good working order, for the purpose of determining the fare payable.

5.Metered taxis may leave their defined areas of operation if:

They carry the same passengers to and from their destinations or if

the taxi returns empty.

6.The vehicle must be marked in the prescribed manner.

7. The vehicle that was approved for the operations shall not be altered without the Gauteng Provincial Regulatory Entity's approval.

8. A metered taxi may be operated at a fare not determined by the meter if the fare for the particular journey is agreed before the journey begins.

9The authority and conditions contained herein may be reviewed at any time.

NOTE: THESE CONDITIONS MUST BE DISPLAYED WITHIN THE VEHICLE AT ALL TIMES.

- GPBRCMETHTS(1205AG1205AG00239938)The conveyance: Metered taxi service.

- National Route code:
- Board route code:

Destination: To any where in the Republic of South Africa. (This must be in accordance with the application made before the Gauteng Provincial Regulatory Entity.).

Origin: The operator is allowed to start the journey from cnr Hay & Tramway Street (Turffontein) in Johannesburg metro Description:

Time Tables: Not applicable

Service conditions imposed by the Gauteng Provincial Regulatory Entity:

1. This operating license is subject to all relevant provisions of the National Land Transport Act 05 of 2009, the National Land Transport Regulations of 2009, the Regulations of Gauteng Public Transport Regulatory Entity of 2011, National Road Traffic Act 93 of 1996, Regulations in terms of the National Road Traffic Act, 1996 and all the by-laws relevant to the local authorities where the operator operates.

2.A valid certificate of fitness (COF) must be submitted to the Gauteng Provincial Regulatory Entity., on an annual basis, that is, one year from the date of issue.

3. The distinguishing mark issued with the operating licence must be displayed on the vehicle at all times in the manner prescribed.

⁴. The operator is allowed to operate a public transport service by means of a motor vehicle which is designed, or lawfully adapted, in compliance with the National Road Traffic Act, (Act No. 93 of 1996), to carry fewer than 7 seated persons, including the driver, where that vehicle:

(a) is available for hire by hailing, by telephone or otherwise;

(b) may stand for hire at a rank as defined above; and

(c) is equipped with a sealed meter calibrated to the specific vehicle in use, in good working order, for the purpose of determining the fare payable.

5.Metered taxis may leave their defined areas of operation if:

6)

They carry the same passengers to and from their destinations or if the taxi returns empty. 6. The vehicle must be marked in the prescribed manner. 7. The vehicle that was approved for the operations shall not be altered without the Gauteng Provincial Regulatory Entity's approval. 8.A metered taxi may be operated at a fare not determined by the meter if the fare for the particular journey is agreed before the journey begins. 9The authority and conditions contained herein may be reviewed at any time. NOTE: THESE CONDITIONS MUST BE DISPLAYED WITHIN THE VEHICLE AT ALL TIMES. 1) AOGPGP01264952) NOKUTHULA PATRICIA MAPHUMULO3) 966 MASOKA STREET, JABULANI LOCATION, 9 7907071097082 SOWETO, 1868 5) 1 x 4 (Seating) 4) not available New OL Gazette Number: nmbjhb416 (13 Feb 2019) 7.1.) Proposed List of Routes 7.1.1.) Metered taxi 7.1.1.1. Area of Operation - The conveyance: Metered taxi service. National Route code: Board route code: Destination: To any where in the Republic of South Africa. (This must be in accordance with the application made before the Gauteng Provincial Regulatory Entity.). Origin: The operator is allowed to start the journey from cnr Hay & Tramway Street (Turffontein) in Johannesburg metro Description: Time Tables: Not applicable Service conditions imposed by the Gauteng Provincial Regulatory Entity: 1 This operating license is subject to all relevant provisions of the National Land Transport Act 05 of 2009, the National Land Transport Regulations of 2009, the Regulations of Gauteng Public Transport Regulatory Entity of 2011, National Road Traffic Act 93 of 1996, Regulations in terms of the National Road Traffic Act, 1996 and all the by-laws relevant to the local authorities where the operator operates. 2.A valid certificate of fitness (COF) must be submitted to the Gauteng Provincial Regulatory Entity., on an annual basis, that is, one year from the date of issue. 3. The distinguishing mark issued with the operating licence must be displayed on the vehicle at all times in the manner prescribed. 4. The operator is allowed to operate a public transport service by means of a motor vehicle which is designed, or lawfully adapted, in compliance with the National Road Traffic Act, (Act No. 93 of 1996), to carry fewer than 7 seated persons, including the driver, where that vehicle: (a) is available for hire by hailing, by telephone or otherwise; (b) may stand for hire at a rank as defined above; and (c) is equipped with a sealed meter calibrated to the specific vehicle in use, in good working order, for the purpose of determining the fare payable. 5.Metered taxis may leave their defined areas of operation if: They carry the same passengers to and from their destinations or if the taxi returns empty. 6. The vehicle must be marked in the prescribed manner. 7. The vehicle that was approved for the operations shall not be altered without the Gauteng Provincial Regulatory Entity's approval. 8.A metered taxi may be operated at a fare not determined by the meter if the fare for the particular journey is agreed before the journey begins. 9The authority and conditions contained herein may be reviewed at any time. NOTE: THESE CONDITIONS MUST BE DISPLAYED WITHIN THE VEHICLE AT ALL TIMES. - GPBRCMETHTS(1205AG1205AG00239938)The conveyance: Metered taxi service. National Route code: Board route code: Destination: To any where in the Republic of South Africa. (This must be in accordance with the application made before the Gauteng Provincial Regulatory Entity.). Origin: The operator is allowed to start the journey from cnr Hay & Tramway Street (Turffontein) in Johannesburg metro Description: Time Tables: Not applicable Service conditions imposed by the Gauteng Provincial Regulatory Entity: 1. This operating license is subject to all relevant provisions of the National Land Transport Act 05 of 2009, the National Land Transport Regulations of 2009, the Regulations of Gauteng Public Transport Regulatory Entity of 2011, National Road Traffic Act 93 of 1996, Regulations in terms of the National Road Traffic Act, 1996 and all the by-laws relevant to the local authorities where the operator operates. 2.A valid certificate of fitness (COF) must be submitted to the Gauteng Provincial Regulatory Entity., on an annual basis, that is, one year from the date of issue. 3. The distinguishing mark issued with the operating licence must be displayed on the vehicle at all times in the manner 38

prescribed.

4. The operator is allowed to operate a public transport service by means of a motor vehicle which is designed, or lawfully adapted, in compliance with the National Road Traffic Act, (Act No. 93 of 1996), to carry fewer than 7 seated persons, including the driver, where that vehicle: (a) is available for hire by hailing, by telephone or otherwise; (b) may stand for hire at a rank as defined above; and (c) is equipped with a sealed meter calibrated to the specific vehicle in use, in good working order, for the purpose of determining the fare payable. 5.Metered taxis may leave their defined areas of operation if: They carry the same passengers to and from their destinations or if the taxi returns empty. 6. The vehicle must be marked in the prescribed manner. 7. The vehicle that was approved for the operations shall not be altered without the Gauteng Provincial Regulatory Entity's approval. 8.A metered taxi may be operated at a fare not determined by the meter if the fare for the particular journey is agreed before the journey begins. 9The authority and conditions contained herein may be reviewed at any time. NOTE: THESE CONDITIONS MUST BE DISPLAYED WITHIN THE VEHICLE AT ALL TIMES. 1) AOGPGP01264962) DUMISANI HAMILTON NGCAMU 3) 11737 ROLONG STREET, DAVEYTON, DAVEYTON, 6712075620082 1520 5) 1 x 4 (Seating) 4) not available New OI nmbjhb416 (13 Feb 2019) 6) Gazette Number: 7.1.) Proposed List of Routes 7.1.1.) Metered taxi 7.1.1.1. Area of Operation - The conveyance: Metered taxi service. National Route code: Board route code: Destination: To any where in the Republic of South Africa. (This must be in accordance with the application made before the Gauteng Provincial Regulatory Entity.). Origin: The operator is allowed to start the journey from cnr Hay & Tramway Street (Turffontein) in Johannesburg metro Description: Time Tables: Not applicable Service conditions imposed by the Gauteng Provincial Regulatory Entity: 1. This operating license is subject to all relevant provisions of the National Land Transport Act 05 of 2009, the National Land Transport Regulations of 2009, the Regulations of Gauteng Public Transport Regulatory Entity of 2011, National Road Traffic Act 93 of 1996, Regulations in terms of the National Road Traffic Act, 1996 and all the by-laws relevant to the local authorities where the operator operates. 2.A valid certificate of fitness (COF) must be submitted to the Gauteng Provincial Regulatory Entity., on an annual basis, that is, one year from the date of issue. 3. The distinguishing mark issued with the operating licence must be displayed on the vehicle at all times in the manner prescribed. 4. The operator is allowed to operate a public transport service by means of a motor vehicle which is designed, or lawfully adapted, in compliance with the National Road Traffic Act, (Act No. 93 of 1996), to carry fewer than 7 seated persons, including the driver, where that vehicle: (a) is available for hire by hailing, by telephone or otherwise; (b) may stand for hire at a rank as defined above; and (c) is equipped with a sealed meter calibrated to the specific vehicle in use, in good working order, for the purpose of determining the fare payable. 5. Metered taxis may leave their defined areas of operation if: They carry the same passengers to and from their destinations or if the taxi returns empty. 6.The vehicle must be marked in the prescribed manner. 7. The vehicle that was approved for the operations shall not be altered without the Gauteng Provincial Regulatory Entity's approval. 8. A metered taxi may be operated at a fare not determined by the meter if the fare for the particular journey is agreed before the journey begins. 9The authority and conditions contained herein may be reviewed at any time. NOTE: THESE CONDITIONS MUST BE DISPLAYED WITHIN THE VEHICLE AT ALL TIMES. - GPBRCMETHTS(1205AG1205AG00239938)The conveyance: Metered taxi service. National Route code: Board route code: Destination: To any where in the Republic of South Africa. (This must be in accordance with the application made before the Gauteng Provincial Regulatory Entity.). Origin: The operator is allowed to start the journey from cnr Hay & Tramway Street (Turffontein) in Johannesburg metro Description:

Time Tables: Not applicable

Service conditions imposed by the Gauteng Provincial Regulatory Entity:

1. This operating license is subject to all relevant provisions of the National Land Transport Act 05 of 2009, the National Land Transport Regulations of 2009, the Regulations of Gauteng Public Transport Regulatory Entity of 2011, National Road Traffic Act 93 of 1996, Regulations in terms of the National Road Traffic Act, 1996 and all the by-laws relevant to the local authorities where the operator operates.

2.A valid certificate of fitness (COF) must be submitted to the Gauteng Provincial Regulatory Entity., on an annual basis, that is, one year from the date of issue.

3. The distinguishing mark issued with the operating licence must be displayed on the vehicle at all times in the manner prescribed.

4. The operator is allowed to operate a public transport service by means of a motor vehicle which is designed, or lawfully adapted, in compliance with the National Road Traffic Act, (Act No. 93 of 1996), to carry fewer than 7 seated persons, including the driver, where that vehicle:

(a) is available for hire by hailing, by telephone or otherwise;

(b) may stand for hire at a rank as defined above; and

(c) is equipped with a sealed meter calibrated to the specific vehicle in use, in good working order, for the purpose of determining the fare payable.

5.Metered taxis may leave their defined areas of operation if:

They carry the same passengers to and from their destinations or if

the taxi returns empty.

6. The vehicle must be marked in the prescribed manner.

7. The vehicle that was approved for the operations shall not be altered without the Gauteng Provincial Regulatory Entity's approval.

5) 1 x 4 (Seating) Gazette Number:

3) 2513 COSMO CITY, EXTENTION 2, KYA SAND, 2169

nmbjhb416 (13 Feb 2019)

8.A metered taxi may be operated at a fare not determined by the meter if the fare for the particular journey is agreed before the journey begins.

9The authority and conditions contained herein may be reviewed at any time.

NOTE: THESE CONDITIONS MUST BE DISPLAYED WITHIN THE VEHICLE AT ALL TIMES.

1) AOGPGP01264962) ALFRED NKOSI 7001046918083

8 4) not available New OL

6)

7.1.) Proposed List of Routes

7.1.1.) Metered taxi

7.1.1.1. Area of Operation - The conveyance: Metered taxi service.

National Route code:

Board route code:

Destination: To any where in the Republic of South Africa. (This must be in accordance with the application made before the Gauteng Provincial Regulatory Entity.).

Origin: The operator is allowed to start the journey from CORNER RISSIK & COMMISSIONER STREET (CBD) in Jhb Metro

Description:

Time Tables: Not applicable

Service conditions imposed by the Gauteng Provincial Regulatory Entity:

1. This operating license is subject to all relevant provisions of the National Land Transport Act 05 of 2009, the National Land Transport Regulations of 2009, the Regulations of Gauteng Public Transport Regulatory Entity of 2011, National Road Traffic Act 93 of 1996, Regulations in terms of the National Road Traffic Act, 1996 and all the by-laws relevant to the local authorities where the operator operates.

2. A valid certificate of fitness (COF) must be submitted to the Gauteng Provincial Regulatory Entity., on an annual basis, that is, one year from the date of issue.

3. The distinguishing mark issued with the operating licence must be displayed on the vehicle at all times in the manner prescribed.

4. The operator is allowed to operate a public transport service by means of a motor vehicle which is designed, or lawfully adapted, in compliance with the National Road Traffic Act, (Act No. 93 of 1996), to carry fewer than 7 seated persons, including the driver, where that vehicle:

(a) is available for hire by hailing, by telephone or otherwise;

(b) may stand for hire at a rank as defined above; and

(c) is equipped with a sealed meter calibrated to the specific vehicle in use, in good working order, for the purpose of determining the fare payable.

5. Metered taxis may leave their defined areas of operation if:

They carry the same passengers to and from their destinations or if

the taxi returns empty.

6. The vehicle must be marked in the prescribed manner.

7. The vehicle that was approved for the operations shall not be altered without the Gauteng Provincial Regulatory Entity's approval.

A metered taxi may be operated at a fare not determined by the 8. meter if the fare for the particular journey is agreed

before the journey begins.

9. The authority and conditions contained herein may be reviewed at any time.

NOTE: THESE CONDITIONS MUST BE DISPLAYED WITHIN THE VEHICLE AT ALL TIMES.

- GPBRCMETRC(135ZKG135ZKG00207938)The conveyance: Metered taxi service.

National Route code:

Board route code:

Destination: To any where in the Republic of South Africa. (This must be in accordance with the application made before the Gauteng Provincial Regulatory Entity.).

Origin: The operator is allowed to start the journey from CORNER RISSIK & COMMISSIONER STREET (CBD) in Jhb Metro

Description:

Time Tables: Not applicable

Service conditions imposed by the Gauteng Provincial Regulatory Entity:

1. This operating license is subject to all relevant provisions of the National Land Transport Act 05 of 2009, the National Land Transport Regulations of 2009, the Regulations of Gauteng Public Transport Regulatory Entity of 2011, National Road Traffic Act 93 of 1996, Regulations in terms of the National Road Traffic Act, 1996 and all the by-laws relevant to the local authorities where the operator operates.

2. A valid certificate of fitness (COF) must be submitted to the Gauteng Provincial Regulatory Entity., on an annual basis, that is, one year from the date of issue.

3. The distinguishing mark issued with the operating licence must be displayed on the vehicle at all times in the manner prescribed.

4. The operator is allowed to operate a public transport service by means of a motor vehicle which is designed, or lawfully adapted, in compliance with the National Road Traffic Act, (Act No. 93 of 1996), to carry fewer than 7 seated persons, including the driver, where that vehicle:

(a) is available for hire by hailing, by telephone or otherwise;

(b) may stand for hire at a rank as defined above; and

(c) is equipped with a sealed meter calibrated to the specific vehicle in use, in good working order, for the purpose of determining the fare payable.

5. Metered taxis may leave their defined areas of operation if:

They carry the same passengers to and from their destinations or if

the taxi returns empty.

6. The vehicle must be marked in the prescribed manner.

7. The vehicle that was approved for the operations shall not be altered without the Gauteng Provincial Regulatory Entity's approval.

A metered taxi may be operated at a fare not determined by the 8. meter if the fare for the particular journey is agreed before the journey begins.

3) EXT 11 211 MZIMHLOPHE, MEADOWLANDS EXT 1,

nmbjhb416 (13 Feb 2019)

MEADOWLANDS, 1852

5) 1 x 4 (Seating) Gazette Number:

9. The authority and conditions contained herein may be reviewed at any time.

NOTE: THESÉ CONDITIONS MUST BE DISPLAYED WITHIN THE VEHICLE AT ALL TIMES.

1) AOGPGP01264992) NDLWEMBI JAMES ZUMA 1 7608085787086

4) not available New OL

6)

7.1.) Proposed List of Routes

7.1.1.) Metered taxi

7.1.1.1. Area of Operation - From 14 TMI Residence Joubert Street Parktown Johannesburg -GPBRCMETZUMANW(GPGPBRCMETZUM0285175)From 14 TMI Residence Joubert Street Parktown Johannesburg

- 7.1.1.2. Area of Operation From 375 block 3 Wolhutter street jeppes hostel, Johannesburg Metro within the borders of RSA GPBRCMETZUMAXN(GPGPBRCMETZUM0290578)From 375 block 3 Wolhutter street jeppes hostel, Johannesburg Metro within the borders of RSA
- 7.1.1.3. Area of Operation FROM ROOM 34 BLOCK 4 WOLHUTER STREET JEPPE HOSTEL JEPPESTOWN IN JOHANNESBURG METRO TO POINTS WITHIN THE BORDERS OF SOUTH AFRICA. -GPBRCMETZUMANS(GPGPBRCMETZUM0296251)FROM ROOM 34 BLOCK 4 WOLHUTER STREET JEPPE HOSTEL JEPPESTOWN IN JOHANNESBURG METRO TO POINTS WITHIN THE BORDERS OF SOUTH AFRICA.

7.1.1.4. Area of Operation - FROM 211D MALEVU STREET, ZONE 11, MEADOWLANDS, SOWETO, 1852 TO POINTS WITHIN THE BOUNDARIES OF RSA - GPBRCMETZUMA(GPGPBRCMETZUM0306979)FROM 211D MALEVU STREET, ZONE 11, MEADOWLANDS, SOWETO, 1852 TO POINTS WITHIN THE BOUNDARIES OF RSA

1) AOGPGP012650 7	22) MPHO MAWELA 9112245859081	3) 5329 MATCH STREET, EXT 7, ALEXANDRA, 2091
4) not available	New OL	5) 1 x 4 (Seating)
		4

Gazette Number: nmbjhb416 (13 Feb 2019)

7.1.) Proposed List of Routes

7.1.1.) Metered taxi

7.1.1.1. Area of Operation - The conveyance: Metered taxi service.

National Route code:

Board route code:

Destination: To any where in the Republic of South Africa. (This must be in accordance with the application made before the Gauteng Provincial Regulatory Entity.).

Origin: The operator is allowed to start the journey from CORNER THIRD & SEVENTH AVENUE (PARKTOWN NORTH) IN JHB METRO

Description:

Time Tables: Not applicable

Service conditions imposed by the Gauteng Provincial Regulatory Entity:

1. This operating license is subject to all relevant provisions of the National Land Transport Act 05 of 2009, the National Land Transport Regulations of 2009, the Regulations of Gauteng Public Transport Regulatory Entity of 2011, National Road Traffic Act 93 of 1996, Regulations in terms of the National Road Traffic Act, 1996 and all the by-laws relevant to the local authorities where the operator operates.

2. A valid certificate of fitness (COF) must be submitted to the Gauteng Provincial Regulatory Entity., on an annual basis, that is, one year from the date of issue.

3. The distinguishing mark issued with the operating licence must be displayed on the vehicle at all times in the manner prescribed.

4. The operator is allowed to operate a public transport service by means of a motor vehicle which is designed, or lawfully adapted, in compliance with the National Road Traffic Act, (Act No. 93 of 1996), to carry fewer than 7 seated persons, including the driver, where that vehicle:

(a) is available for hire by hailing, by telephone or otherwise;

(b) may stand for hire at a rank as defined above; and

(c) is equipped with a sealed meter calibrated to the specific vehicle in use, in good working order, for the purpose of determining the fare payable.

5. Metered taxis may leave their defined areas of operation if:

They carry the same passengers to and from their destinations or if

the taxi returns empty.

6. The vehicle must be marked in the prescribed manner.

7. The vehicle that was approved for the operations shall not be altered without the Gauteng Provincial Regulatory Entity's approval.

8. A metered taxi may be operated at a fare not determined by the meter if the fare for the particular journey is agreed before the journey begins.

9. The authority and conditions contained herein may be reviewed at any time.

NOTE: THESE CONDITIONS MUST BE DISPLAYED WITHIN THE VEHICLE AT ALL TIMES.

- GPBRCMETTSA(1205H91205H900208674)The conveyance: Metered taxi service.

National Route code:

Board route code:

Destination: To any where in the Republic of South Africa. (This must be in accordance with the application made before the Gauteng Provincial Regulatory Entity.).

Origin: The operator is allowed to start the journey from CORNER THIRD & SEVENTH AVENUE (PARKTOWN NORTH) IN JHB METRO

Description:

Time Tables: Not applicable

Service conditions imposed by the Gauteng Provincial Regulatory Entity:

1. This operating license is subject to all relevant provisions of the National Land Transport Act 05 of 2009, the National Land Transport Regulations of 2009, the Regulations of Gauteng Public Transport Regulatory Entity of 2011, National Road Traffic Act 93 of 1996, Regulations in terms of the National Road Traffic Act, 1996 and all the by-laws relevant to the local authorities where the operator operates.

2. A valid certificate of fitness (COF) must be submitted to the Gauteng Provincial Regulatory Entity., on an annual basis, that is, one year from the date of issue.

3. The distinguishing mark issued with the operating licence must be displayed on the vehicle at all times in the manner prescribed.

⁴. The operator is allowed to operate a public transport service by means of a motor vehicle which is designed, or lawfully adapted, in compliance with the National Road Traffic Act, (Act No. 93 of 1996), to carry fewer than 7 seated persons, including the driver, where that vehicle:

(a) is available for hire by hailing, by telephone or otherwise;

(b) may stand for hire at a rank as defined above; and

(c) is equipped with a sealed meter calibrated to the specific vehicle in use, in good working order, for the purpose of determining the fare payable.

5. Metered taxis may leave their defined areas of operation if:

They carry the same passengers to and from their destinations or if

the taxi returns empty.

6. The vehicle must be marked in the prescribed manner.

6)

7. The vehicle that was approved for the operations shall not be altered without the Gauteng Provincial Regulatory Entity's approval. 8. A metered taxi may be operated at a fare not determined by the meter if the fare for the particular journey is agreed before the journey begins. The authority and conditions contained herein may be reviewed at any time. NOTE: THESE CONDITIONS MUST BE DISPLAYED WITHIN THE VEHICLE AT ALL TIMES. 1) AOGPGP01265022) PHILLEMON MALEKGWATHANA 3) 150-6TH AVENUE, ALEXANDRA, JOHANNESBURG, 8 MOTHAPO 8702115670088 2090 4) not available 5) 1 x 4 (Seating) New OL 6) Gazette Number: nmbjhb416 (13 Feb 2019) 7.1.) Proposed List of Routes 7.1.1.) Metered taxi 7.1.1.1. Area of Operation - FROM 5712 DIEPSLOOT EXT 7 IN JOHANNESBURG METRO TO POINTS WITHIN THE BORDERS OF SOUTH. - GPBRCMETMOTHAPOPM(GPGPBRCMETMOT0306997)FROM 5712 DIEPSLOOT EXT 7 IN JOHANNESBURG METRO TO POINTS WITHIN THE BORDERS OF SOUTH. 1) AOGPGP01265102) LEONARD GUMBU 7606067948080 3) 106 NEW RIDGE HEIGHTS CNR, BANKET AND 3 YETTA STREET, BEREA JHB, 2199 5) 1 x 4 (Seating) 4) not available New OL 6) Gazette Number: nmbjhb416 (13 Feb 2019) 7.1.) Proposed List of Routes 7.1.1.) Metered taxi 7.1.1.1. Area of Operation - FROM 106 New ridge heights cnr Banket and yetta street(JHB Metro)to points within the border of RSA. - GPBRCMETGUMBUL(GPGPBRCMETGUM0307042)FROM 106 New ridge heights cnr Banket and yetta street(JHB Metro)to points within the border of RSA. 1) AOGPGP01265122) NATIONAL VERSATILE TRAINING 3) 36 ERDMANN ROAD, ROSEACRES, JHB, 2197 INSTITUTE (PTY) LTD 2013/099347/07 1 4) not available New OL 5) 1 x 4 (Seating) nmbjhb416 (13 Feb 2019) 6) Gazette Number: 7.1.) Proposed List of Routes 7.1.1.) Metered taxi 7.1.1.1. Area of Operation - From 36 Erdman road Roseacre extention 7(JHB METRO)to points within the borders of RSA. -GPBRCMETNATIONALVTI(GPGPBRCMETNAT0307045)From 36 Erdman road Roseacre extention 7(JHB METRO)to points within the borders of RSA. 1) AOGPGP01265172) SAKHUMZI KHANYILE NGCEKE 3) P.O BOX 6383, HALFWAY HOUSE, HALFWAY 2 9201035505085 HOUSE, 1685 5) 1 x 4 (Seating) 4) not available New OL nmbjhb416 (13 Feb 2019) 6) Gazette Number: 7.1.) Proposed List of Routes 7.1.1.) Metered taxi 7.1.1.1. Area of Operation - FROM 5062 TIGERFISH STREET ALLANDALE IN JOHANNESBURG METRO TO POINTS WITHIN THE BORDES OF SOUTH AFRICA. - GPBRCMETNGCEKESK (GPGPBRCMETNGC0307124) FROM 5062 TIGERFISH STREET ALLANDALE IN JOHANNESBURG METRO TO POINTS WITHIN THE BORDES OF SOUTH AFRICA. 1) AOGPGP01265182) JONGILE MONROE MPOFU 3) 47 QUATAR STREET, EXTENTION 10, COSMO CITY, 8408285978083 2188 1 4) not available New OL 5) 1 x 4 (Seating) 6) nmbjhb416 (13 Feb 2019) Gazette Number:

7.1.) Proposed List of Routes

7.1.1.) Metered taxi

7.1.1.1. Area of Operation - The conveyance: Metered taxi service.

National Route code:

Board route code:

Destination: To any where in the Republic of South Africa. (This must be in accordance with the application made before the Gauteng Provincial Regulatory Entity.).

Origin: The operator is allowed to start the journey from CORNER THIRD & SEVENTH AVENUE (PARKTOWN NORTH) IN JHB METRO

Description:

Time Tables: Not applicable

Service conditions imposed by the Gauteng Provincial Regulatory Entity:

1. This operating license is subject to all relevant provisions of the National Land Transport Act 05 of 2009, the National Land Transport Regulations of 2009, the Regulations of Gauteng Public Transport Regulatory Entity of 2011, National Road Traffic Act 93 of 1996, Regulations in terms of the National Road Traffic Act, 1996 and all the by-laws relevant to the local authorities where the operator operates.

2. A valid certificate of fitness (COF) must be submitted to the Gauteng Provincial Regulatory Entity., on an annual basis, that is, one year from the date of issue.

3. The distinguishing mark issued with the operating licence must be displayed on the vehicle at all times in the manner prescribed.

4. The operator is allowed to operate a public transport service by means of a motor vehicle which is designed, or lawfully adapted, in compliance with the National Road Traffic Act, (Act No. 93 of 1996), to carry fewer than 7 seated persons, including the driver, where that vehicle:

(a) is available for hire by hailing, by telephone or otherwise;

(b) may stand for hire at a rank as defined above; and

(c) is equipped with a sealed meter calibrated to the specific vehicle in use, in good working order, for the purpose of determining the fare payable.

5. Metered taxis may leave their defined areas of operation if:

They carry the same passengers to and from their destinations or if

the taxi returns empty.

6. The vehicle must be marked in the prescribed manner.

7. The vehicle that was approved for the operations shall not be altered without the Gauteng Provincial Regulatory Entity's approval.

8. A metered taxi may be operated at a fare not determined by the meter if the fare for the particular journey is agreed before the journey begins.

9. The authority and conditions contained herein may be reviewed at any time.

NOTE: THESE CONDITIONS MUST BE DISPLAYED WITHIN THE VEHICLE AT ALL TIMES.

- GPBRCMETTSA(1205H91205H900208674)The conveyance: Metered taxi service.

National Route code:

Board route code:

Destination: To any where in the Republic of South Africa. (This must be in accordance with the application made before the Gauteng Provincial Regulatory Entity.).

Origin: The operator is allowed to start the journey from CORNER THIRD & SEVENTH AVENUE (PARKTOWN NORTH) IN JHB METRO

Description:

Time Tables: Not applicable

Service conditions imposed by the Gauteng Provincial Regulatory Entity:

1. This operating license is subject to all relevant provisions of the National Land Transport Act 05 of 2009, the National Land Transport Regulations of 2009, the Regulations of Gauteng Public Transport Regulatory Entity of 2011, National Road Traffic Act 93 of 1996, Regulations in terms of the National Road Traffic Act, 1996 and all the by-laws relevant to the local authorities where the operator operates.

2. A valid certificate of fitness (COF) must be submitted to the Gauteng Provincial Regulatory Entity., on an annual basis, that is, one year from the date of issue.

3. The distinguishing mark issued with the operating licence must be displayed on the vehicle at all times in the manner prescribed.

4. The operator is allowed to operate a public transport service by means of a motor vehicle which is designed, or lawfully adapted, in compliance with the National Road Traffic Act, (Act No. 93 of 1996), to carry fewer than 7 seated persons, including the driver, where that vehicle:

(a) is available for hire by hailing, by telephone or otherwise;

(b) may stand for hire at a rank as defined above; and

(c) is equipped with a sealed meter calibrated to the specific vehicle in use, in good working order, for the purpose of determining the fare payable.

5. Metered taxis may leave their defined areas of operation if:

They carry the same passengers to and from their destinations or if

the taxi returns empty.

6. The vehicle must be marked in the prescribed manner.

7. The vehicle that was approved for the operations shall not be altered without the Gauteng Provincial Regulatory

Entity's approval.

- 8. A metered taxi may be operated at a fare not determined by the meter if the fare for the particular journey is agreed before the journey begins.
- 9. The authority and conditions contained herein may be reviewed at any time. NOTE: THESE CONDITIONS MUST BE DISPLAYED WITHIN THE VEHICLE AT ALL TIMES.

 AOGPGP01265 4 not available 	5182) TENDER CARE AND TRAVELLIN CULTURE CC 2007/022860/23 New OL	IG 3) 908 REIGER AV JOHANNESBUI 5) 1 x 4 (Seating)		
6)		Gazette Number:	nmbjhb416 (13 Feb 2019)	
7.1.) Proposed Lis 7.1.1.) Metered ta				
National I	Operation - The conveyance: Metered taxi	service.		
		n Africa. (This must be in a	accordance with the application made before	re
Origin: Th IN JHB M	ne operator is allowed to start the journey IETRO	from CORNER THIRD &	SEVENTH AVENUE (PARKTOWN NORTH	H)
	les: Not applicable			
1. This op Land Trai Road Tra	nsport Regulations of 2009, the Regulation ffic Act 93 of 1996, Regulations in terms of	provisions of the National L ons of Gauteng Public Tra	and Transport Act 05 of 2009, the Nationa nsport Regulatory Entity of 2011, National ic Act, 1996 and all the by-laws relevant to	ıl
A valid	authorities where the operator operates. I certificate of fitness (COF) must be subr ne year from the date of issue.	mitted to the Gauteng Prov	vincial Regulatory Entity., on an annual bas	sis,
 The dis prescribe 	stinguishing mark issued with the operatir d.		red on the vehicle at all times in the manne	
adapted, including		affic Act, (Act No. 93 of 199	a motor vehicle which is designed, or lawf 96), to carry fewer than 7 seated persons,	ully
(b) may s	stand for hire at a rank as defined above; in the stand for hire at a rank as defined above; in the sealed meter calibrated to the sealed meter calibrated	and	in good working order, for the purpose of	
determini	ing the fare payable. ed taxis may leave their defined areas of	•		
the taxi re	ry the same passengers to and from their eturns empty.			
	hicle must be marked in the prescribed m hicle that was approved for the operation pproval.		out the Gauteng Provincial Regulatory	
8. A mete before the	red taxi may be operated at a fare not de e journey begins.		ne fare for the particular journey is agreed	
	Ithority and conditions contained herein m THESE CONDITIONS MUST BE DISPLA			
	CMETTSA(1205H91205H900208674)The Route code: ute code:	e conveyance: Metered tax	ki service.	
the Gaute	eng Provincial Regulatory Entity.).		accordance with the application made before	
Origin: Tr IN JHB M Descriptio	IETRO	from CORNER THIRD &	SEVENTH AVENUE (PARKTOWN NORTH	1)
Time Tab Service c	les: Not applicable conditions imposed by the Gauteng Provir			
Land Trai Road Tra	nsport Regulations of 2009, the Regulatic	ons of Gauteng Public Tran	and Transport Act 05 of 2009, the Nationa nsport Regulatory Entity of 2011, National ic Act, 1996 and all the by-laws relevant to	
A valid		mitted to the Gauteng Prov	vincial Regulatory Entity., on an annual bas	sis,
		ng licence must be display	red on the vehicle at all times in the manne 45	r

adapted, in compliance with the National Road Traffic Act, (Act No. 93 of 1996), to carry fewer than 7 seated persons,

prescribed. 4. The operator is allowed to operate a public transport service by means of a motor vehicle which is designed, or lawfully

including the driver, where that vehicle:

(a) is available for hire by hailing, by telephone or otherwise; (b) may stand for hire at a rank as defined above; and (c) is equipped with a sealed meter calibrated to the specific vehicle in use, in good working order, for the purpose of determining the fare payable. 5. Metered taxis may leave their defined areas of operation if: They carry the same passengers to and from their destinations or if the taxi returns empty. 6. The vehicle must be marked in the prescribed manner. 7. The vehicle that was approved for the operations shall not be altered without the Gauteng Provincial Regulatory Entity's approval. 8. A metered taxi may be operated at a fare not determined by the meter if the fare for the particular journey is agreed before the journey begins. 9. The authority and conditions contained herein may be reviewed at any time. NOTE: THESE CONDITIONS MUST BE DISPLAYED WITHIN THE VEHICLE AT ALL TIMES. 1) AOGPGP01265192) SIPHO MGIDI 8805265462089 3) 179 TANZANIA STREET, KLIPFONTEIN VIEW, 0 MIDRAND, 1685 5) 1 x 9 (Seating) 4) not available New OL 6) Gazette Number: nmbjhb416 (13 Feb 2019) 7.1.) Proposed List of Routes 7.1.1.) Charter service 7.1.1.1. Johannesburg Other (Johannesburg South) (Origin), Johannesburg Other (Johannesburg South) (Destination) -GPBRCCHARTER(12059J12059J00204008)The conveyance : Charter type service. National Route code: Board route code: Destination: To points with a common destination within the boundaries of the Republic of South Africa and back to points within the province of Gauteng. Origin: From points situated within the Province of Gauteng. Description: Trips must be between points situated within the Province of Gauteng to points with a common destination within the boundaries of the Republic of South Africa and transporting the same group back to the starting points within the Province of Gauteng. Time Tables: Pre-arranged trips. 1) AOGPGP01265212) WISANI ARNOUX HLUNGWANE 3) 409 CAPER BUSA AVENUE, RIVER PARK, LOMBARDY EAST, 2090 8608035639089 0 4) not available New OL 5) 1 x 4 (Seating) 6) Gazette Number: nmbjhb416 (13 Feb 2019) 7.1.) Proposed List of Routes 7.1.1.) Metered taxi 7.1.1.1. Area of Operation - From 409 Caper Bush Avenue, River Park in JHB MUNICIPALITY to points within the boundaries of RSA - GPBRCMETHLUNGWANEWA(GPGPBRCMETHLU0307196)From 409 Caper Bush Avenue, River Park in JHB MUNICIPALITY to points within the boundaries of RSA 1) AOGPGP01265212) WISANI ARNOUX HLUNGWANE 3) 409 CAPER BUSA AVENUE, RIVER PARK, 3 8608035639089 LOMBARDY EAST, 2090 4) not available New OL 5) 1 x 4 (Seating) Gazette Number: nmbjhb416 (13 Feb 2019) 6) 7.1.) Proposed List of Routes 7.1.1.) Metered taxi 7.1.1.1. Area of Operation - From 409 Caper Bush Avenue, River Park in JHB MUNICIPALITY to points within the boundaries of RSA - GPBRCMETHLUNGWANEWA(GPGPBRCMETHLU0307196)From 409 Caper Bush Avenue, River Park in JHB MUNICIPALITY to points within the boundaries of RSA

· · · · · · · · · · · · · · · · · · ·
1) AOGPGP01265232) NOSIBA FAITH NDLOVU 96051712980833) UNIT 43 CASTELLO, 8 WITDORING ROAD, 1 SONNEGLANS, 2125
4) not availableNew OL5) 1 x 4 (Seating)6)Gazette Number:nmbjhb416 (13 Feb 2019)
7.1.) Proposed List of Routes7.1.1.) Metered taxi
7.1.1.1. Area of Operation - The conveyance: Metered taxi service. National Route code:
Board route code: Destination: To any where in the Republic of South Africa. (This must be in accordance with the application made before the Gauteng Provincial Regulatory Entity.).
Origin: The operator is allowed to start the journey from CORNER THIRD & SEVENTH AVENUE (PARKTOWN NORTH) IN JHB METRO
Description: Time Tables: Not applicable Service conditions imposed by the Cautons Provincial Pequilatory Entity:
Service conditions imposed by the Gauteng Provincial Regulatory Entity: 1. This operating license is subject to all relevant provisions of the National Land Transport Act 05 of 2009, the National Land Transport Regulations of 2009, the Regulations of Gauteng Public Transport Regulatory Entity of 2011, National Road Traffic Act 93 of 1996, Regulations in terms of the National Road Traffic Act, 1996 and all the by-laws relevant to
the local authorities where the operator operates. 2. A valid certificate of fitness (COF) must be submitted to the Gauteng Provincial Regulatory Entity., on an annual basis, that is, one year from the date of issue.
 The distinguishing mark issued with the operating licence must be displayed on the vehicle at all times in the manner prescribed.
4. The operator is allowed to operate a public transport service by means of a motor vehicle which is designed, or lawfully adapted, in compliance with the National Road Traffic Act, (Act No. 93 of 1996), to carry fewer than 7 seated persons, including the driver, where that vehicle:
(a) is available for hire by hailing, by telephone or otherwise; (b) may stand for hire at a rank as defined above; and
(c) is equipped with a sealed meter calibrated to the specific vehicle in use, in good working order, for the purpose of determining the fare payable.
 Metered taxis may leave their defined areas of operation if: They carry the same passengers to and from their destinations or if the taxi returns empty.
 The vehicle must be marked in the prescribed manner. The vehicle that was approved for the operations shall not be altered without the Gauteng Provincial Regulatory Entity's approval.
8. A metered taxi may be operated at a fare not determined by the meter if the fare for the particular journey is agreed before the journey begins.
9. The authority and conditions contained herein may be reviewed at any time. NOTE: THESE CONDITIONS MUST BE DISPLAYED WITHIN THE VEHICLE AT ALL TIMES.
- GPBRCMETTSA(1205H91205H900208674)The conveyance: Metered taxi service. National Route code:
Board route code: Destination: To any where in the Republic of South Africa. (This must be in accordance with the application made before the Courtered Drawingial Regulatory Entity.)
the Gauteng Provincial Regulatory Entity.). Origin: The operator is allowed to start the journey from CORNER THIRD & SEVENTH AVENUE (PARKTOWN NORTH) IN JHB METRO Description:
Time Tables: Not applicable Service conditions imposed by the Gauteng Provincial Regulatory Entity:
1. This operating license is subject to all relevant provisions of the National Land Transport Act 05 of 2009, the National Land Transport Regulations of 2009, the Regulations of Gauteng Public Transport Regulatory Entity of 2011, National Road Traffic Act 93 of 1996, Regulations in terms of the National Road Traffic Act, 1996 and all the by-laws relevant to the local authorities where the operator operates.
 A valid certificate of fitness (COF) must be submitted to the Gauteng Provincial Regulatory Entity., on an annual basis, that is, one year from the date of issue.
 The distinguishing mark issued with the operating licence must be displayed on the vehicle at all times in the manner prescribed.
4. The operator is allowed to operate a public transport service by means of a motor vehicle which is designed, or lawfully adapted, in compliance with the National Road Traffic Act, (Act No. 93 of 1996), to carry fewer than 7 seated persons, including the driver, where that vehicle:
 (a) is available for hire by hailing, by telephone or otherwise; (b) may stand for hire at a rank as defined above; and (c) is arrived with a cooled matching by telephone or otherwise;
(c) is equipped with a sealed meter calibrated to the specific vehicle in use, in good working order, for the purpose of 47

determining the fare payable. 5. Metered taxis may leave their defined areas of operation if: They carry the same passengers to and from their destinations or if the taxi returns empty. 6. The vehicle must be marked in the prescribed manner. 7. The vehicle that was approved for the operations shall not be altered without the Gauteng Provincial Regulatory Entity's approval. 8. A metered taxi may be operated at a fare not determined by the meter if the fare for the particular journey is agreed before the journey begins. 9. The authority and conditions contained herein may be reviewed at any time. NOTE: THESE CONDITIONS MUST BE DISPLAYED WITHIN THE VEHICLE AT ALL TIMES. 1) AOGPGP01265232) THEMBA DUBE 8604026260084 3) THE SENATOR R0911, 266 SMIT STREET CNR KING GEORGE, JOUBERT PARK, 2001 2 4) not available New OL 5) 1 x 4 (Seating) 6) Gazette Number: nmbjhb416 (13 Feb 2019) 7.1.) Proposed List of Routes 7.1.1.) Metered taxi 7.1.1.1. Area of Operation - FROM R0911 THE SENATOR 266 SMIT STREET CNR KING GEORGE JOUBERT PART IN JOHANNESBURG MUNICIPALITY WITHIN THE BORDERS OF SOUTH AFRICA. GPBRCMETDUBET01(GPGPBRCMETDUB0307211)FROM R0911 THE SENATOR 266 SMIT STREET CNR KING GEORGE JOUBERT PART IN JOHANNESBURG MUNICIPALITY WITHIN THE BORDERS OF SOUTH AFRICA. 1) AOGPGP01265232) RAMADIMETSE MELCIA KGASAGO 3) 63-9TH AVENUE, ALEXANDRA, JHB, 2090 6809100680089 4) not available 5) 1 x 4 (Seating) New OL 6) Gazette Number: nmbjhb416 (13 Feb 2019) 7.1.) Proposed List of Routes 7.1.1.) Metered taxi 7.1.1.1. Area of Operation - The conveyance: Metered taxi service. National Route code: Board route code: Destination: To any where in the Republic of South Africa. (This must be in accordance with the application made before the Gauteng Provincial Regulatory Entity.). Origin: The operator is allowed to start the journey from CORNER JORRISON & STATION STREET (JHB BRAAMFONTEIN) in JHB Metro Description: Time Tables: Not applicable Service conditions imposed by the Gauteng Provincial Regulatory Entity: 1. This operating license is subject to all relevant provisions of the National Land Transport Act 05 of 2009, the National Land Transport Regulations of 2009, the Regulations of Gauteng Public Transport Regulatory Entity of 2011, National Road Traffic Act 93 of 1996, Regulations in terms of the National Road Traffic Act, 1996 and all the by-laws relevant to the local authorities where the operator operates. 2. A valid certificate of fitness (COF) must be submitted to the Gauteng Provincial Regulatory Entity., on an annual basis, that is, one year from the date of issue. 3. The distinguishing mark issued with the operating licence must be displayed on the vehicle at all times in the manner prescribed. 4. The operator is allowed to operate a public transport service by means of a motor vehicle which is designed, or lawfully adapted, in compliance with the National Road Traffic Act, (Act No. 93 of 1996), to carry fewer than 7 seated persons, including the driver, where that vehicle: (a) is available for hire by hailing, by telephone or otherwise; (b) may stand for hire at a rank as defined above; and (c) is equipped with a sealed meter calibrated to the specific vehicle in use, in good working order, for the purpose of determining the fare payable. 5. Metered taxis may leave their defined areas of operation if: They carry the same passengers to and from their destinations or if the taxi returns empty. 6. The vehicle must be marked in the prescribed manner. 7. The vehicle that was approved for the operations shall not be altered without the Gauteng Provincial Regulatory Entity's approval. 8. A metered taxi may be operated at a fare not determined by the meter if the fare for the particular journey is agreed 48

before the journey begins.

9. The authority and conditions contained herein may be reviewed at any time.

NOTE: THESE CONDITIONS MUST BE DISPLAYED WITHIN THE VEHICLE AT ALL TIMES.

- GPBRCMETJS01(1360SY1360SY00211007)The conveyance: Metered taxi service.

National Route code:

Board route code:

Destination: To any where in the Republic of South Africa. (This must be in accordance with the application made before the Gauteng Provincial Regulatory Entity.).

Origin: The operator is allowed to start the journey from CORNER JORRISON & STATION STREET (JHB BRAAMFONTEIN) in JHB Metro

Description:

Time Tables: Not applicable

Service conditions imposed by the Gauteng Provincial Regulatory Entity:

1. This operating license is subject to all relevant provisions of the National Land Transport Act 05 of 2009, the National Land Transport Regulations of 2009, the Regulations of Gauteng Public Transport Regulatory Entity of 2011, National Road Traffic Act 93 of 1996, Regulations in terms of the National Road Traffic Act, 1996 and all the by-laws relevant to the local authorities where the operator operates.

2. A valid certificate of fitness (COF) must be submitted to the Gauteng Provincial Regulatory Entity., on an annual basis, that is, one year from the date of issue.

3. The distinguishing mark issued with the operating licence must be displayed on the vehicle at all times in the manner prescribed.

4. The operator is allowed to operate a public transport service by means of a motor vehicle which is designed, or lawfully adapted, in compliance with the National Road Traffic Act, (Act No. 93 of 1996), to carry fewer than 7 seated persons, including the driver, where that vehicle:

(a) is available for hire by hailing, by telephone or otherwise;

(b) may stand for hire at a rank as defined above; and

(c) is equipped with a sealed meter calibrated to the specific vehicle in use, in good working order, for the purpose of determining the fare payable.

5. Metered taxis may leave their defined areas of operation if:

They carry the same passengers to and from their destinations or if

the taxi returns empty.

6. The vehicle must be marked in the prescribed manner.

7. The vehicle that was approved for the operations shall not be altered without the Gauteng Provincial Regulatory Entity's approval.

8. A metered taxi may be operated at a fare not determined by the meter if the fare for the particular journey is agreed before the journey begins.

9. The authority and conditions contained herein may be reviewed at any time.

NOTE: THESE CONDITIONS MUST BE DISPLAYED WITHIN THE VEHICLE AT ALL TIMES.

1) AOGPGP01265232) CONSTATIA TC TRADING AND OTHER3) 4609 SHIBOBO STREET, ALEXANDRA EXT 7, JHB, 8

- PROJECTS (PTY)LTD 2011/116877/07 2090 5) 1 x 4 (Seating)
- 4) not available New OL

6)

7.1.) Proposed List of Routes

7.1.1.) Metered taxi

7.1.1.1. Area of Operation - The conveyance: Metered taxi service.

National Route code:

Board route code:

Destination: To any where in the Republic of South Africa. (This must be in accordance with the application made before the Gauteng Provincial Regulatory Entity.).

Gazette Number:

nmbjhb416 (13 Feb 2019)

Origin: The operator is allowed to start the journey from TURF ROAD AND TURF CLUB STREET IN ROSETTENVILLE (JHB METRO)

Description:

Time Tables: Not applicable

Service conditions imposed by the Gauteng Provincial Regulatory Entity:

1. This operating license is subject to all relevant provisions of the National Land Transport Act 05 of 2009, the National Land Transport Regulations of 2009, the Regulations of Gauteng Public Transport Regulatory Entity of 2011, National Road Traffic Act 93 of 1996, Regulations in terms of the National Road Traffic Act, 1996 and all the by-laws relevant to the local authorities where the operator operates.

2. A valid certificate of fitness (COF) must be submitted to the Gauteng Provincial Regulatory Entity., on an annual basis, that is, one year from the date of issue.

3. The distinguishing mark issued with the operating licence must be displayed on the vehicle at all times in the manner prescribed.

4. The operator is allowed to operate a public transport service by means of a motor vehicle which is designed, or lawfully

adapted, in compliance with the National Road Traffic Act, (Act No. 93 of 1996), to carry fewer than 7 seated persons, including the driver, where that vehicle:

(a) is available for hire by hailing, by telephone or otherwise;

(b) may stand for hire at a rank as defined above; and

(c) is equipped with a sealed meter calibrated to the specific vehicle in use, in good working order, for the purpose of determining the fare payable.

5. Metered taxis may leave their defined areas of operation if:

They carry the same passengers to and from their destinations or if

the taxi returns empty.

6. The vehicle must be marked in the prescribed manner.

7. The vehicle that was approved for the operations shall not be altered without the Gauteng Provincial Regulatory Entity's approval.

8. A metered taxi may be operated at a fare not determined by the meter if the fare for the particular journey is agreed before the journey begins.

9. The authority and conditions contained herein may be reviewed at any time.

NOTE: THESE CONDITIONS MUST BE DISPLAYED WITHIN THE VEHICLE AT ALL TIMES.

- GPBRCMETTT(1205BB1205BB00207005)The conveyance: Metered taxi service.

National Route code:

Board route code:

Destination: To any where in the Republic of South Africa. (This must be in accordance with the application made before the Gauteng Provincial Regulatory Entity.).

Origin: The operator is allowed to start the journey from TURF ROAD AND TURF CLUB STREET IN ROSETTENVILLE (JHB METRO)

Description:

Time Tables: Not applicable

Service conditions imposed by the Gauteng Provincial Regulatory Entity:

1. This operating license is subject to all relevant provisions of the National Land Transport Act 05 of 2009, the National Land Transport Regulations of 2009, the Regulations of Gauteng Public Transport Regulatory Entity of 2011, National Road Traffic Act 93 of 1996, Regulations in terms of the National Road Traffic Act, 1996 and all the by-laws relevant to the local authorities where the operator operates.

2. A valid certificate of fitness (COF) must be submitted to the Gauteng Provincial Regulatory Entity., on an annual basis, that is, one year from the date of issue.

3. The distinguishing mark issued with the operating licence must be displayed on the vehicle at all times in the manner prescribed.

4. The operator is allowed to operate a public transport service by means of a motor vehicle which is designed, or lawfully adapted, in compliance with the National Road Traffic Act, (Act No. 93 of 1996), to carry fewer than 7 seated persons, including the driver, where that vehicle:

(a) is available for hire by hailing, by telephone or otherwise;

(b) may stand for hire at a rank as defined above; and

(c) is equipped with a sealed meter calibrated to the specific vehicle in use, in good working order, for the purpose of determining the fare payable.

5. Metered taxis may leave their defined areas of operation if:

They carry the same passengers to and from their destinations or if

the taxi returns empty.

6. The vehicle must be marked in the prescribed manner.

7. The vehicle that was approved for the operations shall not be altered without the Gauteng Provincial Regulatory Entity's approval.

8. A metered taxi may be operated at a fare not determined by the meter if the fare for the particular journey is agreed before the journey begins.

9. The authority and conditions contained herein may be reviewed at any time.

NOTE: THESE CONDITIONS MUST BE DISPLAYED WITHIN THE VEHICLE AT ALL TIMES.

1)	AOGPGP01265242) THANDEKA PURITY NTULI	3) 508 STATION LO	OFTS, CNR LOVE DAY AND DE
	2	8610180997080	VILLERS, JHB,	2000
4)	not available	New OL	5) 1 x 4 (Seating)	
6)			Gazette Number:	nmbjhb416 (13 Feb 2019)

7.1.) Proposed List of Routes

7.1.1.) Metered taxi

7.1.1.1. Area of Operation - The conveyance: Metered taxi service. National Route code:

Board route code:

Destination: To any where in the Republic of South Africa. (This must be in accordance with the application made before the Gauteng Provincial Regulatory Entity.). Origin: The operator is allowed to start the journey from CORNER JORRISON & STATION STREET (JHB BRAAMFONTEIN) in JHB Metro

Description:

Time Tables: Not applicable

Service conditions imposed by the Gauteng Provincial Regulatory Entity:

1. This operating license is subject to all relevant provisions of the National Land Transport Act 05 of 2009, the National Land Transport Regulations of 2009, the Regulations of Gauteng Public Transport Regulatory Entity of 2011, National Road Traffic Act 93 of 1996, Regulations in terms of the National Road Traffic Act, 1996 and all the by-laws relevant to the local authorities where the operator operates.

2. A valid certificate of fitness (COF) must be submitted to the Gauteng Provincial Regulatory Entity., on an annual basis, that is, one year from the date of issue.

3. The distinguishing mark issued with the operating licence must be displayed on the vehicle at all times in the manner prescribed.

4. The operator is allowed to operate a public transport service by means of a motor vehicle which is designed, or lawfully adapted, in compliance with the National Road Traffic Act, (Act No. 93 of 1996), to carry fewer than 7 seated persons, including the driver, where that vehicle:

(a) is available for hire by hailing, by telephone or otherwise;

(b) may stand for hire at a rank as defined above; and

(c) is equipped with a sealed meter calibrated to the specific vehicle in use, in good working order, for the purpose of determining the fare payable.

5. Metered taxis may leave their defined areas of operation if:

They carry the same passengers to and from their destinations or if

the taxi returns empty.

6. The vehicle must be marked in the prescribed manner.

7. The vehicle that was approved for the operations shall not be altered without the Gauteng Provincial Regulatory Entity's approval.

8. A metered taxi may be operated at a fare not determined by the meter if the fare for the particular journey is agreed before the journey begins.

9. The authority and conditions contained herein may be reviewed at any time.

NOTE: THESE CONDITIONS MUST BE DISPLAYED WITHIN THE VEHICLE AT ALL TIMES.

- GPBRCMETJS01(1360SY1360SY00211007)The conveyance: Metered taxi service.

National Route code:

Board route code:

Destination: To any where in the Republic of South Africa. (This must be in accordance with the application made before the Gauteng Provincial Regulatory Entity.).

Origin: The operator is allowed to start the journey from CORNER JORRISON & STATION STREET (JHB BRAAMFONTEIN) in JHB Metro

Description:

Time Tables: Not applicable

Service conditions imposed by the Gauteng Provincial Regulatory Entity:

1. This operating license is subject to all relevant provisions of the National Land Transport Act 05 of 2009, the National Land Transport Regulations of 2009, the Regulations of Gauteng Public Transport Regulatory Entity of 2011, National Road Traffic Act 93 of 1996, Regulations in terms of the National Road Traffic Act, 1996 and all the by-laws relevant to the local authorities where the operator operates.

2. A valid certificate of fitness (COF) must be submitted to the Gauteng Provincial Regulatory Entity., on an annual basis, that is, one year from the date of issue.

3. The distinguishing mark issued with the operating licence must be displayed on the vehicle at all times in the manner prescribed.

4. The operator is allowed to operate a public transport service by means of a motor vehicle which is designed, or lawfully adapted, in compliance with the National Road Traffic Act, (Act No. 93 of 1996), to carry fewer than 7 seated persons, including the driver, where that vehicle:

(a) is available for hire by hailing, by telephone or otherwise;

(b) may stand for hire at a rank as defined above; and

(c) is equipped with a sealed meter calibrated to the specific vehicle in use, in good working order, for the purpose of determining the fare payable.

5. Metered taxis may leave their defined areas of operation if:

They carry the same passengers to and from their destinations or if

the taxi returns empty. 6. The vehicle must be marked in the prescribed manner.

7. The vehicle that was approved for the operations shall not be altered without the Gauteng Provincial Regulatory Entity's approval.

8. A metered taxi may be operated at a fare not determined by the meter if the fare for the particular journey is agreed before the journey begins.

9. The authority and conditions contained herein may be reviewed at any time.

NOTE: THESE CONDITIONS MUST BE DISPLAYED WITHIN THE VEHICLE AT ALL TIMES.

1) AOGPGP01265262) MONTGOMERU SITHOLE

6203165699087 4) not available New OL

3) 13 MALUTI ROAD, FINSBURY, RANDFONTEIN, 1759

5) 1 x 4 (Seating)

Gazette Number: nmbjhb416 (13 Feb 2019)

7.1.) Proposed List of Routes

7.1.1.) Metered taxi

7.1.1.1. Area of Operation - The conveyance: Metered taxi service.

National Route code:

Board route code:

Destination: To any where in the Republic of South Africa. (This must be in accordance with the application made before the Gauteng Provincial Regulatory Entity.).

Origin: The operator is allowed to start the journey from CORNER THIRD & SEVENTH AVENUE (PARKTOWN NORTH) IN JHB METRO

Description:

Time Tables: Not applicable

Service conditions imposed by the Gauteng Provincial Regulatory Entity:

1. This operating license is subject to all relevant provisions of the National Land Transport Act 05 of 2009, the National Land Transport Regulations of 2009, the Regulations of Gauteng Public Transport Regulatory Entity of 2011, National Road Traffic Act 93 of 1996, Regulations in terms of the National Road Traffic Act, 1996 and all the by-laws relevant to the local authorities where the operator operates.

2. A valid certificate of fitness (COF) must be submitted to the Gauteng Provincial Regulatory Entity., on an annual basis, that is, one year from the date of issue.

3. The distinguishing mark issued with the operating licence must be displayed on the vehicle at all times in the manner prescribed.

4. The operator is allowed to operate a public transport service by means of a motor vehicle which is designed, or lawfully adapted, in compliance with the National Road Traffic Act, (Act No. 93 of 1996), to carry fewer than 7 seated persons, including the driver, where that vehicle:

(a) is available for hire by hailing, by telephone or otherwise;

(b) may stand for hire at a rank as defined above; and

(c) is equipped with a sealed meter calibrated to the specific vehicle in use, in good working order, for the purpose of determining the fare payable.

5. Metered taxis may leave their defined areas of operation if:

They carry the same passengers to and from their destinations or if

the taxi returns empty.

6. The vehicle must be marked in the prescribed manner.

7. The vehicle that was approved for the operations shall not be altered without the Gauteng Provincial Regulatory Entity's approval.

8. A metered taxi may be operated at a fare not determined by the meter if the fare for the particular journey is agreed before the journey begins.

9. The authority and conditions contained herein may be reviewed at any time.

NOTE: THESE CONDITIONS MUST BE DISPLAYED WITHIN THE VEHICLE AT ALL TIMES.

- GPBRCMETTSA(1205H91205H900208674)The conveyance: Metered taxi service.

National Route code:

Board route code:

Destination: To any where in the Republic of South Africa. (This must be in accordance with the application made before the Gauteng Provincial Regulatory Entity.).

Origin: The operator is allowed to start the journey from CORNER THIRD & SEVENTH AVENUE (PARKTOWN NORTH) IN JHB METRO

Description:

Time Tables: Not applicable

Service conditions imposed by the Gauteng Provincial Regulatory Entity:

1. This operating license is subject to all relevant provisions of the National Land Transport Act 05 of 2009, the National Land Transport Regulations of 2009, the Regulations of Gauteng Public Transport Regulatory Entity of 2011, National Road Traffic Act 93 of 1996, Regulations in terms of the National Road Traffic Act, 1996 and all the by-laws relevant to the local authorities where the operator operates.

2. A valid certificate of fitness (COF) must be submitted to the Gauteng Provincial Regulatory Entity., on an annual basis, that is, one year from the date of issue.

3. The distinguishing mark issued with the operating licence must be displayed on the vehicle at all times in the manner prescribed.

⁴. The operator is allowed to operate a public transport service by means of a motor vehicle which is designed, or lawfully adapted, in compliance with the National Road Traffic Act, (Act No. 93 of 1996), to carry fewer than 7 seated persons, including the driver, where that vehicle:

(a) is available for hire by hailing, by telephone or otherwise;

(b) may stand for hire at a rank as defined above; and

(c) is equipped with a sealed meter calibrated to the specific vehicle in use, in good working order, for the purpose of determining the fare payable.

5. Metered taxis may leave their defined areas of operation if:

They carry the same passengers to and from their destinations or if

the taxi returns empty.

6. The vehicle must be marked in the prescribed manner.

6)

7. The vehicle that was approved for the operations shall not be altered without the Gauteng Provincial Regulatory Entity's approval. 8. A metered taxi may be operated at a fare not determined by the meter if the fare for the particular journey is agreed before the journey begins. The authority and conditions contained herein may be reviewed at any time. NOTE: THESE CONDITIONS MUST BE DISPLAYED WITHIN THE VEHICLE AT ALL TIMES. 1) AOGPGP01265262) ITUMELENG SHABANGU 3) 17661/760 PROTEA GLEN STREET, PROTEA 8903065886084 NORTH, PROTEA NORTH, 1818 9 4) not available 5) 1 x 4 (Seating) New OL 6) Gazette Number: nmbjhb416 (13 Feb 2019) 7.1.) Proposed List of Routes 7.1.1.) Metered taxi 7.1.1.1. Area of Operation - FROM 17661/760 PROTEA GLEN STREET PROTEA NORTH TSIAWELO IN JOHANNESBURG MUNICIPALITY TO POINTS WITHIN THE BORDERS OF SOUTH AFRICA. GPBRCMETSHABANGUI(GPGPBRCMETSHA0307268)FROM 17661/760 PROTEA GLEN STREET PROTEA NORTH TSIAWELO IN JOHANNESBURG MUNICIPALITY TO POINTS WITHIN THE BORDERS OF SOUTH AFRICA. 1) AOGPGP01265302) DUDUZILE ELIZABETH ZWANE 3) 51 QUARTZ CLOSE, ORMONDE, ORMONDE, 2091 6408010859188 3 4) not available New OL 5) 1 x 4 (Seating) 6) Gazette Number: nmbjhb416 (13 Feb 2019) 7.1.) Proposed List of Routes 7.1.1.) Metered taxi 7.1.1.1. Area of Operation - The conveyance: Metered taxi service. National Route code: Board route code: Destination: To any where in the Republic of South Africa. (This must be in accordance with the application made before the Gauteng Provincial Regulatory Entity.). Origin: The operator is allowed to start the journey from CORNER THIRD & SEVENTH AVENUE (PARKTOWN NORTH) IN JHB METRO Description: Time Tables: Not applicable Service conditions imposed by the Gauteng Provincial Regulatory Entity: 1. This operating license is subject to all relevant provisions of the National Land Transport Act 05 of 2009, the National Land Transport Regulations of 2009, the Regulations of Gauteng Public Transport Regulatory Entity of 2011, National Road Traffic Act 93 of 1996, Regulations in terms of the National Road Traffic Act, 1996 and all the by-laws relevant to the local authorities where the operator operates. 2. A valid certificate of fitness (COF) must be submitted to the Gauteng Provincial Regulatory Entity., on an annual basis, that is, one year from the date of issue. 3. The distinguishing mark issued with the operating licence must be displayed on the vehicle at all times in the manner prescribed. 4. The operator is allowed to operate a public transport service by means of a motor vehicle which is designed, or lawfully adapted, in compliance with the National Road Traffic Act, (Act No. 93 of 1996), to carry fewer than 7 seated persons, including the driver, where that vehicle: (a) is available for hire by hailing, by telephone or otherwise; (b) may stand for hire at a rank as defined above; and (c) is equipped with a sealed meter calibrated to the specific vehicle in use, in good working order, for the purpose of determining the fare payable. 5. Metered taxis may leave their defined areas of operation if: They carry the same passengers to and from their destinations or if the taxi returns empty. 6. The vehicle must be marked in the prescribed manner. 7. The vehicle that was approved for the operations shall not be altered without the Gauteng Provincial Regulatory Entity's approval. 8. A metered taxi may be operated at a fare not determined by the meter if the fare for the particular journey is agreed before the journey begins. 9. The authority and conditions contained herein may be reviewed at any time. NOTE: THESE CONDITIONS MUST BE DISPLAYED WITHIN THE VEHICLE AT ALL TIMES. - GPBRCMETTSA(1205H91205H900208674)The conveyance: Metered taxi service. 53

National Route code:

Board route code:

Destination: To any where in the Republic of South Africa. (This must be in accordance with the application made before the Gauteng Provincial Regulatory Entity.).

Origin: The operator is allowed to start the journey from CORNER THIRD & SEVENTH AVENUE (PARKTOWN NORTH) IN JHB METRO

Description:

Time Tables: Not applicable

Service conditions imposed by the Gauteng Provincial Regulatory Entity:

1. This operating license is subject to all relevant provisions of the National Land Transport Act 05 of 2009, the National Land Transport Regulations of 2009, the Regulations of Gauteng Public Transport Regulatory Entity of 2011, National Road Traffic Act 93 of 1996, Regulations in terms of the National Road Traffic Act, 1996 and all the by-laws relevant to the local authorities where the operator operates.

2. A valid certificate of fitness (COF) must be submitted to the Gauteng Provincial Regulatory Entity., on an annual basis, that is, one year from the date of issue.

3. The distinguishing mark issued with the operating licence must be displayed on the vehicle at all times in the manner prescribed.

4. The operator is allowed to operate a public transport service by means of a motor vehicle which is designed, or lawfully adapted, in compliance with the National Road Traffic Act, (Act No. 93 of 1996), to carry fewer than 7 seated persons, including the driver, where that vehicle:

(a) is available for hire by hailing, by telephone or otherwise;

(b) may stand for hire at a rank as defined above; and

(c) is equipped with a sealed meter calibrated to the specific vehicle in use, in good working order, for the purpose of determining the fare payable.

5. Metered taxis may leave their defined areas of operation if:

They carry the same passengers to and from their destinations or if

the taxi returns empty.

6. The vehicle must be marked in the prescribed manner.

7. The vehicle that was approved for the operations shall not be altered without the Gauteng Provincial Regulatory Entity's approval.

8. A metered taxi may be operated at a fare not determined by the meter if the fare for the particular journey is agreed before the journey begins.

ROAD, JHB, 2001

5) 1 x 4 (Seating)

Gazette Number:

9. The authority and conditions contained herein may be reviewed at any time.

NOTE: THESE CONDITIONS MUST BE DISPLAYED WITHIN THE VEHICLE AT ALL TIMES.

1) AOGPGP01265332) PRESTON DAVID WHEATLEY 2 8209275096088

4) not available New OL

6)

6)

7.1.) Proposed List of Routes

7.1.1.) Metered taxi

7.1.1.1. Area of Operation - FROM 004 KILLARNEY COURT 18 1ST STREET KILLARNEY IN JOHANNESBURG MUNICIPALITY TO POINTS WITHIN THE BORDERS OF SOUTH AFRICA. -GPBRCMETWHEATLEYPD(GPGPBRCMETWHE0307308)FROM 004 KILLARNEY COURT 18 1ST STREET KILLARNEY IN JOHANNESBURG MUNICIPALITY TO POINTS WITHIN THE BORDERS OF SOUTH AFRICA.

1) AOGPGP01265332) THULANI INVESTMENT CC 3 2000/049352/23

4) not available New OL

3) PO BOX 172, ORLANDO EAST, SOWETO, 1804

3) C/O UNIT 004 KILLARNEY COURT, 18 RIVIERA

nmbjhb416 (13 Feb 2019)

5) 1 x 69 (Seating) Gazette Number: nmbjhb416 (13 Feb 2019)

7.1.) Proposed List of Routes

7.1.1.) Charter service

7.1.1.1. Johannesburg Other (Johannesburg South) (Origin), Johannesburg Other (Johannesburg South) (Destination) - GPBRCCHARTER(12059J12059J00204008)The conveyance : Charter type service.

National Route code: Board route code:

Destination: To points with a common destination within the boundaries of the Republic of South Africa and back to points within the province of Gauteng.

Origin: From points situated within the Province of Gauteng.

Description: Trips must be between points situated within the Province of Gauteng to points with a common destination within the boundaries of the Republic of South Africa and transporting the same group back to the starting points within

	the Province Time Tables:	of Gauteng. Pre-arranged trips.			
´4		2) THULANI INVESTMENT CC 2000/049352/23 New OL	5) 1 x 69 (Seating)	RLANDO EAST, SOWETO, 1804 nmbjhb416 (13 Feb 2019)	
7.1.1.)	GPBRCCHA National Rou Board route o Destination: " within the pro Origin: From Description: " within the boo the Province	e g Other (Johannesburg South) (Origin), Joh RTER(12059J12059J00204008)The convey te code: code: To points with a common destination within t ovince of Gauteng. points situated within the Province of Gaute Trips must be between points situated within undaries of the Republic of South Africa and	ance : Charter type he boundaries of the ng. the Province of Gau	service. Republic of South Africa and back to po iteng to points with a common destinatio	n
7 4) not a 6)	available		5) 1 x 69 (Seating)	RLANDO EAST, SOWETO, 1804 nmbjhb416 (13 Feb 2019)	
7.1.1.)	GPBRCCHA National Rou Board route of Destination: " within the pro Origin: From Description: " within the boo the Province	e g Other (Johannesburg South) (Origin), Joh RTER(12059J12059J00204008)The convey te code: code: To points with a common destination within t ovince of Gauteng. points situated within the Province of Gaute Trips must be between points situated within undaries of the Republic of South Africa and	ance : Charter type he boundaries of the ng. the Province of Gau	service. Republic of South Africa and back to po uteng to points with a common destinatio	n
9 4) not a		2) THULANI INVESTMENT CC 2000/049352/23 New OL	5) 1 x 69 (Seating)	RLANDO EAST, SOWETO, 1804	
7.1.1.)	GPBRCCHA National Rou Board route of Destination: within the pro Origin: From Description: within the boo the Province	e g Other (Johannesburg South) (Origin), Joh RTER(12059J12059J00204008)The convey te code: code: To points with a common destination within t ovince of Gauteng. points situated within the Province of Gaute Trips must be between points situated within undaries of the Republic of South Africa and	annesburg Other (Jc ance : Charter type he boundaries of the ng. the Province of Gau	service. Republic of South Africa and back to po Iteng to points with a common destinatio ne group back to the starting points withi	n
				55	

1) AOGPGP01265342) 1	THULANI INVESTMENT CC 2000/049352/23	3) PO BOX 172, O	RLANDO EAST, SOWETO, 1804	
	lew OL	5) 1 x 69 (Seating) Gazette Number:	nmbjhb416 (13 Feb 2019)	
7.1.) Proposed List of F 7.1.1.) Charter service	Routes			
GPBRCCHAR National Route Board route co	de:	yance : Charter type		
within the prov Origin: From p Description: Tr within the bour the Province o	ince of Gauteng. oints situated within the Province of Gaute ips must be between points situated within adaries of the Republic of South Africa and	eng. n the Province of Ga	uteng to points with a common destination me group back to the starting points within	
1) AOGPGP01265342) 3	THULANI INVESTMENT CC 2000/049352/23	3) PO BOX 172, O	RLANDO EAST, SOWETO, 1804	
	lew OL	5) 1 x 69 (Seating) Gazette Number:	nmbjhb416 (13 Feb 2019)	
7.1.) Proposed List of F 7.1.1.) Charter service	Routes			
 7.1.1.1 Johannesburg Other (Johannesburg South) (Origin), Johannesburg Other (Johannesburg South) (Destination) - GPBRCCHARTER(12059J12059J00204008)The conveyance : Charter type service. National Route code: Board route code: Destination: To points with a common destination within the boundaries of the Republic of South Africa and back to points within the province of Gauteng. Origin: From points situated within the Province of Gauteng. Description: Trips must be between points situated within the Province of Gauteng to points with a common destination within the Province of Gauteng. Description: Trips must be between points situated within the Province of Gauteng to points with a common destination within the Province of Gauteng. Time Tables: Pre-arranged trips. 				
1) AOGPGP01265342) 8	EDZI MEDIA 2015/200570/07	3) 4774 MANYAKA TEMBISA. 1632	STREET, LILIBA SECTION,	
4) not availableN6)	lew OL	5) 1 x 9 (Seating) Gazette Number:	nmbjhb416 (13 Feb 2019)	
7.1.) Proposed List of F 7.1.1.) Charter service	Routes			
 7.1.1.) Charter service 7.1.1.1 Johannesburg Other (Johannesburg South) (Origin), Johannesburg Other (Johannesburg South) (Destination) - GPBRCCHARTER(12059J12059J00204008)The conveyance : Charter type service. National Route code: Board route code: Destination: To points with a common destination within the boundaries of the Republic of South Africa and back to points within the province of Gauteng. Origin: From points situated within the Province of Gauteng. Description: Trips must be between points situated within the Province of Gauteng to points with a common destination within the Province of Gauteng to points with a common destination within the Province of Gauteng. Description: Trips must be between points situated within the Province of Gauteng to points with a common destination within the Province of Gauteng. Description: Trips must be between points situated within the Province of Gauteng to points with a common destination within the Province of Gauteng. Discription: Trips must be between points situated and transporting the same group back to the starting points within the Province of Gauteng. Time Tables: Pre-arranged trips. 				
9	THABANG MCDONALD NGAKAEMAN 8401115495089 lew OL	G3) 445 DANNY KEI 1809 5) 1 x 4 (Seating) Gazette Number:	KANA STREET, JABAVU, SOWETO, nmbjhb416 (13 Feb 2019) 56	

	AVU IN JOHANNESBURG MUNICIPALITY TO POINTS WITHIN AKAEMANGTM(GPGPBRCMETNGA0307304)FROM 445 ICIPALITY TO POINTS WITHIN THE BORDERS OF SOUTH
 AOGPGP01265352) VUYOLWETHU SYDNEY MDLAMZA 8 8809295866087 not available New OL 7.1.) Proposed List of Routes 	 3) 37 GRAUMANN HOUSE, THAMES ROAD, BETRAMS JHB, 2094 5) 1 x 4 (Seating) Gazette Number: nmbjhb416 (13 Feb 2019)
 7.1.1.) Metered taxi 7.1.1.1. Area of Operation - FROM 37 GRAUMANN HOUSE TH MUNICIPALITY TO POINTS WITHIN THE BORDERS C GPBRCMETMDLAMZAVS(GPGPBRCMETMDL030733 IN JOHANNESBURG MUNICIPALITY TO POINTS WITH 	F SOUTH AFRICA 7)FROM 37 GRAUMANN HOUSE THAMES ROAD BERTRAMS
1) AOGPGP01265362) PRINCE THEMBALAKHE NGCOBO 4 8805125388086	3) 2565 CHAMOMILE STREET, MIDRAND, JHB, 1682
4) not available New OL6)	5) 1 x 4 (Seating) Gazette Number: nmbjhb416 (13 Feb 2019)
7.1.) Proposed List of Routes7.1.1.) Metered taxi	
	MIDRAND IN JOHANNESBURG MUNICIPALITY TO POINTS CMETNGCOBOPT(GPGPBRCMETNGC0307317)FROM 2565 G MUNICIPALITY TO POINTS WITHIN THE BORDERS OF
1) AOGPGP01265372) THULANI INVESTMENT CC	3) PO BOX 172, ORLANDO EAST, SOWETO, 1804
1 2000/049352/23 4) not available New OL 6)	5) 1 x 69 (Seating) Gazette Number: nmbjhb416 (13 Feb 2019)
7.1.) Proposed List of Routes 7.1.1.) Charter service	
 7.1.1.1. Johannesburg Other (Johannesburg South) (Origin), Joh GPBRCCHARTER(12059J12059J00204008)The conve National Route code: 	
within the province of Gauteng. Origin: From points situated within the Province of Gaute Description: Trips must be between points situated within	the boundaries of the Republic of South Africa and back to points eng. n the Province of Gauteng to points with a common destination d transporting the same group back to the starting points within
1) AOGPGP01265522) MONICA YOLISWE MXHAKAZA	3) 107 BOUQUEET STREET, ROSETENVILLE, JHB,
0 7310101900088 4) not available New OL 6)	2190 5) 1 x 4 (Seating) Gazette Number: nmbjhb416 (13 Feb 2019)
7.1.) Proposed List of Routes7.1.1.) Metered taxi	
	57

7.1.1.1. Area of Operation - FROM 107 BOUQUET STREET R POINTS WITHIN THE BORDERS OF SOUTH AFRICA GPBRCMETMXHAKAZAM(GPGPBRCMETMXH03074 JOHANNESBURG MUNICIPALITY TO POINTS WITH	A /444)FROM 107 BOUQUET STREET ROSSETTENVILLE IN
1) AOGPGP01265522) THEMBA MALULEKE 860302538708 3	WEST, 1804
4) not available New OL 6)	5) 1 x 4 (Seating) Gazette Number: nmbjhb416 (13 Feb 2019)
7.1.) Proposed List of Routes 7.1.1.) Metered taxi	
 7.1.1. Area of Operation - The conveyance: Metered taxi serves National Route code: Board route code: Destination: To any where in the Republic of South Afrithe Gauteng Provincial Regulatory Entity.). Origin: The operator is allowed to start the journey from IN JHB METRO Description: Time Tables: Not applicable Service conditions imposed by the Gauteng Provincial 1. This operating license is subject to all relevant proviland 1. This operating license is subject to all relevant proviland 1. This operating license is subject to all relevant proviland 1. This operating license is subject to all relevant provincial and traffic Act 93 of 1996, Regulations in terms of the local authorities where the operator operates. 2. A valid certificate of fitness (COF) must be submitted that is, one year from the date of issue. 3. The distinguishing mark issued with the operating lice prescribed. 4. The operator is allowed to operate a public transport adapted, in compliance with the National Road Traffic / including the driver, where that vehicle: (a) is available for hire by hailing, by telephone or othe (b) may stand for hire at a rank as defined above; and (c) is equipped with a sealed meter calibrated to the spectry the same passengers to and from their despected taxi returns empty. 6. The vehicle must be marked in the prescribed mann 7. The vehicle that was approved for the operations sheritity's approval. 8. A metered taxi may be operated at a fare not determ before the journey begins. 9. The authority and conditions contained herein may the NOTE: THESE CONDITIONS MUST BE DISPLAYED GPBRCMETTSA(1205H91205H900208674)The cor National Route code: Board route code: <l< td=""><td>rica. (This must be in accordance with the application made before m CORNER THIRD & SEVENTH AVENUE (PARKTOWN NORTH) I Regulatory Entity: isions of the National Land Transport Act 05 of 2009, the National of Gauteng Public Transport Regulatory Entity of 2011, National the National Road Traffic Act, 1996 and all the by-laws relevant to ed to the Gauteng Provincial Regulatory Entity., on an annual basis cence must be displayed on the vehicle at all times in the manner rt service by means of a motor vehicle which is designed, or lawfull Act, (Act No. 93 of 1996), to carry fewer than 7 seated persons, erwise; pecific vehicle in use, in good working order, for the purpose of eration if: stinations or if ner. hall not be altered without the Gauteng Provincial Regulatory nined by the meter if the fare for the particular journey is agreed be reviewed at any time. D WITHIN THE VEHICLE AT ALL TIMES. Inveyance: Metered taxi service. rica. (This must be in accordance with the application made before m CORNER THIRD & SEVENTH AVENUE (PARKTOWN NORTH) I Regulatory Entity: isions of the National Land Transport Act 05 of 2009, the National of Gauteng Public Transport Regulatory Entity of 2011, National</td></l<>	rica. (This must be in accordance with the application made before m CORNER THIRD & SEVENTH AVENUE (PARKTOWN NORTH) I Regulatory Entity: isions of the National Land Transport Act 05 of 2009, the National of Gauteng Public Transport Regulatory Entity of 2011, National the National Road Traffic Act, 1996 and all the by-laws relevant to ed to the Gauteng Provincial Regulatory Entity., on an annual basis cence must be displayed on the vehicle at all times in the manner rt service by means of a motor vehicle which is designed, or lawfull Act, (Act No. 93 of 1996), to carry fewer than 7 seated persons, erwise; pecific vehicle in use, in good working order, for the purpose of eration if: stinations or if ner. hall not be altered without the Gauteng Provincial Regulatory nined by the meter if the fare for the particular journey is agreed be reviewed at any time. D WITHIN THE VEHICLE AT ALL TIMES. Inveyance: Metered taxi service. rica. (This must be in accordance with the application made before m CORNER THIRD & SEVENTH AVENUE (PARKTOWN NORTH) I Regulatory Entity: isions of the National Land Transport Act 05 of 2009, the National of Gauteng Public Transport Regulatory Entity of 2011, National
the local authorities where the operator operates. 2. A valid certificate of fitness (COF) must be submitte	ne National Road Traffic Act, 1996 and all the by-laws relevant to ad to the Gauteng Provincial Regulatory Entity., on an annual basis
that is, one year from the date of issue.3. The distinguishing mark issued with the operating lic prescribed.	cence must be displayed on the vehicle at all times in the manner
	58

4. The operator is allowed to operate a public transport service by means of a motor vehicle which is designed, or lawfully adapted, in compliance with the National Road Traffic Act, (Act No. 93 of 1996), to carry fewer than 7 seated persons, including the driver, where that vehicle:

(a) is available for hire by hailing, by telephone or otherwise;

(b) may stand for hire at a rank as defined above; and

(c) is equipped with a sealed meter calibrated to the specific vehicle in use, in good working order, for the purpose of determining the fare payable.

5. Metered taxis may leave their defined areas of operation if:

They carry the same passengers to and from their destinations or if

the taxi returns empty.

6. The vehicle must be marked in the prescribed manner.

7. The vehicle that was approved for the operations shall not be altered without the Gauteng Provincial Regulatory Entity's approval.

8. A metered taxi may be operated at a fare not determined by the meter if the fare for the particular journey is agreed before the journey begins.

9. The authority and conditions contained herein may be reviewed at any time.

NOTE: THESE CONDITIONS MUST BE DISPLAYED WITHIN THE VEHICLE AT ALL TIMES.

1) AOGPGP01265522) SIMPHIWE NJABULO MKHIZE 3) 2906A THEMBA DRIVE, ZOLA, SOWETO, 1868 9409036064081 4) not available New OL 5) 1 x 4 (Seating) nmbjhb416 (13 Feb 2019) Gazette Number:

6)

7.1.) Proposed List of Routes

7.1.1.) Metered taxi

7.1.1.1. Area of Operation - The conveyance: Metered taxi service.

National Route code:

Board route code:

Destination: To any where in the Republic of South Africa. (This must be in accordance with the application made before the Gauteng Provincial Regulatory Entity.).

Origin: The operator is allowed to start the journey from CORNER RISSIK & COMMISSIONER STREET (CBD) in Jhb Metro

Description:

Time Tables: Not applicable

Service conditions imposed by the Gauteng Provincial Regulatory Entity:

1. This operating license is subject to all relevant provisions of the National Land Transport Act 05 of 2009, the National Land Transport Regulations of 2009, the Regulations of Gauteng Public Transport Regulatory Entity of 2011, National Road Traffic Act 93 of 1996, Regulations in terms of the National Road Traffic Act, 1996 and all the by-laws relevant to the local authorities where the operator operates.

2. A valid certificate of fitness (COF) must be submitted to the Gauteng Provincial Regulatory Entity., on an annual basis, that is, one year from the date of issue.

3. The distinguishing mark issued with the operating licence must be displayed on the vehicle at all times in the manner prescribed.

4. The operator is allowed to operate a public transport service by means of a motor vehicle which is designed, or lawfully adapted, in compliance with the National Road Traffic Act, (Act No. 93 of 1996), to carry fewer than 7 seated persons, including the driver, where that vehicle:

(a) is available for hire by hailing, by telephone or otherwise;

(b) may stand for hire at a rank as defined above; and

(c) is equipped with a sealed meter calibrated to the specific vehicle in use, in good working order, for the purpose of determining the fare payable.

5. Metered taxis may leave their defined areas of operation if:

They carry the same passengers to and from their destinations or if

the taxi returns empty.

6. The vehicle must be marked in the prescribed manner.

7. The vehicle that was approved for the operations shall not be altered without the Gauteng Provincial Regulatory Entity's approval.

A metered taxi may be operated at a fare not determined by the 8. meter if the fare for the particular journey is agreed before the journey begins.

9. The authority and conditions contained herein may be reviewed at any time.

NOTE: THESE CONDITIONS MUST BE DISPLAYED WITHIN THE VEHICLE AT ALL TIMES.

- GPBRCMETRC(135ZKG135ZKG00207938)The conveyance: Metered taxi service.

National Route code:

Board route code:

Destination: To any where in the Republic of South Africa. (This must be in accordance with the application made before the Gauteng Provincial Regulatory Entity.).

Origin: The operator is allowed to start the journey from CORNER RISSIK & COMMISSIONER STREET (CBD) in Jhb

Metro

Description:

Time Tables: Not applicable

Service conditions imposed by the Gauteng Provincial Regulatory Entity:

1. This operating license is subject to all relevant provisions of the National Land Transport Act 05 of 2009, the National Land Transport Regulations of 2009, the Regulations of Gauteng Public Transport Regulatory Entity of 2011, National Road Traffic Act 93 of 1996, Regulations in terms of the National Road Traffic Act, 1996 and all the by-laws relevant to the local authorities where the operator operates.

2. A valid certificate of fitness (COF) must be submitted to the Gauteng Provincial Regulatory Entity., on an annual basis, that is, one year from the date of issue.

3. The distinguishing mark issued with the operating licence must be displayed on the vehicle at all times in the manner prescribed.

4. The operator is allowed to operate a public transport service by means of a motor vehicle which is designed, or lawfully adapted, in compliance with the National Road Traffic Act, (Act No. 93 of 1996), to carry fewer than 7 seated persons, including the driver, where that vehicle:

(a) is available for hire by hailing, by telephone or otherwise;

(b) may stand for hire at a rank as defined above; and

(c) is equipped with a sealed meter calibrated to the specific vehicle in use, in good working order, for the purpose of determining the fare payable.

5. Metered taxis may leave their defined areas of operation if:

They carry the same passengers to and from their destinations or if

the taxi returns empty.

6. The vehicle must be marked in the prescribed manner.

7. The vehicle that was approved for the operations shall not be altered without the Gauteng Provincial Regulatory Entity's approval.

A metered taxi may be operated at a fare not determined by the 8. meter if the fare for the particular journey is agreed before the journey begins.

5) 1 x 4 (Seating)

Gazette Number:

GERMISTON, 1431 5) 1 x 4 (Seating)

Gazette Number:

3) 5910 EXTENTION 7, DIEPSLOOT, DIEPSLOOT, 2189

3) 1708 MOLELEKI SECTION, KATLEHONG,

nmbjhb416 (13 Feb 2019)

nmbjhb416 (13 Feb 2019)

9. The authority and conditions contained herein may be reviewed at any time.

NOTE: THESE CONDITIONS MUST BE DISPLAYED WITHIN THE VEHICLE AT ALL TIMES.

1) AOGPGP01265562) HAPPY THABO NGWENYA

- 1 9301076345084
- 4) not available New OL

6)

7.1.) Proposed List of Routes

7.1.1.) Metered taxi

- 7.1.1.1. Area of Operation FROM STAND NO 5910 EXT 05 DIEPSLOOT IN JOHANNESBURG MUNICIPALITY TO POINTS WITHIN THE BORDERS OF SOUTH AFRICA. GPBRCMETNGWENYAHT(GPGPBRCMETNGW0307530)FROM STAND NO 5910 EXT 05 DIEPSLOOT IN JOHANNESBURG MUNICIPALITY TO POINTS WITHIN THE BORDERS OF SOUTH AFRICA.
- 1) AOGPGP01265572) SAGLO AUTO (PTY) LTD

0 2015/080722/07 not available New OL

4) not available
 6)

_ . . _

7.1.) Proposed List of Routes

7.1.1.) Metered taxi

7.1.1.1. Area of Operation - The conveyance: Metered taxi service.

National Route code:

Board route code:

Destination: To any where in the Republic of South Africa. (This must be in accordance with the application made before the Gauteng Provincial Regulatory Entity.).

Origin: The operator is allowed to start the journey from 34-14TH STREET IN MALBORO NORTH(JHB METRO) Description:

Time Tables: Not applicable

Service conditions imposed by the Gauteng Provincial Regulatory Entity:

1. This operating license is subject to all relevant provisions of the National Land Transport Act 05 of 2009, the National Land Transport Regulations of 2009, the Regulations of Gauteng Public Transport Regulatory Entity of 2011, National Road Traffic Act 93 of 1996, Regulations in terms of the National Road Traffic Act, 1996 and all the by-laws relevant to the local authorities where the operator operates.

2. A valid certificate of fitness (COF) must be submitted to the Gauteng Provincial Regulatory Entity., on an annual basis, that is, one year from the date of issue.

3. The distinguishing mark issued with the operating licence must be displayed on the vehicle at all times in the manner prescribed.

4. The operator is allowed to operate a public transport service by means of a motor vehicle which is designed, or lawfully adapted, in compliance with the National Road Traffic Act, (Act No. 93 of 1996), to carry fewer than 7 seated persons, including the driver, where that vehicle:

(a) is available for hire by hailing, by telephone or otherwise;

(b) may stand for hire at a rank as defined above; and

(c) is equipped with a sealed meter calibrated to the specific vehicle in use, in good working order, for the purpose of determining the fare payable.

5. Metered taxis may leave their defined areas of operation if:

They carry the same passengers to and from their destinations or if

the taxi returns empty.

6. The vehicle must be marked in the prescribed manner.

7. The vehicle that was approved for the operations shall not be altered without the Gauteng Provincial Regulatory Entity's approval.

8. A metered taxi may be operated at a fare not determined by the meter if the fare for the particular journey is agreed before the journey begins.

9. The authority and conditions contained herein may be reviewed at any time.

NOTE: THESÉ CONDITIONS MUST BE DISPLAYED WITHIN THE VEHICLE AT ALL TIMES.

- GPBRCMETSAGLO(1205JB1205HF00226145)The conveyance: Metered taxi service.

National Route code:

Board route code:

Destination: To any where in the Republic of South Africa. (This must be in accordance with the application made before the Gauteng Provincial Regulatory Entity.).

Origin: The operator is allowed to start the journey from 34-14TH STREET IN MALBORO NORTH(JHB METRO) Description:

Time Tables: Not applicable

Service conditions imposed by the Gauteng Provincial Regulatory Entity:

1. This operating license is subject to all relevant provisions of the National Land Transport Act 05 of 2009, the National Land Transport Regulations of 2009, the Regulations of Gauteng Public Transport Regulatory Entity of 2011, National Road Traffic Act 93 of 1996, Regulations in terms of the National Road Traffic Act, 1996 and all the by-laws relevant to the local authorities where the operator operates.

2. A valid certificate of fitness (COF) must be submitted to the Gauteng Provincial Regulatory Entity., on an annual basis, that is, one year from the date of issue.

3. The distinguishing mark issued with the operating licence must be displayed on the vehicle at all times in the manner prescribed.

4. The operator is allowed to operate a public transport service by means of a motor vehicle which is designed, or lawfully adapted, in compliance with the National Road Traffic Act, (Act No. 93 of 1996), to carry fewer than 7 seated persons, including the driver, where that vehicle:

(a) is available for hire by hailing, by telephone or otherwise;

(b) may stand for hire at a rank as defined above; and

(c) is equipped with a sealed meter calibrated to the specific vehicle in use, in good working order, for the purpose of determining the fare payable.

5. Metered taxis may leave their defined areas of operation if:

They carry the same passengers to and from their destinations or if

the taxi returns empty.

6. The vehicle must be marked in the prescribed manner.

7. The vehicle that was approved for the operations shall not be altered without the Gauteng Provincial Regulatory Entity's approval.

8. A metered taxi may be operated at a fare not determined by the meter if the fare for the particular journey is agreed before the journey begins.

3) 1708 MOLELEKI SECTION, KATLEHONG,

nmbjhb416 (13 Feb 2019)

GERMISTON, 1431

5) 1 x 4 (Seating)

Gazette Number:

9. The authority and conditions contained herein may be reviewed at any time.

NOTE: THESE CONDITIONS MUST BE DISPLAYED WITHIN THE VEHICLE AT ALL TIMES.

1) AOGPGP01265572) SAGLO AUTO (PTY) LTD 2 2015/080722/07

4) not available New OL

6)

7.1.) Proposed List of Routes

7.1.1.) Metered taxi

7.1.1.1. Area of Operation - The conveyance: Metered taxi service.

National Route code:

Board route code:

Destination: To any where in the Republic of South Africa. (This must be in accordance with the application made before the Gauteng Provincial Regulatory Entity.).

Origin: The operator is allowed to start the journey from 34-14TH STREET IN MALBORO NORTH(JHB METRO)

Description:

Time Tables: Not applicable

Service conditions imposed by the Gauteng Provincial Regulatory Entity:

1. This operating license is subject to all relevant provisions of the National Land Transport Act 05 of 2009, the National Land Transport Regulations of 2009, the Regulations of Gauteng Public Transport Regulatory Entity of 2011, National Road Traffic Act 93 of 1996, Regulations in terms of the National Road Traffic Act, 1996 and all the by-laws relevant to the local authorities where the operator operates.

2. A valid certificate of fitness (COF) must be submitted to the Gauteng Provincial Regulatory Entity., on an annual basis, that is, one year from the date of issue.

3. The distinguishing mark issued with the operating licence must be displayed on the vehicle at all times in the manner prescribed.

4. The operator is allowed to operate a public transport service by means of a motor vehicle which is designed, or lawfully adapted, in compliance with the National Road Traffic Act, (Act No. 93 of 1996), to carry fewer than 7 seated persons, including the driver, where that vehicle:

(a) is available for hire by hailing, by telephone or otherwise;

(b) may stand for hire at a rank as defined above; and

(c) is equipped with a sealed meter calibrated to the specific vehicle in use, in good working order, for the purpose of determining the fare payable.

5. Metered taxis may leave their defined areas of operation if:

They carry the same passengers to and from their destinations or if

the taxi returns empty.

6. The vehicle must be marked in the prescribed manner.

7. The vehicle that was approved for the operations shall not be altered without the Gauteng Provincial Regulatory Entity's approval.

8. A metered taxi may be operated at a fare not determined by the meter if the fare for the particular journey is agreed before the journey begins.

9. The authority and conditions contained herein may be reviewed at any time.

NOTE: THESE CONDITIONS MUST BE DISPLAYED WITHIN THE VEHICLE AT ALL TIMES.

- GPBRCMETSAGLO(1205JB1205HF00226145)The conveyance: Metered taxi service.

National Route code:

Board route code:

Destination: To any where in the Republic of South Africa. (This must be in accordance with the application made before the Gauteng Provincial Regulatory Entity.).

Origin: The operator is allowed to start the journey from 34-14TH STREET IN MALBORO NORTH(JHB METRO) Description:

Time Tables: Not applicable

Service conditions imposed by the Gauteng Provincial Regulatory Entity:

1. This operating license is subject to all relevant provisions of the National Land Transport Act 05 of 2009, the National Land Transport Regulations of 2009, the Regulations of Gauteng Public Transport Regulatory Entity of 2011, National Road Traffic Act 93 of 1996, Regulations in terms of the National Road Traffic Act, 1996 and all the by-laws relevant to the local authorities where the operator operates.

2. A valid certificate of fitness (COF) must be submitted to the Gauteng Provincial Regulatory Entity., on an annual basis, that is, one year from the date of issue.

3. The distinguishing mark issued with the operating licence must be displayed on the vehicle at all times in the manner prescribed.

4. The operator is allowed to operate a public transport service by means of a motor vehicle which is designed, or lawfully adapted, in compliance with the National Road Traffic Act, (Act No. 93 of 1996), to carry fewer than 7 seated persons, including the driver, where that vehicle:

(a) is available for hire by hailing, by telephone or otherwise;

(b) may stand for hire at a rank as defined above; and

(c) is equipped with a sealed meter calibrated to the specific vehicle in use, in good working order, for the purpose of determining the fare payable.

5. Metered taxis may leave their defined areas of operation if:

They carry the same passengers to and from their destinations or if

the taxi returns empty.

6. The vehicle must be marked in the prescribed manner.

7. The vehicle that was approved for the operations shall not be altered without the Gauteng Provincial Regulatory Entity's approval.

8. A metered taxi may be operated at a fare not determined by the meter if the fare for the particular journey is agreed before the journey begins.

9. The authority and conditions contained herein may be reviewed at any time.

NOTE: THESE CONDITIONS MUST BE DISPLAYED WITHIN THE VEHICLE AT ALL TIMES.

1) A	OGPGP01265572)	SAGLO AUTO (PTY) LTD
<u>́</u> 3		2015/080722/07

3 2015/0 4) not available New OL

6)

3) 1708 MOLELEKI SECTION, KATLEHONG, GERMISTON, 1431
5) 1 x 4 (Seating)
Gazette Number: nmbjhb416 (13 Feb 2019)

7.1.) Proposed List of Routes

7.1.1.) Metered taxi

7.1.1.1. Area of Operation - The conveyance: Metered taxi service.

National Route code:

Board route code:

Destination: To any where in the Republic of South Africa. (This must be in accordance with the application made before the Gauteng Provincial Regulatory Entity.).

Origin: The operator is allowed to start the journey from 34-14TH STREET IN MALBORO NORTH(JHB METRO) Description:

Time Tables: Not applicable

Service conditions imposed by the Gauteng Provincial Regulatory Entity:

1. This operating license is subject to all relevant provisions of the National Land Transport Act 05 of 2009, the National Land Transport Regulations of 2009, the Regulations of Gauteng Public Transport Regulatory Entity of 2011, National Road Traffic Act 93 of 1996, Regulations in terms of the National Road Traffic Act, 1996 and all the by-laws relevant to the local authorities where the operator operates.

2. A valid certificate of fitness (COF) must be submitted to the Gauteng Provincial Regulatory Entity., on an annual basis, that is, one year from the date of issue.

3. The distinguishing mark issued with the operating licence must be displayed on the vehicle at all times in the manner prescribed.

4. The operator is allowed to operate a public transport service by means of a motor vehicle which is designed, or lawfully adapted, in compliance with the National Road Traffic Act, (Act No. 93 of 1996), to carry fewer than 7 seated persons, including the driver, where that vehicle:

(a) is available for hire by hailing, by telephone or otherwise;

(b) may stand for hire at a rank as defined above; and

(c) is equipped with a sealed meter calibrated to the specific vehicle in use, in good working order, for the purpose of determining the fare payable.

5. Metered taxis may leave their defined areas of operation if:

They carry the same passengers to and from their destinations or if

the taxi returns empty.

6. The vehicle must be marked in the prescribed manner.

7. The vehicle that was approved for the operations shall not be altered without the Gauteng Provincial Regulatory Entity's approval.

8. A metered taxi may be operated at a fare not determined by the meter if the fare for the particular journey is agreed before the journey begins.

9. The authority and conditions contained herein may be reviewed at any time.

NOTE: THESÉ CONDITIONS MUST BE DISPLAYED WITHIN THE VEHICLE AT ALL TIMES.

- GPBRCMETSAGLO(1205JB1205HF00226145)The conveyance: Metered taxi service.

National Route code:

Board route code:

Destination: To any where in the Republic of South Africa. (This must be in accordance with the application made before the Gauteng Provincial Regulatory Entity.).

Origin: The operator is allowed to start the journey from 34-14TH STREET IN MALBORO NORTH(JHB METRO) Description:

Time Tables: Not applicable

Service conditions imposed by the Gauteng Provincial Regulatory Entity:

1. This operating license is subject to all relevant provisions of the National Land Transport Act 05 of 2009, the National Land Transport Regulations of 2009, the Regulations of Gauteng Public Transport Regulatory Entity of 2011, National Road Traffic Act 93 of 1996, Regulations in terms of the National Road Traffic Act, 1996 and all the by-laws relevant to the local authorities where the operator operates.

2. A valid certificate of fitness (COF) must be submitted to the Gauteng Provincial Regulatory Entity., on an annual basis, that is, one year from the date of issue.

3. The distinguishing mark issued with the operating licence must be displayed on the vehicle at all times in the manner prescribed.

4. The operator is allowed to operate a public transport service by means of a motor vehicle which is designed, or lawfully adapted, in compliance with the National Road Traffic Act, (Act No. 93 of 1996), to carry fewer than 7 seated persons, including the driver, where that vehicle:

(a) is available for hire by hailing, by telephone or otherwise;

(b) may stand for hire at a rank as defined above; and

(c) is equipped with a sealed meter calibrated to the specific vehicle in use, in good working order, for the purpose of determining the fare payable.

5. Metered taxis may leave their defined areas of operation if:

They carry the same passengers to and from their destinations or if

the taxi returns empty.

6. The vehicle must be marked in the prescribed manner.

7. The vehicle that was approved for the operations shall not be altered without the Gauteng Provincial Regulatory Entity's approval.

8. A metered taxi may be operated at a fare not determined by the meter if the fare for the particular journey is agreed before the journey begins.

9. The authority and conditions contained herein may be reviewed at any time.

NOTE: THESE CONDITIONS MUST BE DISPLAYED WITHIN THE VEHICLE AT ALL TIMES.

1) AO 4	GPGP0126557	72)	SAGLO AUTO (PTY) LTD 2015/080722/07	3) 1708 MOLELEK GERMISTON, 1	(I SECTION, KATLEHONG, 431
	available	Ne	ew OL	5) 1 x 4 (Seating) Gazette Number:	nmbjhb416 (13 Feb 2019)
	Proposed List o Metered taxi	of Ro	outes		
7.1.1.)	Metered taxi Area of Open National Ro Board route Destination: the Gauten Origin: The Description: Time Tables Service con 1. This oper Land Transp Road Traffic the local au 2. A valid ce that is, one 3. The distir prescribed. 4. The open adapted, in including the (a) is availa (b) may star (c) is equipp determining 5. Metered 1 They carry 1 the taxi retu 6. The vehic 7. The vehic Entity's app 8. A meterer before the ji 9. The auth NoTE: THF - GPBRCM National Ro Board route Destination: the Gautens Origin: The Description: Time Tables Service con 1. This oper Land Transp Road Traffic the local au 2. A valid ce that is, one 3. The distir prescribed. 4. The open adapted, in including the (a) is availa (b) may star (c) is equipf	eration ute of To ope :: Not dition port thore is the is a corre- thore of the taxis corre- thore is the taxis corre- thore is tho taxis corre- thore is thore is tho taxis corre- thore is tho taxis corre- thore is tho taxis corre- thore is thore is thore	on - The conveyance: Metered taxi s code: le: any where in the Republic of South ovincial Regulatory Entity.). rator is allowed to start the journey f of applicable ons imposed by the Gauteng Provinc g license is subject to all relevant pr Regulations of 2009, the Regulation t 30 of 1996, Regulations in terms of ities where the operator operates. cate of fitness (COF) must be submit r from the date of issue. shing mark issued with the operating is allowed to operate a public transp ipliance with the National Road Traf- iver, where that vehicle: for hire by hailing, by telephone or o or hire at a rank as defined above; a with a sealed meter calibrated to the fare payable. s may leave their defined areas of op same passengers to and from their of empty. nust be marked in the prescribed ma- hat was approved for the operations al. ki may be operated at a fare not deter ey begins. and conditions contained herein ma CONDITIONS MUST BE DISPLAY SAGLO(1205JB1205HF00226145)T code: le: any where in the Republic of South ovincial Regulatory Entity.). rator is allowed to start the journey f of applicable ons imposed by the Gauteng Provind g license is subject to all relevant pr Regulations of 2009, the Regulation is allowed to operate a public transp of 1996, Regulations in terms of ities where the operator operates. cate of fitness (COF) must be submit r from the date of issue. shing mark issued with the operating is allowed to operate a public transp opliance with the National Road Traf- iver, where that vehicle: for hire by hailing, by telephone or o or hire at a rank as defined above; a with a sealed meter calibrated to the	Africa. (This must be in a from 34-14TH STREET II cial Regulatory Entity: ovisions of the National L is of Gauteng Public Trar f the National Road Traffi tted to the Gauteng Prov g licence must be display port service by means of fic Act, (Act No. 93 of 199 therwise; nd e specific vehicle in use, i beration if: destinations or if anner. shall not be altered with ermined by the meter if th ay be reviewed at any tim ED WITHIN THE VEHICI he conveyance: Metered Africa. (This must be in a from 34-14TH STREET II cial Regulatory Entity: ovisions of the National L is of Gauteng Public Trar if the National Road Traffi tted to the Gauteng Prov g licence must be display port service by means of fic Act, (Act No. 93 of 199 therwise; nd	LE AT ALL TIMES.
	ucientining	ane	fare payable.		64

6)

960 No. 42300 GOVERNMENT GAZETTE, 15 MARCH 2019 5. Metered taxis may leave their defined areas of operation if: They carry the same passengers to and from their destinations or if the taxi returns empty. 6. The vehicle must be marked in the prescribed manner. 7. The vehicle that was approved for the operations shall not be altered without the Gauteng Provincial Regulatory Entity's approval. 8. A metered taxi may be operated at a fare not determined by the meter if the fare for the particular journey is agreed before the journey begins. 9. The authority and conditions contained herein may be reviewed at any time. NOTE: THESE CONDITIONS MUST BE DISPLAYED WITHIN THE VEHICLE AT ALL TIMES. 1) AOGPGP01265572) SAGLO AUTO (PTY) LTD 3) 1708 MOLELEKI SECTION, KATLEHONG, 5 2015/080722/07 GERMISTON, 1431 4) not available New OL 5) 1 x 4 (Seating) Gazette Number: nmbihb416 (13 Feb 2019) 7.1.) Proposed List of Routes 7.1.1.) Metered taxi 7.1.1.1. Area of Operation - The conveyance: Metered taxi service. National Route code: Board route code: Destination: To any where in the Republic of South Africa. (This must be in accordance with the application made before the Gauteng Provincial Regulatory Entity.). Origin: The operator is allowed to start the journey from 34-14TH STREET IN MALBORO NORTH(JHB METRO) Description: Time Tables: Not applicable Service conditions imposed by the Gauteng Provincial Regulatory Entity: 1. This operating license is subject to all relevant provisions of the National Land Transport Act 05 of 2009, the National Land Transport Regulations of 2009, the Regulations of Gauteng Public Transport Regulatory Entity of 2011, National Road Traffic Act 93 of 1996, Regulations in terms of the National Road Traffic Act, 1996 and all the by-laws relevant to the local authorities where the operator operates. 2. A valid certificate of fitness (COF) must be submitted to the Gauteng Provincial Regulatory Entity., on an annual basis, that is, one year from the date of issue. 3. The distinguishing mark issued with the operating licence must be displayed on the vehicle at all times in the manner prescribed. 4. The operator is allowed to operate a public transport service by means of a motor vehicle which is designed, or lawfully adapted, in compliance with the National Road Traffic Act, (Act No. 93 of 1996), to carry fewer than 7 seated persons, including the driver, where that vehicle: (a) is available for hire by hailing, by telephone or otherwise; (b) may stand for hire at a rank as defined above; and (c) is equipped with a sealed meter calibrated to the specific vehicle in use, in good working order, for the purpose of determining the fare payable. 5. Metered taxis may leave their defined areas of operation if: They carry the same passengers to and from their destinations or if the taxi returns empty. The vehicle must be marked in the prescribed manner. 7. The vehicle that was approved for the operations shall not be altered without the Gauteng Provincial Regulatory Entity's approval. 8. A metered taxi may be operated at a fare not determined by the meter if the fare for the particular journey is agreed before the journey begins. 9. The authority and conditions contained herein may be reviewed at any time. NOTE: THESE CONDITIONS MUST BE DISPLAYED WITHIN THE VEHICLE AT ALL TIMES. - GPBRCMETSAGLO(1205JB1205HF00226145)The conveyance: Metered taxi service. National Route code: Board route code: Destination: To any where in the Republic of South Africa. (This must be in accordance with the application made before the Gauteng Provincial Regulatory Entity.). Origin: The operator is allowed to start the journey from 34-14TH STREET IN MALBORO NORTH(JHB METRO) Description: Time Tables: Not applicable Service conditions imposed by the Gauteng Provincial Regulatory Entity:

1. This operating license is subject to all relevant provisions of the National Land Transport Act 05 of 2009, the National Land Transport Regulations of 2009, the Regulations of Gauteng Public Transport Regulatory Entity of 2011, National Road Traffic Act 93 of 1996, Regulations in terms of the National Road Traffic Act, 1996 and all the by-laws relevant to the local authorities where the operator operates.

2. A valid certificate of fitness (COF) must be submitted to the Gauteng Provincial Regulatory Entity., on an annual basis, that is, one year from the date of issue.

3. The distinguishing mark issued with the operating licence must be displayed on the vehicle at all times in the manner prescribed.

4. The operator is allowed to operate a public transport service by means of a motor vehicle which is designed, or lawfully adapted, in compliance with the National Road Traffic Act, (Act No. 93 of 1996), to carry fewer than 7 seated persons, including the driver, where that vehicle:

(a) is available for hire by hailing, by telephone or otherwise;

(b) may stand for hire at a rank as defined above; and

(c) is equipped with a sealed meter calibrated to the specific vehicle in use, in good working order, for the purpose of determining the fare payable.

5. Metered taxis may leave their defined areas of operation if:

They carry the same passengers to and from their destinations or if

the taxi returns empty.

6. The vehicle must be marked in the prescribed manner.

7. The vehicle that was approved for the operations shall not be altered without the Gauteng Provincial Regulatory Entity's approval.

8. A metered taxi may be operated at a fare not determined by the meter if the fare for the particular journey is agreed before the journey begins.

9. The authority and conditions contained herein may be reviewed at any time.

NOTE: THESÉ CONDITIONS MUST BE DISPLAYED WITHIN THE VEHICLE AT ALL TIMES.

1) AOGPGP01265572) SAGLO AUTO (PTY) LTD

6 2015/080722/07

4) not availableNew OL6)

3) 1708 MOLELEKI SECTION, KATLEHONG, GERMISTON, 1431
5) 1 x 4 (Seating)
Gazette Number: nmbjhb416 (13 Feb 2019)

7.1.) Proposed List of Routes

7.1.1.) Metered taxi

7.1.1.1. Area of Operation - The conveyance: Metered taxi service.

National Route code: Board route code:

Destination: To any where in the Republic of South Africa. (This must be in accordance with the application made before the Gauteng Provincial Regulatory Entity.).

Origin: The operator is allowed to start the journey from 34-14TH STREET IN MALBORO NORTH(JHB METRO) Description:

Time Tables: Not applicable

Service conditions imposed by the Gauteng Provincial Regulatory Entity:

1. This operating license is subject to all relevant provisions of the National Land Transport Act 05 of 2009, the National Land Transport Regulations of 2009, the Regulations of Gauteng Public Transport Regulatory Entity of 2011, National Road Traffic Act 93 of 1996, Regulations in terms of the National Road Traffic Act, 1996 and all the by-laws relevant to the local authorities where the operator operates.

2. A valid certificate of fitness (COF) must be submitted to the Gauteng Provincial Regulatory Entity., on an annual basis, that is, one year from the date of issue.

3. The distinguishing mark issued with the operating licence must be displayed on the vehicle at all times in the manner prescribed.

4. The operator is allowed to operate a public transport service by means of a motor vehicle which is designed, or lawfully adapted, in compliance with the National Road Traffic Act, (Act No. 93 of 1996), to carry fewer than 7 seated persons, including the driver, where that vehicle:

(a) is available for hire by hailing, by telephone or otherwise;

(b) may stand for hire at a rank as defined above; and

(c) is equipped with a sealed meter calibrated to the specific vehicle in use, in good working order, for the purpose of determining the fare payable.

5. Metered taxis may leave their defined areas of operation if:

They carry the same passengers to and from their destinations or if

the taxi returns empty.

6. The vehicle must be marked in the prescribed manner.

7. The vehicle that was approved for the operations shall not be altered without the Gauteng Provincial Regulatory Entity's approval.

8. A metered taxi may be operated at a fare not determined by the meter if the fare for the particular journey is agreed before the journey begins.

9. The authority and conditions contained herein may be reviewed at any time.

NOTE: THESE CONDITIONS MUST BE DISPLAYED WITHIN THE VEHICLE AT ALL TIMES.

- GPBRCMETSAGLO(1205JB1205HF00226145)The conveyance: Metered taxi service.

National Route code:

Board route code:

Destination: To any where in the Republic of South Africa. (This must be in accordance with the application made before the Gauteng Provincial Regulatory Entity.).

Origin: The operator is allowed to start the journey from 34-14TH STREET IN MALBORO NORTH(JHB METRO)

Description:

Time Tables: Not applicable

Service conditions imposed by the Gauteng Provincial Regulatory Entity:

1. This operating license is subject to all relevant provisions of the National Land Transport Act 05 of 2009, the National Land Transport Regulations of 2009, the Regulations of Gauteng Public Transport Regulatory Entity of 2011, National Road Traffic Act 93 of 1996, Regulations in terms of the National Road Traffic Act, 1996 and all the by-laws relevant to the local authorities where the operator operates.

2. A valid certificate of fitness (COF) must be submitted to the Gauteng Provincial Regulatory Entity., on an annual basis, that is, one year from the date of issue.

3. The distinguishing mark issued with the operating licence must be displayed on the vehicle at all times in the manner prescribed.

4. The operator is allowed to operate a public transport service by means of a motor vehicle which is designed, or lawfully adapted, in compliance with the National Road Traffic Act, (Act No. 93 of 1996), to carry fewer than 7 seated persons, including the driver, where that vehicle:

(a) is available for hire by hailing, by telephone or otherwise;

(b) may stand for hire at a rank as defined above; and

(c) is equipped with a sealed meter calibrated to the specific vehicle in use, in good working order, for the purpose of determining the fare payable.

5. Metered taxis may leave their defined areas of operation if:

They carry the same passengers to and from their destinations or if

the taxi returns empty.

6. The vehicle must be marked in the prescribed manner.

7. The vehicle that was approved for the operations shall not be altered without the Gauteng Provincial Regulatory Entity's approval.

8. A metered taxi may be operated at a fare not determined by the meter if the fare for the particular journey is agreed before the journey begins.

3) 1708 MOLELEKI SECTION, KATLEHONG,

nmbjhb416 (13 Feb 2019)

GERMISTON, 1431

5) 1 x 4 (Seating)

Gazette Number:

9. The authority and conditions contained herein may be reviewed at any time.

NOTE: THESE CONDITIONS MUST BE DISPLAYED WITHIN THE VEHICLE AT ALL TIMES.

1) AOGPGP01265572) SAGLO AUTO (PTY) LTD

7 2015/080722/07 not available New OL

4) not available

6)

7.1.) Proposed List of Routes

7.1.1.) Metered taxi

7.1.1.1. Area of Operation - The conveyance: Metered taxi service.

National Route code:

Board route code:

Destination: To any where in the Republic of South Africa. (This must be in accordance with the application made before the Gauteng Provincial Regulatory Entity.).

Origin: The operator is allowed to start the journey from 34-14TH STREET IN MALBORO NORTH(JHB METRO) Description:

Time Tables: Not applicable

Service conditions imposed by the Gauteng Provincial Regulatory Entity:

1. This operating license is subject to all relevant provisions of the National Land Transport Act 05 of 2009, the National Land Transport Regulations of 2009, the Regulations of Gauteng Public Transport Regulatory Entity of 2011, National Road Traffic Act 93 of 1996, Regulations in terms of the National Road Traffic Act, 1996 and all the by-laws relevant to the local authorities where the operator operates.

2. A valid certificate of fitness (COF) must be submitted to the Gauteng Provincial Regulatory Entity., on an annual basis, that is, one year from the date of issue.

3. The distinguishing mark issued with the operating licence must be displayed on the vehicle at all times in the manner prescribed.

4. The operator is allowed to operate a public transport service by means of a motor vehicle which is designed, or lawfully adapted, in compliance with the National Road Traffic Act, (Act No. 93 of 1996), to carry fewer than 7 seated persons, including the driver, where that vehicle:

(a) is available for hire by hailing, by telephone or otherwise;

(b) may stand for hire at a rank as defined above; and

(c) is equipped with a sealed meter calibrated to the specific vehicle in use, in good working order, for the purpose of determining the fare payable.

5. Metered taxis may leave their defined areas of operation if:

They carry the same passengers to and from their destinations or if

the taxi returns empty.

6. The vehicle must be marked in the prescribed manner.

7. The vehicle that was approved for the operations shall not be altered without the Gauteng Provincial Regulatory Entity's approval.

8. A metered taxi may be operated at a fare not determined by the meter if the fare for the particular journey is agreed

before the journey begins.

9. The authority and conditions contained herein may be reviewed at any time.

NOTE: THESE CONDITIONS MUST BE DISPLAYED WITHIN THE VEHICLE AT ALL TIMES.

- GPBRCMETSAGLO(1205JB1205HF00226145)The conveyance: Metered taxi service.

National Route code:

Board route code:

Destination: To any where in the Republic of South Africa. (This must be in accordance with the application made before the Gauteng Provincial Regulatory Entity.).

Origin: The operator is allowed to start the journey from 34-14TH STREET IN MALBORO NORTH(JHB METRO) Description:

Time Tables: Not applicable

Service conditions imposed by the Gauteng Provincial Regulatory Entity:

1. This operating license is subject to all relevant provisions of the National Land Transport Act 05 of 2009, the National Land Transport Regulations of 2009, the Regulations of Gauteng Public Transport Regulatory Entity of 2011, National Road Traffic Act 93 of 1996, Regulations in terms of the National Road Traffic Act, 1996 and all the by-laws relevant to the local authorities where the operator operates.

2. A valid certificate of fitness (COF) must be submitted to the Gauteng Provincial Regulatory Entity., on an annual basis, that is, one year from the date of issue.

3. The distinguishing mark issued with the operating licence must be displayed on the vehicle at all times in the manner prescribed.

4. The operator is allowed to operate a public transport service by means of a motor vehicle which is designed, or lawfully adapted, in compliance with the National Road Traffic Act, (Act No. 93 of 1996), to carry fewer than 7 seated persons, including the driver, where that vehicle:

(a) is available for hire by hailing, by telephone or otherwise;

(b) may stand for hire at a rank as defined above; and

(c) is equipped with a sealed meter calibrated to the specific vehicle in use, in good working order, for the purpose of determining the fare payable.

5. Metered taxis may leave their defined areas of operation if:

They carry the same passengers to and from their destinations or if

the taxi returns empty.

6. The vehicle must be marked in the prescribed manner.

7. The vehicle that was approved for the operations shall not be altered without the Gauteng Provincial Regulatory Entity's approval.

8. A metered taxi may be operated at a fare not determined by the meter if the fare for the particular journey is agreed before the journey begins.

9. The authority and conditions contained herein may be reviewed at any time.

NOTE: THESÉ CONDITIONS MUST BE DISPLAYED WITHIN THE VEHICLE AT ALL TIMES.

1)	AOGPGP01265572)	SAGLO AUTO (PTY) LTD	3) 1708 MOLELEKI	SECTION, KATLEHONG,
	8	2015/080722/07	GERMISTON, 14	31
4)	not available N	ew OL	5) 1 x 4 (Seating)	
6)			Gazette Number:	nmbjhb416 (13 Feb 2019)

7.1.) Proposed List of Routes

7.1.1.) Metered taxi

7.1.1.1. Area of Operation - The conveyance: Metered taxi service.

National Route code:

Board route code:

Destination: To any where in the Republic of South Africa. (This must be in accordance with the application made before the Gauteng Provincial Regulatory Entity.).

Origin: The operator is allowed to start the journey from 34-14TH STREET IN MALBORO NORTH(JHB METRO) Description:

Time Tables: Not applicable

Service conditions imposed by the Gauteng Provincial Regulatory Entity:

1. This operating license is subject to all relevant provisions of the National Land Transport Act 05 of 2009, the National Land Transport Regulations of 2009, the Regulations of Gauteng Public Transport Regulatory Entity of 2011, National Road Traffic Act 93 of 1996, Regulations in terms of the National Road Traffic Act, 1996 and all the by-laws relevant to the local authorities where the operator operates.

2. A valid certificate of fitness (COF) must be submitted to the Gauteng Provincial Regulatory Entity., on an annual basis, that is, one year from the date of issue.

3. The distinguishing mark issued with the operating licence must be displayed on the vehicle at all times in the manner prescribed.

4. The operator is allowed to operate a public transport service by means of a motor vehicle which is designed, or lawfully adapted, in compliance with the National Road Traffic Act, (Act No. 93 of 1996), to carry fewer than 7 seated persons, including the driver, where that vehicle:

(a) is available for hire by hailing, by telephone or otherwise;

(b) may stand for hire at a rank as defined above; and

(c) is equipped with a sealed meter calibrated to the specific vehicle in use, in good working order, for the purpose of determining the fare payable.

5. Metered taxis may leave their defined areas of operation if:

They carry the same passengers to and from their destinations or if

the taxi returns empty.

6. The vehicle must be marked in the prescribed manner.

7. The vehicle that was approved for the operations shall not be altered without the Gauteng Provincial Regulatory Entity's approval.

8. A metered taxi may be operated at a fare not determined by the meter if the fare for the particular journey is agreed before the journey begins.

9. The authority and conditions contained herein may be reviewed at any time.

NOTE: THESE CONDITIONS MUST BE DISPLAYED WITHIN THE VEHICLE AT ALL TIMES.

- GPBRCMETSAGLO(1205JB1205HF00226145)The conveyance: Metered taxi service.

National Route code:

Board route code:

Destination: To any where in the Republic of South Africa. (This must be in accordance with the application made before the Gauteng Provincial Regulatory Entity.).

Origin: The operator is allowed to start the journey from 34-14TH STREET IN MALBORO NORTH(JHB METRO) Description:

Time Tables: Not applicable

Service conditions imposed by the Gauteng Provincial Regulatory Entity:

1. This operating license is subject to all relevant provisions of the National Land Transport Act 05 of 2009, the National Land Transport Regulations of 2009, the Regulations of Gauteng Public Transport Regulatory Entity of 2011, National Road Traffic Act 93 of 1996, Regulations in terms of the National Road Traffic Act, 1996 and all the by-laws relevant to the local authorities where the operator operates.

2. A valid certificate of fitness (COF) must be submitted to the Gauteng Provincial Regulatory Entity., on an annual basis, that is, one year from the date of issue.

3. The distinguishing mark issued with the operating licence must be displayed on the vehicle at all times in the manner prescribed.

4. The operator is allowed to operate a public transport service by means of a motor vehicle which is designed, or lawfully adapted, in compliance with the National Road Traffic Act, (Act No. 93 of 1996), to carry fewer than 7 seated persons, including the driver, where that vehicle:

(a) is available for hire by hailing, by telephone or otherwise;

(b) may stand for hire at a rank as defined above; and

(c) is equipped with a sealed meter calibrated to the specific vehicle in use, in good working order, for the purpose of determining the fare payable.

5. Metered taxis may leave their defined areas of operation if:

They carry the same passengers to and from their destinations or if

the taxi returns empty.

6. The vehicle must be marked in the prescribed manner.

7. The vehicle that was approved for the operations shall not be altered without the Gauteng Provincial Regulatory Entity's approval.

8. A metered taxi may be operated at a fare not determined by the meter if the fare for the particular journey is agreed before the journey begins.

3) 1708 MOLELEKI SECTION, KATLEHONG,

Gazette Number: nmbjhb416 (13 Feb 2019)

GERMISTON, 1431

5) 1 x 4 (Seating)

9. The authority and conditions contained herein may be reviewed at any time.

NOTE: THESE CONDITIONS MUST BE DISPLAYED WITHIN THE VEHICLE AT ALL TIMES.

1) AOGPGP01265572) SAGLO AUTO (PTY) LTD

9 2015/080722/07

4) not available New OL

6)

7.1.) Proposed List of Routes

7.1.1.) Metered taxi

7.1.1.1. Area of Operation - The conveyance: Metered taxi service.

National Route code:

Board route code:

Destination: To any where in the Republic of South Africa. (This must be in accordance with the application made before the Gauteng Provincial Regulatory Entity.).

Origin: The operator is allowed to start the journey from 34-14TH STREET IN MALBORO NORTH(JHB METRO)

Description: Time Tables: Not applicable

Service conditions imposed by the Gauteng Provincial Regulatory Entity:

1. This operating license is subject to all relevant provisions of the National Land Transport Act 05 of 2009, the National Land Transport Regulations of 2009, the Regulations of Gauteng Public Transport Regulatory Entity of 2011, National Road Traffic Act 93 of 1996, Regulations in terms of the National Road Traffic Act, 1996 and all the by-laws relevant to the local authorities where the operator operates.

2. A valid certificate of fitness (COF) must be submitted to the Gauteng Provincial Regulatory Entity., on an annual basis, that is, one year from the date of issue.

3. The distinguishing mark issued with the operating licence must be displayed on the vehicle at all times in the manner prescribed.

4. The operator is allowed to operate a public transport service by means of a motor vehicle which is designed, or lawfully adapted, in compliance with the National Road Traffic Act, (Act No. 93 of 1996), to carry fewer than 7 seated persons, including the driver, where that vehicle:

(a) is available for hire by hailing, by telephone or otherwise;

(b) may stand for hire at a rank as defined above; and

(c) is equipped with a sealed meter calibrated to the specific vehicle in use, in good working order, for the purpose of determining the fare payable.

5. Metered taxis may leave their defined areas of operation if:

They carry the same passengers to and from their destinations or if

the taxi returns empty.

6. The vehicle must be marked in the prescribed manner.

7. The vehicle that was approved for the operations shall not be altered without the Gauteng Provincial Regulatory Entity's approval.

8. A metered taxi may be operated at a fare not determined by the meter if the fare for the particular journey is agreed before the journey begins.

9. The authority and conditions contained herein may be reviewed at any time.

NOTE: THESE CONDITIONS MUST BE DISPLAYED WITHIN THE VEHICLE AT ALL TIMES.

- GPBRCMETSAGLO(1205JB1205HF00226145)The conveyance: Metered taxi service.

National Route code:

Board route code:

Destination: To any where in the Republic of South Africa. (This must be in accordance with the application made before the Gauteng Provincial Regulatory Entity.).

Origin: The operator is allowed to start the journey from 34-14TH STREET IN MALBORO NORTH(JHB METRO) Description:

Time Tables: Not applicable

Service conditions imposed by the Gauteng Provincial Regulatory Entity:

1. This operating license is subject to all relevant provisions of the National Land Transport Act 05 of 2009, the National Land Transport Regulations of 2009, the Regulations of Gauteng Public Transport Regulatory Entity of 2011, National Road Traffic Act 93 of 1996, Regulations in terms of the National Road Traffic Act, 1996 and all the by-laws relevant to the local authorities where the operator operates.

2. A valid certificate of fitness (COF) must be submitted to the Gauteng Provincial Regulatory Entity., on an annual basis, that is, one year from the date of issue.

3. The distinguishing mark issued with the operating licence must be displayed on the vehicle at all times in the manner prescribed.

4. The operator is allowed to operate a public transport service by means of a motor vehicle which is designed, or lawfully adapted, in compliance with the National Road Traffic Act, (Act No. 93 of 1996), to carry fewer than 7 seated persons, including the driver, where that vehicle:

(a) is available for hire by hailing, by telephone or otherwise;

(b) may stand for hire at a rank as defined above; and

(c) is equipped with a sealed meter calibrated to the specific vehicle in use, in good working order, for the purpose of determining the fare payable.

5. Metered taxis may leave their defined areas of operation if:

They carry the same passengers to and from their destinations or if

the taxi returns empty.

6. The vehicle must be marked in the prescribed manner.

7. The vehicle that was approved for the operations shall not be altered without the Gauteng Provincial Regulatory Entity's approval.

8. A metered taxi may be operated at a fare not determined by the meter if the fare for the particular journey is agreed before the journey begins.

9. The authority and conditions contained herein may be reviewed at any time.

NOTE: THESE CONDITIONS MUST BE DISPLAYED WITHIN THE VEHICLE AT ALL TIMES.

1) AOGPGP01265582) SAGLO AUTO (PTY) LTD

0 2015/080722/07

4) not available New OL

6)

7.1.) Proposed List of Routes

7.1.1.) Metered taxi

7.1.1.1. Area of Operation - The conveyance: Metered taxi service. National Route code: Board route code:

Destination: To any where in the Republic of South Africa. (This must be in accordance with the application made before

3) 1708 MOLELEKI SECTION, KATLEHONG,

nmbjhb416 (13 Feb 2019)

GERMISTON, 1431

5) 1 x 4 (Seating)

Gazette Number:

the Gauteng Provincial Regulatory Entity.).

Origin: The operator is allowed to start the journey from 34-14TH STREET IN MALBORO NORTH(JHB METRO) Description:

Time Tables: Not applicable

Service conditions imposed by the Gauteng Provincial Regulatory Entity:

1. This operating license is subject to all relevant provisions of the National Land Transport Act 05 of 2009, the National Land Transport Regulations of 2009, the Regulations of Gauteng Public Transport Regulatory Entity of 2011, National Road Traffic Act 93 of 1996, Regulations in terms of the National Road Traffic Act, 1996 and all the by-laws relevant to the local authorities where the operator operates.

2. A valid certificate of fitness (COF) must be submitted to the Gauteng Provincial Regulatory Entity., on an annual basis, that is, one year from the date of issue.

3. The distinguishing mark issued with the operating licence must be displayed on the vehicle at all times in the manner prescribed.

4. The operator is allowed to operate a public transport service by means of a motor vehicle which is designed, or lawfully adapted, in compliance with the National Road Traffic Act, (Act No. 93 of 1996), to carry fewer than 7 seated persons, including the driver, where that vehicle:

(a) is available for hire by hailing, by telephone or otherwise;

(b) may stand for hire at a rank as defined above; and

(c) is equipped with a sealed meter calibrated to the specific vehicle in use, in good working order, for the purpose of determining the fare payable.

5. Metered taxis may leave their defined areas of operation if:

They carry the same passengers to and from their destinations or if

the taxi returns empty.

6. The vehicle must be marked in the prescribed manner.

7. The vehicle that was approved for the operations shall not be altered without the Gauteng Provincial Regulatory Entity's approval.

8. A metered taxi may be operated at a fare not determined by the meter if the fare for the particular journey is agreed before the journey begins.

9. The authority and conditions contained herein may be reviewed at any time.

NOTE: THESE CONDITIONS MUST BE DISPLAYED WITHIN THE VEHICLE AT ALL TIMES.

- GPBRCMETSAGLO(1205JB1205HF00226145)The conveyance: Metered taxi service.

National Route code:

Board route code:

Destination: To any where in the Republic of South Africa. (This must be in accordance with the application made before the Gauteng Provincial Regulatory Entity.).

Origin: The operator is allowed to start the journey from 34-14TH STREET IN MALBORO NORTH(JHB METRO) Description:

Time Tables: Not applicable

Service conditions imposed by the Gauteng Provincial Regulatory Entity:

1. This operating license is subject to all relevant provisions of the National Land Transport Act 05 of 2009, the National Land Transport Regulations of 2009, the Regulations of Gauteng Public Transport Regulatory Entity of 2011, National Road Traffic Act 93 of 1996, Regulations in terms of the National Road Traffic Act, 1996 and all the by-laws relevant to the local authorities where the operator operates.

2. A valid certificate of fitness (COF) must be submitted to the Gauteng Provincial Regulatory Entity., on an annual basis, that is, one year from the date of issue.

3. The distinguishing mark issued with the operating licence must be displayed on the vehicle at all times in the manner prescribed.

4. The operator is allowed to operate a public transport service by means of a motor vehicle which is designed, or lawfully adapted, in compliance with the National Road Traffic Act, (Act No. 93 of 1996), to carry fewer than 7 seated persons, including the driver, where that vehicle:

(a) is available for hire by hailing, by telephone or otherwise;

(b) may stand for hire at a rank as defined above; and

(c) is equipped with a sealed meter calibrated to the specific vehicle in use, in good working order, for the purpose of determining the fare payable.

5. Metered taxis may leave their defined areas of operation if:

They carry the same passengers to and from their destinations or if

the taxi returns empty.

6. The vehicle must be marked in the prescribed manner.

7. The vehicle that was approved for the operations shall not be altered without the Gauteng Provincial Regulatory Entity's approval.

8. A metered taxi may be operated at a fare not determined by the meter if the fare for the particular journey is agreed before the journey begins.

9. The authority and conditions contained herein may be reviewed at any time.

NOTE: THESE CONDITIONS MUST BE DISPLAYED WITHIN THE VEHICLE AT ALL TIMES.

1) AOGPGP01265642) PHILANI LINDOKUHLE MABUYA 4 9503156072088

4) not available New OL

3) 305 ITALLAN STREET, ROODEPOORT, ROODEPORT, 1724 5) 1 x 4 (Seating) Gazette Number: nmbjhb416 (13 Feb 2019)

7.1.) Proposed List of Routes

7.1.1.) Metered taxi

6)

- 7.1.1.1. Area of Operation From 305 Italien Street, Roodepoort (JHB MUNICIPALITY) to points within the boundaries of RSA. -GPBRCMETMABUYAPL(GPGPBRCMETMAB0307609)From 305 Italien Street, Roodepoort (JHB MUNICIPALITY) to points within the boundaries of RSA.
- 1) AOGPGP01265642) V.S MAYEKISO 7702285692087 3) 652 SEDIBE STREET, LENASIA, JOHANNESBURG, 2051 9 5) 1 x 15 (Seating) 4) not available New OL nmbjhb416 (13 Feb 2019) 6) Gazette Number: 7.1.) Proposed List of Routes 7.1.1.) Charter service 7.1.1.1. Johannesburg Other (Johannesburg South) (Origin), Johannesburg Other (Johannesburg South) (Destination) -GPBRCCHARTER(12059J12059J00204008)The conveyance : Charter type service. National Route code: Board route code: Destination: To points with a common destination within the boundaries of the Republic of South Africa and back to points within the province of Gauteng. Origin: From points situated within the Province of Gauteng. Description: Trips must be between points situated within the Province of Gauteng to points with a common destination within the boundaries of the Republic of South Africa and transporting the same group back to the starting points within the Province of Gauteng. Time Tables: Pre-arranged trips. 1) AOGPGP01265652) V.S MAYEKISO 7702285692087 3) 652 SEDIBE STREET, LENASIA, JOHANNESBURG, 2 2051 5) 1 x 15 (Seating) 4) not available New OL 6) Gazette Number: nmbjhb416 (13 Feb 2019) 7.1.) Proposed List of Routes 7.1.1.) Charter service 7.1.1.1. Johannesburg Other (Johannesburg South) (Origin), Johannesburg Other (Johannesburg South) (Destination) -GPBRCCHARTER(12059J12059J00204008)The conveyance : Charter type service. National Route code: Board route code: Destination: To points with a common destination within the boundaries of the Republic of South Africa and back to points within the province of Gauteng. Origin: From points situated within the Province of Gauteng. Description: Trips must be between points situated within the Province of Gauteng to points with a common destination within the boundaries of the Republic of South Africa and transporting the same group back to the starting points within the Province of Gauteng. Time Tables: Pre-arranged trips. 1) AOGPGP01265762) KHAKHATHI MARCUS MAMAFHA 3) 3185 MATHASE STREET, TSHIAWELO, SOWETO, 8111235491088 4 1818 4) not available 5) 1 x 4 (Seating) New OL 6) Gazette Number: nmbjhb416 (13 Feb 2019) 7.1.) Proposed List of Routes 7.1.1.) Metered taxi 7.1.1.1. Area of Operation - The conveyance: Metered taxi service. National Route code: Board route code: Destination: To any where in the Republic of South Africa. (This must be in accordance with the application made before the Gauteng Provincial Regulatory Entity.). Origin: The operator is allowed to start the journey from Cnr HARRISON & COMMISSIONER Street in JOHANNESBURG METRO. 72

Description:

Time Tables: Not applicable

Service conditions imposed by the Gauteng Provincial Regulatory Entity:

1. This operating license is subject to all relevant provisions of the National Land Transport Act 05 of 2009, the National Land Transport Regulations of 2009, the Regulations of Gauteng Public Transport Regulatory Entity of 2011, National Road Traffic Act 93 of 1996, Regulations in terms of the National Road Traffic Act, 1996 and all the by-laws relevant to the local authorities where the operator operates.

2. A valid certificate of fitness (COF) must be submitted to the Gauteng Provincial Regulatory Entity., on an annual basis, that is, one year from the date of issue.

3. The distinguishing mark issued with the operating licence must be displayed on the vehicle at all times in the manner prescribed.

4. The operator is allowed to operate a public transport service by means of a motor vehicle which is designed, or lawfully adapted, in compliance with the National Road Traffic Act, (Act No. 93 of 1996), to carry fewer than 7 seated persons, including the driver, where that vehicle:

(a) is available for hire by hailing, by telephone or otherwise;

(b) may stand for hire at a rank as defined above; and

(c) is equipped with a sealed meter calibrated to the specific vehicle in use, in good working order, for the purpose of determining the fare payable.

5. Metered taxis may leave their defined areas of operation if:

They carry the same passengers to and from their destinations or if

the taxi returns empty.

6. The vehicle must be marked in the prescribed manner.

7. The vehicle that was approved for the operations shall not be altered without the Gauteng Provincial Regulatory Entity's approval.

8. A metered taxi may be operated at a fare not determined by the meter if the fare for the particular journey is agreed before the journey begins.

9. The authority and conditions contained herein may be reviewed at any time.

NOTE: THESE CONDITIONS MUST BE DISPLAYED WITHIN THE VEHICLE AT ALL TIMES.

- GPBRCMETHC1(1360LT12059J00204039)The conveyance: Metered taxi service.

National Route code:

Board route code:

Destination: To any where in the Republic of South Africa. (This must be in accordance with the application made before the Gauteng Provincial Regulatory Entity.).

Origin: The operator is allowed to start the journey from Cnr HARRISON & COMMISSIONER Street in JOHANNESBURG METRO.

Description:

Time Tables: Not applicable

Service conditions imposed by the Gauteng Provincial Regulatory Entity:

1. This operating license is subject to all relevant provisions of the National Land Transport Act 05 of 2009, the National Land Transport Regulations of 2009, the Regulations of Gauteng Public Transport Regulatory Entity of 2011, National Road Traffic Act 93 of 1996, Regulations in terms of the National Road Traffic Act, 1996 and all the by-laws relevant to the local authorities where the operator operates.

2. A valid certificate of fitness (COF) must be submitted to the Gauteng Provincial Regulatory Entity., on an annual basis, that is, one year from the date of issue.

3. The distinguishing mark issued with the operating licence must be displayed on the vehicle at all times in the manner prescribed.

4. The operator is allowed to operate a public transport service by means of a motor vehicle which is designed, or lawfully adapted, in compliance with the National Road Traffic Act, (Act No. 93 of 1996), to carry fewer than 7 seated persons, including the driver, where that vehicle:

(a) is available for hire by hailing, by telephone or otherwise;

(b) may stand for hire at a rank as defined above; and

(c) is equipped with a sealed meter calibrated to the specific vehicle in use, in good working order, for the purpose of determining the fare payable.

5. Metered taxis may leave their defined areas of operation if:

They carry the same passengers to and from their destinations or if

the taxi returns empty.6. The vehicle must be marked in the prescribed manner.

7. The vehicle that was approved for the operations shall not be altered without the Gauteng Provincial Regulatory Entity's approval.

8. A metered taxi may be operated at a fare not determined by the meter if the fare for the particular journey is agreed before the journey begins.

9. The authority and conditions contained herein may be reviewed at any time.

NOTE: THESE CONDITIONS MUST BE DISPLAYED WITHIN THE VEHICLE AT ALL TIMES.

1) AOGPGP01265802) SUNDEVI ALEX MUFAMADI

2 8006105717085

4) not available New OL

6)

3) 10702 RAU VISTA STREET, TACHFIELD, CENTURION EXT 20, 0180
5) 1 x 4 (Seating)
Gazette Number: nmbjhb416 (13 Feb 2019)

7.1.) Proposed List of Routes

7.1.1.) Metered taxi

7.1.1.1. Area of Operation - The conveyance: Metered taxi service.

National Route code:

Board route code:

Destination: To any where in the Republic of South Africa. (This must be in accordance with the application made before the Gauteng Provincial Regulatory Entity.).

Origin: The operator is allowed to start the journey from TURF ROAD AND TURF CLUB STREET IN ROSETTENVILLE (JHB METRO)

Description:

Time Tables: Not applicable

Service conditions imposed by the Gauteng Provincial Regulatory Entity:

1. This operating license is subject to all relevant provisions of the National Land Transport Act 05 of 2009, the National Land Transport Regulations of 2009, the Regulations of Gauteng Public Transport Regulatory Entity of 2011, National Road Traffic Act 93 of 1996, Regulations in terms of the National Road Traffic Act, 1996 and all the by-laws relevant to the local authorities where the operator operates.

2. A valid certificate of fitness (COF) must be submitted to the Gauteng Provincial Regulatory Entity., on an annual basis, that is, one year from the date of issue.

3. The distinguishing mark issued with the operating licence must be displayed on the vehicle at all times in the manner prescribed.

4. The operator is allowed to operate a public transport service by means of a motor vehicle which is designed, or lawfully adapted, in compliance with the National Road Traffic Act, (Act No. 93 of 1996), to carry fewer than 7 seated persons, including the driver, where that vehicle:

(a) is available for hire by hailing, by telephone or otherwise;

(b) may stand for hire at a rank as defined above; and

(c) is equipped with a sealed meter calibrated to the specific vehicle in use, in good working order, for the purpose of determining the fare payable.

5. Metered taxis may leave their defined areas of operation if:

They carry the same passengers to and from their destinations or if

the taxi returns empty.

6. The vehicle must be marked in the prescribed manner.

7. The vehicle that was approved for the operations shall not be altered without the Gauteng Provincial Regulatory Entity's approval.

8. A metered taxi may be operated at a fare not determined by the meter if the fare for the particular journey is agreed before the journey begins.

9. The authority and conditions contained herein may be reviewed at any time.

NOTE: THESE CONDITIONS MUST BE DISPLAYED WITHIN THE VEHICLE AT ALL TIMES.

- GPBRCMETTT(1205BB1205BB00207005)The conveyance: Metered taxi service.

National Route code:

Board route code:

Destination: To any where in the Republic of South Africa. (This must be in accordance with the application made before the Gauteng Provincial Regulatory Entity.).

Origin: The operator is allowed to start the journey from TURF ROAD AND TURF CLUB STREET IN ROSETTENVILLE (JHB METRO)

Description:

Time Tables: Not applicable

Service conditions imposed by the Gauteng Provincial Regulatory Entity:

1. This operating license is subject to all relevant provisions of the National Land Transport Act 05 of 2009, the National Land Transport Regulations of 2009, the Regulations of Gauteng Public Transport Regulatory Entity of 2011, National Road Traffic Act 93 of 1996, Regulations in terms of the National Road Traffic Act, 1996 and all the by-laws relevant to the local authorities where the operator operates.

2. A valid certificate of fitness (COF) must be submitted to the Gauteng Provincial Regulatory Entity., on an annual basis, that is, one year from the date of issue.

3. The distinguishing mark issued with the operating licence must be displayed on the vehicle at all times in the manner prescribed.

4. The operator is allowed to operate a public transport service by means of a motor vehicle which is designed, or lawfully adapted, in compliance with the National Road Traffic Act, (Act No. 93 of 1996), to carry fewer than 7 seated persons, including the driver, where that vehicle:

(a) is available for hire by hailing, by telephone or otherwise;

(b) may stand for hire at a rank as defined above; and

(c) is equipped with a sealed meter calibrated to the specific vehicle in use, in good working order, for the purpose of determining the fare payable.

5. Metered taxis may leave their defined areas of operation if:

They carry the same passengers to and from their destinations or if

the taxi returns empty.

6. The vehicle must be marked in the prescribed manner.

7. The vehicle that was approved for the operations shall not be altered without the Gauteng Provincial Regulatory Entity's approval.

6)

8. A metered taxi may be operated at a fare not determined by the meter if the fare for the particular journey is agreed before the journey begins. 9. The authority and conditions contained herein may be reviewed at any time. NOTE: THESE CONDITIONS MUST BE DISPLAYED WITHIN THE VEHICLE AT ALL TIMES. 1) AOGPGP01265802) PULANE ARTITIA ITHOLENG 3) 09 MILTON HEIGHT, CUNCUS DRIVE THREE 7411110525088 RIVERS, JHB, 1929 5 5) 1 x 8 (Seating) 4) not available New OI Gazette Number: nmbjhb416 (13 Feb 2019) 7.1.) Proposed List of Routes 7.1.1.) Metered taxi 7.1.1.1. Area of Operation - The conveyance: Metered taxi service. National Route code: Board route code: Destination: To any where in the Republic of South Africa. (This must be in accordance with the application made before the Gauteng Provincial Regulatory Entity.). Origin: The operator is allowed to start the journey from TURF ROAD AND TURF CLUB STREET IN ROSETTENVILLE (JHB METRO) Description: Time Tables: Not applicable Service conditions imposed by the Gauteng Provincial Regulatory Entity: 1. This operating license is subject to all relevant provisions of the National Land Transport Act 05 of 2009, the National Land Transport Regulations of 2009, the Regulations of Gauteng Public Transport Regulatory Entity of 2011, National Road Traffic Act 93 of 1996, Regulations in terms of the National Road Traffic Act, 1996 and all the by-laws relevant to the local authorities where the operator operates. 2. A valid certificate of fitness (COF) must be submitted to the Gauteng Provincial Regulatory Entity., on an annual basis, that is, one year from the date of issue. 3. The distinguishing mark issued with the operating licence must be displayed on the vehicle at all times in the manner prescribed. 4. The operator is allowed to operate a public transport service by means of a motor vehicle which is designed, or lawfully adapted, in compliance with the National Road Traffic Act, (Act No. 93 of 1996), to carry fewer than 7 seated persons, including the driver, where that vehicle: (a) is available for hire by hailing, by telephone or otherwise; (b) may stand for hire at a rank as defined above; and (c) is equipped with a sealed meter calibrated to the specific vehicle in use, in good working order, for the purpose of determining the fare payable. 5. Metered taxis may leave their defined areas of operation if: They carry the same passengers to and from their destinations or if the taxi returns empty. 6. The vehicle must be marked in the prescribed manner. 7. The vehicle that was approved for the operations shall not be altered without the Gauteng Provincial Regulatory Entity's approval. 8. A metered taxi may be operated at a fare not determined by the meter if the fare for the particular journey is agreed before the journey begins. The authority and conditions contained herein may be reviewed at any time. NOTE: THESE CONDITIONS MUST BE DISPLAYED WITHIN THE VEHICLE AT ALL TIMES. - GPBRCMETTT(1205BB1205BB00207005)The conveyance: Metered taxi service. National Route code: Board route code: Destination: To any where in the Republic of South Africa. (This must be in accordance with the application made before the Gauteng Provincial Regulatory Entity.). Origin: The operator is allowed to start the journey from TURF ROAD AND TURF CLUB STREET IN ROSETTENVILLE (JHB METRO) Description: Time Tables: Not applicable Service conditions imposed by the Gauteng Provincial Regulatory Entity: 1. This operating license is subject to all relevant provisions of the National Land Transport Act 05 of 2009, the National Land Transport Regulations of 2009, the Regulations of Gauteng Public Transport Regulatory Entity of 2011, National Road Traffic Act 93 of 1996, Regulations in terms of the National Road Traffic Act, 1996 and all the by-laws relevant to the local authorities where the operator operates. 2. A valid certificate of fitness (COF) must be submitted to the Gauteng Provincial Regulatory Entity., on an annual basis, that is, one year from the date of issue. 3. The distinguishing mark issued with the operating licence must be displayed on the vehicle at all times in the manner prescribed. 4. The operator is allowed to operate a public transport service by means of a motor vehicle which is designed, or lawfully adapted, in compliance with the National Road Traffic Act, (Act No. 93 of 1996), to carry fewer than 7 seated persons, 75

including the driver, where that vehicle:

(a) is available for hire by hailing, by telephone or otherwise;

(b) may stand for hire at a rank as defined above; and

(c) is equipped with a sealed meter calibrated to the specific vehicle in use, in good working order, for the purpose of determining the fare payable.

5. Metered taxis may leave their defined areas of operation if:

They carry the same passengers to and from their destinations or if

the taxi returns empty.

6. The vehicle must be marked in the prescribed manner.

7. The vehicle that was approved for the operations shall not be altered without the Gauteng Provincial Regulatory Entity's approval.

8. A metered taxi may be operated at a fare not determined by the meter if the fare for the particular journey is agreed before the journey begins.

9. The authority and conditions contained herein may be reviewed at any time.

NOTE: THESÉ CONDITIONS MUST BE DISPLAYED WITHIN THE VEHICLE AT ALL TIMES.

1) AOGPGP01265802) AWELANI TRY MUSEKWA 7 9012025563087 4) not available New Ol

3) 140 LINDEN ROAD, SANDOWN, JHB, 21965) 1 x 4 (Seating)

4) not available6)

Gazette Number: nmbjhb416 (13 Feb 2019)

7.1.) Proposed List of Routes

7.1.1.) Metered taxi

7.1.1.1. Area of Operation - The conveyance: Metered taxi service.

National Route code:

Board route code:

Destination: To any where in the Republic of South Africa. (This must be in accordance with the application made before the Gauteng Provincial Regulatory Entity.).

Origin: The operator is allowed to start the journey from TURF ROAD AND TURF CLUB STREET IN ROSETTENVILLE (JHB METRO)

Description:

Time Tables: Not applicable

Service conditions imposed by the Gauteng Provincial Regulatory Entity:

1. This operating license is subject to all relevant provisions of the National Land Transport Act 05 of 2009, the National Land Transport Regulations of 2009, the Regulations of Gauteng Public Transport Regulatory Entity of 2011, National Road Traffic Act 93 of 1996, Regulations in terms of the National Road Traffic Act, 1996 and all the by-laws relevant to the local authorities where the operator operates.

2. A valid certificate of fitness (COF) must be submitted to the Gauteng Provincial Regulatory Entity., on an annual basis, that is, one year from the date of issue.

3. The distinguishing mark issued with the operating licence must be displayed on the vehicle at all times in the manner prescribed.

4. The operator is allowed to operate a public transport service by means of a motor vehicle which is designed, or lawfully adapted, in compliance with the National Road Traffic Act, (Act No. 93 of 1996), to carry fewer than 7 seated persons, including the driver, where that vehicle:

(a) is available for hire by hailing, by telephone or otherwise;

(b) may stand for hire at a rank as defined above; and

(c) is equipped with a sealed meter calibrated to the specific vehicle in use, in good working order, for the purpose of determining the fare payable.

5. Metered taxis may leave their defined areas of operation if:

They carry the same passengers to and from their destinations or if

the taxi returns empty.

6. The vehicle must be marked in the prescribed manner.

7. The vehicle that was approved for the operations shall not be altered without the Gauteng Provincial Regulatory Entity's approval.

8. A metered taxi may be operated at a fare not determined by the meter if the fare for the particular journey is agreed before the journey begins.

9. The authority and conditions contained herein may be reviewed at any time.

NOTE: THESE CONDITIONS MUST BE DISPLAYED WITHIN THE VEHICLE AT ALL TIMES.

- GPBRCMETTT(1205BB1205BB00207005)The conveyance: Metered taxi service.

National Route code:

Board route code:

Destination: To any where in the Republic of South Africa. (This must be in accordance with the application made before the Gauteng Provincial Regulatory Entity.).

Origin: The operator is allowed to start the journey from TURF ROAD AND TURF CLUB STREET IN ROSETTENVILLE (JHB METRO)

Description:

Time Tables: Not applicable

Service conditions imposed by the Gauteng Provincial Regulatory Entity:

1. This operating license is subject to all relevant provisions of the National Land Transport Act 05 of 2009, the National Land Transport Regulations of 2009, the Regulations of Gauteng Public Transport Regulatory Entity of 2011, National Road Traffic Act 93 of 1996, Regulations in terms of the National Road Traffic Act, 1996 and all the by-laws relevant to the local authorities where the operator operates.

2. A valid certificate of fitness (COF) must be submitted to the Gauteng Provincial Regulatory Entity., on an annual basis, that is, one year from the date of issue.

3. The distinguishing mark issued with the operating licence must be displayed on the vehicle at all times in the manner prescribed.

4. The operator is allowed to operate a public transport service by means of a motor vehicle which is designed, or lawfully adapted, in compliance with the National Road Traffic Act, (Act No. 93 of 1996), to carry fewer than 7 seated persons, including the driver, where that vehicle:

(a) is available for hire by hailing, by telephone or otherwise;

(b) may stand for hire at a rank as defined above; and

(c) is equipped with a sealed meter calibrated to the specific vehicle in use, in good working order, for the purpose of determining the fare payable.

5. Metered taxis may leave their defined areas of operation if:

They carry the same passengers to and from their destinations or if

the taxi returns empty.

6. The vehicle must be marked in the prescribed manner.

7. The vehicle that was approved for the operations shall not be altered without the Gauteng Provincial Regulatory Entity's approval.

8. A metered taxi may be operated at a fare not determined by the meter if the fare for the particular journey is agreed before the journey begins.

REEDS, 0157

5) 1 x 4 (Seating)

3) 15 EVERRLYN AVENUE, PLOT 1858 EXT 9, THE

Gazette Number: nmbjhb416 (13 Feb 2019)

9. The authority and conditions contained herein may be reviewed at any time.

NOTE: THESE CONDITIONS MUST BE DISPLAYED WITHIN THE VEHICLE AT ALL TIMES.

1) AOGPGP01265812) NORMAN NGAMBENI MABOHO

1 7509185633081 4) not available New OL

6)

0)

7.1.) Proposed List of Routes

7.1.1.) Metered taxi

7.1.1.1. Area of Operation - The conveyance: Metered taxi service.

National Route code:

Board route code:

Destination: To any where in the Republic of South Africa. (This must be in accordance with the application made before the Gauteng Provincial Regulatory Entity.).

Origin: The operator is allowed to start the journey from TURF ROAD AND TURF CLUB STREET IN ROSETTENVILLE (JHB METRO)

Description:

Time Tables: Not applicable

Service conditions imposed by the Gauteng Provincial Regulatory Entity:

1. This operating license is subject to all relevant provisions of the National Land Transport Act 05 of 2009, the National Land Transport Regulations of 2009, the Regulations of Gauteng Public Transport Regulatory Entity of 2011, National Road Traffic Act 93 of 1996, Regulations in terms of the National Road Traffic Act, 1996 and all the by-laws relevant to the local authorities where the operator operates.

2. A valid certificate of fitness (COF) must be submitted to the Gauteng Provincial Regulatory Entity., on an annual basis, that is, one year from the date of issue.

3. The distinguishing mark issued with the operating licence must be displayed on the vehicle at all times in the manner prescribed.

4. The operator is allowed to operate a public transport service by means of a motor vehicle which is designed, or lawfully adapted, in compliance with the National Road Traffic Act, (Act No. 93 of 1996), to carry fewer than 7 seated persons, including the driver, where that vehicle:

(a) is available for hire by hailing, by telephone or otherwise;

(b) may stand for hire at a rank as defined above; and

(c) is equipped with a sealed meter calibrated to the specific vehicle in use, in good working order, for the purpose of determining the fare payable.

5. Metered taxis may leave their defined areas of operation if:

They carry the same passengers to and from their destinations or if

the taxi returns empty. 6. The vehicle must be marked in the prescribed manner.

6. The vehicle must be marked in the prescribed manner.

7. The vehicle that was approved for the operations shall not be altered without the Gauteng Provincial Regulatory Entity's approval.

8. A metered taxi may be operated at a fare not determined by the meter if the fare for the particular journey is agreed before the journey begins.

9. The authority and conditions contained herein may be reviewed at any time.

NOTE: THESE CONDITIONS MUST BE DISPLAYED WITHIN THE VEHICLE AT ALL TIMES.

- GPBRCMETTT(1205BB1205BB00207005)The conveyance: Metered taxi service.

National Route code:

Board route code:

Destination: To any where in the Republic of South Africa. (This must be in accordance with the application made before the Gauteng Provincial Regulatory Entity.).

Origin: The operator is allowed to start the journey from TURF ROAD AND TURF CLUB STREET IN ROSETTENVILLE (JHB METRO)

Description:

Time Tables: Not applicable

Service conditions imposed by the Gauteng Provincial Regulatory Entity:

1. This operating license is subject to all relevant provisions of the National Land Transport Act 05 of 2009, the National Land Transport Regulations of 2009, the Regulations of Gauteng Public Transport Regulatory Entity of 2011, National Road Traffic Act 93 of 1996, Regulations in terms of the National Road Traffic Act, 1996 and all the by-laws relevant to the local authorities where the operator operates.

2. A valid certificate of fitness (COF) must be submitted to the Gauteng Provincial Regulatory Entity., on an annual basis, that is, one year from the date of issue.

3. The distinguishing mark issued with the operating licence must be displayed on the vehicle at all times in the manner prescribed.

4. The operator is allowed to operate a public transport service by means of a motor vehicle which is designed, or lawfully adapted, in compliance with the National Road Traffic Act, (Act No. 93 of 1996), to carry fewer than 7 seated persons, including the driver, where that vehicle:

(a) is available for hire by hailing, by telephone or otherwise;

(b) may stand for hire at a rank as defined above; and

(c) is equipped with a sealed meter calibrated to the specific vehicle in use, in good working order, for the purpose of determining the fare payable.

5. Metered taxis may leave their defined areas of operation if:

They carry the same passengers to and from their destinations or if

the taxi returns empty.

6. The vehicle must be marked in the prescribed manner.

7. The vehicle that was approved for the operations shall not be altered without the Gauteng Provincial Regulatory Entity's approval.

8. A metered taxi may be operated at a fare not determined by the meter if the fare for the particular journey is agreed before the journey begins.

9. The authority and conditions contained herein may be reviewed at any time.

NOTE: THESÉ CONDITIONS MUST BE DISPLAYED WITHIN THE VEHICLE AT ALL TIMES.

JOHANNESBURG

Address to which representations must be submitted: The Secretary, Local Road Transportation Board, Private Bag X12, Johannesburg, 2000, and the respective applicant.

Adres waarheen vertoë gerig moet word: Die Sekretaris, Plaaslike Padvervoerraad, Privaat Sak X12, Johannesburg, 2000, en die betrokke applikant.

Full particulars in respect of each application are open to inspection at the Local Road Transportation Board's office.

Volle besonderhede ten opsigte van elke aansoek lê ter insae by die Plaaslike Padvervoerraad se kantoor.

3) NOLLVAN GELPER ROAD, CRYSTALGARDE VIEW.

nmbjhb418 (07 Mar 2019)

JOHANNESBURG, 2090

5) 1 x 4 (Seating)

Gazette Number:

1) AOGPGP0122835 2) THABO MERVIN MABILETSA 5 7903115496083

7903115496083 t available New OL

4) not available

6)

7.1.) Proposed List of Routes

7.1.1.) Metered taxi

7.1.1.1. Area of Operation - The conveyance: Metered taxi service.

- National Route code:
- Board route code:

Destination: To any where in the Republic of South Africa. (This must be in accordance with the application made before the Gauteng Provincial Regulatory Entity.).

Origin: The operator is allowed to start the journey from CORNER THIRD & SEVENTH AVENUE (PARKTOWN NORTH) IN JHB METRO

Description:

Time Tables: Not applicable

Service conditions imposed by the Gauteng Provincial Regulatory Entity:

1. This operating license is subject to all relevant provisions of the National Land Transport Act 05 of 2009, the National Land Transport Regulations of 2009, the Regulations of Gauteng Public Transport Regulatory Entity of 2011, National Road Traffic Act 93 of 1996, Regulations in terms of the National Road Traffic Act, 1996 and all the by-laws relevant to the local authorities where the operator operates.

2. A valid certificate of fitness (COF) must be submitted to the Gauteng Provincial Regulatory Entity., on an annual basis, that is, one year from the date of issue.

3. The distinguishing mark issued with the operating licence must be displayed on the vehicle at all times in the manner prescribed.

4. The operator is allowed to operate a public transport service by means of a motor vehicle which is designed, or lawfully adapted, in compliance with the National Road Traffic Act, (Act No. 93 of 1996), to carry fewer than 7 seated persons, including the driver, where that vehicle:

(a) is available for hire by hailing, by telephone or otherwise;

(b) may stand for hire at a rank as defined above; and

(c) is equipped with a sealed meter calibrated to the specific vehicle in use, in good working order, for the purpose of determining the fare payable.

5. Metered taxis may leave their defined areas of operation if:

They carry the same passengers to and from their destinations or if

the taxi returns empty.

6. The vehicle must be marked in the prescribed manner.

7. The vehicle that was approved for the operations shall not be altered without the Gauteng Provincial Regulatory Entity's approval.

8. A metered taxi may be operated at a fare not determined by the meter if the fare for the particular journey is agreed before the journey begins.

9. The authority and conditions contained herein may be reviewed at any time.

NOTE: THESE CONDITIONS MUST BE DISPLAYED WITHIN THE VEHICLE AT ALL TIMES.

- GPBRCMETTSA(1205H91205H900208674)The conveyance: Metered taxi service.

National Route code:

Board route code:

Destination: To any where in the Republic of South Africa. (This must be in accordance with the application made before the Gauteng Provincial Regulatory Entity.).

Origin: The operator is allowed to start the journey from CORNER THIRD & SEVENTH AVENUE (PARKTOWN NORTH) IN JHB METRO

Description:

Time Tables: Not applicable

Service conditions imposed by the Gauteng Provincial Regulatory Entity:

1. This operating license is subject to all relevant provisions of the National Land Transport Act 05 of 2009, the National Land Transport Regulations of 2009, the Regulations of Gauteng Public Transport Regulatory Entity of 2011, National Road Traffic Act 93 of 1996, Regulations in terms of the National Road Traffic Act, 1996 and all the by-laws relevant to the local authorities where the operator operates.

2. A valid certificate of fitness (COF) must be submitted to the Gauteng Provincial Regulatory Entity., on an annual basis, that is, one year from the date of issue.

3. The distinguishing mark issued with the operating licence must be displayed on the vehicle at all times in the manner prescribed.

4. The operator is allowed to operate a public transport service by means of a motor vehicle which is designed, or lawfully adapted, in compliance with the National Road Traffic Act, (Act No. 93 of 1996), to carry fewer than 7 seated persons, including the driver, where that vehicle:

(a) is available for hire by hailing, by telephone or otherwise;

(b) may stand for hire at a rank as defined above; and

(c) is equipped with a sealed meter calibrated to the specific vehicle in use, in good working order, for the purpose of determining the fare payable.

5. Metered taxis may leave their defined areas of operation if:

They carry the same passengers to and from their destinations or if the taxi returns empty. 6. The vehicle must be marked in the prescribed manner. 7. The vehicle that was approved for the operations shall not be altered without the Gauteng Provincial Regulatory Entity's approval. 8. A metered taxi may be operated at a fare not determined by the meter if the fare for the particular journey is agreed before the journey begins. 9. The authority and conditions contained herein may be reviewed at any time. NOTE: THESE CONDITIONS MUST BE DISPLAYED WITHIN THE VEHICLE AT ALL TIMES. 1) AOGPGP0126592 2) CJM CONSTRUCTION AND PROJECTS) PO BOX 1739, HOEDSPRUIT, HOEDSPRUIT, 1320 2009/107717/23 3 4) not available New OL 5) 1 x 22 (Seating) 6) Gazette Number: nmbjhb418 (07 Mar 2019) 7.1.) Proposed List of Routes 7.1.1.) Charter service 7.1.1.1. Johannesburg Other (Johannesburg South) (Origin), Johannesburg Other (Johannesburg South) (Destination) -GPBRCCHARTER(12059J12059J00204008)The conveyance : Charter type service. National Route code: Board route code: Destination: To points with a common destination within the boundaries of the Republic of South Africa and back to points within the province of Gauteng. Origin: From points situated within the Province of Gauteng. Description: Trips must be between points situated within the Province of Gauteng to points with a common destination within the boundaries of the Republic of South Africa and transporting the same group back to the starting points within the Province of Gauteng. Time Tables: Pre-arranged trips. 1) AOGPGP0126592 2) NABEEL ABOO BAKER 92022754970823) 183 FRANCES STREET, OBSERVATORY, 6 JOHANNESBURG, 2198 5) 1 x 4 (Seating) 4) not available New OL Gazette Number: nmbjhb418 (07 Mar 2019) 6) 7.1.) Proposed List of Routes 7.1.1.) Metered taxi 7.1.1.1. Area of Operation - The conveyance: Metered taxi service. National Route code: Board route code: Destination: To any where in the Republic of South Africa. (This must be in accordance with the application made before the Gauteng Provincial Regulatory Entity.). Origin: The operator is allowed to start the journey from CORNER THIRD & SEVENTH AVENUE (PARKTOWN NORTH) IN JHB METRO Description: Time Tables: Not applicable Service conditions imposed by the Gauteng Provincial Regulatory Entity: 1. This operating license is subject to all relevant provisions of the National Land Transport Act 05 of 2009, the National Land Transport Regulations of 2009, the Regulations of Gauteng Public Transport Regulatory Entity of 2011, National Road Traffic Act 93 of 1996, Regulations in terms of the National Road Traffic Act, 1996 and all the by-laws relevant to the local authorities where the operator operates. 2. A valid certificate of fitness (COF) must be submitted to the Gauteng Provincial Regulatory Entity., on an annual basis, that is, one year from the date of issue. 3. The distinguishing mark issued with the operating licence must be displayed on the vehicle at all times in the manner prescribed. 4. The operator is allowed to operate a public transport service by means of a motor vehicle which is designed, or lawfully adapted, in compliance with the National Road Traffic Act, (Act No. 93 of 1996), to carry fewer than 7 seated persons, including the driver, where that vehicle: (a) is available for hire by hailing, by telephone or otherwise; (b) may stand for hire at a rank as defined above; and (c) is equipped with a sealed meter calibrated to the specific vehicle in use, in good working order, for the purpose of determining the fare payable. 5. Metered taxis may leave their defined areas of operation if: They carry the same passengers to and from their destinations or if 2

the taxi returns empty.

6. The vehicle must be marked in the prescribed manner.

7. The vehicle that was approved for the operations shall not be altered without the Gauteng Provincial Regulatory Entity's approval.

8. A metered taxi may be operated at a fare not determined by the meter if the fare for the particular journey is agreed before the journey begins.

9. The authority and conditions contained herein may be reviewed at any time.

NOTE: THESE CONDITIONS MUST BE DISPLAYED WITHIN THE VEHICLE AT ALL TIMES.

- GPBRCMETTSA(1205H91205H900208674)The conveyance: Metered taxi service.

National Route code:

Board route code:

Destination: To any where in the Republic of South Africa. (This must be in accordance with the application made before the Gauteng Provincial Regulatory Entity.).

Origin: The operator is allowed to start the journey from CORNER THIRD & SEVENTH AVENUE (PARKTOWN NORTH) IN JHB METRO

Description:

Time Tables: Not applicable

Service conditions imposed by the Gauteng Provincial Regulatory Entity:

1. This operating license is subject to all relevant provisions of the National Land Transport Act 05 of 2009, the National Land Transport Regulations of 2009, the Regulations of Gauteng Public Transport Regulatory Entity of 2011, National Road Traffic Act 93 of 1996, Regulations in terms of the National Road Traffic Act, 1996 and all the by-laws relevant to the local authorities where the operator operates.

2. A valid certificate of fitness (COF) must be submitted to the Gauteng Provincial Regulatory Entity., on an annual basis, that is, one year from the date of issue.

3. The distinguishing mark issued with the operating licence must be displayed on the vehicle at all times in the manner prescribed.

4. The operator is allowed to operate a public transport service by means of a motor vehicle which is designed, or lawfully adapted, in compliance with the National Road Traffic Act, (Act No. 93 of 1996), to carry fewer than 7 seated persons, including the driver, where that vehicle:

(a) is available for hire by hailing, by telephone or otherwise;

(b) may stand for hire at a rank as defined above; and

(c) is equipped with a sealed meter calibrated to the specific vehicle in use, in good working order, for the purpose of determining the fare payable.

5. Metered taxis may leave their defined areas of operation if:

They carry the same passengers to and from their destinations or if

the taxi returns empty.

6. The vehicle must be marked in the prescribed manner.

7. The vehicle that was approved for the operations shall not be altered without the Gauteng Provincial Regulatory Entity's approval.

8. A metered taxi may be operated at a fare not determined by the meter if the fare for the particular journey is agreed before the journey begins.

9. The authority and conditions contained herein may be reviewed at any time.

NOTE: THESE CONDITIONS MUST BE DISPLAYED WITHIN THE VEHICLE AT ALL TIMES.

1) AOGPGP0126592 2) NABEEL ABOO BAKER 92022754970826) 183 FRANCES STREET, OBSERVATORY, 7 JOHANNESBURG, 2198			
4) not available	New OL	5) 1 x 4 (Seating)	
6)		Gazette Number:	nmbjhb418 (07 Mar 2019)
7.1.) Proposed List of7.1.1.) Metered taxi	f Routes		
National Ro Board route Destination: the Gauteng Origin: The IN JHB MET Description: Time Tables Service con 1. This oper Land Transp Road Traffic	code: To any where in the Republic of South Afric Provincial Regulatory Entity.). operator is allowed to start the journey from TRO S: Not applicable ditions imposed by the Gauteng Provincial R	a. (This must be in a CORNER THIRD & regulatory Entity: ons of the National L Gauteng Public Trai	

2. A valid certificate of fitness (COF) must be submitted to the Gauteng Provincial Regulatory Entity., on an annual basis, that is, one year from the date of issue.

3. The distinguishing mark issued with the operating licence must be displayed on the vehicle at all times in the manner prescribed.

4. The operator is allowed to operate a public transport service by means of a motor vehicle which is designed, or lawfully adapted, in compliance with the National Road Traffic Act, (Act No. 93 of 1996), to carry fewer than 7 seated persons, including the driver, where that vehicle:

(a) is available for hire by hailing, by telephone or otherwise;

(b) may stand for hire at a rank as defined above; and

(c) is equipped with a sealed meter calibrated to the specific vehicle in use, in good working order, for the purpose of determining the fare payable.

5. Metered taxis may leave their defined areas of operation if:

They carry the same passengers to and from their destinations or if

the taxi returns empty.

6. The vehicle must be marked in the prescribed manner.

7. The vehicle that was approved for the operations shall not be altered without the Gauteng Provincial Regulatory Entity's approval.

8. A metered taxi may be operated at a fare not determined by the meter if the fare for the particular journey is agreed before the journey begins.

9. The authority and conditions contained herein may be reviewed at any time.

NOTE: THESE CONDITIONS MUST BE DISPLAYED WITHIN THE VEHICLE AT ALL TIMES.

- GPBRCMETTSA(1205H91205H900208674)The conveyance: Metered taxi service.

National Route code:

Board route code:

Destination: To any where in the Republic of South Africa. (This must be in accordance with the application made before the Gauteng Provincial Regulatory Entity.).

Origin: The operator is allowed to start the journey from CORNER THIRD & SEVENTH AVENUE (PARKTOWN NORTH) IN JHB METRO

Description:

Time Tables: Not applicable

Service conditions imposed by the Gauteng Provincial Regulatory Entity:

1. This operating license is subject to all relevant provisions of the National Land Transport Act 05 of 2009, the National Land Transport Regulations of 2009, the Regulations of Gauteng Public Transport Regulatory Entity of 2011, National Road Traffic Act 93 of 1996, Regulations in terms of the National Road Traffic Act, 1996 and all the by-laws relevant to the local authorities where the operator operates.

2. A valid certificate of fitness (COF) must be submitted to the Gauteng Provincial Regulatory Entity., on an annual basis, that is, one year from the date of issue.

3. The distinguishing mark issued with the operating licence must be displayed on the vehicle at all times in the manner prescribed.

4. The operator is allowed to operate a public transport service by means of a motor vehicle which is designed, or lawfully adapted, in compliance with the National Road Traffic Act, (Act No. 93 of 1996), to carry fewer than 7 seated persons, including the driver, where that vehicle:

(a) is available for hire by hailing, by telephone or otherwise;

(b) may stand for hire at a rank as defined above; and

(c) is equipped with a sealed meter calibrated to the specific vehicle in use, in good working order, for the purpose of determining the fare payable.

5. Metered taxis may leave their defined areas of operation if:

They carry the same passengers to and from their destinations or if

the taxi returns empty.

6. The vehicle must be marked in the prescribed manner.

7. The vehicle that was approved for the operations shall not be altered without the Gauteng Provincial Regulatory Entity's approval.

8. A metered taxi may be operated at a fare not determined by the meter if the fare for the particular journey is agreed before the journey begins.

5) 1 x 15 (Seating)

Gazette Number: nmbjhb418 (07 Mar 2019)

9. The authority and conditions contained herein may be reviewed at any time.

NOTE: THESÉ CONDITIONS MUST BE DISPLAYED WITHIN THE VEHICLE AT ALL TIMES.

6

4) not available New OL

6)

7.1.) Proposed List of Routes

7.1.1.) Charter service

7.1.1.1. Johannesburg Other (Johannesburg South) (Origin), Johannesburg Other (Johannesburg South) (Destination) -

GPBRCCHARTER(12059J12059J00204008)The conveyance : Charter type service. National Route code: Board route code: Destination: To points with a common destination within the boundaries of the Republic of South Africa and back to points within the province of Gauteng. Origin: From points situated within the Province of Gauteng. Description: Trips must be between points situated within the Province of Gauteng to points with a common destination within the boundaries of the Republic of South Africa and transporting the same group back to the starting points within the Province of Gauteng. Time Tables: Pre-arranged trips. 1) AOGPGP0126599 2) RAFIOU INVESTMENT (PTY) LTD 3) 2 FAIRWAYS SOVEREIGN STREET, BEDFORDVIEW, 2012/209410/07 JHB, 2001 4 4) not available New OL 5) 1 x 4 (Seating) 6) Gazette Number: nmbjhb418 (07 Mar 2019) 7.1.) Proposed List of Routes 7.1.1.) Metered taxi 7.1.1.1. Area of Operation - FROM 2 SOVEREIGN BEDFORDVIEW IN JOHANNESBURG MUNICIPALITY TO POINTS WITHIN THE BORDERS OF SOUTH AFRICA - GPBRCMETRAFIOUINVESTMENT(GPGPBRCMETRAF0307870)FROM 2 SOVEREIGN BEDFORDVIEW IN JOHANNESBURG MUNICIPALITY TO POINTS WITHIN THE BORDERS OF SOUTH **AFRICA** 1) AOGPGP0126602 2) MICHELLE NSONA KAMBA 3) 75 GARDEN ROAD, 30 SUMMERSET HILLS BLUE 9 8602131057080 HILLS, MIDRAND, 1685 4) not available New OL 5) 1 x 4 (Seating) 6) Gazette Number: nmbjhb418 (07 Mar 2019) 7.1.) Proposed List of Routes 7.1.1.) Metered taxi 7.1.1.1. Area of Operation - FROM 30 SUMMERSET HILL 75 GARDEN ROAD BLUE HILLS EXT 89 MIDRAND IN JOHANNESBURG MUNICIPALITY TO POINTS OF SOUTH AFRICA. -GPBRCMETKAMBAMS(GPGPBRCMETKAM0308025)FROM 30 SUMMERSET HILL 75 GARDEN ROAD BLUE HILLS EXT 89 MIDRAND IN JOHANNESBURG MUNICIPALITY TO POINTS OF SOUTH AFRICA. 1) AOGPGP0126603 2) MICHELLE NSONA KAMBA 3) 75 GARDEN ROAD, 30 SUMMERSET HILLS BLUE 2 8602131057080 HILLS, MIDRAND, 1685 5) 1 x 4 (Seating) 4) not available New OI Gazette Number: nmbjhb418 (07 Mar 2019) 6) 7.1.) Proposed List of Routes 7.1.1.) Metered taxi 7.1.1.1. Area of Operation - FROM 30 SUMMERSET HILL 75 GARDEN ROAD BLUE HILLS EXT 89 MIDRAND IN JOHANNESBURG MUNICIPALITY TO POINTS OF SOUTH AFRICA. -GPBRCMETKAMBAMS(GPGPBRCMETKAM0308025)FROM 30 SUMMERSET HILL 75 GARDEN ROAD BLUE HILLS EXT 89 MIDRAND IN JOHANNESBURG MUNICIPALITY TO POINTS OF SOUTH AFRICA. 1) AOGPGP0126603 2) MICHELLE NSONA KAMBA 3) 75 GARDEN ROAD, 30 SUMMERSET HILLS BLUE 8602131057080 HILLS, MIDRAND, 1685 4 5) 1 x 4 (Seating) 4) not available New OL Gazette Number: nmbjhb418 (07 Mar 2019) 6) 7.1.) Proposed List of Routes 7.1.1.) Metered taxi 7.1.1.1. Area of Operation - FROM 30 SUMMERSET HILL 75 GARDEN ROAD BLUE HILLS EXT 89 MIDRAND IN JOHANNESBURG MUNICIPALITY TO POINTS OF SOUTH AFRICA. GPBRCMETKAMBAMS(GPGPBRCMETKAM0308025)FROM 30 SUMMERSET HILL 75 GARDEN ROAD BLUE HILLS EXT 89 MIDRAND IN JOHANNESBURG MUNICIPALITY TO POINTS OF SOUTH AFRICA. 5

6	12 2) LANEWIZ (PTY) LTD 2013/114715/	(07 3) 4 RUIMSIG PALMS, CABERNET STREET, RUIMSIG, 1724
4) not available 6)	New OL	5) 1 x 7 (Seating) Gazette Number: nmbjhb418 (07 Mar 2019)
7.1.) Proposed Lis 7.1.1.) Charter ser		
GPBRCCI National F Board rou Destinatio within the Origin: Fro Descriptio within the the Provin	HARTER(12059J12059J00204008)The cor Route code: n: To points with a common destination wit province of Gauteng. om points situated within the Province of Ga n: Trips must be between points situated w	hin the boundaries of the Republic of South Africa and back to points
) AOGPGP01266 9	12 2) LANEWIZ (PTY) LTD 2013/114715/	(07 3) 4 RUIMSIG PALMS, CABERNET STREET, RUIMSIG, 1724
i) not availableii)	New OL	5) 1 x 7 (Seating) Gazette Number: nmbjhb418 (07 Mar 2019)
7.1.) Proposed Lis 7.1.1.) Charter ser		
Board rou		
Board rou Destinatio within the Origin: Fro Descriptio within the the Provin	te code: n: To points with a common destination wit province of Gauteng. om points situated within the Province of Ga n: Trips must be between points situated w	hin the boundaries of the Republic of South Africa and back to points auteng. /ithin the Province of Gauteng to points with a common destination and transporting the same group back to the starting points within
Board rou Destinatio within the Origin: Fro Descriptio within the the Provin Time Tabl	te code: n: To points with a common destination wit province of Gauteng. om points situated within the Province of Ga n: Trips must be between points situated w boundaries of the Republic of South Africa ice of Gauteng.	auteng. vithin the Province of Gauteng to points with a common destination
Board rou Destinatio within the Origin: Fro Descriptio within the the Provin Time Tabl	te code: n: To points with a common destination wit province of Gauteng. om points situated within the Province of Ga n: Trips must be between points situated w boundaries of the Republic of South Africa ice of Gauteng. les: Pre-arranged trips. 13 2) SIBUSISO IAN HLATSHWAYO	auteng. ithin the Province of Gauteng to points with a common destination and transporting the same group back to the starting points within 3) 999 HORSESHOE STREET, LITTLE FALLS, JHB,
Board rou Destinatio within the Origin: Fro Descriptio within the the Provin Time Tabl	te code: n: To points with a common destination wit province of Gauteng. om points situated within the Province of Ga n: Trips must be between points situated w boundaries of the Republic of South Africa ice of Gauteng. les: Pre-arranged trips. 13 2) SIBUSISO IAN HLATSHWAYO 8401285460087 New OL t of Routes	 auteng. <i>i</i>thin the Province of Gauteng to points with a common destination and transporting the same group back to the starting points within 3) 999 HORSESHOE STREET, LITTLE FALLS, JHB, 1704 5) 1 x 4 (Seating)
Board rou Destinatio within the Origin: Fro Descriptio within the the Provin Time Tabl AOGPGP01266 8 4) not available 5) 7.1.) Proposed Lis: 7.1.1.) Metered ta: 7.1.1.1. Area of O MUNICIP/ GPBRCM	te code: n: To points with a common destination wit province of Gauteng. om points situated within the Province of Ga n: Trips must be between points situated w boundaries of the Republic of South Africa ice of Gauteng. es: Pre-arranged trips. 13 2) SIBUSISO IAN HLATSHWAYO 8401285460087 New OL t of Routes xi peration - FROM 999 HORSESHOE STRE ALITY TO POINTS WITHIN THE BORDER ETHLATSHWAYOSI(GPGPBRCMETHLAC	 auteng. iithin the Province of Gauteng to points with a common destination and transporting the same group back to the starting points within 3) 999 HORSESHOE STREET, LITTLE FALLS, JHB, 1704 5) 1 x 4 (Seating) Gazette Number: nmbjhb418 (07 Mar 2019) ET ROODEPOORT LITTLE FALLS X2 IN JOHANNESBURG
Board rou Destinatio within the Origin: Fro Descriptio within the the Provin Time Tabl AOGPGP01266 8 (1.1.) Proposed Lis: 7.1.1.1. Area of Op MUNICIP/ GPBRCM LITTLE F/	te code: n: To points with a common destination wit province of Gauteng. om points situated within the Province of Ga n: Trips must be between points situated w boundaries of the Republic of South Africa ice of Gauteng. les: Pre-arranged trips. 13 2) SIBUSISO IAN HLATSHWAYO 8401285460087 New OL t of Routes xi peration - FROM 999 HORSESHOE STRE ALITY TO POINTS WITHIN THE BORDER ETHLATSHWAYOSI(GPGPBRCMETHLAC ALLS X2 IN JOHANNESBURG MUNICIPAI	 auteng. iithin the Province of Gauteng to points with a common destination and transporting the same group back to the starting points within 3) 999 HORSESHOE STREET, LITTLE FALLS, JHB, 1704 5) 1 x 4 (Seating) Gazette Number: nmbjhb418 (07 Mar 2019) ET ROODEPOORT LITTLE FALLS X2 IN JOHANNESBURG IS OF SOUTH AFRICA - 0308039)FROM 999 HORSESHOE STREET ROODEPOORT LITY TO POINTS WITHIN THE BORDERS OF SOUTH AFRICA 707 3) 4 RUIMSIG PALMS, CABERNET STREET, RUIMSIG,
Board rou Destinatio within the Origin: Fro Descriptio within the the Provin Time Tabl AOGPGP01266 8 7.1.) Proposed Lis: 7.1.1.1. Area of OJ MUNICIP/ GPBRCM LITTLE F/) AOGPGP01266 3 9) not available	te code: n: To points with a common destination wit province of Gauteng. om points situated within the Province of Ga n: Trips must be between points situated w boundaries of the Republic of South Africa ice of Gauteng. les: Pre-arranged trips. 13 2) SIBUSISO IAN HLATSHWAYO 8401285460087 New OL t of Routes xi peration - FROM 999 HORSESHOE STRE ALITY TO POINTS WITHIN THE BORDER ETHLATSHWAYOSI(GPGPBRCMETHLAC ALLS X2 IN JOHANNESBURG MUNICIPAI	 auteng. iithin the Province of Gauteng to points with a common destination and transporting the same group back to the starting points within 3) 999 HORSESHOE STREET, LITTLE FALLS, JHB, 1704 5) 1 x 4 (Seating) Gazette Number: nmbjhb418 (07 Mar 2019) ET ROODEPOORT LITTLE FALLS X2 IN JOHANNESBURG (S OF SOUTH AFRICA - 0308039)FROM 999 HORSESHOE STREET ROODEPOORT LITY TO POINTS WITHIN THE BORDERS OF SOUTH AFRICA
Board rou Destinatio within the Origin: Fro Descriptio within the the Provin Time Tabl 1) AOGPGP01266 8 4) not available 3) 7.1.) Proposed Lis: 7.1.1.1. Area of Op MUNICIP/ GPBRCM LITTLE F/	te code: n: To points with a common destination wit province of Gauteng. om points situated within the Province of Ga n: Trips must be between points situated w boundaries of the Republic of South Africa ice of Gauteng. es: Pre-arranged trips. 13 2) SIBUSISO IAN HLATSHWAYO 8401285460087 New OL t of Routes xi peration - FROM 999 HORSESHOE STRE ALITY TO POINTS WITHIN THE BORDER ETHLATSHWAYOSI(GPGPBRCMETHLAC ALLS X2 IN JOHANNESBURG MUNICIPAL 14 2) LANEWIZ (PTY) LTD 2013/114715/ New OL t of Routes	 auteng. iithin the Province of Gauteng to points with a common destination and transporting the same group back to the starting points within 3) 999 HORSESHOE STREET, LITTLE FALLS, JHB, 1704 5) 1 x 4 (Seating) Gazette Number: nmbjhb418 (07 Mar 2019) ET ROODEPOORT LITTLE FALLS X2 IN JOHANNESBURG S OF SOUTH AFRICA - 0308039)FROM 999 HORSESHOE STREET ROODEPOORT LITY TO POINTS WITHIN THE BORDERS OF SOUTH AFRICA 707 3) 4 RUIMSIG PALMS, CABERNET STREET, RUIMSIG, 1724 5) 1 x 14 (Seating)

GPBRCCHARTER(12059J12059J00204008)The conveyance : Charter type service. National Route code: Board route code: Destination: To points with a common destination within the boundaries of the Republic of South Africa and back to points within the province of Gauteng. Origin: From points situated within the Province of Gauteng. Description: Trips must be between points situated within the Province of Gauteng to points with a common destination within the boundaries of the Republic of South Africa and transporting the same group back to the starting points within the Province of Gauteng. Time Tables: Pre-arranged trips. 1) AOGPGP0126614 2) LANEWIZ (PTY) LTD 2013/114715/07 3) 4 RUIMSIG PALMS, CABERNET STREET, RUIMSIG, 5 1724 4) not available 5) 1 x 7 (Seating) New OL 6) Gazette Number: nmbjhb418 (07 Mar 2019) 7.1.) Proposed List of Routes 7.1.1.) Charter service 7.1.1.1. Johannesburg Other (Johannesburg South) (Origin), Johannesburg Other (Johannesburg South) (Destination) -GPBRCCHARTER(12059J12059J00204008)The conveyance : Charter type service. National Route code: Board route code: Destination: To points with a common destination within the boundaries of the Republic of South Africa and back to points within the province of Gauteng. Origin: From points situated within the Province of Gauteng. Description: Trips must be between points situated within the Province of Gauteng to points with a common destination within the boundaries of the Republic of South Africa and transporting the same group back to the starting points within the Province of Gauteng. Time Tables: Pre-arranged trips. 1) AOGPGP0126614 2) CT MORUDU 8403280477082 3) 17/18 FLAMINGO BUILDING, MAMELODI EAST, 8 MAMELODI, 0012 5) 1 x 15 (Seating) 4) not available New OL Gazette Number: nmbjhb418 (07 Mar 2019) 6) 7.1.) Proposed List of Routes 7.1.1.) Charter service 7.1.1.1. Johannesburg Other (Johannesburg South) (Origin), Johannesburg Other (Johannesburg South) (Destination) -GPBRCCHARTER(12059J12059J00204008)The conveyance : Charter type service. National Route code: Board route code: Destination: To points with a common destination within the boundaries of the Republic of South Africa and back to points within the province of Gauteng. Origin: From points situated within the Province of Gauteng. Description: Trips must be between points situated within the Province of Gauteng to points with a common destination within the boundaries of the Republic of South Africa and transporting the same group back to the starting points within the Province of Gauteng. Time Tables: Pre-arranged trips. 1) AOGPGP0126616 2) LERATO MERCIA DAHN 83111007930833 61 SIATH STREET, ORANGEFARM, JHB, 2192 1 4) not available New OL 5) 1 x 4 (Seating) 6) Gazette Number: nmbjhb418 (07 Mar 2019) 7.1.) Proposed List of Routes 7.1.1.) Metered taxi 7.1.1.1. Area of Operation - The conveyance: Metered taxi service. National Route code: Board route code: Destination: To any where in the Republic of South Africa. (This must be in accordance with the application made before the Gauteng Provincial Regulatory Entity.). 7

Origin: The operator is allowed to start the journey from CORNER RISSIK & COMMISSIONER STREET (CBD) in Jhb
Metro
Description:
Time Tables: Not applicable
Service conditions imposed by the Gauteng Provincial Regulatory Entity:
1. This operating license is subject to all relevant provisions of the National Land Transport Act 05 of 2009, the National
Land Transport Regulations of 2009, the Regulations of Gauteng Public Transport Regulatory Entity of 2011, National
Road Traffic Act 93 of 1996, Regulations in terms of the National Road Traffic Act, 1996 and all the by-laws relevant to
the local authorities where the operator operates.
2. A valid certificate of fitness (COF) must be submitted to the Gauteng Provincial Regulatory Entity., on an annual basis,
that is, one year from the date of issue.
3. The distinguishing mark issued with the operating licence must be displayed on the vehicle at all times in the manner
prescribed.
4. The operator is allowed to operate a public transport service by means of a motor vehicle which is designed, or lawfully
adapted, in compliance with the National Road Traffic Act, (Act No. 93 of 1996), to carry fewer than 7 seated persons,
including the driver, where that vehicle:
(a) is available for hire by hailing, by telephone or otherwise;
(b) may stand for hire at a rank as defined above; and
(c) is equipped with a sealed meter calibrated to the specific vehicle in use, in good working order, for the purpose of
determining the fare payable.
5. Metered taxis may leave their defined areas of operation if:
They carry the same passengers to and from their destinations or if
the taxi returns empty.
6. The vehicle must be marked in the prescribed manner.
7. The vehicle that was approved for the operations shall not be altered without the Gauteng Provincial Regulatory
Entity's approval.
A metered taxi may be operated at a fare not determined by the 8. meter if the fare for the particular journey is agreed
before the journey begins.
9. The authority and conditions contained herein may be reviewed at any time.
NOTE: THESE CONDITIONS MUST BE DISPLAYED WITHIN THE VEHICLE AT ALL TIMES.
- GPBRCMETRC(135ZKG135ZKG00207938)The conveyance: Metered taxi service.
National Route code:
Board route code:
Destination: To any where in the Republic of South Africa. (This must be in accordance with the application made before
the Gauteng Provincial Regulatory Entity.).
Origin: The operator is allowed to start the journey from CORNER RISSIK & COMMISSIONER STREET (CBD) in Jhb
Metro
Description:
Time Tables: Not applicable
Service conditions imposed by the Gauteng Provincial Regulatory Entity:
1. This operating license is subject to all relevant provisions of the National Land Transport Act 05 of 2009, the National
Land Transport Regulations of 2009, the Regulations of Gauteng Public Transport Regulatory Entity of 2011, National
Road Traffic Act 93 of 1996, Regulations in terms of the National Road Traffic Act, 1996 and all the by-laws relevant to
the local authorities where the operator operates.
2. A valid certificate of fitness (COF) must be submitted to the Gauteng Provincial Regulatory Entity., on an annual basis,
that is, one year from the date of issue.
3. The distinguishing mark issued with the operating licence must be displayed on the vehicle at all times in the manner
prescribed.
4. The operator is allowed to operate a public transport service by means of a motor vehicle which is designed, or lawfully
adapted, in compliance with the National Road Traffic Act. (Act No. 93 of 1996), to carry fewer than 7 seated persons,
including the driver, where that vehicle:
(a) is available for hire by hailing, by telephone or otherwise;
(a) to available to this by indiming, by telepitone or otherwise,

(b) may stand for hire at a rank as defined above; and

(c) is equipped with a sealed meter calibrated to the specific vehicle in use, in good working order, for the purpose of determining the fare payable.

5. Metered taxis may leave their defined areas of operation if:

They carry the same passengers to and from their destinations or if

the taxi returns empty.

6. The vehicle must be marked in the prescribed manner.

7. The vehicle that was approved for the operations shall not be altered without the Gauteng Provincial Regulatory Entity's approval.

A metered taxi may be operated at a fare not determined by the 8. meter if the fare for the particular journey is agreed before the journey begins.

9. The authority and conditions contained herein may be reviewed at any time.

NOTE: THESE CONDITIONS MUST BE DISPLAYED WITHIN THE VEHICLE AT ALL TIMES.

1) AOGPGP0126616 2) DAKALO PHEMULA 9001216137082 3) 3862 YELLOW BILLED KITE STREET, EXT 3 PROTEA GLEN, SOWETO, 1818

4) not available New OL

5) 1 x 4 (Seating)

Gazette Number: nmbjhb418 (07 Mar 2019)

7.1.) Proposed List of Routes

7.1.1.) Metered taxi

6)

7.1.1.1. Area of Operation - The conveyance: Metered taxi service.

National Route code:

Board route code:

Destination: To any where in the Republic of South Africa. (This must be in accordance with the application made before the Gauteng Provincial Regulatory Entity.).

Origin: The operator is allowed to start the journey from CORNER RISSIK & COMMISSIONER STREET (CBD) in Jhb Metro

Description:

Time Tables: Not applicable

Service conditions imposed by the Gauteng Provincial Regulatory Entity:

1. This operating license is subject to all relevant provisions of the National Land Transport Act 05 of 2009, the National Land Transport Regulations of 2009, the Regulations of Gauteng Public Transport Regulatory Entity of 2011, National Road Traffic Act 93 of 1996, Regulations in terms of the National Road Traffic Act, 1996 and all the by-laws relevant to the local authorities where the operator operates.

2. A valid certificate of fitness (COF) must be submitted to the Gauteng Provincial Regulatory Entity., on an annual basis, that is, one year from the date of issue.

3. The distinguishing mark issued with the operating licence must be displayed on the vehicle at all times in the manner prescribed.

4. The operator is allowed to operate a public transport service by means of a motor vehicle which is designed, or lawfully adapted, in compliance with the National Road Traffic Act, (Act No. 93 of 1996), to carry fewer than 7 seated persons, including the driver, where that vehicle:

(a) is available for hire by hailing, by telephone or otherwise;

(b) may stand for hire at a rank as defined above; and

(c) is equipped with a sealed meter calibrated to the specific vehicle in use, in good working order, for the purpose of determining the fare payable.

5. Metered taxis may leave their defined areas of operation if:

They carry the same passengers to and from their destinations or if

the taxi returns empty.

6. The vehicle must be marked in the prescribed manner.

7. The vehicle that was approved for the operations shall not be altered without the Gauteng Provincial Regulatory Entity's approval.

A metered taxi may be operated at a fare not determined by the 8. meter if the fare for the particular journey is agreed before the journey begins.

9. The authority and conditions contained herein may be reviewed at any time.

NOTE: THESÉ CONDITIONS MUST BE DISPLAYÉD WITHIN THE VÉHICLE AT ALL TIMES.

- GPBRCMETRC(135ZKG135ZKG00207938)The conveyance: Metered taxi service.

National Route code:

Board route code:

Destination: To any where in the Republic of South Africa. (This must be in accordance with the application made before the Gauteng Provincial Regulatory Entity.).

Origin: The operator is allowed to start the journey from CORNER RISSIK & COMMISSIONER STREET (CBD) in Jhb Metro

Description:

Time Tables: Not applicable

Service conditions imposed by the Gauteng Provincial Regulatory Entity:

1. This operating license is subject to all relevant provisions of the National Land Transport Act 05 of 2009, the National Land Transport Regulations of 2009, the Regulations of Gauteng Public Transport Regulatory Entity of 2011, National Road Traffic Act 93 of 1996, Regulations in terms of the National Road Traffic Act, 1996 and all the by-laws relevant to the local authorities where the operator operates.

2. A valid certificate of fitness (COF) must be submitted to the Gauteng Provincial Regulatory Entity., on an annual basis, that is, one year from the date of issue.

3. The distinguishing mark issued with the operating licence must be displayed on the vehicle at all times in the manner prescribed.

4. The operator is allowed to operate a public transport service by means of a motor vehicle which is designed, or lawfully adapted, in compliance with the National Road Traffic Act, (Act No. 93 of 1996), to carry fewer than 7 seated persons, including the driver, where that vehicle:

(a) is available for hire by hailing, by telephone or otherwise;

(b) may stand for hire at a rank as defined above; and

(c) is equipped with a sealed meter calibrated to the specific vehicle in use, in good working order, for the purpose of determining the fare payable.

5. Metered taxis may leave their defined areas of operation if:

They carry the same passengers to and from their destinations or if

the taxi returns empty.

6. The vehicle must be marked in the prescribed manner.

7. The vehicle that was approved for the operations shall not be altered without the Gauteng Provincial Regulatory Entity's approval.

A metered taxi may be operated at a fare not determined by the 8. meter if the fare for the particular journey is agreed before the journey begins.

9. The authority and conditions contained herein may be reviewed at any time.

NOTE: THESE CONDITIONS MUST BE DISPLAYED WITHIN THE VEHICLE AT ALL TIMES.

3) BLOCK 123 JABULANI, BOLANI STREET, SOWETO,
1868
5) 1 x 4 (Seating)
Gazette Number: nmbjhb418 (07 Mar 2019)

7.1.) Proposed List of Routes

7.1.1.) Metered taxi

7.1.1.1. Area of Operation - The conveyance: Metered taxi service.

National Route code:

Board route code:

Destination: To any where in the Republic of South Africa. (This must be in accordance with the application made before the Gauteng Provincial Regulatory Entity.).

Origin: The operator is allowed to start the journey from CORNER THIRD & SEVENTH AVENUE (PARKTOWN NORTH) IN JHB METRO

Description:

Time Tables: Not applicable

Service conditions imposed by the Gauteng Provincial Regulatory Entity:

1. This operating license is subject to all relevant provisions of the National Land Transport Act 05 of 2009, the National Land Transport Regulations of 2009, the Regulations of Gauteng Public Transport Regulatory Entity of 2011, National Road Traffic Act 93 of 1996, Regulations in terms of the National Road Traffic Act, 1996 and all the by-laws relevant to the local authorities where the operator operates.

2. A valid certificate of fitness (COF) must be submitted to the Gauteng Provincial Regulatory Entity., on an annual basis, that is, one year from the date of issue.

3. The distinguishing mark issued with the operating licence must be displayed on the vehicle at all times in the manner prescribed.

4. The operator is allowed to operate a public transport service by means of a motor vehicle which is designed, or lawfully adapted, in compliance with the National Road Traffic Act, (Act No. 93 of 1996), to carry fewer than 7 seated persons, including the driver, where that vehicle:

(a) is available for hire by hailing, by telephone or otherwise;

(b) may stand for hire at a rank as defined above; and

(c) is equipped with a sealed meter calibrated to the specific vehicle in use, in good working order, for the purpose of determining the fare payable.

5. Metered taxis may leave their defined areas of operation if:

They carry the same passengers to and from their destinations or if

the taxi returns empty.

6. The vehicle must be marked in the prescribed manner.

7. The vehicle that was approved for the operations shall not be altered without the Gauteng Provincial Regulatory Entity's approval.

8. A metered taxi may be operated at a fare not determined by the meter if the fare for the particular journey is agreed before the journey begins.

9. The authority and conditions contained herein may be reviewed at any time.

NOTE: THESÉ CONDITIONS MUST BE DISPLAYED WITHIN THE VEHICLE AT ALL TIMES.

- GPBRCMETTSA(1205H91205H900208674)The conveyance: Metered taxi service.

National Route code:

Board route code:

Destination: To any where in the Republic of South Africa. (This must be in accordance with the application made before the Gauteng Provincial Regulatory Entity.).

Origin: The operator is allowed to start the journey from CORNER THIRD & SEVENTH AVENUE (PARKTOWN NORTH) IN JHB METRO

Description:

Time Tables: Not applicable

Service conditions imposed by the Gauteng Provincial Regulatory Entity:

1. This operating license is subject to all relevant provisions of the National Land Transport Act 05 of 2009, the National Land Transport Regulations of 2009, the Regulations of Gauteng Public Transport Regulatory Entity of 2011, National Road Traffic Act 93 of 1996, Regulations in terms of the National Road Traffic Act, 1996 and all the by-laws relevant to the local authorities where the operator operates.

2. A valid certificate of fitness (COF) must be submitted to the Gauteng Provincial Regulatory Entity., on an annual basis, that is, one year from the date of issue.

3. The distinguishing mark issued with the operating licence must be displayed on the vehicle at all times in the manner

prescribed.

4. The operator is allowed to operate a public transport service by means of a motor vehicle which is designed, or lawfully adapted, in compliance with the National Road Traffic Act, (Act No. 93 of 1996), to carry fewer than 7 seated persons, including the driver, where that vehicle:

(a) is available for hire by hailing, by telephone or otherwise;

(b) may stand for hire at a rank as defined above; and

(c) is equipped with a sealed meter calibrated to the specific vehicle in use, in good working order, for the purpose of determining the fare payable.

5. Metered taxis may leave their defined areas of operation if:

They carry the same passengers to and from their destinations or if

the taxi returns empty.

6. The vehicle must be marked in the prescribed manner.

7. The vehicle that was approved for the operations shall not be altered without the Gauteng Provincial Regulatory Entity's approval.

8. A metered taxi may be operated at a fare not determined by the meter if the fare for the particular journey is agreed before the journey begins.

9. The authority and conditions contained herein may be reviewed at any time.

NOTE: THESE CONDITIONS MUST BE DISPLAYED WITHIN THE VEHICLE AT ALL TIMES.

1) AOGPGP0126616	2) LUNGILE ANGELINE MSOMI 8608100526088	 213A BOVISTA MENSION, 18 VANDERMERWE, HILBROW, 2001
 4) not available 6) 	New OL	5) 1 x 4 (Seating) Gazette Number: nmbjhb418 (07 Mar 2019)

7.1.) Proposed List of Routes

7.1.1.) Metered taxi

7.1.1.1. Area of Operation - The conveyance: Metered taxi service.

National Route code:

Board route code:

Destination: To any where in the Republic of South Africa. (This must be in accordance with the application made before the Gauteng Provincial Regulatory Entity.).

Origin: The operator is allowed to start the journey from CORNER THIRD & SEVENTH AVENUE (PARKTOWN NORTH) IN JHB METRO

Description:

Time Tables: Not applicable

Service conditions imposed by the Gauteng Provincial Regulatory Entity:

1. This operating license is subject to all relevant provisions of the National Land Transport Act 05 of 2009, the National Land Transport Regulations of 2009, the Regulations of Gauteng Public Transport Regulatory Entity of 2011, National Road Traffic Act 93 of 1996, Regulations in terms of the National Road Traffic Act, 1996 and all the by-laws relevant to the local authorities where the operator operates.

2. A valid certificate of fitness (COF) must be submitted to the Gauteng Provincial Regulatory Entity., on an annual basis, that is, one year from the date of issue.

3. The distinguishing mark issued with the operating licence must be displayed on the vehicle at all times in the manner prescribed.

4. The operator is allowed to operate a public transport service by means of a motor vehicle which is designed, or lawfully adapted, in compliance with the National Road Traffic Act, (Act No. 93 of 1996), to carry fewer than 7 seated persons, including the driver, where that vehicle:

(a) is available for hire by hailing, by telephone or otherwise;

(b) may stand for hire at a rank as defined above; and

(c) is equipped with a sealed meter calibrated to the specific vehicle in use, in good working order, for the purpose of determining the fare payable.

5. Metered taxis may leave their defined areas of operation if:

They carry the same passengers to and from their destinations or if

the taxi returns empty.

6. The vehicle must be marked in the prescribed manner.

7. The vehicle that was approved for the operations shall not be altered without the Gauteng Provincial Regulatory Entity's approval.

8. A metered taxi may be operated at a fare not determined by the meter if the fare for the particular journey is agreed before the journey begins.

9. The authority and conditions contained herein may be reviewed at any time.

NOTE: THESE CONDITIONS MUST BE DISPLAYED WITHIN THE VEHICLE AT ALL TIMES.

- GPBRCMETTSA(1205H91205H900208674)The conveyance: Metered taxi service.

National Route code:

Board route code:

Destination: To any where in the Republic of South Africa. (This must be in accordance with the application made before

the Gauteng Provincial Regulatory Entity.).

Origin: The operator is allowed to start the journey from CORNER THIRD & SEVENTH AVENUE (PARKTOWN NORTH) IN JHB METRO

Description:

Time Tables: Not applicable

Service conditions imposed by the Gauteng Provincial Regulatory Entity:

1. This operating license is subject to all relevant provisions of the National Land Transport Act 05 of 2009, the National Land Transport Regulations of 2009, the Regulations of Gauteng Public Transport Regulatory Entity of 2011, National Road Traffic Act 93 of 1996, Regulations in terms of the National Road Traffic Act, 1996 and all the by-laws relevant to the local authorities where the operator operates.

2. A valid certificate of fitness (COF) must be submitted to the Gauteng Provincial Regulatory Entity., on an annual basis, that is, one year from the date of issue.

3. The distinguishing mark issued with the operating licence must be displayed on the vehicle at all times in the manner prescribed.

4. The operator is allowed to operate a public transport service by means of a motor vehicle which is designed, or lawfully adapted, in compliance with the National Road Traffic Act, (Act No. 93 of 1996), to carry fewer than 7 seated persons, including the driver, where that vehicle:

(a) is available for hire by hailing, by telephone or otherwise;

(b) may stand for hire at a rank as defined above; and

(c) is equipped with a sealed meter calibrated to the specific vehicle in use, in good working order, for the purpose of determining the fare payable.

5. Metered taxis may leave their defined areas of operation if:

They carry the same passengers to and from their destinations or if

the taxi returns empty.

6. The vehicle must be marked in the prescribed manner.

7. The vehicle that was approved for the operations shall not be altered without the Gauteng Provincial Regulatory Entity's approval.

8. A metered taxi may be operated at a fare not determined by the meter if the fare for the particular journey is agreed before the journey begins.

9. The authority and conditions contained herein may be reviewed at any time.

NOTE: THESE CONDITIONS MUST BE DISPLAYED WITHIN THE VEHICLE AT ALL TIMES.

1) AOGPGP0126616 2) LESIBA JACK SERITE 8408305714088 3) 204 THOMAS PODLLE ROAD, KHATAAMPING,

 7
 TEMBISA, 1610

 4) not available
 New OL

 6)
 Gazette Number:

 nmbjhb418 (07 Mar 2019)

7.1.) Proposed List of Routes

7.1.1.) Metered taxi

7.1.1.1. Area of Operation - The conveyance: Metered taxi service.

National Route code:

Board route code:

Destination: To any where in the Republic of South Africa. (This must be in accordance with the application made before the Gauteng Provincial Regulatory Entity.).

Origin: The operator is allowed to start the journey from CORNER RISSIK & COMMISSIONER STREET (CBD) in Jhb Metro

Description:

Time Tables: Not applicable

Service conditions imposed by the Gauteng Provincial Regulatory Entity:

1. This operating license is subject to all relevant provisions of the National Land Transport Act 05 of 2009, the National Land Transport Regulations of 2009, the Regulations of Gauteng Public Transport Regulatory Entity of 2011, National Road Traffic Act 93 of 1996, Regulations in terms of the National Road Traffic Act, 1996 and all the by-laws relevant to the local authorities where the operator operates.

2. A valid certificate of fitness (COF) must be submitted to the Gauteng Provincial Regulatory Entity., on an annual basis, that is, one year from the date of issue.

3. The distinguishing mark issued with the operating licence must be displayed on the vehicle at all times in the manner prescribed.

4. The operator is allowed to operate a public transport service by means of a motor vehicle which is designed, or lawfully adapted, in compliance with the National Road Traffic Act, (Act No. 93 of 1996), to carry fewer than 7 seated persons, including the driver, where that vehicle:

(a) is available for hire by hailing, by telephone or otherwise;

(b) may stand for hire at a rank as defined above; and

(c) is equipped with a sealed meter calibrated to the specific vehicle in use, in good working order, for the purpose of determining the fare payable.

5. Metered taxis may leave their defined areas of operation if:

They carry the same passengers to and from their destinations or if

the taxi returns empty.

6. The vehicle must be marked in the prescribed manner.

7. The vehicle that was approved for the operations shall not be altered without the Gauteng Provincial Regulatory Entity's approval.

A metered taxi may be operated at a fare not determined by the 8. meter if the fare for the particular journey is agreed before the journey begins.

9. The authority and conditions contained herein may be reviewed at any time.

NOTE: THESE CONDITIONS MUST BE DISPLAYED WITHIN THE VEHICLE AT ALL TIMES.

- GPBRCMETRC(135ZKG135ZKG00207938)The conveyance: Metered taxi service.

National Route code:

Board route code:

Destination: To any where in the Republic of South Africa. (This must be in accordance with the application made before the Gauteng Provincial Regulatory Entity.).

Origin: The operator is allowed to start the journey from CORNER RISSIK & COMMISSIONER STREET (CBD) in Jhb Metro

Description:

Time Tables: Not applicable

Service conditions imposed by the Gauteng Provincial Regulatory Entity:

1. This operating license is subject to all relevant provisions of the National Land Transport Act 05 of 2009, the National Land Transport Regulations of 2009, the Regulations of Gauteng Public Transport Regulatory Entity of 2011, National Road Traffic Act 93 of 1996, Regulations in terms of the National Road Traffic Act, 1996 and all the by-laws relevant to the local authorities where the operator operates.

2. A valid certificate of fitness (COF) must be submitted to the Gauteng Provincial Regulatory Entity., on an annual basis, that is, one year from the date of issue.

3. The distinguishing mark issued with the operating licence must be displayed on the vehicle at all times in the manner prescribed.

4. The operator is allowed to operate a public transport service by means of a motor vehicle which is designed, or lawfully adapted, in compliance with the National Road Traffic Act, (Act No. 93 of 1996), to carry fewer than 7 seated persons, including the driver, where that vehicle:

(a) is available for hire by hailing, by telephone or otherwise;

(b) may stand for hire at a rank as defined above; and

(c) is equipped with a sealed meter calibrated to the specific vehicle in use, in good working order, for the purpose of determining the fare payable.

5. Metered taxis may leave their defined areas of operation if:

They carry the same passengers to and from their destinations or if

the taxi returns empty.

6. The vehicle must be marked in the prescribed manner.

7. The vehicle that was approved for the operations shall not be altered without the Gauteng Provincial Regulatory Entity's approval.

A metered taxi may be operated at a fare not determined by the 8. meter if the fare for the particular journey is agreed before the journey begins.

9. The authority and conditions contained herein may be reviewed at any time.

NOTE: THESE CONDITIONS MUST BE DISPLAYED WITHIN THE VEHICLE AT ALL TIMES.

1) AOGPGP0126616 2) LEHLOHONOLO OSCAR NKONYANE 3) 60595 ext 15, evaton west, JHB, 1984 8301165504089 9 4) not available New OL 5) 1 x 15 (Seating) Gazette Number: nmbjhb418 (07 Mar 2019) 6) 7.1.) Proposed List of Routes 7.1.1.) Charter service 7.1.1.1. Johannesburg Other (Johannesburg South) (Origin), Johannesburg Other (Johannesburg South) (Destination) -GPBRCCHARTER(12059J12059J00204008)The conveyance : Charter type service. National Route code: Board route code: Destination: To points with a common destination within the boundaries of the Republic of South Africa and back to points within the province of Gauteng. Origin: From points situated within the Province of Gauteng.

Description: Trips must be between points situated within the Province of Gauteng to points with a common destination within the boundaries of the Republic of South Africa and transporting the same group back to the starting points within the Province of Gauteng.

Time Tables: Pre-arranged trips.

1) AOGPGP0126617 2) PHUMLANI SYDWELL KHUMALO 3 8512245916081

3) 1706 ZIMBABWE-LOOP, TSUTSUMANI VILLAGE, ALEXANDRA, 2090

4) not available New OL

6)

5) 1 x 4 (Seating) Gazette Number: nmbjhb418 (07 Mar 2019)

7.1.) Proposed List of Routes

7.1.1.) Metered taxi

7.1.1.1. Area of Operation - The conveyance: Metered taxi service.

National Route code:

Board route code:

Destination: To any where in the Republic of South Africa. (This must be in accordance with the application made before the Gauteng Provincial Regulatory Entity.).

Origin: The operator is allowed to start the journey from cnr Hay & Tramway Street (Turffontein) in Johannesburg metro Description:

Time Tables: Not applicable

Service conditions imposed by the Gauteng Provincial Regulatory Entity:

1. This operating license is subject to all relevant provisions of the National Land Transport Act 05 of 2009, the National Land Transport Regulations of 2009, the Regulations of Gauteng Public Transport Regulatory Entity of 2011, National Road Traffic Act 93 of 1996, Regulations in terms of the National Road Traffic Act, 1996 and all the by-laws relevant to the local authorities where the operator operates.

2.A valid certificate of fitness (COF) must be submitted to the Gauteng Provincial Regulatory Entity., on an annual basis, that is, one year from the date of issue.

3. The distinguishing mark issued with the operating licence must be displayed on the vehicle at all times in the manner prescribed.

⁴. The operator is allowed to operate a public transport service by means of a motor vehicle which is designed, or lawfully adapted, in compliance with the National Road Traffic Act, (Act No. 93 of 1996), to carry fewer than 7 seated persons, including the driver, where that vehicle:

(a) is available for hire by hailing, by telephone or otherwise;

(b) may stand for hire at a rank as defined above; and

(c) is equipped with a sealed meter calibrated to the specific vehicle in use, in good working order, for the purpose of determining the fare payable.

5.Metered taxis may leave their defined areas of operation if:

They carry the same passengers to and from their destinations or if

the taxi returns empty.

6.The vehicle must be marked in the prescribed manner.

7. The vehicle that was approved for the operations shall not be altered without the Gauteng Provincial Regulatory Entity's approval.

8. A metered taxi may be operated at a fare not determined by the meter if the fare for the particular journey is agreed before the journey begins.

9The authority and conditions contained herein may be reviewed at any time.

NOTE: THESE CONDITIONS MUST BE DISPLAYED WITHIN THE VEHICLE AT ALL TIMES.

- GPBRCMETHTS(1205AG1205AG00239938)The conveyance: Metered taxi service.

National Route code:

Board route code:

Destination: To any where in the Republic of South Africa. (This must be in accordance with the application made before the Gauteng Provincial Regulatory Entity.).

Origin: The operator is allowed to start the journey from cnr Hay & Tramway Street (Turffontein) in Johannesburg metro Description:

Time Tables: Not applicable

Service conditions imposed by the Gauteng Provincial Regulatory Entity:

1. This operating license is subject to all relevant provisions of the National Land Transport Act 05 of 2009, the National Land Transport Regulations of 2009, the Regulations of Gauteng Public Transport Regulatory Entity of 2011, National Road Traffic Act 93 of 1996, Regulations in terms of the National Road Traffic Act, 1996 and all the by-laws relevant to the local authorities where the operator operates.

2.A valid certificate of fitness (COF) must be submitted to the Gauteng Provincial Regulatory Entity., on an annual basis, that is, one year from the date of issue.

3. The distinguishing mark issued with the operating licence must be displayed on the vehicle at all times in the manner prescribed.

4. The operator is allowed to operate a public transport service by means of a motor vehicle which is designed, or lawfully adapted, in compliance with the National Road Traffic Act, (Act No. 93 of 1996), to carry fewer than 7 seated persons, including the driver, where that vehicle:

(a) is available for hire by hailing, by telephone or otherwise;

(b) may stand for hire at a rank as defined above; and

(c) is equipped with a sealed meter calibrated to the specific vehicle in use, in good working order, for the purpose of determining the fare payable.

5.Metered taxis may leave their defined areas of operation if:

They carry the same passengers to and from their destinations or if

the taxi returns empty.

6. The vehicle must be marked in the prescribed manner.

7. The vehicle that was approved for the operations shall not be altered without the Gauteng Provincial Regulatory Entity's approval.

STAATSKOERANT, 15 MAART 2019 No. 42300 8.A metered taxi may be operated at a fare not determined by the meter if the fare for the particular journey is agreed before the journey begins. 9The authority and conditions contained herein may be reviewed at any time. NOTE: THESE CONDITIONS MUST BE DISPLAYED WITHIN THE VEHICLE AT ALL TIMES. 1) AOGPGP0126617 2) BRANDON MADOPANA NGWENYA 3) 32 ROSEDA MANSION, CNR WANDERS AND KOSH, 8008116113080 5 JHB, 2001 4) not available New OL 5) 1 x 4 (Seating) Gazette Number: nmbjhb418 (07 Mar 2019) 7.1.) Proposed List of Routes 7.1.1.) Metered taxi 7.1.1.1. Area of Operation - The conveyance: Metered taxi service. National Route code: Board route code: Destination: To any where in the Republic of South Africa. (This must be in accordance with the application made before the Gauteng Provincial Regulatory Entity.). Origin: The operator is allowed to start the journey from CORNER RISSIK & COMMISSIONER STREET (CBD) in Jhb Metro Description: Time Tables: Not applicable Service conditions imposed by the Gauteng Provincial Regulatory Entity: 1. This operating license is subject to all relevant provisions of the National Land Transport Act 05 of 2009, the National Land Transport Regulations of 2009, the Regulations of Gauteng Public Transport Regulatory Entity of 2011, National Road Traffic Act 93 of 1996, Regulations in terms of the National Road Traffic Act, 1996 and all the by-laws relevant to the local authorities where the operator operates. 2. A valid certificate of fitness (COF) must be submitted to the Gauteng Provincial Regulatory Entity., on an annual basis, that is, one year from the date of issue. 3. The distinguishing mark issued with the operating licence must be displayed on the vehicle at all times in the manner prescribed. 4. The operator is allowed to operate a public transport service by means of a motor vehicle which is designed, or lawfully adapted, in compliance with the National Road Traffic Act, (Act No. 93 of 1996), to carry fewer than 7 seated persons, including the driver, where that vehicle: (a) is available for hire by hailing, by telephone or otherwise; (b) may stand for hire at a rank as defined above; and (c) is equipped with a sealed meter calibrated to the specific vehicle in use, in good working order, for the purpose of determining the fare payable. 5. Metered taxis may leave their defined areas of operation if: They carry the same passengers to and from their destinations or if the taxi returns empty. 6. The vehicle must be marked in the prescribed manner. 7. The vehicle that was approved for the operations shall not be altered without the Gauteng Provincial Regulatory Entity's approval. A metered taxi may be operated at a fare not determined by the 8. meter if the fare for the particular journey is agreed before the journey begins. 9. The authority and conditions contained herein may be reviewed at any time. NOTE: THESE CONDITIONS MUST BE DISPLAYED WITHIN THE VEHICLE AT ALL TIMES. - GPBRCMETRC(135ZKG135ZKG00207938)The conveyance: Metered taxi service. National Route code: Board route code: Destination: To any where in the Republic of South Africa. (This must be in accordance with the application made before the Gauteng Provincial Regulatory Entity.). Origin: The operator is allowed to start the journey from CORNER RISSIK & COMMISSIONER STREET (CBD) in Jhb Metro Description: Time Tables: Not applicable Service conditions imposed by the Gauteng Provincial Regulatory Entity: 1. This operating license is subject to all relevant provisions of the National Land Transport Act 05 of 2009, the National Land Transport Regulations of 2009, the Regulations of Gauteng Public Transport Regulatory Entity of 2011, National Road Traffic Act 93 of 1996, Regulations in terms of the National Road Traffic Act, 1996 and all the by-laws relevant to the local authorities where the operator operates. 2. A valid certificate of fitness (COF) must be submitted to the Gauteng Provincial Regulatory Entity., on an annual basis, that is, one year from the date of issue. 3. The distinguishing mark issued with the operating licence must be displayed on the vehicle at all times in the manner prescribed. 4. The operator is allowed to operate a public transport service by means of a motor vehicle which is designed, or lawfully adapted, in compliance with the National Road Traffic Act, (Act No. 93 of 1996), to carry fewer than 7 seated persons,

6)

including the driver, where that vehicle:

(a) is available for hire by hailing, by telephone or otherwise;

(b) may stand for hire at a rank as defined above; and

(c) is equipped with a sealed meter calibrated to the specific vehicle in use, in good working order, for the purpose of determining the fare payable.

5. Metered taxis may leave their defined areas of operation if:

They carry the same passengers to and from their destinations or if

the taxi returns empty.

6. The vehicle must be marked in the prescribed manner.

7. The vehicle that was approved for the operations shall not be altered without the Gauteng Provincial Regulatory Entity's approval.

A metered taxi may be operated at a fare not determined by the 8. meter if the fare for the particular journey is agreed before the journey begins.

9. The authority and conditions contained herein may be reviewed at any time. NOTE: THESE CONDITIONS MUST BE DISPLAYED WITHIN THE VEHICLE AT ALL TIMES.

1) AOGPGP0126618 2) CECILIA PAPO 6408020727086 0	 3) 14 BOSRUITER CRESCENT, BIRCH ARCES EXT 3, KEMPTON PARK, 1618 		
4) not available New OL	5) 1 x 4 (Seating)		
6)	Gazette Number: nmbjhb418 (07 Mar 2019)		
7.1.) Proposed List of Routes			
7.1.1.) Metered taxi			
 7.1.1.) Metered taxi 7.1.1.1 Area of Operation - The conveyance: Metered taxi serve National Route code: Board route code: Destination: To any where in the Republic of South Afrit the Gauteng Provincial Regulatory Entity.). Origin: The operator is allowed to start the journey from Metro Description: Time Tables: Not applicable Service conditions imposed by the Gauteng Provincial 1. This operating license is subject to all relevant provise Land Transport Regulations of 2009, the Regulations of Road Traffic Act 93 of 1996, Regulations in terms of the the local authorities where the operator operates. 2. A valid certificate of fitness (COF) must be submitte that is, one year from the date of issue. 3. The distinguishing mark issued with the operating lic prescribed. 4. The operator is allowed to operate a public transport adapted, in compliance with the National Road Traffic / including the driver, where that vehicle: (a) is available for hire by hailing, by telephone or other (b) may stand for hire at a rank as defined above; and (c) is equipped with a sealed meter calibrated to the sp determining the fare payable. 5. Metered taxis may leave their defined areas of oper They carry the same passengers to and from their dest the taxi returns empty. 6. The vehicle must be marked in the prescribed mann 7. The vehicle that was approved for the operations sharentity's approval. A metered taxi may be operated at a fare not determine before the journey begins. 9. The authority and conditions contained herein may be NOTE: THESE CONDITIONS MUST BE DISPLAYED - GPBRCMETRC(135ZKG135ZKG00207938)The con National Route code: 	ica. (This must be in accordance with the application made before in CORNER RISSIK & COMMISSIONER STREET (CBD) in Jhb Regulatory Entity: sions of the National Land Transport Act 05 of 2009, the National of Gauteng Public Transport Regulatory Entity of 2011, National e National Road Traffic Act, 1996 and all the by-laws relevant to d to the Gauteng Provincial Regulatory Entity., on an annual basis, sence must be displayed on the vehicle at all times in the manner e service by means of a motor vehicle which is designed, or lawfully Act, (Act No. 93 of 1996), to carry fewer than 7 seated persons, rwise; ecific vehicle in use, in good working order, for the purpose of ation if: tinations or if er. all not be altered without the Gauteng Provincial Regulatory ed by the 8. meter if the fare for the particular journey is agreed be reviewed at any time. WITHIN THE VEHICLE AT ALL TIMES.		
	n CORNER RISSIK & COMMISSIONER STREET (CBD) in Jhb		
Metro			
Description:			
Time Tables: Not applicable			

Service conditions imposed by the Gauteng Provincial Regulatory Entity:

1. This operating license is subject to all relevant provisions of the National Land Transport Act 05 of 2009, the National Land Transport Regulations of 2009, the Regulations of Gauteng Public Transport Regulatory Entity of 2011, National Road Traffic Act 93 of 1996, Regulations in terms of the National Road Traffic Act, 1996 and all the by-laws relevant to the local authorities where the operator operates.

2. A valid certificate of fitness (COF) must be submitted to the Gauteng Provincial Regulatory Entity., on an annual basis, that is, one year from the date of issue.

3. The distinguishing mark issued with the operating licence must be displayed on the vehicle at all times in the manner prescribed.

4. The operator is allowed to operate a public transport service by means of a motor vehicle which is designed, or lawfully adapted, in compliance with the National Road Traffic Act, (Act No. 93 of 1996), to carry fewer than 7 seated persons, including the driver, where that vehicle:

(a) is available for hire by hailing, by telephone or otherwise;

(b) may stand for hire at a rank as defined above; and

(c) is equipped with a sealed meter calibrated to the specific vehicle in use, in good working order, for the purpose of determining the fare payable.

5. Metered taxis may leave their defined areas of operation if:

They carry the same passengers to and from their destinations or if

the taxi returns empty.

6. The vehicle must be marked in the prescribed manner.

7. The vehicle that was approved for the operations shall not be altered without the Gauteng Provincial Regulatory Entity's approval.

A metered taxi may be operated at a fare not determined by the 8. meter if the fare for the particular journey is agreed before the journey begins.

9. The authority and conditions contained herein may be reviewed at any time.

NOTE: THESE CONDITIONS MUST BE DISPLAYED WITHIN THE VEHICLE AT ALL TIMES.

1) AOGPGP0126618 2) STANLEY MOEKETSI MABOKO 2 8511245681083	3) 7177 PHASE 9, ALEXANDRA EXT 9, JHB, 2090	
4) not available New OL	5) 1 x 4 (Seating)	
6)	Gazette Number: nmbjhb418 (07 Mar 2019)	
7.1.) Proposed List of Routes		
7.1.1.) Metered taxi		
the Gauteng Provincial Regulatory Entity.). Origin: The operator is allowed to start the journey fro (JHB METRO) Description: Time Tables: Not applicable Service conditions imposed by the Gauteng Provincia 1. This operating license is subject to all relevant prov Land Transport Regulations of 2009, the Regulations	frica. (This must be in accordance with the application made before or TURF ROAD AND TURF CLUB STREET IN ROSETTENVILLE	

2. A valid certificate of fitness (COF) must be submitted to the Gauteng Provincial Regulatory Entity., on an annual basis, that is, one year from the date of issue.

3. The distinguishing mark issued with the operating licence must be displayed on the vehicle at all times in the manner prescribed.

4. The operator is allowed to operate a public transport service by means of a motor vehicle which is designed, or lawfully adapted, in compliance with the National Road Traffic Act, (Act No. 93 of 1996), to carry fewer than 7 seated persons, including the driver, where that vehicle:

(a) is available for hire by hailing, by telephone or otherwise;

(b) may stand for hire at a rank as defined above; and

(c) is equipped with a sealed meter calibrated to the specific vehicle in use, in good working order, for the purpose of determining the fare payable.

5. Metered taxis may leave their defined areas of operation if:

They carry the same passengers to and from their destinations or if

the taxi returns empty.

6. The vehicle must be marked in the prescribed manner.

7. The vehicle that was approved for the operations shall not be altered without the Gauteng Provincial Regulatory Entity's approval.

8. A metered taxi may be operated at a fare not determined by the meter if the fare for the particular journey is agreed before the journey begins.

9. The authority and conditions contained herein may be reviewed at any time.

NOTE: THESE CONDITIONS MUST BE DISPLAYED WITHIN THE VEHICLE AT ALL TIMES.

- GPBRCMETTT(1205BB1205BB00207005)The conveyance: Metered taxi service.

National Route code:

Board route code:

Destination: To any where in the Republic of South Africa. (This must be in accordance with the application made before the Gauteng Provincial Regulatory Entity.).

Origin: The operator is allowed to start the journey from TURF ROAD AND TURF CLUB STREET IN ROSETTENVILLE (JHB METRO)

Description:

Time Tables: Not applicable

Service conditions imposed by the Gauteng Provincial Regulatory Entity:

1. This operating license is subject to all relevant provisions of the National Land Transport Act 05 of 2009, the National Land Transport Regulations of 2009, the Regulations of Gauteng Public Transport Regulatory Entity of 2011, National Road Traffic Act 93 of 1996, Regulations in terms of the National Road Traffic Act, 1996 and all the by-laws relevant to the local authorities where the operator operates.

2. A valid certificate of fitness (COF) must be submitted to the Gauteng Provincial Regulatory Entity., on an annual basis, that is, one year from the date of issue.

3. The distinguishing mark issued with the operating licence must be displayed on the vehicle at all times in the manner prescribed

4. The operator is allowed to operate a public transport service by means of a motor vehicle which is designed, or lawfully adapted, in compliance with the National Road Traffic Act, (Act No. 93 of 1996), to carry fewer than 7 seated persons, including the driver, where that vehicle:

(a) is available for hire by hailing, by telephone or otherwise;

(b) may stand for hire at a rank as defined above; and

(c) is equipped with a sealed meter calibrated to the specific vehicle in use, in good working order, for the purpose of determining the fare payable.

5. Metered taxis may leave their defined areas of operation if:

They carry the same passengers to and from their destinations or if

the taxi returns empty.

6. The vehicle must be marked in the prescribed manner.

7. The vehicle that was approved for the operations shall not be altered without the Gauteng Provincial Regulatory Entity's approval.

8. A metered taxi may be operated at a fare not determined by the meter if the fare for the particular journey is agreed before the journey begins.

9. The authority and conditions contained herein may be reviewed at any time.

NOTE: THESE CONDITIONS MUST BE DISPLAYED WITHIN THE VEHICLE AT ALL TIMES.

1) AOGPGP01266	18 2) TSHEGOFATSO JOHANNA MO	KOENE3) 3079 1 RUA VISTA, THATCH FIELD CLOSE, VISTA,
3	8411260885083	0157
not available	New OL	5) 1 x 4 (Seating)
6)		Gazette Number: nmbjhb418 (07 Mar 2019)

6)

7.1.) Proposed List of Routes

7.1.1.) Metered taxi

7.1.1.1. Area of Operation - The conveyance: Metered taxi service.

National Route code:

Board route code:

Destination: To any where in the Republic of South Africa. (This must be in accordance with the application made before the Gauteng Provincial Regulatory Entity.).

Origin: The operator is allowed to start the journey from TURF ROAD AND TURF CLUB STREET IN ROSETTENVILLE (JHB METRO)

Description:

Time Tables: Not applicable

Service conditions imposed by the Gauteng Provincial Regulatory Entity:

1. This operating license is subject to all relevant provisions of the National Land Transport Act 05 of 2009, the National Land Transport Regulations of 2009, the Regulations of Gauteng Public Transport Regulatory Entity of 2011, National Road Traffic Act 93 of 1996, Regulations in terms of the National Road Traffic Act, 1996 and all the by-laws relevant to the local authorities where the operator operates.

2. A valid certificate of fitness (COF) must be submitted to the Gauteng Provincial Regulatory Entity., on an annual basis, that is, one year from the date of issue.

3. The distinguishing mark issued with the operating licence must be displayed on the vehicle at all times in the manner prescribed.

4. The operator is allowed to operate a public transport service by means of a motor vehicle which is designed, or lawfully adapted, in compliance with the National Road Traffic Act, (Act No. 93 of 1996), to carry fewer than 7 seated persons, including the driver, where that vehicle:

(a) is available for hire by hailing, by telephone or otherwise;

(b) may stand for hire at a rank as defined above; and (c) is equipped with a sealed meter calibrated to the specific vehicle in use, in good working order, for the purpose of determining the fare payable. 5. Metered taxis may leave their defined areas of operation if: They carry the same passengers to and from their destinations or if the taxi returns empty. 6. The vehicle must be marked in the prescribed manner. 7. The vehicle that was approved for the operations shall not be altered without the Gauteng Provincial Regulatory Entity's approval. 8. A metered taxi may be operated at a fare not determined by the meter if the fare for the particular journey is agreed before the journey begins. 9. The authority and conditions contained herein may be reviewed at any time. NOTE: THESE CONDITIONS MUST BE DISPLAYED WITHIN THE VEHICLE AT ALL TIMES. - GPBRCMETTT(1205BB1205BB00207005)The conveyance: Metered taxi service. National Route code: Board route code: Destination: To any where in the Republic of South Africa. (This must be in accordance with the application made before the Gauteng Provincial Regulatory Entity.). Origin: The operator is allowed to start the journey from TURF ROAD AND TURF CLUB STREET IN ROSETTENVILLE (JHB MFTRO) Description: Time Tables: Not applicable Service conditions imposed by the Gauteng Provincial Regulatory Entity: 1. This operating license is subject to all relevant provisions of the National Land Transport Act 05 of 2009, the National Land Transport Regulations of 2009, the Regulations of Gauteng Public Transport Regulatory Entity of 2011, National Road Traffic Act 93 of 1996, Regulations in terms of the National Road Traffic Act, 1996 and all the by-laws relevant to the local authorities where the operator operates. 2. A valid certificate of fitness (COF) must be submitted to the Gauteng Provincial Regulatory Entity., on an annual basis, that is, one year from the date of issue. 3. The distinguishing mark issued with the operating licence must be displayed on the vehicle at all times in the manner prescribed. 4. The operator is allowed to operate a public transport service by means of a motor vehicle which is designed, or lawfully adapted, in compliance with the National Road Traffic Act, (Act No. 93 of 1996), to carry fewer than 7 seated persons, including the driver, where that vehicle: (a) is available for hire by hailing, by telephone or otherwise; (b) may stand for hire at a rank as defined above; and (c) is equipped with a sealed meter calibrated to the specific vehicle in use, in good working order, for the purpose of determining the fare payable. 5. Metered taxis may leave their defined areas of operation if: They carry the same passengers to and from their destinations or if the taxi returns empty. 6. The vehicle must be marked in the prescribed manner. 7. The vehicle that was approved for the operations shall not be altered without the Gauteng Provincial Regulatory Entity's approval. 8. A metered taxi may be operated at a fare not determined by the meter if the fare for the particular journey is agreed before the journey begins. 9. The authority and conditions contained herein may be reviewed at any time. NOTE: THESE CONDITIONS MUST BE DISPLAYED WITHIN THE VEHICLE AT ALL TIMES. 1) AOGPGP0126619 2) SIZWE THOMAS MAJOLA 3) 1170 HOSPIT 2 HILL, LENISIA SOUTH, JHB, 1829 8411215808081 7 4) not available New OL 5) 1 x 4 (Seating) Gazette Number: nmbjhb418 (07 Mar 2019) 7.1.) Proposed List of Routes 7.1.1.) Metered taxi 7.1.1.1. Area of Operation - FROM 1170 HOSPITALHILLS LENASIA SOUTH IN JOHANNEBURG METRO TO POINTS WITHIN THE BORDERS OF SOUTH AFRICA. - GPBRCMETMAJOLAST(GPGPBRCMETMAJ0308206)FROM 1170 HOSPITALHILLS LENASIA SOUTH IN JOHANNEBURG METRO TO POINTS WITHIN THE BORDERS OF SOUTH AFRICA. 1) AOGPGP0126620 2) COWAN MADLALA 7102265358082 3) 11 PETER STREET, MEVEDALE, JHB, 2091 8 4) not available New OL 5) 1 x 4 (Seating) Gazette Number: nmbihb418 (07 Mar 2019) 19

6)

6)

~,

7.1.) Proposed List of Routes

7.1.1.) Metered taxi

7.1.1.1. Area of Operation - The conveyance: Metered taxi service.

National Route code: Board route code:

Destination: To any where in the Republic of South Africa. (This must be in accordance with the application made before the Gauteng Provincial Regulatory Entity.).

Origin: The operator is allowed to start the journey from CORNER RISSIK & COMMISSIONER STREET (CBD) in Jhb Metro

Description:

Time Tables: Not applicable

Service conditions imposed by the Gauteng Provincial Regulatory Entity:

1. This operating license is subject to all relevant provisions of the National Land Transport Act 05 of 2009, the National Land Transport Regulations of 2009, the Regulations of Gauteng Public Transport Regulatory Entity of 2011, National Road Traffic Act 93 of 1996, Regulations in terms of the National Road Traffic Act, 1996 and all the by-laws relevant to the local authorities where the operator operates.

2. A valid certificate of fitness (COF) must be submitted to the Gauteng Provincial Regulatory Entity., on an annual basis, that is, one year from the date of issue.

3. The distinguishing mark issued with the operating licence must be displayed on the vehicle at all times in the manner prescribed.

4. The operator is allowed to operate a public transport service by means of a motor vehicle which is designed, or lawfully adapted, in compliance with the National Road Traffic Act, (Act No. 93 of 1996), to carry fewer than 7 seated persons, including the driver, where that vehicle:

(a) is available for hire by hailing, by telephone or otherwise;

(b) may stand for hire at a rank as defined above; and

(c) is equipped with a sealed meter calibrated to the specific vehicle in use, in good working order, for the purpose of determining the fare payable.

5. Metered taxis may leave their defined areas of operation if:

They carry the same passengers to and from their destinations or if

the taxi returns empty.

6. The vehicle must be marked in the prescribed manner.

7. The vehicle that was approved for the operations shall not be altered without the Gauteng Provincial Regulatory Entity's approval.

A metered taxi may be operated at a fare not determined by the 8. meter if the fare for the particular journey is agreed before the journey begins.

9. The authority and conditions contained herein may be reviewed at any time.

NOTE: THESE CONDITIONS MUST BE DISPLAYED WITHIN THE VEHICLE AT ALL TIMES.

- GPBRCMETRC(135ZKG135ZKG00207938)The conveyance: Metered taxi service.

National Route code:

Board route code:

Destination: To any where in the Republic of South Africa. (This must be in accordance with the application made before the Gauteng Provincial Regulatory Entity.).

Origin: The operator is allowed to start the journey from CORNER RISSIK & COMMISSIONER STREET (CBD) in Jhb Metro

Description:

Time Tables: Not applicable

Service conditions imposed by the Gauteng Provincial Regulatory Entity:

1. This operating license is subject to all relevant provisions of the National Land Transport Act 05 of 2009, the National Land Transport Regulations of 2009, the Regulations of Gauteng Public Transport Regulatory Entity of 2011, National Road Traffic Act 93 of 1996, Regulations in terms of the National Road Traffic Act, 1996 and all the by-laws relevant to the local authorities where the operator operates.

2. A valid certificate of fitness (COF) must be submitted to the Gauteng Provincial Regulatory Entity., on an annual basis, that is, one year from the date of issue.

3. The distinguishing mark issued with the operating licence must be displayed on the vehicle at all times in the manner prescribed.

4. The operator is allowed to operate a public transport service by means of a motor vehicle which is designed, or lawfully adapted, in compliance with the National Road Traffic Act, (Act No. 93 of 1996), to carry fewer than 7 seated persons, including the driver, where that vehicle:

(a) is available for hire by hailing, by telephone or otherwise;

(b) may stand for hire at a rank as defined above; and

(c) is equipped with a sealed meter calibrated to the specific vehicle in use, in good working order, for the purpose of determining the fare payable.

5. Metered taxis may leave their defined areas of operation if:

They carry the same passengers to and from their destinations or if

the taxi returns empty.

6. The vehicle must be marked in the prescribed manner.

7. The vehicle that was approved for the operations shall not be altered without the Gauteng Provincial Regulatory Entity's approval.

A metered taxi may be operated at a fare not determined by the 8. meter if the fare for the particular journey is agreed before the journey begins. 9. The authority and conditions contained herein may be reviewed at any time. NOTE: THESE CONDITIONS MUST BE DISPLAYED WITHIN THE VEHICLE AT ALL TIMES.

	1 2) LES MIRWA PRODUCTIONS 2006/068759/23		LA CENTRE, 210 DU TOIT STREET, 02	
4) not available	New OL	5) 1 x 4 (Seating)		
6)		Gazette Number:	nmbjhb418 (07 Mar 2019)	
7.1.) Proposed List of	of Routes			
7.1.1.) Metered taxi				
 6) 7.1.) Proposed List of 7.1.1.) Metered taxi 7.1.1.1 Area of Ope National Ro Board route Destination: the Gauteng Origin: The Metro Description: Time Tables Service con 1. This oper Land Transp Road Traffic the local au 2. A valid c that is, one 3. The distin prescribed. 4. The oper: adapted, in including the (a) is availal (b) may star (c) is equipp determining 5. Metered They carry to the taxi retu 6. The vehic 7. The vehic 7. The vehic 9. The authen NOTE: THE GPBRCM National Ro 	of Routes eration - The conveyance: Metered taxi service code: To any where in the Republic of South Africe g Provincial Regulatory Entity.). operator is allowed to start the journey from s: Not applicable ditions imposed by the Gauteng Provincial R rating license is subject to all relevant provisio port Regulations of 2009, the Regulations of c Act 93 of 1996, Regulations in terms of the thorities where the operator operates. ertificate of fitness (COF) must be submitted year from the date of issue. nguishing mark issued with the operating lice ator is allowed to operate a public transport s compliance with the National Road Traffic Act e driver, where that vehicle: ble for hire by hailing, by telephone or otherw d for hire at a rank as defined above; and oed with a sealed meter calibrated to the spe the fare payable. taxis may leave their defined areas of opera he same passengers to and from their destir rns empty. cle must be marked in the prescribed manner cle that was approved for the operations shal roval. axi may be operated at a fare not determined burney begins. Drity and conditions contained herein may be ESE CONDITIONS MUST BE DISPLAYED V ETRC(135ZKG135ZKG00207938)The conve ute code:	Gazette Number: Gazette Number: ce. a. (This must be in a CORNER RISSIK & regulatory Entity: ons of the National L Gauteng Public Trar National Road Traffi to the Gauteng Prov nce must be display service by means of ct, (Act No. 93 of 198 vise; cific vehicle in use, i tion if: hations or if r. I not be altered withe d by the 8. meter if the reviewed at any time VITHIN THE VEHICI	and Transport Act 05 of 2009, the National hsport Regulatory Entity of 2011, National ic Act, 1996 and all the by-laws relevant to vincial Regulatory Entity., on an annual basis, ed on the vehicle at all times in the manner a motor vehicle which is designed, or lawfully 96), to carry fewer than 7 seated persons, n good working order, for the purpose of but the Gauteng Provincial Regulatory he fare for the particular journey is agreed le. LE AT ALL TIMES.	
	code: To any where in the Republic of South Afric pProvincial Regulatory Entity.).	a. (This must be in a	accordance with the application made before	
Origin: The Metro Description: Time Tables	operator is allowed to start the journey from		COMMISSIONER STREET (CBD) in Jhb	
1. This oper Land Trans Road Traffic the local aut	ating license is subject to all relevant provision port Regulations of 2009, the Regulations of Act 93 of 1996, Regulations in terms of the thorities where the operator operates.	ons of the National L Gauteng Public Trar National Road Traffi	nsport Regulatory Entity of 2011, National ic Act, 1996 and all the by-laws relevant to	
that is, one	ertificate of fitness (COF) must be submitted year from the date of issue. nguishing mark issued with the operating lice	-	vincial Regulatory Entity., on an annual basis, ed on the vehicle at all times in the manner	,
prescribed. 4. The oper		service by means of	a motor vehicle which is designed, or lawfully	/
			21	

including the driver, where that vehicle:

(a) is available for hire by hailing, by telephone or otherwise;

(b) may stand for hire at a rank as defined above; and

(c) is equipped with a sealed meter calibrated to the specific vehicle in use, in good working order, for the purpose of determining the fare payable.

5. Metered taxis may leave their defined areas of operation if:

They carry the same passengers to and from their destinations or if

the taxi returns empty.

6. The vehicle must be marked in the prescribed manner.

7. The vehicle that was approved for the operations shall not be altered without the Gauteng Provincial Regulatory Entity's approval.

A metered taxi may be operated at a fare not determined by the 8. meter if the fare for the particular journey is agreed before the journey begins.

9. The authority and conditions contained herein may be reviewed at any time.

NOTE: THESE CONDITIONS MUST BE DISPLAYED WITHIN THE VEHICLE AT ALL TIMES.

1) AOGPGP0126621 2) LEBOGANG GAVENI 8602080638088 3) 15548 TURBON STREET, ZENZELE VILLAGE, ZENZELE VILLAGE, 1520 5 4) not available New OL 5) 1 x 4 (Seating) Gazette Number: nmbjhb418 (07 Mar 2019) 6) 7.1.) Proposed List of Routes 7.1.1.) Metered taxi 7.1.1.1. Area of Operation - The conveyance: Metered taxi service. National Route code: Board route code: Destination: To any where in the Republic of South Africa. (This must be in accordance with the application made before the Gauteng Provincial Regulatory Entity.). Origin: The operator is allowed to start the journey from cnr Hay & Tramway Street (Turffontein) in Johannesburg metro Description: Time Tables: Not applicable Service conditions imposed by the Gauteng Provincial Regulatory Entity: 1. This operating license is subject to all relevant provisions of the National Land Transport Act 05 of 2009, the National Land Transport Regulations of 2009, the Regulations of Gauteng Public Transport Regulatory Entity of 2011, National Road Traffic Act 93 of 1996, Regulations in terms of the National Road Traffic Act, 1996 and all the by-laws relevant to the local authorities where the operator operates. 2.A valid certificate of fitness (COF) must be submitted to the Gauteng Provincial Regulatory Entity., on an annual basis, that is, one year from the date of issue. 3. The distinguishing mark issued with the operating licence must be displayed on the vehicle at all times in the manner prescribed. 4. The operator is allowed to operate a public transport service by means of a motor vehicle which is designed, or lawfully adapted, in compliance with the National Road Traffic Act, (Act No. 93 of 1996), to carry fewer than 7 seated persons, including the driver, where that vehicle: (a) is available for hire by hailing, by telephone or otherwise; (b) may stand for hire at a rank as defined above; and (c) is equipped with a sealed meter calibrated to the specific vehicle in use, in good working order, for the purpose of determining the fare payable. 5.Metered taxis may leave their defined areas of operation if: They carry the same passengers to and from their destinations or if the taxi returns empty. 6.The vehicle must be marked in the prescribed manner. 7. The vehicle that was approved for the operations shall not be altered without the Gauteng Provincial Regulatory Entity's approval. 8.A metered taxi may be operated at a fare not determined by the meter if the fare for the particular journey is agreed before the journey begins. 9The authority and conditions contained herein may be reviewed at any time. NOTE: THESE CONDITIONS MUST BE DISPLAYED WITHIN THE VEHICLE AT ALL TIMES. - GPBRCMETHTS(1205AG1205AG00239938)The conveyance: Metered taxi service. National Route code: Board route code: Destination: To any where in the Republic of South Africa. (This must be in accordance with the application made before the Gauteng Provincial Regulatory Entity.). Origin: The operator is allowed to start the journey from cnr Hay & Tramway Street (Turffontein) in Johannesburg metro Description: Time Tables: Not applicable Service conditions imposed by the Gauteng Provincial Regulatory Entity: 1. This operating license is subject to all relevant provisions of the National Land Transport Act 05 of 2009, the National 22

Land Transport Regulations of 2009, the Regulations of Gauteng Public Transport Regulatory Entity of 2011, National Road Traffic Act 93 of 1996, Regulations in terms of the National Road Traffic Act, 1996 and all the by-laws relevant to the local authorities where the operator operates.

2.A valid certificate of fitness (COF) must be submitted to the Gauteng Provincial Regulatory Entity., on an annual basis, that is, one year from the date of issue.

3. The distinguishing mark issued with the operating licence must be displayed on the vehicle at all times in the manner prescribed.

4. The operator is allowed to operate a public transport service by means of a motor vehicle which is designed, or lawfully adapted, in compliance with the National Road Traffic Act, (Act No. 93 of 1996), to carry fewer than 7 seated persons, including the driver, where that vehicle:

(a) is available for hire by hailing, by telephone or otherwise;

(b) may stand for hire at a rank as defined above; and

(c) is equipped with a sealed meter calibrated to the specific vehicle in use, in good working order, for the purpose of determining the fare payable.

5.Metered taxis may leave their defined areas of operation if:

They carry the same passengers to and from their destinations or if

the taxi returns empty.

6.The vehicle must be marked in the prescribed manner.

7. The vehicle that was approved for the operations shall not be altered without the Gauteng Provincial Regulatory Entity's approval.

8.A metered taxi may be operated at a fare not determined by the meter if the fare for the particular journey is agreed before the journey begins.

9The authority and conditions contained herein may be reviewed at any time.

NOTE: THESE CONDITIONS MUST BE DISPLAYED WITHIN THE VEHICLE AT ALL TIMES.

1) AOGPGP012662	21 2) NTOKOZO SICEBI NGCOBO	3) 27 KATE STRE	ET, BELGROVIA, JHB, 2001
7	7409205998087		
not available	New OL	5) 1 x 4 (Seating)	
6)		Gazette Number:	nmbjhb418 (07 Mar 2019)

7.1.) Proposed List of Routes

7.1.1.) Metered taxi

7.1.1.1. Area of Operation - The conveyance: Metered taxi service.

National Route code: Board route code:

Destination: To any where in the Republic of South Africa. (This must be in accordance with the application made before the Gauteng Provincial Regulatory Entity.).

Origin: The operator is allowed to start the journey from cnr Hay & Tramway Street (Turffontein) in Johannesburg metro Description:

Time Tables: Not applicable

Service conditions imposed by the Gauteng Provincial Regulatory Entity:

1. This operating license is subject to all relevant provisions of the National Land Transport Act 05 of 2009, the National Land Transport Regulations of 2009, the Regulations of Gauteng Public Transport Regulatory Entity of 2011, National Road Traffic Act 93 of 1996, Regulations in terms of the National Road Traffic Act, 1996 and all the by-laws relevant to the local authorities where the operator operates.

2.A valid certificate of fitness (COF) must be submitted to the Gauteng Provincial Regulatory Entity., on an annual basis, that is, one year from the date of issue.

3. The distinguishing mark issued with the operating licence must be displayed on the vehicle at all times in the manner prescribed.

4. The operator is allowed to operate a public transport service by means of a motor vehicle which is designed, or lawfully adapted, in compliance with the National Road Traffic Act, (Act No. 93 of 1996), to carry fewer than 7 seated persons, including the driver, where that vehicle:

(a) is available for hire by hailing, by telephone or otherwise;

(b) may stand for hire at a rank as defined above; and

(c) is equipped with a sealed meter calibrated to the specific vehicle in use, in good working order, for the purpose of determining the fare payable.

5. Metered taxis may leave their defined areas of operation if:

They carry the same passengers to and from their destinations or if

the taxi returns empty.

6. The vehicle must be marked in the prescribed manner.

7. The vehicle that was approved for the operations shall not be altered without the Gauteng Provincial Regulatory Entity's approval.

8.A metered taxi may be operated at a fare not determined by the meter if the fare for the particular journey is agreed before the journey begins.

9The authority and conditions contained herein may be reviewed at any time.

NOTE: THESE CONDITIONS MUST BE DISPLAYED WITHIN THE VEHICLE AT ALL TIMES.

- GPBRCMETHTS(1205AG1205AG00239938)The conveyance: Metered taxi service.

National Route code:

Board route code:

Destination: To any where in the Republic of South Africa. (This must be in accordance with the application made before the Gauteng Provincial Regulatory Entity.).

Origin: The operator is allowed to start the journey from cnr Hay & Tramway Street (Turffontein) in Johannesburg metro Description:

Time Tables: Not applicable

Service conditions imposed by the Gauteng Provincial Regulatory Entity:

1. This operating license is subject to all relevant provisions of the National Land Transport Act 05 of 2009, the National Land Transport Regulations of 2009, the Regulations of Gauteng Public Transport Regulatory Entity of 2011, National Road Traffic Act 93 of 1996, Regulations in terms of the National Road Traffic Act, 1996 and all the by-laws relevant to the local authorities where the operator operates.

2.A valid certificate of fitness (COF) must be submitted to the Gauteng Provincial Regulatory Entity., on an annual basis, that is, one year from the date of issue.

3. The distinguishing mark issued with the operating licence must be displayed on the vehicle at all times in the manner prescribed.

4. The operator is allowed to operate a public transport service by means of a motor vehicle which is designed, or lawfully adapted, in compliance with the National Road Traffic Act, (Act No. 93 of 1996), to carry fewer than 7 seated persons, including the driver, where that vehicle:

(a) is available for hire by hailing, by telephone or otherwise;

(b) may stand for hire at a rank as defined above; and

(c) is equipped with a sealed meter calibrated to the specific vehicle in use, in good working order, for the purpose of determining the fare payable.

5.Metered taxis may leave their defined areas of operation if:

They carry the same passengers to and from their destinations or if

the taxi returns empty.

6.The vehicle must be marked in the prescribed manner.

7. The vehicle that was approved for the operations shall not be altered without the Gauteng Provincial Regulatory Entity's approval.

8.A metered taxi may be operated at a fare not determined by the meter if the fare for the particular journey is agreed before the journey begins.

9The authority and conditions contained herein may be reviewed at any time.

NOTE: THESE CONDITIONS MUST BE DISPLAYED WITHIN THE VEHICLE AT ALL TIMES.

1) AOGPGP0126621 2) NELAKHE SAVIOUR GABELA 3) 1265 BLOCK G, SOSHANGUVE, PRETORIA, 0152 8 6302105458081 4) not available New OI 5) 1 x 4 (Seating) Gazette Number: nmbjhb418 (07 Mar 2019)

6)

7.1.) Proposed List of Routes

7.1.1.) Metered taxi

7.1.1.1. Area of Operation - The conveyance: Metered taxi service.

National Route code:

Board route code:

Destination: To any where in the Republic of South Africa. (This must be in accordance with the application made before the Gauteng Provincial Regulatory Entity.).

Origin: The operator is allowed to start the journey from cnr Hay & Tramway Street (Turffontein) in Johannesburg metro Description:

Time Tables: Not applicable

Service conditions imposed by the Gauteng Provincial Regulatory Entity:

1. This operating license is subject to all relevant provisions of the National Land Transport Act 05 of 2009, the National Land Transport Regulations of 2009, the Regulations of Gauteng Public Transport Regulatory Entity of 2011, National Road Traffic Act 93 of 1996, Regulations in terms of the National Road Traffic Act, 1996 and all the by-laws relevant to the local authorities where the operator operates.

2.A valid certificate of fitness (COF) must be submitted to the Gauteng Provincial Regulatory Entity., on an annual basis, that is, one year from the date of issue.

3. The distinguishing mark issued with the operating licence must be displayed on the vehicle at all times in the manner prescribed

4. The operator is allowed to operate a public transport service by means of a motor vehicle which is designed, or lawfully adapted, in compliance with the National Road Traffic Act, (Act No. 93 of 1996), to carry fewer than 7 seated persons, including the driver, where that vehicle:

(a) is available for hire by hailing, by telephone or otherwise;

(b) may stand for hire at a rank as defined above; and

(c) is equipped with a sealed meter calibrated to the specific vehicle in use, in good working order, for the purpose of determining the fare payable.

5.Metered taxis may leave their defined areas of operation if:

They carry the same passengers to and from their destinations or if

the taxi returns empty

6.The vehicle must be marked in the prescribed manner.

7. The vehicle that was approved for the operations shall not be altered without the Gauteng Provincial Regulatory Entity's approval.

8.A metered taxi may be operated at a fare not determined by the meter if the fare for the particular journey is agreed before the journey begins.

9The authority and conditions contained herein may be reviewed at any time.

NOTE: THESE CONDITIONS MUST BE DISPLAYED WITHIN THE VEHICLE AT ALL TIMES.

- GPBRCMETHTS(1205AG1205AG00239938)The conveyance: Metered taxi service.

National Route code:

Board route code:

Destination: To any where in the Republic of South Africa. (This must be in accordance with the application made before the Gauteng Provincial Regulatory Entity.).

Origin: The operator is allowed to start the journey from cnr Hay & Tramway Street (Turffontein) in Johannesburg metro Description:

Time Tables: Not applicable

Service conditions imposed by the Gauteng Provincial Regulatory Entity:

1. This operating license is subject to all relevant provisions of the National Land Transport Act 05 of 2009, the National Land Transport Regulations of 2009, the Regulations of Gauteng Public Transport Regulatory Entity of 2011, National Road Traffic Act 93 of 1996, Regulations in terms of the National Road Traffic Act, 1996 and all the by-laws relevant to the local authorities where the operator operates.

2.A valid certificate of fitness (COF) must be submitted to the Gauteng Provincial Regulatory Entity., on an annual basis, that is, one year from the date of issue.

3. The distinguishing mark issued with the operating licence must be displayed on the vehicle at all times in the manner prescribed.

4. The operator is allowed to operate a public transport service by means of a motor vehicle which is designed, or lawfully adapted, in compliance with the National Road Traffic Act, (Act No. 93 of 1996), to carry fewer than 7 seated persons, including the driver, where that vehicle:

(a) is available for hire by hailing, by telephone or otherwise;

(b) may stand for hire at a rank as defined above; and

(c) is equipped with a sealed meter calibrated to the specific vehicle in use, in good working order, for the purpose of determining the fare payable.

5.Metered taxis may leave their defined areas of operation if:

They carry the same passengers to and from their destinations or if

the taxi returns empty.

6. The vehicle must be marked in the prescribed manner.

7. The vehicle that was approved for the operations shall not be altered without the Gauteng Provincial Regulatory Entity's approval.

8.A metered taxi may be operated at a fare not determined by the meter if the fare for the particular journey is agreed before the journey begins.

9The authority and conditions contained herein may be reviewed at any time.

NOTE: THESE CONDITIONS MUST BE DISPLAYED WITHIN THE VEHICLE AT ALL TIMES.

1) AOGPGP0126622 2) BEZU PROJECTS AND TRADING	3) 46 OKLANDS ROAD, ORCHARDS, JHB, 2192
0 2019/034958/07	
4) not available New OL	5) 1 x 4 (Seating)
6)	Gazette Number: nmbjhb418 (07 Mar 2019)

6)

7.1.) Proposed List of Routes

7.1.1.) Metered taxi

7.1.1.1. Area of Operation - The conveyance: Metered taxi service.

National Route code:

Board route code:

Destination: To any where in the Republic of South Africa. (This must be in accordance with the application made before the Gauteng Provincial Regulatory Entity.).

Origin: The operator is allowed to start the journey from cnr Hay & Tramway Street (Turffontein) in Johannesburg metro Description:

Time Tables: Not applicable

Service conditions imposed by the Gauteng Provincial Regulatory Entity:

1. This operating license is subject to all relevant provisions of the National Land Transport Act 05 of 2009, the National Land Transport Regulations of 2009, the Regulations of Gauteng Public Transport Regulatory Entity of 2011, National Road Traffic Act 93 of 1996, Regulations in terms of the National Road Traffic Act, 1996 and all the by-laws relevant to the local authorities where the operator operates.

2.A valid certificate of fitness (COF) must be submitted to the Gauteng Provincial Regulatory Entity., on an annual basis, that is, one year from the date of issue.

3. The distinguishing mark issued with the operating licence must be displayed on the vehicle at all times in the manner prescribed.

4. The operator is allowed to operate a public transport service by means of a motor vehicle which is designed, or lawfully adapted, in compliance with the National Road Traffic Act, (Act No. 93 of 1996), to carry fewer than 7 seated persons, including the driver, where that vehicle:

(a) is available for hire by hailing, by telephone or otherwise;

(b) may stand for hire at a rank as defined above; and

(c) is equipped with a sealed meter calibrated to the specific vehicle in use, in good working order, for the purpose of determining the fare payable.

5.Metered taxis may leave their defined areas of operation if:

They carry the same passengers to and from their destinations or if

the taxi returns empty.

6. The vehicle must be marked in the prescribed manner.

7. The vehicle that was approved for the operations shall not be altered without the Gauteng Provincial Regulatory Entity's approval.

8.A metered taxi may be operated at a fare not determined by the meter if the fare for the particular journey is agreed before the journey begins.

9The authority and conditions contained herein may be reviewed at any time.

NOTE: THESE CONDITIONS MUST BE DISPLAYED WITHIN THE VEHICLE AT ALL TIMES.

GPBRCMETHTS(1205AG1205AG00239938)The conveyance: Metered taxi service.

National Route code:

Board route code:

Destination: To any where in the Republic of South Africa. (This must be in accordance with the application made before the Gauteng Provincial Regulatory Entity.).

Origin: The operator is allowed to start the journey from cnr Hay & Tramway Street (Turffontein) in Johannesburg metro Description:

Time Tables: Not applicable

Service conditions imposed by the Gauteng Provincial Regulatory Entity:

1. This operating license is subject to all relevant provisions of the National Land Transport Act 05 of 2009, the National Land Transport Regulations of 2009, the Regulations of Gauteng Public Transport Regulatory Entity of 2011, National Road Traffic Act 93 of 1996, Regulations in terms of the National Road Traffic Act, 1996 and all the by-laws relevant to the local authorities where the operator operates.

2.A valid certificate of fitness (COF) must be submitted to the Gauteng Provincial Regulatory Entity., on an annual basis, that is, one year from the date of issue.

3. The distinguishing mark issued with the operating licence must be displayed on the vehicle at all times in the manner prescribed.

4. The operator is allowed to operate a public transport service by means of a motor vehicle which is designed, or lawfully adapted, in compliance with the National Road Traffic Act, (Act No. 93 of 1996), to carry fewer than 7 seated persons, including the driver, where that vehicle:

(a) is available for hire by hailing, by telephone or otherwise;

(b) may stand for hire at a rank as defined above; and

(c) is equipped with a sealed meter calibrated to the specific vehicle in use, in good working order, for the purpose of determining the fare payable.

5.Metered taxis may leave their defined areas of operation if:

They carry the same passengers to and from their destinations or if

the taxi returns empty.

6. The vehicle must be marked in the prescribed manner.

7. The vehicle that was approved for the operations shall not be altered without the Gauteng Provincial Regulatory Entity's approval.

8.A metered taxi may be operated at a fare not determined by the meter if the fare for the particular journey is agreed before the journey begins.

9The authority and conditions contained herein may be reviewed at any time. NOTE: THESE CONDITIONS MUST BE DISPLAYED WITHIN THE VEHICLE AT ALL TIMES.

1) AOGPGP0126622 2) MELUSI DAVID NKOSI 82100356600803) 30 STREET JULIUS, JHB, JHB, 2001 9

not available	New OL	5) 1 x 4 (Seating)	
6)		Gazette Number:	nmbjhb418 (07 Mar 2019)

7.1.) Proposed List of Routes

7.1.1.) Metered taxi

7.1.1.1. Area of Operation - FROM 30 STREET 15A JULLIS IN JOHANNESBURG MUNICIPALITY TO POINTS WITHIN THE BORDERS OF SOUTH AFRIC AFRICA - GPBRCMETNKOSIMD(GPGPBRCMETNKO0308042)FROM 30 STREET 15A JULLIS IN JOHANNESBURG MUNICIPALITY TO POINTS WITHIN THE BORDERS OF SOUTH AFRIC AFRICA

1) AOGPGP0126627 2) BEKITHEMBA MOYO FN372250 Ο

4) not available New OL

5) 1 x 4 (Seating)

Gazette Number: nmbjhb418 (07 Mar 2019)

7.1.) Proposed List of Routes

7.1.1.) Metered taxi

6)

7.1.1.1. Area of Operation - The conveyance: Metered taxi service.

National Route code:

Board route code:

Destination: To any where in the Republic of South Africa. (This must be in accordance with the application made before the Gauteng Provincial Regulatory Entity.).

Origin: The operator is allowed to start the journey from CORNER THIRD & SEVENTH AVENUE (PARKTOWN NORTH) IN JHB METRO

Description:

Time Tables: Not applicable

Service conditions imposed by the Gauteng Provincial Regulatory Entity:

1. This operating license is subject to all relevant provisions of the National Land Transport Act 05 of 2009, the National Land Transport Regulations of 2009, the Regulations of Gauteng Public Transport Regulatory Entity of 2011, National Road Traffic Act 93 of 1996, Regulations in terms of the National Road Traffic Act, 1996 and all the by-laws relevant to the local authorities where the operator operates.

2. A valid certificate of fitness (COF) must be submitted to the Gauteng Provincial Regulatory Entity., on an annual basis, that is, one year from the date of issue.

3. The distinguishing mark issued with the operating licence must be displayed on the vehicle at all times in the manner prescribed.

4. The operator is allowed to operate a public transport service by means of a motor vehicle which is designed, or lawfully adapted, in compliance with the National Road Traffic Act, (Act No. 93 of 1996), to carry fewer than 7 seated persons, including the driver, where that vehicle:

(a) is available for hire by hailing, by telephone or otherwise;

(b) may stand for hire at a rank as defined above; and

(c) is equipped with a sealed meter calibrated to the specific vehicle in use, in good working order, for the purpose of determining the fare payable.

5. Metered taxis may leave their defined areas of operation if:

They carry the same passengers to and from their destinations or if

the taxi returns empty.

6. The vehicle must be marked in the prescribed manner.

7. The vehicle that was approved for the operations shall not be altered without the Gauteng Provincial Regulatory Entity's approval.

8. A metered taxi may be operated at a fare not determined by the meter if the fare for the particular journey is agreed before the journey begins.

9. The authority and conditions contained herein may be reviewed at any time.

NOTE: THESÉ CONDITIONS MUST BE DISPLAYED WITHIN THE VEHICLE AT ALL TIMES.

- GPBRCMETTSA(1205H91205H900208674)The conveyance: Metered taxi service.

National Route code:

Board route code:

Destination: To any where in the Republic of South Africa. (This must be in accordance with the application made before the Gauteng Provincial Regulatory Entity.).

Origin: The operator is allowed to start the journey from CORNER THIRD & SEVENTH AVENUE (PARKTOWN NORTH) IN JHB METRO

Description:

Time Tables: Not applicable

Service conditions imposed by the Gauteng Provincial Regulatory Entity:

1. This operating license is subject to all relevant provisions of the National Land Transport Act 05 of 2009, the National Land Transport Regulations of 2009, the Regulations of Gauteng Public Transport Regulatory Entity of 2011, National Road Traffic Act 93 of 1996, Regulations in terms of the National Road Traffic Act, 1996 and all the by-laws relevant to the local authorities where the operator operates.

2. A valid certificate of fitness (COF) must be submitted to the Gauteng Provincial Regulatory Entity., on an annual basis, that is, one year from the date of issue.

3. The distinguishing mark issued with the operating licence must be displayed on the vehicle at all times in the manner prescribed.

4. The operator is allowed to operate a public transport service by means of a motor vehicle which is designed, or lawfully adapted, in compliance with the National Road Traffic Act, (Act No. 93 of 1996), to carry fewer than 7 seated persons, including the driver, where that vehicle:

(a) is available for hire by hailing, by telephone or otherwise;

(b) may stand for hire at a rank as defined above; and

(c) is equipped with a sealed meter calibrated to the specific vehicle in use, in good working order, for the purpose of determining the fare payable.

5. Metered taxis may leave their defined areas of operation if:

They carry the same passengers to and from their destinations or if the taxi returns empty.

6. The vehicle must be marked in the prescribed manner.

7. The vehicle that was approved for the operations shall not be altered without the Gauteng Provincial Regulatory

Entity's approval.

8. A metered taxi may be operated at a fare not determined by the meter if the fare for the particular journey is agreed before the journey begins.

9. The authority and conditions contained herein may be reviewed at any time. NOTE: THESE CONDITIONS MUST BE DISPLAYED WITHIN THE VEHICLE AT ALL TIMES.

1) AOGPGP0126627 3	7 2) MATOME LORDWICK RAMOSHABA 7911285520087	3) 17289 CHRIS H HALFWAY HOU	
 4) not available 6) 	New OL	5) 1 x 4 (Seating) Gazette Number:	nmbjhb418 (07 Mar 2019)
7.1.) Proposed List c	of Poutoe	Gazette Number.	
7.1.1.) Metered taxi	in Noules		
 7.1.1.1. Area of Oper National Ro Board route Destination: the Gautero Origin: The IN JHB MET Description: Time Tables Service con 1. This oper Land Transy Road Traffic the local aut 2. A valid c that is, one 3. The distir prescribed. 4. The opera adapted, in including the (a) is availal (b) may star (c) is equipp determining 5. Metered They carry t the taxi retu 6. The vehic Entity's app 8. A metere before the jo 9. The authe NOTE: THE GPBRCM National Ro Board route Destination: the Gautero Origin: The IN JHB MET Description: Time Tables Service con 1. This oper Land Transy 	code: To any where in the Republic of South Africe g Provincial Regulatory Entity.). operator is allowed to start the journey from TRO s: Not applicable ditions imposed by the Gauteng Provincial F ating license is subject to all relevant provisi- port Regulations of 2009, the Regulations of c Act 93 of 1996, Regulations in terms of the thorities where the operator operates. ertificate of fitness (COF) must be submitted year from the date of issue. hguishing mark issued with the operating lice ator is allowed to operate a public transport is compliance with the National Road Traffic A e driver, where that vehicle: ble for hire by hailing, by telephone or otherwide the fare payable. taxis may leave their defined areas of operative the fare payable. taxis may leave their defined areas of operative the fare payable. taxis may leave their defined areas of operative the fare payable. taxis may leave their defined areas of operative the fare payable. taxis may leave their defined areas of operative the same passengers to and from their destive must be marked in the prescribed manner cle that was approved for the operations share roval. d taxi may be operated at a fare not determine tourney begins. ority and conditions contained herein may be ESE CONDITIONS MUST BE DISPLAYED M ETTSA(1205H91205H900208674)The convulte code: To any where in the Republic of South Africo g Provincial Regulatory Entity.). operator is allowed to start the journey from TRO	ca. (This must be in a CORNER THIRD & Regulatory Entity: ons of the National L Gauteng Public Tran National Road Traffi to the Gauteng Prov ence must be display service by means of ct, (Act No. 93 of 199 vise; ecific vehicle in use, i tion if: nations or if r. Il not be altered withe ned by the meter if th e reviewed at any tim WITHIN THE VEHICI reyance: Metered tax ca. (This must be in a CORNER THIRD & Regulatory Entity: ons of the National L Gauteng Public Traf	nsport Regulatory Entity of 2011, National ic Act, 1996 and all the by-laws relevant to vincial Regulatory Entity., on an annual basis, red on the vehicle at all times in the manner a motor vehicle which is designed, or lawfully 96), to carry fewer than 7 seated persons, in good working order, for the purpose of out the Gauteng Provincial Regulatory he fare for the particular journey is agreed he. LE AT ALL TIMES. ci service. accordance with the application made before SEVENTH AVENUE (PARKTOWN NORTH) Land Transport Act 05 of 2009, the National nsport Regulatory Entity of 2011, National
the local aut	thorities where the operator operates.		vincial Regulatory Entity., on an annual basis,
Z. A vallu C	ermode of inness (COF) must be submitted	to the Gauterry PION	

that is, one year from the date of issue.

3. The distinguishing mark issued with the operating licence must be displayed on the vehicle at all times in the manner prescribed.

4. The operator is allowed to operate a public transport service by means of a motor vehicle which is designed, or lawfully adapted, in compliance with the National Road Traffic Act, (Act No. 93 of 1996), to carry fewer than 7 seated persons, including the driver, where that vehicle:

(a) is available for hire by hailing, by telephone or otherwise;

(b) may stand for hire at a rank as defined above; and

(c) is equipped with a sealed meter calibrated to the specific vehicle in use, in good working order, for the purpose of determining the fare payable.

5. Metered taxis may leave their defined areas of operation if:

They carry the same passengers to and from their destinations or if

the taxi returns empty.

6. The vehicle must be marked in the prescribed manner.

7. The vehicle that was approved for the operations shall not be altered without the Gauteng Provincial Regulatory Entity's approval.

8. A metered taxi may be operated at a fare not determined by the meter if the fare for the particular journey is agreed before the journey begins.

9. The authority and conditions contained herein may be reviewed at any time.

NOTE: THESÉ CONDITIONS MUST BE DISPLAYED WITHIN THE VEHICLE AT ALL TIMES.

 1) AOGPGP0126627 2) LAKHALAKHE 0902 GENERAL 4 TRADING 2009/126117/23
 3) 300 DAYLESFORD ROAD, MONDEOR, JHB, 2091

 4) not available
 New OL
 5) 1 x 22 (Seating) Gazette Number: nmbjhb418 (07 Mar 2019)

 6)
 Gazette Number: nmbjhb418 (07 Mar 2019)

 7.1.) Proposed List of Routes
 nttranspiration

 7.1.1.) Charter service
 Charter service

 7.1.1.1. Johannesburg Other (Johannesburg South) (Origin), Johannesburg Other (Johannesburg South) (Destination) -GPBRCCHARTER(12059J10259J00204008)The conveyance : Charter type service.

National Route code: Board route code:

Destination: To points with a common destination within the boundaries of the Republic of South Africa and back to points within the province of Gauteng.

Origin: From points situated within the Province of Gauteng.

Description: Trips must be between points situated within the Province of Gauteng to points with a common destination within the boundaries of the Republic of South Africa and transporting the same group back to the starting points within the Province of Gauteng.

Time Tables: Pre-arranged trips.

1) AOGPGP01266 5	27 2) DELISILE ONNICA DHLOMO 8409080320083	 B1 CAMELTHORN STREET, KOOL FLERHOF, FLEURHOF FLONDO, 1709 	
 4) not available 6) 	New OL	5) 1 x 4 (Seating) Gazette Number: nmbjhb418 (07 Mar 2019)	
7.1.) Proposed List of Routes			

7 1 1) Motored toxi

7.1.1.) Metered taxi

7.1.1.1. Area of Operation - The conveyance: Metered taxi service.

National Route code:

Board route code:

Destination: To any where in the Republic of South Africa. (This must be in accordance with the application made before the Gauteng Provincial Regulatory Entity.).

Origin: The operator is allowed to start the journey from CORNER THIRD & SEVENTH AVENUE (PARKTOWN NORTH) IN JHB METRO

Description:

Time Tables: Not applicable

Service conditions imposed by the Gauteng Provincial Regulatory Entity:

1. This operating license is subject to all relevant provisions of the National Land Transport Act 05 of 2009, the National Land Transport Regulations of 2009, the Regulations of Gauteng Public Transport Regulatory Entity of 2011, National Road Traffic Act 93 of 1996, Regulations in terms of the National Road Traffic Act, 1996 and all the by-laws relevant to the local authorities where the operator operates.

2. A valid certificate of fitness (COF) must be submitted to the Gauteng Provincial Regulatory Entity., on an annual basis, that is, one year from the date of issue.

3. The distinguishing mark issued with the operating licence must be displayed on the vehicle at all times in the manner prescribed.

4. The operator is allowed to operate a public transport service by means of a motor vehicle which is designed, or lawfully adapted, in compliance with the National Road Traffic Act, (Act No. 93 of 1996), to carry fewer than 7 seated persons, including the driver, where that vehicle:

(a) is available for hire by hailing, by telephone or otherwise;

(b) may stand for hire at a rank as defined above; and

(c) is equipped with a sealed meter calibrated to the specific vehicle in use, in good working order, for the purpose of determining the fare payable.

5. Metered taxis may leave their defined areas of operation if:

They carry the same passengers to and from their destinations or if

the taxi returns empty.

6. The vehicle must be marked in the prescribed manner.

7. The vehicle that was approved for the operations shall not be altered without the Gauteng Provincial Regulatory Entity's approval.

8. A metered taxi may be operated at a fare not determined by the meter if the fare for the particular journey is agreed before the journey begins.

9. The authority and conditions contained herein may be reviewed at any time.

NOTE: THESE CONDITIONS MUST BE DISPLAYED WITHIN THE VEHICLE AT ALL TIMES.

- GPBRCMETTSA(1205H91205H900208674)The conveyance: Metered taxi service.

National Route code:

Board route code:

Destination: To any where in the Republic of South Africa. (This must be in accordance with the application made before the Gauteng Provincial Regulatory Entity.).

Origin: The operator is allowed to start the journey from CORNER THIRD & SEVENTH AVENUE (PARKTOWN NORTH) IN JHB METRO

Description:

Time Tables: Not applicable

Service conditions imposed by the Gauteng Provincial Regulatory Entity:

1. This operating license is subject to all relevant provisions of the National Land Transport Act 05 of 2009, the National Land Transport Regulations of 2009, the Regulations of Gauteng Public Transport Regulatory Entity of 2011, National Road Traffic Act 93 of 1996, Regulations in terms of the National Road Traffic Act, 1996 and all the by-laws relevant to the local authorities where the operator operates.

2. A valid certificate of fitness (COF) must be submitted to the Gauteng Provincial Regulatory Entity., on an annual basis, that is, one year from the date of issue.

3. The distinguishing mark issued with the operating licence must be displayed on the vehicle at all times in the manner prescribed.

4. The operator is allowed to operate a public transport service by means of a motor vehicle which is designed, or lawfully adapted, in compliance with the National Road Traffic Act, (Act No. 93 of 1996), to carry fewer than 7 seated persons, including the driver, where that vehicle:

(a) is available for hire by hailing, by telephone or otherwise;

(b) may stand for hire at a rank as defined above; and

(c) is equipped with a sealed meter calibrated to the specific vehicle in use, in good working order, for the purpose of determining the fare payable.

5. Metered taxis may leave their defined areas of operation if:

They carry the same passengers to and from their destinations or if

the taxi returns empty.

6. The vehicle must be marked in the prescribed manner.

7. The vehicle that was approved for the operations shall not be altered without the Gauteng Provincial Regulatory Entity's approval.

8. A metered taxi may be operated at a fare not determined by the meter if the fare for the particular journey is agreed before the journey begins.

MIDRAND, 1685

5) 1 x 4 (Seating)

3) 1723 IVORY PARK EXT 2, HIHLURILE STREET,

Gazette Number: nmbjhb418 (07 Mar 2019)

9. The authority and conditions contained herein may be reviewed at any time.

NOTE: THESE CONDITIONS MUST BE DISPLAYED WITHIN THE VEHICLE AT ALL TIMES.

1) AOGPGP0126627 2)	PHANUEL BONGANI HLATSHWAYO
6	9005276189081

4) not available New OL

6)

7.1.) Proposed List of Routes

7.1.1.) Metered taxi

7.1.1.1. Area of Operation - The conveyance: Metered taxi service. National Route code: Board route code:

Destination: To any where in the Republic of South Africa. (This must be in accordance with the application made before the Gauteng Provincial Regulatory Entity.).

Origin: The operator is allowed to start the journey from CORNER THIRD & SEVENTH AVENUE (PARKTOWN NORTH) IN JHB METRO

Description:

Time Tables: Not applicable

Service conditions imposed by the Gauteng Provincial Regulatory Entity:

1. This operating license is subject to all relevant provisions of the National Land Transport Act 05 of 2009, the National Land Transport Regulations of 2009, the Regulations of Gauteng Public Transport Regulatory Entity of 2011, National Road Traffic Act 93 of 1996, Regulations in terms of the National Road Traffic Act, 1996 and all the by-laws relevant to the local authorities where the operator operates.

2. A valid certificate of fitness (COF) must be submitted to the Gauteng Provincial Regulatory Entity., on an annual basis, that is, one year from the date of issue.

3. The distinguishing mark issued with the operating licence must be displayed on the vehicle at all times in the manner prescribed.

4. The operator is allowed to operate a public transport service by means of a motor vehicle which is designed, or lawfully adapted, in compliance with the National Road Traffic Act, (Act No. 93 of 1996), to carry fewer than 7 seated persons, including the driver, where that vehicle:

(a) is available for hire by hailing, by telephone or otherwise;

(b) may stand for hire at a rank as defined above; and

(c) is equipped with a sealed meter calibrated to the specific vehicle in use, in good working order, for the purpose of determining the fare payable.

5. Metered taxis may leave their defined areas of operation if:

They carry the same passengers to and from their destinations or if

the taxi returns empty.

6. The vehicle must be marked in the prescribed manner.

7. The vehicle that was approved for the operations shall not be altered without the Gauteng Provincial Regulatory Entity's approval.

8. A metered taxi may be operated at a fare not determined by the meter if the fare for the particular journey is agreed before the journey begins.

9. The authority and conditions contained herein may be reviewed at any time.

NOTE: THESE CONDITIONS MUST BE DISPLAYED WITHIN THE VEHICLE AT ALL TIMES.

- GPBRCMETTSA(1205H91205H900208674)The conveyance: Metered taxi service.

National Route code:

Board route code:

Destination: To any where in the Republic of South Africa. (This must be in accordance with the application made before the Gauteng Provincial Regulatory Entity.).

Origin: The operator is allowed to start the journey from CORNER THIRD & SEVENTH AVENUE (PARKTOWN NORTH) IN JHB METRO

Description:

Time Tables: Not applicable

Service conditions imposed by the Gauteng Provincial Regulatory Entity:

1. This operating license is subject to all relevant provisions of the National Land Transport Act 05 of 2009, the National Land Transport Regulations of 2009, the Regulations of Gauteng Public Transport Regulatory Entity of 2011, National Road Traffic Act 93 of 1996, Regulations in terms of the National Road Traffic Act, 1996 and all the by-laws relevant to the local authorities where the operator operates.

2. A valid certificate of fitness (COF) must be submitted to the Gauteng Provincial Regulatory Entity., on an annual basis, that is, one year from the date of issue.

3. The distinguishing mark issued with the operating licence must be displayed on the vehicle at all times in the manner prescribed.

4. The operator is allowed to operate a public transport service by means of a motor vehicle which is designed, or lawfully adapted, in compliance with the National Road Traffic Act, (Act No. 93 of 1996), to carry fewer than 7 seated persons, including the driver, where that vehicle:

(a) is available for hire by hailing, by telephone or otherwise;

(b) may stand for hire at a rank as defined above; and

(c) is equipped with a sealed meter calibrated to the specific vehicle in use, in good working order, for the purpose of determining the fare payable.

5. Metered taxis may leave their defined areas of operation if:

They carry the same passengers to and from their destinations or if

the taxi returns empty.

6. The vehicle must be marked in the prescribed manner.

7. The vehicle that was approved for the operations shall not be altered without the Gauteng Provincial Regulatory Entity's approval.

8. A metered taxi may be operated at a fare not determined by the meter if the fare for the particular journey is agreed before the journey begins.

9. The authority and conditions contained herein may be reviewed at any time.

NOTE: THESE CONDITIONS MUST BE DISPLAYED WITHIN THE VEHICLE AT ALL TIMES.

1) AOGPGP0126627 8	7 2) JEREMY BRIJLAL 7812035084087	3) 105 BEYER NA THANDANANI,	UDE, ROSSEVELT PARK, 0000	
 4) not available 6) 	New OL	5) 1 x 4 (Seating) Gazette Number:	nmbjhb418 (07 Mar 2019)	
7.1.) Proposed List c	of Routes			
 6) 7.1.) Proposed List of 7.1.1) Metered taxi 7.1.1.1 Area of Ope National Ro Board route Destination: the Gauteng Origin: The IN JHB MET Description: Time Tables Service con 1. This oper Land Transp Road Traffic the local auf 2. A valid c that is, one 3. The distin prescribed. 4. The opera adapted, in including the (a) is availal (b) may star (c) is equipp determining 5. Metered They carry t the taxi retu 6. The vehic 7. The vehic 7. The vehic 7. The vehic 9. The authe NOTE: THE - GPBRCM National Ro Board route Destination: the Gauteng Origin: The IN JHB MET Description: Time Tables 	of Routes eration - The conveyance: Metered taxi servi- ute code: To any where in the Republic of South Africe g Provincial Regulatory Entity.). operator is allowed to start the journey from TRO a: Not applicable ditions imposed by the Gauteng Provincial F ating license is subject to all relevant provis port Regulations of 2009, the Regulations of c Act 93 of 1996, Regulations in terms of the thorities where the operator operates. ertificate of fitness (COF) must be submitted year from the date of issue. nguishing mark issued with the operating lice ator is allowed to operate a public transport compliance with the National Road Traffic A e driver, where that vehicle: ble for hire by hailing, by telephone or other nd for hire at a rank as defined above; and yed with a sealed meter calibrated to the spe- the fare payable. taxis may leave their defined areas of opera- he same passengers to and from their desti- rms empty. cle must be marked in the prescribed manne- cle that was approved for the operations shar- roval. d taxi may be operated at a fare not determi- burney begins. ority and conditions contained herein may be SEE CONDITIONS MUST BE DISPLAYED TO ETTSA(1205H91205H900208674)The conv- ute code: code: To any where in the Republic of South Africe g Provincial Regulatory Entity.). operator is allowed to start the journey from TRO	Gazette Number: Gazette Number: ce. ca. (This must be in a CORNER THIRD & Regulatory Entity: ions of the National I Gauteng Public Tra National Road Traff to the Gauteng Pro- ence must be display service by means of ct, (Act No. 93 of 19 wise; ecific vehicle in use, i ation if: nations or if er. Il not be altered with ned by the meter if the erviewed at any tim WITHIN THE VEHIC veyance: Metered tax ca. (This must be in a CORNER THIRD &	accordance with the application made SEVENTH AVENUE (PARKTOWN N Land Transport Act 05 of 2009, the Na nsport Regulatory Entity of 2011, Nat ic Act, 1996 and all the by-laws relevent vincial Regulatory Entity., on an annu- red on the vehicle at all times in the magnetic a motor vehicle which is designed, or 96), to carry fewer than 7 seated person in good working order, for the purpose out the Gauteng Provincial Regulator he fare for the particular journey is ag ne. LE AT ALL TIMES. ki service.	NORTH) ational ional ant to al basis, nanner r lawfully sons, e of y y reed
Time Tables Service con 1. This oper Land Transp		ions of the National I Gauteng Public Tra	nsport Regulatory Entity of 2011, Nat	ional
the local aut 2. A valid c that is, one 3. The distin	ertificate of fitness (COF) must be submitted year from the date of issue. nguishing mark issued with the operating lice	I to the Gauteng Pro	vincial Regulatory Entity., on an annu	ial basis,
adapted, in including the (a) is availal	ator is allowed to operate a public transport compliance with the National Road Traffic A e driver, where that vehicle: ble for hire by hailing, by telephone or othen nd for hire at a rank as defined above; and	ct, (Act No. 93 of 19		
	bed with a sealed meter calibrated to the spe	ecific vehicle in use, i	n good working order, for the purpose	e of
			3	32

determining the fare payable.

5. Metered taxis may leave their defined areas of operation if:

They carry the same passengers to and from their destinations or if

the taxi returns empty.

6. The vehicle must be marked in the prescribed manner.

7. The vehicle that was approved for the operations shall not be altered without the Gauteng Provincial Regulatory

Entity's approval.

8. A metered taxi may be operated at a fare not determined by the meter if the fare for the particular journey is agreed before the journey begins.

9. The authority and conditions contained herein may be reviewed at any time.

NOTE: THESE CONDITIONS MUST BE DISPLAYED WITHIN THE VEHICLE AT ALL TIMES.

1) AOGPGP0126627 2) RODWELL FUNANUMBUSO MHASO 3) 2267 TIMBA LAND, SAVANNA CITY, JHB, 1876 7603226054181 9 4) not available New OL 5) 1 x 4 (Seating) 6) Gazette Number: nmbjhb418 (07 Mar 2019) 7.1.) Proposed List of Routes 7 1 1) Metered taxi 7.1.1.1. Area of Operation - The conveyance: Metered taxi service. National Route code: Board route code: Destination: To any where in the Republic of South Africa. (This must be in accordance with the application made before the Gauteng Provincial Regulatory Entity.). Origin: The operator is allowed to start the journey from CORNER THIRD & SEVENTH AVENUE (PARKTOWN NORTH) IN JHB METRO Description: Time Tables: Not applicable Service conditions imposed by the Gauteng Provincial Regulatory Entity: 1. This operating license is subject to all relevant provisions of the National Land Transport Act 05 of 2009, the National Land Transport Regulations of 2009, the Regulations of Gauteng Public Transport Regulatory Entity of 2011, National Road Traffic Act 93 of 1996, Regulations in terms of the National Road Traffic Act, 1996 and all the by-laws relevant to the local authorities where the operator operates. 2. A valid certificate of fitness (COF) must be submitted to the Gauteng Provincial Regulatory Entity., on an annual basis, that is, one year from the date of issue. 3. The distinguishing mark issued with the operating licence must be displayed on the vehicle at all times in the manner prescribed. 4. The operator is allowed to operate a public transport service by means of a motor vehicle which is designed, or lawfully adapted, in compliance with the National Road Traffic Act, (Act No. 93 of 1996), to carry fewer than 7 seated persons, including the driver, where that vehicle: (a) is available for hire by hailing, by telephone or otherwise; (b) may stand for hire at a rank as defined above; and (c) is equipped with a sealed meter calibrated to the specific vehicle in use, in good working order, for the purpose of determining the fare payable. 5. Metered taxis may leave their defined areas of operation if: They carry the same passengers to and from their destinations or if the taxi returns empty. The vehicle must be marked in the prescribed manner. 7. The vehicle that was approved for the operations shall not be altered without the Gauteng Provincial Regulatory Entity's approval. 8. A metered taxi may be operated at a fare not determined by the meter if the fare for the particular journey is agreed before the journey begins. 9. The authority and conditions contained herein may be reviewed at any time. NOTE: THESE CONDITIONS MUST BE DISPLAYED WITHIN THE VEHICLE AT ALL TIMES. - GPBRCMETTSA(1205H91205H900208674)The conveyance: Metered taxi service. National Route code: Board route code: Destination: To any where in the Republic of South Africa. (This must be in accordance with the application made before the Gauteng Provincial Regulatory Entity.). Origin: The operator is allowed to start the journey from CORNER THIRD & SEVENTH AVENUE (PARKTOWN NORTH) IN JHB METRO Description: Time Tables: Not applicable Service conditions imposed by the Gauteng Provincial Regulatory Entity: 1. This operating license is subject to all relevant provisions of the National Land Transport Act 05 of 2009, the National 33

Land Transport Regulations of 2009, the Regulations of Gauteng Public Transport Regulatory Entity of 2011, National Road Traffic Act 93 of 1996, Regulations in terms of the National Road Traffic Act, 1996 and all the by-laws relevant to the local authorities where the operator operates.

2. A valid certificate of fitness (COF) must be submitted to the Gauteng Provincial Regulatory Entity., on an annual basis, that is, one year from the date of issue.

3. The distinguishing mark issued with the operating licence must be displayed on the vehicle at all times in the manner prescribed.

4. The operator is allowed to operate a public transport service by means of a motor vehicle which is designed, or lawfully adapted, in compliance with the National Road Traffic Act, (Act No. 93 of 1996), to carry fewer than 7 seated persons, including the driver, where that vehicle:

(a) is available for hire by hailing, by telephone or otherwise;

(b) may stand for hire at a rank as defined above; and

(c) is equipped with a sealed meter calibrated to the specific vehicle in use, in good working order, for the purpose of determining the fare payable.

5. Metered taxis may leave their defined areas of operation if:

They carry the same passengers to and from their destinations or if

the taxi returns empty.

6. The vehicle must be marked in the prescribed manner.

7. The vehicle that was approved for the operations shall not be altered without the Gauteng Provincial Regulatory Entity's approval.

8. A metered taxi may be operated at a fare not determined by the meter if the fare for the particular journey is agreed before the journey begins.

9. The authority and conditions contained herein may be reviewed at any time.

NOTE: THESE CONDITIONS MUST BE DISPLAYED WITHIN THE VEHICLE AT ALL TIMES.

1) AOGPGP0126630 2) DAKALO SANDRA RABUDZI	3) 6144 JOY STREET, DIEPSLOOT EXT 9, JHB, 2189
8 9206081067088	
4) not available New OL	5) 1 x 4 (Seating)
6)	Gazette Number: nmbjhb418 (07 Mar 2019)

7.1.) Proposed List of Routes

7.1.1.) Metered taxi

7.1.1.1. Area of Operation - FROM 6144 JOY STREET DIEPSLOO EXT 9 IN JOHANNESBURG METRO TO POINTS WITHIN THE BORDERS OF SOUTH AFRICA. - GPBRCMETRABUDZIDS(GPGPBRCMETRAB0308335)FROM 6144 JOY STREET DIEPSLOO EXT 9 IN JOHANNESBURG METRO TO POINTS WITHIN THE BORDERS OF SOUTH AFRICA.

1) AOGPGP0126631 2) MTHOKOZISI ALTAN NTULI 0 9410180554083	3) 94 MAIN REEF ROAD, BOKSBURG, EKHURULALANI, 1459
4) not available New OL6)	5) 1 x 4 (Seating) Gazette Number: nmbjhb418 (07 Mar 2019)

7.1.) Proposed List of Routes

7.1.1.) Metered taxi

7.1.1.1. Area of Operation - The conveyance: Metered taxi service. National Route code:

Board route code:

Destination: To any where in the Republic of South Africa. (This must be in accordance with the application made before the Gauteng Provincial Regulatory Entity.).

Origin: The operator is allowed to start the journey from CORNER RISSIK & COMMISSIONER STREET (CBD) in Jhb Metro

Description:

Time Tables: Not applicable

Service conditions imposed by the Gauteng Provincial Regulatory Entity:

1. This operating license is subject to all relevant provisions of the National Land Transport Act 05 of 2009, the National Land Transport Regulations of 2009, the Regulations of Gauteng Public Transport Regulatory Entity of 2011, National Road Traffic Act 93 of 1996, Regulations in terms of the National Road Traffic Act, 1996 and all the by-laws relevant to the local authorities where the operator operates.

2. A valid certificate of fitness (COF) must be submitted to the Gauteng Provincial Regulatory Entity., on an annual basis, that is, one year from the date of issue.

3. The distinguishing mark issued with the operating licence must be displayed on the vehicle at all times in the manner prescribed.

4. The operator is allowed to operate a public transport service by means of a motor vehicle which is designed, or lawfully adapted, in compliance with the National Road Traffic Act, (Act No. 93 of 1996), to carry fewer than 7 seated persons,

including the driver, where that vehicle:

(a) is available for hire by hailing, by telephone or otherwise;

(b) may stand for hire at a rank as defined above; and

(c) is equipped with a sealed meter calibrated to the specific vehicle in use, in good working order, for the purpose of determining the fare payable.

5. Metered taxis may leave their defined areas of operation if:

They carry the same passengers to and from their destinations or if

the taxi returns empty.

6. The vehicle must be marked in the prescribed manner.

7. The vehicle that was approved for the operations shall not be altered without the Gauteng Provincial Regulatory Entity's approval.

A metered taxi may be operated at a fare not determined by the 8. meter if the fare for the particular journey is agreed before the journey begins.

9. The authority and conditions contained herein may be reviewed at any time.

NOTE: THESE CONDITIONS MUST BE DISPLAYED WITHIN THE VEHICLE AT ALL TIMES.

- GPBRCMETRC(135ZKG135ZKG00207938)The conveyance: Metered taxi service.

National Route code:

Board route code:

Destination: To any where in the Republic of South Africa. (This must be in accordance with the application made before the Gauteng Provincial Regulatory Entity.).

Origin: The operator is allowed to start the journey from CORNER RISSIK & COMMISSIONER STREET (CBD) in Jhb Metro

Description:

Time Tables: Not applicable

Service conditions imposed by the Gauteng Provincial Regulatory Entity:

1. This operating license is subject to all relevant provisions of the National Land Transport Act 05 of 2009, the National Land Transport Regulations of 2009, the Regulations of Gauteng Public Transport Regulatory Entity of 2011, National Road Traffic Act 93 of 1996, Regulations in terms of the National Road Traffic Act, 1996 and all the by-laws relevant to the local authorities where the operator operates.

2. A valid certificate of fitness (COF) must be submitted to the Gauteng Provincial Regulatory Entity., on an annual basis, that is, one year from the date of issue.

3. The distinguishing mark issued with the operating licence must be displayed on the vehicle at all times in the manner prescribed.

4. The operator is allowed to operate a public transport service by means of a motor vehicle which is designed, or lawfully adapted, in compliance with the National Road Traffic Act, (Act No. 93 of 1996), to carry fewer than 7 seated persons, including the driver, where that vehicle:

(a) is available for hire by hailing, by telephone or otherwise;

(b) may stand for hire at a rank as defined above; and

(c) is equipped with a sealed meter calibrated to the specific vehicle in use, in good working order, for the purpose of determining the fare payable.

5. Metered taxis may leave their defined areas of operation if:

They carry the same passengers to and from their destinations or if

the taxi returns empty.

6. The vehicle must be marked in the prescribed manner.

7. The vehicle that was approved for the operations shall not be altered without the Gauteng Provincial Regulatory Entity's approval.

A metered taxi may be operated at a fare not determined by the 8. meter if the fare for the particular journey is agreed before the journey begins.

9. The authority and conditions contained herein may be reviewed at any time.

NOTE: THESE CONDITIONS MUST BE DISPLAYED WITHIN THE VEHICLE AT ALL TIMES.

1) AOGPGP0126	631 2) WARREN VAN DEN ELST	3) 107 KATHLEEN CLOSE, 16 HATHAWAY ROAD,
4	8603265035082	GRESSWORD JHB, 2000
not available	New OL	5) 1 x 4 (Seating)
6)		Gazette Number: nmbjhb418 (07 Mar 2019)

7.1.) Proposed List of Routes

7.1.1.) Metered taxi

7.1.1.1. Area of Operation - The conveyance: Metered taxi service.

National Route code: Board route code:

Destination: To any where in the Republic of South Africa. (This must be in accordance with the application made before the Gauteng Provincial Regulatory Entity.).

Origin: The operator is allowed to start the journey from CORNER THIRD & SEVENTH AVENUE (PARKTOWN NORTH) IN JHB METRO

Description:

Time Tables: Not applicable

Service conditions imposed by the Gauteng Provincial Regulatory Entity:

1. This operating license is subject to all relevant provisions of the National Land Transport Act 05 of 2009, the National Land Transport Regulations of 2009, the Regulations of Gauteng Public Transport Regulatory Entity of 2011, National Road Traffic Act 93 of 1996, Regulations in terms of the National Road Traffic Act, 1996 and all the by-laws relevant to the local authorities where the operator operates.

2. A valid certificate of fitness (COF) must be submitted to the Gauteng Provincial Regulatory Entity., on an annual basis, that is, one year from the date of issue.

3. The distinguishing mark issued with the operating licence must be displayed on the vehicle at all times in the manner prescribed.

4. The operator is allowed to operate a public transport service by means of a motor vehicle which is designed, or lawfully adapted, in compliance with the National Road Traffic Act, (Act No. 93 of 1996), to carry fewer than 7 seated persons, including the driver, where that vehicle:

(a) is available for hire by hailing, by telephone or otherwise;

(b) may stand for hire at a rank as defined above; and

(c) is equipped with a sealed meter calibrated to the specific vehicle in use, in good working order, for the purpose of determining the fare payable.

5. Metered taxis may leave their defined areas of operation if:

They carry the same passengers to and from their destinations or if

the taxi returns empty.

6. The vehicle must be marked in the prescribed manner.

7. The vehicle that was approved for the operations shall not be altered without the Gauteng Provincial Regulatory Entity's approval.

8. A metered taxi may be operated at a fare not determined by the meter if the fare for the particular journey is agreed before the journey begins.

9. The authority and conditions contained herein may be reviewed at any time.

NOTE: THESE CONDITIONS MUST BE DISPLAYED WITHIN THE VEHICLE AT ALL TIMES.

- GPBRCMETTSA(1205H91205H900208674)The conveyance: Metered taxi service.

National Route code:

Board route code:

Destination: To any where in the Republic of South Africa. (This must be in accordance with the application made before the Gauteng Provincial Regulatory Entity.).

Origin: The operator is allowed to start the journey from CORNER THIRD & SEVENTH AVENUE (PARKTOWN NORTH) IN JHB METRO

Description:

Time Tables: Not applicable

Service conditions imposed by the Gauteng Provincial Regulatory Entity:

1. This operating license is subject to all relevant provisions of the National Land Transport Act 05 of 2009, the National Land Transport Regulations of 2009, the Regulations of Gauteng Public Transport Regulatory Entity of 2011, National Road Traffic Act 93 of 1996, Regulations in terms of the National Road Traffic Act, 1996 and all the by-laws relevant to the local authorities where the operator operates.

2. A valid certificate of fitness (COF) must be submitted to the Gauteng Provincial Regulatory Entity., on an annual basis, that is, one year from the date of issue.

3. The distinguishing mark issued with the operating licence must be displayed on the vehicle at all times in the manner prescribed.

4. The operator is allowed to operate a public transport service by means of a motor vehicle which is designed, or lawfully adapted, in compliance with the National Road Traffic Act, (Act No. 93 of 1996), to carry fewer than 7 seated persons, including the driver, where that vehicle:

(a) is available for hire by hailing, by telephone or otherwise;

(b) may stand for hire at a rank as defined above; and

(c) is equipped with a sealed meter calibrated to the specific vehicle in use, in good working order, for the purpose of determining the fare payable.

5. Metered taxis may leave their defined areas of operation if:

They carry the same passengers to and from their destinations or if

the taxi returns empty.

6. The vehicle must be marked in the prescribed manner.

7. The vehicle that was approved for the operations shall not be altered without the Gauteng Provincial Regulatory Entity's approval.

8. A metered taxi may be operated at a fare not determined by the meter if the fare for the particular journey is agreed before the journey begins.

9. The authority and conditions contained herein may be reviewed at any time.

NOTE: THESE CONDITIONS MUST BE DISPLAYED WITHIN THE VEHICLE AT ALL TIMES.

1) AOGPGP0126631 2) JONATHAN SIMELANE 88062262220833) 7153 COSMO CITY EXT 6, COSMO CITY,

4) not available New OL

6)

RANDBURG, 2194 5) 1 x 4 (Seating) Gazette Number ____nmbihb418 (07 Mar 2019)

Carollo Hambon. Innojno i to (or mai roto)

7.1.) Proposed List of Routes

7.1.1.) Metered taxi

۰,

7.1.1.1. Area of Operation - The conveyance: Metered taxi service.

National Route code:

Board route code:

Destination: To any where in the Republic of South Africa. (This must be in accordance with the application made before the Gauteng Provincial Regulatory Entity.).

Origin: The operator is allowed to start the journey from CORNER THIRD & SEVENTH AVENUE (PARKTOWN NORTH) IN JHB METRO

Description:

Time Tables: Not applicable

Service conditions imposed by the Gauteng Provincial Regulatory Entity:

1. This operating license is subject to all relevant provisions of the National Land Transport Act 05 of 2009, the National Land Transport Regulations of 2009, the Regulations of Gauteng Public Transport Regulatory Entity of 2011, National Road Traffic Act 93 of 1996, Regulations in terms of the National Road Traffic Act, 1996 and all the by-laws relevant to the local authorities where the operator operates.

2. A valid certificate of fitness (COF) must be submitted to the Gauteng Provincial Regulatory Entity., on an annual basis, that is, one year from the date of issue.

3. The distinguishing mark issued with the operating licence must be displayed on the vehicle at all times in the manner prescribed.

4. The operator is allowed to operate a public transport service by means of a motor vehicle which is designed, or lawfully adapted, in compliance with the National Road Traffic Act, (Act No. 93 of 1996), to carry fewer than 7 seated persons, including the driver, where that vehicle:

(a) is available for hire by hailing, by telephone or otherwise;

(b) may stand for hire at a rank as defined above; and

(c) is equipped with a sealed meter calibrated to the specific vehicle in use, in good working order, for the purpose of determining the fare payable.

5. Metered taxis may leave their defined areas of operation if:

They carry the same passengers to and from their destinations or if

the taxi returns empty.

6. The vehicle must be marked in the prescribed manner.

7. The vehicle that was approved for the operations shall not be altered without the Gauteng Provincial Regulatory Entity's approval.

8. A metered taxi may be operated at a fare not determined by the meter if the fare for the particular journey is agreed before the journey begins.

9. The authority and conditions contained herein may be reviewed at any time.

NOTE: THESE CONDITIONS MUST BE DISPLAYED WITHIN THE VEHICLE AT ALL TIMES.

- GPBRCMETTSA(1205H91205H900208674)The conveyance: Metered taxi service.

National Route code:

Board route code:

Destination: To any where in the Republic of South Africa. (This must be in accordance with the application made before the Gauteng Provincial Regulatory Entity.).

Origin: The operator is allowed to start the journey from CORNER THIRD & SEVENTH AVENUE (PARKTOWN NORTH) IN JHB METRO

Description:

Time Tables: Not applicable

Service conditions imposed by the Gauteng Provincial Regulatory Entity:

1. This operating license is subject to all relevant provisions of the National Land Transport Act 05 of 2009, the National Land Transport Regulations of 2009, the Regulations of Gauteng Public Transport Regulatory Entity of 2011, National Road Traffic Act 93 of 1996, Regulations in terms of the National Road Traffic Act, 1996 and all the by-laws relevant to the local authorities where the operator operates.

2. A valid certificate of fitness (COF) must be submitted to the Gauteng Provincial Regulatory Entity., on an annual basis, that is, one year from the date of issue.

3. The distinguishing mark issued with the operating licence must be displayed on the vehicle at all times in the manner prescribed.

4. The operator is allowed to operate a public transport service by means of a motor vehicle which is designed, or lawfully adapted, in compliance with the National Road Traffic Act, (Act No. 93 of 1996), to carry fewer than 7 seated persons, including the driver, where that vehicle:

(a) is available for hire by hailing, by telephone or otherwise;

(b) may stand for hire at a rank as defined above; and

(c) is equipped with a sealed meter calibrated to the specific vehicle in use, in good working order, for the purpose of determining the fare payable.

5. Metered taxis may leave their defined areas of operation if:

They carry the same passengers to and from their destinations or if

the taxi returns empty.

6. The vehicle must be marked in the prescribed manner.

7. The vehicle that was approved for the operations shall not be altered without the Gauteng Provincial Regulatory

Entity's approval.

8. A metered taxi may be operated at a fare not determined by the meter if the fare for the particular journey is agreed before the journey begins.

9. The authority and conditions contained herein may be reviewed at any time.

NOTE: THESE CONDITIONS MUST BE DISPLAYED WITHIN THE VEHICLE AT ALL TIMES.

1) AOGPGP01266 1	32 2) REPLACE MATIMBA MALULEKE 8810065817086	3) 5828 TROILEITE STREET, ENNERDALE EXT 8, ENNERDALE, 1830
4) not available 6)	New OL	5) 1 x 4 (Seating) Gazette Number: nmbjhb418 (07 Mar 2019)

7.1.) Proposed List of Routes

7.1.1.) Metered taxi

7.1.1.1. Area of Operation - The conveyance: Metered taxi service.

National Route code:

Board route code:

Destination: To any where in the Republic of South Africa. (This must be in accordance with the application made before the Gauteng Provincial Regulatory Entity.).

Origin: The operator is allowed to start the journey from CORNER THIRD & SEVENTH AVENUE (PARKTOWN NORTH) IN JHB METRO

Description:

Time Tables: Not applicable

Service conditions imposed by the Gauteng Provincial Regulatory Entity:

1. This operating license is subject to all relevant provisions of the National Land Transport Act 05 of 2009, the National Land Transport Regulations of 2009, the Regulations of Gauteng Public Transport Regulatory Entity of 2011, National Road Traffic Act 93 of 1996, Regulations in terms of the National Road Traffic Act, 1996 and all the by-laws relevant to the local authorities where the operator operates.

2. A valid certificate of fitness (COF) must be submitted to the Gauteng Provincial Regulatory Entity., on an annual basis, that is, one year from the date of issue.

3. The distinguishing mark issued with the operating licence must be displayed on the vehicle at all times in the manner prescribed.

4. The operator is allowed to operate a public transport service by means of a motor vehicle which is designed, or lawfully adapted, in compliance with the National Road Traffic Act, (Act No. 93 of 1996), to carry fewer than 7 seated persons, including the driver, where that vehicle:

(a) is available for hire by hailing, by telephone or otherwise;

(b) may stand for hire at a rank as defined above; and

(c) is equipped with a sealed meter calibrated to the specific vehicle in use, in good working order, for the purpose of determining the fare payable.

5. Metered taxis may leave their defined areas of operation if:

They carry the same passengers to and from their destinations or if

the taxi returns empty.

6. The vehicle must be marked in the prescribed manner.

7. The vehicle that was approved for the operations shall not be altered without the Gauteng Provincial Regulatory Entity's approval.

8. A metered taxi may be operated at a fare not determined by the meter if the fare for the particular journey is agreed before the journey begins.

9. The authority and conditions contained herein may be reviewed at any time.

NOTE: THESÉ CONDITIONS MUST BE DISPLAYED WITHIN THE VEHICLE AT ALL TIMES.

- GPBRCMETTSA(1205H91205H900208674)The conveyance: Metered taxi service.

National Route code:

Board route code:

Destination: To any where in the Republic of South Africa. (This must be in accordance with the application made before the Gauteng Provincial Regulatory Entity.).

Origin: The operator is allowed to start the journey from CORNER THIRD & SEVENTH AVENUE (PARKTOWN NORTH) IN JHB METRO

Description:

Time Tables: Not applicable

Service conditions imposed by the Gauteng Provincial Regulatory Entity:

1. This operating license is subject to all relevant provisions of the National Land Transport Act 05 of 2009, the National Land Transport Regulations of 2009, the Regulations of Gauteng Public Transport Regulatory Entity of 2011, National Road Traffic Act 93 of 1996, Regulations in terms of the National Road Traffic Act, 1996 and all the by-laws relevant to the local authorities where the operator operates.

2. A valid certificate of fitness (COF) must be submitted to the Gauteng Provincial Regulatory Entity., on an annual basis, that is, one year from the date of issue.

3. The distinguishing mark issued with the operating licence must be displayed on the vehicle at all times in the manner

prescribed.

4. The operator is allowed to operate a public transport service by means of a motor vehicle which is designed, or lawfully adapted, in compliance with the National Road Traffic Act, (Act No. 93 of 1996), to carry fewer than 7 seated persons, including the driver, where that vehicle:

(a) is available for hire by hailing, by telephone or otherwise;

(b) may stand for hire at a rank as defined above; and

(c) is equipped with a sealed meter calibrated to the specific vehicle in use, in good working order, for the purpose of determining the fare payable.

5. Metered taxis may leave their defined areas of operation if:

They carry the same passengers to and from their destinations or if

the taxi returns empty.

6. The vehicle must be marked in the prescribed manner.

7. The vehicle that was approved for the operations shall not be altered without the Gauteng Provincial Regulatory Entity's approval.

8. A metered taxi may be operated at a fare not determined by the meter if the fare for the particular journey is agreed before the journey begins.

9. The authority and conditions contained herein may be reviewed at any time. NOTE: THESE CONDITIONS MUST BE DISPLAYED WITHIN THE VEHICLE AT ALL TIMES.

1) AOGPGP0126632 2 9) TRIBAL ZONE TRADING 379 2004/120697/23	3) P O BOX 1550, I	MARLBORO, JOHANNESBURG, 2090
 not available N N 	lew OL	5) 1 x 4 (Seating) Gazette Number:	nmbjhb418 (07 Mar 2019)
7.1.) Proposed List of R	Routes		
,			
National Route Board route co Destination: To the Gauteng P Origin: The ope IN JHB METRO Description: Time Tables: N Service conditi 1. This operatin Land Transpor Road Traffic At the local autho 2. A valid certi that is, one yea 3. The distingu prescribed. 4. The operato adapted, in cor including the d (a) is available (b) may stand f (c) is equipped determining the 5. Metered tax They carry the the taxi returns 6. The vehicle 7. The vehicle 7. The vehicle Entity's approv 8. A metered ta before the jour 9. The authorit NOTE: THESE - GPBRCMET National Route Board route co	ade: b any where in the Republic of South Afric rovincial Regulatory Entity.). erator is allowed to start the journey from O Not applicable ions imposed by the Gauteng Provincial R ng license is subject to all relevant provisi t Regulations of 2009, the Regulations of ct 93 of 1996, Regulations in terms of the rities where the operator operates. ificate of fitness (COF) must be submitted ar from the date of issue. ishing mark issued with the operating lice r is allowed to operate a public transport s mpliance with the National Road Traffic A river, where that vehicle: for hire by hailing, by telephone or otherw for hire at a rank as defined above; and I with a sealed meter calibrated to the spe e fare payable. kis may leave their defined areas of opera same passengers to and from their destin s empty. must be marked in the prescribed manne that was approved for the operations shal ral. axi may be operated at a fare not determin ney begins. y and conditions contained herein may be E CONDITIONS MUST BE DISPLAYED V TSA(1205H91205H900208674)The conv e code: inde:	a. (This must be in a CORNER THIRD & S Regulatory Entity: ons of the National L Gauteng Public Tran National Road Traffi to the Gauteng Prov nce must be displaye service by means of a ct, (Act No. 93 of 199 vise; cific vehicle in use, in tion if: nations or if r. I not be altered witho ned by the meter if the reviewed at any time VITHIN THE VEHICL eyance: Metered tax	n good working order, for the purpose of but the Gauteng Provincial Regulatory he fare for the particular journey is agreed e. LE AT ALL TIMES.
	This gazette is also available fr	ee online at <u>www.gp</u>	wonline.co.za

the Gauteng Provincial Regulatory Entity.).

Origin: The operator is allowed to start the journey from CORNER THIRD & SEVENTH AVENUE (PARKTOWN NORTH) IN JHB METRO

Description:

Time Tables: Not applicable

Service conditions imposed by the Gauteng Provincial Regulatory Entity:

1. This operating license is subject to all relevant provisions of the National Land Transport Act 05 of 2009, the National Land Transport Regulations of 2009, the Regulations of Gauteng Public Transport Regulatory Entity of 2011, National Road Traffic Act 93 of 1996, Regulations in terms of the National Road Traffic Act, 1996 and all the by-laws relevant to the local authorities where the operator operates.

2. A valid certificate of fitness (COF) must be submitted to the Gauteng Provincial Regulatory Entity., on an annual basis, that is, one year from the date of issue.

3. The distinguishing mark issued with the operating licence must be displayed on the vehicle at all times in the manner prescribed.

4. The operator is allowed to operate a public transport service by means of a motor vehicle which is designed, or lawfully adapted, in compliance with the National Road Traffic Act, (Act No. 93 of 1996), to carry fewer than 7 seated persons, including the driver, where that vehicle:

(a) is available for hire by hailing, by telephone or otherwise;

(b) may stand for hire at a rank as defined above; and

(c) is equipped with a sealed meter calibrated to the specific vehicle in use, in good working order, for the purpose of determining the fare payable.

5. Metered taxis may leave their defined areas of operation if:

They carry the same passengers to and from their destinations or if

the taxi returns empty.

6. The vehicle must be marked in the prescribed manner.

7. The vehicle that was approved for the operations shall not be altered without the Gauteng Provincial Regulatory Entity's approval.

8. A metered taxi may be operated at a fare not determined by the meter if the fare for the particular journey is agreed before the journey begins.

9. The authority and conditions contained herein may be reviewed at any time.

NOTE: THESE CONDITIONS MUST BE DISPLAYED WITHIN THE VEHICLE AT ALL TIMES.

1) AOGPGP0126633 2) TRIBAL ZONE TRADING 379 2 2004/120697/23	3) P O BOX 1550, MARLBORO, JOHANNESBURG, 2090
4) not available New OL6)	5) 1 x 4 (Seating) Gazette Number: nmbjhb418 (07 Mar 2019)
7.1.) Proposed List of Routes	

7.1.1.) Metered taxi

7.1.1.1. Area of Operation - The conveyance: Metered taxi service.

National Route code:

Board route code:

Destination: To any where in the Republic of South Africa. (This must be in accordance with the application made before the Gauteng Provincial Regulatory Entity.).

Origin: The operator is allowed to start the journey from CORNER THIRD & SEVENTH AVENUE (PARKTOWN NORTH) IN JHB METRO

Description:

Time Tables: Not applicable

Service conditions imposed by the Gauteng Provincial Regulatory Entity:

1. This operating license is subject to all relevant provisions of the National Land Transport Act 05 of 2009, the National Land Transport Regulations of 2009, the Regulations of Gauteng Public Transport Regulatory Entity of 2011, National Road Traffic Act 93 of 1996, Regulations in terms of the National Road Traffic Act, 1996 and all the by-laws relevant to the local authorities where the operator operates.

2. A valid certificate of fitness (COF) must be submitted to the Gauteng Provincial Regulatory Entity., on an annual basis, that is, one year from the date of issue.

3. The distinguishing mark issued with the operating licence must be displayed on the vehicle at all times in the manner prescribed.

4. The operator is allowed to operate a public transport service by means of a motor vehicle which is designed, or lawfully adapted, in compliance with the National Road Traffic Act, (Act No. 93 of 1996), to carry fewer than 7 seated persons, including the driver, where that vehicle:

(a) is available for hire by hailing, by telephone or otherwise;

(b) may stand for hire at a rank as defined above; and

(c) is equipped with a sealed meter calibrated to the specific vehicle in use, in good working order, for the purpose of determining the fare payable.

5. Metered taxis may leave their defined areas of operation if:

They carry the same passengers to and from their destinations or if

the taxi returns empty

6. The vehicle must be marked in the prescribed manner.

7. The vehicle that was approved for the operations shall not be altered without the Gauteng Provincial Regulatory Entity's approval.

8. A metered taxi may be operated at a fare not determined by the meter if the fare for the particular journey is agreed before the journey begins.

9. The authority and conditions contained herein may be reviewed at any time.

NOTE: THESE CONDITIONS MUST BE DISPLAYED WITHIN THE VEHICLE AT ALL TIMES.

- GPBRCMETTSA(1205H91205H900208674)The conveyance: Metered taxi service.

National Route code:

Board route code:

Destination: To any where in the Republic of South Africa. (This must be in accordance with the application made before the Gauteng Provincial Regulatory Entity.).

Origin: The operator is allowed to start the journey from CORNER THIRD & SEVENTH AVENUE (PARKTOWN NORTH) IN JHB METRO

Description:

Time Tables: Not applicable

Service conditions imposed by the Gauteng Provincial Regulatory Entity:

1. This operating license is subject to all relevant provisions of the National Land Transport Act 05 of 2009, the National Land Transport Regulations of 2009, the Regulations of Gauteng Public Transport Regulatory Entity of 2011, National Road Traffic Act 93 of 1996, Regulations in terms of the National Road Traffic Act, 1996 and all the by-laws relevant to the local authorities where the operator operates.

2. A valid certificate of fitness (COF) must be submitted to the Gauteng Provincial Regulatory Entity., on an annual basis, that is, one year from the date of issue.

3. The distinguishing mark issued with the operating licence must be displayed on the vehicle at all times in the manner prescribed.

4. The operator is allowed to operate a public transport service by means of a motor vehicle which is designed, or lawfully adapted, in compliance with the National Road Traffic Act, (Act No. 93 of 1996), to carry fewer than 7 seated persons, including the driver, where that vehicle:

(a) is available for hire by hailing, by telephone or otherwise;

(b) may stand for hire at a rank as defined above; and

(c) is equipped with a sealed meter calibrated to the specific vehicle in use, in good working order, for the purpose of determining the fare payable.

5. Metered taxis may leave their defined areas of operation if:

They carry the same passengers to and from their destinations or if

the taxi returns empty.

6. The vehicle must be marked in the prescribed manner.

7. The vehicle that was approved for the operations shall not be altered without the Gauteng Provincial Regulatory Entity's approval.

8. A metered taxi may be operated at a fare not determined by the meter if the fare for the particular journey is agreed before the journey begins.

9. The authority and conditions contained herein may be reviewed at any time.

NOTE: THESE CONDITIONS MUST BE DISPLAYED WITHIN THE VEHICLE AT ALL TIMES.

1) AOGPGP0126633 2) TRIBAL ZONE TRADING 379 5 2004/120697/23	3) P O BOX 1550, MARLBORO, JOHANNESBURG, 2090
4) not available New OL6)	5) 1 x 4 (Seating) Gazette Number: nmbjhb418 (07 Mar 2019)
7.1.) Proposed List of Routes	

7.1.1.) Metered taxi

7.1.1.1. Area of Operation - The conveyance: Metered taxi service.

National Route code:

Board route code:

Destination: To any where in the Republic of South Africa. (This must be in accordance with the application made before the Gauteng Provincial Regulatory Entity.).

Origin: The operator is allowed to start the journey from CORNER THIRD & SEVENTH AVENUE (PARKTOWN NORTH) IN JHB METRO

Description:

Time Tables: Not applicable

Service conditions imposed by the Gauteng Provincial Regulatory Entity:

1. This operating license is subject to all relevant provisions of the National Land Transport Act 05 of 2009, the National Land Transport Regulations of 2009, the Regulations of Gauteng Public Transport Regulatory Entity of 2011, National Road Traffic Act 93 of 1996, Regulations in terms of the National Road Traffic Act, 1996 and all the by-laws relevant to the local authorities where the operator operates.

2. A valid certificate of fitness (COF) must be submitted to the Gauteng Provincial Regulatory Entity., on an annual basis, that is, one year from the date of issue.

3. The distinguishing mark issued with the operating licence must be displayed on the vehicle at all times in the manner prescribed.

4. The operator is allowed to operate a public transport service by means of a motor vehicle which is designed, or lawfully adapted, in compliance with the National Road Traffic Act, (Act No. 93 of 1996), to carry fewer than 7 seated persons, including the driver, where that vehicle:

(a) is available for hire by hailing, by telephone or otherwise;

(b) may stand for hire at a rank as defined above; and

(c) is equipped with a sealed meter calibrated to the specific vehicle in use, in good working order, for the purpose of determining the fare payable.

5. Metered taxis may leave their defined areas of operation if:

They carry the same passengers to and from their destinations or if

the taxi returns empty.

6. The vehicle must be marked in the prescribed manner.

7. The vehicle that was approved for the operations shall not be altered without the Gauteng Provincial Regulatory Entity's approval.

8. A metered taxi may be operated at a fare not determined by the meter if the fare for the particular journey is agreed before the journey begins.

9. The authority and conditions contained herein may be reviewed at any time.

NOTE: THESE CONDITIONS MUST BE DISPLAYED WITHIN THE VEHICLE AT ALL TIMES.

- GPBRCMETTSA(1205H91205H900208674)The conveyance: Metered taxi service.

National Route code:

Board route code:

Destination: To any where in the Republic of South Africa. (This must be in accordance with the application made before the Gauteng Provincial Regulatory Entity.).

Origin: The operator is allowed to start the journey from CORNER THIRD & SEVENTH AVENUE (PARKTOWN NORTH) IN JHB METRO

Description:

Time Tables: Not applicable

Service conditions imposed by the Gauteng Provincial Regulatory Entity:

1. This operating license is subject to all relevant provisions of the National Land Transport Act 05 of 2009, the National Land Transport Regulations of 2009, the Regulations of Gauteng Public Transport Regulatory Entity of 2011, National Road Traffic Act 93 of 1996. Regulations in terms of the National Road Traffic Act. 1996 and all the by-laws relevant to the local authorities where the operator operates.

2. A valid certificate of fitness (COF) must be submitted to the Gauteng Provincial Regulatory Entity., on an annual basis, that is, one year from the date of issue.

3. The distinguishing mark issued with the operating licence must be displayed on the vehicle at all times in the manner prescribed.

4. The operator is allowed to operate a public transport service by means of a motor vehicle which is designed, or lawfully adapted, in compliance with the National Road Traffic Act, (Act No. 93 of 1996), to carry fewer than 7 seated persons, including the driver, where that vehicle:

(a) is available for hire by hailing, by telephone or otherwise;

(b) may stand for hire at a rank as defined above; and

(c) is equipped with a sealed meter calibrated to the specific vehicle in use, in good working order, for the purpose of determining the fare payable.

5. Metered taxis may leave their defined areas of operation if:

They carry the same passengers to and from their destinations or if

the taxi returns empty.

6. The vehicle must be marked in the prescribed manner.

The vehicle that was approved for the operations shall not be altered without the Gauteng Provincial Regulatory Entity's approval.

8. A metered taxi may be operated at a fare not determined by the meter if the fare for the particular journey is agreed before the journey begins.

9. The authority and conditions contained herein may be reviewed at any time.

NOTE: THESÉ CONDITIONS MUST BE DISPLAYED WITHIN THE VEHICLE AT ALL TIMES.

1) AOGPGP0126634	4 2) BUSHY RADUPI 8806096083086	3) 2665 IAVE, PR	OTEA NORTH, JHB, 2001
 4) not available 6) 	New OL	5) 1 x 4 (Seating) Gazette Number:	nmbjhb418 (07 Mar 2019)

7.1.) Proposed List of Routes

7.1.1.) Metered taxi

7.1.1.1. Area of Operation - The conveyance: Metered taxi service.

National Route code:

Board route code:

Destination: To any where in the Republic of South Africa. (This must be in accordance with the application made before the Gauteng Provincial Regulatory Entity.).

Origin: The operator is allowed to start the journey from CORNER THIRD & SEVENTH AVENUE (PARKTOWN NORTH) IN JHB METRO

Description:

Time Tables: Not applicable

Service conditions imposed by the Gauteng Provincial Regulatory Entity:

1. This operating license is subject to all relevant provisions of the National Land Transport Act 05 of 2009, the National Land Transport Regulations of 2009, the Regulations of Gauteng Public Transport Regulatory Entity of 2011, National Road Traffic Act 93 of 1996, Regulations in terms of the National Road Traffic Act, 1996 and all the by-laws relevant to the local authorities where the operator operates.

2. A valid certificate of fitness (COF) must be submitted to the Gauteng Provincial Regulatory Entity., on an annual basis, that is, one year from the date of issue.

3. The distinguishing mark issued with the operating licence must be displayed on the vehicle at all times in the manner prescribed.

4. The operator is allowed to operate a public transport service by means of a motor vehicle which is designed, or lawfully adapted, in compliance with the National Road Traffic Act, (Act No. 93 of 1996), to carry fewer than 7 seated persons, including the driver, where that vehicle:

(a) is available for hire by hailing, by telephone or otherwise;

(b) may stand for hire at a rank as defined above; and

(c) is equipped with a sealed meter calibrated to the specific vehicle in use, in good working order, for the purpose of determining the fare payable.

5. Metered taxis may leave their defined areas of operation if:

They carry the same passengers to and from their destinations or if

the taxi returns empty.

6. The vehicle must be marked in the prescribed manner.

7. The vehicle that was approved for the operations shall not be altered without the Gauteng Provincial Regulatory Entity's approval.

8. A metered taxi may be operated at a fare not determined by the meter if the fare for the particular journey is agreed before the journey begins.

9. The authority and conditions contained herein may be reviewed at any time.

NOTE: THESE CONDITIONS MUST BE DISPLAYED WITHIN THE VEHICLE AT ALL TIMES.

- GPBRCMETTSA(1205H91205H900208674)The conveyance: Metered taxi service.

National Route code:

Board route code:

Destination: To any where in the Republic of South Africa. (This must be in accordance with the application made before the Gauteng Provincial Regulatory Entity.).

Origin: The operator is allowed to start the journey from CORNER THIRD & SEVENTH AVENUE (PARKTOWN NORTH) IN JHB METRO

Description:

Time Tables: Not applicable

Service conditions imposed by the Gauteng Provincial Regulatory Entity:

1. This operating license is subject to all relevant provisions of the National Land Transport Act 05 of 2009, the National Land Transport Regulations of 2009, the Regulations of Gauteng Public Transport Regulatory Entity of 2011, National Road Traffic Act 93 of 1996, Regulations in terms of the National Road Traffic Act, 1996 and all the by-laws relevant to the local authorities where the operator operates.

2. A valid certificate of fitness (COF) must be submitted to the Gauteng Provincial Regulatory Entity., on an annual basis, that is, one year from the date of issue.

3. The distinguishing mark issued with the operating licence must be displayed on the vehicle at all times in the manner prescribed.

4. The operator is allowed to operate a public transport service by means of a motor vehicle which is designed, or lawfully adapted, in compliance with the National Road Traffic Act, (Act No. 93 of 1996), to carry fewer than 7 seated persons, including the driver, where that vehicle:

(a) is available for hire by hailing, by telephone or otherwise;

(b) may stand for hire at a rank as defined above; and

(c) is equipped with a sealed meter calibrated to the specific vehicle in use, in good working order, for the purpose of determining the fare payable.

5. Metered taxis may leave their defined areas of operation if:

They carry the same passengers to and from their destinations or if the taxi returns empty.

6. The vehicle must be marked in the prescribed manner.

7. The vehicle that was approved for the operations shall not be altered without the Gauteng Provincial Regulatory Entity's approval.

8. A metered taxi may be operated at a fare not determined by the meter if the fare for the particular journey is agreed before the journey begins.

9. The authority and conditions contained herein may be reviewed at any time.

NOTE: THESE CONDITIONS MUST BE DISPLAYED WITHIN THE VEHICLE AT ALL TIMES.

1) AOGPGP0126635 2) VICTO 5 730507	RIA HLATSHWAYO 70738089	3) 49 9TH ROAD,	KEW, JHB, 2090	
4) not available New OL		5) 1 x 4 (Seating)		
6)		Gazette Number:	nmbjhb418 (07 Mar 2019)	
,				
7.1.) Proposed List of Routes 7.1.1.) Metered taxi				
7 1 1 1 Area of Operation - FR		LIOHANNERURG MET	TRO TO POINTS WITHIN THE BORDERS	
OF SOUTH AFRICA		/(GPGPBRCMETHLA0	308389)FROM 49 NINTH ROAD KEW IN	
1) AOGPGP0126635 2) OWEN				
	15755087	ALEXANDRA, 2		
4) not available New OL		5) 1 x 4 (Seating)		
6)		Gazette Number:	nmbjhb418 (07 Mar 2019)	
8)		Gazelle Number.	11110j110418 (07 Mai 2019)	
7.1.) Proposed List of Routes				
7.1.1.) Metered taxi				
7.1.1.1. Area of Operation - The	conveyance: Metered taxi se	ervice.		
National Route code:				
Board route code:				
		frica. (This must be in a	accordance with the application made before	
the Gauteng Provincial	0, ,			
a 1	allowed to start the journey fro	OM CORNER THIRD &	SEVENTH AVENUE (PARKTOWN NORTH)	
IN JHB METRO				
Description: Time Tables: Not applic	able			
	osed by the Gauteng Provincia	al Regulatory Entity:		
			Land Transport Act 05 of 2009, the National	
			nsport Regulatory Entity of 2011, National	
			fic Act, 1996 and all the by-laws relevant to	
the local authorities whe	ere the operator operates.		·	
		ted to the Gauteng Pro	vincial Regulatory Entity., on an annual basis,	
that is, one year from th				
	ark issued with the operating	licence must be display	ed on the vehicle at all times in the manner	
prescribed.	ed to operate o public transm.	ant a su da a la cuas a s		
4. The operator is allowed to operate a public transport service by means of a motor vehicle which is designed, or lawfully				
	adapted, in compliance with the National Road Traffic Act, (Act No. 93 of 1996), to carry fewer than 7 seated persons, including the driver, where that vehicle:			
0 /	by hailing, by telephone or oth	onvico.		
	it a rank as defined above; and			
(c) is equipped with a s	ealed meter calibrated to the	specific vehicle in use.	in good working order, for the purpose of	
determining the fare pa				
	eave their defined areas of op	eration if:		
They carry the same passengers to and from their destinations or if				
the taxi returns empty.	-			
	marked in the prescribed mar			
	approved for the operations s	shall not be altered with	out the Gauteng Provincial Regulatory	
Entity's approval.				
		rmined by the meter if t	he fare for the particular journey is agreed	
before the journey begi				
	nditions contained herein may ITIONS MUST BE DISPLAYE			
NOTE. THESE COND	TONS WOST DE DISPLATE		AL AL HIVILO.	
- GPBRCMETTSA(120)5H91205H900208674)The co	onvevance: Metered tax	xi service	
National Route code:		and a motor of the		
Board route code:				
Destination: To any where in the Republic of South Africa. (This must be in accordance with the application made before				
the Gauteng Provincial		· · · · · · · · · · · · · · · · · · ·		
		om CORNER THIRD &	SEVENTH AVENUE (PARKTOWN NORTH)	
IN JHB METRO			· · · · · · · · · · · · · · · · · · ·	
Description:				

Time Tables: Not applicable

Service conditions imposed by the Gauteng Provincial Regulatory Entity:

1. This operating license is subject to all relevant provisions of the National Land Transport Act 05 of 2009, the National Land Transport Regulations of 2009, the Regulations of Gauteng Public Transport Regulatory Entity of 2011, National Road Traffic Act 93 of 1996, Regulations in terms of the National Road Traffic Act, 1996 and all the by-laws relevant to the local authorities where the operator operates.

2. A valid certificate of fitness (COF) must be submitted to the Gauteng Provincial Regulatory Entity., on an annual basis, that is, one year from the date of issue.

3. The distinguishing mark issued with the operating licence must be displayed on the vehicle at all times in the manner prescribed.

4. The operator is allowed to operate a public transport service by means of a motor vehicle which is designed, or lawfully adapted, in compliance with the National Road Traffic Act, (Act No. 93 of 1996), to carry fewer than 7 seated persons, including the driver, where that vehicle:

(a) is available for hire by hailing, by telephone or otherwise;

(b) may stand for hire at a rank as defined above; and

(c) is equipped with a sealed meter calibrated to the specific vehicle in use, in good working order, for the purpose of determining the fare payable.

5. Metered taxis may leave their defined areas of operation if:

They carry the same passengers to and from their destinations or if

the taxi returns empty.

6. The vehicle must be marked in the prescribed manner.

7. The vehicle that was approved for the operations shall not be altered without the Gauteng Provincial Regulatory Entity's approval.

8. A metered taxi may be operated at a fare not determined by the meter if the fare for the particular journey is agreed before the journey begins.

3) 144 AGAMA STREET, RIVERSIDE VIEW EXT 35,

Gazette Number: nmbjhb418 (07 Mar 2019)

FOURWAYS, 2191

5) 1 x 4 (Seating)

9. The authority and conditions contained herein may be reviewed at any time.

NOTE: THESÉ CONDITIONS MUST BE DISPLAYED WITHIN THE VEHICLE AT ALL TIMES.

1) AOGPGP0126635 2)	MLUNGISI ROBERT DLAMINI
9	9204275394087

4) not available New OL

6)

7.1.) Proposed List of Routes

7.1.1.) Metered taxi

7.1.1.1. Area of Operation - The conveyance: Metered taxi service.

National Route code:

Board route code:

Destination: To any where in the Republic of South Africa. (This must be in accordance with the application made before the Gauteng Provincial Regulatory Entity.).

Origin: The operator is allowed to start the journey from CORNER THIRD & SEVENTH AVENUE (PARKTOWN NORTH) IN JHB METRO

Description:

Time Tables: Not applicable

Service conditions imposed by the Gauteng Provincial Regulatory Entity:

1. This operating license is subject to all relevant provisions of the National Land Transport Act 05 of 2009, the National Land Transport Regulations of 2009, the Regulations of Gauteng Public Transport Regulatory Entity of 2011, National Road Traffic Act 93 of 1996, Regulations in terms of the National Road Traffic Act, 1996 and all the by-laws relevant to the local authorities where the operator operates.

2. A valid certificate of fitness (COF) must be submitted to the Gauteng Provincial Regulatory Entity., on an annual basis, that is, one year from the date of issue.

3. The distinguishing mark issued with the operating licence must be displayed on the vehicle at all times in the manner prescribed.

4. The operator is allowed to operate a public transport service by means of a motor vehicle which is designed, or lawfully adapted, in compliance with the National Road Traffic Act, (Act No. 93 of 1996), to carry fewer than 7 seated persons, including the driver, where that vehicle:

(a) is available for hire by hailing, by telephone or otherwise;

(b) may stand for hire at a rank as defined above; and

(c) is equipped with a sealed meter calibrated to the specific vehicle in use, in good working order, for the purpose of determining the fare payable.

5. Metered taxis may leave their defined areas of operation if:

They carry the same passengers to and from their destinations or if

the taxi returns empty.

6. The vehicle must be marked in the prescribed manner.

7. The vehicle that was approved for the operations shall not be altered without the Gauteng Provincial Regulatory Entity's approval.

8. A metered taxi may be operated at a fare not determined by the meter if the fare for the particular journey is agreed before the journey begins.

9. The authority and conditions contained herein may be reviewed at any time.

NOTE: THESE CONDITIONS MUST BE DISPLAYED WITHIN THE VEHICLE AT ALL TIMES.

- GPBRCMETTSA(1205H91205H900208674)The conveyance: Metered taxi service. National Route code:

Board route code:

Destination: To any where in the Republic of South Africa. (This must be in accordance with the application made before the Gauteng Provincial Regulatory Entity.).

Origin: The operator is allowed to start the journey from CORNER THIRD & SEVENTH AVENUE (PARKTOWN NORTH) IN JHB METRO

Description:

Time Tables: Not applicable

Service conditions imposed by the Gauteng Provincial Regulatory Entity:

1. This operating license is subject to all relevant provisions of the National Land Transport Act 05 of 2009, the National Land Transport Regulations of 2009, the Regulations of Gauteng Public Transport Regulatory Entity of 2011, National Road Traffic Act 93 of 1996, Regulations in terms of the National Road Traffic Act, 1996 and all the by-laws relevant to the local authorities where the operator operates.

2. A valid certificate of fitness (COF) must be submitted to the Gauteng Provincial Regulatory Entity., on an annual basis, that is, one year from the date of issue.

3. The distinguishing mark issued with the operating licence must be displayed on the vehicle at all times in the manner prescribed.

4. The operator is allowed to operate a public transport service by means of a motor vehicle which is designed, or lawfully adapted, in compliance with the National Road Traffic Act, (Act No. 93 of 1996), to carry fewer than 7 seated persons, including the driver, where that vehicle:

(a) is available for hire by hailing, by telephone or otherwise;

(b) may stand for hire at a rank as defined above; and

(c) is equipped with a sealed meter calibrated to the specific vehicle in use, in good working order, for the purpose of determining the fare payable.

5. Metered taxis may leave their defined areas of operation if:

They carry the same passengers to and from their destinations or if

the taxi returns empty.

6. The vehicle must be marked in the prescribed manner.

7. The vehicle that was approved for the operations shall not be altered without the Gauteng Provincial Regulatory Entity's approval.

8. A metered taxi may be operated at a fare not determined by the meter if the fare for the particular journey is agreed before the journey begins.

9. The authority and conditions contained herein may be reviewed at any time.

NOTE: THESE CONDITIONS MUST BE DISPLAYED WITHIN THE VEHICLE AT ALL TIMES.

- 1) AOGPGP0126636 2) ANGELA TSHEPO MASHAO-JAMBO 3) 127 SETTER STREET, UNIT 63 ROSEWOOD, HONEYDEW, 1710 4 7311110378084 4) not available New OL
- 6)

5) 1 x 4 (Seating) Gazette Number: nmbjhb418 (07 Mar 2019)

3) UNIT 12 BOVLEVARD HEIGHTS, 474 GRAND

Gazette Number: nmbjhb418 (07 Mar 2019)

CENTRAL, MIDRAND, 1685

5) 1 x 4 (Seating)

7.1.) Proposed List of Routes

7.1.1.) Metered taxi

7.1.1.1. Area of Operation - FROM UNIT 63 ROSEWOOD 127 SETTER STREET HONEYPARK HONEYDEW IN JOHANNEBURG METRO TO POINTS WITHIN THE BORDERS OF SOUTH AFRICA. GPBRCMETMASHAO-JAMBOAT(GPGPBRCMETMAS0308239)FROM UNIT 63 ROSEWOOD 127 SETTER STREET HONEYPARK HONEYDEW IN JOHANNEBURG METRO TO POINTS WITHIN THE BORDERS OF SOUTH AFRICA.

1) AOGPGP0126636 2) PHOLOSO PAULINAH NTSIMANE 9111220323089 8

4) not available New OL

6)

7.1.) Proposed List of Routes

7.1.1.) Metered taxi

7.1.1.1. Area of Operation - The conveyance: Metered taxi service. National Route code: Board route code:

Destination: To any where in the Republic of South Africa. (This must be in accordance with the application made before the Gauteng Provincial Regulatory Entity.).

Origin: The operator is allowed to start the journey from CORNER THIRD & SEVENTH AVENUE (PARKTOWN NORTH) IN JHB METRO

Description:

Time Tables: Not applicable

Service conditions imposed by the Gauteng Provincial Regulatory Entity:

1. This operating license is subject to all relevant provisions of the National Land Transport Act 05 of 2009, the National Land Transport Regulations of 2009, the Regulations of Gauteng Public Transport Regulatory Entity of 2011, National Road Traffic Act 93 of 1996, Regulations in terms of the National Road Traffic Act, 1996 and all the by-laws relevant to the local authorities where the operator operates.

2. A valid certificate of fitness (COF) must be submitted to the Gauteng Provincial Regulatory Entity., on an annual basis, that is, one year from the date of issue.

3. The distinguishing mark issued with the operating licence must be displayed on the vehicle at all times in the manner prescribed.

4. The operator is allowed to operate a public transport service by means of a motor vehicle which is designed, or lawfully adapted, in compliance with the National Road Traffic Act, (Act No. 93 of 1996), to carry fewer than 7 seated persons, including the driver, where that vehicle:

(a) is available for hire by hailing, by telephone or otherwise;

(b) may stand for hire at a rank as defined above; and

(c) is equipped with a sealed meter calibrated to the specific vehicle in use, in good working order, for the purpose of determining the fare payable.

5. Metered taxis may leave their defined areas of operation if:

They carry the same passengers to and from their destinations or if

the taxi returns empty.

6. The vehicle must be marked in the prescribed manner.

7. The vehicle that was approved for the operations shall not be altered without the Gauteng Provincial Regulatory Entity's approval.

8. A metered taxi may be operated at a fare not determined by the meter if the fare for the particular journey is agreed before the journey begins.

9. The authority and conditions contained herein may be reviewed at any time.

NOTE: THESE CONDITIONS MUST BE DISPLAYED WITHIN THE VEHICLE AT ALL TIMES.

- GPBRCMETTSA(1205H91205H900208674)The conveyance: Metered taxi service.

National Route code:

Board route code:

Destination: To any where in the Republic of South Africa. (This must be in accordance with the application made before the Gauteng Provincial Regulatory Entity.).

Origin: The operator is allowed to start the journey from CORNER THIRD & SEVENTH AVENUE (PARKTOWN NORTH) IN JHB METRO

Description:

Time Tables: Not applicable

Service conditions imposed by the Gauteng Provincial Regulatory Entity:

1. This operating license is subject to all relevant provisions of the National Land Transport Act 05 of 2009, the National Land Transport Regulations of 2009, the Regulations of Gauteng Public Transport Regulatory Entity of 2011, National Road Traffic Act 93 of 1996, Regulations in terms of the National Road Traffic Act, 1996 and all the by-laws relevant to the local authorities where the operator operates.

2. A valid certificate of fitness (COF) must be submitted to the Gauteng Provincial Regulatory Entity., on an annual basis, that is, one year from the date of issue.

3. The distinguishing mark issued with the operating licence must be displayed on the vehicle at all times in the manner prescribed.

4. The operator is allowed to operate a public transport service by means of a motor vehicle which is designed, or lawfully adapted, in compliance with the National Road Traffic Act, (Act No. 93 of 1996), to carry fewer than 7 seated persons, including the driver, where that vehicle:

(a) is available for hire by hailing, by telephone or otherwise;

(b) may stand for hire at a rank as defined above; and

(c) is equipped with a sealed meter calibrated to the specific vehicle in use, in good working order, for the purpose of determining the fare payable.

5. Metered taxis may leave their defined areas of operation if:

They carry the same passengers to and from their destinations or if

the taxi returns empty.

6. The vehicle must be marked in the prescribed manner.

7. The vehicle that was approved for the operations shall not be altered without the Gauteng Provincial Regulatory Entity's approval.

8. A metered taxi may be operated at a fare not determined by the meter if the fare for the particular journey is agreed before the journey begins.

9. The authority and conditions contained herein may be reviewed at any time.

NOTE: THESE CONDITIONS MUST BE DISPLAYED WITHIN THE VEHICLE AT ALL TIMES.

1) AOGPGP0126636 9	2) NTANDO NKOSI NKUMANE 8701106005080	3) 24 NATAL STR	EET, BELLEVUE, JHB, 2198
4) not available 6)	New OL	5) 1 x 4 (Seating) Gazette Number:	nmbjhb418 (07 Mar 2019)
7.1.) Proposed List c 7.1.1.) Metered taxi	of Routes		
 7.1.1.1. Area of Ope National Ro Board route Destination: the Gauteng Origin: The IN JHB MET Description: Time Tables Service con 1. This oper Land Transp Road Traffic the local au 2. A valid c that is, one 3. The distir prescribed. 4. The open adapted, in including the (a) is availal (b) may star (c) is equipp determining 5. Metered They carry to the taxi retu 6. The vehic 7. The vehic Entity's app 8. A metere before the jo 9. The authority 	code: To any where in the Republic of South Af g Provincial Regulatory Entity.). operator is allowed to start the journey from TRO s: Not applicable ditions imposed by the Gauteng Provincial ating license is subject to all relevant provident port Regulations of 2009, the Regulations c Act 93 of 1996, Regulations in terms of the thorities where the operator operates. ertificate of fitness (COF) must be submitted year from the date of issue. Inguishing mark issued with the operating life ator is allowed to operate a public transport compliance with the National Road Traffice a driver, where that vehicle: ble for hire by hailing, by telephone or other and for hire at a rank as defined above; and yed with a sealed meter calibrated to the signification the fare payable. taxis may leave their defined areas of ope he same passengers to and from their designs rns empty. the must be marked in the prescribed manning the that was approved for the operations shows.	rica. (This must be in a m CORNER THIRD & I Regulatory Entity: isions of the National I of Gauteng Public Tra ne National Road Traff ed to the Gauteng Pro- cence must be display rt service by means of Act, (Act No. 93 of 19) erwise; pecific vehicle in use, i ration if: stinations or if ner. nall not be altered with mined by the meter if the be reviewed at any timestical sectors of the	out the Gauteng Provincial Regulatory he fare for the particular journey is agreed ne.
National Ro Board route Destination: the Gauten Origin: The IN JHB MET Description: Time Tables Service con 1. This oper Land Trans Road Traffic the local au 2. A valid c that is, one 3. The distir prescribed. 4. The oper adapted, in including the (a) is availal (b) may star	code: To any where in the Republic of South Af g Provincial Regulatory Entity.). operator is allowed to start the journey from rRO s: Not applicable ditions imposed by the Gauteng Provincial ating license is subject to all relevant prov port Regulations of 2009, the Regulations c Act 93 of 1996, Regulations in terms of th thorities where the operator operates. ertificate of fitness (COF) must be submitted year from the date of issue. iguishing mark issued with the operating li-	rica. (This must be in a m CORNER THIRD & I Regulatory Entity: isions of the National I of Gauteng Public Tra ne National Road Traff ed to the Gauteng Pro- cence must be display rt service by means of Act, (Act No. 93 of 19) erwise;	accordance with the application made before SEVENTH AVENUE (PARKTOWN NORTH) -and Transport Act 05 of 2009, the National nsport Regulatory Entity of 2011, National ic Act, 1996 and all the by-laws relevant to vincial Regulatory Entity., on an annual basis, red on the vehicle at all times in the manner a motor vehicle which is designed, or lawfully 96), to carry fewer than 7 seated persons,
			48

determining the fare payable.

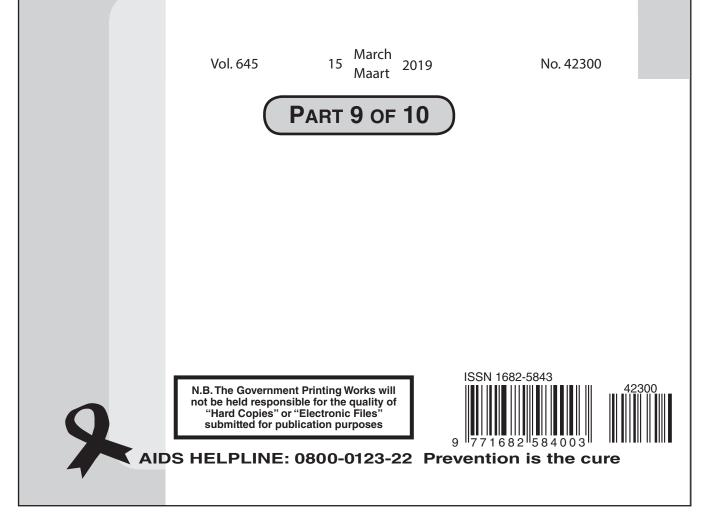
5. Metered taxis may leave their defined areas of operation if: They carry the same passengers to and from their destinations or if

the taxi returns empty. 6. The vehicle must be marked in the prescribed manner. 7. The vehicle that was approved for the operations shall not be altered without the Gauteng Provincial Regulatory Entity's approval. 8. A metered taxi may be operated at a fare not determined by the meter if the fare for the particular journey is agreed before the journey begins. 9. The authority and conditions contained herein may be reviewed at any time. NOTE: THESE CONDITIONS MUST BE DISPLAYED WITHIN THE VEHICLE AT ALL TIMES. 1) AOGPGP0126637 2) ZANELE LETTIE MSIBI 67112202560813) 1589 ZIMBABWE STREET, TSUTSUMANE VILLAGE, 5 JHB. 2990 4) not available New OL 5) 1 x 4 (Seating) 6) Gazette Number: nmbjhb418 (07 Mar 2019) 7.1.) Proposed List of Routes 7 1 1) Metered taxi 7.1.1.1. Area of Operation - FROM 1589 ZIMBABWE LOOP TSUTSUMANI IN JOHANNEBURG METRO TO POITS WITHIN THE BORDERS OF SOUTH AFRICA. - GPBRCMETMSIBIZL(GPGPBRCMETMSI0308421)FROM 1589 ZIMBABWE LOOP TSUTSUMANI IN JOHANNEBURG METRO TO POITS WITHIN THE BORDERS OF SOUTH AFRICA. 1) AOGPGP0126638 2) MAVIS NGWENYA 6903220875081 3) 9 G 23 BURMA CRECENT, COSMO CITY, COSMO CITY, 1188 2 4) not available New OL 5) 1 x 4 (Seating) Gazette Number: nmbjhb418 (07 Mar 2019) 6) 7.1.) Proposed List of Routes 7.1.1.) Metered taxi 7.1.1.1. Area of Operation - The conveyance: Metered taxi service. National Route code: Board route code: Destination: To any where in the Republic of South Africa. (This must be in accordance with the application made before the Gauteng Provincial Regulatory Entity.). Origin: The operator is allowed to start the journey from CORNER THIRD & SEVENTH AVENUE (PARKTOWN NORTH) IN JHB METRO Description: Time Tables: Not applicable Service conditions imposed by the Gauteng Provincial Regulatory Entity: 1. This operating license is subject to all relevant provisions of the National Land Transport Act 05 of 2009, the National Land Transport Regulations of 2009, the Regulations of Gauteng Public Transport Regulatory Entity of 2011, National Road Traffic Act 93 of 1996, Regulations in terms of the National Road Traffic Act, 1996 and all the by-laws relevant to the local authorities where the operator operates. 2. A valid certificate of fitness (COF) must be submitted to the Gauteng Provincial Regulatory Entity., on an annual basis, that is, one year from the date of issue. 3. The distinguishing mark issued with the operating licence must be displayed on the vehicle at all times in the manner prescribed. 4. The operator is allowed to operate a public transport service by means of a motor vehicle which is designed, or lawfully adapted, in compliance with the National Road Traffic Act, (Act No. 93 of 1996), to carry fewer than 7 seated persons, including the driver, where that vehicle: (a) is available for hire by hailing, by telephone or otherwise; (b) may stand for hire at a rank as defined above; and (c) is equipped with a sealed meter calibrated to the specific vehicle in use, in good working order, for the purpose of determining the fare payable. 5. Metered taxis may leave their defined areas of operation if: They carry the same passengers to and from their destinations or if the taxi returns empty. 6. The vehicle must be marked in the prescribed manner. 7. The vehicle that was approved for the operations shall not be altered without the Gauteng Provincial Regulatory Entity's approval. 8. A metered taxi may be operated at a fare not determined by the meter if the fare for the particular journey is agreed before the journey begins. 49

CONTINUES ON PAGE 1026 - PART 9



t Gazette over nmen F R \mathbf{O} E T. P 0 Λ



9. The authority and conditions contained herein may be reviewed at any time.

NOTE: THESE CONDITIONS MUST BE DISPLAYED WITHIN THE VEHICLE AT ALL TIMES.

- GPBRCMETTSA(1205H91205H900208674)The conveyance: Metered taxi service.

National Route code:

Board route code:

Destination: To any where in the Republic of South Africa. (This must be in accordance with the application made before the Gauteng Provincial Regulatory Entity.).

Origin: The operator is allowed to start the journey from CORNER THIRD & SEVENTH AVENUE (PARKTOWN NORTH) IN JHB METRO

Description:

Time Tables: Not applicable

Service conditions imposed by the Gauteng Provincial Regulatory Entity:

1. This operating license is subject to all relevant provisions of the National Land Transport Act 05 of 2009, the National Land Transport Regulations of 2009, the Regulations of Gauteng Public Transport Regulatory Entity of 2011, National Road Traffic Act 93 of 1996, Regulations in terms of the National Road Traffic Act, 1996 and all the by-laws relevant to the local authorities where the operator operates.

2. A valid certificate of fitness (COF) must be submitted to the Gauteng Provincial Regulatory Entity., on an annual basis, that is, one year from the date of issue.

3. The distinguishing mark issued with the operating licence must be displayed on the vehicle at all times in the manner prescribed.

4. The operator is allowed to operate a public transport service by means of a motor vehicle which is designed, or lawfully adapted, in compliance with the National Road Traffic Act, (Act No. 93 of 1996), to carry fewer than 7 seated persons, including the driver, where that vehicle:

(a) is available for hire by hailing, by telephone or otherwise;

(b) may stand for hire at a rank as defined above; and

(c) is equipped with a sealed meter calibrated to the specific vehicle in use, in good working order, for the purpose of determining the fare payable.

5. Metered taxis may leave their defined areas of operation if:

They carry the same passengers to and from their destinations or if

the taxi returns empty.

6. The vehicle must be marked in the prescribed manner.

7. The vehicle that was approved for the operations shall not be altered without the Gauteng Provincial Regulatory Entity's approval.

8. A metered taxi may be operated at a fare not determined by the meter if the fare for the particular journey is agreed before the journey begins.

9. The authority and conditions contained herein may be reviewed at any time.

NOTE: THESE CONDITIONS MUST BE DISPLAYED WITHIN THE VEHICLE AT ALL TIMES.

- 1) AOGPGP0126639 2) NONHLANHLA CLARICE MAZIBUKO
43) 932 BLOCK 9 BRICKFIELDS, GWIGWI, NEWTOWN,
20014) not availableNew OL5) 1 x 4 (Seating)
- 6)

7.1.) Proposed List of Routes

7.1.1.) Metered taxi

7.1.1.1. Area of Operation - The conveyance: Metered taxi service.

National Route code: Board route code:

Destination: To any where in the Republic of South Africa. (This must be in accordance with the application made before the Gauteng Provincial Regulatory Entity.).

Gazette Number:

nmbjhb418 (07 Mar 2019)

Origin: The operator is allowed to start the journey from CORNER THIRD & SEVENTH AVENUE (PARKTOWN NORTH) IN JHB METRO

Description:

Time Tables: Not applicable

Service conditions imposed by the Gauteng Provincial Regulatory Entity:

1. This operating license is subject to all relevant provisions of the National Land Transport Act 05 of 2009, the National Land Transport Regulations of 2009, the Regulations of Gauteng Public Transport Regulatory Entity of 2011, National Road Traffic Act 93 of 1996, Regulations in terms of the National Road Traffic Act, 1996 and all the by-laws relevant to the local authorities where the operator operates.

2. A valid certificate of fitness (COF) must be submitted to the Gauteng Provincial Regulatory Entity., on an annual basis, that is, one year from the date of issue.

3. The distinguishing mark issued with the operating licence must be displayed on the vehicle at all times in the manner prescribed.

4. The operator is allowed to operate a public transport service by means of a motor vehicle which is designed, or lawfully adapted, in compliance with the National Road Traffic Act, (Act No. 93 of 1996), to carry fewer than 7 seated persons,

including the driver, where that vehicle:

(a) is available for hire by hailing, by telephone or otherwise;

(b) may stand for hire at a rank as defined above; and

(c) is equipped with a sealed meter calibrated to the specific vehicle in use, in good working order, for the purpose of determining the fare payable.

5. Metered taxis may leave their defined areas of operation if:

They carry the same passengers to and from their destinations or if

the taxi returns empty.

6. The vehicle must be marked in the prescribed manner.

7. The vehicle that was approved for the operations shall not be altered without the Gauteng Provincial Regulatory Entity's approval.

8. A metered taxi may be operated at a fare not determined by the meter if the fare for the particular journey is agreed before the journey begins.

9. The authority and conditions contained herein may be reviewed at any time.

NOTE: THESE CONDITIONS MUST BE DISPLAYED WITHIN THE VEHICLE AT ALL TIMES.

- GPBRCMETTSA(1205H91205H900208674)The conveyance: Metered taxi service.

National Route code:

Board route code:

Destination: To any where in the Republic of South Africa. (This must be in accordance with the application made before the Gauteng Provincial Regulatory Entity.).

Origin: The operator is allowed to start the journey from CORNER THIRD & SEVENTH AVENUE (PARKTOWN NORTH) IN JHB METRO

Description:

Time Tables: Not applicable

Service conditions imposed by the Gauteng Provincial Regulatory Entity:

1. This operating license is subject to all relevant provisions of the National Land Transport Act 05 of 2009, the National Land Transport Regulations of 2009, the Regulations of Gauteng Public Transport Regulatory Entity of 2011, National Road Traffic Act 93 of 1996, Regulations in terms of the National Road Traffic Act, 1996 and all the by-laws relevant to the local authorities where the operator operates.

2. A valid certificate of fitness (COF) must be submitted to the Gauteng Provincial Regulatory Entity., on an annual basis, that is, one year from the date of issue.

3. The distinguishing mark issued with the operating licence must be displayed on the vehicle at all times in the manner prescribed.

4. The operator is allowed to operate a public transport service by means of a motor vehicle which is designed, or lawfully adapted, in compliance with the National Road Traffic Act, (Act No. 93 of 1996), to carry fewer than 7 seated persons, including the driver, where that vehicle:

(a) is available for hire by hailing, by telephone or otherwise;

(b) may stand for hire at a rank as defined above; and

(c) is equipped with a sealed meter calibrated to the specific vehicle in use, in good working order, for the purpose of determining the fare payable.

5. Metered taxis may leave their defined areas of operation if:

They carry the same passengers to and from their destinations or if

the taxi returns empty.

6. The vehicle must be marked in the prescribed manner.

7. The vehicle that was approved for the operations shall not be altered without the Gauteng Provincial Regulatory Entity's approval.

8. A metered taxi may be operated at a fare not determined by the meter if the fare for the particular journey is agreed before the journey begins.

9. The authority and conditions contained herein may be reviewed at any time.

NOTE: THESE CONDITIONS MUST BE DISPLAYED WITHIN THE VEHICLE AT ALL TIMES.

1) AOGPGP0126639 2) SAGLO AUTO (PTY) LTD	 1708 MOLELEKI SECTION, KATLEHONG,
5 2015/080722/07	GERMISTON, 1431
4) not available New OL6)	5) 1 x 4 (Seating) Gazette Number: nmbjhb418 (07 Mar 2019)

7.1.) Proposed List of Routes

7.1.1.) Metered taxi

7.1.1.1. Area of Operation - The conveyance: Metered taxi service.

National Route code:

Board route code:

Destination: To any where in the Republic of South Africa. (This must be in accordance with the application made before the Gauteng Provincial Regulatory Entity.).

Origin: The operator is allowed to start the journey from 34-14TH STREET IN MALBORO NORTH(JHB METRO) Description:

Time Tables: Not applicable

Service conditions imposed by the Gauteng Provincial Regulatory Entity:

1. This operating license is subject to all relevant provisions of the National Land Transport Act 05 of 2009, the National Land Transport Regulations of 2009, the Regulations of Gauteng Public Transport Regulatory Entity of 2011, National Road Traffic Act 93 of 1996, Regulations in terms of the National Road Traffic Act, 1996 and all the by-laws relevant to the local authorities where the operator operates.

2. A valid certificate of fitness (COF) must be submitted to the Gauteng Provincial Regulatory Entity., on an annual basis, that is, one year from the date of issue.

3. The distinguishing mark issued with the operating licence must be displayed on the vehicle at all times in the manner prescribed.

4. The operator is allowed to operate a public transport service by means of a motor vehicle which is designed, or lawfully adapted, in compliance with the National Road Traffic Act, (Act No. 93 of 1996), to carry fewer than 7 seated persons, including the driver, where that vehicle:

(a) is available for hire by hailing, by telephone or otherwise;

(b) may stand for hire at a rank as defined above; and

(c) is equipped with a sealed meter calibrated to the specific vehicle in use, in good working order, for the purpose of determining the fare payable.

5. Metered taxis may leave their defined areas of operation if:

They carry the same passengers to and from their destinations or if

the taxi returns empty.

6. The vehicle must be marked in the prescribed manner.

7. The vehicle that was approved for the operations shall not be altered without the Gauteng Provincial Regulatory Entity's approval.

8. A metered taxi may be operated at a fare not determined by the meter if the fare for the particular journey is agreed before the journey begins.

9. The authority and conditions contained herein may be reviewed at any time.

NOTE: THESE CONDITIONS MUST BE DISPLAYED WITHIN THE VEHICLE AT ALL TIMES.

- GPBRCMETSAGLO(1205JB1205HF00226145)The conveyance: Metered taxi service.

National Route code:

Board route code:

Destination: To any where in the Republic of South Africa. (This must be in accordance with the application made before the Gauteng Provincial Regulatory Entity.).

Origin: The operator is allowed to start the journey from 34-14TH STREET IN MALBORO NORTH(JHB METRO) Description:

Time Tables: Not applicable

Service conditions imposed by the Gauteng Provincial Regulatory Entity:

1. This operating license is subject to all relevant provisions of the National Land Transport Act 05 of 2009, the National Land Transport Regulations of 2009, the Regulations of Gauteng Public Transport Regulatory Entity of 2011, National Road Traffic Act 93 of 1996, Regulations in terms of the National Road Traffic Act, 1996 and all the by-laws relevant to the local authorities where the operator operates.

2. A valid certificate of fitness (COF) must be submitted to the Gauteng Provincial Regulatory Entity., on an annual basis, that is, one year from the date of issue.

3. The distinguishing mark issued with the operating licence must be displayed on the vehicle at all times in the manner prescribed.

4. The operator is allowed to operate a public transport service by means of a motor vehicle which is designed, or lawfully adapted, in compliance with the National Road Traffic Act, (Act No. 93 of 1996), to carry fewer than 7 seated persons, including the driver, where that vehicle:

(a) is available for hire by hailing, by telephone or otherwise;

(b) may stand for hire at a rank as defined above; and

(c) is equipped with a sealed meter calibrated to the specific vehicle in use, in good working order, for the purpose of determining the fare payable.

5. Metered taxis may leave their defined areas of operation if:

They carry the same passengers to and from their destinations or if

the taxi returns empty.

6. The vehicle must be marked in the prescribed manner.

7. The vehicle that was approved for the operations shall not be altered without the Gauteng Provincial Regulatory Entity's approval.

8. A metered taxi may be operated at a fare not determined by the meter if the fare for the particular journey is agreed before the journey begins.

9. The authority and conditions contained herein may be reviewed at any time.

NOTE: THESE CONDITIONS MUST BE DISPLAYED WITHIN THE VEHICLE AT ALL TIMES.

1) AOGPGP0126639 2) SAGLO AUTO (PTY) LTD	3) 1708 MOLELEKI SECTION, KATLEHONG,
8 2015/080722/07	GERMISTON, 1431
4) not available New OL	5) 1 x 4 (Seating)
6)	Gazette Number: nmbjhb418 (07 Mar 2019)

7.1.) Proposed List of Routes

7.1.1.) Metered taxi

7.1.1.1. Area of Operation - The conveyance: Metered taxi service.

National Route code:

Board route code:

Destination: To any where in the Republic of South Africa. (This must be in accordance with the application made before the Gauteng Provincial Regulatory Entity.).

Origin: The operator is allowed to start the journey from 34-14TH STREET IN MALBORO NORTH(JHB METRO) Description:

Time Tables: Not applicable

Service conditions imposed by the Gauteng Provincial Regulatory Entity:

1. This operating license is subject to all relevant provisions of the National Land Transport Act 05 of 2009, the National Land Transport Regulations of 2009, the Regulations of Gauteng Public Transport Regulatory Entity of 2011, National Road Traffic Act 93 of 1996, Regulations in terms of the National Road Traffic Act, 1996 and all the by-laws relevant to the local authorities where the operator operates.

2. A valid certificate of fitness (COF) must be submitted to the Gauteng Provincial Regulatory Entity., on an annual basis, that is, one year from the date of issue.

3. The distinguishing mark issued with the operating licence must be displayed on the vehicle at all times in the manner prescribed.

4. The operator is allowed to operate a public transport service by means of a motor vehicle which is designed, or lawfully adapted, in compliance with the National Road Traffic Act, (Act No. 93 of 1996), to carry fewer than 7 seated persons, including the driver, where that vehicle:

(a) is available for hire by hailing, by telephone or otherwise;

(b) may stand for hire at a rank as defined above; and

(c) is equipped with a sealed meter calibrated to the specific vehicle in use, in good working order, for the purpose of determining the fare payable.

5. Metered taxis may leave their defined areas of operation if:

They carry the same passengers to and from their destinations or if

the taxi returns empty.

6. The vehicle must be marked in the prescribed manner.

7. The vehicle that was approved for the operations shall not be altered without the Gauteng Provincial Regulatory Entity's approval.

8. A metered taxi may be operated at a fare not determined by the meter if the fare for the particular journey is agreed before the journey begins.

9. The authority and conditions contained herein may be reviewed at any time.

NOTE: THESE CONDITIONS MUST BE DISPLAYED WITHIN THE VEHICLE AT ALL TIMES.

- GPBRCMETSAGLO(1205JB1205HF00226145)The conveyance: Metered taxi service.

National Route code:

Board route code:

Destination: To any where in the Republic of South Africa. (This must be in accordance with the application made before the Gauteng Provincial Regulatory Entity.).

Origin: The operator is allowed to start the journey from 34-14TH STREET IN MALBORO NORTH(JHB METRO) Description:

Time Tables: Not applicable

Service conditions imposed by the Gauteng Provincial Regulatory Entity:

1. This operating license is subject to all relevant provisions of the National Land Transport Act 05 of 2009, the National Land Transport Regulations of 2009, the Regulations of Gauteng Public Transport Regulatory Entity of 2011, National Road Traffic Act 93 of 1996, Regulations in terms of the National Road Traffic Act, 1996 and all the by-laws relevant to the local authorities where the operator operates.

2. A valid certificate of fitness (COF) must be submitted to the Gauteng Provincial Regulatory Entity., on an annual basis, that is, one year from the date of issue.

3. The distinguishing mark issued with the operating licence must be displayed on the vehicle at all times in the manner prescribed.

4. The operator is allowed to operate a public transport service by means of a motor vehicle which is designed, or lawfully adapted, in compliance with the National Road Traffic Act, (Act No. 93 of 1996), to carry fewer than 7 seated persons, including the driver, where that vehicle:

(a) is available for hire by hailing, by telephone or otherwise;

(b) may stand for hire at a rank as defined above; and

(c) is equipped with a sealed meter calibrated to the specific vehicle in use, in good working order, for the purpose of determining the fare payable.

5. Metered taxis may leave their defined areas of operation if:

They carry the same passengers to and from their destinations or if

the taxi returns empty.

6. The vehicle must be marked in the prescribed manner.

7. The vehicle that was approved for the operations shall not be altered without the Gauteng Provincial Regulatory Entity's approval.

8. A metered taxi may be operated at a fare not determined by the meter if the fare for the particular journey is agreed before the journey begins.

9. The authority and conditions contained herein may be reviewed at any time.

NOTE: THESE CONDITIONS MUST BE DISPLAYED WITHIN THE VEHICLE AT ALL TIMES.

1) AOGPGP0126639 2) SAGLO AUTO (PTY) LTD 3) 1708 MOLELEKI SECTION, KATLEHONG, 9 2015/080722/07 GERMISTON, 1431 5) 1 x 4 (Seating) 4) not available New OL Gazette Number: nmbjhb418 (07 Mar 2019) 6) 7.1.) Proposed List of Routes 7.1.1.) Metered taxi 7.1.1.1. Area of Operation - The conveyance: Metered taxi service. National Route code: Board route code: Destination: To any where in the Republic of South Africa. (This must be in accordance with the application made before the Gauteng Provincial Regulatory Entity.). Origin: The operator is allowed to start the journey from 34-14TH STREET IN MALBORO NORTH(JHB METRO) Description: Time Tables: Not applicable Service conditions imposed by the Gauteng Provincial Regulatory Entity: 1. This operating license is subject to all relevant provisions of the National Land Transport Act 05 of 2009, the National Land Transport Regulations of 2009, the Regulations of Gauteng Public Transport Regulatory Entity of 2011, National Road Traffic Act 93 of 1996, Regulations in terms of the National Road Traffic Act, 1996 and all the by-laws relevant to the local authorities where the operator operates. 2. A valid certificate of fitness (COF) must be submitted to the Gauteng Provincial Regulatory Entity., on an annual basis, that is, one year from the date of issue. 3. The distinguishing mark issued with the operating licence must be displayed on the vehicle at all times in the manner prescribed 4. The operator is allowed to operate a public transport service by means of a motor vehicle which is designed, or lawfully adapted, in compliance with the National Road Traffic Act, (Act No. 93 of 1996), to carry fewer than 7 seated persons, including the driver, where that vehicle: (a) is available for hire by hailing, by telephone or otherwise; (b) may stand for hire at a rank as defined above; and (c) is equipped with a sealed meter calibrated to the specific vehicle in use, in good working order, for the purpose of determining the fare payable. 5. Metered taxis may leave their defined areas of operation if: They carry the same passengers to and from their destinations or if the taxi returns empty. 6. The vehicle must be marked in the prescribed manner. 7. The vehicle that was approved for the operations shall not be altered without the Gauteng Provincial Regulatory Entity's approval. 8. A metered taxi may be operated at a fare not determined by the meter if the fare for the particular journey is agreed before the journey begins. 9. The authority and conditions contained herein may be reviewed at any time. NOTE: THESE CONDITIONS MUST BE DISPLAYED WITHIN THE VEHICLE AT ALL TIMES. - GPBRCMETSAGLO(1205JB1205HF00226145)The conveyance: Metered taxi service. National Route code: Board route code: Destination: To any where in the Republic of South Africa. (This must be in accordance with the application made before the Gauteng Provincial Regulatory Entity.). Origin: The operator is allowed to start the journey from 34-14TH STREET IN MALBORO NORTH(JHB METRO) Description: Time Tables: Not applicable Service conditions imposed by the Gauteng Provincial Regulatory Entity: 1. This operating license is subject to all relevant provisions of the National Land Transport Act 05 of 2009, the National Land Transport Regulations of 2009, the Regulations of Gauteng Public Transport Regulatory Entity of 2011, National Road Traffic Act 93 of 1996, Regulations in terms of the National Road Traffic Act, 1996 and all the by-laws relevant to the local authorities where the operator operates. 2. A valid certificate of fitness (COF) must be submitted to the Gauteng Provincial Regulatory Entity., on an annual basis, that is, one year from the date of issue. 3. The distinguishing mark issued with the operating licence must be displayed on the vehicle at all times in the manner prescribed. 4. The operator is allowed to operate a public transport service by means of a motor vehicle which is designed, or lawfully adapted, in compliance with the National Road Traffic Act, (Act No. 93 of 1996), to carry fewer than 7 seated persons, including the driver, where that vehicle: (a) is available for hire by hailing, by telephone or otherwise; (b) may stand for hire at a rank as defined above; and (c) is equipped with a sealed meter calibrated to the specific vehicle in use, in good working order, for the purpose of determining the fare payable. 5. Metered taxis may leave their defined areas of operation if: They carry the same passengers to and from their destinations or if 54

the taxi returns empty.

6. The vehicle must be marked in the prescribed manner.

7. The vehicle that was approved for the operations shall not be altered without the Gauteng Provincial Regulatory Entity's approval.

8. A metered taxi may be operated at a fare not determined by the meter if the fare for the particular journey is agreed before the journey begins.

9. The authority and conditions contained herein may be reviewed at any time.

NOTE: THESE CONDITIONS MUST BE DISPLAYED WITHIN THE VEHICLE AT ALL TIMES.

1) AOGPGP0126640 2	2) SAGLO AUTO (PTY) LTD	3) 1708 MOLELEK	I SECTION, KATLEHONG,
	2015/080722/07	GERMISTON, 1	431
 4) not available 6) 		5) 1 x 4 (Seating) Gazette Number:	nmbjhb418 (07 Mar 2019)

7.1.) Proposed List of Routes

7.1.1.) Metered taxi

7.1.1.1. Area of Operation - The conveyance: Metered taxi service.

National Route code:

Board route code:

Destination: To any where in the Republic of South Africa. (This must be in accordance with the application made before the Gauteng Provincial Regulatory Entity.).

Origin: The operator is allowed to start the journey from 34-14TH STREET IN MALBORO NORTH(JHB METRO) Description:

Time Tables: Not applicable

Service conditions imposed by the Gauteng Provincial Regulatory Entity:

1. This operating license is subject to all relevant provisions of the National Land Transport Act 05 of 2009, the National Land Transport Regulations of 2009, the Regulations of Gauteng Public Transport Regulatory Entity of 2011, National Road Traffic Act 93 of 1996, Regulations in terms of the National Road Traffic Act, 1996 and all the by-laws relevant to the local authorities where the operator operates.

2. A valid certificate of fitness (COF) must be submitted to the Gauteng Provincial Regulatory Entity., on an annual basis, that is, one year from the date of issue.

3. The distinguishing mark issued with the operating licence must be displayed on the vehicle at all times in the manner prescribed.

4. The operator is allowed to operate a public transport service by means of a motor vehicle which is designed, or lawfully adapted, in compliance with the National Road Traffic Act, (Act No. 93 of 1996), to carry fewer than 7 seated persons, including the driver, where that vehicle:

(a) is available for hire by hailing, by telephone or otherwise;

(b) may stand for hire at a rank as defined above; and

(c) is equipped with a sealed meter calibrated to the specific vehicle in use, in good working order, for the purpose of determining the fare payable.

5. Metered taxis may leave their defined areas of operation if:

They carry the same passengers to and from their destinations or if

the taxi returns empty.

6. The vehicle must be marked in the prescribed manner.

7. The vehicle that was approved for the operations shall not be altered without the Gauteng Provincial Regulatory Entity's approval.

8. A metered taxi may be operated at a fare not determined by the meter if the fare for the particular journey is agreed before the journey begins.

9. The authority and conditions contained herein may be reviewed at any time.

NOTE: THESE CONDITIONS MUST BE DISPLAYED WITHIN THE VEHICLE AT ALL TIMES.

- GPBRCMETSAGLO(1205JB1205HF00226145)The conveyance: Metered taxi service.

National Route code:

Board route code:

Destination: To any where in the Republic of South Africa. (This must be in accordance with the application made before the Gauteng Provincial Regulatory Entity.).

Origin: The operator is allowed to start the journey from 34-14TH STREET IN MALBORO NORTH(JHB METRO)

Description:

Time Tables: Not applicable

Service conditions imposed by the Gauteng Provincial Regulatory Entity:

1. This operating license is subject to all relevant provisions of the National Land Transport Act 05 of 2009, the National Land Transport Regulations of 2009, the Regulations of Gauteng Public Transport Regulatory Entity of 2011, National Road Traffic Act 93 of 1996, Regulations in terms of the National Road Traffic Act, 1996 and all the by-laws relevant to the local authorities where the operator operates.

2. A valid certificate of fitness (COF) must be submitted to the Gauteng Provincial Regulatory Entity., on an annual basis, that is, one year from the date of issue.

3. The distinguishing mark issued with the operating licence must be displayed on the vehicle at all times in the manner prescribed.

4. The operator is allowed to operate a public transport service by means of a motor vehicle which is designed, or lawfully adapted, in compliance with the National Road Traffic Act, (Act No. 93 of 1996), to carry fewer than 7 seated persons, including the driver, where that vehicle:

(a) is available for hire by hailing, by telephone or otherwise;

(b) may stand for hire at a rank as defined above; and

(c) is equipped with a sealed meter calibrated to the specific vehicle in use, in good working order, for the purpose of determining the fare payable.

5. Metered taxis may leave their defined areas of operation if:

They carry the same passengers to and from their destinations or if

the taxi returns empty.

6. The vehicle must be marked in the prescribed manner.

7. The vehicle that was approved for the operations shall not be altered without the Gauteng Provincial Regulatory Entity's approval.

8. A metered taxi may be operated at a fare not determined by the meter if the fare for the particular journey is agreed before the journey begins.

3) 1708 MOLELEKI SECTION, KATLEHONG,

nmbjhb418 (07 Mar 2019)

GERMISTON, 1431

5) 1 x 4 (Seating) Gazette Number:

9. The authority and conditions contained herein may be reviewed at any time.

NOTE: THESE CONDITIONS MUST BE DISPLAYED WITHIN THE VEHICLE AT ALL TIMES.

1) AOGPGP0126640 2) SAGLO AUTO (PTY) LTD 4 2015/080722/07

4) not available New OL

6)

7.1.) Proposed List of Routes

7.1.1.) Metered taxi

7.1.1.1. Area of Operation - The conveyance: Metered taxi service.

National Route code: Board route code:

Destination: To any where in the Republic of South Africa. (This must be in accordance with the application made before the Gauteng Provincial Regulatory Entity.).

Origin: The operator is allowed to start the journey from 34-14TH STREET IN MALBORO NORTH(JHB METRO) Description:

Time Tables: Not applicable

Service conditions imposed by the Gauteng Provincial Regulatory Entity:

1. This operating license is subject to all relevant provisions of the National Land Transport Act 05 of 2009, the National Land Transport Regulations of 2009, the Regulations of Gauteng Public Transport Regulatory Entity of 2011, National Road Traffic Act 93 of 1996, Regulations in terms of the National Road Traffic Act, 1996 and all the by-laws relevant to the local authorities where the operator operates.

2. A valid certificate of fitness (COF) must be submitted to the Gauteng Provincial Regulatory Entity., on an annual basis, that is, one year from the date of issue.

3. The distinguishing mark issued with the operating licence must be displayed on the vehicle at all times in the manner prescribed.

4. The operator is allowed to operate a public transport service by means of a motor vehicle which is designed, or lawfully adapted, in compliance with the National Road Traffic Act, (Act No. 93 of 1996), to carry fewer than 7 seated persons, including the driver, where that vehicle:

(a) is available for hire by hailing, by telephone or otherwise;

(b) may stand for hire at a rank as defined above; and

(c) is equipped with a sealed meter calibrated to the specific vehicle in use, in good working order, for the purpose of determining the fare payable.

5. Metered taxis may leave their defined areas of operation if:

They carry the same passengers to and from their destinations or if

the taxi returns empty.

6. The vehicle must be marked in the prescribed manner.

7. The vehicle that was approved for the operations shall not be altered without the Gauteng Provincial Regulatory Entity's approval.

8. A metered taxi may be operated at a fare not determined by the meter if the fare for the particular journey is agreed before the journey begins.

9. The authority and conditions contained herein may be reviewed at any time.

NOTE: THESE CONDITIONS MUST BE DISPLAYED WITHIN THE VEHICLE AT ALL TIMES.

- GPBRCMETSAGLO(1205JB1205HF00226145)The conveyance: Metered taxi service.

National Route code:

Board route code:

Destination: To any where in the Republic of South Africa. (This must be in accordance with the application made before the Gauteng Provincial Regulatory Entity.).

Origin: The operator is allowed to start the journey from 34-14TH STREET IN MALBORO NORTH(JHB METRO) Description:

Time Tables: Not applicable

Service conditions imposed by the Gauteng Provincial Regulatory Entity:

1. This operating license is subject to all relevant provisions of the National Land Transport Act 05 of 2009, the National Land Transport Regulations of 2009, the Regulations of Gauteng Public Transport Regulatory Entity of 2011, National Road Traffic Act 93 of 1996, Regulations in terms of the National Road Traffic Act, 1996 and all the by-laws relevant to the local authorities where the operator operates.

2. A valid certificate of fitness (COF) must be submitted to the Gauteng Provincial Regulatory Entity., on an annual basis, that is, one year from the date of issue.

3. The distinguishing mark issued with the operating licence must be displayed on the vehicle at all times in the manner prescribed.

4. The operator is allowed to operate a public transport service by means of a motor vehicle which is designed, or lawfully adapted, in compliance with the National Road Traffic Act, (Act No. 93 of 1996), to carry fewer than 7 seated persons, including the driver, where that vehicle:

(a) is available for hire by hailing, by telephone or otherwise;

(b) may stand for hire at a rank as defined above; and

(c) is equipped with a sealed meter calibrated to the specific vehicle in use, in good working order, for the purpose of determining the fare payable.

5. Metered taxis may leave their defined areas of operation if:

They carry the same passengers to and from their destinations or if

the taxi returns empty.

6. The vehicle must be marked in the prescribed manner.

7. The vehicle that was approved for the operations shall not be altered without the Gauteng Provincial Regulatory Entity's approval.

8. A metered taxi may be operated at a fare not determined by the meter if the fare for the particular journey is agreed before the journey begins.

3) 1708 MOLELEKI SECTION, KATLEHONG,

nmbjhb418 (07 Mar 2019)

GERMISTON, 1431

5) 1 x 4 (Seating)

Gazette Number:

9. The authority and conditions contained herein may be reviewed at any time.

NOTE: THESE CONDITIONS MUST BE DISPLAYED WITHIN THE VEHICLE AT ALL TIMES.

1) AOGPGP0126640 2) SAGLO AUTO (PTY) LTD 6 2015/080722/07

4) not available New OL

6)

7.1.) Proposed List of Routes

7.1.1.) Metered taxi

7.1.1.1. Area of Operation - The conveyance: Metered taxi service.

National Route code:

Board route code:

Destination: To any where in the Republic of South Africa. (This must be in accordance with the application made before the Gauteng Provincial Regulatory Entity.).

Origin: The operator is allowed to start the journey from 34-14TH STREET IN MALBORO NORTH(JHB METRO) Description:

Time Tables: Not applicable

Service conditions imposed by the Gauteng Provincial Regulatory Entity:

1. This operating license is subject to all relevant provisions of the National Land Transport Act 05 of 2009, the National Land Transport Regulations of 2009, the Regulations of Gauteng Public Transport Regulatory Entity of 2011, National Road Traffic Act 93 of 1996, Regulations in terms of the National Road Traffic Act, 1996 and all the by-laws relevant to the local authorities where the operator operates.

2. A valid certificate of fitness (COF) must be submitted to the Gauteng Provincial Regulatory Entity., on an annual basis, that is, one year from the date of issue.

3. The distinguishing mark issued with the operating licence must be displayed on the vehicle at all times in the manner prescribed.

4. The operator is allowed to operate a public transport service by means of a motor vehicle which is designed, or lawfully adapted, in compliance with the National Road Traffic Act, (Act No. 93 of 1996), to carry fewer than 7 seated persons, including the driver, where that vehicle:

(a) is available for hire by hailing, by telephone or otherwise;

(b) may stand for hire at a rank as defined above; and

(c) is equipped with a sealed meter calibrated to the specific vehicle in use, in good working order, for the purpose of determining the fare payable.

5. Metered taxis may leave their defined areas of operation if:

They carry the same passengers to and from their destinations or if

the taxi returns empty.

6. The vehicle must be marked in the prescribed manner.

7. The vehicle that was approved for the operations shall not be altered without the Gauteng Provincial Regulatory Entity's approval.

8. A metered taxi may be operated at a fare not determined by the meter if the fare for the particular journey is agreed before the journey begins.

9. The authority and conditions contained herein may be reviewed at any time.

NOTE: THESE CONDITIONS MUST BE DISPLAYED WITHIN THE VEHICLE AT ALL TIMES.

- GPBRCMETSAGLO(1205JB1205HF00226145)The conveyance: Metered taxi service.

National Route code:

Board route code:

Destination: To any where in the Republic of South Africa. (This must be in accordance with the application made before the Gauteng Provincial Regulatory Entity.).

Origin: The operator is allowed to start the journey from 34-14TH STREET IN MALBORO NORTH(JHB METRO) Description:

Time Tables: Not applicable

Service conditions imposed by the Gauteng Provincial Regulatory Entity:

1. This operating license is subject to all relevant provisions of the National Land Transport Act 05 of 2009, the National Land Transport Regulations of 2009, the Regulations of Gauteng Public Transport Regulatory Entity of 2011, National Road Traffic Act 93 of 1996, Regulations in terms of the National Road Traffic Act, 1996 and all the by-laws relevant to the local authorities where the operator operates.

2. A valid certificate of fitness (COF) must be submitted to the Gauteng Provincial Regulatory Entity., on an annual basis, that is, one year from the date of issue.

3. The distinguishing mark issued with the operating licence must be displayed on the vehicle at all times in the manner prescribed.

4. The operator is allowed to operate a public transport service by means of a motor vehicle which is designed, or lawfully adapted, in compliance with the National Road Traffic Act, (Act No. 93 of 1996), to carry fewer than 7 seated persons, including the driver, where that vehicle:

(a) is available for hire by hailing, by telephone or otherwise;

(b) may stand for hire at a rank as defined above; and

(c) is equipped with a sealed meter calibrated to the specific vehicle in use, in good working order, for the purpose of determining the fare payable.

5. Metered taxis may leave their defined areas of operation if:

They carry the same passengers to and from their destinations or if

the taxi returns empty.

6. The vehicle must be marked in the prescribed manner.

7. The vehicle that was approved for the operations shall not be altered without the Gauteng Provincial Regulatory Entity's approval.

8. A metered taxi may be operated at a fare not determined by the meter if the fare for the particular journey is agreed before the journey begins.

9. The authority and conditions contained herein may be reviewed at any time.

NOTE: THESE CONDITIONS MUST BE DISPLAYED WITHIN THE VEHICLE AT ALL TIMES.

1) AOGPGP0126640 2) SAGLO AUTO (PTY) LTD	3) 1708 MOLELEKI SECTION, KATLEHONG,
8 2015/080722/07	GERMISTON, 1431
4) not available New OL6)	5) 1 x 4 (Seating) Gazette Number: nmbjhb418 (07 Mar 2019)

7.1.) Proposed List of Routes

7.1.1.) Metered taxi

7.1.1.1. Area of Operation - The conveyance: Metered taxi service.

National Route code: Board route code:

Destination: To any where in the Republic of South Africa. (This must be in accordance with the application made before the Gauteng Provincial Regulatory Entity.).

Origin: The operator is allowed to start the journey from 34-14TH STREET IN MALBORO NORTH(JHB METRO) Description:

Time Tables: Not applicable

Service conditions imposed by the Gauteng Provincial Regulatory Entity:

1. This operating license is subject to all relevant provisions of the National Land Transport Act 05 of 2009, the National Land Transport Regulations of 2009, the Regulations of Gauteng Public Transport Regulatory Entity of 2011, National Road Traffic Act 93 of 1996, Regulations in terms of the National Road Traffic Act, 1996 and all the by-laws relevant to the local authorities where the operator operates.

2. A valid certificate of fitness (COF) must be submitted to the Gauteng Provincial Regulatory Entity., on an annual basis, that is, one year from the date of issue.

3. The distinguishing mark issued with the operating licence must be displayed on the vehicle at all times in the manner prescribed.

⁴. The operator is allowed to operate a public transport service by means of a motor vehicle which is designed, or lawfully adapted, in compliance with the National Road Traffic Act, (Act No. 93 of 1996), to carry fewer than 7 seated persons, including the driver, where that vehicle:

(a) is available for hire by hailing, by telephone or otherwise;

(b) may stand for hire at a rank as defined above; and

(c) is equipped with a sealed meter calibrated to the specific vehicle in use, in good working order, for the purpose of determining the fare payable.

5. Metered taxis may leave their defined areas of operation if:

They carry the same passengers to and from their destinations or if

- the taxi returns empty.
- 6. The vehicle must be marked in the prescribed manner.

7. The vehicle that was approved for the operations shall not be altered without the Gauteng Provincial Regulatory Entity's approval.

8. A metered taxi may be operated at a fare not determined by the meter if the fare for the particular journey is agreed before the journey begins.

9. The authority and conditions contained herein may be reviewed at any time.

NOTE: THESE CONDITIONS MUST BE DISPLAYED WITHIN THE VEHICLE AT ALL TIMES.

- GPBRCMETSAGLO(1205JB1205HF00226145)The conveyance: Metered taxi service.

National Route code:

Board route code:

Destination: To any where in the Republic of South Africa. (This must be in accordance with the application made before the Gauteng Provincial Regulatory Entity.).

Origin: The operator is allowed to start the journey from 34-14TH STREET IN MALBORO NORTH(JHB METRO)

Description:

Time Tables: Not applicable

Service conditions imposed by the Gauteng Provincial Regulatory Entity:

1. This operating license is subject to all relevant provisions of the National Land Transport Act 05 of 2009, the National Land Transport Regulations of 2009, the Regulations of Gauteng Public Transport Regulatory Entity of 2011, National Road Traffic Act 93 of 1996, Regulations in terms of the National Road Traffic Act, 1996 and all the by-laws relevant to the local authorities where the operator operates.

2. A valid certificate of fitness (COF) must be submitted to the Gauteng Provincial Regulatory Entity., on an annual basis, that is, one year from the date of issue.

3. The distinguishing mark issued with the operating licence must be displayed on the vehicle at all times in the manner prescribed.

4. The operator is allowed to operate a public transport service by means of a motor vehicle which is designed, or lawfully adapted, in compliance with the National Road Traffic Act, (Act No. 93 of 1996), to carry fewer than 7 seated persons, including the driver, where that vehicle:

(a) is available for hire by hailing, by telephone or otherwise;

(b) may stand for hire at a rank as defined above; and

(c) is equipped with a sealed meter calibrated to the specific vehicle in use, in good working order, for the purpose of determining the fare payable.

5. Metered taxis may leave their defined areas of operation if:

They carry the same passengers to and from their destinations or if

the taxi returns empty.

6. The vehicle must be marked in the prescribed manner.

7. The vehicle that was approved for the operations shall not be altered without the Gauteng Provincial Regulatory Entity's approval.

8. A metered taxi may be operated at a fare not determined by the meter if the fare for the particular journey is agreed before the journey begins.

9. The authority and conditions contained herein may be reviewed at any time.

NOTE: THESE CONDITIONS MUST BE DISPLAYED WITHIN THE VEHICLE AT ALL TIMES.

1) AOGPGP0126641 2) THULANI MASELA 8304305780080	3) 17015 ABLACE STREET, PHASE 4 BRAMFISHER,
0	ROODEPOORT, 1724
4) not available New OL	5) 1 x 4 (Seating)
6)	Gazette Number: nmbjhb418 (07 Mar 2019)

7.1.) Proposed List of Routes

7.1.1.) Metered taxi

7.1.1.1. Area of Operation - The conveyance: Metered taxi service.

National Route code:

Board route code:

Destination: To any where in the Republic of South Africa. (This must be in accordance with the application made before the Gauteng Provincial Regulatory Entity.).

Origin: The operator is allowed to start the journey from CORNER THIRD & SEVENTH AVENUE (PARKTOWN NORTH) IN JHB METRO

Description:

Time Tables: Not applicable

Service conditions imposed by the Gauteng Provincial Regulatory Entity:

1. This operating license is subject to all relevant provisions of the National Land Transport Act 05 of 2009, the National Land Transport Regulations of 2009, the Regulations of Gauteng Public Transport Regulatory Entity of 2011, National Road Traffic Act 93 of 1996, Regulations in terms of the National Road Traffic Act, 1996 and all the by-laws relevant to the local authorities where the operator operates.

2. A valid certificate of fitness (COF) must be submitted to the Gauteng Provincial Regulatory Entity., on an annual basis,

that is, one year from the date of issue.

3. The distinguishing mark issued with the operating licence must be displayed on the vehicle at all times in the manner prescribed.

4. The operator is allowed to operate a public transport service by means of a motor vehicle which is designed, or lawfully adapted, in compliance with the National Road Traffic Act, (Act No. 93 of 1996), to carry fewer than 7 seated persons, including the driver, where that vehicle:

(a) is available for hire by hailing, by telephone or otherwise;

(b) may stand for hire at a rank as defined above; and

(c) is equipped with a sealed meter calibrated to the specific vehicle in use, in good working order, for the purpose of determining the fare payable.

5. Metered taxis may leave their defined areas of operation if:

They carry the same passengers to and from their destinations or if

the taxi returns empty.

6. The vehicle must be marked in the prescribed manner.

7. The vehicle that was approved for the operations shall not be altered without the Gauteng Provincial Regulatory Entity's approval.

8. A metered taxi may be operated at a fare not determined by the meter if the fare for the particular journey is agreed before the journey begins.

9. The authority and conditions contained herein may be reviewed at any time.

NOTE: THESÉ CONDITIONS MUST BE DISPLAYED WITHIN THE VEHICLE AT ALL TIMES.

- GPBRCMETTSA(1205H91205H900208674)The conveyance: Metered taxi service.

National Route code:

Board route code:

Destination: To any where in the Republic of South Africa. (This must be in accordance with the application made before the Gauteng Provincial Regulatory Entity.).

Origin: The operator is allowed to start the journey from CORNER THIRD & SEVENTH AVENUE (PARKTOWN NORTH) IN JHB METRO

Description:

Time Tables: Not applicable

Service conditions imposed by the Gauteng Provincial Regulatory Entity:

1. This operating license is subject to all relevant provisions of the National Land Transport Act 05 of 2009, the National Land Transport Regulations of 2009, the Regulations of Gauteng Public Transport Regulatory Entity of 2011, National Road Traffic Act 93 of 1996, Regulations in terms of the National Road Traffic Act, 1996 and all the by-laws relevant to the local authorities where the operator operates.

2. A valid certificate of fitness (COF) must be submitted to the Gauteng Provincial Regulatory Entity., on an annual basis, that is, one year from the date of issue.

3. The distinguishing mark issued with the operating licence must be displayed on the vehicle at all times in the manner prescribed.

4. The operator is allowed to operate a public transport service by means of a motor vehicle which is designed, or lawfully adapted, in compliance with the National Road Traffic Act, (Act No. 93 of 1996), to carry fewer than 7 seated persons, including the driver, where that vehicle:

(a) is available for hire by hailing, by telephone or otherwise;

(b) may stand for hire at a rank as defined above; and

(c) is equipped with a sealed meter calibrated to the specific vehicle in use, in good working order, for the purpose of determining the fare payable.

5. Metered taxis may leave their defined areas of operation if:

They carry the same passengers to and from their destinations or if

the taxi returns empty.

6. The vehicle must be marked in the prescribed manner.

7. The vehicle that was approved for the operations shall not be altered without the Gauteng Provincial Regulatory Entity's approval.

8. A metered taxi may be operated at a fare not determined by the meter if the fare for the particular journey is agreed before the journey begins.

9. The authority and conditions contained herein may be reviewed at any time.

NOTE: THESE CONDITIONS MUST BE DISPLAYED WITHIN THE VEHICLE AT ALL TIMES.

1) AOGPGP0126641	2) AVHURENGWI PRINCE	3) 8463 NKAWNA STREET, PRTEA GLEN EXT 11,
5	NETSHIVHAZWAULU 6405056853083	SOWETO, 1819
not available	New OL	5) 1 x 4 (Seating)
6)		Gazette Number: nmbjhb418 (07 Mar 2019)

6)

7.1.) Proposed List of Routes

7.1.1.) Metered taxi

7.1.1.1. Area of Operation - The conveyance: Metered taxi service. National Route code:

Board route code:

Destination: To any where in the Republic of South Africa. (This must be in accordance with the application made before the Gauteng Provincial Regulatory Entity.).

Origin: The operator is allowed to start the journey from CORNER THIRD & SEVENTH AVENUE (PARKTOWN NORTH) IN JHB METRO

Description:

Time Tables: Not applicable

Service conditions imposed by the Gauteng Provincial Regulatory Entity:

1. This operating license is subject to all relevant provisions of the National Land Transport Act 05 of 2009, the National Land Transport Regulations of 2009, the Regulations of Gauteng Public Transport Regulatory Entity of 2011, National Road Traffic Act 93 of 1996, Regulations in terms of the National Road Traffic Act, 1996 and all the by-laws relevant to the local authorities where the operator operates.

2. A valid certificate of fitness (COF) must be submitted to the Gauteng Provincial Regulatory Entity., on an annual basis, that is, one year from the date of issue.

3. The distinguishing mark issued with the operating licence must be displayed on the vehicle at all times in the manner prescribed.

4. The operator is allowed to operate a public transport service by means of a motor vehicle which is designed, or lawfully adapted, in compliance with the National Road Traffic Act, (Act No. 93 of 1996), to carry fewer than 7 seated persons, including the driver, where that vehicle:

(a) is available for hire by hailing, by telephone or otherwise;

(b) may stand for hire at a rank as defined above; and

(c) is equipped with a sealed meter calibrated to the specific vehicle in use, in good working order, for the purpose of determining the fare payable.

5. Metered taxis may leave their defined areas of operation if:

They carry the same passengers to and from their destinations or if

the taxi returns empty.

6. The vehicle must be marked in the prescribed manner.

7. The vehicle that was approved for the operations shall not be altered without the Gauteng Provincial Regulatory Entity's approval.

8. A metered taxi may be operated at a fare not determined by the meter if the fare for the particular journey is agreed before the journey begins.

9. The authority and conditions contained herein may be reviewed at any time.

NOTE: THESE CONDITIONS MUST BE DISPLAYED WITHIN THE VEHICLE AT ALL TIMES.

- GPBRCMETTSA(1205H91205H900208674)The conveyance: Metered taxi service.

National Route code:

Board route code:

Destination: To any where in the Republic of South Africa. (This must be in accordance with the application made before the Gauteng Provincial Regulatory Entity.).

Origin: The operator is allowed to start the journey from CORNER THIRD & SEVENTH AVENUE (PARKTOWN NORTH) IN JHB METRO

Description:

Time Tables: Not applicable

Service conditions imposed by the Gauteng Provincial Regulatory Entity:

1. This operating license is subject to all relevant provisions of the National Land Transport Act 05 of 2009, the National Land Transport Regulations of 2009, the Regulations of Gauteng Public Transport Regulatory Entity of 2011, National Road Traffic Act 93 of 1996, Regulations in terms of the National Road Traffic Act, 1996 and all the by-laws relevant to the local authorities where the operator operates.

2. A valid certificate of fitness (COF) must be submitted to the Gauteng Provincial Regulatory Entity., on an annual basis, that is, one year from the date of issue.

3. The distinguishing mark issued with the operating licence must be displayed on the vehicle at all times in the manner prescribed.

4. The operator is allowed to operate a public transport service by means of a motor vehicle which is designed, or lawfully adapted, in compliance with the National Road Traffic Act, (Act No. 93 of 1996), to carry fewer than 7 seated persons, including the driver, where that vehicle:

(a) is available for hire by hailing, by telephone or otherwise;

(b) may stand for hire at a rank as defined above; and

(c) is equipped with a sealed meter calibrated to the specific vehicle in use, in good working order, for the purpose of determining the fare payable.

5. Metered taxis may leave their defined areas of operation if:

They carry the same passengers to and from their destinations or if

the taxi returns empty.

6. The vehicle must be marked in the prescribed manner.

7. The vehicle that was approved for the operations shall not be altered without the Gauteng Provincial Regulatory Entity's approval.

8. A metered taxi may be operated at a fare not determined by the meter if the fare for the particular journey is agreed before the journey begins.

9. The authority and conditions contained herein may be reviewed at any time.

NOTE: THESE CONDITIONS MUST BE DISPLAYED WITHIN THE VEHICLE AT ALL TIMES.

1) AOGPGP0126642 2) PASANI RONNIE RIKHOTS 3 7401015609087	O 3) 1 KATHERINE BRERETON STREET, DANVILLE, JOHANNESBURG, 0182
4) not available New OL	5) 1 x 4 (Seating)
6)	Gazette Number: nmbjhb418 (07 Mar 2019)
7.1.) Proposed List of Routes7.1.1.) Metered taxi	
7.1.1.1. Area of Operation - The conveyance: Metere	d taxi service
National Route code: Board route code:	South Africa. (This must be in accordance with the application made before
the Gauteng Provincial Regulatory Entity.).	
Origin: The operator is allowed to start the jou IN JHB METRO Description:	urney from CORNER THIRD & SEVENTH AVENUE (PARKTOWN NORTH)
Time Tables: Not applicable	
Service conditions imposed by the Gauteng F	Provincial Regulatory Entity: vant provisions of the National Land Transport Act 05 of 2009, the National
Land Transport Regulations of 2009, the Reg	pulations of Gauteng Public Transport Regulatory Entity of 2011, National erms of the National Road Traffic Act, 1996 and all the by-laws relevant to
	e submitted to the Gauteng Provincial Regulatory Entity., on an annual basis,
	perating licence must be displayed on the vehicle at all times in the manner
4. The operator is allowed to operate a public	c transport service by means of a motor vehicle which is designed, or lawfully ad Traffic Act, (Act No. 93 of 1996), to carry fewer than 7 seated persons,
(a) is available for hire by hailing, by telephor	
(b) may stand for hire at a rank as defined ab	
determining the fare payable.	d to the specific vehicle in use, in good working order, for the purpose of
Metered taxis may leave their defined area They carry the same passengers to and from	
the taxi returns empty.	
	bed manner. rations shall not be altered without the Gauteng Provincial Regulatory
Entity's approval. 8. A metered taxi may be operated at a fare r before the journey begins.	not determined by the meter if the fare for the particular journey is agreed
9. The authority and conditions contained her	rein may be reviewed at any time. SPLAYED WITHIN THE VEHICLE AT ALL TIMES.
- GPBRCMETTSA(1205H91205H900208674 National Route code:	 he conveyance: Metered taxi service.
Board route code: Destination: To any where in the Republic of the Gauteng Provincial Regulatory Entity.).	South Africa. (This must be in accordance with the application made before
	urney from CORNER THIRD & SEVENTH AVENUE (PARKTOWN NORTH)
Description:	
Time Tables: Not applicable	
Service conditions imposed by the Gauteng F 1. This operating license is subject to all relevant	Provincial Regulatory Entity: vant provisions of the National Land Transport Act 05 of 2009, the National
Land Transport Regulations of 2009, the Reg Road Traffic Act 93 of 1996, Regulations in te	pulations of Gauteng Public Transport Regulatory Entity of 2011, National erms of the National Road Traffic Act, 1996 and all the by-laws relevant to
	ates. e submitted to the Gauteng Provincial Regulatory Entity., on an annual basis,
	perating licence must be displayed on the vehicle at all times in the manner
	c transport service by means of a motor vehicle which is designed, or lawfully ad Traffic Act, (Act No. 93 of 1996), to carry fewer than 7 seated persons,
including the driver, where that vehicle: (a) is available for hire by hailing, by telephor	
(b) may stand for hire at a rank as defined ab	

(c) is equipped with a sealed meter calibrated to the specific vehicle in use, in good working order, for the purpose of

determining the fare payable.

5. Metered taxis may leave their defined areas of operation if: They carry the same passengers to and from their destinations or if the taxi returns empty. 6. The vehicle must be marked in the prescribed manner. 7. The vehicle that was approved for the operations shall not be altered without the Gauteng Provincial Regulatory Entity's approval. 8. A metered taxi may be operated at a fare not determined by the meter if the fare for the particular journey is agreed before the journey begins. 9. The authority and conditions contained herein may be reviewed at any time. NOTE: THESE CONDITIONS MUST BE DISPLAYED WITHIN THE VEHICLE AT ALL TIMES. 1) AOGPGP0126642 2) VILA-MORA TOURS AND TRANSFERS) 23 ALBERTINA SISULU STREET, FLORIDA, JOHANNESBURG, 1715 6 2008/160134/23 4) LGPGP01103616 Replacement of Vehicle 5) 1 x 54 (Seating) Gazette Number: nmbjhb418 (07 Mar 2019) 6) 7.1.) Proposed List of Routes 7.1.1.) Charter service 7.1.1.1. Johannesburg Other (Johannesburg South) (Origin), Johannesburg Other (Johannesburg South) (Destination) -GPBRCCHARTER(12059J12059J00204008)The conveyance : Charter type service. National Route code: Board route code: Destination: To points with a common destination within the boundaries of the Republic of South Africa and back to points within the province of Gauteng Origin: From points situated within the Province of Gauteng. Description: Trips must be between points situated within the Province of Gauteng to points with a common destination within the boundaries of the Republic of South Africa and transporting the same group back to the starting points within the Province of Gauteng. Time Tables: Pre-arranged trips. 1) AOGPGP0126642 2) VILA-MORA TOURS AND TRANSFERS) 23 ALBERTINA SISULU STREET, FLORIDA, 2008/160134/23 JOHANNESBURG, 1715 7 4) not available New OL 5) 1 x 54 (Seating) Gazette Number: nmbjhb418 (07 Mar 2019) 6) 7.1.) Proposed List of Routes 7.1.1.) Charter service 7.1.1.1. Johannesburg Other (Johannesburg South) (Origin), Johannesburg Other (Johannesburg South) (Destination) -GPBRCCHARTER(12059J12059J00204008)The conveyance : Charter type service. National Route code: Board route code: Destination: To points with a common destination within the boundaries of the Republic of South Africa and back to points within the province of Gauteng. Origin: From points situated within the Province of Gauteng. Description: Trips must be between points situated within the Province of Gauteng to points with a common destination within the boundaries of the Republic of South Africa and transporting the same group back to the starting points within the Province of Gauteng. Time Tables: Pre-arranged trips. AOGPGP0126643 2) VILA-MORA TOURS AND TRANSFERS() 23 ALBERTINA SISULU STREET, FLORIDA, 2008/160134/23 JOHANNESBURG, 1715 4) not available New OL 5) 1 x 54 (Seating) Gazette Number: nmbjhb418 (07 Mar 2019) 6) 7.1.) Proposed List of Routes 7.1.1.) Charter service 7.1.1.1. Johannesburg Other (Johannesburg South) (Origin), Johannesburg Other (Johannesburg South) (Destination) -GPBRCCHARTER(12059J12059J00204008)The conveyance : Charter type service. 63

National Route code: Board route code: Destination: To points with a common destination within the boundaries of the Republic of South Africa and back to points within the province of Gauteng. Origin: From points situated within the Province of Gauteng. Description: Trips must be between points situated within the Province of Gauteng to points with a common destination within the boundaries of the Republic of South Africa and transporting the same group back to the starting points within the Province of Gauteng. Time Tables: Pre-arranged trips. 1) AOGPGP0126643 2) VILA-MORA TOURS AND TRANSFERS) 23 ALBERTINA SISULU STREET, FLORIDA, 2008/160134/23 1 JOHANNESBURG, 1715 New OL 4) not available 5) 1 x 54 (Seating) Gazette Number: nmbjhb418 (07 Mar 2019) 6) 7.1.) Proposed List of Routes 7.1.1.) Charter service 7.1.1.1. Johannesburg Other (Johannesburg South) (Origin), Johannesburg Other (Johannesburg South) (Destination) -GPBRCCHARTER(12059J12059J00204008)The conveyance : Charter type service. National Route code: Board route code: Destination: To points with a common destination within the boundaries of the Republic of South Africa and back to points within the province of Gauteng. Origin: From points situated within the Province of Gauteng. Description: Trips must be between points situated within the Province of Gauteng to points with a common destination within the boundaries of the Republic of South Africa and transporting the same group back to the starting points within the Province of Gauteng. Time Tables: Pre-arranged trips. 1) AOGPGP0126644 2) MBEKEZELI HONOUR NDLOVU 3) STREET BERIA, 131 RIDGT PLAZA S.A, PRIMROSE, 8 8411035971085 2090 4) not available New OL 5) 1 x 4 (Seating) Gazette Number: nmbjhb418 (07 Mar 2019) 6) 7.1.) Proposed List of Routes 7.1.1.) Metered taxi 7.1.1.1. Area of Operation - The conveyance: Metered taxi service. National Route code: Board route code: Destination: To any where in the Republic of South Africa. (This must be in accordance with the application made before the Gauteng Provincial Regulatory Entity.). Origin: The operator is allowed to start the journey from CORNER THIRD & SEVENTH AVENUE (PARKTOWN NORTH) IN JHB METRO Description: Time Tables: Not applicable Service conditions imposed by the Gauteng Provincial Regulatory Entity: 1. This operating license is subject to all relevant provisions of the National Land Transport Act 05 of 2009, the National Land Transport Regulations of 2009, the Regulations of Gauteng Public Transport Regulatory Entity of 2011, National Road Traffic Act 93 of 1996, Regulations in terms of the National Road Traffic Act, 1996 and all the by-laws relevant to the local authorities where the operator operates. 2. A valid certificate of fitness (COF) must be submitted to the Gauteng Provincial Regulatory Entity., on an annual basis, that is, one year from the date of issue. 3. The distinguishing mark issued with the operating licence must be displayed on the vehicle at all times in the manner prescribed. 4. The operator is allowed to operate a public transport service by means of a motor vehicle which is designed, or lawfully adapted, in compliance with the National Road Traffic Act, (Act No. 93 of 1996), to carry fewer than 7 seated persons, including the driver, where that vehicle: (a) is available for hire by hailing, by telephone or otherwise; (b) may stand for hire at a rank as defined above; and (c) is equipped with a sealed meter calibrated to the specific vehicle in use, in good working order, for the purpose of determining the fare payable. 5. Metered taxis may leave their defined areas of operation if: They carry the same passengers to and from their destinations or if the taxi returns empty. 64

6. The vehicle must be marked in the prescribed manner.

7. The vehicle that was approved for the operations shall not be altered without the Gauteng Provincial Regulatory Entity's approval.

8. A metered taxi may be operated at a fare not determined by the meter if the fare for the particular journey is agreed before the journey begins.

9. The authority and conditions contained herein may be reviewed at any time.

NOTE: THESÉ CONDITIONS MUST BE DISPLAYED WITHIN THE VEHICLE AT ALL TIMES.

- GPBRCMETTSA(1205H91205H900208674)The conveyance: Metered taxi service.

National Route code:

Board route code:

Destination: To any where in the Republic of South Africa. (This must be in accordance with the application made before the Gauteng Provincial Regulatory Entity.).

Origin: The operator is allowed to start the journey from CORNER THIRD & SEVENTH AVENUE (PARKTOWN NORTH) IN JHB METRO

Description:

Time Tables: Not applicable

Service conditions imposed by the Gauteng Provincial Regulatory Entity:

1. This operating license is subject to all relevant provisions of the National Land Transport Act 05 of 2009, the National Land Transport Regulations of 2009, the Regulations of Gauteng Public Transport Regulatory Entity of 2011, National Road Traffic Act 93 of 1996, Regulations in terms of the National Road Traffic Act, 1996 and all the by-laws relevant to the local authorities where the operator operates.

2. A valid certificate of fitness (COF) must be submitted to the Gauteng Provincial Regulatory Entity., on an annual basis, that is, one year from the date of issue.

3. The distinguishing mark issued with the operating licence must be displayed on the vehicle at all times in the manner prescribed.

4. The operator is allowed to operate a public transport service by means of a motor vehicle which is designed, or lawfully adapted, in compliance with the National Road Traffic Act, (Act No. 93 of 1996), to carry fewer than 7 seated persons, including the driver, where that vehicle:

(a) is available for hire by hailing, by telephone or otherwise;

(b) may stand for hire at a rank as defined above; and

(c) is equipped with a sealed meter calibrated to the specific vehicle in use, in good working order, for the purpose of determining the fare payable.

5. Metered taxis may leave their defined areas of operation if:

They carry the same passengers to and from their destinations or if

the taxi returns empty.

6. The vehicle must be marked in the prescribed manner.

7. The vehicle that was approved for the operations shall not be altered without the Gauteng Provincial Regulatory Entity's approval.

8. A metered taxi may be operated at a fare not determined by the meter if the fare for the particular journey is agreed before the journey begins.

9. The authority and conditions contained herein may be reviewed at any time.

NOTE: THESE CONDITIONS MUST BE DISPLAYED WITHIN THE VEHICLE AT ALL TIMES.

1) AOGPGP0126645 2) LEFA MONOSI MOKWE	NA 3) 41 DERBY ROAD, BERTRAMS, JHB, 2094
0 9006215843085	
4) not available New OL	5) 1 x 4 (Seating)
6)	Gazette Number: nmbjhb418 (07 Mar 2019)

7.1.) Proposed List of Routes

7.1.1.) Metered taxi

7.1.1.1. Area of Operation - The conveyance: Metered taxi service.

National Route code:

Board route code:

Destination: To any where in the Republic of South Africa. (This must be in accordance with the application made before the Gauteng Provincial Regulatory Entity.).

Origin: The operator is allowed to start the journey from CORNER THIRD & SEVENTH AVENUE (PARKTOWN NORTH) IN JHB METRO

Description:

Time Tables: Not applicable

Service conditions imposed by the Gauteng Provincial Regulatory Entity:

1. This operating license is subject to all relevant provisions of the National Land Transport Act 05 of 2009, the National Land Transport Regulations of 2009, the Regulations of Gauteng Public Transport Regulatory Entity of 2011, National Road Traffic Act 93 of 1996, Regulations in terms of the National Road Traffic Act, 1996 and all the by-laws relevant to the local authorities where the operator operates.

2. A valid certificate of fitness (COF) must be submitted to the Gauteng Provincial Regulatory Entity., on an annual basis,

that is, one year from the date of issue.

3. The distinguishing mark issued with the operating licence must be displayed on the vehicle at all times in the manner prescribed.

4. The operator is allowed to operate a public transport service by means of a motor vehicle which is designed, or lawfully adapted, in compliance with the National Road Traffic Act, (Act No. 93 of 1996), to carry fewer than 7 seated persons, including the driver, where that vehicle:

(a) is available for hire by hailing, by telephone or otherwise;

(b) may stand for hire at a rank as defined above; and

(c) is equipped with a sealed meter calibrated to the specific vehicle in use, in good working order, for the purpose of determining the fare payable.

5. Metered taxis may leave their defined areas of operation if:

They carry the same passengers to and from their destinations or if

the taxi returns empty.

6. The vehicle must be marked in the prescribed manner.

7. The vehicle that was approved for the operations shall not be altered without the Gauteng Provincial Regulatory Entity's approval.

8. A metered taxi may be operated at a fare not determined by the meter if the fare for the particular journey is agreed before the journey begins.

9. The authority and conditions contained herein may be reviewed at any time.

NOTE: THESÉ CONDITIONS MUST BE DISPLAYED WITHIN THE VEHICLE AT ALL TIMES.

- GPBRCMETTSA(1205H91205H900208674)The conveyance: Metered taxi service.

National Route code:

Board route code:

Destination: To any where in the Republic of South Africa. (This must be in accordance with the application made before the Gauteng Provincial Regulatory Entity.).

Origin: The operator is allowed to start the journey from CORNER THIRD & SEVENTH AVENUE (PARKTOWN NORTH) IN JHB METRO

Description:

Time Tables: Not applicable

Service conditions imposed by the Gauteng Provincial Regulatory Entity:

1. This operating license is subject to all relevant provisions of the National Land Transport Act 05 of 2009, the National Land Transport Regulations of 2009, the Regulations of Gauteng Public Transport Regulatory Entity of 2011, National Road Traffic Act 93 of 1996, Regulations in terms of the National Road Traffic Act, 1996 and all the by-laws relevant to the local authorities where the operator operates.

2. A valid certificate of fitness (COF) must be submitted to the Gauteng Provincial Regulatory Entity., on an annual basis, that is, one year from the date of issue.

3. The distinguishing mark issued with the operating licence must be displayed on the vehicle at all times in the manner prescribed.

4. The operator is allowed to operate a public transport service by means of a motor vehicle which is designed, or lawfully adapted, in compliance with the National Road Traffic Act, (Act No. 93 of 1996), to carry fewer than 7 seated persons, including the driver, where that vehicle:

(a) is available for hire by hailing, by telephone or otherwise;

(b) may stand for hire at a rank as defined above; and

(c) is equipped with a sealed meter calibrated to the specific vehicle in use, in good working order, for the purpose of determining the fare payable.

5. Metered taxis may leave their defined areas of operation if:

They carry the same passengers to and from their destinations or if

the taxi returns empty.

6. The vehicle must be marked in the prescribed manner.

7. The vehicle that was approved for the operations shall not be altered without the Gauteng Provincial Regulatory Entity's approval.

8. A metered taxi may be operated at a fare not determined by the meter if the fare for the particular journey is agreed before the journey begins.

9. The authority and conditions contained herein may be reviewed at any time.

NOTE: THESE CONDITIONS MUST BE DISPLAYED WITHIN THE VEHICLE AT ALL TIMES.

1) AOGPGP0126647 2)	MACDONALD CABANGA NDLOVU	3) 8 TENNESSEE, COSMO CITY, JHB, 2188
7	7408085925087	

 4) not available
 New OL
 5) 1 x 4 (Seating)

 6)
 Gazette Number:
 nmbjhb418 (07 Mar 2019)

7.1.) Proposed List of Routes

7.1.1.) Metered taxi

7.1.1.1. Area of Operation - The conveyance: Metered taxi service. National Route code: Board route code:

Destination: To any where in the Republic of South Africa. (This must be in accordance with the application made before the Gauteng Provincial Regulatory Entity.).

Origin: The operator is allowed to start the journey from CORNER THIRD & SEVENTH AVENUE (PARKTOWN NORTH) IN JHB METRO

Description:

Time Tables: Not applicable

Service conditions imposed by the Gauteng Provincial Regulatory Entity:

1. This operating license is subject to all relevant provisions of the National Land Transport Act 05 of 2009, the National Land Transport Regulations of 2009, the Regulations of Gauteng Public Transport Regulatory Entity of 2011, National Road Traffic Act 93 of 1996, Regulations in terms of the National Road Traffic Act, 1996 and all the by-laws relevant to the local authorities where the operator operates.

2. A valid certificate of fitness (COF) must be submitted to the Gauteng Provincial Regulatory Entity., on an annual basis, that is, one year from the date of issue.

3. The distinguishing mark issued with the operating licence must be displayed on the vehicle at all times in the manner prescribed.

4. The operator is allowed to operate a public transport service by means of a motor vehicle which is designed, or lawfully adapted, in compliance with the National Road Traffic Act, (Act No. 93 of 1996), to carry fewer than 7 seated persons, including the driver, where that vehicle:

(a) is available for hire by hailing, by telephone or otherwise;

(b) may stand for hire at a rank as defined above; and

(c) is equipped with a sealed meter calibrated to the specific vehicle in use, in good working order, for the purpose of determining the fare payable.

5. Metered taxis may leave their defined areas of operation if:

They carry the same passengers to and from their destinations or if

the taxi returns empty.

6. The vehicle must be marked in the prescribed manner.

7. The vehicle that was approved for the operations shall not be altered without the Gauteng Provincial Regulatory Entity's approval.

8. A metered taxi may be operated at a fare not determined by the meter if the fare for the particular journey is agreed before the journey begins.

9. The authority and conditions contained herein may be reviewed at any time.

NOTE: THESE CONDITIONS MUST BE DISPLAYED WITHIN THE VEHICLE AT ALL TIMES.

- GPBRCMETTSA(1205H91205H900208674)The conveyance: Metered taxi service.

National Route code:

Board route code:

Destination: To any where in the Republic of South Africa. (This must be in accordance with the application made before the Gauteng Provincial Regulatory Entity.).

Origin: The operator is allowed to start the journey from CORNER THIRD & SEVENTH AVENUE (PARKTOWN NORTH) IN JHB METRO

Description:

Time Tables: Not applicable

Service conditions imposed by the Gauteng Provincial Regulatory Entity:

1. This operating license is subject to all relevant provisions of the National Land Transport Act 05 of 2009, the National Land Transport Regulations of 2009, the Regulations of Gauteng Public Transport Regulatory Entity of 2011, National Road Traffic Act 93 of 1996, Regulations in terms of the National Road Traffic Act, 1996 and all the by-laws relevant to the local authorities where the operator operates.

2. A valid certificate of fitness (COF) must be submitted to the Gauteng Provincial Regulatory Entity., on an annual basis, that is, one year from the date of issue.

3. The distinguishing mark issued with the operating licence must be displayed on the vehicle at all times in the manner prescribed.

4. The operator is allowed to operate a public transport service by means of a motor vehicle which is designed, or lawfully adapted, in compliance with the National Road Traffic Act, (Act No. 93 of 1996), to carry fewer than 7 seated persons, including the driver, where that vehicle:

(a) is available for hire by hailing, by telephone or otherwise;

(b) may stand for hire at a rank as defined above; and

(c) is equipped with a sealed meter calibrated to the specific vehicle in use, in good working order, for the purpose of determining the fare payable.

5. Metered taxis may leave their defined areas of operation if:

They carry the same passengers to and from their destinations or if

the taxi returns empty.

6. The vehicle must be marked in the prescribed manner.

7. The vehicle that was approved for the operations shall not be altered without the Gauteng Provincial Regulatory Entity's approval.

8. A metered taxi may be operated at a fare not determined by the meter if the fare for the particular journey is agreed before the journey begins.

9. The authority and conditions contained herein may be reviewed at any time.

NOTE: THESE CONDITIONS MUST BE DISPLAYED WITHIN THE VEHICLE AT ALL TIMES.

1) AOGPG 9	P0126647	2) MELINDA JENNIFER ANNE VENTER 7301280024089	3) UNIT 13 TUDOF SUNNING HILL,	
 4) not avail 6) 	able	New OL	5) 1 x 4 (Seating) Gazette Number:	nmbjhb418 (07 Mar 2019)
,				
7.1.) Propo 7.1.1.) Met		Routes		
7.1.1.1. Ar	ea of Oper	ation - The conveyance: Metered taxi servi	ce.	
	ational Rou			
	ard route			
			a. (This must be in a	accordance with the application made before
	the Gauteng Provincial Regulatory Entity.). Origin: The operator is allowed to start the journey from CORNER THIRD & SEVENTH AVENUE (PARKTOWN NORTH)			SEVENTH AVENUE (PARKTOWN NORTH)
	JHB MET			/
	escription:			
		Not applicable itions imposed by the Gauteng Provincial R	logulatory Entity:	
				and Transport Act 05 of 2009, the National
		ort Regulations of 2009, the Regulations of		
		Act 93 of 1996, Regulations in terms of the	National Road Traffi	c Act, 1996 and all the by-laws relevant to
		norities where the operator operates.	to the Cautona Prov	vincial Regulatory Entity., on an annual basis,
tha	at is, one y	ear from the date of issue.	-	
	The disting escribed.	guishing mark issued with the operating lice	nce must be display	ed on the vehicle at all times in the manner
				a motor vehicle which is designed, or lawfully
		ompliance with the National Road Traffic A driver, where that vehicle:	ct, (Act No. 93 of 199	96), to carry fewer than 7 seated persons,
		le for hire by hailing, by telephone or otherv	vise:	
(b)) may stand	d for hire at a rank as defined above; and		
		ed with a sealed meter calibrated to the spe	cific vehicle in use, i	n good working order, for the purpose of
		he fare payable. axis may leave their defined areas of opera	tion if:	
		e same passengers to and from their destin		
	e taxi returi			
		e must be marked in the prescribed manne		
	i ne venici ntity's appro	e that was approved for the operations sha	I not be altered with	but the Gauteng Provincial Regulatory
		taxi may be operated at a fare not determine	ned by the meter if th	ne fare for the particular journey is agreed
be	fore the joi	urney begins.	-	
	9. The authority and conditions contained herein may be reviewed at any time. NOTE: THESE CONDITIONS MUST BE DISPLAYED WITHIN THE VEHICLE AT ALL TIMES.			
INC		SE CONDITIONS MUST BE DISPLATED		LE AT ALL TIMES.
	GPBRCME ational Rou	TTSA(1205H91205H900208674)The conv	eyance: Metered tax	i service.
	ard route			
			a. (This must be in a	accordance with the application made before
		Provincial Regulatory Entity.).		
	Igin: The o		CORNER THIRD &	SEVENTH AVENUE (PARKTOWN NORTH)
	escription:			
		Not applicable		
		itions imposed by the Gauteng Provincial R		
				and Transport Act 05 of 2009, the National
Land Transport Regulations of 2009, the Regulations of Gauteng Public Transport Regulatory Entity of 2011, National Road Traffic Act 93 of 1996, Regulations in terms of the National Road Traffic Act, 1996 and all the by-laws relevant to				
the	e local auth	orities where the operator operates.		· · · · ·
2. A valid certificate of fitness (COF) must be submitted to the Gauteng Provincial Regulatory Entity., on an annual basis,				
	that is, one year from the date of issue. 3. The distinguishing mark issued with the operating licence must be displayed on the vehicle at all times in the manner			
pro	escribed.			
				a motor vehicle which is designed, or lawfully
		ompliance with the National Road Traffic A driver, where that vehicle:	ct, (Act No. 93 of 199	96), to carry fewer than 7 seated persons,
		le for hire by hailing, by telephone or otherv	vise;	
		d for hire at a rank as defined above; and	,	

(c) is equipped with a sealed meter calibrated to the specific vehicle in use, in good working order, for the purpose of determining the fare payable.

5. Metered taxis may leave their defined areas of operation if:

They carry the same passengers to and from their destinations or if

the taxi returns empty.

6. The vehicle must be marked in the prescribed manner.

7. The vehicle that was approved for the operations shall not be altered without the Gauteng Provincial Regulatory Entity's approval.

8. A metered taxi may be operated at a fare not determined by the meter if the fare for the particular journey is agreed before the journey begins.

9. The authority and conditions contained herein may be reviewed at any time.

NOTE: THESE CONDITIONS MUST BE DISPLAYED WITHIN THE VEHICLE AT ALL TIMES.

	8 2) MALIN PILLAY 6811275149080	3) PO BOX 1985, I	KELVIN, JHB, 2054
0 4) not available 6)	New OL	5) 1 x 15 (Seating) Gazette Number:	nmbjhb418 (07 Mar 2019)
7.1.) Proposed List (7.1.1.) Scholar Tran			
RONALD A	eration - FROM 27 HILTON SANDS, 27 MU VE, LINBRO PARK, 2065, JHB - GPBRCEL MULLER STREET, BUCCLEUCH, 2066 TO	DUPILLAYM(GPGPB	RCEDUPIL0308533)FROM 27 HILTON
1) AOGPGP012664	8 2) BELENDA NTHABISENG MAKHOKHA 8806130908082	3) POSTNET SUIT KEMPTON PAR	
4) not available	New OL	5) 1 x 4 (Seating)	.,
6)		Gazette Number:	nmbjhb418 (07 Mar 2019)
7.1.) Proposed List (7.1.1.) Metered taxi			
National Ro Board route Destination the Gauten Origin: The IN JHB ME Description Time Table Service con 1. This oper Land Trans Road Traffic the local au 2. A valid c that is, one 3. The distif prescribed. 4. The oper adapted, in including th (a) is availa (b) may star (c) is equipp determining 5. Metered They carry t the taxi retu 6. The vehic 7. The vehic Entity's app	e code: To any where in the Republic of South Afri g Provincial Regulatory Entity.). operator is allowed to start the journey from TRO s: S: Not applicable iditions imposed by the Gauteng Provincial I rating license is subject to all relevant provis port Regulations of 2009, the Regulations of c Act 93 of 1996, Regulations in terms of the thorities where the operator operates. sertificate of fitness (COF) must be submitted year from the date of issue. nguishing mark issued with the operating licen ator is allowed to operate a public transport compliance with the National Road Traffic A e driver, where that vehicle: ble for hire by hailing, by telephone or other nd for hire at a rank as defined above; and bed with a sealed meter calibrated to the spe taxis may leave their defined areas of operations the same passengers to and from their desti- urns empty. cle must be marked in the prescribed manne- cle that was approved for the operations shall	ca. (This must be in a CORNER THIRD & Regulatory Entity: ions of the National L f Gauteng Public Trai e National Road Traff d to the Gauteng Prov ence must be display service by means of toct, (Act No. 93 of 199 wise; ecific vehicle in use, i ation if: inations or if er. all not be altered withe	nsport Regulatory Entity of 2011, National ic Act, 1996 and all the by-laws relevant to vincial Regulatory Entity., on an annual basis, ed on the vehicle at all times in the manner a motor vehicle which is designed, or lawfully 96), to carry fewer than 7 seated persons, n good working order, for the purpose of out the Gauteng Provincial Regulatory

before the journey begins.

- 9. The authority and conditions contained herein may be reviewed at any time.
- NOTE: THESE CONDITIONS MUST BE DISPLAYED WITHIN THE VEHICLE AT ALL TIMES.

- GPBRCMETTSA(1205H91205H900208674)The conveyance: Metered taxi service.

National Route code:

Board route code:

Destination: To any where in the Republic of South Africa. (This must be in accordance with the application made before the Gauteng Provincial Regulatory Entity.).

Origin: The operator is allowed to start the journey from CORNER THIRD & SEVENTH AVENUE (PARKTOWN NORTH) IN JHB METRO

Description:

Time Tables: Not applicable

Service conditions imposed by the Gauteng Provincial Regulatory Entity:

1. This operating license is subject to all relevant provisions of the National Land Transport Act 05 of 2009, the National Land Transport Regulations of 2009, the Regulations of Gauteng Public Transport Regulatory Entity of 2011, National Road Traffic Act 93 of 1996, Regulations in terms of the National Road Traffic Act, 1996 and all the by-laws relevant to the local authorities where the operator operates.

2. A valid certificate of fitness (COF) must be submitted to the Gauteng Provincial Regulatory Entity., on an annual basis, that is, one year from the date of issue.

3. The distinguishing mark issued with the operating licence must be displayed on the vehicle at all times in the manner prescribed.

⁴. The operator is allowed to operate a public transport service by means of a motor vehicle which is designed, or lawfully adapted, in compliance with the National Road Traffic Act, (Act No. 93 of 1996), to carry fewer than 7 seated persons, including the driver, where that vehicle:

(a) is available for hire by hailing, by telephone or otherwise;

(b) may stand for hire at a rank as defined above; and

(c) is equipped with a sealed meter calibrated to the specific vehicle in use, in good working order, for the purpose of determining the fare payable.

5. Metered taxis may leave their defined areas of operation if:

They carry the same passengers to and from their destinations or if

the taxi returns empty.

6. The vehicle must be marked in the prescribed manner.

7. The vehicle that was approved for the operations shall not be altered without the Gauteng Provincial Regulatory Entity's approval.

8. A metered taxi may be operated at a fare not determined by the meter if the fare for the particular journey is agreed before the journey begins.

9. The authority and conditions contained herein may be reviewed at any time.

NOTE: THESE CONDITIONS MUST BE DISPLAYED WITHIN THE VEHICLE AT ALL TIMES.

1) AOGPGP0126648 2) OFENTSE GREGORY RAMPHAKA	3) 21 FONTEEN STREET, 10TH LOURLTES
7 8607215815089	SONNESLANDS, JHB, 2158
4) not available New OL	5) 1 x 4 (Seating)
6)	Gazette Number: nmbjhb418 (07 Mar 2019)

7.1.) Proposed List of Routes

7.1.1.) Metered taxi

7.1.1.1. Area of Operation - The conveyance: Metered taxi service.

National Route code:

Board route code:

Destination: To any where in the Republic of South Africa. (This must be in accordance with the application made before the Gauteng Provincial Regulatory Entity.).

Origin: The operator is allowed to start the journey from CORNER THIRD & SEVENTH AVENUE (PARKTOWN NORTH) IN JHB METRO

Description:

Time Tables: Not applicable

Service conditions imposed by the Gauteng Provincial Regulatory Entity:

1. This operating license is subject to all relevant provisions of the National Land Transport Act 05 of 2009, the National Land Transport Regulations of 2009, the Regulations of Gauteng Public Transport Regulatory Entity of 2011, National Road Traffic Act 93 of 1996, Regulations in terms of the National Road Traffic Act, 1996 and all the by-laws relevant to the local authorities where the operator operates.

2. A valid certificate of fitness (COF) must be submitted to the Gauteng Provincial Regulatory Entity., on an annual basis, that is, one year from the date of issue.

3. The distinguishing mark issued with the operating licence must be displayed on the vehicle at all times in the manner prescribed.

4. The operator is allowed to operate a public transport service by means of a motor vehicle which is designed, or lawfully

adapted, in compliance with the National Road Traffic Act, (Act No. 93 of 1996), to carry fewer than 7 seated persons, including the driver, where that vehicle:

(a) is available for hire by hailing, by telephone or otherwise;

(b) may stand for hire at a rank as defined above; and

(c) is equipped with a sealed meter calibrated to the specific vehicle in use, in good working order, for the purpose of determining the fare payable.

5. Metered taxis may leave their defined areas of operation if:

They carry the same passengers to and from their destinations or if

the taxi returns empty.

6. The vehicle must be marked in the prescribed manner.

7. The vehicle that was approved for the operations shall not be altered without the Gauteng Provincial Regulatory Entity's approval.

8. A metered taxi may be operated at a fare not determined by the meter if the fare for the particular journey is agreed before the journey begins.

9. The authority and conditions contained herein may be reviewed at any time.

NOTE: THESE CONDITIONS MUST BE DISPLAYED WITHIN THE VEHICLE AT ALL TIMES.

- GPBRCMETTSA(1205H91205H900208674)The conveyance: Metered taxi service.

National Route code:

Board route code:

Destination: To any where in the Republic of South Africa. (This must be in accordance with the application made before the Gauteng Provincial Regulatory Entity.).

Origin: The operator is allowed to start the journey from CORNER THIRD & SEVENTH AVENUE (PARKTOWN NORTH) IN JHB METRO

Description:

Time Tables: Not applicable

Service conditions imposed by the Gauteng Provincial Regulatory Entity:

1. This operating license is subject to all relevant provisions of the National Land Transport Act 05 of 2009, the National Land Transport Regulations of 2009, the Regulations of Gauteng Public Transport Regulatory Entity of 2011, National Road Traffic Act 93 of 1996, Regulations in terms of the National Road Traffic Act, 1996 and all the by-laws relevant to the local authorities where the operator operates.

2. A valid certificate of fitness (COF) must be submitted to the Gauteng Provincial Regulatory Entity., on an annual basis, that is, one year from the date of issue.

3. The distinguishing mark issued with the operating licence must be displayed on the vehicle at all times in the manner prescribed.

4. The operator is allowed to operate a public transport service by means of a motor vehicle which is designed, or lawfully adapted, in compliance with the National Road Traffic Act, (Act No. 93 of 1996), to carry fewer than 7 seated persons, including the driver, where that vehicle:

(a) is available for hire by hailing, by telephone or otherwise;

(b) may stand for hire at a rank as defined above; and

(c) is equipped with a sealed meter calibrated to the specific vehicle in use, in good working order, for the purpose of determining the fare payable.

5. Metered taxis may leave their defined areas of operation if:

They carry the same passengers to and from their destinations or if

the taxi returns empty.

6. The vehicle must be marked in the prescribed manner.

7. The vehicle that was approved for the operations shall not be altered without the Gauteng Provincial Regulatory Entity's approval.

8. A metered taxi may be operated at a fare not determined by the meter if the fare for the particular journey is agreed before the journey begins.

9. The authority and conditions contained herein may be reviewed at any time.

NOTE: THESE CONDITIONS MUST BE DISPLAYED WITHIN THE VEHICLE AT ALL TIMES.

1) AOGPGP012665	1 2) PHUMULANI SYDNEY THANGO	3) 9 SPRUITE STREET, GERMISTON, GERMISTON,
2	7805265327085	1401
4) not available 6)	New OL	5) 1 x 4 (Seating) Gazette Number: nmbjhb418 (07 Mar 2019)

7.1.) Proposed List of Routes

7.1.1.) Metered taxi

7.1.1.1. Area of Operation - B 2 10 OCTAVIA HILLS, 14 PIONEER ROAD, FORDSBURG, JHB, 2092 TO POINTS WITHIN THE BOUNDARIES OF RSA - GPBRCMETTHANGO(GPGPBRCMETTHA0307421)B 2 10 OCTAVIA HILLS, 14 PIONEER ROAD, FORDSBURG, JHB, 2092 TO POINTS WITHIN THE BOUNDARIES OF RSA

1) AOGPGP0126652 2) RMKW (PTY) LTD 2015/265142/07 3) 32 DOLWENI STREET, BOKRUIN, JHB, 2188 2 4) not available New OL 5) 1 x 4 (Seating) 6) Gazette Number: nmbjhb418 (07 Mar 2019) 7.1.) Proposed List of Routes 7.1.1.) Metered taxi 7.1.1.1. Area of Operation - The conveyance: Metered taxi service. National Route code: Board route code: Destination: To any where in the Republic of South Africa. (This must be in accordance with the application made before the Gauteng Provincial Regulatory Entity.). Origin: The operator is allowed to start the journey from CORNER THIRD & SEVENTH AVENUE (PARKTOWN NORTH) IN JHB METRO Description: Time Tables: Not applicable Service conditions imposed by the Gauteng Provincial Regulatory Entity: 1. This operating license is subject to all relevant provisions of the National Land Transport Act 05 of 2009, the National Land Transport Regulations of 2009, the Regulations of Gauteng Public Transport Regulatory Entity of 2011, National Road Traffic Act 93 of 1996, Regulations in terms of the National Road Traffic Act, 1996 and all the by-laws relevant to the local authorities where the operator operates. 2. A valid certificate of fitness (COF) must be submitted to the Gauteng Provincial Regulatory Entity., on an annual basis, that is, one year from the date of issue. 3. The distinguishing mark issued with the operating licence must be displayed on the vehicle at all times in the manner prescribed. 4. The operator is allowed to operate a public transport service by means of a motor vehicle which is designed, or lawfully adapted, in compliance with the National Road Traffic Act, (Act No. 93 of 1996), to carry fewer than 7 seated persons, including the driver, where that vehicle: (a) is available for hire by hailing, by telephone or otherwise; (b) may stand for hire at a rank as defined above; and (c) is equipped with a sealed meter calibrated to the specific vehicle in use, in good working order, for the purpose of determining the fare payable. 5. Metered taxis may leave their defined areas of operation if: They carry the same passengers to and from their destinations or if the taxi returns empty. 6. The vehicle must be marked in the prescribed manner. 7. The vehicle that was approved for the operations shall not be altered without the Gauteng Provincial Regulatory Entity's approval. 8. A metered taxi may be operated at a fare not determined by the meter if the fare for the particular journey is agreed before the journey begins. 9. The authority and conditions contained herein may be reviewed at any time. NOTE: THESE CONDITIONS MUST BE DISPLAYED WITHIN THE VEHICLE AT ALL TIMES. - GPBRCMETTSA(1205H91205H900208674)The conveyance: Metered taxi service. National Route code: Board route code: Destination: To any where in the Republic of South Africa. (This must be in accordance with the application made before the Gauteng Provincial Regulatory Entity.). Origin: The operator is allowed to start the journey from CORNER THIRD & SEVENTH AVENUE (PARKTOWN NORTH) IN JHB METRO Description: Time Tables: Not applicable Service conditions imposed by the Gauteng Provincial Regulatory Entity: 1. This operating license is subject to all relevant provisions of the National Land Transport Act 05 of 2009, the National Land Transport Regulations of 2009, the Regulations of Gauteng Public Transport Regulatory Entity of 2011, National Road Traffic Act 93 of 1996, Regulations in terms of the National Road Traffic Act, 1996 and all the by-laws relevant to the local authorities where the operator operates. 2. A valid certificate of fitness (COF) must be submitted to the Gauteng Provincial Regulatory Entity., on an annual basis, that is, one year from the date of issue. 3. The distinguishing mark issued with the operating licence must be displayed on the vehicle at all times in the manner prescribed. 4. The operator is allowed to operate a public transport service by means of a motor vehicle which is designed, or lawfully adapted, in compliance with the National Road Traffic Act, (Act No. 93 of 1996), to carry fewer than 7 seated persons, including the driver, where that vehicle: (a) is available for hire by hailing, by telephone or otherwise; (b) may stand for hire at a rank as defined above; and (c) is equipped with a sealed meter calibrated to the specific vehicle in use, in good working order, for the purpose of determining the fare payable. 5. Metered taxis may leave their defined areas of operation if: 72

6)

They carry the same passengers to and from their destinations or if the taxi returns empty. 6. The vehicle must be marked in the prescribed manner. 7. The vehicle that was approved for the operations shall not be altered without the Gauteng Provincial Regulatory Entity's approval. 8. A metered taxi may be operated at a fare not determined by the meter if the fare for the particular journey is agreed before the journey begins. 9. The authority and conditions contained herein may be reviewed at any time. NOTE: THESE CONDITIONS MUST BE DISPLAYED WITHIN THE VEHICLE AT ALL TIMES. 1) AOGPGP0126654 2) SAGLO AUTO (PTY) LTD 3) 1708 MOLELEKI SECTION, KATLEHONG, 2015/080722/07 GERMISTON, 1431 5 4) not available New OL 5) 1 x 4 (Seating) Gazette Number: nmbjhb418 (07 Mar 2019) 7.1.) Proposed List of Routes 7.1.1.) Metered taxi 7.1.1.1. Area of Operation - The conveyance: Metered taxi service. National Route code: Board route code: Destination: To any where in the Republic of South Africa. (This must be in accordance with the application made before the Gauteng Provincial Regulatory Entity.). Origin: The operator is allowed to start the journey from 34-14TH STREET IN MALBORO NORTH(JHB METRO) Description: Time Tables: Not applicable Service conditions imposed by the Gauteng Provincial Regulatory Entity: 1. This operating license is subject to all relevant provisions of the National Land Transport Act 05 of 2009, the National Land Transport Regulations of 2009, the Regulations of Gauteng Public Transport Regulatory Entity of 2011, National Road Traffic Act 93 of 1996, Regulations in terms of the National Road Traffic Act, 1996 and all the by-laws relevant to the local authorities where the operator operates. 2. A valid certificate of fitness (COF) must be submitted to the Gauteng Provincial Regulatory Entity., on an annual basis, that is, one year from the date of issue. 3. The distinguishing mark issued with the operating licence must be displayed on the vehicle at all times in the manner prescribed. 4. The operator is allowed to operate a public transport service by means of a motor vehicle which is designed, or lawfully adapted, in compliance with the National Road Traffic Act, (Act No. 93 of 1996), to carry fewer than 7 seated persons, including the driver, where that vehicle: (a) is available for hire by hailing, by telephone or otherwise; (b) may stand for hire at a rank as defined above; and (c) is equipped with a sealed meter calibrated to the specific vehicle in use, in good working order, for the purpose of determining the fare payable. 5. Metered taxis may leave their defined areas of operation if: They carry the same passengers to and from their destinations or if the taxi returns empty. 6. The vehicle must be marked in the prescribed manner. 7. The vehicle that was approved for the operations shall not be altered without the Gauteng Provincial Regulatory Entity's approval. 8. A metered taxi may be operated at a fare not determined by the meter if the fare for the particular journey is agreed before the journey begins. 9. The authority and conditions contained herein may be reviewed at any time. NOTE: THESE CONDITIONS MUST BE DISPLAYED WITHIN THE VEHICLE AT ALL TIMES. - GPBRCMETSAGLO(1205JB1205HF00226145)The conveyance: Metered taxi service. National Route code: Board route code: Destination: To any where in the Republic of South Africa. (This must be in accordance with the application made before the Gauteng Provincial Regulatory Entity.). Origin: The operator is allowed to start the journey from 34-14TH STREET IN MALBORO NORTH(JHB METRO) Description: Time Tables: Not applicable Service conditions imposed by the Gauteng Provincial Regulatory Entity: 1. This operating license is subject to all relevant provisions of the National Land Transport Act 05 of 2009, the National Land Transport Regulations of 2009, the Regulations of Gauteng Public Transport Regulatory Entity of 2011, National Road Traffic Act 93 of 1996, Regulations in terms of the National Road Traffic Act, 1996 and all the by-laws relevant to the local authorities where the operator operates. 2. A valid certificate of fitness (COF) must be submitted to the Gauteng Provincial Regulatory Entity., on an annual basis, that is, one year from the date of issue.

3. The distinguishing mark issued with the operating licence must be displayed on the vehicle at all times in the manner prescribed.

4. The operator is allowed to operate a public transport service by means of a motor vehicle which is designed, or lawfully adapted, in compliance with the National Road Traffic Act, (Act No. 93 of 1996), to carry fewer than 7 seated persons, including the driver, where that vehicle:

(a) is available for hire by hailing, by telephone or otherwise;

(b) may stand for hire at a rank as defined above; and

(c) is equipped with a sealed meter calibrated to the specific vehicle in use, in good working order, for the purpose of determining the fare payable.

5. Metered taxis may leave their defined areas of operation if:

They carry the same passengers to and from their destinations or if

the taxi returns empty.

6. The vehicle must be marked in the prescribed manner.

7. The vehicle that was approved for the operations shall not be altered without the Gauteng Provincial Regulatory Entity's approval.

8. A metered taxi may be operated at a fare not determined by the meter if the fare for the particular journey is agreed before the journey begins.

9. The authority and conditions contained herein may be reviewed at any time.

NOTE: THESE CONDITIONS MUST BE DISPLAYED WITHIN THE VEHICLE AT ALL TIMES.

1) AOGPGP012665 7	56 2) LANEWIZ (PTY) LTD 2013/114715/07	 4 RUIMSIG PALMS, CABERNET STREET, RUIMSIG, 1724 	
4) not available 6)	New OL	5) 1 x 7 (Seating) Gazette Number: nmbjhb418 (07 Mar 2019)	
7.1.) Proposed List 7.1.1.) Charter ser			
GPBRCCH National R Board rout Destination within the Origin: Fro Description within the the Provin	HARTER(12059J12059J00204008)The conve toute code: n: To points with a common destination withir province of Gauteng. Im points situated within the Province of Gau n: Trips must be between points situated with	the boundaries of the Republic of South Africa and back to points	
1) AOGPGP01266	57 2) SIBUSISO NDEBELE 9008166138085	3) 7878 MOURITIUS AVENUE, COSMO CITY, JOHANNESBURG, 2188	
 4) not available 6) 	New OL	5) 1 x 4 (Seating) Gazette Number: nmbjhb418 (07 Mar 2019)	
National R Board rout Destination the Gauter Origin: The Description Time Table Service co 1. This ope Land Tran Road Traff the local a 2. A valid that is, one 3. The dist prescribed	ki beration - The conveyance: Metered taxi serv toute code: the code: in: To any where in the Republic of South Afri ing Provincial Regulatory Entity.). the operator is allowed to start the journey from the operator operator operates. the operator operates of the operator operates. the operator operator operator operator the operator operator operator operator operator the operating mark issued with the operating lice l.	ca. (This must be in accordance with the application made before JORISSEN STREET AND STATION IN JHB METRO	

adapted, in compliance with the National Road Traffic Act, (Act No. 93 of 1996), to carry fewer than 7 seated persons, including the driver, where that vehicle: (a) is available for hire by hailing, by telephone or otherwise; (b) may stand for hire at a rank as defined above; and (c) is equipped with a sealed meter calibrated to the specific vehicle in use, in good working order, for the purpose of determining the fare payable. 5. Metered taxis may leave their defined areas of operation if: They carry the same passengers to and from their destinations or if the taxi returns empty. 6. The vehicle must be marked in the prescribed manner. 7. The vehicle that was approved for the operations shall not be altered without the Gauteng Provincial Regulatory Entity's approval. 8. A metered taxi may be operated at a fare not determined by the meter if the fare for the particular journey is agreed before the journey begins. 9. The authority and conditions contained herein may be reviewed at any time. NOTE: THESE CONDITIONS MUST BE DISPLAYED WITHIN THE VEHICLE AT ALL TIMES. - GPBRCMETJS(135ZLT135ZLT00206601)The conveyance: Metered taxi service. National Route code: Board route code: Destination: To any where in the Republic of South Africa. (This must be in accordance with the application made before the Gauteng Provincial Regulatory Entity.). Origin: The operator is allowed to start the journey from JORISSEN STREET AND STATION IN JHB METRO Description: Time Tables: Not applicable Service conditions imposed by the Gauteng Provincial Regulatory Entity: 1. This operating license is subject to all relevant provisions of the National Land Transport Act 05 of 2009, the National Land Transport Regulations of 2009, the Regulations of Gauteng Public Transport Regulatory Entity of 2011, National Road Traffic Act 93 of 1996, Regulations in terms of the National Road Traffic Act, 1996 and all the by-laws relevant to the local authorities where the operator operates. 2. A valid certificate of fitness (COF) must be submitted to the Gauteng Provincial Regulatory Entity., on an annual basis, that is, one year from the date of issue. 3. The distinguishing mark issued with the operating licence must be displayed on the vehicle at all times in the manner prescribed. 4. The operator is allowed to operate a public transport service by means of a motor vehicle which is designed, or lawfully adapted, in compliance with the National Road Traffic Act, (Act No. 93 of 1996), to carry fewer than 7 seated persons, including the driver, where that vehicle: (a) is available for hire by hailing, by telephone or otherwise; (b) may stand for hire at a rank as defined above; and (c) is equipped with a sealed meter calibrated to the specific vehicle in use, in good working order, for the purpose of determining the fare payable. 5. Metered taxis may leave their defined areas of operation if: They carry the same passengers to and from their destinations or if the taxi returns empty. 6. The vehicle must be marked in the prescribed manner. 7. The vehicle that was approved for the operations shall not be altered without the Gauteng Provincial Regulatory Entity's approval. 8. A metered taxi may be operated at a fare not determined by the meter if the fare for the particular journey is agreed before the journey begins. 9. The authority and conditions contained herein may be reviewed at any time. NOTE: THESE CONDITIONS MUST BE DISPLAYED WITHIN THE VEHICLE AT ALL TIMES.

1) AOGPGP0126658 2 7	2) SHIMANE JOSEPH MARINGA 7410255753083	3) 169 UMSONGE	ROAD, LOMBARDY EAST, JHB,	2090
4) not available	New OL	5) 1 x 4 (Seating)		
6)		Gazette Number:	nmbjhb418 (07 Mar 2019)	
7.1.) Proposed List of 7.1.1.) Metered taxi	Routes			
National Rout Board route or Destination: T the Gauteng F Origin: The op Metro Description:		ca. (This must be in a		

Service conditions imposed by the Gauteng Provincial Regulatory Entity:

1. This operating license is subject to all relevant provisions of the National Land Transport Act 05 of 2009, the National Land Transport Regulations of 2009, the Regulations of Gauteng Public Transport Regulatory Entity of 2011, National Road Traffic Act 93 of 1996, Regulations in terms of the National Road Traffic Act, 1996 and all the by-laws relevant to the local authorities where the operator operates.

2. A valid certificate of fitness (COF) must be submitted to the Gauteng Provincial Regulatory Entity., on an annual basis, that is, one year from the date of issue.

3. The distinguishing mark issued with the operating licence must be displayed on the vehicle at all times in the manner prescribed.

4. The operator is allowed to operate a public transport service by means of a motor vehicle which is designed, or lawfully adapted, in compliance with the National Road Traffic Act, (Act No. 93 of 1996), to carry fewer than 7 seated persons, including the driver, where that vehicle:

(a) is available for hire by hailing, by telephone or otherwise;

(b) may stand for hire at a rank as defined above; and

(c) is equipped with a sealed meter calibrated to the specific vehicle in use, in good working order, for the purpose of determining the fare payable.

5. Metered taxis may leave their defined areas of operation if:

They carry the same passengers to and from their destinations or if

the taxi returns empty.

6. The vehicle must be marked in the prescribed manner.

7. The vehicle that was approved for the operations shall not be altered without the Gauteng Provincial Regulatory Entity's approval.

A metered taxi may be operated at a fare not determined by the 8. meter if the fare for the particular journey is agreed before the journey begins.

9. The authority and conditions contained herein may be reviewed at any time.

NOTE: THESE CONDITIONS MUST BE DISPLAYED WITHIN THE VEHICLE AT ALL TIMES.

- GPBRCMETRC(135ZKG135ZKG00207938)The conveyance: Metered taxi service.

National Route code:

Board route code:

Destination: To any where in the Republic of South Africa. (This must be in accordance with the application made before the Gauteng Provincial Regulatory Entity.).

Origin: The operator is allowed to start the journey from CORNER RISSIK & COMMISSIONER STREET (CBD) in Jhb Metro

Description:

Time Tables: Not applicable

Service conditions imposed by the Gauteng Provincial Regulatory Entity:

1. This operating license is subject to all relevant provisions of the National Land Transport Act 05 of 2009, the National Land Transport Regulations of 2009, the Regulations of Gauteng Public Transport Regulatory Entity of 2011, National Road Traffic Act 93 of 1996, Regulations in terms of the National Road Traffic Act, 1996 and all the by-laws relevant to the local authorities where the operator operates.

2. A valid certificate of fitness (COF) must be submitted to the Gauteng Provincial Regulatory Entity., on an annual basis, that is, one year from the date of issue.

3. The distinguishing mark issued with the operating licence must be displayed on the vehicle at all times in the manner prescribed.

4. The operator is allowed to operate a public transport service by means of a motor vehicle which is designed, or lawfully adapted, in compliance with the National Road Traffic Act, (Act No. 93 of 1996), to carry fewer than 7 seated persons, including the driver, where that vehicle:

(a) is available for hire by hailing, by telephone or otherwise;

(b) may stand for hire at a rank as defined above; and

(c) is equipped with a sealed meter calibrated to the specific vehicle in use, in good working order, for the purpose of determining the fare payable.

5. Metered taxis may leave their defined areas of operation if:

They carry the same passengers to and from their destinations or if

the taxi returns empty.

6. The vehicle must be marked in the prescribed manner.

7. The vehicle that was approved for the operations shall not be altered without the Gauteng Provincial Regulatory Entity's approval.

A metered taxi may be operated at a fare not determined by the 8. meter if the fare for the particular journey is agreed before the journey begins.

9. The authority and conditions contained herein may be reviewed at any time.

NOTE: THESE CONDITIONS MUST BE DISPLAYED WITHIN THE VEHICLE AT ALL TIMES.

1) AOGPGP0126658	2) FUNDOKUHLE LINDINKOSI HADEBE	3) 08 ST LUCIO S	TREET, KIPSPRUIT WEST, SOWETO,
8	8511025776087	1811	
not available	New OL	5) 1 x 4 (Seating)	
6)		Gazette Number:	nmbihb418 (07 Mar 2019)

7.1.) Proposed List of Routes

7.1.1.) Metered taxi

7.1.1.1. Area of Operation - The conveyance: Metered taxi service.

National Route code:

Board route code:

Destination: To any where in the Republic of South Africa. (This must be in accordance with the application made before the Gauteng Provincial Regulatory Entity.).

Origin: The operator is allowed to start the journey from CORNER THIRD & SEVENTH AVENUE (PARKTOWN NORTH) IN JHB METRO

Description:

Time Tables: Not applicable

Service conditions imposed by the Gauteng Provincial Regulatory Entity:

1. This operating license is subject to all relevant provisions of the National Land Transport Act 05 of 2009, the National Land Transport Regulations of 2009, the Regulations of Gauteng Public Transport Regulatory Entity of 2011, National Road Traffic Act 93 of 1996, Regulations in terms of the National Road Traffic Act, 1996 and all the by-laws relevant to the local authorities where the operator operates.

2. A valid certificate of fitness (COF) must be submitted to the Gauteng Provincial Regulatory Entity., on an annual basis, that is, one year from the date of issue.

3. The distinguishing mark issued with the operating licence must be displayed on the vehicle at all times in the manner prescribed.

4. The operator is allowed to operate a public transport service by means of a motor vehicle which is designed, or lawfully adapted, in compliance with the National Road Traffic Act, (Act No. 93 of 1996), to carry fewer than 7 seated persons, including the driver, where that vehicle:

(a) is available for hire by hailing, by telephone or otherwise;

(b) may stand for hire at a rank as defined above; and

(c) is equipped with a sealed meter calibrated to the specific vehicle in use, in good working order, for the purpose of determining the fare payable.

5. Metered taxis may leave their defined areas of operation if:

They carry the same passengers to and from their destinations or if

the taxi returns empty.

6. The vehicle must be marked in the prescribed manner.

7. The vehicle that was approved for the operations shall not be altered without the Gauteng Provincial Regulatory Entity's approval.

8. A metered taxi may be operated at a fare not determined by the meter if the fare for the particular journey is agreed before the journey begins.

9. The authority and conditions contained herein may be reviewed at any time.

NOTE: THESE CONDITIONS MUST BE DISPLAYED WITHIN THE VEHICLE AT ALL TIMES.

- GPBRCMETTSA(1205H91205H900208674)The conveyance: Metered taxi service.

National Route code:

Board route code:

Destination: To any where in the Republic of South Africa. (This must be in accordance with the application made before the Gauteng Provincial Regulatory Entity.).

Origin: The operator is allowed to start the journey from CORNER THIRD & SEVENTH AVENUE (PARKTOWN NORTH) IN JHB METRO

Description:

Time Tables: Not applicable

Service conditions imposed by the Gauteng Provincial Regulatory Entity:

1. This operating license is subject to all relevant provisions of the National Land Transport Act 05 of 2009, the National Land Transport Regulations of 2009, the Regulations of Gauteng Public Transport Regulatory Entity of 2011, National Road Traffic Act 93 of 1996, Regulations in terms of the National Road Traffic Act, 1996 and all the by-laws relevant to the local authorities where the operator operates.

2. A valid certificate of fitness (COF) must be submitted to the Gauteng Provincial Regulatory Entity., on an annual basis, that is, one year from the date of issue.

3. The distinguishing mark issued with the operating licence must be displayed on the vehicle at all times in the manner prescribed.

4. The operator is allowed to operate a public transport service by means of a motor vehicle which is designed, or lawfully adapted, in compliance with the National Road Traffic Act, (Act No. 93 of 1996), to carry fewer than 7 seated persons, including the driver, where that vehicle:

(a) is available for hire by hailing, by telephone or otherwise;

(b) may stand for hire at a rank as defined above; and

(c) is equipped with a sealed meter calibrated to the specific vehicle in use, in good working order, for the purpose of determining the fare payable.

5. Metered taxis may leave their defined areas of operation if:

They carry the same passengers to and from their destinations or if

the taxi returns empty.

6. The vehicle must be marked in the prescribed manner.

7. The vehicle that was approved for the operations shall not be altered without the Gauteng Provincial Regulatory Entity's approval.

8. A metered taxi may be operated at a fare not determined by the meter if the fare for the particular journey is agreed

before the journey begins. 9. The authority and conditions contained herein may be reviewed at any time. NOTE: THESE CONDITIONS MUST BE DISPLAYED WITHIN THE VEHICLE AT ALL TIMES.

1) AOGPGP0126659 6	2) ARNOLD BULELANI PEPU 7401165397087	3) 3346 EXT 3, KIA	A SHA PARK, VLAKFONTEIN, 1826	
	New OL	5) 1 x 4 (Seating)		
6)		Gazette Number:	nmbjhb418 (07 Mar 2019)	
7.1.) Proposed List of 7.1.1) Metered taxi	Routes			
SOUTH AFR	ation - FROM 3346 VLAKFONTEIN IN JOI ICA GPBRCMETPEPUAB(GPGPBRCM JRG METRO TO POINTS WITHIN THE B	ETPEP0308654)FR0		F
8	2) TSHEPO SOLOMON MOFOKENG 8108155431086 New OL	3) 16759 GEORGE SOWETO, 1868 5) 1 x 4 (Seating)	GOEA STREET, MOLAPO SECTION,	
6)	New OL	Gazette Number:	nmbjhb418 (07 Mar 2019)	
7.1.) Proposed List of 7.1.1.) Metered taxi	Routes			
WITHIN HE E	ation - FROM 1675A GEORGEGOCH STF BORDERS OF SOUTH AFRICA GPBRC RGEGOCH STREET KWAXUMA IN JOHA IICA.	METMOFOKENGTS	01(GPGPBRCMETMOF0308661)FROM	
1) AOGPGP0126661	2) LATANI ROSKA MUSHASHA 8602120883082	3) 78 whitney gard 2090	en, 10 van gelde road, bramley view,	
•	New OL	5) 1 x 4 (Seating) Gazette Number:	nmbjhb418 (07 Mar 2019)	
71) Proposed List of	Routes			
7.1.1.) Metered taxi	Notes -			
 1.1) Proposed List of Routes 7.1.1) Metered taxi 7.1.1.1. Area of Operation - The conveyance: Metered taxi service. National Route code: Board route code: Board route code: Destination: To any where in the Republic of South Africa. (This must be in accordance with the application made before the Gauteng Provincial Regulatory Entity.). Origin: The operator is allowed to start the journey from CORNER THIRD & SEVENTH AVENUE (PARKTOWN NORTH) IN JHB METRO Description: Time Tables: Not applicable Service conditions imposed by the Gauteng Provincial Regulatory Entity. 1. This operating license is subject to all relevant provisions of the National Land Transport Act 05 of 2009, the National Land Transport Regulations of 2009, the Regulations of Gauteng Public Transport Regulatory Entity of 2011, National Road Traffic Act 93 of 1996, Regulations in terms of the National Road Traffic Act, 1996 and all the by-laws relevant to the local authorities where the operator operates. 2. A valid certificate of fitness (COF) must be submitted to the Gauteng Provincial Regulatory Entity. on an annual basis, that is, one year from the date of issue. 3. The distinguishing mark issued with the operating licence must be displayed on the vehicle at all times in the manner prescribed. 4. The operator is allowed to operate a public transport service by means of a motor vehicle which is designed, or lawfully adapted, in compliance with the National Road Traffic Act, (Act No. 93 of 1996), to carry fewer than 7 seated persons, including the driver, where that vehicle: (a) is available for hire by hailing, by telephone or otherwise; (b) may stand for hire at rank as defined above; and (c) is equipped with a sealed meter calibrated to the specific vehicle in use, in good working order, for the purpose of determining the fare payable. (a) Meteret at the disting areas of operation if: 			I) is,	

They carry the same passengers to and from their destinations or if the taxi returns empty. 6. The vehicle must be marked in the prescribed manner. 7. The vehicle that was approved for the operations shall not be altered without the Gauteng Provincial Regulatory Entity's approval. 8. A metered taxi may be operated at a fare not determined by the meter if the fare for the particular journey is agreed before the journey begins. 9. The authority and conditions contained herein may be reviewed at any time. NOTE: THESE CONDITIONS MUST BE DISPLAYED WITHIN THE VEHICLE AT ALL TIMES. - GPBRCMETTSA(1205H91205H900208674)The conveyance: Metered taxi service. National Route code: Board route code: Destination: To any where in the Republic of South Africa. (This must be in accordance with the application made before the Gauteng Provincial Regulatory Entity.). Origin: The operator is allowed to start the journey from CORNER THIRD & SEVENTH AVENUE (PARKTOWN NORTH) IN JHB METRO Description: Time Tables: Not applicable Service conditions imposed by the Gauteng Provincial Regulatory Entity: 1. This operating license is subject to all relevant provisions of the National Land Transport Act 05 of 2009, the National Land Transport Regulations of 2009, the Regulations of Gauteng Public Transport Regulatory Entity of 2011, National Road Traffic Act 93 of 1996, Regulations in terms of the National Road Traffic Act, 1996 and all the by-laws relevant to the local authorities where the operator operates. 2. A valid certificate of fitness (COF) must be submitted to the Gauteng Provincial Regulatory Entity., on an annual basis, that is one year from the date of issue 3. The distinguishing mark issued with the operating licence must be displayed on the vehicle at all times in the manner prescribed. 4. The operator is allowed to operate a public transport service by means of a motor vehicle which is designed, or lawfully adapted, in compliance with the National Road Traffic Act, (Act No. 93 of 1996), to carry fewer than 7 seated persons, including the driver, where that vehicle: (a) is available for hire by hailing, by telephone or otherwise; (b) may stand for hire at a rank as defined above; and (c) is equipped with a sealed meter calibrated to the specific vehicle in use, in good working order, for the purpose of determining the fare payable. 5. Metered taxis may leave their defined areas of operation if: They carry the same passengers to and from their destinations or if the taxi returns empty. 6. The vehicle must be marked in the prescribed manner. 7. The vehicle that was approved for the operations shall not be altered without the Gauteng Provincial Regulatory Entity's approval. 8. A metered taxi may be operated at a fare not determined by the meter if the fare for the particular journey is agreed before the journey begins. 9. The authority and conditions contained herein may be reviewed at any time. NOTE: THESE CONDITIONS MUST BE DISPLAYED WITHIN THE VEHICLE AT ALL TIMES. 1) AOGPGP0126661 2) FORTUNE SIBANDA BN844901 3) 59 DAIPHINE PLACE, FLORIDA, ROODEPOORT, 1709 4) not available New OL 5) 1 x 4 (Seating) Gazette Number: nmbihb418 (07 Mar 2019) 7.1.) Proposed List of Routes 7.1.1.) Metered taxi 7.1.1.1. Area of Operation - The conveyance: Metered taxi service. National Route code: Board route code: Destination: To any where in the Republic of South Africa. (This must be in accordance with the application made before the Gauteng Provincial Regulatory Entity.). Origin: The operator is allowed to start the journey from CORNER THIRD & SEVENTH AVENUE (PARKTOWN NORTH) IN JHB METRO Description: Time Tables: Not applicable Service conditions imposed by the Gauteng Provincial Regulatory Entity: 1. This operating license is subject to all relevant provisions of the National Land Transport Act 05 of 2009, the National Land Transport Regulations of 2009, the Regulations of Gauteng Public Transport Regulatory Entity of 2011, National Road Traffic Act 93 of 1996, Regulations in terms of the National Road Traffic Act, 1996 and all the by-laws relevant to

6)

the local authorities where the operator operates.

2. A valid certificate of fitness (COF) must be submitted to the Gauteng Provincial Regulatory Entity., on an annual basis, that is, one year from the date of issue.

3. The distinguishing mark issued with the operating licence must be displayed on the vehicle at all times in the manner prescribed.

4. The operator is allowed to operate a public transport service by means of a motor vehicle which is designed, or lawfully adapted, in compliance with the National Road Traffic Act, (Act No. 93 of 1996), to carry fewer than 7 seated persons, including the driver, where that vehicle:

(a) is available for hire by hailing, by telephone or otherwise;

(b) may stand for hire at a rank as defined above; and

(c) is equipped with a sealed meter calibrated to the specific vehicle in use, in good working order, for the purpose of determining the fare payable.

5. Metered taxis may leave their defined areas of operation if:

They carry the same passengers to and from their destinations or if

the taxi returns empty.

6. The vehicle must be marked in the prescribed manner.

7. The vehicle that was approved for the operations shall not be altered without the Gauteng Provincial Regulatory Entity's approval.

8. A metered taxi may be operated at a fare not determined by the meter if the fare for the particular journey is agreed before the journey begins.

9. The authority and conditions contained herein may be reviewed at any time.

NOTE: THESE CONDITIONS MUST BE DISPLAYED WITHIN THE VEHICLE AT ALL TIMES.

- GPBRCMETTSA(1205H91205H900208674)The conveyance: Metered taxi service.

National Route code:

Board route code:

Destination: To any where in the Republic of South Africa. (This must be in accordance with the application made before the Gauteng Provincial Regulatory Entity.).

Origin: The operator is allowed to start the journey from CORNER THIRD & SEVENTH AVENUE (PARKTOWN NORTH) IN JHB METRO

Description:

Time Tables: Not applicable

Service conditions imposed by the Gauteng Provincial Regulatory Entity:

1. This operating license is subject to all relevant provisions of the National Land Transport Act 05 of 2009, the National Land Transport Regulations of 2009, the Regulations of Gauteng Public Transport Regulatory Entity of 2011, National Road Traffic Act 93 of 1996, Regulations in terms of the National Road Traffic Act, 1996 and all the by-laws relevant to the local authorities where the operator operates.

2. A valid certificate of fitness (COF) must be submitted to the Gauteng Provincial Regulatory Entity., on an annual basis, that is, one year from the date of issue.

3. The distinguishing mark issued with the operating licence must be displayed on the vehicle at all times in the manner prescribed.

4. The operator is allowed to operate a public transport service by means of a motor vehicle which is designed, or lawfully adapted, in compliance with the National Road Traffic Act, (Act No. 93 of 1996), to carry fewer than 7 seated persons, including the driver, where that vehicle:

(a) is available for hire by hailing, by telephone or otherwise;

(b) may stand for hire at a rank as defined above; and

(c) is equipped with a sealed meter calibrated to the specific vehicle in use, in good working order, for the purpose of determining the fare payable.

5. Metered taxis may leave their defined areas of operation if:

They carry the same passengers to and from their destinations or if

the taxi returns empty.

6. The vehicle must be marked in the prescribed manner.

7. The vehicle that was approved for the operations shall not be altered without the Gauteng Provincial Regulatory Entity's approval.

8. A metered taxi may be operated at a fare not determined by the meter if the fare for the particular journey is agreed before the journey begins.

Gazette Number: nmbjhb418 (07 Mar 2019)

9. The authority and conditions contained herein may be reviewed at any time.

NOTE: THESE CONDITIONS MUST BE DISPLAYED WITHIN THE VEHICLE AT ALL TIMES.

1) AOGPGP012666	61 2) SONTO MANTOMBANE NYABELO	3) 9TH ROAD KEW, 150 AVENUE, JHB, 2090
3	9302280455081	
not available	New OL	5) 1 x 4 (Seating)

6)

7.1.) Proposed List of Routes

7.1.1.) Metered taxi

7.1.1.1. Area of Operation - The conveyance: Metered taxi service.

National Route code:

Board route code:

Destination: To any where in the Republic of South Africa. (This must be in accordance with the application made before the Gauteng Provincial Regulatory Entity.).

Origin: The operator is allowed to start the journey from CORNER THIRD & SEVENTH AVENUE (PARKTOWN NORTH) IN JHB METRO

Description:

Time Tables: Not applicable

Service conditions imposed by the Gauteng Provincial Regulatory Entity:

1. This operating license is subject to all relevant provisions of the National Land Transport Act 05 of 2009, the National Land Transport Regulations of 2009, the Regulations of Gauteng Public Transport Regulatory Entity of 2011, National Road Traffic Act 93 of 1996, Regulations in terms of the National Road Traffic Act, 1996 and all the by-laws relevant to the local authorities where the operator operates.

2. A valid certificate of fitness (COF) must be submitted to the Gauteng Provincial Regulatory Entity., on an annual basis, that is, one year from the date of issue.

3. The distinguishing mark issued with the operating licence must be displayed on the vehicle at all times in the manner prescribed.

4. The operator is allowed to operate a public transport service by means of a motor vehicle which is designed, or lawfully adapted, in compliance with the National Road Traffic Act, (Act No. 93 of 1996), to carry fewer than 7 seated persons, including the driver, where that vehicle:

(a) is available for hire by hailing, by telephone or otherwise;

(b) may stand for hire at a rank as defined above; and

(c) is equipped with a sealed meter calibrated to the specific vehicle in use, in good working order, for the purpose of determining the fare payable.

5. Metered taxis may leave their defined areas of operation if:

They carry the same passengers to and from their destinations or if

the taxi returns empty.

6. The vehicle must be marked in the prescribed manner.

7. The vehicle that was approved for the operations shall not be altered without the Gauteng Provincial Regulatory Entity's approval.

8. A metered taxi may be operated at a fare not determined by the meter if the fare for the particular journey is agreed before the journey begins.

9. The authority and conditions contained herein may be reviewed at any time.

NOTE: THESE CONDITIONS MUST BE DISPLAYED WITHIN THE VEHICLE AT ALL TIMES.

- GPBRCMETTSA(1205H91205H900208674)The conveyance: Metered taxi service.

National Route code:

Board route code:

Destination: To any where in the Republic of South Africa. (This must be in accordance with the application made before the Gauteng Provincial Regulatory Entity.).

Origin: The operator is allowed to start the journey from CORNER THIRD & SEVENTH AVENUE (PARKTOWN NORTH) IN JHB METRO

Description:

Time Tables: Not applicable

Service conditions imposed by the Gauteng Provincial Regulatory Entity:

1. This operating license is subject to all relevant provisions of the National Land Transport Act 05 of 2009, the National Land Transport Regulations of 2009, the Regulations of Gauteng Public Transport Regulatory Entity of 2011, National Road Traffic Act 93 of 1996, Regulations in terms of the National Road Traffic Act, 1996 and all the by-laws relevant to the local authorities where the operator operates.

2. A valid certificate of fitness (COF) must be submitted to the Gauteng Provincial Regulatory Entity., on an annual basis, that is, one year from the date of issue.

3. The distinguishing mark issued with the operating licence must be displayed on the vehicle at all times in the manner prescribed.

4. The operator is allowed to operate a public transport service by means of a motor vehicle which is designed, or lawfully adapted, in compliance with the National Road Traffic Act, (Act No. 93 of 1996), to carry fewer than 7 seated persons, including the driver, where that vehicle:

(a) is available for hire by hailing, by telephone or otherwise;

(b) may stand for hire at a rank as defined above; and

(c) is equipped with a sealed meter calibrated to the specific vehicle in use, in good working order, for the purpose of determining the fare payable.

5. Metered taxis may leave their defined areas of operation if:

They carry the same passengers to and from their destinations or if

the taxi returns empty.

6. The vehicle must be marked in the prescribed manner.

7. The vehicle that was approved for the operations shall not be altered without the Gauteng Provincial Regulatory Entity's approval.

8. A metered taxi may be operated at a fare not determined by the meter if the fare for the particular journey is agreed before the journey begins.

9. The authority and conditions contained herein may be reviewed at any time.

.....

NOTE: THESE CONDITIONS MUST BE DISPLAYED WITHIN THE VEHICLE AT ALL TIMES.

1) AOGPGP0126661 2) JOSEPH MBUKENI KU 6 6705025527084	
4) not available New OL6)	5) 1 x 4 (Seating) Gazette Number: nmbjhb418 (07 Mar 2019)
7.1.) Proposed List of Routes	
7.1.1.) Metered taxi	
 7.1.1.) Metered taxi 7.1.1.1 Area of Operation - The conveyance: M National Route code: Board route code: Destination: To any where in the Repub the Gauteng Provincial Regulatory Entit Origin: The operator is allowed to start to IN JHB METRO Description: Time Tables: Not applicable Service conditions imposed by the Gaut 1. This operating license is subject to al Land Transport Regulations of 2009, the Road Traffic Act 93 of 1996, Regulation the local authorities where the operator 2. A valid certificate of fitness (COF) m that is, one year from the date of issue. 3. The distinguishing mark issued with t prescribed. 4. The operator is allowed to operate a adapted, in compliance with the National including the driver, where that vehicle: (a) is available for hire by hailing, by tele (b) may stand for hire at a rank as defin 	lic of South Africa. (This must be in accordance with the application made before y.). he journey from CORNER THIRD & SEVENTH AVENUE (PARKTOWN NORTH) teng Provincial Regulatory Entity: I relevant provisions of the National Land Transport Act 05 of 2009, the National e Regulations of Gauteng Public Transport Regulatory Entity of 2011, National s in terms of the National Road Traffic Act, 1996 and all the by-laws relevant to operates. ust be submitted to the Gauteng Provincial Regulatory Entity., on an annual basis, he operating licence must be displayed on the vehicle at all times in the manner public transport service by means of a motor vehicle which is designed, or lawfully al Road Traffic Act, (Act No. 93 of 1996), to carry fewer than 7 seated persons, ephone or otherwise; ed above; and
 determining the fare payable. 5. Metered taxis may leave their define They carry the same passengers to and the taxi returns empty. 6. The vehicle must be marked in the pr 7. The vehicle that was approved for the Entity's approval. 8. A metered taxi may be operated at a before the journey begins. 9. The authority and conditions contained 	I from their destinations or if rescribed manner. e operations shall not be altered without the Gauteng Provincial Regulatory fare not determined by the meter if the fare for the particular journey is agreed
- GPBRCMETTSA(1205H91205H9002 National Route code: Board route code: Destination: To any where in the Repub the Gauteng Provincial Regulatory Entit	08674)The conveyance: Metered taxi service.
IN JHB METRO Description: Time Tables: Not applicable Service conditions imposed by the Gaut 1. This operating license is subject to al Land Transport Regulations of 2009, the Road Traffic Act 93 of 1996, Regulation the local authorities where the operator 2. A valid certificate of fitness (COF) m that is, one year from the date of issue. 3. The distinguishing mark issued with t prescribed. 4. The operator is allowed to operate a	teng Provincial Regulatory Entity: I relevant provisions of the National Land Transport Act 05 of 2009, the National e Regulations of Gauteng Public Transport Regulatory Entity of 2011, National s in terms of the National Road Traffic Act, 1996 and all the by-laws relevant to

(a) is available for hire by hailing, by telephone or otherwise;

(b) may stand for hire at a rank as defined above; and

(c) is equipped with a sealed meter calibrated to the specific vehicle in use, in good working order, for the purpose of determining the fare payable.

5. Metered taxis may leave their defined areas of operation if:

They carry the same passengers to and from their destinations or if

the taxi returns empty.

6. The vehicle must be marked in the prescribed manner.

7. The vehicle that was approved for the operations shall not be altered without the Gauteng Provincial Regulatory Entity's approval.

8. A metered taxi may be operated at a fare not determined by the meter if the fare for the particular journey is agreed before the journey begins.

9. The authority and conditions contained herein may be reviewed at any time.

NOTE: THESÉ CONDITIONS MUST BE DISPLAYED WITHIN THE VEHICLE AT ALL TIMES.

1) AOGPGP0126661 2) NABEEL ABOO BAKER 92022754970823) 183 FRANCES STREET, OBSERVATORY, JOHANNESBURG, 2198 8 4) not available New OL 5) 1 x 4 (Seating) Gazette Number: nmbjhb418 (07 Mar 2019) 6) 7.1.) Proposed List of Routes 7.1.1.) Metered taxi 7.1.1.1. Area of Operation - The conveyance: Metered taxi service. National Route code: Board route code: Destination: To any where in the Republic of South Africa. (This must be in accordance with the application made before the Gauteng Provincial Regulatory Entity.). Origin: The operator is allowed to start the journey from CORNER THIRD & SEVENTH AVENUE (PARKTOWN NORTH) IN JHB MFTRO Description: Time Tables: Not applicable Service conditions imposed by the Gauteng Provincial Regulatory Entity: 1. This operating license is subject to all relevant provisions of the National Land Transport Act 05 of 2009, the National Land Transport Regulations of 2009, the Regulations of Gauteng Public Transport Regulatory Entity of 2011, National Road Traffic Act 93 of 1996, Regulations in terms of the National Road Traffic Act, 1996 and all the by-laws relevant to the local authorities where the operator operates. 2. A valid certificate of fitness (COF) must be submitted to the Gauteng Provincial Regulatory Entity., on an annual basis, that is, one year from the date of issue. 3. The distinguishing mark issued with the operating licence must be displayed on the vehicle at all times in the manner prescribed. 4. The operator is allowed to operate a public transport service by means of a motor vehicle which is designed, or lawfully adapted, in compliance with the National Road Traffic Act, (Act No. 93 of 1996), to carry fewer than 7 seated persons, including the driver, where that vehicle: (a) is available for hire by hailing, by telephone or otherwise; (b) may stand for hire at a rank as defined above; and (c) is equipped with a sealed meter calibrated to the specific vehicle in use, in good working order, for the purpose of determining the fare payable. 5. Metered taxis may leave their defined areas of operation if: They carry the same passengers to and from their destinations or if the taxi returns empty. 6. The vehicle must be marked in the prescribed manner. 7. The vehicle that was approved for the operations shall not be altered without the Gauteng Provincial Regulatory Entity's approval. 8. A metered taxi may be operated at a fare not determined by the meter if the fare for the particular journey is agreed before the journey begins. 9. The authority and conditions contained herein may be reviewed at any time. NOTE: THESE CONDITIONS MUST BE DISPLAYED WITHIN THE VEHICLE AT ALL TIMES. - GPBRCMETTSA(1205H91205H900208674)The conveyance: Metered taxi service. National Route code: Board route code: Destination: To any where in the Republic of South Africa. (This must be in accordance with the application made before the Gauteng Provincial Regulatory Entity.). Origin: The operator is allowed to start the journey from CORNER THIRD & SEVENTH AVENUE (PARKTOWN NORTH) IN JHB METRO

Description:

Service cor 1. This oper Land Trans Road Traffie the local au 2. A valid co that is, one 3. The disting prescribed. 4. The oper adapted, in including th (a) is availa (b) may sta (c) is equipped determining 5. Metered They carry the taxi retu 6. The vehin 7. The vehin Entity's app 8. A meterer before the j 9. The auth	cle must be marked in the prescribed manner cle that was approved for the operations sha	ions of the National f Gauteng Public Tra A National Road Traf d to the Gauteng Pro ence must be display service by means of vct, (Act No. 93 of 19 wise; ecific vehicle in use, ation if: inations or if er. all not be altered with ined by the meter if t e reviewed at any tin	Insport Regulatory Entity of 2011, I fic Act, 1996 and all the by-laws re wincial Regulatory Entity., on an ar yed on the vehicle at all times in the a motor vehicle which is designed 96), to carry fewer than 7 seated p in good working order, for the purp nout the Gauteng Provincial Regula the fare for the particular journey is ne.	National levant to nnual basis, e manner l, or lawfully persons, pose of
,	2 2) TSHILIVHALI TSHIKORORO	3) 3303 EXT 5, DI	EPSLOOT, JHB, 2189	
8 4) not available	8311200825084 New OL	5) 1 x 4 (Seating)		
6)		Gazette Number:	nmbjhb418 (07 Mar 2019)	
7.1.) Proposed List (7.1.1.) Metered taxi				
7.1.1.1. Area of Ope BORDERS	eration - FROM 3303 EXT 5 DIEPSLOOT IN OF SOUTH AFRICA GPBRCMETTSHIK(T IN JOHANNESBURG METRO TO POINT	OROROT(GPGPBR	CMETTSH0308674)FROM 3303 E	
1) AOGPGP012666 1	3 2) MOHAMED RAFIQUE MOOSA 5304085137082	3) 43 WESTLIFE	PRIVE, PARKVIEW, JHB, 2122	
 4) not available 6) 	New OL	5) 1 x 4 (Seating) Gazette Number:	nmbjhb418 (07 Mar 2019)	
,	of Routes		1.1.10j10-10 (07 Mai 2013)	
7.1.) Proposed List (7.1.1.) Metered taxi				
BOUNDAR	eration - FROM NO. 43 WESTCLIFF DRIVE IES OF RSA - GPBRCMETMOOSAMF(GP(/, JOHANNESBURG, 2122 TO POINTS WIT	GPBRCMETMOO03	08395)FROM NO. 43 WESTCLIFF	
1) AOGPGP012666	3 2) MOLATEDI MADUNA 9008025327085	3) P O BOX 1132	7, LYTTELTON, CENTURION, 015	57
 4) not available 6) 	New OL	5) 1 x 4 (Seating) Gazette Number:	nmbjhb418 (07 Mar 2019)	
7.1.) Proposed List (7.1.1.) Metered taxi				
7.1.1.1. Area of Ope National Ro Board route		ice.		
Board route				84

Destination: To any where in the Republic of South Africa. (This must be in accordance with the application made before the Gauteng Provincial Regulatory Entity.).

Origin: The operator is allowed to start the journey from CORNER THIRD & SEVENTH AVENUE (PARKTOWN NORTH) IN JHB METRO

Description:

Time Tables: Not applicable

Service conditions imposed by the Gauteng Provincial Regulatory Entity:

1. This operating license is subject to all relevant provisions of the National Land Transport Act 05 of 2009, the National Land Transport Regulations of 2009, the Regulations of Gauteng Public Transport Regulatory Entity of 2011, National Road Traffic Act 93 of 1996, Regulations in terms of the National Road Traffic Act, 1996 and all the by-laws relevant to the local authorities where the operator operates.

2. A valid certificate of fitness (COF) must be submitted to the Gauteng Provincial Regulatory Entity., on an annual basis, that is, one year from the date of issue.

3. The distinguishing mark issued with the operating licence must be displayed on the vehicle at all times in the manner prescribed.

4. The operator is allowed to operate a public transport service by means of a motor vehicle which is designed, or lawfully adapted, in compliance with the National Road Traffic Act, (Act No. 93 of 1996), to carry fewer than 7 seated persons, including the driver, where that vehicle:

(a) is available for hire by hailing, by telephone or otherwise;

(b) may stand for hire at a rank as defined above; and

(c) is equipped with a sealed meter calibrated to the specific vehicle in use, in good working order, for the purpose of determining the fare payable.

5. Metered taxis may leave their defined areas of operation if:

They carry the same passengers to and from their destinations or if

the taxi returns empty.

6. The vehicle must be marked in the prescribed manner.

7. The vehicle that was approved for the operations shall not be altered without the Gauteng Provincial Regulatory Entity's approval.

8. A metered taxi may be operated at a fare not determined by the meter if the fare for the particular journey is agreed before the journey begins.

9. The authority and conditions contained herein may be reviewed at any time.

NOTE: THESE CONDITIONS MUST BE DISPLAYED WITHIN THE VEHICLE AT ALL TIMES.

- GPBRCMETTSA(1205H91205H900208674)The conveyance: Metered taxi service.

National Route code:

Board route code:

Destination: To any where in the Republic of South Africa. (This must be in accordance with the application made before the Gauteng Provincial Regulatory Entity.).

Origin: The operator is allowed to start the journey from CORNER THIRD & SEVENTH AVENUE (PARKTOWN NORTH) IN JHB METRO

Description:

Time Tables: Not applicable

Service conditions imposed by the Gauteng Provincial Regulatory Entity:

1. This operating license is subject to all relevant provisions of the National Land Transport Act 05 of 2009, the National Land Transport Regulations of 2009, the Regulations of Gauteng Public Transport Regulatory Entity of 2011, National Road Traffic Act 93 of 1996, Regulations in terms of the National Road Traffic Act, 1996 and all the by-laws relevant to the local authorities where the operator operates.

2. A valid certificate of fitness (COF) must be submitted to the Gauteng Provincial Regulatory Entity., on an annual basis, that is, one year from the date of issue.

3. The distinguishing mark issued with the operating licence must be displayed on the vehicle at all times in the manner prescribed.

4. The operator is allowed to operate a public transport service by means of a motor vehicle which is designed, or lawfully adapted, in compliance with the National Road Traffic Act, (Act No. 93 of 1996), to carry fewer than 7 seated persons, including the driver, where that vehicle:

(a) is available for hire by hailing, by telephone or otherwise;

(b) may stand for hire at a rank as defined above; and

(c) is equipped with a sealed meter calibrated to the specific vehicle in use, in good working order, for the purpose of determining the fare payable.

5. Metered taxis may leave their defined areas of operation if:

They carry the same passengers to and from their destinations or if

the taxi returns empty.

6. The vehicle must be marked in the prescribed manner.

7. The vehicle that was approved for the operations shall not be altered without the Gauteng Provincial Regulatory Entity's approval.

8. A metered taxi may be operated at a fare not determined by the meter if the fare for the particular journey is agreed before the journey begins.

9. The authority and conditions contained herein may be reviewed at any time.

NOTE: THESE CONDITIONS MUST BE DISPLAYED WITHIN THE VEHICLE AT ALL TIMES.

1) AOGI 1	PGP012666	4 2) BASANI LIZZY KV	VINDA 7710170338088	3) 4024 GOLF CO SOWETO, 1811	URSE, PEMVILLE KLIPTOWN,
 4) not av 6) 	ailable	New OL		5) 1 x 4 (Seating) Gazette Number:	nmbjhb418 (07 Mar 2019)
,	pposed List Metered tax				
, 7.1.1.)	Area of Op National Re Board route Destination the Gauten Origin: The IN JHB ME Description Time Table Service cor 1. This ope Land Trans Road Traffit the local au 2. A valid of that is, one 3. The disti prescribed. 4. The opei adapted, in including th (a) is availa (b) may sta (c) is equip determining 5. Metereot They carry the taxi retu 6. The vehi 7. The vehi Entity's app 8. A metere before the j 9. The auth NOTE: TH - GPBRCM National Re Board route Destination	eration - The conveyand oute code: a code: : To any where in the R g Provincial Regulatory operator is allowed to s TRO : s: Not applicable nditions imposed by the rating license is subject port Regulations of 200 c Act 93 of 1996, Regul thorities where the oper- certificate of fitness (CO year from the date of is nguishing mark issued w rator is allowed to operation compliance with the Na- te driver, where that ver- table for hire by hailing, b nd for hire at a rank as ped with a sealed meter of the fare payable. I taxis may leave their d the same passengers to uns empty. cle must be marked in t cle that was approved for proval. ed taxi may be operated ourney begins. nority and conditions cor ESE CONDITIONS MU METTSA(1205H91205H pute code: a code: : To any where in the R	epublic of South Africa Entity.). start the journey from C Gauteng Provincial Re to all relevant provision 9, the Regulations of C ations in terms of the N rator operates. F) must be submitted to sue. with the operating licen the a public transport se ational Road Traffic Act nicle: by telephone or otherwise defined areas of operation or calibrated to the speci- efined areas of operation of the operations shall at a fare not determined nationed herein may be r ST BE DISPLAYED W 900208674)The conver-	. (This must be in a CORNER THIRD & Equilatory Entity: ns of the National L Bauteng Public Trar lational Road Traffi o the Gauteng Prov ce must be displaye ervice by means of c, (Act No. 93 of 199 se; ific vehicle in use, in on if: ations or if not be altered with ed by the meter if the reviewed at any tim ITHIN THE VEHICI yance: Metered tax	LE AT ALL TIMES.
	Origin: The IN JHB ME Description Time Table Service cor 1. This ope Land Trans Road Traffit the local au 2. A valid d that is, one 3. The disti prescribed. 4. The ope adapted, in including th (a) is availa (b) may sta	TRO : s: Not applicable nditions imposed by the rating license is subject port Regulations of 200 c Act 93 of 1996, Regul ithorities where the oper certificate of fitness (CO year from the date of is nguishing mark issued way rator is allowed to operate compliance with the Nate de driver, where that vehicle for hire by hailing, b nd for hire at a rank as	Gauteng Provincial Re to all relevant provision 9, the Regulations of G ations in terms of the N rator operates. F) must be submitted to sue. with the operating licen ational Road Traffic Act nicle: by telephone or otherwis defined above; and	gulatory Entity: ns of the National L Gauteng Public Trar lational Road Traffi o the Gauteng Prov ce must be displaye ervice by means of c, (Act No. 93 of 199 se;	SEVENTH AVENUE (PARKTOWN NORTH) and Transport Act 05 of 2009, the National hsport Regulatory Entity of 2011, National ic Act, 1996 and all the by-laws relevant to vincial Regulatory Entity., on an annual basis, ed on the vehicle at all times in the manner a motor vehicle which is designed, or lawfully 96), to carry fewer than 7 seated persons,
					86

determining the fare payable.

5. Metered taxis may leave their defined areas of operation if:

They carry the same passengers to and from their destinations or if

the taxi returns empty.

6. The vehicle must be marked in the prescribed manner.

7. The vehicle that was approved for the operations shall not be altered without the Gauteng Provincial Regulatory

Entity's approval.

8. A metered taxi may be operated at a fare not determined by the meter if the fare for the particular journey is agreed before the journey begins.

9. The authority and conditions contained herein may be reviewed at any time.

NOTE: THESE CONDITIONS MUST BE DISPLAYED WITHIN THE VEHICLE AT ALL TIMES.

1) AOGPGP0126671 2) SIPHIWE DOMINIC SITHOLE 6 9012255773083	3) 4 RIDLEY STREET, BRIXTON, JHB, 2001
4) not available New OL6)	5) 1 x 4 (Seating) Gazette Number: nmbjhb418 (07 Mar 2019)
7.1.) Proposed List of Routes7.1.1.) Metered taxi	

7.1.1.1. Area of Operation - The conveyance: Metered taxi service.

- National Route code:
- Board route code:

Destination: To any where in the Republic of South Africa. (This must be in accordance with the application made before the Gauteng Provincial Regulatory Entity.).

Origin: The operator is allowed to start the journey from CORNER THIRD & SEVENTH AVENUE (PARKTOWN NORTH) IN JHB METRO

Description:

Time Tables: Not applicable

Service conditions imposed by the Gauteng Provincial Regulatory Entity:

1. This operating license is subject to all relevant provisions of the National Land Transport Act 05 of 2009, the National Land Transport Regulations of 2009, the Regulations of Gauteng Public Transport Regulatory Entity of 2011, National Road Traffic Act 93 of 1996, Regulations in terms of the National Road Traffic Act, 1996 and all the by-laws relevant to the local authorities where the operator operates.

2. A valid certificate of fitness (COF) must be submitted to the Gauteng Provincial Regulatory Entity., on an annual basis, that is, one year from the date of issue.

3. The distinguishing mark issued with the operating licence must be displayed on the vehicle at all times in the manner prescribed.

4. The operator is allowed to operate a public transport service by means of a motor vehicle which is designed, or lawfully adapted, in compliance with the National Road Traffic Act, (Act No. 93 of 1996), to carry fewer than 7 seated persons, including the driver, where that vehicle:

(a) is available for hire by hailing, by telephone or otherwise;

(b) may stand for hire at a rank as defined above; and

(c) is equipped with a sealed meter calibrated to the specific vehicle in use, in good working order, for the purpose of determining the fare payable.

5. Metered taxis may leave their defined areas of operation if:

They carry the same passengers to and from their destinations or if

the taxi returns empty.

6. The vehicle must be marked in the prescribed manner.

7. The vehicle that was approved for the operations shall not be altered without the Gauteng Provincial Regulatory Entity's approval.

8. A metered taxi may be operated at a fare not determined by the meter if the fare for the particular journey is agreed before the journey begins.

9. The authority and conditions contained herein may be reviewed at any time.

NOTE: THESE CONDITIONS MUST BE DISPLAYED WITHIN THE VEHICLE AT ALL TIMES.

- GPBRCMETTSA(1205H91205H900208674)The conveyance: Metered taxi service.

National Route code:

Board route code:

Destination: To any where in the Republic of South Africa. (This must be in accordance with the application made before the Gauteng Provincial Regulatory Entity.).

Origin: The operator is allowed to start the journey from CORNER THIRD & SEVENTH AVENUE (PARKTOWN NORTH) IN JHB METRO

Description:

Time Tables: Not applicable

Service conditions imposed by the Gauteng Provincial Regulatory Entity:

1. This operating license is subject to all relevant provisions of the National Land Transport Act 05 of 2009, the National

Land Transport Regulations of 2009, the Regulations of Gauteng Public Transport Regulatory Entity of 2011, National Road Traffic Act 93 of 1996, Regulations in terms of the National Road Traffic Act, 1996 and all the by-laws relevant to the local authorities where the operator operates.

2. A valid certificate of fitness (COF) must be submitted to the Gauteng Provincial Regulatory Entity., on an annual basis, that is, one year from the date of issue.

3. The distinguishing mark issued with the operating licence must be displayed on the vehicle at all times in the manner prescribed.

4. The operator is allowed to operate a public transport service by means of a motor vehicle which is designed, or lawfully adapted, in compliance with the National Road Traffic Act, (Act No. 93 of 1996), to carry fewer than 7 seated persons, including the driver, where that vehicle:

(a) is available for hire by hailing, by telephone or otherwise;

(b) may stand for hire at a rank as defined above; and

(c) is equipped with a sealed meter calibrated to the specific vehicle in use, in good working order, for the purpose of determining the fare payable.

5. Metered taxis may leave their defined areas of operation if:

They carry the same passengers to and from their destinations or if

the taxi returns empty.

6. The vehicle must be marked in the prescribed manner.

7. The vehicle that was approved for the operations shall not be altered without the Gauteng Provincial Regulatory Entity's approval.

8. A metered taxi may be operated at a fare not determined by the meter if the fare for the particular journey is agreed before the journey begins.

9. The authority and conditions contained herein may be reviewed at any time.

NOTE: THESE CONDITIONS MUST BE DISPLAYED WITHIN THE VEHICLE AT ALL TIMES.

1) AOGPGP0126671 2) DENNIS BOITOMELO MOLOI 3) 136 PERSIMON STR, MALVEN, JHB, 2094 7608125203086 4) not available New OL 5) 1 x 4 (Seating) Gazette Number: nmbjhb418 (07 Mar 2019) 6) 7.1.) Proposed List of Routes 7.1.1.) Metered taxi 7.1.1.1. Area of Operation - The conveyance: Metered taxi service. National Route code: Board route code: Destination: To any where in the Republic of South Africa. (This must be in accordance with the application made before the Gauteng Provincial Regulatory Entity.). Origin: The operator is allowed to start the journey from CORNER THIRD & SEVENTH AVENUE (PARKTOWN NORTH) IN JHB METRO Description: Time Tables: Not applicable Service conditions imposed by the Gauteng Provincial Regulatory Entity: 1. This operating license is subject to all relevant provisions of the National Land Transport Act 05 of 2009, the National Land Transport Regulations of 2009, the Regulations of Gauteng Public Transport Regulatory Entity of 2011, National Road Traffic Act 93 of 1996, Regulations in terms of the National Road Traffic Act, 1996 and all the by-laws relevant to the local authorities where the operator operates. 2. A valid certificate of fitness (COF) must be submitted to the Gauteng Provincial Regulatory Entity., on an annual basis, that is, one year from the date of issue. 3. The distinguishing mark issued with the operating licence must be displayed on the vehicle at all times in the manner prescribed 4. The operator is allowed to operate a public transport service by means of a motor vehicle which is designed, or lawfully adapted, in compliance with the National Road Traffic Act, (Act No. 93 of 1996), to carry fewer than 7 seated persons, including the driver, where that vehicle: (a) is available for hire by hailing, by telephone or otherwise; (b) may stand for hire at a rank as defined above; and (c) is equipped with a sealed meter calibrated to the specific vehicle in use, in good working order, for the purpose of determining the fare payable. 5. Metered taxis may leave their defined areas of operation if: They carry the same passengers to and from their destinations or if the taxi returns empty. 6. The vehicle must be marked in the prescribed manner. 7. The vehicle that was approved for the operations shall not be altered without the Gauteng Provincial Regulatory Entity's approval. 8. A metered taxi may be operated at a fare not determined by the meter if the fare for the particular journey is agreed before the journey begins. 9. The authority and conditions contained herein may be reviewed at any time. 88

NOTE: THESE CONDITIONS MUST BE DISPLAYED WITHIN THE VEHICLE AT ALL TIMES.

- GPBRCMETTSA(1205H91205H900208674)The conveyance: Metered taxi service.

National Route code:

Board route code:

Destination: To any where in the Republic of South Africa. (This must be in accordance with the application made before the Gauteng Provincial Regulatory Entity.).

Origin: The operator is allowed to start the journey from CORNER THIRD & SEVENTH AVENUE (PARKTOWN NORTH) IN JHB METRO

Description:

Time Tables: Not applicable

Service conditions imposed by the Gauteng Provincial Regulatory Entity:

1. This operating license is subject to all relevant provisions of the National Land Transport Act 05 of 2009, the National Land Transport Regulations of 2009, the Regulations of Gauteng Public Transport Regulatory Entity of 2011, National Road Traffic Act 93 of 1996, Regulations in terms of the National Road Traffic Act, 1996 and all the by-laws relevant to the local authorities where the operator operates.

2. A valid certificate of fitness (COF) must be submitted to the Gauteng Provincial Regulatory Entity., on an annual basis, that is, one year from the date of issue.

3. The distinguishing mark issued with the operating licence must be displayed on the vehicle at all times in the manner prescribed.

4. The operator is allowed to operate a public transport service by means of a motor vehicle which is designed, or lawfully adapted, in compliance with the National Road Traffic Act, (Act No. 93 of 1996), to carry fewer than 7 seated persons, including the driver, where that vehicle:

(a) is available for hire by hailing, by telephone or otherwise;

(b) may stand for hire at a rank as defined above; and

(c) is equipped with a sealed meter calibrated to the specific vehicle in use, in good working order, for the purpose of determining the fare payable.

5. Metered taxis may leave their defined areas of operation if:

They carry the same passengers to and from their destinations or if

the taxi returns empty.

6. The vehicle must be marked in the prescribed manner.

7. The vehicle that was approved for the operations shall not be altered without the Gauteng Provincial Regulatory Entity's approval.

8. A metered taxi may be operated at a fare not determined by the meter if the fare for the particular journey is agreed before the journey begins.

9. The authority and conditions contained herein may be reviewed at any time.

NOTE: THESE CONDITIONS MUST BE DISPLAYED WITHIN THE VEHICLE AT ALL TIMES.

1) AOGPGP012	6673 2) EUTYCUS ELIAS MATHEBULA	3) 20 TAMBOTIE S	STREET, 5242 HILBROW DRIVE,
5	7506235462081	MIDRAND, 1684	4
4) not available	New OL	5) 1 x 4 (Seating)	
6)		Gazette Number:	nmbjhb418 (07 Mar 2019)

7.1.) Proposed List of Routes

7.1.1.) Metered taxi

7.1.1.1. Area of Operation - FROM 4 HULBOERBOON DRIVE, SUMMERSET EXT 6, 1684 TO POINTS WITHIN THE BOUNDARIES OF RSA - GPBRCMETMATHEBULAEE(GPGPBRCMETMAT0308786)FROM 4 HULBOERBOON DRIVE, SUMMERSET EXT 6, 1684 TO POINTS WITHIN THE BOUNDARIES OF RSA

 AOGPGP0126674 2) MZAMANI RUSSELL MAKONDO	 3) 2397 KINGBIRD STREET, RIVERLEA EXT 3,
3 8406045464089 not available New OL 6)	RIVERLEA, 2093 5) 1 x 4 (Seating) Gazette Number: nmbjhb418 (07 Mar 2019)
7.1.) Proposed List of Routes7.1.1.) Metered taxi	

7.1.1.1. Area of Operation - The conveyance: Metered taxi service.

National Route code:

Board route code:

Destination: To any where in the Republic of South Africa. (This must be in accordance with the application made before the Gauteng Provincial Regulatory Entity.).

Origin: The operator is allowed to start the journey from CORNER THIRD & SEVENTH AVENUE (PARKTOWN NORTH) IN JHB METRO

Description:

Time Tables: Not applicable

Service conditions imposed by the Gauteng Provincial Regulatory Entity:

1. This operating license is subject to all relevant provisions of the National Land Transport Act 05 of 2009, the National Land Transport Regulations of 2009, the Regulations of Gauteng Public Transport Regulatory Entity of 2011, National Road Traffic Act 93 of 1996, Regulations in terms of the National Road Traffic Act, 1996 and all the by-laws relevant to the local authorities where the operator operates.

2. A valid certificate of fitness (COF) must be submitted to the Gauteng Provincial Regulatory Entity., on an annual basis, that is, one year from the date of issue.

3. The distinguishing mark issued with the operating licence must be displayed on the vehicle at all times in the manner prescribed.

4. The operator is allowed to operate a public transport service by means of a motor vehicle which is designed, or lawfully adapted, in compliance with the National Road Traffic Act, (Act No. 93 of 1996), to carry fewer than 7 seated persons, including the driver, where that vehicle:

(a) is available for hire by hailing, by telephone or otherwise;

(b) may stand for hire at a rank as defined above; and

(c) is equipped with a sealed meter calibrated to the specific vehicle in use, in good working order, for the purpose of determining the fare payable.

5. Metered taxis may leave their defined areas of operation if:

They carry the same passengers to and from their destinations or if the taxi returns empty.

6. The vehicle must be marked in the prescribed manner.

7. The vehicle that was approved for the operations shall not be altered without the Gauteng Provincial Regulatory Entity's approval.

8. A metered taxi may be operated at a fare not determined by the meter if the fare for the particular journey is agreed before the journey begins.

9. The authority and conditions contained herein may be reviewed at any time.

NOTE: THESE CONDITIONS MUST BE DISPLAYED WITHIN THE VEHICLE AT ALL TIMES.

- GPBRCMETTSA(1205H91205H900208674)The conveyance: Metered taxi service.

National Route code:

Board route code:

Destination: To any where in the Republic of South Africa. (This must be in accordance with the application made before the Gauteng Provincial Regulatory Entity.).

Origin: The operator is allowed to start the journey from CORNER THIRD & SEVENTH AVENUE (PARKTOWN NORTH) IN JHB METRO

Description:

Time Tables: Not applicable

Service conditions imposed by the Gauteng Provincial Regulatory Entity:

1. This operating license is subject to all relevant provisions of the National Land Transport Act 05 of 2009, the National Land Transport Regulations of 2009, the Regulations of Gauteng Public Transport Regulatory Entity of 2011, National Road Traffic Act 93 of 1996, Regulations in terms of the National Road Traffic Act, 1996 and all the by-laws relevant to the local authorities where the operator operates.

2. A valid certificate of fitness (COF) must be submitted to the Gauteng Provincial Regulatory Entity., on an annual basis, that is, one year from the date of issue.

The distinguishing mark issued with the operating licence must be displayed on the vehicle at all times in the manner prescribed.

4. The operator is allowed to operate a public transport service by means of a motor vehicle which is designed, or lawfully adapted, in compliance with the National Road Traffic Act, (Act No. 93 of 1996), to carry fewer than 7 seated persons, including the driver, where that vehicle:

(a) is available for hire by hailing, by telephone or otherwise;

(b) may stand for hire at a rank as defined above; and

(c) is equipped with a sealed meter calibrated to the specific vehicle in use, in good working order, for the purpose of determining the fare payable.

5. Metered taxis may leave their defined areas of operation if:

They carry the same passengers to and from their destinations or if

the taxi returns empty.

6. The vehicle must be marked in the prescribed manner.

7. The vehicle that was approved for the operations shall not be altered without the Gauteng Provincial Regulatory Entity's approval.

8. A metered taxi may be operated at a fare not determined by the meter if the fare for the particular journey is agreed before the journey begins.

9. The authority and conditions contained herein may be reviewed at any time.

NOTE: THESE CONDITIONS MUST BE DISPLAYED WITHIN THE VEHICLE AT ALL TIMES.

1) AOGPGP0126675 2) MOHAMED RAFIQUE MOOSA 0 5304085137082 3) 43 WESTLIFE PRIVE, PARKVIEW, JHB, 2122

 4) not available 6) 	New OL	5) 1 x 4 (Seating) Gazette Number:	nmbjhb418 (07 Mar 2019)	
7.1.) Proposed List of 7.1.1.) Metered taxi				
BOUNDAR	eration - FROM NO. 43 WESTCLIFF DRIVE IES OF RSA - GPBRCMETMOOSAMF(GPO /, JOHANNESBURG, 2122 TO POINTS WIT	SPBRCMETMOO030		
 AOGPGP0126678 3 not available 	8 2) SIPHINDILE GOODNESS MAPUMULC 8204100437086 New OL	3) UNIT 17 GARD TORF, CLUB JI 5) 1 x 4 (Seating)		
6)		Gazette Number:	nmbjhb418 (07 Mar 2019)	
7.1.) Proposed List of 7.1.1.) Metered taxi				
BOUNDAR	eration - FROM UNIT 17 28/30 GARDEN ST IES OF RSA - GPBRCMETMAPUMULO(GF URF CLUB, JHB, 2190 TO PINTS WITHIN ⁻	GPBRCMETMAP03	08794)FROM UNIT 17 28/30 GARDEN	
1) AOGPGP0126678 4	8 2) KABELO TSOTETSI 8108106016085	3) 667 NJIKELANI 1809	STREET, JABAVU EXT 2, SOWETO,	
 4) not available 6) 	New OL	5) 1 x 4 (Seating) Gazette Number:	nmbjhb418 (07 Mar 2019)	
7.1.) Proposed List (7.1.1.) Metered taxi				
RSA - GPB			TO POINTS WITHIN THE BOUNDARIES OF IJIKELANI, SOWETO, JABAVU X2, 1809 TO	
1) AOGPGP0126679 1	9 2) VUSUMUZI FLLOYD MOYO 6810025349081	3) 3729 MOFUTSA SOWETO, 1804	ANYANA STREET, ORLANDO EAST,	
 4) not available 6) 	New OL	5) 1 x 4 (Seating) Gazette Number:	nmbjhb418 (07 Mar 2019)	
7.1.) Proposed List of 7.1.1.) Metered taxi				
National Ro		ce.		
Destination	Board route code: Destination: To any where in the Republic of South Africa. (This must be in accordance with the application made before the Gauteng Provincial Regulatory Entity.).			
Origin: The operator is allowed to start the journey from CORNER THIRD & SEVENTH AVENUE (PARKTOWN NORTH) IN JHB METRO Description:				
Time Tables: Not applicable Service conditions imposed by the Gauteng Provincial Regulatory Entity:				
1. This operating license is subject to all relevant provisions of the National Land Transport Act 05 of 2009, the National Land Transport Regulations of 2009, the Regulations of Gauteng Public Transport Regulatory Entity of 2011, National Road Traffic Act 93 of 1996, Regulations in terms of the National Road Traffic Act, 1996 and all the by-laws relevant to the local authorities where the operator operator.				
A valid c that is, one	 the local authorities where the operator operates. A valid certificate of fitness (COF) must be submitted to the Gauteng Provincial Regulatory Entity., on an annual basis, that is, one year from the date of issue. The distinguishing mark issued with the operating licence must be displayed on the vehicle at all times in the manner 			
prescribed.			a motor vehicle which is designed, or lawfully	
adapted, in including th	compliance with the National Road Traffic A e driver, where that vehicle: ble for hire by hailing, by telephone or other	ct, (Act No. 93 of 19		

(b) may stand for hire at a rank as defined above; and

(c) is equipped with a sealed meter calibrated to the specific vehicle in use, in good working order, for the purpose of determining the fare payable.

5. Metered taxis may leave their defined areas of operation if:

They carry the same passengers to and from their destinations or if

the taxi returns empty.

6. The vehicle must be marked in the prescribed manner.

7. The vehicle that was approved for the operations shall not be altered without the Gauteng Provincial Regulatory Entity's approval.

8. A metered taxi may be operated at a fare not determined by the meter if the fare for the particular journey is agreed before the journey begins.

9. The authority and conditions contained herein may be reviewed at any time.

NOTE: THESE CONDITIONS MUST BE DISPLAYED WITHIN THE VEHICLE AT ALL TIMES.

- GPBRCMETTSA(1205H91205H900208674)The conveyance: Metered taxi service.

National Route code:

Board route code:

Destination: To any where in the Republic of South Africa. (This must be in accordance with the application made before the Gauteng Provincial Regulatory Entity.).

Origin: The operator is allowed to start the journey from CORNER THIRD & SEVENTH AVENUE (PARKTOWN NORTH) IN JHB METRO

Description:

Time Tables: Not applicable

Service conditions imposed by the Gauteng Provincial Regulatory Entity:

1. This operating license is subject to all relevant provisions of the National Land Transport Act 05 of 2009, the National Land Transport Regulations of 2009, the Regulations of Gauteng Public Transport Regulatory Entity of 2011, National Road Traffic Act 93 of 1996, Regulations in terms of the National Road Traffic Act, 1996 and all the by-laws relevant to the local authorities where the operator operates.

2. A valid certificate of fitness (COF) must be submitted to the Gauteng Provincial Regulatory Entity., on an annual basis, that is, one year from the date of issue.

3. The distinguishing mark issued with the operating licence must be displayed on the vehicle at all times in the manner prescribed.

4. The operator is allowed to operate a public transport service by means of a motor vehicle which is designed, or lawfully adapted, in compliance with the National Road Traffic Act, (Act No. 93 of 1996), to carry fewer than 7 seated persons, including the driver, where that vehicle:

(a) is available for hire by hailing, by telephone or otherwise;

(b) may stand for hire at a rank as defined above; and

(c) is equipped with a sealed meter calibrated to the specific vehicle in use, in good working order, for the purpose of determining the fare payable.

5. Metered taxis may leave their defined areas of operation if:

They carry the same passengers to and from their destinations or if

the taxi returns empty.

6. The vehicle must be marked in the prescribed manner.

7. The vehicle that was approved for the operations shall not be altered without the Gauteng Provincial Regulatory Entity's approval.

8. A metered taxi may be operated at a fare not determined by the meter if the fare for the particular journey is agreed before the journey begins.

9. The authority and conditions contained herein may be reviewed at any time.

NOTE: THESE CONDITIONS MUST BE DISPLAYED WITHIN THE VEHICLE AT ALL TIMES.

1) AOGPGP0126680 2) ZOVIWELL (PTY) LTD 2017/495192/073) PO BOX 3506, RIVONIA, JHB, 2128

44) not available6)	New OL	5) 1 x 4 (Seating) Gazette Number:	nmbjhb418 (07 Mar 2019)
7.1.) Proposed List of 7.1.1.) Metered taxi			
7.1.1.1. Area of Ope National Ro	eration - The conveyance: Metered taxi serv ute code:	ice.	

Board route code:

Destination: To any where in the Republic of South Africa. (This must be in accordance with the application made before the Gauteng Provincial Regulatory Entity.).

Origin: The operator is allowed to start the journey from CORNER THIRD & SEVENTH AVENUE (PARKTOWN NORTH) IN JHB METRO

Description:

Time Tables: Not applicable

Service conditions imposed by the Gauteng Provincial Regulatory Entity:

1. This operating license is subject to all relevant provisions of the National Land Transport Act 05 of 2009, the National Land Transport Regulations of 2009, the Regulations of Gauteng Public Transport Regulatory Entity of 2011, National Road Traffic Act 93 of 1996, Regulations in terms of the National Road Traffic Act, 1996 and all the by-laws relevant to the local authorities where the operator operates.

2. A valid certificate of fitness (COF) must be submitted to the Gauteng Provincial Regulatory Entity., on an annual basis, that is, one year from the date of issue.

3. The distinguishing mark issued with the operating licence must be displayed on the vehicle at all times in the manner prescribed.

4. The operator is allowed to operate a public transport service by means of a motor vehicle which is designed, or lawfully adapted, in compliance with the National Road Traffic Act, (Act No. 93 of 1996), to carry fewer than 7 seated persons, including the driver, where that vehicle:

(a) is available for hire by hailing, by telephone or otherwise;

(b) may stand for hire at a rank as defined above; and

(c) is equipped with a sealed meter calibrated to the specific vehicle in use, in good working order, for the purpose of determining the fare payable.

5. Metered taxis may leave their defined areas of operation if:

They carry the same passengers to and from their destinations or if

the taxi returns empty.

6. The vehicle must be marked in the prescribed manner.

7. The vehicle that was approved for the operations shall not be altered without the Gauteng Provincial Regulatory Entity's approval.

8. A metered taxi may be operated at a fare not determined by the meter if the fare for the particular journey is agreed before the journey begins.

9. The authority and conditions contained herein may be reviewed at any time.

NOTE: THESE CONDITIONS MUST BE DISPLAYED WITHIN THE VEHICLE AT ALL TIMES.

- GPBRCMETTSA(1205H91205H900208674)The conveyance: Metered taxi service.

National Route code:

Board route code:

Destination: To any where in the Republic of South Africa. (This must be in accordance with the application made before the Gauteng Provincial Regulatory Entity.).

Origin: The operator is allowed to start the journey from CORNER THIRD & SEVENTH AVENUE (PARKTOWN NORTH) IN JHB METRO

Description:

Time Tables: Not applicable

Service conditions imposed by the Gauteng Provincial Regulatory Entity:

1. This operating license is subject to all relevant provisions of the National Land Transport Act 05 of 2009, the National Land Transport Regulations of 2009, the Regulations of Gauteng Public Transport Regulatory Entity of 2011, National Road Traffic Act 93 of 1996, Regulations in terms of the National Road Traffic Act, 1996 and all the by-laws relevant to the local authorities where the operator operates.

2. A valid certificate of fitness (COF) must be submitted to the Gauteng Provincial Regulatory Entity., on an annual basis, that is, one year from the date of issue.

3. The distinguishing mark issued with the operating licence must be displayed on the vehicle at all times in the manner prescribed.

4. The operator is allowed to operate a public transport service by means of a motor vehicle which is designed, or lawfully adapted, in compliance with the National Road Traffic Act, (Act No. 93 of 1996), to carry fewer than 7 seated persons, including the driver, where that vehicle:

(a) is available for hire by hailing, by telephone or otherwise;

(b) may stand for hire at a rank as defined above; and

(c) is equipped with a sealed meter calibrated to the specific vehicle in use, in good working order, for the purpose of determining the fare payable.

5. Metered taxis may leave their defined areas of operation if:

They carry the same passengers to and from their destinations or if

the taxi returns empty.

6. The vehicle must be marked in the prescribed manner.

7. The vehicle that was approved for the operations shall not be altered without the Gauteng Provincial Regulatory Entity's approval.

8. A metered taxi may be operated at a fare not determined by the meter if the fare for the particular journey is agreed before the journey begins.

9. The authority and conditions contained herein may be reviewed at any time.

NOTE: THESE CONDITIONS MUST BE DISPLAYED WITHIN THE VEHICLE AT ALL TIMES.

1) AOGPGP0126681 2) MASENYANI JOSEPH SITHOLE 3) 2124 MOHIAKO STREET, MIDRAND, JHB, 1652 5908235715082

4) not available New OL

5) 1 x 4 (Seating)

6)

Gazette Number nmbihb418 (07 Mar 2019)

Gazette Number: nmbjhb418 (07 Mar 2019)

ς,

7.1.) Proposed List of Routes

7.1.1.) Metered taxi

7.1.1.1. Area of Operation - FROM MOHLAKO STREET EBONY PARK EXT 4 MIDRAND IN JOHANNESBURG METRO TO POINTS WITHIN THE BORDERS OF SOUTH AFRICA. - GPBRCMETSITHOLEMJ(GPGPBRCMETSIT0308763)FROM MOHLAKO STREET EBONY PARK EXT 4 MIDRAND IN JOHANNESBURG METRO TO POINTS WITHIN THE BORDERS OF SOUTH AFRICA.

1) AOGPGP0126685 2) BHEKISISA MNCUBE 8411036015080 3) 1486B MZINHLOPHE, MEADOWLANDS ZONE 1, 0 SOWETO, 1852 4) not available New OL 5) 1 x 4 (Seating)

6)

7.1.) Proposed List of Routes

7.1.1.) Metered taxi

7.1.1.1. Area of Operation - FROM 486 B MZIMHLOPHE ZONE 1 MEADOWLANDS IN JOHANNESBURG METRO TO POINTS WITHIN THE BORDERS OF SOUTH AFRICA. - GPBRCMETMNCUBEB(GPGPBRCMETMNC0308814)FROM 486 B MZIMHLOPHE ZONE 1 MEADOWLANDS IN JOHANNESBURG METRO TO POINTS WITHIN THE BORDERS OF SOUTH AFRICA.

1) AOGPGP0126685 2) MMASEKEGA PHARA PIET MOJAPEL(3) UNIT 11 ROSEWOOD TERRANCE, FLAT 102 7802035673088 DUNIBAR STREET, YEOVILLE BELLEVEN, 2198 5) 1 x 4 (Seating) 4) not available New OL Gazette Number: nmbjhb418 (07 Mar 2019) 6) 7.1.) Proposed List of Routes 7.1.1.) Metered taxi 7.1.1.1. Area of Operation - The conveyance: Metered taxi service. National Route code: Board route code: Destination: To any where in the Republic of South Africa. (This must be in accordance with the application made before the Gauteng Provincial Regulatory Entity.). Origin: The operator is allowed to start the journey from CORNER THIRD & SEVENTH AVENUE (PARKTOWN NORTH) IN JHB METRO Description: Time Tables: Not applicable Service conditions imposed by the Gauteng Provincial Regulatory Entity: 1. This operating license is subject to all relevant provisions of the National Land Transport Act 05 of 2009, the National Land Transport Regulations of 2009, the Regulations of Gauteng Public Transport Regulatory Entity of 2011, National Road Traffic Act 93 of 1996, Regulations in terms of the National Road Traffic Act, 1996 and all the by-laws relevant to the local authorities where the operator operates. 2. A valid certificate of fitness (COF) must be submitted to the Gauteng Provincial Regulatory Entity., on an annual basis, that is, one year from the date of issue. 3. The distinguishing mark issued with the operating licence must be displayed on the vehicle at all times in the manner prescribed. 4. The operator is allowed to operate a public transport service by means of a motor vehicle which is designed, or lawfully adapted, in compliance with the National Road Traffic Act, (Act No. 93 of 1996), to carry fewer than 7 seated persons, including the driver, where that vehicle: (a) is available for hire by hailing, by telephone or otherwise; (b) may stand for hire at a rank as defined above; and (c) is equipped with a sealed meter calibrated to the specific vehicle in use, in good working order, for the purpose of determining the fare payable. 5. Metered taxis may leave their defined areas of operation if: They carry the same passengers to and from their destinations or if the taxi returns empty. 6. The vehicle must be marked in the prescribed manner. 7. The vehicle that was approved for the operations shall not be altered without the Gauteng Provincial Regulatory Entity's approval. 8. A metered taxi may be operated at a fare not determined by the meter if the fare for the particular journey is agreed before the journey begins. 9. The authority and conditions contained herein may be reviewed at any time. NOTE: THESE CONDITIONS MUST BE DISPLAYED WITHIN THE VEHICLE AT ALL TIMES.

- GPBRCMETTSA(1205H91205H900208674)The conveyance: Metered taxi service.

National Route code:

Board route code:

Destination: To any where in the Republic of South Africa. (This must be in accordance with the application made before the Gauteng Provincial Regulatory Entity.).

Origin: The operator is allowed to start the journey from CORNER THIRD & SEVENTH AVENUE (PARKTOWN NORTH) IN JHB METRO

Description:

Time Tables: Not applicable

Service conditions imposed by the Gauteng Provincial Regulatory Entity:

1. This operating license is subject to all relevant provisions of the National Land Transport Act 05 of 2009, the National Land Transport Regulations of 2009, the Regulations of Gauteng Public Transport Regulatory Entity of 2011, National Road Traffic Act 93 of 1996, Regulations in terms of the National Road Traffic Act, 1996 and all the by-laws relevant to the local authorities where the operator operates.

2. A valid certificate of fitness (COF) must be submitted to the Gauteng Provincial Regulatory Entity., on an annual basis, that is, one year from the date of issue.

3. The distinguishing mark issued with the operating licence must be displayed on the vehicle at all times in the manner prescribed.

4. The operator is allowed to operate a public transport service by means of a motor vehicle which is designed, or lawfully adapted, in compliance with the National Road Traffic Act, (Act No. 93 of 1996), to carry fewer than 7 seated persons, including the driver, where that vehicle:

(a) is available for hire by hailing, by telephone or otherwise;

(b) may stand for hire at a rank as defined above; and

(c) is equipped with a sealed meter calibrated to the specific vehicle in use, in good working order, for the purpose of determining the fare payable.

5. Metered taxis may leave their defined areas of operation if:

They carry the same passengers to and from their destinations or if

the taxi returns empty.

6. The vehicle must be marked in the prescribed manner.

7. The vehicle that was approved for the operations shall not be altered without the Gauteng Provincial Regulatory Entity's approval.

8. A metered taxi may be operated at a fare not determined by the meter if the fare for the particular journey is agreed before the journey begins.

9. The authority and conditions contained herein may be reviewed at any time.

NOTE: THESE CONDITIONS MUST BE DISPLAYED WITHIN THE VEHICLE AT ALL TIMES.

1)	AOGPGP0126695	2) KARABO EXCELLENCE MOSHOETE	3) 6292 LEHOLOSIANE STREET, EMDANI EXT 2,	
	0	8209105978083	SOWETO, 1861	
4)	not available	New OL	5) 1 x 9 (Seating)	
6)			Gazette Number: nmbjhb418 (07 Mar 2019)	

7.1.) Proposed List of Routes

7.1.1.) Charter service

7.1.1.1. Johannesburg Other (Johannesburg South) (Origin), Johannesburg Other (Johannesburg South) (Destination) - GPBRCCHARTER(12059J12059J00204008)The conveyance : Charter type service.

National Route code: Board route code:

Destination: To points with a common destination within the boundaries of the Republic of South Africa and back to points within the province of Gauteng.

Origin: From points situated within the Province of Gauteng.

Description: Trips must be between points situated within the Province of Gauteng to points with a common destination within the boundaries of the Republic of South Africa and transporting the same group back to the starting points within the Province of Gauteng.

Time Tables: Pre-arranged trips.

1) AOGPGP0126695 2) LUSANDA LETHOKUHLE KUNENE 1 9305090618087	3) 260 MAIN STREET, JHB, JHB, 2001
4) not available New OL6)	5) 1 x 4 (Seating) Gazette Number: nmbjhb418 (07 Mar 2019)
7.1.) Proposed List of Routes7.1.1.) Metered taxi	

7.1.1.1. Area of Operation - FROM 260 MAIN STREET JOHANNESBURG IN JOHANNESBURG METRO TO POINTS WITHIN

THE BORDERS OF SOUTH AFRICA. - GPBRCMETKUNENELL(GPGPBRCMETKUN0308369)FROM 260 MAIN STREET JOHANNESBURG IN JOHANNESBURG METRO TO POINTS WITHIN THE BORDERS OF SOUTH AFRICA.

1) AOGPGP012669 1	7 2) SUSAZONKE TRADING CC 2007/032666/23	ENTERPRISE3) 84 KATARA, CN 1687	IR LEVER AND GEORGE, NOORDYK,
not available	New OL	5) 1 x 4 (Seating)	
6)		Gazette Number:	nmbjhb418 (07 Mar 2019)
7.1.) Proposed List 7.1.1.) Metered tax			
7.1.1.1. Area of Op National R Board rout Destination the Gauter Origin: The IN JHB ME Description Time Table Service co 1. This ope Land Trans Road Traff the local au 2. A valid that is, one 3. The dist prescribed 4. The ope adapted, in including th (a) is availa (b) may sta (c) is equip	eration - The conveyance: Met bute code: e code: To any where in the Republic g Provincial Regulatory Entity. operator is allowed to start the TRO : es: Not applicable nditions imposed by the Gauter rating license is subject to all r sport Regulations of 2009, the c Act 93 of 1996, Regulations uthorities where the operator op certificate of fitness (COF) mus year from the date of issue. nguishing mark issued with the rator is allowed to operate a pu compliance with the National he driver, where that vehicle: able for hire by hailing, by telep and for hire at a rank as defined	c of South Africa. (This must be in a). e journey from CORNER THIRD & ng Provincial Regulatory Entity: elevant provisions of the National L Regulations of Gauteng Public Trar in terms of the National Road Traffi perates. It be submitted to the Gauteng Prov e operating licence must be display ublic transport service by means of Road Traffic Act, (Act No. 93 of 199 whone or otherwise; d above; and	accordance with the application made before SEVENTH AVENUE (PARKTOWN NORTH) and Transport Act 05 of 2009, the National hsport Regulatory Entity of 2011, National ic Act, 1996 and all the by-laws relevant to vincial Regulatory Entity., on an annual basis, ed on the vehicle at all times in the manner a motor vehicle which is designed, or lawfully 26), to carry fewer than 7 seated persons, n good working order, for the purpose of
5. Metered They carry the taxi ret 6. The veh 7. The veh Entity's ap 8. A meter before the 9. The auth	I taxis may leave their defined the same passengers to and fi urns empty. icle must be marked in the pres icle that was approved for the o proval. ed taxi may be operated at a fa journey begins. nority and conditions contained	rom their destinations or if scribed manner. operations shall not be altered withe	
	//ETTSA(1205H91205H900208 pute code:	3674)The conveyance: Metered tax	
Destinatior the Gauter Origin: The IN JHB ME Descriptior	 To any where in the Republic g Provincial Regulatory Entity. operator is allowed to start the TRO).	accordance with the application made before SEVENTH AVENUE (PARKTOWN NORTH)
Service co 1. This ope Land Trans Road Traff the local au 2. A valid	nditions imposed by the Gaute rating license is subject to all r sport Regulations of 2009, the ic Act 93 of 1996, Regulations uthorities where the operator op	Regulations of Gauteng Public Tran in terms of the National Road Traffi perates.	and Transport Act 05 of 2009, the National nsport Regulatory Entity of 2011, National ic Act, 1996 and all the by-laws relevant to vincial Regulatory Entity., on an annual basis,
 The dist prescribed The ope adapted, ir 	nguishing mark issued with the rator is allowed to operate a pu	blic transport service by means of	ed on the vehicle at all times in the manner a motor vehicle which is designed, or lawfully 96), to carry fewer than 7 seated persons,

(a) is available for hire by hailing, by telephone or otherwise;

(b) may stand for hire at a rank as defined above; and

(c) is equipped with a sealed meter calibrated to the specific vehicle in use, in good working order, for the purpose of determining the fare payable.

5. Metered taxis may leave their defined areas of operation if:

They carry the same passengers to and from their destinations or if

the taxi returns empty.

6. The vehicle must be marked in the prescribed manner.

7. The vehicle that was approved for the operations shall not be altered without the Gauteng Provincial Regulatory Entity's approval.

8. A metered taxi may be operated at a fare not determined by the meter if the fare for the particular journey is agreed before the journey begins.

9. The authority and conditions contained herein may be reviewed at any time.

NOTE: THESÉ CONDITIONS MUST BE DISPLAYED WITHIN THE VEHICLE AT ALL TIMES.

1) AOGPGP0126697 2) MAHAT YUSSUF SALAT 78061264341839 169 8TH AVENUE, MAYFAIR, JHB, 2092

.

4) not availableNew OL5) 1 x 46)Gazette

5) 1 x 4 (Seating) Gazette Number: nmbjhb418 (07 Mar 2019)

7.1.) Proposed List of Routes

7.1.1.) Metered taxi

7.1.1.1. Area of Operation - The conveyance: Metered taxi service.

National Route code:

Board route code: Destination: To any where in the Republic of South Africa. (This must be in accordance with the application made before the Gauteng Provincial Regulatory Entity.).

Origin: The operator is allowed to start the journey from CORNER THIRD & SEVENTH AVENUE (PARKTOWN NORTH) IN JHB METRO

Description:

Time Tables: Not applicable

Service conditions imposed by the Gauteng Provincial Regulatory Entity:

1. This operating license is subject to all relevant provisions of the National Land Transport Act 05 of 2009, the National Land Transport Regulations of 2009, the Regulations of Gauteng Public Transport Regulatory Entity of 2011, National Road Traffic Act 93 of 1996, Regulations in terms of the National Road Traffic Act, 1996 and all the by-laws relevant to the local authorities where the operator operates.

2. A valid certificate of fitness (COF) must be submitted to the Gauteng Provincial Regulatory Entity., on an annual basis, that is, one year from the date of issue.

3. The distinguishing mark issued with the operating licence must be displayed on the vehicle at all times in the manner prescribed.

4. The operator is allowed to operate a public transport service by means of a motor vehicle which is designed, or lawfully adapted, in compliance with the National Road Traffic Act, (Act No. 93 of 1996), to carry fewer than 7 seated persons, including the driver, where that vehicle:

(a) is available for hire by hailing, by telephone or otherwise;

(b) may stand for hire at a rank as defined above; and

(c) is equipped with a sealed meter calibrated to the specific vehicle in use, in good working order, for the purpose of determining the fare payable.

5. Metered taxis may leave their defined areas of operation if:

They carry the same passengers to and from their destinations or if

the taxi returns empty.

6. The vehicle must be marked in the prescribed manner.

7. The vehicle that was approved for the operations shall not be altered without the Gauteng Provincial Regulatory Entity's approval.

8. A metered taxi may be operated at a fare not determined by the meter if the fare for the particular journey is agreed before the journey begins.

9. The authority and conditions contained herein may be reviewed at any time.

NOTE: THESE CONDITIONS MUST BE DISPLAYED WITHIN THE VEHICLE AT ALL TIMES.

- GPBRCMETTSA(1205H91205H900208674)The conveyance: Metered taxi service.

National Route code:

Board route code:

Destination: To any where in the Republic of South Africa. (This must be in accordance with the application made before the Gauteng Provincial Regulatory Entity.).

Origin: The operator is allowed to start the journey from CORNER THIRD & SEVENTH AVENUE (PARKTOWN NORTH) IN JHB METRO

Description:

Time Tables: Not applicable

Service conditions imposed by the Gauteng Provincial Regulatory Entity:

1. This operating license is subject to all relevant provisions of the National Land Transport Act 05 of 2009, the National Land Transport Regulations of 2009, the Regulations of Gauteng Public Transport Regulatory Entity of 2011, National Road Traffic Act 93 of 1996, Regulations in terms of the National Road Traffic Act, 1996 and all the by-laws relevant to the local authorities where the operator operates.

2. A valid certificate of fitness (COF) must be submitted to the Gauteng Provincial Regulatory Entity., on an annual basis, that is, one year from the date of issue.

3. The distinguishing mark issued with the operating licence must be displayed on the vehicle at all times in the manner prescribed.

4. The operator is allowed to operate a public transport service by means of a motor vehicle which is designed, or lawfully adapted, in compliance with the National Road Traffic Act, (Act No. 93 of 1996), to carry fewer than 7 seated persons, including the driver, where that vehicle:

(a) is available for hire by hailing, by telephone or otherwise;

(b) may stand for hire at a rank as defined above; and

(c) is equipped with a sealed meter calibrated to the specific vehicle in use, in good working order, for the purpose of determining the fare payable.

5. Metered taxis may leave their defined areas of operation if:

They carry the same passengers to and from their destinations or if

the taxi returns empty.

6. The vehicle must be marked in the prescribed manner.

7. The vehicle that was approved for the operations shall not be altered without the Gauteng Provincial Regulatory Entity's approval.

8. A metered taxi may be operated at a fare not determined by the meter if the fare for the particular journey is agreed before the journey begins.

3) 1708 MOLELEKI SECTION, KATLEHONG,

Gazette Number: nmbjhb418 (07 Mar 2019)

GERMISTON, 1431

5) 1 x 4 (Seating)

9. The authority and conditions contained herein may be reviewed at any time.

NOTE: THESÉ CONDITIONS MUST BE DISPLAYED WITHIN THE VEHICLE AT ALL TIMES.

1) AOGPGP0126699 2) SAGLO AUTO (PTY) LTD 5 2015/080722/07

- 5 2015/06
- 4) not available New OL

6)

7.1.) Proposed List of Routes

7.1.1.) Metered taxi

7.1.1.1. Area of Operation - The conveyance: Metered taxi service.

National Route code:

Board route code:

Destination: To any where in the Republic of South Africa. (This must be in accordance with the application made before the Gauteng Provincial Regulatory Entity.).

Origin: The operator is allowed to start the journey from 34-14TH STREET IN MALBORO NORTH(JHB METRO) Description:

Time Tables: Not applicable

Service conditions imposed by the Gauteng Provincial Regulatory Entity:

1. This operating license is subject to all relevant provisions of the National Land Transport Act 05 of 2009, the National Land Transport Regulations of 2009, the Regulations of Gauteng Public Transport Regulatory Entity of 2011, National Road Traffic Act 93 of 1996, Regulations in terms of the National Road Traffic Act, 1996 and all the by-laws relevant to the local authorities where the operator operates.

2. A valid certificate of fitness (COF) must be submitted to the Gauteng Provincial Regulatory Entity., on an annual basis, that is, one year from the date of issue.

3. The distinguishing mark issued with the operating licence must be displayed on the vehicle at all times in the manner prescribed.

4. The operator is allowed to operate a public transport service by means of a motor vehicle which is designed, or lawfully adapted, in compliance with the National Road Traffic Act, (Act No. 93 of 1996), to carry fewer than 7 seated persons, including the driver, where that vehicle:

(a) is available for hire by hailing, by telephone or otherwise;

(b) may stand for hire at a rank as defined above; and

(c) is equipped with a sealed meter calibrated to the specific vehicle in use, in good working order, for the purpose of determining the fare payable.

5. Metered taxis may leave their defined areas of operation if:

They carry the same passengers to and from their destinations or if

the taxi returns empty.

6. The vehicle must be marked in the prescribed manner.

7. The vehicle that was approved for the operations shall not be altered without the Gauteng Provincial Regulatory

Entity's approval

8. A metered taxi may be operated at a fare not determined by the meter if the fare for the particular journey is agreed

before the journey begins.

9. The authority and conditions contained herein may be reviewed at any time.

NOTE: THESE CONDITIONS MUST BE DISPLAYED WITHIN THE VEHICLE AT ALL TIMES.

- GPBRCMETSAGLO(1205JB1205HF00226145)The conveyance: Metered taxi service.

National Route code:

Board route code:

Destination: To any where in the Republic of South Africa. (This must be in accordance with the application made before the Gauteng Provincial Regulatory Entity.).

Origin: The operator is allowed to start the journey from 34-14TH STREET IN MALBORO NORTH(JHB METRO) Description:

Time Tables: Not applicable

Service conditions imposed by the Gauteng Provincial Regulatory Entity:

1. This operating license is subject to all relevant provisions of the National Land Transport Act 05 of 2009, the National Land Transport Regulations of 2009, the Regulations of Gauteng Public Transport Regulatory Entity of 2011, National Road Traffic Act 93 of 1996, Regulations in terms of the National Road Traffic Act, 1996 and all the by-laws relevant to the local authorities where the operator operates.

2. A valid certificate of fitness (COF) must be submitted to the Gauteng Provincial Regulatory Entity., on an annual basis, that is, one year from the date of issue.

3. The distinguishing mark issued with the operating licence must be displayed on the vehicle at all times in the manner prescribed.

4. The operator is allowed to operate a public transport service by means of a motor vehicle which is designed, or lawfully adapted, in compliance with the National Road Traffic Act, (Act No. 93 of 1996), to carry fewer than 7 seated persons, including the driver, where that vehicle:

(a) is available for hire by hailing, by telephone or otherwise;

(b) may stand for hire at a rank as defined above; and

(c) is equipped with a sealed meter calibrated to the specific vehicle in use, in good working order, for the purpose of determining the fare payable.

5. Metered taxis may leave their defined areas of operation if:

They carry the same passengers to and from their destinations or if

the taxi returns empty.

6. The vehicle must be marked in the prescribed manner.

7. The vehicle that was approved for the operations shall not be altered without the Gauteng Provincial Regulatory Entity's approval.

8. A metered taxi may be operated at a fare not determined by the meter if the fare for the particular journey is agreed before the journey begins.

9. The authority and conditions contained herein may be reviewed at any time.

NOTE: THESE CONDITIONS MUST BE DISPLAYED WITHIN THE VEHICLE AT ALL TIMES.

1) AOGPGP0126699 2) SAGLO AUTO (PTY) LTD	3) 1708 MOLELEKI SECTION, KATLEHONG,
6 2015/080722/07	GERMISTON, 1431
4) not available New OL	5) 1 x 4 (Seating)
6)	Gazette Number: nmbjhb418 (07 Mar 2019)

7.1.) Proposed List of Routes

7.1.1.) Metered taxi

7.1.1.1. Area of Operation - The conveyance: Metered taxi service.

National Route code:

Board route code:

Destination: To any where in the Republic of South Africa. (This must be in accordance with the application made before the Gauteng Provincial Regulatory Entity.).

Origin: The operator is allowed to start the journey from 34-14TH STREET IN MALBORO NORTH(JHB METRO) Description:

Time Tables: Not applicable

Service conditions imposed by the Gauteng Provincial Regulatory Entity:

1. This operating license is subject to all relevant provisions of the National Land Transport Act 05 of 2009, the National Land Transport Regulations of 2009, the Regulations of Gauteng Public Transport Regulatory Entity of 2011, National Road Traffic Act 93 of 1996, Regulations in terms of the National Road Traffic Act, 1996 and all the by-laws relevant to the local authorities where the operator operates.

2. A valid certificate of fitness (COF) must be submitted to the Gauteng Provincial Regulatory Entity., on an annual basis, that is, one year from the date of issue.

3. The distinguishing mark issued with the operating licence must be displayed on the vehicle at all times in the manner prescribed.

4. The operator is allowed to operate a public transport service by means of a motor vehicle which is designed, or lawfully adapted, in compliance with the National Road Traffic Act, (Act No. 93 of 1996), to carry fewer than 7 seated persons, including the driver, where that vehicle:

(a) is available for hire by hailing, by telephone or otherwise;

(b) may stand for hire at a rank as defined above; and

(c) is equipped with a sealed meter calibrated to the specific vehicle in use, in good working order, for the purpose of determining the fare payable.

5. Metered taxis may leave their defined areas of operation if:

They carry the same passengers to and from their destinations or if

the taxi returns empty.

6. The vehicle must be marked in the prescribed manner.

7. The vehicle that was approved for the operations shall not be altered without the Gauteng Provincial Regulatory Entity's approval.

8. A metered taxi may be operated at a fare not determined by the meter if the fare for the particular journey is agreed before the journey begins.

9. The authority and conditions contained herein may be reviewed at any time.

NOTE: THESE CONDITIONS MUST BE DISPLAYED WITHIN THE VEHICLE AT ALL TIMES.

- GPBRCMETSAGLO(1205JB1205HF00226145)The conveyance: Metered taxi service.

National Route code:

Board route code:

Destination: To any where in the Republic of South Africa. (This must be in accordance with the application made before the Gauteng Provincial Regulatory Entity.).

Origin: The operator is allowed to start the journey from 34-14TH STREET IN MALBORO NORTH(JHB METRO) Description:

Time Tables: Not applicable

Service conditions imposed by the Gauteng Provincial Regulatory Entity:

1. This operating license is subject to all relevant provisions of the National Land Transport Act 05 of 2009, the National Land Transport Regulations of 2009, the Regulations of Gauteng Public Transport Regulatory Entity of 2011, National Road Traffic Act 93 of 1996, Regulations in terms of the National Road Traffic Act, 1996 and all the by-laws relevant to the local authorities where the operator operates.

2. A valid certificate of fitness (COF) must be submitted to the Gauteng Provincial Regulatory Entity., on an annual basis, that is, one year from the date of issue.

3. The distinguishing mark issued with the operating licence must be displayed on the vehicle at all times in the manner prescribed.

4. The operator is allowed to operate a public transport service by means of a motor vehicle which is designed, or lawfully adapted, in compliance with the National Road Traffic Act, (Act No. 93 of 1996), to carry fewer than 7 seated persons, including the driver, where that vehicle:

(a) is available for hire by hailing, by telephone or otherwise;

(b) may stand for hire at a rank as defined above; and

(c) is equipped with a sealed meter calibrated to the specific vehicle in use, in good working order, for the purpose of determining the fare payable.

5. Metered taxis may leave their defined areas of operation if:

They carry the same passengers to and from their destinations or if

the taxi returns empty.

6. The vehicle must be marked in the prescribed manner.

7. The vehicle that was approved for the operations shall not be altered without the Gauteng Provincial Regulatory Entity's approval.

8. A metered taxi may be operated at a fare not determined by the meter if the fare for the particular journey is agreed before the journey begins.

9. The authority and conditions contained herein may be reviewed at any time.

NOTE: THESE CONDITIONS MUST BE DISPLAYED WITHIN THE VEHICLE AT ALL TIMES.

1) AOGPGP0126699 2) OMPHITLHETSE REUBEN MANNAFEL**2**) 5332 Dinokana Village, Lehurutshe, 2868, 2686 9 6701036202080

not available	New OL	5) 1 x 22 (Seating)	
6)		Gazette Number:	nmbjhb418 (07 Mar 2019)

7.1.) Proposed List of Routes

7.1.1.) Charter service

7.1.1.1. Johannesburg Other (Johannesburg South) (Origin), Johannesburg Other (Johannesburg South) (Destination) -

GPBRCCHARTER(12059J12059J00204008)The conveyance : Charter type service.

National Route code: Board route code:

Destination: To points with a common destination within the boundaries of the Republic of South Africa and back to points within the province of Gauteng.

Origin: From points situated within the Province of Gauteng.

Description: Trips must be between points situated within the Province of Gauteng to points with a common destination within the boundaries of the Republic of South Africa and transporting the same group back to the starting points within the Province of Gauteng.

Time Tables: Pre-arranged trips.

1) AOGPGP0126700	2) JAB JLANI AGRIPPA NZIMANDE	3) 8796 JUBANYANE STREET, TOKOZA GARDENS,
1	9310285311084	ALBERTON, 1406
-	New OL	5) 1 x 4 (Seating) Gazette Number: nmbjhb418 (07 Mar 2019)
6)		Gazette Number: nmbjhb418 (07 Mar 2019)
7.1.) Proposed List of7.1.1.) Metered taxi	Routes	
 7.1.1.1. Area of Oper National Rou Board route Destination: the Gauteng Origin: The c Metro Description: Time Tables Service cond 1. This opera Land Transp Road Traffic the local autt 2. A valid ce that is, one y 3. The disting prescribed. 	code: To any where in the Republic of South Afr Provincial Regulatory Entity.). operator is allowed to start the journey from the start is allowed to start the journey from the start of the start start is allowed to start the journey from the start of the start of the start provincial ating license is subject to all relevant provision ort Regulations of 2009, the Regulations of Act 93 of 1996, Regulations in terms of the norities where the operator operates. Intificate of fitness (COF) must be submitted ear from the date of issue. guishing mark issued with the operating lice	ica. (This must be in accordance with the application made before n CORNER RISSIK & COMMISSIONER STREET (CBD) in Jhb
adapted, in c including the (a) is availab (b) may stan (c) is equipp determining 5. Metered t They carry th the taxi retur 6. The vehicl	compliance with the National Road Traffic , driver, where that vehicle: le for hire by hailing, by telephone or othe d for hire at a rank as defined above; and ed with a sealed meter calibrated to the sp the fare payable. axis may leave their defined areas of oper ne same passengers to and from their des ns empty. e must be marked in the prescribed mann e that was approved for the operations sh	Act, (Act No. 93 of 1996), to carry fewer than 7 seated persons, rwise; becific vehicle in use, in good working order, for the purpose of ration if: tinations or if
before the jo 9. The autho NOTE: THE - GPBRCME National Rou Board route Destination: the Gauteng Origin: The c	urney begins. rity and conditions contained herein may be SE CONDITIONS MUST BE DISPLAYED ETRC(135ZKG135ZKG00207938)The con the code: code: To any where in the Republic of South Afr Provincial Regulatory Entity.).	WITHIN THE VEHICLE AT ALL TIMES.
Service cond 1. This opera Land Transp Road Traffic the local autil 2. A valid ce that is, one y 3. The disting prescribed. 4. The opera adapted, in c including the (a) is availab (b) may stan (c) is equippor	ort Regulations of 2009, the Regulations of Act 93 of 1996, Regulations in terms of th horities where the operator operates. rtificate of fitness (COF) must be submitte ear from the date of issue. guishing mark issued with the operating lic tor is allowed to operate a public transpor- compliance with the National Road Traffic driver, where that vehicle: le for hire by hailing, by telephone or othe d for hire at a rank as defined above; and	sions of the National Land Transport Act 05 of 2009, the National of Gauteng Public Transport Regulatory Entity of 2011, National e National Road Traffic Act, 1996 and all the by-laws relevant to ed to the Gauteng Provincial Regulatory Entity., on an annual basis, cence must be displayed on the vehicle at all times in the manner t service by means of a motor vehicle which is designed, or lawfully Act, (Act No. 93 of 1996), to carry fewer than 7 seated persons,

5. Metered taxis may leave their defined areas of operation if:

They carry the same passengers to and from their destinations or if the taxi returns empty. 6. The vehicle must be marked in the prescribed manner. 7. The vehicle that was approved for the operations shall not be altered without the Gauteng Provincial Regulatory Entity's approval. A metered taxi may be operated at a fare not determined by the 8. meter if the fare for the particular journey is agreed before the journey begins. 9. The authority and conditions contained herein may be reviewed at any time. NOTE: THESE CONDITIONS MUST BE DISPLAYED WITHIN THE VEHICLE AT ALL TIMES. 1) AOGPGP0126700 2) OMPHITLHETSE REUBEN MANNAFEL®) 5332 Dinokana Village, Lehurutshe, 2868, 2686 2 6701036202080 4) not available New OL 5) 1 x 22 (Seating) 6) Gazette Number: nmbjhb418 (07 Mar 2019) 7.1.) Proposed List of Routes 7.1.1.) Charter service 7.1.1.1. Johannesburg Other (Johannesburg South) (Origin), Johannesburg Other (Johannesburg South) (Destination) -GPBRCCHARTER(12059J12059J00204008)The conveyance : Charter type service. National Route code: Board route code: Destination: To points with a common destination within the boundaries of the Republic of South Africa and back to points within the province of Gauteng. Origin: From points situated within the Province of Gauteng. Description: Trips must be between points situated within the Province of Gauteng to points with a common destination within the boundaries of the Republic of South Africa and transporting the same group back to the starting points within the Province of Gauteng. Time Tables: Pre-arranged trips. 1) AOGPGP0126700 2) WONGA BIYANA 8311085459082 3) 100 6A PEZA STREET, MZIMHLOPHE, SOWETO, 7 2001 4) not available New OL 5) 1 x 4 (Seating) Gazette Number: nmbjhb418 (07 Mar 2019) 6) 7.1.) Proposed List of Routes 7.1.1.) Metered taxi 7.1.1.1. Area of Operation - The conveyance: Metered taxi service. National Route code: Board route code: Destination: To any where in the Republic of South Africa. (This must be in accordance with the application made before the Gauteng Provincial Regulatory Entity.). Origin: The operator is allowed to start the journey from CORNER RISSIK & COMMISSIONER STREET (CBD) in Jhb Metro Description: Time Tables: Not applicable Service conditions imposed by the Gauteng Provincial Regulatory Entity: 1. This operating license is subject to all relevant provisions of the National Land Transport Act 05 of 2009, the National Land Transport Regulations of 2009, the Regulations of Gauteng Public Transport Regulatory Entity of 2011, National Road Traffic Act 93 of 1996, Regulations in terms of the National Road Traffic Act, 1996 and all the by-laws relevant to the local authorities where the operator operates. 2. A valid certificate of fitness (COF) must be submitted to the Gauteng Provincial Regulatory Entity., on an annual basis, that is, one year from the date of issue. 3. The distinguishing mark issued with the operating licence must be displayed on the vehicle at all times in the manner prescribed. 4. The operator is allowed to operate a public transport service by means of a motor vehicle which is designed, or lawfully adapted, in compliance with the National Road Traffic Act, (Act No. 93 of 1996), to carry fewer than 7 seated persons, including the driver, where that vehicle: (a) is available for hire by hailing, by telephone or otherwise; (b) may stand for hire at a rank as defined above; and (c) is equipped with a sealed meter calibrated to the specific vehicle in use, in good working order, for the purpose of determining the fare payable. 5. Metered taxis may leave their defined areas of operation if: They carry the same passengers to and from their destinations or if the taxi returns empty. 102

6. The vehicle must be marked in the prescribed manner.

7. The vehicle that was approved for the operations shall not be altered without the Gauteng Provincial Regulatory Entity's approval.

A metered taxi may be operated at a fare not determined by the 8. meter if the fare for the particular journey is agreed before the journey begins.

9. The authority and conditions contained herein may be reviewed at any time.

NOTE: THESÉ CONDITIONS MUST BE DISPLAYED WITHIN THE VEHICLE AT ALL TIMES.

- GPBRCMETRC(135ZKG135ZKG00207938)The conveyance: Metered taxi service.

National Route code:

Board route code:

Destination: To any where in the Republic of South Africa. (This must be in accordance with the application made before the Gauteng Provincial Regulatory Entity.).

Origin: The operator is allowed to start the journey from CORNER RISSIK & COMMISSIONER STREET (CBD) in Jhb Metro

Description:

Time Tables: Not applicable

Service conditions imposed by the Gauteng Provincial Regulatory Entity:

1. This operating license is subject to all relevant provisions of the National Land Transport Act 05 of 2009, the National Land Transport Regulations of 2009, the Regulations of Gauteng Public Transport Regulatory Entity of 2011, National Road Traffic Act 93 of 1996, Regulations in terms of the National Road Traffic Act, 1996 and all the by-laws relevant to the local authorities where the operator operates.

2. A valid certificate of fitness (COF) must be submitted to the Gauteng Provincial Regulatory Entity., on an annual basis, that is, one year from the date of issue.

3. The distinguishing mark issued with the operating licence must be displayed on the vehicle at all times in the manner prescribed.

4. The operator is allowed to operate a public transport service by means of a motor vehicle which is designed, or lawfully adapted, in compliance with the National Road Traffic Act, (Act No. 93 of 1996), to carry fewer than 7 seated persons, including the driver, where that vehicle:

(a) is available for hire by hailing, by telephone or otherwise;

(b) may stand for hire at a rank as defined above; and

(c) is equipped with a sealed meter calibrated to the specific vehicle in use, in good working order, for the purpose of determining the fare payable.

5. Metered taxis may leave their defined areas of operation if:

They carry the same passengers to and from their destinations or if

the taxi returns empty.

6. The vehicle must be marked in the prescribed manner.

7. The vehicle that was approved for the operations shall not be altered without the Gauteng Provincial Regulatory Entity's approval.

A metered taxi may be operated at a fare not determined by the 8. meter if the fare for the particular journey is agreed before the journey begins.

9. The authority and conditions contained herein may be reviewed at any time.

NOTE: THESE CONDITIONS MUST BE DISPLAYED WITHIN THE VEHICLE AT ALL TIMES.

1) AOGPGP0126700	2) SAGLO AUTO (PTY) LTD	3) 1708 MOLELEKI SECTION, KATLEHONG,
9	2015/080722/07	GERMISTON, 1431
not available	New OL	5) 1 x 4 (Seating)
6)		Gazette Number: nmbjhb418 (07 Mar 2019)

7.1.) Proposed List of Routes

7.1.1.) Metered taxi

7.1.1.1. Area of Operation - The conveyance: Metered taxi service.

National Route code:

Board route code:

Destination: To any where in the Republic of South Africa. (This must be in accordance with the application made before the Gauteng Provincial Regulatory Entity.).

Origin: The operator is allowed to start the journey from 34-14TH STREET IN MALBORO NORTH(JHB METRO) Description:

Time Tables: Not applicable

Service conditions imposed by the Gauteng Provincial Regulatory Entity:

1. This operating license is subject to all relevant provisions of the National Land Transport Act 05 of 2009, the National Land Transport Regulations of 2009, the Regulations of Gauteng Public Transport Regulatory Entity of 2011, National Road Traffic Act 93 of 1996, Regulations in terms of the National Road Traffic Act, 1996 and all the by-laws relevant to the local authorities where the operator operates.

2. A valid certificate of fitness (COF) must be submitted to the Gauteng Provincial Regulatory Entity., on an annual basis, that is, one year from the date of issue.

3. The distinguishing mark issued with the operating licence must be displayed on the vehicle at all times in the manner prescribed.

4. The operator is allowed to operate a public transport service by means of a motor vehicle which is designed, or lawfully adapted, in compliance with the National Road Traffic Act, (Act No. 93 of 1996), to carry fewer than 7 seated persons, including the driver, where that vehicle:

(a) is available for hire by hailing, by telephone or otherwise;

(b) may stand for hire at a rank as defined above; and

(c) is equipped with a sealed meter calibrated to the specific vehicle in use, in good working order, for the purpose of determining the fare payable.

5. Metered taxis may leave their defined areas of operation if:

They carry the same passengers to and from their destinations or if

the taxi returns empty.

6. The vehicle must be marked in the prescribed manner.

7. The vehicle that was approved for the operations shall not be altered without the Gauteng Provincial Regulatory Entity's approval.

8. A metered taxi may be operated at a fare not determined by the meter if the fare for the particular journey is agreed before the journey begins.

9. The authority and conditions contained herein may be reviewed at any time.

NOTE: THESE CONDITIONS MUST BE DISPLAYED WITHIN THE VEHICLE AT ALL TIMES.

- GPBRCMETSAGLO(1205JB1205HF00226145)The conveyance: Metered taxi service.

National Route code:

Board route code:

Destination: To any where in the Republic of South Africa. (This must be in accordance with the application made before the Gauteng Provincial Regulatory Entity.).

Origin: The operator is allowed to start the journey from 34-14TH STREET IN MALBORO NORTH(JHB METRO) Description:

Time Tables: Not applicable

Service conditions imposed by the Gauteng Provincial Regulatory Entity:

1. This operating license is subject to all relevant provisions of the National Land Transport Act 05 of 2009, the National Land Transport Regulations of 2009, the Regulations of Gauteng Public Transport Regulatory Entity of 2011, National Road Traffic Act 93 of 1996, Regulations in terms of the National Road Traffic Act, 1996 and all the by-laws relevant to the local authorities where the operator operates.

2. A valid certificate of fitness (COF) must be submitted to the Gauteng Provincial Regulatory Entity., on an annual basis, that is, one year from the date of issue.

3. The distinguishing mark issued with the operating licence must be displayed on the vehicle at all times in the manner prescribed.

4. The operator is allowed to operate a public transport service by means of a motor vehicle which is designed, or lawfully adapted, in compliance with the National Road Traffic Act, (Act No. 93 of 1996), to carry fewer than 7 seated persons, including the driver, where that vehicle:

(a) is available for hire by hailing, by telephone or otherwise;

(b) may stand for hire at a rank as defined above; and

(c) is equipped with a sealed meter calibrated to the specific vehicle in use, in good working order, for the purpose of determining the fare payable.

5. Metered taxis may leave their defined areas of operation if:

They carry the same passengers to and from their destinations or if

the taxi returns empty.

6. The vehicle must be marked in the prescribed manner.

7. The vehicle that was approved for the operations shall not be altered without the Gauteng Provincial Regulatory Entity's approval.

8. A metered taxi may be operated at a fare not determined by the meter if the fare for the particular journey is agreed before the journey begins.

9. The authority and conditions contained herein may be reviewed at any time.

NOTE: THESE CONDITIONS MUST BE DISPLAYED WITHIN THE VEHICLE AT ALL TIMES.

1) AOGPGP0126701	2) PHINDILE KATRINA MAZIBUKO	3) LOUIS TRICHA	RDT 23, BARRY HERTZOG PARK,
0	6209080840086	NEWCASTLE. (
 4) not available 6) 	New OL	5) 1 x 4 (Seating) Gazette Number:	nmbjhb418 (07 Mar 2019)

7.1.) Proposed List of Routes

7.1.1.) Metered taxi

7.1.1.1. Area of Operation - The conveyance: Metered taxi service.

National Route code: Board route code:

Destination: To any where in the Republic of South Africa. (This must be in accordance with the application made before the Gauteng Provincial Regulatory Entity.).

Origin: The operator is allowed to start the journey from CORNER RISSIK & COMMISSIONER STREET (CBD) in Jhb Metro

Description:

Time Tables: Not applicable

Service conditions imposed by the Gauteng Provincial Regulatory Entity:

1. This operating license is subject to all relevant provisions of the National Land Transport Act 05 of 2009, the National Land Transport Regulations of 2009, the Regulations of Gauteng Public Transport Regulatory Entity of 2011, National Road Traffic Act 93 of 1996, Regulations in terms of the National Road Traffic Act, 1996 and all the by-laws relevant to the local authorities where the operator operates.

2. A valid certificate of fitness (COF) must be submitted to the Gauteng Provincial Regulatory Entity., on an annual basis, that is, one year from the date of issue.

3. The distinguishing mark issued with the operating licence must be displayed on the vehicle at all times in the manner prescribed.

4. The operator is allowed to operate a public transport service by means of a motor vehicle which is designed, or lawfully adapted, in compliance with the National Road Traffic Act, (Act No. 93 of 1996), to carry fewer than 7 seated persons, including the driver, where that vehicle:

(a) is available for hire by hailing, by telephone or otherwise;

(b) may stand for hire at a rank as defined above; and

(c) is equipped with a sealed meter calibrated to the specific vehicle in use, in good working order, for the purpose of determining the fare payable.

5. Metered taxis may leave their defined areas of operation if:

They carry the same passengers to and from their destinations or if

the taxi returns empty.

6. The vehicle must be marked in the prescribed manner.

7. The vehicle that was approved for the operations shall not be altered without the Gauteng Provincial Regulatory Entity's approval.

A metered taxi may be operated at a fare not determined by the 8. meter if the fare for the particular journey is agreed before the journey begins.

9. The authority and conditions contained herein may be reviewed at any time.

NOTE: THESE CONDITIONS MUST BE DISPLAYED WITHIN THE VEHICLE AT ALL TIMES.

- GPBRCMETRC(135ZKG135ZKG00207938)The conveyance: Metered taxi service.

National Route code:

Board route code:

Destination: To any where in the Republic of South Africa. (This must be in accordance with the application made before the Gauteng Provincial Regulatory Entity.).

Origin: The operator is allowed to start the journey from CORNER RISSIK & COMMISSIONER STREET (CBD) in Jhb Metro

Description:

Time Tables: Not applicable

Service conditions imposed by the Gauteng Provincial Regulatory Entity:

1. This operating license is subject to all relevant provisions of the National Land Transport Act 05 of 2009, the National Land Transport Regulations of 2009, the Regulations of Gauteng Public Transport Regulatory Entity of 2011, National Road Traffic Act 93 of 1996, Regulations in terms of the National Road Traffic Act, 1996 and all the by-laws relevant to the local authorities where the operator operates.

2. A valid certificate of fitness (COF) must be submitted to the Gauteng Provincial Regulatory Entity., on an annual basis, that is, one year from the date of issue.

3. The distinguishing mark issued with the operating licence must be displayed on the vehicle at all times in the manner prescribed.

4. The operator is allowed to operate a public transport service by means of a motor vehicle which is designed, or lawfully adapted, in compliance with the National Road Traffic Act, (Act No. 93 of 1996), to carry fewer than 7 seated persons, including the driver, where that vehicle:

(a) is available for hire by hailing, by telephone or otherwise;

(b) may stand for hire at a rank as defined above; and

(c) is equipped with a sealed meter calibrated to the specific vehicle in use, in good working order, for the purpose of determining the fare payable.

5. Metered taxis may leave their defined areas of operation if:

They carry the same passengers to and from their destinations or if

the taxi returns empty.

6. The vehicle must be marked in the prescribed manner.

7. The vehicle that was approved for the operations shall not be altered without the Gauteng Provincial Regulatory Entity's approval.

A metered taxi may be operated at a fare not determined by the 8. meter if the fare for the particular journey is agreed before the journey begins.

9. The authority and conditions contained herein may be reviewed at any time.

NOTE: THESE CONDITIONS MUST BE DISPLAYED WITHIN THE VEHICLE AT ALL TIMES.

1) AOGPGP0126701 2) SAGLO AUTO (PTY) LTD

2 2015/080722/07

not available New OL

6)

3) 1708 MOLELEKI SECTION, KATLEHONG, GERMISTON, 1431
5) 1 x 4 (Seating)
Gazette Number: nmbjhb418 (07 Mar 2019)

7.1.) Proposed List of Routes

7.1.1.) Metered taxi

7.1.1.1. Area of Operation - The conveyance: Metered taxi service.

National Route code: Board route code:

Destination: To any where in the Republic of South Africa. (This must be in accordance with the application made before the Gauteng Provincial Regulatory Entity.).

Origin: The operator is allowed to start the journey from 34-14TH STREET IN MALBORO NORTH(JHB METRO) Description:

Time Tables: Not applicable

Service conditions imposed by the Gauteng Provincial Regulatory Entity:

1. This operating license is subject to all relevant provisions of the National Land Transport Act 05 of 2009, the National Land Transport Regulations of 2009, the Regulations of Gauteng Public Transport Regulatory Entity of 2011, National Road Traffic Act 93 of 1996, Regulations in terms of the National Road Traffic Act, 1996 and all the by-laws relevant to the local authorities where the operator operates.

2. A valid certificate of fitness (COF) must be submitted to the Gauteng Provincial Regulatory Entity., on an annual basis, that is, one year from the date of issue.

3. The distinguishing mark issued with the operating licence must be displayed on the vehicle at all times in the manner prescribed.

⁴. The operator is allowed to operate a public transport service by means of a motor vehicle which is designed, or lawfully adapted, in compliance with the National Road Traffic Act, (Act No. 93 of 1996), to carry fewer than 7 seated persons, including the driver, where that vehicle:

(a) is available for hire by hailing, by telephone or otherwise;

(b) may stand for hire at a rank as defined above; and

(c) is equipped with a sealed meter calibrated to the specific vehicle in use, in good working order, for the purpose of determining the fare payable.

5. Metered taxis may leave their defined areas of operation if:

They carry the same passengers to and from their destinations or if

the taxi returns empty.

6. The vehicle must be marked in the prescribed manner.

7. The vehicle that was approved for the operations shall not be altered without the Gauteng Provincial Regulatory Entity's approval.

8. A metered taxi may be operated at a fare not determined by the meter if the fare for the particular journey is agreed before the journey begins.

9. The authority and conditions contained herein may be reviewed at any time.

NOTE: THESE CONDITIONS MUST BE DISPLAYED WITHIN THE VEHICLE AT ALL TIMES.

- GPBRCMETSAGLO(1205JB1205HF00226145)The conveyance: Metered taxi service.

National Route code:

Board route code:

Destination: To any where in the Republic of South Africa. (This must be in accordance with the application made before the Gauteng Provincial Regulatory Entity.).

Origin: The operator is allowed to start the journey from 34-14TH STREET IN MALBORO NORTH(JHB METRO) Description:

Time Tables: Not applicable

Service conditions imposed by the Gauteng Provincial Regulatory Entity:

1. This operating license is subject to all relevant provisions of the National Land Transport Act 05 of 2009, the National Land Transport Regulations of 2009, the Regulations of Gauteng Public Transport Regulatory Entity of 2011, National Road Traffic Act 93 of 1996, Regulations in terms of the National Road Traffic Act, 1996 and all the by-laws relevant to the local authorities where the operator operates.

2. A valid certificate of fitness (COF) must be submitted to the Gauteng Provincial Regulatory Entity., on an annual basis, that is, one year from the date of issue.

3. The distinguishing mark issued with the operating licence must be displayed on the vehicle at all times in the manner prescribed.

4. The operator is allowed to operate a public transport service by means of a motor vehicle which is designed, or lawfully adapted, in compliance with the National Road Traffic Act, (Act No. 93 of 1996), to carry fewer than 7 seated persons, including the driver, where that vehicle:

(a) is available for hire by hailing, by telephone or otherwise;

(b) may stand for hire at a rank as defined above; and

(c) is equipped with a sealed meter calibrated to the specific vehicle in use, in good working order, for the purpose of determining the fare payable.

5. Metered taxis may leave their defined areas of operation if:

They carry the same passengers to and from their destinations or if

the taxi returns empty.

6. The vehicle must be marked in the prescribed manner.

7. The vehicle that was approved for the operations shall not be altered without the Gauteng Provincial Regulatory Entity's approval.

8. A metered taxi may be operated at a fare not determined by the meter if the fare for the particular journey is agreed before the journey begins.

9. The authority and conditions contained herein may be reviewed at any time.

NOTE: THESE CONDITIONS MUST BE DISPLAYED WITHIN THE VEHICLE AT ALL TIMES.

1) AOGPGP0126701 2) JAMES DUMISANI KUMALO 3 6608185404088	 1368 MADAGASCAR STREET, TSUTSUMANI VILLAGE, JHB, 2090
4) not available New OL	5) 1 x 4 (Seating)
6)	Gazette Number: nmbjhb418 (07 Mar 2019)
7.1.) Proposed List of Routes	
7.1.1.) Metered taxi	
 4) not available New OL 6) 7.1.) Proposed List of Routes 7.1.1.) Metered taxi 7.1.1. Area of Operation - The conveyance: Metered taxi served National Route code: Board route code: Destination: To any where in the Republic of South Afritic the Gauteng Provincial Regulatory Entity.). Origin: The operator is allowed to start the journey from Metro Description: Time Tables: Not applicable Service conditions imposed by the Gauteng Provincial F 1. This operating license is subject to all relevant provis Land Transport Regulations of 2009, the Regulations of Road Traffic Act 93 of 1996, Regulations in terms of the the local authorities where the operator operates. 2. A valid certificate of fitness (COF) must be submitted that is, one year from the date of issue. 3. The distinguishing mark issued with the operating lice prescribed. 4. The operator is allowed to operate a public transport adapted, in compliance with the National Road Traffic A is available for hire by hailing, by telephone or other (b) may stand for hire at a rank as defined above; and (c) is equipped with a sealed meter calibrated to the spr determining the fare payable. 5. Metered taxis may leave their defined areas of opera They carry the same passengers to and from their destit the taxi returns empty. 6. The vehicle must be marked in the prescribed manne 7. The vehicle that was approved for the operations sha Entity's approval. A metered taxi may be operated at a fare not determine before the journey begins. 9. The avelicity and conditions contained herein may b NOTE: THESE CONDITIONS MUST BE DISPLAYED - GPBRCMETRC(135ZKG135ZKG00207938)The convolution and Route code: Board route code: Destination: To any where in the Republic of South Afrit the Gauteng Provincial Regulatory Entity.). Origin: The operator is allowed to start the journey from Metro Description: Time Tables: Not app	 5) 1 x 4 (Seating) Gazette Number: nmbjhb418 (07 Mar 2019) ice. ca. (This must be in accordance with the application made before CORNER RISSIK & COMMISSIONER STREET (CBD) in Jhb Regulatory Entity: ions of the National Land Transport Act 05 of 2009, the National Gauteng Public Transport Regulatory Entity of 2011, National National Road Traffic Act, 1996 and all the by-laws relevant to d to the Gauteng Provincial Regulatory Entity., on an annual basis, ence must be displayed on the vehicle at all times in the manner service by means of a motor vehicle which is designed, or lawfully uct, (Act No. 93 of 1996), to carry fewer than 7 seated persons, wise; ecific vehicle in use, in good working order, for the purpose of ation if: nations or if ar. Ill not be altered without the Gauteng Provincial Regulatory ad by the 8. meter if the fare for the particular journey is agreed e reviewed at any time. WITHIN THE VEHICLE AT ALL TIMES. /eyance: Metered taxi service. ca. (This must be in accordance with the application made before CORNER RISSIK & COMMISSIONER STREET (CBD) in Jhb
	e National Road Traffic Act, 1996 and all the by-laws relevant to
A valid certificate of fitness (COF) must be submitted that is, one year from the date of issue.	d to the Gauteng Provincial Regulatory Entity., on an annual basis,
The distinguishing mark issued with the operating lice prescribed.	ence must be displayed on the vehicle at all times in the manner
	service by means of a motor vehicle which is designed, or lawfully act, (Act No. 93 of 1996), to carry fewer than 7 seated persons, wise;
(b) may stand for hire at a rank as defined above; and	/
	107

(c) is equipped with a sealed meter calibrated to the specific vehicle in use, in good working order, for the purpose of determining the fare payable.

5. Metered taxis may leave their defined areas of operation if:

They carry the same passengers to and from their destinations or if

the taxi returns empty.

6. The vehicle must be marked in the prescribed manner.

7. The vehicle that was approved for the operations shall not be altered without the Gauteng Provincial Regulatory Entity's approval.

A metered taxi may be operated at a fare not determined by the 8. meter if the fare for the particular journey is agreed before the journey begins.

9. The authority and conditions contained herein may be reviewed at any time.

NOTE: THESE CONDITIONS MUST BE DISPLAYED WITHIN THE VEHICLE AT ALL TIMES.

1) AOGPGP0126701 4	2) SAGLO AUTO (PTY) LTD 2015/080722/07	3) 1708 MOLELE	KI SECTION, KATLEHONG, 1431
4) not available	New OL	5) 1 x 4 (Seating)	
6)		Gazette Number:	nmbjhb418 (07 Mar 2019)
7.1.) Proposed List c	of Routes		
7.1.1.) Metered taxi			
 7.1.1.) Metered taxi 7.1.1.) Area of Ope National Ro Board route Destination: the Gauteng Origin: The Description: Time Tables Service con 1. This oper Land Transg Road Traffic the local aut 2. A valid ce that is, one 3. The distin prescribed. 4. The opera adapted, in including the (a) is availal (b) may star (c) is equipp determining 5. Metered t They carry t the taxi retu 6. The vehic 7. The vehic Entity's app 8. A meteree before the jo 9. The authon NOTE: THE - GPBRCM National Ro Board route Destination: the Gauteng Origin: The Description: Time Tables Service con 1. This oper Land Transg Road Traffic 	eration - The conveyance: Metered taxi servi ute code: To any where in the Republic of South Afrid Provincial Regulatory Entity.). operator is allowed to start the journey from s: Not applicable ditions imposed by the Gauteng Provincial F ating license is subject to all relevant provis port Regulations of 2009, the Regulations of c Act 93 of 1996, Regulations in terms of the thorities where the operator operates. ertificate of fitness (COF) must be submitted year from the date of issue. Inguishing mark issued with the operating lice ator is allowed to operate a public transport compliance with the National Road Traffic A e driver, where that vehicle: ble for hire by hailing, by telephone or other nd for hire at a rank as defined above; and yead with a sealed meter calibrated to the spe- the fare payable. Taxis may leave their defined areas of opera he same passengers to and from their desti- rns empty. the must be marked in the prescribed manne- cle that was approved for the operations sharoval. d taxi may be operated at a fare not determi- purney begins. Drity and conditions contained herein may be SEE CONDITIONS MUST BE DISPLAYED T ETSAGLO(1205JB1205HF00226145)The co- ute code: code: To any where in the Republic of South Afrid g Provincial Regulatory Entity.). operator is allowed to start the journey from s: Not applicable ditions imposed by the Gauteng Provincial F	ca. (This must be in a 34-14TH STREET I Regulatory Entity: ions of the National Gauteng Public Traft to the Gauteng Provence must be display service by means of a fact, (Act No. 93 of 19 wise; ecific vehicle in use, tion if: nations or if er. all not be altered with ined by the meter if the ereviewed at any tim WITHIN THE VEHIC conveyance: Metered ca. (This must be in a 34-14TH STREET I Regulatory Entity: ions of the National f Gauteng Public Traft	Land Transport Act 05 of 2009, the National ansport Regulatory Entity of 2011, National fic Act, 1996 and all the by-laws relevant to vincial Regulatory Entity., on an annual basis, yed on the vehicle at all times in the manner f a motor vehicle which is designed, or lawfully 196), to carry fewer than 7 seated persons, in good working order, for the purpose of nout the Gauteng Provincial Regulatory the fare for the particular journey is agreed me. CLE AT ALL TIMES. d taxi service. accordance with the application made before IN MALBORO NORTH(JHB METRO) Land Transport Act 05 of 2009, the National ansport Regulatory Entity of 2011, National
			108

2. A valid certificate of fitness (COF) must be submitted to the Gauteng Provincial Regulatory Entity., on an annual basis, that is, one year from the date of issue.

3. The distinguishing mark issued with the operating licence must be displayed on the vehicle at all times in the manner prescribed.

4. The operator is allowed to operate a public transport service by means of a motor vehicle which is designed, or lawfully adapted, in compliance with the National Road Traffic Act, (Act No. 93 of 1996), to carry fewer than 7 seated persons, including the driver, where that vehicle:

(a) is available for hire by hailing, by telephone or otherwise;

(b) may stand for hire at a rank as defined above; and

(c) is equipped with a sealed meter calibrated to the specific vehicle in use, in good working order, for the purpose of determining the fare payable.

5. Metered taxis may leave their defined areas of operation if:

They carry the same passengers to and from their destinations or if

the taxi returns empty.

6. The vehicle must be marked in the prescribed manner.

7. The vehicle that was approved for the operations shall not be altered without the Gauteng Provincial Regulatory Entity's approval.

8. A metered taxi may be operated at a fare not determined by the meter if the fare for the particular journey is agreed before the journey begins.

9. The authority and conditions contained herein may be reviewed at any time.

NOTE: THESE CONDITIONS MUST BE DISPLAYED WITHIN THE VEHICLE AT ALL TIMES.

1) AOGPGP0126701 2) SAGLO AUTO (PTY) LTD	 1708 MOLELEKI SECTION, KATLEHONG,
5 2015/080722/07	GERMISTON, 1431
 4) not available New OL 6) 	5) 1 x 4 (Seating) Gazette Number: nmbjhb418 (07 Mar 2019)

7.1.) Proposed List of Routes

7.1.1.) Metered taxi

7.1.1.1. Area of Operation - The conveyance: Metered taxi service.

National Route code: Board route code:

Destination: To any where in the Republic of South Africa. (This must be in accordance with the application made before the Gauteng Provincial Regulatory Entity.).

Origin: The operator is allowed to start the journey from 34-14TH STREET IN MALBORO NORTH(JHB METRO) Description:

Time Tables: Not applicable

Service conditions imposed by the Gauteng Provincial Regulatory Entity:

1. This operating license is subject to all relevant provisions of the National Land Transport Act 05 of 2009, the National Land Transport Regulations of 2009, the Regulations of Gauteng Public Transport Regulatory Entity of 2011, National Road Traffic Act 93 of 1996, Regulations in terms of the National Road Traffic Act, 1996 and all the by-laws relevant to the local authorities where the operator operates.

2. A valid certificate of fitness (COF) must be submitted to the Gauteng Provincial Regulatory Entity., on an annual basis, that is, one year from the date of issue.

3. The distinguishing mark issued with the operating licence must be displayed on the vehicle at all times in the manner prescribed.

4. The operator is allowed to operate a public transport service by means of a motor vehicle which is designed, or lawfully adapted, in compliance with the National Road Traffic Act, (Act No. 93 of 1996), to carry fewer than 7 seated persons, including the driver, where that vehicle:

(a) is available for hire by hailing, by telephone or otherwise;

(b) may stand for hire at a rank as defined above; and

(c) is equipped with a sealed meter calibrated to the specific vehicle in use, in good working order, for the purpose of determining the fare payable.

5. Metered taxis may leave their defined areas of operation if:

They carry the same passengers to and from their destinations or if

the taxi returns empty.

6. The vehicle must be marked in the prescribed manner.

7. The vehicle that was approved for the operations shall not be altered without the Gauteng Provincial Regulatory Entity's approval.

8. A metered taxi may be operated at a fare not determined by the meter if the fare for the particular journey is agreed before the journey begins.

9. The authority and conditions contained herein may be reviewed at any time.

NOTE: THESE CONDITIONS MUST BE DISPLAYED WITHIN THE VEHICLE AT ALL TIMES.

- GPBRCMETSAGLO(1205JB1205HF00226145)The conveyance: Metered taxi service.

National Route code:

Board route code:

Destination: To any where in the Republic of South Africa. (This must be in accordance with the application made before

the Gauteng Provincial Regulatory Entity.).

Origin: The operator is allowed to start the journey from 34-14TH STREET IN MALBORO NORTH(JHB METRO) Description:

Time Tables: Not applicable

Service conditions imposed by the Gauteng Provincial Regulatory Entity:

1. This operating license is subject to all relevant provisions of the National Land Transport Act 05 of 2009, the National Land Transport Regulations of 2009, the Regulations of Gauteng Public Transport Regulatory Entity of 2011, National Road Traffic Act 93 of 1996, Regulations in terms of the National Road Traffic Act, 1996 and all the by-laws relevant to the local authorities where the operator operates.

2. A valid certificate of fitness (COF) must be submitted to the Gauteng Provincial Regulatory Entity., on an annual basis, that is, one year from the date of issue.

3. The distinguishing mark issued with the operating licence must be displayed on the vehicle at all times in the manner prescribed.

4. The operator is allowed to operate a public transport service by means of a motor vehicle which is designed, or lawfully adapted, in compliance with the National Road Traffic Act, (Act No. 93 of 1996), to carry fewer than 7 seated persons, including the driver, where that vehicle:

(a) is available for hire by hailing, by telephone or otherwise;

(b) may stand for hire at a rank as defined above; and

(c) is equipped with a sealed meter calibrated to the specific vehicle in use, in good working order, for the purpose of determining the fare payable.

5. Metered taxis may leave their defined areas of operation if:

They carry the same passengers to and from their destinations or if

the taxi returns empty.

6. The vehicle must be marked in the prescribed manner.

7. The vehicle that was approved for the operations shall not be altered without the Gauteng Provincial Regulatory Entity's approval.

8. A metered taxi may be operated at a fare not determined by the meter if the fare for the particular journey is agreed before the journey begins.

9. The authority and conditions contained herein may be reviewed at any time.

NOTE: THESE CONDITIONS MUST BE DISPLAYED WITHIN THE VEHICLE AT ALL TIMES.

1) AOGPGP0126701 6	2) JOYCE MMALEPAKA PHALANE 7012280858083	3) PO BOX 2223,	NATURENA, JHB, 2095
4) not available	New OL	5) 1 x 4 (Seating)	
6)		Gazette Number:	nmbjhb418 (07 Mar 2019)
7.1.) Proposed List o 7.1.1.) Metered taxi	f Routes		
7.1.1.1. Area of Ope National Rou Board route		ice.	

Destination: To any where in the Republic of South Africa. (This must be in accordance with the application made before the Gauteng Provincial Regulatory Entity.).

Origin: The operator is allowed to start the journey from CORNER THIRD & SEVENTH AVENUE (PARKTOWN NORTH) IN JHB METRO

Description:

Time Tables: Not applicable

Service conditions imposed by the Gauteng Provincial Regulatory Entity:

1. This operating license is subject to all relevant provisions of the National Land Transport Act 05 of 2009, the National Land Transport Regulations of 2009, the Regulations of Gauteng Public Transport Regulatory Entity of 2011, National Road Traffic Act 93 of 1996, Regulations in terms of the National Road Traffic Act, 1996 and all the by-laws relevant to the local authorities where the operator operates.

2. A valid certificate of fitness (COF) must be submitted to the Gauteng Provincial Regulatory Entity., on an annual basis, that is, one year from the date of issue.

3. The distinguishing mark issued with the operating licence must be displayed on the vehicle at all times in the manner prescribed.

4. The operator is allowed to operate a public transport service by means of a motor vehicle which is designed, or lawfully adapted, in compliance with the National Road Traffic Act, (Act No. 93 of 1996), to carry fewer than 7 seated persons, including the driver, where that vehicle:

(a) is available for hire by hailing, by telephone or otherwise;

(b) may stand for hire at a rank as defined above; and

(c) is equipped with a sealed meter calibrated to the specific vehicle in use, in good working order, for the purpose of determining the fare payable.

5. Metered taxis may leave their defined areas of operation if:

They carry the same passengers to and from their destinations or if

the taxi returns empty.

6. The vehicle must be marked in the prescribed manner.

7. The vehicle that was approved for the operations shall not be altered without the Gauteng Provincial Regulatory Entity's approval.

8. A metered taxi may be operated at a fare not determined by the meter if the fare for the particular journey is agreed before the journey begins.

9. The authority and conditions contained herein may be reviewed at any time.

NOTE: THESE CONDITIONS MUST BE DISPLAYED WITHIN THE VEHICLE AT ALL TIMES.

- GPBRCMETTSA(1205H91205H900208674)The conveyance: Metered taxi service. National Route code:

Board route code:

Destination: To any where in the Republic of South Africa. (This must be in accordance with the application made before the Gauteng Provincial Regulatory Entity.).

Origin: The operator is allowed to start the journey from CORNER THIRD & SEVENTH AVENUE (PARKTOWN NORTH) IN JHB METRO

Description:

Time Tables: Not applicable

Service conditions imposed by the Gauteng Provincial Regulatory Entity:

1. This operating license is subject to all relevant provisions of the National Land Transport Act 05 of 2009, the National Land Transport Regulations of 2009, the Regulations of Gauteng Public Transport Regulatory Entity of 2011, National Road Traffic Act 93 of 1996, Regulations in terms of the National Road Traffic Act, 1996 and all the by-laws relevant to the local authorities where the operator operates.

2. A valid certificate of fitness (COF) must be submitted to the Gauteng Provincial Regulatory Entity., on an annual basis, that is, one year from the date of issue.

3. The distinguishing mark issued with the operating licence must be displayed on the vehicle at all times in the manner prescribed.

4. The operator is allowed to operate a public transport service by means of a motor vehicle which is designed, or lawfully adapted, in compliance with the National Road Traffic Act, (Act No. 93 of 1996), to carry fewer than 7 seated persons, including the driver, where that vehicle:

(a) is available for hire by hailing, by telephone or otherwise;

(b) may stand for hire at a rank as defined above; and

(c) is equipped with a sealed meter calibrated to the specific vehicle in use, in good working order, for the purpose of determining the fare payable.

5. Metered taxis may leave their defined areas of operation if:

They carry the same passengers to and from their destinations or if

the taxi returns empty.

6. The vehicle must be marked in the prescribed manner.

7. The vehicle that was approved for the operations shall not be altered without the Gauteng Provincial Regulatory Entity's approval.

8. A metered taxi may be operated at a fare not determined by the meter if the fare for the particular journey is agreed before the journey begins.

TEMBISA, 1634

5) 1 x 4 (Seating)

3) 371 JUNO STREET, MAKHULONG SECTION,

Gazette Number: nmbjhb418 (07 Mar 2019)

9. The authority and conditions contained herein may be reviewed at any time.

NOTE: THESE CONDITIONS MUST BE DISPLAYED WITHIN THE VEHICLE AT ALL TIMES.

1) AOGPGP0126702 2) MOSHISHI OLGA MABUSELA 0 8208040951080

4) not available New OL

6)

7.1.) Proposed List of Routes

7.1.1.) Metered taxi

7.1.1.1. Area of Operation - The conveyance: Metered taxi service.

National Route code:

Board route code:

Destination: To any where in the Republic of South Africa. (This must be in accordance with the application made before the Gauteng Provincial Regulatory Entity.).

Origin: The operator is allowed to start the journey from CORNER RISSIK & COMMISSIONER STREET (CBD) in Jhb Metro

Description:

Time Tables: Not applicable

Service conditions imposed by the Gauteng Provincial Regulatory Entity:

1. This operating license is subject to all relevant provisions of the National Land Transport Act 05 of 2009, the National Land Transport Regulations of 2009, the Regulations of Gauteng Public Transport Regulatory Entity of 2011, National Road Traffic Act 93 of 1996, Regulations in terms of the National Road Traffic Act, 1996 and all the by-laws relevant to the local authorities where the operator operates.

2. A valid certificate of fitness (COF) must be submitted to the Gauteng Provincial Regulatory Entity., on an annual basis, that is, one year from the date of issue.

3. The distinguishing mark issued with the operating licence must be displayed on the vehicle at all times in the manner prescribed.

4. The operator is allowed to operate a public transport service by means of a motor vehicle which is designed, or lawfully adapted, in compliance with the National Road Traffic Act, (Act No. 93 of 1996), to carry fewer than 7 seated persons, including the driver, where that vehicle:

(a) is available for hire by hailing, by telephone or otherwise;

(b) may stand for hire at a rank as defined above; and

(c) is equipped with a sealed meter calibrated to the specific vehicle in use, in good working order, for the purpose of determining the fare payable.

5. Metered taxis may leave their defined areas of operation if:

They carry the same passengers to and from their destinations or if

the taxi returns empty.

6. The vehicle must be marked in the prescribed manner.

7. The vehicle that was approved for the operations shall not be altered without the Gauteng Provincial Regulatory Entity's approval.

A metered taxi may be operated at a fare not determined by the 8. meter if the fare for the particular journey is agreed before the journey begins.

9. The authority and conditions contained herein may be reviewed at any time.

NOTE: THESE CONDITIONS MUST BE DISPLAYED WITHIN THE VEHICLE AT ALL TIMES.

- GPBRCMETRC(135ZKG135ZKG00207938)The conveyance: Metered taxi service.

National Route code:

Board route code:

Destination: To any where in the Republic of South Africa. (This must be in accordance with the application made before the Gauteng Provincial Regulatory Entity.).

Origin: The operator is allowed to start the journey from CORNER RISSIK & COMMISSIONER STREET (CBD) in Jhb Metro

Description:

Time Tables: Not applicable

Service conditions imposed by the Gauteng Provincial Regulatory Entity:

1. This operating license is subject to all relevant provisions of the National Land Transport Act 05 of 2009, the National Land Transport Regulations of 2009, the Regulations of Gauteng Public Transport Regulatory Entity of 2011, National Road Traffic Act 93 of 1996, Regulations in terms of the National Road Traffic Act, 1996 and all the by-laws relevant to the local authorities where the operator operates.

2. A valid certificate of fitness (COF) must be submitted to the Gauteng Provincial Regulatory Entity., on an annual basis, that is, one year from the date of issue.

3. The distinguishing mark issued with the operating licence must be displayed on the vehicle at all times in the manner prescribed.

4. The operator is allowed to operate a public transport service by means of a motor vehicle which is designed, or lawfully adapted, in compliance with the National Road Traffic Act, (Act No. 93 of 1996), to carry fewer than 7 seated persons, including the driver, where that vehicle:

(a) is available for hire by hailing, by telephone or otherwise;

(b) may stand for hire at a rank as defined above; and

(c) is equipped with a sealed meter calibrated to the specific vehicle in use, in good working order, for the purpose of determining the fare payable.

5. Metered taxis may leave their defined areas of operation if:

They carry the same passengers to and from their destinations or if

the taxi returns empty.

6. The vehicle must be marked in the prescribed manner.

7. The vehicle that was approved for the operations shall not be altered without the Gauteng Provincial Regulatory Entity's approval.

A metered taxi may be operated at a fare not determined by the 8. meter if the fare for the particular journey is agreed before the journey begins.

9. The authority and conditions contained herein may be reviewed at any time.

NOTE: THESÉ CONDITIONS MUST BE DISPLAYED WITHIN THE VEHICLE AT ALL TIMES.

1) AOGPGP0126702 2) THATO EDNA SEGONE 7209050535083) 87 YELLOWWOOD STREET, MAYBERRY PARK,

JHB,	2090
------	------

4) not availableNew OL5) 1 x 4 (Seating)6)Gazette Number:nmbjhb418 (07 Mar 2019)

7.1.) Proposed List of Routes

7.1.1.) Metered taxi

1

7.1.1.1. Area of Operation - The conveyance: Metered taxi service.

National Route code:

Board route code:

Destination: To any where in the Republic of South Africa. (This must be in accordance with the application made before the Gauteng Provincial Regulatory Entity.).

Origin: The operator is allowed to start the journey from CORNER RISSIK & COMMISSIONER STREET (CBD) in Jhb Metro

Description:

Time Tables: Not applicable

Service conditions imposed by the Gauteng Provincial Regulatory Entity:

1. This operating license is subject to all relevant provisions of the National Land Transport Act 05 of 2009, the National Land Transport Regulations of 2009, the Regulations of Gauteng Public Transport Regulatory Entity of 2011, National Road Traffic Act 93 of 1996, Regulations in terms of the National Road Traffic Act, 1996 and all the by-laws relevant to the local authorities where the operator operates.

2. A valid certificate of fitness (COF) must be submitted to the Gauteng Provincial Regulatory Entity., on an annual basis, that is, one year from the date of issue.

3. The distinguishing mark issued with the operating licence must be displayed on the vehicle at all times in the manner prescribed.

4. The operator is allowed to operate a public transport service by means of a motor vehicle which is designed, or lawfully adapted, in compliance with the National Road Traffic Act, (Act No. 93 of 1996), to carry fewer than 7 seated persons, including the driver, where that vehicle:

(a) is available for hire by hailing, by telephone or otherwise;

(b) may stand for hire at a rank as defined above; and

(c) is equipped with a sealed meter calibrated to the specific vehicle in use, in good working order, for the purpose of determining the fare payable.

5. Metered taxis may leave their defined areas of operation if:

They carry the same passengers to and from their destinations or if

the taxi returns empty.

6. The vehicle must be marked in the prescribed manner.

7. The vehicle that was approved for the operations shall not be altered without the Gauteng Provincial Regulatory Entity's approval.

A metered taxi may be operated at a fare not determined by the 8. meter if the fare for the particular journey is agreed before the journey begins.

9. The authority and conditions contained herein may be reviewed at any time.

NOTE: THESE CONDITIONS MUST BE DISPLAYED WITHIN THE VEHICLE AT ALL TIMES.

- GPBRCMETRC(135ZKG135ZKG00207938)The conveyance: Metered taxi service.

National Route code:

Board route code:

Destination: To any where in the Republic of South Africa. (This must be in accordance with the application made before the Gauteng Provincial Regulatory Entity.).

Origin: The operator is allowed to start the journey from CORNER RISSIK & COMMISSIONER STREET (CBD) in Jhb Metro

Description:

Time Tables: Not applicable

Service conditions imposed by the Gauteng Provincial Regulatory Entity:

1. This operating license is subject to all relevant provisions of the National Land Transport Act 05 of 2009, the National Land Transport Regulations of 2009, the Regulations of Gauteng Public Transport Regulatory Entity of 2011, National Road Traffic Act 93 of 1996, Regulations in terms of the National Road Traffic Act, 1996 and all the by-laws relevant to the local authorities where the operator operates.

2. A valid certificate of fitness (COF) must be submitted to the Gauteng Provincial Regulatory Entity., on an annual basis, that is, one year from the date of issue.

3. The distinguishing mark issued with the operating licence must be displayed on the vehicle at all times in the manner prescribed.

4. The operator is allowed to operate a public transport service by means of a motor vehicle which is designed, or lawfully adapted, in compliance with the National Road Traffic Act, (Act No. 93 of 1996), to carry fewer than 7 seated persons, including the driver, where that vehicle:

(a) is available for hire by hailing, by telephone or otherwise;

(b) may stand for hire at a rank as defined above; and

(c) is equipped with a sealed meter calibrated to the specific vehicle in use, in good working order, for the purpose of determining the fare payable.

5. Metered taxis may leave their defined areas of operation if:

They carry the same passengers to and from their destinations or if

the taxi returns empty.

6. The vehicle must be marked in the prescribed manner.

7. The vehicle that was approved for the operations shall not be altered without the Gauteng Provincial Regulatory Entity's approval.

A metered taxi may be operated at a fare not determined by the 8. meter if the fare for the particular journey is agreed before the journey begins.

9. The authority and conditions contained herein may be reviewed at any time.

NOTE: THESE CONDITIONS MUST BE DISPLAYED WITHIN THE VEHICLE AT ALL TIMES.

1) AOGPGP0126702 2) TSHIFHIWA EMMANUEL MUSINYALI 3) 6144 JOY STREET, DIEPSLOOT EXT 9, JHB, 2189 4 7804265220085

5) 1 x 4 (Seating)

Gazette Number:

nmbjhb418 (07 Mar 2019)

not available New OL

6)

7.1.) Proposed List of Routes

7.1.1.) Metered taxi

7.1.1.1. Area of Operation - FROM 6144 JOY STREET DIEPSLOOT IN JOHANNESBURG METRO TO POINTS WITHIN THE BORDERS OF SOUTH AFRICA. - GPBRCMETMUSINYALITE(GPGPBRCMETMUS0309050)FROM 6144 JOY STREET DIEPSLOOT IN JOHANNESBURG METRO TO POINTS WITHIN THE BORDERS OF SOUTH AFRICA.

 1) AOGPGP0126703 2) DITEKO JACOB SIBANDA
 3) 2267 KGAPAMADI STREET, EXT 4 DIEPSLOOT, JHB, 2189

 4) not available
 New OL
 5) 1 x 4 (Seating)

 6)
 Gazette Number: nmbjhb418 (07 Mar 2019)

 7.1.) Proposed List of Routes
 The second second

7.1.1.) Metered taxi

7.1.1.1. Area of Operation - The conveyance: Metered taxi service.

National Route code:

Board route code:

Destination: To any where in the Republic of South Africa. (This must be in accordance with the application made before the Gauteng Provincial Regulatory Entity.).

Origin: The operator is allowed to start the journey from CORNER RISSIK & COMMISSIONER STREET (CBD) in Jhb Metro

Description:

Time Tables: Not applicable

Service conditions imposed by the Gauteng Provincial Regulatory Entity:

1. This operating license is subject to all relevant provisions of the National Land Transport Act 05 of 2009, the National Land Transport Regulations of 2009, the Regulations of Gauteng Public Transport Regulatory Entity of 2011, National Road Traffic Act 93 of 1996, Regulations in terms of the National Road Traffic Act, 1996 and all the by-laws relevant to the local authorities where the operator operates.

2. A valid certificate of fitness (COF) must be submitted to the Gauteng Provincial Regulatory Entity., on an annual basis, that is, one year from the date of issue.

3. The distinguishing mark issued with the operating licence must be displayed on the vehicle at all times in the manner prescribed.

4. The operator is allowed to operate a public transport service by means of a motor vehicle which is designed, or lawfully adapted, in compliance with the National Road Traffic Act, (Act No. 93 of 1996), to carry fewer than 7 seated persons, including the driver, where that vehicle:

(a) is available for hire by hailing, by telephone or otherwise;

(b) may stand for hire at a rank as defined above; and

(c) is equipped with a sealed meter calibrated to the specific vehicle in use, in good working order, for the purpose of determining the fare payable.

5. Metered taxis may leave their defined areas of operation if:

They carry the same passengers to and from their destinations or if

the taxi returns empty.

6. The vehicle must be marked in the prescribed manner.

7. The vehicle that was approved for the operations shall not be altered without the Gauteng Provincial Regulatory Entity's approval.

A metered taxi may be operated at a fare not determined by the 8. meter if the fare for the particular journey is agreed before the journey begins.

9. The authority and conditions contained herein may be reviewed at any time.

NOTE: THESE CONDITIONS MUST BE DISPLAYED WITHIN THE VEHICLE AT ALL TIMES.

- GPBRCMETRC(135ZKG135ZKG00207938)The conveyance: Metered taxi service.

National Route code:

Board route code:

Destination: To any where in the Republic of South Africa. (This must be in accordance with the application made before the Gauteng Provincial Regulatory Entity.).

Origin: The operator is allowed to start the journey from CORNER RISSIK & COMMISSIONER STREET (CBD) in Jhb Metro

Description:

Time Tables: Not applicable

Service conditions imposed by the Gauteng Provincial Regulatory Entity:

1. This operating license is subject to all relevant provisions of the National Land Transport Act 05 of 2009, the National Land Transport Regulations of 2009, the Regulations of Gauteng Public Transport Regulatory Entity of 2011, National Road Traffic Act 93 of 1996, Regulations in terms of the National Road Traffic Act, 1996 and all the by-laws relevant to the local authorities where the operator operates.

2. A valid certificate of fitness (COF) must be submitted to the Gauteng Provincial Regulatory Entity., on an annual basis,

that is, one year from the date of issue.

3. The distinguishing mark issued with the operating licence must be displayed on the vehicle at all times in the manner prescribed.

4. The operator is allowed to operate a public transport service by means of a motor vehicle which is designed, or lawfully adapted, in compliance with the National Road Traffic Act, (Act No. 93 of 1996), to carry fewer than 7 seated persons, including the driver, where that vehicle:

(a) is available for hire by hailing, by telephone or otherwise;

(b) may stand for hire at a rank as defined above; and

(c) is equipped with a sealed meter calibrated to the specific vehicle in use, in good working order, for the purpose of determining the fare payable.

5. Metered taxis may leave their defined areas of operation if:

They carry the same passengers to and from their destinations or if

the taxi returns empty.

6. The vehicle must be marked in the prescribed manner.

7. The vehicle that was approved for the operations shall not be altered without the Gauteng Provincial Regulatory Entity's approval.

A metered taxi may be operated at a fare not determined by the 8. meter if the fare for the particular journey is agreed before the journey begins.

9. The authority and conditions contained herein may be reviewed at any time.

NOTE: THESÉ CONDITIONS MUST BE DISPLAYED WITHIN THE VEHICLE AT ALL TIMES.

1) AOGPGP0126703 2) SAMSON SEFOTLE MODIBA
2 76062853240803) 32 FAIRWAY CREST, RUINISING, ROODEPOORT,
17244) not availableNew OL5) 1 x 4 (Seating)6)Gazette Number: nmbjhb418 (07 Mar 2019)

7.1.) Proposed List of Routes

7.1.1.) Metered taxi

7.1.1.1. Area of Operation - The conveyance: Metered taxi service.

National Route code:

Board route code:

Destination: To any where in the Republic of South Africa. (This must be in accordance with the application made before the Gauteng Provincial Regulatory Entity.).

Origin: The operator is allowed to start the journey from CORNER RISSIK & COMMISSIONER STREET (CBD) in Jhb Metro

Description:

Time Tables: Not applicable

Service conditions imposed by the Gauteng Provincial Regulatory Entity:

1. This operating license is subject to all relevant provisions of the National Land Transport Act 05 of 2009, the National Land Transport Regulations of 2009, the Regulations of Gauteng Public Transport Regulatory Entity of 2011, National Road Traffic Act 93 of 1996, Regulations in terms of the National Road Traffic Act, 1996 and all the by-laws relevant to the local authorities where the operator operates.

2. A valid certificate of fitness (COF) must be submitted to the Gauteng Provincial Regulatory Entity., on an annual basis, that is, one year from the date of issue.

3. The distinguishing mark issued with the operating licence must be displayed on the vehicle at all times in the manner prescribed.

4. The operator is allowed to operate a public transport service by means of a motor vehicle which is designed, or lawfully adapted, in compliance with the National Road Traffic Act, (Act No. 93 of 1996), to carry fewer than 7 seated persons, including the driver, where that vehicle:

(a) is available for hire by hailing, by telephone or otherwise;

(b) may stand for hire at a rank as defined above; and

(c) is equipped with a sealed meter calibrated to the specific vehicle in use, in good working order, for the purpose of determining the fare payable.

5. Metered taxis may leave their defined areas of operation if:

They carry the same passengers to and from their destinations or if

the taxi returns empty.

6. The vehicle must be marked in the prescribed manner.

7. The vehicle that was approved for the operations shall not be altered without the Gauteng Provincial Regulatory Entity's approval.

A metered taxi may be operated at a fare not determined by the 8. meter if the fare for the particular journey is agreed before the journey begins.

9. The authority and conditions contained herein may be reviewed at any time.

NOTE: THESE CONDITIONS MUST BE DISPLAYED WITHIN THE VEHICLE AT ALL TIMES.

- GPBRCMETRC(135ZKG135ZKG00207938)The conveyance: Metered taxi service.

National Route code:

Board route code:

Destination: To any where in the Republic of South Africa. (This must be in accordance with the application made before

the Gauteng Provincial Regulatory Entity.).

Origin: The operator is allowed to start the journey from CORNER RISSIK & COMMISSIONER STREET (CBD) in Jhb Metro

Description:

Time Tables: Not applicable

Service conditions imposed by the Gauteng Provincial Regulatory Entity:

1. This operating license is subject to all relevant provisions of the National Land Transport Act 05 of 2009, the National Land Transport Regulations of 2009, the Regulations of Gauteng Public Transport Regulatory Entity of 2011, National Road Traffic Act 93 of 1996, Regulations in terms of the National Road Traffic Act, 1996 and all the by-laws relevant to the local authorities where the operator operates.

2. A valid certificate of fitness (COF) must be submitted to the Gauteng Provincial Regulatory Entity., on an annual basis, that is, one year from the date of issue.

3. The distinguishing mark issued with the operating licence must be displayed on the vehicle at all times in the manner prescribed.

4. The operator is allowed to operate a public transport service by means of a motor vehicle which is designed, or lawfully adapted, in compliance with the National Road Traffic Act, (Act No. 93 of 1996), to carry fewer than 7 seated persons, including the driver, where that vehicle:

(a) is available for hire by hailing, by telephone or otherwise;

(b) may stand for hire at a rank as defined above; and

(c) is equipped with a sealed meter calibrated to the specific vehicle in use, in good working order, for the purpose of determining the fare payable.

5. Metered taxis may leave their defined areas of operation if:

They carry the same passengers to and from their destinations or if

the taxi returns empty.

6. The vehicle must be marked in the prescribed manner.

7. The vehicle that was approved for the operations shall not be altered without the Gauteng Provincial Regulatory Entity's approval.

A metered taxi may be operated at a fare not determined by the 8. meter if the fare for the particular journey is agreed before the journey begins.

9. The authority and conditions contained herein may be reviewed at any time.

NOTE: THESE CONDITIONS MUST BE DISPLAYED WITHIN THE VEHICLE AT ALL TIMES.

JOHANNESBURG

Address to which representations must be submitted: The Secretary, Local Road Transportation Board, Private Bag X12, Johannesburg, 2000, and the respective applicant.

Adres waarheen vertoë gerig moet word: Die Sekretaris, Plaaslike Padvervoerraad, Privaat Sak X12, Johannesburg, 2000, en die betrokke applikant.

Full particulars in respect of each application are open to inspection at the Local Road Transportation Board's office.

Volle besonderhede ten opsigte van elke aansoek lê ter insae by die Plaaslike Padvervoerraad se kantoor.

7.1.) Proposed List of Routes

NMBTSHW106

1) AOGPGP0125434 9	2) MR MOTHEMANE 6804035594083	3) 983 WEIR STRE	EET, CLAREMONT, TSHWANE, 0082
 4) not available 6) 	New OL	5) 1 x 4 (Seating) Gazette Number:	NMBTSHW106 (01 Mar 2019)
7.1.) Proposed List of7.1.1.) Metered taxi	of Routes		
NATIONAL BOARD RC DESTINATI a Holding / I DESCRIPT municipality TIME-TABL TAXI SERV NATIONAL BOARD RC DESTINATI a Holding / I DESCRIPTI municipality	ration - THE CONVEYANCE OF METERED ROUTE CODE: UTE CODE: GPBRCMETBOURKE ON: To any where in the Republic of South A Parking in Bourke and Spuy Rank in TSHWA ON: Conveyance of METERED taxi type set to any points within the boundaries of RSA. ES: Not applicable - GPBRCMETBOURKE(ICES. ROUTE CODE: UTE CODE: UTE CODE: GPBRCMETBOURKE ON: To any where in the Republic of South A Parking in Bourke and Spuy Rank in TSHWA ON: Conveyance of METERED taxi type set to any points within the boundaries of RSA. ES: Not applicable	Africa. ORIGIN: The ANE Metropolitan. rvices passengers fro 1374A11205N90021 Africa. ORIGIN: The ANE Metropolitan. rvices passengers fro	om any points TSHWANE Metropolitan 2851)THE CONVEYANCE OF METERED operator is allowed to start the journey from
1) AOGPGP012556 ⁻ 7	2) JOYCE NTHABISENG PHALA 7907130279085	3) 460 SAVANNAH TSHWANE, 000	I COUNTRY ESTATE, PRETORIA, 1
 4) not available 6) 	New OL	5) 1 x 8 (Seating) Gazette Number:	NMBTSHW106 (01 Mar 2019)
7.1.) Proposed List of 7.1.1.) Educational			
7.1.1.1 Area of Ope NATIONAL BOARD RO DESTINATI Metropolitar ORIGIN: Fri DESCRIPTI supervisors TIME TABL DEPARTUF RETURN TI ROUTE DE Conveyance RASBRCEE NATIONAL BOARD RO DESTINATI Metropolitar ORIGIN: Fri DESCRIPTI supervisors TIME TABL DEPARTUF RETURN TI ROUTE DE Conveyance	aration - THE CONVEYANCE OF EDUCATIO ROUTE CODE: UTE CODE: UTE CODE:RASBRCEDUPHALA ON: To Schools and other Places of Learnin Municipality. om residential areas in and around MAMELO ON: The Education service is specifically for between places of residence (their) and Edu ES: The schedules for this service are as fol E TIMES: 06:00AM – 07:00AM MES: 14:00PM-16:00PM SCRIPTION: e of SCHOOLAR/EDUCATION type service DUPHALA(GPRASBRCEDUPH0290888)TH ROUTE CODE: UTE CODE:RASBRCEDUPHALA ON: To Schools and other Places of Learnin Municipality. om residential areas in and around MAMELO ON: The Education service is specifically for between places of residence (their) and Edu ES: The schedules for this service are as fol RE TIMES: 06:00AM – 07:00AM MES: 14:00PM-16:00PM SCRIPTION: e of SCHOOLAR/EDUCATION type service	Ig at WILLOWRIDGE DDI in Tshwane Metr r the conveyance of I ucation, institutions. lows: passengers from res E CONVEYANCE Of Ig at WILLOWRIDGE DDI in Tshwane Metr r the conveyance of I ucation, institutions. lows:	opolitan Municipality. earners, students, pre-school children, and idential areas within Tshwane Metropolitan F EDUCATION SERVICES: E HIGH SCHOOL within TSHWANE opolitan Municipality. earners, students, pre-school children, and idential areas within Tshwane Metropolitan.
7	2) MAHLOGONOLO MESHACK PATRICK MAELANE 8705045576085 New OL	STREET, ARCA	
 4) not available 6) 	New OL	5) 1 x 51 (Seating) Gazette Number:	NMBTSHW106 (01 Mar 2019)

This gazette is also available free online at www.gpwonline.co.za

7.1.1.) Educational Transport

7.1.1.1. Area of Operation - THE CONVEYANCE OF EDUCATION SERVICES:

- NATIONAL ROUTE CODE:
 - BOARD ROUTE CODE: RASBRCEDUMAE

DESTINATION: To Schools and other Places of Learning at UNISA CRECH within TSHWANE Metropolitan Municipality. ORIGIN: From residential areas in and around SOSHANGUVE in Tshwane Metropolitan Municipality.

DESCRIPTION: The Education service is specifically for the conveyance of learners, students, pre-school children, and supervisors between places of residence (their) and Education, institutions.

TIME TABLES: The schedules for this service are as follows:

DEPARTURE TIMES: 06:00 AM - 07:00 AM

RETURN TIMES: 13:30PM- 14:30PM

ROUTE DESCRIPTION:

Conveyance of SCHOOLAR/EDUCATION type service passengers from residential areas within Tshwane Metropolitan. -RASBRCEDUMAE(GPRASBRCEDUMA0293264)THE CONVEYANCE OF EDUCATION SERVICES:

NATIONAL ROUTE CODE:

BOARD ROUTE CODE: RASBRCEDUMAE

DESTINATION: To Schools and other Places of Learning at UNISA CRECH within TSHWANE Metropolitan Municipality. ORIGIN: From residential areas in and around SOSHANGUVE in Tshwane Metropolitan Municipality.

DESCRIPTION: The Education service is specifically for the conveyance of learners, students, pre-school children, and supervisors between places of residence (their) and Education, institutions.

TIME TABLES: The schedules for this service are as follows:

DEPARTURE TIMES: 06:00 AM - 07:00 AM

RETURN TIMES: 13:30PM- 14:30PM

ROUTE DESCRIPTION:

Conveyance of SCHOOLAR/EDUCATION type service passengers from residential areas within Tshwane Metropolitan.

7.1.2.) Charter service

7.1.2.1. Pretoria (Origin), Pretoria (Destination) - GPBRCCHARTER02(1100HM1100HM00210425)THE CONVEYANCE OF : CHARTER TYPE SERVICES.

NATIONAL ROUTE CODE:

BOARD ROUTE CODE: GPBRCCHARTER02

DESTINATION: To points with a common destination within the boundaries of the Republic of South Africa and back to points within the province of Gauteng.

ORIGIN: From points situated within the Province of Gauteng.

DESCRIPTION: Trips must be between points situated within the Province of Gauteng to points with a common destination within the boundaries of the Republic of South Africa and transporting the same group back to the starting points within the Province of Gauteng.

TIME-TABLE: Pre-arranged trips.

SERVICE CONDITIONS IMPOSED BY GAUTENG PROVINCIAL REGULATORY ENTITY :

1. This operating license is subject to all relevant provisions of the National Land Transport Act 05 of 2009, the National Land Transport Regulations of 2009, the Regulations of Gauteng Public Transport Regulatory Entity of 2011, National Road Traffic Act 93 of 1996, Regulations in terms of the National Road Traffic Act, 1996 and all the by-laws relevant to the local authority within the applicant's area of operation.

2. A valid certificate of fitness (COF) must be submitted to the Gauteng Provincial Regulatory Entity on an annual basis, that is, one year from the date of issue.

3. The vehicle that was approved for the operations shall not be altered without the approval of the Gauteng Provincial Regulatory Entity.

4. The distinguishing mark issued with the operating licence must be displayed on the vehicle at all times in the manner prescribed.

5. This service is for the conveyance of groups of passengers on pre-arranged trips including special events with a chauffer driven vehicle.

6. A "special event" means a cultural, marriage, funerals, religious, sporting (supporters or participants), recreational event, or any entertainment, conference, exhibition or show, which is to occur or be held on a specific day or a number of specific consecutive days at a predetermined venue or venues.

7. The vehicle must be marked in the prescribed manner.

8. In the case of a long distance service the holder must keep in the vehicle a complete passenger list as prescribed, namely, name of passenger, contact person, contact number and address.

The authority and conditions contained herein may be reviewed at any time.

NOTE: THESÉ CONDITIONS MUST BE DISPLAYED WITHIN THE VEHICLE AT ALL TIMES.

4) not available

a)
 b)
 b)
 c)
 c

6)

7.1.) Proposed List of Routes

New OL

5) 1 x 14 (Seating) Gazette Number: NMBTSHW106 (01 Mar 2019)

¹⁾ AOGPGP0126017 2) TOBAKI SIMON RIBA 5304235568087 3) 155 TEMBA, HAMMANSKRAAL, TSHWANE, 0407

7.1.1.) Educational Transport

7.1.1.1. Area of Operation - THE CONVEYANCE OF EDUCATION SERVICES:

NATIONAL ROUTE CODE:

BOARD ROUTE CODE: RASBRCEDUIBA

DESTINATION: To Schools and other Places of Learning at TAAL-NET GROUP OF SCHOOLS within TSHWANE Metropolitan Municipality.

ORIGIN: From residential areas in and around HAMMANSKRAAL in Tshwane Metropolitan Municipality.

DESCRIPTION: The Education service is specifically for the conveyance of learners, students, pre-school children, and supervisors between places of residence (their) and Education, institutions.

TIME TABLES: The schedules for this service are as follows:

DEPARTURE TIMES: 06:00 AM - 08:00 AM

- RETURN TIMES: 14:30PM- 16:45PM
- ROUTE DESCRIPTION:

Conveyance of SCHOOLAR/EDUCATION type service passengers from residential areas within Tshwane Metropolitan - RASBRCEDUIBA(GPRASBRCEDUIB0296963)THE CONVEYANCE OF EDUCATION SERVICES: NATIONAL ROUTE CODE:

BOARD ROUTE CODE: RASBRCEDUIBA

DESTINATION: To Schools and other Places of Learning at TAAL-NET GROUP OF SCHOOLS within TSHWANE Metropolitan Municipality.

ORIGIN: From residential areas in and around HAMMANSKRAAL in Tshwane Metropolitan Municipality.

DESCRIPTION: The Education service is specifically for the conveyance of learners, students, pre-school children, and supervisors between places of residence (their) and Education, institutions.

TIME TABLES: The schedules for this service are as follows:

DEPARTURE TIMES: 06:00 AM - 08:00 AM

RETURN TIMES: 14:30PM- 16:45PM

ROUTE DESCRIPTION:

Conveyance of SCHOOLAR/EDUCATION type service passengers from residential areas within Tshwane Metropolitan

7.1.2.) Charter service

7.1.2.1. Pretoria (Origin), Pretoria (Destination) - GPBRCCHARTER02(1100HM1100HM00210425)THE CONVEYANCE OF : CHARTER TYPE SERVICES.

NATIONAL ROUTE CODE:

BOARD ROUTE CODE: GPBRCCHARTER02

DESTINATION: To points with a common destination within the boundaries of the Republic of South Africa and back to points within the province of Gauteng.

ORIGIN: From points situated within the Province of Gauteng.

DESCRIPTION: Trips must be between points situated within the Province of Gauteng to points with a common destination within the boundaries of the Republic of South Africa and transporting the same group back to the starting points within the Province of Gauteng.

TIME-TABLE: Pre-arranged trips.

SERVICE CONDITIONS IMPOSED BY GAUTENG PROVINCIAL REGULATORY ENTITY :

1. This operating license is subject to all relevant provisions of the National Land Transport Act 05 of 2009, the National Land Transport Regulations of 2009, the Regulations of Gauteng Public Transport Regulatory Entity of 2011, National Road Traffic Act 93 of 1996, Regulations in terms of the National Road Traffic Act, 1996 and all the by-laws relevant to the local authority within the applicant's area of operation.

2. A valid certificate of fitness (COF) must be submitted to the Gauteng Provincial Regulatory Entity on an annual basis, that is, one year from the date of issue.

3. The vehicle that was approved for the operations shall not be altered without the approval of the Gauteng Provincial Regulatory Entity.

4. The distinguishing mark issued with the operating licence must be displayed on the vehicle at all times in the manner prescribed.

5. This service is for the conveyance of groups of passengers on pre-arranged trips including special events with a chauffer driven vehicle.

6. A "special event" means a cultural, marriage, funerals, religious, sporting (supporters or participants), recreational event, or any entertainment, conference, exhibition or show, which is to occur or be held on a specific day or a number of specific consecutive days at a predetermined venue or venues.

7. The vehicle must be marked in the prescribed manner.

8. In the case of a long distance service the holder must keep in the vehicle a complete passenger list as prescribed, namely, name of passenger, contact person, contact number and address.

9. The authority and conditions contained herein may be reviewed at any time.

NOTE: THESE CONDITIONS MUST BE DISPLAYED WITHIN THE VEHICLE AT ALL TIMES.

1) AOGPGP01261	10 2) TONDANI GOODNESS THEMELI	3) 157 MOROKO STREET, ATTERIDGEVILLE,
2	8609091091082	TSHWANE, 0125
not available	New OL	5) 1 x 7 (Seating)
6)		Gazette Number: NMBTSHW106 (01 Mar 2019)

Calotto Hambol. Himb For Himbol (0 - Hiar 2010)

∼,

7.1.) Proposed List of Routes

7.1.1.) Educational Transport

7.1.1.1. Area of Operation - THE CONVEYANCE OF EDUCATION SERVICES: NATIONAL ROUTE CODE: BOARD ROUTE CODE: RASBRCEDUTHEM DESTINATION: To Schools and other Places of Learning at MAKHOSINI SECONDARY SCHOOL within TSHWANE Metropolitan Municipality. ORIGIN: From residential areas in and around ATTERIDGEVILLE in Tshwane Metropolitan Municipality. DESCRIPTION: The Education service is specifically for the conveyance of learners, students, pre-school children, and supervisors between places of residence (their) and Education, institutions. TIME TABLES: The schedules for this service are as follows: DEPARTURE TIMES: 06:00 AM - 08:00 AM RETURN TIMES: 14:00PM- 15:00 PM ROUTE DESCRIPTION: Conveyance of SCHOOLAR/EDUCATION type service passengers from residential areas within Tshwane Metropolitan. -RASBRCEDUTHEM(GPRASBRCEDUTH0299121)THE CONVEYANCE OF EDUCATION SERVICES: NATIONAL ROUTE CODE: BOARD ROUTE CODE: RASBRCEDUTHEM DESTINATION: To Schools and other Places of Learning at MAKHOSINI SECONDARY SCHOOL within TSHWANE Metropolitan Municipality. ORIGIN: From residential areas in and around ATTERIDGEVILLE in Tshwane Metropolitan Municipality. DESCRIPTION: The Education service is specifically for the conveyance of learners, students, pre-school children, and supervisors between places of residence (their) and Education, institutions. TIME TABLES: The schedules for this service are as follows: DEPARTURE TIMES: 06:00 AM - 08:00 AM **RETURN TIMES: 14:00PM- 15:00 PM** ROUTE DESCRIPTION: Conveyance of SCHOOLAR/EDUCATION type service passengers from residential areas within Tshwane Metropolitan.

7.1.2.) Charter service

7.1.2.1. Pretoria (Origin), Pretoria (Destination) - GPBRCCHARTER02(1100HM1100HM00210425)THE CONVEYANCE OF : CHARTER TYPE SERVICES.

NATIONAL ROUTE CODE: BOARD ROUTE CODE:GPBRCCHARTER02

DESTINATION: To points with a common destination within the boundaries of the Republic of South Africa and back to points within the province of Gauteng.

ORIGIN: From points situated within the Province of Gauteng.

DESCRIPTION: Trips must be between points situated within the Province of Gauteng to points with a common destination within the boundaries of the Republic of South Africa and transporting the same group back to the starting points within the Province of Gauteng.

TIME-TABLE: Pre-arranged trips.

SERVICE CONDITIONS IMPOSED BY GAUTENG PROVINCIAL REGULATORY ENTITY :

1. This operating license is subject to all relevant provisions of the National Land Transport Act 05 of 2009, the National Land Transport Regulations of 2009, the Regulations of Gauteng Public Transport Regulatory Entity of 2011, National Road Traffic Act 93 of 1996, Regulations in terms of the National Road Traffic Act, 1996 and all the by-laws relevant to the local authority within the applicant's area of operation.

2. A valid certificate of fitness (COF) must be submitted to the Gauteng Provincial Regulatory Entity on an annual basis, that is, one year from the date of issue.

3. The vehicle that was approved for the operations shall not be altered without the approval of the Gauteng Provincial Regulatory Entity.

4. The distinguishing mark issued with the operating licence must be displayed on the vehicle at all times in the manner prescribed.

5. This service is for the conveyance of groups of passengers on pre-arranged trips including special events with a chauffer driven vehicle.

6. A "special event" means a cultural, marriage, funerals, religious, sporting (supporters or participants), recreational event, or any entertainment, conference, exhibition or show, which is to occur or be held on a specific day or a number of specific consecutive days at a predetermined venue or venues.

7. The vehicle must be marked in the prescribed manner.

8. In the case of a long distance service the holder must keep in the vehicle a complete passenger list as prescribed, namely, name of passenger, contact person, contact number and address.

9. The authority and conditions contained herein may be reviewed at any time.

NOTE: THESE CONDITIONS MUST BE DISPLAYED WITHIN THE VEHICLE AT ALL TIMES.

1) AOGPGP0126115 2)MATLHOGONOLO REAFILWE MOLEFE)34 NAUDE AVENUE EXTENSION 11, THE
ORCHARDS PTA NORTH, TSHWANE, 0182

4) not available New OL 5) 1 x 9 (Seating) 6) Gazette Number: NMBTSHW106 (01 Mar 2019) 7.1.) Proposed List of Routes 7.1.1.) Educational Transport 7.1.1.1. Area of Operation - THE CONVEYANCE OF EDUCATION SERVICES: NATIONAL ROUTE CODE: BOARD ROUTE CODE: RASBRCEDUMOLE DESTINATION: To Schools and other Places of Learning at QUEENS PRIVATE SCHOOL within TSHWANE Metropolitan Municipality. ORIGIN: From residential areas in and around PRETORIA in Tshwane Metropolitan Municipality. DESCRIPTION: The Education service is specifically for the conveyance of learners, students, pre-school children, and supervisors between places of residence (their) and Education, institutions. TIME TABLES: The schedules for this service are as follows: DEPARTURE TIMES: 05:30 AM - 08:00 AM RETURN TIMES: 14:30 PM- 17:00 PM ROUTE DESCRIPTION: Conveyance of SCHOOLAR/EDUCATION type service passengers from residential areas within Tshwane Metropolitan. -RASBRCEDUMOLE(GPRASBRCEDUMO0299703)THE CONVEYANCE OF EDUCATION SERVICES: NATIONAL ROUTE CODE: BOARD ROUTE CODE: RASBRCEDUMOLE DESTINATION: To Schools and other Places of Learning at QUEENS PRIVATE SCHOOL within TSHWANE Metropolitan Municipality. ORIGIN: From residential areas in and around PRETORIA in Tshwane Metropolitan Municipality. DESCRIPTION: The Education service is specifically for the conveyance of learners, students, pre-school children, and supervisors between places of residence (their) and Education, institutions. TIME TABLES: The schedules for this service are as follows: DEPARTURE TIMES: 05:30 AM – 08:00 AM RETURN TIMES: 14:30 PM- 17:00 PM ROUTE DESCRIPTION: Conveyance of SCHOOLAR/EDUCATION type service passengers from residential areas within Tshwane Metropolitan. 7.1.2.) Charter service 7.1.2.1. Pretoria (Origin), Pretoria (Destination) - GPBRCCHARTER02(1100HM1100HM00210425)THE CONVEYANCE OF : CHARTER TYPE SERVICES. NATIONAL ROUTE CODE: BOARD ROUTE CODE: GPBRCCHARTER02 DESTINATION: To points with a common destination within the boundaries of the Republic of South Africa and back to points within the province of Gauteng. ORIGIN: From points situated within the Province of Gauteng. DESCRIPTION: Trips must be between points situated within the Province of Gauteng to points with a common destination within the boundaries of the Republic of South Africa and transporting the same group back to the starting points within the Province of Gauteng. TIME-TABLE: Pre-arranged trips. SERVICE CONDITIONS IMPOSED BY GAUTENG PROVINCIAL REGULATORY ENTITY : 1. This operating license is subject to all relevant provisions of the National Land Transport Act 05 of 2009, the National Land Transport Regulations of 2009, the Regulations of Gauteng Public Transport Regulatory Entity of 2011, National Road Traffic Act 93 of 1996, Regulations in terms of the National Road Traffic Act, 1996 and all the by-laws relevant to the local authority within the applicant's area of operation. 2. A valid certificate of fitness (COF) must be submitted to the Gauteng Provincial Regulatory Entity on an annual basis, that is, one year from the date of issue. 3. The vehicle that was approved for the operations shall not be altered without the approval of the Gauteng Provincial Regulatory Entity. 4. The distinguishing mark issued with the operating licence must be displayed on the vehicle at all times in the manner prescribed 5. This service is for the conveyance of groups of passengers on pre-arranged trips including special events with a chauffer driven vehicle. 6. A "special event" means a cultural, marriage, funerals, religious, sporting (supporters or participants), recreational event, or any entertainment, conference, exhibition or show, which is to occur or be held on a specific day or a number of specific consecutive days at a predetermined venue or venues. 7. The vehicle must be marked in the prescribed manner. 8. In the case of a long distance service the holder must keep in the vehicle a complete passenger list as prescribed, namely, name of passenger, contact person, contact number and address. 9. The authority and conditions contained herein may be reviewed at any time. NOTE: THESE CONDITIONS MUST BE DISPLAYED WITHIN THE VEHICLE AT ALL TIMES.

1) AOGPGP0126238 2) PAUL PULE DITSHEGO 7810125525083) 621 BLOCK L, SOSHANGUVE, TSHWANE, 0152 0 5) 1 x 22 (Seating) 4) not available New OL 6) Gazette Number: NMBTSHW106 (01 Mar 2019) 7.1.) Proposed List of Routes 7.1.1.) Educational Transport 7.1.1.1. Area of Operation - THE CONVEYANCE OF EDUCATION SERVICES: NATIONAL ROUTE CODE: BOARD ROUTE CODE: RASBRCEDUDITSH DESTINATION: To Schools and other Places of Learning at LAERSKROOL GENERAL NICOLAAS SMIT within TSHWANE Metropolitan Municipality. ORIGIN: From residential areas in and around AKASIA in Tshwane Metropolitan Municipality. DESCRIPTION: The Education service is specifically for the conveyance of learners, students, pre-school children, and supervisors between places of residence (their) and Education, institutions. TIME TABLES: The schedules for this service are as follows: DEPARTURE TIMES: 06:00 AM - 06:45 AM **RETURN TIMES: 15:15PM-16:00 PM** ROUTE DESCRIPTION: Conveyance of SCHOOLAR/EDUCATION type service passengers from residential areas within Tshwane Metropolitan. -RASBRCEDUDITSH(GPRASBRCEDUDI0300646)THE CONVEYANCE OF EDUCATION SERVICES: NATIONAL ROUTE CODE: BOARD ROUTE CODE: RASBRCEDUDITSH DESTINATION: To Schools and other Places of Learning at LAERSKROOL GENERAL NICOLAAS SMIT within TSHWANE Metropolitan Municipality. ORIGIN: From residential areas in and around AKASIA in Tshwane Metropolitan Municipality. DESCRIPTION: The Education service is specifically for the conveyance of learners, students, pre-school children, and supervisors between places of residence (their) and Education, institutions. TIME TABLES: The schedules for this service are as follows: DEPARTURE TIMES: 06:00 AM - 06:45 AM RETURN TIMES: 15:15PM-16:00 PM ROUTE DESCRIPTION: Conveyance of SCHOOLAR/EDUCATION type service passengers from residential areas within Tshwane Metropolitan. 7.1.2.) Charter service 7.1.2.1. Pretoria (Origin), Pretoria (Destination) - GPBRCCHARTER02(1100HM1100HM00210425)THE CONVEYANCE OF : CHARTER TYPE SERVICES. NATIONAL ROUTE CODE: BOARD ROUTE CODE: GPBRCCHARTER02 DESTINATION: To points with a common destination within the boundaries of the Republic of South Africa and back to points within the province of Gauteng. ORIGIN: From points situated within the Province of Gauteng. DESCRIPTION: Trips must be between points situated within the Province of Gauteng to points with a common destination within the boundaries of the Republic of South Africa and transporting the same group back to the starting points within the Province of Gauteng. TIME-TABLE: Pre-arranged trips SERVICE CONDITIONS IMPOSED BY GAUTENG PROVINCIAL REGULATORY ENTITY : 1. This operating license is subject to all relevant provisions of the National Land Transport Act 05 of 2009, the National Land Transport Regulations of 2009, the Regulations of Gauteng Public Transport Regulatory Entity of 2011, National Road Traffic Act 93 of 1996, Regulations in terms of the National Road Traffic Act, 1996 and all the by-laws relevant to the local authority within the applicant's area of operation. 2. A valid certificate of fitness (COF) must be submitted to the Gauteng Provincial Regulatory Entity on an annual basis, that is, one year from the date of issue. 3. The vehicle that was approved for the operations shall not be altered without the approval of the Gauteng Provincial Regulatory Entity. 4. The distinguishing mark issued with the operating licence must be displayed on the vehicle at all times in the manner prescribed. 5. This service is for the conveyance of groups of passengers on pre-arranged trips including special events with a chauffer driven vehicle. 6. A "special event" means a cultural, marriage, funerals, religious, sporting (supporters or participants), recreational event, or any entertainment, conference, exhibition or show, which is to occur or be held on a specific day or a number of specific consecutive days at a predetermined venue or venues. 7. The vehicle must be marked in the prescribed manner. 8. In the case of a long distance service the holder must keep in the vehicle a complete passenger list as prescribed, namely, name of passenger, contact person, contact number and address. 9. The authority and conditions contained herein may be reviewed at any time. NOTE: THESE CONDITIONS MUST BE DISPLAYED WITHIN THE VEHICLE AT ALL TIMES. 6

1) AOGPGP0126268 8	8 2) NTWANANO ALDRIN MCALLY MOKOENA 8210106032086	3) 68 SOUTH STREET DIE HOEWES, CENTURI TSHWANE, 0046 CENTURION METERED TA ASSOCIATION	
 4) not available 6) 	New OL	5) 1 x 4 (Seating) Gazette Number: NMBTSHW106 (01 Mar 2019)	
0)			
7.1.) Proposed List of 7.1.1.) Metered taxi			
NATIONAL BOARD RC DESTINATI a Holding / DESCRIPT TSHWANE TIME TABL GPBRCM NATIONAL BOARD RC DESTINATI a Holding / DESCRIPT TSHWANE	Parking area in CENTURION MALL in TSH ION:Conveyance of Metered taxi type servic Metropolitan Municipality to any point within .ES: Not applicable METCENTURION(1205MG1100HM0021283 ROUTE CODE: DUTE CODE: DUTE CODE:GPBRCMETCENTURION ION: To any where in the Republic of South Parking area in CENTURION MALL in TSH ION:Conveyance of Metered taxi type servic	Africa. ORIGIN: The operator is allowed to start the j VANE Metropolitan municipality. es passengers from any point within the boundaries the Boundaries of the Republic of South Africa. 3)THE CONVEYANCE OF METERED TAXI SERVI Africa. ORIGIN: The operator is allowed to start the j	of CES. ourney from
		3) 3624 DIE HOWES, CENTURION, TSHWANE,	0152
7 4) not available	9211025366083 New OL	CENTURION METERED TAXI ASSOCIATION 5) 1 x 4 (Seating)	
6)		Gazette Number: NMBTSHW106 (01 Mar 2019)	
7.1.) Proposed List of 7.1.) Metered taxi			
7.1.1.1. Area of Ope NATIONAL BOARD RC DESTINATI a Holding / DESCRIPT TSHWANE TIME TABL GPBRCM NATIONAL BOARD RC DESTINATI a Holding / DESCRIPT TSHWANE	eration - THE CONVEYANCE OF METEREL ROUTE CODE: DUTE CODE:GPBRCMETCENTURION ION: To any where in the Republic of South Parking area in CENTURION MALL in TSH' ION:Conveyance of Metered taxi type servic Metropolitan Municipality to any point withir .ES: Not applicable METCENTURION(1205MG1100HM0021283 ROUTE CODE: DUTE CO	Africa. ORIGIN: The operator is allowed to start the VANE Metropolitan municipality. es passengers from any point within the boundaries the Boundaries of the Republic of South Africa. B)THE CONVEYANCE OF METERED TAXI SERVI Africa. ORIGIN: The operator is allowed to start the j	of CES. ourney from
1) AOGPGP012628	9 2) GODFREY KANYANA 800708579408(3) 842/30 STAND, SOSHANGUVE WW, TSHWAI	NE, 0152
´5		,	
 4) not available 6) 	New OL	5) 1 x 4 (Seating) Gazette Number: NMBTSHW106 (01 Mar 2019)	
7.1.) Proposed List of 7.1.1.) Charter servi			
CHARTER	rigin), Pretoria (Destination) - GPBRCCHAR TYPE SERVICES. ROUTE CODE:	ER02(1100HM1100HM00210425)THE CONVEYA	NCE OF :
			7

BOARD ROUTE CODE: GPBRCCHARTER02

DESTINATION: To points with a common destination within the boundaries of the Republic of South Africa and back to points within the province of Gauteng.

ORIGIN: From points situated within the Province of Gauteng.

DESCRIPTION: Trips must be between points situated within the Province of Gauteng to points with a common destination within the boundaries of the Republic of South Africa and transporting the same group back to the starting points within the Province of Gauteng.

TIME-TABLE: Pre-arranged trips.

SERVICE CONDITIONS IMPOSED BY GAUTENG PROVINCIAL REGULATORY ENTITY :

1. This operating license is subject to all relevant provisions of the National Land Transport Act 05 of 2009, the National Land Transport Regulations of 2009, the Regulations of Gauteng Public Transport Regulatory Entity of 2011, National Road Traffic Act 93 of 1996, Regulations in terms of the National Road Traffic Act, 1996 and all the by-laws relevant to the local authority within the applicant's area of operation.

2. A valid certificate of fitness (COF) must be submitted to the Gauteng Provincial Regulatory Entity on an annual basis, that is, one year from the date of issue.

3. The vehicle that was approved for the operations shall not be altered without the approval of the Gauteng Provincial Regulatory Entity.

4. The distinguishing mark issued with the operating licence must be displayed on the vehicle at all times in the manner prescribed.

5. This service is for the conveyance of groups of passengers on pre-arranged trips including special events with a chauffer driven vehicle.

6. A "special event" means a cultural, marriage, funerals, religious, sporting (supporters or participants), recreational event, or any entertainment, conference, exhibition or show, which is to occur or be held on a specific day or a number of specific consecutive days at a predetermined venue or venues.

7. The vehicle must be marked in the prescribed manner.

8. In the case of a long distance service the holder must keep in the vehicle a complete passenger list as prescribed, namely, name of passenger, contact person, contact number and address.

9. The authority and conditions contained herein may be reviewed at any time.

NOTE: THESE CONDITIONS MUST BE DISPLAYED WITHIN THE VEHICLE AT ALL TIMES.

1) AOGPGP01263	35 2) NGWAKO CALVIN KGOWA	3) PO BOX 4512, DORINGKLOOF, TSHWANE, 0157
3	7112255618080	CENTURION METERED TAXI ASSOCIATION
4) not available	New OL	5) 1 x 4 (Seating)
6)		Gazette Number: NMBTSHW106 (01 Mar 2019)

- 6)
- 7.1.) Proposed List of Routes

7.1.1.) Metered taxi

7.1.1.1. Area of Operation - The conveyance: Metered taxi service.

National Route code:

Board route code:

Destination: To any where in the Republic of South Africa. (This must be in accordance with the application made before the Gauteng Provincial Regulatory Entity.).

Origin: The operator is allowed to start the journey from HADDINGTON IN CENTURION.

Description:

Time Tables: Not applicable

Service conditions imposed by the Gauteng Provincial Regulatory Entity:

1. This operating license is subject to all relevant provisions of the National Land Transport Act 05 of 2009, the National Land Transport Regulations of 2009, the Regulations of Gauteng Public Transport Regulatory Entity of 2011, National Road Traffic Act 93 of 1996, Regulations in terms of the National Road Traffic Act, 1996 and all the by-laws relevant to the local authorities where the operator operates.

2. A valid certificate of fitness (COF) must be submitted to the Gauteng Provincial Regulatory Entity., on an annual basis, that is, one year from the date of issue.

3. The distinguishing mark issued with the operating licence must be displayed on the vehicle at all times in the manner prescribed.

4. The operator is allowed to operate a public transport service by means of a motor vehicle which is designed, or lawfully adapted, in compliance with the National Road Traffic Act, (Act No. 93 of 1996), to carry fewer than 7 seated persons, including the driver, where that vehicle:

(a) is available for hire by hailing, by telephone or otherwise;

(b) may stand for hire at a rank as defined above; and

(c) is equipped with a sealed meter calibrated to the specific vehicle in use, in good working order, for the purpose of determining the fare payable.

5. Metered taxis may leave their defined areas of operation if:

They carry the same passengers to and from their destinations or if the taxi returns empty.

6. The vehicle must be marked in the prescribed manner.

7. The vehicle that was approved for the operations shall not be altered without the Gauteng Provincial Regulatory Entity's approval.

8. A metered taxi may be operated at a fare not determined by the meter if the fare for the particular journey is agreed

before the journey begins.

9. The authority and conditions contained herein may be reviewed at any time.

NOTE: THESE CONDITIONS MUST BE DISPLAYED WITHIN THE VEHICLE AT ALL TIMES. -

GPBRCMETCENTURION1(1205MG1205MG00227465)The conveyance: Metered taxi service.

National Route code:

Board route code:

Destination: To any where in the Republic of South Africa. (This must be in accordance with the application made before the Gauteng Provincial Regulatory Entity.).

Origin: The operator is allowed to start the journey from HADDINGTON IN CENTURION.

Description:

Time Tables: Not applicable

Service conditions imposed by the Gauteng Provincial Regulatory Entity:

1. This operating license is subject to all relevant provisions of the National Land Transport Act 05 of 2009, the National Land Transport Regulations of 2009, the Regulations of Gauteng Public Transport Regulatory Entity of 2011, National Road Traffic Act 93 of 1996, Regulations in terms of the National Road Traffic Act, 1996 and all the by-laws relevant to the local authorities where the operator operates.

2. A valid certificate of fitness (COF) must be submitted to the Gauteng Provincial Regulatory Entity., on an annual basis, that is, one year from the date of issue.

3. The distinguishing mark issued with the operating licence must be displayed on the vehicle at all times in the manner prescribed.

4. The operator is allowed to operate a public transport service by means of a motor vehicle which is designed, or lawfully adapted, in compliance with the National Road Traffic Act, (Act No. 93 of 1996), to carry fewer than 7 seated persons, including the driver, where that vehicle:

(a) is available for hire by hailing, by telephone or otherwise;

(b) may stand for hire at a rank as defined above; and

(c) is equipped with a sealed meter calibrated to the specific vehicle in use, in good working order, for the purpose of determining the fare payable.

5. Metered taxis may leave their defined areas of operation if:

They carry the same passengers to and from their destinations or if the taxi returns empty.

6. The vehicle must be marked in the prescribed manner.

7. The vehicle that was approved for the operations shall not be altered without the Gauteng Provincial Regulatory Entity's approval.

8. A metered taxi may be operated at a fare not determined by the meter if the fare for the particular journey is agreed before the journey begins.

9. The authority and conditions contained herein may be reviewed at any time.

NOTE: THESE CONDITIONS MUST BE DISPLAYED WITHIN THE VEHICLE AT ALL TIMES.

1) AOGPGP0126365 2) JERRY DIBETSO 7104235602086	 3) 16 RHODESIAN TEAK AVENUE, HEUWELOORD,
1	TSHWANE, 0157
4) not available New OL6)	5) 1 x 14 (Seating) Gazette Number: NMBTSHW106 (01 Mar 2019)

7.1.) Proposed List of Routes

7.1.1.) Educational Transport

7.1.1.1. Area of Operation - THE CONVEYANCE OF EDUCATION SERVICES:

NATIONAL ROUTE CODE: BOARD ROUTE CODE: RASBRCEDUDIB

DESTINATION: To Schools and other Places of Learning at SPRINGVALE PRIMARY SCHOOL within TSHWANE Metropolitan Municipality.

ORIGIN: From residential areas in and around HEUWELWLOORD in Tshwane Metropolitan Municipality.

DESCRIPTION: The Education service is specifically for the conveyance of learners, students, pre-school children, and supervisors between places of residence (their) and Education, institutions.

TIME TABLES: The schedules for this service are as follows:

DEPARTURE TIMES: 05:20AM - 06:40 AM

RETURN TIMES: 14:30PM- 16:00PM

ROUTE DESCRIPTION:

Conveyance of SCHOOLAR/EDUCATION type service passengers from residential areas within Tshwane Metropolitan. -RASBRCEDUDIB(GPRASBRCEDUDI0289897)THE CONVEYANCE OF EDUCATION SERVICES: NATIONAL ROUTE CODE:

BOARD ROUTE CODE: RASBRCEDUDIB

DESTINATION: To Schools and other Places of Learning at SPRINGVALE PRIMARY SCHOOL within TSHWANE Metropolitan Municipality.

ORIGIN: From residential areas in and around HEUWELWLOORD in Tshwane Metropolitan Municipality.

DESCRIPTION: The Education service is specifically for the conveyance of learners, students, pre-school children, and supervisors between places of residence (their) and Education, institutions.

TIME TABLES: The schedules for this service are as follows:

DEPARTURE TIMES: 05:20AM - 06:40 AM

RETURN TIMES: 14:30PM- 16:00PM ROUTE DESCRIPTION: Conveyance of SCHOOLAR/EDUCATION type service passengers from residential areas within Tshwane Metropolitan.

7.1.2.) Charter service

7.1.2.1. Pretoria (Origin), Pretoria (Destination) - GPBRCCHARTER02(1100HM1100HM00210425)THE CONVEYANCE OF : CHARTER TYPE SERVICES.

NATIONAL ROUTE CODE:

BOARD ROUTE CODE: GPBRCCHARTER02

DESTINATION: To points with a common destination within the boundaries of the Republic of South Africa and back to points within the province of Gauteng.

ORIGIN: From points situated within the Province of Gauteng.

DESCRIPTION: Trips must be between points situated within the Province of Gauteng to points with a common destination within the boundaries of the Republic of South Africa and transporting the same group back to the starting points within the Province of Gauteng.

TIME-TABLE: Pre-arranged trips.

SERVICE CONDITIONS IMPOSED BY GAUTENG PROVINCIAL REGULATORY ENTITY :

1. This operating license is subject to all relevant provisions of the National Land Transport Act 05 of 2009, the National Land Transport Regulations of 2009, the Regulations of Gauteng Public Transport Regulatory Entity of 2011, National Road Traffic Act 93 of 1996, Regulations in terms of the National Road Traffic Act, 1996 and all the by-laws relevant to the local authority within the applicant's area of operation.

2. A valid certificate of fitness (COF) must be submitted to the Gauteng Provincial Regulatory Entity on an annual basis, that is, one year from the date of issue.

3. The vehicle that was approved for the operations shall not be altered without the approval of the Gauteng Provincial Regulatory Entity.

4. The distinguishing mark issued with the operating licence must be displayed on the vehicle at all times in the manner prescribed.

5. This service is for the conveyance of groups of passengers on pre-arranged trips including special events with a chauffer driven vehicle.

6. A "special event" means a cultural, marriage, funerals, religious, sporting (supporters or participants), recreational event, or any entertainment, conference, exhibition or show, which is to occur or be held on a specific day or a number of specific consecutive days at a predetermined venue or venues.

7. The vehicle must be marked in the prescribed manner.

8. In the case of a long distance service the holder must keep in the vehicle a complete passenger list as prescribed,

namely, name of passenger, contact person, contact number and address.

9. The authority and conditions contained herein may be reviewed at any time.

NOTE: THESE CONDITIONS MUST BE DISPLAYED WITHIN THE VEHICLE AT ALL TIMES.

1) AOGPGP01263	72 2) COLLINS AND SONS TRANSPORT	3) POSBUS 353, MENLYN, TSHWANE, 0063
2	2015/315789/07	
not available	New OL	5) 1 x 65 (Seating)
6)		Gazette Number: NMBTSHW106 (01 Mar 2019)

7.1.) Proposed List of Routes

7.1.1.) Educational Transport

7.1.1.1. Area of Operation - THE CONVEYANCE: CONTRACTED TYPE SERVICE.

NATIONAL ROUTE CODE:

BOARD ROUTE CODE: GPBRCCONTRACOLLI

DESTINATION: To points within TSHWANE Metropolitan Municipality or any other points within the Boundaries of the Republic of South Africa on a Contracted Type Services.

ORIGIN: From points within TSHWANE metropolitan Municipality in Gauteng Province.

DESCRIPTION: Contracted service is a Public transport service for customers or clients provided by an organisation on behalf of or for another Organisation, in a form of "Negotiated/Subsidised/Commercial" Contract entered into by two parties, operated between the origin and destination as described above.

TIME TABLES: Not Applicable - GPBRCCONTRACOLLI(GPGPBRCCONTRA0300651)THE CONVEYANCE: CONTRACTED TYPE SERVICE.

NATIONAL ROUTE CODE

BOARD ROUTE CODE: GPBRCCONTRACOLLI

DESTINATION: To points within TSHWANE Metropolitan Municipality or any other points within the Boundaries of the Republic of South Africa on a Contracted Type Services.

ORIGIN: From points within TSHWANE metropolitan Municipality in Gauteng Province.

DESCRIPTION: Contracted service is a Public transport service for customers or clients provided by an organisation on behalf of or for another Organisation, in a form of "Negotiated/Subsidised/Commercial" Contract entered into by two parties, operated between the origin and destination as described above.

TIME TABLES: Not Applicable

7.1.2.) Charter service

7.1.2.1. Pretoria (Origin), Pretoria (Destination) - GPBRCCHARTER02(1100HM1100HM00210425)THE CONVEYANCE OF : CHARTER TYPE SERVICES.

NATIONAL ROUTE CODE:

BOARD ROUTE CODE: GPBRCCHARTER02

DESTINATION: To points with a common destination within the boundaries of the Republic of South Africa and back to points within the province of Gauteng.

ORIGIN: From points situated within the Province of Gauteng.

DESCRIPTION: Trips must be between points situated within the Province of Gauteng to points with a common

destination within the boundaries of the Republic of South Africa and transporting the same group back to the starting points within the Province of Gauteng.

TIME-TABLE: Pre-arranged trips.

SERVICE CONDITIONS IMPOSED BY GAUTENG PROVINCIAL REGULATORY ENTITY :

1. This operating license is subject to all relevant provisions of the National Land Transport Act 05 of 2009, the National Land Transport Regulations of 2009, the Regulations of Gauteng Public Transport Regulatory Entity of 2011, National Road Traffic Act 93 of 1996, Regulations in terms of the National Road Traffic Act, 1996 and all the by-laws relevant to the local authority within the applicant's area of operation.

2. A valid certificate of fitness (COF) must be submitted to the Gauteng Provincial Regulatory Entity on an annual basis, that is, one year from the date of issue.

3. The vehicle that was approved for the operations shall not be altered without the approval of the Gauteng Provincial Regulatory Entity.

4. The distinguishing mark issued with the operating licence must be displayed on the vehicle at all times in the manner prescribed.

5. This service is for the conveyance of groups of passengers on pre-arranged trips including special events with a chauffer driven vehicle.

6. A "special event" means a cultural, marriage, funerals, religious, sporting (supporters or participants), recreational event, or any entertainment, conference, exhibition or show, which is to occur or be held on a specific day or a number of specific consecutive days at a predetermined venue or venues.

7. The vehicle must be marked in the prescribed manner.

8. In the case of a long distance service the holder must keep in the vehicle a complete passenger list as prescribed, namely, name of passenger, contact person, contact number and address.

9. The authority and conditions contained herein may be reviewed at any time.

NOTE: THESE CONDITIONS MUST BE DISPLAYED WITHIN THE VEHICLE AT ALL TIMES.

1) AOGPGP0126379 2 2	2) JAN MALESELA SEKWATI 6104115636080	3) 716 GREENSID	E, MAUBANE, SOSHANGUVE, 0412
4) not available	New OL	5) 1 x 15 (Seating)	
6)		Gazette Number:	NMBTSHW106 (01 Mar 2019)
7.1.) Proposed List of	Routes		
7.1.1.) Educational Tra	ansport		
NATIONAL R BOARD ROU DESTINATIO Municipality. ORIGIN: Fron DESCRIPTIO Supervisors b TIME TABLES DEPARTURE RETURN TIM ROUTE DESC Conveyance o RASBRCEDU NATIONAL R BOARD ROU DESTINATIO Municipality. ORIGIN: Fron DESCRIPTIO Supervisors b TIME TABLES DEPARTURE	etween places of residence (their) and Edu S: The schedules for this service are as foll TIMES: 05:30 AM – 08:00 AM IES: 14:30PM- 16:45PM CRIPTION: of SCHOOLAR/EDUCATION type service p JSEKW(GPRASBRCEDUSE0302109)THE OUTE CODE: TE CODE: RASBRCEDUSEKW N: To Schools and other Places of MAKHO n residential areas in and around HAMMAN N: The Education service is specifically for etween places of residence (their) and Edu S: The schedules for this service are as foll TIMES: 05:30 AM – 08:00 AM IES: 14:30PM- 16:45PM	DSINI SECONDARY NSKRAAL in Tshwar the conveyance of I ication, institutions. lows: passengers from res CONVEYANCE OF DSINI SECONDARY NSKRAAL in Tshwar the conveyance of I ication, institutions.	he Metropolitan Municipality. earners, students, pre-school children, and idential areas within Tshwane Metropolitan EDUCATION SERVICES: SCHOOL within TSHWANE Metropolitan

Conveyance of SCHOOLAR/EDUCATION type service passengers from residential areas within Tshwane Metropolitan.

7.1.2.) Charter service

7.1.2.1. Pretoria (Origin), Pretoria (Destination) - GPBRCCHARTER02(1100HM1100HM00210425)THE CONVEYANCE OF : CHARTER TYPE SERVICES.

NATIONAL ROUTE CODE:

BOARD ROUTE CODE: GPBRCCHARTER02

DESTINATION: To points with a common destination within the boundaries of the Republic of South Africa and back to points within the province of Gauteng.

ORIGIN: From points situated within the Province of Gauteng.

DESCRIPTION: Trips must be between points situated within the Province of Gauteng to points with a common destination within the boundaries of the Republic of South Africa and transporting the same group back to the starting points within the Province of Gauteng.

TIME-TABLE: Pre-arranged trips.

SERVICE CONDITIONS IMPOSED BY GAUTENG PROVINCIAL REGULATORY ENTITY :

1. This operating license is subject to all relevant provisions of the National Land Transport Act 05 of 2009, the National Land Transport Regulations of 2009, the Regulations of Gauteng Public Transport Regulatory Entity of 2011, National Road Traffic Act 93 of 1996, Regulations in terms of the National Road Traffic Act, 1996 and all the by-laws relevant to the local authority within the applicant's area of operation.

2. A valid certificate of fitness (COF) must be submitted to the Gauteng Provincial Regulatory Entity on an annual basis, that is, one year from the date of issue.

3. The vehicle that was approved for the operations shall not be altered without the approval of the Gauteng Provincial Regulatory Entity.

4. The distinguishing mark issued with the operating licence must be displayed on the vehicle at all times in the manner prescribed.

5. This service is for the conveyance of groups of passengers on pre-arranged trips including special events with a chauffer driven vehicle.

6. A "special event" means a cultural, marriage, funerals, religious, sporting (supporters or participants), recreational event, or any entertainment, conference, exhibition or show, which is to occur or be held on a specific day or a number of specific consecutive days at a predetermined venue or venues.

7. The vehicle must be marked in the prescribed manner.

8. In the case of a long distance service the holder must keep in the vehicle a complete passenger list as prescribed,

namely, name of passenger, contact person, contact number and address.

9. The authority and conditions contained herein may be reviewed at any time.

NOTE: THESE CONDITIONS MUST BE DISPLAYED WITHIN THE VEHICLE AT ALL TIMES.

1) AOG 1	GP012644	1 2) JAMES MOGALE MOGALE 6805205612084	 31 THOMPSOI TSHWANE, 01 	N AVENUE, THE ORCHARDS, 82
4) not a	available	New OL	5) 1 x 4 (Seating)	
6)			Gazette Number:	NMBTSHW106 (01 Mar 2019)
,	roposed List o			
7.1.1.)	Metered taxi			
7.1.1.1.	National Ro Board route Destination the Gauten Origin: The Description Time Tables National Ro Board route Destination the Gauten Origin: The Description	 code: To any where in the Republic of South Afr g Provincial Regulatory Entity.). operator is allowed to start the journey from s: Not applicable GPBRCMETAMC(1201 bute code: code: : To any where in the Republic of South Afr g Provincial Regulatory Entity.). operator is allowed to start the journey from 	ica. (This must be in n AKASIA, WONDEF GG1201GG0020542 ica. (This must be in	9)The conveyance: Metered taxi service. accordance with the application made before
		s: Not applicable.		
1) 400				

1) AOGPGP0126441 2) JAMES MOGALE MOGALE 3 6805205612084

4) not available New OL

6)

3) 31 THOMPSON AVENUE, THE ORCHARDS, TSHWANE, 0182
5) 1 x 6 (Seating)

Gazette Number: NMBTSHW106 (01 Mar 2019)

7.1.) Proposed List of Routes

- 7.1.1.) Metered taxi
- 7.1.1.1. Area of Operation The conveyance: Metered taxi service.

National Route code:

Board route code: Destination: To any where in the Republic of South Africa. (This must be in accordance with the application made before the Gauteng Provincial Regulatory Entity.). Origin: The operator is allowed to start the journey from AKASIA, WONDERPARK MALL IN TSHWANE METRO Description: Time Tables: Not applicable. - GPBRCMETAMC(1201GG1201GG00205429)The conveyance: Metered taxi service. National Route code: Board route code: Destination: To any where in the Republic of South Africa. (This must be in accordance with the application made before the Gauteng Provincial Regulatory Entity.). Origin: The operator is allowed to start the journey from AKASIA, WONDERPARK MALL IN TSHWANE METRO Description: Time Tables: Not applicable.

 AOGPGP0126461 2) HULISANI MODAU 9110125641082
 a) 10076 TRIGONELLA STREET, THE ORCHARDS, PRETORIA, 0182
 b) not available New OL
 c) 1 x 4 (Seating)
 Gazette Number: NMBTSHW106 (01 Mar 2019)
 7.1.) Proposed List of Routes
 7.1.1. Area of Operation - THE CONVEYANCE: METERED TAXI SERVICE. NATIONAL ROUTE CODE: BOARD ROUTE CODE: GPBRCMETUBER1
 b) 10076 TRIGONELLA STREET, THE ORCHARDS, PRETORIA, 0182
 c) 1 x 4 (Seating)
 Gazette Number: NMBTSHW106 (01 Mar 2019)

DESTINATION: To Any Where in the Republic Of South Africa.

ORIGIN: The Operator is allowed to start the journey from Cnr. Eskia Mphahlele and WF Nkomo within TSHWANE Metropolitan Municipality.

DESCRIPTION: Conveyance of Metered Taxi passengers may stand for hire at a holding area as defined above and is available for hire by hailing, by telephone or by any other communication the Tshwane Metropolitan Area to anywhere within the Boundaries of the Republic of South Africa.

TIME TABLES: Not Applicable - GPBRCMETUBER1(1205N912059J10261158)THE CONVEYANCE: METERED TAXI SERVICE.

NATIONAL ROUTE CODE:

BOARD ROUTE CODE: GPBRCMETUBER1

DESTINATION: To Any Where in the Republic Of South Africa.

ORIGIN: The Operator is allowed to start the journey from Cnr. Eskia Mphahlele and WF Nkomo within TSHWANE Metropolitan Municipality.

DESCRIPTION: Conveyance of Metered Taxi passengers may stand for hire at a holding area as defined above and is available for hire by hailing, by telephone or by any other communication the Tshwane Metropolitan Area to anywhere within the Boundaries of the Republic of South Africa.

TIME TABLES: Not Applicable

1) AOGPGP0126514 2) MARIO ENRICO MOODLEY 2 8811065150080	3) 352 JACINTH STREET, LAUDIUM, TSHWANE, 0037
4) not available New OL	5) 1 x 9 (Seating)
6)	Gazette Number: NMBTSHW106 (01 Mar 2019)
7.1.) Proposed List of Routes7.1.1.) Educational Transport	
TSHWANE Metropolitan Municipality. ORIGIN: From residential areas in and around EERSTE	ng at HOERSKOOL STAATSPRESIDENT C.R. SWART within ERUST in Tshwane Metropolitan Municipality. r the conveyance of learners, students, pre-school children, and

TIME TABLES: The schedules for this service are as follows:

DEPARTURE TIMES: 06:00 AM - 07:50 AM

RETURN TIMES: 14:10PM- 16:30PM ROUTE DESCRIPTION: Conveyance of SCHOOLAR/EDUCATION type service passengers from residential areas within Tshwane Metropolitan -RASBRCEDUMOOD(GPRASBRCEDUMO0294618)THE CONVEYANCE OF EDUCATION SERVICES: NATIONAL ROUTE CODE: BOARD ROUTE CODE: RASBRCEDUMOOD DESTINATION: To Schools and other Places of Learning at HOERSKOOL STAATSPRESIDENT C.R. SWART within TSHWANE Metropolitan Municipality. ORIGIN: From residential areas in and around EERSTERUST in Tshwane Metropolitan Municipality. DESCRIPTION: The Education service is specifically for the conveyance of learners, students, pre-school children, and supervisors between places of residence (their) and Education, institutions. TIME TABLES: The schedules for this service are as follows: DEPARTURE TIMES: 06:00 AM - 07:50 AM RETURN TIMES: 14:10PM- 16:30PM ROUTE DESCRIPTION: Conveyance of SCHOOLAR/EDUCATION type service passengers from residential areas within Tshwane Metropolitan 1) AOGPGP0126529 2) (PTY) LTD THEMVUK TOURS 3) 420 LEYDS STREET, SUNNYSIDE, TSHWANE, 0002 2018/576083/07 4 4) not available New OL 5) 1 x 13 (Seating) Gazette Number: NMBTSHW106 (01 Mar 2019) 7.1.) Proposed List of Routes 7.1.1.) Educational Transport 7.1.1.1. Area of Operation - THE CONVEYANCE OF EDUCATION SERVICES: NATIONAL ROUTE CODE: BOARD ROUTE CODE: RASBRCEDUTHEMV DESTINATION: To Schools and other Places of Learning at KIDDIIELAND NURSARY & PRE-SCHOOL within TSHWANE Metropolitan Municipality. ORIGIN: From residential areas in and around PRETORIA in Tshwane Metropolitan Municipality. DESCRIPTION: The Education service is specifically for the conveyance of learners, students, pre-school children, and supervisors between places of residence (their) and Education, institutions. TIME TABLES: The schedules for this service are as follows: DEPARTURE TIMES: 05:30 AM - 08:00 AM RETURN TIMES: 14:30 PM- 17:00 PM **ROUTE DESCRIPTION:** Conveyance of SCHOOLAR/EDUCATION type service passengers from residential areas within Tshwane Metropolitan. -RASBRCEDUTHEMV(GPRASBRCEDUTH0307086)THE CONVEYANCE OF EDUCATION SERVICES: NATIONAL ROUTE CODE: BOARD ROUTE CODE: RASBRCEDUTHEMV DESTINATION: To Schools and other Places of Learning at KIDDIIELAND NURSARY & PRE-SCHOOL within TSHWANE Metropolitan Municipality. ORIGIN: From residential areas in and around PRETORIA in Tshwane Metropolitan Municipality. DESCRIPTION: The Education service is specifically for the conveyance of learners, students, pre-school children, and supervisors between places of residence (their) and Education, institutions. TIME TABLES: The schedules for this service are as follows: DEPARTURE TIMES: 05:30 AM - 08:00 AM RETURN TIMES: 14:30 PM- 17:00 PM ROUTE DESCRIPTION: Conveyance of SCHOOLAR/EDUCATION type service passengers from residential areas within Tshwane Metropolitan. 7.1.2.) Charter service 7.1.2.1. Pretoria (Origin), Pretoria (Destination) - GPBRCCHARTER02(1100HM1100HM00210425)THE CONVEYANCE OF : CHARTER TYPE SERVICES. NATIONAL ROUTE CODE: BOARD ROUTE CODE: GPBRCCHARTER02 DESTINATION: To points with a common destination within the boundaries of the Republic of South Africa and back to points within the province of Gauteng. ORIGIN: From points situated within the Province of Gauteng. DESCRIPTION: Trips must be between points situated within the Province of Gauteng to points with a common destination within the boundaries of the Republic of South Africa and transporting the same group back to the starting points within the Province of Gauteng. TIME-TABLE: Pre-arranged trips. SERVICE CONDITIONS IMPOSED BY GAUTENG PROVINCIAL REGULATORY ENTITY : 1. This operating license is subject to all relevant provisions of the National Land Transport Act 05 of 2009, the National Land Transport Regulations of 2009, the Regulations of Gauteng Public Transport Regulatory Entity of 2011, National 14

6)

Road Traffic Act 93 of 1996, Regulations in terms of the National Road Traffic Act, 1996 and all the by-laws relevant to the local authority within the applicant's area of operation.

2. A valid certificate of fitness (COF) must be submitted to the Gauteng Provincial Regulatory Entity on an annual basis, that is, one year from the date of issue.

3. The vehicle that was approved for the operations shall not be altered without the approval of the Gauteng Provincial Regulatory Entity.

4. The distinguishing mark issued with the operating licence must be displayed on the vehicle at all times in the manner prescribed.

5. This service is for the conveyance of groups of passengers on pre-arranged trips including special events with a chauffer driven vehicle.

6. A "special event" means a cultural, marriage, funerals, religious, sporting (supporters or participants), recreational event, or any entertainment, conference, exhibition or show, which is to occur or be held on a specific day or a number of specific consecutive days at a predetermined venue or venues.

7. The vehicle must be marked in the prescribed manner.

8. In the case of a long distance service the holder must keep in the vehicle a complete passenger list as prescribed, namely, name of passenger, contact person, contact number and address.

9. The authority and conditions contained herein may be reviewed at any time.

NOTE: THESE CONDITIONS MUST BE DISPLAYED WITHIN THE VEHICLE AT ALL TIMES.

 AOGPGP0126530 4 not available 6) 	0 2) LEBIDIKE JOHANNES THOBEJANE 6706155445089 New OL	,	DULOS, SUNNYSIDE, PRETORIA, DA CITY METERED TAXI CABS NMBTSHW106 (01 Mar 2019)	
7.1.) Proposed List of 7.1.1.) Metered taxi				
NATIONAL BOARD RC DESTINATI a Holding / DESCRIPT municipality TIME-TABL TAXI SERV NATIONAL BOARD RC DESTINATI a Holding / DESCRIPT municipality	eration - THE CONVEYANCE OF METERED ROUTE CODE: DUTE CODE: GPBRCMETBOURKE ON: To any where in the Republic of South A Parking in Bourke and Spuy Rank in TSHW/ ION: Conveyance of METERED taxi type se to any points within the boundaries of RSA. ES: Not applicable - GPBRCMETBOURKE (ICES. ROUTE CODE: DUTE CODE: DUTE CODE: ON: To any where in the Republic of South A Parking in Bourke and Spuy Rank in TSHW/ ION: Conveyance of METERED taxi type se to any points within the boundaries of RSA. ES: Not applicable	Africa. ORIGIN: The ANE Metropolitan. rvices passengers fr 1374A11205N90021 Africa. ORIGIN: The ANE Metropolitan. rvices passengers fr	om any points TSHWANE Metropol 2851)THE CONVEYANCE OF ME	itan TERED ney from
1) AOGPGP012653 4	1 2) TSHITAHA CONSULTING AND PROJECT MANAGEMENT (PTY) LTD 2012/128045/07	3) 1 RHINE STRE	ET, MONAVONI, CENTURION, 018	57
4) not available	New OL	5) 1 x 4 (Seating)		
6)		Gazette Number:	NMBTSHW106 (01 Mar 2019)	
7.1.) Proposed List of	of Routes			
7.1.1.) Metered taxi				
NATIONAL BOARD RC DESTINATI ORIGIN: Th Metropolitar DESCRIPT available fo within the B TIME TABL SERVICE. NATIONAL	eration - THE CONVEYANCE: METERED TA ROUTE CODE: DUTE CODE: GPBRCMETUBER1 ON: To Any Where in the Republic Of South the Operator is allowed to start the journey from municipality. ION: Conveyance of Metered Taxi passenge r hire by hailing, by telephone or by any othe oundaries of the Republic of South Africa. ES: Not Applicable - GPBRCMETUBER1(12 ROUTE CODE: DUTE CODE: GPBRCMETUBER1	a Africa. Im Cnr. Eskia Mphah ers may stand for hire er communication the	e at a holding area as defined above Tshwane Metropolitan Area to any	e and is where D TAXI
				15

DESTINATION: To Any Where in the Republic Of South Africa. ORIGIN: The Operator is allowed to start the journey from Cnr. Eskia Mphahlele and WF Nkomo within TSHWANE Metropolitan Municipality. DESCRIPTION: Conveyance of Metered Taxi passengers may stand for hire at a holding area as defined above and is available for hire by hailing, by telephone or by any other communication the Tshwane Metropolitan Area to anywhere within the Boundaries of the Republic of South Africa. TIME TABLES: Not Applicable 1) AOGPGP0126605 2) A.J NGWENYA 7501016806085 3) P.O BOX 15400, WITSIESHOEK, TSHWANE, 9870 9 CENTURION METERED TAXI ASSOCIATION 4) not available New OL 5) 1 x 4 (Seating) Gazette Number: NMBTSHW106 (01 Mar 2019) 6) 7.1.) Proposed List of Routes 7.1.1.) Metered taxi 7.1.1.1. Area of Operation - THE CONVEYANCE OF METERED TAXI SERVICES. NATIONAL ROUTE CODE: BOARD ROUTE CODE: GPBRCMETCENTURION DESTINATION: To any where in the Republic of South Africa. ORIGIN: The operator is allowed to start the journey from a Holding / Parking area in CENTURION MALL in TSHWANE Metropolitan municipality. DESCRIPTION: Conveyance of Metered taxi type services passengers from any point within the boundaries of TSHWANE Metropolitan Municipality to any point within the Boundaries of the Republic of South Africa. TIME TABLES: Not applicable - GPBRCMETCENTURION(1205MG1100HM00212833)THE CONVEYANCE OF METERED TAXI SERVICES. NATIONAL ROUTE CODE: BOARD ROUTE CODE: GPBRCMETCENTURION DESTINATION: To any where in the Republic of South Africa. ORIGIN: The operator is allowed to start the journey from a Holding / Parking area in CENTURION MALL in TSHWANE Metropolitan municipality. DESCRIPTION: Conveyance of Metered taxi type services passengers from any point within the boundaries of TSHWANE Metropolitan Municipality to any point within the Boundaries of the Republic of South Africa. TIME TABLES: Not applicable 1) AOGPGP0126606 2) ENOS KGOKGOLANE MANGOEDI 3) P.O BOX 15400, WITSIESHOEK, TSHWANE, 9870 8808235429089 CENTURION METERED TAXI ASSOCIATION 0 4) not available New OL 5) 1 x 4 (Seating) Gazette Number: NMBTSHW106 (01 Mar 2019) 6) 7.1.) Proposed List of Routes 7.1.1.) Metered taxi 7.1.1.1. Area of Operation - THE CONVEYANCE OF METERED TAXI SERVICES. NATIONAL ROUTE CODE: BOARD ROUTE CODE: GPBRCMETCENTURION DESTINATION: To any where in the Republic of South Africa. ORIGIN: The operator is allowed to start the journey from a Holding / Parking area in CENTURION MALL in TSHWANE Metropolitan municipality. DESCRIPTION: Conveyance of Metered taxi type services passengers from any point within the boundaries of TSHWANE Metropolitan Municipality to any point within the Boundaries of the Republic of South Africa. TIME TABLES: Not applicable - GPBRCMETCENTURION(1205MG1100HM00212833)THE CONVEYANCE OF METERED TAXI SERVICES. NATIONAL ROUTE CODE: BOARD ROUTE CODE: GPBRCMETCENTURION DESTINATION: To any where in the Republic of South Africa. ORIGIN: The operator is allowed to start the journey from a Holding / Parking area in CENTURION MALL in TSHWANE Metropolitan municipality. DESCRIPTION: Conveyance of Metered taxi type services passengers from any point within the boundaries of TSHWANE Metropolitan Municipality to any point within the Boundaries of the Republic of South Africa. TIME TABLES: Not applicable 1) AOGPGP0126608 2) LESETSA SAMUEL MALATJIE 3) BLOCK G 3A, ROOM D HOSTEL, SAULSVILLE, 0152 7802027170085 JAKARANDA CITY METERED TAXI CABS 4) not available New OL 5) 1 x 4 (Seating) Gazette Number: NMBTSHW106 (01 Mar 2019) 6) 16

Calotto Hambon. Himb For Him 100 (01 mai 2010)

~	,

- 7.1.) Proposed List of Routes
- 7.1.1.) Metered taxi

7.1.1.1. Area of Operation - The conveyance: Metered taxi service. National Route code: Board route code: Destination: To any where in the Republic of South Africa. (This must be in accordance with the application made before the Gauteng Provincial Regulatory Entity.). Origin: The operator is allowed to start the journey from CNR SCHEIDING & PAUL KRUGER(PRETORIA STATION) IN TSHWANE METRO. Description: Time Tables: Not applicable - GPBRCMETTMTC1(136V34136V3400204580)The conveyance: Metered taxi service. National Route code: Board route code: Destination: To any where in the Republic of South Africa. (This must be in accordance with the application made before the Gauteng Provincial Regulatory Entity.). Origin: The operator is allowed to start the journey from CNR SCHEIDING & PAUL KRUGER(PRETORIA STATION) IN TSHWANE METRO. Description: Time Tables: Not applicable

	1) AOGPGP0126608 8	3 2) SONNY NGOMA 5909255720085		SOSHANGUVE, TSHWANE, 0208 CITY METERED TAXI CABS
	4) not available	New OL	5) 1 x 4 (Seating)	
	6)		Gazette Number:	NMBTSHW106 (01 Mar 2019)
	7.1.) Proposed List of7.1.1.) Metered taxi7.1.1.1. Area of Ope	of Routes eration - The conveyance: Metered taxi serv	vice.	
	National Ro Board route Destination: the Gautenc Origin: The TSHWANE Description:	ute code: code: To any where in the Republic of South Afr p Provincial Regulatory Entity.). operator is allowed to start the journey fron METRO.	ica. (This must be in a n CNR SCHEIDING 8	accordance with the application made before & PAUL KRUGER(PRETORIA STATION) IN
Time Tables: Not applicable - GPBRCMETTMTC1(136V34136V3400204580)The conveyance: Metered taxi service. National Route code: Board route code: Destination: To any where in the Republic of South Africa. (This must be in accordance with the application made before the Gauteng Provincial Regulatory Entity.).				accordance with the application made before
	Origin: The TSHWANE Description:	METRO.	1 CNR SCHEIDING 8	& PAUL KRUGER(PRETORIA STATION) IN
		s: Not applicable		
	Time Tables	s: Not applicable 9 2) MP SEDIBI 7006156425084		0, LIEBENBERG STREET, DANVILLE, NDA CITY METERED TAXI CABS
	Time Tables 1) AOGPGP0126608 0 4) not available		0183 JAKARAN 5) 1 x 4 (Seating)	NDA CITY METERED TAXI CABS
	Time Tables	9 2) MP SEDIBI 7006156425084	0183 JAKARAN	NDA CITY METERED TAXI CABS
	Time Tables 1) AOGPGP0126608 0 4) not available	9 2) MP SEDIBI 7006156425084 New OL	0183 JAKARAN 5) 1 x 4 (Seating)	NDA CITY METERED TAXI CABS

BOARD ROUTE CODE: GPBRCMETSOUTHERNS

DESTINATION: To any where in the Republic of South Africa. ORIGIN: The operator is allowed to start the journey from Holding / Parking area at SOUTHERN SUN, Cnr. Church and Beatrix streets in TSHWANE Metropolitan Municipality. DESCRIPTION:Conveyance of Metered Taxi Type Services passengers from any points within the Boundaries of TSHWANE metropolitan Municipality to any points within the Boundaries of Republic of South Africa. TIME TABLES: Not applicable

1) AOGPGP0126609 2) SIMON NKAKANE SEOKA 3) 495 REITZ STREET, SUNNYSIDE, PRETORIA, 0002 7301315592084 JAKARANDA CITY METERED TAXI CABS 4) not available New OL 5) 1 x 4 (Seating) Gazette Number: NMBTSHW106 (01 Mar 2019) 6) 7.1.) Proposed List of Routes 7.1.1.) Metered taxi 7.1.1.1. Area of Operation - THE CONVEYANCE OF METERED TAXI SERVICES. NATIONAL ROUTE CODE: BOARD ROUTE CODE: GPBRCMETBOURKE DESTINATION: To any where in the Republic of South Africa. ORIGIN: The operator is allowed to start the journey from a Holding / Parking in Bourke and Spuy Rank in TSHWANE Metropolitan. DESCRIPTION: Conveyance of METERED taxi type services passengers from any points TSHWANE Metropolitan municipality to any points within the boundaries of RSA. TIME-TABLES: Not applicable - GPBRCMETBOURKE(1374A11205N900212851)THE CONVEYANCE OF METERED TAXI SERVICES. NATIONAL ROUTE CODE: BOARD ROUTE CODE: GPBRCMETBOURKE DESTINATION: To any where in the Republic of South Africa. ORIGIN: The operator is allowed to start the journey from a Holding / Parking in Bourke and Spuy Rank in TSHWANE Metropolitan. DESCRIPTION: Conveyance of METERED taxi type services passengers from any points TSHWANE Metropolitan municipality to any points within the boundaries of RSA. TIME-TABLES: Not applicable 3) 105 LOUIS BOTHA HOF, 147 CELLIERS STREET, 1) AOGPGP0126609 2) PHILLIP SEMANGA MAHLANGU SUNNYSIDE, TSHWANE, 0002 JAKARANDA CITY 2 8206245717082 METERED TAXI CABS 4) not available New OI 5) 1 x 4 (Seating) Gazette Number: NMBTSHW106 (01 Mar 2019) 6) 7.1.) Proposed List of Routes 7.1.1.) Metered taxi 7.1.1.1. Area of Operation - The conveyance: Metered taxi service. National Route code: Board route code: Destination: To any where in the Republic of South Africa. (This must be in accordance with the application made before the Gauteng Provincial Regulatory Entity.). Origin: The operator is allowed to start the journey from CORNER TROYE & ESSELEN STREET (SUNNYSIDE) in Tshwane Metro Description: Time Tables: Not applicable - GPBRCMETTES(13749P13749P00213211)The conveyance: Metered taxi service. National Route code: Board route code: Destination: To any where in the Republic of South Africa. (This must be in accordance with the application made before the Gauteng Provincial Regulatory Entity.). Origin: The operator is allowed to start the journey from CORNER TROYE & ESSELEN STREET (SUNNYSIDE) in Tshwane Metro Description: Time Tables: Not applicable 1) AOGPGP0126609 2) EPHRAIM MOLEFE KGARUME 3) STAND NO 4710, ZONE 4, GARANKUWA, 0001 JAKARANDA CITY METERED TAXI CABS

6)

5) 1 x 4 (Seating)

Gazette Number: NMBTSHW106 (01 Mar 2019)

7.1.) Proposed List of Routes

7.1.1.) Metered taxi

7.1.1.1. Area of Operation - The conveyance: Metered taxi service. National Route code: Board route code: Destination: To any where in the Republic of South Africa. (This must be in accordance with the application made before the Gauteng Provincial Regulatory Entity.). Origin: The operator is allowed to start the journey from CNR SCHEIDING & PAUL KRUGER(PRETORIA STATION) IN TSHWANE METRO. Description: Time Tables: Not applicable - GPBRCMETTMTC1(136V34136V3400204580)The conveyance: Metered taxi service. National Route code: Board route code: Destination: To any where in the Republic of South Africa. (This must be in accordance with the application made before the Gauteng Provincial Regulatory Entity.).

Origin: The operator is allowed to start the journey from CNR SCHEIDING & PAUL KRUGER(PRETORIA STATION) IN TSHWANE METRO. Description:

Time Tables: Not applicable

1) AOGPGP0126609 2) JOHANNES MATHASE 84012252470813) AJO ACCOMODATION, 235 VISSAGIE, PRETORIA, 0001 4 4) not available New OL 5) 1 x 4 (Seating) Gazette Number: NMBTSHW106 (01 Mar 2019) 6) 7.1.) Proposed List of Routes 7.1.1.) Metered taxi 7.1.1.1. Area of Operation - The conveyance: Metered taxi service. National Route code: Board route code: Destination: To any where in the Republic of South Africa. (This must be in accordance with the application made before the Gauteng Provincial Regulatory Entity.). Origin: The operator is allowed to start the journey from CNR SCHEIDING & PAUL KRUGER(PRETORIA STATION) IN TSHWANE METRO. Description: Time Tables: Not applicable - GPBRCMETTMTC1(136V34136V3400204580)The conveyance: Metered taxi service. National Route code: Board route code: Destination: To any where in the Republic of South Africa. (This must be in accordance with the application made before the Gauteng Provincial Regulatory Entity.). Origin: The operator is allowed to start the journey from CNR SCHEIDING & PAUL KRUGER(PRETORIA STATION) IN TSHWANE METRO. Description: Time Tables: Not applicable

1) AOGPGP0126609 2) JABULANI PHILLIP SITHOLE 3) 1953 B GA-RANKUWA, GA-RANKUWA, TSHWANE, 5 6409035716080 0410 JAKARANDA CITY METERED TAXI CABS 4) not available New OL 5) 1 x 4 (Seating) Gazette Number: NMBTSHW106 (01 Mar 2019) 6) 7.1.) Proposed List of Routes 7.1.1.) Metered taxi 7.1.1.1. Area of Operation - The conveyance: Metered taxi service. National Route code: Board route code: Destination: To any where in the Republic of South Africa. (This must be in accordance with the application made before the Gauteng Provincial Regulatory Entity.). Origin: The operator is allowed to start the journey from HILDA AND BURNET STREET IN PRETORIA METRO. Description: Time Tables: Not applicable - GPBRCMETHBP(1205N91205N900205554)The conveyance: Metered taxi service. National Route code: Board route code: Destination: To any where in the Republic of South Africa. (This must be in accordance with the application made before

the Gauteng Provincial Regulatory Entity.). Origin: The operator is allowed to start the journey from HILDA AND BURNET STREET IN PRETORIA METRO. Description: Time Tables: Not applicable

 4) not available New OL 5) 1 x 4 (Seating) Gazette Number: NMBTSHW106 (01 Mar 2019) 7.1.) Proposed List of Routes 7.1.1.) Metered taxi 7.1.1.1. Area of Operation - THE CONVEYANCE OF METERED TAXI SERVICES. NATIONAL ROUTE CODE: BOARD ROUTE CODE: GPBRCMETBOURKE DESTINATION: To any where in the Republic of South Africa. ORIGIN: The operator is allowed to start the journey from a Holding / Parking in Bourke and Spuy Rank in TSHWANE Metropolitan. DESCIPTION: Conveyance of METERED taxi ype services passengers from any points TSHWANE Metropolitan municipality to any points within the boundaries of RSA. TIME-TABLES: Not applicable - GPBRCMETBOURKE (1374A11205N90212851)THE CONVEYANCE OF METERED TAXI SERVICES. NATIONAL ROUTE CODE: BOARD ROUTE CODE: DESCIPTION: Conveyance of METERED taxi ype services passengers from any points TSHWANE Metropolitan municipality to any points within the boundaries of RSA. TIME-TABLES: Not applicable 1) AOGPGP0126609 2) MOSOEU HLALELE 6505045804087 3) PROTEA 206, 542 SERVAASSTRAAT, PRETORIA, 0002 JAKARANDA CITY METERED TAXI CABS 1) AOGPGP0126609 2) MOSOEU HLALELE 6505045804087 3) PROTEA 206, 542 SERVAASSTRAAT, PRETORIA, 0002 JAKARANDA CITY METERED TAXI CABS 1) AOGPGP0126609 2) MOSOEU HLALELE 6505045804087 3) PROTEA 206, 542 SERVAASSTRAAT, PRETORIA, 0002 JAKARANDA CITY METERED TAXI CABS 11.1.1, Metered taxi 7.1.1.1, Metered taxi 7.1.1.1, Metered taxi 7.1.1.1, Metered taxi 7.1.1.1, Metered taxi 7.1.1.1	1) AOGPGP0126609 6	9 2) EDWIN NKABE MADIBA 69072753110		STREET, ATTERIDGEVILLE WEST, 6 JAKARANDA CITY METERED TAXI	
7.1.1.) Metered taxi 7.1.1.1 Area of Operation - THE CONEYANCE OF METERED TAXI SERVICES. NATIONAL ROUTE CODE: BOARD ROUTE CODE: GPBRCMETBOURKE DESCRIPTION: Conveyance of ME Republic of South Africa. ORIGIN: The operator is allowed to start the journey from a Holding / Parking in Bourke and Spuy Rank in TSHWANE Metropolitan. DESCRIPTION: Conveyance of METERED taxi type services passengers from any points TSHWANE Metropolitan municipality to any points within the boundaries of RSA. TIME-TABLES: Not applicable - GPBRCMETBOURKE (1374A11205N900212851)THE CONVEYANCE OF METERED TAXI SERVICES. NATIONAL ROUTE CODE: BOARD ROUTE CODE: GPBRCMETBOURKE DESTINATION: To any where in the Republic of South Africa. ORIGIN: The operator is allowed to start the journey from a Holding / Parking in Bourke and Spuy Rank in TSHWANE Metropolitan. DESCRIPTION: Conveyance of METERED taxi type services passengers from any points TSHWANE Metropolitan municipality to any points within the boundaries of RSA. TIME-TABLES: Not applicable 1) AOGPGP0126609 2) MOSOEU HLALELE 6505045804087 3) PROTEA 206, 542 SERVAASSTRAAT, PRETORIA, 0002 JAKARANDA CITY METERED TAXI CABS 4) not available New OL 5) 1 x 4 (Seating) 6) Gazette Number: NMBTSHW106 (01 Mar 2019) 7.1.1) Area of Operation - THE CONVEYANCE OF METERED TAXI SERVICES. NATIONAL ROUTE CODE: BOARD ROUTE C	,	New OL		NMBTSHW106 (01 Mar 2019)	
NATIONÁL ROUTE CODE: BOARD ROUTE CODE: BESTINATION: To any where in the Republic of South Africa. ORIGIN: The operator is allowed to start the journey from a Holding / Parking in Bourke and Spuy Rank in TSHWANE Metropolitan. DESCRIPTION: Conveyance of METERED taxi type services passengers from any points TSHWANE Metropolitan municipality to any points within the boundaries of RSA. TIME-TABLES: Not applicable - GPBRCMETBOURKE(1374A11205N900212851)THE CONVEYANCE OF METERED TAXI SERVICES. NATIONAL ROUTE CODE: BOARD ROUTE CODE: GPBRCMETBOURKE DESTINATION: To any where in the Republic of South Africa. ORIGIN: The operator is allowed to start the journey from a Holding / Parking in Bourke and Spuy Rank in TSHWANE Metropolitan. DESCRIPTION: Conveyance of METERED taxi type services passengers from any points TSHWANE Metropolitan municipality to any points within the boundaries of RSA. TIME-TABLES: Not applicable 1) AOGPGP0126609 2) MOSOEU HLALELE 6505045804087 3) PROTEA 206, 542 SERVAASSTRAAT, PRETORIA, 8 0002 JAKARANDA CITY METERED TAXI CABS 4) not available New OL 5) 1 x 4 (Seating) 6) G32 (Seate Number: NMBTSHW106 (01 Mar 2019) 7.1.) Proposed List of Routes 7.1.1.) Metered taxi 7.1.1. Area of Operation - THE CONVEYANCE OF METERED TAXI SERVICES. NATIONAL ROUTE CODE: BOARD ROUTE CODE: BOARD ROUTE CODE (SPBRCMETSOUTHERNS DESTINATION: To any where in the Republic of South Africa. ORIGIN: The operator is allowed to start the journey from Holding / Parking area at SOUTHERN SUN, Crin: Church and Beatrix streets in TSHWANE Metropolitan Municipality. DESCRIPTION: Conveyance of Metered Taxi Type Services passengers from any points within the Boundaries of TSHWANE metropolitan Municipality to any points within the Boundaries of TSHWANE Metropolitan Municipality. DESCRIPTION: Conveyance of Metered Taxi Type Services passengers from any points within the Boundaries of TSHWANE metropolitan Municipality to any points within the Boundaries of Republic of South Africa. TIME TABLES: Not applicable - GPBRCMETSOUTHERNS DESTINATION: To	, ,				
8 0002 JAKARANDA CITY METERED TAXI CABS 4) not available New OL 5) 1 x 4 (Seating) 6) Gazette Number: NMBTSHW106 (01 Mar 2019) 7.1.) Proposed List of Routes 7.1.1.1 Area of Operation - THE CONVEYANCE OF METERED TAXI SERVICES. NATIONAL ROUTE CODE: BOARD ROUTE CODE: BOARD ROUTE CODE:GPBRCMETSOUTHERNS DESTINATION: To any where in the Republic of South Africa. ORIGIN: The operator is allowed to start the journey from Holding / Parking area at SOUTHERN SUN, Cnr. Church and Beatrix streets in TSHWANE Metropolitan Municipality. DESCRIPTION:Conveyance of Metered Taxi Type Services passengers from any points within the Boundaries of TSHWANE metropolitan Municipality to any points within the Boundaries of Republic of South Africa. TIME TABLES: Not applicable - GPBRCMETSOUTHERNS DESTINATION: To any where in the Republic of South Africa. ORIGIN: The operator is allowed to start the journey from Holding / Parking area at SOUTHERNS DESTINATION: To any where in the Republic of South Africa. ORIGIN: The operator is allowed to start the journey from Holding / Parking area at SOUTHERNS DESTINATION: To any where in the Republic of South Africa. ORIGIN: The operator is allowed to start the journey from Holding / Parking area at SOUTHERN SUN, Cnr. Church and Beatrix streets in TSHWANE Metropolitan Municipality. DESCRIPTION:Conveyance of Metered Taxi Type Services passengers from any points within the Boundaries of TSHWANE metropolitan Municipality to any points within the Boundaries of TSHWANE metropolitan Municipality to any points within the Boundaries of TSHWANE metropolitan Municipality to any points within the Boundaries of Republic of South Africa. TIME TABLES: Not applicable 1) AOGPGP0126614 2) TAMOLEDI MIKA RAGANYA 6 3) 9241B ZONE 14, GA-RANK	 7.1.1.1. Area of Operation - THE CONVEYANCE OF METERED TAXI SERVICES. NATIONAL ROUTE CODE: BOARD ROUTE CODE: GPBRCMETBOURKE DESTINATION: To any where in the Republic of South Africa. ORIGIN: The operator is allowed to start the journey from a Holding / Parking in Bourke and Spuy Rank in TSHWANE Metropolitan. DESCRIPTION: Conveyance of METERED taxi type services passengers from any points TSHWANE Metropolitan municipality to any points within the boundaries of RSA. TIME-TABLES: Not applicable - GPBRCMETBOURKE(1374A11205N900212851)THE CONVEYANCE OF METERED TAXI SERVICES. NATIONAL ROUTE CODE: BOARD ROUTE CODE: BOARD ROUTE CODE: GPBRCMETBOURKE DESTINATION: To any where in the Republic of South Africa. ORIGIN: The operator is allowed to start the journey from a Holding / Parking in Bourke and Spuy Rank in TSHWANE Metropolitan. DESCRIPTION: Conveyance of METERED taxi type services passengers from any points TSHWANE Metropolitan municipality to any points within the boundaries of RSA. 				
 4) not available New OL 5) 1 x 4 (Seating) Gazette Number: NMBTSHW106 (01 Mar 2019) 7.1.) Proposed List of Routes 7.1.1) Metered taxi 7.1.1.1. Area of Operation - THE CONVEYANCE OF METERED TAXI SERVICES. NATIONAL ROUTE CODE: BOARD ROUTE CODE:GPBRCMETSOUTHERNS DESTINATION: To any where in the Republic of South Africa. ORIGIN: The operator is allowed to start the journey from Holding / Parking area at SOUTHERN SUN, Cnr. Church and Beatrix streets in TSHWANE Metropolitan Municipality. DESCRIPTION:Conveyance of Metered Taxi Type Services passengers from any points within the Boundaries of TSHWANE metropolitan Municipality to any points within the Boundaries of Republic of South Africa. TIME TABLES: Not applicable - GPBRCMETSOUTHERNS DESTINATION: To any where in the Republic of South Africa. ORIGIN: The operator is allowed to start the journey from Holding / Parking area at SOUTHERNS UN, Cnr. Church and Beatrix streets in TSHWANE Metropolitan Municipality. DESCRIPTION:Conveyance of Metered Taxi Type Services passengers from any points within the Boundaries of TSHWANE metropolitan Municipality to any points within the Boundaries of Republic of South Africa. TIME TABLES: Not applicable - GPBRCMETSOUTHERNS DESTINATION: To any where in the Republic of South Africa. ORIGIN: The operator is allowed to start the journey from Holding / Parking area at SOUTHERN SUN, Cnr. Church and Beatrix streets in TSHWANE Metropolitan Municipality. DESCRIPTION:Conveyance of Metered Taxi Type Services passengers from any points within the Boundaries of TSHWANE metropolitan Municipality to any points within the Boundaries of Republic of South Africa. TIME TABLES: Not applicable 1) AOGPGP0126614 2) TAMOLEDI MIKA RAGANYA 6 8412065546086 3) 9241B ZONE 14, GA-RANKUWA, TSHWANE, 0208 JAKARANDA CITY METERED TAXI CABS 5) 1 x 4 (Seating) 	1) AOGPGP012660	9 2) MOSOEU HLALELE 6505045804087	3) PROTEA 206, 5	42 SERVAASSTRAAT, PRETORIA,	
 7.1.1.) Metered taxi 7.1.1.1. Area of Operation - THE CONVEYANCE OF METERED TAXI SERVICES. NATIONAL ROUTE CODE: BOARD ROUTE CODE:GPBRCMETSOUTHERNS DESTINATION: To any where in the Republic of South Africa. ORIGIN: The operator is allowed to start the journey from Holding / Parking area at SOUTHERN SUN, Cnr. Church and Beatrix streets in TSHWANE Metropolitan Municipality. DESCRIPTION:Conveyance of Metered Taxi Type Services passengers from any points within the Boundaries of TSHWANE metropolitan Municipality to any points within the Boundaries of Republic of South Africa. TIME TABLES: Not applicable - GPBRCMETSOUTHERNS(1374AU1100HM00212839)THE CONVEYANCE OF METERED TAXI SERVICES. NATIONAL ROUTE CODE: BOARD ROUTE CODE:GPBRCMETSOUTHERNS DESTINATION: To any where in the Republic of South Africa. ORIGIN: The operator is allowed to start the journey from Holding / Parking area at SOUTHERN SUN, Cnr. Church and Beatrix streets in TSHWANE Metropolitan Municipality. DESCRIPTION:Conveyance of Metered Taxi Type Services passengers from any points within the Boundaries of TSHWANE metropolitan Municipality to any points within the Boundaries of Republic of South Africa. TIME TABLES: Not applicable 1) AOGFGP0126614 2) TAMOLEDI MIKA RAGANYA 6 8412065546086 3) 9241B ZONE 14, GA-RANKUWA, TSHWANE, 0208 JAKARANDA CITY METERED TAXI CABS 4) not available New OL 5) 1 x 4 (Seating) 	4) not available	New OL	5) 1 x 4 (Seating)		
 NATIONAL ROUTE CODE: BOARD ROUTE CODE:GPBRCMETSOUTHERNS DESTINATION: To any where in the Republic of South Africa. ORIGIN: The operator is allowed to start the journey from Holding / Parking area at SOUTHERN SUN, Cnr. Church and Beatrix streets in TSHWANE Metropolitan Municipality. DESCRIPTION:Conveyance of Metered Taxi Type Services passengers from any points within the Boundaries of TSHWANE metropolitan Municipality to any points within the Boundaries of Republic of South Africa. TIME TABLES: Not applicable - GPBRCMETSOUTHERNS(1374AU1100HM00212839)THE CONVEYANCE OF METERED TAXI SERVICES. NATIONAL ROUTE CODE: BOARD ROUTE CODE:GPBRCMETSOUTHERNS DESTINATION: To any where in the Republic of South Africa. ORIGIN: The operator is allowed to start the journey from Holding / Parking area at SOUTHERN SUN, Cnr. Church and Beatrix streets in TSHWANE Metropolitan Municipality. DESCRIPTION:Conveyance of Metered Taxi Type Services passengers from any points within the Boundaries of TSHWANE metropolitan Municipality to any points within the Boundaries of South Africa. TIME TABLES: Not applicable 1) AOGPGP0126614 2) TAMOLEDI MIKA RAGANYA 6 8412065546086 4) not available New OL 3) 9241B ZONE 14, GA-RANKUWA, TSHWANE, 0208 JAKARANDA CITY METERED TAXI CABS 	, · ·				
68412065546086JAKARANDA CITY METERED TAXI CABS4) not availableNew OL5) 1 x 4 (Seating)	NATIONAL ROUTE CODE: BOARD ROUTE CODE:GPBRCMETSOUTHERNS DESTINATION: To any where in the Republic of South Africa. ORIGIN: The operator is allowed to start the journey from Holding / Parking area at SOUTHERN SUN,Cnr. Church and Beatrix streets in TSHWANE Metropolitan Municipality. DESCRIPTION:Conveyance of Metered Taxi Type Services passengers from any points within the Boundaries of TSHWANE metropolitan Municipality to any points within the Boundaries of Republic of South Africa. TIME TABLES: Not applicable - GPBRCMETSOUTHERNS(1374AU1100HM00212839)THE CONVEYANCE OF METERED TAXI SERVICES. NATIONAL ROUTE CODE: BOARD ROUTE CODE:GPBRCMETSOUTHERNS DESTINATION: To any where in the Republic of South Africa. ORIGIN: The operator is allowed to start the journey from Holding / Parking area at SOUTHERN SUN,Cnr. Church and Beatrix streets in TSHWANE Metropolitan Municipality. DESCRIPTION:Conveyance of Metered Taxi Type Services passengers from any points within the Boundaries of TSHWANE metropolitan Municipality to any points within the Boundaries of Republic of South Africa.				
	6 4) not available	8412065546086	JAKARANDA C 5) 1 x 4 (Seating)	ITY METERED TAXI CABS	

7.1.) Proposed List of Routes

7.1.1.) Metered taxi

7.1.1.1. Area of Operation - The conveyance: Metered taxi service. National Route code: Board route code: Destination: To any where in the Republic of South Africa. (This must be in accordance with the application made before the Gauteng Provincial Regulatory Entity.). Origin: The operator is allowed to start the journey from CNR SCHEIDING & PAUL KRUGER(PRETORIA STATION) IN TSHWANE METRO. Description: Time Tables: Not applicable - GPBRCMETTMTC1(136V34136V3400204580)The conveyance: Metered taxi service. National Route code: Board route code: Destination: To any where in the Republic of South Africa. (This must be in accordance with the application made before the Gauteng Provincial Regulatory Entity.). Origin: The operator is allowed to start the journey from CNR SCHEIDING & PAUL KRUGER(PRETORIA STATION) IN TSHWANE METRO. Description: Time Tables: Not applicable 1) AOGPGP0126614 2) PANNIE SIMON OLIFANT 3) 80 SEKHU STREET, ATTERIDGEVILLE, TSHWANE, 9 5211255735084 0008 JAKARANDA CITY METERED TAXI CABS 4) not available New OL 5) 1 x 4 (Seating) Gazette Number: NMBTSHW106 (01 Mar 2019) 6) 7.1.) Proposed List of Routes 7.1.1.) Metered taxi 7.1.1.1. Area of Operation - THE CONVEYANCE OF METERED TAXI SERVICES. NATIONAL ROUTE CODE: BOARD ROUTE CODE: GPBRCMETSOUTHERNS DESTINATION: To any where in the Republic of South Africa. ORIGIN: The operator is allowed to start the journey from Holding / Parking area at SOUTHERN SUN, Cnr. Church and Beatrix streets in TSHWANE Metropolitan Municipality. DESCRIPTION: Conveyance of Metered Taxi Type Services passengers from any points within the Boundaries of TSHWANE metropolitan Municipality to any points within the Boundaries of Republic of South Africa. TIME TABLES: Not applicable - GPBRCMETSOUTHERNS(1374AU1100HM00212839)THE CONVEYANCE OF METERED TAXI SERVICES. NATIONAL ROUTE CODE: BOARD ROUTE CODE: GPBRCMETSOUTHERNS DESTINATION: To any where in the Republic of South Africa. ORIGIN: The operator is allowed to start the journey from Holding / Parking area at SOUTHERN SUN, Cnr. Church and Beatrix streets in TSHWANE Metropolitan Municipality. DESCRIPTION: Conveyance of Metered Taxi Type Services passengers from any points within the Boundaries of TSHWANE metropolitan Municipality to any points within the Boundaries of Republic of South Africa. TIME TABLES: Not applicable 1) AOGPGP0126615 2) MADIE PHILLEMON TABANE 3) 44 D LIEBENBERG STREET, DANVILLE X 9, 8002175493087 TSHWANE, 0183 JAKARANDA CITY METERED TAXI 0 CABS 4) not available New OL 5) 1 x 4 (Seating) 6) Gazette Number: NMBTSHW106 (01 Mar 2019) 7.1.) Proposed List of Routes 7.1.1.) Metered taxi 7.1.1.1. Area of Operation - THE CONVEYANCE OF METERED TAXI SERVICES. NATIONAL ROUTE CODE: BOARD ROUTE CODE: GPBRCMETSOUTHERNS DESTINATION: To any where in the Republic of South Africa. ORIGIN: The operator is allowed to start the journey from Holding / Parking area at SOUTHERN SUN Cnr. Church and Beatrix streets in TSHWANE Metropolitan Municipality. DESCRIPTION: Conveyance of Metered Taxi Type Services passengers from any points within the Boundaries of TSHWANE metropolitan Municipality to any points within the Boundaries of Republic of South Africa. TIME TABLES: Not applicable - GPBRCMETSOUTHERNS(1374AU1100HM00212839)THE CONVEYANCE OF METERED TAXI SERVICES. NATIONAL ROUTE CODE: BOARD ROUTE CODE: GPBRCMETSOUTHERNS DESTINATION: To any where in the Republic of South Africa. ORIGIN: The operator is allowed to start the journey from Holding / Parking area at SOUTHERN SUN, Cnr. Church and Beatrix streets in TSHWANE Metropolitan Municipality. DESCRIPTION: Conveyance of Metered Taxi Type Services passengers from any points within the Boundaries of 21

TSHWANE metropolitan Municipality to any points within the Boundaries of Republic of South Africa. TIME TABLES: Not applicable

1) AOGPGP0126615 2) FRANCE LESEDI MABUSO 1 7710095550080	3) 6 MARANCO FLAT 1096, MOUNTAIN VIEW, TSHWANE, 0084 JAKARANDA CITY METERED TAXI CABS
 4) not available New OL 6) 	5) 1 x 4 (Seating) Gazette Number: NMBTSHW106 (01 Mar 2019)
7.1.) Proposed List of Routes7.1.1.) Metered taxi	
the Gauteng Provincial Regulatory Entity.). Origin: The operator is allowed to start the journey from TSHWANE METRO. Description: Time Tables: Not applicable - GPBRCMETTMTC1(136 ^N National Route code: Board route code: Destination: To any where in the Republic of South Afric the Gauteng Provincial Regulatory Entity.). Origin: The operator is allowed to start the journey from TSHWANE METRO. Description: Time Tables: Not applicable	ca. (This must be in accordance with the application made before CNR SCHEIDING & PAUL KRUGER(PRETORIA STATION) IN /34136V3400204580)The conveyance: Metered taxi service. ca. (This must be in accordance with the application made before CNR SCHEIDING & PAUL KRUGER(PRETORIA STATION) IN
 AOGPGP0126615 2) PHAHLEDI ADAM INAMA 5402145763 2 not available New OL 6) 	 5085 202 CLARA BEREA, 18 CLARA STREET, PRETORIA, 0001 JAKARANDA CITY METERED TAXI CABS 5) 1 x 4 (Seating) Gazette Number: NMBTSHW106 (01 Mar 2019)
7.1.) Proposed List of Routes7.1.1.) Metered taxi	
the Gauteng Provincial Regulatory Entity.). Origin: The operator is allowed to start the journey from TSHWANE METRO. Description: Time Tables: Not applicable - GPBRCMETTMTC1(136 ¹ National Route code: Board route code: Destination: To any where in the Republic of South Afric the Gauteng Provincial Regulatory Entity.).	ice. ca. (This must be in accordance with the application made before CNR SCHEIDING & PAUL KRUGER(PRETORIA STATION) IN /34136V3400204580)The conveyance: Metered taxi service. ca. (This must be in accordance with the application made before CNR SCHEIDING & PAUL KRUGER(PRETORIA STATION) IN

 1) AOGPGP0126615 2) LETSIRI DAVID RAMATSETSE
 3) 17 SNOWDROP, NEWLANDS, PRETORIA, 0181

 3
 5608305359080
 3) 17 SNOWDROP, NEWLANDS, PRETORIA, 0181

 4) not available
 New OL
 3) 17 SNOWDROP, NEWLANDS, PRETORIA, 0181

 6)
 JAKARANDA CITY METERED TAXI CABS

 7.1.) Proposed List of Routes
 South State State

7.1.1.) Metered taxi

7.1.1.1. Area of Operation - The conveyance: Metered taxi service. National Route code: Board route code: Destination: To any where in the Republic of South Africa. (This must be in accordance with the application made before the Gauteng Provincial Regulatory Entity.). Origin: The operator is allowed to start the journey from CNR SCHEIDING & PAUL KRUGER(PRETORIA STATION) IN TSHWANE METRO. Description: Time Tables: Not applicable - GPBRCMETTMTC1(136V34136V3400204580)The conveyance: Metered taxi service. National Route code: Board route code: Destination: To any where in the Republic of South Africa. (This must be in accordance with the application made before the Gauteng Provincial Regulatory Entity.). Origin: The operator is allowed to start the journey from CNR SCHEIDING & PAUL KRUGER(PRETORIA STATION) IN TSHWANE METRO. Description: Time Tables: Not applicable 1) AOGPGP0126615 2) LETLOTLO FRANS NTULI 3) 173 4TH AVENUE, SALVOKOP, PRETORIA, 0002 5 7701315328084 JAKARANDA CITY METERED TAXI CABS 4) not available New OL 5) 1 x 4 (Seating) Gazette Number: NMBTSHW106 (01 Mar 2019) 6) 7.1.) Proposed List of Routes 7.1.1.) Metered taxi 7.1.1.1. Area of Operation - The conveyance: Metered taxi service. National Route code: Board route code: Destination: To any where in the Republic of South Africa. (This must be in accordance with the application made before the Gauteng Provincial Regulatory Entity.). Origin: The operator is allowed to start the journey from CNR SCHEIDING & PAUL KRUGER(PRETORIA STATION) IN TSHWANE METRO. Description: Time Tables: Not applicable - GPBRCMETTMTC1(136V34136V3400204580)The conveyance: Metered taxi service. National Route code: Board route code: Destination: To any where in the Republic of South Africa. (This must be in accordance with the application made before the Gauteng Provincial Regulatory Entity.). Origin: The operator is allowed to start the journey from CNR SCHEIDING & PAUL KRUGER(PRETORIA STATION) IN TSHWANE METRO. Description: Time Tables: Not applicable 1) AOGPGP0126625 2) POOR BOYS PROPERTY 3) UNIT 1493 BLOCK NN, SOSHANGUVE, TSHWANE, MANEGEMENT SERVICES 3 0152 2001/073956/23 New OI 4) not available 5) 1 x 21 (Seating) Gazette Number: NMBTSHW106 (01 Mar 2019) 6) 7.1.) Proposed List of Routes 7.1.1.) Charter service 7.1.1.1. Pretoria (Origin), Pretoria (Destination) - GPBRCCHARTER02(1100HM1100HM00210425)THE CONVEYANCE OF : CHARTER TYPE SERVICES. NATIONAL ROUTE CODE: BOARD ROUTE CODE: GPBRCCHARTER02 DESTINATION: To points with a common destination within the boundaries of the Republic of South Africa and back to points within the province of Gauteng. ORIGIN: From points situated within the Province of Gauteng. DESCRIPTION: Trips must be between points situated within the Province of Gauteng to points with a common destination within the boundaries of the Republic of South Africa and transporting the same group back to the starting points within the Province of Gauteng. TIME-TABLE: Pre-arranged trips.

SERVICE CONDITIONS IMPOSED BY GAUTENG PROVINCIAL REGULATORY ENTITY :

1. This operating license is subject to all relevant provisions of the National Land Transport Act 05 of 2009, the National

Land Transport Regulations of 2009, the Regulations of Gauteng Public Transport Regulatory Entity of 2011, National Road Traffic Act 93 of 1996, Regulations in terms of the National Road Traffic Act, 1996 and all the by-laws relevant to the local authority within the applicant's area of operation.

2. A valid certificate of fitness (COF) must be submitted to the Gauteng Provincial Regulatory Entity on an annual basis, that is, one year from the date of issue.

3. The vehicle that was approved for the operations shall not be altered without the approval of the Gauteng Provincial Regulatory Entity.

4. The distinguishing mark issued with the operating licence must be displayed on the vehicle at all times in the manner prescribed.

5. This service is for the conveyance of groups of passengers on pre-arranged trips including special events with a chauffer driven vehicle.

6. A "special event" means a cultural, marriage, funerals, religious, sporting (supporters or participants), recreational event, or any entertainment, conference, exhibition or show, which is to occur or be held on a specific day or a number of specific consecutive days at a predetermined venue or venues.

7. The vehicle must be marked in the prescribed manner.

8. In the case of a long distance service the holder must keep in the vehicle a complete passenger list as prescribed, namely, name of passenger, contact pumper and address.

namely, name of passenger, contact person, contact number and address.

The authority and conditions contained herein may be reviewed at any time.NOTE: THESE CONDITIONS MUST BE DISPLAYED WITHIN THE VEHICLE AT ALL TIMES.

1) AOGPGP0126625 2) MOYAHABO CHRISTOPHER MOLELE 3) PO BOX 1209, LYTTELTON, TSHWANE, 0157 9 8409205659084 CENTURION METERED TAXI ASSOCIATION 4) not available New OL 5) 1 x 4 (Seating) Gazette Number: NMBTSHW106 (01 Mar 2019) 6) 7.1.) Proposed List of Routes 7.1.1.) Metered taxi 7.1.1.1. Area of Operation - THE CONVEYANCE OF METERED TAXI SERVICES. NATIONAL ROUTE CODE: BOARD ROUTE CODE: GPBRCMETCENTURION DESTINATION: To any where in the Republic of South Africa. ORIGIN: The operator is allowed to start the journey from a Holding / Parking area in CENTURION MALL in TSHWANE Metropolitan municipality. DESCRIPTION: Conveyance of Metered taxi type services passengers from any point within the boundaries of TSHWANE Metropolitan Municipality to any point within the Boundaries of the Republic of South Africa. TIME TABLES: Not applicable - GPBRCMETCENTURION(1205MG1100HM00212833)THE CONVEYANCE OF METERED TAXI SERVICES. NATIONAL ROUTE CODE: BOARD ROUTE CODE: GPBRCMETCENTURION DESTINATION: To any where in the Republic of South Africa. ORIGIN: The operator is allowed to start the journey from a Holding / Parking area in CENTURION MALL in TSHWANE Metropolitan municipality. DESCRIPTION: Conveyance of Metered taxi type services passengers from any point within the boundaries of TSHWANE Metropolitan Municipality to any point within the Boundaries of the Republic of South Africa. TIME TABLES: Not applicable 1) AOGPGP0126648 2) RONALD MOREMI 8305175771083 3) 200 HARVARD AVENUE, CLUBVIEW, TSHWANE, 0157 1 4) not available New OL 5) 1 x 15 (Seating) 6) Gazette Number: NMBTSHW106 (01 Mar 2019) 7.1.) Proposed List of Routes 7.1.1.) Charter service 7.1.1.1. Pretoria (Origin), Pretoria (Destination) - GPBRCCHARTER02(1100HM1100HM00210425)THE CONVEYANCE OF : CHARTER TYPE SERVICES. NATIONAL ROUTE CODE: BOARD ROUTE CODE: GPBRCCHARTER02 DESTINATION: To points with a common destination within the boundaries of the Republic of South Africa and back to points within the province of Gauteng. ORIGIN: From points situated within the Province of Gauteng. DESCRIPTION: Trips must be between points situated within the Province of Gauteng to points with a common destination within the boundaries of the Republic of South Africa and transporting the same group back to the starting points within the Province of Gauteng. TIME-TABLE: Pre-arranged trips SERVICE CONDITIONS IMPOSED BY GAUTENG PROVINCIAL REGULATORY ENTITY : 24

1. This operating license is subject to all relevant provisions of the National Land Transport Act 05 of 2009. the National Land Transport Regulations of 2009, the Regulations of Gauteng Public Transport Regulatory Entity of 2011, National Road Traffic Act 93 of 1996, Regulations in terms of the National Road Traffic Act, 1996 and all the by-laws relevant to the local authority within the applicant's area of operation. 2. A valid certificate of fitness (COF) must be submitted to the Gauteng Provincial Regulatory Entity on an annual basis, that is, one year from the date of issue. 3. The vehicle that was approved for the operations shall not be altered without the approval of the Gauteng Provincial Regulatory Entity. 4. The distinguishing mark issued with the operating licence must be displayed on the vehicle at all times in the manner prescribed. 5. This service is for the conveyance of groups of passengers on pre-arranged trips including special events with a chauffer driven vehicle. 6. A "special event" means a cultural, marriage, funerals, religious, sporting (supporters or participants), recreational event, or any entertainment, conference, exhibition or show, which is to occur or be held on a specific day or a number of specific consecutive days at a predetermined venue or venues. 7. The vehicle must be marked in the prescribed manner. 8. In the case of a long distance service the holder must keep in the vehicle a complete passenger list as prescribed, namely, name of passenger, contact person, contact number and address. 9. The authority and conditions contained herein may be reviewed at any time. NOTE: THESÉ CONDITIONS MUST BE DISPLAYED WITHIN THE VEHICLE AT ALL TIMES. 1) AOGPGP0126652 2) MODUPI SIMON PHAHLANE 3) 119 HAMILTON STREET, ARCADIA, TSHWANE, 0083 7306245766088 JAKARANDA CITY METERED TAXI CABS 3 4) not available New OL 5) 1 x 4 (Seating) 6) Gazette Number: NMBTSHW106 (01 Mar 2019) 7.1.) Proposed List of Routes 7.1.1.) Metered taxi 7.1.1.1. Area of Operation - THE CONVEYANCE OF METERED TAXI SERVICES. NATIONAL ROUTE CODE: BOARD ROUTE CODE: GPBRCMETSOUTHERNS DESTINATION: To any where in the Republic of South Africa. ORIGIN: The operator is allowed to start the journey from Holding / Parking area at SOUTHERN SUN, Cnr. Church and Beatrix streets in TSHWANE Metropolitan Municipality. DESCRIPTION: Conveyance of Metered Taxi Type Services passengers from any points within the Boundaries of TSHWANE metropolitan Municipality to any points within the Boundaries of Republic of South Africa. TIME TABLES: Not applicable - GPBRCMETSOUTHERNS(1374AU1100HM00212839)THE CONVEYANCE OF METERED TAXI SERVICES. NATIONAL ROUTE CODE: BOARD ROUTE CODE: GPBRCMETSOUTHERNS DESTINATION: To any where in the Republic of South Africa. ORIGIN: The operator is allowed to start the journey from Holding / Parking area at SOUTHERN SUN, Cnr. Church and Beatrix streets in TSHWANE Metropolitan Municipality. DESCRIPTION: Conveyance of Metered Taxi Type Services passengers from any points within the Boundaries of TSHWANE metropolitan Municipality to any points within the Boundaries of Republic of South Africa. TIME TABLES: Not applicable 1) AOGPGP0126652 2) JS MASELA 7712315589088 574 LESOLANG STR X3, MAHUBE VALLEY. TSHWANE, 0001 JAKARANDA CITY METERED TAXI 4 CABS 4) not available New OI 5) 1 x 4 (Seating) Gazette Number: NMBTSHW106 (01 Mar 2019) 6) 7.1.) Proposed List of Routes 7.1.1.) Metered taxi 7.1.1.1. Area of Operation - The conveyance: Metered taxi service. National Route code: Board route code: Destination: To any where in the Republic of South Africa. (This must be in accordance with the application made before the Gauteng Provincial Regulatory Entity.). Origin: The operator is allowed to start the journey from CNR SCHEIDING & PAUL KRUGER(PRETORIA STATION) IN TSHWANE METRO. Description: Time Tables: Not applicable - GPBRCMETTMTC1(136V34136V3400204580)The conveyance: Metered taxi service. National Route code: Board route code:

Destination: To any where in the Republic of South Africa. (This must be in accordance with the application made before

6)

6)

6)

the Gauteng Provincial Regulatory Entity.). Origin: The operator is allowed to start the journey from CNR SCHEIDING & PAUL KRUGER(PRETORIA STATION) IN TSHWANE METRO. Description: Time Tables: Not applicable 1) AOGPGP0126652 2) MOGALE DANIEL RAMMALO 3) UNIT 665 BLOCK UU, SOSHANGUVE, TSHWANE, 5 6111115369083 0152 JAKARANDA CITY METERED TAXI CABS 4) not available New OL 5) 1 x 4 (Seating) Gazette Number: NMBTSHW106 (01 Mar 2019) 7.1.) Proposed List of Routes 7.1.1.) Metered taxi 7.1.1.1. Area of Operation - THE CONVEYANCE OF METERED TAXI SERVICES. NATIONAL ROUTE CODE: BOARD ROUTE CODE: GPBRCMETSOUTHERNS DESTINATION: To any where in the Republic of South Africa. ORIGIN: The operator is allowed to start the journey from Holding / Parking area at SOUTHERN SUN, Cnr. Church and Beatrix streets in TSHWANE Metropolitan Municipality. DESCRIPTION: Conveyance of Metered Taxi Type Services passengers from any points within the Boundaries of TSHWANE metropolitan Municipality to any points within the Boundaries of Republic of South Africa TIME TABLES: Not applicable - GPBRCMETSOUTHERNS(1374AU1100HM00212839)THE CONVEYANCE OF METERED TAXI SERVICES. NATIONAL ROUTE CODE: BOARD ROUTE CODE: GPBRCMETSOUTHERNS DESTINATION: To any where in the Republic of South Africa. ORIGIN: The operator is allowed to start the journey from Holding / Parking area at SOUTHERN SUN, Cnr. Church and Beatrix streets in TSHWANE Metropolitan Municipality. DESCRIPTION: Conveyance of Metered Taxi Type Services passengers from any points within the Boundaries of TSHWANE metropolitan Municipality to any points within the Boundaries of Republic of South Africa. TIME TABLES: Not applicable 3) PO BOX 12479, DORINGKLOOF, TSHWANE, 0157 1) AOGPGP0126652 2) THENJIWE XOLISILE BUTHELEZI 8603161094084 CENTURION METERED TAXI ASSOCIATION 6 4) not available New OL 5) 1 x 4 (Seating) Gazette Number: NMBTSHW106 (01 Mar 2019) 7.1.) Proposed List of Routes 7.1.1.) Metered taxi 7.1.1.1. Area of Operation - THE CONVEYANCE OF METERED TAXI SERVICES. NATIONAL ROUTE CODE: BOARD ROUTE CODE: GPBRCMETCENTURION DESTINATION: To any where in the Republic of South Africa. ORIGIN: The operator is allowed to start the journey from a Holding / Parking area in CENTURION MALL in TSHWANE Metropolitan municipality. DESCRIPTION: Conveyance of Metered taxi type services passengers from any point within the boundaries of TSHWANE Metropolitan Municipality to any point within the Boundaries of the Republic of South Africa. TIME TABLES: Not applicable - GPBRCMETCENTURION(1205MG1100HM00212833)THE CONVEYANCE OF METERED TAXI SERVICES. NATIONAL ROUTE CODE: BOARD ROUTE CODE: GPBRCMETCENTURION DESTINATION: To any where in the Republic of South Africa. ORIGIN: The operator is allowed to start the journey from a Holding / Parking area in CENTURION MALL in TSHWANE Metropolitan municipality. DESCRIPTION: Conveyance of Metered taxi type services passengers from any point within the boundaries of TSHWANE Metropolitan Municipality to any point within the Boundaries of the Republic of South Africa. TIME TABLES: Not applicable 1) AOGPGP0126652 2) MOKOANG PHILLIP KGOKANE 3) 17 JACOB LEYER STREET, PHILIPNEL PARK, GEZINA, 0002 JAKARANDA CITY METERED TAXI 6802295640083 CABS 5) 1 x 4 (Seating) 4) not available New OL Gazette Number: NMBTSHW106 (01 Mar 2019) 26

7.1.) Proposed List of Routes

7.1.1.) Metered taxi

7.1.1.1. Area of Operation - THE CONVEYANCE OF METERED TAXI SERVICES. NATIONAL ROUTE CODE: BOARD ROUTE CODE: GPBRCMETPTAHOTEL DESTINATION: To any where in the Republic of South Africa. ORIGIN: The operator is allowed to start the journey from a Holding / Parking in Hamilton; Church and Pretorius Street (PRETORIA HOTEL) in TSHWANE Metropolitan. DESCRIPTION: Conveyance of METERED taxi type services passengers from any points TSHWANE Metropolitan municipality to any points within the boundaries of RSA. TIME-TABLES: Not applicable - GPBRCMETPTAHOTEL(13764E1205N900212853)THE CONVEYANCE OF METERED TAXI SERVICES NATIONAL ROUTE CODE: BOARD ROUTE CODE: GPBRCMETPTAHOTEL DESTINATION: To any where in the Republic of South Africa. ORIGIN: The operator is allowed to start the journey from a Holding / Parking in Hamilton; Church and Pretorius Street (PRETORIA HOTEL) in TSHWANE Metropolitan. DESCRIPTION: Conveyance of METERED taxi type services passengers from any points TSHWANE Metropolitan municipality to any points within the boundaries of RSA. TIME-TABLES: Not applicable 1) AOGPGP0126653 2) MD FAYILANI 5706066071082 3) STAND NO 4878, BLOCK B, MABOPANE, 0190 JAKARANDA CITY METERED TAXI CABS 0 4) not available New OL 5) 1 x 4 (Seating) 6) Gazette Number: NMBTSHW106 (01 Mar 2019) 7.1.) Proposed List of Routes 7.1.1.) Metered taxi 7.1.1.1. Area of Operation - The conveyance: Metered taxi service. National Route code: Board route code: Destination: To any where in the Republic of South Africa. (This must be in accordance with the application made before the Gauteng Provincial Regulatory Entity.). Origin: The operator is allowed to start the journey from MENLYN MALL(MENLYN) IN TSHWANE METRO. Description: - GPBRCMETMNL(1205OC1205OC00204965)The conveyance: Metered taxi service. National Route code: Board route code: Destination: To any where in the Republic of South Africa. (This must be in accordance with the application made before the Gauteng Provincial Regulatory Entity.). Origin: The operator is allowed to start the journey from MENLYN MALL(MENLYN) IN TSHWANE METRO. Description: 1) AOGPGP0126653 2) KAMOHELO JOHANNES MABULA 3) 3372 EXT 4, NELLMAPIUS, TSHWANE, 0162 5801195814088 JAKARANDA CITY METERED TAXI CABS 1 4) not available 5) 1 x 4 (Seating) New OL Gazette Number: NMBTSHW106 (01 Mar 2019) 6) 7.1.) Proposed List of Routes 7.1.1.) Metered taxi 7.1.1.1. Area of Operation - THE CONVEYANCE OF METERED TAXI SERVICES. NATIONAL ROUTE CODE: BOARD ROUTE CODE: GPBRCMETPTAHOTEL DESTINATION: To any where in the Republic of South Africa. ORIGIN: The operator is allowed to start the journey from a Holding / Parking in Hamilton; Church and Pretorius Street (PRETORIA HOTEL) in TSHWANE Metropolitan. DESCRIPTION: Conveyance of METERED taxi type services passengers from any points TSHWANE Metropolitan municipality to any points within the boundaries of RSA. TIME-TABLES: Not applicable - GPBRCMETPTAHOTEL(13764E1205N900212853)THE CONVEYANCE OF METERED TAXI SERVICES. NATIONAL ROUTE CODE: BOARD ROUTE CODE: GPBRCMETPTAHOTEL DESTINATION: To any where in the Republic of South Africa. ORIGIN: The operator is allowed to start the journey from

DESTINATION: To any where in the Republic of South Africa. ORIGIN: The operator is allowed to start the journey from a Holding / Parking in Hamilton; Church and Pretorius Street (PRETORIA HOTEL) in TSHWANE Metropolitan. DESCRIPTION: Conveyance of METERED taxi type services passengers from any points TSHWANE Metropolitan municipality to any points within the boundaries of RSA. TIME-TABLES: Not applicable

1) AOGPGP0126653 2	3 2) EM MOEKETSANA 9103016182084		LM, 543 LEYDS STREET, PRETORIA, DA CITY METERED TAXI CABS
 not available 	New OL	5) 1 x 4 (Seating)	
6)		Gazette Number:	NMBTSHW106 (01 Mar 2019)
7.1.) Proposed List of7.1.1.) Metered taxi	of Routes		
National Ro Board route Destination: the Gauteng Origin: The	code: To any where in the Republic of South Afric Provincial Regulatory Entity.). operator is allowed to start the journey from - GPBRCMETMNL(1205OC1205OC00204 ute code:	ca. (This must be in a MENLYN MALL(ME	
Destination: the Gauteng	To any where in the Republic of South Afric Provincial Regulatory Entity.). operator is allowed to start the journey from		accordance with the application made before NLYN) IN TSHWANE METRO.
1) AOGPGP0126653 4	3 2) BELLAH NKELE PUSELETSO MABUS 7910010765082		A SOUTH, 0001 JAKARANDA CITY
 4) not available 6) 	New OL	5) 1 x 4 (Seating) Gazette Number:	NMBTSHW106 (01 Mar 2019)
7.1.) Proposed List of	of Routes		
7.1.1.) Metered taxi			
National Ro Board route Destination: the Gautens Origin: The	code: To any where in the Republic of South Afric Provincial Regulatory Entity.). operator is allowed to start the journey from - GPBRCMETMNL(1205OC1205OC00204	ca. (This must be in a MENLYN MALL(ME	
the Gauten	To any where in the Republic of South Afric p Provincial Regulatory Entity.). operator is allowed to start the journey from		accordance with the application made before NLYN) IN TSHWANE METRO.
1) AOGPGP0126653 5	3 2) STEPHENS HAHENG MALOKA 6904235685085		TREET, NELLMAPIUS, TSHWANE, DA CITY METERED TAXI CABS
 4) not available 6) 	New OL	5) 1 x 4 (Seating) Gazette Number:	NMBTSHW106 (01 Mar 2019)
7.1.) Proposed List o 7.1.1.) Metered taxi			
7.1.1.1. Area of Ope NATIONAL BOARD RC DESTINATI Holding / Pa DESCRIPT TSHWANE TIME TABL METERED NATIONAL	eration - THE CONVEYANCE OF METERED ROUTE CODE: DUTE CODE:GPBRCMETSOUTHERNS	Africa. ORIGIN: The h and Beatrix streets vices passengers fror n the Boundaries of I	n any points within the Boundaries of Republic of South Africa.

DESTINATION: To any where in the Republic of South Africa. ORIGIN: The operator is allowed to start the journey from Holding / Parking area at SOUTHERN SUN, Cnr. Church and Beatrix streets in TSHWANE Metropolitan Municipality. DESCRIPTION: Conveyance of Metered Taxi Type Services passengers from any points within the Boundaries of TSHWANE metropolitan Municipality to any points within the Boundaries of Republic of South Africa. TIME TABLES: Not applicable

1) AOGPGP0126653 2) LESIBA CHARLES MA 6 6205175520088	ALATJI 3) BLOCK GVH03AD, SAULSVILLE, PRETORIA, 0125
4) not available New OL	5) 1 x 4 (Seating)
6)	Gazette Number: NMBTSHW106 (01 Mar 2019)
7.1.) Proposed List of Routes	
7.1.1.) Metered taxi	
the Gauteng Provincial Regulatory Enti Origin: The operator is allowed to start TSHWANE METRO. Description: Time Tables: Not applicable - GPBRCM National Route code: Board route code: Destination: To any where in the Repul the Gauteng Provincial Regulatory Enti	olic of South Africa. (This must be in accordance with the application made before ty.). the journey from CNR SCHEIDING & PAUL KRUGER(PRETORIA STATION) IN METTMTC1(136V34136V3400204580)The conveyance: Metered taxi service. blic of South Africa. (This must be in accordance with the application made before
1) AOGPGP0126670 2) BESEDI BUS HIRE C	C 2004/069068/233) 337 MAHUBE VALLEY, MAMELODI, TSHWANE, 0122
2	
 4) not available New OL 6) 	5) 1 x 64 (Seating) Gazette Number: NMBTSHW106 (01 Mar 2019)
7.1.) Proposed List of Routes	
7.1.1.) Charter service	
 7.1.1.1 Pretoria (Origin), Pretoria (Destination) CHARTER TYPE SERVICES. NATIONAL ROUTE CODE: BOARD ROUTE CODE:GPBRCCHAR DESTINATION: To points with a comm points within the province of Gauteng. ORIGIN: From points situated within the DESCRIPTION: Trips must be betweer destination within the boundaries of the points within the Province of Gauteng. TIME-TABLE: Pre-arranged trips. SERVICE CONDITIONS IMPOSED BY 1. This operating license is subject to a Land Transport Regulations of 2009, th Road Traffic Act 93 of 1996, Regulation the local authority within the applicant's 2. A valid certificate of fitness (COF) m that is, one year from the date of issue. 3. The vehicle that was approved for th Regulatory Entity. 4. The distinguishing mark issued with prescribed. 5. This service is for the conveyance of chauffer driven vehicle. 6. A "special event" means a cultural, r 	on destination within the boundaries of the Republic of South Africa and back to e Province of Gauteng. n points situated within the Province of Gauteng to points with a common Republic of South Africa and transporting the same group back to the starting GAUTENG PROVINCIAL REGULATORY ENTITY : Il relevant provisions of the National Land Transport Act 05 of 2009, the National he Regulations of Gauteng Public Transport Regulatory Entity of 2011, National is in terms of the National Road Traffic Act, 1996 and all the by-laws relevant to a area of operation.

specific consecutive days at a predetermined venue or venues. 7. The vehicle must be marked in the prescribed manner. 8. In the case of a long distance service the holder must keep in the vehicle a complete passenger list as prescribed, namely, name of passenger, contact person, contact number and address. 9. The authority and conditions contained herein may be reviewed at any time. NOTE: THESE CONDITIONS MUST BE DISPLAYED WITHIN THE VEHICLE AT ALL TIMES. 1) AOGPGP0126670 2) BESEDI BUS HIRE CC 2004/069068/233) 337 MAHUBE VALLEY, MAMELODI, TSHWANE, 0122 4) not available New OL 5) 1 x 64 (Seating) Gazette Number: NMBTSHW106 (01 Mar 2019) 6) 7.1.) Proposed List of Routes 7.1.1.) Charter service 7.1.1.1. Pretoria (Origin), Pretoria (Destination) - GPBRCCHARTER02(1100HM1100HM00210425)THE CONVEYANCE OF : CHARTER TYPE SERVICES. NATIONAL ROUTE CODE: BOARD ROUTE CODE: GPBRCCHARTER02 DESTINATION: To points with a common destination within the boundaries of the Republic of South Africa and back to points within the province of Gauteng. ORIGIN: From points situated within the Province of Gauteng. DESCRIPTION: Trips must be between points situated within the Province of Gauteng to points with a common destination within the boundaries of the Republic of South Africa and transporting the same group back to the starting points within the Province of Gauteng. TIME-TABLE: Pre-arranged trips. SERVICE CONDITIONS IMPOSED BY GAUTENG PROVINCIAL REGULATORY ENTITY : 1. This operating license is subject to all relevant provisions of the National Land Transport Act 05 of 2009, the National Land Transport Regulations of 2009, the Regulations of Gauteng Public Transport Regulatory Entity of 2011, National Road Traffic Act 93 of 1996, Regulations in terms of the National Road Traffic Act, 1996 and all the by-laws relevant to the local authority within the applicant's area of operation. 2. A valid certificate of fitness (COF) must be submitted to the Gauteng Provincial Regulatory Entity on an annual basis, that is, one year from the date of issue. 3. The vehicle that was approved for the operations shall not be altered without the approval of the Gauteng Provincial Regulatory Entity. 4. The distinguishing mark issued with the operating licence must be displayed on the vehicle at all times in the manner prescribed. 5. This service is for the conveyance of groups of passengers on pre-arranged trips including special events with a chauffer driven vehicle. 6. A "special event" means a cultural, marriage, funerals, religious, sporting (supporters or participants), recreational event, or any entertainment, conference, exhibition or show, which is to occur or be held on a specific day or a number of specific consecutive days at a predetermined venue or venues. 7. The vehicle must be marked in the prescribed manner. 8. In the case of a long distance service the holder must keep in the vehicle a complete passenger list as prescribed, namely, name of passenger, contact person, contact number and address. 9. The authority and conditions contained herein may be reviewed at any time. NOTE: THESE CONDITIONS MUST BE DISPLAYED WITHIN THE VEHICLE AT ALL TIMES. 1) AOGPGP0126670 2) BESEDI BUS HIRE CC 2004/069068/233) 337 MAHUBE VALLEY, MAMELODI, TSHWANE, 0122 5 4) not available New OL 5) 1 x 64 (Seating) Gazette Number: NMBTSHW106 (01 Mar 2019) 6) 7.1.) Proposed List of Routes 7.1.1.) Charter service 7.1.1.1. Pretoria (Origin), Pretoria (Destination) - GPBRCCHARTER02(1100HM1100HM00210425)THE CONVEYANCE OF : CHARTER TYPE SERVICES. NATIONAL ROUTE CODE: BOARD ROUTE CODE: GPBRCCHARTER02 DESTINATION: To points with a common destination within the boundaries of the Republic of South Africa and back to points within the province of Gauteng. ORIGIN: From points situated within the Province of Gauteng. DESCRIPTION: Trips must be between points situated within the Province of Gauteng to points with a common destination within the boundaries of the Republic of South Africa and transporting the same group back to the starting points within the Province of Gauteng. 30

TIME-TABLE: Pre-arranged trips.

SERVICE CONDITIONS IMPOSED BY GAUTENG PROVINCIAL REGULATORY ENTITY :

1. This operating license is subject to all relevant provisions of the National Land Transport Act 05 of 2009, the National Land Transport Regulations of 2009, the Regulations of Gauteng Public Transport Regulatory Entity of 2011, National Road Traffic Act 93 of 1996, Regulations in terms of the National Road Traffic Act, 1996 and all the by-laws relevant to the local authority within the applicant's area of operation.

2. A valid certificate of fitness (COF) must be submitted to the Gauteng Provincial Regulatory Entity on an annual basis, that is, one year from the date of issue.

3. The vehicle that was approved for the operations shall not be altered without the approval of the Gauteng Provincial Regulatory Entity.

4. The distinguishing mark issued with the operating licence must be displayed on the vehicle at all times in the manner prescribed.

5. This service is for the conveyance of groups of passengers on pre-arranged trips including special events with a chauffer driven vehicle.

6. A "special event" means a cultural, marriage, funerals, religious, sporting (supporters or participants), recreational event, or any entertainment, conference, exhibition or show, which is to occur or be held on a specific day or a number of specific consecutive days at a predetermined venue or venues.

7. The vehicle must be marked in the prescribed manner.

8. In the case of a long distance service the holder must keep in the vehicle a complete passenger list as prescribed, namely, name of passenger, contact person, contact number and address.

9. The authority and conditions contained herein may be reviewed at any time.

NOTE: THESE CONDITIONS MUST BE DISPLAYED WITHIN THE VEHICLE AT ALL TIMES.

1) AOGPGP0126670 2) BESEDI BUS HIRE CC 2004/069068/233) 337 MAHUBE VALLEY, MAMELODI, TSHWANE, 0122 6

not available New OL

5) 1 x 64 (Seating) Gazette Number: NMBTSHW106 (01 Mar 2019)

7.1.) Proposed List of Routes

7.1.1.) Charter service

6)

7.1.1.1. Pretoria (Origin), Pretoria (Destination) - GPBRCCHARTER02(1100HM1100HM00210425)THE CONVEYANCE OF : CHARTER TYPE SERVICES.

NATIONAL ROUTE CODE:

BOARD ROUTE CODE:GPBRCCHARTER02

DESTINATION: To points with a common destination within the boundaries of the Republic of South Africa and back to points within the province of Gauteng.

ORIGIN: From points situated within the Province of Gauteng.

DESCRIPTION: Trips must be between points situated within the Province of Gauteng to points with a common destination within the boundaries of the Republic of South Africa and transporting the same group back to the starting points within the Province of Gauteng.

TIME-TABLE: Pre-arranged trips.

SERVICE CONDITIONS IMPOSED BY GAUTENG PROVINCIAL REGULATORY ENTITY :

1. This operating license is subject to all relevant provisions of the National Land Transport Act 05 of 2009, the National Land Transport Regulations of 2009, the Regulations of Gauteng Public Transport Regulatory Entity of 2011, National Road Traffic Act 93 of 1996, Regulations in terms of the National Road Traffic Act, 1996 and all the by-laws relevant to the local authority within the applicant's area of operation.

2. A valid certificate of fitness (COF) must be submitted to the Gauteng Provincial Regulatory Entity on an annual basis, that is, one year from the date of issue.

3. The vehicle that was approved for the operations shall not be altered without the approval of the Gauteng Provincial Regulatory Entity.

4. The distinguishing mark issued with the operating licence must be displayed on the vehicle at all times in the manner prescribed.

5. This service is for the conveyance of groups of passengers on pre-arranged trips including special events with a chauffer driven vehicle.

6. A "special event" means a cultural, marriage, funerals, religious, sporting (supporters or participants), recreational event, or any entertainment, conference, exhibition or show, which is to occur or be held on a specific day or a number of specific consecutive days at a predetermined venue or venues.

7. The vehicle must be marked in the prescribed manner.

8. In the case of a long distance service the holder must keep in the vehicle a complete passenger list as prescribed, namely, name of passenger, contact person, contact number and address.

9. The authority and conditions contained herein may be reviewed at any time.

NOTE: THESÉ CONDITIONS MUST BE DISPLAYED WITHIN THE VEHICLE AT ALL TIMES.

1) AOGPGP0126672 2) ISAAC MOTSWAKGOLE MOLOISANE 3) STAND NO 6960, SOSHANGUVE SOUTH, 8 7106175756087 TSHWANE, 0152 JAKARANDA CITY METERED TAXI

 4) not available 6) 	New OL	CABS 5) 1 x 4 (Seating) Gazette Number:	NMBTSHW106 (01 Mar 2019)
7.1.) Proposed List 7.1.1.) Metered tax			
7.1.1.1 Area of Op National Re Board rout Destination the Gauten Origin: The Tshwane N Description Time Table National Re Board rout Destination the Gauten Origin: The Tshwane N Description	eration - The conveyance: Metered taxi ser bute code: a code: To any where in the Republic of South Afrig Provincial Regulatory Entity.). a operator is allowed to start the journey from Metro Second: Second: To any where in the Republic of South Afrig provincial Regulatory Entity.). a operator is allowed to start the journey from Metro	rica. (This must be in a m CORNER TROYE & P13749P00213211)T rica. (This must be in a	he conveyance: Metered taxi service.
1) AOGPGP012667 9	2 2) LESIBA CHARLES MALATJI 6205175520088	3) BLOCK GVH03	AD, SAULSVILLE, PRETORIA, 0125
 4) not available 6) 	New OL	5) 1 x 4 (Seating) Gazette Number:	NMBTSHW106 (01 Mar 2019)
7.1.) Proposed List 7.1.1.) Metered tax			
National Re Board route Destination the Gauten Origin: The TSHWANE Description Time Table National Re Board route Destination the Gauten Origin: The TSHWANE Description	e code: To any where in the Republic of South Afrig Provincial Regulatory Entity.). operator is allowed to start the journey from METRO. South applicable - GPBRCMETTMTC1(136 bute code: e code: to any where in the Republic of South Afrig g Provincial Regulatory Entity.). operator is allowed to start the journey from METRO.	rica. (This must be in a m CNR SCHEIDING & 6V34136V340020458 rica. (This must be in a	accordance with the application made before A PAUL KRUGER(PRETORIA STATION) IN 0)The conveyance: Metered taxi service. accordance with the application made before A PAUL KRUGER(PRETORIA STATION) IN
 AOGPGP012667 2 not available 	4 2) NYADIWE WILLIAM LEBELO 5401045732083 New OL		ONTS FLATS, GEZINA, PRETORIA, IDA CITY METERED TAXI CABS
6)	of Devites	Gazette Number:	NMBTSHW106 (01 Mar 2019)
7.1.) Proposed List 7.1.1.) Metered tax	i		
NATIONAL BOARD R(DESTINAT a Holding / DESCRIPT	eration - THE CONVEYANCE OF METERE . ROUTE CODE: DUTE CODE: GPBRCMETBOURKE 'ION: To any where in the Republic of South Parking in Bourke and Spuy Rank in TSHV 'ION: Conveyance of METERED taxi type s y to any points within the boundaries of RS/	n Africa. ORIGIN: The VANE Metropolitan. ervices passengers fi	operator is allowed to start the journey from rom any points TSHWANE Metropolitan 32

TAXI SERVICES. NATIONAL ROUTE CODE: BOARD ROUTE CODE: GPBRCMETBOURKE DESTINATION: To any where in the Republic of South <i>A</i> a Holding / Parking in Bourke and Spuy Rank in TSHWA	rvices passengers from any points TSHWANE Metropolitan
1) AOGPGP0126675 2) MASHUDU SHERLEY MAIWASHE 8 8211070933085	3) 358 VEDA STREET, SILVERTON, TSHWANE, 0182 REBABOTHLE EDUCATION TRANSPORT SERVICES ASSOCIATION
4) not available New OL6)	5) 1 x 6 (Seating) Gazette Number: NMBTSHW106 (01 Mar 2019)
7.1.) Proposed List of Routes7.1.1.) Educational Transport	
 supervisors between places of residence (their) and Edu TIME TABLES: The schedules for this service are as fol DEPARTURE TIMES: 05H00AM – 07h00AM RETURN TIMES: 14H00PM - 17H00PM DETAILED ROUTE DESCRIPTION: Conveyance of Learners / Students from residential area Tshwane Metropolitan Municipality and return the same SERVICE CONDITIONS IMPOSED BY THE GAUTENO 1. This operating license is subject to all relevant provisi Land Transport Regulations of 2009, and the Regulation National Road Traffic Act 93 of 1996, Regulations in terr relevant to the local authorities where the operator opera 2. A valid certificate of fitness (COF) must be submitted of issue. 3. The distinguishing mark issued with the operating licen prescribed. 4. The operator is also allowed to transport individuals of their educational institution on unscheduled trips that area 5. The holder of this operating licence must have in their name, contact person, contact number and address of e 	IE CONVEYANCE OF EDUCATION SERVICES: Ig within TSHWANE Metropolitan Municipality. DDI in Tshwane Metropolitan Municipality. r the conveyance of learners, students, pre-school children, and ucation, institutions. lows: as within Mamelodi to place of Learning or schools within City of route in reverse. B PROVINCIAL REGULATORY ENTITY: ons of the National Land Transport Act 05 of 2009, the National hs of Gauteng Public Transport Regulatory Entity of 2011, ms of the National Road Traffic Act, 1996 and all the by-laws ates. to the Board on an annual basis, that is, one year from the date ence must be displayed on the vehicle at all times in the manner or groups of passengers (Learners and educators) to and from e concerned exclusively with education-related activities. r vehicle, at all times, a completed passenger list reflecting the each passenger. Il not be altered without the Gauteng Provincial Regulatory Entity
1) AOGPGP0126695 2) TJ RAMOHAUOA 7106265373082	3) P.O BOX 15400, WITSIESHOEK, TSHWANE, 9870 CENTURION METERED TAXI ASSOCIATION
4) not available New OL6)	5) 1 x 8 (Seating) Gazette Number: NMBTSHW106 (01 Mar 2019)
7.1.) Proposed List of Routes7.1.1.) Metered taxi	
 7.1.1.1. Area of Operation - The conveyance: Metered taxi service National Route code: Board route code: Destination: To any where in the Republic of South Africt the Gauteng Provincial Regulatory Entity.). Origin: The operator is allowed to start the journey from Description: Time Tables: Not applicable 	a. (This must be in accordance with the application made before
	33

Service conditions imposed by the Gauteng Provincial Regulatory Entity:

1. This operating license is subject to all relevant provisions of the National Land Transport Act 05 of 2009, the National Land Transport Regulations of 2009, the Regulations of Gauteng Public Transport Regulatory Entity of 2011, National Road Traffic Act 93 of 1996, Regulations in terms of the National Road Traffic Act, 1996 and all the by-laws relevant to the local authorities where the operator operates.

2. A valid certificate of fitness (COF) must be submitted to the Gauteng Provincial Regulatory Entity., on an annual basis, that is, one year from the date of issue.

3. The distinguishing mark issued with the operating licence must be displayed on the vehicle at all times in the manner prescribed.

4. The operator is allowed to operate a public transport service by means of a motor vehicle which is designed, or lawfully adapted, in compliance with the National Road Traffic Act, (Act No. 93 of 1996), to carry fewer than 7 seated persons, including the driver, where that vehicle:

(a) is available for hire by hailing, by telephone or otherwise;

(b) may stand for hire at a rank as defined above; and

(c) is equipped with a sealed meter calibrated to the specific vehicle in use, in good working order, for the purpose of determining the fare payable.

5. Metered taxis may leave their defined areas of operation if:

They carry the same passengers to and from their destinations or if the taxi returns empty.

6. The vehicle must be marked in the prescribed manner.

7. The vehicle that was approved for the operations shall not be altered without the Gauteng Provincial Regulatory Entity's approval.

8. A metered taxi may be operated at a fare not determined by the meter if the fare for the particular journey is agreed before the journey begins.

9. The authority and conditions contained herein may be reviewed at any time.

NOTE: THESE CONDITIONS MUST BE DISPLAYED WITHIN THE VEHICLE AT ALL TIMES. -

GPBRCMETCENTURION1(1205MG1205MG00227465)The conveyance: Metered taxi service.

National Route code:

Board route code:

Destination: To any where in the Republic of South Africa. (This must be in accordance with the application made before the Gauteng Provincial Regulatory Entity.).

Origin: The operator is allowed to start the journey from HADDINGTON IN CENTURION.

Description:

Time Tables: Not applicable

Service conditions imposed by the Gauteng Provincial Regulatory Entity:

1. This operating license is subject to all relevant provisions of the National Land Transport Act 05 of 2009, the National Land Transport Regulations of 2009, the Regulations of Gauteng Public Transport Regulatory Entity of 2011, National Road Traffic Act 93 of 1996, Regulations in terms of the National Road Traffic Act, 1996 and all the by-laws relevant to the local authorities where the operator operates.

2. A valid certificate of fitness (COF) must be submitted to the Gauteng Provincial Regulatory Entity., on an annual basis, that is, one year from the date of issue.

3. The distinguishing mark issued with the operating licence must be displayed on the vehicle at all times in the manner prescribed.

4. The operator is allowed to operate a public transport service by means of a motor vehicle which is designed, or lawfully adapted, in compliance with the National Road Traffic Act, (Act No. 93 of 1996), to carry fewer than 7 seated persons, including the driver, where that vehicle:

(a) is available for hire by hailing, by telephone or otherwise;

(b) may stand for hire at a rank as defined above; and

(c) is equipped with a sealed meter calibrated to the specific vehicle in use, in good working order, for the purpose of determining the fare payable.

5. Metered taxis may leave their defined areas of operation if:

They carry the same passengers to and from their destinations or if the taxi returns empty.

6. The vehicle must be marked in the prescribed manner.

7. The vehicle that was approved for the operations shall not be altered without the Gauteng Provincial Regulatory Entity's approval.

8. A metered taxi may be operated at a fare not determined by the meter if the fare for the particular journey is agreed before the journey begins.

9. The authority and conditions contained herein may be reviewed at any time.

NOTE: THESE CONDITIONS MUST BE DISPLAYED WITHIN THE VEHICLE AT ALL TIMES.

PORT ELIZABETH

Address to which representations must be submitted: The Secretary, Local Road Transportation Board, Private Bag X6010, Port Elizabeth, 6056, and the respective applicant.

Adres waarheen vertoë gerig moet word: Die Sekretaris, Plaaslike Padvervoerraad, Privaat Sak X6010, Port Elizabeth, 6056, en die betrokke applikant.

Full particulars in respect of each application are open to inspection at the Local Road Transportation Board's office.

Volle besonderhede ten opsigte van elke aansoek lê ter insae by die Plaaslike Padvervoerraad se kantoor.

- 1) AOECWDLB1523 2) NATALIE CELESTINE JANSEN 3) 27 ROSE LANE, ROSEDALE, UITENHAGE, 6229 7712080140083 88 4) not available New OL 5) 1 x 21 (Seating) 6) Gazette Number: PE9 (07 Dec 2018) 7.1.) Proposed List of Routes 7.1.1.) Charter service 7.1.1.1. Uitenhage (Origin), Uitenhage (Destination) - ECBRCWDCHART004(3100L93100L900128177)FROM POINTS SITUATED WITHIN THE NELSON MANDELA METROPOLITAN AREA OF UITENHAGE TO POINTS SITUATED WITHIN THE REPUBLIC OF SOUTH AFRICA AND RETURN. 7.1.1.2. Uitenhage (Origin), Uitenhage (Destination) - ECBRCWDCHART004(3100L93100L900128177)FROM POINTS SITUATED WITHIN THE NELSON MANDELA METROPOLITAN AREA OF UITENHAGE TO POINTS SITUATED WITHIN THE REPUBLIC OF SOUTH AFRICA AND RETURN. 1) AOECWDLB1541 2) ZAMAZWI SIYANDA MTHIYANE 3) 54 7th Avenue, Newton Park, Port Elizabeth, 6001 8905265287088 82 4) not available New OI 5) 1 x 4 (Seating) Gazette Number: PE11 (01 Mar 2019) 6) 7.1.) Proposed List of Routes 7.1.1.) Metered taxi 7.1.1.1. Area of Operation - FROM POINTS SITUATED WITHIN THE NELSON MANDELA METROPOLITAN AREA OF PORT ELIZABETH TO POINTS SITUATED WITHIN THE REPUBLIC OF SOUTH AFRICA AND RETURN. ECBRCWDMCAB001(ECECBRCWDMCAB0128721)FROM POINTS SITUATED WITHIN THE NELSON MANDELA METROPOLITAN AREA OF PORT ELIZABETH TO POINTS SITUATED WITHIN THE REPUBLIC OF SOUTH AFRICA AND RETURN. 7.1.1.2. Area of Operation - FROM POINTS SITUATED WITHIN THE NELSON MANDELA METROPOLITAN AREA OF PORT ELIZABETH TO POINTS SITUATED WITHIN THE REPUBLIC OF SOUTH AFRICA AND RETURN. ECBRCWDMCAB001(ECECBRCWDMCAB0128721)FROM POINTS SITUATED WITHIN THE NELSON MANDELA METROPOLITAN AREA OF PORT ELIZABETH TO POINTS SITUATED WITHIN THE REPUBLIC OF SOUTH AFRICA AND RETURN. 1) AOECWDLB1546 2) S SPEELMAN 6811305341087 3) 138 Nkamela Str, NU12 - Motherwell, Port Elizabeth, 6211 PORT ELIZABETH UNCEDO SERVICE TAXI ASSOCIATION 5) 1 x 15 (Seating) 4) LECWDLB25575 Additional Authority Gazette Number: PE 12 (16 Mar 2019) 6) 7.1.) Proposed List of Routes 7.1.1.) Minibus taxi-type service 7.1.1.1. Port Elizabeth (Origin), Port Elizabeth (Destination) - ecbrcwd428(3100NP3100NP00045875)From NU2 taxi rank, Motherwell turn into Ngonyama Rd, then into Maku Rd into Addo Rd into NU2, turn left to city off ramp M4 to Sidon Str into Darling Str into Govan Mbeki Ave, turn into Cawood Str, North End and return via the same route. 7.1.1.2. Port Elizabeth (Origin), Uitenhage (Destination) - ecbrcwd429(3100NP3100L900045876)From Njoli Square taxi rank, Kwazakhele up Daku Rd, into Struandale Rd into Spondo Str into Uitenhage Rd via Despatch then join Algoa Rd turn into Drostdy Str into Constitution Rd taxi rank, Uitenhage and return via Kwamagxaki Ralo Str then Koyana Str into Njoli Rd to Njoli Square taxi rank. 7.1.1.3. Port Elizabeth (Origin), Port Elizabeth (Destination) - ecbrcwd430(3100NP3100NP00045877)From Kwalamani taxi rank,
 - 7.1.1.3. Port Elizabeth (Origin), Port Elizabeth (Destination) ecbrcwd430(3100NP3100NP00045877)From Kwalamani taxi rank, Kwazakhele into Koyana Str through to Spondo Str into Uitenhage Rd into Chase Str into Keeton Str into Lindsay Rd into Standford Rd into Harrower Rd to New Law Courts, North End and return via the same route.
 - 7.1.1.4. Port Elizabeth (Origin), Port Elizabeth (Destination) ecbrcwd438(3100NP3100NP00045887)From Daku taxi rank, Kwazakhele into Daku Rd into Njoli Rd into Ntshekisa Rd into Mati Rd into Commercial Rd into Uitenhage Rd to Govan Mbeki Ave into Holland Str into Victoria Quay to Cawood Str taxi rank, North End and return via the same route.
 - 7.1.1.5. Port Elizabeth (Origin), Port Elizabeth (Destination) ecbrcwd436(3100NP3100NP00045885)From Salamntu taxi rank, Kwazakhele into Daku Rd into Seyisi Str into Matomela through to Maqanda Str into Tshangana Str through to Ave A into Ferguson Rd into old Grahamstown Rd into Baxter Rd into Burman Rd through to M4 to Govan Mbeki Ave to Cawood Str taxi rank, North End and return via the same route.

- 7.1.1.6. Njoli Square (Nelson Mandela Rural) (Origin), Durban Metro (Destination) ecbrcwd441(3209UO21004R10045896)From Njoli taxi rank, Kwazakhele down Daku Rd then onto the M17 into Addo Rd onto the N2 via Grahamstown, Raglan Str taxi rank (drop off & pick up) via Peddie taxi rank (drop off & pick up) via King William's Town, Market Square taxi rank (drop off & pick up) via Butterworth, Grubb Str taxi rank (drop off & pick up) then via Idutywa, via Umtata, Eagle Str taxi rank (drop off & pick up) via Qumba, via Mount Frere, via Mount Ayliff, via Kokstad, via Hardin, via Port Shepstone, proceed to the Swintin Str taxi rank next to the Walmer Hostel, Durban (drop off & pick up) and return via the same route.
- 7.1.1.7. Njoli Square (Nelson Mandela Rural) (Origin), Queenstown (Destination) ecbrcwd442(3209UO3100HT10045898)From Njoli taxi rank, Kwazakhele down Daku Rd then onto the M17 into Addo Rd onto the N2 via Grahamstown, Raglan Str taxi rank (drop off & pick up) turn back onto the N2, and join the R67, onto the R63 via Fort Beaufort, Camble Str taxi rank (drop off & pick up) via Seymore taxi rank (drop off & pick up) via Whittlesea taxi rank (drop off & pick up) proceed to the Victoria Rd city taxi rank, Queenstown (drop off & pick up) and return via the same route.
- 7.1.1.8. Njoli Square (Nelson Mandela Rural) (Origin), Khayelitsha (Khayelitsha) (Destination) ecbrcwd443(3209UO4200P910045899)From Njoli taxi rank, Kwazakhele alond Daku Rd, into Struandale Rd, into Ntshekisa Rd, into Uitenhage Rd onto the N2, via Humansdorp, via Plettenberg Bay, Skosana taxi rank, (drop off & pick up) via Knysna, Nelson Str taxi rank (drop off & pick up) via George, Cradock Str taxi rank (drop off & pick up) via Mosselbay, Bill Jeffrey Dr taxi rank (drop off & pick up) via Riversdale, via Riviersonderend, via Swellendam, via Caledon, via Grabouw via Somerset West proceed to the Khayelitsha taxi rank, Cape Town (drop off & pick up) and return via the same route.
- 7.1.1.9. Njoli Square (Nelson Mandela Rural) (Origin), Johannesburg Other (Johannesburg South) (Destination) ecbrcwd444(3209UO12059J10045901)From Njoli taxi rank, Kwazakhele down Daku Rd then onto the M17 into Addo Rd onto the N2 Freeway, then onto the R67 via Whittlesea taxi rank (drop off & pick up) via Queenstown, turn onto the N6 via Aliwal North, via Rouxville, via Smithfield, via Reddersburg, via Bloemfontein, via Kroonstad, via Ventersburg then proceed to the Park Station taxi rank, Johannesburg (drop off & pick up) and return via Colesburg, onto the N9, via Noupoort, via Middelburg, via Cradock then onto the N10 via Cookhouse, via Paterson, onto the N2, into Addo Rd, onto M17 then into Daku Rd to Njoli taxi rank, Kwazakhele, Port Elizabeth.
- 7.1.1.1 Njoli Square (Nelson Mandela Rural) (Origin), East London (Destination) ecbrcwd445(3209UO31004U10045902)From Njoli taxi rank, Kwazakhele down Daku Rd then onto the M17 into Addo Rd onto the N2 via Ncanaha onto the R72 via Alexandria taxi rank (drop off & pick up) via Kenton-on-sea taxi rank (drop off & pick up) via Port Alfred taxi rank (drop off & pick up) proceed to North Str taxi rank, East London (drop off & pick up) and return via the same route.
- 7.2.) Current List of Routes
- 7.2.1.) Minibus taxi-type service
- 7.2.1.1. Njoli Square (Nelson Mandela Rural) (Origin), Khayelitsha (Khayelitsha) (Destination) ecbrcwd443(3209UO4200P910045899)From Njoli taxi rank, Kwazakhele alond Daku Rd, into Struandale Rd, into Ntshekisa Rd, into Uitenhage Rd onto the N2, via Humansdorp, via Plettenberg Bay, Skosana taxi rank, (drop off & pick up) via Knysna, Nelson Str taxi rank (drop off & pick up) via George, Cradock Str taxi rank (drop off & pick up) via Mosselbay, Bill Jeffrey Dr taxi rank (drop off & pick up) via Riversdale, via Riviersonderend, via Swellendam, via Caledon, via Grabouw via Somerset West proceed to the Khayelitsha taxi rank, Cape Town (drop off & pick up) and return via the same route.
- 7.2.1.2. Njoli Square (Nelson Mandela Rural) (Origin), Durban Metro (Destination) ecbrcwd441(3209UO21004R10045896)From Njoli taxi rank, Kwazakhele down Daku Rd then onto the M17 into Addo Rd onto the N2 via Grahamstown, Raglan Str taxi rank (drop off & pick up) via Peddie taxi rank (drop off & pick up) via King William's Town, Market Square taxi rank (drop off & pick up) via Komga via Butterworth, Grubb Str taxi rank (drop off & pick up) then via Idutywa, via Umtata, Eagle Str taxi rank (drop off & pick up) via Qumba, via Mount Frere, via Mount Ayliff, via Kokstad, via Hardin, via Port Shepstone, proceed to the Swintin Str taxi rank next to the Walmer Hostel, Durban (drop off & pick up) and return via the same route.
- 7.2.1.3. Njoli Square (Nelson Mandela Rural) (Origin), Queenstown (Destination) ecbrcwd442(3209UO3100HT10045898)From Njoli taxi rank, Kwazakhele down Daku Rd then onto the M17 into Addo Rd onto the N2 via Grahamstown, Raglan Str taxi rank (drop off & pick up) turn back onto the N2, and join the R67, onto the R63 via Fort Beaufort, Camble Str taxi rank (drop off & pick up) via Seymore taxi rank (drop off & pick up) via Whittlesea taxi rank (drop off & pick up) proceed to the Victoria Rd city taxi rank, Queenstown (drop off & pick up) and return via the same route.
- 7.2.1.4. Port Elizabeth (Origin), Port Elizabeth (Destination) ecbrcwd436(3100NP3100NP00045885)From Salamntu taxi rank, Kwazakhele into Daku Rd into Seyisi Str into Matomela through to Maqanda Str into Tshangana Str through to Ave A into Ferguson Rd into old Grahamstown Rd into Baxter Rd into Burman Rd through to M4 to Govan Mbeki Ave to Cawood Str taxi rank, North End and return via the same route.
- 7.2.1.5. Port Elizabeth (Origin), Port Elizabeth (Destination) ecbrcwd438(3100NP3100NP00045887)From Daku taxi rank, Kwazakhele into Daku Rd into Njoli Rd into Ntshekisa Rd into Mati Rd into Commercial Rd into Uitenhage Rd to Govan

Mbeki Ave into Holland Str into Victoria Quay to Cawood Str taxi rank, North End and return via the same route.

- 7.2.1.6. Port Elizabeth (Origin), Uitenhage (Destination) ecbrcwd429(3100NP3100L900045876)From Njoli Square taxi rank, Kwazakhele up Daku Rd, into Struandale Rd into Spondo Str into Uitenhage Rd via Despatch then join Algoa Rd turn into Drostdy Str into Constitution Rd taxi rank, Uitenhage and return via Kwamagxaki Ralo Str then Koyana Str into Njoli Rd to Njoli Square taxi rank.
- 7.2.1.7. Port Elizabeth (Origin), Port Elizabeth (Destination) ecbrcwd428(3100NP3100NP00045875)From NU2 taxi rank, Motherwell turn into Ngonyama Rd, then into Maku Rd into Addo Rd into NU2, turn left to city off ramp M4 to Sidon Str into Darling Str into Govan Mbeki Ave, turn into Cawood Str, North End and return via the same route.
- 7.2.1.8. Port Elizabeth (Origin), Port Elizabeth (Destination) ecbrcwd430(3100NP3100NP00045877)From Kwalamani taxi rank, Kwazakhele into Koyana Str through to Spondo Str into Uitenhage Rd into Chase Str into Keeton Str into Lindsay Rd into Standford Rd into Harrower Rd to New Law Courts, North End and return via the same route.
- 1) AOECWDLB1546 2) B Bastiaan 6204065190086

10

4) not available New OL

- 6) Algoa Taxi Association PO Box 82, Cleary Estate, Port Elizabeth, 6059
- 7.1.) Proposed List of Routes
- 7.1.1.) Minibus taxi-type service

Elizabeth, 6059 Algoa Taxi Association 5) 1 x 13 (Seating) Gazette Number: PE 12 (16 Mar 2019)

3) 33 ASPELING STREET, BLOEMENDAL, Port

7.1.1.1. Cleary Park (Nelson Mandela Rural) (Origin), Greenacres (Nelson Mandela Rural) (Destination) ecbrcwd014(3209PK3209PF00045289)From Cleary Park taxi rank into Standford rd into Kempston rd into Langenhoven dr into

Ring rd into taxi rank at Checkers at Greenacres and return via the same route.

- 7.1.1.2. Cleary Park (Nelson Mandela Rural) (Origin), EXT 31 (Port Elizabeth) (Destination) ecbrcwd012(3209PK320AG800045287)From Cleary Park taxi rank into Norman Middleton into Rensburg str into Soudien rd into Ackeer into Lawrence Erasmus dr into Rensbug str into Barberry around into Strelitzia into Barberry into Pinchusion into Rensburg str into Butterlilly then into Barberry into Rensburg str into Lawrence Erasmus into Ackeer into Soudien rd into Rensburg str into Norman Middleton back into Cleary Park taxi rank.
- 7.1.1.3. Cleary Park (Nelson Mandela Rural) (Origin), Booysens Park (Nelson Mandela Rural) (Destination) ecbrcwd011(3209PK32007600045286)(a) From Cleary Park taxi rank into Norman Middleton into Standford rd into Booysens Park dr until the 4th stop. Turn into William Slammert dr proceed to Ext 3 & 4 and return via the same route to Booysens Park dr then into Coriander str into Sapphire Cresc into Coral rd to the corner of Coral & Booysens Park dr and turn to new area Ext 3 & 4 and return along the same route.

(b) From Cleary Park taxi rank into Norman Middleton into Standford Rd into Booysens Park drive until Booysens Park Shopping Centre taxi rank and return via the same route

7.1.1.4. Cleary Park (Nelson Mandela Rural) (Origin), Bloemendal (Nelson Mandela Rural) (Destination) ecbrcwd010(3209PK32007P00045284)a) From Cleary Park taxi rank into Norman Middleton into Standford rd
proceed until Heathcote rd and into William Slammert and proceed to corner of William Slammert & Lawrence Erasmus
dr and return via the same route.

b) From Cleary Park taxi rank into Norman Middleton across into Rensburg str into Soudien rd into William Slammert into Kroonenberg then into William Slammert and return via the same route.

7.1.1.5. Cleary Park (Nelson Mandela Rural) (Origin), STRAND(S/B) (PE-Central) (Destination) ecbrcwd008(3209PK332F7Y00045282)a) From Cleary Park taxi rank into University rd into Standford rd into Gail rd into Kobus rd into Beetlestone rd into Standford rd into Ablett str into Highfield rd into Cottrell str into Standford rd across into Harrower rd into Fettes rd left at Traffic circle to Hennens and into Govan Mbeki ave proceed until Russell rd and then into Strand str until rank and return via the same route.

b) From Cleary Park taxi rank into University rd into Standford rd proceed until Bridge turn left on N2 and proceed to town into Strand str until taxi rank and return via Govan Mbeki into Harrower rd across into Standford rd proceed into University rd into Cleary Park taxi rank.

1) AOECWDLB1546 2) RUTHANNE VEARRA	MBOYI 3) 82 st Patricks Road, Richmond Hill, PORT ELIZABETH,
11 7911280421083	6001
4) not available New OL	5) 1 x 4 (Seating)
6)	Gazette Number PF 12 (16 Mar 2019)

ς,

19

7.1.) Proposed List of Routes

7.1.1.) Metered taxi

7.1.1.1. Area of Operation - FROM POINTS SITUATED WITHIN THE NELSON MANDELA METROPOLITAN AREA OF PORT ELIZABETH TO POINTS SITUATED WITHIN THE PROVINCE OF THE EASTERN CAPE AND RETURN. -ECBRCWDMCAB002(ECECBRCWDMCAB0128722)FROM POINTS SITUATED WITHIN THE NELSON MANDELA METROPOLITAN AREA OF PORT ELIZABETH TO POINTS SITUATED WITHIN THE PROVINCE OF THE EASTERN CAPE AND RETURN.

1) AOECWDLB1546 2) M Vywers 6208025140081

4) not available New OL 3) 42 Grey Street, Aberdeen, 6270 NORWICH LONG DISTANCE TAXI ASSOCIATION

Calono Hambon. I L 12 (10 mai 2010)

5) 1 x 13 (Seating) 6) NORWICH LONG DISTANCE TAXI ASSOCIATION PO BOX Gazette Number: PE 12 (16 Mar 2019) 22078, MAIN STREET, PORT ELIZABETH, 6001

7.1.1.) Minibus taxi-type service

- 7.1.1.1. Aberdeen (Origin), Norwich (Nelson Mandela Rural) (Destination) ecbrcwd269(3100013209UM10045679)From taxi rank, Jones str, into Hope Str onto N9 via taxi rank on corner of Narsing & Snowdrop Str, Graaff-Reinet (pick up & drop off) via Springbok Str. Jansenville (pick up & drop off) via Constitution taxi rank, Uitenhage (pick up & drop off) onto N2 onto M4 to Norwich taxi rank, Strand Str, Port Elizabeth (drop off & pick up) and return via the same route.
- 7.1.1.2. Aberdeen (Origin), Cape Town CBD (City of Cape Town) (Destination) ecbrcwd270(3100014209SS10045680)From taxi rank, Jones str, into Hope Str onto R61 via Beaufort West onto N1 via Laingsburg to Belhar taxi rank on the corner of Alabama & Hanover Str, Cape Town (pick up & drop off) and return via the same route.
- 7.1.1.3. Aberdeen (Origin), Oudtshoorn (Destination) ecbrcwd271(3100014100GA10045682)From taxi rank, Jones str, into Hope Str onto N9 via Dam Str, Willowmore (pick up & drop off) onto R341, via De Rust (pick up & drop off) onto N12 to Springbok Str taxi rank, Oudtshoorn (drop off & pick up) and return via the same route.
- 7.1.1.4. Aberdeen (Origin), Upington (Destination) ecbrcwd272(3100019100LS10045683)From taxi rank, Jones Str, into Hope Str onto N9 via taxi rank on corner of Narsing & Snowdrop Str, Graaff-Reinet (pick up & drop off), via Middelburg station (pick up & drop off) onto N10 via De Aar station (pick up & drop off) via Britstown, Prieska, Marydale to Groblershoop to Goodhope Taxi rank, Upington (drop off & pick up) and return via the same route.
- 7.1.1.5. Aberdeen (Origin), Richmond (Destination) ecbrcwd273(3100019100I810045685)From taxi rank, Jones Str, into Hope Str onto N9 via taxi rank on corner of Narsing & Snowdrop Str, Graaff-Reinet (pick up & drop off) onto R63 via Murraysburg to Richmond taxi rank (R388) (drop off & pick up) and return via the same route.
- 7.1.1.6. Aberdeen (Origin), Knysna (Destination) ecbrcwd274(31000141009W10045686)From taxi rank, Jones Str, into Hope Str onto N9 via Dam str taxi rank, Willowmore (pick up & drop off) onto R341 via De Rust (pick up & drop off) onto N12 to Oudtshoorn taxi rank (pick up & drop off) via St Marks Square, George (pick up & drop off) onto N2 to Knysna taxi rank in Nelson Str (drop off & pick up) and return via the same route.
- 7.1.1.7. Aberdeen (Origin), Johannesburg Other (Johannesburg South) (Destination) ecbrcwd275(31000112059J10045687)From taxi rank, Jones Str, into Hope Str onto N9 via taxi rank on corner of Narsing & Snowdrop Str, Graaff-Reinet (pick up & drop off), via Middelburg via Colesburg onto N1 via Bloemfontein via Kroonstad to Johannesburg Park Station taxi rank (drop off) and return via the same route.
- 7.1.1.8. Aberdeen (Origin), East London Taxi City Rank (Destination) ecbrcwd276(31000130013F10045688)From taxi rank, Jones Str, into Hope Str onto N9 via taxi rank on corner of Narsing & Snowdrop str, Graaff-Reinet (pick up & drop off) onto R63 via Pearston taxi rank (pick up & drop off) via Francis Str taxi rank, Somerset East (pick up & drop off) via Cookhouse station (pick up & drop off) onto N10 via East Poort onto R63 via Bedford (pick up & drop off), via Adelaide, Fort Beaufort, Alice to King William's Town onto N2 to East London City taxi rank (drop off only) and return via the same route.
- 7.1.1.9. Aberdeen (Origin), Kimberley (Destination) ecbrcwd277(31000191009M10045689)From taxi rank, Jones Str, into Hope Str onto N9 via taxi rank on corner of Narsing & Snowdrop Str, Graaff-Reinet (pick up & drop off) onto N9 via Middelburg station (pick up & drop off) onto N10 via De Aar station (pick up & drop off), via Britstown onto N12 via Hope Town to Kimberley taxi rank (drop off & pick up) and return via the same route.
- 7.1.1.1 Aberdeen (Origin), Umtata (Destination) ecbrcwd278(3100013100LI10045690)From taxi rank, Jones Str, into Hope Str onto N9 via taxi rank on corner of Narsing & Snowdrop Str, Graaff-Reinet (pick up & drop off) onto R63 via Pearston (pick up & drop off), via Francis Str taxi rank, Somerset East (pick up & drop off) via Cookhouse, Fort Beaufort Alice via King William's Town via Bisho onto N2 via Butterworth to Eagle Str taxi rank, Umtata (drop off & pick up) and return via the same route.

^{7.1.)} Proposed List of Routes

- 7.1.1.1 Aberdeen (Origin), Cape Town CBD (City of Cape Town) (Destination) ecbrcwd279(3100014209SS10045692)From taxi rank, Jones Str, into Hope Str onto N9 via Dam str taxi rank, Willowmore (pick up & drop off), via Uniondale (pick up & drop off) via St Marks Square taxi rank, George (pick up & drop off) onto N2 via Mosselbay taxi rank in Bill Jeffreys Dr (pick up & drop off) via Riversdal, Heidelberg, Swellendam via Somerset West to Belhar taxi rank on the corner of Alabama & Hanover Str, Cape Town (pick up & drop off) and return via the same route.
- AOECWDLB1546 2) Cliford Lulamile Majo 5407245744083 40
 1254 Madikane Street, Kwazkhele, Port Elizabeth, 6205 PORT ELIZABETH UNCEDO SERVICE TAXI ASSOCIATION
 not available
 New OL
 1 x 15 (Seating)
 PORT ELIZABETH UNCEDO SERVICE TAXI ASSOCIATION
 Sazette Number: PE 12 (16 Mar 2019) P.O. Box 145, Main street, Port Elizabeth, 6001

7.1.) Proposed List of Routes

7.1.1.) Minibus taxi-type service

- 7.1.1.1. Port Elizabeth (Origin), Port Elizabeth (Destination) ecbrcwd428(3100NP3100NP00045875)From NU2 taxi rank, Motherwell turn into Ngonyama Rd, then into Maku Rd into Addo Rd into NU2, turn left to city off ramp M4 to Sidon Str into Darling Str into Govan Mbeki Ave, turn into Cawood Str, North End and return via the same route.
- 7.1.1.2. Port Elizabeth (Origin), Uitenhage (Destination) ecbrcwd429(3100NP3100L900045876)From Njoli Square taxi rank, Kwazakhele up Daku Rd, into Struandale Rd into Spondo Str into Uitenhage Rd via Despatch then join Algoa Rd turn into Drostdy Str into Constitution Rd taxi rank, Uitenhage and return via Kwamagxaki Ralo Str then Koyana Str into Njoli Rd to Njoli Square taxi rank.
- 7.1.1.3. Port Elizabeth (Origin), Port Elizabeth (Destination) ecbrcwd433(3100NP3100NP00045881)From Ngonyama taxi rank, Motherwell into Ngonyama Rd into Maku Rd into Addo Rd onto the N2 turn left to Kempston Rd off ramp up CJ Langenhoven Rd into Cape Rd into William Moffett Rd into Buffelsfontein Rd proceed till end of the Road at the Chinese Shop (Mount Pleasant) and return via the same route.
- 7.1.1.4. Port Elizabeth (Origin), Port Elizabeth (Destination) ecbrcwd434(3100NP3100NP00045883)From Ngonyama taxi rank, Motherwell into Ngonyama Rd into Maku Rd into Addo Rd onto the N2 turn left to city off ramp M4 turn left to Humewood then into University Rd proceed to UPE Entrance, Summerstrand (drop off only) and return via the same route.
- 7.1.1.5. Port Elizabeth (Origin), Port Elizabeth (Destination) ecbrcwd435(3100NP3100NP00045884)From Ngonyama taxi rank, Motherwell into Ngonyama Rd into Maku Rd into Addo Rd onto the N2 turn left to Kempston Rd off ramp up CJ Langenhoven Rd turn left to Greenacres Shopping Complex taxi rank and return via the same Route
- 7.1.1.6. Njoli Square (Nelson Mandela Rural) (Origin), Khayelitsha (Khayelitsha) (Destination) ecbrcwd443(3209UO4200P910045899)From Njoli taxi rank, Kwazakhele alond Daku Rd, into Struandale Rd, into Ntshekisa Rd, into Uitenhage Rd onto the N2, via Humansdorp, via Plettenberg Bay, Skosana taxi rank, (drop off & pick up) via Knysna, Nelson Str taxi rank (drop off & pick up) via George, Cradock Str taxi rank (drop off & pick up) via Mosselbay, Bill Jeffrey Dr taxi rank (drop off & pick up) via Riversdale, via Riviersonderend, via Swellendam, via Caledon, via Grabouw via Somerset West proceed to the Khayelitsha taxi rank, Cape Town (drop off & pick up) and return via the same route.
- 7.1.1.7. Njoli Square (Nelson Mandela Rural) (Origin), Johannesburg Other (Johannesburg South) (Destination) ecbrcwd444(3209UO12059J10045901)From Njoli taxi rank, Kwazakhele down Daku Rd then onto the M17 into Addo Rd onto the N2 Freeway, then onto the R67 via Whittlesea taxi rank (drop off & pick up) via Queenstown, turn onto the N6 via Aliwal North, via Rouxville, via Smithfield, via Reddersburg, via Bloemfontein, via Kroonstad, via Ventersburg then proceed to the Park Station taxi rank, Johannesburg (drop off & pick up) and return via Colesburg, onto the N9, via Noupoort, via Middelburg, via Cradock then onto the N10 via Cookhouse, via Paterson, onto the N2, into Addo Rd, onto M17 then into Daku Rd to Njoli taxi rank, Kwazakhele, Port Elizabeth.
- 7.1.1.8. Njoli Square (Nelson Mandela Rural) (Origin), East London (Destination) ecbrcwd445(3209UO31004U10045902)From Njoli taxi rank, Kwazakhele down Daku Rd then onto the M17 into Addo Rd onto the N2 via Ncanaha onto the R72 via Alexandria taxi rank (drop off & pick up) via Kenton-on-sea taxi rank (drop off & pick up) via Port Alfred taxi rank (drop off & pick up) proceed to North Str taxi rank, East London (drop off & pick up) and return via the same route.
- 7.1.1.9. Njoli Square (Nelson Mandela Rural) (Origin), Umtata (Destination) ecbrcwd448(3209UO3100L110045905)From Njoli taxi rank, Kwazakhele down Daku Rd then onto the M17 into Addo Rd onto the N2 via Grahamstown, Raglan Str taxi rank (drop off & pick up) via Peddie taxi rank (drop off & pick up) via King William's Town, Market Square taxi rank (drop off & pick up) via Komga via Butterworth, Grubb Str taxi rank (drop off & pick up) then via Idutywa to Eagle Str taxi rank, Umtata (drop off & pick up) and return via the same route.

1) AOECWDLB1546 2) BENNETT MZIMKHULU MOOI

3) 151 Grattan street, New Brigthon, PORT ELIZABETH,

50 4) not available 6)	6501135301084 New OL	6200 5) 1 x 4 (Seating) Gazette Number:	PE 12 (16 Mar 2019)
7.1.) Proposed List (7.1.1.) Charter serv			
7.1.1.1. Nelson Mar ECBRCWD	ndela Metropolitan area (Origin), Nelson Mar CHART001(3100P03100P000128167)FRO LITAN AREA OF PORT ELIZABETH TO PC	M POINTS SITUATE	
1) AOECWDLB1546 66	2) MASIXOLE MOSS 8606085241087	3) 183 Mkhombe s 6211	treet, Motherwell, PORT ELIZABETH,
 4) not available 6) 	New OL	5) 1 x 4 (Seating) Gazette Number:	PE 12 (16 Mar 2019)
7.1.) Proposed List (7.1.1.) Metered taxi			
7.1.1.1. Area of Ope ELIZABETH ECBRCWD	eration - FROM POINTS SITUATED WITHIN H TO POINTS SITUATED WITHIN THE PRO MCAB002(ECECBRCWDMCAB0128722)FI LITAN AREA OF PORT ELIZABETH TO PO	OVINCE OF THE EAS	STERN CAPE AND RETURN ATED WITHIN THE NELSON MANDELA
1) AOECWDLB1546 69	2) WARREN SHAUN MARVIN PHILANDE 9305115395083	ER3) 14 Dolfyn street	, Pellsrus, Jaffreys Bay, 6330
4) not available6)	New OL	5) 1 x 4 (Seating) Gazette Number:	PE 12 (16 Mar 2019)
7.1.) Proposed List (7.1.1.) Metered taxi			
7.1.1.1. Area of Ope POINTS SI ECBRCWD	eration - FROM POINTS SITUATED WITHIN TUATED WITHIN THE PROVINCE OF THE MCAB008(ECECBRCWDMCAB0128728)FI	EASTERN CAPE AI	ND RETURN
1) AOECWDLB1546 71	2) TASNEEM AJAM 9307070128087	3) 13 Syddard stre 6020	et, Gelvandale, PORT ELIZABETH,
 4) not available 6) 	New OL	5) 1 x 4 (Seating) Gazette Number:	PE 12 (16 Mar 2019)
7.1.) Proposed List (7.1.1.) Metered taxi			
ELIZABETH ECBRCWD	eration - FROM POINTS SITUATED WITHIN H TO POINTS SITUATED WITHIN THE PRO MCAB002(ECECBRCWDMCAB0128722)FI LITAN AREA OF PORT ELIZABETH TO PC RETURN.	OVINCE OF THE EAS ROM POINTS SITUA	STERN CAPE AND RETURN ATED WITHIN THE NELSON MANDELA
1) AOECWDLB1546 77	2) MAROSAT (PTY) LTD 201423813307	3) 12 Birdlip Avenu	ie, Linkside, PORT ELIZABETH, 6001
4) not available6)	New OL	5) 1 x 4 (Seating) Gazette Number:	PE 12 (16 Mar 2019)
7.1.) Proposed List (7.1.1.) Metered taxi			
,	eration - FROM POINTS SITUATED WITHIN	I THE NELSON MAN	NDELA METROPOLITAN AREA OF PORT 6

ELIZABETH TO POINTS SITUATED WITHIN THE PROVINCE OF THE EASTERN CAPE AND RETURN. -ECBRCWDMCAB002(ECECBRCWDMCAB0128722)FROM POINTS SITUATED WITHIN THE NELSON MANDELA METROPOLITAN AREA OF PORT ELIZABETH TO POINTS SITUATED WITHIN THE PROVINCE OF THE EASTERN CAPE AND RETURN.

1) AOECWDLB1546 2) Deon Selwyn Davies 6506255228082 81	 Block B6 Married unit, East side , st Albans, Port Elizabeth, 6385
4) not available New OL 6)	5) 1 x 3 (Seating) Gazette Number: PE 12 (16 Mar 2019)
7.1.) Proposed List of Routes	
7.1.1.) Metered taxi	
ELIZABETH TO POINTS SITUATED WITHIN THE PR ECBRCWDMCAB002(ECECBRCWDMCAB0128722)	N THE NELSON MANDELA METROPOLITAN AREA OF PORT OVINCE OF THE EASTERN CAPE AND RETURN FROM POINTS SITUATED WITHIN THE NELSON MANDELA OINTS SITUATED WITHIN THE PROVINCE OF THE EASTERN
1) AOECWDLB1546 2) A Majola 7004105799089 90	3) 42 Chudleigh Street, Algoa Park, Port Elizabeth, 6001
4) not available New OL	5) 1 x 15 (Seating)
6)	Gazette Number: PE 12 (16 Mar 2019)
7.1.) Proposed List of Routes 7.1.1.) Charter service	
7.1.1.1. Nelson Mandela Metropolitan area (Origin), Nelson Ma ECBRCWDCHART001(3100P03100P000128167)FRC	andela Metropolitan area (Destination) - DM POINTS SITUATED WITHIN THE NELSON MANDELA OINTS SITUATED WITHIN THE REPUBLIC OF SOUTH AFRICA
1) AOECWDLB1546 2) M SWELINDAWO 8106245360083 92	 21 OSAMA STREET, WELLS ESTATE, MOTHERWELL, PORT ELIZABETH, 6210 PORT
4) LECWDLB112257 Additional Authority	ELIZABETH UNCEDO SERVICE TAXI ASSOCIATION 5) 1 x 6 (Seating)
6)	Gazette Number: PE 12 (16 Mar 2019)
7.1.) Proposed List of Routes	
7.1.1.) Minibus taxi-type service	
taxi rank, Kwazakhele down Daku Rd then onto the M rank (drop off & pick up) via Peddie taxi rank (drop off	(Destination) - ecbrcwd448(3209UO3100L110045905)From Njoli 17 into Addo Rd onto the N2 via Grahamstown, Raglan Str taxi & pick up) via King William's Town, Market Square taxi rank (drop ki rank (drop off & pick up) then via Idutywa to Eagle Str taxi rank, ute.
Ntshekisa Rd, into Uitenhage Rd onto the N2 , via Hur up) via Knysna, Nelson Str taxi rank (drop off & pick up Mosselbay, Bill Jeffrey Dr taxi rank (drop off & pick up)	sha (Khayelitsha) (Destination) - rank, Kwazakhele alond Daku Rd, into Struandale Rd, into nansdorp, via Plettenberg Bay, Skosana taxi rank, (drop off & pick b) via George, Cradock Str taxi rank (drop off & pick up) via via Riversdale, via Riviersonderend, via Swellendam, via Caledon, litsha taxi rank, Cape Town (drop off & pick up) and return via the
Njoli taxi rank, Kwazakhele down Daku Rd then onto th	ndon (Destination) - ecbrcwd445(3209UO31004U10045902)From ne M17 into Addo Rd onto the N2 via Ncanaha onto the R72 via -sea taxi rank (drop off & pick up) via Port Alfred taxi rank (drop off (drop off & pick up) and return via the same route.
onto the N2 Freeway, then onto the R67 via Whittlesea	esburg Other (Johannesburg South) (Destination) - rank, Kwazakhele down Daku Rd then onto the M17 into Addo Rd a taxi rank (drop off & pick up) via Queenstown, turn onto the N6 ersburg, via Bloemfontein, via Kroonstad, via Ventersburg then 7

proceed to the Park Station taxi rank, Johannesburg (drop off & pick up) and return via Colesburg, onto the N9, via Noupoort, via Middelburg, via Cradock then onto the N10 via Cookhouse, via Paterson, onto the N2, into Addo Rd, onto M17 then into Daku Rd to Njoli taxi rank, Kwazakhele, Port Elizabeth.

- 7.2.) Current List of Routes
- 7.2.1.) Minibus taxi-type service
- 7.2.1.1. Njoli Square (Nelson Mandela Rural) (Origin), Johannesburg Other (Johannesburg South) (Destination) ecbrcwd444(3209UO12059J10045901)From Njoli taxi rank, Kwazakhele down Daku Rd then onto the M17 into Addo Rd onto the N2 Freeway, then onto the R67 via Whittlesea taxi rank (drop off & pick up) via Queenstown, turn onto the N6 via Aliwal North, via Rouxville, via Smithfield, via Reddersburg, via Bloemfontein, via Kroonstad, via Ventersburg then proceed to the Park Station taxi rank, Johannesburg (drop off & pick up) and return via Colesburg, onto the N9, via Noupoort, via Middelburg, via Cradock then onto the N10 via Cookhouse, via Paterson, onto the N2, into Addo Rd, onto M17 then into Daku Rd to Njoli taxi rank, Kwazakhele, Port Elizabeth.
- 7.2.1.2. Njoli Square (Nelson Mandela Rural) (Origin), Khayelitsha (Khayelitsha) (Destination) ecbrcwd443(3209UO4200P910045899)From Njoli taxi rank, Kwazakhele alond Daku Rd, into Struandale Rd, into Ntshekisa Rd, into Uitenhage Rd onto the N2, via Humansdorp, via Plettenberg Bay, Skosana taxi rank, (drop off & pick up) via Knysna, Nelson Str taxi rank (drop off & pick up) via George, Cradock Str taxi rank (drop off & pick up) via Mosselbay, Bill Jeffrey Dr taxi rank (drop off & pick up) via Riversdale, via Riviersonderend, via Swellendam, via Caledon, via Grabouw via Somerset West proceed to the Khayelitsha taxi rank, Cape Town (drop off & pick up) and return via the same route.

1) AOECWDLB1546 93	2) M SWELINDAWO 8106245360083	3)	MOTHERWELL,	EET, WELLS ESTATE, , PORT ELIZABETH, 6210 PORT CEDO SERVICE TAXI ASSOCIATION
not available	New OL	5)	1 x 15 (Seating)	
,	H UNCEDO SERVICE TAXI ASSOCIATION in street, Port Elizabeth, 6001	Ga	azette Number:	PE 12 (16 Mar 2019)
7.1.) Proposed List of	of Routes			

- 7.1.1.) Minibus taxi-type service
- 7.1.1.1. Njoli Square (Nelson Mandela Rural) (Origin), Khayelitsha (Khayelitsha) (Destination) ecbrcwd443(3209UO4200P910045899)From Njoli taxi rank, Kwazakhele alond Daku Rd, into Struandale Rd, into Ntshekisa Rd, into Uitenhage Rd onto the N2, via Humansdorp, via Plettenberg Bay, Skosana taxi rank, (drop off & pick up) via Knysna, Nelson Str taxi rank (drop off & pick up) via George, Cradock Str taxi rank (drop off & pick up) via Mosselbay, Bill Jeffrey Dr taxi rank (drop off & pick up) via Riversdale, via Riviersonderend, via Swellendam, via Caledon, via Grabouw via Somerset West proceed to the Khayelitsha taxi rank, Cape Town (drop off & pick up) and return via the same route.
- 7.1.1.2. Njoli Square (Nelson Mandela Rural) (Origin), Johannesburg Other (Johannesburg South) (Destination) ecbrcwd444(3209UO12059J10045901)From Njoli taxi rank, Kwazakhele down Daku Rd then onto the M17 into Addo Rd onto the N2 Freeway, then onto the R67 via Whittlesea taxi rank (drop off & pick up) via Queenstown, turn onto the N6 via Aliwal North, via Rouxville, via Smithfield, via Reddersburg, via Bloemfontein, via Kroonstad, via Ventersburg then proceed to the Park Station taxi rank, Johannesburg (drop off & pick up) and return via Colesburg, onto the N9, via Noupoort, via Middelburg, via Cradock then onto the N10 via Cookhouse, via Paterson, onto the N2, into Addo Rd, onto M17 then into Daku Rd to Njoli taxi rank, Kwazakhele, Port Elizabeth.
- 7.1.1.3. Njoli Square (Nelson Mandela Rural) (Origin), East London (Destination) ecbrcwd445(3209UO31004U10045902)From Njoli taxi rank, Kwazakhele down Daku Rd then onto the M17 into Addo Rd onto the N2 via Ncanaha onto the R72 via Alexandria taxi rank (drop off & pick up) via Kenton-on-sea taxi rank (drop off & pick up) via Port Alfred taxi rank (drop off & pick up) proceed to North Str taxi rank, East London (drop off & pick up) and return via the same route.
- 7.1.1.4. Njoli Square (Nelson Mandela Rural) (Origin), Umtata (Destination) ecbrcwd448(3209UO3100L110045905)From Njoli taxi rank, Kwazakhele down Daku Rd then onto the M17 into Addo Rd onto the N2 via Grahamstown, Raglan Str taxi rank (drop off & pick up) via Peddie taxi rank (drop off & pick up) via King William's Town, Market Square taxi rank (drop off & pick up) via Komga via Butterworth, Grubb Str taxi rank (drop off & pick up) then via Idutywa to Eagle Str taxi rank, Umtata (drop off & pick up) and return via the same route.
- 7.1.1.5. Port Elizabeth (Origin), Uitenhage (Destination) ecbrcwd429(3100NP3100L900045876)From Njoli Square taxi rank, Kwazakhele up Daku Rd, into Struandale Rd into Spondo Str into Uitenhage Rd via Despatch then join Algoa Rd turn into Drostdy Str into Constitution Rd taxi rank, Uitenhage and return via Kwamagxaki Ralo Str then Koyana Str into Njoli Rd to Njoli Square taxi rank.
- 7.1.1.6. Port Elizabeth (Origin), Port Elizabeth (Destination) ecbrcwd428(3100NP3100NP00045875)From NU2 taxi rank, Motherwell turn into Ngonyama Rd, then into Maku Rd into Addo Rd into NU2, turn left to city off ramp M4 to Sidon Str

into Darling Str into Govan Mbeki Ave, turn into Cawood Str, North End and return via the same route.

- 7.1.1.7. Port Elizabeth (Origin), Port Elizabeth (Destination) ecbrcwd435(3100NP3100NP00045884)From Ngonyama taxi rank, Motherwell into Ngonyama Rd into Maku Rd into Addo Rd onto the N2 turn left to Kempston Rd off ramp up CJ Langenhoven Rd turn left to Greenacres Shopping Complex taxi rank and return via the same Route
- 7.1.1.8. Port Elizabeth (Origin), Port Elizabeth (Destination) ecbrcwd433(3100NP3100NP00045881)From Ngonyama taxi rank, Motherwell into Ngonyama Rd into Maku Rd into Addo Rd onto the N2 turn left to Kempston Rd off ramp up CJ Langenhoven Rd into Cape Rd into William Moffett Rd into Buffelsfontein Rd proceed till end of the Road at the Chinese Shop (Mount Pleasant) and return via the same route.
- 7.1.1.9. Port Elizabeth (Origin), Port Elizabeth (Destination) ecbrcwd434(3100NP3100NP00045883)From Ngonyama taxi rank, Motherwell into Ngonyama Rd into Maku Rd into Addo Rd onto the N2 turn left to city off ramp M4 turn left to Humewood then into University Rd proceed to UPE Entrance, Summerstrand (drop off only) and return via the same route.

 1) AOECWDLB1546 2) M SWELINDAWO 8106245360083	3) 21 OSAMA STREET, WELLS ESTATE,
95	MOTHERWELL, PORT ELIZABETH, 6210 PORT
	ELIZABETH UNCEDO SERVICE TAXI ASSOCIATION
LECWDLB112258 Additional Authority	5) 1 x 15 (Seating)
6)	Gazette Number: PE 12 (16 Mar 2019)

- 7.1.) Proposed List of Routes
- 7.1.1.) Minibus taxi-type service
- 7.1.1.1. Port Elizabeth (Origin), Port Elizabeth (Destination) ecbrcwd433(3100NP3100NP00045881)From Ngonyama taxi rank, Motherwell into Ngonyama Rd into Maku Rd into Addo Rd onto the N2 turn left to Kempston Rd off ramp up CJ Langenhoven Rd into Cape Rd into William Moffett Rd into Buffelsfontein Rd proceed till end of the Road at the Chinese Shop (Mount Pleasant) and return via the same route.
- 7.1.1.2. Port Elizabeth (Origin), Port Elizabeth (Destination) ecbrcwd434(3100NP3100NP00045883)From Ngonyama taxi rank, Motherwell into Ngonyama Rd into Maku Rd into Addo Rd onto the N2 turn left to city off ramp M4 turn left to Humewood then into University Rd proceed to UPE Entrance, Summerstrand (drop off only) and return via the same route.
- 7.1.1.3. Port Elizabeth (Origin), Port Elizabeth (Destination) ecbrcwd435(3100NP3100NP00045884)From Ngonyama taxi rank, Motherwell into Ngonyama Rd into Maku Rd into Addo Rd onto the N2 turn left to Kempston Rd off ramp up CJ Langenhoven Rd turn left to Greenacres Shopping Complex taxi rank and return via the same Route
- 7.1.1.4. Port Elizabeth (Origin), Port Elizabeth (Destination) ecbrcwd428(3100NP3100NP00045875)From NU2 taxi rank, Motherwell turn into Ngonyama Rd, then into Maku Rd into Addo Rd into NU2, turn left to city off ramp M4 to Sidon Str into Darling Str into Govan Mbeki Ave, turn into Cawood Str, North End and return via the same route.
- 7.1.1.5. Port Elizabeth (Origin), Uitenhage (Destination) ecbrcwd429(3100NP3100L900045876)From Njoli Square taxi rank, Kwazakhele up Daku Rd, into Struandale Rd into Spondo Str into Uitenhage Rd via Despatch then join Algoa Rd turn into Drostdy Str into Constitution Rd taxi rank, Uitenhage and return via Kwamagxaki Ralo Str then Koyana Str into Njoli Rd to Njoli Square taxi rank.
- 7.1.1.6. Njoli Square (Nelson Mandela Rural) (Origin), Umtata (Destination) ecbrcwd448(3209UO3100L110045905)From Njoli taxi rank, Kwazakhele down Daku Rd then onto the M17 into Addo Rd onto the N2 via Grahamstown, Raglan Str taxi rank (drop off & pick up) via Peddie taxi rank (drop off & pick up) via King William's Town, Market Square taxi rank (drop off & pick up) via Komga via Butterworth, Grubb Str taxi rank (drop off & pick up) then via Idutywa to Eagle Str taxi rank, Umtata (drop off & pick up) and return via the same route.
- 7.1.1.7. Njoli Square (Nelson Mandela Rural) (Origin), East London (Destination) ecbrcwd445(3209UO31004U10045902)From Njoli taxi rank, Kwazakhele down Daku Rd then onto the M17 into Addo Rd onto the N2 via Ncanaha onto the R72 via Alexandria taxi rank (drop off & pick up) via Kenton-on-sea taxi rank (drop off & pick up) via Port Alfred taxi rank (drop off & pick up) proceed to North Str taxi rank, East London (drop off & pick up) and return via the same route.
- 7.1.1.8. Njoli Square (Nelson Mandela Rural) (Origin), Johannesburg Other (Johannesburg South) (Destination) ecbrcwd444(3209UO12059J10045901)From Njoli taxi rank, Kwazakhele down Daku Rd then onto the M17 into Addo Rd onto the N2 Freeway, then onto the R67 via Whittlesea taxi rank (drop off & pick up) via Queenstown, turn onto the N6 via Aliwal North, via Rouxville, via Smithfield, via Reddersburg, via Bloemfontein, via Kroonstad, via Ventersburg then proceed to the Park Station taxi rank, Johannesburg (drop off & pick up) and return via Colesburg, onto the N9, via Noupoort, via Middelburg, via Cradock then onto the N10 via Cookhouse, via Paterson, onto the N2, into Addo Rd, onto M17 then into Daku Rd to Njoli taxi rank, Kwazakhele, Port Elizabeth.
- 7.1.1.9. Njoli Square (Nelson Mandela Rural) (Origin), Khayelitsha (Khayelitsha) (Destination) ecbrcwd443(3209UO4200P910045899)From Njoli taxi rank, Kwazakhele alond Daku Rd, into Struandale Rd, into Ntshekisa Rd, into Uitenhage Rd onto the N2, via Humansdorp, via Plettenberg Bay, Skosana taxi rank, (drop off & pick

up) via Knysna, Nelson Str taxi rank (drop off & pick up) via George, Cradock Str taxi rank (drop off & pick up) via Mosselbay, Bill Jeffrey Dr taxi rank (drop off & pick up) via Riversdale, via Riviersonderend, via Swellendam, via Caledon, via Grabouw via Somerset West proceed to the Khayelitsha taxi rank, Cape Town (drop off & pick up) and return via the same route.

- 7.2.) Current List of Routes
- 7.2.1.) Minibus taxi-type service
- 7.2.1.1. Njoli Square (Nelson Mandela Rural) (Origin), Khayelitsha (Khayelitsha) (Destination)
 - ecbrcwd443(3209UO4200P910045899)From Njoli taxi rank, Kwazakhele alond Daku Rd, into Struandale Rd, into Ntshekisa Rd, into Uitenhage Rd onto the N2, via Humansdorp, via Plettenberg Bay, Skosana taxi rank, (drop off & pick up) via Knysna, Nelson Str taxi rank (drop off & pick up) via George, Cradock Str taxi rank (drop off & pick up) via Mosselbay, Bill Jeffrey Dr taxi rank (drop off & pick up) via Riversdale, via Riviersonderend, via Swellendam, via Caledon, via Grabouw via Somerset West proceed to the Khayelitsha taxi rank, Cape Town (drop off & pick up) and return via the same route.
- 7.2.1.2. Njoli Square (Nelson Mandela Rural) (Origin), Johannesburg Other (Johannesburg South) (Destination) ecbrcwd444(3209UO12059J10045901)From Njoli taxi rank, Kwazakhele down Daku Rd then onto the M17 into Addo Rd onto the N2 Freeway, then onto the R67 via Whittlesea taxi rank (drop off & pick up) via Queenstown, turn onto the N6 via Aliwal North, via Rouxville, via Smithfield, via Reddersburg, via Bloemfontein, via Kroonstad, via Ventersburg then proceed to the Park Station taxi rank, Johannesburg (drop off & pick up) and return via Colesburg, onto the N9, via Noupoort, via Middelburg, via Cradock then onto the N10 via Cookhouse, via Paterson, onto the N2, into Addo Rd, onto M17 then into Daku Rd to Njoli taxi rank, Kwazakhele, Port Elizabeth.
- 7.2.1.3. Port Elizabeth (Origin), Port Elizabeth (Destination) ecbrcwd428(3100NP3100NP00045875)From NU2 taxi rank, Motherwell turn into Ngonyama Rd, then into Maku Rd into Addo Rd into NU2, turn left to city off ramp M4 to Sidon Str into Darling Str into Govan Mbeki Ave, turn into Cawood Str, North End and return via the same route.
- 7.2.1.4. Port Elizabeth (Origin), Uitenhage (Destination) ecbrcwd429(3100NP3100L900045876)From Njoli Square taxi rank, Kwazakhele up Daku Rd, into Struandale Rd into Spondo Str into Uitenhage Rd via Despatch then join Algoa Rd turn into Drostdy Str into Constitution Rd taxi rank, Uitenhage and return via Kwamagxaki Ralo Str then Koyana Str into Njoli Rd to Njoli Square taxi rank.
- 7.2.1.5. Port Elizabeth (Origin), Port Elizabeth (Destination) ecbrcwd433(3100NP3100NP00045881)From Ngonyama taxi rank, Motherwell into Ngonyama Rd into Maku Rd into Addo Rd onto the N2 turn left to Kempston Rd off ramp up CJ Langenhoven Rd into Cape Rd into William Moffett Rd into Buffelsfontein Rd proceed till end of the Road at the Chinese Shop (Mount Pleasant) and return via the same route.
- 7.2.1.6. Port Elizabeth (Origin), Port Elizabeth (Destination) ecbrcwd434(3100NP3100NP00045883)From Ngonyama taxi rank, Motherwell into Ngonyama Rd into Maku Rd into Addo Rd onto the N2 turn left to city off ramp M4 turn left to Humewood then into University Rd proceed to UPE Entrance, Summerstrand (drop off only) and return via the same route.
- 7.2.1.7. Port Elizabeth (Origin), Port Elizabeth (Destination) ecbrcwd435(3100NP3100NP00045884)From Ngonyama taxi rank, Motherwell into Ngonyama Rd into Maku Rd into Addo Rd onto the N2 turn left to Kempston Rd off ramp up CJ Langenhoven Rd turn left to Greenacres Shopping Complex taxi rank and return via the same Route
- 1) AOECWDLB1546 2) T.D. Mlonzi 6002215278086 96
- 4) not available New OL
- 6) Uitenhage and District Taxi Association PO Box 1330, Uitenhage , Uitenhage , 6230
- 7.1.) Proposed List of Routes
- 7.1.1.) Minibus taxi-type service

UITENHAGE, 6242 Uitenhage and District Taxi Association
5) 1 x 15 (Seating)
Gazette Number: PE 12 (16 Mar 2019)

3) 73 JONGI LAANGA STREET, KWA-NOBUHLE,

- 7.1.1.1. Uitenhage (Origin), Graaff-Reinet (Destination) ecbrcwd384(3100L931006B10045822)From Durban Str Taxi Rank, Uitenhage into Durban Str into Market Str into Caledon Str into Church Str join Graaff-Reinet Rd onto the R75 via Bricks Field str, Jansenville (pick up & drop off) to Goedhals Square, Graaff-Reinet (pick up & drop off) and return via the same route.
- 7.1.1.2. Uitenhage (Origin), Port Elizabeth (Destination) ecbrcwd378(3100L93100NP00045816)From Durban Str Taxi Rank, Uitenhage into Durban Str into Algoa Rd via Despatch join R75 then into Uitenhage Road via Kwamagxaki and Kwadwesi then into Govan Mbeki ave into Holland Str into Strand Str Taxi Rank, Port Elizabeth and return via the same route.
- 7.1.1.3. Uitenhage (Origin), Njoli Square (Nelson Mandela Rural) (Destination) ecbrcwd379(3100L93209UO00045817)From Durban Str Taxi Rank, Uitenhage into Durban Str into Algoa Rd via Despatch, join R75 into Ralo then into Koyana then

into Njoli Square taxi rank and return via Daku Rd, Struandale Rd, Koyana Str and join R75 back to Durban Str Taxi Rank, Uitenhage.

- 7.1.1.4. Uitenhage (Origin), Uitenhage (Destination) ecbrcwd380(3100L93100L900045818)From Durban Str Taxi rank into Durban Str into Gibon Str into Kamesh Rd then turn into 24th Ave into Maduna Rd into 20th Ave, Tambo Village, then join 24th Ave and return via the same route.
- 7.1.1.5. Uitenhage (Origin), Despatch (Destination) ecbrcwd381(3100L931004700045819)From Durban Str taxi rank proceed into Algoa Rd pass Goodyear and Volkswagen factories pass the bridge and turn into Botha Rd into Main Rd, Despatch proceed across the robot into Azalia Park and turn back into Main Rd, Despatch proceed until turn into Handel Str into Berg Str into Bergsig Str proceed to Daleview pass Resevoir Hills proceed and turn into Lorrie Rd pass Kayamnandi Cemetary into Thobil Busakwe Str down to 4-way stop proceed into Fort Calata Str proceed pass Nomathamsanqa School into Nonthinga Str proceed to J Moroko Str join Busakwe Str into Chief Albert Luthuli Rd into Voortrekker Str into Botha Str proceed into Durban Str to Durban str taxi rank, Uitenhage.
- 7.1.1.6. Uitenhage (Origin), Uitenhage (Destination) ecbrcwd382(3100L93100L900045820)From Durban Str taxi rank into Caledon Str proceed into Market Str into Birds Str into John Str (pick up and drop off) proceed into Cuyler Str cross bridge to join Rocklands Rd (pick up and drop off) to Rocklands turn into Wide Horizon Rd and to all farms surroundings or proceed straight to Rocklands garage (pick up & drop off), proceed via Thornhill and all surroundings farms and via Fairview (pick up and drop off) proceed to St. Albans (pick up & drop off) and return via the same route.
- 7.1.1.7. Uitenhage (Origin), Umtata (Destination) ecbrcwd383(3100L93100LI10045821)From Durban Str Taxi Rank, Uitenhage into Durban Str into Drostdy Rd into Caledon Str to Riebeeck Hoogte into Daniel Pienaar Rd into Addo Rd into Coega Rd join the N2 via Beaufort str taxi rank, Grahamstown (pick up & drop off) via Peddie (pick up & drop off) via Walker str taxi rank, King William's Town (pick up & drop off) via Main str, Bisho (pick up & drop off) via Butterworth via Main str, Komga (pick up & drop off) via Main str, Idutywa (pick up & drop off) straight into Mandela Dr into the taxi rank at York Rd, Umtata (pick up & drop off)and return via the same route.
- 7.1.1.8. Uitenhage (Origin), Uitenhage (Destination) ecbrcwd375(3100L93100L900045813)a) From Durban Str Taxi Rank into Durban Str into Magennis Str into MelBrookes Ave cross the bridge into Matanzima Rd into Ponana Tini Rd into Zinto Str cross Pityana Str into Mondile Rd, join Ponana Tini Rd again and return via the same route.

b) From Durban Str Taxi Rank into Durban Str into Magennis Str into MelBrookes Ave cross the bridge into Matanzima Rd into Ponana Tini Rd into Mondile rd into Pilani Ntsiko Rd into Ngeyakhe Str into 1st Ave into Pilani Ntsiko Rd into Lawrence Vingi Rd into Ponana Tini Rd and return via the same route.

c) From Durban Str Taxi Rank into Durban Str into Magennis Str into MelBrookes Ave cross the bridge into Matanzima Rd into Ponana Tini Rd into Mbengo Rd into Pilani Ntsiko Rd into Lawrence Vinqi into Ponana Tini Rd and return via the same route.

d) From Durban Str Taxi Rank into Durban Str into Magennis Str into MelBrooks Ave cross the bridge into Matanzima Rd into Ponana Tini Rd into Mondile str into Makapa Str into Dlala Str into Ponana Tini Rd and return via the same route or

From Makapa Str into Nyanda Str into Nxarane Str cross Pityana Str into Ponana Tini Rd and return to Durban Str Taxi Rank.

7.1.1.9. Uitenhage (Origin), Uitenhage (Destination) - ecbrcwd376(3100L93100L900045814)a) From Durban Str Taxi Rank into Durban Str into Magennis Rd into MelBrooks Rd into Matanzima Rd into Kama Str into Ngangelizwe into Ndlambe into Potao Str into Tshiwo Str into Phalo Str into Khozi into Hlungulu into Hintsa into Phalo Str into Matanzima Rd into Nkulu Str into Siwasa Str into Siwani into Tyhulu Str into Rayi Str into Relu Str joining Bucwa Str into Kwinana Str into Lindani Cresc then into Mabandla Square and return via the same route.

b) From Durban Str Taxi Rank into Durban Str into Magennis Rd into Melbrooks Rd into Matanzima Rd into Mabandla Rd into Bantom Str cross Bucwa Str then cross Nkohli Str then cross Zolile Nogcazi Str down into Bantom to the end of Tyok's ville, then into Helen Joseph into Philemon Kona into Fundam into Bucwa into Kwinana into Lindani Cresc into Mabandla Square and return via the same route.

7.1.1.1 Uitenhage (Origin), Kirkwood (Destination) - ecbrcwd377(3100L931009Q10045815)From Durban Str Taxi Rank, Uitenhage into lower Drostdy join Caledon into Church Str then Graaff-Reinet Rd, turn onto R75 to Moses Mabida taxi rank, Kirkwood (pick up & drop off) and return via the same route. Or alternatively via Addo taxi rank.

1) AOECWDLB1547 04	2) V.S. NOKOLE 4803305573084	PORT ELIZABE	OURT, MILNER AVE, SYDENHAM, TH, 6000 NORWICH LONG
4) not available	New OL	5) 1 x 15 (Seating)	
6) NORWICH LONG	DISTANCE TAXI ASSOCIATION PO BOX	Gazette Number:	PF 12 (16 Mar 2019)

22078, MAIN STREET, PORT ELIZABETH, 6001

7.1.) Proposed List of Routes

7.1.1.) Minibus taxi-type service

- 7.1.1.1. Norwich (Nelson Mandela Rural) (Origin), UPE (Urban) (Nelson Mandela Rural) (Destination) ecbrcwd191(3209UM3209UN00045578)From Norwich rank along Strand Str into Humewood Dr into Admirelity Dr into University dr and turn into rank at UPE and return via the same route.
- 7.1.1.2. Norwich (Nelson Mandela Rural) (Origin), UPE (Urban) (Nelson Mandela Rural) (Destination) ecbrcwd192(3209UM3209UN00045579)From Norwich rank along Strand Str into Humewood Dr right on 2nd Avenue, into College Campus into 3rd Avenue, into Erasmus Dr into Admirelity Dr into University Dr turn into rank at UPE and return via the same route.
- 7.1.1.3. Norwich (Nelson Mandela Rural) (Origin), Forest Hill (Nelson Mandela Rural) (Destination) ecbrcwd193(3209UM3200CR00045580)From Norwich rank along Strand Street into Walmer Boulevard into Mitchell Str, along Forest Hill Drive until end at bus shelters and return via the same route.
- 7.1.1.4. Norwich (Nelson Mandela Rural) (Origin), Missionvale (Nelson Mandela Rural) (Destination) ecbrcwd196(3209UM32007W00045584)From Norwich rank along Strand Str into Russell Rd into Govan Mbeki Ave into Uitenhage Rd into Commercial Rd into Uitenhage Rd into Dyke Rd into Rottingdean Rd into St. Leonards Rd into Dyke Road into Old Bethelsdorp Rd into Old Uitenhage Rd (Missionvale) to bus shelters at Vista University and return via the same route.

7.1.1.5. Norwich (Nelson Mandela Rural) (Origin), Cape Town CBD (City of Cape Town) (Destination) ecbrcwd199(3209UM4209SS10045588)From Norwich Taxi Rank into Strand Str into Victoria Quay, into Manchester Str, into Govan Mbeki Ave into Mount Rd onto the N2, via Humansdorp Taxi Rank (drop off & pick up) via the New Horizons taxi rank, Plettenberg Bay (drop off & pick up) via Knysna Taxi Rank in Nelson Street (drop off & pick up) via Norwich Taxi Rank, St. Marks Square, George (pick up & drop off) via Mossel Bay Taxi rank in Bill Jeffrey Dr (pick up & drop off) to Belhar taxi rank on the corner of Alabama & Hanover Str, Cape Town (pick up & drop off) and return via the same route.

/	2) THOZAMA ELIZABETH GORA	3) 19 Ext 5, Joza I	_ocation, Grahamstown, 6139
06	6210140653089		
not available	New OL	5) 1 x 4 (Seating)	
6)		Gazette Number:	PE 12 (16 Mar 2019)

7.1.) Proposed List of Routes

7.1.1.) Metered taxi

7.1.1.1. Area of Operation - FROM POINTS SITUATED WITHIN THE MAKANA MUNICIPAL AREA OF GRAHAMSTOWN TO POINTS SITUATED WITHIN THE PROVINCE OF THE EASTERN CAPE AND RETURN. ECBRCWDMCAB010(ECECBRCWDMCAB0128730)FROM POINTS SITUATED WITHIN THE MAKANA MUNICIPAL AREA OF GRAHAMSTOWN TO POINTS SITUATED WITHIN THE PROVINCE OF THE EASTERN CAPE AND RETURN.

> 3) 05 TEMBANI STREET, KABAL, UITENHAGE, 6229 Uitenhage and District Taxi Association

Gazette Number: PE 12 (16 Mar 2019)

1) AOECWDLB1547 2) Sergeant Kondile 4712235569080 13

6) Uitenhage and District Taxi Association PO Box 1330, Uitenhage, Uitenhage, 6230

7.1.) Proposed List of Routes

- 7.1.1.) Minibus taxi-type service 7.1.1.1. Uitenhage (Origin), Kirkwood (Destination) - ecbrcwd377(3100L931009Q10045815)From Durban Str Taxi Rank, Uitenhage into lower Drostdy join Caledon into Church Str then Graaff-Reinet Rd, turn onto R75 to Moses Mabida taxi rank, Kirkwood (pick up & drop off) and return via the same route.

5) 1 x 15 (Seating)

- Or alternatively via Addo taxi rank.
- 7.1.1.2. Uitenhage (Origin), Uitenhage (Destination) ecbrcwd375(3100L93100L900045813)a) From Durban Str Taxi Rank into Durban Str into Magennis Str into MelBrookes Ave cross the bridge into Matanzima Rd into Ponana Tini Rd into Zinto Str cross Pityana Str into Mondile Rd, join Ponana Tini Rd again and return via the same route.

From Durban Str Taxi Rank into Durban Str into Magennis Str into MelBrookes Ave cross the bridge into b) Matanzima Rd into Ponana Tini Rd into Mondile rd into Pilani Ntsiko Rd into Ngeyakhe Str into 1st Ave into Pilani Ntsiko Rd into Lawrence Vingi Rd into Ponana Tini Rd and return via the same route.

⁴⁾ not available New OL

c) From Durban Str Taxi Rank into Durban Str into Magennis Str into MelBrookes Ave cross the bridge into Matanzima Rd into Ponana Tini Rd into Mbengo Rd into Pilani Ntsiko Rd into Lawrence Vingi into Ponana Tini Rd and return via the same route.

d) From Durban Str Taxi Rank into Durban Str into Magennis Str into MelBrooks Ave cross the bridge into Matanzima Rd into Ponana Tini Rd into Mondile str into Makapa Str into Dlala Str into Ponana Tini Rd and return via the same route or

From Makapa Str into Nyanda Str into Nxarane Str cross Pityana Str into Ponana Tini Rd and return to Durban Str Taxi Rank.

- 7.1.1.3. Uitenhage (Origin), Umtata (Destination) ecbrcwd383(3100L93100L110045821)From Durban Str Taxi Rank, Uitenhage into Durban Str into Drostdy Rd into Caledon Str to Riebeeck Hoogte into Daniel Pienaar Rd into Addo Rd into Coega Rd join the N2 via Beaufort str taxi rank, Grahamstown (pick up & drop off) via Peddie (pick up & drop off) via Walker str taxi rank, King William's Town (pick up & drop off) via Main str, Bisho (pick up & drop off) via Butterworth via Main str, Komga (pick up & drop off) via Main str, Idutywa (pick up & drop off) straight into Mandela Dr into the taxi rank at York Rd, Umtata (pick up & drop off)and return via the same route.
- 7.1.1.4. Uitenhage (Origin), Despatch (Destination) ecbrcwd381(3100L931004700045819)From Durban Str taxi rank proceed into Algoa Rd pass Goodyear and Volkswagen factories pass the bridge and turn into Botha Rd into Main Rd, Despatch proceed across the robot into Azalia Park and turn back into Main Rd, Despatch proceed until turn into Handel Str into Berg Str into Bergsig Str proceed to Daleview pass Resevoir Hills proceed and turn into Lorrie Rd pass Kayamnandi Cemetary into Thobil Busakwe Str down to 4-way stop proceed into Fort Calata Str proceed pass Nomathamsanqa School into Nonthinga Str proceed to J Moroko Str join Busakwe Str into Chief Albert Luthuli Rd into Voortrekker Str into Botha Str proceed into Durban Str to Durban str taxi rank, Uitenhage.
- 7.1.1.5. Uitenhage (Origin), Njoli Square (Nelson Mandela Rural) (Destination) ecbrcwd379(3100L93209UO00045817)From Durban Str Taxi Rank, Uitenhage into Durban Str into Algoa Rd via Despatch, join R75 into Ralo then into Koyana then into Njoli Square taxi rank and return via Daku Rd, Struandale Rd, Koyana Str and join R75 back to Durban Str Taxi Rank, Uitenhage.
- 7.1.1.6. Uitenhage (Origin), Uitenhage (Destination) ecbrcwd376(3100L93100L900045814)a) From Durban Str Taxi Rank into Durban Str into Magennis Rd into MelBrooks Rd into Matanzima Rd into Kama Str into Ngangelizwe into Ndlambe into Potao Str into Tshiwo Str into Phalo Str into Khozi into Hlungulu into Hintsa into Phalo Str into Matanzima Rd into Nkulu Str into Siwasa Str into Siwani into Tyhulu Str into Rayi Str into Relu Str joining Bucwa Str into Kwinana Str into Lindani Cresc then into Mabandla Square and return via the same route.

b) From Durban Str Taxi Rank into Durban Str into Magennis Rd into Melbrooks Rd into Matanzima Rd into Mabandla Rd into Bantom Str cross Bucwa Str then cross Nkohli Str then cross Zolile Nogcazi Str down into Bantom to the end of Tyok's ville, then into Helen Joseph into Philemon Kona into Fundam into Bucwa into Kwinana into Lindani Cresc into Mabandla Square and return via the same route.

- 7.1.1.7. Uitenhage (Origin), Port Elizabeth (Destination) ecbrcwd378(3100L93100NP00045816)From Durban Str Taxi Rank, Uitenhage into Durban Str into Algoa Rd via Despatch join R75 then into Uitenhage Road via Kwamagxaki and Kwadwesi then into Govan Mbeki ave into Holland Str into Strand Str Taxi Rank, Port Elizabeth and return via the same route.
- 7.1.1.8. Uitenhage (Origin), Uitenhage (Destination) ecbrcwd380(3100L93100L900045818)From Durban Str Taxi rank into Durban Str into Gibon Str into Kamesh Rd then turn into 24th Ave into Maduna Rd into 20th Ave, Tambo Village, then join 24th Ave and return via the same route.
- 7.1.1.9. Uitenhage (Origin), Uitenhage (Destination) ecbrcwd382(3100L93100L900045820)From Durban Str taxi rank into Caledon Str proceed into Market Str into Birds Str into John Str (pick up and drop off) proceed into Cuyler Str cross bridge to join Rocklands Rd (pick up and drop off) to Rocklands turn into Wide Horizon Rd and to all farms surroundings or proceed straight to Rocklands garage (pick up & drop off), proceed via Thornhill and all surroundings farms and via Fairview (pick up and drop off) proceed to St. Albans (pick up & drop off) and return via the same route.
- 7.1.1.1 Uitenhage (Origin), Graaff-Reinet (Destination) ecbrcwd384(3100L931006B10045822)From Durban Str Taxi Rank, Uitenhage into Durban Str into Market Str into Caledon Str into Church Str join Graaff-Reinet Rd onto the R75 via Bricks Field str, Jansenville (pick up & drop off) to Goedhals Square, Graaff-Reinet (pick up & drop off) and return via the same route.

1) AOECWDLB1547 16	2) LUNGELO MZAMO NGUBANE 8912196141087	3) 1 CADLES FLA	T, SIDWELL, PORT ELIZABETH, 6001
 4) not available 6) 	New OL	5) 1 x 4 (Seating) Gazette Number:	PE 12 (16 Mar 2019)

7.1.) Proposed List of Routes

7.1.1.) Metered taxi

7.1.1.1. Area of Operation - FROM POINTS SITUATED WITHIN THE NELSON MANDELA METROPOLITAN AREA OF PORT ELIZABETH TO POINTS SITUATED WITHIN THE PROVINCE OF THE EASTERN CAPE AND RETURN. -ECBRCWDMCAB002(ECECBRCWDMCAB0128722)FROM POINTS SITUATED WITHIN THE NELSON MANDELA METROPOLITAN AREA OF PORT ELIZABETH TO POINTS SITUATED WITHIN THE PROVINCE OF THE EASTERN CAPE AND RETURN.

1) AOECWDLB1547 17	2) SINDISWA NDZOTO 8204100393081		E, CNR CLYDE AND ROSE STREET
4) not available	New OL	5) 1 x 4 (Seating)	
6)		Gazette Number:	PE 12 (16 Mar 2019)
7.1.) Proposed List o 7.1.1.) Metered taxi	f Routes		
ELIZABETH ECBRCWDI		VINCE OF THE EAS ROM POINTS SITUA	STERN CAPE AND RETURN
1) AOECWDLB1547 23	 MALKEY TRANSPORT (PTY) LTD 201907525107 	3) 9A Durban Road	d, Korsten, PORT ELIZABETH, 6001
4) not available	New OL	5) 1 x 4 (Seating)	
6)		Gazette Number:	PE 12 (16 Mar 2019)
7.1.) Proposed List o 7.1.1.) Metered taxi	f Routes		
ELIZABETH ECBRCWDI		VINCE OF THE EAS ROM POINTS SITUA	STERN CAPE AND RETURN
1) AOECWDLB1547 32	2) ANDISWA NODIPHA 8903161196081	3) 01 Nciniba Stree	et, Motherwell, PORT ELIZABETH,
4) not available	New OL	5) 1 x 7 (Seating)	
6)		Gazette Number:	PE 12 (16 Mar 2019)
7.1.) Proposed List o 7.1.1.) Metered taxi	f Routes		
ELIZABETH ECBRCWDI		VINCE OF THE EAS ROM POINTS SITUA	STERN CAPE AND RETURN
	2) RUGARA ENTERPRISES 2019076475		eet, Motherwell, PORT ELIZABETH,
43 4) not available	New OL	6211 5) 1 x 4 (Seating)	
6)		Gazette Number:	PE 12 (16 Mar 2019)
7.1.) Proposed List o 7.1.1.) Metered taxi	f Routes		
7.1.1.1. Area of Ope			

METROPOLITAN AREA OF PORT ELIZABETH TO POINTS SITUATED WITHIN THE PROVINCE OF THE EASTERN CAPE AND RETURN.

- 1) AOECWDLB1547 2) Michael Eric Daniels 7202205719086 49
- 4) not available New OL
- 6) GRAHAMSTOWN TAXI ASSOCIATION 7 LINK STREET, GRAHAMSTOWN, GRAHAMSTOWN, 6140
- 7.1.) Proposed List of Routes
- 7.1.1.) Minibus taxi-type service

3) 6 HELLIER STREET, GRAHAMSTOWN, 6139 GRAHAMSTOWN TAXI ASSOCIATION
5) 1 x 13 (Seating)
Gazette Number: PE 12 (16 Mar 2019)

- 7.1.1.1. Grahamstown (Origin), Grahamstown (Grahamstown) (Destination) ecbrcwd0985(31006E32008300201545)From Queen Street Taxi Rank, join High Street, Elliff Street, via Hoegenoeg, Extension 10 and return on the same route.
- 7.1.1.2. Grahamstown (Origin), Grahamstown (Grahamstown) (Destination) ecbrcwd0986(31006E32008300201546)From Queens Street, join Beaufort Street, Raglan Road via Vukani Location, Kenya, "B" Street, "D" Street, Newtown Extension join Raglan Road and return on the same route.
- 7.1.1.3. Grahamstown (Origin), Grahamstown (Destination) ecbrcwd09890(31006E31006E00205287)From Link Street Taxi Rank, Grahamstown, join Beaufort Street and turn to Cradock Road to Riebeeck East Taxi Rank (drop off and pick up) and return via the same route.
- 7.1.1.4. Grahamstown (Origin), Grahamstown (Destination) ecbrcwd086(31006E31006E00045447)1. From Queen Str taxi rank into Chapel Str into Beaufort Str and Raglan Rd into Albert Rd into "A" Street into Kenya into "B" Street into "D" Street then into Newtown Extension into Raglan Rd and return via the same route.

2. From Queen Str taxi rank into Chapel Str into Beaufort Str and Raglan Rd into Albert Rd into Mandela Rd - Tantyi, turn into Ncame Str, Joza into Sani Str, Extension 5, 6, 7 and 8, then turn into Vellem Str into Nompondo and return via the same route.

3. From Queen Str taxi rank into Chapel Str into Beaufort Str and Raglan Rd into Albert Rd into "B" Street into "D" Street then into Newtown Extension into Raglan Rd and return via the same route.

- 7.1.1.5. Grahamstown (Origin), Motherwell (Nelson Mandela Rural) (Destination) ecbrcwd087(31006E3200JS10045448)From taxi rank, Link str, Grahamstown into Beaufort str onto N2 freeway via Colchester to Ngxungxu taxi rank, Ngonyama str, Motherwell, Port Elizabeth (pick up & drop off) and return via the same route.
- 7.1.1.6. Grahamstown (Origin), Khayelitsha (Khayelitsha) (Destination) ecbrcwd088(31006E4200P910045449)From taxi rank, Link str, Grahamstown into Beaufort str onto N2 freeway via Colchester via Port Elizabeth via Hankey via Humansdorp via N2 Freeway via Kwanothula taxi rank, Plettenberg Bay (pick up & drop off) via taxi rank into Nielson Str, Knysna (pick up & drop off) via Thembalethu taxi rank, George (pick up & drop off) via Kwanonqaba taxi rank, Mossel Bay (pick up & drop off) proceed to Khayelitsha taxi rank, Cape Town (pick up & drop off) and return via the same route.
- 7.1.1.7. Grahamstown (Origin), Johannesburg Taxi Rank (Destination) ecbrcwd096(31006E1000Z310045458)From taxi rank, Link str, Grahamstown via Beaufort str via Raglan rd onto N2 freeway via Fort Beaufort via Seymore via Whittlesea, Queenstown via Jamestown via Aliwal North via Rouxville, via Bloemfontein proceed to Park Station taxi rank, Johannesburg (pick up & drop off) and return via the same route.
- 7.1.1.8. Grahamstown (Origin), Mdantsane (East London) (Destination) ecbrcwd098(31006E3204IW10045461)From taxi rank, Link str, Grahamstown via Beaufort str via Raglan rd onto N2 freeway via Peddie via King William's Town proceed to Highway taxi rank, Mdantsane, East London (pick up & drop off) and return via the same route.

1) AOECWDLB1547 2) FM DLAMINI 6906290507088 50	 15 Yale Road, Bluewater Bay, Port Elizabeth, 6210 PORT ELIZABETH UNCEDO SERVICE TAXI ASSOCIATION
 4) LECWDLB57994 Additional Authority 6) 	5) 1 x 15 (Seating) Gazette Number: PE 12 (16 Mar 2019)

7.1.) Proposed List of Routes

7.1.1.) Minibus taxi-type service

7.1.1.1. Port Elizabeth (Origin), Uitenhage (Destination) - ecbrcwd429(3100NP3100L900045876)From Njoli Square taxi rank, Kwazakhele up Daku Rd, into Struandale Rd into Spondo Str into Uitenhage Rd via Despatch then join Algoa Rd turn into Drostdy Str into Constitution Rd taxi rank, Uitenhage and return via Kwamagxaki Ralo Str then Koyana Str into Njoli Rd to Njoli Square taxi rank.

- 7.1.1.2. Port Elizabeth (Origin), Port Elizabeth (Destination) ecbrcwd430(3100NP3100NP00045877)From Kwalamani taxi rank, Kwazakhele into Koyana Str through to Spondo Str into Uitenhage Rd into Chase Str into Keeton Str into Lindsay Rd into Standford Rd into Harrower Rd to New Law Courts, North End and return via the same route.
- 7.1.1.3. Port Elizabeth (Origin), Port Elizabeth (Destination) ecbrcwd433(3100NP3100NP00045881)From Ngonyama taxi rank, Motherwell into Ngonyama Rd into Maku Rd into Addo Rd onto the N2 turn left to Kempston Rd off ramp up CJ Langenhoven Rd into Cape Rd into William Moffett Rd into Buffelsfontein Rd proceed till end of the Road at the Chinese Shop (Mount Pleasant) and return via the same route.
- 7.1.1.4. Port Elizabeth (Origin), Port Elizabeth (Destination) ecbrcwd435(3100NP3100NP00045884)From Ngonyama taxi rank, Motherwell into Ngonyama Rd into Maku Rd into Addo Rd onto the N2 turn left to Kempston Rd off ramp up CJ Langenhoven Rd turn left to Greenacres Shopping Complex taxi rank and return via the same Route
- 7.1.1.5. Port Elizabeth (Origin), Port Elizabeth (Destination) ecbrcwd438(3100NP3100NP00045887)From Daku taxi rank, Kwazakhele into Daku Rd into Njoli Rd into Ntshekisa Rd into Mati Rd into Commercial Rd into Uitenhage Rd to Govan Mbeki Ave into Holland Str into Victoria Quay to Cawood Str taxi rank, North End and return via the same route.
- 7.1.1.6. Njoli Square (Nelson Mandela Rural) (Origin), East London (Destination) ecbrcwd445(3209UO31004U10045902)From Njoli taxi rank, Kwazakhele down Daku Rd then onto the M17 into Addo Rd onto the N2 via Ncanaha onto the R72 via Alexandria taxi rank (drop off & pick up) via Kenton-on-sea taxi rank (drop off & pick up) via Port Alfred taxi rank (drop off & pick up) proceed to North Str taxi rank, East London (drop off & pick up) and return via the same route.
- 7.1.1.7. Njoli Square (Nelson Mandela Rural) (Origin), Queenstown (Destination) ecbrcwd442(3209UO3100HT10045898)From Njoli taxi rank, Kwazakhele down Daku Rd then onto the M17 into Addo Rd onto the N2 via Grahamstown, Raglan Str taxi rank (drop off & pick up) turn back onto the N2, and join the R67, onto the R63 via Fort Beaufort, Camble Str taxi rank (drop off & pick up) via Seymore taxi rank (drop off & pick up) via Whittlesea taxi rank (drop off & pick up) proceed to the Victoria Rd city taxi rank, Queenstown (drop off & pick up) and return via the same route.
- 7.1.1.8. Njoli Square (Nelson Mandela Rural) (Origin), Khayelitsha (Khayelitsha) (Destination) ecbrcwd443(3209UO4200P910045899)From Njoli taxi rank, Kwazakhele alond Daku Rd, into Struandale Rd, into Ntshekisa Rd, into Uitenhage Rd onto the N2, via Humansdorp, via Plettenberg Bay, Skosana taxi rank, (drop off & pick up) via Knysna, Nelson Str taxi rank (drop off & pick up) via George, Cradock Str taxi rank (drop off & pick up) via Mosselbay, Bill Jeffrey Dr taxi rank (drop off & pick up) via Riversdale, via Riviersonderend, via Swellendam, via Caledon, via Grabouw via Somerset West proceed to the Khayelitsha taxi rank, Cape Town (drop off & pick up) and return via the same route.
- 7.1.1.9. Njoli Square (Nelson Mandela Rural) (Origin), Umtata (Destination) ecbrcwd448(3209UO3100L110045905)From Njoli taxi rank, Kwazakhele down Daku Rd then onto the M17 into Addo Rd onto the N2 via Grahamstown, Raglan Str taxi rank (drop off & pick up) via Peddie taxi rank (drop off & pick up) via King William's Town, Market Square taxi rank (drop off & pick up) via Komga via Butterworth, Grubb Str taxi rank (drop off & pick up) then via Idutywa to Eagle Str taxi rank, Umtata (drop off & pick up) and return via the same route.
- 7.2.) Current List of Routes
- 7.2.1.) Minibus taxi-type service
- 7.2.1.1. Njoli Square (Nelson Mandela Rural) (Origin), Queenstown (Destination) ecbrcwd442(3209UO3100HT10045898)From Njoli taxi rank, Kwazakhele down Daku Rd then onto the M17 into Addo Rd onto the N2 via Grahamstown, Raglan Str taxi rank (drop off & pick up) turn back onto the N2, and join the R67, onto the R63 via Fort Beaufort, Camble Str taxi rank (drop off & pick up) via Seymore taxi rank (drop off & pick up) via Whittlesea taxi rank (drop off & pick up) proceed to the Victoria Rd city taxi rank, Queenstown (drop off & pick up) and return via the same route.
- 7.2.1.2. Njoli Square (Nelson Mandela Rural) (Origin), East London (Destination) ecbrcwd445(3209UO31004U10045902)From Njoli taxi rank, Kwazakhele down Daku Rd then onto the M17 into Addo Rd onto the N2 via Ncanaha onto the R72 via Alexandria taxi rank (drop off & pick up) via Kenton-on-sea taxi rank (drop off & pick up) via Port Alfred taxi rank (drop off & pick up) proceed to North Str taxi rank, East London (drop off & pick up) and return via the same route.
- 7.2.1.3. Port Elizabeth (Origin), Port Elizabeth (Destination) ecbrcwd438(3100NP3100NP00045887)From Daku taxi rank, Kwazakhele into Daku Rd into Njoli Rd into Ntshekisa Rd into Mati Rd into Commercial Rd into Uitenhage Rd to Govan Mbeki Ave into Holland Str into Victoria Quay to Cawood Str taxi rank, North End and return via the same route.
- 7.2.1.4. Port Elizabeth (Origin), Port Elizabeth (Destination) ecbrcwd435(3100NP3100NP00045884)From Ngonyama taxi rank, Motherwell into Ngonyama Rd into Maku Rd into Addo Rd onto the N2 turn left to Kempston Rd off ramp up CJ Langenhoven Rd turn left to Greenacres Shopping Complex taxi rank and return via the same Route
- 7.2.1.5. Port Elizabeth (Origin), Port Elizabeth (Destination) ecbrcwd430(3100NP3100NP00045877)From Kwalamani taxi rank, Kwazakhele into Koyana Str through to Spondo Str into Uitenhage Rd into Chase Str into Keeton Str into Lindsay Rd into Standford Rd into Harrower Rd to New Law Courts, North End and return via the same route.

- 7.2.1.6. Port Elizabeth (Origin), Port Elizabeth (Destination) ecbrcwd433(3100NP3100NP00045881)From Ngonyama taxi rank, Motherwell into Ngonyama Rd into Maku Rd into Addo Rd onto the N2 turn left to Kempston Rd off ramp up CJ Langenhoven Rd into Cape Rd into William Moffett Rd into Buffelsfontein Rd proceed till end of the Road at the Chinese Shop (Mount Pleasant) and return via the same route.
- 7.2.1.7. Port Elizabeth (Origin), Uitenhage (Destination) ecbrcwd429(3100NP3100L900045876)From Njoli Square taxi rank, Kwazakhele up Daku Rd, into Struandale Rd into Spondo Str into Uitenhage Rd via Despatch then join Algoa Rd turn into Drostdy Str into Constitution Rd taxi rank, Uitenhage and return via Kwamagxaki Ralo Str then Koyana Str into Njoli Rd to Njoli Square taxi rank.

ASSOCIATION

5) 1 x 15 (Seating)

 15 Yale Road, Bluewater Bay, Port Elizabeth, 6210 PORT ELIZABETH UNCEDO SERVICE TAXI

Gazette Number: PE 12 (16 Mar 2019)

1) AOECWDLB1547 2) FM DLAMINI 6906290507088 51

- 4) LECWDLB12203 Additional Authority
- 6)

7.1.) Proposed List of Routes

- 7.1.1.) Minibus taxi-type service
- 7.1.1.1. Port Elizabeth (Origin), Port Elizabeth (Destination) ecbrcwd434(3100NP3100NP00045883)From Ngonyama taxi rank, Motherwell into Ngonyama Rd into Maku Rd into Addo Rd onto the N2 turn left to city off ramp M4 turn left to Humewood then into University Rd proceed to UPE Entrance, Summerstrand (drop off only) and return via the same route.
- 7.1.1.2. Port Elizabeth (Origin), Port Elizabeth (Destination) ecbrcwd435(3100NP3100NP00045884)From Ngonyama taxi rank, Motherwell into Ngonyama Rd into Maku Rd into Addo Rd onto the N2 turn left to Kempston Rd off ramp up CJ Langenhoven Rd turn left to Greenacres Shopping Complex taxi rank and return via the same Route
- 7.1.1.3. Port Elizabeth (Origin), Port Elizabeth (Destination) ecbrcwd436(3100NP3100NP00045885)From Salamntu taxi rank, Kwazakhele into Daku Rd into Seyisi Str into Matomela through to Maqanda Str into Tshangana Str through to Ave A into Ferguson Rd into old Grahamstown Rd into Baxter Rd into Burman Rd through to M4 to Govan Mbeki Ave to Cawood Str taxi rank, North End and return via the same route.
- 7.1.1.4. Motherwell (Nelson Mandela Rural) (Origin), Korsten (Nelson Mandela Rural) (Destination) ecbrcwd440(3200JS3200CY00045895)From Ngonyama taxi rank, Motherwell into Ngonyama Rd into Maku Rd into Addo Rd onto the N2 join Uitenhage Rd turn left then turn right into Cadle Str into Sutton Rd into Lindsay Rd into Standford Rd into Cottrell Str to Berg Str taxi rank, Korsten and return via the same route.
- 7.1.1.5. Port Elizabeth (Origin), Port Elizabeth (Destination) ecbrcwd438(3100NP3100NP00045887)From Daku taxi rank, Kwazakhele into Daku Rd into Njoli Rd into Ntshekisa Rd into Mati Rd into Commercial Rd into Uitenhage Rd to Govan Mbeki Ave into Holland Str into Victoria Quay to Cawood Str taxi rank, North End and return via the same route.
- 7.1.1.6. Njoli Square (Nelson Mandela Rural) (Origin), Queenstown (Destination) ecbrcwd442(3209UO3100HT10045898)From Njoli taxi rank, Kwazakhele down Daku Rd then onto the M17 into Addo Rd onto the N2 via Grahamstown, Raglan Str taxi rank (drop off & pick up) turn back onto the N2, and join the R67, onto the R63 via Fort Beaufort, Camble Str taxi rank (drop off & pick up) via Seymore taxi rank (drop off & pick up) via Whittlesea taxi rank (drop off & pick up) proceed to the Victoria Rd city taxi rank, Queenstown (drop off & pick up) and return via the same route.
- 7.1.1.7. Njoli Square (Nelson Mandela Rural) (Origin), Johannesburg Other (Johannesburg South) (Destination) ecbrcwd444(3209UO12059J10045901)From Njoli taxi rank, Kwazakhele down Daku Rd then onto the M17 into Addo Rd onto the N2 Freeway, then onto the R67 via Whittlesea taxi rank (drop off & pick up) via Queenstown, turn onto the N6 via Aliwal North, via Rouxville, via Smithfield, via Reddersburg, via Bloemfontein, via Kroonstad, via Ventersburg then proceed to the Park Station taxi rank, Johannesburg (drop off & pick up) and return via Colesburg, onto the N9, via Noupoort, via Middelburg, via Cradock then onto the N10 via Cookhouse, via Paterson, onto the N2, into Addo Rd, onto M17 then into Daku Rd to Njoli taxi rank, Kwazakhele, Port Elizabeth.
- 7.1.1.8. Njoli Square (Nelson Mandela Rural) (Origin), East London (Destination) ecbrcwd445(3209UO31004U10045902)From Njoli taxi rank, Kwazakhele down Daku Rd then onto the M17 into Addo Rd onto the N2 via Ncanaha onto the R72 via Alexandria taxi rank (drop off & pick up) via Kenton-on-sea taxi rank (drop off & pick up) via Port Alfred taxi rank (drop off & pick up) proceed to North Str taxi rank, East London (drop off & pick up) and return via the same route.
- 7.1.1.9. Njoli Square (Nelson Mandela Rural) (Origin), Khayelitsha (Khayelitsha) (Destination) ecbrcwd443(3209UO4200P910045899)From Njoli taxi rank, Kwazakhele alond Daku Rd, into Struandale Rd, into Ntshekisa Rd, into Uitenhage Rd onto the N2, via Humansdorp, via Plettenberg Bay, Skosana taxi rank, (drop off & pick up) via Knysna, Nelson Str taxi rank (drop off & pick up) via George, Cradock Str taxi rank (drop off & pick up) via Mosselbay, Bill Jeffrey Dr taxi rank (drop off & pick up) via Riversdale, via Riviersonderend, via Swellendam, via Caledon, via Grabouw via Somerset West proceed to the Khayelitsha taxi rank, Cape Town (drop off & pick up) and return via the same route.

- Njoli Square (Nelson Mandela Rural) (Origin), Umtata (Destination) ecbrcwd448(3209UO3100LI10045905)From Njoli 7111 taxi rank, Kwazakhele down Daku Rd then onto the M17 into Addo Rd onto the N2 via Grahamstown, Raglan Str taxi rank (drop off & pick up) via Peddie taxi rank (drop off & pick up) via King William's Town, Market Square taxi rank (drop off & pick up) via Komga via Butterworth, Grubb Str taxi rank (drop off & pick up) then via Idutywa to Eagle Str taxi rank, Umtata (drop off & pick up) and return via the same route.
- 7.2.) Current List of Routes
- 7.2.1.) Minibus taxi-type service
- 7.2.1.1. Motherwell (Nelson Mandela Rural) (Origin), Korsten (Nelson Mandela Rural) (Destination) ecbrcwd440(3200JS3200CY00045895)From Ngonyama taxi rank, Motherwell into Ngonyama Rd into Maku Rd into Addo Rd onto the N2 join Uitenhage Rd turn left then turn right into Cadle Str into Sutton Rd into Lindsay Rd into Standford Rd into Cottrell Str to Berg Str taxi rank, Korsten and return via the same route.
- 7.2.1.2. Nioli Square (Nelson Mandela Rural) (Origin), Queenstown (Destination) ecbrcwd442(3209UO3100HT10045898)From Njoli taxi rank, Kwazakhele down Daku Rd then onto the M17 into Addo Rd onto the N2 via Grahamstown, Raglan Str taxi rank (drop off & pick up) turn back onto the N2, and join the R67, onto the R63 via Fort Beaufort, Camble Štr taxi rank (drop off & pick up) via Seymore taxi rank (drop off & pick up) via Whittlesea taxi rank (drop off & pick up) proceed to the Victoria Rd city taxi rank, Queenstown (drop off & pick up) and return via the same route.
- 7.2.1.3. Njoli Square (Nelson Mandela Rural) (Origin), East London (Destination) ecbrcwd445(3209UO31004U10045902)From Njoli taxi rank, Kwazakhele down Daku Rd then onto the M17 into Addo Rd onto the N2 via Ncanaha onto the R72 via Alexandria taxi rank (drop off & pick up) via Kenton-on-sea taxi rank (drop off & pick up) via Port Alfred taxi rank (drop off & pick up) proceed to North Str taxi rank, East London (drop off & pick up) and return via the same route.
- 7.2.1.4. Njoli Square (Nelson Mandela Rural) (Origin), Umtata (Destination) ecbrcwd448(3209UO3100L110045905)From Njoli taxi rank, Kwazakhele down Daku Rd then onto the M17 into Addo Rd onto the N2 via Grahamstown, Raglan Str taxi rank (drop off & pick up) via Peddie taxi rank (drop off & pick up) via King William's Town, Market Square taxi rank (drop off & pick up) via Komga via Butterworth, Grubb Str taxi rank (drop off & pick up) then via Idutywa to Eagle Str taxi rank, Umtata (drop off & pick up) and return via the same route.
- 7.2.1.5. Port Elizabeth (Origin), Port Elizabeth (Destination) ecbrcwd436(3100NP3100NP00045885)From Salamntu taxi rank, Kwazakhele into Daku Rd into Sevisi Str into Matomela through to Maganda Str into Tshangana Str through to Ave A into Ferguson Rd into old Grahamstown Rd into Baxter Rd into Burman Rd through to M4 to Govan Mbeki Ave to Cawood Str taxi rank, North End and return via the same route.
- 7.2.1.6. Port Elizabeth (Origin), Port Elizabeth (Destination) ecbrcwd438(3100NP3100NP00045887)From Daku taxi rank, Kwazakhele into Daku Rd into Njoli Rd into Ntshekisa Rd into Mati Rd into Commercial Rd into Uitenhage Rd to Govan Mbeki Ave into Holland Str into Victoria Quay to Cawood Str taxi rank, North End and return via the same route.
- 7.2.1.7. Port Elizabeth (Origin), Port Elizabeth (Destination) ecbrcwd434(3100NP3100NP00045883)From Ngonyama taxi rank, Motherwell into Ngonyama Rd into Maku Rd into Addo Rd onto the N2 turn left to city off ramp M4 turn left to Humewood then into University Rd proceed to UPE Entrance, Summerstrand (drop off only) and return via the same route.
- 7.2.1.8. Port Elizabeth (Origin), Port Elizabeth (Destination) ecbrcwd435(3100NP3100NP00045884)From Ngonyama taxi rank, Motherwell into Ngonyama Rd into Maku Rd into Addo Rd onto the N2 turn left to Kempston Rd off ramp up CJ Langenhoven Rd turn left to Greenacres Shopping Complex taxi rank and return via the same Route

1) AOECWDLB1547 2) SOM UNITE 52 20183637890	,	RBAN ROAD, KORSTEN, PORT ELIZABERTH,
4) not available New OL	5) 1 x 4 (Seating)
6)	Gazette N	lumber: PE 12 (16 Mar 2019)
7.1.) Proposed List of Routes		
7.1.1.) Metered taxi		
ELIZABETH TO POINTS SITU ECBRCWDMCAB002(ECECE	JATED WITHIN THE PROVINCE OF BRCWDMCAB0128722)FROM POIN	SON MANDELA METROPOLITAN AREA OF PORT THE EASTERN CAPE AND RETURN TS SITUATED WITHIN THE NELSON MANDELA ATED WITHIN THE PROVINCE OF THE EASTERN
1) AOECWDLB1547 2) N KUTEGWA 53 20190363230		Songololo street, Walmer Location, PORT BETH, 6070
4) not available New OL	5) 1 x 4 (Seating)

5) 1 x 4 (Seating)

6)		Gazette Number:	PE 12 (16 Mar 2019)
7.1.) Proposed List of 7.1.1.) Metered taxi	of Routes		
ELIZABETH ECBRCWD	eration - FROM POINTS SITUATED WITHIN I TO POINTS SITUATED WITHIN THE PRO MCAB002(ECECBRCWDMCAB0128722)FI LITAN AREA OF PORT ELIZABETH TO PC RETURN.	OVINCE OF THE EAS ROM POINTS SITUA	STERN CAPE AND RETURN TED WITHIN THE NELSON MANDELA
1) AOECWDLB1549 08	2) DARZEN RANGASAMY 471021511408	33) P.O BOX 2129,	North End, Port Elizabeth, 6056
 4) not available 6) 	New OL	5) 1 x 61 (Seating) Gazette Number:	PE 12 (16 Mar 2019)
7.1.) Proposed List of 7.1.1.) Charter servi			
ECBRCWD	ndela Metropolitan area (Origin), Nelson Mar CHART001(3100P03100P000128167)FROI LITAN AREA OF PORT ELIZABETH TO PC RN.	M POINTS SITUATE	D WITHIN THE NELSON MANDELA
1) AOECWDLB1549 13	2) DARZEN RANGASAMY 471021511408	33) P.O BOX 2129,	North End, Port Elizabeth, 6056
 4) not available 6) 	New OL	5) 1 x 22 (Seating) Gazette Number:	PE 12 (16 Mar 2019)
7.1.) Proposed List of 7.1.1.) Charter servi			
ECBRCWD	ndela Metropolitan area (Origin), Nelson Mar CHART001(3100P03100P000128167)FROI LITAN AREA OF PORT ELIZABETH TO PC RN.	M POINTS SITUATE	D WITHIN THE NELSON MANDELA
1) AOECWDLB1549 21	2) NOMPUMEZO MALITI 7703160658086	3) 118 Mhlalokatsh ELIZABETH, 620	
 4) not available 6) 	New OL	5) 1 x 4 (Seating) Gazette Number:	PE 12 (16 Mar 2019)
7.1.) Proposed List of 7.1.1.) Metered taxi			
ELIZABETH ECBRCWD	eration - FROM POINTS SITUATED WITHIN 1 TO POINTS SITUATED WITHIN THE PRO MCAB002(ECECBRCWDMCAB0128722)FI LITAN AREA OF PORT ELIZABETH TO PO RETURN.	OVINCE OF THE EAS ROM POINTS SITUA	STERN CAPE AND RETURN TED WITHIN THE NELSON MANDELA
1) AOECWDLB1549 84	2) ODWA NTSEPE 9201185681082	3) 135 Ngwekazi st	reet, Zwide, Port Elizabeth, 6201
 4) not available 6) 	New OL	5) 1 x 4 (Seating) Gazette Number:	PE 12 (16 Mar 2019)
7.1.) Proposed List of 7.1.1.) Metered taxi			
ELIZABETH	eration - FROM POINTS SITUATED WITHIN I TO POINTS SITUATED WITHIN THE PRO MCAB002(ECECBRCWDMCAB0128722)FI	VINCE OF THE EAS	STERN CAPE AND RETURN

METROPOLITAN AREA OF PORT ELIZABETH TO POINTS SITUATED WITHIN THE PROVINCE OF THE EASTERN CAPE AND RETURN.

 1) AOECWDLB1549 85	2) MAGORAKAZI NTENTENI 5805300834089	3) 9 Karmi street, E	Bluewaterbay, PORT ELIZABETH, 6000
 4) not available 6) 	New OL	5) 1 x 4 (Seating) Gazette Number:	PE 12 (16 Mar 2019)
7.1.) Proposed List c7.1.1.) Metered taxi	of Routes		
ELIZABETH ECBRCWD	eration - FROM POINTS SITUATED WITHIN I TO POINTS SITUATED WITHIN THE PRO MCAB002(ECECBRCWDMCAB0128722)FF LITAN AREA OF PORT ELIZABETH TO PO RETURN.	VINCE OF THE EAS ROM POINTS SITUA	STERN CAPE AND RETURN ATED WITHIN THE NELSON MANDELA
 1) AOECWDLB1550 05	2) SAKUMZI BAMBALAZA 800517555108	353) 2 BRAMPTON A ELIZABETH, 62	
4) not available	New OL	5) 1 x 4 (Seating)	
6)		Gazette Number:	PE 12 (16 Mar 2019)
7.1.) Proposed List c 7.1.1.) Metered taxi	of Routes		
ELIZABETH ECBRCWD	eration - FROM POINTS SITUATED WITHIN I TO POINTS SITUATED WITHIN THE PRO MCAB002(ECECBRCWDMCAB0128722)FF LITAN AREA OF PORT ELIZABETH TO PO RETURN.	VINCE OF THE EAS ROM POINTS SITUA	STERN CAPE AND RETURN ATED WITHIN THE NELSON MANDELA
 ,	2) KOENA MAMAROPENG MASHITISHC	,	treet, KwaMagxaki, PORT ELIZABETH,
07	9201085916083	6202	
 4) not available 6) 	New OL	5) 1 x 4 (Seating) Gazette Number:	PE 12 (16 Mar 2019)
0)			
7.1.) Proposed List c7.1.1.) Metered taxi	of Routes		
ELIZABETH ECBRCWD	eration - FROM POINTS SITUATED WITHIN I TO POINTS SITUATED WITHIN THE PRO MCAB002(ECECBRCWDMCAB0128722)FF LITAN AREA OF PORT ELIZABETH TO PO RETURN.	VINCE OF THE EAS	STERN CAPE AND RETURN ATED WITHIN THE NELSON MANDELA
 1) AOECWDLB1550 10	2) CLIFF CAB (PTY) LTD 201904978007	3) 55 Richmond Hi	II, Central, PORT ELIZABETH, 6001
4) not available	New OL	5) 1 x 4 (Seating)	
6)		Gazette Number:	PE 12 (16 Mar 2019)
7.1.) Proposed List c	of Routes		
7.1.1.) Metered taxi			
ELIZABETH ECBRCWD	eration - FROM POINTS SITUATED WITHIN I TO POINTS SITUATED WITHIN THE PRO MCAB002(ECECBRCWDMCAB0128722)FF LITAN AREA OF PORT ELIZABETH TO PO RETURN.	VINCE OF THE EAS	STERN CAPE AND RETURN ATED WITHIN THE NELSON MANDELA
 1) AOECWDLB1550	2) KELLY CECILIA DE BRUYN	3) 43 Martin street	, Gelvandale, PORT ELIZABETH, 6020

13	8809120219080		
 4) not available 6) 	New OL	5) 1 x 4 (Seating) Gazette Number:	PE 12 (16 Mar 2019)
,		Gazette Number.	FE 12 (10 Wai 2013)
7.1.) Proposed List o 7.1.1.) Metered taxi	f Routes		
ELIZABETH ECBRCWDM	ration - FROM POINTS SITUATED WITHIN TO POINTS SITUATED WITHIN THE PRC MCAB002(ECECBRCWDMCAB0128722)FF ITAN AREA OF PORT ELIZABETH TO PO RETURN.	VINCE OF THE EAS ROM POINTS SITUA	STERN CAPE AND RETURN TED WITHIN THE NELSON MANDELA
1) AOECWDLB1550 22	2) NAZMIRA ADAM 7811250168088	3) 30 Amery cresce 6001	ent, Summerstrand, PORT ELIZABETH,
4) not available6)	New OL	5) 1 x 4 (Seating) Gazette Number:	PE 12 (16 Mar 2019)
7.1.) Proposed List o 7.1.1.) Metered taxi	f Routes		
7.1.1.1. Area of Ope ELIZABETH ECBRCWDM	ration - FROM POINTS SITUATED WITHIN TO POINTS SITUATED WITHIN THE PRC MCAB002(ECECBRCWDMCAB0128722)FF ITAN AREA OF PORT ELIZABETH TO PO RETURN.	VINCE OF THE EAS ROM POINTS SITUA	STERN CAPE AND RETURN TED WITHIN THE NELSON MANDELA
1) AOECWDLB1550 26	2) GRANT ANGUS HENDRICKS 8307315094087	3) 112 3RD AVENI PORT ELIZABE	JE, HILLSIDE - BETHELSDORP, TH 6059
4) not available	New OL	5) 1 x 4 (Seating)	
6)		Gazette Number:	PE 12 (16 Mar 2019)
7.1.) Proposed List o 7.1.1.) Metered taxi	fRoutes		
ELIZABETH ECBRCWDM	ration - FROM POINTS SITUATED WITHIN TO POINTS SITUATED WITHIN THE PRC MCAB002(ECECBRCWDMCAB0128722)FF ITAN AREA OF PORT ELIZABETH TO PO RETURN.	VINCE OF THE EAS ROM POINTS SITUA	STERN CAPE AND RETURN TED WITHIN THE NELSON MANDELA
1) AOECWDLB1550 29	2) ZAMAWELA MDADANE 890811019808	38) 105 Wabler stree	et, Taybank, PORT ELIZABETH, 6025
 4) not available 6) 	New OL	5) 1 x 4 (Seating) Gazette Number:	PE 12 (16 Mar 2019)
7.1.) Proposed List o 7.1.1.) Metered taxi	f Routes		
ELIZABETH ECBRCWDM	ration - FROM POINTS SITUATED WITHIN TO POINTS SITUATED WITHIN THE PRC MCAB002(ECECBRCWDMCAB0128722)FF ITAN AREA OF PORT ELIZABETH TO PO RETURN.	VINCE OF THE EAS ROM POINTS SITUA	STERN CAPE AND RETURN TED WITHIN THE NELSON MANDELA
32	2) LUNTU LICON MABANDLA 7708175409086		A STREET, Kwa Zakhele, PORT 05 PORT ELIZABETH UNCEDO ASSOCIATION
	New OL I UNCEDO SERVICE TAXI ASSOCIATION n street, Port Elizabeth, 6001	5) 1 x 15 (Seating) Gazette Number:	PE 12 (16 Mar 2019)
			21

- 7.1.) Proposed List of Routes
- 7.1.1.) Minibus taxi-type service
- 7.1.1.1. Njoli Square (Nelson Mandela Rural) (Origin), Umtata (Destination) ecbrcwd448(3209UO3100L110045905)From Njoli taxi rank, Kwazakhele down Daku Rd then onto the M17 into Addo Rd onto the N2 via Grahamstown, Raglan Str taxi rank (drop off & pick up) via Peddie taxi rank (drop off & pick up) via King William's Town, Market Square taxi rank (drop off & pick up) via Komga via Butterworth, Grubb Str taxi rank (drop off & pick up) then via Idutywa to Eagle Str taxi rank, Umtata (drop off & pick up) and return via the same route.
- 7.1.1.2. Njoli Square (Nelson Mandela Rural) (Origin), East London (Destination) ecbrcwd445(3209UO31004U10045902)From Njoli taxi rank, Kwazakhele down Daku Rd then onto the M17 into Addo Rd onto the N2 via Ncanaha onto the R72 via Alexandria taxi rank (drop off & pick up) via Kenton-on-sea taxi rank (drop off & pick up) via Port Alfred taxi rank (drop off & pick up) proceed to North Str taxi rank, East London (drop off & pick up) and return via the same route.
- 7.1.1.3. Njoli Square (Nelson Mandela Rural) (Origin), Johannesburg Other (Johannesburg South) (Destination) ecbrcwd444(3209UO12059J10045901)From Njoli taxi rank, Kwazakhele down Daku Rd then onto the M17 into Addo Rd onto the N2 Freeway, then onto the R67 via Whittlesea taxi rank (drop off & pick up) via Queenstown, turn onto the N6 via Aliwal North, via Rouxville, via Smithfield, via Reddersburg, via Bloemfontein, via Kroonstad, via Ventersburg then proceed to the Park Station taxi rank, Johannesburg (drop off & pick up) and return via Colesburg, onto the N9, via Noupoort, via Middelburg, via Cradock then onto the N10 via Cookhouse, via Paterson, onto the N2, into Addo Rd, onto M17 then into Daku Rd to Njoli taxi rank, Kwazakhele, Port Elizabeth.
- 7.1.1.4. Njoli Square (Nelson Mandela Rural) (Origin), Khayelitsha (Khayelitsha) (Destination) ecbrcwd443(3209UO4200P910045899)From Njoli taxi rank, Kwazakhele alond Daku Rd, into Struandale Rd, into Ntshekisa Rd, into Uitenhage Rd onto the N2, via Humansdorp, via Plettenberg Bay, Skosana taxi rank, (drop off & pick up) via Knysna, Nelson Str taxi rank (drop off & pick up) via George, Cradock Str taxi rank (drop off & pick up) via Mosselbay, Bill Jeffrey Dr taxi rank (drop off & pick up) via Riversdale, via Riviersonderend, via Swellendam, via Caledon, via Grabouw via Somerset West proceed to the Khayelitsha taxi rank, Cape Town (drop off & pick up) and return via the same route.
- 7.1.1.5. Port Elizabeth (Origin), Port Elizabeth (Destination) ecbrcwd435(3100NP3100NP00045884)From Ngonyama taxi rank, Motherwell into Ngonyama Rd into Maku Rd into Addo Rd onto the N2 turn left to Kempston Rd off ramp up CJ Langenhoven Rd turn left to Greenacres Shopping Complex taxi rank and return via the same Route
- 7.1.1.6. Port Elizabeth (Origin), Port Elizabeth (Destination) ecbrcwd434(3100NP3100NP00045883)From Ngonyama taxi rank, Motherwell into Ngonyama Rd into Maku Rd into Addo Rd onto the N2 turn left to city off ramp M4 turn left to Humewood then into University Rd proceed to UPE Entrance, Summerstrand (drop off only) and return via the same route.
- 7.1.1.7. Port Elizabeth (Origin), Port Elizabeth (Destination) ecbrcwd433(3100NP3100NP00045881)From Ngonyama taxi rank, Motherwell into Ngonyama Rd into Maku Rd into Addo Rd onto the N2 turn left to Kempston Rd off ramp up CJ Langenhoven Rd into Cape Rd into William Moffett Rd into Buffelsfontein Rd proceed till end of the Road at the Chinese Shop (Mount Pleasant) and return via the same route.
- 7.1.1.8. Port Elizabeth (Origin), Uitenhage (Destination) ecbrcwd429(3100NP3100L900045876)From Njoli Square taxi rank, Kwazakhele up Daku Rd, into Struandale Rd into Spondo Str into Uitenhage Rd via Despatch then join Algoa Rd turn into Drostdy Str into Constitution Rd taxi rank, Uitenhage and return via Kwamagxaki Ralo Str then Koyana Str into Njoli Rd to Njoli Square taxi rank.
- 7.1.1.9. Port Elizabeth (Origin), Port Elizabeth (Destination) ecbrcwd428(3100NP3100NP00045875)From NU2 taxi rank, Motherwell turn into Ngonyama Rd, then into Maku Rd into Addo Rd into NU2, turn left to city off ramp M4 to Sidon Str into Darling Str into Govan Mbeki Ave, turn into Cawood Str, North End and return via the same route.

 AOECWDLB1550 2) SINDILE JEFFREY MKALIPI 34 7505056684088 not available New OL GRAHAMSTOWN TAXI ASSOCIATION 7 LINK STREET, GRAHAMSTOWN, GRAHAMSTOWN, 6140 	 4535 EXT.7, JOZA LOCATION, GRAHAMSTOWN, 6140 GRAHAMSTOWN TAXI ASSOCIATION 1 x 15 (Seating) Gazette Number: PE 12 (16 Mar 2019) 	
7.1.) Proposed List of Routes7.1.1.) Minibus taxi-type service		

- 7.1.1.1. Grahamstown (Origin), Grahamstown (Destination) ecbrcwd09890(31006E31006E00205287)From Link Street Taxi Rank, Grahamstown, join Beaufort Street and turn to Cradock Road to Riebeeck East Taxi Rank (drop off and pick up) and return via the same route.
- 7.1.1.2. Grahamstown (Origin), Grahamstown (Destination) ecbrcwd086(31006E31006E00045447)1. From Queen Str taxi rank into Chapel Str into Beaufort Str and Raglan Rd into Albert Rd into "A" Street into Kenya into "B" Street into "D" Street then into Newtown Extension into Raglan Rd and return via the same route.

From Queen Str taxi rank into Chapel Str into Beaufort Str and Raglan Rd into Albert Rd into Mandela Rd -Tantyi, turn into Ncame Str, Joza into Sani Str, Extension 5, 6, 7 and 8, then turn into Vellem Str into Nompondo and return via the same route.

From Queen Str taxi rank into Chapel Str into Beaufort Str and Raglan Rd into Albert Rd into "B" Street into "D" Street then into Newtown Extension into Raglan Rd and return via the same route.

- 7.1.1.3. Grahamstown (Origin), Alicedale (Destination) ecbrcwd0989(31006E31000C00205274)From Link Street Taxi Rank, Grahamstown join Beaufort Street, join N2 to Nonzwakazi Taxi, Alicedale (drop off and pick up) and return via the same route
- 7.1.1.4. Grahamstown (Origin), Grahamstown (Grahamstown) (Destination) ecbrcwd0986(31006E32008300201546)From Queens Street, join Beaufort Street, Raglan Road via Vukani Location, Kenya, "B" Street, "D" Street, Newtown Extension join Raglan Road and return on the same route.
- 7.1.1.5. Grahamstown (Origin), Grahamstown (Grahamstown) (Destination) ecbrcwd0985(31006E32008300201545)From Queen Street Taxi Rank, join High Street, Elliff Street, via Hoegenoeg, Extension 10 and return on the same route.
- 7.1.1.6. Grahamstown (Origin), Keiskammahoek (Destination) ecbrcwd097(31006E31009D10045459)From taxi rank, Link str, Grahamstown via Beaufort str via Raglan rd onto N2 freeway via Peddie via King William's Town onto the R63 then onto R62 to Keiskamma Hoek taxi rank (pick up & drop off) and return via the same route.
- 7.1.1.7. Grahamstown (Origin), Johannesburg Taxi Rank (Destination) ecbrcwd096(31006E1000Z310045458)From taxi rank, Link str, Grahamstown via Beaufort str via Raglan rd onto N2 freeway via Fort Beaufort via Seymore via Whittlesea, Queenstown via Jamestown via Aliwal North via Rouxville, via Bloemfontein proceed to Park Station taxi rank, Johannesburg (pick up & drop off) and return via the same route.
- 7.1.1.8. Grahamstown (Origin), Khayelitsha (Khayelitsha) (Destination) ecbrcwd088(31006E4200P910045449)From taxi rank, Link str, Grahamstown into Beaufort str onto N2 freeway via Colchester via Port Elizabeth via Hankey via Humansdorp via N2 Freeway via Kwanothula taxi rank, Plettenberg Bay (pick up & drop off) via taxi rank into Nielson Str, Knysna (pick up & drop off) via Thembalethu taxi rank, George (pick up & drop off) via Kwanonqaba taxi rank, Mossel Bay (pick up & drop off) proceed to Khayelitsha taxi rank, Cape Town (pick up & drop off) and return via the same route.
- 7.1.1.9. Grahamstown (Origin), Motherwell (Nelson Mandela Rural) (Destination) ecbrcwd087(31006E3200JS10045448)From taxi rank, Link str, Grahamstown into Beaufort str onto N2 freeway via Colchester to Ngxungxu taxi rank, Ngonyama str, Motherwell, Port Elizabeth (pick up & drop off) and return via the same route.

1) AOECWDLB1550	2) VI WENDILE 7203186051085
35	

- 4) not available New OI
- 6) Humansdorp Taxi Association P.O Box 1359, Humansdorp, Gazette Number: PE 12 (16 Mar 2019) Humansdorp, 6300
- 3) PO BOX 1359, Humansdorp, HUMANSDORP, 6300 Humansdorp Taxi Association 5) 1 x 6 (Seating)

7.1.) Proposed List of Routes

- 7.1.1.) Minibus taxi-type service
- 7.1.1.1. Humansdorp (Origin), Noupoort (Destination) ecbrcwd115(3100889100FO10045484)From Humansdorp taxi rank onto N2 via Port Elizabeth onto R32 via Cookhouse onto N10 via Cradock via Middleburg proceed to Silvertown taxi rank, Noupoort (pick up & drop off) and return via the same route.
- 7.1.1.2. Humansdorp (Origin), Port Shepstone (Destination) ecbrcwd113(3100882100HE10045476)From Humansdorp taxi rank onto the N2 via Port Elizabeth via Grahamstown via Bisho via Butterworth via Umtata via Mount Frere via Bizana to Sgodini taxi rank, Port Shepstone (pick up & drop off) and return via the same route.
- 7.1.1.3. Humansdorp (Origin), Pietersburg (Destination) ecbrcwd112(3100885100H410045475)From Humansdorp taxi rank onto the N2 via Port Elizabeth via Grahamstown via Fort Beaufort onto N5 via Queenstown via Aliwal North (pick up & drop off) via Bloemfontein onto N1 via Kroonstad via. Pretoria (pick up & drop off) proceed to Moria taxi rank, Pietersburg (pick up & drop off) and return via the same route.
- 7.1.1.4. Humansdorp (Origin), Khayelitsha (Khayelitsha) (Destination) ecbrcwd109(3100884200P910045472)From Humansdorp taxi rank, Voortrekker rd onto the R102 via Clarkson taxi rank (pick up & drop off) via Witelsbos shelters (pick up & drop off) via Thornham & Sundrift shelters (pick up & drop off) via Stormriver Post Office (pick up & drop off) via Boskor Factory Entrance (pick up & drop off) via Witcher factory, Coldstream (pick up & drop off) and then left onto the N2 Freeway via the Toll Gate via Kwanokuthula taxi rank, Plettenberg Bay (drop off) via Knysna taxi rank in Nelson street (drop off) via Thembalethu taxi rank, George (drop off) via Kwanongaba taxi rank, Mossel Bay (drop off) to Khavelitsha taxi rank, Cape Town (drop off) and return via the same route.

CONTINUES ON PAGE 1154 - PART 10



Government Gazette Staatskoerant REPUBLIC OF SOUTH AFRICA REPUBLIEK VAN SUID AFRIKA

		Vol. 645	15 March Maart 20)19	No. 42300	
		P	ART 10 OF ⁻	10		
				ISSN 1682-5		
Q		N.B. The Government not be held responsib "Hard Copies" or " submitted for publ	ble for the quality of Electronic Files"	9 771682	4 5 8 4 0 0 3	2300
	AIDS	6 HELPLINE: (0800-0123-22			

- 7.1.1.5. Humansdorp (Origin), East London Taxi City Rank (Destination) ecbrcwd106(31008830013F10045469)From Humansdorp taxi rank, Voortrekker rd onto the N2 Freeway via Port Elizabeth, via Colchester, via Alexandria, via Port Alfred taxi rank (Main road)(pick up & drop off) to East London City taxi rank (drop off & pick up) and return via the same route.
- 7.1.1.6. Humansdorp (Origin), Griffin Street Taxi Rank (Port Elizabeth) (Destination) ecbrcwd104(310088320AG910045467)From Humansdorp taxi rank, Voortrekker rd onto the R102 via Jeffreys Bay, Friendly Grocer (pick up & drop off) then onto the N2 Freeway to Port Elizabeth onto Stanford rd, with stops at Cleary Park taxi rank (pick up & drop off), Livingstone Hospital (pick up & drop off), Mercantile Hospital (pick up & drop off) to Griffen Str taxi rank (pick up & drop off) and return via the same route.
- 7.1.1.7. Humansdorp (Origin), Jeffrey's Bay (Destination) ecbrcwd101(31008831008Y00045464)From Humansdorp taxi rank, Voortrekker rd onto the R102 proceed to the Friendly Grocer taxi rank, Jeffreys Bay (pick up & drop off) and return via the same route.
- 7.1.1.8. Humansdorp (Origin), St Francis Bay (Destination) ecbrcwd100(3100883100JP00045463)From Humansdorp taxi rank, Voortrekker rd, into main rd, via the Kwanomzamo township (pick up & drop off Main road) proceed to China Camp taxi rank, St Francis Bay (pick up & drop off) and return via the same route.

1) AOECWDLB1550 2) VI WENDILE 7203186051085 36	 PO BOX 1359, Humansdorp, HUMANSDORP, 6300 Humansdorp Taxi Association
4) not available New OL	5) 1 x 6 (Seating)
6) Humansdorp Taxi Association P.O Box 1359, Humansdorp,	Gazette Number: PE 12 (16 Mar 2019)
Humansdorp, 6300	

7.1.) Proposed List of Routes

7.1.1.) Minibus taxi-type service

- 7.1.1.1. Humansdorp (Origin), Noupoort (Destination) ecbrcwd115(3100889100FO10045484)From Humansdorp taxi rank onto N2 via Port Elizabeth onto R32 via Cookhouse onto N10 via Cradock via Middleburg proceed to Silvertown taxi rank, Noupoort (pick up & drop off) and return via the same route.
- 7.1.1.2. Humansdorp (Origin), Port Shepstone (Destination) ecbrcwd113(3100882100HE10045476)From Humansdorp taxi rank onto the N2 via Port Elizabeth via Grahamstown via Bisho via Butterworth via Umtata via Mount Frere via Bizana to Sgodini taxi rank, Port Shepstone (pick up & drop off) and return via the same route.
- 7.1.1.3. Humansdorp (Origin), Pietersburg (Destination) ecbrcwd112(3100885100H410045475)From Humansdorp taxi rank onto the N2 via Port Elizabeth via Grahamstown via Fort Beaufort onto N5 via Queenstown via Aliwal North (pick up & drop off) via Bloemfontein onto N1 via Kroonstad via. Pretoria (pick up & drop off) proceed to Moria taxi rank, Pietersburg (pick up & drop off) and return via the same route.
- 7.1.1.4. Humansdorp (Origin), Khayelitsha (Khayelitsha) (Destination) ecbrcwd109(3100884200P910045472)From Humansdorp taxi rank, Voortrekker rd onto the R102 via Clarkson taxi rank (pick up & drop off) via Witelsbos shelters (pick up & drop off) via Thornham & Sundrift shelters (pick up & drop off) via Stormriver Post Office (pick up & drop off) via Boskor Factory Entrance (pick up & drop off) via Witcher factory, Coldstream (pick up & drop off) and then left onto the N2 Freeway via the Toll Gate via Kwanokuthula taxi rank, Plettenberg Bay (drop off) via Knysna taxi rank in Nelson street (drop off) via Thembalethu taxi rank, George (drop off) via Kwanonqaba taxi rank, Mossel Bay (drop off) to Khayelitsha taxi rank, Cape Town (drop off) and return via the same route.
- 7.1.1.5. Humansdorp (Origin), East London Taxi City Rank (Destination) ecbrcwd106(31008830013F10045469)From Humansdorp taxi rank, Voortrekker rd onto the N2 Freeway via Port Elizabeth, via Colchester, via Alexandria, via Port Alfred taxi rank (Main road)(pick up & drop off) to East London City taxi rank (drop off & pick up) and return via the same route.
- 7.1.1.6. Humansdorp (Origin), Griffin Street Taxi Rank (Port Elizabeth) (Destination) ecbrcwd104(310088320AG910045467)From Humansdorp taxi rank, Voortrekker rd onto the R102 via Jeffreys Bay, Friendly Grocer (pick up & drop off) then onto the N2 Freeway to Port Elizabeth onto Stanford rd, with stops at Cleary Park taxi rank (pick up & drop off), Livingstone Hospital (pick up & drop off), Mercantile Hospital (pick up & drop off) to Griffen Str taxi rank (pick up & drop off) and return via the same route.
- 7.1.1.7. Humansdorp (Origin), Jeffrey's Bay (Destination) ecbrcwd101(31008831008Y00045464)From Humansdorp taxi rank, Voortrekker rd onto the R102 proceed to the Friendly Grocer taxi rank, Jeffreys Bay (pick up & drop off) and return via the same route.
- 7.1.1.8. Humansdorp (Origin), St Francis Bay (Destination) ecbrcwd100(3100883100JP00045463)From Humansdorp taxi rank, Voortrekker rd, into main rd, via the Kwanomzamo township (pick up & drop off Main road) proceed to China Camp taxi rank, St Francis Bay (pick up & drop

off) and return via the same route.

1) AOECWDLB1550 2) MLUNGISWA MPANDA 78051061120843) 81 GOLF CURSE, HUMANSDORP, HUMANSDORP, 6300 Humansdorp Taxi Association 37 4) not available New OL 5) 1 x 6 (Seating) 6) Humansdorp Taxi Association P.O Box 1359, Humansdorp, Gazette Number: PE 12 (16 Mar 2019) Humansdorp, 6300 7.1.) Proposed List of Routes 7.1.1.) Minibus taxi-type service 7.1.1.1. Humansdorp (Origin), St Francis Bay (Destination) - ecbrcwd100(3100883100JP00045463)From Humansdorp taxi rank, Voortrekker rd, into main rd, via the Kwanomzamo township (pick up & drop off Main road) proceed to China Camp taxi rank, St Francis Bay (pick up & drop off) and return via the same route. 7.1.1.2. Humansdorp (Origin), East London Taxi City Rank (Destination) - ecbrcwd106(31008830013F10045469)From Humansdorp taxi rank, Voortrekker rd onto the N2 Freeway via Port Elizabeth, via Colchester, via Alexandria, via Port Alfred taxi rank (Main road)(pick up & drop off) to East London City taxi rank (drop off & pick up) and return via the same route 7.1.1.3. Humansdorp (Origin), Khayelitsha (Khayelitsha) (Destination) - ecbrcwd109(3100884200P910045472)From Humansdorp taxi rank, Voortrekker rd onto the R102 via Clarkson taxi rank (pick up & drop off) via Witelsbos shelters (pick up & drop off) via Thornham & Sundrift shelters (pick up & drop off) via Stormriver Post Office (pick up & drop off) via Boskor Factory Entrance (pick up & drop off) via Witcher factory, Coldstream (pick up & drop off) and then left onto the N2 Freeway via the Toll Gate via Kwanokuthula taxi rank, Plettenberg Bay (drop off) via Knysna taxi rank in Nelson street (drop off) via Thembalethu taxi rank, George (drop off) via Kwanonqaba taxi rank, Mossel Bay (drop off) to Khayelitsha taxi rank, Cape Town (drop off) and return via the same route. 7.1.1.4. Humansdorp (Origin), Pietersburg (Destination) - ecbrcwd112(3100885100H410045475)From Humansdorp taxi rank onto the N2 via Port Elizabeth via Grahamstown via Fort Beaufort onto N5 via Queenstown via Aliwal North (pick up & drop off) via Bloemfontein onto N1 via Kroonstad via. Pretoria (pick up & drop off) proceed to Moria taxi rank, Pietersburg (pick up & drop off) and return via the same route. 7.1.1.5. Humansdorp (Origin), Port Shepstone (Destination) - ecbrcwd113(3100882100HE10045476)From Humansdorp taxi rank onto the N2 via Port Elizabeth via Grahamstown via Bisho via Butterworth via Umtata via Mount Frere via Bizana to Sqodini taxi rank, Port Shepstone (pick up & drop off) and return via the same route. 7.1.1.6. Humansdorp (Origin), Middelburg - EC (Destination) - ecbrcwd114(3100883100DM10045477)From Humansdorp taxi rank onto R102 onto R62 via Kareedouw via Misgund via Uniondale onto N9 via Aberdeen via Graaff-Reinet to Thembalethu taxi rank, Middleburg (pick up & drop off) and return via the same route. 7.1.1.7. Humansdorp (Origin), Noupoort (Destination) - ecbrcwd115(3100889100FO10045484)From Humansdorp taxi rank onto N2 via Port Elizabeth onto R32 via Cookhouse onto N10 via Cradock via Middleburg proceed to Silvertown taxi rank, Noupoort (pick up & drop off) and return via the same route. 7.1.1.8. Humansdorp (Origin), Oudtshoorn (Destination) - ecbrcwd116(3100884100GA10045485)From Humansdorp taxi rank onto R102 onto R62 via Kareedouw via Joubertina via Avontuur onto R29 to Unieplein taxi rank, Oudtshoorn (pick up & drop off) and return via the same route.

 AOECWDLB1550 2) NHLANHLA DENNIS SHOZI 39 8005115059082 not available New OL Humansdorp Taxi Association P.O Box 1359, Humansdorp, Humansdorp, 6300 	 3) 3826 GOLF COURSE, KWANOMZAMO, HUMANSDORP, 6300 Humansdorp Taxi Association 5) 1 x 6 (Seating) Gazette Number: PE 12 (16 Mar 2019)

7.1.) Proposed List of Routes

7.1.1.) Minibus taxi-type service

- 7.1.1.1. Humansdorp (Origin), St Francis Bay (Destination) ecbrcwd100(3100883100JP00045463)From Humansdorp taxi rank, Voortrekker rd, into main rd, via the Kwanomzamo township (pick up & drop off Main road) proceed to China Camp taxi rank, St Francis Bay (pick up & drop off) and return via the same route.
- 7.1.1.2. Humansdorp (Origin), East London Taxi City Rank (Destination) ecbrcwd106(31008830013F10045469)From Humansdorp taxi rank, Voortrekker rd onto the N2 Freeway via Port Elizabeth, via Colchester, via Alexandria, via Port Alfred taxi rank (Main road)(pick up & drop off) to East London City taxi rank (drop off & pick up) and return via the same

route.

- 7.1.1.3. Humansdorp (Origin), Khayelitsha (Khayelitsha) (Destination) ecbrcwd109(3100884200P910045472)From Humansdorp taxi rank, Voortrekker rd onto the R102 via Clarkson taxi rank (pick up & drop off) via Witelsbos shelters (pick up & drop off) via Thornham & Sundrift shelters (pick up & drop off) via Stormriver Post Office (pick up & drop off) via Boskor Factory Entrance (pick up & drop off) via Witcher factory, Coldstream (pick up & drop off) and then left onto the N2 Freeway via the Toll Gate via Kwanokuthula taxi rank, Plettenberg Bay (drop off) via Knysna taxi rank in Nelson street (drop off) via Thembalethu taxi rank, George (drop off) via Kwanonqaba taxi rank, Mossel Bay (drop off) to Khayelitsha taxi rank, Cape Town (drop off) and return via the same route.
- 7.1.1.4. Humansdorp (Origin), Pietersburg (Destination) ecbrcwd112(3100885100H410045475)From Humansdorp taxi rank onto the N2 via Port Elizabeth via Grahamstown via Fort Beaufort onto N5 via Queenstown via Aliwal North (pick up & drop off) via Bloemfontein onto N1 via Kroonstad via. Pretoria (pick up & drop off) proceed to Moria taxi rank, Pietersburg (pick up & drop off) and return via the same route.
- 7.1.1.5. Humansdorp (Origin), Port Shepstone (Destination) ecbrcwd113(3100882100HE10045476)From Humansdorp taxi rank onto the N2 via Port Elizabeth via Grahamstown via Bisho via Butterworth via Umtata via Mount Frere via Bizana to Sgodini taxi rank, Port Shepstone (pick up & drop off) and return via the same route.
- 7.1.1.6. Humansdorp (Origin), Middelburg EC (Destination) ecbrcwd114(3100883100DM10045477)From Humansdorp taxi rank onto R102 onto R62 via Kareedouw via Misgund via Uniondale onto N9 via Aberdeen via Graaff-Reinet to Thembalethu taxi rank, Middleburg (pick up & drop off) and return via the same route.
- 7.1.1.7. Humansdorp (Origin), Noupoort (Destination) ecbrcwd115(3100889100FO10045484)From Humansdorp taxi rank onto N2 via Port Elizabeth onto R32 via Cookhouse onto N10 via Cradock via Middleburg proceed to Silvertown taxi rank, Noupoort (pick up & drop off) and return via the same route.
- 7.1.1.8. Humansdorp (Origin), Oudtshoorn (Destination) ecbrcwd116(3100884100GA10045485)From Humansdorp taxi rank onto R102 onto R62 via Kareedouw via Joubertina via Avontuur onto R29 to Unieplein taxi rank, Oudtshoorn (pick up & drop off) and return via the same route.

 AOECWDLB155 40 not available 6) 	0 2) JODY GEORGE RITZENBERG 9309075071080 New OL	 3) 14 Wynford Crescent, Salsonville, PORT ELIZABETH, 6059 5) 1 x 15 (Seating) Gazette Number: PE 12 (16 Mar 2019)
7.1.) Proposed List 7.1.1.) Charter serv		
	ndela Metropolitan area (Origin), Nelson Ma	andela Metropolitan area (Destination) -

ECBRCWDCHART001(3100P03100P000128167)FROM POINTS SITUATED WITHIN THE NELSON MANDELA METROPOLITAN AREA OF PORT ELIZABETH TO POINTS SITUATED WITHIN THE REPUBLIC OF SOUTH AFRICA AND RETURN.

1) AOECWDLB1550 2) SIYABONGA MAHASHE 8505106202088) 6945 Fort Calata street, Ocean view, Jeffreys Bay, 6330 54

4) not available New OL6)

5) 1 x 6 (Seating) Gazette Number: PE 12 (16 Mar 2019)

7.1.) Proposed List of Routes

7.1.1.) Charter service

7.1.1.1. Jeffrey's Bay (Origin), Jeffrey's Bay (Destination) - ECBRCWDCHART019(31008Y31008Y00128337)FROM POINTS SITUATED WITHIN THE KOUGA MUNICIPAL AREA OF JEFFREYS BAY TO POINTS SITUATED WITHIN THE REPUBLIC OF SOUTH AFRICA AND RETURN

1) AOECWDLB1550 2) RANDOLPH PATRICK JONAS 62 5802215133087	 7 Bunting Crescent, Cotswold, PORT ELIZABETH, 6045
4) not available New OL	5) 1 x 4 (Seating)
6)	Gazette Number: PE 12 (16 Mar 2019)
7	.1.) Proposed List of Routes	
7	.1.1.) Metered taxi	

7.1.1.1. Area of Operation - FROM POINTS SITUATED WITHIN THE NELSON MANDELA METROPOLITAN AREA OF PORT ELIZABETH TO POINTS SITUATED WITHIN THE PROVINCE OF THE EASTERN CAPE AND RETURN. -ECBRCWDMCAB002(ECECBRCWDMCAB0128722)FROM POINTS SITUATED WITHIN THE NELSON MANDELA METROPOLITAN AREA OF PORT ELIZABETH TO POINTS SITUATED WITHIN THE PROVINCE OF THE EASTERN CAPE AND RETURN.

1) AOE0 65	CWDLB1550	2) LITTLE AMBASSA (PTY) LTD 2015399		L3) 106 ALBERT R0 6070	DAD, WALMER, PORT ELIZABETH,	
4) not a	vailable	New OL		5) 1 x 4 (Seating)		
6)				Gazette Number:	PE 12 (16 Mar 2019)	
,	oposed List o Educational ⁻					
7.1.1.1.	ECBRCWD		H00297250)PRE SC	CHOOL CHILDRÉN	Destination) - FROM WALMER AND WALMER LOCATION AND RETURN VIA SAME ROUTE.	1
 1) AOE0 69	CWDLB1550	2) FUNDILE BOYCE 7	912225199081		REET, NU9 MOTHERWELL, PORT 11 PORT ELIZABETH UNCEDO ASSOCIATION	
4) not a		New OL		5) 1 x 15 (Seating)		
		H UNCEDO SERVICE T in street, Port Elizabeth,		Gazette Number:	PE 12 (16 Mar 2019)	
,	oposed List o Minibus taxi-					
7.1.1.1.	Motherwell	urn into Ngonyama Rd,	thèn into Maku Rd ir	nto Addo Rd into NU	00NP00045875)From NU2 taxi rank, 2, turn left to city off ramp M4 to Sidon Str return via the same route.	
7.1.1.2.	Motherwell i Langenhove	nto Ngonyama Rd into M	/laku Rd into Áddo F William Moffett Rd ir	Rd onto the N2 turn l	00NP00045881)From Ngonyama taxi rank, eft to Kempston Rd off ramp up CJ proceed till end of the Road at the Chinese	
7.1.1.3.	Kwazakhele	up Daku Rd, into Strua into Constitution Rd taxi	ndale Rd into Spond	lo Str into Uitenhage	.900045876)From Njoli Square taxi rank, Rd via Despatch then join Algoa Rd turn into xaki Ralo Str then Koyana Str into Njoli Rd to	
7.1.1.4.	ecbrcwd443 Ntshekisa R up) via Knys Mosselbay,	d, into Uitenhage Rd on sna, Nelson Str taxi rank Bill Jeffrey Dr taxi rank (v via Somerset West pro	399)From Njoli taxi r to the N2 , via Huma (drop off & pick up) drop off & pick up) v	ank, Kwazakhele alo ansdorp, via Plettenk via George, Cradoc ria Riversdale, via Ri	stination) - ond Daku Rd, into Struandale Rd, into berg Bay, Skosana taxi rank, (drop off & pick k Str taxi rank (drop off & pick up) via viersonderend, via Swellendam, via Caledon Town (drop off & pick up) and return via the	3
7.1.1.5.	ecbrcwd444 onto the N2 via Aliwal N proceed to t Noupoort, vi	(3209UO12059J100459 Freeway, then onto the orth, via Rouxville, via S he Park Station taxi ran	01)From Njoli taxi ra R67 via Whittlesea t mithfield, via Redder , Johannesburg (dro ck then onto the N1	ank, Kwazakhele dov taxi rank (drop off & rsburg, via Bloemfor op off & pick up) and 0 via Cookhouse, via	esburg South) (Destination) - wn Daku Rd then onto the M17 into Addo Rd pick up) via Queenstown, turn onto the N6 tein, via Kroonstad, via Ventersburg then return via Colesburg, onto the N9, via a Paterson, onto the N2, into Addo Rd, onto	
7.1.1.6.	Njoli taxi rar Alexandria t	ik, Kwazakhele down Da axi rank (drop off & pick	aku Rd then onto the up) via Kenton-on-s	e M17 into Addo Rd o ea taxi rank (drop of	cbrcwd445(3209UO31004U10045902)From onto the N2 via Ncanaha onto the R72 via f & pick up) via Port Alfred taxi rank (drop off nd return via the same route.	
7.1.1.7.	taxi rank, Kv	vazakhele down Daku R	d then onto the M17	into Addo Rd onto t	d448(3209UO3100LI10045905)From Njoli he N2 via Grahamstown, Raglan Str taxi Iliam's Town, Market Square taxi rank (drop	

off & pick up) via Komga via Butterworth, Grubb Str taxi rank (drop off & pick up) then via Idutywa to Eagle Str taxi rank, Umtata (drop off & pick up) and return via the same route.

- 7.1.1.8. Port Elizabeth (Origin), Port Elizabeth (Destination) ecbrcwd435(3100NP3100NP00045884)From Ngonyama taxi rank, Motherwell into Ngonyama Rd into Maku Rd into Addo Rd onto the N2 turn left to Kempston Rd off ramp up CJ Langenhoven Rd turn left to Greenacres Shopping Complex taxi rank and return via the same Route
- 7.1.1.9. Port Elizabeth (Origin), Port Elizabeth (Destination) ecbrcwd434(3100NP3100NP00045883)From Ngonyama taxi rank, Motherwell into Ngonyama Rd into Maku Rd into Addo Rd onto the N2 turn left to city off ramp M4 turn left to Humewood then into University Rd proceed to UPE Entrance, Summerstrand (drop off only) and return via the same route.
- AOECWDLB1550 2) LIFA WEBB MAFANI 9307125784082 70
 3) 79 INDWE STREET, MOTHERWELL, PORT ELIZABETH, 6211 PORT ELIZABETH UNCEDO SERVICE TAXI ASSOCIATION
 not available New OL
 5) 1 x 15 (Seating)
 PORT ELIZABETH UNCEDO SERVICE TAXI ASSOCIATION
 Gazette Number: PE 12 (16 Mar 2019) P.O. Box 145, Main street, Port Elizabeth, 6001

7.1.) Proposed List of Routes

- 7.1.1.) Minibus taxi-type service
- 7.1.1.1. Port Elizabeth (Origin), Port Elizabeth (Destination) ecbrcwd435(3100NP3100NP00045884)From Ngonyama taxi rank, Motherwell into Ngonyama Rd into Maku Rd into Addo Rd onto the N2 turn left to Kempston Rd off ramp up CJ Langenhoven Rd turn left to Greenacres Shopping Complex taxi rank and return via the same Route
- 7.1.1.2. Njoli Square (Nelson Mandela Rural) (Origin), Umtata (Destination) ecbrcwd448(3209UO3100L110045905)From Njoli taxi rank, Kwazakhele down Daku Rd then onto the M17 into Addo Rd onto the N2 via Grahamstown, Raglan Str taxi rank (drop off & pick up) via Peddie taxi rank (drop off & pick up) via King William's Town, Market Square taxi rank (drop off & pick up) via Komga via Butterworth, Grubb Str taxi rank (drop off & pick up) then via Idutywa to Eagle Str taxi rank, Umtata (drop off & pick up) and return via the same route.
- 7.1.1.3. Njoli Square (Nelson Mandela Rural) (Origin), Khayelitsha (Khayelitsha) (Destination)
 - ecbrcwd443(3209UO4200P910045899)From Njoli taxi rank, Kwazakhele alond Daku Rd, into Struandale Rd, into Ntshekisa Rd, into Uitenhage Rd onto the N2, via Humansdorp, via Plettenberg Bay, Skosana taxi rank, (drop off & pick up) via Knysna, Nelson Str taxi rank (drop off & pick up) via George, Cradock Str taxi rank (drop off & pick up) via Mosselbay, Bill Jeffrey Dr taxi rank (drop off & pick up) via Riversdale, via Riviersonderend, via Swellendam, via Caledon, via Grabouw via Somerset West proceed to the Khayelitsha taxi rank, Cape Town (drop off & pick up) and return via the same route.
- 7.1.1.4. Njoli Square (Nelson Mandela Rural) (Origin), Johannesburg Other (Johannesburg South) (Destination) ecbrcwd444(3209UO12059J10045901)From Njoli taxi rank, Kwazakhele down Daku Rd then onto the M17 into Addo Rd onto the N2 Freeway, then onto the R67 via Whittlesea taxi rank (drop off & pick up) via Queenstown, turn onto the N6 via Aliwal North, via Rouxville, via Smithfield, via Reddersburg, via Bloemfontein, via Kroonstad, via Ventersburg then proceed to the Park Station taxi rank, Johannesburg (drop off & pick up) and return via Colesburg, onto the N9, via Noupoort, via Middelburg, via Cradock then onto the N10 via Cookhouse, via Paterson, onto the N2, into Addo Rd, onto M17 then into Daku Rd to Njoli taxi rank, Kwazakhele, Port Elizabeth.
- 7.1.1.5. Njoli Square (Nelson Mandela Rural) (Origin), East London (Destination) ecbrcwd445(3209UO31004U10045902)From Njoli taxi rank, Kwazakhele down Daku Rd then onto the M17 into Addo Rd onto the N2 via Ncanaha onto the R72 via Alexandria taxi rank (drop off & pick up) via Kenton-on-sea taxi rank (drop off & pick up) via Port Alfred taxi rank (drop off & pick up) proceed to North Str taxi rank, East London (drop off & pick up) and return via the same route.
- 7.1.1.6. Port Elizabeth (Origin), Uitenhage (Destination) ecbrcwd429(3100NP3100L900045876)From Njoli Square taxi rank, Kwazakhele up Daku Rd, into Struandale Rd into Spondo Str into Uitenhage Rd via Despatch then join Algoa Rd turn into Drostdy Str into Constitution Rd taxi rank, Uitenhage and return via Kwamagxaki Ralo Str then Koyana Str into Njoli Rd to Njoli Square taxi rank.
- 7.1.1.7. Port Elizabeth (Origin), Port Elizabeth (Destination) ecbrcwd433(3100NP3100NP00045881)From Ngonyama taxi rank, Motherwell into Ngonyama Rd into Maku Rd into Addo Rd onto the N2 turn left to Kempston Rd off ramp up CJ Langenhoven Rd into Cape Rd into William Moffett Rd into Buffelsfontein Rd proceed till end of the Road at the Chinese Shop (Mount Pleasant) and return via the same route.
- 7.1.1.8. Port Elizabeth (Origin), Port Elizabeth (Destination) ecbrcwd434(3100NP3100NP00045883)From Ngonyama taxi rank, Motherwell into Ngonyama Rd into Maku Rd into Addo Rd onto the N2 turn left to city off ramp M4 turn left to Humewood then into University Rd proceed to UPE Entrance, Summerstrand (drop off only) and return via the same route.
- 7.1.1.9. Port Elizabeth (Origin), Port Elizabeth (Destination) ecbrcwd428(3100NP3100NP00045875)From NU2 taxi rank, Motherwell turn into Ngonyama Rd, then into Maku Rd into Addo Rd into NU2, turn left to city off ramp M4 to Sidon Str

into Darling Str into Govan Mbeki Ave, turn into Cawood Str, North End and return via the same route.

- 1) AOECWDLB1550 2) Nombeko Patricia Zonke 7902121246086) 16 Nkwenta Street, Zwide, Port Elizabeth, 6201 PORT 71 ELIZABETH UNCEDO SERVICE TAXI ASSOCIATION
 - New OL 5) 1 x 15 (Seating)
- 6) PORT ELIZABETH UNCEDO SERVICE TAXI ASSOCIATION Gazette Number: PE 12 (16 Mar 2019) P.O. Box 145, Main street, Port Elizabeth, 6001
- 7.1.) Proposed List of Routes

4) not available

- 7.1.1.) Minibus taxi-type service
- 7.1.1.1. Port Elizabeth (Origin), Port Elizabeth (Destination) ecbrcwd428(3100NP3100NP00045875)From NU2 taxi rank, Motherwell turn into Ngonyama Rd, then into Maku Rd into Addo Rd into NU2, turn left to city off ramp M4 to Sidon Str into Darling Str into Govan Mbeki Ave, turn into Cawood Str, North End and return via the same route.
- 7.1.1.2. Port Elizabeth (Origin), Port Elizabeth (Destination) ecbrcwd434(3100NP3100NP00045883)From Ngonyama taxi rank, Motherwell into Ngonyama Rd into Maku Rd into Addo Rd onto the N2 turn left to city off ramp M4 turn left to Humewood then into University Rd proceed to UPE Entrance, Summerstrand (drop off only) and return via the same route.
- 7.1.1.3. Port Elizabeth (Origin), Port Elizabeth (Destination) ecbrcwd433(3100NP3100NP00045881)From Ngonyama taxi rank, Motherwell into Ngonyama Rd into Maku Rd into Addo Rd onto the N2 turn left to Kempston Rd off ramp up CJ Langenhoven Rd into Cape Rd into William Moffett Rd into Buffelsfontein Rd proceed till end of the Road at the Chinese Shop (Mount Pleasant) and return via the same route.
- 7.1.1.4. Port Elizabeth (Origin), Uitenhage (Destination) ecbrcwd429(3100NP3100L900045876)From Njoli Square taxi rank, Kwazakhele up Daku Rd, into Struandale Rd into Spondo Str into Uitenhage Rd via Despatch then join Algoa Rd turn into Drostdy Str into Constitution Rd taxi rank, Uitenhage and return via Kwamagxaki Ralo Str then Koyana Str into Njoli Rd to Njoli Square taxi rank.
- 7.1.1.5. Njoli Square (Nelson Mandela Rural) (Origin), Johannesburg Other (Johannesburg South) (Destination) ecbrcwd444(3209UO12059J10045901)From Njoli taxi rank, Kwazakhele down Daku Rd then onto the M17 into Addo Rd onto the N2 Freeway, then onto the R67 via Whittlesea taxi rank (drop off & pick up) via Queenstown, turn onto the N6 via Aliwal North, via Rouxville, via Smithfield, via Reddersburg, via Bloemfontein, via Kroonstad, via Ventersburg then proceed to the Park Station taxi rank, Johannesburg (drop off & pick up) and return via Colesburg, onto the N9, via Noupoort, via Middelburg, via Cradock then onto the N10 via Cookhouse, via Paterson, onto the N2, into Addo Rd, onto M17 then into Daku Rd to Njoli taxi rank, Kwazakhele, Port Elizabeth.
- 7.1.1.6. Njoli Square (Nelson Mandela Rural) (Origin), East London (Destination) ecbrcwd445(3209UO31004U10045902)From Njoli taxi rank, Kwazakhele down Daku Rd then onto the M17 into Addo Rd onto the N2 via Ncanaha onto the R72 via Alexandria taxi rank (drop off & pick up) via Kenton-on-sea taxi rank (drop off & pick up) via Port Alfred taxi rank (drop off & pick up) proceed to North Str taxi rank, East London (drop off & pick up) and return via the same route.
- 7.1.1.7. Njoli Square (Nelson Mandela Rural) (Origin), Umtata (Destination) ecbrcwd448(3209UO3100L110045905)From Njoli taxi rank, Kwazakhele down Daku Rd then onto the M17 into Addo Rd onto the N2 via Grahamstown, Raglan Str taxi rank (drop off & pick up) via Peddie taxi rank (drop off & pick up) via King William's Town, Market Square taxi rank (drop off & pick up) via Komga via Butterworth, Grubb Str taxi rank (drop off & pick up) then via Idutywa to Eagle Str taxi rank, Umtata (drop off & pick up) and return via the same route.
- 7.1.1.8. Port Elizabeth (Origin), Port Elizabeth (Destination) ecbrcwd435(3100NP3100NP00045884)From Ngonyama taxi rank, Motherwell into Ngonyama Rd into Maku Rd into Addo Rd onto the N2 turn left to Kempston Rd off ramp up CJ Langenhoven Rd turn left to Greenacres Shopping Complex taxi rank and return via the same Route
- 7.1.1.9. Njoli Square (Nelson Mandela Rural) (Origin), Khayelitsha (Khayelitsha) (Destination) ecbrcwd443(3209UO4200P910045899)From Njoli taxi rank, Kwazakhele alond Daku Rd, into Struandale Rd, into Ntshekisa Rd, into Uitenhage Rd onto the N2, via Humansdorp, via Plettenberg Bay, Skosana taxi rank, (drop off & pick up) via Knysna, Nelson Str taxi rank (drop off & pick up) via George, Cradock Str taxi rank (drop off & pick up) via Mosselbay, Bill Jeffrey Dr taxi rank (drop off & pick up) via Riversdale, via Riviersonderend, via Swellendam, via Caledon, via Grabouw via Somerset West proceed to the Khayelitsha taxi rank, Cape Town (drop off & pick up) and return via the same route.

1) AOECWDLB1550	2) SIBUSISO HLATYWAYO 86061562330			STREET, KWAZAKHELE, PORT D5 PORT ELIZABETH UNCEDO
12			, -	
			SERVICE TAXI	ASSOCIATION
4) not available	New OL	5)	1 x 15 (Seating)	
6) PORT ELIZABETH	LUNCEDO SERVICE TAXI ASSOCIATION	Ga	zette Number	PE 12 (16 Mar 2019)

6) PORT ELIZABETH UNCEDO SERVICE TAXI ASSOCIATION Gazette Number: PE 12 (16 Mar 2019) P O Box 145 Main street Port Flizabeth 6001

7.1.) Proposed List of Routes

7.1.1.) Minibus taxi-type service

- 7.1.1.1. Port Elizabeth (Origin), Port Elizabeth (Destination) ecbrcwd435(3100NP3100NP00045884)From Ngonyama taxi rank, Motherwell into Ngonyama Rd into Maku Rd into Addo Rd onto the N2 turn left to Kempston Rd off ramp up CJ Langenhoven Rd turn left to Greenacres Shopping Complex taxi rank and return via the same Route
- 7.1.1.2. Njoli Square (Nelson Mandela Rural) (Origin), Khayelitsha (Khayelitsha) (Destination) ecbrcwd443(3209UO4200P910045899)From Njoli taxi rank, Kwazakhele alond Daku Rd, into Struandale Rd, into Ntshekisa Rd, into Uitenhage Rd onto the N2, via Humansdorp, via Plettenberg Bay, Skosana taxi rank, (drop off & pick up) via Knysna, Nelson Str taxi rank (drop off & pick up) via George, Cradock Str taxi rank (drop off & pick up) via Mosselbay, Bill Jeffrey Dr taxi rank (drop off & pick up) via Riversdale, via Riviersonderend, via Swellendam, via Caledon, via Grabouw via Somerset West proceed to the Khayelitsha taxi rank, Cape Town (drop off & pick up) and return via the same route.
- 7.1.1.3. Njoli Square (Nelson Mandela Rural) (Origin), Umtata (Destination) ecbrcwd448(3209UO3100L110045905)From Njoli taxi rank, Kwazakhele down Daku Rd then onto the M17 into Addo Rd onto the N2 via Grahamstown, Raglan Str taxi rank (drop off & pick up) via Peddie taxi rank (drop off & pick up) via King William's Town, Market Square taxi rank (drop off & pick up) via Komga via Butterworth, Grubb Str taxi rank (drop off & pick up) then via Idutywa to Eagle Str taxi rank, Umtata (drop off & pick up) and return via the same route.
- 7.1.1.4. Njoli Square (Nelson Mandela Rural) (Origin), Johannesburg Other (Johannesburg South) (Destination) ecbrcwd444(3209UO12059J10045901)From Njoli taxi rank, Kwazakhele down Daku Rd then onto the M17 into Addo Rd onto the N2 Freeway, then onto the R67 via Whittlesea taxi rank (drop off & pick up) via Queenstown, turn onto the N6 via Aliwal North, via Rouxville, via Smithfield, via Reddersburg, via Bloemfontein, via Kroonstad, via Ventersburg then proceed to the Park Station taxi rank, Johannesburg (drop off & pick up) and return via Colesburg, onto the N9, via Noupoort, via Middelburg, via Cradock then onto the N10 via Cookhouse, via Paterson, onto the N2, into Addo Rd, onto M17 then into Daku Rd to Njoli taxi rank, Kwazakhele, Port Elizabeth.
- 7.1.1.5. Njoli Square (Nelson Mandela Rural) (Origin), East London (Destination) ecbrcwd445(3209UO31004U10045902)From Njoli taxi rank, Kwazakhele down Daku Rd then onto the M17 into Addo Rd onto the N2 via Ncanaha onto the R72 via Alexandria taxi rank (drop off & pick up) via Kenton-on-sea taxi rank (drop off & pick up) via Port Alfred taxi rank (drop off & pick up) proceed to North Str taxi rank, East London (drop off & pick up) and return via the same route.
- 7.1.1.6. Port Elizabeth (Origin), Port Elizabeth (Destination) ecbrcwd433(3100NP3100NP00045881)From Ngonyama taxi rank, Motherwell into Ngonyama Rd into Maku Rd into Addo Rd onto the N2 turn left to Kempston Rd off ramp up CJ Langenhoven Rd into Cape Rd into William Moffett Rd into Buffelsfontein Rd proceed till end of the Road at the Chinese Shop (Mount Pleasant) and return via the same route.
- 7.1.1.7. Port Elizabeth (Origin), Port Elizabeth (Destination) ecbrcwd434(3100NP3100NP00045883)From Ngonyama taxi rank, Motherwell into Ngonyama Rd into Maku Rd into Addo Rd onto the N2 turn left to city off ramp M4 turn left to Humewood then into University Rd proceed to UPE Entrance, Summerstrand (drop off only) and return via the same route.
- 7.1.1.8. Port Elizabeth (Origin), Port Elizabeth (Destination) ecbrcwd428(3100NP3100NP00045875)From NU2 taxi rank, Motherwell turn into Ngonyama Rd, then into Maku Rd into Addo Rd into NU2, turn left to city off ramp M4 to Sidon Str into Darling Str into Govan Mbeki Ave, turn into Cawood Str, North End and return via the same route.
- 7.1.1.9. Port Elizabeth (Origin), Uitenhage (Destination) ecbrcwd429(3100NP3100L900045876)From Njoli Square taxi rank, Kwazakhele up Daku Rd, into Struandale Rd into Spondo Str into Uitenhage Rd via Despatch then join Algoa Rd turn into Drostdy Str into Constitution Rd taxi rank, Uitenhage and return via Kwamagxaki Ralo Str then Koyana Str into Njoli Rd to Njoli Square taxi rank.
- AOECWDLB1550 2) C. MAJOLA 9201106007086 73
 8320 SALAMNTU STREET, KWAZAKHELE, PORT ELIZABETH, 6205 PORT ELIZABETH UNCEDO SERVICE TAXI ASSOCIATION
 not available New OL
 PORT ELIZABETH UNCEDO SERVICE TAXI ASSOCIATION
 Sox 145, Main street, Port Elizabeth, 6001

7.1.) Proposed List of Routes

7.1.1.) Minibus taxi-type service

7.1.1.1. Port Elizabeth (Origin), Port Elizabeth (Destination) - ecbrcwd433(3100NP3100NP00045881)From Ngonyama taxi rank, Motherwell into Ngonyama Rd into Maku Rd into Addo Rd onto the N2 turn left to Kempston Rd off ramp up CJ Langenhoven Rd into Cape Rd into William Moffett Rd into Buffelsfontein Rd proceed till end of the Road at the Chinese Shop (Mount Pleasant) and return via the same route.

- 7.1.1.2. Port Elizabeth (Origin), Port Elizabeth (Destination) ecbrcwd428(3100NP3100NP00045875)From NU2 taxi rank, Motherwell turn into Ngonyama Rd, then into Maku Rd into Addo Rd into NU2, turn left to city off ramp M4 to Sidon Str into Darling Str into Govan Mbeki Ave, turn into Cawood Str, North End and return via the same route.
- 7.1.1.3. Port Elizabeth (Origin), Uitenhage (Destination) ecbrcwd429(3100NP3100L900045876)From Njoli Square taxi rank, Kwazakhele up Daku Rd, into Struandale Rd into Spondo Str into Uitenhage Rd via Despatch then join Algoa Rd turn into Drostdy Str into Constitution Rd taxi rank, Uitenhage and return via Kwamagxaki Ralo Str then Koyana Str into Njoli Rd to Njoli Square taxi rank.
- 7.1.1.4. Njoli Square (Nelson Mandela Rural) (Origin), Khayelitsha (Khayelitsha) (Destination) ecbrcwd443(3209UO4200P910045899)From Njoli taxi rank, Kwazakhele alond Daku Rd, into Struandale Rd, into Ntshekisa Rd, into Uitenhage Rd onto the N2, via Humansdorp, via Plettenberg Bay, Skosana taxi rank, (drop off & pick up) via Knysna, Nelson Str taxi rank (drop off & pick up) via George, Cradock Str taxi rank (drop off & pick up) via Mosselbay, Bill Jeffrey Dr taxi rank (drop off & pick up) via Riversdale, via Riviersonderend, via Swellendam, via Caledon, via Grabouw via Somerset West proceed to the Khayelitsha taxi rank, Cape Town (drop off & pick up) and return via the same route.
- 7.1.1.5. Njoli Square (Nelson Mandela Rural) (Origin), Johannesburg Other (Johannesburg South) (Destination) ecbrcwd444(3209UO12059J10045901)From Njoli taxi rank, Kwazakhele down Daku Rd then onto the M17 into Addo Rd onto the N2 Freeway, then onto the R67 via Whittlesea taxi rank (drop off & pick up) via Queenstown, turn onto the N6 via Aliwal North, via Rouxville, via Smithfield, via Reddersburg, via Bloemfontein, via Kroonstad, via Ventersburg then proceed to the Park Station taxi rank, Johannesburg (drop off & pick up) and return via Colesburg, onto the N9, via Noupoort, via Middelburg, via Cradock then onto the N10 via Cookhouse, via Paterson, onto the N2, into Addo Rd, onto M17 then into Daku Rd to Njoli taxi rank, Kwazakhele, Port Elizabeth.
- 7.1.1.6. Njoli Square (Nelson Mandela Rural) (Origin), East London (Destination) ecbrcwd445(3209UO31004U10045902)From Njoli taxi rank, Kwazakhele down Daku Rd then onto the M17 into Addo Rd onto the N2 via Ncanaha onto the R72 via Alexandria taxi rank (drop off & pick up) via Kenton-on-sea taxi rank (drop off & pick up) via Port Alfred taxi rank (drop off & pick up) proceed to North Str taxi rank, East London (drop off & pick up) and return via the same route.
- 7.1.1.7. Njoli Square (Nelson Mandela Rural) (Origin), Umtata (Destination) ecbrcwd448(3209UO3100L110045905)From Njoli taxi rank, Kwazakhele down Daku Rd then onto the M17 into Addo Rd onto the N2 via Grahamstown, Raglan Str taxi rank (drop off & pick up) via Peddie taxi rank (drop off & pick up) via King William's Town, Market Square taxi rank (drop off & pick up) via Komga via Butterworth, Grubb Str taxi rank (drop off & pick up) then via Idutywa to Eagle Str taxi rank, Umtata (drop off & pick up) and return via the same route.
- 7.1.1.8. Port Elizabeth (Origin), Port Elizabeth (Destination) ecbrcwd434(3100NP3100NP00045883)From Ngonyama taxi rank, Motherwell into Ngonyama Rd into Maku Rd into Addo Rd onto the N2 turn left to city off ramp M4 turn left to Humewood then into University Rd proceed to UPE Entrance, Summerstrand (drop off only) and return via the same route.
- 7.1.1.9. Port Elizabeth (Origin), Port Elizabeth (Destination) ecbrcwd435(3100NP3100NP00045884)From Ngonyama taxi rank, Motherwell into Ngonyama Rd into Maku Rd into Addo Rd onto the N2 turn left to Kempston Rd off ramp up CJ Langenhoven Rd turn left to Greenacres Shopping Complex taxi rank and return via the same Route

1) AOECWDLB1550 2) SIBUSISO NCALU 8605180554089 77

- 4) not available New OL
- 6) Western Suburbs Taxi Association Highfield Road Kempstone Motors, Port Elizabeth , Port Elizabeth , 6001
- 7.1.) Proposed List of Routes
- 7.1.1.) Minibus taxi-type service

 25 BERGEN VILLAS, MARNE AVENUE LORRAINE, PORT ELIZABETH, 6070 Western Suburbs Taxi Association
 1 x 15 (Seating)
 Gazette Number: PE 12 (16 Mar 2019)

- 7.1.1.1. COTTERELL (Korsten) (Origin), THORNHILL (Mount Croix) (Destination) ecbrcwd006(332I7O3329YE00045275)From taxi rank on the corner of Cottrell Str and Highfield Rd, Korsten into Cottrell Str into Durban Rd into Kempston Rd into Burt Dr into Disa Ave onto Freeway (N2) into Old Cape Rd, (or from taxi rank into Highfield Rd into Ablett Str into Standford Rd onto N2 Freeway into Old Cape Rd no pick up) via Linton Grange, Kabega Park, Rowallan Park to Kuyga taxi rank, Greenbushes proceed to St. Albans, to Witteklip(Woodridge School) proceed to Thornhill station (pick up & drop off) and return via the same route.
- 7.1.1.2. COTTERELL (Korsten) (Origin), Lorraine (Nelson Mandela Rural) (Destination) -

ecbrcwd005(332I7O3200E100045274)From taxi rank on the corner of Cottrell Str and Highfield Rd into Cottrell Str into Durban Rd into Kempston Rd into Burt Dr into Disa Ave onto Freeway (N2), (or from taxi rank into Highfield Rd into Ablett Str into Standford Rd onto N2 Freeway – no pick up), left turn-off to Kragga Kamma turn at robot in Circular dr into Van Eck Str into Luneville Rd into Kragga Kamma Rd onto Freeway (N2), into Disa Ave into Burt Dr into Kempston Rd into Durban Rd to taxi rank at the corner of Cottrell Str and Highfield rd, Korsten or Return from Luneville Rd into Van Eck Str into Pine Ave into William Moffett Expressway to Old Cape Rd into Langenhoven Dr into Kempston Rd into Gately Rd into Cottrell Str into taxi rank at the corner of Cottrell Str and Highfield Rd, Korsten.

7.1.1.3. COTTERELL (Korsten) (Origin), Kabega Park (Nelson Mandela Rural) (Destination) ecbrcwd004(332I7O3200E000045273)From taxi rank on the corner of Cottrell Str and Highfield Rd, Korsten into Cottrell Str into Durban Rd into Kempston Rd into Burt Dr into Disa Ave onto Freeway (N2), (or from taxi rank into Highfield Rd into Ablett Str into Standford Rd onto N2 Freeway – no pick up) into second turn-off into Samantha Rd into Frikkie Kotze Dr into Walker Dr (Sherwood area) into Devon Rd into Caledon Str into Headingley Rd into Penridge Rd into Delt Str into Avondale Rd, Kabega Park into Northumberland Ave into Old Cape Rd onto Freeway (N2) into Disa Ave into Burt Drive into Kempston Rd into Durban Rd into Cottrell Str into taxi rank on the corner of Cottrell Str and Highfield Road, Korsten.

7.1.1.4. COTTERELL (Korsten) (Origin), Draaifontein (Nelson Mandela Rural) (Destination) ecbrcwd003(332I363209U800045272)From taxi rank on the corner of Cottrell Str and Highfield Rd, Korsten into Cottrell Str into Durban Rd into Kempston Rd into Burt Dr into Disa Ave onto Freeway (N2), (or from taxi rank into Highfield Rd into Ablett Str into Standford Rd onto N2 Freeway – no pick up) left at turn-off to Kragga Kamma Rd, via Sunridge Park, Lorraine, Theescombe, Richmond, Lakeside, Colleen Glen to Seaview and Draaifontein area and return via the same route or

Return via Colleen Glen, Lakeside, Richmond, Theescombe, Lorraine, Sunridge Park into Kragga Kamma Rd onto Old Cape Road via Newton Park, Greenacres, down Langenhoven Dr into Kempston Rd into Durban Rd into Cottrell Str into taxi rank on the corner of Cottrell Str and Highfield Rd, Korsten.

- 7.1.1.5. Korsten (Nelson Mandela Rural) (Origin), Korsten (Nelson Mandela Rural) (Destination) ecbrcwd002(3200CY3200CY00045271)From taxi rank on the corner of Cottrell Str and Highfield Rd, Korsten into Cottrell Str into Durban Rd into Kempston Rd into Burt Dr into Disa Ave into Warbler Str (or from taxi rank into Highfield Rd into Ablett Str into Standford Rd onto N2 in Warbler Str – no pick up) to Westering area and return via Boshoff Str onto the Freeway (N2) into Disa Ave into Burt Drive into Kempston Rd into Durban Rd into Cottrell Str into the taxi rank on the corner of Cottrell Str and Highfield Road, Korsten.
- 7.1.1.6. Greenbushes (Nelson Mandela Rural) (Origin), Korsten (Nelson Mandela Rural) (Destination) ecbrcwd001(3209U33200CY00045270)From Kuyga taxi rank, Greenbushes into Old Cape Rd onto Freeway (N2), into Disa Ave into Burt Dr into Kempston Rd into Durban Rd, into Cottrell Str into taxi rank on the corner of Cottrell Str and Highfield Rd, Korsten and return via the same route.

1) AOECWDLB1550 78	2) SIBUSISO NCALU 8605180554089	PORT ELIZABE		IE,
4) not available	New OL	5) 1 x 60 (Seating)		
6)		Gazette Number:	PE 12 (16 Mar 2019)	
7.1.) Proposed List c 7.1.1.) Charter servi				
ECBRCWD	idela Metropolitan area (Origin), Nelson Mai CHART001(3100P03100P000128167)FRO LITAN AREA OF PORT ELIZABETH TO PC RN.	M POINTS SITUATE	D WITHIN THE NELSON MANDE	
1) AOECWDLB1550 85	2) XANAVIN LANCELOT VON BUCHENRODER 8107055061084	3) 45 Terblanch st 6020	reet, Gelvandale, PORT ELIZABET	Ή,
4) not available	New OL	5) 1 x 4 (Seating)		
6)		Gazette Number:	PE 12 (16 Mar 2019)	
7.1.) Proposed List c 7.1.1.) Metered taxi	of Routes			
,				
ELIZABETH ECBRCWD	Pration - FROM POINTS SITUATED WITHIN TO POINTS SITUATED WITHIN THE PRO MCAB002(ECECBRCWDMCAB0128722)F LITAN AREA OF PORT ELIZABETH TO PC RETURN.	OVINCE OF THE EA	STERN CAPE AND RETURN ATED WITHIN THE NELSON MAN	DELA
		2) 5620 DOSADV		Foot
93	2) JM MARTIN 7802245054087		STREET, AEROVILLE, Somerset E I LONG DISTANCE TAXI	_aəl,
				32

4) not available New OL

ASSOCIATION

```
5) 1 x 15 (Seating)
```

- 6) NORWICH LONG DISTANCE TAXI ASSOCIATION PO BOX Gazette Number: PE 12 (16 Mar 2019) 22078, MAIN STREET, PORT ELIZABETH, 6001
- 7.1.) Proposed List of Routes
- 7.1.1.) Minibus taxi-type service
- 7.1.1.1. Somerset East (Origin), Upington (Destination) ecbrcwd304(3100JI9100LS10045719)From taxi rank in Francis str into Worcester str onto R63 via Cookhouse station (pick up & drop off) via Beeren Str taxi rank, Cradock (pick up & drop off) via Middelburg station (pick up & drop off) onto the N10 via De Aar station (pick up & drop off) via Britstown via Prieska to Good Hope taxi rank, Upington (pick up & drop off) and return via the same route.
- 7.1.1.2. Somerset East (Origin), Port Elizabeth (Destination) ecbrcwd298(3100JI3100NP10045713)From taxi rank in Francis str into Worcester str onto R63 via Cookhouse station (pick up & drop off) onto N10 via Golden Valley bus shelter (pick up & drop off) via Middleton (pick up & drop off) via Alicedale taxi rank on the corner of Main rd and Ontspanning str (drop off & pick up) via Paterson bus shelters (pick up & drop off) via N2 into Colchester str into Colchester garage (pick up & drop off) onto Settlers Freeway to Norwich taxi rank, Strand str, Port Elizabeth (pick up & drop off) and return via the same route.
- 7.1.1.3. Somerset East (Origin), Cape Town CBD (City of Cape Town) (Destination) ecbrcwd299(3100JI4209SS10045714)From taxi rank in Francis str into Worcester str onto R63 via Cookhouse station (pick up & drop off) onto N10 via Golden Valley bus shelter (pick up & drop off) via Alicedale taxi rank on the corner of Main rd and Ontspanning str (drop off & pick up) via Paterson bus shelters (pick up & drop off) via N2 into Colchester str into Colchester garage (pick up & drop off) onto Settlers Freeway to Norwich taxi rank, Strand str, Port Elizabeth (pick up & drop off) proceed Elizabeth back onto the N2 via Humansdorp taxi rank (drop off & pick up) via New Horizons taxi rank, Plettenberg Bay (drop off & pick up) via Knysna taxi rank in Nelson str (drop off & pick up) via St. Marks Square taxi rank, George (drop off & pick up) via Mossel Bay taxi rank in Bill Jeffrey Dr (drop off & pick up) proceed to Belhar taxi rank on the corner of Alabama & Hanover Str, Cape Town (drop off & pick up) and return via the same route.
- 7.1.1.4. Somerset East (Origin), East London (Destination) ecbrcwd303(3100JI31004U10045718)From taxi rank in Francis str into Worcester str onto R63 via Cookhouse station (pick up & drop off) onto N10 via Bedford taxi rank (pick up & drop off) via Fort Beaufort taxi rank (pick up & drop off) via Alice taxi rank (pick up & drop off) via Forum taxi rank, Lookey Str, King William's Town (pick up & drop off) to East London city taxi rank (drop off & pick up) and return via the same route.
- 7.1.1.5. Somerset East (Origin), Middelburg EC (Destination) ecbrcwd302(3100JI3100DM10045717)From taxi rank in Francis str into Worcester str onto R63 via Cookhouse station (pick up & drop off) via Beeren str taxi rank, Cradock (drop off & pick up) to Middelburg taxi rank (drop off & pick up) and return via the same route.
- 7.1.1.6. Somerset East (Origin), Cape Town CBD (City of Cape Town) (Destination) ecbrcwd301(3100JI4209SS10045716)From taxi rank in Francis str into Worcester str onto R62 via Pearston taxi rank (drop off & pick up) onto R75 via taxi rank on corner of Narsing & Snowdrop Str, Graaff-Reinet (pick up & drop off) onto N9 via Jones str taxi rank, Aberdeen (pick up & drop off) onto R61 via Beaufort West via Leeugamka via Laingsburg via Touwsrivier via De Doorns via Worcester via Paarl proceed to Belhar taxi rank on the corner of Alabama & Hanover Str, Cape Town (pick up & drop off) and return via the same route.
- 7.1.1.7. Somerset East (Origin), Oudtshoorn (Destination) ecbrcwd300(3100Jl4100GA10045715)From taxi rank in Francis str into Worcester str onto R62 via Pearston taxi rank (drop off & pick up) onto R75 via taxi rank on corner of Narsing & Snowdrop Str, Graaff-Reinet (pick up & drop off) onto N9 via Jones str taxi rank, Aberdeen (pick up & drop off) via Dam str taxi rank, Willowmore (drop off & pick up) proceed to Oudtshoorn taxi rank (drop off & pick up) and return via the same route.
- 7.1.1.8. Somerset East (Origin), Somerset East (Destination) ecbrcwd296(3100JI3100JI00045711)From taxi rank in Francis str into First Ave, old location into Koffie str into Eight Ave, old location into into Glen Avon into Siyanxoba str into Nompumelelo into Hlungulu str into Zebra str and return via the same route.
- 7.1.1.9. Somerset East (Origin), Somerset East (Destination) ecbrcwd294(3100JI3100JI00045709)From taxi rank in Francis str into Worcester str into Henry str into Nel str into Paulet str into Kalelaway into Paulsmith into Fontein str into Mackay str into Paulet str into Pastorie str into January str and return via the same route.
- 7.1.1.1 Somerset East (Origin), Somerset East (Destination) ecbrcwd292(3100JI3100JI00045707)From taxi rank in Francis str into Worcester str into Charles str into old Suurberg rd into Coetzee dr into Perserverance str into Grace Cresc into Gemsbok str into Flamingo str into Porcupine str into Mossie str into Inyala str into Falcon str into Bossery str into Perserverance str into Coetzee str into Hope str into Bird dr into Carnation str into Petunia dr an return via the same route.

1) AOECWDLB1550 2) NV BAZI 6002010833085

3) 10766 Jali Str, KwaZakhele, PORT ELIZABETH, 6000

PORT ELIZABETH AND DISTRICTS TAXI

Gazette Number: PE 12 (16 Mar 2019)

ASSOCIATION

5) 1 x 15 (Seating)

95

- 4) not available New OL
- 6) PORT ELIZABETH AND DISTRICTS TAXI ASSOCIATION 801 CORNER HOUSE, MAIN STREET, PORT ELIZABETH, 6001
- 7.1.) Proposed List of Routes
- 7.1.1.) Minibus taxi-type service
- 7.1.1.1. Seyisi Square (Nelson Mandela Rural) (Origin), DURBAN (Korsten) (Destination) ecbrcwd024(3209UP332AQQ00045301)From Seyisi Square taxi rank, Kwazakhele along Seyisi Str into Maqanda Str into Moduka Str into Ntshekisa Str into Chase Str into Keeton Str into Rd into Standford Rd into Durban Road taxi rank, Korsten and return via the same route.
- 7.1.1.2. Griffin Street Taxi Rank (Port Elizabeth) (Origin), Humansdorp (Destination) ecbrcwd062(320AG931008810045366)From Griffin Str taxi rank Holland Str into Govan Mbeki Ave onto Settlers Freeway, onto N2 via R330 to Hankey Main Rd taxi rank (pick up & drop off) proceed R330 to Meerblock taxi rank, Jeffreys Bay (pick up & drop off) back onto R330 onto R102 to Humansdorp taxi rank (pick up & drop off) and return via R102 onto N2 to Griffen Str taxi rank, Port Elizabeth.
- 7.1.1.3. NGONYAMA (Motherwell) (Origin), Uitenhage (Destination) ecbrcwd059(332KSP3100L900045363)From Ngxungxu taxi rank, NU1, Ngonyama str, Motherwell along Ngoyama str into Maku rd into Addo rd onto M20 onto M6 Despatch rd into Durban rd taxi rank, Uitenhage (pick up & drop off) and return via the same route.
- 7.1.1.4. NJOLI (Kwazakhele) (Origin), Durban Metro (Destination) ecbrcwd056(332GEE21004R10045359)From Singlemen's Quarters taxi rank, Njoli Rd, Kwazakhele into Ntshekisa Str into Ferguson Rd into old Grahamstown rd onto N2 via Nanaga via Grahamstown via Peddie via King William's Town via Komga via Butterworth (drop off) via Idutywa (drop off), via Umtata Main rank, York rd (drop off & pick up) via Qumbu (drop off) via Mount Frere via Mount Ayliff via Kokstad via Hardin via Port Shepstone via Empangeni to Beria Str taxi rank, Durban (pick up & drop off) and return via the same route.
- 7.1.1.5. Griffin Street Taxi Rank (Port Elizabeth) (Origin), East London (Destination) ecbrcwd055(320AG931004U10045358)From Griffen Str taxi rank Holland Str into Govan Mbeki Avenue onto Settlers Freeway, N2 north via Colchester, via Grahamstown, via Beaufort Street taxi rank (drop off) via Peddie taxi rank (drop off) to Cathcart Str taxi rank, King William's Town (pick up & drop off) proceed onto N2 to Mdantsane, Qumza High Way taxi rank, East London (pick up & drop off) and return via the same route.
- 7.1.1.6. MKWENKWE (KwaDwesi) (Origin), Griffin Street Taxi Rank (Port Elizabeth) (Destination) ecbrcwd046(332EVB320AG900045349)From Mkwenkwe str taxi rank, Kwadwesi along Mkwenkwe str cross Uitenhage rd into Ralo str into Bethelsdorp rd into Uitenhage rd into Commercial rd into Govan Mbeki Ave into Griffen str taxi rank and return via the same route.
- 7.1.1.7. GOVAN MBEKI (PE-Central) (Origin), UPE (Urban) (Nelson Mandela Rural) (Destination) ecbrcwd042(332AG83209UN00045342)From Griffen str taxi rank, Holland Str into Govan Mbeki Ave onto Settlers freeway into Humewood Dr into 2nd Ave into College Campus, into 3rd Ave into Erasmus dr into Admirelity Dr into University Drive and turn at UPE Entrance and return via the same route.
- 7.1.1.8. NU6 Motherwell (Nelson Mandela Rural) (Origin), Griffin Street Taxi Rank (Port Elizabeth) (Destination) ecbrcwd038(3209UR320AG900045315)From NU6 taxi rank, Weza Str, Motherwell into Nzunga Str onto M17 into old Grahamstown Rd through Swartkops, onto N2 freeway through to Griffen Str taxi rank and return via M17 into Nzunga Str into Weza Str into Nyara str into Kaulela Str into Tyityaba Str into Nkcembe Str to Xhama str taxi rank, N12, Motherwell.

 1) AOECWDLB1550 96	2) NV BAZI 6002010833085		KwaZakhele, PORT ELIZABETH, 6000 TH AND DISTRICTS TAXI
not available	New OL	5) 1 x 15 (Seating))
,	H AND DISTRICTS TAXI ASSOCIATION DUSE, MAIN STREET, PORT ELIZABETH,	Gazette Number:	PE 12 (16 Mar 2019)
7.1.) Proposed List of	of Routes		
7.1.1.) Minibus taxi-	type service		

7.1.1.1. NU6 Motherwell (Nelson Mandela Rural) (Origin), Griffin Street Taxi Rank (Port Elizabeth) (Destination) ecbrcwd038(3209UR320AG900045315)From NU6 taxi rank, Weza Str, Motherwell into Nzunga Str onto M17 into old Grahamstown Rd through Swartkops, onto N2 freeway through to Griffen Str taxi rank and return via M17 into Nzunga Str into Weza Str into Nyara str into Kaulela Str into Tyityaba Str into Nkcembe Str to Xhama str taxi rank, N12, Motherwell.

- 7.1.1.2. Seyisi Square (Nelson Mandela Rural) (Origin), DURBAN (Korsten) (Destination) ecbrcwd024(3209UP332AQQ00045301)From Seyisi Square taxi rank, Kwazakhele along Seyisi Str into Maqanda Str into Moduka Str into Ntshekisa Str into Chase Str into Keeton Str into Rd into Standford Rd into Durban Road taxi rank, Korsten and return via the same route.
- 7.1.1.3. MKWENKWE (KwaDwesi) (Origin), Griffin Street Taxi Rank (Port Elizabeth) (Destination) ecbrcwd046(332EVB320AG900045349)From Mkwenkwe str taxi rank, Kwadwesi along Mkwenkwe str cross Uitenhage rd into Ralo str into Bethelsdorp rd into Uitenhage rd into Commercial rd into Govan Mbeki Ave into Griffen str taxi rank and return via the same route.
- 7.1.1.4. GOVAN MBEKI (PE-Central) (Origin), UPE (Urban) (Nelson Mandela Rural) (Destination) ecbrcwd042(332AG83209UN00045342)From Griffen str taxi rank, Holland Str into Govan Mbeki Ave onto Settlers freeway into Humewood Dr into 2nd Ave into College Campus, into 3rd Ave into Erasmus dr into Admirelity Dr into University Drive and turn at UPE Entrance and return via the same route.
- 7.1.1.5. NJOLI (Kwazakhele) (Origin), Durban Metro (Destination) ecbrcwd056(332GEE21004R10045359)From Singlemen's Quarters taxi rank, Njoli Rd, Kwazakhele into Ntshekisa Str into Ferguson Rd into old Grahamstown rd onto N2 via Nanaga via Grahamstown via Peddie via King William's Town via Komga via Butterworth (drop off) via Idutywa (drop off), via Umtata Main rank, York rd (drop off & pick up) via Qumbu (drop off) via Mount Frere via Mount Ayliff via Kokstad via Hardin via Port Shepstone via Empangeni to Beria Str taxi rank, Durban (pick up & drop off) and return via the same route.
- 7.1.1.6. Griffin Street Taxi Rank (Port Elizabeth) (Origin), East London (Destination) ecbrcwd055(320AG931004U10045358)From Griffen Str taxi rank Holland Str into Govan Mbeki Avenue onto Settlers Freeway, N2 north via Colchester, via Grahamstown, via Beaufort Street taxi rank (drop off) via Peddie taxi rank (drop off) to Cathcart Str taxi rank, King William's Town (pick up & drop off) proceed onto N2 to Mdantsane, Qumza High Way taxi rank, East London (pick up & drop off) and return via the same route.
- 7.1.1.7. Griffin Street Taxi Rank (Port Elizabeth) (Origin), Humansdorp (Destination) ecbrcwd062(320AG931008810045366)From Griffin Str taxi rank Holland Str into Govan Mbeki Ave onto Settlers Freeway, onto N2 via R330 to Hankey Main Rd taxi rank (pick up & drop off) proceed R330 to Meerblock taxi rank, Jeffreys Bay (pick up & drop off) back onto R330 onto R102 to Humansdorp taxi rank (pick up & drop off) and return via R102 onto N2 to Griffen Str taxi rank, Port Elizabeth.
- 7.1.1.8. NGONYAMA (Motherwell) (Origin), Uitenhage (Destination) ecbrcwd059(332KSP3100L900045363)From Ngxungxu taxi rank, NU1, Ngonyama str, Motherwell along Ngoyama str into Maku rd into Addo rd onto M20 onto M6 Despatch rd into Durban rd taxi rank, Uitenhage (pick up & drop off) and return via the same route.

´ 01	2) CLYDE PRINS 7802195096088 New OL	 3) 36 DE LA Fontein, Youngpark, PORT ELIZABETH, 6001 5) 1 x 4 (Seating)
6)		Gazette Number: PE 12 (16 Mar 2019)
7.1.) Proposed List o 7.1.1.) Metered taxi	fRoutes	
ELIZABETH ECBRCWDM	TO POINTS SITUATED WITHIN THE PRO //CAB002(ECECBRCWDMCAB0128722)FF ITAN AREA OF PORT ELIZABETH TO PO	THE NELSON MANDELA METROPOLITAN AREA OF PORT OVINCE OF THE EASTERN CAPE AND RETURN ROM POINTS SITUATED WITHIN THE NELSON MANDELA INTS SITUATED WITHIN THE PROVINCE OF THE EASTERN
1) AOECWDLB1551 73	2) WANDISWA SHWAYE 8905170298089	9.3) 4 Kondoa Flat , Rose street, Central, PORT ELIZABETH, 6001
4) not available	New OL	5) 1 x 4 (Seating)
6)		Gazette Number: PE 12 (16 Mar 2019)
7.1.) Proposed List o	fRoutes	

7.1.1.) Metered taxi

7.1.1.1. Area of Operation - FROM POINTS SITUATED WITHIN THE NELSON MANDELA METROPOLITAN AREA OF PORT ELIZABETH TO POINTS SITUATED WITHIN THE PROVINCE OF THE EASTERN CAPE AND RETURN. -ECBRCWDMCAB002(ECECBRCWDMCAB0128722)FROM POINTS SITUATED WITHIN THE NELSON MANDELA METROPOLITAN AREA OF PORT ELIZABETH TO POINTS SITUATED WITHIN THE PROVINCE OF THE EASTERN CAPE AND RETURN. 1) AOECWDLB1551 2) OLWETHU MNUKWA 8906011109089 3) 43 Norfolk street, sherwood, PORT ELIZABETH, 6025 81 4) not available New OL 5) 1 x 4 (Seating) Gazette Number: PE 12 (16 Mar 2019) 6) 7.1.) Proposed List of Routes 7.1.1.) Metered taxi 7.1.1.1. Area of Operation - FROM POINTS SITUATED WITHIN THE NELSON MANDELA METROPOLITAN AREA OF PORT ELIZABETH TO POINTS SITUATED WITHIN THE PROVINCE OF THE EASTERN CAPE AND RETURN. ECBRCWDMCAB002(ECECBRCWDMCAB0128722)FROM POINTS SITUATED WITHIN THE NELSON MANDELA METROPOLITAN AREA OF PORT ELIZABETH TO POINTS SITUATED WITHIN THE PROVINCE OF THE EASTERN CAPE AND RETURN. 1) AOECWDLB1551 2) TRIGRANIT (PTY) LTD 201214044507 3) 250 WALMER BOULEVARD, SOUTH END, PORT ELIZABETH, 6001 89 4) not available New OL 5) 1 x 3 (Seating) 6) Gazette Number: PE 12 (16 Mar 2019) 7.1.) Proposed List of Routes 7.1.1.) Metered taxi 7.1.1.1. Area of Operation - FROM POINTS SITUATED WITHIN THE NELSON MANDELA METROPOLITAN AREA OF PORT ELIZABETH TO POINTS SITUATED WITHIN THE PROVINCE OF THE EASTERN CAPE AND RETURN. ECBRCWDMCAB002(ECECBRCWDMCAB0128722)FROM POINTS SITUATED WITHIN THE NELSON MANDELA METROPOLITAN AREA OF PORT ELIZABETH TO POINTS SITUATED WITHIN THE PROVINCE OF THE EASTERN CAPE AND RETURN. 1) AOECWDLB1551 2) QHAMANI TOM 9610125161080 3) D307 Protea -Residence, university way Summerstrand, PORT ELIZABETH, 6001 99 4) not available New OL 5) 1 x 4 (Seating) Gazette Number: PE 12 (16 Mar 2019) 6) 7.1.) Proposed List of Routes 7.1.1.) Metered taxi 7.1.1.1. Area of Operation - FROM POINTS SITUATED WITHIN THE NELSON MANDELA METROPOLITAN AREA OF PORT ELIZABETH TO POINTS SITUATED WITHIN THE PROVINCE OF THE EASTERN CAPE AND RETURN. ECBRCWDMCAB002(ECECBRCWDMCAB0128722)FROM POINTS SITUATED WITHIN THE NELSON MANDELA METROPOLITAN AREA OF PORT ELIZABETH TO POINTS SITUATED WITHIN THE PROVINCE OF THE EASTERN CAPE AND RETURN. 1) AOECWDLB1552 2) THOKOZANI QOTOYI 8705066011087 3) P.O. BOX 1359, HUMANSDORP, 6300 Humansdorp 01 Taxi Association 4) not available New OL 5) 1 x 7 (Seating) 6) Humansdorp Taxi Association P.O Box 1359, Humansdorp, Gazette Number: PE 12 (16 Mar 2019) Humansdorp, 6300 7.1.) Proposed List of Routes 7.1.1.) Minibus taxi-type service 7.1.1.1. Jeffrey's Bay (Origin), Oudtshoorn (Destination) - ecbrcwd161(31008Y4100GA10045538)From Jeffreys Bay taxi rank onto R102 onto R62 via Kareedouw via Joubertina via Avontuur onto R29 to Unieplein taxi rank, Oudtshoorn (pick up & drop off) and return via the same route. 7.1.1.2. Jeffrey's Bay (Origin), Queenstown (Destination) - ecbrcwd155(31008Y3100HT10045531)From the Friendly Grocer taxi rank, Jeffreys Bay onto the N2 via Port Elizabeth via Grahamstown onto R67 via Fort Beaufort to the Corner House, Queenstown (pick up & drop off) and return via the same route. 7.1.1.3. Jeffrey's Bay (Origin), Humansdorp (Destination) - ecbrcwd149(31008Y31008800045524)From the Friendly Grocer taxi rank, Jeffreys Bay onto R102 to Humansdorp taxi rank (pick up & drop off) and return via the same route. 7.1.1.4. Jeffrey's Bay (Origin), Mosselbay (Destination) - ecbrcwd153(31008Y4100EE10045529)From the Friendly Grocer taxi 36

rank, Jeffreys Bay onto R102 via Humansdorp taxi rank (pick up & drop off) via Clarkson shelters (pick up & drop off) onto N2 via Stormsriver Post Office (pick up & drop off), via Kwanokuthula taxk rank, Plettenberg Bay (drop off)via Thembalethu taxi rank, George (drop off) to Kwanonqaba taxi rank, Mossel Bay (drop off) and return via the same route.

- 7.1.1.5. Jeffrey's Bay (Origin), Griffin Street Taxi Rank (Port Elizabeth) (Destination) ecbrcwd151(31008Y320AG910045526)From the Friendly Grocer taxi rank, Jeffreys Bay via Thornhill station (pick up & drop off) onto the N2 to Port Elizabeth onto Stanford Road with stops at Cleary Park taxi rank (pick up & drop off), Livingstone Hospital (pick up & drop off), Mercantile Hospital (pick up & drop off) to Griffen Str taxi rank (pick up & drop off) and return via the same route.
- 7.1.1.6. Jeffrey's Bay (Origin), Pietersburg (Destination) ecbrcwd157(31008Y5100H410045533)From Jeffreys Bay taxi rank onto the N2 via Port Elizabeth via Grahamstown via Fort Beaufort onto N5 via Queenstown via Aliwal North (pick up & drop off) via Bloemfontein onto N1 via Kroonstad via, Pretoria (pick up & drop off) proceed to Moria taxi rank, Pietersburg (pick up & drop off) and return via the same route.
- 7.1.1.7. Jeffrey's Bay (Origin), Noupoort (Destination) ecbrcwd160(31008Y9100FO10045536)From Jeffreys Bay taxi rank onto the R102 onto N2 via Port Elizabeth onto R32 via Cookhouse onto N10 via Cradock via Middleburg proceed to Silvertown taxi rank, Noupoort (pick up & drop off) and return via the same route.
- 7.1.1.8. Jeffrey's Bay (Origin), Middelburg EC (Destination) ecbrcwd159(31008Y3100DM10045535)From Jeffrey's Bay taxi rank onto R102 via Humansdorp taxi rank onto R62 via Kareedouw via Misgund via Uniondale onto N9 via Aberdeen via Graaff-Reinet to Thembalethu taxi rank, Middleburg (pick up & drop off) and return via the same route.
- 7.1.1.9. Jeffrey's Bay (Origin), Port Shepstone (Destination) ecbrcwd158(31008Y2100HE10045534)From Jeffreys Bay taxi rank onto the R102 onto the N2 via Port Elizabeth via Grahamstown via Bisho via Butterworth via Umtata via Mount Frere via Bizana to Sgodini taxi rank, Port Shepstone (pick up & drop off) and return via the same route.

1) AO 02	ECWDLB1552	2) CHARLTON AMBROSE BOLLIGELO 7704095194080	3) ERF271 Prinsva	ale, KLIPPLAAT, 6255
,	available	New OL	5) 1 x 7 (Seating)	
6)			Gazette Number:	PE 12 (16 Mar 2019)
,	Proposed List o			
7.1.1.)	Charter servio	ce		
7.1.1.1	WİTHIN THE	igin), Klipplaat (Destination) - ECBRCWDC E BEYERS NAUDE LOCAL MUNICIPAL A OF SOUTH AFRICA AND RETURN.	(1009U00128400)FROM POINTS SITUATED TO POINTS SITUATED WITHIN THE
1) AO	ECWDLB1552	2) NKULULEKO FAKU 7312256730088	3) 7310 BLADE N2	ZIMANDE STREET, OCEAN VIEW,

 04
 JEFFREY'S BAY, 6330 Humansdorp Taxi Association

 4) not available
 New OL

 6) Humansdorp Taxi Association P.O Box 1359, Humansdorp, Humansdorp, 6300
 Gazette Number:

7.1.) Proposed List of Routes

- 7.1.1.) Minibus taxi-type service
- 7.1.1.1. Jeffrey's Bay (Origin), Queenstown (Destination) ecbrcwd155(31008Y3100HT10045531)From the Friendly Grocer taxi rank, Jeffreys Bay onto the N2 via Port Elizabeth via Grahamstown onto R67 via Fort Beaufort to the Corner House, Queenstown (pick up & drop off) and return via the same route.
- 7.1.1.2. Jeffrey's Bay (Origin), Mosselbay (Destination) ecbrcwd153(31008Y4100EE10045529)From the Friendly Grocer taxi rank, Jeffreys Bay onto R102 via Humansdorp taxi rank (pick up & drop off) via Clarkson shelters (pick up & drop off) onto N2 via Stormsriver Post Office (pick up & drop off), via Kwanokuthula taxk rank, Plettenberg Bay (drop off)via Thembalethu taxi rank, George (drop off) to Kwanongaba taxi rank, Mossel Bay (drop off) and return via the same route.
- 7.1.1.3. Jeffrey's Bay (Origin), Port Shepstone (Destination) ecbrcwd158(31008Y2100HE10045534)From Jeffreys Bay taxi rank onto the R102 onto the N2 via Port Elizabeth via Grahamstown via Bisho via Butterworth via Umtata via Mount Frere via Bizana to Sgodini taxi rank, Port Shepstone (pick up & drop off) and return via the same route.
- 7.1.1.4. Jeffrey's Bay (Origin), Pietersburg (Destination) ecbrcwd157(31008Y5100H410045533)From Jeffrey's Bay taxi rank onto the N2 via Port Elizabeth via Grahamstown via Fort Beaufort onto N5 via Queenstown via Aliwal North (pick up & drop off) via Bloemfontein onto N1 via Kroonstad via, Pretoria (pick up & drop off) proceed to Moria taxi rank, Pietersburg (pick up & drop off) and return via the same route.

- 7.1.1.5. Jeffrey's Bay (Origin), Griffin Street Taxi Rank (Port Elizabeth) (Destination) ecbrcwd151(31008Y320AG910045526)From the Friendly Grocer taxi rank, Jeffreys Bay via Thornhill station (pick up & drop off) onto the N2 to Port Elizabeth onto Stanford Road with stops at Cleary Park taxi rank (pick up & drop off), Livingstone Hospital (pick up & drop off), Mercantile Hospital (pick up & drop off) to Griffen Str taxi rank (pick up & drop off) and return via the same route.
- 7.1.1.6. Jeffrey's Bay (Origin), Patensie (Destination) ecbrcwd150(31008Y3100GK00045525)From the Friendly Grocer taxi rank, Jeffreys Bay onto R102 to Humansdorp taxi rank (pick up & drop off) onto R330 via Hankey taxi rank (pick up & drop off) to Patensie taxi rank (pick up & drop off) and return via the same route.
- 7.1.1.7. Jeffrey's Bay (Origin), Humansdorp (Destination) ecbrcwd149(31008Y31008800045524)From the Friendly Grocer taxi rank, Jeffreys Bay onto R102 to Humansdorp taxi rank (pick up & drop off) and return via the same route.
- 7.1.1.8. Jeffrey's Bay (Origin), Noupoort (Destination) ecbrcwd160(31008Y9100FO10045536)From Jeffreys Bay taxi rank onto the R102 onto N2 via Port Elizabeth onto R32 via Cookhouse onto N10 via Cradock via Middleburg proceed to Silvertown taxi rank, Noupoort (pick up & drop off) and return via the same route.
- 3) 116 Mpongo Street, NU7 Motherwell, Port Elizabeth. 1) AOECWDLB1552 2) VK Makapela 6309285768080 6211 PORT ELIZABETH UNCEDO SERVICE TAXI 10 ASSOCIATION 5) 1 x 15 (Seating) 4) not available New OL 6) PORT ELIZABETH UNCEDO SERVICE TAXI ASSOCIATION Gazette Number: PE 12 (16 Mar 2019) P.O. Box 145, Main street, Port Elizabeth, 6001 7.1.) Proposed List of Routes 7.1.1.) Minibus taxi-type service 7.1.1.1. Port Elizabeth (Origin), Uitenhage (Destination) - ecbrcwd429(3100NP3100L900045876)From Njoli Square taxi rank, Kwazakhele up Daku Rd, into Struandale Rd into Spondo Str into Uitenhage Rd via Despatch then join Algoa Rd turn into Drostdy Str into Constitution Rd taxi rank, Uitenhage and return via Kwamagxaki Ralo Str then Koyana Str into Njoli Rd to Njoli Square taxi rank.
- 7.1.1.2. Port Elizabeth (Origin), Port Elizabeth (Destination) ecbrcwd430(3100NP3100NP00045877)From Kwalamani taxi rank, Kwazakhele into Koyana Str through to Spondo Str into Uitenhage Rd into Chase Str into Keeton Str into Lindsay Rd into Standford Rd into Harrower Rd to New Law Courts, North End and return via the same route.
- 7.1.1.3. Port Elizabeth (Origin), Port Elizabeth (Destination) ecbrcwd438(3100NP3100NP00045887)From Daku taxi rank, Kwazakhele into Daku Rd into Njoli Rd into Ntshekisa Rd into Mati Rd into Commercial Rd into Uitenhage Rd to Govan Mbeki Ave into Holland Str into Victoria Quay to Cawood Str taxi rank, North End and return via the same route.
- 7.1.1.4. Port Elizabeth (Origin), Port Elizabeth (Destination) ecbrcwd436(3100NP3100NP00045885)From Salamntu taxi rank, Kwazakhele into Daku Rd into Seyisi Str into Matomela through to Maqanda Str into Tshangana Str through to Ave A into Ferguson Rd into old Grahamstown Rd into Baxter Rd into Burman Rd through to M4 to Govan Mbeki Ave to Cawood Str taxi rank, North End and return via the same route.
- 7.1.1.5. Njoli Square (Nelson Mandela Rural) (Origin), Durban Metro (Destination) ecbrcwd441(3209UO21004R10045896)From Njoli taxi rank, Kwazakhele down Daku Rd then onto the M17 into Addo Rd onto the N2 via Grahamstown, Raglan Str taxi rank (drop off & pick up) via Peddie taxi rank (drop off & pick up) via King William's Town, Market Square taxi rank (drop off & pick up) via Butterworth, Grubb Str taxi rank (drop off & pick up) then via Idutywa, via Umtata, Eagle Str taxi rank (drop off & pick up) via Qumba, via Mount Frere, via Mount Ayliff, via Kokstad, via Hardin, via Port Shepstone, proceed to the Swintin Str taxi rank next to the Walmer Hostel, Durban (drop off & pick up) and return via the same route.
- 7.1.1.6. Port Elizabeth (Origin), Port Elizabeth (Destination) ecbrcwd439(3100NP3100NP00045893)From Kwapama taxi rank, Kwazakhele up Njoli Rd into Ntshekisa Rd through to Mati Rd into Commercial Rd into Uitenhage Main Rd then through Govan Mbeki Ave into Holland Str into Victoria Quay to Cawood Str taxi rank, North End and return via the same route.
- 7.1.1.7. Njoli Square (Nelson Mandela Rural) (Origin), Queenstown (Destination) ecbrcwd442(3209UO3100HT10045898)From Njoli taxi rank, Kwazakhele down Daku Rd then onto the M17 into Addo Rd onto the N2 via Grahamstown, Raglan Str taxi rank (drop off & pick up) turn back onto the N2, and join the R67, onto the R63 via Fort Beaufort, Camble Str taxi rank (drop off & pick up) via Seymore taxi rank (drop off & pick up) via Whittlesea taxi rank (drop off & pick up) proceed to the Victoria Rd city taxi rank, Queenstown (drop off & pick up) and return via the same route.
- 7.1.1.8. Njoli Square (Nelson Mandela Rural) (Origin), Khayelitsha (Khayelitsha) (Destination) ecbrcwd443(3209UO4200P910045899)From Njoli taxi rank, Kwazakhele alond Daku Rd, into Struandale Rd, into Ntshekisa Rd, into Uitenhage Rd onto the N2, via Humansdorp, via Plettenberg Bay, Skosana taxi rank, (drop off & pick up) via Knysna, Nelson Str taxi rank (drop off & pick up) via George, Cradock Str taxi rank (drop off & pick up) via Mosselbay, Bill Jeffrey Dr taxi rank (drop off & pick up) via Riversdale, via Riviersonderend, via Swellendam, via Caledon,

via Grabouw via Somerset West proceed to the Khayelitsha taxi rank, Cape Town (drop off & pick up) and return via the same route.

1) AOECWDLB1552 40	2) BEVERLEY CAROL PAGE 6901090262083	3) 06 Martins Way,	Westering, Port Elizabeth, 6025
 4) not available 6) 	New OL	5) 1 x 15 (Seating) Gazette Number:	PE 12 (16 Mar 2019)
7.1.) Proposed List of	of Routes		
7.1.1.) Charter serv			
ECBRCWD	ndela Metropolitan area (Origin), Nelson Mar CHART001(3100P03100P000128167)FROI LITAN AREA OF PORT ELIZABETH TO PC RN.	M POINTS SITUATE	D WITHIN THE NELSON MANDELA
 1) AOECWDLB1552 41	2) BEVERLEY CAROL PAGE 6901090262083	3) 06 Martins Way,	Westering, Port Elizabeth, 6025
4) not available	New OL	5) 1 x 15 (Seating)	
6)		Gazette Number:	PE 12 (16 Mar 2019)
7.1.) Proposed List of7.1.1.) Charter service			
ECBRCWD	ndela Metropolitan area (Origin), Nelson Mar CHART001(3100P03100P000128167)FROI LITAN AREA OF PORT ELIZABETH TO PC RN.	M POINTS SITUATE	D WITHIN THE NELSON MANDELA
 1) AOECWDLB1552	2) MANDLENKOSI KRELELE	3) 31 Madala Stree	t, New Brighton, PORT ELIZABETH,
46	8405075558083	6205 PORT ELIZ ASSOCIATION	ZABETH UNCEDO SERVICE TAXI
	New OL H UNCEDO SERVICE TAXI ASSOCIATION in street, Port Elizabeth, 6001	5) 1 x 15 (Seating) Gazette Number:	PE 12 (16 Mar 2019)
7.1.) Proposed List (7.1.1.) Minibus taxi-			
ecbrcwd443 Ntshekisa F up) via Knys Mosselbay,	sna, Nelson Str taxi rank (drop off & pick up) Bill Jeffrey Dr taxi rank (drop off & pick up) w via Somerset West proceed to the Khayeli	ank, Kwazakhele alo ansdorp, via Plettenb via George, Cradocl via Riversdale, via Ri	nd Daku Rd, into Struandale Rd, into erg Bay, Skosana taxi rank, (drop off & pick < Str taxi rank (drop off & pick up) via viersonderend, via Swellendam, via Caledon,
taxi rank, K rank (drop o off & pick u	e (Nelson Mandela Rural) (Origin), Umtata (I wazakhele down Daku Rd then onto the M17 off & pick up) via Peddie taxi rank (drop off & o) via Komga via Butterworth, Grubb Str taxi op off & pick up) and return via the same rout	7 into Addo Rd onto t pick up) via King Wi rank (drop off & pick	he N2 via Grahamstown, Raglan Str taxi Iliam's Town, Market Square taxi rank (drop
Njoli taxi rai Alexandria	e (Nelson Mandela Rural) (Origin), East Long nk, Kwazakhele down Daku Rd then onto the taxi rank (drop off & pick up) via Kenton-on-s proceed to North Str taxi rank, East London (e M17 into Addo Rd o sea taxi rank (drop of	onto the N2 via Ncanaha onto the R72 via f & pick up) via Port Alfred taxi rank (drop off
Motherwell	eth (Origin), Port Elizabeth (Destination) - ec into Ngonyama Rd into Maku Rd into Addo I en Rd turn left to Greenacres Shopping Com	Rd onto the N2 turn le	eft to Kempston Rd off ramp up CJ
	eth (Origin), Port Elizabeth (Destination) - ec into Ngonyama Rd into Maku Rd into Addo I		00NP00045883)From Ngonyama taxi rank, eft to city off ramp M4 turn left to Humewood

then into University Rd proceed to UPE Entrance, Summerstrand (drop off only) and return via the same route.

- 7.1.1.6. Port Elizabeth (Origin), Port Elizabeth (Destination) ecbrcwd433(3100NP3100NP00045881)From Ngonyama taxi rank, Motherwell into Ngonyama Rd into Maku Rd into Addo Rd onto the N2 turn left to Kempston Rd off ramp up CJ Langenhoven Rd into Cape Rd into William Moffett Rd into Buffelsfontein Rd proceed till end of the Road at the Chinese Shop (Mount Pleasant) and return via the same route.
- 7.1.1.7. Port Elizabeth (Origin), Port Elizabeth (Destination) ecbrcwd428(3100NP3100NP00045875)From NU2 taxi rank, Motherwell turn into Ngonyama Rd, then into Maku Rd into Addo Rd into NU2, turn left to city off ramp M4 to Sidon Str into Darling Str into Govan Mbeki Ave, turn into Cawood Str, North End and return via the same route.
- 7.1.1.8. Port Elizabeth (Origin), Uitenhage (Destination) ecbrcwd429(3100NP3100L900045876)From Njoli Square taxi rank, Kwazakhele up Daku Rd, into Struandale Rd into Spondo Str into Uitenhage Rd via Despatch then join Algoa Rd turn into Drostdy Str into Constitution Rd taxi rank, Uitenhage and return via Kwamagxaki Ralo Str then Koyana Str into Njoli Rd to Njoli Square taxi rank.
- 1) AOECWDLB1552 2) M.S Jack 5411255675088 47
- 4) not available New OL
- 6) Uitenhage and District Taxi Association PO Box 1330, Uitenhage , Uitenhage , 6230
- 7.1.) Proposed List of Routes
- 7.1.1.) Minibus taxi-type service

- 3) 321 MABANDLA ROAD, KWA NOBUHLE, UITENHAGE, 6229 Uitenhage and District Taxi Association
 5) 1 x 15 (Seating)
- 5) TX 15 (Seating)

Gazette Number: PE 12 (16 Mar 2019)

- 7.1.1.1. Uitenhage (Origin), Njoli Square (Nelson Mandela Rural) (Destination) ecbrcwd379(3100L93209UO00045817)From Durban Str Taxi Rank, Uitenhage into Durban Str into Algoa Rd via Despatch, join R75 into Ralo then into Koyana then into Njoli Square taxi rank and return via Daku Rd, Struandale Rd, Koyana Str and join R75 back to Durban Str Taxi Rank, Uitenhage.
- 7.1.1.2. Uitenhage (Origin), Uitenhage (Destination) ecbrcwd380(3100L93100L900045818)From Durban Str Taxi rank into Durban Str into Gibon Str into Kamesh Rd then turn into 24th Ave into Maduna Rd into 20th Ave, Tambo Village, then join 24th Ave and return via the same route.
- 7.1.1.3. Uitenhage (Origin), Despatch (Destination) ecbrcwd381(3100L931004700045819)From Durban Str taxi rank proceed into Algoa Rd pass Goodyear and Volkswagen factories pass the bridge and turn into Botha Rd into Main Rd, Despatch proceed across the robot into Azalia Park and turn back into Main Rd, Despatch proceed until turn into Handel Str into Berg Str into Bergsig Str proceed to Daleview pass Resevoir Hills proceed and turn into Lorrie Rd pass Kayamnandi Cemetary into Thobil Busakwe Str down to 4-way stop proceed into Fort Calata Str proceed pass Nomathamsanqa School into Nonthinga Str proceed to J Moroko Str join Busakwe Str into Chief Albert Luthuli Rd into Voortrekker Str into Botha Str proceed into Durban Str to Durban str taxi rank, Uitenhage.
- 7.1.1.4. Uitenhage (Origin), Umtata (Destination) ecbrcwd383(3100L93100L110045821)From Durban Str Taxi Rank, Uitenhage into Durban Str into Drostdy Rd into Caledon Str to Riebeeck Hoogte into Daniel Pienaar Rd into Addo Rd into Coega Rd join the N2 via Beaufort str taxi rank, Grahamstown (pick up & drop off) via Peddie (pick up & drop off) via Walker str taxi rank, King William's Town (pick up & drop off) via Main str, Bisho (pick up & drop off) via Butterworth via Main str, Komga (pick up & drop off) via Main str, Idutywa (pick up & drop off) straight into Mandela Dr into the taxi rank at York Rd, Umtata (pick up & drop off)and return via the same route.
- 7.1.1.5. Uitenhage (Origin), Graaff-Reinet (Destination) ecbrcwd384(3100L931006B10045822)From Durban Str Taxi Rank, Uitenhage into Durban Str into Market Str into Caledon Str into Church Str join Graaff-Reinet Rd onto the R75 via Bricks Field str, Jansenville (pick up & drop off) to Goedhals Square, Graaff-Reinet (pick up & drop off) and return via the same route.
- 7.1.1.6. Uitenhage (Origin), Uitenhage (Destination) ecbrcwd375(3100L93100L900045813)a) From Durban Str Taxi Rank into Durban Str into Magennis Str into MelBrookes Ave cross the bridge into Matanzima Rd into Ponana Tini Rd into Zinto Str cross Pityana Str into Mondile Rd, join Ponana Tini Rd again and return via the same route.

b) From Durban Str Taxi Rank into Durban Str into Magennis Str into MelBrookes Ave cross the bridge into Matanzima Rd into Ponana Tini Rd into Mondile rd into Pilani Ntsiko Rd into Ngeyakhe Str into 1st Ave into Pilani Ntsiko Rd into Lawrence Vingi Rd into Ponana Tini Rd and return via the same route.

c) From Durban Str Taxi Rank into Durban Str into Magennis Str into MelBrookes Ave cross the bridge into Matanzima Rd into Ponana Tini Rd into Mbengo Rd into Pilani Ntsiko Rd into Lawrence Vinqi into Ponana Tini Rd and return via the same route.

d) From Durban Str Taxi Rank into Durban Str into Magennis Str into MelBrooks Ave cross the bridge into

Matanzima Rd into Ponana Tini Rd into Mondile str into Makapa Str into Dlala Str into Ponana Tini Rd and return via the same route or

From Makapa Str into Nyanda Str into Nxarane Str cross Pityana Str into Ponana Tini Rd and return to Durban Str Taxi Rank.

7.1.1.7. Uitenhage (Origin), Uitenhage (Destination) - ecbrcwd376(3100L93100L900045814)a) From Durban Str Taxi Rank into Durban Str into Magennis Rd into MelBrooks Rd into Matanzima Rd into Kama Str into Ngangelizwe into Ndlambe into Potao Str into Tshiwo Str into Phalo Str into Khozi into Hlungulu into Hintsa into Phalo Str into Matanzima Rd into Nkulu Str into Siwasa Str into Siwani into Tyhulu Str into Rayi Str into Relu Str joining Bucwa Str into Kwinana Str into Lindani Cresc then into Mabandla Square and return via the same route.

b) From Durban Str Taxi Rank into Durban Str into Magennis Rd into Melbrooks Rd into Matanzima Rd into Mabandla Rd into Bantom Str cross Bucwa Str then cross Nkohli Str then cross Zolile Nogcazi Str down into Bantom to the end of Tyok's ville, then into Helen Joseph into Philemon Kona into Fundam into Bucwa into Kwinana into Lindani Cresc into Mabandla Square and return via the same route.

- 7.1.1.8. Uitenhage (Origin), Kirkwood (Destination) ecbrcwd377(3100L931009Q10045815)From Durban Str Taxi Rank, Uitenhage into lower Drostdy join Caledon into Church Str then Graaff-Reinet Rd, turn onto R75 to Moses Mabida taxi rank, Kirkwood (pick up & drop off) and return via the same route. Or alternatively via Addo taxi rank.
- 7.1.1.9. Uitenhage (Origin), Port Elizabeth (Destination) ecbrcwd378(3100L93100NP00045816)From Durban Str Taxi Rank, Uitenhage into Durban Str into Algoa Rd via Despatch join R75 then into Uitenhage Road via Kwamagxaki and Kwadwesi then into Govan Mbeki ave into Holland Str into Strand Str Taxi Rank, Port Elizabeth and return via the same route.

 1) AOECWDLB1552 48	2) YAMKELA LUVO MFUNEKO KOHLIWE 9210205690080	E3) 26 Vigne Road, ELIZABETH, 60	
not available	New OL	5) 1 x 4 (Seating)	
6)		Gazette Number:	PE 12 (16 Mar 2019)
7.1.) Proposed List of7.1.1.) Metered taxi	of Routes		
ELIZABETH ECBRCWD	eration - FROM POINTS SITUATED WITHIN I TO POINTS SITUATED WITHIN THE PRO MCAB002(ECECBRCWDMCAB0128722)FF LITAN AREA OF PORT ELIZABETH TO PO RETURN.	VINCE OF THE EAR ROM POINTS SITUA	STERN CAPE AND RETURN TED WITHIN THE NELSON MANDELA
 1) AOECWDLB1552 54	2) ANELE UNATHI NTSENDWANA 8401060909084	3) 12 Richmond co	urt, Cooper street, Richmond Hill, 6001
4) not available	New OL	5) 1 x 4 (Seating)	
6)		Gazette Number:	PE 12 (16 Mar 2019)
7.1.) Proposed List c	of Routes		
7.1.1.) Metered taxi			
ELIZABETH ECBRCWD	eration - FROM POINTS SITUATED WITHIN I TO POINTS SITUATED WITHIN THE PRO MCAB002(ECECBRCWDMCAB0128722)FF LITAN AREA OF PORT ELIZABETH TO PO RETURN.	VINCE OF THE EAR ROM POINTS SITUA	STERN CAPE AND RETURN TED WITHIN THE NELSON MANDELA
 1) AOECWDLB1552 55	2) MALIBONGWE TWANI 840522539108	83) 1 Owen Street,	Mount Croix, PORT ELIZABETH, 6001
4) not available	New OL	5) 1 x 4 (Seating)	
6)		Gazette Number:	PE 12 (16 Mar 2019)
7.1.) Proposed List of7.1.1.) Metered taxi	of Routes		
	eration - FROM POINTS SITUATED WITHIN I TO POINTS SITUATED WITHIN THE PRC		

ECBRCWDMCAB002(ECECBRCWDMCAB0128722)FROM POINTS SITUATED WITHIN THE NELSON MANDELA METROPOLITAN AREA OF PORT ELIZABETH TO POINTS SITUATED WITHIN THE PROVINCE OF THE EASTERN CAPE AND RETURN.

Gazette Number: PE 12 (16 Mar 2019)

 1) AOECWDLB1552
 2) MILLIA QALANE 8107200812084
 3) 3037 Vergenoeg, KwaNomzamo, HUMANSDORP, 6300

 4) not available
 New OL
 5) 1 x 6 (Seating)

6)

7.1.) Proposed List of Routes

7.1.1.) Charter service

7.1.1.1. Humansdorp (Origin), Humansdorp (Destination) - ECBRCWDCHART015(31008831008800128188)FROM POINTS SITUATED WITHIN THE KOUGA MUNICIPAL AREA OF HUMANSDORP TO POINTS SITUATED WITHIN THE REPUBLIC OF SOUTH AFRICA AND RETURN.

This gazette is also available free online at www.gpwonline.co.za

WARNING!!!

To all suppliers and potential suppliers of goods to the Government Printing Works

The Government Printing Works would like to warn members of the public against an organised syndicate(s) scamming unsuspecting members of the public and claiming to act on behalf of the Government Printing Works.

One of the ways in which the syndicate operates is by requesting quotations for various goods and services on a quotation form with the logo of the Government Printing Works. Once the official order is placed the syndicate requesting upfront payment before delivery will take place. Once the upfront payment is done the syndicate do not deliver the goods and service provider then expect payment from Government Printing Works.

Government Printing Works condemns such illegal activities and encourages service providers to confirm the legitimacy of purchase orders with GPW SCM, prior to processing and delivery of goods.

To confirm the legitimacy of purchase orders, please contact:

Anna-Marie du Toit (012) 748-6292 (Anna-Marie.DuToit@gpw.gov.za) and

Siraj Rizvi (012) 748-6380 (Siraj.Rizvi@gpw.gov.za)

Printed by and obtainable from the Government Printer, Bosman Street, Private Bag X85, Pretoria, 0001 Contact Centre Tel: 012-748 6200. eMail: info.egazette@gpw.gov.za Publications: Tel: (012) 748 6053, 748 6061, 748 6065